

# Government Gazette Staatskoerant

REPUBLIC OF SOUTH AFRICA REPUBLIEK VAN SUID-AFRIKA

Vol. 471

Pretoria, 10 September 2004

No. 26756





AIDS HELPLINE: 0800-0123-22 Prevention is the cure

# CROSS-BORDER ROAD TRANSPORT AGENCY

# APPLICATIONS FOR PERMITS

Particulars in respect of applications for permits as submitted to the Cross-Border Road Transport Agency, indicating, firstly, the reference number, and then-

(i) the name of the applicant and the name of the applicant's representative, if applicable;

(ii) the country of departure, destination and, where applicable, transit;

- (iii) the applicant's postal address or, in the case of a representative applying on behalf of the applicant, the representative's postal address;
- (iv) the number and type of vehicles, including the carrying capacity of each vehicle; and
- (v) a full route description

Particulars concerning any existing authorization of the applicant must be available for scrutiny at the offices of the Agency.

In terms of the regulation 3 of the Cross-Border Road Transport Agency Regulations, 1988, written representations supporting or opposing these applications must within 21 (twenty-one) days from the date of this publication be lodged by hand with or dispatched by registered post to the Regulatory Committee in five fold or lodged by hand with or dispatched by registered post to the applicant at his advertised address in single copy.

# HATFIELD

Address to which representations must be submitted: The Chief Executive Officer, PO Box 13105, Hatfield, 0028 and the respective applicant.

Full particulars in respect of each applicant are open to inspection at the Regulatory Committee, Parkfield Court, Park Street, Hatfield, Pretoria, 0028.

- O.P. 215989(2) AUTOPAX PASSENGER SERVICES (PTY) LTD I.N. 950086107 (3) Regions: Republic of South Africa/Zimbabwe/Zambia/Malawi (4) PO BOX 1907 PRETORIA 0001 (5) Renewal Permit(6) Permit: 176496/1 = 1 x 71 passenger Bus (Single Deck) - 815CTCGP Permit: 176522/1 = 1 x 71 passenger Bus (Single Deck) - 815CTCGP Permit: 176510/2 = 1 x 71 passenger Bus (Single Deck) - 815CTCGP(7) 1. RSA/Bulawayo: Passengers on a particular bus route and their personal effects from Johannesburg (Park City) via N1 to Pretoria (Bosman Station), Naboomspruit, Zebediela (Engen 1-stop), Potgietersrus, Pietersburg (Asmo Place), Louis Trichardt, Messina (Copper Motors) through the RSA/Zimbabwe border at Beit Bridge border post via Beit Bridge (Total Garage) and Gwanda (Total Garage) to Bulawayo (Cnr 12th Avenue and Robert Mugabe Avenue) and return to Johannesburg (Park City) via Gwanda (Total Garage) and Beit Bridge town (Total Garage) through the Zimbabwe/RSA border at Beit Bridge border post via Messina (Copper Motors), Louis Trichardt, Pietersburg (Asmo Place), Potgietersrus, Zebediela (Engen 1-stop) and Pretoria (Bosman Station) to Johannesburg (Park City). SUBJECT TO THE FOLLOWING CONDITIONS:
- on the forward journey to Zimbabwe passengers may only embark within the boundaries of the Republic of South Africa and disembark within the boundaries of Zimbabwe;
- on the return journey to the Republic of South Africa passengers may 2. only embark within the boundaries of Zimbabwe and disembark within the boundaries of the Republic of South Africa;
- no more than two buses may on any given day be used to operate on the 3. same route and proof of this is retained by way of vehicle schedule by the applicant who has to submit it to this office within twenty-one days after each calendar month;
- the permit holder must adhere to the timetable as set out below; 4.
- the permit holder may only advertise his services as prescribed in the 5. timetable.

DAII	Y	KM	STOPP	STOPPING POINTS					
D	19:0	0	JNB	Johannesburg (Park City)	878	A	07:00		
D		58	PRY	Pretoria (Bosman Station ) Drop Off only	820	D			
D		281	ZEB	*Zebediela (Engen 1-Stop)	597				
A D		339	PTG	Pietersburg (Asmo Place)	539	D A			
D	+	540	MES	*Messina (Copper Motors) #	338	D			
D		556	BBD	Beit Bridge (Total Garage) #	322	D			
D		752	GWA	*Gwanda (Total Garage)	126	D			
A	12:0	878	BUQ	Bulawayo (Cnr 12 <sup>th</sup> Avenue and Robert Mugabe Avenue)	0	D	15:00		
	0			nozere may	KM		DAILY		
		<del>21 (3 )</del>			SERV 3811	-50-5000	1965 - 1965 - 1966 19		

\*Indicates refreshment stops

#Refuelling / Loading

Arrival date: Day after departure

- 2. RSA/Harare: Passengers on a particular bus route and their personal effects and goods from Johannesburg (Park City) via N1 highway to Pretoria (Bosman Street) Naboomspruit, Zebediela (Engen 1-Stop) Potgietersrus, Pietersburg, Louis Trichardt, Messina (Copper Motors) through the RSA./Zimbabwe border at Beit Bridge border post via Beit Bridge town (Total Service Station) Masvingo (Shell Filling Station) to Harare (Roadport) and return to Johannesburg (Park City) via Masvingo (Shell Filling Station) and Beit Bridge (Total Filling Station) through the Zimbabwe/RSA border at Beit Bridge border post via Messina (Copper Motors) Louis Trichardt, Pietersburg, Potgietersrus, Zebediela (Engen 1-Stop) Naboomspruit, Pretoria (Bosman Street) to Johannesburg (Park City) SUBJECT TO THE FOLLOWING CONDITIONS:
- on the forward journey to Zimbabwe passengers may only embark within the boundaries of the Republic of South Africa and disembark within the boundaries of Zimbabwe;

- on the return journey to the Republic of South Africa passengers may only embark within the boundaries of Zimbabwe and disembark within the boundaries of the Republic of South Africa;
- no more than four buses may on any given day be used to operate on the same route and proof of this is retained by way of vehicle schedule by the applicant who has to submit it to the C-BRTA within twenty one days after each calendar month;
- the permit holder must adhere to the timetable as set out below;
- the permit holder may only advertise his services as prescribed in the timetable.

m	TME	PO 70	-	
-1	I MIP	1.0		F - 100

DA	ILY		KM		STOPPING POINTS				
D	20:0	10:0	0	JNB	Johannesburg (Park City)	1136	Α	07:00	16:30
-	-	-	58	PRY	Pretoria (Bosman Street) Drop off only	1078	D		
A D			281	ZEB	*Zebediela (Engen 1-Stop	855	D A		
D	16 99	, %	339	PTG	Pietersburg	797	D		
D			540	MES	*Messina (Copper Motors)#	596	D		10000
D	4 (		556	BBD	Beit Bridge (Total Service Station)#	580	D		
D			884	MCQ	*Masvingo (Shell Filling Station)#	292	D		
A	16:0 0	07:0	119	HRE	Harare (Roadport)	0	D .	10:30	20:00
		-e/4:	Ŋ.			KM		DAILY	-
		8 9 J. S.				SERVIO 3821	CE .		1

- Arrival date: day after departure
- \* Indicates refreshment stops only
- # Refuelling/ Loading
- 3. RSA/Blantyre: Passengers on a particular bus route and their personal effects and goods from Johannesburg (Park City) via N1 highway to Pretoria Station, Naboomspruit, Potgietersrus, Pietersburg, Louis Trichardt (Safari Motors), Messina (Limpopo River Lodge) through the RSA / Zimbabwe border at Beit Bridge border post via Beit Bridge town (Total Service Station) Masvingo and Harare (Roadport) through the Zimbabwe/Malawi border at Nyamapanda border post to Blantyre (Stagecoach Depot) and return to Johannesburg (Park City) through the Malawi/Zimbabwe border at Nyamapanda border post via Harare, Masvingo, Beit Bridge through the Zimbabwe/RSA border at Beit Bridge border post via Messina, Louis Trichardt, Pietersburg, Potgietersrus, Naboomspruit and Pretoria to Johannesburg (Park City).
- on the forward journey to Malawi passengers may only embark within the boundaries of the Republic of South Africa and disembark within the boundaries of Malawi;
- on the return journey to the Republic of South Africa passengers may only embark within the boundaries of Malawi and disembark within the boundaries of the Republic of South Africa;
- no passengers may embark or disembark within Zimbabwe;
- the permit holder must adhere to the timetable as set out below;
- the permit holder may only advertise his services as prescribed in the timetable.

DAILY		KM	STOPP				
D	10:0	58	JNB	Johannesburg (Park City)	174	D	14:00
D .		116	PRY	Pretoria	168	D	-
A		392	PTG	Pietersburg	140	D	



			- N		SERV	ICE 3	833
							DAILY
		1	-La		KM		
A	15:0	179	BLR	Blantyre (ACT, Hannover (Avenue)	0	D	09:00
d		4				A	20.00
A	-	119	HRE	Harare	605	D	
D		614	BBD	Beit Bridge (Total Service Station)	106 9	D	
D	1				7	A	

\*Indicates refreshment stops only

#Refuelling / Loading

Arrival date: Day after departure

O.P. 215991(2) AUTOPAX PASSENGER SERVICES (PTY) LTD I.N. 950086107 (3) Regions: Republic of South Africa/Zimbabwe/Mozambique/Zambia/Malawi(4) PO BOX 1907 PRETORIA 0001(5) Renewal Permit(6) Permit: 176498/1 = 1 x 69 passenger Bus (Single Deck) - 822CTCGP Permit: 176512/1 = 1 x 69 passenger Bus (Single Deck) - 822CTCGP Permit: 176524/1 = 1 x 69 passenger Bus (Single Deck) - 822CTCGP Permit: 176526/3 = 1 x 76 passenger Bus (Single Deck) -816CTCGP Permit:  $176514/4 = 1 \times 76$  passenger Bus (Single Deck) - 816CTCGP Permit:  $176515/7 = 1 \times 71$  passenger Bus (Single Deck) - 818CTCGP Permit: 176501/7 = 1 x 76 passenger Bus (Single Deck) - 826CTCGP Permit: 176503/3 = 1 x 76 passenger Bus (Single Deck) - 826CTCGP(7) 1. RSA/Bulawayo: Passengers on a particular bus route and their personal effects from Johannesburg (Park City) via N1 to Pretoria (Bosman Station), Naboomspruit, Zebediela (Engen 1stop), Potgietersrus, Pietersburg (Asmo Place), Louis Trichardt, Messina (Copper Motors) through the RSA/Zimbabwe border at Beit Bridge border post via Beit Bridge (Total Garage) and Gwanda (Total Garage) to Bulawayo (Cnr 12th Avenue and Robert Mugabe Avenue) and return to Johannesburg (Park City) via Gwanda (Total Garage) and Beit Bridge town (Total Garage) through the Zimbabwe/RSA border at Beit Bridge border post via Messina (Copper Motors), Louis Trichardt, Pietersburg (Asmo Place), Potgietersrus, Zebediela (Engen 1-stop) and Pretoria (Bosman Station) to Johannesburg (Park City). SUBJECT TO THE FOLLOWING CONDITIONS:

- on the forward journey to Zimbabwe passengers may only embark within the boundaries of the Republic of South Africa and disembark within the boundaries of Zimbabwe;
- 2. on the return journey to the Republic of South Africa passengers may only embark within the boundaries of Zimbabwe and disembark within the boundaries of the Republic of South Africa;
- 3. no more than two buses may on any given day be used to operate on the same route and proof of this is retained by way of vehicle schedule by the applicant who has to submit it to this office within twenty-one days after each calendar month;
- 4. the permit holder must adhere to the timetable as set out below;
- 5. the permit holder may only advertise his services as prescribed in the timetable.

DAII	Y	KM		STOPPING POINTS						
D	19:0	0	JNB	Johannesburg (Park City)	878	A	07:00			
D		58	PRY	Pretoria (Bosman Station ) Drop Off only	820	D				
D		281	ZEB	*Zebediela (Engen 1-Stop)	597					
A		339	PTG	Pietersburg (Asmo Place)	539	D	20-100000000000000000000000000000000000			
D	: 1		0808000636			A				
D		540	MES	*Messina (Copper Motors) #	338	D				
D		556	BBD	Beit Bridge (Total Garage) #	322	D				
D		752	GWA	*Gwanda (Total Garage)	126	D				
A	12:0	878	BUQ	Bulawayo (Cnr 12 <sup>th</sup> Avenue and Robert Mugabe Avenue)	0	D	15:00			
755				<del></del>	KM		DAILY			

SERVICE 3811

\*Indicates refreshment stops #Refuelling / Loading

- Arrival date: Day after departure 2. RSA/Harare: Passengers on a particular bus route and their personal effects and goods from Johannesburg (Park City) via N1 highway to Pretoria (Bosman Street) Naboomspruit, Zebediela (Engen 1-Stop) Potgietersrus, Pietersburg, Louis Trichardt, Messina (Copper Motors) through the RSA./Zimbabwe border at Beit Bridge border post via Beit Bridge town (Total Service Station) Masvingo (Shell Filling Station) to Harare (Roadport) and return to Johannesburg (Park City) via Masvingo (Shell Filling Station) and Beit Bridge (Total Filling Station) through the Zimbabwe/RSA border at Beit Bridge border post via Messina (Copper Motors) Louis Trichardt, Pietersburg, Potgietersrus, Zebediela (Engen 1-Stop) Naboomspruit, Pretoria (Bosman Street) to Johannesburg (Park City)
- on the forward journey to Zimbabwe passengers may only embark within the boundaries of the Republic of South Africa and disembark within the boundaries of Zimbabwe;
- on the return journey to the Republic of South Africa passengers may only embark within the boundaries of Zimbabwe and disembark within the boundaries of the Republic of South Africa;
- 3. no more than four buses may on any given day be used to operate on the same route and proof of this is retained by way of vehicle schedule by the applicant who has to submit it to the C-BRTA within twenty one days after each calendar month;
- the permit holder must adhere to the timetable as set out below;
- the permit holder may only advertise his services as prescribed in the timetable.

#### TIMETABLE

DA	ILY		KM	1	STOPPING POINTS		-	· · · · · · · · · · · · · · · · · · ·	
D	20:0	10:0	0	JNB	Johannesburg (Park City)	1136	A	07:00	16:30
-	-	-	58	PRY	Pretoria (Bosman Street) Drop off only	1078	D		
A D			281	ZEB	*Zebediela (Engen 1-Stop	855	D A		
D			339	PTG	Pietersburg	797	D		
D			540	MES	*Messina (Copper Motors)#	596	D		<del>                                     </del>
D		-	556	BBD	Beit Bridge (Total Service Station)#	580	D		
D			884	MCQ	*Masvingo (Shell Filling Station)#	292	D		
A	16:0 0	07:0 0	119 4	HRE	Harare (Roadport)	0 .	D	10:30	20:00
						KM		DAILY	
			1		11 10	SERVI 3821	CE		

Arrival date: day after departure
Indicates refreshment stops only

# Refuelling/ Loading
3. RSA/Lusaka: Passengers on a particular bus route and their personal
effects and goods from Johannesburg (Park City) via N1 highway to Pretoria
(Bosman Street), Naboomspruit, Zebediela (Engen 1-stop), Potgietersrus,
Pietersburg (Asmo Place), Louis Trichardt, Messina (Copper Motors) through
the RSA/Zimbabwe border at Beit Bridge border post via Beit Bridge town
(Total Service Station), Masvingo (Shell Filling Station), Harare
(Roadport), Harare (Engen Complex) through the Zimbabwe/Zambia border at
Chirundu border post to Lusaka (Bus Terminus) and return from Lusaka through
the Zambia/Zimbabwe border at Chirundu border post via Harare (Engen
Complex), Harare (Roadport), Masvingo (Shell Filling Station), Beit Bridge
town (Total Service Station) through the Zimbabwe/ RSA border at Beit Bridge
border post to Messina (Copper Motors), Louis Trichardt, Pietersburg (Asmo



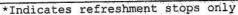
Zebediela (Engen 1-stop) Naboomspruit, Pretoria Potgietersrus, (Bosman Street) to Johannesburg (Park City).

## SUBJECT TO THE FOLLOWING CONDITIONS:

- on the forward journey to Zambia passengers may only embark within the 1. boundaries of the Republic of South Africa and disembark within the boundaries of Zambia;
- on the return journey to the Republic of South Africa passengers may 2. only embark within the boundaries of Zambia and disembark within the boundaries of the Republic of South Africa;
- no passengers may embark or disembark within Zimbabwe; 3.
- no more than three buses may on any given day be used to operate on the same route and proof of this is retained by way of vehicle schedule by the applicant who has to submit it to the C-BRTA within 4. twenty-one days after each calendar month;
- the permit holder must adhere to the timetable as set out below; 5.
- the permit holder may only advertise his services as prescribed in the 6. timetable.

#### TIMETABLE

DAII	·Y	KM	STOPPI	ING POINTS			
D	10:0	0,	JNB .	Johannesburg (Park City)	162 5	A	14:45
D	1	58	PRY	Pretoria (Bosman Street) Drop off only	156 7	D.	
D		281	ZEB	*Zebediela (Engen 1- Stop)	134	D	
D	_	339	3-1	Pietersburg (Asmo Place)	986	D	
D <sub>.</sub>		540	MES	*Messina (Copper Motors) #	108 5	D	14
D		556	BBD	Beit Bridge (Total Service Station) #	106 9	D	
D		844	MCQ	*Masvingo (Shell Filling Station)	781	D	
D		113	HRE	Harare (Roadport) *Engen Complex	489	D	
D		149	CHR	Chirundu (Zambian Customs)	135	D	
Α	12:0	162	FOR	Lusaka (Bus Terminus)	0	D	13:00
	1.0	10	J	-	SERV 3831		




#Refuelling / Loading

Arrival date: Day after departure

### 4. RSA/Lusaka: Translux

Passengers on a particular bus route and their personal effects and goods from Pretoria (Depot) to Johannesburg (Park City). From Johannesburg (Park City) via N1 highway to Pretoria Station, Naboomspruit, Potgietersrus, Pietersburg (Shell Ultra City), Pietersburg (Asmo Place), Louis Trichardt, Messina (Limpopo River Lodge) through the RSA/Zimbabwe border at Beit Bridge border post via Beit Bridge town (Total Service Station) and Masvingo (Shell Filling Station) and Harare (Roadport) through the Zimbabwe /Zambia border at Chirundu border post to Lusaka (Farmers House, Cairo Street) and return from Lusaka (Farmers House, Cairo Street) through the Zambia/Zimbabwe border at Chirundu border post via Harare (Engen Complex), Harare (Roadport), Masvingo (Shell Filling Station) through the Zimbabwe/ RSA border at Beit Bridge border post via Messina (Limpopo River Lodge), Louis Trichardt, Pietersburg (Asmo Place), Pietersburg (Shell Ultra City), Potgietersrus, Naboomspruit, Pretoria (Station), Johannesburg (Park City) to Pretoria (Depot). SUBJECT TO THE FOLLOWING CONDITIONS:

on the forward journey to Zambia passengers may only embark within the boundaries of the Republic of South Africa and disembark within the boundaries of Zambia;



- ponudaries of the Republic of South Africa; only embark within the boundaries of Zambia and disembark within the on the return journey to the Republic of South Africa passengers may . 2
- no passengers may embark or disembark within Simbabwe;
- ٠, the permit holder must adhere to the timetable as set out below; · Þ
- timetable. the permit holder may only advertise his services as prescribed in the

	TACK.	TAST	20			W.	
Daily	القا	-11GB0	And the state of t	war war			
II:32 OEE Book	+	КМ					11:ф 900к
13:00	а	0	Lusaka (Farmer House, Cairo Street)	TOK	89T	0:11	Æ
0E:ST	A	321	Chirundu (Zambian Customs)	СНВ	8 724	£:80	₩
00:71	а	SET	Chirundu (Zimbabwe Customs)	СНВ	8	\$ \$:90	A
ZZ:00 ZI:30	Ā	687	*Engen Complex	аян	ъ 611	0 : 0 0 : 0 0 : 0	G V
01:12 01:42	a A	T84,	*Masvingo (Shell Filling Station)	мсб	206	21:3 0 22:0 0	
54:30	а	6 90T	Beit Bridge (Total Garage)	aga	<b>∌</b> T9	18:0	C
91:90	A	O LOT	Beit Bridge (Zimbabwe Customs)	gaa	613	0 9:11	C
00:70	а	0 201	Beit Bridge (RSA Customs)	ава	613	7e:5	F
00:70	D	0 40T	Messina (Limpopo River Lodge)	WES	869	0 19:4	0
09:60	a	728 9	Fietersburg (Asmo Place)	ITG	٤6٤	13:5	C
95:60 10:30	d A	129	*Pietersburg (Shell Ultra City)	Бъф	392	73:4 2 13:4	
00:01	a	951	Pretoria (Station)	PRY	911	\$ \$	0
S#:#T	а	291	lohannesburg (Park City)	ЭИВ	85	0:60	
S#:ST	A	89T	Pretoria (Depot)	ьва	0	0:40	
16:25 Off Book							900K
TALLET STA	-	5 <del>†</del>	NG DOINLS	STOPPI	KON	FRI	aui

Arrival date: Day after departure

Garcia border post via N4, Nelspruit and Pretoria Station to Johannesburg Lebombo border post via Matola to Maputo and return from Maputo (Trans Africa, Avenida 24 de Julho) through the RSA / Mozambique border at Ressano effects and goods from Johannesburg (Park City), via the Ml highway to Pretoria Station and M4 to Welspruit through the RSA / Mozambique border at 5. RSA/Mozambique: Passengers on a particular bus route and their personal

SOBJECT TO THE FOLLOWING CONDITIONS: (Park City).

- on the forward journey to Mozambique passengers may only embark within the boundaries of the Republic of South Africa and disembark within the boundaries of Mozambique;
- on the return journey to the Republic of South Africa passengers may only embark within the boundaries of Mozambique and disembark within the boundaries of the Republic of South Africa;
- 3. the permit holder must adhere to the timetable as set out below;
- the permit holder may only advertise his services as prescribed in the timetable.

DAILY		KM	STOPPING POINTS						
D	09:0	58	JNB	Johannesburg (Park City)	677	A	17:00		
D		116	PRY	Pretoria (Station)	561	D			
D		471	NLP	Nelspruit	206	D			
D		576		Komatipoort Border (RSA) Ressano Garcia Border (Mozambique)	101	D			
D		660	MAT	Matola	17	D			
A	17:0 0	677	MPM	Maputo (Trans Africa, Avenida 24de Julho)	0	D	09:00		
					KM				
					1		DAILY		
					SERV	ICE	3835		

Arrival date: Day after departure

- 6. RSA/Blantyre: Passengers on a particular bus route and their personal effects and goods from Johannesburg (Park City) via N1 highway to Pretoria Station, Naboomspruit, Potgietersrus, Pietersburg, Louis Trichardt (Safari Motors), Messina (Limpopo River Lodge) through the RSA / Zimbabwe border at Beit Bridge border post via Beit Bridge town (Total Service Station) Masvingo and Harare (Roadport) through the Zimbabwe/Malawi border at Nyamapanda border post to Blantyre (Stagecoach Depot) and return to Johannesburg (Park City) through the Malawi/Zimbabwe border at Nyamapanda border post via Harare, Masvingo, Beit Bridge through the Zimbabwe/RSA border at Beit Bridge border post via Messina, Louis Trichardt, Pietersburg, Potgietersrus, Naboomspruit and Pretoria to Johannesburg (Park City). SUBJECT TO THE FOLLOWING CONDITIONS:
- on the forward journey to Malawi passengers may only embark within the boundaries of the Republic of South Africa and disembark within the boundaries of Malawi;
- on the return journey to the Republic of South Africa passengers may only embark within the boundaries of Malawi and disembark within the boundaries of the Republic of South Africa;
- 3. no passengers may embark or disembark within Zimbabwe;
- the permit holder must adhere to the timetable as set out below;
- the permit holder may only advertise his services as prescribed in the timetable.

DAI	LY.	KM		STOPPING POINTS						
D	10:0	58	JNB	Johannesburg (Park City)	174	D	14:00			
D		116	PRY	Pretoria	168 3	D				
A D		392	PTG	Pietersburg	140 7	D A				
D		614	BBD	Beit Bridge (Total Service Station)	106	D				
A	Ta Haraco	119	HRE	Harare	605	D				
d		4				A				
A	15:0 0	179 9	BLR	Blantyre (ACT, Hannover(Avenue)	0	D	09:00			
					KM	•				





	DAILY
	SERVICE 3833

\*Indicates refreshment stops only #Refuelling / Loading Arrival date: Day after departure

- O.P. 215999(2) AUTOPAX PASSENGER SERVICES (PTY) LTD I.N. 950086107 (3) Regions: Republic of South Africa/Zimbabwe/Mozambique/Zambia/Malawi (4) PO BOX 1907 PRETORIA 0001(5) Renewal Permit(6) Permit:  $176500/3 = 1 \times 76$ passenger Bus (Single Deck) - 816CTCGP Permit: 176514/4 = 1 x 76 passenger Bus (Single Deck) - 816CTCGP Permit: 176526/3 = 1 x 76 passenger Bus (Single Deck) - 816CTCGP Permit: 176501/7 = 1 x 43 passenger Bus (Single Deck) - 004TLXGP Permit:  $176527/4 = 1 \times 76$  passenger Bus (Single Deck) - 826CTCGP Permit:  $176498/1 = 1 \times 76$ passenger Bus (Single Deck) - 826CTCGP Permit: 176512/1 = 1 x 69 passenger Bus (Single Deck) - 822CTCGP Permit: 176524/1 = 1 x 69 passenger Bus (Single Deck) - 822CTCGP Permit:  $176496/1 = 1 \times 69$  passenger Bus (Single Deck) -822CTCGP Permit: 176507/6 = 1 x 71 passenger Bus (Single Deck) - 768CTCGP Permit: 176510/2 = 1 x 71 passenger Bus (Single Deck) - 815CTCGP Permit: 176522/1 = 1 x 71 passenger Bus (Single Deck) - 815CTCGP(7) 1. RSA/Bulawayo: Passengers on a particular bus route and their personal effects from Johannesburg (Park City) via N1 to Pretoria (Bosman Station), Naboomspruit, Zebediela (Engen 1-stop), Potgietersrus, Pietersburg (Asmo Place), Louis Trichardt, Messina (Copper Motors) through the RSA/Zimbabwe border at Beit Bridge border post via Beit Bridge (Total Garage) and Gwanda (Total Garage) to Bulawayo (Cnr 12th Avenue and Robert Mugabe Avenue) and return to Johannesburg (Park City) via Gwanda (Total Garage) and Beit Bridge town (Total Garage) through the Zimbabwe/RSA border at Beit Bridge border post via Messina (Copper Motors), Louis Trichardt, Pietersburg (Asmo Place), Potgietersrus, Zebediela (Engen 1-stop) and Pretoria (Bosman Station) to Johannesburg (Park City). SUBJECT TO THE FOLLOWING CONDITIONS:
- on the forward journey to Zimbabwe passengers may only embark within the boundaries of the Republic of South Africa and disembark within the boundaries of Zimbabwe;
- on the return journey to the Republic of South Africa passengers may only embark within the boundaries of Zimbabwe and disembark within the boundaries of the Republic of South Africa;
- 3. no more than two buses may on any given day be used to operate on the same route and proof of this is retained by way of vehicle schedule by the applicant who has to submit it to this office within twenty-one days after each calendar month;
- 4. the permit holder must adhere to the timetable as set out below;
- the permit holder may only advertise his services as prescribed in the timetable.

#### TIMETABLE

DAII	Y	KM		STOPPING POINTS	W		
D	19:0	0	JNB	Johannesburg (Park City)	878	A	07:00
D		58	PRY	Pretoria (Bosman Station ) Drop Off only	820	D	
D	- 1	281	ZEB	*Zebediela (Engen 1-Stop)	597		1000000
A D	No. 194	339	PTG	Pietersburg (Asmo Place)	539	D A	
D		540	MES	*Messina (Copper Motors) #	338	D	
D		556	BBD	Beit Bridge (Total Garage) #	322	D	
D		752	GWA	*Gwanda (Total Garage)	126	D	
A	12:0	878	BUQ	Bulawayo (Cnr 12 <sup>th</sup> Avenue and Robert Mugabe Avenue)	0	D	15:00
					KM	E 1	DAILY
	35	500			SERV:	ICE	*3

\*Indicates refreshment stops #Refuelling / Loading Arrival date: Day after departure



- 2. RSA/Lusaka (City-to-City): Passengers on a particular bus route and their personal effects and goods from Johannesburg (Park City) via N1 highway to Pretoria (Bosman Street), Naboomspruit, Zebediela (Engen 1-stop), Potgietersrus, Pietersburg (Asmo Place), Louis Trichardt, Messina (Copper Motors) through the RSA/Zimbabwe border at Beit Bridge border post via Beit Bridge town (Total Service Station), Masvingo (Shell Filling Station), Harare (Roadport), Harare (Engen Complex) through the Zimbabwe/Zambia border at Chirundu border post to Lusaka (Bus Terminus) and return from Lusaka through the Zambia/Zimbabwe border at Chirundu border post via Harare (Engen Complex), Harare (Roadport), Masvingo (Shell Filling Station), Beit Bridge town (Total Service Station) through the Zimbabwe/ RSA border at Beit Bridge border post to Messina (Copper Motors), Louis Trichardt, Pietersburg (Asmo Place), Potgietersrus, Zebediela (Engen 1-stop) Naboomspruit, Pretoria (Bosman Street) to Johannesburg (Park City). SUBJECT TO THE FOLLOWING CONDITIONS:
- on the forward journey to Zambia passengers may only embark within the boundaries of the Republic of South Africa and disembark within the boundaries of Zambia;
- on the return journey to the Republic of South Africa passengers may only embark within the boundaries of Zambia and disembark within the boundaries of the Republic of South Africa;
- 5. no passengers may embark or disembark within Zimbabwe;
- 6. no more than three buses may on any given day be used to operate on the same route and proof of this is retained by way of vehicle schedule by the applicant who has to submit it to the C-BRTA within twenty-one days after each calendar month;
- 5. the permit holder must adhere to the timetable as set out below;
- the permit holder may only advertise his services as prescribed in the timetable.

DAII	'A	KM		STOPPING POINTS		0.000	
D	10:0	0	JNB	Johannesburg (Park City)	162 5	A	14:45
D		58	PRY	Pretoria (Bosman Street) Drop off only	156 7	D	
D		281	ZEB	*Zebediela (Engen 1- Stop)	134 4	D	
D		339	1.000	Pietersburg (Asmo Place)	986	D	
D		540	MES	*Messina (Copper Motors) #	108 5	D	
D		556	BBD	Beit Bridge (Total Service Station) #	106 9	D	
D		844	MCQ	*Masvingo (Shell Filling Station)	781	D	
D		113	HRE	Harare (Roadport) *Engen Complex	489	D	
D		149 0	CHR	Chirundu (Zambian Customs)	135	D	
A	12:0	162 5	LUK	Lusaka (Bus Terminus)	0	D	13:00
			Ufa 53663		SERV:	ICE	30

\*Indicates refreshment stops only

#Refuelling / Loading

Arrival date: Day after departure

3. RSA/Lusaka: (Translux): Passengers on a particular bus route and their personal effects and goods from Pretoria (Depot) to Johannesburg (Park City). From Johannesburg (Park City) via N1 highway to Pretoria Station, Naboomspruit, Potgietersrus, Pietersburg (Shell Ultra City), Pietersburg (Asmo Place), Louis Trichardt, Messina (Limpopo River Lodge) through the RSA/Zimbabwe border at Beit Bridge border post via Beit Bridge town (Total Service Station) and Masvingo (Shell Filling Station) and Harare(Roadport) through the Zimbabwe /Zambia border at Chirundu border post to Lusaka (Farmers House, Cairo Street) and return from Lusaka (Farmers House, Cairo Street) through the Zambia/Zimbabwe border at



Chirundu border post via Harare (Engen Complex), Harare (Roadport), Masvingo (Shell Filling Station) through the Zimbabwe/ RSA border at Beit Bridge border post via Messina (Limpopo River Lodge), Louis Trichardt, Pietersburg (Asmo Place), Pietersburg (Shell Ultra City), Potgietersrus, Naboomspruit, Pretoria (Station), Johannesburg (Park City) to Pretoria (Depot). SUBJECT TO THE FOLLOWING CONDITIONS:

- on the forward journey to Zambia passengers may only embark within the boundaries of the Republic of South Africa and disembark within the boundaries of Zambia;
- on the return journey to the Republic of South Africa passengers may only embark within the boundaries of Zambia and disembark within the boundaries of the Republic of South Africa;
- 3. no passengers may embark or disembark within Zimbabwe;
- 4. the permit holder must adhere to the timetable as set out below;
- the permit holder may only advertise his services as prescribed in the timetable.

#### TIMETABLE

TUE F	RI	KM	a 2.44	STOPPING POINTS	V - V		
		- 10			125 17		ē
Book C 06:15						-1 4	Book Off 16:25
D	07:0 0	0	PRY	Pretoria (Depot)	168	A	15:45
PO0000 11 0	09:0	58	JNB	Johannesburg (Park City)	162 5	D	14:45
	09:4 5	116	PRY	Pretoria (Station)	156 7	D	14:00
A D	13:2 5	392	PTG	*Pietersburg (Shell Ultra City)	129	D A	10:30 09:55
	13:4 5					f	
	13:5 0	397	PTI	Pietersburg (Asmo Place)	128	D	09:50
	16:4 0	598	MES	Messina (Limpopo River Lodge)	107	D	07:00
A .	16:5 0	613	BBD	Beit Bridge (RSA Customs)	107	D	07:00
	17:5 0	613	BBD	Beit Bridge (Zimbabwe Customs)	107	A	06:15
	18:0 0	614	BBD	Beit Bridge (Total Garage)	106	D	05:45
D	21:3 0 22:0	902	MCQ	*Masvingo (Shell Filling Station)	781	D A	01:45 01:15
D	01:4 5 02:0	119 4	HRE	Harare (Roadport) *Engen Complex	489	D A	22:00 21:30
A	06:4 5	154 8	CHR	Chirundu (Zimbabwe Customs)	135	D	17:00
email .	08:1 5	154 8	CHR	Chirundu (Zambian Customs)	135	A	15:30
A	11:0	168	LUK	Lusaka (Farmer House, Cairo Street)	0	D	13:00
Book 0 11:40	n.				KM		Book Off 11:35 Daily
		- 1	-		SERVI	CE	Darra

\*Indicates refreshment stops only Arrival date: Day after departure



- 4. RSA/Blantyre (City-to-City): Passengers on a particular bus route and their personal effects and goods from Johannesburg (Park City) via N1 highway to Pretoria Station, Naboomspruit, Potgietersrus, Pietersburg, Louis Trichardt (Safari Motors), Messina (Limpopo River Lodge) through the RSA / Zimbabwe border at Beit Bridge border post via Beit Bridge town (Total Service Station) Masvingo and Harare (Roadport) through the Zimbabwe/Malawi border at Nyamapanda border post to Blantyre (Stagecoach Depot) and return to Johannesburg (Park City) through the Malawi/Zimbabwe border at Nyamapanda border post via Harare, Masvingo, Beit Bridge through the Zimbabwe/RSA border at Beit Bridge border post via Messina, Louis Trichardt, Pietersburg, Potgietersrus, Naboomspruit and Pretoria to Johannesburg (Park City). SUBJECT TO THE FOLLOWING CONDITIONS:
- on the forward journey to Malawi passengers may only embark within the boundaries of the Republic of South Africa and disembark within the boundaries of Malawi;
- on the return journey to the Republic of South Africa passengers may only embark within the boundaries of Malawi and disembark within the boundaries of the Republic of South Africa;
- 3. no passengers may embark or disembark within Zimbabwe;
- 4. the permit holder must adhere to the timetable as set out below;
- the permit holder may only advertise his services as prescribed in the timetable.

DAIL	Y	KM		STOPPING POINTS			
D	10:0	58	JNB	Johannesburg (Park City)	174	D	14:00
D		116	PRY	Pretoria	168 3	D	
A D		392	PTG	Pietersburg	140 7	D A	
D		614	BBD	Beit Bridge (Total Service Station)	106 9	D	
A d		119 4	HRE	Harare	605	D A	
A	15:0	179 9	BLR	Blantyre (ACT, Hannover (Avenue)	0	D .	09:00
(t 550) 4650					KM	-250 500	
							DAILY
					SERV	ICE 3	3833

\*Indicates refreshment stops only #Refuelling / Loading

Arrival date: Day after departure

- 5. RSA/Blantyre(Translux): Passengers on a particular bus route and their personal effects from Pretoria (Depot) via Johannesburg (Park City) via highway Pretoria (Station), Naboomspruit, to Potgietersrus, (Shell Ultra City), Pietersburg (Asmo Pietersburg Place), Trichardt, Messina (Limpopo River Lodge) through the RSA/Zimbabwe border at Beit Bridge border post via Beit Bridge town (Total Service Station), Masvingo, Harare (Roadport), Harare (Engen Complex) through the Zimbabwe/Malawi border at Nyamapanda border post to Blantyre (Supa Foods, Hannover Avenue) and return to Pretoria (Depot) through Malawi/Zimbabwe border at Nyamapanda border post via Harare (Engen Complex), Harare (Roadport), Masvingo, Beit Bridge town (Total Garage) through the Zimbabwe/RSA border at Beit Bridge border post via Messina (Limpopo River Lodge), Louise Trichardt, Pietersburg (Asmo Place), Pietersburg (Shell Ultra City), Potgietersrus, Naboomspruit, Johannesburg (Park City) to Pretoria (Depot).SUBJECT TO THE FOLLOWING CONDITIONS:
- on the forward journey to Malawi passengers may only embark within the boundaries of the Republic of South Africa and disembark within the boundaries of Malawi;



- on the return journey to the Republic of South Africa passengers may only embark within the boundaries of Malawi and disembark within the boundaries of the Republic of South Africa;
- 3. no passengers may embark or disembark within Zimbabwe;
- 4. the permit holder must adhere to the timetable as set out below;
- the permit holder may only advertise his services as prescribed in the timetable.

DAIL	Y	KM		STOPPING POINTS			
300k 37:1							Book Off 18:40
)	08:00	0	PRY	Pretoria (Depot)	179 9	A	18:00#
)	10:00	58	JNB	Johannesburg (Park City)	174	D	17:00#
A O	14:25 14:45	392	PTR	*Pietersburg (Shell Ultra City)	140 7	D A	09:25
) .	14:50	397	PTI	Pietersburg (Asmo Place)	140	D	08:50
)	17:45	598	MES	Messina (Limpopo River Lodge)	108	D.	06:30
)	19:00	614	BBD	Beit Bridge (Total Garage)	106 9	D	06:00
A O	02:45 03:15	119 4	HRE	Harare (Roadport) *Engen Complex	605	D A	17:15 16:45
A	17:00 #	179 9	BLR	Blantyre (Supa Foods, Hannover Avenue)	0	. D	09:00
300k 17:4	Off O ,	e s	e di G		KM		Book Or 07:40
					17.19		DAILY

Arrival date: day after departure \*Indicates refreshment stops

- O.P. 216367(2) AUTOPAX PASSENGER SERVICES (PTY) LTD I.N. 950086107 (3) Regions: Republic of South Africa/Zimbabwe/Mozambique (4) PO BOX 1907 PRETORIA 0001(5) Renewal Permit(6) Permit: 176497/2 = 1 x 76 passenger Bus (Single Deck) - 823CTCGP Permit: 176523/2 = 1 x 76 passenger Bus (Single Deck) - 823CTCGP(7) 1. RSA/Lusaka (City-to-City): Passengers on a particular bus route and their personal effects and goods from Johannesburg (Park City) via N1 highway to Pretoria (Bosman Street), Naboomspruit, Zebediela (Engen 1-stop), Potgietersrus, Pietersburg (Asmo Place), Louis Trichardt, Messina (Copper Motors) through the RSA/Zimbabwe border at Beit Bridge border post via Beit Bridge town (Total Service Station), Masvingo (Shell Filling Station), Harare (Roadport), Harare (Engen Complex) through the Zimbabwe/Zambia border at Chirundu border post to Lusaka (Bus Terminus) and return from Lusaka through the Zambia/Zimbabwe border at Chirundu border post via Harare (Engen Complex), Harare (Roadport), Masvingo (Shell Filling Station), Beit Bridge town (Total Service Station) through the Zimbabwe/ RSA border at Beit Bridge border post to Messina (Copper Motors), Louis Trichardt, Pietersburg (Asmo Place), Potgietersrus, Zebediela (Engen 1-stop) Naboomspruit, Pretoria (Bosman Street) to Johannesburg (Park City). SUBJECT TO THE FOLLOWING CONDITIONS:
- on the forward journey to Zambia passengers may only embark within the boundaries of the Republic of South Africa and disembark within the boundaries of Zambia;
- 2. on the return journey to the Republic of South Africa passengers may only embark within the boundaries of Zambia and disembark within the boundaries of the Republic of South Africa;
- 3. no passengers may embark or disembark within Zimbabwe;
- 4. no more than three buses may on any given day be used to operate on the same route and proof of this is retained by way of vehicle schedule by

- the applicant who has to submit it to the C-BRTA within twenty-one days after each calendar month;
- the permit holder must adhere to the timetable as set out below;
- the permit holder may only advertise his services as prescribed in the timetable.

DAII	LY	KM		STOPPING POINTS			
D	10:0	0	JNB	Johannesburg (Park City)	162 5	A	14:45
D		58	PRY	Pretoria (Bosman Street) Drop off only	156 7	D	
D		281	ZEB	*Zebediela (Engen 1- Stop)	134	D	
D		339		Pietersburg (Asmo Place)	986	D	
D		540	MES	*Messina (Copper Motors) #	108	Ď	
D		556	BBD	Beit Bridge (Total Service Station) #	106 9	D	
D		844	MCQ	*Masvingo (Shell Filling Station)	781	D	
D		113	HRE	Harare (Roadport) *Engen Complex	489	D	
D	78 Meestings	149	CHR	Chirundu (Zambian Customs)	135	D	
A	12:0	162 5	LUK	Lusaka (Bus Terminus)	0	D	13:00
					SERV:	ICE	

\*Indicates refreshment stops only #Refuelling / Loading

Arrival date: Day after departure

- 2. RSA/Blantyre (City-to City): Passengers on a particular bus route and their personal effects and goods from Johannesburg (Park City) via N1 highway to Pretoria Station, Naboomspruit, Potgietersrus, Pietersburg, Louis Trichardt (Safari Motors), Messina (Limpopo River Lodge) through the RSA / Zimbabwe border at Beit Bridge border post via Beit Bridge town (Total Service Station) Masvingo and Harare (Roadport) through the Zimbabwe/Malawi border at Nyamapanda border post to Blantyre (Stagecoach Depot) and return to Johannesburg (Park City) through the Malawi/Zimbabwe border at Nyamapanda border post via Harare, Masvingo, Beit Bridge through the Zimbabwe/RSA border at Beit Bridge border post via Messina, Louis Trichardt, Pietersburg, Potgietersrus, Naboomspruit and Pretoria to Johannesburg (Park City). SUBJECT TO THE FOLLOWING CONDITIONS:
- on the forward journey to Malawi passengers may only embark within the boundaries of the Republic of South Africa and disembark within the boundaries of Malawi;
- on the return journey to the Republic of South Africa passengers may 2. only embark within the boundaries of Malawi and disembark within the boundaries of the Republic of South Africa;
- no passengers may embark or disembark within Zimbabwe; 3.
- the permit holder must adhere to the timetable as set out below; 4.
- the permit holder may only advertise his services as prescribed in the 5. timetable.

DAI	Y	KM		STOPPING POINTS			
D	10:0	58	JNB	Johannesburg (Park City)	174 1	D	14:00
D		116	PRY	Pretoria	168 3	D	W. 77
A D		392	PTG	Pietersburg	140 7	D A	
D	2	614	BBD	Beit Bridge (Total Service Station)	106 9	D	



A d		119	HRE	Harare	605	D A	
A	15:0	179 9	BLR	Blantyre (ACT, Hannover(Avenue)	0	- D ,	09:00
					KM.		
-				10 10 10 10 10 10 10 10 10 10 10 10 10 1			DAILY
		2000011107771	# 500 005500 (IV)		SERV	ICE	3833

\*Indicates refreshment stops only #Refuelling / Loading Arrival date: Day after departure

O.P. 216381(2) AUTOPAX PASSENGER SERVICES (PTY) LTD I.N. 950086107 (3) Regions: Republic of South Africa/Zimbabwe (4) PO BOX 1907 PRETORIA 0001(5) Renewal Permit(6) Permit: 176508/8 = 1 x 71 passenger Bus (Single Deck) 839CTCGP(7) 1. RSA/Bulawayo (City-to-City): Passengers on a particular bus route and their personal effects from Johannesburg (Park City) via N1 to Pretoria (Bosman Station), Naboomspruit, Zebediela (Engen 1-stop), Potgietersrus, Pietersburg (Asmo Place), Louis Trichardt, Messina (Copper Motors) through the RSA/Zimbabwe border at Beit Bridge border post via Beit Bridge (Total Garage) and Gwanda (Total Garage) to Bulawayo (Cnr 12th Avenue and Robert Mugabe Avenue) and return to Johannesburg (Park City) via Gwanda (Total Garage) and Beit Bridge town (Total Garage) through the Zimbabwe/RSA border at Beit Bridge border post via Messina (Copper Motors), Louis Trichardt, Pietersburg (Asmo Place), Potgietersrus, Zebediela (Engen 1-stop) and Pretoria (Bosman Station) to Johannesburg (Park City). SUBJECT TO THE FOLLOWING CONDITIONS:

- on the forward journey to Zimbabwe passengers may only embark within the boundaries of the Republic of South Africa and disembark within the boundaries of Zimbabwe;
- on the return journey to the Republic of South Africa passengers may only embark within the boundaries of Zimbabwe and disembark within the boundaries of the Republic of South Africa;
- 5. no more than two buses may on any given day be used to operate on the same route and proof of this is retained by way of vehicle schedule by the applicant who has to submit it to this office within twenty-one days after each calendar month;
- the permit holder must adhere to the timetable as set out below;
- the permit holder may only advertise his services as prescribed in the timetable.

### TIMETABLE

DAIL	Y	KM		STOPPING POINTS			
D ·	19:0	0	JNB	Johannesburg (Park City)	878	A	07:00
D		58	PRY	Pretoria (Bosman Station ) Drop Off only	820	D	
D		281	ZEB	*Zebediela (Engen 1-Stop)	597		
A D		339	PTG	Pietersburg (Asmo Place)	539	D A	- 1
D		540	MES	*Messina (Copper Motors) #	338	D	
D		556	BBD	Beit Bridge (Total Garage) #	322	D	
D		752	GWA	*Gwanda (Total Garage)	126	D	
A	12:0	878	BUQ	Bulawayo (Cnr 12 <sup>th</sup> Avenue and Robert Mugabe Avenue)	0	D	15:00
			125.00		KM		DAILY
		21 21		No. 60 17 28 6 10	SERV 3811		

\*Indicates refreshment stops #Refuelling / Loading Arrival date: Day after departure



- 2. RSA/ Harare (City-to-City): Passengers on a particular bus route and their personal effects and goods from Johannesburg (Park City) via N1 highway to Pretoria (Bosman Street) Naboomspruit, Zebediela (Engen 1-Stop) Potgietersrus, Pietersburg, Louis Trichardt, Messina (Copper Motors) through the RSA./Zimbabwe border at Beit Bridge border post via Beit Bridge town (Total Service Station) Masvingo (Shell Filling Station) to Harare (Roadport) and return to Johannesburg (Park City) via Masvingo (Shell Filling Station) and Beit Bridge (Total Filling Station) through the Zimbabwe/RSA border at Beit Bridge border post via Messina (Copper Motors) Louis Trichardt, Pietersburg, Potgietersrus, Zebediela (Engen 1-Stop) Naboomspruit, Pretoria (Bosman Street) to Johannesburg (Park City) SUBJECT TO THE FOLLOWING CONDITIONS:
- on the forward journey to Zimbabwe passengers may only embark within the boundaries of the Republic of South Africa and disembark within the boundaries of Zimbabwe;
- on the return journey to the Republic of South Africa passengers may only embark within the boundaries of Zimbabwe and disembark within the boundaries of the Republic of South Africa;
- 3. no more than four buses may on any given day be used to operate on the same route and proof of this is retained by way of vehicle schedule by the applicant who has to submit it to the C-BRTA within twenty one days after each calendar month;
- 4. the permit holder must adhere to the timetable as set out below;
- the permit holder may only advertise his services as prescribed in the timetable.

#### SERVICE 3820 DAILY KM STOPPING POINTS 20:0 10:0 JNB Johannesburg (Park City) 07:00 16:30 1136 0 0 PRY 58 Pretoria (Bosman Street) 1078 D Drop off only A 281 ZEB \*Zebediela (Engen 1-Stop 855 D D D 339 PTG 797 Pietersburg D D 540 MES \*Messina (Copper Motors)# 596 D Beit Bridge (Total Service BBD D 556 580 Station)# D 884 MCQ \*Masvingo (Shell Filling 292 Station) # 16:0 07:0 119 HRE Harare (Roadport) 0 D 10:30 20:00 0 0 4 DAILY SERVICE 3821

- Arrival date: day after departure

  \* Indicates refreshment stops only
- O.P. 216459(2) AUTOPAX PASSENGER SERVICES (PTY) LTD I.N. 950086107 (3) Regions: Republic of South Africa/Zimbabwe/Malawi (4) PO BOX 1907 PRETORIA 0001(5) Renewal Permit(6) Permit: 176501/7 = 1 x 43 passenger Bus (Single Deck) 004TLXGP(7) 1. RSA/Bulawayo: Passengers on a particular bus route and their personal effects from Johannesburg (Park City) via N1 to Pretoria (Bosman Station), Naboomspruit, Zebediela (Engen 1-stop), Potgietersrus, Pietersburg (Asmo Place), Louis Trichardt, Messina (Copper Motors) through the RSA/Zimbabwe border at Beit Bridge border post via Beit Bridge (Total Garage) and Gwanda (Total Garage) to Bulawayo (Cnr 12<sup>th</sup> Avenue and Robert Mugabe Avenue) and return to Johannesburg (Park City) via Gwanda (Total Garage) and Beit Bridge town (Total Garage) through the Zimbabwe/RSA border at Beit Bridge border post via Messina (Copper Motors), Louis Trichardt, Pietersburg (Asmo Place), Potgietersrus, Zebediela (Engen 1-stop) and Pretoria (Bosman Station) to Johannesburg (Park City).
- on the forward journey to Zimbabwe passengers may only embark within the boundaries of the Republic of South Africa and disembark within the boundaries of Zimbabwe;



- on the return journey to the Republic of South Africa passengers may only embark within the boundaries of Zimbabwe and disembark within the boundaries of the Republic of South Africa;
- 7. no more than two buses may on any given day be used to operate on the same route and proof of this is retained by way of vehicle schedule by the applicant who has to submit it to this office within twenty-one days after each calendar month;
- the permit holder must adhere to the timetable as set out below;
- the permit holder may only advertise his services as prescribed in the timetable.

DAII	LY	KM	61	STOPPING POINTS	1 <sub>0</sub> W 3	-	
D	19:0	0	JNB	Johannesburg (Park City)	878	A	07:00
D		58	PRY	Pretoria (Bosman Station ) Drop Off only	820	D	20
D		281	ZEB	*Zebediela (Engen 1-Stop)	597		
A	1. Charles - 1999	339	PTG	Pietersburg (Asmo Place)	539	D	
D	1					A	
D		540	MES	*Messina (Copper Motors) #	338	D .	
D		556	BBD	Beit Bridge (Total Garage) #	322	D	
D		752	GWA	*Gwanda (Total Garage)	126	D	
A	12:0	878	BUQ	Bulawayo (Cnr 12 <sup>th</sup> Avenue and Robert Mugabe Avenue)	0	D	15:00
			+:		KM		DAILY
		0	*		SERV:	ICE	1

\*Indicates refreshment stops

#Refuelling / Loading

Arrival date: Day after departure

RSA/Harare: Passengers on a particular bus route and their personal effects and goods from Johannesburg (Park City) via N1 highway to Pretoria (Bosman Street) Naboomspruit, Zebediela (Engen 1-Stop) Potgietersrus, Pietersburg, Louis Trichardt, Messina (Copper Motors) through the RSA./Zimbabwe border at Beit Bridge border post via Beit Bridge town (Total Service Station) Masvingo (Shell Filling Station) to Harare (Roadport) and return to Johannesburg (Park City) via Masvingo (Shell Filling Station) and Beit Bridge (Total Filling Station) through the Zimbabwe/RSA border at Beit Bridge border post via Messina (Copper Motors) Louis Trichardt, Pietersburg, Potgietersrus, Zebediela (Engen 1-Stop) Naboomspruit, Pretoria (Bosman Street) to Johannesburg (Park City)

- on the forward journey to Zimbabwe passengers may only embark within the boundaries of the Republic of South Africa and disembark within the boundaries of Zimbabwe;
- on the return journey to the Republic of South Africa passengers may only embark within the boundaries of Zimbabwe and disembark within the boundaries of the Republic of South Africa;
- no more than four buses may on any given day be used to operate on the same route and proof of this is retained by way of vehicle schedule by the applicant who has to submit it to the C-BRTA within twenty one days after each calendar month;
- 4. the permit holder must adhere to the timetable as set out below;
- 5. the permit holder may only advertise his services as prescribed in the timetable.

_	RVICE 3	0020	KM		STOPPING POINTS						
D	20:0	10:0	0	JNB	Johannesburg (Park City)	1136	A	07:00	16:30		
-	-	-	58	PRY	Pretoria (Bosman Street) Drop off only	1078	D				
A D		E	281	ZEB	*Zebediela (Engen 1-Stop	855	D A		6)		
D		1	339	PTG	Pietersburg	797	D				





				1		SERVI 3821	CE		
		[ N N	1			KM		DAILY	
A	16:0 0	07:0	119	HRE	Harare (Roadport)	0	D	10:30	20:00
D	20		884	MCQ	*Masvingo (Shell Filling Station)#	292	D		
D	1.41		556	BBD	Beit Bridge (Total Service Station)#	580	D		
D			540	MES	*Messina (Copper Motors)#	596	D		

Arrival date: day after departure

\* Indicates refreshment stops only

# Refuelling/ Loading

RSA/Blantyre: Passengers on a particular bus route and their personal effects and goods from Johannesburg (Park City) via N1 highway to Pretoria Station, Naboomspruit, Potgietersrus, Pietersburg, Louis Trichardt (Safari Motors), Messina (Limpopo River Lodge) through the RSA / Zimbabwe border at Beit Bridge border post via Beit Bridge town (Total Service Station) Masvingo and Harare (Roadport) through the Zimbabwe/Malawi border at Nyamapanda border post to Blantyre (Stagecoach Depot) and return to Johannesburg (Park City) through the Malawi/Zimbabwe border at Nyamapanda border post via Harare, Masvingo, Beit Bridge through the Zimbabwe/RSA border at Beit Bridge border post via Messina, Louis Trichardt, Pietersburg, Potgietersrus, Naboomspruit and Pretoria to Johannesburg (Park City). SUBJECT TO THE FOLLOWING CONDITIONS:

- on the forward journey to Malawi passengers may only embark within the boundaries of the Republic of South Africa and disembark within the boundaries of Malawi;
- on the return journey to the Republic of South Africa passengers may only embark within the boundaries of Malawi and disembark within the boundaries of the Republic of South Africa;
- 3. no passengers may embark or disembark within Zimbabwe;
- 4. the permit holder must adhere to the timetable as set out below;
- the permit holder may only advertise his services as prescribed in the timetable.

#### TIMETABLE

DAII	Y	KM		STOPPING POINTS	- 50		
D	10:0	58	JNB	Johannesburg (Park City)	174	D	14:00
D		116	PRY	Pretoria	168	D	
A D		392	PTG	Pietersburg	140	D A	
D		614	BBD	Beit Bridge (Total Service Station)	106 9	D	
A d		119 4	HRE	Harare	605	D A	
A	15:0	179 9	BLR	Blantyre (ACT, Hannover(Avenue)	0	D	09:00
					KM		
	38			N.			DAILY
				The state of the s	SERV	ICE 3	1833

\*Indicates refreshment stops only #Refuelling / Loading Arrival date: Day after departure

O.P. 216467(2) AUTOPAX PASSENGER SERVICES (PTY) LTD I.N. 950086107 (3) Regions: Republic of South Africa/Mozambique (4) PO BOX 1907 PRETORIA 0001(5) Renewal Permit(6) Permit: 176515/7 = 1 x 71 passenger Bus (Single Deck) - 818CTCGP(7) 1. PASSENGERS ON A PARTICULAR BUS ROUTE AND THEIR PERSONAL EFFECTS AND GOODS AS SET OUT ON THE ATTACHED ANNEXURE K.



- O.P. 216496(2) AUTOPAX PASSENGER SERVICES (PTY) LTD I.N. 950086107 Regions: Republic of South Africa/Zimbabwe (4) PO BOX 1907 PRETORIA 0001(5) Renewal Permit(6) Permit: 176501/7 = 1 x 43 passenger Bus (Single Deck) 004TLXGP(7) 1. RSA/Lusaka(City-to-City): Passengers on a particular bus route and their personal effects and goods from Johannesburg (Park City) via N1 highway to Pretoria (Bosman Street), Naboomspruit, Zebediela (Engen 1stop), Potgietersrus, Pietersburg (Asmo Place), Louis Trichardt, Messina (Copper Motors) through the RSA/Zimbabwe border at Beit Bridge border post via Beit Bridge town (Total Service Station), Masvingo (Shell Filling Station), Harare (Roadport), Harare (Engen Complex) through the Zimbabwe/Zambia border at Chirundu border post to Lusaka (Bus Terminus) and return from Lusaka through the Zambia/Zimbabwe border at Chirundu border post via Harare (Engen Complex), Harare (Roadport), Masvingo (Shell Filling Station), Beit Bridge town (Total Service Station) through the Zimbabwe/ RSA border at Beit Bridge border post to Messina (Copper Motors), Louis Trichardt, Pietersburg (Asmo Place), Potgietersrus, Zebediela (Engen 1-stop) Naboomspruit, Pretoria (Bosman Street) to Johannesburg (Park City). SUBJECT TO THE FOLLOWING CONDITIONS:
- on the forward journey to Zambia passengers may only embark within the boundaries of the Republic of South Africa and disembark within the boundaries of Zambia;
- on the return journey to the Republic of South Africa passengers may only embark within the boundaries of Zambia and disembark within the boundaries of the Republic of South Africa;
- 3. no passengers may embark or disembark within Zimbabwe;
- 4. no more than three buses may on any given day be used to operate on the same route and proof of this is retained by way of vehicle schedule by the applicant who has to submit it to the C-BRTA within twenty-one days after each calendar month;
- 5. the permit holder must adhere to the timetable as set out below;
- the permit holder may only advertise his services as prescribed in the timetable.

DAIL	¥	KM	WE38-050-000WA	STOPPING POINTS							
D	10:0	0	JNB	Johannesburg (Park City)	162 5	A	14:45				
D		58	PRY	Pretoria (Bosman Street) Drop off only	156 7	D					
D		281	ZEB	*Zebediela (Engen 1- Stop)	134	D					
D		339		Pietersburg (Asmo Place)	986	D					
D		540	MES	*Messina (Copper Motors) #	108 5	D					
D		556	BBD	Beit Bridge (Total Service Station) #	106 9	D					
D		844	MCQ	*Masvingo (Shell Filling Station)	781	D					
D -		113 6	HRE	Harare (Roadport) *Engen Complex	489	D					
D		149	CHR	Chirundu (Zambian Customs)	135	D					
A	12:0	162 5	LUK	Lusaka (Bus Terminus)	0	D	13:00				
					SERV:	ICE					

\*Indicates refreshment stops only #Refuelling / Loading Arrival date: Day after departure

O.P. 216497(2) AUTOPAX PASSENGER SERVICES (PTY) LTD I.N. 950086107 (3) Regions: Republic of South Africa/Mozambique (4) PO BOX 1907 PRETORIA 0001(5) Renewal Permit(6) Permit: 176514/4 = 1 x 76 passenger Bus (Single Deck) - 816CTCGP(7) 1. RSA/Harare (City-to-City): Passengers on a particular bus route and their personal effects and goods from Johannesburg (Park City) via N1 highway to Pretoria (Bosman Street) Naboomspruit,



Zebediela (Engen 1-Stop) Potgietersrus, Pietersburg, Louis Trichardt, Messina (Copper Motors) through the RSA./Zimbabwe border at Beit Bridge border post via Beit Bridge town (Total Service Station) Masvingo (Shell Filling Station) to Harare (Roadport) and return to Johannesburg (Park City) via Masvingo (Shell Filling Station) and Beit Bridge (Total Filling Station) through the Zimbabwe/RSA border at Beit Bridge border post via Messina (Copper Motors) Louis Trichardt, Pietersburg, Potgietersrus, Zebediela (Engen 1-Stop) Naboomspruit, Pretoria (Bosman Street) to Johannesburg (Park City) SUBJECT TO THE FOLLOWING CONDITIONS:

- on the forward journey to Zimbabwe passengers may only embark within the boundaries of the Republic of South Africa and disembark within the boundaries of Zimbabwe;
- on the return journey to the Republic of South Africa passengers may only embark within the boundaries of Zimbabwe and disembark within the boundaries of the Republic of South Africa;
- 3. no more than four buses may on any given day be used to operate on the same route and proof of this is retained by way of vehicle schedule by the applicant who has to submit it to the C-BRTA within twenty one days after each calendar month;
- 4. the permit holder must adhere to the timetable as set out below;
- the permit holder may only advertise his services as prescribed in the timetable.

#### SERVICE 3820 DAILY KM STOPPING POINTS JNB 1136 07:00 16:30 D 20:0 10:0 0 Johannesburg (Park City) A 0 0 PRY Pretoria (Bosman Street) 1078 Drop off only ZEB A 281-\*Zebediela (Engen 1-Stop 855 D D D 339 PTG Pietersburg 797 D 540 596 D D MES \*Messina (Copper Motors)# D 556 BBD Beit Bridge (Total Service 580 D Station)# D 884 MCQ \*Masvingo (Shell Filling 292 D Station)# 16:0 07:0 119 HRE Harare (Roadport) 10:30 20:00 4 DAILY KM SERVICE 3821

#### TIMETABLE

Arrival date: day after departure

\* Indicates refreshment stops only

# Refuelling/ Loading

RSA/Bulawayo (City-to-City): Passengers on a particular bus route and their personal effects from Johannesburg (Park City) via N1 to Pretoria (Bosman Station), Naboomspruit, Zebediela (Engen 1-stop), Potgietersrus, Pietersburg (Asmo Place), Louis Trichardt, Messina (Copper Motors) through the RSA/Zimbabwe border at Beit Bridge border post via Beit Bridge (Total Garage) and Gwanda (Total Garage) to Bulawayo (Cnr 12<sup>th</sup> Avenue and Robert Mugabe Avenue) and return to Johannesburg (Park City) via Gwanda (Total Garage) and Beit Bridge town (Total Garage) through the Zimbabwe/RSA border at Beit Bridge border post via Messina (Copper Motors), Louis Trichardt, Pietersburg (Asmo Place), Potgietersrus, Zebediela (Engen 1-stop) and Pretoria (Bosman Station) to Johannesburg (Park City).

- on the forward journey to Zimbabwe passengers may only embark within the boundaries of the Republic of South Africa and disembark within the boundaries of Zimbabwe;
- on the return journey to the Republic of South Africa passengers may only embark within the boundaries of Zimbabwe and disembark within the boundaries of the Republic of South Africa;
- no more than two buses may on any given day be used to operate on the same route and proof of this is retained by way of vehicle schedule by



the applicant who has to submit it to this office within twenty-one days after each calendar month;

the permit holder must adhere to the timetable as set out below;

 the permit holder may only advertise his services as prescribed in the timetable.

TIMETA	BLE
--------	-----

DAI	LY	KM	STOPPING POINTS							
D	19:0	0	JNB	Johannesburg (Park City)	878	A	07:00			
D		58	PRY	Pretoria (Bosman Station ) Drop Off only	820	D				
D		281	ZEB	*Zebediela (Engen 1-Stop)	597	1				
A D		339	PTG	Pietersburg (Asmo Place)	539	D A				
D		540	MES	*Messina (Copper Motors) #	338	D				
D		556	BBD	Beit Bridge (Total Garage) #	322	D				
D		752	GWA	*Gwanda (Total Garage)	126	D				
A	12:0	878	BUQ	Bulawayo (Cnr 12 <sup>th</sup> Avenue and Robert Mugabe Avenue)	0	D -	15:00			
				77	KM		DAILY			
sursider in File	0000.00	-55	77 2000	21 10	SERV:	ICE				

\*Indicates refreshment stops #Refuelling / Loading Arrival date: Day after departure

O.P. 218423(2) AUTOPAX PASSENGER SERVICES (PTY) LTD I.N. 950086107 (3) Regions: Republic of South Africa/Zimbabwe/Zambia/Malawi (4) PO BOX 1907 PRETORIA 0001(5) Renewal Permit(6) Permit: 176521/1 = 1 x 76 passenger Bus (Single Deck) - 821CTCGP Permit: 176495/2 = 1 x 76 passenger Bus (Single Deck) - 821CTCGP Permit: 176509/2 = 1 x 76 passenger Bus (Single Deck) - 821CTCGP(7) 1. RSA/Bulawayo (City-to-City): Passengers on a particular bus route and their personal effects from Johannesburg (Park City) via N1 to Pretoria (Bosman Station), Naboomspruit, Zebediela (Engen 1-stop), Potgietersrus, Pietersburg (Asmo Place), Louis Trichardt, Messina (Copper Motors) through the RSA/Zimbabwe border at Beit Bridge border post via Beit Bridge (Total Garage) and Gwanda (Total Garage) to Bulawayo (Cnr 12<sup>th</sup> Avenue and Robert Mugabe Avenue) and return to Johannesburg (Park City) via Gwanda (Total Garage) and Beit Bridge town (Total Garage) through the Zimbabwe/RSA border at Beit Bridge border post via Messina (Copper Motors), Louis Trichardt, Pietersburg (Asmo Place), Potgietersrus, Zebediela (Engen 1-stop) and Pretoria (Bosman Station) to Johannesburg (Park City).

- on the forward journey to Zimbabwe passengers may only embark within the boundaries of the Republic of South Africa and disembark within the boundaries of Zimbabwe;
- on the return journey to the Republic of South Africa passengers may only embark within the boundaries of Zimbabwe and disembark within the boundaries of the Republic of South Africa;
- 3. no more than two buses may on any given day be used to operate on the same route and proof of this is retained by way of vehicle schedule by the applicant who has to submit it to this office within twenty-one days after each calendar month;
- 4. the permit holder must adhere to the timetable as set out below;

SUBJECT TO THE FOLLOWING CONDITIONS:

the permit holder may only advertise his services as prescribed in the timetable.

DAILY		KM					
D	19:0	0	JNB	Johannesburg (Park City)	878	A	07:00
D		58	PRY	Pretoria (Bosman Station ) Drop Off only	820	D	
D		281	ZEB	*Zebediela (Engen 1-Stop)	597		



			# 2000		SERV 3811	ICE	
				11 10 1 1 1 1 1 1 1 1 1 1 1 1 1 1 1 1 1	KM		DAILY
A	12:0	878	BUQ	Bulawayo (Cnr 12 <sup>th</sup> Avenue and Robert Mugabe Avenue)	0	D	15:00
D		752	GWA	*Gwanda (Total Garage)	126	D	
D		556	BBD	Beit Bridge (Total Garage) #	322	D	
D		540	MES	*Messina (Copper Motors) #	338	D	
D.					32223000	A	
A	7	339	PTG	Pietersburg (Asmo Place)	539	D	


\*Indicates refreshment stops #Refuelling / Loading Arrival date: Day after departure

#### 2. RSA/Lusaka:

Passengers on a particular bus route and their personal effects and goods from Johannesburg (Park City) via N1 highway to Pretoria (Bosman Street), Naboomspruit, Zebediela (Engen 1-stop), Potgietersrus, Pietersburg (Asmo Place), Louis Trichardt, Messina (Copper Motors) through the RSA/Zimbabwe border at Beit Bridge border post via Beit Bridge town (Total Service Station), Masvingo (Shell Filling Station), Harare (Roadport), Harare (Engen Complex) through the Zimbabwe/Zambia border at Chirundu border post to Lusaka (Bus Terminus) and return from Lusaka through the Zambia/Zimbabwe border at Chirundu border post via Harare (Engen Complex), Harare (Roadport), Masvingo (Shell Filling Station), Beit Bridge town (Total Service Station) through the Zimbabwe/ RSA border at Beit Bridge border post to Messina (Copper Motors), Louis Trichardt, Pietersburg (Asmo Place), Potgietersrus, Zebediela (Engen 1-stop) Naboomspruit, Pretoria (Bosman Street) to Johannesburg (Park City).

- on the forward journey to Zambia passengers may only embark within the boundaries of the Republic of South Africa and disembark within the boundaries of Zambia;
- on the return journey to the Republic of South Africa passengers may only embark within the boundaries of Zambia and disembark within the boundaries of the Republic of South Africa;
- 3. no passengers may embark or disembark within Zimbabwe;
- 4. no more than three buses may on any given day be used to operate on the same route and proof of this is retained by way of vehicle schedule by the applicant who has to submit it to the C-BRTA within twenty-one days after each calendar month;
- 5. the permit holder must adhere to the timetable as set out below;
- the permit holder may only advertise his services as prescribed in the timetable.

DAII	Υ	KM		STOPPING POINTS			
D	10:0	0	JNB	Johannesburg (Park City)	162 5	A	14:45
D .		58	PRY	Pretoria (Bosman Street) Drop off only	156 7	D	
D		281	ZEB	*Zebediela (Engen 1- Stop)	134	D	
D		339		Pietersburg (Asmo Place)	986	D	
D		540	MES	*Messina (Copper Motors) #	108 5	D	
D		556	BBD	Beit Bridge (Total Service Station) #	106	D	
D		844	MCQ	*Masvingo (Shell Filling Station)	781	D	
D		113	HRE	Harare (Roadport) *Engen Complex	489	D	
D		149	CHR	Chirundu (Zambian Customs)	135	D	
A	12:0	162	LUK	Lusaka (Bus Terminus)	0	D	13:00



0	5	STAN ES SERVI					
				Ę	SERV	ICE	A
					3831		

\*Indicates refreshment stops only #Refuelling / Loading Arrival date: Day after departure

#### 3. RSA/Blantyre:

Passengers on a particular bus route and their personal effects and goods from Johannesburg (Park City) via N1 highway to Pretoria Station, Naboomspruit, Potgietersrus, Pietersburg, Louis Trichardt (Safari Motors), Messina (Limpopo River Lodge) through the RSA / Zimbabwe border at Beit Bridge border post via Beit Bridge town (Total Service Station) Masvingo and Harare (Roadport) through the Zimbabwe/Malawi border at Nyamapanda border post to Blantyre (Stagecoach Depot) and return to Johannesburg (Park City) through the Malawi/Zimbabwe border at Nyamapanda border post via Harare, Masvingo, Beit Bridge through the Zimbabwe/RSA border at Beit Bridge border post via Messina, Louis Trichardt, Pietersburg, Potgietersrus, Naboomspruit and Pretoria to Johannesburg (Park City).

- on the forward journey to Malawi passengers may only embark within the boundaries of the Republic of South Africa and disembark within the boundaries of Malawi;
- on the return journey to the Republic of South Africa passengers may only embark within the boundaries of Malawi and disembark within the boundaries of the Republic of South Africa;
- 3. no passengers may embark or disembark within Zimbabwe;
- 4. the permit holder must adhere to the timetable as set out below;
- the permit holder may only advertise his services as prescribed in the timetable.

#### TIMETABLE

DAIL	Y	KM	N PAGE 1	STOPPING POINTS			
D	10:0	58	JNB	Johannesburg (Park City)	174	D	14:00
D		116	PRY	Pretoria	168 3	D	
A D		392	PTG	Pietersburg	140	D A	
D		614	BBD	Beit Bridge (Total Service Station)	106	D	
A d		119 4	HRE	Harare	605	D A	
A	15:0	179 9	BLR	Blantyre (ACT, Hannover(Avenue)	0	D	09:00
					KM	98.8 34 	
					SERV		DAILY

\*Indicates refreshment stops only #Refuelling / Loading Arrival date: Day after departure

O.P. 218440(2) AUTOPAX PASSENGER SERVICES (PTY) LTD I.N. 950086107 (3) Regions: Republic of South Africa/Transit Zimbabwe/Zambia/Malawi (4) PO BOX 1907 PRETORIA 0001(5) Renewal Permit(6) Permit: 112892/8 = 1 x 69 passenger Bus (Single Deck) - 854CTCGP(7) 1.RSA/Blantyre (City-to-City): Passengers on a particular bus route and their personal effects and goods from Johannesburg (Park City) via N1 highway to Pretoria Station, Naboomspruit, Potgietersrus, Pietersburg, Louis Trichardt (Safari Motors), Messina (Limpopo River Lodge) through the RSA / Zimbabwe border at Beit Bridge border post via Beit Bridge town (Total Service Station) Masvingo and Harare (Roadport) through the Zimbabwe/Malawi border at Nyamapanda border post to Blantyre (Stagecoach Depot) and return to Johannesburg (Park City)



through the Malawi/Zimbabwe border at Nyamapanda border post via Harare, Masvingo, Beit Bridge through the Zimbabwe/RSA border at Beit Bridge border post via Messina, Louis Trichardt, Pietersburg, Potgietersrus, Naboomspruit and Pretoria to Johannesburg (Park City).
SUBJECT TO THE FOLLOWING CONDITIONS:

- on the forward journey to Malawi passengers may only embark within the boundaries of the Republic of South Africa and disembark within the boundaries of Malawi;
- on the return journey to the Republic of South Africa passengers may only embark within the boundaries of Malawi and disembark within the boundaries of the Republic of South Africa;
- 3. no passengers may embark or disembark within Zimbabwe;
- 4. the permit holder must adhere to the timetable as set out below;
- the permit holder may only advertise his services as prescribed in the timetable.

#### TIMETABLE

DAIL	Y	KM	Contract Contract Brook	STOPPING POINTS			
D	10:0	58	JNB	Johannesburg (Park City)	174	D	14:00
D		116	PRY	Pretoria	168	D	
A D		392	PTG	Pietersburg	140	D A	
D		614	BBD	Beit Bridge (Total Service Station)	106	D	
A d		119	HRE	Harare	605	D A	
A	15:0 0	179 9	BLR	Blantyre (ACT, Hannover(Avenue)	0	D	09:00
			02 00000000		KM		
200 200 000		N					DAILY

\*Indicates refreshment stops only #Refuelling / Loading Arrival date: Day after departure

- 2. RSA/Lusaka: Passengers on a particular bus route and their personal effects and goods from Johannesburg (Park City) via N1 highway to Pretoria (Bosman Street), Naboomspruit, Zebediela (Engen 1-stop), Potgietersrus, Pietersburg (Asmo Place), Louis Trichardt, Messina (Copper Motors) through the RSA/Zimbabwe border at Beit Bridge border post via Beit Bridge town (Total Service Station), Masvingo (Shell Filling Station), Harare (Roadport), Harare (Engen Complex) through the Zimbabwe/Zambia border at Chirundu border post to Lusaka (Bus Terminus) and return from Lusaka through the Zambia/Zimbabwe border at Chirundu border post via Harare (Engen Complex), Harare (Roadport), Masvingo (Shell Filling Station), Beit Bridge town (Total Service Station) through the Zimbabwe/ RSA border at Beit Bridge border post to Messina (Copper Motors), Louis Trichardt, Pietersburg (Asmo Place), Potgietersrus, Zebediela (Engen 1-stop) Naboomspruit, Pretoria (Bosman Street) to Johannesburg (Park City).
- on the forward journey to Zambia passengers may only embark within the boundaries of the Republic of South Africa and disembark within the boundaries of Zambia;
- on the return journey to the Republic of South Africa passengers may only embark within the boundaries of Zambia and disembark within the boundaries of the Republic of South Africa;
- 3. no passengers may embark or disembark within Zimbabwe;
- 4. no more than three buses may on any given day be used to operate on the same route and proof of this is retained by way of vehicle schedule by the applicant who has to submit it to the C-BRTA within twenty-one days after each calendar month;

- 5. the permit holder must adhere to the timetable as set out below;
- the permit holder may only advertise his services as prescribed in the timetable.

DAII	ĽΥ	KM		STOPPING POINTS	TOTAL PROPERTY.		
D	10:0	0	JNB	Johannesburg (Park City)	162 5	A	14:45
D		58	PRY	Pretoria (Bosman Street) Drop off only	156 7	D	
D		281	ZEB	*Zebediela (Engen 1- Stop)	134	D	
D		339		Pietersburg (Asmo Place)	986	D.	
D		540	MES	*Messina (Copper Motors) #	108	D <sub>.</sub>	
D		556	BBD	Beit Bridge (Total Service Station) #	106	D	
D		844	MCQ	*Masvingo (Shell Filling Station)	781	D	4.
D		113 6	HRE	Harare (Roadport) *Engen Complex	489	D	
D		149	CHR	Chirundu (Zambian Customs)	135	D	_0
A	12:0	162 5	LUK	Lusaka (Bus Terminus)	0	D	13:00
		N			SERV:	ICE	

\*Indicates refreshment stops only #Refuelling / Loading Arrival date: Day after departure

O.P. 218446(2) AUTOPAX PASSENGER SERVICES (PTY) LTD I.N. 950086107 (3) Regions: Republic of South Africa/Zambia/Zimbabwe/Malawi (4) PO BOX 1907 PRETORIA 0001(5) Renewal Permit(6) Permit: 112891/7 = 1 x 76 passenger Bus (Single Deck) - 817CTCGP Permit: 176508/9 = 1 x 69 passenger Bus (Single Deck) - 822CTCGP(7) 1. RSA/Lusaka: Passengers on a particular bus route and their personal effects and goods from Johannesburg (Park City) via N1 highway to Pretoria (Bosman Street), Naboomspruit, Zebediela (Engen 1-stop), Potgietersrus, Pietersburg (Asmo Place), Louis Trichardt, Messina (Copper Motors) through the RSA/Zimbabwe border at Beit Bridge border post via Beit Bridge town (Total Service Station), Masvingo (Shell Filling Station), Harare (Roadport), Harare (Engen Complex) through the Zimbabwe/Zambia border at Chirundu border post to Lusaka (Bus Terminus) and return from Lusaka through the Zambia/Zimbabwe border at Chirundu border post via Harare (Engen Complex), Harare (Roadport), Masvingo (Shell Filling Station), Beit Bridge town (Total Service Station) through the Zimbabwe/ RSA border at Beit Bridge border post to Messina (Copper Motors), Louis Trichardt, Pietersburg (Asmo Place), Potgietersrus, Zebediela (Engen 1-stop) Naboomspruit, Pretoria (Bosman Street) to Johannesburg (Park City). SUBJECT TO THE FOLLOWING CONDITIONS:

- on the forward journey to Zambia passengers may only embark within the boundaries of the Republic of South Africa and disembark within the boundaries of Zambia;
- on the return journey to the Republic of South Africa passengers may only embark within the boundaries of Zambia and disembark within the boundaries of the Republic of South Africa;
- no passengers may embark or disembark within Zimbabwe;
- 4. no more than three buses may on any given day be used to operate on the same route and proof of this is retained by way of vehicle schedule by the applicant who has to submit it to the C-BRTA within twenty-one days after each calendar month;
- 5. the permit holder must adhere to the timetable as set out below;
- the permit holder may only advertise his services as prescribed in the timetable.

DAII	LY	KM		STOPPING POINTS			
D	10:0	0	JNB	Johannesburg (Park City)	162 5	A	14:45
D		58	PRY	Pretoria (Bosman Street) Drop off only	156 7	D	
D		281	ZEB	*Zebediela (Engen 1- Stop)	134	D	
D		339		Pietersburg (Asmo Place)	986	D	
D		540	MES	*Messina (Copper Motors) #	108 5	D	
D		556	BBD	Beit Bridge (Total Service Station) #	106 9	D	
D		844	MCQ	*Masvingo (Shell Filling Station)	781	D	
D .		113	HRE	Harare (Roadport) *Engen Complex	489	D	
D		149	CHR	Chirundu (Zambian Customs)	135	D	
A	12:0	162 5	LUK	Lusaka (Bus Terminus)	0	D	13:00
			1001095		SERV 3831		

\*Indicates refreshment stops only #Refuelling / Loading Arrival date: Day after departure


2. RSA/Blantyre:

Passengers on a particular bus route and their personal effects and goods from Johannesburg (Park City) via N1 highway to Pretoria Station, Naboomspruit, Potgietersrus, Pietersburg, Louis Trichardt (Safari Motors), Messina (Limpopo River Lodge) through the RSA / Zimbabwe border at Beit Bridge border post via Beit Bridge town (Total Service Station) Masvingo and Harare (Roadport) through the Zimbabwe/Malawi border at Nyamapanda border post to Blantyre (Stagecoach Depot) and return to Johannesburg (Park City) through the Malawi/Zimbabwe border at Nyamapanda border post via Harare, Masvingo, Beit Bridge through the Zimbabwe/RSA border at Beit Bridge border post via Messina, Louis Trichardt, Pietersburg, Potgietersrus, Naboomspruit and Pretoria to Johannesburg (Park City). SUBJECT TO THE FOLLOWING CONDITIONS:

- on the forward journey to Malawi passengers may only embark within the boundaries of the Republic of South Africa and disembark within the boundaries of Malawi;
- on the return journey to the Republic of South Africa passengers may 2. only embark within the boundaries of Malawi and disembark within the boundaries of the Republic of South Africa;
- no passengers may embark or disembark within Zimbabwe; 3.
- the permit holder must adhere to the timetable as set out below; 4.
- the permit holder may only advertise his services as prescribed in the 5. timetable.

DAII	Y	KM		STOPPING POINTS			
D	10:0	58	JNB	Johannesburg (Park City)	174	D	14:00
D		116	PRY	Pretoria	168 3	D	
A D		392	PTG	Pietersburg	140	D A	
D	***	614	BBD	Beit Bridge (Total Service Station)	106 9	D	
A d		119 4	HRE	Harare	605	D A	
A	15:0	179 9	BLR	Blantyre (ACT, Hannover(Avenue)	0	D	09:00
			-		KM		





\*Indicates refreshment stops only #Refuelling / Loading Arrival date: Day after departure

#### 3. RSA/Bulawayo:

Passengers on a particular bus route and their personal effects from Johannesburg (Park City) via N1 to Pretoria (Bosman Station), Naboomspruit, Zebediela (Engen 1-stop), Potgietersrus, Pietersburg (Asmo Place), Louis Trichardt, Messina (Copper Motors) through the RSA/Zimbabwe border at Beit Bridge border post via Beit Bridge (Total Garage) and Gwanda (Total Garage) to Bulawayo (Cnr 12<sup>th</sup> Avenue and Robert Mugabe Avenue) and return to Johannesburg (Park City) via Gwanda (Total Garage) and Beit Bridge town (Total Garage) through the Zimbabwe/RSA border at Beit Bridge border post via Messina (Copper Motors), Louis Trichardt, Pietersburg (Asmo Place), Potgietersrus, Zebediela (Engen 1-stop) and Pretoria (Bosman Station) to Johannesburg (Park City).

SUBJECT TO THE FOLLOWING CONDITIONS:

- on the forward journey to Zimbabwe passengers may only embark within the boundaries of the Republic of South Africa and disembark within the boundaries of Zimbabwe;
- on the return journey to the Republic of South Africa passengers may only embark within the boundaries of Zimbabwe and disembark within the boundaries of the Republic of South Africa;
- 3. no more than two buses may on any given day be used to operate on the same route and proof of this is retained by way of vehicle schedule by the applicant who has to submit it to this office within twenty-one days after each calendar month;
- 4. the permit holder must adhere to the timetable as set out below;
- 5. the permit holder may only advertise his services as prescribed in the timetable.

#### SERVICE 3810 STOPPING POINTS DAILY KM 19:0 Johannesburg (Park City) 878 07:00 JNB 0 D 58 PRY Pretoria (Bosman Station ) Drop 820 D Off only 281 ZEB \*Zebediela (Engen 1-Stop) D 597 339 A PTG Pietersburg (Asmo Place) 539 D D A 540 MES \*Messina (Copper Motors) # 338 D D D 556 BBD Beit Bridge (Total Garage) # 322 D 752 D GWA \*Gwanda (Total Garage) 126 D Bulawayo (Cnr 12th Avenue and 12:0 878 BUQ D 15:00 0 Robert Mugabe Avenue) KM DAILY SERVICE 3811

#### TIMETABLE

\*Indicates refreshment stops #Refuelling / Loading Arrival date: Day after departure

#### 4. RSA/Beit Bridge:

Passengers on a particular bus route and their personal effects and goods from Johannesburg (Park City) via N1 highway to Pretoria (Bosman Station), Naboomspruit, Zebediela (Engen 1-stop) Potgietersrus, Pietersburg (Polokwane), Louis Trichardt (Station), Messina (Copper Motors) through the RSA/ Zimbabwe border at Beit Bridge border post to Beit Bridge town (Total Service Station) and return to Johannesburg (Park City) through the Zimbabwe/RSA border at Beit Bridge border post via Messina (Copper Motors), Louis Trichardt (Station), Pietersburg (Polokwane), Potgietersrus, Zebediela

(Engen 1-stop), Naboomspruit and Pretoria (Bosman Station) to Johannesburg

SUBJECT TO THE FOLLOWING CONDITIONS:

- on the forward journey to Zimbabwe passengers may only embark within the boundaries of the Republic of South Africa and disembark within the boundaries of Zimbabwe;
- 2. on the return journey to the Republic of South Africa passengers may only embark within the boundaries of Zimbabwe and disembark within the boundaries of the Republic of South Africa;
- 3. no more than five buses may on any given day be used to operate on the same route and proof of this is retained by way of vehicle schedule by the applicant who has to submit it to the C-BRTA within twenty one days after each calendar month;
- 4. the permit holder must adhere to the timetable as set out below;
- 5. the permit holder may only advertise his services as prescribed in the timetable.

	~				SERVICE 3900			, a			
DAIL	Y		KM		STOPPING POIN	INTS					
D	09:0	19:0	0	JNB	Johannesburg (Park City)	556	A	07:0	17:00		
D			58	PRY	Pretoria (Bosman Station) Drop off only	498	D				
			281	ZEB	*Zebediela (Engen 1-Stop)	275					
D -		4	339	PTG	Pietersburg (Polokwane)	217	D				
D			443	LTT	Louis Trichardt (Station)	113	D	1			
D	3		540	MES	#Messina (Copper Motors)	16	D		Step House		
A	18:0 0	07:0	614	BBD	#Beit Bridge (Total Service Station)	0	D	19:3 0	07:30		
- 1				1		KM					
		*		-16-1-1-1/m - 12-1				DAILY			

TTMETABLE

\*Indicates refreshment stops only #Refuelling / loading Arrival date: Day after departure

SERVICE

3901

O.P. 218477(2) AUTOPAX PASSENGER SERVICES (PTY) LTD I.N. 950086107 (3) Regions: Republic of South Africa/Zambia/Zimbabwe (4) PO BOX 1907 PRETORIA 0001(5) Renewal Permit(6) Permit:  $176515/7 = 1 \times 71$  passenger Bus (Single - 818CTCGP Permit: 241670/1 = 1 x 71 passenger Bus (Single Deck) 818CTCGP Permit : 241675/0 = 1 x 71 passenger Bus (Single Deck) 818CTCGP(7) 1. RSA/Bulawayo: Passengers on a particular bus route and their personal effects from Johannesburg (Park City) via N1 to Pretoria (Bosman Station), Naboomspruit, Zebediela (Engen 1-stop), Potgietersrus, Pietersburg (Asmo Place), Louis Trichardt, Messina (Copper Motors) through the RSA/Zimbabwe border at Beit Bridge border post via Beit Bridge (Total Garage) and Gwanda (Total Garage) to Bulawayo (Cnr 12th Avenue and Robert Mugabe Avenue) and return to Johannesburg (Park City) via Gwanda (Total Garage) and Beit Bridge town (Total Garage) through the Zimbabwe/RSA border at Beit Bridge border post via Messina (Copper Motors), Louis Trichardt, Pietersburg (Asmo Place), Potgietersrus, Zebediela (Engen 1-stop) and Pretoria (Bosman Station) to Johannesburg (Park City). SUBJECT TO THE FOLLOWING CONDITIONS:

- on the forward journey to Zimbabwe passengers may only embark within the boundaries of the Republic of South Africa and disembark within the boundaries of Zimbabwe;
- 2. on the return journey to the Republic of South Africa passengers may only embark within the boundaries of Zimbabwe and disembark within the boundaries of the Republic of South Africa;
- 3. no more than two buses may on any given day be used to operate on the same route and proof of this is retained by way of vehicle schedule by the applicant who has to submit it to this office within twenty-one days after each calendar month;

- 4. the permit holder must adhere to the timetable as set out below;
- the permit holder may only advertise his services as prescribed in the timetable.

DAI	LY	KM		STOPPING POINTS			
D	19:0	0	JNB	Johannesburg (Park City)	878	A	07:00
D		58	PRY	Pretoria (Bosman Station ) Drop Off only	820	D	
D		281	ZEB	*Zebediela (Engen 1-Stop)	597		
A		339	PTG	Pietersburg (Asmo Place)	539	D	
D						A	320
D		540	MES	*Messina (Copper Motors) #	338	D	
D -		556	BBD	Beit Bridge (Total Garage) #	322	D	
D		752	GWA	*Gwanda (Total Garage)	126	D	100
A	12:0	878	BUQ	Bulawayo (Cnr 12 <sup>th</sup> Avenue and Robert Mugabe Avenue)	0	D .	15:00
					KM		DAILY
					SERV 3811	ICE	

\*Indicates refreshment stops #Refuelling / Loading

Arrival date: Day after departure

#### 2. RSA/Harare:

Passengers on a particular bus route and their personal effects and goods from Johannesburg (Park City) via N1 highway to Pretoria (Bosman Street) Naboomspruit, Zebediela (Engen 1-Stop) Potgietersrus, Pietersburg, Louis Trichardt, Messina (Copper Motors) through the RSA./Zimbabwe border at Beit Bridge border post via Beit Bridge town (Total Service Station) Masvingo (Shell Filling Station) to Harare (Roadport) and return to Johannesburg (Park City) via Masvingo (Shell Filling Station) and Beit Bridge (Total Filling Station) through the Zimbabwe/RSA border at Beit Bridge border post via Messina (Copper Motors) Louis Trichardt, Pietersburg, Potgietersrus, Zebediela (Engen 1-Stop) Naboomspruit, Pretoria (Bosman Street) to Johannesburg (Park City)

SUBJECT TO THE FOLLOWING CONDITIONS:

- on the forward journey to Zimbabwe passengers may only embark within the boundaries of the Republic of South Africa and disembark within the boundaries of Zimbabwe;
- on the return journey to the Republic of South Africa passengers may only embark within the boundaries of Zimbabwe and disembark within the boundaries of the Republic of South Africa;
- no more than four buses may on any given day be used to operate on the same route and proof of this is retained by way of vehicle schedule by the applicant who has to submit it to the C-BRTA within twenty one days after each calendar month;
- 4. the permit holder must adhere to the timetable as set out below;
- the permit holder may only advertise his services as prescribed in the timetable.

SE	RVICE 3	820					V 4		
DA	ILY		KM		STOPPING POINTS				
D	20:0	10:0	0	JNB	Johannesburg (Park City)	1136	Α	07:00	16:30
S <del>.</del>	-	-	58	PRY	Pretoria (Bosman Street) Drop off only	1078	D		
A D			281	ZEB	*Zebediela (Engen 1-Stop	855	D A		
D			339	PTG	Pietersburg	797	D		
D			540	MES	*Messina (Copper Motors)#	596	D .		
D			556	BBD	Beit Bridge (Total Service Station)#	580	D		



						SERVI 3821	CE		
						KM		DAILY	
A	16:0 0	07:0	119	HRE	Harare (Roadport)	0	D	10:30	20:00
D			884	MCQ	*Masvingo (Shell Filling Station)#	292	D		

Arrival date: day after departure
Indicates refreshment stops only
# Refuelling/ Loading

#### 3. RSA/Blantyre:

Passengers on a particular bus route and their personal effects and goods from Johannesburg (Park City) via N1 highway to Pretoria Station, Naboomspruit, Potgietersrus, Pietersburg, Louis Trichardt (Safari Motors), Messina (Limpopo River Lodge) through the RSA / Zimbabwe border at Beit Bridge border post via Beit Bridge town (Total Service Station) Masvingo and Harare (Roadport) through the Zimbabwe/Malawi border at Nyamapanda border post to Blantyre (Stagecoach Depot) and return to Johannesburg (Park City) through the Malawi/Zimbabwe border at Nyamapanda border post via Harare, Masvingo, Beit Bridge through the Zimbabwe/RSA border at Beit Bridge border post via Messina, Louis Trichardt, Pietersburg, Potgietersrus, Naboomspruit and Pretoria to Johannesburg (Park City).

#### SUBJECT TO THE FOLLOWING CONDITIONS:

- on the forward journey to Malawi passengers may only embark within the boundaries of the Republic of South Africa and disembark within the boundaries of Malawi;
- on the return journey to the Republic of South Africa passengers may only embark within the boundaries of Malawi and disembark within the boundaries of the Republic of South Africa;
- 3. no passengers may embark or disembark within Zimbabwe;
- 4. the permit holder must adhere to the timetable as set out below;
- the permit holder may only advertise his services as prescribed in the timetable.

#### TIMETABLE

	Z .	KM	140000	STOPPING POINTS			
D	10:0	58	JNB	Johannesburg (Park City)	174	D	14:00
D		116	PRY	Pretoria	168 3	D	
A D		392	PTG	Pietersburg	140 7	D A	
D		614	BBD	Beit Bridge (Total Service Station)	106 9	D	
A d		119	HRE	Harare	605	D A	
A	15:0 0	179 9	BLR	Blantyre (ACT, Hannover(Avenue)	0	D	09:00
					KM		
		W 750 75 8760					DAILY

\*Indicates refreshment stops only #Refuelling / Loading Arrival date: Day after departure

O.P. 218496(2) AUTOPAX PASSENGER SERVICES (PTY) LTD I.N. 950086107 (3) Regions: Republic of South Africa/Zambia/Zimbabwe/Mozambique/Malawi (4) PO BOX 1907 PRETORIA 0001(5) Renewal Permit(6) Permit: 112893/7 = 1 x 69 passenger Bus (Single Deck) - 837CTCGP Permit: 163668/2 = 1 x 69 passenger



Bus (Single Deck) - 837CTCGP Permit:  $176507/6 = 1 \times 71$  passenger Bus (Single Deck) - 768CTCGP(7) 1. RSA/Blantyre: Passengers on a particular bus route and their personal effects and goods from Johannesburg (Park City) via N1 highway to Pretoria Station, Naboomspruit, Potgietersrus, Pietersburg, Louis Trichardt (Safari Motors), Messina (Limpopo River Lodge) through the RSA / Zimbabwe border at Beit Bridge border post via Beit Bridge town (Total Service Station) Masvingo and Harare (Roadport) through the Zimbabwe/Malawi border at Nyamapanda border post to Blantyre (Stagecoach Depot) and return to Johannesburg (Park City) through the Malawi/Zimbabwe border at Nyamapanda border post via Harare, Masvingo, Beit Bridge through the Zimbabwe/RSA border at Beit Bridge border post via Messina, Louis Trichardt, Pietersburg, Potgietersrus, Naboomspruit and Pretoria to Johannesburg (Park City).

## SUBJECT TO THE FOLLOWING CONDITIONS:

- on the forward journey to Malawi passengers may only embark within the 1. boundaries of the Republic of South Africa and disembark within the boundaries of Malawi;
- on the return journey to the Republic of South Africa passengers may 2. only embark within the boundaries of Malawi and disembark within the boundaries of the Republic of South Africa;
- 3. no passengers may embark or disembark within Zimbabwe;
- the permit holder must adhere to the timetable as set out below; 4.
- the permit holder may only advertise his services as prescribed in the 5. timetable.

#### SERVICE 3832 DAILY KM STOPPING POINTS D 10:0 58 JNB Johannesburg (Park City) 174 D 14:00 0 1 D 116 PRY Pretoria 168 D 3 A 392 PTG Pietersburg 140 D D 7 A D 614 BBD Beit Bridge (Total Service 106 D Station) 9 A 119 HRE Harare 605 D d 4 A 15:0 A 179 BLR Blantyre (ACT, Hannover (Avenue) D 09:00 0 9 DATLY SERVICE 3833

#### TIMETABLE

\*Indicates refreshment stops only #Refuelling / Loading Arrival date: Day after departure

2. RSA/Bulawayo: Passengers on a particular bus route and their personal effects from Johannesburg (Park City) via N1 to Pretoria (Bosman Station), Naboomspruit, Zebediela (Engen 1-stop), Potgietersrus, Pietersburg (Asmo Place), Louis Trichardt, Messina (Copper Motors) through the RSA/Zimbabwe border at Beit Bridge border post via Beit Bridge (Total Garage) and Gwanda (Total Garage) to Bulawayo (Cnr 12th Avenue and Robert Mugabe Avenue) and return to Johannesburg (Park City) via Gwanda (Total Garage) and Beit Bridge town (Total Garage) through the Zimbabwe/RSA border at Beit Bridge border post via Messina (Copper Motors), Louis Trichardt, Pietersburg (Asmo Place), Potgietersrus, Zebediela (Engen 1-stop) and Pretoria (Bosman Station) to Johannesburg (Park City).

SUBJECT TO THE FOLLOWING CONDITIONS:

- on the forward journey to Zimbabwe passengers may only embark within the boundaries of the Republic of South Africa and disembark within the boundaries of Zimbabwe;
- 2. on the return journey to the Republic of South Africa passengers may only embark within the boundaries of Zimbabwe and disembark within the boundaries of the Republic of South Africa;

03-177458-2

- no more than two buses may on any given day be used to operate on the same route and proof of this is retained by way of vehicle schedule by the applicant who has to submit it to this office within twenty-one days after each calendar month;
- 4. the permit holder must adhere to the timetable as set out below;
- the permit holder may only advertise his services as prescribed in the timetable.

TIMETABLE

DAII	Y	KM		STOPPING POINTS		1 -	107.00
D	19:0	0	JNB	Johannesburg (Park City)	878	A	07:00
D	0	58	PRY	Pretoria (Bosman Station ) Drop Off only	820	D	
_		281	ZEB	*Zebediela (Engen 1-Stop)	597		
D A	-	339	PTG	Pietersburg (Asmo Place)	539	D A	
D_		540	MES	*Messina (Copper Motors) #	338	D	
D		556	BBD	Beit Bridge (Total Garage) #	322	D	
D		752	GWA	*Gwanda (Total Garage)	126	D	
D A	12:0	878	BUQ	Bulawayo (Cnr 12 <sup>th</sup> Avenue and Robert Mugabe Avenue)	0	D	15:00
	10	J	<u> </u>	RODELL Magazo III olias,	KM	11	DAILY
					SERV 3811		

\*Indicates refreshment stops #Refuelling / Loading Arrival date: Day after departure

- 3. RSA/Harare: Passengers on a particular bus route and their personal effects and goods from Johannesburg (Park City) via N1 highway to Pretoria (Bosman Street) Naboomspruit, Zebediela (Engen 1-Stop) Potgietersrus, Pietersburg, Louis Trichardt, Messina (Copper Motors) through the RSA./Zimbabwe border at Beit Bridge border post via Beit Bridge town (Total Service Station) Masvingo (Shell Filling Station) to Harare (Roadport) and return to Johannesburg (Park City) via Masvingo (Shell Filling Station) and Beit Bridge (Total Filling Station) through the Zimbabwe/RSA border at Beit Bridge border post via Messina (Copper Motors) Louis Trichardt, Pietersburg, Potgietersrus, Zebediela (Engen 1-Stop) Naboomspruit, Pretoria (Bosman Street) to Johannesburg (Park City)
- on the forward journey to Zimbabwe passengers may only embark within the boundaries of the Republic of South Africa and disembark within the boundaries of Zimbabwe;
- on the return journey to the Republic of South Africa passengers may only embark within the boundaries of Zimbabwe and disembark within the boundaries of the Republic of South Africa;
- no more than four buses may on any given day be used to operate on the same route and proof of this is retained by way of vehicle schedule by the applicant who has to submit it to the C-BRTA within twenty one days after each calendar month;
- 4. the permit holder must adhere to the timetable as set out below;
- the permit holder may only advertise his services as prescribed in the timetable.

TIMETABLE
-----------

SERVICE 3820 DAILY		KM		STOPPING POINTS			1	110.20	
DA.	20:0	10:0	0	JNB	Johannesburg (Park City)	1136	A	07:00	16:30
3	0	0		-	(December Ctroot)	1078	D		The state of the s
	-	-	58	PRY	Pretoria (Bosman Street) Drop off only			ļ	-
-		<del> </del>	281	ZEB	*Zebediela (Engen 1-Stop	855	D	L	
A		1 2	201	1 255	acaccar (====================================	100	A		
D					<del></del>	797	D .	1	
D			339	PTG	Pietersburg				-

				-		SERVI 3821	CE	1	
		-		<u> </u>		KM	(1)	DAILY	·
A	16:0	07:0	119	HRE	Harare (Roadport)	0	D	10:30	20:00
D	16.0	7-7-2	884	MCQ	*Masvingo (Shell Filling Station)#	292	D		
D			556	BBD	Beit Bridge (Total Service Station)#	580	D		
D			540	MES	*Messina (Copper Motors)#	596	D	T -	i

Arrival date: day after departure

\* Indicates refreshment stops only

# Refuelling/ Loading

#### 4. RSA/Lusaka:

Passengers on a particular bus route and their personal effects and goods from Johannesburg (Park City) via N1 highway to Pretoria (Bosman Street), Naboomspruit, Zebediela (Engen 1-stop), Potgietersrus, Pietersburg (Asmo Place), Louis Trichardt, Messina (Copper Motors) through the RSA/Zimbabwe border at Beit Bridge border post via Beit Bridge town (Total Service Station), Masvingo (Shell Filling Station), Harare (Roadport), Harare (Engen Complex) through the Zimbabwe/Zambia border at Chirundu border post to Lusaka (Bus Terminus) and return from Lusaka through the Zambia/Zimbabwe border at Chirundu border post via Harare (Engen Complex), Harare (Roadport), Masvingo (Shell Filling Station), Beit Bridge town (Total Service Station) through the Zimbabwe/RSA border at Beit Bridge border post to Messina (Copper Motors), Louis Trichardt, Pietersburg (Asmo Place), Potgietersrus, Zebediela (Engen 1-stop) Naboomspruit, Pretoria (Bosman Street) to Johannesburg (Park City).

on the forward journey to Zambia passengers may only embark within the boundaries of the Republic of South Africa and disembark within the boundaries of Zambia;

on the return journey to the Republic of South Africa passengers may only embark within the boundaries of Zambia and disembark within the boundaries of the Republic of South Africa;

no passengers may embark or disembark within Zimbabwe;

no more than three buses may on any given day be used to operate on the same route and proof of this is retained by way of vehicle schedule by the applicant who has to submit it to the C-BRTA within twenty-one days after each calendar month;

the permit holder must adhere to the timetable as set out below; the permit holder may only advertise his services as prescribed in the timetable.

DAIL	ICE 383	KM	Тепорр	ING POINTS			
					38 - 3		
D	10:0	0	JNB	Johannesburg (Park City)	162	A	14:45
D		58	PRY	Pretoria (Bosman Street) Drop off only	156	D	
D ,		281	ZEB	*Zebediela (Engen 1- Stop)	134	D	
D	11:11	339	0.05	Pietersburg (Asmo Place)	986	D	+
D	SK V	540	MES	*Messina (Copper Motors) #	108	D	
D		556	BBD	Beit Bridge (Total Service Station) #	106	D	1
D		844	MCQ	*Masvingo (Shell Filling Station)	781	D	+
)		113 6	HRE	Harare (Roadport) *Engen Complex	489	D	
)	-	149	CHR	Chirundu (Zambian Customs)	135	D	
1	12:0	162 5	LUK	Lusaka (Bus Terminus)	0	D	13:00
			.5		SERVI 3831	CE	

\*Indicates refreshment stops only #Refuelling / Loading Arrival date: Day after departure

5. RSA/Mozambique:

Passengers on a particular bus route and their personal effects and goods from Johannesburg (Park City), via the N1 highway to Pretoria Station and N4 to Nelspruit through the RSA / Mozambique border at Lebombo border post via Matola to Maputo and return from Maputo (Trans Africa, Avenida 24 de Julho) through the RSA / Mozambique border at Ressano Garcia border post via N4, Nelspruit and Pretoria Station to Johannesburg (Park City). SUBJECT TO THE FOLLOWING CONDITIONS:

- on the forward journey to Mozambique passengers may only embark within the boundaries of the Republic of South Africa and disembark within the boundaries of Mozambique;
- 2. on the return journey to the Republic of South Africa passengers may only embark within the boundaries of Mozambique and disembark within the boundaries of the Republic of South Africa;
- 3. the permit holder must adhere to the timetable as set out below;
- 4. the permit holder may only advertise his services as prescribed in the timetable.

#### TIMETABLE

DAILY		KM	STOPPING POINTS   677   A   17:00				
D	09:0	58	JNB	Johannesburg (Park City)	677	A	17:00
D		116	PRY	Pretoria (Station)	561	D	
D		471	NLP	Nelspruit	206	D .	
D		576		Komatipoort Border (RSA) Ressano Garcia Border (Mozambique)	101	D	
D		660	MAT	Matola	17	D	
A	17:0	677	MPM	Maputo (Trans Africa, Avenida 24de Julho)	0	D	09:00
	. 1	<del></del>			KM		
						V 15	DAILY
					SERVICE		3835

Day after departure Arrival date:

O.P. 213210(2) KOBESE S V I.N. 5403015746085(3) Regions: Republic of South Africa/Lesotho (4) PO BOX 42 RUSTENBURG 0300(5) New Permit (6) 1 x 34 passenger Semi-bus (7) ROUTE 1: From all mines, hostels, towns, terminuses, suburbs and townships in the Magisterial Districts of Rustenburg, Bafokeng and Swartruggens with routes as approved by relevant authority to S.V.K. Tours and Transport. From there onto Road N4, continue with Road N4, up to Road R24, left onto R24, continue with R24 up to Road R30, right onto Road R30, continue with Road R30 via Derby, Ventersdorp, Klerksdorp, Bothaville, Welkom, Theunissen, Brandfort and then join N1 to Bloemfontein. From Bloemfontein with Road R702 via Dewetsdorp and Wepener to the RSA/Lesotho border at Van Rooyenshek border post. Proceed through the RSA/Lesotho border at Van Rooyen's gate to the Bus Rank at Mafeteng and return via the same route in reverse. ROUTE 2: From all mines, hostels, towns, terminuses, suburbs and townships in the Magisterial Districts of Rustenburg, Bafokeng and Swartruggens, with routes as approved by relevant authority to S.V.K. Tours and Transport. From there onto Road N4, continue with Road N4, up to Road R24, left onto R24, continue with R24 up to Road R30, right onto Road R30, continue with Road R30 via Derby, Ventersdorp, Klerksdorp, Bothaville, Welkom, Theunissen and Bloemfontein. From Bloemfontein with Road R702 to Wepener. From there with Road R26 to Zastron proceed with Road R726 to Sterkspruit. Proceed from Sterkspruit with Road R726 to Road R393 to the RSA/Lesotho Border at Telebridge proceed through RSA/Lesotho border to Quithing and return via the same route in reverse. ROUTE 3: From all mines, hostels, towns, terminuses, suburbs and townships in the Magisterial Districts of Rustenburg, Bafokeng and Swartruggens, with routes as approved by relevant authority to S.V.K. Tours and Transport. From there onto Road N4, continue with Road N4, up to Road R24, left onto R24, continue with R24 up to Road R30, right onto Road R30, continue with Road R30 via Derby, Ventersdorp, left onto Road R53 to Potchefstroom and then with Road R501, R59 and R76 via Kroonstad to Steynsrus, right with Road R720, left with Road R70 and then Road R707, left with Road R708 via Clocolan, right with Road R26 via Ladybrand, left with Road N8 to the RSA/Lesotho border at Maseru border post and then to the Bus Rank in Maseru, Mafeteng, Mohales Hoek and Quithing and return via the same route in reverse. ROUTE 4: From all mines, hostels, towns, terminuses, suburbs and townships in the Magisterial Districts of Rustenburg, Bafokeng and Swartruggens and Thabazimbi, with routes as approved by relevant authority to S.V.K Tours and Transport. From there onto Road N4, continue with Road N4, up to Road R24, left onto R24, continue with R24 up to Road R30, right onto Road R30, continue with Road R30 via Derby and Ventersdorp. From there with Road R53 to Potchefstroom and then with Road R501, R59 and R76 via Kroonstad to Steynsrus, right with Road R702, left with Road R70. From R70 onto Road R707, continue to Road R708, left onto Road R708, continue via Clocolan to Road R26, left onto Road R26, proceed to the RSA/Lesotho border at Ficksburg, proceed through the RSA/Lesotho border at Ficksburg border post to Maputsoe and Leribe bus/taxi ranks and return the same route in reverse. Timetable:

ROUTE 1

PLACE	PLACE	TIME
SWARTRUGGENS	MAFETENG TERMINIS	13:00
		13:30
ZINNIAVILLE		14:00
RUSTENBURG		14:45
DERBY	BLOEMFONTEIN	16:00
	SWARTRUGGENS BAFOKENG MINE NO 6 ZINNIAVILLE RUSTENBURG	SWARTRUGGENS MAFETENG TERMINUS BAFOKENG MINE No 6 VAN ROOYEN ZINNIAVILLE WEPENER RUSTENBURG DEWETSDORP

10.50	VENTERSDORP	BRANDFORT	16:20
19:50	KLERKSDORP	THEUNISSEN	16:40
21:50		WELKOM	17:05
22:40	BOTHAVILLE	BOTHAVILLE	17:35
23:15	WELKOM		18:45
23:40	THEUNISSEN	KLERKSDORP	19:45
00:02	BRANDFORT	VENTERSDORP	
00:32	BLOEMFONTEIN	DERBY	20:15
01:12	DEWETSDORP	RUSTENBURG	20:45
01:37	WEPENER	ZINNIAVILLE	21:15
01:57	VAN ROOYEN	BAFOKENG MINE No 6	21:50
08:00	MAFETENG TERMINUS	SWARTRUGGENS	22:50

# ROUTE 2

TIME	PLACE	PLACE	TIME
	SWARTRUGGENS	QUITHING	13:00
16:00	BAFOKENG MINE No 6	TELE BRIDGE	13:30
17:00	DEL OTCHIO TITLE	STERKSPRUIT	14:00
18:30	ZINNIAVILLE	ZASTRON	14:45
18:40	RUSTENBURG	WEPENER	16:00
19:10	DERBY	11	16:20
19:50	VENTERSDORP	BLOEMFONTEIN	16:40
21:50	KLERKSDORP	THEUNISSEN	17:05
22:40	BOTHAVILLE	WELKOM	17:35
23:15	WELKOM	BOTHAVILLE	100000 0000000
23:40	THEUNISSEN	KLERKSDORP	18:45
00:02	BLOEMFONTEIN	VENTERSDORP	19:45
01:12	WEPENER	DERBY	20:15
01:57	ZASTRON	RUSTENBURG	20:45
02:30	STERKSPRUIT	ZINNIAVILLE	20:55
1000	TELE BRIDGE	BAFOKENG MINE No 6	21:25
02:50	QUITHING	SWARTRUGGENS	22:25

## ROUTE 3

TIME	PLACE	PLACE	TIME
		MASERU	13:00
16:00	SWARTRUGGENS BAFOKENG MINE No 6	LADYBRAND	13:30
17:00	Ditt Otto	CLOCOLAN	14:00
18:30	ZINNIAVILLE		14:45
18:40	RUSTENBURG	STEYNSRUS	16:00
19:10	DERBY	KROONSTAD	
19:50	VENTERSDORP	POTCHEFSTROOM	16:20
21:50	POTCHEFSTROOM	VENTERSDORP	16:50
23:20	KROONSTAD	DERBY	17:20
23:46	STEYNSRUS	RUSTENBURG	17:50
	CLOCOLAN	ZINNIAVILLE	18:00
01:16		BAFOKENG MINE No 6	18:30
01:40	LADYBRAND	SWARTRUGGENS	19:30
01:51	MASERU	SWAKIROGGENS	

## ROUTE 4

MINE	PLACE	PLACE	TIME
TIME 16:00	SWARTRUGGENS	LERIBE BUS & TAXI	13:00
17:00	BAFOKENG MINE No 6	FICKSBURG	13:30
18:30	ZINNIAVILLE	CLOCOLAN	14:00
18:40	RUSTENBURG	STEYNSRUS	14:45
19:10	DERBY	KROONSTAD	16:00
19:15	VENTERSDORP	POTCHEFSTROOM	16:20

21:50	POTCHEFSTROOM	VENTERSDORP	16:50
23:20	KROONSTAD	DERBY	17:20
23:46	STEYNSRUS	RUSTENBURG	17:50
01:16	CLOCOLAN	ZINNIAVILLE	18:00
02:01	FICKSBURG	BAFOKENG MINE No 6	18:30
02:20	LERIBE BUS & TAXI RANK	SWARTRUGGENS	19:30

O.P. 213211(2) SVK TOURS & TRANSPORT ENTERPRISES I.N. 200107377823 T/A SVK (3) Regions: Republic of South Africa/Lesotho (4) P O BOX 42 RUSTENBURG 0300(5) New Permit (6) 1 x 60 passenger Bus (Single Deck) 1 x 68 passenger Bus (Single Deck)(7) ROUTE 1: From all mines, hostels, towns, terminuses, suburbs and townships in the Magisterial Districts of Rustenburg, Bafokeng and Swartruggens, with routes as approved by relevant authority to S.V.K. Tours and Transport. From there onto Road N4, continue with Road N4, up to Road R24, left onto R24, continue with R24 up to Road R30, right onto Road R30, continue with Road R30 via Derby, Ventersdorp, Klerksdorp, Bothaville, Welkom, Theunissen, Brandfort and then join N1 to Bloemfontein. From Bloemfontein with Road R702 via Dewetsdorp and Wepener to the RSA/Lesotho border at Van Rooyenshek border post. Proceed through the RSA/Lesotho border at Van Rooyen's gate to the Bus Rank at Mafeteng and return via the same route in reverse. ROUTE 2: From all mines, hostels, towns, terminuses, suburbs and townships in the Magisterial Districts of Rustenburg, Bafokeng and Swartruggens, with routes as approved by relevant authority to S.V.K. Tours and Transport. From there onto Road N4, continue with Road N4, up to Road R24, left onto R24, continue with R24 up to Road R30, right onto Road R30, continue with Road R30 via Derby, Ventersdorp, Klerksdorp, Bothaville, Welkom, Theunissen and Bloemfontein. From Bloemfontein with Road R702 to Wepener. From there with Road R26 to Zastron proceed with Road R726 to Sterkspruit. Proceed from Sterkspruit with Road R726 to Road R393 to the RSA/Lesotho Border at Telebridge proceed through RSA/Lesotho border to Quithing and return via the same route in reverse. ROUTE 3: From all mines, hostels, towns, terminuses, suburbs and townships in the Magisterial Districts of Rustenburg, Bafokeng and Swartruggens, with routes as approved by relevant authority to S.V.K. Tours and Transport. From there onto Road N4, continue with Road N4, up to Road R24, left onto R24, continue with R24 up to Road R30, right onto Road R30, continue with Road R30 via Derby, Ventersdorp, left onto Road R53 to Potchefstroom and then with Road R501, R59 and R76 via Kroonstad to Steynsrus, right with Road R720, left with Road R70 and then Road R707, left with Road R708 via Clocolan, right with Road R26 via Ladybrand, left with Road N8 to the RSA/Lesotho border at Maseru border post and then to the Bus Rank in Maseru, Mafeteng, Mohales Hoek and Quithing and return via the same route in reverse. ROUTE 4: From all mines, hostels, towns, terminuses, suburbs and townships in the Magisterial Districts of Rustenburg, Bafokeng and Swartruggens and Thabazimbi, with routes as approved by relevant authority to S.V.K Tours and Transport. From there onto Road N4, continue with Road N4, up to Road R24, left onto R24, continue with R24 up to Road R30, right onto Road R30, continue with Road R30 via Derby and Ventersdorp. From there with Road R53 to Potchefstroom and then with Road R501, R59 and R76 via Kroonstad to Steynsrus, right with Road R702, left with Road R70. From R70 onto Road R707, continue to Road R708, left onto Road R708, continue via Clocolan to Road R26, left onto Road R26, proceed to the RSA/Lesotho border at Ficksburg, proceed through the RSA/Lesotho border at Ficksburg border post to Maputsoe and Leribe bus/taxi ranks and return the same route in reverse. TIMETABLE:

### FBJ956NW ROUTE 1

TIME	PLACE	PLACE	TIME
17:00	SWARTRUGGENS	MAFETENG TERMINUS	15:00
18:00	BAFOKENG MINE No 6	VAN ROOYEN	15:30
19:30	ZINNIAVILLE	WEPENER	15:50
19:40	RUSTENBURG	DEWETSDORP	16:15
20:10	DERBY	BLOEMFONTEIN	17:30
20:50	VENTERSDORP	BRANDFORT	17:50
22:50	KLERKSDORP	THEUNISSEN	18:10
23:40	BOTHAVILLE	WELKOM	18:35
00:15	WELKOM	BOTHAVILLE	19:05
00:13	THEUNISSEN	KLERKSDORP	20:15
01:02	BRANDFORT	VENTERSDORP	21:15
01:02	BLOEMFONTEIN	DERBY	21:45
02:12	DEWETSDORP	RUSTENBURG	22:15
02:12	WEPENER	ZINNIAVILLE	22:45
	VAN ROOYEN	BAFOKENG MINE No 6	23:20
02:57	MAFETENG TERMINUS	SWARTRUGGENS	00:20

#### ROUTE 2

TIME	PLACE	PLACE	TIME
17:00	SWARTRUGGENS	OUITHING	15:00
18:00	BAFOKENG MINE No 6	TELE BRIDGE	15:30
19:30	ZINNIAVILLE	STERKSPRUIT	16:00
	RUSTENBURG	ZASTRON	16:30
19:40	DERBY	WEPENER	17:05
20:10		BLOEMFONTEIN	18:05
20:50	VENTERSDORP	THEUNISSEN	18:30
22:50	KLERKSDORP	WELKOM	19:05
23:40	BOTHAVILLE	BOTHAVILLE	19:35
00:15	WELKOM	KLERKSDORP	20:25
00:40	THEUNISSEN	VENTERSDORP	21:00
01:02	BLOEMFONTEIN		21:40
02:12	WEPENER	DERBY	22:15
02:57	ZASTRON		22:25
03:30	STERKSPRUIT	ZINNIAVILLE	22:55
03:50	TELE BRIDGE	BAFOKENG MINE No 6	23:55
07:00	QUITHING	SWARTRUGGENS	

# ROUTE 3

TIME	PLACE	PLACE	TIME
17:00	SWARTRUGGENS	MASERU	15:00
18:00	BAFOKENG MINE No 6	LADYBRAND	15:30
19:30	ZINNIAVILLE	CLOCOLAN	16:00
19:30	RUSTENBURG	STEYNSRUS	16:45
	DERBY	KROONSTAD	18:00
20:10	VENTERSDORP	POTCHEFSTROOM	18:20
20:50	POTCHEFSTROOM	VENTERSDORP	18:50
22:50	KROONSTAD	DERBY	19:20
00:20	STEYNSRUS	RUSTENBURG	19:50
00:46	CLOCOLAN	ZINNIAVILLE	20:00
02:16	LADYBRAND	BAFOKENG MINE No 6	20:30
02:41	MASERU	SWARTRUGGENS	21:30

#### ROUTE 4

TIME	PLACE	PLACE	TIME
17:00	SWARTRUGGENS	LERIBE BUS & TAXI	15:00
18:00	BAFOKENG MINE No 6	FICKSBURG	15:30
19:30	ZINNIAVILLE	CLOCOLAN	16:00
19:40	RUSTENBURG	STEYNSRUS	16:45
20:10	DERBY	KROONSTAD	18:00
20:50	VENTERSDORP	POTCHEFSTROOM	18:20
22:50	POTCHEFSTROOM	VENTERSDORP	18:50
00:20	KROONSTAD	DERBY	19:20
00:46	STEYNSRUS	RUSTENBURG	19:50
02:16	CLOCOLAN	ZINNIAVILLE	
03:01	FICKSBURG	BAFOKENG MINE No 6	20:00
03:20	LERIBE BUS & TAXI RANK	SWARTRUGGENS	21:30

### FFD279NW: ROUTE 1

TIME	PLACE	PLACE	TIME
16:30	SWARTRUGGENS	MAFETENG TERMINUS	14:00
17:30	BAFOKENG MINE No 6	VAN ROOYEN	14:30
19:00	ZINNIAVILLE	WEPENER	15:00
19:10	RUSTENBURG	DEWETSDORP	15:45
19:40	DERBY	BLOEMFONTEIN	17:00
20:20	VENTERSDORP	BRANDFORT	17:20
22:20	KLERKSDORP	THEUNISSEN	17:40
23:10	BOTHAVILLE	WELKOM	18:05
23:45	WELKOM	BOTHAVILLE	18:35
00:10	THEUNISSEN	KLERKSDORP	19:45
00:32	BRANDFORT	VENTERSDORP	20:45
01:02	BLOEMFONTEIN	DERBY	21:15
01:42	DEWETSDORP	RUSTENBURG	21:45
02:07	WEPENER	ZINNIAVILLE	
02:23	VAN ROOYEN	BAFOKENG MINE No 6	22:15
08:00	MAFETENG TERMINUS	SWARTRUGGENS	22:50

# ROUTE 2

TIME	PLACE	PLACE	TIME
16:30	SWARTRUGGENS	QUITHING	14:00
17:30	BAFOKENG MINE No 6	TELE BRIDGE	14:30
19:00	ZINNIAVILLE	STERKSPRUIT	15:00
19:10	RUSTENBURG	ZASTRON	15:45
19:40	DERBY	WEPENER	17:00
20:20	VENTERSDORP	BLOEMFONTEIN	
22:20	KLERKSDORP	THEUNISSEN	17:20
23:10	BOTHAVILLE	WELKOM	17:40
23:45	WELKOM	BOTHAVILLE	18:05
00:10	THEUNISSEN		18:35
00:32	BLOEMFONTEIN	KLERKSDORP	19:45
01:42	WEPENER	VENTERSDORP	20:45
		DERBY	21:15
02:27	ZASTRON	RUSTENBURG	21:45
03:00	STERKSPRUIT	ZINNIAVILLE	21:50

03:20	TELE BRIDGE	BAFOKENG MINE No 6	22:20
07:00	QUITHING	SWARTRUGGENS	23:20

#### ROUTE 3

TIME	PLACE	PLACE	TIME
16:30	SWARTRUGGENS	MASERU	14:00
17:30	BAFOKENG MINE No 6	LADYBRAND	14:30
19:00	ZINNIAVILLE	CLOCOLAN	15:00
19:10	RUSTENBURG	STEYNSRUS	15:45
19:40	DERBY	KROONSTAD	17:00
20:20	VENTERSDORP	POTCHEFSTROOM	17:20
22:20	POTCHEFSTROOM	VENTERSDORP	17:50
23:50	KROONSTAD	DERBY	18:20
00:16	STEYNSRUS	RUSTENBURG	18:50
01:46	CLOCOLAN	ZINNIAVILLE	19:00
02:11	I.ADYBRAND	BAFOKENG MINE No 6	19:30
02:21	MASERU	SWARTRUGGENS	20:30

#### ROUTE 4

TIME	PLACE	PLACE	TIME
16:30	SWARTRUGGENS	LERIBE BUS & TAXI	14:00
		RANK	
17:30	BAFOKENG MINE No 6	FICKSBURG	14:30
19:00	ZINNIAVILLE	CLOCOLAN	15:00
19:10	RUSTENBURG	STEYNSRUS	15:45
19:40	DERBY	KROONSTAD	17:00
20:20	VENTERSDORP	POTCHEFSTROOM	17:20
22:20	POTCHEFSTROOM	VENTERSDORP	17:50
23:50	KROONSTAD	DERBY	18:20
00:16	STEYNSRUS	RUSTENBURG	18:50
01:46	CLOCOLAN	ZINNIAVILLE	19:00
02:31	FICKSBURG	BAFOKENG	19:30
		MINE No 6	3000 CONTRACTOR (1900 C
02:50	LERIBE BUS & TAXI	SWARTRUGGENS	20:30
	RANK	W 55	

O.P. 217328(2) INTERKAAP FERREIRA BUS SERVICE (PTY) LTD I.N. 700298207(3) Regions: Republic of South Africa/Namibia (4) PO BOX 11687 CENTURION 0046(5) Renewal Permit (6) Permit:  $259752/2 = 1 \times 74$ passenger Bus (Double Deck) - CY52943 Permit:  $259753/4 = 1 \times 74$ passenger Bus (Double Deck) - ICG350GP (7) 1. Passengers on a particular bus route and their personal effects from Intercape Office at Cape Town Station to the RSA/Namibia border at Vioolsdrift border post to Grunau, Keetmanshoop, Mariental, Rehoboth to Windhoek, c/o Independence Avenue and Peter Muller Street and return from Windhoek, c/o Independence Avenue and Peter Muller Street via Grunau, Keetmanshoop, Mariental and Rehoboth to the Namibia/RSA border at Vioolsdrift Border Post to Intercape Office at Cape Town Station. 2. Passengers on a particular bus route and their personal effects from Upington Intercape Office, Lutz Street to the RSA/Namibia border at Nakop via Karasburg, Grunau, Keetmanshoop, Mariental and Rehoboth to Windhoek, c/o Independence Avenue and Peter Muller Street and return from Windhoek via Karasburg, Grunau, Keetmanshoop, Mariental and Rehoboth to the RSA/Namibia border post at Ariamsvlei border post to Upington Intercape Office, Lutz Street.

O.P. 217330(2) INTERKAAP FERREIRA BUS SERVICE (PTY) LTD I.N. 700298207(3) Regions: Republic of South Africa/Namibia (4) PO BOX

11687 CENTURION 0046(5) Renewal Permit (6) Permit: 269106/1 = 1 x 74 passenger Bus (Double Deck) - CY270400 Permit:  $269107/5 = 1 \times 45$ passenger Bus (Single Deck) - ICG457GP Permit: 269108/4 = 1 x 46 passenger Bus (Single Deck) - ICG640GP (7) 1. Passengers on a particular bus route and their personal effects from Intercape Office at Cape Town Station to the RSA/Namibia border at Vioolsdrift border post to Grunau, Keetmanshoop, Mariental, Rehoboth to Windhoek, c/o Independence Avenue and Peter Muller Street and return from Windhoek, c/o Independence and Muller Street via Grunau, Keetmanshoop, Mariental and Rehoboth to the Namibia/RSA border at Vioolsdrift Border Post to Intercape Office at Cape Town Station. 2. Passengers on a particular bus route and their personal effects from Upington Intercape Office, Lutz Street to the RSA/Namibia border at Nakop via Karasburg, Grunau, Keetmanshoop, Mariental and Rehoboth to Windhoek, c/o Independence and Peter Muller Street and return from Windhoek via Karasburg, Grunau, Keetmanshoop, Mariental and Rehoboth to the RSA/Namibia border at Ariamsvlei border post to Upington Intercape Office, Lutz Street.

- O.P. 217696(2) WESI A B I.N. 5001165612089(3) Regions: Republic of South Africa/Botswana (4) PO BOX 419 CARLETONVILLE 2500(5) Renewal Permit (6) Permit: 241992/1 = 1 x 16 passenger Microbus KXN109GP (7) 1. Taxi Passengers and their personal effects from Elandsrand Gold Mine Carletonville via Welverdiend, Derby, Koster, Swartruggens and Zeerust through the RSA/Botswana border at Kopfontein/Tlokweng border post via Kwaneng to Molepolole Taxi Rank. 2. Taxi Passengers and their personal effects from Molepolole Taxi Rank via Kwaneng through the RSA/Botswana border at Kopfontein/Tlokweng border post via Zeerust, Swartruggens, Koster, Derby and Welverdiend to Elandsrand Gold Mine Carletonville.
- O.P. 217987(2) AEMRAS BUSINESS ENTERPRISES CC I.N. 200106867923(3) Regions: Republic of South Africa/Mozambique (4) 20854 ETWATWA WEST DAVEYTON 1520(5) New Permit (6) 2 x 65 passenger Bus (Single Deck)(7) Bus passengers and their personal effects from Rustenburg to the RSA/Mozambique border at Lebombo border post to Xai-Xai, Chibuto, Chokwe and Macia and return via the same route in reverse.
- O.P. 218278(2) WESSIE K J I.N. 4011155376083(3) Regions: Republic of South Africa/Mozambique (4) PO BOX 110 KLERKSDORP 2574(5) Renewal Permit (6) Permit: 230349/2 = 1 x 25 passenger Semi-bus DYL790NW (7) 1. Taxi passengers and their personal effects from Klerksdorp via Nelspruit through the RSA/Mozambique border at Lebombo/Ressano Garcia border post to Maputo. 2. Taxi passengers and their personal effects from Maputo through the RSA/Mozambique border at Lebombo/Ressano Garcia border post via Nelspruit to Klerksdorp.
- O.P. 218406(2) LEMZIN 2001 T/A KADZIVANIKE TRUCKING AND PLANT I.N. 5708235174185 (3) Regions: Republic of South Africa Cabotage Goods (4) P O BOX 1336 POLOKWANE 0700(5) New Permit (6) 1 x 3500 kg Mechanical Horse 2 x 3500 kg Flat deck (trailer)(7) Goods between a point within the Northern Province and the Gauteng Province.
- O.P. 218529(2) RASOOL S I.N. 4001205033081(3) Regions: Republic of South Africa/Botswana (4) C/O RUSBOLDTA PO BOX 226 DINOKANA 2868(5) Renewal Permit (6) Permit: 291774/0 = 1 x 16 passenger Micro bus JDF754GP (7) 1. Taxi Passengers and their personal effects from Rustenburg Taxi Rank via Swartruggens and Zeerust to the RSA/Botswana border at Skilpadshek/Pioneers Gate border post to Lobatse Taxi Rank. 2. Taxi Passengers and their personal effects from Lobatse Taxi Rank,

to the RSA/Botswana border at Skilpadshek/Pioneers Gate border post via Zeerust and Swartruggens to Rustenburg Taxi Rank.

O.P. 218539(2) EPIC EXPEDITIONS CC I.N. 921088723(3) Regions: Republic of South Africa - Tourism Transit (4) 14 CLOVELLY ROAD FISH HOEK CAPE TOWN 7975(5) Permanent Application (Late Renewal)(6) 1 x 25 passenger Bus (Single Deck) 1 x 23 passenger Bus (Single Deck) (7) Tourists and their personal effects. BOTSWANA: Tourists and their personal effects touring or transiting through the Republic of Botswana. 1. From a point within the Republic of South Africa touring or transiting the Republic of Botswana via the RSA/Botswana border at: a) Ramatlabama or: b) Kopfontein, c) Skilpadshek, d) Groblersbrug, e) Stockpoort and f) Pontdrift border posts. 2. From a point within the Republic of Botswana to a point within the Republic of South Africa via the Botswana/RSA border at: a) Pontdrift or: b) Martin's Drift, c) Parr's Halt, d) Tlokweng, e) Pioneers Gate and f) Ramatlabama border posts. LESOTHO: Tourists and their personal effects on tour into the Kingdom of Lesotho. 1. From a point within the Republic of South Africa touring the Kingdom of Lesotho via the RSA/Lesotho border at: a) Caledonspoort or: b) Ficksburg Bridge, c) Maseru Bridge, d) Van Rooyen's Gate and e) Qacha's Nek, f) Ramatseliso's Gate, g) Tele Bridge, h) Sephapu's Gate, i) Peka Bridge, j) Monontsa's Pass, k) Sani-Pass, l) Ongeluksnek and m) Bushman's Nek border posts. 2. From a point within the Kingdom of Lesotho to a point within the Republic of South Africa via the Lesotho/RSA border at: a) Caledonspoort or: b) Maputsoe, c) Maseru Bridge, d) Makhaleng Bridge, e) Qacha's Nek, f) Ramatseliso's Gate, g) Tele Bridge, h) Sephapu's Gate, i) Peka Bridge, j) Monontsa's Pass, k) Sani-Pass 1) Ongeluksnek and m) Nkonkoana border posts. NAMIBIA: Tourists and their personal effects touring or transiting through the Republic of Namibia. 1. From a point within the Republic of South Africa touring or transiting the Republic of Namibia via the RSA/Namibia border at: a) Vioolsdrift or b) Onseepkans and c) Nakop border posts, or the RSA/Botswana border gate at d) Ramatlabama or: e) Skilpadshek, f) Kopfontein and g) Groblersbrug border posts, in transit or touring through the Republic of Botswana to the Botswana/Namibia border at: h) Buitepos or: i) Mohembo and j) Ngoma border posts. 2. From a point within the Republic of Namibia to a point within the Republic of South Africa via the Namibia/RSA border at: a) Noordoewer or: b) Vioolsdrift and c) Ariamsvlei border posts, or the Namibia/Botswana border at: d) Buitepos, e) Mohembo and f) Ngoma border posts, touring or transiting through the Republic of Botswana to the Botswana/RSA border at: g) Ramatlabama or: h) Pioneers Gate, i) Tlokweng and j) Martin's Drift border posts. SWAZILAND: Tourists and their personal effects touring or transiting through the Kingdom of Swaziland. 1. From a point within the Republic of South Africa touring or transiting through the Kingdom of Swaziland via the RSA/Swaziland border at: a) Border Gate or: b) Jeppe's Reef, c) Josefsdal, d) Oshoek, e) Nerston, f) Houtkop g) Mahamba and h) Golela border posts or the Swaziland/Mozambique border at: i) Mhlumeni or j) Namaacha border post. 2. From a point within the Kingdom of Swaziland to a point within the Republic of South Africa via the Swaziland/RSA border at: a) Mananga or: b) Matsamo, c) Bulembu, d) Ngwenya, e) Sandlane, f) Sicunusa, g) Mahamba and h) Lavumisa border posts, or the Mozambique/Swaziland border at: i) Goba Fronteira or j) Lomahasha border posts. ZIMBABWE: Tourists and their personal effects on tour into or through Zimbabwe. 1. From a point situated within the Republic of South Africa touring or transiting the Republic of Zimbabwe via the RSA/Zimbabwe border at: a) Beit Bridge or the RSA/Botswana border post at: b) Ramatlabama or: c) Skilpadshek, d) Kopfontein, e) Groblersbrug, f) Stockpoort and g)

Pontdrift border posts, touring or transiting through the Republic of Botswana to the Botswana/Zimbabwe border at: h) Kazungula or i) Plumtree border posts, or through the Zimbabwe/Mozambique border at: j) Mutare or: k) Mt Selinda, 1) Nyama-Panda border posts. 2. From a point within the Republic of Zimbabwe touring or transiting through the Republic of South Africa, via the Zimbabwe/RSA border at: a) Beit Bridge border post, or the Zimbabwe/Botswana border at: b) Plumtree or c) Kazungula border post, touring or transiting through the Republic of Botswana to the Botswana/RSA border at: d) Pontdrift or: e) Martin's Drift, f) Parr's Halt, g) Tlokweng, h) Pioneers Gate and i) Ramatlabama border posts, or the Zimbabwe/Mozambique border at: j) Machipanda or: k) Espungabera, 1) Cochemane border posts. MOZAMBIQUE: Tourists and their personal effects on tour into or through the Republic of Mozambique. 1. From a point within the Republic of South Africa touring or transiting through the Republic of Mozambique via the RSA/Mozambique border at: a) Lebombo border post, or the RSA/Swaziland border at: b) Golela or: c) Mahamba, d) Nerston, e) Oshoek, f) Josefsdal and g) Jeppe's Reef border post, touring or transiting through the Kingdom of Swaziland to the Swaziland/Mozambique border at: h) Lomahasha border post, or through the Mozambique/Zimbabwe border at: i) Mutare or j) Mt Selinda and k) Nyama-panda border posts. 2. From a point situated within the Republic of Mozambique to a point within the Republic of South Africa via the Mozambique/RSA border at: a) Ressano Garcia border post, or the Mozambique/Swaziland border at: b) Namaacha touring or transiting through the Kingdom of Swaziland to the Swaziland/RSA border at: c) Lavumisa or: d) Mahamba, e) Sandlane, f) Ngwenya, g) Bulembu and h) Matsamo border posts, or through the Mozambique/Zimbabwe border at: i) Mutare or: j) Espungabera and k) Cochemane border posts. ZAMBIA: Tourists and their personal effects on tour into and through the Republic of Zambia. 1. From a point within the Republic of South Africa touring or transiting within the Republic of Zambia via the RSA/Zimbabwe border at: a) Beit Bridge border post, touring or transiting through Zimbabwe to the Zimbabwe/Zambia border at: b) Chirundu or: c) Kariba, d) Kazungula and e) Victoria Falls border posts, or via the RSA/Botswana border at: f) Ramatlabama or: g) Skilpadshek, h) Kopfontein, i) Groblersbrug, j) Stockpoort and k) Pontdrift border posts, touring or transiting through the Republic of Botswana to the Botswana/Zambia border at: 1) Kazungula, or through the Botswana/Zimbabwe border post at: m) Kazungula Road or: n) Padamatenga and o) Plumtree border posts. 2. From a point within the Republic of Zambia to a point within the Republic of South Africa via the Zambia/Zimbabwe border at: a) Chirundu border or: b) Siavonga, c) Livingstone and d) Kazungula border posts, in transit or touring through the Republic of Zimbabwe to the Zimbabwe/RSA border at: e) Beit Bridge border post, or in transit or touring through the Republic of Zimbabwe to the Zimbabwe/Botswana border at: f) Ramokawebana or: g) Padamatenga and h) Kazungula Road border post, in transit or touring through the Republic of Botswana to the Botswana/RSA border at: i) Pontdrift or: j) Martin's Drift, k) Parr's halt, 1) Tlokweng, m) Pioneers Gate and n) Ramatlabama or through the Zambia/Botswana border post at: o) Kazungula Ferry border posts. MALAWI: Tourists and their personal effects touring or transiting through the Republic of Malawi. 1. From a point within the Republic of South Africa to a point within the Republic of Malawi via the RSA/Zimbabwe border at: a) Beit Bridge border post in transit or touring through Zimbabwe to the Zimbabwe/Mozambique border at: b) Nyama-panda or: c) Mt Selinda, d) Mutare and e) Sango border posts, in transit or touring through Mozambique to the Mozambique/Malawi border at: f) Zobue or: g) Milange, h) Ulongwe and i) Mandimba border posts, or from a point within the RSA to the RSA/Mozambique border

- at: j) Lebombo border post touring or transiting through Mozambique to the Mozambique/Malawi border at: k) Zobue border post, or to the RSA/Swaziland border at: 1) Border Gate or: m) Jeppe's Reef, n) Josefsdal, o) Oshoek, p) Nerston q) Mahamba or r) Golela border posts touring or transiting through Swaziland to the Swaziland/Mozambique border at: s) Lomahasha or t) Goba Fronteira border posts in transit to the Mozambique/Malawi border at: u) Zobue border post. 2. From a point within the Republic of Malawi to a point within the Republic of South Africa via the Malawi/Mozambique border at: a) Mwanza border post, touring or transiting Mozambique to the Mozambique/RSA border at: b) Ressano Garcia border post, touring or transiting Mozambique to the Mozambique/Zimbabwe border at: c) Cochemane or: d) Chicualacuala, e) Espungabera and f) Machipanda border posts, touring or transiting Zimbabwe to the Zimbabwe/RSA border at: g) Beit Bridge border post or from Mwanza to the Mozambique/Swaziland border at: h) Lomahasha or i) Mhlumeni border posts, touring or transiting Swaziland to the Swaziland/RSA border at: j) Mananga or: k) Matsamo, 1) Bulembu, m) Ngwenya, n) Sandlane, o) Mahamba and p) Lavumisa border posts. NOTE: Subject to the condition that no scheduled intercity or inter-town services may be operated in terms of this permit.
- O.P. 218567(2) MMOTSI M S I.N. 5503055041089(3) Regions: Republic of South Africa/Botswana (4) C/O MAFIKENG GABORONE TAXI ASSOCIATION P O BOX 6116 MMABATHO 2735(5) Renewal Permit (6) Permit: 48144/7 = 1 x 16 passenger Micro bus DWC521NW (7) 1. Taxi passengers and their personal effects from Mafikeng Taxi Rank through the RSA/Botswana border at Ramatlabama border post to Lobatse Taxi Rank. 2. Taxi passengers and their personal effects from Lobatse Taxi Rank through the RSA/Botswana border at Ramatlabama border post to Mafikeng Taxi Rank.
- O.P. 218719(2) FISHER M T/A CHRISTIAN REVIVAL CHURCH I.N. 7011115013088 (3) Regions: Republic of South Africa/Lesotho (4) PO BOX 394 LADYBRAND 9745(5) New Permit (6) 1 x 33 passenger Bus (Single Deck) (7) 1. Learners and Teachers of a private school and their personal effects between Maseru and Ladybrand via the RSA/Lesotho border at Maseru Bridge border post.
- O.P. 218752(2) VAN DER WALT FJS T/A CAMPIRA'S BORDER TRANSPORT I.N. 5708105079084 (3) Regions: Republic of South Africa/Mozambique (4) PO BOX 21064 PROTEA PARK RUSTENBURG 0305(5) New Permit (6) 1 x 23 passenger Bus (Single Deck)(7) Mine workers and their personal effects from Rustenburg through the RSA/Mozambique border at Lebombo border post to Maputo and return via the same route in reverse.
- O.P. 218767(2) FERNANDO MFJ I.N. 6412260151189(3) Regions: Republic of South Africa/Mozambique (4) C/O VAAL MAPUTO 59 GABRIEL STREET FORESTHILL 2190
- (5) New Permit (6) 1 x 16 passenger Micro bus (7) Taxi passengers and their personal effects from Sebokeng Taxi Rank through the RSA/Mozambique border at Lebombo border post to Maputo, Xai-Xai, Moshungwe and Beira and return via the same route in reverse.
- O.P. 218768(2) MOTHEOGANE R M T/A KETLAKGONA TRANSPORT I.N. 5201018059088 (3) Regions: Republic of South Africa/Mozambique (4) C/O NORTHAM EASTERN STAR TAXI ASSOCIATION PO BOX 843 BAPONG 0269 (5) New Permit (6) 1 x 16 passenger Micro bus (7) Taxi passengers and their personal effects from Northam Taxi Rank through the RSA/Mozambique border at Lebombo border post to Maputo and return via the same route in reverse.

- O.P. 218784(2) NHANCALE J R I.N. 5904205168188(3) Regions: Republic of South Africa/Mozambique (4) C/O JOHANNESBURG MAPUTO LONG DISTANCE TAXI ASSOCIATION PO BOX 5099 JOHANNESBURG 2000(5) Additional Authority (6) 1 x 16 passenger micro bus (7) 1. Taxi Passengers and their personal effects from King George Street Taxi Rank, Johannesburg via Smith Street, Saratoga Avenue, Kitchener, N12, N4, Witbank, Belfast, Machadodorp, Waterval-Boven, Ngodwane, Nelspruit, Kaapmuiden and Malelane to the RSA/Mozambique border at Lebombo border post to Xai-Xai, Chokwe, Macia and Maputo Taxi Rank. 2. Taxi Passengers and their personal effects from Xai-Xai, Chokwe, Macia and Maputo Taxi Rank to the RSA/Mozambique border at Lebombo border post to King George Street Taxi Rank, Johannesburg via Smith Street, Saratoga Avenue, Kitchener, N12, N4, Witbank, Belfast, Machadodorp, Waterval-Boven, Ngodwane, Nelspruit, Kaapmuiden and Malelane.
- O.P. 218788(2) LOPES F I.N. 5504155239086(3) Regions: Republic of South Africa/Mozambique (4) C/O JOHANNESBURG MAPUTO LONG DISTANCE TAXI ASSOCIATION PO BOX 5099 JOHANNESBURG 2000(5) Additional Authority (6) 1 x 16 passenger Motorcar (7) 1. Taxi Passengers and their personal effects from King George Street Taxi Rank, Johannesburg via Smith Street, Saratoga Avenue, Kitchener, N12, N4, Witbank, Belfast, Machadodorp, Waterval-Boven, Ngodwane, Nelspruit, Kaapmuiden and Malelane to the RSA/Mozambique border at Lebombo border post to Xai-Xai, Chokwe, Macia and Maputo Taxi Rank. 2. Taxi Passengers and their personal effects from Xai-Xai, Chokwe, Macia and Maputo Taxi Rank to the RSA/Mozambique border at Lebombo border post to King George Street Taxi Rank, Johannesburg via Smith Street, Saratoga Avenue, Kitchener, N12, N4, Witbank, Belfast, Machadodorp, Waterval-Boven, Ngodwane, Nelspruit, Kaapmuiden and Malelane.
- O.P. 218790(2) NKUNA J I.N. 6409185324081(3) Regions: Republic of South Africa/Mozambique (4) C/O JOHANNESBURG MAPUTO LONG DISTANCE TAXI ASSOCIATION PO BOX 5099 JOHANNESBURG 2000(5) Additional Authority (6) 1 x 16 passenger Micro bus (7) 1. Taxi Passengers and their personal effects from King George Street Taxi Rank, Johannesburg via Smith Street, Saratoga Avenue, Kitchener, N12, N4, Witbank, Belfast, Machadodorp, Waterval-Boven, Ngodwane, Nelspruit, Kaapmuiden and Malelane to the RSA/Mozambique border at Lebombo border post to Xai-Xai, Chokwe, Macia and Maputo Taxi Rank. 2. Taxi Passengers and their personal effects from Xai-Xai, Chokwe, Macia and Maputo Taxi Rank to the RSA/Mozambique border at Lebombo border post to King George Street Taxi Rank, Johannesburg via Smith Street, Saratoga Avenue, Kitchener, N12, N4, Witbank, Belfast, Machadodorp, Waterval-Boven, Ngodwane, Nelspruit, Kaapmuiden and Malelane.
- O.P. 218800(2) NKOSI M Z I.N. 7210265296085(3) Regions: Republic of South Africa/Mozambique (4) C/O JOHANNESBURG MAPUTO LONG DISTANCE TAXI ASSOCIATION PO BOX 5099 JOHANNESBURG 2000(5) Additional Authority (6) 1 x 16 passenger Micro bus (7) 1. Taxi Passengers and their personal effects from King George Street Taxi Rank, Johannesburg via Smith Street, Saratoga Avenue, Kitchener, N12, N4, Witbank, Belfast, Machadodorp, Waterval-Boven, Ngodwane, Nelspruit, Kaapmuiden and Malelane to the RSA/Mozambique border at Lebombo border post to Xai-Xai, Chokwe, Macia and Maputo Taxi Rank. 2. Taxi Passengers and their personal effects from Xai-Xai, Chokwe, Macia and Maputo Taxi Rank to the RSA/Mozambique border at Lebombo border post to King George Street Taxi Rank, Johannesburg via Smith Street, Saratoga Avenue, Kitchener, N12, N4, Witbank, Belfast, Machadodorp, Waterval-Boven, Ngodwane, Nelspruit, Kaapmuiden and Malelane.

- O.P. 218863(2) TOBELA E I.N. 5712035467088(3) Regions: Republic of South Africa/Mozambique (4) C/O TOPSTAR TAXI ASSOCIATION PO BOX 4337 NELSPRUIT 1200(5) Renewal Permit (6) Permit: 140005/4 = 1 x 16 passenger Micro bus CVH956MP (7) Taxi passengers and their personal effects from Nelspruit Plaza Taxi Rank via Kaapmuiden, Malelane and Hectorspruit through the RSA/Mozambique border at Lebombo border post to Maputo Taxi Rank and return via the same route in reverse.
- O.P. 218932(2) MANYIKE JG I.N. C335046 (3) Regions: Republic of South Africa/Mozambique (4) C/O RUSBOLDTA 147 KLOPPER STREET RUSTENBURG 0299 (5) Renewal Permit (6) Permit: 66650/7 = 1 x 14 passenger Micro bus DTT185NW (7) 1. Taxi Passengers and their personal effects from Rustenburg Taxi Rank via N4 through the RSA/Mozambique border at Lebombo/Ressano Garcia border post to Maputo Taxi Rank and Mashishi Taxi Rank. 2. Taxi Passengers and their personal effects from Mashishi Taxi Rank and Maputo Taxi Rank through the RSA/Mozambique border at Lebombo/Ressano Garcia border post via N4 to Rustenburg Taxi Rank.
- O.P. 219000(2) TWALA G G I.N. 2811035165081 (3) Regions: Republic of South Africa/Swaziland (4) C/O DIPPENAAR TRANSPORT CONSULTANTS P O BOX 2551 PRETORIA 0001 (5) Renewal Permit (6) Permit: 27553/7 = 1 x 16 passenger Micro bus BLS289GP (7) 1. Taxi passengers and their personal effects from Soweto Taxi Rank, Johannesburg via Ermelo through the RSA/Swaziland border at Houtkop/Gege border post to Mankayane Taxi Rank. 2. Taxi passengers and their personal effects from Mankanyane Taxi Rank through the RSA/Swaziland border at Houtkop/Gege border post to Soweto Taxi Rank, Johannesburg via Ermelo.
- O.P. 219014(2) NDWANDWE B I.N. 3607145144084(3) Regions: Republic of South Africa/Mozambique (4) C/O DURBAN LONG DISTANCE TAXI ASSOCIATION P O BOX 891 PINETOWN 3600 (5) Renewal Permit (6) Permit: 277131/2 = 1 x 16 passenger Micro bus ND271887 (7) 1. Taxi passengers and their personal effects from Durban Station Taxi Rank via Stanger, Empangeni and Richards Bay through the RSA/Swaziland border at Golela/Lavumisa border post transit Swaziland through the Swaziland/Mozambique border at Namaacha/Lomahasha border post to Maputo Taxi Rank. No passengers may be picked up or set down within Swaziland. 2. Taxi passengers and their personal effects from Maputo Taxi Rank through the Swaziland/Mozambique border at Namaacha/Lomahasha border post, transit Swaziland through the RSA/Swaziland border at Golela/Lavumisa border post via Richards Bay, Empangeni and Stanger to Durban Station Taxi Rank. No passengers may be picked up or set down within Swaziland.
- O.P. 219046(2) MALEKE PD I.N. 5502115288086(3) Regions: Republic of South Africa/Swaziland (4) C/O GOLDFIELDS MAJAKATHATA TAXI ASSOCIATION PO BOX 40331 WELKOM 9463(5) New Permit (6) 1 x 16 passenger Micro bus (7) ROUTE ONE: FORWARD JOURNEY: Taxi Passengers and their personal effects from Majakathata Taxi Rank, Onyx Mine, Joel Mine and Beatrix Mine via Kroonstad, Edenvale, Heilbron, Frankfort, Vredefort, Standerton and Ermelo to the RSA/Swaziland border at Oshoek border post and/or Mahamba border post to Mbabane, Manzini and Nhlangano Taxi Ranks. RETURN JOURNEY: Taxi Passengers and their personal effects from Nhlangano and Manzini via Mbabane Taxi Ranks to the Swaziland/RSA border at Oshoek border post and/or Mahamba border post via Ermelo, Standerton, Vredefort, Frankfort, Heilbron, Edenvale and Kroonstad to Majakathata Taxi Rank, Onyx Mine, Joel Mine and Beatrice Mine. ROUTE TWO: FORWARD JOURNEY: Taxi Passengers and their personal effects from Majakathata Taxi Rank via

Kroonstad, Edenvale, Heilbron, Frankfort, Vredefort, Standerton and Ermelo to the RSA/Swaziland border at Oshoek border post and/or Mahamba border post to Mbabane, Manzini and Nhlangano Taxi Ranks. RETURN JOURNEY: Taxi Passengers and their personal effects from Nhlangano and Manzini Taxi Ranks via Mbabane to the Swaziland/RSA border at Oshoek border post and/or Mahamba border post via Ermelo, Standerton, Vredefort, Frankfort, Heilbron, Edenvale and Kroonstad to Majakathata Taxi Rank, ROUTE THREE: FORWARD JOURNEY: Taxi Passengers and their personal effects from Beatrix Mine via Kroonstad, Edenvale, Heilbron, Frankfort, Vredefort, Standerton and Ermelo to the RSA/Swaziland border at Oshoek border post and/or Mahamba border post to Mbabane, Manzini and Nhlangano Taxi Ranks. RETURN JOURNEY: Taxi Passengers and their personal effects from Nhlangano and Manzini Taxi Ranks via Mbabane to the Swaziland/RSA border at Oshoek border post and/or Mahamba border post via Ermelo, Standerton, Vredefort, Frankfort, Heilbron, Edenvale and Kroonstad to Beatrice Mine. ROUTE FOUR: FORWARD JOURNEY: Taxi Passengers and their personal effects from Joel Mine via Kroonstad, Edenvale, Heilbron, Frankfort, Vredefort, Standerton and Ermelo to the RSA/Swaziland border at Oshoek border post and/or Mahamba border post to Mbabane, Manzini and Nhlangano Taxi Ranks. RETURN JOURNEY: Taxi Passengers and their personal effects from Nhlangano and Manzini Taxi Ranks via Mbabane to the Swaziland/RSA border at Oshoek border post and/or Mahamba border post via Ermelo, Standerton, Vredefort, Frankfort, Heilbron, Edenvale and Kroonstad to Joel Mine. ROUTE FIVE: FORWARD JOURNEY: Taxi Passengers and their personal effects from Onyx Mine via Kroonstad, Edenvale, Heilbron, Frankfort, Vredefort, Standerton and Ermelo to the RSA/Swaziland border at Oshoek Border post and/or Mahamba border post to Mbabane, Manzini and Nhlangano Taxi Ranks. RETURN JOURNEY: Taxi Passengers and their personal effects from Nhlangano and Manzini Taxi Ranks via Mbabane to the Swaziland/RSA border at Oshoek border post and/or Mahamba border post via Ermelo, Standerton, Vredefort, Frankfort, Heilbron, Edenvale and Kroonstad to Onyx Mine. ROUTE SIX: FORWARD JOURNEY: Taxi Passengers and their personal effects from Beatrix Mine, Joel Mine and Orapa Mine via Majakathata Taxi Rank, Kroonstad, Edenvale, Heilbron, Frankfort, Vredefort, Standerton and Ermelo to the RSA/Swaziland border at Oshoek border post and/or Mahamba border post to Mbabane, Manzini and Nhlangano Taxi Ranks. ROUTE SIX: RETURN JOURNEY: Taxi Passengers and their personal effects from Nhlangano and Manzini Taxi Ranks via Mbabane to the Swaziland/RSA border at Oshoek border post and/or Mahamba border post via Ermelo, Standerton, Vredefort, Frankfort, Heilbron, Edenvale and Kroonstad via Majakathata Taxi Rank to Onyx Mine, Joel Mine and Beatrice Mine. ROUTE SEVEN: FORWARD JOURNEY: Taxi Passengers and their personal effects from Free State Geduld Mines via Majakathata Taxi Rank, Kroonstad, Edenvale, Heilbron, Frankfort, Vredefort, Standerton and Ermelo to the RSA/Swaziland border at Oshoek border post and/or Mahamba border post to Mbabane, Manzini and Nhlangano Taxi Ranks. RETURN JOURNEY: Taxi Passengers and their personal effects from Nhlangano and Manzini Taxi Ranks via Mbabane to the Swaziland/RSA border at Mahamba border post and/or Oshoek border post via Standerton, Vredefort, Frankfort, Heilbron, Edenvale, Kroonstad and Majakathata Taxi Rank to Free State Geduld Mines.

O.P. 219051(2) NKOBO LJ I.N. 4610195320082(3) Regions: Regions: Republic of South Africa/Swaziland (4) C/O GOLDFIELDS MAJAKATHATA TAXI ASSOCIATION PO BOX 40331 WELKOM 9463 (5) New Permit (6) 1 x 16 passenger Micro bus (7) 1. ROUTE ONE: FORWARD JOURNEY: Taxi Passengers and their personal effects from Majakathata Taxi Rank, Onyx Mine, Joel Mine and Beatrix Mine via Kroonstad, Edenvale, Heilbron, Frankfort, Vredefort, Standerton and Ermelo to the

RSA/Swaziland border at Oshoek border post and/or Mahamba border post to Mbabane, Manzini and Nhlangano Taxi Ranks. RETURN JOURNEY: Taxi Passengers and their personal effects from Nhlangano and Manzini via Mbabane Taxi Ranks to the Swaziland/RSA border at Oshoek border post and/or Mahamba border post via Ermelo, Standerton, Vredefort, Frankfort, Heilbron, Edenvale and Kroonstad to Majakathata Taxi Rank, Onyx Mine, Joel Mine and Beatrice Mine. ROUTE TWO: FORWARD JOURNEY: Taxi Passengers and their personal effects from Majakathata Taxi Rank via Kroonstad, Edenvale, Heilbron, Frankfort, Vredefort, Standerton and Ermelo to the RSA/Swaziland border at Oshoek border post and/or Mahamba border post to Mbabane, Manzini and Nhlangano Taxi Ranks. RETURN JOURNEY: Taxi Passengers and their personal effects from Nhlangano and Manzini Taxi Ranks via Mbabane to the Swaziland/RSA border at Oshoek border post and/or Mahamba border post via Ermelo, Standerton, Vredefort, Frankfort, Heilbron, Edenvale and Kroonstad to Majakathata Taxi Rank. ROUTE THREE: FORWARD JOURNEY: Taxi Passengers and their personal effects from Beatrix Mine via Kroonstad, Edenvale, Heilbron, Frankfort, Vredefort, Standerton and Ermelo to the RSA/Swaziland border at Oshoek border post and/or Mahamba border post to Mbabane, Manzini and Nhlangano Taxi Ranks. RETURN JOURNEY: Taxi Passengers and their personal effects from Nhlangano and Manzini Taxi Ranks via Mbabane to the Swaziland/RSA border at Oshoek border post and/or Mahamba border post via Ermelo, Standerton, Vredefort, Frankfort, Heilbron, Edenvale and Kroonstad to Beatrice Mine. ROUTE FOUR: FORWARD JOURNEY: Taxi Passengers and their personal effects from Joel Mine via Kroonstad, Edenvale, Heilbron, Frankfort, Vredefort, Standerton and Ermelo to the RSA/Swaziland border at Oshoek border post and/or Mahamba border post to Mbabane, Manzini and Nhlangano Taxi Ranks. RETURN JOURNEY: Taxi Passengers and their personal effects from Nhlangano and Manzini Taxi Ranks via Mbabane to the Swaziland/RSA border at Oshoek border post and/or Mahamba border post via Ermelo, Standerton, Vredefort, Frankfort, Heilbron, Edenvale and Kroonstad to Joel Mine. ROUTE FIVE: FORWARD JOURNEY: Taxi Passengers and their personal effects from Onyx Mine via Kroonstad, Edenvale, Heilbron, Frankfort, Vredefort, Standerton and Ermelo to the RSA/Swaziland border at Oshoek Border post and/or Mahamba border post to Mbabane, Manzini and Nhlangano Taxi Ranks. RETURN JOURNEY: Taxi Passengers and their personal effects from Nhlangano and Manzini Taxi Ranks via Mbabane to the Swaziland/RSA border at Oshoek border post and/or Mahamba border post via Ermelo, Standerton, Vredefort, Frankfort, Heilbron, Edenvale and Kroonstad to Onyx Mine. ROUTE SIX: FORWARD JOURNEY: Taxi Passengers and their personal effects from Beatrice Mine, Joel Mine and Orapa Mine via Majakathata Taxi Rank, Kroonstad, Edenvale, Heilbron, Frankfort, Vredefort, Standerton and Ermelo to the RSA/Swaziland border at Oshoek border post and/or Mahamba border post to Mbabane, Manzini and Nhlangano Taxi Ranks. ROUTE SIX: RETURN JOURNEY: Taxi Passengers and their personal effects from Nhlangano and Manzini Taxi Ranks via Mbabane to the Swaziland/RSA border at Oshoek border post and/or Mahamba border post via Ermelo, Standerton, Vredefort, Frankfort, Heilbron, Edenvale and Kroonstad via Majakathata Taxi Rank to Onyx Mine, Joel Mine and Beatrice Mine. ROUTE SEVEN: FORWARD JOURNEY: Taxi Passengers and their personal effects from Free State Geduld Mines via Majakathata Taxi Rank, Kroonstad, Edenvale, Heilbron, Frankfort, Vredefort, Standerton and Ermelo to the RSA/Swaziland border at Oshoek border post and/or Mahamba border post to Mbabane, Manzini and Nhlangano Taxi Ranks. RETURN JOURNEY: Taxi Passengers and their personal effects from Nhlangano and Manzini Taxi Ranks via Mbabane to the Swaziland/RSA border at Mahamba border post and/or Oshoek border post via Standerton, Vredefort, Frankfort, Heilbron, Edenvale, Kroonstad and Majakathata Taxi Rank to Free State Geduld Mines.

O.P. 218009(2) DHLUDHLU DZ I.N. 3703255208080 (3) Regions: Republic of South Africa/Swaziland (4) C/O KANGWANE SWAZI TAXI ASSOCIATION PO BOX 1696 JOHANNESBURG 2000 (5) Renewal Permit (6) Permit: 41653/9 = 1 x 16 passenger Micro bus - PPF898GP (7) Forward Journey: Taxi passengers and their personal effects from Wanderers Street Taxi Rank via Wolmarans Street, Saratoga Avenue, Bertrams Road, Bezuidenhout Street, Kitchener, Broadway, Allum Extension into N12, R50, R574, R545, Bethal, N17, Ermelo, N2 via Panbult to Piet Retief, R543 through the RSA/Swaziland border at Mahamba border post to Nhlangano Taxi Rank, Swaziland. Return Journey: Taxi passengers and their personal effects from Nhlangano Taxi Rank, Swaziland through the RSA/Swaziland border at Mahamba border post into R543, Piet Retief via Panbult N2, Ermelo, N17, Bethal, R545, R574, Delmas, R50, N12 via Allum Extension, Broadway, Kitchener, Bezuidenhout Street, Bertrams Road, Charlton Terrace, Saratoga Avenue, Wolmarans Street into Wanderers Street Taxi Rank. ALTERNATIVE ROUTE: Forward Journey: Taxi passengers and their personal effects from Wanderers Street Taxi Rank via Kitchener Avenue, Broadway, Allum Extension into N12, N4, R33 via Voortrekker Street, Carolina, R33, R39, through the RSA/Swaziland border at Oshoek/Ngwenya border post to Manzini Taxi Rank, Swaziland. Return Journey: Taxi passengers and their personal effects from Manzini Taxi Rank, Swaziland through the RSA/Swaziland border at Oshoek/Ngwenya border post into R39, R33 via Carolina, Voortrekker Street, R33, into N4, N12 via Allum Extension, Broadway, Kitchener, Bezuidenhout Street, Bertrams Road, Charlton Terrace, Saratoga Avenue, Wolmarans Street into Wanderers Street Taxi Rank.

O.P. 218147(2) MOFOKENG T D I.N. 5410075356085 (3) Regions: Republic of South Africa/Lesotho (4) C/O CARLETONVILLE UNITED TAXI ASSOCIATION PO BOX 794 CARLETONVILLE 2500(5) Permanent Application (Late Renewal) (6) 1 x 16 passenger Micro bus (7) Route 1: Taxi Passengers and their personal effects crossing and/or intending to cross the border from Carletonville Main Taxi Rank via Fochville, Parys, Vredefort, Kroonstad, Steynsrus, Senekal, Marquard and Clocolan through the RSA/Lesotho border at Maseru Bridge border post to Maseru Taxi Rank and return via the same route in reverse. Route 2: Taxi Passengers and their personal effects crossing and/or intending to cross the border from Carletonville Main Taxi Rank via Fochville, Parys, Vredefort, Kroonstad, Steynsrus, Senekal, Marquard, Clocolan and Wepener through the RSA/Lesotho border at Van Rooyenshek/Mafeteng border post to Mafeteng Taxi Rank and return via the same route in reverse. Route 3: Taxi Passengers and their personal effects crossing and/or intending to cross the border from Carletonville Main Taxi Rank via Fochville, Sasolburg, Heilbron, Petrussteyn, Bethlehem and Fouriesburg through the RSA/Lesotho border at Caledonspoort/Butha Buthe border post to Butha-Buthe Taxi Rank and return via the same route in reverse. Route 4: Taxi Passengers and their personal effects/ crossing and/or intending to cross the border from Carletonville Main Taxi Rank via Fochville, Parys, Vredefort, Kroonstad, Steynsrus, Senekal and Rosendal through the RSA/Lesotho border at Ficksburg Bridge/Maputsoe border post to Maputsoe Taxi Rank and return via the same route in reverse. Route 5: Taxi Passengers and their personal effects crossing and/or intending to cross the border from Carletonville Main Taxi Rank via Fochville, Parys, Vredefort, Kroonstad, Ventersburg, Winburg, Tweespruit, Hobhouse, Wepener, Zastron and Sterkspruit through the RSA/Lesotho border at Tele Bridge border post to Tele Bridge Taxi Rank and return via the same route in reverse. Route 6: Taxi Passengers and their personal effects crossing and/or intending to cross the border from Carletonville Main Taxi

Rank via Fochville, Parys, Vredefort, Kroonstad, Ventersburg, Winburg, Tweespruit, Hobhouse, Wepener, Zastron and Sterkspruit through the RSA/Lesotho border at Makhaleng Bridge border post to Makhaleng Taxi Rank and return via the same route in reverse.

- O.P. 218222(2) CUNA A D I.N. AA034865 (3) Regions: Republic of South Africa/Mozambique (4) 1760 RANDFONTEIN 665 XUMA STREET MOHLAKENG 1759(5) Renewal Permit (6) Permit: 149469/4 = 1 x 16 passenger Micro bus NNP829GP (7) 1. Taxi Passengers and their personal effects from Westonaria Taxi Rank through the RSA/Mozambique border at Lebombo/Ressano Garcia border post via Maputo to Xai-Xai Taxi Rank via Maputo through the RSA/Mozambique border at Lebombo/Ressano Garcia border post to Westonaria Taxi Rank.
- O.P. 218475(2) LEDWABA F M I.N. 4706125255081(3) Regions: Republic of South Africa/Botswana (4) PO BOX 144 PO KHOTSO DIEPKLOOF 1864 (5) Renewal Permit (6) Permit: 95348/2 = 1 x 30 passenger Bus (Single Deck) JZL956GP (7) 1. Taxi Passengers and their personal effects from Wanderers Street Taxi Rank, Johannesburg via Krugersdorp, Magaliesburg, Koster, Swartruggens and Zeerust through the RSA/Botswana border at Kopfontein/Tlokweng border post to Gaborone Taxi Rank. 2. Taxi Passengers and their personal effects from Gaborone Taxi Rank through the RSA/Botswana border at Kopfontein/Tlokweng border post via Zeerust, Swartruggens, Magaliesburg and Krugersdorp to the Wanderers Street Taxi Rank, Johannesburg.
- O.P. 219177(2) NDLOVU F P I.N. 5512155605081(3) Regions: Republic of South Africa/Mozambique (4) 20854 ETWATWA WEST DAVEYTON 1520(5) New Permit (6) 1 x 65 passenger Bus (Single Deck)(7) 1. Taxi Passengers and their personal effects from Benoni Station Taxi Rank via Luton Road, Liverpool, Hamper and Bunyani, join N12, Mpumalanga and Witbank, join N4 through the RSA/Mozambique border at Lebombo border post via Gaza, Chokwe, Xai-Xai and Macia to Maputo Taxi Rank. 2. Taxi Passengers and their personal effects from Maputo Taxi Rank via Macia, Chokwe, Xai-Xai, Gaza through the RSA/Mozambique border at Ressano Garcia border to Benoni Station Taxi Rank.
- O.P. 219612(2) MATHEBULA M R I.N. 6108145283086(3) Regions: Republic of South Africa/Mozambique (4) PO BOX 46241 BELLEOMBRE 0142(5) Renewal Permit (6) Permit: 262031/3 = 1 x 30 passenger Bus (Single Deck) MYV792GP (7) 1. Taxi Passengers and their personal effects from E.R.P.M.mining in Boksburg Taxi Rank through the RSA/Mozambique border at Lebombo/Ressano Garcia border post to Xai-Xai Taxi Rank and Massinga Taxi Rank in Mozambique. 2. Taxi Passengers and their personal effects from Massinga Taxi Rank to Xai-Xai Taxi Rank in Mozambique through the RSA/Mozambique border at Lebombo/Ressano Garcia border post to the E.R.P.M.mining in Boksburg Taxi Rank.
- O.P. 219620(2) NDOBE A I.N. 6706166328084(3) Regions: Republic of South Africa/Mozambique (4) 282 COMMISIONER STREET 4 TH FLOOR ROOM 401 BOKSBURG 1459 (5) Renewal Permit (6) Permit: 153411/7 = 1 x 12 passenger Micro bus JBK105GP (7) Forward Journey: Taxi passengers and their personal effects from Boksburg Taxi Rank via Benoni, Witbank and Komatipoort through the RSA/Mozambique border at Lebombo/Ressano Garcia border post to Xai-Xai Taxi Rank. Return Journey: Taxi passengers and their personal effects from Xai-Xai Taxi Rank through the RSA/Mozambique border at Lebombo/Ressano Garcia border post via Komatipoort, Witbank and Benoni to Boksburg Taxi Rank.

- O.P. 219701(2) LEFAWANE MJ I.N. 3908275169085(3) Regions: Republic of South Africa/Botswana (4) C/O LENGANENG TAXI ASSOCIATION PO BOX 23 SELEKA 0609(5) Renewal Permit (6) Permit: 98260/5 = 1 x 16 passenger Micro bus - NSZ843GP (7) 1. Taxi Passengers and their personal effects from King George Street Taxi Rank, Johannesburg via Ellisras through the RSA/Botswana border at Stockpoort/Parr's Halt border post and/or through the RSA/Botswana border at Groblersbrug/Martin's Drift border post to Mahalapye Taxi Rank and Phalapye Taxi Rank. Passengers and their personal effects from Mahalapye Taxi Rank and Phalapye Taxi Rank through the Botswana/RSA border at Martin's Drift /Groblersbrug border post and/or through the Parr's Halt/Stockpoort border post via Ellisras to King George Street Taxi Rank, Johannesburg.
- O.P. 220439(2) SITHOLE BA I.N. 7011245620083(3) Regions: Republic of South Africa/Zimbabwe (4) C/O LIZATRAC 214B DARRAH HOUSE CNR PLEIN & WANDERERS JOHANNESBURG 2001(5) Renewal Permit (6) Permit: 77087/8 = 1 x 16 passenger Micro bus - PLM456GP (7) Forward Journey: Taxi Passengers and their personal effects from Park Station Taxi Rank, Johannesburg via N1 through the RSA/Zimbabwe border at Beit Bridge border post to Monomotapo Hotel Taxi Rank, Harare. Return Journey: Taxi Passengers and their personal effects from Monomotapo Hotel Taxi Rank, Harare through the RSA/Zimbabwe border at Beit Bridge border post to Park Station Taxi Rank, Johannesburg. Forward Journey: Taxi Passengers and their personal effects from Park Station Taxi Rank, Johannesburg through the RSA/Zimbabwe border at Beit Bridge border post to Gweru. Return Journey: Taxi Passengers and their personal effects from Gweru through the RSA/Zimbabwe border at Beit Bridge border post to Park Station Taxi Rank, Johannesburg. Forward Journey: Taxi Passengers and their personal effects from Park Station Taxi Rank, Johannesburg through the RSA/Zimbabwe border at Beit Bridge border post to Mutare. Return Journey: Taxi Passengers and their personal effects from Mutare through the RSA/Zimbabwe border at Beit Bridge border post to Park Station Taxi Rank, Johannesburg.
- O.P. 220507(2) THOBOKE A S I.N. 5004275681085(3) Regions: Republic of South Africa/Botswana (4) C/O RUSBOLDTA PO BOX 7664 RUSTENBURG 0300(5) Renewal Permit (6) Permit: 264439/1 = 1 x 24 passenger Bus (Single Deck) - FDV664NW (7) 1. Taxi passengers and their personal effects from Rustenburg Taxi Rank via Swartruggens and Zeerust through the RSA/Botswana border at Kopfontein/Tlokweng border post to Gaborone Taxi Rank. 2. Taxi passengers and their personal effects from Gaborone Taxi Rank through the RSA/Botswana border at Derdepoort/Sikwane border post to Rustenburg Taxi Rank.
- O.P. 220514(2) MKHABELA L J I.N. 6501017961088(3) Regions: Republic of South Africa/Mozambique (4) C/O GREATER WESTONARIA TAXI ASSOCIATION PO BOX 1174 WESTONARIA 1780(5) Renewal Permit (6) Permit: 145647/2 = 1 x 23 passenger Bus (Single Deck) - NSC345GP (7) Forward Journey: Taxi Passengers and their personal effects from Westonaria Taxi Rank through the RSA/Mozambique border at Lebombo/Ressano Garcia border post to Macia, Xai-Xai, Massinga and Chokwe Taxi Ranks. Return Journey: Taxi Passengers and their personal effects from Chokwe, Massinga, Xai-Xai and Macia Taxi Ranks through the RSA/Mozambique border at Lebombo/Ressano Garcia border post to Westonaria Taxi Rank.
- O.P. 220568(2) SPRINGBOK ATLAS (PTY) LTD I.N. 720794807(3) Regions: Republic of South Africa - Tourism Transit (4) PO BOX 14884 BREDELL JOHANNESBURG 1623(5) Renewal Permit (6) Permit:  $190946/1 = 1 \times 46$ passenger Bus (Single Deck) - CA323255 Permit:  $190944/1 = 1 \times 46$

passenger Bus (Single Deck) - CA323245 Permit:  $190947/2 = 1 \times 46$ passenger Bus (Single Deck) - CA86993 Permit:  $190945/1 = 1 \times 46$ passenger Bus (Single Deck) - CA153686 (7) Tourists and their personal effects. BOTSWANA: Tourists and their personal effects touring or transiting through the Republic of Botswana. 1. From a point within the Republic of South Africa touring or transiting the Republic of Botswana via the RSA/Botswana border at: a) Ramatlabama or: b) Kopfontein, c) Skilpadshek, d) Groblersbrug, e) Stockpoort and f) Pontdrift border posts. 2. From a point within the Republic of Botswana to a point within the Republic of South Africa via the Botswana/RSA border at: a) Pontdrift or: b) Martin's Drift, c) Parr's Halt, d) Tlokweng, e) Pioneers Gate and f) Ramatlabama border posts. LESOTHO: Tourists and their personal effects on tour into the Kingdom of Lesotho. 1. From a point within the Republic of South Africa touring the Kingdom of Lesotho via the RSA/Lesotho border at: a) Caledonspoort or: b) Ficksburg Bridge, c) Maseru Bridge, d) Van Rooyen's Gate and e) Qacha's Nek, f) Ramatseliso's Gate, g) Tele Bridge, h) Sephapu's Gate, i) Peka Bridge, j) Monontsa's Pass, k) Sani-Pass, 1) Ongeluksnek and m) Bushman's Nek border posts. 2. From a point within the Kingdom of Lesotho to a point within the Republic of South Africa via the Lesotho/RSA border at: a) Caledonspoort or: b) Maputsoe, c) Maseru Bridge, d) Makhaleng Bridge, e) Qacha's Nek, f) Ramatseliso's Gate, g) Tele Bridge, h) Sephapu's Gate, i) Peka Bridge, j) Monontsa's Pass, k) Sani-Pass 1) Ongeluksnek and m) Nkonkoana border posts. NAMIBIA: Tourists and their personal effects touring or transiting through the Republic of Namibia. 1. From a point within the Republic of South Africa touring or transiting the Republic of Namibia via the RSA/Namibia border at: a) Vioolsdrift or b) Onseepkans and c) Nakop border posts, or the RSA/Botswana border gate at d) Ramatlabama or: e) Skilpadshek, f) Kopfontein and g) Groblersbrug border posts, in transit or touring through the Republic of Botswana to the Botswana/Namibia border at: h) Buitepos or: i) Mohembo and j) Ngoma border posts. 2. From a point within the Republic of Namibia to a point within the Republic of South Africa via the Namibia/RSA border at: a) Noordoewer or: b) Vioolsdrift and c) Ariamsvlei border posts, or the Namibia/Botswana border at: d) Buitepos, e) Mohembo and f) Ngoma border posts, touring or transiting through the Republic of Botswana to the Botswana/RSA border at: g) Ramatlabama or: h) Pioneers Gate, i) Tlokweng and j) Martin's Drift border posts. SWAZILAND: Tourists and their personal effects touring or transiting through the Kingdom of Swaziland. 1. From a point within the Republic of South Africa touring or transiting through the Kingdom of Swaziland via the RSA/Swaziland border at: a) Border Gate or: b) Jeppe's Reef, c) Josefsdal, d) Oshoek, e) Nerston, f) Houtkop g) Mahamba and h) Golela border posts or the Swaziland/Mozambique border at: i) Mhlumeni or j) Namaacha border post. 2. From a point within the Kingdom of Swaziland to a point within the Republic of South Africa via the Swaziland/RSA border at: a) Mananga or: b) Matsamo, c) Bulembu, d) Ngwenya, e) Sandlane, f) Sicunusa, g) Mahamba and h) Lavumisa border posts, or the Mozambique/Swaziland border at: i) Goba Fronteira or j) Lomahasha border posts. ZIMBABWE: Tourists and their personal effects on tour into or through Zimbabwe. 1. From a point situated within the Republic of South Africa touring or transiting the Republic of Zimbabwe via the RSA/Zimbabwe border at: a) Beit Bridge or the RSA/Botswana border post at: b) Ramatlabama or: c) Skilpadshek, d) Kopfontein, e) Groblersbrug, f) Stockpoort and g) Pontdrift border posts, touring or transiting through the Republic of Botswana to the Botswana/Zimbabwe border at: h) Kazungula or i) Plumtree border posts, or through the Zimbabwe/Mozambique border at: j) Mutare or: k) Mt Selinda, l) Nyama-Panda border posts. 2. From a point within the Republic of Zimbabwe touring or transiting through

the Republic of South Africa, via the Zimbabwe/RSA border at: a) Beit Bridge border post, or the Zimbabwe/Botswana border at: b) Plumtree or c) Kazungula border post, touring or transiting through the Republic of Botswana to the Botswana/RSA border at: d) Pontdrift or: e) Martin's Drift, f) Parr's Halt, g) Tlokweng, h) Pioneers Gate and i) Ramatlabama border posts, or the Zimbabwe/Mozambique border at: j) Machipanda or: k) Espungabera, 1) Cochemane border posts. MOZAMBIQUE: Tourists and their personal effects on tour into or through the Republic of Mozambique. 1. From a point within the Republic of South Africa touring or transiting through the Republic of Mozambique via the RSA/Mozambique border at: a) Lebombo border post, or the RSA/Swaziland border at: b) Golela or: c) Mahamba, d) Nerston, e) Oshoek, f) Josefsdal and g) Jeppe's Reef border post, touring or transiting through the Kingdom of Swaziland to the Swaziland/Mozambique border at: h) Lomahasha border post, or through the Mozambique/Zimbabwe border at: i) Mutare or j) Mt Selinda and k) Nyama-panda border posts. 2. From a point situated within the Republic of Mozambique to a point within the Republic of South Africa via the Mozambique/RSA border at: a) Ressano Garcia border post, or the Mozambique/Swaziland border at: b) Namaacha touring or transiting through the Kingdom of Swaziland to the Swaziland/RSA border at: c) Lavumisa or: d) Mahamba, e) Sandlane, f) Ngwenya, g) Bulembu and h) Matsamo border posts, or through the Mozambique/Zimbabwe border at: i) Mutare or: j) Espungabera and k) Cochemane border posts. ZAMBIA: Tourists and their personal effects on tour into and through the Republic of Zambia. 1. From a point within the Republic of South Africa touring or transiting within the Republic of Zambia via the RSA/Zimbabwe border at: a) Beit Bridge border post, touring or transiting through Zimbabwe to the Zimbabwe/Zambia border at: b) Chirundu or: c) Kariba, d) Kazungula and e) Victoria Falls border posts, or via the RSA/Botswana border at: f) Ramatlabama or: g) Skilpadshek, h) Kopfontein, i) Groblersbrug, j) Stockpoort and k) Pontdrift border posts, touring or transiting through the Republic of Botswana to the Botswana/Zambia border at: 1) Kazungula, or through the Botswana/Zimbabwe border post at: m) Kazungula Road or: n) Padamatenga and o) Plumtree border posts. 2. From a point within the Republic of Zambia to a point within the Republic of South Africa via the Zambia/Zimbabwe border at: a) Chirundu border or: b) Siavonga, c) Livingstone and d) Kazungula border posts, in transit or touring through the Republic of Zimbabwe to the Zimbabwe/RSA border at: e) Beit Bridge border post, or in transit or touring through the Republic of Zimbabwe to the Zimbabwe/Botswana border at: f) Ramokawebana or: g) Padamatenga and h) Kazungula Road border post, in transit or touring through the Republic of Botswana to the Botswana/RSA border at: i) Pontdrift or: j) Martin's Drift, k) Parr's halt, 1) Tlokweng, m) Pioneers Gate and n) Ramatlabama or through the Zambia/Botswana border post at: o) Kazungula Ferry border posts. MALAWI: Tourists and their personal effects touring or transiting through the Republic of Malawi. 1. From a point within the Republic of South Africa to a point within the Republic of Malawi via the RSA/Zimbabwe border at: a) Beit Bridge border post in transit or touring through Zimbabwe to the Zimbabwe/Mozambique border at: b) Nyama-panda or: c) Mt Selinda, d) Mutare and e) Sango border posts, in transit or touring through Mozambique to the Mozambique/Malawi border at: f) Zobue or: g) Milange, h) Ulongwe and i) Mandimba border posts, or from a point within the RSA to the RSA/Mozambique border at: j) Lebombo border post touring or transiting through Mozambique to the Mozambique/Malawi border at: k) Zobue border post, or to the RSA/Swaziland border at: 1) Border Gate or: m) Jeppe's Reef, n) Josefsdal, o) Oshoek, p) Nerston q) Mahamba or r) Golela border posts touring or transiting through Swaziland to the Swaziland/Mozambique

border at: s) Lomahasha or t) Goba Fronteira border posts in transit to the Mozambique/Malawi border at: u) Zobue border post. 2. From a point within the Republic of Malawi to a point within the Republic of South Africa via the Malawi/Mozambique border at: a) Mwanza border post, touring or transiting Mozambique to the Mozambique/RSA border at: b) Ressano Garcia border post, touring or transiting Mozambique to the Mozambique/Zimbabwe border at: c) Cochemane or: d) Chicualacuala, e) Espungabera and f) Machipanda border posts, touring or transiting Zimbabwe to the Zimbabwe/RSA border at: g) Beit Bridge border post or from Mwanza to the Mozambique/Swaziland border at: h) Lomahasha or i) Mhlumeni border posts, touring or transiting Swaziland to the Swaziland/RSA border at: j) Mananga or: k) Matsamo, l) Bulembu, m) Ngwenya, n) Sandlane, o) Mahamba and p) Lavumisa border posts. NOTE: Subject to the condition that no scheduled intercity or inter-town services may be operated in terms of this permit.

O.P. 220569(2) SPRINGBOK ATLAS (PTY) LTD I.N. 720794807(3) Regions: Republic of South Africa - Tourism Transit (4) PO BOX 14884 BREDELL JOHANNESBURG 1623 (5) Additional Vehicle (6) 1 x 46 passenger Bus (Single Deck) (7) Tourists and their personal effects. BOTSWANA: Tourists and their personal effects touring or transiting through the Republic of Botswana. 1. From a point within the Republic of South Africa touring or transiting the Republic of Botswana via the RSA/Botswana border at: a) Ramatlabama or: b) Kopfontein, c) Skilpadshek, d) Groblersbrug, e) Stockpoort and f) Pontdrift border 2. From a point within the Republic of Botswana to a point posts. within the Republic of South Africa via the Botswana/RSA border at: a) Pontdrift or: b) Martin's Drift, c) Parr's Halt, d) Tlokweng, e) Pioneers Gate and f) Ramatlabama border posts. LESOTHO: Tourists and their personal effects on tour into the Kingdom of Lesotho. 1. From a point within the Republic of South Africa touring the Kingdom of Lesotho via the RSA/Lesotho border at: a) Caledonspoort or: b) Ficksburg Bridge, c) Maseru Bridge, d) Van Rooyen's Gate and e) Qacha's Nek, f) Ramatseliso's Gate, g) Tele Bridge, h) Sephapu's Gate, i) Peka Bridge, j) Monontsa's Pass, k) Sani-Pass, 1) Ongeluksnek and m) Bushman's Nek border posts. 2. From a point within the Kingdom of Lesotho to a point within the Republic of South Africa via the Lesotho/RSA border at: a) Caledonspoort or: b) Maputsoe, c) Maseru Bridge, d) Makhaleng Bridge, e) Qacha's Nek, f) Ramatseliso's Gate, g) Tele Bridge, h) Sephapu's Gate, i) Peka Bridge, j) Monontsa's Pass, k) Sani-Pass 1) Ongeluksnek and m) Nkonkoana border posts. NAMIBIA: Tourists and their personal effects touring or transiting through the Republic of Namibia. 1. From a point within the Republic of South Africa touring or transiting the Republic of Namibia via the RSA/Namibia border at: a) Vioolsdrift or b) Onseepkans and c) Nakop border posts, or the RSA/Botswana border gate at d) Ramatlabama or: e) Skilpadshek, f) Kopfontein and g) Groblersbrug border posts, in transit or touring through the Republic of Botswana to the Botswana/Namibia border at: h) Buitepos or: i) Mohembo and j) Ngoma border posts. 2. From a point within the Republic of Namibia to a point within the Republic of South Africa via the Namibia/RSA border at: a) Noordoewer or: b) Vioolsdrift and c) Ariamsvlei border posts, or the Namibia/Botswana border at: d) Buitepos, e) Mohembo and f) Ngoma border posts, touring or transiting through the Republic of Botswana to the Botswana/RSA border at: q) Ramatlabama or: h) Pioneers Gate, i) Tlokweng and j) Martin's Drift border posts. SWAZILAND: Tourists and their personal effects touring or transiting through the Kingdom of Swaziland. 1. From a point within the Republic of South Africa touring or transiting through the Kingdom of Swaziland via the RSA/Swaziland border at: a) Border Gate or: b) Jeppe's Reef, c) Josefsdal, d) Oshoek, e) Nerston, f) Houtkop

q) Mahamba and h) Golela border posts or the Swaziland/Mozambique border at: i) Mhlumeni or j) Namaacha border post. 2. From a point within the Kingdom of Swaziland to a point within the Republic of South Africa via the Swaziland/RSA border at: a) Mananga or: b) Matsamo, c) Bulembu, d) Ngwenya, e) Sandlane, f) Sicunusa, g) Mahamba and h) Lavumisa border posts, or the Mozambique/Swaziland border at: i) Goba Fronteira or j) Lomahasha border posts. ZIMBABWE: Tourists and their personal effects on tour into or through Zimbabwe. 1. From a point situated within the Republic of South Africa touring or transiting the Republic of Zimbabwe via the RSA/Zimbabwe border at: a) Beit Bridge or the RSA/Botswana border post at: b) Ramatlabama or: c) Skilpadshek, d) Kopfontein, e) Groblersbrug, f) Stockpoort and g) Pontdrift border posts, touring or transiting through the Republic of Botswana to the Botswana/Zimbabwe border at: h) Kazungula or i) Plumtree border posts, or through the Zimbabwe/Mozambique border at: j) Mutare or: k) Mt Selinda, l) Nyama-Panda border posts. point within the Republic of Zimbabwe touring or transiting through the Republic of South Africa, via the Zimbabwe/RSA border at: a) Beit Bridge border post, or the Zimbabwe/Botswana border at: b) Plumtree or c) Kazungula border post, touring or transiting through the Republic of Botswana to the Botswana/RSA border at: d) Pontdrift or: e) Martin's Drift, f) Parr's Halt, g) Tlokweng, h) Pioneers Gate and i) Ramatlabama border posts, or the Zimbabwe/Mozambique border at: j) Machipanda or: k) Espungabera, 1) Cochemane border posts. MOZAMBIQUE: Tourists and their personal effects on tour into or through the Republic of Mozambique. 1. From a point within the Republic of South Africa touring or transiting through the Republic of Mozambique via the RSA/Mozambique border at: a) Lebombo border post, or the RSA/Swaziland border at: b) Golela or: c) Mahamba, d) Nerston, e) Oshoek, f) Josefsdal and g) Jeppe's Reef border post, touring or transiting through the Kingdom of Swaziland to the Swaziland/Mozambique border at: h) Lomahasha border post, or through the Mozambique/Zimbabwe border at: i) Mutare or j) Mt Selinda and k) Nyama-panda border posts. 2. From a point situated within the Republic of Mozambique to a point within the Republic of South Africa via the Mozambique/RSA border at: a) Ressano Garcia border post, or the Mozambique/Swaziland border at: b) Namaacha touring or transiting through the Kingdom of Swaziland to the Swaziland/RSA border at: c) Lavumisa or: d) Mahamba, e) Sandlane, f) Ngwenya, g) Bulembu and h) Matsamo border posts, or through the Mozambique/Zimbabwe border at: i) Mutare or: j) Espungabera and k) Cochemane border posts. ZAMBIA: Tourists and their personal effects on tour into and through the Republic of Zambia. 1. From a point within the Republic of South Africa touring or transiting within the Republic of Zambia via the RSA/Zimbabwe border at: a) Beit Bridge border post, touring or transiting through Zimbabwe to the Zimbabwe/Zambia border at: b) Chirundu or: c) Kariba, d) Kazungula and e) Victoria Falls border posts, or via the RSA/Botswana border at: f) Ramatlabama or: g) Skilpadshek, h) Kopfontein, i) Groblersbrug, j) Stockpoort and k) Pontdrift border posts, touring or transiting through the Republic of Botswana to the Botswana/Zambia border at: 1) Kazungula, or through the Botswana/Zimbabwe border post at: m) Kazungula Road or: n) Padamatenga and o) Plumtree border posts. 2. From a point within the Republic of Zambia to a point within the Republic of South Africa via the Zambia/Zimbabwe border at: a) Chirundu border or: b) Siavonga, c) Livingstone and d) Kazungula border posts, in transit or touring through the Republic of Zimbabwe to the Zimbabwe/RSA border at: e) Beit Bridge border post, or in transit or touring through the Republic of Zimbabwe to the Zimbabwe/Botswana border at: f) Ramokawebana or: g) Padamatenga and h) Kazungula Road border post, in transit or touring through the Republic of Botswana to the

Botswana/RSA border at: i) Pontdrift or: j) Martin's Drift, k) Parr's halt, 1) Tlokweng, m) Pioneers Gate and n) Ramatlabama or through the Zambia/Botswana border post at: o) Kazungula Ferry border posts. MALAWI: Tourists and their personal effects touring or transiting through the Republic of Malawi. 1. From a point within the Republic of South Africa to a point within the Republic of Malawi via the RSA/Zimbabwe border at: a) Beit Bridge border post in transit or touring through Zimbabwe to the Zimbabwe/Mozambique border at: b) Nyama-panda or: c) Mt Selinda, d) Mutare and e) Sango border posts, in transit or touring through Mozambique to the Mozambique/Malawi border at: f) Zobue or: g) Milange, h) Ulongwe and i) Mandimba border posts, or from a point within the RSA to the RSA/Mozambique border at: j) Lebombo border post touring or transiting through Mozambique to the Mozambique/Malawi border at: k) Zobue border post, or to the RSA/Swaziland border at: 1) Border Gate or: m) Jeppe's Reef, n) Josefsdal, o) Oshoek, p) Nerston q) Mahamba or r) Golela border posts touring or transiting through Swaziland to the Swaziland/Mozambique border at: s) Lomahasha or t) Goba Fronteira border posts in transit to the Mozambique/Malawi border at: u) Zobue border post. 2. From a point within the Republic of Malawi to a point within the Republic of South Africa via the Malawi/Mozambique border at: a) Mwanza border post, touring or transiting Mozambique to the Mozambique/RSA border at: b) Ressano Garcia border post, touring or transiting Mozambique to the Mozambique/Zimbabwe border at: c) Cochemane or: d) Chicualacuala, e) Espungabera and f) Machipanda border posts, touring or transiting Zimbabwe to the Zimbabwe/RSA border at: g) Beit Bridge border post or from Mwanza to the Mozambique/Swaziland border at: h) Lomahasha or i) Mhlumeni border posts, touring or transiting Swaziland to the Swaziland/RSA border at: j) Mananga or: k) Matsamo, 1) Bulembu, m) Ngwenya, n) Sandlane, o) Mahamba and p) Lavumisa border posts. NOTE: Subject to the condition that no scheduled intercity or inter-town services may be operated in terms of this permit.

O.P. 220700(2) MHLAULI PF I.N. 3710115116080 (3) Regions: Republic of South Africa/Lesotho (4) C/O MATATIELE-DRAKENSBERG TAXI ASSOCIATION PO BOX 1381 MATATIELE 4730(5) New Permit (6) 2 x 15 passenger Micro bus (7) 1. Taxi Passengers and their personal effects from Taxi Rank in Matatiele Town Magisterial district of Mount Currie along Station Road to join T12 road bypass Maluti Township to Belford location up into Lesotho though Qacha's Nek Town Taxi Rank and return using the same route to Matatiele Taxi Rank. 2. Taxi Passengers and their personal effects from Taxi Rank in Matatiele Magisterial district of Mount Currie along Station Road, continue to join T12 branch to T13 bypass Maluti Township, Sibi join T14 bypass Mphotshongweni, Newresh and Mahangu to Ramatseliso and return via the same route to Matatiele Taxi Rank. 3. Taxi Passengers and their personal effects from Taxi Rank in Matatiele Magisterial district of Mount Currie along Market Street, join R56 to T646 bypass Mariazell to Ongeluksnek border gate to Quithing and return via the same route to Matatiele Taxi Rank. 4. Taxi Passengers and their personal effects from Taxi Rank in Matatiele Magisterial district of Mount Currie along Market Street to Main Street join R56 to R394 to Main Street join R617 join Busman's Nek Road to Busman's Nek border to Sehlabatebe and return via the same route to Matatiele Taxi Rank. 5. Taxi Passengers and their personal effects from Taxi Rank in Matatiele, Magisterial district of Mount Currie along Market Street to Main Street join R56 to R394 to Swartberg along Main Street join R617 Underberg along Main Street join R617 join R617 join Himeville Road to Sani pass/Sani Top border to Mokhotlong and return via the same route to Matatiele Taxi Rank.

O.P. 220704(2) SUCHET R I.N. 6210155042087 T/A DRAKENSBERG ADVENTURES (3) Regions: Republic of South Africa - Tourism Transit (4) PO BOX 485 UNDERBERG 3257(5) Renewal Permit (6) Permit:  $201881/1 = 1 \times 10$ passenger Micro bus - NUD2030 (7) SOUTH AFRICA - SWAZILAND: Tourists and their personal effects from points within South Africa to points within Swaziland through the RSA/Swaziland border at (see list below); and/or tourists from points within Swaziland to points within South Africa through the Swaziland/RSA border at (see border post list below): South Africa/Swaziland: Bordergate/Mananga; Jeppe's Reef/Matsamo; Josefsdal/Bulembu; Oshoek/Ngwenya; Lundzi/Waverley; Nerston/Sandlane; Houtkop; Botha'shoop; Mahamba; Golela/Lavumisa. SWAZILAND - MOZAMBIQUE: Tourists and their personal effects from points within Swaziland to points within Mozambique through the Swaziland/Mozambique border at border post (see list below); and/or tourists and their personal effects from points within Mozambique to points within Swaziland through the Mozambique/Swaziland border at (see border post list below): Swaziland/Mozambique: Lomahasha/Namaacha Mhlumeni/Gorba Fronteira. MOZAMBIQUE - MALAWI: Tourists and their personal effects from points within Mozambique to points within Malawi through the Mozambique/Malawi border at (see border post list below); and/or tourists and their personal effects from points within Malawi to points within Mozambique through the Malawi/Mozambique border at (see border post list below); Mozambique/Malawi: Ulongwe/Dedza; Zobue/Mwanza; Milange/Mulanje; Mandimba/Chipode. MOZAMBIQUE - ZIMBABWE: Tourists and their personal effects from points within Mozambique to points within Zimbabwe through the Mozambique/Zimbabwe border at (see border post list below); and/or tourists and their personal effects from points within Zimbabwe to points within Mozambique through the Mozambique/Zimbabwe border at (see border post list below): Mozambique/Zimbabwe: Chicualacuala/Sango; Espungabera/Mount Selinda; Machipanda/Forbes-Mutare; Rotunda/Cashel; Chohemane/Nyamapanda; Mecumbura/Mukumbura; Zumbo/Kanyemba. SOUTH AFRICA - MOZAMBIQUE: Tourists and their personal effects from points within South Africa to points within Mozambique through the RSA/Mozambique border at (see border post list below); and/or tourists and their personal effects from points within Mozambique to points within South Africa through the Mozambique/RSA border at (see border post list below): South Africa/Mozambique: Lebombo/Ressano Garcia. SOUTH AFRICA -ZIMBABWE: Tourists and their personal effects from points within South Africa to points within Zimbabwe through the RSA/Zimbabwe border at (see border post list below); and/or tourists and their personal effects from points within Zimbabwe to points within South Africa through the Zimbabwe/RSA border at (see border post list South Africa/Zimbabwe: Beit Bridge/Beit Bridge. ZIMBABWE - ZAMBIA: Tourists and their personal effects from points within Zimbabwe to points within Zambia through the Zimbabwe/Zambia border at (see border post list below); and/or tourists and their personal effects from points within Zambia to points within Zimbabwe through the Zambia/Zimbabwe border at (see border post list below): Zimbabwe/Zambia: Victoria Falls/Livingstone; Kariba/Kariba; Chirundu/Chirundu. ZAMBIA - MALAWI: Tourists and their personal effects from points within Zambia to points within Malawi through the Zambia/Malawi border at (see border post list below); and/or tourists and their personal effects from points within Malawi to points within Zambia through the Malawi/Zambia border at (see border post list below): Zambia/Malawi: Chipata/Mohinji. ZIMBABWE - BOTSWANA: Tourists and their personal effects from points within Zimbabwe to points within Botswana through the Zimbabwe/Botswana border at (see border

post list below); and/or tourists and their personal effects from

points within Botswana to points within Zimbabwe through the Botswana/ Zimbabwe border at (see border post list below): Zimbabwe/Botswana: Kazungula/Kazungula; Mpandamatenga/Mpandamatenga; Plumtree/Ramokawebana. SOUTH AFRICA - BOTSWANA: Tourists and their personal effects from points within South Africa to points within Botswana through the RSA/Botswana border at (see border post list below); and/or tourists and their personal effects from points within Botswana to points within South Africa through the Botswana/RSA border at (see border post list below): South Africa/Botswana: Boshoek; Bray; Derdepoort/Sikwane; Gemsbok; Grobler's Bridge/Martin's Drift; Kopfontein/Tlokweng; Makgobistad; McCarthysrust; Middelputs; Mokopong; Platjan; Baine's Drift; Pontdrift; Ramatlabama; Skilpadshek/Pioneer's Gate; Stockpoort/Parr's Halt; Swartkopfontein/Ramotswa; Zanzibar. BOTSWANA - ZAMBIA: Tourists and their personal effects from points within Botswana to points within Zambia through the Botswana/Zambia border at (see border post list below); and/or tourists and their personal effects from points within Zambia to points within Botswana through the Mozambique/RSA border at (see border post list below): Botswana/Zambia: Kazungula Ferry/Kazungula Ferry. BOTSWANA - NAMIBIA: Tourists and their personal effects from points within Botswana to points within Namibia through the Botswana/Namibia border at (see border post list below); and/or tourists and their personal effects from points within Namibia to points within Botswana through the Namibia/Botswana border at (see border post list below): Botswana/Namibia: Ngoma/Ngoma; Shakawe; Buitepos/Mamuno; Mohembo/Mohembo. NAMIBIA - ZAMBIA: Tourists and their personal effects from points within Namibia to points within Zambia through the Namibia/Zambia border at (see border post list below); and/or tourists and their personal effects from points within Zambia to points within Namibia through the Zambia/Namibia border at (see border post list below): Namibia/Zambia: Katima Mulilo/Sesheke. SOUTH AFRICA - NAMIBIA: Tourists and their personal effects from points within South Africa to points within Namibia through the RSA/Namibia border at (see border post list below); and/or tourists and their personal effects from points within Namibia to points within South Africa through the Namibia/RSA border at (see border post list below): South Africa/Namibia: Rietfontein/Rietfontein; Nakop/Ariamsvlei; Noenieput; Onseepkans/Velloorsdrif; Vioolsdrift/Noordoewer. SOUTH AFRICA - LESOTHO: Tourists and their personal effects from points within South Africa to points within Lesotho through the RSA/Lesotho border at (see border post list below); and/or tourists and their personal effects from points within Lesotho to points within South Africa through the Lesotho/RSA border at (see border post list below): South Africa/Lesotho: Caledonspoort/Butha-Buthe; Ficksburg Bridge/Maputsoe; Makhaleen Bridge; Maseru Bridge; Monontsapas; Ongeluksnek; Peka Bridge; Qacha's Nek; Ramatseliso Gate; Sani Pass; Sephapu'shek; Tele Bridge; Van Rooyen's Gate/Mafeteng. General Conditions: Any tour conducted in terms of this permit and route description must start and/or end within the Republic of South Africa.

O.P. 220723(2) WOODROFFE TS T/A WOODROFFE TAXIS I.N. 5909205041087
(3) Regions: Republic of South Africa/Lesotho (4) C/O MATATIELEDRAKENSBERG TAXI ASSOCIATION PO BOX 1381 MATATIELE 4730(5) New Permit
(6) 1 x 16 passenger Micro bus (7) 1. From Taxi Rank in Matatiele
town Magisterial district of Mount Currie along station road to join
T12 road bypass Maluti Township to Belford location up into Lesotho
though Qacha's Nek town taxi rank and return using the same route to
Matatiele Taxi Rank. 2. From Taxi Rank in Matatiele Magisterial
district of Mount Currie along station road continue to join T12
branch to T13 bypass Maluti Township, Sibi join T14 bypass

Mphotshongweni, Newresh and Mahangu to Ramatseliso and return via the same route to Matatiele Taxi Rank. 3. From Taxi Rank Matatiele Magisterial district of Mount Currie along Market Street join R56 to T646 bypass Mariazell to Ongeluksnek border gate to Quithing and return via the same route to Matatiele Taxi Rank. 4. From Taxi Rank in Matatiele Magisterial district of Mount Currie along Market Street to Main Street join R56 to R394 to Main Street join R617 join Busman's Nek road to Busman's Nek border to Sehlabatebe and return via the same route to Matatiele Taxi Rank. 5. From Taxi Rank in Matatiele, Magisterial district of Mount Currie along Market Street to Main Street join R56 to R394 to Swartberg along Main Street join R617 Underberg along Main Street join R617 join R617 join Himeville road to Sani pass/Sani Top border to Mokhotlong and return via the same route to Matatiele Taxi Rank.

- O.P. 220735(2) MAZIBUKO MP I.N. 4008135412087(3) Regions: Republic of South Africa/Botswana (4) C/O RAINBOW TAXI ASSOCIATION PO BOX 70009 THABONG WELKOM 9463(5) Renewal Permit (6) Permit: 48412/9 = 1 x 30 seater passenger Bus (Single Deck) BFR059FS Permit: 129389/2 = 1 x 29 seater passenger Bus (Single Deck) BRY873FS (7) 1. Taxi passengers and their personal effects from Welkom Mines Taxi Rank through the RSA/Mozambique border at Lebombo/Ressano Garcia border post to Xai-Xai, Chokwe, and Maputo Taxi Ranks. 2. Taxi passengers and their personal effects from Maputo, Chokwe and Xai-Xai Taxi Ranks through the RSA/Mozambique border at Lebombo/Ressano Garcia border post to Welkom Mines Taxi Ranks.
- O.P. 220756(2) MAKITELA NS T/A MAKITELA TAXIS I.N. 5002085624089 (3) Regions: Republic of South Africa/Lesotho (4) C/O MATATIELE-DRAKENSBERG TAXI ASSOCIATION PO BOX 1381 MATATIELE 4730(5) New Permit (6) 1 x 16 passenger Micro bus (7) 1. From Taxi Rank in Matatiele town Magisterial district of Mount Currie along station road to join T12 road bypass Maluti Township to Belford location up into Lesotho though Qacha's Nek town taxi rank and return using the same route to Matatiele Taxi Rank. 2. From Taxi Rank in Matatiele Magisterial district of Mount Currie along station road continue to join T12 branch to T13 bypass Maluti Township, Sibi join T14 bypass Mphotshongweni, Newresh and Mahangu to Ramatseliso and return via the same route to Matatiele Taxi Rank. 3. From Taxi Rank Matatiele Magisterial district of Mount Currie along Market Street join R56 to T646 bypass Mariazell to Ongeluksnek border gate to Quithing and return via the same route to Matatiele Taxi Rank. 4. From Taxi Rank in Matatiele Magisterial district of Mount Currie along Market Street to Main Street join R56 to R394 to Main Street join R617 join Busman's Nek road to Busman's Nek border to Sehlabatebe and return via the same route to Matatiele Taxi Rank. 5. From Taxi Rank in Matatiele, Magisterial district of Mount Currie along Market Street to Main Street join R56 to R394 to Swartberg along Main Street join R617 Underberg along Main Street join R617 join R617 join Himeville road to Sani pass/Sani Top border to Mokhotlong and return via the same route to Matatiele Taxi Rank.
- O.P. 220757(2) MOKHANTSO WM T/A MOKHANTSO TAXIS I.N. 4702285709082
  (3) Regions: Republic of South Africa/Lesotho (4) C/O MATATIELEDRAKENSBERG TAXI ASSOCIATION PO BOX 1381 MATATIELE 4730(5) New Permit
  (6) 1 x 16 passenger Micro bus (7) 1. From Taxi Rank in Matatiele
  town Magisterial district of Mount Currie along station road to join
  T12 road bypass Maluti Township to Belford location up into Lesotho
  though Qacha's Nek town taxi rank and return using the same route to
  Matatiele Taxi Rank. 2. From Taxi Rank in Matatiele Magisterial
  district of Mount Currie along station road continue to join T12

branch to T13 bypass Maluti Township, Sibi join T14 bypass Mphotshongweni, Newresh and Mahangu to Ramatseliso and return via the same route to Matatiele Taxi Rank. 3. From Taxi Rank Matatiele Magisterial district of Mount Currie along Market Street join R56 to T646 bypass Mariazell to Ongeluksnek border gate to Quithing and return via the same route to Matatiele Taxi Rank. 4. From Taxi Rank in Matatiele Magisterial district of Mount Currie along Market Street to Main Street join R56 to R394 to Main Street join R617 join Busman's Nek road to Busman's Nek border to Sehlabatebe and return via the same route to Matatiele Taxi Rank. 5. From Taxi Rank in Matatiele, Magisterial district of Mount Currie along Market Street to Main Street join R56 to R394 to Swartberg along Main Street join R617 Underberg along Main Street join R617 join R617 join Himeville road to Sani pass/Sani Top border to Mokhotlong and return via the same route to Matatiele Taxi Rank.

- O.P. 220761(2) LEBEKO DM T/A LEBEKO TAXIS I.N. 5004265622081 (3) Regions: Republic of South Africa/Lesotho (4) C/O MATATIELE-DRAKENSBERG TAXI ASSOCIATION PO BOX 1381 MATATIELE 4730(5) New Permit (6) 1 x 15 passenger Micro bus (7) 1. From Taxi Rank in Matatiele town Magisterial district of Mount Currie along station road to join T12 road bypass Maluti Township to Belford location up into Lesotho though Qacha's Nek town taxi rank and return using the same route to Matatiele Taxi Rank. 2. From Taxi Rank in Matatiele Magisterial district of Mount Currie along station road continue to join T12 branch to T13 bypass Maluti Township, Sibi join T14 bypass Mphotshongweni, Newresh and Mahangu to Ramatseliso and return via the same route to Matatiele Taxi Rank. 3. From Taxi Rank Matatiele Magisterial district of Mount Currie along Market Street join R56 to T646 bypass Mariazell to Ongeluksnek border gate to Quithing and return via the same route to Matatiele Taxi Rank. 4. From Taxi Rank in Matatiele Magisterial district of Mount Currie along Market Street to Main Street join R56 to R394 to Main Street join R617 join Busman's Nek road to Busman's Nek border to Sehlabatebe and return via the same route to Matatiele Taxi Rank. 5. From Taxi Rank in Matatiele, Magisterial district of Mount Currie along Market Street to Main Street join R56 to R394 to Swartberg along Main Street join R617 Underberg along Main Street join R617 join R617 join Himeville road to Sani pass/Sani Top border to Mokhotlong and return via the same route to Matatiele Taxi Rank.
- O.P. 220763(2) MLOTHA MA T/A MLOTHA TAXIS I.N. 6305135218086 (3) Regions: Republic of South Africa/Lesotho (4) C/O MATATIELE-DRAKENSBERG TAXI ASSOCIATION PO BOX 1381 MATATIELE 4730(5) New Permit (6) 1 x 22 passenger Bus (Single Deck) (7) 1. From Taxi Rank in Matatiele town Magisterial district of Mount Currie along station road to join T12 road bypass Maluti Township to Belford location up into Lesotho though Qacha's Nek town taxi rank and return using the same route to Matatiele Taxi Rank. 2. From Taxi Rank in Matatiele Magisterial district of Mount Currie along station road continue to join T12 branch to T13 bypass Maluti Township, Sibi join T14 bypass Mphotshongweni, Newresh and Mahangu to Ramatseliso and return via the same route to Matatiele Taxi Rank. 3. From Taxi Rank Matatiele Magisterial district of Mount Currie along Market Street join R56 to T646 bypass Mariazell to Ongeluksnek border gate to Quithing and return via the same route to Matatiele Taxi Rank. 4. From Taxi Rank in Matatiele Magisterial district of Mount Currie along Market Street to Main Street join R56 to R394 to Main Street join R617 join Busman's Nek road to Busman's Nek border to Sehlabatebe and return via the same route to Matatiele Taxi Rank. 5. From Taxi Rank in Matatiele, Magisterial district of Mount Currie along Market Street

to Main Street join R56 to R394 to Swartberg along Main Street join R617 Underberg along Main Street join R617 join R617 join Himeville road to Sani pass/Sani Top border to Mokhotlong and return via the same route to Matatiele Taxi Rank.

- O.P. 220775(2) MOTHIBELI SA T/A SPARKS TAXIS I.N. 5709085943083 (3) Regions: Republic of South Africa/Lesotho (4) C/O MATATIELE-DRAKENSBERG TAXI ASSOCIATION PO BOX 1381 MATATIELE 4730(5) New Permit (6) 1 x 14 passenger Micro bus (7) 1. From Taxi Rank in Matatiele town Magisterial district of Mount Currie along station road to join T12 road bypass Maluti Township to Belford location up into Lesotho though Qacha's Nek town taxi rank and return using the same route to Matatiele Taxi Rank. 2. From Taxi Rank in Matatiele Magisterial district of Mount Currie along station road continue to join T12 branch to T13 bypass Maluti Township, Sibi join T14 bypass Mphotshongweni, Newresh and Mahangu to Ramatseliso and return via the same route to Matatiele Taxi Rank. 3. From Taxi Rank Matatiele Magisterial district of Mount Currie along Market Street join R56 to T646 bypass Mariazell to Ongeluksnek border gate to Quithing and return via the same route to Matatiele Taxi Rank. 4. From Taxi Rank in Matatiele Magisterial district of Mount Currie along Market Street to Main Street join R56 to R394 to Main Street join R617 join Busman's Nek road to Busman's Nek border to Sehlabatebe and return via the same route to Matatiele Taxi Rank. 5. From Taxi Rank in Matatiele, Magisterial district of Mount Currie along Market Street to Main Street join R56 to R394 to Swartberg along Main Street join R617 Underberg along Main Street join R617 join R617 join Himeville road to Sani pass/Sani Top border to Mokhotlong and return via the same route to Matatiele Taxi Rank.
- O.P. 220776(2) JAFTER DS T/A JAFTER TAXIS I.N. 4203205490085 (3) Regions: Republic of South Africa/Lesotho (4) C/O MATATIELE-DRAKENSBERG TAXI ASSOCIATION PO BOX 1381 MATATIELE 4730(5) New Permit (6) 1 x 16 passenger Micro bus (7) 1. From Taxi Rank in Matatiele town Magisterial district of Mount Currie along station road to join T12 road bypass Maluti Township to Belford location up into Lesotho though Qacha's Nek town taxi rank and return using the same route to Matatiele Taxi Rank. 2. From Taxi Rank in Matatiele Magisterial district of Mount Currie along station road continue to join T12 branch to T13 bypass Maluti Township, Sibi join T14 bypass Mphotshongweni, Newresh and Mahangu to Ramatseliso and return via the same route to Matatiele Taxi Rank. 3. From Taxi Rank Matatiele Magisterial district of Mount Currie along Market Street join R56 to T646 bypass Mariazell to Ongeluksnek border gate to Quithing and return via the same route to Matatiele Taxi Rank. 4. From Taxi Rank in Matatiele Magisterial district of Mount Currie along Market Street to Main Street join R56 to R394 to Main Street join R617 join Busman's Nek road to Busman's Nek border to Sehlabatebe and return via the same route to Matatiele Taxi Rank. 5. From Taxi Rank in Matatiele, Magisterial district of Mount Currie along Market Street to Main Street join R56 to R394 to Swartberg along Main Street join R617 Underberg along Main Street join R617 join R617 join Himeville road to Sani pass/Sani Top border to Mokhotlong and return via the same route to Matatiele Taxi Rank.
- O.P. 220778(2) KUTWANA MH T/A KUTWANA TAXI I.N. 3706215214080 (3) Regions: Republic of South Africa/Lesotho (4) C/O MATATIELE-DRAKENSBERG TAXI ASSOCIATION PO BOX 1381 MATATIELE 4730(5) New Permit (6) 1 x 15 passenger Micro bus (7) 1. From Taxi Rank in Matatiele town Magisterial district of Mount Currie along station road to join T12 road bypass Maluti Township to Belford location up into Lesotho

though Qacha's Nek town taxi rank and return using the same route to Matatiele Taxi Rank. 2. From Taxi Rank in Matatiele Magisterial district of Mount Currie along station road continue to join T12 branch to T13 bypass Maluti Township, Sibi join T14 bypass Mphotshongweni, Newresh and Mahangu to Ramatseliso and return via the same route to Matatiele Taxi Rank. 3. From Taxi Rank Matatiele Magisterial district of Mount Currie along Market Street join R56 to T646 bypass Mariazell to Ongeluksnek border gate to Quithing and return via the same route to Matatiele Taxi Rank. 4. From Taxi Rank in Matatiele Magisterial district of Mount Currie along Market Street to Main Street join R56 to R394 to Main Street join R617 join Busman's Nek road to Busman's Nek border to Sehlabatebe and return via the same route to Matatiele Taxi Rank. 5. From Taxi Rank in Matatiele, Magisterial district of Mount Currie along Market Street to Main Street join R56 to R394 to Swartberg along Main Street join R617 Underberg along Main Street join R617 join R617 join Himeville road to Sani pass/Sani Top border to Mokhotlong and return via the same route to Matatiele Taxi Rank.

- O.P. 220780(2) MINI MR T/A MINI TAXIS I.N. 5212165970084 (3) Regions: Republic of South Africa/Lesotho (4) C/O MATATIELE-DRAKENSBERG TAXI ASSOCIATION PO BOX 1381 MATATIELE 4730(5) New Permit (6) 1 x 16 passenger Micro bus (7) 1. From Taxi Rank in Matatiele town Magisterial district of Mount Currie along station road to join T12 road bypass Maluti Township to Belford location up into Lesotho though Qacha's Nek town taxi rank and return using the same route to Matatiele Taxi Rank. 2. From Taxi Rank in Matatiele Magisterial district of Mount Currie along station road continue to join T12 branch to T13 bypass Maluti Township, Sibi join T14 bypass Mphotshongweni, Newresh and Mahangu to Ramatseliso and return via the same route to Matatiele Taxi Rank. 3. From Taxi Rank Matatiele Magisterial district of Mount Currie along Market Street join R56 to T646 bypass Mariazell to Ongeluksnek border gate to Quithing and return via the same route to Matatiele Taxi Rank: 4. From Taxi Rank in Matatiele Magisterial district of Mount Currie along Market Street to Main Street join R56 to R394 to Main Street join R617 join Busman's Nek road to Busman's Nek border to Sehlabatebe and return via the same route to Matatiele Taxi Rank. 5. From Taxi Rank in Matatiele, Magisterial district of Mount Currie along Market Street to Main Street join R56 to R394 to Swartberg along Main Street join R617 Underberg along Main Street join R617 join R617 join Himeville road to Sani pass/Sani Top border to Mokhotlong and return via the same route to Matatiele Taxi Rank.
- O.P. 220781(2) BHARAZA BN T/A BHARAZA TAXIS I.N. 6004215930088 (3) Regions: Republic of South Africa/Lesotho (4) C/O MATATIELE-DRAKENSBERG TAXI ASSOCIATION PO BOX 1381 MATATIELE 4730(5) New Permit (6) 1 x 16 passenger Micro bus (7) 1. From Taxi Rank in Matatiele town Magisterial district of Mount Currie along station road to join T12 road bypass Maluti Township to Belford location up into Lesotho though Qacha's Nek town taxi rank and return using the same route to Matatiele Taxi Rank. 2. From Taxi Rank in Matatiele Magisterial district of Mount Currie along station road continue to join T12 branch to T13 bypass Maluti Township, Sibi join T14 bypass Mphotshongweni, Newresh and Mahangu to Ramatseliso and return via the same route to Matatiele Taxi Rank. 3. From Taxi Rank Matatiele Magisterial district of Mount Currie along Market Street join R56 to T646 bypass Mariazell to Ongeluksnek border gate to Quithing and return via the same route to Matatiele Taxi Rank. 4. From Taxi Rank in Matatiele Magisterial district of Mount Currie along Market Street to Main Street join R56 to R394 to Main Street join R617 join

Busman's Nek road to Busman's Nek border to Sehlabatebe and return via the same route to Matatiele Taxi Rank. 5. From Taxi Rank in Matatiele, Magisterial district of Mount Currie along Market Street to Main Street join R56 to R394 to Swartberg along Main Street join R617 Underberg along Main Street join R617 join R617 join Himeville road to Sani pass/Sani Top border to Mokhotlong and return via the same route to Matatiele Taxi Rank.

- O.P. 220784(2) MELTAFA ML T/A MWLTAFA TAXIS I.N. 5101315131087 (3) Regions: Republic of South Africa/Lesotho (4) C/O MATATIELE-DRAKENSBERG TAXI ASSOCIATION PO BOX 1381 MATATIELE 4730(5) New Permit (6) 1 x 16 passenger Micro bus (7) 1. From Taxi Rank in Matatiele town Magisterial district of Mount Currie along station road to join T12 road bypass Maluti Township to Belford location up into Lesotho though Qacha's Nek town taxi rank and return using the same route to Matatiele Taxi Rank. 2. From Taxi Rank in Matatiele Magisterial district of Mount Currie along station road continue to join T12 branch to T13 bypass Maluti Township, Sibi join T14 bypass Mphotshongweni, Newresh and Mahangu to Ramatseliso and return via the same route to Matatiele Taxi Rank. 3. From Taxi Rank Matatiele Magisterial district of Mount Currie along Market Street join R56 to T646 bypass Mariazell to Ongeluksnek border gate to Quithing and return via the same route to Matatiele Taxi Rank. 4. From Taxi Rank in Matatiele Magisterial district of Mount Currie along Market Street to Main Street join R56 to R394 to Main Street join R617 join Busman's Nek road to Busman's Nek border to Sehlabatebe and return via the same route to Matatiele Taxi Rank. 5. From Taxi Rank in Matatiele, Magisterial district of Mount Currie along Market Street to Main Street join R56 to R394 to Swartberg along Main Street join R617 Underberg along Main Street join R617 join R617 join Himeville road to Sani pass/Sani Top border to Mokhotlong and return via the same route to Matatiele Taxi Rank.
- O.P. 220786(2) MAGCAI SS T/A MAGCAI TAXIS I.N. 5910025251088 (3) Regions: Republic of South Africa/Lesotho (4) C/O MATATIELE-DRAKENSBERG TAXI ASSOCIATION PO BOX 1381 MATATIELE 4730(5) New Permit (6) 1 x 16 passenger Micro bus (7) 1. From Taxi Rank in Matatiele town Magisterial district of Mount Currie along station road to join T12 road bypass Maluti Township to Belford location up into Lesotho though Qacha's Nek town taxi rank and return using the same route to Matatiele Taxi Rank. 2. From Taxi Rank in Matatiele Magisterial district of Mount Currie along station road continue to join T12 branch to T13 bypass Maluti Township, Sibi join T14 bypass Mphotshongweni, Newresh and Mahangu to Ramatseliso and return via the same route to Matatiele Taxi Rank. 3. From Taxi Rank Matatiele Magisterial district of Mount Currie along Market Street join R56 to T646 bypass Mariazell to Ongeluksnek border gate to Quithing and return via the same route to Matatiele Taxi Rank. 4. From Taxi Rank in Matatiele Magisterial district of Mount Currie along Market Street to Main Street join R56 to R394 to Main Street join R617 join Busman's Nek road to Busman's Nek border to Sehlabatebe and return via the same route to Matatiele Taxi Rank. 5. From Taxi Rank in Matatiele, Magisterial district of Mount Currie along Market Street to Main Street join R56 to R394 to Swartberg along Main Street join R617 Underberg along Main Street join R617 join R617 join Himeville road to Sani pass/Sani Top border to Mokhotlong and return via the same route to Matatiele Taxi Rank.
- O.P. 220790(2) MUNYU BO T/A MUNTU TAXIS I.N. 7610235421087 (3) Regions: Republic of South Africa/Lesotho (4) C/O MATATIELE-DRAKENSBERG TAXI ASSOCIATION PO BOX 1381 MATATIELE 4730(5) New Permit

- (6) 1 x 16 passenger Micro bus (7) 1. From Taxi Rank in Matatiele town Magisterial district of Mount Currie along station road to join T12 road bypass Maluti Township to Belford location up into Lesotho though Qacha's Nek town taxi rank and return using the same route to Matatiele Taxi Rank. 2. From Taxi Rank in Matatiele Magisterial district of Mount Currie along station road continue to join T12 branch to T13 bypass Maluti Township, Sibi join T14 bypass Mphotshongweni, Newresh and Mahangu to Ramatseliso and return via the same route to Matatiele Taxi Rank. 3. From Taxi Rank Matatiele Magisterial district of Mount Currie along Market Street join R56 to T646 bypass Mariazell to Ongeluksnek border gate to Quithing and return via the same route to Matatiele Taxi Rank. 4. From Taxi Rank in Matatiele Magisterial district of Mount Currie along Market Street to Main Street join R56 to R394 to Main Street join R617 join Busman's Nek road to Busman's Nek border to Sehlabatebe and return via the same route to Matatiele Taxi Rank. 5. From Taxi Rank in Matatiele, Magisterial district of Mount Currie along Market Street to Main Street join R56 to R394 to Swartberg along Main Street join R617 Underberg along Main Street join R617 join R617 join Himeville road to Sani pass/Sani Top border to Mokhotlong and return via the same route to Matatiele Taxi Rank.
- O.P. 220792(2) MOSHOESHOE K T/A MOSHOESHOE TAXIS I.N. 6902235671089 (3) Regions: Republic of South Africa/Lesotho (4) C/O MATATIELE-DRAKENSBERG TAXI ASSOCIATION PO BOX 1381 MATATIELE 4730(5) New Permit (6) 1  $\times$  16 passenger Micro bus (7) 1. From Taxi Rank in Matatiele town Magisterial district of Mount Currie along station road to join T12 road bypass Maluti Township to Belford location up into Lesotho though Qacha's Nek town taxi rank and return using the same route to Matatiele Taxi Rank. 2. From Taxi Rank in Matatiele Magisterial district of Mount Currie along station road continue to join T12 branch to T13 bypass Maluti Township, Sibi join T14 bypass Mphotshongweni, Newresh and Mahangu to Ramatseliso and return via the same route to Matatiele Taxi Rank. 3. From Taxi Rank Matatiele Magisterial district of Mount Currie along Market Street join R56 to T646 bypass Mariazell to Ongeluksnek border gate to Quithing and . return via the same route to Matatiele Taxi Rank. 4. From Taxi Rank in Matatiele Magisterial district of Mount Currie along Market Street to Main Street join R56 to R394 to Main Street join R617 join Busman's Nek road to Busman's Nek border to Sehlabatebe and return via the same route to Matatiele Taxi Rank. 5. From Taxi Rank in Matatiele, Magisterial district of Mount Currie along Market Street to Main Street join R56 to R394 to Swartberg along Main Street join R617 Underberg along Main Street join R617 join R617 join Himeville road to Sani pass/Sani Top border to Mokhotlong and return via the same route to Matatiele Taxi Rank.
  - O.P. 220795(2) NGOZWANA LM T/A NGOZWANA TAXIS I.N. 5204280747083 (3) Regions: Republic of South Africa/Lesotho (4) C/O MATATIELE-DRAKENSBERG TAXI ASSOCIATION PO BOX 1381 MATATIELE 4730(5) New Permit (6) 1 x 16 passenger Micro bus (7) 1. From Taxi Rank in Matatiele town Magisterial district of Mount Currie along station road to join T12 road bypass Maluti Township to Belford location up into Lesotho though Qacha's Nek town taxi rank and return using the same route to Matatiele Taxi Rank. 2. From Taxi Rank in Matatiele Magisterial district of Mount Currie along station road continue to join T12 branch to T13 bypass Maluti Township, Sibi join T14 bypass Mphotshongweni, Newresh and Mahangu to Ramatseliso and return via the same route to Matatiele Taxi Rank. 3. From Taxi Rank Matatiele Magisterial district of Mount Currie along Market Street join R56 to T646 bypass Mariazell to Ongeluksnek border gate to Quithing and

return via the same route to Matatiele Taxi Rank. 4. From Taxi Rank in Matatiele Magisterial district of Mount Currie along Market Street to Main Street join R56 to R394 to Main Street join R617 join Busman's Nek road to Busman's Nek border to Sehlabatebe and return via the same route to Matatiele Taxi Rank. 5. From Taxi Rank in Matatiele, Magisterial district of Mount Currie along Market Street to Main Street join R56 to R394 to Swartberg along Main Street join R617 Underberg along Main Street join R617 join R617 join Himeville road to Sani pass/Sani Top border to Mokhotlong and return via the same route to Matatiele Taxi Rank.

- O.P. 220798(2) MAQUBA M P T/A MAQUBA TAXIS I.N. 3407105300085 (3) Regions: Republic of South Africa/Lesotho (4) C/O MATATIELE-DRAKENSBERG TAXI ASSOCIATION PO BOX 1381 MATATIELE 4730(5) New Permit (6) 1 x 16 passenger Micro bus (7) 1. From Taxi Rank in Matatiele town Magisterial district of Mount Currie along station road to join T12 road bypass Maluti Township to Belford location up into Lesotho though Qacha's Nek town taxi rank and return using the same route to Matatiele Taxi Rank. 2. From Taxi Rank in Matatiele Magisterial district of Mount Currie along station road continue to join T12 branch to T13 bypass Maluti Township, Sibi join T14 bypass Mphotshongweni, Newresh and Mahangu to Ramatseliso and return via the same route to Matatiele Taxi Rank. 3. From Taxi Rank Matatiele Magisterial district of Mount Currie along Market Street join R56 to T646 bypass Mariazell to Ongeluksnek border gate to Quithing and return via the same route to Matatiele Taxi Rank. 4. From Taxi Rank in Matatiele Magisterial district of Mount Currie along Market Street to Main Street join R56 to R394 to Main Street join R617 join Busman's Nek road to Busman's Nek border to Sehlabatebe and return via the same route to Matatiele Taxi Rank. 5. From Taxi Rank in Matatiele, Magisterial district of Mount Currie along Market Street to Main Street join R56 to R394 to Swartberg along Main Street join R617 Underberg along Main Street join R617 join R617 join Himeville road to Sani pass/Sani Top border to Mokhotlong and return via the same route to Matatiele Taxi Rank.
- O.P. 220799(2) MAMILE D E T/A MAMILE TAXIS I.N. 5711225789087 (3) Regions: Republic of South Africa/Lesotho (4) C/O MATATIELE-DRAKENSBERG TAXI ASSOCIATION PO BOX 1381 MATATIELE 4730(5) Temporary Permit (6) 1 x 16 passenger Micro bus (7) 1. From Taxi Rank in Matatiele town Magisterial district of Mount Currie along station road to join T12 road bypass Maluti Township to Belford location up into Lesotho though Qacha's Nek town taxi rank and return using the same route to Matatiele Taxi Rank. 2. From Taxi Rank in Matatiele Magisterial district of Mount Currie along station road continue to join T12 branch to T13 bypass Maluti Township, Sibi join T14 bypass Mphotshongweni, Newresh and Mahangu to Ramatseliso and return via the same route to Matatiele Taxi Rank. 3. From Taxi Rank Matatiele Magisterial district of Mount Currie along Market Street join R56 to T646 bypass Mariazell to Ongeluksnek border gate to Quithing and return via the same route to Matatiele Taxi Rank. 4. From Taxi Rank in Matatiele Magisterial district of Mount Currie along Market Street to Main Street join R56 to R394 to Main Street join R617 join Busman's Nek road to Busman's Nek border to Sehlabatebe and return via the same route to Matatiele Taxi Rank. 5. From Taxi Rank in Matatiele, Magisterial district of Mount Currie along Market Street to Main Street join R56 to R394 to Swartberg along Main Street join R617 Underberg along Main Street join R617 join R617 join Himeville road to Sani pass/Sani Top border to Mokhotlong and return via the same route to Matatiele Taxi Rank.

- O.P. 220801(2) MAKABA K A T/A MAKABA TAXIS I.N. 6907045858081 (3) Regions: Republic of South Africa/Lesotho (4) C/O MATATIELE-DRAKENSBERG TAXI ASSOCIATION PO BOX 1381 MATATIELE 4730(5) New Permit (6) 1 x 16 passenger Micro bus (7) 1. From Taxi Rank in Matatiele town Magisterial district of Mount Currie along station road to join T12 road bypass Maluti Township to Belford location up into Lesotho though Qacha's Nek town taxi rank and return using the same route to Matatiele Taxi Rank. 2. From Taxi Rank in Matatiele Magisterial district of Mount Currie along station road continue to join T12 branch to T13 bypass Maluti Township, Sibi join T14 bypass Mphotshongweni, Newresh and Mahangu to Ramatseliso and return via the same route to Matatiele Taxi Rank. 3. From Taxi Rank Matatiele Magisterial district of Mount Currie along Market Street join R56 to T646 bypass Mariazell to Ongeluksnek border gate to Quithing and return via the same route to Matatiele Taxi Rank. 4. From Taxi Rank in Matatiele Magisterial district of Mount Currie along Market Street to Main Street join R56 to R394 to Main Street join R617 join Busman's Nek road to Busman's Nek border to Sehlabatebe and return via the same route to Matatiele Taxi Rank. 5. From Taxi Rank in Matatiele, Magisterial district of Mount Currie along Market Street to Main Street join R56 to R394 to Swartberg along Main Street join R617 Underberg along Main Street join R617 join R617 join Himeville road to Sani pass/Sani Top border to Mokhotlong and return via the same route to Matatiele Taxi Rank.
- O.P. 220802(2) MBUTHUMA T E T/A MBUTHUMA TAXIS I.N. 5101017030082 (3) Regions: Republic of South Africa/Lesotho (4) C/O MATATIELE-DRAKENSBERG TAXI ASSOCIATION PO BOX 1381 MATATIELE 4730(5) New Permit (6) 1 x 16 passenger Micro bus (7) 1. From Taxi Rank in Matatiele town Magisterial district of Mount Currie along station road to join T12 road bypass Maluti Township to Belford location up into Lesotho though Qacha's Nek town taxi rank and return using the same route to Matatiele Taxi Rank. 2. From Taxi Rank in Matatiele Magisterial district of Mount Currie along station road continue to join T12 branch to T13 bypass Maluti Township, Sibi join T14 bypass Mphotshongweni, Newresh and Mahangu to Ramatseliso and return via the same route to Matatiele Taxi Rank. 3. From Taxi Rank Matatiele Magisterial district of Mount Currie along Market Street join R56 to T646 bypass Mariazell to Ongeluksnek border gate to Quithing and return via the same route to Matatiele Taxi Rank. 4. From Taxi Rank in Matatiele Magisterial district of Mount Currie along Market Street to Main Street join R56 to R394 to Main Street join R617 join Busman's Nek road to Busman's Nek border to Sehlabatebe and return via the same route to Matatiele Taxi Rank. 5. From Taxi Rank in Matatiele, Magisterial district of Mount Currie along Market Street to Main Street join R56 to R394 to Swartberg along Main Street join R617 Underberg along Main Street join R617 join R617 join Himeville road to Sani pass/Sani Top border to Mokhotlong and return via the same route to Matatiele Taxi Rank.
  - O.P. 220803(2) LIKHETHE F I.N. 3612035109080(3) Regions: Republic of South Africa/Lesotho (4) C/O MATATIELE-DRAKENSBERG TAXI ASSOCIATION PO BOX 1381 MATATIELE 4730(5) New Permit (6) 1 x 16 passenger Micro bus (7) 1. From Taxi Rank in Matatiele town Magisterial district of Mount Currie along station road to join T12 road bypass Maluti Township to Belford location up into Lesotho though Qacha's Nek town taxi rank and return using the same route to Matatiele Taxi Rank. 2. From Taxi Rank in Matatiele Magisterial district of Mount Currie along station road continue to join T12 branch to T13 bypass Maluti Township, Sibi join T14 bypass Mphotshongweni, Newresh and Mahangu to Ramatseliso and return via the same route to Matatiele Taxi Rank. 3.

From Taxi Rank Matatiele Magisterial district of Mount Currie along Market Street join R56 to T646 bypass Mariazell to Ongeluksnek border gate to Quithing and return via the same route to Matatiele Taxi Rank. 4. From Taxi Rank in Matatiele Magisterial district of Mount Currie along Market Street to Main Street join R56 to R394 to Main Street join R617 join Busman's Nek road to Busman's Nek border to Sehlabatebe and return via the same route to Matatiele Taxi Rank. 5. From Taxi Rank in Matatiele, Magisterial district of Mount Currie along Market Street to Main Street join R56 to R394 to Swartberg along Main Street join R617 Underberg along Main Street join R617 join Himeville road to Sani pass/Sani Top border to Mokhotlong and return via the same route to Matatiele Taxi Rank.

- O.P. 220805(2) LESETLA I T/A LESETLA TAXIS I.N. 4912290580085 (3) Regions: Republic of South Africa/Lesotho (4) C/O MATATIELE-DRAKENSBERG TAXI ASSOCIATION PO BOX 1381 MATATIELE 4730(5) New Permit (6) 1 x 16 passenger Micro bus (7) 1. From Taxi Rank in Matatiele town Magisterial district of Mount Currie along station road to join T12 road bypass Maluti Township to Belford location up into Lesotho though Qacha's Nek town taxi rank and return using the same route to Matatiele Taxi Rank. 2. From Taxi Rank in Matatiele Magisterial district of Mount Currie along station road continue to join T12 branch to T13 bypass Maluti Township, Sibi join T14 bypass Mphotshongweni, Newresh and Mahangu to Ramatseliso and return via the same route to Matatiele Taxi Rank. 3. From Taxi Rank Matatiele Magisterial district of Mount Currie along Market Street join R56 to T646 bypass Mariazell to Ongeluksnek border gate to Quithing and return via the same route to Matatiele Taxi Rank. 4. From Taxi Rank in Matatiele Magisterial district of Mount Currie along Market Street to Main Street join R56 to R394 to Main Street join R617 join Busman's Nek road to Busman's Nek border to Sehlabatebe and return via the same route to Matatiele Taxi Rank. 5. From Taxi Rank in Matatiele, Magisterial district of Mount Currie along Market Street to Main Street join R56 to R394 to Swartberg along Main Street join R617 Underberg along Main Street join R617 join R617 join Himeville road to Sani pass/Sani Top border to Mokhotlong and return via the same route to Matatiele Taxi Rank.
- O.P. 220807(2) SUNDUZWAYO SM T/A SUNDUZWAYO TAXIS I.N. 5604010976086 (3) Regions: Republic of South Africa/Lesotho (4) C/O MATATIELE-DRAKENSBERG TAXI ASSOCIATION PO BOX 1381 MATATIELE 4730(5) New Permit (6) 1 x 16 passenger Micro bus (7) 1. From Taxi Rank in Matatiele town Magisterial district of Mount Currie along station road to join T12 road bypass Maluti Township to Belford location up into Lesotho though Qacha's Nek town taxi rank and return using the same route to Matatiele Taxi Rank. 2. From Taxi Rank in Matatiele Magisterial district of Mount Currie along station road continue to join T12 branch to T13 bypass Maluti Township, Sibi join T14 bypass Mphotshongweni, Newresh and Mahangu to Ramatseliso and return via the same route to Matatiele Taxi Rank. 3. From Taxi Rank Matatiele Magisterial district of Mount Currie along Market Street join R56 to T646 bypass Mariazell to Ongeluksnek border gate to Quithing and return via the same route to Matatiele Taxi Rank. 4. From Taxi Rank in Matatiele Magisterial district of Mount Currie along Market Street to Main Street join R56 to R394 to Main Street join R617 join Busman's Nek road to Busman's Nek border to Sehlabatebe and return via the same route to Matatiele Taxi Rank. 5. From Taxi Rank in Matatiele, Magisterial district of Mount Currie along Market Street to Main Street join R56 to R394 to Swartberg along Main Street join R617 Underberg along Main Street join R617 join R617 join Himeville

road to Sani pass/Sani Top border to Mokhotlong and return via the same route to Matatiele Taxi Rank.

- O.P. 220809(2) MOBLE W T/A MOBLE I.N. 5105065078083 (3) Regions: Republic of South Africa/Lesotho (4) C/O MATATIELE-DRAKENSBERG TAXI ASSOCIATION PO BOX 1381 MATATIELE 4730(5) New Permit (6) 1 x 16 passenger Micro bus (7) 1. From Taxi Rank in Matatiele town Magisterial district of Mount Currie along station road to join T12 road bypass Maluti Township to Belford location up into Lesotho though Qacha's Nek town taxi rank and return using the same route to Matatiele Taxi Rank. 2. From Taxi Rank in Matatiele Magisterial district of Mount Currie along station road continue to join T12 branch to T13 bypass Maluti Township, Sibi join T14 bypass Mphotshongweni, Newresh and Mahangu to Ramatseliso and return via the same route to Matatiele Taxi Rank. 3. From Taxi Rank Matatiele Magisterial district of Mount Currie along Market Street join R56 to T646 bypass Mariazell to Ongeluksnek border gate to Quithing and return via the same route to Matatiele Taxi Rank. 4. From Taxi Rank in Matatiele Magisterial district of Mount Currie along Market Street to Main Street join R56 to R394 to Main Street join R617 join Busman's Nek road to Busman's Nek border to Sehlabatebe and return via the same route to Matatiele Taxi Rank. 5. From Taxi Rank in Matatiele, Magisterial district of Mount Currie along Market Street to Main Street join R56 to R394 to Swartberg along Main Street join R617 Underberg along Main Street join R617 join R617 join Himeville road to Sani pass/Sani Top border to Mokhotlong and return via the same route to Matatiele Taxi Rank.
  - O.P. 220810(2) DUBA B T T/A DUBA TAXIS I.N. 5504145899080 (3) Regions: Republic of South Africa/Lesotho (4) C/O MATATIELE-DRAKENSBERG TAXI ASSOCIATION PO BOX 1381 MATATIELE 4730(5) New Permit (6) 1 x 16 passenger Micro bus (7) 1. From Taxi Rank in Matatiele town Magisterial district of Mount Currie along station road to join T12 road bypass Maluti Township to Belford location up into Lesotho though Qacha's Nek town taxi rank and return using the same route to Matatiele Taxi Rank. 2. From Taxi Rank in Matatiele Magisterial district of Mount Currie along station road continue to join T12 branch to T13 bypass Maluti Township, Sibi join T14 bypass Mphotshongweni, Newresh and Mahangu to Ramatseliso and return via the same route to Matatiele Taxi Rank. 3. From Taxi Rank Matatiele Magisterial district of Mount Currie along Market Street join R56 to T646 bypass Mariazell to Ongeluksnek border gate to Quithing and return via the same route to Matatiele Taxi Rank. 4. From Taxi Rank in Matatiele Magisterial district of Mount Currie along Market Street to Main Street join R56 to R394 to Main Street join R617 join Busman's Nek road to Busman's Nek border to Sehlabatebe and return via the same route to Matatiele Taxi Rank. 5. From Taxi Rank in Matatiele, Magisterial district of Mount Currie along Market Street to Main Street join R56 to R394 to Swartberg along Main Street join R617 Underberg along Main Street join R617 join R617 join Himeville road to Sani pass/Sani Top border to Mokhotlong and return via the same route to Matatiele Taxi Rank.
    - O.P. 220811(2) MOSHESH R L T/A MOSHESH TAXIS I.N. 4409080505083 (3) Regions: Republic of South Africa/Lesotho (4) C/O MATATIELE-DRAKENSBERG TAXI ASSOCIATION PO BOX 1381 MATATIELE 4730(5) New Permit (6) 1 x 16 passenger Micro bus (7) 1. From Taxi Rank in Matatiele town Magisterial district of Mount Currie along station road to join T12 road bypass Maluti Township to Belford location up into Lesotho though Qacha's Nek town taxi rank and return using the same route to Matatiele Taxi Rank. 2. From Taxi Rank in Matatiele Magisterial

district of Mount Currie along station road continue to join T12 branch to T13 bypass Maluti Township, Sibi join T14 bypass Mphotshongweni, Newresh and Mahangu to Ramatseliso and return via the same route to Matatiele Taxi Rank. 3. From Taxi Rank Matatiele Magisterial district of Mount Currie along Market Street join R56 to T646 bypass Mariazell to Ongeluksnek border gate to Quithing and return via the same route to Matatiele Taxi Rank. 4. From Taxi Rank in Matatiele Magisterial district of Mount Currie along Market Street to Main Street join R56 to R394 to Main Street join R617 join Busman's Nek road to Busman's Nek border to Sehlabatebe and return via the same route to Matatiele Taxi Rank. 5. From Taxi Rank in Matatiele, Magisterial district of Mount Currie along Market Street to Main Street join R56 to R394 to Swartberg along Main Street join R617 Underberg along Main Street join R617 join R617 join Himeville road to Sani pass/Sani Top border to Mokhotlong and return via the same route to Matatiele Taxi Rank.

- O.P. 220812(2) BHEKEBHU S P T/A BHEKEBHU TAXIS I.N. 5906135905084 (3) Regions: Republic of South Africa/Lesotho (4) C/O MATATIELE-DRAKENSBERG TAXI ASSOCIATION PO BOX 1381 MATATIELE 4730(5) New Permit (6) 1 x 14 passenger Micro bus (7) 1. From Taxi Rank in Matatiele town Magisterial district of Mount Currie along station road to join T12 road bypass Maluti Township to Belford location up into Lesotho though Qacha's Nek town taxi rank and return using the same route to Matatiele Taxi Rank. 2. From Taxi Rank in Matatiele Magisterial district of Mount Currie along station road continue to join T12 branch to T13 bypass Maluti Township, Sibi join T14 bypass Mphotshongweni, Newresh and Mahangu to Ramatseliso and return via the same route to Matatiele Taxi Rank. 3. From Taxi Rank Matatiele Magisterial district of Mount Currie along Market Street join R56 to T646 bypass Mariazell to Ongeluksnek border gate to Quithing and return via the same route to Matatiele Taxi Rank. 4. From Taxi Rank in Matatiele Magisterial district of Mount Currie along Market Street to Main Street join R56 to R394 to Main Street join R617 join Busman's Nek road to Busman's Nek border to Sehlabatebe and return via the same route to Matatiele Taxi Rank. 5. From Taxi Rank in Matatiele, Magisterial district of Mount Currie along Market Street to Main Street join R56 to R394 to Swartberg along Main Street join R617 Underberg along Main Street join R617 join R617 join Himeville road to Sani pass/Sani Top border to Mokhotlong and return via the same route to Matatiele Taxi Rank.
- O.P. 220815(2) NTSOOANE M T/A NTSOOANES I.N. 7506110205084 (3) Regions: Republic of South Africa/Lesotho (4) C/O MATATIELE-DRAKENSBERG TAXI ASSOCIATION PO BOX 1381 MATATIELE 4730(5) New Permit (6) 1 x 16 passenger Micro bus (7) 1. From Taxi Rank in Matatiele town Magisterial district of Mount Currie along station road to join T12 road bypass Maluti Township to Belford location up into Lesotho though Qacha's Nek town taxi rank and return using the same route to Matatiele Taxi Rank. 2. From Taxi Rank in Matatiele Magisterial district of Mount Currie along station road continue to join T12 branch to T13 bypass Maluti Township, Sibi join T14 bypass Mphotshongweni, Newresh and Mahangu to Ramatseliso and return via the same route to Matatiele Taxi Rank. 3. From Taxi Rank Matatiele Magisterial district of Mount Currie along Market Street join R56 to T646 bypass Mariazell to Ongeluksnek border gate to Quithing and return via the same route to Matatiele Taxi Rank. 4. From Taxi Rank in Matatiele Magisterial district of Mount Currie along Market Street to Main Street join R56 to R394 to Main Street join R617 join Busman's Nek road to Busman's Nek border to Sehlabatebe and return via the same route to Matatiele Taxi Rank. 5. From Taxi Rank in

Matatiele, Magisterial district of Mount Currie along Market Street to Main Street join R56 to R394 to Swartberg along Main Street join R617 Underberg along Main Street join R617 join R617 join Himeville road to Sani pass/Sani Top border to Mokhotlong and return via the same route to Matatiele Taxi Rank.

- O.P. 220816(2) MAJOZI T A T/A MAJOZI TAXIS I.N. 6502135455086 (3) Regions: Republic of South Africa/Lesotho (4) C/O MATATIELE-DRAKENSBERG TAXI ASSOCIATION PO BOX 1381 MATATIELE 4730(5) New Permit (6) 1  $\times$  16 passenger Micro bus (7) 1. From Taxi Rank in Matatiele town Magisterial district of Mount Currie along station road to join T12 road bypass Maluti Township to Belford location up into Lesotho though Qacha's Nek town taxi rank and return using the same route to Matatiele Taxi Rank. 2. From Taxi Rank in Matatiele Magisterial district of Mount Currie along station road continue to join T12 branch to T13 bypass Maluti Township, Sibi join T14 bypass Mphotshongweni, Newresh and Mahangu to Ramatseliso and return via the same route to Matatiele Taxi Rank. 3. From Taxi Rank Matatiele Magisterial district of Mount Currie along Market Street join R56 to T646 bypass Mariazell to Ongeluksnek border gate to Quithing and return via the same route to Matatiele Taxi Rank. 4. From Taxi Rank in Matatiele Magisterial district of Mount Currie along Market Street to Main Street join R56 to R394 to Main Street join R617 join Busman's Nek road to Busman's Nek border to Sehlabatebe and return via the same route to Matatiele Taxi Rank. 5. From Taxi Rank in Matatiele, Magisterial district of Mount Currie along Market Street to Main Street join R56 to R394 to Swartberg along Main Street join R617 Underberg along Main Street join R617 join R617 join Himeville road to Sani pass/Sani Top border to Mokhotlong and return via the same route to Matatiele Taxi Rank.
  - O.P. 220818(2) MGIJIMA T S T/A MGIJIMA TAXIS I.N. 6406125048085 (3) Regions: Republic of South Africa/Lesotho (4) C/O MATATIELE-DRAKENSBERG TAXI ASSOCIATION PO BOX 1381 MATATIELE 4730(5) New Permit (6) 1 x 10 passenger Micro bus (7) 1. From Taxi Rank in Matatiele town Magisterial district of Mount Currie along station road to join T12 road bypass Maluti Township to Belford location up into Lesotho though Qacha's Nek town taxi rank and return using the same route to Matatiele Taxi Rank. 2. From Taxi Rank in Matatiele Magisterial district of Mount Currie along station road continue to join T12 branch to T13 bypass Maluti Township, Sibi join T14 bypass Mphotshongweni, Newresh and Mahangu to Ramatseliso and return via the same route to Matatiele Taxi Rank. 3. From Taxi Rank Matatiele Magisterial district of Mount Currie along Market Street join R56 to T646 bypass Mariazell to Ongeluksnek border gate to Quithing and return via the same route to Matatiele Taxi Rank. 4. From Taxi Rank in Matatiele Magisterial district of Mount Currie along Market Street to Main Street join R56 to R394 to Main Street join R617 join Busman's Nek road to Busman's Nek border to Sehlabatebe and return via the same route to Matatiele Taxi Rank. 5. From Taxi Rank in Matatiele, Magisterial district of Mount Currie along Market Street to Main Street join R56 to R394 to Swartberg along Main Street join R617 Underberg along Main Street join R617 join R617 join Himeville road to Sani pass/Sani Top border to Mokhotlong and return via the same route to Matatiele Taxi Rank.
    - O.P. 220819(2) MGIJIMA T S T/A MGIJIMA TAXIS I.N. 6406125048085 (3) Regions: Republic of South Africa/Lesotho (4) C/O MATATIELE-DRAKENSBERG TAXI ASSOCIATION PO BOX 1381 MATATIELE 4730(5) New Permit (6) 1 x 16 passenger Micro bus (7) 1. From Taxi Rank in Matatiele town Magisterial district of Mount Currie along station road to join

T12 road bypass Maluti Township to Belford location up into Lesotho though Qacha's Nek town taxi rank and return using the same route to Matatiele Taxi Rank. 2. From Taxi Rank in Matatiele Magisterial district of Mount Currie along station road continue to join T12 branch to T13 bypass Maluti Township, Sibi join T14 bypass Mphotshongweni, Newresh and Mahangu to Ramatseliso and return via the same route to Matatiele Taxi Rank. 3. From Taxi Rank Matatiele Magisterial district of Mount Currie along Market Street join R56 to T646 bypass Mariazell to Ongeluksnek border gate to Quithing and return via the same route to Matatiele Taxi Rank. 4. From Taxi Rank in Matatiele Magisterial district of Mount Currie along Market Street to Main Street join R56 to R394 to Main Street join R617 join Busman's Nek road to Busman's Nek border to Sehlabatebe and return via the same route to Matatiele Taxi Rank. 5. From Taxi Rank in Matatiele, Magisterial district of Mount Currie along Market Street to Main Street join R56 to R394 to Swartberg along Main Street join R617 Underberg along Main Street join R617 join R617 join Himeville road to Sani pass/Sani Top border to Mokhotlong and return via the same route to Matatiele Taxi Rank.

- O.P. 220820(2) PIETERS M W I.N. 6012285084082 (3) Regions: Republic of South Africa/Lesotho (4) C/O MATATIELE-DRAKENSBERG TAXI ASSOCIATION PO BOX 1381 MATATIELE 4730(5) New Permit (6) 1 x 16 kg Micro bus (7) 1. From Taxi Rank in Matatiele town Magisterial district of Mount Currie along station road to join T12 road bypass Maluti Township to Belford location up into Lesotho though Qacha's Nek town taxi rank and return using the same route to Matatiele Taxi Rank. 2. From Taxi Rank in Matatiele Magisterial district of Mount Currie along station road continue to join T12 branch to T13 bypass Maluti Township, Sibi join T14 bypass Mphotshongweni, Newresh and Mahangu to Ramatseliso and return via the same route to Matatiele Taxi Rank. 3. From Taxi Rank Matatiele Magisterial district of Mount Currie along Market Street join R56 to T646 bypass Mariazell to Ongeluksnek border gate to Quithing and return via the same route to Matatiele Taxi Rank. 4. From Taxi Rank in Matatiele Magisterial district of Mount Currie along Market Street to Main Street join R56 to R394 to Main Street join R617 join Busman's Nek road to Busman's Nek border to Sehlabatebe and return via the same route to Matatiele Taxi Rank. 5. From Taxi Rank in Matatiele, Magisterial district of Mount Currie along Market Street to Main Street join R56 to R394 to Swartberg along Main Street join R617 Underberg along Main Street join R617 join R617 join Himeville road to Sani pass/Sani Top border to Mokhotlong and return via the same route to Matatiele Taxi Rank.
- O.P. 220823(2) MOGALE ED I.N. 5405295272088(3) Regions: Republic of South Africa/Mozambique (4) PO BOX 5763 NELSPRUIT 1200(5) New Permit (6) 1 x 16 passenger Micro bus (7) 1. Taxi Passengers and their personal effects from Nelspruit Taxi Rank via Kaapmuiden, Malelane, Hectorspruit and Komatipoort through the RSA/Mozambique border at Lebombo/Ressano Garcia border post to Maputo Taxi Rank. 2. Taxi Passengers and their personal effects from Maputo Taxi Rank through the RSA/Mozambique border at Lebombo/Ressano Garcia border post via Komatipoort, Hectorspruit, Malelane and Kaapmuiden to Nelspruit Taxi Rank.
- O.P. 220903(2) CROPELDA MARKETING CC T/A COACHMAN I.N. 980962323 (3) Regions: Republic of South Africa Tourism Transit (4) C/O INTERAFRICA TRANSPORT CONSULTANTS (PTY) LTD PO BOX 13907 HATFIELD 0028(5) Renewal Permit (6) Permit: 187146/1 = 1 x 46 passenger Bus (Single Deck) JFS388GP (7) Tourists and their personal effects. BOTSWANA: Tourists and their personal effects touring or transiting

through the Republic of Botswana. 1. From a point within the Republic of South Africa touring or transiting the Republic of Botswana via the RSA/Botswana border at: a) Ramatlabama or: b) Kopfontein, c) Skilpadshek, d) Groblersbrug, e) Stockpoort and f) Pontdrift border posts. 2. From a point within the Republic of Botswana to a point within the Republic of South Africa via the Botswana/RSA border at: a) Pontdrift or: b) Martin's Drift, c) Parr's Halt, d) Tlokweng, e) Pioneers Gate and f) Ramatlabama border posts. LESOTHO: Tourists and their personal effects on tour into the Kingdom of Lesotho. 1. From a point within the Republic of South Africa touring the Kingdom of Lesotho via the RSA/Lesotho border at: a) Caledonspoort or: b) Ficksburg Bridge, c) Maseru Bridge, d) Van Rooyen's Gate and e) Qacha's Nek, f) Ramatseliso's Gate, g) Tele Bridge, h) Sephapu's Gate, i) Peka Bridge, j) Monontsa's Pass, k) Sani-Pass, 1) Ongeluksnek and m) Bushman's Nek border posts. 2. From a point within the Kingdom of Lesotho to a point within the Republic of South Africa via the Lesotho/RSA border at: a) Caledonspoort or: b) Maputsoe, c) Maseru Bridge, d) Makhaleng Bridge, e) Qacha's Nek, f) Ramatseliso's Gate, g) Tele Bridge, h) Sephapu's Gate, i) Peka Bridge, j) Monontsa's Pass, k) Sani-Pass 1) Ongeluksnek and m) Nkonkoana border posts. NAMIBIA: Tourists and their personal effects touring or transiting through the Republic of Namibia. 1. From a point within the Republic of South Africa touring or transiting the Republic of Namibia via the RSA/Namibia border at: a) Vioolsdrift or b) Onseepkans and c) Nakop border posts, or the RSA/Botswana border gate at d) Ramatlabama or: e) Skilpadshek, f) Kopfontein and g) Groblersbrug border posts, in transit or touring through the Republic of Botswana to the Botswana/Namibia border at: h) Buitepos or: i) Mohembo and j) Ngoma border posts. 2. From a point within the Republic of Namibia to a point within the Republic of South Africa via the Namibia/RSA border at: a) Noordoewer or: b) Vioolsdrift and c) Ariamsvlei border posts, or the Namibia/Botswana border at: d) Buitepos, e) Mohembo and f) Ngoma border posts, touring or transiting through the Republic of Botswana to the Botswana/RSA border at: g) Ramatlabama or: h) Pioneers Gate, i) Tlokweng and j) Martin's Drift border posts. SWAZILAND: Tourists and their personal effects touring or transiting through the Kingdom of Swaziland. 1. From a point within the Republic of South Africa touring or transiting through the Kingdom of Swaziland via the RSA/Swaziland border at: a) Border Gate or: b) Jeppe's Reef, c) Josefsdal, d) Oshoek, e) Nerston, f) Houtkop g) Mahamba and h) Golela border posts or the Swaziland/Mozambique border at: i) Mhlumeni or j) Namaacha border post. 2. From a point within the Kingdom of Swaziland to a point within the Republic of South Africa via the Swaziland/RSA border at: a) Mananga or: b) Matsamo, c) Bulembu, d) Ngwenya, e) Sandlane, f) Sicunusa, g) Mahamba and h) Lavumisa border posts, or the Mozambique/Swaziland border at: i) Goba Fronteira or j) Lomahasha border posts. ZIMBABWE: Tourists and their personal effects on tour into or through Zimbabwe. 1. From a point situated within the Republic of South Africa touring or transiting the Republic of Zimbabwe via the RSA/Zimbabwe border at: a) Beit Bridge or the RSA/Botswana border post at: b) Ramatlabama or: c) Skilpadshek, d) Kopfontein, e) Groblersbrug, f) Stockpoort and g) Pontdrift border posts, touring or transiting through the Republic of Botswana to the Botswana/Zimbabwe border at: h) Kazungula or i) Plumtree border posts, or through the Zimbabwe/Mozambique border at: j) Mutare or: k) Mt Selinda, 1) Nyama-Panda border posts. 2. From a point within the Republic of Zimbabwe touring or transiting through the Republic of South Africa, via the Zimbabwe/RSA border at: a) Beit Bridge border post, or the Zimbabwe/Botswana border at: b) Plumtree or c) Kazungula border post, touring or transiting through the Republic of Botswana to the Botswana/RSA border at: d) Pontdrift or:

e) Martin's Drift, f) Parr's Halt, g) Tlokweng, h) Pioneers Gate and i) Ramatlabama border posts, or the Zimbabwe/Mozambique border at: j) Machipanda or: k) Espungabera, 1) Cochemane border posts. MOZAMBIQUE: Tourists and their personal effects on tour into or through the Republic of Mozambique. 1. From a point within the Republic of South Africa touring or transiting through the Republic of Mozambique via the RSA/Mozambique border at: a) Lebombo border post, or the RSA/Swaziland border at: b) Golela or: c) Mahamba, d) Nerston, e) Oshoek, f) Josefsdal and g) Jeppe's Reef border post, touring or transiting through the Kingdom of Swaziland to the Swaziland/Mozambique border at: h) Lomahasha border post, or through the Mozambique/Zimbabwe border at: i) Mutare or j) Mt Selinda and k) Nyama-panda border posts. 2. From a point situated within the Republic of Mozambique to a point within the Republic of South Africa via the Mozambique/RSA border at: a) Ressano Garcia border post, or the Mozambique/Swaziland border at: b) Namaacha touring or transiting through the Kingdom of Swaziland to the Swaziland/RSA border at: c) Lavumisa or: d) Mahamba, e) Sandlane, f) Ngwenya, g) Bulembu and h) Matsamo border posts, or through the Mozambique/Zimbabwe border at: i) Mutare or: j) Espungabera and k) Cochemane border posts. ZAMBIA: Tourists and their personal effects on tour into and through the Republic of Zambia. 1. From a point within the Republic of South Africa touring or transiting within the Republic of Zambia via the RSA/Zimbabwe border at: a) Beit Bridge border post, touring or transiting through Zimbabwe to the Zimbabwe/Zambia border at: b) Chirundu or: c) Kariba, d) Kazungula and e) Victoria Falls border posts, or via the RSA/Botswana border at: f) Ramatlabama or: g) Skilpadshek, h) Kopfontein, i) Groblersbrug, j) Stockpoort and k) Pontdrift border posts, touring or transiting through the Republic of Botswana to the Botswana/Zambia border at: 1) Kazungula, or through the Botswana/Zimbabwe border post at: m) Kazungula Road or: n) Padamatenga and o) Plumtree border posts. 2. From a point within the Republic of Zambia to a point within the Republic of South Africa via the Zambia/Zimbabwe border at: a) Chirundu border or: b) Siavonga, c) Livingstone and d) Kazungula border posts, in transit or touring through the Republic of Zimbabwe to the Zimbabwe/RSA border at: e) Beit Bridge border post, or in transit or touring through the Republic of Zimbabwe to the Zimbabwe/Botswana border at: f) Ramokawebana or: g) Padamatenga and h) Kazungula Road border post, in transit or touring through the Republic of Botswana to the Botswana/RSA border at: i) Pontdrift or: j) Martin's Drift, k) Parr's halt, 1) Tlokweng, m) Pioneers Gate and n) Ramatlabama or through the Zambia/Botswana border post at: o) Kazungula Ferry border posts. MALAWI: Tourists and their personal effects touring or transiting through the Republic of Malawi. 1. From a point within the Republic of South Africa to a point within the Republic of Malawi via the RSA/Zimbabwe border at: a) Beit Bridge border post in transit or touring through Zimbabwe to the Zimbabwe/Mozambique border at: b) Nyama-panda or: c) Mt Selinda, d) Mutare and e) Sango border posts, in transit or touring through Mozambique to the Mozambique/Malawi border at: f) Zobue or: g) Milange, h) Ulongwe and i) Mandimba border posts, or from a point within the RSA to the RSA/Mozambique border at: j) Lebombo border post touring or transiting through Mozambique to the Mozambique/Malawi border at: k) Zobue border post, or to the RSA/Swaziland border at: 1) Border Gate or: m) Jeppe's Reef, n) Josefsdal, o) Oshoek, p) Nerston q) Mahamba or r) Golela border posts touring or transiting through Swaziland to the Swaziland/Mozambique border at: s) Lomahasha or t) Goba Fronteira border posts in transit to the Mozambique/Malawi border at: u) Zobue border post. 2. From a point within the Republic of Malawi to a point within the Republic of South Africa via the Malawi/Mozambique border at: a) Mwanza border

post, touring or transiting Mozambique to the Mozambique/RSA border at: b) Ressano Garcia border post, touring or transiting Mozambique to the Mozambique/Zimbabwe border at: c) Cochemane or: d) Chicualacuala, e) Espungabera and f) Machipanda border posts, touring or transiting Zimbabwe to the Zimbabwe/RSA border at: g) Beit Bridge border post or from Mwanza to the Mozambique/Swaziland border at: h) Lomahasha or i) Mhlumeni border posts, touring or transiting Swaziland to the Swaziland/RSA border at: j) Mananga or: k) Matsamo, l) Bulembu, m) Ngwenya, n) Sandlane, o) Mahamba and p) Lavumisa border posts. NOTE: Subject to the condition that no scheduled intercity or inter-town services may be operated in terms of this permit.

O.P. 217226(2) INGWE LINKING AFRICA (PTY) LTD I.N. 200400768407(3) Regions: Republic of South Africa/Zambia/Malawi (4) PO BOX 455 KEMPTON PARK 1620(5) New Permit(6) 1 x 52 passenger Bus (Single Deck) 5 x 48 passenger Bus (Single Deck) 1 x 47 passenger Bus (Single 3 x 44 passenger Bus (Single Deck) (7) ROUTE ONE: FORWARD JOURNEY: JOHANNESBURG - LUSAKA (VIA CHIRUNDU) Passengers on a particular bus route and their personal effects and goods from Johannesburg (Park City) via the N1 route to the RSA/Zimbabwe border at Beit Bridge border post via the A4 route to Harare, and from Harare via the Al route to the Zimbabwe/Zambia border at Chirundu border post via the T2 route to (Great Wall Chinese Restaurant) RETURN JOURNEY: From Lusaka (Great Wall Chinese Restaurant) via the T2 route to the Zambia/Zimbabwe border at Chirundu border post. From Chirundu border post via the Al route to Harare and from Harare via the A4 route to the Zimbabwe/RSA border at Beit Bridge border post via the N1 route to Johannesburg Station (Park City). JOHANNESBURG -LUSAKA (VIA CHIRUNDU). TIMETABLE MON, TUES, WED, THUR FRI, SAT & SUN Johannesburg (Park City Coach Terminal) DEPART Pietersburg S Masvingo - Harare S - Karoi Chirundu Arrive 06:30 Chirundu Depart 10:00 Lusaka (Great Wall Chinese Restaurant) Arrive 12:00 "S" : Logical stop MON, TUE, WED, THUR FRI, SAT, SUN Lusaka (Great Wall Chinese Restaurant) Depart 12:00 Chirundu Arrive 15:00 Chirundu Arrive 16:30 Karoi - Harare S - Masvingo S - Beit Bridge` - Messina S - Pietersburg 10:00 Johannesburg (Park City Coach Terminal) Arrive "S": Logical Stop. RESTRICTIONS: 1. No passengers that are picked up in South Africa will be set down in South Africa and Zimbabwe. 2. No passengers destined for South Africa will be picked up in Zimbabwe. 3. There shall not be more than four coaches serving the RSA - Zambia route. ROUTE TWO: JOHANNESBURG - LILONGWE (VIA TETE). Passengers on a particular bus route and their personal effects and goods: FORWARD JOURNEY: From Johannesburg Station (Park City) via the N1 route to the RSA/Zimbabwe border at Beit Bridge border post . From Beit Bridge border post via the A4 route to Harare, and from Harare via the A2 route tot the Zimbabwe/Mozambique border at Chohemane (Nyamapanda) border post via Tete to the Mozambique/Malawi border at Zobue (Mwanza) border post. RETURN JOURNEY: From Lilongwe to the Malawi/Mozambique border at Mwanza border post via Tete to the Mozambique/Zimbabwe border at Nyamapanda (Chohemane) border post via the A2 route to Harare and from Harare via the A4 route to the Zimbabwe/RSA border at Beit Bridge border post via the N1 route to Johannesburg (Park City). JOHANNESBURG-LILONGWE TIMETABLE: WED Johannesburg Depart - Pietersburg

S

- Messina

- Beit Bridge - Masvingo

- Harare		S		
- Choheman	ne			
(Nyamapan	da)	S	₩	58
- Zobue (I		S		
- Lilongwe			Arrive	18:00
"S" - Logical	Stops			
RETURN JOURNEY:				0.7.00
SAT Lilongwe			Depart	07:00
- Mwanza	(Zobue)	S		점
- Nyamapa				
	ohemane)	S		
<ul><li>Harare</li><li>Masvingo</li><li>Beit Bridge</li><li>Messina</li><li>Pietersburg</li></ul>		S S S S S		
		S		
		S		
		S		
		S		10 90000000000000
- Johanne			Arrive	14:00
0011011111				that are right

"S" - Logical Stop. RESTRICTIONS: 1. No passengers that are picked up in South Africa will be set down in South Africa or in Zimbabwe. 2. No passengers that are picked up in Malawi will be set down in Malawi, Mozambique or in Zimbabwe. 3.No passengers destined for South Africa will be picked up in Zimbabwe.

- O.P. 217979(2) MACHEKA M W I.N. 4008245342083(3) Regions: Republic of South Africa/Swaziland (4) C/O DIPPENAAR TRANSPORT CONSULTANTS P O BOX 2551 PRETORIA 0001 (5) Renewal Permit(6) Permit: 148506/3 = 1 x 16 passenger Micro bus BCS682FS(7) 1. Taxi passengers and their personal effects from Welkom Taxi Rank via Kroonstad, Heilbron, Frankfort, Standerton, Ermelo and Piet Retief through the RSA/Swaziland border at Mahamba border post, and/or through the RSA/Swaziland border at Oshoek/Ngwenya border post via Nhlangano to Manzini Taxi Rank. 2. Taxi passengers and their personal effects from Manzini Taxi Rank via Nhlangano, through the RSA/Swaziland border at Oshoek/Ngwenya border post and/or through the RSA/Swaziland border at Mahamba border post via Piet Retief, Ermelo, Standerton, Frankfort, Heilbron and Kroonstad to Welkom Taxi Rank.
- O.P. 218336(2) CROPELDA MARKETING CC T/A COACHMAN I.N. 980962323 (3) Regions: Republic of South Africa - Tourism Transit (4) C/O INTERAFRICA TRANSPORT CONSULTANTS (PTY) LTD PO BOX 13907 HATFIELD 0028 (5) Renewal Permit(6) Permit:  $181741/1 = 1 \times 46$  passenger Bus (Single Deck) - JFS393GP (7) Tourists and their personal effects. BOTSWANA: Tourists and their personal effects touring or transiting through the Republic of Botswana. 1. From a point within the Republic of South Africa touring or transiting the Republic of Botswana via the RSA/Botswana border at: a) Ramatlabama or: b) Kopfontein, c) Skilpadshek, d) Groblersbrug, e) Stockpoort and f) Pontdrift border posts. 2. From a point within the Republic of Botswana to a point within the Republic of South Africa via the Botswana/RSA border at: a) Pontdrift or: b) Martin's Drift, c) Parr's Halt, d) Tlokweng, e) Pioneers Gate and f) Ramatlabama border posts. LESOTHO: Tourists and their personal effects on tour into the Kingdom of Lesotho. 1. From a point within the Republic of South Africa touring the Kingdom of Lesotho via the RSA/Lesotho border at: a) Caledonspoort or: b) Ficksburg Bridge, c) Maseru Bridge, d) Van Rooyen's Gate and e) Qacha's Nek, f) Ramatseliso's Gate, g) Tele Bridge, h) Sephapu's Gate, i) Peka Bridge, j) Monontsa's Pass, k) Sani-Pass, 1) Ongeluksnek and m) Bushman's Nek border posts. 2. From a point within the Kingdom of Lesotho to a point within the Republic of South Africa via the Lesotho/RSA border at: a) Caledonspoort or: b) Maputsoe, c) Maseru Bridge, d) Makhaleng Bridge, e) Qacha's Nek, f) Ramatseliso's

Gate, g) Tele Bridge, h) Sephapu's Gate, i) Peka Bridge, j) Monontsa's Pass, k) Sani-Pass 1) Ongeluksnek and m) Nkonkoana border posts. NAMIBIA: Tourists and their personal effects touring or transiting through the Republic of Namibia. 1. From a point within the Republic of South Africa touring or transiting the Republic of Namibia via the RSA/Namibia border at: a) Vioolsdrift or b) Onseepkans and c) Nakop border posts, or the RSA/Botswana border gate at d) Ramatlabama or: e) Skilpadshek, f) Kopfontein and g) Groblersbrug border posts, in transit or touring through the Republic of Botswana to the Botswana/Namibia border at: h) Buitepos or: i) Mohembo and j) Ngoma border posts. 2. From a point within the Republic of Namibia to a point within the Republic of South Africa via the Namibia/RSA border at: a) Noordoewer or: b) Vioolsdrift and c) Ariamsvlei border posts, or the Namibia/Botswana border at: d) Buitepos, e) Mohembo and f) Ngoma border posts, touring or transiting through the Republic of Botswana to the Botswana/RSA border at: g) Ramatlabama or: h) Pioneers Gate, i) Tlokweng and j) Martin's Drift border posts. SWAZILAND: Tourists and their personal effects touring or transiting through the Kingdom of Swaziland. 1. From a point within the Republic of South Africa touring or transiting through the Kingdom of Swaziland via the RSA/Swaziland border at: a) Border Gate or: b) Jeppe's Reef, c) Josefsdal, d) Oshoek, e) Nerston, f) Houtkop g) Mahamba and h) Golela border posts or the Swaziland/Mozambique border at: i) Mhlumeni or j) Namaacha border post. 2. From a point within the Kingdom of Swaziland to a point within the Republic of South Africa via the Swaziland/RSA border at: a) Mananga or: b) Matsamo, c) Bulembu, d) Ngwenya, e) Sandlane, f) Sicunusa, g) Mahamba and h) Lavumisa border posts, or the Mozambique/Swaziland border at: i) Goba Fronteira or j) Lomahasha border posts. ZIMBABWE: Tourists and their personal effects on tour into or through Zimbabwe. 1. From a point situated within the Republic of South Africa touring or transiting the Republic of Zimbabwe via the RSA/Zimbabwe border at: a) Beit Bridge or the RSA/Botswana border post at: b) Ramatlabama or: c) Skilpadshek, d) Kopfontein, e) Groblersbrug, f) Stockpoort and g) Pontdrift border posts, touring or transiting through the Republic of Botswana to the Botswana/Zimbabwe border at: h) Kazungula or i) Plumtree border posts, or through the Zimbabwe/Mozambique border at: j) Mutare or: k) Mt Selinda, 1) Nyama-Panda border posts. 2. From a point within the Republic of Zimbabwe touring or transiting through the Republic of South Africa, via the Zimbabwe/RSA border at: a) Beit Bridge border post, or the Zimbabwe/Botswana border at: b) Plumtree or c) Kazungula border post, touring or transiting through the Republic of Botswana to the Botswana/RSA border at: d) Pontdrift or: e) Martin's Drift, f) Parr's Halt, g) Tlokweng, h) Pioneers Gate and i) Ramatlabama border posts, or the Zimbabwe/Mozambique border at: j) Machipanda or: k) Espungabera, 1) Cochemane border posts. MOZAMBIQUE: Tourists and their personal effects on tour into or through the Republic of Mozambique. 1. From a point within the Republic of South Africa touring or transiting through the Republic of Mozambique via the RSA/Mozambique border at: a) Lebombo border post, or the RSA/Swaziland border at: b) Golela or: c) Mahamba, d) Nerston, e) Oshoek, f) Josefsdal and g) Jeppe's Reef border post, touring or transiting through the Kingdom of Swaziland to the Swaziland/Mozambique border at: h) Lomahasha border post, or through the Mozambique/Zimbabwe border at: i) Mutare or j) Mt Selinda and k) Nyama-panda border posts. 2. From a point situated within the Republic of Mozambique to a point within the Republic of South Africa via the Mozambique/RSA border at: a) Ressano Garcia border post, or the Mozambique/Swaziland border at: b) Namaacha touring or transiting through the Kingdom of Swaziland to the Swaziland/RSA border at: c) Lavumisa or: d) Mahamba, e) Sandlane, f) Ngwenya, g) Bulembu and h)

Matsamo border posts, or through the Mozambique/Zimbabwe border at: i) Mutare or: j) Espungabera and k) Cochemane border posts. ZAMBIA: Tourists and their personal effects on tour into and through the Republic of Zambia. 1. From a point within the Republic of South Africa touring or transiting within the Republic of Zambia via the RSA/Zimbabwe border at: a) Beit Bridge border post, touring or transiting through Zimbabwe to the Zimbabwe/Zambia border at: b) Chirundu or: c) Kariba, d) Kazungula and e) Victoria Falls border posts, or via the RSA/Botswana border at: f) Ramatlabama or: g) Skilpadshek, h) Kopfontein, i) Groblersbrug, j) Stockpoort and k) Pontdrift border posts, touring or transiting through the Republic of Botswana to the Botswana/Zambia border at: 1) Kazungula, or through the Botswana/Zimbabwe border post at: m) Kazungula Road or: n) Padamatenga and o) Plumtree border posts. 2. From a point within the Republic of Zambia to a point within the Republic of South Africa via the Zambia/Zimbabwe border at: a) Chirundu border or: b) Siavonga, c) Livingstone and d) Kazungula border posts, in transit or touring through the Republic of Zimbabwe to the Zimbabwe/RSA border at: e) Beit Bridge border post, or in transit or touring through the Republic of Zimbabwe to the Zimbabwe/Botswana border at: f) Ramokawebana or: g) Padamatenga and h) Kazungula Road border post, in transit or touring through the Republic of Botswana to the Botswana/RSA border at: i) Pontdrift or: j) Martin's Drift, k) Parr's halt, 1) Tlokweng, m) Pioneers Gate and n) Ramatlabama or through the Zambia/Botswana border post at: o) Kazungula Ferry border posts. MALAWI: Tourists and their personal effects touring or transiting through the Republic of Malawi. 1. From a point within the Republic of South Africa to a point within the Republic of Malawi via the RSA/Zimbabwe border at: a) Beit Bridge border post in transit or touring through Zimbabwe to the Zimbabwe/Mozambique border at: b) Nyama-panda or: c) Mt Selinda, d) Mutare and e) Sango border posts, in transit or touring through Mozambique to the Mozambique/Malawi border at: f) Zobue or: g) Milange, h) Ulongwe and i) Mandimba border posts, or from a point within the RSA to the RSA/Mozambique border at: j) Lebombo border post touring or transiting through Mozambique to the Mozambique/Malawi border at: k) Zobue border post, or to the RSA/Swaziland border at: 1) Border Gate or: m) Jeppe's Reef, n) Josefsdal, o) Oshoek, p) Nerston q) Mahamba or r) Golela border posts touring or transiting through Swaziland to the Swaziland/Mozambique border at: s) Lomahasha or t) Goba Fronteira border posts in transit to the Mozambique/Malawi border at: u) Zobue border post. 2. From a point within the Republic of Malawi to a point within the Republic of South Africa via the Malawi/Mozambique border at: a) Mwanza border post, touring or transiting Mozambique to the Mozambique/RSA border at: b) Ressano Garcia border post, touring or transiting Mozambique to the Mozambique/Zimbabwe border at: c) Cochemane or: d) Chicualacuala, e) Espungabera and f) Machipanda border posts, touring or transiting Zimbabwe to the Zimbabwe/RSA border at: g) Beit Bridge border post or from Mwanza to the Mozambique/Swaziland border at: h) Lomahasha or i) Mhlumeni border posts, touring or transiting Swaziland to the Swaziland/RSA border at: j) Mananga or: k) Matsamo, 1) Bulembu, m) Ngwenya, n) Sandlane, o) Mahamba and p) Lavumisa border posts. NOTE: Subject to the condition that no scheduled intercity or inter-town services may be operated in terms of this permit.

O.P. 218339(2) SITOE P M I.N. 5502035278183(3) Regions the Republic of South Africa/Mozambique (4) C/O RUSMOLDTA 147 KLOPPER STREET RUSTENBURG 0300 (5) Renewal Permit (6) Permit: 140498/4 = 1 x 16 passenger Micro bus - DML051NW(7) 1. Taxi Passengers and their personal effects from Rustenburg Taxi Rank through the RSA/Mozambique border at Lebombo/Ressano Garcia border post to Maputo Taxi Rank. 2.

Taxi Passengers and their personal effects from Maputo Taxi Rank through the RSA/Mozambique border at Lebombo/Ressano Garcia border post to Rustenburg Taxi Rank.

O.P. 218569(2) HAUSIKU H I.N. 5702025982089(3) Regions: Republic of South Africa/Botswana (4) C/O G.W.T.S. PO BOX 7889 WESTONARIA 1772(5) Renewal Permit (6) Permit: 55443/6 = 1 x 15 passenger Micro bus - HML003GP(7) 1. Taxi passengers and their personal effects from Westonaria Taxi Rank via Carletonville, Derby, Koster, Swartruggens and Zeerust, through the RSA/Botswana border at Kopfontein/Tlokweng border post to Gaborone Station Taxi Rank. 2. Taxi passengers and their personal effects from Gaborone Station Taxi Rank through the RSA/Botswana border at Kopfontein/Tlokweng border post via Zeerust, Swartruggens, Koster, Derby and Carletonville to Westonaria Taxi Rank.

O.P. 218624(2) SUNWAY SAFARIS CC I.N. 943921723(3) Regions: Republic of South Africa - Tourism Transit (4) PO BOX 2657 PINEGOWRIE 2123(5) Additional Vehicle(6) 1 x 15 passenger Bus (Single Deck)(7) From Johannesburg: BOTSWANA: Tourists and their personal effects touring or transiting through the Republic of Botswana. 1. From a point within the Republic of South Africa touring or transiting the Republic of Botswana via the RSA/Botswana border at: a) Ramatlabama or: b) Kopfontein, c) Skilpadshek, d) Groblersbrug, e) Stockpoort and f) Pontdrift border posts. 2. From a point within the Republic of Botswana to a point within the Republic of South Africa via the Botswana/RSA border at: a) Pontdrift or: b) Martin's Drift, c) Parr's Halt, d) Tlokweng, e) Pioneers Gate and f) Ramatlabama border posts. LESOTHO: Tourists and their personal effects on tour into the Kingdom of Lesotho. 1. From a point within the Republic of South Africa touring the Kingdom of Lesotho via the RSA/Lesotho border at: a) Caledonspoort or: b) Ficksburg Bridge, c) Maseru Bridge, d) Van Rooyen's Gate and e) Qacha's Nek, f) Ramatseliso's Gate, g) Tele Bridge, h) Sephapu's Gate, i) Peka Bridge, j) Monontsa's Pass, k) Sani-Pass, 1) Ongeluksnek and m) Bushman's Nek border posts. 2. From a point within the Kingdom of Lesotho to a point within the Republic of South Africa via the Lesotho/RSA border at: a) Caledonspoort or: b) Maputsoe, c) Maseru Bridge, d) Makhaleng Bridge, e) Qacha's Nek, f) Ramatseliso's Gate, g) Tele Bridge, h) Sephapu's Gate, i) Peka Bridge, j) Monontsa's Pass, k) Sani-Pass 1) Ongeluksnek and m) Nkonkoana border posts. NAMIBIA: Tourists and their personal effects touring or transiting through the Republic of Namibia. 1. From a point within the Republic of South Africa touring or transiting the Republic of Namibia via the RSA/Namibia border at: a) Vioolsdrift or b) Onseepkans and c) Nakop border posts, or the RSA/Botswana border gate at d) Ramatlabama or: e) Skilpadshek, f) Kopfontein and g) Groblersbrug border posts, in transit or touring through the Republic of Botswana to the Botswana/Namibia border at: h) Buitepos or: i) Mohembo and j) Ngoma border posts. 2. From a point within the Republic of Namibia to a point within the Republic of South Africa via the Namibia/RSA border at: a) Noordoewer or: b) Vioolsdrift and c) Ariamsvlei border posts, or the Namibia/Botswana border at: d) Buitepos, e) Mohembo and f) Ngoma border posts, touring or transiting through the Republic of Botswana to the Botswana/RSA border at: g) Ramatlabama or: h) Pioneers Gate, i) Tlokweng and j) Martin's Drift border posts. SWAZILAND: Tourists and their personal effects touring or transiting through the Kingdom of Swaziland. 1. From a point within the Republic of South Africa touring or transiting through the Kingdom of Swaziland via the RSA/Swaziland border at: a) Border Gate or: b) Jeppe's Reef, c) Josefsdal, d) Oshoek, e) Nerston, f) Houtkop g) Mahamba and h) Golela border posts or the Swaziland/Mozambique

border at: i) Mhlumeni or j) Namaacha border post. 2. From a point within the Kingdom of Swaziland to a point within the Republic of South Africa via the Swaziland/RSA border at: a) Mananga or: b) Matsamo, c) Bulembu, d) Ngwenya, e) Sandlane, f) Sicunusa, g) Mahamba and h) Lavumisa border posts, or the Mozambique/Swaziland border at: i) Goba Fronteira or j) Lomahasha border posts. ZIMBABWE: Tourists and their personal effects on tour into or through Zimbabwe. 1. From a point situated within the Republic of South Africa touring or transiting the Republic of Zimbabwe via the RSA/Zimbabwe border at: a) Beit Bridge or the RSA/Botswana border post at: b) Ramatlabama or: c) Skilpadshek, d) Kopfontein, e) Groblersbrug, f) Stockpoort and g) Pontdrift border posts, touring or transiting through the Republic of Botswana to the Botswana/Zimbabwe border at: h) Kazungula or i) Plumtree border posts, or through the Zimbabwe/Mozambique border at: j) Mutare or: k) Mt Selinda, l) Nyama-Panda border posts. 2. From a point within the Republic of Zimbabwe touring or transiting through the Republic of South Africa, via the Zimbabwe/RSA border at: a) Beit Bridge border post, or the Zimbabwe/Botswana border at: b) Plumtree or c) Kazungula border post, touring or transiting through the Republic of Botswana to the Botswana/RSA border at: d) Pontdrift or: e) Martin's Drift, f) Parr's Halt, g) Tlokweng, h) Pioneers Gate and i) Ramatlabama border posts, or the Zimbabwe/Mozambique border at: j) Machipanda or: k) Espungabera, 1) Cochemane border posts. MOZAMBIQUE: Tourists and their personal effects on tour into or through the Republic of Mozambique. 1. From a point within the Republic of South Africa touring or transiting through the Republic of Mozambique via the RSA/Mozambique border at: a) Lebombo border post, or the RSA/Swaziland border at: b) Golela or: c) Mahamba, d) Nerston, e) Oshoek, f) Josefsdal and g) Jeppe's Reef border post, touring or transiting through the Kingdom of Swaziland to the Swaziland/Mozambique border at: h) Lomahasha border post, or through the Mozambique/Zimbabwe border at: i) Mutare or j) Mt Selinda and k) Nyama-panda border posts. 2. From a point situated within the Republic of Mozambique to a point within the Republic of South Africa via the Mozambique/RSA border at: a) Ressano Garcia border post, or the Mozambique/Swaziland border at: b) Namaacha touring or transiting through the Kingdom of Swaziland to the Swaziland/RSA border at: c) Lavumisa or: d) Mahamba, e) Sandlane, f) Ngwenya, g) Bulembu and h) Matsamo border posts, or through the Mozambique/Zimbabwe border at: i) Mutare or: j) Espungabera and k) Cochemane border posts. ZAMBIA: Tourists and their personal effects on tour into and through the Republic of Zambia. 1. From a point within the Republic of South Africa touring or transiting within the Republic of Zambia via the RSA/Zimbabwe border at: a) Beit Bridge border post, touring or transiting through Zimbabwe to the Zimbabwe/Zambia border at: b) Chirundu or: c) Kariba, d) Kazungula and e) Victoria Falls border posts, or via the RSA/Botswana border at: f) Ramatlabama or: g) Skilpadshek, h) Kopfontein, i) Groblersbrug, j) Stockpoort and k) Pontdrift border posts, touring or transiting through the Republic of Botswana to the Botswana/Zambia border at: 1) Kazungula, or through the Botswana/Zimbabwe border post at: m) Kazungula Road or: n) Padamatenga and o) Plumtree border posts. 2. From a point within the Republic of Zambia to a point within the Republic of South Africa via the Zambia/Zimbabwe border at: a) Chirundu border or: b) Siavonga, c) Livingstone and d) Kazungula border posts, in transit or touring through the Republic of Zimbabwe to the Zimbabwe/RSA border at: e) Beit Bridge border post, or in transit or touring through the Republic of Zimbabwe to the Zimbabwe/Botswana border at: f) Ramokawebana or: g) Padamatenga and h) Kazungula Road border post, in transit or touring through the Republic of Botswana to the Botswana/RSA border at: i) Pontdrift or: j) Martin's Drift, k) Parr's

halt, 1) Tlokweng, m) Pioneers Gate and n) Ramatlabama or through the Zambia/Botswana border post at: o) Kazungula Ferry border posts. MALAWI: Tourists and their personal effects touring or transiting through the Republic of Malawi. 1. From a point within the Republic of South Africa to a point within the Republic of Malawi via the RSA/Zimbabwe border at: a) Beit Bridge border post in transit or touring through Zimbabwe to the Zimbabwe/Mozambique border at: b) Nyama-panda or: c) Mt Selinda, d) Mutare and e) Sango border posts, in transit or touring through Mozambique to the Mozambique/Malawi border at: f) Zobue or: g) Milange, h) Ulongwe and i) Mandimba border posts, or from a point within the RSA to the RSA/Mozambique border at: j) Lebombo border post touring or transiting through Mozambique to the Mozambique/Malawi border at: k) Zobue border post, or to the RSA/Swaziland border at: 1) Border Gate or: m) Jeppe's Reef, n) Josefsdal, o) Oshoek, p) Nerston q) Mahamba or r) Golela border posts touring or transiting through Swaziland to the Swaziland/Mozambique border at: s) Lomahasha or t) Goba Fronteira border posts in transit to the Mozambique/Malawi border at: u) Zobue border post. 2. From a point within the Republic of Malawi to a point within the Republic of South Africa via the Malawi/Mozambique border at: a) Mwanza border post, touring or transiting Mozambique to the Mozambique/RSA border at: b) Ressano Garcia border post, touring or transiting Mozambique to the Mozambique/Zimbabwe border at: c) Cochemane or: d) Chicualacuala, e) Espungabera and f) Machipanda border posts, touring or transiting Zimbabwe to the Zimbabwe/RSA border at: g) Beit Bridge border post or from Mwanza to the Mozambique/Swaziland border at: h) Lomahasha or i) Mhlumeni border posts, touring or transiting Swaziland to the Swaziland/RSA border at: j) Mananga or: k) Matsamo, 1) Bulembu, m) Ngwenya, n) Sandlane, o) Mahamba and p) Lavumisa border posts. NOTE: Subject to the condition that no scheduled intercity or inter-town services may be operated in terms of this permit.

O.P. 218631(2) SUNWAY SAFARIS CC I.N. 943921723(3) Regions: Republic of South Africa - Tourism Transit (4) PO BOX 2657 PINEGOWRIE 2123(5) Renewal Permit(6) Permit: 192250/3 = 1 x 15 passenger Bus (Single Deck) - PLV402GP(7) Tourists and their personal effects. BOTSWANA: Tourists and their personal effects touring or transiting through the Republic of Botswana. 1. From a point within the Republic of South Africa touring or transiting the Republic of Botswana via the RSA/Botswana border at: a) Ramatlabama or: b) Kopfontein, c) Skilpadshek, d) Groblersbrug, e) Stockpoort and f) Pontdrift border posts. 2. From a point within the Republic of Botswana to a point within the Republic of South Africa via the Botswana/RSA border at: a) Pontdrift or: b) Martin's Drift, c) Parr's Halt, d) Tlokweng, e) Pioneers Gate and f) Ramatlabama border posts. LESOTHO: Tourists and their personal effects on tour into the Kingdom of Lesotho. 1. From a point within the Republic of South Africa touring the Kingdom of Lesotho via the RSA/Lesotho border at: a) Caledonspoort or: b) Ficksburg Bridge, c) Maseru Bridge, d) Van Rooyen's Gate and e) Qacha's Nek, f) Ramatseliso's Gate, g) Tele Bridge, h) Sephapu's Gate, i) Peka Bridge, j) Monontsa's Pass, k) Sani-Pass, 1) Ongeluksnek and m) Bushman's Nek border posts. 2. From a point within the Kingdom of Lesotho to a point within the Republic of South Africa via the Lesotho/RSA border at: a) Caledonspoort or: b) Maputsoe, c) Maseru Bridge, d) Makhaleng Bridge, e) Qacha's Nek, f) Ramatseliso's Gate, g) Tele Bridge, h) Sephapu's Gate, i) Peka Bridge, j) Monontsa's Pass, k) Sani-Pass 1) Ongeluksnek and m) Nkonkoana border posts. NAMIBIA: Tourists and their personal effects touring or transiting through the Republic of Namibia. 1. From a point within the Republic of South Africa touring or transiting the Republic of Namibia via the RSA/Namibia border at: a) Vioolsdrift or b)

Onseepkans and c) Nakop border posts, or the RSA/Botswana border gate at d) Ramatlabama or: e) Skilpadshek, f) Kopfontein and g) Groblersbrug border posts, in transit or touring through the Republic of Botswana to the Botswana/Namibia border at: h) Buitepos or: i) Mohembo and j) Ngoma border posts. 2. From a point within the Republic of Namibia to a point within the Republic of South Africa via the Namibia/RSA border at: a) Noordoewer or: b) Vioolsdrift and c) Ariamsvlei border posts, or the Namibia/Botswana border at: d) Buitepos, e) Mohembo and f) Ngoma border posts, touring or transiting through the Republic of Botswana to the Botswana/RSA border at: g) Ramatlabama or: h) Pioneers Gate, i) Tlokweng and j) Martin's Drift border posts. SWAZILAND: Tourists and their personal effects touring or transiting through the Kingdom of Swaziland. 1. From a point within the Republic of South Africa touring or transiting through the Kingdom of Swaziland via the RSA/Swaziland border at: a) Border Gate or: b) Jeppe's Reef, c) Josefsdal, d) Oshoek, e) Nerston, f) Houtkop g) Mahamba and h) Golela border posts or the Swaziland/Mozambique border at: i) Mhlumeni or j) Namaacha border post. 2. From a point within the Kingdom of Swaziland to a point within the Republic of South Africa via the Swaziland/RSA border at: a) Mananga or: b) Matsamo, c) Bulembu, d) Ngwenya, e) Sandlane, f) Sicunusa, q) Mahamba and h) Lavumisa border posts, or the Mozambique/Swaziland border at: i) Goba Fronteira or j) Lomahasha border posts. ZIMBABWE: Tourists and their personal effects on tour into or through Zimbabwe. 1. From a point situated within the Republic of South Africa touring or transiting the Republic of Zimbabwe via the RSA/Zimbabwe border at: a) Beit Bridge or the RSA/Botswana border post at: b) Ramatlabama or: c) Skilpadshek, d) Kopfontein, e) Groblersbrug, f) Stockpoort and g) Pontdrift border posts, touring or transiting through the Republic of Botswana to the Botswana/Zimbabwe border at: h) Kazungula or i) Plumtree border posts, or through the Zimbabwe/Mozambique border at: j) Mutare or: k) Mt Selinda, l) Nyama-Panda border posts. 2. From a point within the Republic of Zimbabwe touring or transiting through the Republic of South Africa, via the Zimbabwe/RSA border at: a) Beit Bridge border post, or the Zimbabwe/Botswana border at: b) Plumtree or c) Kazungula border post, touring or transiting through the Republic of Botswana to the Botswana/RSA border at: d) Pontdrift or: e) Martin's Drift, f) Parr's Halt, g) Tlokweng, h) Pioneers Gate and i) Ramatlabama border posts, or the Zimbabwe/Mozambique border at: j) Machipanda or: k) Espungabera, 1) Cochemane border posts. MOZAMBIQUE: Tourists and their personal effects on tour into or through the Republic of Mozambique. 1. From a point within the Republic of South Africa touring or transiting through the Republic of Mozambique via the RSA/Mozambique border at: a) Lebombo border post, or the RSA/Swaziland border at: b) Golela or: c) Mahamba, d) Nerston, e) Oshoek, f) Josefsdal and g) Jeppe's Reef border post, touring or transiting through the Kingdom of Swaziland to the Swaziland/Mozambique border at: h) Lomahasha border post, or through the Mozambique/Zimbabwe border at: i) Mutare or j) Mt Selinda and k) Nyama-panda border posts. 2. From a point situated within the Republic of Mozambique to a point within the Republic of South Africa via the Mozambique/RSA border at: a) Ressano Garcia border post, or the Mozambique/Swaziland border at: b) Namaacha touring or transiting through the Kingdom of Swaziland to the Swaziland/RSA border at: c) Lavumisa or: d) Mahamba, e) Sandlane, f) Ngwenya, g) Bulembu and h) Matsamo border posts, or through the Mozambique/Zimbabwe border at: Mutare or: j) Espungabera and k) Cochemane border posts. ZAMBIA: Tourists and their personal effects on tour into and through the Republic of Zambia. 1. From a point within the Republic of South Africa touring or transiting within the Republic of Zambia via the RSA/Zimbabwe border at: a) Beit Bridge border post, touring or

transiting through Zimbabwe to the Zimbabwe/Zambia border at: b) Chirundu or: c) Kariba, d) Kazungula and e) Victoria Falls border posts, or via the RSA/Botswana border at: f) Ramatlabama or: g) Skilpadshek, h) Kopfontein, i) Groblersbrug, j) Stockpoort and k) Pontdrift border posts, touring or transiting through the Republic of Botswana to the Botswana/Zambia border at: 1) Kazungula, or through the Botswana/Zimbabwe border post at: m) Kazungula Road or: n) Padamatenga and o) Plumtree border posts. 2. From a point within the Republic of Zambia to a point within the Republic of South Africa via the Zambia/Zimbabwe border at: a) Chirundu border or: b) Siavonga, c) Livingstone and d) Kazungula border posts, in transit or touring through the Republic of Zimbabwe to the Zimbabwe/RSA border at: e) Beit Bridge border post, or in transit or touring through the Republic of Zimbabwe to the Zimbabwe/Botswana border at: f) Ramokawebana or: g) Padamatenga and h) Kazungula Road border post, in transit or touring through the Republic of Botswana to the Botswana/RSA border at: i) Pontdrift or: j) Martin's Drift, k) Parr's halt, 1) Tlokweng, m) Pioneers Gate and n) Ramatlabama or through the Zambia/Botswana border post at: o) Kazungula Ferry border posts. MALAWI: Tourists and their personal effects touring or transiting through the Republic of Malawi. 1. From a point within the Republic of South Africa to a point within the Republic of Malawi via the RSA/Zimbabwe border at: a) Beit Bridge border post in transit or touring through Zimbabwe to the Zimbabwe/Mozambique border at: b) Nyama-panda or: c) Mt Selinda, d) Mutare and e) Sango border posts, in transit or touring through Mozambique to the Mozambique/Malawi border at: f) Zobue or: g) Milange, h) Ulongwe and i) Mandimba border posts, or from a point within the RSA to the RSA/Mozambique border at: j) Lebombo border post touring or transiting through Mozambique to the Mozambique/Malawi border at: k) Zobue border post, or to the RSA/Swaziland border at: 1) Border Gate or: m) Jeppe's Reef, n) Josefsdal, o) Oshoek, p) Nerston q) Mahamba or r) Golela border posts touring or transiting through Swaziland to the Swaziland/Mozambique border at: s) Lomahasha or t) Goba Fronteira border posts in transit to the Mozambique/Malawi border at: u) Zobue border post. 2. From a point within the Republic of Malawi to a point within the Republic of South Africa via the Malawi/Mozambique border at: a) Mwanza border post, touring or transiting Mozambique to the Mozambique/RSA border at: b) Ressano Garcia border post, touring or transiting Mozambique to the Mozambique/Zimbabwe border at: c) Cochemane or: d) Chicualacuala, e) Espungabera and f) Machipanda border posts, touring or transiting Zimbabwe to the Zimbabwe/RSA border at: g) Beit Bridge border post or from Mwanza to the Mozambique/Swaziland border at: h) Lomahasha or i) Mhlumeni border posts, touring or transiting Swaziland to the Swaziland/RSA border at: j) Mananga or: k) Matsamo, 1) Bulembu, m) Ngwenya, n) Sandlane, o) Mahamba and p) Lavumisa border posts. NOTE: Subject to the condition that no scheduled intercity or inter-town services may be operated in terms of this permit.

O.P. 218646(2) SUNWAY SAFARIS CC I.N. 943921723(3) Regions: Republic of South Africa - Tourism Transit (4) PO BOX 2657 PINEGOWRIE 2123(5) Additional Vehicle (6) 1 x 16 passenger Bus (Single Deck) (7) From Johannesburg: Tourists and their personal effects. BOTSWANA: Tourists and their personal effects touring or transiting through the Republic of Botswana. 1. From a point within the Republic of South Africa touring or transiting the Republic of Botswana via the RSA/Botswana border at: a) Ramatlabama or: b) Kopfontein, c) Skilpadshek, d) Groblersbrug, e) Stockpoort and f) Pontdrift border posts. 2. From a point within the Republic of Botswana to a point within the Republic of South Africa via the Botswana/RSA border at: a) Pontdrift or: b) Martin's Drift, c) Parr's Halt, d) Tlokweng, e) Pioneers Gate and f)

Ramatlabama border posts. LESOTHO: Tourists and their personal effects on tour into the Kingdom of Lesotho. 1. From a point within the Republic of South Africa touring the Kingdom of Lesotho via the RSA/Lesotho border at: a) Caledonspoort or: b) Ficksburg Bridge, c) Maseru Bridge, d) Van Rooyen's Gate and e) Qacha's Nek, f) Ramatseliso's Gate, g) Tele Bridge, h) Sephapu's Gate, i) Peka Bridge, j) Monontsa's Pass, k) Sani-Pass, l) Ongeluksnek and m) Bushman's Nek border posts. 2. From a point within the Kingdom of Lesotho to a point within the Republic of South Africa via the Lesotho/RSA border at: a) Caledonspoort or: b) Maputsoe, c) Maseru Bridge, d) Makhaleng Bridge, e) Qacha's Nek, f) Ramatseliso's Gate, g) Tele Bridge, h) Sephapu's Gate, i) Peka Bridge, j) Monontsa's Pass, k) Sani-Pass 1) Ongeluksnek and m) Nkonkoana border posts. NAMIBIA: Tourists and their personal effects touring or transiting through the Republic of Namibia. 1. From a point within the Republic of South Africa touring or transiting the Republic of Namibia via the RSA/Namibia border at: a) Vioolsdrift or b) Onseepkans and c) Nakop border posts, or the RSA/Botswana border gate at d) Ramatlabama or: e) Skilpadshek, f) Kopfontein and g) Groblersbrug border posts, in transit or touring through the Republic of Botswana to the Botswana/Namibia border at: h) Buitepos or: i) Mohembo and j) Ngoma border posts. 2. From a point within the Republic of Namibia to a point within the Republic of South Africa via the Namibia/RSA border at: a) Noordoewer or: b) Vioolsdrift and c) Ariamsvlei border posts, or the Namibia/Botswana border at: d) Buitepos, e) Mohembo and f) Ngoma border posts, touring or transiting through the Republic of Botswana to the Botswana/RSA border at: q) Ramatlabama or: h) Pioneers Gate, i) Tlokweng and j) Martin's Drift border posts. SWAZILAND: Tourists and their personal effects touring or transiting through the Kingdom of Swaziland. 1. From a point within the Republic of South Africa touring or transiting through the Kingdom of Swaziland via the RSA/Swaziland border at: a) Border Gate or: b) Jeppe's Reef, c) Josefsdal, d) Oshoek, e) Nerston, f) Houtkop g) Mahamba and h) Golela border posts or the Swaziland/Mozambique border at: i) Mhlumeni or j) Namaacha border post. 2. From a point within the Kingdom of Swaziland to a point within the Republic of South Africa via the Swaziland/RSA border at: a) Mananga or: b) Matsamo, c) Bulembu, d) Ngwenya, e) Sandlane, f) Sicunusa, g) Mahamba and h) Lavumisa border posts, or the Mozambique/Swaziland border at: i) Goba Fronteira or j) Lomahasha border posts. ZIMBABWE: Tourists and their personal effects on tour into or through Zimbabwe. 1. From a point situated within the Republic of South Africa touring or transiting the Republic of Zimbabwe via the RSA/Zimbabwe border at: a) Beit Bridge or the RSA/Botswana border post at: b) Ramatlabama or: c) Skilpadshek, d) Kopfontein, e) Groblersbrug, f) Stockpoort and g) Pontdrift border posts, touring or transiting through the Republic of Botswana to the Botswana/Zimbabwe border at: h) Kazungula or i) Plumtree border posts, or through the Zimbabwe/Mozambique border at: j) Mutare or: k) Mt Selinda, l) Nyama-Panda border posts. 2. From a point within the Republic of Zimbabwe touring or transiting through the Republic of South Africa, via the Zimbabwe/RSA border at: a) Beit Bridge border post, or the Zimbabwe/Botswana border at: b) Plumtree or c) Kazungula border post, touring or transiting through the Republic of Botswana to the Botswana/RSA border at: d) Pontdrift or: e) Martin's Drift, f) Parr's Halt, g) Tlokweng, h) Pioneers Gate and i) Ramatlabama border posts, or the Zimbabwe/Mozambique border at: j) Machipanda or: k) Espungabera, 1) Cochemane border posts. MOZAMBIQUE: Tourists and their personal effects on tour into or through the Republic of Mozambique. 1. From a point within the Republic of South Africa touring or transiting through the Republic of Mozambique via the RSA/Mozambique border at: a) Lebombo border post, or the

RSA/Swaziland border at: b) Golela or: c) Mahamba, d) Nerston, e) Oshoek, f) Josefsdal and g) Jeppe's Reef border post, touring or transiting through the Kingdom of Swaziland to the Swaziland/Mozambique border at: h) Lomahasha border post, or through the Mozambique/Zimbabwe border at: i) Mutare or j) Mt Selinda and k) Nyama-panda border posts. 2. From a point situated within the Republic of Mozambique to a point within the Republic of South Africa via the Mozambique/RSA border at: a) Ressano Garcia border post, or the Mozambique/Swaziland border at: b) Namaacha touring or transiting through the Kingdom of Swaziland to the Swaziland/RSA border at: c) Lavumisa or: d) Mahamba, e) Sandlane, f) Ngwenya, g) Bulembu and h) Matsamo border posts, or through the Mozambique/Zimbabwe border at: i) Mutare or: j) Espungabera and k) Cochemane border posts. ZAMBIA: Tourists and their personal effects on tour into and through the Republic of Zambia. 1. From a point within the Republic of South Africa touring or transiting within the Republic of Zambia via the RSA/Zimbabwe border at: a) Beit Bridge border post, touring or transiting through Zimbabwe to the Zimbabwe/Zambia border at: b) Chirundu or: c) Kariba, d) Kazungula and e) Victoria Falls border posts, or via the RSA/Botswana border at: f) Ramatlabama or: g) Skilpadshek, h) Kopfontein, i) Groblersbrug, j) Stockpoort and k) Pontdrift border posts, touring or transiting through the Republic of Botswana to the Botswana/Zambia border at: 1) Kazungula, or through the Botswana/Zimbabwe border post at: m) Kazungula Road or: n) Padamatenga and o) Plumtree border posts. 2. From a point within the Republic of Zambia to a point within the Republic of South Africa via the Zambia/Zimbabwe border at: a) Chirundu border or: b) Siavonga, c) Livingstone and d) Kazungula border posts, in transit or touring through the Republic of Zimbabwe to the Zimbabwe/RSA border at: e) Beit Bridge border post, or in transit or touring through the Republic of Zimbabwe to the Zimbabwe/Botswana border at: f) Ramokawebana or: g) Padamatenga and h) Kazungula Road border post, in transit or touring through the Republic of Botswana to the Botswana/RSA border at: i) Pontdrift or: j) Martin's Drift, k) Parr's halt, 1) Tlokweng, m) Pioneers Gate and n) Ramatlabama or through the Zambia/Botswana border post at: o) Kazungula Ferry border posts. MALAWI: Tourists and their personal effects touring or transiting through the Republic of Malawi. 1. From a point within the Republic of South Africa to a point within the Republic of Malawi via the RSA/Zimbabwe border at: a) Beit Bridge border post in transit or touring through Zimbabwe to the Zimbabwe/Mozambique border at: b) Nyama-panda or: c) Mt Selinda, d) Mutare and e) Sango border posts, in transit or touring through Mozambique to the Mozambique/Malawi border at: f) Zobue or: g) Milange, h) Ulongwe and i) Mandimba border posts, or from a point within the RSA to the RSA/Mozambique border at: j) Lebombo border post touring or transiting through Mozambique to the Mozambique/Malawi border at: k) Zobue border post, or to the RSA/Swaziland border at: 1) Border Gate or: m) Jeppe's Reef, n) Josefsdal, o) Oshoek, p) Nerston q) Mahamba or r) Golela border posts touring or transiting through Swaziland to the Swaziland/Mozambique border at: s) Lomahasha or t) Goba Fronteira border posts in transit to the Mozambique/Malawi border at: u) Zobue border post. 2. From a point within the Republic of Malawi to a point within the Republic of South Africa via the Malawi/Mozambique border at: a) Mwanza border post, touring or transiting Mozambique to the Mozambique/RSA border at: b) Ressano Garcia border post, touring or transiting Mozambique to the Mozambique/Zimbabwe border at: c) Cochemane or: d) Chicualacuala, e) Espungabera and f) Machipanda border posts, touring or transiting Zimbabwe to the Zimbabwe/RSA border at: g) Beit Bridge border post or from Mwanza to the Mozambique/Swaziland border at: h) Lomahasha or i) Mhlumeni border posts, touring or transiting

- Swaziland to the Swaziland/RSA border at: j) Mananga or: k) Matsamo, l) Bulembu, m) Ngwenya, n) Sandlane, o) Mahamba and p) Lavumisa border posts. NOTE: Subject to the condition that no scheduled intercity or inter-town services may be operated in terms of this permit.
- O.P. 219065(2) MONONELE P S I.N. 5708065313085 (3) Regions: Republic of South Africa/Lesotho (4) C/O WEDELA TAXI ASSOCIATION PO BOX 41 PHOFUNG 2499 (5) Permanent Application (Late Renewal) (6) 1 x 16 passenger Micro bus (7) 1. Taxi Passengers and their personal effects crossing and/or intending to cross the border to Lesotho from Carletonville Taxi Rank via Parys, Vredefort, Kroonstad, Steynsrus, Senekal, Marquard, Clocolan and Ladybrand through the RSA/Lesotho border at Maseru Bridge border post to Maseru Taxi Rank and return via the same route in reverse. 2. Taxi Passengers and their personal effects from Carletonville Taxi Rank via Parys, Vredefort, Kroonstad, Steynsrus, Senekal and Rosendal through the RSA/Lesotho border at Ficksburg Bridge/Maputsoe border post to Maputsoe Taxi Rank and return via the same route in reverse. 3. Taxi Passengers and their personal effects crossing and/or intending to cross the border to Lesotho from Carletonville Taxi Rank via Sebokeng, Vanderbijlpark, Sasolburg, Heilbron, Petrus Steyn, Reitz, Bethlehem and Fouriesburg through the RSA/Lesotho border at Caledonspoort/Butha-Buthe border post to Butha-Buthe Taxi Rank and return via the same route in reverse.
- O.P. 219105(2) THOBOKE A S I.N. 5004275681085(3) Regions: Republic of South Africa/Botswana (4) C/O RUSTENBURG BOTSWANA CROSS BORDER TAXI ASSOCIATION PO BOX 7664 RUSTENBURG 0300 (5) Renewal Permit(6) Permit: 89732/10 = 1 x 16 passenger Micro bus FGT973NW (7) 1. Taxi passengers and their personal effects from Rustenburg Taxi Rank via Swartruggens and Zeerust through the RSA/Botswana border at Kopfontein/Tlokweng border post to Gaborone Taxi Rank, Botswana. 2. Taxi passengers and their personal effects from Gaborone Taxi Rank, Botswana through the RSA/Botswana border at Derdepoort/Sikwane border post to Rustenburg Taxi Rank.
- O.P. 219166(2) DUMANI S I.N. 4801105695180(3) Regions: Republic of South Africa/Transit Botswana/Zimbabwe (4) C/O ZIMBABWE INTERNATIONAL LONG DISTANCE TAXI ASSOCIATION PO BOX 1152 CROWN MINES 2025 (5) New Permit(6) 1 x 16 passenger Micro bus(7) Route 1: Taxi passengers and their personal effects from King George Street Taxi Rank 33 in Johannesburg, proceed out of King George Street, turn left into Wolmarans Street, turn right onto Braamfontein off ramp N1 highway in a northerly direction to Pietersburg Town, turn left into Landdros Maree Street, proceed out to N1 to Louis Trichardt, through the Verwoerd Tunnel to Messina Town through the RSA/Zimbabwe border at Beit Bridge border post to Beit Bridge Town and then to the City Hall in Bulawayo and return via the same route to King George Street Taxi Rank 33 in Johannesburg. Route 2: Taxi passengers and their personal effects from King George Street Taxi Rank 33 in Johannesburg, proceed out of King George Street, turn left into Wolmarans Street, turn right onto Braamfontein off ramp, N1 highway in a northerly direction, turn left at Kranskop to Ellisras through the RSA/Botswana border at Groblersbrug/Martin's Drift via Francistown through the Botswana/Zimbabwe border at Plumtree/Ramokawebana border post to Plumtree Town and to Bulawayo Town and return via the same route to King George Street Taxi Rank 33 in Johannesburg. No Passengers may be picked up or dropped off within Botswana. Alternatively: Taxi passengers and their personal effects from King George Street Taxi Rank 33 in Johannesburg, through the RSA/Zimbabwe border at Beit Bridge border post to Beit Bridge Town and Bulawayo and then to

Plumtree Town and return via the same route in reverse to King George Street Taxi Rank in Johannesburg.

- O.P. 219171(2) KGASI M G I.N. 5605300540086(3) Regions: Republic of South Africa/Transit Botswana/Zimbabwe (4) C/O ZIMBABWE INTERNATIONAL LONG DISTANCE TAXI ASSOCIAT PO BOX 1152 CROWN MINES 2025 (5) Renewal Permit(6) Permit: 107011/4 = 1 x 16 passenger Micro bus - FNG638GP(7) 1. Taxi Passengers and their personal effects from King George Street Taxi Rank, Johannesburg via Kranskop and through the RSA/Botswana border at Groblersbrug/Martin's Drift border post, transit Botswana through the Botswana/Zimbabwe border at Plumtree/Ramokawebana border post to City Hall Taxi Rank Bulawayo in Zimbabwe. No passengers may be picked up or set down within Botswana. 2. Taxi Passengers and their personal effects from City Hall Taxi Rank, Bulawayo in Zimbabwe through the Botswana/Zimbabwe border at Plumtree/Ramokawebana border post transit Botswana through the RSA/Botswana border at Groblersbrug/Martin's Drift border post to King George Street Taxi Rank, Johannesburg via Ellisras and Kranskop. No passengers may be picked up or set down within Botswana. 3. RETURN VIA: Taxi Passengers and their personal effects from City Hall Taxi Rank, Bulawayo through the Zimbabwe/RSA border at Beit Bridge border post to King George Street Taxi Rank, Johannesburg via Ellisras and Kranskop.
- O.P. 219173(2) GUMEDE A Z I.N. 6402015901087(3) Regions: Republic of South Africa/Transit Botswana/Zimbabwe (4) C/O ZIMBABWE INTERNATIONAL LONG DISTANCE TAXI ASSOCIATION PO BOX 1152 CROWN MINES 2025(5) Renewal Permit(6) Permit: 34349/7 = 1 x 16 passenger Micro bus -DKT842GP(7) Route 1: Taxi passengers and their personal effects from King George Street Taxi Rank 33 in Johannesburg, proceed out of King George Street, turn left onto Wolmarans Street, proceed turn right onto Braamfontein off-ramp N1 highway in a northerly direction to Pietersburg, turn left into Landdros Maree Street, proceed out to N1 to Louis Trichardt through the Verwoerd Tunnel to Musina through the RSA/Zimbabwe border at Beit Bridge border post to Beit Bridge Town and City Hall in Bulawayo and return via the same route to King George Street Taxi Rank in Johannesburg. Route 2: Taxi passengers and their personal effects from King George Street Taxi Rank 33 Johannesburg proceed out of King George Street, turn left onto Wolmarans Street, proceed turn right onto Braamfontein on ramp N1 highway in a northerly direction, turn left at Kranskop to Ellisras through the RSA/Botswana border at Groblersbrug/Martin's Drift border post via Francistown through the Botswana/Zimbabwe border at Plumtree/Ramokawebana border post to Plumtree Town and Bulawayo and return via the same route to King George Street Taxi Rank 33 in Johannesburg. No Passengers may be picked up or set down within Botswana. Alternatively: Taxi passengers and their personal effects from King George Street Taxi Rank 33 in Johannesburg through the RSA/Zimbabwe border at Beit Bridge border post to Beit Bridge Town, proceed to Bulawayo, Plumtree Town and return via the same route to King George Street Taxi.
- O.P. 219180(2) KUMBE R I.N. 6403205390081 (3) Regions: Republic of South Africa/Mozambique (4) C/O GREATER WESTONARIA TAXI ASSOCIATION PO BOX 1174 WESTONARIA 1780 (5) Renewal Permit (6) Permit: 294854/0 = 1 x 16 passenger Micro bus NBP353GP (7) 1. Taxi Passengers and their personal effects from Westonaria Taxi Rank via Davis Street, Botha Street, turn right into Edward Street, turn right to R28, turn left into N12 and N4 through the RSA/Mozambique border at Lebombo/Ressano Garcia border post to Gaza, Maputo, Macia, Xai-Xai, Inhambane, Massinga and Chokwe Taxi Rank and return via the same route in reverse.

- O.P. 219208(2) NHLAPO J M I.N. 5006235244086(3) Regions: Republic of South Africa/Zimbabwe (4) C/O LIMPOPO ZAMBEZI TRANSPORT DARRAGH HOUSE NO 214B CORNER OF PLEIN & WANDERER JOHANNESBURG 2001 (5) Renewal Permit (6) Permit: 173876/2 = 1 x 16 passenger Micro bus - PGL870GP Permit:  $41831/5 = 1 \times 16$  passenger Micro bus - HZN234GP (7) 1. ROUTE 1: Taxi passengers and their personal effects from Park Station Taxi Rank, Johannesburg into Wolmarans Street into N1 North via Pietersburg, Louis Trichardt and Musina through the RSA/Zimbabwe border at Beit Bridge border post to Harare, Monomotapo Taxi Rank and returning via the same route in reverse. ROUTE 2: Taxi passengers and their personal effects from Park Station Taxi Rank, Johannesburg, into Wolmarans Street, into N1 North via Pietersburg, Louis Trichardt and Musina through the RSA/Zimbabwe border at Beit Bridge border post to Gweru Taxi Rank and returning via the same route in reverse. ROUTE 3: Taxi passengers and their personal effects from Park Station Taxi Rank, Johannesburg into Wolmarans Street, into N1 North via Pietersburg, Louis Trichardt and Musina through the RSA/Zimbabwe border at Beit Bridge border post to Mutare Taxi Rank and returning via the same route in reverse.
- O.P. 219217(2) MGIBA N F I.N. 5406215438080(3) Regions the Republic of South Africa/Mozambique (4) C/O JOHANNESBURG MAPUTO LONG DISTANCE TAXI ASSOCIATION PO BOX 5099 JOHANNESBURG 2000 (5) Renewal Permit (6) Permit:  $25519/9 = 1 \times 16$  passenger Micro bus - NBV208GP(7) 1. Taxi Passengers and their personal effects from De Villiers Street Taxi Rank (Between Rissik and Joubert Streets), right into Eloff, Left into Bree Street, Left into Right End Street, Right into Rocky Street, Right into Sivewright Street, onto M2 East Durban, onto N1 North Pretoria, N3 onto N12 East Witbank, onto N4 through the RSA/Mozambique border at Lebombo border post to Maputo Taxi Rank. 2. Taxi Passengers and their personal effects from Maputo Taxi Rank through the RSA/Mozambique border at Lebombo border post, onto N4, N3 onto N12 East Witbank, onto N1 North Pretoria, onto M2 East Durban, Right into Sivewright Street, Right into Rocky Street, Left into Right End Street, Left into Bree Street, Right into Eloff to De Villiers Street Taxi Rank, (Between Rissik and Joubert Streets), Johannesburg.
- O.P. 219222(2) CLEMENTS B L I.N. 6508015186089 (3) Regions: Republic of South Africa/Mozambique (4) C/O BOKSBURG/MOZAMBIQUE CROSS BORDER TRANSPORT SERVICES P O Box 145 BOKSBURG 1475 (5) Renewal Permit (6) Permit: 33929/10 = 1 x 14 passenger Micro bus NZL495GP (7) 1. Taxi Passengers and their personal effects from Boksburg Taxi Rank through the RSA/Mozambique border at Lebombo border post to Maputo Taxi Rank through the RSA/Mozambique border at Lebombo border post to Boksburg Taxi Rank through the RSA/Mozambique border at Lebombo border post to Boksburg Taxi Rank.
- O.P. 219329(2) NKOSI E I.N. 6606285535082 (3) Regions: Republic of South Africa/Transit Botswana/Zimbabwe (4) C/O JBZ TAXI ASSOCIATION PO BOX 763 BRAMLEY 2018 (5) Renewal Permit (6) Permit: 93214/5 = 1 x 16 passenger Micro bus PVF973GP(7) 1. Taxi Passengers and their personal effects from Quartz Street Taxi Rank in Johannesburg via N1 Naboomspruit, N1 Potgietersrus, Mahwelereng, R35 Lebowa, R45 Steilloopbrug through the RSA/Botswana border at Groblersbrug/Martin's Drift border post, in transit through Botswana, via Selebi-Phikwe, Shashe, Francistown, Ramokawebana through the Botswana/Zimbabwe border at Plumtree/Ramokawebana border post to Plumtree Taxi Rank, proceed to Marula, Figtree and Bulawayo Country Bus Terminal and Entumbane Taxi Rank in Bulawayo. No passengers may

be picked up or set down within Botswana. 2. Taxi Passengers and their personal effects from Entumbane Taxi Rank in Bulawayo proceed to Figtree, Marula and Plumtree Town through the Botswana/Zimbabwe border at Plumtree/Ramokawebana border post, in transit through Botswana via Ramokawebana, Francistown, Shashe, Selebi-Phikwe through the RSA/Botswana border at Groblersbrug/Martin's Drift border post via R35 Steilloopbrug, R35 Lebowa, Mahwelereng, N1 Potgietersrus, Naboomspruit, N1 Pretoria to Quartz Street Taxi Rank in Johannesburg. No passengers may be picked up or set down within Botswana. ALTERNATIVE ROUTE: Taxi passengers and their personal effects from Quartz Street Taxi Rank in Johannesburg via N1 Pretoria to Naboomspruit N1 Potgietersrus, Pietersburg, Louis Trichardt and Musina through the RSA/Zimbabwe border at Beit Bridge border post via Beit Bridge Town in Zimbabwe proceed to West Nicholson Gwanda to Entumbane Taxi Rank in Bulawayo, proceed to Figtree, Marula and Plumtree Town Taxi Rank. Taxi Passengers and their personal effects from Plumtree Town Taxi Rank to Entumbane Taxi Rank in Bulawayo via Gwanda to West Nicholson through the RSA/Zimbabwe border at Beit Bridge border post via Musina, N1 Louis Trichardt, Pietersburg, Potgietersrus, Naboomspruit and Pretoria to Quartz Street Taxi Rank, Johannesburg. Vehicle to be stationed at Quartz Street Taxi Rank, Johannesburg.

- O.P. 219339(2) MASITLHA LA I.N. 667614207(3) Regions: Republic of South Africa/Botswana (4) C/O LENGANENG TAXI ASSOCIATION PO BOX 52 REBONE 0617 (5) Renewal Permit (6) Permit: 85122/4 = 1 x 16 passenger Micro bus - BDR585N (7) 1. Taxi passengers and their personal effects from King George Street Taxi Rank in Johannesburg via Ellisras through the RSA/Botswana border at Groblersbrug/Martin's Drift and/or Stockpoort border posts to Mahalapye and Phalapye Taxi Ranks. 2. Taxi passengers and their personal effects from Phalapye and Mahalapye Taxi Ranks through the RSA/Botswana border at Groblersbrug/Martin's Drift and/or Stockpoort border posts via Ellisras to King George Street Taxi Rank in Johannesburg.
- O.P. 219601(2) DE BEER DCH T/A U M AFRICA TOURS AND SAFARIS I.N. 6105155083083 (3) Regions: Republic of South Africa - Tourism Transit (4) 53 PYRACANTHA STREET HELDERVUE SOMERSET WEST 7130(5) Renewal Permit(6) Permit: 265118/0 = 1 x 27 passenger Bus (Single Deck) -CFM50326 Permit: 265121/0 = 1 x 27 passenger Bus (Single Deck) -CEY12407 Permit: 265119/0 = 1 x 25 passenger Bus (Single Deck) -CEY21585(7) Tourists and their personal effects. BOTSWANA: Tourists and their personal effects touring or transiting through the Republic of Botswana. 1. From a point within the Republic of South Africa touring or transiting the Republic of Botswana via the RSA/Botswana border at: a) Ramatlabama or: b) Kopfontein, c) Skilpadshek, d) Groblersbrug, e) Stockpoort and f) Pontdrift border posts. 2. From a point within the Republic of Botswana to a point within the Republic of South Africa via the Botswana/RSA border at: a) Pontdrift or: b) Martin's Drift, c) Parr's Halt, d) Tlokweng, e) Pioneers Gate and f) Ramatlabama border posts. LESOTHO: Tourists and their personal effects on tour into the Kingdom of Lesotho. 1. From a point within the Republic of South Africa touring the Kingdom of Lesotho via the RSA/Lesotho border at: a) Caledonspoort or: b) Ficksburg Bridge, c) Maseru Bridge, d) Van Rooyen's Gate and e) Qacha's Nek, f) Ramatseliso's Gate, g) Tele Bridge, h) Sephapu's Gate, i) Peka Bridge, j) Monontsa's Pass, k) Sani-Pass, l) Ongeluksnek and m) Bushman's Nek border posts. 2. From a point within the Kingdom of Lesotho to a point within the Republic of South Africa via the Lesotho/RSA border at: a) Caledonspoort or: b) Maputsoe, c) Maseru Bridge, d) Makhaleng Bridge, e) Qacha's Nek, f) Ramatseliso's Gate,

q) Tele Bridge, h) Sephapu's Gate, i) Peka Bridge, j) Monontsa's Pass, k) Sani-Pass 1) Ongeluksnek and m) Nkonkoana border posts. NAMIBIA: Tourists and their personal effects touring or transiting through the Republic of Namibia. 1. From a point within the Republic of South Africa touring or transiting the Republic of Namibia via the RSA/Namibia border at: a) Vioolsdrift or b) Onseepkans and c) Nakop border posts, or the RSA/Botswana border gate at d) Ramatlabama or: e) Skilpadshek, f) Kopfontein and g) Groblersbrug border posts, in transit or touring through the Republic of Botswana to the Botswana/Namibia border at: h) Buitepos or: i) Mohembo and j) Ngoma border posts. 2. From a point within the Republic of Namibia to a point within the Republic of South Africa via the Namibia/RSA border at: a) Noordoewer or: b) Vioolsdrift and c) Ariamsvlei border posts, or the Namibia/Botswana border at: d) Buitepos, e) Mohembo and f) Ngoma border posts, touring or transiting through the Republic of Botswana to the Botswana/RSA border at: g) Ramatlabama or: h) Pioneers Gate, i) Tlokweng and j) Martin's Drift border posts. SWAZILAND: Tourists and their personal effects touring or transiting through the Kingdom of Swaziland. 1. From a point within the Republic of South Africa touring or transiting through the Kingdom of Swaziland via the RSA/Swaziland border at: a) Border Gate or: b) Jeppe's Reef, c) Josefsdal, d) Oshoek, e) Nerston, f) Houtkop g) Mahamba and h) Golela border posts or the Swaziland/Mozambique border at: i) Mhlumeni or j) Namaacha border post. 2. From a point within the Kingdom of Swaziland to a point within the Republic of South Africa via the Swaziland/RSA border at: a) Mananga or: b) Matsamo, c) Bulembu, d) Ngwenya, e) Sandlane, f) Sicunusa, g) Mahamba and h) Lavumisa border posts, or the Mozambique/Swaziland border at: i) Goba Fronteira or j) Lomahasha border posts. ZIMBABWE: Tourists and their personal effects on tour into or through Zimbabwe. 1. From a point situated within the Republic of South Africa touring or transiting the Republic of Zimbabwe via the RSA/Zimbabwe border at: a) Beit Bridge or the RSA/Botswana border post at: b) Ramatlabama or: c) Skilpadshek, d) Kopfontein, e) Groblersbrug, f) Stockpoort and g) Pontdrift border posts, touring or transiting through the Republic of Botswana to the Botswana/Zimbabwe border at: h) Kazungula or i) Plumtree border posts, or through the Zimbabwe/Mozambique border at: j) Mutare or: k) Mt Selinda, 1) Nyama-Panda border posts. 2. From a point within the Republic of Zimbabwe touring or transiting through the Republic of South Africa, via the Zimbabwe/RSA border at: a) Beit Bridge border post, or the Zimbabwe/Botswana border at: b) Plumtree or c) Kazungula border post, touring or transiting through the Republic of Botswana to the Botswana/RSA border at: d) Pontdrift or: e) Martin's Drift, f) Parr's Halt, g) Tlokweng, h) Pioneers Gate and i) Ramatlabama border posts, or the Zimbabwe/Mozambique border at: j) Machipanda or: k) Espungabera, l) Cochemane border posts. MOZAMBIQUE: Tourists and their personal effects on tour into or through the Republic of Mozambique. 1. From a point within the Republic of South Africa touring or transiting through the Republic of Mozambique via the RSA/Mozambique border at: a) Lebombo border post, or the RSA/Swaziland border at: b) Golela or: c) Mahamba, d) Nerston, e) Oshoek, f) Josefsdal and g) Jeppe's Reef border post, touring or transiting through the Kingdom of Swaziland to the Swaziland/Mozambique border at: h) Lomahasha border post, or through the Mozambique/Zimbabwe border at: i) Mutare or j) Mt Selinda and k) Nyama-panda border posts. 2. From a point situated within the Republic of Mozambique to a point within the Republic of South Africa via the Mozambique/RSA border at: a) Ressano Garcia border post, or the Mozambique/Swaziland border at: b) Namaacha touring or transiting through the Kingdom of Swaziland to the Swaziland/RSA border at: c) Lavumisa or: d) Mahamba, e) Sandlane, f) Ngwenya, g) Bulembu and h)

Matsamo border posts, or through the Mozambique/Zimbabwe border at: i) Mutare or: j) Espungabera and k) Cochemane border posts. ZAMBIA: Tourists and their personal effects on tour into and through the Republic of Zambia. 1. From a point within the Republic of South Africa touring or transiting within the Republic of Zambia via the RSA/Zimbabwe border at: a) Beit Bridge border post, touring or transiting through Zimbabwe to the Zimbabwe/Zambia border at: b) Chirundu or: c) Kariba, d) Kazungula and e) Victoria Falls border posts, or via the RSA/Botswana border at: f) Ramatlabama or: g) Skilpadshek, h) Kopfontein, i) Groblersbrug, j) Stockpoort and k) Pontdrift border posts, touring or transiting through the Republic of Botswana to the Botswana/Zambia border at: 1) Kazungula, or through the Botswana/Zimbabwe border post at: m) Kazungula Road or: n) Padamatenga and o) Plumtree border posts, 2. From a point within the Republic of Zambia to a point within the Republic of South Africa via the Zambia/Zimbabwe border at: a) Chirundu border or: b) Siavonga, c) Livingstone and d) Kazungula border posts, in transit or touring through the Republic of Zimbabwe to the Zimbabwe/RSA border at: e) Beit Bridge border post, or in transit or touring through the Republic of Zimbabwe to the Zimbabwe/Botswana border at: f) Ramokawebana or: g) Padamatenga and h) Kazungula Road border post, in transit or touring through the Republic of Botswana to the Botswana/RSA border at: i) Pontdrift or: j) Martin's Drift, k) Parr's halt, 1) Tlokweng, m) Pioneers Gate and n) Ramatlabama or through the Zambia/Botswana border post at: o) Kazungula Ferry border posts. MALAWI: Tourists and their personal effects touring or transiting through the Republic of Malawi. 1. From a point within the Republic of South Africa to a point within the Republic of Malawi via the RSA/Zimbabwe border at: a) Beit Bridge border post in transit or touring through Zimbabwe to the Zimbabwe/Mozambique border at: b) Nyama-panda or: c) Mt Selinda, d) Mutare and e) Sango border posts, in transit or touring through Mozambique to the Mozambique/Malawi border at: f) Zobue or: g) Milange, h) Ulongwe and i) Mandimba border posts, or from a point within the RSA to the RSA/Mozambique border at: j) Lebombo border post touring or transiting through Mozambique to the Mozambique/Malawi border at: k) Zobue border post, or to the RSA/Swaziland border at: 1) Border Gate or: m) Jeppe's Reef, n) Josefsdal, o) Oshoek, p) Nerston q) Mahamba or r) Golela border posts touring or transiting through Swaziland to the Swaziland/Mozambique border at: s) Lomahasha or t) Goba Fronteira border posts in transit to the Mozambique/Malawi border at: u) Zobue border post. 2. From a point within the Republic of Malawi to a point within the Republic of South Africa via the Malawi/Mozambique border at: a) Mwanza border post, touring or transiting Mozambique to the Mozambique/RSA border at: b) Ressano Garcia border post, touring or transiting Mozambique to the Mozambique/Zimbabwe border at: c) Cochemane or: d) Chicualacuala, e) Espungabera and f) Machipanda border posts, touring or transiting Zimbabwe to the Zimbabwe/RSA border at: g) Beit Bridge border post or from Mwanza to the Mozambique/Swaziland border at: h) Lomahasha or i) Mhlumeni border posts, touring or transiting Swaziland to the Swaziland/RSA border at: j) Mananga or: k) Matsamo, 1) Bulembu, m) Ngwenya, n) Sandlane, o) Mahamba and p) Lavumisa border posts. NOTE: Subject to the condition that no scheduled intercity or inter-town services may be operated in terms of this permit.

O.P. 219704(2) MAQAMA AT I.N. 6204046673085 (3) Regions: Republic of South Africa/Transit Botswana/Zimbabwe (4) C/O JBZ TAXI ASSOCIATION PO BOX 763 BRAMLEY 2018(5) Permanent Application (Late Renewal)(6) 1 x 16 passenger Micro bus (7) 1. Taxi passengers and their personal effects from Quartz Taxi Rank situated on the Farm District of Johannesburg via N1 Pretoria, Naboomspruit, N1 Potgietersrus,

Mahwelereng, R35 Lebowa, R35 Steilloopbrug through the RSA/Botswana border at Groberlersbrug/Martin's Drift border post in transit through Botswana via Selebi-Phikwe, Shashe, Francistown and Ramokawebana through the Botswana/Zimbabwe border at Plumtree/Ramokawebana border post to Plumtree Taxi Rank, proceed to Marula, Figtree and Bulawayo to Entumbane Taxi Rank. No passengers may be picked up or set down within Botswana. 2. Taxi passengers and their personal effects from Entumbane Taxi Rank proceed to Figtree, Marula and Plumtree Taxi Rank through the Botswana/Zimbabwe border at Plumtree/Ramokawebana border post in transit through Botswana, via Ramokawebana, Francistown, Shashe, Selebi-Phikwe through the RSA/Botswana border at Groblersbrug/Martins Drift border post via R35 Steilloopbrug, R35 Lebowa, Mahwelereng, N1 Potgietersrus, Naboomspruit, N1 Pretoria to Quarts Taxi Rank in Johannesburg. No passengers may be picked up or set down within Botswana. ALTERNATIVE ROUTE: Taxi passengers and their personal effects from Quartz Taxi Rank situated on the farm District of Johannesburg via N1 Pretoria to Naboomspruit N1, Potgietersrus, to Pietersburg to Louis Trichardt to Messina proceed to the RSA/Zimbabwe border at Beit Bridge border post proceed to Beit Bridge town in Zimbabwe, proceed to West Nicholson and Gwanda to Bulawayo in Entumbane taxi rank, proceed to Figtree and Marula proceed to Plumtree Town Taxi Rank. Taxi passengers and their personal effects from Plumtree Taxi Rank proceed to Entumbane Taxi Rank in Bulawayo via Gwanda to West Nicholson through the RSA/Zimbabwe border at Beit Bridge border post, proceed to Messina via N1, Louis Trichardt, Pietersburg, Kranskop and Pretoria, to Quartz Taxi Rank, Johannesburg.

- O.P. 219708(2) NDLOVU M A I.N. 5212065616084(3) Regions: Republic of South Africa/Transit Botswana/Zimbabwe (4) C/O ZILDTA PO BOX 1152 CROWN MINES 2025 (5) New Permit (6) 1 x 16 passenger Micro bus (7) Route 1: Taxi passengers and their personal effects from King George Street Taxi Rank 33 in Johannesburg, proceed out of King George Street, turn left onto Wolmarans Street, turn right onto Braamfontein off-ramp N1 highway in a northerly direction to Pietersburg, turn left into Landdros Maree Street, N1 to Louis Trichardt through the Verwoerd Tunnel to Musina through the RSA/Zimbabwe border at Beit Bridge border post to Beit Bridge Town, City Hall in Bulawayo and return via the same route to King George Street Taxi Rank in Johannesburg. Route 2: Taxi passengers and their personal effects from King George Street Taxi Rank 33 Johannesburg proceed out of King George Street, turn left onto Wolmarans Street, turn right onto Braamfontein off-ramp N1 highway in a northerly direction, turn left at Kranskop to Ellisras through the RSA/Botswana border at Groblersbrug/Martin's Drift border post via Francistown through the Botswana/Zimbabwe border at Plumtree/Ramokawebana border post to Plumtree Town and Bulawayo and return via the same route to King George Street Taxi Rank 33 in Johannesburg. No Passengers may be picked up or set down within Botswana. Alternatively: Taxi passengers and their personal effects from King George Street Taxi Rank 33 in Johannesburg through the RSA/Zimbabwe border at Beit Bridge border post to Beit Bridge Town to Bulawayo and Plumtree Town and return via the same route to King George Street Taxi Rank.
- O.P. 219736(2) NOMAD ADVENTURE TOURS & SAFARIS CC I.N. 970168223(3) Regions: Republic of South Africa Tourism Transit (4) PO BOX 2600 SOMERSET WEST 7129(5) Additional Vehicle (6) 1 x 27 passenger Bus (Single Deck)(7) BOTSWANA: Tourists and their personal effects touring or transiting through the Republic of Botswana. 1. From a point within the Republic of South Africa touring or transiting the Republic of Botswana via the RSA/Botswana border at: a) Ramatlabama

or: b) Kopfontein, c) Skilpadshek, d) Groblersbrug, e) Stockpoort and f) Pontdrift border posts. 2. From a point within the Republic of Botswana to a point within the Republic of South Africa via the Botswana/RSA border at: a) Pontdrift or: b) Martin's Drift, c) Parr's Halt, d) Tlokweng, e) Pioneers Gate and f) Ramatlabama border posts. LESOTHO: Tourists and their personal effects on tour into the Kingdom of Lesotho. 1. From a point within the Republic of South Africa touring the Kingdom of Lesotho via the RSA/Lesotho border at: a) Caledonspoort or: b) Ficksburg Bridge, c) Maseru Bridge, d) Van Rooyen's Gate and e) Qacha's Nek, f) Ramatseliso's Gate, g) Tele Bridge, h) Sephapu's Gate, i) Peka Bridge, j) Monontsa's Pass, k) Sani-Pass, 1) Ongeluksnek and m) Bushman's Nek border posts. 2. From a point within the Kingdom of Lesotho to a point within the Republic of South Africa via the Lesotho/RSA border at: a) Caledonspoort or: b) Maputsoe, c) Maseru Bridge, d) Makhaleng Bridge, e) Qacha's Nek, f) Ramatseliso's Gate, g) Tele Bridge, h) Sephapu's Gate, i) Peka Bridge, j) Monontsa's Pass, k) Sani-Pass 1) Ongeluksnek and m) Nkonkoana border posts. NAMIBIA: Tourists and their personal effects touring or transiting through the Republic of Namibia. 1. From a point within the Republic of South Africa touring or transiting the Republic of Namibia via the RSA/Namibia border at: a) Vioolsdrift or b) Onseepkans and c) Nakop border posts, or the RSA/Botswana border gate at d) Ramatlabama or: e) Skilpadshek, f) Kopfontein and g) Groblersbrug border posts, in transit or touring through the Republic of Botswana to the Botswana/Namibia border at: h) Buitepos or: i) Mohembo and j) Ngoma border posts. 2. From a point within the Republic of Namibia to a point within the Republic of South Africa via the Namibia/RSA border at: a) Noordoewer or: b) Vioolsdrift and c) Ariamsvlei border posts, or the Namibia/Botswana border at: d) Buitepos, e) Mohembo and f) Ngoma border posts, touring or transiting through the Republic of Botswana to the Botswana/RSA border at: g) Ramatlabama or: h) Pioneers Gate, i) Tlokweng and j) Martin's Drift border posts. SWAZILAND: Tourists and their personal effects touring or transiting through the Kingdom of Swaziland. 1. From a point within the Republic of South Africa touring or transiting through the Kingdom of Swaziland via the RSA/Swaziland border at: a) Border Gate or: b) Jeppe's Reef, c) Josefsdal, d) Oshoek, e) Nerston, f) Houtkop q) Mahamba and h) Golela border posts or the Swaziland/Mozambique border at: i) Mhlumeni or j) Namaacha border post. 2. From a point within the Kingdom of Swaziland to a point within the Republic of South Africa via the Swaziland/RSA border at: a) Mananga or: b) Matsamo, c) Bulembu, d) Ngwenya, e) Sandlane, f) Sicunusa, g) Mahamba and h) Lavumisa border posts, or the Mozambique/Swaziland border at: i) Goba Fronteira or j) Lomahasha border posts. ZIMBABWE: Tourists and their personal effects on tour into or through Zimbabwe. 1. From a point situated within the Republic of South Africa touring or transiting the Republic of Zimbabwe via the RSA/Zimbabwe border at: a) Beit Bridge or the RSA/Botswana border post at: b) Ramatlabama or: c) Skilpadshek, d) Kopfontein, e) Groblersbrug, f) Stockpoort and g) Pontdrift border posts, touring or transiting through the Republic of Botswana to the Botswana/Zimbabwe border at: h) Kazungula or i) Plumtree border posts, or through the Zimbabwe/Mozambique border at: j) Mutare or: k) Mt Selinda, l) Nyama-Panda border posts. 2. From a point within the Republic of Zimbabwe touring or transiting through the Republic of South Africa, via the Zimbabwe/RSA border at: a) Beit Bridge border post, or the Zimbabwe/Botswana border at: b) Plumtree or c) Kazungula border post, touring or transiting through the Republic of Botswana to the Botswana/RSA border at: d) Pontdrift or: e) Martin's Drift, f) Parr's Halt, g) Tlokweng, h) Pioneers Gate and i) Ramatlabama border posts, or the Zimbabwe/Mozambique border at: j) Machipanda or: k) Espungabera, 1) Cochemane border posts. MOZAMBIQUE:

Tourists and their personal effects on tour into or through the Republic of Mozambique. 1. From a point within the Republic of South Africa touring or transiting through the Republic of Mozambique via the RSA/Mozambique border at: a) Lebombo border post, or the RSA/Swaziland border at: b) Golela or: c) Mahamba, d) Nerston, e) Oshoek, f) Josefsdal and g) Jeppe's Reef border post, touring or transiting through the Kingdom of Swaziland to the Swaziland/Mozambique border at: h) Lomahasha border post, or through the Mozambique/Zimbabwe border at: i) Mutare or j) Mt Selinda and k) Nyama-panda border posts. 2. From a point situated within the Republic of Mozambique to a point within the Republic of South Africa via the Mozambique/RSA border at: a) Ressano Garcia border post, or the Mozambique/Swaziland border at: b) Namaacha touring or transiting through the Kingdom of Swaziland to the Swaziland/RSA border at: c) Lavumisa or: d) Mahamba, e) Sandlane, f) Ngwenya, g) Bulembu and h) Matsamo border posts, or through the Mozambique/Zimbabwe border at: i) Mutare or: j) Espungabera and k) Cochemane border posts. ZAMBIA: Tourists and their personal effects on tour into and through the Republic of Zambia. 1. From a point within the Republic of South Africa touring or transiting within the Republic of Zambia via the RSA/Zimbabwe border at: a) Beit Bridge border post, touring or transiting through Zimbabwe to the Zimbabwe/Zambia border at: b) Chirundu or: c) Kariba, d) Kazungula and e) Victoria Falls border posts, or via the RSA/Botswana border at: f) Ramatlabama or: g) Skilpadshek, h) Kopfontein, i) Groblersbrug, j) Stockpoort and k) Pontdrift border posts, touring or transiting through the Republic of Botswana to the Botswana/Zambia border at: 1) Kazungula, or through the Botswana/Zimbabwe border post at: m) Kazungula Road or: n) Padamatenga and o) Plumtree border posts. 2. From a point within the Republic of Zambia to a point within the Republic of South Africa via the Zambia/Zimbabwe border at: a) Chirundu border or: b) Siavonga, c) Livingstone and d) Kazungula border posts, in transit or touring through the Republic of Zimbabwe to the Zimbabwe/RSA border at: e) Beit Bridge border post, or in transit or touring through the Republic of Zimbabwe to the Zimbabwe/Botswana border at: f) Ramokawebana or: g) Padamatenga and h) Kazungula Road border post, in transit or touring through the Republic of Botswana to the Botswana/RSA border at: i) Pontdrift or: j) Martin's Drift, k) Parr's halt, 1) Tlokweng, m) Pioneers Gate and n) Ramatlabama or through the Zambia/Botswana border post at: o) Kazungula Ferry border posts. MALAWI: Tourists and their personal effects touring or transiting through the Republic of Malawi. 1. From a point within the Republic of South Africa to a point within the Republic of Malawi via the RSA/Zimbabwe border at: a) Beit Bridge border post in transit or touring through Zimbabwe to the Zimbabwe/Mozambique border at: b) Nyama-panda or: c) Mt Selinda, d) Mutare and e) Sango border posts, in transit or touring through Mozambique to the Mozambique/Malawi border at: f) Zobue or: g) Milange, h) Ulongwe and i) Mandimba border posts, or from a point within the RSA to the RSA/Mozambique border at: j) Lebombo border post touring or transiting through Mozambique to the Mozambique/Malawi border at: k) Zobue border post, or to the RSA/Swaziland border at: 1) Border Gate or: m) Jeppe's Reef, n) Josefsdal, o) Oshoek, p) Nerston q) Mahamba or r) Golela border posts touring or transiting through Swaziland to the Swaziland/Mozambique border at: s) Lomahasha or t) Goba Fronteira border posts in transit to the Mozambique/Malawi border at: u) Zobue border post. 2. From a point within the Republic of Malawi to a point within the Republic of South Africa via the Malawi/Mozambique border at: a) Mwanza border post, touring or transiting Mozambique to the Mozambique/RSA border at: b) Ressano Garcia border post, touring or transiting Mozambique to the Mozambique/Zimbabwe border at: c) Cochemane or: d)

Chicualacuala, e) Espungabera and f) Machipanda border posts, touring or transiting Zimbabwe to the Zimbabwe/RSA border at: g) Beit Bridge border post or from Mwanza to the Mozambique/Swaziland border at: h) Lomahasha or i) Mhlumeni border posts, touring or transiting Swaziland to the Swaziland/RSA border at: j) Mananga or: k) Matsamo, l) Bulembu, m) Ngwenya, n) Sandlane, o) Mahamba and p) Lavumisa border posts. NOTE: Subject to the condition that no scheduled intercity or inter-town services may be operated in terms of this permit.

O.P. 219737(2) CROPELDA MARKETING CC T/A COACHMAN I.N. 980962323 (3) Regions: Republic of South Africa - Tourism Transit (4) C/O INTERAFRICA TRANSPORT CONSULTANTS (PTY) LTD PO BOX 13907 HATFIELD 0028 (5) Renewal Permit (6) Permit: 264106/0 = 1 x 31 passenger Bus (Single Deck) - BGP376GP (7) Tourists and their personal effects. BOTSWANA: Tourists and their personal effects touring or transiting through the Republic of Botswana. 1. From a point within the Republic of South Africa touring or transiting the Republic of Botswana via the RSA/Botswana border at: a) Ramatlabama or: b) Kopfontein, c) Skilpadshek, d) Groblersbrug, e) Stockpoort and f) Pontdrift border posts. 2. From a point within the Republic of Botswana to a point within the Republic of South Africa via the Botswana/RSA border at: a) Pontdrift or: b) Martin's Drift, c) Parr's Halt, d) Tlokweng, e) Pioneers Gate and f) Ramatlabama border posts. LESOTHO: Tourists and their personal effects on tour into the Kingdom of Lesotho. 1. From a point within the Republic of South Africa touring the Kingdom of Lesotho via the RSA/Lesotho border at: a) Caledonspoort or: b) Ficksburg Bridge, c) Maseru Bridge, d) Van Rooyen's Gate and e) Qacha's Nek, f) Ramatseliso's Gate, g) Tele Bridge, h) Sephapu's Gate, i) Peka Bridge, j) Monontsa's Pass, k) Sani-Pass, 1) Ongeluksnek and m) Bushman's Nek border posts. 2. From a point within the Kingdom of Lesotho to a point within the Republic of South Africa via the Lesotho/RSA border at: a) Caledonspoort or: b) Maputsoe, c) Maseru Bridge, d) Makhaleng Bridge, e) Qacha's Nek, f) Ramatseliso's Gate, g) Tele Bridge, h) Sephapu's Gate, i) Peka Bridge, j) Monontsa's Pass, k) Sani-Pass 1) Ongeluksnek and m) Nkonkoana border posts. NAMIBIA: Tourists and their personal effects touring or transiting through the Republic of Namibia. 1. From a point within the Republic of South Africa touring or transiting the Republic of Namibia via the RSA/Namibia border at: a) Vioolsdrift or b) Onseepkans and c) Nakop border posts, or the RSA/Botswana border gate at d) Ramatlabama or: e) Skilpadshek, f) Kopfontein and g) Groblersbrug border posts, in transit or touring through the Republic of Botswana to the Botswana/Namibia border at: h) Buitepos or: i) Mohembo and j) Ngoma border posts. 2. From a point within the Republic of Namibia to a point within the Republic of South Africa via the Namibia/RSA border at: a) Noordoewer or: b) Vioolsdrift and c) Ariamsvlei border posts, or the Namibia/Botswana border at: d) Buitepos, e) Mohembo and f) Ngoma border posts, touring or transiting through the Republic of Botswana to the Botswana/RSA border at: g) Ramatlabama or: h) Pioneers Gate, i) Tlokweng and j) Martin's Drift border posts. SWAZILAND: Tourists and their personal effects touring or transiting through the Kingdom of Swaziland. 1. From a point within the Republic of South Africa touring or transiting through the Kingdom of Swaziland via the RSA/Swaziland border at: a) Border Gate or: b) Jeppe's Reef, c) Josefsdal, d) Oshoek, e) Nerston, f) Houtkop g) Mahamba and h) Golela border posts or the Swaziland/Mozambique border at: i) Mhlumeni or j) Namaacha border post. 2. From a point within the Kingdom of Swaziland to a point within the Republic of South Africa via the Swaziland/RSA border at: a) Mananga or: b) Matsamo, c) Bulembu, d) Ngwenya, e) Sandlane, f) Sicunusa, g) Mahamba and h) Lavumisa border posts, or the Mozambique/Swaziland border at:

03-177458-4

i) Goba Fronteira or j) Lomahasha border posts. ZIMBABWE: Tourists and their personal effects on tour into or through Zimbabwe. 1. From a point situated within the Republic of South Africa touring or transiting the Republic of Zimbabwe via the RSA/Zimbabwe border at: a) Beit Bridge or the RSA/Botswana border post at: b) Ramatlabama or: c) Skilpadshek, d) Kopfontein, e) Groblersbrug, f) Stockpoort and g) Pontdrift border posts, touring or transiting through the Republic of Botswana to the Botswana/Zimbabwe border at: h) Kazungula or i) Plumtree border posts, or through the Zimbabwe/Mozambique border at: j) Mutare or: k) Mt Selinda, l) Nyama-Panda border posts. 2. From a point within the Republic of Zimbabwe touring or transiting through the Republic of South Africa, via the Zimbabwe/RSA border at: a) Beit Bridge border post, or the Zimbabwe/Botswana border at: b) Plumtree or c) Kazungula border post, touring or transiting through the Republic of Botswana to the Botswana/RSA border at: d) Pontdrift or: e) Martin's Drift, f) Parr's Halt, g) Tlokweng, h) Pioneers Gate and i) Ramatlabama border posts, or the Zimbabwe/Mozambique border at: j) Machipanda or: k) Espungabera, 1) Cochemane border posts. MOZAMBIQUE: Tourists and their personal effects on tour into or through the Republic of Mozambique. 1. From a point within the Republic of South Africa touring or transiting through the Republic of Mozambique via the RSA/Mozambique border at: a) Lebombo border post, or the RSA/Swaziland border at: b) Golela or: c) Mahamba, d) Nerston, e) Oshoek, f) Josefsdal and g) Jeppe's Reef border post, touring or transiting through the Kingdom of Swaziland to the Swaziland/Mozambique border at: h) Lomahasha border post, or through the Mozambique/Zimbabwe border at: i) Mutare or j) Mt Selinda and k) Nyama-panda border posts. 2. From a point situated within the Republic of Mozambique to a point within the Republic of South Africa via the Mozambique/RSA border at: a) Ressano Garcia border post, or the Mozambique/Swaziland border at: b) Namaacha touring or transiting through the Kingdom of Swaziland to the Swaziland/RSA border at: c) Lavumisa or: d) Mahamba, e) Sandlane, f) Ngwenya, g) Bulembu and h) Matsamo border posts, or through the Mozambique/Zimbabwe border at: i) Mutare or: j) Espungabera and k) Cochemane border posts. ZAMBIA: Tourists and their personal effects on tour into and through the Republic of Zambia. 1. From a point within the Republic of South Africa touring or transiting within the Republic of Zambia via the RSA/Zimbabwe border at: a) Beit Bridge border post, touring or transiting through Zimbabwe to the Zimbabwe/Zambia border at: b) Chirundu or: c) Kariba, d) Kazungula and e) Victoria Falls border posts, or via the RSA/Botswana border at: f) Ramatlabama or: g) Skilpadshek, h) Kopfontein, i) Groblersbrug, j) Stockpoort and k) Pontdrift border posts, touring or transiting through the Republic of Botswana to the Botswana/Zambia border at: 1) Kazungula, or through the Botswana/Zimbabwe border post at: m) Kazungula Road or: n) Padamatenga and o) Plumtree border posts. 2. From a point within the Republic of Zambia to a point within the Republic of South Africa via the Zambia/Zimbabwe border at: a) Chirundu border or: b) Siavonga, c) Livingstone and d) Kazungula border posts, in transit or touring through the Republic of Zimbabwe to the Zimbabwe/RSA border at: e) Beit Bridge border post, or in transit or touring through the Republic of Zimbabwe to the Zimbabwe/Botswana border at: f) Ramokawebana or: g) Padamatenga and h) Kazungula Road border post, in transit or touring through the Republic of Botswana to the Botswana/RSA border at: i) Pontdrift or: j) Martin's Drift, k) Parr's halt, 1) Tlokweng, m) Pioneers Gate and n) Ramatlabama or through the Zambia/Botswana border post at: o) Kazungula Ferry border posts. MALAWI: Tourists and their personal effects touring or transiting through the Republic of Malawi. 1. From a point within the Republic of South Africa to a point within the Republic of Malawi via the

RSA/Zimbabwe border at: a) Beit Bridge border post in transit or touring through Zimbabwe to the Zimbabwe/Mozambique border at: b) Nyama-panda or: c) Mt Selinda, d) Mutare and e) Sango border posts, in transit or touring through Mozambique to the Mozambique/Malawi border at: f) Zobue or: g) Milange, h) Ulongwe and i) Mandimba border posts, or from a point within the RSA to the RSA/Mozambique border at: j) Lebombo border post touring or transiting through Mozambique to the Mozambique/Malawi border at: k) Zobue border post, or to the RSA/Swaziland border at: 1) Border Gate or: m) Jeppe's Reef, n) Josefsdal, o) Oshoek, p) Nerston q) Mahamba or r) Golela border posts touring or transiting through Swaziland to the Swaziland/Mozambique border at: s) Lomahasha or t) Goba Fronteira border posts in transit to the Mozambique/Malawi border at: u) Zobue border post. 2. From a point within the Republic of Malawi to a point within the Republic of South Africa via the Malawi/Mozambique border at: a) Mwanza border post, touring or transiting Mozambique to the Mozambique/RSA border at: b) Ressano Garcia border post, touring or transiting Mozambique to the Mozambique/Zimbabwe border at: c) Cochemane or: d) Chicualacuala, e) Espungabera and f) Machipanda border posts, touring or transiting Zimbabwe to the Zimbabwe/RSA border at: q) Beit Bridge border post or from Mwanza to the Mozambique/Swaziland border at: h) Lomahasha or i) Mhlumeni border posts, touring or transiting Swaziland to the Swaziland/RSA border at: j) Mananga or: k) Matsamo, 1) Bulembu, m) Ngwenya, n) Sandlane, o) Mahamba and p) Lavumisa border posts. NOTE: Subject to the condition that no scheduled intercity or inter-town services may be operated in terms of this permit.

O.P. 219806(2) UMKULU ADVENTURES (PTY) LTD I.N. 961724907(3) Regions: Republic of South Africa - Tourism Transit (4) UNIT 3 2 GERBER BOULEVARD GRANT CENTRE STRAND 7140(5) Renewal Permit(6) Permit : 54945/3 = 1 x 24 passenger Bus (Single Deck) - CEY26726(7) Tourists and their personal effects. BOTSWANA: Tourists and their personal effects touring or transiting through the Republic of Botswana. 1. From a point within the Republic of South Africa touring or transiting the Republic of Botswana via the RSA/Botswana border at: a) Ramatlabama or: b) Kopfontein, c) Skilpadshek, d) Groblersbrug, e) Stockpoort and f) Pontdrift border posts. 2. From a point within the Republic of Botswana to a point within the Republic of South Africa via the Botswana/RSA border at: a) Pontdrift or: b) Martin's Drift, c) Parr's Halt, d) Tlokweng, e) Pioneers Gate and f) Ramatlabama border posts. LESOTHO: Tourists and their personal effects on tour into the Kingdom of Lesotho. 1. From a point within the Republic of South Africa touring the Kingdom of Lesotho via the RSA/Lesotho border at: a) Caledonspoort or: b) Ficksburg Bridge, c) Maseru Bridge, d) Van Rooyen's Gate and e) Qacha's Nek, f) Ramatseliso's Gate, g) Tele Bridge, h) Sephapu's Gate, i) Peka Bridge, j) Monontsa's Pass, k) Sani-Pass, l) Ongeluksnek and m) Bushman's Nek border posts. 2. From a point within the Kingdom of Lesotho to a point within the Republic of South Africa via the Lesotho/RSA border at: a) Caledonspoort or: b) Maputsoe, c) Maseru Bridge, d) Makhaleng Bridge, e) Qacha's Nek, f) Ramatseliso's Gate, g) Tele Bridge, h) Sephapu's Gate, i) Peka Bridge, j) Monontsa's Pass, k) Sani-Pass 1) Ongeluksnek and m) Nkonkoana border posts. NAMIBIA: Tourists and their personal effects touring or transiting through the Republic of Namibia. 1. From a point within the Republic of South Africa touring or transiting the Republic of Namibia via the RSA/Namibia border at: a) Vioolsdrift or b) Onseepkans and c) Nakop border posts, or the RSA/Botswana border gate at d) Ramatlabama or: e) Skilpadshek, f) Kopfontein and g) Groblersbrug border posts, in transit or touring through the Republic of Botswana to the Botswana/Namibia border at: h) Buitepos or: i) Mohembo and j) Ngoma

border posts. 2. From a point within the Republic of Namibia to a point within the Republic of South Africa via the Namibia/RSA border at: a) Noordoewer or: b) Vioolsdrift and c) Ariamsvlei border posts, or the Namibia/Botswana border at: d) Buitepos, e) Mohembo and f) Ngoma border posts, touring or transiting through the Republic of Botswana to the Botswana/RSA border at: g) Ramatlabama or: h) Pioneers Gate, i) Tlokweng and j) Martin's Drift border posts. SWAZILAND: Tourists and their personal effects touring or transiting through the Kingdom of Swaziland. 1. From a point within the Republic of South Africa touring or transiting through the Kingdom of Swaziland via the RSA/Swaziland border at: a) Border Gate or: b) Jeppe's Reef, c) Josefsdal, d) Oshoek, e) Nerston, f) Houtkop g) Mahamba and h) Golela border posts or the Swaziland/Mozambique border at: i) Mhlumeni or j) Namaacha border post. 2. From a point within the Kingdom of Swaziland to a point within the Republic of South Africa via the Swaziland/RSA border at: a) Mananga or: b) Matsamo, c) Bulembu, d) Ngwenya, e) Sandlane, f) Sicunusa, g) Mahamba and h) Lavumisa border posts, or the Mozambique/Swaziland border at: i) Goba Fronteira or j) Lomahasha border posts. ZIMBABWE: Tourists and their personal effects on tour into or through Zimbabwe. 1. From a point situated within the Republic of South Africa touring or transiting the Republic of Zimbabwe via the RSA/Zimbabwe border at: a) Beit Bridge or the RSA/Botswana border post at: b) Ramatlabama or: c) Skilpadshek, d) Kopfontein, e) Groblersbrug, f) Stockpoort and g) Pontdrift border posts, touring or transiting through the Republic of Botswana to the Botswana/Zimbabwe border at: h) Kazungula or i) Plumtree border posts, or through the Zimbabwe/Mozambique border at: j) Mutare or: k) Mt Selinda, 1) Nyama-Panda border posts. 2. From a point within the Republic of Zimbabwe touring or transiting through the Republic of South Africa, via the Zimbabwe/RSA border at: a) Beit Bridge border post, or the Zimbabwe/Botswana border at: b) Plumtree or c) Kazungula border post, touring or transiting through the Republic of Botswana to the Botswana/RSA border at: d) Pontdrift or: e) Martin's Drift, f) Parr's Halt, g) Tlokweng, h) Pioneers Gate and i) Ramatlabama border posts, or the Zimbabwe/Mozambique border at: j) Machipanda or: k) Espungabera, 1) Cochemane border posts. MOZAMBIQUE: Tourists and their personal effects on tour into or through the Republic of Mozambique. 1. From a point within the Republic of South Africa touring or transiting through the Republic of Mozambique via the RSA/Mozambique border at: a) Lebombo border post, or the RSA/Swaziland border at: b) Golela or: c) Mahamba, d) Nerston, e) Oshoek, f) Josefsdal and g) Jeppe's Reef border post, touring or transiting through the Kingdom of Swaziland to the Swaziland/Mozambique border at: h) Lomahasha border post, or through the Mozambique/Zimbabwe border at: i) Mutare or j) Mt Selinda and k) Nyama-panda border posts. 2. From a point situated within the Republic of Mozambique to a point within the Republic of South Africa via the Mozambique/RSA border at: a) Ressano Garcia border post, or the Mozambique/Swaziland border at: b) Namaacha touring or transiting through the Kingdom of Swaziland to the Swaziland/RSA border at: c) Lavumisa or: d) Mahamba, e) Sandlane, f) Ngwenya, g) Bulembu and h) Matsamo border posts, or through the Mozambique/Zimbabwe border at: i) Mutare or: j) Espungabera and k) Cochemane border posts. ZAMBIA: Tourists and their personal effects on tour into and through the Republic of Zambia. 1. From a point within the Republic of South Africa touring or transiting within the Republic of Zambia via the RSA/Zimbabwe border at: a) Beit Bridge border post, touring or transiting through Zimbabwe to the Zimbabwe/Zambia border at: b) Chirundu or: c) Kariba, d) Kazungula and e) Victoria Falls border posts, or via the RSA/Botswana border at: f) Ramatlabama or: g) Skilpadshek, h) Kopfontein, i) Groblersbrug, j) Stockpoort and k)

Pontdrift border posts, touring or transiting through the Republic of Botswana to the Botswana/Zambia border at: 1) Kazungula, or through the Botswana/Zimbabwe border post at: m) Kazungula Road or: n) Padamatenga and o) Plumtree border posts. 2. From a point within the Republic of Zambia to a point within the Republic of South Africa via the Zambia/Zimbabwe border at: a) Chirundu border or: b) Siavonga, c) Livingstone and d) Kazungula border posts, in transit or touring through the Republic of Zimbabwe to the Zimbabwe/RSA border at: e) Beit Bridge border post, or in transit or touring through the Republic of Zimbabwe to the Zimbabwe/Botswana border at: f) Ramokawebana or: g) Padamatenga and h) Kazungula Road border post, in transit or touring through the Republic of Botswana to the Botswana/RSA border at: i) Pontdrift or: j) Martin's Drift, k) Parr's halt, 1) Tlokweng, m) Pioneers Gate and n) Ramatlabama or through the Zambia/Botswana border post at: o) Kazungula Ferry border posts. MALAWI: Tourists and their personal effects touring or transiting through the Republic of Malawi. 1. From a point within the Republic of South Africa to a point within the Republic of Malawi via the RSA/Zimbabwe border at: a) Beit Bridge border post in transit or touring through Zimbabwe to the Zimbabwe/Mozambique border at: b) Nyama-panda or: c) Mt Selinda, d) Mutare and e) Sango border posts, in transit or touring through Mozambique to the Mozambique/Malawi border at: f) Zobue or: g) Milange, h) Ulongwe and i) Mandimba border posts, or from a point within the RSA to the RSA/Mozambique border at: j) Lebombo border post touring or transiting through Mozambique to the Mozambique/Malawi border at: k) Zobue border post, or to the RSA/Swaziland border at: 1) Border Gate or: m) Jeppe's Reef, n) Josefsdal, o) Oshoek, p) Nerston q) Mahamba or r) Golela border posts touring or transiting through Swaziland to the Swaziland/Mozambique border at: s) Lomahasha or t) Goba Fronteira border posts in transit to the Mozambique/Malawi border at: u) Zobue border post. 2. From a point within the Republic of Malawi to a point within the Republic of South Africa via the Malawi/Mozambique border at: a) Mwanza border post, touring or transiting Mozambique to the Mozambique/RSA border at: b) Ressano Garcia border post, touring or transiting Mozambique to the Mozambique/Zimbabwe border at: c) Cochemane or: d) Chicualacuala, e) Espungabera and f) Machipanda border posts, touring or transiting Zimbabwe to the Zimbabwe/RSA border at: g) Beit Bridge border post or from Mwanza to the Mozambique/Swaziland border at: h) Lomahasha or i) Mhlumeni border posts, touring or transiting Swaziland to the Swaziland/RSA border at: j) Mananga or: k) Matsamo, 1) Bulembu, m) Ngwenya, n) Sandlane, o) Mahamba and p) Lavumisa border posts. NOTE: Subject to the condition that no scheduled intercity or inter-town services may be operated in terms of this permit.

O.P. 219814(2) MOYO M L I.N. 5809265218189(3) Regions: Republic of South Africa/Transit Botswana/Zimbabwe (4) C/O JBZ TAXI ASSOCIATION PO BOX 763 BRAMLEY 2018(5) Renewal Permit(6) Permit: 101782/4 = 1 x 16 passenger Micro bus - DWD993GP(7) Forward Journey: Taxi Passengers and their personal effects from Quartz Street Taxi Rank in Johannesburg via N1 Pretoria, Naboomspruit, N1 Potgietersrus, Mahwelereng, R35, Lebowa, R35 and Steilloopbrug through the RSA/Botswana border at Groblersbrug/Martin's Drift border post in transit through Botswana via Selebi-Phikwe, Shashe, Francistown, Ramokawebana through the Botswana/Zimbabwe border at Plumtree/Ramokawebana border post to Plumtree Taxi Rank via Marula and Figtree to Entumbane Taxi Rank, Bulawayo . No passengers may be picked up or set down within Botswana. Return Journey: Taxi Passengers and their personal effects from Entumbane Taxi Rank, Bulawayo via Figtree and Marula to Plumtree Town through the Botswana/Zimbabwe border at Plumtree/Ramokawebana border post in

transit through Botswana via Ramokawebana, Francistown, Shashe and Selebi-Phikwe through the RSA/Botswana border at Groblersbrug/Martin's Drift border post via R35, Steilloopbrug, R35 Lebowa, Mahwelereng, N1 Potgietersrus, Naboomspruit, N1 Pretoria to Quartz Street Taxi Rank, Johannesburg. No passengers may be picked up or set down within Botswana. ALTERNATIVE ROUTE: Forward Journey: Taxi Passengers and their personal effects from Quartz Street Taxi Rank in Johannesburg via N1 Pretoria to Naboomspruit N1, Potgietersrus, Pietersburg, Louis Trichardt and Messina to RSA/Zimbabwe border at Beit Bridge border post to Beit Bridge Town in Zimbabwe to West Nicholson via Gwanda to Entumbane Taxi Rank, Bulawayo via Figtree and Marula to Plumtree Town Taxi Rank. Return Journey: Taxi Passengers and their personal effects from Plumtree Taxi Rank to Entumbane Taxi Rank, Bulawayo via Gwanda to West Nicholson through the RSA/Zimbabwe border at Beit Bridge border post to Messina via N1 to Louis Trichardt, Pietersburg, Kranskop and Pretoria to Quartz Street Taxi Rank, Johannesburg.

- O.P. 219844(2) VATE AF I.N. 6003295872186(3) Regions: Republic of South Africa/Mozambique (4) C/O JBZ TAXI ASSOCIATION PO BOX 763 BRAMLEY 2018(5) Renewal Permit(6) Permit: 139677/7 = 1 x 33 passenger Bus (Single Deck) RJZ658GP(7) 1. Taxi Passengers and their personal effects from Westonaria Taxi Rank through the RSA/Mozambique border at Lebombo/Ressano Garcia border post via Maputo to Xai-Xai Taxi Rank and return via the same route in reverse.
- O.P. 219904(2) MASHELE E I.N. 6310135564083(3) Regions: Republic of South Africa/Mozambique (4) C/O CARLETONVILLE UNITED TAXI ASSOCIATION PO BOX 794 CARLETONVILLE 2500 (5) Renewal Permit (6) Permit: 86478/6 = 1 x 16 passenger Micro bus HNK953GP (7) 1. Taxi passengers and their personal effects from Carletonville Taxi Rank, through the RSA/Mozambique border at Lebombo border post to Xai-Xai Taxi Rank via Maputo. 2. Taxi passengers and their personal effects from Xai-Xai Taxi Rank via Maputo through the RSA/Mozambique border at Lebombo border post to Carletonville Taxi Rank.
- O.P. 219905(2) LOCHLONG CONSULTANTS CC T/A THABA TOURS I.N. 3803165046180 (3) Regions: Republic of South Africa Tourism Transit (4) P O BOX 361 UNDERBERG 3257 (5) Renewal Permit (6) Permit: 68258/0 = 1 x 6 passenger Motorcar NUD1808 (7) 1. Tourists and their personal effects from Underberg through the RSA/Lesotho border at Sanipass border post touring through Lesotho. 2. Tourists and their personal effects from touring Lesotho through the RSA/Lesotho border at Sanipass border post to points situated within Underberg.
- O.P. 220125(2) MODISE SE I.N. 5703085424087(3) Regions: Republic of South Africa/Botswana (4) C/O LENGANENG TAXI ASSOCIATION PO BOX 1037 ELLISRAS 0555(5) Renewal Permit(6) Permit: 94105/6 = 1 x 15 passenger Micro bus DFM855N(7) 1. Taxi Passengers and their personal effects from King George Street Taxi Rank, Johannesburg, via Ellisras, through the RSA/Botswana border at Stockpoort/Parr's Halt border post and/or through the RSA/Botswana border at Groblersbrug/Martin's Drift border post to Mahalapye Taxi Rank and Phalapye Taxi Rank. 2. Taxi Passengers and their personal effects from Mahalapye Taxi Rank and Phalapye Taxi Rank, through the Botswana/RSA border at Martin's Drift/Groblersbrug border post and/or through the Parr's Halt/Stockpoort border post via Ellisras, to King George Street Taxi Rank, Johannesburg.
- O.P. 220148(2) LEKULA TG I.N. 3401155203083(3) Regions: Republic of South Africa/Mozambique (4) C/O BENONI TAXI ASSOCIATION 863 LUGEDLANE

- STREET DAVEYTON BENONI 1520 (5) Permanent Application (Late Renewal) (6) 1 x 16 passenger Micro bus (7) 1. Taxi Passengers and their personal effects from Benoni Station, Luton via Liverpool, Hamper, Bunyani to N12, Witbank join N4, through the RSA/Mozambique border at Lebombo border post, via Gaza, Xai-Xai, Chokwe and Macia to Maputo Taxi Rank. 2. Taxi Passengers and their personal effects from Maputo Taxi Rank, via Macia, Chokwe, Xai-Xai and Gaza through the Mozambique/RSA border at Ressano Garcia border post via N12 and Johannesburg to Benoni.
- O.P. 220203(2) SHEN W I.N. CHN149820141(3) Regions: Republic of South Africa Goods Cabotage (4) PO BOX 7458 MASERU LESOTHO 0100(5) New Permit(6) 1 x 3500 kg Bakkie (7) Goods between points within the Province of Kwazulu Natal.
- O.P. 220233(2) NKOMO G I.N. 5402085647082 (3) Regions: Republic of South Africa/Zimbabwe (4) C/O BEIT BRIDGE TAXI ASSOCIATION P O BOX 1069 MESSINA 0900 (5) Renewal Permit(6) Permit: 98684/4 = 1 x 16 passenger Micro bus DWJ538N Permit: 98685/4 = 1 x 16 passenger Micro bus DWJ539N (7) 1. Taxi Passengers and their personal effects from Messina Railway Station Taxi Rank through the RSA/Zimbabwe border at Beit Bridge border post to Dulubadzimu Taxi Rank in Zimbabwe. 2. Taxi Passengers and their personal effects from Dulubadzimu Taxi Rank in Zimbabwe through the RSA/Zimbabwe border at Beit Bridge border post to Messina Railway Station Taxi Rank.
- O.P. 220254(2) MUSSA M Z I.N. 088636(3) Regions: Republic of South Africa/Mozambique (4) C/O BOKSBURG MOZAMBIQUE TAXI ASSOCIATION ROOM 173 CINDERELLA HOSTEL BOKSBURG 1459(5) Renewal Permit (6) Permit: 70248/6 = 1 x 11 passenger Micro bus BDR221GP (7) Taxi Passengers and their personal effects from Boksburg Taxi Rank through the RSA/Mozambique border at Lebombo/Ressano Garcia border post to Maputo Taxi Rank and return from Maputo Taxi Rank through the RSA/Mozambique border at Lebombo/Ressano Garcia border post to Boksburg Taxi Rank.
- O.P. 220321(2) DLAMINI K A I.N. 4801105732082(3) Regions: Republic of South Africa/Swaziland (4) C/O KANGWANE-SWAZI TAXI ASSOCIATION 5980 MAGWAZA STREET DAVEYTON BENONI 1520(5) Renewal Permit(6) Permit:  $298265/0 = 1 \times 16$  passenger Micro bus - HJZ266GP(7) 1. Taxi Passengers and their personal effects from Wanderers Street Taxi Rank, Wolmarans Street, Saratoga Avenue, Bertrams Road, Bezuidenhout Street, Kitchener, Broadway, Allum Extension into N12, R50, R574, R545, Bethal, N17, Ermelo, N2 via Panbult to Piet Retief, R543, through the RSA/Swaziland border at Mahamba border post to Nhlangano Taxi Rank. 2. Taxi Passengers and their personal effects from Nhlangano Taxi Rank through the RSA/Swaziland border at Mahamba border post, into R543, Piet Retief, via Panbult N2, Ermelo, N17, Bethal, R545, R574, Delmas, R50, N12 into Allum Extension, Broadway, Kitchener, Bezuidenhout Street, Bertrams Road, Charlton Terrace, Saratoga Avenue, Wolmarans Street into Wanderers Street Taxi Rank. ALTERNATIVE ROUTE: Taxi Passengers and their personal effects from Wanderers Street Taxi Rank, Kitchener, Broadway, Allum Extension into N12, N4, R33, Voortrekker Street, Carolina, R33, R39 through the RSA/Swaziland border at Oshoek border post to Manzini Taxi Rank. Taxi Passengers and their personal effects from Manzini Taxi Rank, through the RSA/Swaziland border at Oshoek border post, into R39, R33, Carolina, Voortrekker Street, R33 into N4, N12 into Allum Extension, Broadway, Kitchener, Bezuidenhout Street, Bertrams Road, Charlton Terrace, Saratoga Avenue, Wolmarans Street into Wanderers Street Taxi Rank, Johannesburg.

O.P. 220325(2) MBOKANI N M I.N. 5411030212082 (3) Regions: Republic of South Africa/Swaziland (4) 9613 NGUBENI STREET KWA THEMA SPRINGS 1563(5) Renewal Permit(6) Permit: 298405/0 = 1 x 16 passenger Micro bus - PYJ583GP (7) 1. Taxi passengers and their personal effects from Wanderers Street Taxi Rank in Johannesburg, via Wolmarans Street, Saratoga Avenue, Bertrams Road, Bezuidenhout Street, Kitchener, Broadway, Allum Extension into N12, R50, R574, R545, Bethal, N17, Ermelo, N2 via Panbult to Piet Retief, R543, through the RSA/Swaziland border at Mahamba border post to Nhlangano Taxi Rank in Swaziland. 2. Taxi passengers and their personal effects from Nhlangano Taxi Rank in Swaziland, through the RSA/Swaziland border at Mahamba, into R543, Piet Retief, via Panbult N2, Ermelo, N17, Bethal, R545, R574, Delmas, R50, N12 into Allum Extension, Broadway, Kitchener, Bezuidenhout Street, Bertrams Road, Charlton Terrace and Saratoga Avenue, Wolmarans Street into Wanderers Street Taxi Rank in Johannesburg. ALTERNATIVE ROUTE: Taxi passengers and their personal effects from Wanderers Street Taxi Rank, via Kitchener Avenue, Broadway, Allum Extension into N12, N4, R33, via Voortrekker Street Carolina, R33, R39 through the RSA/Swaziland border at Oshoek/Ngwenya, to Manzini Taxi Rank, Swaziland. Taxi passengers and their personal effects from Manzini Taxi Rank, Swaziland, through the RSA/Swaziland border at Oshoek/Ngwenya border post, into R39, R33, via Voortrekker Street Carolina, into R33, N4, N12 via Allum Extension, Broadway, Kitchener Avenue to Wanderers Street Taxi Rank.

O.P. 220346(2) FUTURE COACHES & TOURS CC I.N. 954829423(3) Regions: Republic of South Africa - Tourism Transit (4) P O BOX 11382 ERASMUSKLOOF PRETORIA 0048(5) Renewal Permit(6) Permit: 271622/4 = 1 x 46 passenger Bus (Single Deck) - NGV082GP Permit: 271623/5 = 1 x 46 passenger Bus (Single Deck) - PPC351GP Permit: 271624/3 = 1 x 46 passenger Bus (Single Deck) - NGV081GP(7) Tourists and their personal effects. BOTSWANA: Tourists and their personal effects touring or transiting through the Republic of Botswana. 1. From a point within the Republic of South Africa touring or transiting the Republic of Botswana via the RSA/Botswana border at: a) Ramatlabama or: b) Kopfontein, c) Skilpadshek, d) Groblersbrug, e) Stockpoort and f) Pontdrift border posts. 2. From a point within the Republic of Botswana to a point within the Republic of South Africa via the Botswana/RSA border at: a) Pontdrift or: b) Martin's Drift, c) Parr's Halt, d) Tlokweng, e) Pioneers Gate and f) Ramatlabama border posts. LESOTHO: Tourists and their personal effects on tour into the Kingdom of Lesotho. 1. From a point within the Republic of South Africa touring the Kingdom of Lesotho via the RSA/Lesotho border at: a) Caledonspoort or: b) Ficksburg Bridge, c) Maseru Bridge, d) Van Rooyen's Gate and e) Qacha's Nek, f) Ramatseliso's Gate, g) Tele Bridge, h) Sephapu's Gate, i) Peka Bridge, j) Monontsa's Pass, k) Sani-Pass, 1) Ongeluksnek and m) Bushman's Nek border posts. 2. From a point within the Kingdom of Lesotho to a point within the Republic of South Africa via the Lesotho/RSA border at: a) Caledonspoort or: b) Maputsoe, c) Maseru Bridge, d) Makhaleng Bridge, e) Qacha's Nek, f) Ramatseliso's Gate, g) Tele Bridge, h) Sephapu's Gate, i) Peka Bridge, j) Monontsa's Pass, k) Sani-Pass 1) Ongeluksnek and m) Nkonkoana border posts. NAMIBIA: Tourists and their personal effects touring or transiting through the Republic of Namibia. 1. From a point within the Republic of South Africa touring or transiting the Republic of Namibia via the RSA/Namibia border at: a) Vioolsdrift or b) Onseepkans and c) Nakop border posts, or the RSA/Botswana border gate at d) Ramatlabama or: e) Skilpadshek, f) Kopfontein and g) Groblersbrug border posts, in transit or touring through the Republic of Botswana to the Botswana/Namibia border at: h) Buitepos or: i) Mohembo and j) Ngoma border posts. 2. From a point within the

Republic of Namibia to a point within the Republic of South Africa via the Namibia/RSA border at: a) Noordoewer or: b) Vicolsdrift and c) Ariamsvlei border posts, or the Namibia/Botswana border at: d) Buitepos, e) Mohembo and f) Ngoma border posts, touring or transiting through the Republic of Botswana to the Botswana/RSA border at: g) Ramatlabama or: h) Pioneers Gate, i) Tlokweng and j) Martin's Drift border posts, SWAZILAND: Tourists and their personal effects touring or transiting through the Kingdom of Swaziland. 1. From a point within the Republic of South Africa touring or transiting through the Kingdom of Swaziland via the RSA/Swaziland border at: a) Border Gate or: b) Jeppe's Reef, c) Josefsdal, d) Oshoek, e) Nerston, f) Houtkop q) Mahamba and h) Golela border posts or the Swaziland/Mozambique border at: i) Mhlumeni or j) Namaacha border post. 2. From a point within the Kingdom of Swaziland to a point within the Republic of South Africa via the Swaziland/RSA border at: a) Mananga or: b) Matsamo, c) Bulembu, d) Ngwenya, e) Sandlane, f) Sicunusa, g) Mahamba and h) Lavumisa border posts, or the Mozambique/Swaziland border at: i) Goba Fronteira or j) Lomahasha border posts. ZIMBABWE: Tourists and their personal effects on tour into or through Zimbabwe. 1. From a point situated within the Republic of South Africa touring or transiting the Republic of Zimbabwe via the RSA/Zimbabwe border at: a) Beit Bridge or the RSA/Botswana border post at: b) Ramatlabama or: c) Skilpadshek, d) Kopfontein, e) Groblersbrug, f) Stockpoort and g) Pontdrift border posts, touring or transiting through the Republic of Botswana to the Botswana/Zimbabwe border at: h) Kazungula or i) Plumtree border posts, or through the Zimbabwe/Mozambique border at: j) Mutare or: k) Mt Selinda, 1) Nyama-Panda border posts. 2. From a point within the Republic of Zimbabwe touring or transiting through the Republic of South Africa, via the Zimbabwe/RSA border at: a) Beit Bridge border post, or the Zimbabwe/Botswana border at: b) Plumtree or c) Kazungula border post, touring or transiting through the Republic of Botswana to the Botswana/RSA border at: d) Pontdrift or: e) Martin's Drift, f) Parr's Halt, g) Tlokweng, h) Pioneers Gate and i) Ramatlabama border posts, or the Zimbabwe/Mozambique border at: j) Machipanda or: k) Espungabera, 1) Cochemane border posts. MOZAMBIQUE: Tourists and their personal effects on tour into or through the Republic of Mozambique. 1. From a point within the Republic of South Africa touring or transiting through the Republic of Mozambique via the RSA/Mozambique border at: a) Lebombo border post, or the RSA/Swaziland border at: b) Golela or: c) Mahamba, d) Nerston, e) Oshoek, f) Josefsdal and g) Jeppe's Reef border post, touring or transiting through the Kingdom of Swaziland to the Swaziland/Mozambique border at: h) Lomahasha border post, or through the Mozambique/Zimbabwe border at: i) Mutare or j) Mt Selinda and k) Nyama-panda border posts. 2. From a point situated within the Republic of Mozambique to a point within the Republic of South Africa via the Mozambique/RSA border at: a) Ressano Garcia border post, or the Mozambique/Swaziland border at: b) Namaacha touring or transiting through the Kingdom of Swaziland to the Swaziland/RSA border at: c) Lavumisa or: d) Mahamba, e) Sandlane, f) Ngwenya, g) Bulembu and h) Matsamo border posts, or through the Mozambique/Zimbabwe border at: i) Mutare or: j) Espungabera and k) Cochemane border posts. ZAMBIA: Tourists and their personal effects on tour into and through the Republic of Zambia. 1. From a point within the Republic of South Africa touring or transiting within the Republic of Zambia via the RSA/Zimbabwe border at: a) Beit Bridge border post, touring or transiting through Zimbabwe to the Zimbabwe/Zambia border at: b) Chirundu or: c) Kariba, d) Kazungula and e) Victoria Falls border posts, or via the RSA/Botswana border at: f) Ramatlabama or: g) Skilpadshek, h) Kopfontein, i) Groblersbrug, j) Stockpoort and k) Pontdrift border posts, touring or transiting through the Republic of

Botswana to the Botswana/Zambia border at: 1) Kazungula, or through the Botswana/Zimbabwe border post at: m) Kazungula Road or: n) Padamatenga and o) Plumtree border posts. 2. From a point within the Republic of Zambia to a point within the Republic of South Africa via the Zambia/Zimbabwe border at: a) Chirundu border or: b) Siavonga, c) Livingstone and d) Kazungula border posts, in transit or touring through the Republic of Zimbabwe to the Zimbabwe/RSA border at: e) Beit Bridge border post, or in transit or touring through the Republic of Zimbabwe to the Zimbabwe/Botswana border at: f) Ramokawebana or: g) Padamatenga and h) Kazungula Road border post, in transit or touring through the Republic of Botswana to the Botswana/RSA border at: i) Pontdrift or: j) Martin's Drift, k) Parr's halt, 1) Tlokweng, m) Pioneers Gate and n) Ramatlabama or through the Zambia/Botswana border post at: o) Kazungula Ferry border posts. MALAWI: Tourists and their personal effects touring or transiting through the Republic of Malawi. 1. From a point within the Republic of South Africa to a point within the Republic of Malawi via the RSA/Zimbabwe border at: a) Beit Bridge border post in transit or touring through Zimbabwe to the Zimbabwe/Mozambique border at: b) Nyama-panda or: c) Mt Selinda, d) Mutare and e) Sango border posts, in transit or touring through Mozambique to the Mozambique/Malawi border at: f) Zobue or: g) Milange, h) Ulongwe and i) Mandimba border posts, or from a point within the RSA to the RSA/Mozambique border at: j) Lebombo border post touring or transiting through Mozambique to the Mozambique/Malawi border at: k) Zobue border post, or to the RSA/Swaziland border at: 1) Border Gate or: m) Jeppe's Reef, n) Josefsdal, o) Oshoek, p) Nerston q) Mahamba or r) Golela border posts touring or transiting through Swaziland to the Swaziland/Mozambique border at: s) Lomahasha or t) Goba Fronteira border posts in transit to the Mozambique/Malawi border at: u) Zobue border post. 2. From a point within the Republic of Malawi to a point within the Republic of South Africa via the Malawi/Mozambique border at: a) Mwanza border post, touring or transiting Mozambique to the Mozambique/RSA border at: b) Ressano Garcia border post, touring or transiting Mozambique to the Mozambique/Zimbabwe border at: c) Cochemane or: d) Chicualacuala, e) Espungabera and f) Machipanda border posts, touring or transiting Zimbabwe to the Zimbabwe/RSA border at: g) Beit Bridge border post or from Mwanza to the Mozambique/Swaziland border at: h) Lomahasha or i) Mhlumeni border posts, touring or transiting Swaziland to the Swaziland/RSA border at: j) Mananga or: k) Matsamo, 1) Bulembu, m) Ngwenya, n) Sandlane, o) Mahamba and p) Lavumisa border posts. NOTE: Subject to the condition that no scheduled intercity or inter-town services may be operated in terms of this permit.

O.P. 220348(2) FUTURE COACHES & TOURS CC I.N. 954829423(3) Regions: Republic of South Africa - Tourism Transit (4) P O BOX 11382 ERASMUSKLOOF PRETORIA 0048(5) Additional Vehicle(6) 3 x 46 passenger Bus (Single Deck) 1 x 16 passenger Bus (Single Deck) (7) Tourists and their personal effects. BOTSWANA: Tourists and their personal effects touring or transiting through the Republic of Botswana. 1. From a point within the Republic of South Africa touring or transiting the Republic of Botswana via the RSA/Botswana border at: a) Ramatlabama or: b) Kopfontein, c) Skilpadshek, d) Groblersbrug, e) Stockpoort and f) Pontdrift border posts. 2. From a point within the Republic of Botswana to a point within the Republic of South Africa via the Botswana/RSA border at: a) Pontdrift or: b) Martin's Drift, c) Parr's Halt, d) Tlokweng, e) Pioneers Gate and f) Ramatlabama border posts. LESOTHO: Tourists and their personal effects on tour into the Kingdom of Lesotho. 1. From a point within the Republic of South Africa touring the Kingdom of Lesotho via the RSA/Lesotho border at: a) Caledonspoort or: b) Ficksburg Bridge, c) Maseru Bridge, d) Van

Rooyen's Gate and e) Qacha's Nek, f) Ramatseliso's Gate, g) Tele Bridge, h) Sephapu's Gate, i) Peka Bridge, j) Monontsa's Pass, k) Sani-Pass, 1) Ongeluksnek and m) Bushman's Nek border posts. 2. From a point within the Kingdom of Lesotho to a point within the Republic of South Africa via the Lesotho/RSA border at: a) Caledonspoort or: b) Maputsoe, c) Maseru Bridge, d) Makhaleng Bridge, e) Qacha's Nek, f) Ramatseliso's Gate, g) Tele Bridge, h) Sephapu's Gate, i) Peka Bridge, j) Monontsa's Pass, k) Sani-Pass 1) Ongeluksnek and m) Nkonkoana border posts. NAMIBIA: Tourists and their personal effects touring or transiting through the Republic of Namibia. 1. From a point within the Republic of South Africa touring or transiting the Republic of Namibia via the RSA/Namibia border at: a) Vioolsdrift or b) Onseepkans and c) Nakop border posts, or the RSA/Botswana border gate at d) Ramatlabama or: e) Skilpadshek, f) Kopfontein and g) Groblersbrug border posts, in transit or touring through the Republic of Botswana to the Botswana/Namibia border at: h) Buitepos or: i) Mohembo and j) Ngoma border posts. 2. From a point within the Republic of Namibia to a point within the Republic of South Africa via the Namibia/RSA border at: a) Noordoewer or: b) Vioolsdrift and c) Ariamsvlei border posts, or the Namibia/Botswana border at: d) Buitepos, e) Mohembo and f) Ngoma border posts, touring or transiting through the Republic of Botswana to the Botswana/RSA border at: g) Ramatlabama or: h) Pioneers Gate, i) Tlokweng and j) Martin's Drift border posts. SWAZILAND: Tourists and their personal effects touring or transiting through the Kingdom of Swaziland. 1. From a point within the Republic of South Africa touring or transiting through the Kingdom of Swaziland via the RSA/Swaziland border at: a) Border Gate or: b) Jeppe's Reef, c) Josefsdal, d) Oshoek, e) Nerston, f) Houtkop q) Mahamba and h) Golela border posts or the Swaziland/Mozambique border at: i) Mhlumeni or j) Namaacha border post. 2. From a point within the Kingdom of Swaziland to a point within the Republic of South Africa via the Swaziland/RSA border at: a) Mananga or: b) Matsamo, c) Bulembu, d) Ngwenya, e) Sandlane, f) Sicunusa, g) Mahamba and h) Lavumisa border posts, or the Mozambique/Swaziland border at: i) Goba Fronteira or j) Lomahasha border posts. ZIMBABWE: Tourists and their personal effects on tour into or through Zimbabwe. 1. From \* a point situated within the Republic of South Africa touring or transiting the Republic of Zimbabwe via the RSA/Zimbabwe border at: a) Beit Bridge or the RSA/Botswana border post at: b) Ramatlabama or: c) Skilpadshek, d) Kopfontein, e) Groblersbrug, f) Stockpoort and g) Pontdrift border posts, touring or transiting through the Republic of Botswana to the Botswana/Zimbabwe border at: h) Kazungula or i) Plumtree border posts, or through the Zimbabwe/Mozambique border at: j) Mutare or: k) Mt Selinda, 1) Nyama-Panda border posts. 2. From a point within the Republic of Zimbabwe touring or transiting through the Republic of South Africa, via the Zimbabwe/RSA border at: a) Beit Bridge border post, or the Zimbabwe/Botswana border at: b) Plumtree or c) Kazungula border post, touring or transiting through the Republic of Botswana to the Botswana/RSA border at: d) Pontdrift or: e) Martin's Drift, f) Parr's Halt, g) Tlokweng, h) Pioneers Gate and i) Ramatlabama border posts, or the Zimbabwe/Mozambique border at: j) Machipanda or: k) Espungabera, l) Cochemane border posts. MOZAMBIQUE: Tourists and their personal effects on tour into or through the Republic of Mozambique. 1. From a point within the Republic of South Africa touring or transiting through the Republic of Mozambique via the RSA/Mozambique border at: a) Lebombo border post, or the RSA/Swaziland border at: b) Golela or: c) Mahamba, d) Nerston, e) Oshoek, f) Josefsdal and g) Jeppe's Reef border post, touring or transiting through the Kingdom of Swaziland to the Swaziland/Mozambique border at: h) Lomahasha border post, or through the Mozambique/Zimbabwe border at: i) Mutare or j) Mt Selinda and k)

Nyama-panda border posts. 2. From a point situated within the Republic of Mozambique to a point within the Republic of South Africa via the Mozambique/RSA border at: a) Ressano Garcia border post, or the Mozambique/Swaziland border at: b) Namaacha touring or transiting through the Kingdom of Swaziland to the Swaziland/RSA border at: c) Lavumisa or: d) Mahamba, e) Sandlane, f) Ngwenya, g) Bulembu and h) Matsamo border posts, or through the Mozambique/Zimbabwe border at: i) Mutare or: j) Espungabera and k) Cochemane border posts. ZAMBIA: Tourists and their personal effects on tour into and through the Republic of Zambia. 1. From a point within the Republic of South Africa touring or transiting within the Republic of Zambia via the RSA/Zimbabwe border at: a) Beit Bridge border post, touring or transiting through Zimbabwe to the Zimbabwe/Zambia border at: b) Chirundu or: c) Kariba, d) Kazungula and e) Victoria Falls border posts, or via the RSA/Botswana border at: f) Ramatlabama or: g) Skilpadshek, h) Kopfontein, i) Groblersbrug, j) Stockpoort and k) Pontdrift border posts, touring or transiting through the Republic of Botswana to the Botswana/Zambia border at: 1) Kazungula, or through the Botswana/Zimbabwe border post at: m) Kazungula Road or: n) Padamatenga and o) Plumtree border posts. 2. From a point within the Republic of Zambia to a point within the Republic of South Africa via the Zambia/Zimbabwe border at: a) Chirundu border or: b) Siavonga, c) Livingstone and d) Kazungula border posts, in transit or touring through the Republic of Zimbabwe to the Zimbabwe/RSA border at: e) Beit Bridge border post, or in transit or touring through the Republic of Zimbabwe to the Zimbabwe/Botswana border at: f) Ramokawebana or: g) Padamatenga and h) Kazungula Road border post, in transit or touring through the Republic of Botswana to the Botswana/RSA border at: i) Pontdrift or: j) Martin's Drift, k) Parr's halt, 1) Tlokweng, m) Pioneers Gate and n) Ramatlabama or through the Zambia/Botswana border post at: o) Kazungula Ferry border posts. MALAWI: Tourists and their personal effects touring or transiting through the Republic of Malawi. 1. From a point within the Republic of South Africa to a point within the Republic of Malawi via the RSA/Zimbabwe border at: a) Beit Bridge border post in transit or touring through Zimbabwe to the Zimbabwe/Mozambique border at: b) Nyama-panda or: c) Mt Selinda, d) Mutare and e) Sango border posts, in transit or touring through Mozambique to the Mozambique/Malawi border at: f) Zobue or: g) Milange, h) Ulongwe and i) Mandimba border posts, or from a point within the RSA to the RSA/Mozambique border at: j) Lebombo border post touring or transiting through Mozambique to the Mozambique/Malawi border at: k) Zobue border post, or to the RSA/Swaziland border at: 1) Border Gate or: m) Jeppe's Reef, n) Josefsdal, o) Oshoek, p) Nerston q) Mahamba or r) Golela border posts touring or transiting through Swaziland to the Swaziland/Mozambique border at: s) Lomahasha or t) Goba Fronteira border posts in transit to the Mozambique/Malawi border at: u) Zobue border post. 2. From a point within the Republic of Malawi to a point within the Republic of South Africa via the Malawi/Mozambique border at: a) Mwanza border post, touring or transiting Mozambique to the Mozambique/RSA border at: b) Ressano Garcia border post, touring or transiting Mozambique to the Mozambique/Zimbabwe border at: c) Cochemane or: d) Chicualacuala, e) Espungabera and f) Machipanda border posts, touring or transiting Zimbabwe to the Zimbabwe/RSA border at: g) Beit Bridge border post or from Mwanza to the Mozambique/Swaziland border at: h) Lomahasha or i) Mhlumeni border posts, touring or transiting Swaziland to the Swaziland/RSA border at: j) Mananga or: k) Matsamo, 1) Bulembu, m) Ngwenya, n) Sandlane, o) Mahamba and p) Lavumisa border posts. NOTE: Subject to the condition that no scheduled intercity or inter-town services may be operated in terms of this permit.

- O.P. 220354(2) LONG WHARF INVESTMENTS (PTY) LTD T/A THABA TRANS I.N. 200202752307 (3) Regions: Republic of South Africa/Swaziland (4) P O BOS 2476 THABAZIMBI 0380 (5) New Permit (6) 1 x 65 passenger Bus (Single Deck) (7) Mineworkers from Amandelbult to the RSA/Swaziland border at Oshoek border post to Mbabane, Manzini, Mpaka and Siteki and return via the same route in reverse. Time Table: Depart on Fridays from Amandelbult at 14H30. Return on Sundays from Siteki at 13H00.
- O.P. 220355(2) LONG WHARF INVESTMENTS (PTY) LTD T/A THABA TRANS I.N. 200202752307 (3) Regions: Republic of South Africa/Botswana (4) P O BOS 2476 THABAZIMBI 0380(5) New Permit(6) 1 x 65 passenger Bus (Single Deck)(7) 1. Mineworkers from Northam Platinum Mine to the RSA/Botswana border at Derdepoort to Gaborone and Thamaga and return via the same route in reverse. 2. Time Table: Depart on Fridays from Northam Platinum Mine at 14H30. Return on Sundays from Thamaga at 13H00
- O.P. 220532(2) MASINGA K I.N. 4606155439086 (3) Regions: Republic of South Africa/Mozambique (4) C/O TOPSTAR TAXI ORGANISATION P.O.BOX 5763 NELSPRUIT 1200(5) Renewal Permit(6) Permit: 140011/4 = 1 x 16 passenger Micro bus CGB443MP (7) 1. Taxi passengers and their personal effects from Nelspruit Plaza Taxi Rank via Kaapmuiden, Malelane and Hectorspruit through the RSA/Mozambique border at Lebombo border post to Maputo Taxi Rank and return via the same route in reverse.
- O.P. 220555(2) INDABA EXPLORATIONS CC I.N. 995412323(3) Regions: Republic of South Africa - Tourism Transit (4) NO 4 AMPARO INDUSTRIAL PARK BRIDGE ROAD PLANKENBURG STELLENBOSCH 7600(5) Renewal Permit(6) Permit:  $212190/1 = 1 \times 27$  passenger Bus (Single Deck) - CL37714 Permit:  $212189/1 = 1 \times 27$  passenger Bus (Single Deck) - CL35813 (7) BOTSWANA: Tourists and their personal effects touring or transiting through the Republic of Botswana. 1. From a point within the Republic of South Africa touring or transiting the Republic of Botswana via the RSA/Botswana border at: a) Ramatlabama or: b) Kopfontein, c) Skilpadshek, d) Groblersbrug, e) Stockpoort and f) Pontdrift border posts. 2. From a point within the Republic of Botswana to a point within the Republic of South Africa via the Botswana/RSA border at: a) Pontdrift or: b) Martin's Drift, c) Parr's Halt, d) Tlokweng, e) Pioneers Gate and f) Ramatlabama border posts. LESOTHO: Tourists and their personal effects on tour into the Kingdom of Lesotho. 1. From a point within the Republic of South Africa touring the Kingdom of Lesotho via the RSA/Lesotho border at: a) Caledonspoort or: b) Ficksburg Bridge, c) Maseru Bridge, d) Van Rooyen's Gate and e) Qacha's Nek, f) Ramatseliso's Gate, g) Tele Bridge, h) Sephapu's Gate, i) Peka Bridge, j) Monontsa's Pass, k) Sani-Pass, 1) Ongeluksnek and m) Bushman's Nek border posts. 2. From a point within the Kingdom of Lesotho to a point within the Republic of South Africa via the Lesotho/RSA border at: a) Caledonspoort or: b) Maputsoe, c) Maseru Bridge, d) Makhaleng Bridge, e) Qacha's Nek, f) Ramatseliso's Gate, g) Tele Bridge, h) Sephapu's Gate, i) Peka Bridge, j) Monontsa's Pass, k) Sani-Pass 1) Ongeluksnek and m) Nkonkoana border posts. NAMIBIA: Tourists and their personal effects touring or transiting through the Republic of Namibia. 1. From a point within the Republic of South Africa touring or transiting the Republic of Namibia via the RSA/Namibia border at: a) Vioolsdrift or b) Onseepkans and c) Nakop border posts, or the RSA/Botswana border gate at d) Ramatlabama or: e) Skilpadshek, f) Kopfontein and g) Groblersbrug border posts, in transit or touring through the Republic of Botswana to the Botswana/Namibia border at: h) Buitepos or: i)

Mohembo and j) Ngoma border posts. 2. From a point within the Republic of Namibia to a point within the Republic of South Africa via the Namibia/RSA border at: a) Noordoewer or: b) Vioolsdrift and c) Ariamsvlei border posts, or the Namibia/Botswana border at: d) Buitepos, e) Mohembo and f) Ngoma border posts, touring or transiting through the Republic of Botswana to the Botswana/RSA border at: q) Ramatlabama or: h) Pioneers Gate, i) Tlokweng and j) Martin's Drift border posts. SWAZILAND: Tourists and their personal effects touring or transiting through the Kingdom of Swaziland. 1. From a point within the Republic of South Africa touring or transiting through the Kingdom of Swaziland via the RSA/Swaziland border at: a) Border Gate or: b) Jeppe's Reef, c) Josefsdal, d) Oshoek, e) Nerston, f) Houtkop q) Mahamba and h) Golela border posts or the Swaziland/Mozambique border at: i) Mhlumeni or j) Namaacha border post. 2. From a point within the Kingdom of Swaziland to a point within the Republic of South Africa via the Swaziland/RSA border at: a) Mananga or: b) Matsamo, c) Bulembu, d) Ngwenya, e) Sandlane, f) Sicunusa, g) Mahamba and h) Lavumisa border posts, or the Mozambique/Swaziland border at: i) Goba Fronteira or j) Lomahasha border posts. ZIMBABWE: Tourists and their personal effects on tour into or through Zimbabwe. 1. From a point situated within the Republic of South Africa touring or transiting the Republic of Zimbabwe via the RSA/Zimbabwe border at: a) Beit Bridge or the RSA/Botswana border post at: b) Ramatlabama or: c) Skilpadshek, d) Kopfontein, e) Groblersbrug, f) Stockpoort and g) Pontdrift border posts, touring or transiting through the Republic of Botswana to the Botswana/Zimbabwe border at: h) Kazungula or i) Plumtree border posts, or through the Zimbabwe/Mozambique border at: j) Mutare or: k) Mt Selinda, 1) Nyama-Panda border posts. 2. From a point within the Republic of Zimbabwe touring or transiting through the Republic of South Africa, via the Zimbabwe/RSA border at: a) Beit Bridge border post, or the Zimbabwe/Botswana border at: b) Plumtree or c) Kazungula border post, touring or transiting through the Republic of Botswana to the Botswana/RSA border at: d) Pontdrift or: e) Martin's Drift, f) Parr's Halt, g) Tlokweng, h) Pioneers Gate and i) Ramatlabama border posts, or the Zimbabwe/Mozambique border at: j) Machipanda or: k) Espungabera, 1) Cochemane border posts. MOZAMBIQUE: Tourists and their personal effects on tour into or through the Republic of Mozambique. 1. From a point within the Republic of South Africa touring or transiting through the Republic of Mozambique via the RSA/Mozambique border at: a) Lebombo border post, or the RSA/Swaziland border at: b) Golela or: c) Mahamba, d) Nerston, e) Oshoek, f) Josefsdal and g) Jeppe's Reef border post, touring or transiting through the Kingdom of Swaziland to the Swaziland/Mozambique border at: h) Lomahasha border post, or through the Mozambique/Zimbabwe border at: i) Mutare or j) Mt Selinda and k) Nyama-panda border posts. 2. From a point situated within the Republic of Mozambique to a point within the Republic of South Africa via the Mozambique/RSA border at: a) Ressano Garcia border post, or the Mozambique/Swaziland border at: b) Namaacha touring or transiting through the Kingdom of Swaziland to the Swaziland/RSA border at: c) Lavumisa or: d) Mahamba, e) Sandlane, f) Ngwenya, g) Bulembu and h) Matsamo border posts, or through the Mozambique/Zimbabwe border at: i) Mutare or: j) Espungabera and k) Cochemane border posts. ZAMBIA: Tourists and their personal effects on tour into and through the Republic of Zambia. 1. From a point within the Republic of South Africa touring or transiting within the Republic of Zambia via the RSA/Zimbabwe border at: a) Beit Bridge border post, touring or transiting through Zimbabwe to the Zimbabwe/Zambia border at: b) Chirundu or: c) Kariba, d) Kazungula and e) Victoria Falls border posts, or via the RSA/Botswana border at: f) Ramatlabama or: g) Skilpadshek, h) Kopfontein, i) Groblersbrug, j) Stockpoort and k)

Pontdrift border posts, touring or transiting through the Republic of Botswana to the Botswana/Zambia border at: 1) Kazungula, or through the Botswana/Zimbabwe border post at: m) Kazungula Road or: n) Padamatenga and o) Plumtree border posts. 2. From a point within the Republic of Zambia to a point within the Republic of South Africa via the Zambia/Zimbabwe border at: a) Chirundu border or: b) Siavonga, c) Livingstone and d) Kazungula border posts, in transit or touring through the Republic of Zimbabwe to the Zimbabwe/RSA border at: e) Beit Bridge border post, or in transit or touring through the Republic of Zimbabwe to the Zimbabwe/Botswana border at: f) Ramokawebana or: g) Padamatenga and h) Kazungula Road border post, in transit or touring through the Republic of Botswana to the Botswana/RSA border at: i) Pontdrift or: j) Martin's Drift, k) Parr's halt, 1) Tlokweng, m) Pioneers Gate and n) Ramatlabama or through the Zambia/Botswana border post at: o) Kazungula Ferry border posts. MALAWI: Tourists and their personal effects touring or transiting through the Republic of Malawi. 1. From a point within the Republic of South Africa to a point within the Republic of Malawi via the RSA/Zimbabwe border at: a) Beit Bridge border post in transit or touring through Zimbabwe to the Zimbabwe/Mozambique border at: b) Nyama-panda or: c) Mt Selinda, d) Mutare and e) Sango border posts, in transit or touring through Mozambique to the Mozambique/Malawi border at: f) Zobue or: g) Milange, h) Ulongwe and i) Mandimba border posts, or from a point within the RSA to the RSA/Mozambique border at: j) Lebombo border post touring or transiting through Mozambique to the Mozambique/Malawi border at: k) Zobue border post, or to the RSA/Swaziland border at: 1) Border Gate or: m) Jeppe's Reef, n) Josefsdal, o) Oshoek, p) Nerston q) Mahamba or r) Golela border posts touring or transiting through Swaziland to the Swaziland/Mozambique border at: s) Lomahasha or t) Goba Fronteira border posts in transit to the Mozambique/Malawi border at: u) Zobue border post. 2. From a point within the Republic of Malawi to a point within the Republic of South Africa via the Malawi/Mozambique border at: a) Mwanza border post, touring or transiting Mozambique to the Mozambique/RSA border at: b) Ressano Garcia border post, touring or transiting Mozambique to the Mozambique/Zimbabwe border at: c) Cochemane or: d) Chicualacuala, e) Espungabera and f) Machipanda border posts, touring or transiting Zimbabwe to the Zimbabwe/RSA border at: g) Beit Bridge border post or from Mwanza to the Mozambique/Swaziland border at: h) Lomahasha or i) Mhlumeni border posts, touring or transiting Swaziland to the Swaziland/RSA border at: j) Mananga or: k) Matsamo, 1) Bulembu, m) Ngwenya, n) Sandlane, o) Mahamba and p) Lavumisa border posts. NOTE: Subject to the condition that no scheduled intercity or inter-town services may be operated in terms of this permit.

O.P. 220657(2) DE BEER DCH T/A U M AFRICA TOURS AND SAFARIS I.N. 6105155083083 (3) Regions: Republic of South Africa - Tourism Transit (4) 53 PYRACANTHA STREET HELDERVUE SOMERSET WEST 7130(5) Renewal Permit (6) Permit: 265120/0 = 1 x 22 passenger Bus (Single - CEO1865(7) lTourists and their personal effects. BOTSWANA: Tourists and their personal effects touring or transiting through the Republic of Botswana. 1. From a point within the Republic of South Africa touring or transiting the Republic of Botswana via the RSA/Botswana border at: a) Ramatlabama or: b) Kopfontein, c) Skilpadshek, d) Groblersbrug, e) Stockpoort and f) Pontdrift border posts. 2. From a point within the Republic of Botswana to a point within the Republic of South Africa via the Botswana/RSA border at: a) Pontdrift or: b) Martin's Drift, c) Parr's Halt, d) Tlokweng, e) Pioneers Gate and f) Ramatlabama border posts. LESOTHO: Tourists and their personal effects on tour into the Kingdom of Lesotho. 1. From a point within the Republic of South Africa touring the Kingdom of

Lesotho via the RSA/Lesotho border at: a) Caledonspoort or: b) Ficksburg Bridge, c) Maseru Bridge, d) Van Rooyen's Gate and e) Qacha's Nek, f) Ramatseliso's Gate, g) Tele Bridge, h) Sephapu's Gate, i) Peka Bridge, j) Monontsa's Pass, k) Sani-Pass, 1) Ongeluksnek and m) Bushman's Nek border posts. 2. From a point within the Kingdom of Lesotho to a point within the Republic of South Africa via the Lesotho/RSA border at: a) Caledonspoort or: b) Maputsoe, c) Maseru Bridge, d) Makhaleng Bridge, e) Qacha's Nek, f) Ramatseliso's Gate, g) Tele Bridge, h) Sephapu's Gate, i) Peka Bridge, j) Monontsa's Pass, k) Sani-Pass 1) Ongeluksnek and m) Nkonkoana border posts. NAMIBIA: Tourists and their personal effects touring or transiting through the Republic of Namibia. 1. From a point within the Republic of South Africa touring or transiting the Republic of Namibia via the RSA/Namibia border at: a) Vioolsdrift or b) Onseepkans and c) Nakop border posts, or the RSA/Botswana border gate at d) Ramatlabama or: e) Skilpadshek, f) Kopfontein and g) Groblersbrug border posts, in transit or touring through the Republic of Botswana to the Botswana/Namibia border at: h) Buitepos or: i) Mohembo and j) Ngoma border posts. 2. From a point within the Republic of Namibia to a point within the Republic of South Africa via the Namibia/RSA border at: a) Noordoewer or: b) Vioolsdrift and c) Ariamsvlei border posts, or the Namibia/Botswana border at: d) Buitepos, e) Mohembo and f) Ngoma border posts, touring or transiting through the Republic of Botswana to the Botswana/RSA border at: g) Ramatlabama or: h) Pioneers Gate, i) Tlokweng and j) Martin's Drift border posts. SWAZILAND: Tourists and their personal effects touring or transiting through the Kingdom of Swaziland. 1. From a point within the Republic of South Africa touring or transiting through the Kingdom of Swaziland via the RSA/Swaziland border at: a) Border Gate or: b) Jeppe's Reef, c) Josefsdal, d) Oshoek, e) Nerston, f) Houtkop g) Mahamba and h) Golela border posts or the Swaziland/Mozambique border at: i) Mhlumeni or j) Namaacha border post. 2. From a point within the Kingdom of Swaziland to a point within the Republic of South Africa via the Swaziland/RSA border at: a) Mananga or: b) Matsamo, c) Bulembu, d) Ngwenya, e) Sandlane, f) Sicunusa, g) Mahamba and h) Lavumisa border posts, or the Mozambique/Swaziland border at: i) Goba Fronteira or j) Lomahasha border posts. ZIMBABWE: Tourists and their personal effects on tour into or through Zimbabwe. 1. From a point situated within the Republic of South Africa touring or transiting the Republic of Zimbabwe via the RSA/Zimbabwe border at: a) Beit Bridge or the RSA/Botswana border post at: b) Ramatlabama or: c) Skilpadshek, d) Kopfontein, e) Groblersbrug, f) Stockpoort and g) Pontdrift border posts, touring or transiting through the Republic of Botswana to the Botswana/Zimbabwe border at: h) Kazungula or i) Plumtree border posts, or through the Zimbabwe/Mozambique border at: j) Mutare or: k) Mt Selinda, l) Nyama-Panda border posts. 2. From a point within the Republic of Zimbabwe touring or transiting through the Republic of South Africa, via the Zimbabwe/RSA border at: a) Beit Bridge border post, or the Zimbabwe/Botswana border at: b) Plumtree or c) Kazungula border post, touring or transiting through the Republic of Botswana to the Botswana/RSA border at: d) Pontdrift or: e) Martin's Drift, f) Parr's Halt, g) Tlokweng, h) Pioneers Gate and i) Ramatlabama border posts, or the Zimbabwe/Mozambique border at: j) Machipanda or: k) Espungabera, 1) Cochemane border posts. MOZAMBIQUE: Tourists and their personal effects on tour into or through the Republic of Mozambique. 1. From a point within the Republic of South Africa touring or transiting through the Republic of Mozambique via the RSA/Mozambique border at: a) Lebombo border post, or the RSA/Swaziland border at: b) Golela or: c) Mahamba, d) Nerston, e) Oshoek, f) Josefsdal and g) Jeppe's Reef border post, touring or transiting through the Kingdom of Swaziland to the

and the second s

Swaziland/Mozambique border at: h) Lomahasha border post, or through the Mozambique/Zimbabwe border at: i) Mutare or j) Mt Selinda and k) Nyama-panda border posts. 2. From a point situated within the Republic of Mozambique to a point within the Republic of South Africa via the Mozambique/RSA border at: a) Ressano Garcia border post, or the Mozambique/Swaziland border at: b) Namaacha touring or transiting through the Kingdom of Swaziland to the Swaziland/RSA border at: c) Lavumisa or: d) Mahamba, e) Sandlane, f) Ngwenya, g) Bulembu and h) Matsamo border posts, or through the Mozambique/Zimbabwe border at: i) Mutare or: j) Espungabera and k) Cochemane border posts. ZAMBIA: Tourists and their personal effects on tour into and through the Republic of Zambia, 1. From a point within the Republic of South Africa touring or transiting within the Republic of Zambia via the RSA/Zimbabwe border at: a) Beit Bridge border post, touring or transiting through Zimbabwe to the Zimbabwe/Zambia border at: b) Chirundu or: c) Kariba, d) Kazungula and e) Victoria Falls border posts, or via the RSA/Botswana border at: f) Ramatlabama or: g) Skilpadshek, h) Kopfontein, i) Groblersbrug, j) Stockpoort and k) Pontdrift border posts, touring or transiting through the Republic of Botswana to the Botswana/Zambia border at: 1) Kazungula, or through the Botswana/Zimbabwe border post at: m) Kazungula Road or: n) Padamatenga and o) Plumtree border posts. 2. From a point within the Republic of Zambia to a point within the Republic of South Africa via the Zambia/Zimbabwe border at: a) Chirundu border or: b) Siavonga, c) Livingstone and d) Kazungula border posts, in transit or touring through the Republic of Zimbabwe to the Zimbabwe/RSA border at: e) Beit Bridge border post, or in transit or touring through the Republic of Zimbabwe to the Zimbabwe/Botswana border at: f) Ramokawebana or: g) Padamatenga and h) Kazungula Road border post, in transit or touring through the Republic of Botswana to the Botswana/RSA border at: i) Pontdrift or: j) Martin's Drift, k) Parr's halt, 1) Tlokweng, m) Pioneers Gate and n) Ramatlabama or through the Zambia/Botswana border post at: o) Kazungula Ferry border posts. MALAWI: Tourists and their personal effects touring or transiting through the Republic of Malawi. 1. From a point within the Republic of South Africa to a point within the Republic of Malawi via the RSA/Zimbabwe border at: a) Beit Bridge border post in transit or touring through Zimbabwe to the Zimbabwe/Mozambique border at: b) Nyama-panda or: c) Mt Selinda, d) Mutare and e) Sango border posts, in transit or touring through Mozambique to the Mozambique/Malawi border at: f) Zobue or: g) Milange, h) Ulongwe and i) Mandimba border posts, or from a point within the RSA to the RSA/Mozambique border at: j) Lebombo border post touring or transiting through Mozambique to the Mozambique/Malawi border at: k) Zobue border post, or to the RSA/Swaziland border at: 1) Border Gate or: m) Jeppe's Reef, n) Josefsdal, o) Oshoek, p) Nerston q) Mahamba or r) Golela border posts touring or transiting through Swaziland to the Swaziland/Mozambique border at: s) Lomahasha or t) Goba Fronteira border posts in transit to the Mozambique/Malawi border at: u) Zobue border post. 2. From a point within the Republic of Malawi to a point within the Republic of South Africa via the Malawi/Mozambique border at: a) Mwanza border post, touring or transiting Mozambique to the Mozambique/RSA border at: b) Ressano Garcia border post, touring or transiting Mozambique to the Mozambique/Zimbabwe border at: c) Cochemane or: d) Chicualacuala, e) Espungabera and f) Machipanda border posts, touring or transiting Zimbabwe to the Zimbabwe/RSA border at: g) Beit Bridge border post or from Mwanza to the Mozambique/Swaziland border at: h) Lomahasha or i) Mhlumeni border posts, touring or transiting Swaziland to the Swaziland/RSA border at: j) Mananga or: k) Matsamo, 1) Bulembu, m) Ngwenya, n) Sandlane, o) Mahamba and p) Lavumisa border posts. NOTE: Subject to the condition that no scheduled intercity or inter-town services may be operated in terms of this permit.

## GOODWOOD

Address to which representations must be submitted: The Secretary, Local Road Transportation Board, Private Bag X8, Goodwood, 7460, and the respective applicant.

Adres waarheen vertoë gerig moet word: Die Sekretaris, Plaaslike Padvervoerraad, Privaat Sak X8, Goodwood, 7460, en die betrokke applikant.

Full particulars in respect of each application are open to inspection at the Local Road Transportation Board's Office, 5 Magnolia, Valencia Park, 1201.

Volle besonderhede ten opsigte van elke aansoek lê ter insae by die Plaaslike Padvervoerraad se Kantoor, Magnolia 5, Valencia Park, 1201.

FROM/VAN: 2004-09-10

FROM/VAN: N195

TO/TOT:

2004-09-10

TO/TOT:

N105

OP.1520980. (2) SCHEIBE ROGER MARTIN RM ID NO 4403045031087. (3) DISTRICT: CAPE TOWN. POSTAL ADDRESS: 4 MOUNT PLEASANT ROAD, NEWLANDS, CAPE TOWN, 7700. (4) ADD AUTH. (INC PASS 4-8), PERMIT NO. 1514011/3 FROM SCHEIBE ROGER MARTIN RM (8 X PASSENGERS, DISTRICT: CAPE TOWN). (5) 1 X 8 PASSENGERS. (6) THE CONVEYANCE OF OTHER. (7) AUTHORITY: Permit No. 1514011/3
PERSONS ATTENDING WEDDINGS, MATRIC DANCES, FUNERALS - FROM PICK UP POINTS WITHIN A RADIUS OF 40 KM OF 4 MOUNT PLEASANT ROAD, NEWLANDS, CAPE TOWN TO POINTS SITUATED WITHIN A RADIUS OF 60 KM OF NEWLANDS AND RETURN SUBJECT TO THE CONDITION THAT THE CONVEYANCE OF SUCH A PARTY MAY ONLY BE UNDERTAKEN IF THE SAME PARTY UNDERTAKES THE FORWARD AND RETURN JOURNEY AS A UNIT.

OP.1530746. (2) TYANTSI JULY MONTYI JM ID NO 6002265741082. (3) DISTRICT: WYNBERG. POSTAL ADDRESS: 11 PEAR CIRCLE, TEMBANI, KHAYELITSHA, 7784 C/O CATA - SEAWATER BALA STREET 193, NYANGA, 7750. (4) NEW APPLICATION(PERMIT HOLDER). (5) 1 X 15 PASSENGERS. (6) THE CONVEYANCE OF TAXI PASSENGERS. (7) AUTHORITY: 14 NYANGA - KILLARNEY THE CONVEYANCE OF

FROM TAXI RANK AT NYANGA, RIGHT INTO EMMS DRIVE, RIGHT INTO SITHANDATHU STREET, LEFT INTO NTLANGANO STREET INTO BORCHARDS QUARRY ROAD, LEFT ONTO N2, RIGHT INTO VANGUARD DRIVE, LEFT AT OFF-RAMP TO BOSMANSDAM ROAD, PROCEEI ALONG BOSMANSDAM ROAD, RIGHT INTO MONTAGU DRIVE, RIGHT AT KOEBERG ROAD, LEFT INTO BLAAUWBERG ROAD, RIGHT INTO MARINE DRIVE TO BLUE PETER HOTEL, BLAAUWBERG, PROCEED ALONG MARINE DRIVE TO MELKBOSSTRAND, PROCEED OVER THE R27, WEST COAST ROAD TO N7, RIGHT INTO N7, ALONG N7 TO POTSDAM ROAD, RIGHT INTO POTSDAM ROAD, ALONG POTSDAM ROAD TO TAXI RANK AT KILLARNEY AND RETURN ALONG THE SAME ROUTE.

FROM TAXI RANK AT NYANGA, RIGHT INTO EMMS DRIVE, LEFT INTO TERMINUS ROAD, RIGHT INTO NY78, LEFT INTO NY5, RIGHT INTO NY6, LEFT INTO NY108, INTO KLIPFONTEIN ROAD, LEFT INTO OLD KLIPFONTEIN ROAD TO TAXI RANK AT ATHLONE RAILWAY STATION ATHLONE AND RETURN ALONG THE SAME ROUTE. 16 NYANGA - MOWBRAY

FROM TAXI RANK AT NYANGA, RIGHT INTO EMMS DRIVE, LEFT INTO TERMINUS ROAD, RIGHT INTO NY78, LEFT INTO NY5, RIGHT INTO NY6, LEFT INTO NY108, INTO KLIPFONTEIN ROAD WHICH BECOMES DURBAN ROAD TO TAXI RANK AT THE EASTERN SIDE OF MOWBRAY RAILWAY STATION MOWBRAY AND RETURN ALONG THE SAME ROUTE.

17 NYANGA - CAPE TOWN

FROM TAXI RANK AT NYANGA, RIGHT INTO EMMS DRIVE, RIGHT INTO SITHANDATHU STREET, LEFT INTO NTLANGANO STREET, INTO BORCHARDS QUARRY ROAD, LEFT ONTO N2, WHICH BECOMES SETTLERS WAY, EASTERN BOULEVARD, LEFT INTO OSWALD PIROW ROAD, RIGHT INTO TOP DECK, CAPE TOWN RAILWAY STATION AND RETURN ALONG THE SAME ROUTE. C13 NYANGA - SEA POINT

FROM TAXI RANK AT NYANGA, RIGHT INTO EMMS DRIVE, RIGHT INTO SITHANDATHU STREET, LEFT INTO NTLANGANO STREET, LEFT INTO TERMINUS ROAD, INTO BORCHARDS QUARRY ROAD, LEFT ONTO N2, ALONG N2 WHICH BECOMES SETTLERS WAY, EASTERN BOULEVARD, LEFT INTO OSWALD PIROW ROAD, RIGHT INTO TOP DECK, CAPE TOWN RAILWAY STATION OFF LOADING ONLY, LEFT INTO OSWALD PIROW ROAD, LEFT INTO HERTZOG BOULEVARD, LEFT INTO HEERENGRACHT, RIGHT INTO HANS STRYDOM STREET, LEFT INTO BUITENGRACHT STREET, RIGHT INTO SOMERSET ROAD, ALONG SOMERSET ROAD WHICH BECOMES MAIN ROAD, SEA POINT TO REGENT STREET, SEA POINT, AROUND CIRCLE IN QUEENS ROAD, SEA POINT (DROP OFF PASSENGERS ONLY) AND RETURN AS FOLLOWS: INTO REGENT STREET, ALONG REGENT STREET WHICH BECOMES MAIN ROAD, MAIN ROAD BECOMES SOMERSET ROAD, LEFT INTO BUITENGRACHT STREET, RIGHT INTO HANS STRYDOM AVENUE, LEFT INTO HEERENGRACHT, RIGHT INTO HERTZOG BOULEVARD, ONTO EASTERN BOULEVARD WHICH BECOMES SETTLERS WAY, ALONG SETTLERS WAY WHICH BECOMES NZ, RIGHT INTO BORCHARDS QUARRY ROAD, INTO SITHANDATHU ROAD, RIGHT INTO TERMINUS ROAD, LEFT INTO EMMS DRIVE TO TAXI RANK AT NYANGA.

OP.1541212. (2) EDWARDS SHAREEF S ID NO 6610055200083. POSTAL ADDRESS: 5 MARILYN STREET, WOODLANDS, MITCHELL'S PLAIN, 7785 (4) REPL VEHICLE(INC PASS 12-15), PERMIT NO. 504636/3 FROM EDWARDS SHAREEF S (15 X PASSENGERS, DISTRICT: WYNBERG).

Permit No. 504636/3
TAXI PASSENGERS -

512 MITCHELLS PLAIN - HANOVER PARK

FROM TAXI RANK AT 3RD AND 7TH AVENUE MITCHELL'S PLAIN, LEFT INTO 2ND AVENUE, RIGHT INTO KATDORING ROAD, RIGHT INTO SPINE

ROAD, RIGHT INTO MERRYDALE ROAD, LEFT INTO LAVENDER ROAD, RIGHT INTO EISLEBEN ROAD, LEFT INTO HIGHLANDS DRIVE, RIGHT INTO VANGUARD DRIVE, LEFT INTO DUINEFONTEIN ROAD, LEFT INTO LANSDOWNE ROAD, RIGHT INTO HEYNS ROAD, LEFT INTO LONEDOWNE ROAD, RIGHT INTO HANOVER PARK CIVIC CENTRE HANOVER PARK AND RETURN ALONG THE SAME ROUTE.

513 MITCHELL'S PLAIN - HANOVER PARK

FROM TAXI RANK AT 3RD AND 7TH AVENUE MITCHELL'S PLAIN, LEFT INTO 2ND AVENUE, RIGHT INTO WESPOORT DRIVE, RIGHT INTO MERRYDALE ROAD, LEFT INTO LAVENDER ROAD, RIGHT INTO EISLEBEN ROAD, LEFT INTO LANSDOWNE ROAD, RIGHT INTO HEYNS ROAD, LEFT INTO LONEDOWNE ROAD, RIGHT INTO HANOVER PARK CIVIC CENTRE HANOVER PARK AND RETURN ALONG THE SAME ROUTE.

FROM TAXI RANK AT 3RD AND 7TH AVENUE, MITCHELL'S PLAIN, RIGHT INTO 2ND AVENUE, RIGHT INTO KATDORING ROAD, RIGHT INTO SPINE ROAD, RIGHT INTO WELTEVREDEN AVENUE, RIGHT INTO CEDARS ROAD, LEFT INTO PARK AVENUE, RIGHT INTO DAGBREEK AVENUE, LEFT INTO MORGENSTER DRIVE, RIGHT INTO WESTGATE AVENUE, LEFT INTO FULLHAM AVENUE, LEFT INTO HIGHLANDS DRIVE, RIGHT INTO VANGUARD AVENUE, LEFT INTO DUINEFONTEIN ROAD, LEFT INTO LANSDOWNE ROAD, RIGHT INTO HANOVER PARK AVENUE, RIGHT INTO LONEDOWNE ROAD, LEFT INTO HANOVER PARK CIVIC CENTRE HANOVER PARK AND RETURN. ROUTES ARE SUBJECT TO THE FOLLOWING CONDITIONS

- THAT NO PASSENGERS ARE PICKED UP AT ANY OTHER TAXI RANK. THE VEHICLE MUST BE REGISTERED IN THE NAME OF THE PERMIT (A) THA (B) THE HOLDER.
- (C) THE HOLDER OF THIS PERMIT IS PROHIBITED FROM ENTERING INTO ANY AGREEMENT WHEREBY ANOTHER PARTY IS PERMITTED TO UNDERTAKE ROAD TRANSPORTATION FOR OWN GAIN UNDER AUTHORITY OF THIS PERMIT.

  (D) THE COMPLETE ROUTE MUST BE TRAVERSED AND NOT ONLY A PORTION OF IT.

OP.1543626. (2) MACAMBA GOODMAN MABONYANA GM ID NO 6701145679087. (3) DISTRICT: WYNBERG. POSTAL ADDRESS: NY64 - NO.169, SECTION 2, GUGULETU, 7750. (4) ADDITIONAL AUTHORITY, PERMIT NO. 1543620/0 FROM MACAMBA GOODMAN MABONYANA GM (15 X PASSENGERS, DISTRICT: WYNBERG). (5) 1 X 15 PASSENGERS. (6) THE CONVEYANCE OF TAXI PASSENGERS. (7) AUTHORITY: Permit No. 1543620/0 EXISTING AUTHORITY: Permit No. 1543620 EXISTING AUTHORITY:

#### 6: GUGULETU - SEA POINT

FROM EYONA TAXI RANK AT GUGULETU, RIGHT INTO NY1, LEFT INTO NY3, LEFT INTO NY78, BACK INTO NY3, LEFT INTO NY1, LEFT INTO NY75, RIGHT INTO NY72, RIGHT INTO LANSDOWNE ROAD, RIGHT INTO DUINEFONTEIN ROAD, LEFT INTO SETTLERS WAY, ALONG EASTERN BOULEVARD, LEFT INTO OSWALD PIROW ROAD, RIGHT TO DROP-OFF AT TOP DECK CAPE TOWN RAILWAY STATION, LEFT INTO OSWALD PIROW ROAD, LEFT INTO HERTZOG BOULEVARD, LEFT INTO HEERENGRACHT, RIGHT INTO STRAND STREET, RIGHT INTO CHIAPPINI STREET, LEFT INTO SOMERSET ROAD, ALONG SOMERSET ROAD WHICH BECOMES MAIN ROAD TO REGENT STREET SEA POINT (DROP-OFF ONLY) AND RETURN ALONG THE SAME ROUTE SUBJECT TO THE CONDITION THAT PASSENGERS MAY ONLY BE PICKED UP ON THE RETURN JOURNEY AT TOP DECK CAPE TOWN RAILWAY STATION.

FROM EYONA TAXI RANK AT GUGULETU, RIGHT INTO NY1, LEFT INTO NY3, LEFT INTO NY78, BACK INTO NY3, LEFT INTO NY1, LEFT INTO NY75, RIGHT INTO NY72, RIGHT INTO LANSDOWNE ROAD, RIGHT INTO DUINEFONTEIN ROAD, LEFT INTO N2 WHICH BECOMES SETTLERS WAY, ALONG EASTERN BOULEVARD, LEFT INTO OSWALD PIROW ROAD, RIGHT TO DROP-OFF AT TOP DECK CAPE TOWN RAILWAY STATION, LEFT INTO OSWALD PIROW ROAD, LEFT INTO HERTZOG BOULEVARD, LEFT INTO HERERGRACHT, RIGHT INTO HANS STRYDOM AVE, LEFT INTO BUITENGRACHT STREET, RIGHT INTO SOMERSET ROAD, ALONG SOMERSET ROAD WHICH BECOMES MAIN ROAD TO REGENT STREET SEA POINT (DROP-OFF ONLY) AND RETURN ALONG THE SAME ROUTE SUBJECT TO THE CONDITION THAT ON THE RETURN TRIP PASSENGERS MAY ONLY BE PICKED UP AT TOP DECK CAPE TOWN RAILWAY STATION. RIGHT INTO

FROM EYONA TAXI RANK AT GUGULETU, RIGHT INTO NY1 LEFT INTO KLIPFONTEIN ROAD, RIGHT INTO DUINEFONTEIN ROAD, LEFT INTO N2 WHICH BECOMES SETTLERS WAY, ALONG EASTERN BOULEVARD, LEFT INTO OSWALD PIROW ROAD, RIGHT TO TOP DECK, CAPE TOWN RAILWAY STATION AND RETURN ALONG THE SAME ROUTE. THE ABOVE ROUTES ARE SUBJECT TO THE FOLLOWING CONDITIONS:

(A) THAT NO PASSENGERS ARE PICKED UP AT ANY OTHER RANK. (B) THE VEHICLE MUST BE REGISTERED IN THE NAME OF THE OPERATING LICENCE HOLDER. (C) THE HOLDER OF THIS OPERATING LICENCE IS PROHIBITED FROM ENTERING INTO ANY AGREEMENT WHEREBY ANOTHER PARTY IS PERMITTED TO UNDERTAKE ROAD TRANSPORTATION FOR OWN GAIN UNDER AUTHORITY OF THIS LICENCE. (D) THE COMPLETE ROUTE MUST BE TRAVERSED AND NOT ONLY A PORTION OF IT. (E) THE OPERATING LICENCE IS NOT TRANSFERABLE. (F) THE AUTHORITY IS REVIEWABLE AT ANY TIME.

ADDITIONAL AUTHORITY:

## D16 GUGULETU - CAPE TOWN

FROM TAXI RANK AT EYONA GUGULETU, RIGHT INTO NY1, LEFT INTO KLIPFONTEIN ROAD, INTO DURBAN ROAD, INTO ST PETERS ROAD, RIGHT INTO MAIN ROAD, MOWBRAY, ALONG MAIN ROAD WHICH BECOMES VICTORIA ROAD, WHICH BECOMES SIR LOWRY ROAD, RIGHT INTO OSWALD PIROW STREET, LEFT INTO TOP DECK, CAPE TOWN RAILWAY STATION, CAPE TOWN AND RETURN ALONG THE SAME ROUTE.

FROM THE TAXI RANK IN NYANGA, INTO SITHANDATHU DRIVE, LEFT INTO ZWELITSHA DRIVE, LEFT INTO MILLER ROAD, RIGHT INTO OWEN ROAD, RIGHT INTO KLIPFONTEIN ROAD, LEFT INTO QUARRY ROAD, RIGHT INTO SETTLERS WAY (N2), LEFT ONTO R300, RIGHT ONTO N1, ALONG N1 TO BEAUFORT WEST, RIGHT ONTO R61, ALONG R61 TO ABERDEEN, LEFT ONTO R57 TO GRAAFF REINET, RIGHT ONTO R61 TO TAXI RANK IN UMTATA AND RETURN ALONG THE SAME ROUTE.

A55 NYANGA - KING WILLIAM'S TOWN

FROM THE TAXI RANK IN NYANGA, INTO SITHANDATHU DRIVE, LEFT INTO ZWELITSHA DRIVE, LEFT INTO MILLER ROAD, RIGHT INTO OWEN ROAD, RIGHT INTO KLIPFONTEIN ROAD, LEFT INTO QUARRY ROAD, RIGHT INTO SETTLERS WAY (N2), LEFT ONTO R300, RIGHT ONTO N1, ALONG N1 TO BEAUFORT WEST, RIGHT ONTO R61, ALONG R61 TO ABERDEEN, LEFT ONTO R57 TO GRAAFF REINET, RIGHT ONTO R63 TO KEISKAMMAHOEK, PROCEED ALONG R352 TO TANDALA, LEFT ONTO N2 TO KING WILLIAM'S TOWN, RIGHT INTO WELLINGTON STREET TO TAXI RANK IN KING WILLIAM'S TOWN AND RETURN ALONG THE SAME ROUTE.

FROM NYANGA TAXI RANK, TURN RIGHT INTO EMMS DRIVE, TURN LEFT INTO SITHANDATHU ROAD, QUARRY ROAD, N2, R300, N1, LAINGSBURG, BEAUFORT WEST, GRAAFF REINET, MIDDELBURG, MOLTENO, INDWE, ELLIOT, MACLEAR, TSOLO, QUMBU, MOUNT FRERE, MOUNT AYLIFF, KOKSTAD AND RETURN.

FROM NYANGA VIA SOMERSET WEST, GRABOUW, SWELLENDAM, KNYSNA, PORT ELIZABETH, MDANTSANE VIA N2 TO BUTTERWORTH TO UMTATA TO QUMBU TO MOUNT FRERE AND RETURN.

OP.1543743. (2) PETERSEN KENNETH CLEMENT KC ID NO 4901085100084. (3) DISTRICT: GEORGE. POSTAL ADDRESS: P O BOX 3566, GEORGE INDUSTRIA, 6534. (4) ADDITIONAL AUTHORITY, PERMIT NO. 508058/5 FROM PETERSEN KENNETH CLEMENT KC (15 X PASSENGERS, DISTRICT: GEORGE). (5) 1 X 15 PASSENGERS. (6) THE CONVEYANCE OF TAXI PASSENGERS. (7) AUTHORITY: Permit No. 508058/5 BESTAANDE MAGTIGING:

## 892 PACALTSDORP - GEORGE

VANAF PUNTE GELEË BINNE DIE WOONGEBIED VAN PACALTSDORP, LANGS BEACHWEG, IN YORKSTRAAT, LINKS IN R102 TOT BY GROENEWEIDE PARK, TERUG IN R102, IN YORKSTRAAT, REGS IN MARKSTRAAT, LINKS IN CRADOCKSTRAAT, REGS IN TAXI STAANPLEK TE CRADOCKSTRAAT GEORGE EN TERUG. 893 PACALTSDORP - GEORGE

VANAF PUNTE GELEË BINNE DIE WOONGEBIED VAN PACALTSDORP, LANGS BEACHWEG, IN YORKSTRAAT, REGS IN MARKSTRAAT, LINKS IN CRADOCKSTRAAT TOT BY TAXI RANK IN CRADOCKSTRAAT GEORGE EN TERUG.

914 GEORGE - PACALTSDORP

VANAF TAXI STAANPLEK TE CRADOCKSTRAAT GEORGE, LINKS IN CRADOCKSTRAAT, REGS IN MARKSTRAAT, LINKS IN MEADESTRAAT, REGS IN VICTORIASTRAAT, LINKS IN YORKSTRAAT, TOT BY AANSLUITING BEACHWEG, LINKS MISSIONSTRAAT, REGS FERNSTRAAT, LINKS CYCADSTRAAT, LINKS HIBUSCUSSTRAAT PACALTSDORP EN TERUG.

915 GEORGE - PACALTSDORP

VANAF TAXI STAANPLEK TE CRADOCKSTRAAT GEORGE, LINKS IN CRADOCKSTRAAT, REGS IN MARKSTRAAT, LINKS IN MEADESTRAAT, REGS IN VICTORIASTRAAT, LINKS IN YORKSTRAAT, AANSLUITING BEACHWEG, LINKS IN PANTHERLAAN, LINKS IN ARTILLERYLAAN, REGS

```
IN LYNXLAAN, LINKS IN SPRINGBOKLAAN, LINKS OLIMPICWEG, REG
BEACHWEG, LINKS HEATHERWEG, AANSLUITING ROSESTRAAT, LINKS
SKOOLSTRAAT, REGS CYCADSTRAAT, LINKS HIBUSCUSSTRAAT, REGS
PROTEASTRAAT, AANSLUITING HOUTKAPPERLAAN, VIA
TARENTAALSTRAAT, TERUG NA PROTEASTRAAT, AANSLUITING
FERNSTRAAT, OF MISSIONSTRAAT PACALTSDORP EN TERUG.
BOGENOEMDE ROETES IS ONDERWORPE AAN DIE VOLGENDE
                                                                                                                                                                                                                                                                                                                     REGS
     VOORWAARDES:
   (A) DAT GEEN PASSASIERS BY ENIGE ANDER HUURMOTORSTAANPLEK
OPGETEL MAG WORD NIE.
(B) DIE VOERTUIG MOET IN DIE NAAM VAN DIE APPLIKANT
  (B) DIE VOERTUIG MOET IN DIE NAAM VAN DIE APPLIKANT
GEREGISTREER WEES.
(C) DIE HOUER VAN HIERDIE PERMIT WORD BELET OM 'N OOREENKOMS
AAN TE GAAN WAARKRAGTENS ENIGE ANDER PARTY GEMAGTIG WORD
OM VIR EIE GEWIN PADVERVOER TE ONDERNEEM KRAGTENS
MAGTIGING VERLEEN DEUR HIERDIE PERMIT.
(D) DIE VOLLEDIGE ROETE MOET BEDRYF WORD EN NIE SLEGS 'N
GEDEELTE VAN DIE ROETE NIE.
ADDITIONAL AUTHORITY:
  FROM GEORGE TO BEAUFORT WEST AND RETURN.
FROM GEORGE TO OUDTSHOORN AND RETURN.
FROM GEORGE TO PLETTENBERG BAY AND RETURN.
FROM GEORGE TO LADISMITH AND RETURN.
FROM GEORGE TO MOSSEL BAY AN RETURN.
 OP.1543744. (2) PETERSEN KENNETH CLEMENT KC ID NO 4901085100084. (3) DISTRICT: GEORGE. POSTAL ADDRESS: P O BOX 3566, GEORGE INDUSTRIA, 6534. ADDITIONAL AUTHORITY, PERMIT NO. 1533525/0 FROM PETERSEN KENNETH CLEMENT KC (14 X PASSENGERS, DISTRICT: GEORGE). (5) 1 X 14 PASSENGERS. (6) THE CONVEYANCE OF OTHER. (7) AUTHORITY: Permit No. 1533525/0 BESTAANDE MACTICING.
   BESTAANDE MAGTIGING:
                HUURMOTORPASSASIERS -
VANAF PUNTE GELEË BINNE DIE WOONGEBIED VAN NEW DAWN PARK LANGS BEACHWEG, REGS IN YORKSTRAAT, REGS IN MARKSTRAAT, LINKS IN CRADOCKSTRAAT NA TAXI STAANPLEK TE CRADOCKSTRAAT, GEORGE EN TERUG OOR DIESELFDE ROETE ONDERWORPE AAN DIE VOLGENDE VOORWAARDES: A) DAT GEEN PASSASIERS BY ENIGE ANDER HUURMOTORSTAANPLEK OPGETEL MAG WORD NIE. B) DIE VOERTUIG MOET IN DIE NAAM VAN DIE APPLIKANT GEREGISTREER WEES. C) DIE HOUER VAN HIERDIE OPENBARE LISENSIE WORD BELET OM 'N OOREENKOMS AAN TE GAAN WAARKRAGTENS ENIGE ANDER PARTY GEMAGTIG WORD OM VIR EIE GEWIN PADVERVOER TE ONDERNEEM KRAGTENS MAGTIGING VERLEEN DEUR HIERDIE LISENSIE. D) DIE VOLLEDIGE ROETE MOET BEDRYF WORD EN NIE SLEGS 'N GEDEELTE VAN DIE ROETE NIE.

E) DIE OPENBARE LISENSIE IS NIE OORDRAAGBAAR NIE. F) BOGEMELDE MAGTIGING IS HERSIENBAAR TEN ENIGE TYD.

2. PERSONS WHO HAVE ORGANISED THEMSELVES INTO A PARTY - FROM PICK UP POINTS SITUATED WITHIN A RADIUS OF 20 KM FROM 11 HIBISCUS STREET, PACALTSDORP TO POINTS SITUATED WITHIN THE RSA AND RETURN TO THE PLACE WHERE THE PARTY WAS PICKED UP IN THE FIRST INSTANCE: SUBJECT TO THE EXPRESS CONDITION THAT THE CONVEYANCE OF SUCH A PARTY MAY ONLY BE UNDERTAKEN IF THE SAME PARTY UNDERTAKES THE FORWARD AND RETURN JOURNEY AS A UNIT WITH THE SOLE MUTUAL PURPOSE OF ATTENDING ONE OR MORE OF THE FOLLOWING:

I) A WEDDING; II) A FUNERAL; III) A RELIGIOUS GATHERING; IV) A
   D99 NEW DAWN PARK - GEORGE
  I) A WEDDING; II) A FUNERAL; III) A RELIGIOUS GATHERING; SPORTS MEETING, WHETHER AS PARTICIPANTS OR AS SPECTATORS; V) ANY SIMILAR KIND OF ORGANISED ENTERTAINMENT OR RECREATION.
                                                                                                                                                                                                                                                                                                                                                                    A PICNIC OR
   ADDITIONAL AUTHORITY:
  FROM GEORGE TO BEAUFORT WEST AND RETURN. FROM GEORGE TO OUDTSHOORN AND RETURN. FROM GEORGE TO PLETTENBERG BAY AN RETURN. FROM GEORGE TO LADISMITH AND RETURN. FROM GEORGE TO MOSSEL BAY AND RETURN.
 OP.1544045. (2) DE CASTRO GARY ALAN GA ID NO 5801195162082. (3) DISTRICT: CAPE TOWN. POSTAL ADDRESS: P.O. BOX 15866, VLAEBERG, 8018. (4) NEW APPLICATION (PERMIT HOLDER). (5) 1 X 5 PASSENGERS. (6) THE CONVEYANCE OF TOURISTS. (7) AUTHORITY: FROM PICK UP POINTS SITUATED WITHIN A RADIUS OF 30 KM FROM PLACE OF BUSINESS AT 5 BELLEVUE ROAD, SEA POINT TO POINTS WITHIN THE WESTERN AND EASTERN CAPE AND RETURN.
```

OP.1544050. (2) RASMENI PHILLIP DUMA PD ID NO 4708115536082. (3) DISTRICT: GOODWOOD. POSTAL ADDRESS: 2 PEDDIE ROAD, MILNERTON, 7441 C/O

FROM TAXI RANK AT KOEBERG RAILWAY STATION, INTO CAMP ROAD, RIGHT INTO BEACH ROAD, LEFT INTO KOEBERG ROAD, RIGHT INTO MONTAGUE DRIVE, MONTAGUE GARDENS AND RETURN AS FOLLOWS: LEFT INTO BOSMANSDAM ROAD, RIGHT INTO N7, LEFT ONTO N1, LEFT INTO KOEBERG ROAD, LEFT INTO CORONATION ROAD, RIGHT INTO STATION ROAD MAITLAND, LEFT INTO VOORTREKKER ROAD, LEFT INTO CAMP ROAD TO KOEBERG ROAD MAITLAND, LEFT INTO VOORTREKKER ROAD, LEFT INTO CAMP RAILWAY STATION. 143 KOEBERG STATION MAITLAND - MELKBOSSTRAND - CAPE TOWN

\*
FROM TAXI RANK AT KOEBERG RAILWAY STATION INTO CAMP ROAD, RIGHT INTO BEACH ROAD, LEFT INTO KOEBERG ROAD, RIGHT ONTO N1, LEFT INTO BOSMANSDAM ROAD, RIGHT INTO MONTAGUE DRIVE, LEFT INTO KOEBERG ROAD, LEFT INTO BOSMANSDAM ROAD, RIGHT INTO CORSAIR ROAD SANDDRIF AND RETURN AS FOLLOWS: RIGHT INTO PRINGLE ROAD, RIGHT INTO TYGERHOF ROAD, LEFT INTO KOEBERG ROAD, RIGHT INTO WYMESS ROAD, LEFT INTO KINGS ROAD, LEFT INTO VAN RIEBEECK STREET OR SECTION STREET, RIGHT INTO KOEBERG ROAD, LEFT INTO CORONATION ROAD, RIGHT INTO STATION ROAD MAITLAND, RETURN TO VOORTREKKER ROAD, LEFT INTO CAMP ROAD TO KOEBERG RAILWAY STATION. TION - SANDDRIF - MONTA KOEBERG STATION - MONTAGUE GARDENS

FROM TAXI RANK AT KOEBERG RAILWAY STATION, INTO CAMP ROAD, RIGHT INTO BEACH ROAD, LEFT INTO KOEBERG ROAD, ALONG KOEBERG ROAD, RIGHT INTO BOSMANSDAM ROAD VIA SANDRIFT, LEFT INTO MONTAGUE DRIVE, MONTAGUE GARDENS AND RETURN AS FOLLOWS: LEFT INTO FREEDOM ROAD OR RACE COURSE ROAD, LEFT INTO KOEBERG ROAD VIA CAMBRIDGE TAXI RANK PROCEED ALONG KOEBERG ROAD, LEFT INTO ROYAL ROAD, RIGHT INTO STATION ROAD TO MAITLAND RAILWAY STATION, RETURN TO VOORTREKKER ROAD, LEFT INTO CAMP ROAD TO KOEBERG RAILWAY STATION.

148 KOEBERG STATION - MILNERTON

FROM TAXI RANK AT KOEBERG RAILWAY STATION, INTO CAMP ROAD, RIGHT INTO BEACH ROAD, LEFT INTO KOEBERG ROAD, PROCEED ALONG KOEBERG ROAD, LEFT INTO IXIA ROAD MILNERTON AND RETURN AS FOLLOWS: LEFT INTO LANGERMANN AVENUE, RIGHT INTO ERICA ROAD, LEFT INTO GRAAFF AVENUE, LEFT INTO ZASTRON ROAD, RIGHT INTO ASCOT ROAD, LEFT INTO LOXTON ROAD, RIGHT INTO KOEBERG ROAD VIA CAMBRIDGE TAXI RANK, PROCEED ALONG KOEBERG ROAD, LEFT INTO CORONATION ROAD,

FROM TAXI RANK AT KOEBERG RAILWAY STATION INTO CAMP ROAD, RIGHT INTO VOORTREKKER ROAD, RIGHT INTO CANON ROAD, RIGHT INTO BERKLEY ROAD, LEFT ONTO M15, PROCEED ALONG M15, LEFT ONTO N2, ALONG N2, LEFT AT R300/MITCHELL'S PLAIN TURN-OFF, ALONG R300 TOWARDS MITCHELL'S PLAIN, LEFT INTO A Z BERMAN AVENUE, RIGHT INTO 8TH AVENUE TO TOWN CENTRE, MITCHELL'S PLAIN AND RETURN ALONG THE SAME ROUTE.

ROUTES ARE SUBJECT TO THE FOLLOWING CONDITIONS: LEFT ONTO

THAT NO PASSENGERS ARE PICKED UP AT ANY OTHER TAXI RANK.
THE VEHICLE MUST BE REGISTERED IN THE NAME OF THE APPLICANT.
THE HOLDER OF THIS LICENCE IS PROHIBITED FROM ENTERING INTO ANY
AGREEMENT WHEREBY ANOTHER PARTY IS PERMITTED TO UNDERTAKE ROAD
TRANSPORTATION FOR OWN GAIN UNDER AUTHORITY OF THIS LICENCE.
THE COMPLETE ROUTE MUST BE TRAVERSED AND NOT ONLY A PORTION OF IT.
THE OPERATING LICENCE IS NOT TRANSFERABLE.
THE AUTHORITY IS REVIEWABLE AT ANY TIME.

OP.1544358. (2) RINQUEST GEORGE GRAHAM GG ID NO 5704065140081. POSTAL ADDRESS: 27 BISHOP ROAD, OBSERVATORY, 7925 (4) CHANGE OF TARIFFS, PERMIT NO. 503722/4 FROM RINQUEST GEORGE GRAHAM GG (5 X PASSENGERS, DISTRICT: CAPE TOWN). (7) AUTHORITY AS IN LAST MENTIONED PERMIT(S).

OP.1544636. (2) NTLIKITI NKOSENTSHA N ID NO 4605105500088. (3) DISTRICT: CAPE TOWN. POSTAL ADDRESS: NO.9 FIRST AVENUE, NEW CROSS ROADS, NYANGA, 7755 C/O MR Z SUMBULU P.O. BOX 44450, CLAREMONT, 7735. (4) NEW APPLICATION (PERMIT HOLDER). (5) 1 x 15 PASSENGERS. (6) THE CONVEYANCE OF TAXI PASSENGERS. (7) AUTHORITY: JOEBURG - CLAREMONT

FROM JOEBURG TAXI RANK INTO LANSDOWNE ROAD, RIGHT INTO JAN SMUTS DRIVE, LEFT INTO TURFHALL ROAD, RIGHT INTO PRINCE ARTHUR ROAD, LEFT INTO LANSDOWNE ROAD OVER THE BRIDGE RIGHT INTO FIR STREET TO THE CLAREMONT TAXI RANK AND JOEBURG TAXI RANK - CLAREMONT VIA WYNBERG

FROM JOEBURG TAXI RANK INTO LANSDOWNE ROAD, AROUND WETTON CIRCLE INTO WETTON ROAD, LEFT INTO MOROM ROAD, LEFT INTO THOMAS ROAD INTO THE WYNBERG TAXI RANK OFF LOAD INTO CHURCH STREET, RIGHT INTO EGHAM ROAD, LEFT INTO WETTON ROAD, RIGHT INTO THE MAIN ROAD, RIGHT INTO RALPH STREET TO CLAREMONT WETTON ROAD, RIGHT IN TAXI RANK AND RETURN.

OP.1544639. (2) MLONZI ERNEST MZUVUKILE EM ID NO 4301025430081. (3) DISTRICT: WYNBERG. POSTAL ADDRESS: NY 61 NO.104, GUGULETU, 7750 C/O NOMALA MN NY99 18, GUGULETU, 7750. (4) ADDITIONAL AUTHORITY, PERMIT NO. 1528724/O FROM MLONZI ERNEST MZUVUKILE EM (15 X PASSENGERS, DISTRICT: WYNBERG). (5) 1 X 15 PASSENGERS. (6) THE CONVEYANCE OF TAXI PASSENGERS. (7) AUTHORITY:

Permit No. 1528724/0 EXISTING AUTHORITY:

420 LANGA - KHAYELITSHA

FROM TAXI RANK IN LANGA, RIGHT INTO WASHINGTON ROAD, RIGHT INTO VANGUARD DRIVE, LEFT INTO SETTLERS WAY FREE WAY, LEFT INTO BORCHARDS QUARRY ROAD, LEFT INTO NY108, LEFT INTO LANSDOWNE ROAD TO TAXI RANK AT KHAYELITSHA AND RETURN ALONG THE SAME ROUTE.

D90 LANGA - NYANGA

FROM TAXI RANK AT WASHINGTON STREET, LANGA, INTO WASHINGTON STREET, RI INTO VANGUARD DRIVE, LEFT ONTO N2, ALONG N2, LEFT INTO MODDERDAM ROAD, RIGHT INTO VALHALLA DRIVE, INTO NY1, ALONG NY1, LEFT INTO NY3A, INTO KOORNHOF ROAD, LEFT INTO EMMS DRIVE, RIGHT INTO NYANGA TAXI RANK. ABOVE ROUTES ARE SUBJECT TO THE FOLLOWING CONDITIONS:-

A) THAT NO PASSENGERS ARE PICKED UP AT ANY OTHER RANK.

- B) THE VEHICLE MUST BE REGISTERED IN THE NAME OF THE OPERATING LICENCE HOLDER.
- THE HOLDER OF THIS OPERATING LICENCE IS PERMITTED TO UNDERTAKE ROAD TRANSPORTATION FOR OWN GAIN UNDER AUTHORITY OF THIS LICENCE.
  THE COMPLETE ROUTE MUST BE TRAVERSED AND NOT ONLY A PORTION OF IT.
  THE OPERATING LICENCE IS NOT TRANSFERABLE.
  THE AUTHORITY IS REVIEWABLE AT ANY TIME.

E)

ADDITIONAL AUTHORITY:

#### LANGA - RYLANDS

FROM LANGA RANK WASHINGTON STREET TO VANGUARD DRIVE, TURN RIGHT TO KLIPFONTEIN ROAD THEN LEFT TO OLD KLIPFONTEIN ROAD THEN LEFT TO THE RANK IN FRONT OF THE SHOPPING CENTRE AND RETURN.

OP.1544654. (2) NELSANA KONZAPI NONGODLWANA KN ID NO 5008235418082. (3) DISTRICT: STRAND. POSTAL ADDRESS: P.O. BOX 282, NONKQUBELA, KHAYELITSHA, 7784 C/O CODETA - KHAYELITSHA CODETA KUWAIT RANK; SOLOMON, TSHUKU AVE; TRUST FUND OFFICE, SITE C; KHAYELITSHA, 7784. (4) ADDITIONAL AUTHORITY, PERMIT NO. 507777/4 FROM NELSANA KONZAPI NONGODLWANA KN (15 X PASSENGERS, DISTRICT: STRAND). (5) 1 X 15 PASSENGERS. (6) THE CONVEYANCE OF TAXI PASSENGERS. (7) AUTHORITY:

Permit No. 507777/4
EXISTING AUTHORITY. Permit No. 507777/ EXISTING AUTHORITY:

KHAYELITSHA - SOMERSET WEST 611

FROM THE TAXI RANK IN KHAYELITSHA, LEFT INTO BADEN POWELL DRIVE, ALONG BADEN POWELL DRIVE, RIGHT ONTO N2, ALONG N2, LEFT INTO VICTORIA ROAD SOMERSET WEST, RIGHT INTO ANDRIES PRETORIUS STREET TO TAXI RANK AT O K BAZAARS IN SOMERSET WEST AND RETURN SUBJECT TO THE FOLLOWING CONDITIONS: NO PASSENGERS ARE LOADED AT SOMERSET WEST AND THAT NO RANKING TAKES PLACE IN SOMERSET WEST.

D98 KHAYELITSHA - GRABOUW

FROM TAXI RANK IN SITE C KHAYELITSHA, INTO HOZA STREET, LEFT INTO LANSDOWNE ROAD EXT, LEFT INTO BADEN POWELL DRIVE, RIGHT ONTO N2, ALONG N2, LEFT INTO OU KAAPSE ROAD GRABOUW, INTO MAIN ROAD TO TAXI RANK AT THE PLAIN GRABOUW AND RETURN ALONG THE SAME ROUTE SUBJECT TO THE CONDITION THAT NO PASSENGERS ARE PICKED UP AFTER LEAVING KHAYELITSHA ON THE FORWARD JOURNEY AND ON THE RETURN JOURNEY NO PASSENGERS ARE DROPPED OFF BEFORE REACHING KHAYELITSHA.

THE ROUTES ARE SUBJECT TO THE FOLLOWING CONDITIONS:

- THAT NO PASSENGERS ARE PICKED UP AT ANY OTHER TAXI RANK. THE VEHICLE MUST BE REGISTERED IN THE NAME OF THE PERMIT (A) (B) HOLDER.
- THE HOLDER OF THIS PERMIT IS PROHIBITED FROM ENTERING INTO ANY AGREEMENT WHEREBY ANOTHER PARTY IS PERMITTED TO UNDERTAKE ROAD TRANSPORTATION FOR OWN GAIN UNDER AUTHORITY OF THIS PERMIT.
- AUTHORITY OF THIS PERMIT.

  (D) THE COMPLETE ROUTE MUST BE TRAVERSED AND NOT ONLY A PORTION OF IT.

  ADDITIONAL AUTHORITY:

FROM THE TAXI RANK IN KHAYELITSHA, LEFT INTO BADEN POWELL DRIVE, ACROSS BADEN POWELL ONTO MACASSAR ROAD, RIGHT TO N2, LEFT ONTO BOULEVARD, RIGHT INTO MAIN ROAD ALONG PASS VAN DER STELL, RIGHT TO SHORT STREET, LEFT INTO N2 BACK TO KHAYELITSHA.
E08 KHAYELITSHA - EAST LONDON

FROM TAXI RANK AT THE TREK GARAGE IN KHAYELITSHA, INTO LANSDOWNE ROAD, LEINTO MEW WAY, RIGHT ONTO N2, ALONG TO PORT ELIZABETH, INTO R72, ALONG R72 TO TAXI RANK IN EAST LONDON AND RETURN ALONG THE SAME ROUTE.
C38 KHAYELITSHA - QUEENSTOWN

FROM THE TAXI RANK AT THE TREK GARAGE IN LANSDOWNE ROAD KHAYELITSHA, LEF INTO MEW WAY, LEFT ONTO R300, ONTO N1, ALONG N1 TO BEAUFORT WEST, INTO DONKIN STREET, RIGHT INTO VOORTREKKER STREET, INTO R61 TO ABERDEEN, LEFT ONTO R57 TO GRAAFF REINET, THEN ALONG THE R61, ALONG R61 TO ABERDEEN, LE ONTO R57 TO GRAAFF REINET, THEN ALONG THE R61 TO QUEENSTOWN, RIGHT INTO ROBERTSON ROAD, RIGHT INTO CALDERWOOD STREET TO TAXI RANK IN CALDERWOOD STREET QUEENSTOWN AND RETURN ALONG THE SAME ROUTE.

FROM TAXI RANK AT THE TREK GARAGE KHAYELITSHA, INTO LANSDOWNE ROAD, LEFT

INTO MEW WAY, LEFT ONTO N2, ALONG, LEFT ONTO R300 TOWARDS N1, ALONG N1 TO RICHMOND, RIGHT ONTO R398, ALONG R398 TO MIDDELBURG, ONTO R56, ALONG R56 TO INDWE, RIGHT ONTO R396, ALONG R396 TO TAXI RANK TSOLO AND RETURN ALONG THE SAME ROUTE. ALONG R56 TO

F44 KHAYELITSHA - IDUTYWA

FROM TAXI RANK AT TREK GARAGE IN LANSDOWNE ROAD KHAYELITSHA LEFT INTO MEW WAY, LEFT ONTO N2, ALONG N2 TO R300, ONTO N1, ONTO N1 TO WORCESTER, RIGHT ONTO R60 THROUGH ROBERTSON AND ASHTON, RIGHT TO SWELLENDAM, LEFT ONTO N2, ALONG N2 TO COLCHESTER, RIGHT INTO R72 TO EAST LONDON, ONTO N2 TO IDUTYWA AND RETURN ALONG THE SAME ROUTE.
F61 KHAYELITSHA - TELLE BRIDGE

FROM TAXI RANK AT TREK GARAGE IN LANSDOWNE ROAD KHAYELITSHA LEFT INTO MEW WAY, LEFT ONTO N2, TO R300, ONTO N1 TO COLESBURG, RIGHT ONTO R58 TO LADY GREY, RIGHT ONTO R393 TO STERKSPRUIT ONTO PALMIET AT TELLE BRIDGE AND RETURN ALONG THE SAME ROUTE.
E99 KHAYELITSHA - MDANTSANE

FROM TAXI RANK SITE C IN KHAYELITSHA LEFT INTO MEW WAY, LEFT ONTO N2, LEFT ONTO R300, ONTO N1, ALONG N1 TO BEAUFORT WEST, RIGHT INTO R61 ALONG R61 TOWARDS GRAAFF REINET, TURN RIGHT TO PORT ELIZABETH, THROUGH JANSENVILLE, SOMERSET EAST, ADELAIDE, FORT BEAUFORT, MADALA, ALICE, KING WILLIAM'S TOWN TO MDANTSANE AND RETURN ALONG THE SAME ROUTE.

FROM THE TAXI GARAGE IN LANSDOWNE ROAD, KHAYELITSHA, LEFT INTO MEW WAY, LEFT ONTO R300, ONTO N1, ALONG N1, UNTIL BEAUFORT WEST, RIGHT INTO R61, ALONG R61 TOWARDS GRAAFF REINET, TURN RIGHT TO PORT ELIZABETH, THROUGH JANSENVILLE, SOMERSET EAST, ADELAIDE, FORT BEAUFORT, MADALE, ALICE, KING WILLIAM'S TOWN TO EAST LONDON AND RETURN ALONG THE SAME ROUTE.

OP.1544655. (2) NELSANA KONZAPI NONGODLWANA KN ID NO 5008235418082. (DISTRICT: WYNBERG. POSTAL ADDRESS: P.O. BOX 282, NONKQUBELA, KHAYELITSHA, 7784 C/O CODETA - KHAYELITSHA CODETA KUWAIT RANK; SOLŌMON, TSHUKU AVE; TRUST FUND OFFICE, SITE C; KHAYELITSHA, 7784. (4) ADDITIONAL AUTHORITY, PERMIT NO. 1525275/O FROM NELSANA KONZAPI NONGODLWANA KN (15 X PASSENGERS, DISTRICT: WYNBERG). (5) 1 X 15 PASSENGERS. (6) THE CONVEYANCE OF TAXI PASSENGERS. (7) AUTHORITY:

Permit No. 1525275/0
EXISTING AUTHORITY: Permit No. 1525275 EXISTING AUTHORITY:

KHAYELITSHA - SOMERSET WEST

FROM THE TAXI RANK IN KHAYELITSHA, LEFT INTO BADEN POWELL DRIVE, ALONG BADEN POWELL DRIVE, RIGHT ONTO N2, ALONG N2, LEFT INTO VICTORIA ROAD SOMERSET WEST, RIGHT INTO ANDRIES PRETORIUS STREET TO TAXI RANK AT O K BAZAARS IN SOMERSET WEST AND RETURN SUBJECT TO THE FOLLOWING CONDITIONS: NO PASSENGERS ARE LOADED AT SOMERSET WEST AND THAT NO RANKING TAKES PLACE IN SOMERSET WEST.

FROM TAXI RANK IN SITE C KHAYELITSHA, INTO HOZA STREET, LEFT INTO LANSDOWNE ROAD EXT, LEFT INTO BADEN POWELL DRIVE, RIGHT ONTO N2, ALONG N2, LEFT INTO OU KAAPSE ROAD GRABOUW, INTO MAIN ROAD TO TAXI RANK AT THE PLAIN GRABOUW AND RETURN ALONG THE SAME ROUTE SUBJECT TO THE CONDITION THAT NO PASSENGERS ARE PICKED UP AFTER LEAVING KHAYELITSHA ON THE FORWARD JOURNEY AND ON THE RETURN JOURNEY NO PASSENGERS ARE DROPPED OFF BEFORE REACHING KHAYELITSHA.

THE ROUTES ARE SUBJECT TO THE FOLLOWING CONDITIONS:

- THAT NO PASSENGERS ARE PICKED UP AT ANY OTHER TAXI RANK. THE VEHICLE MUST BE REGISTERED IN THE NAME OF THE PERMIT (B) HOLDER
- (C) THE HOLDER OF THIS PERMIT IS PROHIBITED FROM ENTERING INTO ANY AGREEMENT WHEREBY ANOTHER PARTY IS PERMITTED TO UNDERTAKE ROAD TRANSPORTATION FOR OWN GAIN UNDER AUTHORITY OF THIS PERMIT.

  (D) THE COMPLETE ROUTE MUST BE TRAVERSED AND NOT ONLY A PORTION OF IT.

  ADDITIONAL AUTHORITY:

FROM THE TAXI RANK IN KHAYELITSHA, LEFT INTO BADEN POWELL DRIVE, ACROSS BADEN POWELL ONTO MACASSAR ROAD, RIGHT TO N2, LEFT ONTO BOULEVARD, RIGHT INTO MAIN ROAD ALONG PASS VAN DER STELL, RIGHT TO SHORT STREET, LEFT INTO N2 BACK TO KHAYELITSHA.

#### E08 KHAYELITSHA - EAST LONDON

FROM TAXI RANK AT THE TREK GARAGE IN KHAYELITSHA, INTO LANSDOWNE ROAD, LEINTO MEW WAY, RIGHT ONTO N2, ALONG TO PORT ELIZABETH, INTO R72, ALONG R72 TO TAXI RANK IN EAST LONDON AND RETURN ALONG THE SAME ROUTE.
C38 KHAYELITSHA - QUEENSTOWN

FROM THE TAXI RANK AT THE TREK GARAGE IN LANSDOWNE ROAD KHAYELITSHA, LEFT INTO MEW WAY, LEFT ONTO R300, ONTO N1, ALONG N1 TO BEAUFORT WEST, INTO DONKIN STREET, RIGHT INTO VOORTREKKER STREET, INTO R61 TO ABERDEEN, LEFT ONTO R57 TO GRAAFF REINET, THEN ALONG THE R61, ALONG R61 TO ABERDEEN, LEFT ONTO R57 TO GRAAFF REINET, THEN ALONG THE R61 TO QUEENSTOWN, RIGHT INTO ROBERTSON ROAD, RIGHT INTO CALDERWOOD STREET TO TAXI RANK IN CALDERWOOD STREET QUEENSTOWN AND RETURN ALONG THE SAME ROUTE.

FROM TAXI RANK AT THE TREK GARAGE KHAYELITSHA, INTO LANSDOWNE ROAD, LEFT INTO MEW WAY, LEFT ONTO N2, ALONG, LEFT ONTO R300 TOWARDS N1, ALONG N1 TO RICHMOND, RIGHT ONTO R398, ALONG R398 TO MIDDELBURG, ONTO R56, ALONG R56 TO TOWE, RIGHT ONTO R396, ALONG R396 TO TAXI RANK TSOLO AND RETURN ALONG THE SAME ROUTE. F44 KHAYELITSHA - IDUTYWA

FROM TAXI RANK AT TREK GARAGE IN LANSDOWNE ROAD KHAYELITSHA LEFT INTO MEW WAY, LEFT ONTO N2, ALONG N2 TO R300, ONTO N1, ONTO N1 TO WORCESTER, RIGHT ONTO R60 THROUGH ROBERTSON AND ASHTON, RIGHT TO SWELLENDAM, LEFT ONTO N2, ALONG N2 TO COLCHESTER, RIGHT INTO R72 TO EAST LONDON, ONTO N2 TO IDUTYWA AND RETURN ALONG THE SAME ROUTE.

F61 KHAYELITSHA - TELLE BRIDGE

FROM TAXI RANK AT TREK GARAGE IN LANSDOWNE ROAD KHAYELITSHA LEFT INTO MEW WAY, LEFT ONTO N2, TO R300, ONTO N1 TO COLESBURG, RIGHT ONTO R58 TO LADY GREY, RIGHT ONTO R393 TO STERKSPRUIT ONTO PALMIET AT TELLE BRIDGE AND RETURN ALONG THE SAME ROUTE.
E99 KHAYELITSHA - MDANTSANE

FROM TAXI RANK SITE C IN KHAYELITSHA LEFT INTO MEW WAY, LEFT ONTO N2, LEFT ONTO R300, ONTO N1, ALONG N1 TO BEAUFORT WEST, RIGHT INTO R61 ALONG R61 TOWARDS GRAAFF REINET, TURN RIGHT TO PORT ELIZABETH, THROUGH JANSENVILLE, SOMERSET EAST, ADELAIDE, FORT BEAUFORT, MADALA, ALICE, KING WILLIAM'S TOWN TO MDANTSANE AND RETURN ALONG THE SAME ROUTE.

FROM THE TAXI GARAGE IN LANSDOWNE ROAD, KHAYELITSHA, LEFT INTO MEW WAY, LEFT ONTO R300, ONTO N1, ALONG N1, UNTIL BEAUFORT WEST, RIGHT INTO R61, ALONG R61 TOWARDS GRAAFF REINET, TURN RIGHT TO PORT ELIZABETH, THROUGH JANSENVILLE, SOMERSET EAST, ADELAIDE, FORT BEAUFORT, MADALE, ALICE, KING WILLIAM'S TOWN TO EAST LONDON AND RETURN ALONG THE SAME ROUTE.

OP.1544804. (2) ABADER FAAIEK F ID NO 7711175080089. POSTAL ADDRESS: 6 CLARENCE ROAD, WOODSTOCK, 7925. (4) TRANSFER OF PERMIT, PERMIT NO. 505749/7 FROM KARRIEM EBRAHIM & FAGMA E&F (4 X PASSENGERS, DISTRICT: CAPE TOWN). (7) AUTHORITY AS IN LAST MENTIONED PERMIT(S).

OP.1544805. (2) ABADER FAAIEK F ID NO 7711175080089. POSTAL ADDRESS: 6 CLARENCE ROAD, WOODSTOCK, 7925. (4) TRANSFER OF PERMIT, PERMIT NO. 508034/10 FROM KARRIEM EBRAHIM & FAGMA E&F (9 X PASSENGERS, DISTRICT: CAPE TOWN). (7) AUTHORITY AS IN LAST MENTIONED PERMIT(S).

OP.1544808. (2) SALIE EBRAHIEMA E ID NO 6804035104081. POSTAL ADDRESS: 67 SECOND AVENUE, RETREAT, 7945. (4) TRANSFER OF PERMIT, PERMIT NO. 508268/1 FROM JONES GEDULD GEORGE GG (15 X PASSENGERS, DISTRICT: WYNBERG). (7) AUTHORITY AS IN LAST MENTIONED PERMIT(S).

OP.1545068. (2) RINQUEST GEORGE GRAHAM GG ID NO 5704065140081. (3) DISTRICT: VREDENBURG. PŌSTAL ADDRESS: 27 BISHOP ROAD, OBSERVATORY, 7925. (4) NEW APPLICATION(PERMIT HOLDER). (5) 1 X 4 PASSENGERS. (6) THE CONVEYANCE OF TAXI PASSENGERS. (7) AUTHORITY: FROM PICK UP POINTS SITUATED WITHIN A RADIUS OF 45 KM FROM SALDANHA HARBOUR AND RETURN.
SUBJECT TO THE FOLLOWING CONDITIONS:

(A) THAT NO PASSENGERS ARE PICKED UP AT ANY RANK.

(B) THE VEHICLE MUST BE REGISTERED IN THE NAME OF THE LICENCE HOLDER.

(C) THE HOLDER OF THIS LICENCE IS PROHIBITED FROM ENTERING INTO ANY AGREEMENT WHEREBY ANOTHER PARTY IS PERMITTED TO UNDERTAKE ROAD TRANSPORTATION FOR OWN GAIN UNDER AUTHORITY OF THIS LICENCE.

(D) THE LICENCE IS NOT TRANSFERABLE AT ANY TIME.

OP.1545074. (2) RINQUEST GEORGE GRAHAM GG ID NO 5704065140081. (3) DISTRICT: WYNBERG. POSTĀL ADDRESS: 27 BISHOP ROAD, OBSERVATORY, 7925. (4) NEW APPLICATION (PERMIT HOLDER). (5) 1 X 4 PASSENGERS. (6) THE CONVEYANCE OF TAXI PASSENGERS. (7) AUTHORITY: FROM RONDEBOSCH STATION WITHIN A RADIUS OF 50 KM AND RETURN. START FLAG FALL R5.00 EACH KILOMETRE R10.00 EVERY HOUR WAITING TIME R60.00

OP.1545075. (2) RINQUEST GEORGE GRAHAM GG ID NO 5704065140081. (3) DISTRICT: WYNBERG. POSTAL ADDRESS: 27 BISHOP ROAD, OBSERVATORY, 7925. (4) NEW APPLICATION(PERMIT HOLDER). (5) 1 X 4 PASSENGERS. (6) THE CONVEYANCE OF TAXI PASSENGERS. (7) AUTHORITY: FROM RONDEBOSCH STATION WITHIN A RADIUS OF 50 KM AND RETURN. START FLAG FALL R5.00 EACH KILOMETRE R10.00 EVERY HOUR WAITING TIME R60.00

OP.1545315. (2) INDIANA SLOANE CC ID NO 200310429523. POSTAL ADDRESS: 29 RIVERVIEW, BAVIAANSKLOOF ROAD, HOUT BAY, 7806. (4) TRANSFER OF PERMIT, PERMIT NO. 1533908/0 FROM SILVERMOON INVESTMENTS 23CC (10 X PASSENGERS, DISTRICT: WYNBERG). (7) AUTHORITY AS IN LAST MENTIONED PERMIT(S).

OP.1545316. (2) INDIANA SLOANE CC ID NO 200310429523. POSTAL ADDRESS: 29 RIVERVIEW, BAVIAANSKLOOF ROAD, HOUT BAY, 7806. (4) TRANSFER OF PERMIT, PERMIT NO. 1537419/0 FROM SILVERMOON INVESTMENTS 23CC (10 X PASSENGERS, DISTRICT: WYNBERG). (7) AUTHORITY AS IN LAST MENTIONED PERMIT(S).

OP.1545361. (2) LUYENGO CORNWELLERS BAFANA CB ID NO 7310106568088. (3) DISTRICT: KNYSNA. POSTAL ADDRESS: P.O. BOX 1960, PLETTENBERG BAY, 6600 C/O MANINJWA G B P.O. BOX 5648, CAPE TOWN, 8000. (4) NEW APPLICATION. (5) 1 X 16 PASSENGERS. (6) THE CONVEYANCE OF OTHER. (7) AUTHORITY: A. TAXI PASSENGERS - PLETTENBERG BAY TO KNYSNA

DEPART FROM PLETTENBERG BAY TAXI RANK, TURN RIGHT INTO HIGH STREET AT CORNER OF HIGH STREET & MARINE DRIVE, TURN RIGHT INTO MARINE DRIVE AND PROCEED TOWARDS N2 ROUTE AT CORNER OF MARINE AND N2 TURN LEFT ON N2 & PROCEED TOWARDS KNYSNA PICKING UP COMMUTERS AT DESIGNATED STOPS. IN KNYSNA AT CORNER OF MAIN AND GRAY STREET, TURN LEFT INTO GRAY STREET AND PROCEED ALONG SAID ROAD. AT CORNER OF GRAY AND NELSON STREET, TURN LEFT IN NELSON AND PROCEED TOWARDS TAXI RANK. TURN LEFT INTO TAXI RANK AND RETURN. KNYSNA RANK TO PLETTENBERG BAY RANK

DEPART FROM KNYSNA RANK TURN LEFT INTO NELSON STREET AND PROCEED ALONG SAID ROAD. AT CORNER OF NELSON AND ST GEORGE ROAD TURN RIGHT INTO ST GEORGES ROAD AND PROCEED, TURN LEFT AT CORNER OF ST GEORGES AND RAWSON STREET AND PROCEED ALONG SAID ROAD. TURN LEFT AT CORNER OF RAWSON AND LONG STREET AND PROCEED ALONG SAID ROAD. TURN RIGHT AT CORNER OF LONG AND MAIN STREET AND PROCEED ALONG MAIN ROAD ONTO N2 ROUTE TOWARDS PLETTENBERG BAY DROPPING OFF AND PICKING UP COMMUTERS ALONG THE ROUTE. TURN RIGHT AT CORNER OF N2 AND MARINE DRIVE AND PROCEED ALONG SAID ROAD. TURN LEFT AT CORNER OF MARINE AND WILGER STREET AND RIGHT AGAIN INTO PLETTENBERG BAY TAXI RANK AND RETURN.

B. PERSONS WHO HAVE ORGANISED THEMSELVES IN A PARTY, AND THEIR PERSONAL EFFECTS -

FROM POINTS SITUATED WITHIN THE ADMINISTRATIVE AREA OF PLETTENBERG BAY TO

PLACES SITUATED WITHIN AN AREA WITH A RADIUS OF 850 KM AND BACK TO THE PLACE WHERE THE PARTY WAS PICKED UP IN THE FIRST INSTANCE. THE SAME PARTY WILL UNDERTAKE THE JOURNEY FROM AND BACK TO THE PLACE WHERE THE PARTY WERE PICKED UP. THE SOLE PURPOSE OF THE PARTY THAT UNDERTAKES THE JOURNEY WOULD BE ONE OR MORE OF THE FOLLOWING: WEDDING; FUNERAL; RELIGIOUS GATHERING; SPORTS MEETING, AS PARTICIPANTS OR SPECTATORS; PICNIC OR ANY SIMILAR KIND OF ORGANISED ENTERTAINMENT OR RECREATION.

OP.1545366. (2) SOUTHERN AFRICA SPECTRUM TOURS (PTY) LTD ID NO 200100926707. (3) DISTRICT: CAPE TOWN. POSTAL ADDRESS: POSBUS 387, BRACKENFELL, 7561. (4) ADDITIONAL VEHICLE. (5) 1 x 5 PASSENGERS. (6) THE CONVEYANCE OF TOURISTS. (7) AUTHORITY: FROM POINTS WITHIN A RADIUS OF 30 KM FROM PLACE OF BUSINESS AT VREDEKLOOF TO POINTS WITHIN THE RSA AND RETURN.

OP.1545367. (2) SOUTHERN AFRICA SPECTRUM TOURS (PTY) LTD ID NO 200100926707. (3) DISTRICT: CAPE TOWN. POSTAL ADDRESS: POSBUS 387, BRACKENFELL, 7561. (4) ADDITIONAL VEHICLE. (5) 1 X 8 PASSENGERS. (6) THE CONVEYANCE OF TOURISTS. (7) AUTHORITY: FROM POINTS WITHIN A RADIUS OF 30 KM FROM PLACE OF BUSINESS AT VREDEKLOOF TO POINTS WITHIN THE RSA AND RETURN.

OP.1545368. (2) SOUTHERN AFRICA SPECTRUM TOURS (PTY) LTD ID NO 200100926707. (3) DISTRICT: CAPE TOWN. POSTAL ADDRESS: POSBUS 387, BRACKENFELL, 7561. (4) ADDITIONAL VEHICLE. (5) 1 X 8 PASSENGERS. (6) THE CONVEYANCE OF TOURISTS. (7) AUTHORITY: FROM POINTS WITHIN A RADIUS OF 30 KM FROM PLACE OF BUSINESS AT VREDEKLOOF TO POINTS WITHIN THE RSA AND RETURN.

OP.1545422. (2) HENDRICKS KOELSUM K ID NO 3201130045082. POSTAL ADDRESS: POPPY VILLA, AVENUE LE BRETON 6, STEENBERG, 7945. (4) TRANSFER OF PERMIT, PERMIT NO. 503341/1 FROM HENDRICKS ABOUBAKAAR A (15 X PASSENGERS, DISTRICT: WYNBERG). (7) AUTHORITY AS IN LAST MENTIONED PERMIT(S).

OP.1545560. (2) MARABELA NTSIKELELO ARTHUR NA ID NO 7308025959081. (3) DISTRICT: BELLVILLE. POSTAL ADDRESS: ROOM 14442, WALLACEDENE, KRAAIFONTEIN, 7570 C/O BELLVILLE TAXI ASSO-CATA 24 VOLKSENTRUM, CROSS STR, BELLVILLE, 7530. (4) NEW APPLICATION(PERMIT HOLDER). (5) 1 x 15 PASSENGERS. (6) THE CONVEYANCE OF TAXI PASSENGERS. (7) AUTHORITY: 172 - BLOEKOMBOS - WALLACEDENE - BELLVILLE

VANAF TAXI STAANPLEK TE BLOEKOMBOS, IN OU PAARLWEG, REGS IN VOORTREKKERWEG, REGS IN STASIESTRAAT, LINKS IN TWAALFDELAAN TOT BY STASIE, LINKS IN MARKSTRAAT TOT BY NEGENDELAAN, LINKS IN KERKSTRAAT, REGS IN VOORTREKKERWEG, LINKS IN BOTFONTEINWEG, LINKS IN BOESAKSTRAAT, REGS IN LABOHEMEWEG, REGS IN BOTFONTEINWEG, IN VAN RIEBEECKWEG, BRIGTONWEG, LANGEBERGWEG TOT IN DURBANVILLE, LINKS IN WELLINGTONWEG TOT BY NUWESTRAAT DURBANVILLE, TERUG MET WELLINGTONWEG, REGS MET LANGEBERGWEG, BRIGTONWEG, VAN RIEBEECKWEG, REGS IN VAN DER MERWESTRAAT, LINKS IN PETUNIASTRAAT, REGS MET AANDBLOMSTRAAT, LINKS IN VAN DER MERWESTRAAT, REGS IN REMBRANDTSTRAAT, LINKS IN MILTONWEG, REGS IN MILNERSTRAAT, REGS IN GRAAFSTRAAT, REGS IN VAN DER MERWESTRAAT, REGUIT IN FRANS CONRADIE RYLAAN, LINKS IN OKAVANGOWEG, REGS MET OU PAARLWEG BELLVILLE, REGS IN VOORTREKKERWEG, LINKS IN MODDERDAMWEG, REGS IN BELLVILLE EN TERUG OOR DIESELFDE ROETE.

466 - BLOEKOMBOS - WALLACEDENE

FROM TAXI RANK IN OLD PAARL ROAD BLOEKOMBOS, INTO VOORTREKKER ROAD, RIGHT INTO STATION ROAD KRAAIFONTEIN, BACK INTO STATION ROAD, RIGHT INTO OLD PAARL ROAD, LEFT INTO BOTFONTEIN ROAD, LEFT INTO LABOHEME ROAD TO TAXI RANK IN BOESAK STREET WALLACEDENE AND RETURN ALONG THE SAME ROUTE.

467 - BLOEKOMBOS - BELLVILLE

FROM TAXI RANK IN OLD PAARL ROAD BLOEKOMBOS, ALONG OLD PAARL ROAD, RIGHT INTO VOORTREKKER ROAD, LEFT INTO BELLRAIL STREET TO TAXI TERMINUS BELLVILLE AND RETURN AS FOLLOWS: INTO BELLRAIL STREET, RIGHT INTO VOORTREKKER ROAD, LEFT INTO OLD PAARL ROAD, INTO BRACKENFELL HYPERMARKET, BACK INTO OLD PAARL ROAD, RIGHT INTO NORTHPINE DRIVE, LEFT INTO EASTWOOD DRIVE, RIGHT INTO HOWARD DRIVE, RIGHT INTO CENTRAL DRIVE, LEFT INTO NORTHPINE DRIVE, INTO BUITEN CRESCENT, RIGHT INTO LABOHEME STREET TO TAXI IN BOESAK STREET WALLACEDENE, RIGHT INTO BOTFONTEIN ROAD, RIGHT INTO OLD PAARL ROAD TO TAXI RANK IN BLOEKOMBOS.

468 - BLOEKOMBOS - DURBANVILLE

FROM TAXI RANK IN OLD PAARL ROAD BLOEKOMBOS, ALONG OLD PAARL ROAD, INTO VOORTREKKER ROAD, RIGHT INTO VAN RIEBEECK ROAD, INTO BRIGHTON ROAD, INTO LANGEBERG ROAD, LEFT INTO WELLINGTON ROAD TO TAXI RANK IN NUWE STREET

DURBANVILLE AND RETURN ALONG THE SAME ROUTE SUBJECT TO THE CONDITION THAT PASSENGERS ARE ONLY DROPPED-OFF IN DURBANVILLE AND NOT PICKED UP. F15 - BLOEKOMBOS - BELLVILLE

FROM TAXI RANK IN OLD PAARL ROAD BLOEKOMBOS, ALONG OLD PAARL ROAD, RIGHT INTO VOORTREKKER ROAD, LEFT INTO MODDERDAM ROAD, RIGHT INTO BELLRAIL STREET TO TAXI TERMINUS BELLVILLE AND RETURN AS FOLLOWS: INTO BELLRAIL STREET, RIGHT INTO VOORTREKKER ROAD, LEFT INTO OLD PAARL ROAD, ALONG OLD PAARL ROAD TO TAXI RANK IN BLOEKOMBOS.

I 58 MOSSELBAAI - GEORGE \*\*\*\*\*

VANAF MARLINSTRAAT, LINKS BILL JEFFREYLAAN, REGS LOUIS FOURIEWEG, REGS N2 NA KLEIN BRAKRIVIER NA GROOT BRAKRIVIER, NA BLANCO, NA GEORGE, NA PACALTSDORP EN TERUG NA MOSSELBAAI.
BOSTAANDE ROETE IS ONDERWORPE AAN DIE VOLGENDE VOORWAARDES:

DAT GEEN PASSASIERS BY ENIGE ANDER HUURMOTORSTAANPLEK OPGETEL MAG WORD A) ΝÍΕ.

DIE VOERTUIG MOET IN DIE NAAM VAN DIE APPLIKANT GEREGISTREER WEES.

C) DIE HOUER VAN HIERDIE OPENBARE LISENSIE WORD BELET OM 'N OOREENKOMS AAN
TE GAAN WAARKRAGTENS ENIGE ANDER PARTY GEMAGTIG WORD OM VIR EIE GEWIN
PADVERVOER TE ONDERNEEM KRAGTENS MAGTIGING VERLEEN DEUR HIERDIE LISENSIE.
D) DIE VOLLEDIGE ROETE MOET BEDRYF WORD EN NIE SLEGS 'N GEDEELTE VAN DIE

ROETE NIE. E) DIE OPENBARE LISENSIE IS NIE OORDRAAGBAAR NIE. F) BOGEMELDE MAGTIGING IS HERSIENBAAR TEN ENIGE TYD. BYKOMENDE MAGTIGING:

JO9 MOSSELBAAI - OUDTSHOORN

VANAF MOSSELBAAI TAXI STAANPLEK DRAAI REGS IN MARSHSTRAAT, DRAAI REGS LOUIS FOURIEWEG, OOR ROBINSONPAS, DRAAI REGS IN VOORTREKKERSTRAAT, LINKS IN ADDERLEYSTRAAT, LINKS IN BONDSTRAAT TOT BY UNIEPLEIN TAXI STAANPLEK OUDTSHOORN EN TERUG OOR DIESELFDE ROETE.

OP.1545795. (2) OLKERS NICOLAAS JOHANNES NJ ID NO 5001125104086. (3) DISTRICT: GEORGE. POSTAL ADDRESS: POSBUS 3183, GEORGE INDUSTRIEEL, GEORGE, 6339. (4) AMENDMENT OF ROUTE, PERMIT NO. 513160/1 FROM OLKERS NICOLAAS JOHANNES NJ (15 X PASSENGERS, DISTRICT: GEORGE). (5) 1 X 15 PASSENGERS. (6) THE CONVEYANCE OF TAXI PASSENGERS. (7) AUTHORITY: Permit No. 513160/1
1. VANAF TAXI STAANPLEKKE IN CRADOCKSTRAAT, LINKS IN CRADOCKSTRAAT, REGS IN MARKSTRAAT, LINKS IN YORKSTRAAT, OOR NA BEACHWEG, LINKS IN HEATHERWEG, EN WEER LINKS IN HEATHERWEG OOR NA ROSESTRAAT, LINKS IN SKOOLSTRAAT, REGS IN PROTEAWEG, OOR NA NEW DAWN PARK EN SLUIT WEER AAN BY PROTEASTRAAT, REGS IN FERNSTRAAT, LINKS IN MISSIONSTRAAT, REGS IN BEACHWEG, OOR NA YORK STRAAT, REGS IN MARKSTRAAT, LINKS IN CRADOCKSTRAAT, REGS IN BY STAANPLEKKE TE CRADOCKSTRAAT, REGS IN MARKSTRAAT, LINKS IN CRADOCKSTRAAT, REGS IN BEACHWEG, OR NA YORK STRAAT, REGS IN MARKSTRAAT, LINKS IN CRADOCKSTRAAT, REGS IN MARKSTRAAT, LINKS IN CRADOCKSTRAAT, REGS IN MARKSTRAAT, LINKS IN CRADOCKSTRAAT, REGS IN MARKSTRAAT, LINKS IN STAANPLEKKE IN CRADOCKSTRAAT, REGS IN LYNKSINGEL LINKS IN PANTHER RYLAAN, EN DADELIK WEER LINKS IN PANTHERRYLAAN, LINKS IN STAGRYLAAN, REGS IN LYNKSINGEL, LINKS IN PANTHERRYLAAN, LINKS IN STAGRYLAAN, REGS IN BEACHWEG, LINKS IN MISSIONSTRAAT, REGS IN FERNSTRAAT, OOR NA NEW DAWNPARK EN SLUIT WEER AAN BY PROTEASTRAAT, REGS IN FERNSTRAAT, LINKS IN MISSIONSTRAAT, REGS IN FERNSTRAAT, LINKS IN CRADOCKSTRAAT, REGS IN MARKSTRAAT, LINKS IN MISSIONSTRAAT, REGS IN MARKSTRAAT, LINKS IN CRADOCKSTRAAT, REGS IN

OP.1545801. (2) ALEXANDER ARRIE A ID NO 6312295784089. (3) DISTRICT: VREDENDAL. POSTAL ADDRESS: HOOGSTRAAT 313, VREDENDAL NOORD, 8160. (4) NEW APPLICATION (PERMIT HOLDER). (5) 1 X 5 PASSENGERS. (6) THE CONVEYANCE OF TAXI PASSENGERS. (7) AUTHORITY: VANAF WATERKANTSTRAAT, VREDENDAL BINNE 'N RADIUS VAN 5 KM ONDERWORPE AAN DIE VOLGENDE VOORWAARDES: A. DAT GEEN PASSASIERS BY ENIGE ANDER HUURMOTORSTAANPLEK OPGETEL MAG WORD NIE. B. DIE VOERTUIG MOET IN DIE NAAM VAN DIE APPLIKANT GEREGISTREER WEES. C. DIE HOUER VAN HIERDIE LISENSIE WORD BELET OM 'N OOREENKOMS AAN TE GAAN WAARKRAGTENS ENIGE ANDER PARTY GEMAGTIG WORD OM VIR EIE GEWIN PADVERVOER TE ONDERNEEM KRAGTENS MAGTIGING VERLEEN DEUR HIERDIE LISENSIE. D. DIE LISENSIE IS NIE OORDRAAGBAAR NIE. E.

BOGEMELDE MAGTIGING IS HERSIENBAAR TEN ENIGE TYD.

OP.1545919. (2) AFRICA FAHIMA F ID NO 7104300097089. POSTAL ADDRESS: 45 KERKSTRAAT, SALDANHA, 7395. (4) TRANSFER OF PERMIT, PERMIT NO. 501809/5 FROM FRANZMAN SOLOMON ARTHUR SA (15 X PASSENGERS, DISTRICT: VREDENBURG). (7) AUTHORITY AS IN LAST MENTIONED PERMIT(S).

OP.1545920. (2) BACELA SKUNJANA S ID NO 5002155661086. POSTAL ADDRESS: P.O. BOX 217, STOMPNEUSBAAI, 7382. (4) TRANSFER OF PERMIT, PERMIT NO. 501810/5 FROM FRANZMAN SOLOMON ARTHUR SA (15 X PASSENGERS, DISTRICT: VREDENBURG). (7) AUTHORITY AS IN LAST MENTIONED PERMIT(S).

OP.1545952. (2) BEDA TEMBA ISAAC TI ID NO 6211135797089. (3) DISTRICT: WYNBERG. POSTAL ADDRESS: 124 TOM STREET, NEW CROSS ROADS, NYANGA, 7750 C/O CATA - SEAWATER BALA STREET 193, NYANGA, 7750. (4) NEW APPLICATION(PERMIT HOLDER). (5) 1 X 15 PASSENGERS. (6) THE CONVEYANCE OF TAXI PASSENGERS. (7) AUTHORITY: 17 NYANGA - CAPE TOWN

FROM TAXI RANK AT NYANGA, RIGHT INTO EMMS DRIVE, RIGHT INTO SITHANDATHU STREET, LEFT INTO NTLANGANO STREET, INTO BORCHARDS QUARRY ROAD, LEFT ONTO N2, WHICH BECOMES SETTLERS WAY, EASTERN BOULEVARD, LEFT INTO OSWALD PIROW ROAD, RIGHT INTO TOP DECK, CAPE TOWN RAILWAY STATION AND RETURN ALONG THE SAME ROUTE.

171 NYANGA - SEA POINT

FROM TAXI RANK AT NYANGA, RIGHT INTO EMMS DRIVE, RIGHT INTO SITHANDATHU STREET, LEFT INTO NTLANGANO STREET, LEFT INTO TERMINUS ROAD, INTO BORCHARDS QUARRY ROAD, LEFT ONTO N2, ALONG N2 WHICH BECOMES SETTLERS WAY, EASTERN BOULEVARD, LEFT INTO OSWALD PIROW ROAD, RIGHT INTO TOP DECK, CAPE TOWN RAILWAY STATION OFF LOADING ONLY, LEFT INTO OSWALD PIROW ROAD, LEFT INTO HERTZOG BOULEVARD, LEFT INTO HEERENGRACHT RIGHT INTO HANS STRYDOM STREET, LEFT INTO BUITENKANT STREET, RIGHT INTO STRAND STREET, RIGHT INTO CHIAPPINI STREET, LEFT INTO SOMERSET ROAD, ALONG SOMERSET ROAD WHICH BECOMES MAIN ROAD, SEA POINT TO REGENT STREET, SEA POINT AROUND CIRCLE IN QUEENS ROAD, SEA POINT AND RETURN ALONG THE SAME ROUTE.

FROM TAXI RANK AT NYANGA, RIGHT INTO EMMS DRIVE, LEFT INTO TERMINUS ROAD, RIGHT INTO NY78, LEFT INTO NY5, RIGHT INTO NY6, LEFT INTO NY108, INTO KLIPFONTEIN ROAD, LEFT INTO OLD KLIPFONTEIN ROAD TO TAXI RANK AT ATHLONE RAILWAY STATION ATHLONE AND RETURN ALONG THE SAME ROUTE.

16 NYANGA - MOWBRAY

FROM TAXI RANK AT NYANGA, RIGHT INTO EMMS DRIVE, LEFT INTO TERMINUS ROAD, RIGHT INTO NY78, LEFT INTO NY5, RIGHT INTO NY6, LEFT INTO NY108, INTO KLIPFONTEIN ROAD WHICH BECOMES DURBAN ROAD TO TAXI RANK AT THE EASTERN SIDE OF MOWBRAY RAILWAY STATION AND RETURN ALONG THE SAME ROUTE.

FROM TAXI RANK AT NYANGA, RIGHT INTO TERMINUS ROAD, LEFT INTO NTLANGAMISO STREET, LEFT INTO NY5, RIGHT INTO NY6, LEFT INTO NY108, INTO KLIPFONTEIN ROAD, ALONG KLIPFONTEIN ROAD WHICH BECOMES DURBAN ROAD, INTO PETERS ROAD, RIGHT INTO MAIN ROAD WHICH BECOMES VICTORIA ROAD ALONG VICTORIA ROAD WHICH BECOMES SIR LOWRY ROAD TO DROP OFF OPPOSITE GOOD HOPE CENTRE, CAPE TOWN AND RETURN ALONG THE SAME ROUTE.

OP.1545971. (2) HENDRICKS FRANS MARTINUS FM ID NO 5203305138088. (3) DISTRICT: BELLVILLE. POSTAL ADDRESS: 5DE LAAN 253, EIKENDAL, KRAAIFONTEIN, 7570. (4) NEW APPLICATION. (5) 1 X 10 PASSENGERS. (6) THE CONVEYANCE OF OTHER. (7) AUTHORITY:

1. PICK UP PEOPLE AT HOME IN KRAAIFONTEIN AREA TO DURBANVILLE MEDI CLINIC AND BACK HOME TO KRAAIFONTEIN AREA.

2. PICK UP CHILDREN AT HOME IN KRAAIFONTEIN AREA TO SCHOOL AND BACK TO HOMES IN KRAAIFONTEIN AREA.

OP.1546139. (2) THAMBA ZOLILE Z ID NO 5208085671083. (3) DISTRICT: WYNBERG. POSTAL ADDRESS: NY 61 ROOM 80, GUGULETU, 7750 C/O CATA - SEAWATER BALA STREET 193, NYANGA, 7750. (4) ADDITIONAL AUTHORITY, PERMIT NO. 504370/2 FROM THAMBA ZOLILE Z (15 X PASSENGERS, DISTRICT: WYNBERG). (5) 1 X 15 PASSENGERS. (6) THE CONVEYANCE OF TAXI PASSENGERS. (7) AUTHORITY: Permit No. 504370/2

Permit No. 504370/2 EXISTING AUTHORITY: \*\*\*\*\*\*\*\*

15: NYANGA - ATHLONE

FROM TAXI RANK AT NYANGA, RIGHT INTO EMMS DRIVE, LEFT INTO

TERMINUS ROAD, RIGHT INTO NY78, LEFT INTO NY5, RIGHT INTO NY6, LEFT INTO NY108, INTO KLIPFONTEIN ROAD WHICH BECOMES DURBAN ROAD TO TAXI RANK AT ATHLONE RAILWAY STATION ATHLONE AND RETURN SUBJECT TO THE FOLLOWING CONDITIONS:-A) THAT NO PASSENGERS ARE PICKED UP AT ANY OTHER TAXI RANK.B) THE VEHICLE MUST BE REGISTERED IN THE NAME OF THE PERMIT C) THE HOLDER OF THIS PERMIT IS PROHIBITED FROM ENTERING INTO ANY AGREEMENT WHEREBY ANOTHER PARTY IS PERMITTED TO UNDERTAKE ROAD TRANSPORTATION FOR OWN GAIN UNDER AUTHORITY OF THIS PERMIT. AUTHORITY OF THIS PERMIT.
D) THE COMPLETE ROUTE MUST BE TRAVERSED AND NOT ONLY A PROTION OF IT.
ADDITIONAL AUTHORITY:

# 14 NYANGA - KILLARNEY

FROM TAXI RANK AT NYANGA, RIGHT INTO EMMS DRIVE, RIGHT INTO SITHANDATU STREET, LEFT INTO NTLANGANO STREET, INTO BORCHARDS QUARRY ROAD, LEFT ONTO N2, RIGHT INTO VANGUARD DRIVE, LEFT AT OFF-RAMP TO BOSMANSDAM ROAD, PROCEED ALONG BOSMANSDAM ROAD, RIGHT INTO MONTAGU DRIVE, RIGHT AT KOEBERG ROAD, LEFT INTO BLAAUWBERG ROAD, RIGHT INTO MARINE DRIVE TO BLUE PETER HOTEL, BLAAUWBERG, PROCEED ALONG MARINE DRIVE TO MELKBOSSTRAND, PROCEED OVER THE R27, WEST COAST ROAD TO N7, RIGHT INTO N7, ALONG N7 TO POTSDAM ROAD, RIGHT INTO POTSDAM ROAD, ALONG POTSDAM ROAD TO TAXI RANK AT KILLARNEY AND RETURN ALONG THE SAME ROUTE.

16 NYANGA - MOWBRAY

FROM TAXI RANK AT NYANGA, RIGHT INTO EMMS DRIVE, LEFT INTO TERMINUS ROAD, RIGHT INTO NY78, LEFT INTO NY5, RIGHT INTO NY6, LEFT INTO NY108, INTO KLIPFONTEIN ROAD WHICH BECOMES DURBAN ROAD TO TAXI RANK AT THE EASTERN SIDE OF MOWBRAY RAILWAY STATION MOWBRAY AND RETURN ALONG THE SAME ROUTE.

FROM TAXI RANK AT NYANGA, RIGHT INTO EMMS DRIVE, RIGHT INTO TERMINUS ROAD, LEFT INTO NTLANGAMISO STREET, LEFT INTO NY5, RIGHT INTO NY6, LEFT INTO NY 108, INTO KLIPFONTEIN ROAD, ALONG KLIPFONTEIN ROAD WHICH BECOMES DURBAN ROAD, INTO PETERS ROAD, RIGHT INTO MAIN ROAD, ALONG MAIN ROAD WHICH BECOMES VICTORIA ROAD ALONG VICTORIA ROAD WHICH BECOMES SIR LOWRY ROAD TO DROP OFF OPPOSITE GOOD HOPE CENTRE, CAPE TOWN AND RETURN ALONG THE SAME ROUTE.

FROM TAXI RANK AT NYANGA, RIGHT INTO EMMS DRIVE, RIGHT INTO SITHANDATHU STREET, LEFT INTO NTLANGANO STREET, LEFT INTO TERMINUS ROAD, INTO BORCHARDS QUARRY ROAD, LEFT ONTO N2, ALONG N2, WHICH BECOMES SETTLERS WAY, EASTERN BOULEVARD, LEFT INTO OSWALD PIROW ROAD, RIGHT INTO TOP DECK, CAPE TOWN RAILWAY STATION OFF LOADING ONLY, LEFT INTO OSWALD PIROW ROAD, LEFT INTO HERTZOG BOULEVARD, LEFT INTO HEERENGRACHT, RIGHT INTO HANS STRYDOM STREET, LEFT INTO BUITEKANT STREET, RIGHT INTO STRAND STREET, RIGHT INTO CHIAPPINI STREET, LEFT INTO SOMERSET ROAD, ALONG SOMERSET ROAD WHICH BECOMES MAIN ROAD, SEA POINT TO REGENT STREET, SEA POINT AROUND CIRCLE IN QUEENS ROAD, SEA POINT AND RETURN ALONG THE SAME ROUTE.

FROM TAXI RANK AT NYANGA, RIGHT INTO EMMS DRIVE, RIGHT INTO SITHANDATHU STREET, LEFT INTO NTLANGANO STREET, INTO BORCHARDS QUARRY ROAD, LEFT ONTO N2, WHICH BECOMES SETTLERS WAY, EASTERN BOULEVARD, LEFT INTO OSWALD PIROW ROAD, RIGHT INTO TOP DECK, CAPE TOWN RAILWAY STATION AND RETURN ALONG THE SAME ROUTE.

OP.1546140. (2) LUHADI ZONGEZILE Z ID NO 5210125737080. (3) DISTRICT BELLVILLE. POSTAL ADDRESS: 59 TOPCO, OLD CROSS ROADS, NYANGA, 7750. (4) ADDITIONAL AUTHORITY, PERMIT NO. 1543823/0 FROM LUHADI ZONGEZILE Z (15) PASSENGERS, DISTRICT: BELLVILLE). (5) 1 X 15 PASSENGERS. (6) THE CONVEYANCE OF TAXI PASSENGERS. (7) AUTHORITY: Permit No. 1543823/0 EXISTING AUTHORITY: DISTRICT:

## 2 BELLVILLE - NYANGA

FROM TAXI RANK AT BELLVILLE, RIGHT INTO CHARL MALAN STREET, RIGHT INTO BELRAIL ROAD, RIGHT INTO MODDERDAM ROAD, LEFT INTO BORCHARDS QUARRY ROAD, RIGHT INTO NY 108, LEFT INTO OWEN ROAD, LEFT INTO MILLERS ROAD, RIGHT INTO ZWELITSHA DRIVE, RIGHT INTO SITHANDATHU ROAD TO NYANGA TAXI RANK AND RETURN SUBJECT TO THE FOLLOWING CONDITIONS: (A) THAT NO PASSENGERS ARE PICKED UP AT ANY OTHER TAXI RANK. (B) THE VEHICLE MUST BE REGISTERED IN THE NAME OF THE LICENCE HOLDER. (C) THE HOLDER OF THIS LICENCE IS PROHIBITED FROM ENTERING INTO ANY AGREEMENT WHEREBY ANOTHER PARTY IS PERMITTED TO

UNDERTAKE ROAD TRANSPORTATION FOR OWN GAIN UNDER AUTHORITY OF THIS LICENCE. (D) THE COMPLETE ROUTE MUST BE TRAVERSED AND NOT ONLY A PORTION OF IT. (E) THE LICENCE IS NOT TRANSFERABLE. (F) THE AUTHORITY IS REVIEWABLE AT ANY TIME. ADDITIONAL AUTHORITY:

## 1 - BELLVILLE - DURBANVILLE

FROM TAXI RANK AT BELLVILLE, LEFT INTO STATION ROAD, RIGHT INTO DURBAN ROAD WHICH BECOMES WILLIE VAN SCHOOR ROAD, LEFT INTO BILL BEZUIDENHOUT ROAD, RIGHT INTO TYGER VALLEY CENTRE, RIGHT INTO OLD OAK ROAD, LEFT INTO DURBANVILLE ROAD, RIGHT INTO WELLINGTON ROAD, LEFT INTO NEW STREET, RIGHT INTO DURBANVILLE TAXI RANK AND RETURN ALONG THE SAME ROUTE.

2 - BELLVILLE - NYANGA

FROM TAXI RANK AT BELLVILLE, RIGHT INTO BELLRAIL ROAD, RIGHT INTO MODDERDAM ROAD, LEFT INTO BORCHARDS QUARRY ROAD, RIGHT INTO NY108, LEFT INTO OWEN ROAD, LEFT INTO MILLERS ROAD, RIGHT INTO ZWELITSHA DRIVE, RIGHT INTO SITHADANTU ROAD TO NYANGA TAXI RANK AND RETURN ALONG THE SAME ROUTE.

FROM THE TAXI RANK AT BELLVILLE, RIGHT INTO CHARL MALAN STREET, RIGHT IN BELRAIL ROAD, RIGHT INTO MODDERDAM ROAD WHICH BECOMES DUINEFONTEIN ROAD, RIGHT INTO KLIPFONTEIN ROAD, ALONG KLIPFONTEIN ROAD WHICH BECOMES DURBAN ROAD TO TAXI RANK AT MOWBRAY RAILWAY STATION AND RETURN ALONG THE SAME RIGHT INTO ROUTE. 175 - BELLVILLE - EVERSDAL

VANAF TAXI STAANPLEK TE BELLVILLE, IN CHARL MALANSTRAAT, REGS IN VOORTREKKERWEG, LINKS MET OU PAARLWEG, LINKS IN BILL BEZUIDENHOUT RYLAAN, REGS IN SUIKERBOSSIESTRAAT, LINKS IN OLD OAKWEG, REGS IN PANORAMAWEG, LINKS IN MOUNTAINVIEW, REGS IN EDELWEISSTRAAT, REGS IN KENDALWEG, REGS IN SONDAL OOR EVERSDALWEG IN MOPANIESTRAAT, LINKS IN BETHANIESTRAAT, REGS IN VYEBOOMSTRAAT EVERSDAL EN TERUG SOOS VOLG: REGS IN HEBRONSTRAAT, OOR EVERSDALWEG, IN CHANTELEUR OOR MOUNTAINVIEW IN PANORAMAWEG, OOR OLD OAKWEG IN SONNEBLOMSTRAAT, LINKS IN BILL BEZUIDENHOUT RYLAAN, REGS IN OU PAARLWEG, REGS IN VOORTREKKERWEG, LINKS IN CHARL MALANSTRAAT NA STAANPLEK TE BELLVILLE SPOORWEGSTASIE. 404 BELLVILLE - BLOEKOMBOS

FROM BELLVILLE TAXI RANK BELLVILLE, INTO CHARL MALAN STREET, RIGHT INTO VOORTREKKER ROAD, LEFT INTO OLD PAARL ROAD, RIGHT INTO NORTHPINE DRIVE, INTO BUITENSINGEL, INTO PARK AVENUE, INTO BOESAK STREET, RIGHT INTO FIRST GATE TO WALLACEDENE, INTO SECOND GATE INTO BLOEKOMBOS AND RETURN ALONG THE SAME ROUTE. - BELLVILLE - WELGEMOED

FROM TAXI RANK AT BELLVILLE, INTO STATION ROAD, RIGHT INTO DURBAN ROAD, LEFT INTO A J WEST ROAD, LEFT INTO MARKET STREET, RIGHT INTO LANDROS STREET, LEFT INTO VOORTREKKER ROAD, RIGHT INTO LINCOLN AVE, LEFT INTO HENDRIK VERWOERD ROAD, RIGHT INTO JIP DE JAGER DRIVE, RIGHT INTO VAN RIEBEECKHOF ROAD TO WELGEDACHT WELGEMOED TO DROP-OFF AND PICK-UP ONLY AND RETURN ALONG THE SAME ROUTE.

FROM TAXI RANK AT BELLVILLE RAILWAY STATION, RIGHT INTO CHARL MALAN STREET, RIGHT INTO VOORTREKKER ROAD, LEFT INTO OLD PAARL ROAD, PAST BRACKENFELL, NORTHPINE, SCOTTSDENE TO WALLACEDENE TURN-OFF TO TAXI RANK WALLACEDENE AND RETURN ALONG THE SAME ROUTE.
H56 BELLVILLE - HERMANUS

VANAF HUURMOTORSTAANPLEK TE BELLVILLE, CHARL MALAN STRAAT REGS IN VOORTREKKERSTRAAT, REGS IN R300, LINKS N2, GAAN VOORT OP N2 NA SOMERSET WES, GRABOUW, BOTRIVIER LINKS IN HAWSTON, ZWELIHLE NA HERMANUS HUURMOTORSTAANPLEK EN TERUG.
H57 BELLVILLE - WORCESTER

VANAF HUURMOTORSTAANPLEK TE BELLVILLE, LINKS IN CHARL MALAN STRAAT REGS IN VOORTREKKERSTRAAT, LINKS IN R300, KUILSRIVIER SNELWEG REGS N1 VERBY PAARL TOT BY EERSTE ROBOT BY WORCESTER WAAR REGS GEDRAAI WORD IN BRANDWAGHTWEG, LANGS RABIELAAN, LINKS IN TULBAGHSTRAAT TOT BY HUURMOTORSTAANPLEK TE HOEK VAN BARING & TULBAGHSTRATE TE WORCESTER EN TERUG.

OP.1546256. (2) HENDRICKS STOFFEL S ID NO 3305075079087. POSTAL ADDRESS: PETUNIALAAN 48, TOEKOMSRUS, OUDTSHOORN, 6620 (4) REPLACEMENT (INC. 12-15 PASS), PERMIT NO. 1528807/0 FROM HENDRICKS STOFFEL S (15 X PASSENGERS, DISTRICT: OUDTSHOORN).

Permit No. 1528807/0

```
BESTAANDE MAGTIGING:
695 - OUDTSHOORN - OUDTSHOORN NOORD
*************************************
VANAF TAXI STAANPLEK TE UNIEPLEIN OUDTSHOORN NA PUNTE GELEE
BINNE DIE MUNISIPALE GEBIED VAN OUDTSHOORN EN TERUG OP DIE
VOORWAARDE DAT HIERDIE VERVOER OP HIERDIE ROETE SLEGS TUSSEN
DIE VOLGENDE TYE MAG PLAASVIND: 1. MAANDAE TOT DONDERDAE
TUSSEN (I) 08H30 EN 12H00; (II) 14H00 EN 16H30 EN (III)
17H30 EN 07H30. 2. VRYDAE 08H30 TOT MAANDAE 07H00 OP
VOORWAARDE DAT GEEN PASSASIERS OPGELAAI MAG WORD TE GEORGE.
978 - OUDTSHOORN - WABOOMSKRAAL - GEORGE
VANAF TAXI STAANPLEK TE UNIEPLEIN OUDTSHOORN OOR N12, IN R328 OOR VOLMOED, KANDELAARSRIVIER NA MOUNT HOPE EN TERUG OOR DIESELFDE ROETE.
A98 - OUDTSHOORN - CALITSDORP
 VANAF TAXI STAANPLEK TE UNIEPLEIN IN BONDSTRAAT OUDTSHOORN, REGS IN ADDERLEYSTRAAT, REGS IN VOORTREKKERWEG, IN R62 OOR
```

DE HOOP, OOR WELBEDACHT, OOR UITVLUGT, OOR WARMBAD NA TAXI STAANPLEK TE GEMEENSKAPSAAL CALITZDORP EN TERUG OOR DIESELFDE ROETE. D57 - OUDTSHOORN - MATJIESRIVIER D57

VANAF TAXI STAANPLEK TE UNIEPLEIN OUDTSHOORN, LINKS IN ADDERLEYSTRAAT, LINKS IN KERKSTRAAT, REGS IN BARON VAN RHEEDESTRAAT, LINKS IN R28 OOR BUFFELSDRIFT, SCHOEMANSHOEK EN GROOTKRAAL TOT BY POSKANTOOR MATJIESRIVIER EN TERUG OOR DIESELFDE ROETE.

D60 - OUDTSHOORN - VLAKTEPLAAS

VANAF TAXI STAANPLEK TE UNIEPLEIN OUDTSHOORN, REGS IN ADDERLEYSTRAAT, REGS IN VOORTREKKERWEG, LINKS IN LANGENHOVENWEG, REGS IN RADEMEYERSTRAAT, OOR WELGELUK, IN R328, REGS IN ONBEKENDE PAD NA LOKASIE TE VOLMOED EN TERUG OOR DIESELFDE ROETE.

D63 - OUDTSHOORN - SPITSKOP

VANAF TAXI STAANPLEK TE UNIEPLEIN OUDTSHOORN, REGS IN ADDERLEYSTRAAT, LINKS IN VOORTREKKERWEG, IN R29, LINKS BY OUDEMURAAGIE AFDRAAI NA SPITSKOP WINKEL SPITSKOP EN TERUG OOR DIESELFDE ROETE.
ROETES IS ONDERWORPE AAN DIE VOLGENDE VOORWAARDES:

(A) DAT GEEN PASSASIERS BY ENIGE ANDER HUURMOTORSTAANPLEK

(A) DAT GEEN PASSASIERS BY ENIGE ANDER HUURMOTORSTAANPLEK OPGETEL MAG WORD NIE.
(B) DIE VOERTUIG MOET IN DIE NAAM VAN DIE APPLIKANT GEREGISTREER WEES.
(C) DIE HOUER VAN HIERDIE PERMIT WORD BELET OM 'N OOREENKOMS AAN TE GAAN WAARKRAGTENS ENIGE ANDER PARTY GEMAGTIG WORD OM VIR EIE GEWIN PADVERVOER TE ONDERNEEM KRAGTENS MAGTIGING VERLEEN DEUR HIERDIE PERMIT.
(D) DIE VOLLEDIGE ROETE MOET BEDRYF WORD EN NIE SLEGS 'N GEDEELTE VAN DIE ROETE NIE.
(E) DIE PERMIT IS NIE OORDRAAGBAAR NIE.
(F) BOGEMELDE MAGTIGING IS HERSIENBAAR TEN ENIGE TYD.

(3) DISTRICT:

VANAF TAXI STAANPLEK TE UNIEPLEIN OUDTSHOORN, IN BONDSTRAA IN ADDERLEYSTRAAT, IN ST. SAVIOURSTRAAT, IN BARON VAN RHEEDESTRAAT, IN NOORDSTRAAT, IN PARKWEG NOORD, OOR VOORTREKKERWEG, IN PARKWEG SUID IN RADEMEYERSTRAAT, OOR LANGENHOVENWEG, IN DASSIEWEG, IN 12DE LAAN, OM SIRKEL IN ZEBRAWEG, IN ARNOLD DE JAGER RYLAAN OUDTSHOORN NOORD EN TERUG SOOS VOLG: IN PETUNIALAAN, IN ZEBRAWEG, IN DUIFLAAN, OM BRIDGETON SIRKEL, IN IMPALAWEG, IN POPLARSTRAAT, IN JACOBSTRAAT, IN QUARRYSTRAAT, IN JONESSTRAAT, IN MEULSTRAAT, IN ADDERLEYSTRAAT, IN BONDSTRAAT, IN TAXI STAANPLEK TE UNIEPLEIN OUDTSHOORN OP VOORWAARDE DAT GEEN PASSASIERS OPGELAAI MAG WORD TE GEORGE. IN BONDSTRAAT,

```
976 - OUDTSHOORN - OUDTSHOORN NOORD
VANAF TAXI STAANPLEK TE UNIEPLEIN OUDTSHOORN NA PUNTE GELEE BINNE DIE MUNISIPALE GEBIED VAN OUDTSHOORN EN TERUG OP DIE VOORWAARDE DAT HIERDIE VERVOER OP HIERDIE ROETE SLEGS TUSSEN DIE VOLGENDE TYE MAG PLAASVIND: 1. MAANDAE TOT DONDERDAE TUSSEN (I) 08H30 EN 12H00; (II) 14H00 EN 16H30 EN (III) 17H30 EN 07H30. 2. VRYDAE 08H30 TOT MAANDAE 07H00 OP VOORWAARDE DAT GEEN PASSASIERS OPGELAAI MAG WORD TE GEORGE.
VANAF TAXI STAANPLEK TE UNIEPLEIN IN BONDSTRAAT OUDTSHOORN, REGS IN ADDERLEYSTRAAT, REGS IN VOORTREKKERWEG, IN R62 OOR DE HOOP, OOR WELBEDACHT, OOR UITVLUGT, OOR WARMBAD NA TAXI STAANPLEK TE GEMEENSKAPSAAL CALITZDORP EN TERUG OOR DIESELFDE ROETE.
 D57 - OUDTSHOORN - MATJIESRIVIER
```

VANAF TAXI STAANPLEK TE UNIEPLEIN OUDTSHOORN, REGS IN ADDERLEYSTRAAT, LINKS IN VOORTREKKERWEG, IN R29, LINKS BY OUDEMURAAGIE AFDRAAI NA SPITSKOP WINKEL SPITSKOP EN TERUG OOR DIESELFDE ROETE.

OP.1546333. (2) ORIANO TRANSPORT CC ID NO 200402787923. POSTAL ADDRESS: 60 ASSEGAAI ROAD, BONTEHEUWEL, 7764. (4) TRANSFER OF PERMIT, PERMIT NO. 508197/3 FROM DILGEE KAREL SALVESTER KS (15 X PASSENGERS, DISTRICT: WYNBERG). (7) AUTHORITY AS IN LAST MENTIONED PERMIT(S).

OP.1546334. (2) ORIANO TRANSPORT CC ID NO 200402787923. POSTAL ADDRESS: 60 ASSEGAAI ROAD, BONTEHEUWEL, 7764. (4) TRANSFER OF PERMIT, PERMIT NO. 508778/1 FROM DILGEE KAREL SALVESTER KS (15 X PASSENGERS, DISTRICT: WYNBERG). (7) AUTHORITY AS IN LAST MENTIONED PERMIT(S).

OP.1546335. (2) ORIANO TRANSPORT CC ID NO 200402787923. POSTAL ADDRESS: 60 ASSEGAAI ROAD, BONTEHEUWEL, 7764. (4) TRANSFER OF PERMIT, PERMIT NO. 505966/2 FROM DILGEE KAREL SALVESTER KS (15 X PASSENGERS, DISTRICT: WYNBERG). (7) AUTHORITY AS IN LAST MENTIONED PERMIT(S).

OP.1546336. (2) ORIANO TRANSPORT CC ID NO 200402787923. POSTAL ADDRESS: 60 ASSEGAAI ROAD, BONTEHEUWEL, 7764. (4) TRANSFER OF PERMIT, PERMIT NO. 508346/0 FROM DILGEE KAREL SALVESTER KS (15 X PASSENGERS, DISTRICT: WYNBERG). (7) AUTHORITY AS IN LAST MENTIONED PERMIT(S).

OP.1546337. (2) ORIANO TRANSPORT CC ID NO 200402787923. POSTAL ADDRESS: 60 ASSEGAAI ROAD, BONTEHEUWEL, 7764. (4) TRANSFER OF PERMIT, PERMIT NO. 505968/2 FROM DILGEE KAREL SALVESTER KS (15 X PASSENGERS, DISTRICT: WYNBERG). (7) AUTHORITY AS IN LAST MENTIONED PERMIT(S).

OP.1546338. (2) ORIANO TRANSPORT CC ID NO 200402787923. POSTAL ADDRESS: 60 ASSEGAAI ROAD, BONTEHEUWEL, 7764. (4) TRANSFER OF PERMIT, PERMIT NO. 506920/0 FROM DILGEE KAREL SALVESTER KS (15 X PASSENGERS, DISTRICT: WYNBERG). (7) AUTHORITY AS IN LAST MENTIONED PERMIT(S).

OP.1546401. (2) MANKEBE KHAYALAKHE ISAAC KI ID NO 7203185451088. (3) DISTRICT: WYNBERG. POSTAL ADDRESS: 13657 BHARU STREET, WALLACEDENE, KRAAIFONTEIN, 7570 C/O BELLVILLE TAXI ASSO-CATA 24 VOLKSENTRUM, CROSS STR, BELLVILLE, 7530. (4) NEW APPLICATION (PERMIT HOLDER). (5) 1 X 15 PASSENGERS. (6) THE CONVEYANCE OF TAXI PASSENGERS. (7) AUTHORITY: FROM JOE GOABI, PHILIPPI INTERCHANGE, A Z BERMAN STREET, LEFT INTO R300 VIA LAINGSBURG, BEAUFORT WEST, PROCEED ALONG N1 THREE SISTERS, RICHMOND, HANOVER ROAD, TURN LEFT TO MIDDELBURG, TURN LEFT ALONG THE ROUTE STEYNSBURG, MOLTENO, DORDRECHT, PROCEED TO INDWE, ELLIOT, MACLEAR TO MOUNT FLETCHER TURN RIGHT PROCEED TO KATKOP, KHALANKOMO AND LOWER NXAXA AND RETURN ALONG THE SAME ROUTE.

OP.1546405. (2) MBALO DO D ID NO 5909285706088. (3) DISTRICT: WYNBERG. POSTAL ADDRESS: ZONE 18 ROOM 21, LANGA, 7455 C/O CATA - LANGA/SEA POINT P.O. BOX 82, LANGA, 7455. (4) ADDITIONAL AUTHORITY, PERMIT NO. 1500895/5 FROM MBALO DO D (15 x PASSENGERS, DISTRICT: WYNBERG). (5) 1 x 15 PASSENGERS. (6) THE CONVEYANCE OF TAXI PASSENGERS. (7) AUTHORITY: EXISTING AUTHORITY:

158 LANGA - ATHLONE

FROM TAXI RANK AT LANGA OPPOSITE MUNICIPAL OFFICES, ALONG WASHINGTON DRIVE, LEFT INTO BHUNGA ROAD, RIGHT INTO N2, LEFT INTO JAN SMUTS DRIVE, ACROSS KLIPFONTEIN ROAD, RIGHT INTO ADEN ROAD TO ATHLONE RAILWAY STATION AND RETURN.

10 LANGA - SEA POINT

FROM TAXI RANK AT LANGA OPPOSITE MUNICIPAL OFFICES, ALONG WASHINGTON DRIVE, LEFT INTO BHUNGA ROAD, RIGHT INTO N2, SETTLERS WAY, ALONG EASTERN BOULEVARD LEFT INTO OSWALD PIROW ROAD, RIGHT TOP DECK CAPE TOWN RAILWAY STATION CAPE TOWN (DROP-OFF ONLY), LEFT INTO OSWALD PIROW ROAD, LEFT INTO HERTZOG BOULEVARD, LEFT INTO HERERGRACHT, RIGHT INTO STRAND STREET, RIGHT INTO CHIAPPINI STREET, LEFT INTO SOMERSET ROAD, ALONG SOMERSET ROAD WHICH BECOMES MAIN ROAD TO REGENT SEA POINT AROUND CIRCLE IN QUEENS ROAD SEA POINT (DROP-OFF ONLY) AND RETURN ALONG THE SAME ROUTE SUBJECT TO THE CONDITION THAT PASSENGERS MAY ONLY BE PICKED UP FROM DECK CAPE TOWN RAILWAY AROUND COURSES CHRISTIAN AROUND COURSE COU

ABOVE ROUTES SUBJECT TO THE FOLLOWING CONDITIONS:

(A) THAT NO PASSENGERS ARE PICKED UP AT ANY OTHER RANK.
(B) THE VEHICLE MUST BE REGISTERED IN THE NAME OF THE PERMIT HOLDER.

(C) THE HOLDER OF THIS PERMIT IS PROHIBITED FROM ENTERING INTO ANY AGREEMENT WHEREBY ANOTHER PARTY IS PERMITTED TO UNDERTAKE ROAD TRANSPORTATION FOR OWN GAIN UNDER AUTHORITY OF THIS PERMIT. (D) THE COMPLETE ROUTE MUST BE TRAVERSED AND NOT ONLY A PORTION OF IT. (E) THE PERMIT IS NOT TRANSFERABLE. (F) THE AUTHORITY IS REVIEWABLE AT ANY TIME. ADDITIONAL AUTHORITY:

LANGA TAXI TERMINUS - SEA POINT TAXI RANK

FROM LANGA TERMINUS ALONG WASHINGTON STREET TO SEA POINT TAXI TERMINUS. FROM LANGA TERMINUS ALONG WASHINGTON STREET, LEFT ONTO BUNGA AVENUE, OVER THE SETTLERS WAY BRIDGE, TURN RIGHT SETTLERS WAY, EASTERN BOULEVARD, LEFT INTO HERTZOG BOULEVARD, LEFT INTO OSWALD PIROW ROAD, RIGHT INTO TOP DECK, OFF LOAD AND PROCEED TO OSWALD PIROW ROAD, LEFT HERTZOG BOULEVARD, LEFT ADDERLEY STREET, RIGHT INTO STRAND STREET, RIGHT INTO SOMERSET ROAD MAIN ROAD, SEA POINT AND RETURN.
LANGA TAXI RANK - KILLARNEY TAXI RANK

FROM LANGA TAXI RANK ALONG WASHINGTON STREET, LEFT INTO VANGUARD DRIVE, EPPING, GOODWOOD N7 TURN LEFT INTO BOSMANSDAM ROAD INTO KOEBERG ROAD, RIGHT KOEBERG ROAD INTO KILLARNEY TAXI RANK AND RETURN ALONG THE SAME ROUTE TO LANGA TAXI TERMINUS.

OP.1546406. (2) MBALO DO D ID NO 5909285706088. (3) DISTRICT: WYNBERG. POSTAL ADDRESS: ZONE 18 ROOM 21, LANGA, 7455 C/O CATA - LANGA/SEA POINT P.O. BOX 82, LANGA, 7455. (4) ADDITIONAL AUTHORITY, PERMIT NO. 1500734/5 FROM MBALO DO D (15 X PASSENGERS, DISTRICT: WYNBERG). (5) 1 X 15 PASSENGERS. (6) THE CONVEYANCE OF TAXI PASSENGERS. (7) AUTHORITY: Permit No. 1500734/5 EXISTING AUTHORITY:

158 LANGA - ATHLONE

FROM TAXI RANK AT LANGA OPPOSITE MUNICIPAL OFFICES, ALONG WASHINGTON DRIVE, LEFT INTO BHUNGA ROAD, RIGHT INTO N2, LEFT INTO JAN SMUTS DRIVE, ALONG JAN SMUTS DRIVE, ACROSS KLIPFONTEIN ROAD, RIGHT INTO ADEN ROAD TO ATHLONE RAILWAY STATION AND RETURN.

10 LANGA - SEA POINT

FROM TAXI RANK AT LANGA OPPOSITE MUNICIPAL OFFICES, ALONG WASHINGTON DRIVE, LEFT INTO BHUNGA ROAD, RIGHT INTO N2, SETTLERS WAY, ALONG EASTERN BOULEVARD LEFT INTO OSWALD PIROW ROAD, RIGHT TOP DECK CAPE TOWN RAILWAY STATION CAPE TOWN (DROP-OFF ONLY), LEFT INTO OSWALD PIROW ROAD, LEFT INTO HEERENGRACHT, RIGHT INTO STRAND STREET, RIGHT INTO CHIAPPINI STREET, LEFT INTO SOMERSET ROAD, ALONG SOMERSET ROAD WHICH BECOMES MAIN ROAD TO REGENT SEA POINT AROUND CIRCLE IN QUEENS ROAD SEA POINT (DROP-OFF ONLY) AND RETURN ALONG THE SAME ROUTE SUBJECT TO THE CONDITION THAT PASSENGERS MAY ONLY BE PICKED UP FROM DECK CAPE TOWN RAILWAY STATION STATION. ABOVE ROUTES SUBJECT TO THE FOLLOWING CONDITIONS:

(A) THAT NO PASSENGERS ARE PICKED UP AT ANY OTHER RANK.

(B) THE VEHICLE MUST BE REGISTERED IN THE NAME OF THE PERMIT HOLDER.

(C) THE HOLDER OF THIS PERMIT IS PROHIBITED FROM ENTERING INTO ANY AGREEMENT WHEREBY ANOTHER PARTY IS PERMITTED TO UNDERTAKE ROAD TRANSPORTATION FOR OWN GAIN UNDER AUTHORITY OF THIS PERMIT. (D) THE COMPLETE ROUTE MUST BE TRAVERSED AND NOT ONLY A PORTION OF IT.

(E) THE PERMIT IS NOT TRANSFERABLE.

(F) THE AUTHORITY IS REVIEWABLE AT ANY TIME.

ADDITIONAL AUTHORITY:

LANGA TAXI TERMINUS - SEA POINT TAXI RANK

FROM LANGA TAXI RANK ALONG WASHINGTON STREET, LEFT INTO BUNGA AVENUE, OVER SETTLERS WAY BRIDGE ONTO EASTERN BOULEVARD, SETTLERS WAY, LEFT ONTO HERTZOG BOULEVARD, LEFT ONTO OSWALD PIROW ROAD, RIGHT ONTO TOP DECK OFF LOAD PROCEED OSWALD PIROW ROAD, LEFT ON HERTZOG BOULEVARD, LEFT ONTO ADDERLEY STREET, RIGHT ONTO STRAND STREET, RIGHT CHIAPPINI ROAD, LEFT SOMERSET ROAD, MAIN ROAD TO REGENT ROAD SEA POINT AND RETURN ALONG THE SAME ROUTE TO TOP DECK, LOAD AND PROCEED TO LANGA TAXI RANK.

FROM WASHINGTON STREET TO VANGUARD DRIVE, LEFT EPPING, GOODWOOD, N7 LEFT TO BOSMANSDAM ROAD ONTO RIGHT KOEBERG ROAD ONTO KILLARNEY TAXI RANK AND RETURN ALONG THE SAME ROUTE TO LANGA TAXI RANK.

OP.1546410. (2) DEPHA GXADUBESHE G ID NO 4001017485081. (3) DISTRICT: WYNBERG. POSTAL ADDRESS: C259A SITE C, KHAYELITSHA, 7784 C/O CODETA - KHAYELITSHA CODETA KUWAIT RANK; SOLOMON, TSHUKU AVE; TRUST FUND OFFICE, SITE C; KHAYELITSHA, 7784. (4) NEW APPLICATION (PERMIT HOLDER). (5) 1 X 23 PASSENGERS. (6) THE CONVEYANCE OF ORGANISED PARTIES. (7) AUTHORITY: FROM PICK UP POINTS WITHIN A RADIUS OF 20 km OF KHAYELITSHA TO PLACES SITUATED WITHIN THE RSA AND RETURN TO THE PLACE WHERE THE PARTY WAS PICKED UP IN THE FIRST INSTANCE: SUBJECT TO THE EXPRESS CONDITION THAT THE CONVEYANCE OF SUCH A PARTY MAY ONLY BE UNDERTAKEN IF THE SAME PARTY UNDERTAKES THE FORWARD AND RETURN JOURNEY AS A UNIT WITH THE SOLE MUTUAL PURPOSE OF ATTENDING ONE OR MORE OF THE FOLLOWING:- (I) A WEDDING; (I) A WEDDING; (II) A FUNERAL; (III) A RELIGIOUS GATHERING; (IV) A SPORTS MEETING, WHETHER AS PARTICIPANTS OR AS

SPECTATORS; A PICNIC OR ANY SIMILAR KIND OF ORGANISED ENTERTAINMENT OR RECREATION.

OP.1546411. (2) KONI FUYIZIZWE ENOCH FE ID NO 7009065738084. (3) DISTRICT: WYNBERG. POSTAL ADDRESS: 34 PUTNAM STREET, WESBANK, KUILSRIVER, 7580 C/O CODETA - KHAYELITSHA CODETA KUWAIT RANK; SOLOMON, TSHUKU AVE; TRUST FUND OFFICE, SITE C; KHAYELITSHA, 7784. (4) NEW APPLICATION(PERMIT HOLDER). (5) 1 X 15 PASSENGERS. (6) THE CONVEYANCE OF TAXI PASSENGERS. (7) AUTHORITY: KHAYELITSHA - BELLVILLE

FROM KHAYELITSHA TAXI RANK, LEFT AT TRAFFIC SIGNAL, LEFT ONTO N2, PROCEED ALONG N2, LEFT AT R300 TOWARDS BELLVILLE, LEFT AT KUILSRIVER / BELLVILLE OFF-RAMP, LEFT IN STRAND STREET, VOORTREKKER ROAD, BELLVILLE, LEFT INTO CHARL MALAN STREET TO BELLVILLE TAXI RANK AND RETURN.

KHAYELITSHA - KAYAMANDI / PAARL (MBEKWENI) PROCEED

FROM KHAYELITSHA TAXI RANK, TURN RIGHT INTO HOZA ROAD, LEFT INTO LANSDOWNE ROAD, LEFT INTO MEW WAY, RIGHT INTO N2, LEFT INTO R310, BADEN POWELL DRIVE, RIGHT INTO M12, LEFT INTO ADAM TAS ROAD, LEFT INTO BIRD ROAD R304, LEFT INTO MASITHANDANE ROAD TO KAYAMANDI TAXI RANK DROP OFF AND TURN BACK LEFT INTO BIRD ROAD R304, LEFT INTO N1, LEFT INTO JAN VAN RIEBEECK DRIVE R301, LEFT INTO OOSBOSCH STREET, RIGHT INTO DROMMEDARIS STREET JOINING MADIKANE STREET, LEFT INTO SUN STREET TO MBEKWENI TAXI RANK AND RETURN VIA THE SAME POUTE. ROUTE. KUWAIT - HARARE

FROM SITE C, KUWAIT RANK LEFT INTO SOLOMON TSHUKU LEFT INTO MAPHONGWANA AVENUE RIGHT INTO LANSDOWNE ROAD VIA LUZUKO AND DRIFTSAND OLD FAURE ROAD BACK INTO LANSDOWNE ROAD RIGHT INTO SPINE ROAD LEFT INTO NTLAZANE ROAD RIGHT INTO STEVE BIKO ROAD LEFT INTO BUKWAYO ROAD RIGHT INTO NCUMO ROAD RIGHT INTO FUNZA STREET VIA KUYASA INTO WALTER SISULU ROAD VIA MAKAYA OSCAR MPETHA INTO TAMBO ROAD INTO BATANDWA NDONDO ROAD TO HARARE AND RETURN VIA THE SAME ROUTE KUWAIT - MAKAYA

FROM SITE C, KUWAIT RANK LEFT INTO SOLOMON TSHUKU LEFT INTO MAPHONGWANA AVENUE RIGHT INTO LANSDOWNE ROAD VIA LUZUKO AND DRIFTSAND OLD FAURE ROAD BACK INTO LANSDOWNE ROAD RIGHT INTO MEW WAY LEFT INTO PAMA ROAD RIGHT INTO KUSASA ROAD RIGHT INTO MAKABENI ROAD LEFT INTO SPINE ROAD INTO LWANDLE DRIVE INTO ALBERTINIA SISULU INTO MONGEZI ROAD INTO LAWULO RIGHT TO LANSDOWNE INTO TUTU AVENUE RIGHT INTO LANSDOWNE ROAD LEFT INTO LINDELA ROAD TO MAKAZA AND RETURN VIA THE SAME ROUTE.

FROM SITE C, KUWAIT RANK RIGHT INTO SOLOMON TSHUKU LEFT INTO LANSDOWNE ROAD RIGHT INTO MEW WAY LEFT INTO PAMA ROAD LEFT INTO BONGA DRIVE (M45) INTO SULANI DRIVE INTO NYATHI AVENUE INTO LANSDOWNE ROAD RIGHT INTO FUKUTHA ROAD INTO CEKETHA ROAD TO MACASSAR AND RETURN THE SAME ROUTE.

OP.1546534. (2) POSWAYO GIBSON MPHQUSHO MG ID NO 3205155216080. (3) DISTRICT: WYNBERG. POSTAL ADDRESS: NY 108 NO.67, GUGULETU, 7750 C/O CODETA - KHAYELITSHA CODETA KUWAIT RANK; SOLOMON, TSHUKU AVE; TRUST FUND OFFICE, SITE C; KHAYELITSHA, 7784. (4) NEW APPLICATION (PERMIT HOLDER). (5) 1 X 16 PASSENGERS. (6) THE CONVEYANCE OF TAXI PASSENGERS. (7) AUTHORITY:

KHAYELITSHA - WYNBERG

FROM SITE C KHAYELITSHA VIA LANSDOWNE ROAD, INTO WETTON ROAD, LEFT INTO MORON ROAD TO TAXI RANK AT WYNBERG RAILWAY STATION AND RETURN AS FOLLOWS: INTO CHURCH STREET, RIGHT INTO EGHAM ROAD, RIGHT INTO WETTON ROAD, INTO LANSDOWNE ROAD TO SITE C KHAYELITSHA.

131 KHAYELITSHA - CLAREMONT

FROM TAXI RANK AT KHAYELITSHA, LEFT INTO LANSDOWNE ROAD, ALONG LANSDOWNE ROAD, RIGHT INTO JAN SMUTS DRIVE, LEFT INTO TURFHALL ROAD, RIGHT INTO PRINCE ARTHUR ROAD, LEFT INTO LANSDOWNE ROAD WHICH BECOMES STANHOPE ROAD, RIGHT INTO STATION ROAD TO TAXI RANK AT CLAREMONT RAILWAY STATION AND RETURN ALONG THE SAME ROUTE.

FROM SITE C, KUWAIT RANK LEFT INTO SOLOMON TSHUKU STREET, LEFT INTO MAPHONGWANA AVENUE, RIGHT INTO LANSDOWNE ROAD, VIA LUZUKO AND DRIFTSAND OLD FAURE BACK INTO LANSDOWNE ROAD, RIGHT INTO MEW WAY, LEFT INTO PAMA ROAD, RIGHT INTO KUSASA ROAD, RIGHT INTO MAKABENI ROAD, LEFT INTO SPINE ROAD, LEFT INTO NTLAZANE ROAD, RIGHT INTO STEVE BIKO ROAD, LEFT INTO BUKWAYO ROAD, RIGHT INTO NCUMO ROAD, RIGHT INTO FUNZA STREET VIA KUYASA INTO WALTER SISULU ROAD, VIA MAKAYA OSCAR MPETHA, INTO TAMBO ROAD, INTO BATANDWA NDONDO ROAD TO HARARE AND RETURN ALONG THE SAME ROUTE.

FROM SITE C KUWAIT RANK, LEFT INTO SOLOMON TSHUKU STREET, LEFT INTO MAPHONGWANA AVENUE, RIGHT INTO LANSDOWNE ROAD VIA LUZUKO AND DRIFTSAND OLD FAURE ROAD, BACK INTO LANSDOWNE ROAD, RIGHT INTO MEW WAY, LEFT INTO PAMA ROAD, RIGHT INTO KUSASA ROAD, RIGHT INTO MAKABENI ROAD, LEFT INTO SPINE ROAD, INTO LWANDLE DRIVE, INTO ALBERTINA SISULU, INTO MONGEZI ROAD, INTO LAWULO, RIGHT INTO LANSDOWNE INTO TUTU AVENUE, RIGHT INTO LINDELA ROAD TO MACASSAR AND RETURN VIA THE SAME ROUTE.

FROM SITE C, KUWAIT RANK RIGHT INTO SOLOMON TSHUKU STREET, LEFT INTO LANSDOWNE ROAD, RIGHT INTO MEW WAY, LEFT INTO PAMA ROAD, LEFT INTO BONGA DRIVE (M45), INTO SULANI DRIVE, INTO NYATHI AVENUE, INTO LANSDOWNE ROAD, RIGHT INTO FUKUTHA ROAD, INTO CEKECHA ROAD TO MACASSAR AND RETURN VIA THE SAME ROUTE.

G27 KHAYELITSHA - VIA CLAREMONT - WYNBERG

FROM TAXI RANK AT SITE C, KHAYELITSHA, LEFT INTO LANSDOWNE ROAD, ALONG LANSDOWNE ROAD, RIGHT INTO JAN SMUTS DRIVE, LEFT INTO TURFHALL ROAD, RIGHT INTO PRINCE ARTHUR ROAD, LEFT INTO LANSDOWNE ROAD WHICH BECOMES STANHOPE ROAD, RIGHT INTO STATION ROAD TO TAXI RANK AT CLAREMONT RAILWAY STATION. FROM TAXI RANK IN CLAREMONT, INTO NEWRY ROAD, LEFT INTO MAIN ROAD, ALONG MAIN ROAD, LEFT INTO WETTON ROAD, WYNBERG, ALONG WETTON ROAD, RIGHT INTO THOMAS ROAD TO TAXI RANK IN MOROM ROAD, WYNBERG SUBJECT TO THE CONDITION THAT NO PASSENGERS ARE PICKED UP IN MAIN ROAD BETWEEN CLAREMONT AND WYNBERG AND FURTHER THAT PASSENGERS ARE ONLY DROPPED OFF IN CLAREMONT AND NOT PICKED UP.

FROM TAXI RANK AT SITE C, KHAYELITSHA, LEFT INTO LANSDOWNE ROAD, INTO WETTON ROAD, LEFT INTO MOROM ROAD TO TAXI RANK AT WYNBERG RAILWAY STATION. FROM TAXI RANK IN MOROM ROAD, WYNBERG RIGHT INTO CHURCH STREET, RIGHT INTO EGHAM ROAD, LEFT INTO WETTON ROAD, RIGHT INTO MAIN ROAD, ALONG MAIN ROAD, RIGHT INTO RALPH STREET, CLAREMONT, LEFT INTO FIR STREET TO TAXI RANK IN CLAREMONT SUBJECT TO THE CONDITION THAT NO PASSENGERS ARE PICKED UP IN MAIN ROAD BETWEEN WYNBERG AND CLAREMONT AND FURTHER THAT PASSENGERS ARE ONLY DROPPED OFF IN WYNBERG AND NOT PICKED UP.

FROM SITE C TAXI RANK TURN LEFT INTO LANSDOWNE ROAD, RIGHT TO STEVE BIKO ROAD, LEFT TO SWARTKLIP ROAD, RIGHT TO BADEN POWELL DRIVE AROUND TRAFFIC CIRCLE AT PRINCE GEORGE DRIVE INTO ROYAL ROAD INTO BEACH ROAD INTO ATLANTIC ROAD, MUIZENBERG LEFT INTO MAIN ROAD TO FISHHOEK MAIN ROAD, LEFT INTO SUNRAY INTO BEACH ROAD, LEFT INTO TAXI RANK AT FISHHOEK STATION AND RETURN. FROM TAXI RANK FISHHOEK STATION RIGHT INTO STATION ROAD AND RIGHT INTO MAIN ROAD TO KHAYELITSHA TRAVERSING THE SAME ROUTE ON THE RETURN JOURNEY. NO PICKING UP OF PASSENGERS AFTER LEAVING THE TAXI RANK ON THE FORWARD AND RETURN JOURNEY AND NO RANKING.

OP.1546639. (2) EBRAHIM SHAHEED S ID NO 6906085187088. POSTAL ADDRESS: P.O. BOX 2728, CAPE TOWN, 8000 (4) CHANGE OF TARIFFS, PERMIT NO. 508608/3 FROM EBRAHIM SHAHEED S (4 X PASSENGERS, DISTRICT: CAPE TOWN). (7) AUTHORITY AS IN LAST MENTIONED PERMIT(S).

OP.1546641. (2) EBRAHIM AMINA A ID NO 3803300041088. POSTAL ADDRESS: P.O. BOX 2728, CAPE TOWN, 8000 (4) CHANGE OF TARIFFS, PERMIT NO. 501621/5

- FROM EBRAHIM AMINA A (4 X PASSENGERS, DISTRICT: CAPE TOWN). (7) AUTHORITY AS IN LAST MENTIONED PERMIT(S).
- OP.1546642. (2) EBRAHIM AMINA A ID NO 3803300041088. POSTAL ADDRESS: P.O. BOX 2728, CAPE TOWN, 8000 (4) CHANGE OF TARIFFS, PERMIT NO. 501960/7 FROM EBRAHIM AMINA A (4 X PASSENGERS, DISTRICT: CAPE TOWN). (7) AUTHORITY AS IN LAST MENTIONED PERMIT(S).
- OP.1546643. (2) EBRAHIM AMINA A ID NO 3803300041088. POSTAL ADDRESS: P.O. BOX 2728, CAPE TOWN, 8000 (4) CHANGE OF TARIFFS, PERMIT NO. 500747/5 FROM EBRAHIM AMINA A (4 X PASSENGERS, DISTRICT: CAPE TOWN). (7) AUTHORITY AS IN LAST MENTIONED PERMIT(S).
- OP.1546644. (2) EBRAHIM AMINA A ID NO 3803300041088. POSTAL ADDRESS: P.O. BOX 2728, CAPE TOWN, 8000 (4) CHANGE OF TARIFFS, PERMIT NO. 502687/6 FROM EBRAHIM AMINA A (4 X PASSENGERS, DISTRICT: CAPE TOWN). (7) AUTHORITY AS IN LAST MENTIONED PERMIT(S).
- OP.1546694. (2) LUSITHI SIDWEL MALIBONGWE SM ID NO 6406195827087. (3) DISTRICT: CAPE TOWN. POSTAL ADDRESS: 40-215 MAKHASAR, KHAYELITSHA, 7784 C/O CENTRAL UNITY TAXI ASSOCIATION P.O. BOX 1600, CAPE TOWN, 8000. (4) NEW APPLICATION (PERMIT HOLDER). (5) 1 X 15 PASSENGERS. (6) THE CONVEYANCE OF TAXI PASSENGERS. (7) AUTHORITY: 22 CAPE TOWN STATION DECK HOUT BAY AND RETURN
- FROM CAPE TOWN STATION DECK, LEFT INTO OSWALD PIROW ROAD, LEFT INTO HERTZOG BOULEVARD, LEFT INTO ADDERLEY STREET, LEFT INTO HANS STRYDOM, LEFT INTO BUITENGRACHT STREET, RIGHT INTO SOMERSET ROAD, WHICH BECOMES MAIN ROAD, ALONG MAIN ROAD THROUGH GREEN POINT, SEA POINT, BANTRY BAY, CLIFTON, VICTORIA ROAD, CAMPS BAY, BAKOVEN TO HOUT BAY AND RETURN ALONG THE SAME ROUTE
- OP.1546697. (2) RAYMOND SUSANNA ELIZABETH MARIA SEM ID NO 3206010036085. (3) DISTRICT: CAPE TOWN. POSTAL ADDRESS: 41 BRYANT STREET, BO-KAAP, CAPE TOWN, 8000 C/O CENTRAL UNITY TAXI ASSOCIATION P.O. BOX 1600, CAPE TOWN, 8000. (4) NEW APPLICATION(PERMIT HOLDER). (5) 1 x 15 PASSENGERS. (6) THE CONVEYANCE OF TAXI PASSENGERS. (7) AUTHORITY: CAPE TOWN STATION DECK WORCESTER AND RETURN
- FROM CAPE TOWN STATION DECK, LEFT INTO OSWALD PIROW ROAD, THEN RIGHT INTO N1, THEN TRAVEL STRAIGHT INTO WORCESTER, TURN RIGHT INTO RABIE AVENUE (R43), THEN TURN RIGHT INTO HIGH STREET AND RETURN ALONG THE SAME ROUTE. 22 CAPE TOWN STATION DECK HOUT BAY AND RETURN
- FROM CAPE TOWN STATION DECK, LEFT INTO OSWALD PIROW ROAD, LEFT INTO HER BOULEVARD, LEFT INTO ADDERLEY STREET, LEFT INTO HANS STRYDOM, LEFT INTO BUITENGRACHT STREET, RIGHT INTO SOMERSET ROAD, WHICH BECOMES MAIN ROAD, ALONG MAIN ROAD THROUGH GREEN POINT, SEA POINT, BANTRY BAY, CLIFTON, VICTORIA ROAD, CAMPS BAY, BAKOVEN TO HOUT BAY AND RETURN ALONG THE SAME LEFT INTO HERTZOG CAPE TOWN STATION DECK - PAARL AND RETURN
- FROM CAPE TOWN STATION DECK, LEFT INTO OSWALD PIROW ROAD, THEN RIGHT INTO N1, TURN LEFT INTO MAIN ROAD, TURN RIGHT INTO BERG RIVER BOULEVARD, TURN LEFT INTO BREDA ROAD, TURN RIGHT INTO THE TAXI RANK AND RETURN ALONG THE SAME ROUTE.

  CAPE TOWN STATION DECK CERES VIA PAARL AND RETURN
- FROM CAPE TOWN STATION DECK, LEFT INTO OSWALD PIROW ROAD, RIGHT INTO N1, TURN LEFT INTO MAIN ROAD, TURN RIGHT INTO BERG RIVER BOULEVARD, TURN LEFT INTO BREDA ROAD, TURN RIGHT INTO LADY GREY ROAD, LEFT INTO HUGUENOT BYPASS INTO JAN VAN RIEBEECK ROAD (R303) WHICH BECOMES VOORTREKKER STREET INTO CERES AND RETURN ALONG THE SAME ROUTE.

  CAPE TOWN STATION DECK CERES AND RETURN
- FROM CAPE TOWN STATION DECK, LEFT INTO OSWALD PIROW ROAD, THEN RIGHT INTO N1, THEN TURN LEFT INTO JAN VAN RIEBEECK ROAD (R303) WHICH BECOMES VOORTREKKER STREET INTO CERES AND RETURN ALONG THE SAME ROUTE. CAPE TOWN STATION DECK HERMANUS VIA STRAND AND RETURN
- FROM CAPE TOWN STATION DECK, LEFT INTO OSWALD PIROW ROAD, THEN RIGHT INTO N2, TURN RIGHT INTO MAIN ROAD (R44), THEN LEFT INTO FAURE MARINE ROAD (R44), TURN LEFT INTO R43 TO HERMANUS RANK AND RETURN ALONG THE SAME ROUTE. CAPE TOWN STATION DECK HERMANUS VIA CALEDON AND RETURN
- FROM CAPE TOWN STATION DECK, LEFT INTO OSWALD PIROW ROAD, RIGHT INTO N2, TURN RIGHT INTO PRINCE ALFRED ROAD, TURN RIGHT INTO PLEIN STREET, TURN RIGHT INTO R320 TO HERMANUS AND RETURN ALONG THE SAME ROUTE.

CAPE TOWN STATION DECK - HERMANUS VIA STRAND AND RETURN

FROM CAPE TOWN STATION DECK, LEFT INTO OSWALD PIROW ROAD, RIGHT INTO N2, TURN RIGHT INTO SIR LOWRY'S PASS ROAD, TURN LEFT INTO FAURE MARINE ROAD (R44) TURN LEFT INTO R43 TO HERMANUS RANK AND RETURN ALONG THE SAME ROUTE.

OP.1546699. (2) RAYMOND SUSANNA ELIZABETH MARIA SEM ID NO 3206010036085. (3) DISTRICT: CAPE TOWN. POSTAL ADDRESS: 41 BRYANT STREET, BO-KAAP, CAPE TOWN, 8000 C/O CENTRAL UNITY TAXI ASSOCIATION P.O. BOX 1600, CAPE TOWN, 8000. (4) NEW APPLICATION (PERMIT HOLDER). (5) 1 X 15 PASSENGERS. (6) THE CONVEYANCE OF TAXI PASSENGERS. (7) AUTHORITY: CAPE TOWN STATION DECK - WORCESTER AND RETURN

FROM CAPE TOWN STATION DECK, LEFT INTO OSWALD PIROW ROAD, THEN RIGHT INTO N1, THEN TRAVEL STRAIGHT INTO WORCESTER, TURN RIGHT INTO RABIE AVENUE (R43), THEN TURN RIGHT INTO HIGH STREET AND RETURN ALONG THE SAME ROUTE. 22 CAPE TOWN STATION DECK - HOUT BAY AND RETURN

FROM CAPE TOWN STATION DECK, LEFT INTO OSWALD PIROW ROAD, LEFT INTO HERTZOG BOULEVARD, LEFT INTO ADDERLEY STREET, LEFT INTO HANS STRYDOM, LEFT INTO BUITENGRACHT STREET, RIGHT INTO SOMERSET ROAD, WHICH BECOMES MAIN ROAD, ALONG MAIN ROAD THROUGH GREEN POINT, SEA POINT, BANTRY BAY, CLIFTON, VICTORIA ROAD, CAMPS BAY, BAKOVEN TO HOUT BAY AND RETURN ALONG THE SAME

CAPE TOWN STATION DECK - PAARL AND RETURN

FROM CAPE TOWN STATION DECK, LEFT INTO OSWALD PIROW ROAD, THEN RIGHT INTO N1, TURN LEFT INTO MAIN ROAD, TURN RIGHT INTO BERG RIVER BOULEVARD, TURN LEFT INTO BREDA ROAD, TURN RIGHT INTO THE TAXI RANK AND RETURN ALONG THE SAME ROUTE.
CAPE TOWN STATION DECK - CERES VIA PAARL AND RETURN

FROM CAPE TOWN STATION DECK, LEFT INTO OSWALD PIROW ROAD, RIGHT INTO N1, TURN LEFT INTO MAIN ROAD, TURN RIGHT INTO BERG RIVER BOULEVARD, TURN LEFT INTO BREDA ROAD, TURN RIGHT INTO LADY GREY ROAD, LEFT INTO HUGUENOT BYPASS INTO JAN VAN RIEBEECK ROAD (R303) WHICH BECOMES VOORTREKKER STREET INTO CERES AND RETURN ALONG THE SAME ROUTE.
CAPE TOWN STATION DECK - CERES AND RETURN

FROM CAPE TOWN STATION DECK, LEFT INTO OSWALD PIROW ROAD, THEN RIGH N1, THEN TURN LEFT INTO JAN VAN RIEBEECK ROAD (R303) WHICH BECOMES VOORTREKKER STREET INTO CERES AND RETURN ALONG THE SAME ROUTE. CAPE TOWN STATION DECK - HERMANUS VIA STRAND AND RETURN THEN RIGHT INTO

FROM CAPE TOWN STATION DECK, LEFT INTO OSWALD PIROW ROAD, THEN RIGHT INTO N2, TURN RIGHT INTO MAIN ROAD (R44), THEN LEFT INTO FAURE MARINE ROAD (R44), TURN LEFT INTO R43 TO HERMANUS RANK AND RETURN ALONG THE SAME ROUTE. CAPE TOWN STATION DECK - HERMANUS VIA CALEDON AND RETURN

FROM CAPE TOWN STATION DECK, LEFT INTO OSWALD PIROW ROAD, RIGHT INTO N2, TURN RIGHT INTO PRINCE ALFRED ROAD, TURN RIGHT INTO PLEIN STREET, TURN RIGHT INTO R320 TO HERMANUS AND RETURN ALONG THE SAME ROUTE. CAPE TOWN STATION DECK - HERMANUS VIA STRAND AND RETURN

FROM CAPE TOWN STATION DECK, LEFT INTO OSWALD PIROW ROAD, RIGHT INTO N2, TURN RIGHT INTO SIR LOWRY'S PASS ROAD, TURN LEFT INTO FAURE MARINE ROAD (R44) TURN LEFT INTO R43 TO HERMANUS RANK AND RETURN ALONG THE SAME ROUTE.

OP.1546819. (2) MALIWA ELIAS E ID NO 5706066150084. (3) DISTRICT: WYNBERG. POSTAL ADDRESS: A 51 A NTULI STREET, KHAYELITSHA, 7784 C/O CODETA - KHAYELITSHA CODETA KUWAIT RANK; SOLOMON, TSHUKU AVE; TRUST FUND OFFICE, SITE C; KHAYELITSHA, 7784. (4) NEW APPLICATION (PERMIT HOLDER). (5) 1 X 16 PASSENGERS. (6) THE CONVEYANCE OF TAXI PASSENGERS. (7) AUTHORITY

KHAYELITSHA - BELLVILLE

FROM KHAYELITSHA TAXI RANK, LEFT AT TRAFFIC SIGNAL, LEFT ONTO N2, PROCEED ALONG N2, LEFT AT R300 TOWARDS BELLVILLE, LEFT AT KUILSRIVER / BELLVILLE OFF-RAMP, LEFT IN STRAND STREET, VOORTREKKER ROAD, BELLVILLE, LEFT INTO CHARL MALAN STREET TO BELLVILLE TAXI RANK AND RETURN.

KHAYELITSHA - KAYAMANDI / PAARL (MBEKWENI)

FROM KHAYELITSHA TAXI RANK, TURN RIGHT INTO HOZA ROAD, LEFT INTO LANSDOWNE ROAD, LEFT INTO MEW WAY, RIGHT INTO N2, LEFT INTO R310, BADEN POWELL DRIVE, RIGHT INTO M12, LEFT INTO ADAM TAS ROAD, LEFT INTO BIRD ROAD R304, LEFT INTO MASITHANDANE ROAD TO KAYAMANDI TAXI RANK DROP OFF AND TURN BACK LEFT INTO BIRD ROAD R304, LEFT INTO N1, LEFT INTO JAN VAN RIEBEECK DRIVE R301, LEFT INTO OOSBOSCH STREET, RIGHT INTO DROMMEDARIS STREET JOINING MADIKANE

STREET, LEFT INTO SUN STREET TO MBEKWENI TAXI RANK AND RETURN VIA THE SAME ROUTE.

KUWAIT - HARARE

FROM SITE C, KUWAIT RANK LEFT INTO SOLOMON TSHUKU LEFT INTO MAPHONGWANA AVENUE RIGHT INTO LANSDONWE ROAD VIA LUZUKO AND DRIFTSAND OLD FAURE ROAD BACK INTO LANSDOWNE ROAD RIGHT INTO MEW WAY LEFT INTO PAMA ROAD RIGHT INTO KUSASA ROAD RIGHT INTO MAKABENI ROAD LEFT INTO SPINE ROAD LEFT INTO NTLAZANE ROAD RIGHT INTO STEVE BIKO ROAD LEFT INTO BUKWAYO ROAD RIGHT INTO NCUMO ROAD RIGHT INTO FUNZA STREET VIA KUYASA INTO WALTER SISULU ROAD VIA MAKAYA OSCAR MPETHA INTO TAMBO ROAD INTO BATANDWA NDONDO ROAD TO HARARE AND RETURN VIA THE SAME ROUTE.

FROM SITE C, KUWAIT RANK LEFT INTO SOLOMON TSHUKU LEFT INTO MAPHONGWANA AVENUE RIGHT INTO LANSDOWNE ROAD VIA LUZUKO AND DRIFTSAND OLD FAURE ROAD BACK INTO LANSDOWNE ROAD RIGHT INTO MEW WAY LEFT INTO PAMA ROAD RIGHT INTO KUSASA ROAD RIGHT INTO MAKABENI ROAD LEFT INTO SPINE ROAD INTO LWANDLE DRIVE INTO ALBERTINIA SISULU INTO MONGEZI ROAD INTO LAWULO RIGHT INTO LANSDOWNE INTO TUTU AVENUE RIGHT INTO LANSDOWNE ROAD LEFT INTO LINDELA ROAD TO MACASSAR AND RETURN VIA THE SAME ROUTE.

FROM SITE C, KUWAIT RANK RIGHT INTO SOLOMON TSHUKU LEFT INTO LANSDOWNE ROAD RIGHT INTO MEW WAY LEFT INTO PAMA ROAD LEFT INTO BONGA DRIVE (M45) INTO SULANI DRIVE INTO NYATHI AVENUE INTO LANSDOWNE ROAD RIGHT INTO FUKUTHA ROAD INTO CEKECHA ROAD TO MACASSAR AND RETURN THE SAME ROUTE. KHAYELITSHA - DURBANVILLE

FROM TAXI RANK AT KHAYELITSHA LEFT AT TRAFFIC SIGNED LEFT ONTO N2 PROCEED ALONG N2, LEFT TO R300 OFF RAMP PROCEED WITH R300 LEFT TO OLD PAARL ROAD RIGHT TO OLD OAK ROAD PROCEED WITH OLD OAK ROAD TURN RIGHT TO DURBANVILLE ROAD AND THEN BECOMES TO MAIN ROAD RIGHT TO WELLINGTON ROAD TURN LEFT TO TAXI RANK IN DURBANVILLE AND RETURN VIA THE SAME ROUTE.

FROM KHAYELITSHA TAXI RANK LEFT AT TRAFFIC SIGNAL, LEFT ONTO N2, PROCEED ALONG N2, LEFT AT R300 TOWARDS BELLVILLE, LEFT AT KUILSRIVIER/BELLVILLE OFF RAMP, LEFT IN STRAN STREET, C VOORTREKKER ROAD, TURN INTO DURBAN ROAD STRAIGHT DURBANVILLE AND RETURN VIA THE SAME ROUTE.

OP.1546821. (2) MRWATA SINTU JOSEPH SJ ID NO 5206235682083. (3) DISTRICT: WYNBERG. POSTAL ADDRESS: NY64 NO.169, SECTION 2, GUGULETU, 7750 C/O CODETA - KHAYELITSHA CODETA KUWAIT RANK; SOLOMON, TSHUKU AVE; TRUST FUND OFFICE, SITE C; KHAYELITSHA, 7784. (4) NEW APPLICATION. (5) 1 X 16 PASSENGERS. (6) THE CONVEYANCE OF TAXI PASSENGERS. (7) AUTHORITY: C94 KHAYELITSHA - MITCHELL'S PLAIN

FROM TAXI RANK IN KHAYELITSHA, LEFT INTO SPINE ROAD, RIGHT INTO SWARTKLIP ROAD, INTO LUZUKO AND DRIFTSAND, INTO SWARTKLIP ROAD, RIGHT INTO IMPERIAL ROAD TO TOWN CENTRE, MITCHELL'S PLAIN AND RETURN ALONG THE SAME ROUTE. E47 KUWAIT KHAYELITSHA - MITCHELL'S PLAIN

FROM THE TAXI RANK IN KUWAIT KHAYELITSHA, RIGHT INTO SOLOMON TSHUKU DRIVE, RIGHT INTO LANSDOWNE ROAD, RIGHT INTO MEW WAY, RIGHT INTO SPINE ROAD, RIGHT INTO A Z BERMAN ROAD, LEFT INTO IMPERIAL ROAD, LEFT INTO 1ST AVENUE, LEFT INTO TAXI RANK AT MITCHELL'S PLAIN AND RETURN ALONG THE SAME ROUTE. E48 KUWAIT KHAYELITSHA - MITCHELL'S PLAIN

FROM THE TAXI RANK IN KUWAIT KHAYELITSHA, RIGHT INTO SOLOMON TSHUKU DRIVE, LEFT INTO LANSDOWNE ROAD, LEFT INTO SWARTKLIP ROAD, RIGHT INTO HIGHLANDS ROAD, LEFT INTO A Z BERMAN ROAD, RIGHT INTO IMPERIAL ROAD, LEFT INTO 1ST AVENUE, LEFT INTO TAXI RANK AT MITCHELL'S PLAIN AND RETURN ALONG THE SAME ROUTE.

E79 KUWAIT - HARARE

FROM TAXI RANK IN SITE C, KUWAIT, LEFT INTO SOLOMON TSHUKU STREET, LEFT INTO MAPHONGWANA AVENUE, RIGHT INTO LANSDOWNE ROAD, INTO LUZUKO AND DRIFTSAND, INTO OLD FUARE ROAD, BACK INTO LANSDOWNE ROAD, RIGHT INTO MEW WAY, LEFT INTO PAMA ROAD, RIGHT INTO KUSANA ROAD, RIGHT INTO MAKABENI ROAD, LEFT INTO SPINE ROAD, LEFT INTO NTLAZANE ROAD, RIGHT INTO STEVE BIKO ROAD, LEFT INTO BUKWAYO ROAD, RIGHT INTO NCUMO ROAD, RIGHT INTO FUNZA STREET,

INTO KUYASA INTO WALTER SISULU ROAD, INTO MAKAYA OSCAR MPETHA, INTO TAMBO ROAD, INTO BATANDWA NDONDO ROAD TO HARARE AND RETURN ALONG THE SAME ROUTE. E80 KUWAIT - MAKAZA

FROM TAXI RANK IN SITE C, KUWAIT LEFT INTO SOLOMON TSHUKU STREET, LEFT INTO MAPHONGWANA AVENUE, RIGHT INTO LANSDOWNE ROAD, INTO LUZUKO AND DRIFTSAND, INTO OLD FAURE ROAD, BACK INTO LANSDOWNE ROAD, RIGHT INTO MEW WAY, LEFT INTO PAMA ROAD, RIGHT INTO KUSANA ROAD, RIGHT INTO MAKABENI ROAD, LEFT INTO SPINE ROAD, INTO LWANDLE DRIVE, INTO ALBERTINA SISULU, INTO MONGEZI ROAD, INTO LAWULO, RIGHT INTO LANSDOWNE ROAD, INTO TUTU AVENUE, RIGHT INTO LINDELA ROAD TO MAKAZA AND RETURN ALONG THE SAME ROUTE.

FROM TAXI RANK IN SITE C KUWAIT, RIGHT INTO SOLOMON TSHUKU STREET, LEFT INTO LANSDOWNE ROAD, RIGHT INTO MEW WAY, LEFT INTO PAMA ROAD, LEFT INTO BONGA DRIVE (M45), INTO SULANI DRIVE, INTO NYATHI AVENUE, INTO LANSDOWNE ROAD, RIGHT INTO FUKUTHA ROAD, INTO CEKECHA ROAD TO MACASSAR AND RETURN ALONG THE SAME ROUTE.

E49 SITE B KHAYELITSHA - MITCHELL'S PLAIN

FROM TAXI RANK AT SANLAM CENTRE, SITE B, KHAYELITSHA, LEFT INTO SULANI DRIVE, RIGHT INTO BONGA DRIVE, LEFT INTO PAMA ROAD, LEFT INTO MONGEZI STREET, LEFT INTO BONGA DRIVE, RIGHT INTO SPINE ROAD, RIGHT INTO SWARTKLIP ROAD, LEFT INTO IMPERIAL ROAD, LEFT INTO 1ST AVENUE, RIGHT INTO 4TH AVENUE, LEFT INTO TAXI RANK AT MITCHELL'S PLAIN AND RETURN ALONG THE SAME ROUTE.

FROM TAXI RANK AT NUWAYS MACASSAR, KHAYELITSHA, RIGHT INTO FUKUTHA STREET RIGHT INTO WALTER SISULU ROAD, LEFT INTO STEVE BIKO ROAD, RIGHT INTO SWARTKLIP ROAD, LEFT INTO KATDORING STREET, INTO 1ST AVENUE, LEFT INTO 4 AVENUE, LEFT INTO TAXI RANK AT MITCHELL'S PLAIN AND RETURN ALONG THE SAME ROUTE.

E51 TOWN TWO KHAYELITSHA - MITCHELL'S PLAIN

FROM TAXI RANK IN TOWN TWO, KHAYELITSHA, RIGHT INTO LANSDOWNE ROAD, LEFT INTO SPINE ROAD, RIGHT INTO 1ST AVENUE, LEFT INTO NABOOM ROAD, MITCHELL'S PLAIN AND RETURN ALONG THE SAME ROUTE.
E52 LUZUKO RANK KHAYELITSHA - MITCHELL'S PLAIN

FROM THE LUZUKO TAXI RANK, KHAYELITSHA, RIGHT INTO SWARTKLIP ROAD, LEFT INTO SHEFFIELD ROAD, INTO A Z BERMAN ROAD, RIGHT INTO 8TH AVENUE, LEFT INTO 1ST AVENUE, RIGHT INTO NABOOM ROAD, MITCHELL'S PLAIN AND RETURN ALONG THE SAME ROUTE E53 HARARE KHAYELITSHA - MITCHELL'S PLAIN

FROM TAXI RANK AT HARARE KHAYELITSHA, LEFT INTO NCUMO ROAD, LEFT INTO NTLAZANE ROAD, LEFT INTO NCUMO ROAD, RIGHT INTO BUKWAYO STREET, LEFT INTO STEVE BIKO ROAD, RIGHT INTO MEW WAY, LEFT INTO SPINE ROAD, RIGHT INTO 1ST AVENUE, LEFT INTO NABOOM ROAD, MITCHELL'S PLAIN AND RETURN ALONG THE SAME ROUTE.

E54 MAKAYA KHAYELITSHA - MITCHELL'S PLAIN

FROM TAXI RANK AT MAKAYA KHAYELITSHA, RIGHT INTO OSCAR MPETA ROAD, RIGHT INTO JOE GOABI STREET, RIGHT INTO GOVAN MBEKI STREET, LEFT INTO OSCAR MPETA ROAD, RIGHT INTO THAMBO ROAD, LEFT INTO BATANDWA NDONDO ROAD, RIGHT INTO WALTER SISULU ROAD, LEFT INTO SPINE ROAD, RIGHT INTO 1ST AVENUE, LEFT INTO NABOOM ROAD, MITCHELL'S PLAIN AND RETURN ALONG THE SAME ROUTE.

OP.1546822. (2) MALIWA ELIAS E ID NO 5706066150084. (3) DISTRICT: WYNBERG. POSTAL ADDRESS: A 51 A NTULI STREET, KHAYELITSHA, 7784 C/O CODETA - KHAYELITSHA CODETA KUWAIT RANK; SOLOMON, TSHUKU AVE; TRUST FUND OFFICE, SITE C; KHAYELITSHA, 7784. (4) NEW APPLICATION (PERMIT HOLDER). (5) 1 X 15 PASSENGERS. (6) THE CONVEYANCE OF TAXI PASSENGERS. (7)

KHAYELITSHA - BELLVILLE

FROM KHAYELITSHA TAXI RANK, LEFT AT TRAFFIC SIGNAL, LEFT ONTO N2, PROCEED ALONG N2, LEFT AT R300 TOWARDS BELLVILLE, LEFT AT KUILSRIVER / BELLVILLE OFF-RAMP, LEFT IN STRAND STREET, VOORTREKKER ROAD, BELLVILLE, LEFT INTO CHARL MALAN STREET TO BELLVILLE TAXI RANK AND RETURN.

KHAYELITSHA - KAYAMANDI / PAARL (MBEKWENI) PROCEED

FROM KHAYELITSHA TAXI RANK, TURN RIGHT INTO HOZA ROAD, LEFT INTO LANSDOWNE ROAD, LEFT INTO MEW WAY, RIGHT INTO N2, LEFT INTO R310, BADEN POWELL DRIVE, RIGHT INTO M12, LEFT INTO ADAM TAS ROAD, LEFT INTO BIRD ROAD R304, LEFT INTO MASITHANDANE ROAD TO KAYAMANDI TAXI RANK DROP OFF AND TURN BACK LEFT INTO BIRD ROAD R304, LEFT INTO N1, LEFT INTO JAN VAN RIEBEECK DRIVE R301, LEFT INTO OOSBOSCH STREET, RIGHT INTO DROMMEDARIS STREET JOINING MADIKANE

STREET, LEFT INTO SUN STREET TO MBEKWENI TAXI RANK AND RETURN VIA THE SAME ROUTE.

KUWAIT - HARARE

FROM SITE C, KUWAIT RANK LEFT INTO SOLOMON TSHUKU LEFT INTO MAPHONGWANA AVENUE RIGHT INTO LANSDONWE ROAD VIA LUZUKO AND DRIFTSAND OLD FAURE ROAD BACK INTO LANSDOWNE ROAD RIGHT INTO MEW WAY LEFT INTO PAMA ROAD RIGHT INTO KUSASA ROAD RIGHT INTO MAKABENI ROAD LEFT INTO SPINE ROAD LEFT INTO NTLAZANE ROAD RIGHT INTO STEVE BIKO ROAD LEFT INTO BUKWAYO ROAD RIGHT INTO NCUMO ROAD RIGHT INTO FUNZA STREET VIA KUYASA INTO WALTER SISULU ROAD VIA MAKAYA OSCAR MPETHA INTO TAMBO ROAD INTO BATANDWA NDONDO ROAD TO HARARE AND RETURN VIA THE SAME ROUTE.

KUWAIT - MAKAYA

FROM SITE C, KUWAIT RANK LEFT INTO SOLOMON TSHUKU LEFT INTO MAPHONGWANA AVENUE RIGHT INTO LANSDOWNE ROAD VIA LUZUKO AND DRIFTSAND OLD FAURE ROAD BACK INTO LANSDOWNE ROAD RIGHT INTO MEW WAY LEFT INTO PAMA ROAD RIGHT INTO KUSASA ROAD RIGHT INTO MAKABENI ROAD LEFT INTO SPINE ROAD INTO LWANDLE DRIVE INTO ALBERTINIA SISULU INTO MONGEZI ROAD INTO LAWULO RIGHT INTO LANSDOWNE INTO TUTU AVENUE RIGHT INTO LANSDOWNE ROAD LEFT INTO LINDELA ROAD TO MACASSAR AND RETURN VIA THE SAME ROUTE.

FROM SITE C, KUWAIT RANK RIGHT INTO SOLOMON TSHUKU LEFT INTO LANSDOWNE ROAD RIGHT INTO MEW WAY LEFT INTO PAMA ROAD LEFT INTO BONGA DRIVE (M45) INTO SULANI DRIVE INTO NYATHI AVENUE INTO LANSDOWNE ROAD RIGHT INTO FUKUTHA ROAD INTO CEKECHA ROAD TO MACASSAR AND RETURN THE SAME ROUTE. KHAYELITSHA - DURBANVILLE

FROM TAXI RANK AT KHAYELITSHA LEFT AT TRAFFIC SIGNED LEFT ONTO N2 PROCEED ALONG N2, LEFT TO R300 OFF RAMP PROCEED WITH R300 LEFT TO OLD PAARL ROAD RIGHT TO OLD OAK ROAD PROCEED WITH OLD OAK ROAD TURN RIGHT TO DURBANVILLE ROAD AND THEN BECOMES TO MAIN ROAD RIGHT TO WELLINGTON ROAD TURN LEFT TO TAXI RANK IN DURBANVILLE AND RETURN VIA THE SAME ROUTE.

FROM KHAYELITSHA TAXI RANK LEFT AT TRAFFIC SIGNAL, LEFT ONTO N2, PROCEED ALONG N2, LEFT AT R300 TOWARDS BELLVILLE, LEFT AT KUILSRIVIER/BELLVILLE OFF RAMP, LEFT IN STRAN STREET, C VOORTREKKER ROAD, TURN INTO DURBAN ROAD STRAIGHT DURBANVILLE AND RETURN VIA THE SAME ROUTE.

OP.1546823. (2) MRWATA SINTU JOSEPH SJ ID NO 5206235682083. (3) DISTRICT: WYNBERG. POSTAL ADDRESS: NY64 NO.169, SECTION 2, GUGULETU, 7750 C/O CODETA - KHAYELITSHA CODETA KUWAIT RANK; SOLOMON, TSHUKU AVE; TRUST FUND OFFICE, SITE C; KHAYELITSHA, 7784. (4) NEW APPLICATION. (5) 1 X 15 PASSENGERS. (6) THE CONVEYANCE OF TAXI PASSENGERS. (7) AUTHORITY: C94 KHAYELITSHA - MITCHELL'S PLAIN

FROM TAXI RANK IN KHAYELITSHA, LEFT INTO SPINE ROAD, RIGHT INTO SWARTKLIP ROAD, INTO LUZUKO AND DRIFTSAND, INTO SWARTKLIP ROAD, RIGHT INTO IMPERIAL ROAD TO TOWN CENTRE, MITCHELL'S PLAIN AND RETURN ALONG THE SAME ROUTE. E47 KUWAIT KHAYELITSHA - MITCHELL'S PLAIN

FROM THE TAXI RANK IN KUWAIT KHAYELITSHA, RIGHT INTO SOLOMON TSHUKU DRIVE, RIGHT INTO LANSDOWNE ROAD, RIGHT INTO MEW WAY, RIGHT INTO SPINE ROAD, RIGHT INTO A Z BERMAN ROAD, LEFT INTO IMPERIAL ROAD, LEFT INTO 1ST AVENUE, LEFT INTO TAXI RANK AT MITCHELL'S PLAIN AND RETURN ALONG THE SAME ROUTE. E48 KUWAIT KHAYELITSHA - MITCHELL'S PLAIN

FROM THE TAXI RANK IN KUWAIT KHAYELITSHA, RIGHT INTO SOLOMON TSHUKU DRIVE, LEFT INTO LANSDOWNE ROAD, LEFT INTO SWARTKLIP ROAD, RIGHT INTO HIGHLANDS ROAD, LEFT INTO A Z BERMAN ROAD, RIGHT INTO IMPERIAL ROAD, LEFT INTO 1ST AVENUE, LEFT INTO TAXI RANK AT MITCHELL'S PLAIN AND RETURN ALONG THE SAME ROUTE.

E79 KUWAIT - HARARE

FROM TAXI RANK IN SITE C, KUWAIT, LEFT INTO SOLOMON TSHUKU STREET, LEFT INTO MAPHONGWANA AVENUE, RIGHT INTO LANSDOWNE ROAD, INTO LUZUKO AND DRIFTSAND, INTO OLD FUARE ROAD, BACK INTO LANSDOWNE ROAD, RIGHT INTO MEW WAY, LEFT INTO PAMA ROAD, RIGHT INTO KUSANA ROAD, RIGHT INTO MAKABENI ROAD, LEFT INTO SPINE ROAD, LEFT INTO NTLAZANE ROAD, RIGHT INTO STEVE BIKO ROAD, LEFT INTO BUKWAYO ROAD, RIGHT INTO NCUMO ROAD, RIGHT INTO FUNZA STREET,

INTO KUYASA INTO WALTER SISULU ROAD, INTO MAKAYA OSCAR MPETHA, INTO TAMBO ROAD, INTO BATANDWA NDONDO ROAD TO HARARE AND RETURN ALONG THE SAME ROUTE. E80 KUWAIT - MAKAZA

FROM TAXI RANK IN SITE C, KUWAIT LEFT INTO SOLOMON TSHUKU STREET, LEFT INTO MAPHONGWANA AVENUE, RIGHT INTO LANSDOWNE ROAD, INTO LUZUKO AND DRIFTSAND, INTO OLD FAURE ROAD, BACK INTO LANSDOWNE ROAD, RIGHT INTO MEW WAY, LEFT INTO PAMA ROAD, RIGHT INTO KUSANA ROAD, RIGHT INTO MAKABENI ROAD, LEFT INTO SPINE ROAD, INTO LWANDLE DRIVE, INTO ALBERTINA SISULU, INTO MONGEZI ROAD, INTO LAWULO, RIGHT INTO LANSDOWNE ROAD, INTO TUTU AVENUE, RIGHT INTO LINDELA ROAD TO MAKAZA AND RETURN ALONG THE SAME ROUTE.

FROM TAXI RANK IN SITE C KUWAIT, RIGHT INTO SOLOMON TSHUKU STREET, LEFT INTO LANSDOWNE ROAD, RIGHT INTO MEW WAY, LEFT INTO PAMA ROAD, LEFT INTO BONGA DRIVE (M45), INTO SULANI DRIVE, INTO NYATHI AVENUE, INTO LANSDOWNE ROAD, RIGHT INTO FUKUTHA ROAD, INTO CEKECHA ROAD TO MACASSAR AND RETURN ALONG THE SAME ROUTE.

E49 SITE B KHAYELITSHA - MITCHELL'S PLAIN

FROM TAXI RANK AT SANLAM CENTRE, SITE B, KHAYELITSHA, LEFT INTO SULANI DRIVE, RIGHT INTO BONGA DRIVE, LEFT INTO PAMA ROAD, LEFT INTO MONGEZI STREET, LEFT INTO BONGA DRIVE, RIGHT INTO SPINE ROAD, RIGHT INTO SWARTKLIP ROAD, LEFT INTO IMPERIAL ROAD, LEFT INTO 1ST AVENUE, RIGHT INTO 4TH AVENUE, LEFT INTO TAXI RANK AT MITCHELL'S PLAIN AND RETURN ALONG THE SAME ROUTE.

FROM TAXI RANK AT NUWAYS MACASSAR, KHAYELITSHA, RIGHT INTO FUKUTHA STREET, RIGHT INTO WALTER SISULU ROAD, LEFT INTO STEVE BIKO ROAD, RIGHT INTO SWARTKLIP ROAD, LEFT INTO KATDORING STREET, INTO 1ST AVENUE, LEFT INTO 4TH AVENUE, LEFT INTO TAXI RANK AT MITCHELL'S PLAIN AND RETURN ALONG THE SAME ROUTE.

E51 TOWN TWO KHAYELITSHA - MITCHELL'S PLAIN

FROM TAXI RANK IN TOWN TWO, KHAYELITSHA, RIGHT INTO LANSDOWNE ROAD, LEFT INTO SPINE ROAD, RIGHT INTO 1ST AVENUE, LEFT INTO NABOOM ROAD, MITCHELL'S PLAIN AND RETURN ALONG THE SAME ROUTE.
E52 LUZUKO RANK KHAYELITSHA - MITCHELL'S PLAIN

FROM THE LUZUKO TAXI RANK, KHAYELITSHA, RIGHT INTO SWARTKLIP ROAD, LEFT INTO SHEFFIELD ROAD, INTO A Z BERMAN ROAD, RIGHT INTO 8TH AVENUE, LEFT INTO 1ST AVENUE, RIGHT INTO NABOOM ROAD, MITCHELL'S PLAIN AND RETURN ALONG THE SAME ROUTE.

E53 HARARE KHAYELITSHA - MITCHELL'S PLAIN

FROM TAXI RANK AT HARARE KHAYELITSHA, LEFT INTO NCUMO ROAD, LEFT INTO NTLAZANE ROAD, LEFT INTO NCUMO ROAD, RIGHT INTO BUKWAYO STREET, LEFT INTO STEVE BIKO ROAD, RIGHT INTO MEW WAY, LEFT INTO SPINE ROAD, RIGHT INTO 1ST AVENUE, LEFT INTO NABOOM ROAD, MITCHELL'S PLAIN AND RETURN ALONG THE SAME ROUTE.

E54 MAKAYA KHAYELITSHA - MITCHELL'S PLAIN

FROM TAXI RANK AT MAKAYA KHAYELITSHA, RIGHT INTO OSCAR MPETA ROAD, RIGHT INTO JOE GOABI STREET, RIGHT INTO GOVAN MBEKI STREET, LEFT INTO OSCAR MPETA ROAD, RIGHT INTO THAMBO ROAD, LEFT INTO BATANDWA NDONDO ROAD, RIGHT INTO WALTER SISULU ROAD, LEFT INTO SPINE ROAD, RIGHT INTO 1ST AVENUE, LEFT INTO NABOOM ROAD, MITCHELL'S PLAIN AND RETURN ALONG THE SAME ROUTE.

OP.1546836. (2) SODLAKA MANDLAKAYISE GOODMAN MG ID NO 6512105849085. (3) DISTRICT: GEORGE. POSTAL ADDRESS: P.O. BOX 3680, GEORGE INDUSTRIA, GEORGE, 6530. (4) NEW APPLICATION. (5) 1 x 15 PASSENGERS. (6) THE CONVEYANCE OF TAXI PASSENGERS. (7) AUTHORITY: 971 THEMBALETHU - GEORGE

FROM TAXI RANK IN THEMBALETHU VIA SANDKRAAL ROAD, INTO ALBERT STREET, RIGHT INTO CRADOCK STREET TO TAXI RANK IN CRADOCK STREET, GEORGE AND RETURN ALONG THE SAME ROUTE SUBJECT TO THE FOLLOWING CONDITIONS: (A) THAT NO PASSENGERS ARE PICKED UP AT ANY OTHER TAXI RANK. (B) THE VEHICLE IS REGISTERED IN THE NAME OF THE PERMIT HOLDER. (C) THE HOLDER OF THIS PERMIT IS PROHIBITED FROM ENTERING INTO ANY AGREEMENT WHEREBY ANOTHER PARTY IS PERMITTED TO UNDERTAKE ROAD TRANSPORTATION FOR OWN GAIN UNDER AUTHORITY OF THIS PERMIT. (D) THE COMPLETE ROUTE MUST BE TRAVERSED AND NOT ONLY A PORTION OF IT. (E) THE OPERATING LICENCE IS NOT TRANSFERABLE. (F) THE AUTHORITY IS REVIEWABLE AT ANY TIME.

OP.1546872. (2) SODLAKA MANDLAKAYISE GOODMAN MG ID NO 6512105849085. (3) DISTRICT: GEORGE. POSTAL ADDRESS: P.O. BOX 3680, GEORGE INDUSTRIA, GEORGE, 6530. (4) NEW APPLICATION. (5) 1 X 11 PASSENGERS. (6) THE

CONVEYANCE OF TAXI PASSENGERS. (7) AUTHORITY: 971 THEMBALETHU - GEORGE

FROM TAXI RANK IN THEMBALETHU VIA SANDKRAAL ROAD, INTO ALBERT STREET, RIGHT INTO CRADOCK STREET TO TAXI RANK IN CRADOCK STREET, GEORGE AND RETURN ALONG THE SAME ROUTE.

OP.1546920. (2) NDONGENI BAMBISANI B ID NO 7301015725083. (3) DISTRICT: WYNBERG. POSTAL ADDRESS: P O BOX 2982, CAPE TOWN, 8000 C/O NOMALA MN NY99 18, GUGULETU, 7750. (4) NEW APPLICATION (PERMIT HOLDER). (5) 1 X 15 PASSENGERS. (6) THE CONVEYANCE OF TAXI PASSENGERS. (7) AUTHORITY: 14 NYANGA - KILLARNEY

FROM TAXI RANK AT NYANGA, RIGHT INTO EMMS DRIVE, RIGHT INTO SITHANDATHU STREET, LEFT INTO NTLANGANO STREET, INTO BORCHARDS QUARRY ROAD, LEFT ONTO N2, RIGHT INTO VANGUARD DRIVE, LEFT AT OFF RAMP TO BOSMANSDAM ROAD, PROCEED ALONG BOSMANSDAM ROAD, RIGHT INTO MONTAGU DRIVE, RIGHT AT KOEBERG ROAD, LEFT INTO BLAAUWBERG ROAD, RIGHT INTO MARINE DRIVE TO BLUE PETER HOTEL, BLAAUWBERG, PROCEED ALONG MARINE DRIVE TO MELKBOSSTRAND, PROCEED OVER THE R27, WEST COAST ROAD TO N7, RIGHT INTO N7, ALONG N7 TO POTSDAM ROAD, RIGHT INTO POTSDAM ROAD, ALONG POTSDAM ROAD TO TAXI RANK AT KILLARNEY AND RETURN ALONG THE SAME ROUTE.

FROM TAXI RANK AT NYANGA, RIGHT INTO EMMS DRIVE, RIGHT INTO SITHANDATHU STREET, LEFT INTO NTLANGANO STREET, INTO BORCHARDS QUARRY ROAD, LEFT ONTO N2, WHICH BECOMES SETTLERS WAY, EASTERN BOULEVARD, LEFT INTO OSWALD PIROW ROAD, RIGHT INTO TOP DECK, CAPE TOWN RAILWAY STATION AND RETURN ALONG THE SAME ROUTE.

171 NYANGA - SEA POINT

FROM TAXI RANK AT NYANGA, RIGHT INTO EMMS DRIVE, RIGHT INTO SITHANDATHU STREET, LEFT INTO NTLANGANO STREET, LEFT INTO TERMINUS ROAD, INTO BORCHARDS QUARRY ROAD, LEFT ONTO N2, ALONG N2 WHICH BECOMES SETTLERS WAY, EASTERN BOULEVARD, LEFT INTO OSWALD PIROW ROAD, RIGHT INTO TOP DECK, CAPE TOWN RAILWAY STATION OFF LOADING ONLY, LEFT INTO OSWALD PIROW ROAD, LEFT INTO HERTZOG BOULEVARD, LEFT INTO HEERENGRACHT RIGHT INTO HANS STRYDOM STREET, LEFT INTO BUITENKANT STREET, RIGHT INTO STRAND STREET, RIGHT INTO CHIAPPINI STREET, LEFT INTO SOMERSET ROAD, ALONG SOMERSET ROAD WHICH BECOMES MAIN ROAD, SEA POINT TO REGENT STREET, SEA POINT AROUND CIRCLE IN QUEENS ROAD, SEA POINT AND RETURN ALONG THE SAME ROUTE.

FROM TAXI RANK AT NYANGA, RIGHT INTO EMMS DRIVE, LEFT INTO TERMINUS ROAD, RIGHT INTO NY78, LEFT INTO NY5, RIGHT INTO NY6, LEFT INTO NY108, INTO KLIPFONTEIN ROAD, LEFT INTO OLD KLIPFONTEIN ROAD TO TAXI RANK AT ATHLONE RAILWAY STATION ATHLONE AND RETURN ALONG THE SAME ROUTE.

16 NYANGA - MOWBRAY

FROM TAXI RANK AT NYANGA, RIGHT INTO EMMS DRIVE, LEFT INTO TERMINUS ROAD, RIGHT INTO NY78, LEFT INTO NY5, RIGHT INTO NY6, LEFT INTO NY108, INTO KLIPFONTEIN ROAD WHICH BECOMES DURBAN ROAD TO TAXI RANK AT THE EASTERN SIDE OF MOWBRAY RAILWAY STATION AND RETURN ALONG THE SAME ROUTE.

FROM TAXI RANK AT NYANGA, RIGHT INTO TERMINUS ROAD, LEFT INTO NTLANGAMISO STREET, LEFT INTO NY5, RIGHT INTO NY6, LEFT INTO NY108, INTO KLIPFONTEIN ROAD, ALONG KLIPFONTEIN ROAD WHICH BECOMES DURBAN ROAD, INTO PETERS ROAD, RIGHT INTO MAIN ROAD WHICH BECOMES VICTORIA ROAD ALONG VICTORIA ROAD WHICH BECOMES SIR LOWRY ROAD TO DROP OFF OPPOSITE GOOD HOPE CENTRE, CAPE TOWN AND RETURN ALONG THE SAME ROUTE.

OP.1546922. (2) MATHEWS ACHMAT A ID NO 4810185095088. (3) DISTRICT: CAPE TOWN. POSTAL ADDRESS: 3 CAMBRAI WAY, STRANDFONTEIN, 7785 C/O CENTRAL UNITY TAXI ASSOCIATION P.O. BOX 1600, CAPE TOWN, 8000. (4) NEW APPLICATION(PERMIT HOLDER). (5) 1 X 15 PASSENGERS. (6) THE CONVEYANCE OF TAXI PASSENGERS. (7) AUTHORITY: CAPE TOWN STATION DECK - WORCESTER AND RETURN

FROM CAPE TOWN STATION DECK, LEFT INTO OSWALD PIROW ROAD, THEN RIGHT INTO N1, THEN TRAVEL STRAIGHT INTO WORCESTER, TURN RIGHT INTO RABIE AVENUE (R43), THEN TURN RIGHT INTO HIGH STREET AND RETURN ALONG THE SAME ROUTE. CAPE TOWN STATION DECK - PAARL AND RETURN

FROM CAPE TOWN STATION DECK, LEFT INTO OSWALD PIROW ROAD, THEN RIGHT INTO N1, TURN LEFT INTO MAIN ROAD, TURN RIGHT INTO BERG RIVER BOULEVARD, TURN LEFT INTO BREDA ROAD, TURN RIGHT INTO THE TAXI RANK AND RETURN ALONG THE SAME ROUTE.

CAPE TOWN STATION DECK - CERES VIA PAARL AND RETURN

FROM CAPE TOWN STATION DECK, LEFT INTO OSWALD PIROW ROAD, RIGHT INTO N1, TURN LEFT INTO MAIN ROAD, TURN RIGHT INTO BERG RIVER BOULEVARD, TURN LEFT INTO BREDA ROAD, TURN RIGHT INTO LADY GREY ROAD, LEFT INTO HUGUENOT BYPASS INTO JAN VAN RIEBEECK ROAD (R303) WHICH BECOMES VOORTREKKER STREET INTO CERES AND RETURN ALONG THE SAME ROUTE.

CAPE TOWN STATION DECK - CERES AND RETURN

FROM CAPE TOWN STATION DECK, LEFT INTO OSWALD PIROW ROAD, THEN RIGHT INTO N1, THEN TURN LEFT INTO JAN VAN RIEBEECK ROAD (R303) WHICH BECOMES VOORTREKKER STREET INTO CERES AND RETURN ALONG THE SAME ROUTE. CAPE TOWN STATION DECK - HERMANUS VIA STRAND AND RETURN

FROM CAPE TOWN STATION DECK, LEFT INTO OSWALD PIROW ROAD, THEN RIGHT INTO N2, TURN RIGHT INTO MAIN ROAD (R44), THEN LEFT INTO FAURE MARINE ROAD (R44), TURN LEFT INTO R43 TO HERMANUS RANK AND RETURN ALONG THE SAME ROUTE. CAPE TOWN STATION DECK - HERMANUS VIA CALEDON AND RETURN

FROM CAPE TOWN STATION DECK, LEFT INTO OSWALD PIROW ROAD, RIGHT INTO N2, TURN RIGHT INTO PRINCE ALFRED ROAD, TURN RIGHT INTO PLEIN STREET, TURN RIGHT INTO R320 TO HERMANUS AND RETURN ALONG THE SAME ROUTE. CAPE TOWN STATION DECK - HERMANUS VIA STRAND AND RETURN

FROM CAPE TOWN STATION DECK, LEFT INTO OSWALD PIROW ROAD, RIGHT INTO N2, TURN RIGHT INTO SIR LOWRY'S PASS ROAD, TURN LEFT INTO FAURE MARINE ROAD (R44) TURN LEFT INTO R43 TO HERMANUS RANK AND RETURN ALONG THE SAME ROUTE.

OP.1546923. (2) MATHEWS ACHMAT A ID NO 4810185095088. (3) DISTRICT: CAPE TOWN. POSTAL ADDRESS: 3 CAMBRAI WAY, STRANDFONTEIN, 7785 C/O CENTRAL UNITY TAXI ASSOCIATION P.O. BOX 1600, CAPE TOWN, 8000. (4) NEW APPLICATION(PERMIT HOLDER). (5) 1 X 15 PASSENGERS. (6) THE CONVEYANCE OF TAXI PASSENGERS. (7) AUTHORITY: 22 CAPE TOWN STATION DECK - HOUT BAY AND RETURN

FROM CAPE TOWN STATION DECK, LEFT INTO OSWALD PIROW ROAD, LEFT INTO HERTZOG BOULEVARD, LEFT INTO ADDERLEY STREET, LEFT INTO HANS STRYDOM, LEFT INTO BUITENGRACHT STREET, RIGHT INTO SOMERSET ROAD, WHICH BECOMES MAIN ROAD, ALONG MAIN ROAD THROUGH GREEN POINT, SEA POINT, BANTRY BAY, CLIFTON, VICTORIA ROAD, CAMPS BAY, BAKOVEN TO HOUT BAY AND RETURN ALONG THE SAME ROUTE.

OP.1546949. (2) FUTURE COACHES AND TOURS CC ID NO 954829423. (3) DISTRICT: BELLVILLE. POSTAL ADDRESS: P.O. BOX 11382, ERASMUS KLOOF, 0048 C/O MR B I MISKEY P.O. BOX 5577, TYGERVALLEY, 7530. (4) NEW APPLICATION. (5) 1 X 8 PASSENGERS. (6) THE CONVEYANCE OF TOURISTS. (7) AUTHORITY: FROM POINTS SITUATED WITHIN A RADIUS OF 80 KM FROM THE BELLVILLE MAGISTRATES OFFICE TO POINTS SITUATED WITHIN THE BOUNDARIES OF THE RSA AND RETURN.

OP.1546950. (2) FUTURE COACHES AND TOURS CC ID NO 954829423. (3) DISTRICT: BELLVILLE. POSTAL ADDRESS: P.O. BOX 11382, ERASMUS KLOOF, 0048 C/O MR B I MISKEY P.O. BOX 5577, TYGERVALLEY, 7530. (4) NEW APPLICATION. (5) 1 X 8 PASSENGERS. (6) THE CONVEYANCE OF TOURISTS. (7) AUTHORITY: FROM POINTS SITUATED WITHIN A RADIUS OF 80 KM FROM THE BELLVILLE MAGISTRATES OFFICE TO POINTS SITUATED WITHIN THE BOUNDARIES OF THE RSA AND RETURN.

OP.1546951. (2) FUTURE COACHES AND TOURS CC ID NO 954829423. (3) DISTRICT: BELLVILLE. POSTAL ADDRESS: P.O. BOX 11382, ERASMUS KLOOF, 0048 C/O MR B I MISKEY P.O. BOX 5577, TYGERVALLEY, 7530. (4) NEW APPLICATION. (5) 1 X 8 PASSENGERS. (6) THE CONVEYANCE OF TOURISTS. (7) AUTHORITY: FROM POINTS SITUATED WITHIN A RADIUS OF 80 KM FROM THE BELLVILLE MAGISTRATES OFFICE TO POINTS SITUATED WITHIN THE BOUNDARIES OF THE RSA AND RETURN.

OP.1546952. (2) FUTURE COACHES AND TOURS CC ID NO 954829423. (3) DISTRICT: BELLVILLE. POSTAL ADDRESS: P.O. BOX 11382, ERASMUS KLOOF, 0048 C/O MR B I MISKEY P.O. BOX 5577, TYGERVALLEY, 7530. (4) NEW APPLICATION. (5) 1 X 8 PASSENGERS. (6) THE CONVEYANCE OF TOURISTS. (7) AUTHORITY: FROM POINTS SITUATED WITHIN A RADIUS OF 80 KM FROM THE BELLVILLE MAGISTRATES OFFICE TO POINTS SITUATED WITHIN THE BOUNDARIES OF THE RSA AND RETURN.

OP.1546953. (2) FUTURE COACHES AND TOURS CC ID NO 954829423. (3) DISTRICT: BELLVILLE. POSTAL ADDRESS: P.O. BOX 11382, ERASMUS KLOOF, 0048 C/O MR B I MISKEY P.O. BOX 5577, TYGERVALLEY, 7530. (4) NEW APPLICATION. (5) 1 X 8 PASSENGERS. (6) THE CONVEYANCE OF TOURISTS. (7) AUTHORITY:

FROM POINTS SITUATED WITHIN A RADIUS OF 80 KM FROM THE BELLVILLE MAGISTRATES OFFICE TO POINTS SITUATED WITHIN THE BOUNDARIES OF THE RSA AND RETURN.

OP.1546954. (2) FUTURE COACHES AND TOURS CC ID NO 954829423. (3)
DISTRICT: BELLVILLE. POSTAL ADDRESS: P.O. BOX 11382, ERASMUS KLOOF, 0048
C/O MR B I MISKEY P.O. BOX 5577, TYGERVALLEY, 7530. (4) NEW APPLICATION.
(5) 1 X 18 PASSENGERS. (6) THE CONVEYANCE OF TOURISTS. (7) AUTHORITY:
FROM POINTS SITUATED WITHIN A RADIUS OF 80 KM FROM THE BELLVILLE
MAGISTRATES OFFICE TO POINTS SITUATED WITHIN THE BOUNDARIES OF THE RSA AND
RETURN.

OP.1546955. (2) FUTURE COACHES AND TOURS CC ID NO 954829423. (3)
DISTRICT: BELLVILLE. POSTAL ADDRESS: P.O. BOX 11382, ERASMUS KLOOF, 0048
C/O MR B I MISKEY P.O. BOX 5577, TYGERVALLEY, 7530. (4) NEW APPLICATION.
(5) 1 X 18 PASSENGERS. (6) THE CONVEYANCE OF TOURISTS. (7) AUTHORITY:
FROM POINTS SITUATED WITHIN A RADIUS OF 80 KM FROM THE BELLVILLE
MAGISTRATES OFFICE TO POINTS SITUATED WITHIN THE BOUNDARIES OF THE RSA AND
RETURN

OP.1546956. (2) FUTURE COACHES AND TOURS CC ID NO 954829423. (3)
DISTRICT: BELLVILLE. POSTAL ADDRESS: P.O. BOX 11382, ERASMUS KLOOF, 0048
C/O MR B I MISKEY P.O. BOX 5577, TYGERVALLEY, 7530. (4) NEW APPLICATION.
(5) 1 X 16 PASSENGERS. (6) THE CONVEYANCE OF TOURISTS. (7) AUTHORITY:
FROM POINTS SITUATED WITHIN A RADIUS OF 80 KM FROM THE BELLVILLE
MAGISTRATES OFFICE TO POINTS SITUATED WITHIN THE BOUNDARIES OF THE RSA AND RETURN.

OP.1546957. (2) FUTURE COACHES AND TOURS CC ID NO 954829423. (3)
DISTRICT: BELLVILLE. POSTAL ADDRESS: P.O. BOX 11382, ERASMUS KLOOF, 0048
C/O MR B I MISKEY P.O. BOX 5577, TYGERVALLEY, 7530. (4) NEW APPLICATION.
(5) 1 X 16 PASSENGERS. (6) THE CONVEYANCE OF TOURISTS. (7) AUTHORITY:
FROM POINTS SITUATED WITHIN A RADIUS OF 80 KM FROM THE BELLVILLE
MAGISTRATES OFFICE TO POINTS SITUATED WITHIN THE BOUNDARIES OF THE RSA AND
RETURN.

OP.1546958. (2) FUTURE COACHES AND TOURS CC ID NO 954829423. (3)
DISTRICT: BELLVILLE. POSTAL ADDRESS: P.O. BOX 11382, ERASMUS KLOOF, 0048
C/O MR B I MISKEY P.O. BOX 5577, TYGERVALLEY, 7530. (4) NEW APPLICATION.
(5) 1 X 16 PASSENGERS. (6) THE CONVEYANCE OF TOURISTS. (7) AUTHORITY:
FROM POINTS SITUATED WITHIN A RADIUS OF 80 KM FROM THE BELLVILLE
MAGISTRATES OFFICE TO POINTS SITUATED WITHIN THE BOUNDARIES OF THE RSA AND RETURN.

OP.1546959. (2) FUTURE COACHES AND TOURS CC ID NO 954829423. (3)
DISTRICT: BELLVILLE. POSTAL ADDRESS: P.O. BOX 11382, ERASMUS KLOOF, 0048
C/O MR B I MISKEY P.O. BOX 5577, TYGERVALLEY, 7530. (4) NEW APPLICATION.
(5) 1 X 16 PASSENGERS. (6) THE CONVEYANCE OF TOURISTS. (7) AUTHORITY:
FROM POINTS SITUATED WITHIN A RADIUS OF 80 KM FROM THE BELLVILLE
MAGISTRATES OFFICE TO POINTS SITUATED WITHIN THE BOUNDARIES OF THE RSA AND RETURN.

OP.1546961. (2) FUTURE COACHES AND TOURS CC ID NO 954829423. (3)
DISTRICT: BELLVILLE. POSTAL ADDRESS: P.O. BOX 11382, ERASMUS KLOOF, 0048
C/O MR B I MISKEY P.O. BOX 5577, TYGERVALLEY, 7530. (4) NEW APPLICATION.
(5) 1 X 30 PASSENGERS. (6) THE CONVEYANCE OF TOURISTS. (7) AUTHORITY:
FROM POINTS SITUATED WITHIN A RADIUS OF 80 KM FROM THE BELLVILLE
MAGISTRATES OFFICE TO POINTS SITUATED WITHIN THE BOUNDARIES OF THE RSA AND RETURN.

OP.1546962. (2) FUTURE COACHES AND TOURS CC ID NO 954829423. (3) DISTRICT: BELLVILLE. POSTAL ADDRESS: P.O. BOX 11382, ERASMUS KLOOF, 0048 C/O MR B I MISKEY P.O. BOX 5577, TYGERVALLEY, 7530. (4) NEW APPLICATION. (5) 1 X 30 PASSENGERS. (6) THE CONVEYANCE OF TOURISTS. (7) AUTHORITY: FROM POINTS SITUATED WITHIN A RADIUS OF 80 KM FROM THE BELLVILLE MAGISTRATES OFFICE TO POINTS SITUATED WITHIN THE BOUNDARIES OF THE RSA AND RETURN.

OP.1546963. (2) FUTURE COACHES AND TOURS CC ID NO 954829423. (3) DISTRICT: BELLVILLE. POSTAL ADDRESS: P.O. BOX 11382, ERASMUS KLOOF, 0048 C/O MR B I MISKEY P.O. BOX 5577, TYGERVALLEY, 7530. (4) NEW APPLICATION. (5) 1 X 30 PASSENGERS. (6) THE CONVEYANCE OF TOURISTS. (7) AUTHORITY: FROM POINTS SITUATED WITHIN A RADIUS OF 80 KM FROM THE BELLVILLE MAGISTRATES OFFICE TO POINTS SITUATED WITHIN THE BOUNDARIES OF THE RSA AND RETURN.

OP.1546964. (2) FUTURE COACHES AND TOURS CC ID NO 954829423. (3) DISTRICT: BELLVILLE. POSTAL ADDRESS: P.O. BOX 11382, ERASMUS KLOOF, 0048

C/O MR B I MISKEY P.O. BOX 5577, TYGERVALLEY, 7530. (4) NEW APPLICATION. (5) 1 X 46 PASSENGERS. (6) THE CONVEYANCE OF TOURISTS. (7) AUTHORITY: FROM POINTS SITUATED WITHIN A RADIUS OF 80 KM FROM THE BELLVILLE MAGISTRATES OFFICE TO POINTS SITUATED WITHIN THE BOUNDARIES OF THE RSA AND RETURN.

OP.1546965. (2) FUTURE COACHES AND TOURS CC ID NO 954829423. (3) DISTRICT: BELLVILLE. POSTAL ADDRESS: P.O. BOX 11382, ERASMUS KLOOF, 0048 C/O MR B I MISKEY P.O. BOX 5577, TYGERVALLEY, 7530. (4) NEW APPLICATION. (5) 1 X 46 PASSENGERS. (6) THE CONVEYANCE OF TOURISTS. (7) AUTHORITY: FROM POINTS SITUATED WITHIN A RADIUS OF 80 KM FROM THE BELLVILLE MAGISTRATES OFFICE TO POINTS SITUATED WITHIN THE BOUNDARIES OF THE RSA AND RETURN.

OP.1546966. (2) FUTURE COACHES AND TOURS CC ID NO 954829423. (3) DISTRICT: BELLVILLE. POSTAL ADDRESS: P.O. BOX 11382, ERASMUS KLOOF, 0048 C/O MR B I MISKEY P.O. BOX 5577, TYGERVALLEY, 7530. (4) NEW APPLICATION. (5) 1 X 46 PASSENGERS. (6) THE CONVEYANCE OF TOURISTS. (7) AUTHORITY: FROM POINTS SITUATED WITHIN A RADIUS OF 80 KM FROM THE BELLVILLE MAGISTRATES OFFICE TO POINTS SITUATED WITHIN THE BOUNDARIES OF THE RSA AND RETURN.

OP.1546967. (2) FUTURE COACHES AND TOURS CC ID NO 954829423. (3) DISTRICT: BELLVILLE. POSTAL ADDRESS: P.O. BOX 11382, ERASMUS KLOOF, 0048 C/O MR B I MISKEY P.O. BOX 5577, TYGERVALLEY, 7530. (4) NEW APPLICATION. (5) 1 X 46 PASSENGERS. (6) THE CONVEYANCE OF TOURISTS. (7) AUTHORITY: FROM POINTS SITUATED WITHIN A RADIUS OF 80 KM FROM THE BELLVILLE MAGISTRATES OFFICE TO POINTS SITUATED WITHIN THE BOUNDARIES OF THE RSA AND RETURN.

OP.1546968. (2) FUTURE COACHES AND TOURS CC ID NO 954829423. (3) DISTRICT: BELLVILLE. POSTAL ADDRESS: P.O. BOX 11382, ERASMUS KLOOF, 0048 C/O MR B I MISKEY P.O. BOX 5577, TYGERVALLEY, 7530. (4) NEW APPLICATION. (5) 1 X 46 PASSENGERS. (6) THE CONVEYANCE OF TOURISTS. (7) AUTHORITY: FROM POINTS SITUATED WITHIN A RADIUS OF 80 KM FROM THE BELLVILLE MAGISTRATES OFFICE TO POINTS SITUATED WITHIN THE BOUNDARIES OF THE RSA AND RETURN.

OP.1546969. (2) FUTURE COACHES AND TOURS CC ID NO 954829423. (3) DISTRICT: BELLVILLE. POSTAL ADDRESS: P.O. BOX 11382, ERASMUS KLOOF, 0048 C/O MR B I MISKEY P.O. BOX 5577, TYGERVALLEY, 7530. (4) NEW APPLICATION. (5) 1 X 46 PASSENGERS. (6) THE CONVEYANCE OF TOURISTS. (7) AUTHORITY: FROM POINTS SITUATED WITHIN A RADIUS OF 80 KM FROM THE BELLVILLE MAGISTRATES OFFICE TO POINTS SITUATED WITHIN THE BOUNDARIES OF THE RSA AND RETURN.

OP.1546970. (2) FUTURE COACHES AND TOURS CC ID NO 954829423. (3) DISTRICT: BELLVILLE. POSTAL ADDRESS: P.O. BOX 11382, ERASMUS KLOOF, 0048 C/O MR B I MISKEY P.O. BOX 5577, TYGERVALLEY, 7530. (4) NEW APPLICATION. (5) 1 X 46 PASSENGERS. (6) THE CONVEYANCE OF TOURISTS. (7) AUTHORITY: FROM POINTS SITUATED WITHIN A RADIUS OF 80 KM FROM THE BELLVILLE MAGISTRATES OFFICE TO POINTS SITUATED WITHIN THE BOUNDARIES OF THE RSA AND RETURN.

OP.1546971. (2) FUTURE COACHES AND TOURS CC ID NO 954829423. (3) DISTRICT: BELLVILLE. POSTAL ADDRESS: P.O. BOX 11382, ERASMUS KLOOF, 0048 C/O MR B I MISKEY P.O. BOX 5577, TYGERVALLEY, 7530. (4) NEW APPLICATION. (5) 1 X 46 PASSENGERS. (6) THE CONVEYANCE OF TOURISTS. (7) AUTHORITY: FROM POINTS SITUATED WITHIN A RADIUS OF 80 KM FROM THE BELLVILLE MAGISTRATES OFFICE TO POINTS SITUATED WITHIN THE BOUNDARIES OF THE RSA AND RETURN.

OP.1546972. (2) FUTURE COACHES AND TOURS CC ID NO 954829423. (3) DISTRICT: BELLVILLE. POSTAL ADDRESS: P.O. BOX 11382, ERASMUS KLOOF, 0048 C/O MR B I MISKEY P.O. BOX 5577, TYGERVALLEY, 7530. (4) NEW APPLICATION. (5) 1 X 46 PASSENGERS. (6) THE CONVEYANCE OF TOURISTS. (7) AUTHORITY: FROM POINTS SITUATED WITHIN A RADIUS OF 80 KM FROM THE BELLVILLE MAGISTRATES OFFICE TO POINTS SITUATED WITHIN THE BOUNDARIES OF THE RSA AND RETURN.

OP.1546973. (2) FUTURE COACHES AND TOURS CC ID NO 954829423. (3) DISTRICT: BELLVILLE. POSTAL ADDRESS: P.O. BOX 11382, ERASMUS KLOOF, 0048 C/O MR B I MISKEY P.O. BOX 5577, TYGERVALLEY, 7530. (4) NEW APPLICATION. (5) 1 X 46 PASSENGERS. (6) THE CONVEYANCE OF TOURISTS. (7) AUTHORITY: FROM POINTS SITUATED WITHIN A RADIUS OF 80 KM FROM THE BELLVILLE MAGISTRATES OFFICE TO POINTS SITUATED WITHIN THE BOUNDARIES OF THE RSA AND RETURN.

OP.1546974. (2) RACONTOURS PTY LTD ID NO 200301684607. (3) DISTRICT: WYNBERG. POSTAL ADDRESS: P.O. BOX 352, BERGVLIET, 7864 C/O MR B I MISKEY P.O. BOX 5577, TYGERVALLEY, 7530. (4) NEW APPLICATION. (5) 1 X 4 PASSENGERS. (6) THE CONVEYANCE OF TOURISTS. (7) AUTHORITY: FROM POINTS SITUATED WITHIN A RADIUS OF 30 km FROM HOLDERS PLACE OF BUSINESS SITUATED AT WILLOW HOUSE, SPAANSCHEMAT RIVER ROAD, CONSTANTIA TO POINTS SITUATED WITHIN THE BOUNDARIES OF THE WESTERN CAPE PROVINCE AND RETURN.

OP.1546975. (2) RACONTOURS PTY LTD ID NO 200301684607. (3) DISTRICT: WYNBERG. POSTAL ADDRESS: P.O. BOX 352, BERGVLIET, 7864 C/O MR B I MISKEY P.O. BOX 5577, TYGERVALLEY, 7530. (4) NEW APPLICATION. (5) 1 X 7 PASSENGERS. (6) THE CONVEYANCE OF TOURISTS. (7) AUTHORITY: FROM POINTS SITUATED WITHIN A RADIUS OF 30 KM FROM HOLDERS PLACE OF BUSINESS SITUATED AT WILLOW HOUSE, SPAANSCHEMAT RIVER ROAD, CONSTANTIA TO POINTS SITUATED WITHIN THE BOUNDARIES OF THE WESTERN CAPE PROVINCE AND RETURN.

OP.1546976. (2) RACONTOURS PTY LTD ID NO 200301684607. (3) DISTRICT: WYNBERG. POSTAL ADDRESS: P.O. BOX 352, BERGVLIET, 7864 C/O MR B I MISKEY P.O. BOX 5577, TYGERVALLEY, 7530. (4) NEW APPLICATION. (5) 1 X 18 PASSENGERS. (6) THE CONVEYANCE OF TOURISTS. (7) AUTHORITY: FROM POINTS SITUATED WITHIN A RADIUS OF 30 KM FROM HOLDERS PLACE OF BUSINESS SITUATED AT WILLOW HOUSE, SPAANSCHEMAT RIVER ROAD, CONSTANTIA TO POINTS SITUATED WITHIN THE BOUNDARIES OF THE WESTERN CAPE PROVINCE AND RETURN.

OP.1546977. (2) RACONTOURS PTY LTD ID NO 200301684607. (3) DISTRICT: WYNBERG. POSTAL ADDRESS: P.O. BOX 352, BERGVLIET, 7864 C/O MR B I MISKEY P.O. BOX 5577, TYGERVALLEY, 7530. (4) NEW APPLICATION. (5) 1 X 8 PASSENGERS. (6) THE CONVEYANCE OF TOURISTS. (7) AUTHORITY: FROM POINTS SITUATED WITHIN A RADIUS OF 30 KM FROM HOLDERS PLACE OF BUSINESS SITUATED AT WILLOW HOUSE, SPAANSCHEMAT RIVER ROAD, CONSTANTIA TO POINTS SITUATED WITHIN THE BOUNDARIES OF THE WESTERN CAPE PROVINCE AND RETURN.

OP.1547111. (2) MRWATA SINTU JOSEPH SJ ID NO 5206235682083. (3) DISTRICT: WYNBERG. POSTAL ADDRESS: NY64 NO.169, SECTION 2, GUGULETU, 7750 C/O CODETA - KHAYELITSHA CODETA KUWAIT RÄNK; SOLOMON, TSHUKU AVE; TRUST FUND OFFICE, SITE C; KHAYELITSHA, 7784. (4) NEW APPLICATION. (5) 1 X 16 PASSENGERS. (6) THE CONVEYANCE OF TAXI PASSENGERS. (7) AUTHORITY: C94 KHAYELITSHA - MITCHELL'S PLAIN

FROM TAXI RANK IN KHAYELITSHA, LEFT INTO SPINE ROAD, RIGHT INTO SWARTKLIP ROAD, INTO LUZUKO AND DRIFTSAND, INTO SWARTKLIP ROAD, RIGHT INTO IMPERIAL ROAD TO TOWN CENTRE, MITCHELL'S PLAIN AND RETURN ALONG THE SAME ROUTE. E47 KUWAIT KHAYELITSHA - MITCHELL'S PLAIN

FROM THE TAXI RANK IN KUWAIT KHAYELITSHA, RIGHT INTO SOLOMON TSHUKU DRIVE, RIGHT INTO LANSDOWNE ROAD, RIGHT INTO MEW WAY, RIGHT INTO SPINE ROAD, RIGHT INTO A Z BERMAN ROAD, LEFT INTO IMPERIAL ROAD, LEFT INTO 1ST AVENUE, LEFT INTO TAXI RANK AT MITCHELL'S PLAIN AND RETURN ALONG THE SAME ROUTE.

FROM THE TAXI RANK IN KUWAIT KHAYELITSHA, RIGHT INTO SOLOMON TSHUKU DRIVE, LEFT INTO LANSDOWNE ROAD, LEFT INTO SWARTKLIP ROAD, RIGHT INTO HIGHLANDS ROAD, LEFT INTO A Z BERMAN ROAD, RIGHT INTO IMPERIAL ROAD, LEFT INTO 1ST AVENUE, LEFT INTO TAXI RANK AT MITCHELL'S PLAIN AND RETURN ALONG THE SAME ROUTE.

E79 KUWAIT - HARARE

FROM TAXI RANK IN SITE C, KUWAIT, LEFT INTO SOLOMON TSHUKU STREET, LEFT INTO MAPHONGWANA AVENUE, RIGHT INTO LANSDOWNE ROAD, INTO LUZUKO AND DRIFTSAND, INTO OLD FUARE ROAD, BACK INTO LANSDOWNE ROAD, RIGHT INTO MEW WAY, LEFT INTO PAMA ROAD, RIGHT INTO KUSANA ROAD, RIGHT INTO MAKABENI ROAD, LEFT INTO SPINE ROAD, LEFT INTO NTLAZANE ROAD, RIGHT INTO STEVE BIKO ROAD, LEFT INTO BUKWAYO ROAD, RIGHT INTO NCUMO ROAD, RIGHT INTO FUNZA STREET, INTO KUYASA INTO WALTER SISULU ROAD, INTO MAKAYA OSCAR MPETHA, INTO TAMBO ROAD, INTO BATANDWA NDONDO ROAD TO HARARE AND RETURN ALONG THE SAME ROUTE.

FROM TAXI RANK IN SITE C, KUWAIT LEFT INTO SOLOMON TSHUKU STREET, LEFT INTO MAPHONGWANA AVENUE, RIGHT INTO LANSDOWNE ROAD, INTO LUZUKO AND DRIFTSAND, INTO OLD FAURE ROAD, BACK INTO LANSDOWNE ROAD, RIGHT INTO MEW WAY, LEFT INTO PAMA ROAD, RIGHT INTO KUSANA ROAD, RIGHT INTO MAKABENI ROAD, LEFT INTO

SPINE ROAD, INTO LWANDLE DRIVE, INTO ALBERTINA SISULU, INTO MONGEZI ROAD, INTO LAWULO, RIGHT INTO LANSDOWNE ROAD, INTO TUTU AVENUE, RIGHT INTO LINDELA ROAD TO MAKAZA AND RETURN ALONG THE SAME ROUTE.

E81 KUWAIT - MACASSAR

FROM TAXI RANK IN SITE C KUWAIT, RIGHT INTO SOLOMON TSHUKU STREET, LEFT INTO LANSDOWNE ROAD, RIGHT INTO MEW WAY, LEFT INTO PAMA ROAD, LEFT INTO BONGA DRIVE (M45), INTO SULANI DRIVE, INTO NYATHI AVENUE, INTO LANSDOWNE ROAD, RIGHT INTO FUKUTHA ROAD, INTO CEKECHA ROAD TO MACASSAR AND RETURN ALONG THE SAME ROUTE. E49 SITE B KHAYELITSHA - MITCHELL'S PLAIN

FROM TAXI RANK AT SANLAM CENTRE, SITE B, KHAYELITSHA, LEFT INTO SULANI DRIVE, RIGHT INTO BONGA DRIVE, LEFT INTO PAMA ROAD, LEFT INTO MONGEZI STREET, LEFT INTO BONGA DRIVE, RIGHT INTO SPINE ROAD, RIGHT INTO SWARTKLIP ROAD, LEFT INTO IMPERIAL ROAD, LEFT INTO 1ST AVENUE, RIGHT INTO 4TH AVENUE, LEFT INTO TAXI RANK AT MITCHELL'S PLAIN AND RETURN ALONG THE SAME ROUTE.

FROM TAXI RANK AT NUWAYS MACASSAR, KHAYELITSHA, RIGHT INTO FUKUTHA STREET RIGHT INTO WALTER SISULU ROAD, LEFT INTO STEVE BIKO ROAD, RIGHT INTO SWARTKLIP ROAD, LEFT INTO KATDORING STREET, INTO 1ST AVENUE, LEFT INTO 4 AVENUE, LEFT INTO TAXI RANK AT MITCHELL'S PLAIN AND RETURN ALONG THE SAME ROUTE.

E51 TOWN TWO KHAYELITSHA - MITCHELL'S PLAIN

FROM TAXI RANK IN TOWN TWO, KHAYELITSHA, RIGHT INTO LANSDOWNE ROAD, LEFT INTO SPINE ROAD, RIGHT INTO 1ST AVENUE, LEFT INTO NABOOM ROAD, MITCHELL'S PLAIN AND RETURN ALONG THE SAME ROUTE.

E52 LUZUKO RANK KHAYELITSHA - MITCHELL'S PLAIN

FROM THE LUZUKO TAXI RANK, KHAYELITSHA, RIGHT INTO SWARTKLIP ROAD, LEFT INTO SHEFFIELD ROAD, INTO A Z BERMAN ROAD, RIGHT INTO 8TH AVENUE, LEFT IN 1ST AVENUE, RIGHT INTO NABOOM ROAD, MITCHELL'S PLAIN AND RETURN ALONG THE INTO SAME ROUTE. E53 HARARE KHAYELITSHA - MITCHELL'S PLAIN

FROM TAXI RANK AT HARARE KHAYELITSHA, LEFT INTO NCUMO ROAD, LEFT INTO NTLAZANE ROAD, LEFT INTO NCUMO ROAD, RIGHT INTO BUKWAYO STREET, LEFT INTO STEVE BIKO ROAD, RIGHT INTO MEW WAY, LEFT INTO SPINE ROAD, RIGHT INTO 1ST AVENUE, LEFT INTO NABOOM ROAD, MITCHELL'S PLAIN AND RETURN ALONG THE SAME ROUTE

E54 MAKAYA KHAYELITSHA - MITCHELL'S PLAIN

FROM TAXI RANK AT MAKAYA KHAYELITSHA, RIGHT INTO OSCAR MPETA ROAD, RIGHT INTO JOE GOABI STREET, RIGHT INTO GOVAN MBEKI STREET, LEFT INTO OSCAR MPETA ROAD, RIGHT INTO THAMBO ROAD, LEFT INTO BATANDWA NDONDO ROAD, RIGHT INTO WALTER SISULU ROAD, LEFT INTO SPINE ROAD, RIGHT INTO 1ST AVENUE, LEFT INTO NABOOM ROAD, MITCHELL'S PLAIN AND RETURN ALONG THE SAME ROUTE.

OP.1547271. (2) WHITE SHARK ECOVENTURES CC ID NO 9603365723. (3)
DISTRICT: CAPE TOWN. POSTAL ADDRESS: P.O. BOX 50325, V & A WATERFRONT,
8002 C/O MARAIS MULLER - MNR A P JOOSTE P.O. BOX 36, KUILSRIVER, 7580.
(4) NEW APPLICATION (PERMIT HOLDER). (5) 1 X 23 PASSENGERS. (6) THE
CONVEYANCE OF TOURISTS. (7) AUTHORITY:
PREBOOKED TOURISTS FOR SHARK VIEWING AND DIVING TOURS FROM POINTS SITUATED WITHIN A RADIUS OF 20 KILOMETRES FROM
THE CAPE TOWN TO POINTS SITUATED WITHIN A RADIUS OF 60
KILOMETRES FROM THE GPO, GANSBAAI AND RETURN
SUBJECT TO THE CONDITION THAT:
(A) NO COMMUTER SERVICES, INTERCITY SERVICES AND INTERTOWN
SERVICES OPERATED IN ACCORDANCE WITH A TIME TABLE WILL
BE UNDERTAKEN BY THE HOLDER OF THIS LICENCE IN TERMS OF
THIS AUTHORITY FROM ANY POINTS REFERRED TO IN THE SAID
AUTHORITY TO ANY OTHER POINT REFERRED TO THEREIN.
(B) THE TOURISTS TRAVEL IN A GROUP AND THAT ALL TOURISTS
COMPRISING SUCH A GROUP SHALL EMBARK AND DISEMBARK AS A
GROUP AT THE SAME POINT NOTWITHSTANDING THE FACT THAT
THE POINT OF EMBARKATION MAY DIFFER FROM THE POINT OF
DISEMBARKATION. DISEMBARKATION. DISEMBARKATION.

(C) WHENEVER THE TOURIST ACT REQUIRES A GUIDE TO ACCOMPANY A GROUP OF TOURISTS, SUCH GUIDE BE REGISTERED AS A TOURIST GUIDE FOR THE RELEVANT GEOGRAPHICAL AREA IN WHICH THE CONVEYANCE TAKES PLACE OR BE REGISTERED AS A SPECIALIST TOURIST GUIDE APPROPRIATE TO THAT AREA; AND

(D) THE PASSENGERS MUST BE PROTECTED BY A VALID PASSENGER LIABILITY INSURANCE COVER.

- THE VEHICLE MUST BE FITTED WITH AIRCONDITIONING NO SHUTTLE SERVICE TO BE OPERATED IN TERMS OF THIS AUTHORITY.
- (G) THE OPERATOR CONCERNED SHALL SUBMIT TO THE OLB, TOWN THE FOLLOWING PARTICULARS EVERY 3 (THREE) MONTHS GIVING THE TOTAL NUMBER OF PASSENGERS PER TRIP TO A CAPE DESTINATION.

OP.1547332. (2) SINDELO ZIHLALELE SAMUEL ZS ID NO 7007055611089. (3) DISTRICT: CALEDON. POSTAL ADDRESS: P.O. BOX 388, VILLIERSDORP, 6848. (4) ADDITIONAL AUTHORITY, PERMIT NO. 1545608/0 FROM SINDELO ZIHLALELE SAMUEL ZS (13 X PASSENGERS, DISTRICT: CALEDON). (5) 1 X 13 PASSENGERS. (6) THE CONVEYANCE OF TAXI PASSENGERS. (7) AUTHORITY: Permit No. 1545608/0 BESTAANDE MAGTIGING:

# G29 - GONIWE PARK VILLIERS - WORCESTER

VANAF TAXI STAANPLEK TE TELEFOONHOKKIES TE GONIWE PARK VILLIERSDORP, REGS IN MAMESILLASTRAAT, LINKS IN BUITEKANTSTRAAT, LANGS VILLIERSDORP PAD (R43), LANGS HOOF PAD 298 (OU RAWSONVILLE PAD), LANGS DURBANSTRAAT, REGS IN LESUEURSTRAAT TOT BY TAXI STAANPLEK TE LESUEURSTRAAT WORCESTER EN TERUG OOR DIESELFDE ROETE ONDERWORPE AAN DIE VOLGENDE VOORWAARDES: - (A) DAT GEEN PASSASIERS BY ENIGE ANDER HUURMOTORSTAANPLEK OPGETEL MAG WORD NIE. (B) DIE VOERTUIG MOET IN DIE NAAM VAN DIE APPLIKANT GEREGISTREER WEES. (C) DIE HOUER VAN HIERDIE LISENSIE WORD BELET OM 'N OOREENKOMS AAN TE GAAN WAARKRAGTENS ENIGE ANDER PARTY GEMAGTIG WORD OM VIR EIE GEWIN PADVERVOER TE ONDERNEEM KRAGTENS MAGTIGING VERLEEN DEUR HIERDIE LISENSIE. (D) DIE VOLLEDIGE ROETE MOET BEDRYF WORD EN NIE SLEGS 'N GEDEELTE VAN DIE ROETE NIE (E) THE LISENSIE IS NIE OORDRAAGBAAR NIE. (F) DIE MAGTIGING IS HERSIENBAAR TEN ENIGE TYD.

# GONIWE PARK VILLIERSDORP - BELLVILLE

FROM TAXI RANK IN BEGONIA STREET, GONIWE PARK, VILLIERSDORP, ALONG BUITENKANT STREET, RIGHT IN R321 ALONG TO GRABOUW, RIGHT INTO MAIN ROAD GRABOUW ALONG MAIN ROAD WHICH BECOMES OU KAAPSE ROAD, RIGHT INTO N2, ALONG N2, RIGHT INTO VICTORIA ROAD, SOMERSET WEST, INTO ANDRIES PRETORIUS STREET, INTO CHURCH STREET TO TAXI RANK AT O K BAZAARS, SOMERSET WEST. DROP OFF ONLY INTO ANDRIES PRETORIUS STREET, INTO VICTORIA STREET RIGHT INTO N2 ALONG N2, RIGHT INTO R102, ALONG R102 WHICH BECOMES STRAND ROAD WHICH BECOMES RIEBEECK ROAD KUILSRIVER, WHICH BECOMES STRAND ROAD, BELLVILLE, INTO VOORTREKKER ROAD, LEFT INTO BELLRAIL TO TAXI RANK IN BELLVILLE DROP AND PICK UP AND RETURN ALONG THE SAME ROUTE.

GONIWE PARK VILLIERSDORP - WORCESTER

FROM TAXI RANK AT TELEPHONE BOXES AT GONIWE PARK, VILLIERSDORP, RIGHT INTO AMARRILLA STREET, LEFT INTO BUITEKANT STREET, ALONG VILLIERSDORP MAIN ROAD (R43), ALONG MAIN ROAD R298 (OLD RAWSONVILLE ROAD), ALONG DURBAN STREET, RIGHT IN LESUER STREET TO TAXI RANK AT LESUER STREET, WORCESTER AND RETURN ALONG THE SAME ROUTE.

OP.1547355. (2) MJIQIZA ELLIOT MNCEDISI EM ID NO 6909145559080. (3) DISTRICT: BELLVILLE. POSTAL ADDRESS: P.O. BOX 397, KLAPMUTS, 7625. (4) ADDITIONAL AUTHORITY, PERMIT NO. 1528079/0 FROM MJIQIZA ELLIOT MNCEDISI EM (15 X PASSENGERS, DISTRICT: BELLVILLE). (5) 1 X 15 PASSENGERS. (6) THE CONVEYANCE OF TAXI PASSENGERS. (7) AUTHORITY: Permit No. 1528079/0 EXISTING AUTHORITY:

B98 MBEKWENI - SHOPRITE PAARL

FROM TAXI RANK AT MBEKWENI LEFT INTO MPHAKALASI STREET, LEFT INTO NTSHAMBA STREET, LEFT INTO DROMMEDARIS STREET, RIGHT INTO OOSBOSCH STREET, LEFT INT BERGRIVER BOULEVARD, RIGHT INTO LADY GREY STREET, LEFT INTO WATERKANT STREET TO PICK UP POINT AT SHOPRITE PAARL AND RETURN ALONG THE SAME ROUTE. B99 MBEKWENI - SHOPRITE PAARL LEFT INTO

FROM TAXI RANK AT MBEKWENI, LEFT INTO MOHAJANE STREET, LEFT INTO MADIKANE STREET, RIGHT INTO SAND STREET, RIGHT INTO JAN VAN RIEBEECK ROAD, RIGHT INTO OOSBOSCH STREET, LEFT INTO BERGRIVER BOULEVARD, RIGHT INTO LADY GREY STREET, LEFT INTO WATERKANT STREET TO PICK UP POINT AT SHOPRITE PAARL AND RETURN ALONG THE SAME ROUTE.

ABOVE ROUTES SUBJECT TO THE FOLLOWING CONDITIONS:

A) THAT NO PASSENGERS ARE PICKED UP AT ANY OTHER RANK; B) THE MUST BE REGISTERED IN THE NAME OF THE OPERATING LICENCE HOLDER; THE VEHICLE HOLDER OF THIS OPERATING LICENCE IS PROHIBITED FROM ENTERING INTO ANY AGREEMENT WHEREBY ANOTHER PARTY IS PERMITTED TO UNDERTAKE ROAD TRANSPORTATION FOR OWN GAIN UNDER AUTHORITY OF THE LICENCE; D) THE COMPLETE ROUTE MUST BE TRAVERSED AND NOT ONLY A PORTION OF IT; E) THE OPERATING LICENCE IS NOT TRANSFERABLE; F) THE AUTHORITY IT REVIEWABLE AT ANY TIME. BYKOMENDE MAGTIGING:

G15 KLAPMUTS - PAARL

VANAF TAXI STAANPLEK TE KLAPMUTS SPOORWEGSTASIE KLAPMUTS, REGS IN STASIEWEG, REGS IN MERCHANTSTRAAT, LINKS IN ADAMSTRAAT, IN CALENISSTRAAT, REGS IN JACOBSTRAAT, REGS IN MERCHANTSTRAAT, LINKS IN R44, REGS IN R101, IN HOOFSTRAAT PAARL, REGS IN BOULEVARDWEG, LINKS IN VAN DER LINGENSTRAAT, LANGS VAN DER LINGENSTRAAT TOT BY TAXI STAANPLEK TE SHOPRITE PAARL EN TERUG OOR DIESELFDE ROETE.

OP.1547364. (2) MAGOQWANA THOZAMILE ELLIOT TE ID NO 6111205540080. (3) DISTRICT: GEORGE. POSTAL ADDRESS: P.O. BOX 3436, GEORGE INDUSTRIA, 6539. (4) NEW APPLICATION(PERMIT HOLDER). (5) 1 X 30 PASSENGERS. (6) THE CONVEYANCE OF OTHER. (7) AUTHORITY:
A. WERKNEMERS IN DIENS VAN WILDERNESS RESORT BEGIN IN THEMBALETHU WAAR EERSTE PERSOON OPGELAAI WORD IN RAMAPHOSA 'N GEBIED SONDER STRAATNAME, DAARNA WORD BEWEEG NA PAVING PAD EN NA NGCAKANISTRAAT IN THEMBALETHU, DRAAI REGS IN SANDKRAALWEG, LINKS BY N2 NA PACALTSDORP, LINKS IN BEACHWEG IN PACALTSDORP, LINKS IN HEATHERWEG, BEWEEG OOR NA ROSESTRAAT, LINKS IN HIBISCUSSTRAAT, OR NA MISSIONSTRAAT, REGS IN BEACHWEG, REGS BY N2, LINKS BY SANDKRAALWEG, LINKS IN NAMAZANASTRAAT BY LAWAAIKAMP EN MAAK IN STRAAT 'N U DRAAI, BEWEEG TERUG NA SANDKRAALWEG, BEWEEG OOR NA MAINSTRAAT IN PARKDENE, BEWEEG AF MET MAINSTRAAT, REGS BY BALLOTSTRAAT, BEWEEG OOR NA GOLFSTRAAT, LINKS BY MAINSTRAAT, REGS BY SANDKRAALWEG, REGS BY PIENAARSTRAAT, BEWEEG OOR NA FOTHERINGHAMSTRAAT. B. GEORGANISEERDE GROEPE EN HUL PERSOONLIKE BAGASIE - VANAF THEMBALETHU NA PUNTE GELEË BINNE 'N GEBIED MET 'N STRAAL VAN 480 KM VANAF THEMBALETHU EN TERUG NA DIE PLEK WAAR DIE GROEP IN DIE EERSTE INSTANSIE OPGELAAI IS: ONDERWORPE AAN DIE UITDRUKLIKE VOORWAARDE DAT DIE VERVOER VAN SO 'N GROEP SLEGS ONDERNEEM MAG WORD INDIEN DIESELFDE GROEP AS 'N EENHEID DIE HEEN- EN TERUGREIS ONDERNEEM MET DIE UITSLUITLIKE GEMEENSKAPLIKE DOEL (I) 'N TROUE; (II) 'N TROUE; (II) 'N BEGRAFNIS; (III) 'N BEGRAFNIS;

(ÎÎ)

'N BEGRAFNIS;
'N GODSDIENSTIGE BYEENKOMS;
'N SPORTBYEENKOMS, HETSY AS DEELNEMERS OF AS

TOESKOUERS; 'N PIEKNIEK OF ENIGE ANDER SOORTGELYKE VORM VAN GEORGANISEERDE VERMAAK OF ONTSPANNING. (V)

GEORGANISEERDE VERMAAK OF ONTSPANNING.

OP.1547365. (2) MAGOQWANA THOZAMILE ELLIOT TE ID NO 6111205540080. (3)
DISTRICT: GEORGE. POSTAL ADDRESS: P.O. BOX 3436, GEORGE INDUSTRIA, 6539.

(4) NEW APPLICATION(PERMIT HOLDER). (5) 1 x 30 PASSENGERS. (6) THE
CONVEYANCE OF OTHER. (7) AUTHORITY:
A. WERKNEMERS IN DIENS VAN WILDERNESS RESORT BEGIN IN THEMBALETHU WAAR EERSTE PERSOON OPGELAAI WORD IN RAMAPHOSA 'N
GEBIED SONDER STRAATNAME, DAARNA WORD BEWEEG NA PAVING PAD EN NA
NGCAKANISTRAAT IN THEMBALETHU, DRAAI RESS IN SANDKRAALWEG, LINKS BY N2 NA
PACALTSDORP, LINKS IN BEACHWEG IN PACALTSDORP, LINKS IN HEATHERWEG, BEWEEG
OOR NA ROSESTRAAT, LINKS IN HIBISCUSSTRAAT, OOR NA MISSIONSTRAAT, REGS IN
BEACHWEG, REGS BY N2, LINKS BY SANDKRAALWEG, LINKS IN NAMAZANASTRAAT BY
LAWAAIKAMP EN MAAK IN STRAAT 'N U DRAAI, BEWEEG TERUG NA SANDKRAALWEG,
BEWEEG OOR NA MAINSTRAAT IN PARKDENE, BEWEEG AF MET MAINSTRAAT, REGS BY
BALLOTSTRAAT, BEWEEG OOR NA GOLFSTRAAT, LINKS BY MAINSTRAAT, REGS IN
SANDKRAALWEG, REGS BY PIENAARSTRAAT, BEWEEG OOR NA FOTHERINGHAMSTRAAT,
LINKS BY BEERSTRAAT EN DADELIK WEER REGS IN STRAAT, OOR NA
WOLHUTERSTRAAT, REGS BY PARKSTRAAT, LINKS BY CORNATIONSTRAAT, LINKS BY
KRISANTSTRAAT, REGS BY PARKSTRAAT, LINKS BY CORNATIONSTRAAT, LINKS BY
KRISANTSTRAAT, REGS BY SWEATPEASTRAAT, LINKS BY CORNATIONSTRAAT, LINKS BY
KRISANTSTRAAT, REGS BY SWEATPEASTRAAT, LINKS BY CORNATIONSTRAAT, LINKS BY
COT BY WILDERNESS, LINKS BY GEORGE PAD TOT BY RESORT EN TERUG.
B. GEORGANISEERDE GROEPE EN HUL PERSOONLIKE BAGASIE VANAF THEMBALETHU EN TERUG NA DIE PLEK WAAR DIE GROEP IN DIE EERSTE
INSTANSIE OPGELAAI IS: ONDERWORPE AAN DIE UITDRUKLIKE VOORWAARDE DAT
DIE VERVOER VAN SO 'N GROEP SLEGS ONDERNEM MAG WORD INDIEN DIESELFDE GROEP
AS 'N EENHEID DIE HEEN-EN
TERUGGEIS ONDERNEM MET DIE UITSLUITLIKE GEMEENSKAPLIKE DOEL
OM EEN OF MEER VAN DIE VOLGENDE BY TE WOON:

(I) 'N TROUE;
(II) 'N BEGRAFNIS;
(III) 'N GODSDIENSTIGE BYEENKOMS;

'N BEGRAFNIS; 'N GODSDIENSTIGE BYEENKOMS;

- (IV) 'N SPORTBYEENKOMS, HETSY AS DEELNEMERS OF AS
  - TOESKOUERS; 'N PIEKNIEK OF ENIGE ANDER SOORTGELYKE VORM VAN GEORGANISEERDE VERMAAK OF ONTSPANNING.

OP.1547530. (2) ALAM JULIA J ID NO 6605170165088. POSTAL ADDRESS: P.O. BOX 1070, HERMANUS, 7200 (4) REPL VEHICLE(INC PASS 21-23), PERMIT NO. 1501344/1 FROM ALAM JULIA J (23 X PASSENGERS, DISTRICT: HERMANUS). Permit No. 1501344/1
PERSONS WHO HAVE ORGANIZED THEMSELVES IN A PARTY, AND THEIR PERSONAL EFFECTS - FROM PICK UP POINTS WITHIN A RADIUS OF 20 KM WITHIN THE ADMINISTRATIVE AREA OF HERMANUS TO PLACES SITUATED WITHIN THE WESTERN CAPE AND EASTERN CAPE AND RETURN TO THE PLACE WHERE THE PARTY WAS PICKED UP IN THE FIRST INSTANCE: SUBJECT TO THE EXPRESS CONDITION THAT THE CONVEYANCE OF SUCH A PARTY MAY ONLY BE UNDERTAKEN IF THE SAME PARTY UNDERTAKES THE FORWARD AND RETURN JOURNEY AS A UNIT WITH THE SOLE MUTUAL PURPOSE OF ATTENDING ONE OR MORE OF THE FOLLOWING:-

- ATTENDING ONE OR MORE OF THE FOLLOWING:(I) A WEDDING;
  (II) A FUNERAL;
  (III) A RELIGIOUS GATHERING;
  (IV) A SPORTS MEETING, WHETHER AS PARTICIPANTS OR AS SPECTATORS;
  (V) A PICNIC OR ANY SIMILAR KIND OF ORGANISED ENTERTAINMENT OR RECREATION.

OP.1547552. (2) BASSON PERCY P ID NO 7011305122087. (3) DISTRICT: HERMANUS. POSTAL ADDRESS: 21 GEORGE VILJOENSTREET, HAWSTON, 7202. (4) NEW APPLICATION. (5) 1 X 15 PASSENGERS. (6) THE CONVEYANCE OF TAXI PASSENGERS. (7) AUTHORITY: HAWSTON - HERMANUS

FROM HAWSTON ON TO THE R43, FIRST PICK UP POINT ON THE R43 IS ONRUS RIVER, THEN KIDBROOKE, SANDBAAI, MOUNT PLEASANT AND HERMANUS. HERMANUS - HAWSTON

FROM HERMANUS ON TO THE R43 PICK UP AND SET DOWN POINTS. FIRST MOUNT PLEASANT, SANDBAAI, KIDBROOKE, ONRUS RIVER, LAST IN HAWSTON (SET DOWN POINTS IN HAWSTON), CHURCH STREET, THEN GEORGE VILJOEN STREET, ESSEX STREET, CHESTERSTREET, WOODLANDSSTREET, THEN AGAIN IN CHRUCH STREET. 768 HAWSTON - HERMANUS

VANAF HAWSTON, IN KERKSTRAAT, IN WOODLANDSTRAAT, IN ESSEXSTRAAT, IN CHESTERSTRAAT, IN GEORGE VILJOENSTRAAT, IN R43, IN ONRUS HOOFWEG, TERUG IN R43, IN SANDBAAI HOOFWEG, TERUG IN R43, IN HOOFWEG HERMANUS, IN LORD ROBERTSTRAAT, IN MITCHELLSSTRAAT NA TAXI STAANPLEK TE HERMANUS EN TERUG. 769 MOUNT PLEASANT HERMANUS - HERMANUS

VANAF MOUNT PLEASANT, IN ASTERSTRAAT, IN MALVASTRAAT, IN HOOFWEG, IN HIBISCUSSTRAAT, IN ALWYNSTRAAT, IN HOOFWEG, IN ALWYNSTRAAT, IN ANGELIERSTRAAT, IN MALVASTRAAT IN HOOFSTRAAT, IN LORD ROBERTSTRAAT, IN HOOFWEG NA TAXI STAANPLEK TE MITCHELLSSTRAAT HERMANUS EN TERUG. 770 ZWELIHLE HERMANUS - HERMANUS

VANAF ZWELIHLE HERMANUS, IN SWARTDAMWEG, IN HOOFWEG, IN STILLSTRAAT, IN WESTCLIFF HOOFSTRAAT, IN PATTERSON STRAAT NA TAXI STAANPLEK TE HERMANUS EN TERUG SOOS VOLG: IN ABERDEENSTRAAT, IN MITCHELLSSTRAAT, IN LORD ROBERTSTRAAT, IN HOOFSTRAAT, IN 7DE STRAAT, IN 18DE LAAN, IN 10 DE STRAAT. ROETES IS ONDERWORPE AAN DIE VOLGENDE VOORWAARDES:

- (A) DAT GEEN PASSASIERS BY ENIGE ANDER HUURMOTORSTAANPLEK OPGETEL MAG WORD NIE. (B) DIE VOERTUIG MOET IN DIE NAAM VAN DIE APPLIKANT

(B) DIE VOERTUIG MOET IN DIE NAAM VAN DIE APPLIKANT
GEREGISTREER WEES.
(C) DIE HOUER VAN HIERDIE PERMIT WORD BELET OM 'N OOREENKOMS
AAN TE GAAN WAARKRAGTENS ENIGE ANDER PARTY GEMAGTIG WORD
OM VIR EIE GEWIN PADVERVOER TE ONDERNEEM KRAGTENS
MAGTIGING VERLEEN DEUR HIERDIE PERMIT.
(D) DIE VOLLEDIGE ROETE MOET BEDRYF WORD EN NIE SLEGS 'N
GEDEELTE VAN DIE ROETE NIE.

OP.1547585. (2) AREND YAGYA Y ID NO 6902225163089. POSTAL ADDRESS: 47 DORP STREET, BO KAAP, CAPE TOWN, 8001 (4) REPL VEHICLE(INC PASS 14-15), PERMIT NO. 1516549/2 FROM AREND YAGYA Y (15 X PASSENGERS, DISTRICT: CAPE TOWN) .

Permit No. 1516549/2 TAXI PASSENGERS -214 CAPE TOWN HIGH LEVEL ROAD - CAMPS BAY

FROM TAXI RANK AT TOP DECK CAPE TOWN RAILWAY STATION, LEFT INTO OSWALD PIROW ROAD, LEFT INTO HERTZOG BOULEVARD, LEFT INTO HEREROGRACHT, RIGHT INTO HANS STRYDOM, LEFT INTO BUITEGRACHT STREET, RIGHT INTO STRAND STREET, THROUGH DE WATERKANT, CONTINUE ALONG HIGH LEVEL ROAD, RIGHT INTO DE AVE, LEFT INTO KLOOF ROAD, RIGHT INTO FIR ROAD, LEFT INTO BROMPTON ROAD WHICH BECOMES RAVINE ROAD, RIGHT INTO VICTORIA ROAD, CONTINUE ALONG VICTORIA ROAD THROUGH BANTRY BAY, CLIFTON TO CAMPS BAY AND RETURN.

FROM TAXI RANK AT TOP DECK CAPE TOWN RAILWAY STATION, LEFT INTO OSWALD PIROW ROAD, LEFT INTO HERTZOG BOULEVARD, LEFT INTO HERERORACHT, RIGHT INTO HANS STRYDOM, LEFT INTO BUITEGRACHT STREET, RIGHT INTO SOMERSET ROAD WHICH BECOMES MAIN ROAD GREEN POINT, THROUGH SEA POINT TAKING RIGHT HAND FORK WHICH BECOMES REGENT STREET, LEFT INTO QUEENS ROAD, RIGHT INTO VICTORIA ROAD BANTRY BAY, CONTINUE ALONG VICTORIA ROAD THROUGH CLIFTON TO CAMPS BAY AND RETURN.

FROM TAXI RANK AT TOP DECK CAPE TOWN RAILWAY STATION, LEFT INTO OSWALD PIROW ROAD, LEFT INTO HERTZOG BOULEVARD, LEFT INTO HEERENGRACHT, RIGHT INTO HANS STRYDOM, LEFT INTO BUITGRACHT STREET, CONTINUE ALONG NEW CHURCH STREET, OVER KLOOF NEK TO CAMPS BAY DRIVE ALONG CAMPS BAY DRIVE TO VICTORIA ROAD THROUGH BANTRY BAY, CLIFTON TO CAMPS BAY AND RETURN.

217 CAPE TOWN WESTERN BOULEVARD - CAMPS BAY

FROM TAXI RANK AT TOP DECK CAPE TOWN RAILWAY STATION, LEFT INTO OSWALD PIROW ROAD, LEFT INTO HERTZOG BOULEVARD, LEFT INTO HERENGRACHT, RIGHT INTO HANS STRYDOM, ALONG PORT ROAD WHICH BECOMES WESTERN BOULEVARD, WHICH BECOMES BEACH ROAD, THROUGH THREE ANCHOR BAY, CONTINUE ALONG BEACH ROAD, LEFT INTO QUEENS ROAD, RIGHT INTO VICTORIA ROAD, THROUGH BANTRY BAY, CLIFTON TO CAMPS BAY AND RETURN.

FROM TAXI RANK AT TOP DECK CAPE TOWN RAILWAY STATION, RIGHT INTO OSWALD PIROW ROAD, RIGHT INTO SIR LOWRY ROAD, ALONG DARLING STREET, LEFT INTO ADDERLEY STREET, RIGHT INTO WALE STREET, LEFT INTO LONG STREET, ALONG LONG STREET WHICH BECOMES KLOOF STREET, RIGHT INTO BELLEVUE STREET, RIGHT INTO KEW STREET GARDENS AND RETURN AS FOLLOWS: RIGHT INTO CONSTANTIA STREET WHICH BECOMES FIRDALE STREET, LEFT INTO KLOOF STREET, LEFT INTO BUITENSINGEL, RIGHT INTO LOOP STREET, RIGHT INTO RIEBEECK STREET, RIGHT INTO ADDERLEY STREET.

FROM TAXI RANK AT TOP DECK CAPE TOWN RAILWAY STATION, RIGHT INTO OSWALD PIROW ROAD, RIGHT INTO SIR LOWRY ROAD, ALONG DARLING STREET, LEFT INTO ADDERLEY STREET, LEFT INTO BUREAU STREET, RIGHT INTO PLEIN STREET WHICH BECOMES HATFIELD STREET, ALONG UPPER ORANGE STREET, RIGHT INTO MONTROSE STREET, LEFT INTO MARMION STREET TO TERMINUS IN ORANJEZICHT AND RETURN AS FOLLOWS: DOWN MARMION STREET, LEFT INTO MONTROSE STREET, RIGHT INTO MOLTENO STREET, LEFT INTO RAYDEN STREET, LEFT INTO HOF STREET, RIGHT INTO KLOOF STREET, LEFT INTO BUITENSINGEL, RIGHT INTO LOOP STREET, RIGHT INTO RIEBEECK STREET, RIGHT INTO ADDERLEY STREET.

FROM TAXI RANK AT TOP DECK, CAPE TOWN RAILWAY STATION, RIGHT INTO OSWALD PIROW ROAD, RIGHT INTO SIR LOWRY ROAD, ALONG DARLING STREET, LEFT INTO ADDERLEY STREET, RIGHT INTO WALE STREET, LEFT INTO BUITENGRACHT STREET, ALONG BUITENGRACHT STREET WHICH BECOMES NEW CHURCH STREET, CONTINUE ALONG NEW CHURCH STREET WHICH BECOMES KLOOF NECK, ALONG KLOOF NECK LEFT INTO TAFELBERG ROAD TO LOWER CABLE WAY STATION AND RETURN ALONG THE SAME ROUTE. ROUTES ARE SUBJECT TO THE FOLLOWING CONDITIONS:

(A) THAT NO PASSENGERS ARE PICKED UP AT ANY OTHER TAXI RANK.
(B) THE VEHICLE MUST BE REGISTERED IN THE NAME OF THE PERMIT

HOLDER.

(C) THE HOLDER OF THIS PERMIT IS PROHIBITED FROM ENTERING INTO ANY AGREEMENT WHEREBY ANOTHER PARTY IS PERMITTED TO UNDERTAKE ROAD TRANSPORTATION FOR OWN GAIN UNDER AUTHORITY OF THIS PERMIT.

(D) THE COMPLETE ROUTE MUST BE TRAVERSED AND NOT ONLY A PORTION OF IT.

(E) THE PERMIT IS NOT TRANSFERABLE.

(F) THE AUTHORITY IS REVIEWABLE AT ANY TIME.

OP.1547702. (2) TABANE MALEBYE URIA MU ID NO 6701265562089. (3) DISTRICT: CAPE TOWN. POSTAL ADDRESS: G4 SPRINGFIELD TERRACE, QUEENS STREET, CAPE TOWN, 8000. (4) NEW APPLICATION. (5) 1 X 4 PASSENGERS. (6) THE CONVEYANCE OF METER TAXI PASSENGERS. (7) AUTHORITY: FROM CITY BOWL WITHIN A RADIUS OF 100 KM AND RETURN.

OP.1547703. (2) TABANE MALEBYE URIA MU ID NO 6701265562089. (3) DISTRICT: CAPE TOWN. POSTAL ADDRESS: G4 SPRINGFIELD TERRACE, QUEENS STREET, CAPE TOWN, 8000. (4) NEW APPLICATION. (5) 1 X 4 PASSENGERS. (6) THE CONVEYANCE OF METER TAXI PASSENGERS. (7) AUTHORITY: FROM CITY BOWL WITHIN A RADIUS OF 100 KM AND RETURN.

OP.1547704. (2) TABANE MALEBYE URIA MU ID NO 6701265562089. (3) DISTRICT: CAPE TOWN. POSTAL ADDRESS: G4 SPRINGFIELD TERRACE, QUEENS STREET, CAPE TOWN, 8000. (4) NEW APPLICATION. (5) 1 X 4 PASSENGERS. (6) THE CONVEYANCE OF TAXI PASSENGERS. (7) AUTHORITY: FROM AIRPORT TO POINTS WITHIN A RADIUS OF 100 KM AND RETURN.

OP.1547723. (2) CETYWAYO MNTUKANTI ALFRED MA ID NO 5301275412184. (3) DISTRICT: KUILSRIVIER. POSTAL ADDRESS: 31 LUYOLO CRESCENT, HAPPY VALLEY, BLACKHEATH, 7580 C/O HAPPY VALLEY TAXI ASSOCIATES EKUPHUMLENI STREET, HAPPY VALLEY, BLACKHEATH, 7580. (4) NEW APPLICATION. (5) 1 X 16 PASSENGERS. (6) THE CONVEYANCE OF TAXI PASSENGERS. (7) AUTHORITY: FROM EKUPHUMLENI RANK TO MZABALAZO STREET TURN TO SIZAMILE OUT ALLEN BUSAKWE DRIVE TO WIMBLEDON ROAD TURN TO SCHOOL ROAD TO RANGE ROAD TO BLACKHEATH STATION BACK TO RANGE ROAD INTO STELLENBOSCH ARTERIAL ROAD TURN RIGHT TO VAN RIEBEECK ROAD, KUILSRIVER (RETURN AT FRIENDLY SUPERMARKET) BACK TO VAN RIEBEECK ROAD TO VOORTREKKER ROAD TO BELLVILLE TAXI RANK.

OP.1547725. (2) MBULALE SILUMGELO S ID NO 4111165421083. (3) DISTRICT: KUILSRIVIER. POSTAL ADDRESS: 54 MELANI STREET, NEW CROSS, 7750 C/O CODETA - KHAYELITSHA CODETA KUWAIT RANK; SOLOMON, TSHUKU AVE; TRUST FUND OFFICE, SITE C; KHAYELITSHA, 7784. (4) NEW APPLICATION. (5) 1 X 10 PASSENGERS. (6) THE CONVEYANCE OF TAXI PASSENGERS. (7) AUTHORITY: FROM EKUPHUMLENI RANK TO MZABALAZO STREET TURN TO SIZAMILE OU ALLEN BUSAKWE DRIVE TO WIMBLEDON ROAD TURN TO SCHOOL ROAD TO RANGE ROAD TO BLACKHEATH STATION BACK TO RANGE ROAD INTO STELLENBOSCH ARTERIAL ROAD TURN RIGHT TO VAN RIEBEECK ROAD, KUILSRIVER (RETURN AT FRIENDLY SUPERMARKET) BACK TO VAN RIEBEECK ROAD TO VOORTREKKER ROAD TO BELLVILLE TAXI RANK.

OP.1547727. (2) MOHELE WEZILE JULIUS WJ ID NO 6406145749084. (3) DISTRICT: WYNBERG. POSTAL ADDRESS: E561 GILI STREET, KHAYELITSHA, 7784 C/O BELLVILLE TAXI ASSO-CATA 24 VOLKSENTRUM, CROSS STR, BELLVILLE, 7530. (4) NEW APPLICATION (PERMIT HOLDER). (5) 1 X 23 PASSENGERS. (6) THE CONVEYANCE OF TAXI PASSENGERS. (7) AUTHORITY: ROUTE 1

FROM STOCK ROAD INTERCHANGE PHILIPPI A Z BERMAN, LEFT R300, VIA N1, PAARL OFF RAMP, ALONG THE N1, VIA DU TOITS KLOOF, WORCESTER, TOUWSRIVER ALTERNATIVE TO THE SECTION OF THE ROUTE FROM THE N7.

ALONG THE N1, LEFT R44, VIA WELLINGTON, HERMON, GOUDA, THEN ALONG THE R46 VIA TULBAGH, WOLSELEY, CERES, LEFT THE N1 VIA TOUWSRIVER, CONTINUE ALONG THE N1 VIA LAINGSBURG, LEEU GAMKA, BEAUFORT WEST, THREE SISTERS, RICHMOND, HANOVER, COLESBERG, THEN ALONG THE BURGERSDORP/PHILIPPOLIS OFF RAMP, RIGHT ALONG THE R58 VIA NORVALSPONT, VENTERSTAD, BURGERSDORP, ALIWAL NORTH, LEFT ALONG THE R392 VIA HERSCHEL TO STERKSPRUIT.

RETURN ALONG THE SAME ROUTE IN THE REVERSE DIRECTION SUBJECT CENTRE OF CERES INCLUDING THE MAIN STREET THROUGH THE TOWN OTHER THAN POINT THAT MAY BE APPROVED BY THE CERES TOWN COUNCIL FROM TIME TO TIME.

CONTINUE ALONG THE N1, LAINGSBURG, LEEU GAMKA, BEAUFORT WEST, RIGHT ALONG THE R61, VIA ABERDEEN, GRAAFF REINET, CRADOCK, TARKASTAD, QUEENSTOWN, COFIMVABA, ENGCOBO, NTIBANI, BAZIYA, TABASE, NEISE, THEN LEFT ALONG THE N2 TO UMTATA, RIGHT ALONG SUTHERLAND STREET TO UMTATA BUS TERMINUS RETURN ALONG THE SAME ROUTE IN THE REVERSE DIRECTION.

DEPART FROM PHILIPPI INTERCHANGE ON FRIDAYS 14H00: ARRIVE STERKSPRUIT SATURDAYS 08H00: DEPART STERKSPRUIT SUNDAYS 12H00: ARRIVE PHILIPPI INTERCHANGE MONDAYS 06H00: DEPART PHILIPPI INTERCHANGE TUESDAYS 14H00: ARRIVE STERKSPRUIT WEDNESDAYS 08H00: DEPART STERKSPRUIT THURSDAYS 11H00: ARRIVE PHILIPPI INTERCHANGE FRIDAYS 05H00. ALSO AS AND WHEN REQUIRED. TARIFFS: AS AGREED BETWEEN THE PARTIES.

FROM STOCK ROAD INTERCHANGE PHILIPPI, A Z BERMAN STREET, LEFT R300 VIA N1, PAARL, TOUWSRIVER ARRIVE TO THIS SECTION OF THE ROUTE FROM THE N7.
FOLLOW THE N1, LEFT R44 VIA WELLINGTON, HERMON, GOUDA, THEN THE R46 VIA TULBAGH, WOLSELEY, CERES, LEFT THE N1 VIA TOUWSRIVER SUBJECT THAT NO PASSENGERS MAY BE SET DOWN OR PICKED UP IN THE TOWN CENTRE OF CERES INCLUDING THE MAIN STREET THROUGH THE TOWN OTHER THAN POINTS THAT MAY BE APPROVED BY THE CERES TOWN COUNCIL FROM TIME TO TIME.
CONTINUE ALONG THE N1, VIA LAINGSBURG, LEEU GAMKA, BEAUFORT WEST, RIGHT ALONG THE R61 VIA ABERDEEN, GRAAFF REINET, CRADOCK, THEN ALONG THE N10, LEFT R63 VIA BEDFORD, ADELAIDE, FORT BEAUFORT, ALICE, MIDDELDRIFT, DIMBAZA TO KING WILLIAM'S TOWN.
RETURN ALONG THE SAME ROUTE IN THE REVERSE DIRECTION.

DEPART PHILIPPI INTERCHANGE FRIDAYS 17H00; ARRIVE KING WILLIAM'S TOWN SATURDAYS 07H00; DEPART KING WILLIAM'S TOWN SUNDAYS 15H00; ARRIVE PHILIPPI INTERCHANGE MONDAYS 05H00; DEPART PHILIPPI INTERCHANGE TUESDAYS 18H00; ARRIVE KING WILLIAM'S TOWN WEDNESDAY 08H00; DEPART KING WILLIAM'S TOWN THURSDAYS 17H00; ARRIVE PHILIPPI INTERCHANGE FRIDAYS 07H00.

ALSO AS AND WHEN REQUIRED.

TARIFFS: AS AGREED BETWEEN THE PARTIES.
FROM STOCK ROAD INTERCHANGE, PHILIPPI A Z BERMAN LEFT R300 VIA N1, PAARL, WORCESTER, LAINGSBURG, R61, GRAAFF REINET, CRADOCK, TARKASTAD, QUEENSTOWN, COFIMVABA, RIGHT TO TSOMO, NGQAMAKWE, BUTTERWORTH TO IDUTYWA AND RETURN ALONG THE SAME ROUTE.

DEPART SUNDAY 14H00 ARRIVE MONDAY IDUTYWA 02H00 DEPART IDUTYWA TUESDAY 09H00 ARRIVE PHILIPPI WEDNESDAY 05H00.

OP.1547769. (2) CULLINAN HOLDINGS LTD T/A THOMPSONS TOUR ID NO 190200180806. (3) DISTRICT: CAPE TOWN. POSTAL ADDRESS: LOFT 509 VICTORIA JUNCTION HOT, CNR OF SOMERSET & EBENEZER RD, GREENPOINT, 8001. (4) NEW APPLICATION(PERMIT HOLDER). (5) 1 X 7 PASSENGERS. (6) THE CONVEYANCE OF TOURISTS. (7) AUTHORITY: PICK UP POINTS SITUATED WITHIN A RADIUS OF 20 KM FROM PLACE OF BUSINESS AT LF 509 VICTORIA JUNCTION HOTEL, CORNER OF SOMERSET & EBENEZER ROAD, GREEN POINT TO POINTS WITHIN THE WESTERN CAPE AND EASTERN CAPE PROVINCE AND RETURN.

OP.1547874. (2) MAGERMAN HENRY ERNEST HE ID NO 5011195109089. (3) DISTRICT: MALMESBURY. POSTAL ADDRESS: ROOIKRANSLAAN 73, NEWCLAIRE, MALMESBURY, 7300. (4) NEW APPLICATION(PERMIT HOLDER). (5) 1 X 54 PASSENGERS. (6) THE CONVEYANCE OF OTHER. (7) AUTHORITY:

1. LEERDERS OOR 'N TOTALE AFSTAND VAN 26.4 KM VANAF TIERFONTEIN/GOEIE HOOP LAAN DENNELAAN, DAMASCUS STUD, DIE LAPA/SUIDERWESTER, FYNBOSLAAN EN SCHAAPKRAAL NA PRIMÊRE SKOOL ST MICHEALS DISTRIK MALMESBURY, WESKAAP ONDERWYS DEPARTEMENT EN TERUG.

2. LEERDERS OOR 'N TOTALE AFSTAND VAN 20.2 KM VANAF SKOONSIG, LEEUKUIL, DOMONIA, PRIMÊRE SKOOL LANGGEWENS EN FAIRVIEW NA PRIMÊRE SKOOL RUSSTASIE EN TERUG. MALMESBURY DISTRIK.

TYDTAFEL:

07H00 TOT 10H00 - OPTEL SOGGENS.
13H00 TOT 15H00 - AFLAAI SMIDDAE.
3. LEERDERS OOR 'N TOTALE AFSTAND VAN 26.4 KM VANAF TIERFONTEIN/GOEIE HOOP LAAN, DENNELAAN, DAMASKUS STUD, DIE LAPA/SUIDERWESTER, FYNBOSLAAN, ADLOU-WOONHUISE EN SCHAAPKRAAL NA PRIMÊRE SKOOL ST. MICHAELS.

OP.1547875. (2) MAGERMAN HENRY ERNEST HE ID NO 5011195109089. (3) DISTRICT: MALMESBURY. POSTAL ADDRESS: ROOIKRANSLAAN 73, NEWCLAIRE, MALMESBURY, 7300. (4) NEW APPLICATION(PERMIT HOLDER). (5) 1 x 59 PASSENGERS. (6) THE CONVEYANCE OF OTHER. (7) AUTHORITY:

1. VERVOER VAN LEERDERS OOR 'N TOTALE AFSTAND VAN 20.2 KM - VANAF SKOONSIG, LEEUKUIL, DOMANIA, PRIMÊRE SKOOL LANGGEWENS EN FAIRVIEW NA PRIMÊRE SKOOL RUSSTASIE. DISTRIK MALMESBURY EN TERUG. WESKAAP ONDERWYS DEPARTEMENT.

2. VERVOER VAN LEERDERS OOR 'N TOTALE AFSTAND VAN 26.4 KM -

VANAF TIERFONTEIN/GOEIE HOOP LAAN, DENNELAAN, DAMASKUS STUD, DIE LAPA/SUIDWESTER, FYNBOSLAAN, ADLOU WOONHUISE EN SCHAAPKRAAL NA PRIMÊRE SKOOL ST MICHAELS EN TERUG. MALMESBURY DISTRIK. TYDTAFEL: 07H00 TOT 10H00 - OPTEL SOGGENS 13H00 TOT 15H00 - AFLAAI SMIDDAE

OP.1547902. (2) KAGEE NAZLINA N ID NO 6104280266085. POSTAL ADDRESS: 5
DONEGAL STREET, CONNAUGHT ESTATE, ELSIES RIVER, 7490 (4) REPL VEHICLE(INC PASS 10-12), PERMIT NO. 504664/7 FROM KAGEE NAZLINA N (12 X PASSENGERS, DISTRICT: BELLVILLE).

Permit No. 504664/7
TAXI PASSENGERS - 45 - PAROW - UTTELC

PAROW - UITSIG

FROM TAXI RANK AT PAROW RAILWAY STATION SOUTH SIDE, INTO CONNAUGHT ROAD TO TAXI RANK IN UITSIG AND RETURN AS FOLLOWS: LEFT INTO OWEN ROAD, RIGHT INTO DONEGAL ROAD, RIGHT INTO BALVENIE DRIVE, LEFT INTO CONNAUGHT ROAD TO PAROW RAILWAY STATION SOUTH SIDE PAROW AND SUBJECT TO THE FOLLOWING CONDITIONS: (A) THAT NO PASSENGERS ARE PICKED UP AT ANY OTHER TAXI RANK. (B) THE VEHICLE MUST BE REGISTERED IN THE NAME OF THE PERMIT HOLDER. (C) THE HOLDER OF THIS PERMIT IS PROHIBITED FROM ENTERING INTO ANY AGREEMENT WHEREBY ANOTHER PARTY IS PERMITTED TO UNDERTAKE ROAD TRANSPORTATION FOR OWN GAIN UNDER AUTHORITY OF THIS PERMIT. (D) THE COMPLETE ROUTE MUST BE TRAVERSED AND NOT ONLY A PORTION OF IT.

OP.1547969. (2) MAZIBUKO LINDUBUHLE INNOCENT LI ID NO 7402205443089. (3) DISTRICT: WYNBERG. POSTAL ADDRESS: 7784 SOBUKWE STREET, IMIZAMO YETHU, HOUT BAY, 7800. (4) ADDITIONAL AUTHORITY, PERMIT NO. 505373/6 FROM MAZIBUKO LINDUBUHLE INNOCENT LI (15 X PASSENGERS, DISTRICT: WYNBERG). (5) 1 X 15 PASSENGERS. (6) THE CONVEYANCE OF TAXI PASSENGERS. (7) AUTHORITY:

Permit No. 505373/ EXISTING AUTHORITY: 505373/6

19 - WYNBERG - CONSTANTIA

FROM TAXI RANK IN STATION ROAD WYNBERG, INTO MAYNARD ROAD, LEFT INTO MAIN ROAD, RIGHT INTO CONSTANTIA ROAD, RIGHT INTO ALPHEN ROAD, LEFT INTO BROMMERSVLEI ROAD, LEFT INTO MAIN ROAD INTO CONSTANTIA AND RETURN ALONG THE SAME ROUTE. INTO 295 - WYNBERG - RETREAT

THAT ON

(A) THAT NO PASSENGERS ARE PICKED UP AT ANY OTHER TAXI RANK.
(B) THE VEHICLE MUST BE REGISTERED IN THE NAME OF THE LICENCE HOLDER. (C) THE HOLDER OF THIS LICENCE IS PROHIBITED FROM ENTERING INTO ANY AGREEMENT WHEREBY ANOTHER PARTY IS PERMITTED TO UNDERTAKE ROAD TRANSPORTAITON FOR OWN GAIN UNDER AUTHORITY OF THIS LICENCE. (D) THE COMPLETE ROUTE MUST BE TRAVERSED AND NOT ONLY A PORTION OF IT.
ADDITIONAL AUTHORITY:

H70 WYNBERG - CONSTANTIA: SWEETVALLEY

FROM STATION ROAD WYNBERG TAXI RANK, LEFT INTO MAYNARD ROAD, RIGHT INTO

DESSIE ROAD, LEFT INTO GABRIEL ROAD, RIGHT INTO DOORDRIFT ROAD, LEFT INTO VAN RHYN ROAD, LEFT INTO WALLOON ROAD, LEFT INTO KENDAL ROAD, RIGHT INTO EDISON DRIVE, RIGHT INTO HUXLEY DRIVE, LEFT INTO LADIES MILE AND AT TRAFFIC CIRCLE PROCEED LEFT INTO FIRGROVE ROAD AND DROP OFF, THEN PROCEED ON FIRGROVE STRAIGHT INTO HEERENGRACHT ROAD, RIGHT INTO LADIES MILE AND DROP OFF ONLY, THEN PROCEED LEFT INTO FIRGROVE ROAD AT TRAFFIC CIRCLE, LEFT INTO SPAANSCHEMAT RIVER ROAD, WHICH BECOMES ORPEN ROAD, DROP OFF ONLY BEFORE TOKAI ROAD, CONTINUE AROUND TRAFFIC CIRCLE AND RETURN VIA THE SAME ROUTE TO WYNBERG TAXI RANK.

OP.1548045. (2) TOMELA MARTIN DICKSON MD ID NO 5105055747085. (3) DISTRICT: WYNBERG. POSTAL ADDRESS: 6 AMANDEL STREET, DELFT SOUTH, 7100 C/O CATA - 1 (R BOMSENI) P.O. BOX 2982, CAPE TOWN, 8000. (4) ADDITIONAL AUTHORITY, PERMIT NO. 513049/4 FROM TOMELA MARTIN DICKSON MD (16 X PASSENGERS, DISTRICT: WYNBERG). (5) 1 X 16 PASSENGERS. (6) THE CONVEYANCE OF TAXI PASSENGERS. (7) AUTHORITY: Permit No. 513049/4 EXISTING AUTHORITY:

608 - NYANGA - MOWBRAY

FROM TAXI RANK AT NYANGA, RIGHT INTO EMMS DRIVE, RIGHT INTO SITHANDATU STREET, LEFT INTO NTLANGANO STREET, INTO BORCHARDS QUARRY ROAD, LEFT ONTO N2, WHICH BECOMES SETTLERS WAY EASTERN BOULEVARD, LEFT INTO OSWALD PIROW ROAD, RIGHT INTO TOP DECK CAPE TOWN RAILWAY STATION AND RETURN ALONG THE SAME ROUTE.

14 NYANGA - KILLARNEY

(A) THAT NO PASSENGERS ARE PICKED UP AT ANY OTHER TAXI RANK.
(B) THE VEHICLE MUST BE REGISTERED IN THE NAME OF THE LICENCE HOLDER. (C) THE HOLDER OF THIS LICENCE IS PROHIBITED FROM ENTERING INTO ANY AGREEMENT WHEREBY ANOTHER PARTY IS PERMITTED TO UNDERTAKE ROAD TRANSPORTATION FOR OWN GAIN UNDER AUTHORITY OF THIS LICENCE. (D) THE COMPLETE ROUTE MUST BE TRAVERSED AND NOT ONLY A PORTION OF IT. ADDITIONAL AUTHORITY:

# A53 NYANGA - UMTATA

FROM THE TAXI RANK IN NYANGA, INTO SITHANDATHU DRIVE, LEFT INTO ZWELITSHA DRIVE, LEFT INTO MILLER ROAD, RIGHT INTO OWEN ROAD, RIGHT INTO KLIPFONTEIN ROAD, LEFT INTO QUARRY ROAD, RIGHT INTO SETTLERS WAY (N2), LEFT ONTO R300, RIGHT ONTO N1, ALONG N1 TO BEAUFORT WEST, RIGHT ONTO R61, ALONG R61 TO ABERDEEN, LEFT ONTO R57 TO GRAAFF REINET, RIGHT ONTO R61 TO TAXI RANK IN

UMTATA AND RETURN ALONG THE SAME ROUTE. A55 NYANGA - KING WILLIAM'S TOWN

FROM THE TAXI RANK IN NYANGA, INTO SITHANDATHU DRIVE, LEFT INTO ZWELITSHA DRIVE, LEFT INTO MILLER ROAD, RIGHT INTO OWEN ROAD, RIGHT INTO KLIPFONTEIN ROAD, LEFT INTO QUARRY ROAD, RIGHT INTO SETTLERS WAY (N2), LEFT ONTO R300, RIGHT ONTO N1, ALONG N1 TO BEAUFORT WEST, RIGHT ONTO R61, ALONG R61 TO ABERDEEN, LEFT ONTO R57 TO GRAAFF REINET, RIGHT ONTO R63 TO KEISKAMMAHOEK, PROCEED ALONG R352 TO TANDALA, LEFT ONTO N2 TO KING WILLIAM'S TOWN, RIGHT INTO WELLINGTON STREET TO TAXI RANK IN KING WILLIAM'S TOWN AND RETURN ALONG THE SAME ROUTE.

OP.1548081. (2) TYANTSI JULY MONTYI JM ID NO 6002265741082. (3) DISTRICT: CAPE TOWN. POSTAL ADDRESS: 11 PEAR CIRCLE, TEMBANI, KHAYELITSHA, 7784 C/O CATA - SEAWATER BALA STREET 193, NYANGA, 7750. (4 ADDITIONAL AUTHORITY, PERMIT NO. 1516687/3 FROM TYANTSI JULY MONTYI JM (15 X PASSENGERS, DISTRICT: CAPE TOWN). (5) 1 X 15 PASSENGERS. (6) THE CONVEYANCE OF TAXI PASSENGERS. (7) AUTHORITY:

Permit No. 1516687/3
EXISTING AUTHORITY: Permit No. 1516687 EXISTING AUTHORITY:

# 17 NYANGA - CAPE TOWN

FROM TAXI RANK AT NYANGA, RIGHT INTO EMMS DRIVE, RIGHT INTO SITHANDATU STREET, LEFT INTO NTLANGANO STREET, INTO BORCHARDS QUARRY ROAD, LEFT ONTO N2, WHICH BECOMES SETTLERS WAY, EASTERN BOULEVARD, LEFT INTO OSWALD PIROW ROAD, RIGHT INTO TOP DECK CAPE TOWN RAILWAY STATION AND RETURN ALONG THE NZ, WHICH B ROAD, RIGHT SAME ROUTE. C13 NYANGA - SEA POINT

FROM TAXI RANK AT NYANGA, RIGHT INTO EMMS DRIVE, RIGHT INTO SITHANDATU STREET, LEFT INTO NTLANGANO STREET, LEFT INTO TERMINUS ROAD, INTO BORCHARDS QUARRY ROAD, LEFT ONTO N2, ALONG N2 WHICH BECOMES SETTLERS WAY, EASTERN BOULEVARD, LEFT INTO OSWALD PIROW ROAD, RIGHT INTO TOP DECK CAPE TOWN RAILWAY STATION OFF-LOADING ONLY, LEFT INTO OSWALD PIROW ROAD, LEFT INTO HERTZOG BOULEVARD, LEFT INTO HEERENGRACHT, RIGHT INTO HANS STRYDOM STREET, LEFT INTO BUITENGRACHT, STREET, RIGHT INTO SOMERSET ROAD, ALONG SOMERSET ROAD WHICH BECOMES MAIN ROAD SEA POINT TO REGENT STREET SEA POINT, AROUND CIRCLE IN QUEENS ROAD SEA POINT (DROP-OFF PASSENGERS ONLY) AND RETURN AS FOLLOWS: INTO REGENT STREET, ALONG REGENT STREET WHICH BECOMES MAIN ROAD, MAIN ROAD BECOMES SOMERSET ROAD, LEFT INTO BUITENGRACHT, RIGHT INTO HANS STRYDOM AVENUE, LEFT INTO HEERENGRACHT, RIGHT INTO HERTZOG BOULEVARD, ONTO EASTERN BOULEVARD WHICH BECOMES SETTLERS WAY, ALONG SETTLERS WAY WHICH BECOMES N2, RIGHT INTO BORCHARDS QUARRY ROAD, INTO SITHANDATHU ROAD, RIGHT INTO TERMINUS ROAD, LEFT INTO EMMS DRIVE TO TAXI RANK AT NYANGA. NYANGA.

NYANGA.
ROUTES ARE SUBJECT TO THE FOLLOWING CONDITIONS: (A) THAT NO PASSENGERS ARE PICKED UP AT ANY OTHER TAXI RANK. (B) THE VEHICLE MUST BE REGISTERED IN THE NAME OF THE LICENCE HOLDER. (C) THE HOLDER OF THIS LICENCE IS PROHIBITED FROM ENTERING INTO ANY AGREEMENT WHEREBY ANOTHER PARTY IS PERMITTED TO UNDERTAKE ROAD TRANSPORTATION FOR OWN GAIN UNDER AUTHORITY OF THIS LICENCE. (D) THE COMPLETE ROUTE MUST BE TRAVERSED AND NOT ONLY A PORTION OF IT. (E) THE LICENCE IS NOT TRANSFERABLE. (F) THE AUTHORITY IS REVIEWABLE AT ANY TIME.
ADDITIONAL AUTHORITY:

### 14 NYANGA - KILLARNEY

FROM TAXI RANK AT NYANGA, RIGHT INTO EMMS DRIVE, RIGHT INTO SITHANDATHU STREET, LEFT INTO NTLANGANO STREET, INTO BORCHARDS QUARRY ROAD, LEFT ONTO N2, RIGHT INTO VANGUARD DRIVE, LEFT AT OFF-RAMP TO BOSMANSDAM ROAD, PROCEED ALONG BOSMANSDAM ROAD, RIGHT INTO MONTAGUE DRIVE, RIGHT AT KOEBERG ROAD, LEFT INTO BLAAUWBERG ROAD, RIGHT INTO MARINE DRIVE TO BLUE PETER HOTEL BLAAUWBERG, PROCEED ALONG MARINE DRIVE TO MELKBOSSTRAND, PROCEED OVER THE R27, WEST COAST ROAD TO N7, RIGHT NTO N7, ALONG N7 TO POTSDAM ROAD, RIGHT INTO POTSDAM ROAD, ALONG POTSDAM ROAD TO TAXI RANK AT KILLARNEY AND RETURN ALONG THE SAME ROUTE.

FROM TAXI RANK AT NYANGA, RIGHT INTO EMMS DRIVE, RIGHT INTO SITHANDATHU STREET, LEFT INTO NTLANGANO STREET, LEFT INTO TERMINUS ROAD, INTO BORCHARDS QUARRY ROAD, LEFT ONTO N2, ALONG N2 WHICH BECOMES SETTLERS WAY, EASTERN BOULEVARD, LEFT INTO OSWALD PIROW ROAD, RIGHT INTO TOP DECK, CAPE TOWN RAILWAY STATION OFF LOADING ONLY, LEFT INTO OSWALD PIROW ROAD, LEFT INTO

HERTZOG BOULEVARD, LEFT INTO HEERENGRACHT RIGHT INTO HANS STRYDOM STREET, LEFT INTO BUITENKANT STREET, RIGHT INTO STRAND STREET, RIGHT INTO CHIAPPINI STREET, LEFT INTO SOMERSET ROAD, ALONG SOMERSET ROAD WHICH BECOMES MAIN ROAD, SEA POINT TO REGENT STREET, SEA POINT AROUND CIRCLE IN QUEENS ROAD, SEA POINT AND RETURN ALONG THE SAME ROUTE.

15 NYANGA - ATHLONE

FROM TAXI RANK AT NYANGA, RIGHT INTO EMMS DRIVE, LEFT INTO TERMINUS ROAD, RIGHT INTO NY78, LEFT INTO NY5, RIGHT INTO NY6, LEFT INTO NY108, INTO KLIPFONTEIN ROAD, LEFT INTO OLD KLIPFONTEIN ROAD TO TAXI RANK AT ATHLONE RAILWAY STATION ATHLONE AND RETURN ALONG THE SAME ROUTE. 16 NYANGA - MOWBRAY

FROM TAXI RANK AT NYANGA, RIGHT INTO EMMS DRIVE, LEFT INTO TERMINUS ROAD, RIGHT INTO NY78, LEFT INTO NY5, RIGHT INTO NY6, LEFT INTO NY108, INTO KLIPFONTEIN ROAD WHICH BECOMES DURBAN ROAD TO TAXI RANK AT THE EASTERN SIDE OF MOWBRAY RAILWAY STATION AND RETURN ALONG THE SAME ROUTE.

FROM TAXI RANK AT NYANGA, RIGHT INTO TERMINUS ROAD, LEFT INTO NTLANGAMISO STREET, LEFT INTO NY5, RIGHT INTO NY6, LEFT INTO NY108, INTO KLIPFONTEIN ROAD, ALONG KLIPFONTEIN ROAD WHICH BECOMES DURBAN ROAD, INTO PETERS ROAD, RIGHT INTO MAIN ROAD WHICH BECOMES VICTORIA ROAD ALONG VICTORIA ROAD WHICH BECOMES SIR LOWRY ROAD TO DROP OFF OPPOSITE GOOD HOPE CENTRE, CAPE TOWN AND RETURN ALONG THE SAME ROUTE.

OP.1548210. (2) ADAMS MOGAMAT TAPE MT ID NO 6404135194080. POSTAL ADDRESS: 30 WASHINGTON WAY, PORTLANDS, MITCHELL'S PLAIN, 7785 (4) REPL VEHICLE(INC PASS 12-15), PERMIT NO. 1501912/3 FROM ADAMS MOGAMAT TAPE MT (15 X PASSENGERS, DISTRICT: WYNBERG). Permit No. 1501912/3
TAXI PASSENGERS 99 - TOWN CENTRE CALYPSO SQUARE, MITCHELL'S PLAIN - CAPE TOWN

FROM TAXI RANK AT TOWN CENTRE CALYPSO SQUARE, MITCHELL'S PLAIN, LEFT INTO 3RD AVE, RIGHT INTO 7TH AVE, INTO ALPHA STREET, LEFT INTO 10TH AVE, RIGHT INTO CHARLIE STREET, LEFT INTO A Z BERMAN DRIVE, LEFT INTO R300, RIGHT INTO VANGUARD DRIVE, LEFT INTO SETTLERS WAY WHICH BECOMES HOSPITAL BEND, WHICH BECOMES EASTERN BOULEVARD, LEFT INTO OSWALD PIROW ROAD, RIGHT INTO TOP DECK CAPE TOWN RAILWAY STATION CAPE TOWN AND RETURN ALONG THE SAME ROUTE.

116 - TOWN CENTRE CALYPSO SQUARE MITCHELL'S PLAIN - MOWBRAY

# MERRYDALE ROAD - CAPE TOWN \*\*\*\*\*\*\*\*\*\*\*

FROM TAXI RANK AT TOWN CENTRE CALYPSO SQAURE MITCHELL'S PLAIN, LEFT INTO 3RD AVE, RIGHT INTO ALPHA STREET, RIGHT INTO CHARLIE ROAD, LEFT INTO A Z BERMAN DRIVE, LEFT INTO

THAT NO PASSENGERS ARE PICKED UP AT ANY OTHER TAXI RANK. THE VEHICLE MUST BE REGISTERED IN THE NAME OF THE PERMIT HOLDER. (C) THE HOLDER OF THIS PERMIT IS PROHIBITED FROM ENTERING INTO ANY AGREEMENT WHEREBY ANOTHER PARTY IS PERMITTED TO UNDERTAKE ROAD TRANSPORTATION FOR OWN GAIN UNDER AUTHORITY OF THIS PERMIT.

(D) THE COMPLETE ROUTE MUST BE TRAVERSED AND NOT ONLY A PORTION OF IT. THE PERMIT IS NOT TRANSFERABLE.
THE AUTHORITY IS REVIEWABLE AT ANY TIME.

OP.1548225. (2) LEE ANDRINA HENDRIHETTA AH ID NO 2804010072083. (3) DISTRICT: CAPE TOWN. POSTAL ADDRESS: CNR 8TH STREET & KENSINGTON, ROAD, MAITLAND, 7405. (4) NEW APPLICATION (PERMIT HOLDER). (5) 1 X 4 PASSENGERS. (6) THE CONVEYANCE OF TAXI PASSENGERS. (7) AUTHORITY: SOMERSET ROAD, GREEN POINT WITH A RADIUS OF 5 KM PICK UP WITH A RADIUS OF 35 KM RADIUS FROM PICK UP POINTS AND BACK TO PICK UP POINT.

OP.1548226. (2) LEE ANDRINA HENDRIHETTA AH ID NO 2804010072083. (3) DISTRICT: CAPE TOWN. POSTAL ADDRESS: CNR 8TH STREET & KENSINGTON, ROAD, MAITLAND, 7405. (4) NEW APPLICATION (PERMIT HOLDER). (5) 1 X 8 PASSENGERS. (6) THE CONVEYANCE OF TAXI PASSENGERS. (7) AUTHORITY: FROM POINTS A RADIUS 5 KM FROM GRAND CENTRAL, CAPE TOWN TO POINTS WITHIN A RADIUS OF 35 KM FROM GRAND CENTRAL, CAPE TOWN AND RETURN.

VANAF TAXI STAANPLEK TE CRADOCKSTRAAT GEORGE, LINKS IN CRADOCKSTRAAT, REGS IN COURTNEYSTRAAT, REGS IN KNYSNAWEG, LANGS KNYSNAWEG TOT BY RADEMEYER KWEKERY, TERUG IN KNYSNAWEG NA VICTORIABAAI, TERUG OP KNYSNAWEG NA WILDERNESS, TERUG OP KNYSNAWEG NA LAKES AND GARDEN COURT HOLIDAY INN EN KLEINKRANS, TERUG OP KNYSNAWEG, LINKS IN HOEKWIL, TOUSRANTEN, COLLINS HOEK, WOODVILLE, TERUG OP HOEKWIL PAD NA MANDALAY FARMS, OP GRONDPAD NA PLAAS DANKBAAR, TERUG OP GRONDPAD NA HOEKWIL, REGS IN BY PLAAS LANCEWOOD EN SAAGMEULE EN TERUG. ROETE IS ONDERWORPE AAN DIE VOLGENDE VOORWAARDE:

(A) DAT GEEN PASSASIERS BY ENIGE ANDER HUURMOTORSTAANPLEK OPGETEL MAG WORD DIE VOERTUIG MOET IN DIE NAAM VAN DIE APPLIKANT GEREGISTREER WEES. DIE VOERTUIG MOET IN DIE NAAM VAN DIE APPLIKANT GEREGISTREER WEES. DIE HOUER VAN HIERDIE PERMIT WORD BELET OM 'N OOREENKOMS AAN TE GAAN WAARKRAGTENS ENIGE ANDER PARTY GEMAGTIG WORD OM VIR EIE GEWIN PADVERVOER TE ONDERNEEM KRAGTENS MAGTIGING VERLEEN DEUR HIERDIE PERMIT DIE VOLLEDIGE ROETE MOET BEDRYF WORD EN NIE SLEGS 'N GEDEELTE VAN DIE PERMIT. ROETE NIE.
PECIAL HIRE TRIP FROM POINTS SITUATED IN GEORGE TO POINTS SITUATED WITHIN A RADIUS OF 450 KM FROM GEORGE AND RETURN SUBJECT TO THE FOLLOWING CONDITIONS: PERMIT HOLDER OR THE DRIVER RECEIVE A) NEITHER THE PI INDIVIDUAL FARES INDIVIDUAL FARES;
B) THE SPECIAL HIRE TRIP ORGANISER HAS THE RIGHT TO DECIDE
THE ROUTE, DATE AND TIME OF TRAVEL;
C) AFTER COMPLETING A SPECIAL HIRE TRIP, THE OPERATOR
CONCERNED SHALL SUBMIT TO THE OLB, CAPE TOWN THE
FOLLOWING PARTICULARS WITHIN 24 HOURS OF COMPLETING SUCH
A TRIP: (I) THE NAME, IDENTITY NUMBER AND ADDRESS OF
EACH PASSENGER BEING CONVEYED; (II) THE ITINERARY OF THE
TRIP UNDERTAKEN; AND
D) LIST OF NAMES MUST BE SIGNED BY THE LOCAL TRAFFIC
DEPARTMENT OR SAPS MUST BE CARRIED ON THE VEHICLE WHILE
UNDERTAKING THE TRIP.
E) THE AUTHORITY IS REVIEWABLE AT ANY TIME IF THE PERMIT
HOLDER HABITUALLY UNDERTAKES SPECIAL HIRE TRIPS WITHOUT
COMPLETING THE NECESSARY DOCUMENTS OR HABITUALLY ABUSES SUCH
SPECIAL HIRE TRIPS EG. UNDERTAKING REGULAR SERVICES IN THE SUCH 6538. (4) \*
VANAF TAXI STAANPLEK TE CRADOCKSTRAAT GEORGE, LINKS IN CRADOCKSTRAAT, REGS IN COURTNEYSTRAAT, REGS IN KNYSNAWEG, LANGS KNYSNAWEG TOT BY RADEMEYER KWEKERY, TERUG IN KNYSNAWEG NA VICTORIABAAI, TERUG OP KNYSNAWEG NA WILDERNESS, TERUG OP KNYSNAWEG NA LAKES AND GARDEN COURT HOLIDAY INN EN KLEINKRANS, TERUG OP KNYSNAWEG, LINKS IN HOEKWIL, TOUSRANTEN, COLLINS HOEK, WOODVILLE, TERUG OP HOEKWIL PAD NA MANDALAY FARMS, OP GRONDPAD NA PLAAS DANKBAAR, TERUG OP GRONDPAD NA HOEKWIL, REGS IN BY PLAAS LANCEWOOD EN SAAGMEULE EN TERUG. DANKBAAR, TERUG OP GRONDPAD NA HOEKWIL, REGS IN BY SAAGMEULE EN TERUG.
ROETE IS ONDERWORPE AAN DIE VOLGENDE VOORWAARDE: (A) DAT GEEN PASSASIERS BY ENIGE ANDER HUURMOTORSTAANPLEK OPGETEL MAG WORD NIE.
DIE VOERTUIG MOET IN DIE NAAM VAN DIE APPLIKANT GEREGISTREER WEES.
DIE VOERTUIG MOET IN DIE NAAM VAN DIE APPLIKANT GEREGISTREER WEES.
DIE HOUER VAN HIERDIE PERMIT WORD BELET OM 'N OOREENKOMS AAN TE GAAN
WAARKRAGTENS ENIGE ANDER PARTY GEMAGTIG WORD OM VIR EIE GEWIN
PADVERVOER TE ONDERNEEM KRAGTENS MAGTIGING VERLEEN DEUR HIERDIE PERMIT
DIE VOLLEDIGE ROETE MOET BEDRYF WORD EN NIE SLEGS 'N GEDEELTE VAN DIE PERMIT. ROETE NIE. E C I A L S P E C I A L H I R E T R I P FROM POINTS SITUATED IN GEORGE TO POINTS SITUATED WITHIN A RADIUS OF 450 KM FROM GEORGE AND RETURN SUBJECT TO THE FOLLOWING CONDITIONS: RADIUS OF 450 km from George and Retorn 5555257

FOLLOWING CONDITIONS:
A) NEITHER THE PERMIT HOLDER OR THE DRIVER RECEIVE
INDIVIDUAL FARES;
B) THE SPECIAL HIRE TRIP ORGANISER HAS THE RIGHT TO DECIDE
THE ROUTE, DATE AND TIME OF TRAVEL;
C) AFTER COMPLETING A SPECIAL HIRE TRIP, THE OPERATOR
CONCERNED SHALL SUBMIT TO THE OLB, CAPE TOWN THE
FOLLOWING PARTICULARS WITHIN 24 HOURS OF COMPLETING SUCH
A TRIP: (I) THE NAME, IDENTITY NUMBER AND ADDRESS OF
EACH PASSENGER BEING CONVEYED; (II) THE ITINERARY OF THE
TRIP UNDERTAKEN; AND
D) LIST OF NAMES MUST BE SIGNED BY THE LOCAL TRAFFIC
DEPARTMENT OR SAPS MUST BE CARRIED ON THE VEHICLE WHILE
UNDERTAKING THE TRIP.
E) THE AUTHORITY IS REVIEWABLE AT ANY TIME IF THE PERMIT
HOLDER HABITUALLY UNDERTAKES SPECIAL HIRE TRIPS WITHOUT
COMPLETING THE NECESSARY DOCUMENTS OR HABITUALLY ABUSES SUCH

# GUISE OF A SPECIAL HIRE TRIP.

OP.1548268. (2) VAN DER LINDE EDGAR BENJAMIN EB ID NO 6905095150086. POSTAL ADDRESS: 5 CYPRESS CLOSE, WESTRIDGE, MITCHELL'S PLAIN, 7802 (4) REPL VEHICLE(INC PASS 14-15), PERMIT NO. 508540/7 FROM VAN DER LINDE EDGAR BENJAMIN EB (15 X PASSENGERS, DISTRICT: WYNBERG). Permit No. 508540/7 TAXI PASSENGERS - CALVESO SOUNDE MIRCHELLES PLAIN.

93 - CALYPSO SOUARE MITCHELL'S PLAIN - NEW LENTEGEUR

HIGHLANDS - NEW LENTEGEUR

MORGENSTER

(A) THAT NO PASSENGERS ARE PICKED UP AT ANY OTHER TAXI RANK.
(B) THE VEHICLE MUST BE REGISTERED IN THE NAME OF THE PERMIT HOLDER. (C) THE HOLDER OF THIS PERMIT IS PROHIBITED FROM ENTERING INTO ANY AGREEMENT WHEREBY ANOTHER PARTY IS PERMITTED TO UNDERTAKE ROAD TRANSPORTATION FOR OWN GAIN UNDER AUTHORITY OF THIS PERMIT. (D) THE COMPLETE ROUTE MUST BE TRAVERSED AND NOT ONLY A PORTION OF IT.

OP.1548284. (2) WINDWARD COACH CC T/A WINDWARD CHARTERS ID NO 903146623. (3) DISTRICT: REPUBLIC OF SA. POSTAL ADDRESS: P.O. BOX 26591, HOUT BAY, 7872 C/O MR B I MISKEY P.O. BOX 5577, TYGERVALLEY, 7530. (4) NEW APPLICATION(PERMIT HOLDER). (5) 1 X 25 PASSENGERS. (6) THE CONVEYANCE OF TOURISTS. (7) AUTHORITY: BETWEEN POINTS SITUATED WITHIN THE BOUNDARIES OF THE RSA.

OP.1548327. (2) KLEINKNECHT KARL ERWIN KE ID NO 4210205092183. (3 DISTRICT: GOODWOOD. POSTAL ADDRESS: 41 AMBLESIDE, PINELANDS, 7405. (4 NEW APPLICATION. (5) 1 X 8 PASSENGERS. (6) THE CONVEYANCE OF OTHER. AUTHORITY: PEOPLE FROM A AIRLINE FROM PICK UP POINTS SITUATED WITHIN A RADIUS OF 25 KM FROM PLACE OF
BUSINESS SITUATED AT 41 AMBLESIDE, PINELANDS TO THE WESTERN CAPE PROVINCE

OP.1548334. (2) A.T.M. TRANSPORT SERVICES CC ID NO 200106355223. (3) DISTRICT: CAPE TOWN. POSTAL ADDRESS: 168 KINGS ROAD, BROOKLYN, MAITLAND, 7405. (4) NEW APPLICATION(PERMIT HOLDER). (5) 1 X 15 PASSENGERS. (6) THE CONVEYANCE OF TAXI PASSENGERS. (7) AUTHORITY: CAPE TOWN STATION DECK - WORCESTER AND RETURN

```
FROM CAPE TOWN STATION DECK, LEFT INTO OSWALD PIROW ROAD, THEN RIGHT INTO N1, THEN TRAVEL STRAIGHT INTO WORCESTER, TURN RIGHT INTO RABIE AVENUE (R43), THEN TURN RIGHT INTO HIGH STREET AND RETURN ALONG THE SAME ROUTE. CAPE TOWN STATION DECK - PAARL AND RETURN
FROM CAPE TOWN STATION DECK, LEFT INTO OSWALD PIROW ROAD, THEN RIGHT INTO N1, TURN LEFT INTO MAIN ROAD, TURN RIGHT INTO BERG RIVER BOULEVARD, TURN LEFT INTO BREDA ROAD, TURN RIGHT INTO THE TAXI RANK AND RETURN ALONG THE SAME ROUTE.

CAPE TOWN STATION DECK - CERES VIA PAARL AND RETURN
FROM CAPE TOWN STATION DECK, LEFT INTO OSWALD PIROW ROAD, RIGHT INTO N1, TURN LEFT INTO MAIN ROAD, TURN RIGHT INTO BERG RIVER BOULEVARD, TURN LEFT INTO BREDA ROAD, TURN RIGHT INTO LADY GREY ROAD, LEFT INTO HUGUENOT BYPASS INTO JAN VAN RIEBEECK ROAD (R303) WHICH BECOMES VOORTREKKER STREET INTO CERES AND RETURN ALONG THE SAME ROUTE.

CAPE TOWN STATION DECK - CERES AND RETURN
FROM CAPE TOWN STATION DECK, LEFT INTO OSWALD PIROW ROAD, THEN RIGHT INTO N1, THEN TURN LEFT INTO JAN VAN RIEBEECK ROAD (R303) WHICH BECOMES VOORTREKKER STREET INTO CERES AND RETURN ALONG THE SAME ROUTE. CAPE TOWN STATION DECK - HERMANUS VIA STRAND AND RETURN
 FROM CAPE TOWN STATION DECK, LEFT INTO OSWALD PIROW ROAD, THEN RIGHT INTO N2, TURN RIGHT INTO MAIN ROAD (R44), THEN LEFT INTO FAURE MARINE ROAD (R44), TURN LEFT INTO R43 TO HERMANUS RANK AND RETURN ALONG THE SAME ROUTE. CAPE TOWN STATION DECK - HERMANUS VIA CALEDON AND RETURN
  FROM CAPE TOWN STATION DECK, LEFT INTO OSWALD PIROW ROAD, RIGHT INTO N2, TURN RIGHT INTO PRINCE ALFRED ROAD, TURN RIGHT INTO PLEIN STREET, TURN RIGHT INTO R320 TO HERMANUS AND RETURN ALONG THE SAME ROUTE. CAPE TOWN STATION DECK - HERMANUS VIA STRAND AND RETURN
  FROM CAPE TOWN STATION DECK, LEFT INTO OSWALD PIROW ROAD, RIGHT INTO N2, TURN RIGHT INTO SIR LOWRY'S PASS ROAD, TURN LEFT INTO FAURE MARINE ROAD (R44) TURN LEFT INTO R43 TO HERMANUS RANK AND RETURN ALONG THE SAME ROUTE.
 OP.1548335. (2) A.T.M. TRANSPORT SERVICES CC ID NO 200106355223. (3) DISTRICT: CAPE TOWN. POSTAL ADDRESS: 168 KINGS ROAD, BROOKLYN, MAITLAND, 7405. (4) NEW APPLICATION (PERMIT HOLDER). (5) 1 X 15 PASSENGERS. (6) THE CONVEYANCE OF TAXI PASSENGERS. (7) AUTHORITY: CAPE TOWN STATION DECK - WORCESTER AND RETURN
  FROM CAPE TOWN STATION DECK, LEFT INTO OSWALD PIROW ROAD, THEN RIGHT INTO N1, THEN TRAVEL STRAIGHT INTO WORCESTER, TURN RIGHT INTO RABIE AVENUE (R43), THEN TURN RIGHT INTO HIGH STREET AND RETURN ALONG THE SAME ROUTE. CAPE TOWN STATION DECK - PAARL AND RETURN
  FROM CAPE TOWN STATION DECK, LEFT INTO OSWALD PIROW ROAD, THEN RIGHT INTO N1, TURN LEFT INTO MAIN ROAD, TURN RIGHT INTO BERG RIVER BOULEVARD, TURN LEFT INTO BREDA ROAD, TURN RIGHT INTO THE TAXI RANK AND RETURN ALONG THE SAME ROUTE.
CAPE TOWN STATION DECK - CERES VIA PAARL AND RETURN
  FROM CAPE TOWN STATION DECK, LEFT INTO OSWALD PIROW ROAD, RIGHT INTO N1, TURN LEFT INTO MAIN ROAD, TURN RIGHT INTO BERG RIVER BOULEVARD, TURN LEFT INTO BREDA ROAD, TURN RIGHT INTO LADY GREY ROAD, LEFT INTO HUGUENOT BYPASS INTO JAN VAN RIEBEECK ROAD (R303) WHICH BECOMES VOORTREKKER STREET INTO CERES AND RETURN ALONG THE SAME ROUTE.

CAPE TOWN STATION DECK - CERES AND RETURN
   FROM CAPE TOWN STATION DECK, LEFT INTO OSWALD PIROW ROAD, THEN RIGHT INTO N1, THEN TURN LEFT INTO JAN VAN RIEBEECK ROAD (R303) WHICH BECOMES VOORTREKKER STREET INTO CERES AND RETURN ALONG THE SAME ROUTE. CAPE TOWN STATION DECK - HERMANUS VIA STRAND AND RETURN
   FROM CAPE TOWN STATION DECK, LEFT INTO OSWALD PIROW ROAD, THEN RIGHT INTO N2, TURN RIGHT INTO MAIN ROAD (R44), THEN LEFT INTO FAURE MARINE ROAD (R44), TURN LEFT INTO R43 TO HERMANUS RANK AND RETURN ALONG THE SAME ROUTE. CAPE TOWN STATION DECK - HERMANUS VIA CALEDON AND RETURN
    FROM CAPE TOWN STATION DECK, LEFT INTO OSWALD PIROW ROAD, RIGHT INTO N2, TURN RIGHT INTO PRINCE ALFRED ROAD, TURN RIGHT INTO PLEIN STREET, TURN RIGHT INTO R320 TO HERMANUS AND RETURN ALONG THE SAME ROUTE. CAPE TOWN STATION DECK - HERMANUS VIA STRAND AND RETURN
    FROM CAPE TOWN STATION DECK, LEFT INTO OSWALD PIROW ROAD, RIGHT INTO N2,
```

TURN RIGHT INTO SIR LOWRY'S PASS ROAD, TURN LEFT INTO FAURE MARINE ROAD (R44) TURN LEFT INTO R43 TO HERMANUS RANK AND RETURN ALONG THE SAME ROUTE.

OP.1548346. (2) MANUEL NAJHMA N ID NO 6210160882089. (3) DISTRICT: CAPE TOWN. POSTAL ADDRESS: 11 HOTAGTERKLIP, WESBANK, KUILSRIVIER, 7580. (4) NEW APPLICATION. (5) 1 X 4 PASSENGERS. (6) THE CONVEYANCE OF TAXI PASSENGERS. (7) AUTHORITY: WITHIN A RADIUS OF 5 KM OF GREEN POINT MAIN ROAD AND RETURN.

OP.1548374. (2) WITBOOI RICHARD JOHN RJ ID NO 6106305147083. (3) DISTRICT: CALEDON. POSTAL ADDRESS: LR SMIDT AVENUE, GENADEDAL, 7234. (4) NEW APPLICATION. (5) 1 x 16 PASSENGERS. (6) THE CONVEYANCE OF TAXI PASSENGERS. (7) AUTHORITY: FROM GENADENDAL AREA TO CALEDON, BOTRIVER, GRABOUW, SOMERSET WEST AND CAPE TOWN.
FROM GENADENDAL TO CALEDON.
FROM CAPE TOWN, SOMERSET, GRABOUW, BOTRIVER, CALEDON AND RETURN.
FROM CALEDON TO GENADENDAL.

OP.1548391. (2) FOLOSI JOSEPH SAGWITYI JS ID NO 5911015713087. (3) DISTRICT: CAPE TOWN. POSTAL ADDRESS: 908 NEW FLATS, LANGA, 7455 C/O G C MALUKA & ASSOCIATES POSBUS 839, BELLVILLE, 7530. (4) NEW APPLICATION (PERMIT HOLDER). (5) 1 X 9 PASSENGERS. (6) THE CONVEYANCE OF TAXI PASSENGERS. (7) AUTHORITY: FROM POINTS WITHIN A RADIUS OF 5 KM FROM GRAND CENTRAL, CAPE TOWN TO POINTS WITHIN A RADIUS OF 35 KM FROM GRAND CENTRAL, CAPE TOWN AND RETURN.

FROM TAXI RANK AT NYANGA, RIGHT INTO EMMS DRIVE, LEFT INTO TERMINUS ROAD, RIGHT INTO NY78, LEFT INTO NY5, RIGHT INTO NY6, LEFT INTO NY 108, INTO KLIPFONTEIN ROAD WHICH BECOMES DURBAN ROAD TO TAXI RANK AT THE EASTERN SIDE OF MOWBRAY RAILWAY STATION MOWBRAY AND RETURN ALONG THE SAME ROUTE.

FROM TAXI RANK AT NYANGA, RIGHT INTO EMMS DRIVE, RIGHT INTO TERMINUS ROAD, LEFT INTO NTLANGAMISO STREET, LEFT INTO NY 5, RIGHT INTO NY 6, LEFT INTO NY 108, INTO KLIPFONTEIN ROAD, ALONG KLIPFONTEIN ROAD WHICH BECOMES DURBAN ROAD, INTO PETERS ROAD, RIGHT INTO MAIN ROAD, ALONG MAIN ROAD WHICH BECOMES VICTORIA ROAD ALONG VICTORIA ROAD WHICH BECOMES SIR LOWRY ROAD TO DROP-OFF OPPOSITE GOOD HOPE CENTRE CAPE TOWN AND RETURN ALONG THE SAME ROUTE.

OP.1548438. (2) MEMANI MANDLENKOSI M ID NO 6103115672087. (3) DISTRICT: WYNBERG. POSTAL ADDRESS: H323 MAFUNGA CRESCENT, KHAYELITSHA, 7784 C/O CODETA - KHAYELITSHA CODETA KUWAIT RANK; SOLOMON, TSHUKU AVE; TRUST FUND OFFICE, SITE C; KHAYELITSHA, 7784. (4) NEW APPLICATION (PERMIT HOLDER). (5) 1 X 16 PASSENGERS. (6) THE CONVEYANCE OF TAXI PASSENGERS. (7) AUTHORITY: 7 KHAYELITSHA - WYNBERG

FROM SITE C KHAYELITSHA VIA LANSDOWNE ROAD, INTO WETTON ROAD, LEFT INTO MORON ROAD TO TAXI RANK AT WYNBERG RAILWAY STATION AND RETURN AS FOLLOWS: INTO CHURCH STREET, RIGHT INTO EGHAM ROAD, RIGHT INTO WETTON ROAD, INTO LANSDOWNE ROAD TO SITE C KHAYELITSHA.

131 KHAYELITSHA - CLAREMONT

FROM TAXI RANK AT KHAYELITSHA, LEFT INTO LANSDOWNE ROAD, ALONG LANSDOWNE ROAD, RIGHT INTO JAN SMUTS DRIVE, LEFT INTO TURFHALL ROAD, RIGHT INTO PRINCE ARTHUR ROAD, LEFT INTO LANSDOWNE ROAD WHICH BECOMES STANHOPE ROAD, RIGHT INTO STATION ROAD TO TAXI RANK AT CLAREMONT RAILWAY STATION AND RETURN ALONG THE SAME ROUTE.

FROM SITE C, KUWAIT RANK LEFT INTO SOLOMON TSHUKU STREET, LEFT INTO MAPHONGWANA AVENUE, RIGHT INTO LANSDOWNE ROAD, VIA LUZUKO AND DRIFTSAND OLD FAURE BACK INTO LANSDOWNE ROAD, RIGHT INTO MEW WAY, LEFT INTO PAMA ROAD, RIGHT INTO KUSASA ROAD, RIGHT INTO MAKABENI ROAD, LEFT INTO SPINE ROAD, LEFT INTO NTLAZANE ROAD, RIGHT INTO STEVE BIKO ROAD, LEFT INTO BUKWAYO ROAD, RIGHT INTO NCUMO ROAD, RIGHT INTO FUNZA STREET VIA KUYASA INTO WALTER SISULU ROAD, VIA MAKAYA OSCAR MPETHA, INTO TAMBO ROAD,

INTO BATANDWA NDONDO ROAD TO HARARE AND RETURN ALONG THE SAME ROUTE. E80 KUWAIT - MAKAYA

FROM SITE C KUWAIT RANK, LEFT INTO SOLOMON TSHUKU STREET, LEFT INTO MAPHONGWANA AVENUE, RIGHT INTO LANSDOWNE ROAD VIA LUZUKO AND DRIFTSAND OLD FAURE ROAD, BACK INTO LANSDOWNE ROAD, RIGHT INTO MEW WAY, LEFT INTO PAMA ROAD, RIGHT INTO KUSASA ROAD, RIGHT INTO MAKABENI ROAD, LEFT INTO PAMA ROAD, INTO LWANDLE DRIVE, INTO ALBERTINA SISULU, INTO MONGEZI ROAD, SPINE ROAD, INTO LWANDLE DRIVE, INTO ALBERTINA SISULU, INTO MONGEZI ROAD, INTO LAWULO, RIGHT INTO LANSDOWNE INTO TUTU AVENUE, RIGHT INTO LINDELA ROAD TO MACASSAR AND RETURN VIA THE SAME ROUTE.

FROM SITE C, KUWAIT RANK RIGHT INTO SOLOMON TSHUKU STREET, LEFT INTO LANSDOWNE ROAD, RIGHT INTO MEW WAY, LEFT INTO PAMA ROAD, LEFT INTO BONGA DRIVE (M45), INTO SULANI DRIVE, INTO NYATHI AVENUE, INTO LANSDOWNE ROAD, RIGHT INTO FUKUTHA ROAD, INTO CEKECHA ROAD TO MACASSAR AND RETURN VIA THE SAME ROUTE.

G27 KHAYELITSHA - VIA CLAREMONT - WYNBERG

FROM TAXI RANK AT SITE C, KHAYELITSHA, LEFT INTO LANSDOWNE ROAD, ALONG LANSDOWNE ROAD, RIGHT INTO JAN SMUTS DRIVE, LEFT INTO TURFHALL ROAD, RIGHT INTO PRINCE ARTHUR ROAD, LEFT INTO LANSDOWNE ROAD WHICH BECOMES STANHOPE ROAD, RIGHT INTO STATION ROAD TO TAXI RANK AT CLAREMONT RAILWAY STATION. FROM TAXI RANK IN CLAREMONT, INTO NEWRY ROAD, LEFT INTO MAIN ROAD, ALONG MAIN ROAD, LEFT INTO WETTON ROAD, WYNBERG, ALONG WETTON ROAD, RIGHT INTO THOMAS ROAD TO TAXI RANK IN MOROM ROAD, WYNBERG SUBJECT TO THE CONDITION THAT NO PASSENGERS ARE PICKED UP IN MAIN ROAD BETWEEN CLAREMONT AND WYNBERG AND FURTHER THAT PASSENGERS ARE ONLY DROPPED OFF IN CLAREMONT AND NOT PICKED UP PICKED UP.

G28 KHAYELITSHA VIA WYNBERG - CLAREMONT

FROM TAXI RANK AT SITE C, KHAYELITSHA, LEFT INTO LANSDOWNE ROAD, INTO WETTON ROAD, LEFT INTO MOROM ROAD TO TAXI RANK AT WYNBERG RAILWAY STATION. FROM TAXI RANK IN MOROM ROAD, WYNBERG RIGHT INTO CHURCH STREET, RIGHT INTO EGHAM ROAD, LEFT INTO WETTON ROAD, RIGHT INTO MAIN ROAD, ALONG MAIN ROAD, RIGHT INTO RALPH STREET, CLAREMONT, LEFT INTO FIR STREET TO TAXI RANK IN CLAREMONT SUBJECT TO THE CONDITION THAT NO PASSENGERS ARE PICKED UP IN MAIN ROAD BETWEEN WYNBERG AND CLAREMONT AND FURTHER THAT PASSENGERS ARE ONLY DROPPED OFF IN WYNBERG AND NOT PICKED UP.

FROM SITE C TAXI RANK TURN LEFT INTO LANSDOWNE ROAD, RIGHT TO STEVE BIKO ROAD, LEFT TO SWARTKLIP ROAD, RIGHT TO BADEN POWELL DRIVE AROUND TRAFFIC CIRCLE AT PRINCE GEORGE DRIVE INTO ROYAL ROAD INTO BEACH ROAD INTO ATLANTIC ROAD, MUIZENBERG LEFT INTO MAIN ROAD TO FISHHOEK MAIN ROAD, LEFT INTO SUNRAY INTO BEACH ROAD, LEFT INTO TAXI RANK AT FISHHOEK STATION AND RETURN. FROM TAXI RANK FISHHOEK STATION RIGHT INTO STATION ROAD AND RIGHT INTO MAIN ROAD TO KHAYELITSHA TRAVERSING THE SAME ROUTE ON THE RETURN JOURNEY. NO PICKING UP OF PASSENGERS AFTER LEAVING THE TAXI RANK ON THE FORWARD AND RETURN JOURNEY AND NO RANKING.

OP.1548439. (2) SOMDAKA MALIBONGWE M ID NO 6604075805088. (3) DISTRICT: WYNBERG. POSTAL ADDRESS: 38075 HARARE, KHAYELITSHA, 7784 C/O CODETA - KHAYELITSHA CODETA KUWAIT RANK; SOLOMON, TSHUKU AVE; TRUST FUND OFFICE, SITE C; KHAYELITSHA, 7784. (4) NEW APPLICATION. (5) 1 x 16 PASSENGERS. (6) THE CONVEYANCE OF TAXI PASSENGERS. (7) AUTHORITY: D29 - KHAYELITSHA - MOWBRAY

FROM TAXI RANK IN SITE C, KHAYELITSHA, RIGHT INTO HOZA STREET, LEFT INTO LANSDOWNE EXTENSION, LEFT ONTO N2, LEFTI NTO RAPENBERG/FOREST DRIVE, RIGHT INTO KLIPFONTEIN ROAD, KLIPFONTEIN ROAD BECOMES DURBAN ROAD, ALONG DURBAN ROAD INTO TAXI RANK AT MOWBRAY AND RETURN ALONG THE SAME ROUTE. D30 KHAYELITSHA - WOODSTOCK RIGHT

FROM TAXI RANK IN SITE C, KHAYELITSHA, RIGHT INTO HOZA STREET, LEFT INTO LANSDOWNE EXTENSION, LEFT ONTO N2, LEFT INTO RAPENBERG/FOREST DRIVE, RIGHT INTO KLIPFONTEIN ROAD, KLIPFONTEIN ROAD BECOMES DURBAN ROAD, ALONG DURBAN ROAD INTO ST PETERS ROAD, RIGHT INTO MAIN ROAD MOWBRAY, ALONG MAIN ROAD WHICH BECOMES VICTORIA ROAD TO SEARLE STEET, WOODSTOCK SUBJECT TO THE CONDITION THAT NO PASSENGERS ARE PICKED UP BETWEEN MAIN ROAD, MOWBRAY AND SEARLE STREET, WOODSTOCK. SEARLE STREET, WOODSTOCK. 977 KHAYELITSHA - GATESVILLE

FROM TAXI RANK AT SITE C, KHAYELITSHA, RIGHT INTO HOZA STREET, LEFT INTO LANSDOWNE EXT, LEFT INTO MEW WAY, LEFT ONTO N2, LEFT INTO VANGUARD DRIVE, RIGHT INTO KLIPFONTEIN ROAD, LEFT INTO OLD KLIPFONTEIN ROAD, LEFT INTO TAXI RANK AT GATESVILLE AND RETURN ALONG THE SAME ROUTE.

979 KHAYELITSHA - ATHLONE

FROM TAXI RANK AT SITE C, KHAYELITSHA RIGHT INTO HOZA STREET, LEFT INTO LANSDOWNE EXT, LEFT INTO MEW WAY, LEFT ONTO N2, LEFT INTO VANGUARD DRIVE, RIGHT INTO KLIPFONTEIN ROAD LEFT INTO OLD KLIPFONTEIN ROAD, RIGHT INTO DOBSON STREET TO TAXI RANK AT ATHLONE AND RETURN ALONG THE SAME ROUTE. KHAYELITSHA - MOWBRAY/PINELANDS

FROM TAXI RANK, EASTERN SIDE, MOWBRAY LEFT INTO DURBAN ROAD, LEFT INTO RAAPENBERG ROAD, LEFT INTO ALEXANDER ROAD, RIGHT INTO BERKLEY ROAD TOWARDS SUNRISE CIRCLE, LEFT INTO AVONDUUR ROAD, RIGHT INTO NEW MILL STREET ACROSS INTO OLD MILL STREET, RIGHT INTO INYONI STREET RETURN LEFT INTO OLD MILL STREET, LEFT INTO MORNINGSIDE TOWARDS CIRCLE, LEFT INTO BERKLEY ROAD, LEFT INTO ALEXANDER ROAD, RIGHT INTO RAAPENBERG UP TO DURBAN ROAD TOWARDS TAXI RANK MOWBRAY, EASTERN SIDE AND RETURN THE SAME ROUTE.

FROM SITE C, KUWAIT RANK LEFT INTO SOLOMON TSHUKU LEFT INTO MAPHONGWANA AVENUE, RIGHT INTO LANSDOWNE ROAD VIA LUZUKO AND DRIFTSAND OLD FAURE ROAD BACK INTO LANSDOWNE ROAD, RIGHT INTO MEW WAY, LEFT INTO PAMA ROAD RIGHT INTO KUSASA ROAD, RIGHT INTO MAKABENI ROAD LEFT INTO SPINE ROAD, LEFT INTO NTLAZANE ROAD, RIGHT INTO STEVE BIKO ROAD LEFT INTO BUKWAYO ROAD, RIGHT INTO NCUMO ROAD, RIGHT INTO FUNZA STREET VIA KUYASA INTO WALTER SISULU ROAD VIA MAKAYA OSCAR MPETHA INTO TAMBO ROAD INTO BATANDWA NDONDO ROAD TO HARARE KUWAIT - MAKAYA

FROM SITE C KUWAIT RANK, LEFT INTO SOLOMON TSHUKU LEFT INTO MAPHONGWANA AVENUE, RIGHT INTO LANSDOWNE ROAD VIA LUZUKO AND DRIFTSAND OLD FAURE ROAD BACK INTO LANSDOWNE ROAD RIGHT INTO MEW WAY, LEFT INTO PAMA ROAD, RIGHT INTO KUSASA ROAD, RIGHT INTO MAKABENI ROAD LEFT INTO LANSDOWNE ROAD INTO TUTU AVENUE, RIGHT INTO LANSDOWNE ROAD INTO LINDELA ROAD TO MACASSAR AND RETURN VIA THE SAME ROUTE.

FROM SITE C, KUWAIT RANK RIGHT INTO SOLOMON TSHUKU LEFT INTO LANSDOWNE ROAD, RIGHT INTO MEW WAY, LEFT INTO PAMA ROAD, LEFT INTO BONGA DRIVE, (M45), INTO SULANI DRIVE INTO NYATHI AVENUE INTO LANSDOWNE ROAD RIGHT INTO FUKUTHA ROAD INTO CEKETHA ROAD TO MACASSAR AND RETURN VIA THE SAME ROUTE.

# **JOHANNESBURG**

Address to which representations must be submitted: The Secretary, Local Road Transportation Board, Private Bag X12, Johannesburg, 2000, and the respective applicant.

Adres waarheen vertoë gerig moet word: Die Sekretaris, Plaaslike Padvervoerraad, Privaat Sak X12, Johannesburg, 2000, en die betrokke applikant.

Full particulars in respect of each application are open to inspection at the Local Road Transportation Board's office.

Volle besonderhede ten opsigte van elke aansoek lê ter insae by die Plaaslike Padvervoerraad se kantoor.

from/van : 2004/08/16 from/van : G184 to/tot : 2004/08/16 to/tot : G184

- OP.1198747. (2) LAMOLA NS ID NO 4002275160085. POSTAL ADDRESS: 7778 EXTENSION 3, SOSHANGUVE, PRETORIA, 0152. (4) TRANSFER OF PERMIT, PERMIT NO. 6009531/0 FROM SKOSANA SM (14 X PASSENGERS, DISTRICT: ODI I). (7) AUTHORITY AS IN LAST MENTIONED PERMIT(S).
- OP.8247582. (2) NWAMBA KJ ID NO 5808165743080. POSTAL ADDRESS: 22236 EXT 4, MAMELODI EAST, MAMELODI, 0122. (4) TRANSFER OF PERMIT, PERMIT NO. 61273/0 FROM MOLOTSANE RM (14 X PASSENGERS, DISTRICT: WONDERBOOM). (7) AUTHORITY AS IN LAST MENTIONED PERMIT(S).
- OP.8249683. (2) MYENI NC ID NO 4904270304081. POSTAL ADDRESS: 1889 BLOCK L, SOSHANGUVE, PRETORIA, 0152. (4) TRANSFER OF PERMIT, PERMIT NO. 16221/4 FROM MYENI LS (15 X PASSENGERS, DISTRICT: WONDERBOOM). (7) AUTHORITY AS IN LAST MENTIONED PERMIT(S).
- OP.8250441. (2) MORIFI DJ ID NO 4512165521089. POSTAL ADDRESS: 1005 BLOCK K, SOSHANGUVE, PRETORIA, 0152. (4) TRANSFER OF PERMIT, PERMIT NO. 6009510/0 FROM LEPHOTO ML (10 X PASSENGERS, DISTRICT: WONDERBOOM). (7) AUTHORITY AS IN LAST MENTIONED PERMIT(S).
- OP.8252337. (2) MBOWENI E ID NO 5312050764087. POSTAL ADDRESS: 79 RAND-PARK DRIVE, RANDPARKRIDGE, RANDBURG, 2194. (4) TRANSFER OF PERMIT, PERMIT NO. 17565/1 FROM MBOWENI HRM (9 X PASSENGERS, DISTRICT: PRETORIA), PERMIT NO. 41646/0 FROM MBOWENI HRM (0 X PASSENGERS, DISTRICT: XALANGA). (7) AUTHORITY AS IN LAST MENTIONED PERMIT(S).
- OP.8252843. (2) MASANGO SB ID NO 7404045607089. POSTAL ADDRESS: 3043 BLOCK 'K', MAMELODI WEST, 0122. (4) TRANSFER OF PERMIT, PERMIT NO. 50975/2 FROM MAHLANGO JZ (15 X PASSENGERS, DISTRICT: PRETORIA). (7) AUTHORITY AS IN LAST MENTIONED PERMIT(S).
- OP.8253224. (2) MANDLATE CJ ID NO 4607155261181. POSTAL ADDRESS: P O BOX 1517, HAMMANSKRAAL, HAMMANSKRAAL, 0400. (4) TRANSFER OF PERMIT, PERMIT NO. 45893/0 FROM JUMA JR (14 X PASSENGERS, DISTRICT: XALANGA). (7) AUTHORITY AS IN LAST MENTIONED PERMIT(S).
- OP.8254024. (2) MOLOKOANE FM ID NO 5501025896087. POSTAL ADDRESS: 21203 MAMELODI EAST, BUFFER ZONE, MAMELODI, 0122. (4) TRANSFER OF PERMIT, PERMIT NO. 61273/0 FROM MOLOTSANE RM (14 X PASSENGERS, DISTRICT: WONDERBOOM). (7) AUTHORITY AS IN LAST MENTIONED PERMIT(S).
- OP.8254113. (2) MAILA DJ ID NO 6004135768089. POSTAL ADDRESS: 387 BLOCK DD, SOSHANGUVE, 0152. (4) TRANSFER OF PERMIT, PERMIT NO. 16091/0 FROM MONAMA CM (14 X PASSENGERS, DISTRICT: WONDERBOOM). (7) AUTHORITY AS IN LAST MENTIONED PERMIT(S).
- OP.8254124. (2) MASHALA B ID NO 6509175259088. POSTAL ADDRESS: 16 MJAPEDI STREET, ATTERIDGEVILLE, 0008. (4) TRANSFER OF PERMIT, PERMIT NO. 6009200/0 FROM SITHOLE MP (8 X PASSENGERS, DISTRICT: PRETORIA). (7) AUTHORITY AS IN LAST MENTIONED PERMIT(S).
- OP.8254279. (2) MAHLANGU SP ID NO 5904205485087. POSTAL ADDRESS: P.O. BOX 12239, QUEENSWOOD, 0121. (4) TRANSFER OF PERMIT, PERMIT NO. 13634/0 FROM TEME RM (14 X PASSENGERS, DISTRICT: PRETORIA). (7) AUTHORITY AS IN LAST MENTIONED PERMIT(S).
- OP.8254280. (2) MOUMAKWE AJ ID NO 6310285920085. POSTAL ADDRESS: 602 BLOCK M, SOSHANGUVE, 0152. (4) TRANSFER OF PERMIT, PERMIT NO. 35320/0 FROM MARUTLA PJ (0 X PASSENGERS, DISTRICT: XALANGA). (7) AUTHORITY AS IN LAST MENTIONED PERMIT(S).
- OP.8254338. (2) MAIMELA SR ID NO 7210285591085. POSTAL ADDRESS: 704 BLOCK F, SOSHANGUVE, 0152. (4) TRANSFER OF PERMIT , PERMIT NO. 30687/0 FROM MATHE S (0 X PASSENGERS, DISTRICT: XALANGA). (7) AUTHORITY AS IN LAST MENTIONED PERMIT(S).
- OP.8254343. (2) DIGAOTO MA ID NO 7101125793082. POSTAL ADDRESS: P.O BOX 22336, ACKERVILLE, 1039. (4) TRANSFER OF PERMIT, PERMIT NO. 34348/0 FROM MKHWASHU NR (0 X PASSENGERS, DISTRICT: XALANGA). (7) AUTHORITY AS IN LAST MENTIONED PERMIT(S).
- OP.8254510. (2) MAJADIBODU KT ID NO 7305115794089. POSTAL ADDRESS: 855 BLOCK C, MABOPANE, 0190. (4) TRANSFER OF PERMIT, PERMIT NO. 11237/0 FROM MABYE MM (13 X PASSENGERS, DISTRICT: WONDERBOOM). (7) AUTHORITY AS IN LAST MENTIONED PERMIT(S).
  - OP.8254511. (2) MAHLANGU M.E ID NO 6205095522081. POSTAL ADDRESS: P.O

- BOX 527, EKANGALA, 1021. (4) TRANSFER OF PERMIT, PERMIT NO. 29588/0 FROM MABENA ME (15 X PASSENGERS, DISTRICT: PRETORIA). (7) AUTHORITY AS IN LAST MENTIONED PERMIT(S).
- OP.8254512. (2) HOBYANE CM ID NO 6209200564087. POSTAL ADDRESS: P.O BOX 120, ROSSLY, PRETORIA, 0200. (4) TRANSFER OF PERMIT, PERMIT NO. 53319/1 FROM MAGAGULA TAXIS J (15 X PASSENGERS, DISTRICT: WONDERBOOM). (7) AUTHORITY AS IN LAST MENTIONED PERMIT(S).
- OP.8254513. (2) NGUBENGUSHA LN ID NO 6511105364087. POSTAL ADDRESS: 111 MORITENG SECTION C, TEMBISA, 1628. (4) TRANSFER OF PERMIT, PERMIT NO. 36448/1 FROM TJIANE CF (15 X PASSENGERS, DISTRICT: PRETORIA). (7) AUTHORITY AS IN LAST MENTIONED PERMIT(S).
- OP.8254531. (2) MOJELA MK ID NO 7811285579085. POSTAL ADDRESS: 13164 MAMELODI EAST, PO RETHABILE, PO RETHABILE, 0001. (4) TRANSFER OF PERMIT, PERMIT NO. 27031/2 FROM SIBIYA B J (12 X PASSENGERS, DISTRICT: WONDERBOOM). (7) AUTHORITY AS IN LAST MENTIONED PERMIT(S).
- OP.8254546. (2) BOKABA MS ID NO 7206015693084. POSTAL ADDRESS: 393 MAHUBE VALEY, P.O RETHABILE, 0122. (4) TRANSFER OF PERMIT, PERMIT NO. 45239/0 FROM SELALA J M (15 X PASSENGERS, DISTRICT: WONDERBOOM). (7) AUTHORITY AS IN LAST MENTIONED PERMIT(S).
- OP.8254604. (2) DHLAMINI PB ID NO 4609035288087. (3) DISTRICT: WONDERBOOM. POSTAL ADDRESS: 934 BLOCK C, MAMELODI WEST, 0122. (4) NEW APPLICATION. (5) 1 X 20 PASSENGERS. (6) THE CONVEYANCE OF OTHER. (7) AUTHORITY:
  MAMELODI, NELLMAPIUS TO EERSTERUS. NANTES SIONSBERG AVENUE, JACARANDA (KAWIE AVENUE) P S FOURIE (ST JOSEPH AVENUE) AND NORRIDGE PARK (P S FOURIE DRIVE PRIMARY SCHOOLS EERSTERUS AND PROSPERITUS HIGH SCHOOL, MEYERS PARK PRIMARY SCHOOL, EASTLYN, SILVERTON, FAERIE GLEN, GARSFONTEIN, LA MONTAGNE, LYNNWOOD, QUEENSWOOD, RIETFONTEIN, VILLERIA AND WAVERLEY.
- OP.8254605. (2) SMITH SC ID NO 6308155109086. (3) DISTRICT: PRETORIA. POSTAL ADDRESS: P.O BOX 41317, EERSTERUS, 0022. (4) NEW APPLICATION. (5) 1 X 20 PASSENGERS. (6) THE CONVEYANCE OF OTHER. (7) AUTHORITY: FROM EERSTERUS TO DIE HOERSSKOOL, F.H. ODENDAAL, BAVIAANSPOORT ROAD, LYN EAST, KOEDOESPOORT, RIETFONTEIN, SILVERTON, MEYERS PARK, LA-MONTANA AND LYNWOOD, BMW EMPLOYEES FROM MAMELODI TO ROSSLYN PLANT AND BACK TO MAMELODI.
- OP.8254703. (2) KOLA TA ID NO 6509245550086. POSTAL ADDRESS: 103 SUN VALLEY, MAMELODI WEST, 0122. (4) TRANSFER OF PERMIT, PERMIT NO. 6009170/0 FROM SKHONDE BE (15 X PASSENGERS, DISTRICT: WONDERBOOM). (7) AUTHORITY AS IN LAST MENTIONED PERMIT(S).
- OP.8254705. (2) MAHLANGU BM ID NO 7504270736089. POSTAL ADDRESS: 202 RUSSELL STREET, RITONDALE, 0084. (4) TRANSFER OF PERMIT, PERMIT NO. 6008129/0 FROM GOVANE TL (15 X PASSENGERS, DISTRICT: PRETORIA). (7) AUTHORITY AS IN LAST MENTIONED PERMIT(S).
- OP.8254708. (2) MASEMOLA KA ID NO 7703065375083. POSTAL ADDRESS: 35611 CHABALALA STREET, MANDELA VILLAGE, MAMELODI, 0122. (4) TRANSFER OF PERMIT, PERMIT NO. 45483/1 FROM MASEMOLA ME (13 X PASSENGERS, DISTRICT: PRETORIA). (7) AUTHORITY AS IN LAST MENTIONED PERMIT(S).
- OP.8254709. (2) MUKHELI MAM ID NO 6803056412084. POSTAL ADDRESS: 1299 BLOCK FF, SOSHANGUVE, 0152. (4) TRANSFER OF PERMIT, PERMIT NO. 174913/3 FROM JOMAVULAS TRANSPORT CC SJ (15 X PASSENGERS, DISTRICT: WONDERBOOM). (7) AUTHORITY AS IN LAST MENTIONED PERMIT(S).
- OP.8254712. (2) TSHABALALA B ID NO 6509235697087. POSTAL ADDRESS: 481 EXT 2, SOSHANGUVE, SOSHANGUVE, 0152. (4) TRANSFER OF PERMIT, PERMIT NO. 39967/1 FROM SITHOLE JO (14 X PASSENGERS, DISTRICT: XALANGA). (7) AUTHORITY AS IN LAST MENTIONED PERMIT(S).
- OP.8254713. (2) PHOSA A ID NO 5409235307087. POSTAL ADDRESS: 803 BLOCK LL, SOSHANGUVE, 0152. (4) TRANSFER OF PERMIT, PERMIT NO. 64783/0 FROM MTHOMBENI M O (12 X PASSENGERS, DISTRICT: WONDERBOOM). (7) AUTHORITY AS IN LAST MENTIONED PERMIT(S).
- OP.8254714. (2) MORATA TS ID NO 7404155580084. POSTAL ADDRESS: 1135 BLOCK R, SOSHANGUVE, 0152. (4) TRANSFER OF PERMIT, PERMIT NO. 36000/0 FROM CHILOANE SE (14 X PASSENGERS, DISTRICT: XALANGA). (7) AUTHORITY AS IN LAST MENTIONED PERMIT(S).
- OP.8254725. (2) NYALUNGA SM ID NO 3801012123087. (3) DISTRICT: PRETORIA. POSTAL ADDRESS: 11680 P.O RETHABILE, MAMELODI, 0122. (4) NEW

- APPLICATION. (5) 1 X 20 PASSENGERS. (6) THE CONVEYANCE OF OTHER. (7) AUTHORITY: FROM MAMELODI NELLMAPIUS TO EERSTERUS NANTES (SIONSBERG AVENUE, JACARANDA (KOWIE AVENUE) P/S FOUREI (ST JOSEPH AVENUE) NORRIDGE PARK (R/S FOURIE DRIVE PRIMARY SCHOOLS, EERSTERUS AND PROSPERITUS HIGH SCHOOLS.
- OP.8254844. (2) MOTLAKE MA ID NO 6709225680081. POSTAL ADDRESS: 88 CAROLIN STREET, DANVILLE, PRETORIA, 0001. (4) TRANSFER OF PERMIT, PERMIT NO. 29165/0 FROM MAHLANGU JH (14 X PASSENGERS, DISTRICT: WONDERBOOM). (7) AUTHORITY AS IN LAST MENTIONED PERMIT(S).
- OP.8254846. (2) MAHLANGU KP ID NO 7108275653081. POSTAL ADDRESS: 2330 SECTION G, MAMELODI WEST, 0122. (4) TRANSFER OF PERMIT, PERMIT NO. 53622/0 FROM NYAMA MA (14 X PASSENGERS, DISTRICT: XALANGA). (7) AUTHORITY AS IN LAST MENTIONED PERMIT(S).
- OP.8254847. (2) MASHISHI PN ID NO 6411015885083. POSTAL ADDRESS: 8701 PHASE 5, MORULAVIEW, 0152. (4) TRANSFER OF PERMIT, PERMIT NO. 54511/1 FROM MAMOGWA JP (15 X PASSENGERS, DISTRICT: WONDERBOOM). (7) AUTHORITY AS IN LAST MENTIONED PERMIT(S).
- OP.8254851. (2) MNGUNI LB ID NO 7710285265085. POSTAL ADDRESS: 2343 SECTION H, MAMELODI WEST, 0122. (4) TRANSFER OF PERMIT, PERMIT NO. 192727/0 FROM SKOSANA MJ (14 X PASSENGERS, DISTRICT: WONDERBOOM). (7) AUTHORITY AS IN LAST MENTIONED PERMIT(S).
- OP.8254852. (2) LEBELO MJ ID NO 5304105780085. POSTAL ADDRESS: 15159 MAMELODI EAST, MAMELODI, PRETORIA, 0122. (4) TRANSFER OF PERMIT, PERMIT NO. 38133/0 FROM VUMA NC (12 X PASSENGERS, DISTRICT: XALANGA). (7) AUTHORITY AS IN LAST MENTIONED PERMIT(S).
- OP.8254853. (2) BATES A ID NO 8402040150088. POSTAL ADDRESS: 353 SPITFIRE AVENUE, EESRTERUS, 0022. (4) TRANSFER OF PERMIT, PERMIT NO. 2758/0 FROM GRAAF B (9 X PASSENGERS, DISTRICT: PRETORIA). (7) AUTHORITY AS IN LAST MENTIONED PERMIT(S).
- OP.8254854. (2) MASHIGO ME ID NO 8202185559089. POSTAL ADDRESS: 431 BLOCK K, SOSHANGUVE, 0122. (4) TRANSFER OF PERMIT, PERMIT NO. 41048/1 FROM MASHIGO KM (9 X PASSENGERS, DISTRICT: XALANGA). (7) AUTHORITY AS IN LAST MENTIONED PERMIT(S).
- OP.8254899. (2) TAU KM ID NO 5001265635089. POSTAL ADDRESS: 1240 BLOCK K, SOSHANGUVE, SOSHANGUVE, 0152. (4) TRANSFER OF PERMIT, PERMIT NO. 51516/0 FROM SEOPA R (15 X PASSENGERS, DISTRICT: XALANGA). (7) AUTHORITY AS IN LAST MENTIONED PERMIT(S).
- OP.8254918. (2) ZONDI NJ ID NO 5105120282084. POSTAL ADDRESS: 30119 EXT 10, MAMELODI EAST, PRETORIA, 0122. (4) TRANSFER OF PERMIT, PERMIT NO. 33756/0 FROM SIBIYA PE (13 X PASSENGERS, DISTRICT: XALANGA). (7) AUTHORITY AS IN LAST MENTIONED PERMIT(S).
- OP.8254921. (2) MOGOROSI MS ID NO 6005145902089. POSTAL ADDRESS: P O BOX 877, PYRARAMID, HAMMANSKRAAL, 0120. (4) TRANSFER OF PERMIT, PERMIT NO. 27474/0 FROM NKUNA KJ (14 X PASSENGERS, DISTRICT: WONDERBOOM). (7) AUTHORITY AS IN LAST MENTIONED PERMIT(S).
- OP.8254932. (2) SKOSANA AS ID NO 6905165742085. POSTAL ADDRESS: 3043 BLOCK K, SOSHANGUVE, 0152. (4) TRANSFER OF PERMIT, PERMIT NO. 27145/0 FROM SKOSANA JK (15 X PASSENGERS, DISTRICT: PRETORIA). (7) AUTHORITY AS IN LAST MENTIONED PERMIT(S).
- OP.8254935. (2) LUKHELE JJ ID NO 4206115259086. POSTAL ADDRESS: 10863 MAMELODI EAST, P.O RETHABILE, 0122. (4) TRANSFER OF PERMIT, PERMIT NO. 22428/0 FROM MASILELA JP (15 X PASSENGERS, DISTRICT: WONDERBOOM). (7) AUTHORITY AS IN LAST MENTIONED PERMIT(S).
- OP.8254939. (2) MPYANE KP ID NO 5912246028089. POSTAL ADDRESS: 4 MOLOTLEGI STREET, ATTERIDGEVIILE, 0125. (4) TRANSFER OF PERMIT, PERMIT NO. 31687/0 FROM MONYAMANE NI (15 X PASSENGERS, DISTRICT: XALANGA). (7) AUTHORITY AS IN LAST MENTIONED PERMIT(S).
- OP.8254940. (2) DIFETO SA ID NO 6910265823082. POSTAL ADDRESS: P.O BOX 173, MEDUNSA, 0204. (4) TRANSFER OF PERMIT, PERMIT NO. 37924/0 FROM MATHE E (0 X PASSENGERS, DISTRICT: XALANGA). (7) AUTHORITY AS IN LAST MENTIONED PERMIT(S).
- OP.8254941. (2) MAIMELA G ID NO 6604025659080. POSTAL ADDRESS: 6492 SECTION R, MAMELODI, 0122. (4) TRANSFER OF PERMIT, PERMIT NO. 7981/3

FROM MKAZI MI (14 X PASSENGERS, DISTRICT: PRETORIA). (7) AUTHORITY AS IN LAST MENTIONED PERMIT(S).

OP.8254945. (2) MABITSELA MJ ID NO 5007225458082. POSTAL ADDRESS: 34 MOLOANTOA STR, ATTERIDGEVILLE, 0008. (4) TRANSFER OF PERMIT, PERMIT NO. 19351/2 FROM RASEROKA JK (10 X PASSENGERS, DISTRICT: PRETORIA). (7) AUTHORITY AS IN LAST MENTIONED PERMIT(S).

OP.8254977. (2) NDLELA JJ ID NO 7603065935086. POSTAL ADDRESS: 1582 BLOCK P, SOSHANGUVE, SOSHANGUVE, 0152. (4) TRANSFER OF PERMIT, PERMIT NO. 29679/0 FROM MANGANYE M M (10 X PASSENGERS, DISTRICT: WONDERBOOM). (7) AUTHORITY AS IN LAST MENTIONED PERMIT(S).

OP.8254978. (2) KEKANA JH ID NO 5009045572084. POSTAL ADDRESS: SECTION P 35624, TSHABALA STREET, TSHWANE, 0122. (4) TRANSFER OF PERMIT, PERMIT NO. 192716/1 FROM KODIBONA MA (15 X PASSENGERS, DISTRICT: CULLINAN). (7) AUTHORITY AS IN LAST MENTIONED PERMIT(S).

OP.8255008. (2) BAPELA MP ID NO 7912305292087. POSTAL ADDRESS: P.O BOX 92448, BOORDFONTEIN, 0201. (4) TRANSFER OF PERMIT, PERMIT NO. 183257/2 FROM CHABALALA V.S. T/A EARLY CAB INC. (4 X PASSENGERS, DISTRICT: PRETORIA). (7) AUTHORITY AS IN LAST MENTIONED PERMIT(S).

OP.8255012. (2) MASHILWANE A ID NO 7609065705080. POSTAL ADDRESS: 1861 BLOCK A, MABOPANE, 0190. (4) TRANSFER OF PERMIT, PERMIT NO. 31663/0 FROM SKOSANA R B (14 X PASSENGERS, DISTRICT: WONDERBOOM). (7) AUTHORITY AS IN LAST MENTIONED PERMIT(S).

OP.8255037. (2) HARRIS NS ID NO 5408195004080. POSTAL ADDRESS: 193 VILLAGE, EERSTERUST, PRETORIA, 0022. (4) TRANSFER OF PERMIT, PERMIT NO.829408/0 FROM KABINI MG (9 X PASSENGERS, DISTRICT: WONDERBOOM). (7) AUTHORITY AS IN LAST MENTIONED PERMIT(S).

OP.8255132. (2) MAJADIBODU KT ID NO 7305115794089. POSTAL ADDRESS: 855 BLOCK C, MABOPANE, 0190. (4) TRANSFER OF PERMIT, PERMIT NO. 6009597/0 FROM NYAMA NB (14 x PASSENGERS, DISTRICT: WONDERBOOM). (7) AUTHORITY AS IN LAST MENTIONED PERMIT(S).

from/van : 2004/08/17 to/tot : 2004/08/17 from/van : G185 to/tot : G185

OP.8254123. (2) DE VILLIERS AJ ID NO 5602105012080. (3) DISTRICT: PRETORIA. POSTAL ADDRESS: 258 LOVEDAY STREET, PRETORIA, PRETORIA, 000 (4) ADDITIONAL VEHICLE. (5) 1 X 8 PASSENGERS. (6) THE CONVEYANCE OF 0002. (4) ADDITIONAL VEHICLE. (5) 1 X 8 PASSENGERS. (6) THE CONVEYANCE OF TOURISTS. (7) AUTHORITY:
FROM WITHIN THE BOUNDARIES OF GAUTENG TO ANY PLACE OF INTEREST WITHIN THE BOUNDARIES OF REPUBLIC OF SOUTH AFRICA, AND TO THE JOHANNESBURG INTERNATIONAL AIRPORT ON PRE-ARRANGED TRIPS. THE CONVEYANCE AUTHORISED AS SPECIFIED ABOVE, SHALL BE SUBJECT TO THE FOLLOWING CONDITIONS: (I) NO REPETATIVE DAILY SCHEDULED SERVICES OPERATED IN ACCORDANCE WITH A TIME TABLE WILL BE UNDERTAKEN BY THE HOLDER OF THIS PERMIT IN TERMS OF THIS AUTHORITY FROM ANY POINT REFERRED TO IN THE SAID AUTHORITY FROM ANY POINT REFERRED TO THERIN. (II) THE TOURISTS TRAVEL IN A GROUP AND THAT ALL TOURISTS COMPRISING SUCH A GROUP SHALL EMBARK AND DISEMBARK AS A GROUP AT THE SAME POINT NOTWITHSTANDING THE FACT THAT THE POINT OF EMBARKATION MAY DIFFER FROM THE POINT OF DISEMBARKATION.
(III) WHEN TOURISTS ARE BEING CONVEYED.
(A) THE DRIVER OF THE VEHICLE MUST BE IN POSSESSION OF A PUBLIC DRIVER'S PERMIT; PERMIT;
(B) AND THE DRIVER OF TH VEHICLE TO WHICH THIS PERMIT RELATES OR ANY OTHER PERSON ACCOMPANYING THE TOURISTS, FURNISHES SUCH TOURISTS WITH INFORMATION OR COMMENTS WITH REGARD TO ANY MATTER, SUCH DRIVER OR SUCH OTHER PERSON MUST BE REGISTERED AS A TOURIST GUIDE FOR THE RELEVANT GEOGRAPHICAL AREA IN WHICH THE CONVEYANCE TAKES PLACE OR BE REGISTERED AS A SPECIALIST TOURIST GUIDE APPROPRIATE TO THAT AREA OR RELEVANT MATTER: AND
(C) THE PASSENGERS MUST BE PROTECTED BY VALID PASSENGER LIABILITY INSURANCE THE CONDITIONS CONTAINED HEREIN SHALL BE SUBJECT TO REVIEW AT ANY TIME. OP.8254353. (2) ATTERIDGEVILLE BUS SERVICE ID NO 8800223007. (3) DISTRICT: PRETORIA. POSTAL ADDRESS: P O BOX 19339, PRETORIA WEST, 01: (4) ADDITIONAL VEHICLE. (5) 1 X 63 PASSENGERS. (6) THE CONVEYANCE OF PERSONS ON A PARTICULAR BUS ROUTE. (7) AUTHORITY: CONTRACT D28/96 SEE MAP ATTACHED AS ANNEXURE A: (MAXIMUM SEVEN BUSES) BETWEEN ATTERIDGEVILLE/SAULSVILLE AND CENTRAL PRETORIA ROUTE 001 ROUTE 001
1.1 SAULSVILLE TO CALLIES (20 KM)
SAULSVILLE TERMINUS, MASOPHA, L.RAMAKGOA, L.HLAHLA, R.
MAREKA, SEEISO, R.MOROE, R,KHOZA (MOSALO), L.KALAFONG,
R.CHURCH, L.REBECCA, R.VON HAGEN, L.DF MALAN, R.BOOM,
SOUTPANSBERG, R.HAMILTON, R.PRETORIUS, L.EDWARD, TO TERMINUS
BETWEEN PRETORIUS AND SCHOEMAN.
1.2 CALLIES TO SAULSVILLE (20 KM)
EDWARD STREET (CALLIES), L.SCHOEMAN, L.BEATRIX,
L.SOUTPANSBERG, DR SAVAGE, PRINSLOO R.PROES, R.POTGIETER,
L.BLOED, L.DF MALAN, R.CHURCH, L.KALAFONG, R.KHOZA
(MOSALO), L.MOROE, L.SEEISO, MAREKA, L.HLAHLA, R.
RAMAKGOPA, R. MASOPHA TO SAULSVILLE TERMIUS. ROUTE 002 ROUTE 002
2.1 MADIBAKWENA TO CALLIES (23 KM)
MAUNDE STREET (NEAR MONOA), R.MASOPHA, SAULSVILLE TERMINUS,
L.RAMAKGOPA, L.HLAHLA R.MAREKA, SENICO, R.MOROE, R.KHOZA
(MOSALO), L.KALAFONG, R.CHURCH, L.REBECCA, R.VOM HAGEN, L.
DF MALAN, R.BOOM, L.SOUTPANSBERG, R.HAMILTON, R.PRETORIUS,
L.EDWARD TO TERMINUS BETWEEN PRETORIUS AND SCHOEMAN.
CONTRACT D29/96 SEE MAP ATTACHED AS ANNEXURE B:
(MAXIMUM ELEVEN BUSES) BETWEEN ATTERIDGEVILLE/SAULSVILLE AND
WESTERN/NORTH-WESTERN AREAS OF GREATER PRETORIA ROUTE 014 ROUTE 014
14.1 PRETORIA WEST HOSPITAL TO SAULSVILLE (12 KM)
PRETORIA WEST HOSPITAL, R.SYTZE WIERDA, R.MORKEL EAST,
L.TRANS ORANJE, R.CHURCH, L.KALAFONG, R,KHOZA(MOSALO),
L.MOROE, L.SEEISO, MAREKA, L.HLAHLA, R.RAMAKGOPA TO
SAULSVILLE TERMINUS.
14.2 PRETORIA WEST HOSPITAL VIA DANVILLE TO SAULSVILLE 14.2 (13KM) PRETORIA WEST HOSPITAL, R.SYTZE WIERDA, MORKEL, L.DAN, L.ASHLEY, L.TRANS ORANJE, R.CHURCH, L.KALAFONG, R.KHOZA (MOSALO), L.MOROE, L.SEEISO, MAREKA, L.HLAHLA, R.RAMAKGOPA TO SAULSVILLE TERMINUS. R.RAMAKGOPA TO SAULSVILLE TERMINUS.
ROUTE 015
15.1 SAULSVILLE TO DANVILLE (11KM)
SAULSVILLE TERMINUS, MASOPHA, L.RAMAKGOPA, L.HLAHLA,
R.MAREKA, SEEISO, R.MOROE, R.KHOZA(MOSALO), L.KALAFONG,
R.CHURCH, L.TRANS ORANJE, L.ASHLEY, R,DAN, R.MORKEL TO
TERMINUS NEAR TRANS ORANJE ROAD L.KALAFONG,

```
DANVILLE TO SAULSVILLE (11KM)
MORKEL STREET (NEAR TRANS ORANJE ROAD), MORKEL, L.DAN,
L.ASHLEY, R.TRANS ORANJE, R.CHURCH, L.KALAFONG, R.KHOZA
(MOSALO), L.MOROE, L.SEEISO, MAREKA, L.HLAHLA, R.RAMAKGOPA
TO SAULSVILLE TERMINUS.
ROUTE 017
17.1 SAULSVILLE TO MAHEM (16KM)
SAULSVILLE TERMINUS, MASOPHA, L.RAMAKGOPA, L.HLAHLA,
R.MAREKA, SEEISO, R.MOROE, R.KHOZA (MOSALO), L.KALAFONG,
R.CHURCH, L.TRANS ORANJE, BREMER, L.VDHOFF TO TERMINUS NEAR
RICHARDSBAAI AVENUE.
17.2 MAHEM TO SAULSVILLE (16KM)
MAHEM (NEAR RICHARDSBAAL AVE), VDHOFF, R.BREMER, TRANS
ORANJE, R.CHURCH, L.KALAFONG, R.KHOZA (MOSALO), L.MOROE,
L.SEEISO, MAREKA, L.HLAHLA, R.RAMAKGOPA TO SAULSVILLE
TERMINUS.
   TERMINUS
 NOUTE 019
19.1 MADIBAKWENA TO PRETORIA WEST HOSPITAL (15KM)
MAUNDE STREET (NEAR MONOA), R.MASOPHA, SAULSVILLE TERMINUS,
MASOPHA, L.RAMAKGOPA, L.HLAHLA, R.MAREKA, SEEISO, R.MOROE,
R.KHOZA (MOSALO), L.KALAFONG, R.CHURCH, L.TRANS ORANJE,
R.MORKEL EAST, L.SYTZE WIERDA HOSPITAL ACCESS ROAD.
   ROUTE 019
  20.1 SAULSVILLE TO WONDERPARK (22KM)
SAULSVILLE TERMINUS, MASOPHA, L.RAMAKGOPA, L.HLAHLA,
R.MAREKA, SEEISO, R.MOROE, R.KHOZA (MOSALO), L.KALAFONG,
R.CHURCH, L.TRANS, ORANJE, BREMER, (R80) MABOPANE HGHWAY,
L.R513 BRITS ROAD, R.HEINRICH TO WONDERPARK SHOPPING
   ROUTE 020
  WONDERPARK TO SAULSVILLE (22KM)
20.2 WONDERPARK SHOPPING COMPLEX VIA HEINRICH, L.(R513)
BRITS ROAD, R.R(80) MABOPANE HIGHWAY, R.BREMER, TRANS
ORANJE, R.CHURCH, L.KALAFONG, R.KHOZA (MOSALO), L.MOROE,
L.SEEISO, MAREKA, L.HLAHLA, R.RAMAKGOPA TO SAULSVILLE
   COMPLEX.
   TERMINUS.
ROUTE -21
 21.1
SAULSVILLE TO ROSSLYN (ROUTE DISTRANCE=41KM, SUBSIDISED
DISTANCE= 40KM)
SAULSVILLE TERMINUS, MOSOPHA, L.RAMAKOGOPA, L.HLAHLA,
R.MAREKA, SEEISO, R.MOROE, R.KHOZA (MOSALO), L.KALAFONG,
R.CHURCH, L.TRANS ORANJE, BREMER, L.VDHOFF, R. (M17) HORNSEK
ROAD, R. (R566) BRITS ROAD, R.ERNEST OPPENHEIMER, L.HENDRIK
VAN ECK, L.HARDIE MULLER, L. (R566) BRITS ROAD, R.PIET
RAUTENBACH, R.KITSHOFF, R.JOBSON TO TERMINUS IN SLOAN STREET
NEAR SECOND AVENUE.
21.2 ROSSLYN TO SAULSVILLE (ROUTE DISTRANCE=41KM,
SUSIDISES DISTANCE=40KM) SLOAN STREET (NEAR SECOND AVENUE),
L.JOBSON, L.PIET RAUTENBACH, L. (R566) BRITS ROAD, R.HARDIE
MULLER, R.HENDRIK VAN ECK, R.ERNEST OPPENHEIMER, L. (R566)
BRITS ROAD, L. (M17) HORNSNEK ROAD, VDHOFF, R.BREMER, TRANS
ORANJE, R.CHURCH, L.KALAFONG, R.KHOZA (MOSALO), L.MOROE,
L.SEEISO, MAREKA, L.HLAHLA, R.RAMAKGOPA TO SAULSVILLE
   22.1 SAULSVILLE TO GARANKUWA HOSPITAL (38KM)
SAUSVILLE TERMINUS, MASOPHA, L.RAMAKGOPA, L.HLAHLA,
R.MAREKA, SIEESO, R.MOROE, R.KHOZA (MOSALO), L.KALAFONG,
R.CHURCH. L.TRANS ORANJE, BREMMER, LVDHOFF, R. (M17) HORNSNEK
ROAD, R(R566) BRITS ROAD, L.MEDUNSA ROAD TO GARANKUWA
HOSPITAL.
   HOSPITAL.

22.2 GARANKUWA HOSPITAL TO SAULSVILLE (38KM) GARANKUWA HOSPITAL, MEDUNSA, ROAD, R. (R566) BRITS ROAD, L(M17) HORNSNEK ROAD, VDHOFF, R.BRAMER, TRANS ORANJE, R.CHURCH, KALAFONG, R.KHOZA (MOSALO), L.MOROE, L.SEEISO, MAREKA, L.HLAHLA, R.RAMAKGOPA TO SAULSVILLE TERMINUS.

CONTRACT D30/96 SEE MAP, ANNEXURE 'C' (MAXIMUM FORTY EIGHT BUSES) BETWEEN ATTERIDGEVILLE SAULSVILLE AND CENTURION, MIDRAND AND MENLYN.

ROUTE 030
                                                                                                                                                                                                                                                                   R.CHURCH, L.
     ROUTE 030
30.1 SAULSVILLE TO ISCOR (10KM)
SAULSVILLE TERMINUS, MASOPHA, L.MAUNDE, L.QUAGGA, R.STAAL TO
ISCOR TERMINUS CORNER STEPHENSON ROAD.
30.2 SAULSVILLE VIA ISCOR TO CONSOL GLASS (13KM)
SAULSVILLE TERMINUS, MASOPHA, L.MAUNDE, L.QUAGGA, R.STAAL TO
ISCOR TERMINUS CORNER STEPHENSON ROAD, RETURN VIA STAAL,
DELEGG ROAD TO CONSOL GLASS
      ROUTE 030
      R.INDUSTRIAL, DELFOS ROAD TO CONSOL GLASS.
```

```
30.3 ISCOR TO SAULSVILLE (10KM)
STAAL ROAD (CORNER STEPHENSON), STAAL, L.QUAGGA, R.MAUNDE,
R.MASOPHA, SAULVILLE TERMINUS.
30.4 CORDELFOS VIA ISCOR TO SAULSVILLE (11KM)
CORDEFOS STATION, BESSEMER, L.STAAL TO ISCOR TERMINUS CORNER
STEPHENSON, RETURN VIA STAAL, L.QUAGGA, R.MAUNDE, R.MASOPHA,
SAULSVILLE TERMINUS.
30.5 BBT VIA CONSOL GLASS AND ISCOR TO SAULSVILLE (13KM)
DEPART CARL STREET CORNER COURT, CARL, L.DELFOS (CONSOL
GLASS), DELFOS, INDUSTRIAL, L.STAAL TO ISCOR TERMINUS
CORNER STEPHENSON, RETURN VIA STAAL, L.QUAGGA, R.MAUNDE,
R.MASOPHA TO SAULSVILLE TERMINUS.
ROUTE 31
   CORNER STEPHENSON, RETURN VIA STAAL, L.QUAGGA, R.MAUNDE, R.MASOPHA TO SAULSVILLE TERMINUS.
ROUTE 31
31.1 SAULSVILLE TO LAUDIUM (14KM)
SAULVILLE TERMUNIS, MASOPHA, L.MAUNDE. R.GUAGGA (R55),
R.FIRST (MAXWELL), L.EMERALD, L.19TH AVE, L.CUPRENE, L.13TH
AVE TO TERMINUS NEAR EMERALD STREET.
31.2 LAUDIUM TO SAULSVILLE (14KM)
13TH AVENUE (NEAR EMERALD STR), R.CUPRENE, R.19TH AVE,
R.EMERALD, R.FIRST (MAXWELL) R.R55 (QUAGGA), L.MAUNDE,
R.MASOPHA, SAULSVILLE TERMINUS.
31.3 ATTERIDGEVILLE WEST TO LAUDIUM (17KM)
ATTERIDGEVILLE WEST TO LAUDIUM (17KM)
ATTERIDGEVILLE WEST EXT 6, MAUNDE STREET ECT, MAUNDE STREET,
R.QUAGGA (R55), R.FIRST (MAXWELL), L.EMERALD, L.19TH AVE,
L.CUPRENE, L.13TH AVE TO TERMINUS NEAR EMERALD STREET.
31.4 SAULSVILLE TO LAUDIUM HOSPITAL (12 KM)
SAULSVILLE TERMINUS, MASOPHA, L.MAUNDE, R.QUAGGA (R55),
R.FIRST (MAXWELL), BENGAL STREET TO LAUDIUM HOSPITAL CORNER
BENGAL STREET AND 25TH AVENUE.
31.5 LAUDIUM HOSPITAL TO SAULSVILLE (12KM)
BENGAL STREET CORNER 25TH AVENUE.
31.6 ATTERIDGEVILLE SWIMMING POOL TO LAUDIUM (11KM)
DEPART MAUNDE STR. (EAST TO HLAHLA STREET), MAUNDE, R.QUAGGA
(R55), R.FIRST (MAXWELL), L.EMERALD, L.19TH AVE, L.CUPRENE,
L.13TH AVE TO TERMINUS NEAR EMERALD STREET.
ROUTE 033
33.1 SAULSVILLE TO SUNDERLAND RIDGE (18KM)
     ROUTE 033
33.1 SAULSVILLE TO SUNDERLAND RIDGE (18KM)
SAULSVILLE TERMINUS, MASOPHA, R.MAUNDE, R.QUAGGA(R55),
R.R55, R.ELLMAN(AMKA FACTORY), ELLMAN, L.SESMYLSPRUIT, L.VAN
TONDER TO TERMINUS IN RUDOLPH STREET BETWEEN VAN TONDER AND
ROWAN STREET.
33.2 SINDEPLAND RIGGE.
 ROWAN STREET.

33.2 SUNDERLAND RIDGE TO SAULSVILLE (18KM)
FROM TERMINUS IN RUDOLPH STREET BETWEEN VAN TONDER AND ROWAN
STREET, VAN TONDER, R.SESMYLSPRUIT, R.ELLMAN(AMKA FACTORY),
L.R55, L.MAUNDE, R.MASOPHA TO SAULSVILLE TERMINUS.
33.3 ATTERIDGEVILLE WEST TO SUNDERLAND RIDGE(20KM)
ATTERIDGEVILLE WEST EXT 6, MAUNDE STREET EXT, MAUNDE,
R.OUAGGA(R55), R.ELLMAN(AMKA FACTORY), ELLMAN,
L.SESMYLSPRUIT, L.VAN TONDER TO TERMINUS IN RUDOLPH STREET
BETWEEN VAN TONDER AND ROWAN STREET.
33.4 SUNDERLAND RIDGE TO ATTERIDGEVILLE WEST (20 KM)
FROM TERMINUS IN RUDOLPH STREET BETWEEN VAN TONDER AND ROWAN
STREET VAN TONDER, R.SESMYLSPRUIT, R.ELLMAN(AMKA FACTORY),
L.R55, MAUNDE, MAUNDE STREET EXT, TO ATTERIDGEVILLE WEST
    EXT. 6
  33.5 RANKI SHOPS TO SUNDERLAND RIDGE(18KM)
DEPART SEEISO STREET(NEAR TEMBA STR), SEEISO, MAREKA,
L.HLAHLA, R.RAMAKGOPA, L.SEKHU, L.MAUNDE, R.R55, R.ELLMAN
(AMKA FACTORY), ELLMAN, L.SESMYLSPRUIT, L.VAN TONDER TO
TERMINUS IN TUDOLPH STREET BETWEEN VAN TONDER AND ROWAN
STREET.

33.6 TAU STREET TO SUNDERLAND RIDGE (46KM) DEPART MAUNDE STREET CORNER TAU STREET, MAUNDE, R.R55, R.ELLMAN(AMKA FACTORY), ELLMAN, LSESMYLSPRUIT, L.VAN TONDER TO TERMINUS IN RUDOLPH STREET BETWEEN VAN TONDER AND ROWAN STREET.

33.7 SAULSVILLE CEMETERY TO SUNDERLAND RIDGE (17KM) DEPART MAUNDE STREET CORNER MASOPHA, MAUNDE, R.R55, R.ELLMAN(AMKA FACTORY), ELLMAN, L.SESMYLSPRUIT, L.VAN TONDER TO TERMINUS IN RUDOLPH STREET BETWEEN VAN TONDER AND ROWAN STREET
   STREET.
33.8 SUNDERLAND RIDGE (AMKA) TO SAULSVILLE (15KM)
DEPART ELLMAN STREET (OPPOSITE AMKA FACTORY), R.R55,
MAUNDE, R.MASOPHA TO SAULSVILLE TERMINUS
ROUTE 035
                                         SAULSVILLE TO ERASMIA (14KM)
 35.1
```

i garanteris en re-

```
SAULSVILLE TERMINUS, MASOPHA, R.MAUNDE, R.QUAGGA(R55), R.HOOF(M26) TO ERASMIA TERMINUS CORNER HOOF AND FORTUNA. 35.2 SAULSVILLE VIA LAUDIUM TO ERASMIA (15KM) SAULSVILLE TERMINUS, MASOPHA, R.MAUNDE, R.QUAGGA (R5%), R.FIRST(MAXWELL), L.EMERALD, L.19TH AVE, BARBARA COETZER, L.WILLEM ERASMUS, R.HOOF M26) TO ERASMIA TERMINUS CORNER HOOF AND FORTUNA.
HOUF AND FORTUNA.

35.3 ERASMIA VIA LAUDIUM TO SAULSVILLE (15KM)
DEPART HOOF ROAD (M26) CORNER FORTUNA, HOOF, L.WILLEM
ERASMUS, R.BARBARA COETZER, R.EMERALD, R.FIRST (MAXWELL),
L.R55 (QUAGGA), L.MAUNDE, R.MASOPHA TO SAULSVILLE TERMINUS.
ROUTE 038
38.1 SAULSVILLE VIA
                                    SAULSVILLE VIA LAUDIUM HOSPITAL TO SUNDERLAND RIDGE
  38.1
(23KM)
 (23km)
SAULSVILLE TERMINUS, MASOPHA, R.MAUNDE, R.QUAGGA(R55),
R.FIRST(MAXWELL), BENGAL, LAUDIUM HOSPITAL (CORNER BENGAL
AND 25TH ROAD), RETURN VIA BENGAL, FIRST(MAXWELL), R.R55,
R.ELLMAN(AMKA FACTORY), ELLMAN, L.SESMYLSPRUIT, L.VAN TONDER
TO TERMINUS IN RUDOLPH STREET BETWEEN VAN TONDER AND ROWAN
   STREET.
 STREET.
ROUTE 039
39.1 SEEISO STREET TO BBT (12KM)
SEEISO STREET (NEAR TEMBA), MAREKA, L.HLAHLA, R.RAMAKGOPA,
L.SEKHU, L.MAUNDE, L.QUAGGA, R.STAAL, L.INDUSTRIAL, DELFOS,
R.CARL TO BBT CORNER COURT STREET.
39.2 BBT TO SEEISO STREET (12KM)
CARL STREET (CORNER COURT STREET), CARL, L.DELFOS,
INDUSTRIAL, R.STAAL, L.QUAGGA, R.MAUNDE. R.SEKHU,
R.RAMAKGOPA, L.HLAHLA, R.MAREKA, SEEISO STREET TO TERMINUS
NEAR TEMBA STREET.
ROUTE 040
  NEAR TEMBA STREET.
ROUTE 040
40.1 SAULSVILLE VIA ISCOR TO 1 MILITARY HOSPITAL (14KM)
SAULSVILLE TERMINUS, MASOPHA, L.MAUNDE, L.QUAGGA(R55),
R.STAAL, L.INDUSTRIAL, R.ROGER DYASON, R.VOORTREKKER TO 1
MILITARY HOSPITAL.
40.2 1 MILITARY HOSPITAL VIA ISCOR TO SAULSVILLE (14KM)
1 MILITARY HOSPITAL, VOORTREKKER, L.ROGER DYASON, L.
INDUSTRIAL, R.STAAL, L.R55(QUAGGA), R.MAUNDE, R.MASOPHA,
SAULSVILLE TERMINUS.
40.3 1 MILITARY HOSPITAL VIA ISCOR TO SAULSVILLE STATION
(15KM)
      (15KM)
    1 MILITARY HOSPITAL, VOORTREKKER, L.ROGER DYASON,
L.INDUSTRIAL, R.STAAL, L.R55 (QUAGGA), R.MAUNDE, R.MASOPHA,
SAULSVILLE TERMINUS, MASOPHA, R.MARIVATE TO SAULSVILLE
  STATION.
ROUTE 042
42.1 SAULSVILLE TO SAMI (17KM)
SAULSVILLE TERMINUS, MASOPHA, L.MAUNDE, L.QUAGGA(R55),
R.STAAL, L.INDUSTRIAL, R.ROGER DYASON, R.VOORTREKKER, VAN
RIEBEECK, SAMI, L.PAUL KRUGER TO VOORTREKKERHOOGTE TERMINUS.
4.2.2 SAUMI TO SAULSVILLE (17KM)
VOORTREKKERHOOGTE TERMINUS (PAUL KRUGER STREET), PAUL KRUGER,
R.VAN RIEBEECK, VOORTREKKER, L.ROGER DYASON, L.INDUSTRIAL,
R.STAAL, L.QUAGGA, R.MAUNDE, R.MASOPHA, SAULSVILLE TERMINUS.
4.2.3 ATTERIDGEVILLE WEST VIA ISCOR TO SAMI (19KM)
ATTERIDGEVILLE EXT.6. MAUNDE STREET EXT, MAUNDE,
L.QUAGGA(R55), R.STAAL, L.INDUSTRIAL, R.ROGER DYASON,
R.VOORTREKKER, VAN RIEBEECK, SAMI, L.PAUL KRUGER TO
VOORTREKKERHOOGTE TERMINUS.
ROUTE 043
    VOORTREKEERHOOGIE TERMINOS.
ROUTE 043
43.1 SAULSVILLE TO VALHALLA(21KM)
SAULSVILLE TERMINUS, MASOPHA, L.MAUNDE, L.QUAGGA, R.STAAL,
L.INDUSTRIAL, R.ROGER DYASON, R.VOORTREKKER, VAN RIEBEECK,
L.PAUL KRUGER, R.ALARIC, L.ROGER, L. FERGUS, L.ANGVICK,
R.FJORD, BROADWAY EAST TO VALHALLA TERMINUS CORNER SHIRLEY
   STREET.

43.2 VALHALLA TO SAULLSVILLE (21KM)
VALHALLA TERMINUS CORNER BROADWAY EAST AND SHIRLEY, BROADWAY
EAST, FJORD, L.ANGVICK, R.FERGUS, R.ALARIC, L.PAUL KRUGER,
R.VAN RIEBEECK, VOORTREKKER, L.ROGER DYASON, L.INDUSTRIAL
R.STAAL, L.QUAGGA, R.MAUNDE, R.MASOPHA, SAULSVILLE TERMINUS.
43.3 SAULSVILLE STATION TO VALHALLA (22KM)
SAULSVILLE STATION, MARIVATE, L.MOSOPHA, SAULSVILLE
TERMINUS, MASOPHA, L.MAUNDE, L.QUAGGA, R.STAAL,
L.INDUSTRIAL, R.ROGER DYASON, R.VOORTREKKER, VAN RIEBEECK,
L.PAUL KRUGER, R.ALARIC, L.FERGUS, L.ANGIVICK. R.FJORD,
BROADWAY EAST TO TERMINUS CORNER SHIRLEY.
43.4 VALHALLA VIA SWARTKOP TO SAULSVILLE (19KM)
```

```
VALHALLA TERMINUS CORNER BROADWAY EAST AND SHIRLEY, BROADWAY EAST, FJORD, L.ANGVICK, ALARIC, L.STEPHANUS SCHOEMAN (M24), R.R55, L.MAUNDE, R.MASOPHA, SAULSVILLE TERMINUS.
43.5 VALHALLA TO MAKHAZA STREET(23KM)
VALHALA TERMINUS CORNERBROADWAY EAST AND SHIRLEY, BROADWAY EAST, FJORD, L.ANGVICK, R.FERGUS, R.ALARIC. L.PAUL KRUGER, R.VAN RIEBEECK, VOORTREKKER, L.ROGER DYASON, L.INDUSTRIAL, R.STAAL, L.QUAGGA, R.MAUNDE, R.MASOPHA, MASOPHA TERMINUS, HLAKOLA, L.CHAUKE. L.MAKHAZA.
  HLAKOLA,
ROUTE 050
 ROUTE U50
50.1 SAULSVILLE VIA ZWARTKOP (M24) TO WIERDA PARK (25KM)
SAULSVILLE TERMINUS, MASOPHA, L.MAUNDE, R.QUAGGA (R55),
L.STEPHANUS SCHOEMAN (M24), R.ALARIC, R.ANGVICK, R.FJORD,
BROADWAY EAST, HUGO, R.VINDHELLA, L.VIKING, R.OLD
JOHANNESBURG ROAD (R101), R.RUIMTE (R34), L.WILLEM BOTHA,
R.SERVICE ROAD TO TERMINUS AT BUSINESS CENTRE.
50.2 ATTERIDGEVILLE WEST VIA ZWARTKOP (M24) TO WIERDA PARK
MAKHAZA STREET VIA ZWARTKOP (M24) TO WIERDA PARK
   53.1 MA
X2(30KM)
  MAKHAZA STREET, R.CHAUKE, R.HLAKOLA, SAULSVILLE TERMINUS MASOPHA, L.MAUNDE, R.QUAGGA (R55), L. STEPHANUS SCHOEMAN (M24), R.ALARIC, R.ANGVICK, R.FJORD, BROADWAY EAST, HUGO, R.VINDHELLA, L.VIKING, R.OLD JOHANNESBURG ROAD (R101), R.RUIMTE (R34), L.WILLEM BOTHA, R.SERVICE ROAD (VIA BUSINESS CENTRE), L. CHRIS HOUGARD. R.SPRINGBOK, L.THEUNS VAN NIEKERK TO TERMINUS CORNER UNDERBERG STREET.
  NIEKERK TO TERMINUS CURNER ONDER ONDER PARK X2 (28KM) ROUTE 053
53.1 SAULSVILLE VIA ZWARTKOP (M24) TO WIERDA PARK X2 (28KM) SAULSVILLE TERMINUS, MASOPHA, L.MAUNDE, R.QUAGGA (R55), L.STEPHANUS SCHOEMAN (M24), R.ALARIC, R.ANGVICK, R.FJORD, BROADWAY EAST, HUGO, R.VINDHELLA, L.VIKING, R.OLD JOHANNESBURG ROAD (R101), R.RUIMTE (R34), L.WILLEM BOTHA, R.SERVICE ROAD (VIA BUSINESS CENTRE), L.CHRIS HOUGARD, R.SPRINGBOK, L.THEUNS VAN NIEKERK TO TERMINUS CORNER
 UNDERBERG STREET.
53.2 WIERDA PARK X2 VIA ZWARTKOP (M24) TO SAULSVILLE (28K THEUNS VAN NIEKERK (CORNER UNDERBERG), THEUNS VAN NIEKERK, R.SPRINGBOK, L CHRIS HOUGARD, R.RUIMTE SERVICE ROAD, (WIE PARK BUSINESS CENTRE BETWEEN CHRIS HOUGARD AND WILLEM BOTHA), R.RUIMTE (R34), L.OLD JOHANNESBURG ROAD (R101), L.VIKING, R.VINDHELLA, L.HUGO, BROADWAY EAST FJORD, L.ANGVICK, ALARIC, L.STEPHANUS SCHOEMAN (M24), R.R55, L.MAUNDE, R.MASOPHA, SAULSVILLE TERMINUS.
ROUTE 054
                                                                                                                                                                                                                                                                                        (WIERDA
    54.1 SAULSVILLE TO CENTURION CENTRE (28KM)
SAULSVILLE TERMINUS, MASOPHA, L.MAUNDE, R.QUAGGA(R55),
L.STEPHANUS SCHOEMAN(M24), R.ALARIC, R.ANGVICK, R.FJORD,
BROADWAY EAST, HUGO, R.VINDHELLA, L.VIKING, R.OLD
JOHANNESBURG ROAD(R101), L.HENDRIK VERWOERD, R.SOUTH TO
```

```
CENTURION CENTRE BUS STATION.
      CENTURION CENTRE BUS STATION.
54.2 CENTURION CENTRE TO SAULSVILLE (28KM)
CENTURION CENTRE BUS STATION, SOUTH, L.HENDRIK VERWOERD,
R.OLD JOHANNESBURG ROAD (R101), L.VIKING, R.VINDHELLA,
L.HUGO, BROADWAY EAST, FJORD, L.ANGVICK, ALARIC, L.STEPHANUS
SCHOEMAN (M24), R.R55, L.MAUNDE, R.MASOPHA, SAULSVILLE
       TERMINUS.
    TERMINUS.
53.3 SAULSVILLE VIA HENNOPSPARK TO CENTURION CENTRE (31km)
SAULSVILLE TERMINUS, MASOPHA, L.MAUNDE, R.QUAGGA (R55),
L.STEPHANUS SCHOEMAN (M24), R.ALARIC, R.ANGVICK, R.FJORD,
BROADWAY EAST, HUGO, R.VINDHELLA, L.VIKING, R.OLD
JOHANNESBURG ROAD (R101), L.LENCHEN, L.JAKARANDA, R.EDISON
CRESCENT, R.JAKARANDA, GALWAY, R.HENDRIK VERWOERD (M25),
R.SOUTH TO CENTURION CENTRE BUS STATION.
54.4 ATTERIDGEVILLE WEST VIA HENNOPSPARK TO CENTURION
CENTRE (33KM)
ATTERIDGEVILLE WEST EXT 6. MAUNDE STREET EXT. MAINDE
    CENTRE (35AM)
ATTERIDGEVILLE WEST EXT 6, MAUNDE STREET EXT, MAUNDE,
R.QUAGGA(R55), L.STEPHANUS SCHOEMAN(M24), R.ALARIC,
R.ANGVICK, R.FJORD, BROADWAY EAST, HUGO, R.VINDHELLA,
L.VIKING, R.OLD JOHANNESBURG ROAD(R101), L.LENCHEN,
L.JAKARANDA, R.EDISON CRESCENT, R.JAKARANDA, GALWAY,
R.HENDRIK VERWOERD(M25), R.SOUTH TO CENTURION CENTRE BUS
    54.6 SEKHU STREET TO CENTURION CENTRE (26KM)
DEPART SEKHU STREET (CORNER RAMAKGOPA STREET), SEKHU,
.MAUNDE, R.QUAGGA (R55), L.STEPHANUS SCHOEMAN (M24),
R.ALARIC, R.ANGVICK, R.FJORD, BROADWAY EAST, HUGO,
R.VINDHELLA, L.VIKING, R.OLD JOHANNESBURG ROAD(101), L.
HENDRIK VERWOERD, R.SOUTH TO CENTURION CENTRE BUS STATION.
     ROUTE 055
   SOUTE USS
55.1 SAULSVILLE VIA CENTURION CENTRE TO DORINGKLOOF (32KM)
SAULSVILLE TERMINUS, MASOPHA, L.MAUNDE, R.QUAGGA (R55),
L.STEPHANUS SCHOEMAN (M24), R.ALARIC, R.ANGVICK, R.FJORD,
BROADWAY EAST, HUGO, R.VINDHELLA, L.VIKING, R.OLD
JOHANNESBURG ROAD (R101), L, HENDRIK VERWOERD, R.SOUTH,
CENTURION CENTRE BUS STATION, L.LENCHEN NORTH, LENCHEN,
R.JEAN, L.SONJA TO DORINGKLOOF PICK 'N PAY BETWEEN ASTER AND
PROTEA STREET.
  R.JEAN, L.SUNDA TO DOMINGE R.JEAN, L.SUNDA TO DOMINGE TO SAULSVILLE (32 KM) PROTEA STREET.

55.2 DORINGELOOF VIA CENTURION CENTRE TO SAULSVILLE (32 KM) DORINGELOOF PICK 'N PAY BETWEEN ASTER AND PROTEA STREET, SONJA, R.JEAN, L.LENCHEN, LENCHEN SOUTH, R.SUID, CENTURION CENTRE BUS STATION, SUID, L.HENDRIK VERWOERD, R.OLD JOHANNESBURG ROAD (R101), L.VIKING, R.VINDHELLA, L.HUGO, BROADWAY EAST, FJORD, L.ANGVICK, ALARIC, L.STEPHANUS SCHOEMAN (M24), R.R55, LMAUNDE, R.MASOPHA SAULSVILLE TERMINUS.
    ROUTE 056
  ROUTE 056
56.1 SAULSVILLE VIA CENTURION TO MAKRO HIGHVELD (30KM)
SAULSVILLE TERMINUS, MASOPHA, L.MAUNDE, R.QUAGGA (R55),
L.STEPHANUS SCHOEMAN (M24), R.ALARIC, R.ANGVICK, R.FJORD,
BROADWAY EAST, HUGO R.VINDHELLA, L.VIKING, R.OLD
JOHANNESBURG ROAD (R101), L. HENDRIK VERWOERD, R.SOUTH,
CENTURION CENTRE BUS STATION, SOUTH, R.HEUWEL, L.JOHN
VORSTER, L.BLOUKRANS TO MAKRO HIGHVELD.
56.2 MAKRO HIGHVELD VIA CENTURION CENTRE TO SAULSVILLE
      (30KM)
  MAKRO HIGHVELD, BLOUKRANS, R.JOHN VORSTER (M25), R.LENCHEN NORTH, L.SOUTH, CENTURION CENTRE BUS STATION, SOUTH, L.HENDRIK VERWOERD, R.OLD JOHANNESBURG ROAD (101), L.VIKING, R.VINDHELLA, L.HUGO, BROADWAY EAST, FJORD, L.ANGVICK, ALARIC, L.STEPHANUS SCHOEMAN (M24), R.R55, L.MAUNDE, R.MASOPHA, SAULSVILLE TERMINUS.
SAULSVILLE VIA HENNOPSPARK AND CENTURION CENTRE TO MAKRO HIGHVELD (33KM)
SAULSVILLE TERMINUS, MASOPHA, L.MAUNDE, R.QUAGGA (R55),
L.STEPHANUS SCHOEMAN (M24), R.ALARIC, R.ANGVICK, R.FJORD,
BROADWAY EAST, HUGO, R.VINDHELLA, L.VIKING, R.OLD
JOHANNESBURG ROAD(R101), L.LENCHEN, L.JAKARANDA, R.EDISON
CRESCENT, R.JAKARANDA, GALWAY, R.HENDRIK VERWOERD, R.SOUTH,
CENTURION CENTRE BUS STATION, SOUTH, R.HEUWEL, L.JOHN
VORSTER, L.BLOUKRANS TO MARKRO HIGHVELD.
ROUTE 058
   56.3
SAULSVILLE TO HENNOPSPARK (27 KM)
SAULSVILLE TERMINUS, MASOPHA, L.MAUNDE, R.QUAGGA (R55),
L.STEPHANUS SCHOEMAN(M24), R.ALARIC, R.ANGVICK, R.FJORD,
BROADWAY EAST, HUGO, R.VINDHELLA, L.VIKING, R.OLD
```

```
JOHANNESBURG ROAD (R101), L.LENCHEN, L.JAKARANDA, R.EDISON CRECENT, R.JAKARANDA, GALWAY TO CORNER HENDRIK VERWOERD
DRIVE.
58.2
DRIVE.
58.2 HENNOPSPARK TO SAULSVILLE (27KM)
DEPART EDISON CRESCENT CORNER JAKARANDA, EDISON,
R.JAKARANDA, GALWAY, L.HENDRIK VERWOERD, R.OLD JOHANNESBURG
ROAD (R101), L.VINDHELLA, L.HUGO, BROADWAY EAST, FJORD,
L.ANGVICK, ALARIC, L.STEPHANUS SCHOEMAN (M24), R.R55,
L.MAUNDE, R.MASOPHA, SAULSVILLE TERMINUS.
 ROUTE 64
 64.1 SAULSVILLE TO SA MINT (31KM)
SAULSVILLE TERMINUS, MASOPHA, L.MAUNDE, R.QUAGGA (R55),
L.WIERDA ROAD (M10) R.OLD JOHANNESBURG ROAD (R101) S.A.
64.2 SA MINT TO SAULSVILLE (32KM)
S.A. MINT, OLD JOHANNESBURG ROAD (R101), VIKING,
R.VINDHELLA, L.HUGO, BROADWAY EAST, FJORD, L.ANGVICK,
ALARIC, L.STEPHANUS SCHOEMAN (M24), R.R55, L.MAUNDE,
R.MASOPHA, SAULSVILLE TERMINUS.
 MINT.
 ROUTE U65
065.1 SAULSVILLE TO MIDRAND (ROUTE DISTANCE=43KM,
SUBSIDISED DISTANCE=40KM)
SAULSVILLE TERMINUS, MASOPHA, L.MAUNDE, R.QUAGGA(R55),
L.WIERDA ROAD (M10) R.OLD JOHANNESBURG ROAD (R101) TO MIDRAND
TERMINUS, IMMEDIATELY NORTH OF ALLANDALE ROAD.
065.2 MIDRAND TO SAULSVILLE (ROUTE DISTANCE-43KM,
SUBSIDISED DISTANCE-40KM)
DEPART MIDRAND TERMINUS IN OLD JOHANNESBURG ROAD (R101).
 ROUTE 065
 DEPART MIDRAND TERMINUS IN OLD JOHANNESBURG ROAD (R101), IMMEDIATELY NORTH OF ALLANDALE ROAD, OLD JOHANNESBURG ROAD, L.WIERDA ROAD (M10), R.R55, QUAGGA, L.MAUNDE, R.MASOPHA TO SAULSVILLE TERMINUS.
  ROUTE 066
                               SAULSVILLE VIA CENTURION CENTRE TO UNITAS HOSPITAL
  66.1
(32KM)
(32KM)
SAULSVILLE TERMINUS, MASOPHA, L.MAUNDE, R.QUAGGA (R55),
L.STEPHANUS SCHOEMAN (M24), R, ALARIC, R.ANGVICK, R.FJORD,
BROADWAY EAST, HUGO, RVINDHELLA, L.VIKING, R.OLD
JOHANNESBURG ROAD (R101), L.HENDRIK VERWOERD, GERHARD,
STATION, L.CLIFTON TO UNITAS HOSPITAL CORNER CANTONMENT.
66.2 UNITAS HOSPITAL TO SAULSVILLE (31KM)
UNITAS HOSPITAL (CORNER CANTONMENT AND CLIFTON), CLIFTON,
R.STATION, GERHARD, HENDRIK VERWOERD, R.OLD JOHANNESBURG
ROAD (R101), L.VIKING, R.VINDHELLA, L.HUGO, BROADWAY EAST,
FJORD, L.ANGVICK, ALARIC, L.STEPHANUS SCHOEMAN (M24), R.R55,
L.MAUNDE, R.MASOPHA, SAULSVILLE TERMINUS.
ROUTE 068
68.1 SAULSVILLE VIA GATEWAY PARK TO THE REEDS (32KM)
  ROUTE 068
68.1 SAULSVILLE VIA GATEWAY PARK TO THE REEDS (32KM)
SAULSVILLE TERMINUS, MASOPHA, L.MAUNDE, R.QUAGGA (R55),
L.WIERDA ROAD (M10), R.OLD JOHANNESBURG ROAD (R101), GATEWA
PARK BUS STOP AT SAREL BAARD STREET, OLD JOHANNESBURG ROAD
(R101), R.UITSIG, L.MARABOE, R.HOFSANGER, R.KESTREL,
L.PANORAMA CENTRE CORNER WILSON STREET.
68.2 THE REEDS VIA GATEWAY PARK AND HENNOPSPARK TO
                                                                                                                                                                                                                                                                           GATEWAY
SAULSVIOLLE (32KM)
DEPART PANORAMA CENTRE CORNER PANORAMA AND WILSON STREET,
PANORAMA, R.KESTREL, L.HOFSANGER, L.MARABOE, R.UITSIG, L.OLD
JOHANNESBURG ROAD (R101), GATEWAY PARK BUS STOP AT SAREL
BAARD STREET, OLD JOHANNESBURG ROAD (R101), R.LENCHEN,
L.JAKARANDA, R.EDISON CRESCENT, R.JAKARANDA, GALWAY,
L.HENDRIK VERWOERD, R.OLD JOHANNESBURG ROAD (R101),
L.VIKING, R.VINDHELLA, L.HUGO, BROADWAY EAST, FJORD,
L.ANGVICK, ALARIC, L.STEPHANUS SCHOEMAN (M24), R.R55,
L.MAUNDE, R.MASOPHA, SAULSVILLE TERMINUS.
ROUTE 070
70.1 ATTERIDGEVILLE WEST TO SAULSVILLE TERMINUS (4KM)
ATTERIDGEVILLE WEST EXT 6, MAUNDE STREET EXT, L.MASOPHA
STREET TO SAULSVILLE TERMINUS.
70.2 SAULSVILLE TERMINUS TO ATTERIDGEVILLE WEST (4KM)
SAULSVILLE TERMINUS, MASOPHA STREET, R.MAUNDE STREET EXT,
R.ATTERIDGEVILLE EXT 6.
70.3 SAULSVILLE CEMETERY TO ATTERIDGEVILLE WEST (3KM)
SAULSVILLE CEMETARY CORNER MAUNDE AND MASOPHA, MAUNDE STREET
EXT, R.ATTERIDGEVILLE EXT 6.
ROUTE 080
80.1 SEEISO STR VIA SAULSVILLE STATION AND MILCOL TO 1
                                SEEISO STR VIA SAULSVILLE STATION AND MILCOL TO 1
    80.1
  MILITARY HOSPITAL (17KM)
DEPART SEEISO STREET CORNER TEMBA STREET, MAREKA, L.HLAHLA,
R.RAMAKGOPA, R.SEKHU, R.MARIVATE, L.MASOPHA, SAULSVILLE
```

TERMINUS, MASOPHA, L.MAUNDE, R.QUAGGA (R55), L.PIERRE VAN RYNEVELD, TOBIAS SMUTS, L.HENDRÎK ALBERTS, R.HENDRÎK POTGIETER, L.VOORTREKKER TO 1 MILITARY HOSPITAL. (16KM) DEPART 1 MILITARY HOSPITAL, VOORTREKKER, R.HENDRIK POTGIETER, L.HENDRIK ALBERTS, R.TOBIAS SMUTS, PIERRE VAN RYNEVELD, R.QUAGGA (R55), L,MAUNDE, R.MASOPHA, SAULSVILLI TERMINUS, MASOPHA, R.MARIVATE TO SAULSVILLE STATION. SAULSVILLE TERMINUS, ROUTE 083 ROUTE 083
83.1 SAULSVILLE STATION VIA OLD MILITARY HOSPITAL TO N.TVL HQ(15KM) SAULSVILLE STATION, MARIVATE, L.MASOPHA, SAULSVILLE TERMINUS, MASOPHA, L.MAUNDE, R.QUAGGA(R55), L.PIERRE VAN RYNEVELD, TOBIAS SMUTS, R.HENDRIK ALBERTS, L.ANDDRIES PRETORIUS, R.FREDERIK ERNST, R.STEPHANUS SHCOEMAN (M24), L.NORTHERN TVL HQ ACCESS ROAD.
83.2 N.TVL HQ VIA SWARTKOP TO SEEISO STREET (13KM) NORTHERN TVL HQ ACCESS ROAD, L.STEPHANUS SCHOEMAN (M24), R55, QUAGGA, L.MAUNDE, R.MASOPHA, SAULSVILLE TERMINUS, L.MASOPHA, L.RAMAKGOPA, L.HLAHLA, MAREKA, SEEIDO STREET TO TERMINUS NEAR TEMBA STREET. TERMINUS NEAR TEMBA STREET.

ROUTE 084
84.1 SAULSVILLE STATION TO WATERKLOOF AIRFORCE BASE (24KM)
SAULSVILLE STATION, MARIVATE, L.MASOPHA, SAULSVILLE
TERMINUS, MASOPHA, L.MAUNDE, R.QUAGGA (R55), L.PIERRE VAN
RYNEVELD, TOBIAS SMUTS, R.HENDRIK ALBERTS, L.ANDRIES
PRETORIUS, R. VAN RIEBEECK, L.PAUL KRUGER, SNAKE VALLEY
(M24), L.UNNAMED ROAD VIA SA ARMY ENGINEER AND TEK BASE,
R.SELBORNE, L.TRICHARDT, R.KRUGER, L.FITZPATRICK TO CORNER SMUTS. SMUTS.
84.2 WATERKLOOF AIRFORSE BASE TO SAULSVILLE STATION (24KM)
DEPART FITZPATRICK CORNER SMUTS, FITZPATRICK, R.KRUGER,
LTRICHARDT, R.SELBORNE, L.UNNAMED ROAD VIA TEK BASE AND SA
ARMY ENGINEER, R.M24, PAUL KRUGER, R.VAN RIEBEECK, L.ANDRIES
PRETORIUS, R.HENDRIK ALBERTS, L.TOBIAS SMUTS, PIERRE VAN
RYNEVELD, R.QUAGGA (R55), L.MAUNDE, R.MASOPHA, SAULSVILLE
TERMINUS, MASOPHA, R.MARIVATE TO SAULSVILLE STATION.
POUTE 085 ROUTE 085 ROUTE 085
85.1 SAULSVILLE STATION TO SWARTKOP AIRFORCE BASE (17KM)
SAULSVILLE STATION, MARIVATE, L.MASOPHA, SAULSVILLE
TERMINUS, MASOPHA, L.MAUNDE, R.R55 (QUAGGA), L.PIERRE VAN
RYNEVELD, TOBIAS SMUTS, R.HENDRIK ALBERTS, L.ANDRIES
PRETORIUS, R.VAN RIEBEECK, L.PAUL KRUGER, R.OLD JOHANNESBURG
ROAD (R101) TO SWARTKOP AIRFORCE BASE.
85.2 SWARKOP AIRFORCE BASE TO SAULSVILLE STATION (17KM)
SWARTKOP AIRFORCE BASE, OLD JOHANNESBURG ROAD (R101), L.PAUL
KRUGER, R.VAN RIEBEECK, L.ANDRIES PRETORIUS, R.HENDRIK
ALBERTS, L.TOBIAS SMUTS, PIERRE VAN RYNEVELD, R.R55
(QUAGGA), L.MAUNDE, R.MASOPHA, SAULSVILLE TERMINUS, MASOPHA,
R.MARIVATE TO SAULSVILLE STATION.
ROUTE 086 ROUTE 086
86.1 SEEISO STREET TO SWARTKOP AIRFORCE BASE (16KM)
SEEISO STREET (NEAR TEMBA), MAREKA, L.HLAHLA, R.RAMAKGOPA,
L.SEKHU, L.MAUNDE, R.R55 (QUAGGA), L.PIERRE VAN RYNEVELD,
TOBIAS SMUTS, R.HENDRIK ALBERTS, L.ANDRIES PRETORIUS, R.VAN
RIEBEECK, L.PAUL KRUGER, R.OLD JOHANNESBURG ROAD (R101) TO
SWARTKOP AIRFORCE BASE.
86.2 SNAKE VALLEY TO SEEISO STREET (18KM)
SWARTKOP AIRFORCE BASE [EASTERN ON M24 JUST NORTH OF M1
INTERSECTION), M24, PAUL KRUGER, R.VAN RIEBEECK, L.ANDRIES
PRETORIUS, R.HENDRICK ALBERTS, L.TOBIAS SMUTS, PIERRE VAN
RYNEVELD, R.R55 (QUAGGA), L.MAUNDE, R.MASOPHA, SAULSVILLE
TERMINUS, L.MASOPHA, LRAMAKGOPA, L.HLAHLA, R.MAREKA, SEEISO
STREET TO TERMINUS NEAR TEMBA STREET.
ROUTE 087 ROUTE 086 ROUTE 087 SAULSVILLE STATION VIA OLD MILITARY HOSPITAL TO VOORTREKKERHOOGTE (15KM)
SAULSVILLE STATION VIA OLD MILITARY HOSPITAL TO
VOORTREKKERHOOGTE (15KM)
SAULSVILLE STATION, MARIVATE, L.MASOPHA, SAULSVILLE
TERMINUS, MASOPHA, L.MAUNDE, R.QUAGGA(R55), L.PIERRE VAN
RYNEVELD, TOBIAS SMUTS, R.HENDRIK ALBERTS, L.ANDRIES
PRETORIUS, R.FREDERICK ERNEST, L.STEPHANUS SCHOEMAN, L.VI
RIEBEECK, R.PAUL KRUGER TO VOORTREKKERHOOGTE TERMINUS.
87.2 VOORTREKKERHOOGTE VIA OLD MILL HOS TO SAULSVILLE STN(15KM) FROM VOORTREKKERHOOGTE TERMINUS, PAUL KRUGER, L.VAN
RIEBEECK, R.STEPHANUS SCHOEMAN, R.FREDRIK ERNEST, L.ANDRIES
PRETORIUS, R.HENDRIK ALBERTS, L.TOBIAS SMUTS, PIERRE VAN
RYNDEVELD, R.QUAGGA (R55), L.MAUNDE, R.MASOPHA, SAULSVILLE

TERMINUS, MASOPHA, R.MARIVATE TO SAULSVILLE STATION. ROUTE 089 89.1 (13KM) SAULSVILLE VIA JAN KEMP HEUWEL TO VOORTREKKERHOOGTE SAULSVILLE TERMINUS, MASOPHA, L.MAUNDE, R.QUAGGA (R55), L.PIERRE VAN RYNEVELD, TOBIAS SMUTS, R.HENDRIK ALBERTS, L.ANDRIES PRETORIUS, JOHANNES KOCK TO TERMINUS NEAR VOORTREKKERHOOGTE H.SCHOOL. VOORTREKKERHOOGTE VIA JAN KEMP HEUWEL TO SAULSVILLE 89.2 (13KM) FROM TERMINUS NEAR VOORTREKKER H.SCHOOL, JOHANNES KOCK, ANDRIES PRETORIUS, R.HENDRIK ALBERTS, L.TOBIAS SMUTS, PIERRE VAN RYNEVELD, R.QUAGGA (R55), L.MAUNDE, R.MASOPHA, SAULSVILLE TERMINUS. SAULSVILLE TERMINUS.

ROUTE 091
91.1 SAULSVILLE TO MENLYN (29KM)
SAULSVILLE TERMINUS, MASOPHA, L.MAUNDE, L.QUAGGA, R.STAAL,
L.INDUSTRIAL, R.ROGER DYASON, EEUFEES, L.CHRISTINA DE WIT,
GEORGE STORRAR, MIDDEL, DUNCAN, R.LYNNWOOD, R.ATTERBURY,
R.LOIS, L.MENLYN ROAD TO TERMINUS NEAR LOUIS BOTHA ROAD.
91.2 MENLYN TO SAULSVILLE (29KM)
MENLYN ROAD (NEAR LOUIS BOTHA ROAD), MENLYN ROAD, R.LOIS,
L.ATTERBURY, L.LYNNWOOD, L.DUNCAN, MIDDEL, GEORGE STORRAR,
CHRISTINA DE WIT, R.EEUFEES, ROGER DYASON, L.INDUSTRIAL,
R.STAAL, L.QUAGGA, R.MAUNDE, R.MASOPHA SAULSVILLE TERMINUS.
ORGANISED PARTIES:
PERSONS WHO EMANATE FROM ATTERIDGEVILLE, AND WHO HAVE
ORGANISED THEMSELVES IN A GROUP, FROM POINTS WITHIN THE
MUNICIPAL AREA OF ATTERIDGEVILLE TO POINTS WITHIN THE
REPUBLIC OF SOUTH AFRICA AND RETURN TO THE ORIGINAL POINT OF
EMBARKATION. SUBJECT TO THE SPECIFIC CONDITION THAT SUCH
TRANSPORTION SHALL ONLY BE UNDERTAKEN WHERE SUCH PERSONS
UNDERTAKE THE FORWARD AND
RETURN JOURNEY AS A GROUP AND WITH THE COMMON OBJECTIVE TO
ATTEND ONE OR MORE OF THE FOLLOWING OCCURANCES: A WEDDING,
A FUNERAL, A RELIGIOUS GATHERING, A SPORTING EVENT, EITHER
AS PARTICIPANTS OR SPECTATORS, A PICNIC OR ANY SIMILAR FORM
OF AMUSEMENT.
PERMITS VALID FROM 15 JULY 1999 TO 30 MARCH 2000 OR THE OF AMUSEMENT.
PERMITS VALID FROM 15 JULY 1999 TO 30 MARCH 2000 OR THE
DURATION OF CONTRACTS D28/96, D29/96 AND D30/96 WHICHEVER IS
THE EALIEST DATE
SCHEDULE AND TIME-TABLE ATTACHED AS ANNEXURE 'D'
SUBJECT TO THE CONDITIONS THAT: A) NO STANDING PASSENGERS
MAY BE CONVEYED; B) PASSENGER LIABILITY INSURANCE OF NOT LESS THAN R20 MILLION PER BUS, PER INCIDENT MUST BE MAINTAINED, PROOF OF WHICH MUST BE AVAILABLE ON EACH BUS COVERED AT ALL TIMES.

OP.8254631. (2) K P SEKATI TRANSPORT ID NO 200304810123. (3) DISTRICT: PRETORIA. POSTAL ADDRESS: 194 SOKOR STREET, SILVERTON, PRETORIA, 0127 C/O T MAAKE CONSULTANT PO BOX 38, ATTERIDGEVILLE, 0008. (4) NEW APPLICATION. (5) 1 X 22 PASSENGERS. (6) THE CONVEYANCE OF ORGANISED PARTIES. (7) AUTHORITY:
THE CONVEYANCE OF PASSENGERS IN AN AIR-CONDITIONED VEHICLE. FROM POINTS WITHIN GAUTENG PROVINCE TO POINTS WITHIN THE BOUNDARIES OF THE REPUBLIC OF SOUTH AFRICA AND RETURN. SUBJECT TO THE CONDITIONS THAT:
NO REPETITIVE DAILY SCHEDULED SERVICES TO BE ALLOWED, THE GROUP BE PICKED UP, CONVEYED AND DISEMBARK AS A SINGLE GROUP, THAT INDIVIDUALS MAY NOT BE TRANSPORTED AND THAT THE SOLE COMMON GOAL OF THE GROUP BE TO ATTEND ONE OF THE FOLLOWING EVENTS:
1.MARRIAGE CEREMONY;
2.A FUNERAL;
3.A RELIGIOUS GATHERING;
4.A SPORT EVENT AS SUPPORTERS OR PARTICIPNTS;
PRE-PAIDAND PRE-ARRANGED PASSENGER LIABILITY INSURANCE OF AT LEAST R 5 MILLION (COMBI) AND R15 MILLION FOR BUSES AND SHALL BE MAINTEAINED PROOF

OP.8254702. (2) MATHIBA SJ ID NO 6209260832085. (3) DISTRICT: PRETORIA. POSTAL ADDRESS: 4623 BLOCK B, MABOPANE, PRETORIA, 0190 C/O BEN SIBANYONI 1028 BLOCK 'F', SOSHANGUVE. (4) NEW APPLICATION. (5) 1 x 23 PASSENGERS. (6) THE CONVEYANCE OF ORGANISED PARTIES. (7) AUTHORITY: THE CONVEYANCE OF PASSENGERS IN AN AIR-CONDITIONED VEHICLE. FROM POINTS WITHIN GAUTENG PROVINCE TO POINTS WITHIN THE BOUNDARIES OF THE REPUBLIC OF SOUTH AFRICA AND RETURN. SUBJECT TO THE CONDITIONS THAT: NO REPETITIVE DAILY SCHEDULED SERVICES TO BE ALLOWED, THE GROUP BE PICKED UP, CONVEYED AND DISEMBARK AS A SINGLE GROUP, THAT INDIVIDUALS MAY NOT BE TRANSPORTED AND THAT THE SOLE COMMON GOAL OF THE GROUP BE TO ATTEND ONE OF

THE FOLLOWING EVENTS:

1.MARRIAGE CEREMONY;
2.A FUNERAL;
3.A RELIGIOUS GATHERING;
4.A SPORT EVENT AS SUPPORTERS OR PARTICIPATS;
PRE-PAIDAND PRE-ARRANGED PASSENGER LIABILITY INSURANCE OF AT LEAST R 5
MILLION(COMBI) AND R15 MILLION FOR BUSES AND SHALL BE MAINTEAINED PROOF

OP.8254704. (2) MILLS DGS ID NO 6704125510082. (3) DISTRICT: PRETORIA. POSTAL ADDRESS: P.O BOX 72698, LYNNWOODRIDGE, 0040 C/O M J MOAGI P O BOX 54636, WIERDA PARK, CENTURION, 0149. (4) NEW APPLICATION. (5) 1 X 4 PASSENGERS. (6) THE CONVEYANCE OF TOURISTS. (7) AUTHORITY: FROM WITHIN THE BOUNDARIES OF GAUTENG TO ANY PLACE OF INTEREST WITHIN THE BOUNDARIES OF REPUBLIC OF SOUTH AFRICA, AND TO THE JOHANNESBURG INTERNATIONAL AIRPORT ON PRE-ARRANGED TRIPS. THE CONVEYANCE AUTHORISED AS SPECIFIED ABOVE, SHALL BE SUBJECT TO THE FOLLOWING CONDITIONS: (I) NO REPETATIVE DAILY SCHEDULED SERVICES OPERATED IN ACCORDANCE WITH A TIME TABLE WILL BE UNDERTAKEN BY THE HOLDER OF THIS PERMIT IN TERMS OF THIS AUTHORITY FROM ANY POINT REFERRED TO IN THE SAID AUTHORITY FROM ANY POINT REFERRED TO THERIN. (II) THE TOURISTS TRAVEL IN A GROUP AND THAT ALL TOURISTS COMPRISING SUCH A GROUP SHALL EMBARK AND DISEMBARK AS A GROUP AT THE SAME POINT NOTWITHSTANDING THE FACT THAT THE POINT OF EMBARKATION MAY DIFFER FROM THE DIFFER FROM THE POINT OF DISEMBARKATION.
(III) WHEN TOURISTS ARE BEING CONVEYED.
(A) THE DRIVER OF THE VEHICLE MUST BE IN POSSESSION OF A PUBLIC DRIVER'S

(A) THE DRIVER OF THE VEHICLE MUST BE IN POSSESSION OF A PUBLIC DRIVER'S PERMIT;
(B) AND THE DRIVER OF TH VEHICLE TO WHICH THIS PERMIT RELATES OR ANY OTHER PERSON ACCOMPANYING THE TOURISTS, FURNISHES SUCH TOURISTS WITH INFORMATION OR COMMENTS WITH REGARD TO ANY MATTER, SUCH DRIVER OR SUCH OTHER PERSON MUST BE REGISTERED AS A TOURIST GUIDE FOR THE RELEVANT GEOGRAPHICAL AREA IN WHICH THE CONVEYANCE TAKES PLACE OR BE REGISTERED AS A SPECIALIST TOURIST GUIDE APPROPRIATE TO THAT AREA OR RELEVANT MATTER: AND
(C) THE PASSENGERS MUST BE PROTECTED BY VALID PASSENGER LIABILITY INSURANCE COVER

THE CONDITIONS CONTAINED HEREIN SHALL BE SUBJECT TO REVIEW AT ANY TIME.

OP.8254717. (2) INSPIRATION CHAUFFER DRIVE ICD ID NO 200208997423. (3) DISTRICT: PRETORIA. POSTAL ADDRESS: P.O BOX 72698, LYNWOODRIDGE, PRETORIA, 0040 C/O M J MOAGI P O BOX 54636, WIERDA PARK, CENTURION, 0149. (4) NEW APPLICATION. (5) 1 X 8 PASSENGERS. (6) THE CONVEYANCE OF TOURISTS. (7) AUTHORITY: FROM WITHIN THE BOUNDARIES OF GAUTENG TO ANY PLACE OF INTEREST WITHIN THE BOUNDARIES OF REPUBLIC OF SOUTH AFRICA, AND TO THE JOHANNESBURG INTERNATIONAL AIRPORT ON PRE-ARRANGED TRIPS. THE CONVEYANCE AUTHORISED AS SPECIFIED ABOVE, SHALL BE SUBJECT TO THE FOLLOWING CONDITIONS: (1) NO REPETATIVE DAILY SCHEDULED SERVICES OPERATED IN ACCORDANCE WITH A TIME TABLE WILL BE UNDERTAKEN BY THE HOLDER OF THIS PERMIT IN TERMS OF THIS AUTHORITY FROM ANY POINT REFERRED TO THE SAUD AUTHORITY FROM ANY POINT REFERRED TO THERIN. (II) THE TOURISTS TRAVEL IN A GROUP AND THAT ALL TOURISTS COMPRISING SUCH A GROUP SHALL EMBARK AND DISEMBARK AS A GROUP AT THE SAME POINT NOTWITHSTANDING THE FACT THAT THE POINT OF EMBARKATION MAY DIFFER FROM THE DIFFER FROM THE

POINT OF DISEMBARKATION.
(III) WHEN TOURISTS ARE BEING CONVEYED.
(A) THE DRIVER OF THE VEHICLE MUST BE IN POSSESSION OF A PUBLIC DRIVER'S PERMIT;

PERMIT;
(B) AND THE DRIVER OF TH VEHICLE TO WHICH THIS PERMIT RELATES OR ANY OTHER PERSON ACCOMPANYING THE TOURISTS, FURNISHES SUCH TOURISTS WITH INFORMATION OR COMMENTS WITH REGARD TO ANY MATTER, SUCH DRIVER OR SUCH OTHER PERSON MUST BE REGISTERED AS A TOURIST GUIDE FOR THE RELEVANT GEOGRAPHICAL AREA IN WHICH THE CONVEYANCE TAKES PLACE OR BE REGISTERED AS A SPECIALIST TOURIST GUIDE APPROPRIATE TO THAT AREA OR RELEVANT MATTER: AND
(C) THE PASSENGERS MUST BE PROTECTED BY VALID PASSENGER LIABILITY INSURANCE IN

COVER

THE CONDITIONS CONTAINED HEREIN SHALL BE SUBJECT TO REVIEW AT ANY TIME.

OP.8254889. (2) WATERBERG TRANSFERS ID NO 200400753123. (3) DISTRICT: PRETORIA. POSTAL ADDRESS: PO BOX 1126, JHB INTERNATIONAL AIPORT, JOHANNESBURG, 1627. (4) NEW APPLICATION. (5) 5 X 8 PASSENGERS. (6) THE CONVEYANCE OF TOURISTS. (7) AUTHORITY: FROM WITHIN THE BOUNDARIES OF GAUTENG TO ANY PLACE OF INTEREST WITHIN THE BOUNDARIES OF REPUBLIC OF SOUTH AFRICA, AND TO THE JOHANNESBURG INTERNATIONAL AIRPORT ON PRE-ARRANGED TRIPS. THE CONVEYANCE AUTHORISED AS SPECIFIED ABOVE, SHALL BE SUBJECT TO THE FOLLOWING CONDITIONS: (1) NO REPETATIVE DAILY SCHEDULED SERVICES OPERATED IN ACCORDANCE WITH A TIME TABLE WILL BE UNDERTAKEN BY THE HOLDER OF THIS PERMIT IN TERMS OF THIS AUTHORITY FROM ANY POINT

REFERRED TO THERIN. (II) THE TOURISTS TRAVEL IN A GROUP AND THAT ALL TOURISTS COMPRISING SUCH A GROUP SHALL EMBARK AND DISEMBARK AS A GROUP AT THE SAME POINT NOTWITHSTANDING THE FACT THAT THE POINT OF EMBARKATION MAY DIFFER FROM THE

POINT OF DISEMBARKATION.
(III) WHEN TOURISTS ARE BEING CONVEYED.
(A) THE DRIVER OF THE VEHICLE MUST BE IN POSSESSION OF A PUBLIC DRIVER'S PERMIT;

PERMIT;
(B) AND THE DRIVER OF TH VEHICLE TO WHICH THIS PERMIT RELATES OR ANY OTHER PERSON ACCOMPANYING THE TOURISTS, FURNISHES SUCH TOURISTS WITH INFORMATION OR COMMENTS WITH REGARD TO ANY MATTER, SUCH DRIVER OR SUCH OTHER PERSON MUST BE REGISTERED AS A TOURIST GUIDE FOR THE RELEVANT GEOGRAPHICAL AREA IN WHICH THE CONVEYANCE TAKES PLACE OR BE REGISTERED AS A SPECIALIST TOURIST GUIDE APPROPRIATE TO THAT AREA OR RELEVANT MATTER: AND
(C) THE PASSENGERS MUST BE PROTECTED BY VALID PASSENGER LIABILITY INSURANCE COVERN

COVER

THE CONDITIONS CONTAINED HEREIN SHALL BE SUBJECT TO REVIEW AT ANY TIME.

- from/van: 2004/08/23 to/tot: 2004/08/23 from/van: G186 to/tot: G186
- OP.8254262. (2) SEKHAOLELA SJ ID NO 6802095506088. POSTAL ADDRESS: 516 CHURCH STREET, PRETORIA WEST, PRETORIA WEST, 0001. (4) TRANSFER OF PERMIT, PERMIT NO. 27006/0 FROM MUTULENI MS (14 X PASSENGERS, DISTRICT: PRETORIA). (7) AUTHORITY AS IN LAST MENTIONED PERMIT(S).
- OP.8254536. (2) NKOANA RA ID NO 6108265573084. POSTAL ADDRESS: 29634 TSHWENE STREET, VISTA VIEW, MAMELODI EAST, 0122. (4) TRANSFER OF PERMIT, PERMIT NO. 16953/0 FROM SEBATA SL (9 X PASSENGERS, DISTRICT: WONDERBOOM). (7) AUTHORITY AS IN LAST MENTIONED PERMIT(S).
- OP.8254554. (2) MATHIBELA SR ID NO 7006140964081. POSTAL ADDRESS: 293 BLOCK P, SOSHANGUVE, 0152. (4) TRANSFER OF PERMIT, PERMIT NO. 53630/0 FROM SHAKWANE DV (15 X PASSENGERS, DISTRICT: WONDERBOOM). (7) AUTHORITY AS IN LAST MENTIONED PERMIT(S).
- OP.8254993. (2) MAHLANGUS TAXIS NJ ID NO 6701017505089. POSTAL ADDRESS: 1742 BLOCK P, SOSHANGUVE, 0152. (4) TRANSFER OF PERMIT , PERMIT NO. 37163/1 FROM CHAUKE TM (14 X PASSENGERS, DISTRICT: WONDERBOOM). (7) AUTHORITY AS IN LAST MENTIONED PERMIT(S).
- OP.8255009. (2) NKUNA J ID NO 6508145554081. POSTAL ADDRESS: 27369 EXT 5, MAMELODI EAST, MAMELODI EAST, 0122. (4) TRANSFER OF PERMIT, PERMIT NO. 13802/0 FROM NDULI S (9 X PASSENGERS, DISTRICT: WONDERBOOM). (7) AUTHORITY AS IN LAST MENTIONED PERMIT(S).
- OP.8255144. (2) ERASMUS TL ID NO 5505110219089. POSTAL ADDRESS: 15929 MAMELODI EAST, P.O RETHABILE, MAMELODI, 0122. (4) TRANSFER OF PERMIT, PERMIT NO. 51038/0 FROM MAHLANGU MS (14 X PASSENGERS, DISTRICT: WONDERBOOM). (7) AUTHORITY AS IN LAST MENTIONED PERMIT(S).
- OP.8255149. (2) RAMOROLA R ID NO 6207025981080. POSTAL ADDRESS: 1445 BLOCK U, MABOPANE, 0190. (4) TRANSFER OF PERMIT , PERMIT NO. 12407/0 FROM MATENTSHI CL (15 X PASSENGERS, DISTRICT: WONDERBOOM). (7) AUTHORITY AS IN LAST MENTIONED PERMIT(S).
- OP.8255154. (2) MAHLANGU WS ID NO 5906105578085. POSTAL ADDRESS: 2738 BLOCK J, MAMELODI WEST, MAMELODI, 0122. (4) TRANSFER OF PERMIT, PERMIT NO. 36756/0 FROM SIBIYA PE (15 X PASSENGERS, DISTRICT: XALANGA). (7) AUTHORITY AS IN LAST MENTIONED PERMIT(S).
- OP.8255163. (2) TUTU N ID NO 5804035864081. POSTAL ADDRESS: P.O. BOX 43689, THERESA PARK, 0155. (4) TRANSFER OF PERMIT, PERMIT NO. 12046/0 FROM CHILOANE SE (12 X PASSENGERS, DISTRICT: WONDERBOOM). (7) AUTHORITY AS IN LAST MENTIONED PERMIT(S).
- OP.8255175. (2) MALEPE CJ ID NO 7211085373088. POSTAL ADDRESS: P.O BOX 290, BRONKHORSPRUIT, BRONKHORSPRUIT, 1020. (4) TRANSFER OF PERMIT, PERMIT NO. 12184/1 FROM PHAHLANE AA (10 X PASSENGERS, DISTRICT: BRONKHORSTSPRUIT). (7) AUTHORITY AS IN LAST MENTIONED PERMIT(S).
- OP.8255215. (2) MAHLANGU MW ID NO 7809135324082. POSTAL ADDRESS: 1174 SECTION D, MAMELODI WEST, 0122. (4) TRANSFER OF PERMIT, PERMIT NO. 24907/2 FROM MAHLANGU M S (14 X PASSENGERS, DISTRICT: WONDERBOOM). (7) AUTHORITY AS IN LAST MENTIONED PERMIT(S).
- OP.8255217. (2) KEKANA MA ID NO 5708315522089. POSTAL ADDRESS: 328 MAHUBE VALLEY, MAMELODI EAST, 0122. (4) TRANSFER OF PERMIT, PERMIT NO. 1926/1 FROM RAMAGOSHI ES (15 X PASSENGERS, DISTRICT: WONDERBOOM). (7) AUTHORITY AS IN LAST MENTIONED PERMIT(S).
- OP.8255218. (2) MATSHERENG LJ ID NO 7805105226083. POSTAL ADDRESS: 2 IBIF STREET, CHANTEL, ROSSLYN, 0208. (4) TRANSFER OF PERMIT, PERMIT NO 6009630/0 FROM MOAGI P.M (9 X PASSENGERS, DISTRICT: ODI I). (7) AUTHORITY AS IN LAST MENTIONED PERMIT(S).
- OP.8255219. (2) MASINA JVM ID NO 6407060379089. POSTAL ADDRESS: 5482 BLOCK Q, MAMELODI WEST, 0122. (4) TRANSFER OF PERMIT, PERMIT NO. 19420/3 FROM MASINA MG (15 X PASSENGERS, DISTRICT: WONDERBOOM). (7) AUTHORITY AS IN LAST MENTIONED PERMIT(S).
- OP.8255223. (2) MAHLANGU RM ID NO 7207145535088. POSTAL ADDRESS: 157 3RD STREET, MARABASTAD, BELLEOMBRE, 0183. (4) TRANSFER OF PERMIT, PERMIT NO. 49151/0 FROM NYABANGA MD (15 X PASSENGERS, DISTRICT: XALANGA). (7) AUTHORITY AS IN LAST MENTIONED PERMIT(S).
- OP.8255224. (2) MNGUNI SW ID NO 2905315125086. POSTAL ADDRESS: 110 ISIZIBA SECTION, TEMBISA, 1628. (4) TRANSFER OF PERMIT, PERMIT NO.

6009209/0 FROM SKHOSANA TJ (15 X PASSENGERS, DISTRICT: PRETORIA). (7) AUTHORITY AS IN LAST MENTIONED PERMIT(S).

OP.8255225. (2) MABUNDA JM ID NO 7004045504086. POSTAL ADDRESS: 12943 MALODI EAST, MAMELODI, 0122. (4) TRANSFER OF PERMIT, PERMIT NO. 199708/0 FROM MNISI SA (4 X PASSENGERS, DISTRICT: PRETORIA). (7) AUTHORITY AS IN LAST MENTIONED PERMIT(S).

OP.8255227. (2) LEFAKGOMO KJ ID NO 5212035516083. POSTAL ADDRESS: 1145 BLOCK BB, SOSHANGUVE, PRETORIA, 0152. (4) TRANSFER OF PERMIT, PERMIT NO. 15497/1 FROM MATHABATHE MS (15 X PASSENGERS, DISTRICT: WONDERBOOM). (7) AUTHORITY AS IN LAST MENTIONED PERMIT(S).

OP.8255228. (2) MAJOKO BM ID NO 4810145581086. POSTAL ADDRESS: 1400 BLOCK HH, SOSHANGUVE, PRETORIA, 0152. (4) TRANSFER OF PERMIT, PERMIT NO. 46832/0 FROM MAGORO P (15 X PASSENGERS, DISTRICT: XALANGA). (7) AUTHORITY AS IN LAST MENTIONED PERMIT(S).

OP.8255229. (2) LETEBELE MP ID NO 6710165594084. POSTAL ADDRESS: 6230 BLOCK S, MABOPANE, 0190. (4) TRANSFER OF PERMIT, PERMIT NO. 18497/0 FROM MATENTSHI CL (15 X PASSENGERS, DISTRICT: WONDERBOOM). (7) AUTHORITY AS IN LAST MENTIONED PERMIT(S).

OP.8255236. (2) SHIWARA S ID NO 6509085875080. POSTAL ADDRESS: NO 338 LUTTIG STREET, PRETORIA WEST, PRETORIA WEST, 0001. (4) TRANSFER OF PERMIT PERMIT NO. 52752/0 FROM MNGUNI MJ (14 X PASSENGERS, DISTRICT: XALANGA). (7) AUTHORITY AS IN LAST MENTIONED PERMIT(S).

OP.8255237. (2) MAWELA MD ID NO 5508315686086. POSTAL ADDRESS: P.O BOX 764, OLIFANTSFONTEIN, 1665. (4) TRANSFER OF PERMIT, PERMIT NO. 190607/1 FROM SETOABA J (15 X PASSENGERS, DISTRICT: PRETORIA). (7) AUTHORITY AS IN LAST MENTIONED PERMIT(S).

OP.8255241. (2) NSIBANDE PPD ID NO 7406165479082. POSTAL ADDRESS: 1174 BLOCK GG, SOSHANGUVE, 0152. (4) TRANSFER OF PERMIT, PERMIT NO. 176917/2 FROM MATLOA ME (15 X PASSENGERS, DISTRICT: WONDERBOOM). (7) AUTHORITY AS IN LAST MENTIONED PERMIT(S).

OP.8255242. (2) MOTHA MM ID NO 6810015918085. POSTAL ADDRESS: 34117 MOHLWARE STR, EXTENTION 6, MAMELODI EAST, 0127. (4) TRANSFER OF PERMIT , PERMIT NO. 187372/1 FROM NDHLOVU NI (10 X PASSENGERS, DISTRICT: WONDERBOOM). (7) AUTHORITY AS IN LAST MENTIONED PERMIT(S).

OP.8255400. (2) MANGWATO MP ID NO 4707315263083. (3) DISTRICT: WONDERBOOM. POSTAL ADDRESS: 1989 MAMELODI GARDENS, PRETORIA, 0122. (4) CHANGE OF PARTICULARS, PERMIT NO. 24104/1 FROM MANGWATO MP (15 X PASSENGERS, DISTRICT: WONDERBOOM). (5) 1 X 15 PASSENGERS. (6) THE CONVEYANCE OF TAXI PASSENGERS. (7) AUTHORITY:

Permit No. 24104/1
EXISTING AUTHORITY.

EXISTING AUTHORITY:

EXISTING AUTHORITY:
FROM DENNEBOOM RAILWAY STATION SITUATED IN MAMELODI DISTRICT WONDEBOOM VIA
CULLINAN KWAGGAFONTEIN DENNILTON GROBLERSDAL, NEBO, ST RITAS HOSPITAL, JAN
FURSE MEMORIAL HOSPITAL TO SCHOENORD 209 DISTRICT LYDENBURG, AND TO RETURAN
TO DENNEBOOM RAILWAY STATION, SITUATED IN MAMELODI DISTRICT WONDERBOOM VIA
THE SAME ROUTE IN REVERSE, ON CONDITION NO PASSENGERS ARE PICKED UP BETWEEN
POINTS OF DEPARTURE AND DESTINATION IN EITHER DIRECTION.

PROPOSED ROUTE: FROM MAMELODI TAXI RANK IN MAMELODI STATION TO PRETORIA TAXI RANK AND

OP.8255401. (2) MTHIMUNYE AL ID NO 6810025529088. POSTAL ADDRESS: P O BOX 773, WINGATE PARK, 0158. (4) TRANSFER OF PERMIT, PERMIT NO. 12724/3 FROM MASILELA SG (14 X PASSENGERS, DISTRICT: WONDERBOOM). (7) AUTHORITY AS IN LAST MENTIONED PERMIT(S).

OP.8255402. (2) MASILELA SG ID NO 5602195769086. POSTAL ADDRESS: 12944 MAMELODI EAST, RETHABILE, PRETORIA, 0122. (4) TRANSFER OF PERMIT, PERMIT NO. 6009804/1 FROM MTHIMUNYE AL (14 X PASSENGERS, DISTRICT: WONDERBOOM). (7) AUTHORITY AS IN LAST MENTIONED PERMIT(S).

OP.8255403. (2) MASANGO MM ID NO 5705225530087. POSTAL ADDRESS: 11546 HATFIELD, P.O. BOX 11546, PRETORIA, 0028. (4) TRANSFER OF PERMIT, PERMIT NO. 49151/0 FROM NYABANGA MD (15 X PASSENGERS, DISTRICT: WONDERBOOM). (7) AUTHORITY AS IN LAST MENTIONED PERMIT(S).

OP.8255404. (2) MONONYANA J ID NO 5608025697082. POSTAL ADDRESS: 29348 MAMELODI EXT.5, PO RETHABILE, MAMELODI EAST, 0122. (4) TRANSFER OF PERMIT, PERMIT NO. 13706/0 FROM MAHLANGU NB (12 X PASSENGERS, DISTRICT:

- WONDERBOOM). (7) AUTHORITY AS IN LAST MENTIONED PERMIT(S).
- OP.8255405. (2) THOMBENI AS ID NO 6901035609083. POSTAL ADDRESS: 1124 SECTION D, MAMELODI WEST, PRETORIA, 0122. (4) TRANSFER OF PERMIT, PERMIT NO. 32749/0 FROM NYABANGA MD (15 X PASSENGERS, DISTRICT: WONDERBOOM). (7) AUTHORITY AS IN LAST MENTIONED PERMIT(S).
- OP.8255406. (2) MAHLANGU TP ID NO 5908265296086. POSTAL ADDRESS: 2217 BLOCK R, SOSHANGUVE, PRETORIA, 0152. (4) TRANSFER OF PERMIT, PERMIT NO. 27714/0 FROM SELUMANE S (15 X PASSENGERS, DISTRICT: WONDERBOOM). (7) AUTHORITY AS IN LAST MENTIONED PERMIT(S).
- OP.8255407. (2) PHIRI LR ID NO 7810285481086. POSTAL ADDRESS: 847 BLOCK GG, SOSHANGUVE, PRETORIA, 0152. (4) TRANSFER OF PERMIT, PERMIT NO. 42941/2 FROM MOLOI SL (14 X PASSENGERS, DISTRICT: WONDERBOOM). (7) AUTHORITY AS IN LAST MENTIONED PERMIT(S).
- OP.8255408. (2) NDLEBE SJ ID NO 5804125260083. POSTAL ADDRESS: 19 FICUS STREET, ANNLIN, PRETORIA NORTH, 0182. (4) TRANSFER OF PERMIT, PERMIT NO. 1003352/1 FROM MAHLANGU B (14 X PASSENGERS, DISTRICT: WONDERBOOM). (7) AUTHORITY AS IN LAST MENTIONED PERMIT(S).
- OP.8255412. (2) BOBELA JN ID NO 4503075428085. POSTAL ADDRESS: P.O. BOX 1902, MARLBORO, SANDTON, 2063. (4) TRANSFER OF PERMIT, PERMIT NO. 650/0 FROM MASANGO JP (8 X PASSENGERS, DISTRICT: CULLINAN). (7) AUTHORITY AS IN LAST MENTIONED PERMIT(S).
- OP.8255413. (2) CHAMANE NC ID NO 6901250437087. POSTAL ADDRESS: 130 MABOTHE STREET, ATTERIDGEVILLE, PRETORIA, 0008. (4) TRANSFER OF PERMIT, PERMIT NO. 49298/1 FROM MOKGOKO B (10 X PASSENGERS, DISTRICT: XALANGA). (7) AUTHORITY AS IN LAST MENTIONED PERMIT(S).
- OP.8255478. (2) KUBHEKA ML ID NO 6311085455082. POSTAL ADDRESS: 1575 COLTS STREET, NELMAPIUS, 0162. (4) TRANSFER OF PERMIT, PERMIT NO. 50171/0 FROM MASILELA BA (14 X PASSENGERS, DISTRICT: XALANGA). (7) AUTHORITY AS IN LAST MENTIONED PERMIT(S).
- OP.8255490. (2) MASHIANOKE MK ID NO 7709245901086. POSTAL ADDRESS: 36385 PHASWANE, EXTENTION 24, MAMELODI EAST, 0122. (4) TRANSFER OF PERMIT , PERMIT NO. 6009170/0 FROM SKHONDE BE (15 X PASSENGERS, DISTRICT: WONDERBOOM). (7) AUTHORITY AS IN LAST MENTIONED PERMIT(S).
- OP.8255492. (2) MASHEGO BH ID NO 6102165377084. POSTAL ADDRESS: P.O BOX 993, CULLINAN, 1000. (4) TRANSFER OF PERMIT, PERMIT NO. 29019/1 FROM MASEMOLA JL (12 X PASSENGERS, DISTRICT: XALANGA). (7) AUTHORITY AS IN LAST MENTIONED PERMIT(S).
- OP.8255498. (2) SEABILA MG ID NO 5711295341082. POSTAL ADDRESS: 1411 BLOCK L, SOSHANGUVE, 0152. (4) TRANSFER OF PERMIT, PERMIT NO. 24448/0 FROM MABUYA MJ (15 X PASSENGERS, DISTRICT: WONDERBOOM). (7) AUTHORITY AS IN LAST MENTIONED PERMIT(S).
- OP.8255501. (2) MAPHAKELA SL ID NO 5211185671086. POSTAL ADDRESS: 2686 BLOCK J, MAMELODI WEST, 0022. (4) TRANSFER OF PERMIT, PERMIT NO. 53991/2 FROM MASEMULA W (4 X PASSENGERS, DISTRICT: WONDERBOOM). (7) AUTHORITY AS IN LAST MENTIONED PERMIT(S).
- OP.8255502. (2) NOVUNGA T ID NO 3512095096088. POSTAL ADDRESS: P.O. MAJANENG, HAMMANSKRAAL, 0152. (4) TRANSFER OF PERMIT, PERMIT NO. 55564/1 FROM MKASI'S TAXI MJ (15 X PASSENGERS, DISTRICT: WONDERBOOM). (7) AUTHORITY AS IN LAST MENTIONED PERMIT(S).
- OP.8255506. (2) KOTLOLO FL ID NO 6004145672081. POSTAL ADDRESS: 1789 MAMELODI GARDERNS, P.O.RETHABILE, MAMELODI, 0122. (4) TRANSFER OF PERMIT, PERMIT NO. 24901/4 FROM MASHABA PP (13 X PASSENGERS, DISTRICT: WONDERBOOM). (7) AUTHORITY AS IN LAST MENTIONED PERMIT(S).

to/tot : to/tot : from/van :
from/van : 2004/08/24 2004/08/24 G187 G187

OP.8254099. (2) MOTAUNG NL ID NO 4802285443086. (3) DISTRICT: PRETORIA. POSTAL ADDRESS: 4014 ROCKVILLE, TEMBA, HAMMANSKRAAL, 0401 C/O S.L MOJELA PO BOX 1075, HAMMANSKRAAL, 0400. (4) NEW APPLICATION. (5) 1 X 16 PASSENGERS. (6) THE CONVEYANCE OF OTHER. (7) AUTHORITY: FROM HAMMANSKRAAL HOUSE 4014 BEIRUT STREET TO MURRAYHILL, WALMANSDAL RAMP, MAUBANE CAROUSEL MAIN TOLL PLAZA ON CONTRACT TO CONVEY WORKERS FOR 72 SECTOR TWO PLAZA EMPLOYEES. SECTOR TWO PLAZA EMPLOYEES.

SHIFT I(ONE) - 06:00-14:00

SHIFT 2(TWO) - 14:00-22:00

SHIFT 3(THREE) - 22:00-06:00

ON CONDITION THAT THE DRIVER SHALL IN HIS/HER POSSESSION CARRY A VALID PASSENGER LIABILITY INSURANCE.

OP.8254463. (2) MASENAMELA AC ID NO 4611045380086. (3) DISTRICT:
PRETORIA. POSTAL ADDRESS: 983 BLOCK L, SOSHANGUVE, 0152 C/O M P LANGA
1727 ZONE I, SOSHANGUVE 1, 0152. (4) NEW APPLICATION. (5) 1 X 23
PASSENGERS. (6) THE CONVEYANCE OF ORGANISED PARTIES. (7) AUTHORITY:
THE CONVEYANCE OF PASSENGERS IN AN AIR-CONDITIONED VEHICLE. FROM POINTS
WITHIN GAUTENG PROVINCE TO POINTS WITHIN THE BOUNDARIES OF THE REPUBLIC
OF SOUTH AFRICA AND RETURN. SUBJECT TO THE CONDITIONS THAT:
NO REPETITIVE DAILY SCHEDULED SERVICES TO BE ALLOWED, THE GROUP BE PICKED
UP, CONVEYED AND DISEMBARK AS A SINGLE GROUP, THAT INDIVIDUALS MAY NOT BE
TRANSPORTED AND THAT THE SOLE COMMON GOAL OF THE GROUP BE TO ATTEND ONE OF THE FOLLOWING EVENTS:

1.MARRIAGE CEREMONY;

2.A FUNERAL;

3.A RELIGIOUS GATHERING;

4.A SPORT EVENT AS SUPPORTERS OR PARTICIPATS; PRE-PAIDAND PRE-ARRANGED PASSENGER LIABILITY INSURANCE OF AT LEAST R 5 MILLION (COMBI) AND R15 MILLION FOR BUSES AND SHALL BE MAINTEAINED PROOF

OP.8254919. (2) ELWIERDA STELLENBOSH ES ID NO 200100455907. (3) DISTRICT: PRETORIA. POSTAL ADDRESS: POSBUS 31, THE REEDS, CENTURION, 0061. (4) NEW APPLICATION. (5) 8 X 8 PASSENGERS. (6) THE CONVEYANCE OF TOURISTS. (7) AUTHORITY: FROM WITHIN THE BOUNDARIES OF GAUTENG TO ANY PLACE OF INTEREST WITHIN THE BOUNDARIES OF REPUBLIC OF SOUTH AFRICA, AND TO THE JOHANNESBURG INTERNATIONAL AIRPORT ON PRE-ARRANGED TRIPS. THE CONVEYANCE AUTHORISED AS INTERNATIONAL AIRPORT ON PRE-ARRANGED TRIPS. THE CONVEYANCE AUTHORISED AS SPECIFIED ABOVE, SHALL BE SUBJECT TO THE FOLLOWING CONDITIONS: (I) NO REPETATIVE DAILY SCHEDULED SERVICES OPERATED IN ACCORDANCE WITH A TIME TABLE WILL BE UNDERTAKEN BY THE HOLDER OF THIS PERMIT IN TERMS OF THIS AUTHORITY FROM ANY POINT REFERRED TO IN THE SAID AUTHORITY FROM ANY POINT REFERRED TO THERIN. (II) THE TOURISTS TRAVEL IN A GROUP AND THAT ALL TOURISTS COMPRISING SUCH A GROUP SHALL EMBARK AND DISEMBARK AS A GROUP AT THE SAME POINT NOTWITHSTANDING THE FACT THAT THE POINT OF EMBARKATION MAY DIFFER FROM THE POINT OF DISEMBARKATION.
(III) WHEN TOURISTS ARE BEING CONVEYED.
(A) THE DRIVER OF THE VEHICLE MUST BE IN POSSESSION OF A PUBLIC DRIVER'S

PERMIT;

PERMIT;
(B) AND THE DRIVER OF TH VEHICLE TO WHICH THIS PERMIT RELATES OR ANY OTHER PERSON ACCOMPANYING THE TOURISTS, FURNISHES SUCH TOURISTS WITH INFORMATION OR COMMENTS WITH REGARD TO ANY MATTER, SUCH DRIVER OR SUCH OTHER PERSON MUST BE REGISTERED AS A TOURIST GUIDE FOR THE RELEVANT GEOGRAPHICAL AREA IN WHICH THE CONVEYANCE TAKES PLACE OR BE REGISTERED AS A SPECIALIST TOURIST GUIDE APPROPRIATE TO THAT AREA OR RELEVANT MATTER: AND
(C) THE PASSENGERS MUST BE PROTECTED BY VALID PASSENGER LIABILITY INSURANCE COVER IN

THE CONDITIONS CONTAINED HEREIN SHALL BE SUBJECT TO REVIEW AT ANY TIME.

OP.8255140. (2) SESHIBE MC ID NO 7012175326089. (3) DISTRICT: PRETORI POSTAL ADDRESS: 11 MPHAKANYANE STREET, ATTERIDGEVILLE, ATTERIDGEVILLE, 0008 C/O S.L MOJELA PO BOX 1075, HAMMANSKRAAL, 0400. (4) NEW APPLICATION. (5) 1 X 10 PASSENGERS. (6) THE CONVEYANCE OF ORGANISED PARTIES. (7) AUTHORITY:

AUTHORITY:
THE CONVEYANCE OF PASSENGERS IN AN AIR-CONDITIONED VEHICLE. FROM POINTS
WITHIN GAUTENG PROVINCE TO POINTS WITHIN THE BOUNDARIES OF THE REPUBLIC
OF SOUTH AFRICA AND RETURN. SUBJECT TO THE CONDITIONS THAT:
NO REPETITIVE DAILY SCHEDULED SERVICES TO BE ALLOWED, THE GROUP BE PICKED
UP, CONVEYED AND DISEMBARK AS A SINGLE GROUP, THAT INDIVIDUALS MAY NOT BE
TRANSPORTED AND THAT THE SOLE COMMON GOAL OF THE GROUP BE TO ATTEND ONE OF THE FOLLOWING EVENTS:

1.MARRIAGE CEREMONY;
2.A FUNERAL;

3.A RELIGIOUS GATHERING;

4.A SPORT EVENT AS SUPPORTERS OR PARTICIPATS;
PRE-PAIDAND PRE-ARRANGED PASSENGER LIABILITY INSURANCE OF AT LEAST R 5

MILLION(COMBI) AND R15 MILLION FOR BUSES AND SHALL BE MAINTEAINED PROOF

OP.8255145. (2) RAKHOHO SM ID NO 6402125849085. (3) DISTRICT: PRETORIA. POSTAL ADDRESS: 812 DABCHICK STREET, MONTANA PARK, PRETORIA, 0195. (4) NEW APPLICATION. (5) 1 X 25 PASSENGERS. (6) THE CONVEYANCE OF ORGANISED PARTIES. (7) AUTHORITY: PARTIES. (7) AUTHORITY:
THE CONVEYANCE OF PASSENGERS IN AN AIR-CONDITIONED VEHICLE. FROM POINTS WITHIN GAUTENG PROVINCE TO POINTS WITHIN THE BOUNDARIES OF THE REPUBLIC OF SOUTH AFRICA AND RETURN. SUBJECT TO THE CONDITIONS THAT:
NO REPETITIVE DAILY SCHEDULED SERVICES TO BE ALLOWED, THE GROUP BE PICKED UP, CONVEYED AND DISEMBARK AS A SINGLE GROUP, THAT INDIVIDUALS MAY NOT BE TRANSPORTED AND THAT THE SOLE COMMON GOAL OF THE GROUP BE TO ATTEND ONE OF THE FOLLOWING EVENTS:
1.MARRIAGE CEREMONY;
2.A FUNERAL;
3.A RELIGIOUS GATHERING

3.A RELIGIOUS GATHERING;

4.A SPORT EVENT AS SUPPORTERS OR PARTICIPATS; PRE-PAIDAND PRE-ARRANGED PASSENGER LIABILITY INSURANCE OF AT LEAST R 5 MILLION(COMBI) AND R15 MILLION FOR BUSES AND SHALL BE MAINTEAINED PROOF

OP.8255162. (2) MAVULANI TRANSPORT CC MJ ID NO Z010712750015. (3) DISTRICT: PRETORIA. POSTAL ADDRESS: 988 BLOCK DD, SOSHANGUVE, 0152 C/O BEN SIBANYONI 1028 BLOCK 'F', SOSHANGUVE. (4) NEW APPLICATION. (5) 1 X 23 PASSENGERS. (6) THE CONVEYANCE OF ORGANISED PARTIES. (7) AUTHORITY: THE CONVEYANCE OF PASSENGERS IN AN AIR-CONDITIONED VEHICLE. FROM POINTS WITHIN GAUTENG PROVINCE TO POINTS WITHIN THE BOUNDARIES OF THE REPUBLIC OF SOUTH AFRICA AND RETURN. SUBJECT TO THE CONDITIONS THAT: NO REPETITIVE DAILY SCHEDULED SERVICES TO BE ALLOWED, THE GROUP BE PICKED UP, CONVEYED AND DISEMBARK AS A SINGLE GROUP, THAT INDIVIDUALS MAY NOT BE TRANSPORTED AND THAT THE SOLE COMMON GOAL OF THE GROUP BE TO ATTEND ONE OF THE FOLLOWING EVENTS: 1.MARRIAGE CEREMONY;

2.A FUNERAL;

3.A RELIGIOUS GATHERING; 4.A SPORT EVENT AS SUPPORTERS OR PARTICIPNTS; PRE-PAIDAND PRE-ARRANGED PASSENGER LIABILITY INSURANCE OF AT LEAST R 5 MILLION(COMBI) AND R15 MILLION FOR BUSES AND SHALL BE MAINTEAINED PROOF

OP.8255222. (2) GREENJACKET TOURS AND SAFARIS GJT ID NO 200308843723. (3) DISTRICT: PRETORIA. POSTAL ADDRESS: P.O BOX 477, SILVERTON, 0127 C/O M J MOAGI P O BOX 54636, WIERDA PARK, CENTURION, 0149. (4) NEW APPLICATION. (5) 1 X 8 PASSENGERS. (6) THE CONVEYANCE OF TOURISTS. (7) AUTHORITY: AUTHORITY:
FROM WITHIN THE BOUNDARIES OF GAUTENG TO ANY PLACE OF INTEREST WITHIN THE
BOUNDARIES OF REPUBLIC OF SOUTH AFRICA, AND TO THE JOHANNESBURG
INTERNATIONAL AIRPORT ON PRE-ARRANGED TRIPS. THE CONVEYANCE AUTHORISED AS
SPECIFIED ABOVE, SHALL BE SUBJECT TO THE FOLLOWING CONDITIONS: (I) NO
REPETATIVE DAILY SCHEDULED SERVICES OPERATED IN ACCORDANCE WITH A TIME
TABLE WILL BE UNDERTAKEN BY THE HOLDER OF THIS PERMIT IN TERMS OF THIS
AUTHORITY FROM ANY POINT REFERRED TO IN THE SAID AUTHORITY FROM ANY POINT
REFERRED TO THERIN. (II) THE TOURISTS TRAVEL IN A GROUP AND THAT ALL
TOURISTS COMPRISING SUCH A GROUP SHALL EMBARK AND DISEMBARK AS A GROUP AT
THE SAME POINT NOTWITHSTANDING THE FACT THAT THE POINT OF EMBARKATION MAY
DIFFER FROM THE DIFFER FROM THE POINT OF DISEMBARKATION.

(III) WHEN TOURISTS ARE BEING CONVEYED.

(A) THE DRIVER OF THE VEHICLE MUST BE IN POSSESSION OF A PUBLIC DRIVER'S

(A) THE DRIVER OF THE VEHICLE MUST BE IN POSSESSION OF A PUBLIC DRIVER'S PERMIT;
(B) AND THE DRIVER OF TH VEHICLE TO WHICH THIS PERMIT RELATES OR ANY OTHER PERSON ACCOMPANYING THE TOURISTS, FURNISHES SUCH TOURISTS WITH INFORMATION OR COMMENTS WITH REGARD TO ANY MATTER, SUCH DRIVER OR SUCH OTHER PERSON MUST BE REGISTERED AS A TOURIST GUIDE FOR THE RELEVANT GEOGRAPHICAL AREA IN WHICH THE CONVEYANCE TAKES PLACE OR BE REGISTERED AS A SPECIALIST TOURIST GUIDE APPROPRIATE TO THAT AREA OR RELEVANT MATTER: AND
(C) THE PASSENGERS MUST BE PROTECTED BY VALID PASSENGER LIABILITY INSURANCE COVER

COVER

THE CONDITIONS CONTAINED HEREIN SHALL BE SUBJECT TO REVIEW AT ANY TIME.

OP.8255226. (2) MPHAKE TD ID NO 8003225465083. (3) DISTRICT: PRETORIA. POSTAL ADDRESS: 6 NAMUNE STREET, ATTERDGEVILLE, 0008. (4) NEW APPLICATION. (5) 1 x 16 PASSENGERS. (6) THE CONVEYANCE OF TOURISTS. (7) AUTHORITY: FROM WITHIN THE BOUNDARIES OF GAUTENG TO ANY PLACE OF INTEREST WITHIN THE BOUNDARIES OF REPUBLIC OF SOUTH AFRICA, AND TO THE JOHANNESBURG INTERNATIONAL AIRPORT ON PRE-ARRANGED TRIPS. THE CONVEYANCE AUTHORISED AS SPECIFIED ABOVE, SHALL BE SUBJECT TO THE FOLLOWING CONDITIONS: (I) NO REPETATIVE DAILY SCHEDULED SERVICES OPERATED IN ACCORDANCE WITH A TIME TABLE WILL BE UNDERTAKEN BY THE HOLDER OF THIS PERMIT IN TERMS OF THIS AUTHORITY FROM ANY POINT

REFERRED TO THERIN. (II) THE TOURISTS TRAVEL IN A GROUP AND THAT ALL TOURISTS COMPRISING SUCH A GROUP SHALL EMBARK AND DISEMBARK AS A GROUP AT THE SAME POINT NOTWITHSTANDING THE FACT THAT THE POINT OF EMBARKATION MAY DIFFER FROM THE

POINT OF DISEMBARKATION.
(III) WHEN TOURISTS ARE BEING CONVEYED.
(A) THE DRIVER OF THE VEHICLE MUST BE IN POSSESSION OF A PUBLIC DRIVER'S

PERMIT;
(B) AND THE DRIVER OF THE VEHICLE MUST BE IN POSSESSION OF A PUBLIC DRIVER'S PERMIT;
(B) AND THE DRIVER OF TH VEHICLE TO WHICH THIS PERMIT RELATES OR ANY OTHER PERSON ACCOMPANYING THE TOURISTS, FURNISHES SUCH TOURISTS WITH INFORMATION OR COMMENTS WITH REGARD TO ANY MATTER, SUCH DRIVER OR SUCH OTHER PERSON MUST BE REGISTERED AS A TOURIST GUIDE FOR THE RELEVANT GEOGRAPHICAL AREA IN WHICH THE CONVEYANCE TAKES PLACE OR BE REGISTERED AS A SPECIALIST TOURIST GUIDE APPROPRIATE TO THAT AREA OR RELEVANT MATTER: AND
(C) THE PASSENGERS MUST BE PROTECTED BY VALID PASSENGER LIABILITY INSURANCE

THE CONDITIONS CONTAINED HEREIN SHALL BE SUBJECT TO REVIEW AT ANY TIME.

### **PORT ELIZABETH**

Address to which representations must be submitted: The Secretary, Local Road Transportation Board, Private Bag X6010, Port Elizabeth, 6056, and the respective applicant.

Adres waarheen vertoë gerig moet word: Die Sekretaris, Plaaslike Padvervoerraad, Privaat Sak X6010, Port Elizabeth, 6056, en die betrokke applikant.

Full particulars in respect of each application are open to inspection at the Local Road Transportation Board's office.

Volle besonderhede ten opsigte van elke aansoek lê ter insae by die Plaaslike Padvervoerraad se kantoor.

from/van :
from/van :

2004/09/10 G163 to/tot : to/tot :

OP.428308. (2) SWINI J ID NO 6806105341089. (3) DISTRICT: HUMANSDORP. POSTAL ADDRESS: P O BOX 783, 1, HUMANSDORP, 6300 C/O HUMANSDORP TAXI ASSOCIATION P.O. BOX 1359, HUMANSDORP, 6300. (4) NEW APPLICATION. (5) 1 X 15 PASSENGERS. (6) THE CONVEYANCE OF TAXI PASSENGERS. (7) AUTHORITY: 1. HUMANSDORP - ST. FRANCIS BAY FROM HUMANSDORP TAXI RANK, VOORTREKKER RD, INTO MAIN RD, VIA THE KWANOMZAMO TOWNSHIP (PICK UP & DROP OFF MAIN RD) PROCEED TO CHINA CAMP TAXI RANK, ST. FRANCIS BAY (PICK UP & DROP OFF) AND RETURN WITH PASSENGERS VIA THE SAME ROUTE.

2. HUMANSDORP - JEFFREY'S BAY
FROM HUMANSDORP TAXI RANK, VOORTREKKER RD, ONTO THE R102 PROCEED TO THE
FRIENDLY GROCER TAXI RANK, JEFFREY'S BAY (PICK UP & DROP OFF) AND RETURN
WITH PASSENGERS VIA THE SAME ROUTE.

3. HUMANSDORP - PATENSIE
FROM HUMANSDORP TAXI RANK, VOORTREKKER RD ONTO THE R331 VIA THE HANKEY TAXI
RANK IN MAIN RD (PICK UP & DROP OFF) AND PROCEED ON THE R331 TO PATENSIE
TAXI RANK, RANAPOSA LOCATION (PICK UP & DROP OFF) AND RETURN WITH
PASSENGERS VIA THE SAME ROUTE.

4. HUMANSDORP - KAREEDOUW
FROM HUMANSDORP TAXI RANK, VOORTREKKER RD ONTO THR R102, TURN ONTO THE R62
PROCEED TO THE UITKYK TAXI RANK, KAREEDOUW (PICK UP & DROP OFF) AND RETURN
WITH PASSENGERS VIA THE SAME ROUTE.

5. HUMANSDORP - PORT ELIZABETH
FROM HUMANSDORP TAXI RANK, VOORTREKKER RD ONTO THE R102 VIA JEFFREY'S BAY, ROUTE. S. HUMANSDORP - PORT ELIZABETH
FROM HUMANSDORP TAXI RANK, VOORTREKKER RD ONTO THE R102 VIA JEFFREY'S BAY,
FRIENDLY GROCER (PICK UP & DROP OFF) THEN ONTO THE N2 FREEWAY TO PORT
ELIZABETH ONTO STANDFORD RD, WITH STOPS AT CLEARY PARK TAXI RANK (PICK UP &
DROP OFF), LIVINGSTONE HOSPITAL (PICK UP & DROP OFF), MERCANTILE HOSPITAL
(PICK UP & DROP OFF) TO GRIFFEN STR TAXI RANK (PICK UP & DROP OFF) AND
RETURN WITH PASSENGERS VIA THE SAME ROUTE.
6. HUMANSDORP - EAST LONDON
FROM HUMANDSDORP TAXI RANK, VOORTREKKER RD ONTO THE N2 FREEWAY VIA PORT
ELIZABETH, VIA COLCHESTER, VIA GRAHAMSTOWN, VIA PEDDIE, VIA KING WILLIAM'S
TOWN TO HIGHWAY TAXI RANK, MDANTSANE EAST LONDON (DROP OFF & PICK UP) AND
RETURN WITH PASSENGERS VIA THE SAME ROUTE.
7. HUMANSDORP - GRAAFF-REINET - MIDDELBURG
FROM HUMANSDORP TAXI RANK, VOORTREKKER RD ONTO THE N2 FREEWAY THEN ONTO THE
R334 VIA ROCKLANDS, VIA DURBAN RD TAXI RANK, UITENHAGE (PICK UP & DROP OFF)
VIA ENON TAXI RANK, KIRKWOOD (PICK UP & DROP OFF) VIA WOLWEFOTNEIN VIA
KWAZAMUKUCINGA TAXI RANK, JANSENVILLE (PICK UP & DROP OFF) VIA MARK PLEIN
TAXI RANK, GRAAFF-REINET (DROP OFF ONLY) TO KWANONZAME TAXI RANK,
MIDDELBURG (PICK UP & DROP OFF) AND RETURN WITH PASSENGERS VIA THE SAME
ROUTE. ROUTE ROUTE.
8. HUMANSDORP - CAPE TOWN
FROM HUMANSDORP TAXI RANK, VOORTREKKER RD ONTO THE R102 VIA CLARKSON TAXI
RANK (PICK UP & DROP OFF) VIA WITELSBOS SHELTERS (PICK UP & DROP OFF) VIA
THORNHAM & SUNDRIFT SHELTERS (PICK UP & DROP OFF) VIA STORMRIVER POST
OFFICE (PICK UP & DROP OFF) VIA BOSKOR FACTORY ENTRANCE (PICK UP & DROP
OFF) VIA WITCHER FACTORY, COLDSTREAM (PICK UP & DROP OFF) AND THEN LEFT
ONTO THE N2 FREEWAY VIA THE TOLL GATE VIA KWANOKUTHULA TAXI RANK,
PLETTENBERG BAY (DROP OFF) VIA KNYSNA TAXI RANK IN NELSON STR (DROP OFF)
VIA THEMBALETHU TAXI RANK, GEORGE (DROP OFF) VIA KWANONQABA TAXI RANK,
MOSSEL BAY (DROP OFF) TO KHAYELITSHA TAXI RANK, CAPE TOWN (DROP OFF) AND
RETURN VIA THE SAME ROUTE. OP.428309. (2) TIMAKWE WN ID NO 5709155950083. (3) DISTRICT: PORT ELIZABETH. POSTAL ADDRESS: 45 MPONGO STREET N U 7, MOTHERWELL, PORT ELIZABETH, 6001 C/O BORDER ALLIANCE TAXI ASS. ROOM 801, 8TH FLOOR, CORNER HOUSE, PORT ELIZABETH, 6000. (4) NEW APPLICATION. (5) 1 X 15 PASSENGERS. (6) THE CONVEYANCE OF TAXI PASSENGERS. (7) AUTHORITY:

1. XHAMA STR - GRIFFEN STR
FROM XHAMA STR TAXI RANK, NU12, MOTHERWELL INTO NKCEMBE STR INTO NGEDLE STR INTO ADDO RD ONTO N2 FREEWAY (SETTLERS) VIA RUSSELL RD TO GRIFFEN STR TAXI RANK AND RETURN VIA THE SAME ROUTE.

2. NU1 - DURBAN RD (KORSTEN)
FROM NU1 TAXI RANK, MOTHERWELL ALONG NGONYAMA STR INTO MAKU RD INTO ADDO RD ONTO N2 FREEWAY INTO KEMPSTON RD INTO DURBAN RD TAXI RANK, KORSTEN AND RETURN VIA KEMPSTON RD, N2, ADDO RD ONTO M17 INTO TYINIRHA STR INTO NGONYAMA STR TO NU6 TAXI RANK.

3. NU 6 - GRIFFEN STR NGONYAMA STR TO NU6 TAXI RANK.

3. NU 6 - GRIFFEN STR
FROM NU6 TAXI RANK, WEZA STR, MOTHERWELL INTO NZUNGA STR ONTO M17 INTO OLD
GRAHAMSTOWN RD THROUGH SWARTKOPS, ONTO N2 FREEWAY THROUGH TO GRIFFEN STR
TAXI RANK AND RETURN VIA M17 INTO NZUNGA STR INTO WEZA STR INTO NYARA STR
INTO KAULELA STR INTO TYITYABA STR INTO NKCEMBE STR TO XHAMA STR TAXI RANK,

4. NJOLI - GRIFFEN STR FROM NJOLI SQUARE, KWAZAKHELE ALONG NJOLI RD INTO NTSHEKISA STR INTO COMMERCIAL RD, GOVAN MBEKI AVE TO GRIFFEN STR TAXI RANK AND RETURN VIA

N12,

MOTHERWELL.

HOLLAND STR INTO GOVAN MBEKI AVE ONTO SETTLERS FREEWAY INTO BURMAN RD INTO OLD GRAHAMSTOWN RD INTO FERGUSON VIA MENDI RD INTO NGESI STR INTO NTSHEKISA RD INTO NJOLI RD TO NJOLI SQUARE, KWAZAKHELE.

5. GRIFFEN STR - FOUNTAIN STR (WALMER)
FROM GRIFFEN STR TAXI RANK, HOLLAND STR INTO GOVAN MBEKI AVE INTO RUSSELL RD VIA CAPE RD INTO TARGET KLOOF STR INTO RIVER RD INTO 8TH AVE INTO MAIN RD (WALMER) INTO 9TH AVE CROSS HEUGH RD INTO FOUTAIN STR TO FOUNTAIN STR TAXI RANK AND RETURN VIA THE SAME ROUTE OR VIA HEUGH RD INTO 6TH AVE INTO TARGET KLOOF, INTO CAPE RD, RUSSELL RD TO GRIFFEN STR TAXI RANK. LONG DISTANCE

CONG DISTANCE

6. PORT ELIZABETH - UMTATA

FROM SINGLEMEN'S QUARTERS TAXI RANK, NJOLI RD, KWAZAKHELE INTO NTSHEKISA

STR INTO FERGUSON RD INTO OLD GRAHAMSTOWN RD ONTO N2 VIA NANAGA VIA

GRAHAMSTOWN VIA PEDDIE VIA KING WILLIAM'S TOWN VIA KOMGA VIA BUTTERWORTH

(DROP OFF) VIA IDUTYWA (DROP OFF), VIA UMTATA MAIN RANK, YORK STR, UMTATA

(DROP OFF & PICK UP) AND RETURN WITH PASSENGERS VIA THE SAME ROUTE.

7. PORT ELIZABETH - ENGCOBO

FROM SINGLEMEN'S QUARTERS TAYI PANK NIOLI RD KWAZAKHELE INTO NICHEKISA

7. PORT ELIZABETH - ENGCOBO
FROM SINGLEMEN'S QUARTERS TAXI RANK, NJOLI RD, KWAZAKHELE INTO NTSHEKISA
STR INTO FERGUSON RD INTO OLD GRAHAMSTOWN RD INTO BAXTER RD INTO BURMAN RD
ONTO NZ VIA NANAGA VIA GRAHAMSTOWN, VIA FORT BEAUFORT VIA SEYMOUR VIA
WHITTLESEA VIA QUEENSTOWN VIA COFIMVABA TO ENGCOBO HIGH STR TAXI RANK (PICK
UP & DROP OFF) AND RETURN WITH PASSENGERS VIA THE SAME ROUTE.

8. PORT ELIZABETH - HUMANSDORP
FROM GRIFFEN STR TAXI RANK HOLLAND STR INTO GOVAN MBEKI AVE ONTO SETTLERS
FREEWAY, ONTO N2 VIA R330 TO HANKEY MAIN RD TAXI RANK (PICK UP & DROP OFF)
PROCEED R330 TO MEERBLOCK TAXI RANK, JEFFREYS BAY (PICK UP & DROP OFF) BACK
ONTO R3330 ONTO R102 TO HUMANSDORP TAXI RANK (PICK UP & DROP OFF) AND
RETURN WITH PASSENGERS VIA R102 ONTO N2 TO GRIFFEN STR TAXI RANK, PORT
ELIZABETH. ELIZABETH.

OP.428313. (2) JOHAAR ME ID NO 6804205135089. POSTAL ADDRESS: 37 VIRGILIA STR, MALABAR, PE, 6020. (4) TRANSFER OF PERMIT, PERMIT NO. 404548/2 FROM CALISTE SE (10 X PASSENGERS, DISTRICT: PORT ELIZABETH). (7) AUTHORITY AS IN LAST MENTIONED PERMIT(S).

OP.428318. (2) PETERSON EC ID NO 7305200012082. POSTAL ADDRESS: 10 KUDU STREET, GELVANDALE, PORT ELIZABETH, 6020. (4) TRANSFER OF PERMIT, PERMIT NO. 402569/4 FROM PETERSON MDC (15 X PASSENGERS, DISTRICT: PORT ELIZABETH). (7) AUTHORITY AS IN LAST MENTIONED PERMIT(S).

OP.428319. (2) MPOLONGWANA RA ID NO 4807175337082. (3) DISTRICT: PORT ELIZABETH. POSTAL ADDRESS: 17 KWANE STREET, N U 6 SWARTKOPSVALLEY, PORT ELIZABETH, 6210 C/O UNCEDO PORT ELIZABETH SERVICE TAXI ASS. P.O. BOX 145, KWAZAKHELE, PORT ELIZABETH, 6025. (4) NEW APPLICATION. (5) 1 X 15 PASSENGERS. (6) THE CONVEYANCE OF TAXI PASSENGERS. (7) AUTHORITY: (3) DISTRICT: PORT LOCAL ROUTES

LOCAL ROUTES

1. NU2, MOTHERWELL - CAWOOD STR, NORTH END
FROM NU2 TAXI RANK, MOTHERWELL TURN INTO NGONYAMA RD THEN INTO MAKU RD
INTO ADDO RD INTO NU2, TURN LEFT TO CITY OFF RAMP M4 TO SIDON STR INTO
DARLING STR INTO GOVAN MBEKI AVE TURN INTO CAWOOD STR, NORTH END AND RETURN
VIA THE SAME ROUTE.

2. KWALAMANI, KWAZAKHELE - NEW LAW COURTS, NORTH END
FROM KWALAMANI TAXI RANK, KWAZAKHELE INTO KOYANA STR THROUGH TO SPONDO STR
INTO UITENHAGE RD INTO CHASE STR INTO KEETON STR INTO LINDSAY RD INTO
STANDFORD RD INTO HARROWER RD TO NEW LAW COURTS, NORTH END AND RETURN VIA
THE SAME ROUTE.

3. NGONYAMA. MOTHERWELL - MOUNT PLEASANT

THE SAME ROUTE.

3. NGONYAMA, MOTHERWELL - MOUNT PLEASANT
FROM NGONYAMA TAXI RANK, MOTHERWELL INTO NGONYAMA RD INTO MAKU RD INTO ADDO
RD ONTO THE N2 TURN LEFT TO KEMPSTON RD OFF RAMP UP CJ LANGENHOVEN RD INTO
CAPE RD INTO WILLIAM MOFFETT RD INTO BUFFELSFONTEIN RD PROCEED TILL END OF
THE ROAD AT THE CHINESE SHOP (MOUNT PLEASANT) AND RETURN VIA THE SAME ROUTE.

ROUTE.

4. NGONYAMA, MOTHERWELL - UPE, SUMMERSTRAND
FROM NGONYAMA TAXI RANK, MOTHERWELL INTO NGONYAMA RD INTO MAKU RD INTO ADDO
RD ONTO THE N2 TURN LEFT TO CITY OFF RAMP M4 TURN LEFT TO HUMEWOOD THEN
INTO UNIVERSITY RD PROCEED TO UPE ENTRANCE, SUMMERSTRAND (DROP OFF ONLY)
AND RETURN VIA THE SAME ROUTE.

5. NJOLI, KWAZAKHELE - CONSTITUTION RANK, UITENHAGE
FROM NJOLI SQUARE TAXI RANK, KWAZAKHELE UP DAKU RD, INTO STRUANDALE RD INTO
SPONDO STR INTO UITENHAGE RD VIA DESPATCH THEN JOIN ALGOA RD TURN INTO
DROSTDY STR INTO CONSTITUTION RD TAXI RANK, UITENHAGE AND RETURN VIA
KWAMAGYAKI RALO STR THEN KOYANA STR INTO NJOLI RD TO NJOLI SQUARE TAXI
RANK. RANK.

LONG DISTANCE 6. PORT ELIZABETH TO QUEENSTOWN
FROM NJOLI TAXI RANK, KWAZAKHELE DOWN DAKU RD THEN ONTO THE M17 INTO ADDO
RD ONTO THE N2 VIA GRAHAMSTOWN, RAGLAN STR TAXI RANK (DROP OFF & PICK UP)
TURN BACK ONTO THE N2 AND JOIN THE R67, ONTO THE R63 VIA FORT BEAUFORT, CAMBLE STR TAXI RANK (DROP OFF & PICK UP) VIA ALICE TAXI RANK (DROP OFF & PICK UP), VIA SEYMORE TAXI RANK (DROP OFF & PICK UP) VIA WHITTLESEA TAX RANK (DROP OFF & PICK UP) PROCEED TO THE VICTORIA RD CITY TAXI RANK, OUEENSTOWN (DROP OFF & PICK UP) AND RETURN WITH PASSENGERS VIA THE SAME ROUTE.

ROUTE.

7. PORT ELIZABETH TO DURBAN
FROM NJOLI TAXI RANK, KWAZAKHELE, DOWN DAKU RD THEN ONTO THE M17 INTO ADDO
RD ONTO THE N2 VIA GRAHAMSTOWN, RAGLAN STR TAXI RANK (DROP OFF & PICK UP)
VIA PEDDIE TAXI RANK (DROP OFF & PICK UP) VIA KING WILLIAM'S TOWN, MARKET
SQUARE TAXI RANK (DROP OFF & PICK UP) VIA KOMGA VIA BUTTERWORTH, GRUBB STR
TAXI RANK (DROP OFF & PICK UP) THEN VIA IDUTYWA, VIA UMTATA, EAGLE STR TAXI
RANK (DROP OFF & PICK UP) VIA QUMBA, VIA MOUNT FRERE, VIA MOUNT AYLIFF, VIA
KOKSTAD, VIA HARDIN, VIA PORT SHEPSTONE, PROCEED TO THE SWINTIN STR TAXI
KOKSTAD, VIA HARDIN, VIA PORT SHEPSTONE, PROCEED TO THE SWINTIN STR TAXI
WITH PASSENGERS VIA THE SAME ROUTE.
8. PORT ELIZABETH TO CAPE TOWN
FROM NJOLI TAXI RANK, KWAZAKHELE ALONG DAKU RD, INTO STRUANDALE RD, INTO
NTSHEKISA RD INTO UITENHAGE RD ONTO THE N2 VIA HUMANSDORP, VIA PLETTNBERG
BAY SKOSANA TAXI RANK, (DROP OFF & PICK UP), VIA KNYSNA, NELSON STR TAXI
RANK (DROP OFF & PICK UP) VIA GEORGE, CRADOCK STR TAXI RANK (DROP OFF &
PICK UP) VIA MOSSELBAY, BILL JEFFREY DR TAXI RANK (DROP OFF &
PICK UP) VIA RIVIERSONDEREND, VIA SWELLENDAM, VIA CALEDON, VIA GRABOUW
VIA SOMERSET WEST PROCEED TO KHAYELITSHA TAXI RANK, CAPE TOWN (DROP OFF &
PICK UP) AND RETURN WITH PASSENGERS VIA THE SAME ROUTE. PORT ELIZABETH TO DURBAN

OP.428320. (2) ADAMS M ID NO 5310145058085. (3) DISTRICT: HUMANSDORP. POSTAL ADDRESS: POSBUS 805, HUMANSDORP, 6300 C/O HUMANSDORP TAXI ASSOCIATION P.O. BOX 1359, HUMANSDORP, 6300. (4) NEW APPLICATION. (5) 1 X 15 PASSENGERS. (6) THE CONVEYANCE OF TAXI PASSENGERS. (7) AUTHORITY: 1. HUMANSDORP - KRUISFONTEIN FROM HUMANSDORP TAXI RANK, VOORTREKKER RD INTO BOOYSEN STR INTO JACOB STR

FROM HUMANSDORP TAXI RANK, VOORTREKKER RD INTO BOOYSEN STR INTO JACOB STR , ARCADIA, INTO FELIX STR SHELTERS, KRUISFONTEIN (PICK UP & DROP OFF ALONG THE ROUTE) AND RETURN WITH PASSENGERS VIA THE SAME ROUTE.

2. HUMANSDORP - ST. FRANCIS BAY
FROM HUMANSDORP TAXI RANK, VOORTREKKER RD, INTO MAIN RD, VIA THE KWANOMZAMO TOWNSHIP (PICK UP & DROP OFF MAIN RD) PROCEED TO CHINA CAMP TAXI RANK, ST. FRANCIS BAY (PICK UP & DROP OFF) AND RETURN WITH PASSENGERS VIA THE SAME ROUTE.

ROUTE.

3. HUMANSDORP - JEFFREY'S BAY
FROM HUMANSDORP TAXI RANK, VOORTREKKER RD, ONTO THE R102 PROCEED TO THE
FRIENDLY GROCER TAXI RANK, JEFFREY'S BAY (PICK UP & DROP OFF) AND RETURN
WITH PASSENGERS VIA THE SAME ROUTE.

4. HUMANSDORP - PATENSIE
FROM HUMANSDORP TAXI RANK, VOORTREKKER RD ONTO THE R331 VIA THE HANKEY TAXI
RANK IN MAIN RD (PICK UP & DROP OFF) AND PROCEED ON THE R331 TO PATENSIE
TAXI RANK, RANAPOSA LOCATION (PICK UP & DROP OFF) AND RETURN WITH
PASSENGERS VIA THE SAME ROUTE.

5. HUMANSDORP - KAREEDOUW
FROM HUMANSDORP TAXI RANK, VOORTREKKER RD ONTO THR R102. TURN ONTO THE R62

PASSENGERS VIA THE SAME ROUTE.
5. HUMANSDORP - KAREEDOUW
FROM HUMANSDORP TAXI RANK, VOORTREKKER RD ONTO THR R102, TURN ONTO THE R62
PROCEED TO THE UITKYK TAXI RANK, KAREEDOUW (PICK UP & DROP OFF) AND RETURN
WITH PASSENGERS VIA THE SAME ROUTE.
6. HUMANSDORP - PORT ELIZABETH
FROM HUMANSDORP TAXI RANK, VOORTREKKER RD ONTO THE R102 VIA JEFFREY'S BAY,
FRIENDLY GROCER (PICK UP & DROP OFF) THEN ONTO THE N2 FREEWAY TO PORT
ELIZABETH ONTO STANDFORD RD, WITH STOPS AT CLEARY PARK TAXI RANK (PICK UP &
DROP OFF), LIVINGSTONE HOSPITAL (PICK UP & DROP OFF), MERCANTILE HOSPITAL
(PICK UP & DROP OFF) TO GRIFFEN STR TAXI RANK (PICK UP & DROP OFF) AND
RETURN WITH PASSENGERS VIA THE SAME ROUTE.
7. HUMANSDORP - CAPE TOWN
FROM HUMANSDORP TAXI RANK, VOORTREKKER RD ONTO THE R102 VIA CLARKSON TAXI
RANK (PICK UP & DROP OFF) VIA WITELSBOS SHELTERS (PICK UP & DROP OFF) VIA
THORNHAM & SUNDRIFT SHELTERS (PICK UP & DROP OFF) VIA STORMRIVER POST
OFFICE (PICK UP & DROP OFF) VIA BOSKOR FACTORY ENTRANCE (PICK UP & DROP
OFF) VIA WITCHER FACTORY, COLDSTREAM (PICK UP & DROP OFF) AND THEN LEFT
ONTO THE N2 FREEWAY VIA THE TOLL GATE VIA KWANOKUTHULA TAXI RANK,
PLETTENBERG BAY (DROP OFF) VIA KNYSNA TAXI RANK IN NELSON STR (DROP OFF)
VIA THEMBALETHU TAXI RANK, GEORGE (DROP OFF) VIA KWANONQABA TAXI RANK,
MOSSEL BAY (DROP OFF) TO KHAYELITSHA TAXI RANK, CAPE TOWN (DROP OFF) AND
RETURN VIA THE SAME ROUTE.

OP.428321. (2) FUNDAM NG ID NO 7101210632088. (3) DISTRICT: PORT ELIZABETH. POSTAL ADDRESS: 26 SIDIDI STREET, KWANOBUHLE, UITENHAGE, 6242 C/O BORDER ALLIANCE TAXI ASS. ROOM 801, 8TH FLOOR, CORNER HOUSE, PORT ELIZABETH, 6000. (4) NEW APPLICATION. (5) 1 x 15 PASSENGERS. (6) THE CONVEYANCE OF TAXI PASSENGERS. (7) AUTHORITY:

1. CROWN RANK - GRIFFEN STR
FROM CROWN TAXI RANK, KOYANA STR, VEEPLAAS ALONG KOYANA STR INTO NJOLI RD INTO NTSHEKISA STR INTO COMMERCIAL RD INTO GOVAN MBEKI AVE INTO GRIFFEN STR

TAXI RANK AND RETURN VIA THE SAME ROUTE OR VIA SETTLERS FREEWAY INTO COMMERCIAL RD INTO UITENHAGE RD INTO SPONDO STR INTO SOWETO SQUARE INTO MBANE STR INTO KOYANA STR TO CROWN TAXI RANK, KOYANA STR.

2. GUNGULUZA - DURBAN RD (KORSTEN)
FROM GUNGULUZA STR TAXI RANK, NEW BRIGHTON ALONG TSHANGANE STR INTO MODUKA STR INTO NTSHEKISA STR INTO CHASE STR INTO KEETON STR INTO LINDSAY RD INTO STANDFORD RD INTO DURBAN RD TAXI RANK, KORSTEN AND RETURN VIA THE SAME

3. NU 6 - GRIFFEN STR
FROM NU6 TAXI RANK, WEZA STR, MOTHERWELL INTO NZUNGA STR ONTO M17 INTO OLD
GRAHAMSTOWN RD THROUGH SWARTKOPS, ONTO N2 FREEWAY THROUGH TO GRIFFEN STR
TAXI RANK AND RETURN VIA M17 INTO NZUNGA STR INTO WEZA STR INTO NYARA STR
INTO KAULELA STR INTO TYITYABA STR INTO NKCEMBE STR TO XHAMA STR TAXI RANK,
N12, MOTHERWELL.

INTO KAULELA STA INTO
N12, MOTHERWELL.

4. MKWENKWE STR - GRIFFEN STR
FROM MKWENKWE STR TAXI RANK, KWADWESI ALONG MKWENKWE STR CROSS UITENHAGE RD
FROM MKWENKWE STR TAXI RANK, KWADWESI ALONG MKWENKWE STR CROSS UITENHAGE RD
INTO RALO STR INTO GRIFFEN STR TAXI RANK AND RETURN VIA THE SAME ROUTE.

5. MKWENKWE STR - DURBAN RD (KORSTEN)
FROM MKWENKWE STR TAXI RANK, KWADWESI ALONG MKWENKWE STR CROSS UITENHAGE RD
INTO RALO STR INTO BETHELSDORP RD INTO UITENHAGE RD INTO CHASE STR INTO
INTO RALO STR INTO LINDSAY RD INTO STANDFORD RD INTO DURBAN RD TAXI RANK,
KORSTEN AND RETURN VIA THE SAME ROUTE.
LONG DISTANCE
6. PORT ELIZABETH - UMTATA
FROM SINGLEMEN'S QUARTERS TAXI RANK, NJOLI RD, KWAZAKHELE INTO NTSHEKISA
FROM SINGLEMEN'S QUARTERS TAXI RANK, NJOLI RD, KWAZAKHELE INTO NTSHEKISA

6. PORT ELIZABETH - UMTATA
FROM SINGLEMEN'S QUARTERS TAXI RANK, NJOLI RD, KWAZAKHELE INTO NTSHEKISA
STR INTO FERGUSON RD INTO OLD GRAHAMSTOWN RD ONTO N2 VIA NANAGA VIA
GRAHAMSTOWN VIA PEDDIE VIA KING WILLIAM'S TOWN VIA KOMGA VIA BUTTERWORTH
(DROP OFF) VIA IDUTYWA (DROP OFF), VIA UMTATA MAIN RANK, YORK STR, UMTATA
(DROP OFF & PICK UP) AND RETURN WITH PASSENGERS VIA THE SAME ROUTE.
7. PORT ELIZABETH - UITENHAGE
FROM NGKUNGKU TAXI RANK, NU1, NGONYAMA STR, MOTHERWELL ALONG NGONYAMA STR
INTO MAKU RD INTO ADDO RD ONTO M20 ONTO M6 DESPATCH RD INTO DURBAN RD TAXI
RANK, UITENHAGE (PICK UP & DROP OFF) AND RETURN WITH PASSENGERS VIA THE

RANK, ULLER RANK, POUTE.

9. PORT ELIZABETH - HUMANSDORP
FROM GRIFFEN STR TAXI RANK HOLLAND STR INTO GOVAN MBEKI AVE ONTO SETTLERS
FREEWAY, ONTO N2 VIA R330 TO HANKEY MAIN RD TAXI RANK (PICK UP & DROP OFF)
PROCEED R330 TO MEERBLOCK TAXI RANK, JEFFREYS BAY (PICK UP & DROP OFF) BAC
ONTO R3330 ONTO R102 TO HUMANSDORP TAXI RANK (PICK UP & DROP OFF) AND
RETURN WITH PASSENGERS VIA R102 ONTO N2 TO GRIFFEN STR TAXI RANK, PORT ELIZABETH.

OP.428322. (2) NONGOGO TW ID NO 6012185727087. (3) DISTRICT: PORT ELIZABETH. POSTAL ADDRESS: BONGWENI HOSTEL, BLOCK7 ROOM9, PORT ELIZABETH, 6001 C/O BORDER ALLIANCE TAXI ASS. ROOM 801, 8TH FLOOR, CORNER HOUSE, PORT ELIZABETH, 6000. (4) NEW APPLICATION. (5) 1 X 15 PASSENGERS. (6) THE CONVEYANCE OF TAXI PASSENGERS. (7) AUTHORITY:

1. KWANOXOLO - DURBAN RD (KORSTEN)
FROM KWANOXOLO TOWNSHIP TAXI RANK INTO OLD UITENAHGE RD THROUGH KLEINSKOOL, INTO MAIN RD, MISSIONVALE, INTO MAIN RD, ALGOA PARK INTO CHASE STR INTO STANDFORD RD INTO DURBAN RD TAXI RANK, KORSTEN AND RETURN VIA THE SAME ROUTE.

ROUTE.

2. CROWN RANK - DURBAN RD (KORSTEN)
FROM CROWN TAXI RANK, KOYANA STR, VEEPLAAS ALONG KOYANA STR INTO SPONDO STR
INTO UITENHAGE RD INTO CHASE STR INTO KEETON STR INTO LINDSAY RD INTO
STANDFORD RD INTO DURBAN RD TAXI RANK, KORSTEN AND RETURN VIA THE SAME

3. NU 6 - GRIFFEN STR
FROM NU6 TAXI RANK, WEZA STR, MOTHERWELL INTO NZUNGA STR ONTO M17 INTO OLD
GRAHAMSTOWN RD THROUGH SWARTKOPS, ONTO N2 FREEWAY THROUGH TO GRIFFEN STR
TAXI RANK AND RETURN VIA M17 INTO NZUNGA STR INTO WEZA STR INTO NYARA STR
INTO KAULELA STR INTO TYITYABA STR INTO NKCEMBE STR TO XHAMA STR TAXI RANK, MOTHERWELL.

N12, MOTHERWELL.
4. NJOLI - GRIFFEN STR 4. NJOLI - GRIFFEN STR
FROM NJOLI SQUARE, KWAZAKHELE ALONG NJOLI RD INTO NTSHEKISA STR INTO
COMMERCIAL RD, GOVAN MBEKI AVE TO GRIFFEN STR TAXI RANK AND RETURN VIA
HOLLAND STR INTO GOVAN MBEKI AVE ONTO SETTLERS FREEWAY INTO BURMAN RD INTO
OLD GRAHAMSTOWN RD INTO FERGUSON VIA MENDI RD INTO NGESI STR INTO NTSHEKISA
RD INTO NJOLI RD TO NJOLI SQUARE, KWAZAKHELE.
5. NJOLI - DURBAN RD (KORSTEN)
FROM NJOLI SQUARE, KWAZAKHELE ALONG NJOLI RD INTO NTSHEKISA STR INTO CHASE
STR INTO KEETON STR INTO LINDSAY RD INTO STANDFORD RD INTO DURBAN RD TAXI
RANK, KORSTEN AND RETURN VIA THE SAME ROUTE.
LONG DISTANCE
6. PORT ELIZABETH - UMTATA

PORT ELIZABETH - UMTATA FROM SINGLEMEN'S QUARTERS TAXI RANK, NJOLI RD, KWAZAKHELE INTO NTSHEKISA STR INTO FERGUSON RD INTO OLD GRAHAMSTOWN RD ONTO N2 VIA NANAGA VIA GRAHAMSTOWN VIA PEDDIE VIA KING WILLIAM'S TOWN VIA KOMGA VIA BUTTERWORTH (DROP OFF) VIA IDUTYWA (DROP OFF), VIA UMTATA MAIN RANK, YORK STR, UMTATA (DROP OFF & PICK UP) AND RETURN WITH PASSENGERS VIA THE SAME ROUTE.

7. PORT ELIZABETH - ENGCOBO
FROM SINGLEMEN'S QUARTERS TAXI RANK, NJOLI RD, KWAZAKHELE INTO NTSHEKISA STR INTO FERGUSON RD INTO OLD GRAHAMSTOWN RD INTO BAXTER RD INTO BURMAN RD ONTO N2 VIA NANAGA VIA GRAHAMSTOWN, VIA FORT BEAUFORT VIA SEYMOUR VIA WHITTLESEA VIA QUEENSTOWN VIA COFIMVABA TO ENGCOBO HIGH STR TAXI RANK (PICK UP & DROP OFF) AND RETURN WITH PASSENGERS VIA THE SAME ROUTE.

8. PORT ELIZABETH - HUMANSDORP
FROM GRIFFEN STR TAXI RANK HOLLAND STR INTO GOVAN MBEKI AVE ONTO SETTLERS FREEWAY, ONTO N2 VIA R330 TO HANKEY MAIN RD TAXI RANK (PICK UP & DROP OFF) PROCEED R330 TO MEERBLOCK TAXI RANK, JEFFREYS BAY (PICK UP & DROP OFF) BACK ONTO R3330 ONTO R102 TO HUMANSDORP TAXI RANK (PICK UP & DROP OFF) AND RETURN WITH PASSENGERS VIA R102 ONTO N2 TO GRIFFEN STR TAXI RANK, PORT ELIZABETH.

OP.428323. (2) MANGOABISHANA TA ID NO 5205160334082. (3) DISTRICT: PORT ELIZABETH. POSTAL ADDRESS: 1 KOLISI STREET, NEWBRIGHTON, PORT ELIZABETH, 6001 C/O BORDER ALLIANCE TAXI ASS. ROOM 801, 8TH FLOOR, CORNER HOUSE, PORT ELIZABETH, 6000. (4) NEW APPLICATION. (5) 1 X 15 PASSENGERS. (6) THE CONVEYANCE OF TAXI PASSENGERS. (7) AUTHORITY:

1. GRIFFEN STR - FOUNTAIN STR (WALMER)
FROM GRIFFEN STR TAXI RANK, HOLLAND STR INTO GOVAN MBEKI AVE INTO RUSSELL RD VIA CAPE RD INTO TARGET KLOOF STR INTO RIVER RD INTO 8TH AVE INTO MAIN RD (WALMER) INTO 9TH AVE CROSS HEUGH RD INTO FOUNTAIN STR TO FOUNTAIN STR TAXI RANK AND RETURN VIA THE SAME ROUTE, OR VIA HEUGH RD INTO 6TH AVE INTO TARGET KLOOF INTO CAPE RD, RUSSELL RD TO GRIFFEN STR TAXI RANK.

2. NU1 - DURBAN RD (KORSTEN)
FROM NU1 TAXI RANK, MOTHERWELL ALONG NGONYAMA STR INTO MAKU RD INTO ADDO RD ONTO N2 FREEWAY INTO KEMPSTON RD INTO DURBAN RD TAXI RANK, KORSTEN AND RETURN VIA KEMPSTON RD, N2, ADDO RD ONTO M17 INTO TYINIRHA STR INTO NGONYAMA STR TO NU6 TAXI RANK.

3. SEYISI - DURBAN RD (KORSTEN)
FROM SEYISI SOUARE TAXI RANK, KWAZAKHELE ALONG SEYISI STR INTO MAQANDA STR INTO MODUKA STR INTO NTSHEKISA STR INTO CHASE STR INTO KEETON STR INTO STANDFORD RD INTO DURBAN RD TAXI RANK, KORSTEN AND RETURN VIA THE SAME ROUTE.

4. NJOLT - GRIFFEN STR ROUTE.

4. NJOLI - GRIFFEN STR

FROM NJOLI SQUARE, KWAZAKHELE ALONG NJOLI RD INTO NTSHEKISA STR INTO COMMERCIAL RD, GOVAN MBEKI AVE TO GRIFFEN STR TAXI RANK AND RETURN VIA HOLLAND STR INTO GOVAN MBEKI AVE ONTO SETTLERS FREEWAY INTO BURMAN RD INTO OLD GRAHAMSTOWN RD INTO FERGUSON VIA MENDI RD INTO NGESI STR INTO NTSHEKISA RD INTO NJOLI RD TO NJOLI SQUARE, KWAZAKHELE.

5. KWANOXOLO - DURBAN RD (KORSTEN)
FROM KWANOXOLO TOWNSHIP TAXI RANK INTO OLD UITENHAGE RD THROUGH KLEINSKOOL, MAIN RD, MISSIONVALE INTO MAIN RD, ALGOA PARK INTO CHASE STR INTO STANDFORD RD INTO DURBAN RD TAXI RANK, KORSTEN AND RETURN VIA THE SAME ROUTE. 6. PORT ELIZABETH - UMTATA
FROM SINGLEMEN'S QUARTERS TAXI RANK, NJOLI RD, KWAZAKHELE INTO NTSHEKISA
STR INTO FERGUSON RD INTO OLD GRAHAMSTOWN RD ONTO N2 VIA NANAGA VIA
GRAHAMSTOWN VIA PEDDIE VIA KING WILLIAM'S TOWN VIA KOMGA VIA BUTTERWORTH
(DROP OFF) VIA IDUTYWA (DROP OFF), VIA UMTATA MAIN RANK, YORK STR, UMTATA
(DROP OFF & PICK UP) AND RETURN WITH PASSENGERS VIA THE SAME ROUTE.

7. PORT ELIZABETH - ENGCOBO
FROM SINGLEMEN'S QUARTERS TAXI RANK, NJOLI RD, KWAZAKHELE INTO NTSHEKISA
STR INTO FERGUSON RD INTO OLD GRAHAMSTOWN RD INTO BAXTER RD INTO BURMAN RD
ONTO N2 VIA NANAGA VIA GRAHAMSTOWN, VIA FORT BEAUFORT VIA SEYMOUR VIA
WHITTLESEA VIA QUEENSTOWN VIA COFIMVABA TO ENGCOBO HIGH STR TAXI RANK (PICK
UP & DROP OFF) AND RETURN WITH PASSENGERS VIA THE SAME ROUTE.

8. PORT ELIZABETH - HUMANSDORP
FROM GRIFFEN STR TAXI RANK HOLLAND STR INTO GOVAN MBEKI AVE ONTO SETTLERS
FREEWAY, ONTO N2 VIA R330 TO HANKEY MAIN RD TAXI RANK (PICK UP & DROP OFF)
PROCEED R330 TO MEERBLOCK TAXI RANK, JEFFREYS BAY (PICK UP & DROP OFF)
BACK
ONTO R3330 ONTO R102 TO HUMANSDORP TAXI RANK (PICK UP & DROP OFF) AND
RETURN WITH PASSENGERS VIA R102 ONTO N2 TO GRIFFEN STR TAXI RANK, PORT PORT ELIZABETH - UMTATA

OP.428327. (2) TANDA NO ID NO 6408160785084. POSTAL ADDRESS: 2555 CHINA TOWN, SEA VISTA, ST FRANCIS BAY, 6312 (4) REPLACEMENT OF PERMIT, PERMIT NO. 400153/2 FROM TANDA NO (14 X PASSENGERS, DISTRICT: HUMANSDORP).

A) WITHIN A RADIUS OF 20 (TWENTY)KM FROM HUMANSDORP TAXI RANK.

B) ON CASUAL TRIPS FROM POINTS SITUATED WITHIN THE AREA DESCRIBED IN (A) ABOVE TO POINTS SITUATED WITHIN A RADIUS OF 300 (THREE HUNDRED)KM FROM POST OFFICE HUMANSDORP AND RETURN.

### KIMBERLEY

Address to which representations must be submitted: The Secretary, Local Road Transportation Board, Private Bag X5019, Kimberley, 8300, and the respective applicant.

Adres waarheen vertoë gerig moet word: Die Sekretaris, Plaaslike Padvervoerraad, Privaat Sak X5019, Kimberley, 8300, en die betrokke applikant.

Full particulars in respect of each application are open to inspection at the Local Road Transportation Board's office.

Volle besonderhede ten opsigte van elke aansoek lê ter insae by die Plaaslike Padvervoerraad se kantoor.

from/van : 2
from/van : G

2004/08/30 G461 to/tot :

2004/08/30 G461

to/tot : G461

- OP.315775. (2) LEGODU M ID NO 6708165730088. (3) DISTRICT: POSTMASBURG. POSTAL ADDRESS: P O BOX 721, DANIELSKUIL, DANIELSKUIL, 8405. (4) NEW APPLICATION. (5) 1 X 15 PASSENGERS. (6) THE CONVEYANCE OF TAXI PASSENGERS. (7) AUTHORITY: TAXI PASSENGERS:
- I) FROM LIME ACRES/DANIELSKUIL OVER KOOPMANSFONTEIN, BARKLY WEST TO KIMBERLEY AND BACK OVER THE SAME ROUTE.
- OP.315779. (2) MOTLHANKE MS ID NO 5912225695080. (3) DISTRICT: POSTMASBURG. POSTAL ADDRESS: P O BOX 77, LIME ACRES, LIME ACRES, 8410. (4) NEW APPLICATION. (5) 1 x 15 PASSENGERS. (6) THE CONVEYANCE OF TAXI PASSENGERS. (7) AUTHORITY: TAXI PASSENGERS:
- I) FROM LIME ACRES/DANIËLSKUIL OVER POSTMASBURG, OLIFANTSHOEK TO UPINGTON AND BACK OVER THE SAME ROUTE.
- OP.315780. (2) ALEXANDER GJ ID NO 6002286139084. (3) DISTRICT: POSTMASBURG. POSTAL ADDRESS: P O BOX 666, LIME ACRES, LIME ACRES, 8410 (4) NEW APPLICATION. (5) 1 x 15 PASSENGERS. (6) THE CONVEYANCE OF TAXI PASSENGERS. (7) AUTHORITY: TAXI PASSENGERS:
- I) FROM LIME ACRES/DANIËLSKUIL TO KURUMAN AND BACK OVER THE SAME ROUTE.
- OP.316358. (2) BOJOSI TJ ID NO 5009025219086. (3) DISTRICT: KURUMAN. POSTAL ADDRESS: P.O. BOX 1390, KURUMAN, KURUMAN, 8460. (4) NEW APPLICATION. (5) 1 X 25 PASSENGERS. (6) THE CONVEYANCE OF ORGANISED PARTIES. (7) AUTHORITY: NEW APPLICATION:

- I) FROM KURUMAN TO KIMBERLEY, UPINGTON, SPRINGBOK, KAKAMAS, BLOUPUT, DE AAR AND BACK TO KURUMAN.

  II) FROM KURUMAN TO MOTHIBISTAD, VRYBURG, RUSTENBURG, POTCHEFSTROOM, KLERKSDORP, MAFIKENG AND BACK TO KURUMAN.

  III) FROM KURUMAN TO BLOEMFONTEIN, WELKOM, THABA NCHU, SASOLBURG, ZASTRON AND BACK TO KURUMAN.

  IV) FROM KURUMAN TO JOHANNESBURG, PRETORIA, VERENIGING, GERMISTON, SPRINGS, BENONI, BOKSBURG, BRAKPAN AND BACK TO KURUMAN.

  V) FROM KURUMAN TO CAPE TOWN, GEORGE, PAARL, KNYSNA, WORCESTER, WELLINGTON AND BACK TO KURUMAN.

  VI) FROM KURUMAN TO PIETERSBURG, MAHWERELENG AND BACK TO KURUMAN.

  VII) FROM KURUMAN TO DURBAN, PIETERMARITZBURG, RICHARDS BAY, MAPUMELO, ULUNDI AND BACK TO KURUMAN.

  VIII) FROM KURUMAN TO PORT ELIZABETH, GRAHAMSTOWN, ALICE, GRAAFF REINET UMTATA, ALIWAL NORTH, EAST LONDON AND BACK TO KURUMAN.

  IX) FROM KURUMAN TO WITBANK, TZANEEN, ELISRUS, ERMELO, SIYABUSWA AND BACK TO KURUMAN.

  Permit No. 305072/0

  NEW APPLICATION: NEW APPLICATION:

- I) FROM KURUMAN TO KIMBERLEY, UPINGTON, SPRINGBOK, KAKAMAS, BLOUPUT, DE AAR AND BACK TO KURUMAN.

  II) FROM KURUMAN TO MOTHIBISTAD, VRYBURG, RUSTENBURG, POTCHEFSTROOM, KLERKSDORP, MAFIKENG AND BACK TO KURUMAN.

  III) FROM KURUMAN TO BLOEMFONTEIN, WELKOM, THABA NCHU, SASOLBURG, ZASTRON AND BACK TO KURUMAN.

  IV) FROM KURUMAN TO JOHANNESBURG, PRETORIA, VERENIGING, GERMISTON, SPRINGS, BENONI, BOKSBURG, BRAKPAN AND BACK TO KURUMAN.

  V) FROM KURUMAN TO CAPE TOWN, GEORGE, PAARL, KNYSNA, WORCESTER, WELLINGTON AND BACK TO KURUMAN.

  VI) FROM KURUMAN TO PIETERSBURG, MAHWERELENG AND BACK TO KURUMAN.

  VII) FROM KURUMAN TO DURBAN, PIETERMARITZBURG, RICHARDS BAY, MAPUMELO, ULUNDI AND BACK TO KURUMAN.

  VIII) FROM KURUMAN TO PORT ELIZABETH, GRAHAMSTOWN, ALICE, GRAAFF REINET UMTATA, ALIWAL NORTH, EAST LONDON AND BACK TO KURUMAN.

  IX) FROM KURUMAN TO WITBANK, TZANEEN, ELISRUS, ERMELO, SIYABUSWA AND BACK TO KURUMAN. GRAAFF REINET,
- OP.316424. (2) GREEF D ID NO 6201085252086. (3) DISTRIK: GORDONIA. POSADRES: ROSEDALE, UPINGTON, UPINGTON, 8801. (4) NUWE AANSOEK. (5) 1 4 PASSASIERS. (6) DIE VERVOER VAN TAXI PASSASIERS. (7) MAGTIGING: TAXI PASSASIERS:
- VANAF WOLKBERGSTRAAT 31, ROSED UPINGTON EN TERUG NA ROSEDALE. I) ROSEDALE NA SHOPRITE TAXISTAANPLEK,

VANAF SHOPRITE TAXISTAANPLEK NA ROSEDALE, PROGRESS, MORNING GLORY, BELLVUE, PABALLELO, LEMOENDRAAI EN KAMEELMONDEILANDE EN TERUG NA TAXISTAANPLEK. II)

III)

VANAF TAXISTAANPLEK NA INDUSTRIËLE GEBIED, UPINGTON GEVANGENIS EN GORDONIA HOSPITAAL EN TERUG NA WOONGEBIEDE. VANAF TAXISTAANPLEK, UPINGTON NA UAP, RAND, KEIDEBEES, MELKSTROOM EN UITZIP EN TERUG NA TAXISTAANPLEK.

OP.316425. (2) MALAN J ID NO 5003235094082. (3) DISTRIK: GORDONIA. POSADRES: VOORUITSIGSTRAAT 208, BELLVUE, UPINGTON, 8801. (4) NUWE AANSOEK. (5) 1 X 4 PASSASIERS. (6) DIE VERVOER VAN TAXI PASSASIERS. (7) MAGTIGING: TAXI PASSASIERS:

VANAF MUNISIPALE TAXISTAANPLEK, UPINGTON NA ROSEDALE, MORNING GLORY, BELLVUE, PROGRESS, PABALLELO, UPINGTON GEVANGENIS, GORDONIA HOSPITAAL EN TERUG.

VANAF MUNISIPALE TAXISTAANPLEK, UPINGTON NA INDUSTRIËLE GEBIED, CHECKERS, SHOPRITE, PICK 'N PAY EN TERUG.

VANAF MUNISIPALE TAXISTAANPLEK, UPINGTON NA SESBRUGGE, SOVERBY, KANONEILAND, KEIMOES, KENHARDT EN KAKAMAS EN TERUG.

VANAF MUNISIPALE TAXISTAANPLEK, UPINGTON NA INTERKAAP DEPOT EN BIG SKY BUSDIENSTE EN TERUG.

VANAF VOORUITSIGSTRAAT TOT BY KEIMOESWEG AF MET LE ROUXSTRAAT TOT BY TAXISTAANPLEK, UPINGTON. T)

II)

TTT)

IV)

V) BY TAXISTAANPLEK, UPINGTON.

OP.316426. (2) BENNETT MG ID NO 6704195132080. POSADRES: 27 ST SIMONS STREET, COLVILLE, KIMBERLEY, 8301. (4) OORDRAG VAN PERMIT, PERMIT NO. 300018/4 VAN ABRAHAMS HL (12 X PASSASIERS, DISTRIK: KIMBERLEY). (7) MAGTIGING SOOS IN LAASGENOEMDE PERMIT(TE).

OP.316432. (2) GOEIEMAN LOJ ID NO 7911065472087. (3) DISTRICT: HARTSWATER. POSTAL ADDRESS: P O BOX 764, JAN KEMPDORP, JAN KEMPDORP, 8550. (4) ADDITIONAL AUTHORITY. (5) 1 X 28 PASSENGERS. (6) THE CONVEYANCE OF OTHER. (7) AUTHORITY: SCHOLARS:

FROM V.H.S FARMS TO MOCWALEDI PRIMARY SCHOOL AND BACK.

OP.316438. (2) RICH P ID NO 4212305094010. (3) DISTRICT: KIMBERLEY.
POSTAL ADDRESS: 10 KORHAAN STRAAT, ROODEPAN, KIMBERLEY, 8300. (4)
ADDITIONAL VEHICLE. (5) 1 X 15 PASSENGERS. (6) THE CONVEYANCE OF TAXI
PASSENGERS. (7) AUTHORITY:

1. FROM OPEN MINE CITY TAXI RANK, BULTFONTEIN ROAD,
KIMBERLEY TO GALESHEWE, KIMBERLEY VIA PNIEL ROAD,
NORTH CIRCULAR, FINDLAYSON ROAD, JOHN DAKA ROAD,
KAGISHO, PHOMOLONG, PETER MOKABA, PHUTANANG, CLUB 3000
CLUB 2000, NOBENGULA STREET, MAGODA STREET, DINGAAN
STREET, MONTSHIWA ROAD, MOSHOESHOE STREET, ROYAL
STREET, TYSON ROAD, GALESHEWE ROAD, HULANA STREET,
SEOCHOARENG STREET, RAMATSELA STREET, DINATLHA DRIVE,
SEDITI STREET AND PRESIDENT MANGOPE STREET AND BACK TO
OPEN MINE CITY TAXI RANK, BULTFONTEIN ROAD, KIMBERLEY.

2. FROM OPEN MINE CITY TAXI RANK, BULTFONTEIN ROAD,
KIMBERLEY TO GALESHEWE, KIMBERLEY VIA BARKLY ROAD,
SELEKE STREET, TSHWENI STREET, STAMPER STREET, ADAM
NOMAKOLA STREET, MADALANE STREET, MAGASHULA STREET,
NYATHI HIGHWAY, KWA NOBANTU, WHITE CITY, LANG STREET,
NONTLHANTLHA STREET, MATOPO STREET, MORGAN ROAD, ROYAL
STREET, TYSON ROAD AND BACK TO APPROVED OPEN MINE CITY
TAXI RANK, BULTFONTEIN ROAD, KIMBERLEY.

OP.316440. (2) MEYERS PJ ID NO 6606115257089. (3) DISTRIK: KIMBERLEY. POSADRES: POSBUS 1572, RITCHIE, 8701. (4) NUWE AANSOEK. (5) 1 X 14 PASSASIERS. (6) DIE VERVOER VAN TAXI PASSASIERS. (7) MAGTIGING: TAXI PASSASIERS:

VANAF RIETVALE, RITCHIE DEUR OPPERMANSTRAAT, MOTSWEDIMOSA, RITCHIESTRAAT, RITCHIE NA MODDERRIVIER EN KIMBERLEY, INDIAN CENTRE EN TERUG OOR DIESELFDE ROETE.

OP.316452. (2) VAN ROOYEN JM ID NO 6302175175086. (3) DISTRIK: CALVINIA. POSADRES: ROOIPLAATSTRAAT 604, CALVINIA, CALVINIA, 8910. BYKOMENDE VOERTUIG. (5) 1 X 15 PASSASIERS. (6) DIE VERVOER VAN TAXI

PASSASIERS. (7) MAGTIGING:

(I) VANAF CALVINIA OOR DIE KORTSTE DIREKTE ROETES NA WILLISTON,

UPINGTON EN CARNARVON EN TERUG NA CALVINIA OOR DIE KORTSTE

DIREKTE ROETES. VANAF CALVINIA NA CERES EN TERUG NA CALVINIA. (II)

- (III) VANAF CALVINIA NA PORT NOLLOTH EN TERUG NA CALVINIA.
  (IV) VANAF CALVINIA NA KIMBERLEY EM TERUG NA CALVINIA.
  (V) VANAF CALVINIA NA GEORGE EN TERUG NA CALVINIA.
  (VI) VANAF CALVINIA NA KAAPSTAD EN TERUG NA CALVINIA.
  (VII) VANAF CALVINIA NA ATLANTIS EN TERUG NA CALVINIA.

OP.316455. (2) LOUW PG ID NO 5907295145081. (3) DISTRIK: CALVINIA. POSADRES: POSBUS 50, CALVINIA, CALVINIA, 8190. (4) NUWE AANSOEK. (5) 1 PASSASIERS. (6) DIE VERVOER VAN TAXI PASSASIERS. (7) MAGTIGING: TAXI PASSASIERS:

I) VANAF CALVINIA NA UPINGTON EN TERUG.
II) VANAF CALVINIA NA CARNARVON EN TERUG.
III) VANAF CALVINIA NA CERES EN TERUG.
IV) VANAF CALVINIA NA WILLISTON EN TERUG.
V) VANAF CALVINIA NA PORT NOLLOTH EN TERUG.
VI) VANAF CALVINIA NA KIMBERLEY EN TERUG.
VII) VANAF CALVINIA NA GEORGE EN TERUG.
VIII) VANAF CALVINIA NA KAAPSTAD EN TERUG.
IX) VANAF CALVINIA NA ATLANTIS EN TERUG.

OP.316458. (2) LAERSKOOL NEWTON ID NO 5906215092084. (3) DISTRIK: KIMBERLEY. POSADRES: POSBUS 110231, HADISON PARK, HADISON PARK, 8306. (NUWE AANSOEK. (5) 1 X 16 PASSASIERS. (6) DIE VERVOER VAN GEORGANISEERDE GESELSKAPPE. (7) MAGTIGING: GEORGANISEERDE GROEPE:

2.

4.

- VANAF KIMBERLEY NA BLOEMFONTEIN EN TERUG NA KIMBERLEY.

  VANAF KIMBERLEY NA HOPETOWN EN TERUG NA KIMBERLEY.

  VANAF KIMBERLEY NA HOPETOWN EN TERUG NA KIMBERLEY.

  VANAF KIMBERLEY NA MIMBERLEY TEATER EN TERUG NA KIMBERLEY.

  VANAF KIMBERLEY NA ROOIPOORT EN TERUG NA KIMBERLEY.

  VANAF KIMBERLEY NA ROOIPOORT EN TERUG NA KIMBERLEY.

  VANAF KIMBERLEY NA ALLE LAERSKOLE IN KIMBERLEY EN TERUG NA KIMBERLEY.

  VANAF KIMBERLEY NA WARRENTON, CHRISTIANA, BLOEMHOF, WOLMARANSSTAD,

  KLERKSDORP, POTCHEFSTROOM, JOHANNESBURG EN PRETORIA EN TERUG.

  VANAF KIMBERLEY OOR PETRUSBURG, BLOEMFONTEIN, WINBURG, SENEKAL, PAUL

  ROUX, BETLEHEM, HARRYSMITH, LADYSMITH, ESTCOURT, PIETERMARITZBURG NA

  DURBAN EN TERUG OP DIESELFDE ROETE.

  VANAF KIMBERLEY OOR MODDERRIVIER, HOPETOWN, BRITSTOWN, VICTORIA WES

  BEAUFORT WES, LAINSBURG, TOUWSRIVIER, DE DOORNS, WORCESTER, PAARL NA

  KAAPSTAD EN TERUG OP DIESELFDE ROETE.

  VANAF KIMBERLEY OOR WARRENTON, CHRISTIANA, BLOEMHOF, WOLMARANSTAD,

  KLERKSDORP, POTCHEFSTROOM NA JOHANNESBURG EN TERUG OP DIESELFDE ROETE.

  VANAF KIMBERLEY OOR WARRENTON, CHRISTIANA, BLOEMHOF, WOLMARANSTAD,

  KLERKSDORP, POTCHEFSTROOM, JOHANNESBURG, SANDTON NA PRETORIA EN TERUG

  OP DIESELFDE ROETE.

  VANAF KIMBERLEY OOR PETRUSBURG NA BLOEMFONTEIN EN TERUG OP DIESELFDE

  ROETE. 8.

- NAMAF KIMBERLEY OOR PETRUSBURG NA BLOEMFONTEIN EN TERUG OP DIESELFDE ROETE.

  13. VANAF KIMBERLEY OOR SCHMIDTSDRIFT, GRIEKWASTAD, GROBLERSHOOP NA UPINGTON EN TERUG OOR DIESELFDE ROETE.

  14. VANAF KIMBERLEY OOR PETRUSBURG, BLOEMFONTEIN, REDDERSBURG, SMITHFIELD, ROUXVILLE, ALIWAL NOORD, JAMESTOWN, QUEENSTOWN, CATHCART, SUTTERHEIM NA OOS-LONDEN EN TERUG OP DIESELFDE ROETE.

  15. VANAF KIMBERLEY OOR MODDERRIVIER, HOPETOWN, STRYDENBURG, BRITSTOWN, DE AAR, HANOVER, MIDDELBURG, CRADOCK, COOKHOUSE, RIEBEECK-OOS, NEW BRIGHTON NA PORT ELIZABETH EN TERUG OP DIESELFDE ROETE.

  16. VANAF KIMBERLEY OOR HOPETOWN, BRITSTOWN, VICTORIA-WES, BEAUFORT-WES, KLAARSTROOM, DE RUST, OUDTSHOORN NA GEORGE EN TERUG OP DIESELFDE ROETE.

  17. VANAF KIMBERLEY OOR WARRENTON, CHIRISTIANA, BLOEMHOF, HOOPSTAD, WESSELSBRON TOT BY WELKOM EN TERUG OP DIESELFDE ROETE.

  18. VANAF KIMBERLEY OOR HOPETOWN, STRYDENBURG, BRITSTOWN, DE AAR, HANOVER, MIDDELBURG, CRADOCK, COOKHOUSE, MIDDLETON, RIEBEECK-OOS, GRAHAMSTOWN NA PORT ALFRED EN TERUG OP DIESELFDE ROETE.

  19. VANAF KIMBERLEY OOR PETRUSBURG, BLOEMFONTEIN, REDDERSBURG, SMITHFIELD, ROUXVILLE NA ALIWAL NOORD EN TERUG OP DIESELFDE ROETE.

  20. VANAF KIMBERLEY OOR CAMPBELL NA WITSAND EN TERUG OP DIESELFDE ROETE.

  21. VANAF KIMBERLEY OOR BARKLEY-WES OOR DELPORTSHOOP, ULCO, DANIËLSKUIL, KURUMAN NA KATHU EN TERUG OP DIESELFDE ROETE.

OP.316459. (2) LAERSKOOL NEWTON ID NO 5906215092084. (3) DISTRIK: KIMBERLEY. POSADRES: POSBUS 110231, HADISON PARK, HADISON PARK, 8306. (NUWE AANSOEK. (5) 1 X 16 PASSASIERS. (6) DIE VERVOER VAN GEORGANISEERDE GESELSKAPPE. (7) MAGTIGING: (4)GEORGANISEERDE GROEPE:

- VANAF KIMBERLEY NA BLOEMFONTEIN EN TERUG NA KIMBERLEY. VANAF KIMBERLEY NA HOPETOWN EN TERUG NA KIMBERLEY. VANAF KIMBERLEY NA DOUGLAS EN TERUG NA KIMBERLEY.

- 4. VANAF KIMBERLEY NA KIMBERLEY TEATER EN TERUG NA KIMBERLEY.
  5. VANAF KIMBERLEY NA ROOIPOORT EN TERUG NA KIMBERLEY.
  6. VANAF KIMBERLEY NA ALLE LAERSKOLE IN KIMBERLEY EN TERUG NA KIMBERLEY.
  7. VANAF KIMBERLEY NA WARRENTON, CHRISTIANA, BLOEMHOF, WOLMARANSSTAD, KLERKSDORP, POTCHEFSTROOM, JOHANNESBURG EN PRETORIA EN TERUG.
  8. VANAF KIMBERLEY OOR PETRUSBURG, BLOEMFONTEIN, WINBURG, SENEKAL, PAUL ROUX, BETLEHEM, HARRYSMITH, LADYSMITH, ESTCOURT, PIETERMARITZBURG NA DURBAN EN TERUG OP DIESELFDE ROETE.
  9. VANAF KIMBERLEY OOR MODDERRIVIER, HOPETOWN, BRITSTOWN, VICTORIA WES BEAUFORT WES, LAINSBURG, TOUWSRIVIER, DE DOORNS, WORCESTER, PAARL NA KAAPSTAD EN TERUG OP DIESELFDE ROETE.
  10. VANAF KIMBERLEY OOR WARRENTON, CHRISTIANA, BLOEMHOF, WOLMARANSTAD, KLERKSDORP, POTCHEFSTROOM NA JOHANNESBURG EN TERUG OP DIESELFDE ROETE.
  11. VANAF KIMBERLEY OOR WARRENTON, CHRISTIANA, BLOEMHOF, WOLMARANSTAD, KLERKSDORP, POTCHEFSTROOM, JOHANNESBURG, SANDTON NA PRETORIA EN TERUG OP DIESELFDE ROETE.
  12. VANAF KIMBERLEY OOR PETRUSBURG NA BLOEMFONTEIN EN TERUG OP DIESELFDE ROETE.

- 12. VANAF KIMBERLEY OOR SCHMIDTSDRIFT, GRIEKWASTAD, GROBLERSHOOP NA
  UPINGTON EN TERUG OOR DIESELFDE ROETE.

  14. VANAF KIMBERLEY OOR PETRUSBURG, BLOEMFONTEIN, REDDERSBURG, SMITHFIELD,
  ROUXVILLE, ALIWAL NOORD, JAMESTOWN, QUEENSTOWN, CATHCART, SUTTERHEIM NA
  OOS-LONDEN EN TERUG OP DIESELFDE ROETE.

  15. VANAF KIMBERLEY OOR MODDERRIVIER, HOPETOWN, STRYDENBURG, BRITSTOWN, DE
  AAR, HANOVER, MIDDELBURG, CRADOCK, COOKHOUSE, RIEBEECK-OOS, NEW
  BRIGHTON NA PORT ELIZABETH EN TERUG OP DIESELFDE ROETE.

  16. VANAF KIMBERLEY OOR HOPETOWN, BRITSTOWN, VICTORIA-WES, BEAUFORT-WES,
  KLAARSTROOM, DE RUST, OUDTSHOORN NA GEORGE EN TERUG OP DIESELFDE ROETE.

  17. VANAF KIMBERLEY OOR WARRENTON, CHIRISTIANA, BLOEMHOF, HOOPSTAD,
  WESSELSBRON TOT BY WELKOM EN TERUG OP DIESELFDE ROETE.

  18. VANAF KIMBERLEY OOR HOPETOWN, STRYDENBURG, BRITSTOWN, DE AAR, HANOVER,
  MIDDELBURG, CRADOCK, COOKHOUSE, MIDDLETON, RIEBEECK-OOS, GRAHAMSTOWN
  NA PORT ALFRED EN TERUG OP DIESELFDE ROETE.

  19. VANAF KIMBERLEY OOR PETRUSBURG, BLOEMFONTEIN, REDDERSBURG, SMITHFIELD,
  ROUXVILLE NA ALIWAL NOORD EN TERUG OP DIESELFDE ROETE.

  20. VANAF KIMBERLEY OOR CAMPBELL NA WITSAND EN TERUG OP DIESELFDE ROETE.

  21. VANAF KIMBERLEY OOR BARKLEY-WES OOR DELPORTSHOOP, ULCO, DANIËLSKUIL,
  KURUMAN NA KATHU EN TERUG OP DIESELFDE ROETE.

- OP.316460. (2) SAKOOR HE ID NO 7501065076085. (3) DISTRIK: KURUMAN. POSADRES: POSBUS 42, WRENCHVILLE, KURUMAN, 8468. (4) NUWE AANSOEK. (5) X 15 PASSASIERS. (6) DIE VERVOER VAN PERSONE OOR 'N BEPAALDE BUSROETE. (7) MAGTIGING: TAXI PASSASIERS:
- I) VANAF WRENCHVILLE NA KURUMAN EN TERUG.
  II) VANAF KURUMAN NA BANGKARA-BODULONG EN TERUG.
  III) VANAF KURUMAN NA KATHU EN TERUG.
  IV) VANAF KURUMAN NA KIMBERLEY EN TERUG.

- OP.316461. (2) SAKOOR HE ID NO 7501065076085. (3) DISTRIK: KURUMAN. POSADRES: POSBUS 42, WRENCHVILLE, KURUMAN, 8468. (4) NUWE AANSOEK. (5) X 29 PASSASIERS. (6) DIE VERVOER VAN PERSONE OOR 'N BEPAALDE BUSROETE. (7) MAGTIGING: NUWE AANSOEK:

- I) VANAF WRENCHVILLE NA KURUMAN EN TERUG. II) VANAF KURUMAN NA BANKARA EN TERUG. III) VANAF KURUMAN NA UPINGTON EN TERUG. IV) VANAF KURUMAN NA KIMBERLEY EN TERUG.
- OP.316462. (2) SAKOOR HE ID NO 7501065076085. (3) DISTRIK: KURUMAN. POSADRES: POSBUS 42, WRENCHVILLE, KURUMAN, 8468. (4) NUWE AANSOEK. (5) 1 X 15 PASSASIERS. (6) DIE VERVOER VAN PERSONE OOR 'N BEPAALDE BUSROETE. (7) MAGTIGING: NUWE AANSOEK:

- I) VANAF WRENCHVILLE NA KURUMAN EN TERUG.
  II) VANAF KURUMAN NA JOHANNESBURG EN TERUG.
  III) VANAF KURUMAN NA KIMBERLEY EN TERUG.
  IV) VANAF KURUMAN NA KAAPSTAD EN TERUG.
  V) VANAF KURUMAN NA PORT ELIZABETH EN TERUG.
  VI) VANAF KURUMAN NA DURBAN EN TERUG.
- OP.316463. (2) ISAAKS DS ID NO 6502245073084. (3) DISTRIK: GORDONIA POSADRES: POSBUS 65, MARCHAND, MARCHAND, 8873. (4) WYSIGING VAN TYDTAFELS/TARIEWE. (5) 1 X 52 PASSASIERS. (6) DIE VERVOER VAN GEORGANISEERDE GESELSKAPPE. (7) AS PER EXISTING APPROVED PERMIT(S). (7) DISTRIK: GORDONIA.

MAGTIGING SOOS IN LAASGENOEMDE PERMIT (TE) .

OP.316466. (2) MOORCROFT C ID NO 5112240178085. POSADRES: POSBUS 82, WRENCHVILLE, WRENCHVILLE, 8468. (4) OORDRAG VAN PERMIT, PERMIT NO. 302071/6 VAN MOORCROFT A (12 X PASSASIERS, DISTRIK: KURUMAN). (7) MAGTIGING SOOS IN LAASGENOEMDE PERMIT(TE).

OP.316469. (2) DAVIDS J ID NO 4705105226088. (3) DISTRIK: KIMBERLEY. POSADRES: LIPHUKUSTRAAT 46, GREENPOINT, KIMBERLEY, 8301. (4) NUWE AANSOEK. (5) 1 X 15 PASSASIERS. (6) DIE VERVOER VAN TAXI PASSASIERS. (7) MAGTIGING: TAXI PASSASIERS:

TT)

VANAF GOEDGEKEURDE MUNISIPALE TAXISTAANPLEK, KIMBERLEY AF MET ROPERSTRAAR, DRAAI REGS IN MET QUINNSTRAAT SLUIT AAN BY DU TOITSPANWEG BEACONSFIELD, DEUR DUIKWEG NA GREENPOINT, DISKOBOLOS, MAGERSFONTEIN, LUGHAWE EN TERUG OOR DIESELFDE ROETE NA TAXISTAANPLEK.

VANAF GOEDGEKEURDE MUNISIPALE TAXISTAANPLEK, KIMBERLEY AF MET ROPERSTRAAT, DRAAI REGS IN MET QUINNSTRAAT, DU TOITSPANWEG, DRAAI LINKS AF IN ARISROTLERLAAN NA CASSANDRA, GUMTREE LODGE EN TERUG OOR DIESELFDE ROETE NA BEACONSFIELD DEUR DIE DUIKWEG NA GREENPOINT EN TERUG NA TAXISTAANPLEK.

VANAF GOEDGEKEURDE MUNISIPALE TAXISTAANPLEK, KIMBERLEY AF MET BULTFONTEINWEG DRAAI REGS IN BISHOPSTRAAT, SLUIT AAN BY BY MEMORIALWEG TOT BY HORSESHOE MOTEL DAN MET KEKEWICHRYLAAN, MONUMENT HOOGTE OOR MEMORIALWEG, AF MET CHAMBERSTRAAT, DRAAI LINKS IN OLIVESTRAAT DAN IN CARRINGTONWEG DRAAI REGS IN DALHAMWEG NA KLISSERVILLE (KOMPLEKS) AF MET HERCULESSTRAAT DRAAI REGS IN HOOFWEG NA BEACONSFIELD DEUR DIE DUIKWEG NA GREENPOINT EN TERUG NA GOEDGEKEURDE MUNISIPALE TAXISTAANPLEK.

OP.316470. (2) VAN WYK L ID NO 2512105006086. (3) DISTRIK: KIMBERLEY. POSADRES: MAKOLOANESTRAAT 29, GREENPOINT, KIMBERLEY, 8301. (4) NUWE AANSOEK. (5) 1 X 15 PASSASIERS. (6) DIE VERVOER VAN TAXI PASSASIERS. (7) MAGTIGING: TAXI PASSASIERS:

T)

VANAF GOEDGEKEURDE MUNISIPALE TAXISTAANPLEK, KIMBERLEY AF MET ROPERSTRAAR, DRAAI REGS IN MET QUINNSTRAAT SLUIT AAN BY DU TOITSPANWEG BEACONSFIELD, DEUR DUIKWEG NA GREENPOINT, DISKOBOLOS, MAGERSFONTEIN, LUGHAWE EN TERUG OOR DIESELFDE ROETE NA TAXISTAANPLEK.

VANAF GOEDGEKEURDE MUNISIPALE TAXISTAANPLEK, KIMBERLEY AF MET ROPERSTRAAT, DRAAI REGS IN MET QUINNSTRAAT, DU TOITSPANWEG, DRAAI LINKS AF IN ARISROTLERLAAN NA CASSANDRA, GUMTREE LODGE EN TERUG OOR DIESELFDE ROETE NA BEACONSFIELD DEUR DIE DUIKWEG NA GREENPOINT EN TERUG NA TAXISTAANPLEK. II)

EN TERUG NA TAXISTAANPLEK.

VANAF GOEDGEKEURDE MUNISIPALE TAXISTAANPLEK, KIMBERLEY AF MET
BULTFONTEINWEG DRAAI REGS IN BISHOPSTRAAT, SLUIT AAN BY
BY MEMORIALWEG TOT BY HORSESHOE MOTEL DAN MET KEKEWICHRYLAAN,
MONUMENT HOOGTE OOR MEMORIALWEG, AF MET CHAMBERSTRAAT, DRAAI
LINKS IN OLIVESTRAAT DAN IN CARRINGTONWEG DRAAI REGS IN
DALHAMWEG NA KLISSERVILLE (KOMPLEKS) AF MET HERCULESSTRAAT
DRAAI REGS IN HOOFWEG NA BEACONSFIELD DEUR DIE DUIKWEG NA
GREENPOINT EN TERUG NA GOEDGEKEURDE MUNISIPALE TAXISTAANPLEK.

OP.316471. (2) ISAAKS DS ID NO 6502245073084. (3) DISTRIK: GORDONIA. POSADRES: POSBUS 65, MARCHAND, MARCHAND, 8873. (4) BYKOMENDE MAGTIGING, PERMIT NO. 304424/1 VAN ISAAKS DS (15 X PASSASIERS, DISTRIK: GORDONIA). (5) 1 X 15 PASSASIERS. (6) DIE VERVOER VAN TAXI PASSASIERS. (7) MAGTIGING: Permit No. 304424/1 Permit No. 304424/1 BESTAANDE MAGTIGING:

- (I) VANAF MARCHAND NA KAKAMAS, KEIMOES EN UPINGTON EN TERUG NA KEIMOES, KAKAMAS EN MARCHAND OOR DIE KORTSTE DIREKTE ROETE.

  (II) VANAF MARCHAND EN ALHEIT NA KAKAMAS EN TERUG NA MARCHAND.

  (III) VANAF MARCHAND, ALHEIT, KAKAMAS, KEIMOES EN UPINGTON NA OLIFANTSHOEK EN TERUG NA MARCHAND OOR DIE KORTSTE DIREKTE ROETE.

  (IV) VANAF MARCHAND NA AUGRABIES, NOUDONSIES, ROOIPAD, BLOUPUTS EN SKEIDRIFT EN TERUG NA MARCHAND OOR DIE KORTSTE DIREKTE ROETE. BYKOMENDE MAGTIGING:

VANAF BLOUPUTS EN KAKAMAS NA KURUMAN EN TERUG.

OP.316472. (2) ALEXCOR ID NO 199200636806. (3) DISTRIK: NAMAKWALAND. POSADRES: PRIVAATSAK X5, ALEXANDERBAAI, ALEXANDERBAAI, 8290. (4) NUWE AANSOEK. (5) 9 X 22 PASSASIERS. (6) DIE VERVOER VAN ANDER. (7) MAGTIGING: MYNWERKERS:

- I) VANAF ALEXANDERBAAI NA KAAPSTAD EN TERUG.
  II) VANAF ALEXANDERBAAI NA BLOEMFONTEIN EN TERUG.
  III) VANAF ALEXANDERBAAI NA JOHANNESBURG EN PRETORIA EN TERUG.
  IV) VANAF ALEXANDERBAAI NA UPINGTON EN TERUG.

OP.316476. (2) BOVUNGANA HZ ID NO 6909125537080. (3) DISTRICT:
KIMBERLEY. POSTAL ADDRESS: 7966 RUBEN MCETYWA STREET, VERGENOEG,
KIMBERLEY, 8301. (4) ADDITIONAL VEHICLE. (5) 1 X 15 PASSENGERS. (6) THE
CONVEYANCE OF TAXI PASSENGERS. (7) AUTHORITY:
FROM INDIAN CENTRE TAXI RANK, KIMBERLEY TO GALESHEWE, KIMBERLEY VIA: GREEN
STREET, FINDLAYSON ROAD, JOHN DAKA ROAD, IPELENG, CLUB 2000, PHUTANANG,
RETSWELELE, IPOPENG, RAMATSELA STREET, NOBENGULA STREET, DINGAAN STREET,
MONTSHIWA ROAD, STAMPER STREET, TSHWENA STREET, ADAM NOMAKOLA STREET,
SEOCHOARENG STREET AND HULANA STREET AND RETURN TO INDIAN CENTRE TAXI RANK,
KIMBERLEY

OP.316477. (2) BODUMELE KC ID NO 4609175540081. (3) DISTRICT: KIMBERLEY. POSTAL ADDRESS: 6944 MATHIBE STREET, P.O. MANKURWANE, KIMBERLEY, 8345. (4) ADDITIONAL VEHICLE. (5) 1 x 15 PASSENGERS. (CONVEYANCE OF TAXI PASSENGERS. (7) AUTHORITY: FROM INDIAN CENTRE TAXI RANK, KIMBERLEY TO GALESHEWE, KIMBERLEY VIA:

PNIEL ROAD, PNIEL ROAD, TYSON ROAD, GALESHEWE ROAD, MORGAN ROAD, HULANA STREET, SEOCHOARENG STREET, NOBENGULA STREET, MAGODA STREET, DINGAAN STREET, MONTSHIWA STREET AND

- MAGODA STREET, DINGAAN STREET, MONISHINA STREET MOSHOESHOE STREET;

  (II) BARKLY ROAD, TSHWENI ROAD, STAMPER STREET AND ADAM NOMAKOLA STREET;

  (III) GREEN STREET, FINDLAYSON ROAD, JOHN DAKA STREET, LESHOGO STREET AND ROYAL STREET AND BACK TO INDIAN CENTRE TAXI RANK, KIMBERLEY.
- OP.316478. (2) MOLOI A ID NO 6306105276088. (3) DISTRICT: KIMBERLEY. POSTAL ADDRESS: 17029 CHABAGAE STREET, KUTLWANONG, KIMBERLEY, 8300. (4) ADDITIONAL VEHICLE. (5) 1 X 15 PASSENGERS. (6) THE CONVEYANCE OF TAXI

ADDITIONAL VEHICLE. (5) 1 X 15 PASSENGERS. (6) THE CONVEYANCE OF TAXI
PASSENGERS. (7) AUTHORITY:
FROM INDIAN CENTRE TAXI RANK, KIMBERLEY TO GALESHEWE, KIMBERLEY VIA:
(I) PNIEL ROAD, TYSON ROAD, GALESHEWE ROAD, MORGAN ROAD, HULANA STREET,
SEOCHOARENG STREET, NOBENGULA STREET, MAGODA STREET, DINGAAN STREET,
MONTSHIWA STREET AND MOSHOESHOE STREET;
(II) BARKLY ROAD, TSHWENI ROAD, STAMPER STREET AND ADAM NOMAKOLA STREET;
(III) GREEN STREET, FINDLAYSON ROAD, JOHN DAKA STREET, LESHOGO STREET AND
ROYAL STREET AND BACK TO INDIAN CENTRE TAXI RANK, KIMBERLEY.

- OP.316479. (2) DIPOKOJE KS ID NO 5511015682082. (3) DISTRICT: KIMBERLEY. POSTAL ADDRESS: 5479 KESIAMANG STREET, MANKURWANE, KIMBERLEY, 8301. (4) ADDITIONAL VEHICLE. (5) 1 X 15 PASSENGERS. (6) THE CONVEYANCE OF TAXI PASSENGERS. (7) AUTHORITY: FROM CITY TAXI RANK, BULTFONTEIN ROAD, KIMBERLEY TO GALESHEWE, KIMBERLEY VIA:
- (I) PNIEL ROAD, TYSON ROAD, GALESHEWE ROAD, MORGAN ROAD, HULANA STREET, SEOCHOARENG STREET, NOBENGULA STREET, MAGODA STREET, DINGAAN STREET, MONTSHIWA STREET AND MOSHOESHOE STREET;
  (II) BARKLY ROAD, TSHWENI ROAD, STAMPER STREET AND ADAM NOMAKOLA STREET;
  (III) GREEN STREET, FINDLAYSON ROAD, JOHN DAKA STREET, LESHOGO STREET AND ROYAL STREET AND RETURN TO CITY TAXI RANK, BULTFONTEIN ROAD, KIMBERLEY OVER THE SAME ROUTE.
- OP.316489. (2) KANDULA MA ID NO 5508135389085. (3) DISTRICT: KIMBERLEY. POSTAL ADDRESS: MALEFANESTRAAT 5583, VERGENOEG, KIMBERLEY, 8300. (4) NEW APPLICATION. (5) 1 X 15 PASSENGERS. (6) THE CONVEYANCE OF TAXI PASSENGERS. (7) AUTHORITY: TAXI PASSENGERS:
- I) FROM APPROVED TAXI RANK TO GALESHEWE VIA PNIEL ROAD, GALESHEWE,
  TYSON ROAD TO GALESHEWE AND BACK TO APPROVED TAXI RANK.

  II) FROM APPROVED TAXI RANK TO GALESHEWE VIA PNIEL ROAD, NORTH
  CIRCULAR, BARKLY ROAD, GREEN STREET, FINDLAYSON ROAD, JOHN DAKA
  TO GALESHWEW AND BACK TO APPROVED TAXI RANK.

  III) FROM APPROVED TAXI RANK TO GALESHEWE VIA PNIEL ROAD, BARKLY ROAI
  SEOCHOARENG STREET, SELEKE STREET TO GALESHEWE AND BACK TO
  APPROVED TAXI RANK.
- BARKLY ROAD,
- APPROVED TAXI RANK.

  FROM APPROVED TAXI RANK TO GALESHEWE VIA PNIEL ROAD, BULTFONTEIN ROAD, LONG STREET, SCHMIDTSDRIFT ROAD, NOBENGULA STREET AND BACK TO APPROVED TAXI RANK. IV)
- OP.316495. (2) NTSHALINTSHALI MJ ID NO 7005125506081. POSADRES: VERGENOEG, KIMBERLEY, KIMBERLEY, 8300. (4) OORDRAG VAN PERMIT, PERMIT

NO. 302989/4 VAN JAKKALS S (13 X PASSASIERS, DISTRIK: KIMBERLEY). (7) MAGTIGING SOOS IN LAASGENOEMDE PERMIT(TE).

OP.316496. (2) MOTSHABI F ID NO 5511030212089. (3) DISTRICT: KIMBERLEY. POSTAL ADDRESS: PHAKEDISTRAAT 16, GALESHEWE, KIMBERLEY, 8301. (4) NEW APPLICATION. (5) 1 X 15 PASSENGERS. (6) THE CONVEYANCE OF TAXI PASSENGERS. (7) AUTHORITY: TAXI PASSENGERS:

FROM AN APPROVED MUNICIPAL TAXI RANK TO GALESHEWE VIA:

1) WEST END, FINDLAYSON ROAD VIA SMIDSDRIFT ROAD OVER CLUB 2000,
JOE SELAI, TEBOGO KOCK, NOBENGULA ROAD TO PLAATFONTEIN VIA PHUTANANG,
O.R TAMBO, KHUZWAYO, JOHN DAKA ROAD, MANGOPE ROAD, RETSWELELE, IPELENG,
RAMATSELA, MONTSHIWA ROAD, NO. 5, STAMPER STREET, TSWENI, BLUE
MANDA, TIP TOE, 4 WAY HOMELITE, SELEKE STREET, SANTA, PNIEL ROAD.

11) BARKLY ROAD, ROYAL STREET, MONTSHIWA ROAD, HULANA, SEOCHOARENG ROAD
AND RETURN TO APPROVED TAXI RANK.

OP.316497. (2) KELLA LJ ID NO 5510065694088. (3) DISTRIK: GORDONIA. POSADRES: RALAWESTRAAT 101, PABALELLO, UPINGTON, 8801. (4) NUWE AANSOEK. (5) 1 X 4 PASSASIERS. (6) DIE VERVOER VAN TAXI PASSASIERS. (7) MAGTIGING: TAXI PASSASIERS:

- I)
- VANAF TAXISTAANPLEK, UPINGTON NA PABALLELO, ROSEDALE, MORNING GLORY, PROGRESS, BELLVUE, KAMEELMOND, LEMOENDRAAI, RAND, KEIDEBEESEN TERUG NA TAXISTAANPLEK.

  VANAF TAXISTAANPLEK, UPINGTON NA UPINGTON GEVANGENIS, GORDONIA HOSPITAAL, LUGHAWE, LOUISVALE KLINIEK, SHOPERITE, CHECKERS, PICK 'N PAY, SKAAPLAND EN TERUG NA TAXISTAANPLEK.

  VANAF TAXISTAANPLEK, UPINGTON NA KEIMOES, WARMSAND, KAKAMAS, AUGRABIES WATERVALLE EN TERUG NA TAXISTAANPLEK.

  VANAF TOERISTE SLAAPLEKKE NA BOEGOEBERGDAM, GEMSBOK PARK, WYN KELDERS, S.A.D FABRIEKE EN TERUG NA TAXISTAANPLEK.
- III)
- IV)

OP.316499. (2) FORTUIN HJ ID NO 6312195850089. (3) DISTRIK: CALVINIA. POSADRES: POSBUS 23, NIEUWOUDTVILLE, NIEUWOUDTVILLE, 8180. (4) NUWE AANSOEK. (5) 1 X 12 PASSASIERS. (6) DIE VERVOER VAN ANDER. (7) MAGTIGING: SKOLIERE:

VANAF LOCKENBURG PLAAS NA MELKKRAAL LAERSKOOL EN TERUG.

OP.316504. (2) VAN NEEL GJ ID NO 5509125038088. (3) DISTRIK: GORDONIA. POSADRES: POSBUS 1923, UPINGTON, UPINGTON, 8800. (4) SITPLEKKE VERMEER, PERMIT NO. 302881/7 VAN VAN NEEL GJ (15 X PASSASIERS, DISTRIK: GORDONIA). (5) 1 X 15 PASSASIERS. (6) DIE VERVOER VAN TAXI PASSASIERS. (7) MAGTIGING:

MAGTIGING:
Permit No. 302881/7

(I) VANAF MUNISIPALE GOEDGEKEURDE TAXI STAANPLEK, UPINGTON NA WOONGEBIEDE PROGRESS, BELLVUE, MORNING GLORY, ROSEDALE EN FREEDOM SQUARE, UPINGTON EN TERUG NA MUNISIPALE GOEDGEKEURDE TAXI STAANPLEK, UPINGTON.

(II) VANAF MUNISIPALE GOEDGEKEURDE TAXI STAANPLEK, UPINGTON OOR DIE KORTSTE DIREKTE ROETE NA KENHARDT EN TERUG NA MUNISIPALE GOEDGEKEURDE TAXI STAANPLEK, UPINGTON OOR DIE KORTSTE DIREKTE ROETE.

(III) VANAF MUNISIPALE GOEDGEKEURDE TAXI STAANPLEK, UPINGTON OOR DIE KORTSTE DIREKTE ROETE NA GROBLERSHOOP EN TERUG NA MUNISIPALE GOEDGEKEURDE TAXI STAANPLEK, UPINGTON OOR DIE KORTSTE DIREKTE ROETE.

(IV) VANAF MUNISIPALE GOEDGEKEURDE TAXI STAANPLEK, UPINGTON OOR DIE KORTSTE DIREKTE ROETE.

(IV) VANAF MUNISIPALE GOEDGEKEURDE TAXI STAANPLEK, UPINGTON OOR DIE KORTSTE DIREKTE ROETE NA AUGRABIES EN TERUG NA MUNISIPALE GOEDGEKEURDE TAXI STAANPLEK, UPINGTON OOR DIE KORTSTE DIREKTE ROETE.

DIE KORTSTE DIREKTE ROETE,

OP.316507. (2) SWAN CS ID NO 5611115162082. (3) DISTRIK: BARKLY WEST. POSADRES: P.O. BOX 423, BARKLY WEST, BARKLY WEST, 8375. (4) NUWE AANSOEK. (5) 1 X 15 PASSASIERS. (6) DIE VERVOER VAN ANDER. (7) MAGTIGING: SKOLIERE:

VANAF OMLIGGENDE PLASE NA OWENVALE LAERSKOOL EN TERUG.

OP.316512. (2) UNITRANS PASSENGER (PTY) LTD. ID NO 680869907. (3) DISTRICT: KURUMAN. POSTAL ADDRESS: P.O. BOX 317, KURUMAN, KURUMAN, 84 (4) NEW APPLICATION. (5) 2 X 61 PASSENGERS. (6) THE CONVEYANCE OF PERSONS ON A PARTICULAR BUS ROUTE. (7) AUTHORITY: NEW APPLICATION:

FROM KURUMAN TO RANCH MOTEL, KAGUNG, AUNTI NAOMI, TZANEEN,

YARONA BOTTLE STORE, COLSTON, GAKHOE, DITHAKON, BOTHITONE AND BACK.

II) ROUTE 20 SCHOLARS AS PER ANNEXURE
( FOR INSPECTION: OPERATING LICENCE BOARD - PERMANENT BUILDING 1ST FLOOR - ROOM 109)

OP.316513. (2) UNITRANS PASSENGER (PTY) LTD. ID NO 680869907. (3) DISTRICT: KIMBERLEY. POSTAL ADDRESS: P.O. BOX 317, KURUMAN, KURUMAN, (4) ADDITIONAL AUTHORITY, PERMIT NO. 304704/1 FROM UNITRANS PASSENGER (PTY) LTD. (65 X PASSENGERS, DISTRICT: KIMBERLEY). (5) 5 X 65 PASSENGERS. (6) THE CONVEYANCE OF OTHER. (7) AUTHORITY: Permit No. 304704/1 AUTHORITY AS PER ANNEXURE ATTACHED. ADDITIONAL AUTHORITY:

- FROM KURUMAN TO RANCH MOTEL, KAGUNG, AUNTI NAOMI, TZANEEN, YARONA BOTTLE STORE, COLSTON, GAKHOE, DITHAKONG, BOTHITONE
- AND BACK.

  II) ROUTE 20 SCHOLARS SERVICE AS PER ANNEXURE 1.

OP.316517. (2) MOSIMANYANE KG ID NO 5605055633086. (3) DISTRICT: KURUMAN. POSTAL ADDRESS: PRIVATE BAG X 461, KURUMAN, KURUMAN, 8460. NEW APPLICATION. (5) 1 X 15 PASSENGERS. (6) THE CONVEYANCE OF TAXI PASSENGERS. (7) AUTHORITY: TAXI PASSENGERS:

FROM KURUMAN TO TSINENG (NORTH WEST PROV.) AND BACK OVER THE SAME ROUTE.

OP.316518. (2) JARVIS EK ID NO 7110035923085. (3) DISTRICT: KURUMAN. POSTAL ADDRESS: P O BOX 958, KURUMAN, KURUMAN, 8460. (4) NEW APPLICATION. (5) 1 X 15 PASSENGERS. (6) THE CONVEYANCE OF TAXI PASSENGERS. (7) AUTHORITY: TAXI PASSENGERS:

FROM KURUMAN TO TSINENG (NORTH WEST PROV.) AND BACK OVER THE SAME ROUTE.

OP.316519. (2) MNTWANA MA ID NO 5209275758086. (3) DISTRICT: KIMBERLEY. POSTAL ADDRESS: 6674 MOGWERA STREET, GALESHEWE, KIMBERLEY, 8301. (4) NEW APPLICATION. (5) 1 x 14 PASSENGERS. (6) THE CONVEYANCE OF TAXI PASSENGERS. (7) AUTHORITY: TAXI PASSENGERS:

FROM MUNICIPAL TAXI RANK, INDIAN CENTRE, KIMBERLEY THROUGH CAPE TOWN ROAD TO RITCHIE AND BACK TO KIMBERLEY.

OP.316525. (2) MATHANE TJ ID NO 8005315193087. (3) DISTRICT: BARKLY WEST. POSTAL ADDRESS: P.O.BOX 370, BARKLY WEST, BARKLY WEST, 8375. (4) NEW APPLICATION. (5) 1 X 9 PASSENGERS. (6) THE CONVEYANCE OF OTHER. (7) AUTHORITY: SCHOLARS:

FROM RIVERTON TO HILL PRIMARY SCHOOL AND BACK.

OP.316527. (2) MBATA SF ID NO 7809185929087. POSTAL ADDRESS: 16221 DINGAAN STREET, VERGENOEG, KIMBERLEY, 8301. (4) TRANSFER OF PERMIT, PERMIT NO. 302318/2 FROM MBATHA SM (13 X PASSENGERS, DISTRICT: KIMBERLEY). (7) AUTHORITY AS IN LAST MENTIONED PERMIT(S).

OP.316534. (2) LOSPER AC ID NO 6802035060089. POSADRES: POSBUS 36, KEIMOES, KEIMOES, 8860. (4) OORDRAG VAN PERMIT , PERMIT NO. 301432/3 VAN ADAMS ED (15 X PASSASIERS, DISTRIK: GORDONIA). (7) MAGTIGING SOOS IN LAASGENOEMDE PERMIT(TE).

OP.316535. (2) PHAMA MM ID NO 6207015778082. POSTAL ADDRESS: 3975 NKGARE, GALESHEWE, KIMBERLEY, 8301. (4) TRANSFER OF PERMIT, PERMIT NO. 300628/3 FROM POSS H (15 X PASSENGERS, DISTRICT: KIMBERLEY). (7) AUTHORITY AS IN LAST MENTIONED PERMIT(S).

OP.316536. (2) MOKIDIANE KW ID NO 5508235657084. (3) DISTRICT: KURUMAN. POSTAL ADDRESS: POSBUS 167, KURUMAN, KURUMAN, 8460. (4) ADDITIONAL AUTHORITY, PERMIT NO. 300140/4 FROM MOKIDIANE KW (14 X PASSENGERS, DISTRICT: KURUMAN). (5) 1 X 14 PASSENGERS. (6) THE CONVEYANCE OF TAXI PASSENGERS. (7) AUTHORITY:

Permit No. 300140/4

EXISTING AUTHORITY:

EXISTING AUTHORITY:

VANAF DRIES VAN ZYL TAXISTAANPLEK, KURUMAN NA TLAPING (NOORD WESTELIKE

PROVINSIE) EN TERUG NA DRIES VAN ZYL GOEDGEKEURDE TAXI STAANPLEK KURUMAN. ADDITIONAL AUTHORITY:

FROM APPROVED MUNICIPAL TAXI RANK, KURUMAN TO TLAPING VIA SEODING, DIKUWENG, THAMOYANJE, CHURCH HILL AND BACK OVER THE SAME ROUTE.

OP.316542. (2) PHUTI TS ID NO 5703225847080. (3) DISTRIK: KURUMAN. POSADRES: P O BOX 72, SANTOY, KURUMAN, 8460. (4) ADDITIONAL AUTHORITY, PERMIT NO. 307569/0 VAN PHUTI TS (9 X PASSASIERS, DISTRIK: KURUMAN). (5) 1 X 9 PASSASIERS. (6) DIE VERVOER VAN TAXI PASSASIERS. (7) MAGTIGING: Permit No. 307569/0 EXISTING AUTHORITY:

- (I) FROM TAXI RANK, KURUMAN VIA BATLHAROS VILLAGE AND GA RUELE VILLAGE TO GADIBOE VILLAGE AND RETURN TO TAXI RANK, KURUMAN.
  ADDITIONAL AUTHORITY:
- I) FROM KURUMAN TAXI RANK TO GADIBOE AND BACK TO KURUMAN TAXI RANK.
  II) FROM KURUMAN TAXI RANK TO BLACK ROCK AND BACK TO KURUMAN TAXI RANK.
- OP.316547. (2) MOTSWALEDI RE ID NO 5010175731086. (3) DISTRICT: HARTSWATER. POSTAL ADDRESS: P.O. BOX 557, HARTSWATER, 8570, 0000. (4) NEW APPLICATION. (5) 1 X 76 PASSENGERS. (6) THE CONVEYANCE OF OTHER. (7) AUTHORITY: SCHOLARS:

FROM MAGAGONG & SURROUNDING FARMS TO THE MOTSWEDITHUTO PRIMARY SCHOOL AND BACK.

OP.316548. (2) LUNGILE LJ ID NO 3906125472089. POSTAL ADDRESS: P.O. BOX 859, KURUMAN, KURUMAN, 8640 (4) CHANGE A RADIUS PERMIT, PERMIT NO. 300318/5 FROM LUNGILE LJ (14 X PASSENGERS, DISTRICT: KURUMAN). (7) AUTHORITY AS IN LAST MENTIONED PERMIT(S).

OP.316558. (2) MATHOPA SP ID NO 5608305759081. (3) DISTRICT: KIMBERLEY. POSTAL ADDRESS: 24 HOLLAND ROAD, NEW PARK, KIMBERLEY, 8301. (4) NEW APPLICATION. (5) 1 X 15 PASSENGERS. (6) THE CONVEYANCE OF TAXI PASSENGERS. (7) AUTHORITY: TAXI PASSENGERS:

FROM AN APPROVED MUNICIPAL TAXI RANK, KIMBERLEY TO GALESHEWE VIA: BULTFONTEIN ROAD, BARKLY ROAD, GALESHEWE ROAD, ROYAL STREET, MORGAN ROAD, MOSHOESHOE, MATOPO, MOKGELEDI, HULANA, TYALA, PHILLIP MPHIWA, SEHURUTSHI, TSHAKA, SEOCHOARENG, KGOSI STREET, DINGAAN, MORALADI, MAGASHULA, MAGODA STREET, SELEKE, BLOEMANDA, RAMORWA, ADAM NOMAKOLA, MADALANE, MAGODA, RAMATSELA, IPOPENG, MATANZIMA, NOBENGULA, JOHN DAKA, CLUB 2000, CLUB 3000, PHOMOLONG, RETSWELELE, PHUTANANG, DONKER HOEK, CORLESS ROAD, FINDLAYSON ROAD, GREEN STREET, LONG STREET, HOMELITE, TIP TOE, GEORGE STREET AND BACK TO APPROVED MUNICIPAL TAXI RANK.

OP.316560. (2) SPRINGBOK P ID NO 5404045047080. (3) DISTRIK: KIMBERLEY. POSADRES: 92 WEAVER STREET, PESCODIA, KIMBERLEY, 8301. (4) NUWE AANSOEK. (5) 1 X 14 PASSASIERS. (6) DIE VERVOER VAN ANDER. (7) MAGTIGING: SKOLIERE:

VANAF ROODEPAN, CAMELIA, STAPELIA, HAMERKOP, CRANE, WEAVER, CHOPIN STRAAT, 9DE STRAAT, EARLSTRAAT, STOKROOSSTRAAT NA HERLEAR LAERSKOOL, NG HEYNS, VOORUITSIG LAERSKOOL, KIMBERLEY JUNION LAERSKOOL EN OOR OLIMPIASTRAAT, WILLIAM GOSONSTRAAT, MCDOUGALLSTRAAT, MONUMENT HEIGHTS, MEMORIALSTRAAT NA ROODEPAN.

OP.316569. (2) MOYA KJ ID NO 6702105773084. (3) DISTRIK: GORDONIA. POSADRES: HOOFSTRAAT 25, LAMBRECHTS DRIFT, LAMBRECHTS DRIFT, 8820. (4) NUWE AANSOEK. (5) 1 X 15 PASSASIERS. (6) DIE VERVOER VAN TAXI PASSASIERS. (7) MAGTIGING: TAXI PASSASIERS:

VANAF HOOFSTRAAT 25, LAMBRECHTSDRIFT NA KAROS, LEERKRANS, STRAUSSBURG EN UPINGTON EN TERUG NA HOOFSTRAAT 25, LAMBRECHTSDRIFT.

OP.316570. (2) MOENG ML ID NO 6005225724087. (3) DISTRICT: HARTSWATER. POSTAL ADDRESS: P.O. BOX 4275, HARTSWATER, HARTSWATER, 8570. (4) NEW APPLICATION. (5) 3 X 64 PASSENGERS. (6) THE CONVEYANCE OF OTHER. (7) AUTHORITY: SCHOLARS:

FROM MAINROAD TO MOCWALEDI PRIMARY SCHOOL AND BACK.

316575. (2) OATS ZW ID NO 4610065415087. (3) DISTRICT: KURUMAN. POSADDRESS: POSBUS 922, KURUMAN, KURUMAN, 8460. (4) NEW APPLICATION. (5) 1 X 15 PASSENGERS. (6) THE CONVEYANCE OF TAXI PASSENGERS. (7) AUTHORITY: TAXI PASSENGERS: POSTAL

FROM KURUMAN TAXI RANK OVER THE SHORTEST DIRECT ROUTE TO SEODING, NORTH WEST PROVINCE AND RETURN TO TAXI RANK, KURUMAN.

OP.316581. (2) JANSEN CJS ID NO 6707115128088. (3) DISTRIK: GORDONIA. POSADRES: POSBUS 152, KAKAMAS, KAKAMAS, 8870. (4) WYSIGING VAN ROETE, PERMIT NO. 307461/1 VAN JANSEN CJS (14 X PASSASIERS, DISTRIK: GORDONIA). (5) 1 X 14 PASSASIERS. (6) DIE VERVOER VAN TAXI PASSASIERS. (7) MAGTIGING: Permit No. 307461/1 BESTAANDE MAGTIGING:

(I) VANAF KAKAMAS, BLOUPUTS EN AUGRABIES OOR KEIMOES, UPINGTON EN OLI-FANTSHOEK NA KURUMAN EN TERUG NA AUGRABIES, BLOUPUTS EN KAKAMAS. (II) VANAF BLOUPUTS EN NUWEPOS NA KAKAMAS EN TERUG NA NUWEPOS EN BLOUPUTS. WYSIGING VAN ROETE:

VANAF KAKAMAS NA POFFADER, PELLA, AGGENEYS, SPRINGBOK EN TERUG NA

OP.316584. (2) BOTES AM ID NO 5212310064080. (3) DISTRIK: HOPETOWN. POSADRES: P.O. BOX 59, ORANIA, ORANIA, 8752. (4) NUWE AANSOEK. (5) 1 X 15 PASSASIERS. (6) DIE VERVOER VAN ANDER. (7) MAGTIGING:

VANAF KALKPLAAT, ZOUTPANSDRIFT, SANDDRAAI, WANDA EN DANVILLE NA GRANGE LAERSKOOL EN TERUG.

OP.316587. (2) NTSENGE MD ID NO 5103155559088. POSADRES: 19216 STEVE BIKO STREET, JOHN MAMPE, KIMBERLEY, 8301. (4) OORDRAG VAN PERMIT, PERMIT NO. 302718/3 VAN MATUTU B (12 X PASSASIERS, DISTRIK: KIMBERLEY). (7) MAGTIGING SOOS IN LAASGENOEMDE PERMIT(TE). PERMIT

OP.316595. (2) QALINGWE KS ID NO 3512245198081. (3) DISTRICT:
KIMBERLEY. POSTAL ADDRESS: 6954 MATHIBI STREET, MANKURWANE, KIMBERLEY,
8301. (4) ADDITIONAL VEHICLE. (5) 1 X 14 PASSENGERS. (6) THE CONVEYANCE
OF TAXI PASSENGERS. (7) AUTHORITY:
(1) FROM OPEN MINE CITY TAXI RANK, BULTFONTEIN ROAD, KIMBERLEY
TO GALESHEWE, KIMBERLEY VIA:
PNIEL ROAD, NORTH CIRCULAR, FINDLAYSON ROAD, JOHN DAKA ROAD,
KAGISHO, PHOMOLONG, PETER MOKABA, PHUTANANG, CLUB 3000, CLUB 2000,
NOBENGULA STREET, MAGODA STREET, DINGAAN STREET, MONTSHIWA ROAD,
MOSHOESHOE STREET, ROYAL STREET, TYSON ROAD, GALESHEWE ROAD, HULANY
STREET, SEOCHOARENG STREET, RAMATSELE STREET, DINATLHA DRIVE,
SEDITI STREET AND RESIDENT MANGOPE STREET AND BACK TO OPEN
MINE CITY TAXI RANK, BULTFONTEIN ROAD, KIMBERLEY.
(2) FROM OPEN MINE CITY TAXI RANK, BULTFONTEIN ROAD, KIMBERLEY
TO GALESHEWE, KIMBERLEY VIA:
BARKLY ROAD, SELEKE STREET, TSHWENI STREET, STAMPER STREET,
ADAM NOMAKOLA STREET, MADALANE STREET, MAGASHULA STREET,
NYATHI HIGHWAY, KWA NOBANTU, WHITE CITY LANG STREET, NONTLHANTLHA
STREET, MATOPO STREET, MORGAN ROAD, ROYAL STREET, TYSON ROAD
AND BACK TO APPROVED OPEN MINE CITY TAXI RANK, BULTFONTEIN ROAD,
KIMBERLEY.

OP.316605. (2) LOTTERING F ID NO 7006245749080. (3) DISTRIK: KIMBERLEY. POSADRES: POSBUS 1370, RIETVALE, RITCHIE, 8701. (4) NUWE AANSOEK. (5) 1 X 15 PASSASIERS. (6) DIE VERVOER VAN TAXI PASSASIERS. (7) MAGTIGING: TAXI PASSASIRES:

VANAF RIETVALE, RITCHIE DEUR MOTSWEDIMOSA OP N12 NA INDIAN CENTRE, KIMBERLEY EN TERUG OOR DIESELFDE ROETE.

(2) MOORCROFT C ID NO 5112240178085. POSADRES: POSBUS 82, WRENCHVILLE, WRENCHVILLE, 8468. (4) OORDRAG VAN PERMIT, PERMIT NO. 302071/6 VAN MOORCROFT A (12 X PASSASIERS, DISTRIK: KURUMAN). (7) MAGTIGING SOOS IN LAASGENOEMDE PERMIT(TE).

OP.316652. (2) MOORCROFT C ID NO 5112240178085. POSADRES: POSBUS 82, WRENCHVILLE, WRENCHVILLE, 8468. (4) OORDRAG VAN PERMIT, PERMIT NO. 305402/1 VAN MOORCROFT A (14 X PASSASIERS, DISTRIK: KURUMAN). (7) MAGTIGING SOOS IN LAASGENOEMDE PERMIT (TE) .

OP. 316486 (2) ANTHONY CAR, ID 6804010290087 : KIMBERLEY

Verander in Radius Permit: (Georganisærde Geselskappe) BESTAANDE MAGTIGING:

VANAF KIMBERLEY NA PLEKKE GELEE BINNE 'N GEBIED MET 'N RADIUS VAN 240
(TWEEHONDERD-EN-VEERTIG) KM VANAF HPK. KIMBERLEY EN TERUG NA DIE PLEK WAAR
DIE GROEP IN DIE EERSTE INSTANSIE OPGELAAI IS: ONDERHEWIG AAN DIE
UITDRUKLIKE VOORWAARDE DAT DIE VERVOER VAN SO 'N GROEP AS 'N EENHEID DIE
HEEN- EN TERUGREIS ONDERNEEM MET DIE UITSLUITLIKE GEMEEN- SKAPLIKE DOEL OM
EEN OF MEER VAN DIE VOLGENDE GELEENTHEDE BY TE WOON:(1) 'N TROUE;
(11) 'N BEGRAFNIS;
(11) 'N GODSDIENSTIGE BYEENKOMS;
(11) 'N SPORTBYEENKOMS, HETSY AS DEELNEMERS OF AS TOESKOUERS
(V) 'N PIEKNIEK OF ENIGE ANDER SOORTGELYKE VORM VAN GEORGANISEERDE VERMAAK OF ONTSPANNING.
OP SATERDAE, SONDAE EN PUBLIEKE VAKANSIEDAE ALLEENLIK OP
VOORWAARDE DAT DIE TERUGREIS AANVAAR WORD BINNE 24
(VIER-EN-TWINTIG) UUR NA AANKOMS BY BESTEMMING.
VRYWILLIGE WYSIGING VAN RADIUS NA ROETE;

VANAF KIMBERLEY NA JOHANNESBURG, MAFIKENG, HARRISMITH, TAUNG, VRYBURG, KURUMAN, UPINGTON, POSTMASBURG, BETHLEHEM, THABA NCHU, WARRENTON, KLERKSDORP, BEAUFORTWES, DELPORTSHOOP, BARKLY WES, GRIEKWASTAD, WELKOM, KROONSTAD, DURBAN, KAAPSTAD, SPRINGBOK EN PRETORIA EN TERUG NA KIMBERLEY.

OP. 316501 (2) SAKOOR HE ID 7501065076085 : KURUMAN Verander in Radius Permit: (Bus Passasiers)

DIE VERVOER VAN GEORGANISEERDE GESELSKAPPE THE CONVEYANCE OF ORGANISED PARTIES SOOS PER AANGEHEGTE BYLAAG. TER INSAE BY OPENBARE PADVERVOERRAAD KANTORE - PERMANENT GEBOU -ISTE VLOER - KAMER 109 - KIMBERLEY WYSIGING VAN RADIUS NA ROETE:

i) VANAF WRENCHVILLE NA KURUMAN EN TERUG.
ii) VANAF KURUMAN NA BANKARA EN TERUG.
iii) VANAF KURUMAN NA KATHU EN TERUG.
iv) VANAF KURUMAN NA UPINGTON EN TERUG.
v) VANAF KURUMAN NA KIMBERLEY EN TERUG.
vi) VANAF KURUMAN NA MAFIKENG EN TERUG.
vii) VANAF KURUMAN NA RANDFONTEIN EN TERUG.
vii) VANAF KURUMAN NA RUSTENBURG EN TERUG.
viii) VANAF KURUMAN NA RUSTENBURG EN TERUG.
ix) VANAF KURUMAN NA VRYBURG EN TERUG.

OP. 316548 (2) LUNGILE LJ ID 3906125472089

Verander in Raduis fermit: (Taxi Passasiers) EXISTING AUTHORITY:

(i) FROM TAXI RANK, KURUMAN TO POINTS WITHIN A RADIUS OF 50 FIFTY) KM FROM G.P.O., KURUMAN AND RETURN TO TAXI RANK, KURUMAN.

(ii) FROM KURUMAN WITH R29 VIA DELAREYVILLE AND WITH R47 VIA WOLMARANSSTAD AND THEN WITH R507 VIA KLERKSDORP AND POTCHEFSTROOM TO JOHANNESBURG AND RETURN TO KURUMAN OVER THE SAME ROUTE. ON CONDITION THAT NO INTERMEDIATE PASSENGERS BE PICKED UP OR SET DOWN ALONG THE ROUTE.

(iii) FROM KURUMAN WITH R29 VIA DELAREYVILLE AND WITH R47 VIA WOLMARANSSTAD AND THEN WITH R507 VIA KLERKSDORP AND POTCHEFSTROOM TO JOHANNESBURG AND FROM WEST STREET TAXI TERMINUS, JOHANNESBURG VIA NI NORTH ROUTE R29 TO PRETORIA STATION, PRETORIA AND RETURN TO KURUMAN TAXI RANK VIA JOHANNESBURG, POTCHEFSTROOM, KLERKSDORP, WOLMARANSSTAD AND DELAREYVILLE AND BACK.

RADIUS TO ROUTE:

i) FROM KURUMAN TO MAGOJANENG AND BACK. ii) FROM KURUMAN TO SEODIN AND BACK. iii) FROM KURUMAN TO MOTHIBISTAD AND BACK.

OP. 316562 (2) MAGAVU M ID. 400 5035376081 : Upington Verander in Riadius Permit: (Taxi Passasiers)

BESTAANDE MAGTIGING:

GEDURENDE DAG VANAF HUURMOTORSTAANPLEK, UPINGTON EN GEDURENDE NAG VANAF PILANESTRAAT 412, PABALELLO, UPINGTON NA PUNTE BINNE DIE MUNISIPALE GEBIED VAN UPINGTON EN TERUG.

STAANPLEK:

GEDURENDE DAG - HUURMOTORSTAANPLEK, UPINGTON.
GEDURENDE NAG - PILANESTRAAT 412, PABALELLO, UPINGTON.
(ii) VANAF UPINGTON NA JOHANNESBURG OR OLIFANTSHOEK,
KURUMAN, VRYBURG, DELARAYVILLE, OTTOSDAL, KLERKSDORP,
POTCHEFSTROOM EN TERUG OOR DIESELFDE ROETE NA
UPINGTON.
(iii) VANAF UPINGTON NA DE AAR OOR GROBLERSHOOP, MARYDALE,
PRIESKA EN BRITSTOWN EN TERUG NA UPINGTON OOR
DIESELFDE ROETE.
VRYWILLIGE WYSIGING VAN RADIUS NA ROETE:

VANAF PABALLELO NA SIYANDA HOSPITAAL, KEIDEBEES, HELE STREEK VAN UPINGTON EN DIE RAND EN TERUG NA MUNISIPALE TAXISTAANPLEK. VANAF MUNISIPALE TAXISTAANPLEK. UPINGTON NA KAKAMAS, KEIMOES EN SPRINGBOK EN TERUG. VANAF GOEDGEKEURDE MUNISIPALE TAXISTAANPLEK, UPINGTON NA HANOVER, MIDDELBURG, CRADOCK, STERKSPRUIT EN TERUG. i)

ii)

09.316593 (2) SIBERO MW Ib. 4909105656084 : DE AAR Nerander in Radius Permit: CTaxi Passasiers) BESTAANDE MAGTIGING:

2.

VANAF HUURMOTORSTAANPLEK (AGTER SHOPRITE), DE AAR NA PUNTE BINNE 'N RADIUS VAN 50 (VYFTIG) KM VANAF HUURMOTORSTAANPLEK (AGTER SHOPRITE), GELEË TE DE AAR EN TERUG NA DE AAR.
PERSONE WAT HULLE SELF IN 'N GROEP GEORGANISEER HET EN HULLE PERSOON-LIKE BESITTINGS:
VANAF DE AAR NA KAAPSTAD EN TERUG NA DE AAR.
VANAF DE AAR NA PUNTE BINNE 'N RADIUS VAN 500 (VYFHONDERD) KM VANAF HPK. DE AAR EN TERUG NA DIE PLEK WAAR DIE GROEP IN DIE EERSTE INTANSIE OPGELAAI IS:
ONDERHEWIG AAN DIE UITDRUKLIKE VOORWAARDE DAT DIE VERVOER VAN SO 'N VERVOER VAN SO 'N GROEP AS 'N EENHEID DIE HEEN- EN TERUGREIS ONDERNEEM MET DIE UITSLUITLIKE GEMEENSKAPLIKE DOEL OM EEN OF MEER VAN DIE 'N TROUE;

VOLGENDE GELEENTHEDE BY TE WOON:

(i) 'N TROUE;

(ii) 'N BEGRAFNIS;

(iii) 'N GODSDIENSTIGE BYEENKOMS;

(iv) 'N SPORTBYEENKOMS HETSY AS DEELNEMERS OF AS TOESKOUERS;

(v) 'N PIEKNIEK OF ENIGE ANDER SOORTGELYKE VORM VAN GEORGANISEERDE VER
MAAK OF ONTSPANNING.

VANAF VRYDAE 17H00 TOT MAANDAG 08H00 EN OP PUBLIEKE VAKANSIEDAE OP

VOORWAARDE DAT DIE TERUGREIS AANVAAR EN VOLTOOI WORD BINNE DIE BESTEK

VRYWILLIGE RADIUS NA ROETE:

FROM DE AAR TO CAPE TOWN ON N10-N1 VIA VICTORIA WEST, WORCSTER AND i)

BACK. FROM DE AAR TO UPINGTON ON N10 VIA BRITSTOWN, GROBLERSHOOP AND ii)

iii)

iv)

V)

vi)

vii)

ix)

FROM DE AAR TO UPINGTON ON N10 VIA BRITSTOWN, GROBLERSHOOP AND BACK.
FROM DE AAR TO POSTMASBURG ON R48-R369-R385 VIA PETRUSVILLE,
HOPETOWN, KIMBERLEY AND BACK.
FROM DE AAR TO PORT ELIZABETH ON N10-N9-N2 VIA GRAAFF REINETT,
UITHENAGE AND BACK.
FROM DE AAR TO KING WILLIAMS TOWN ON N10-N2 VIA MIDDELBURG,
CRADOCK AND BACK.
FROM DE AAR TO ALIWAL NORTH AND STERKSPRUIT ON R48-R369-R58 VIA
COLESBERG, BURGERSDORP AND BACK.
FROM DE AAR TO BLOEMFONTEIN ON N10-N9-N1 VIA COLESBERG,
SPRINGFONTEIN AND BACK.
FROM DE AAR CARNARVON ON N10-N12-R63 VIA VICTORIA WEST, LOXTON
AND BACK.
FROM DE AAR TO KIMBERLEY ON R48-N12 VIA PHILLIPSTOWN,
PETRUSVILLE AND HOPETOWN AND BACK.
FROM DE AAR TO EAST LONDON ON N10-R63-N2 VIA HANOVER, MIDDELBURG,
CRADOCK, BEDFORT AND KING WILLIAMSTOWN AND BACK.
FROM DE AAR TO GEORGE ON N10-N12-R29-N9 VIA BEAUFORT WEST AND BACK. x)

xi)

### **EAST LONDON · OOS-LONDEN**

Address to which representations must be submitted: The Secretary, Local Road Transportation Board, Private Bag X9009, East London, 5200, and the respective applicant.

Adres waarheen vertoë gerig moet word: Die Sekretaris, Plaaslike Padvervoerraad, Privaat Sak X9009, Oos-Londen, 5200, en die betrokke applikant.

Full particulars in respect of each application are open to inspection at the Local Road Transportation Board's office.

Volle besonderhede ten opsigte van elke aansoek lê ter insae by die Plaaslike Padvervoerraad se kantoor.

```
OP.1450325. (2) MASHIBINI VM ID NO 5603155948082. (3) DISTRICT: KING WILLIAM'S TOWN. POSTAL ADDRESS: 37 MABONA STREET, BISHO, BISHO, 5605. (4 NEW APPLICATION. (5) 1 X 4 PASSENGERS. (6) THE CONVEYANCE OF TAXI PASSENGERS. (7) AUTHORITY:
  PASSENGERS. (7) AUTHORITY:
AND THEIR PERSONAL EFFECTS:
THE CONVEYANCE OF PERSONS IN A METERED TAXI:
FROM KING WILLIAMS TOWN STATION TO ALICE, FROT BEAUFORT, KING WILLIAMS TOWN RURAL AREAS, BISHO, STUTTERHEIM AND RETURN.
TARIFFS TO BE SUBMITTED.
  OP.1450326. (2) MGCINA G ID NO 6307175902082. (3) DISTRICT: CACADU. POSTAL ADDRESS: PO BOX 100, LADY FRERE, LADY FRERE, 5410 C/O LADY FRERE UNCEDO TAXI ASSOC. INDWE STREET NO 70, LADY FRERE, 5410. (4) NEW APPLICATION. (5) 1 X 15 PASSENGERS. (6) THE CONVEYANCE OF TAXI PASSENGERS. (7) AUTHORITY:
  AND THEIR PERSONAL EFFECTS:
                                                                              LFUTA ANNEXURE A.
  LOCAL ROUTES:
              INTERNAL EMALAHLENI MUNICIPAL AREA
LADY FRERE TO COFIMVABA/QUEENSTOWN/KING WILLIAMS TOWN/EAST LONDON
LADY FRERE TO CALA/UMTATA
LADY FRERE TO STERKSPRUIT
  R2:
  R3:
  R4:
 LADY FREEE TO STERRSPRUIT
LONG DISTANCE ROUTES:
R1: LADY FREEE TO PORT ELIZABETH/GEORGE/MOSSEL BAY/PAARL/CAPE TOWN
R2: LADY FREEE TO WELKOM/JOHANNESBURG
R3: LADY FREEE TO DURBAN
 (NO PASSENGERS TO BE PICKED UP EN ROUTE)
DETAILED ROUTES HELD AT E.C. OPERATING LICENCE BOARD, EAST LONDON.
OP.1450329. (2) THOMPSON TAXIS N ID NO 6208075761083. (3) DISTRICT: KING WILLIAM'S TOWN. POSTAL ADDRESS: P.O. BOX 4844, KING WILLIAM'S TOWN, KING WILLIAM'S TOWN, 5600 C/O KWT UNCEDO TAXI ASSOC. 26 SMITH STREET, KING WILLIAMS TOWN, 5600. (4) NEW APPLICATION. (5) 1 x 15 PASSENGERS. (6) THE CONVEYANCE OF TAXI PASSENGERS. (7) AUTHORITY: AND THIER PERSONAL EFFECTS AS PER KWUTA ANNEXURE A:
 LOCAL ROUTES:
R1: INTERNAL BUFFALO CITY MUNICIPAL AREA
              KING WILLIAMS TOWN TO QUEENSTOWN
KING WILLIAMS TOWN TO BUTTERWORTH
KING WILLIAMS TOWN TO MIDDLEDRIFT/FORT BEAUFORT/GRAHAMSTOWN
 R2:
 R3:
 R4:
LONG DISTANCE ROUTES:
R1: KING WILLIAMS TOWN TO PORT ELIZABETH/CAPE TOWN
R2: KING WILLIAMS TOWN TO WELKOM/KLERKSDORP/CARLETONVILLE/SECUNDA/
              JOHANNESBURG
R3: KING WILLIAMS TOWN TO UMTATA
(NO PASSENGERS TO BE PICKED UP EN ROUTE)
DETAILED ROUTES HELD AT THE E.C. OPERATING LICENCE BOARD, EAST LONDON.
OP.1450330. (2) MZIMASI N ID NO 4203175529086. (3) DISTRICT: MDATSANE. POSTAL ADDRESS: 1661 NEEDS CAMP, EAST LONDON, EAST LONDON, 5201 C/O MDANTSANE UNCEDO TA MADYAKA BUILDING, ROOM 4,586, MDANTSANE, 5219. (4) NEW APPLICATION. (5) 1 X 15 PASSENGERS. (6) THE CONVEYANCE OF TAXI PASSENGERS. (7) AUTHORITY:
PASSENGERS. (7) AUTHORITY:
AND THEIR PERSONAL EFFECTS: MELTA ANNEXURE A
 LOCAL ROUTES:
             INTERNAL BUFFALO CITY MUNICIPAL AREA
MDANTSANE/EAST LONDON TO QUEENSTOWN
MDANTSANE/EAST LONDON TO MOOIPLAAS/BUTTERWORTH/IDUTYWA/KENTANI/KEI
R1:
R2:
R3:
             MOUTH
R4: MDANTSANE/EAST LONDON TO PEDDIE LONG DISTANCE ROUTES:
R1: MDANTSANE/EAST LONDON TO PORT ELIZABETH/CAPE TOWN
R2: MDANTSANE/EAST LONDON TO UMTATA/DURBAN
R3: MDANTSANE/EAST LONDON TO JOHANNESBURG
(NO PASSENGERS TO BE PICKED UP EN ROUTE)
DETAILED ROUTES HELD AT E.C. OPERATING LICENCE BOARD, EAST LONDON.
OP.1450334. (2) JIKWA MJ ID NO 6604165961080. POSTAL ADDRESS: PO BOX 183, KEISKAMAHOEK, KEISKAMAHOEK, 5670. (4) TRANSFER OF PERMIT, PERMIT NO. 457229/1 FROM HLELA DM (15 X PASSENGERS, DISTRICT: KEISKAMMAHOEK). (7) AUTHORITY AS IN LAST MENTIONED PERMIT(S).
OP.1450336. (2) THONGO TAXIS EN. ID NO 4405220451089. (3) DISTRICT: EAST LONDON. POSTAL ADDRESS: P.O. BOX 5007, MDANTSANE, MDANTSANE, 5219. (4) NEW APPLICATION. (5) 1 X 5 PASSENGERS. (6) THE CONVEYANCE OF TAXI
PASSENGERS. (7) AUTHORITY:
AND THEIR PERSONAL EFFECTS:
THE CONVEYANCE OF PERSONS IN A METERED TAXI:
```

FROM GLADSTONE STREET TAXI RANK TO ANY POINT WITHIN THE BUFFALO CITY MUNICIPAL AREA AND RETURN. TARIFFS TO BE SUBMITTED.

OP.1450338. (2) NDLEBE MA ID NO 6603156001088. POSTAL ADDRESS: PO BOX 18, UGIE, UGIE, 5470. (4) TRANSFER OF PERMIT, PERMIT NO. 452459/0 FROM MATOLENGWE W (15 X PASSENGERS, DISTRICT: ELLIOT). (7) AUTHORITY AS IN LAST MENTIONED PERMIT(S).

OP.1450341. (2) MVUMBI S ID NO 6404035729084. (3) DISTRICT: XALANGA.
POSTAL ADDRESS: PO BOX 926, CALA, CALA, 5455 C/O XALANGA TAXI ASSOCIATION
PRIVATE X531, CALA, 5455. (4) NEW APPLICATION. (5) 1 X 15 PASSENGERS.
(6) THE CONVEYANCE OF TAXI PASSENGERS. (7) AUTHORITY:
AND THEIR PERSONAL EFFECTS AND PER XATA ANNEXURE "A":-

LOCAL ROUTES:

LOCAL ROUTES:
R1: INTERNAL SAKHISIZWE MUNICIPAL AREA
R2: CALA TO COFIMVABA/TSOMO
R3: CALA TO ENGCOBO
R4: CALA TO LADY FRERE/INDWE
LONG DISTANCE ROUTES:
R1: CALA TO CAPE TOWN
R2: CALA TO JOHANNESBURG
(NO PASSENGERS TO BE PICKED UP EN ROUTE)
DETAILED ROUTES HELD AT E.C. OPERATING LICINCE BOARD, EAST LONDON.

OP.1450342. (2) PATOSE ZR ID NO 5608095760083. (3) DISTRICT: MDATSANE POSTAL ADDRESS: 767 MEKI STREET, DUNCAN VILLAGE, EAST LONDON, 5201 C/O MELTA 2 BUSHVIEW TERRACE, EAST LONDON, 5201. (4) NEW APPLICATION. (5) 1 X 5 PASSENGERS. (6) THE CONVEYANCE OF TAXI PASSENGERS. (7) AUTHORITY: AND THEIR PERSONAL EFFECTS: MELTA ANNEXURE A. LOCAL ROUTES:

INTERNAL BUFFALO CITY MUNICIPAL AREA
MDANTSANE/EAST LONDON TO QUEENSTOWN
MDANTSANE/EAST LONDON TO MOOIPLAAS/BUTTERWORTH/IDUTYWA/KENTANI/KEI MOUTH

MOUTH
R4: MDANTSANE/EAST LONDON TO PEDDIE
LONG DISTANCE ROUTES:
R1: MDANTSANE/EAST LONDON TO PORT ELIZABETH/CAPE TOWN
R2: MDANTSANE/EAST LONDON TO UMTATA/DURBAN
R3: MDANTSANE/EAST LONDON TO JOHANNESBURG
(NO PASSENGERS TO BE PICKED UP EN ROUTE)
DETAILED ROUTES HELD AT E.C. OPERATING LICENCE BOARD, EAST LONDON.

OP.1450343. (2) JEGELS DH ID NO 5107175089083. (3) DISTRICT: EAST LONDON. POSTAL ADDRESS: 17 SHARP STREET, BUFFALO FLATS, EAST LONDON, 5201 C/O E L T A P O BOX 847, EAST LONDON, 5200. (4) NEW APPLICATION. (5) 1 X 15 PASSENGERS. (6) THE CONVEYANCE OF TAXI PASSENGERS. (7) AUTHORITY: AND THEIR PERSONAL EFFECTS: ELTA ANNEXURE A.

LOCAL ROUTES:
R1: INTERNAL BUFFALO CITY MUNICIPAL AREA
R2: EAST LONDON TO QUEENSTOWN
R3: EAST LONDON TO CINTSA/MOOIPLAAS/BUTTERWORTH
R4: EAST LONDON TO PORT ALFRED
LONG DISTANCE ROUTES:
R1: EAST LONDON TO PORT ELIZABETH/CAPE TOWN
R2: EAST LONDON TO BLOEMFONTEIN/JOHANNESBURG
R3: EAST LONDON TO UMTATA/DURBAN
(NO PASSENGERS TO BE PICKED UP EN ROUTE)
DETAILED ROUTES HELD AT E.C. OPERATING LICENCE BOARD, EAST LONDON.

OP.1450347. (2) NYATI BUSES M ID NO 6708125886087. (3) DISTRICT: HERSCHEL. POSTAL ADDRESS: PO BOX 362, STERKSPRUIT, STERKSPRUIT, 9762. (4) NEW APPLICATION. (5) 1 x 22 PASSENGERS. (6) THE CONVEYANCE OF PERSONS ON A PARTICULAR BUS ROUTE. (7) AUTHORITY: AND THEIR PERSONAL EFFECTS BUS ROUTE: FROM STERKSPRU AND THEIR PERSONAL EFFECTS:
BUS ROUTE: FROM STERKSPRUIT TO CAPE TOWN AND RETURN.
FROM STERKSPRUIT BUS RANK TURN LEFT INTO MAIN STREET AND PROCEED ALONG R392
TO LADY GREY (PICKING UP AND DROPPING OFF). FROM LADY GREY PROCEED ALONG
R58 TO ALIWAL NORTH (PICKING UP AND DROPPING OFF). FROM ALIWAL NORTH
PROCEED ALONG R58 TO BURGERSDORP (PICK UP AND DROPP OFF) AND THEN CONTINUE
TO VENTERSTAD (PICKING UP AND DROPPING OFF). FROM VENTERSTAD CONTINUE ON
R58 TO COLESBURG (PICKING UP AND DROPPING OFF). FROM COLESBURG TURN ONTO
N1 AND PROCEED TO HANOVER. FROM HANOVER TO RICHMOND CONTINUING ON N1
THROUGH BEAUFORT WEST, LAINGSBURG, TOUWS RIVER, WORCESTER. FROM WORCESTER
TURN ONTO R43 AND PROCEED TO CERES. FROM CERES PROCEED ON R46 TO PAARL.
FROM PAARL TURN ONTO N1 AND THEN TURN ONTO R300 TO STOCK ROAD AND THEN
PROCEED TO JOE GOABI BUS RANK.
RETURN VIA SAME ROUTE PICKING UP PASSENGERS IN CERES, WORCESTER AND DE DORINGS.

TIME TABLE AND TARIFFS FOR INSPECTION AT THE E.C. OPERATING LICENCE BOARD, EAST LONDON.

OP.1450350. (2) MANGKITHI MN ID NO 6911145605087. (3) DISTRICT: EAST LONDON. POSTAL ADDRESS: 37220 PHASE ONE, SCENERY PARK, EAST LONDON, 5201 C/O E L T A P O BOX 847, EAST LONDON, 5200. (4) NEW APPLICATION. (5) 1 X 15 PASSENGERS. (6) THE CONVEYANCE OF TAXI PASSENGERS. (7) AUTHORITY: AND THEIR PERSONAL EFFECTS: ELTA ANNEXURE A. LOCAL ROUTES:

LOCAL ROUTES:
R1: INTERNAL BUFFALO CITY MUNICIPAL AREA
R2: EAST LONDON TO QUEENSTOWN
R3: EAST LONDON TO CINTSA/MOOIPLAAS/BUTTERWORTH
R4: EAST LONDON TO PORT ALFRED
LONG DISTANCE ROUTES:
R1: EAST LONDON TO PORT ELIZABETH/CAPE TOWN
R2: EAST LONDON TO BLOEMFONTEIN/JOHANNESBURG
R3: EAST LONDON TO UMTATA/DURBAN
(NO PASSENGERS TO BE PICKED UP EN ROUTE)
DETAILED ROUTES HELD AT E.C. OPERATING LICENCE BOARD, EAST LONDON.

OP.1450352. (2) BUFFALO CITY PASSENGERS TRANSPORT ID NO 1097035JN0007. POSTAL ADDRESS: 15 LEASK CRESCENT, PAMURE, EAST LONDON, 5201. (4) TRANSFER OF PERMIT, PERMIT NO. 452989/2 FROM LOTTERING E (4 X PASSENGERS, DISTRICT: EAST LONDON). (7) AUTHORITY AS IN LAST MENTIONED PERMIT(S).

#### **POTCHEFSTROOM**

Address to which representations must be submitted: The Secretary, Local Road Transportation Board, Private Bag X925, Potchefstroom, 2520, and the respective applicant.

Adres waarheen vertoë gerig moet word: Die Sekretaris, Plaaslike Padvervoerraad, Privaat Sak X925, Potchefstroom, 2520, en die betrokke applikant.

Full particulars in respect of each application are open to inspection at the Local Road Transportation Board's office.

Volle besonderhede ten opsigte van elke aansoek lê ter insae by die Plaaslike Padvervoerraad se kantoor.

from/van: 2004/08/27 to/tot: 2004/08/27 from/van: A19/2004 to/tot: A19/2004

OP.1227696. (2) SESHABELA MP ID No 5505125329089. (3) District: KLERKSDORP. Postal address: Z9731 TIKAMOTSE, KANANA, ORKNEY, 2620. (4) LATE RENEWAL: POT 224709/2. (5) 1 x 15 passengers. (6) The conveyance of taxi passengers. (7) Authority: FROM KANANA TO VAAL REEFS VIA ORKNEY AND RETURN.

OP.1227697. (2) KHUMALO MH ID No 5402135625088. (3) District: KLERKSDORP. Postal address: P O BOX 166, ORKNEY, ORKNEY, 2620. (4) NUWE AANSOEK. (5) 1 x 10 passengers. (6) The conveyance of other. (7) Authority: CONVEYANCE OF LEARNERS, STUDENTS, TEACHERS OR LECTURERS TO AND FROM Z 199 MOSALA STREET AT JOUBERTON TO THE FOLLOWING PICK-UP POINTS EXT 1 TO EXT 10 AT JOUBERTON TO VAAL REEFS TECH HIGH SCHOOL AND RETURN.

OP.1227698. (2) KHUMALO MH ID NO 5402135625088. (3) District: KLERKSDORP. Postal address: P O BOX 166, ORKNEY, ORKNEY, 2620. (4) NUWE AANSOEK. (5) 1 x 16 passengers. (6) The conveyance of other. (7) Authority: CONVEYANCE OF LEARNERS, STUDENTS, TEACHERS OR LECTURERS TO AND FROM 2205 KHUMALO STREET, KANANA TO THE FOLOWING PUCK-UP POINTS X SECTION, KANANA AND ORKNEY TO VAAL REEFS TECH HIGH SCHOOL AND RETURN.

OP.1227699. (2) MAPANE JJ ID NO 4310245307086. (3) District: KLERKSDORP. Postal address: 1690 SAMUEL FOUT STR, KANANA, ORKNEY, 2619. (4) NUWE AANSOEK. (5) 1 x 9 passengers. (6) The conveyance of other. (7) Authority: CONVEYANCE OF LEARNERS, STUDENTS, TEACHERS OR LECTURERS TO AND FROM 1690 SAMUEL FOUT STREET KANANA TO THE FOLLOWING PICK-UP POINTS X SECTION, MOKABA STREET TO MILNER HIGH SCHOOL AT KLERKSDORP AND RETURN.

OP.1227700. (2) MCABA E ID No 6107305442086. (3) District: KLERKSDORP. Postal address: 2932 EXT 4, KANANA, ORKNEY, 2619. (4) NUWE AANSOEK. (5) 1 x 25 passengers. (6) The conveyance of other. (7) Authority: CONVEYANCE OF LEARNERS, STUDENTS, TEACHERS OR LECTURERS TO AND FROM 2932 EXT 4 AT KANANA TO THE FOLLOWING PICK-UP POINTS EXT 1, 3, 5 AND X SECTION TO ALABAMA SECONDARY SCHOOL AT ALABAMA AND RETURN.

OP.1227702. (2) VAAL MASERU BUSDIENS (EDMS)BPK ID NO 671062807. (3) District: RUSTENBURG. Postal address: POSBUS 1488, KLERKSDORP, KLERKSDORP, 2570. (4) NEW APPLICATION. (5) 10 x 68 passengers. (6) The CONVEYANCE Of persons on a particular bus route. (7) Authority: RUUTE 24: COLLECTION SERVICE: RUSTENBURG, BAFOKENG, BRITS AND ODI 2

OWN RECRUITED PASSENGERS WITH THEIR PERSONAL EFFECTS, FREE OF CHARGE, FROM ALL MINES, HOSTELS AND TOWNSHIPS IN THE MAGISTERIAL DISTRICTS OF KUSTENBURG, BRITS, ODI 2 AND BAFOKENG TO THE VAAL MASERU BUS SERVICE (PTY) LTD. DEPOT OR TRANSFER DEPOTS, WITH ROADS AS AGREED WITH THE RELEVANT AUTHORITIES, WHICH DEPOT IS SITUATED IN THE MAGISTERIAL DISTRICTS OF KUSTENBURG, PASSENGERS COLLECTED IN TERMS HEREOF MAY ONLY BE CONVEYED FOR THE PURPOSES OF CONNECTION ON TO THE HOLDERS LONG DISTANCE ROUTES.

ROUTE 25: BETWEEN RUSTENBURG PLATINUM MINES AND EASTERN CAPE:
ROUTE1:
FORWARD JOURNEY: FROM ALL COMPOUNDS, TOWNSHIPS AND MINES WITHIN THE MAGISTERIAL DISTRICTS OF RUSTENBURG, BRITS, BAFOKENG AND ODI 2: ALONG ROADS AS APPROVED BY THE RELEVANT AUTHORITY TO ROAD R 27 (ALSO KNOWN AS N4 OR THE PRETORIA/RUSTENBURG ROAD) TO KROONDAL WHICH IS APPROXIMATELY 12 KM FROM RUSTENBURG ON THE WAY TO PRETORIA. FROM KROONDAL WITH ROAD R27 (N4) TOWARDS RUSTENBURG. TURN LEFT WITH ROAD R30 AND FOLLOW R30 VIA DERBY, VENTERSDORP TOWARDS KLERKSDORP.
FOLLOW ROUTE THROUGH KLERKSDORP ON ROADS AS APPROVED BY THE RELEVANT AUTHORITIES TO THE VAAL MASERU BED SERVICE (PTY) LTD DEPOT. FROM THE VAAL MASERU DEPOT PROCEED WITH ROAD R30 VIA BOTHAVILLE, ALLANRIDGE, ODENDAALSRUS, WELKOM, THEUNISSEN, BRANDFORT, BLOEMFONTEIN, REDDERSBURG, SMITHFIELD, ROUXVILLE, ALLANRIDGE, ODENDAALSRUS, WELKOM, THEUNISSEN, BRANDFORT, BLOEMFONTEIN, REDDERSBURG, SMITHFIELD, ROUXVILLE, ALLANRIDGE, ODENDAALSRUS, WELKOM, THEUNISSEN, BRANDFORT, BLOEMFONTEIN, REDDERSBURG, SMITHFIELD, ROUXVILLE, ALLANRIDGE, ODENDAALSRUS, WELKOM, OUTEN STOWN, THEN LEFT WITH ROAD R61 TO THE FORMER TSA/TRANSKEI BORDER (ALSO KNOWN AS ST. MARKS). PROCEED FURTHER WITH ROAD R61 TURN R

```
DIRECTION. ROUTE 2:
   FORWARD JOURNEY: AS PER ROUTE 1 TO JAMESTOWN, THEN FOLLOW ROAD 344 TO ROAD R56, TURN LEFT ON ROAD R56 TO VAAL MASERU DEPOT IN DORDRECHT.

PROCEED FROM VAAL MASERU DEPOT WITH ROAD R56 VIA INDWE, ELLIOT, UGIE, MACLEAR, FORMER RSA/TRANSKEI BORDER AT HALCYON DRIFT, MT FLETCHER, MATATIELE AND QUACHASNEK (RSA/LESOTHO
   BORDER).
RETURN JOURNEY: AS PER FORWARD JOURNEY BUT IN OPPOSITE DIRECTION.
ROUTE 3:
ROUTE 3:
  ROUTE 3:
FORWARD JOURNEY: AS PER ROUTE 2 TO INDWE. PROCEED WITH
ROAD R56 AND TURN LEFT AT ROAD R393 APPROXIMATELY 10KM
BEFORE REACHING ELLIOT. FOLLOW ROAD R393 TO THE JUNCTION AT
QIBA, TURN LEFT AND FOLLOW THE ROUTE TO ENGOBO VIA THE
FORMER RSA/TRANSKEI BORDER AT DEEPDALE, PROCEED VIA
SATANSNECK PASS TO ENGOBO. FROM ENGOBO FOLLOOW ROAD R61 TO
UMTATA. FROM UMTATA FOLLOW ROAD R61 VIA LIBODE, NTLAZA,
TOMBO TO PORT ST JOHNS.
RETURN JOURNEY: AS PER FORWARD JOURNEY BUT IN THE OPPOSITE
DIRECTION.
ROUTE 4:
FORWARD JOURNEY: AS PER ROUTE 2 TO MACLEAR, THEN TURN RIGHT
   FORWARD JOURNEY: AS PER ROUTE 2 TO MACLEAR, THEN TURN RIGHT ON ROAD R396 VIA FORMER RSA/TRANSKEI BORDER AT NTYWENKA. PROCEED VIA ROAD R396 VIA TSOLO TO THE N2 ROUTE. TURN LEFT AND FOLLOW N2 ROUTE VIA QUMBU TO MOUNT FRERE, MOUNT AYLIFF, FORMER RSA/TRANSKEI BORDER AT BROOKS NECK, TURN LEFT ON ROAD R56 AND PROCEED TO KOKSTAD. RETURN JOURNEY: AS PER FORWARD JOURNEY BUT IN THE OPPOSITE DIRECTION.
    ROUTE
 ROUTE 5:
FORWARD JOURNEY: AS PER ROUTE 3 TO THE JUNCTION AT QIBA,
PROCEED ON ROAD R393, TO CALA, TURN LEFT ON UNNUMBERED ROAD
TO NCORA AND PROCEED TO ROAD R61, TURN LEFT WITH R61 TO
ENGOBO, PROCEED VIA ENGOBO TO THE COGHLAN TURN OFF, TURN
RIGHT WITH UNNUMBERED ROAD VIA CLARKBURY, BOLOTWA, MUNYA AND
PROCEED TO ROUTE N2, TURN LEFT WITH N2 AND PROCEED TO
VIEDGESVILLE. TURN RIGHT AT VIEDGESVILLE AND PROCEED TO
MOANDULI AND FURTHER TO ELLIOTDALE.
RETURN JOURNEY: AS PER FORWARD JOURNEY BUT IN THE OPPOSITE
DIRECTION.
ROUTE 6:
FORWARD JOURNEY: AS PER ROUTE 2 TO DORDRECHT, PROCEED FROM
  FORWARD JOURNEY: AS PER ROUTE 2 TO DORDRECHT, PROCEED FROM DORDRECHT WITH ROAD R392 TO FORMER RSA/TRANSKEI BORDER AT BANKIES, PROCEED WITH ROAD R392 TO FORMER RSA/TRANSKEI BORDER AT BONGOLO NEK TO QUEENSTOWN. FROM QUEENSTOWN AS PER ROUTE 1 TO BUTTERWORTH. FROM BUTTERWORTH WITH UNNUMBERED ROUTE KENTANI. FROM KENTANI BACK TO BUTTERWORTH, CONTINUE FURTHER WITH N2 TO IDUTYWA. FROM IDUTYWA TO WILLOWVALE WITH
  TOOM BUTTERWORTH WITH UNNUMBERED FURTHER WITH N2 TO IDUTYWA. FROM IDUTYWA TO WILLOWVALE WIT UNNUMBERED ROAD.
RETURN JOURNEY: AS PER FORWARD JOURNEY BUT IN THE OPPOSITE DIRECTION.
ROUTE 7:
ROUTE 7:
FORWARD JOURNEY: AS PER ROUTE 1 TO KLERKSDORP, PROCEED FROM KLERKSDORP WITH ROAD R30, LEFT WITH ROAD R76 VIA
VILJOENSKROON, KROONSTAD, STEYNSRUS, LINDLEY, AND BETHLEHEM PROCEED WITH ROAD R49 TO HARRISMITH WHICH BECOMES N3,
FURHTER WITH N3 VIA LADYSMITH, ESTCOURT, MOOIRIVIER, HOWICK TO PIETERMARITZBURG. FROM PIETERMARITZBURGH WITH ROAD R56
VIA RICHMOND, IXOPO TO THE FORMER RSA/TRANSKEI BORDER AT BROOKS NECK. PROCEED AND TURN LEFT ON ROAD T61 VIA FORD DONALD TO BIZANA.
RETURN JOURNEY: VIA FORWARD JOURNEY BUT IN THE OPPOSITE DIRECTION.
ROUTE 8:
FORWARD JOURNEY: AS DEP BOURDE 7
                                                                                                                                                                                                                                                 AND BETHLEHEM.
  FOUTE 8:
FORWARD JOURNEY: AS PER ROUTE 7 TO FORT DONALD, BUT AT
JUNCTION AT MAGUSHENI TURN RIGHT AND FOLLOW ROAD VIA
FLAGSTAFF TO LUSIKISIKI.
RETURN JOURNEY: AS PER FORWARD JOURNEY BUT IN THE OPPOSITE
DIRECTION.
ROUTE 9:
  FORWARD JOURNEY: AS PER ROUTE 7 TO BROOKS NECK, PROCEED WITH N2 VIA MOUNT AYLIFF, MOUNT FRERE, QUMBU TO UMTATA. RETURN JOURNEY: AS PER FORWARD JOURNEY BUT IN THE OPPOSITE
 RETURN JOURNEY:
DIRECTION.
ROUTE 10:
   FORWARD JOURNEY: AS PER ROUTE 7 TO N2 VIA STAFFORD'S POST,
```

LOUGH CARRY STRANGER COMMISSION

eservication de la company de la company

TURN RIGHT ON ROAD R56 TO KOKSTAD. PROCEED WITH ROAD R56 VIA CEDARVILLE, MATATIELE TO MOUNT FLETCHER. RETURN JOURNEY: AS PER FORWARD JOURNEY BUT IN THE OPPOSITE DIRECTION. ROUTE 11:
FORWARD JOURNEY: AS PER ROUTE 10 TO MATATIELE, PROCEED WITH UNNUMBERED ROUTE TO QUACHAS NECK ON THE RSA/LESOTHO BORDER.
RETURN JOURNEY: AS PER FORWARD JOURNEY BUT IN THE OPPOSITE DIRECTION. TIME TABLE:
AS AND WHEN REQUIRED: DAILY DEPARTURES ON THE RETURN AND FORWARD JOURNEY.
TARIFF:
AS PER AGREEMENT WITH PASSENGERS
CONDITIONS: CONDITIONS:

1. THE ROUTE AND/OR BUSES TO START FROM ANY POINT WITHIN THE MAGISTERIAL DISTRICTS OF RUSTENBURG, BRITS, BAFOKENG, ODI 2 ON THE FORWARD JOURNEYS.

2. ROUTES AND/OR BUSES TO START FROM ANY POINT IN THE EASTERN CAPE (FORMER TRANSKEI) ON THE RETURN JOURNEY.

3. BUSES TO STOP OR SLEEP OVER WHERE THE LAST PASSENGERS ARE OFF-LOADED, IF SO REQUIRED.

ROUTE 26:
BETWEEN RUSTENBURG PLATINUM MINES AND LESOTHO BORDERS.
CONVEYANCE OF PASSENGERS AND THEIR PERSONAL EFFECTS AND GOODS GOODS GOODS

FORWARD JOURNEY: FROM ALL COMPOUNDS, TOWNSHIPS AND MINES
WITHIN THE MAGISTERIAL DISTRICTS OF RUSTENBURG, BRITS,
BAFOKENG AND ODI 2 ALONG ROADS AS APPROVED BY THE RELEVANT
AUTHORITY TO ROAD R27 (N4) TO KROONDAL WHICH IS
APPROXIMATELY 12 KM FROM RUSTENBURG ON THE WAY TO PRETORIA
OR A VAAL MASERU DEPOT SITUATED IN THE MAGISTERIAL DISTRICT
OF RUSTENBURG. FROM KROONDAL WITH ROAD R27 (N4) TOWARDS
RUSTENBURG. TURN LEFT WITH ROAD R30 AND FOLLOW R30 VIA
DERBY, VENTERSDORP TOWARDS KLERKSDORP. FOLLOW ROUTE THROUGH
KLERKSDORP ON ROADS AS APPROCED BY THE RELEVANT AUTHORITY TO
THE VAAL MASERU DEPOT. PROCEED FURTHER WITH ROAD R30, LEFT
WITH ROAD R76 VIA VILJOENSKROON, KROONSTAD ON THE WAY TO
STEYNSRUS. TURN RIGHT BEFORE REACHING STEYNSRUS ON ROAD R70
TO SENEKAL. PROCEED WITH ROAD R70 TO SENEKAL. PROCEED
THROUGH SENEKAL AND CONTINUE ON ROAD N5 ON THE WAY TO PAUL
ROUX. TURN RIGHT WITH ROAD R70 VIA ROSENDAL. ROAD R70 RUNS
INTO ROAD R26 AND PROCEED TO FICKSBURG. PROCEED TO THE
RSA/LESOTHO BORDER NEAR FICKSBURG.
RETURN JOURNEY: AS PER FORWARD JOURNEY BUT IN THE OPPOSITE
DIRECTION.
ROULE 2
FORWARD JOURNEY: AS DER ROUTE 1 TO ROAD R70 NEAR SENEKAL. Route DIRECTION.
ROULE 2
FORWARD JOURNEY: AS PER ROUTE 1 TO ROAD R70 NEAR SENEKAL.
PROCEED FROM INTERSECTION WITH ROAD R707 TO MARQUARD, FROM
MARQUARD PROCEED WITH ROAD R708 TO CLOCOLAN. FROM CLOCOLAN
PROCEED WITH ROAD R26 TO LADYBRAND, PROCEED PAST LADYBRAND
AND TURN LEFT ON ROAD N8 TO RSA/LESOTHO BORDER AT MASERU.
RETURN JOURNEY: AS PER FORWARD JOURNEY BUT IN THE OPPOSITE
DIRECTION.
ROULE 3 FORWARD JOURNEY: AS PER ROUTE 1 TO KLERKSDORP, PROCEED WITH ROUTE R30 VIA BOTHAVILLE, ALLANRIDGE, ODENDAALSRUS, WELKOM, THEUNISSEN, BRANDFORD TO BLOEMFONTEIN. TURN OFF AT BLOEMFONTEIN WITH ROAD R702 VIA DEWETSDORP TO WEPENERAND PROCEED TO THE RSA/LESOTHO BORDER AT VAN ROOYENSHEK. RETURN JOURNEY: AS PER FORWARD JOURNEY BUT IN THE OPPOSITE DIRECTION. PROCEED WITH Route 4 Route 4
FORWARD JOURNEY: AS PER ROUTE 3 TO WEPENER INTERSECTION,
PROCEED WITH ROAD R26 VIA VAN STADENSRUS TO ZASTRON. THEN
TURN LEFT ON ROAD R726 TO FORMER RSA/TRANSKEI BORDER AT
WALAZA. PROCEED WITH ROAD R726 TO STERKSPRUIT AND TO TELLE
BRIDGE (RSA/LESOTHO BORDER) WITH UNNUMBERED ROAD.
RETURN JOURNEY: AS PER FORWARD JOURNEY BUT IN THE OPPOSITE
DIRECTION.
TIME TABLE:
DAILY DEPARTURES ON THE RETURN AND FORWARD JOURNEY AS AND DAILY DEPARTURES ON THE RETURN AND FORWARD JOURNEY AS AND WHEN REQUIRED. COLLECTION OF PASSENGERS TO START 6 HOURS BEFORE DEPARTURE. TARIFF: AS PER AGREEMENT WITH PASSENGERS CONDITIONS:

- 1. ROUTES AND/OR BUSES TO START FROM ANY POINT WITHIN THE MAGISTERIAL DISTRICTS OF RUSTENBURG, BRITS, BAFOKENG AND ODI 2 ON THE FORWARD JOURNEY.
- OP.1227703. (2) VAAL MASERU BUSDIENS (EDMS)BPK ID No 671062807. (3) District: KLERKSDORP. Postal address: POSBUS 1488, KLERKSDORP, KLERKSDORP, 2570. (4) NEW APPLICATION. (5) 30 x 68 passengers. (6) The conveyance of persons on a particular bus route. (7) Authority: AS PER EXISTING AUTHORITY HELD BY VAAL MASERU BUS SERVICE FOR INSPECTION AT THE LOCAL ROAD TRANSPORTATION BOARD'S OFFICES AT POTCHEFSTROOM.
- OP.1227704. (2) KAMANYANE MV ID No 6512095675086. Postal address: PO BOIX 6355, RUSTENBURG, 0300. (4) TRANSFER OF PERMIT, Permit No. 5296/0 from THUSI DM (14 x passengers, district: RUSTENBURG). (7) Authority as in last mentioned permit(s).
- OP.1227706. (2) MEKWA MD ID No 6601095753082. Postal address: P O BOX 541, GA-RANKUWA, GA-RANKUWA, 0221. (4) TRANSFER OF PERMIT, Permit No. 24406/2 from MTHETHWA FS (14 x passengers, district: BRITS). (7) Authority as in last mentioned permit(s).
- OP.1227708. (2) KOTOKOANE ML ID No 6605230465080. Postal address: 21623 EXT 8, JOUBERTON, KLERKSDORP, 2574. (4) TRANSFER OF PERMIT, Permit No. 204237/0 from MBIPHA MM (14 x passengers, district: KLERKSDORP). (7) Authority as in last mentioned permit(s).
- OP.1227709. (2) NDLOVU NS ID No 6909066121084. Postal address: 21788 EXT 22, JOUBERTON, KLERKSDORP, 2570. (4) TRANSFER OF PERMIT, Permit No. 205207/0 from KHABA AM (15 x passengers, district: KLERKSDORP). (7) Authority as in last mentioned permit(s).
- OP.1227711. (2) SITHONGA ML ID No 5503090281088. Postal address: 1618 ELKENSTR, KANANA, ORKNEY, 2620. (4) TRANSFER OF PERMIT, Permit No. 207142/1 from NTEU LM (15 x passengers, district: KLERKSDORP). (7) Authority as in last mentioned permit(s).
- OP.1227712. (2) FORANE MG ID No 3503315152082. (3) District: KLERKSDORP. Postal address: Z 199 MAKOME STREET, JOUBERTON, KLERKSDORP, 2570. (4) NUWE AANSOEK. (5) 1 x 10 passengers. (6) The conveyance of other. (7) Authority: CONVEYANCE OF LEARNERS, STUDENTS, TEACHERS OR LECTURERS TO AND FROM 199 MOSALA STREET AT JOUBERTON TO THE FOLLOWING PICK-UP POINTS AT EXT 1 TO EXT 10 JOUBERTON TO VAAL REEFS TECH HIGH SCHOOL AND RETURN.
- NOSALA STREET AT SUGBERTON TO THE FOLLOWING PICK-UP POINTS AT EXT TO EXT 10 JOUBERTON TO VAAL REEFS TECH HIGH SCHOOL AND RETURN.

  OP.1227784. (2) ATAMELANG BUS TRANSPORT (PTY) LTD ID NO 021705307. Postal address: P O BOX 3300, MMABATHO, MMABATHO, 2735. (4) TRANSFER OF PERMIT P PERMIT PORT NO. 219984/2 from NORTH-WEST STAR TRANSPORT PTY LTD. (70 x passengers, district: RUSTENBURG) Permit No. 219983/2 from NORTH-WEST STAR TRANSPORT PTY LTD. (70 x passengers, district: RUSTENBURG) Permit No. 220086/3 from NORTH-WEST STAR TRANSPORT PTY LTD. (70 x passengers, district: RUSTENBURG) Permit No. 220062/2 from NORTH-WEST STAR TRANSPORT PTY LTD. (91 x passengers, district: RUSTENBURG), Permit No. 219980/2 from NORTH-WEST STAR TRANSPORT PTY LTD. (70 x passengers, district: RUSTENBURG), Permit No. 219978/2 from NORTH-WEST STAR TRANSPORT PTY LTD. (70 x passengers, district: RUSTENBURG), Permit No. 219978/2 from NORTH-WEST STAR TRANSPORT PTY LTD. (65 x passengers, district: RUSTENBURG), Permit No. 22030/2 from NORTH-WEST STAR TRANSPORT PTY LTD. (66 x passengers, district: RUSTENBURG), Permit No. 219974/2 from NORTH-WEST STAR TRANSPORT PTY LTD. (66 x passengers, district: RUSTENBURG), Permit No. 220351/2 from NORTH-WEST STAR TRANSPORT PTY LTD. (66 x passengers, district: RUSTENBURG), Permit No. 220393/3 from NORTH-WEST STAR TRANSPORT PTY LTD. (65 x passengers, district: RUSTENBURG), Permit No. 220393/3 from NORTH-WEST STAR TRANSPORT PTY LTD. (65 x passengers, district: RUSTENBURG), Permit No. 220393/3 from NORTH-WEST STAR TRANSPORT PTY LTD. (65 x passengers, district: RUSTENBURG), Permit No. 220436/3 from NORTH-WEST STAR TRANSPORT PTY LTD. (65 x passengers, district: RUSTENBURG), Permit No. 220412/2 from NORTH-WEST STAR TRANSPORT PTY LTD. (65 x passengers, district: RUSTENBURG), Permit No. 220412/2 from NORTH-WEST STAR TRANSPORT PTY LTD. (71 x passengers, district: RUSTENBURG), Permit No. 220412/2 from NORTH-WEST STAR TRANSPORT PTY LTD. (71 x passengers, district: RUSTENBURG), Permit No. 220436/2 from NORTH-WEST STAR TRANSPORT

TRANSPORT PTY LTD. (70 x passengers, district: RUSTENBURG), Permit No. 219979/3 from MORTH-WEST STAR TRANSPORT PTY LTD. (70 x passengers, district: RUSTENBURG), Permit No. 219977/2 from MORTH-WEST STAR TRANSPORT PTY LTD. (70 x passengers, district: RUSTENBURG), Permit No. 219987/2 from MORTH-WEST STAR TRANSPORT PTY LTD. (69 x passengers, district: RUSTENBURG), Permit No. 221647/2 from MORTH-WEST STAR TRANSPORT PTY LTD. (69 x passengers, district: RUSTENBURG), Permit No. 221647/2 from MORTH-WEST STAR TRANSPORT PTY LTD. (70 x passengers, district: RUSTENBURG), Permit No. 221647/2 from MORTH-WEST STAR TRANSPORT PTY LTD. (70 x passengers, district: RUSTENBURG), Permit No. 220401/2 from MORTH-WEST STAR TRANSPORT PTY LTD. (70 x passengers, district: RUSTENBURG), Permit No. 220401/2 from MORTH-WEST STAR, TRANSPORT PTY LTD. (70 x passengers, district: RUSTENBURG), Permit No. 22059/2 from MORTH-WEST STAR, TRANSPORT PTY LTD. (70 x passengers, district: RUSTENBURG), Permit No. 22059/2 from MORTH-WEST STAR, TRANSPORT PTY LTD. (70 x passengers, district: RUSTENBURG), Permit No. 22052/2 from MORTH-WEST STAR, TRANSPORT PTY LTD. (70 x passengers, district: RUSTENBURG), Permit No. 22052/2 from MORTH-WEST STAR, TRANSPORT PTY LTD. (70 x passengers, district: RUSTENBURG), Permit No. 22052/2 from MORTH-WEST STAR, TRANSPORT PTY LTD. (70 x passengers, district: RUSTENBURG), Permit No. 22052/2 from MORTH-WEST STAR, TRANSPORT PTY LTD. (70 x passengers, district: RUSTENBURG), Permit No. 22052/2 from MORTH-WEST STAR, TRANSPORT PTY LTD. (70 x passengers, district: RUSTENBURG), Permit No. 22052/2 from MORTH-WEST STAR, TRANSPORT PTY LTD. (70 x passengers, district: RUSTENBURG), Permit No. 22052/2 from MORTH-WEST STAR, TRANSPORT PTY LTD. (70 x passengers, district: RUSTENBURG), Permit No. 22055/2 from MORTH-WEST STAR, TRANSPORT PTY LTD. (70 x passengers, district: RUSTENBURG), Permit No. 22056/2 from MORTH-WEST STAR, TRANSPORT PTY LTD. (70 x passengers, district: RUSTENBURG), Permit No. 22053/2 from MORTH-WEST STAR, TRANSPORT PTY LTD. (70 x

OP.1227785. (2) HLONGWANE TJ ID No 5110255474084. Postal address: P.O. BOX 11, BRITS, 0250. (4) TRANSFER OF PERMIT, Permit No. 7941/1 from HLONGWANE PM (10 x passengers, district: BRITS). (7) Authority as in last mentioned permit(s).

OP.1227786. (2) MOTLHAMME DM ID No 6311235716086. Postal address: 7092 EXT 12, JOUBERTON, KLERKSDORP, 2570. (4) TRANSFER OF PERMIT, Permit No. 200960/0 from BUTI GT (14 x passengers, district: KLERKSDORP). (7) Authority as in last mentioned permit(s).

OP.1227787. (2) SEETSI TJ ID No 6803135402080. Postal address: 1 LANGENHOVEN ROAD, ORKENY, ORKENY, 2620. (4) TRANSFER OF PERMIT, Permit No. 203958/8 from MOREMI OJ (15 x passengers, district: KLERKSDORP). (7) Authority as in last mentioned permit(s).

- OP.1227791. (2) MARWANQANA SS ID NO 5704065990089, Postal address: PO BOX 4218, UMUZIMUHLE, ORKNEY, 2627. (4) TRANSFER OF PERMIT, Permit No. 210914/0 from MOTTITIMI SJ (15 x passengers, district: KLERKSDORP). (7) Authority as in last mentioned permit(s).
- OP.1227790. (2) MOYO SM ID No 6310165809085. Postal address: P O BOX 75, LEHLAKANENG, BRITS, 0217. (4) TRANSFER OF PERMIT, Permit No. 40704/5 from PHOSA A (16 x passengers, district: ODI I). (7) Authority as in fast mentioned permit(s).
- OP.1227789. (2) SEBOTHENYANE PE ID NO 6504150986086. POSTAL RERKSDORP). PETMIT NO. 206942/2 from MANANA FF (4 x passengers, district: KLERKSDORP). (7) Authority as in last mentioned permit(s).
- OP.1227788. (2) SELEHO K ID NO 5806081109089. Postal address: P O BOX 375, CANYESA, CANYESA, 8613. (4) TRANSFER OF PERMIT, Permit No. 208998/0 from SELEHO B (15 x passengers, district: BOPHUTHATSWANA). (7) Authority as in last mentioned permit(s).

BOX 50298, ZINNIAVILLE, ZINNIAVILLE, 0302. (4) TRANSFER OF PERMIT, Permit No. 5160/0 from MABOTHE NE (14 x passengers, district: BAFOKENG). (7) Authority as in last mentioned permit(s).

OP.1227833. (2) NYEDIMANE NS ID No 5412065702088. Postal address: 818 MORALADISTRAAT, IKAGENG, POTCHEFSTROOM, 2520. (4) TRANSFER OF PERMIT, Permit No. 211118/2 from SEPHAKWE TP (14 x passengers, district: POTCHEFSTROOM). (7) Authority as in last mentioned permit(s).

OP.1227834. (2) BATANTSE SJ ID No 6101185660081. Postal address: P O BOX 359, ITSOSENG, ITSOSENG, 2744. (4) TRANSFER OF PERMIT, Permit No. 209117/4 from TIRANO MS (16 x passengers, district: UNKNOWN). (7) Authority as in last mentioned permit(s).

OP.1227835. (2) MOKWALAO RT ID No 6603025959086. Postal address: 2774 MOTSATSI STREET, TLHABANE, TLHABANE, 0305. (4) TRANSFER OF PERMIT, Permit No. 220453/1 from MOKGETHI MM (14 x passengers, district: RUSTENBURG). (7) Authority as in last mentioned permit(s).

OP.1227836. (2) DISWAAI BA ID No 5606145718085. Postal address: P O BOX 511, TSITSING, PHOKENG, 0333. (4) TRANSFER OF PERMIT, Permit No. 223368/2 from MOATSHE M (10 x passengers, district: BAFOKENG). (7) Authority as in last mentioned permit(s).

OP.1227837. (2) MOHOLO NH ID No 6508085738082. (3) District: KLERKSDORP. Postal address: 4632 EXT 7, JOUBERTON, KLERKSDORP, 2574. (4) LATE RENEWAL ON POT 223101/2. (5) 1 x 14 passengers. (6) The conveyance of taxi passengers. (7) Authority: FROM JOUBERTON TO KLERKSDORP AND RETURN.

OP.1227838. (2) MOLOI BL ID No 5506155284087. (3) District: RUSTENBURG. Postal address: PO BOX 4131, MABOLOKA, 0197. (4) LATE RENEWAL ON POT 17011/0. (5) 1 x 14 passengers. (6) The conveyance of taxi passengers. (7) Authority: FROM THE MAIN TAXI RANK IN RUSTENBURG TO THE DERDEPOORT BORDER POST ON THE FARM DERDEPOORT 84, DISTRICT MARICO AND BACK ALONG THE FOLLOWING ROUTE: R565 TO SUN CITY TURN OFF VIA MABESKRAAL, DWARSBERG, KAYASEPUT TO DERDEPOORT BORDER POST AND RETURN ALONG THE SAME ROUTE. SUBJECT TO THE CONDITION THAT NO INTERMEDIATE PASSENGERS TO BE CONVEYED.

OP.1227839. (2) LERUTLE ZP ID No 5101105725080. (3) District: LICHTENBURG. Postal address: 841 MOROBE STREET, BOIKHUTSO, LICHTENBURG, 2740. (4) NEW APPLICATION. (5) 1 x 30 passengers. (6) The conveyance of other. (7) Authority: CONVEYANCE OF LEARNERS, STUDENTS, TEACHERS OR LECTURERS TO AND FROM BOIKHUTSO AT LICHTENBURG TO THE FOLLOWING SCHOOLS AT LICHTENBURG: SHUKRAN PRIMARY SCHOOL, LITTLE SUNFLOWER, TOY STORY PRE-SCHOOL AND RETURN TO BOIKHUTSO.

OP.1227840. (2) LEBETHE FN ID No 4307195464081. (3) District: BRITS. Postal address: 7288 ZONE 6, GA-RANKUWA, GA-RANKUWA, 0208. (4) CHANGE OF ROUTE, Permit No. 21014/2 from LEBETHE FN (15 x passengers, district: BRITS). (5) 1 x 15 passengers. (6) The conveyance of taxi passengers. (7) Authority: Permit No. 21014/2 EXISTING AUTHORITY:

FROM BRITS TAXI RANK SITUATED IN BRITS DISTRICT BRITS TO PLACES SITUATED WITHIN AN AREA WITH A RADIUS OF 60(SIXTY)KILOMETERS AND ALSO FROM PLACES SITUATED WITHIN 60(SIXTY)KILOMETERS FROM BRITS TAXI RANK AND RETURN TO BRITS.
REQUESTED CHANGE:

FROM JERICHO TAXI RANK TO HEBRON, ERASMUS AND ROSSLYN INDUSTRIAL SITE AND RETURN.

OP.1227841. (2) LEBETHE FN ID No 4307195464081. (3) District: BRITS. Postal address: 7288 ZONE 6, GA-RANKUWA, GA-RANKUWA, 0208. (4) CHANGE OF ROUTE, Permit No. 25973/2 from LEBETHE FN (15 x passengers, district: BRITS). (5) 1 x 15 passengers. (6) The conveyance of taxi passengers. (7) Authority:

Permit No. 25973/2
EXISTING AUTHORITY:

Vanaf Skeerpoort distrik Brits na Hartebeesfontein distrik Brits vanaf Hartbeesfontein distrik Brits na Skeerpoort distrik Brits. REQUESTED CHANGE:

FROM (D2330) GARASAI VILLAGE RANK BULTFONTEIN (P6411) BORAKALALO G/R (2609) SEPHAI (2623) P6311 LEGONYANE (2613) VALBOSLOOT (D1841) GATSOGWE (P634) KOEDOESPOORT (6311) JERICHO TAXI RANK, MEDINYANE (D617) LETLHAKANENG (P631) MABOLOKA TAXI RANK (260612608) TNENG (P6311) LETLHABILE, OSKRAAL, RABOKALA, KGABALATSANE, HEBRON TAXI RANK (P6211) TO ERASMUS AND BLOEDSTREET TAXI RANK AND BACK ON THE SAME ROUTE.

# Dog ate your Gazette? ... read it online



# www.SA GdZettes.co.za

A new information Portal keeping you up to date with news, legislation, the Parliamentary programme and which is the largest pool of SA Gazette information available on the Web.

- · Easily accessible through the www!
  - Government Gazettes from January 1994
  - Compilations of all Indexes pertaining to the past week's Government Gazettes
  - All Provincial Gazettes from September 1995
  - Parliamentary Bills as of January 1999
- · Available in full-text, with keyword searching
- Sabinet Online scans, formats, edits and organize information for you. Diagrams and forms included as images.
- · No stacks of printed gazettes all on computer. Think of the storage space you save.
- · Offers Bill Tracker complementing the SA Gazettes products.

For easy electronic access to full-text gazette info, subscribe to the SA Gazettes from Sabinet Online. Please visit us at www.sagazettes.co.za



# Looking for out of print issues of Government and Provincial Gazettes

We can provide photocopies

### Contact

The National Library of South Africa,
Pretoria Campus
PO Box 397
0001 PRETORIA

## Physical address

C/o Andries and Vermeulen Streets Entrance in Andries Street

### Contact details

Tel: (012) 321-8931 Fax: (012) 325-5984

E-mail: infodesk@nlsa.ac.za

Printed by and obtainable from the Government Printer, Bosman Street, Private Bag X85, Pretoria, 0001 Publications: Tel: (012) 334-4508, 334-4509, 334-4510 Advertisements: Tel: (012) 334-4673, 334-4674, 334-4504 Subscriptions: Tel: (012) 334-4735, 334-4736, 334-4737 Cape Town Branch: Tel: (021) 465-7531

Gedruk deur en verkrygbaar by die Staatsdrukker, Bosmanstraat, Privaatsak X85, Pretoria, 0001 Publikasies: Tel: (012) 334-4508, 334-4509, 334-4510 Advertensies: Tel: (012) 334-4673, 334-4674, 334-4504 Subskripsies: Tel: (012) 334-4735, 334-4737 Kaapstad-tak: Tel: (021) 465-7531