

Vol. 480

Pretoria, 24 June 2005

No. 27684





AIDS HELPLINE: 0800-0123-22 Prevention is the cure

# **CONTENTS • INHOUD**

No.

Page Gazette
No. No.

#### **GENERAL NOTICE**

#### **Gauteng Provincial Administration**

General Notice

# THE GOVERNMENT PRINTING WORKS

14.774



# PUBLICATIONS DIVISION

NB: The Publications Division of the Government Printing Works will be relocating to its new premises within the:

MASADA BUILDING at 196 PROES STREET, PRETORIA (i.e. CORNER OF PAUL KRUGER AND PROES STREETS) with effect from 3 May 2005.

For enquiries and information:

Mr M Z Montjane Tel: (012) 334-4653

Cell: 083 640 6121

# GENERAL NOTICE

#### **NOTICE 932 OF 2005**

CITY OF TSHWANE METROPOLITAN MUNICIPALITY LEGAL AND SECRETARIAL SERVICE DEPARTMENT LEGAL SERVICE DIVISION OFFICE OF THE GENERAL MANAGER

#### NOTICE OF EXPROPRIATION

#### THIS NOTICE IS ADDRESSED TO:

The parties described in the attached schedule under Item D thereof as "Owners" and which expression includes to mean the executor in the estate of an Owner deceased, or the trustee or liquidator in the insolvent estate of an Owner, or if the Owner of the Property is under legal disability his/her legal representative and includes the authorised representative of the Owner in the Republic.

PLEASE TAKE NOTICE THAT the City of Tshwane Metropolitan Municipality (hereinafter referred to as "the Municipality") in terms of the powers vested in the Municipality by Section 9(3)(a) of the Housing Act, 1997 (Act 107 of 1997) ("the Housing Act") read with and in terms of Section 1, 6 to 15, 18 to 23 of the Expropriation Act, 1975 (Act 63 of 1975) ("the Expropriation Act"), HEREBY EXPROPRIATES the following properties for housing purposes:

those properties described under the names of the respective owners in the attached schedule under Item A thereof ("the Properties") and a description of the approximate extent of each property being expropriated described under Item C of the schedule and the approximate location of the area being expropriated, depicted on the attached plans/maps of the respective Properties held by the Owners under Deeds of Transfer, as described under Item B in the attached schedule.

### PLEASE TAKE FURTHER NOTICE:

- 1 That the Expropriation Date is the 30<sup>th</sup> day of JUNE 2005, from which date ownership in the Properties shall vest in the Municipality.
- 2 That the Municipality shall take possession of the Properties on the 1<sup>st</sup> day of SEPTEMBER 2005.
- 3 That no compensation is offered to the Owner by the Municipality in terms of the expropriation notice and the Owners' attention is drawn to the provisions described hereinafter with regards the claim for compensation.
- 4 Of the provisions of Section 9(1) of the Expropriation Act, read with Section 9(3)(b) of the Housing Act, which provides that:
  - "(1) An owner whose property has been expropriated in terms of this Act, shall, within sixty days from the date of notice in question, deliver or cause to be delivered to the Minister a written statement indicating-
  - (a) if any compensation was in the notice of expropriation offered for such property, whether or not he accepts that compensation and, if he does not accept it, the amount claimed by him as compensation and how much of that amount represents each of the respective amounts contemplated in section 12 (1) (a) (i) and (ii) or (b) and full particulars as to how such amounts are made up;
  - (b) if no such compensation was so offered, the amount claimed as compensation by him and how much of that amount represents each of the respective amounts contemplated in section 12 (1) (a) (i) and (ii) or (b) and full particulars as to how such amounts are made up;
  - (c) if the property expropriated is land and any amount is claimed in terms of paragraph (a) or (b), full particulars of all improvements thereon which, in the opinion of the owner, affect the value of such land; if the property being expropriated is land -
  - (i) which prior to the date of notice was leased as a whole or in part by unregistered lease, the name and address of the lessee, and accompanied by the lease or a certified copy thereof, if it is in writing, or full particulars of the lease, if it is not in writing;
  - (ii) which, prior to the date of notice, was sold by the owner, the name and address of the buyer, and accompanied by the contract of purchase and sale of a certified copy thereof;

- (iii) on which a building has been erected which is subject to a builder's lien by virtue of a written building-contract, the name and address of the building, and accompanied by the building contract or a certified copy thereof;
- (d) the address to or at which the owner desires that further documents in connection with the expropriation may be posted or delivered or tendered.

Provided that the Municipality may at its discretion extend the said period of sixty days, and that, if the Owner requests the Municipality in writing within thirty days as from the date of notice to extend the said period of sixty days, the Municipality shall extend such period by a further sixty days."

- Of the provisions of Section 12(3)(a)(ii) of the Expropriation Act (read with Section 9(3)(b) of the Housing Act) which provides that:
  - "(3) (a) Interest at the standard interest rate determined in terms of section 26 (1) of the Exchequer Act, 1975 (Act 66 of 1975), shall, subject to the provisions of subsection (4), be payable from the date on which the State takes possession of the property in question in terms of section 8 (3) or (5) on any outstanding portion of the amount of compensation payable in accordance with subsection (1)."

and the provisions of sub-Section 12(3)(a)(ii) of the Expropriation Act which provides:

- "(ii) if the owner fails to comply with the provisions of section 9 (1) within the appropriate period referred to in the said section, the amount so payable shall during the period of such failure and for the purpose of the payment of interest be deemed not to be an outstanding amount"
- 6 Of the provisions of Section 14(3) of the Expropriation Act, which provides that:
  - "If the owner of expropriated property fails to comply with the provisions of section 9 (1) (d) (i) and the Municipality did not, prior to the payment of any compensation money to the owner, become aware of the existence of the lease in respect of such property, the Municipality shall not be obliged to pay compensation to the lessee concerned in respect of the termination of his rights, but such owner shall be liable to any such lessee for damage sustained by him in consequence of the termination of his rights."
- 7 Of the provisions of Section 19(1) of the Expropriation Act, read with Section21(4) of the same Act, which provides that:

"If the property, expropriated under the Act was immediately prior to the date of expropriation encumbered by a mortgage bond and the owner and the mortgagee have not notified the Municipality in terms of section 19 in regard to the payment of compensation or the terms of compensation being paid, then the Municipality shall, subject to the provisions of section 19 (3) pay the amount of such compensation to the Master of the High Court."

8 Please take further notice that all response in terms of this Notice of Expropriation must be addressed to

> Room 223, 2<sup>nd</sup> Floor, Old Raadsaal Building Church Square, Pretoria PO Box 6338, PRETORIA 0001 REFERENCE: MR K C ROSENBERG

9 That the attached schedules/plans of the expropriated areas forms an integral part of this expropriation notice.

General Manager: Legal Services

22 June 2005 (Notice No 655/2005)

# SCHEDULE

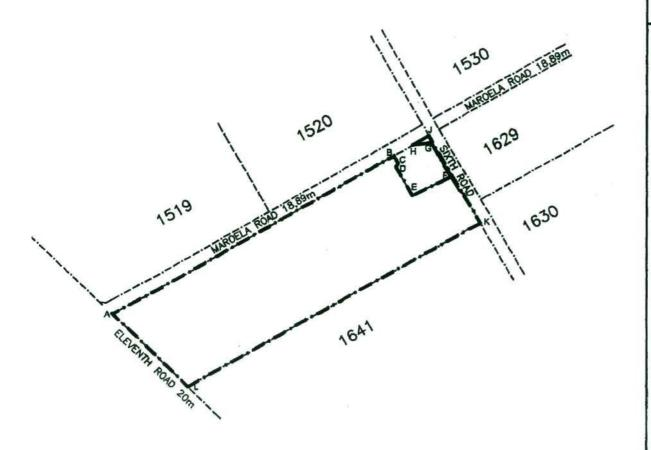
|    | A   | В                         | С   | D                               |
|----|---|---------------------------|---|---------------------------------|
|    | PROPERTIES WINTER-<br>VELD EXTENSION 1<br>AGRICULTURAL<br>HOLDINGS NO   | TITLE DEED<br>DESCRIPTION | APPROXIMATE EXTENT<br>OF EXPROPRIATED<br>AREA IN HECTARES | OWNER                           |
| 1  | Certain Portion ABCDEA of<br>Plot No 1541, Winterveld<br>Agricultural Holdings<br>Extension 1, as indicated on<br>Map No 62 attached hereto.                                | T440/1987 BP              | 4,13 hectares   | Matabogi,<br>Moepeng Tryphina   |
| 2  | Certain Portion ABCDA of<br>Plot No 1542, Winterveld<br>Agricultural Holdings<br>Extension 1, as indicated on<br>Map 63 attached hereto.                                    | T16104/1956 BP            | 4,23 hectares   | Mokwebo,<br>John                |
| 3  | Certain Portion ABCDA and<br>EFGHJKE of Plot No 1590,<br>Winterveld Agricultural<br>Holdings Extension 1, as<br>indicated on Map 58<br>attached hereto.                     | T14696/1956 BP            | 3,62 hectares   | Choene,<br>Albert               |
| 4  | Certain Portion ABCDEA of<br>Plot No 1591, Winterveld<br>Agricultural Holdings<br>Extension 1, excluding<br>portion FGHJKLF as<br>indicated on Map 59<br>attached hereto.   | T299/1983 BP              | 3,29 hectares   | Mamaregane,<br>Amos             |
| 5  | Certain Portion ABCDA of<br>Plot No 1592, Winterveld<br>Agricultural Holdings<br>Extension 1, excluding<br>portion EFGHJKLMNE as<br>indicated on Map 60<br>attached hereto. | T6525/1957` BP            | 6,08 hectares   | Mafena,<br>Simon                |
| 6  | Certain Portion ABCDEFGH<br>JKA of Plot No 1593, Winter-<br>veld Agricultural Holdings<br>Extension 1, as indicated on<br>Map 61 attached hereto.                           | T 62 / 1978 BP            | 4,56 hectares   | Motsuenyane,<br>Samuel Mokgethi |
| 7  | Certain Portion ABCDEFGH<br>JKLMA of Plot No 1594,<br>Winterveld Agricultural<br>Holdings Extension 1, as<br>indicated on Map 57<br>attached hereto.                        | T5959/1959 BP             | 4,02 hectares   | Mahlangu,<br>Johannes           |
| 8  | Certain Portion ABCDEFGH<br>JKA of Plot No 1595, Winter-<br>veld Agricultural Holdings<br>Extension 1, as indicated on<br>Map 56 attached hereto.                           | T 17926 / 1965 BP         | 3,87 hectares   | Kgomo,<br>Frans                 |
| 9  | Certain Portion ABCDEFGH<br>JKA of Plot No 1596, Winter-<br>veld Agricultural Holdings<br>Extension 1, as indicated on<br>Map 55 attached hereto.                           | T433/1988 BP              | 3,74 hectares   | Pelego,<br>Robert Moropeng      |
| 10 | Certain Portion ABCDA of<br>Plot No 1597, Winterveld<br>Agricultural Holdings<br>Extension 1, excluding<br>portion EFGHE as indicated<br>on Map 54 attached hereto.         | T10343/1969 BP            | 4,21 hectares   | Thema,<br>Jonas                 |

| 21 | Certain Portion ABCDEFGH<br>JKLMNPA of Plot No 1609,<br>Winterveld Agricultural<br>Holdings Extension 1, as<br>indicated on Map 49<br>attached hereto.                   | T4233/1975 BP  | 3,81 hectares | Rapetsoa,<br>Makalo Charles     |
|----|--|----------------|---------------|---------------------------------|
| 22 | Certain Portion ABCDEFG HA of Plot No 1610, Winter- veld Agricultural Holdings Extension 1, as indicated on Map 42 attached hereto.                                      | T21558/1962 BP | 8,00 hectares | Sitole,<br>Saul                 |
| 23 | Certain Portion ABCDEA of<br>Plot No 1611, Winterveld<br>Agricultural Holdings Exten-<br>sion 1, excluding portion<br>FGHJKLF as indicated on<br>Map 24 attached hereto. | T3/1978 BP     | 4,09 hectares | Sefatsa,<br>Magabane Hofmeyer   |
| 24 | Certain Portion ABCDEFG<br>HA of Plot No 1612, Winter-<br>veld Agricultural Holdings<br>Extension 1, as indicated on<br>Map 25 attached hereto.                          | T5342/1960 BP  | 4,11 hectares | Nyatlo,<br>Joconius             |
| 25 | Certain Portion ABCDA of<br>Plot No 1613, Winterveld<br>Agricultural Holdings<br>Extension 1, excluding<br>portion EFGHE as indicated<br>on Map 26 attached hereto.      | T6261/1956 BP  | 4,14 hectares | Nkuna,<br>Lazarus               |
| 26 | Certain Portion ABCDEFG<br>HJKA of Plot No 1614,<br>Winterveld Agricultural<br>Holdings Extension 1, as<br>indicated on Map 27<br>attached hereto.                       | T344/1994 BP   | 4,06 hectares | Maswanganye,<br>Dora Tsatsawane |
| 27 | Certain Portion ABCDEFGH<br>JKA of Plot No 1615, Winter-<br>veld Agricultural Holdings<br>Extension 1, as indicated on<br>Map 28 attached hereto.                        | T9304/1955 BP  | 3,83 hectares | Ndaba,<br>Piet                  |
| 28 | Certain Portion ABCDEFG<br>HA of Plot No 1616, Winter-<br>veld Agricultural Holdings<br>Extension 1, as indicated on<br>Map 29 attached hereto.                          | T33494/2000    | 4,08 hectares | Mashego,<br>Mmatjatjie Maggie   |
| 29 | Certain Portion ABCDEFGA<br>of Plot No 1617, Winterveld<br>Agricultural Holdings<br>Extension 1, as indicated on<br>Map 30 attached hereto.                              | T36407/1964 BP | 3,84 hectares | Mahlangu,<br>Willem             |
| 30 | Certain Portion ABCDEF<br>GHA of Plot No 1618,<br>Winterveld Agricultural<br>Holdings Extension 1, as<br>indicated on Map 31<br>attached hereto.                         | T1936/1996 BP  | 3,99 hectares | Manana,<br>Mthumeni Stephen     |
| 31 | Certain Portion ABCDA of<br>Plot No 1619, Winterveld<br>Agricultural Holdings<br>Extension 1, excluding<br>portion EFGHE as indicated<br>on Map 32 attached hereto.      | T12971/1966 BP | 4,09 hectares | Phalatsi,<br>Simon              |

| 32 | Certain Portion ABCDEFGH  | T24591/1971 BP | 3,93 hectares | Modise,                         |
|----|---|----------------|---------------|---------------------------------|
|    | JKLMNPA of Plot No 1620,<br>Winterveld Agricultural<br>Holdings Extension 1, as<br>indicated on Map 33<br>attached hereto.  |                |               | Moshidi Maria                   |
| 33 | Certain Portion ABCDEFGH<br>JKLMA of Plot No 1621,<br>Winterveld Agricultural<br>Holdings Extension 1, as<br>indicated on Map 34<br>attached hereto.                        | T27101/1975 BP | 6,79 hectares | Mamabolo,<br>Matthews Mathiba   |
| 34 | Certain Portion ABCDA of<br>Plot No 1622, Winterveld<br>Agricultural Holdings<br>Extension 1, excluding<br>portion EFGHJKLME, as<br>indicated on Map 17<br>attached hereto. | T110/1985 BP   | 4,16 hectares | Baloyi,<br>Violet               |
| 35 | Certain Portion ABCDEFG<br>HA of Plot No 1623, Winter-<br>veld Agricultural Holdings<br>Extension 1, as indicated on<br>Map 18 attached hereto.                             | T15220/1957 BP | 4,11 hectares | Sefatsa,<br>Jacob               |
| 36 | Certain Portion ABCDEF<br>GHA of Plot No 1624,<br>Winterveld Agricultural<br>Holdings Extension 1, as<br>indicated on Map 19<br>attached hereto.                            | T23022/1963 BP | 3,98 hectares | Khoza,<br>Elias Mavabasa        |
| 37 | Certain Portion ABCDEFGH JKLMNA of Plot No 1625, Winterveld Agricultural Holdings Extension 1, as indicated on Map 20 attached hereto.                                      | T9874/1975 BP  | 3,75 hectares | Ramatsoma,<br>Mathiba Paulina   |
| 38 | Certain Portion ABCDEFGH<br>JKA of Plot No 1626, Winter-<br>veld Agricultural Holdings<br>Extension 1, as indicated on<br>Map 21 attached hereto.                           | T535/1997 BP   | 4,02 hectares | Maluleke,<br>Aniki Annah        |
| 39 | Certain Portion ABCDA of<br>Plot No 1627, Winterveld<br>Agricultural Holdings Exten-<br>sion 1, excluding portion<br>EFGHJE as indicated on<br>Map 22 attached hereto.      | T3/1979 BP     | 4,10 hectares | Maswanganye,<br>Anna Tsatsawana |
| 40 | Certain Portion ABCDEFG<br>HA and JKLMJ of Plot No<br>1628, Winterveld Agricultural<br>Holdings Extension 1, as<br>indicated on Map 23<br>attached hereto.                  | T19686/1960 BP | 6,57 hectares | Thabana,<br>Annie               |
| 41 | Certain Portion ABCDEFG<br>HJA of Plot No 1629, Winter-<br>veld Agricultural Holdings<br>Extension 1, as indicated on<br>Map 16 attached hereto.                            | T16235/1955 BP | 3,82 hectares | Selwane,<br>Ernest              |
| 42 | Certain Portion ABCDA of<br>Plot No 1630, Winterveld<br>Agricultural Holdings Exten-<br>sion 1, excluding portion<br>EFGHJE as indicated on<br>Map 15 attached hereto.      | T7584/1956 BP  | 4,22 hectares | Moeketzi,<br>Jeremiah           |

| ,  |  |                |               |   |
|----|--|----------------|---------------|---|
| 43 | Certain Portion ABCDA of Plot No 1631, Winterveld Agricultural Holdings Extension 1, excluding portion EFGHJKLE as indicated on Map 14 attached hereto.                          | T23768/1962 BP | 3,78 hectares | Kumalo,<br>Sophie   |
| 44 | Certain Portion ABCDA of<br>Plot No 1632, Winterveld<br>Agricultural Holdings Exten-<br>sion 1, excluding portion<br>EFGHJKLMNPQRE as<br>indicated on Map 13<br>attached hereto. | T38955/1976 BP | 4,01 hectares | Nkuna,<br>Magdalena   |
| 45 | Certain Portion ABCDA of<br>Plot No 1633, Winterveld<br>Agricultural Holdings Exten-<br>sion 1, as indicated on Map<br>12 attached hereto.                                       | T3200/1955 BP  | 4,28 hectares | Boloyi,<br>Philemon   |
| 46 | Certain Portion ABCDA of<br>Plot No 1634, Winterveld<br>Agricultural Holdings Exten-<br>sion 1, excluding portion<br>EFGHJE as indicated on<br>Map 11 attached hereto.           | T28969/1955 BP | 3,93 hectares | Gomba,<br>Solomon   |
| 47 | Certain Portion ABCDA of<br>Plot No 1635, Winterveld<br>Agricultural Holdings Exten-<br>sion 1, excluding portion<br>EFGHJE as indicated on<br>Map 10 attached hereto.           | T14542/1976 BP | 4,08 hectares | Matsheke,<br>Nyalo Lizzy  |
| 48 | Certain Portion ABCDA of<br>Plot No 1636, Winterveld<br>Agricultural Holdings Exten-<br>sion 1, excluding portion<br>EFGHJKE as indicated on<br>Map 9 attached hereto.           | T2301/1960 BP  | 4,24 hectares | Jackson, Dirk Cloete;<br>Estate Fehrsen, James<br>Henry; Stegmann, Edwin<br>De Villiers; Hagen<br>Corneluis; Estate Van<br>Schalkwyk, Nicolaas<br>Gabriel; Bosman, Jacob<br>Izak. |
| 49 | Certain Portion ABCDA of<br>Plot No 1637, Winterveld<br>Agricultural Holdings<br>Extension 1, excluding<br>portion EFGHE as indicated<br>on Map 8 attached hereto.               | T12624/1955 BP | 4,22 hectares | Moshobane,<br>Frans   |
| 50 | Certain Portion ABCDA of Plot No 1638, Winterveld Agricultural Holdings Extension 1, excluding portion EFGHJKLE as indicated on Map 7 attached hereto.                           | T18184/1958 BP | 2,34 hectares | Maluleka,<br>Solomon  |
| 51 | Certain Portion ABCDEFG<br>HJA of Plot No 1639, Winter-<br>veld Agricultural Holdings<br>Extension 1, as indicated on<br>Map 6 attached hereto.                                  | T139/1978 BP   | 6,02 hectares | Magagaue Erna /<br>Magagane Erna  |
| 52 | Certain Portion ABCDEFGH<br>JKLA of Plot No 1640,<br>Winterveld Agricultural<br>Holdings Extension 1, as<br>indicated on Map 1 attached<br>hereto.                               | T7898/1967 BP  | 7,39 hectares | Mokati,<br>Shadrack   |

| 53 | Certain Portion ABCDEFG  | T5345/1960 BP   | 7,18 hectares | Mathya                       |
|----|--|-----------------|---------------|------------------------------|
|    | HA of Plot No 1641, Winterveld Agricultural Holdings Extension 1, as indicated on Map 2 attached hereto.   |                 | 7,10 nectares | Mathya,<br>Moses             |
| 54 | Certain Portion ABCDEFA<br>and GHJG of Plot No 1642,<br>Winterveld Agricultural<br>Holdings Extension 1, as<br>indicated on Map 3 attached<br>hereto.                            | T9901/1974 BP   | 7,21 hectares | Chiloane,<br>Sethunya Thomas |
| 55 | Certain Portion ABCDEFGA<br>of Plot No 1643, Winterveld<br>Agricultural Holdings Exten-<br>sion 1, as indicated on Map<br>4 attached hereto.                                     | T24411/1971 BP  | 8,17 hectares | Makgobathe,<br>Johannes      |
| 56 | Certain Portion ABCDA of<br>Plot No 1645, Winterveld<br>Agricultural Holdings Exten-<br>sion 1, excluding portion<br>EFGHJKLMNPQE as indi-<br>cated on Map 5 attached<br>hereto. | T 321 / 1988 BP | 7,84 hectares | Diphare,<br>Queenie Elsie    |
| 57 | Certain Portion ABCA of Plot<br>No 1646, Winterveld Agri-<br>cultural Holdings Extension<br>1, as indicated on Map 41<br>attached hereto.  |                 | 5,64 hectares | Ndaba,<br>Alvinah            |
| 58 | Certain Portion ABCDA of<br>Plot No 1647, Winterveld<br>Agricultural Holdings Exten-<br>sion 1, as indicated on Map<br>40 attached hereto.                                       | T9416/1966 BP   | 4,46 hectares | Mahlangu,<br>Geelbooi        |
| 59 | Certain Portion ABCDEFA of<br>Plot No 1650, Winterveld<br>Agricultural Holdings Exten-<br>sion 1, as indicated on Map<br>38 attached hereto.                                     | T146309/2000    | 4,60 hectares | Rapolai,<br>Linda Mokgadi    |
| 60 | Certain Portion ABCDEFGH<br>JKLA of Plot No 1651,<br>Winterveld Agricultural<br>Holdings Extension 1, as<br>indicated on Map 37<br>attached hereto.                              | T6668/1954 BP   | 4,05 hectares | Lebopo,<br>Martha            |
| 61 | Certain Portion ABCDEFG<br>HA of Plot No 1652, Winter-<br>veld Agricultural Holdings<br>Extension 1, as indicated on<br>Map 36 attached hereto.                                  | T89479/1997 BP  | 3,88 hectares | Lebopo,<br>Brenda Moipone    |
| 62 | Certain Portion ABCDEA<br>and FGHF of Plot No 1653,<br>Winterveld Agricultural<br>Holdings Extension 1, as<br>indicated on Map 35<br>attached hereto.                            | T5346/1960 BP   | 4,15 hectares | Maseko,<br>Isaac             |



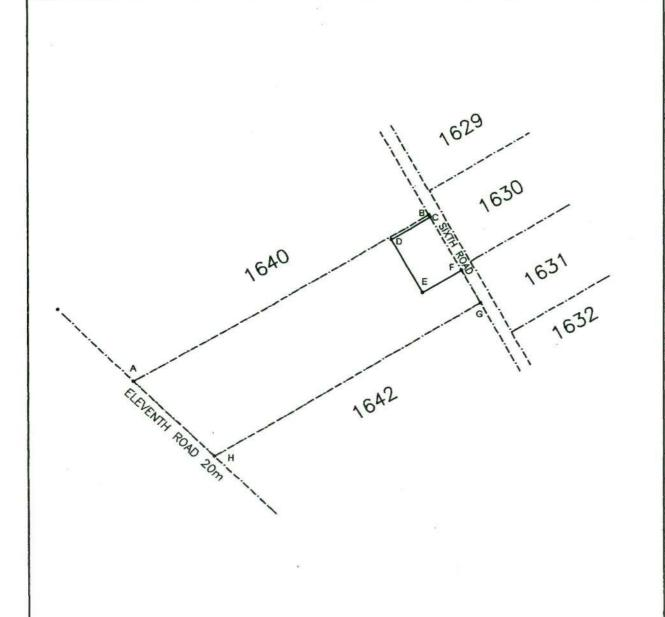
EXPROPRIATION DIAGRAM
HOLDING 1640
WINTERVELD AGRICULTURAL
HOLDINGS EXTENSION 1
MEASURING APPROXIMATELY 7,83
IN EXTENT.

THE SITE

THE FIGURE ABCDEFGHJKLA REPRESENTS
APPROXIMATELY 7,39ho OF LAND BEING THE
EXPROPRIATED PORTION OF HOLDING 1640,
WINTERVELD AGRICULTURAL HOLDINGS EXTENSION 1.



NOT TO SCALI



EXPROPRIATION DIAGRAM
HOLDING 1641
WINTERVELD AGRICULTURAL
HOLDINGS EXTENSION 1
MEASURING APPROXIMATELY 7,91ha
IN EXTENT.

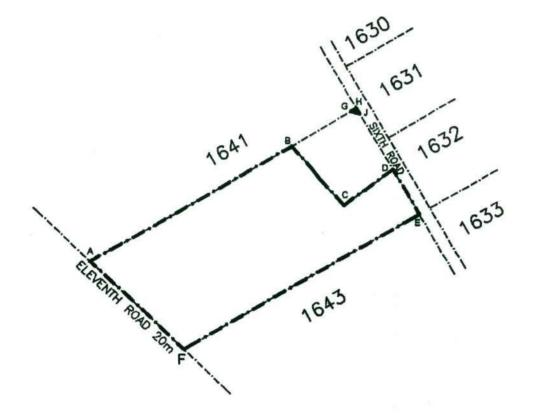


THE SITE

THE FIGURE ABCDEFGHA REPRESENTS
APPROXIMATELY 7,18ha OF LAND BEING THE
EXPROPRIATED PORTION OF HOLDING 1641,
WINTERVELD AGRICULTURAL HOLDINGS EXTENSION 1.



NOT TO SCALE



EXPROPRIATION DIAGRAM
HOLDING 1642
WINTERVELD AGRICULTURAL
HOLDINGS EXTENSION 1
MEASURING APPROXIMATELY 8,40ha
IN EXTENT.

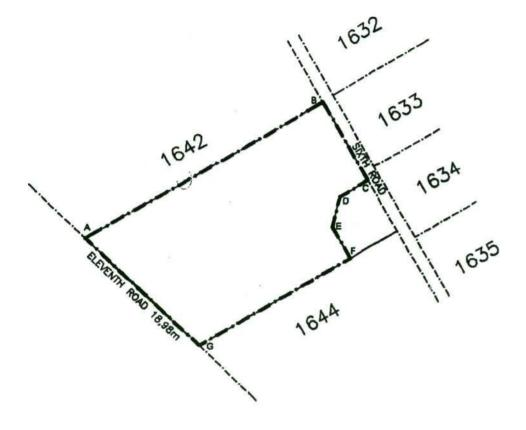


THE SITE

THE FIGURE ABCDEFA AND GHJG REPRESENTS APPROXIMATELY 7,21ho OF LAND BEING THE EXPROPRIATED PORTION OF HOLDING 1642, WINTERVELD AGRICULTURAL HOLDINGS EXTENSION 1.



NOT TO SCALE



EXPROPRIATION DIAGRAM
HOLDING 1643
WINTERVELD AGRICULTURAL
HOLDINGS EXTENSION 1
MEASURING APPROXIMATELY 8,87ha
IN EXTENT.

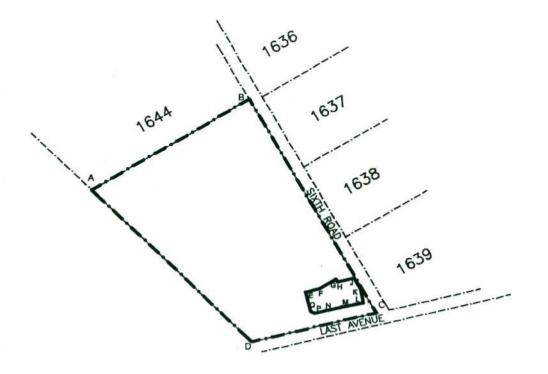


THE SITE

THE FIGURE ABCDEFGA REPRESENTS
APPROXIMATELY 8,17ha OF LAND BEING THE
EXPROPRIATED PORTION OF HOLDING 1643,
WINTERVELD AGRICULTURAL HOLDINGS EXTENSION 1.



NOT TO SCALE



EXPROPRIATION DIAGRAM
HOLDING 1645
WINTERVELD AGRICULTURAL
HOLDINGS EXTENSION 1
MEASURING APPROXIMATELY 8,15ha
IN EXTENT.

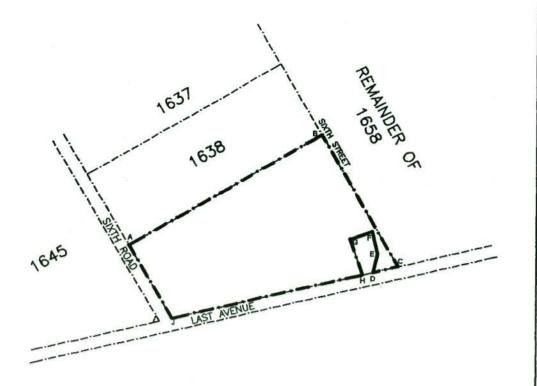


THE SITE

THE FIGURE ABCDA EXCLUDING EFGHJKLMNPQE REPRESENTS APPROXIMATELY 7,84hd OF LAND BEING THE EXPROPRIATED PORTION OF HOLDING 1645, WINTERVELD AGRICULTURAL HOLDINGS EXTENSION 1.



NOT TO SCALE



EXPROPRIATION DIAGRAM
HOLDING 1639
WINTERVELD AGRICULTURAL
HOLDINGS EXTENSION 1
MEASURING APPROXIMATELY 6,19ha
IN EXTENT.

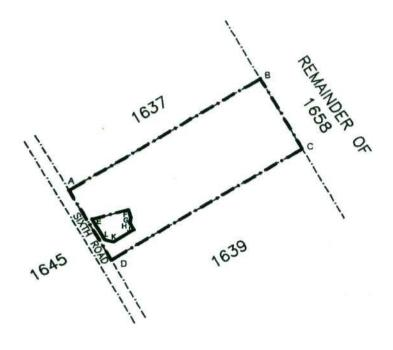


THE SITE

THE FIGURE ABCDEFGHJA REPRESENTS
APPROXIMATELY 6,02ha OF LAND BEING THE
EXPROPRIATED PORTION OF HOLDING 1639,
WINTERVELD AGRICULTURAL HOLDINGS EXTENSION 1.



NOT TO SCALE



# **EXPROPRIATION DIAGRAM**

HOLDING 1638
WINTERVELD AGRICULTURAL
HOLDINGS EXTENSION 1
MEASURING APPROXIMATELY 4,28ha
IN EXTENT.

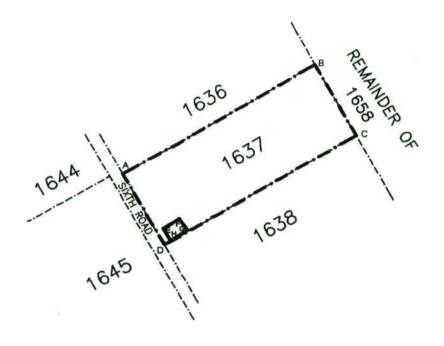


THE SITE

THE FIGURE ABCDA EXCLUDING EFGHJKLE REPRESENTS APPROXIMATELY 2,34ha OF LAND BEING THE EXPROPRIATED PORTION OF HOLDING 1638, WINTERVELD AGRICULTURAL HOLDINGS EXTENSION 1.



NOT TO SCALE



EXPROPRIATION DIAGRAM
HOLDING 1637
WINTERVELD AGRICULTURAL
HOLDINGS EXTENSION 1
MEASURING APPROXIMATELY 4,28ha
IN EXTENT.

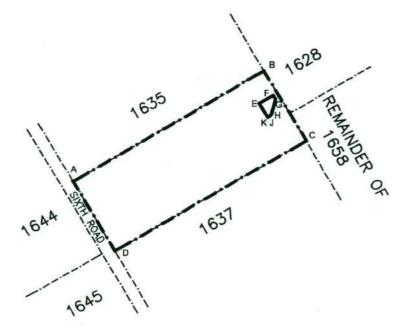


THE SITE

THE FIGURE ABCDA EXCLUDING EFGHE REPRESENTS APPROXIMATELY 4,22ha OF LAND BEING THE EXPROPRIATED PORTION OF HOLDING 1637, WINTERVELD AGRICULTURAL HOLDINGS EXTENSION 1.



NOT TO SCALE

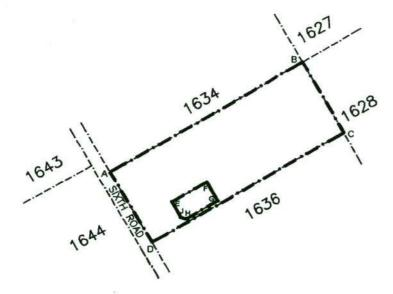


**EXPROPRIATION DIAGRAM HOLDING 1636** WINTERVELD AGRICULTURAL **HOLDINGS EXTENSION 1** MEASURING APPROXIMATELY 4,28ha IN EXTENT.



THE FIGURE ABCDA EXCLUDING EFGHJKE REPRESENTS APPROXIMATELY 4,24ha OF LAND BEING THE EXPROPRIATED PORTION OF HOLDING 1636, WINTERVELD AGRICULTURAL HOLDINGS EXTENSION 1.





EXPROPRIATION DIAGRAM
HOLDING 1635
WINTERVELD AGRICULTURAL
HOLDINGS EXTENSION 1
MEASURING APPROXIMATELY 4,28ha
IN EXTENT.

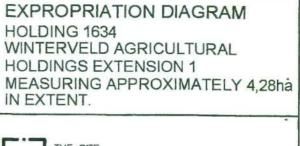


THE SITE

THE FIGURE ABCDA EXCLUDING EFGHJE REPRESENTS APPROXIMATELY 4,08ha OF LAND BEING THE EXPROPRIATED PORTION OF HOLDING 1635, WINTERVELD AGRICULTURAL HOLDINGS EXTENSION 1.



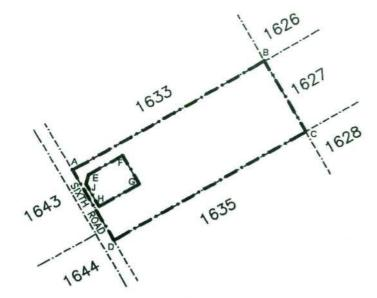
NOT TO SCALE





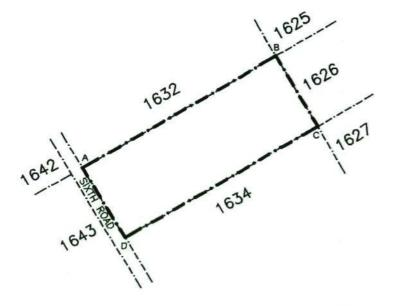
THE SITE

THE FIGURE ABCDA EXCLUDING EFGHJE REPRESENTS APPROXIMATELY 3,93ho OF LAND BEING THE EXPROPRIATED PORTION OF HOLDING 1634, WINTERVELD AGRICULTURAL HOLDINGS EXTENSION 1.





NOT TO SCALE



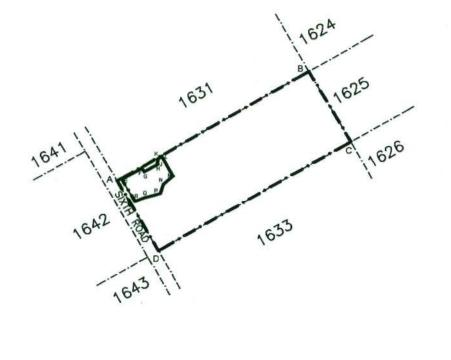
EXPROPRIATION DIAGRAM
HOLDING 1633
WINTERVELD AGRICULTURAL
HOLDINGS EXTENSION 1
MEASURING APPROXIMATELY 4,28ha
IN EXTENT.



THE FIGURE ABCDA REPRESENTS
APPROXIMATELY 4,28ha OF LAND BEING THE
EXPROPRIATED PORTION OF HOLDING 1633,
WINTERVELD AGRICULTURAL HOLDINGS EXTENSION 1.



NOT TO SCALE



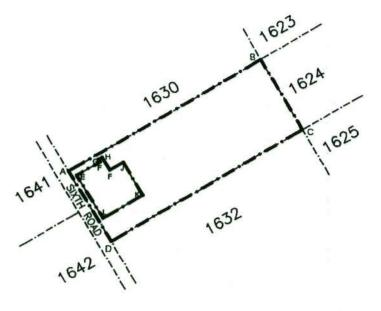
EXPROPRIATION DIAGRAM
HOLDING 1632
WINTERVELD AGRICULTURAL
HOLDINGS EXTENSION 1
MEASURING APPROXIMATELY 4,28hå
IN EXTENT.

THE SITE

THE FIGURE ABCDA EXCLUDING EFGHJKLMNPQRE REPRESENTS APPROXIMATELY 4,01ha OF LAND BEING THE EXPROPRIATED PORTION OF HOLDING 1632, WINTERVELD AGRICULTURAL HOLDINGS EXTENSION 1.



NOT TO SCALE



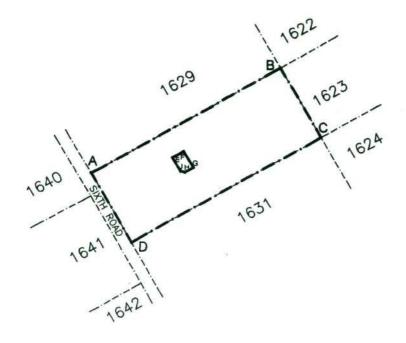
**EXPROPRIATION DIAGRAM** HOLDING 1631 WINTERVELD AGRICULTURAL **HOLDINGS EXTENSION 1** MEASURING APPROXIMATELY 4,28ha IN EXTENT.



THE FIGURE ABCDA EXCLUDING EFGHJKLE REPRESENTS APPROXIMATELY 3,78ha OF LAND BEING THE EXPROPRIATED PORTION OF HOLDING 1631, WINTERVELD AGRICULTURAL HOLDINGS EXTENSION 1.



NOT TO SCALE



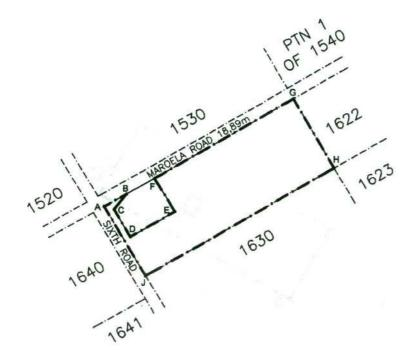
EXPROPRIATION DIAGRAM
HOLDING 1630
WINTERVELD AGRICULTURAL
HOLDINGS EXTENSION 1
MEASURING APPROXIMATELY 4,28ha
IN EXTENT.

THE SITE

THE FIGURE ABCDA EXCLUDING EFGHJE REPRESENTS APPROXIMATELY 4,22ha OF LAND BEING THE EXPROPRIATED PORTION OF HOLDING 1630, WINTERVELD AGRICULTURAL HOLDINGS EXTENSION 1.



NOT TO SCALE



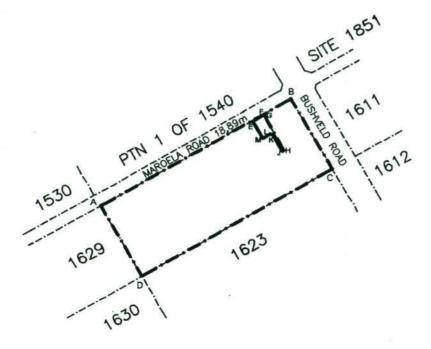
**EXPROPRIATION DIAGRAM HOLDING 1629** WINTERVELD AGRICULTURAL **HOLDINGS EXTENSION 1** MEASURING APPROXIMATELY 4,28ha IN EXTENT.

THE SITE

THE FIGURE ABCDEFGHJA REPRESENTS APPROXIMATELY 3,82ha OF LAND BEING THE EXPROPRIATED PORTION OF HOLDING 1629, WINTERVELD AGRICULTURAL HOLDINGS EXTENSION 1.



NOT TO SCALE



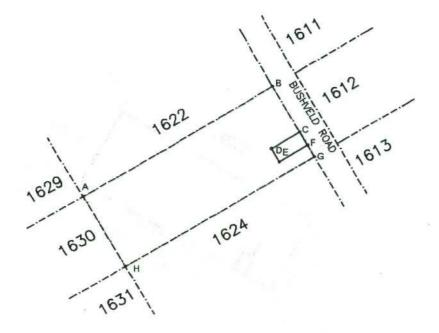
EXPROPRIATION DIAGRAM
HOLDING 1622
WINTERVELD AGRICULTURAL
HOLDINGS EXTENSION 1
MEASURING APPROXIMATELY 4,23ha
IN EXTENT.

THE SITE

THE FIGURE ABCDA EXCLUDING EFGHJKLME
REPRESENTS APPROXIMATELY 4,16ha OF LAND BEING
THE EXPROPRIATED PORTION OF HOLDING 1622,
WINTERVELD AGRICULTURAL HOLDINGS EXTENSION 1.



NOT TO SCALE



**EXPROPRIATION DIAGRAM HOLDING 1623** WINTERVELD AGRICULTURAL **HOLDINGS EXTENSION 1** MEASURING APPROXIMATELY 4,23ha IN EXTENT.

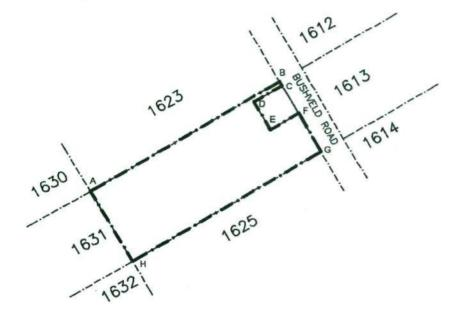


THE SITE

THE FIGURE ABCDEFGHA REPRESENTS APPROXIMATELY 4,11ha OF LAND BEING THE EXPROPRIATED PORTION OF HOLDING 1623, WINTERVELD AGRICULTURAL HOLDINGS EXTENSION 1.



NOT TO SCALE



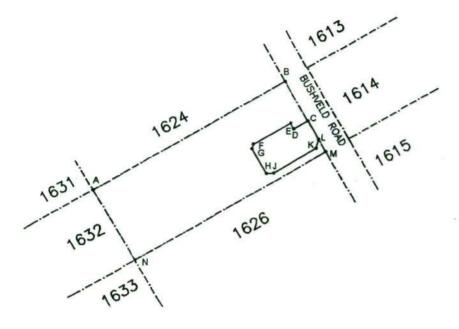
EXPROPRIATION DIAGRAM
HOLDING 1624
WINTERVELD AGRICULTURAL
HOLDINGS EXTENSION 1
MEASURING APPROXIMATELY 4,23ha
IN EXTENT.

THE SITE

THE FIGURE ABCDEFGHA REPRESENTS
APPROXIMATELY 3,98ha OF LAND BEING THE
EXPROPRIATED PORTION OF HOLDING 1624,
WINTERVELD AGRICULTURAL HOLDINGS EXTENSION 1.



NOT TO SCALE



EXPROPRIATION DIAGRAM
HOLDING 1625
WINTERVELD AGRICULTURAL
HOLDINGS EXTENSION 1
MEASURING APPROXIMATELY 4,23ha
IN EXTENT.



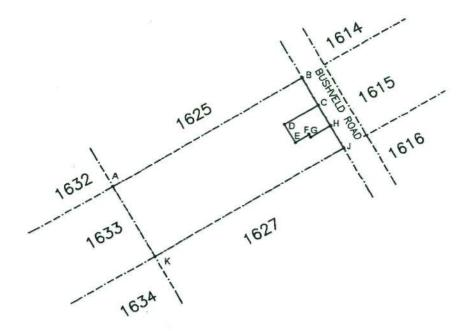
THE SITE

THE FIGURE ABCDEFGHJKLMNA REPRESENTS
APPROXIMATELY 3,75ha OF LAND BEING THE
EXPROPRIATED PORTION OF HOLDING 1625,
WINTERVELD AGRICULTURAL HOLDINGS EXTENSION 1.



NOT TO SCALE

31



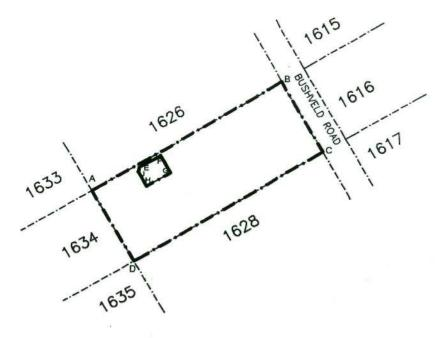
EXPROPRIATION DIAGRAM
HOLDING 1626
WINTERVELD AGRICULTURAL
HOLDINGS EXTENSION 1
MEASURING APPROXIMATELY 4,23ha
IN EXTENT.

THE SITE

THE FIGURE ABCDEFGHJKA REPRESENTS
APPROXIMATELY 4,02ha OF LAND BEING
THE EXPROPRIATED PORTION OF HOLDING 1626,
WINTERVELD AGRICULTURAL HOLDINGS EXTENSION 1.



NOT TO SCALE



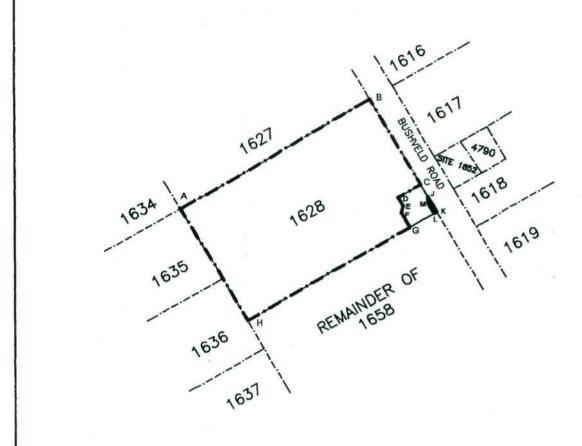
EXPROPRIATION DIAGRAM
HOLDING 1627
WINTERVELD AGRICULTURAL
HOLDINGS EXTENSION 1
MEASURING APPROXIMATELY 4,23tra
IN EXTENT.



THE SITE

THE FIGURE ABCDA EXCLUDING EFGHJE REPRESENTS APPROXIMATELY 4,10ha OF LAND BEING THE EXPROPRIATED PORTION OF HOLDING 1627 WINTERVELD AGRICULTURAL HOLDINGS EXTENSION 1.





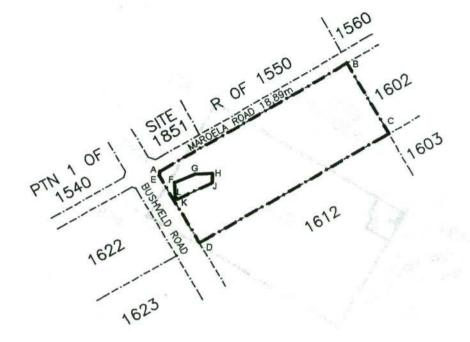
EXPROPRIATION DIAGRAM
HOLDING 1628
WINTERVELD AGRICULTURAL
HOLDINGS EXTENSION 1
MEASURING APPROXIMATELY 6,78ha
IN EXTENT.

THE SITE

THE FIGURE ABCDEFGHA AND JKLMJ REPRESENTS APPROXIMATELY 6,57ho OF LAND BEING THE EXPROPRIATED PORTION OF HOLDING 1628, WINTERVELD AGRICULTURAL HOLDINGS EXTENSION 1.



NOT TO SCALE

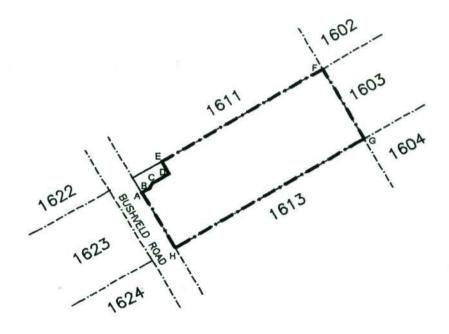


**EXPROPRIATION DIAGRAM** HOLDING 1611 WINTERVELD AGRICULTURAL **HOLDINGS EXTENSION 1** MEASURING APPROXIMATELY 4,23ha IN EXTENT.

THE SITE

THE FIGURE ABODEA EXCLUDING FGHJKLF REPRESENTS APPROXIMATELY 4,09ha OF LAND BEING THE EXPROPRIATED PORTION OF HOLDING 1611, WINTERVELD AGRICULTURAL HOLDINGS EXTENSION 1.





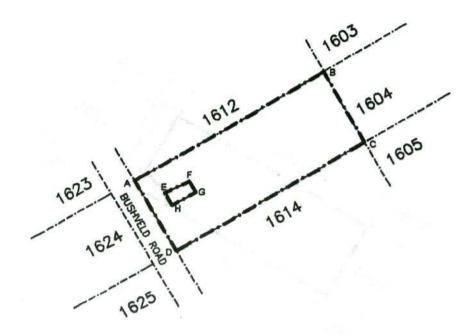
EXPROPRIATION DIAGRAM
HOLDING 1612
WINTERVELD AGRICULTURAL
HOLDINGS EXTENSION 1
MEASURING APPROXIMATELY 4,23ha
IN EXTENT.

THE SITE

THE FIGURE ABCDEFGHA REPRESENTS
APPROXIMATELY 4,11ha OF LAND BEING
THE EXPROPRIATED PORTION OF HOLDING 1612,
WINTERVELD AGRICULTURAL HOLDINGS EXTENSION 1.



NOT TO SCALE



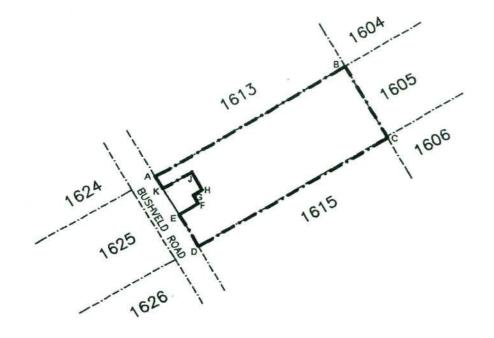
EXPROPRIATION DIAGRAM
HOLDING 1613
WINTERVELD AGRICULTURAL
HOLDINGS EXTENSION 1
MEASURING APPROXIMATELY 4,23ha
IN EXTENT.



THE FIGURE ABCDA EXCLUDING EFGHE REPRESENTS APPROXIMATELY 4,14ha OF LAND BEING THE EXPROPRIATED PORTION OF HOLDING 1613 WINTERVELD AGRICULTURAL HOLDINGS EXTENSION 1,



NOT TO SCALE



**EXPROPRIATION DIAGRAM** 

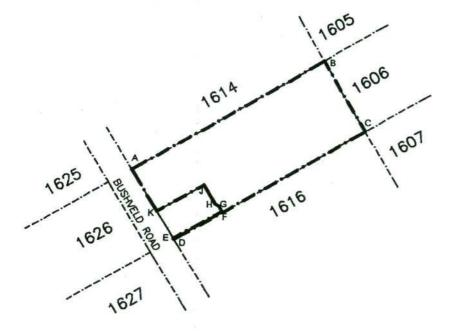
HOLDING 1614
WINTERVELD AGRICULTURAL
HOLDINGS EXTENSION 1
MEASURING APPROXIMATELY 4,23ha
IN EXTENT.

THE SITE

THE FIGURE ABCDEFGHJKA REPRESENTS
APPROXIMATELY 4,06ha OF LAND BEING THE
EXPROPRIATED PORTION OF HOLDING 1614,
WINTERVELD AGRICULTURAL HOLDINGS EXTENSION 1.



NOT TO SCALE



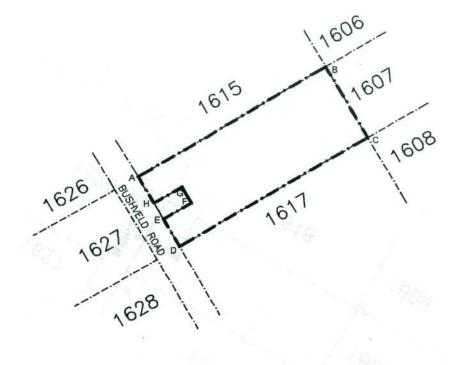
**EXPROPRIATION DIAGRAM HOLDING 1615** WINTERVELD AGRICULTURAL **HOLDINGS EXTENSION 1** MEASURING APPROXIMATELY 4,25ha IN EXTENT.

THE SITE

THE FIGURE ABCDEFGHJKA REPRESENTS APPROXIMATELY 3,83ha OF LAND BEING THE EXPROPRIATED PORTION OF HOLDING 1615, WINTERVELD AGRICULTURAL HOLDINGS EXTENSION 1.



NOT TO SCALE



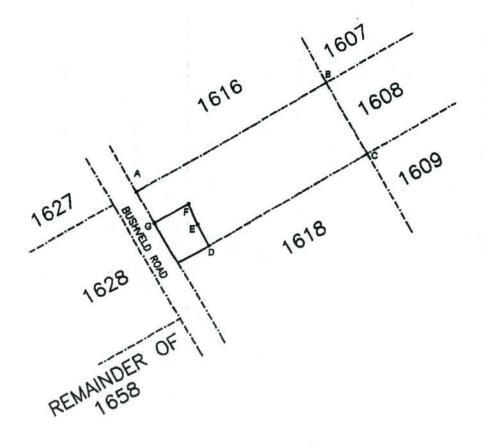
**EXPROPRIATION DIAGRAM** HOLDING 1616 WINTERVELD AGRICULTURAL **HOLDINGS EXTENSION 1** MEASURING APPROXIMATELY 4,23ha IN EXTENT.

THE SITE

THE FIGURE ABCDEFGHA REPRESENTS
APPROXIMATELY 4,08hg OF LAND BEING
THE EXPROPRIATED PORTION OF HOLDING 1616,
WINTERVELD AGRICULTURAL HOLDINGS EXTENSION 1.



NOT TO SCALE EXEROPENTION DIAGRAMAP 29



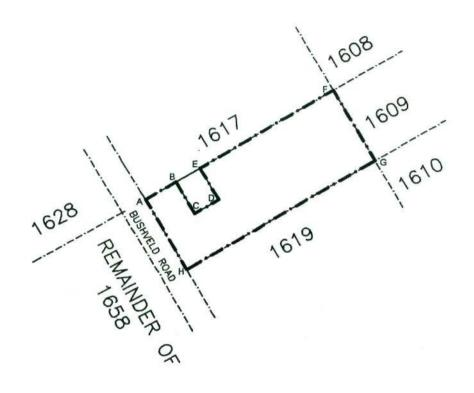
**EXPROPRIATION DIAGRAM HOLDING 1617** WINTERVELD AGRICULTURAL **HOLDINGS EXTENSION 1** MEASURING APPROXIMATELY 4,23ha IN EXTENT.



THE FIGURE ABCDEFGA REPRESENTS
APPROXIMATELY 3,84ho OF LAND BEING THE
EXPROPRIATED PORTION OF HOLDING 1617,
WINTERVELD AGRICULTURAL HOLDINGS EXTENSION 1.



NOT TO SCALE



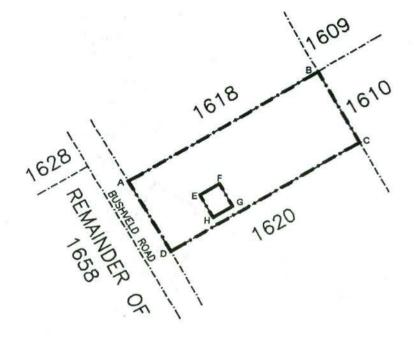
EXPROPRIATION DIAGRAM
HOLDING 1618
WINTERVELD AGRICULTURAL
HOLDINGS EXTENSION 1
MEASURING APPROXIMATELY 4,22ha

IN EXTENT.

THE SITE

THE FIGURE ABCDEFGHA REPRESENTS
APPROXIMATELY 3,99ho OF LAND BEING THE
EXPROPRIATED PORTION OF HOLDING 1618,
WINTERVELD AGRICULTURAL HOLDINGS EXTENSION 1.





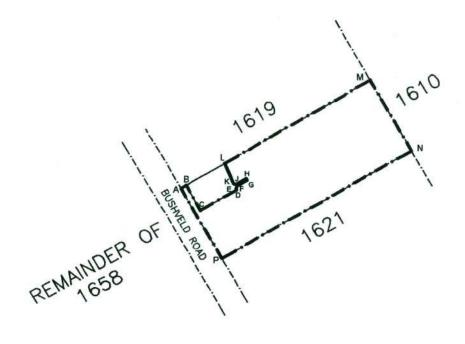
**EXPROPRIATION DIAGRAM HOLDING 1619** WINTERVELD AGRICULTURAL **HOLDINGS EXTENSION 1** MEASURING APPROXIMATELY 4,23ha IN EXTENT.

THE SITE

THE FIGURE ABCDA EXCLUDING EFGHE REPRESENTS APPROXIMATELY 4,09ha OF LAND BEING THE EXPROPRIATED PORTION OF HOLDING 1619, WINTERVELD AGRICULTURAL HOLDINGS EXTENSION 1.



NOT TO SCALE

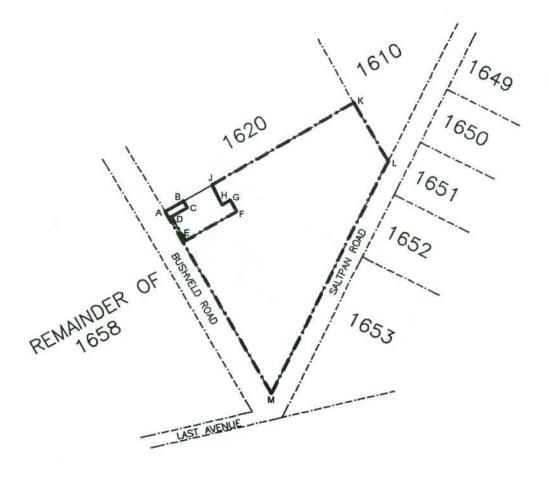


EXPROPRIATION DIAGRAM
HOLDING 1620
WINTERVELD AGRICULTURAL
HOLDINGS EXTENSION 1
MEASURING APPROXIMATELY 4,23ha
IN EXTENT.

THE SITE

THE FIGURE ABCDEFGHJKLMNPA REPRESENTS
APPROXIMATELY 3,93ha OF LAND BEING
THE EXPROPRIATED PORTION OF HOLDING 1620,
WINTERVELD AGRICULTURAL HOLDINGS EXTENSION 1.





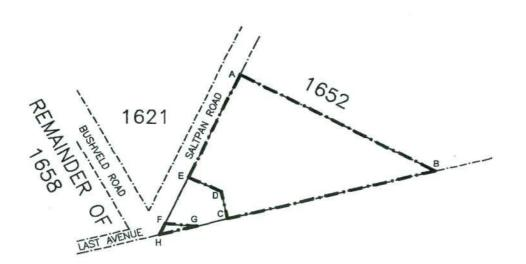
EXPROPRIATION DIAGRAM
HOLDING 1621
WINTERVELD AGRICULTURAL
HOLDINGS EXTENSION 1
MEASURING APPROXIMATELY 7,20ha
IN EXTENT.

THE SITE

THE FIGURE ABCDEFGHJKLMA REPRESENTS
APPROXIMATELY 6,79ha OF LAND BEING
THE EXPROPRIATED PORTION OF HOLDING 1621,
WINTERVELD AGRICULTURAL HOLDINGS EXTENSION 1.



NOT TO SCALE



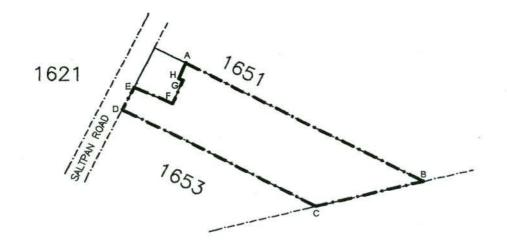
EXPROPRIATION DIAGRAM
HOLDING 1653
WINTERVELD AGRICULTURAL
HOLDINGS EXTENSION 1
MEASURING APPROXIMATELY 4,61ha
IN EXTENT.



THE SITE

THE FIGURE ABCDEA AND FGHF REPRESENTS
APPROXIMATELY 4,15ha OF LAND BEING THE
EXPROPRIATED PORTION OF HOLDING 1653,
WINTERVELD AGRICULTURAL HOLDINGS EXTENSION 1.

NOT TO SCALE

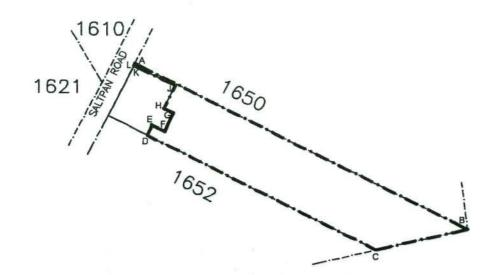


EXPROPRIATION DIAGRAM
HOLDING 1652
WINTERVELD AGRICULTURAL
HOLDINGS EXTENSION 1
MEASURING APPROXIMATELY 4,27ha
IN EXTENT.



THE FIGURE ABCDEFGHA REPRESENTS
APPROXIMATELY 3,88ha OF LAND BEING THE
EXPROPRIATED PORTION OF HOLDING 1652,
WINTERVELD AGRICULTURAL HOLDINGS EXTENSION 1.





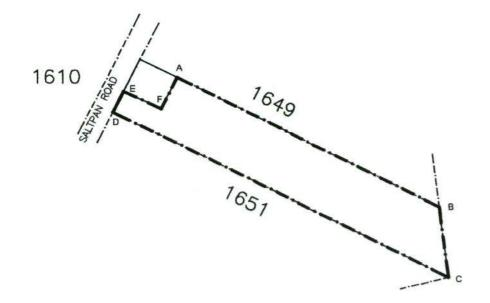
**EXPROPRIATION DIAGRAM** 

HOLDING 1651
WINTERVELD AGRICULTURAL
HOLDINGS EXTENSION 1
MEASURING APPROXIMATELY 4,74ha
IN EXTENT.

THE SITE

THE FIGURE ABCDEFGHUKLA REPRESENTS
APPROXIMATELY 4,05ha OF LAND BEING
THE EXPROPRIATED PORTION OF HOLDING 1651,
WINTERVELD AGRICULTURAL HOLDINGS EXTENSION 1.

NOT TO SCALE



EXPROPRIATION DIAGRAM
HOLDING 1650
WINTERVELD AGRICULTURAL
HOLDINGS EXTENSION 1
MEASURING APPROXIMATELY 4,93ha
IN EXTENT.



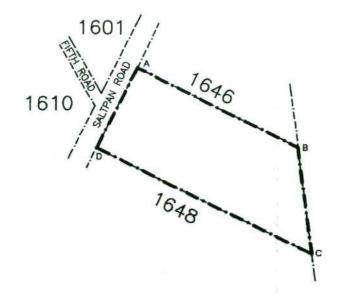
THE SITE

THE FIGURE ABCDEFA REPRESENTS
APPROXIMATELY 4,60hg OF LAND BEING THE
EXPROPRIATED PORTION OF HOLDING 1650,
WINTERVELD AGRICULTURAL HOLDINGS EXTENSION 1.



NOT TO SCALE

49



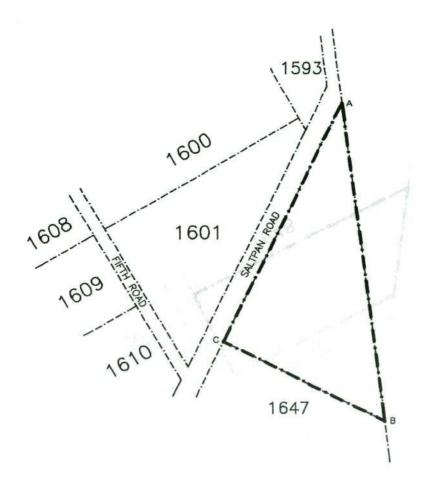
## **EXPROPRIATION DIAGRAM**

HOLDING 1647
WINTERVELD AGRICULTURAL
HOLDINGS EXTENSION 1
MEASURING APPROXIMATELY 4,46ha
IN EXTENT.



THE SITE

THE FIGURE ABCDA REPRESENTS
APPROXIMATELY 4,46ha OF LAND BEING THE
EXPROPRIATED PORTION OF HOLDING 1647,
WINTERVELD AGRICULTURAL HOLDINGS EXTENSION 1.



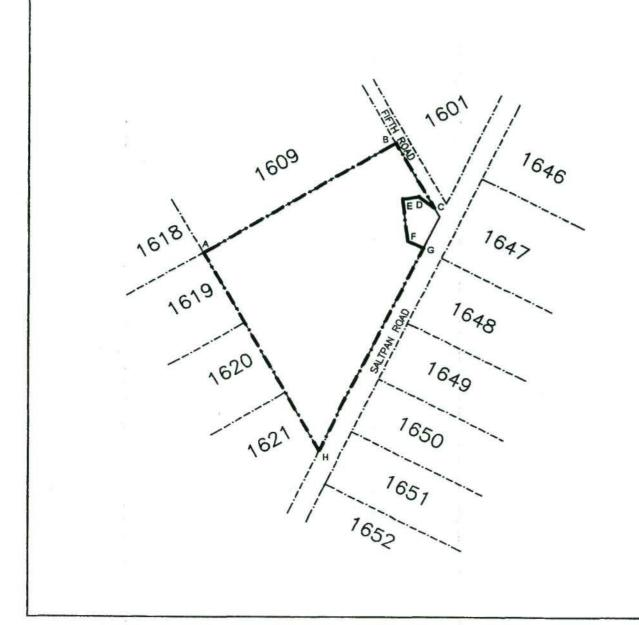
**EXPROPRIATION DIAGRAM HOLDING 1646** WINTERVELD AGRICULTURAL **HOLDINGS EXTENSION 1** MEASURING APPROXIMATELY 5,64ha IN EXTENT.

THE SITE

THE FIGURE ABCA REPRESENTS APPROXIMATELY 5,64ho OF LAND BEING
THE EXPROPRIATED PORTION OF HOLDING 1646,
WINTERVELD AGRICULTURAL HOLDINGS EXTENSION 1.



NOT TO SCALE



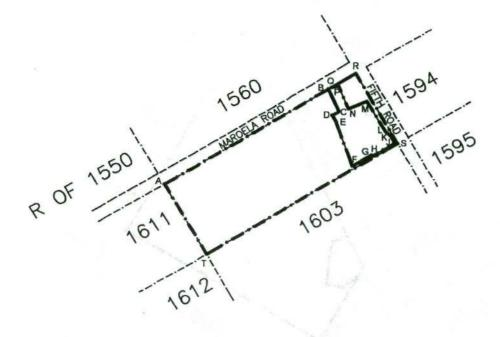
EXPROPRIATION DIAGRAM
HOLDING 1610
WINTERVELD AGRICULTURAL
HOLDINGS EXTENSION 1
MEASURING APPROXIMATELY 8,30ha
IN EXTENT.

THE SITE

THE FIGURE ABCDEFGHA REPRESENTS
APPROXIMATELY 8,00ha OF LAND BEING THE
EXPROPRIATED PORTION OF HOLDING 1610,
WINTERVELD AGRICULTURAL HOLDINGS EXTENSION 1.



NOT TO SCALE



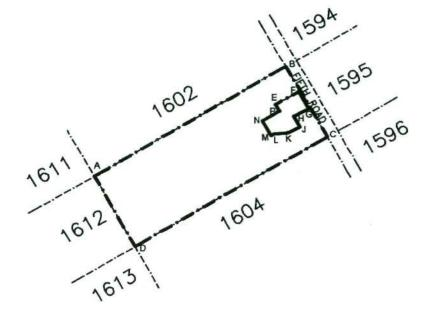
EXPROPRIATION DIAGRAM HOLDING 1602 WINTERVELD AGRICULTURAL **HOLDINGS EXTENSION 1** MEASURING APPROXIMATELY 4,28ha IN EXTENT.



THE FIGURE ABCDEFGHJKLMNPQRSTA REPRESENTS APPROXIMATELY 3,71ha OF LAND BEING THE EXPROPRIATED PORTION OF HOLDING 1602, WINTERVELD AGRICULTURAL HOLDINGS EXTENSION 1.



NOT TO SCALE

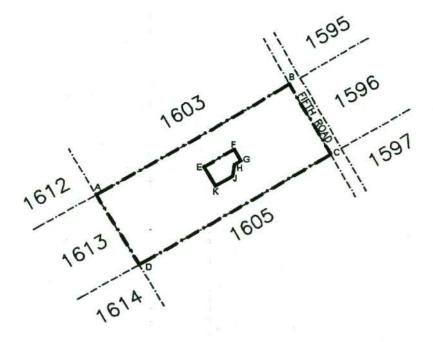


**EXPROPRIATION DIAGRAM** HOLDING 1603 WINTERVELD AGRICULTURAL **HOLDINGS EXTENSION 1** MEASURING APPROXIMATELY 4,28ha IN EXTENT.

THE SITE

THE FIGURE ABCDA EXCLUDING EFGHJKLMNPE REPRESENTS APPROXIMATELY 4,04ha OF LAND BEING THE EXPROPRIATED PORTION OF HOLDING 1603, WINTERVELD AGRICULTURAL HOLDINGS EXTENSION 1.

NOT TO SCALE



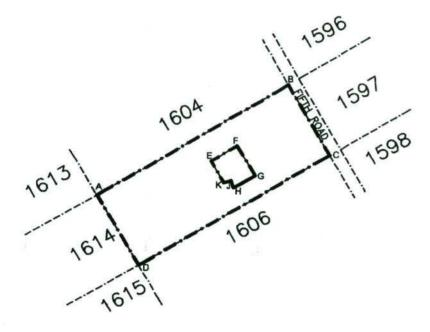
EXPROPRIATION DIAGRAM
HOLDING 1604
WINTERVELD AGRICULTURAL
HOLDINGS EXTENSION 1
MEASURING APPROXIMATELY 4,28ha
IN EXTENT.



THE FIGURE ABCDA EXCLUDING EFGHJKE REPRESENTS APPROXIMATELY 4,12ha OF LAND BEING THE EXPROPRIATED PORTION OF HOLDING 1604, WINTERVELD AGRICULTURAL HOLDINGS EXTENSION 1.



NOT TO SCALE



EXPROPRIATION DIAGRAM
HOLDING 1605
WINTERVELD AGRICULTURAL
HOLDINGS EXTENSION 1
MEASURING APPROXIMATELY 4,28ha
IN EXTENT.

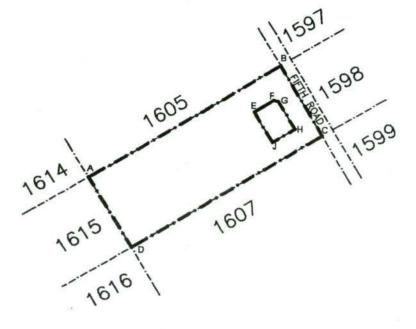


THE SITE

THE FIGURE ABCDA EXCLUDING EFGHJKE REPRESENTS APPROXIMATELY 4,05ha OF LAND BEING THE EXPROPRIATED PORTION OF HOLDING 1605, WINTERVELD AGRICULTURAL HOLDINGS EXTENSION 1.



NOT TO SCALE



EXPROPRIATION DIAGRAM
HOLDING 1606
WINTERVELD AGRICULTURAL
HOLDINGS EXTENSION 1
MEASURING APPROXIMATELY 4,28ha
IN EXTENT.

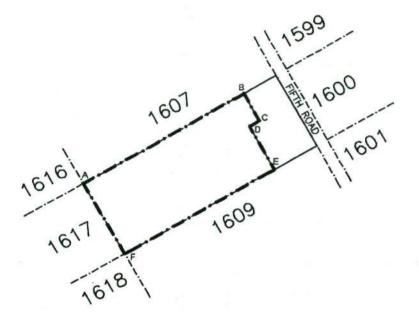


THE SITE

THE FIGURE ABCDA EXCLUDING EFGHJE REPRESENTS APPROXIMATELY 4,06ha OF LAND BEING THE EXPROPRIATED PORTION OF HOLDING 1606, WINTERVELD AGRICULTURAL HOLDINGS EXTENSION 1.



NOT TO SCALE



**EXPROPRIATION DIAGRAM** 

HOLDING 1608
WINTERVELD AGRICULTURAL
HOLDINGS EXTENSION 1
MEASURING APPROXIMATELY 4,28ha
IN EXTENT.

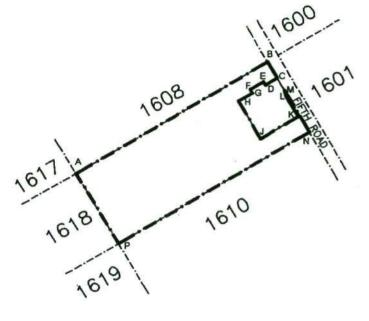


THE SITE

THE FIGURE ABCDEFA REPRESENTS
APPROXIMATELY 3,42ha OF LAND BEING THE
EXPROPRIATED PORTION OF HOLDING 1608,
WINTERVELD AGRICULTURAL HOLDINGS EXTENSION 1.



NOT TO SCALE



EXPROPRIATION DIAGRAM
HOLDING 1609
WINTERVELD AGRICULTURAL
HOLDINGS EXTENSION 1
MEASURING APPROXIMATELY 4,28ha
IN EXTENT.

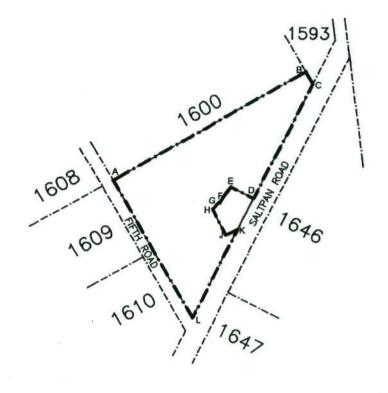


THE SITE

THE FIGURE ABCDEFGHJKLMNPA REPRESENTS
APPROXIMATELY 3,81ha OF LAND BEING
THE EXPROPRIATED PORTION OF HOLDING 1609,
WINTERVELD AGRICULTURAL HOLDINGS EXTENSION 1.



NOT TO SCALE



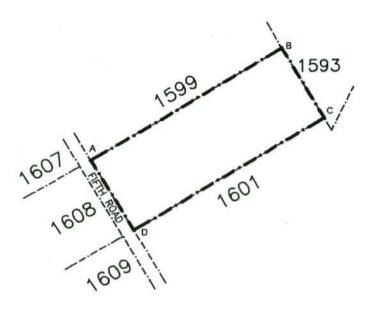
EXPROPRIATION DIAGRAM
HOLDING 1601
WINTERVELD AGRICULTURAL
HOLDINGS EXTENSION 1
MEASURING APPROXIMATELY 4,55ha
IN EXTENT.

THE SITE

THE FIGURE ABCDEFGHJKLA REPRESENTS
APPROXIMATELY 4,29ha OF LAND BEING THE
EXPROPRIATED PORTION OF HOLDING 1601
WINTERVELD AGRICULTURAL HOLDINGS EXTENSION 1.



NOT TO SCALE



EXPROPRIATION DIAGRAM
HOLDING 1600
WINTERVELD AGRICULTURAL
HOLDINGS EXTENSION 1
MEASURING APPROXIMATELY 4,28ha
IN EXTENT.

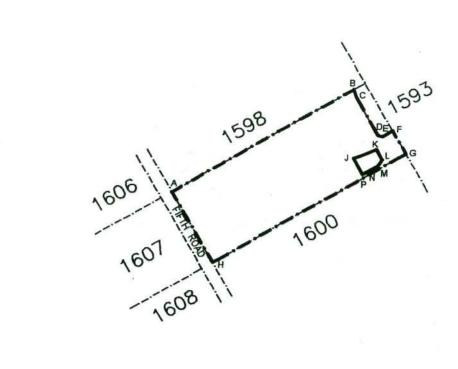


THE SITE

THE FIGURE ABCDA REPRESENTS
APPROXIMATELY 4,28ha OF LAND BEING THE
EXPROPRIATED PORTION OF HOLDING 1600,
WINTERVELD AGRICULTURAL HOLDINGS EXTENSION 1.



NOT TO SCALE



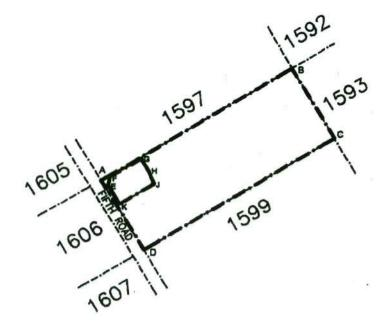
EXPROPRIATION DIAGRAM
HOLDING 1599
WINTERVELD AGRICULTURAL
HOLDINGS EXTENSION 1
MEASURING APPROXIMATELY 4,28ha
IN EXTENT.



THE SITE

THE FIGURE ABCDEFGHA EXCLUDING JKLMNPJ REPRESENTS APPROXIMATELY 4,00ha OF LAND BEING THE EXPROPRIATED PORTION OF HOLDING 1599, WINTERVELD AGRICULTURAL HOLDINGS EXTENSION 1.





EXPROPRIATION DIAGRAM
HOLDING 1598
WINTERVELD AGRICULTURAL
HOLDINGS EXTENSION 1
MEASURING APPROXIMATELY 4,28ha
IN EXTENT.

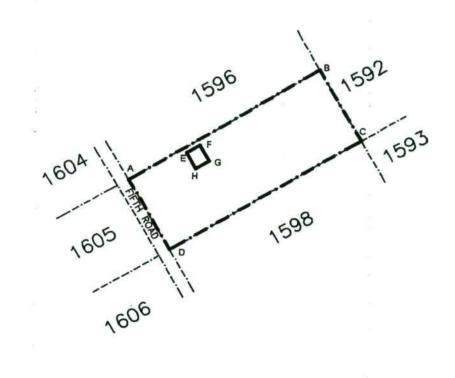


THE SITE

THE FIGURE ABCDA EXCLUDING EFGHJKE REPRESENTS APPROXIMATELY 4,01hg OF LAND BEING THE EXPROPRIATED PORTION OF HOLDING 1598, WINTERVELD AGRICULTURAL HOLDINGS EXTENSION 1.



NOT TO SCALE



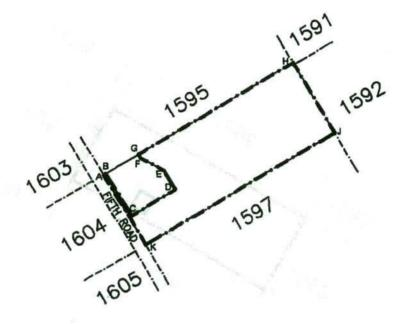
EXPROPRIATION DIAGRAM
HOLDING 1597
WINTERVELD AGRICULTURAL
HOLDINGS EXTENSION 1
MEASURING APPROXIMATELY 4,28ĥa
IN EXTENT.

THE SITE

THE FIGURE ABCDA EXCLUDING EFGHE REPRESENTS APPROXIMATELY 4,21ha OF LAND BEING THE EXPROPRIATED PORTION OF HOLDING 1597, WINTERVELD AGRICULTURAL HOLDINGS EXTENSION 1.



NOT TO SCALE



EXPROPRIATION DIAGRAM
HOLDING 1596
WINTERVELD AGRICULTURAL
HOLDINGS EXTENSION 1
MEASURING APPROXIMATELY 4,28ha
IN EXTENT.

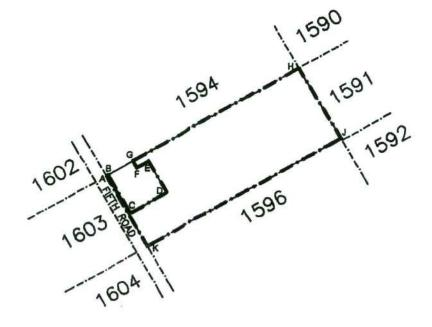


THE SITE

THE FIGURE ABCDEFGHJKA REPRESENTS
APPROXIMATELY 3,74ho OF LAND BEING THE
EXPROPRIATED PORTION OF HOLDING 1598,
WINTERVELD AGRICULTURAL HOLDINGS EXTENSION 1.



NOT TO SCALE



EXPROPRIATION DIAGRAM
HOLDING 1595
WINTERVELD AGRICULTURAL
HOLDINGS EXTENSION 1
MEASURING APPROXIMATELY 4,28ha
IN EXTENT.

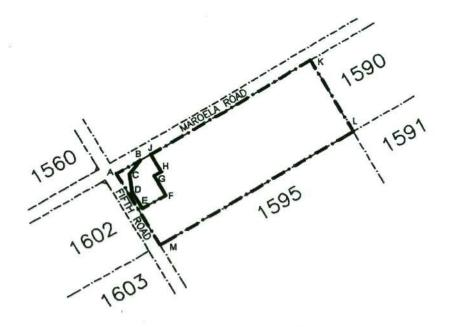


THE SITE

THE FIGURE ABCDEFGHJKA REPRESENTS
APPROXIMATELY 3,87ha OF LAND BEING THE
EXPROPRIATED PORTION OF HOLDING 1595,
WINTERVELD AGRICULTURAL HOLDINGS EXTENSION 1.



NOT TO SCALE



EXPROPRIATION DIAGRAM
HOLDING 1594
WINTERVELD AGRICULTURAL
HOLDINGS EXTENSION 1
MEASURING APPROXIMATELY 4,28ha
IN EXTENT.

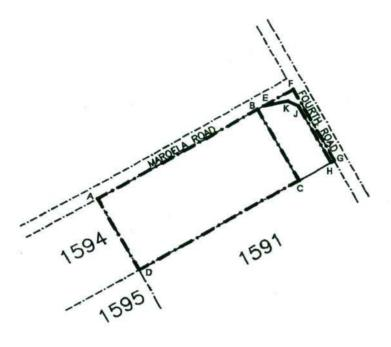


THE SITE

THE FIGURE ABCDEFGHJKLMA REPRESENTS
APPROXIMATELY 4,02ha OF LAND BEING
THE EXPROPRIATED PORTION OF HOLDING 1594,
WINTERVELD AGRICULTURAL HOLDINGS EXTENSION 1.



NOT TO SCALE



EXPROPRIATION DIAGRAM
HOLDING 1590
WINTERVELD AGRICULTURAL
HOLDINGS EXTENSION 1
MEASURING APPROXIMATELY 4,29ha
IN EXTENT.

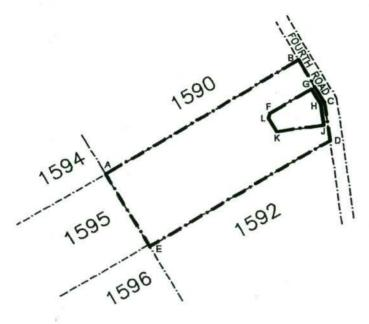


THE SITE

THE FIGURE ABCDA AND EFGHJKE REPRESENTS APPROXIMATELY 3,62ha OF LAND BEING THE EXPROPRIATED PORTION OF HOLDING 1590 WINTERVELD AGRICULTURAL HOLDINGS EXTENSION 1.



NOT TO SCALE



**EXPROPRIATION DIAGRAM HOLDING 1591** WINTERVELD AGRICULTURAL **HOLDINGS EXTENSION 1** MEASURING APPROXIMATELY 4,33ha IN EXTENT.

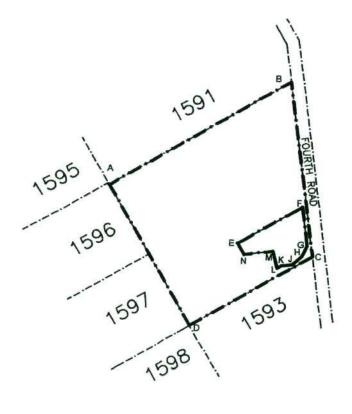


THE SITE

THE FIGURE ABCDEA EXCLUDING FGHJKLF REPRESENTS APPROXIMATELY 3,29ha OF LAND BEING THE EXPROPRIATED PORTION OF HOLDING 1591, WINTERVELD AGRICULTURAL HOLDINGS EXTENSION 1.



NOT TO SCALE



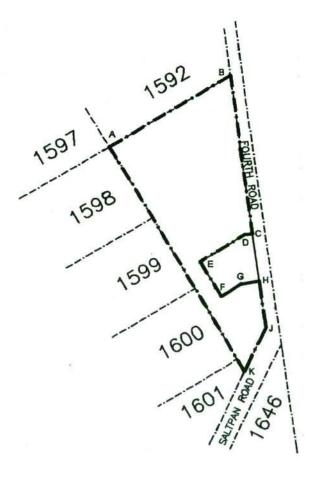
EXPROPRIATION DIAGRAM
HOLDING 1592
WINTERVELD AGRICULTURAL
HOLDINGS EXTENSION 1
MEASURING APPROXIMATELY 6,59ha
IN EXTENT.



THE SITE

THE FIGURE ABCDA EXCLUDING EFGHJKLMNE REPRESENTS APPROXIMATELY 6,08ha OF LAND BEING THE EXPROPRIATED PORTION OF HOLDING 1592, WINTERVELD AGRICULTURAL HOLDINGS EXTENSION 1.

NOT TO SCALE



EXPROPRIATION DIAGRAM
HOLDING 1593
WINTERVELD AGRICULTURAL
HOLDINGS EXTENSION 1
MEASURING APPROXIMATELY 5,07ha
IN EXTENT.

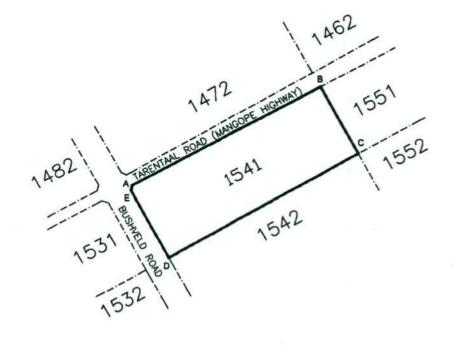


THE SITE

THE FIGURE ABCDEFGHJKA REPRESENTS
APPROXIMATELY 4,56ha OF LAND BEING
THE EXPROPRIATED PORTION OF HOLDING 1593,
WINTERVELD AGRICULTURAL HOLDINGS EXTENSION 1.



NOT TO SCALE



EXPROPRIATION DIAGRAM
HOLDING 1541
WINTERVELD AGRICULTURAL
HOLDINGS EXTENSION 1
MEASURING APPROXIMATELY 4,13ha
IN EXTENT.

THE SITE

THE FIGURE ABCDEA REPRESENTS
APPROXIMATELY 4,13ha OF LAND BEING THE
EXPROPRIATED PORTION OF HOLDING 1541,
WINTERVELD AGRICULTURAL HOLDINGS EXTENSION 1.

R

NOT TO SCALE

1543

**EXPROPRIATION DIAGRAM** HOLDING 1542 WINTERVELD AGRICULTURAL **HOLDINGS EXTENSION 1** MEASURING APPROXIMATELY 4,23ha IN EXTENT.

THE SITE

THE FIGURE ABCDA REPRESENTS
APPROXIMATELY 4,23hd OF LAND BEING THE
EXPROPRIATED PORTION OF HOLDING 1542,
WINTERVELD AGRICULTURAL HOLDINGS EXTENSION 1.



NOT TO SCALE

**MAP 63** 

Printed by

and obtainable from the Government Printer, Bosman Street, Private Bag Publications: Tel: (012) 334-4508, 334-4509, 334-4510 Advertisements: Tel: (012) 334-4673, 334-4674, 334-4504

X85,

Pretoria,

0001