

# Government Gazette Staatskoerant

EPUBLIEK VAN SUID AFRIKA

Vol. 605

20 November November

2015

No. 39419

**PART 1 OF 9** 

N.B. The Government Printing Works will not be held responsible for the quality of "Hard Copies" or "Electronic Files" submitted for publication purposes ISSN 1682-5843

39419

AIDS HELPLINE: 0800-0123-22 Prevention is the cure

# **IMPORTANT**

# Information

## from Government Printing Works

Dear Valued Customers,

Government Printing Works has implemented rules for completing and submitting the electronic Adobe Forms when you, the customer, submits your notice request.

Please take note of these guidelines when completing your form.

#### **GPW Business Rules**

- 1. No hand written notices will be accepted for processing, this includes Adobe forms which have been completed by hand.
- 2. Notices can only be submitted in Adobe electronic form format to the email submission address <a href="mailto:submit.egazette@gpw.gov.za">submit.egazette@gpw.gov.za</a>. This means that any notice submissions not on an Adobe electronic form that are submitted to this mailbox will be <a href="mailto:rejected">rejected</a>. National or Provincial gazette notices, where the Z95 or Z95Prov must be an Adobe form but the notice content (body) will be an attachment.
- 3. Notices brought into GPW by "walk-in" customers on electronic media can only be submitted in Adobe electronic form format. This means that any notice submissions not on an Adobe electronic form that are submitted by the customer on electronic media will be <u>rejected</u>. National or Provincial gazette notices, where the Z95 or Z95Prov must be an Adobe form but the notice content (body) will be an attachment.
- 4. All customers who walk in to GPW that wish to submit a notice that is not on an electronic Adobe form will be routed to the Contact Centre where the customer will be taken through the completion of the form by a GPW representative. Where a customer walks into GPW with a stack of hard copy notices delivered by a messenger on behalf of a newspaper the messenger must be referred back to the sender as the submission does not adhere to the submission rules.
- 5. All notice submissions that do not comply with point 2 will be charged full price for the notice submission.
- 6. The current cut-off of all Gazette's remains unchanged for all channels. (Refer to the GPW website for submission deadlines <a href="https://www.gpwonline.co.za">www.gpwonline.co.za</a>)
- 7. Incorrectly completed forms and notices submitted in the wrong format will be rejected to the customer to be corrected and resubmitted. Assistance will be available through the Contact Centre should help be required when completing the forms. (012-748 6200 or email <a href="info.egazette@gpw.gov.za">info.egazette@gpw.gov.za</a>)
- 8. All re-submissions by customers will be subject to the above cut-off times.
- 9. All submissions and re-submissions that miss the cut-off will be rejected to the customer to be submitted with a new publication date.
- 10. Information on forms will be taken as the primary source of the notice to be published. Any instructions that are on the email body or covering letter that contradicts the notice form content will be ignored.

You are therefore advised that effective from **Monday**, **18 May 2015** should you not comply with our new rules of engagement, all notice requests will be rejected by our new system.

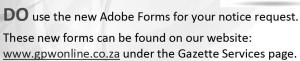
Furthermore, the fax number **012-748 6030** will also be <u>discontinued</u> from this date and customers will only be able to submit notice requests through the email address <u>submit.egazette@gpw.gov.za.</u>











**DO** attach documents separately in your email to GPW. (In other words, your email should have an Adobe Form plus proof of payment – 2 separate attachments – where notice content is applicable, it should also be a 3<sup>rd</sup> separate attachment)

**DO** specify your requested publication date.

**DO** send us the electronic Adobe form. (There is no need to print and scan it).



**DON'T** submit request as a single PDF containing all other documents, i.e. form, proof of payment & notice content, it will be **FAILED** by our new system.

**DON'T** print and scan the electronic Adobe form.

**DON'T** send queries or RFQ's to the submit.egazette mailbox.

**DON'T** send bad quality documents to GPW. (Check that documents are clear and can be read)

#### **Form Completion Rules**

No.	Rule Description	Explanation/example	
1.	All forms must be completed in the chosen language.	GPW does not take responsibility for translation of notice content.	
2.	All forms must be completed in sentence case, i.e. No fields should be completed in all uppercase.	e.g. "The company is called XYZ Production Works"	
3.	No single line text fields should end with any punctuation, unless the last word is an abbreviation.	e.g. "Pty Ltd.", e.g. Do not end an address field, company name, etc. with a period (.) comma (,) etc.	
4.	Multi line fields should not have additional hard returns at the end of lines or the field itself.	This causes unwanted line breaks in the final output, e.g.  • <u>Do not</u> type as: 43 Bloubokrand Street Putsonderwater 1923  • <u>Text should be entered</u> as: 43 Bloubokrand Street, Putsonderwater, 1923	
5.	Grid fields (Used for dates, ID Numbers, Telephone No., etc.)	<ul> <li>Date fields are verified against format CCYY-MM-DD</li> <li>Time fields are verified against format HH:MM</li> <li>Telephone/Fax Numbers are not verified and allow for any of the following formats limited to 13 characters: including brackets, hyphens, and spaces         <ul> <li>0123679089</li> <li>(012) 367-9089</li> </ul> </li> <li>(012)367-9089</li> </ul>	
6.	Copy/Paste from other documents/text editors into the text blocks on forms.	<ul> <li>Avoid using this option as it carries the original formatting, i.e. font type, size, line spacing, etc.</li> <li>Do not include company letterheads, logos, headers, footers, etc. in text block fields.</li> </ul>	

important?







Font type should remain as Arial Font size should remain unchanged at 9pt Line spacing should remain at the default of 1.0 The following formatting is allowed:  Bold  Italic  Underline  Superscript  Subscript
Do not use tabs and bullets, or repeated spaces in lieu of tabs and indents  Text justification is allowed:      Left     Right     Center     Full  Do not use additional hard or soft returns at the end of line/paragraphs. The paragraph breaks are automatically applied by the output software      Allow the text to wrap automatically to the next line only use single hard return to indicate the next paragraph     Numbered lists are allowed, but no special formatting is applied. It maintain the standard paragraph styling of the gazette, i.e. first line is indented.



You can find the **new electronic Adobe Forms** on the website

<u>www.gpwonline.co.za</u> under the

Gazette Services page.

For any **queries** or **quotations**, please contact the **eGazette Contact Centre** on 012-748 6200 or email <a href="mailto:info.egazette@gpw.gov.za">info.egazette@gpw.gov.za</a>

### Disclaimer

Government Printing Works does not accept responsibility for notice requests submitted through the discontinued channels as well as for the quality and accuracy of information, or incorrectly captured information and will not amend information supplied.

GPW will not be held responsible for notices not published due to non-compliance and/or late submission.







#### **DISCLAIMER:**

Government Printing Works reserves the right to apply the 25% discount to all Legal and Liquor notices that comply with the business rules for notice submissions for publication in gazettes.

National, Provincial, Road Carrier Permits and Tender notices will pay the price as published in the Government Gazettes.

For any information, please contact the eGazette Contact Centre on 012-748 6200 or email <u>info.egazette@gpw.gov.za</u>

#### **Contents**

		Page
		No.
•	rt, Department of	
Cross E	Border Road Transport Agency: Applications for Permits	
	Menlyn	6
Applica	ations concerning Operating Licences	
	Goodwood	14
	Johannesburg – GPGTSHW 686	146
	Johannesburg – GPGTSHW 697	229
	Johannesburg – GPGTSHW 698	277
	Johannesburg – GPGWR164	413
	Johannesburg – GPGWR165	498
	Johannesburg – GPGWR167	577
	Johannesburg – GPGWR169	603
	Johannesburg – GPGWR171	676
	Johannesburg – GPGWR172	691
	Johannesburg – GPGWR175	723
	Johannesburg – NMBTSHW47	812
	Johannesburg -GPGWR174	815
	Mmabatho – GNWMAHN4	860
	Mthatha—ORT104NAT	887
	Rustenburg – RUSTNW560	1077
	Vrybura – NW000VRY	1100

#### CROSS-BORDER ROAD TRANSPORT AGENCY

#### APPLICATIONS FOR PERMITS

Particulars in respect of applications for permits as submitted to the Cross-Border Road Transport Agency, indicating, firstly, the reference number, and then-

- (i) the name of the applicant and the name of the applicant's representative, if applicable;
- (iii) the applicant's postal address or, in the case of a representative applying on behalf of the applicant, the representative's postal address;
- (iv) the number and type of vehicles, including the carrying capacity of each vehicle; and
- (v) a full route description

Particulars concerning any existing authorization of the applicant must be available for scrutiny at the offices of the Agency.

In terms of the regulation 3 of the Cross-Border Road Transport Regulations, 1998, if any interested party wants to object to an application being granted, he or she has to do so by putting the reasons therefor in writing and handing over five copies thereof personally, or by posting them by registered post, to the Regulatory Committee, and so handing over or posting one copy thereof to the applicant or his or her representative, within 21 days of the publication in the Gazette.

-----

#### **MENLYN**

Address to which representations must be submitted:

The Chief Executive Officer, PO Box 560, Menlyn, 0063 and the respective applicant.

Full particulars in respect of each applicant are open to inspection at the Regulatory Committee, Glen Manor Office Block, Building No 3, Frikkie de Beer Street, Menlyn, Pretoria, 0063.

O.P. 775455(2) CHAMPAGNE SHUTTLE AND COACH HIRE CC T/A CHAMPAGNE SHUTTLE & COACH HIRE I.N. 200901933423 (3) Regions: Republic of South Africa - Tourism (4) P O BOX 383 WINTERTON 3340(5) New Permit (6) 2 x 46 passenger BUS-SEMI-LUXURY( Above 30 Passengers)(7) SOUTH AFRICA-SWAZILAND: Tourists and their personal effects from points within South Africa to points within Swaziland through the RSA/Swaziland border at (see list below); and/or tourists from points within Swaziland to points within South Africa through the Swaziland/RSA border at (see border post list below): South Africa/Swaziland: Mananga Border Gate; Jeppe's Reef/Matsamo; Josefsdal/Bulembu; Oshoek/Ngwenya; Waverley/Lunatsi; Nerston/Sandlane; Bothashoop/Gege; Onverwacht/Salitje; Mahamba; Emahlathini/Sicunusa; Golela/Lavumisa. SWAZILAND - MOZAMBIQUE: Tourists and their personal effects from points within Swaziland to points within Mozambique through the Swaziland/Mozambique border at border post (see list below); and/or tourists and their personal effects from points within Mozambique to points within Swaziland through the Mozambique/Swaziland border at (see border post list below): Swaziland/Mozambique: Lomahasha/Namaacha; Mhlumeni/Goba Fronteira. MOZAMBIQUE-MALAWI: Tourists and their personal effects from points within Mozambique to points within Malawi through the Mozambique/Malawi border at (see border post list below); and/or tourists and their personal effects from points within Malawi to points within Mozambique through the Malawi/Mozambique border at (see border post list below): Mozambique/Malawi: Ulongwe/Dedza; Zobue/Mwanza; Milange/Mulanje; Mandimba/Chiponde. MOZAMBIQUE-ZIMBABWE: Tourists and their personal effects from points within Mozambique to points within Zimbabwe through the Mozambique/Zimbabwe border at (see border post list below); and/or tourists and their personal effects from points within Zimbabwe to points within Mozambique through the Mozambique/Zimbabwe border at: (see border post list below): Mozambique/Zimbabwe: Chicualacuala/Sango; Espungabera/Mount Selinda; Machipanda/Forbes-Mutare; Rotanda/Cashel; Cochemane/Nyamapanda; Mukumbura/Mukumbura; Zomba/Kanyemba. SOUTH AFRICA-MOZAMBIQUE: Tourists and their personal effects from points within South Africa to points within Mozambique through the RSA/Mozambique border at (see border post list below); and/or tourists and their personal effects from points within Mozambique to points within South Africa through the Mozambique/RSA border at (see border post list below): South Africa/Mozambique: Lebombo/Ressano Garcia; Kosi Bay (Tourist use only); Giriyondo (Tourist use only); Pafuri (Tourist use only). SOUTH AFRICA-ZIMBABWE: Tourists and their personal effects from points within South Africa to points within Zimbabwe through the RSA/Zimbabwe border at (see border post list below); and/or tourists and their personal effects from points within Zimbabwe to points within South Africa through the Zimbabwe/RSA border at (see border post list below): South Africa/Zimbabwe: Beit Bridge/Beit Bridge. ZIMBABWE-ZAMBIA: Tourists and their personal effects from points within Zimbabwe to points within Zambia through the Zimbabwe/Zambia border at (see border post list below); and/or tourists and their personal effects from points within Zambia to points within Zimbabwe through the Zambia/Zimbabwe border at (see border post list below): Zimbabwe/Zambia: Victoria Falls/Livingstone; Kariba; Chirundu. ZAMBIA-MALAWI: Tourists and their personal effects from points within Zambia to points within Malawi through the Zambia/Malawi border at (see border post list below); and/or tourists and their personal effects from points within Malawi to points within Zambia through the Malawi/Zambia border at (see border post list below): Zambia/Malawi: Chipata/Mchinga: Chitipa/Nyika Plateau. ZIMBABWE-BOTSWANA: Tourists and their personal effects from points within Zimbabwe to points within Botswana through Zimbabwe/Botswana border at (see border post list below); and/or tourists and their personal effects from points within Botswana to points within Zimbabwe through the Botswana/Zimbabwe border at (see border post list below): Zimbabwe/Botswana: Kazungula/Kazungula Road; Pandamatenga; Plumtree/Ramokawebana. SOUTH AFRICA-BOTSWANA: Tourists and their personal effects from points within South Africa to points within Botswana through the RSA/Botswana border at (see border post list below); and/or tourists and their personal effects from points within Botswana to points within South Africa through the Botswana/RSA border at (see border post list below): South Africa/Botswana: Boshoek; Bray; Derdepoort/Sikwane; Gemsbok; Groblersbrug/Martin's Drift; Kopfontein/Tlokweng; Makgobistad; McCarthysrust; Middelputs; Makopong; Platjan/Baine's Drift; Pontdrift/Mashatu; Ramatlabama; Skilpadshek/Pioneer Gate; Stockpoort/Parr's Halt; Swartkoppiesfontein/Ramotswa; Zanzibar. BOTSWANA-ZAMBIA: Tourists and their personal effects from points within Botswana to points within Zambia through the Botswana/Zambia border at (see border post list below); and/or tourists and their personal effects from points within Zambia to points within Botswana through the Zambia/Botswana border at (see border post list below): Botswana/ Zambia: Kazungula Ferry/Kazungula Ferry; Ferry/Kazungula Ferry. BOTSWANA-NAMIBIA: Tourists and their personal effects from points within Botswana to points within Namibia through the Botswana/Namibia border at (see border post list below); and/or tourists and their personal effects from points within Namibia to points within Botswana through the Namibia/Botswana border at (see border post list below): Botswana/Namibia: Ngoma Bridge/Ngoma; Shakawe/Muhembo; Buitepos/Mamuno. NAMIBIA-ZAMBIA: Tourists and their personal effects from points within Namibia to points within Zambia through the Namibia/Zambia border at (see border post list below); and/or tourists and their personal effects from points within Zambia to points within Namibia through the Zambia/Namibia border at (see border post list below): Namibia/Zambia: Katima Mulilo/Sesheke. SOUTH AFRICA-NAMIBIA: Tourists and their personal effects from points within South Africa to points within Namibia through the RSA/Namibia border at: (see border post list below); and/or tourists and their personal effects from points within Namibia to points within South Africa through the Namibia/RSA border at (see border post list below): South Africa/Namibia: Klein Menasse/Rietfontein; Nakop/Ariamsvlei; Noenieput; Onseepkans/Velloorsdrift; Vioolsdrift/Noordoewer; Mata-Mata (Tourist use only); Welverdiend; Sendelingsdrif (Tourist use only). SOUTH AFRICA-LESOTHO: Tourists and their personal effects from points within South Africa to points within Lesotho through the RSA/Lesotho border at: (see border post list below); and/or tourists and their personal effects from points within Lesotho to points within

South Africa through the Lesotho/RSA border at (see border post list below): South Africa/Lesotho: Caledonspoort; Ficksburg Bridge/Maputsoe; Makhaleen Bridge; Maseru Bridge; Monantsa's Pass; Ongeluksnek; Peka Bridge; Qacha's Nek; Ramatseliso's Gate; Sani Pass; Sepapu's Gate; Bushman's Nek/Nkonkoana; Tele Bridge; Van Rooyen's Gate/Mafeteng. General Condition: Any tour conducted in terms of this permit and route description must start and/or end within the Republic of South Africa.

- O.P. 775840(2) MASANGO A I.N. 7201015539080(3) Regions: Republic of South Africa/Mozambique (4) C/O THUSANO ORKNEY TAXI ASSOCIATION PO BOX 1191 ORKNEY 2620(5) New Permit (6) 1 x 16 passenger Micro bus (7) Taxi passengers and their personal effects from Orkney Taxi Rank onto the R502, into Waal Reef Road, onto the N12 pass Potchefstroom, Johannesburg and Witbank through the toll gate plaza, pass Middleburg, Machadodorp, Nelspruit and Malelane to the RSA/Mozambique Border at Lebombo/ Ressano Garcia Border Post, onto the EN4 pass Moamba Tollgate, Matola Tollgate and Maputo, onto EN1 pass Macia, Xai-Xai, Inharrime and Maxixe to Massinga Taxi Rank. Return via the same route in reverse. Subject to the condition that on the forward journey passengers may only be picked up from Orkney Taxi Rank and set down at Massinga Taxi Rank and that on the return journey passengers may be picked up from Massinga Taxi Rank and set down at Orkney Taxi Rank. No intermediate passengers may be conveyed on the route.
- O.P. 775859(2) KHOMBA B L I.N. 5409145242085(3) Regions: Republic of South Africa/Zimbabwe (4) C/O NANCEFIELD TAXI ASSOCIATION BOX 499 MUSINA 0900(5) New Permit (6) 1 x 16 passenger Micro bus (7) Taxi passengers and their personal effects from Musina Taxi Rank, onto the N1, onto the R10, into Nancefield Location pass Ralph Small Street and Elias Ramuthivheli Street, into Pontdrift Road, onto the R572 to the RSA/Zimbabwe border at Beit Bridge border post, onto the A6, pass West Nicholson Gwanda and Esigodini to Entumbane District Commercial Centre Bus Terminus in Bulawayo. Return via the same route in reverse. Subject to the condition that on the forward journey passengers may only be picked up from Musina Taxi Rank and set down at Entumbane District Commercial Centre Bus Terminus in Bulawayo, Zimbabwe and that on the return journey passengers may only be picked up from Entumbane District Commercial Centre Bus Terminus in Bulawayo, Zimbabwe and that on the return journey passengers may only be picked up from Entumbane District Commercial Centre Bus Terminus in Bulawayo, Zimbabwe and set down at the Musina Taxi Rank. No intermediate passengers may be conveyed on the route.
- O.P. 776152(2) MOYO S M I.N. 6409115396183(3) Regions: Republic of South Africa/Zimbabwe (4) C/O ZIMBABWE INTERNATIONAL LONG DISTANCE TAXI ASSOCIATION PO BOX 1152 CROWN MINES 2025(5) New Permit (6) 1 x 16 passenger Micro bus (7) Taxi Passengers and their personal effects from Park City Taxi Rank, into Wolmarans Street, into Viljoen Street, into Smith Street, onto the M1, onto the N1, pass Midrand, Pretoria, Bela-Bela, Mookgophong, Mokopane and Polokwane, onto the N1 pass Makhado and Musina to the RSA/Zimbabwe border at Beit Bridge border post onto the A6 pass West Nicholson, Gwanda, Esigodini and Bulawayo, onto the A7 pass Marula to Plumtree Taxi Rank. Return via the same route in reverse. Subject to the condition that on the forward journey passengers will be picked up from Park City Taxi Rank in Johannesburg and set down at Plumtree Taxi Rank in Zimbabwe and that on the return journey passengers will be picked up from Plumtree Taxi Rank in Zimbabwe and set down at Park City Taxi Rank, Johannesburg. No intermediate passengers may be conveyed on the route.
- O.P. 776155(2) NYANGAVE TM I.N. 7404047743080(3) Regions: Republic of South Africa/Mozambique (4) C/O SIZWE INTERNATIONAL TRANSPORT ASSOCIATION P O BOX 3440 BRITS 0250(5) New Permit (6) 1 x 23 passenger Midi-Bus (7) Taxi passengers and their personal effects from Brits Taxi Rank, onto the N1, onto the N4 pass Bronkhorstspruit, Witbank, Middelburg, Belfast, Machadodorp, Waterval Boven, Ngodwana, Nelspruit, Malelane, Kaapmuiden, Hectorspruit and Komatipoort to the RSA/Mozambique Border at Lebombo/Ressano Garcia Border Post, onto the EN4 pass Moamba Tollgate, Matola Tollgate and Maputo, onto the EN1 pass Macia, Xai-Xai, Inharrime and Maxixe to Massinga Taxi Rank. Return via the same route in reverse. Subject to the condition that on the forward journey passengers may only be picked up from Brits Taxi Rank and set down at Massinga Taxi Rank and that on the return journey passengers may only be picked up from Massinga Taxi Rank and set down at Brits Taxi Rank. No intermediate passengers may be conveyed on the route.
- O.P. 776159(2) KHOZA P I.N. 7002036618188(3) Regions: Republic of South Africa/Mozambique (4) C/O SIZWE INTERNATIONAL TRANSPORT ASSOCIATION P O BOX 3440 BRITS 0250(5) New Permit (6) 1 x 23 passenger Midi-Bus (7) Taxi passengers and their personal effects from Wonderkop Taxi Rank, into Sun City Road, onto Bakwena platinum highway, pass Pretoria, onto the N1, onto the N4 pass Bronkhorstspruit, Witbank, Middelburg, Belfast, Machadodorp, Waterval Boven, Ngodwana, Nelspruit, Malelane, Kaapmuiden, Hectorspruit and Komatipoort to the RSA/Mozambique Border at Lebombo/Ressano Garcia Border Post, onto the EN4 pass Moamba Tollgate, Matola Tollgate and Maputo, onto the EN1 pass Macia, Xai-Xai, Inharrime and Maxixe to Massinga Taxi Rank. Return via the same route in reverse. Subject to the condition that on the forward journey passengers may only be picked up from Wonderkop Taxi Rank and set down at Massinga Taxi Rank and that on the return journey passengers may only be picked up from Massinga Taxi Rank and set down at Wonderkop Taxi Rank. No intermediate passengers may be conveyed on the route.
- O.P. 776160(2) MUBAI J A I.N. 7206136102189(3) Regions: Republic of South Africa/Mozambique (4) C/O SIZWE INTERNATIONAL TRANSPORT ASSOCIATION P O BOX 3440 BRITS 0250(5) New Permit (6) 1 x 23 passenger Midi-Bus (7) Taxi passengers and their personal effects from Wonderkop Taxi Rank, into Sun City Road, onto Bakwena platinum highway, pass Pretoria, onto the N1, onto the N4 pass Bronkhorstspruit, Witbank, Middelburg, Belfast, Machadodorp, Waterval Boven, Ngodwana,

Nelspruit, Malelane, Kaapmuiden, Hectorspruit and Komatipoort to the RSA/Mozambique Border at Lebombo/Ressano Garcia Border Post, onto the EN4 pass Moamba Tollgate, Matola Tollgate and Maputo, onto the EN1 pass Macia, Xai-Xai, Inharrime and Maxixe to Massinga Taxi Rank. Return via the same route in reverse. Subject to the condition that on the forward journey passengers may only be picked up from Wonderkop Taxi Rank and set down at Massinga Taxi Rank and that on the return journey passengers may only be picked up from Massinga Taxi Rank and set down at Wonderkop Taxi Rank. No intermediate passengers may be conveyed on the route.

- O.P. 776242(2) MACAMO G F I.N. 7207165302088(3) Regions: Republic of South Africa/Mozambique (4) C/O RUSTENBURG-SWAZILAND-MOZAMBIQUE TAXI ASSOCIATION PO BOX 979 RUSTENBURG 0300(5) New Permit (6) 1 x 23 passenger Midi-Bus (7) Taxi passengers and their personal effects from Rustenburg Taxi Rank, into Bethlehem Drive, into Oliver Tambo Drive, into Bosch Street, onto the R104 pass Kroondal onto the N4 pass Marikana, Mooinooi, Brits and Pretoria, onto the N1 onto the N4 pass Bronkhorstspruit, Witbank, Middelburg, Belfast, Machadodorp, Waterval Boven, Ngodwana, Nelspruit, Malelane and Komatipoort to the RSA/Mozambique Border at Lebombo/Ressano Garcia Border Post, onto the EN4 pass Moamba Tollgate, Matola Tollgate and Maputo, onto the EN1 pass Macia, Xai-Xai, Inharrime and Maxixe to Massinga Taxi Rank. Return via the same route in reverse. Subject to the condition that on the forward journey passengers may only be picked up from Rustenburg Taxi Rank and set down at Rustenburg Taxi Rank. No intermediate passengers may be conveyed on the route.
- O.P. 776298(2) MAKAXI S S I.N. 8401235480086(3) Regions: Republic of South Africa/Zimbabwe (4) C/O NANCEFIELD TAXI ASSOCIATION BOX 499 MUSINA 0900(5) New Permit (6) 1 x 14 passenger Micro bus (7) Taxi passengers and their personal effects from Musina Taxi Rank onto the N1, onto the R10, into Nancefield Location pass Ralph Small Street and Elias Ramuthivheli Street, into Pontdrift Road, onto the R572 to the RSA/Zimbabwe border at Beit Bridge border post, onto the A6 pass West Nicholson and Gwanda and Esigodini to Entumbane District Commercial Centre Bus Terminus in Bulawayo. Return via the same route in reverse. Subject to the condition that on the forward journey passengers may only be picked up from Musina Taxi Rank and set down at Entumbane District Commercial Centre Bus Terminus in Bulawayo, Zimbabwe and that on the return journey passengers may only be picked up from Entumbane District Commercial Centre Bus Terminus in Bulawayo, Zimbabwe and set down at the Musina Taxi Rank. No intermediate passengers may be conveyed on the route.
- O.P. 776384(2) MASINGA B I.N. 8511215572080(3) Regions: Republic of South Africa/Mozambique (4) C/O GREATER KRUGERSDORP TAXI ASSOCIATION P O BOX 157 KAGISO 2 1754(5) New Permit (6) 1 x 16 passenger Micro bus (7) Taxi Passengers and their personal effects from Leratong Taxi Rank Adcock Street, Mogale City, onto the R41, onto the M2, onto the N12 pass Benoni, Boksburg, onto the N4 pass Witbank, Middelburg, Machadodorp, Nelspruit, Kaapmuiden, Malelane, Hectorspruit and Komatipoort to the RSA/Mozambique Border at Lebombo/Ressano Garcia Border Post, onto the EN4 pass Moamba Tollgate and Matola Tollgate, Maputo onto the EN1 pass Macia to Xai-Xai Taxi Rank. Return via the same route in reverse. Subject to the condition that on the forward journey passengers may only be picked up from Leratong Taxi Rank in Mogale City and set down at Xai-Xai Taxi Rank in Mozambique and that on the return journey passengers may only be picked up from Xai-Xai Taxi Rank in Mozambique and set down at Leratong Taxi Rank in Mogale City. No intermediate passengers may be conveyed on the route.
- O.P. 776386(2) MABASO K J I.N. 4903155296081(3) Regions: Republic of South Africa/Lesotho (4) C/O THAHAMISO NTSWANATSATSI THUSANANG PO BOX 12514 KATLEHONG 1432(5) New Permit (6) 1 x 16 passenger Micro bus  $1 \times 23$  passenger Midi-Bus (7) Taxi passengers and their personal effects from Germiston Taxi Rank, into Plantation Street, into Rand Street, into Park Road, into Jack Street, onto the M2 West, onto the N3 South pass Heidelberg, onto the R28 pass Frankfort, onto the R26, pass Tweeling, Reitz, Bethlehem and Fouriesburg to the RSA/Lesotho border at Caledonspoort border post to Butha-Buthe Taxi Rank. Return via the same route in reverse. Subject to the condition that on the forward journey passengers may only be picked up from Germiston Taxi Rank and set down at Butha-Buthe Taxi Rank in Lesotho and that on the return journey passengers may only be picked up from Butha-Buthe Taxi Rank in Lesotho and set down at Germiston Taxi Rank. No intermediate passengers may be conveyed on the route. Maputsoe: Taxi passengers and their personal effects from Germiston Taxi Rank, into Plantation Street, into Rand Street, into Park Road, into Jack Street, onto the M2 West, onto the N3, onto the R59 pass Vereeniging, into Sharpville Road, onto the R28 pass Heilbron, Petrus Steyn, Lindley, onto the R707 pass Arlington, onto the N5 pass Senekal, onto the R707 pass Rosendal, onto the R26 to the RSA/Lesotho border at Ficksburg border post to Maputsoe Taxi Rank. Return via the same route in reverse. Subject to the condition that on the forward journey passengers may only be picked up from Germiston Taxi Rank and set down at Maputsoe Taxi Rank in Lesotho and that on the return journey passengers may only be picked up from Maputsoe Taxi Rank in Lesotho and set down at Germiston Taxi Rank. No intermediate passengers may be conveyed on the route. Maseru: Taxi passengers and their personal effects from Germiston Taxi Rank, into Plantation Street, into Rand Street, into Park Road, into Jack Street, onto the M2 West, onto the N3, onto the R59 pass Vereeniging, into Sharpville Road, onto the R28 pass Heilbron, Petrus Steyn, Lindley, onto the R707 pass Arlington, onto the N5 pass Senekal, onto the R707 pass Marquard onto the R708 pass Clocolan, onto the R26, pass Ladybrand to the RSA/Lesotho border at Maseru border post to Maseru Taxi Rank. Return via the same route in reverse. Subject to the condition that on the forward journey passengers may only be picked up from Germiston Taxi Rank and set down at Maseru Taxi Rank in Lesotho and that on the return journey passengers may

only be picked up from Maseru Taxi Rank in Lesotho and set down at Germiston Taxi Rank. No intermediate passengers may be conveyed on the route.

O.P. 776469(2) SUN MALTI TRIOS TRADING ENTERPRISE CC I.N. 200719352823(3) Regions: Republic of South Africa - Tourism (4) 527B SERVAAS STREET PRETORIA WEST PRETORIA 0183(5) New Permit (6) 1 x 65 passenger M3 Midi-bus (24-34 Passengers) 1 x 60 passenger M3 Midi-bus (24-34 Passengers) (7) **SOUTH AFRICA-SWAZILAND:** Tourists and their personal effects from points within South Africa to points within Swaziland through the RSA/Swaziland border at (see list below); and/or tourists from points within Swaziland to points within South Africa through the Swaziland/RSA border at (see border post list below): South Africa/Swaziland: Mananga Border Josefsdal/Bulembu; Reef/Matsamo; Jeppe's Oshoek/Ngwenya; Waverlev/Lunatsi; Nerston/Sandlane; Houtkop; Bothashoop/Gege; Onverwacht/Salitje; Mahamba; Emahlathini/Sicunusa; Golela/Lavumisa. SWAZILAND - MOZAMBIQUE: Tourists and their personal effects from points within Swaziland to points within Mozambique through the Swaziland/Mozambique border at border post (see list below); and/or tourists and their personal effects from points within Mozambique to points within Swaziland through the Mozambique/Swaziland border at (see border post list below): Swaziland/Mozambique: Lomahasha/Namaacha; Mhlumeni/Goba MOZAMBIQUE-MALAWI: Tourists and their personal effects from points within Mozambique to points within Malawi through the Mozambique/Malawi border at (see border post list below); and/or tourists and their personal effects from points within Malawi to points within Mozambique through the Malawi/Mozambique border at (see border post list below): Mozambique/Malawi: Ulongwe/Dedza; Zobue/Mwanza; Milange/Mulanje; Mandimba/Chiponde. MOZAMBIQUE-ZIMBABWE: Tourists and their personal effects from points within Mozambique to points within Zimbabwe through the Mozambique/Zimbabwe border at (see border post list below); and/or tourists and their personal effects from points within Zimbabwe to points within Mozambique through the Mozambique/Zimbabwe border at: (see border post list below): Mozambique/Zimbabwe: Chicualacuala/Sango; Espungabera/Mount Selinda; Machipanda/Forbes-Mutare; Rotanda/Cashel; Cochemane/Nyamapanda; Mukumbura/Mukumbura; Zomba/Kanyemba. SOUTH AFRICA-MOZAMBIQUE: Tourists and their personal effects from points within South Africa to points within Mozambique through the RSA/Mozambique border at (see border post list below); and/or tourists and their personal effects from points within Mozambique to points within South Africa through the Mozambique/RSA border at (see border post list below): South Africa/Mozambique: Lebombo/Ressano Garcia; Kosi Bay (Tourist use only); Giriyondo (Tourist use only); Pafuri (Tourist use only). SOUTH AFRICA-ZIMBABWE: Tourists and their personal effects from points within South Africa to points within Zimbabwe through the RSA/Zimbabwe border at (see border post list below); and/or tourists and their personal effects from points within Zimbabwe to points within South Africa through the Zimbabwe/RSA border at (see border post list below): South Africa/Zimbabwe: Beit Bridge/Beit  $\hbox{\tt Bridge. {\tt ZIMBABWE-ZAMBIA:} Tourists and their personal effects from points within {\tt Zimbabwe to} \\$ points within Zambia through the Zimbabwe/Zambia border at (see border post list below); and/or tourists and their personal effects from points within Zambia to points within Zimbabwe through the Zambia/Zimbabwe border at (see border post list below): Zimbabwe/Zambia: Victoria Falls/Livingstone; Kariba; Chirundu. ZAMBIA-MALAWI: Tourists and their personal effects from points within Zambia to points within Malawi through the Zambia/Malawi border at (see border post list below); and/or tourists and their personal effects from points within Malawi to points within Zambia through the Malawi/Zambia border at (see border post list below): Zambia/Malawi: Chipata/Mchinga: Chitipa/Nyika Plateau. ZIMBABWE-BOTSWANA: Tourists and their personal effects from points within Zimbabwe to points within Botswana through the Zimbabwe/Botswana border at (see border post list below); and/or tourists and their personal effects from points within Botswana to points within Zimbabwe through the Botswana/Zimbabwe border at (see border post list below): Zimbabwe/Botswana: Kazungula/Kazungula Road; Pandamatenga; Plumtree/Ramokawebana. **SOUTH AFRICA-BOTSWANA:** Tourists and their personal effects from points within South Africa to points within Botswana through the RSA/Botswana border at (see border post list below); and/or tourists and their personal effects from points within Botswana to points within South Africa through the Botswana/RSA border at (see border post list below): South Africa/Botswana: Boshoek; Bray; Derdepoort/Sikwane; Gemsbok; Groblersbrug/Martin's Drift; Kopfontein/Tlokweng; Makgobistad; McCarthysrust; Middelputs; Makopong; Platjan/Baine's Drift; Pontdrift/Mashatu; Ramatlabama; Skilpadshek/Pioneer Gate; Stockpoort/Parr's Halt; Swartkoppiesfontein/Ramotswa; Zanzibar. BOTSWANA-ZAMBIA: Tourists and their personal effects from points within Botswana to points within Zambia through the Botswana/Zambia border at (see border post list below); and/or tourists and their personal effects from points within Zambia to points within Botswana through the Zambia/Botswana border at (see border post list below): Botswana/ Zambia: Kazungula Ferry/Kazungula Ferry; Ferry/Kazungula Ferry. BOTSWANA-NAMIBIA: Tourists and their personal effects from points within Botswana to points within Namibia through the Botswana/Namibia border at (see border post list below); and/or tourists and their personal effects from points within Namibia to points within Botswana through the Namibia/Botswana border at (see border post list below): Botswana/Namibia: Ngoma Bridge/Ngoma; Shakawe/Muhembo; Buitepos/Mamuno. NAMIBIA-ZAMBIA: Tourists and their personal effects from points within Namibia to points within Zambia through the Namibia/Zambia border at (see border post list below); and/or tourists and their personal effects from points within Zambia to points within Namibia through the Zambia/Namibia border at (see border post list below): Namibia/Zambia: Katima Mulilo/Sesheke. SOUTH AFRICA-NAMIBIA: Tourists and their personal effects from points within South Africa to points within Namibia through the RSA/Namibia border at: (see border post list below); and/or tourists and their personal effects from points within Namibia to points within South Africa through the Namibia/RSA border at (see border post list below): South Africa/Namibia: Klein Menasse/Rietfontein; Nakop/Ariamsvlei; Noenieput; Onseepkans/Velloorsdrift; Vioolsdrift/Noordoewer; Mata-Mata (Tourist use only); Welverdiend; Sendelingsdrif (Tourist use

only). SOUTH AFRICA-LESOTHO: Tourists and their personal effects from points within South Africa to points within Lesotho through the RSA/Lesotho border at: (see border post list below); and/or tourists and their personal effects from points within Lesotho to points within South Africa through the Lesotho/RSA border at (see border post list below): South Africa/Lesotho: Caledonspoort; Ficksburg Bridge/Maputsoe; Makhaleen Bridge; Maseru Bridge; Monantsa's Pass; Ongeluksnek; Peka Bridge; Qacha's Nek; Ramatseliso's Gate; Sani Pass; Sepapu's Gate; Bushman's Nek/Nkonkoana; Tele Bridge; Van Rooyen's Gate/Mafeteng. General Condition: Any tour conducted in terms of this permit and route description must start and/or end within the Republic of South Africa.

O.P. 776576(2) SIBIYA PS I.N. 6603295492081(3) Regions: Republic of South Africa - Tourism (4) 345 ASSELBERG STREET DANVILLE EXT 5 PRETORIA 0183(5) **New Permit** (6) 1 x 23 passenger Midi-Bus (7) **SOUTH AFRICA-SWAZILAND:** Tourists and their personal effects from points within South Africa to points within Swaziland through the RSA/Swaziland border at (see list below); and/or tourists from points within Swaziland to points within South Africa through the Swaziland/RSA border at (see border post list below): South Africa/Swaziland: Mananga Border Gate; Jeppe's Reef/Matsamo; Josefsdal/Bulembu; Oshoek/Ngwenya; Waverley/Lunatsi; Nerston/Sandlane; Houtkop; Bothashoop/Gege; Onverwacht/Salitje; Mahamba; Emahlathini/Sicunusa; Golela/Lavumisa. SWAZILAND - MOZAMBIQUE: Tourists and their personal effects from points within Swaziland to points within Mozambique through the Swaziland/Mozambique border at border post (see list below); and/or tourists and their personal effects from points within Mozambique to points within Swaziland through the Mozambique/Swaziland border at (see border post list below): Swaziland/Mozambique: Lomahasha/Namaacha; Mhlumeni/Goba Fronteira. MOZAMBIQUE-MALAWI: Tourists and their personal effects from points within Mozambique to points within Malawi through the Mozambique/Malawi border at (see border post list below); and/or tourists and their personal effects from points within Malawi to points within Mozambique through the Malawi/Mozambique border at (see border post list below): Mozambique/Malawi: Ulongwe/Dedza; Zobue/Mwanza; Milange/Mulanje; Mandimba/Chiponde. MOZAMBIQUE-ZIMBABWE: Tourists and their personal effects from points within Mozambique to points within Zimbabwe through the Mozambique/Zimbabwe border at (see border post list below); and/or tourists and their personal effects from points within Zimbabwe to points within Mozambique through the Mozambique/Zimbabwe border at: (see border post list below): Mozambique/Zimbabwe: Chicualacuala/Sango; Espungabera/Mount Selinda; Machipanda/Forbes-Mutare; Rotanda/Cashel; Cochemane/Nyamapanda; Mukumbura/Mukumbura; Zomba/Kanyemba. **SOUTH AFRICA-MOZAMBIQUE:** Tourists and their personal effects from points within South Africa to points within Mozambique through the RSA/Mozambique border at (see border post list below); and/or tourists and their personal effects from points within Mozambique to points within South Africa through the Mozambique/RSA border at (see border post list below): South Africa/Mozambique: Lebombo/Ressano Garcia; Kosi Bay (Tourist use only); Giriyondo (Tourist use only); Pafuri (Tourist use only). SOUTH AFRICA-ZIMBABWE: Tourists and their personal effects from points within South Africa to points within Zimbabwe through the RSA/Zimbabwe border at (see border post list below); and/or tourists and their personal effects from points within Zimbabwe to points within South Africa through the Zimbabwe/RSA border at (see border post list below): South Africa/Zimbabwe: Beit Bridge/Beit Bridge. ZIMBABWE-ZAMBIA: Tourists and their personal effects from points within Zimbabwe to points within Zambia through the Zimbabwe/Zambia border at (see border post list below); and/or tourists and their personal effects from points within Zambia to points within Zimbabwe through the Zambia/Zimbabwe border at (see border post list below): Zimbabwe/Zambia: Victoria Falls/Livingstone; Kariba; Chirundu. ZAMBIA-MALAWI: Tourists and their personal effects from points within Zambia to points within Malawi through the Zambia/Malawi border at (see border post list below); and/or tourists and their personal effects from points within Malawi to points within Zambia through the Malawi/Zambia border at (see border post list below): Zambia/Malawi: Chipata/Mchinga: Chitipa/Nyika Plateau. ZIMBABWE-BOTSWANA: Tourists and their personal effects from points within Zimbabwe to points within Botswana through the Zimbabwe/Botswana border at (see border post list below); and/or tourists and their personal effects from points within Botswana to points within Zimbabwe through the Botswana/Zimbabwe border at (see border post list below): Zimbabwe/Botswana: Kazungula/Kazungula Road; Pandamatenga; Plumtree/Ramokawebana. **SOUTH AFRICA-BOTSWANA**: Tourists and their personal effects from points within South Africa to points within Botswana through the RSA/Botswana border at (see border post list below); and/or tourists and their personal effects from points within Botswana to points within South Africa through the Botswana/RSA border at (see border post list below): South Africa/Botswana: Boshoek; Bray; Derdepoort/Sikwane; Gemsbok: Groblersbrug/Martin's Drift; Kopfontein/Tlokweng; Makgobistad; McCarthysrust; Middelputs; Makopong; Platjan/Baine's Drift; Pontdrift/Mashatu; Ramatlabama; Skilpadshek/Pioneer Gate; Stockpoort/Parr's Halt; Swartkoppiesfontein/Ramotswa; Zanzibar. BOTSWANA-ZAMBIA: Tourists and their personal effects from points within Botswana to points within Zambia through the Botswana/Zambia border at (see border post list below); and/or tourists and their personal effects from points within Zambia to points within Botswana through the Zambia/Botswana border at (see border post list below): Botswana/ Zambia: Kazungula Ferry/Kazungula Ferry; BOTSWANA-NAMIBIA: Tourists and their personal effects from points Ferry/Kazungula Ferry. within Botswana to points within Namibia through the Botswana/Namibia border at (see border post list below); and/or tourists and their personal effects from points within Namibia to points within Botswana through the Namibia/Botswana border at (see border post list below): Botswana/Namibia: Ngoma Bridge/Ngoma; Shakawe/Muhembo; Buitepos/Mamuno. NAMIBIA-ZAMBIA: Tourists and their personal effects from points within Namibia to points within Zambia through the Namibia/Zambia border at (see border post list below); and/or tourists and their personal effects from points within Zambia to points within Namibia through the Zambia/Namibia border at (see border post list below): Namibia/Zambia: Katima Mulilo/Sesheke. SOUTH AFRICA-NAMIBIA:

Tourists and their personal effects from points within South Africa to points within Namibia through the RSA/Namibia border at: (see border post list below); and/or tourists and their personal effects from points within Namibia to points within South Africa through the Namibia/RSA border at (see border post list below): South Africa/Namibia: Klein Menasse/Rietfontein; Nakop/Ariamsvlei; Noenieput; Onseepkans/Velloorsdrift; Vioolsdrift/Noordoewer; Mata-Mata (Tourist use only); Welverdiend; Sendelingsdrif (Tourist use only). SOUTH AFRICA-LESOTHO: Tourists and their personal effects from points within South Africa to points within Lesotho through the RSA/Lesotho border at: (see border post list below); and/or tourists and their personal effects from points within Lesotho to points within South Africa through the Lesotho/RSA border at (see border post list below): Africa/Lesotho: Caledonspoort; Ficksburg Bridge/Maputsoe; Makhaleen Bridge; Maseru Bridge; Monantsa's Pass; Ongeluksnek; Peka Bridge; Qacha's Nek; Ramatseliso's Gate; Sani Pass; Sepapu's Gate; Bushman's Nek/Nkonkoana; Tele Bridge; Van Rooyen's Gate/Mafeteng. General Condition: Any tour conducted in terms of this permit and route description must start and/or end within the Republic of South Africa.

- O.P. 776665(2) MSIMANGA BE I.N. 8406015447080(3) Regions: Republic of South Africa/Zimbabwe (4) C/O BOKSBURG CROSS BORDER TAXI ASSOCIATION KIMAX BUILDING 69 MARKET STREET 1ST FLOOR 2 BOKSBURG 1460(5) New Permit (6) 1 x 16 passenger Micro bus (7) Taxi Passengers and their personal effects from Market Street Taxi Rank in Boksburg onto the R21, onto the N1 pass Pretoria, Hammanskraal, Modimolle, Mookgophong and Polokwane, onto the N1 pass Makhado and Musina through the RSA/Zimbabwe Border at Beit Bridge border post pass West Nicholson, Bawu, Gwanda and Esigodini to Bulawayo Taxi Rank in Zimbabwe. Return via the same route in reverse. Subject to the condition that on the forward journey passengers will only be picked up from Market Street Taxi Rank in Boksburg and set down at Bulawayo Taxi Rank and that on the return journey passengers will only be picked up from Bulawayo Taxi Rank and set down at Market Street Taxi Rank in Boksburg. No intermediate passengers may be conveyed on route.
- O.P. 776698(2) MOLOTO M P I.N. 7303035495085(3) Regions: Republic of South Africa/Botswana (4) C/O LENGANENG TAXI ASSOCIATION 526 CONSTANTIA BUILDING CNR ANDRIES AND SCHOEMAN STREE PRETORIA 0002(5) New Permit (6) 1 x 15 passenger Micro bus (7) Taxi Passengers and their personal effects from Belle Ombre Taxi Rank, Pretoria into Boom Street, into Soutpansbergweg, into CR Swart Street, into Stormvoëlweg, onto the N1 North through the Kransfontein Toll Gate, onto the R33 pass Modimolle, Vaalwater and Ellisras to the RSA/Botswana Border at Martin's Drift/Stockpoort Border Post to Palapye Taxi Rank in Botswana. Return via the same route in reverse. Subject to the condition that on the forward journey passengers may only be picked up from Belle Ombre Taxi Rank and set down at Palapye Taxi Rank in Botswana and that on the return journey passengers may be picked up from Palapye Taxi Rank in Botswana and set down at Belle Ombre Taxi Rank, Pretoria. No intermediate passengers may be conveyed on the route.
- O.P. 776717(2) MAPHUMLO MS I.N. 5007075474080(3) Regions: Republic of South Africa/Mozambique (4) C/O GREATER WESTONARIA TAXI ASSOCIATION PO BOX 1174 WESTONARIA 1780(5) New Permit (6) 1 x 16 passenger Micro bus (7) Taxi passengers and their personal effects from Westonaria Taxi Rank in Botha Street, into Edward Street, onto the R28, onto the N12 pass Johannesburg and Witbank, onto the N4, pass Middelburg, Belfast, Machadodorp, Nelspruit, Malelane, Hectorspruit and Komatipoort through to the RSA/Mozambique Border at Lebombo/Ressano Garcia Border Post, onto the EN4 pass Moamba Tollgate, Matola Tollgate and Maputo, onto EN1 pass Macia to Xai-Xai Taxi Rank. Return via the same route in reverse. Subject to the condition that on the forward journey passengers may only be picked up from Westonaria Taxi Rank and set down at Xai-Xai Taxi Rank and that on the return journey passengers may only be picked up from Xai-Xai Taxi Rank and set down at Westonaria Taxi Rank. No intermediate passengers may be conveyed on the route.
- O.P. 777027(2) ZONDI SM I.N. 4003235496080(3) Regions: Republic of South Africa/Mozambique (4) C/O BOKSBURG CROSS BORDER TAXI ASSOCIATION KIMAX BUILDING 69 MARKET STREET 1ST FLOOR 2 BOKSBURG 1460(5) New Permit (6) 1 x 14 passenger Micro bus (7) Taxi Passengers and their personal effects from Market Street Taxi Rank in Boksburg, onto the R21 pass Benoni, Springs Delmas and Ogies, onto the N4 pass Witbank, Middelburg, Hectorspruit and Komatipoort through the RSA/Mozambique border at Lebombo/Ressano Garcia border post onto the EN4 pass Ressano Garcia and Matola, onto the EN1 pass Macia and Xai-Xai to Massinga Taxi Rank. Return via the same route in reverse. Subject to the condition that on the forward journey passengers will be picked up from Market Street Taxi Rank and set down at Massinga Taxi Rank and that on the return journey passengers will be picked up from Massinga Taxi Rank and set down at Market Street Taxi Rank. No intermediate passengers may be conveyed on the route.
- O.P. 777039(2) KHOZA J I.N. 6806175959083(3) Regions: Republic of South Africa/Mozambique (4) C/O EKURHULENI CROSS BORDER TAXI ASSOCIATION 159 MEYER STREET MELODY CENTER ROOM 505 GERMISTON 1401(5) New Permit (6) 1 x 14 passenger Micro bus (7) Taxi Passengers and their personal effects from Simmer Street Taxi Rank in Germiston, into Meyer Street, into Man Road, into Pretoria Road, pass Boksburg and Benoni, onto the N12 pass Delmas and Ogies, onto the N4 pass Witbank, Middelburg, Wonderfontein, Belfast, Machadodorp, Waterval Boven, Ngodwana, Nelspruit, Kaapmuiden, Malelane and Komatipoort to the RSA/Mozambique Border at Lebombo/Ressano Garcia Border Post, onto the EN4 pass Moamba Tollgate and Matola Tollgate, into Olvero Street, into Juta Street to Junta Taxi Rank in Maputo. Return via the same route in reverse. Subject to the condition that on the forward journey passengers may be picked up from Simmer Street Taxi Rank in Germiston and set down at Junta Taxi Rank in Mozambique and that on the return journey

passengers may be picked up from Junta Taxi Rank in Mozambique and set down at the Simmer Street Taxi Rank in Germiston No intermediate passengers may be conveyed on the route.

- O.P. 777042(2) SIMANDOLA A I.N. 7712035717084(3) Regions: Republic of South Africa/Mozambique (4) C/O TSHWANE CROSS-BORDER TAXI ASSOCIATION PO BOX 576 DENNEBOOM 0160(5) New Permit (6) 1 x 19 passenger Midi-Bus (7) Taxi Passengers and their personal effects from 7TH Avenue and Barber Street, Marabastad, into Boom Street, into Schubart Street, into Schoeman Street, onto the N4 Highway pass Bronkhorstspruit, Witbank, Middelburg, Belfast, Machadodorp, Nelspruit, Kaapmuiden, Malelane, Hectorspruit and Komatipoort to the RSA/Mozambique Border at Lebombo/Ressano Garcia Border Post, onto the EN4 pass Moamba Tollgate, Matola Tollgate and Maputo, onto the EN1 pass Macia, Xai-Xai, Inharrime and Maxixe to Massinga Taxi Rank. Return via the same route in reverse. Subject to the condition that on the forward journey passengers may only be picked up from 7TH Avenue and Barber Street, Marabastad and set down at Massinga Taxi Rank in Mozambique and that on the return journey passengers may only be picked up from Massinga Taxi Rank in Mozambique and set down at 7TH Avenue and Barber Street, Marabastad. No intermediate passengers may be conveyed on the route.
- O.P. 777045(2) HONWANE AAM I.N. 40242DDMK0008(3) Regions: Republic of South Africa/Mozambique (4) C/O GREATER KRUGERSDORP TAXI ASSOCIATION P O BOX 157 KAGISO 2 1754(5) New Permit (6) 1 x 15 passenger Micro bus (7) Taxi Passengers and their personal effects from Leratong Taxi Rank in Adcock Street, Mogale City, onto the R41, onto the M2, onto the N12 pass Benoni, Boksburg onto the N4 pass Witbank, Middelburg, Machadodorp, Nelspruit, onto the N4 pass Kaapmuiden, Malelane, Hectorspruit and Komatipoort to the RSA/Mozambique Border at Lebombo/Ressano Garcia Border Post, onto the EN4 pass Moamba Tollgate, Matola Tollgate and Maputo, onto the EN1 pass Macia to Xai-Xai Taxi Rank. Return via the same route in reverse. Subject to the condition that on the forward journey passengers will only be picked up from Leratong Taxi Rank in Mogale City and set down at Xai-Xai Taxi Rank in Mozambique and that on the return journey passengers will only be picked up from Xai-Xai Taxi Rank in Mozambique and set down at Leratong Taxi Rank in Mogale City on the return journey. No intermediate passengers may be conveyed on the route.

#### APPLICATIONS CONCERNING OPERATING LICENCES

Particulars in respect of applications concerning operating licences and permits (as submitted to the respective Provincial Regulatory Entities/Operating Licensing Boards or the National Public Transport Regulator) indicating, firstly, the reference number, and then—

- (a) the name of the applicant;
- (b) the place where the applicant conducts his/her/its business or wishes to conduct such business, as well as his/her/its postal address;
- (c) the nature of the application, that is whether it is an application for-
  - (i) the granting of an operating licence;
  - (ii) the granting of additional authority;
  - (iii) the amendment of a route;
  - (iv) the amendment of a time-table;
  - (v) the amendment of tariffs;
  - (vi) the transfer of an operating licence or permit;
  - (vii) the change of the name of the undertaking concerned;
  - (viii) an additional vehicle with existing authorisation; or,
  - (ix) the conversion of a permit to an operating licence (conversion from radius/area based permit to route specific operating licence in case of a minibus taxi-type or scheduled service);

as well as, in the case of an application contemplated in (ii) to (ix)-

- (x) the number of the operating licence or permit concerned.
- (d) the number and type of the vehicle or vehicles, including the passenger carrying capacity of the vehicle or vehicles involved in the application;
- (e) the nature of the public transport or proposed public transport; and
- (f) the points between or the route or routes along or the area or areas within which the public transport is conducted or the proposed public transport is to be conducted,

where any of (a) to (f) above are applicable, are published below in terms of section 59 of the National Land Transport Act, 2009 (Act No. 5 of 2009).

In terms of regulation 17 (4) of the National Land Transport Regulations, 2009, written representations supporting or opposing these applications must be lodged by hand with, or sent by registered post, electronic mail (e-mail) or fax to, the Provincial Regulatory Entity/Operating Licensing Board concerned/Public Transport Regulatory Entity, in quadruplicate and lodged by hand with, or sent by registered post, e-mail or fax to, the applicant at his/her/its advertised address [see (b) above], in single copy, within 21 (twenty-one) days from the date of this publication.

#### **AANSOEKE AANGAANDE BEDRYFSLISENSIES**

Besonderhede ten opsigte van aansoeke om bedryfslisensies en permitte (soos by die onderskeie Provinsiale Reguleringsentiteite/Bedryfslisensierade of die Nasionale Openbare Vervoerreguleerder), met aanduiding van, eerstens die verwysingsnommer, en dan—

(a) die naam van die aansoeker:

- (iv) die wysiging van 'n tydtafel;
- (v) die wysiging van tariewe;
- (vi) die oordrag van 'n bedryfslisensie of permit;
- (vii) die verandering van die naam van die betrokke onderneming;
- (viii) 'n bykomende voertuig met bestaande magtiging; of
- (ix) die omskakeling van 'n permit in 'n bedryfslisensie (omskakeling van radius/gebiedgebaseerde permit na roetespesifieke bedryfslisensie in die geval van 'n minibus taxitipe of geskeduleerde diens);

asook in die geval van 'n aansoek in (ii) tot (ix) bedoel-

- (x) die nommer van die betrokke bedryfslisensie of permit;
- (d) die getal en tipe voertuig of voertuie, met inbegrip van die passasierdravermoë van die voertuig of voertuie wat by die aansoek betrokke is;
- (e) die aard van die openbare vervoer of voorgenome openbare vervoer; en,
- (f) die punte waartussen, die roete of roetes waaroor, of die gebied of geiede waarbinne die openbare vervoer of voorgestelde openbare vervoer onderneem word of staan te word,

waar enige van (a) tot (f) hierbo van toepassing is, word ingevolge artikel 59 van die Wet op Nasionale Landvervoer, 2009 (Wet No. 5 van 2009), hieronder gepubliseer.

Ingevolge regulasie 17 (4) van die Nasionale Landvervoerregulasies, 2009, moet skriftelike vertoë ter ondersteuning of bestryding van hierdie aansoeke, binne 21 (een-en-twintig) dae vanaf die datum van hierdie publikasie, in viervoud, óf per hand ingedien word by, óf per geregistreerde pos gestuur word aan, die betrokke Provinsiale Reguleringsentiteit/Bedryfslisensieraad of die Nasionale Openbare Vervoerreguleerder en in enkelvoud óf per hand ingedien word óf per geregistreerde pos gestuur word aan die aansoeker by sy gepubliseerde adres [kyk (b) hierbo].

#### **GOODWOOD**

Address to which representations must be submitted: The Secretary, Local Road Transportation Board, Private Bag X8, Goodwood, 7460, and the respective applicant.

Adres waarheen vertoë gerig moet word: Die Sekretaris, Plaaslike Padvervoerraad, Privaat Sak X8, Goodwood, 7460, en die betrokke applikant.

Full particulars in respect of each application are open to inspection at the Local Road Transportation Board's Office, 5 Magnolia, Valencia Park, 1201.

Volle besonderhede ten opsigte van elke aansoek lê ter insae by die Plaaslike Padvervoerraad se Kantoor, Magnolia 5, Valencia Park, 1201.

FROM/VAN: 2015/11/20 TO/TOT: 2015/11/20 FROM/VAN: 2015/11/20 TO/TOT: 2015/11/20

OP.8311524. (2) SOKAPASE SITEMELELE JULIAS SJ ID NO 6603095684085. (3) DISTRIK: VREDENBURG. POSADRES: MAARTBLOM STREET 34, LAINGVILLE, ST HELENABAAI, 7390. (4) ADDITIONAL AUTHORITY, PERMIT NO. 1796118/2 VAN SOKAPASE SITEMELELE JULIAS SJ (15 X PASSASIERS, DISTRIK: VREDENBURG). (5) 1 X 15 PASSASIERS. (6) DIE VERVOER VAN TAXI PASSASIERS. (7) MAGTIGING:

Permit No. 1796118/2

F96 TIMBERCITY VREDENBURG - VREDENBURG

\_\_\_\_\_

849 VREDENBURG - LANGEBAAN

-----

ADDITIONAL AUTHORITY

-----

H90 VREDENBURG - DUFERCO

\_\_\_\_\_

FROM TAXI RANK AT VREDENBURG LEFT INTO STEPHEN STREET RIGHT INTO SALDANHA ROAD LEFT ONTO R27 RIGHT ONTO OP599 RIGHT INTO KAMP STREET RIGHT INTO PLATINUM STREET STRAIGHT TILL DUFERCO AND RETURN ALONG THE SAME ROUTE. FROM TAXI RANK AT SALDANHA IN SALDANHA ROAD RIGHT INTO SALDANHA ROAD RIGHT INTO KAMP STREET RIGHT ONTO R27 RIGHT ONTO M233 PROCEED UNTIL THE MUNICIPALITY SUBURB OF LANGEBAAN AND RETURN ALONG THE SAME ROUTE.

U34 VREDENBURG - WILLOWVALE

\_\_\_\_\_

FROM TAXI RANK IN VREDENBURG PROCEED TO LANGEBAAN, HOPEFIELD, RIEBEECK - WEST ON THE N1 TO WORCESTER, TOUWSRIVER, LAINGSBURG, LEEU GAMKA, BEAUFORT WEST, ABERDEEN, GRAAF REINET, CRADOCK, TARKASTAD, ENGCOBO, COMFIMVABA, TSOMO, BUTTERWORTH, IDUTYWA TO WILLOWVALE AND RETURN ALONG THE SAME ROUTE. J41 VREDENBURG - ENGCOBO

-----

FROM TAXI RANK AT VREDENBURG IN STEPHEN STREET RIGHT INTO MARK STREET INTO MAIN STREET TILL THE R27 CROSSING CROSS R27 TO LANGEBAAN ROAD CROSS

HOPEFILED TO MOORREESBURG, RIEBEECK WEST, TULBAGH, CERES, LAINGSBURG, LEEU GAMKA, ABERDEEN, GRAAFF-REINET, CRADOCK, TARKASTAD, QUEENSTOWN, COFIMVABA TO ENGCOBO TO TAXI AND RETURN ALONG THE SAME ROUTE.

J42 VREDENBURG - MOUNT FLETCHER

-----

FROM THE TAXI RANK IN VREDENBURG INTO STEPHAN STREET RIGHT INTO MARK STREET TO THE MAIN ROAD PROCEED TO THE R27 INTERSECTION CROSS THE R27 INTERSECTION PROCEED TO LANGEBAAN ROAD PASS HOPEFIELD TO MOORREESBURG, RIEBEECK WEST, TULBAGH, CERES, LAINGSBURG, LEEU-GAMKA, ABERDEEN, GRAAF-REINETT, MIDDLEBURG, STEYNSBURG, MOLTENO, DORDRECHT, INWE, ELLIOTSDALE, UGIE, MACLEAR PROCEED TO MOUNT FLETCHER TAXI RANK AND RETURN.

O78 VREDENBURG - MOSSGASS

-----

FROM COMMUNITY HALL AT LOUWVILLE RIGHT INTO MOCLOND STREET RIGHT INTO SUIKERBOS AVENUE LEFT INTO ANEMONE STREET RIGHT ONTO R45 PROCEED TO SPOORNET HEAD OFFICE PROCEED TO PORTNET HEAD OFFICE RIGHT TO DUFERCO PROCEED TO MOSSGASS PROJECT AND RETURN ALONG THE SAME ROUTE.

O79 VREDENBURG - PORT ELIZABETH

-----

FROM VREDENBURG PROCEED TO LANGEBAAN ROAD VREDENBURG, HOPEFIELD, MALMESBURY, PAARL, SWELLENDAM, RIVIERSEONDEREND, ALBERTINA, MOSSEL BAY, GEORGE, KNYSNA, PLETTENBERG BAY, HUMANSDORP, PORT ELIZABETH AND RETURN ALONG THE SAME ROUTE.

928 VREDENBURG - ONGEGUND

-----

FROM TAXI RANK AT JACOB SADIE STREET VREDENBURG LEFT INTO STEPHEN STREET
LEFT INTO SALDANHA ROAD LEFT INTO KOOTJIESKLOOF STREET TO LOUWVILLE RIGHT
INTO BERGSIG STREET LEFT INTO HOUTKAPPER STREET LEFT INTO VINK STREET TILL SELF BUILD SCHEME
SUBURB INTO PETRUS MEYER DRIVE LEFT INTO KOOJIESKLOOF STREET RIGHT INTO SUIKERBOS AVENUE TILL
RAILWAY SUBURB RIGHT INTO PETUNIA STREET TILL NAMAKWA SANDS SUBURB INTO LUPINE STREET RETURN

INTO PETUNIA STREET RIGHT INTO ERIKA ROAD RIGHT INTO ANAMONE STREET RIGHT INTO R45 TIGHT TO ONGEGUND SUBURB AND RETURN ALONG THE SAME ROUTE.

OP.8320901. (2) ISLAND VIBE (PTY) LTD ID NO 200401836507. (3) DISTRICT: CAPE TOWN. POSTAL ADDRESS: P O BOX 3012, JEFFREY'S BAY, JEFFREY'S BAY, 6332. (4) NEW APPLICATION. (5) 1 X 9 PASSENGERS. (6) THE CONVEYANCE OF OTHER. (7) AUTHORITY:

KNYSNA - HARKERVILLE

-----

LEAVE KNYSNA HEADING TOWARDS PLETTENBERG BAY ON N2 FOR 16KM TURN RIGHT TOWARDS HARKERVILLE GO DOWN DIRT ROAD FOR 3KM TURN RIGHT TOWARDS KRANSHOEK GO DOWN DIRT ROAD FOR 6KM. DO HIKE WITH GUESTS AND RETURN TO KNYSNA. WHITE BRIDGE

\_\_\_\_\_

LEAVE KNYSNA HEADING TOWARDS GEORGE AFTER 5KM TAKE TURNOFF TOWARDS BRENTON AND RETURN.

OP.8324219. (2) BEZANA VUSANI VELICIOUS VV ID NO 7002156373085. (3) DISTRIK: PIKETBERG. POSADRES: NERINA ST 5, PIKETBERG, PIKETBERG, 7320. (4) NUWE AANSOEK. (5) 1 X 22 PASSASIERS. (6) DIE VERVOER VAN TAXI PASSASIERS. (7) MAGTIGING:

MINIBUS TAXI SERVICE

-----

H33 WITTEWATER - PLASE - PIKETBERG

\_\_\_\_\_

FROM TAXI RANK AT WITTEWATER TURN RIGHT INTO KERK STREET PROCEED UNTIL THE R399 INTERSECTION TURN RIGHT AND THEN LEFT INTO UNNAMED ROAD AND PROCEED TO THE FOLLOWING FARMS MORAVIA MÔRESTER AND BROODKRAAL RTURN BACK INTO THE OPPOSITE DIRECTION AND PROCEED TO THE R399 TURN RIGHT ONTO R399 AND PROCEED UNTIL LANG STREET INTERSECTION TURN LEFT AT TAXI RANK AND BOLAND SPAR, PIKETBERG AND RETURN INTO THE OPPOSITE DIRECTION TO TAXI RANK AT WITTEWATER. D75 PIKETBERG - GOEDVERWACHT

\_\_\_\_\_

FROM TAXI RANK IN LONG STREET PIKETBERG IN LONG STREET RIGHT TO DE HOEK ONTO R399 RIGHT IN UNMARKED ROAD TO WITTEWATER TO TAXI RANK AND RETURN IN UNMARKED ROAD TO MORAVIA STATION AND RETURN IN UNMARKED ROAD LEFT IN R399 TO GOEDVERWACHT UNTIL THE FORK IN THE ROAD LEFT TO TOWNSHIP GOEDVERWACHT AND RETURN ALONG THE SAME ROUTE.

D79 PIKETBERG - ELANDSBAAI

-----

FROM TAXI RANK IN LONG STREET PIKETBERG IN LONG STREET TURN RIGHT INTO R366 THROUGH REDELINGHUIS TO TAXI RANK AT ELANDSBAAI AND RETURN ALONG THE SAME ROUTE.

D80 PIKETBERG - SKEURPOORT

-----

FROM TAXI RANK IN LONG STREET PIKETBERG IN LONG STREET, TURN RIGHT INTO R366 LEFT IN UNMARKED ROAD TO FARMS, POMONA, BUGLARS POST, WHITE CITY, SANDLEEGTE, GENADENBERG, VOORSTELVLEI, AGTERVLEI, KLEINBEGIN, LANGEBERG AND RETURN TO UNMARKED ROAD TO STAWEKLIP AND SKEURPOORT AND RETURN ALONG THE SAME ROUTE. G5 PIKETBERG - EENDEKUIL

-----

FROM TAXI RANK AT STREET PIKETBERG, TO R365 TO R365 INTERSECTION TO THE R366 INTERSECTION, TURN RIGHT IN R366 THE T - JUCTION TO MAIN ROAD AT THE TAXI RANK IN EENDEKUIL AND RETURN ALONG THE SAME ROUTE TO PIKETBERG.

OP.8324294. (2) STONGA ELIZABETH VUYISWA EV ID NO 5410170765081. (3) DISTRIK: PRINCE ALBERT. POSADRES: ABRAHAMSSTRAAT 17, KLIPRUG, PRINCE ALFRED HAMLET, 6840. (4) NUWE AANSOEK. (5) 1 X 6 PASSASIERS. (6) DIE VERVOER VAN TAXI PASSASIERS. (7) MAGTIGING: MINIBUS TAXI SERVICE

-----

D66 PRINCE ALFRED HAMLET - CERES

\_\_\_\_\_

FROM TAXI RANK AT VOORTREKKER STREET PRINCE ALFRED HAMLET INTO KERK STREET INTO SAREL CILLIERS STREET, JAGGERSKRAAL CROSSING, SONOP AND DELTA CROSSING, CASCADE CROSSING, PANOMA CROSSING, FAIRFIELD CROSSING, BUITE STREET, PANORAMA ROAD, BOLAND EIER, VREELAND, KLEIN PRUISE, CERES FRUIT PROCESSORS AND RETIEF STREET TILL DROP OFF PLACE AT VOS STREET CERES AND RETURN ALONG THE SAME ROUTE.

D67 PRINCE ALFRED HAMLET - FARMS PRINCE ALFRED HAMLET

FROM TAXI RANK AT VOORTREKKER STREET PRINCE ALFRED HAMLET TO FARMS OUDEKRAAL, BORDEAUX, VEELGEWAAGD, KOELFONTEIN, DORINGBOS, EXCESIORS, UITKOMS, MORESON, KOMPANIE, SKOONGESIG, VAALDRAAI, MIDDELPOS, ROOI-KRAAK, MONTEPELLIER, BELVUE, GIFFONTEIN, LUSHOF, MONTANA, ELIM, WELGEMEEN, CASCADE, MENDOZA, LA ROCHELLE, EEN VOELVLEI, MFULENI, VERDUN, SLAGBOOM, STERKWATER, DE VLAKTE, ROSENDALFONTEIN, VISGAT, DIE EIKE, OU PLAAS, VASTRAP, PAARDEKLOOF, DOORNKRAAL, WAKKERSTROOM, NOOITGEDACHT, BOKVELDSKLOOF, ESPERANTO, PARYS, ROCK-LAND, DE HOEK, NUWEDORP, DE KEUR, KROMFONTEIN, LINDESHOF, FONTEINTJIE, HELPMEKAAR, RIETFONTEIN, DONKER-BOS, LEEUKRUIS, KALIFORNIA, UITSIG, KNAPDAAR, LANGRIVIER, TANDFONTEIN, WELTEVREDE, MORESTER, BRONAAR, SNEEU-KOP, ODESSA, DE ERF, DRIEFONTEIN, AND LANGKLOOF FARMS SITUATED AT PRINCE ALFRED HAMLET AND RETURN ALONG THE

OP.8324475. (2) KHAHLULE VUYANI V ID NO 7306235922089. (3) DISTRICT: CAPE TOWN. POSTAL ADDRESS: BOX 3680, GEORGE INDUSTRIA, GEORGE, 6530. (4) NEW APPLICATION. (5) 1 X 15 PASSENGERS. (6) THE CONVEYANCE OF TAXI PASSENGERS. (7) AUTHORITY: MINIBUS TAXI SERVICE

\_\_\_\_\_

SAME ROUTE.

880 THEMBALETHU - GEORGE

-----

FROM POINTS WITHIN THE SUBURD OF THEMBALETHU ALONG SANDKRAAL ROAD, LEFT INTO NGCAKANI STREET, RIGHT INTO SANDKRAAL ROAD, LEFT TO NEW EXTENSION WITHOUT STREET NAMES, LEFT INTO SANDKRAAL ROAD, INTO ALBERT STREET, RIGHT INTO CRADOCK STREET, RIGHT INTO TAXI RANK INTO CRADOCK STREET GEORGE AND RETURN ALONG THE SAME ROUTE SUBJECT TO CONDITION THAT NO PASSENGERS ARE PICK UP ALONG SANDKRAAL ROAD.

188 GEORGE - OUDTSHOORN

-----

FROM CRADOCK STREET TAXI RANK, LEFT INTO CRADOCK STREET, RIGHT INTO MARKET STREET, RIGHT INTO YORK STREET, LEFT INTO LANGENHOVEN ROAD MOVE PASS OUTENIKWA PASS, LEFT TO OUDTSHOORN FROM LANGENHOVEN ROAD, RIGHT INTO HOOG STREET, RIGHT INTO VOORTREKKER ROAD, LEFT INTO ADDERLEY STREET TILL TAXI RANK AND RETURN.

189 GEORGE - MOSSEL BAY

-----

FROM TAXI RANK IN CRADOCK STREET, LEFT INTO CRADOCK STREET, RIGHT IN MARK STREET, LEFT INTO YORK STREET, RIGHT INTO N2, LEFT INTO LINKS ROAD, RIGHT INTO LOUIS FOURIE ROAD, LEFT INTO GEORGE ROAD, RIGHT INTO KERK STREET, LEFT INTO MARSH STREET, RIGHT INTO ZIETSMAN STEER TO TAXI RANK AND RETURN.

190 GEORGE - BEAUFORT WEST

\_\_\_\_\_

FROM CRADOCK TAXI RANK, LEFT INTO CRADOCK STREET, RIGHT INTO MARK STREET, RIGHT INTO YORK STREET, LEFT INTO LANGENHOVEN ROAD MOVE PASS OUTENIKWA PASS, LEFT TO OUDTSHOORN FROM LANGENHOVEN ROAD, RIGHT INTO BARON VAN RHEEDE STREET TO ROBOT STRAIGHT TO R62, RIGHT INTO N1 MOVE INTO DONKIN STREET TO TAXI RANK IN DONKIN STREET AND RETURN.

191 GEORGE - LADISMITH

-----

FROM CRADOCK STREET GEORGE, JOIN WILLINGTON STREET, TURN LEFT TO HIBERNIA

STREET, STRAIGHT TO R62 TO LANGHOVEN STREET AND RETURN RIGHT TO HIGH STREET AND TURN RIGHT AGAIN TO REGION STREET TO TAXI RANK AT OUDTSHOORN, JOIN R62 TO CALITZDORP TO RUITERS PADKAFEE IN ZOAR TO TAXI RANK IN KING STREET LADISMITH AND RETURN.

M4 GEORGE - GRAAFF - REINETT

\_\_\_\_\_

FROM THEMBALETHU TAXI RANK, RIGHT INTO SANDKRAAL ROAD, CROSS TO ALBERT STREET, RIGHT INTO YORK STREET, LEFT INTO LANGENHOVEN ROAD CROSS TO N9 - UNIONDALE, VIA WILLOWMORE, VIA ABERDEEN, GRAAFF-REINET AND RETURN.

M2 GEORGE - QUEENSTOWN

\_\_\_\_\_

FROM THEMBALETHU TAXI RANK, RIGHT INTO SANDKRAAL ROAD ACROSS TO ALBERT STREET, RIGHT INTO YORK STREET, LEFT INTO LANGENHOVEN ROAD ACROSS TO N9 - UNIONDALE, WILLOWMORE, ABERDEEN, GRAAFF-REINET, MIDDLEBURG, RIGHT AT N10 TO CRADOCK PROCEED TO R61 TO QUEENSTOWN AND RETURN.

M3 GEORGE - PORT ELIZABETH

-----

FROM THEMBALETHU, RIGHT INTO SANDKRAAL ROAD, RIGHT AT N2 VIA KNYSNA, VIA PLETTENBERG BAY, VIA HUMANDORPS, VIA JEFFREYS BAY, VIA UITENHAGE ROAD TO NBEKISH ROAD TO STRUANDALE ROAD TO DEK ROAD AND TO NJOLI AT PORT ELIZABETH AND RETURN. M5 GEORGE - WHITTLESEA

\_\_\_\_\_

FROM THEMBALETHU, RIGHT INTO SANDKRAAL ROAD, RIGHT AT N2 VIA KNYSNA, VIA PLETTENBERG BAY, VIA HUMANSDORP, VIA JEFFREYS BAY VIA PORT ELIZABETH VIA GRAHAMSTOWN VIA FORT BEAUFORT, VIA SEAMORE TO WHITTLESEA TAXI RANK AND RETURN.

OP.8324477. (2) NGIXI LUVUYO WILSON LW ID NO 6210125940089. (3) DISTRICT: CAPE TOWN. POSTAL ADDRESS: BOX 3680, GEORGE INDUSTRIA, GEORGE, 6530. (4) NEW APPLICATION. (5) 1 X 7 PASSENGERS. (6) THE CONVEYANCE OF TAXI PASSENGERS. (7) AUTHORITY: MINIBUS TAXI SERVICE

-----

188 GEORGE - OUDTSHOORN

-----

FROM CRADOCK STREET TAXI RANK, LEFT INTO CRADOCK STREET, RIGHT INTO MARKET STREET, RIGHT INTO YORK STREET, LEFT INTO LANGENHOVEN ROAD MOVE PASS OUTENIKWA PASS, LEFT TO OUDTSHOORN FROM LANGENHOVEN ROAD, RIGHT INTO HOOG STREET, RIGHT INTO VOORTREKKER ROAD, LEFT INTO ADDERLEY STREET TILL TAXI RANK AND RETURN.

189 GEORGE - MOSSEL BAY

-----

FROM TAXI RANK IN CRADOCK STREET, LEFT INTO CRADOCK STREET, RIGHT IN MARK STREET, LEFT INTO YORK STREET, RIGHT INTO N2, LEFT INTO LINKS ROAD, RIGHT INTO LOUIS FOURIE ROAD, LEFT INTO GEORGE ROAD, RIGHT INTO KERK STREET, LEFT INTO MARSH STREET, RIGHT INTO ZIETSMAN STEER TO TAXI RANK AND RETURN.

190 GEORGE - BEAUFORT WEST

\_\_\_\_\_

FROM CRADOCK TAXI RANK, LEFT INTO CRADOCK STREET, RIGHT INTO MARK STREET, RIGHT INTO YORK STREET, LEFT INTO LANGENHOVEN ROAD MOVE PASS OUTENIKWA PASS, LEFT TO OUDTSHOORN FROM LANGENHOVEN ROAD, RIGHT INTO BARON VAN RHEEDE STREET TO ROBOT STRAIGHT TO R62, RIGHT INTO N1 MOVE INTO DONKIN STREET TO TAXI RANK IN DONKIN STREET AND RETURN.

191 GEORGE - LADISMITH

\_\_\_\_\_

FROM CRADOCK STREET GEORGE, JOIN WILLINGTON STREET, TURN LEFT TO HIBERNIA STREET, STRAIGHT TO R62 TO LANGHOVEN STREET AND RETURN RIGHT TO HIGH STREET AND TURN RIGHT AGAIN TO REGION STREET TO TAXI RANK AT OUDTSHOORN, JOIN R62 TO CALITZDORP TO RUITERS PADKAFEE IN ZOAR TO TAXI RANK IN KING STREET LADISMITH AND RETURN.

OP.8324646. (2) SIKAHLA ANDILE A ID NO 6912275648087. (3) DISTRICT: CAPE TOWN. POSTAL ADDRESS: HOUSE 7424, INKWALI STREET, THAMBO SQUARE, THEMBALETHU, 6529. (4) NEW APPLICATION. (5) 1 X 15 PASSENGERS. (6) THE CONVEYANCE OF TAXI PASSENGERS. (7) AUTHORITY: MINIBUS TAXI SERVICE

-----

880 THEMBALETHU - GEORGE

-----

FROM POINTS WITHIN THE SUBURD OF THEMBALETHU ALONG SANDKRAAL ROAD, LEFT INTO NGAKANI STREET, RIGHT INTO SANDKRAAL ROAD, LEFT TO NEW EXTENSION WITHOUT STREET NAMES, LEFT INTO SANDKRAAL ROAD, INTO ALBERT STREET, RIGHT INTO CRADOCK STREET, RIGHT INTO TAXI RANK INTO CRADOCK STREET GEORGE AND RETURN ALONG THE SAME ROUTE SUBJECT TO CONDITION THAT NO PASSENGERS ARE PICK UP ALONG SANDKRAAL ROAD.

P5 THEMBALETHU - LADY FRERE

-----

FROM THEMBALETHU TAXI RANK, TO SANDKRAAL ENTER ALBERT STREET TURN LEFT IN YORKS STREET VIA UNIONDALE, VIA WILLOWMORE, VIA ABERDEEN, VIA GRAAFF-REINET, VIA MIDDLEBERG, VIA CRADOCK, VIA TARKASTAD, VIA QUEENTOWNS TO LADY FRERE TAXI RANK AND RETURN BACK VIA SAME ROUTE.

**188 GEORGE - OUDTSHOORN** 

\_\_\_\_\_

FROM CRADOCK STREET TAXI RANK, LEFT INTO CRADOCK STREET, RIGHT INTO MARKET STREET, RIGHT INTO YORK STREET, LEFT INTO LANGENHOVEN ROAD MOVE PASS OUTENIKWA PASS, LEFT TO OUDTSHOORN FROM LANGENHOVEN ROAD, RIGHT INTO HOOG STREET, RIGHT INTO VOORTREKKER ROAD, LEFT INTO ADDERLEY STREET TILL TAXI RANK DROP OFF ONLY AND RETURN.

189 GEORGE - MOSSELBAAI

-----

FROM TAXI RANK IN CRADOCK STREET, LEFT INTO CRADOCK STREET, RIGHT IN MARK STREET, LEFT INTO YORK STREET, RIGHT INTO N2, LEFT INTO LINKS ROAD, RIGHT INTO LOUIS FOURIE ROAD, LEFT INTO GEORGE ROAD, RIGHT INTO KERK STREET, LEFT INTO MARSH STREET, RIGHT INTO ZIETSMAN STEET TO TAXI RANK AND RETURN.

190 GEORGE - BEAUFORT WEST

\_\_\_\_\_

FROM CRADOCK TAXI RANK, LEFT INTO CRADOCK STREET, RIGHT INTO MARK STREET, RIGHT INTO YORK STREET, LEFT INTO LANGENHOVEN ROAD MOVE PASS OUTENIKWA PASS, LEFT TO OUDTSHOORN FROM LANGENHOVEN ROAD, RIGHT INTO BARON VAN RHEEDE STREET TO ROBOT STRAIGHT TO R62, RIGHT INTO N1 MOVE INTO DONKIN STREET TO TAXI RANK IN DONKIN STREET AND RETURN.

N7 GEORGE - WILDERNESS

\_\_\_\_\_

FROM TAXI RANK THEMBALETHU INTO SANDKRAAL ROAD, RIGHT INTO N2 VIA N2 TO HOLIDAY INN GARAGE WILDERNESS AND RETURN ALONG THE SAME ROUTE. N44 THEMBALETHU - OUBAAI GOLF CLUB

-----

FROM THEMBALETHU TAXI RANK ONTO SANDKRAAL ROAD TURN RIGHT ONTO N2 VIA PACALTSDORP VIA AIRPORT TURN LEFT TO HEROLDSBAY EXT 1 & 2, PROCEED TO OUBAAI GOLF CLUB, DROP OFF AND PICK UP AND RETURN VIA THE SAME ROUTE N45 THEMBALETHU - BLANCO

\_\_\_\_\_

FROM THEMBALETHU TAXI RANK TO SANDKRAAL ROAD, ENTER ALBERT STREET, TURN RIGHT TO YORK STREET TURN LEFT ONTO LANGENHOVEN ROAD VIA GEORGE HOSPITAL, TURN LEFT TO BLANCO AND PROCEED TO LINKS DROP OFF, RETURN VIA THE SAME ROUTE.

M2 GEORGE - QUEENSTOWN

-----

FROM THEMBALETHU TAXI RANK, RIGHT INTO SANDKRAAL ROAD CROSS TO ALBERT STREET, RIGHT INTO YORK STREET, LEFT INTO LANGENHOVEN ROAD CROSS TO N9 -

UNIONDALE, WILLOWMORE, ABERDEEN, GRAAFF-REINET, MIDDLEBURG, RIGHT AT N10 TO CRADOCK TO R61 TO QUEENSTOWN AND RETURN.

M3 GEORGE - PORT ELIZABETH

-----

FROM THEMBALETHU, RIGHT INTO SANDKRAAL ROAD, RIGHT AT N2 VIA KNYSNA, VIA PLETTENBERG BAY, VIA HUMANDORPS, VIA JEFFREYS BAY, VIA UITENHAGE ROAD TO NBEKISH ROAD TO STRUANDALE ROAD TO DEK ROAD AND TO NJOLI AT PORT ELIZABETH AND RETURN. M5 GEORGE - WHITTLESEA

\_\_\_\_\_

FROM THEMBALETHU, RIGHT INTO SANDKRAAL ROAD, RIGHT AT N2 VIA KNYSNA, VIA PLETTENBERG BAY, VIA HUMANSDORP, VIA JEFFREYS BAY VIA PORT ELIZABETH VIA GRAHAMSTOWN VIA FORT BEAUFORT, VIA SEAMORE TO WHITTLESEA TAXI RANK AND RETURN.

N61 GEORGE - UMTATA

-----

FROM THEMBALETHU TAXI RANK TO SANDKRAAL ROAD, ONTO N2, VIA KNYSNA, VIA PLETTENBERG BAY, VIA HUMANSDORP, VIA PORT ELIZABETH, VIA GRAHAMSTOWN, VIA KING WILLIAMS TOWN, VIA KOMGA, VIA BUTTERWORTH TO UMTATA TAXI RANK AND RETURN VIA THE SAME ROUTE.

N62 GEORGE - UMQANDULI

\_\_\_\_\_

FROM THEMBALETHU TAXI RANK, TO SANDKRAAL ROAD, ONTO N2 VIA KNYSNA, VIA PLETTENBERG BAY, VIA HUMANSDORP, VIA PORT ELIZABETH, VIA GRAHAMSTOWN, VIA KING WILLIAMS TOWN, VIA KOMGA, VIA BUTTERWORTH, VIA IDUTYWA TURN RIGHT TO UMQANDULI AND RETURN BACK VIA THE SAME ROUTE.

N63 GEORGE - EAST LONDON

\_\_\_\_\_

FROM THEMBALETHU TAXI RANK, TO SANDKRAAL ROAD, ONTO N2 VIA KNYSNA, VIA PLETTENBERG BAY, VIA HUMANSDORP, VIA PORT ELIZABETH, VIA PORT ALFRED PROCEED TO EAST LONDON ENTER BUFFALO STREET, TURN LEFT TO EMTHINI TAXI RANK IN EAST LONDON AND RETURN BACK VIA THE SAME ROUTE.

P3 THEMBALETHU - ELLIOTDALE

\_\_\_\_\_

FROM THEMBALETHU TAXI RANK TO SANDKRAAL ROAD, ONTO THE N2 VIA KNYSNA, VIA PLETTENBERG BAY, VIA HUMANSDORP, VIA PORT ELIZABETH, VIA GRAHAMSTOWN, VIA KING WILLIAM'S TOWN, VIA KOMGA, VIA BUTTERWORTH, VIA VIEGSVILLE, VIA UMQANDULI TO ELLIOTDALE TAXI RANK AND RETURN VIA SAME ROUTE. 752 THEMBALETHU - GEORGE

-----

FROM SANDKRAAL ROAD THEMBALETHU INTO SANKRAAL ROAD, LEFT INTO N2, LEFT AT CROSSING TO PICK 'N PAY THEN TO CHECKERS COURTNAY STREET FORWARD TILL FRIENDLY GROCER, RIGHT INTO WELLINGTON STREET TILL PALLOT DENNE OORD AND RETURN INTO COURTNAY STREET, RIGHT INTO YORK STREET, LEFT AT THE COURT THEN TO DROP OFF AT GAME RETURN TO YORK STREET, RIGHT INTO VICTORIA STREET, LEFT INTO CRADOCK STREET TO GEORGE TAXI RANK GEORGE AND RETURN ALONG THE SAME ROUTE.

P4 THEMBALETHU - EAST LONDON

\_\_\_\_\_

FROM THEMBALETHU TAXI RANK, TO SANDKRAAL ROAD, ONTO N2 VIA KNYSNA, VIA PLETTENBERG BAY, VIA HUMANSDORP, VIA PORT ALFRED PROCEED TO EAST LONDON ENTER BUFFALO STREET TURN LEFT TO EMTHINI TAXI RANK IN EAST LONDON AND RETURN BACK VIA THE SAME ROUTE.

P93 THEMBALETHU - GARDEN ROUTE MALL

-----

FROM THEMBALETHU TAXI RANK TO SANDKRAAL ROAD, TURN RIGHT INTO SANDKRAAL ROAD, TURN RIGHT ONTO THE N2, TURN LEFT TO KNYSNA ROAD TURN LEFT INTO GARDEN ROUTE MALL DROP OFF AND PICK UP ONLY.

S57 THEMBALETHU - LUSIKISIKI

\_\_\_\_\_

FROM THEMBALETHU TAXI RANK TO SANDKRAAL ROAD ONTO N2 VIA KNYSNA, VIA PLETTENBERG BAY VIA HUMANSDORP VIA PORT ELIZABETH VIA GRAHAMSTOWN VIA KING WILLIAMS TOWN VIA KOMGA VIA BUTTERWORTH VIA UMTATA VIA MISTY MOUTH VIA NTLAZA PORT ST JOHNS AND PROCEED TO LUSIKISIKI TAXI RANK OFF LOAD AND PICK UP AND RETURN VIA THE SAME ROUTE.

OP.8324647. (2) SIKAHLA ANDILE A ID NO 6912275648087. (3) DISTRICT: CAPE TOWN. POSTAL ADDRESS: HOUSE 7424, INKWALI STREET, THAMBO SQUARE, THEMBALETHU, 6529. (4) NEW APPLICATION. (5) 1 X 9 PASSENGERS. (6) THE CONVEYANCE OF TAXI PASSENGERS. (7) AUTHORITY: MINIBUS TAXI SERVICES

-----

880 THEMBALETHU - GEORGE

\_\_\_\_\_

FROM POINTS WITHIN THE SUBURD OF THEMBALETHU ALONG SANDKRAAL ROAD, LEFT INTO NGAKANI STREET, RIGHT INTO SANDKRAAL ROAD, LEFT TO NEW EXTENSION WITHOUT STREET NAMES, LEFT INTO SANDKRAAL ROAD, INTO ALBERT STREET, RIGHT INTO CRADOCK STREET, RIGHT INTO TAXI RANK INTO CRADOCK STREET GEORGE AND RETURN ALONG THE SAME ROUTE SUBJECT TO CONDITION THAT NO PASSENGERS ARE PICK UP ALONG SANDKRAAL ROAD.

P5 THEMBALETHU - LADY FRERE

\_\_\_\_\_

FROM THEMBALETHU TAXI RANK, TO SANDKRAAL ENTER ALBERT STREET TURN LEFT IN YORKS STREET VIA UNIONDALE, VIA WILLOWMORE, VIA ABERDEEN, VIA GRAAFF-REINET, VIA MIDDLEBERG, VIA CRADOCK, VIA TARKASTAD, VIA QUEENTOWNS TO LADY FRERE TAXI RANK AND RETURN BACK VIA SAME ROUTE.

OP.8324713. (2) MKHALAKAHLA LUNGA L ID NO 8010106771083. (3) DISTRICT: CAPE TOWN. POSTAL ADDRESS: PO BOX 806, DA0GAMASKOP, MOSSEL-BAY, 6501. (4) ADDITIONAL AUTHORITY, PERMIT NO. 1817669/1 FROM MKHALAKAHLA LUNGA L (15 X PASSENGERS, DISTRICT: CAPE TOWN). (5) 1 X 15 PASSENGERS. (6) THE CONVEYANCE OF TAXI PASSENGERS. (7) AUTHORITY:

Permit No. 1817669/1

**EXISTING AUTHORITY** 

-----

MINIBUS TAXI SERVICE

-----

858 MOSSEL BAY - MOSSEL BAY

-----

N2 MOSSEL BAY - UMTATA

-----

N1 MOSSEL BAY - STERKSPRUIT

-----

P79 MOSSEL BAY - LUSIKISIKI

-----

ADDITIONAL AUTHORITY

-----

V28 MOSSEL BAY - MITCHELL'S PLAIN

-----

FROM MOSSEL BAY LONG DISTANCE TAXI RANK VIA N2 VIA RIVERSDALE VIA SWELLENDAM, VIA HEIDELBERG VIA CALEDON VIA GRABOUW VIA SOMERSET WEST TO MITCHELL'S PLAIN AND RETURN BACK WITH THE SAME ROUTE.

MOSSEL BAY - PORT ELIZABETH

-----

FROM MOSSEL BAY TAXI RANK JOIN N2 VIA GEORGE SMALL TOWNS AND VILLAGE / FARMS VIA WILDERNESS VIA SEDGEFIELD VIA KNYSNA VIA PLETTENBERG BAY VIA TSITSIKAMA VIA HUMANSDORP TO PORT ELIZABETH AND RETURN.

MOSSEL BAY - PORT ELIZABETH (NORWICH RANK)

-----

FROM MOSSEL BAY TAXI RANK JOIN N2 VIA GEORGE SMALL TOWNS AND VILLAGE / FARMS VIA WILDERNESS VIA SEDGEFIELD VIA KNYSNA VIA PLETTENBERG BAY VIA

TSITSIKAMA VIA HUMANSDORP TO PORT ELIZABETH (NORWICH RANK) AND RETURN. MOSSEL BAY - JOHANNESBURG

-----

FROM MOSSEL BAY TAXI RANK MAYIXHALE STREET LEFT IN LOUIS FOURIE ROAD JOIN N2 VIA GEORGE VIA BLANCO PROCEED WITH N2 VIA OUDTSHOORN VIA DYSSELSDORP VIA DE RUST AND TURN RIGHT TO JOIN N1 TO BEAUFORT WEST VIA THREE SISTERS AND TURN LEFT JOIN N12 VIA VICTORIA WEST VIA BRITSTOWN VIA STRYDENBURG VIA HOPE TOWN VIA RITCHIE VIA KIMBERLEY PROCEED WITH N12 VIA WARRANT VIA CHRISTIANA VIA BLOEMHOF VIA WOLRANASTARD VIA KLERKSDORP VIA STILFONTEIN VIA POTCHEFSTROOM VIA FOCHVILLE VIA SOWETO TO JOHANNESBURG AND RETURN. MOSSEL BAY - JOHANNESBURG

\_\_\_\_\_

FROM MOSSEL BAY TAXI RANK MAYIXHALE STREET LEFT IN LOUIS FOURIE ROAD JOIN R328 TO FRIEMERSHEIM VIA OUDTSHOORN VIA DYSSELSDORP VIA DE RUST AND TURN RIGHT N1 TO BEAUFORT WEST VIA THREE SISTERS PROCEED WITH N1 TO RICHMOND VIA HANOVER VIA COLESBURG VIA BETHULIE VIA SPRINGFONTEIN VIA TROMPSBURG VIA JAGERSDORNTEIN TO BLOEMFONTEIN PROCEED WITH N1 TO WINDBURG VIA VENTERSDORP VIA KROONSTAD VIA EVATON EXIT N1 TO JOIN M1 VIA GERMISTON TO JOHANNESBURG AND RETURN.

MOSSEL BAY - ENGCOBO

FROM MOSSEL BAY TAX RANK MAYIXHALE STREET LEFT IN LOUIS FOURIE ROAD LEFT IN LINK ROAD ON N2 OFF-RAMP VIA GEORGE (MR347) JOIN TR101 TO BLANCO AND PROCEED WITH N9 VIA UNIONDALE VIA WILLOWMORE VIA ABERDEEN VIA GRAAF-REINETTE TURN RIGHT TO CRADOCK VIA TARKASTAD VIA QUEENSTOWN VIA COFIMVABA TO ENGCOBO AND RETURN ALONG THE SAME ROUTE.

OP.8324714. (2) MKHALAKAHLA LUNGA L ID NO 8010106771083. (3) DISTRICT: MOSSELBAAI. POSTAL ADDRESS: PO BOX 806, DA0GAMASKOP, MOSSEL-BAY, 6501. (4) ADDITIONAL AUTHORITY, PERMIT NO. 1813957/3 FROM MKHALAKAHLA LUNGA L (14 X PASSENGERS, DISTRICT: MOSSELBAAI). (5) 1 X 14 PASSENGERS. (6) THE CONVEYANCE OF TAXI PASSENGERS. (7) AUTHORITY:

Permit No. 1813957/3

**EXISTING AUTHORITY** 

-----

MINIBUS TAXI SERVICES

-----

858 MOSSEL BAY - MOSSEL BAY

-----

158 MOSSEL BAY - GEORGE

-----

J09 MOSSEL BAY - OUDTSHOORN

\_\_\_\_\_

ADDITIONAL AUTHORITY

-----

N2 MOSSEL BAY - UMTATA

-----

FROM MOSSEL BAY TAXI RANK MAYIXHALE STREET, KWANONQABA RANK, LEFT IN LOUIS FOURIE ROAD, LEFT INTO LINK ROAD ONTO N2 OFF-RAMP, VIA GEORGE AIRPORT (MR347), JOIN TR101 TO BLANCO AND PROCEED WITH N9, UNIONDALE, WILLOWMORE, ABERDEEN, GRAAFF-REINETTE, TURN RIGHT TO CRADOCK, TARKASTAD, QUEENSTOWN, COFIMVABA, ENGCOBO TO MADEIRA LONG DISTANCE RANK, UMTATA AND RETURN SUBJECT TO THE CONDITION THAT NO PASSENGERS ARE TO BE PICKED UP AFTER LEAVING MOSSEL BAY AND ON THE RETURN JOURNEY THAT NO PASSENGERS TO BE SET DOWN BEFORE REACHING MOSSEL BAY. N1 MOSSEL BAY - STERKSPRUIT

\_\_\_\_\_

FROM MOSSEL BAY TAXI RANK MAYIXHALE STREET, KWANONQABA RANK, LEFT IN LOUIS FOURIE ROAD, LEFT INTO LINK ROAD ONTO N2 OFF-RAMP, GEORGE AIRPORT (MR347), JOIN TR101 TO BLANCO AND PROCEED WITH N9, UNIONDALE, WILLOWMORE, ABERDEEN, GRAAFF-REINETTE, MIDDELBURG, TURN LEFT JOIN R61, TO STEYNBURG, PROCEED STRAIGHT AND TURN LEFT, BURGERSDORP, ALIWAL NORTH, TURN LEFT, LADY GREY, TURN LEFT TO STERKSPRUIT LONG DISTANCE RANK AND RETURN, SUBJECT TO THE CONDITION THAT NO

PASSENGERS ARE TO BE PICKED UP AFTER LEAVING MOSSEL BAY AND ON THE RETURN JOURNEY THAT NO PASSENGERS ARE TO BE SET DOWN BEFORE REACHING MOSSEL BAY.

MOSSEL BAY - ENGCOBO

-----

FROM MOSSEL BAY TAX RANK MAYIXHALE STREET LEFT IN LOUIS FOURIE ROAD LEFT IN LINK ROAD ON N2 OFF-RAMP VIA GEORGE (MR347) JOIN TR101 TO BLANCO AND PROCEED WITH N9 VIA UNIONDALE VIA WILLOWMORE VIA ABERDEEN VIA GRAAF-REINETTE TURN RIGHT TO CRADOCK VIA TARKASTAD VIA QUEENSTOWN VIA COFIMVABA TO ENGCOBO AND RETURN ALONG THE SAME ROUTE. P79 MOSSEL BAY - LUSIKISIKI

\_\_\_\_\_

FROM MOSSEL BAY TAXI RANK VIA N2, GEORGE, KNYSNA, PLETTENEBRG BAY, TSITSIKAMA, PORT ELIZABETH, UITENHAGE, COLCHESTER, CRADOCK, PORT ALFRED, GRAHAMSTOWN, PEDDIE, KING WILLIAMS TOWN, BISHO, KOMGA, BUTTERWORTH, IDUTYWA, UMTATA TO LUSIKISIKI AND RETURN.

V28 MOSSEL BAY - MITCHELL'S PLAIN

-----

FROM MOSSEL BAY LONG DISTANCE TAXI RANK VIA N2 VIA RIVERSDALE VIA SWELLENDAM, VIA HEIDELBERG VIA CALEDON VIA GRABOUW VIA SOMERSET WEST TO MITCHELL'S PLAIN AND RETURN BACK WITH THE SAME ROUTE. MOSSEL BAY - PORT ELIZABETH

\_\_\_\_\_

FROM MOSSEL BAY TAXI RANK JOIN N2 VIA GEORGE SMALL TOWNS AND VILLAGE / FARMS VIA WILDERNESS VIA SEDGEFIELD VIA KNYSNA VIA PLETTENBERG BAY VIA TSITSIKAMA VIA HUMANSDORP TO PORT ELIZABETH AND RETURN.
MOSSEL BAY - PORT ELIZABETH (NORWICH RANK)

\_\_\_\_\_

FROM MOSSEL BAY TAXI RANK JOIN N2 VIA GEORGE SMALL TOWNS AND VILLAGE / FARMS VIA WILDERNESS VIA SEDGEFIELD VIA KNYSNA VIA PLETTENBERG BAY VIA TSITSIKAMA VIA HUMANSDORP TO PORT ELIZABETH (NORWICH RANK) AND RETURN. MOSSEL BAY - JOHANNESBURG

-----

FROM MOSSEL BAY TAXI RANK MAYIXHALE STREET LEFT IN LOUIS FOURIE ROAD JOIN N2 VIA GEORGE VIA BLANCO PROCEED WITH N2 VIA OUDTSHOORN VIA DYSSELSDORP VIA DE RUST AND TURN RIGHT TO JOIN N1 TO BEAUFORT WEST VIA THREE SISTERS AND TURN LEFT JOIN N12 VIA VICTORIA WEST VIA BRITSTOWN VIA STRYDENBURG VIA HOPE TOWN VIA RITCHIE VIA KIMBERLEY PROCEED WITH N12 VIA WARRANT VIA CHRISTIANA VIA BLOEMHOF VIA WOLRANASTARD VIA KLERKSDORP VIA STILFONTEIN VIA POTCHEFSTROOM VIA FOCHVILLE VIA SOWETO TO JOHANNESBURG AND RETURN. MOSSEL BAY - JOHANNESBURG

-----

FROM MOSSEL BAY TAXI RANK MAYIXHALE STREET LEFT IN LOUIS FOURIE ROAD JOIN R328 TO FRIEMERSHEIM VIA OUDTSHOORN VIA DYSSELSDORP VIA DE RUST AND TURN RIGHT N1 TO BEAUFORT WEST VIA THREE SISTERS PROCEED WITH N1 TO RICHMOND VIA HANOVER VIA COLESBURG VIA BETHULIE VIA SPRINGFONTEIN VIA TROMPSBURG VIA JAGERSDORNTEIN TO BLOEMFONTEIN PROCEED WITH N1 TO WINDBURG VIA VENTERSDORP VIA KROONSTAD VIA EVATON EXIT N1 TO JOIN M1 VIA GERMISTON TO JOHANNESBURG AND RETURN.

OP.8324716. (2) BOY WILLIAM MATATA WM ID NO 4205255518087. (3) DISTRICT: KNYSNA. POSTAL ADDRESS: P O BOX 244, KWANOKUTHULA, PLETTENBERG BAY, 6600. (4) ADDITIONAL AUTHORITY, PERMIT NO. 1779728/4 FROM BOY WILLIAM MATATA WM (15 X PASSENGERS, DISTRICT: KNYSNA). (5) 1 X 15 PASSENGERS. (6) THE CONVEYANCE OF TAXI PASSENGERS. (7) AUTHORITY:

Permit No. 1779728/4

**EXISTING AUTHORITY** 

-----

MINIBUS TAXI SERVICE

-----

826 PLETTENBERG BAY - KNYSNA

\_\_\_\_\_

777 KWANONKUTHULA - PLETTENBERG BAY

-----

ADDITIONAL AUTHORITY

CHARTER SERVICES

-----

CHARTER SERVICE

\_\_\_\_\_

FROM PLACE OF BUSINESS SITUATED AT 7 ANGOLA STREET, KWANOKUTHULA, PLETTENBERG BAY TO POINTS WITHIN THE REPUBLIC OF SOUTH AFRICA AND RETURN.

OP.8324962. (2) MLAMBO ZAKHELE JOHANNES ZJ ID NO 5412045600089. (3) DISTRICT: GEORGE. POSTAL ADDRESS: P.O. BOX 3092, GEORGE INDUSTRIA, 6530. (4) ADDITIONAL AUTHORITY, PERMIT NO. 521656/5 FROM MLAMBO ZAKHELE JOHANNES ZJ (15 X PASSENGERS, DISTRICT: GEORGE). (5) 1 X 15 PASSENGERS. (6) THE CONVEYANCE OF TAXI PASSENGERS. (7) AUTHORITY:

Permit No. 521656/5

**EXISTING AUTHORITY** 

-----

MINIBUS TAXI SERVICE

-----

880 THEMBALETHU - GEORGE

\_\_\_\_\_

ADDIDITONAL AUTHORITY

-----

P5 THEMBALETHU - LADY FRERE

-----

FROM THEMBALETHU TAXI RANK, TO SANDKRAAL ENTER ALBERT STREET TURN LEFT IN YORKS STREET VIA UNIONDALE, VIA WILLOWMORE, VIA ABERDEEN, VIA GRAAFF-REINET, VIA MIDDLEBERG, VIA CRADOCK, VIA TARKASTAD, VIA QUEENTOWNS TO LADY FRERE TAXI RANK AND RETURN BACK VIA SAME ROUTE.

**I88 GEORGE - OUDTSHOORN** 

-----

FROM CRADOCK STREET TAXI RANK, LEFT INTO CRADOCK STREET, RIGHT INTO MARKET STREET, RIGHT INTO YORK STREET, LEFT INTO LANGENHOVEN ROAD MOVE PASS OUTENIKWA PASS, LEFT TO OUDTSHOORN FROM LANGENHOVEN ROAD, RIGHT INTO HOOG STREET, RIGHT INTO VOORTREKKER ROAD, LEFT INTO ADDERLEY STREET TILL TAXI RANK DROP OFF ONLY AND RETURN.

189 GEORGE - MOSSELBAAI

-----

FROM TAXI RANK IN CRADOCK STREET, LEFT INTO CRADOCK STREET, RIGHT IN MARK STREET, LEFT INTO YORK STREET, RIGHT INTO N2, LEFT INTO LINKS ROAD, RIGHT INTO LOUIS FOURIE ROAD, LEFT INTO GEORGE ROAD, RIGHT INTO KERK STREET, LEFT INTO MARSH STREET, RIGHT INTO ZIETSMAN STEET TO TAXI RANK AND RETURN.

190 GEORGE - BEAUFORT WEST

-----

FROM CRADOCK TAXI RANK, LEFT INTO CRADOCK STREET, RIGHT INTO MARK STREET, RIGHT INTO YORK STREET, LEFT INTO LANGENHOVEN ROAD MOVE PASS OUTENIKWA

PASS, LEFT TO OUDTSHOORN FROM LANGENHOVEN ROAD, RIGHT INTO BARON VAN RHEEDE STREET TO ROBOT STRAIGHT TO R62, RIGHT INTO N1 MOVE INTO DONKIN STREET TO TAXI RANK IN DONKIN STREET AND RETURN.

M2 GEORGE - QUEENSTOWN

-----

FROM THEMBALETHU TAXI RANK, RIGHT INTO SANDKRAAL ROAD CROSS TO ALBERT STREET, RIGHT INTO YORK STREET, LEFT INTO LANGENHOVEN ROAD CROSS TO N9 -

UNIONDALE, WILLOWMORE, ABERDEEN, GRAAFF-REINET, MIDDLEBURG, RIGHT AT N10 TO CRADOCK TO R61 TO QUEENSTOWN AND RETURN.

M3 GEORGE - PORT ELIZABETH

-----

FROM THEMBALETHU, RIGHT INTO SANDKRAAL ROAD, RIGHT AT N2 VIA KNYSNA, VIA

PLETTENBERG BAY, VIA HUMANDORPS, VIA JEFFREYS BAY, VIA UITENHAGE ROAD TO NBEKISH ROAD TO STRUANDALE ROAD TO DEK ROAD AND TO NJOLI AT PORT ELIZABETH AND RETURN. M4 GEORGE - GRAAFF-REINETT

\_\_\_\_\_

FROM THEMBALETHU TAXI RANK, RIGHT INTO SANDKRAAL ROAD, CROSS TO ALBERT STREET, RIGHT INTO YORK STREET, LEFT INTO LANGENHOVEN ROAD CROSS TO N9 - UNIONDALE, VIA WILLOWMORE, VIA ABERDEEN, GRAAFF-REINET AND RETURN.
M5 GEORGE - WHITTLESEA

\_\_\_\_\_

FROM THEMBALETHU, RIGHT INTO SANDKRAAL ROAD, RIGHT AT N2 VIA KNYSNA, VIA PLETTENBERG BAY, VIA HUMANSDORP, VIA JEFFREYS BAY VIA PORT ELIZABETH VIA GRAHAMSTOWN VIA FORT BEAUFORT, VIA SEAMORE TO WHITTLESEA TAXI RANK AND RETURN.

N61 GEORGE - UMTATA

-----

FROM THEMBALETHU TAXI RANK TO SANDKRAAL ROAD, ONTO N2, VIA KNYSNA, VIA PLETTENBERG BAY, VIA HUMANSDORP, VIA PORT ELIZABETH, VIA GRAHAMSTOWN, VIA KING WILLIAMS TOWN, VIA KOMGA, VIA BUTTERWORTH TO UMTATA TAXI RANK AND RETURN VIA THE SAME ROUTE.

N62 GEORGE - UMQANDULI

\_\_\_\_\_

FROM THEMBALETHU TAXI RANK, TO SANDKRAAL ROAD, ONTO N2 VIA KNYSNA, VIA PLETTENBERG BAY, VIA HUMANSDORP, VIA PORT ELIZABETH, VIA GRAHAMSTOWN, VIA KING WILLIAMS TOWN, VIA KOMGA, VIA BUTTERWORTH, VIA IDUTYWA TURN RIGHT TO UMQANDULI AND RETURN BACK VIA THE SAME ROUTE.

N63 GEORGE - EAST LONDON

\_\_\_\_\_

FROM THEMBALETHU TAXI RANK, TO SANDKRAAL ROAD, ONTO N2 VIA KNYSNA, VIA PLETTENBERG BAY, VIA HUMANSDORP, VIA PORT ELIZABETH, VIA PORT ALFRED PROCEED TO EAST LONDON ENTER BUFFALO STREET, TURN LEFT TO EMTHINI TAXI RANK IN EAST LONDON AND RETURN BACK VIA THE SAME ROUTE.

P3 THEMBALETHU - ELLIOTDALE

\_\_\_\_\_

FROM THEMBALETHU TAXI RANK TO SANDKRAAL ROAD, ONTO THE N2 VIA KNYSNA, VIA PLETTENBERG BAY, VIA HUMANSDORP, VIA PORT ELIZABETH, VIA GRAHAMSTOWN, VIA KING WILLIAM'S TOWN, VIA KOMGA, VIA BUTTERWORTH, VIA VIEGSVILLE, VIA UMQANDULI TO ELLIOTDALE TAXI RANK AND RETURN VIA SAME ROUTE. P4 THEMBALETHU - EAST LONDON

FROM THEMBALETHU TAXI RANK, TO SANDKRAAL ROAD, ONTO N2 VIA KNYSNA, VIA PLETTENBERG BAY, VIA HUMANSDORP, VIA PORT ALFRED PROCEED TO EAST LONDON ENTER BUFFALO STREET TURN LEFT TO EMTHINI TAXI RANK IN EAST LONDON AND RETURN BACK VIA THE SAME ROUTE.

S57 THEMBALETHU - LUSIKISIKI

\_\_\_\_\_

FROM THEMBALETHU TAXI RANK TO SANDKRAAL ROAD ONTO N2 VIA KNYSNA, VIA PLETTENBERG BAY VIA HUMANSDORP VIA PORT ELIZABETH VIA GRAHAMSTOWN VIA KING WILLIAMS TOWN VIA KOMGA VIA BUTTERWORTH VIA UMTATA VIA MISTY MOUTH VIA NTLAZA PORT ST JOHNS AND PROCEED TO LUSIKISIKI TAXI RANK OFF LOAD AND PICK UP AND RETURN VIA THE SAME ROUTE.

N64 GEORGE - WORCESTER

-----

FROM THEMBALETHU TAXI RANK TO SANDKRAAL ROAD ENTER N2 VIA MOSSELBAY VIA SWELLENDAM VIA ASHTON VIA ROBERTSON PROCEED TO WORCESTER ALONG HIGH STREET, TURN RIGHT AT BARING STREET AND PROCEED TILL TULBAGH STREET, TURN RIGHT TO TAXI RANK IN TULBAGH STREET AND RETURN ALONG THE SAME ROUTE.

O66 GEORGE - CAPE TOWN / BELLVILLE

\_\_\_\_\_

FROM THEMBALETHU TAXI RANK TURN RIGHT ONTO SANDKRAAL ROAD, TURN LEFT ON N2, TURN LEFT, VIA MOSSELBAY, VIA RIVERSDALE, VIA SWELLENDAM, VIA

RIVIERSONDEREND, VIA GRABOUW, N2 ALONG ANDRIES PRETORIUS TO SOMERSET WEST RANK, DROP OFF ONLY, PROCEED ALONG N2, TURN INTO R300, TURN LEFT INTO STRAND (VOORTREKKER ROAD) AND PROCEED TO RANK TO BELLVILLE, DROP OFF AND PICK UP AND RETURN VIA THE SAME ROUTE.

W63 GEORGE - KNYSNA

-----

FROM CRADOCK TAXI RANK LEFT INTO CRADOCK STREET RIGHT INTO COURTENAY STREET LEFT INTO N2 VIA WILDERNESS VIA SEDGEFIELD TO KNYSNA TAXI RANK IN NELSON STREET AND RETURN.

OP.8324966. (2) NGONO SITHEMBELE S ID NO 8512166126082. (3) DISTRICT: CAPE TOWN. POSTAL ADDRESS: 02 SIBAWU STREET, ZONE 5 KWANONQABA, MOSSEL BAY, 6500. (4) ADDITIONAL AUTHORITY, PERMIT NO. 1831065/1 FROM NGONO SITHEMBELE S (15 X PASSENGERS, DISTRICT: CAPE TOWN). (5) 1 X 15 PASSENGERS. (6) THE CONVEYANCE OF TAXI PASSENGERS. (7) AUTHORITY:

Permit No. 1831065/1

**EXISTING AUTHORITY** 

MINIBUS TAXI SERVICES

-----

858 MOSSEL BAY - MOSSEL BAY

\_\_\_\_\_

O75 MOSSEL BAY - LUSIKISIKI

-----

ADDITIONAL AUTHORITY

-----

T62 MOSSEL BAY - KHAYELITSHA SITE C LONG DISTANCE

\_\_\_\_\_

FROM MOSSEL BAY TAXI RANK VIA N2 VIA RIVERSDALE VIA SWELLENDAM VIA HEIDELBERG VIA RIVIERSONDEREND VIA CALEDON VIA GRABOUW VIA SOMERSET WEST TO KHAYELITSHA LONG DISTANCE TAXI RANK (KUWAIT) AND RETURN ON CONDITION THAT NO PASSENGERS SHOULD BE LOADED/OFF LOADED AFTER THE VEHICLE HAS LEFT MOSSEL BAY UNTIL THE VEHICLE HAS REACHED ITS FINAL DESTINATION.

U52 MOSSEL BAY - LUSIKISIKI

-----

FROM MOSSEL BAY LONG DISTANCE RANK VIA BLANCO, UNIONDALE, ABERDEEN, GRAAFF-REINET, CRADOCK, QUEENSTOWN, COMFIMVABA, ENGOBO, UMTATA TO LUSIKISIKI AND RETURN.

J9 MOSSEL BAY - OUDTSHOORN

-----

FROM MOSSEL BAY TAXI RANK TURN RIGHT INTO MARSH STREET TURN RIGHT LOUIS FOURIE ROAD CROSS ROBINSON PASS TURN RIGHT INTO VOORTREKKER STREET LEFT INTO ADDERLEY STREET LEFT INTO BOND STREET PROCEED UNTIL UNION SQUARE TAXI RANK OUDTSHOORN AND RETURN ALONG THE SAME ROUTE.

N10 MOSSEL BAY - PLETTENBERG BAY

-----

FROM TAXI RANK AT ERNEST ROBERTSON STREET RIGHT INTO MONTAGU STREET RIGHT INTO KERK STREET LEFT INTO GEORGE ROAD RIGHT INTO FOURIE ROAD LEFT INTO LINK ROAD RIGHT ONTO N2 PROCEED TO PLETTENBERG BAY RIGHT INTO MARINE DRIVE LEFT INTO SEAWICH STREET RIGHT AND PROCEED TO TAXI RANK AT PLETTENBERG BAY SUBJECT TO THE CONDITION THAT NO PASSENGERS MAY BE PICKED UP AFTER DEPARTING FROM MOSSEL BAY AND ON THE RETURN JOURNEY THAT NO PASSENGERS MAY BE DROPPED OFF AFTER DEPARTING MOSSEL BAY.

OP.8325134. (2) TOBILOBI DINA RWANGURWANGU ID NO 4812040300083. (3) DISTRICT: GEORGE. POSTAL ADDRESS: PO BOX 3680, GEORGE INDUSTRIA, GEORGE, 6530. (4) ADDITIONAL AUTHORITY, PERMIT NO. 1782842/4 FROM TOBILOBI DINA RWANGURWANGU (14 X PASSENGERS, DISTRICT: GEORGE). (5) 1 X 14 PASSENGERS. (6) THE CONVEYANCE OF TAXI PASSENGERS. (7) AUTHORITY:

Permit No. 1782842/4

**EXISTING AUTHORITY** MINIBUS TAXI SERVICE 880 THEMBALETHU - GEORGE 752 THEMBALETHU - GEORGE N44 THEMBALETHU - OUBAAI GOLF CLUB N45 THEMBALETHU - BLANCO N7 GEORGE - WILDERNESS -----S40 THEMBALETHU - KINGSWOOD -----S41 THEMBALETHU - HAROLD'S BAY P93 THEMBALETHU - GARDEN ROUTE MALL \_\_\_\_\_ M2 GEORGE - QUEENSTOWN M4 THEMBALETHU - GRAAFF-REINET M5 GEORGE - WHITTLESEA

M3 GEORGE - PORT ELIZABETH

N61 GEORGE - UMTATA

\_\_\_\_\_

N62 GEORGE - UMQANDULI

P3 THEMBALETHU ELLIOTDALE

-----

P4 THEMBALETHU - EAST LONDON

-----

P5 THEMBALETHU - LADY FRERE

-----

S57 THEMBALETHU - LUSIKISIKI

-----

ADDITIONAL AUTHORITY

-----

188 GEORGE - OUDTSHOORN

-----

FROM CRADOCK STREET TAXI RANK, LEFT INTO CRADOCK STREET, RIGHT INTO MARKET STREET, RIGHT INTO YORK STREET, LEFT INTO LANGENHOVEN ROAD MOVE PASS OUTENIKWA PASS, LEFT TO OUDTSHOORN FROM LANGENHOVEN ROAD, RIGHT INTO HOOG STREET, RIGHT INTO VOORTREKKER ROAD, LEFT INTO ADDERLEY STREET TILL TAXI RANK AND RETURN.

189 GEORGE - MOSSEL BAY

-----

FROM TAXI RANK IN CRADOCK STREET, LEFT INTO CRADOCK STREET, RIGHT IN MARK STREET, LEFT INTO YORK STREET, RIGHT INTO N2, LEFT INTO LINKS ROAD, RIGHT INTO LOUIS FOURIE ROAD, LEFT INTO GEORGE ROAD, RIGHT INTO KERK STREET, LEFT INTO MARSH STREET, RIGHT INTO ZIETSMAN STEER TO TAXI RANK AND RETURN. 190 GEORGE - BEAUFORT WEST

-----

FROM CRADOCK TAXI RANK, LEFT INTO CRADOCK STREET, RIGHT INTO MARK STREET,

RIGHT INTO YORK STREET, LEFT INTO LANGENHOVEN ROAD MOVE PASS OUTENIKWA PASS, LEFT TO OUDTSHOORN FROM LANGENHOVEN ROAD, RIGHT INTO BARON VAN RHEEDE STREET TO ROBOT STRAIGHT TO R62, RIGHT INTO N1 MOVE INTO DONKIN STREET TO TAXI RANK IN DONKIN STREET AND RETURN.

N64 GEORGE - WORCESTER

FROM THEMBALETHU TAXI RANK TO SANDKRAAL ROAD ENTER N2 VIA MOSSELBAY VIA SWELLENDAM VIA ASHTON VIA ROBERTSON PROCEED TO WORCESTER ALONG HIGH STREET, TURN RIGHT AT BARING STREET AND PROCEED TILL TULBAGH STREET, TURN RIGHT TO TAXI RANK IN TULBAGH STREET AND RETURN ALONG THE SAME ROUTE.

O66 GEORGE - CAPE TOWN / BELLVILLE

FROM THEMBALETHU TAXI RANK TURN RIGHT ONTO SANDKRAAL ROAD, TURN LEFT ON N2, TURN LEFT, VIA MOSSELBAY, VIA RIVERSDALE, VIA SWELLENDAM, VIA

RIVIERSONDEREND, VIA GRABOUW, N2 ALONG ANDRIES PRETORIUS TO SOMERSET WEST RANK, DROP OFF ONLY, PROCEED ALONG N2, TURN INTO R300, TURN LEFT INTO STRAND (VOORTREKKER ROAD) AND PROCEED TO RANK TO BELLVILLE, DROP OFF AND PICK UP AND RETURN VIA THE SAME ROUTE.

W63 GEORGE - KNYSNA

FROM CRADOCK TAXI RANK LEFT INTO CRADOCK STREET RIGHT INTO COURTENAY STREET LEFT INTO N2 VIA WILDERNESS VIA SEDGEFIELD TO KNYSNA TAXI RANK IN NELSON STREET AND RETURN.

OP.8325136. (2) SINDISWA TOTI S ID NO 6906151207083. (3) DISTRICT: MOSSELBAAI. POSTAL ADDRESS: 23 MAWAWA STREET, KWANONQABA, MOSSEL BAY, 6500. (4) ADDITIONAL AUTHORITY, PERMIT NO. 1502993/18 FROM SINDISWA TOTI S (15 X PASSENGERS, DISTRICT: MOSSELBAAI). (5) 1 X 15 PASSENGERS. (6) THE CONVEYANCE OF TAXI PASSENGERS. (7) AUTHORITY:

Permit No. 1502993/18

**EXISTING AUTHORITY** 

MINIBUS TAXI SERVICE

858 MOSSEL BAY - MOSSEL BAY

N1 MOSSEL BAY - STERKSPRUIT

N3 MOSSEL BAY - VAALBANK

CHARTER SERVICES

ADDITIONAL AUTHORITY

J9 MOSSEL BAY - OUDTSHOORN

FROM MOSSEL BAY TAXI RANK TURN RIGHT INTO MARSH STREET TURN RIGHT LOUIS FOURIE ROAD CROSS ROBINSON PASS TURN RIGHT INTO VOORTREKKER STREET LEFT INTO ADDERLEY STREET LEFT INTO BOND STREET PROCEED UNTIL UNION SQUARE TAXI RANK OUDTSHOORN AND RETURN ALONG THE SAME ROUTE.

V28 MOSSEL BAY - MITCHELL'S PLAIN

FROM MOSSEL BAY LONG DISTANCE TAXI RANK VIA N2 VIA RIVERSDALE VIA SWELLENDAM, VIA HEIDELBERG VIA CALEDON VIA GRABOUW VIA SOMERSET WEST TO MITCHELL'S PLAIN AND RETURN BACK WITH THE SAME ROUTE.

N2 MOSSEL BAY - UMTATA

FROM MOSSEL BAY TAXI RANK MAYIXHALE STREET, KWANONQABA RANK, LEFT IN LOUIS FOURIE ROAD, LEFT INTO LINK ROAD ONTO N2 OFF-RAMP, VIA GEORGE AIRPORT (MR347), JOIN TR101 TO BLANCO AND PROCEED WITH N9, UNIONDALE, WILLOWMORE, ABERDEEN, GRAAFF-REINETTE, TURN RIGHT TO CRADOCK, TARKASTAD, QUEENSTOWN, COFIMVABA, ENGCOBO TO MADEIRA LONG DISTANCE RANK, UMTATA AND RETURN SUBJECT TO THE CONDITION THAT NO PASSENGERS ARE TO BE PICKED UP AFTER LEAVING MOSSEL BAY AND ON THE RETURN JOURNEY THAT NO PASSENGERS TO BE SET DOWN BEFORE REACHING MOSSEL BAY. P79 MOSSEL BAY - LUSIKISIKI

\_\_\_\_\_

FROM MOSSEL BAY TAXI RANK VIA N2, GEORGE, KNYSNA, PLETTENEBRG BAY, TSITSIKAMA, PORT ELIZABETH, UITENHAGE, COLCHESTER, CRADOCK, PORT ALFRED, GRAHAMSTOWN, PEDDIE, KING WILLIAMS TOWN, BISHO, KOMGA, BUTTERWORTH, IDUTYWA, UMTATA TO LUSIKISIKI AND RETURN.

MOSSEL BAY - PORT ELIZABETH

\_\_\_\_\_

FROM MOSSEL BAY TAXI RANK JOIN N2 VIA GEORGE SMALL TOWNS AND VILLAGE / FARMS VIA WILDERNESS VIA SEDGEFIELD VIA KNYSNA VIA PLETTENBERG BAY VIA TSITSIKAMA VIA HUMANSDORP TO PORT ELIZABETH AND RETURN. MOSSEL BAY - PORT ELIZABETH (NORWICH RANK)

WOSSEL DAT - FORT ELIZABETTI (NORW

FROM MOSSEL BAY TAXI RANK JOIN N2 VIA GEORGE SMALL TOWNS AND VILLAGE / FARMS VIA WILDERNESS VIA SEDGEFIELD VIA KNYSNA VIA PLETTENBERG BAY VIA TSITSIKAMA VIA HUMANSDORP TO PORT ELIZABETH (NORWICH RANK) AND RETURN. MOSSEL BAY - JOHANNESBURG

-----

FROM MOSSEL BAY TAXI RANK MAYIXHALE STREET LEFT IN LOUIS FOURIE ROAD JOIN R328 TO FRIEMERSHEIM VIA OUDTSHOORN VIA DYSSELSDORP VIA DE RUST AND TURN RIGHT N1 TO BEAUFORT WEST VIA THREE SISTERS PROCEED WITH N1 TO RICHMOND VIA HANOVER VIA COLESBURG VIA BETHULIE VIA SPRINGFONTEIN VIA TROMPSBURG VIA JAGERSDORNTEIN TO BLOEMFONTEIN PROCEED WITH N1 TO WINDBURG VIA VENTERSDORP VIA KROONSTAD VIA EVATON EXIT N1 TO JOIN M1 VIA GERMISTON TO JOHANNESBURG AND RETURN.

MOSSEL BAY - JOHANNESBURG

\_\_\_\_\_

FROM MOSSEL BAY TAXI RANK MAYIXHALE STREET LEFT IN LOUIS FOURIE ROAD JOIN N2 VIA GEORGE VIA BLANCO PROCEED WITH N2 VIA OUDTSHOORN VIA DYSSELSDORP VIA DE RUST AND TURN RIGHT TO JOIN N1 TO BEAUFORT WEST VIA THREE SISTERS AND TURN LEFT JOIN N12 VIA VICTORIA WEST VIA BRITSTOWN VIA STRYDENBURG VIA HOPE TOWN VIA RITCHIE VIA KIMBERLEY PROCEED WITH N12 VIA WARRANT VIA CHRISTIANA VIA BLOEMHOF VIA WOLRANASTARD VIA KLERKSDORP VIA STILFONTEIN VIA POTCHEFSTROOM VIA FOCHVILLE VIA SOWETO TO JOHANNESBURG AND RETURN. MOSSEL BAY - ENGCOBO

-----

FROM MOSSEL BAY TAX RANK MAYIXHALE STREET LEFT IN LOUIS FOURIE ROAD LEFT IN LINK ROAD ON N2 OFF-RAMP VIA GEORGE (MR347) JOIN TR101 TO BLANCO AND PROCEED WITH N9 VIA UNIONDALE VIA WILLOWMORE VIA ABERDEEN VIA GRAAF-REINETTE TURN RIGHT TO CRADOCK VIA TARKASTAD VIA QUEENSTOWN VIA COFIMVABA TO ENGCOBO AND RETURN ALONG THE SAME ROUTE.

OP.8325139. (2) MEYER TREVOR WILLIAM TW ID NO 6610205098080. (3) DISTRICT: CAPE TOWN. POSTAL ADDRESS: POSBUS 392, GREENHAVEN, GROOT BRAKRIVIER, 6525. (4) NEW APPLICATION. (5) 1 X 10 PASSENGERS. (6) THE CONVEYANCE OF TAXI PASSENGERS. (7) AUTHORITY: MINIBUS TAXI SERVICES

....

W64 GREAT BRAK RIVER - GEORGE

FROM GREENHAVEN BUS STATION IN AMY SEARLE ROAD, GREAT BRAK RIVER LEFT IN LONG STREET IN CHARLES STREET, LEFT IN STATION ROAD, OVER R102 IN GLENTANA, IN R102, IN YORK STREET, LEFT DOWN TILL RIGHT IN CATHEDRAL STREET, INTO BUS TERMINUS ST MARKS SQUARE OFF LOAD AND BACK LOAD OF PASSENGERS OVER THE SAME ROUTE.

T97 GREAT BRAKRIVER - LITTLE BRAKRIVER - HARTENBOS - MOSSEL BAY

\_\_\_\_\_

FROM GREENHAVEN BUSSTOP IN AMY SEARLE ROAD, GREAT BRAKRIVER, RIGHT INTO

LONG STREET, RIGHT IN R102, LEFT IN CHARLES KEEN STREET, LEFT IN ROBERTSON STREET INTO TERGNIET RESIDENTIAL AREA AND BACK IN ROBERTSON STREET, VIA IMPALA ROAD, LEFT IN R102, RIGHT TOWARDS LITTLE BRAKRIVER VIA R102, LEFT IN LOUIS FOURIE ROAD, LEFT IN MARSH STREET, RIGHT IN CHURCH STREET, LEFT IN MONTAGU STREET, LEFT IN POWRIE STREET TO PARKING AREA AT REAR OF TAXI RANK IN ERNEST ROBINSON STREET, MOSSEL BAY TO DROP-OFF AND LOAD PASSENGERS AND BACK ON THE SAME ROUTE. CHARTER SERVICE

-----

FROM PLACE OF BUSINESS SITUATED AT 7 ST JOHN'S CIRCLE, GREAT BRAKRIVER TO POINTS WITHIN THE WESTERN CAPE AND EASTERN CAPE PROVINCE AND RETURN.

OP.8325140. (2) SOUWESIA COACH TRANSPORT CC ID NO 200304916323. (3) DISTRICT: CAPE TOWN. POSTAL ADDRESS: P O BOX 392, GREENHAVEN, GROOT BRAKRIVIER, 6525. (4) NEW APPLICATION. (5) 1 X 15 PASSENGERS. (6) THE CONVEYANCE OF TAXI PASSENGERS. (7) AUTHORITY: MINIBUS TAXI SERVICES

-----

W64 GREAT BRAK RIVER - GEORGE

\_\_\_\_\_

FROM GREENHAVEN BUS STATION IN AMY SEARLE ROAD, GREAT BRAK RIVER LEFT IN LONG STREET IN CHARLES STREET, LEFT IN STATION ROAD, OVER R102 IN GLENTANA, IN R102, IN YORK STREET, LEFT DOWN TILL RIGHT IN CATHEDRAL STREET, INTO BUS TERMINUS ST MARKS SQUARE OFF LOAD AND BACK LOAD OF PASSENGERS OVER THE SAME ROUTE.

T97 GREAT BRAKRIVER - LITTLE BRAKRIVER - HARTENBOS - MOSSEL BAY

FROM GREENHAVEN BUSSTOP IN AMY SEARLE ROAD, GREAT BRAKRIVER, RIGHT INTO LONG STREET, RIGHT IN R102, LEFT IN CHARLES KEEN STREET, LEFT IN ROBERTSON STREET INTO TERGNIET RESIDENTIAL AREA AND BACK IN ROBERTSON STREET, VIA IMPALA ROAD, LEFT IN R102, RIGHT TOWARDS LITTLE BRAKRIVER VIA R102, LEFT IN LOUIS FOURIE ROAD, LEFT IN MARSH STREET, RIGHT IN CHURCH STREET, LEFT IN MONTAGU STREET, LEFT IN POWRIE STREET TO PARKING AREA AT REAR OF TAXI RANK IN ERNEST ROBINSON STREET, MOSSEL BAY TO DROP-OFF AND LOAD PASSENGERS AND BACK ON THE SAME ROUTE.

\_\_\_\_\_

CHARTER SERVICE

FROM PLACE OF BUSINESS SITUATED AT 7 ST JOHN'S CIRCLE, GREAT BRAKRIVER TO POINTS WITHIN THE WESTERN CAPE AND EASTERN CAPE PROVINCE AND RETURN.

OP.8325223. (2) BRIESIES KELVIN K ID NO 6107095128085. (3) DISTRICT: MOSSELBAAI. POSTAL ADDRESS: POSBUS 2037, MOSSELBAAI, 6500. (4) ADDITIONAL AUTHORITY, PERMIT NO. 1783968/9 FROM BRIESIES KELVIN K (15 X PASSENGERS, DISTRICT: MOSSELBAAI). (5) 1 X 15 PASSENGERS. (6) THE CONVEYANCE OF TAXI PASSENGERS. (7) AUTHORITY:

Permit No. 1783968/9

**EXISTING AUTHORITY** 

-----

MINIBUS TAXI SERVICE

-----

858 MOSSEL BAY - MOSSEL BAY

SCHOLAR SERVICE

-----

ADDITIONAL AUTHORITY

-----

V16 MOSSEL BAY - MITCHELL'S PLAIN LONG DISTANCE TAXI RANK

-----

FROM MIKEVA LOUIS FOURIE AVENUE, D'ALMEIDA MOSSEL BAY 6506, RIGHT INTO
BILL JEFFREY AVENUE, RIGHT INTO MOSSEL STREET, LEFT INTO LOUIS FOURIE
CONTINUE UNTIL N2 RIGHT INTO STASIE STREET ALBERTINIA SHELL GARAGE LEFT
INTO STASIE STREET, RIGHT ONTO N2, RIVERSDALE RIGHT INTO HIGHWAY TO POST
OFFICE AND BACK TO N2 RIGHT INTO EKSTEEN STREET TO BP GARAGE TO HEIDELBERG RIGHT INTO EKSTEEN
RIGHT INTO N2 LEFT INTO VLEIDAM STATION TO SLANG RIVERAND LEFT TO N2 TO HIGH WAY BACK TO THE
POLICE STATION, RIGHT ONTO N2, RIGHT TO SWELLLENDAM REBEL HOTEL TO SWELLENDAM HIGH WAY AND

BACK TO N2 LEFT ONTO HIGH WAY CALEDON POST OFFICE AND BACK ONTO N2 LEFT TO BOTRIVIER HIGH WAY PROCEED TO MITCHELLS PLAIN TAXI RANK, 7789 AND BACK ON THE SAME ROUTE.

OP.8325243. (2) CHARLES DAVID NUNN ID NO 5409145094080. (3) DISTRICT: CAPE TOWN. POSTAL ADDRESS: PO BOX 1802, OUDTSHOORN, OUDTSHOORN, 6625. (4) NEW APPLICATION. (5) 1 X 7 PASSENGERS. (6) THE CONVEYANCE OF OTHER. (7) AUTHORITY: TOURIST

FROM PLACE OF BUSINESS SITUATED AT 16A ORANJE STREET, OUDTSHOORN TO POINTS WITHIN THE WESTERN CAPE AND EASTERN CAPE PROVINCE AND RETURN.

OP.8325322. (2) SIKWEYIYA MICHAEL M ID NO 5902265839086. (3) DISTRICT: CAPE TOWN. POSTAL ADDRESS: P.O. BOX 806, MOSSEL BAY, 6502. (4) NEW APPLICATION. (5) 1 X 13 PASSENGERS. (6) THE CONVEYANCE OF TAXI PASSENGERS. (7) AUTHORITY:

MINIBUS TAXI SERVICES

-----

858 MOSSEL BAY - MOSSEL BAY

\_\_\_\_\_

FROM THE TAXI RANK IN MOSSEL BAY TO POINTS WITHIN THE MUNICIPAL AREA OF MOSSEL BAY AND RETURN.

751 MOSSEL BAY - CIVIC PARK MOSSEL BAY

\_\_\_\_\_

FROM TAXI RANK AT ERNEST ROBERTSON STREET MOSSEL BAY RIGHT INTO MAFIELD STREET LEFT INTO MARSH STREET INTO LOUIS FOURIE ROAD RIGHT INTO MOSSEL STREET LEFT INTO BILL JEFFREY DRIVE RIGHT INTO GUNTER STREET RIGHT INTO ROMAN STREET RIGHT INTO SALERY AVENUE LEFT INTO SADIEN STREET LEFT INTO COB STREET INTO BARRACUDA STREET RIGHT INTO GUNTER STREET RIGHT INTO MARLIN STREET RIGHT INTO SAMPSON STREET LEFT INTO DUTHIE STREET RIGHT INTO BILL JEFFREY DRIVE LEFT INTO CROTZ DRIVE RIGHT INTO CIVIC PARK MOSSEL BAY AND RETURN ALONG THE SAME ROUTE.

OP.8325394. (2) SOLO NOMALANGA CONSTANCE NOKUKHANYA NCN ID NO 6806270729084. (3) DISTRICT: GEORGE. POSTAL ADDRESS: P O BOX 3680, GEORGE INDUSTRIA, GEORGE, 6530. (4) ADDITIONAL AUTHORITY, PERMIT NO. 1800373/1 FROM SOLO NOMALANGA CONSTANCE NOKUKHANYA NCN (13 X PASSENGERS, DISTRICT: GEORGE). (5) 1 X 13 PASSENGERS. (6) THE CONVEYANCE OF TAXI PASSENGERS. (7) AUTHORITY: Permit No. 1800373/1

**EXISTING AUTHORITY** 

-----

MINIBUS TAXI SERVICE

-----

880 THEMBALETHU - GEORGE

-----

ADDIDITONAL AUTHORITY

-----

P5 THEMBALETHU - LADY FRERE

\_\_\_\_\_

FROM THEMBALETHU TAXI RANK, TO SANDKRAAL ENTER ALBERT STREET TURN LEFT IN YORKS STREET VIA UNIONDALE, VIA WILLOWMORE, VIA ABERDEEN, VIA GRAAFF-REINET, VIA MIDDLEBERG, VIA CRADOCK, VIA TARKASTAD, VIA QUEENTOWNS TO LADY FRERE TAXI RANK AND RETURN BACK VIA SAME ROUTE.

188 GEORGE - OUDTSHOORN

-----

FROM CRADOCK STREET TAXI RANK, LEFT INTO CRADOCK STREET, RIGHT INTO MARKET STREET, RIGHT INTO YORK STREET, LEFT INTO LANGENHOVEN ROAD MOVE PASS OUTENIKWA PASS, LEFT TO OUDTSHOORN FROM LANGENHOVEN ROAD, RIGHT INTO HOOG STREET, RIGHT INTO VOORTREKKER ROAD, LEFT INTO ADDERLEY STREET TILL TAXI RANK DROP OFF ONLY AND RETURN.

189 GEORGE - MOSSELBAAI

-----

FROM TAXI RANK IN CRADOCK STREET, LEFT INTO CRADOCK STREET, RIGHT IN MARK

STREET, LEFT INTO YORK STREET, RIGHT INTO N2, LEFT INTO LINKS ROAD, RIGHT INTO LOUIS FOURIE ROAD, LEFT INTO GEORGE ROAD, RIGHT INTO KERK STREET, LEFT INTO MARSH STREET, RIGHT INTO ZIETSMAN STEET TO TAXI RANK AND RETURN.

190 GEORGE - BEAUFORT WEST

\_\_\_\_\_

FROM CRADOCK TAXI RANK, LEFT INTO CRADOCK STREET, RIGHT INTO MARK STREET, RIGHT INTO YORK STREET, LEFT INTO LANGENHOVEN ROAD MOVE PASS OUTENIKWA PASS, LEFT TO OUDTSHOORN FROM LANGENHOVEN ROAD, RIGHT INTO BARON VAN RHEEDE STREET TO ROBOT STRAIGHT TO R62, RIGHT INTO N1 MOVE INTO DONKIN STREET TO TAXI RANK IN DONKIN STREET AND RETURN.

M2 GEORGE - QUEENSTOWN

-----

FROM THEMBALETHU TAXI RANK, RIGHT INTO SANDKRAAL ROAD CROSS TO ALBERT STREET, RIGHT INTO YORK STREET, LEFT INTO LANGENHOVEN ROAD CROSS TO N9 - UNIONDALE, WILLOWMORE, ABERDEEN, GRAAFF-REINET, MIDDLEBURG, RIGHT AT N10 TO CRADOCK TO R61 TO QUEENSTOWN AND RETURN.

M3 GEORGE - PORT ELIZABETH

\_\_\_\_\_

FROM THEMBALETHU, RIGHT INTO SANDKRAAL ROAD, RIGHT AT N2 VIA KNYSNA, VIA PLETTENBERG BAY, VIA HUMANDORPS, VIA JEFFREYS BAY, VIA UITENHAGE ROAD TO NBEKISH ROAD TO STRUANDALE ROAD TO DEK ROAD AND TO NJOLI AT PORT ELIZABETH AND RETURN. M4 GEORGE - GRAAFF-REINETT

-----

FROM THEMBALETHU TAXI RANK, RIGHT INTO SANDKRAAL ROAD, CROSS TO ALBERT STREET, RIGHT INTO YORK STREET, LEFT INTO LANGENHOVEN ROAD CROSS TO N9 - UNIONDALE, VIA WILLOWMORE, VIA ABERDEEN, GRAAFF-REINET AND RETURN. M5 GEORGE - WHITTLESEA

\_\_\_\_\_

FROM THEMBALETHU, RIGHT INTO SANDKRAAL ROAD, RIGHT AT N2 VIA KNYSNA, VIA PLETTENBERG BAY, VIA HUMANSDORP, VIA JEFFREYS BAY VIA PORT ELIZABETH VIA GRAHAMSTOWN VIA FORT BEAUFORT, VIA SEAMORE TO WHITTLESEA TAXI RANK AND RETURN.

N61 GEORGE - UMTATA

-----

FROM THEMBALETHU TAXI RANK TO SANDKRAAL ROAD, ONTO N2, VIA KNYSNA, VIA PLETTENBERG BAY, VIA HUMANSDORP, VIA PORT ELIZABETH, VIA GRAHAMSTOWN, VIA KING WILLIAMS TOWN, VIA KOMGA, VIA BUTTERWORTH TO UMTATA TAXI RANK AND RETURN VIA THE SAME ROUTE.

N62 GEORGE - UMQANDULI

-----

FROM THEMBALETHU TAXI RANK, TO SANDKRAAL ROAD, ONTO N2 VIA KNYSNA, VIA PLETTENBERG BAY, VIA HUMANSDORP, VIA PORT ELIZABETH, VIA GRAHAMSTOWN, VIA KING WILLIAMS TOWN, VIA KOMGA, VIA BUTTERWORTH, VIA IDUTYWA TURN RIGHT TO UMQANDULI AND RETURN BACK VIA THE SAME ROUTE.

N63 GEORGE - EAST LONDON

-----

FROM THEMBALETHU TAXI RANK, TO SANDKRAAL ROAD, ONTO N2 VIA KNYSNA, VIA PLETTENBERG BAY, VIA HUMANSDORP, VIA PORT ELIZABETH, VIA PORT ALFRED PROCEED TO EAST LONDON ENTER BUFFALO STREET, TURN LEFT TO EMTHINI TAXI RANK IN EAST LONDON AND RETURN BACK VIA THE SAME ROUTE.

P3 THEMBALETHU - ELLIOTDALE

-----

FROM THEMBALETHU TAXI RANK TO SANDKRAAL ROAD, ONTO THE N2 VIA KNYSNA, VIA PLETTENBERG BAY, VIA HUMANSDORP, VIA PORT ELIZABETH, VIA GRAHAMSTOWN, VIA KING WILLIAM'S TOWN, VIA KOMGA, VIA BUTTERWORTH, VIA VIEGSVILLE, VIA UMQANDULI TO ELLIOTDALE TAXI RANK AND RETURN VIA SAME ROUTE. P4 THEMBALETHU - EAST LONDON

\_\_\_\_\_

FROM THEMBALETHU TAXI RANK, TO SANDKRAAL ROAD, ONTO N2 VIA KNYSNA, VIA PLETTENBERG BAY, VIA HUMANSDORP, VIA PORT ALFRED PROCEED TO EAST LONDON ENTER BUFFALO STREET TURN LEFT TO EMTHINI TAXI RANK IN EAST LONDON AND RETURN BACK VIA THE SAME ROUTE.

S57 THEMBALETHU - LUSIKISIKI

\_\_\_\_\_

FROM THEMBALETHU TAXI RANK TO SANDKRAAL ROAD ONTO N2 VIA KNYSNA, VIA PLETTENBERG BAY VIA HUMANSDORP VIA PORT ELIZABETH VIA GRAHAMSTOWN VIA KING WILLIAMS TOWN VIA KOMGA VIA BUTTERWORTH VIA UMTATA VIA MISTY MOUTH VIA NTLAZA PORT ST JOHNS AND PROCEED TO LUSIKISIKI TAXI RANK OFF LOAD AND PICK UP AND RETURN VIA THE SAME ROUTE.

N64 GEORGE - WORCESTER

-----

FROM THEMBALETHU TAXI RANK TO SANDKRAAL ROAD ENTER N2 VIA MOSSELBAY VIA SWELLENDAM VIA ASHTON VIA ROBERTSON PROCEED TO WORCESTER ALONG HIGH STREET, TURN RIGHT AT BARING STREET AND PROCEED TILL TULBAGH STREET, TURN RIGHT TO TAXI RANK IN TULBAGH STREET AND RETURN ALONG THE SAME ROUTE.

O66 GEORGE - CAPE TOWN / BELLVILLE

\_\_\_\_\_

FROM THEMBALETHU TAXI RANK TURN RIGHT ONTO SANDKRAAL ROAD, TURN LEFT ON N2, TURN LEFT, VIA MOSSELBAY, VIA RIVERSDALE, VIA SWELLENDAM, VIA

RIVIERSONDEREND, VIA GRABOUW, N2 ALONG ANDRIES PRETORIUS TO SOMERSET WEST RANK, DROP OFF ONLY, PROCEED ALONG N2, TURN INTO R300, TURN LEFT INTO STRAND (VOORTREKKER ROAD) AND PROCEED TO RANK TO BELLVILLE, DROP OFF AND PICK UP AND RETURN VIA THE SAME ROUTE.

W63 GEORGE - KNYSNA

\_\_\_\_\_

FROM CRADOCK TAXI RANK LEFT INTO CRADOCK STREET RIGHT INTO COURTENAY STREET LEFT INTO N2 VIA WILDERNESS VIA SEDGEFIELD TO KNYSNA TAXI RANK IN NELSON STREET AND RETURN.

OP.8325419. (2) NGALO SAMSON MAEZANA SM ID NO 6412165413080. (3) DISTRICT: KNYSNA. POSTAL ADDRESS: FEATHERBED NATURE RESERVE, P.O. BOX 1261, KNYSNA, 6570. (4) ADDITIONAL AUTHORITY, PERMIT NO. 520431/6 FROM NGALO SAMSON MAEZANA SM (15 X PASSENGERS, DISTRICT: KNYSNA). (5) 1 X 15 PASSENGERS. (6) THE CONVEYANCE OF TAXI PASSENGERS. (7) AUTHORITY:

Permit No. 520431/6

**EXISTING AUTHORITY** 

-----

MINIBUS TAXI SERVICES

-----

P81 KNYSNA SANLAM TAXI RANK - EAST LONDON

-----

996 KNYSNA - HORNLEE

\_\_\_\_\_

997 KNYSNA - NEKKIES

-----

998 KNYSNA - CONCORDIA(KNYSNA)

\_\_\_\_\_

999 KNYSNA - KEURHOEK

CHARTER SERVICE

OID WITH DERV

ADDITIONAL AUTHORITY

-----

P82 KNYSNA SANLAM TAXI RANK - KEISKAMAHOEK

-----

FROM SANLAM TAXI RANK IN KNYSNA TURN LEFT TO JOIN N2 VIA PLETTENBERG BAY PASS HUMANSDORP PASS JEFFREYS BAY PASS PORT ELIZABETH PASS GRAHAMSTOWN PASS FORT BEAUFORT PASS ALICE PASS MIDDLEDRIFT PASS DEBENEK TURN LEFT PASS NTABAKANDODA AND PROCEED TO KEISKAMAHOEK TAXI RANK DROP OFF AND RETURN.

P84 KNYSNA SANLAM TAXI RANK - LUSIKISIKI

\_\_\_\_\_

FROM SANLAM TAXI RANK IN KNYSNA TURN LEFT TO JOIN N2 VIA PLETTENBERG BAY VIA HUMANSDORP VIA JEFFREYS BAY VIA PORT ELIZABETH VIA GRAHAMSTOWN VIA PEDDIE VIA KING WILLIAMS TOWN VIA KOMGA VIA BUTTERWORTH VIA IDUTYWA VIA UMTATA VIA LIBODE VIA PORT ST. JOHNS PROCEED TO LUSIKISIKI TAXI RANK DROP OFF AND RETURN.

P85 KNYSNA SANLAM TAXI RANK - UMTATA

\_\_\_\_\_

FROM SANLAM TAXI RANK IN KNYSNA TURN LEFT TO JOIN N2 VIA PLETTENBERG BAY PASS HUMANSDORP PASS JEFFREYS BAY PASS PORT ELIZABETH PASS GRAHAMSTOWN PASS FORT BEAUFORT PASS CATH CART PASS COFIMVABA PASS ENGCOBO PROCEED TO UMTATA TAXI RANK DROP OFF AND RETURN.

T88 KNYSNA SANLAM TAXI RANK - KHAYELITSHA, SITE B

-----

FROM SANLAM TAXI RANK IN KNYSNA TURN LEFT JOIN N2 VIA SEDGEFIELD VIA WILDERNESS VIA GEORGE VIA MOSSELBAY VIA ALBERTINIA VIA RIVERSDALE VIA SWELLENDAM VIA RIVIERSONDEREND VIA SOMERSET WEST AND PROCEED TO KHAYALITSHA TAXI RANK, SITE B, DROP OFF AND RETURN.

KNYSNA - PLETTENBERG BAY

-----

FROM KNYSNA RAXI RANK ALONG N2 TO PLETT TURN OFF FOR KWANOKUTHULA, RIGHT TO SISHUBA , DROP OFF IN KWANOKUTHULA RANK, RIGHT TO N2 STRAIGHT TO

PLETTENBERG BAY MAIN RANK DROP OFF AND PICK UP AND RETURN ALONG THE SAME ROUTE.

OP.8325443. (2) SUIDKAAP KARWEIERS EDMS BPK ID NO 831111507. (3) DISTRICT: CAPE TOWN. POSTAL ADDRESS: 1 THYS VISSIE ROAD, STILBAAI, STILBAAI, 6674. (4) NEW APPLICATION. (5) 1 X 66 PASSENGERS. (6) THE CONVEYANCE OF OTHER. (7) AUTHORITY:

CHARTER SERVICE

-----

WITH PICK UP IN THE HESSEQUA MUNICIPAL AREA TO POINTS WITHIN THE REPUBLIC OF SOUTH AFRICA AND RETURN.

LEARNER TRANSPORT

-----

CONVEYANCE OF LEARNERS OF PRIMARY SCHOOL BERTIE BARNARD, MELKHOUTFONTEIN PRIMARY SCHOOL AND LANGEHAVEN HIGH SCHOOL FROM THEIR RESIDENCE TO THEIR RESPECTIVE SCHOOL AND RETURN.

TIME TABLE

-----

MORNING: 06H10 - 07H20 AFTERNOON: 13H20 - 14H30

OP.8325498. (2) EAGLE CABS ID NO 201535199507. (3) DISTRICT: CAPE TOWN. POSTAL ADDRESS: PO BOX147, RHEENENDAL, KNYSNA, 6576. (4) NEW APPLICATION. (5) 1 X 5 PASSENGERS. (6) THE CONVEYANCE OF OTHER. (7) AUTHORITY:

CHARTER SERVICE:-

-----

FROM PLACE OF BUSINESS SITUATED AT 435 MURRAY STREET, RHEENENDAL, KNYSNA TO POINTS WITHIN THE WESTERN CAPE AND EASTERN CAPE PROVINCE AND RETURN.
TOURIST SERVICE:-

\_\_\_\_\_

FROM PLACE OF BUSINESS SITUATED AT 435 MURRAY STREET, RHEENENDAL, KNYSNA TO POINTS WITHIN THE WESTERN CAPE AND EASTERN CAPE PROVINCE AND RETURN.

OP.8325625. (2) DAMYANOV DANIEL TSANKOV DT ID NO 7005295815189. (3) DISTRICT: CAPE TOWN. POSTAL ADDRESS: PO BOX 1217, MILNERTON, MILNERTON, 7441. (4) NEW APPLICATION. (5) 1 X 7 PASSENGERS. (6) THE CONVEYANCE OF OTHER. (7) AUTHORITY:

#### **TOURIST SERVICE**

\_\_\_\_\_

FROM PICK UP POINTS WITHIN A 50 KILOMETERS RADIUS FROM PLACE OF BUSINESS AT 24 WAYFARER AVE.MILNERTON, TO POINTS IN THE WESTERN CAPE AND RETURN.

OP.8325666. (2) WILFRED SIVILE TYATYEKA ID NO 6411285406081. (3) DISTRICT: CAPE TOWN. POSTAL ADDRESS: 21 VAZI STREET, KHAYALETHU SOUTH, KNYSNA, 6570. (4) ADDITIONAL AUTHORITY, PERMIT NO. 1827248/1 FROM WILFRED SIVILE TYATYEKA (6 X PASSENGERS, DISTRICT: CAPE TOWN). (5) 1 X 6 PASSENGERS. (6) THE CONVEYANCE OF TAXI PASSENGERS. (7) AUTHORITY:

Permit No. 1827248/1

**EXISTING AUTHORITY** 

MINIBUS TAXI SERVICES

-----

867 KNYSNA - KNYSNA

-----

ADDITIONAL AUTHORITY

\_\_\_\_\_

U47 KNYSNA SANLAM TAXI RANK - QUMBU

\_\_\_\_\_

FROM SANLAM TAXI RANK IN KNYSNA TURN LEFT JOIN N2 PASS PLETTENBERG BAY PAS HUMANSDORP PASS JEFFREYS BAY PASS PORT ELIZABETH PASS GRAHAMSTOWN PASS PEDDIE PASS KING WILLIAMSTOWN PASS KOMGA PASS BUTTERWORTH PASS IDUTYWA PASS UMTATA PASS TSOLO PROCEED TO QUMBU DROP OFF AND PICK UP AND RETURN.

P83 KNYSNA SANLAM TAXI RANK - QUEENSTOWN

\_\_\_\_\_

FROM SANLAM TAXI RANK IN KNYSNA JOIN N2 PASS PLETTENBERG BAY PASS HUMANSDORP PASS JEFFREY'S BAY PASS PORT ELIZABETH PASS GRAHAMSTOWN PASS FORT BEAUFORT PASS SEYMOUR PASS WHITTLESEA PROCEED TO QUEENSTOWN TAXI RANK DROP OFF. P84 KNYSNA SANLAM TAXI RANK - LUSIKISIKI

\_\_\_\_\_

FROM SANLAM TAXI RANK IN KNYSNA TURN LEFT TO JOIN N2 VIA PLETTENBERG BAY VIA HUMANSDORP VIA JEFFREYS BAY VIA PORT ELIZABETH VIA GRAHAMSTOWN VIA PEDDIE VIA KING WILLIAMS TOWN VIA KOMGA VIA BUTTERWORTH VIA IDUTYWA VIA UMTATA VIA LIBODE VIA PORT ST. JOHNS PROCEED TO LUSIKISIKI TAXI RANK DROP OFF AND RETURN.

OP.8325699. (2) NALEDI COACH SERVICE CC ID NO 200107123223. (3) DISTRICT: WYNBERG. POSTAL ADDRESS: 20 BOWER STREET, MANDALAY, MITCHELL'S PLAIN, 7785. (4) NEW APPLICATION. (5) 1 X 38 PASSENGERS. (6) THE CONVEYANCE OF OTHER. (7) AUTHORITY:

SCHEDULE BUS SERVICE

ROUTE 1

11001

**CISKEI ROUTE** 

\_\_\_\_\_

FROM STOCK ROAD BUS RANK, PHILIPPI EAST VIA STOCK ROAD AND TURN LEFT INTO R300, TURN RIGHT INTO N1, PAARL, WORCESTER, LAINGSBURG, LEEU GAMKA, BEAUFORT WEST, ABERDEEN, GRAAFF REINET, PEARSTON, COOKHOUSE, SOMERSET WEST, BEDFORD, ADELAIDE, FORT BEAUFORT, ALICE, KING WILLIAMS TOWN, MARKET SQUARE, TO EAST LONDON AND RETURN SAME ROUTE.

ROUTE 2

-----

FROM STOCK ROAD BUS RANK, PHILIPPI EAST VIA STOCK ROAD AND TURN LEFT INTO R300, TURN RIGHT INTO N1, PAARL, WORCESTER, LAINGSBURG, BEAUFORT WEST, ABERDEEN, GRAAFF REINET, CRADOCK, TARKASTAD, QUEENSTOWN, COFIMVABA, TSOMO, NGQAMAKHWE, IDUTYWA TO WILLOWVALE AND RETURN SAME ROUTE. ROUTE 3

-----

#### MAIN ROUTE

-----

FROM STOCK ROAD BUS RANK, PHILIPPI EAST, VIA STOCK ROAD, AND TURN LEFT INTO R300, TURN RIGHT INTO N1, PAARL, WORCESTER, LAINGSBURG, LEEU GAMKA, BEAUFORT WEST, ABERDEEN, GRAAFF REINET, CRADOCK, TARKASTAD, QUEENSTOWN, COFIMVABA, ENGCOBO, UMTATA, TSOLO, QUMBU, MOUNT FRERE AND RETURN. ROUTE 4

\_\_\_\_\_

**TOP ROUTE 1** 

-----

FROM STOCK ROAD BUS RANK, PHILIPPI EAST, VIA STOCK ROAD, AND TURN LEFT INTO R300, TURN RIGHT INTO N1, PAARL, WORCESTER, LAINGSBURG, LEEU GAMKA, BEAUFORT WEST, ABERDEEN, GRAAFF REINET, MIDDELBURG, STEYNSBURG, MOLTENO, DORDRECHT, INDWE, ELLIOT, UGIE, MACLEAR, MOUNT FLETCHER TO MATATIELE AND RETURN.

ROUTE 5

-----

### **TOP ROUTE 2**

-----

FROM STOCK ROAD BUS RANK, PHILIPPI EAST VIA STOCK ROAD, AND TURN LEFT INTO R300, TURN RIGHT INTO N1, PAARL, WORCESTER, LAINGSBURG, LEEU GAMKA, BEAUFORT WEST, ABERDEEN, GRAAFF REINET, MIDDELBURG, STEYNSBURG, MOLTENO, DORDRECHT, INDWE, ELLIOT, UGIE, MACLEAR, TSOLO, QUMBU, MOUNT FRERE, LIBODE, LUSIKISIKI AND RETURN.

**ROUTE 6** 

\_\_\_\_\_

NORTH ROUTE

-----

FROM STOCK ROAD BUS RANK, PHILIPPI EAST VIA STOCK ROAD, TURN LEFT INTO R300, TURN RIGHT INTO N1, PAARL, WORCESTER, LAINGSBURG, LEEU GAMKA, BEAUFORT WEST, THREE SISTERS, RICHMOND, HANOVER, VENTERSTAD, BURGERSDORP, ALIWAL NORTH, HERSCHEL TO STERKSPRUIT AND RETURN. ROUTE 7

-----

FROM STOCK ROAD BUS RANK, PHILIPPI EAST VIA STOCK ROAD, AND TURN LEFT INTO R300, TURN RIGHT INTO N1, PAARL, WORCESTER, LAINGSBURG, LEEU GAMKA, BEAUFORT WEST, ABERDEEN, GRAAFF REINET, CRADOCK, TARKASTAD, QUEENSTOWN, LADY FRERE TO CALA AND RETURN.

**TIMETABLE** 

-----

FORWARD JOURNEY

JOE GQABI

-----

SUNDAY DEPART 11H00
MONDAY DEPART 19H00
TUESDAY DEPART 19H00
WEDNESDAY DEPART 19H00
THURSDAY DEPART 19H00
FRIDAY DEPART 19H00
SATURDAY DEPART 19H00

**EASTERN CAPE** 

-----

SUNDAY ARRIVAL 06H00 MONDAY ARRIVAL 10H00 TUESDAY ARRIVAL 10H00 WEDNESDAY ARRIVAL 10H00 THURSDAY ARRIVAL 10H00 FRIDAY ARRIVAL 10H00 SATURDAY ARRIVAL 10H00 RETURN JOURNEY

-----

### **EASTERN CAPE**

-----

SUNDAY DEPART 14H00
MONDAY DEPART 14H00
TUESDAY DEPART 14H00
WEDNESDAY DEPART 14H00
THURSDAY DEPART 14H00
FRIDAY DEPART 14H00
SATURDAY DEPART 14H00
JOE GOABI

-----

SUNDAY ARRIVAL 06H00
MONDAY ARRIVAL 06H00
TUESDAY ARRIVAL 06H00
WEDNESDAY ARRIVAL 06H00
THURSDAY ARRIVAL 06H00
FRIDAY ARRIVAL 06H00
SATURDAY ARRIVAL 06H00

OP.8325700. (2) NALEDI COACH SERVICE CC ID NO 200107123223. (3) DISTRICT: GANYESA. POSTAL ADDRESS: 20 BOWER STREET, MANDALAY, MITCHELL'S PLAIN, 7785. (4) NEW APPLICATION. (5) 1 X 52 PASSENGERS. (6) THE CONVEYANCE OF OTHER. (7) AUTHORITY:

**CHARTER SERVICE** 

-----

FROM POINTS SITUATED WITHIN THE MAISTRERIAL DISTRICTS OF BELLVILLE, THE CAPE, KUILRIVER, GOODWOOD, SIMONS TOWN, MITCHELLS PLAIN AND WYNBERG TO PLACES SITUATED WITHIN THE REPUBLIC OF SOUTH AFRICA AND RETURN.
ROUTE 1

-----

# CISKEI ROUTE

-----

FROM STOCK ROAD BUS RANK, PHILIPPI EAST VIA STOCK ROAD AND TURN LEFT INTO R300, TURN RIGHT INTO N1, PAARL, WORCESTER, LAINGSBURG, LEEU GAMKA, BEAUFORT WEST, ABERDEEN, GRAAFF REINET, PEARSTON, COOKHOUSE, SOMERSET WEST, BEDFORD, ADELAIDE, FORT BEAUFORT, ALICE, KING WILLIAMS TOWN, MARKET SQUARE, TO EAST LONDON AND RETURN SAME ROUTE.

ROUTE 2

FROM STOCK ROAD BUS RANK, PHILIPPI EAST VIA STOCK ROAD AND TURN LEFT INTO R300, TURN RIGHT INTO N1, PAARL, WORCESTER, LAINGSBURG, BEAUFORT WEST, ABERDEEN, GRAAFF REINET, CRADOCK ,TARKASTAD, QUEENSTOWN, COFIMVABA, TSOMO, NGQAMAKHWE, IDUTYWA TO WILLOWVALE AND RETURN SAME ROUTE.

ROUTE 3

# MAIN ROUTE

-----

FROM STOCK ROAD BUS RANK, PHILIPPI EAST, VIA STOCK ROAD, AND TURN LEFT INTO R300, TURN RIGHT INTO N1, PAARL, WORCESTER, LAINGSBURG, LEEU GAMKA, BEAUFORT WEST, ABERDEEN, GRAAFF REINET, CRADOCK, TARKASTAD, QUEENSTOWN, COFIMVABA, ENGCOBO, UMTATA, TSOLO, QUMBU, MOUNT FRERE AND RETURN. ROUTE 4

-----

**TOP ROUTE 1** 

-----

FROM STOCK ROAD BUS RANK, PHILIPPI EAST, VIA STOCK ROAD, AND TURN LEFT INTO R300, TURN RIGHT INTO N1, PAARL, WORCESTER, LAINGSBURG, LEEU GAMKA, BEAUFORT WEST, ABERDEEN, GRAAFF REINET, MIDDELBURG, STEYNSBURG, MOLTENO, DORDRECHT, INDWE, ELLIOT, UGIE, MACLEAR, MOUNT FLETCHER TO MATATIELE AND RETURN.

**ROUTE 5** 

\_\_\_\_

#### **TOP ROUTE 2**

\_\_\_\_\_

FROM STOCK ROAD BUS RANK, PHILIPPI EAST VIA STOCK ROAD, AND TURN LEFT INTO R300, TURN RIGHT INTO N1, PAARL, WORCESTER, LAINGSBURG, LEEU GAMKA, BEAUFORT WEST, ABERDEEN, GRAAFF REINET, MIDDELBURG, STEYNSBURG, MOLTENO, DORDRECHT, INDWE, ELLIOT, UGIE, MACLEAR, TSOLO, QUMBU, MOUNT FRERE, LIBODE, LUSIKISIKI AND RETURN.

**ROUTE 6** 

-----

#### NORTH ROUTE

-----

FROM STOCK ROAD BUS RANK, PHILIPPI EAST VIA STOCK ROAD, TURN LEFT INTO R300, TURN RIGHT INTO N1, PAARL, WORCESTER, LAINGSBURG, LEEU GAMKA, BEAUFORT WEST, THREE SISTERS, RICHMOND, HANOVER, VENTERSTAD, BURGERSDORP, ALIWAL NORTH, HERSCHEL TO STERKSPRUIT AND RETURN. ROUTE 7

\_\_\_\_

FROM STOCK ROAD BUS RANK, PHILIPPI EAST VIA STOCK ROAD, AND TURN LEFT INTO R300, TURN RIGHT INTO N1, PAARL, WORCESTER, LAINGSBURG, LEEU GAMKA, BEAUFORT WEST, ABERDEEN, GRAAFF REINET, CRADOCK, TARKASTAD, QUEENSTOWN, LADY FRERE TO CALA AND RETURN.

**TIMETABLE** 

-----

FORWARD JOURNEY

JOE GQABI

-----

SUNDAY DEPART 11H00
MONDAY DEPART 19H00
TUESDAY DEPART 19H00
WEDNESDAY DEPART 19H00
THURSDAY DEPART 19H00
FRIDAY DEPART 19H00
SATURDAY DEPART 19H00
EASTERN CAPE

-----

SUNDAY ARRIVAL 06H00
MONDAY ARRIVAL 10H00
TUESDAY ARRIVAL 10H00
WEDNESDAY ARRIVAL 10H00
THURSDAY ARRIVAL 10H00
FRIDAY ARRIVAL 10H00
SATURDAY ARRIVAL 10H00
RETURN JOURNEY

-----

**EASTERN CAPE** 

-----

SUNDAY DEPART 14H00 MONDAY DEPART 14H00 TUESDAY DEPART 14H00 WEDNESDAY DEPART 14H00 THURSDAY DEPART 14H00 FRIDAY DEPART 14H00 SATURDAY DEPART 14H00 JOE GQABI

-----

SUNDAY ARRIVAL 06H00
MONDAY ARRIVAL 06H00
TUESDAY ARRIVAL 06H00
WEDNESDAY ARRIVAL 06H00
THURSDAY ARRIVAL 06H00
FRIDAY ARRIVAL 06H00
SATURDAY ARRIVAL 06H00

OP.8325714. (2) SIKAHLA ANDILE A ID NO 6912275648087. (3) DISTRICT: CAPE TOWN. POSTAL ADDRESS: HOUSE 7424, INKWALI STREET, THAMBO SQUARE, THEMBALETHU, 6529. (4) NEW APPLICATION. (5) 1 X 13 PASSENGERS. (6) THE CONVEYANCE OF TAXI PASSENGERS. (7) AUTHORITY: MINIBUS TAXI SERVICES

-----

P5 THEMBALETHU - LADY FRERE

\_\_\_\_\_

FROM THEMBALETHU TAXI RANK, TO SANDKRAAL ENTER ALBERT STREET TURN LEFT IN YORKS STREET VIA UNIONDALE, VIA WILLOWMORE, VIA ABERDEEN, VIA GRAAFF-REINET, VIA MIDDLEBERG, VIA CRADOCK, VIA TARKASTAD, VIA QUEENTOWNS TO LADY FRERE TAXI RANK AND RETURN BACK VIA SAME ROUTE.

880 THEMBALETHU - GEORGE

\_\_\_\_\_

FROM POINTS WITHIN THE SUBURB OF THEMBALETHU ALONG SANDKRAAL ROAD, LEFT INTO NGAKANI STREET, RIGHT INTO SANDKRAAL ROAD, LEFT TO NEW EXTENSION WITHOUT STREET NAMES, LEFT INTO SANDKRAAL ROAD, INTO ALBERT STREET, RIGHT INTO CRADOCK STREET, RIGHT INTO TAXI RANK INTO CRADOCK STREET GEORGE AND RETURN ALONG THE SAME ROUTE SUBJECT TO CONDITION THAT NO PASSENGERS ARE PICK UP ALONG SANDKRAAL ROAD.

188 GEORGE - OUDTSHOORN

-----

FROM CRADOCK STREET TAXI RANK, LEFT INTO CRADOCK STREET, RIGHT INTO MARKET STREET, RIGHT INTO YORK STREET, LEFT INTO LANGENHOVEN ROAD MOVE PASS OUTENIKWA PASS, LEFT TO OUDTSHOORN FROM LANGENHOVEN ROAD, RIGHT INTO HOOG STREET, RIGHT INTO VOORTREKKER ROAD, LEFT INTO ADDERLEY STREET TILL TAXI RANK AND RETURN.

189 GEORGE - MOSSEL BAY

-----

FROM TAXI RANK IN CRADOCK STREET, LEFT INTO CRADOCK STREET, RIGHT IN MARK STREET, LEFT INTO YORK STREET, RIGHT INTO N2, LEFT INTO LINKS ROAD, RIGHT INTO LOUIS FOURIE ROAD, LEFT INTO GEORGE ROAD, RIGHT INTO KERK STREET, LEFT INTO MARSH STREET, RIGHT INTO ZIETSMAN STEER TO TAXI RANK AND RETURN.

752 THEMBALETHU - GEORGE

-----

FROM SANDKRAAL ROAD THEMBALETHU INTO SANKRAAL ROAD, LEFT INTO N2, LEFT AT CROSSING TO PICK 'N PAY THEN TO CHECKERS COURTNAY STREET FORWARD TILL FRIENDLY GROCER, RIGHT INTO WELLINGTON STREET TILL PALLOT DENNE OORD AND RETURN INTO COURTNAY STREET, RIGHT INTO YORK STREET, LEFT AT THE COURT THEN TO DROP OFF AT GAME RETURN TO YORK STREET, RIGHT INTO VICTORIA STREET, LEFT INTO CRADOCK STREET TO GEORGE TAXI RANK GEORGE AND RETURN ALONG THE SAME ROUTE.

190 GEORGE - BEAUFORT WEST

-----

FROM CRADOCK TAXI RANK, LEFT INTO CRADOCK STREET, RIGHT INTO MARK STREET, RIGHT INTO YORK STREET, LEFT INTO LANGENHOVEN ROAD MOVE PASS OUTENIKWA

PASS, LEFT TO OUDTSHOORN FROM LANGENHOVEN ROAD, RIGHT INTO BARON VAN RHEEDE STREET TO ROBOT STRAIGHT TO R62, RIGHT INTO N1 MOVE INTO DONKIN STREET TO TAXI RANK IN DONKIN STREET AND RETURN

M5 GEORGE - WHITTLESEA

-----

FROM THEMBALETHU, RIGHT INTO SANDKRAAL ROAD, RIGHT AT N2 VIA KNYSNA, VIA PLETTENBERG BAY, VIA HUMANSDORP, VIA JEFFREYS BAY VIA PORT ELIZABETH VIA GRAHAMSTOWN VIA FORT BEAUFORT, VIA SEAMORE TO WHITTLESEA TAXI RANK AND RETURN.

M2 GEORGE - QUEENSTOWN

-----

FROM THEMBALETHU TAXI RANK, RIGHT INTO SANDKRAAL ROAD ACROSS TO ALBERT STREET, RIGHT INTO YORK STREET, LEFT INTO LANGENHOVEN ROAD ACROSS TO N9 - UNIONDALE, WILLOWMORE, ABERDEEN, GRAAFF-REINET, MIDDLEBURG, RIGHT AT N10 TO CRADOCK PROCEED TO R61 TO QUEENSTOWN AND RETURN.

M3 GEORGE - PORT ELIZABETH

-----

FROM THEMBALETHU, RIGHT INTO SANDKRAAL ROAD, RIGHT AT N2 VIA KNYSNA, VIA PLETTENBERG BAY, VIA HUMANDORPS, VIA JEFFREYS BAY, VIA UITENHAGE ROAD TO NBEKISH ROAD TO STRUANDALE ROAD TO DEK ROAD AND TO NJOLI AT PORT ELIZABETH AND RETURN. N61 GEORGE - UMTATA

\_\_\_\_\_

FROM THEMBALETHU TAXI RANK TO SANDKRAAL ROAD, ONTO N2, VIA KNYSNA, VIA PLETTENBERG BAY, VIA HUMANSDORP, VIA PORT ELIZABETH, VIA GRAHAMSTOWN, VIA KING WILLIAMS TOWN, VIA KOMGA, VIA BUTTERWORTH TO UMTATA TAXI RANK AND RETURN VIA THE SAME ROUTE.

N62 GEORGE - UMQUANDULI

-----

FROM THEMBALETHU TAXI RANK, TO SANDKRAAL ROAD, ONTO N2 VIA KNYSNA, VIA PLETTENBERG BAY, VIA HUMANSDORP, VIA PORT ELIZABETH, VIA GRAHAMSTOWN, VIA KING WILLIAMS TOWN, VIA KOMGA, VIA BUTTERWORTH, VIA IDUTYWA TURN RIGHT TO UMQANDULI AND RETURN BACK VIA THE SAME ROUTE.

N63 GEORGE - EAST LONDON

-----

FROM THEMBALETHU TAXI RANK, TO SANDKRAAL ROAD, ONTO N2 VIA KNYSNA, VIA PLETTENBERG BAY, VIA HUMANSDORP, VIA PORT ELIZABETH, VIA PORT ALFRED PROCEED TO EAST LONDON ENTER BUFFALO STREET, TURN LEFT TO EMTHINI TAXI RANK IN EAST LONDON AND RETURN BACK VIA THE SAME ROUTE.

P3 THEMBALETHU - ELLIOTSDALE

-----

FROM THEMBALETHU TAXI RANK TO SANDKRAAL ROAD, ONTO THE N2 VIA KNYSNA, VIA PLETTENBERG BAY, VIA HUMANSDORP, VIA PORT ELIZABETH, VIA GRAHAMSTOWN, VIA KING WILLIAM'S TOWN, VIA KOMGA, VIA BUTTERWORTH, VIA VIEGSVILLE, VIA UMQANDULI TO ELLIOTDALE TAXI RANK AND RETURN VIA SAME ROUTE. P4 THEMBALETHU - EAST LONDON

-----

FROM THEMBALETHU TAXI RANK, TO SANDKRAAL ROAD, ONTO N2 VIA KNYSNA, VIA PLETTENBERG BAY, VIA HUMANSDORP, VIA PORT ALFRED PROCEED TO EAST LONDON ENTER BUFFALO STREET TURN LEFT TO EMTHINI TAXI RANK IN EAST LONDON AND RETURN BACK VIA THE SAME ROUTE.

S57 THEMBALETHU - LUSIKISIKI

-----

FROM THEMBALETHU TAXI RANK TO SANDKRAAL ROAD ONTO N2 VIA KNYSNA VIA
PLETTENBERG BAY VIA HUMANSDORP VIA PORT ELIZABETH VIA GRAHAMSTOWN VIA KING WILLIAMS TOWN VIA
KOMGA VIA BUTTERWORTH VIA UMTATA VIA MISTY MOUNT VIA NTLAZA, PORT ST JOHNS AND PROCEED TO
LUSIKISIKI TAXI RANK OFF LOAD AND PICK UP AND RETURN VIA THE SAME ROUTE.
P93 THEMBALETHU - GARDEN ROUTE MALL

\_\_\_\_\_

FROM THEMBALETHU TAXI RANK TO SANDKRAAL ROAD, TURN RIGHT INTO SANDKRAAL ROAD, TURN RIGHT ONTO THE N2, TURN LEFT TO KNYSNA ROAD TURN LEFT INTO GARDEN ROUTE MALL DROP OFF AND PICK UP ONLY.

N7 GEORGE - WILDERNESS

-----

FROM TAXI RANK THEMBALETHU INTO SANDKRAAL ROAD, RIGHT INTO N2 VIA N2 TO HOLIDAY INN GARAGE WILDERNESS AND RETURN ALONG THE SAME ROUTE. N44 THEMBALEHTU - OUBAAI GOLF CLUB

\_\_\_\_\_

FROM THEMBALETHU TAXI RANK ONTO SANDKRAAL ROAD TURN RIGHT ONTO N2 VIA PACALTSDORP VIA AIRPORT TURN LEFT TO HEROLDSBAY EXT 1 & 2, PROCEED TO OUBAAI GOLF CLUB, DROP OFF AND PICK UP AND RETURN VIA THE SAME ROUTE. N45 THEMBALETHU - BLANCO

-----

FROM THEMBALETHU TAXI RANK TO SANDKRAAL ROAD, ENTER ALBERT STREET, TURN RIGHT TO YORK STREET TURN LEFT ONTO LANGENHOVEN ROAD VIA GEORGE HOSPITAL, TURN LEFT TO BLANCO AND PROCEED TO LINKS DROP OFF, RETURN VIA THE SAME ROUTE.

S40 THEMBALETHU - KINGSWOOD

\_\_\_\_\_

FROM THEMBALETHU TAXI RANK RIGHT INTO SANDKRAAL ROAD LEFT AT BINNE STREET RIGHT INTO RAND STREET STRAIGHT INTO UNION STREET PROCEED INTO PLATNER BOULEVARD TO KINGSWOOD DROP OFF AND RETURN.

S41 THEMBALETHU - HEROLD'S BAY

-----

FROM THEMBALETHU TAXI RANK RIGHT INTO SANDKRAAL ROAD LEFT INTO N2 LEFT INTO R404 STRAIGHT INTO HEROLDS BAY DROP OFF AND PICK UP AND RETURN VIA THE SAME ROUTE.

OP.8325797. (2) MEMANI MANDLENKOSI M ID NO 6103115672087. (3) DISTRICT: WYNBERG. POSTAL ADDRESS: H323 MAFUNGA CRESCENT, KHAYELITSHA, 7784. (4) ADDITIONAL AUTHORITY, PERMIT NO. 1710549/6 FROM MEMANI MANDLENKOSI M (15 X PASSENGERS, DISTRICT: WYNBERG). (5) 1 X 15 PASSENGERS. (6) THE CONVEYANCE OF TAXI PASSENGERS. (7) AUTHORITY:

Permit No. 1710549/6

**E79 KUWAIT -HARARE** 

-----

E80 KUWAIT - MAKAYA

-----

E81 KUWAIT -MACASSAR

-----

ADDITIONAL AUTHORITY

-----

MINIBUS TAXI SERVICE

-----

7 KHAYELITSHA - WYNBERG

-----

FROM SITE C KHAYELITSHA VIA LANSDOWNE ROAD, INTO WETTON ROAD, LEFT INTO MORON ROAD TO TAXI RANK AT WYNBERG RAILWAY STATION AND RETURN AS FOLLOWS: INTO CHURCH STREET, RIGHT INTO EGHAM ROAD, RIGHT INTO WETTON ROAD, INTO LANSDOWNE ROAD TO SITE C KHAYELITSHA.

131 KHAYELITSHA - CLAREMONT

-----

FROM TAXI RANK AT KHAYELITSHA, LEFT INTO LANSDOWNE ROAD, ALONG LANSDOWNE ROAD, RIGHT INTO JAN SMUTS DRIVE, LEFT INTO TURFHALL ROAD, RIGHT INTO PRINCE ARTHUR ROAD, LEFT INTO LANSDOWNE ROAD WHICH BECOMES STANHOPE ROAD, RIGHT INTO STATION ROAD TO TAXI RANK AT CLAREMONT RAILWAY STATION AND RETURN ALONG THE SAME ROUTE.

J6 KHAYELITSHA - FISH HOEK

\_\_\_\_\_

FROM SITE C TAXI RANK, TURN LEFT INTO LANSDOWNE ROAD, RIGHT INTO STEVE BIKO ROAD, LEFT TO SWARTKLIP ROAD, RIGHT TO BADEN POWELL DRIVE AROUND TRAFFIC CIRCLE AT PRINCE GEORGE DRIVE, INTO ROYAL ROAD, INTO BEACH ROAD INTO ATLANTIC ROAD MUIZENBERG, LEFT INTO MAIN ROAD TO FISH HOEK MAIN ROAD, LEFT INTO SURRAY, INTO BEACH ROAD, LEFT INTO TAXI RANK AT FISH HOEK STATION AND RETURN FROM TAXI RANK FISH HOEK STATION, RIGHT INTO STATION ROAD AND RIGHT INTO MAIN ROAD TO KHAYELITSHA TRANSVERSING THE SAME ROUTE ON THE RETURN JOURNEY SUBJECT TO THE FOLLOWING CONDITION: NO PICKING UP OF PASSENGERS AFTER LEAVING THE TAXI RANK ON THE FORWARD AND RETURN JOURNEY AND NO RANKING.

OP.8325801. (2) MATHIBE AUSTIN BANTU AB ID NO 5702125735080. (3) DISTRICT: WYNBERG. POSTAL ADDRESS: B575A, SITE C, KHAYELITSHA, 7784. (4) ADDITIONAL AUTHORITY, PERMIT NO. 502936/2 FROM MATHIBE AUSTIN BANTU AB (16 X PASSENGERS, DISTRICT: WYNBERG). (5) 1 X 16 PASSENGERS. (6) THE CONVEYANCE OF TAXI PASSENGERS. (7) AUTHORITY:

Permit No. 502936/2

C38 KHAYELITSHA - QUEENSTOWN

\_\_\_\_\_

M39 KHAYELITSHA - EAST LONDON

-----

E99 KHAYELITSHA - MDANTSANE

-----

E9 KHAYELITSHA - EAST LONDON

-----

ADDITIONAL AUTHROITY

-----

MINIBUS TAXI SERVICE

-----

7 KHAYELITSHA - WYNBERG

-----

FROM SITE C KHAYELITSHA VIA LANSDOWNE ROAD, INTO WETTON ROAD, LEFT INTO MORON ROAD TO TAXI RANK AT WYNBERG RAILWAY STATION AND RETURN AS FOLLOWS: INTO CHURCH STREET, RIGHT INTO EGHAM ROAD, RIGHT INTO WETTON ROAD, INTO LANSDOWNE ROAD TO SITE C KHAYELITSHA.

131 KHAYELITSHA - CLAREMONT

\_\_\_\_\_

FROM TAXI RANK AT KHAYELITSHA, LEFT INTO LANSDOWNE ROAD, ALONG LANSDOWNE ROAD, RIGHT INTO JAN SMUTS DRIVE, LEFT INTO TURFHALL ROAD, RIGHT INTO PRINCE ARTHUR ROAD, LEFT INTO LANSDOWNE ROAD WHICH BECOMES STANHOPE ROAD, RIGHT INTO STATION ROAD TO TAXI RANK AT CLAREMONT RAILWAY STATION AND RETURN ALONG THE SAME ROUTE.

J6 KHAYELITSHA - FISH HOEK

\_\_\_\_\_

FROM SITE C TAXI RANK, TURN LEFT INTO LANSDOWNE ROAD, RIGHT INTO STEVE BIKO ROAD, LEFT TO SWARTKLIP ROAD, RIGHT TO BADEN POWELL DRIVE AROUND TRAFFIC CIRCLE AT PRINCE GEORGE DRIVE, INTO ROYAL ROAD, INTO BEACH ROAD INTO ATLANTIC ROAD MUIZENBERG, LEFT INTO MAIN ROAD TO FISH HOEK MAIN ROAD, LEFT INTO SURRAY, INTO BEACH ROAD, LEFT INTO TAXI RANK AT FISH HOEK STATION AND RETURN FROM TAXI RANK FISH HOEK STATION, RIGHT INTO STATION ROAD AND RIGHT INTO MAIN ROAD TO KHAYELITSHA TRANSVERSING THE SAME ROUTE ON THE RETURN JOURNEY SUBJECT TO THE FOLLOWING CONDITION: NO PICKING UP OF PASSENGERS AFTER LEAVING THE TAXI RANK ON THE FORWARD AND RETURN JOURNEY AND NO RANKING.

E79 KUWAIT - HARARE

-----

FROM TAXI RANK IN SITE C KUWAIT, LEFT INTO SOLOMON TSHUKU STREET, LEFT INTO MAPHONGWANA AVE, RIGHT INTO LANSDOWNE ROAD, INTO LUZUKO AND DRIFTSAND, INTO OLD FAURE ROAD, BACK INTO LANSDOWNE ROAD, RIGHT INTO MEW WAY, LEFT INTO PAMA ROAD, RIGHT INTO KUSANA ROAD, RIGHT INTO MAKABENI ROAD, LEFT INTO SPINE ROAD, LEFT INTO NTLAZANE ROAD, RIGHT INTO STEVE BIKO ROAD, LEFT INTO BUKWAYO ROAD, RIGHT INTO NCUMO ROAD, RIGHT INTO FUNZA STREET, INTO KUYASA, INTO WALTER SISULU ROAD, INTO MAKAYA OSCAR MPETHA, INTO TAMBO ROAD, INTO BATANDWA NDONDO ROAD TO HARARE AND RETURN ALONG THE SAME ROUTE.

E80 KUWAIT - MAKAZA

-----

FROM TAXI RANK IN SITE C KUWAIT, LEFT INTO SOLOMON TSHUKU STREET, LEFT INTO MAPHONGWANA AVE, RIGHT INTO LANSDOWNE ROAD, INTO LUZUKO AND DRIFTSAND, INTO OLD FAURE ROAD, BACK INTO LANSDOWNE ROAD, RIGHT INTO MEW WAY, LEFT INTO PAMA ROAD, RIGHT INTO KUSANA ROAD, RIGHT INTO MAKABENI ROAD, LEFT INTO SPINE ROAD, INTO LWANDLE DRIVE, INTO ALBERTINA SISULU, INTO MONGEZI ROAD, INTO LAWULO, RIGHT INTO LANSDOWNE ROAD, INTO TUTUAVE, RIGHT INTO LINDELA ROAD TO MAKAZA AND RETURN ALONG THE SAME ROUTE.

E81 KUWAIT - MACASSAR

\_\_\_\_\_

FROM TAXI RANK IN SITE C KUWAIT, RIGHT INTO SOLOMON TSHUKU STREET, LEFT INTO LANSDOWNE ROAD, RIGHT INTO MEW WAY, LEFT INTO PAMA ROAD, LEFT INTO BONGA DRIVE (M45), INTO SULANI DRIVE, INTO NYATHI AVE, INTO LANSDOWNE ROAD, RIGHT INTO FUKUTHA ROAD, INTO CEKECHA ROAD TO MACASSAR AND RETURN ALONG THE SAME ROUTE.

OP.8325804. (2) BUSHULA CHRISTOPHER KRANZO CK ID NO 5404105646086. (3) DISTRICT: PAARL. POSTAL ADDRESS: V6 MPHAKALASI LOCATION, MBEKWENI, PAARL, 7626. (4) ADDITIONAL AUTHROITY, PERMIT NO. 1847778/0 FROM BUSHULA CHRISTOPHER KRANZO CK (15 X PASSENGERS, DISTRICT: PAARL). (5) 1 X 15 PASSENGERS. (6) THE CONVEYANCE OF TAXI PASSENGERS. (7) AUTHORITY:

Permit No. 1847778/0

767 MBEKWENI - PAARL

\_\_\_\_\_

780 MBEKWENI - AMBAGSVALLEI PAARL

-----

803 MBEKWENI - PAARL

-----

C3 MBEKWENI - DANDARACH FARM PAARL

\_\_\_\_\_

ADDITIONAL AUTHORITY

MINIDUO TAVI

MINIBUS TAXI SERVICE

K19 MBEKWENI - LADY FRERE

-----

FROM TAXI RANK IN MBEKWENI, RIGHT TO MPHKALASI STREET, RIGHT TO MAFILA STREET, LEFT TO SAND STREET, RIGHT AT MAX GARAGE, RIGHT INTO R303 INTO N1 ALONG N1 TO BEAUFORT WEST VIA WORCESTER, DE DOORNS, TOUWSRIVER, LAINGSBURG, PRINCE ALBERT STATION, LEEU GAMKA INTO DONKIN STREET, RIGHT INTO VOORTREKKER STREET INTO R61, ALONG R61 INTO ABERDEEN, LEFT ONTO R57 TO GRAAFF-REINET, INTO COLLEGE STREET TO CHURCH STREET IN GRAAFF REINET, RIGHT TO CALEDON STREET, ALONG F57 TO MIDDELBURG CAPE INTO MEINTJIES STREET, TURN LEFT TO LOOP STREET, RIGHT TO CHURCH STREET, LEFT TO JUBILEE STREET, ALONG R56 TO STEYNSBURG THROUGH TO MOLTENO TURN LEFT TO GREY STREET IN DORDRECHT ALONG R56 TO INDWE TURN RIGHT TO R359 INTO LADY FRERE TAXI RANK AND RETURN ALONG THE SAME ROUTE.

A10 MBEKWENI - CALA

-----

FROM TAXI RANK IN MBEKWENI, RIGHT INTO MPHAKALASI STREET, RIGHT INTO MAFILA STREET, LEFT INTO SAND STREET, RIGHT AT MAX GARAGE, RIGHT INTO R303, INTO N1, ALONG N1 TO BEAUFORT WEST, INTO DONKIN STREET, RIGHT INTO VOORTREKKER STREET, INTO R61, ALONG R61 TO GRAAFF REINETT, ALONG R63 TO DIMBAZA, ONTO N2 TO KING WILLIAM'S TOWN, ALONG R30 TO QUEENSTOWN, ALONG R393 TO CALA AND RETURN ALONG THE SAME ROUTE.

U51 MBEKWENI - LADY FRERE

-----

FROM MBEKWENI TAXI RANK IN MPHAKALASI STREET TO MAHOJANE STREET, INTO MADIKANE STREET TO BUITEKANT STREET TO R301, INTO JAN VAN RIEBEECK DRIVE TO N1, THROUGH HUGUENOT TUNNEL THROUGH WORCESTER, DE DOONRS, TOUWSRIVER, LAINGSBURG, BEAUFORT WEST TURN RIGHT TO R61 TO ABERDEEN, GRAAF REINET, CRADOCK, TARKASTAD, QUEENSTOWN, COMFIVABA, TSOMO, ENGCOBO, CALA TO LADY FRERE AND RETURN ALONG THE SAME ROUTE.

OP.8325826. (2) BANTHAM ROBERT JOSEPH RJ ID NO 6210215253088. (3) DISTRICT: WELLINGTON. POSTAL ADDRESS: GARDENIA STRAAT 3, CHAMPAGNE VILLAGE, WELLINGTON, 7655. (4) NEW APPLICATION. (5) 1 X 15 PASSENGERS. (6) THE CONVEYANCE OF TAXI PASSENGERS. (7) AUTHORITY:

771 WELLINGTON - PLASE WELLINGTON

FROM TAXI RANK AT MELLING STREET WELLINGTON LEFT INTO KERK STREET INTO MAIN ROAD TO STASIE BRIDGE RIGHT INTO HERMON ROAD MR 23 TO AGTER GROENBERG FARMS KWEEKVLEI, SOETENDAL AND

772 WELLINGTON - PLASE WELLINGTON

ROOSHOEK WELLINGTOM AND RETURN ALONG THE SAME ROUTE.

\_\_\_\_\_

FROM TAXI RANK AT MELLING STREET WELLINGTON LEFT INTO KERK STREET INTO MAIN ROAD TO SECTION ROAD DRO W152 BEFORE GROENBERG FARMS ROOI, MAVUSULA,

KOPLANDE, STILLERUS, WOLWEKLOOF, JAKALSVLEI WELLINGTON AND RETURN ALONG TE SAME ROUTE. 773 WELLINGTON - PLASE WELLINGTON

-----

FROM TAXI RANK AT MELLING STREET WELLINGTON LEFT INTO KERK STREET INTO MAIN ROAD TO SECTION ROAD DRO 1408 TO STELLENBOSCH FARMERS, WELBEDACHT,

RHEBOKSKLOOF, ONGEGUND, LEEURIVIER, FARMS HEXBERG, LELIEFONTEIN, VRUGBAAR, KLIPRUG, WELVANPAS, AND OAKLANDS WELINGTON AND RETURN ALONG THE SAME ROUTE.

774 WELLINGTON - PLASE WELLINGTON

\_\_\_\_\_

FROM TAXI RANK AT MELLING STREET WELLINGTON LEFT INTO KERK STREET INTO MAIN ROAD TO BAINSKLOOF ROAD TO ANTONIESVLEI, HAWEKWA-JEUG SITE AND BOSBOU PLANTATION WELLINGTON AND RETURN ALONG THE SAME ROUTE.ETE.

F13 WELLINGTON - PLASE WELLINGTON

FROM TAXI RANK AT MELLING STREET WELLINGTON LEFT INTO MAIN STREET RIGHT INTO HERMON ROAD PROCEED TO FARMS MAZUPA, LENDO AND FRESNO SITUATED AT WELLINGTON AND RETURN ALONG THE SAME ROUTE.

F14 WELLINGTON - PLASE WELLINGTON

-----

FROM TAXI RANK AT MELLING STREET WELLINGTON LEFT INTO MAIN STREET RIGHT CROSS LADY LOCH BRIDGE PROCEED TO FARMS ALONG BERGRIVER NAMELY ZANDRIF, GOEIEHOOP, DE LA FONTEIN, MIDDELPOS, VOGELSAND, MEDESTO, HAASKRAAL, WASPLAAS, ONGEGIN, SWARTFONTEIN, DIEMERSFONTEIN, KOOLDRIF, GRENSPLAAS AND BONTABAPLAAS SITUATED AT WELLINGTON EN RETURN ALONG THE SAME ROUTE. 970 WELLINGTON - PAARL

-----

FROM TAXI RANK AT MELLING STREET WELLINGTON INTO VOOR STREET LEFT INTO CHAMPANJE STREET RIGHT INTO KNOOP STREET RIGHT INTO BLOEKOM STREET LEFT INTO BLIGNAUT AVE LEFT INTO MAY AVE LEFT INTO POOL AVE RIGHT INTO RUSSEL ROAD RIGHT INTO SPRINGBOK ROAD RIGHT INTO JAN VAN RIEBEECK ROAD RIGHT TO HUGUENOT RAILWAY STATION RIGHT ALONG JAN VAN RIEBEECK ROAD INTO LADY GREY STREET TO PICK-UP AND DROP OFF AT SHOPRITE PAARL AND RETURN OVER BERGRIVIER BOULEVARD AND HUGUENOT VERBY ROAD.

OP.8325834. (2) MBESHU THEOPHYLLUS ID NO 7002106259087. (3) DISTRICT: STELLENBOSCH. POSTAL ADDRESS: 14999 NONDUMISO STREET, BLOEKOMBOS, KRAAIFONTEIN, 7570. (4) NEW APPLICATION. (5) 1 X 22 PASSENGERS. (6) THE CONVEYANCE OF TAXI PASSENGERS. (7) AUTHORITY: MINIBUS TAXI SERVICE

-----

676 STELLENBOSCH - KAYAMANDI

-----

FROM TAXI RANK AT BERGZICHT STELLENBOSCH LEFT INTO MERRIMAN AVE LEFT INTO ADAM TAS ROAD RIGHT INTO GEORGE BLAKE AVE TILL KAYAMANDI SUBURB AND RETURN AS FOLLOW INTO GEORGE BLAKE AVE TO STELLENBOSCH BUSINESS SECTION AND SURROUNDED SUBURBS NAMELY PARADYSKLOOF, ONDER PAPAGAAIBERG, DIE BOORD, DALSIG, KRIGEVILLE, KARINDAL, UNIE PARK, SIMONSWYK, PLAKENBURG INDUSTRIAL AREA AND DEVONALLE INDUSTRIAL AREA SUBJECT TO THE

FOLLOWING CONDITIONS 1. PASSENGERS MAY ONLY BE PICK-UP AT BERGZICHT TAXI RANK 2. PASSENGERS MUST BE PICK-UP AT ALL TIMES FROM SHOWN AREAS EXCEPTED BETWEEN 19:00 AND 09:00 AND ONLY IF IT'S A LEGAL PARKING.

677 STELLENBOSCH - KAYAMANDI

-----

FROM TAXI RANK AT BERGZICHT STELLENBOSCH LEFT INTO BIRD STREET TILL KAYAMNDI TRAFFIC LIGHTS TO KAYAMANDI SUBUR AND RETURN AS FOLLOWS RIGHT INTO BIRD STREET TO TO STELLENBOSCH BUSINESS SECTION AND SURROUNDED SUBURBS NAMELY PARADYSKLOOF, ONDER PAPAGAAIBERG, DIE BOORD, DALSIG, KRIGEVILLE, KARINDAL, UNIE PARK, SIMONSWYK, PLAKENBURG INDUSTRIAL AREA AND DEVONALLE INDUSTRIAL AREA SUBJECT TO THE FOLLOWING CONDITIONS 1. PASSENGERS MAY ONLY BE PICK-UP AT BERGZICHT TAXI RANK 2. PASSENGERS MUST BE PICK-UP AT ALL TIMES FROM SHOWN AREAS EXCEPTED BETWEEN 19:00 AND 09:00 AND ONLY IF IT'S A LEGAL PARKING.

OP.8325843. (2) VISSER CATHARINA MAGDALENA CM ID NO 5801070074089. (3) DISTRICT: HERMANUS. POSTAL ADDRESS: CARIN VISSER, MAIL COLLECTION 196, HEMEL COLLECTION HERMANUS, 7200. (4) NEW APPLICATION. (5) 1 X 7 PASSENGERS. (6) THE CONVEYANCE OF TOURISTS. (7) AUTHORITY: TOURIST SERVICE

-----

FROM PICK UP POINTS WITHIN A RADIUS OF 200 KILOMETRES FROM PLACE OF BUSINESS SITUATED AT 10 KITTIWAKE, HEMEL & AARDE ESTATE, HERMANUS TO POINTS WITHIN THE WESTERN CAPE AND RETURN.

OP.8325855. (2) HASHIBI ZANDISILE GLADSTONE ZG ID NO 6005095892082. (3) DISTRICT: SOMERSET WEST. POSTAL ADDRESS: 15670 MBEKWENI STREET, LWANDLWE LOCATION, STRAND, 7140. (4) NEW APPLICATION. (5) 1 X 7 PASSENGERS. (6) THE CONVEYANCE OF OTHER. (7) AUTHORITY: SCHOLAR SERVICE

\_\_\_\_\_

THE CONVEYANCE OF LEARNERS FROM GREEN ACRE, BROADLANDS, SOTENIA TO THEIR RESPECTIVE SCHOOL NAMELY HOTTENTOTS-HOLLAND HIGH SCHOOL AND RETURN.

**TIMETABLE** 

-----

MORNING 07H00 - 08H00 AFTERNOON 14H30 - 15H30

OP.8325857. (2) STRYDOM ANDRE THEUNIS DANIEL ATD ID NO 8108215116081. (3) DISTRICT: SIMONSTAD. POSTAL ADDRESS: 3 GREENHILL CLOSE, FISH HOEK, 7974 C/O MR G J SPEELMAN P O BOX 328, ELSIES RIVER, 7490. (4) NEW APPLICATION. (5) 1 X 9 PASSENGERS. (6) THE CONVEYANCE OF TOURISTS. (7) AUTHORITY: TOURIST SERVICE

-----

FROM PICK UP POINTS WITHIN A RADIUS OF 50 KILOMETRES FROM PLACE OF BUSINESS SITUATED AT 3 GREENHILL CLOSE, FISH HOEK TO POINTS WITHIN THE REPUBLIC OF SOUTH AFRICA AND RETURN.

OP.8325859. (2) SIDAKWA ZALENI Z ID NO 5310205723081. (3) DISTRICT: WYNBERG. POSTAL ADDRESS: 55205 KUYASA, KHAYELITSHA, 7784. (4) NEW APPLICATION. (5) 1 X 14 PASSENGERS. (6) THE CONVEYANCE OF TAXI PASSENGERS. (7) AUTHORITY:

E10 KHAYELITSHA - ELSIES RIVER

-----

FROM TAXI RANK IN KHAYELITSHA, INTO HOZA AVE, INTO LANSDOWNE ROAD, LEFT INTO TUNGWANE ROAD, LEFT ONTO N2, ALONG N2, ONTO BORCHARDS QUARRY OFF-RAMP, RIGHT INTO MODDERDAM ROAD, LEFT INTO 35TH STREET WHICH BECOMES VAN RIEBEECK ROAD, LEFT INTO EPPING AVE, OVER 21ST AVE, INTO CONSANI ROAD TO TAXI RANK AT ELSIES RIVER TERMINUS AND RETURN ALONG THE SAME ROUTE.

E11 KHAYELITSHA - PAROW RAILWAY STATION PAROW

-----

FROM TAXI RANK IN KHAYELITSHA, INTO HOZA AVE, INTO LANSDOWNE ROAD, LEFT INTO TUNGWANE ROAD, LEFT ONTO N2, ALONG N2, ONTO BORCHARDS QUARRY OFF-RAMP, RIGHT INTO MODDERDAM ROAD, LEFT INTO 35TH STREET WHICH BECOMES VAN RIEBEECK ROAD, LEFT INTO EPPING AVE,

OVER 21ST AVE, INTO CONSANI ROAD TO TAXI RANK AT ELSIES RIVER TERMINUS, RIGHT INTO HALT ROAD, RIGHT INTO VOORTREKKER ROAD, RIGHT INTO JAN VAN RIEBEECK ROAD, LEFT INTO ALEXANDER ROAD, RIGHT INTO STEENBRAS STREET, LEFT INTO CLOETE STREET TO PAROW RAILWAY STATION PAROW AND RETURN AS FOLLOWS: INTO CLOETE STREET, RIGHT INTO STEENBRAS STREET, LEFT INTO ALEXANDER ROAD, LEFT INTO JAN VAN RIEBEECK ROAD WHICH BECOMES 35TH STREET, RIGHT INTO MODDERDAM ROAD, LEFT INTO BORCHARDS QUARRY ROAD, LEFT ONTO N2, ALONG N2, LEFT AT MEW WAY OFF-RAMP, RIGHT INTO MEW WAY, RIGHT INTO LANSDOWNE ROAD, RIGHT INTO HOZA AVE TO TAXI RANK IN KHAYELITSHA. E12 KHAYELITSHA - TYGERBERG RAILWAY STATION PAROW

-----

FROM TAXI RANK IN KHAYELITSHA, INTO HOZA AVE, INTO LANSDOWNE ROAD, LEFT INTO TUNGWANE ROAD, LEFT ONTO N2, ALONG N2, ONTO BORCHARDS QUARRY OFF-RAMP, RIGHT INTO MODDERDAM ROAD, LEFT INTO 35TH STREET WHICH BECOMES VAN RIEBEECK ROAD, LEFT INTO EPPING AVE, OVER 21ST AVE, INTO CONSANI ROAD TO TAXI RANK AT ELSIES RIVER TERMINUS, RIGHT INTO HALT ROAD, RIGHT INTO VOORTREKKER ROAD, RIGHT INTO JAN VAN RIEBEECK ROAD, LEFT INTO ALEXANDER ROAD, RIGHT INTO STEENBRAS STREET, LEFT INTO CLOETE STREET TO PAROW RAILWAY STATION PAROW, LEFT INTO PICTON STREET, INTO PAROW STREET, RIGHT INTO JEAN SIMONS STREET TOWARDS SANLAM CENTRE, LINK UP WITH RAILWAY STREET TO DROP-OFF ONLY, THROUGH SANLAM CENTRE PARKING AREA, LEFT INTO DE LA REY STREET, LEFT INTO FRANSIE VAN ZYL DRIVE, LEFT INTO TYGERBERG HOSPITAL TOP-OFF ONLY, LEFT INTO FRANSIE VAN ZYL DRIVE, LEFT INTO BOAD, LEFT INTO STELLENBERG ROAD, RIGHT INTO RADNOR STREET TO PEP STORES HEAD OFFICE, LEFT INTO DE LA REY ROAD, RIGHT INTO MODDERDAM ROAD, LEFT INTO BORCHARDS QUARRY ROAD, LEFT ONTO N2, ALONG N2, LEFT AT MEW WAY OFF-RAMP, RIGHT INTO MEW WAY, RIGHT INTO LANSDOWNE ROAD, RIGHT INTO HOZA AVE TO TAXI RANK IN KHAYELITSHA. E79 KUWAIT - HARARE

-----

FROM TAXI RANK IN SITE C KUWAIT, LEFT INTO SOLOMON TSHUKU STREET, LEFT INTO MAPHONGWANA AVE, RIGHT INTO LANSDOWNE ROAD, INTO LUZUKO AND DRIFTSAND, INTO OLD FAURE ROAD, BACK INTO LANSDOWNE ROAD, RIGHT INTO MEW WAY, LEFT INTO PAMA ROAD, RIGHT INTO KUSANA ROAD, RIGHT INTO MAKABENI ROAD, LEFT INTO SPINE ROAD, LEFT INTO NTLAZANE ROAD, RIGHT INTO STEVE BIKO ROAD, LEFT INTO BUKWAYO ROAD, RIGHT INTO NCUMO ROAD, RIGHT INTO FUNZA STREET, INTO KUYASA, INTO WALTER SISULU ROAD, INTO MAKAYA OSCAR MPETHA, INTO TAMBO ROAD, INTO BATANDWA NDONDO ROAD TO HARARE AND RETURN ALONG THE SAME ROUTE.

E80 KUWAIT - MAKAZA

\_\_\_\_\_

FROM TAXI RANK IN SITE C KUWAIT, LEFT INTO SOLOMON TSHUKU STREET, LEFT INTO MAPHONGWANA AVE, RIGHT INTO LANSDOWNE ROAD, INTO LUZUKO AND DRIFTSAND, INTO OLD FAURE ROAD, BACK INTO LANSDOWNE ROAD, RIGHT INTO MEW WAY, LEFT INTO PAMA ROAD, RIGHT INTO KUSANA ROAD, RIGHT INTO MAKABENI ROAD, LEFT INTO SPINE ROAD, INTO LWANDLE DRIVE, INTO ALBERTINA SISULU, INTO MONGEZI ROAD, INTO LAWULO, RIGHT INTO LANSDOWNE ROAD, INTO TUTUAVE, RIGHT INTO LINDELA ROAD TO MAKAZA AND RETURN ALONG THE SAME ROUTE.

E81 KUWAIT - MACASSAR

-----

FROM TAXI RANK IN SITE C KUWAIT, RIGHT INTO SOLOMON TSHUKU STREET, LEFT INTO LANSDOWNE ROAD, RIGHT INTO MEW WAY, LEFT INTO PAMA ROAD, LEFT INTO BONGA DRIVE (M45), INTO SULANI DRIVE, INTO NYATHI AVE, INTO LANSDOWNE ROAD, RIGHT INTO FUKUTHA ROAD, INTO CEKECHA ROAD TO MACASSAR AND RETURN ALONG THE SAME ROUTE.

M50 KHAYELITSHA - MONTE VISTA

\_\_\_\_\_

FROM SITE C INTO SOLOMON TSHUKU AVENUE LEFT INTO LANSDOWNE ROAD LEFT INTO TUNGWANA ROAD LEFT INTO N2 ALONG N2 ONTO BORCHARDS QUARRY OFF RAMP INTO MODDERDAM ROAD LEFT INTO 35TH STREET WHICH BECOMES VAN RIEBEECK ROAD WHICH BECOME GIEL BASSON DRIVE TURN LEFT RO FRANS CONRADIE DRIVE RIGHT INTO MONTE VISTA BOULEVARD TURN LEFT TO GET TO GLENNKUILE AVENUE RIGHT INTO DELMEIDE RIGHT INTO LECTWORTH DRIVE LEFT INTO KASTEEL STREET, VRYBURGER AVENUE, DE GRENDEL, RIGHT INTO CIRCLE COORNHOP STREET LEFT TO DE ALMEIDA THEN LEFT TO GET MONTAGUE AVENUE RIGHT TO MONTE VISTA BOULEVARD AND RETURN ALONG THE SAME ROUTE

M45 KHAYELITSHA - PANORAMA

-----

FROM SITE C TAXI RANK INTO SOLOMON TSHUKU AVENUE LEFT INTO LANSDOWNE ROAD

LEFT INTO TUNGWANA ROAD LEFT INTO N2 ALONG N2 ONTO BORCHARDS QUARRY OFF RAMP INTO MODDERDAM ROAD LEFT INTO 35TH STREET WHICH BECOMES VAN RIEBEECK ROAD WHICH BECOMES GIEL BASSON ROAD RIGHT TO FRANS CONRADIE LEFT AT MC INTYRE ROAD WHICH BECOMES PLATTEKLOOF ROAD LEFT INTO HENDRIK VERWOERD RIGHT INTO HENNIE WINTERBACH AND RETURN.

K60 KHAYELITSHA - GOODWOOD

-----

FROM SITE C TAXI RANK INTO SOLOMON TSHUKU AVENUE, TURN LEFT TO LANSDOWNE ROAD, LEFT INTO TUNGWANE ROAD, LEFT INTO N2, ALONG N2, ONTO BORCHARDS QUARRY OFF RAMP INTO MODDERDAM ROAD, LEFT ONTO 35TH STREET WHICH BECOMES VAN RIEBEECK ROAD, LEFT INTO EPPING AVENUE, OVER 21ST AVENUE INTO CONSANI ROAD TO TAXI RANK AT ELSIES RIVER TERMINUS RIGHT INTO HALT ROAD AND TURN LEFT TO VOORTREKKER ROAD. FROM VOORTREKKER ROAD TURN LEFT TO ANDERSON ROAD TO GOODWOOD STATION AND TURN RIGHT TO FITZROY ROAD TURN LEFT TO VOORTREKKER ROAD AND TURN LEFT TO VANGUARD DRIVE ONTO N7 ONTO N2 TURN RIGHT MEW WAY AND TURN RIGHT TO LANSDOWNE ROAD ONTO SOLOMON TSHUKU TO SITE C RANK RETURN VIA THE SAME ROUTE.

\_\_\_\_\_

FROM TAXI RANK IN KHAYELITSHA, LEFT TOWARDS TRAFFIC SIGNAL, LEFT INTO N2, ALONG N2 TOWARDS OFF-RAMP TO BORCHARDS QUARRY ROAD, ALONG BORCHARDS QUARRY ROAD, LEFT INTO MODDERDAM ROAD, ALONG MODDERDAM ROAD INTO STELLENBOSCH ARTERIAL ROAD, INTO 35TH STREET, INTO JAN VAN RIEBEECK ROAD, TURN LEFT INTO EPPING AVE, PASS OVER 21ST STREET AND CONSANI ROAD TO TAXI RANK AT ELSIES RIVER AND RETURN ALONG THE SAME ROUTE. 537 KHAYELITSHA - EAST LONDON

FROM THE TREK GARAGE IN LANSDOWNE ROAD KHAYELITSHA, LEFT INTO MEW WAY, LEFT ONTO N2, LEFT ONTO R300, ONTO N1, ALONG N1 UNTIL BEAUFORT WEST, RIGHT INTO R61, ALONG R61 TOWARDS GRAAFF REINETTE, TURN RIGHT TO PORT ELIZABETH, THROUGH JANSENVILLE, SOMERSET EAST, ADELAIDE, FORT BEAUFORT, MADALA, ALICE, KING WILLIAMS TOWN TO EAST LONDON AND RETURN ALONG THE SAME ROUTE. C38 KHAYELITSHA - QUEENSTOWN

-----

FROM THE TAXI RANK AT THE TREK GARAGE IN LANSDOWNE ROAD KHAYELITSHA, LEFT INTO MEW WAY, LEFT ONTO R300, ONTO N1, ALONG N1 TO BEAUFORT WEST, INTO DONKIN STREET, RIGHT INTO VOORTREKKER STREET, INTO R61, ALONG R61 TO ABERDEEN, LEFT ONTO R57 TO GRAAFF REINET, THEN ALONG THE R61 TO QUEENSTOWN, RIGHT INTO ROBERTSON ROAD, RIGHT INTO CALDERWOOD STREET TO TAXI RANK IN CALDERWOOD STREET QUEENSTOWN AND RETURN ALONG THE SAME ROUTE. S37 KHAYELITSHA - EAST LONDON

\_\_\_\_\_

FROM KHAYELTISHA, LEFT ONTO R300 ONTO N1 ALONG N1 TO BEAUFORT WEST RIGHT INTO R61 TOWARDS GRAAF REINET, PEARSTON THROUGH JANSENVILLE, SOMERSET, BISHO, MDANTSANE, EAST LONDON AND RETURN ALONG THE SAME ROUTE. F55 KHAYELITSHA - KING WILLIAMSTOWN

FROM TAXI RANK AT THE TREK GARAGE IN KHAYELITSHA, INTO LANSDOWNE ROAD, LEFT INTO MEW WAY, RIGHT ONTO N2, ALONG N2 TO KING WILLIAMSTOWN AND RETURN ALONG THE SAME ROUTE. L79 KHAYELITSHA - LADY FRERE

\_\_\_\_\_

FROM TAXI RANK AT THE TREK GARAGE IN LANSDOWNE ROAD KHAYELITSHA, LEFT INTO MEW WAY, LEFT ONTO R300, ONTO N1 ALONG N1 TO BEAUFORT WEST INTO DONKIN STREET, RIGHT INTO VOORTREKKER STREET, INTO R61, ALONG R61 TO ABERDEEN, LEFT ONTO R57 TO GRAAF REINET, THEN ALONG THE R61 TO QUEENSTOWN, STRAIGHT TO LADY FRERE AND RETURN THE SAME ROUTE.

E9 KHAYELITSHA - EAST LONDON

-----

FROM TAXI RANK AT THE TREK GARAGE IN KHAYELITSHA, INTO LANSDOWNE ROAD, LEFT INTO MEW WAY, RIGHT ONTO N2, ALONG N2 TO KING WILLIAMS TOWN, ALONG N2 TO THE AMALINDA OFF-RAMP IN EAST LONDON, PROCEED ALONG THE OFF-RAMP TO THE STOP STREET, TURN RIGHT INTO VOORTREKKER ROAD AND PROCEED ALONG VOORTREKKER ROAD WHICH BECOMES AMALINDA MAIN ROAD TO THE FRERE HOSPITAL, TURN RIGHT INTO LENNOX ROAD AND PROCEED TO THE 4 WAY STOP AT THE ORIENTAL PLAZA,

PROCEED ALONG MILNER ROAD TO THE STOP STREET, TURN RIGHT INTO ST. JOHN'S ROAD TO THE ROBOT, THEN TURN LEFT INTO NORTH WEST EXPRESS WAY, PROCEED ALONG NORTH WEST EXPRESS WAY WHICH BECOMES BUFFALO STREET, TURN INTO EAST LONDON TAXI CITY RANK AND RETURN.
E98 KHAYELITSHA - UMTATA

\_\_\_\_\_

FROM THE TAXI RANK AT THE TREK GARAGE IN LANSDOWNE ROAD KHAYELITSHA, LEFT INTO MEW WAY, LEFT ONTO R300, ONTO N1, ALONG N1 TO BEAUFORT WEST, INTO DONKIN STREET, RIGHT INTO VOORTREKKER STREET, INTO R61, ALONG R61 TO ABERDEEN, LEFT ONTO R57 TO GRAAFF REINET, THEN ALONG THE R61 TO QUEENSTOWN, RIGHT INTO ROBERTSON ROAD, RIGHT INTO CALDERWOOD STREET TO TAXI RANK IN CALDERWOOD STREET QUEENSTOWN, INTO R61 TO TAXI RANK IN UMTATA AND RETURN ALONG THE SAME ROUTE.

O60 KHAYELITSHA - MDANTSANE

\_\_\_\_\_

FROM KHAYELITSHA LEFT INTO MEW WAY, LEFT ONTO R300, RIGHT ONTO N1 ALONG N1 TO BEAUFORT WEST RIGHT ONTO R61 TO ABERDEEN, RIGHT ONTO R63 TO

KEISKAMMAHOEK, PROCEED ALONG R352 TO TANDALA, LEFT ONTO N2 TO KING WILLIAMS TOWN, RIGHT INTO WELLINGTON STREET TO TAXI RANK IN KING WILLIAMS TOWN, MDANTSANE AND RETURN THE SAME ROUTE. O61 KHAYELITSHA - MDANTSANE

\_\_\_\_\_

FROM KHAYELITSHA LEFT INTO MEW WAY, RIGHT ONTO N2, PAST SOMERSET WEST, GRABOUW, CALEDON, SWELLENDAM, RIVERSDALE, GEORGE, KNYSNA, HUMANSDORP, PORTELIZABETH, GRAHAMSTOWN TO FISH RIVER NEAR PEDDIE AND RAY TO KING WILLIAMS TOWN MDANTSANE AND RETURN THE SAME ROUTE.

E97 KHAYELITSHA - MDANTSANE

-----

FROM TAXI RANK AT THE TREK GARAGE IN KHAYELITSHA, INTO LANSDOWNE ROAD, LEFT INTO MEW WAY, RIGHT ONTO N2, ALONG N2 TO PORT ELIZABETH, INTO R72, ALONG R72 TO TAXI RANK IN MDANTSANE AND RETURN ALONG THE SAME ROUTE SUBJECT TO THE CONDITION THAT ON THE FORWARD JOURNEY NO PASSENGERS ARE PICKED –UP AFTER LEAVING KHAYELITSHA AND ON THE RETURN JOURNEY NO PASSENGERS ARE DROPPED-OFF BEFORE REACHING KHAYELITSHA.

M51 KHAYELITSHA - MATATIELE

\_\_\_\_\_

FROM TAXI RANK AT THE TREK GARAGE IN LANSDOWNE ROAD KHAYELITSHA, LEFT INTO MEW-WAY, LEFT ONTO R300, ONTO N1 ALONG N1 TO BEAUFORT WEST, INTO DONKIN STREET, RIGHT INTO VOORTREKKER STREET, INTO R61 TO ABERDEEN, LEFT ONTO R57 TO GRAAF REINET, LEFT ONTO N10 TO MIDDELBURG, LEFT ONTO R58 TO STEYNSBURG, MOLTENO, DORDRECHT, ELLIOT, INDWE, MACLAER, MOUNT FLETCHER STRAIGHT TO MATATIELE AND RETURN THE SAME ROUTE.

E20 KHAYELITSHA - TSOLO

\_\_\_\_\_

FROM TAXI RANK AT THE TREK GARAGE KHAYELITSHA, INTO LANSDOWNE ROAD, LEFT INTO MEW WAY, LEFT ONTO N2, ALONG N2, LEFT ONTO R300 TOWARDS N1, ONTO N1, ALONG N1 TO RICHMOND, RIGHT ONTO R398, ALONG R398 TO MIDDELBURG, ONTO R56, ALONG R56 TO INDWE, RIGHT ONTO R396, ALONG R396 TO TAXI RANK AT TSOLO AND RETURN ALONG THE SAME ROUTE. F61 KHAYELITSHA - TELLE BRIDGE

FROM TAXI RANK AT TREK GARAGE IN LANSDOWNE ROAD KHAYELITSHA, LEFT INTO MEW WAY, LEFT ONTO N2,

ALONG N2 TO R300, ONTO R300 TO N1, ONTO N1 TO COLESBERG, RIGHT ONTO R58 TO LADY GREY, RIGHT ONTO R393 TO STERKSPRUIT ONTO PALMIET AT TELLE BRIDGE AND RETURN ALONG THE SAME ROUTE.
L80 KHAYELITSHA - WILLOWVALE

-----

FROM TAXI RANK AT THE TREK GARAGE IN LANSDOWNE ROAD KHAYELITSHA, LEFT INTO MEW WAY, LEFT ONTO R300, ONTO N1 ALONG N1 TO BEAUFORT WEST, INTO DONKIN STREET, RIGHT INTO VOORTREKKER STREET, INTO R61, ALONG R61 TO ABERDEEN, LEFT ONTO R57 TO GRAAFF REINET, THEN ALONG THE R61 TO QUEENSTOWN, COFIMVABA, TSOMO, NGQAMAKHWE, BUTTERWORTH, IDUTYWA STRAIGHT TO WILLOWVALE AND RETURN.

OP.8325860. (2) LUTHULI NOMATSHAWE PRINCESS NP ID NO 5409250728183. (3) DISTRICT: EERSTE RIVER. POSTAL ADDRESS: NO.33 GOURITZ ROAD, SILWOOD ESTATE, EERSTE RIVIER, 7100. (4) NEW APPLICATION. (5) 1 X 7 PASSENGERS. (6) THE CONVEYANCE OF OTHER. (7) AUTHORITY: SCHOLAR SERVICE

\_\_\_\_\_

THE CONVEYANCE OF LEARNERS FROM THEIR PLACES OF RESIDENCE SITUATED IN EERSTE RIVER AND BLUE DOWNS TO THEIR RESPECTIVE SCHOOL NAMELY BLUE DOWNS PRIMARY SCHOOL AND RETURN ALONG THE SAME ROUTE.

**TIMETABLE** 

-----

MORNING 07H00 - 08H00 AFTERNOON 15H00 - 16H00

OP.8325866. (2) ZELDA ROWENA HOFMAN ID NO 6811210094086. (3) DISTRICT: CAPE TOWN. POSTAL ADDRESS: VETTERIVIER RYLAAN 194, RIVERSDAL, RIVERSDAL, 6670. (4) NEW APPLICATION. (5) 1 X 4 PASSENGERS. (6) THE CONVEYANCE OF TAXI PASSENGERS. (7) AUTHORITY: 866 RIVERSDAL - RIVERSDAL

\_\_\_\_\_

FROM TAXI RANK AT MAIN STREET RIVERSDAL TO POINTS WITHIN THE MUNICIPALITY OF RIVERSDAL AND RETURN ALONG THE SAME ROUTE.

OP.8325898. (2) DAVIDS MUNEEB M ID NO 8308235047080. (3) DISTRICT: CAPE TOWN. POSTAL ADDRESS: 8 HOLLAND STREET, TOWNSEND ESTATE, GOODWOOD, 7460. (4) NEW APPLICATION. (5) 1 X 7 PASSENGERS. (6) THE CONVEYANCE OF OTHER. (7) AUTHORITY:

STAFF SERVICE

-----

THE CONVEYANCE OF STAFF OR EMPLOYEES FROM THEIR RESIDENCES SITUATED AT NORTHERN SUBURBS, PAROW, BELLVILLE AND DURBANVILLE TO THEIR PLACE OF EMPLOYMENT AT CLOVER AND RETURN ALONG THE SAME ROUTE.

TIMETABLE

· · · · · · · · ·

EVENING 20H00 - 22H00PM CHARTER SERVICE

-----

FROM PICK UP POINTS WITHIN A RADIUS OF 150 KILOMETRES FROM PLACE OF BUSINESS SITUATED AT 58 LION STREET, BO-KAAP TO POINTS WITHIN THE REPUBLIC OF SOUTH AFRICA AND RETURN.

OP.8325908. (2) BROWN ISHMAEEL I ID NO 9110275058087. (3) DISTRICT: GANYESA. POSTAL ADDRESS: 46 GOODWOOD STREET, GOODWOOD, 7460 C/O MR G J SPEELMAN P O BOX 328, ELSIES RIVER, 7490. (4) NEW APPLICATION. (5) 1 X 4 PASSENGERS. (6) THE CONVEYANCE OF OTHER. (7) AUTHORITY: CHARTER SERVICE

-----

FROM PICK UP POINTS WITHIN A RADIUS OF 50 KILOMETRES FROM PLACE OF BUSINESS SITUATED AT 46 GOODWOOD STREET, GOODWOOD TO POINTS WITHIN THE REPUBLIC OF SOUTH AFRICA AND RETURN.

OP.8325912. (2) KUSELO THEMBALETHU LAWRENCE TL ID NO 7406015610084. (3) DISTRICT: BELLVILLE. POSTAL ADDRESS: M 276 MOOITRAP STREET, WALLACDENE, KRAAIFONTEIN, 7570. (4) ADDITIONAL AUTHORITY, PERMIT NO. 1811576/0 FROM KUSELO THEMBALETHU LAWRENCE TL (15 X PASSENGERS, DISTRICT: BELLVILLE). (5) 1 X 15 PASSENGERS. (6) THE CONVEYANCE OF TAXI PASSENGERS. (7) AUTHORITY:

Permit No. 1811576/0

L68.SUBURBAN BLISS - ATHLONE

L69.SUBURBAN BLISS - MOWBRAY

-----

L70.SUBURBAN BLISS -- CAPE TOWN

-----

L71.SUBURBAN BLISS - CAPE TOWN

-----

K76.SUBURBAN BLISS - KILLARNEY

-----

ADDITIONAL AUTHORITY

V78 NYANGA - EAST LONDON

-----

FROM NYANGA CENTRAL MINIBUS TAXI TERMINUS SITUATED AT THE CORNER OF EMMS DRIVE, RIGHT INTO EMMS DRIVE, LEFT INTO TERMINUS ROAD, LEFT INTO GREAT DUTCH STREET, WHICH BECOMES NTLANGANO CRESCENT STRAIGHT INTO BORCHERDS QUARRY ROAD, RIGHT ONTO THE N2 PROCEED STRAIGHT ALONG THE N2 TO GRABOUW, CALEDON, SWELLENDAM, RIVIERSONDEREND, MOSSEL BAY, GEORGE, KNYSNA, PORT ELIZABETH, PORT ALFRED, GRAHAMSTOWN, PEDDIE TO EAST LONDON AND RETURN ALONG THE SAME ROUTE. V79 NYANGA - EAST LONDON

-----

FROM NYANGA CENTRAL MINIBUS TAXI TERMINUS SITUATED AT THE CORNER OF EMMS DRIVE, RIGHT INTO EMMS DRIVE, LEFT INTO TERMINUS ROAD, LEFT INTO GREAT DUTCH STREET, WHICH BECOMES NTLANGANO CRESCENT STRAIGHT INTO BORCHERDS QUARRY ROAD, RIGHT ONTO THE N2 TURN LEFT INTO R300 PROCEED STRAIGHT ALONG THE R300, RIGHT ONTO N1 OFF-RAMP ONTO THE N1 TOWARDS PAARL, WORCESTER, ASHTON, SWELLENDAM, HEIDELBERG, GEORGE, KNYSNA, PLETTENBERG BAY, PORT ELIZABETH, PORT ALFRED TO EAST LONDON AND RETURN ALONG THE SAME ROUTE. V80 NYANGA - MATATIELE

-----

FROM NYANGA CENTRAL MINIBUS TAXI TERMINUS SITUATED AT THE CORNER OF EMMS DRIVE, RIGHT INTO EMMS DRIVE, LEFT INTO TERMINUS ROAD, LEFT INTO GREAT DUTCH STREET, WHICH BECOMES NTLANGANO CRESCENT STRAIGHT INTO BORCHERDS QUARRY ROAD, RIGHT ONTO THE N2 TURN LEFT INTO R300 PROCEED STRAIGHT ALONG THE R300, RIGHT ONTO N1 OFF-RAMP ONTO THE N1 TOWARDS PAARL, WORCESTER, LAINGSBURG, BEAUFORT WEST, ABERDEEN, GRAAFF-REINET, MIDDLEBURG, STEYNSBERG, MOLTENO, DORDRECHT, INDWE, ELLIOT, UGIE, MACLEAR, MOUNT FLETCHER TO MATATIELE AND RETURN ALONG THE SAME ROUTE.

V81 NYANGA - MATATIELE

-----

FROM NYANGA CENTRAL MINIBUS TAXI TERMINUS SITUATED AT THE CORNER OF EMMS DRIVE, RIGHT INTO EMMS DRIVE, LEFT INTO TERMINUS ROAD, LEFT INTO GREAT DUTCH STREET, WHICH BECOMES NTLANGANO CRESCENT STRAIGHT INTO BORCHERDS QUARRY ROAD, RIGHT ONTO THE N2 TURN LEFT INTO R300 PROCEED STRAIGHT ALONG THE R300, RIGHT ONTO N1 OFF-RAMP ONTO THE N1 TOWARDS PAARL, WORCESTER, LAINGSBURG, BEAUFORT WEST, ABERDEEN, GRAAFF-REINET, CRADOCK, TARKASTAD, QUEENSTOWN, LADY FRERE, CALLA, ELLIOT, UGIE, MACLEAR, MOUNT FLETCHER TO MATATIELE AND RETURN ALONG THE SAME ROUTE.

V82 NYANGA - KEISKAMMAHOEK

EDOM NIVANICA CE

FROM NYANGA CENTRAL MINIBUS TAXI TERMINUS SITUATED AT THE CORNER OF EMMS DRIVE, RIGHT INTO EMMS DRIVE, LEFT INTO TERMINUS ROAD, LEFT INTO GREAT DUTCH STREET, WHICH BECOMES NTLANGANO CRESCENT STRAIGHT INTO BORCHERDS QUARRY ROAD, RIGHT ONTO THE N2 TURN LEFT INTO R300 PROCEED STRAIGHT ALONG THE R300, RIGHT ONTO N1 OFF-RAMP ONTO THE N1 TOWARDS PAARL, WORCESTER, LAINGSBURG, BEAUFORT WEST, ABERDEEN, GRAAFF-REINET, PEARSTON, COOKHOUSE, FORT BEAUFORT, ALICE, PEDDIE TO KEISKAMMAHOEK AND RETURN ALONG THE SAME ROUTE.

V83 NYANGA - CALA

-----

FROM NYANGA CENTRAL MINIBUS TAXI TERMINUS SITUATED AT THE CORNER OF EMMS DRIVE, RIGHT INTO EMMS DRIVE, LEFT INTO TERMINUS ROAD, LEFT INTO GREAT DUTCH STREET, WHICH BECOMES NTLANGANO CRESCENT STRAIGHT INTO BORCHERDS QUARRY ROAD, RIGHT ONTO THE N2 TURN LEFT INTO R300 PROCEED STRAIGHT ALONG

THE R300, RIGHT ONTO N1 OFF-RAMP ONTO THE N1 TOWARDS PAARL, WORCESTER, LAINGSBURG, BEAUFORT WEST, ABERDEEN, GRAAFF-REINET, CRADOCK, TARKASTAD, QUEENSTOWN, LADY FRERE TO CALA AND RETURN ALONG THE SAME ROUTE. V84 NYANGA - UMTATA

\_\_\_\_\_

FROM NYANGA CENTRAL MINIBUS TAXI TERMINUS SITUATED AT THE CORNER OF EMMS DRIVE, RIGHT INTO EMMS DRIVE, LEFT INTO TERMINUS ROAD, LEFT INTO GREAT DUTCH STREET, WHICH BECOMES NTLANGANO CRESCENT STRAIGHT INTO BORCHERDS QUARRY ROAD, RIGHT ONTO THE N2 TURN LEFT INTO R300 PROCEED STRAIGHT ALONG THE R300, RIGHT ONTO N1 OFF-RAMP ONTO THE N1 TOWARDS PAARL, WORCESTER, LAINGSBURG, BEAUFORT WEST, ABERDEEN, GRAAFF-REINET, CRADOCK, TARKASTAD, QUEENSTOWN, COFIMVABA, TSOMO, NGQAMAKWE, BUTTERWORTH, CENTANE, IDUTYWA, ELLIOTSDALE, MQANDULI TO UMTATA AND RETURN ALONG THE SAME ROUTE. V85 NYANGA - WILLOWVALE

-----

FROM NYANGA CENTRAL MINIBUS TAXI TERMINUS SITUATED AT THE CORNER OF EMMS DRIVE, RIGHT INTO EMMS DRIVE, LEFT INTO TERMINUS ROAD, LEFT INTO GREAT DUTCH STREET, WHICH BECOMES NTLANGANO CRESCENT STRAIGHT INTO BORCHERDS QUARRY ROAD, RIGHT ONTO THE N2 TURN LEFT INTO R300 PROCEED STRAIGHT ALONG THE R300, RIGHT ONTO N1 OFF-RAMP ONTO THE N1 TOWARDS PAARL, WORCESTER, LAINGSBURG, BEAUFORT WEST, ABERDEEN, GRAAFF-REINET, CRADOCK, TARKASTAD, QUEENSTOWN, COFIMVABA, TSOMO, NGQAMAKWE, BUTTERWORTH, CENTANE TO WILLOWVALE AND RETURN ALONG THE SAME ROUTE.

V86 NYANGA - UMTATA

FROM NYANGA CENTRAL MINIBUS TAXI TERMINUS SITUATED AT THE CORNER OF EMMS DRIVE, RIGHT INTO EMMS DRIVE, LEFT INTO TERMINUS ROAD, LEFT INTO GREAT DUTCH STREET, WHICH BECOMES NTLANGANO CRESCENT STRAIGHT INTO BORCHERDS QUARRY ROAD, RIGHT ONTO THE N2 TURN LEFT INTO R300 PROCEED STRAIGHT ALONG THE R300, RIGHT ONTO N1 OFF-RAMP ONTO THE N1 TOWARDS PAARL, WORCESTER, LAINGSBURG, BEAUFORT WEST, ABERDEEN, GRAAFF-REINET, MIDDLEBURG, STEYNSBURG, THREE SISTERS, HANOVER, COLESBURG, BURGERSDORP, ALIWAL NORTH, STERKSPRUIT, CRADOCK, SADA, QUEENSTOWN, LADY FRERE, COFIMVABA, TSOMO, ENGCOBO, DORDRECHT, INDWE, UGIE, MACLEAR, TSOLO, QUMBU, MOUNT FRERE, MOUNT FLETCHER, MATATIELE, KOKSTAD, PEARSTON, ADELAIDE, FORT BEAUFORT, ALICE, PEDDIE, KING WILLIAMS TOWN, EAST LONDON, BUTTERWORTH, CENTANE, IDUTYWA, WILLOWVALE TO UMTATA AND RETURN ALONG THE SAME ROUTE.

V87 NYANGA - TELLE BRIDGE

-----

FROM NYANGA CENTRAL MINIBUS TAXI TERMINUS SITUATED AT THE CORNER OF EMMS DRIVE, RIGHT INTO EMMS DRIVE, LEFT INTO TERMINUS ROAD, LEFT INTO GREAT DUTCH STREET, WHICH BECOMES NTLANGANO CRESCENT STRAIGHT INTO BORCHERDS QUARRY ROAD, RIGHT ONTO THE N2 TURN LEFT INTO R300 PROCEED STRAIGHT ALONG THE R300, RIGHT ONTO N1 OFF-RAMP ONTO THE N1 TOWARDS PAARL, WORCESTER, LAINGSBURG, BEAUFORT WEST, THREE SISTERS, RICHMOND, HANOVER, COLESBURG, VENTERSTAD, BURGERSDORP, ALIWAL NORTH, STERKSPRUIT TO TELLE BRIDGE AND RETURN ALONG THE SAME ROUTE.

V88 NYANGA - BHIZANA

-----

FROM NYANGA CENTRAL MINIBUS TAXI TERMINUS SITUATED AT THE CORNER OF EMMS DRIVE, RIGHT INTO EMMS DRIVE, LEFT INTO TERMINUS ROAD, LEFT INTO GREAT DUTCH STREET, WHICH BECOMES NTLANGANO CRESCENT STRAIGHT INTO BORCHERDS QUARRY ROAD, RIGHT ONTO THE N2 TURN LEFT INTO R300 PROCEED STRAIGHT ALONG THE R300, RIGHT ONTO N1 OFF-RAMP ONTO THE N1 TOWARDS PAARL, WORCESTER, LAINGSBURG, BEAUFORT WEST, ABERDEEN, GRAAFF-REINET, CRADOCK, TARKASTAD, QUEENSTOWN, COFIMVABA, ENGCOBO, UMTATA, QUMBU, MOUNT FRERE, MOUNT FLETCHER, MOUNT AYLIFF TO BHIZANA AND RETURN ALONG THE SAME ROUTE.

701111111011 1 011

FROM NYANGA CENTRAL MINIBUS TAXI TERMINUS SITUATED AT THE CORNER OF EMMS DRIVE, RIGHT INTO EMMS DRIVE, LEFT INTO TERMINUS ROAD, LEFT INTO GREAT DUTCH STREET, WHICH BECOMES NTLANGANO CRESCENT STRAIGHT INTO BORCHERDS QUARRY ROAD, RIGHT ONTO THE N2 PROCEED STRAIGHT ALONG THE N2 TO RIVIERSONDEREND, SWELLENDAM, HEIDELBERG, RIVERSDALE, GEORGE, KNYSNA, PLETTENBERG BAY TO PORT ELIZABETH AND RETURN ALONG THE SAME ROUTE. V53 NYANGA - DURBAN

-----

FROM NYANGA CENTRAL MINIBUS TAXI TERMINUS SITUATED AT THE CORNER OF EMMS DRIVE, RIGHT INTO EMMS DRIVE, LEFT INTO TERMINUS ROAD, LEFT INTO GREAT DUTCH STREET, WHICH BECOMES NTLANGANO CRESCENT STRAIGHT INTO BORCHERDS QUARRY ROAD, RIGHT ONTO THE N2 PROCEED STRAIGHT ALONG THE N2 LEFT ONTO R300 OFF-RAMP ONTO R300 RIGHT ONTO N1 PROCEED STRAIGHT ALONG THE N1 TO PAARL, WORCESTER, LAINGSBURG, BEAUFORT WEST, ABERDEEN, GRAAFF-REINET,

CRADOCK, TARKASTAD, QUEENSTOWN, COFIMVABA, ENGCOBO, UMTATA, QUMBU, MOUNT FRERE, MOUNT AYLIFF, BROOKS NEK, HARDING, PORT SHEPSTONE TO DURBAN AND RETURN ALONG THE SAME ROUTE.

C60 NYANGA - MATATIELE

-----

FROM THE TAXI RANK IN NYANGA, INTO SITHANDDATU DRIVE, LEFT INTO ZWELITSHA DRIVE, LEFT INTO MILLER ROAD, RIGHT INTO OWEN ROAD, RIGHT INTO KLIPFONTEIN ROAD, LEFT INTO QUARRY ROAD, RIGHT INTO SETTLERS WAY (N2), LEFT ONTO R300, RIGHT ONTO N1, ALONG N1 TO HANOVER, LEFT ONTO N10 TO MIDDELBURG, LEFT ONTO R58 TO MATATIELE AND RETURN ALONG THE SAME ROUTE. J25 NYANGA - MOUNT FLETCHER

-----

FROM NYANGA RANK ONTO VANGUARD DRIVE ONTO N1, PAARL ROUTE VIA MBEKWENI PAARL VIA WORCESTER, LAINGSBURG, BEAUFORT WEST TO GRAAFF-REINET ONTO R61 TO CRADOCK, TARKASTAD, QUEENSTOWN, LADY FRERE ONTO R56 TO ELLIOT, MACLEAR TO MOUNT FLETCHER AND RETURN. S91 NYANGA - TSOLO

-----

FROM THE TAXI RANK IN NYANGA, INTO SITHANDATHU AVENUE, LEFT INTO ZWELITSHA DRIVE, LEFT INTO MILLER ROAD, RIGHT INTO OWEN ROAD, RIGHT INTO KLIPFONTEIN ROAD, LEFT INTO BORCHERDS QUARRY ROAD LEFT INTO SETTLERS WAY ONTO N2, LEFT ONTO R300 RIGHT ONTO N1 ALONG THE N1 TO BEAUFORT WEST, RIGHT ONTO R61 LEFT ONTO N9 TO GRAAFF REINET ALONG N9 TO MIDDELBURG RIGHT AT R56 TO STEYNSBURG ALONG R56 TO INDWE VIA MACLEAR ALONG R56 TO TSOLO AND RETURN ALONG THE SAME ROUTE.

A53 NYANGA - UMTATA

\_\_\_\_\_

FROM THE TAXI RANK IN NYANGA, INTO SITHANDDATU DRIVE, LEFT INTO ZWELITSHA DRIVE, LEFT INTO MILLER ROAD, RIGHT INTO OWEN ROAD, RIGHT INTO KLIPFONTEIN ROAD, LEFT INTO QUARRY ROAD, RIGHT INTO SETTLERS WAY (N2), LEFT ONTO R300, RIGHT ONTO N1, ALONG N1 TO BEAUFORT WEST, RIGHT ONTO R61, ALONG R61 TO ABERDEEN, LEFT ONTO R57 TO GRAAF-REINET, RIGHT ONTO R61 TO TAXI RANK IN UMTATA AND RETURN ALONG THE SAME ROUTE.

A54 NYANGA - TELLE BRIDGE

-----

FROM THE TAXI RANK IN NYANGA, INTO SITHANDDATU DRIVE, LEFT INTO ZWELITSHA DRIVE, LEFT INTO MILLER ROAD, RIGHT INTO OWEN ROAD, RIGHT INTO KLIPFONTEIN ROAD, LEFT INTO QUARRY ROAD, RIGHT INTO SETTLERS WAY (N2), LEFT ONTO R300, RIGHT ONTO N1, ALONG N1 TO COLESBERG, RIGHT ONTO R58 TO LADY GREY, RIGHT ONTO R393 TO STERKSPRUIT ONTO PALMIET AT TELLE BRIDGE AND RETURN ALONG THE SAME ROUTE.

T34 NYANGA - EAST LONDON

-----

FROM THE TAXI RANK IN NYANGA, INTO SITHANDATHU AVENUE, LEFT INTO NLANGANO CRESCENT, INTO BORCHERDS QUARRY ROAD, RIGHT INTO SETTLERS WAY (N2) ALONG N2 TO PORT ELIZABETH INTO GRAHAMSTOWN, SETTLERS WAY, BACK TO N2 ALONG N2 INTO PEDDIE IN KING WILLIAMS TOWN INTO MDANTSANE INTO EAST LONDON AND RETURN ALONG THE SAME ROUTE.

T33 NYANGA - PORT ELIZABETH

\_\_\_\_\_

FROM THE TAXI RANK IN NYANGA, INTO SITHANDATHU AVENUE, LEFT INTO NTLANGANO CRESCENT, INTO BORCHERDS QUARRY ROAD, RIGHT INTO SETTLERS WAY (N2) VIA GRABOUW VIA CALEDON ALONG N2 INTO RIVIERSENDEREND INTO SWELLENDAM INTO RIVERSDALE VIA MOSSEL BAY BACK TO N2 VIA GEORGE BACK TO N2 INTO UITENHAGE TO PORT ELIZABETH AND RETURN ALONG THE SAME ROUTE T32 NYANGA - ELLIOTDALE (XHORHA)

\_\_\_\_\_

FROM THE TAXI RANK IN NYANGA, INTO SITHANDATHU AVENUE, LEFT INTO NTLANGANO CRESCENT, INTO BORCHERDS QUARRY ROAD, RIGHT INTO SETTLERS WAY, LEFT ONTO N2, LEFT ONTO R300, RIGHT ONTO N1 ALONG N1 TO BEAUFORT WEST, RIGHT ONTO R61, LEFT ONTO N9 TO GRAAFF - REINET, RIGHT ONTO N10 TO CRADOCK, FROM N10 RIGHT ONTO R61 TO TARKASTAD RIGHT ONTO N6 TO QUEENSTOWN INTO CATHCART ROAD, RIGHT INTO R61 TO COFIMVABA RIGHT TO TSOMO INTO NGQAMAKHWE TO NDABAKAZI LEFT ONTO N2 TO B UTTERWORTH INTO IDUTYWA ALONG N2 RIGHT INTO VIEDGESVILLE INTO MQUANDULI TO ELLIOTDALE AND RETURN ALONG THE SAME ROUTE

T31 NYANGA - BHIZANA

-----

FROM THE TAXI RANK IN NYANGA, INTO SITHANDATHU AVENUE, LEFT INTO NTLANGANO CRESCENT, INTO BORCHERDS QUARRY ROAD, RIGHT INTO SETTLERS WAY, LEFT ONTO N2, LEFT ONTO R300, RIGHT ONTO N1 ALONG N1 TO BEAUFORT WEST, RIGHT ONTO R61, LEFT ONTO N9 GRAAFF - REINET, RIGHT ONTO N10 TO CRADOCK, FROM N10 RIGHT ONTO R61 TO UMTATA, LEFT ONTO N2 TO MOUNT AYLIFF RIGHT ONTO R61 TO BHIZANA AND RETURN ALONG THE SAME ROUTE.

T27 NYANGA - TSOLO

-----

FROM THE TAXI RANK NYANGA, INTO SITHANDATHU AVENUE, LEFT INTO NTLANGANO CRESCENT, INTO BORCHERDS QUARRY ROAD, RIGHT INTO SETTLERS WAY, LEFT ONTO N2, LEFT ONTO R300, RIGHT ONTO N1 ALONG N1 TO BEAUFORT WEST, RIGHT INTO R61, LEFT ONTO N9 TO GRAAFF - REINET ALONG N9 ONTO R56 TO STEYNSBURG INTO MOLTENO, INTO DODRECHT, INTO INDWE, INTO UGIE INTO MCLEAR TO TSOLO AND RETURN ALONG THE SAME ROUTE.

T28 NYANGA - LUSIKISIKI

-----

FROM THE TAXI RANK IN NYANGA, INTO SITHANDATHU AVENUE, LEFT INTO NTLANGANO CRESCENT, INTO BORCHERDS QUARRY ROAD, RIGHT INTO SETTLERS WAY, LEFT ONTO N2, LEFT ONTO R300, RIGHT ONTO N1 ALONG N1 TO BEAUFORT WEST, RIGHT ONTO R61, LEFT ONTO N9 TO GRAAFF - REINET, RIGHT ONTO N10 TO CRADOCK, FROM N10 RIGHT ONTO R61 TO TARKASTAD RIGHT ONTO N6 TO QUEENSTOWN INTO CATHCART RIGHT INTO COFIMVABE INTO ENGCOBO INTO UMTATA, LEFT INTO N2 TO QUMBU, INTO MOUNT FLETCHER, INTO FLAGSTAFF TO LUSISKISIKI AND RETURN ALONG THE SAME ROUTE.

T29 NYANGA - PORT ST. JOHNS

-----

FROM THE TAXI RANK IN NYANGA, INTO SITHANDATHU AVENUE, LEFT INTO NTLANGANO CRESCENT, INTO BORCHERDS QUARRY ROAD, RIGHT INTO SETTLERS WAY, LEFT INTO R300, RIGHT ONTO N1 ALONG N1 TO BEAUFORT WEST, RIGHT INTO R61, LEFT ONTO N9 TO GRAAF - REINET, RIGHT INTO N10 TO CRADOCK, FROM N10 RIGHT INTO R61 TO TARKASTAD RIGHT ONTO N6 TO QUEENSTOWN INTO CATHCART ROAD, RIGHT INTO R61 TO COFIMVABA INTO ENGCOBO INTO UMTATA INTO BANDINGVILLE INTO LIBODE VIA NTLAZA TO PORT ST.JOHNS AND RETURN ALONG THE SAME ROUTE.

T30 NYANGA - COFFI BAY

FROM THE TAXI RANK IN NYANGA, INTO SITHANDU AVENUE, LEFT INTO NTLANGANO CRESCENT, INTO BORCHERDS QUARRY ROAD, RIGHT INTO SETTLERS WAY, LEFT ONTO N2, LEFT ONTO R300, RIGHT ONTO N1 ALONG N1 TO BEAUFORT WEST, RIGHT INTO R61 LEFT ONTO N9 TO GRAAFF - REINET, RIGHT ONTO N10 TO CRADOCK, FROM N10 RIGHT INTO R61 TO TARKASTAD RIGHT ONTO N6 TO QUEENSTOWN INTO CATHCART ROAD, RIGHT INTO COFIMVABA, INTO ENGCOBO INTO UMTATA LEFT INTO N2 LEFT INTO VIEDGERSVILLE ROAD TO MQUANDULI TO COFFI BAY AND RETURN ALONG THE SAME ROUTE. A56 NYANGA - EAST LONDON

-----

FROM THE TAXI RANK IN NYANGA, INTO SITHANDDATU DRIVE, LEFT INTO ZWELITSHA DRIVE, LEFT INTO MILLER ROAD, RIGHT INTO OWEN ROAD, RIGHT INTO KLIPFONTEIN ROAD, LEFT INTO QUARRY ROAD, RIGHT INTO SETTLERS WAY (N2), ALONG N2 TO EAST LONDON AND RETURN ALONG THE SAME ROUTE.

#### A55 NYANGA - KING WILLIAMSTOWN

\_\_\_\_\_

FROM THE TAXI RANK IN NYANGA, INTO SITHANDDATU DRIVE, LEFT INTO ZWELITSHA DRIVE, LEFT INTO MILLER ROAD, RIGHT INTO OWEN ROAD, RIGHT INTO KLIPFONTEIN ROAD, LEFT INTO QUARRY ROAD, RIGHT INTO SETTLERS WAY (N2), LEFT ONTO R300, RIGHT ONTO N1, ALONG N1 TO BEAUFORT WEST, RIGHT ONTO R61, ALONG R61 TO ABERDEEN, LEFT ONTO R57 TO GRAAF-REINET, RIGHT ONTO R63 TO KEISKAMMAHOEK, PROCEED ALONG R352 TO TANDALA, LEFT ONTO N2 TO KING WILLIAMS TOWN, RIGHT INTO WELLINGTON STREET TO TAXI RANK IN KING WILLIAMS TOWN AND RETURN ALONG THE SAME ROUTE.

OP.8325932. (2) BRAND ELZET E ID NO 7912190164086. (3) DISTRICT: GANYESA. POSTAL ADDRESS: 19 PAARL STREET, RUYTERWACHT, 7460. (4) NEW APPLICATION. (5) 1 X 4 PASSENGERS. (6) THE CONVEYANCE OF OTHER. (7) AUTHORITY:

METERED TAXI SERVICE

-----

WITH A PICK UP RADIUS OF 20 KILOMETRES FROM PLACE OF BUSINESS SITATED AT 4 CARNAVORN STREET, RUYTERWACHT TO 35 KILOMETRE RADIUS AND RETURN.

**TARIFFS** 

\_\_\_\_\_

START (FLAG FALL)......R2.00

FOR EACH KILOMETRE.....R10.00

WAITING TIME: FOR EVERY HOUR WAITING TIME......R48.00

(ONLY TO BE CHARGED WHEN THE HIRER REQUEST THE TAXI TO WAIT)

LUGGAGE: FOR THE FIRST 25 KILOGRAMS.......NO CHARGE EVERY EXTRA 25 KILOGRAMS OR PART THEREOF......R1.00

OP.8325939. (2) HLAWULA TEMBINKOSI T ID NO 7507105911082. (3) DISTRICT: SIMONSTAD. POSTAL ADDRESS: 7117 MANDELA ROAD, IMIZAMO YETHO, HOUT BAY, 7806. (4) NEW APPLICATION. (5) 1 X 7 PASSENGERS. (6) THE CONVEYANCE OF TAXI PASSENGERS. (7) AUTHORITY:

P25 IMIZAMO YETHU - LLANDUDNO

\_\_\_\_\_

FROM MANDELA DRIVE IMIZAMO YETHU STRAIGHT ACROSS INTO VICTORIA ROAD RIGHT INTO SUIKER BOSSIE ROAD LEFT INTO LLANDUDNO DRIVE DROP OFF AND RETURN ALONG THE SAME ROUTE. RESTRICTIONS: NO RANKING IN LLANDUDNO, NO TAXIS BEYOND FISHERMAN'S BEND. 030 IMIZAMO YETHU - HOUT BAY DAY HOSPITAL

FROM MANDELA DRIVE IMIZAMO YETHU LEFT INTO MAIN ROAD RIGHT INTO PRINCESS STREET LEFT INTO VICTORIA ROAD TO HARBOUR AND RIGHT INTO KARBONKEL ROAD TO HOUTBAY DAY HOSPITAL AND RETURN VIA VICTORIA ROAD RESTRICTIONS: NO LOADING OR RANKING ALONG KARBONKEL ROAD ON THE FORWARD JOURNEY, ONLY TO LOAD AT DAY HOSPITAL PASSENGERS BOUND FOR IMIZAMO YETHU, NO RANKING AT DAY HOSPITAL.

O31 IMIZAMO YETHU - SHOPRITE HOUT BAY

\_\_\_\_\_

FROM MANDELA DRIVE IMIZAMO YETHU LEFT INTO MAIN ROAD RIGHT INTO BEACH ROAD LEFT INTO PROMENADE ROAD RIGHT INTO MELKHOUT CRESCENT TO SHOPRITE HOUT BAY AND RETURN ALONG THE SAME ROUTE.

OP.8325944. (2) WITBOOI HLUMISA PATRICIA HP ID NO 7910121125085. (3) DISTRICT: SIMONSTAD. POSTAL ADDRESS: NO 1 YARMOUTH ROAD, MUIZENBERG, 7945. (4) NEW APPLICATION. (5) 1 X 26 PASSENGERS. (6) THE CONVEYANCE OF OTHER. (7) AUTHORITY:

SCHOLAR SERVICE

-----

THE CONVEYANCE OF LEARNERS FROM THEIR PLACES OF RESIDENCE TO THEIR RESPECTIVE SCHOOLS NAMELY HARMONY PRIMARY SCHOOL, THOMAS WILDSCHUTT SENIOR PRIMARY SCHOOL, STEENBERG PRIMARY SCHOOL, LOURIER PRIMARY SCHOOL AND SQUARE HILL PRIMARY SCHOOL AND RETURN.

**TIMETABLE** 

\_\_\_\_

MORNING 06H00 - 08H00

#### AFTERNOON 11H30 - 15H30

OP.8325952. (2) MGINQGI TEMBILIZWE T T ID NO 6308105935085. (3) DISTRICT: WYNBERG. POSTAL ADDRESS: 17 SUSSEY HEIGHTS, OTTERY ROAD, WYNBERG, 7784. (4) NEW APPLICATION. (5) 1 X 15 PASSENGERS. (6) THE CONVEYANCE OF TAXI PASSENGERS. (7) AUTHORITY:

611 KHAYELITSHA - SOMERSET WEST

-----

FROM THE TAXI RANK IN KHAYELITSHA, LEFT INTO BADEN POWELL DRIVE, ALONG BADEN POWELL DRIVE, RIGHT ONTO N2, ALONG N2, LEFT INTO VICTORIA ROAD SOMERSET WEST, RIGHT INTO ANDRIES PRETORUIS STREET TO TAXI RANK AT OK BAZAARS IN SOMERSET WEST AND RETURN ALONG THE SAME ROUTE SUBJECT TO THE FOLLOWING CONDITIONS: NO PASSENGERS ARE LOADED AT SOMERSET WEST AND THAT NO RANKING TAKES PLACE IN SOMERSET WEST.

D98 KHAYELITSHA - GRABOUW

-----

FROM TAXI RANK IN SITE C KHAYELITSHA, INTO HOZA STREET, LEFT INTO LANSDOWNE ROAD EXT, LEFT INTO BADEN POWELL DRIVE, RIGHT ONTO N2, ALONG N2, LEFT INTO OU KAAPSE ROAD GRABOUW, INTO MAIN ROAD TO TAXI RANK AT THE PLAIN GRABOUW AND RETURN ALONG THE SAME ROUTE SUBJECT TO THE CONDITION THAT NO PASSENGERS ARE PICKED UP AFTER LEAVING KHAYELITSHA ON THE FORWARD JOURNEY AND ON THE RETURN JOURNEY NO PASSENGERS ARE DROPPED OFF BEFORE REACHING KHAYELITSHA. R97 KHAYELITSHA-WATTERSTONE MALL-SOMERSET WEST

\_\_\_\_\_

FROM KHAYELITSHA MINIBUS TAXI RANK (MAKHAZA) SITUATED ON THE C/O LANSDOWNE ROAD PROCEED STRAIGHT OVER BADEN POWELL DRIVE INTO MACASSAR ROAD, PROCEED ALONG MACASSAR ROAD ACROSS THE N2, ACROSS THE R102, RIGHT INTO MAIN ROAD (DROP OFF ONLY) LEFT INTO SOMERSET STREET OR LEFT INTO MAIN ROAD TO THE N2, RIGHT INTO VICTORIA STREET TO SOMERSET WEST PUBLIC TRANSPORT INTERCHANGE, RIGHT INTO THE N2 PROCEED ALONG THE N2, LEFT ONTO BADEN POWEL OFF-RAMP, LEFT INTO BADEN POWELL ROAD, RIGHT INTO LANSDOWNE ROAD TO KHAYELITSHA MINIBUS TAXI RANK(MAKHAZA)AND RETURN.

FROM TAXI RANK IN SITE C KUWAIT, LEFT INTO SOLOMON TSHUKU STREET, LEFT INTO MAPHONGWANA AVENUE, RIGHT INTO LANSDOWNE ROAD, INTO LUZUKO AND DRIFTSAND, INTO OLD FAURE ROAD, BACK INTO LANSDOWNE ROAD, RIGHT INTO MEW WAY, LEFT INTO PAMA ROAD, RIGHT INTO KUSANA ROAD, RIGHT INTO MAKABENI ROAD, LEFT INTO SPINE ROAD, LEFT INTO NTLAZANE ROAD, RIGHT INTO STEVE BIKO ROAD, LEFT INTO BUKWAYO ROAD, RIGHT INTO NCUMO ROAD, RIGHT INTO FUNZA STREET, INTO KUYASA, INTO WALTER SISULU ROAD, INTO MAKAYA OSCAR MPETHA, INTO TAMBO ROAD, INTO BATANDWA NDONDO ROAD TO HARARE AND RETURN ALONG THE SAME ROUTE.

E80 KUWAIT - MAKAZA

-----

FROM TAXI RANK IN SITE C KUWAIT, LEFT INTO SOLOMON TSHUKU STREET, LEFT INTO MAPHONGWANA AVENUE, RIGHT INTO LANSDOWNE ROAD, INTO LUZUKO AND DRIFTSAND, INTO OLD FAURE ROAD, BACK INTO LANSDOWNE ROAD, RIGHT INTO MEW WAY, LEFT INTO PAMA ROAD, RIGHT INTO KUSANA ROAD, RIGHT INTO MAKABENI ROAD, LEFT INTO SPINE ROAD, INTO LWANDLE DRIVE, INTO ALBERTINA SISULU, INTO MONGEZI ROAD, INTO LAWULO, RIGHT INTO LANSDOWNE ROAD, INTO TUTU AVENUE, RIGHT INTO LINDELA ROAD TO MAKAZA AND RETURN ALONG THE SAME ROUTE.

E81 KUWAIT - MAKAZA

-----

FROM TAXI RANK IN SITE C KUWAIT, RIGHT INTO SOLOMON TSHUKU STREET, LEFT INTO LANSDOWNE ROAD, RIGHT INTO MEW WAY, LEFT INTO PAMA ROAD, LEFT INTO BONGA DRIVE (M45), INTO SULANI DRIVE, INTO NYATHI AVENUE, INTO LANSDOWNE ROAD, RIGHT INTO FUKUTHA ROAD, INTO CEKECHA ROAD TO MACASSAR AND RETURN ALONG THE SAME ROUTE.

R96 KHAYELITSHA -SOMERSET WEST VIA SOMERSET MALL

-----

FROM KHAYELITSHA MINIBUS TAXI RANK (MAKHAZA) SITUATED ON THE C/O LANSDOWNE ROAD AND TUTU AVENUE, LEFT INTO LANSDOWNE ROAD, LEFT INTO BADEN POWELL ROAD, PROCEED ALONG BADEN POWELL ROAD, RIGHT ONTO THE N2 PROCEED STRAIGHT ALONG THE N2 THEN TURN LEFT ONTO R44 (BROADWAY

ROAD) OFF-RAMP RIGHT INTO BROADWAY ROAD, LEFT INTO SOMERSET MALL (DROP OFF ONLY) PROCEED INTO DE BEERS AVENUE, OVER DE BEERS AVENUE STRAIGHT INTO LINK ROAD, RIGHT INTO VICTORIA ROAD PROCEED STRAIGHT ALONG VICTORIA ROAD, RIGHT INTO REITZ

STREET, LEFT INTO CHURCH STREET TO SOMERSET WEST PUBLIC TRANSPORT INTERCHANGE AND RETURN.

L80 KHAYELITSHA - WILLOWVALE

-----

FROM TAXI RANK AT THE TREK GARAGE IN LANSDOWNE ROAD KHAYELITSHA, LEFT INTO MEW WAY, LEFT ONTO R300, ONTO N1 ALONG N1 TO BEAUFORT WEST, INTO DONKIN STREET, RIGHT INTO VOORTREKKER STREET, INTO R61, ALONG R61 TO ABERDEEN, LEFT ONTO R57 TO GRAAFF REINET, THEN ALONG THE R61 TO QUEENSTOWN, COFIMVABA, TSOMO, NGQAMAKHWE, BUTTERWORTH, IDUTYWA STRAIGHT TO WILLOWVALE AND RETURN.

537 KHAYELITSHA - EAST LONDON

-----

FROM THE TREK GARAGE IN LANSDOWNE ROAD KHAYELITSHA, LEFT INTO MEW WAY, LEFT ONTO N2, LEFT ONTO R300, ONTO N1, ALONG N1 UNTIL BEAUFORT WEST, RIGHT INTO R61, ALONG R61 TOWARDS GRAAFF REINETTE, TURN RIGHT TO PORT ELIZABETH, THROUGH JANSENVILLE, SOMERSET EAST, ADELAIDE, FORT BEAUFORT, MADALA, ALICE, KING WILLIAMS TOWN TO EAST LONDON AND RETURN ALONG THE SAME ROUTE. C38 KHAYELITSHA - QUEENSTOWN

\_\_\_\_\_

FROM THE TAXI RANK AT THE TREK GARAGE IN LANSDOWNE ROAD KHAYELITSHA, LEFT INTO MEW WAY, LEFT ONTO R300, ONTO N1, ALONG N1 TO BEAUFORT WEST, INTO DONKIN STREET, RIGHT INTO VOORTREKKER STREET, INTO R61, ALONG R61 TO ABERDEEN, LEFT ONTO R57 TO GRAAFF REINET, THEN ALONG THE R61 TO QUEENSTOWN, RIGHT INTO ROBERTSON ROAD, RIGHT INTO CALDERWOOD STREET TO TAXI RANK IN CALDERWOOD STREET QUEENSTOWN AND RETURN ALONG THE SAME ROUTE.

S37 KHAYELITSHA - EAST LONDON

-----

FROM KHAYELITSHA, LEFT INTO LANSDOWNE ROAD, LEFT INTO MEW WAY, LEFT ONTO N2 OFF-RAMP TO THE R300, ONTO THE N1 PROCEED ALONG THE N1 TO BEAUFORT WEST, RIGHT INTO R61 TOWARDS GRAAF REINET, PEARSTON THROUGH JANSENVILLE, SOMERSET EAST, ADELAIDE, ALICE, FORT BEAUFORT, MADALA, KING WILLIAMS TOWN, BISHO, MDANTSANE, EAST LONDON AND RETURN ALONG THE SAME ROUTE.

F55 KHAYELITSHA - KING WILLIAMSTOWN

\_\_\_\_\_

FROM TAXI RANK AT THE TREK GARAGE IN KHAYELITSHA, INTO LANSDOWNE ROAD, LEFT INTO MEW WAY, RIGHT ONTO N2, ALONG N2 TO KING WILLIAMSTOWN AND RETURN ALONG THE SAME ROUTE.
L79 KHAYELITSHA - LADY FRERE

-----

FROM TAXI RANK AT THE TREK GARAGE IN LANSDOWNE ROAD KHAYELITSHA, LEFT INTO MEW WAY, LEFT ONTO R300, ONTO N1 ALONG N1 TO BEAUFORT WEST INTO DONKIN STREET, RIGHT INTO VOORTREKKER STREET, INTO R61, ALONG R61 TO ABERDEEN, LEFT ONTO R57 TO GRAAF REINET, THEN ALONG THE R61 TO QUEENSTOWN, STRAIGHT TO LADY FRERE AND RETURN THE SAME ROUTE.

E9 KHAYELITSHA - EAST LONDON

-----

FROM TAXI RANK AT THE TREK GARAGE IN KHAYELITSHA, INTO LANSDOWNE ROAD, LEFT INTO MEW WAY, RIGHT ONTO N2, ALONG N2 TO KING WILLIAMS TOWN, ALONG N2 TO THE AMALINDA OFF-RAMP IN EAST LONDON, PROCEED ALONG THE OFF-RAMP TO THE STOP STREET, TURN RIGHT INTO VOORTREKKER ROAD AND PROCEED ALONG VOORTREKKER ROAD WHICH BECOMES AMALINDA MAIN ROAD TO THE FRERE HOSPITAL, TURN RIGHT INTO LENNOX ROAD AND PROCEED TO THE 4 WAY STOP AT THE ORIENTAL PLAZA, PROCEED ALONG MILNER ROAD TO THE STOP STREET, TURN RIGHT INTO ST. JOHN'S ROAD TO THE ROBOT, THEN TURN LEFT INTO NORTH WEST EXPRESS WAY, PROCEED ALONG NORTH WEST EXPRESS WAY WHICH BECOMES BUFFALO STREET, TURN INTO EAST LONDON TAXI CITY RANK AND RETURN.

-----

FROM THE TAXI RANK AT THE TREK GARAGE IN LANSDOWNE ROAD KHAYELITSHA, LEFT INTO MEW WAY, LEFT ONTO R300, ONTO N1, ALONG N1 TO BEAUFORT WEST, INTO DONKIN STREET, RIGHT INTO VOORTREKKER STREET, INTO R61, ALONG R61 TO

ABERDEEN, LEFT ONTO R57 TO GRAAFF REINET, THEN ALONG THE R61 TO QUEENSTOWN, RIGHT INTO ROBERTSON ROAD, RIGHT INTO CALDERWOOD STREET TO TAXI RANK IN CALDERWOOD STREET QUEENSTOWN, INTO R61 TO TAXI RANK IN UMTATA AND RETURN ALONG THE SAME ROUTE.

O60 KHAYELITSHA - MDANTSANE

\_\_\_\_\_

FROM KHAYELITSHA LEFT INTO MEW WAY, LEFT ONTO R300, RIGHT ONTO N1 ALONG N1 TO BEAUFORT WEST RIGHT ONTO R61 TO ABERDEEN, RIGHT ONTO R63 TO

KEISKAMMAHOEK, PROCEED ALONG R352 TO TANDALA, LEFT ONTO N2 TO KING WILLIAMS TOWN, RIGHT INTO WELLINGTON STREET TO TAXI RANK IN KING WILLIAMS TOWN, MDANTSANE AND RETURN THE SAME ROUTE. O61 KHAYELITSHA - MDANTSANE

\_\_\_\_\_

FROM KHAYELITSHA LEFT INTO MEW WAY, RIGHT ONTO N2, PAST SOMERSET WEST, GRABOUW, CALEDON, SWELLENDAM, RIVERSDALE, GEORGE, KNYSNA, HUMANSDORP, PORT ELIZABETH, GRAHAMSTOWN TO FISH RIVER NEAR PEDDIE AND RAY TO KING WILLIAMS TOWN MDANTSANE AND RETURN THE SAME ROUTE.

M51 KHAYELITSHA - MATATIELE

\_\_\_\_\_

FROM TAXI RANK AT THE TREK GARAGE IN LANSDOWNE ROAD KHAYELITSHA, LEFT INTO MEW-WAY, LEFT ONTO R300, ONTO N1 ALONG N1 TO BEAUFORT WEST, INTO DONKIN STREET, RIGHT INTO VOORTREKKER STREET, INTO R61 TO ABERDEEN, LEFT ONTO R57 TO GRAAF REINET, LEFT ONTO N10 TO MIDDELBURG, LEFT ONTO R58 TO STEYNSBURG, MOLTENO, DORDRECHT, ELLIOT, INDWE, MACLAER, MOUNT FLETCHER STRAIGHT TO MATATIELE AND RETURN THE SAME ROUTE.

E20 KHAYELITSHA - TSOLO

-----

FROM TAXI RANK AT THE TREK GARAGE KHAYELITSHA, INTO LANSDOWNE ROAD, LEFT INTO MEW WAY, LEFT ONTO N2, ALONG N2, LEFT ONTO R300 TOWARDS N1, ONTO N1, ALONG N1 TO RICHMOND, RIGHT ONTO R398, ALONG R398 TO MIDDELBURG, ONTO R56, ALONG R56 TO INDWE, RIGHT ONTO R396, ALONG R396 TO TAXI RANK AT TSOLO AND RETURN ALONG THE SAME ROUTE. F61 KHAYELITSHA - TELLE BRIDGE

-----

FROM TAXI RANK AT TREK GARAGE IN LANSDOWNE ROAD KHAYELITSHA, LEFT INTO MEW WAY, LEFT ONTO N2, ALONG N2 TO R300, ONTO R300 TO N1, ONTO N1 TO COLESBERG, RIGHT ONTO R58 TO LADY GREY, RIGHT ONTO R393 TO STERKSPRUIT ONTO PALMIET AT TELLE BRIDGE AND RETURN ALONG THE SAME ROUTE.

OP.8325954. (2) ATLANTIC CHARTERS AND TOURS CC ID NO 200910765223. (3) DISTRICT: CAPE TOWN. POSTAL ADDRESS: PO BOX 489, GATESVILLE, ATHLONE, 7860 C/O E ARIEFDIEN 8 SIDNEY ROAD, WYNBERG, 7800. (4) NEW APPLICATION. (5) 1 X 60 PASSENGERS. (6) THE CONVEYANCE OF OTHER. (7) AUTHORITY: LONG DISTANCE SERVICE

-----

CAPE TOWN - JOHANNESBURG PARK STATION - PRETORIA INTERCITY

DEPART CAPE TOWN RAILWAY STATION TURN RIGHT TURN INTO OLD MARINE ROAD, TURN LEFT INTO CIVIC ROAD, RIGHT TURN INTO HERTZOG BOULEVARD, LEFT INTO OSWALD PIROW, PROCEED ON THE N1 BELLVILLE TURN LEFT ONTO DURBAN ROAD OFF RAMP, TURN LEFT ONTO MISPEL ROAD - THE BELLVILLE STOP, FROM HERE RETURN ONTO THE N1 TOWARDS TOUWS RIVER, PROCEED ON N1 TOWARDS BEAUFORT WEST, ENTER BAUFORT WEST AND TURN RIGHT INTO TOTAL GARAGE(STOPPING POINT). PROCEED WITH N1 TO THREE SISSTERS, PASSING RICHMOND AS A STOP STAR STOP KAROO, CALTEX GARAGE, HANOVER(POPS GARAGE), COLESBERG(MERINO ONE STOP, ENGEN GARAGE) AND BLOEMFONTEIN RAILWAY STATION AT ATLANTIC OFFICES.

DEPART BLOEMFONTEIN BACK TO N1 TOWARDS KROONSTAD(SHELL ULTRA CITY) VIA WINBURG, VENTERSBURG FOLLOWING N1 TO KROONSTAD TOLL PLAZA, VIA VANDERBIJLPARK TO ATLANTIC OFFICE JOHANNESBURG PARK STATION. TAKE BEN SCHOEMAN M1 VIA MIDRAND TOWARDS ATLANTIC OFFICES IN PRETORIA STATION. RETURN JOURNEY: VIA THE SAME ROUTES IN THE OPPOSITE DIRECTION. ROUTES THROUGHT TOWNS AND CITIES ARE DETERMINED BY THE RELEVANT LOCAL AUTHORITY.

CAPE TOWN TO PRETORIA VIA KIMBERLEY

\_\_\_\_\_

THE TRANSPORT OF PASSENGERS AND THEIR PERSONAL LUGGAGE FRON CAPE TOWN STATION TURN RIGHT INTO OLD MARINE ROAD, TURN LEFT INTO CIVIC ROAD, RIGHT TURN INTO HERZOG BOULEVARD, LEFT INTO OSWALD PIROW, PROCEED ON THE N1 BELLVILLE, TURN LEFT ON DURBAN ROAD OFF-RAMP, TURN LEFT INTO MISPEL ROAD, TURN RIGHT INTO HARDFORD ROAD, THAN LEFT INTO STATION ROAD(STOPPING POINT PAARL STATION). FROM HERE PROCEED RIGHT INTO LOUWSLANE ROAD, PROCEED OVER STOP UNTIL R45 MAIN ROAD. FROM RIGHT INTO HARDFORD ROAD, THAN LEFT INTO STATION ROAD(STOPPING POINT PAARL STASTION). FROM HERE PROCEED RIGHT INTO LOUWSLANE ROAD. PROCEED OVER STOP UNTIL R45 MAIN ROAD, TURN LEFT AND PROCEED TO N1 TO WORCESTER, TURN INTO ULTRA CITY WORCESTER(STOPPING POINT) PROCEED BACK TO N1 TOWARDS TOUWSRIVER, IN TOUWSRIVER TURN LEFT INTO KOM KYK MOTOR GARAGE(STOPPING POINT) PROCEED ON N1 TO LAINGSBURG, IN LAINGSBURG TURN LEFT INTO SHELL ULTRA CITY(STOPPING POINT). PROCEED BACK TO N1 TOWARDS BEAUFORT WEST, ENTER BEAUFORT WEST AND TURN RIGHT INTO TOTAL GARAGE(STOPPING POINT), PROCEED WITH N1 TO THREE SISTERS, TURN INTO SHELL ULTRA CITY IN THREE SISTERS (STOPPING POINT)TURN ONTO N12 TOWARDS VICTORIA WEST, IN VICTORIA WEST STOP AT MIRAGE GARAGE(STOPPING POINT) PROCEED WITH N12 TO HOPETOWN, ENTER HOPETOWN AND STOP AT CALTEX GARAGE(STOPPING POINT) PROCEED WITH N12 TO KIMBERLEY, STOP AT INFORMATION CENTRE BUS PARKING(STOPPING POINT), PROCEED WITH N12 TO SHELL GARAGE CITY (STOPPING POINT) PROCEED ON N12 TO WARRENTON, ENTER WARRENTON AND STOP AT BURGER MOTORS(STOPPING POINT) PROCEED ON N12 TO BLOEMHOF, ENTER BLOEMHOF AND STOP AT EXCEL TOPSTOP( STOPPING POINT), PROCEED ON N12 TO WOLMARANSTAD ENTER WOLMARANSSTAD AND STOP AT TOTAL GARAGE (STOPPING POINT) PROCEED WITH N12 KLERKDORP AND STOP AT FLAMWOOD WALK(STOPPOINT) PROCEED WITH N12 STILFONTEIN AND STOP AT PIONEER CALTEX(STOPPING POINT) PROCEED WITH N12 POTCHEFSTROOM, ENTER POTCHEFSTROOM AND STOP AT MEGA BURGER(STOPPING POINT) PROCEED WITH N12 AND JOIN N1, TAKE SMITH STREET OFF-RAMP, PROCEED DOWN SMITH STREET. TURN LEFT AT ROBOT, PROCEED TO SECOND ROBOT AND TURN RIGHT INTO WOLMARANS STREET, PROCEED DOWN WOLMARANS STREET TO JOHANNESBURG PARK CITY STATION(STOPPING POINT), TURN RIGHT BACK INTO SMITH STREET, TAKE OFF-RAMP BACK TO N1 PROCEED TO MIDRAND STOP AT STATION EGOLI GARAGE(STOPPING POINT), PROCEED WITH N1 TO PRETORIA, STOPPING POINT. RETURN JOURNEY: VIA THE SAME ROUTES IN THE OPPOSITE DIRECTION, ROUTES THROUGH TOWNS AND CITIES ARE AS DETERMINED BY THE RELEVANT LOCAL AUTHROITY TIME TABLE AS AND WHEN REQUIRED.

OP.8325955. (2) ATLANTIC CHARTERS AND TOURS CC ID NO 200910765223. (3) DISTRICT: CAPE TOWN. POSTAL ADDRESS: PO BOX 489, GATESVILLE, ATHLONE, 7860 C/O E ARIEFDIEN 8 SIDNEY ROAD, WYNBERG, 7800. (4) NEW APPLICATION. (5) 1 X 60 PASSENGERS. (6) THE CONVEYANCE OF OTHER. (7) AUTHORITY:

• SEE APPLICATION REF: 8325954 FOR DETAILED ROUTE DESCRIPTION

OP.8325956. (2) ATLANTIC CHARTERS AND TOURS CC ID NO 200910765223. (3) DISTRICT: CAPE TOWN. POSTAL ADDRESS: PO BOX 489, GATESVILLE, ATHLONE, 7860 C/O E ARIEFDIEN 8 SIDNEY ROAD, WYNBERG, 7800. (4) NEW APPLICATION. (5) 1 X 60 PASSENGERS. (6) THE CONVEYANCE OF OTHER. (7) AUTHORITY:

SEE APPLICATION REF: 8325954 FOR DETAILED ROUTE DESCRIPTION

OP.8325957. (2) ATLANTIC CHARTERS AND TOURS CC ID NO 200910765223. (3) DISTRICT: CAPE TOWN. POSTAL ADDRESS: PO BOX 489, GATESVILLE, ATHLONE, 7860 C/O E ARIEFDIEN 8 SIDNEY ROAD, WYNBERG, 7800. (4) NEW APPLICATION. (5) 1 X 60 PASSENGERS. (6) THE CONVEYANCE OF OTHER. (7) AUTHORITY:

SEE APPLICATION REF: 8325954 FOR DETAILED ROUTE DESCRIPTION

OP.8325959. (2) ATLANTIC CHARTERS AND TOURS CC ID NO 200910765223. (3) DISTRICT: CAPE TOWN. POSTAL ADDRESS: PO BOX 489, GATESVILLE, ATHLONE, 7860 C/O E ARIEFDIEN 8 SIDNEY ROAD, WYNBERG, 7800. (4) NEW APPLICATION. (5) 1 X 60 PASSENGERS. (6) THE CONVEYANCE OF OTHER. (7) AUTHORITY:

SEE APPLICATION REF: 8325954 FOR DETAILED ROUTE DESCRIPTION

OP.8325960. (2) ATLANTIC CHARTERS AND TOURS CC ID NO 200910765223. (3) DISTRICT: CAPE TOWN. POSTAL ADDRESS: PO BOX 489, GATESVILLE, ATHLONE, 7860 C/O E ARIEFDIEN 8 SIDNEY ROAD, WYNBERG, 7800. (4) NEW APPLICATION. (5) 1 X 60 PASSENGERS. (6) THE CONVEYANCE OF OTHER. (7) AUTHORITY:

SEE APPLICATION REF: 8325954 FOR DETAILED ROUTE DESCRIPTION

OP.8325961. (2) ATLANTIC CHARTERS AND TOURS CC ID NO 200910765223. (3) DISTRICT: CAPE TOWN. POSTAL ADDRESS: PO BOX 489, GATESVILLE, ATHLONE, 7860 C/O E ARIEFDIEN 8 SIDNEY ROAD, WYNBERG, 7800. (4) NEW APPLICATION. (5) 1 X 60 PASSENGERS. (6) THE CONVEYANCE OF OTHER. (7) AUTHORITY:

SEE APPLICATION REF: 8325954 FOR DETAILED ROUTE DESCRIPTION

OP.8325962. (2) ATLANTIC CHARTERS AND TOURS CC ID NO 200910765223. (3) DISTRICT: CAPE TOWN. POSTAL ADDRESS: PO BOX 489, GATESVILLE, ATHLONE, 7860 C/O E ARIEFDIEN 8 SIDNEY ROAD, WYNBERG, 7800. (4) NEW APPLICATION. (5) 1 X 60 PASSENGERS. (6) THE CONVEYANCE OF OTHER. (7) AUTHORITY:

• SEE APPLICATION REF: 8325954 FOR DETAILED ROUTE DESCRIPTION

OP.8325963. (2) ATLANTIC CHARTERS AND TOURS CC ID NO 200910765223. (3) DISTRICT: CAPE TOWN. POSTAL ADDRESS: PO BOX 489, GATESVILLE, ATHLONE, 7860 C/O E ARIEFDIEN 8 SIDNEY ROAD, WYNBERG, 7800. (4) NEW APPLICATION. (5) 1 X 60 PASSENGERS. (6) THE CONVEYANCE OF OTHER. (7) AUTHORITY:

SEE APPLICATION REF: 8325954 FOR DETAILED ROUTE DESCRIPTION

OP.8325964. (2) ATLANTIC CHARTERS AND TOURS CC ID NO 200910765223. (3) DISTRICT: CAPE TOWN. POSTAL ADDRESS: PO BOX 489, GATESVILLE, ATHLONE, 7860 C/O E ARIEFDIEN 8 SIDNEY ROAD, WYNBERG, 7800. (4) NEW APPLICATION. (5) 1 X 60 PASSENGERS. (6) THE CONVEYANCE OF OTHER. (7) AUTHORITY:

SEE APPLICATION REF: 8325954 FOR DETAILED ROUTE DESCRIPTION

OP.8325970. (2) MOLWANA THOMAS T ID NO 6507255255083. (3) DISTRICT: BELLVILLE. POSTAL ADDRESS: 1734 UNATHI STREET, OLD CROSS ROADS, NYANGA, 7750. (4) ADDITIONAL AUTHORITY, PERMIT NO. 1586148/6 FROM MOLWANA THOMAS T (14 X PASSENGERS, DISTRICT: BELLVILLE). (5) 1 X 14 PASSENGERS. (6) THE CONVEYANCE OF TAXI PASSENGERS. (7) AUTHORITY:

Permit No. 1586148/6 H57 BELLVILLE - WORCESTER

G30 BELLVILLE - UMTATA

-----

ADDITIONAL AUTHROITY

-----

MINIBUS TAXI SERVICE

-----

1 BELLVILLE - DURBANVILLE

FROM TAXI RANK AT BELLVILLE, LEFT INTO STATION ROAD, RIGHT INTO DURBAN ROAD WHICH BECOMES WILLIE VAN SCHOOR ROAD, LEFT INTO BILL BEZUIDENHOUT ROAD, RIGHT INTO TYGER VALLEY CENTRE, RIGHT INTO OLD OAK ROAD, LEFT INTO

DURBANVILLE ROAD, RIGHT INTO WELLINGTON ROAD, LEFT INTO NEW STREET, RIGHT INTO DURBANVILLE TAXI RANK AND RETURN ALONG THE SAME ROUTE.

2 BELLVILLE - NYANGA

-----

FROM TAXI RANK AT BELLVILLE, RIGHT INTO CHARL MALAN STREET, RIGHT INTO
BELLRAIL ROAD, RIGHT INTO MODDERDAM ROAD, LEFT INTO BORCHARDS QUARRY ROAD, RIGHT INTO NY 108,
LEFT INTO OWEN ROAD, LEFT INTO MILLERS ROAD, RIGHT INTO ZWELITSHA DRIVE, RIGHT INTO SITHANDATHU
ROAD TO NYANGA TAXI RANK AND RETURN ALONG THE SAME ROUTE.

#### 4 BELLVILLE - MOWBRAY

\_\_\_\_\_

FROM THE TAXI RANK AT BELLVILLE, RIGHT INTO CHARL MALAN STREET, RIGHT INTO BELLRAIL ROAD, RIGHT INTO MODDERDAM ROAD WHICH BECOMES DUINEFONTEIN ROAD, RIGHT INTO KLIPFONTEIN ROAD, ALONG KLIPFONTEIN ROAD WHICH BECOMES DURBAN ROAD TO TAXI RANK AT MOWBRAY RAILWAY STATION AND RETURN ALONG THE SAME ROUTE.

175 BELLVILLE - EVERSDAL

\_\_\_\_\_

FROM TAXI RANK IN BELLVILLE, INTO CHARL MALAN STREET, RIGHT INTO VOORTREKKER ROAD, LEFT WITH OLD PAARL ROAD, LEFT INTO BILL BEZUDENHOUT AVENUE, RIGHT INTO SUIKERBOSSIE STREET, LEFT INTO OLD OAK ROAD, RIGHT INTO PANORAMA ROAD, LEFT INTO MOUNTAINVIEW, RIGHT INTO EDELWEIS STREET, RIGHT INTO KENDAL ROAD, RIGHT INTO SONDAL CROSS EVERSDAL ROAD INTO MOPANIE STREET, LEFT INTO BETHANIE STREET, RIGHT INTO VYEBOOM STREET, EVERSDAL AND RETURN AS FOLLOW: RIGHT INTO HEBRON STREET CROSS EVERSDAL ROAD, INTO CHANTELEUR CROSS MOUNTANVIEW INTO PANORAM ROAD CROSS OLD PAARL ROAD, INTO SONNEBLOM STREET, LEFT INTO BILL BEZUIDENHOUT, RIGHT INTO OLD PAARL ROAD, RIGHT INTO VOORTREKKER ROAD, LEFT INTO CHARL MALAN STREET TO TAXI RANK IN BELLVILLE RAILWAY STATION.

\_\_\_\_\_

FROM BELLVILLE TAXI RANK BELLVILLE, INTO CHARL MALAN STREET, RIGHT INTO VOORTREKKER ROAD, LEFT INTO OLD PAARL ROAD, RIGHT INTO BOTFONTEIN ROAD, LEFT INTO BOESAK STREET, RIGHT INTO FIRST GATE AT WALLACEDENE, INTO SECOND GATE AT BLOEKOMBOS AND RETURN ALONG THE SAME ROUTE.

602 BELLVILLE - WELGEMOED

\_\_\_\_\_

FROM TAXI RANK AT BELLVILLE, INTO STATION ROAD, RIGHT INTO DURBAN ROAD, LEFT INTO AJ WEST ROAD, LEFT INTO MARKET STREET, RIGHT INTO LANDROS STREET, LEFT INTO VOORTREKKER ROAD, RIGHT INTO LINCOLN AVENUE, LEFT INTO VERVOED ROAD, RIGHT INTO JIP DE JAGER DRIVE, RIGHT INTO VAN RIEBEECKHOF

ROAD TO WELGEDACHT, WELGEMOED TO DROP-OFF AND PICK-UP ONLY AND RETURN ALONG THE SAME ROUTE.

Q74 BELLVILLE - CERES

-----

FROM BELLVILLE TAXI RANK CHARL MALAN ROAD, VOORTREKKER ROAD, R300, N1, KLAPMUTS ROAD TO WELLINGTON ROAD, R303 PAST HERMON, TULBAGH, WOLSELEY TO CERES AND RETURN ALONG THE SAME ROUTE. DROP OFF ONLY.

**R94 BELLVILLE - ROBERTSON** 

-----

FROM BELLVILLE STATION TRANSPORT INTERCHANGE OFF BELLRAIL ROAD, LEFT INTO BELLRAIL ROAD, RIGHT INTO CHARL MALAN STREET, LEFT INTO VOORTREKKER ROAD, RIGHT INTO DURBAN ROAD (NO PICK UP & DROP OFFS) RIGHT ONTO N1 OFF-RAMP ONTO THE N1 VIA HOOG STREET, LEFT INTO HOOG STREET VIA WORCESTER VIA R60 RIGHT INTO ROBERTSON TAXI RANK AND RETURN ALONG THE SAME ROUTE.

K91 BELLVILLE - GEORGE

-----

FROM BELLVILLE INTERCHANGE, RIGHT INTO VOORTREKKER ROAD, R300, N2, SOMERSET WEST, GRABOUW, CALEDON, HEIDERBERG, MOSSEL BAY TO GEORGE TAXI RANK AND RETURN ALONG THE SAME ROUTE. H56 BELLVILLE - HERMANUS

-----

FROM TAXI RANK AT BELLVILLE CHARL MALAN STREET RIGHT INTO VOORTREKKER STREET RIGHT INTO R300 LEFT INTO N2 ALONG N2 TO SOMERSET WEST, GRABOUW, BOTRIVER LEFT INTO HAWSTON, ZWELIHLENA HERMANUS TAXI RANK AND RETURN ALONG THE SAME ROUTE. 40 BELLVILLE - WALLACEDENE

-----

FROM TAXI RANK AT BELLVILLE RAILWAY STATION, RIGHT INTO CHARL MALAN STREET, RIGHT INTO VOORTREKKER ROAD, LEFT INTO OLD PAARL ROAD PAST BRACKENFELL, NORTHPINE, SCOTTSDENE TO WALLACEDENE TURN-OFF TO TAXI RANK WALLACEDENE AND RETURN ALONG THE SAME ROUTE. J23 BELLVILLE - EAST LONDON

\_\_\_\_\_

FROM BELLVILLE TAXI RANK INTO CHARL MALAN, RIGHT VOORTREKKER ROAD, RIGHT R300, LEFT N2, PROCEED ON N2 PAST SOMERST WEST, GRABOUW, CALEDON, RIVIERSONDEREND, RIVERSDAL, MOSSEL BAY, GEORGE, KNYSNA, PLETTENBERG BAY, HUMANSDORP, PORT ELIZABETH, GRAHAMSTOWN INTO R72, ALONG R72 TO TAXI RANK IN EAST LONDON AND RETURN ALONG THE SAME ROUTE.

T7 BELLVILLE - STERKSPRUIT

-----

FROM BELLVILLE STATION TRANSPORT INTERCHANGE OFF BELLRAIL ROAD, LEFT INTO BELLRAIL ROAD, RIGHT INTO CHARL MALAN STREET, LEFT INTO VOORTREKKER ROAD, RIGHT INTO DURBAN ROAD, (NO PICK UP AND DROP OFFS) RIGHT ONTO N1 OFF-RAMP ONTO THE N1, VIA PAARL, WORCESTER, LAINGSBURG, BEAUFORT WEST, THREE SISTERS, RICHMOND, HANOVER, VENTERSTAD, BURGERSDORP, ALIWAL NORTH TO STERKSPRUIT AND RETURN ALONG THE SAME ROUTE.

T11 BELLVILLE - MATATIELE

-----

FROM BELLVILLE STATION TRANSPORT INTERCHANGE OFF BELLRAIL ROAD, LEFT INTO BELLRAIL ROAD, RIGHT INTO CHARL MALAN STREET, LEFT INTO VOORTREKKER ROAD, RIGHT INTO DURBAN ROAD, (NO PICK UP AND DROP OFFS) RIGHT ONTO N1 OFF-RAMP ONTO THE N1, VIA PAARL, WORCESTER, LAINGSBURG, BEAUFORT WEST, THREE SISTERS, RICHMOND, HANOVER, MIDDELBURG, STEYNSBURG, MOLTENO, DORDRECHT, ELLIOT, UGIE, MACLEAR, MOUNT FLETCHER TO MATATIELE AND RETURN ALONG THE SAME ROUTE.

T12 BELLVILLE - CALA

-----

FROM BELLVILLE STATION TRANSPORT INTERCHANGE OFF BELLRAIL ROAD, LEFT INTO BELLRAIL ROAD, RIGHT INTO CHARL MALAN STREET, LEFT INTO VOORTREKKER ROAD, RIGHT INTO DURBAN ROAD, (NO PICK UP AND DROP OFFS) RIGHT ONTO N1 OFF-RAMP ONTO THE N1, VIA PAARL, WORCESTER, LAINGSBURG, BEAUFORT WEST, ABERDEEN, GRAAF REINET, CRADOCK, TARKASTAD, QUEENSTOWN, LADY FRERE TO CALA AND RETURN ALONG THE SAME ROUTE.

T13 BELLVILLE - WILLOWVALE

\_\_\_\_\_

FROM BELLVILLE STATION TRANSPORT INTERCHANGE OFF BELLRAIL ROAD, LEFT INTO BELLRAIL ROAD, RIGHT INTO CHARL MALAN STREET, LEFT INTO VOORTREKKER ROAD, RIGHT INTO DURBAN ROAD, (NO PICK UP AND DROP OFFS) RIGHT ONTO N1 OFF-RAMP ONTO THE N1, VIA PAARL, WORCESTER, LAINGSBURG, BEAUFORT WEST, ABERDEEN, GRAAF REINET, CRADOCK, TARKASTAD, QUEENSTOWN, COFIMVABA, TSOMO, NGQAMAKWE, CENTANE TO WILLOWVALE AND RETURN ALONG THE SAME ROUTE.

-----

T3 BELLVILLE - MATATIELE

FROM BELLVILLE STATION TRANSPORT INTERCHANGE OFF BELLRAIL ROAD, LEFT INTO BELLRAIL ROAD, RIGHT INTO CHARL MALAN STREET, LEFT INTO VOORTREKKER ROAD, RIGHT INTO DURBAN ROAD, (NO PICK UP AND DROP OFFS) RIGHT ONTO N1 OFF-RAMP ONTO THE N1 VIA PAARL, WORCESTER, LAINGSBURG, BEAUFORT WEST, ABERDEEN, GRAAFF REINET, MIDDELBURG, STEYNSBURG, MOLTENO, DORDRECHT, INDWE, ELLIOT, UGIE, MACLEAR, MOUNT FLETCHER TO MATATIELE AND RETURN ALONG THE SAME ROUTE. T4 BELLVILLE - MATATIELE

-----

FROM BELLVILLE STATION TRANSPORT INTERCHANGE OFF BELLRAIL ROAD, LEFT INTO BELLRAIL ROAD, RIGHT INTO CHARL MALAN STREET, LEFT INTO VOORTREKKER ROAD, RIGHT INTO DURBAN ROAD, (NO PICK UP AND DROP OFFS) RIGHT ONTO N1 OFF-RAMP ONTO THE N1, VIA PAARL, WORCESTER, LAINGSBURG, BEAUFORT WEST, ABERDEEN, GRAAFF REINET, CRADOCK, TARKASTAD, QUEENSTOWN, LADY FRERE, CALA, ELLIOT, UGIE, MACLEAR, MOUNT FLETCHER TO MATATIELE AND RETURN ALONG THE SAME ROUTE. T5 BELLVILLE - UMTATA

-----

FROM BELLVILLE STATION TRANSPORT INTERCHANGE OFF BELLRAIL ROAD, LEFT INTO

BELLRAIL ROAD, RIGHT INTO CHARL MALAN STREET, LEFT INTO VOORTREKKER ROAD, RIGHT INTO DURBAN ROAD, (NO PICK UP AND DROP OFFS) RIGHT ONTO N1 OFF-RAMP ONTO THE N1, VIA PAARL, WORCESTER, LAINGSBURG, BEAUFORT WEST, ABERDEEN, GRAAFF REINET, MIDDELBURG, STEYNSBURG, CRADOCK, SADA, QUEENSTOWN, LADY FRERE, COFIMVABA, TSOMO, ENGCOBO, DORDRECHT, INDWE, UGIE, MACLEAR, TSOLO, QUMBU, MOUNT FRERE, MOUNT FLETCHER, MATATIELE, KOKSTAD, PEARSTON, ADELAIDE, FORT BEAUFORT, ALICE, PEDDIE, KING WILLIAMSTOWN, EAST LONDON, BUTTERWORTH, CENTANE, IDUTYWA, WILLOWVALE TO UMTATA AND RETURN ALONG THE SAME ROUTE. T6 BELLVILLE - KING WILLIAMS TOWN

\_\_\_\_\_

FROM BELLVILLE STATION TRANSPORT INTERCHANGE OFF BELLRAIL ROAD, LEFT INTO BELLRAIL ROAD, RIGHT INTO CHARL MALAN STREET, LEFT INTO VOORTREKKER ROAD, RIGHT INTO DURBAN ROAD, (NO PICK UP AND DROP OFFS) RIGHT ONTO N1 OFF-RAMP ONTO THE N1, VIA PAARL, WORCESTER, LAINGSBURG, BEAUFORT WEST, ABERDEEN, GRAAFF REINET, CRADOCK, TARKASTAD, QUEENSTOWN, CATHACART, STUTTERHEIM TO KING WILLIAMS TOWN AND RETURN ALONG THE SAME ROUTE.

T8 BELLVILLE - LADY FRERE

\_\_\_\_\_

FROM BELLVILLE STATION TRANSPORT INTERCHANGE OFF BELLRAIL ROAD, LEFT INTO BELLRAIL ROAD, RIGHT INTO CHARL MALAN STREET, LEFT INTO VOORTREKKER ROAD, RIGHT INTO DURBAN ROAD, (NO PICK UP AND DROP OFFS) RIGHT ONTO N1 OFF-RAMP ONTO THE N1, VIA PAARL, WORCESTER, LAINGSBURG, BEAUFORT WEST, ABERDEEN, GRAAFF REINET, CRADOCK, TARKASTAD, QUEENSTOWN TO LADY FRERE AND RETURN ALONG THE SAME ROUTE.

T10 BELLVILLE - IDUTYWA

-----

FROM BELLVILLE STATION TRANSPORT INTERCHANGE OFF BELLRAIL ROAD, LEFT INTO BELLRAIL ROAD, RIGHT INTO CHARL MALAN STREET, LEFT INTO VOORTREKKER ROAD, RIGHT INTO DURBAN ROAD, (NO PICK UP AND DROP OFFS) RIGHT ONTO N1 OFF-RAMP ONTO THE N1, VIA PAARL, WORCESTER, LAINGSBURG, BEAUFORT WEST, ABERDEEN, GRAAFF REINET, CRADOCK, TARKASTAD, QUEENSTOWN, COFIMVABA, TSOMO, NGQAMAKWE, BUTTERWORTH TO IDUTYWA AND RETURN ALONG THE SAME ROUTE.

\_\_\_\_\_

FROM TAXI RANK IN BELLVILLE, INTO CHARL MALAN STREET, RIGHT INTO VOORTREKKER ROAD, RIGHT INTO R300, ALONG R300, LEFT INTO AZ BERMAN ROAD, RIGHT INTO IMPERIAL ROAD, RIGHT INTO FIRST AVENUE TO MITCHELLS PLAIN TAXI RANK MITCHELLS PLAIN AND RETURN ALONG THE SAME ROUTE.

BELLVILLE - MOORREESBURG

-----

FROM BELLVILLE TAXI RANK JOIN DURBAN ROAD, PASS DURBANVILLE TO N7, MALMESBURY TO MOORREESBURG AND RETURN K92 BELLVILLE - STELLENBOSCH

\_\_\_\_\_

FROM TAXI RANK IN BELLVILLE, INTO CHARL MALAN STREET, RIGHT INTO VOORTREKKER ROAD, RIGHT INTO R300, ALONG R300, LEFT INTO AZ BERMAN ROAD, RIGHT INTO IMPERIAL ROAD, RIGHT INTO FIRST AVENUE TO MITCHELLS PLAIN TAXI RANK MITCHELLS PLAIN AND RETURN ALONG THE SAME ROUTE.
P51 BELLVILLE - LANGA

PST BELLVILLE - LAING

FROM BELLVILLE TAXI RANK, CHARL MALAN STREET, LEFT VOORTREKKER ROAD, LEFT VANGUARD DRIVE, RIGHT TO LANGA TAXI RANK AND RETURN ALONG THE SAME ROUTE. K57 BELLVILLE - LOWER CROSS ROADS

-----

FROM TAXI RANK AT BELLVILLE RIGHT INTO CHARL MALAN STREET RIGHT INTO
BELRAIL ROAD RIGHT INTO MODDERDAM ROAD LEFT INTO BORCHARDS QUARRY ROAD
RIGHT INTO NY108 LEFT INTO OWEN ROAD LEFT INTO M5 DRIVE PROCEED TO PHILLIPI NGULUBE ROAD LEFT
SYMPHONY ROAD PROCEED RIGHT STOCK ROAD LEFT NGWEBEBA ROAD AND RETURN THE SAME ROUTE.
Q56 BELLVILLE - LOWER CROSS ROADS

\_\_\_\_\_

FROM BELLVILLE INTERCHANGE MODDERDAM ROAD LEFT STELLENBOSCH ROAD RIGHT TO M171 TO SYMPHONY WAY TURN LEFT NONDLWANA ROAD NTLOYIYA ROAD RIGHT QAQNZI STREET LEFT TO LOWER CROSS ROADS TAXI RANK.

P72 BELLVILLE - SOMARA MACHEL

-----

FROM BELLVILLE INTERCHANGE RIGHT INTO BELLRAIL ROAD, MODDERDAM ROAD, LEFT INTO BORCHARDS QUARRY, RIGHT MILLER N5, RIGHT INTO NY 6, LEFT INTO NY 108, LEFT INTO NY 1, RIGHT LANSDOWNE LEFT IN DUINEFONTEIN EXT, LEFT INTO VANGUARD DRIVE, LEFT INTO OLIVER TAMBO DRIVE TO RANK AND RETURN ALONG THE SAME ROUTE.

P54 BELLVILLE - CAPE GATE MALL

-----

FROM BELLVILLE PUBLIC TRANSPORT INTERCHANGE, RIGHT INTO CHARL MALAN LEFT VOORTREKKER RIGHT INTO DURBAN ROAD, RIGHT INTO N1, LEFT INTO OKAVANGO ROAD, RIGHT INTO CAPE GATE CENTRE AND RETURN ALONG THE SAME ROUTE.

P55 BELLVILLE - TYGER VALLEY MALL VIA TYGER WATERFRONT

\_\_\_\_\_

FROM BELLVILLE PUBLIC TRANSPORT INTERCHANGE, LEFT INTO BELLRAIL ROAD, RIGHT INTO CHARL MALAN, LEFT VOORTREKKER ROAD, RIGHT INTO DURBAN ROAD, LEFT INTO BILL BEZUIDENHOUT, RIGHT INTO FRANS CONRADIE, (DROP OFF ONLY AT WOODBRIDGE SHOPPING CENTRE AND TYGER WATERFRONT AREA, RIGHT INTO TYGER VALLEY MALL AND RETURN ALONG THE SAME ROUTE.

P56 BELLVILLE - VREDEKLOOF

-----

FROM BELLVILLE PUBLIC TRANSPORT INTERCHANGE, BELLRAIL ROAD, LEFT MODDERDAM ROAD, RIGHT VOORTREKKER ROAD, LEFT INTO OLD PAARL, LEFT INTO BILL BEZUIDENHOUT, RIGHT INTO SUIKERBOSSIE ROAD, LEFT INTO OLD OAK, RIGHT INTO EVERSDAL/STELLENRYK, RIGHT INTO DE BRON, RIGHT INTO VREDEKLOOF, LEFT INTO BOULEVARD ROAD, RIGHT INTO DE BRON ROAD AND RETURN ALONG THE SAME ROUTE.

124 BELLVILLE - CAPE TOWN

-----

FROM TAXI RANK IN SUID STREET BELLVILLE, RIGHT INTO CHARL MALAN STREET, LEFT INTO VOORTREKKER ROAD, ALONG VOORTREKKER ROAD THROUGH PAROW, GOODWOOD, MAITLAND AND SALT RIVER, INTO RUSSEL STREET, RIGHT INTO SIR LOWRY ROAD, RIGHT INTO OSWALD PIROW STREET TO TOP DECK CAPE TOWN RAILWAY STATION CAPE TOWN AND RETURN ALONG THE SAME ROUTE. (DROP-OFF ONLY)

J33 BELLVILLE - CENTURY CITY VIA N1

-----

FROM BELLVILLE TAXI RANK INTO SOUTH STREET, RIGHT INTO DURBAN ROAD, LEFT ONTO N1 FREEWAY, LEFT INTO SABLE ROAD, RIGHT INTO RATANGA ROAD AND RIGHT INTO CENTURY CITY TAXI RANK AND RETURN ALONG THE SAME ROUTE.

F43 BELLVILLE - ATLANTIS

-----

FROM TAXI RANK AT BELLVILLE RAILWAY STATION BELLVILLE, INTO SOUTH ROAD, RIGHT INTO DURBAN ROAD, ALONG DURBAN ROAD WHICH BECOMES WILLIE VAN SCHOOR ROAD, ALONG WILLIE VAN SCHOOR ROAD WHICH BECOMES DURBANVILLE ROAD, ALONG DURBANVILLE ROAD, AT CIRCLE IN DURBANVILLE INTO KOEBERG ROAD, INTO ADDERLEY STREET, INTO R304, ALONG R304 TO ATLANTIS, LEFT INTO REYGERSDAL ROAD, RIGHT INTO WESFLEUR CIRCLE, LEFT INTO TAXI RANK AT WESFLEUR ATLANTIS AND RETURN ALONG THE SAME ROUTE.

N73 BELLVILLE - DU NOON

-----

FROM BELLVILLE TAXI RANK INTO CHARL MALAN LEFT INTO VOORTREKKER RIGHT INTO DURBAN ROAD INTO FRANS CONRADIE INTO MCINTYRE, INTO PLATTEKLOOF ROAD INTO POTSDAM INTO DU NOON TAXI RANK AND RETURN ALONG THE SAME ROUTE.

M42 BELLVILLE - EAST LONDON

-----

FROM BELLVILLE VIA PAARL, WORCESTER, TOUWSRIVER, LAINGSBURG, LEEU GAMKA,

BEAUFORT WEST, ABERDEEN, PEARSTON, SOMERSET EAST, COOKHOUSE, ADELAIDE, FORT BEAUFORT, ALICE, MIDDELDRIFT, KEISKAMMAHOEK, KING WILLIAM'S TOWN, BISHO TO EAST LONDON AND RETURN ALONG THE SAME ROUTE.

K90 BELLVILLE - KING WILLIAM'S TOWN

\_\_\_\_\_

FROM BELLVILLE - INTERCHANGE INTO CHARL MALAN (RT) VOORTREKKER ROAD (LT) R300 - (RT) N1 PROCEED OVER N1 PAST PAARL, WORCESTER, DE DOORNS, TOUWSRIVER, LAINGSBURG, BEAUFORT WEST, (RT) INTO R61 PAST ABERDEEN, GRAAFF REINET, PROCEED PAST BEDFORD, ADELAIDE, FORT BEAUFORT, PROCEED OVER R63 TURN - (LT) HIGH STREET TO ALICE TAXI RANK. (LT) R63 TO KEISKAMMAHOEK TAXI RANK OPPOSITE POST OFFICE, PROCEED WITH R352 TO TANDALA - (LT) N2. PROCEED ALONG N2 (RT) TO WELLINGTON STREET TO KING WILLIAM'S TOWN TAXI RANK AND RETURN ALONG THE SAME ROUTE.

**U61 BELLVILLE - BONNIEVALE** 

\_\_\_\_\_

FROM BELLVILLE STATION TRANSPORT, LEFT INTO BELLRAIL ROAD, RIGHT CHARL MALAN, LEFT INTO VOORTREKKER ROAD, RIGHT INTO DURBAN ROAD, RIGHT ONTO N1 OFF - RAMP ONTO N1 PROCEED STRAIGHT ALONG THE N1 TO PAARL, WORCESTER, ROBERTSON PAST ASHTON TURN RIGHT TO BONNIEVALE AND RETURN ALONG THE SAME ROUTE.

U63 BELLVILLE - POLOKWANE

\_\_\_\_\_

FROM BELLVILLE STATION TRANSPORT, LEFT INTO BELLRAIL ROAD, RIGHT CHARL MALAN, LEFT INTO VOORTREKKER ROAD, RIGHT INTO DURBAN ROAD, RIGHT ONTO N1 OFF - RAMP ONTO N1 PROCEED STRAIGHT ALONG THE N1 TO PAARL, WORCESTER, LAINGSBURG, BEAUFORT WEST, THREE SISTERS, RICHMOND, HANOVER, COLESBURG, BLOEMFONTEIN, KROONSTAD, JOHANNESBURG, PRETORIA TO POLOKWANE AND RETURN ALONG THE SAME ROUTE.

U64 BELLVILLE - DURBAN

-----

FROM BELLVILLE STATION TRANSPORT, LEFT INTO BELLRAIL ROAD, RIGHT CHARL MALAN, LEFT INTO VOORTREKKER ROAD, RIGHT INTO DURBAN ROAD, RIGHT ONTO N1 OFF - RAMP ONTO N1 PROCEED STRAIGHT ALONG THE N1 TO PAARL, WORCESTER, LAINGSBURG, BEAUFORT WEST, RICHMOND, HANOVER, MIDDELBURG, STEYNSBURG, MOLTENO, DODRECHT, INDWE, ELLIOT, UGIE, MACLEAR, MOUNT FLETCHER, MATATIELE, KOKSTAD TO DURBAN AND RETURN ALONG THE SAME ROUTE.

T16 BELLVILLE - PORT ELIZABETH

-----

FROM BELLVILLE STATION TRANSPORT INTERCHANGE OFF BELLRAIL ROAD, LEFT INTO BELLRAIL ROAD, RIGHT INTO CHARL MALAN STREET, LEFT INTO VOORTREKKER ROAD, RIGHT INTO DURBAN ROAD, (NO PICK UP AND DROP OFFS) RIGHT ONTO N1 OFF-RAMP ONTO THE N1, VIA PAARL, WORCESTER, ASHTON, SWELLENDAM, HEIDELBERG, GEORGE, KNYSNA, PLETTENBERG BAY TO PORT ELIZABETH AND RETURN ALONG THE SAME ROUTE. BELLVILLE - EAST LONDON

-----

FROM BELLVILLE INTERCHANGE INTO CHARL MALAN STREET INTO VOORTREKKER ROAD, LEFT INTO R300, INTO THE N1 PASS PAARL, WORCESTER, LAINGSBURG, BEAUFORT WEST TO GRAAF REINETTE, RIGHT TO PORT ELIZABETH THOUGH JANSENVILLE, SOMERSET EAST, ADELAIDE FORT BEAUFORT, MADALA, ALICE, KING WILIAMS TOWN TO EAST LONDON AND RETURN ALONG THE SAME ROUTE BELLVILLE - GRAHAMSTOWN

-----

FROM BELLVILLE JOIN VOORTREKKER ROAD, RIGHT INTO R300, LEFT INTO N2 PAST SOMERSET WEST, GRABOUW, BOTRIVER, ALONG THE N2 PAST CALEDON, RIVIERSONDEREND, RIVERSDALE, ALBERTINIA, MOSSELBAY, GEORGE, SEDGEFIELD, KYNSA, PLETTENBERG BAY, HUMANSDORP, UITENHAGE TO PORT ELIZABETH, ALONG THE N2 TO GRAHAMSTOWN AND RETURN ALONG THE SAME ROUTE.

U58 BELLVILLE - VILLIERSDORP

-----

FROM BELLVILLE STATION TRANSPORT, RIGHT INTO BELLRAIL ROAD, LEFT INTO

ROBERT SOBUKWE ROAD, RIGHT INTO VOORTREKKER ROAD WHICH BECOMES STRAND ROAD, WHICH BECOMES VAN RIEBEECK ROAD (R102) LEFT ONTO THE N2 PROCEED STRAIGHT ALONG THE N2 TO GRABOUW TO VILLIERSDORP AND RETURN ALONG THE SAME ROUTE.

OP.8325975. (2) FEBRUARY CHARLES C ID NO 5307185132085. (3) DISTRICT: STRAND. POSTAL ADDRESS: 14 REMBRANDT AVANUE, MARVIN PARK, MACASSAR, 7130. (4) NEW APPLICATION. (5) 1 X 13 PASSENGERS. (6) THE CONVEYANCE OF OTHER. (7) AUTHORITY:

SCHOLAR SERVICE

-----

THE CONVEYANCE OF LEARNERS FROM THEIR PLACES OF RESIDENCE SITUATED AT MACASSAR, PAARDEVLEI AND VICTORIA PARK TO THEIR RESPECTIVE SCHOOLS NAMELY DANIE ACKERMANN PRIMARY SCHOOL, SOMERSET WEST PRIMARY SCHOOL AND SOMERSET WEST METHODIST PRIMARY SCHOOL AND RETURN.

TIMETABLE

-----

MORNING 06H15 - 08H00 AFTERNOON 13H00 - 15H00

OP.8325986. (2) MENTOOR ELSEBE MARGARET EM ID NO 5612300147086. (3) DISTRICT: PAARL. POSTAL ADDRESS: TINKTINKIE STRAAT 69, AMSTELHOF, PAARL, 7646. (4) NEW APPLICATION. (5) 1 X 7 PASSENGERS. (6) THE CONVEYANCE OF OTHER. (7) AUTHORITY:

SCHOLAR SERVICE

THE CONVEYANCE OF LEARNERS FROM THEIR PLACE OF RESIDENCES SITUATED IN AMSTELHOF, NEW - YORK, NEDERBURG, CHARLESTON HILL, NEW ORLEANS AND CHIGAGO TO THEIR RESPECTIVE SCHOOLS NAMLEY WILLIAM LLOYD PRIMARY SCHOOL, PAULUS JOUBERT PRIMARY SCHOOL, EBENEZER PRIMARY SCHOOL, CHARLESTON PRIMARY SCHOOL, MARY HELP OF CHRISTIANS PRIMARY SCHOOL, AMSTELHOF PRIMARY SCHOOL AND NEW ORLEANS SECONDARY SCHOOL AND RETURN. TIME TABLE

-----

MORNING: 06H30 -08H00 AFTERNOON: 13H00 - 15H00

OP.8325995. (2) NORMAN ZITA ANNALINE ZA ID NO 8005090066086. (3) DISTRICT: WYNBERG. POSTAL ADDRESS: 319 FOURTH AVENUE, GRASSY PARK, GRASSY PARK, 7941. (4) NEW APPLICATION. (5) 1 X 8 PASSENGERS. (6) THE CONVEYANCE OF OTHER. (7) AUTHORITY:

STAFF SERVICE

-----

THE CONVEYANCE OF STAFF FROM THEIR RESIDENCE SITUATED IN KHAYELITSHA, NDABENI, MITCHELL'S PLAIN, STRANDFONTEIN, EERSTE RIVER, BELHAR AND DELFT TO THEIR PLACE OF EMPLOYMENT NAMLEY THINGS OF WHEELS AND RETURN.

TIME TABLE

MORNING: 04H30 - 06H00 EVENING: 20H30 - 23H00

SCHOLAR SERVICE

-----

THE CONVEYANCE OF SCHOLARS FROM THEIR PLACE OF RESIDENCES SITUATED IN PELICAN PARK, GRASSY PARK, LANSDOWN AND ATHLONE TO THEIR RESPECTIVE SCHOOL NAMLEY RYLANDS HIGH SCHOOL AND RETURN.

TIME TABLE

-----

MORNING: 06H00 - 08H00 AFTERNOON: 12H00 - 16H00

OP.8326004. (2) NOBLE JAMES J ID NO 6808225304088. (3) DISTRICT: SWELLENDAM. POSTAL ADDRESS: P O BOX 310, LOUISIANA, BONNIEVALE, 6730. (4) NEW APPLICATION. (5) 1 X 80 PASSENGERS. (6) THE CONVEYANCE OF OTHER. (7) AUTHORITY:

#### **CHARTER SERVICE**

-----

PICK UP FROM POINTS WITHIN A 35 KILOMETRE RADIUS FROM PLACE OF BUSINESS SITUATED AT NO.12 PANORAMA STREET, LOUISIANA, BONNIEVALE TO POINTS WITHIN THE REPUBLIC OF SOUTH AFRICA AND RETURN.

OP.8326005. (2) HOLLOWAY NICKOLAS N ID NO 6509205856085. (3) DISTRICT: BELLVILLE. POSTAL ADDRESS: SITE B, GREENPOINT, KHAYELITSHA, 7784. (4) NEW APPLICATION. (5) 1 X 32 PASSENGERS. (6) THE CONVEYANCE OF OTHER. (7) AUTHORITY:

SCHOLAR SERVICE

-----

THE CONVEYANCE OF SCHOLARS FROM THEIR PLACE OF RESIDENCES SITUATED IN KRAAIFONTEIN, KUILSRIVER, MFULENI, EERSTE RIVER, BLUE DOWNS, STELLENBOSCH, STRAND, MAKHAZA, KUYASA, ZWEZWE, NKANINI, HARARE, DLOVINI, LITHA PARK, SITE C, SITE B, MANDELA PARK, GREEN POINT, THE HALL KHAYELITSHA, LUZUKO, LOWER CROSSROADS, PHILLIPI, LIECKS, SAMORA, FLAY, LANGA, DANNON, GUGULETHU, NYANGA, LUSAKA, NEW CROSS, BELLVILLE, PAROW TO THEIR RESPECTIVE SCHOOL NAMLEY NOLUTHANDO SCHOOL FOR THE DEAF AND RETURN.

TIME TABLE:

MORNING: 05H00 - 08H00 AFTERNOON: 14H30 - 18H30

CHARTER SERVICE

\_\_\_\_\_

FROM PICK UP POINTS SITUATED WITHIN A RADIUS OF 50 KILOMETRES FROM PLACE OF BUSINESS SITUATED AT NOLUTHANDO SCHOOL FOR THE DEAF GREENPOINT, PAARL,

STRAND, STELLENBOSCH, WORCESTER, GRABOUW, KHAYELITSHA TO POINTS WITHIN THE REPUBLIC OF SOUTH AFRICA AND RETURN.

STAFF SERVICE

-----

THE CONVEYANCE OF STAFF FROM THEIR RESIDENCES SITUATED IN KHAYELITSHA, NYANGA, GUGULETHU, GOODWOOD, EERSTERIVER, PAARL, KRAAIFONTEIN, STELLENBOSCH, STRAND, CAPE TOWN AND FISH HOEK TO THEIR PLACE OF EMPLOYMENT NAMLEY NOLUTHANDO SCHOOL FOR THE DEAF SITUATED IN KAHYELITSHA AND RETURN.

TIME TABLE

MORNING: 05H00 - 08H00 AFTERNOON: 14H30 - 00H00

OP.8326006. (2) HOLLOWAY NICKOLAS N ID NO 6509205856085. (3) DISTRICT: BELLVILLE. POSTAL ADDRESS: SITE B, GREENPOINT, KHAYELITSHA, 7784. (4) NEW APPLICATION. (5) 1 X 32 PASSENGERS. (6) THE CONVEYANCE OF OTHER. (7) AUTHORITY: SCHOLAR SERVICE

\_\_\_\_\_

THE CONVEYANCE OF SCHOLARS FROM THEIR PLACE OF RESIDENCES SITUATED IN KRAAIFONTEIN, KUILSRIVER, MFULENI, EERSTE RIVER, BLUE DOWNS, STELLENBOSCH, STRAND, MAKHAZA, KUYASA, ZWEZWE, NKANINI, HARARE, DLOVINI, LITHA PARK, SITE C, SITE B, MANDELA PARK, GREEN POINT, THE HALL KHAYELITSHA, LUZUKO, LOWER CROSSROADS, PHILLIPI, LIECKS, SAMORA, FLAY, LANGA, DANNON, GUGULETHU, NYANGA, LUSAKA, NEW CROSS, BELLVILLE, PAROW TO THEIR RESPECTIVE SCHOOL NAMLEY NOLUTHANDO SCHOOL FOR THE DEAF AND RETURN.

TIME TABLE:

MORNING: 05H00 - 08H00 AFTERNOON: 14H30 - 18H30

CHARTER SERVICE

-----

FROM PICK UP POINTS SITUATED WITHIN A RADIUS OF 50 KILOMETRES FROM PLACE OF BUSINESS SITUATED AT NOLUTHANDO SCHOOL FOR THE DEAF GREENPOINT, PAARL.

STRAND, STELLENBOSCH, WORCESTER, GRABOUW, KHAYELITSHA TO POINTS WITHIN THE REPUBLIC OF SOUTH AFRICA AND RETURN.

STAFF SERVICE

\_\_\_\_\_

THE CONVEYANCE OF STAFF FROM THEIR RESIDENCES SITUATED IN KHAYELITSHA, NYANGA, GUGULETHU, GOODWOOD, EERSTERIVER, PAARL, KRAAIFONTEIN, STELLENBOSCH, STRAND, CAPE TOWN AND FISH HOEK TO THEIR PLACE OF EMPLOYMENT NAMLEY NOLUTHANDO SCHOOL FOR THE DEAF SITUATED IN KAHYELITSHA AND RETURN. TIME TABLE

\_\_\_\_\_

MORNING: 05H00 - 08H00 AFTERNOON: 14H30 - 00H00

OP.8326007. (2) HOLLOWAY NICKOLAS N ID NO 6509205856085. (3) DISTRICT: BELLVILLE. POSTAL ADDRESS: SITE B, GREENPOINT, KHAYELITSHA, 7784. (4) NEW APPLICATION. (5) 1 X 32 PASSENGERS. (6) THE CONVEYANCE OF OTHER. (7) AUTHORITY:

-----

SCHOLAR SERVICE

THE CONVEYANCE OF SCHOLARS FROM THEIR PLACE OF RESIDENCES SITUATED IN KRAAIFONTEIN, KUILSRIVER, MFULENI, EERSTE RIVER, BLUE DOWNS, STELLENBOSCH, STRAND, MAKHAZA, KUYASA, ZWEZWE, NKANINI, HARARE, DLOVINI, LITHA PARK, SITE C, SITE B, MANDELA PARK, GREEN POINT, THE HALL KHAYELITSHA, LUZUKO, LOWER CROSSROADS, PHILLIPI, LIECKS, SAMORA, FLAY, LANGA, DANNON, GUGULETHU, NYANGA, LUSAKA, NEW CROSS, BELLVILLE, PAROW TO THEIR RESPECTIVE SCHOOL NAMLEY NOLUTHANDO SCHOOL FOR THE DEAF AND RETURN.

MORNING: 05H00 - 08H00 AFTERNOON: 14H30 - 18H30

**CHARTER SERVICE** 

-----

TIME TABLE:

FROM PICK UP POINTS SITUATED WITHIN A RADIUS OF 50 KILOMETRES FROM PLACE OF BUSINESS SITUATED AT NOLUTHANDO SCHOOL FOR THE DEAF GREENPOINT. PAARL.

STRAND, STELLENBOSCH, WORCESTER, GRABOUW, KHAYELITSHA TO POINTS WITHIN THE REPUBLIC OF SOUTH AFRICA AND RETURN.

STAFF SERVICE

-----

THE CONVEYANCE OF STAFF FROM THEIR RESIDENCES SITUATED IN KHAYELITSHA, NYANGA, GUGULETHU, GOODWOOD, EERSTERIVER, PAARL, KRAAIFONTEIN, STELLENBOSCH, STRAND, CAPE TOWN AND FISH HOEK TO THEIR PLACE OF EMPLOYMENT NAMLEY NOLUTHANDO SCHOOL FOR THE DEAF SITUATED IN KAHYELITSHA AND RETURN. TIME TABLE

-----

MORNING: 05H00 - 08H00 AFTERNOON: 14H30 - 00H00

OP.8326008. (2) HOLLOWAY NICKOLAS N ID NO 6509205856085. (3) DISTRICT: BELLVILLE. POSTAL ADDRESS: SITE B, GREENPOINT, KHAYELITSHA, 7784. (4) NEW APPLICATION. (5) 1 X 32 PASSENGERS. (6) THE CONVEYANCE OF OTHER. (7) AUTHORITY:

SCHOLAR SERVICE

-----

THE CONVEYANCE OF SCHOLARS FROM THEIR PLACE OF RESIDENCES SITUATED IN KRAAIFONTEIN, KUILSRIVER, MFULENI, EERSTE RIVER, BLUE DOWNS, STELLENBOSCH, STRAND, MAKHAZA, KUYASA, ZWEZWE, NKANINI, HARARE, DLOVINI, LITHA PARK, SITE C, SITE B, MANDELA PARK, GREEN POINT, THE HALL KHAYELITSHA, LUZUKO, LOWER CROSSROADS, PHILLIPI, LIECKS, SAMORA, FLAY, LANGA, DANNON, GUGULETHU, NYANGA, LUSAKA, NEW CROSS, BELLVILLE, PAROW TO THEIR RESPECTIVE SCHOOL NAMLEY NOLUTHANDO SCHOOL FOR THE DEAF AND RETURN.

TIME TABLE:

MORNING: 05H00 - 08H00 AFTERNOON: 14H30 - 18H30

CHARTER SERVICE

-----

FROM PICK UP POINTS SITUATED WITHIN A RADIUS OF 50 KILOMETRES FROM PLACE OF BUSINESS SITUATED AT NOLUTHANDO SCHOOL FOR THE DEAF GREENPOINT, PAARL,

STRAND, STELLENBOSCH, WORCESTER, GRABOUW, KHAYELITSHA TO POINTS WITHIN THE REPUBLIC OF SOUTH AFRICA AND RETURN.

STAFF SERVICE

-----

THE CONVEYANCE OF STAFF FROM THEIR RESIDENCES SITUATED IN KHAYELITSHA, NYANGA, GUGULETHU, GOODWOOD, EERSTERIVER, PAARL, KRAAIFONTEIN, STELLENBOSCH, STRAND, CAPE TOWN AND FISH HOEK TO THEIR PLACE OF EMPLOYMENT NAMLEY NOLUTHANDO SCHOOL FOR THE DEAF SITUATED IN KAHYELITSHA AND RETURN. TIME TABLE

-----

MORNING: 05H00 - 08H00 AFTERNOON: 14H30 - 00H00

OP.8326010. (2) HOLLOWAY NICKOLAS N ID NO 6509205856085. (3) DISTRICT: BELLVILLE. POSTAL ADDRESS: SITE B, GREENPOINT, KHAYELITSHA, 7784. (4) NEW APPLICATION. (5) 1 X 35 PASSENGERS. (6) THE CONVEYANCE OF OTHER. (7) AUTHORITY:

SCHOLAR SERVICE

-----

THE CONVEYANCE OF SCHOLARS FROM THEIR PLACE OF RESIDENCES SITUATED IN KRAAIFONTEIN, KUILSRIVER, MFULENI, EERSTE RIVER, BLUE DOWNS, STELLENBOSCH, STRAND, MAKHAZA, KUYASA, ZWEZWE, NKANINI, HARARE, DLOVINI, LITHA PARK, SITE C, SITE B, MANDELA PARK, GREEN POINT, THE HALL KHAYELITSHA, LUZUKO, LOWER CROSSROADS, PHILLIPI, LIECKS, SAMORA, FLAY, LANGA, DANNON, GUGULETHU, NYANGA, LUSAKA, NEW CROSS, BELLVILLE, PAROW TO THEIR RESPECTIVE SCHOOL NAMLEY NOLUTHANDO SCHOOL FOR THE DEAF AND RETURN.

TIME TABLE:

MORNING: 05H00 - 08H00 AFTERNOON: 14H30 - 18H30

**CHARTER SERVICE** 

\_\_\_\_\_

FROM PICK UP POINTS SITUATED WITHIN A RADIUS OF 50 KILOMETRES FROM PLACE OF BUSINESS SITUATED AT NOLUTHANDO SCHOOL FOR THE DEAF GREENPOINT, PAARL,

STRAND, STELLENBOSCH, WORCESTER, GRABOUW, KHAYELITSHA TO POINTS WITHIN THE REPUBLIC OF SOUTH AFRICA AND RETURN.

STAFF SERVICE

-----

THE CONVEYANCE OF STAFF FROM THEIR RESIDENCES SITUATED IN KHAYELITSHA, NYANGA, GUGULETHU, GOODWOOD, EERSTERIVER, PAARL, KRAAIFONTEIN, STELLENBOSCH, STRAND, CAPE TOWN AND FISH HOEK TO THEIR PLACE OF EMPLOYMENT NAMLEY NOLUTHANDO SCHOOL FOR THE DEAF SITUATED IN KAHYELITSHA AND RETURN. TIME TABLE

....\_ ..

MORNING: 05H00 - 08H00 AFTERNOON: 14H30 - 00H00

OP.8326011. (2) HOLLOWAY NICKOLAS N ID NO 6509205856085. (3) DISTRICT: BELLVILLE. POSTAL ADDRESS: SITE B, GREENPOINT, KHAYELITSHA, 7784. (4) NEW APPLICATION. (5) 1 X 32 PASSENGERS. (6) THE CONVEYANCE OF OTHER. (7) AUTHORITY:

SCHOLAR SERVICE

-----

THE CONVEYANCE OF SCHOLARS FROM THEIR PLACE OF RESIDENCES SITUATED IN KRAAIFONTEIN, KUILSRIVER, MFULENI, EERSTE RIVER, BLUE DOWNS, STELLENBOSCH, STRAND, MAKHAZA, KUYASA, ZWEZWE, NKANINI, HARARE, DLOVINI, LITHA PARK, SITE C, SITE B, MANDELA PARK, GREEN POINT, THE HALL KHAYELITSHA, LUZUKO, LOWER CROSSROADS, PHILLIPI, LIECKS, SAMORA, FLAY, LANGA, DANNON, GUGULETHU, NYANGA, LUSAKA, NEW CROSS, BELLVILLE, PAROW TO THEIR RESPECTIVE SCHOOL NAMLEY NOLUTHANDO SCHOOL FOR THE DEAF AND RETURN. TIME TABLE:

MORNING: 05H00 - 08H00 AFTERNOON: 14H30 - 18H30

**CHARTER SERVICE** 

-----

FROM PICK UP POINTS SITUATED WITHIN A RADIUS OF 50 KILOMETRES FROM PLACE OF BUSINESS SITUATED AT NOLUTHANDO SCHOOL FOR THE DEAF GREENPOINT, PAARL,

STRAND, STELLENBOSCH, WORCESTER, GRABOUW, KHAYELITSHA TO POINTS WITHIN THE REPUBLIC OF SOUTH AFRICA AND RETURN.

STAFF SERVICE

\_\_\_\_\_

THE CONVEYANCE OF STAFF FROM THEIR RESIDENCES SITUATED IN KHAYELITSHA, NYANGA, GUGULETHU, GOODWOOD, EERSTERIVER, PAARL, KRAAIFONTEIN, STELLENBOSCH, STRAND, CAPE TOWN AND FISH HOEK TO THEIR PLACE OF EMPLOYMENT NAMLEY NOLUTHANDO SCHOOL FOR THE DEAF SITUATED IN KAHYELITSHA AND RETURN. TIME TABLE

\_\_\_\_\_

MORNING: 05H00 - 08H00 AFTERNOON: 14H30 - 00H00

OP.8326012. (2) NOKHOLO SERGEANT S ID NO 6806066991088. (3) DISTRICT: BELLVILLE. POSTAL ADDRESS: 15884 JIKIZINIO STREET, BLOEKOMBOS, KRAAIFONTEIN, 7570. (4) NEW APPLICATION. (5) 1 X 15 PASSENGERS. (6) THE CONVEYANCE OF TAXI PASSENGERS. (7) AUTHORITY: MINIBUS TAXI SERVICE

\_\_\_\_\_

172 BLOEKOMBOS - WALLACEDENE - BELLVILLE

-----

FROM TAXI RANK IN BLOEKOMBOS IN OLD PAARL ROAD, RIGHT INTO VOORTREKKER ROAD, RIGHT INTO STATION STREET, LEFT INTO 12TH AVE TILL THE STATION, LEFT INTO MARK STREET TILL 9TH AVE, LEFT INTO KERK STREET, RIGHT INTO

VOORTREKKER ROAD, LEFT INTO BOTFONTEIN ROAD, LEFT INTO BOESAK STREET, RIGHT INTO LABOHEME ROAD, RIGHT INTO BOTFONTEIN ROAD, INTO VAN RIEBEECK ROAD, BRIGHTON ROAD, LANGBERG ROAD TILLDURBANVILLE, LEFT INTO WELLINGTON TILL NUWE STREET, DURBANVILLE RETURN WITH WELLINGTON, RIGHT WITH LANGEBERG ROAD, BRIGHTON ROAD, VAN RIEBEECK ROAD, RIGHT INTO VAN DER MERWE STREET, LEFT INTO PETUNIA STREET, RIGHT WITH AANBLOM STREET, LEFT INTO VAN DER MERWE STRAIGHT INTO FRANS CONRADIE AVE, LEFT INTO OKAVANGO, RIGHT WITH OLD PAARL ROAD, BELLVILLE, RIGHT VOORTREKKER ROAD, LEFT INTO MODDERDAM ROAD, RIGHT INTO BELRAIL ROAD TILL TAXI RANK IN BELLVILLE RAILWAY STATION AND RETURN ALONG THE SAME ROUTE.

466 BLOEKOMBOS - WALLACEDENE

-----

FROM TAXI RANK IN OLD PAARL ROAD BLOEKOMBOS, INTO VOORTREKKER ROAD, RIGHT INTO STATION ROAD KRAAIFONTEIN, BACK INTO STATION ROAD, RIGHT INTO OLD PAARL ROAD, LEFT INTO BOTFONTEIN ROAD, LEFT INTO LABOHEME ROAD TO TAXI RANK IN BOESAK STREET WALLACEDENE AND RETURN ALONG THE SAME ROUTE.

467 BLOEKOMBOS - BELLVILLE

\_\_\_\_\_

FROM TAXI RANK IN OLD PAARL ROAD BLOEKOMBOS, ALONG OLD PAARL ROAD, RIGHT INTO VOORTREKKER ROAD, LEFT INTO BELLRAIL STREET TO TAXI TERMINUS BELLVILLE AND RETURN AS FOLLOWS: INTO BELLRAIL STREET, RIGHT INTO VOORTREKKER ROAD, LEFT INTO OLD PAARL ROAD, INTO BRACKENFELL HYPERMARKET, BACK INTO OLD PAARL ROAD, RIGHT INTO NORTHPINE DRIVE, LEFT INTO EASTWOOD DRIVE, RIGHT INTO HOWARD DRIVE, RIGHT INTO CENTRAL DRIVE, LEFT INTO NORTHPINE DRIVE, INTO BUITEN CRESCENT, RIGHT INTO LABOHEME STREET TO TAXI IN BOESAK STREET WALLACEDENE, RIGHT INTO BOTFONTEIN ROAD, RIGHT INTO OLD PAARL ROAD TO TAXI RANK IN BLOEKOMBOS.

468 BLOEKOMBOS - DURBANVILLE

-----

FROM TAXI RANK IN OLD PAARL ROAD BLOEKOMBOS, ALONG OLD PAARL ROAD, INTO VOORTREKKER ROAD, RIGHT INTO VAN RIEBEECK ROAD, INTO BRIGHTON ROAD, INTO LANGEBERG ROAD, LEFT INTO WELLINGTON ROAD TO TAXI RANK IN NUWE STREET DURBANVILLE AND RETURN ALONG THE SAME ROUTE SUBJECT TO THE CONDITION THAT

PASSENGERS ARE ONLY DROPPED-OFF IN DURBANVILLE AND NOT PICKED-UP.

OP.8326013. (2) SAMUELS CHRISTOPHER MERWYN CM ID NO 6608185059080. (3) DISTRICT: MALMESBURY. POSTAL ADDRESS: 17 GARDENIA STREET, MAMRE, 7347. (4) NEW APPLICATION. (5) 1 X 5 PASSENGERS. (6) THE CONVEYANCE OF OTHER. (7) AUTHORITY:

SCHOLAR SERVICE

-----

THE CONVEYANCE OF LEARNERS FROM THEIR PLACES OF RESIDENCE SITUATED IN MAMRE TO THEIR RESPECTIVE SCHOOLS NAMELY WESFLEUR PRIMARY SCHOOL AND AVONDALE PRIMARY SCHOOL AND RETURN.

**TIMETABLE** 

-----

MORNING 06H00 - 08H00 AFTERNOON 12H00 - 16H00

OP.8326015. (2) BAADJIES DELIA ANTHEA D.A ID NO 7506230199084. (3) DISTRICT: MALMESBURY. POSTAL ADDRESS: 19 CHEVIOT STREET, BEACONHILL, ATLANTIS, 7349. (4) NEW APPLICATION. (5) 1 X 10 PASSENGERS. (6) THE CONVEYANCE OF OTHER. (7) AUTHORITY:

SCHOLAR SERVICE

\_\_\_\_\_

THE CONVEYANCE OF LEARNERS FROM THEIR PLACES OF RESIDENCE SITUATED IN SAXONSEA AND GROSVENOR TO THEIR RESPECTIVE SCHOOLS NAMELY GROSVENOR PRIMARY SCHOOL AND SAXONSEA PRIMARY SCHOOL AND RETURN.

**TIMETABLE** 

-----

MORNING 06H00 - 08H00 AFTERNOON 12H00 - 16H00

OP.8326017. (2) VAN ASWEGEN MAURICE QUINTIN MQ ID NO 6810285116089. (3) DISTRICT: MALMESBURY. POSTAL ADDRESS: 7 BLOUBERG LANE, BEACON HILL, ATLANTIS, 7349. (4) NEW APPLICATION. (5) 1 X 10 PASSENGERS. (6) THE CONVEYANCE OF OTHER. (7) AUTHORITY: SCHOLAR SERVICE

\_\_\_\_\_

THE CONVEYANCE OF LEARNERS FROM THEIR PLACES OF RESIDENCE SITUATED IN WESLFLEUR, BERZELIA, PROTEA PARK, SAXONSEA AND AVONDALE TO THEIR RESPECTIVE SCHOOLS NAMELY PROTEA PARK PRIMARY SCHOOL, BERZELIA PRIMARY SCHOOL, WESFLEUR PRIMARY SCHOOL, REYGERSDAL PRIMARY SCHOOL, AVONDALE PRIMARY SCHOOL AND SAXONSEA PRIMARY SCHOOL AND RETURN. TIMETABLE

-----

MORNING 06H00 - 08H00 AFTERNOON 12H00 - 16H00

OP.8326025. (2) UNITRANS PASSENGER PTY LTD ID NO 680869907. (3) DISTRICT: DZANANI. POSTAL ADDRESS: P.O. BOX 817, EPPING INDUSTRIA, 7475. (4) NEW APPLICATION. (5) 1 X 9 PASSENGERS. (6) THE CONVEYANCE OF OTHER. (7) AUTHORITY:

CHARTER SERVICE

-----

FROM PICK UP POINTS SITUATED WITHIN A RADIUS OF 10 KILOMETRES FROM THE OPERATING LICENCE HOLDERS APPROVED ROUTES TO POINTS WITHIN THE REPUBLIC OF SOUTH AFRICA AND RETURN.

TOURIST SERVICE

-----

TOURIST, BUSINESS MAN AND THEIR PERSONAL EFFECTS PART OF NAMAKWA SANDS BETWEEN LUTZILLE AND POINTS WITHIN THE CAPE TOWN METROPLITIAL AREA AND THE CAPE TOWN INTERNATIONAL AIRPORT.

OP.8326042. (2) VELLEM LUNGILE L ID NO 5808085957083. (3) DISTRICT: SIMONSTAD. POSTAL ADDRESS: P O BOX 26861, HOUT BAY, 7872. (4) NEW APPLICATION. (5) 1 X 8 PASSENGERS. (6) THE CONVEYANCE OF TAXI PASSENGERS. (7) AUTHORITY:

P25 IMIZAMO YETHU - LLANDUDNO

-----

FROM MANDELA DRIVE IMIZAMO YETHU STRAIGHT ACROSS INTO VICTORIA ROAD RIGHT INTO SUIKER BOSSIE ROAD LEFT INTO LLANDUDNO DRIVE DROP OFF AND RETURN ALONG THE SAME ROUTE. RESTRICTIONS: NO RANKING IN LLANDUDNO, NO TAXIS BEYOND FISHERMAN'S BEND. 030 IMIZAMO YETHU - HOUT BAY DAY HOSPITAL

\_\_\_\_\_

FROM MANDELA DRIVE IMIZAMO YETHU LEFT INTO MAIN ROAD RIGHT INTO PRINCESS STREET LEFT INTO VICTORIA ROAD TO HARBOUR AND RIGHT INTO KARBONKEL ROAD TO HOUTBAY DAY HOSPITAL AND RETURN VIA VICTORIA ROAD RESTRICTIONS: NO LOADING OR RANKING ALONG KARBONKEL ROAD ON THE FORWARD JOURNEY, ONLY TO LOAD AT DAY HOSPITAL PASSENGERS BOUND FOR IMIZAMO YETHU, NO RANKING AT DAY HOSPITAL.

O31 IMIZAMO YETHU - SHOPRITE HOUT BAY

\_\_\_\_\_

FROM MANDELA DRIVE IMIZAMO YETHU LEFT INTO MAIN ROAD RIGHT INTO BEACH ROAD LEFT INTO PROMENADE ROAD RIGHT INTO MELKHOUT CRESCENT TO SHOPRITE HOUT BAY AND RETURN ALONG THE SAME ROUTE.

OP.8326046. (2) MAKABA VICTOR MPUTUMI VM ID NO 6803225739086. (3) DISTRICT: CERES. POSTAL ADDRESS: 70 ELUXOLWENI, NDULI, CERES, 6835. (4) NEW APPLICATION. (5) 1 X 15 PASSENGERS. (6) THE CONVEYANCE OF OTHER. (7) AUTHORITY:

SCHOLAR SERVICE

-----

THE CONVEYANCE OF LEARNERS FROM THEIR RESIDENCES WHICH IS SITUATED IN NDULI TO THEIR RESPECTIVE SCHOOL NAMELY MORRISDALE PRIMARY SCHOOL IN CERES AND RETURN ALONG THE SAME ROUTE.

TIME TABLE

-----

MORNING 07H30 - 08H00 AFTERNOON 13H30 - 14H00

OP.8326073. (2) NTOTO PANZU FLORIBERT F ID NO 6206016391184. (3) DISTRICT: WYNBERG. POSTAL ADDRESS: PO BOX 167, RETREAT, CAPE TOWN, 7965. (4) NEW APPLICATION. (5) 1 X 4 PASSENGERS. (6) THE CONVEYANCE OF OTHER. (7) AUTHORITY:

CHARTER SERVICE

-----

FROM PICK UP POINTS SITUATED WITHIN A RADIUS OF 50 KILOMETRES FROM PLACE OF BUSINESS WHICH IS SITUATED AT 122, RETREAT ROAD, RETREAT TO POINTS WITHIN THE REPUBLIC OF SOUTH AFRICA AND RETURN.

OP.8326084. (2) VENA LINDELWA MONICA LM ID NO 6109090490080. (3) DISTRICT: VREDENBURG. POSTAL ADDRESS: 36 SILVER STREET, ONGEGUND, VREDENBURG, 7380. (4) NEW APPLICATION. (5) 1 X 16 PASSENGERS. (6) THE CONVEYANCE OF OTHER. (7) AUTHORITY: CHARTER SERVICE

-----

FROM POINTS SITUATED WITHIN A RADIUS OF 50 KILOMETRES FROM PLACE OF BUSINESS WHICH IS SITUATED AT NO 36 LOUVILLE, VREDENBURG TO POINTS WITHIN THE REPUBLIC OF SOUTH AFRICA AND RETURN ALONG THE SAME ROUTE. STAFF SERVICE

-----

THE CONVEYANCE OF STAFF OR EMPLOYEES FROM THEIR RESIDENCES WHICH IS SITUATED IN VREDENBURG TO THEIR PLACE OF EMPLOYMENT IN LANGEBAAN AN RETURN ALONG THE SAME ROUTE.

TIME TABLE

-----

MORNING 06H00 - 08H00 AFTERNOON 16H00 - 18H00

OP.8326103. (2) OCTOBER IVAN I ID NO 6408125255082. (3) DISTRICT: CAPE TOWN. POSTAL ADDRESS: 46 KONINGKLIPSTRAAT, UITBREIDING 26, MOSSELBAAI, 6500. (4) NEW APPLICATION. (5) 1 X 14 PASSENGERS. (6) THE CONVEYANCE OF OTHER. (7) AUTHORITY:

CHARTER SERVICE

FROM, PICK UP POINTS IN MOSSEL BAY TO POINTS WITHIN THE R.S.A AND RETURN. STAFF SERVICE

\_\_\_\_\_

THE CONVEYANCE OF NESTLE STAFF FROM THEIR RESIDENTIAL AREAS IN MOSSEL BAY TO THEIR PLACE OF EMPLOYMENT AT NESTLE, VOORBAY MOSSEL BAY AND RETURN.

CONTRACT VALID FROMN 01 MARCH 2013 - 28 FEBRUARY 2015

TIME TABLE

-----

06H00 - 09H30 15H00 - 16H40 23H00 - 24H40 SCHOLAR SERVICE

-----

THE CONVEYANCE OF LEANERS FROM THEIR PLACE OF RESIDENCE IN MOSSEL BAY TO THEIR RESPECTIVE SCHOOLS, PARK PRIMARY AND POINTS HIGH SCHOOL AND RETURN. TIME TABLE

MORNINGS: 06H30 - 08H00 AFTERNOONS: 14H00 - 16H00

OP.8326106. (2) LAKAY RUDI R ID NO 8604295133087. (3) DISTRICT: KUILSRIVIER. POSTAL ADDRESS: 24 VICTORIA COURT, OU NOOIENS FONTEIN ROAD, KUILSRIVIER, 7580. (4) NEW APPLICATION. (5) 1 X 13 PASSENGERS. (6) THE CONVEYANCE OF OTHER. (7) AUTHORITY:

**CHARTER SERVICE** 

-----

FROM PICK UP POINTS WITHIN A RADIUS OF 50 KILOMETRES FROM PLACE OF BUSINESS WHICH IS SIATUATED AT NO 24 VICTORIA COURT, OLD NOOIENSFONTEIN KUILSRIVER TO POINTS WITHIN THE REPUBLIC OF SOUTH AFRICA AND RETURN ALONG THE SAME ROUTE.

STAFF SERVICE

-----

THE CONVEYANCE OF STAFF IN THE EMPLOYMENT OF BURGER KING SITUATED IN SOMERSET MALL, FROM THEIR PLACE OF EMPLOYMENT AT BURGER KING, SOMERSET MALL (OPERATION AREAS STRAND, SOMERSET WEST, MACASSAR, KHAYELITSHA,

EERSTERIVER, BLUEDOWMNS, DELFT, PHILLIPI, GUGULETHU, NYANGA, GOODWOOD, LANGA AND STELLENBOSCH) TO THEIR RESIDENCES.

TIME TABLE

-----

20H00 (PICK UP) 21H20 (DROP OFF) 23H00 (PICK UP) 23H20 (DROP OFF) 01H00 (PICK UP) 02H20 (DROP OFF)

OP.8326107. (2) HILL LABEN HENRY LH ID NO 7006185325081. (3) DISTRICT: EERSTE RIVER. POSTAL ADDRESS: 28 AVON WAY, DEVON PARK, EERSTE RIVER, 7100. (4) NEW APPLICATION. (5) 1 X 16 PASSENGERS. (6) THE CONVEYANCE OF OTHER. (7) AUTHORITY:

SCHOLAR SERVICE

-----

THE CONVEYANCE OF LEARNERS OF EXCELSIOR PRIMARY SCHOOL, HEBRON CHRISTIAN ACADEMY, KUILSRIVER PRIMARY SCHOOL, BELLVILLE TECHNICAL HIGH SCHOOL AND LABIANCE PRIMARY SCHOOL AND JAN KRIEL PRIMARY SCHOOL, FROM THEIR RESIDENCES (OPERATION AREAS) RUSTDAL, BLACKHEATH, EERSTE RIVER AND KLEINVLEI TO THEIR RESPECTIVE SCHOOLS AND RETURN ALONG THE SAME ROUTE.

TIME TABLE

-----

MORNING 06H30 - 07H45 AFTERNOON 13H00 - 16H00 CHARTER SERVICE

-----

FROM PICK UP POINTS WITHIN A RADIUS OF 50 KILOMETRES FROM PLACE OF WHICH IS SITUATED AT NO 28 AVONWAY, DEVON PARK, EERSTERIVER TO POINTS WITHIN THE REPUBLIC OF SOUTH AFRICA AND RETURN ALONG THE SAME ROUTE.

OP.8326108. (2) HILL LABEN HENRY LH ID NO 7006185325081. (3) DISTRICT: EERSTE RIVER. POSTAL ADDRESS: 28 AVON WAY, DEVON PARK, EERSTE RIVER, 7100. (4) ADDITIONAL AUTHORITY, PERMIT NO. 1800264/3 FROM HILL LABEN HENRY LH (15 X PASSENGERS, DISTRICT: EERSTE RIVER). (5) 1 X 15 PASSENGERS. (6) THE CONVEYANCE OF OTHER. (7) AUTHORITY:

Permit No. 1800264/3

SCHOLAR SERVICE

-----

THE CONVEYANCE OF LEARNERS FROM THEIR RESIDENCE SITUATED IN EERSTE RIVER TO THEIR SCHOOL NAMELY EXCELSIOR HIGH SCHOOL AND RETURN.

TIME TABLE

-----

MORNINGS: 06H30 - 07H30 AFTERNOONS: 14H30 - 15H30 ADDITIONAL AUTHORITY

-----

**CHARTER SERVICE** 

-----

FROM PICK UP POINTS WITHIN A RADIUS OF 35 KILOMETRES FROM PLACE OF BUSINESS WHICH IS SITUATED AT NO 28 AVON WAY, DEVON PARK EERSTE RIVER TO POINTS WITHIN THE REPUBLIC OF SOUTH AFRICA AND RETURN ALONG THE SAME ROUTE.

SCHOLAR SERVICE

-----

THE CONVEYANCE OF LEARNERS OF HEBRON CHRISTIAN ACADEMY, KUILSRIVER PRIMARY SCHOOL, BELLVILLE TECHNICAL SCHOOL AND LABIANCE PRIMARY SCHOOL AND JAN KRIEL PRIMARY SCHOOL FROM THEIR RESIDENCES (OPERATION AREAS RUSTDAL, BLACKHEATH, EERSTE RIVER, KLEINVLEI) TO THEIR RESPECTIVE SCHOOLS AND RETURN ALONG THE SAME ROUTE.

TIME TABLE

-----

MORNING 06H30 - 07H45 AFTERNOON 13H00 - 16H00

OP.8326109. (2) RUITERS DAVID D ID NO 5807015136081. (3) DISTRICT: PAARL. POSTAL ADDRESS: P O BOX 3489, PAARL, 7646. (4) NEW APPLICATION. (5) 1 X 18 PASSENGERS. (6) THE CONVEYANCE OF OTHER. (7) AUTHORITY: CHARTER SERVICE

-----

FROM PLACE OF BUSINESS BEING NO 8 BOSCH STREET, PAARL WITH A PICK UP RADIUS OF 35 KILOMETRES WITHIN THE REPUBLIC OF SOUTH AFRICA AND RETURN ALONG THE SAME ROUTE.

OP.8326110. (2) RUITERS DAVID D ID NO 5807015136081. (3) DISTRICT: PAARL. POSTAL ADDRESS: P O BOX 3489, PAARL, 7646. (4) NEW APPLICATION. (5) 1 X 22 PASSENGERS. (6) THE CONVEYANCE OF OTHER. (7) AUTHORITY: CHARTER SERVICE

-----

FROM PLACE OF BUSINESS BEING NO 8 BOSCH STREET, PAARL WITH A PICK UP RADIUS OF 35 KILOMETRES WITHIN THE REPUBLIC OF SOUTH AFRICA AND RETURN ALONG THE SAME ROUTE.

OP.8326111. (2) RUITERS DAVID D ID NO 5807015136081. (3) DISTRICT: PAARL. POSTAL ADDRESS: P O BOX 3489, PAARL, 7646. (4) NEW APPLICATION. (5) 1 X 18 PASSENGERS. (6) THE CONVEYANCE OF OTHER. (7) AUTHORITY: CHARTER SERVICE

-----

FROM PLACE OF BUSINESS BEING NO 8 BOSCH STREET, PAARL WITH A PICK UP RADIUS OF 35 KILOMETRES WITHIN THE REPUBLIC OF SOUTH AFRICA AND RETURN ALONG THE SAME ROUTE.

OP.8326113. (2) FELANDER JASMIENA J ID NO 7210230242081. (3) DISTRICT: CAPE TOWN. POSTAL ADDRESS: 33 SYCAMORE WAY, BRIDGETOWN, ATHLONE, 7704. (4) NEW APPLICATION. (5) 1 X 6 PASSENGERS. (6) THE CONVEYANCE OF OTHER. (7) AUTHORITY:

METERED TAXI SERVICE

\_\_\_\_\_

FROM CAPE TOWN INTERNATIONAL AIRPORT TO POINTS WITHIN A RADIUS OF 100 KILOMETRES FROM CAPE TOWN AIRPORT AND RETURN.

TARIFFS

-----

START (FLAG FALL).....R7, 00 FOR EACH KILOMETRE....R13, 00

WAITING TIME

FOR EVERY HOUR WAITING TIME.....R48, 00

(ONLY TO BE CHARGED WHEN THE HIRER REQUESTED THE TAXI TO WAIT)

**LUGGAGE** 

-----

FOR THE FIRST 25 KILOGRAMS ......NO CHARGE

FOR EVERY EXTRA 25 KILOGRAMS OR PART THEREOF ...R0.30

OP.8326117. (2) L MUTSI L ID NO 7904105801084. (3) DISTRICT: CERES. POSTAL ADDRESS: B69 MNANDI, NDULI, CERES, 6835. (4) ADDITIONAL AUTHORITY, PERMIT NO. 1808319/0 FROM L MUTSI L (7 X PASSENGERS, DISTRICT: CERES). (5) 1 X 7 PASSENGERS. (6) THE CONVEYANCE OF OTHER. (7) AUTHORITY:

Permit No. 1808319/0

CHARTER SERVICE

-----

ADDITIONAL AUTHORITY

-----

SCHOLAR SERVICE

-----

THE CONVEYANCE OF SCHOLARS FROM THEIR RESIDENCES SITUATED IN NDULI, CERES TO THEIR RESPECTIVE SCHOOL NAMLEY MORRISDALE PRIMARY SCHOOL SITUATED IN CERES AND RETURN.

TIME TABLE

-----

MORNING: 07H30 - 0800 AFTERNOON: 13H00 - 14H00

OP.8326118. (2) MAZAMISA MZIMASI M ID NO 6607125731089. (3) DISTRICT: WYNBERG. POSTAL ADDRESS: 32234 KADWA STREET, MACASSAR, KHAYELITSHA, 7784. (4) NEW APPLICATION. (5) 1 X 16 PASSENGERS. (6) THE CONVEYANCE OF TAXI PASSENGERS. (7) AUTHORITY:

E79 KUWAIT - HARARE

\_\_\_\_\_

FROM TAXI RANK IN SITE C KUWAIT, LEFT INTO SOLOMON TSHUKU STREET, LEFT INTO MAPHONGWANA AVENUE, RIGHT INTO LANSDOWNE ROAD, INTO LUZUKO AND DRIFTSAND, INTO OLD FAURE ROAD, BACK INTO LANSDOWNE ROAD, RIGHT INTO MEW WAY, LEFT INTO PAMA ROAD, RIGHT INTO KUSANA ROAD, RIGHT INTO MAKABENI ROAD, LEFT INTO SPINE ROAD, LEFT INTO NTLAZANE ROAD, RIGHT INTO STEVE BIKO ROAD, LEFT INTO BUKWAYO ROAD, RIGHT INTO NCUMO ROAD, RIGHT INTO FUNZA STREET, INTO KUYASA, INTO WALTER SISULU ROAD, INTO MAKAYA OSCAR MPETHA, INTO TAMBO ROAD, INTO BATANDWA NDONDO ROAD TO HARARE AND RETURN ALONG THE SAME ROUTE.

E80 KUWAIT - MAKAZA

-----

FROM TAXI RANK IN SITE C KUWAIT, LEFT INTO SOLOMON TSHUKU STREET, LEFT INTO MAPHONGWANA AVENUE, RIGHT INTO LANSDOWNE ROAD, INTO LUZUKO AND DRIFTSAND, INTO OLD FAURE ROAD, BACK INTO LANSDOWNE ROAD, RIGHT INTO MEW WAY, LEFT INTO PAMA ROAD, RIGHT INTO KUSANA ROAD, RIGHT INTO

MAKABENI ROAD, LEFT INTO SPINE ROAD, INTO LWANDLE DRIVE, INTO ALBERTINA SISULU, INTO MONGEZI ROAD, INTO LAWULO, RIGHT INTO LANSDOWNE ROAD, INTO TUTU AVENUE, RIGHT INTO LINDELA ROAD TO MAKAZA AND RETURN ALONG THE SAME ROUTE.

E81 KUWAIT - MACASSAR

FROM TAXI RANK IN SITE C KUWAIT, RIGHT INTO SOLOMON TSHUKU STREET, LEFT INTO LANSDOWNE ROAD, RIGHT INTO MEW WAY, LEFT INTO PAMA ROAD, LEFT INTO BONGA DRIVE (M45), INTO SULANI DRIVE, INTO NYATHI AVENUE, INTO LANSDOWNE ROAD, RIGHT INTO FUKUTHA ROAD, INTO CEKECHA ROAD TO MACASSAR AND RETURN ALONG THE SAME ROUTE.

7 KHAYELITSHA - WYNBERG

FROM SITE C KHAYELITSHA VIA LANSDOWNE ROAD, INTO WETTON ROAD, LEFT INTO MORON ROAD TO TAXI RANK AT WYNBERG RAILWAY STATION AND RETURN AS FOLLOWS: INTO CHURCH STREET, RIGHT INTO EGHAM ROAD, RIGHT INTO WETTON ROAD, INTO LANSDOWNE ROAD TO SITE C KHAYELITSHA.

E98 KHAYELITSHA - UMTATA

FROM THE TAXI RANK AT THE TREK GARAGE IN LANSDOWNE ROAD KHAYELITSHA, LEFT INTO MEW WAY, LEFT ONTO R300, ONTO N1, ALONG N1 TO BEAUFORT WEST, INTO DONKIN STREET, RIGHT INTO VOORTREKKER STREET, INTO R61, ALONG R61 TO ABERDEEN, LEFT ONTO R57 TO GRAAFF REINET, THEN ALONG THE R61 TO QUEENSTOWN, RIGHT INTO ROBERTSON ROAD, RIGHT INTO CALDERWOOD STREET TO TAXI RANK IN CALDERWOOD STREET QUEENSTOWN, INTO R61 TO TAXI RANK IN UMTATA AND RETURN ALONG THE SAME ROUTE. O60 KHAYELITSHA - MDANTSANE

FROM KHAYELITSHA LEFT INTO MEW WAY, LEFT ONTO R300, RIGHT ONTO N1 ALONG N1 TO BEAUFORT WEST RIGHT ONTO R61 TO ABERDEEN. RIGHT ONTO R63 TO

KEISKAMMAHOEK, PROCEED ALONG R352 TO TANDALA, LEFT ONTO N2 TO KING WILLIAMS TOWN, RIGHT INTO WELLINGTON STREET TO TAXI RANK IN KING WILLIAMS TOWN, MDANTSANE AND RETURN THE SAME ROUTE. E20 KHAYELITSHA - TSOLO

FROM TAXI RANK AT THE TREK GARAGE KHAYELITSHA, INTO LANSDOWNE ROAD, LEFT INTO MEW WAY, LEFT ONTO N2, ALONG N2, LEFT ONTO R300 TOWARDS N1, ONTO N1, ALONG N1 TO RICHMOND, RIGHT ONTO R398, ALONG R398 TO MIDDELBURG, ONTO R56, ALONG R56 TO INDWE, RIGHT ONTO R396, ALONG R396 TO TAXI RANK AT TSOLO AND RETURN ALONG THE SAME ROUTE... O62 KHAYELITSHA - UMTATA

FROM KHAYELITSHA LEFT ONTO R300 ONTO N1 ALONG N1 TO BEAUFORT WEST RIGHT INTO INTO R61 TOWARDS GRAAFF REINET, PEARSTON THROUGH JANSENVILLE, SOMERSET R61 TOWARDS GRAAF REINET, PEARSTON THROUGH JANSENVILLE, SOMERSET EAST, , ADELAIDE, FORT BEAUFORT, MADALA, ALICE, KING WILLIAMS TOWN, BISHO, KOMGA, BUTTERWORTH, IDUTYWA, UMTATA AND RETURN THE SAME ROUTE.

OP.8326124. (2) MATYALA MICHAEL M ID NO 6101145725081. (3) DISTRICT: WYNBERG. POSTAL ADDRESS: 56 LINX WAY, WESTLAKE, 7945. (4) INCREASE (15-22). (5) 1 X 22 PASSENGERS. (6) THE CONVEYANCE OF TAXI PASSENGERS. (7) AUTHORITY:

R52 WESTLAKE - WYNBERG (CONSTANTIA)

FROM THE CORNER OF LYNX WAY AND STIBITZ STREET IN WESTLAKE, RIGHT INTO WESTLAKE DRIVE RIGHT INTO STENNBERG ROAD WHICH BECOMES ORPEN ROAD AND BECOMES SPAANSCEMAT RRIVER ROAD, RIGHT INTO FIRGROVE WAY LEFT INTO LADIES MILE ROAD RIGHT INTO HUXLEY WAY LEFT INTO EDISON DRIVE LEFT INTO KENDAL ROAD RIGHT INTO WALLOON ROAD WHICH BECOMES VAN RYN STREET RIGHT INTO DOORDRIFT ROAD LEFT INTO GABRIEL ROAD RIGHT DESSIE ROAD LEFT INTO MAIN ROAD RIGHT INTO STATION ROAD TO WYNBERG STATION

OP.8326127. (2) GOBILE NOKUZOLA DORIS ND ID NO 4902080276085. (3) DISTRICT: WYNBERG. POSTAL ADDRESS: 33 LYNDON CRESCENT, LANSDOWNE, LANSDOWNE, 7780. (4) NEW APPLICATION. (5) 1 X 15 PASSENGERS. (6) THE CONVEYANCE OF OTHER. (7) AUTHORITY: SCHOLAR SERVICE

-----

THE CONVEYANCE OF LEARNERS FROM THEIR RESIDENCES TO THEIR RESPECTIVE SCHOOL NAMELY NORMAROAD PRIMARY SCHOOL IN SILVERTOWN, ATHLONE AND RETURN.

**TIMETABLE** 

-----

MORNING 06H00 - 07H45 AFTERNOON 15H00 - 17H00 CHARTER SERVICE

-----

FROM PICK UP POINTS SITUATED WITHIN A RADIUS OF 50 KILOMETRES FROM PLACE OF BUSINESS SITUATED AT 33 LYNDON CRESCENT, LANSDOWNE TO POINTS WITHIN THE REPUBLIC OF SOUTH AFRICA AND RETURN.

OP.8326131. (2) SOLOMONS IGSHAAN I ID NO 7805145082082. (3) DISTRICT: GOODWOOD. POSTAL ADDRESS: 247 13TH AVENUE, KENSINGTON, 7405 C/O MNR M F WAGGIE J19 ALBOW GORDONS, RUGBY, MILNERTON, 7405. (4) NEW APPLICATION. (5) 1 X 15 PASSENGERS. (6) THE CONVEYANCE OF TAXI PASSENGERS. (7) AUTHORITY: 72 MAITLAND - KOEBERG POWER STATION

-----

FROM TAXI RANK AT MAITLAND RAILWAY STATION, RIGHT INTO STATION ROAD, LEFT AT CORONATION ROAD, RIGHT AT KOEBERG ROAD, PASSING BROOKLYN, RUGBY, LEFT INTO BOUNDARY ROAD, RIGHT INTO OTTO DU PLESSIS DRIVE, LEFT INTO OCEAN WAY DRIVE SUNSET BEACH, RIGHT AT BAY BEACH AVENUE, LEFT INTO OTTO DU PLESSIS DRIVE, LEFT AT MARINE DRIVE, PASSING DOLPHIN BEACH HOTEL, LEFT AT SIR DAVID BAIRD DRIVE BLOUBERGSTRAND, LEFT AT MARINE DRIVE, LEFT INTO OTTO DU PLESSIS DRIVE MELKBOSSTRAND UNTIL KOEBERG POWER STATION AND RETURN AS FOLLOWS: INTO OTTO DU PLESSIS DRIVE, RIGHT INTO MARINE DRIVE, LEFT INTO BLAAUWBERG ROAD, PASSING BAYSIDE CENTRE TABLE VIEW, RIGHT INTO KOEBERG ROAD, PASSING KILLARNEY, MONTAGUE GARDENS, MARCONI BEAM, RIGHT INTO RACE COURSE ROAD, RETURN INTO KOEBERG ROAD, RIGHT INTO KOEBERG ROAD, LEFT INTO FREEDOM WAY TO JOE SLOVO PARK, RETURN INTO FREEDOM WAY, RIGHT INTO MILKY WAY DRIVE PHOENIX, LEFT AT KOEBERG ROAD PASSING CAMBRIDGE CENTRE POINT, RUGBY, BROOKLYN, LEFT INTO CORONATION ROAD, RIGHT INTO STATION ROAD, LEFT TO TAXI TERMINUS AT MAITLAND RAILWAY STATION.

137 MAITLAND - BLOUBERGSTRAND

-----

FROM TAXI RANK AT MAITLAND RAILWAY STATION, RIGHT AT STATION ROAD, LEFT AT CORONATION ROAD, RIGHT AT KOEBERG ROAD, ALONG KOEBERG ROAD, LEFT INTO

BOUNDARY ROAD AT THE START OF MILNERTON, RIGHT INTO OTTO DU PLESSIS DRIVE, LEFT AT OCEAN WAY DRIVE SUNSET BEACH, RIGHT AT BAY BEACH AVENUE, LEFT AT OTTO DU PLESSIS DRIVE, LEFT AT MARINE DRIVE PASSING DOLPHIN BEACH HOTEL, LEFT INTO SIR DAVID BAIRD DRIVE BLOUBERGSTRAND AND RETURN ALONG THE SAME ROUTE.

355 MAITLAND - MITCHELLS PLAIN

-----

FROM TAXI RANK AT MAITLAND RAILWAY STATION, RIGHT INTO STATION ROAD, LEFT INTO VOORTREKKER ROAD, LEFT INTO KOEBERG ROAD (M15), PROCEED ALONG M15, LEFT ONTO N2, ALONG N2, LEFT AT R300 / MITCHELLS PLAIN TURN-OFF, ALONG R300 TOWARDS MITCHELLS PLAIN, LEFT INTO AZ BERMAN AVENUE, RIGHT INTO 8TH AVENUE TO TOWN CENTRE MITCHELLS PLAIN AND RETURN ALONG THE SAME ROUTE.

357 MAITLAND - MONTAGUE GARDENS

-----

FROM TAXI RANK AT MAITLAND RAILWAY STATION, RIGHT INTO STATION ROAD, LEFT INTO CORONATION ROAD, RIGHT INTO KOEBERG ROAD, ALONG KOEBERG ROAD, RIGHT ONTO N1, LEFT AT N7 TURN-OFF, LEFT INTO BOSMANSDAM ROAD, RIGHT INTO MONTAGUE DRIVE MONTAGUE GARDENS AND RETURN AS FOLLOWS: LEFT INTO FREEDOM ROAD OR RACE COURSE ROAD, LEFT INTO KOEBERG ROAD, VIA CAMBRIDGE TAXI RANK, PROCEED ALONG KOEBERG ROAD, LEFT INTO CORONATION ROAD, RIGHT INTO STATION ROAD, TO MAITLAND RAILWAY STATION. 358 MAITLAND - KILLARNEY

-----

FROM TAXI RANK MAITLAND RAILWAY STATION, RIGHT INTO STATION ROAD, LEFT INTO CORONATION ROAD, RIGHT INTO KOEBERG ROAD, ALONG KOEBERG ROAD TO KILLARNEY AND RETURN ALONG THE SAME ROUTE. 414 MAITLAND - CAPE TOWN

-----

FROM TAXI RANK IN MAITLAND, RIGHT INTO STATION ROAD, LEFT INTO VOORTREKKER ROAD, ALONG VOORTREKKER ROAD, AROUND CIRCLE, RIGHT INTO ALBERT ROAD, ALONG ALBERT ROAD, INTO NEW MARKET STREET, LEFT INTO RUSSELL ROAD, RIGHT INTO SIR LOWRY ROAD, RIGHT INTO OSWALD PIROW ROAD, LEFT INTO TOP DECK CAPE TOWN RAILWAY STATION CAPE TOWN AND RETURN ALONG THE SAME ROUTE. 415 MAITLAND - KILLARNEY GARDENS

\_\_\_\_\_

FROM TAXI RANK IN MAITLAND, RIGHT INTO STATION ROAD, LEFT INTO CORONATION ROAD, RIGHT INTO KOEBERG ROAD, ALONG KOEBERG ROAD, INTO POTSDAM ROAD, RIGHT INTO KILLARNEY AVENUE KILLARNEY AND RETURN ALONG THE SAME ROUTE.

O45 MAITLAND STATION - SUMMER GREENS VIA N1 FREEWAY

\_\_\_\_\_

FROM MAITLAND STATION INTO STATION ROAD, LEFT MCGREGOR, RIGHT DUBLIN STREET, LEFT VOORTREKKER ROAD, RIGHT AT ROBOTS INTO KOEBERG ROAD ALONG KOEBERG ROAD, RIGHT ONTO N1 FREEWAY, LEFT ONTO OFF RAMP INTO SABLE ROAD, RIGHT RATANGA ROAD, RIGHT BOSMANSDAM ROAD, AT INTERSECTION ROBOTS OFF MONTAGUE DRIVE AND BOSMANSDAM ROAD, TURN RIGHT INTO CENTURY DRIVE AND LEFT INTO SUMMER GREENS DRIVE ALONG SUMMER GREENS DRIVE, RIGHT INTO SOLDIER WAY INTO BLACKSMITH WAY, RIGHT INTO LODGER ROAD INTO GREEN STREET, ROUND CIRCLE AT THE END OF VICTORIA DRIVE AND RETURN ALONG SUMMER GREENS DRIVE, RIGHT CENTURY AVENUE INTO MONTAGUE DRIVE, LEFT INTO FREEDOM WAY, LEFT INTO DEMOCRACY WAY, RIGHT INTO BOSMANSDAM ROAD, LEFT INTO CORSAIR ROAD, RIGHT INTO PRINGLE ROAD, RIGHT NOBLE ROAD, LEFT MASSON ROAD, RIGHT DE GRENDEL ROAD AND LEFT INTO KOEBERG ROAD, ALONG KOEBERG ROAD, LEFT INTO GALTON ROAD, RIGHT INTO GRANVILLE ROAD, LEFT MARTELL STREET, RIGHT BOLMEAR ROAD OR RIGHT INTO IONA ROAD, INTO GANNET STREET, LEFT AT GLUCKMAN AVENUE, RIGHT AT HUSSAR STREET, LEFT INTO ZALKIN STREET, LEFT MAX ROAD, RIGHT NAHUM STREET INTO WILLIAM MASSON STREET, RIGHT INTO KOEBERG ROAD, ALONG KOEBERG ROAD, LEFT INTO PIET GROBBELAAR STREET, RIGHT PRINCESS ALICE AVENUE, RIGHT LADY ANNE WALK OR RIGHT ROOS STREET, LEFT CLARENDON CIRCLE, LEFT KOEBERG ROAD, LEFT ROYAL ROAD, RIGHT STATION ROAD, LEFT CORONATION ROAD, RIGHT COLIN STREET, LEFT VOORTREKKER ROAD, AND RIGHT FERNDALE ROAD TO MAITLAND.

O46 MAITLAND STATION - KILLARNEY AND DU NOON VIA N1 AND N7

-----

FROM MAITLAND STATION DOWN FERNDALE ROAD, RIGHT VOORTREKKER ROAD TO KOEBERG ROAD ROBOTS, RIGHT KOEBERG ROAD, RIGHT ONTO N1 FREE WAY, LEFT ONTO N7, ALONG N7, LEFT ONTO PLATTEKLOOF OFF RAMP INTO PLATTEKLOOF, LEFT PLATTEKLOOF ROAD, RIGHT KOEBERG ROAD, ALONG KOEBERG ROAD INTO POTSDAM ROAD PAST KILLARNEY, KILLARNEY GARDENS GATE 1, GATE 2, GATE 3 AND TO DU NOON, RIGHT INTO USASAZA DRIVE INTO MNANDI AVENUE LEFT INTO CURRY STREET, RIGHT MNANDI DRIVE, LEFT DUMANI DRIVE TO DU NOON RANK, LEFT POTSDAM ROAD AND RETURN TO MAITLAND STATION ALONG KOEBERG ROAD, LEFT OMURAMBA ROAD, RIGHT INTO FREEDOM WAY, THROUGH JOE SLOVO AND PHOENIX VILLAGE, LEFT MILKY WAY, RIGHT SCHOOL STREET, LEFT KOEBERG ROAD, RIGHT ZASTRON ROAD, LEFT ASCOT ROAD, ALONG ASCOT ROAD INTO UNION ROAD, LEFT BOUNDARY ROAD, RIGHT INTO KOEBERG ROAD, ALONG KOEBERG ROAD, RIGHT STANBERRY ROAD, LEFT EGRET STREET INTO CURLEW STREET, LEFT POOLE STREET, RIGHT DA GAMA ROAD, LEFT FENWICK STREET, RIGHT INTO KOEBERG ROAD, LEFT INTO VOORTREKKER ROAD, RIGHT INTO DUBLIN STREET, LEFT INTO MCGREGOR ROAD RIGHT INTO FERNDALE STREET TO MAITLAND. O47 MAITLAND STATION VIA PAARDEN EILAND TO 3RD STEEN BIG BAY

-----

FROM MAITLAND STATION DOWN FERNDALE ROAD, LEFT VOORTREKKER ROAD, RIGHT KOEBERG ROAD, LEFT SECTION STREET, THROUGH PAARDEN EILAND, RIGHT INTO MARINE DRIVE, ALONG MARINE DRIVE PASSING LAGOON BEACH, WOODBRIDGE ISLAND SUNSET BEACH, BAY BEACH, LEFT OTTO DU PLESSIS DRIVE PASSING DOLFIN BEACH, LEFT SIR DAVID BAIRD DRIVE, LEFT INTO STADLER ROAD/GENERAL JANSEN ROAD LEFT SIR DAVID BAIRD DRIVE, LEFT INTO POPHAM STREET, RIGHT INTO DE MIST STREET, LEFT INTO SIR DAVID BAIRD STREET PASSING CIRCLE AT BIG BAY BOULEVARD, INTO OTTO DU PLESSIS DRIVE PASSING 1ST STEEN, 2DE STEEN AND TURN AROUND AT 3DE STEEN RETURNING ALONG OTTO DU PLESSIS DRIVE, LEFT INTO CORMORANT AVENUE,

TURN RIGHT INTO WEST COAST ROAD, ALONG WEST COAST ROAD PASSING BLOUBERG SANDS, BLOUBERG RISE, WEST BEACH, PARKLANDS, SUNNINGDALE AND TURN LEFT AT BLAAUWBERG ROAD ALONG BLAAUWBERG ROAD TURN RIGHT INTO JANSENS AVENUE, LEFT INTO ATHENS ROAD, CROSSING INTO SOUTH ROAD OR RIGHT INTO STUDY STREET, LEFT INTO SOUTH ROAD, LEFT INTO GILL ROAD, RIGHT INTO BLAAUWBERG ROAD, RIGHT INTO KOEBERG ROAD AND RETURN TO MAITLAND STATION ALONG KOEBERG ROAD, RIGHT INTO RACE COURSE ROAD, LEFT INTO MARINE DRIVE LEFT INTO SECTION STREET, RIGHT KOEBERG ROAD, LEFT VOORTREKKER ROAD, AND RIGHT FERNDALE ROAD TO MAITLAND. O48 MAITLAND STATION - SUMMER GREENS VIA SANDDRIFT

-----

FROM MAITLAND STATION DOWN FERNDALE ROAD, LEFT VOORTREKKER ROAD, RIGHT HIGHCLERE ROAD, LEFT ROYAL ROAD, RIGHT KOEBERG ROAD, ALONG KOEBERG ROAD PAST BROOKLYN, RUGBY, CAMBRIDGE AND MILNERTON, RIGHT INTO BOSMANSDAM ROAD PASSING SANDDRIFT, ALONG BOSMANSDAM ROAD TO INTERSECTION MONTAGUE DRIVE ROBOTS, RIGHT CENTURY AVENUE, LEFT SUMMER GREENS DRIVE, RIGHT SOLDIER WAY, INTO BLACKSMITH WAY, RIGHT LODGER ROAD INTO GREEN STREET ROUND CIRCLE AT VICTORIA PALMS AND RETURN LONG SUMMER GREENS DRIVE, RIGHT CENTURY AVENUE, LEFT BOSMANSDAM ROAD, LEFT OCEAN SPIRIT AVENUE, LEFT RATANGA ROAD LEFT SABLE ROAD AND RIGHT ONTO N1 FREEWAY, LEFT ONTO KOEBERG ROAD OFF RAMP INTO KOEBERG ROAD, LEFT VOORTREKKER ROAD, RIGHT DUBLIN STREET, LEFT MCGREGOR ROAD RIGHT INTO FERNDALE STREET TO MAITLAND.

O49 MAITLAND STATION TO WEST BEACH, SUNNINGDALE AND PARKLANDS

\_\_\_\_\_

FROM MAITLAND STATION DOWN FERNDALE ROAD, LEFT INTO VOORTREKKER ROAD, RIGHT INTO KOEBERG ROAD, ALONG KOEBERG ROAD PASSING BROOKLYN, RUGBY TO CENTRE POINT, AT ROBOTS, LEFT INTO LOXTON ROAD, RIGHT INTO MARINE DRIVE ALONG MARINE DRIVE PASSING SUNSET BEACH, BAY BEACH, DOLFIN BEACH CROSSING

BLAAUWBERG ROAD ONTO WEST COAST ROAD, ALONG WEST COAST ROAD, LEFT INTO SANDOWN ROAD THROUGH BLOUBERG SANDS AND WEST BEACH TURNING RIGHT INTO WEST COAST ROAD, LEFT INTO SUNNINGDALE DRIVE, FIRST ROAD RIGHT ALSO SUNNINGDALE DRIVE, LEFT INTO HUMEWOOD DRIVE. ALONG HUMEWOOD DRIVE LEFT INTO GARDEN DRIVE, AT CORNER OF PARK AND LINK DRIVE, TURN LEFT INTO LINK ROAD, LEFT INTO PARKLANDS MAIN ROAD UNTIL THE CIRCLE AT GIE ROAD, TURN AROUND AND BACK ALONG PARKLANDS MAIN ROAD, AT CIRCLE OF PARKLANDS AND LINK ROAD, TURN LEFT AND FOLLOW PARKLANDS MAIN ROAD INTO RAATS DRIVE, ALONG RAATS DRIVE TURN RIGHT INTO BLAAUWBERG ROAD AND LEFT INTO MARINE DRIVE, ALONG MARINE DRIVE, LEFT INTO BROAD ROAD, AROUND CIRCLE, RIGHT INTO ASCOT ROAD, LEFT INTO LOXTON ROAD RIGHT INTO KOEBERG ROAD TO MAITLAND STATION, LEFT INTO VOORTREKKER ROAD, RIGHT INTO FERNDALE STREET TO MAITLAND STATION.

O50 MAITLAND - KILLARNEY AND DU NOON VIA KOEBERG

-----

FROM MAITLAND STATION DOWN FERNDALE ROAD, LEFT VOORTREKKER ROAD, RIGHT INTO KOEBERG ROAD, ALONG KOEBERG ROAD PASSING BROOKLYN, RUGBY, CAMBRIDGE,

MILNERTON, PHOENIX VILLAGE, JOE SLOVO, PADDOCKS, MARCONI BEAM, MONTAGUE GARDEN INTO KILLARNEY INTO POTSDAM ROAD, RIGHT KILLARNEY AVENUE, LEFT MONZA ROAD, RIGHT MANSELL ROAD, LEFT KILLARNEY ROAD AND RIGHT INTO POTSDAM ROAD, ALONG POTSDAM ROAD, RIGHT INTO DUMANI DRIVE PASSING DU NOON RANK, RIGHT MNANDI DRIVE INTO CURRY STREET, RIGHT MNANDI DRIVE, INTO USASAZA DRIVE, LEFT INTO POTSDAM ROAD INTO KOEBERG ROAD AND RETURN ALONG THE SAME ROUTE TO MAITLAND.

O51 MAITLAND STATION - MILNERTON RIDGE VIA ASCOT VILLAGE

-----

FROM MAITLAND STATION DOWN FERNDALE ROAD INTO STATION ROAD, LEFT INTO CORONATION ROAD, RIGHT INTO KOEBERG ROAD, ALONG KOEBERG ROAD PASSING BROOKLYN, RUGBY, CAMBRIDGE, PHOENIX, JOE SLOVO AND TURN LEFT INTO RACE COURSE ROAD, RIGHT INTO GRAND NATIONAL BOULEVARD TILL LAST CIRCLE AND BACK UP GRAND NATIONAL BOULEVARD, RIGHT AT PARADE ROAD CIRCLE, LEFT BRIDLE WAY, RIGHT INTO MILNERTON DRIVE, ALONG MILNERTON DRIVE, RIGHT SEA COTTAGE, LEFT WILLIAM PENN STREET, LEFT MONTAGUE DRIVE, RIGHT INTO KOEBERG ROAD AND RETURN TO MAITLAND STATION ALONG KOEBERG ROAD, LEFT RACE COURSE ROAD, RIGHT INTO UMURAMBA ROAD, RIGHT INTO BOSMANSDAM ROAD, PASSING SANDDRIFT, LEFT INTO KOEBERG ROAD, RIGHT INTO WEMYSS STREET, LEFT INTO KINGS ROAD, LEFT INTO SECTION STREET, RIGHT INTO KOEBERG ROAD, LEFT ROYAL ROAD, RIGHT STATION INTO FERNDALE ROAD TO MAITLAND STATION.

\_\_\_\_\_

FROM MAITLAND STATION, RIGHT FERNDALE ROAD, LEFT MCGREGOR STREET, RIGHT DUBLIN STREET, LEFT VOORTREKKER ROAD, RIGHT INTO KOEBERG ROAD, ALONG KOEBERG ROAD PASSING BROOKLYN, RUGBY, CAMBRIDGE, MILNERTON RACE COURSE, MONTAGUE GARDENS, CALTEX REFINERY AND TURN LEFT INTO BLAAUWBERG ROAD AT KILLARNEY, TURN RIGHT INTO GIE ROAD, ALONG GIE ROAD AT CIRCLE LEFT INTO PARKLANDS MAIN ROAD AT CIRCLE IN PARKLANDS MAIN ROAD, TURN RIGHT INTO LINK ROAD, CROSS INTO PARK DRIVE, LEFT INTO WEST COAST ROAD TO BAYSIDE SHOPPING CENTRE, LEFT INTO BLAAUWBERG ROAD ALONG BLAAUWBERG ROAD, LEFT GREY AVENUE, RIGHT INTO ARUM ROAD ACROSS INTO NORTH ROAD, RIGHT SHELLEY ROAD INTO BOYDE GOEDE CIRCLE, LEFT INTO BLAAUWBERG ROAD, OR LEFT JANSEN OR LEFT WOOD DRIVE, RIGHT NORTH ROAD, RIGHT ARNOLD ROAD, OR RIGHT GIE ROAD AND LEFT INTO BLAAUWBERG ROAD, RIGHT INTO KOEBERG ROAD TO MAITLAND STATION.

OP.8326132. (2) ADONIS MOEGAMAD SHAFEEQ MS ID NO 6611075241081. (3) DISTRICT: CAPE TOWN. POSTAL ADDRESS: 30 STEENOVEN STREET, BOTHASIG, 7441 C/O MNR M F WAGGIE J19 ALBOW GORDONS, RUGBY, MILNERTON, 7405. (4) NEW APPLICATION. (5) 1 X 15 PASSENGERS. (6) THE CONVEYANCE OF TAXI PASSENGERS. (7) AUTHORITY:

143 KOEBERG STATION MAITLAND - MELKBOSSTRAND - CAPE TOWN

-----

FROM TAXI RANK AT KOEBERG RAILWAY STATION MAITLAND, INTO CAMP ROAD, RIGHT INTO BEACH ROAD OR VOORTREKKER ROAD, LEFT INTO KOEBERG ROAD, ALONG KOEBERG ROAD TOWARDS KILLARNEY, LEFT INTO BLAAUWBERG ROAD, ALONG BLAAUWBERG ROAD UNTIL OTTO DU PLESSIS TURN-OFF, RIGHT INTO OTTO DU PLESSIS ROAD, ALONG OTTO DU PLESSIS DRIVE, LEFT INTO SIR DAVID BAIRD DRIVE, CONTINUE TO OTTO DU PLESSIS DRIVE, LEFT INTO OTTO DU PLESSIS DRIVE, CONTINUE ALONG OTTO DU PLESSIS DRIVE TOWARDS MELKBOSSTRAND, ONTO M14, CONTINUE OVER WEST COAST ROAD, INTO M19, CONTINUE ALONG M19 UNTIL THE N7 TURN-OFF, RIGHT INTO N7, RIGHT INTO POTSDAM ROAD, ALONG POTSDAM ROAD TO KILLARNEY INTERCHANGE, INTO KOEBERG ROAD, LEFT INTO MONTAGUE DRIVE, ALONG MONTAGUE DRIVE INTO SUMMER GREENS MAIN ROAD, TO THE STATION AND RETURN INTO BOSMANSDAM ROAD, LEFT INTO KOEBERG ROAD, RIGHT INTO SECTION ROAD, LEFT INTO PAARDEN EILAND ROAD TO PAARDEN EILAND AND RETURN INTO SECTION ROAD, RIGHT INTO KOEBERG ROAD, LEFT AT ROYAL, CORONATION OR VOORTREKKER ROAD, RIGHT AT STATION ROAD TO MAITLAND RAILWAY STATION AND RETURN INTO VOORTREKKER ROAD, ALONG VOORTREKKER ROAD, INTO ALBERT STREET, LEFT INTO RUSSEL STREET, RIGHT INTO SIR LOWRY ROAD, RIGHT INTO OSWALD PIROW ROAD, LEFT INTO TOP DECK CAPE TOWN RAILWAY STATION DROP-OFF ONLY AND RETURN AS FOLLOWS: LEFT INTO OSWALD PIROW ROAD, RIGHT INTO N1, LEFT AT WOODSTOCK TURN-OFF, RIGHT INTO LOWER CHURCH STREET, LEFT INTO ALBERT STREET, INTO VOORTREKKER ROAD, RIGHT INTO CAMP ROAD TO KOEBERG RAILWAY STATION.

144 KOEBERG STATION - TABLEVIEW - MELKBOSSTRAND

-----

ROM TAXI RANK AT KOEBERG RAILWAY STATION, INTO CAMP ROAD, RIGHT INTO BEACH ROAD, LEFT INTO KOEBERG ROAD, LEFT INTO SECTION ROAD, RIGHT INTO KINGS ROAD, ALONG KINGS ROAD, RIGHT INTO WEMYSS STREET, LEFT INTO KOEBERG ROAD, LEFT INTO BOUNDARY ROAD OR LOXTON ROAD OR RACE COURSE ROAD, RIGHT INTO OTTO DU PLESSIS ROAD, RIGHT INTO BLAAUWBERG ROAD, INTO SERVICE ROAD INTO MARINE CIRCLE, RIGHT INTO BEACH ROAD, INTO PERLEMOEN STREET, LEFT INTO WAVE STREET, INTO OTTO DU PLESSIS DRIVE, ALONG OTTO DU PLESSIS DRIVE TO MELKBOSSTRAND AND RETURN AS FOLLOWS: OTTO DU PLESSIS DRIVE, LEFT INTO

BLAAUWBERG BOULEVARD, BAYSIDE CENTRE TABLE VIEW PICK-UP POINT, LEFT INTO RAATZ DRIVE, RIGHT INTO JANSENS AVENUE, LEFT INTO BLAAUWBERG ROAD, ALONG BLAAUWBERG ROAD, RIGHT INTO KOEBERG ROAD, LEFT INTO FREEDOM ROAD, RETURN IN KOEBERG ROAD, LEFT INTO TYGERHOF ROAD, RIGHT INTO DANIEL ROAD, INTO

CHEPSTOWE ROAD, RIGHT INTO GANNET ROAD, LEFT INTO CLUCKMANN ROAD, LEFT INTO NAHUM ROAD, INTO WILLIAM MASON ROAD, LEFT INTO KOEBERG ROAD, ALONG KOEBERG ROAD, LEFT INTO PIET GROBLER ROAD, RIGHT INTO PRINCESS ALICE ROAD, LEFT INTO CLARENDON STREET OR LADY ANNE ROAD, LEFT INTO KOEBERG ROAD, RIGHT INTO CORONATION ROAD OR VOORTREKKER ROAD, LEFT INTO CAMP ROAD TO KOEBERG RAILWAY STATION.

145 KOEBERG STATION - FRANKDALE

-----

FROM TAXI RANK AT KOEBERG RAILWAY STATION INTO CAMP ROAD, RIGHT INTO BEACH ROAD OR VOORTREKKER ROAD, LEFT INTO KOEBERG ROAD, RIGHT INTO BOSMANSDAM ROAD, RIGHT INTO SUMMERS

GREENS MAIN ROAD TOWARDS CENTURY CITY, RETURN ALONG MAIN ROAD, INTO RAILWAY ROAD MONTAGUE GARDENS, LEFT INTO LINK ROAD, LEFT INTO MONTAGUE DRIVE, RIGHT INTO MARCONI ROAD, LEFT INTO MONTAGUE DRIVE, RIGHT INTO KOEBERG ROAD, ALONG KOEBERG ROAD INTO POTSDAM ROAD THROUGH KILLARNEY GARDENS, DE NOON, LEFT INTO N7, ALONG N7 PAST FRANKDALE AND MORNINGSTAR, RETURN AS FOLLOWS: LEFT INTO M19, ALONG M19, LEFT INTO WEST COAST ROAD, ALONG WEST COAST ROAD, RIGHT INTO SANDOWN ROAD, TURN BACK INTO WEST COAST ROAD, RIGHT INTO OTTO DU PLESSIS DRIVE, LEFT INTO ZASTRON ROAD, RIGHT INTO ASCOT ROAD, INTO UNION ROAD, LEFT INTO BOUNDARY ROAD, RIGHT INTO KOEBERG ROAD, LEFT INTO ROYAL ROAD, CORONATION ROAD OR VOORTREKKER ROAD, RIGHT INTO STATION ROAD TO MAITLAND STATION AND RETURN INTO KOEBERG ROAD, LEFT INTO CAMP ROAD TO KOEBERG RAILWAY STATION.

146 KOEBERG STATION - SANDRIFT

-----

FROM TAXI RANK AT KOEBERG RAILWAY STATION INTO CAMP ROAD, RIGHT INTO BEACH ROAD, LEFT INTO KOEBERG ROAD, RIGHT ONTO N1, LEFT INTO BOSMANSDAM ROAD, RIGHT INTO MONTAGUE DRIVE, LEFT INTO KOEBERG ROAD, LEFT INTO BOSMANSDAM ROAD, RIGHT INTO COSAIR ROAD SANDRIFT AND RETURN AS FOLLOWS: RIGHT INTO PRINGLE ROAD, RIGHT INTO TYGERHOF ROAD, LEFT INTO KOEBERG ROAD, RIGHT INTO WYMESS ROAD, LEFT INTO KINGS ROAD, LEFT INTO VAN RIEBEECK STREET OR SECTION STREET, RIGHT INTO KOEBERG ROAD, LEFT INTO CORONATION ROAD, RIGHT INTO STATION ROAD MAITLAND, RETURN TO VOORTREKKER ROAD, LEFT INTO CAMP ROAD TO KOEBERG RAILWAY STATION.

147 KOEBERG STATION - SANDRIFT - MONTAGUE GARDENS

\_\_\_\_\_

FROM TAXI RANK AT KOEBERG RAILWAY STATION, INTO CAMP ROAD, RIGHT INTO BEACH ROAD, LEFT INTO KOEBERG ROAD, ALONG KOEBERG RAOD, RIGHT INTO BOSMANSDAM ROAD VIA SANDRIFT, LEFT INTO MONTAGUE DRIVE MONTAGUE GARDENS AND RETURN AS FOLLOWS: LEFT INTO FREEDOM ROAD OR RACE COURSE ROAD, LEFT INTO KOEBERG ROAD, VIA CAMBRIDGE TAXI RANK, PROCEED ALONG KOEBERG ROAD, LEFT INTO ROYAL ROAD, RIGHT INTO STATION ROAD, TO MAITLAND RAILWAY STATION, RETURN TO VOORTREKKER ROAD, LEFT INTO CAMP ROAD TO KOEBERG RAILWAY STATION.

148 KOEBERG STATION - MILNERTON

FROM TAXI RANK AT KOEBERG RAILWAY STATION INTO CAMP ROAD, RIGHT INTO BEACH ROAD, LEFT INTO KOEBERG ROAD, PROCEED ALONG KOEBERG ROAD, LEFT INTO IXIA ROAD MILNERTON AND RETURN AS FOLLOWS: LEFT INTO LANGERMANN AVENUE, RIGHT INTO ERICA ROAD, LEFT INTO GRAAFF AVENUE, LEFT INTO ZASTRON ROAD, RIGHT INTO ASCOT ROAD, LEFT INTO LOXTON ROAD, RIGHT INTO KOEBERG ROAD VIA CAMBRIDGE TAXI RANK, PROCEED ALONG KOEBERG ROAD, LEFT INTO CORONATION ROAD, RIGHT INTO STATION ROAD TO MAITLAND RAILWAY STATION, RETURN INTO

VOORTREKKER ROAD, LEFT INTO CAMP ROAD TO KOEBERG RAILWAY STATION.

149 KOEBERG STATION - CAMBRIDGE

-----

FROM TAXI RANK KOEBERG RAILWAY STATION INTO CAMP ROAD, RIGHT INTO BEACH ROAD, LEFT INTO KOEBERG ROAD, ALONG KOEBERG ROAD, RIGHT INTO DE GRENDEL ROAD, LEFT INTO MASSON STREET, LEFT INTO MANSELL OR NOBLE STREET, RIGHT INTO KOEBERG ROAD TO CAMBRIDGE TAXI RANK AND RETURN AS FOLLOWS: PROCEED ALONG KOEBERG ROAD, LEFT INTO CORONATION ROAD, RIGHT INTO STATION ROAD TO MAITLAND RAILWAY STATION, RETURN INTO VOORTREKKER ROAD, LEFT INTO CAMP ROAD TO KOEBERG RAILWAY STATION.

OP.8326142. (2) MANYUKI CLEVER C ID NO 7404096263188. (3) DISTRICT: CALEDON. POSTAL ADDRESS: 5125 THABO MBEKI STREET, GRABOUW, GRABOUW, 7160. (4) NEW APPLICATION. (5) 1 X 23 PASSENGERS. (6) THE CONVEYANCE OF OTHER. (7) AUTHORITY:

CHARTER SERVICE

-----

FROM PICK UP POINTS WITHIN A RADIUS OF 25 KILOMETRES FROM PLACE OF BUSINESS SITUATED AT 5125 THABO MBEKI STREET, GRABOUW TO POINTS WITHIN THE REPUBLIC OF SOUTH AFRICA AND RETURN ALONG THE SAME ROUTE.

OP.8326143. (2) MANYUKI CLEVER C ID NO 7404096263188. (3) DISTRICT: CALEDON. POSTAL ADDRESS: 5125 THABO MBEKI STREET, GRABOUW, GRABOUW, 7160. (4) NEW APPLICATION. (5) 1 X 23 PASSENGERS. (6) THE CONVEYANCE OF OTHER. (7) AUTHORITY:

## **CHARTER SERVICE**

\_\_\_\_\_

FROM PICK UP POINTS WITHIN A RADIUS OF 25 KILOMETRES FROM PLACE OF BUSINESS SITUATED AT 5125 THABO MBEKI STREET, GRABOUW TO POINTS WITHIN THE REPUBLIC OF SOUTH AFRICA AND RETURN ALONG THE SAME ROUTE.

OP.8326145. (2) BEDU NV NV ID NO 6902075740085. (3) DISTRICT: MALMESBURY. POSTAL ADDRESS: F-57, WITSAND, ATLANTIS, 7349. (4) NEW APPLICATION. (5) 1 X 16 PASSENGERS. (6) THE CONVEYANCE OF OTHER. (7) AUTHORITY:

**CHARTER SERVICE** 

\_\_\_\_\_

FROM PICK UP POINTS WITHIN A RADIUS OF 25 KILOMETRES FROM PLACE OF BUSINESS SITUATED AT 1595 TOLOFIYA STREET, SAXONWOLD, ATLANTIS TO POINTS WITHIN THE REPUBLIC OF SOUTH AFRICA AND RETURN ALONG THE SAME ROUTE.

OP.8326154. (2) BROWN JAMES ALBERT JA ID NO 5902035798083. (3) DISTRICT: KUILSRIVIER. POSTAL ADDRESS: 103 CHESTNUT WAY, BELHAR, 7493, 0000. (4) NEW APPLICATION. (5) 1 X 9 PASSENGERS. (6) THE CONVEYANCE OF TAXI PASSENGERS. (7) AUTHORITY:

C2 DELFT SOUTH - ELSIES RIVER

\_\_\_\_\_

FROM TAXI RANK IN MANGO STREET DELFT SOUTH, RIGHT INTO VOORBRUG AVENUE, RIGHT INTO DELFT MAIN ROAD, OVER STELLENBOSCH ARTERIAL ROAD, INTO BELHAR DRIVE, LEFT INTO BLOEMENDAL ROAD, RIGHT INTO BATAVIA STREET, LEFT INTO HEERENGRACHT AVENUE, LEFT INTO ERICA ROAD, LEFT INTO CHESTNUT WAY, INTO AKKERBOOM ROAD, LEFT INTO MODDERDAM ROAD, RIGHT INTO 35TH STREET, LEFT INTO OWEN ROAD, RIGHT INTO HALT ROAD TO TAXI TERMINUS ELSIES RIVER AND RETURN ALONG THE SAME ROUTE SUBJECT TO THE CONDITION THAT PASSENGERS WILL ONLY BE PICKED UP FROM DISKOM IN HALT ROAD AND FURTHER THAT RANKING WILL ONLY TAKE PLACE AT DISKOM WHERE ONLY 10 MINUTES WILL BE ALLOWED TO LOAD PASSENGERS ON THE RETURN TRIP FROM ELSIES RIVER RAILWAY STATION.

OP.8326160. (2) NYANGWENI NDOYISILE JOHN NJ ID NO 4901105589084. (3) DISTRICT: WYNBERG. POSTAL ADDRESS: A270 THULANI STREET, KHAYELITSHA, 7784 C/O CODETA - KHAYELITSHA CODETA KUWAIT RANK; SOLOMON, TSHUKU AVE; TRUST FUND OFFICE, SITE C; KHAYELITSHA, 7784. (4) NEW APPLICATION. (5) 1 X 14 PASSENGERS. (6) THE CONVEYANCE OF TAXI PASSENGERS. (7) AUTHORITY: F21 KHAYELITSHA - NYANGA

-----

FROM TAXI RANK AT SITE C KHAYELITSHA, RIGHT INTO SOLOMON TSHUKU AVENUE, RIGHT INTO LANSDOWNE ROAD, INTO LUZUKO LOCATION, ACROSS SYMPHONY WAY, CROSS EISLEBEN ROAD, RIGHT INTO EMMS DRIVE, RIGHT INTO TAXI RANK IN NYANGA AND RETURN ALONG THE SAME ROUTE SUBJECT TO THE CONDITION THAT PASSENGERS ARE ONLY DROPPED-OFF IN NYANGA AND NOT PICKED-UP. E79 KUWAIT - HARARE

-----

FROM TAXI RANK IN SITE C KUWAIT, LEFT INTO SOLOMON TSHUKU STREET, LEFT INTO MAPHONGWANA AVENUE, RIGHT INTO LANSDOWNE ROAD, INTO LUZUKO AND DRIFTSAND, INTO OLD FAURE ROAD, BACK INTO LANSDOWNE ROAD, RIGHT INTO MEW WAY, LEFT INTO PAMA ROAD, RIGHT INTO KUSANA ROAD, RIGHT INTO MAKABENI ROAD, LEFT INTO SPINE ROAD, LEFT INTO NTLAZANE ROAD, RIGHT INTO STEVE BIKO ROAD, LEFT INTO BUKWAYO ROAD, RIGHT INTO NCUMO ROAD, RIGHT INTO FUNZA STREET, INTO KUYASA, INTO WALTER SISULU ROAD, INTO MAKAYA OSCAR MPETHA, INTO TAMBO ROAD, INTO BATANDWA NDONDO ROAD TO HARARE AND RETURN ALONG THE SAME ROUTE.

E80 KUWAIT - MAKAZA

-----

FROM TAXI RANK IN SITE C KUWAIT, LEFT INTO SOLOMON TSHUKU STREET, LEFT INTO MAPHONGWANA AVENUE, RIGHT INTO LANSDOWNE ROAD, INTO LUZUKO AND DRIFTSAND, INTO OLD FAURE ROAD, BACK INTO LANSDOWNE ROAD, RIGHT INTO MEW WAY, LEFT INTO PAMA ROAD, RIGHT INTO KUSANA ROAD, RIGHT INTO MAKABENI ROAD, LEFT INTO SPINE ROAD, INTO LWANDLE DRIVE, INTO ALBERTINA SISULU, INTO MONGEZI ROAD, INTO LAWULO, RIGHT INTO LANSDOWNE ROAD, INTO TUTU AVENUE, RIGHT INTO LINDELA ROAD TO MAKAZA AND RETURN ALONG THE SAME ROUTE.

E81 KUWAIT - MACASSAR

-----

FROM TAXI RANK IN SITE C KUWAIT, RIGHT INTO SOLOMON TSHUKU STREET, LEFT INTO LANSDOWNE ROAD, RIGHT INTO MEW WAY, LEFT INTO PAMA ROAD, LEFT INTO BONGA DRIVE (M45), INTO SULANI DRIVE, INTO NYATHI AVENUE, INTO LANSDOWNE ROAD, RIGHT INTO FUKUTHA ROAD, INTO CEKECHA ROAD TO MACASSAR AND RETURN ALONG THE SAME ROUTE.

409 KHAYELITSHA - MFULENI

\_\_\_\_\_

FROM SITE C KHAYELITSHA, LEFT INTO LANSDOWNE ROAD TOWARDS ROBOT AT MEW WAY AND LANSDOWNE ROAD, LEFT INTO MEW WAY, RIGHT INTO OU KAAPSE VLAKTE ROAD, LEFT INTO EERSTE RIVER WAY, LEFT INTO MAIN ROAD TO MFULENI TAXI RANK MFULENI AND RETURN ALONG THE SAME ROUTE.

OP.8326161. (2) MGULI ERIC MALBONGWANDILE EM ID NO 5210155722085. (3) DISTRICT: WYNBERG. POSTAL ADDRESS: 44778 NGQUSHA CRESCENT, MAKHAZA, KHAYELITSHA, 7784 C/O CODETA - KHAYELITSHA CODETA KUWAIT RANK; SOLOMON, TSHUKU AVE; TRUST FUND OFFICE, SITE C; KHAYELITSHA, 7784. (4) NEW APPLICATION. (5) 1 X 16 PASSENGERS. (6) THE CONVEYANCE OF TAXI PASSENGERS. (7) AUTHORITY: F21 KHAYELITSHA - NYANGA

\_\_\_\_\_

FROM TAXI RANK AT SITE C KHAYELITSHA, RIGHT INTO SOLOMON TSHUKU AVENUE, RIGHT INTO LANSDOWNE ROAD, INTO LUZUKO LOCATION, ACROSS SYMPHONY WAY, CROSS EISLEBEN ROAD, RIGHT INTO EMMS DRIVE, RIGHT INTO TAXI RANK IN NYANGA AND RETURN ALONG THE SAME ROUTE SUBJECT TO THE CONDITION THAT PASSENGERS ARE ONLY DROPPED-OFF IN NYANGA AND NOT PICKED-UP. E79 KUWAIT - HARARE

-----

FROM TAXI RANK IN SITE C KUWAIT, LEFT INTO SOLOMON TSHUKU STREET, LEFT INTO MAPHONGWANA AVENUE, RIGHT INTO LANSDOWNE ROAD, INTO LUZUKO AND DRIFTSAND, INTO OLD FAURE ROAD, BACK INTO LANSDOWNE ROAD, RIGHT INTO MEW WAY, LEFT INTO PAMA ROAD, RIGHT INTO KUSANA ROAD, RIGHT INTO MAKABENI ROAD, LEFT INTO SPINE ROAD, LEFT INTO NTLAZANE ROAD, RIGHT INTO STEVE BIKO ROAD, LEFT INTO BUKWAYO ROAD, RIGHT INTO NCUMO ROAD, RIGHT INTO FUNZA STREET, INTO KUYASA, INTO WALTER SISULU ROAD, INTO MAKAYA OSCAR MPETHA, INTO TAMBO ROAD, INTO BATANDWA NDONDO ROAD TO HARARE AND RETURN ALONG THE SAME ROUTE.

E80 KUWAIT - MAKAZA

\_\_\_\_\_

FROM TAXI RANK IN SITE C KUWAIT, LEFT INTO SOLOMON TSHUKU STREET, LEFT INTO MAPHONGWANA AVENUE, RIGHT INTO LANSDOWNE ROAD, INTO LUZUKO AND DRIFTSAND, INTO OLD FAURE ROAD, BACK INTO LANSDOWNE ROAD, RIGHT INTO MEW WAY, LEFT INTO PAMA ROAD, RIGHT INTO KUSANA ROAD, RIGHT INTO MAKABENI ROAD, LEFT INTO SPINE ROAD, INTO LWANDLE DRIVE, INTO ALBERTINA SISULU, INTO MONGEZI ROAD, INTO LAWULO, RIGHT INTO LANSDOWNE ROAD, INTO TUTU AVENUE, RIGHT INTO LINDELA ROAD TO MAKAZA AND RETURN ALONG THE SAME ROUTE.

E81 KUWAIT - MACASSAR

-----

FROM TAXI RANK IN SITE C KUWAIT, RIGHT INTO SOLOMON TSHUKU STREET, LEFT INTO LANSDOWNE ROAD, RIGHT INTO MEW WAY, LEFT INTO PAMA ROAD, LEFT INTO BONGA DRIVE (M45), INTO SULANI DRIVE, INTO NYATHI AVENUE, INTO LANSDOWNE ROAD, RIGHT INTO FUKUTHA ROAD, INTO CEKECHA ROAD TO MACASSAR AND RETURN ALONG THE SAME ROUTE.

409 KHAYELITSHA - MFULENI

-----

FROM SITE C KHAYELITSHA, LEFT INTO LANSDOWNE ROAD TOWARDS ROBOT AT MEW WAY AND LANSDOWNE ROAD, LEFT INTO MEW WAY, RIGHT INTO OU KAAPSE VLAKTE ROAD, LEFT INTO EERSTE RIVER WAY, LEFT INTO MAIN ROAD TO MFULENI TAXI RANK MFULENI AND RETURN ALONG THE SAME ROUTE.

OP.8326162. (2) BOKWE SIVUYILE S ID NO 7811145451087. (3) DISTRICT: WYNBERG. POSTAL ADDRESS: 58 SINQOLAMTHI STREET, LITHA PARK, KHAYELITSHA, 7784 C/O CODETA - KHAYELITSHA CODETA KUWAIT RANK; SOLOMON, TSHUKU AVE; TRUST FUND OFFICE, SITE C; KHAYELITSHA, 7784. (4) NEW APPLICATION. (5) 1 X 14 PASSENGERS. (6) THE CONVEYANCE OF TAXI PASSENGERS. (7) AUTHORITY: F21 KHAYELITSHA - NYANGA

FROM TAXI RANK AT SITE C KHAYELITSHA, RIGHT INTO SOLOMON TSHUKU AVENUE,

RIGHT INTO LANSDOWNE ROAD, INTO LUZUKO LOCATION, ACROSS SYMPHONY WAY, CROSS EISLEBEN ROAD, RIGHT INTO EMMS DRIVE, RIGHT INTO TAXI RANK IN NYANGA AND RETURN ALONG THE SAME ROUTE SUBJECT TO THE CONDITION THAT PASSENGERS ARE ONLY DROPPED-OFF IN NYANGA AND NOT PICKED-UP. E79 KUWAIT - HARARE

-----

FROM TAXI RANK IN SITE C KUWAIT, LEFT INTO SOLOMON TSHUKU STREET, LEFT INTO MAPHONGWANA AVENUE, RIGHT INTO LANSDOWNE ROAD, INTO LUZUKO AND DRIFTSAND, INTO OLD FAURE ROAD, BACK INTO LANSDOWNE ROAD, RIGHT INTO MEW WAY, LEFT INTO PAMA ROAD, RIGHT INTO KUSANA ROAD, RIGHT INTO MAKABENI ROAD, LEFT INTO SPINE ROAD, LEFT INTO NTLAZANE ROAD, RIGHT INTO STEVE BIKO ROAD, LEFT INTO BUKWAYO ROAD, RIGHT INTO NCUMO ROAD, RIGHT INTO FUNZA STREET, INTO KUYASA, INTO WALTER SISULU ROAD, INTO MAKAYA OSCAR MPETHA, INTO TAMBO ROAD, INTO BATANDWA NDONDO ROAD TO HARARE AND RETURN ALONG THE SAME ROUTE.

E80 KUWAIT - MAKAZA

-----

FROM TAXI RANK IN SITE C KUWAIT, LEFT INTO SOLOMON TSHUKU STREET, LEFT INTO MAPHONGWANA AVENUE, RIGHT INTO LANSDOWNE ROAD, INTO LUZUKO AND DRIFTSAND, INTO OLD FAURE ROAD, BACK INTO LANSDOWNE ROAD, RIGHT INTO MEW WAY, LEFT INTO PAMA ROAD, RIGHT INTO KUSANA ROAD, RIGHT INTO MAKABENI ROAD, LEFT INTO SPINE ROAD, INTO LWANDLE DRIVE, INTO ALBERTINA SISULU, INTO MONGEZI ROAD, INTO LAWULO, RIGHT INTO LANSDOWNE ROAD, INTO TUTU AVENUE, RIGHT INTO LINDELA ROAD TO MAKAZA AND RETURN ALONG THE SAME ROUTE.

E81 KUWAIT - MACASSAR

-----

FROM TAXI RANK IN SITE C KUWAIT, RIGHT INTO SOLOMON TSHUKU STREET, LEFT INTO LANSDOWNE ROAD, RIGHT INTO MEW WAY, LEFT INTO PAMA ROAD, LEFT INTO BONGA DRIVE (M45), INTO SULANI DRIVE, INTO NYATHI AVENUE, INTO LANSDOWNE ROAD, RIGHT INTO FUKUTHA ROAD, INTO CEKECHA ROAD TO MACASSAR AND RETURN ALONG THE SAME ROUTE.

409 KHAYELITSHA - MFULENI

-----

FROM SITE C KHAYELITSHA, LEFT INTO LANSDOWNE ROAD TOWARDS ROBOT AT MEW WAY AND LANSDOWNE ROAD, LEFT INTO MEW WAY, RIGHT INTO OU KAAPSE VLAKTE ROAD, LEFT INTO EERSTE RIVER WAY, LEFT INTO MAIN ROAD TO MFULENI TAXI RANK MFULENI AND RETURN ALONG THE SAME ROUTE. S75 KHAYELITSHA - UMTATA

-----

FROM KHAYELITSHA, LEFT INTO LANSDOWNE ROAD, LEFT INTO MEW WAY, LEFT ONTO N2 OFF-RAMP TO THE R300, ONTO N1 TO BEAUFORT WEST INTO DONKIN STREET, RIGHT INTO VOORTREKKER ROAD INTO R61 ALONG R61 TO ABERDEEN, LEFT ONTO R57 TO GRAAFF REINET THEN ALONG THE R61 TO QUEENSTOWN, COFIMVABA, ENGCOBO STRAIGHT TO UMTATA AND RETURN.

O60 KHAYELITSHA - MDANTSANE

-----

FROM KHAYELITSHA LEFT INTO MEW WAY, LEFT ONTO R300, RIGHT ONTO N1 ALONG N1 TO BEAUFORT WEST RIGHT ONTO R61 TO ABERDEEN, RIGHT ONTO R63 TO

KEISKAMMAHOEK, PROCEED ALONG R352 TO TANDALA, LEFT ONTO N2 TO KING WILLIAMS TOWN, RIGHT INTO WELLINGTON STREET TO TAXI RANK IN KING WILLIAMS TOWN, MDANTSANE AND RETURN THE SAME ROUTE. O61 KHAYELITSHA - MDANTSANE

-----

FROM KHAYELITSHA LEFT INTO MEW WAY, RIGHT ONTO N2, PAST SOMERSET WEST, GRABOUW, CALEDON, SWELLENDAM, RIVERSDALE, GEORGE, KNYSNA, HUMANSDORP, PORT ELIZABETH, GRAHAMSTOWN TO FISH RIVER NEAR PEDDIE AND RAY TO KING WILLIAMS TOWN MDANTSANE AND RETURN THE SAME ROUTE.

E99 KHAYELITSHA - MDANTSANE

-----

FROM THE TREK GARAGE IN LANSDOWNE ROAD KHAYELITSHA, LEFT INTO MEW WAY, LEFT ONTO N2, LEFT ONTO R300, ONTO N1, ALONG N1 TO BEAUFORT WEST, RIGHT INTO R61, ALONG R61 TOWARDS GRAAFF REINETTE, TURN RIGHT TO PORT ELIZABETH, THROUGH JANSENVILLE, SOMERSET EAST, ADELAIDE, FORT BEAUFORT, MADALA, ALICE, KING WILLIAMS TOWN TO MDANTSANE AND RETURN ALONG THE SAME ROUTE SUBJECT TO THE CONDITION THAT ON THE FORWARD JOURNEY NO PASSENGERS ARE PICKED —UP AFTER

LEAVING KHAYELITSHA AND ON THE RETURN JOURNEY NO PASSENGERS ARE DROPPED-OFF BEFORE REACHING KHAYELITSHA.

M51 KHAYELITSHA - MATATIELE

\_\_\_\_\_

FROM TAXI RANK AT THE TREK GARAGE IN LANSDOWNE ROAD KHAYELITSHA, LEFT INTO MEW-WAY, LEFT ONTO R300, ONTO N1 ALONG N1 TO BEAUFORT WEST, INTO DONKIN STREET, RIGHT INTO VOORTREKKER STREET, INTO R61 TO ABERDEEN, LEFT ONTO R57 TO GRAAF REINET, LEFT ONTO N10 TO MIDDELBURG, LEFT ONTO R58 TO STEYNSBURG, MOLTENO, DORDRECHT, ELLIOT, INDWE, MACLAER, MOUNT FLETCHER STRAIGHT TO MATATIELE AND RETURN THE SAME ROUTE.

S61 KHAYELITSHA - TSOLO

\_\_\_\_\_

FROM KHAYELITSHA, LEFT INTO LANSDOWNE ROAD, LEFT INTO MEW WAY, LEFT ONTO N2 OFF-RAMP TO THE R300, ONTO N1 TO BEAUFORT WEST INTO DONKIN STREET, RIGHT INTO VOORTREKKER ROAD INTO R61 TO ABERDEEN, LEFT ONTO R57 TO GRAAFF REINET LEFT ONTO N10 TO MIDDELBURG, LEFT ONOT R58 TO STEYNBURG, MOLTENO,

DORDRECHT, ELLIOT, INDWE, MACLEAR, TSOLO AND RETURN ALONG THE SAME ROUTE. S74 KHAYELITSHA - TELLE BRIDGE

\_\_\_\_\_

FROM KHAYELITSHA, LEFT INTO LANSDOWNE ROAD, LEFT INTO MEW WAY, LEFT ONTO N2 OFF-RAMP TO THE R300, ONTO THE N1 PROCEED ALONG THE N1 TO BEAUFORT WEST, THREE SISTERS, RICHMOND, HANOVER, COLESBURG, VENTERSTAD, BURGERSDORP, ALIWAL NORTH, LADY GREY, RIGHT ONTO R393 TO STERKSPRUIT, PALMIET AT TELLE BRIDGE AND RETURN.

L80 KHAYELITSHA - WILLOWVALE

-----

FROM TAXI RANK AT THE TREK GARAGE IN LANSDOWNE ROAD KHAYELITSHA, LEFT INTO MEW WAY, LEFT ONTO R300, ONTO N1 ALONG N1 TO BEAUFORT WEST, INTO DONKIN STREET, RIGHT INTO VOORTREKKER STREET, INTO R61, ALONG R61 TO ABERDEEN, LEFT ONTO R57 TO GRAAFF REINET, THEN ALONG THE R61 TO QUEENSTOWN, COFIMVABA, TSOMO, NGQAMAKHWE, BUTTERWORTH, IDUTYWA STRAIGHT TO WILLOWVALE AND RETURN.

S37 KHAYELITSHA - EAST LONDON

-----

FROM KHAYELITSHA, LEFT INTO LANSDOWNE ROAD, LEFT INTO MEW WAY, LEFT ONTO N2 OFF-RAMP TO THE R300, ONTO THE N1 PROCEED ALONG THE N1 TO BEAUFORT WEST, RIGHT INTO R61 TOWARDS GRAAF REINET, PEARSTON THROUGH JANSENVILLE, SOMERSET EAST, ADELAIDE, ALICE, FORT BEAUFORT, MADALA, KING WILLIAMS TOWN, BISHO, MDANTSANE, EAST LONDON AND RETURN ALONG THE SAME ROUTE.

C38 KHAYELITSHA - QUEENSTOWN

\_\_\_\_\_

FROM THE TAXI RANK AT THE TREK GARAGE IN LANSDOWNE ROAD KHAYELITSHA, LEFT INTO MEW WAY, LEFT ONTO R300, ONTO N1, ALONG N1 TO BEAUFORT WEST, INTO DONKIN STREET, RIGHT INTO VOORTREKKER STREET, INTO R61, ALONG R61 TO ABERDEEN, LEFT ONTO R57 TO GRAAFF REINET, THEN ALONG THE R61 TO QUEENSTOWN, RIGHT INTO ROBERTSON ROAD, RIGHT INTO CALDERWOOD STREET TO TAXI RANK IN CALDERWOOD STREET QUEENSTOWN AND RETURN ALONG THE SAME ROUTE.

**064 KHAYELITSHA - EAST LONDON** 

-----

FROM KHAYELITSHA, LEFT INTO MEW WAY, RIGHT ONTO N2, PAST SOMERSET WEST, GRABOUW, CALEDON, SWELLENDAM, RIVERSDALE, GEORGE, KNYSNA, HUMANSDORP, PORT ELIZABETH, GRAHAMSTOWN, FORT BEAUFORT, ALICE, KING WILLIAMS TOWN, MDANTSANE TO EAST LONDON AND RETURN THE SAME ROUTE.

F55 KHAYELITSHA - KING WILLIAMSTOWN

-----

FROM TAXI RANK AT THE TREK GARAGE IN KHAYELITSHA, INTO LANSDOWNE ROAD, LEFT INTO MEW WAY, RIGHT ONTO N2, ALONG N2 TO KING WILLIAMSTOWN AND RETURN ALONG THE SAME ROUTE. L79 KHAYELITSHA - LADY FRERE

-----

FROM TAXI RANK AT THE TREK GARAGE IN LANSDOWNE ROAD KHAYELITSHA, LEFT INTO MEW WAY, LEFT ONTO R300, ONTO N1 ALONG N1 TO BEAUFORT WEST INTO DONKIN STREET, RIGHT INTO VOORTREKKER

STREET, INTO R61, ALONG R61 TO ABERDEEN, LEFT ONTO R57 TO GRAAF REINET, THEN ALONG THE R61 TO QUEENSTOWN, STRAIGHT TO LADY FRERE AND RETURN THE SAME ROUTE.
E9 KHAYELITSHA - EAST LONDON

\_\_\_\_\_

FROM TAXI RANK AT THE TREK GARAGE IN KHAYELITSHA, INTO LANSDOWNE ROAD, LEFT INTO MEW WAY, RIGHT ONTO N2, ALONG N2 TO KING WILLIAMS TOWN, ALONG N2 TO THE AMALINDA OFF-RAMP IN EAST LONDON, PROCEED ALONG THE OFF-RAMP TO THE STOP STREET, TURN RIGHT INTO VOORTREKKER ROAD AND PROCEED ALONG VOORTREKKER ROAD WHICH BECOMES AMALINDA MAIN ROAD TO THE FRERE HOSPITAL, TURN RIGHT INTO LENNOX ROAD AND PROCEED TO THE 4 WAY STOP AT THE ORIENTAL PLAZA, PROCEED ALONG MILNER ROAD TO THE STOP STREET, TURN RIGHT INTO ST. JOHN'S ROAD TO THE ROBOT, THEN TURN LEFT INTO NORTH WEST EXPRESS WAY, PROCEED ALONG NORTH WEST EXPRESS WAY WHICH BECOMES BUFFALO STREET, TURN INTO EAST LONDON TAXI CITY RANK AND RETURN.

OP.8326163. (2) NOMNGANGA ZOLEKA JUDY FELICITY ZF ID NO 6408310736086. (3) DISTRICT: WYNBERG. POSTAL ADDRESS: 44 - 369 HLUTHA STREET, MACASSAR, KHAYELITSHA, 7100 C/O CODETA - KHAYELITSHA CODETA KUWAIT RANK; SOLOMON, TSHUKU AVE; TRUST FUND OFFICE, SITE C; KHAYELITSHA, 7784. (4) NEW APPLICATION. (5) 1 X 16 PASSENGERS. (6) THE CONVEYANCE OF TAXI PASSENGERS. (7) AUTHORITY: F21 KHAYELITSHA - NYANGA

\_\_\_\_\_

FROM TAXI RANK AT SITE C KHAYELITSHA, RIGHT INTO SOLOMON TSHUKU AVENUE, RIGHT INTO LANSDOWNE ROAD, INTO LUZUKO LOCATION, ACROSS SYMPHONY WAY, CROSS EISLEBEN ROAD, RIGHT INTO EMMS DRIVE, RIGHT INTO TAXI RANK IN NYANGA AND RETURN ALONG THE SAME ROUTE SUBJECT TO THE CONDITION THAT PASSENGERS ARE ONLY DROPPED-OFF IN NYANGA AND NOT PICKED-UP. E79 KUWAIT - HARARE

-----

FROM TAXI RANK IN SITE C KUWAIT, LEFT INTO SOLOMON TSHUKU STREET, LEFT INTO MAPHONGWANA AVENUE, RIGHT INTO LANSDOWNE ROAD, INTO LUZUKO AND DRIFTSAND, INTO OLD FAURE ROAD, BACK INTO LANSDOWNE ROAD, RIGHT INTO MEW WAY, LEFT INTO PAMA ROAD, RIGHT INTO KUSANA ROAD, RIGHT INTO MAKABENI ROAD, LEFT INTO SPINE ROAD, LEFT INTO NTLAZANE ROAD, RIGHT INTO STEVE BIKO ROAD, LEFT INTO BUKWAYO ROAD, RIGHT INTO NCUMO ROAD, RIGHT INTO FUNZA STREET, INTO KUYASA, INTO WALTER SISULU ROAD, INTO MAKAYA OSCAR MPETHA, INTO TAMBO ROAD, INTO BATANDWA NDONDO ROAD TO HARARE AND RETURN ALONG THE SAME ROUTE.

E80 KUWAIT - MAKAZA

-----

FROM TAXI RANK IN SITE C KUWAIT, LEFT INTO SOLOMON TSHUKU STREET, LEFT INTO MAPHONGWANA AVENUE, RIGHT INTO LANSDOWNE ROAD, INTO LUZUKO AND DRIFTSAND, INTO OLD FAURE ROAD, BACK INTO LANSDOWNE ROAD, RIGHT INTO MEW WAY, LEFT INTO PAMA ROAD, RIGHT INTO KUSANA ROAD, RIGHT INTO MAKABENI ROAD, LEFT INTO SPINE ROAD, INTO LWANDLE DRIVE, INTO ALBERTINA SISULU, INTO MONGEZI ROAD, INTO LAWULO, RIGHT INTO LANSDOWNE ROAD, INTO TUTU AVENUE, RIGHT INTO LINDELA ROAD TO MAKAZA AND RETURN ALONG THE SAME ROUTE.

E81 KUWAIT - MACASSAR

-----

FROM TAXI RANK IN SITE C KUWAIT, RIGHT INTO SOLOMON TSHUKU STREET, LEFT INTO LANSDOWNE ROAD, RIGHT INTO MEW WAY, LEFT INTO PAMA ROAD, LEFT INTO BONGA DRIVE (M45), INTO SULANI DRIVE, INTO NYATHI AVENUE, INTO LANSDOWNE ROAD, RIGHT INTO FUKUTHA ROAD, INTO CEKECHA ROAD TO MACASSAR AND RETURN ALONG THE SAME ROUTE.

409 KHAYELITSHA - MFULENI

-----

FROM SITE C KHAYELITSHA, LEFT INTO LANSDOWNE ROAD TOWARDS ROBOT AT MEW WAY AND LANSDOWNE ROAD, LEFT INTO MEW WAY, RIGHT INTO OU KAAPSE VLAKTE ROAD, LEFT INTO EERSTE RIVER WAY, LEFT INTO MAIN ROAD TO MFULENI TAXI RANK MFULENI AND RETURN ALONG THE SAME ROUTE.

OP.8326165. (2) MANDITA ZAMUBUNTU Z ID NO 5006265638082. (3) DISTRICT: WYNBERG. POSTAL ADDRESS: Y 66, SITE B, KHAYELITSHA, 7784 C/O CODETA - KHAYELITSHA CODETA KUWAIT RANK; SOLOMON, TSHUKU AVE; TRUST FUND OFFICE, SITE C; KHAYELITSHA, 7784. (4) NEW APPLICATION. (5) 1 X 16 PASSENGERS. (6) THE CONVEYANCE OF TAXI PASSENGERS. (7) AUTHORITY: F21 KHAYELITSHA - NYANGA

\_\_\_\_\_

FROM TAXI RANK AT SITE C KHAYELITSHA, RIGHT INTO SOLOMON TSHUKU AVENUE, RIGHT INTO LANSDOWNE ROAD, INTO LUZUKO LOCATION, ACROSS SYMPHONY WAY, CROSS EISLEBEN ROAD, RIGHT INTO EMMS DRIVE, RIGHT INTO TAXI RANK IN NYANGA AND RETURN ALONG THE SAME ROUTE SUBJECT TO THE CONDITION THAT PASSENGERS ARE ONLY DROPPED-OFF IN NYANGA AND NOT PICKED-UP. E79 KUWAIT - HARARE

-----

FROM TAXI RANK IN SITE C KUWAIT, LEFT INTO SOLOMON TSHUKU STREET, LEFT INTO MAPHONGWANA AVENUE, RIGHT INTO LANSDOWNE ROAD, INTO LUZUKO AND DRIFTSAND, INTO OLD FAURE ROAD, BACK INTO LANSDOWNE ROAD, RIGHT INTO MEW WAY, LEFT INTO PAMA ROAD, RIGHT INTO KUSANA ROAD, RIGHT INTO MAKABENI ROAD, LEFT INTO SPINE ROAD, LEFT INTO NTLAZANE ROAD, RIGHT INTO STEVE BIKO ROAD, LEFT INTO BUKWAYO ROAD, RIGHT INTO NCUMO ROAD, RIGHT INTO FUNZA STREET, INTO KUYASA, INTO WALTER SISULU ROAD, INTO MAKAYA OSCAR MPETHA, INTO TAMBO ROAD, INTO BATANDWA NDONDO ROAD TO HARARE AND RETURN ALONG THE SAME ROUTE.

E80 KUWAIT - MAKAZA

-----

FROM TAXI RANK IN SITE C KUWAIT, LEFT INTO SOLOMON TSHUKU STREET, LEFT INTO MAPHONGWANA AVENUE, RIGHT INTO LANSDOWNE ROAD, INTO LUZUKO AND DRIFTSAND, INTO OLD FAURE ROAD, BACK INTO LANSDOWNE ROAD, RIGHT INTO MEW WAY, LEFT INTO PAMA ROAD, RIGHT INTO KUSANA ROAD, RIGHT INTO MAKABENI ROAD, LEFT INTO SPINE ROAD, INTO LWANDLE DRIVE, INTO ALBERTINA SISULU, INTO MONGEZI ROAD, INTO LAWULO, RIGHT INTO LANSDOWNE ROAD, INTO TUTU AVENUE, RIGHT INTO LINDELA ROAD TO MAKAZA AND RETURN ALONG THE SAME ROUTE.

E81 KUWAIT - MACASSAR

-----

FROM TAXI RANK IN SITE C KUWAIT, RIGHT INTO SOLOMON TSHUKU STREET, LEFT INTO LANSDOWNE ROAD, RIGHT INTO MEW WAY, LEFT INTO PAMA ROAD, LEFT INTO BONGA DRIVE (M45), INTO SULANI DRIVE, INTO NYATHI AVENUE, INTO LANSDOWNE ROAD, RIGHT INTO FUKUTHA ROAD, INTO CEKECHA ROAD TO MACASSAR AND RETURN ALONG THE SAME ROUTE.

409 KHAYELITSHA - MFULENI

-----

FROM SITE C KHAYELITSHA, LEFT INTO LANSDOWNE ROAD TOWARDS ROBOT AT MEW WAY AND LANSDOWNE ROAD, LEFT INTO MEW WAY, RIGHT INTO OU KAAPSE VLAKTE ROAD, LEFT INTO EERSTE RIVER WAY, LEFT INTO MAIN ROAD TO MFULENI TAXI RANK MFULENI AND RETURN ALONG THE SAME ROUTE.

OP.8326167. (2) GEORGE FIKILE F ID NO 7103065399086. (3) DISTRICT: WYNBERG. POSTAL ADDRESS: C 1316B, SITE C, KHAYELITSHA, 7784 C/O CODETA - KHAYELITSHA CODETA KUWAIT RANK; SOLOMON, TSHUKU AVE; TRUST FUND OFFICE, SITE C; KHAYELITSHA, 7784. (4) NEW APPLICATION. (5) 1 X 14 PASSENGERS. (6) THE CONVEYANCE OF TAXI PASSENGERS. (7) AUTHORITY:

F21 KHAYELITSHA - NYANGA

-----

FROM TAXI RANK AT SITE C KHAYELITSHA, RIGHT INTO SOLOMON TSHUKU AVENUE, RIGHT INTO LANSDOWNE ROAD, INTO LUZUKO LOCATION, ACROSS SYMPHONY WAY, CROSS EISLEBEN ROAD, RIGHT INTO EMMS DRIVE, RIGHT INTO TAXI RANK IN NYANGA AND RETURN ALONG THE SAME ROUTE SUBJECT TO THE CONDITION THAT PASSENGERS ARE ONLY DROPPED-OFF IN NYANGA AND NOT PICKED-UP. E79 KUWAIT - HARARE

-----

FROM TAXI RANK IN SITE C KUWAIT, LEFT INTO SOLOMON TSHUKU STREET, LEFT INTO MAPHONGWANA AVENUE, RIGHT INTO LANSDOWNE ROAD, INTO LUZUKO AND DRIFTSAND, INTO OLD FAURE ROAD, BACK INTO LANSDOWNE ROAD, RIGHT INTO MEW WAY, LEFT INTO PAMA ROAD, RIGHT INTO KUSANA ROAD, RIGHT INTO MAKABENI ROAD, LEFT INTO SPINE ROAD, LEFT INTO NTLAZANE ROAD, RIGHT INTO STEVE BIKO ROAD, LEFT INTO BUKWAYO ROAD, RIGHT INTO NCUMO ROAD, RIGHT INTO FUNZA STREET, INTO KUYASA, INTO WALTER SISULU ROAD, INTO MAKAYA OSCAR MPETHA, INTO TAMBO ROAD, INTO BATANDWA NDONDO ROAD TO HARARE AND RETURN ALONG THE SAME ROUTE.

E80 KUWAIT - MAKAZA

-----

FROM TAXI RANK IN SITE C KUWAIT, LEFT INTO SOLOMON TSHUKU STREET, LEFT INTO MAPHONGWANA AVENUE, RIGHT INTO LANSDOWNE ROAD, INTO LUZUKO AND DRIFTSAND, INTO OLD FAURE ROAD, BACK INTO

LANSDOWNE ROAD, RIGHT INTO MEW WAY, LEFT INTO PAMA ROAD, RIGHT INTO KUSANA ROAD, RIGHT INTO MAKABENI ROAD, LEFT INTO SPINE ROAD, INTO LWANDLE DRIVE, INTO ALBERTINA SISULU, INTO MONGEZI ROAD, INTO LAWULO, RIGHT INTO LANSDOWNE ROAD, INTO TUTU AVENUE, RIGHT INTO LINDELA ROAD TO MAKAZA AND RETURN ALONG THE SAME ROUTE.

E81 KUWAIT - MACASSAR

-----

FROM TAXI RANK IN SITE C KUWAIT, RIGHT INTO SOLOMON TSHUKU STREET, LEFT INTO LANSDOWNE ROAD, RIGHT INTO MEW WAY, LEFT INTO PAMA ROAD, LEFT INTO BONGA DRIVE (M45), INTO SULANI DRIVE, INTO NYATHI AVENUE, INTO LANSDOWNE ROAD, RIGHT INTO FUKUTHA ROAD, INTO CEKECHA ROAD TO MACASSAR AND RETURN ALONG THE SAME ROUTE.

409 KHAYELITSHA - MFULENI

-----

FROM SITE C KHAYELITSHA, LEFT INTO LANSDOWNE ROAD TOWARDS ROBOT AT MEW WAY AND LANSDOWNE ROAD, LEFT INTO MEW WAY, RIGHT INTO OU KAAPSE VLAKTE ROAD, LEFT INTO EERSTE RIVER WAY, LEFT INTO MAIN ROAD TO MFULENI TAXI RANK MFULENI AND RETURN ALONG THE SAME ROUTE.

OP.8326168. (2) GETYENGANA NOLUSINDISO SIGNESS NS ID NO 6312060868083. (3) DISTRICT: WYNBERG. POSTAL ADDRESS: 3 MOLTA CLOSE, LEIDEN, DELFT, 7100 C/O CODETA - KHAYELITSHA CODETA KUWAIT RANK; SOLOMON, TSHUKU AVE; TRUST FUND OFFICE, SITE C; KHAYELITSHA, 7784. (4) NEW APPLICATION. (5) 1 X 14 PASSENGERS. (6) THE CONVEYANCE OF TAXI PASSENGERS. (7) AUTHORITY: F21 KHAYELITSHA - NYANGA

-----

FROM TAXI RANK AT SITE C KHAYELITSHA, RIGHT INTO SOLOMON TSHUKU AVENUE, RIGHT INTO LANSDOWNE ROAD, INTO LUZUKO LOCATION, ACROSS SYMPHONY WAY, CROSS EISLEBEN ROAD, RIGHT INTO EMMS DRIVE, RIGHT INTO TAXI RANK IN NYANGA AND RETURN ALONG THE SAME ROUTE SUBJECT TO THE CONDITION THAT PASSENGERS ARE ONLY DROPPED-OFF IN NYANGA AND NOT PICKED-UP. E79 KUWAIT - HARARE

\_\_\_\_\_

FROM TAXI RANK IN SITE C KUWAIT, LEFT INTO SOLOMON TSHUKU STREET, LEFT INTO MAPHONGWANA AVENUE, RIGHT INTO LANSDOWNE ROAD, INTO LUZUKO AND DRIFTSAND, INTO OLD FAURE ROAD, BACK INTO LANSDOWNE ROAD, RIGHT INTO MEW WAY, LEFT INTO PAMA ROAD, RIGHT INTO KUSANA ROAD, RIGHT INTO MAKABENI ROAD, LEFT INTO SPINE ROAD, LEFT INTO NTLAZANE ROAD, RIGHT INTO STEVE BIKO ROAD, LEFT INTO BUKWAYO ROAD, RIGHT INTO NCUMO ROAD, RIGHT INTO FUNZA STREET, INTO KUYASA, INTO WALTER SISULU ROAD, INTO MAKAYA OSCAR MPETHA, INTO TAMBO ROAD, INTO BATANDWA NDONDO ROAD TO HARARE AND RETURN ALONG THE SAME ROUTE.

E80 KUWAIT - MAKAZA

\_\_\_\_\_

FROM TAXI RANK IN SITE C KUWAIT, LEFT INTO SOLOMON TSHUKU STREET, LEFT INTO MAPHONGWANA AVENUE, RIGHT INTO LANSDOWNE ROAD, INTO LUZUKO AND DRIFTSAND, INTO OLD FAURE ROAD, BACK INTO LANSDOWNE ROAD, RIGHT INTO MEW WAY, LEFT INTO PAMA ROAD, RIGHT INTO KUSANA ROAD, RIGHT INTO MAKABENI ROAD, LEFT INTO SPINE ROAD, INTO LWANDLE DRIVE, INTO ALBERTINA SISULU, INTO MONGEZI ROAD, INTO LAWULO, RIGHT INTO LANSDOWNE ROAD, INTO TUTU AVENUE, RIGHT INTO LINDELA ROAD TO MAKAZA AND RETURN ALONG THE SAME ROUTE.

E81 KUWAIT - MACASSAR

\_\_\_\_\_

FROM TAXI RANK IN SITE C KUWAIT, RIGHT INTO SOLOMON TSHUKU STREET, LEFT INTO LANSDOWNE ROAD, RIGHT INTO MEW WAY, LEFT INTO PAMA ROAD, LEFT INTO BONGA DRIVE (M45), INTO SULANI DRIVE, INTO NYATHI AVENUE, INTO LANSDOWNE ROAD, RIGHT INTO FUKUTHA ROAD, INTO CEKECHA ROAD TO MACASSAR AND RETURN ALONG THE SAME ROUTE.

409 KHAYELITSHA - MFULENI

-----

FROM SITE C KHAYELITSHA, LEFT INTO LANSDOWNE ROAD TOWARDS ROBOT AT MEW WAY AND LANSDOWNE ROAD, LEFT INTO MEW WAY, RIGHT INTO OU KAAPSE VLAKTE ROAD, LEFT INTO EERSTE RIVER WAY, LEFT INTO MAIN ROAD TO MFULENI TAXI RANK MFULENI AND RETURN ALONG THE SAME ROUTE.

OP.8326169. (2) PRINGANA SABULELA S ID NO 7912115517087. (3) DISTRICT: WYNBERG. POSTAL ADDRESS: AA 128 PHAKAMANI STREET, TOWN TWO, KHAYELITSHA, 7784 C/O CODETA - KHAYELITSHA CODETA KUWAIT RANK; SOLOMON, TSHUKU AVE; TRUST FUND OFFICE, SITE C; KHAYELITSHA, 7784. (4) NEW APPLICATION. (5) 1 X 14 PASSENGERS. (6) THE CONVEYANCE OF TAXI PASSENGERS. (7) AUTHORITY: F21 KHAYELITSHA - NYANGA

-----

FROM TAXI RANK AT SITE C KHAYELITSHA, RIGHT INTO SOLOMON TSHUKU AVENUE, RIGHT INTO LANSDOWNE ROAD, INTO LUZUKO LOCATION, ACROSS SYMPHONY WAY, CROSS EISLEBEN ROAD, RIGHT INTO EMMS DRIVE, RIGHT INTO TAXI RANK IN NYANGA AND RETURN ALONG THE SAME ROUTE SUBJECT TO THE CONDITION THAT PASSENGERS ARE ONLY DROPPED-OFF IN NYANGA AND NOT PICKED-UP.

E79 KUWAIT - HARARE

-----

FROM TAXI RANK IN SITE C KUWAIT, LEFT INTO SOLOMON TSHUKU STREET, LEFT INTO MAPHONGWANA AVENUE, RIGHT INTO LANSDOWNE ROAD, INTO LUZUKO AND DRIFTSAND, INTO OLD FAURE ROAD, BACK INTO LANSDOWNE ROAD, RIGHT INTO MEW WAY, LEFT INTO PAMA ROAD, RIGHT INTO KUSANA ROAD, RIGHT INTO MAKABENI ROAD, LEFT INTO SPINE ROAD, LEFT INTO NTLAZANE ROAD, RIGHT INTO STEVE BIKO ROAD, LEFT INTO BUKWAYO ROAD, RIGHT INTO NCUMO ROAD, RIGHT INTO FUNZA STREET, INTO KUYASA, INTO WALTER SISULU ROAD, INTO MAKAYA OSCAR MPETHA, INTO TAMBO ROAD, INTO BATANDWA NDONDO ROAD TO HARARE AND RETURN ALONG THE SAME ROUTE.

E80 KUWAIT - MAKAZA

-----

FROM TAXI RANK IN SITE C KUWAIT, LEFT INTO SOLOMON TSHUKU STREET, LEFT INTO MAPHONGWANA AVENUE, RIGHT INTO LANSDOWNE ROAD, INTO LUZUKO AND DRIFTSAND, INTO OLD FAURE ROAD, BACK INTO LANSDOWNE ROAD, RIGHT INTO MEW WAY, LEFT INTO PAMA ROAD, RIGHT INTO KUSANA ROAD, RIGHT INTO MAKABENI ROAD, LEFT INTO SPINE ROAD, INTO LWANDLE DRIVE, INTO ALBERTINA SISULU, INTO MONGEZI ROAD, INTO LAWULO, RIGHT INTO LANSDOWNE ROAD, INTO TUTU AVENUE, RIGHT INTO LINDELA ROAD TO MAKAZA AND RETURN ALONG THE SAME ROUTE.

E81 KUWAIT - MACASSAR

-----

FROM TAXI RANK IN SITE C KUWAIT, RIGHT INTO SOLOMON TSHUKU STREET, LEFT INTO LANSDOWNE ROAD, RIGHT INTO MEW WAY, LEFT INTO PAMA ROAD, LEFT INTO BONGA DRIVE (M45), INTO SULANI DRIVE, INTO NYATHI AVENUE, INTO LANSDOWNE ROAD, RIGHT INTO FUKUTHA ROAD, INTO CEKECHA ROAD TO MACASSAR AND RETURN ALONG THE SAME ROUTE.

409 KHAYELITSHA - MFULENI

-----

FROM SITE C KHAYELITSHA, LEFT INTO LANSDOWNE ROAD TOWARDS ROBOT AT MEW WAY AND LANSDOWNE ROAD, LEFT INTO MEW WAY, RIGHT INTO OU KAAPSE VLAKTE ROAD, LEFT INTO EERSTE RIVER WAY, LEFT INTO MAIN ROAD TO MFULENI TAXI RANK MFULENI AND RETURN ALONG THE SAME ROUTE.

OP.8326170. (2) MPAYIPHELI NCEDILE ALNETY NA ID NO 6606126065083. (3) DISTRICT: WYNBERG. POSTAL ADDRESS: 36896 MAKHASA, KHAYELITSHA, KHAYELITSHA, 7784 C/O CODETA - KHAYELITSHA CODETA KUWAIT RANK; SOLOMON, TSHUKU AVE; TRUST FUND OFFICE, SITE C; KHAYELITSHA, 7784. (4) NEW APPLICATION. (5) 1 X 14 PASSENGERS. (6) THE CONVEYANCE OF TAXI PASSENGERS. (7) AUTHORITY: F21 KHAYELITSHA - NYANGA

-----

FROM TAXI RANK AT SITE C KHAYELITSHA, RIGHT INTO SOLOMON TSHUKU AVENUE, RIGHT INTO LANSDOWNE ROAD, INTO LUZUKO LOCATION, ACROSS SYMPHONY WAY, CROSS EISLEBEN ROAD, RIGHT INTO EMMS DRIVE, RIGHT INTO TAXI RANK IN NYANGA AND RETURN ALONG THE SAME ROUTE SUBJECT TO THE CONDITION THAT PASSENGERS ARE ONLY DROPPED-OFF IN NYANGA AND NOT PICKED-UP. E79 KUWAIT - HARARE

-----

FROM TAXI RANK IN SITE C KUWAIT, LEFT INTO SOLOMON TSHUKU STREET, LEFT INTO MAPHONGWANA AVENUE, RIGHT INTO LANSDOWNE ROAD, INTO LUZUKO AND DRIFTSAND, INTO OLD FAURE ROAD, BACK INTO LANSDOWNE ROAD, RIGHT INTO MEW WAY, LEFT INTO PAMA ROAD, RIGHT INTO KUSANA ROAD, RIGHT INTO MAKABENI ROAD, LEFT INTO SPINE ROAD, LEFT INTO NTLAZANE ROAD, RIGHT INTO STEVE BIKO ROAD, LEFT INTO BUKWAYO ROAD, RIGHT INTO NCUMO ROAD, RIGHT INTO FUNZA STREET, INTO KUYASA, INTO WALTER

SISULU ROAD, INTO MAKAYA OSCAR MPETHA, INTO TAMBO ROAD, INTO BATANDWA NDONDO ROAD TO HARARE AND RETURN ALONG THE SAME ROUTE.

E80 KUWAIT - MAKAZA

-----

FROM TAXI RANK IN SITE C KUWAIT, LEFT INTO SOLOMON TSHUKU STREET, LEFT INTO MAPHONGWANA AVENUE, RIGHT INTO LANSDOWNE ROAD, INTO LUZUKO AND DRIFTSAND, INTO OLD FAURE ROAD, BACK INTO LANSDOWNE ROAD, RIGHT INTO MEW WAY, LEFT INTO PAMA ROAD, RIGHT INTO KUSANA ROAD, RIGHT INTO MAKABENI ROAD, LEFT INTO SPINE ROAD, INTO LWANDLE DRIVE, INTO ALBERTINA SISULU, INTO MONGEZI ROAD, INTO LAWULO, RIGHT INTO LANSDOWNE ROAD, INTO TUTU AVENUE, RIGHT INTO LINDELA ROAD TO MAKAZA AND RETURN ALONG THE SAME ROUTE.

E81 KUWAIT - MACASSAR

-----

FROM TAXI RANK IN SITE C KUWAIT, RIGHT INTO SOLOMON TSHUKU STREET, LEFT INTO LANSDOWNE ROAD, RIGHT INTO MEW WAY, LEFT INTO PAMA ROAD, LEFT INTO BONGA DRIVE (M45), INTO SULANI DRIVE, INTO NYATHI AVENUE, INTO LANSDOWNE ROAD, RIGHT INTO FUKUTHA ROAD, INTO CEKECHA ROAD TO MACASSAR AND RETURN ALONG THE SAME ROUTE.

409 KHAYELITSHA - MFULENI

-----

FROM SITE C KHAYELITSHA, LEFT INTO LANSDOWNE ROAD TOWARDS ROBOT AT MEW WAY AND LANSDOWNE ROAD, LEFT INTO MEW WAY, RIGHT INTO OU KAAPSE VLAKTE ROAD, LEFT INTO EERSTE RIVER WAY, LEFT INTO MAIN ROAD TO MFULENI TAXI RANK MFULENI AND RETURN ALONG THE SAME ROUTE.

OP.8326171. (2) MPAYIPHELI NCEDILE ALNETY NA ID NO 6606126065083. (3) DISTRICT: WYNBERG. POSTAL ADDRESS: 36896 MAKHASA, KHAYELITSHA, KHAYELITSHA, 7784 C/O CODETA - KHAYELITSHA CODETA KUWAIT RANK; SOLOMON, TSHUKU AVE; TRUST FUND OFFICE, SITE C; KHAYELITSHA, 7784. (4) NEW APPLICATION. (5) 1 X 14 PASSENGERS. (6) THE CONVEYANCE OF TAXI PASSENGERS. (7) AUTHORITY: F21 KHAYELITSHA - NYANGA

121 Kill Kill Elif Olif K

FROM TAXI RANK AT SITE C KHAYELITSHA, RIGHT INTO SOLOMON TSHUKU AVENUE,

RIGHT INTO LANSDOWNE ROAD, INTO LUZUKO LOCATION, ACROSS SYMPHONY WAY, CROSS EISLEBEN ROAD, RIGHT INTO EMMS DRIVE, RIGHT INTO TAXI RANK IN NYANGA AND RETURN ALONG THE SAME ROUTE SUBJECT TO THE CONDITION THAT PASSENGERS ARE ONLY DROPPED-OFF IN NYANGA AND NOT PICKED-UP. E79 KUWAIT - HARARE

\_\_\_\_\_

FROM TAXI RANK IN SITE C KUWAIT, LEFT INTO SOLOMON TSHUKU STREET, LEFT INTO MAPHONGWANA AVENUE, RIGHT INTO LANSDOWNE ROAD, INTO LUZUKO AND DRIFTSAND, INTO OLD FAURE ROAD, BACK INTO LANSDOWNE ROAD, RIGHT INTO MEW WAY, LEFT INTO PAMA ROAD, RIGHT INTO KUSANA ROAD, RIGHT INTO MAKABENI ROAD, LEFT INTO SPINE ROAD, LEFT INTO NTLAZANE ROAD, RIGHT INTO STEVE BIKO ROAD, LEFT INTO BUKWAYO ROAD, RIGHT INTO NCUMO ROAD, RIGHT INTO FUNZA STREET, INTO KUYASA, INTO WALTER SISULU ROAD, INTO MAKAYA OSCAR MPETHA, INTO TAMBO ROAD, INTO BATANDWA NDONDO ROAD TO HARARE AND RETURN ALONG THE SAME ROUTE.

E80 KUWAIT - MAKAZA

-----

FROM TAXI RANK IN SITE C KUWAIT, LEFT INTO SOLOMON TSHUKU STREET, LEFT INTO MAPHONGWANA AVENUE, RIGHT INTO LANSDOWNE ROAD, INTO LUZUKO AND DRIFTSAND, INTO OLD FAURE ROAD, BACK INTO LANSDOWNE ROAD, RIGHT INTO MEW WAY, LEFT INTO PAMA ROAD, RIGHT INTO KUSANA ROAD, RIGHT INTO MAKABENI ROAD, LEFT INTO SPINE ROAD, INTO LWANDLE DRIVE, INTO ALBERTINA SISULU, INTO MONGEZI ROAD, INTO LAWULO, RIGHT INTO LANSDOWNE ROAD, INTO TUTU AVENUE, RIGHT INTO LINDELA ROAD TO MAKAZA AND RETURN ALONG THE SAME ROUTE.

E81 KUWAIT - MACASSAR

-----

FROM TAXI RANK IN SITE C KUWAIT, RIGHT INTO SOLOMON TSHUKU STREET, LEFT INTO LANSDOWNE ROAD, RIGHT INTO MEW WAY, LEFT INTO PAMA ROAD, LEFT INTO BONGA DRIVE (M45), INTO SULANI DRIVE, INTO NYATHI AVENUE, INTO LANSDOWNE ROAD, RIGHT INTO FUKUTHA ROAD, INTO CEKECHA ROAD TO MACASSAR AND RETURN ALONG THE SAME ROUTE.

409 KHAYELITSHA - MFULENI

\_\_\_\_\_

FROM SITE C KHAYELITSHA, LEFT INTO LANSDOWNE ROAD TOWARDS ROBOT AT MEW WAY AND LANSDOWNE ROAD, LEFT INTO MEW WAY, RIGHT INTO OU KAAPSE VLAKTE ROAD, LEFT INTO EERSTE RIVER WAY, LEFT INTO MAIN ROAD TO MFULENI TAXI RANK MFULENI AND RETURN ALONG THE SAME ROUTE.

OP.8326175. (2) MOHLAFUNO MOHLAFUNO M ID NO 8303036389088. (3) DISTRICT: BELLVILLE. POSTAL ADDRESS: 20229 RHIGALA STREET, BLOEKOMBOS, KRAAIFONTEIN, 7570. (4) NEW APPLICATION. (5) 1 X 15 PASSENGERS. (6) THE CONVEYANCE OF OTHER. (7) AUTHORITY:

**CHARTER SERVICE** 

-----

FROM PICK UP POINTS SITUATED WITHIN A RADIUS OF 30 KILOMETRES FROM PLACE OF BUSINESS SITUATED AT 20229, LIRLI STREET, BLOEKEMBOS, KRAAIFONTEIN TO POINTS WITHIN THE REPUBLIC OF SOUTH AFRICA AND RETURN.

OP.8326180. (2) AJ FOX SHUTTLE SERVICES CC ID NO 200805635923. (3) DISTRICT: CAPE TOWN. POSTAL ADDRESS: P O BOX 845, HORWARD PLACE, PINELANDS, 7405. (4) ADDITIONAL AUTHROITY, PERMIT NO. 1803772/2 FROM AJ FOX SHUTTLE SERVICES CC (13 X PASSENGERS, DISTRICT: CAPE TOWN). (5) 1 X 13 PASSENGERS. (6) THE CONVEYANCE OF OTHER. (7) AUTHORITY:

Permit No. 1803772/2

STAFF SERVICE

-----

ADDITIONAL AUTHROITY

-----

STAFF SERVICE

-----

THE CONVEYANCE OF STAFF EMPLOYED BY ATLANTIS FOUNDRIES FROM THEIR PLACE OF WORK SITUATED AT WILLIAM GOURLAY STREET ATLANTIS INDUSTRIA TO THEIR PLACE OF RESIDENCE TO THE FOLLOWING AREA'S. MAITLAND, KENSINGTON, GOODWOOD, BELLVILLE, BRACKENFELL, MONTA VISTA, NORTHPINE, PANAROMA, PAROW, PAROW EAST, DURBANVILLE, NORTHPINE, PLATTEKLOOF, VASCO, CLAREMONT, HANOVER PARK, LANSDOWNE, PLUMSTEAD, EAGLE PARK, ZEEKOEVLEI, THORTON, MATROOSFONTEIN, BLACKHEATH, RUYTERWACHT, VALHALLA PARK, NETREG, RAVENSMEAD, PINELANDS, BISHOP LAVIS, MONTANA, HEATHFIELD, LAKESIDE, LAVENDER HILL, RETREAT, SEA WINDS SOUTHFIELD, WESTLAKE, GRASSY PARK, TOKAI, CONSTANTIA, ELFINDALE, PARKWOOD, STEENBERG, HEIDEVELD, NEWFIELDS, SURREY ESTASTE, MANENBERG, GREENHAVEN, SAMORA MACHEL, CAPE TOWN, ZONNEBLOEM, WALMER ESTATE, VREDEHOEK, RONDEBOSCH, NEWLANDS, WOODSTOCK, KRAAIFONTEIN, OTTERY, WYNBERG, CLAREMONT, RONDEBOSCH, OBSERVATORY, MOWBRAY, DIEP RIVER, PLUMSTEAD, LAKESIDE, LAVENDERHILL, RETREAT, SEA WINDS, SOUTHFIELD, WESTLAKE, BERGVLIET, MUIZENBERG, BELHAR, BLUE DOWNS, SEREPTA, KUILS RIVER, DELFT, EERSTE RIVER, FAURE, MFULENI, SUNBIRD PARK, TUSCANY GLEN, GUGULETU, LANGA, BONTEHEUWEL, PHILLIPI, NYANGA, CROSS ROADS, NEW CROSS ROADS, DRIFTSANDS, KHAYELITSHA, SITE B AND C, LITHA PARK, MANDALAY, MAKAZA, BLOUBERG, BOTHASIG, MILNERTON, PARKLANDS, TABLE VIEW, DU NOON, BROOKLYN, SUMMERGREENS, EDGEMEAD, SUNNINGDALE, ATHLONE, CRAWFORD, BELGRAVIA, SYBRAND PARK, KEWTOWN, BRIDGETOWN, RYLANDS, SURREY ESTATE, PRIMROSE PARK, MANENBERG, HEIDEVELD, ELSIES RIVER, MATROOSFONTEIN,

LANDSDOWNE, MITCHELLS PLAIN, PELICAN PARK, STANDFONTEIN, STELLENBOSCH, FISH HOEK, STRAND, MACASSAR, MELKBOS STRAND, NOORD HOEK, GRANGER BAY

AND RETURN ALONG THE SAME ROUTE.

TIME TABLE

-----

MONDAY TO SUNDAY AND PUBLIC HOLIDAYS

04H00 - 10H00

101100 101100

12H00 - 18H00

19H00 - 02H00

24 HOUR REQUEST FOR ADHOC SERVICE ON DAILY BASIS 365 DAYS

OP.8326181. (2) AJ FOX SHUTTLE SERVICES CC ID NO 200805635923. (3) DISTRICT: XALANGA. POSTAL ADDRESS: P O BOX 845, HORWARD PLACE, PINELANDS, 7405. (4) ADDITIONAL AUTHROITY, PERMIT NO. 1803771/2 FROM AJ

FOX SHUTTLE SERVICES CC (13 X PASSENGERS, DISTRICT: XALANGA). (5) 1 X 13 PASSENGERS. (6) THE CONVEYANCE OF OTHER. (7) AUTHORITY:

Permit No. 1803771/2

STAFF SERVICE

-----

SEE APPLICATION REF: 8326180 FOR DETAILED ROUTE DESCRIPTION

OP.8326182. (2) AJ FOX SHUTTLE SERVICES CC ID NO 200805635923. (3) DISTRICT: GOODWOOD. POSTAL ADDRESS: P O BOX 845, HORWARD PLACE, PINELANDS, 7405. (4) ADDITIONAL AUTHORITY, PERMIT NO. 1841758/0 FROM AJ FOX SHUTTLE SERVICES CC (15 X PASSENGERS, DISTRICT: GOODWOOD). (5) 1 X 15 PASSENGERS. (6) THE CONVEYANCE OF OTHER. (7) AUTHORITY:

Permit No. 1841758/0

STAFF SERVICE

-----

SEE APPLICATION REF: 8326180 FOR DETAILED ROUTE DESCRIPTION

OP.8326183. (2) AJ FOX SHUTTLE SERVICES CC ID NO 200805635923. (3) DISTRICT: GOODWOOD. POSTAL ADDRESS: P O BOX 845, HORWARD PLACE, PINELANDS, 7405. (4) ADDITIONAL AUTHORITY, PERMIT NO. 1841001/1 FROM AJ FOX SHUTTLE SERVICES CC (15 X PASSENGERS, DISTRICT: GOODWOOD). (5) 1 X 15 PASSENGERS. (6) THE CONVEYANCE OF OTHER. (7) AUTHORITY:

Permit No. 1841001/1

STAFF SERVICE

-----

SEE APPLICATION REF: 8326180 FOR DETAILED ROUTE DESCRIPTION

OP.8326184. (2) AJ FOX SHUTTLE SERVICES CC ID NO 200805635923. (3) DISTRICT: CAPE TOWN. POSTAL ADDRESS: P O BOX 845, HORWARD PLACE, PINELANDS, 7405. (4) ADDITIONAL AUTHROITY, PERMIT NO. 1849879/0 FROM AJ FOX SHUTTLE SERVICES CC (9 X PASSENGERS, DISTRICT: CAPE TOWN). (5) 1 X 9 PASSENGERS. (6) THE CONVEYANCE OF OTHER. (7) AUTHORITY:

Permit No. 1849879/0

STAFF SERVICES

-----

SEE APPLICATION REF: 8326180 FOR DETAILED ROUTE DESCRIPTION

OP.8326185. (2) AJ FOX SHUTTLE SERVICES CC ID NO 200805635923. (3) DISTRICT: CAPE TOWN. POSTAL ADDRESS: P O BOX 845, HORWARD PLACE, PINELANDS, 7405. (4) ADDITIONAL AUTHROITY, PERMIT NO. 1849880/0 FROM AJ FOX SHUTTLE SERVICES CC (9 X PASSENGERS, DISTRICT: CAPE TOWN). (5) 1 X 9 PASSENGERS. (6) THE CONVEYANCE OF OTHER. (7) AUTHORITY:

Permit No. 1849880/0

STAFF SERVICES

-----

SEE APPLICATION REF: 8326180 FOR DETAILED ROUTE DESCRIPTION

OP.8326186. (2) AJ FOX SHUTTLE SERVICES CC ID NO 200805635923. (3) DISTRICT: CAPE TOWN. POSTAL ADDRESS: P O BOX 845, HORWARD PLACE, PINELANDS, 7405. (4) ADDITIONAL AUTHROITY, PERMIT NO. 1834095/1 FROM AJ FOX SHUTTLE SERVICES CC (9 X PASSENGERS, DISTRICT: CAPE TOWN). (5) 1 X 9 PASSENGERS. (6) THE CONVEYANCE OF OWN EMPLOYEES. (7) AUTHORITY:

Permit No. 1834095/1

STAFF SERVICE

-----

SEE APPLICATION REF: 8326180 FOR DETAILED ROUTE DESCRIPTION

OP.8326187. (2) AJ FOX SHUTTLE SERVICES CC ID NO 200805635923. (3) DISTRICT: CAPE TOWN. POSTAL ADDRESS: P O BOX 845, HORWARD PLACE, PINELANDS, 7405. (4) ADDITIONAL AUTHROITY, PERMIT NO. 1833928/1 FROM AJ FOX SHUTTLE SERVICES CC (13 X PASSENGERS, DISTRICT: CAPE TOWN). (5) 1 X 13 PASSENGERS. (6) THE CONVEYANCE OF OWN EMPLOYEES. (7) AUTHORITY:

Permit No. 1833928/1

STAFF SERVICE

-----

SEE APPLICATION REF: 8326180 FOR DETAILED ROUTE DESCRIPTION

OP.8326188. (2) AJ FOX SHUTTLE SERVICES CC ID NO 200805635923. (3) DISTRICT: GOODWOOD. POSTAL ADDRESS: P O BOX 845, HORWARD PLACE, PINELANDS, 7405. (4) ADDITIONAL AUTHROITY, PERMIT NO. 1840974/0 FROM AJ FOX SHUTTLE SERVICES CC (13 X PASSENGERS, DISTRICT: GOODWOOD). (5) 1 X 13 PASSENGERS. (6) THE CONVEYANCE OF OTHER. (7) AUTHORITY:

Permit No. 1840974/0

STAFF SERVICE

-----

SEE APPLICATION REF: 8326180 FOR DETAILED ROUTE DESCRIPTION

OP.8326189. (2) AJ FOX SHUTTLE SERVICES CC ID NO 200805635923. (3) DISTRICT: GOODWOOD. POSTAL ADDRESS: P O BOX 845, HORWARD PLACE, PINELANDS, 7405. (4) ADDITIONAL AUTHROITY, PERMIT NO. 1840700/0 FROM AJ FOX SHUTTLE SERVICES CC (13 X PASSENGERS, DISTRICT: GOODWOOD). (5) 1 X 13 PASSENGERS. (6) THE CONVEYANCE OF OTHER. (7) AUTHORITY:

Permit No. 1840700/0

STAFF SERVICE

SEE APPLICATION REF: 8326180 FOR DETAILED ROUTE DESCRIPTION

OP.8326191. (2) AJ FOX SHUTTLE SERVICES CC ID NO 200805635923. (3) DISTRICT: GOODWOOD. POSTAL ADDRESS: P O BOX 845, HORWARD PLACE, PINELANDS, 7405. (4) ADDITIONAL AUTHROITY, PERMIT NO. 1841028/0 FROM AJ FOX SHUTTLE SERVICES CC (13 X PASSENGERS, DISTRICT: GOODWOOD). (5) 1 X 13 PASSENGERS. (6) THE CONVEYANCE OF OTHER. (7) AUTHORITY:

Permit No. 1841028/0

STAFF SERVICE

-----

SEE APPLICATION REF: 8326180 FOR DETAILED ROUTE DESCRIPTION

OP.8326192. (2) AJ FOX SHUTTLE SERVICES CC ID NO 200805635923. (3) DISTRICT: CAPE TOWN. POSTAL ADDRESS: P O BOX 845, HORWARD PLACE, PINELANDS, 7405. (4) ADDITIONAL AUTHROITY, PERMIT NO. 1848721/0 FROM AJ FOX SHUTTLE SERVICES CC (13 X PASSENGERS, DISTRICT: CAPE TOWN). (5) 1 X 13 PASSENGERS. (6) THE CONVEYANCE OF OTHER. (7) AUTHORITY:

Permit No. 1848721/0

STAFF SERVICES

-----

SEE APPLICATION REF: 8326180 FOR DETAILED ROUTE DESCRIPTION

OP.8326193. (2) AJ FOX SHUTTLE SERVICES CC ID NO 200805635923. (3) DISTRICT: CAPE TOWN. POSTAL ADDRESS: P O BOX 845, HORWARD PLACE, PINELANDS, 7405. (4) ADDITIONAL AUTHORITY, PERMIT NO. 1833944/0 FROM AJ FOX SHUTTLE SERVICES CC (13 X PASSENGERS, DISTRICT: CAPE TOWN). (5) 1 X 13 PASSENGERS. (6) THE CONVEYANCE OF OWN EMPLOYEES. (7) AUTHORITY:

Permit No. 1833944/0

STAFF SERVICE

\_\_\_\_\_

SEE APPLICATION REF: 8326180 FOR DETAILED ROUTE DESCRIPTION

OP.8326194. (2) AJ FOX SHUTTLE SERVICES CC ID NO 200805635923. (3) DISTRICT: CAPE TOWN. POSTAL ADDRESS: P O BOX 845, HORWARD PLACE, PINELANDS, 7405. (4) ADDITIONAL AUTHORITY, PERMIT NO. 1834096/0 FROM AJ FOX SHUTTLE SERVICES CC (9 X PASSENGERS, DISTRICT: CAPE TOWN). (5) 1 X 9 PASSENGERS. (6) THE CONVEYANCE OF OWN EMPLOYEES. (7) AUTHORITY:

Permit No. 1834096/0

STAFF SERVICE

-----

SEE APPLICATION REF: 8326180 FOR DETAILED ROUTE DESCRIPTION

OP.8326195. (2) AJ FOX SHUTTLE SERVICES CC ID NO 200805635923. (3) DISTRICT: CAPE TOWN. POSTAL ADDRESS: P O BOX 845, HORWARD PLACE, PINELANDS, 7405. (4) ADDITIONAL AUTHROITY, PERMIT NO. 1803773/2 FROM AJ FOX SHUTTLE SERVICES CC (13 X PASSENGERS, DISTRICT: CAPE TOWN). (5) 1 X 13 PASSENGERS. (6) THE CONVEYANCE OF OTHER. (7) AUTHORITY:

Permit No. 1803773/2

STAFF SERVICE

-----

SEE APPLICATION REF: 8326180 FOR DETAILED ROUTE DESCRIPTION

OP.8326196. (2) AJ FOX SHUTTLE SERVICES CC ID NO 200805635923. (3) DISTRICT: GOODWOOD. POSTAL ADDRESS: P O BOX 845, HORWARD PLACE, PINELANDS, 7405. (4) ADDITIONAL AUTHORITY, PERMIT NO. 1842506/3 FROM AJ FOX SHUTTLE SERVICES CC (13 X PASSENGERS, DISTRICT: GOODWOOD). (5) 1 X 13 PASSENGERS. (6) THE CONVEYANCE OF OTHER. (7) AUTHORITY:

Permit No. 1842506/3

STAFF SERVICE

-----

SEE APPLICATION REF: 8326180 FOR DETAILED ROUTE DESCRIPTION

OP.8326197. (2) AJ FOX SHUTTLE SERVICES CC ID NO 200805635923. (3) DISTRICT: GOODWOOD. POSTAL ADDRESS: P O BOX 845, HORWARD PLACE, PINELANDS, 7405. (4) ADDITIONAL AUTHORITY, PERMIT NO. 1840468/0 FROM AJ FOX SHUTTLE SERVICES CC (13 X PASSENGERS, DISTRICT: GOODWOOD). (5) 1 X 13 PASSENGERS. (6) THE CONVEYANCE OF OTHER. (7) AUTHORITY:

Permit No. 1840468/0

STAFF SERVICE

-----

SEE APPLICATION REF: 8326180 FOR DETAILED ROUTE DESCRIPTION

OP.8326202. (2) HUMPREYS ALENA A ID NO 8612080194081. (3) DISTRICT: EERSTE RIVER. POSTAL ADDRESS: 25 MYRA STREET, DEVON PARK, EERSTE RIVIER, 7490. (4) NEW APPLICATION. (5) 1 X 13 PASSENGERS. (6) THE CONVEYANCE OF OTHER. (7) AUTHORITY:

SCHOLAR SERVICE

-----

THE CONVEYANCE OF LEARNERS FROM THEIR RESIDENCES SITUATED IN EERSTE RIVER, DEVON PARK, STRATFORD, FOREST HEIGHTS, HILLCREST HEIGHTS, BEVERLY PARK, PENHILL, ROSEDALE, PINE PARK AND PINE PLACE TO SOMERSET WEST PRIMARY SCHOOL AND HOTTENTOTS HOLLAND HIGH SCHOOL AND RETURN. TIMETABLE:

-----

MORNINGS: 06H30 TO 07H45 AFTERNOON: 13H30 TO 16H30

CHARTER SERVICE

-----

WITH A PICK-UP RADIUS OF 35 KILOMETERS FROM PLACE OF BUSINESS SITUATED AT 25 MYRA STREET, DEVON PARK, EERSTE RIVER TO POINTS SITUATED WITHIN THE REPUBLIC OF SOUTH AFRICA AND RETURN.

OP.8326203. (2) PIETERSEN WINSTON WESLEY WW ID NO 5805245075087. (3) DISTRICT: EERSTE RIVER. POSTAL ADDRESS: 34 HAROLD STREET, DEVON PARK, EERSTE RIVER, 7100. (4) ADDITIONAL AUTHORITY, PERMIT NO. 1844024/1 FROM PIETERSEN WINSTON WESLEY WW (22 X PASSENGERS, DISTRICT: EERSTE RIVER). (5) 1 X 22 PASSENGERS. (6) THE CONVEYANCE OF OTHER. (7) AUTHORITY:

Permit No. 1844024/1

SCHOLAR SERVICE

-----

ADDITIONAL AUTHORITY

-----

CHARTER SERVICE

-----

WITH A PICK-UP RADIUS OF 50 KILOMETERS FROM PLACE OF BUSINESS SITUATED AT 35 HAROLD STREET, DEVON PARK, EERSTE RIVER TO POINTS SITUATED WITHIN THE REPUBLIC OF SOUTH AFRICA AND RETURN.

OP.8326208. (2) MEYER VERNON WILLIAM JOHN VWJ ID NO 5011125133084. (3) DISTRICT: BELLVILLE. POSTAL ADDRESS: NO 9 MANYWAYS, 77 DOODRIFT RD, PLUMSTEAD, 7800. (4) NEW APPLICATION. (5) 1 X 9 PASSENGERS. (6) THE CONVEYANCE OF OTHER. (7) AUTHORITY: SCHOLAR SERVICE

OOHOL/ II COLIC

THE CONVEYANCE OF LEARNERS FROM THEIR PLACES OF RESIDENCE WHICH IS SITUATED AT PAROW AREAS TO THEIR RESPECTIVE SCHOOLS NAMELY SETTLERS HIGH SCHOOL, TYGERBERG KIDS AND PAROW NORTH PRIMARY AND RETURN ALONG THE SAME ROUTE.

TIME TABLE

-----

MORNING 06H30 - 08H00 AFTERNOON 12H00 - 14H30

OP.8326210. (2) AJ FOX SHUTTLE SERVICES CC ID NO 200805635923. (3) DISTRICT: CAPE TOWN. POSTAL ADDRESS: P O BOX 845, HORWARD PLACE, PINELANDS, 7405. (4) ADDITIONAL AUTHROITY, PERMIT NO. 1833963/1 FROM AJ FOX SHUTTLE SERVICES CC (13 X PASSENGERS, DISTRICT: CAPE TOWN). (5) 1 X 13 PASSENGERS. (6) THE CONVEYANCE OF OWN EMPLOYEES. (7) AUTHORITY:

Permit No. 1833963/1

STAFF SERVICE

-----

SEE APPLICATION REF: 8326180 FOR DETAILED ROUTE DESCRIPTION

OP.8326218. (2) MNGQIBISA AYANDA A ID NO 7509145088087. (3) DISTRICT: WYNBERG. POSTAL ADDRESS: 3975 CIKIZA STREET, OLD CROSS ROADS, NYANGA EAST, 7750. (4) NEW APPLICATION. (5) 1 X 15 PASSENGERS. (6) THE CONVEYANCE OF TAXI PASSENGERS. (7) AUTHORITY:

MINIBUS TAXI SERVICE

\_\_\_\_\_

NYANGA - KHAYELITSHA (SITE B, MAKHAZA, TOWN 2)

FROM NYANGA CENTRAL MINIBUS TAXI TERMINUS SITUATED AT C/O EMMS DRIVE AND SITHANDATHU AVENUE, LEFT INTO EMMS DRIVE, RIGHT INTO GOVAN MBEKI ROAD, LEFT INTO WELTEVREDEN ROAD, LEFT INTO VANGUARD DRIVE, LEFT INTO OLIVER TAMBO DRIVE TO SAMORA MACHEL MINIBUS TAXI TERMINUS (DROP OFFS ONLY) PROCEED STRAIGHT ONTO OLIVER TAMBO DRIVE, LEFT INTO WHITE HART LANE, RIGHT INTO NEW EISLEBEN, LEFT INTO HIGHLANDS DRIVE, LEFT INTO SWARTKLIP ROAD, RIGHT INTO GOVAN MBEKI ROAD, LEFT INTO MAPHONGWANA AVENUE, RIGHT IN SOLOMON TSHUKU AVENUE TO KHAYELITSHA (NOLUNGILE STATION SITE C TRANSPORT INTERCHANGE) (DROP OFFS ONLY), LEFT INTO JAPHTA K MASEMOLA ROAD, RIGHT INTO MEW WAY, LEFT INTO PAMA ROAD, LEFT INTO BONGA DRIVE, LEFT INTO SULANI ROAD TO KHAYELITYSHA (NONQUBELA STATION SITE B TRANSPORT INTERCHANGE) (DROP OFFS

ONLY) RIGHT FUKUTHA ROAD, RIGHT INTO WALTER SISULU ROAD, TO (KHAYELITSHA STATION TRANSPORT INTERCHANGE TOWN TWO) (DROP OFFS ONLY)PROCEED STRAIGHT ALONG WALTER SISULU, RIGHT INTO SPINE ROAD, RIGHT INTO JAPHTA K MASEMOLA ROAD PROCEED STRAIGHT ALONG JAPHTA K MASEMOLA ROAD, WHICH BECOMES GOVAN MBEKI ROAD PROCEED STRAIGHT ALONG GOVAN MBEKI ROAD, RIGHT INTO EMMS DRIVE, RIGHT INTO NYANGA CENTRAL MINIBUS TAXI TERMINUS.

T68 NYANGA - KHAYELITSHA (SITE C, HARARE)

-----

FROM NYANGA CENTRAL MINIBUS TAXI TERMINUS SITUATED AT C/O EMMS DRIVE AND SITHANDATHU AVENUE, LEFT INTO EMMS DRIVE, LEFT INTO GOVAN MBEKI ROAD, PROCEED STRAIGHT ALONG GOVAN MBEKI ROAD, RIGHT INTO STOCK ROAD, LEFT INTO MARKET STREET, WHICH BECOMES NGQWANGI DRIVE PROCEED STRAIGHT ALONG NGQWANGI DRIVE, LEFT INTO UMYEZO DRIVE, RIGHT INTO INDWE STREET, RIGHT INTO GOVAN MBEKI ROAD, LEFT INTO MAPHONGWANA AVENUE, RIGHT INTO SOLOMON TSHUKU AVENUE TO KHAYELITSHA (NOLUNGILE STATION SITE C TRANSPORT INTERCHANGE) (DROP OFFS ONLY), LEFT INTO JAPHTA K MASEMOLA ROAD, RIGHT INTO MEW WAY, LEFT INTO PAMA ROAD, RIGHT INTO KUSASA ROAD, RIGHT INTO MAKABENI ROAD, LEFT INTO SPINE ROAD, RIGHT INTO NTLAZANE ROAD, RIGHT JOBELA STREET, RIGHT MSOBOMVU DRIVE, LEFT INTO NGCWALAZI DRIVE, STRAIGHT OVER STEVE BIKO ROAD INTO BUKWAYO ROAD RIGHT INTO NCUMO ROAD, RIGHT INTO FUNZA STREET, RIGHT OSCAR MPETHA STREET, LEFT INTO MEW WAY PROCEED STRAIGHT ALONG MEW WAY, LEFT INTO GQABI STREET, PROCEED ALONG GQABI STREET STRAIGHT OVER NTALAZANE ROAD, INTO LINDELA ROAD, LEFT INTO JAPHTA K MASEMOLA ROAD, PROCEED STRAIGHT ALONG JAPTHTA K MASEMOLA ROAD, WHICH BECOMES GOVAN MBEKI ROAD, PROCEED STRAIGHT ALONG GOVAN MBEKI ROAD, RIGHT INTO EMMS DRIVE, RIGHT INTO NYANGA CENTRAL MINIBUS TAXI TERMINUS.

MINIBUS LONG DISTANCE

-----

A53 NYANGA - UMTATA

-----

FROM THE TAXI RANK IN NYANGA, INTO SITHANDDATU DRIVE, LEFT INTO ZWELITSHA DRIVE, LEFT INTO MILLER ROAD, RIGHT INTO OWEN ROAD, RIGHT INTO KLIPFONTEIN ROAD, LEFT INTO QUARRY ROAD, RIGHT INTO SETTLERS WAY (N2), LEFT ONTO R300, RIGHT ONTO N1, ALONG N1 TO BEAUFORT WEST, RIGHT ONTO R61, ALONG R61 TO ABERDEEN, LEFT ONTO R57 TO GRAAF-REINET, RIGHT ONTO R61 TO TAXI RANK IN UMTATA AND RETURN ALONG THE SAME ROUTE.

A54 NYANGA - TELLE BRIDGE

-----

FROM THE TAXI RANK IN NYANGA, INTO SITHANDDATU DRIVE, LEFT INTO ZWELITSHA DRIVE, LEFT INTO MILLER ROAD, RIGHT INTO OWEN ROAD, RIGHT INTO KLIPFONTEIN ROAD, LEFT INTO QUARRY ROAD, RIGHT INTO SETTLERS WAY (N2), LEFT ONTO R300, RIGHT ONTO N1, ALONG N1 TO COLESBERG, RIGHT ONTO R58 TO LADY GREY, RIGHT ONTO R393 TO STERKSPRUIT ONTO PALMIET AT TELLE BRIDGE AND RETURN ALONG THE SAME ROUTE.

C60 NYANGA - MATATIELE

-----

FROM THE TAXI RANK IN NYANGA, INTO SITHANDDATU DRIVE, LEFT INTO ZWELITSHA DRIVE, LEFT INTO MILLER ROAD, RIGHT INTO OWEN ROAD, RIGHT INTO KLIPFONTEIN ROAD, LEFT INTO QUARRY ROAD, RIGHT INTO SETTLERS WAY (N2), LEFT ONTO R300, RIGHT ONTO N1, ALONG N1 TO HANOVER, LEFT ONTO N10 TO MIDDELBURG, LEFT ONTO R58 TO MATATIELE AND RETURN ALONG THE SAME ROUTE. J25 NYANGA - MOUNT FLETCHER

\_\_\_\_\_

FROM NYANGA RANK ONTO VANGUARD DRIVE ONTO N1, PAARL ROUTE VIA MBEKWENI PAARL VIA WORCESTER, LAINGSBURG, BEAUFORT WEST TO GRAAFF-REINET ONTO R61 TO CRADOCK, TARKASTAD, QUEENSTOWN, LADY FRERE ONTO R56 TO ELLIOT, MACLEAR TO MOUNT FLETCHER AND RETURN. T27 NYANGA - TSOLO

-----

FROM THE TAXI RANK NYANGA, INTO SITHANDATHU AVENUE, LEFT INTO NTLANGANO CRESCENT, INTO BORCHERDS QUARRY ROAD, RIGHT INTO SETTLERS WAY, LEFT ONTO N2, LEFT ONTO R300, RIGHT ONTO N1 ALONG N1 TO BEAUFORT WEST, RIGHT INTO R61, LEFT ONTO N9 TO GRAAFF - REINET ALONG N9 ONTO R56 TO STEYNSBURG INTO MOLTENO, INTO DODRECHT, INTO INDWE, INTO UGIE INTO MCLEAR TO TSOLO AND RETURN ALONG THE SAME ROUTE.

## T28 NYANGA - LUSIKISIKI

\_\_\_\_\_

FROM THE TAXI RANK IN NYANGA, INTO SITHANDATHU AVENUE, LEFT INTO NTLANGANO CRESCENT, INTO BORCHERDS QUARRY ROAD, RIGHT INTO SETTLERS WAY, LEFT ONTO N2, LEFT ONTO R300, RIGHT ONTO N1 ALONG N1 TO BEAUFORT WEST, RIGHT ONTO R61, LEFT ONTO N9 TO GRAAFF - REINET, RIGHT ONTO N10 TO CRADOCK, FROM N10 RIGHT ONTO R61 TO TARKASTAD RIGHT ONTO N6 TO QUEENSTOWN INTO CATHCART RIGHT INTO COFIMVABE INTO ENGCOBO INTO UMTATA, LEFT INTO N2 TO QUMBU, INTO MOUNT FLETCHER, INTO FLAGSTAFF TO LUSISKISIKI AND RETURN ALONG THE SAME ROUTE.

\_\_\_\_\_

FROM THE TAXI RANK IN NYANGA, INTO SITHANDATHU AVENUE, LEFT INTO NTLANGANO CRESCENT, INTO BORCHERDS QUARRY ROAD, RIGHT INTO SETTLERS WAY (N2) VIA GRABOUW VIA CALEDON ALONG N2 INTO RIVIERSENDEREND INTO SWELLENDAM INTO RIVERSDALE VIA MOSSEL BAY BACK TO N2 VIA GEORGE BACK TO N2 INTO UITENHAGE TO PORT ELIZABETH AND RETURN ALONG THE SAME ROUTE A56 NYANGA - EAST LONDON

-----

FROM THE TAXI RANK IN NYANGA, INTO SITHANDDATU DRIVE, LEFT INTO ZWELITSHA DRIVE, LEFT INTO MILLER ROAD, RIGHT INTO OWEN ROAD, RIGHT INTO KLIPFONTEIN ROAD, LEFT INTO QUARRY ROAD, RIGHT INTO SETTLERS WAY (N2), ALONG N2 TO EAST LONDON AND RETURN ALONG THE SAME ROUTE.

A55 NYANGA - KING WILLIAMSTOWN

\_\_\_\_\_

FROM THE TAXI RANK IN NYANGA, INTO SITHANDDATU DRIVE, LEFT INTO ZWELITSHA DRIVE, LEFT INTO MILLER ROAD, RIGHT INTO OWEN ROAD, RIGHT INTO KLIPFONTEIN ROAD, LEFT INTO QUARRY ROAD, RIGHT INTO SETTLERS WAY (N2), LEFT ONTO R300, RIGHT ONTO N1, ALONG N1 TO BEAUFORT WEST, RIGHT ONTO R61, ALONG R61 TO ABERDEEN, LEFT ONTO R57 TO GRAAF-REINET, RIGHT ONTO R63 TO KEISKAMMAHOEK, PROCEED ALONG R352 TO TANDALA, LEFT ONTO N2 TO KING WILLIAMS TOWN, RIGHT INTO WELLINGTON STREET TO TAXI RANK IN KING WILLIAMS TOWN AND RETURN ALONG THE SAME ROUTE. T29 NYANGA - PORT ST. JOHNS

\_\_\_\_\_

FROM THE TAXI RANK IN NYANGA, INTO SITHANDATHU AVENUE, LEFT INTO NTLANGANO CRESCENT, INTO BORCHERDS QUARRY ROAD, RIGHT INTO SETTLERS WAY, LEFT INTO R300, RIGHT ONTO N1 ALONG N1 TO BEAUFORT WEST, RIGHT INTO R61, LEFT ONTO N9 TO GRAAF - REINET, RIGHT INTO N10 TO CRADOCK, FROM N10 RIGHT INTO R61 TO TARKASTAD RIGHT ONTO N6 TO QUEENSTOWN INTO CATHCART ROAD, RIGHT INTO R61 TO COFIMVABA INTO ENGCOBO INTO UMTATA INTO BANDINGVILLE INTO LIBODE VIA NTLAZA TO PORT ST.JOHNS AND RETURN ALONG THE SAME ROUTE.

T30 NYANGA - COFFI BAY

-----

FROM THE TAXI RANK IN NYANGA, INTO SITHANDU AVENUE, LEFT INTO NTLANGANO CRESCENT, INTO BORCHERDS QUARRY ROAD, RIGHT INTO SETTLERS WAY, LEFT ONTO N2, LEFT ONTO R300, RIGHT ONTO N1 ALONG N1 TO BEAUFORT WEST, RIGHT INTO R61 LEFT ONTO N9 TO GRAAFF - REINET, RIGHT ONTO N10 TO CRADOCK, FROM N10 RIGHT INTO R61 TO TARKASTAD RIGHT ONTO N6 TO QUEENSTOWN INTO CATHCART ROAD, RIGHT INTO COFIMVABA, INTO ENGCOBO INTO UMTATA LEFT INTO N2 LEFT INTO VIEDGERSVILLE ROAD TO MQUANDULI TO COFFI BAY AND RETURN ALONG THE SAME ROUTE. T31 NYANGA - BHIZANA

FROM THE TAXI RANK IN NYANGA, INTO SITHANDATHU AVENUE, LEFT INTO NTLANGANO CRESCENT, INTO BORCHERDS QUARRY ROAD, RIGHT INTO SETTLERS WAY, LEFT ONTO N2, LEFT ONTO R300, RIGHT ONTO N1 ALONG N1 TO BEAUFORT WEST, RIGHT ONTO R61, LEFT ONTO N9 GRAAFF - REINET, RIGHT ONTO N10 TO CRADOCK, FROM N10 RIGHT ONTO R61 TO UMTATA, LEFT ONTO N2 TO MOUNT AYLIFF RIGHT ONTO R61 TO BHIZANA AND RETURN ALONG THE SAME ROUTE.

T32 NYANGA - ELLIOTDALE (XHORHA)

-----

FROM THE TAXI RANK IN NYANGA, INTO SITHANDATHU AVENUE, LEFT INTO NTLANGANO CRESCENT, INTO BORCHERDS QUARRY ROAD, RIGHT INTO SETTLERS WAY, LEFT ONTO N2, LEFT ONTO R300, RIGHT ONTO N1 ALONG N1 TO BEAUFORT WEST, RIGHT ONTO R61, LEFT ONTO N9 TO GRAAFF - REINET, RIGHT ONTO N10 TO CRADOCK, FROM N10 RIGHT ONTO R61 TO TARKASTAD RIGHT ONTO N6 TO QUEENSTOWN INTO CATHCART ROAD, RIGHT INTO R61 TO COFIMVABA RIGHT TO TSOMO INTO NGQAMAKHWE TO NDABAKAZI LEFT ONTO N2

TO B UTTERWORTH INTO IDUTYWA ALONG N2 RIGHT INTO VIEDGESVILLE INTO MQUANDULI TO ELLIOTDALE AND RETURN ALONG THE SAME ROUTE

OP.8326219. (2) DLALUHLAZA JACKSON MZWANDILE JM ID NO 6007105909088. (3) DISTRICT: BELLVILLE. POSTAL ADDRESS: 14723 MALIFA STREET, BLOEKOMBOS, KRAAIFONTEIN, 7570. (4) ADDITIONAL AUTHORITY, PERMIT NO. 1805139/0 FROM DLALUHLAZA JACKSON MZWANDILE JM (15 X PASSENGERS, DISTRICT: BELLVILLE). (5) 1 X 15 PASSENGERS. (6) THE CONVEYANCE OF TAXI PASSENGERS. (7) AUTHORITY:

Permit No. 1805139/0

F15 BLOEKOMBOS - BELLVILLE

-----

466 BLOEKOMBOS - WALLACEDENE

-----

467 BLOEKOMBOS - BELLVILLE

-----

468 BLOEKOMBOS - DURBANVILLE

-----

172 BLOEKOMBOS - WALLACEDENE - BELLVILLE

\_\_\_\_\_

ADDITIONAL AUTHORITY

Q74 BELLVILLE - CERES

\_\_\_\_\_

FROM BELLVILLE TAXI RANK CHARL MALAN ROAD, VOORTREKKER ROAD, R300, N1, KLAPMUTS ROAD TO WELLINGTON ROAD, R303 PAST HERMON, TULBAGH, WOLSELY TO CERES AND RETURN ALONG THE SAME ROUTE. DROP OFF ONLY.

R94 BELLVILLE - ROBERTSON

\_\_\_\_\_

FROM BELLVILLE STATION TRANSPORT INTERCHANGE OFF BELLRAIL ROAD, LEFT INTO BELLRAIL ROAD, RIGHT INTO CHARL MALAN STREET, LEFT INTO VOORTREKKER ROAD, RIGHT INTO DURBAN ROAD (NO PICK UP & DROP OFFS) RIGHT ONTO N1 OFF-RAMP ONTO THE N1 VIA HOOG STREET, LEFT INTO HOOG STREET VIA WORCESTER VIA R60 RIGHT INTO ROBERTSON TAXI RANK AND RETURN ALONG THE SAME ROUTE.

H56 BELLVILLE - HERMANUS

-----

FROM TAXI RANK AT BELLVILLE CHARL MALAN STREET RIGHT INTO VOORTREKKER STREET RIGHT INTO R300 LEFT INTO N2 ALONG N2 TO SOMERSET WEST, GRABOUW, BOTRIVER LEFT INTO HAWSTON, ZWELIHLENA HERMANUS TAXI RANK AND RETURN ALONG THE SAME ROUTE. K91 BELLVILLE - GEORGE

-----

FROM BELLVILLE INTERCHANGE, RIGHT INTO VOORTREKKER ROAD, R300, N2, SOMERSET WEST, GRABOUW, CALEDON, HEIDELBERG, MOSSEL BAY TO GEORGE TAXI RANK AND RETURN ALONG THE SAME ROUTE. 40 BELLVILLE - WALLACEDENE

-----

FROM TAXI RANK AT BELLVILLE RAILWAY STATION, RIGHT INTO CHARL MALAN STREET, RIGHT INTO VOORTREKKER ROAD, LEFT INTO OLD PAARL ROAD PAST BRACKENFELL, NORTHPINE, SCOTTSDENE TO WALLACEDENE TURN-OFF TO TAXI RANK WALLACEDENE AND RETURN ALONG THE SAME ROUTE. G30 BELLVILLE - UMTATA

-----

FROM TAXI RANK AT BELLVILLE IN CHARL MALAN STREET RIGHT INTO VOORTREKKER STREET LEFT ONTO R300 RIGHT ONTO N1 ALONG N1 PROCEED UNTIL BEAUFORT WEST RIGHT ONTO R61 ALONG R61 AND PROCEED UNTIL ABERDEEN LEFT ONTO R57 AND PROCEED UNTIL GRAAF-REINET RIGHT ONTO R62 ALONG R61 UNTIL TAXI RANK AT UMTATA AND RETURN ALONG THE SAME ROUTE.

J23 BELLVILLE - EAST LONDON

-----

FROM BELLVILLE TAXI RANK INTO CHARL MALAN, RIGHT VOORTREKKER ROAD, RIGHT R300, LEFT N2, PROCEED ON N2 PAST SOMERST WEST, GRABOUW, CALEDON, RIVIERSONDEREND, RIVERSDAL, MOSSEL BAY, GEORGE, KNYSNA, PLETTENBERG BAY,

HUMANSDORP, PORT ELIZABETH, GRAHAMSTOWN ONTO R72, ALONG R72 TO TAXI RANK IN EAST LONDON AND RETURN ALONG THE SAME ROUTE.

T7 BELLVILE - STERKSPRUIT

-----

FROM BELLVILLE STATION TRANSPORT INTERCHANGE OFF BELLRAIL ROAD, LEFT INTO BELLRAIL ROAD, RIGHT INTO CHARL MALAN STREET, LEFT INTO VOORTREKKER ROAD, RIGHT INTO DURBAN ROAD ( NO PICK UP AND DROP OFFS) RIGHT ONTO N1 OFF-RAMP ONTO THE N1, VIA PAARL, WORCESTER, LAINGSBURG, BEAUFORT WEST, THREE SISTERS, RICHMOND, HANOVER, VENTERSTAD, BURGERSDORP, ALIWAL NORTH TO STERKSPRUIT AND RETURN ALONG THE SAME ROUTE.

T11 BELLVILLE - MATATIELE

-----

FROM BELLVILLE STATION TRANSPORT INTERCHANGE OFF BELLRAIL ROAD, LEFT INTO BELLRAIL ROAD, RIGHT INTO CHARL MALAN STREET, LEFT INTO VOORTREKKER ROAD, RIGHT INTO DURBAN ROAD, (NO PICK UP AND DROP OFFS) RIGHT ONTO N1 OFF-RAMP ONTO N1, VIA PAARL, WORCESTER, LAINGSBURG, BEAUFORT WEST, THREE SISTERS, RICHMOND, HANOVER, MIDDELBURG, STEYNSBURG, MOLTENO, DORDRECHT, ELLIOT, UGIE, MACLEAR, MOUNT FLETCHER TO MATATIELE AND RETURN ALONG THE SAME ROUTE.

T12 BELLVILLE - CALA

\_\_\_\_\_

FROM BELLVILLE STATION TRANSPORT INTERCHANGE OFF BELLRAIL ROAD, LEFT INTO BELLRAIL ROAD, RIGHT INTO CHARL MALAN STREET, LEFT INTO VOORTREKKER ROAD, RIGHT INTO DURBAN ROAD, (NO PICK UP AND DROP OFFS) RIGHT ONTO N1 OFF-RAMP ONTO THE N1, VIA PAARL, WORCESTER, LAINGSBURG, BEAUFORT WEST, ABERDEEN, GRAAFF REINET, CRADOCK, TARKASTAD, QUEENSTOWN, LADY FRERE TO CALA AND RETURN ALONG THE SAME ROUTE.

T13 BELLVILLE - WILLOWVALE

-----

FROM BELLVILLE STATIONTRANSPORT INTERCHANGE OFF BELLRAIL ROAD, LEFT INTO BELLRAIL ROAD, RIGHT INTO CHARL MALAN STREET, LEFT INTO VOORTREKKER ROAD, RIGHT INTO DURBAN ROAD, (NO PICK UP AND DROP OFFS) RIGHT ONTO N1 OFF-RAMP ONTO THE N1, VIA PAARL, WORCESTER, LAINGSBURG, BEAUFORT WEST, ABERDEEN, GRAAFF REINET, CRADOCK, TARKASTAD, QUEENSTOWN, COFIMVABA, TSOMO, NGQAMKWE, CENTANE TO WILLOWVALE AND RETURN ALONG THE SAME ROUTE.

T3 BELLVILLE - MATATIELE

-----

FROM BELLVILLE STATION TRANSPORT INTERCHANGE OFF BELLRAIL ROAD, LEFT INTO BELLRAIL ROAD, RIGHT INTO CHARL MALAN STREET, LEFT INTO VOORTREKKER ROAD, RIGHT INTO DURBAN ROAD, (NO PICK UP AND DROP OFFS) RIGHT ONTO N1 OFF-RAMP ONTO THE N1 VIA PAARL, WORCESTER, LAINGSBURG, BEAUFORT WEST, ABERDEEN, GRAAFF REINET, MIDDELBURG, STEYNSBURG, MOLTENO, DORDRECHT, INDWE, ELLIOT, UGIE, MACLEAR, MOUNT FLETCHER TO MATATIELE AND RETURN ALONG THE SAME ROUTE. T4 BELLVILLE - MATATIELE

-----

FROM BELLVILLE STATION TRANSPORT INTERCHANGE OFF BELLRAIL ROAD, LEFT INTO BELLRAIL ROAD, RIGHT INTO CHARL MALAN STREET, LEFT INTO VOORTREKKER ROAD, RIGHT INTO DURBAN ROAD, (NO PICK UP AND DROP OFFS) RIGHT ONTO N1 OFF-RAMP ONTO THE N1, VIA PAARL, WORCESTER, LAINGSBURG, BEAUFORT WEST, ABERDEEN, GRAAFF REINET, CRADOCK, TARKASTAD, QUEENSTOWN, LADY FRERE, CALA, ELLIOT, UGIE, MACLEAR, MOUNT FLETCHER TO MATATIELE AND RETURN ALONG THE SAME ROUTE. T5 BELLVILLE - UMTATA

-----

FROM BELLVILLE STATION TRANSPORT INTERCHANGE OFF BELLRAIL ROAD, LEFT INTO BELLRAIL ROAD, RIGHT INTO CHARL MALAN STREET, LEFT INTO VOORTREKKER ROAD, RIGHT INTO DURBAN ROAD, (NO PICK UP AND DROP OFFS) RIGHT ONTO N1 OFF-RAMP ONTO THE N1, VIA PAARL, WORCESTER, LAINGSBURG, BEAUFORT WEST, ABERDEEN, GRAAFF REINET, MIDDELBURG, STEYNSBURG, CRADOCK, SADA, QUEENSTOWN, LADY FRERE, COFIMVABA, TSOMO, ENGCOBO, DORDRECHT, INDWE, UGIE, MACLEAR, TSOLO, QUMBU, MOUNT FRERE, MOUNT FLETCHER, MATATIELE, KOKSTAD,

PEARSTON, ADELAIDE, FORT BEAUFORT, ALICE, PEDDIE, KING WILLIAMSTOWN, EAST LONDON, BUTTERWORTH, CENTANE, IDUTYWA, WILLOWVALE TO UMTATA AND RETURN ALONG THE SAME ROUTE. T6 BELLVILLE - KING WILLIAMS TOWN

\_\_\_\_\_

FROM BELLVILLE STATION TRANSPORT INTERCHANGE OFF BELLRAIL ROAD, LEFT INTO BELLRAIL ROAD, RIGHT INTO CHARL MALAN STREET, LEFT INTO VOORTREKKER ROAD, RIGHT INTO DURBAN ROAD, (NO PICK UP AND DROP OFFS) RIGHT ONTO N1 OFF-RAMP ONTO THE N1, VIA PAARL, WORCESTER, LAINGSBURG, BEAUFORT WEST, ABERDEEN, GRAAFF REINET, CRADOCK, TARKASTAD, QUEENSTOWN, CATHACART, STUTTERHEIM TO KING WILLIAMS TOWN AND RETURN ALONG THE SAME ROUTE.

T8 BELLVILLE - LADY FRERE

-----

FROM BELLVILLE SATION TRANSPORT INTERCHANGE OFF BELLRAIL ROAD, LEFT INTO BELLRAIL ROAD, RIGHT INTO CHARL MALAN STREET, LEFT INTO VOORTREKKER ROAD, RIGHT INTO DURBAN ROAD, (NO PICK UP AND DROP OFFS) RIGHT ONTO N1 OFF-RAMP ONTO THE N1, VIA PAARL, WORCESTER, LAINGSBURG, BEAUFORT WEST, ABERDEEN, GRAAFF REINET, CRADOCK, TARKASTAD, QUEENSTOWN TO LADY FRERE AND RETURN ALONG THE SAME ROUTE.

T10 BELLVILLE - IDUTYWA

\_\_\_\_\_

FROM BELLVILLE STATION TRANSPORT INTERCHANGE OFF BELLRAIL ROAD, LEFT INTO BELLRAIL ROAD, RIGHT INTO CHARL MALAN STREET, LEFT INTO VOORTREKKER ROAD, RIGHT INTO DURBAN ROAD, (NO PICK UP AND DROP OFFS ) RIGHT ONTO N1 OFF-RAMP ONTO THE N1, VIA PAARL, WORCESTER, LAINGSBURG, BEAUFORT WEST, ABERDEEN, GRAAFF REINET, CRADOCK, TARKASTAD, QUEENSTOWN, COFIMVABA, TSOMO, NGQAMAKWE, BUTTERWORTH TO IDUTYWA AND RETURN ALONG THE SAME ROUTE.

T14 BELLVILEE - UMTATA

-----

FROM BELLVILLE STATION TRANSPORT INTERCHANG OFF BELLRAIL ROAD, LEFT INTO BELLRAIL ROAD, RIGHT INTO CHARL MALAN STREET, LEFT INTO VOORTREKKER ROAD, RIGHT INTO DURBAN ROAD, (NO PICK UP AND DROP OFFS) RIGHT ONTO N1 OFF-RAMP ONTO THE N1, VIA PAARL, WORCESTER, LAINGSBURG, BEAUFORT WEST, ABERDEEN, GRAAFF REINET, CRADOCK, TARKASTAD, QUEENSTOWN, COFIMVABA, TSOMO, NGQAMAKWE, CENTANE, WILLOWVALE, IDUTYWA, ELLIOTDALE, MQANDULI TO UMTATA AND RETURN ALONG THE SAME ROUTE.

OP.8326221. (2) MOHEDIEN OMAR O ID NO 7506125261080. (3) DISTRICT: CAPE TOWN. POSTAL ADDRESS: 15 LANGEVLEI ROAD, RETREAT, 7945. (4) NEW APPLICATION. (5) 1 X 14 PASSENGERS. (6) THE CONVEYANCE OF TAXI PASSENGERS. (7) AUTHORITY:

MINIBUS TAXI SERVICE

-----

101 CAPE TOWN - WYNBERG

-----

FROM TAXI RANK AT TOP DECK CAPE TOWN RAILWAY STATION, RIGHT INTO OSWALD PIROW ROAD, LEFT INTO SIR LOWRY ROAD, ALONG SIR LOWRY ROAD WHICH BECOMES VICTORIA ROAD, WHICH BECOMES MAIN ROAD TO MAIN ROAD WYNBERG, INTO THOMAS ROAD, INTO MORAM ROAD TO DROP-OFF PASSENGERS ONLY IN MORAM ROAD WYNBERG AND RETURN AS FOLLOWS: INTO CHURCH STREET, INTO EGHAM ROAD WITH THE REST OF THE ROUTE THE REVERSE OF THE FORWARD JOURNEY SUBJECT TO THE CONDITION THAT NO PASSENGERS ARE PICKED-UP WITHIN A RADIUS OF 400M OF ANY TAXI RANK IN WYNBERG.

214 CAPE TOWN HIGH LEVEL ROAD - CAMPS BAY

-----

FROM TAXI RANK AT TOP DECK CAPE TOWN RAILWAY STATION, LEFT INTO OSWALD PIROW ROAD, LEFT INTO HERTZOG BOULEVARD, LEFT INTO HERENGRACHT, RIGHT INTO HANS STRYDOM, LEFT INTO BUITENGRACHT STREET, RIGHT INTO STRAND STREET, THROUGH DE WATERKANT, CONTINUE ALONG HIGH LEVEL ROAD, RIGHT INTO DE AVENUE, LEFT INTO KLOOF ROAD, RIGHT INTO FIR ROAD, LEFT INTO BROMPTON ROAD WHICH BECOMES RAVINE ROAD, RIGHT INTO VICTORIA ROAD, CONTINUE ALONG VICTORIA ROAD THROUGH BANTRY BAY, CLIFTON TO CAMPS BAY AND RETURN ALONG THE SAME ROUTE.

-----

FROM TAXI RANK AT TOP DECK CAPE TOWN RAILWAY STATION, LEFT INTO OSWALD PIROW ROAD, LEFT INTO HERTZOG BOULEVARD, LEFT INTO HERENGRACHT, RIGHT INTO HANS STRYDOM, LEFT INTO BUITENGRACHT STREET, RIGHT INTO SOMERSET ROAD WHICH BECOMES MAIN ROAD GREEN POINT, THROUGH SEA POINT TAKING RIGHT HAND FORK WHICH BECOMES REGENT STREET, LEFT INTO QUEENS ROAD, RIGHT INTO VICTORIA ROAD BANTRY BAY, CONTINUE ALONG VICTORIA ROAD THROUGH CLIFTON TO CAMPS BAY AND RETURN ALONG THE SAME ROUTE.

216 CAPE TOWN KLOOF ROAD - CAMPS BAY

-----

FROM TAXI RANK AT TOP DECK CAPE TOWN RAILWAY STATION, LEFT INTO OSWALD PIROW ROAD, LEFT INTO HERTZOG BOULEVARD, LEFT INTO HERENGRAGHT, RIGHT INTO HANS STRYDOM, LEFT INTO BUITENGRACHT STREET, CONTINUE ALONG NEW CHURCH STREET, OVER KLOOF NEK TO CAMPS BAY DRIVE, ALONG CAMPS BAY DRIVE TO VICTORIA ROAD THROUGH BANTRY BAY, CLIFTON TO CAMPS BAY AND RETURN ALONG THE SAME ROUTE.

217 CAPE TOWN WESTERN BOULEVARD - CAMPS BAY

-----

FROM TAXI RANK AT TOP DECK CAPE TOWN RAILWAY STATION, LEFT INTO OSWALD PIROW ROAD, LEFT INTO HERTZOG BOULEVARD, LEFT INTO HERENGRAGHT, RIGHT INTO HANS STRYDOM, ALONG PORT ROAD WHICH BECOMES WESTERN BOULEVARD, WHICH BECOMES BEACH ROAD, THROUGH THREE ANCHOR BAY, CONTINUE ALONG BEACH ROAD, LEFT INTO QUEENS ROAD, RIGHT INTO VICTORIA ROAD, THROUGH BANTRY BAY, CLIFTON TO CAMPS BAY AND RETURN ALONG THE SAME ROUTE. 243 CAPE TOWN - WYNBERG VIA M3

\_\_\_\_\_

FROM TAXI RANK AT TOP DECK CAPE TOWN RAILWAY STATION, LEFT INTO OSWALD PIROW ROAD, RIGHT ONTO EASTERN BOULEVARD, ALONG EASTERN BOULEVARD TAKING THE M3, ALONG M3, LEFT AT WOLSAC DRIVE RONDEBOSH, RIGHT INTO MAIN ROAD RONDEBOSCH, ALONG MAIN ROAD THROUGH RONDEBOSCH, NEWLANDS, CLAREMONT, HARFIELD, KENILWORTH TO WYNBERG, INTO THOMAS ROAD, INTO MORAM ROAD TO DROP-OFF PASSENGERS ONLY IN MORAM ROAD WYNBERG AND RETURN AS FOLLOWS: INTO CHURCH STREET, INTO EGHAM ROAD WITH THE REST OF THE ROUTE THE REVERSE OF THE FORWARD JOURNEY SUBJECT TO THE CONDITION THAT NO PASSENGERS ARE PICKED-UP WITHIN A RADIUS OF 400M OF ANY TAXI RANK IN WYNBERG.

624 CAPE TOWN - WYNBERG

\_\_\_\_\_

FROM TAXI RANK AT TOP DECK CAPE TOWN RAILWAY STATION CAPE TOWN, LEFT INTO OSWALD PIROW STREET, RIGHT INTO EASTERN BOULEVARD, ONTO M3, ALONG M3, LEFT INTO KLIPPER ROAD, RIGHT INTO NEWLANDS AVENUE, LEFT INTO DEAN STREET, RIGHT INTO MAIN ROAD, ALONG MAIN ROAD THROUGH NEWLANDS, CLAREMONT, KENILWORTH, LEFT INTO KENILWORTH ROAD, RIGHT INTO THOMAS ROAD, INTO MORAM ROAD TO TAXI RANK AT WYNBERG RAILWAY STATION WYNBERG AND RETURN ALONG THE SAME ROUTE SUBJECT TO THE CONDITION THAT PASSENGERS MAY ONLY BE DROPPED-OFF IN MORAM ROAD AND FURTHER SUBJECT TO THE CONDITION THAT NO PASSENGERS ARE PICKED-UP WITHIN A RADIUS OF 400M OF ANY TAXI RANK IN WYNBERG.

625 CAPE TOWN - CAMPS BAY

-----

FROM TAXI RANK AT TOP DECK CAPE TOWN RAILWAY STATION CAPE TOWN, RIGHT INTO OSWALD PIROW STREET, RIGHT INTO SIR LOWRY ROAD, INTO DARLING STREET, RIGHT INTO ADDERLEY STREET, PICK-UP AT WOOLWORTHS ONLY, LEFT INTO STRAND STREET, RIGHT INTO CHIAPPINI STREET, LEFT INTO WATERKANT STREET, RIGHT INTO HUDSON STREET, LEFT INTO SOMERSET ROAD, INTO MAIN ROAD, ALONG MAIN ROAD, LEFT INTO QUEENS ROAD, RIGHT INTO VICTORIA ROAD, ALONG VICTORIA ROAD TO TAXI RANK IN MAIN ROAD CAMPS BAY AND RETURN ALONG THE SAME ROUTE.

OP.8326224. (2) SOBEKWA TAXI JDS ID NO 8201045353089. (3) DISTRIK: PIKETBERG. POSADRES: PO BOX 54, ELANDSBAY, 8110. (4) NUWE AANSOEK. (5) 1 X 15 PASSASIERS. (6) DIE VERVOER VAN ANDER. (7) MAGTIGING:

T60 ELANDS BAY - LAMBERTS BAY

-----

FROM ELANDS BAY TURN LEFT TO R364 STRAIGHT TO LEIPOLDTVILLE RETURN ON THE

R364 TO LAMBERTS BAY AND BACK ON THE R364 TO ELANDS BAY LUCKY SEVEN TAXI

T59 ELANDS BAY - ELANDS BAY

\_\_\_\_\_

FROM ELANDS BAY LUCKY SEVEN TURN LEFT INTO STRAND STREET TURN RIGHT INTO THE R364 TO LAMBERTS BAY TURN LEFT TO PARK STREET TURN RIGHT INTO KREEF STREET TO THE TAXI RANK AND RETURN TO ELANDS BAY TAXI RANK.

G76 ELANDSBAAI - CLANWILLIAM

\_\_\_\_\_

FROM ELANDSBAY TAXI RANK, RIGHT INTO MAIN STREET, RIGHT INTO TOLL ROAD (RAILWAY DIENS ROAD), LEFT INTO R27 THAT IS THE HIGHWAY IN LAMBERTSBAY, RIGHT INTO R364 INTO GRAAFWATER WAY, RIGHT INTO MAIN STREET, OU KAAPSE WAY, INTO VISSER STREET, CLANWILLIAM AND RETURN ALONG THE SAME ROUTE. T61 ELANDS BAY - VREDENBURG

-----

FROM ELANDS BAY LUCKY SEVEN TAXI RANK TURN LEFT INTO STRAND STREET TURN RIGHT INTO LONG STREET TURN RIGHT TO THE R364 TO R26 TURN LEFT TO VREDENBURG ON THE R399 TO THE WESKUS MALL AND RETURN ON THE SAME ROUTE. CHARTER SERVICE

\_\_\_\_\_

FROM PICK UP POINTS AT BERGRIVER MUNICIPALITY TO POINTS WITHIN THE REPUBLIC OF SOUTH AFRICA AND RETURN ALONG THE SAME ROUTE.

OP.8326229. (2) UNITRANS PASSENGER PTY LTD ID NO 680869907. (3) DISTRICT: GANYESA. POSTAL ADDRESS: P.O. BOX 817, EPPING INDUSTRIA, 7475. (4) NEW APPLICATION. (5) 1 X 7 PASSENGERS. (6) THE CONVEYANCE OF OTHER. (7) AUTHORITY:

TOURIST SERVICE:

-----

WITH A PICK UP RADIUS OF 50KM FROM PLACE OF BUSINESS SITUATED AT EPPING INDUSTRIA TO POINTS WITHIN THE RSA AND RETURN.
STAFF SERVICE.

-----

STAFF IN THE EMPLOYMENT OF MALAYSIA AIRLINES (IN TERMS OF A CONTRACT OR ANY EXTENSION THEREOF NOT EXEEDING 5 YEARS).
FROM CAPE TOWN INTERNATIONAL AIRPORT TO POINTS WITHIN A RADIUS OF 70KM FROM

CAPE TOWN INTERNATIONAL AIRPORT AND RETURN.

OP.8326230. (2) SIMONS FARIED F ID NO 5010055170082. (3) DISTRICT: HANOVER PARK. POSTAL ADDRESS: 14 ASHWOOD CRESCENT, HANOVER PARK, 7785. (4) NEW APPLICATION. (5) 1 X 10 PASSENGERS. (6) THE CONVEYANCE OF OTHER. (7) AUTHORITY:

SCHOLARS SERVICE

THE CONVEYANCE OF SCHOLARS FROM THEIR RESIDENCES SITUATED IN HANOVER PARK, NEW FIELDS AND MOUNTVIEW TO THEIR RESPECTIVE SCHOOL NAMLEY LIVINGSTONE HIGH SCHOOL SITUATED IN CLAREMONT AND RETURN.

TIME TABLE

-----

MORNING: 06H30 - 07H30 AFTERNOON: 15H00 - 16H00

OP.8326235. (2) NDUNENI SANDISILE SYLVESTER SS ID NO 8111235527089. (3) DISTRICT: WYNBERG. POSTAL ADDRESS: 35 GALAXY CRESCENT, IKWEZI PARK, KHAYELITSHA, 7784. (4) NEW APPLICATION. (5) 1 X 16 PASSENGERS. (6) THE CONVEYANCE OF OTHER. (7) AUTHORITY:

CHARTER SERVICE

FROM PICK UP POINTS SITUATED WITHIN A RADIUS OF 30 KILOMETRES FROM PLACE OF BUSINESS SITUATED AT 35 GALAXY CRESCENT, IKWEZI, KHAYELITSHA TO POINTS WITHIN THE REPUBLIC OF SOUTH AFRICA AND RETURN.

## STAFF SERVICE

-----

THE CONVEYANCE OF STAFF FROM THEIR RESIDENCES SITUATED IN LANGA, GUGULETHU, NYANGA, CROSS ROADS, LOWER CROSS ROAD, KHAYELITSHA, DRIFTSAND, MFULENI, DELFT, MITCHELL'S PLAIN, KUILS RIVER, EERSTE RIVER, ELSIES RIVER, BELLVILLE, DURBANVILLE, MONTAGUE GARDENS TO THEIR PLACE OF EMPLOYMENT NAMLEY TEXAS SPUR SITUATED IN N1 CITY MALL AND RETURN.

TIME TABLE

-----

MONDAY - SATERDAY: 22H00 - 02H00

SUNDAY

MORNINIG: 07H00 - 09H00 AFTERNOON: 14H00 - 16H00

SUNDAY NIGHT SHIFT: 23H00 - 01H00

OP.8326236. (2) NDUNENI SANDISILE SYLVESTER SS ID NO 8111235527089. (3) DISTRICT: WYNBERG. POSTAL ADDRESS: 35 GALAXY CRESCENT, IKWEZI PARK, KHAYELITSHA, 7784. (4) NEW APPLICATION. (5) 1 X 16 PASSENGERS. (6) THE CONVEYANCE OF OTHER. (7) AUTHORITY:

CHARTER SERVICE

\_\_\_\_\_

FROM PICK UP POINTS SITUATED WITHIN A RADIUS OF 30 KILOMETRES FROM PLACE OF BUSINESS SITUATED AT 35 GALAXY CRESCENT, IKWEZI, KHAYELITSHA TO POINTS WITHIN THE REPUBLIC OF SOUTH AFRICA AND RETURN. STAFF SERVICE

\_\_\_\_

THE CONVEYANCE OF STAFF FROM THEIR RESIDENCES SITUATED IN LANGA, GUGULETHU, NYANGA, CROSS ROADS, LOWER CROSS ROAD, KHAYELITSHA, DRIFTSAND, MFULENI, DELFT, MITCHELL'S PLAIN, KUILS RIVER, EERSTE RIVER, ELSIES RIVER, BELLVILLE, DURBANVILLE, MONTAGUE GARDENS TO THEIR PLACE OF EMPLOYMENT NAMLEY TEXAS SPUR SITUATED IN N1 CITY MALL AND RETURN.

TIME TABLE

-----

MONDAY - SATERDAY: 22H00 - 02H00

SUNDAY

MORNINIG: 07H00 - 09H00 AFTERNOON: 14H00 - 16H00

SUNDAY NIGHT SHIFT: 23H00 - 01H00

OP.8326237. (2) WORLD FOCUS 1305 CC ID NO 200614935323. (3) DISTRICT: WYNBERG. POSTAL ADDRESS: PO BOX 54532, STRANDFONTEIN, STRANDFONTEIN, 7788. (4) NEW APPLICATION. (5) 1 X 13 PASSENGERS. (6) THE CONVEYANCE OF OTHER. (7) AUTHORITY:

CHARTER SERVICE

-----

FROM PICK UP POINTS WITHIN A RADIUS OF 40 KILOMETRES FROM PLACE OF BUSINESS SITUATED AT 23 RECIFE CRESCENT, STRANDFONTEIN TO POINTS WITHIN THE WESTERN CAPE AND RETURN.

STUDENT TRANSPORT

-----

FROM THEIR PLACE OF RESIDENCE, UCT (UNIVERSITY OF CAPE TOWN) TO SCHOOLS AND YOUTH CENTRES NAMELY LANGA HIGH, HEIDEVELD HIGH, ID MKIZE GUGULETHU NYANGA YOUTH CENTRE, CROSS ROADS YOUTH CENTRE, PHILLIPI YOUTH CENTRE, MANENBERG YOUTH CENTRE, ZANOKHANYO AND SOPHUMALELA HIGH SCHOOL, WOODLANDS HIGH, MFULENI HIGH, COSAT AND LUHLAZA HIGH, CHRISTEL HOUSE HIGH, STRANDFONTEIN HIGH AND RETURN.

**TIMETABLE** 

-----

MONDAY - FRIDAY

-----

PICK UP TIME: 13H30 - 14H30 / DROP: 16H00 - 17H00

SATURDAY

PICK UP TIME: 08H30 - 09H30 / DROP: 12H00 - 13H00

SUNDAY

PICK UP TIME: 08H30 - 09H30 / DROP: 17H00 - 18H00

STAFF SERVICE

THE CONVEYANCE OF STAFF FROM THEIR RESIDENCES SITUATED IN DELFT, BELHAR, BELLVILLE, PAROW, BISHOP LAVIS, BONTEHEUWEL, GUGULETHU, PHILLIPI, MANENBERG, HANOVER PARK, LOTUS RIVER, GRASSY PARK, RETREAT, STEENBERG, MITCHELLS PLAIN, KHAYELITSHA, MILNERTON AND EERSTE RIVER TO THEIR PLACE OF EMPLOYMENT AT JOHNSON & JOHNSON AND RETURN ALONG THE SAME ROUTE. **TIMETABLE** 

MORNING: 03H00 - 04H30 / 06H00 - 07H30 / 08H00 - 09H30

AFTERNOON: 13H00 - 14H30 / 15H00 - 16H30 EVENING: 18H30 - 20H00 / 20H30 - 22H00

OP.8326238. (2) WORLD FOCUS 1305 CC ID NO 200614935323. (3) DISTRICT: WYNBERG. POSTAL ADDRESS: PO BOX 54532, STRANDFONTEIN, STRANDFONTEIN, 7788. (4) NEW APPLICATION. (5) 1 X 13 PASSENGERS. (6) THE CONVEYANCE OF OTHER. (7) AUTHORITY:

**CHARTER SERVICE** 

FROM PICK UP POINTS WITHIN A RADIUS OF 40 KILOMETRES FROM PLACE OF BUSINESS SITUATED AT 23 RECIFE CRESCENT, STRANDFONTEIN TO POINTS WITHIN THE WESTERN CAPE AND RETURN.

STUDENT TRANSPORT

FROM THEIR PLACE OF RESIDENCE, UCT (UNIVERSITY OF CAPE TOWN) TO SCHOOLS AND YOUTH CENTRES NAMELY LANGA HIGH, HEIDEVELD HIGH, ID MKIZE GUGULETHU NYANGA YOUTH CENTRE, CROSS ROADS YOUTH CENTRE, PHILLIPI YOUTH CENTRE, MANENBERG YOUTH CENTRE, ZANOKHANYO AND SOPHUMALELA HIGH SCHOOL, WOODLANDS HIGH, MFULENI HIGH, COSAT AND LUHLAZA HIGH, CHRISTEL HOUSE HIGH, STRANDFONTEIN HIGH AND RETURN.

**TIMETABLE** 

MONDAY - FRIDAY

PICK UP TIME: 13H30 - 14H30 / DROP: 16H00 - 17H00

**SATURDAY** 

PICK UP TIME: 08H30 - 09H30 / DROP: 12H00 - 13H00

SUNDAY

PICK UP TIME: 08H30 - 09H30 / DROP: 17H00 - 18H00

STAFF SERVICE

THE CONVEYANCE OF STAFF FROM THEIR RESIDENCES SITUATED IN DELFT, BELHAR, BELLVILLE, PAROW, BISHOP LAVIS, BONTEHEUWEL, GUGULETHU, PHILLIPI, MANENBERG, HANOVER PARK, LOTUS RIVER, GRASSY PARK, RETREAT, STEENBERG, MITCHELLS PLAIN, KHAYELITSHA, MILNERTON AND EERSTE RIVER TO THEIR PLACE OF EMPLOYMENT AT JOHNSON & JOHNSON AND RETURN ALONG THE SAME ROUTE.

**TIMETABLE** 

MORNING: 03H00 - 04H30 / 06H00 - 07H30 / 08H00 - 09H30

AFTERNOON: 13H00 - 14H30 / 15H00 - 16H30

EVENING: 18H30 - 20H00 / 20H30 - 22H00

OP.8326239. (2) WORLD FOCUS 1305 CC ID NO 200614935323. (3) DISTRICT: WYNBERG. POSTAL ADDRESS: PO BOX 54532, STRANDFONTEIN, STRANDFONTEIN, 7788. (4) NEW APPLICATION. (5) 1 X 51 PASSENGERS. (6) THE CONVEYANCE OF OTHER. (7) AUTHORITY:

CHARTER SERVICE

-----

FROM PICK UP POINTS WITHIN A RADIUS OF 40 KILOMETRES FROM PLACE OF BUSINESS SITUATED AT 23 RECIFE CRESCENT, STRANDFONTEIN TO POINTS WITHIN THE WESTERN CAPE AND RETURN.

STUDENT TRANSPORT

-----

FROM THEIR PLACE OF RESIDENCE, UCT (UNIVERSITY OF CAPE TOWN) TO SCHOOLS AND YOUTH CENTRES NAMELY LANGA HIGH, HEIDEVELD HIGH, ID MKIZE GUGULETHU NYANGA YOUTH CENTRE, CROSS ROADS YOUTH CENTRE, PHILLIPI YOUTH CENTRE, MANENBERG YOUTH CENTRE, ZANOKHANYO AND SOPHUMALELA HIGH SCHOOL, WOODLANDS HIGH, MFULENI HIGH, COSAT AND LUHLAZA HIGH, CHRISTEL HOUSE HIGH, STRANDFONTEIN HIGH AND RETURN.

**TIMETABLE** 

\_\_\_\_\_

MONDAY - FRIDAY

\_\_\_\_\_

PICK UP TIME: 13H30 - 14H30 / DROP: 16H00 - 17H00

SATURDAY

-----

PICK UP TIME: 08H30 - 09H30 / DROP: 12H00 - 13H00

SUNDAY

-----

PICK UP TIME: 08H30 - 09H30 / DROP: 17H00 - 18H00

STAFF SERVICE

-----

THE CONVEYANCE OF STAFF FROM THEIR RESIDENCES SITUATED IN DELFT, BELHAR, BELLVILLE, PAROW, BISHOP LAVIS, BONTEHEUWEL, GUGULETHU, PHILLIPI, MANENBERG, HANOVER PARK, LOTUS RIVER, GRASSY PARK, RETREAT, STEENBERG, MITCHELLS PLAIN, KHAYELITSHA, MILNERTON AND EERSTE RIVER TO THEIR PLACE OF EMPLOYMENT AT JOHNSON & JOHNSON AND RETURN ALONG THE SAME ROUTE. TIMETABLE

-----

MORNING: 03H00 - 04H30 / 06H00 - 07H30 / 08H00 - 09H30

AFTERNOON: 13H00 - 14H30 / 15H00 - 16H30 EVENING: 18H30 - 20H00 / 20H30 - 22H00

OP.8326240. (2) WORLD FOCUS 1305 CC ID NO 200614935323. (3) DISTRICT: WYNBERG. POSTAL ADDRESS: PO BOX 54532, STRANDFONTEIN, STRANDFONTEIN, 7788. (4) NEW APPLICATION. (5) 1 X 13 PASSENGERS. (6) THE CONVEYANCE OF OTHER. (7) AUTHORITY:

CHARTER SERVICE

-----

FROM PICK UP POINTS WITHIN A RADIUS OF 40 KILOMETRES FROM PLACE OF BUSINESS SITUATED AT 23 RECIFE CRESCENT, STRANDFONTEIN TO POINTS WITHIN THE WESTERN CAPE AND RETURN.

STUDENT TRANSPORT

-----

FROM THEIR PLACE OF RESIDENCE, UCT (UNIVERSITY OF CAPE TOWN) TO SCHOOLS AND YOUTH CENTRES NAMELY LANGA HIGH, HEIDEVELD HIGH, ID MKIZE GUGULETHU NYANGA YOUTH CENTRE, CROSS ROADS YOUTH CENTRE, PHILLIPI YOUTH CENTRE, MANENBERG YOUTH CENTRE, ZANOKHANYO AND SOPHUMALELA HIGH SCHOOL, WOODLANDS HIGH, MFULENI HIGH, COSAT AND LUHLAZA HIGH, CHRISTEL HOUSE HIGH, STRANDFONTEIN HIGH AND RETURN.

**TIMETABLE** 

-----

MONDAY - FRIDAY

-----

PICK UP TIME: 13H30 - 14H30 / DROP: 16H00 - 17H00

**SATURDAY** 

-----

PICK UP TIME: 08H30 - 09H30 / DROP: 12H00 - 13H00

**SUNDAY** 

\_\_\_\_

PICK UP TIME: 08H30 - 09H30 / DROP: 17H00 - 18H00

STAFF SERVICE

-----

THE CONVEYANCE OF STAFF FROM THEIR RESIDENCES SITUATED IN DELFT, BELHAR, BELLVILLE, PAROW, BISHOP LAVIS, BONTEHEUWEL, GUGULETHU, PHILLIPI, MANENBERG, HANOVER PARK, LOTUS RIVER, GRASSY PARK, RETREAT, STEENBERG, MITCHELLS PLAIN, KHAYELITSHA, MILNERTON AND EERSTE RIVER TO THEIR PLACE OF EMPLOYMENT AT JOHNSON & JOHNSON AND RETURN ALONG THE SAME ROUTE.

**TIMETABLE** 

-----

MORNING: 03H00 - 04H30 / 06H00 - 07H30 / 08H00 - 09H30

AFTERNOON: 13H00 - 14H30 / 15H00 - 16H30 EVENING: 18H30 - 20H00 / 20H30 - 22H00

OP.8326241. (2) WORLD FOCUS 1305 CC ID NO 200614935323. (3) DISTRICT: WYNBERG. POSTAL ADDRESS: PO BOX 54532, STRANDFONTEIN, STRANDFONTEIN, 7788. (4) NEW APPLICATION. (5) 1 X 15 PASSENGERS. (6) THE CONVEYANCE OF OTHER. (7) AUTHORITY:

CHARTER SERVICE

-----

FROM PICK UP POINTS WITHIN A RADIUS OF 40 KILOMETRES FROM PLACE OF BUSINESS SITUATED AT 23 RECIFE CRESCENT, STRANDFONTEIN TO POINTS WITHIN THE WESTERN CAPE AND RETURN.

STUDENT TRANSPORT

-----

FROM THEIR PLACE OF RESIDENCE, UCT (UNIVERSITY OF CAPE TOWN) TO SCHOOLS AND YOUTH CENTRES NAMELY LANGA HIGH, HEIDEVELD HIGH, ID MKIZE GUGULETHU NYANGA YOUTH CENTRE, CROSS ROADS YOUTH CENTRE, PHILLIPI YOUTH CENTRE, MANENBERG YOUTH CENTRE, ZANOKHANYO AND SOPHUMALELA HIGH SCHOOL, WOODLANDS HIGH, MFULENI HIGH, COSAT AND LUHLAZA HIGH, CHRISTEL HOUSE HIGH, STRANDFONTEIN HIGH AND RETURN.

**TIMETABLE** 

\_\_\_\_\_

MONDAY - FRIDAY

\_\_\_\_\_

PICK UP TIME: 13H30 - 14H30 / DROP: 16H00 - 17H00

SATURDAY

-----

PICK UP TIME: 08H30 - 09H30 / DROP: 12H00 - 13H00

SUNDAY

\_\_\_\_\_

PICK UP TIME: 08H30 - 09H30 / DROP: 17H00 - 18H00

STAFF SERVICE

-----

THE CONVEYANCE OF STAFF FROM THEIR RESIDENCES SITUATED IN DELFT, BELHAR, BELLVILLE, PAROW, BISHOP LAVIS, BONTEHEUWEL, GUGULETHU, PHILLIPI, MANENBERG, HANOVER PARK, LOTUS RIVER, GRASSY PARK, RETREAT, STEENBERG, MITCHELLS PLAIN, KHAYELITSHA, MILNERTON AND EERSTE RIVER TO THEIR PLACE OF EMPLOYMENT AT JOHNSON & JOHNSON AND RETURN ALONG THE SAME ROUTE.

**TIMETABLE** 

-----

MORNING: 03H00 - 04H30 / 06H00 - 07H30 / 08H00 - 09H30

AFTERNOON: 13H00 - 14H30 / 15H00 - 16H30 EVENING: 18H30 - 20H00 / 20H30 - 22H00

OP.8326242. (2) WORLD FOCUS 1305 CC ID NO 200614935323. (3) DISTRICT: WYNBERG. POSTAL ADDRESS: PO BOX 54532, STRANDFONTEIN, STRANDFONTEIN, 7788. (4) NEW APPLICATION. (5) 1 X 16 PASSENGERS. (6) THE CONVEYANCE OF OTHER. (7) AUTHORITY:

**CHARTER SERVICE** 

-----

FROM PICK UP POINTS WITHIN A RADIUS OF 40 KILOMETRES FROM PLACE OF BUSINESS SITUATED AT 23 RECIFE CRESCENT, STRANDFONTEIN TO POINTS WITHIN THE WESTERN CAPE AND RETURN.

STUDENT TRANSPORT

-----

FROM THEIR PLACE OF RESIDENCE, UCT (UNIVERSITY OF CAPE TOWN) TO SCHOOLS AND YOUTH CENTRES NAMELY LANGA HIGH, HEIDEVELD HIGH, ID MKIZE GUGULETHU NYANGA YOUTH CENTRE, CROSS ROADS YOUTH CENTRE, PHILLIPI YOUTH CENTRE, MANENBERG YOUTH CENTRE, ZANOKHANYO AND SOPHUMALELA HIGH SCHOOL, WOODLANDS HIGH, MFULENI HIGH, COSAT AND LUHLAZA HIGH, CHRISTEL HOUSE HIGH, STRANDFONTEIN HIGH AND RETURN.

**TIMETABLE** 

-----

**MONDAY - FRIDAY** 

-----

PICK UP TIME: 13H30 - 14H30 / DROP: 16H00 - 17H00

**SATURDAY** 

-----

PICK UP TIME: 08H30 - 09H30 / DROP: 12H00 - 13H00

SUNDAY

-----

PICK UP TIME: 08H30 - 09H30 / DROP: 17H00 - 18H00

STAFF SERVICE

\_\_\_\_\_

THE CONVEYANCE OF STAFF FROM THEIR RESIDENCES SITUATED IN DELFT, BELHAR, BELLVILLE, PAROW, BISHOP LAVIS, BONTEHEUWEL, GUGULETHU, PHILLIPI, MANENBERG, HANOVER PARK, LOTUS RIVER, GRASSY PARK, RETREAT, STEENBERG, MITCHELLS PLAIN, KHAYELITSHA TO THEIR PLACE OF EMPLOYMENT AT JOHNSON & JOHNSON AND RETURN ALONG THE SAME ROUTE.

**TIMETABLE** 

-----

MORNING: 03H00 - 04H30 / 06H00 - 07H30 / 08H00 - 09H30

AFTERNOON: 13H00 - 14H30 / 15H00 - 16H30 EVENING: 18H30 - 20H00 / 20H30 - 22H00

OP.8326244. (2) MELANE DUZE DOUGLAS DD ID NO 6612015780089. (3) DISTRICT: WYNBERG. POSTAL ADDRESS: 55304 MQHA ROAD, KUYASA, KHAYELITSHA, 7784 C/O CODETA - KHAYELITSHA CODETA KUWAIT RANK; SOLOMON, TSHUKU AVE; TRUST FUND OFFICE, SITE C; KHAYELITSHA, 7784. (4) ADDITIONAL AUTHORITY, PERMIT NO. 1805014/2 FROM MELANE DUZE DOUGLAS DD (14 X PASSENGERS, DISTRICT: WYNBERG). (5) 1 X 14 PASSENGERS. (6) THE CONVEYANCE OF TAXI PASSENGERS. (7) AUTHORITY:

Permit No. 1805014/2

S67 - KHAYELITSHA MALL TAXI RANK - ILITHA PARK

-----

S68 - KHAYELITSHA MALL TAXI RANK - NDLOVINI VIA KHAYELITSHA CEMETERY - TEMBANI

\_\_\_\_\_

S69 - KHAYELITSHA MALL TAXI RANK VIA KUYASA FEDERATION - NKANINI

-----

S70 - KHAYELITSHA MALL TAXI RANK - MAKHAZA

S71 - KHAYELITSHA MALL TAXI RANK VIA SITE C - LUZUKO

\_\_\_\_\_

S72 - KHAYELITSHA MALL TAXI RANK - SITE B TO SITE C- LUZUKO

-----

ADDITIONAL AUTHORITY

LONG DISTANCE

S75 KHAYELITSHA - UMTATA

\_\_\_\_\_

FROM KHAYELITSHA, LEFT INTO LANSDOWNE ROAD, LEFT INTO MEW WAY, LEFT ONTO N2 OFF-RAMP TO THE R300, ONTO N1 TO BEAUFORT WEST INTO DONKIN STREET, RIGHT INTO VOORTREKKER ROAD INTO R61 ALONG R61 TO ABERDEEN, LEFT ONTO R57 TO GRAAFF REINET THEN ALONG THE R61 TO QUEENSTOWN, COFIMVABA, ENGCOBO STRAIGHT TO UMTATA AND RETURN.

O60 KHAYELITSHA - MDANTSANE

\_\_\_\_\_

FROM KHAYELITSHA LEFT INTO MEW WAY, LEFT ONTO R300, RIGHT ONTO N1 ALONG N1 TO BEAUFORT WEST RIGHT ONTO R61 TO ABERDEEN, RIGHT ONTO R63 TO KEISKAMMAHOEK, PROCEED ALONG R352 TO TANDALA, LEFT ONTO N2 TO KING WILLIAMS TOWN, RIGHT INTO WELLINGTON STREET TO TAXI RANK IN KING WILLIAMS TOWN, MDANTSANE AND RETURN THE SAME ROUTE.

O61 KHAYELITSHA - MDANTSANE

-----

FROM KHAYELITSHA LEFT INTO MEW WAY, RIGHT ONTO N2, PAST SOMERSET WEST, GRABOUW, CALEDON, SWELLENDAM, RIVERSDALE, GEORGE, KNYSNA, HUMANSDORP, PORT ELIZABETH, GRAHAMSTOWN TO FISH RIVER NEAR PEDDIE AND RAY TO KING WILLIAMS TOWN MDANTSANE AND RETURN THE SAME ROUTE.

E99 KHAYELITSHA - MDANTSANE

\_\_\_\_\_

FROM THE TREK GARAGE IN LANSDOWNE ROAD KHAYELITSHA, LEFT INTO MEW WAY, LEFT ONTO N2, LEFT ONTO R300, ONTO N1, ALONG N1 TO BEAUFORT WEST, RIGHT INTO R61, ALONG R61 TOWARDS GRAAFF REINETTE, TURN RIGHT TO PORT ELIZABETH, THROUGH JANSENVILLE, SOMERSET EAST, ADELAIDE, FORT BEAUFORT, MADALA, ALICE, KING WILLIAMS TOWN TO MDANTSANE AND RETURN ALONG THE SAME ROUTE SUBJECT TO THE CONDITION THAT ON THE FORWARD JOURNEY NO PASSENGERS ARE PICKED -UP AFTER LEAVING KHAYELITSHA AND ON THE RETURN JOURNEY NO PASSENGERS ARE DROPPED-OFF BEFORE REACHING KHAYELITSHA.

M51 KHAYELITSHA - MATATIELE

-----

FROM TAXI RANK AT THE TREK GARAGE IN LANSDOWNE ROAD KHAYELITSHA, LEFT INTO MEW-WAY, LEFT ONTO R300, ONTO N1 ALONG N1 TO BEAUFORT WEST, INTO DONKIN STREET, RIGHT INTO VOORTREKKER STREET, INTO R61 TO ABERDEEN, LEFT ONTO R57 TO GRAAF REINET, LEFT ONTO N10 TO MIDDELBURG, LEFT ONTO R58 TO STEYNSBURG, MOLTENO, DORDRECHT, ELLIOT, INDWE, MACLAER, MOUNT FLETCHER STRAIGHT TO MATATIELE AND RETURN THE SAME ROUTE.

S61 KHAYELITSHA - TSOLO

-----

FROM KHAYELITSHA, LEFT INTO LANSDOWNE ROAD, LEFT INTO MEW WAY, LEFT ONTO N2 OFF-RAMP TO THE R300, ONTO N1 TO BEAUFORT WEST INTO DONKIN STREET, RIGHT INTO VOORTREKKER ROAD INTO R61 TO ABERDEEN, LEFT ONTO R57 TO GRAAFF REINET LEFT ONTO N10 TO MIDDELBURG, LEFT ONOT R58 TO STEYNBURG, MOLTENO, DORDRECHT, ELLIOT, INDWE, MACLEAR, TSOLO AND RETURN ALONG THE SAME ROUTE. S74 KHAYELITSHA - TELLE BRIDGE

\_\_\_\_\_

FROM KHAYELITSHA, LEFT INTO LANSDOWNE ROAD, LEFT INTO MEW WAY, LEFT ONTO N2 OFF-RAMP TO THE R300, ONTO THE N1 PROCEED ALONG THE N1 TO BEAUFORT WEST, THREE SISTERS, RICHMOND, HANOVER, COLESBURG, VENTERSTAD, BURGERSDORP, ALIWAL NORTH, LADY GREY, RIGHT ONTO R393 TO STERKSPRUIT, PALMIET AT TELLE BRIDGE AND RETURN.

L80 KHAYELITSHA - WILLOWVALE

-----

FROM TAXI RANK AT THE TREK GARAGE IN LANSDOWNE ROAD KHAYELITSHA, LEFT INTO MEW WAY, LEFT ONTO R300, ONTO N1 ALONG N1 TO BEAUFORT WEST, INTO DONKIN STREET, RIGHT INTO VOORTREKKER STREET, INTO R61, ALONG R61 TO ABERDEEN, LEFT ONTO R57 TO GRAAFF REINET, THEN ALONG THE R61 TO QUEENSTOWN, COFIMVABA, TSOMO, NGQAMAKHWE, BUTTERWORTH, IDUTYWA STRAIGHT TO WILLOWVALE AND RETURN.

S37 KHAYELITSHA - EAST LONDON

-----

FROM KHAYELITSHA, LEFT INTO LANSDOWNE ROAD, LEFT INTO MEW WAY, LEFT ONTO N2 OFF-RAMP TO THE R300, ONTO THE N1 PROCEED ALONG THE N1 TO BEAUFORT WEST, RIGHT INTO R61 TOWARDS GRAAF REINET, PEARSON THROUGH JANSENVILLE, SOMERSET EAST, ADELAIDE, ALICE, FORT BEAUFORT, MADALA, KING WILLIAMS TOWN, BISHO, MDANTSANE, EAST LONDON AND RETURN ALONG THE SAME ROUTE.

C38 KHAYELITSHA - QUEENSTOWN

\_\_\_\_\_

FROM THE TAXI RANK AT THE TREK GARAGE IN LANSDOWNE ROAD KHAYELITSHA, LEFT INTO MEW WAY, LEFT ONTO R300, ONTO N1, ALONG N1 TO BEAUFORT WEST, INTO DONKIN STREET, RIGHT INTO VOORTREKKER STREET, INTO R61, ALONG R61 TO ABERDEEN, LEFT ONTO R57 TO GRAAFF REINET, THEN ALONG THE R61 TO QUEENSTOWN, RIGHT INTO ROBERTSON ROAD, RIGHT INTO CALDERWOOD STREET TO TAXI RANK IN CALDERWOOD STREET QUEENSTOWN AND RETURN ALONG THE SAME ROUTE. 064 KHAYELITSHA - EAST LONDON

\_\_\_\_\_

FROM KHAYELITSHA, LEFT INTO MEW WAY, RIGHT ONTO N2, PAST SOMERSET WEST, GRABOUW, CALEDON, SWELLENDAM, RIVERSDALE, GEORGE, KNYSNA, HUMANSDORP, PORT ELIZABETH, GRAHAMSTOWN, FORT BEAUFORT, ALICE, KING WILLIAMS TOWN, MDANTSANE TO EAST LONDON AND RETURN THE SAME ROUTE.

F55 KHAYELITSHA - KING WILLIAMS TOWN

-----

FROM TAXI RANK AT THE TREK GARAGE IN KHAYELITSHA, INTO LANSDOWNE ROAD, LEFT INTO MEW WAY, RIGHT ONTO N2, ALONG N2 TO KING WILLIAMSTOWN AND RETURN ALONG THE SAME ROUTE.

L79 KHAYELITSHA - LADY FRERE

-----

FROM TAXI RANK AT THE TREK GARAGE IN LANSDOWNE ROAD KHAYELITSHA, LEFT INTO MEW WAY, LEFT ONTO R300, ONTO N1 ALONG N1 TO BEAUFORT WEST INTO DONKIN STREET, RIGHT INTO VOORTREKKER STREET, INTO R61, ALONG R61 TO ABERDEEN, LEFT ONTO R57 TO GRAAF REINET, THEN ALONG THE R61 TO QUEENSTOWN, STRAIGHT TO LADY FRERE AND RETURN THE SAME ROUTE.

E09 KHAYELITSHA - EAST LONDON

-----

FROM TAXI RANK AT THE TREK GARAGE IN KHAYELITSHA, INTO LANSDOWNE ROAD, LEFT INTO MEW WAY, RIGHT ONTO N2, ALONG N2 TO KING WILLIAMS TOWN, ALONG N2 TO THE AMALINDA OFF-RAMP IN EAST LONDON, PROCEED ALONG THE OFF-RAMP TO THE STOP STREET, TURN RIGHT INTO VOORTREKKER ROAD AND PROCEED ALONG VOORTREKKER ROAD WHICH BECOMES AMALINDA MAIN ROAD TO THE FRERE HOSPITAL, TURN RIGHT INTO LENNOX ROAD AND PROCEED TO THE 4 WAY STOP AT THE ORIENTAL PLAZA, PROCEED ALONG MILNER ROAD TO THE STOP STREET, TURN RIGHT INTO ST. JOHN'S ROAD TO THE ROBOT, THEN TURN LEFT INTO NORTH WEST EXPRESS WAY, PROCEED ALONG NORTH WEST EXPRESS WAY WHICH BECOMES BUFFALO STREET, TURN INTO EAST LONDON TAXI CITY RANK AND RETURN.

OP.8326246. (2) MAQHAWULA STANLEY S ID NO 5309265650085. (3) DISTRICT: WYNBERG. POSTAL ADDRESS: NO 7 HELEN STREET, KALKFONTEIN, KUILSRIVER, 7580 C/O CODETA - KHAYELITSHA CODETA KUWAIT RANK; SOLOMON, TSHUKU AVE; TRUST FUND OFFICE, SITE C; KHAYELITSHA, 7784. (4) ADDITIONAL AUTHORITY, PERMIT NO. 1805025/1 FROM MAQHAWULA STANLEY S (15 X PASSENGERS, DISTRICT: WYNBERG). (5) 1 X 15 PASSENGERS. (6) THE CONVEYANCE OF TAXI PASSENGERS. (7) AUTHORITY:

Permit No. 1805025/1

S67 - KHAYELITSHA MALL TAXI RANK - ILITHA PARK

S68 - KHAYELITSHA MALL TAXI RANK - NDLOVINI VIA KHAYELITSHA CEMETERY -**TEMBANI** 

S69 - KHAYELITSHA MALL TAXI RANK VIA KUYASA FEDERATION - NKANINI

S70 - KHAYELITSHA MALL TAXI RANK - MAKHAZA

S71 - KHAYELITSHA MALL TAXI RANK VIA SITE C - LUZUKO

S72 - KHAYELITSHA MALL TAXI RANK - SITE B TO SITE C- LUZUKO

ADDITIONAL AUTHORITY

LONG DISTANCE

SEE APPLICATION REF: 8326244 FOR DETAILED ROUTE DESCRIPTION

OP.8326248. (2) NDLEBE ENOCK XAKILE EX ID NO 7308245439088. (3) DISTRICT: WYNBERG. POSTAL ADDRESS: QQ 127, SITE B, KHAYELITSHA, 7784 C/O CODETA - KHAYELITSHA CODETA KUWAIT RANK; SOLOMON, TSHUKU AVE; TRUST FUND OFFICE, SITE C; KHAYELITSHA, 7784. (4) ADDITIONAL AUTHORITY, PERMIT NO. 1805960/1 FROM NDLEBE ENOCK XAKILE EX (15 X PASSENGERS, DISTRICT: WYNBERG). (5) 1 X 15 PASSENGERS. (6) THE CONVEYANCE OF TAXI PASSENGERS. (7) AUTHORITY:

Permit No. 1805960/1

S67 - KHAYELITSHA MALL TAXI RANK - ILITHA PARK

S68 - KHAYELITSHA MALL TAXI RANK - NDLOVINI VIA KHAYELITSHA CEMETERY -**TFMBANI** 

S69 - KHAYELITSHA MALL TAXI RANK VIA KUYASA FEDERATION - NKANINI

S70 - KHAYELITSHA MALL TAXI RANK - MAKHAZA

S71 - KHAYELITSHA MALL TAXI RANK VIA SITE C - LUZUKO

S72 - KHAYELITSHA MALL TAXI RANK - SITE B TO SITE C- LUZUKO

ADDITIONAL AUTHORITY

MINIBUS LONG DISTANCE

SEE APPLICATION REF: 8326244 FOR DETAILED ROUTE DESCRIPTION

OP.8326249. (2) ZWAKALA ZWELIDUMILE Z ID NO 6106045876082. (3) DISTRICT: KUILSRIVIER. POSTAL ADDRESS: 55182 KUYASA, KHAYELITSHA, KHAYELITSHA, 7784 C/O CATA SEAWATER 3 LWANDLE ROD, THEMBANI, MANDALAY, 7785. (4) ADDITIONAL AUTHORITY, PERMIT NO. 1807999/1 FROM ZWAKALA ZWELIDUMILE Z (15 X PASSENGERS, DISTRICT: KUILSRIVIER). (5) 1 X 15 PASSENGERS. (6) THE CONVEYANCE OF TAXI PASSENGERS. (7) AUTHORITY:

Permit No. 1807999/1

L68 SUBURBAN BLISS - ATHLONE

L69 SUBURBAN BLISS - MOWBRAY

-----

L70 SUBURBAN BLISS - CAPE TOWN

-----

L71 SUBURBAN BLISS - CAPE TOWN

-----

K76 SUBURBAN BLISS - KILLARNEY

-----

ADDITIONAL AUTHORITY

-----

MINIBUS TAXI SEVICE

-----

V78 NYANGA - EAST LONDON

-----

FROM NYANGA CENTRAL MINIBUS TAXI TERMINUS SITUATED AT THE CORNER OF EMMS DRIVE, RIGHT INTO EMMS DRIVE, LEFT INTO TERMINUS ROAD, LEFT INTO GREAT DUTCH STREET, WHICH BECOMES NTLANGANO CRESCENT STRAIGHT INTO BORCHERDS QUARRY ROAD, RIGHT ONTO THE N2 PROCEED STRAIGHT ALONG THE N2 TO GRABOUW, CALEDON, SWELLENDAM, RIVIERSONDEREND, MOSSEL BAY, GEORGE, KNYSNA, PORT ELIZABETH, PORT ALFRED, GRAHAMSTOWN, PEDDIE TO EAST LONDON AND RETURN ALONG THE SAME ROUTE.

V79 NYANGA - EAST LONDON

-----

FROM NYANGA CENTRAL MINIBUS TAXI TERMINUS SITUATED AT THE CORNER OF EMMS DRIVE, RIGHT INTO EMMS DRIVE, LEFT INTO TERMINUS ROAD, LEFT INTO GREAT DUTCH STREET, WHICH BECOMES NTLANGANO CRESCENT STRAIGHT INTO BORCHERDS QUARRY ROAD, RIGHT ONTO THE N2 TURN LEFT INTO R300 PROCEED STRAIGHT ALONG THE R300, RIGHT ONTO N1 OFF-RAMP ONTO THE N1 TOWARDS PAARL, WORCESTER, ASHTON, SWELLENDAM, HEIDELBERG, GEORGE, KNYSNA, PLETTENBERG BAY, PORT ELIZABETH, PORT ALFRED TO EAST LONDON AND RETURN ALONG THE SAME ROUTE. V80 NYANGA - MATATIELE

-----

FROM NYANGA CENTRAL MINIBUS TAXI TERMINUS SITUATED AT THE CORNER OF EMMS DRIVE, RIGHT INTO EMMS DRIVE, LEFT INTO TERMINUS ROAD, LEFT INTO GREAT DUTCH STREET, WHICH BECOMES NTLANGANO CRESCENT STRAIGHT INTO BORCHERDS QUARRY ROAD, RIGHT ONTO THE N2 TURN LEFT INTO R300 PROCEED STRAIGHT ALONG THE R300, RIGHT ONTO N1 OFF-RAMP ONTO THE N1 TOWARDS PAARL, WORCESTER, LAINGSBURG, BEAUFORT WEST, ABERDEEN, GRAAFF-REINET, MIDDLEBURG, STEYNSBERG, MOLTENO, DORDRECHT, INDWE, ELLIOT, UGIE, MACLEAR, MOUNT FLETCHER TO MATATIELE AND RETURN ALONG THE SAME ROUTE.

VOT INTANIOA - IVIA

FROM NYANGA CENTRAL MINIBUS TAXI TERMINUS SITUATED AT THE CORNER OF EMMS DRIVE, RIGHT INTO EMMS DRIVE, LEFT INTO TERMINUS ROAD, LEFT INTO GREAT DUTCH STREET, WHICH BECOMES NTLANGANO CRESCENT STRAIGHT INTO BORCHERDS QUARRY ROAD, RIGHT ONTO THE N2 TURN LEFT INTO R300 PROCEED STRAIGHT ALONG THE R300, RIGHT ONTO N1 OFF-RAMP ONTO THE N1 TOWARDS PAARL, WORCESTER, LAINGSBURG, BEAUFORT WEST, ABERDEEN, GRAAFF-REINET, CRADOCK, TARKASTAD, QUEENSTOWN, LADY FRERE, CALLA, ELLIOT, UGIE, MACLEAR, MOUNT FLETCHER TO MATATIELE AND RETURN ALONG THE SAME ROUTE. V82 NYANGA - KEISKAMMAHOEK

TOE ITT ATOM TREATMENT

FROM NYANGA CENTRAL MINIBUS TAXI TERMINUS SITUATED AT THE CORNER OF EMMS DRIVE, RIGHT INTO EMMS DRIVE, LEFT INTO TERMINUS ROAD, LEFT INTO GREAT DUTCH STREET, WHICH BECOMES NTLANGANO CRESCENT STRAIGHT INTO BORCHERDS QUARRY ROAD, RIGHT ONTO THE N2 TURN LEFT INTO R300 PROCEED STRAIGHT ALONG

THE R300, RIGHT ONTO N1 OFF-RAMP ONTO THE N1 TOWARDS PAARL, WORCESTER, LAINGSBURG, BEAUFORT WEST, ABERDEEN, GRAAFF-REINET, PEARSTON, COOKHOUSE, FORT BEAUFORT, ALICE, PEDDIE TO KEISKAMMAHOEK AND RETURN ALONG THE SAME ROUTE.

V83 NYANGA - CALA

-----

FROM NYANGA CENTRAL MINIBUS TAXI TERMINUS SITUATED AT THE CORNER OF EMMS DRIVE, RIGHT INTO EMMS DRIVE, LEFT INTO TERMINUS ROAD, LEFT INTO GREAT DUTCH STREET, WHICH BECOMES NTLANGANO CRESCENT STRAIGHT INTO BORCHERDS QUARRY ROAD, RIGHT ONTO THE N2 TURN LEFT INTO R300 PROCEED STRAIGHT ALONG THE R300, RIGHT ONTO N1 OFF-RAMP ONTO THE N1 TOWARDS PAARL, WORCESTER, LAINGSBURG, BEAUFORT WEST, ABERDEEN, GRAAFF-REINET, CRADOCK, TARKASTAD, QUEENSTOWN, LADY FRERE TO CALA AND RETURN ALONG THE SAME ROUTE. V84 NYANGA - UMTATA

-----

FROM NYANGA CENTRAL MINIBUS TAXI TERMINUS SITUATED AT THE CORNER OF EMMS DRIVE, RIGHT INTO EMMS DRIVE, LEFT INTO TERMINUS ROAD, LEFT INTO GREAT DUTCH STREET, WHICH BECOMES NTLANGANO CRESCENT STRAIGHT INTO BORCHERDS QUARRY ROAD, RIGHT ONTO THE N2 TURN LEFT INTO R300 PROCEED STRAIGHT ALONG THE R300, RIGHT ONTO N1 OFF-RAMP ONTO THE N1 TOWARDS PAARL, WORCESTER, LAINGSBURG, BEAUFORT WEST, ABERDEEN, GRAAFF-REINET, CRADOCK, TARKASTAD, QUEENSTOWN, COFIMVABA, TSOMO, NGQAMAKWE, BUTTERWORTH, CENTANE, IDUTYWA, ELLIOTSDALE, MQANDULI TO UMTATA AND RETURN ALONG THE SAME ROUTE. V85 NYANGA - WILLOWVALE

-----

FROM NYANGA CENTRAL MINIBUS TAXI TERMINUS SITUATED AT THE CORNER OF EMMS DRIVE, RIGHT INTO EMMS DRIVE, LEFT INTO TERMINUS ROAD, LEFT INTO GREAT DUTCH STREET, WHICH BECOMES NTLANGANO CRESCENT STRAIGHT INTO BORCHERDS QUARRY ROAD, RIGHT ONTO THE N2 TURN LEFT INTO R300 PROCEED STRAIGHT ALONG THE R300, RIGHT ONTO N1 OFF-RAMP ONTO THE N1 TOWARDS PAARL, WORCESTER, LAINGSBURG, BEAUFORT WEST, ABERDEEN, GRAAFF-REINET, CRADOCK, TARKASTAD, QUEENSTOWN, COFIMVABA, TSOMO, NGQAMAKWE, BUTTERWORTH, CENTANE TO WILLOWVALE AND RETURN ALONG THE SAME ROUTE.

V86 NYANGA - UMTATA

-----

FROM NYANGA CENTRAL MINIBUS TAXI TERMINUS SITUATED AT THE CORNER OF EMMS DRIVE, RIGHT INTO EMMS DRIVE, LEFT INTO TERMINUS ROAD, LEFT INTO GREAT DUTCH STREET, WHICH BECOMES NTLANGANO CRESCENT STRAIGHT INTO BORCHERDS QUARRY ROAD, RIGHT ONTO THE N2 TURN LEFT INTO R300 PROCEED STRAIGHT ALONG THE R300, RIGHT ONTO N1 OFF-RAMP ONTO THE N1 TOWARDS PAARL, WORCESTER, LAINGSBURG, BEAUFORT WEST, ABERDEEN, GRAAFF-REINET, MIDDLEBURG, STEYNSBURG, THREE SISTERS, HANOVER, COLESBURG, BURGERSDORP, ALIWAL NORTH, STERKSPRUIT, CRADOCK, SADA, QUEENSTOWN, LADY FRERE, COFIMVABA, TSOMO, ENGCOBO, DORDRECHT, INDWE, UGIE, MACLEAR, TSOLO, QUMBU, MOUNT FRERE, MOUNT FLETCHER, MATATIELE, KOKSTAD, PEARSTON, ADELAIDE, FORT BEAUFORT, ALICE, PEDDIE, KING WILLIAMS TOWN, EAST LONDON, BUTTERWORTH, CENTANE, IDUTYWA, WILLOWVALE TO UMTATA AND RETURN ALONG THE SAME ROUTE.

V87 NYANGA - TELLE BRIDGE

-----

V88 NYANGA - BHIZANA

FROM NYANGA CENTRAL MINIBUS TAXI TERMINUS SITUATED AT THE CORNER OF EMMS DRIVE, RIGHT INTO EMMS DRIVE, LEFT INTO TERMINUS ROAD, LEFT INTO GREAT DUTCH STREET, WHICH BECOMES NTLANGANO CRESCENT STRAIGHT INTO BORCHERDS QUARRY ROAD, RIGHT ONTO THE N2 TURN LEFT INTO R300 PROCEED STRAIGHT ALONG THE R300, RIGHT ONTO N1 OFF-RAMP ONTO THE N1 TOWARDS PAARL, WORCESTER, LAINGSBURG, BEAUFORT WEST, THREE SISTERS, RICHMOND, HANOVER, COLESBURG, VENTERSTAD, BURGERSDORP, ALIWAL NORTH, STERKSPRUIT TO TELLE BRIDGE AND RETURN ALONG THE SAME ROUTE.

-----

FROM NYANGA CENTRAL MINIBUS TAXI TERMINUS SITUATED AT THE CORNER OF EMMS DRIVE, RIGHT INTO EMMS DRIVE, LEFT INTO TERMINUS ROAD, LEFT INTO GREAT DUTCH STREET, WHICH BECOMES NTLANGANO CRESCENT STRAIGHT INTO BORCHERDS QUARRY ROAD, RIGHT ONTO THE N2 TURN LEFT INTO R300 PROCEED STRAIGHT ALONG THE R300, RIGHT ONTO N1 OFF-RAMP ONTO THE N1 TOWARDS PAARL, WORCESTER, LAINGSBURG, BEAUFORT WEST, ABERDEEN, GRAAFF-REINET, CRADOCK, TARKASTAD, QUEENSTOWN, COFIMVABA, ENGCOBO, UMTATA, QUMBU, MOUNT FRERE, MOUNT FLETCHER, MOUNT AYLIFF TO BHIZANA AND RETURN ALONG THE SAME ROUTE.

\_\_\_\_\_

FROM NYANGA CENTRAL MINIBUS TAXI TERMINUS SITUATED AT THE CORNER OF EMMS DRIVE, RIGHT INTO EMMS DRIVE, LEFT INTO TERMINUS ROAD, LEFT INTO GREAT DUTCH STREET, WHICH BECOMES NTLANGANO CRESCENT STRAIGHT INTO BORCHERDS QUARRY ROAD, RIGHT ONTO THE N2 PROCEED STRAIGHT ALONG THE N2 TO RIVIERSONDEREND, SWELLENDAM, HEIDELBERG, RIVERSDALE, GEORGE, KNYSNA, PLETTENBERG BAY TO PORT ELIZABETH AND RETURN ALONG THE SAME ROUTE. C60 NYANGA - MATATIELE

-----

FROM THE TAXI RANK IN NYANGA, INTO SITHANDDATU DRIVE, LEFT INTO ZWELITSHA DRIVE, LEFT INTO MILLER ROAD, RIGHT INTO OWEN ROAD, RIGHT INTO KLIPFONTEIN ROAD, LEFT INTO QUARRY ROAD, RIGHT INTO SETTLERS WAY (N2), LEFT ONTO R300, RIGHT ONTO N1, ALONG N1 TO HANOVER, LEFT ONTO N10 TO MIDDELBURG, LEFT ONTO R58 TO MATATIELE AND RETURN ALONG THE SAME ROUTE.

J25 NYANGA - MOUNT FLETCHER

-----

FROM NYANGA RANK ONTO VANGUARD DRIVE ONTO N1, PAARL ROUTE VIA MBEKWENI PAARL VIA WORCESTER, LAINGSBURG, BEAUFORT WEST TO GRAAFF-REINET ONTO R61 TO CRADOCK, TARKASTAD, QUEENSTOWN, LADY FRERE ONTO R56 TO ELLIOT, MACLEAR TO MOUNT FLETCHER AND RETURN.

S91 NYANGA - TSOLO

-----

FROM THE TAXI RANK IN NYANGA, INTO SITHANDATHU AVENUE, LEFT INTO ZWELITSHA DRIVE, LEFT INTO MILLER ROAD, RIGHT INTO OWEN ROAD, RIGHT INTO KLIPFONTEIN ROAD, LEFT INTO BORCHERDS QUARRY ROAD LEFT INTO SETTLERS WAY ONTO N2, LEFT ONTO R300 RIGHT ONTO N1 ALONG THE N1 TO BEAUFORT WEST, RIGHT ONTO R61 LEFT ONTO N9 TO GRAAFF REINET ALONG N9 TO MIDDELBURG RIGHT AT R56 TO STEYNSBURG ALONG R56 TO INDWE VIA MACLEAR ALONG R56 TO TSOLO AND RETURN ALONG THE SAME ROUTE.

A53 NYANGA - UMTATA

-----

FROM THE TAXI RANK IN NYANGA, INTO SITHANDDATU DRIVE, LEFT INTO ZWELITSHA DRIVE, LEFT INTO MILLER ROAD, RIGHT INTO OWEN ROAD, RIGHT INTO KLIPFONTEIN ROAD, LEFT INTO QUARRY ROAD, RIGHT INTO SETTLERS WAY (N2), LEFT ONTO R300, RIGHT ONTO N1, ALONG N1 TO BEAUFORT WEST, RIGHT ONTO R61, ALONG R61 TO ABERDEEN, LEFT ONTO R57 TO GRAAF-REINET, RIGHT ONTO R61 TO TAXI RANK IN UMTATA AND RETURN ALONG THE SAME ROUTE.

A54 NYANGA - TELLE BRIDGE

-----

FROM THE TAXI RANK IN NYANGA, INTO SITHANDDATU DRIVE, LEFT INTO ZWELITSHA DRIVE, LEFT INTO MILLER ROAD, RIGHT INTO OWEN ROAD, RIGHT INTO KLIPFONTEIN ROAD, LEFT INTO QUARRY ROAD, RIGHT INTO SETTLERS WAY (N2), LEFT ONTO R300, RIGHT ONTO N1, ALONG N1 TO COLESBERG, RIGHT ONTO R58 TO LADY GREY, RIGHT ONTO R393 TO STERKSPRUIT ONTO PALMIET AT TELLE BRIDGE AND RETURN ALONG THE SAME ROUTE.

T34 NYANGA - EAST LONDON

-----

FROM THE TAXI RANK IN NYANGA, INTO SITHANDATHU AVENUE, LEFT INTO NTLANGANO

CRESCENT, INTO BORCHERDS QUARRY ROAD, RIGHT INTO SETTLERS WAY (N2) ALONG N2 TO PORT ELIZABETH INTO GRAHAMSTOWN SETTLERS WAY, BACK TO N2 ALONG N2 INTO PEDDIE INTO KING WILLIAMS TOWN INTO MDANTSANE INTO EAST LONDON AND RETURN ALONG THE SAME ROUTE.

T33 NYANGA - PORT ELIZABETH

-----

FROM THE TAXI RANK IN NYANGA, INTO SITHADATHU AVENUE, LEFT INTO NTLANGANO CRESCENT, INTO BORCHERDS QUARRY ROAD, RIGHT INTO SETTLERS WAY (N2) VIA GRABOUW VIA CALEDON ALONG N2 INTO RIVIERSONDEREND INTO SWELLENDAM INTO RIVERSDALE VIA MOSSEL BAY BACK TO N2 VIA GEORGE BACK TO N2 INTO UITENHAGE TO PORT ELIZABETH AND RETURN ALONG THE SAME ROUTE.

T32 NYANGA - ELLIOTDALE (XHORHA)

FROM THE TAXI RANK IN NYANGA, INTO SITHANDATHU AVENUE, LEFT INTO NTLANGANO CRESCENT, INTO BORCHERDS QUARRY ROAD, RIGHT INTO SETTLERS WAY, LEFT INTO N2, LEFT INTO R300, RIGHT INTO N1 ALONG N1 TO BEAUFORT WEST, RIGHT INTO R61, LEFT INTO N9 TO GRAAFF-REINET, RIGHT INTO N10 TO CRADOCK, FROM N10 RIGHT INTO R61 TO TARKASTAD RIGHT INTO N6 TO QUEENSTOWN INTO CATHCART ROAD, RIGHT INTO R61 TO COFIMVABA RIGHT TO TSOMO INTO NGQAMKHWE TO NDABAKAZI LEFT INTO N2 TO BUTTERWORTH INTO IDUTYWA ALONG N2 RIGHT INTO VIEDGESVILLE INTO MQUANDULI TO ELLIOTDALE AND RETURN ALONG THE SAME ROUTE.

-----

FROM THE TAXI RANK IN NYANGA, INTO SITHANDATHU AVENUE, LEFT INTO NTLANGANO CRESCENT, INTO BORCHERDS QUARRY ROAD, RIGHT INTO SETTLERS WAY, LEFT INTO N2, LEFT INTO R300, RIGHT INTO N1 ALONG N1 TO BEAUFORT WEST, RIGHT INTO R61, LEFT INTO N9 TO GRAAFF-REINET, RIGHT INTO N10 TO CRADOCK, FROM N10 RIGHT INTO R61 TO TARKASTAD RIGHT INTO N6 TO QUEENSTOWN INTO CATHCART ROAD, RIGHT INTO R61, ALONG R61 TO UMTATA, LEFT INTO N2 TO MOUNT AYLIFF RIGHT INTO R61 TO BHIZANA AND RETURN ALONG THE SAME ROUTE.

-----

FROM THE TAXI RANK IN NYANGA, INTO SITHANDATHU AVENUE, LEFT INTO NTLANGANO CRESCENT, INTO BORCHERDS QUARRY ROAD, RIGHT INTO SETTLERS WAY, LEFT INTO N2, LEFT INTO R300, RIGHT INTO N1 ALONG N1 TO BEAUFORT WEST, RIGHT INTO R61, LEFT INTO N9 TO GRAAFF - REINET ALONG N9 TO MIDDLEBURG, LEFT INTO R56 TO STEYNSBURG INTO MOLTENO, INTO DODRECHT, INTO INDWE INTO UGIE INTO MCLEAR TO TSOLO AND RETURN ALONG THE SAME ROUTE. T28 NYANGA - LUSIKISIKI

-----

FROM THE TAXI RANK IN NYANGA, INTO SITHANDATHU AVENUE, LEFT INTO NTLANGANO CRESCENT, INTO BORCHERDS QUARRY ROAD, RIGHT INTO SETTLERS WAY, LEFT INTO N2, LEFT INTO R300, RIGHT INTO N1 ALONG N1 TO BEAUFORT WEST, RIGHT INTO R61, LEFT INTO N9 TO GRAAFF - REINET, RIGHT INTO N10 TO CRADOCK, FROM N10 RIGHT INTO R61 TO TARKASTAD RIGHT INTO N6 TO QUEENSTOWN INTO CATHCART RIGHT INTO COFIMVABA INTO ENGCOBO INTO UMTATA, LEFT INTO N2 TO QUMBU, INTO MOUNT AYLIFF, MOUNT FLETCHER INTO FLAGSTAFF TO LUSIKISIKI AND RETURN ALONG THE SAME ROUTE.

T29 NYANGA - PORT ST. JOHNS

-----

FROM THE TAXI RANK IN NYANGA, INTO SITHANDATHU AVENUE, LEFT INTO NTLANGANO CRESCENT, INTO BORCHERDS QUARRY ROAD, RIGHT INTO SETTLERS WAY, LEFT INTO N2, LEFT INTO R300, RIGHT INTO N1 ALONG N1 TO BEAUFORT WEST, RIGHT INTO R61, LEFT INTO N9 TO GRAAFF - REINET, RIGHT INTO N10 TO CRADOCK, FROM N10 RIGHT INTO R61 TO TARKASTAD RIGHT INTO N6 TO QUEENSTOWN INTO CATHCART ROAD, RIGHT INTO R61 TO COFIMVABA INTO ENGCOBO INTO UMTATA INTO BANDINGVILLE INTO LIBODE VIA NTLAZA TO PORT ST. JOHNS AND RETURN ALONG THE SAME ROUTE. T30 NYANGA - COFFEE BAY

\_\_\_\_\_

FROM THE TAXI RANK IN NYANGA, INTO SITHANDATHU AVENUE, LEFT INTO NTLANGANO CRESCENT, INTO BORCHERDS QUARRY ROAD, RIGHT INTO SETTLERS WAY, LEFT INTO N2, LEFT INTO R300, RIGHT INTO N1 ALONG N1 TO BEAUFORT WEST, RIGHT INTO R61, LEFT INTO N9 TO GRAAFF - REINET, RIGHT INTO N10 TO CRADOCK, FROM N10 RIGHT INTO R61 TO TARKASTAD RIGHT INTO N6 TO QUEENSTOWN INTO CATHCART ROAD, RIGHT INTO COFIMVABA, INTO ENGCOBO INTO UMTATA LEFT INTO N2 LEFT INTO VIEDGERSVILLE ROAD TO MQUANDULI TO COFFI BAY AND RETURN ALONG THE SAME ROUTE.

A56 NYANGA - EAST LONDON

\_\_\_\_\_

FROM THE TAXI RANK IN NYANGA, INTO SITHANDDATU DRIVE, LEFT INTO ZWELITSHA DRIVE, LEFT INTO MILLER ROAD, RIGHT INTO OWEN ROAD, RIGHT INTO KLIPFONTEIN ROAD, LEFT INTO QUARRY ROAD, RIGHT INTO SETTLERS WAY (N2), ALONG N2 TO EAST LONDON AND RETURN ALONG THE SAME ROUTE.

V53 NYANGA - DURBAN

\_\_\_\_\_

FROM NYANGA CENTRAL MINIBUS TAXI TERMINUS SITUATED AT THE CORNER OF EMMS DRIVE, RIGHT INTO EMMS DRIVE, LEFT INTO TERMINUS ROAD, LEFT INTO GREAT DUTCH STREET, WHICH BECOMES NTLANGANO CRESCENT STRAIGHT INTO BORCHERDS QUARRY ROAD, RIGHT ONTO THE N2 PROCEED STRAIGHT ALONG THE N2 LEFT ONTO R300 OFF-RAMP ONTO R300 RIGHT ONTO N1 PROCEED STRAIGHT ALONG THE N1 TO PAARL, WORCESTER, LAINGSBURG, BEAUFORT WEST, ABERDEEN, GRAAFF-REINET, CRADOCK,TARKASTAD, QUEENSTOWN, COFIMVABA, ENGCOBO, UMTATA, QUMBU, MOUNT FRERE, MOUNT AYLIFF, BROOKS NEK, HARDING, PORT SHEPSTONE TO DURBAN AND RETURN ALONG THE SAME ROUTE.

\_\_\_\_\_

FROM THE TAXI RANK IN NYANGA, INTO SITHANDDATU DRIVE, LEFT INTO ZWELITSHA DRIVE, LEFT INTO MILLER ROAD, RIGHT INTO OWEN ROAD, RIGHT INTO KLIPFONTEIN ROAD, LEFT INTO QUARRY ROAD, RIGHT INTO SETTLERS WAY (N2), LEFT ONTO R300, RIGHT ONTO N1, ALONG N1 TO BEAUFORT WEST, RIGHT ONTO R61, ALONG R61 TO ABERDEEN, LEFT ONTO R57 TO GRAAF-REINET, RIGHT ONTO R63 TO KEISKAMMAHOEK, PROCEED ALONG R352 TO TANDALA, LEFT ONTO N2 TO KING WILLIAMS TOWN, RIGHT INTO WELLINGTON STREET TO TAXI RANK IN KING WILLIAMS TOWN AND RETURN ALONG THE SAME ROUTE.

OP.8326250. (2) LOSTILE BANTU GIBSON BG ID NO 5303235650085. (3) DISTRICT: WYNBERG. POSTAL ADDRESS: NO.40411 KHALIPHA CRESCENT, MAKHAZA, KHAYELITSHA, 7784 C/O CODETA - KHAYELITSHA CODETA KUWAIT RANK; SOLOMON, TSHUKU AVE; TRUST FUND OFFICE, SITE C; KHAYELITSHA, 7784. (4) ADDITIONAL AUTHORITY, PERMIT NO. 1808967/5 FROM LOSTILE BANTU GIBSON BG (15 X PASSENGERS, DISTRICT: WYNBERG). (5) 1 X 15 PASSENGERS. (6) THE CONVEYANCE OF TAXI PASSENGERS. (7) AUTHORITY:

Permit No. 1808967/5

S67 - KHAYELITSHA MALL TAXI RANK - ILITHA PARK

\_\_\_\_\_

S68 - KHAYELITSHA MALL TAXI RANK - NDLOVINI VIA KHAYELITSHA CEMETERY - TEMBANI

\_\_\_\_\_

S69 - KHAYELITSHA MALL TAXI RANK VIA KUYASA FEDERATION - NKANINI

-----

S70 - KHAYELITSHA MALL TAXI RANK - MAKHAZA

S71 - KHAYELITSHA MALL TAXI RANK VIA SITE C - LUZUKO

-----

S72 - KHAYELITSHA MALL TAXI RANK - SITE B TO SITE C- LUZUKO

ADDITIONAL AUTHORITY

-----

## MINIBUS LONG DISTANCE

-----

SEE APPLICATION REF: 8326244 FOR DETAILED ROUTE DESCRIPTION

OP.8326251. (2) KWAYINTO ELSIE NOPESI EN ID NO 5201280552083. (3) DISTRICT: WYNBERG. POSTAL ADDRESS: T146 CORSA AVENUE, SITE B, KHAYALITSHA, 7784 C/O CODETA - KHAYELITSHA CODETA KUWAIT RANK; SOLOMON, TSHUKU AVE; TRUST FUND OFFICE, SITE C; KHAYELITSHA, 7784. (4) ADDITIONAL AUTHORITY, PERMIT NO. 1823474/0 FROM KWAYINTO ELSIE NOPESI EN (14 X PASSENGERS, DISTRICT: WYNBERG). (5) 1 X 14 PASSENGERS. (6) THE CONVEYANCE OF TAXI PASSENGERS. (7) AUTHORITY:

Permit No. 1823474/0

S67 KHAYELITSHA - MALL TAXI RANK - ILITHA PARK

-----

S68 KHAYLITSHA MALL TAXI RANK - NDLOVINI VIA KHAYELITSHA CEMETERY - TEMBANI

\_\_\_\_\_

S69 KHAYELITSHA MALL TAXI RANK VIA KUYASA FEDERATION - NKANINI

S70 KHAYELITSHA MALL TAXI RANK - MAKHAZA

\_\_\_\_\_

S71 KHAYELITSHA MALL TAXI RANK VIA SITE C - LUZUKO

-----

S72 KHAYELITSHA MALL TAXI RANK - SITE B TO SITE C - LUZUKO

-----

ADDITIONAL AUTHORITY

LONG DISTANCE

LONG DIST

SEE APPLICATION REF: 8326244 FOR DETAILED ROUTE DESCRIPTION

OP.8326252. (2) NGAMLANA LUCKY THAMBILE LT ID NO 5503065722082. (3) DISTRICT: WYNBERG. POSTAL ADDRESS: T316 JIKWA STREET, SITE B, KHAYELITSHA, 7784 C/O CATA SEAWATER 3 LWANDLE ROD, THEMBANI, MANDALAY, 7785. (4) ADDITIONAL AUTHROITY, PERMIT NO. 1647789/3 FROM NGAMLANA LUCKY THAMBILE LT (12 X PASSENGERS, DISTRICT: WYNBERG). (5) 1 X 12 PASSENGERS. (6) THE CONVEYANCE OF TAXI PASSENGERS. (7) AUTHORITY:

Permit No. 1647789/3

16 NYANGA - MOWBRAY

-----

17 NYANGA - CAPE TOWN

-----

171 NYANGA - SEA POINT

-----

ADDITIONAL AUTHORITY

-----

V78 NYANGA - EAST LONDON

-----

FROM NYANGA CENTRAL MINIBUS TAXI TERMINUS SITUATED AT THE CORNER OF EMMS DRIVE, RIGHT INTO EMMS DRIVE, LEFT INTO TERMINUS ROAD, LEFT INTO GREAT DUTCH STREET, WHICH BECOMES NTLANGANO CRESCENT STRAIGHT INTO BORCHERDS QUARRY ROAD, RIGHT ONTO THE N2 PROCEED STRAIGHT ALONG THE N2 TO GRABOUW, CALEDON, SWELLENDAM, RIVIERSONDEREND, MOSSEL BAY, GEORGE, KNYSNA, PORT ELIZABETH, PORT ALFRED, GRAHAMSTOWN, PEDDIE TO EAST LONDON AND RETURN ALONG THE SAME ROUTE.

V79 NYANGA - EAST LONDON

-----

FROM NYANGA CENTRAL MINIBUS TAXI TERMINUS SITUATED AT THE CORNER OF EMMS DRIVE, RIGHT INTO EMMS DRIVE, LEFT INTO TERMINUS ROAD, LEFT INTO GREAT DUTCH STREET, WHICH BECOMES NTLANGANO CRESCENT STRAIGHT INTO BORCHERDS

QUARRY ROAD, RIGHT ONTO THE N2 TURN LEFT INTO R300 PROCEED STRAIGHT ALONG THE R300, RIGHT ONTO N1 OFF-RAMP ONTO THE N1 TOWARDS PAARL, WORCESTER, ASHTON, SWELLENDAM, HEIDELBERG, GEORGE, KNYSNA, PLETTENBERG BAY,PORT ELIZABETH, PORT ALFRED TO EAST LONDON AND RETURN ALONG THE SAME ROUTE. V80 NYANGA - MATATIELE

-----

FROM NYANGA CENTRAL MINIBUS TAXI TERMINUS SITUATED AT THE CORNER OF EMMS DRIVE, RIGHT INTO EMMS DRIVE, LEFT INTO TERMINUS ROAD, LEFT INTO GREAT DUTCH STREET, WHICH BECOMES NTLANGANO CRESCENT STRAIGHT INTO BORCHERDS QUARRY ROAD, RIGHT ONTO THE N2 TURN LEFT INTO R300 PROCEED STRAIGHT ALONG THE R300, RIGHT ONTO N1 OFF-RAMP ONTO THE N1 TOWARDS PAARL, WORCESTER, LAINGSBURG, BEAUFORT WEST, ABERDEEN, GRAAFF-REINET, MIDDLEBURG, STEYNSBERG, MOLTENO, DORDRECHT, INDWE, ELLIOT, UGIE, MACLEAR, MOUNT FLETCHER TO MATATIELE AND RETURN ALONG THE SAME ROUTE.

V81 NYANGA - MATATIELE

FROM NYANGA CENTRAL MINIBUS TAXI TERMINUS SITUATED AT THE CORNER OF EMMS DRIVE, RIGHT INTO EMMS DRIVE, LEFT INTO TERMINUS ROAD, LEFT INTO GREAT DUTCH STREET, WHICH BECOMES NTLANGANO CRESCENT STRAIGHT INTO BORCHERDS QUARRY ROAD, RIGHT ONTO THE N2 TURN LEFT INTO R300 PROCEED STRAIGHT ALONG THE R300, RIGHT ONTO N1 OFF-RAMP ONTO THE N1 TOWARDS PAARL, WORCESTER, LAINGSBURG, BEAUFORT WEST, ABERDEEN, GRAAFF-REINET, CRADOCK, TARKASTAD, QUEENSTOWN, LADY FRERE, CALLA, ELLIOT, UGIE, MACLEAR, MOUNT FLETCHER TO MATATIELE AND RETURN ALONG THE SAME ROUTE.

V82 NYANGA - KEISKAMMAHOEK

\_\_\_\_\_

FROM NYANGA CENTRAL MINIBUS TAXI TERMINUS SITUATED AT THE CORNER OF EMMS DRIVE, RIGHT INTO EMMS DRIVE, LEFT INTO TERMINUS ROAD, LEFT INTO GREAT DUTCH STREET, WHICH BECOMES NTLANGANO CRESCENT STRAIGHT INTO BORCHERDS QUARRY ROAD, RIGHT ONTO THE N2 TURN LEFT INTO R300 PROCEED STRAIGHT ALONG THE R300, RIGHT ONTO N1 OFF-RAMP ONTO THE N1 TOWARDS PAARL, WORCESTER, LAINGSBURG, BEAUFORT WEST, ABERDEEN, GRAAFF-REINET, PEARSTON, COOKHOUSE, FORT BEAUFORT, ALICE, PEDDIE TO KEISKAMMAHOEK AND RETURN ALONG THE SAME ROUTE.

V83 NYANGA - CALA

-----

FROM NYANGA CENTRAL MINIBUS TAXI TERMINUS SITUATED AT THE CORNER OF EMMS DRIVE, RIGHT INTO EMMS DRIVE, LEFT INTO TERMINUS ROAD, LEFT INTO GREAT DUTCH STREET, WHICH BECOMES NTLANGANO CRESCENT STRAIGHT INTO BORCHERDS QUARRY ROAD, RIGHT ONTO THE N2 TURN LEFT INTO R300 PROCEED STRAIGHT ALONG THE R300, RIGHT ONTO N1 OFF-RAMP ONTO THE N1 TOWARDS PAARL, WORCESTER, LAINGSBURG, BEAUFORT WEST, ABERDEEN, GRAAFF-REINET, CRADOCK, TARKASTAD, QUEENSTOWN, LADY FRERE TO CALA AND RETURN ALONG THE SAME ROUTE. V84 NYANGA - UMTATA

-----

FROM NYANGA CENTRAL MINIBUS TAXI TERMINUS SITUATED AT THE CORNER OF EMMS DRIVE, RIGHT INTO EMMS DRIVE, LEFT INTO TERMINUS ROAD, LEFT INTO GREAT DUTCH STREET, WHICH BECOMES NTLANGANO CRESCENT STRAIGHT INTO BORCHERDS QUARRY ROAD, RIGHT ONTO THE N2 TURN LEFT INTO R300 PROCEED STRAIGHT ALONG THE R300, RIGHT ONTO N1 OFF-RAMP ONTO THE N1 TOWARDS PAARL, WORCESTER, LAINGSBURG, BEAUFORT WEST, ABERDEEN, GRAAFF-REINET, CRADOCK, TARKASTAD, QUEENSTOWN, COFIMVABA, TSOMO, NGQAMAKWE, BUTTERWORTH, CENTANE, IDUTYWA, ELLIOTSDALE, MQANDULI TO UMTATA AND RETURN ALONG THE SAME ROUTE. V85 NYANGA - WILLOWVALE

FROM NYANGA CENTRAL MINIBUS TAXI TERMINUS SITUATED AT THE CORNER OF EMMS DRIVE, RIGHT INTO EMMS DRIVE, LEFT INTO TERMINUS ROAD, LEFT INTO GREAT DUTCH STREET, WHICH BECOMES NTLANGANO CRESCENT STRAIGHT INTO BORCHERDS

QUARRY ROAD, RIGHT ONTO THE N2 TURN LEFT INTO R300 PROCEED STRAIGHT ALONG THE R300, RIGHT ONTO N1 OFF-RAMP ONTO THE N1 TOWARDS PAARL, WORCESTER, LAINGSBURG, BEAUFORT WEST, ABERDEEN, GRAAFF-REINET, CRADOCK, TARKASTAD, QUEENSTOWN, COFIMVABA, TSOMO, NGQAMAKWE, BUTTERWORTH, CENTANE TO WILLOWVALE AND RETURN ALONG THE SAME ROUTE.

V86 NYANGA - UMTATA

\_\_\_\_\_

FROM NYANGA CENTRAL MINIBUS TAXI TERMINUS SITUATED AT THE CORNER OF EMMS DRIVE, RIGHT INTO EMMS DRIVE, LEFT INTO TERMINUS ROAD, LEFT INTO GREAT DUTCH STREET, WHICH BECOMES NTLANGANO CRESCENT STRAIGHT INTO BORCHERDS QUARRY ROAD, RIGHT ONTO THE N2 TURN LEFT INTO R300 PROCEED STRAIGHT ALONG THE R300, RIGHT ONTO N1 OFF-RAMP ONTO THE N1 TOWARDS PAARL, WORCESTER, LAINGSBURG, BEAUFORT WEST, ABERDEEN, GRAAFF-REINET, MIDDLEBURG, STEYNSBURG, THREE SISTERS, HANOVER, COLESBURG, BURGERSDORP, ALIWAL NORTH, STERKSPRUIT, CRADOCK, SADA, QUEENSTOWN, LADY FRERE, COFIMVABA, TSOMO, ENGCOBO, DORDRECHT, INDWE, UGIE, MACLEAR, TSOLO, QUMBU, MOUNT FRERE, MOUNT FLETCHER, MATATIELE, KOKSTAD, PEARSTON, ADELAIDE, FORT BEAUFORT, ALICE, PEDDIE, KING WILLIAMS TOWN, EAST LONDON, BUTTERWORTH,

CENTANE, IDUTYWA, WILLOWVALE TO UMTATA AND RETURN ALONG THE SAME ROUTE. V87 NYANGA - TELLE BRIDGE

-----

FROM NYANGA CENTRAL MINIBUS TAXI TERMINUS SITUATED AT THE CORNER OF EMMS DRIVE, RIGHT INTO EMMS DRIVE, LEFT INTO TERMINUS ROAD, LEFT INTO GREAT DUTCH STREET, WHICH BECOMES NTLANGANO CRESCENT STRAIGHT INTO BORCHERDS QUARRY ROAD, RIGHT ONTO THE N2 TURN LEFT INTO R300 PROCEED STRAIGHT ALONG THE R300, RIGHT ONTO N1 OFF-RAMP ONTO THE N1 TOWARDS PAARL, WORCESTER, LAINGSBURG, BEAUFORT WEST, THREE SISTERS, RICHMOND, HANOVER, COLESBURG, VENTERSTAD, BURGERSDORP, ALIWAL NORTH, STERKSPRUIT TO TELLE BRIDGE AND RETURN ALONG THE SAME ROUTE.

V88 NYANGA - BHIZANA

-----

FROM NYANGA CENTRAL MINIBUS TAXI TERMINUS SITUATED AT THE CORNER OF EMMS DRIVE, RIGHT INTO EMMS DRIVE, LEFT INTO TERMINUS ROAD, LEFT INTO GREAT DUTCH STREET, WHICH BECOMES NTLANGANO CRESCENT STRAIGHT INTO BORCHERDS QUARRY ROAD, RIGHT ONTO THE N2 TURN LEFT INTO R300 PROCEED STRAIGHT ALONG THE R300, RIGHT ONTO N1 OFF-RAMP ONTO THE N1 TOWARDS PAARL, WORCESTER, LAINGSBURG, BEAUFORT WEST, ABERDEEN, GRAAFF-REINET, CRADOCK, TARKASTAD, QUEENSTOWN, COFIMVABA, ENGCOBO, UMTATA, QUMBU, MOUNT FRERE, MOUNT FLETCHER, MOUNT AYLIFF TO BHIZANA AND RETURN ALONG THE SAME ROUTE.

-----

FROM NYANGA CENTRAL MINIBUS TAXI TERMINUS SITUATED AT THE CORNER OF EMMS DRIVE, RIGHT INTO EMMS DRIVE, LEFT INTO TERMINUS ROAD, LEFT INTO GREAT DUTCH STREET, WHICH BECOMES NTLANGANO CRESCENT STRAIGHT INTO BORCHERDS QUARRY ROAD, RIGHT ONTO THE N2 PROCEED STRAIGHT ALONG THE N2 TO RIVIERSONDEREND, SWELLENDAM, HEIDELBERG, RIVERSDALE, GEORGE, KNYSNA, PLETTENBERG BAY TO PORT ELIZABETH AND RETURN ALONG THE SAME ROUTE. C60 NYANGA - MATATIELE

-----

FROM THE TAXI RANK IN NYANGA, INTO SITHANDDATU DRIVE, LEFT INTO ZWELITSHA DRIVE, LEFT INTO MILLER ROAD, RIGHT INTO OWEN ROAD, RIGHT INTO KLIPFONTEIN ROAD, LEFT INTO QUARRY ROAD, RIGHT INTO SETTLERS WAY (N2), LEFT ONTO R300, RIGHT ONTO N1, ALONG N1 TO HANOVER, LEFT ONTO N10 TO MIDDELBURG, LEFT ONTO R58 TO MATATIELE AND RETURN ALONG THE SAME ROUTE.

J25 NYANGA - MOUNT FLETCHER

FROM NYANGA RANK ONTO VANGUARD DRIVE ONTO N1, PAARL ROUTE VIA MBEKWENI PAARL VIA WORCESTER, LAINGSBURG, BEAUFORT WEST TO GRAAFF-REINET ONTO R61 TO

CRADOCK, TARKASTAD, QUEENSTOWN, LADY FRERE ONTO R56 TO ELLIOT, MACLEAR TO MOUNT FLETCHER AND RETURN.

S91 NYANGA - TSOLO

-----

FROM THE TAXI RANK IN NYANGA, INTO SITHANDATHU AVENUE, LEFT INTO ZWELITSHA DRIVE, LEFT INTO MILLER ROAD, RIGHT INTO OWEN ROAD, RIGHT INTO KLIPFONTEIN ROAD, LEFT INTO BORCHERDS QUARRY ROAD LEFT INTO SETTLERS WAY ONTO N2, LEFT ONTO R300 RIGHT ONTO N1 ALONG THE N1 TO BEAUFORT WEST, RIGHT ONTO R61 LEFT ONTO N9 TO GRAAFF REINET ALONG N9 TO MIDDELBURG RIGHT AT R56 TO STEYNSBURG ALONG R56 TO INDWE VIA MACLEAR ALONG R56 TO TSOLO AND RETURN ALONG THE SAME ROUTE

A53 NYANGA - UMTATA

\_\_\_\_\_

FROM THE TAXI RANK IN NYANGA, INTO SITHANDDATU DRIVE, LEFT INTO ZWELITSHA DRIVE, LEFT INTO MILLER ROAD, RIGHT INTO OWEN ROAD, RIGHT INTO KLIPFONTEIN ROAD, LEFT INTO QUARRY ROAD, RIGHT INTO SETTLERS WAY (N2), LEFT ONTO R300, RIGHT ONTO N1, ALONG N1 TO BEAUFORT WEST, RIGHT ONTO R61, ALONG R61 TO ABERDEEN, LEFT ONTO R57 TO GRAAF-REINET, RIGHT ONTO R61 TO TAXI RANK IN UMTATA AND RETURN ALONG THE SAME ROUTE.

A54 NYANGA - TELLE BRIDGE

\_\_\_\_\_

FROM THE TAXI RANK IN NYANGA, INTO SITHANDDATU DRIVE, LEFT INTO ZWELITSHA DRIVE, LEFT INTO MILLER ROAD, RIGHT INTO OWEN ROAD, RIGHT INTO KLIPFONTEIN ROAD, LEFT INTO QUARRY ROAD, RIGHT INTO SETTLERS WAY (N2), LEFT ONTO R300, RIGHT ONTO N1, ALONG N1 TO COLESBERG, RIGHT ONTO R58 TO LADY GREY, RIGHT ONTO R393 TO STERKSPRUIT ONTO PALMIET AT TELLE BRIDGE AND RETURN ALONG THE SAME ROUTE.

T34 NYANGA - EAST LONDON

-----

FROM THE TAXI RANK IN NYANGA, INTO SITHANDATHU AVENUE, LEFT INTO NLANGANO CRESCENT, INTO BORCHERDS QUARRY ROAD, RIGHT INTO SETTLERS WAY (N2) ALONG N2 TO PORT ELIZABETH INTO GRAHAMSTOWN, SETTLERS WAY, BACK TO N2 ALONG N2 INTO PEDDIE IN KING WILLIAMS TOWN INTO MDANTSANE INTO EAST LONDON AND RETURN ALONG THE SAME ROUTE.

T33 NYANGA - PORT ELIZABETH

-----

FROM THE TAXI RANK IN NYANGA, INTO SITHANDATHU AVENUE, LEFT INTO NTLANGANO CRESCENT, INTO BORCHERDS QUARRY ROAD, RIGHT INTO SETTLERS WAY (N2) VIA GRABOUW VIA CALEDON ALONG N2 INTO RIVIERSENDEREND INTO SWELLENDAM INTO RIVERSDALE VIA MOSSEL BAY BACK TO N2 VIA GEORGE BACK TO N2 INTO UITENHAGE TO PORT ELIZABETH AND RETURN ALONG THE SAME ROUTE T32 NYANGA - ELLIOTDALE (XHORHA)

-----

FROM THE TAXI RANK IN NYANGA, INTO SITHANDATHU AVENUE, LEFT INTO NTLANGANO CRESCENT, INTO BORCHERDS QUARRY ROAD, RIGHT INTO SETTLERS WAY, LEFT ONTO N2, LEFT ONTO R300, RIGHT ONTO N1 ALONG N1 TO BEAUFORT WEST, RIGHT ONTO R61, LEFT ONTO N9 TO GRAAFF - REINET, RIGHT ONTO N10 TO CRADOCK, FROM N10 RIGHT ONTO R61 TO TARKASTAD RIGHT ONTO N6 TO QUEENSTOWN INTO CATHCART ROAD, RIGHT INTO R61 TO COFIMVABA RIGHT TO TSOMO INTO NGQAMAKHWE TO NDABAKAZI LEFT ONTO N2 TO B UTTERWORTH INTO IDUTYWA ALONG N2 RIGHT INTO VIEDGESVILLE INTO MQUANDULI TO ELLIOTDALE AND RETURN ALONG THE SAME ROUTE T31 NYANGA - BHIZANA

-----

FROM THE TAXI RANK IN NYANGA, INTO SITHANDATHU AVENUE, LEFT INTO NTLANGANO CRESCENT, INTO BORCHERDS QUARRY ROAD, RIGHT INTO SETTLERS WAY, LEFT ONTO N2, LEFT ONTO R300, RIGHT ONTO N1 ALONG N1 TO BEAUFORT WEST, RIGHT ONTO R61, LEFT ONTO N9 GRAAFF - REINET, RIGHT ONTO N10 TO CRADOCK, FROM N10 RIGHT ONTO R61 TO UMTATA, LEFT ONTO N2 TO MOUNT AYLIFF RIGHT ONTO R61 TO

BHIZANA AND RETURN ALONG THE SAME ROUTE. T27 NYANGA - TSOLO

-----

FROM THE TAXI RANK NYANGA, INTO SITHANDATHU AVENUE, LEFT INTO NTLANGANO CRESCENT, INTO BORCHERDS QUARRY ROAD, RIGHT INTO SETTLERS WAY, LEFT ONTO N2, LEFT ONTO R300, RIGHT ONTO N1 ALONG N1 TO BEAUFORT WEST, RIGHT INTO R61, LEFT ONTO N9 TO GRAAFF - REINET ALONG N9 ONTO R56 TO STEYNSBURG INTO MOLTENO, INTO DODRECHT, INTO INDWE, INTO UGIE INTO MCLEAR TO TSOLO AND RETURN ALONG THE SAME ROUTE.

T28 NYANGA - LUSIKISIKI

\_\_\_\_\_

FROM THE TAXI RANK IN NYANGA, INTO SITHANDATHU AVENUE, LEFT INTO NTLANGANO CRESCENT, INTO BORCHERDS QUARRY ROAD, RIGHT INTO SETTLERS WAY, LEFT ONTO N2, LEFT ONTO R300, RIGHT ONTO N1 ALONG N1 TO BEAUFORT WEST, RIGHT ONTO R61, LEFT ONTO N9 TO GRAAFF - REINET, RIGHT ONTO N10 TO CRADOCK, FROM N10 RIGHT ONTO R61 TO TARKASTAD RIGHT ONTO N6 TO QUEENSTOWN INTO CATHCART RIGHT INTO COFIMVABE INTO ENGCOBO INTO UMTATA, LEFT INTO N2 TO QUMBU, INTO MOUNT FLETCHER, INTO FLAGSTAFF TO LUSISKISIKI AND RETURN ALONG THE SAME ROUTE. T29 NYANGA - PORT ST. JOHNS

\_\_\_\_\_

FROM THE TAXI RANK IN NYANGA, INTO SITHANDATHU AVENUE, LEFT INTO NTLANGANO CRESCENT, INTO BORCHERDS QUARRY ROAD, RIGHT INTO SETTLERS WAY, LEFT INTO R300, RIGHT ONTO N1 ALONG N1 TO BEAUFORT WEST, RIGHT INTO R61, LEFT ONTO N9 TO GRAAF - REINET, RIGHT INTO N10 TO CRADOCK, FROM N10 RIGHT INTO R61 TO TARKASTAD RIGHT ONTO N6 TO QUEENSTOWN INTO CATHCART ROAD, RIGHT INTO R61 TO COFIMVABA INTO ENGCOBO INTO UMTATA INTO BANDINGVILLE INTO LIBODE VIA NTLAZA TO PORT ST.JOHNS AND RETURN ALONG THE SAME ROUTE.

T30 NYANGA - COFFI BAY

-----

FROM THE TAXI RANK IN NYANGA, INTO SITHANDU AVENUE, LEFT INTO NTLANGANO CRESCENT, INTO BORCHERDS QUARRY ROAD, RIGHT INTO SETTLERS WAY, LEFT ONTO N2, LEFT ONTO R300, RIGHT ONTO N1 ALONG N1 TO BEAUFORT WEST, RIGHT INTO R61 LEFT ONTO N9 TO GRAAFF - REINET, RIGHT ONTO N10 TO CRADOCK, FROM N10 RIGHT INTO R61 TO TARKASTAD RIGHT ONTO N6 TO QUEENSTOWN INTO CATHCART ROAD, RIGHT INTO COFIMVABA, INTO ENGCOBO INTO UMTATA LEFT INTO N2 LEFT INTO VIEDGERSVILLE ROAD TO MQUANDULI TO COFFI BAY AND RETURN ALONG THE SAME ROUTE.

A56 NYANGA - EAST LONDON

-----

FROM THE TAXI RANK IN NYANGA, INTO SITHANDDATU DRIVE, LEFT INTO ZWELITSHA DRIVE, LEFT INTO MILLER ROAD, RIGHT INTO OWEN ROAD, RIGHT INTO KLIPFONTEIN ROAD, LEFT INTO QUARRY ROAD, RIGHT INTO SETTLERS WAY (N2), ALONG N2 TO EAST LONDON AND RETURN ALONG THE SAME ROUTE. V53 NYANGA - DURBAN

FROM NYANGA CENTRAL MINIBUS TAXI TERMINUS SITUATED AT THE CORNER OF EMMS DRIVE, RIGHT INTO EMMS DRIVE, LEFT INTO TERMINUS ROAD, LEFT INTO GREAT DUTCH STREET, WHICH BECOMES NTLANGANO CRESCENT STRAIGHT INTO BORCHERDS QUARRY ROAD, RIGHT ONTO THE N2 PROCEED STRAIGHT ALONG THE N2 LEFT ONTO R300 OFF-RAMP ONTO R300 RIGHT ONTO N1 PROCEED STRAIGHT ALONG THE N1 TO PAARL, WORCESTER, LAINGSBURG, BEAUFORT WEST, ABERDEEN, GRAAFF-REINET, CRADOCK,TARKASTAD, QUEENSTOWN, COFIMVABA, ENGCOBO, UMTATA, QUMBU, MOUNT FRERE, MOUNT AYLIFF, BROOKS NEK, HARDING, PORT SHEPSTONE TO DURBAN AND RETURN ALONG THE SAME ROUTE.

A55 NYANGA - KING WILLIAMSTOWN

-----

FROM THE TAXI RANK IN NYANGA, INTO SITHANDDATU DRIVE, LEFT INTO ZWELITSHA DRIVE, LEFT INTO MILLER ROAD, RIGHT INTO OWEN ROAD, RIGHT INTO KLIPFONTEIN

ROAD, LEFT INTO QUARRY ROAD, RIGHT INTO SETTLERS WAY (N2), LEFT ONTO R300, RIGHT ONTO N1, ALONG N1 TO BEAUFORT WEST, RIGHT ONTO R61, ALONG R61 TO ABERDEEN, LEFT ONTO R57 TO GRAAF-REINET, RIGHT ONTO R63 TO KEISKAMMAHOEK, PROCEED ALONG R352 TO TANDALA, LEFT ONTO N2 TO KING WILLIAMS TOWN, RIGHT INTO WELLINGTON STREET TO TAXI RANK IN KING WILLIAMS TOWN AND RETURN ALONG THE SAME ROUTE.

OP.8326253. (2) NGAMLANA LUCKY THAMBILE LT ID NO 5503065722082. (3) DISTRICT: WYNBERG. POSTAL ADDRESS: T316 JIKWA STREET, SITE B, KHAYELITSHA, 7784 C/O CATA SEAWATER 3 LWANDLE ROD, THEMBANI, MANDALAY, 7785. (4) ADDITIONAL AUTHORITY, PERMIT NO. 1647789/3 FROM NGAMLANA LUCKY THAMBILE LT (12 X PASSENGERS, DISTRICT: WYNBERG). (5) 1 X 12 PASSENGERS. (6) THE CONVEYANCE OF TAXI PASSENGERS. (7) AUTHORITY:

Permit No. 1647789/3

16 NYANGA - MOWBRAY

-----

17 NYANGA - CAPE TOWN 171 NYANGA - SEA POINT

-----

ADDITIONAL AUTHORITY

-----

V78 NYANGA - EAST LONDON

\_\_\_\_\_

FROM NYANGA CENTRAL MINIBUS TAXI TERMINUS SITUATED AT THE CORNER OF EMMS DRIVE, RIGHT INTO EMMS DRIVE, LEFT INTO TERMINUS ROAD, LEFT INTO GREAT DUTCH STREET, WHICH BECOMES NTLANGANO CRESCENT STRAIGHT INTO BORCHERDS QUARRY ROAD, RIGHT ONTO THE N2 PROCEED STRAIGHT ALONG THE N2 TO GRABOUW, CALEDON, SWELLENDAM, RIVIERSONDEREND, MOSSEL BAY, GEORGE, KNYSNA, PORT ELIZABETH, PORT ALFRED, GRAHAMSTOWN, PEDDIE TO EAST LONDON AND RETURN ALONG THE SAME ROUTE.

V79 NYANGA - EAST LONDON

-----

FROM NYANGA CENTRAL MINIBUS TAXI TERMINUS SITUATED AT THE CORNER OF EMMS DRIVE, RIGHT INTO EMMS DRIVE, LEFT INTO TERMINUS ROAD, LEFT INTO GREAT DUTCH STREET, WHICH BECOMES NTLANGANO CRESCENT STRAIGHT INTO BORCHERDS QUARRY ROAD, RIGHT ONTO THE N2 TURN LEFT INTO R300 PROCEED STRAIGHT ALONG THE R300, RIGHT ONTO N1 OFF-RAMP ONTO THE N1 TOWARDS PAARL, WORCESTER, ASHTON, SWELLENDAM, HEIDELBERG, GEORGE, KNYSNA, PLETTENBERG BAY, PORT ELIZABETH, PORT ALFRED TO EAST LONDON AND RETURN ALONG THE SAME ROUTE. V80 NYANGA - MATATIELE

-----

FROM NYANGA CENTRAL MINIBUS TAXI TERMINUS SITUATED AT THE CORNER OF EMMS DRIVE, RIGHT INTO EMMS DRIVE, LEFT INTO TERMINUS ROAD, LEFT INTO GREAT DUTCH STREET, WHICH BECOMES NTLANGANO CRESCENT STRAIGHT INTO BORCHERDS QUARRY ROAD, RIGHT ONTO THE N2 TURN LEFT INTO R300 PROCEED STRAIGHT ALONG THE R300, RIGHT ONTO N1 OFF-RAMP ONTO THE N1 TOWARDS PAARL, WORCESTER, LAINGSBURG, BEAUFORT WEST, ABERDEEN, GRAAFF-REINET, MIDDLEBURG, STEYNSBERG, MOLTENO, DORDRECHT, INDWE, ELLIOT, UGIE, MACLEAR, MOUNT FLETCHER TO MATATIELE AND RETURN ALONG THE SAME ROUTE.

-----

FROM NYANGA CENTRAL MINIBUS TAXI TERMINUS SITUATED AT THE CORNER OF EMMS DRIVE, RIGHT INTO EMMS DRIVE, LEFT INTO TERMINUS ROAD, LEFT INTO GREAT DUTCH STREET, WHICH BECOMES NTLANGANO CRESCENT STRAIGHT INTO BORCHERDS QUARRY ROAD, RIGHT ONTO THE N2 TURN LEFT INTO R300 PROCEED STRAIGHT ALONG THE R300, RIGHT ONTO N1 OFF-RAMP ONTO THE N1 TOWARDS PAARL, WORCESTER, LAINGSBURG, BEAUFORT WEST, ABERDEEN, GRAAFF-REINET, CRADOCK, TARKASTAD, QUEENSTOWN, LADY FRERE, CALLA, ELLIOT, UGIE, MACLEAR, MOUNT FLETCHER TO MATATIELE AND RETURN ALONG THE SAME ROUTE.

## V82 NYANGA - KEISKAMMAHOEK

\_\_\_\_\_

FROM NYANGA CENTRAL MINIBUS TAXI TERMINUS SITUATED AT THE CORNER OF EMMS DRIVE, RIGHT INTO EMMS DRIVE, LEFT INTO TERMINUS ROAD, LEFT INTO GREAT DUTCH STREET, WHICH BECOMES NTLANGANO CRESCENT STRAIGHT INTO BORCHERDS QUARRY ROAD, RIGHT ONTO THE N2 TURN LEFT INTO R300 PROCEED STRAIGHT ALONG THE R300, RIGHT ONTO N1 OFF-RAMP ONTO THE N1 TOWARDS PAARL, WORCESTER, LAINGSBURG, BEAUFORT WEST, ABERDEEN, GRAAFF-REINET, PEARSTON, COOKHOUSE, FORT BEAUFORT, ALICE, PEDDIE TO KEISKAMMAHOEK AND RETURN ALONG THE SAME ROUTE.

V83 NYANGA - CALA

-----

FROM NYANGA CENTRAL MINIBUS TAXI TERMINUS SITUATED AT THE CORNER OF EMMS DRIVE, RIGHT INTO EMMS DRIVE, LEFT INTO TERMINUS ROAD, LEFT INTO GREAT DUTCH STREET, WHICH BECOMES NTLANGANO CRESCENT STRAIGHT INTO BORCHERDS QUARRY ROAD, RIGHT ONTO THE N2 TURN LEFT INTO R300 PROCEED STRAIGHT ALONG THE R300, RIGHT ONTO N1 OFF-RAMP ONTO THE N1 TOWARDS PAARL, WORCESTER, LAINGSBURG, BEAUFORT WEST, ABERDEEN, GRAAFF-REINET, CRADOCK, TARKASTAD, QUEENSTOWN, LADY FRERE TO CALA AND RETURN ALONG THE SAME ROUTE. V84 NYANGA - UMTATA

-----

FROM NYANGA CENTRAL MINIBUS TAXI TERMINUS SITUATED AT THE CORNER OF EMMS DRIVE, RIGHT INTO EMMS DRIVE, LEFT INTO TERMINUS ROAD, LEFT INTO GREAT DUTCH STREET, WHICH BECOMES NTLANGANO CRESCENT STRAIGHT INTO BORCHERDS QUARRY ROAD, RIGHT ONTO THE N2 TURN LEFT INTO R300 PROCEED STRAIGHT ALONG THE R300, RIGHT ONTO N1 OFF-RAMP ONTO THE N1 TOWARDS PAARL, WORCESTER, LAINGSBURG, BEAUFORT WEST, ABERDEEN, GRAAFF-REINET, CRADOCK, TARKASTAD, QUEENSTOWN, COFIMVABA, TSOMO, NGQAMAKWE, BUTTERWORTH, CENTANE, IDUTYWA, ELLIOTSDALE, MQANDULI TO UMTATA AND RETURN ALONG THE SAME ROUTE. V85 NYANGA - WILLOWVALE

-----

FROM NYANGA CENTRAL MINIBUS TAXI TERMINUS SITUATED AT THE CORNER OF EMMS DRIVE, RIGHT INTO EMMS DRIVE, LEFT INTO TERMINUS ROAD, LEFT INTO GREAT DUTCH STREET, WHICH BECOMES NTLANGANO CRESCENT STRAIGHT INTO BORCHERDS QUARRY ROAD, RIGHT ONTO THE N2 TURN LEFT INTO R300 PROCEED STRAIGHT ALONG THE R300, RIGHT ONTO N1 OFF-RAMP ONTO THE N1 TOWARDS PAARL, WORCESTER, LAINGSBURG, BEAUFORT WEST, ABERDEEN, GRAAFF-REINET, CRADOCK, TARKASTAD, QUEENSTOWN, COFIMVABA, TSOMO, NGQAMAKWE, BUTTERWORTH, CENTANE TO WILLOWVALE AND RETURN ALONG THE SAME ROUTE.

V86 NYANGA - UMTATA

-----

FROM NYANGA CENTRAL MINIBUS TAXI TERMINUS SITUATED AT THE CORNER OF EMMS DRIVE, RIGHT INTO EMMS DRIVE, LEFT INTO TERMINUS ROAD, LEFT INTO GREAT DUTCH STREET, WHICH BECOMES NTLANGANO CRESCENT STRAIGHT INTO BORCHERDS QUARRY ROAD, RIGHT ONTO THE N2 TURN LEFT INTO R300 PROCEED STRAIGHT ALONG THE R300, RIGHT ONTO N1 OFF-RAMP ONTO THE N1 TOWARDS PAARL, WORCESTER, LAINGSBURG, BEAUFORT WEST, ABERDEEN, GRAAFF-REINET, MIDDLEBURG, STEYNSBURG, THREE SISTERS, HANOVER, COLESBURG, BURGERSDORP, ALIWAL NORTH, STERKSPRUIT, CRADOCK, SADA, QUEENSTOWN, LADY FRERE, COFIMVABA, TSOMO, ENGCOBO, DORDRECHT, INDWE, UGIE, MACLEAR, TSOLO, QUMBU, MOUNT FRERE, MOUNT FLETCHER, MATATIELE, KOKSTAD, PEARSTON, ADELAIDE, FORT BEAUFORT, ALICE, PEDDIE, KING WILLIAMS TOWN, EAST LONDON, BUTTERWORTH,

CENTANE, IDUTYWA, WILLOWVALE TO UMTATA AND RETURN ALONG THE SAME ROUTE. V87 NYANGA - TELLE BRIDGE

-----

FROM NYANGA CENTRAL MINIBUS TAXI TERMINUS SITUATED AT THE CORNER OF EMMS DRIVE, RIGHT INTO EMMS DRIVE, LEFT INTO TERMINUS ROAD, LEFT INTO GREAT DUTCH STREET, WHICH BECOMES NTLANGANO CRESCENT STRAIGHT INTO BORCHERDS

QUARRY ROAD, RIGHT ONTO THE N2 TURN LEFT INTO R300 PROCEED STRAIGHT ALONG THE R300, RIGHT ONTO N1 OFF-RAMP ONTO THE N1 TOWARDS PAARL, WORCESTER, LAINGSBURG, BEAUFORT WEST, THREE SISTERS, RICHMOND, HANOVER, COLESBURG, VENTERSTAD, BURGERSDORP, ALIWAL NORTH, STERKSPRUIT TO TELLE BRIDGE AND RETURN ALONG THE SAME ROUTE.

V88 NYANGA - BHIZANA

-----

FROM NYANGA CENTRAL MINIBUS TAXI TERMINUS SITUATED AT THE CORNER OF EMMS DRIVE, RIGHT INTO EMMS DRIVE, LEFT INTO TERMINUS ROAD, LEFT INTO GREAT DUTCH STREET, WHICH BECOMES NTLANGANO CRESCENT STRAIGHT INTO BORCHERDS QUARRY ROAD, RIGHT ONTO THE N2 TURN LEFT INTO R300 PROCEED STRAIGHT ALONG THE R300, RIGHT ONTO N1 OFF-RAMP ONTO THE N1 TOWARDS PAARL, WORCESTER, LAINGSBURG, BEAUFORT WEST, ABERDEEN, GRAAFF-REINET, CRADOCK, TARKASTAD, QUEENSTOWN, COFIMVABA, ENGCOBO, UMTATA, QUMBU, MOUNT FRERE, MOUNT FLETCHER, MOUNT AYLIFF TO BHIZANA AND RETURN ALONG THE SAME ROUTE.

-----

FROM NYANGA CENTRAL MINIBUS TAXI TERMINUS SITUATED AT THE CORNER OF EMMS DRIVE, RIGHT INTO EMMS DRIVE, LEFT INTO TERMINUS ROAD, LEFT INTO GREAT DUTCH STREET, WHICH BECOMES NTLANGANO CRESCENT STRAIGHT INTO BORCHERDS QUARRY ROAD, RIGHT ONTO THE N2 PROCEED STRAIGHT ALONG THE N2 TO RIVIERSONDEREND, SWELLENDAM, HEIDELBERG, RIVERSDALE, GEORGE, KNYSNA, PLETTENBERG BAY TO PORT ELIZABETH AND RETURN ALONG THE SAME ROUTE. C60 NYANGA - MATATIELE

-----

FROM THE TAXI RANK IN NYANGA, INTO SITHANDDATU DRIVE, LEFT INTO ZWELITSHA DRIVE, LEFT INTO MILLER ROAD, RIGHT INTO OWEN ROAD, RIGHT INTO KLIPFONTEIN ROAD, LEFT INTO QUARRY ROAD, RIGHT INTO SETTLERS WAY (N2), LEFT ONTO R300, RIGHT ONTO N1, ALONG N1 TO HANOVER, LEFT ONTO N10 TO MIDDELBURG, LEFT ONTO R58 TO MATATIELE AND RETURN ALONG THE SAME ROUTE.

J25 NYANGA - MOUNT FLETCHER

-----

FROM NYANGA RANK ONTO VANGUARD DRIVE ONTO N1, PAARL ROUTE VIA MBEKWENI PAARL VIA WORCESTER, LAINGSBURG, BEAUFORT WEST TO GRAAFF-REINET ONTO R61 TO CRADOCK, TARKASTAD, QUEENSTOWN, LADY FRERE ONTO R56 TO ELLIOT, MACLEAR TO MOUNT FLETCHER AND RETURN.

S91 NYANGA - TSOLO

\_\_\_\_\_

FROM THE TAXI RANK IN NYANGA, INTO SITHANDATHU AVENUE, LEFT INTO ZWELITSHA DRIVE, LEFT INTO MILLER ROAD, RIGHT INTO OWEN ROAD, RIGHT INTO KLIPFONTEIN ROAD, LEFT INTO BORCHERDS QUARRY ROAD LEFT INTO SETTLERS WAY ONTO N2, LEFT ONTO R300 RIGHT ONTO N1 ALONG THE N1 TO BEAUFORT WEST, RIGHT ONTO R61 LEFT ONTO N9 TO GRAAFF REINET ALONG N9 TO MIDDELBURG RIGHT AT R56 TO STEYNSBURG ALONG R56 TO INDWE VIA MACLEAR ALONG R56 TO TSOLO AND RETURN ALONG THE SAME ROUTE.

A53 NYANGA - UMTATA

-----

FROM THE TAXI RANK IN NYANGA, INTO SITHANDDATU DRIVE, LEFT INTO ZWELITSHA DRIVE, LEFT INTO MILLER ROAD, RIGHT INTO OWEN ROAD, RIGHT INTO KLIPFONTEIN ROAD, LEFT INTO QUARRY ROAD, RIGHT INTO SETTLERS WAY (N2), LEFT ONTO R300, RIGHT ONTO N1, ALONG N1 TO BEAUFORT WEST, RIGHT ONTO R61, ALONG R61 TO ABERDEEN, LEFT ONTO R57 TO GRAAF-REINET, RIGHT ONTO R61 TO TAXI RANK IN UMTATA AND RETURN ALONG THE SAME ROUTE.

A54 NYANGA - TELLE BRIDGE

-----

FROM THE TAXI RANK IN NYANGA, INTO SITHANDDATU DRIVE, LEFT INTO ZWELITSHA DRIVE, LEFT INTO MILLER ROAD, RIGHT INTO OWEN ROAD, RIGHT INTO KLIPFONTEIN ROAD, LEFT INTO QUARRY ROAD, RIGHT INTO SETTLERS WAY (N2), LEFT ONTO R300,

RIGHT ONTO N1, ALONG N1 TO COLESBERG, RIGHT ONTO R58 TO LADY GREY, RIGHT ONTO R393 TO STERKSPRUIT ONTO PALMIET AT TELLE BRIDGE AND RETURN ALONG THE SAME ROUTE.

T34 NYANGA - EAST LONDON

\_\_\_\_\_

FROM THE TAXI RANK IN NYANGA, INTO SITHANDATHU AVENUE, LEFT INTO NLANGANO CRESCENT, INTO BORCHERDS QUARRY ROAD, RIGHT INTO SETTLERS WAY (N2) ALONG N2 TO PORT ELIZABETH INTO GRAHAMSTOWN, SETTLERS WAY, BACK TO N2 ALONG N2 INTO PEDDIE IN KING WILLIAMS TOWN INTO MDANTSANE INTO EAST LONDON AND RETURN ALONG THE SAME ROUTE.

T33 NYANGA - PORT ELIZABETH

-----

FROM THE TAXI RANK IN NYANGA, INTO SITHANDATHU AVENUE, LEFT INTO NTLANGANO CRESCENT, INTO BORCHERDS QUARRY ROAD, RIGHT INTO SETTLERS WAY (N2) VIA GRABOUW VIA CALEDON ALONG N2 INTO RIVIERSENDEREND INTO SWELLENDAM INTO RIVERSDALE VIA MOSSEL BAY BACK TO N2 VIA GEORGE BACK TO N2 INTO UITENHAGE TO PORT ELIZABETH AND RETURN ALONG THE SAME ROUTE T32 NYANGA - ELLIOTDALE (XHORHA)

-----

FROM THE TAXI RANK IN NYANGA, INTO SITHANDATHU AVENUE, LEFT INTO NTLANGANO CRESCENT, INTO BORCHERDS QUARRY ROAD, RIGHT INTO SETTLERS WAY, LEFT ONTO N2, LEFT ONTO R300, RIGHT ONTO N1 ALONG N1 TO BEAUFORT WEST, RIGHT ONTO R61, LEFT ONTO N9 TO GRAAFF - REINET, RIGHT ONTO N10 TO CRADOCK, FROM N10 RIGHT ONTO R61 TO TARKASTAD RIGHT ONTO N6 TO QUEENSTOWN INTO CATHCART ROAD, RIGHT INTO R61 TO COFIMVABA RIGHT TO TSOMO INTO NGQAMAKHWE TO NDABAKAZI LEFT ONTO N2 TO B UTTERWORTH INTO IDUTYWA ALONG N2 RIGHT INTO VIEDGESVILLE INTO MQUANDULI TO ELLIOTDALE AND RETURN ALONG THE SAME ROUTE T31 NYANGA - BHIZANA

-----

FROM THE TAXI RANK IN NYANGA, INTO SITHANDATHU AVENUE, LEFT INTO NTLANGANO CRESCENT, INTO BORCHERDS QUARRY ROAD, RIGHT INTO SETTLERS WAY, LEFT ONTO N2, LEFT ONTO R300, RIGHT ONTO N1 ALONG N1 TO BEAUFORT WEST, RIGHT ONTO R61, LEFT ONTO N9 GRAAFF - REINET, RIGHT ONTO N10 TO CRADOCK, FROM N10 RIGHT ONTO R61 TO UMTATA, LEFT ONTO N2 TO MOUNT AYLIFF RIGHT ONTO R61 TO BHIZANA AND RETURN ALONG THE SAME ROUTE.

-----

T27 NYANGA - TSOLO

FROM THE TAXI RANK NYANGA, INTO SITHANDATHU AVENUE, LEFT INTO NTLANGANO CRESCENT, INTO BORCHERDS QUARRY ROAD, RIGHT INTO SETTLERS WAY, LEFT ONTO N2, LEFT ONTO R300, RIGHT ONTO N1 ALONG N1 TO BEAUFORT WEST, RIGHT INTO R61, LEFT ONTO N9 TO GRAAFF - REINET ALONG N9 ONTO R56 TO STEYNSBURG INTO MOLTENO, INTO DODRECHT, INTO INDWE, INTO UGIE INTO MCLEAR TO TSOLO AND RETURN ALONG THE SAME ROUTE.

T28 NYANGA - LUSIKISIKI

-----

FROM THE TAXI RANK IN NYANGA, INTO SITHANDATHU AVENUE, LEFT INTO NTLANGANO CRESCENT, INTO BORCHERDS QUARRY ROAD, RIGHT INTO SETTLERS WAY, LEFT ONTO N2, LEFT ONTO R300, RIGHT ONTO N1 ALONG N1 TO BEAUFORT WEST, RIGHT ONTO R61, LEFT ONTO N9 TO GRAAFF - REINET, RIGHT ONTO N10 TO CRADOCK, FROM N10 RIGHT ONTO R61 TO TARKASTAD RIGHT ONTO N6 TO QUEENSTOWN INTO CATHCART RIGHT INTO COFIMVABE INTO ENGCOBO INTO UMTATA, LEFT INTO N2 TO QUMBU, INTO MOUNT FLETCHER, INTO FLAGSTAFF TO LUSISKISIKI AND RETURN ALONG THE SAME ROUTE. T29 NYANGA - PORT ST. JOHNS

\_\_\_\_\_

FROM THE TAXI RANK IN NYANGA, INTO SITHANDATHU AVENUE, LEFT INTO NTLANGANO CRESCENT, INTO BORCHERDS QUARRY ROAD, RIGHT INTO SETTLERS WAY, LEFT INTO R300, RIGHT ONTO N1 ALONG N1 TO BEAUFORT WEST, RIGHT INTO R61, LEFT ONTO N9 TO GRAAF - REINET, RIGHT INTO N10 TO CRADOCK, FROM N10 RIGHT INTO R61 TO

TARKASTAD RIGHT ONTO N6 TO QUEENSTOWN INTO CATHCART ROAD, RIGHT INTO R61 TO COFIMVABA INTO ENGCOBO INTO UMTATA INTO BANDINGVILLE INTO LIBODE VIA NTLAZA TO PORT ST.JOHNS AND RETURN ALONG THE SAME ROUTE.

T30 NYANGA - COFFI BAY

-----

FROM THE TAXI RANK IN NYANGA, INTO SITHANDU AVENUE, LEFT INTO NTLANGANO CRESCENT, INTO BORCHERDS QUARRY ROAD, RIGHT INTO SETTLERS WAY, LEFT ONTO N2, LEFT ONTO R300, RIGHT ONTO N1 ALONG N1 TO BEAUFORT WEST, RIGHT INTO R61 LEFT ONTO N9 TO GRAAFF - REINET, RIGHT ONTO N10 TO CRADOCK, FROM N10 RIGHT INTO R61 TO TARKASTAD RIGHT ONTO N6 TO QUEENSTOWN INTO CATHCART ROAD, RIGHT INTO COFIMVABA, INTO ENGCOBO INTO UMTATA LEFT INTO N2 LEFT INTO VIEDGERSVILLE ROAD TO MQUANDULI TO COFFI BAY AND RETURN ALONG THE SAME ROUTE.

A56 NYANGA - EAST LONDON

-----

FROM THE TAXI RANK IN NYANGA, INTO SITHANDDATU DRIVE, LEFT INTO ZWELITSHA DRIVE, LEFT INTO MILLER ROAD, RIGHT INTO OWEN ROAD, RIGHT INTO KLIPFONTEIN ROAD, LEFT INTO QUARRY ROAD, RIGHT INTO SETTLERS WAY (N2), ALONG N2 TO EAST LONDON AND RETURN ALONG THE SAME ROUTE.

V53 NYANGA - DURBAN

-----

FROM NYANGA CENTRAL MINIBUS TAXI TERMINUS SITUATED AT THE CORNER OF EMMS DRIVE, RIGHT INTO EMMS DRIVE, LEFT INTO TERMINUS ROAD, LEFT INTO GREAT DUTCH STREET, WHICH BECOMES NTLANGANO CRESCENT STRAIGHT INTO BORCHERDS QUARRY ROAD, RIGHT ONTO THE N2 PROCEED STRAIGHT ALONG THE N2 LEFT ONTO R300 OFF-RAMP ONTO R300 RIGHT ONTO N1 PROCEED STRAIGHT ALONG THE N1 TO PAARL, WORCESTER, LAINGSBURG, BEAUFORT WEST, ABERDEEN, GRAAFF-REINET, CRADOCK,TARKASTAD, QUEENSTOWN, COFIMVABA, ENGCOBO, UMTATA, QUMBU, MOUNT FRERE, MOUNT AYLIFF, BROOKS NEK, HARDING, PORT SHEPSTONE TO DURBAN AND RETURN ALONG THE SAME ROUTE.

A55 NYANGA - KING WILLIAMSTOWN

-----

FROM THE TAXI RANK IN NYANGA, INTO SITHANDDATU DRIVE, LEFT INTO ZWELITSHA DRIVE, LEFT INTO MILLER ROAD, RIGHT INTO OWEN ROAD, RIGHT INTO KLIPFONTEIN ROAD, LEFT INTO QUARRY ROAD, RIGHT INTO SETTLERS WAY (N2), LEFT ONTO R300, RIGHT ONTO N1, ALONG N1 TO BEAUFORT WEST, RIGHT ONTO R61, ALONG R61 TO ABERDEEN, LEFT ONTO R57 TO GRAAF-REINET, RIGHT ONTO R63 TO KEISKAMMAHOEK, PROCEED ALONG R352 TO TANDALA, LEFT ONTO N2 TO KING WILLIAMS TOWN, RIGHT INTO WELLINGTON STREET TO TAXI RANK IN KING WILLIAMS TOWN AND RETURN ALONG THE SAME ROUTE.

OP.8326254. (2) VULA MZOLISI SIMON MS ID NO 5608105764083. (3) DISTRICT: WYNBERG. POSTAL ADDRESS: LL95 LAHLEKA STREET, TOWN 2, KHAYELITSHA, 7784 C/O CATA SEAWATER 3 LWANDLE ROD, THEMBANI, MANDALAY, 7785. (4) ADDITIONAL AUTHORITY, PERMIT NO. 1832591/0 FROM VULA MZOLISI SIMON MS (15 X PASSENGERS, DISTRICT: WYNBERG). (5) 1 X 15 PASSENGERS. (6) THE CONVEYANCE OF TAXI PASSENGERS. (7) AUTHORITY:

Permit No. 1832591/0

14 NYANGA - KILLARNEY

-----

15 NYANGA - ATHLONE

-----

16 NYANGA - MOWBRAY

17 NVANCA C

17 NYANGA - CAPE TOWN

-----

ADDITIONAL AUTHORITY

-----

V78 NYANGA - EAST LONDON

-----

FROM NYANGA CENTRAL MINIBUS TAXI TERMINUS SITUATED AT THE CORNER OF EMMS DRIVE, RIGHT INTO EMMS DRIVE, LEFT INTO TERMINUS ROAD, LEFT INTO GREAT DUTCH STREET, WHICH BECOMES NTLANGANO CRESCENT STRAIGHT INTO BORCHERDS QUARRY ROAD, RIGHT ONTO THE N2 PROCEED STRAIGHT ALONG THE N2 TO GRABOUW, CALEDON, SWELLENDAM, RIVIERSONDEREND, MOSSEL BAY, GEORGE, KNYSNA, PORT ELIZABETH, PORT ALFRED, GRAHAMSTOWN, PEDDIE TO EAST LONDON AND RETURN ALONG THE SAME ROUTE.

V79 NYANGA - EAST LONDON

\_\_\_\_\_

FROM NYANGA CENTRAL MINIBUS TAXI TERMINUS SITUATED AT THE CORNER OF EMMS DRIVE, RIGHT INTO EMMS DRIVE, LEFT INTO TERMINUS ROAD, LEFT INTO GREAT DUTCH STREET, WHICH BECOMES NTLANGANO CRESCENT STRAIGHT INTO BORCHERDS QUARRY ROAD, RIGHT ONTO THE N2 TURN LEFT INTO R300 PROCEED STRAIGHT ALONG THE R300, RIGHT ONTO N1 OFF-RAMP ONTO THE N1 TOWARDS PAARL, WORCESTER, ASHTON, SWELLENDAM, HEIDELBERG, GEORGE, KNYSNA, PLETTENBERG BAY,PORT ELIZABETH, PORT ALFRED TO EAST LONDON AND RETURN ALONG THE SAME ROUTE. V80 NYANGA - MATATIELE

\_\_\_\_\_

FROM NYANGA CENTRAL MINIBUS TAXI TERMINUS SITUATED AT THE CORNER OF EMMS DRIVE, RIGHT INTO EMMS DRIVE, LEFT INTO TERMINUS ROAD, LEFT INTO GREAT DUTCH STREET, WHICH BECOMES NTLANGANO CRESCENT STRAIGHT INTO BORCHERDS QUARRY ROAD, RIGHT ONTO THE N2 TURN LEFT INTO R300 PROCEED STRAIGHT ALONG THE R300, RIGHT ONTO N1 OFF-RAMP ONTO THE N1 TOWARDS PAARL, WORCESTER, LAINGSBURG, BEAUFORT WEST, ABERDEEN, GRAAFF-REINET, MIDDLEBURG, STEYNSBERG, MOLTENO, DORDRECHT, INDWE, ELLIOT, UGIE, MACLEAR, MOUNT FLETCHER TO MATATIELE AND RETURN ALONG THE SAME ROUTE.

V81 NYANGA - MATATIELE

-----

FROM NYANGA CENTRAL MINIBUS TAXI TERMINUS SITUATED AT THE CORNER OF EMMS DRIVE, RIGHT INTO EMMS DRIVE, LEFT INTO TERMINUS ROAD, LEFT INTO GREAT DUTCH STREET, WHICH BECOMES NTLANGANO CRESCENT STRAIGHT INTO BORCHERDS QUARRY ROAD, RIGHT ONTO THE N2 TURN LEFT INTO R300 PROCEED STRAIGHT ALONG THE R300, RIGHT ONTO N1 OFF-RAMP ONTO THE N1 TOWARDS PAARL, WORCESTER, LAINGSBURG, BEAUFORT WEST, ABERDEEN, GRAAFF-REINET, CRADOCK, TARKASTAD, QUEENSTOWN, LADY FRERE, CALLA, ELLIOT, UGIE, MACLEAR, MOUNT FLETCHER TO MATATIELE AND RETURN ALONG THE SAME ROUTE.

V82 NYANGA - KEISKAMMAHOEK

-----

FROM NYANGA CENTRAL MINIBUS TAXI TERMINUS SITUATED AT THE CORNER OF EMMS DRIVE, RIGHT INTO EMMS DRIVE, LEFT INTO TERMINUS ROAD, LEFT INTO GREAT DUTCH STREET, WHICH BECOMES NTLANGANO CRESCENT STRAIGHT INTO BORCHERDS QUARRY ROAD, RIGHT ONTO THE N2 TURN LEFT INTO R300 PROCEED STRAIGHT ALONG THE R300, RIGHT ONTO N1 OFF-RAMP ONTO THE N1 TOWARDS PAARL, WORCESTER, LAINGSBURG, BEAUFORT WEST, ABERDEEN, GRAAFF-REINET, PEARSTON, COOKHOUSE, FORT BEAUFORT, ALICE, PEDDIE TO KEISKAMMAHOEK AND RETURN ALONG THE SAME ROUTE.

V83 NYANGA - CALA

-----

FROM NYANGA CENTRAL MINIBUS TAXI TERMINUS SITUATED AT THE CORNER OF EMMS DRIVE, RIGHT INTO EMMS DRIVE, LEFT INTO TERMINUS ROAD, LEFT INTO GREAT DUTCH STREET, WHICH BECOMES NTLANGANO CRESCENT STRAIGHT INTO BORCHERDS QUARRY ROAD, RIGHT ONTO THE N2 TURN LEFT INTO R300 PROCEED STRAIGHT ALONG THE R300, RIGHT ONTO N1 OFF-RAMP ONTO THE N1 TOWARDS PAARL, WORCESTER, LAINGSBURG, BEAUFORT WEST, ABERDEEN, GRAAFF-REINET, CRADOCK, TARKASTAD, QUEENSTOWN, LADY FRERE TO CALA AND RETURN ALONG THE SAME ROUTE. V84 NYANGA - UMTATA

-----

## **CONTINUES ON PAGE 130 - PART 2**



# Government Gazette Staatskoerant

REPUBLIC OF SOUTH AFRICA REPUBLIEK VAN SUID AFRIKA

Vol. 605

20 November November 2015

No. 39419

**PART 2 OF 9** 

N.B. The Government Printing Works will not be held responsible for the quality of "Hard Copies" or "Electronic Files" submitted for publication purposes ISSN 1682-5843







AIDS HELPLINE: 0800-0123-22 Prevention is the cure

FROM NYANGA CENTRAL MINIBUS TAXI TERMINUS SITUATED AT THE CORNER OF EMMS DRIVE, RIGHT INTO EMMS DRIVE, LEFT INTO TERMINUS ROAD, LEFT INTO GREAT DUTCH STREET, WHICH BECOMES NTLANGANO CRESCENT STRAIGHT INTO BORCHERDS QUARRY ROAD, RIGHT ONTO THE N2 TURN LEFT INTO R300 PROCEED STRAIGHT ALONG THE R300, RIGHT ONTO N1 OFF-RAMP ONTO THE N1 TOWARDS PAARL, WORCESTER, LAINGSBURG, BEAUFORT WEST, ABERDEEN, GRAAFF-REINET, CRADOCK, TARKASTAD, QUEENSTOWN, COFIMVABA, TSOMO, NGQAMAKWE, BUTTERWORTH, CENTANE, IDUTYWA, ELLIOTSDALE, MQANDULI TO UMTATA AND RETURN ALONG THE SAME ROUTE. V85 NYANGA - WILLOWVALE

\_\_\_\_\_

FROM NYANGA CENTRAL MINIBUS TAXI TERMINUS SITUATED AT THE CORNER OF EMMS DRIVE, RIGHT INTO EMMS DRIVE, LEFT INTO TERMINUS ROAD, LEFT INTO GREAT DUTCH STREET, WHICH BECOMES NTLANGANO CRESCENT STRAIGHT INTO BORCHERDS QUARRY ROAD, RIGHT ONTO THE N2 TURN LEFT INTO R300 PROCEED STRAIGHT ALONG THE R300, RIGHT ONTO N1 OFF-RAMP ONTO THE N1 TOWARDS PAARL, WORCESTER, LAINGSBURG, BEAUFORT WEST, ABERDEEN, GRAAFF-REINET, CRADOCK, TARKASTAD, QUEENSTOWN, COFIMVABA, TSOMO, NGQAMAKWE, BUTTERWORTH, CENTANE TO WILLOWVALE AND RETURN ALONG THE SAME ROUTE.

V86 NYANGA - UMTATA

-----

FROM NYANGA CENTRAL MINIBUS TAXI TERMINUS SITUATED AT THE CORNER OF EMMS DRIVE, RIGHT INTO EMMS DRIVE, LEFT INTO TERMINUS ROAD, LEFT INTO GREAT DUTCH STREET, WHICH BECOMES NTLANGANO CRESCENT STRAIGHT INTO BORCHERDS QUARRY ROAD, RIGHT ONTO THE N2 TURN LEFT INTO R300 PROCEED STRAIGHT ALONG THE R300, RIGHT ONTO N1 OFF-RAMP ONTO THE N1 TOWARDS PAARL, WORCESTER, LAINGSBURG, BEAUFORT WEST, ABERDEEN, GRAAFF-REINET, MIDDLEBURG, STEYNSBURG, THREE SISTERS, HANOVER, COLESBURG, BURGERSDORP, ALIWAL NORTH, STERKSPRUIT, CRADOCK, SADA, QUEENSTOWN, LADY FRERE, COFIMVABA, TSOMO, ENGCOBO, DORDRECHT, INDWE, UGIE, MACLEAR, TSOLO, QUMBU, MOUNT FRERE, MOUNT FLETCHER, MATATIELE, KOKSTAD, PEARSTON, ADELAIDE, FORT BEAUFORT, ALICE, PEDDIE, KING WILLIAMS TOWN, EAST LONDON, BUTTERWORTH,

CENTANE, IDUTYWA, WILLOWVALE TO UMTATA AND RETURN ALONG THE SAME ROUTE. V87 NYANGA - TELLE BRIDGE

-----

FROM NYANGA CENTRAL MINIBUS TAXI TERMINUS SITUATED AT THE CORNER OF EMMS DRIVE, RIGHT INTO EMMS DRIVE, LEFT INTO TERMINUS ROAD, LEFT INTO GREAT DUTCH STREET, WHICH BECOMES NTLANGANO CRESCENT STRAIGHT INTO BORCHERDS QUARRY ROAD, RIGHT ONTO THE N2 TURN LEFT INTO R300 PROCEED STRAIGHT ALONG THE R300, RIGHT ONTO N1 OFF-RAMP ONTO THE N1 TOWARDS PAARL, WORCESTER, LAINGSBURG, BEAUFORT WEST, THREE SISTERS, RICHMOND, HANOVER, COLESBURG, VENTERSTAD, BURGERSDORP, ALIWAL NORTH, STERKSPRUIT TO TELLE BRIDGE AND RETURN ALONG THE SAME ROUTE.

V88 NYANGA - BHIZANA

-----

FROM NYANGA CENTRAL MINIBUS TAXI TERMINUS SITUATED AT THE CORNER OF EMMS DRIVE, RIGHT INTO EMMS DRIVE, LEFT INTO TERMINUS ROAD, LEFT INTO GREAT DUTCH STREET, WHICH BECOMES NTLANGANO CRESCENT STRAIGHT INTO BORCHERDS QUARRY ROAD, RIGHT ONTO THE N2 TURN LEFT INTO R300 PROCEED STRAIGHT ALONG THE R300, RIGHT ONTO N1 OFF-RAMP ONTO THE N1 TOWARDS PAARL, WORCESTER, LAINGSBURG, BEAUFORT WEST, ABERDEEN, GRAAFF-REINET, CRADOCK, TARKASTAD, QUEENSTOWN, COFIMVABA, ENGCOBO, UMTATA, QUMBU, MOUNT FRERE, MOUNT FLETCHER, MOUNT AYLIFF TO BHIZANA AND RETURN ALONG THE SAME ROUTE.

-----

FROM NYANGA CENTRAL MINIBUS TAXI TERMINUS SITUATED AT THE CORNER OF EMMS DRIVE, RIGHT INTO EMMS DRIVE, LEFT INTO TERMINUS ROAD, LEFT INTO GREAT DUTCH STREET, WHICH BECOMES NTLANGANO CRESCENT STRAIGHT INTO BORCHERDS QUARRY ROAD, RIGHT ONTO THE N2 PROCEED STRAIGHT ALONG THE N2 TO

RIVIERSONDEREND, SWELLENDAM, HEIDELBERG, RIVERSDALE, GEORGE, KNYSNA, PLETTENBERG BAY TO PORT ELIZABETH AND RETURN ALONG THE SAME ROUTE. C60 NYANGA - MATATIELE

\_\_\_\_\_

FROM THE TAXI RANK IN NYANGA, INTO SITHANDDATU DRIVE, LEFT INTO ZWELITSHA DRIVE, LEFT INTO MILLER ROAD, RIGHT INTO OWEN ROAD, RIGHT INTO KLIPFONTEIN ROAD, LEFT INTO QUARRY ROAD, RIGHT INTO SETTLERS WAY (N2), LEFT ONTO R300, RIGHT ONTO N1, ALONG N1 TO HANOVER, LEFT ONTO N10 TO MIDDELBURG, LEFT ONTO R58 TO MATATIELE AND RETURN ALONG THE SAME ROUTE.

J25 NYANGA - MOUNT FLETCHER

\_\_\_\_\_

FROM NYANGA RANK ONTO VANGUARD DRIVE ONTO N1, PAARL ROUTE VIA MBEKWENI PAARL VIA WORCESTER, LAINGSBURG, BEAUFORT WEST TO GRAAFF-REINET ONTO R61 TO CRADOCK, TARKASTAD, QUEENSTOWN, LADY FRERE ONTO R56 TO ELLIOT, MACLEAR TO MOUNT FLETCHER AND RETURN.

S91 NYANGA - TSOLO

-----

FROM THE TAXI RANK IN NYANGA, INTO SITHANDATHU AVENUE, LEFT INTO ZWELITSHA DRIVE, LEFT INTO MILLER ROAD, RIGHT INTO OWEN ROAD, RIGHT INTO KLIPFONTEIN ROAD, LEFT INTO BORCHERDS QUARRY ROAD LEFT INTO SETTLERS WAY ONTO N2, LEFT ONTO R300 RIGHT ONTO N1 ALONG THE N1 TO BEAUFORT WEST, RIGHT ONTO R61 LEFT ONTO N9 TO GRAAFF REINET ALONG N9 TO MIDDELBURG RIGHT AT R56 TO STEYNSBURG ALONG R56 TO INDWE VIA MACLEAR ALONG R56 TO TSOLO AND RETURN ALONG THE SAME ROUTE.

A53 NYANGA - UMTATA

\_\_\_\_\_

FROM THE TAXI RANK IN NYANGA, INTO SITHANDDATU DRIVE, LEFT INTO ZWELITSHA DRIVE, LEFT INTO MILLER ROAD, RIGHT INTO OWEN ROAD, RIGHT INTO KLIPFONTEIN ROAD, LEFT INTO QUARRY ROAD, RIGHT INTO SETTLERS WAY (N2), LEFT ONTO R300, RIGHT ONTO N1, ALONG N1 TO BEAUFORT WEST, RIGHT ONTO R61, ALONG R61 TO ABERDEEN, LEFT ONTO R57 TO GRAAF-REINET, RIGHT ONTO R61 TO TAXI RANK IN UMTATA AND RETURN ALONG THE SAME ROUTE.

A54 NYANGA - TELLE BRIDGE

-----

FROM THE TAXI RANK IN NYANGA, INTO SITHANDDATU DRIVE, LEFT INTO ZWELITSHA DRIVE, LEFT INTO MILLER ROAD, RIGHT INTO OWEN ROAD, RIGHT INTO KLIPFONTEIN ROAD, LEFT INTO QUARRY ROAD, RIGHT INTO SETTLERS WAY (N2), LEFT ONTO R300, RIGHT ONTO N1, ALONG N1 TO COLESBERG, RIGHT ONTO R58 TO LADY GREY, RIGHT ONTO R393 TO STERKSPRUIT ONTO PALMIET AT TELLE BRIDGE AND RETURN ALONG THE SAME ROUTE.

T34 NYANGA - EAST LONDON

-----

FROM THE TAXI RANK IN NYANGA, INTO SITHANDATHU AVENUE, LEFT INTO NLANGANO CRESCENT, INTO BORCHERDS QUARRY ROAD, RIGHT INTO SETTLERS WAY (N2) ALONG N2 TO PORT ELIZABETH INTO GRAHAMSTOWN, SETTLERS WAY, BACK TO N2 ALONG N2 INTO PEDDIE IN KING WILLIAMS TOWN INTO MDANTSANE INTO EAST LONDON AND RETURN ALONG THE SAME ROUTE.

T33 NYANGA - PORT ELIZABETH

-----

FROM THE TAXI RANK IN NYANGA, INTO SITHANDATHU AVENUE, LEFT INTO NTLANGANO CRESCENT, INTO BORCHERDS QUARRY ROAD, RIGHT INTO SETTLERS WAY (N2) VIA GRABOUW VIA CALEDON ALONG N2 INTO RIVIERSENDEREND INTO SWELLENDAM INTO RIVIERSDALE VIA MOSSEL BAY BACK TO N2 VIA GEORGE BACK TO N2 INTO UITENHAGE TO PORT ELIZABETH AND RETURN ALONG THE SAME ROUTE

T32 NYANGA - ELLIOTDALE (XHORHA)

-----

FROM THE TAXI RANK IN NYANGA, INTO SITHANDATHU AVENUE, LEFT INTO NTLANGANO CRESCENT, INTO BORCHERDS QUARRY ROAD, RIGHT INTO SETTLERS WAY, LEFT ONTO

N2, LEFT ONTO R300, RIGHT ONTO N1 ALONG N1 TO BEAUFORT WEST, RIGHT ONTO R61, LEFT ONTO N9 TO GRAAFF - REINET, RIGHT ONTO N10 TO CRADOCK, FROM N10 RIGHT ONTO R61 TO TARKASTAD RIGHT ONTO N6 TO QUEENSTOWN INTO CATHCART ROAD, RIGHT INTO R61 TO COFIMVABA RIGHT TO TSOMO INTO NGQAMAKHWE TO NDABAKAZI LEFT ONTO N2 TO B UTTERWORTH INTO IDUTYWA ALONG N2 RIGHT INTO VIEDGESVILLE INTO MQUANDULI TO ELLIOTDALE AND RETURN ALONG THE SAME ROUTE T31 NYANGA - BHIZANA

-----

FROM THE TAXI RANK IN NYANGA, INTO SITHANDATHU AVENUE, LEFT INTO NTLANGANO CRESCENT, INTO BORCHERDS QUARRY ROAD, RIGHT INTO SETTLERS WAY, LEFT ONTO N2, LEFT ONTO R300, RIGHT ONTO N1 ALONG N1 TO BEAUFORT WEST, RIGHT ONTO R61, LEFT ONTO N9 GRAAFF - REINET, RIGHT ONTO N10 TO CRADOCK, FROM N10 RIGHT ONTO R61 TO UMTATA, LEFT ONTO N2 TO MOUNT AYLIFF RIGHT ONTO R61 TO BHIZANA AND RETURN ALONG THE SAME ROUTE.

T27 NYANGA - TSOLO

FROM THE TAXI RANK NYANGA, INTO SITHANDATHU AVENUE, LEFT INTO NTLANGANO CRESCENT, INTO BORCHERDS QUARRY ROAD, RIGHT INTO SETTLERS WAY, LEFT ONTO N2, LEFT ONTO R300, RIGHT ONTO N1 ALONG N1 TO BEAUFORT WEST, RIGHT INTO R61, LEFT ONTO N9 TO GRAAFF - REINET ALONG N9 ONTO R56 TO STEYNSBURG INTO MOLTENO, INTO DODRECHT, INTO INDWE, INTO UGIE INTO MCLEAR TO TSOLO AND RETURN ALONG THE SAME ROUTE.

T28 NYANGA - LUSIKISIKI

-----

FROM THE TAXI RANK IN NYANGA, INTO SITHANDATHU AVENUE, LEFT INTO NTLANGANO CRESCENT, INTO BORCHERDS QUARRY ROAD, RIGHT INTO SETTLERS WAY, LEFT ONTO N2, LEFT ONTO R300, RIGHT ONTO N1 ALONG N1 TO BEAUFORT WEST, RIGHT ONTO R61, LEFT ONTO N9 TO GRAAFF - REINET, RIGHT ONTO N10 TO CRADOCK, FROM N10 RIGHT ONTO R61 TO TARKASTAD RIGHT ONTO N6 TO QUEENSTOWN INTO CATHCART RIGHT INTO COFIMVABE INTO ENGCOBO INTO UMTATA, LEFT INTO N2 TO QUMBU, INTO MOUNT FLETCHER, INTO FLAGSTAFF TO LUSISKISIKI AND RETURN ALONG THE SAME ROUTE. T29 NYANGA - PORT ST. JOHNS

\_\_\_\_\_

FROM THE TAXI RANK IN NYANGA, INTO SITHANDATHU AVENUE, LEFT INTO NTLANGANO CRESCENT, INTO BORCHERDS QUARRY ROAD, RIGHT INTO SETTLERS WAY, LEFT INTO R300, RIGHT ONTO N1 ALONG N1 TO BEAUFORT WEST, RIGHT INTO R61, LEFT ONTO N9 TO GRAAF - REINET, RIGHT INTO N10 TO CRADOCK, FROM N10 RIGHT INTO R61 TO TARKASTAD RIGHT ONTO N6 TO QUEENSTOWN INTO CATHCART ROAD, RIGHT INTO R61 TO COFIMVABA INTO ENGCOBO INTO UMTATA INTO BANDINGVILLE INTO LIBODE VIA NTLAZA TO PORT ST.JOHNS AND RETURN ALONG THE SAME ROUTE.

-----

FROM THE TAXI RANK IN NYANGA, INTO SITHANDU AVENUE, LEFT INTO NTLANGANO CRESCENT, INTO BORCHERDS QUARRY ROAD, RIGHT INTO SETTLERS WAY, LEFT ONTO N2, LEFT ONTO R300, RIGHT ONTO N1 ALONG N1 TO BEAUFORT WEST, RIGHT INTO R61 LEFT ONTO N9 TO GRAAFF - REINET, RIGHT ONTO N10 TO CRADOCK, FROM N10 RIGHT INTO R61 TO TARKASTAD RIGHT ONTO N6 TO QUEENSTOWN INTO CATHCART ROAD, RIGHT INTO COFIMVABA, INTO ENGCOBO INTO UMTATA LEFT INTO N2 LEFT INTO VIEDGERSVILLE ROAD TO MQUANDULI TO COFFI BAY AND RETURN ALONG THE SAME ROUTE.

A56 NYANGA - EAST LONDON

\_\_\_\_\_

FROM THE TAXI RANK IN NYANGA, INTO SITHANDDATU DRIVE, LEFT INTO ZWELITSHA DRIVE, LEFT INTO MILLER ROAD, RIGHT INTO OWEN ROAD, RIGHT INTO KLIPFONTEIN ROAD, LEFT INTO QUARRY ROAD, RIGHT INTO SETTLERS WAY (N2), ALONG N2 TO EAST LONDON AND RETURN ALONG THE SAME ROUTE.

V53 NYANGA - DURBAN

\_\_\_\_\_

FROM NYANGA CENTRAL MINIBUS TAXI TERMINUS SITUATED AT THE CORNER OF EMMS DRIVE, RIGHT INTO EMMS DRIVE, LEFT INTO TERMINUS ROAD, LEFT INTO GREAT DUTCH STREET, WHICH BECOMES NTLANGANO CRESCENT STRAIGHT INTO BORCHERDS QUARRY ROAD, RIGHT ONTO THE N2 PROCEED STRAIGHT ALONG THE N2 LEFT ONTO R300 OFF-RAMP ONTO R300 RIGHT ONTO N1 PROCEED STRAIGHT ALONG THE N1 TO PAARL, WORCESTER, LAINGSBURG, BEAUFORT WEST, ABERDEEN, GRAAFF-REINET, CRADOCK,TARKASTAD, QUEENSTOWN, COFIMVABA, ENGCOBO, UMTATA, QUMBU, MOUNT FRERE, MOUNT AYLIFF, BROOKS NEK, HARDING, PORT SHEPSTONE TO DURBAN AND RETURN ALONG THE SAME ROUTE.

A55 NYANGA - KING WILLIAMSTOWN

\_\_\_\_\_

FROM THE TAXI RANK IN NYANGA, INTO SITHANDDATU DRIVE, LEFT INTO ZWELITSHA DRIVE, LEFT INTO MILLER ROAD, RIGHT INTO OWEN ROAD, RIGHT INTO KLIPFONTEIN ROAD, LEFT INTO QUARRY ROAD, RIGHT INTO SETTLERS WAY (N2), LEFT ONTO R300, RIGHT ONTO N1, ALONG N1 TO BEAUFORT WEST, RIGHT ONTO R61, ALONG R61 TO ABERDEEN, LEFT ONTO R57 TO GRAAF-REINET, RIGHT ONTO R63 TO KEISKAMMAHOEK, PROCEED ALONG R352 TO TANDALA, LEFT ONTO N2 TO KING WILLIAMS TOWN, RIGHT INTO WELLINGTON STREET TO TAXI RANK IN KING WILLIAMS TOWN AND RETURN ALONG THE SAME ROUTE.

OP.8326255. (2) ZWAKALA ZWELIDUMILE Z ID NO 6106045876082. (3) DISTRICT: WYNBERG. POSTAL ADDRESS: 55182 KUYASA, KHAYELITSHA, KHAYELITSHA, 7784 C/O CATA SEAWATER 3 LWANDLE ROD, THEMBANI, MANDALAY, 7785. (4) ADDITIONAL AUTHROITY, PERMIT NO. 1763530/1 FROM ZWAKALA ZWELIDUMILE Z (13 X PASSENGERS, DISTRICT: WYNBERG). (5) 1 X 13 PASSENGERS. (6) THE CONVEYANCE OF TAXI PASSENGERS. (7) AUTHORITY:

Permit No. 1763530/1

L68 SUBURBAN BLISS - ATHLONE

L69 SUBURBAN BLISS - MOWBRAY

L70 SUBURBAN BLISS - CAPE TOWN

-----

L71 SUBURBAN BLISS - CAPE TOWN

-----

K76 SUBURBAN BLISS - KILLARNEY

-----

ADDITIONAL AUTHORITY

-----

MINIBUS TAXI SEVICE

-----

V78 NYANGA - EAST LONDON

-----

FROM NYANGA CENTRAL MINIBUS TAXI TERMINUS SITUATED AT THE CORNER OF EMMS DRIVE, RIGHT INTO EMMS DRIVE, LEFT INTO TERMINUS ROAD, LEFT INTO GREAT DUTCH STREET, WHICH BECOMES NTLANGANO CRESCENT STRAIGHT INTO BORCHERDS QUARRY ROAD, RIGHT ONTO THE N2 PROCEED STRAIGHT ALONG THE N2 TO GRABOUW, CALEDON, SWELLENDAM, RIVIERSONDEREND, MOSSEL BAY, GEORGE, KNYSNA, PORT ELIZABETH, PORT ALFRED, GRAHAMSTOWN, PEDDIE TO EAST LONDON AND RETURN ALONG THE SAME ROUTE.

V79 NYANGA - EAST LONDON

-----

FROM NYANGA CENTRAL MINIBUS TAXI TERMINUS SITUATED AT THE CORNER OF EMMS DRIVE, RIGHT INTO EMMS DRIVE, LEFT INTO TERMINUS ROAD, LEFT INTO GREAT DUTCH STREET, WHICH BECOMES NTLANGANO CRESCENT STRAIGHT INTO BORCHERDS QUARRY ROAD, RIGHT ONTO THE N2 TURN LEFT INTO R300 PROCEED STRAIGHT ALONG THE R300, RIGHT ONTO N1 OFF-RAMP ONTO THE N1 TOWARDS PAARL, WORCESTER, ASHTON, SWELLENDAM, HEIDELBERG, GEORGE, KNYSNA, PLETTENBERG BAY, PORT ELIZABETH, PORT ALFRED TO EAST LONDON AND RETURN ALONG THE SAME ROUTE.

## V80 NYANGA - MATATIELE

\_\_\_\_\_

FROM NYANGA CENTRAL MINIBUS TAXI TERMINUS SITUATED AT THE CORNER OF EMMS DRIVE, RIGHT INTO EMMS DRIVE, LEFT INTO TERMINUS ROAD, LEFT INTO GREAT DUTCH STREET, WHICH BECOMES NTLANGANO CRESCENT STRAIGHT INTO BORCHERDS QUARRY ROAD, RIGHT ONTO THE N2 TURN LEFT INTO R300 PROCEED STRAIGHT ALONG THE R300, RIGHT ONTO N1 OFF-RAMP ONTO THE N1 TOWARDS PAARL, WORCESTER, LAINGSBURG, BEAUFORT WEST, ABERDEEN, GRAAFF-REINET, MIDDLEBURG, STEYNSBERG, MOLTENO, DORDRECHT, INDWE, ELLIOT, UGIE, MACLEAR, MOUNT FLETCHER TO MATATIELE AND RETURN ALONG THE SAME ROUTE.

V81 NYANGA - MATATIELE

FROM NYANGA CENTRAL MINIBUS TAXI TERMINUS SITUATED AT THE CORNER OF EMMS DRIVE, RIGHT INTO EMMS DRIVE, LEFT INTO TERMINUS ROAD, LEFT INTO GREAT DUTCH STREET, WHICH BECOMES NTLANGANO CRESCENT STRAIGHT INTO BORCHERDS QUARRY ROAD, RIGHT ONTO THE N2 TURN LEFT INTO R300 PROCEED STRAIGHT ALONG THE R300, RIGHT ONTO N1 OFF-RAMP ONTO THE N1 TOWARDS PAARL, WORCESTER, LAINGSBURG, BEAUFORT WEST, ABERDEEN, GRAAFF-REINET, CRADOCK, TARKASTAD, QUEENSTOWN, LADY FRERE, CALLA, ELLIOT, UGIE, MACLEAR, MOUNT FLETCHER TO MATATIELE AND RETURN ALONG THE SAME ROUTE.

V82 NYANGA - KEISKAMMAHOEK

\_\_\_\_\_

FROM NYANGA CENTRAL MINIBUS TAXI TERMINUS SITUATED AT THE CORNER OF EMMS DRIVE, RIGHT INTO EMMS DRIVE, LEFT INTO TERMINUS ROAD, LEFT INTO GREAT DUTCH STREET, WHICH BECOMES NTLANGANO CRESCENT STRAIGHT INTO BORCHERDS QUARRY ROAD, RIGHT ONTO THE N2 TURN LEFT INTO R300 PROCEED STRAIGHT ALONG THE R300, RIGHT ONTO N1 OFF-RAMP ONTO THE N1 TOWARDS PAARL, WORCESTER, LAINGSBURG, BEAUFORT WEST, ABERDEEN, GRAAFF-REINET, PEARSTON, COOKHOUSE, FORT BEAUFORT, ALICE, PEDDIE TO KEISKAMMAHOEK AND RETURN ALONG THE SAME ROUTE.

V83 NYANGA - CALA

-----

FROM NYANGA CENTRAL MINIBUS TAXI TERMINUS SITUATED AT THE CORNER OF EMMS DRIVE, RIGHT INTO EMMS DRIVE, LEFT INTO TERMINUS ROAD, LEFT INTO GREAT DUTCH STREET, WHICH BECOMES NTLANGANO CRESCENT STRAIGHT INTO BORCHERDS QUARRY ROAD, RIGHT ONTO THE N2 TURN LEFT INTO R300 PROCEED STRAIGHT ALONG THE R300, RIGHT ONTO N1 OFF-RAMP ONTO THE N1 TOWARDS PAARL, WORCESTER, LAINGSBURG, BEAUFORT WEST, ABERDEEN, GRAAFF-REINET, CRADOCK, TARKASTAD, QUEENSTOWN, LADY FRERE TO CALA AND RETURN ALONG THE SAME ROUTE. V84 NYANGA - UMTATA

FROM NYANGA CENTRAL MINIBUS TAXI TERMINUS SITUATED AT THE CORNER OF EMMS DRIVE, RIGHT INTO EMMS DRIVE, LEFT INTO TERMINUS ROAD, LEFT INTO GREAT DUTCH STREET, WHICH BECOMES NTLANGANO CRESCENT STRAIGHT INTO BORCHERDS QUARRY ROAD, RIGHT ONTO THE N2 TURN LEFT INTO R300 PROCEED STRAIGHT ALONG THE R300, RIGHT ONTO N1 OFF-RAMP ONTO THE N1 TOWARDS PAARL, WORCESTER, LAINGSBURG, BEAUFORT WEST, ABERDEEN, GRAAFF-REINET, CRADOCK, TARKASTAD, QUEENSTOWN, COFIMVABA, TSOMO, NGQAMAKWE, BUTTERWORTH, CENTANE, IDUTYWA, ELLIOTSDALE, MQANDULI TO UMTATA AND RETURN ALONG THE SAME ROUTE. V85 NYANGA - WILLOWVALE

-----

FROM NYANGA CENTRAL MINIBUS TAXI TERMINUS SITUATED AT THE CORNER OF EMMS DRIVE, RIGHT INTO EMMS DRIVE, LEFT INTO TERMINUS ROAD, LEFT INTO GREAT DUTCH STREET, WHICH BECOMES NTLANGANO CRESCENT STRAIGHT INTO BORCHERDS QUARRY ROAD, RIGHT ONTO THE N2 TURN LEFT INTO R300 PROCEED STRAIGHT ALONG THE R300, RIGHT ONTO N1 OFF-RAMP ONTO THE N1 TOWARDS PAARL, WORCESTER, LAINGSBURG, BEAUFORT WEST, ABERDEEN, GRAAFF-REINET, CRADOCK, TARKASTAD, QUEENSTOWN, COFIMVABA, TSOMO, NGQAMAKWE, BUTTERWORTH, CENTANE TO WILLOWVALE

AND RETURN ALONG THE SAME ROUTE. V86 NYANGA - UMTATA

\_\_\_\_\_

FROM NYANGA CENTRAL MINIBUS TAXI TERMINUS SITUATED AT THE CORNER OF EMMS DRIVE, RIGHT INTO EMMS DRIVE, LEFT INTO TERMINUS ROAD, LEFT INTO GREAT DUTCH STREET, WHICH BECOMES NTLANGANO CRESCENT STRAIGHT INTO BORCHERDS QUARRY ROAD, RIGHT ONTO THE N2 TURN LEFT INTO R300 PROCEED STRAIGHT ALONG THE R300, RIGHT ONTO N1 OFF-RAMP ONTO THE N1 TOWARDS PAARL, WORCESTER, LAINGSBURG, BEAUFORT WEST, ABERDEEN, GRAAFF-REINET, MIDDLEBURG, STEYNSBURG, THREE SISTERS, HANOVER, COLESBURG, BURGERSDORP, ALIWAL NORTH, STERKSPRUIT, CRADOCK, SADA, QUEENSTOWN, LADY FRERE, COFIMVABA, TSOMO, ENGCOBO, DORDRECHT, INDWE, UGIE, MACLEAR, TSOLO, QUMBU, MOUNT FRERE, MOUNT FLETCHER, MATATIELE, KOKSTAD, PEARSTON, ADELAIDE, FORT BEAUFORT, ALICE, PEDDIE, KING WILLIAMS TOWN, EAST LONDON, BUTTERWORTH, CENTANE, IDUTYWA, WILLOWVALE TO UMTATA AND RETURN ALONG THE SAME ROUTE.

V87 NYANGA - TELLE BRIDGE

FROM NYANGA CENTRAL MINIBUS TAXI TERMINUS SITUATED AT THE CORNER OF EMMS DRIVE, RIGHT INTO EMMS DRIVE, LEFT INTO TERMINUS ROAD, LEFT INTO GREAT DUTCH STREET, WHICH BECOMES NTLANGANO CRESCENT STRAIGHT INTO BORCHERDS QUARRY ROAD, RIGHT ONTO THE N2 TURN LEFT INTO R300 PROCEED STRAIGHT ALONG THE R300, RIGHT ONTO N1 OFF-RAMP ONTO THE N1 TOWARDS PAARL, WORCESTER, LAINGSBURG, BEAUFORT WEST, THREE SISTERS, RICHMOND, HANOVER, COLESBURG, VENTERSTAD, BURGERSDORP, ALIWAL NORTH, STERKSPRUIT TO TELLE BRIDGE AND RETURN ALONG THE SAME ROUTE.

V88 NYANGA - BHIZANA

-----

FROM NYANGA CENTRAL MINIBUS TAXI TERMINUS SITUATED AT THE CORNER OF EMMS DRIVE, RIGHT INTO EMMS DRIVE, LEFT INTO TERMINUS ROAD, LEFT INTO GREAT DUTCH STREET, WHICH BECOMES NTLANGANO CRESCENT STRAIGHT INTO BORCHERDS QUARRY ROAD, RIGHT ONTO THE N2 TURN LEFT INTO R300 PROCEED STRAIGHT ALONG THE R300, RIGHT ONTO N1 OFF-RAMP ONTO THE N1 TOWARDS PAARL, WORCESTER, LAINGSBURG, BEAUFORT WEST, ABERDEEN, GRAAFF-REINET, CRADOCK, TARKASTAD, QUEENSTOWN, COFIMVABA, ENGCOBO, UMTATA, QUMBU, MOUNT FRERE, MOUNT FLETCHER, MOUNT AYLIFF TO BHIZANA AND RETURN ALONG THE SAME ROUTE.

\_\_\_\_\_

FROM NYANGA CENTRAL MINIBUS TAXI TERMINUS SITUATED AT THE CORNER OF EMMS DRIVE, RIGHT INTO EMMS DRIVE, LEFT INTO TERMINUS ROAD, LEFT INTO GREAT DUTCH STREET, WHICH BECOMES NTLANGANO CRESCENT STRAIGHT INTO BORCHERDS QUARRY ROAD, RIGHT ONTO THE N2 PROCEED STRAIGHT ALONG THE N2 TO RIVIERSONDEREND, SWELLENDAM, HEIDELBERG, RIVERSDALE, GEORGE, KNYSNA, PLETTENBERG BAY TO PORT ELIZABETH AND RETURN ALONG THE SAME ROUTE. C60 NYANGA - MATATIELE

-----

FROM THE TAXI RANK IN NYANGA, INTO SITHANDDATU DRIVE, LEFT INTO ZWELITSHA DRIVE, LEFT INTO MILLER ROAD, RIGHT INTO OWEN ROAD, RIGHT INTO KLIPFONTEIN ROAD, LEFT INTO QUARRY ROAD, RIGHT INTO SETTLERS WAY (N2), LEFT ONTO R300, RIGHT ONTO N1, ALONG N1 TO HANOVER, LEFT ONTO N10 TO MIDDELBURG, LEFT ONTO R58 TO MATATIELE AND RETURN ALONG THE SAME ROUTE.

J25 NYANGA - MOUNT FLETCHER

FROM NYANGA RANK ONTO VANGUARD DRIVE ONTO N1, PAARL ROUTE VIA MBEKWENI PAARL VIA WORCESTER, LAINGSBURG, BEAUFORT WEST TO GRAAFF-REINET ONTO R61 TO CRADOCK, TARKASTAD, QUEENSTOWN, LADY FRERE ONTO R56 TO ELLIOT, MACLEAR TO MOUNT FLETCHER AND RETURN.

S91 NYANGA - TSOLO

-----

FROM THE TAXI RANK IN NYANGA, INTO SITHANDATHU AVENUE, LEFT INTO ZWELITSHA DRIVE, LEFT INTO MILLER ROAD, RIGHT INTO OWEN ROAD, RIGHT INTO KLIPFONTEIN ROAD, LEFT INTO BORCHERDS QUARRY ROAD LEFT INTO SETTLERS WAY ONTO N2, LEFT ONTO R300 RIGHT ONTO N1 ALONG THE N1 TO BEAUFORT WEST, RIGHT ONTO R61 LEFT ONTO N9 TO GRAAFF REINET ALONG N9 TO MIDDELBURG RIGHT AT R56 TO STEYNSBURG ALONG R56 TO INDWE VIA MACLEAR ALONG R56 TO TSOLO AND RETURN ALONG THE SAME ROUTE

A53 NYANGA - UMTATA

\_\_\_\_\_

FROM THE TAXI RANK IN NYANGA, INTO SITHANDDATU DRIVE, LEFT INTO ZWELITSHA DRIVE, LEFT INTO MILLER ROAD, RIGHT INTO OWEN ROAD, RIGHT INTO KLIPFONTEIN ROAD, LEFT INTO QUARRY ROAD, RIGHT INTO SETTLERS WAY (N2), LEFT ONTO R300, RIGHT ONTO N1, ALONG N1 TO BEAUFORT WEST, RIGHT ONTO R61, ALONG R61 TO ABERDEEN, LEFT ONTO R57 TO GRAAF-REINET, RIGHT ONTO R61 TO TAXI RANK IN UMTATA AND RETURN ALONG THE SAME ROUTE.

A54 NYANGA - TELLE BRIDGE

\_\_\_\_\_

FROM THE TAXI RANK IN NYANGA, INTO SITHANDDATU DRIVE, LEFT INTO ZWELITSHA DRIVE, LEFT INTO MILLER ROAD, RIGHT INTO OWEN ROAD, RIGHT INTO KLIPFONTEIN ROAD, LEFT INTO QUARRY ROAD, RIGHT INTO SETTLERS WAY (N2), LEFT ONTO R300, RIGHT ONTO N1, ALONG N1 TO COLESBERG, RIGHT ONTO R58 TO LADY GREY, RIGHT ONTO R393 TO STERKSPRUIT ONTO PALMIET AT TELLE BRIDGE AND RETURN ALONG THE SAME ROUTE.

T34 NYANGA - EAST LONDON

-----

FROM THE TAXI RANK IN NYANGA, INTO SITHANDATHU AVENUE, LEFT INTO NTLANGANO CRESCENT, INTO BORCHERDS QUARRY ROAD, RIGHT INTO SETTLERS WAY (N2) ALONG N2 TO PORT ELIZABETH INTO GRAHAMSTOWN SETTLERS WAY, BACK TO N2 ALONG N2 INTO PEDDIE INTO KING WILLIAMS TOWN INTO MDANTSANE INTO EAST LONDON AND RETURN ALONG THE SAME ROUTE.

T33 NYANGA - PORT ELIZABETH

-----

FROM THE TAXI RANK IN NYANGA, INTO SITHADATHU AVENUE, LEFT INTO NTLANGANO CRESCENT, INTO BORCHERDS QUARRY ROAD, RIGHT INTO SETTLERS WAY (N2) VIA GRABOUW VIA CALEDON ALONG N2 INTO RIVIERSONDEREND INTO SWELLENDAM INTO RIVERSDALE VIA MOSSEL BAY BACK TO N2 VIA GEORGE BACK TO N2 INTO UITENHAGE TO PORT ELIZABETH AND RETURN ALONG THE SAME ROUTE.

T32 NYANGA - ELLIOTDALE (XHORHA)

-----

FROM THE TAXI RANK IN NYANGA, INTO SITHANDATHU AVENUE, LEFT INTO NTLANGANO CRESCENT, INTO BORCHERDS QUARRY ROAD, RIGHT INTO SETTLERS WAY, LEFT INTO N2, LEFT INTO R300, RIGHT INTO N1 ALONG N1 TO BEAUFORT WEST, RIGHT INTO R61, LEFT INTO N9 TO GRAAFF-REINET, RIGHT INTO N10 TO CRADOCK, FROM N10 RIGHT INTO R61 TO TARKASTAD RIGHT INTO N6 TO QUEENSTOWN INTO CATHCART ROAD, RIGHT INTO R61 TO COFIMVABA RIGHT TO TSOMO INTO NGQAMKHWE TO NDABAKAZI LEFT INTO N2 TO BUTTERWORTH INTO IDUTYWA ALONG N2 RIGHT INTO VIEDGESVILLE INTO MQUANDULI TO ELLIOTDALE AND RETURN ALONG THE SAME ROUTE.

T31 NYANGA - BHIZANA

-----

FROM THE TAXI RANK IN NYANGA, INTO SITHANDATHU AVENUE, LEFT INTO NTLANGANO CRESCENT, INTO BORCHERDS QUARRY ROAD, RIGHT INTO SETTLERS WAY, LEFT INTO N2, LEFT INTO R300, RIGHT INTO N1 ALONG N1 TO BEAUFORT WEST, RIGHT INTO R61, LEFT INTO N9 TO GRAAFF-REINET, RIGHT INTO N10 TO CRADOCK, FROM N10 RIGHT INTO R61 TO TARKASTAD RIGHT INTO N6 TO QUEENSTOWN INTO CATHCART ROAD, RIGHT INTO R61, ALONG R61 TO UMTATA, LEFT INTO N2 TO MOUNT AYLIFF RIGHT INTO R61 TO BHIZANA AND RETURN ALONG THE SAME ROUTE.

\_\_\_\_\_

FROM THE TAXI RANK IN NYANGA, INTO SITHANDATHU AVENUE, LEFT INTO NTLANGANO CRESCENT, INTO BORCHERDS QUARRY ROAD, RIGHT INTO SETTLERS WAY, LEFT INTO N2, LEFT INTO R300, RIGHT INTO N1 ALONG N1 TO BEAUFORT WEST, RIGHT INTO R61, LEFT INTO N9 TO GRAAFF - REINET ALONG N9 TO MIDDLEBURG, LEFT INTO R56 TO STEYNSBURG INTO MOLTENO, INTO DODRECHT, INTO INDWE INTO UGIE INTO MCLEAR TO TSOLO AND RETURN ALONG THE SAME ROUTE.

-----

FROM THE TAXI RANK IN NYANGA, INTO SITHANDATHU AVENUE, LEFT INTO NTLANGANO CRESCENT, INTO BORCHERDS QUARRY ROAD, RIGHT INTO SETTLERS WAY, LEFT INTO N2, LEFT INTO R300, RIGHT INTO N1 ALONG N1 TO BEAUFORT WEST, RIGHT INTO R61, LEFT INTO N9 TO GRAAFF - REINET, RIGHT INTO N10 TO CRADOCK, FROM N10 RIGHT INTO R61 TO TARKASTAD RIGHT INTO N6 TO QUEENSTOWN INTO CATHCART RIGHT INTO COFIMVABA INTO ENGCOBO INTO UMTATA, LEFT INTO N2 TO QUMBU, INTO MOUNT AYLIFF, MOUNT FLETCHER INTO FLAGSTAFF TO LUSIKISIKI AND RETURN ALONG THE SAME ROUTE.

T29 NYANGA - PORT ST. JOHNS

\_\_\_\_\_

FROM THE TAXI RANK IN NYANGA, INTO SITHANDATHU AVENUE, LEFT INTO NTLANGANO CRESCENT, INTO BORCHERDS QUARRY ROAD, RIGHT INTO SETTLERS WAY, LEFT INTO N2, LEFT INTO R300, RIGHT INTO N1 ALONG N1 TO BEAUFORT WEST, RIGHT INTO R61, LEFT INTO N9 TO GRAAFF - REINET, RIGHT INTO N10 TO CRADOCK, FROM N10 RIGHT INTO R61 TO TARKASTAD RIGHT INTO N6 TO QUEENSTOWN INTO CATHCART ROAD, RIGHT INTO R61 TO COFIMVABA INTO ENGCOBO INTO UMTATA INTO BANDINGVILLE INTO LIBODE VIA NTLAZA TO PORT ST. JOHNS AND RETURN ALONG THE SAME ROUTE. T30 NYANGA - COFFEE BAY

\_\_\_\_\_

FROM THE TAXI RANK IN NYANGA, INTO SITHANDATHU AVENUE, LEFT INTO NTLANGANO CRESCENT, INTO BORCHERDS QUARRY ROAD, RIGHT INTO SETTLERS WAY, LEFT INTO N2, LEFT INTO R300, RIGHT INTO N1 ALONG N1 TO BEAUFORT WEST, RIGHT INTO R61, LEFT INTO N9 TO GRAAFF - REINET, RIGHT INTO N10 TO CRADOCK, FROM N10 RIGHT INTO R61 TO TARKASTAD RIGHT INTO N6 TO QUEENSTOWN INTO CATHCART ROAD, RIGHT INTO COFIMVABA, INTO ENGCOBO INTO UMTATA LEFT INTO N2 LEFT INTO VIEDGERSVILLE ROAD TO MQUANDULI TO COFFI BAY AND RETURN ALONG THE SAME ROUTE.

A56 NYANGA - EAST LONDON

-----

FROM THE TAXI RANK IN NYANGA, INTO SITHANDDATU DRIVE, LEFT INTO ZWELITSHA DRIVE, LEFT INTO MILLER ROAD, RIGHT INTO OWEN ROAD, RIGHT INTO KLIPFONTEIN ROAD, LEFT INTO QUARRY ROAD, RIGHT INTO SETTLERS WAY (N2), ALONG N2 TO EAST LONDON AND RETURN ALONG THE SAME ROUTE.

V53 NYANGA - DURBAN

-----

FROM NYANGA CENTRAL MINIBUS TAXI TERMINUS SITUATED AT THE CORNER OF EMMS DRIVE, RIGHT INTO EMMS DRIVE, LEFT INTO TERMINUS ROAD, LEFT INTO GREAT DUTCH STREET, WHICH BECOMES NTLANGANO CRESCENT STRAIGHT INTO BORCHERDS QUARRY ROAD, RIGHT ONTO THE N2 PROCEED STRAIGHT ALONG THE N2 LEFT ONTO R300 OFF-RAMP ONTO R300 RIGHT ONTO N1 PROCEED STRAIGHT ALONG THE N1 TO PAARL, WORCESTER, LAINGSBURG, BEAUFORT WEST, ABERDEEN, GRAAFF-REINET, CRADOCK,TARKASTAD, QUEENSTOWN, COFIMVABA, ENGCOBO, UMTATA, QUMBU, MOUNT FRERE, MOUNT AYLIFF, BROOKS NEK, HARDING, PORT SHEPSTONE TO DURBAN AND RETURN ALONG THE SAME ROUTE.

A55 NYANGA - KING WILLIAMSTOWN

FROM THE TAXI RANK IN NYANGA, INTO SITHANDDATU DRIVE, LEFT INTO ZWELITSHA DRIVE, LEFT INTO MILLER ROAD, RIGHT INTO OWEN ROAD, RIGHT INTO KLIPFONTEIN ROAD, LEFT INTO QUARRY ROAD, RIGHT INTO SETTLERS WAY (N2), LEFT ONTO R300, RIGHT ONTO N1, ALONG N1 TO BEAUFORT WEST, RIGHT ONTO R61, ALONG R61 TO

ABERDEEN, LEFT ONTO R57 TO GRAAF-REINET, RIGHT ONTO R63 TO KEISKAMMAHOEK, PROCEED ALONG R352 TO TANDALA, LEFT ONTO N2 TO KING WILLIAMS TOWN, RIGHT INTO WELLINGTON STREET TO TAXI RANK IN KING WILLIAMS TOWN AND RETURN ALONG THE SAME ROUTE.

OP.8326256. (2) MELANE DUZE DOUGLAS DD ID NO 6612015780089. (3) DISTRICT: WYNBERG. POSTAL ADDRESS: 55304 MQHA ROAD, KUYASA, KHAYELITSHA, 7784 C/O CODETA - KHAYELITSHA CODETA KUWAIT RANK; SOLOMON, TSHUKU AVE; TRUST FUND OFFICE, SITE C; KHAYELITSHA, 7784. (4) ADDITIONAL AUTHORITY, PERMIT NO. 1805183/2 FROM MELANE DUZE DOUGLAS DD (15 X PASSENGERS, DISTRICT: WYNBERG). (5) 1 X 15 PASSENGERS. (6) THE CONVEYANCE OF TAXI PASSENGERS. (7) AUTHORITY:

Permit No. 1805183/2

S67 - KHAYELITSHA MALL TAXI RANK - ILITHA PARK

-----

S68 - KHAYELITSHA MALL TAXI RANK - NDLOVINI VIA KHAYELITSHA CEMETERY - TEMBANI

-----

S69 - KHAYELITSHA MALL TAXI RANK VIA KUYASA FEDERATION - NKANINI

\_\_\_\_\_

S70 - KHAYELITSHA MALL TAXI RANK - MAKHAZA

-----

S71 - KHAYELITSHA MALL TAXI RANK VIA SITE C - LUZUKO

-----

S72 - KHAYELITSHA MALL TAXI RANK - SITE B TO SITE C- LUZUKO

-----

ADDITIONAL AUTHORITY

-----

LONG DISTANCE

-----

SEE APPLICATION REF: 8326244 FOR DETAILED ROUTE DESCRIPTION

OP.8326257. (2) MDAKANE ANDILE A ID NO 6809015900085. (3) DISTRICT: WYNBERG. POSTAL ADDRESS: NO 38 PIET MY VROU STREET, KLEIN VLEI, EESTERIVIER, 7100 C/O CODETA - KHAYELITSHA CODETA KUWAIT RANK; SOLOMON, TSHUKU AVE; TRUST FUND OFFICE, SITE C; KHAYELITSHA, 7784. (4) ADDITIONAL AUTHORITY, PERMIT NO. 1826737/0 FROM MDAKANE ANDILE A (14 X PASSENGERS, DISTRICT: WYNBERG). (5) 1 X 14 PASSENGERS. (6) THE CONVEYANCE OF TAXI PASSENGERS. (7) AUTHORITY:

Permit No. 1826737/0

S67 KHAYELITSHA - MALL TAXI RANK - ILITHA PARK

\_\_\_\_\_

S68 KHAYLITSHA MALL TAXI RANK - NDLOVINI VIA KHAYELITSHA CEMETERY - TEMBANI

\_\_\_\_\_

S69 KHAYELITSHA MALL TAXI RANK VIA KUYASA FEDERATION - NKANINI

S70 KHAYELITSHA MALL TAXI RANK - MAKHAZA

S71 KHAYELITSHA MALL TAXI RANK VIA SITE C - LUZUKO

-----

S72 KHAYELITSHA MALL TAXI RANK - SITE B TO SITE C - LUZUKO

-----

ADDITIONAL AUTHORITY

LONG DISTANCE

-----

SEE APPLICATION REF: 8326244 FOR DETAILED ROUTE DESCRIPTION

OP.8326268. (2) PHAMBA KHULILE K ID NO 8411046076080. (3) DISTRICT: WYNBERG. POSTAL ADDRESS: B1097 BHERE STREET, SITE C, KHAYELITSHA, 7784. (4) NEW APPLICATION. (5) 1 X 15 PASSENGERS. (6) THE CONVEYANCE OF TAXI PASSENGERS. (7) AUTHORITY:

MINIBUS TAXI SERVICE

J15 SAMORA MACHEL - CLAREMONT

FROM SAMORA MACHEL INTO OLIVER TAMBO DRIVE, RIGHT INTO VANGUARD DRIVE, LEFT INTO LANSDOWNE ROAD, RIGHT INTO JAN SMUTS DRIVE, LEFT INTO TURFHALL ROAD, RIGHT INTO PRINCE ARTHUR ROAD, LEFT INTO LANSDOWNE ROAD, RIGHT INTO FIR STREET TO TAXI RANK IN CLAREMONT AND RETURN.

OP.8326269. (2) NGWABENI THOBELA T ID NO 6005065911086. (3) DISTRICT: WYNBERG. POSTAL ADDRESS: V166 SITE B, KHAYELITSHA, 7784. (4) NEW APPLICATION. (5) 1 X 16 PASSENGERS. (6) THE CONVEYANCE OF TAXI PASSENGERS. (7) AUTHORITY:

7 KHAYELITSHA - WYNBERG

FROM SITE C KHAYELITSHA VIA LANSDOWNE ROAD, INTO WETTON ROAD, LEFT INTO MORON ROAD TO TAXI RANK AT WYNBERG RAILWAY STATION AND RETURN AS FOLLOWS: INTO CHURCH STREET, RIGHT INTO EGHAM ROAD, RIGHT INTO WETTON ROAD, INTO LANSDOWNE ROAD TO SITE C KHAYELITSHA.

131 KHAYELITSHA - CLAREMONT

FROM TAXI RANK AT KHAYELITSHA, LEFT INTO LANSDOWNE ROAD, ALONG LANSDOWNE ROAD, RIGHT INTO JAN SMUTS DRIVE, LEFT INTO TURFHALL ROAD, RIGHT INTO PRINCE ARTHUR ROAD, LEFT INTO LANSDOWNE ROAD WHICH BECOMES STANHOPE ROAD, RIGHT INTO STATION ROAD TO TAXI RANK AT CLAREMONT RAILWAY STATION AND RETURN ALONG THE SAME ROUTE.

J6 KHAYELITSHA - FISH HOEK

FROM SITE C TAXI RANK, TURN LEFT INTO LANSDOWNE ROAD, RIGHT INTO STEVE BIKO ROAD, LEFT TO SWARTKLIP ROAD, RIGHT TO BADEN POWELL DRIVE AROUND TRAFFIC CIRCLE AT PRINCE GEORGE DRIVE, INTO ROYAL ROAD, INTO BEACH ROAD INTO ATLANTIC ROAD MUIZENBERG, LEFT INTO MAIN ROAD TO FISH HOEK MAIN ROAD, LEFT INTO SURRAY, INTO BEACH ROAD, LEFT INTO TAXI RANK AT FISH HOEK STATION AND RETURN FROM TAXI RANK FISH HOEK STATION, RIGHT INTO STATION ROAD AND RIGHT INTO MAIN ROAD TO KHAYELITSHA TRANS VERSING THE SAME ROUTE ON THE RETURN JOURNEY SUBJECT TO THE FOLLOWING CONDITION: NO PICKING UP OF PASSENGERS AFTER LEAVING THE TAXI RANK ON THE FORWARD AND RETURN JOURNEY AND NO RANKING.

E79 KUWAIT - HARARE

FROM TAXI RANK IN SITE C KUWAIT, LEFT INTO SOLOMON TSHUKU STREET, LEFT INTO MAPHONGWANA AVENUE, RIGHT INTO LANSDOWNE ROAD, INTO LUZUKO AND DRIFTSAND, INTO OLD FAURE ROAD, BACK INTO LANSDOWNE ROAD, RIGHT INTO MEW WAY, LEFT INTO PAMA ROAD, RIGHT INTO KUSANA ROAD, RIGHT INTO MAKABENI ROAD, LEFT INTO SPINE ROAD, LEFT INTO NTLAZANE ROAD, RIGHT INTO STEVE BIKO ROAD, LEFT INTO BUKWAYO ROAD, RIGHT INTO NCUMO ROAD, RIGHT INTO FUNZA STREET, INTO KUYASA, INTO WALTER SISULU ROAD, INTO MAKAYA OSCAR MPETHA, INTO TAMBO ROAD, INTO BATANDWA NDONDO ROAD TO HARARE AND RETURN ALONG THE SAME ROUTE. E80 KUWAIT - MAKAZA

FROM TAXI RANK IN SITE C KUWAIT, LEFT INTO SOLOMON TSHUKU STREET, LEFT INTO MAPHONGWANA AVENUE, RIGHT INTO LANSDOWNE ROAD, INTO LUZUKO AND DRIFTSAND, INTO OLD FAURE ROAD, BACK INTO LANSDOWNE ROAD, RIGHT INTO MEW WAY, LEFT INTO PAMA ROAD, RIGHT INTO KUSANA ROAD, RIGHT INTO MAKABENI ROAD, LEFT INTO SPINE ROAD, INTO LWANDLE DRIVE, INTO ALBERTINA SISULU, INTO MONGEZI ROAD, INTO LAWULO, RIGHT INTO LANSDOWNE ROAD, INTO TUTU AVENUE, RIGHT INTO

LINDELA ROAD TO MAKAZA AND RETURN ALONG THE SAME ROUTE. F81 KUWAIT - MACASSAR

\_\_\_\_\_

FROM TAXI RANK IN SITE C KUWAIT, RIGHT INTO SOLOMON TSHUKU STREET, LEFT INTO LANSDOWNE ROAD, RIGHT INTO MEW WAY, LEFT INTO PAMA ROAD, LEFT INTO BONGA DRIVE (M45), INTO SULANI DRIVE, INTO NYATHI AVENUE, INTO LANSDOWNE ROAD, RIGHT INTO FUKUTHA ROAD, INTO CEKECHA ROAD TO MACASSAR AND RETURN ALONG THE SAME ROUTE.

E98 KHAYELITSHA - UMTATA

-----

FROM THE TAXI RANK AT THE TREK GARAGE IN LANSDOWNE ROAD KHAYELITSHA, LEFT INTO MEW WAY, LEFT ONTO R300, ONTO N1, ALONG N1 TO BEAUFORT WEST, INTO DONKIN STREET, RIGHT INTO VOORTREKKER STREET, INTO R61, ALONG R61 TO ABERDEEN, LEFT ONTO R57 TO GRAAFF REINET, THEN ALONG THE R61 TO QUEENSTOWN, RIGHT INTO ROBERTSON ROAD, RIGHT INTO CALDERWOOD STREET TO TAXI RANK IN CALDERWOOD STREET QUEENSTOWN, INTO R61 TO TAXI RANK IN UMTATA AND RETURN ALONG THE SAME ROUTE.

O60 KHAYELITSHA - MDANTSANE

\_\_\_\_\_

FROM KHAYELITSHA LEFT INTO MEW WAY, LEFT ONTO R300, RIGHT ONTO N1 ALONG N1 TO BEAUFORT WEST RIGHT ONTO R61 TO ABERDEEN, RIGHT ONTO R63 TO KEISKAMMAHOEK, PROCEED ALONG R352 TO TANDALA, LEFT ONTO N2 TO KING WILLIAMS TOWN, RIGHT INTO WELLINGTON STREET TO TAXI RANK IN KING WILLIAMS TOWN, MDANTSANE AND RETURN THE SAME ROUTE.

E97 KHAYELITSHA - MDANTSANE

-----

FROM TAXI RANK AT THE TREK GARAGE IN KHAYELITSHA, INTO LANSDOWNE ROAD, LEFT INTO MEW WAY, RIGHT ONTO N2, ALONG N2 TO PORT ELIZABETH, INTO R72, ALONG R72 TO TAXI RANK IN MDANTSANE AND RETURN ALONG THE SAME ROUTE SUBJECT TO THE CONDITION THAT ON THE FORWARD JOURNEY NO PASSENGERS ARE PICKED -UP AFTER LEAVING KHAYELITSHA AND ON THE RETURN JOURNEY NO PASSENGERS ARE DROPPED-OFF BEFORE REACHING KHAYELITSHA.

E99 KHAYELITSHA - MDANTSANE

-----

FROM THE TREK GARAGE IN LANSDOWNE ROAD KHAYELITSHA, LEFT INTO MEW WAY, LEFT ONTO N2, LEFT ONTO R300, ONTO N1, ALONG N1 TO BEAUFORT WEST, RIGHT INTO R61, ALONG R61 TOWARDS GRAAFF REINETTE, TURN RIGHT TO PORT ELIZABETH, THROUGH JANSENVILLE, SOMERSET EAST, ADELAIDE, FORT BEAUFORT, MADALA, ALICE, KING WILLIAMS TOWN TO MDANTSANE AND RETURN ALONG THE SAME ROUTE SUBJECT TO THE CONDITION THAT ON THE FORWARD JOURNEY NO PASSENGERS ARE PICKED -UP AFTER LEAVING KHAYELITSHA AND ON THE RETURN JOURNEY NO PASSENGERS ARE DROPPED-OFF BEFORE REACHING KHAYELITSHA.

M51 KHAYELITSHA - MATATIELE

FDOM TAXUDANIK AT

FROM TAXI RANK AT THE TREK GARAGE IN LANSDOWNE ROAD KHAYELITSHA, LEFT INTO MEW-WAY, LEFT ONTO R300, ONTO N1 ALONG N1 TO BEAUFORT WEST, INTO DONKIN STREET, RIGHT INTO VOORTREKKER STREET, INTO R61 TO ABERDEEN, LEFT ONTO R57 TO GRAAF REINET, LEFT ONTO N10 TO MIDDELBURG, LEFT ONTO R58 TO STEYNSBURG, MOLTENO, DORDRECHT, ELLIOT, INDWE, MACLAER, MOUNT FLETCHER STRAIGHT TO MATATIELE AND RETURN THE SAME ROUTE.

E20 KHAYELITSHA - TSOLO

-----

FROM TAXI RANK AT THE TREK GARAGE KHAYELITSHA, INTO LANSDOWNE ROAD, LEFT INTO MEW WAY, LEFT ONTO N2, ALONG N2, LEFT ONTO R300 TOWARDS N1, ONTO N1, ALONG N1 TO RICHMOND, RIGHT ONTO R398, ALONG R398 TO MIDDELBURG, ONTO R56, ALONG R56 TO INDWE, RIGHT ONTO R396, ALONG R396 TO TAXI RANK AT TSOLO AND RETURN ALONG THE SAME ROUTE.

F61 KHAYELITSHA - TELLE BRIDGE

-----

FROM TAXI RANK AT TREK GARAGE IN LANSDOWNE ROAD KHAYELITSHA, LEFT INTO MEW WAY, LEFT ONTO N2, ALONG N2 TO R300, ONTO R300 TO N1, ONTO N1 TO COLESBERG, RIGHT ONTO R58 TO LADY GREY, RIGHT ONTO R393 TO STERKSPRUIT ONTO PALMIET AT TELLE BRIDGE AND RETURN ALONG THE SAME ROUTE.

L80 KHAYELITSHA - WILLOWVALE

-----

FROM TAXI RANK AT THE TREK GARAGE IN LANSDOWNE ROAD KHAYELITSHA, LEFT INTO MEW WAY, LEFT ONTO R300, ONTO N1 ALONG N1 TO BEAUFORT WEST, INTO DONKIN STREET, RIGHT INTO VOORTREKKER STREET, INTO R61, ALONG R61 TO ABERDEEN, LEFT ONTO R57 TO GRAAFF REINET, THEN ALONG THE R61 TO QUEENSTOWN, COFIMVABA, TSOMO, NGQAMAKHWE, BUTTERWORTH, IDUTYWA STRAIGHT TO WILLOWVALE AND RETURN.

537 KHAYELITSHA - EAST LONDON

-----

FROM THE TREK GARAGE IN LANSDOWNE ROAD KHAYELITSHA, LEFT INTO MEW WAY, LEFT ONTO N2, LEFT ONTO R300, ONTO N1, ALONG N1 UNTIL BEAUFORT WEST, RIGHT INTO R61, ALONG R61 TOWARDS GRAAFF REINETTE, TURN RIGHT TO PORT ELIZABETH, THROUGH JANSENVILLE, SOMERSET EAST, ADELAIDE, FORT BEAUFORT, MADALA, ALICE, KING WILLIAMS TOWN TO EAST LONDON AND RETURN ALONG THE SAME ROUTE. C38 KHAYELITSHA - QUEENSTOWN

\_\_\_\_\_

FROM THE TAXI RANK AT THE TREK GARAGE IN LANSDOWNE ROAD KHAYELITSHA, LEFT INTO MEW WAY, LEFT ONTO R300, ONTO N1, ALONG N1 TO BEAUFORT WEST, INTO DONKIN STREET, RIGHT INTO VOORTREKKER STREET, INTO R61, ALONG R61 TO ABERDEEN, LEFT ONTO R57 TO GRAAFF REINET, THEN ALONG THE R61 TO QUEENSTOWN, RIGHT INTO ROBERTSON ROAD, RIGHT INTO CALDERWOOD STREET TO TAXI RANK IN CALDERWOOD STREET QUEENSTOWN AND RETURN ALONG THE SAME ROUTE. F55 KHAYELITSHA - KING WILLIAMSTOWN

\_\_\_\_\_

FROM TAXI RANK AT THE TREK GARAGE IN KHAYELITSHA, INTO LANSDOWNE ROAD, LEFT INTO MEW WAY, RIGHT ONTO N2, ALONG N2 TO KING WILLIAMSTOWN AND RETURN ALONG THE SAME ROUTE.

L79 KHAYELITSHA - LADY FRERE

\_\_\_\_\_

FROM TAXI RANK AT THE TREK GARAGE IN LANSDOWNE ROAD KHAYELITSHA, LEFT INTO MEW WAY, LEFT ONTO R300, ONTO N1 ALONG N1 TO BEAUFORT WEST INTO DONKIN STREET, RIGHT INTO VOORTREKKER STREET, INTO R61, ALONG R61 TO ABERDEEN, LEFT ONTO R57 TO GRAAF REINET, THEN ALONG THE R61 TO QUEENSTOWN, STRAIGHT TO LADY FRERE AND RETURN THE SAME ROUTE.

E9 KHAYELITSHA - EAST LONDON

-----

FROM TAXI RANK AT THE TREK GARAGE IN KHAYELITSHA, INTO LANSDOWNE ROAD, LEFT INTO MEW WAY, RIGHT ONTO N2, ALONG N2 TO KING WILLIAMS TOWN, ALONG N2 TO THE AMALINDA OFF-RAMP IN EAST LONDON, PROCEED ALONG THE OFF-RAMP TO THE STOP STREET, TURN RIGHT INTO VOORTREKKER ROAD AND PROCEED ALONG VOORTREKKER ROAD WHICH BECOMES AMALINDA MAIN ROAD TO THE FRERE HOSPITAL, TURN RIGHT INTO LENNOX ROAD AND PROCEED TO THE 4 WAY STOP AT THE ORIENTAL PLAZA, PROCEED ALONG MILNER ROAD TO THE STOP STREET, TURN RIGHT INTO ST. JOHN'S ROAD TO THE ROBOT, THEN TURN LEFT INTO NORTH WEST EXPRESS WAY, PROCEED ALONG NORTH WEST EXPRESS WAY WHICH BECOMES BUFFALO STREET, TURN INTO EAST LONDON TAXI CITY RANK AND RETURN.

OP.8326270. (2) LAMBATHA ZWELINZIMA JOHN ID NO 4709125569089. (3) DISTRICT: WYNBERG. POSTAL ADDRESS: C1280 NTYATYAMBO STREET, SITE C, KHAYELITSHA, 7784. (4) NEW APPLICATION. (5) 1 X 16 PASSENGERS. (6) THE CONVEYANCE OF OTHER. (7) AUTHORITY: MINIBUS TAXI SERVICE

\_\_\_\_\_

## 132 KHAYELITSHA - BELLVILLE

\_\_\_\_\_

FROM TAXI RANK AT KHAYELITSHA, LEFT AT TRAFFIC SIGNAL, LEFT ONTO N2, PROCEED ALONG N2, LEFT AT R300 OFF-RAMP, ALONG R300 TOWARDS BELLVILLE, LEFT AT KUILSRIVER / BELLVILLE OFF-RAMP, LEFT INTO STRAND STREET, WHICH BECOMES VOORTREKKER ROAD BELLVILLE, LEFT INTO MODDERDAM ROAD, RIGHT INTO BELRAIL ROAD TO BELLVILLE TAXI RANK BELLVILLE AND RETURN ALONG THE SAME ROUTE.

OP.8326276. (2) MOKOENA NTAI DAVID ND ID NO 6801156125085. (3) DISTRICT: CAPE TOWN. POSTAL ADDRESS: P O BOX 690, EIKEFONTEIN, KRAAIFONTEIN, 7570. (4) NEW APPLICATION. (5) 1 X 15 PASSENGERS. (6) THE CONVEYANCE OF TAXI PASSENGERS. (7) AUTHORITY:

1 BELLVILLE - DURBANVILLE

-----

FROM TAXI RANK AT BELLVILLE, LEFT INTO STATION ROAD, RIGHT INTO DURBAN ROAD WHICH BECOMES WILLIE VAN SCHOOR ROAD, LEFT INTO BILL BEZUIDENHOUT ROAD, RIGHT INTO TYGER VALLEY CENTRE, RIGHT INTO OLD OAK ROAD, LEFT INTO DURBANVILLE ROAD, RIGHT INTO WELLINGTON ROAD, LEFT INTO NEW STREET, RIGHT INTO DURBANVILLE TAXI RANK AND RETURN ALONG THE SAME ROUTE.

4 BELLVILLE - MOWBRAY

-----

FROM THE TAXI RANK AT BELLVILLE, RIGHT INTO CHARL MALAN STREET, RIGHT INTO BELLRAIL ROAD, RIGHT INTO MODDERDAM ROAD WHICH BECOMES DUINEFONTEIN ROAD, RIGHT INTO KLIPFONTEIN ROAD, ALONG KLIPFONTEIN ROAD WHICH BECOMES DURBAN ROAD TO TAXI RANK AT MOWBRAY RAILWAY STATION AND RETURN ALONG THE SAME ROUTE.

40 BELLVILLE - WALLACEDENE

-----

FROM TAXI RANK AT BELLVILLE RAILWAY STATION, RIGHT INTO CHARL MALAN STREET, RIGHT INTO VOORTREKKER ROAD, LEFT INTO OLD PAARL ROAD PAST BRACKENFELL, NORTHPINE, SCOTTSDENE TO WALLACEDENE TURN-OFF TO TAXI RANK WALLACEDENE AND RETURN ALONG THE SAME ROUTE.

175 BELLVILLE - EVERSDAL

\_\_\_\_\_

FROM TAXI RANK IN BELLVILLE, INTO CHARL MALAN STREET, RIGHT INTO VOORTREKKER ROAD, LEFT WITH OLD PAARL ROAD, LEFT INTO BILL BEZUDENHOUT AVENUE, RIGHT INTO SUIKERBOSSIE STREET, LEFT INTO OLD OAK ROAD, RIGHT INTO PANORAMA ROAD, LEFT INTO MOUNTAINVIEW, RIGHT INTO EDELWEIS STREET, RIGHT INTO KENDAL ROAD, RIGHT INTO SONDAL CROSS EVERSDAL ROAD INTO MOPANIE STREET, LEFT INTO BETHANIE STREET, RIGHT INTO VYEBOOM STREET, EVERSDAL AND RETURN AS FOLLOW: RIGHT INTO HEBRON STREET CROSS EVERSDAL ROAD, INTO CHANTELEUR CROSS MOUNTANVIEW INTO PANORAM ROAD CROSS OLD PAARL ROAD, INTO SONNEBLOM STREET, LEFT INTO BILL BEZUIDENHOUT, RIGHT INTO OLD PAARL ROAD, RIGHT INTO VOORTREKKER ROAD, LEFT INTO CHARL MALAN STREET TO TAXI RANK IN BELLVILLE RAILWAY STATION.

F77 BELLVILLE - MITCHELLS PLAIN

-----

FROM TAXI RANK IN BELLVILLE, INTO CHARL MALAN STREET, RIGHT INTO VOORTREKKER ROAD, RIGHT INTO R300, ALONG R300, LEFT INTO AZ BERMAN ROAD, RIGHT INTO IMPERIAL ROAD, RIGHT INTO FIRST AVENUE TO MITCHELLS PLAIN TAXI RANK MITCHELLS PLAIN AND RETURN ALONG THE SAME ROUTE.
P56 BELLVILLE - VREDEKLOOF

\_\_\_\_\_

FROM BELLVILLE PUBLIC TRANSPORT INTERCHANGE, BELLRAIL ROAD, LEFT MODDERDAM ROAD, RIGHT VOORTREKKER ROAD, LEFT INTO OLD PAARL, LEFT INTO BILL BEZUIDENHOUT, RIGHT INTO SUIKERBOSSIE ROAD, LEFT INTO OLD OAK, RIGHT INTO EVERSDAL/STELLENRYK, RIGHT INTO DE BRON, RIGHT INTO VREDEKLOOF, LEFT INTO BOULEVARD ROAD, RIGHT INTO DE BRON ROAD AND RETURN ALONG THE SAME ROUTE. H56 BELLVILLE - HERMANUS

-----

FROM TAXI RANK AT BELLVILLE CHARL MALAN STREET RIGHT INTO VOORTREKKER STREET RIGHT INTO R300 LEFT INTO N2 ALONG N2 TO SOMERSET WEST, GRABOUW, BOTRIVER LEFT INTO HAWSTON, ZWELIHLENA HERMANUS TAXI RANK AND RETURN ALONG THE SAME ROUTE.

H57 BELLVILLE - WORCESTER

-----

FROM TAXI RANK AT BELLVILLE LEFT INTO CHARL MALAN STREET RIGHT INTO VOORTREKKER STREET LEFT INTO R300 KUILSRIVER NATIONAL ROAD RIGHT N1 PASS PAARL TILL FIRST ROBOT TILL WORCESTER TURN RIGHT INTO BRANDWEG ROAD ALONG RABIE AVENUE LEFT INTO TULBACH STREET TILL TAXI RANK AT THE CORNER OF BARING AND TULBACH STREEET AT WORCESTER AND RETURN ALONG THE SAME ROUTE. 2 BELLVILLE - NYANGA

-----

FROM TAXI RANK AT BELLVILLE, RIGHT INTO CHARL MALAN STREET, RIGHT INTO BELLRAIL ROAD, RIGHT INTO MODDERDAM ROAD, LEFT INTO BORCHARDS QUARRY ROAD, RIGHT INTO NY 108, LEFT INTO OWEN ROAD, LEFT INTO MILLERS ROAD, RIGHT INTO ZWELITSHA DRIVE, RIGHT INTO SITHANDATHU ROAD TO NYANGA TAXI RANK AND RETURN ALONG THE SAME ROUTE.

OP.8326278. (2) SANDAZA LINDIWE PATRICIA LP ID NO 6801010630080. (3) DISTRICT: BELLVILLE. POSTAL ADDRESS: 15201 KUPISO STREET, BLOEKOMBOS, KRAAIFONTEIN, 7570. (4) NEW APPLICATION. (5) 1 X 16 PASSENGERS. (6) THE CONVEYANCE OF TAXI PASSENGERS. (7) AUTHORITY: F15 BLOEKOMBOS - BELLVILLE

-----

FROM TAXI RANK IN OLD PAARL ROAD BLOEKOMBOS, ALONG OLD PAARL ROAD, RIGHT INTO VOORTREKKER ROAD, LEFT INTO MODDERDAM ROAD, RIGHT INTO BELLRAIL STREET TO TAXI TERMINUS BELLVILLE AND RETURN AS FOLLOWS: INTO BELLRAIL STREET, RIGHT INTO VOORTREKKER ROAD, LEFT INTO OLD PAARL ROAD, ALONG OLD PAARL ROAD TO TAXI RANK IN BLOEKOMBOS.

OP.8326285. (2) MOREKURE KHOTSO K ID NO 8211305378080. (3) DISTRICT: CAPE TOWN. POSTAL ADDRESS: 51 MOUNTAIN ROAD, WOODSTOCK, 7925. (4) NEW APPLICATION. (5) 1 X 5 PASSENGERS. (6) THE CONVEYANCE OF OTHER. (7) AUTHORITY:

METERED TAXI SERVICE

WITH A PICK-UP RADIUS OF 10 KILOMETERS FROM PLACE OF BUSINESS SITUATED AT 51 MOUNTAIN ROAD, WOODSTOCK TO POINTS SITUATED WITHIN A 50 KILOMETER RADIUS AND BETLIEN

OP.8326287. (2) GETYENGANA NOLUSINDISO SIGNESS NS ID NO 6312060868083. (3) DISTRICT: WYNBERG. POSTAL ADDRESS: 3 MOLTA CLOSE, LEIDEN, DELFT, 7100. (4) NEW APPLICATION. (5) 1 X 16 PASSENGERS. (6) THE CONVEYANCE OF OTHER. (7) AUTHORITY: CHARTER SERVICE

-----

FROM PLACE OF BUSINESS SITUATED IN KHAYELITSHA IN A PICK UP RADIUS OF 2 KILOMETRES TO POINTS WITHIN THE REPUBLIC OF SOUTH AFRICA AND RETURN.

OP.8326288. (2) SIVE TRANS TRADING ID NO 201420211807. (3) DISTRICT: WYNBERG. POSTAL ADDRESS: C270 XOLASA STREET, KHAYELITSHA, KHAYELITSHA, 7750. (4) NEW APPLICATION. (5) 1 X 23 PASSENGERS. (6) THE CONVEYANCE OF OTHER. (7) AUTHORITY:

CHARTER SERVICE

-----

FROM PICK UP POINTS WITHIN A RADIUS OF 30 KILOMETRES FROM PLACE OF BUSINESS SITUATED AT 33199 KHOKELA STREET, MAKAZA, KHAYELITSHA TO POINTS WITHIN THE REPUBLIC OF SOUTH AFRICA AND RETURN.

OP.8326291. (2) BABA MOGAMAD M ID NO 7407215149089. (3) DISTRICT: CAPE TOWN. POSTAL ADDRESS: P.O. BOX 2557, CLAREINCH, 7740. (4) INCREASE OF PASS(6-13). (5) 1 X 13 PASSENGERS. (6) THE CONVEYANCE OF OTHER. (7) AUTHORITY:

**TOURIST SERVICE** 

FROM POINTS WITHIN THE MAGISTERIAL DISTRICTS OF THE CAPE, WYNBERG, SIMON'S TOWN, KUILSRIVER, BELLVILLE AND GOODWOOD TO POINTS WITHIN THE REPUBLIC OF SOUTH AFRICA AND RETURN ALONG THE SAME ROUTE.

OP.8326292. (2) SOLOMONS LENINA MARCELLA LM ID NO 5502270103088. (3) DISTRICT: CAPE TOWN. POSTAL ADDRESS: 6 DWYKA STREET, MANNENBERG, MANNENBERG, 7764 C/O SOBETHWA CODELIA NOSISA 9 HALFWAY STR, D BLOCK WESBANK, KUILSRIVIER, 7850. (4) NEW APPLICATION. (5) 1 X 16 PASSENGERS. (6) THE CONVEYANCE OF OTHER. (7) AUTHORITY:

STAFF SERVICE

THE CONVEYANCE OF STAFF FROM THEIR RESIDENCES WHICH IS SITUATED AT VASCO TO THEIR PLACE OF EMPLOYMENT NEW ERA AND RETURN ALONG THE SAME ROUTE. TIME TABLE

06H00 - 04H00

OP.8326293. (2) DE KLERK DANIEL D ID NO 6306125095088. (3) DISTRICT: KUILSRIVIER. POSTAL ADDRESS: 60 KARNEOOLSTRAAT, HILLVIEW, MELTON ROSE EERSTE RIVER, 7100 C/O MELTONROSE TAXI ASSOCIATION 37 OLIEN STREET, SOMERSET HEIGHTS MELTONROSE, EERSTERIVIER, 7100. (4) ADDITIONAL AUTHORITY, PERMIT NO. 1811640/2 FROM DE KLERK DANIEL D (15 X PASSENGERS, DISTRICT: KUILSRIVIER). (5) 1 X 15 PASSENGERS. (6) THE CONVEYANCE OF TAXI PASSENGERS. (7) AUTHORITY:

Permit No. 1811640/2

58 MELTON ROSE - EERSTE RIVER

FROM TAXI RANK AT MELTON ROSE RAILWAY STATION, INTO ALBERT PHILANDER ROAD, INTO TUSCANY GLEN, INTO KEEROM STREET UNTIL PICK 'N PAY AND SHOPRITE EERSTE RIVER AND RETURN ALONG THE SAME ROUTE.

ADDITIONAL AUTHORITY

70 MELTON ROSE - BELLVILLE

FROM TAXI RANK AT MELTON ROSE RAILWAY STATION INTO ALBERT PHILANDER STREET, RIGHT INTO ROGER ROAD, LEFT INTO FREDERICKS DRIVE, RIGHT INTO BUTTSKOP DRIVE, LEFT INTO STRAND ROAD, LEFT TO BLACKHEATH RAILWAY STATION, BACK INTO STRAND ROAD, STRAIGHT INTO VAN RIEBEECK DRIVE, LEFT INTO BELLRAIL ROAD UNTIL THE BELLVILLE RAILWAY STATION BELLVILLE AND RETURN ALONG THE SAME ROUTE.

OP.8326295. (2) DANIELS JOHN THOMAS JT ID NO 6402045134089. (3) DISTRICT: KUILSRIVIER. POSTAL ADDRESS: P O BOX 154, MACASSAR, 7134 C/O MELTONROSE TAXI ASSOCIATION 37 OLIEN STREET, SOMERSET HEIGHTS MELTONROSE, EERSTERIVIER, 7100. (4) ADDITIONAL AUTHORITY, PERMIT NO. 1837159/0 FROM DANIELS JOHN THOMAS JT (15 X PASSENGERS, DISTRICT: KUILSRIVIER). (5) 1 X 15 PASSENGERS. (6) THE CONVEYANCE OF TAXI PASSENGERS. (7) AUTHORITY:

Permit No. 1837159/0

58 MELTON ROSE - EERSTE RIVER

FROM TAXI RANK AT MELTON ROSE RAILWAY STATION, INTO ALBERT PHILANDER ROAD, INTO TUSCANY GLEN, INTO KEEROM STREET UNTIL PICK 'N PAY AND SHOPRITE EERSTE RIVER AND RETURN ALONG THE SAME ROUTE.

98 MELTON ROSE - DELFT

FROM TAXI RANK AT MELTON ROSE RAILWAY STATION, INTO ALBERT PHILANDER STREET, INTO RAYMOND ACKERMAN AVENUE, INTO HINDLE DRIVE TO TAXI RANK AT DELFT AND RETURN ALONG THE SAME ROUTE. 550 MELTON ROSE - TUSCANY GLEN

-----

FROM MELTON ROSE RAILWAY STATION RIGHT INTO ALBERT PHILANDER ROAD LEFT INTO KEEROM ROAD RIGHT INTO RAYMOND ACKERMOND ROAD INTO BLUE DOWNS ROAD TILL SEVEN ELEVEN TUSCANY GLEN AND RETURN ALONG THE SAME ROUTE.

552 MEI TON ROSE - FERSTE RIVER

-----

FROM MELTON ROSE RAILWAY STATION INTO MELTON ROD LEFT INTO HINDE ROAD LEFT INTO FOREST ROAD RIGHT INTO GORDON ROAD TO PICK 'N PAY RIGHT INTO SERVICE ROAD INTO STRAND ROAD RIGHT INTO PLEIN ROAD LEFT TO SHOPRITE EESTE RIVER AND RETURN ALONG THE SAME ROUTE.

ADDITIONAL AUTHORITY

-----

70 MELTON ROSE - BELLVILLE

-----

FROM TAXI RANK AT MELTON ROSE RAILWAY STATION INTO ALBERT PHILANDER STREET, RIGHT INTO ROGER ROAD, LEFT INTO FREDERICKS DRIVE, RIGHT INTO BUTTSKOP DRIVE, LEFT INTO STRAND ROAD, LEFT TO BLACKHEATH RAILWAY STATION, BACK INTO STRAND ROAD, STRAIGHT INTO VAN RIEBEECK DRIVE, LEFT INTO BELLRAIL ROAD UNTIL THE BELLVILLE RAILWAY STATION BELLVILLE AND RETURN ALONG THE SAME ROUTE.

OP.8326297. (2) BOTTOM RIAAN JOHANNES RJ ID NO 8203265130080. (3) DISTRICT: EERSTE RIVER. POSTAL ADDRESS: 67 LONDONWAY, MALIBU, BLACKHEATH, 7100 C/O MELTONROSE TAXI ASSOCIATION 37 OLIEN STREET, SOMERSET HEIGHTS MELTONROSE, EERSTERIVIER, 7100. (4) ADDITIONAL AUHTORITY, PERMIT NO. 1570515/5 FROM BOTTOM RIAAN JOHANNES RJ (15 X PASSENGERS, DISTRICT: EERSTE RIVER). (5) 1 X 15 PASSENGERS. (6) THE CONVEYANCE OF TAXI PASSENGERS. (7) AUTHORITY:

Permit No. 1570515/5

58 MELTON ROSE - EERSTE RIVER

\_\_\_\_\_

FROM TAXI RANK AT MELTON ROSE RAILWAY STATION, INTO ALBERT PHILANDER ROAD, INTO TUSCANY GLEN, INTO KEEROM STREET UNTIL PICK 'N PAY AND SHOPRITE EERSTE RIVER AND RETURN ALONG THE SAME ROUTE.

CHARTER SERVICE

-----

FROM PICK UP POINTS WITHIN A RADIUS OF 2 KILOMETERS FROM MELTON ROSE TO POINTS WITHIN THE REPUBLIC OF SOUTH AFRICA AND RETURN. ADDITIONAL AUTHORITY

-----

70 MELTON ROSE - BELLVILLE

-----

FROM TAXI RANK AT MELTON ROSE RAILWAY STATION INTO ALBERT PHILANDER STREET, RIGHT INTO ROGER ROAD, LEFT INTO FREDERICKS DRIVE, RIGHT INTO BUTTSKOP DRIVE, LEFT INTO STRAND ROAD, LEFT TO BLACKHEATH RAILWAY STATION, BACK INTO STRAND ROAD, STRAIGHT INTO VAN RIEBEECK DRIVE, LEFT INTO BELLRAIL ROAD UNTIL THE BELLVILLE RAILWAY STATION BELLVILLE AND RETURN ALONG THE SAME ROUTE.

## **JOHANNESBURG**

Address to which representations must be submitted: The Secretary, Local Road Transportation Board, Private Bag X12, Johannesburg, 2000, and the respective applicant.

Adres waarheen vertoë gerig moet word: Die Sekretaris, Plaaslike Padvervoerraad, Privaat Sak X12, Johannesburg, 2000, en die betrokke applikant.

Full particulars in respect of each application are open to inspection at the Local Road Transportation Board's office.

Volle besonderhede ten opsigte van elke aansoek lê ter insae by die Plaaslike Padvervoerraad se kantoor.

# **GPGTSHW 686**

- 1) AOGPGP0117154 2) Pricillah Mahlaula 6008270631085 0
- 4) LNWN/A21691

Transfer of OL

6)

- P.o.box221, Temba, Temba, 0407 Stinkwater Eersterus Taxi Association
- 5) 1 x 10 (Seating)

Gazette Number: GPGTSHW 686 (22 Jun 2015)

- 7.1.) Proposed List of Routes
- 7.1.1.) Minibus taxi-type service
- 7.1.1.1. Kopanong Shopping Complex (Origin), Mabopane (Destination) BRCNWSETA01(6001DE1100CC10046914)From Kopanong through Kanana, Durabuild road, Temba Magistrate court, Sekampaneng,Tambo village,unit 7,unit 5,Suurman, Dilopye, Stinkwater, Refentse,Mogogelo, Eersterus, F4 and Soutpan to Mabopane Railway station and back with the same route.
- 7.1.1.2. Kopanong Shopping Complex (Origin), Rosslyn(Main Rank) (Piet Pretorius) (Destination) BRCNWSETA02(6001DE1000MV10050877)FROM KOPANONG TAXI RANK IN HAMMANSKRAAL THROUGH KANANA DURABILD ROAD, TEMBA MAGISTRATE COURT, TAMBO VILLAGE ,SKAMPANENG ,UNIT 7 ,5 SUUR AN, DILOPYE, REFENTSE. MOGOGELO, EERSTERUS, F4, TURN LEFT INTO SOUTPAN ROUTE AND PROCEED STRAIGHT AND TURN RIGHT INTO ROSSLYN TAXI RANK AND BACK WITH THE SAME ROUTE.

- 1) AOGPGP0117150 2) NS MOLAOA 5612300477087
- 4) LNWN/A21835 Transfer of OL
- 6)

- PO BOX177, TEMBA, PRETORIA, 0407 Temba Taxi Association
- 5) 1 x 15 (Seating)

- 7.1.) Proposed List of Routes
- 7.1.1.) Minibus taxi-type service
- 7.1.1.1. Kopanong Shopping Complex (Origin), Temba NU (Moretele Rural) (Destination) BRCNWTEMBA01(6001DE6201GD00046613)KOPANONG TAXI RANK THROUGH MAJANENG, LEPHENGVILLE,
  TWEEFONTEIN, DILOPYE, DRYGIN, MAROKOLONG, RAMOTSE, RENSTOWN, BOSPLAAS EAST ANS WEST
  CAROUSEL BABELEGI, SEKAMPANG, THABOVILLE, MANDELA VILLAGE POSITION 12,9, KEKANA GARDEN,
  LEHWELERENG KANANA, PIENAARSRIVIER, OPPERMAN THULWE, PRIEKA POTONE TO TEMBA CITY AND
  BACK. THE CORRECT ROUTE IS.

- 1) AOGPGP0117141 2) S.J MOLOISANE 7706210490087 6
- 4) LGPGP0140753 Transfer of OL
- 6)

- 1259 BLOCK P, SOSHANGUVE, TSWANE, 0152 Soshanguve Taxi Owners Association
- 5) 1 x 13 (Seating)

- 7.1.) Proposed List of Routes
- 7.1.1.) Minibus taxi-type service
- 7.1.1.1 SOSHANGUVE RIETGAT MAIN TAXI RANK (Origin), PRETORIA BLOED STREET MAIN TAXI RANK (Destination) GPTSHSOTOA3601A1(1000MW1001MX00051946)ALTERNATIVE ROUTE:A1
  FROM MABOPANE STATION REITGART TAXI RANK, LOAD, TURN LEFT INTO BUITEKANT STREET, TURN RIGHT
  INTO MASHAMAITE FOURWAY STOP, PROCEED TO BLOCK BB AND FF, LOAD AND OFFLOAD, PROCEED TO
  BLOCK KK, LOAD AND OFFLOAD, TURN LEFT INTO SOUTPAN ROAD,LOAD AND OFFLOAD, PROCEED AND
  TURN RIGHT INTO SOSHANGUVE BLOCK T, LOAD AND OFFLOAD, PROCEED TO BLOCK V, LOAD AND
  OFFLOAD, TURN RIGHT INTO LUCAS MANGOPE HIGHWAY, TURN LEFT INTO BLOCK W AND BLOCK S,
  PROCEED STRAIGHT BETWEEN BLOCK X AND BLOCK R, LOAD AND OFFLOAD, PROCEED TO BLOCK Y AND
  BLOCK P, LOAD AND OFFLOAD, TURN RIGHT BETWEEN BLOCK MM AND BLOCK P, LOAD AND OFFLOAD, TURN
  LEFT INTO M35 (SOUTPAN ROAD), LOAD AND OFFLOAD, PROCEED AND TURN LEFT INTO R566, LOAD AND
  OFFLOAD, TURN RIGHT INTO LAVENDER STREET, LOAD AND OFFLOAD, TURN LEFT INTO VOORTREKKER
  STREET, LOAD AND OFFLOAD, TURN RIGHT INTO DOCTOR SAVAGE ROAD, OFFLOAD AND LOAD, TURN RIGHT
  INTO PRETORIA BLOED STREET MAIN TAXI RANK. LOAD AND OFFLOAD.

### RETURN ROUTE

FROM BLOED STREET MAIN TAXI RANK. LOAD, TURN RIGHT INTO BLOED STREET, TURN RIGHT INTO VAN DER WALT STREET, TURN RIGHT INTO BOOM STREET, TURN LEFT INTO DOCTOR SAVAGE STREET, CONTINUE ON SAME ROUTE AS TAKEN WHEN COMING LOADING AND OFFLOADING FROM THIS POINT.

7.1.1.2. SOSHANGUVE RIETGAT MAIN TAXI RANK (Origin), PRETORIA BLOED STREET MAIN TAXI RANK (Destination) -GPTSHSOTOA3601A4(1000MW1001MX00051945)FROM SOSHANGUVE REIGART MAIN TAXI RANK, LOAD, TÚRN LEFT INTO BUITEKANT STREET, PROCEED TO BLOCK BB, OFF LOAD AND LOAD, PROCEED TO BLOCK FF, LOAD AND OFF LOAD, PROCEED TO BLOCK NN, OFFLOAD AND LOAD, PROCEED TO BLOCK GG AND LL, OFFLOAD AND LOAD, PROCEED AND PASS MANGOPE HIGHWAY, PROCEED TO BLOCK JJ AND HH, LOAD AND OFFLOAD, PROCEED STRAIGHT BETWEEN APLA AND BLOCK HH, OFFLOAD AND LOAD, PROCEED STRAIGHT ALONGSIDE BLOCK HH AND ACA JOE, OFFLOAD AND LOAD, PROCEED TO KOPANONG POLICE STATION, OFFLOAD AND LOAD, PROCEED STRAIGHT ALONG BLOCK GG, OFFLOAD AND LOAD, PROCEED ALONG BLOCK FF, OFFLOAD AND LOAD, PROCEED ALONG BLOCK BB AND BLOCK DD, OFFLOAD AND LOAD, PROCEED STRAIGHT BETWEEN BLOCK AA AND CC, OFFLOAD AND LOAD, PROCEED TO BLOCK G AND F, OFFLOAD AND LOAD PROCEED BETWEEN BLOCK F ND H, OFFLOAD AND LOAD, TURN LEFT INTO TOTAL GARAGE, OFF LOAD AND LOAD, TURN LEFT INTO COMMISSIONER STREET, OFFLOAD AND LOAD, PROCEED TO TRANSFER TAXI RANK, OFFLOAD AND LOAD, TURN RIGHT INTO R80, PROCEED AND PASS WONDERPARK SHOPPING COMPLEX PROCEED AND TURN RIGHT INTO D.F MALAN ROAD, LOAD AND OFFLOD, TURN LEFT INTO BOOM STREET LOAD AND OFFLOAD, PROCEED AND TURN RIGHT INTO SCHUBBART STREET, LOAD AND OFFLOAD, TURN LEFT INTO VERMUELEN STREET, OFFLOAD AND LOAD, PROCEED STRAIGHT AND TURN LEFT INTO BEATRICE STREET, OFFLOAD AND LOAD, TURN LEFT INTO SOUTSPANBERG ROAD, OFFLOAD AND LOAD, PROCEED INTO DR SALVAGE ROAD, TURN RIGHT INTO BLOED STREET, PROCEED AND TURN RIGHT INTO PRETORIA BLOED STREET MAIN TAXI RANK OFF LOAD AND LOAD.

## **RETURN ROUTE:**

FROM PRETORIA BLOED STREETMAIN TAXI RANK, LOAD, TURN RIGHT INTO BLOED STREET, PROCEED AND TURN RIGHT INTO DF MALAN DRIVE, PROCEED ON SAME ROUTE AS TAKEN WHEN COMING, UP TO RIETGAT TAXI RANK.

7.1.1.3. SOSHANGUVE RIETGAT MAIN TAXI RANK (Origin), PRETORIA BLOED STREET MAIN TAXI RANK (Destination) - GPTSHSOTOA3601(1000MW1001FJ00051943)FROM SOSHANGUVE RIETGART MAIN TAXI RANK, LOAD, TURN RIGHT INTO BUITEKANT STREET, PROCEED AND TURN LEFT INTO COMMISSIONER STREET, LOAD, PROCEED INTO R80, PROCEED AND WONDERPARK SHOPPING COMPLEX, PROCEED AND TURN RIGHT INTO DEFLOAD, TURN LEFT INTO BOOM STREET, LOAD AND OFFLOAD, PROCEED AND TURN RIGHT INTO SCHUBBART STREET, LOAD AND OFFLOAD, TURN LEFT INTO VERMUELEN STREET, OFFLOAD AND LOAD, TURN LEFT INTO DU TOIT STREET, OFFLOAD AND LOAD, TURN RIGHT INTO BLOED STREET MAIN TAXI RANK. DROP OFF AND LOAD.

## **RETURN ROUTE**

FROM PRETORIA BLOED STREET MAIN TAXI RANK, LOAD, TURN RIGHT INTO BLOED STREET, RIGHT INTO D.F. MALAN, PROCEED ON THE SAME ROUTE AS TAKEN ON FORWARD JOURNEY.

7.1.1.4. SOSHANGUVE RIETGAT MAIN TAXI RANK (Origin), PRETORIA BLOED STREET MAIN TAXI RANK (Destination) - GPTSHSOTOA3601A3(1000MW1001MX00051947)ALTERNATIVE ROUTE: A3

1

FROM SOSHANGUVE RIETGAT MAIN TAX! RANK, LOAD, TURN RIGHT INTO BUITEKANT STREET, PROCEED AND PASS COMMISSIONER STREET, TURN RIGHT INTO RUTH FIRST STREET, OFFLOAD AND LOAD, TURN LEFT INTO M17, OFFLOAD AND LOAD, PROCEED AND TURN LEFT INTO M20, PROCEED TO BLOCK XX, LOAD AND OFFLOAD, AND TURN LEFT INTO R80, PROCEED AND TURN LEFT INTO BREMMER STREET, OFFLOAD ONLY, TURN LEFT INTO WILHELEM STREET, OFFLOAD ONLY, TURN LEFT INTO CLEREMONT STREET, OFFLOAD ONLY, TURN RIGHT INTO D.F MALAN STREET, OFFLOAD, TURN RIGHT INTO BOOM STREET, OFFLOAD AND LOAD, PROCEED AND TURN RIGHT INTO BLOE STREET, PROCEED AND TURN RIGHT INTO BLOED STREET MAIN TAXI RANK, OFFLOAD AND LOAD.

### RETURN ROUTE:

FORM PRETORIA BLOED STREET MAIN TAXI RANK, LOAD, TURN RIGHT INTO BLOED STREET, TURN RIGHT INTO D.F MALAN STREET,.....PROCEED ON THE SOME ROUTE AS TAKEN WHEN COMING, UP UNTIL SOSHANGUVE REITGAT MAIN TAXI RANK.

7.1.1.5. SOSHANGUVE RIETGAT MAIN TAXI RANK (Origin), PRETORIA BLOED STREET MAIN TAXI RANK (Destination) -GPTSHSOTOA3601A2(1000MW1001MX00051948)ALTERNATIVE ROUTE A2: FROM SOSHANGUVE RIETGAT MAIN TAXI RANK, LOAD, TURN RIGHT INTO BUITEKANT STREET, PROCEED AND PASS COMMISSIONER STREET, PROCEED ALONG SIDE BLOCK M, OFFLOAD AND LOAD, TURN RIGHT INTO RUTH FIRST, OFFLOAD AND LOAD, TURN LEFT INTO M17 CENTRAL HOUSE ROAD, OFF LOAD AND LOAD, PROCEEDAND TURN LEFT INTO M20 BETWEEN EXT.8 AND 3, PROCEED AND TURN RIGHT INTO M20, BETWEEN EXT.4,5, AND 9, PROCEED STRAIGHT INTO ROSSLYN, PASS R566 INTO DOREEN STREET, OFFLOAD AND LOAD, TURN LEFT INTO FIRST ROAD, TURN RIGHT INTO HENDRICH STREET, PROCEED AND ENTER WONERPARK SHOPPING COMPLEX, OFFLOAD AND LOAD, TURN LEFT INTO HENDRICH STREET, PROCEED AND TURN LEFT INTO R513, PROCEED STRAIGHT INTO PRETORIA NORTH, OFFLOAD AND LOAD, TURN LEFT DAN DE WIT NEL, OFFLOAD AND LOAD, TURN RIGHT INTO GERT MARITZ STREET, LOAD AND OFFLOAD, TURN LEFT INTO EMILY HOPHOUSE STREET, TURN RIGHT PRETORIA NORTH SHOPRITE CHECKERS TEMPORARY ALLOCATED TAXI RANK, OFFLOAD AND LOAD, TURN LEFT INTO FERT MARITZ STREET, TURN RIGHT INTO KOOS DE LA REY STREET, OFFLOAD AND LOAD, TURN LEFT INTO RACHEL DE BEER, PROCEED STRAIGHT INTO WONDERBOOM INFORMAL TAXI RANK, DROP OFF AND LOAD, PROCEED INTO PAUL KRUGER STREET. TURN LEFT INTO BOOM STREET, OFFLOAD ONLY, TURN RIGHT INTO ADRIES STREET, OFFLOAD ONLY, LEFT INTO VERMUELEN, OFFFLOAD ONLY, TURN LEFT INTO VAN DER WALT STREET, OFFLOAD ONLY, TURN RIGHT INTO BOOM STREET, OFFLOAD ONLY, TURN RIGHT INTO BLOED STREET, PROCEED AND TURN RIGHT INTO BLOED STREET TAXI RANK, OFFLOAD AND LOAD.

## **RETURN ROUTE:**

FROM BLOED STREET, MAIN TAXI RANK, LOAD, TURN RIGHT INTO BLOED STREET, TURN RIGHT INTO PAUL KRUGER STREET, PROCEED ON SAME ROUTE AS TAKEN WHEN COMING, UP UNTIL SOSHANGUVE REITGAT MAIN TAXI RANK.

- 1) AOGPGP0117107 2) MAKER JAMES NZIANE 6107165298083) 151 BLOCK V, SOSHANGUVE, TSHWANE, 0152 Soshanguve Taxi Owners Association
- 4) LGPGP0141410 Transfer of OL

5) 1 x 14 (Seating)

6) Gazette Number: GPGTSHW 686 (22 Jun 2015)

- 7.1.) Proposed List of Routes
- 7.1.1.) Minibus taxi-type service
- 7.1.1.1 SOSHANGUVE TRANSFER TEMPORARY TAXI RANK (Origin), WINTERVELD CHECKERS SHOPPING CENTRE (Destination) GPTSHSOTOA3602(10010M12056F00052053)FROM SOSHANGUVE TRANSFER TEMPORARY TAXI RANK, LOAD, PROCEED STRAIGHT INTO COMMISSIONER STREET, OFFLOAD AND LOAD, PROCEED TO WALTER, OFFLOAD AND LOAD, PROCEED ALONG BLOCK E AND LEWATE POLICE STATION, OFFLOAD AND LOAD, PROCEED TO MAGATOE, OFFLOAD AND LOAD, PROCEED INTO CHECKERS SHOPPING CENTRE, OFFLOAD AND LOAD.

RETURN BACK USING THE SAME ROUTE.

- 7.1.1.2. SOSHANGUVE RIETGAT MAIN TAXI RANK (Origin), WONDERPARK SHOPPING COMPLEX TAXI RANK (Destination) GPTSH(SOTOA)3607(10010K1001UM00055569)FROM SOSHANGUVE RIETGAT MAIN TAXI RANK, LOAD, TURN RIGHT INTO BUITEKANT STREET, PROCEED AND PASS COMMISSIONER STREET, PROCEED ALONG SIDE BLOCK M, OFFLOAD AND LOAD, TURN RIGHT INTO RUTH FIRST, OFFLOAD AND LOAD, TURN LEFT INTO M17 CENTRAL HOUSE ROAD, OFF LOAD AND LOAD, PROCEED AND TURN LEFT INTO M20 BETWEEN EXT.8 AND 3, PROCEED AND TURN RIGHT INTO M20, BETWEEN EXT.4,5, AND 9, PROCEED STRAIGHT INTO TURN RIGHT INTO PIET PRETORIUS STREET, TURN RIGHT INTO ROSSLYN TAXI RANK, LOAD AND OFFLOAD, PROCEED AND TURN RIGHT INTO PIET PRETORIUS STREET, TURN LEFT INTO R566, TURN RIGHT INTO DOREEN STREET, OFFLOAD AND LOAD, TURN LEFT INTO FIRST ROAD, TURN RIGHT INTO HENDRICH STREET, PROCEED AND ENTER WONERPARK SHOPPING COMPLEX INFORMAL TAXI RANK, OFFLOAD AND LOAD.
- 7.1.1.3. SOSHANGUVE RIETGAT MAIN TAXI RANK (Origin), WONDERPARK SHOPPING COMPLEX TAXI RANK (Destination) GPTSH(SOTOA)3607.A1(1001OK1001UM00055570)FROM SOSHANGUVE RIETGAT MAIN TAXI RANK, LOAD, TURN RIGHT INTO BUITEKANT STREET, PROCEED AND PASS COMMISSIONER STREET, PROCEED ALONG SIDE BLOCK M, OFFLOAD AND LOAD, PROCEED STAIGHT BETWENN BLOCK UU AND WW, OFFLOAD AND LOAD. TURN LEFT INTO M20, TURN RIGHT INTO BLOCK XX, PROCEED INTO BLOCK XX INFORMAL TAXI RANK, LOAD AND OFFLOAD, PROCEED AND TURN LEFT INTO M20, TURN LEFT INTO M20 BETWEEN EXT.4,5, AND 9, PROCEED STRAIGHT INTO TURN RIGHT INTO PIET PRETORIUS STREET, TURN RIGHT INTO ROSSLYN TAXI RANK, LOAD AND OFFLOAD, PROCEED AND TURN RIGHT INTO PIET PRETORIUS STREET, TURN LEFT INTO R566, TURN RIGHT INTO DOREEN STREET, OFFLOAD AND LOAD, TURN LEFT INTO FIRST ROAD, TURN RIGHT INTO HENDRICH STREET, PROCEED AND ENTER WONERPARK SHOPPING COMPLEX INFORMAL TAXI RANK. OFFLOAD AND LOAD.

**RETURN USING SAME ROUTE** 

- 7.1.1.4. SOSHANGUVE RIETGAT MAIN TAXI RANK (Origin), ALL LOCAL OPERATIONS (Destination) GPTSH(SOTOA)3608(10010K1001UN00055571)FROM ALL SECTIONS OF SOSHNGUVE i.e. BLOCKS AA, BB, CC,
  DD, FF, GG, HH, JJ, KK, MM, NN, SS, TT, XX, UU, YY, WW, F, G, L, M, N, P, R, S, T, U, V, W, X, Y AND
  EXTENSIONS 1 13 AND ALL FUTURE EXTENSIONS AND RETURN.
- 7.1.1.5. SOSHANGUVE RIETGAT MAIN TAXI RANK (Origin), PRETORIA BLOED STREET MAIN TAXI RANK (Destination) -GPTSHSOTOA3601A2(1000MW1001MX00051948)ALTERNATIVE ROUTE A2: FROM SOSHANGUVE RIETGAT MAIN TAXI RANK, LOAD, TURN RIGHT INTO BUITEKANT STREET, PROCEED AND PASS COMMISSIONER STREET, PROCEED ALONG SIDE BLOCK M, OFFLOAD AND LOAD, TURN RIGHT INTO RUTH FIRST, OFFLOAD AND LOAD, TURN LEFT INTO M17 CENTRAL HOUSE ROAD, OFF LOAD AND LOAD, PROCEEDAND TURN LEFT INTO M20 BETWEEN EXT.8 AND 3, PROCEED AND TURN RIGHT INTO M20, BETWEEN EXT.4,5, AND 9, PROCEED STRAIGHT INTO ROSSLYN, PASS R566 INTO DOREEN STREET, OFFLOAD AND LOAD, TURN LEFT INTO FIRST ROAD, TURN RIGHT INTO HENDRICH STREET, PROCEED AND ENTER WONERPARK SHOPPING COMPLEX, OFFLOAD AND LOAD, TURN LEFT INTO HENDRICH STREET, PROCEED AND TURN LEFT INTO R513, PROCEED STRAIGHT INTO PRETORIA NORTH, OFFLOAD AND LOAD, TURN LEFT DAN DE WIT NEL, OFFLOAD AND LOAD, TURN RIGHT INTO GERT MARITZ STREET, LOAD AND OFFLOAD, TURN LEFT INTO EMILY HOPHOUSE STREET, TURN RIGHT PRETORIA NORTH SHOPRITE CHECKERS TEMPORARY ALLOCATED TAXI RANK, OFFLOAD AND LOAD, TURN LEFT INTO FERT MARITZ STREET, TURN RIGHT INTO KOOS DE LA REY STREET, OFFLOAD AND LOAD, TURN LEFT INTO RACHEL DE BEER, PROCEED STRAIGHT INTO WONDERBOOM INFORMAL TAXI RANK, DROP OFF AND LOAD, PROCEED INTO PAUL KRUGER STREET, TURN LEFT INTO BOOM STREET, OFFLOAD ONLY, TURN RIGHT INTO ADRIES STREET, OFFLOAD ONLY, LEFT INTO VERMUELEN, OFFLOAD ONLY, TURN LEFT INTO VAN DER WALT STREET, OFFLOAD ONLY, TURN RIGHT INTO BOOM STREET, OFFLOAD ONLY, TURN RIGHT INTO BLOED STREET, PROCEED AND TURN RIGHT INTO BLOED STREET TAXI RANK, OFFLOAD AND LOAD,

RETURN ROUTE:

1

FROM BLOED STREET MAIN TAXI RANK, LOAD, TURN RIGHT INTO BLOED STREET, TURN RIGHT INTO PAUL KRUGER STREET, PROCEED ON SAME ROUTE AS TAKEN WHEN COMING, UP UNTIL SOSHANGUVE REITGAT MAIN TAXI RANK.

7.1.1.6. SOSHANGUVE RIETGAT MAIN TAXI RANK (Origin), PRETORIA BLOED STREET MAIN TAXI RANK (Destination) - GPTSHSOTOA3601A3(1000MW1001MX00051947)ALTERNATIVE ROUTE: A3
FROM SOSHANGUVE RIETGAT MAIN TAXI RANK, LOAD, TURN RIGHT INTO BUITEKANT STREET, PROCEED AND PASS COMMISSIONER STREET, TURN RIGHT INTO RUTH FIRST STREET, OFFLOAD AND LOAD, TURN LEFT INTO M17, OFFLOAD AND LOAD, PROCEED AND TURN LEFT INTO M20, PROCEED TO BLOCK XX, LOAD AND OFFLOAD, AND TURN LEFT INTO R80, PROCEED AND TURN LEFT INTO BREMMER STREET, OFFLOAD ONLY, TURN LEFT INTO WITHELEM STREET, OFFLOAD ONLY, TURN LEFT INTO MOET STREET, OFFLOAD, TURN RIGHT INTO D.F MALAN STREET, OFFLOAD, TURN LEFT INTO BOOM STREET, OFFLOAD AND LOAD, PROCEED AND TURN RIGHT INTO BLOE STREET, PROCEED AND TURN RIGHT INTO BLOE STREET, MAIN TAXI RANK, OFFLOAD AND LOAD.

### RETURN ROUTE:

FORM PRETORIA BLOED STREET MAIN TAXI RANK, LOAD, TURN RIGHT INTO BLOED STREET, TURN RIGHT INTO D.F MALAN STREET,.....PROCEED ON THE SOME ROUTE AS TAKEN WHEN COMING, UP UNTIL SOSHANGUVE REITGAT MAIN TAXI RANK,

7.1.1.7. SOSHANGUVE RIETGAT MAIN TAXI RANK (Origin), PRETORIA BLOED STREET MAIN TAXI RANK (Destination) GPTSHSOTOA3601A1(1000MW1001MX00051946)ALTERNATIVE ROUTE:A1
FROM MABOPANE STATION REITGART TAXI RANK, LOAD, TURN LEFT INTO BUITEKANT STREET, TURN RIGHT
INTO MASHAMAITE FOURWAY STOP, PROCEED TO BLOCK BB AND FF, LOAD AND OFFLOAD, PROCEED TO
BLOCK KK, LOAD AND OFFLOAD, TURN LEFT INTO SOUTPAN ROAD, LOAD AND OFFLOAD, PROCEED AND
TURN RIGHT INTO SOSHANGUVE BLOCK T, LOAD AND OFFLOAD, PROCEED TO BLOCK V, LOAD AND
OFFLOAD, TURN RIGHT INTO LUCAS MANGOPE HIGHWAY, TURN LEFT INTO BLOCK W AND BLOCK S,
PROCEED STRAIGHT BETWEEN BLOCK X AND BLOCK R, LOAD AND OFFLOAD, PROCEED TO BLOCK Y AND
BLOCK P, LOAD AND OFFLOAD, TURN RIGHT BETWEEN BLOCK MM AND BLOCK P, LOAD AND OFFLOAD, TURN
LEFT INTO M35 (SOUTPAN ROAD), LOAD AND OFFLOAD, PROCEED AND TURN LEFT INTO R566, LOAD AND
OFFLOAD, TURN RIGHT INTO LAVENDER STREET, LOAD AND OFFLOAD, TURN LEFT INTO VOORTREKKER
STREET, LOAD AND OFFLOAD, TURN RIGHT INTO DOCTOR SAVAGE ROAD, OFFLOAD AND LOAD, TURN RIGHT
INTO PRETORIA BLOED STREET MAIN TAXI RANK. LOAD AND OFFLOAD.

## RETURN ROUTE

FROM BLOED STREET MAIN TAXI RANK. LOAD, TURN RIGHT INTO BLOED STREET, TURN RIGHT INTO VAN DER WALT STREET, TURN RIGHT INTO BOOM STREET, TURN LEFT INTO DOCTOR SAVAGE STREET, CONTINUE ON SAME ROUTE AS TAKEN WHEN COMING LOADING AND OFFLOADING FROM THIS POINT.

7.1.1.8. SOSHANGUVE RIETGAT MAIN TAXI RANK (Origin), PRETORIA BLOED STREET MAIN TAXI RANK (Destination) GPTSHSOTOA3601A4(1000MW1001MX00051945)FROM SOSHANGUVE REIGART MAIN TAXI RANK, LOAD, TURN LEFT INTO BUITEKANT STREET, PROCEED TO BLOCK BB, OFF LOAD AND LOAD, PROCEED TO BLOCK FF, LOAD AND OFF LOAD, PROCEED TO BLOCK NN, OFFLOAD AND LOAD, PROCEED TO BLOCK GG AND LL, OFFLOAD AND LOAD, PROCEED AND PASS MANGOPE HIGHWAY, PROCEED TO BLOCK JJ AND HH, LOAD AND OFFLOAD, PROCEED STRAIGHT BETWEEN APLA AND BLOCK HH, OFFLOAD AND LOAD, PROCEED STRAIGHT ALONGSIDE BLOCK HH AND ACA JOE, OFFLOAD AND LOAD, PROCEED TO KOPANONG POLICE STATION, OFFLOAD AND LOAD, PROCEED STRAIGHT ALONG BLOCK GG, OFFLOAD AND LOAD, PROCEED ALONG BLOCK FF, OFFLOAD AND LOAD, PROCEED ALONG BLOCK BB AND BLOCK DD, OFFLOAD AND LOAD, PROCEED STRAIGHT BETWEEN BLOCK AA AND CC, OFFLOAD AND LOAD, PROCEED TO BLOCK G AND F, OFFLOAD AND LOAD, PROCEED BETWEEN BLOCK F ND H, OFFLOAD AND LOAD, TURN LEFT INTO TOTAL GARAGE, OFF LOAD AND LOAD, TURN LEFT INTO COMMISSIONER STREET, OFFLOAD AND LOAD, PROCEED TO TRANSFER TAXI RANK, OFFLOAD AND LOAD, TURN RIGHT INTO R80, PROCEED AND PASS WONDERPARK SHOPPING COMPLEX, PROCEED AND TURN RIGHT INTO D.F MALAN ROAD, LOAD AND OFFLOD, TURN LEFT INTO BOOM STREET, LOAD AND OFFLOAD, PROCEED AND TURN RIGHT INTO SCHUBBART STREET, LOAD AND OFFLOAD, TURN LEFT INTO VERMUELEN STREET, OFFLOAD AND LOAD, PROCEED STRAIGHT AND TURN LEFT INTO BEATRICE STREET, OFFLOAD AND LOAD, TURN LEFT INTO SOUTSPANBERG ROAD, OFFLOAD AND LOAD, PROCEED INTO DR SALVAGE ROAD, TURN RIGHT INTO BLOED STREET, PROCEED AND TURN RIGHT INTO PRETORIA BLOED STREET MAIN TAXI RANK OFF LOAD AND LOAD.

## RETURN ROUTE:

FROM PRETORIA BLOED STREETMAIN TAXI RANK, LOAD, TURN RIGHT INTO BLOED STREET, PROCEED AND TURN RIGHT INTO DF MALAN DRIVE, PROCEED ON SAME ROUTE AS TAKEN WHEN COMING, UP TO RIETGAT TAXI RANK.

7.1.1.9. SOSHANGUVE RIETGAT MAIN TAXI RANK (Origin), GA-RANKUWA GEORGE MUKHARI HOSPITAL TAXI RANK (Destination) - GPTSHSOTOA3603(1000MW1000MP00051941)FROM SOSHANGUVE TRANSFER TAXI RANK, LOAD,

PROCEED INTO COMMISSIONER STREET, PASS BUITEKANT STREET, PROCEED AND TURN LEFT AT WALTER'S GARAGE, LOAD AND OFFLOAD ALL THE WAY, TURN LEFT INTO LOVEDAY STREET, TURN RIGHT IN BETWEEN BLOCK C AND UX, PROCEED AND TURN LEFT INTO LUCAS MANGOPE HIGHWAY, PROCEED STRAIGHT INTO ZONE 16, PROCEED AND TURN LEFT INTO ZONE 1, TURN LEFT INTO GA-RANKUWA GEORGE MUKHARI HOSPITAL TAXI RANK, OFFLOAD AND LOAD.

RETURN BACK USING THE SAME ROUTE......UP UNTIL SOSHANGUVE TRANSFER TEMPORARY TAXI RANK.

7.1.1.1 SOSHANGUVE RIETGAT MAIN TAXI RANK (Origin), GA-RANKUWA GEORGE MUKHARI HOSPITAL TAXI RANK (Destination) - GPTSHSOTOA3604(1000MW1000MP00051942)FROM SOSHANGUVE TRANSFER TAXI RANK, LOAD, TURN RIGHT INTO BUITEKANT STREET, TURN RIGHT INTO RUTH FIRST STREET, LEFT INTO M17, PROCEED STRAIGHT BETWEEN BLOCK TT AND EXT 1, PASS M20, PROCEED STRAIGHT BETWEEN EXT 8 AND 11, AND FUTURE EXT 15, OFFLOAD AND LOAD ALL THE WAY, TURN RIGHT INTO GA-RANKUWA/ GEORGE MUKHARI HOSPITAL TAXI RANK, OFFLOAD AND LOAD.

RETURN BACK THE SAME ROUTE... UP UNTIL SOSHANGUVE RIETGAT MAIN TAXI RANK.

7.1.1.1 SOSHANGUVE RIETGAT MAIN TAXI RANK (Origin), PRETORIA BLOED STREET MAIN TAXI RANK (Destination) - GPTSHSOTOA3601(1000MW1001FJ00051943)FROM SOSHANGUVE RIETGART MAIN TAXI RANK, LOAD, TURN RIGHT INTO BUITEKANT STREET, PROCEED AND TURN LEFT INTO COMMISSIONER STREET, LOAD, PROCEED INTO R80, PROCEED AND WONDERPARK SHOPPING COMPLEX, PROCEED AND TURN RIGHT INTO D.F MALAN ROAD, LOAD AND OFFLOD, TURN LEFT INTO BOOM STREET, LOAD AND OFFLOAD, PROCEED AND TURN RIGHT INTO SCHUBBART STREET, LOAD AND OFFLOAD, TURN LEFT INTO VERMUELEN STREET, OFFLOAD AND LOAD, TURN LEFT INTO DU TOIT STREET, OFFLOAD AND LOAD, TURN RIGHT INTO BLOED STREET MAIN TAXI RANK. DROP OFF AND LOAD.

### RETURN ROUTE

FROM PRETORIA BLOED STREET MAIN TAXI RANK, LOAD, TURN RIGHT INTO BLOED STREET, RIGHT INTO D.F MALAN, PROCEED ON THE SAME ROUTE AS TAKEN ON FORWARD JOURNEY.

6)

- 1) AOGPGP0117105 2) SEUTLWADI TEBOGO MATHIGELA 3) PO BOX 92251, BOORDFONTEIN, TSHWANE, 0201 9606085019086
- 4) LNWN/A13310

Transfer of OL

- Mabopane Winterveldt Klipgat Taxi Association
- 5) 1 x 10 (Seating)

Gazette Number: GPGTSHW 686 (22 Jun 2015)

- 7.1.) Proposed List of Routes
- 7.1.1.) Minibus taxi-type service
- 7.1.1.1. Mabopane railway Station Taxi Rank(Brits) (Origin), Ga-Rankuwa NU (Brits Rural) (Destination) -BRCNWMAWIKTA01(6000ZC6201FP00047255)

From Mabopane railway station taxi rank through Winterveld at Ipeleng, turn left into Mangope highway to Zone Morula Sun, Hebron, Zone 16, Ramogodi, Zone 1 to George Mokhari hospital and back.

## **ALTERNATIVE 1**

From Mabopane railway station taxi rank through Odi prison, Extention U, oDI hospital turn right into Hebron road, Zone 15, Garankuwa shopping complex, Sakkies road, Zone 2 to George Mokhari hospital and back.

## **ALTERNATIVE 2**

From Mabopane railway station taxi rank through Soshanguve, M17 at George Mokhari hospital and back.

1

- 1) AOGPGP0117077 2) E.R.T NKHUMISE 7707045429084
- 4) LGPGP0114525 Transfer of OL
- 61

- 3) 19627 SECTION P, MAMELODI WEST, PRETORIA, 0122 MAMELODI AMALGAMATED TAXI ASSOCIATION
- 5) 1 x 15 (Seating)

- 7.1.) Proposed List of Routes
- 7.1.1.) Minibus taxi-type service
- 7.1.1.1. DENNEBOOM STATION MAIN TAXI RANK (Origin), SHELL GARAGE\PHOMOLONG\EXT 6 TEMPORARY ALLOCATED TAXI RANK (Destination) GPTSHMATA1909(1001MY1000GX00052075)FROM DENNEBOOM STATION MAIN TAXI RANK, LOAD, TURN RIGHT INTO TSAMAYA ROAD PROCEED AND TURN RIGHT INTO HINTER LAND DRIVE PROCEED AND PASS HANS STRYDOM ROAD, DROP OFF AND LOAD, PROCEED AND CHANGE INTO MOHWELERENG STREET PROCEED UP TO HANS STRYDOM ROAD DROP OFF AND LOAD.

#### RETURN1

FROM MAHWELERENG TURN LEFT INTO HANS STRYDOM ROAD, PROCEED TURN RIGHT INTO HINTER LAND DRIVE, PROCEED TURN LEFT INTO TSAMAYA ROAD PROCEED TURN LEFT INTO DENNEBOOM MAIN TAXI RANK, DROP OFF AND LOAD.

- 7.1.1.2. DENNEBOOM STATION MAIN TAXI RANK (Origin), LION BRIDGEWOTIMALENYORA) ALLOCATED TAXI RANK (Destination) GPTSHMATA1910(1001MY1001MY00052076) FROM DENNEBOOM STATION MAIN TAXI RANK .TURN RIGHT INTO TSAMAYA ROAD PROCEED AND TURN RIGHT INTO PHIRI STREET PROCEED TURN LEFT INTO HINTER LAND DRIVE PROCEED AND TURN LEFT INTO BROADWAY DRIVE ,PROCEED AND JOIN PHATUDI STREET,PROCEED TURN LEFT INTO TSAMAYA ROAD ,PROCEED NAD TURN LEFT INTO THE DENNEBOOM MAIN TAXI RANK.DROP OFF AND LOAD.
- 7.1.1.3. DENNEBOOM STATION MAIN TAXI RANK (Origin), PHASE 5\RDP\LUSAKA\EXT1\EXT 5 TEMPORARY ALLOACTED TAXI RANK (Destination) GPTSHMATA1911(1001MY1205RN00052079)FROM DENNEBOOM STATION MAIN TAXI RANK .TURN RIGHT INTO TSAMAYA ROAD PROCEED AND TURN RIGHT INTO SHILOBANE STREET DROP OFF AND LOAD, PROCEED TURN LEFT INTO HANS STRYDOM ROAD, PROCEED AND TURN RIGHT INTO HECTOR PIETERSON DRIVE DROP OFF AND LOAD.

RETURN BACK USING THE SAME ROUTES.

- 7.1.1.4. DENNEBOOM STATION MAIN TAXI RANK (Origin), MAHUBE\EXT10\EXT17 TEMPORARY ALLOCATED TAXI RANK (Destination) GPTSHMATA1912(1001MY1000NP00052081)FROM DENNEBOOM STATION MAIN TAXI RANK .TURN RIGHT INTO TSAMAYA ROAD PROCEED AND TURN RIGHT INTO MALULEKE STREET, JOIN HANS STRYDOM,TURN LEFT IN TSAMAYA ROAD PROCEED AND TURN LEFT INTO DENNEBOOM STATION MAIN TAXI RANK
- 7.1.1.5. DENNEBOOM STATION MAIN TAXI RANK (Origin), SANDS/MASEKO TEMPORARY ALLOCATED TAXI RANK (Destination) GPTS/HMATA1913(1001MY138EEQ00052086)FROM DENNEBOOM STATION MAIN TAXI RANK .TURN RIGHT INTO TSAMAYA ROAD PROCEED AND TURN LEFT INTO DR REBEIRO DRIVE, TURN RIGHT INTO SHABANGU STREET, AND PROCEED PASS MASEKO SHOPPING CENTRE, PROCEED AND JOIN TSOMO STREET, TURN LEFT INTO SIBANDA STREET, DROP OFF AND LOAD PROCEED TO WATERKLOOF STREET.THEN JOIN TSAMAYA ROAD, DROP OFF AND LOAD, THE PROCEED TO DENNEBOOM STATION MAIN TAXI RANK.

RETURN BACK USING THE SAME ROUTES.

7.1.1.6. DENNEBOOM STATION MAIN TAXI RANK (Origin), SANDS\KUBONE TEMPORARY ALLOCATED TAXI RANK (Destination) - GPTSHMATA1914(1001MY138AP600052094)FROM DENNEBOOM STATION MAIN TAXI RANK .TURN LEFT INTO TSAMAYA ROAD ,TURN RIGHT INTO MAKHUBELA STREET,DROP OFF AND LOAD ,JOIN KUBONE STREET,PROCEED INTO H.M PITJE STREET,TURN LEFT INTO TSOMO STREET DROP OFF AND LOAD,PROCEED TO BALEBOGENG CENTRE,DROP OFF AND LOAD.

RETURN BACK USING THE SAME ROUTES.

7.1.1.7. DENNEBOOM STATION MAIN TAXI RANK (Origin), NEW ROAD\B3 TEMPORARY ALLOCATED TAXI RANK (Destination) - GPTSHMATA1915(1001MY13743Y00052095)FROM DENNEBOOM STATION MAIN TAXI RANK LOAD, TURN LEFT INTO TSAMAYA ROAD, TURN RIGHT INTO MAKHUBELA STREET, DROP OFF AND LOAD, TURN RIGHT INTO SIBANDA STREET, DROP OFF AND LOAD, PROCEED AND TURN RIGHT INTO MASEHLE STREET, DROP OFF AND LOAD, TURN RIGHT INTO KUBONE

1

STREET, DROP OFF AND LOAD,

#### RETURN

FROM KUBONE STREET, PROCEED INTO MAKHUBELA STREET, DROP OFF AND LOAD, PROCEED AND TURN LEFT INTO TSAMAYA ROAD, DROP OFF AND LOAD, TURN RIGHT INTO DENNEBOOM STATION MAIN TAXI RANK.DROP OFF AND LOAD.

7.1.1.8. DENNEBOOM/MAMELODI EAST TAXI RANK (Origin), WATERKLOOF VIA HYPERAMA (INFORMALTAXI RANK) (Destination) - GPTSHMATA1917(1001MY1205O400052097)FROM DENNEBOOM/MAMELODI EAST TAXI RANK LOAD, PROCEED INTO MASAKHANE ROAD, DROP OFF AND LOAD PROCEED AND JOIN WATLOO ROAD, DROP OFF AND LOAD, PROCEED AND JOIN WATER MEYER STREET, DROP OFF AND LOAD, TURN LEFT INTO GLENWOOD ROAD, DROP OFF AND LOAD PROCEED AND TURN RIGHT INTO INGERSOL ROAD DROP OFF AND LOAD, PROCEED AND JOIN LOIS AVENUE DROP OFF AND LOAD, PROCEED STRAIGHT AND TURN RIGHT INTO HYPERAMA SHOPPING CENTRE DROP OFF AND LOAD.

RETURN BACK THE SAME ROUTE TO DENNEBOOM/ MAMELODI EAST TAXI RANK DROP OFF AND LOAD.

7.1.1.9. DENNEBOOM/MAMELODI EAST TAXI RANK (Origin), WATERKLOOF VIA LYNWOOD ROAD (BROOKLYN SHOPPING CENTRE) (Destination) - GPTSHMATA1918(1001MY1205O400052098)FROM DENNEBOOM/MAMELODI EAST TAXI RANK LOAD, PROCEED INTO MASAKHANE ROAD, PROCEED AND JOIN WATLOO ROAD, PROCEED AND JOIN WATER MEYER ROAD DROP OFF AND LOAD, PROCEED AND JOIN LYNBURG STREET DROP OFF AND LOAD, PROCEED AND TURN LEFT INTO GLENWOOD ROAD DROP OFF AND LOAD, TURN RIGHT INTO LYNWOOD ROAD DROP OFF AND LOAD, PROCEED STRAIGHT AND TURN LEFT INTO DUNCAN ROAD DROP OFF AND LOAD, TURN LEFT INTO CROWN STREET DROP OFF AND LOAD, PROCEED AND TURN RIGHT INTO BROOKLYN SHOPPING CENTRE DROP OFF AND LOAD.

RETURN BACK THE SAME ROUTE, DROP OFF AND LOAD.

7.1.1.1 DENNEBOOM/MAMELODI EAST TAXI RANK (Origin), ERASMUS KLOOF TAXI RANK (Destination) GPTSHMATA1919(1001MY10011Q00052099)FROM DENNEBOOM/MAMELODI EAST TAXI RANK LOAD, PROCEED
INTO MASAKHANE ROAD, TURN LEFT INTO SIMON VER MOOTEN ROAD DROP OFF AND LOAD, PROCEED
STRAIGHT AND TURN LEFT INTO LYNWOOD ROAD DROP OFF AND LOAD, TURN RIGHT INTO HANS STRYDOM
ROAD DROP OFF AND LOAD, PROCEED AND TURN LEFT INTO DELFY STREET DROP OFF AND LOAD,
PROCEED AND TURN RIGHT INTO RUBEN STEIN ROAD DROP OFF AND LOAD, PROCEED STRAIGHT INTO
ERASMUS KLOOF TAXI RANK DROP OFF AND LOAD.

RETURN BACK THE SAME ROUTE, AND DROPPING OFF AND LOAD.

7.1.1.1 DENNEBOOM/MAMELODI EAST TAXI RANK (Origin), MARABASTAD VIA GEZINA/SOUTPAN/CHAMBELIN (Destination) - GPTSHMATA1903A3(1001MY1001IF00052051)FROM MAMELODI EAST TAXI RANK, LOAD, TURN LEFT INTO TSAMAYA ROAD, TURN RIGHT INTO CROSS ROAD, PROCEED INTO LEDWABA STREET, PROCEED INTO SIBANDA STREET, TURN RIGHT INTO TSAMAYA ROAD, PASS DENNEBOOM TAXI RANK, PROCEED TO STORMVEOL ROAD, PROCEED TO MICHAEL BRINK STREET, TURN LEFT INTO D.F. MALAN, TURN RIGHT INTO H.F VERWOED DRIVE, PROCEED AND TURN RIGHT INTO DR SALVAGE ROAD, PROCEED TURN LEFT INTO BLOED STREET, PROCEED TURN RIGHT INTO JERUSALEM STREET, PROCEED AND ENTER JERUSALEM TAXI RANK, OFFLOAD AND LOAD ALL THE WAY.

## **RETURN ROUTE:**

FROM JERUSALEM TAXI RANK, LOAD, PROCEED TO BOOM STREET, PROCEED AND TURN LEFT INTO DR SALVAGE STREET, PROCEED AND TURN LEFT INTO VOORTREKKER ROAD, PROCEED TURN RIGHT INTO FREDERIKA STREET, PROCEED AND TURN RIGHT INTO FRATES STREET, PROCEED AND TURN LEFT INTO MICHAEL BRINK, PROCEED TO STORMVOEL ROAD, PROCEED AND TURN RIGHT INTO MASAKHANE ROAD, PROCEED INTO TSAMAYA ROAD, TURN LEFT INTO SIBANDA STREET, TURN RIGHT INTO LEDWABA STREET, PROCEED INTO CROSS ROAD, PROCEED AND TURN LEFT INTO TSAMAYA ROAD, PROCEED AND ENTER MAMELODI EAST TAXI RANK, OFFLOAD AND ALL THE WAY.

7.1.1.1 DENNEBOOM STATION MAIN TAXI RANK (Origin), BUFFERZONE/IKAGENG/PHOMOLONG/MAMELODI EXTENSION 6 TEMPORARY ALLOCATED TAXI RANK (Destination) GPTSHMATA1908(1001MY1000GX00052074)FROM DENNEBOOM STATION MAIN TAXI RANK, LOAD, TURN RIGHT INTO TSAMAYA ROAD PROCEED INTO SERAPENG STREET, PASS MAMELODI DAY HOSPITAL PROCEED, TURN LEFT INTO MOTIMALENYORA STREET, DROP OFF AND LOAD, PROCEED AND TURN RIGHT INTO POLOMETSI STREET, DROP OFF AND LOAD, TURN RIGHT INTO MOLOKOLOKO STREET DROP OFF AND LOAD, PROCEED TURN RIGHT INTO HINTER LAND DRIVE, PROCEED AND PASS HANS STRYDOM ROAD, DROP OFF AND

LOAD, PROCEED AND CHANGE INTO MOHWELERENG STREET PROCEED UP TO HANS STRYDOM ROAD DROP OFF AND LOAD.

RETURN BACK USING THE SAME ROUTES LOAD.

7.1.1.1 DENNEBOOM/MAMELODI EAST TAXI RANK (Origin), CONSTANTIA PARK TEMPORARY ALLOCATED TAXI RANK (Destination) - GPTSHMATA1921(1001MY1205OE00052114)FROM DENNEBOOM/MAMELODI EAST TAXI RANK LOAD, PROCEED AND JOIN MASAKHANE ROAD, PROCEED AND JOIN SIMON VER MOOTEN ROAD DROP OFF AND LOAD, PROCEED AND TURN RIGHT INTO LYNWOOD ROAD DROP OFF AND LOAD, PROCEED AND TURN LEFT INTO GENERAL LOUIS BOTHA AVENUE DROP OFF AND LOAD, PROCEED STRAIGHT AND TURN LEFT INTO ATTER BURY ROAD DROP OFF AND LOAD, PROCEED TURN RIGHT INTO WINDSOR DRIVE DROP OFF AND LOAD, PROCEED AND TURN RIGHT INTO JAQUELINE STREET DROP OFF AND LOAD, PROCEED TURN LEFT INTO SERENE STREET DROP OFF AND LOAD, PROCEED AND TURN LEFT INTO ISIE SMUTS STREET DROP OFF AND LOAD, PROCEED STRAIGHT INTO CONSTANTIA PARK TEMPORARY ALLOCATED TAXI RANK DROP OFF AND LOAD.

RETURN BACK THE SAME ROUTE, DROP OFF AND LOAD.

7.1.1.1 DENNEBOOM/MAMELODI EAST TAXI RANK (Origin), ELARDUSPARK VIA MORELETA PARK TEMPORARY ALLOCATED TAXI RANK (Destination) - GPTSHMATA1922(1001MY1205MT00052115)FROM DENNEBOOM/MAMELODI EAST TAXI RANK LOAD, PROCEED AND JOIN MASAKHANE ROAD, PROCEED AND JOIN WATLOO ROAD, PROCEED AND JOIN WATER MEYER STREET DROP OFF AND LOAD, PROCEED AND TURN RIGHT INTO CUSSONIA STREET DROP OFF AND LOAD, PROCEED AND TURN LEFT INTO MEIRING NAUDE STREET DROP OFF AND LOAD, PROCEED AND CROSS LYNWOOD ROAD, PROCEED STRAIGHT INTO N1 SOUTH, PROCEED STRIAGHT AND TURN LEFT INTO DELMAS OFF RAMP, TURN RIGHT INTO ELARDUS PARK SHOPPING CENTRE DROP OFF AND LOAD.

RETURN BACK THE SAME ROUTE, DROP OFF AND LOAD.

7.1.1.1 DENNEBOOM/MAMELODI EAST TAXI RANK (Origin), WOODLOANDS/MORELETA EAST TEMPORARY ALLOCATED TAXI RANK (Destination) - GPTSHMATA1923(1001MY1205MW00052116)FROM DENNEBOOM/MAMELODI EAST TAXI RANK LOAD, PROCEED AND JOIN MASAKHANE ROAD, TURN LEFT INTO SIMON VER MOOTEN ROAD DROP OFF AND LOAD, PROCEED AND TURN LEFT INTO OLD PRETORIA ROAD DROP OFF AND LOAD, PROCEED TURN RIGHT INTO LIBERTAS ROAD DROP OFF AND LOAD, PROCEED TURN RIGHT INTO HANS STRYDOM ROAD DROP OFF AND LOAD, PROCEED AND TURN RIGHT INTO HANS STRYDOM ROAD DROP OFF AND LOAD, PROCEED AND TURN LEFT INTO OLYMPUS DRIVE DROP OFF AND LOAD, PROCEED AND JOIN DEVILLE BOIS MARVIL DRIVE DROP OFF AND LOAD, PROCEED AND SOULEVARD AND GOLF COURT DROP OFF AND LOAD, PROCEED STRAIGHT UPTO OLIVEWOOD CENTRE DROP OFF AND LOAD, PROCEED STRAIGHT UPTO ELARDUS PARK SHOPPING CENTRE DROP OFF AND LOAD.

RETURN BACK THE SAME ROUTE, DROP OFF AND LOAD.

7.1.1.1 DENNEBOOM/MAMELODI EAST TAXI RANK (Origin), ONBEKEND/WELBEKEND TEMPORARY ALLOCATED TAXI RANK (Destination) - GPTSHMATA1924(1001MY1205UD00052118)FROM DENNEBOOM/MAMELODI EAST TAXI RANK LOAD, PROCEED AND JOIN MASAKHANE ROAD, PROCEED AND JOIN SIMON VER MOOTEN ROAD DROP OFF AND LOAD, PROCEED AND TURN LEFT INTO LYWOOD ROAD DROP OFF AND LOAD, PROCEED AND TURN RIGHT INTO HANS STRYDOM ROAD DROP OFF AND LOAD, PROCEED AND TURN LEFT INTO GARSFONTEIN ROAD DROP OFF AND LOAD, PROCEED AND PASS PRETORIA EAST HOSPITAL DROP OFF AND LOAD, PASS WOODLANDS BOULEVARD, MOOIKLOOF, RIETFONTIEN, GROOTFONTEIN, TIERPOORT, PROCEED AND TURN LEFT INTO M6(LYNWOOD ROAD) DROP OFF AND LOAD.

RETURN BACK THE SAME ROUTE, DROP OFF AND LOAD.

7.1.1.1 DENNEBOOM/MAMELODI EAST TAXI RANK (Origin), BROOKLYN TAXI RANK (Destination) GPTSHMATA1925(1001MY1000L300052119)FROM DENNEBOOM/MAMELODI EAST TAXI RANK LOAD, PROCEED
AND JOIN MASAKHANE ROAD, PROCEED AND JOIN SIMON VER MOOTEN ROAD DROP OFF AND LOAD,
PROCEED AND TURN RIGHT INTO N4, TO PRETORIA, PROCEED AND TURN LEFT INTO GORDON ROAD DROP
OFF AND LOAD, PROCEED AND JOIN DUNCAN ROAD DROP OFF AND LOAD, PROCEED UPTO BROOKLYN
SHOPPING CENTRE TAXI RANK DROP OFF AND LOAD.

## RETURN ROUTE:

FROM BROOKLYN SHOPPING CENTRE TAXI RANK LOAD, PROCEED INTO DUNCAN STREET, PROCEED AND TURN RIGHT INTO LYNWOOD ROAD DROP OFF AND LOAD, PROCEED AND TURN LEFT INTO LYNBURN ROAD DROP OFF AND LOAD, PROCEED TURN RIGHT INTO WATER MEYER STREET DROP OFF AND LOAD, PROCEED AND JOIN WATLOO ROAD, TURN LEFT INTO ZASM ROAD, PROCEED STRAIGHT INTO DENNEBOOM/MAMELODI

EAST TAXI RANK.

7.1.1.1 DENNEBOOM/MAMELODI EAST TAXI RANK (Origin), CENTURION TAXI RANK (Destination) GPTSHMATA1926(1001MY1001KT00052120)FROM DENNEBOOM/MAMELODI EAST MAIN TAXI RANK, LOAD,
PROCEED INTO MASAKHANE ROAD, PROCEED INTO WATLOO ROAD, PROCEED INTO WATERMEYER ROAD,
PROCEED AND TURN RIGHT INTO N4 WEST, PROCEED AND TURN LEFT INTO N1 SOUTH, PROCEED AND
OFFRAMP LEFT INTO JOHN VOSTER DRIVE, PROCEED AND TURN RIGHT INTO LENCHEN AVENUE, TURN LEFT
INTO SOUTH STREET, TURN LEFT INTO CENTURION MAIN TAXI RANK, OFFLOAD AND LOAD.

### RETURN TRIP.

FROM CENTURION MAIN TAXI RANK, LOAD, TURN RIGHT INTO SOUTH STREET, PROCEED AND TURN RIGHT INTO HEUEL STREET, PROCEED AND TURN LEFT INTO JOHN VOSTER DRIVE, PROCEED AND TURN LEFT INTO N1 NORTH, PROCEED AND TURN LEFT INTO N4 EAST, PROCEED AND TURN LEFT INTO WATERMEYER ROAD, PROCEED AINTO WATLOO ROAD, TURN LEFT INTO ZASM STREET, PROCEED AND TURN RIGHT INTO MASAKHANE ROAD, PROCEED AND ENTER DENNEBOOM STATION MAIN TAXI RANK, OFFLOAD AND LOAD,

7.1.1.1 DENNEBOOM/MAMELODI EAST TAXI RANK (Origin), MIDRAND/ALEXANDRA/SANDTON CITY (Destination) -GPTSHMATA1927(1001MY1001KO10052121)FRŌM DENNEBOOM/MAMELODI EAST MAIN TAXI RANK, LOAD, PROCEED INTO MASAKHANE ROAD, PROCEED INTO WATLOO ROAD, PROCEED STRAIGHT INTO WATERMEYER ROAD, PROCEED AND TURN RIGHT INTO N4 WEST, PROCEED AND TURN LEFT N1 SOUTH, PROCEED AND PASS CENTURION, PROCEED TURN LEFT INTO OLD JOHANNESBURG ROAD, PROCEED AND TURN RIGHT INTO BRAKFONTEIN ROAD, PROCEED AND TURN LEFT INTO OLD JOHANNESBURG ROAD, PROCEED AND TURN RIGHT INTO R562 WEST, TURN LEFT INTO NOORDWYK LEYER ROAD, PLROCEED AND TURN LEFT INTO VODACOM BOULEVARD, OFFLOAD ONLY, TURN BACK INTO BOULEVARD ROAD, PROCEED AND TURN LEFT INTO NOORDWYK LEYER ROAD, PROCEED AND TURN LEFT INTO NEW ROAD AVENUE PROCEED AND TURN RIGHT INTO OLD PRETORIA MAIN ROAD, PROCEED AND TURN LEFT INTO SUID STREET, PROCEED INTO MIDRAND TAXI RANK, OFFLOAD ONLY, TURN RIGHT INTO SUID STREET, TURN LEFT INTO OLD PRETORIA MAIN ROAD, PROCEED AND TURN RIGHT INTO ALLENDALE ROAD, TURN LEFT MI SOUTH PROCEED AND OFFRAMP LEFT INTO WOODMEAD ROAD, PROCEED AND TURN LEFT INTO WOODMEAD DRIVE, PROCEED AND TURN RIGHT INTO PRETORIA MAIN ROAD, PROCEED AND TURN LEFT INTO WATT AVENUE, PROCEED AND TURN LEFT INTO THIRD AVENUE, PROCEED INTO ALEXANDER MAIN TAXI RANK, OFFLOAD ONLY, PROCEED AND TURN RIGHT INTO THIRD AVENUE, PROCEED AND TURN LEFT INTO OLD PRETORIA MAIN ROAD, PROCEED AND TURN RIGHT INTO M85 (ARTRIGHT DRIVE), PROCEED AND TURN LEFT INTO KATHERINE AVENUE, TURN RIGHT SANDTON CITY MAIN TAXI RANK, OFFLOAD AND LOAD.

RETURN BACK USING SAME ROUTE.

7.1.1.2 DENNEBOOM/MAMELODI EAST TAXI RANK (Origin), HAMMANSKRAAL/KOPANONG MAIN TAXI RANK (Destination)
- GPTSHMATA1928(1001MY1001N100052122)FROM DENNEBOOM STATION MAIN TAXI RANK, LOAD, TURN LEFT
INTO TSAMAYA ROAD, PROCEED STRAIGHT INTO STORMVOEL STREET, PROCEED AND TURN RIGHT INTO N1
NORTH, PROCEED TURN LEFT AT WALLMANSTHAL OFF RAMP, TURN RIGHT INTO R101 NORTH, PROCEED
AND CROSS DOUGLAS ROAD, PROCEED AND TURN LEFT INTO HAMMANSKRAAL/KOPANONG
MAIN TAXI RANK.

FROM HAMMANSKRAAL KOPANONG MAIN TAXI RANK, LOAD, TURN RIGHT INTO HERMAN STREET, TURN RIGHT INTO R101, TURN LEFT TOWARDS WALLMANSTHAL ROAD, PROCEED AND TURN RIGHT INTO N1 SOUTH, PROCEED AND TURN LEFT INTO STORMVOEL/MAMELODI OFF RAMP, PROCEED AND TURN LEFT STORMVOEL ROAD, PROCEED AND TURN RIGHT INTO MASAKHANE ROAD, TURN RIGHT INTO ZASM STREET, PROCEE INTO DENNEBOOM MAIN TAXI RANK. OFFLOAD AND LOAD

7.1.1.2 DENNEBOOM STATION MAIN TAXI RANK (Origin), EKANGALA TEMPORARY ALLOCATED TAXI RANK (Destination) - GPTSHMATA1929(1001MY1201D410052123)FROM DENNEBOOM STATION LOAD, TURN RIGHT INTO TSAMAYA ROAD, PROCEED AND TURN LEFT INTO BAVIAAN ROAD, PROCEED AND RIGHT INTO CULLINAN ROAD, PROCEED AND PASS CULLINAN SHOPPING CENTRE, PROCEED AND TURN LEFT INTO BRONKORSPRUIT ROAD, PROCEED AND TURN RIGHT INTO EKANGALA TAXI RANK, OFFLOAD AND LOAD.

**RETURN SAME ROUTE** 

7.1.1.2 DENNEBOOM/MAMELODI EAST TAXI RANK (Origin), WONDERBOOM STATION/WONDERPARK/ROSSLYN (Destination) - GPTSHMATA1931(1001MY1000N800052124)FROM DENNEBOOM/MAMELODI EAST TAXI RANK LOAD, INTO TSAMAYA ROAD PROCEED AND JOIN STORMVOEL PROCEED TURN RIGHT INTO N1 TO PIETERSBURG PROCEED TURN LEFT INTO ZAMBESI DRIVE PROCEED PASS KOLONADE, SINOVILLE PROCEED AND TURN RIGHT INTO LAVENDER ROAD, TURN LEFT INTO ONDERSTEPOORT ROAD TURN LEFT INTO M1 TO

PRETORIA PROCEED UPTO WONDERBOOM STATION DROP OFF AND LOAD, TURN RIGHT INTO RACHEL DE BEER STREET PROCEED PASS THERESA PARK DROP OFF, PROCEED ON RACHEL DE BEER, PROCEED AND JOIN BRITS ROAD, CROSS OVER (R80) MABOPANE HIGHWAY TURN RIGHT INTO HEINRICH AVENUE TURN RIGHT INTO WONDERPARK SHOPPING CENTRE DROP OFF AND LOAD, FROM WONDERPARK SHOPPING CENTRE TURN LEFT INTO HEINRICH AVENUE TURN LEFT INTO BRITS ROAD PROCEED AND TURN LEFT INTO R80 MABOPANE HIGHWAY PROCEED UNTIL AT ROSSLYN OFF RAMP TURN LEFT INTO BRITS ROAD PROCEED AND JOIN ROSSLYN ROAD INTO ROSSLYN SHOPPING CENTRE DROP OFF AND LOAD.

RETURN BACK SAME ROUTE TO WONDERBOOM STATION, TURN RIGHT INTO ONDERSTEPOORT ROAD PROCEED AND TURN RIGHT INTO LAVENDER ROAD PROCEED AND TURN LEFT INTO ZAMBESI ROAD PROCEED, PASS SINOVILLE, PASS KOLONADE PROCEED AND TURN RIGHT INTO N1 SOUTH PROCEED AND TURN LEFT INTO STORNVOEL / MAMELODI OFF RAMP PROCEED AND TURN LEFT STORMVOEL ROAD TURN RIGHT INTO MASAKHANE ROAD TURN RIGHT INTO ZASM STREET, TURN RIGHT INTO DENNEBOOM STATION DROP OFF.

7.1.1.2 DENNEBOOM/MAMELODI EAST TAXI RANK (Origin), WONDERBOOM STATION/WONDERPARK/ROSSLYN (Destination) - GPTSHMATA1931A1(1001MY1000N900052125)FROM DENNEBOOM/MAMELODI EAST TAXI RANK LOAD, INTO TSAMAYA ROAD PROCEED AND JOIN STORMVOEL PROCEED TURN RIGHT INTO N1 TO PIETERSBURG PROCEED TURN LEFT INTO ZAMBESI DRIVE PROCEED PASS KOLONADE, SINOVILLE PROCEED AND TURN RIGHT INTO LAVENDER ROAD, TURN LEFT INTO ONDERSTEPOORT, PROCEED AND PASS AKASIA, PROCEED AND JOIN BRITS ROAD PROCEED AND JOIN ROSSELYN ROAD, PROCEED STRAIGHT INTO ROSSLYN TAXI RANK DROP OFF AND LOAD.

RETURN BACK THE SAME ROUTE, DROP OFF AND LOAD.

7.1.1.2 DENNEBOOM/MAMELODI EAST TAXI RANK (Origin), TEMBISA OAKMOOR TAXI RANK (Destination) GPTSHMATA1932(1001MY1001MK10052126)FROM DENNEBOOM/MAMELODI EAST TAXI RANK LOAD, PROCEED
AND JOIN MASAKHANE ROAD, PROCEED AND JOIN WATLOO ROAD, PROCEED AND JOIN WATER MEYER
ROAD, TURN RIGHT INTO N4 WEST, PROCEED AND TURN LEFT INTO N1 SOUTH, PROCEED TURN LEFT INTO
JAN SMUTS OFF RAMP (R21) PROCEED AND TURN LEFT INTO OLIFANTSFONTEIN OFF RAMP, TURN RIGHT
OLD KEMPTON PARK ROAD DROP OFF, PROCEED STRAIGHT AND TURN LEFT INTO OLD KEMPTON PARK
DROP OFF ROAD, TURN RIGHT INTO TEMBISA SOUTH ROAD DROP OFF, PROCEED AND TURN LEFT INTO
BRIAN MAZIBUKO STREET DROP OFF, PROCEED STRAIGHT INTO TEMBISA OAKMOOR TAXI RANK DROP OFF
AND LOAD.

RETURN BACK THE SAME ROUTE.

7.1.1.2 DENNEBOOM/MAMELODI EAST TAXI RANK (Origin), TEMBISA OAKMOOR TAXI RANK (Destination) GPTSHMATA1932A1(1001MY1001MK10052127)FROM DENNEBOOM/MAMELODI EAST TAXI RANK LOAD,
PROCEED AND JOIN MASAKHANE ROAD, PROCEED AND JOIN WATLOO ROAD, PROCEED AND JOIN WATER
MEYER ROAD, TURN RIGHT INTO N4 WEST, PROCEED AND TURN LEFT INTO N1 SOUTH, PROCEED TURN LEFT
INTO BOTHA AVENUE, DROP OFF AT IRENE STATION, PROCEED AND JOIN IRENE ROAD, PROCEED STRAIGHT
UNTIL AT OLIFANTS FONTEIN ROAD DROP OFF, PROCEED AND PASS TEMBISA HOSPITAL DROP OFF,
PROCEED AND JOIN BRIAN MAZIBUKO STREET, PROCEED STRAIGHT INTO TEMBISA OAKMOOR TAXI RANK
DROP OFF AND LOAD.

RETURN BACK THE SAME ROUTE.

7.1.1.2 DENNEBOOM/MAMELODI EAST TAXI RANK (Origin), MARABASTAD VIA GEZINA/SOUTPAN/CHAMBELIN (Destination) - GPTSHMATA1903A2(1001MY1001IF00052045)FROM DENNEBOOM TAXI RANK, TURN RIGHT INTO TSAMAYA ROAD, PROCEED TO STORMVOEL ROAD, PROCEED TO MICHAEL BRINK, TURN LEFT INTO CHAMBERLIAN ROAD, PROCEED TURN RIGHT INTO SOUTPAN ROAD, PROCEED TO BLOED STREET, OFFLOAD ONLY, TURN RIGHT INTO JERUSALEM STREET, PROCEED AND ENTER JERUSALEM TAXI RANK, OFFLOAD AND LOAD ALL THE WAY.

## RETURN ROUTE:

FROM JERUSALEM TAXI RANK, LOAD, TURN RIGHT INTO BOOM STREET, PROCEED TO DR SALVAGE, PROCEED TO SOUTPAN ROAD, PROCEED AND TURN LEFT INTO SOUTPAN, PROCEED TO STORMVOEL, PROCEED TO MASAKHANE ROAD, PROCEED AND TURN RIGHT INTO ZASM STREET, TURN RIGHT INTO MASAKHANE STREET, PROCEED AND ENTER DENNEBOOM TAXI RANK, OFFLOAD AND LOAD ALL THE WAY

7.1.1.2 DENNEBOOM/MAMELODI EAST TAXI RANK (Origin), MARABASTAD VIA GEZINA/SOUTPAN/CHAMBELIN (Destination) - GPTSHMATA1903A1(1001MY1001IF00052044)FROM DENNEBOOM TAXI RANK, LOAD, TURN LEFT INTO TSAMAYA ROAD, PROCEED TO STORMVOEL, PROCEED AND TURN LEFT INTO SOUTPAN ROAD,

PROCEED TO BLOED STREET, OFFLOAD ONLY, TURN RIGHT INTO JERUSALEM STREET, PROCEED AND ENTER JERUSALEM TAXI RANK, OFFLOAD AND LOAD ALL THE WAY.

### RETURN ROUTE:

FROM JERUSALEM TAXI RANK, LOAD, TURN RIGHT INTO BOOM STREET, PROCEED TO DR SALVAGE, PROCEED TO SOUTPAN ROAD, PROCEED AND TURN LEFT INTO SOUTPAN, PROCEED INTO MICHAEL BRINK, PROCEED TO STORMVOEL, PROCEED TO MASAKHANE ROAD, PROCEED AND TURN RIGHT INTO ZASM STREET, TURN RIGHT INTO MASAKHANE STREET, PROCEED AND ENTER DENNEBOOM TAXI RANK, OFFLOAD AND LOAD ALL THE WAY.

7.1.1.2 DENNEBOOM/MAMELODI EAST TAXI RANK (Origin), MARABASTAD VIA GEZINA/SOUTPAN/CHAMBELIN (Destination) - GPTSHMATA1903(1001MY1001IF00052042)(A)
FROM DENNEBOOM TAXI RANK, LOAD, TURN LEFT INTO TSAMAYA ROAD, PROCEED TO STORMVEOL ROAD, PROCEED TO MICHAEL BRINK STREET, TURN LEFT INTO D.F. MALAN, TURN RIGHT INTO H.F VERWOED DRIVE, PROCEED AND TURN RIGHT INTO DR SALVAGE ROAD, PROCEED TURN LEFT INTO BLOED STREET, PROCEED TURN RIGHT INTO JERUSALEM STREET, PROCEED AND ENTER JERUSALEM TAXI RANK, OFFLOAD AND LOAD ALL THE WAY.

## **RETURN ROUTE:**

FROM JERUSALEM TAXI RANK, LOAD, PROCEED TO BOOM STREET, PROCEED AND TURN LEFT INTO DR SALVAGE STREET, PROCEED AND TURN LEFT INTO VOORTREKKER ROAD, PROCEED TURN RIGHT INTO FREDERIKA STREET, PROCEED AND STURN RIGHT INTO FRATES STREET, PROCED AND TURN LEFT INTO MICHAEL BRIK, PROCEED TO STORMVOEL ROAD, PROCEED AND TURN RIGHT INTO MASAKHANE ROAD, PROCEED AND TURN RIGHT INTO ZASM STREET, TURN RIGHT INTO MASAKHANE STREET, PROCEED AND ENTER DENNEBOOM TAXI RANK, OFFLOAD AND LOAD ALL THE WAY.

7.1.1.2 DENNEBOOM STATION MAIN TAXI RANK (Origin), BOSMAN STATION TAXI RANK (Destination) GPTSHMATA1902(1001MY1001K100052041)FROM DENNEBOOM STATION MAIN TAXI RANK, LOAD, PROCEED
STRAIGHT INTO MASAKHANE ROAD, PROCEED STRAIGHT INTO WATLOO ROAD, PROCEED STRAIGHT INTO
WATERMEYER ROAD, PROCEED AND TURN RIGHT INTO N4 WEST, PROCEED STRAIGHT INTO PRETORIUS
STREET, PROCEED AND TURN LEFT INTO GORDON ROAD, LOAD AND OFFLOAD, PROCEED AND TURN RIGHT
INTO DUNCAN STREET, OFFLOAD ONLY, PROCEED AND TURN RIGHT INTO LYNWOOD ROAD, LOAD AND
OFFLOAD, PROCEED AND TURN RIGHT INTO PARK STREET, OFFLOAD, PROCEED AND PASS LOFTUS
STADIUM, PROCEED AND TURN LEFT INTO ANDRIES STREET OFFLOAD PROCEED AND TURN RIGHT INTO
BOSMAN STATION MAIN TAXI RANK, LOAD AND OFFLOAD.

RETURN USING SAME ROUTE:

7.1.1.3 DENNEBOOMWAMELODI MAIN TAXI RANK (Origin), PRETORIA CBD (Destination) -

GPTSHMATA1901A1(1001MY1001OL00052038)ALTERNATIVE 1.

FROM DENNEBOOM STATION MAIN TAXI RANK, PROCEED AND JOIN PRETORIUS STREET, COLBAYN, PROCEED AND TURN LEFT INTO HEMILTON ROAD, TURN RIGHT IN EASLYN STREET, PROCEED TO SUNNYSIDE, JOIN SKINNER STREET, TURN RIGHT VAN DER WALT STRET, PROCEED INTO BLOED STREET, PROCEED TO BLOED STREET MAIN TAXI RANK, OFFLOAD ONLY,

## RETURN ROUTE:

FROM BLOED STREET MAIN TAXI RANK, TURN RIGHT INTO BOOM STREET, TURN RIGHT INTO PRINSLOO STREET, LOAD, PROCEED AND TURN LEFT INTO SCHOEMAN STREET, PROCEED STRAIGHT INTO N4 EAST, TURN LEFT INTO WATERMEYER STREET, PROCEED STRAIGHT INTO WATLOO ROAD, PROCEED AND TURN LEFT INTO ZASM STREET, PROCEED AND TURN RIGHT INTO MASAKHANE STREET, PROCEED AND ENTER DENNEBOOM STATION MAIN TAXI RANK. OFFLOAD AND LOAD.

7.1.1.3 DENNEBOOM STATION MAIN TAXI RANK (Origin), PRETORIA BLOED STREET MAIN TAXI RANK (Destination) GPTSHMATA1901(1001MY1001OL00052037)FROM DENNEBOOM/MAMELODI EAST TAXI RANK, LOAD, TURN
LEFT INTO TSAMAYA ROAD, PROCEED TO WATLOO ROAD, TURN RIGHT INTO OLD PRETORIA ROAD,
PROCEED INTO CHURCH STREET, PROCEED AND TURN LEFT INTO PRINSLOO STREET, TURN RIGHT INTO
PRETORIUS STREET, TURN RIGHT INTO VANDER WALT STREET, PROCEED AND TURN RIGHT INTO BLOED
STREET TAXI RANK, OFFLOAD AND LOAD. OFFLOAD AND LOAD ALL THE WAY.

## **RETURN ROUTE:**

FROM BLOED STREET MAIN TAXI RANK, LOAD, TURN RIGHT INTO PRINSLOO STREET, PROCEED AND TURN LEFT INTO VERMELEUN STREET, PROCEED INTO CHURCH STREET, PROCEED TO OLD PRETORIA ROAD, PROCEED AND TURN LEFT INTO WATLOO ROAD, TURN INTO ZASM STREET, TURN INTO MASAKHANE ROAD, PROCEED AND ENTER DENNEBOOM/ MAMELODI EAST TAXI RANK, OFFLOAD AND LOAD ALL THE WAY.

7.1.1.3 DENNEBOOM/MAMELODI EAST TAX! RANK (Origin), SILVERLAKE TEMORARY ALLOCATED TAX! RANK (Destination) - GPTSHMATA1920(1001MY1000MM00052112)FROM DENNEBOOM/MAMELODI EAST TAX! RANK

LOAD, PROCEED AND JOIN MASAKHANE ROAD, PROCEED AND JOIN SIMON VER MOOTEN ROAD DROP OFF AND LOAD, PROCEED AND TURN LEFT INTO LYNWOOD ROAD DROP OFF AND LOAD, PROCEED AND PASS HANSDRIJDOM ROAD, PROCEED STRAIGHT INTO SILVERLAKE TEMPORARY ALLOCATED TAXI RANK DROP OFF AND LOAD.

### RETURN

FROM SILVERLAKE TEMPORARY ALLOCATED TAXI RANK LOAD, PROCEED AND JOIN LYNWOOD ROAD, PROCEED STRAIGHT AND TURN RIGHT INTO SIMON VER MOOTEN ROAD DROP OFF AND LOAD, PROCEED AND JOIN ZASAM STREET DROP OFF AND LOAD, PROCEED AND TURN RIGHT INTO MASAKHANE ROAD, PROCEED INTO DENNEBOOM/MAMELODI EAST TAXI RANK.

7.1.1.3 NELLMAPIUS MAIN TAXI RANK (Origin), PRETORIA BLOED STREET MAIN TAXI RANK (Destination) GPTSHMATA1907A1(1000PN10010L00052073)FROM NELLMIPIUS TAXI RANK, LOAD, PROCEED ALWYN STREET,
TURN RIGHT INTO OLD PRETORIA ROAD, PROCEED TRURN RIGHT INTO SILVERTON OAKLAND ROAD,
PROCEED TO STORMVOEL ROAD, PROCEED TO MICHAEL BRINK ROAD, PROCEED AND TURN LEFT INTO H.F.
VERWOED DRIVE, PROCEED AND TURN RIGHT INTO DOCTOR SAVAGE ROAD, PROCEDD TO BLOED STREET
RANK OFFLOAD AND LOAD ALL THE WAY.

## **RETURN ROUTE:**

FROM BLOED STREET TAXI RANK, TURN RIGHT INTO BOOM STREET, PROCEED TO DR SALVAGE ROAD, TURN LEFT INOT VOORTREKKER ROAD, PROCEED TURN RIGHT INTO FREDERIKA STREET, PROCEED AND TURN RIGHT INTO FRATES DRIVE, TURN LEFT INTO MICHAEL BRINK STREET, PROCEED TO STORMVOEL ROAD, PROCEED AND TURN RIGHT INTO SILVERTON AUCKLAND ROAD, PROCEED AND TURN RIGHT INTO PRETORIA ROAD, PROCEED AND TURN LEFT INTO ALWYN ROAD, PROCEED AND ENTER NELLMAPIUS TAXI RANK, OFFLOAD AND LOAD ALL THE WAY.

7.1.1.3 NELLMAPIUS MAIN TAXI RANK (Origin), PRETORIA BLOED STREET MAIN TAXI RANK (Destination) GPTSHMATA1907(1000PN10010L00052072)FROM NELLMIPIUS TAXI RANK, LOAD, PROCEED INTO ALWYN
STREET, TURN RIGHT INTO OLD PRETORIA ROAD, PROCEED AND TURN LEFT INTO WATERMEYER ROAD,
PROCEED AND TURN RIGHT INTO N4 WEST, PROCEED TO PRETORIA STREET, PROCEED AND TURN RIGHT
INTO BEATRICE STREET, PROCEEDAND TURN LEFT INTO DR SALVAGE ROAD, PROCEED TO BLOED STREET,
OFFLOAD AND LOAD ALL THE WAY.

## **RETURN ROUTE:**

FROM BLOED STREET, LOAD, TURN RIGHT INTO BOOM STREET, PROCEED AND TURN RIGHT INTO PRINSLOO STREET, PROCEED AND TURN RIGHT INOT PRINSLOO STREET, PROCEED AND TURN LEFT INTO WATERMEYER ROAD, PROCEED AND TURN RIGHT INTO PRETORIA ROAD, PROCEED AND TURN LEFT INTO ALWYN STREET, PROCEED AND ENTER NELLMAPIUS TAXI RANK, OFFLOAD AND LOAD ALL THE WAY.

7.1.1.3 NELLMAPIUS MAIN TAXI RANK (Origin), BOSMAN STATION TAXI RANK (Destination) GPTSHMATA1906(1000PN10012J00052071)FROM NELLMAPIUS TAXI RANK, LOAD, PROCEED TO ALWYN
STREET, TURN LEFT INTO LESEDI STREET, PROCEED TO OLD PRETORIA ROAD, TURN LEFT INTO SIMON
VERMOTEN, PROCEED AND TURN RIGHT INTO N4, PROCEED TO PRETORIUS STREET, TURN LEFT INTO PAUL
KRUGER STREET, TURN RIGHT INTO SCHIDING STREET, PROCEED TO BOSMAN STATION, OFFLOAD,

RETURN BY TURNING RIGHT INTO JACOB MAREE STREET, TURN RIGHT INTO SCHOEMAN STREET, BACK INTO N4 EAST, PROCEED TURN LEFT INTO SIMON VERMOTEN, PROCEED AND TURN RIGHT INTO OLD PRETORIA ROAD, PROCEED AND ENTER NELLMAPIUS TAXI RANK, OFFLOAD AND LOAD ALL THE WAY.

7.1.1.3 NELLMAPIUS MAIN TAXI RANK (Origin), PRINSLOO TEMPORARY ALLOCATED TAXI RANK (Destination) GPTSHMATA1905(1000PN1000LT00052070)FROM NELLMAPIUS MAIN TAXI RANK, LOAD, PROCEED TO ALWYN
STREET, TURN RIGHT INTO OLD PRETORIA ROAD, PROCEED TO CHURCH STREET, PROCEED AND TUR
NLEFT IJNTO PRINSLOO STREET, TURN RIGHT INTO PRETORIA STREET, PROCEED AND TURN RIGHT INTO
VANDERWALT STREET, PROCEED TO BLOED TAXI RANK, OFFLOAD, PROCEED AND TURN RIGHT INTO BOOM
STREET, PROCEED INTO PRINSLOO STREET, AND ENTER PRINSLOO STREET TEMPORARY RANK, OFFLOAD
AND LOAD ALL THE WAY.

## RETURN ROUTE:

FROM PRINSLOO STREET TEMPORARY TAXI RANK, LOAD, PROCEED AND TURN LEFT INTO CHURCH STREET,PROCEED TO OLD PRETORIA ROAD, PROCEED AND TURN LEFT INTO ALWYN STREET, AND ENTER NELLMAPIUS TAXI RANK, OFFLOAD AND LOAD ALL THE WAY.

7.1.1.3 NELLMAPIUS TAXI RANK (Origin), MARABASTADUERUSELEM TAXI RANK (Destination) GPTSHMATA1904(1000PO1001IF00052069)FROM NELLMAPIUS TOWNSHIP MAIN TAXI RANK, LOAD, PROCEED
TO ALWYN STREET, TURN RIGHT INTO OLD PRETORIA STREET, TURN RIGHT INTO HANS STRYDOM, TURN

RIGHT INTO N4 WEST ,PROCEED TO PRETORIUS STREET, PROCEED AND TURN RIGHT INTO BOSMAN STREET,PROCEED TURN LEFT INTO BLOEDSTREET, PROCEED TURN RIGHT INTO JERUSALEM STREET, PROCEED AND ENTER JERUSALEM TAXI RANK, OFFLOAD AND LOAD.

### RETURN ROUTE:

FROM JERUSALEM TAXI RANK, LOAD, PROCEED TO BOOM STREET, PROCEED AND TURN RIGHTY INTO ANDRIES STREET, PROCEED AND TUR NLEFT INTO SCHOEMAN STREET, PROCEED TO N2 EAST, PROCEED, TURN HANS STRYDOM STREET, PROCEED AND TURN LEFT INTO OLD PRETORIA ROAD, PROCEED AND TURN ALWYN STREET, PROCEED AND ENTER NELLMAPIUS TOWN, OFFLAOD AND LOAD ALL THE WAY.

7.1.1.3 DENNEBOOM/MAMELODI EAST TAXI RANK (Origin), MARABASTAD VIA GEZINA/SOUTPAN/CHAMBELIN (Destination) - GPTSHMATA1903A4(1001MY1001IF00052052)FROM MAMELODI EAST TAXI RANK, LOAD, TURN LEFT INTO TSAMAYA ROAD, TURN RIGHT INTO CROSS ROAD, PROCEED INTO LEDWABA STREET, PROCEED INTO SIBANDA STREET, TURN RIGHT INTO TSAMAYA ROAD, PASS DENNEBOOM TAXI RANK, PROCEED TO STORMVEOL ROAD, TURN LEFT INTO SOUTPAN ROAD, PROCEED TO DR SALVAGE ROAD, PROCEED STRAIGHT INTO BLOED STREET, OFFLOAD AND LOAD, PROCEED AND TURN RIGHT INTO JERUSALEM STREET, PROCEED AND ENTER MARABASTAD MAIN TAXI RANK, OFFLOAD AND LOAD.

**RETURN USING SAME ROUTE** 

7.1.1.3 DENNEBOOM/MAMELODI EAST TAXI RANK (Origin), SILVERLAKE TEMORARY ALLOCATED TAXI RANK (Destination) - GPTSHMATA1920A1(1001MY1000MM00052113)FROM DENNEBOOM/MAMELODI EAST TAXI RANK LOAD, PROCEED INTO MASAKHANE ROAD, PROCEED AND JOIN SIMON VER MOOTEN ROAD DROP OFF AND LOAD, PROCEED AND TURN LEFT INTO OLD PRETORIA ROAD DROP OFF AND LOAD, PROCEED AND TURN RIGHT INTO LIBERTAS ROAD DROP OFF AND LOAD, PROCEED AND TURN LEFT INTO STELLENBERG ROAD DROP OFF AND LOAD, PROCEED AND PASS HANSDRIJDOM ROAD, PROCEED INTO TRADE CENTRE DROP OFF AND LOAD.

RETURN BACK THE SAME ROUTE, DROP OFF AND LOAD.

7.1.1.4 DENNEBOOM STATION MAIN TAXI RANK (Origin), NELLMAPIUS\EXT1,2,3,4 (Destination) GPTSHMATA1916(1001MY1001PO00052312)FROM DENNEBOOM STATION MAIN TAXI RANK .TURN LEFT INTO
MASAKHANE ROAD, JOIN SIMON VERMOOTEN ROAD, DROP OFF AND LOAD, TURN LEFT INTO PRETORIA
ROAD, TURN LEFT INTO LOV DRIVE AVENUE INTO NELLMAPIUS. DROP OFF AND LOAD.

RETURN BACK THE SAME ROUTES.

- 1) AOGPGP0117071 2) POPI ELIZABETH MOTHWA 2 2908070259082
- 4) LGPGP0110919 Transfer of OL
- 6)

- 3) 197 BLOCK A, EERTERUS, HAMMANSKRAAL, 0400 HAMMANSKRAAL TAXI ORGANISATION
- 5) 1 x 14 (Seating)

- 7.1.) Proposed List of Routes
- 7.1.1.) Minibus taxi-type service
- 7.1.1.1. HAMMANSKRAAL (TEMBA CITY/KOPANONG) (Origin), PRETORIA (MARABASTAD/BELLE OMBRE) MAIN TAXI RANK (Destination) GPTSHHATO1407 (1000NU1001K100051779) FROM TEMBA CITY/HAMMANSKRAAL MAIN TAXI RANK, LOAD, TURN LEFT OR RIGHT INTO MABOPANE ROAD, TURN LEFT INTO JUBILEE ROAD, PROCEED OFFLOADING AND LOADING, TURN LEFT KUDUBE ROAD, TURN RIGHT INTO R101, PROCEED TO PETRONELLA, OFFLOAD AND LOAD, PROCEED TO VASFONTEIN, OFFLOAD AND LOAD, PROCEED TO PYRAMID, OFFLOAD AND LOAD, PROCEED TO BON ACCORD, OFFLOAD AND LOAD, PROCEED INTO LAVENDER STREET, TURN RIGHT INTO ONDERSTEPOORT ROAD, TURN LEFT INTO PAUL KRUGER STREET, OFFLOAD ONLY, PROCEED TO WONDERBOOM STATION, OFFLOAD ONLY, PROCEED AND TURN RIGHT INTO DF MALAN DRIVE, OFFLOAD ONLY, PROCEED AND TURN LEFT INTO POTGITER STREET, PROCEED AND ENTER BELLE OMBRE MAIN TAXI RANK, OFFLOAD AND LOAD.

### **RETURN ROUTE:**

FROM PRETORIA MARABASTAD/BELLE OMBRE MAIN TAXI RANK, LOAD, TURN RIGHT INTO SCHUBART STREET, TURN LEFT INTO BOOM STREET, PROCEED AND TURN LEFT INTO PAUL KRUGER STREET, PROCEED WITH PAUL KRUGER STREET OR MANSFIELD STREET, OFFLOAD AND LOAD, PROCEED AND TURN RIGHT INTO ONDERSTEPOORT ROAD (R566), TURN LEFT INTO R101, LOAD AND OFFLOAD, PROCEED TO BON ACCORD, OFFLOAD AND LOAD, PROCEED TO PYRAMID, OFFLOAD AND LOAD, PROCEED TO VASFONTEIN, OFFLOAD AND LOAD, PROCEED TO PETRONELLA, OFFLOAD AND LOAD, PROCEED AND TURN LEFT INTO DOUGLASRENS STREET, PROCEED AND ENTER KOPANONG TAXI RANK, OFFLOAD ONLY, PROCEED INTO HERMAN STREET, TURN LEFT INTO R101, PROCEED AND TURN LEFT INTO KUDUBE ROAD, OFFLOAD, PROCEED AND TURN RIGHT INTO JUBILLE ROAD, OFFLOAD ONLY, PROCEED OFFLOADING AND TURN RIGHT INTO MABOPANE ROAD, OFFLOAD ONLY, PROCEED AND ENTER HAMMANSKRAAL/TEMBA CITY MAIN TAXI RANK. OFFLOAD AND LOAD.

7.1.1.2. HAMMANSKRAAL/(TEMBA CITY) MAIN TAXI RANK (Origin), DENNEBOOM STATION MAIN TAXI RANK (Destination) - GPTSHHATO1402(1000NU1000PM00051778)FROM HAMMANSKRAAL/TEMBA CITY MAIN TAXI RANK, LOAD, TURN RIGHT INTO MABOPANE ROAD, PROCEED AND TURN LEFT INTO JUBILEE ROAD, LOAD ONLY, TURN LEFT INTO KUDUBE ROAD, PROCEED AND PASS HAMMANSKRAAL POLICE STATION, TURN RIGHT INTO R101, DO NOT LOAD UP TO DOUGLAS STREET, PROCEED TO PETRONELLA, OFFLOAD AND LOAD, PROCEED TO VASFONTEIN, OFFLOAD AND LOAD, TURN LEFT INTO WALLMANSTHALL ROAD, LOAD AND OFFLOAD, TURN RIGHT INTO N1 SOUTH, PROCEED AND OFFRAMP LEFT INTO ZAMBEZI ROAD, TURN RIGHT INTO KOOS DE LAREY ROAD, TURN RIGHT INTO BAVIANSPOORT ROAD OFFLOAD ONLY, PROCEED TO EASTLYN TAXI RANK, OFFLOAD ONLY, AND TURN LEFT INTO STORMVOEL ROAD, PROCEED INTO TSAMAYA ROAD, TURN RIGHT INTO WATLOO ROAD, PROCEED AND ENTER INTO DENNEBOOM TAXI RANK, OFFLOAD AND LOAD.

## **RETURN ROUTE**

FROM DENNEBOOM STATION MAIN TAXI RANK, LOAD, TURN LEFT INTO ZASM ROAD, TURN LEFT INTO WATLOO ROAD AND TURN LEFT INTO TSAMAYA ROAD, PROCEED INTO STORMVOEL ROAD, TURN RIGHT INTO BAVIANSPOORT ROAD, TURN RIGHT INTO EASTLYN TAXI RANK, LOAD ONLY, PROCEED AND TURN RIGHT INTO BAVIANSPOORT ROAD, TURN RIGHT INTO STORMVOEL ROAD, TURN RIGHT TOWARDS NI NORTH AND LOAD, PROCEED INTO N1 NORTH, PROCEED AND OFFRAMP INTO WALLMANSTHALL PETROPORT, OFFLOAD AND LOAD, PROCEED BACK ONTO N1 NORTH, PROCEED AND OFFRAMP LEFT INTO WALLMANSTHALL ROAD, TURN RIGHT INTO R101, PROCEED TO VASFONTEIN, OFFLOAD AND LOAD, PROCEED TO PETRONELLA, OFFLOAD AND LOAD, PROCEED AND TURN LEFT INTO DOUGLASRENS ROAD, PROCEED AND ENTER KOPANONG TAXI RANK, OFFLOAD ONLY, PROCEED INTO HERMAN STREET, TURN LEFT INTO R101, PROCEED AND TURN LEFT INTO KUDUBE ROAD, OFFLOADING ONLY, TURN RIGHT INTO JUBILEE ROAD, OFFLOAD ONLY, PROCEED AND TURN RIGHT INTO JUBILEE ROAD, OFFLOAD ONLY, PROCEED AND TURN LEFT INTO TEMBA CITY/HAMMANSKRAAL MAIN TAXI RANK.

7.1.1.3. HAMMANSKRAAL/(TEMBA CITY) MAIN TAXI RANK (Origin), PRETORIA BLOED STREET RETAIL PARK MAIN TAXI RANK (Destination) - GPTSHHATO1401(1000NU1001K100051777)FROM HAMMANSKRAAL/TEMBA CITY MAIN TAXI RANK, LOAD, TURN LEFT INTO DOUGLASRENS ROAD, PROCEED AND TURN RIGHT INTO R101, PROCEED TO PETRONELLA, OFFLOAD AND LOAD, PROCEED TO VASFONTEIN, OFFLOAD AND LOAD, PROCEED TO PYRAMID, OFFLOAD AND LOAD, PROCEED TO BON ACCORD, LOAD AND OFFLOAD, PROCEED INTO LAVENDER ROAD, LOAD AND OFFLOAD, TURN LEFT INTO PAUL KRUGER OR MANSFIELD AVENUE, PROCEED AND TURN LEFT BOOM STREET, TURN RIGHT ANDRIES STREET, OFFLOAD ONLY, TURN RIGHT SCHEIDING STREET, OFFLOAD ONLY, PROCEED INTO BOSMAN

1

STREET, TURN RIGHT BOOM STREET, PROCEED AND TURN RIGHT INTO BLOED STREET RETAIL PARK MAIN TAXI RANK.OFFLOAD AND LOAD.

### RETURN ROUTE

FROM PRETORIA BLOED STREET RETAIL PARK MAIN TAXI RANK, LOAD, TURN RIGHT INTO BLOED STREET, PROCEED AND TURN RIGHT INTO PAUL KRUGER STREET, PROCEED AND TURN RIGHT INTO ONDERSTEPOORT ROAD (R566), TURN LEFT INTO R101, PROCEED TO BON ACCORD, LOAD AND OFFLOAD, PROCEED TO PYRAMID, OFFLOAD AND LOAD, PROCEED TO PETRONELLA, OFFLOAD AND LOAD, PROCEED AND TURN LEFT INTO KOPANONG TAXI RANK IN HAMMANSKRAAL, OFFLOAD ONLY, PROCEED INTO HERMAN STREET, TURN LEFT INTO R101, PROCEED AND TURN LEFT INTO KUDUBE AVENUE, OFFLOAD ONLY, PROCEED AND TURN RIGHT INTO JUBILEE ROAD, PROCEED AND TURN RIGHT INTO MABOPANE ROAD, PROCEED AND TURN LEFT TO ENTER TEMBA CITYHAMMANSKRAAL MAIN TAXI RANK, OFFLOAD AND LOAD.

7.1.1.4. HAMMANSKRAAL/(TEMBA CITY) MAIN TAXI RANK (Origin), MENLYN SHOPPING CENTRE MAIN TAXI RANK (Destination) - GPTSHHATO1403(1000NU1000M800051776)FROM HAMMANSKRAAL/ TEMBA CITY MAIN TAXI RANK, LOAD, TURN RIGHT INTO MABOPANE ROAD, PROCEED AND TURN LEFT INTO JUBILEE ROAD, LOAD ONLY, TURN LEFT INTO KUDUBE ROAD, PROCEED AND PASS HAMMANSKRAAL POLICE STATION, TURN RIGHT INTO R101, DO NOT LOAD UP TO DOUGLAS STREET, PROCEED TO PETRONELLA, OFFLOAD AND LOAD, PROCEED TO VASFONTEIN, OFFLOAD AND LOAD, TURN LEFT INTO WALLMANSTHALL ROAD, LOAD AND OFFLOAD, TURN RIGHT INTO N1 SOUTH, PROCEED AND OFFRAMP INTO WALLMANSTHALL PETROPORT, OFFLOAD AND LOAD, PROCEED BACK INTO N1 SOUTH, PROCEED AND TURN LEFT INTO ATTURBURY ROAD, PROCEED AND ENTER MENLYN SHOPPING MALL MAIN TAXI RANK, OFFLOAD LOAD.

#### RETURN ROUTE:

FROM MENLYN SHOPPING CENTER MAIN TAXI RANK, LOAD, TURN LEFT INTO ATTERBURY, TURN LEFT INTO N1 NORTH, PROCEED AND OFFRAMP LEFT INTO ZAMBEZI ROAD, LOAD AND OFFLOAD, TURN RIGHT INTO R101, OFFLOAD AND LOAD, PROCEED TO PORAMID, OFFLOAD AND LOAD, PROCEED TO VASFONTEIN, OFFLOAD AND LOAD, PROCEED TO PETRONELLA, OFFLOAD AND LOAD, PROCEED AND TURN LEFT INTO DOUGLASRENS ROAD, PROCEED AND TURN LEFT INTO KOPANONG TAXI RANK, OFFLOAD ONLY, PROCEED INTO HERMAN STREET, TURN LEFT INTO R101, PROCEED AND TURN LEFT INTO KUDUBE ROAD, OFFLOAD ONLY, PROCEED AND TURN RIGHT INTO JUBILLE ROAD, OFFLOAD ONLY, TURN RIGHT INTO MABOPANE ROAD, PROCEED AND TURN LEFT INTO HAMMANSKRAAL/TEMBA CITY MAIN TAXI RANK. DROP OFF AND LOAD.

7.1.1.5. HAMMANSKRAAL MAIN TAXI RANK (Origin), GERMISTON STATION MAIN TAXI RANK (Destination) GPTSHHATO1406(1000NU1001MM10051775)FROM HAMMANSKRAAL MAIN TAXI RANK, LOAD, TURN RIGHT INTO
HERMAN STREET, PROCEED AND TURN RIGHT INTO N1 SOUTH, PROCEED AND TURN LEFT INTO R21,
PROCEED TO KALFONTEIN OLD ROAD, PROCEED TO KAALFONTEIN STATION, OFFLOAD ONLY, PROCEED TO
KEMPTON PARK, OFFLOAD ONLY, PROCEED INTO R24, PROCEED TO GERMISTON STATION, DROP OFF AND
LOAD.

## RETURN USING SAME ROUTE

LOAD ON RETURN ON ALL OFFLOADING POINTS ON FORWARD JOURNEY.

7.1.1.6. HAMMANSKRAAL MAIN TAXI RANK (Origin), KEKANA GARDENS TEMPORARY ALLOCATED TAXI RANK (Destination) - GPTSHHATO1405(1000NU1204R300051774)FROM HAMMANSKRAAL MAIN TAXI RANK, LOAD, TURN RIGHT INTO HERMAN STREET, PROCEED AND PASS MANDELA SETTLEMENT, PROCEED AND TURN LEFT INTO RUS DE VENTER ROAD, TURN LEFT INTO KEKANA GARDENS FARM JR90, PORCEED TO DEWITSKRAAL, LOAD AND OFFLOAD.

RETURN USING SAME ROUTE.

7.1.1.7. HAMMANSKRAAL/(TEMBA CITY) MAIN TAXI RANK (Origin), PRETORIA BLOED STREET RETAIL PARK MAIN TAXI RANK (Destination) - GPTSHHATO1401A1(1000NU1001K100051773)ALTERNATIVE: A1
FROM HAMMANSKRAAL/TEMBA CITY MAIN TAXI RANK, LOAD, TURN RIGHT INTO MABOPANE ROAD, PROCEED AND TURN LEFT INTO JUBILEE ROAD, LOAD ONLY, TURN LEFT INTO KUDUBE ROAD, PROCEED AND PASS HAMMANSKRAAL POLICE STATION, TURN RIGHT INTO R101, DO NOT LOAD UP TO DOUGLAS RENS STREET, PROCEED TO PETRONELLA, OFFLOAD AND LOAD, PROCEED TO VASFONTEIN, OFFLOAD AND LOAD, PROCEED TO PYRAMID, OFFLOAD AND LOAD, PROCEED TO BON ACCORD, OFFLOAD AND LOAD, PROCEED AND TURN LEFT INTO VOORTREKKER ROAD, PROCEED AND INTO HENDRIK VERWOERD ROAD, TURN RIGHT INTO SOUTPAN ROAD, OFFLOAD ONLY, PROCEED INTO BLOED STREET, PROCEED AND TURN RIGHT INTO VAN DER WALT STREET, PROCEED AND TURN LEFT INTO PRETORIA BLOED STREET RETAIL PARK MAIN TAXI RANK, OFFLOAD AND LOAD.

### RETURN ROUTE:

FROM PRETORIA BLOED STREET RETAIL PARK MAIN TAXI RANK, LOAD, TURN RIGHT INTO BOOM STREET, PROCEED AND TURN LEFT INTO DOCTOR SAVAGE ROAD, PROCEED INTO SOUTPAN ROAD, TURN LEFT INTO VOORTREKKER ROAD, PROCEED LOADING, PROCEED AND JOIN LAVENDER ROAD, PROCEED INTO R101, OFFLOADING AND LOADING, PROCEED TO BON ACCORD, OFFLOAD AND LOAD, PROCEED TO PYRAMID, OFFLOAD AND LOAD, PROCEED TO VASFONTEIN, OFFLOAD AND LOAD, PROCEED TO PETRONELLA, OFFLOAD AND LOAD, PROCEED AND TURN LEFT INTO DOUGLASRENS ROAD, PROCEED AND TURN LEFT INTO KOPANONG TAXI RANK, OFFLOAD ONLY, PROCEED INTO HERMAN STREET, TURN LEFT INTO R101, PROCEED AND TURN LEFT INTO KUDUBE ROAD, OFFLOAD ONLY, PROCEED AND TURN RIGHT INTO JUBILLE ROAD, OFFLOAD ONLY, TURN RIGHT INTO MABOPANE ROAD, PROCEED AND TURN LEFT INTO TEMBA CITYL HAMMANSKRAAL MAIN TAXI RANK. DROP OFF AND LOAD.

7.1.1.8. HAMMANSKRAAL/(TEMBA CITY) MAIN TAXI RANK (Origin), PRETORIA BLOED STREET RETAIL PARK MAIN TAXI RANK (Destination) - GPTSHHATO1401A2(1000NU1001K100051772)ALTERNATIVE ROUTE: A2 FROM TEMBA CITYHAMMANSKRAAL MAIN TAXI RANK, LOAD, TURN RIGHT INTO MABOPANE ROAD, PROCEED AND TURN LEFT INTO JUBILEE ROAD, PROCEED INTO KANANA, LOAD ONLY, PROCEED TO MOTSUMI BUSH CAMP, LOAD, TURN RIGHT INTO R101 SOUTH, PROCEED TO PETRONELLA, OFFLOAD AND LOAD, PROCEED TO VASFONTEIN, OFFLOAD AND LOAD, PROCEED TO DYRAMID, OFFLOAD AND LOAD, PROCEED TO BON ACCORD, LOAD AND OFFLOAD, PROCEED INTO LAVENDER ROAD, LOAD AND OFFLOAD, TURN LEFT INTO PAUL KRUGER OR MANSFIELD AVENUE, PROCEED AND TURN LEFT BOOM STREET, TURN RIGHT PRINSLOO STREET, OFFLOAD ONLY, TURN LEFT INTO SCHOEMAN STREET, OFFLOAD ONLY, PROCEED AND TURN LEFT INTO BEATRIX STREET, OFFLOAD ONLY, PROCEED INTO PROES STREET, OFFLOAD, TURN RIGHT DU TOIT STREET, PROCEED INTO BLOED STREET, TURN RIGHT INTO VAN DER WALT STREET, PROCEED AND TURN LEFT INTO BLOED STREET RETAIL PARK MAIN TAXI RANK.OFFLOAD AND LOAD.

### **RETURN ROUTE:**

FROM BLOED STREET RETAI PARK MAIN TAXI RANK, LOAD, TURN RIGHT INTO BLOED STREET, TURN RIGHT INTO PAUL KRUGER STREET/MANSFIELD, PROCEED AND TURN RIGHT INTO ONDERSTEPOORT ROAD, PROCEED AND TURNLEFT INTO R101, OFFLOADING AND LOADING, PROCEED TO BON ACCORD, OFFLOAD AND LOAD, PROCEED TO PYRAMID, OFFLOAD AND LOAD, PROCEED TO VASFONTEIN, OFFLOAD AND LOAD, PROCEED TO PETRONELLA, OFFLOAD AND LOAD, PROCEED AND TURN LEFT INTO MOTSUMI BUSH CAMP ROAD, PROCEED AND TURN RIGHT INTO KANANA ROAD, OFFLOAD ONLY, PROCEED TO JUBILEE ROAD, OFFLOAD, TURN RIGHT INTO MABOPANE ROAD, PROCEED AND TURN LEFT INTO HAMMANSKRAAL/TEMBA CITY MAIN TAXI RANK. OFFLOAD AND LOAD.

- 1) AOGPGP0117071 2) POPI ELIZABETH MOTHWA 0 2908070259082
- 4) LGPGP0110916 Transfer of OL
- 6)

- 3) 197 BLOCK A, EERTERUS, HAMMANSKRAAL, 0400 HAMMANSKRAAL TAXI ORGANISATION
- 5) 1 x 11 (Seating)

- 7.1.) Proposed List of Routes
- 7.1.1.) Minibus taxi-type service
- 7.1.1.1. HAMMANSKRAAL MAIN TAXI RANK (Origin), KEKANA GARDENS TEMPORARY ALLOCATED TAXI RANK (Destination) GPTSHHATO1405(1000NU1204R300051774)FROM HAMMANSKRAAL MAIN TAXI RANK, LOAD, TURN RIGHT INTO HERMAN STREET, PROCEED AND PASS MANDELA SETTLEMENT, PROCEED AND TURN LEFT INTO RUS DE VENTER ROAD, TURN LEFT INTO KEKANA GARDENS FARM JR90, PORCEED TO DEWITSKRAAL, LOAD AND OFFLOAD.

RETURN USING SAME ROUTE.

7.1.1.2. HAMMANSKRAAL/(TEMBA CITY) MAIN TAXI RANK (Origin), PRETORIA BLOED STREET RETAIL PARK MAIN TAXI RANK (Destination) - GPTSHHATO1401A1(1000NU1001K100051773)ALTERNATIVE: A1
FROM HAMMANSKRAAL/TEMBA CITY MAIN TAXI RANK, LOAD, TURN RIGHT INTO MABOPANE ROAD, PROCEED AND TURN LEFT INTO JUBILEE ROAD, LOAD ONLY, TURN LEFT INTO KUDUBE ROAD, PROCEED AND PASS HAMMANSKRAAL POLICE STATION, TURN RIGHT INTO R101, DO NOT LOAD UP TO DOUGLAS RENS STREET, PROCEED TO PETRONELLA, OFFLOAD AND LOAD, PROCEED TO VASFONTEIN, OFFLOAD AND LOAD, PROCEED TO PYRAMID, OFFLOAD AND LOAD, PROCEED TO BON ACCORD, OFFLOAD AND LOAD, PROCEED AND TURN LEFT INTO VOORTREKKER ROAD, PROCEED AND INTO HENDRIK VERWOERD ROAD, TURN RIGHT INTO SOUTPAN ROAD, OFFLOAD ONLY, PROCEED INTO BLOED STREET, PROCEED AND TURN RIGHT INTO VAN DER WALT STREET, PROCEED AND TURN LEFT INTO PRETORIA BLOED STREET RETAIL PARK MAIN TAXI RANK, OFFLOAD AND LOAD.

### **RETURN ROUTE:**

FROM PRETORIA BLOED STREET RETAIL PARK MAIN TAXI RANK, LOAD, TURN RIGHT INTO BOOM STREET, PROCEED AND TURN LEFT INTO DOCTOR SAVAGE ROAD, PROCEED INTO SOUTPAN ROAD, TURN LEFT INTO VOORTREKKER ROAD, PROCEED LOADING, PROCEED AND JOIN LAVENDER ROAD, PROCEED INTO R101, OFFLOADING AND LOADING, PROCEED TO BON ACCORD, OFFLOAD AND LOAD, PROCEED TO PYRAMID, OFFLOAD AND LOAD, PROCEED TO VASFONTEIN, OFFLOAD AND LOAD, PROCEED TO PETRONELLA, OFFLOAD AND LOAD, PROCEED AND TURN LEFT INTO DOUGLASRENS ROAD, PROCEED AND TURN LEFT INTO KOPANONG TAXI RANK, OFFLOAD ONLY, PROCEED INTO HERMAN STREET, TURN LEFT INTO R101, PROCEED AND TURN LEFT INTO KUDUBE ROAD, OFFLOAD ONLY, PROCEED AND TURN RIGHT INTO JUBILLE ROAD, OFFLOAD ONLY, TURN RIGHT INTO MABOPANE ROAD, PROCEED AND TURN LEFT INTO TEMBA CITYL HAMMANSKRAAL MAIN TAXI RANK. DROP OFF AND LOAD.

7.1.1.3. HAMMANSKRAAL/(TEMBA CITY) MAIN TAXI RANK (Origin), PRETORIA BLOED STREET RETAIL PARK MAIN TAXI RANK (Destination) - GPTSHHATO1401A2(1000NU1001K100051772)ALTERNATIVE ROUTE: A2 FROM TEMBA CITYHAMMANSKRAAL MAIN TAXI RANK, LOAD, TURN RIGHT INTO MABOPANE ROAD, PROCEED AND TURN LEFT INTO JUBILEE ROAD, PROCEED INTO KANANA, LOAD ONLY, PROCEED TO MOTSUMI BUSH CAMP, LOAD, TURN RIGHT INTO R101 SOUTH, PROCEED TO PETRONELLA, OFFLOAD AND LOAD, PROCEED TO VASFONTEIN, OFFLOAD AND LOAD, PROCEED TO DYRAMID, OFFLOAD AND LOAD, PROCEED TO BON ACCORD, LOAD AND OFFLOAD, PROCEED INTO LAVENDER ROAD, LOAD AND OFFLOAD, TURN LEFT INTO PAUL KRUGER OR MANSFIELD AVENUE, PROCEED AND TURN LEFT BOOM STREET, TURN RIGHT PRINSLOO STREET, OFFLOAD ONLY, TURN LEFT INTO SCHOEMAN STREET, OFFLOAD ONLY, PROCEED AND TURN LEFT INTO BEATRIX STREET, OFFLOAD ONLY, PROCEED INTO PROES STREET, OFFLOAD, TURN RIGHT DU TOIT STREET, PROCEED INTO BLOED STREET, TURN RIGHT INTO VAN DER WALT STREET, PROCEED AND TURN LEFT INTO BLOED STREET RETAIL PARK MAIN TAXI RANK.OFFLOAD AND LOAD.

## RETURN ROUTE:

FROM BLOED STREET RETAI PARK MAIN TAXI RANK, LOAD, TURN RIGHT INTO BLOED STREET, TURN RIGHT INTO PAUL KRUGER STREET/MANSFIELD, PROCEED AND TURN RIGHT INTO ONDERSTEPOORT ROAD, PROCEED AND TURNLEFT INTO R101, OFFLOADING AND LOADING, PROCEED TO BON ACCORD, OFFLOAD AND LOAD, PROCEED TO PYRAMID, OFFLOAD AND LOAD, PROCEED TO VASFONTEIN, OFFLOAD AND LOAD, PROCEED TO PETRONELLA, OFFLOAD AND LOAD, PROCEED AND TURN LEFT INTO MOTSUMI BUSH CAMP ROAD, PROCEED AND TURN RIGHT INOT KANANA ROAD, OFFLOAD ONLY, PROCEED TO JUBILEE ROAD, OFFLOAD, TURN RIGHT INTO MABOPANE ROAD, PROCEED AND TURN LEFT INTO HAMMANSKRAAL/TEMBA CITY MAIN TAXI RANK. OFFLOAD AND LOAD.

7.1.1.4. HAMMANSKRAAL MAIN TAXI RANK (Origin), GERMISTON STATION MAIN TAXI RANK (Destination) GPTSHHATO1406(1000NU1001MM10051775)FROM HAMMANSKRAAL MAIN TAXI RANK, LOAD, TURN RIGHT INTO
HERMAN STREET, PROCEED AND TURN RIGHT INTO N1 SOUTH, PROCEED AND TURN LEFT INTO R21,

PROCEED TO KALFONTEIN OLD ROAD, PROCEED TO KAALFONTEIN STATION, OFFLOAD ONLY, PROCEED TO KEMPTON PARK, OFFLOAD ONLY, PROCEED INTO R24, PROCEED TO GERMISTON STATION, DROP OFF AND LOAD.

RETURN USING SAME ROUTE LOAD ON RETURN ON ALL OFFLOADING POINTS ON FORWARD JOURNEY.

7.1.1.5. HAMMANSKRAAL/(TEMBA CITY) MAIN TAXI RANK (Origin), MENLYN SHOPPING CENTRE MAIN TAXI RANK (Destination) - GPTSHHATO1403(1000NU1000M800051776)FROM HAMMANSKRAAL/ TEMBA CITY MAIN TAXI RANK, LOAD, TURN RIGHT INTO MABOPANE ROAD, PROCEED AND TURN LEFT INTO JUBILEE ROAD, LOAD ONLY, TURN LEFT INTO KUDUBE ROAD, PROCEED AND PASS HAMMANSKRAAL POLICE STATION, TURN RIGHT INTO R101, DO NOT LOAD UP TO DOUGLAS STREET, PROCEED TO PETRONELLA, OFFLOAD AND LOAD, PROCEED TO VASFONTEIN, OFFLOAD AND LOAD, TURN LEFT INTO WALLMANSTHALL ROAD, LOAD AND OFFLOAD, TURN RIGHT INTO N1 SOUTH, PROCEED AND OFFRAMP INTO WALLMANSTHALL PETROPORT, OFFLOAD AND LOAD, PROCEED BACK INTO N1 SOUTH, PROCEED AND TURN LEFT INTO ATTURBURY ROAD, PROCEED AND ENTER MENLYN SHOPPING MALL MAIN TAXI RANK, OFFLOAD LOAD.

### RETURN ROUTE:

FROM MENLYN SHOPPING CENTER MAIN TAXI RANK, LOAD, TURN LEFT INTO ATTERBURY, TURN LEFT INTO N1 NORTH, PROCEED AND OFFRAMP LEFT INTO ZAMBEZI ROAD, LOAD AND OFFLOAD, TURN RIGHT INTO R101, OFFLOADING AND LOADING, PROCEED TO BON ACCORD, OFFLOAD AND LOAD, PROCEED TO PYRAMID, OFFLOAD AND LOAD, PROCEED TO VASFONTEIN, OFFLOAD AND LOAD, PROCEED AND TURN LEFT INTO DOUGLASRENS ROAD, PROCEED AND TURN LEFT INTO KOPANONG TAXI RANK, OFFLOAD ONLY, PROCEED INTO HERMAN STREET, TURN LEFT INTO R101, PROCEED AND TURN LEFT INTO KUDUBE ROAD, OFFLOAD ONLY, PROCEED AND TURN RIGHT INTO JUBILLE ROAD, OFFLOAD ONLY, TURN RIGHT INTO MABOPANE ROAD, PROCEED AND TURN LEFT INTO HAMMANSKRAAL/TEMBA CITY MAIN TAXI RANK. DROP OFF AND LOAD.

7.1.1.6. HAMMANSKRAAL/(TEMBA CITY) MAIN TAXI RANK (Origin), PRETORIA BLOED STREET RETAIL PARK MAIN TAXI RANK (Destination) - GPTSHHATO1401(1000NU1001K100051777)FROM HAMMANSKRAAL/TEMBA CITY MAIN TAXI RANK, LOAD, TURN LEFT INTO DOUGLASRENS ROAD, PROCEED AND TURN RIGHT INTO R101, PROCEED TO PETRONELLA, OFFLOAD AND LOAD, PROCEED TO VASFONTEIN, OFFLOAD AND LOAD, PROCEED TO PYRAMID, OFFLOAD AND LOAD, PROCEED TO BON ACCORD, LOAD AND OFFLOAD, PROCEED INTO LAVENDER ROAD, LOAD AND OFFLOAD, TURN LEFT INTO PAUL KRUGER OR MANSFIELD AVENUE, PROCEED AND TURN LEFT BOOM STREET, TURN RIGHT ANDRIES STREET, OFFLOAD ONLY, TURN RIGHT SCHEIDING STREET, OFFLOAD ONLY, PROCEED INTO BOSMAN STREET, TURN RIGHT BOOM STREET, PROCEED AND TURN RIGHT INTO BLOED STREET RETAIL PARK MAIN TAXI RANK.OFFLOAD AND LOAD.

## **RETURN ROUTE**

FROM PRETORIA BLOED STREET RETAIL PARK MAIN TAXI RANK, LOAD, TURN RIGHT INTO BLOED STREET, PROCEED AND TURN RIGHT INTO PAUL KRUGER STREET, PROCEED AND TURN RIGHT INTO ONDERSTEPOORT ROAD (R566), TURN LEFT INTO R101, PROCEED TO BON ACCORD, LOAD AND OFFLOAD, PROCEED TO PYRAMID, OFFLOAD AND LOAD, PROCEED TO PETRONELLA, OFFLOAD AND LOAD, PROCEED AND TURN LEFT INTO DOUGLASRENS ROAD, TURN LEFT INTO KOPANONG TAXI RANK IN HAMMANSKRAAL, OFFLOAD ONLY, PROCEED INTO HERMAN STREET, TURN LEFT INTO R101, PROCEED AND TURN LEFT INTO KUDUBE AVENUE, OFFLOAD ONLY, PROCEED AND TURN RIGHT INTO JUBILEE ROAD, PROCEED AND TURN RIGHT INTO MABOPANE ROAD, PROCEED AND TURN LEFT TO ENTER TEMBA CITY/HAMMANSKRAAL MAIN TAXI RANK, OFFLOAD AND LOAD.

7.1.1.7. HAMMANSKRAAL/(TEMBA CITY) MAIN TAXI RANK (Origin), DENNEBOOM STATION MAIN TAXI RANK (Destination) - GPTSHHATO1402(1000NU1000PM00051778)FROM HAMMANSKRAAL/TEMBA CITY MAIN TAXI RANK, LOAD, TURN RIGHT INTO MABOPANE ROAD, PROCEED AND TURN LEFT INTO JUBILEE ROAD, LOAD ONLY, TURN LEFT INTO KUDUBE ROAD, PROCEED AND PASS HAMMANSKRAAL POLICE STATION, TURN RIGHT INTO R101, DO NOT LOAD UP TO DOUGLAS STREET, PROCEED TO PETRONELLA, OFFLOAD AND LOAD, PROCEED TO VASFONTEIN, OFFLOAD AND LOAD, TURN LEFT INTO WALLMANSTHALL ROAD, LOAD AND OFFLOAD, TURN RIGHT INTO N1 SOUTH, PROCEED AND OFFRAMP LEFT INTO ZAMBEZI ROAD, TURN RIGHT INTO KOOS DE LAREY ROAD, TURN RIGHT INTO BAVIANSPOORT ROAD OFFLOAD ONLY, PROCEED TO EASTLYN TAXI RANK, OFFLOAD ONLY, AND TURN LEFT INTO STORMVOEL ROAD, PROCEED INTO TSAMAYA ROAD, TURN RIGHT INTO WATLOO ROAD, PROCEED AND TURN RIGHT INTO DENNEBOOM TAXI RANK, OFFLOAD AND LOAD.

## **RETURN ROUTE:**

FROM DENNEBOOM STATION MAIN TAXI RANK, LOAD, TURN LEFT INTO ZASM ROAD, TURN LEFT INTO WATLOO ROAD AND TURN LEFT INTO TSAMAYA ROAD, PROCEED INTO STORMVOEL ROAD, TURN RIGHT

INTO BAVIANSPOORT ROAD, TURN LEFT INTO EASTLYN TAXI RANK, LOAD ONLY, PROCEED AND TURN RIGHT INTO BAVIANSPOORT ROAD, TURN RIGHT INTO STORMVOEL ROAD, TURN RIGHT TOWARDS NI NORTH AND LOAD, PROCEED INTO N1 NORTH, PROCEED AND OFFRAMP INTO WALLMANSTHALL PETROPORT, OFFLOAD AND LOAD, PROCEED BACK ONTO N1 NORTH, PROCEED AND OFFRAMP LEFT INTO WALLMANSTHALL ROAD, TURN RIGHT INTO R101, PROCEED TO VASFONTEIN, OFFLOAD AND LOAD, PROCEED TO PETRONELLA, OFFLOAD AND LOAD, PROCEED AND TURN LEFT INTO DOUGLASRENS ROAD, PROCEED AND ENTER KOPANONG TAXI RANK, OFFLOAD ONLY, PROCEED INTO HERMAN STREET, TURN LEFT INTO R101, PROCEED AND TURN LEFT INTO KUDUBE ROAD, OFFLOADING ONLY, TURN RIGHT INTO JUBILEE ROAD, OFFLOAD ONLY, PROCEED AND TURN RIGHT INTO MABOPANE ROAD, OFFLOAD ONLY ALONG THE WAY, PROCEED AND TURN LEFT INTO TEMBA CITYHAMMANSKRAAL MAIN TAXI RANK.

7.1.1.8. HAMMANSKRAAL (TEMBA CITY/KOPANONG) (Origin), PRETORIA (MARABASTAD/BELLE OMBRE) MAIN TAXI RANK (Destination) - GPTSHHATO1407 (1000NU1001K100051779) FROM TEMBA CITY/HAMMANSKRAAL MAIN TAXI RANK, LOAD, TURN LEFT OR RIGHT INTO MABOPANE ROAD, TURN LEFT INTO JUBILEE ROAD, PROCEED OFFLOADING AND LOADING, TURN LEFT KUDUBE ROAD, TURN RIGHT INTO R101, PROCEED TO PETRONELLA, OFFLOAD AND LOAD, PROCEED TO VASFONTEIN, OFFLOAD AND LOAD, PROCEED TO PYRAMID, OFFLOAD AND LOAD, PROCEED TO BON ACCORD, OFFLOAD AND LOAD, PROCEED INTO LAVENDER STREET, TURN RIGHT INTO ONDERSTEPOORT ROAD, TURN LEFT INTO PAUL KRUGER STREET, OFFLOAD ONLY, PROCEED TO WONDERBOOM STATION, OFFLOAD ONLY, PROCEED AND TURN RIGHT INTO DF MALAN DRIVE, OFFLOAD ONLY, PROCEED AND TURN LEFT INTO POTGITER STREET, PROCEED AND ENTER BELLE OMBRE MAIN TAXI RANK, OFFLOAD AND LOAD.

### RETURN ROUTE:

FROM PRETORIA MARABASTAD/BELLE OMBRE MAIN TAXI RANK, LOAD, TURN RIGHT INTO SCHUBART STREET, TURN LEFT INTO BOOM STREET, PROCEED AND TURN LEFT INTO PAUL KRUGER STREET, PROCEED WITH PAUL KRUGER STREET OR MANSFIELD STREET, OFFLOAD AND LOAD, PROCEED AND TURN RIGHT INTO ONDERSTEPOORT ROAD (R566), TURN LEFT INTO R101, LOAD AND OFFLOAD, PROCEED TO BON ACCORD, OFFLOAD AND LOAD, PROCEED TO PYRAMID, OFFLOAD AND LOAD, PROCEED TO VASFONTEIN, OFFLOAD AND LOAD, PROCEED TO PETRONELLA, OFFLOAD AND LOAD, PROCEED AND TURN LEFT INTO DOUGLASRENS STREET, PROCEED AND ENTER KOPANONG TAXI RANK, OFFLOAD ONLY, PROCEED INTO HERMAN STREET, TURN LEFT INTO R101, PROCEED AND TURN LEFT INTO KUDUBE ROAD, OFFLOAD, OFFLOAD, OFFLOAD ONLY, PROCEED AND TURN RIGHT INTO JUBILLE ROAD, OFFLOAD ONLY, PROCEED OFFLOADING AND TURN RIGHT INTO MABOPANE ROAD, OFFLOAD ONLY, PROCEED AND ENTER HAMMANSKRAAL/TEMBA CITY MAIN TAXI RANK, OFFLOAD AND LOAD.

7.1.1.9. PRETORIA BLOED STREET RETAIL PARK MAIN TAXI RANK (Origin), Makapanstad Taxi Rank (Destination) GPTSHHATO1408INP(1001MX60011H10051892)FROM PRETORIA BLOED STREET RETAIL PARK MAIN TAXI
RANK, LOAD, TURN RIGHT INTO BLOED STREET, TURN RIGHT INTO PAUL KRUGER STREET, PROCEED AND
TURN LEFT INTO ONDERSTEPOORT ROAD, TURN RIGHT INTO SOUTPAN ROAD, PROCEED AND PASS
SOSHANGUVE BLOCK XX, PROCEED TO MOTLE VILLAGE OFFLOAD ONLY, PROCEED MOEKA, OFFLOAD,
PROCEED TO SWARTDAM, OFFLOAD, TURN LEFT INTO HAMMANSKRAAL ROAD, OFFLOAD, TURN LEFT INTO
MAKAPANSTAD TAXI RANK. DROP OFF AND LOAD.

## RETURN ROUTE:

FROM MAKAPANSTAD MAIN TAXI RANK, LOAD, TURN RIGHT INTO SWARTDAM ROAD, LOAD, PROCEED TO MOEKA, LOAD, PROCEED TO MOTLE, LOAD, PROCEED AND PASS SOSHANGUVE BLOCK XX, PROCEED AND TURN LEFT INTO ONDERSTEPOORT, OFFLOAD, TURN RIGHT INTO PAUL KRUGER STREET, OFFLOAD, PROCEED AND TURN LEFT INTO BOOM STREET, PROCEED AND TURN RIGHT INTO BLOED STREET RETAIL PARK MAIN TAXI RANK LOAD AND OFFLOAD.

7.1.1.1 PRETORIA BLOED STREET RETAIL PARK MAIN TAXI RANK (Origin), Marapyane (Dr J S Moroka Rural) (Destination)
- GPTSHHATO1404INP(1001MX8201M610051891)FROM PRETORIA BLOED STREET RETAIL PARK MAIN TAXI
RANK, LOAD, TURN RIGHT INTO BOOM STREET, TURN LEFT INTO DOCTOR SAVAGE ROAD, PROCEED INTO
SOUTPAN ROAD, PROCEED AND TURN LEFT INTO C.R SWART ROAD, TURN RIGHT INTO STORMVOEL ROAD,
TURN LEFT INTO N1 NORTH, PROCEED AND TURN LEFT INTO WALLMANSTHALL PETROPORT, DROP OFF AND
LOAD, PROCEED BACK INTO N1 NORTH, PROCEED AND OFFRAMP LEFT INTO HERMAN STREET, TURN LEFT
INTO RUS DE VENTER ROAD, PROCEED AND TURN LEFT INTO PIENAAS RIVIER ROAD, TURN RIGHT INTO
PANKOP ROAD, OFFLOAD, PROCEED TO PHAKE 1, OFFLOAD ONLY, PROCEED TO PHAKE 2, OFFLOAD ONLY,
PROCEED TO MAMETLAKE, OFFLOAD ONLY, PROCEED AND TURN INTO NOKANENG ROAD, OFFLOAD ONLY,
RIGHT INTO MARAPYANE MAIN TAXI RANK. OFFLOAD AND LOAD

## RETURN ROUTE:

FROM MARAPYANE MAIN TAXI RANK, LOAD, TURN LEFT INTO MARAPYANE ROAD, PROCEED TO GREENSIDE, LOAD, PROCEED TO SEABE, LOAD, PROCEED TO NOKANENG, LOAD, PROCEED AND TURN RIGHT INTO

MAMETHLAKE ROAD, LOAD, PROCEED TO PHAKE 2, LOAD AND OFFLOAD, PROCEED TO PHAKE 1, LOAD AND OFFLOAD, PROCEED TO PANKOP, LOAD AND OFFLOAD, PROCEED AND TURN LEFT INTO PINAS RIVIER ROAD, PROCEED AND TURN RIGHT INTO RUS DE VENTER ROAD, PROCEED TO KEKANA GARDENS, LOAD AND OFFLOAD, PROCEED TO AND TURN LEFT INTO N1 SOUTH, PROCEED AND OFFRAMP INTO WALLMANSTHALL PETROPORT, OFFLOAD AND LOAD, PROCEED BACK ONTO N1 SOUTH, PROCEED AND OFFRAMP RIGHT INTO STORMVOEL ROAD, OFFLOAD ONLY, PROCEED INTO C.R SWART ROAD, TURN RIGHT INTO SOUTPAN ROAD, OFFLOAD ONLY, PROCEED AND TURN LEFT INTO HEMALTON ROAD, OFFLOAD ONLY, TURN RIGHT INTO PROES STREET, OFFLOAD ONLY, TURN RIGHT INTO VAN DER WALT STREET, OFFLOAD ONLY, PROCEED AND TURN LEFT INTO BLOED STREET RETAIL PARK MAIN TAXI RANK. DROP OFF AND LOAD.

7.1.1.1 BLOED STREET TAXI RANK (Origin), Warmbad (Warmbad) (Destination) GPTSHHATO1409INP(1001055201KC10051893)FROM PRETORIA BLOED STREET RETAIL PARK MAIN TAXI
RANK, LOAD, TURN RIGHT INTO BLOED STREET, PROCEED AND TURN RIGHT INTO PAUL KRUGER STREET,
PROCEED AND TURN RIGHT ONDERSTEPOORT ROAD, TURN LEFT INTO R101, PROCEED TO BON ACCORD,
LOAD AND OFFLOAD, PROCEED TO PYRAMID, LOAD AND OFFLOAD, PROCEED TO VAFONTEIN, LOAD AND
OFFLOAD, PROCEED TO PETRONELLA, LOAD AND OFFLOAD, PROCEED AND PASS HAMMANSKRAAL,
PROCEED AND PASS MAROKULUNG VILLAGE, PROCEED AND PASS CAROUSELVILLE, PROCEED TO
PIENAARSRIVIER, OFFLOAD, PROCEED TO RADIUM, OFFLOAD, PROCEED TO WARMBAD AND TURN LEFT
INTO VOORTREKKER ROAD, TURN LEFT INTO BELLA BELLA MAIN TAXI RANK, OFFLOAD AND LAOD.

RETURN USING SAME ROUTE:

7.1.1.1 PRETORIA BLOED STREET RETAIL PARK MAIN TAXI RANK (Origin), Makapanstad Taxi Rank (Destination) GPTSHHATO1408A1INP(1001MX60011H10051894)ALTERNATIVE ROUTE: A1
FROM PRETORIA BLOED STREET RETAIL PARK MAIN TAXI RANK, LOAD, TURN RIGHT INTO BLOED STREET,
PROCEED AND TURN RIGHT INTO PAUL KRUGER STREET, PROCEED ON PAUL KRUGER/MANSFIELD AVENUE,
TURN RIGHT INTO ONDERSTEPOORT ROAD (R566), TURN LEFT INTO R101, PROCEED AND PASS BON
ACCORD, PASS PYRAMID, PASS VAFONTEIN, PASS PETRONELLA, PASS HAMMANSKRAAL, TURN LEFT INTO,
KUDUBE ROAD, PROCEED AND PASS HAMMANSKRAAL POLICE STATION, PASS KANANA, TURN RIGHT INTO
MAKAPANSTAD ROAD, PROCEED AND PASS TEMBA EXTENSION D, PROCEED AND PASS MAJANENG,
PROCEED AND PASS BOSPLAAS WEST, OFFLOAD, PROCEED TO DANHOUSE, OFFLOAD, PROCEED
TO MAKAPANSTAD, OFFLOAD, PROCEED AND ENTER MAKAPANSTAD MAIN TAXI RANK, OFFLOAD AND LOAD

RETURN USING THE SAME ROUTE.

7.1.1.1 HAMMANSKRAAL MAIN TAXI RANK (Origin), Kwamahlanga (Destination) GPTSHHATO1410INP(1001N18100BA10051895)FROM HAMMANSKRAAL MAIN TAXI RANK, LOAD, TURN RIGHT
INTO DOUGLARENS ROAD, TURN RIGHT INTO HERMAN STREET, TURN LEFT INTO R101, PROCEED INTO
PIENAARSRIVIER ROAD, TURN RIGHT INTO RAS DE VENTE ROAD, PROCEED AND TURN RIGHT INTO
BRONKHONSPRUIT ROAD, TURN LEFT INTO MOLOTO ROAD, PROCEED AND TURN LEFT INTO KWA-MHLANGA
MAIN TAXI RANK, OFFLOAD AND LOAD.

**RETURN USING SAME ROUTE** 

- 1) AOGPGP0117063 2) M.C RAMEETSE 6106035734085
- 4) LGPGP0110314 Transfer of OL
- 6)

- 3) 71 MATLEPE STREET, SAULSVILLE, PRETORIA, 0125 Atteridgeville Saulsville Taxi Owners Association
- 5) 1 x 13 (Seating)

- 7.1.) Proposed List of Routes
- 7.1.1.) Minibus taxi-type service
- 7.1.1.1 MPHALANE MAIN TAXI RANK (Origin), KALAFONG HOSPITAL TAXI RANK (Destination) GPTSHASTOA0206(1000K01000K300052588)FROM MPHALANE MAIN TAXI RANK, ,TURN LEFT INTO MAUNDE
  STREET,TURN LEFT INTO KHOZA STREET,DROP OFF AND LOAD,PROCEED STRAIGHT TO TECHNICAL,DROP
  OFF AND LOAD,TURN RIGHT INTO KALAFONG MAIN TAXI RANK,RETURN BACK SAME ROUTE TO MPHALANE
  MAIN TAXI RANK
- 7.1.1.2. MPHALANE MAIN TAXI RANK (Origin), KALAFONG HOSPITAL TAXI RANK (Destination) GPTSHASTOA0206A1(1000K0100K300052589)ALTERNATIVE A1:
  FROM MPHALANE MAIN TAXI RANK, LOAD, TURN RIGHT INTO MAUNDE STREET, DROP OFF AND LOAD, TURN
  LEFT INTO HLAHLA STREET, TURN RIGHT INTO MAREKA STREET, JOIN SEEISO STREET, DFROP OFF AND
  LOAD, TURN RIGHT INTO KALAFONG HOSPITAL, DROP OFF AND LOAD, RETURN BACK SAME ROUTE TO
  MPHALANE MAIN TAXI RANK
- 7.1.1.3. MPHALANE MAIN TAXI RANK (Origin), LAUDIUM MAIN TAXI RANK (Destination) GPTSHASTOA0207(1000K01001QF00052590)FROM MPHALANE MAIN TAXI RANK,LOAD,TURN INTO RIGHT INTO
  MAUNDE STREET,DROP OFF AND LOAD,TURN RIGHT INTO KWAGA ROAD,TURN RIGHT INTO SCHURINEBERG
  STREET,ENTRE LADIUM MAIN TAXI RANK

### RETURN:

FROM LAUDIUM MAIN TAXI RANK,LOAD,TURN RIGHT INTO SCHURINEBERG STREET,TURN LEFT INTO KWAGA ROAD,TURN LEFT INTO MAUNDE STREET,DROP OFF AND LOAD,PROCEED INTO EXTENTION 6,7,17,DROP OFF AND LOAD,RETURN BACK TO MPHALANE MAIN TAXI RANK.

- 7.1.1.4. MPHALANE MAIN TAXI RANK (Origin), ATTERIDGEVILLE STATION TAXI RANK (Destination) GPTSHASTOA0208(1000K01000JT00052592)FROM MPHALANE MAIN TAXI RANK, TURN RIGHT INTO MAUNDE
  STREET, TURN RIGHT INTO HLAHLA STREER, PROCEED STRAIGHT TURN LEFT INTO LETSWALO STREET, TURN
  LEFT INTO MADIBA STREET, DROP OFF AND LOAD, TURN RIGHT INTO MAGOMBANE STREET, TURN LEFT INTO
  MAUNDE STREET, TURN RIGHT INTO HLAHLA STREET, PROCEED STRIAGHT INTO MORWE STREET, TURN
  RIGHT ENTER ATTRIDGEVILLE STATION, DROP OFF AND LOAD, RETURN BACK SAME ROUTE BACK TO
  MPHALANE MAIN TAXI RANK.
- 7.1.1.5. MPHALANE MAIN TAXI RANK (Origin), EXTENSION 6,7&17;RAZAVILLE;PHOMOLONG (Destination) GPTSHASTOA0209(1000K01000GX00052593)FROM MPHALANE MAIN TAXI RANK,TURN LEFT INTO MAUNDE
  STREET,PROCEED,PASS PHOMOLONG SECTION,DROP OFF AND LOAD,BRAZAVILLE,SUPERMARKET DROP
  OFF AND LOAD,TURN LEFT INTO MASUPA STREET,TURN RIGHT INTO RAMOKGOPA STREET DROP OFF AND
  LOAD,TURN LEFT INTO KOMANE STREET,TURN RIGHT INTO MORWE STREET,RETURN BACK SAME ROUTE TO
  MPHALANE MAIN TAXI RANK.
- 7.1.1.6. MPHALANE MAIN TAXI RANK (Origin), PRETORIA RETAIL PARK MAIN TAXI RANK (Destination) GPTSHASTOA0210(1000K01001MX00052594)FROM MPHALANE MAIN TAXI RANK, TURN LEFT INTO MASUPA
  STREET, TURN RIGHT INTO CHURCH STREET (R104), TURN LEFT INTO DF MALAN ROAD, TURN RIGHT INTO
  BOOM STREET, TURN LEFT INTO MARABASTARD MAIN TAXI RANK, DROP OFF ONLY, TURN RIGHT INTO
  ANDRIES STREET, TURN LEFT INTO VERMEULIN STREET, TURN LEFT INTO VANDER-WALT MAIN TAXI RANK.

## RETURN:

FROM WANDER- WALT MAIN TAXI RANK, LOAD, TURN LEFT INTO PROED STREET, RIGHT INTO DF MALAN ROAD, OFF-RAMP INTO T.U.T, TURN LEFT INTO VAN-DEMBERG STREET, TURN RIGHT INTO STAATSARTILLERIE STREET, TURN LEFT INTO DUPLESSI STREET, TURN LEFT INTO ALBERTINO STREET, TURN RIGHT INTO MOKEL STREET, TURN LEFT INTO SECHARACHANG STREET, TURN RIGHT INTO N4, OFFRAMP INTO ARCADIAN STREET, TURN LEFT INTO LAUTUS STREET, PROCEED TO LAUTUAS EXTENTION, TURN RIGHT JOIN R104, TURN LEFT INTO MASUPA STREET, TURN RIGHT INTO MAUNDE STREET, JOIN R511, TURN LEFT INTO R512, TURN LEFT INTO R104, PROCEED INTO BROEDERSTROOM TAXI RANK, DROP OFF AND LOAD, PROCEED AND TURN RIGHT INTO MPHALANE MAIN TAXI RANK.

7.1.1.7. ATTERIDGEVILLE MPHALANE MAIN TAXI RANK (Origin), SAUSVILLE STATION MAIN TAXI RANK (Destination) GPSHASTOA0205A1(1000JS1000K100052586)ALTERNATIVE:A1
FROM MPHALANE MAIN TAXI RANK ,LOAD,TURN LEFT INTO MAUNDE STREET,PROCEED STRAIGHT INTO
PHOMOLONG SECTION,DROP OFF AND LOAD ,BRAZAVILLE, DROP OFF AND LOAD MABUNDA SECTION,DROP

'

OFF AND LOAD, EXTENTION 17, DROP OFF AND LOAD, SUPERMAKET DROP OFF AND LOAD, TURN LEFT INTO MOJAJI STREET, TURN LEFT INTO TLHAKOLE STREET, TURN RIGHT INTO CHAUKE STREET, PROCEED TURN LEFT INTO MASUPA STREET, PROCEED STRAIGHT INTO SAUSVILLE STATION. RETUN BACK SAME ROUTE. BACK TO MPHALANE MAIN TAXI RANK.

7.1.1.8. MPHALANE MAIN TAXI RANK (Origin), BLOED STREET RETAIL PARK MAIN TAXI RANK (Destination) GPTSHASTOA0201(1000K01001Q500052573)FROM MPHALANE MAIN TAXI RANK, LOAD, TURN INTO RIGHT INTO
MAUNDE STREET, TURN LEFT INTO HLAHLA STREET, TURN RIGHT INTO MAREKA STREET, JOIN SEISO
STREET, TURN RIGHT INTO R104, PROCEED, DROP OFF AND LOAD, TURN LEFT INTO BOOM STREET, TURN
LEFT INTO ANDRIES STREET, TURN RIGHT INTO VERMEULIN STREET, TURN LEFT INTO DU-TOIT STREET,
ENTER BLOED STREET RETAIL PARK MAIN TAXI RANK

#### RETURN:

FROM PRETORIA RETAIL PARK MAIN TAXI RANK, LOAD, TURN LEFT INTO BLOED STREET, TURN LEFT INTO DF MALAN ROAD, TURN RIGHT INTO R104, DROP OFF AND LOAD, PROCEED STRAIGHT, TURN LEFT INTO SEISO STREET, JOIN MAREKA STREET, TURN LEFT INTO HLAHLA STREET, TURN RIGHT MAUNDE STREET, DROP OFF AND LOAD, PROCEED INTO EXTENTION 6,7,17 DROP OFF ONLY, RETURN BACK TO MPHALANE MAIN TAXI RANK.

7.1.1.9. MPHALANE MAIN TAXI RANK (Origin), BLOED STREET RETAIL PARK MAIN TAXI RANK (Destination) GPTSHASTOA0201A1(1000K01001Q500052574)ALTERNATIVE::A1
FROM MPHALANE MAIN TAXI RANK, LOAD, TURN RIGHT INTO R104, TURN LEFT INTO PAND ROAD, DROP OFF
AND LOAD, PROCEED TO LUITUS TURN RIGHT INTO ARCADIAN, OFFRAMP INTO N4 TO KWAGAA PLAZA, JOIN
VOM HAGEN STREET, TURN RIGHT DF MALN, TURN LEFT INTO STRUBEN STREET, TURN RIGHT INTO SHURBAT
STREET, TURN LEFT INTO VERMEULIN STREET, TURN LEFT INTO DU-TOIT STREET, ENTER BLOED STREET
RETAIL PARK MAIN TAXI RANK.

#### RETURN

FROM PRETORIA RETAIL PARK MAIN TAXI RANK, LOAD, TURN LEFT INTO BLOED STREET, TURN LEFT INTO DF MALAN ROAD, TURN LEFT INTO VOM-HAGEN STREET, JOIN N4, OFF-RAMP JOIN ARCADIAN STREET, PROCEED TURN LEFT INTO LAUTUS STREET, PASS LUITUS SECTION JOIN R104, DROP OFF, TURN LEFT INTO MASUPA STREET, ENTRE MPHALANE MAIN TAXI RANK.

7.1.1.1 MPHALANE MAIN TAXI RANK (Origin), VANDERWALT STREET TAXI RANK (Destination) GPTSHASTOA0202(1000K01000LC00052575)FROM MPHALANE MAIN TAXI RANK, LOAD, TURN RIGHT INTO
MAUNDE STREET, TURN LEFT INTO KWAGGA ROAD, TURN RIGHT INTO SOUTER STREET, DROP OFF AND
LOAD, JOIN SCHUMAN STREET, DROP OFF ONLY, PROCEED, TURN LEFT INTO DU-TOIT STREET, DROP
OFF, TURN LEFT INTO PRETORIUS STREET, TURN RIGHT INTO WANDER-WALT STREET, WANDER WALT TAXI
RANK.

## RETURN:

FROM WANDER- WALT MAIN TAXI RANK, LOAD, TURN LEFT INTO PROES STREET, TURN LEFT INTO SCHURBAT STREET, TURN RIGHT INTO SKINNNER STREET, JOIN MICHEL STREET, DROP OFF AND LOAD, TURN LEFT INTO KWAGGA ROAD, DROP OFF AND LOAD, TURN RIHGT INTO MAUNDE STREET, ENTER MPHALANE MAIN TAXI RANK.

## ALTERNATIVE RETURN:

FROM WANDER- WALT MAIN TAXI RANK, LOAD, TURN LEFT INTO PROES STREET, RIGHT INTO DF MALAN ROAD TURN LEFT INTO VOM-HAGEN STREET, JOIN N4 PROCEED INTO KWAGGA PLAZAAR, OFF-RAMP AND JOIN ACADIAN STREET, PROCEED INTO KALAFONG HOSPITAL, DROP OFF ONLY, TURN RIGHT INTO MORWE STREET, TURN LEFT INTO KOMANE STREET, TURN RIGHT INTO RAMUSHU STREET, DROP OFF ONLY, TURN LEFT INTO SEKHU STREET, TURN RIGHT INTO RAMOKGOPA STREET, ENTER MPHALANE MAIN TAXI RANK.

7.1.1.1 ATTERIDGEVILLE MPHALANE MAIN TAXI RANK (Origin), LAUDIUM MAIN TAXI RANK (Destination) GPTSHASTOA0203(1000JT1001QF00052576)FROM MPHALANE MAIN TAXI RANK,LOAD,TURN RIGHT INTO
MAUNDE STREET,PROCEED STRAIGHT INTO ISCOR TAXI RANK DROP ONLY,ALONG THE ROUTE OF DROP
OFF AND LOAD,TURN LEFT INTO KWAGA ROAD,TURN RIGHT INTO TRANSORANGE STREET,DROP OFF AND
LOAD,TURN LEFT INTO KWAGA ROAD,TURN RIGHT INTO JEWEL STREET,TURN RIGHT INTO TANGERINE
STREET,PROCEED STRAIGHT TO 9TH STREET,ENTER LAUDIUM MAIN TAXI RANK.

## RETURN

FROM LAUDIUM MAIN TAXI RANK,LOAD,TURN LEFT INTO JEWEL STREET,PROCEED AND TURN LEFT INTO KWAGA ROAD,TURN LEFT INTO ISCOR TAXI RANK DROP OFF AND LOAD,TURN RIGHT INTO MAUNDE STREET,DROP OFF ONLY,PROCEED AND DROP OFF INTO BRAZAVILLE,EXTENTION 6,DROP OFF ONLY,EXTERNTION 17, PHOMOLONG DROP OFF ONLY,JOIN MAUNDE STREET, ENTER MPHALANE MAIN TAXI RANK.

7.1.1.1 MPHALANE MAIN TAXI RANK (Origin), ISCOR MAIN TAXI RANK (Destination) -

GPTSHASTOA0204(1000K01000K900052581)FROM MPHALANE MAIN TAXI RANK, TURN RIGHT INTO MAUNDE STREET, PROCEED STRAIGHT TURN LEFT INTO SEKHU STREET, TURN RIGHT INTO MORWE STREET, TURN LEFT INTO TLOU STREET, TURN RIGHT INTO R104, TURN LEFT INTO CITRON STREET, TURN LEFT INTO MAKHOSONKE STREET, TURN LEFT INTO RUTH FIRST, JOIN CITRON STREET, TURN LEFT INTO TLOU STREET, TURN RIGHT INTO MORWE STREET, TURN LEFT INTO SEKHU STREET, TURN LEFT INTO MAUNDE STREET, PROCEED STRAIGHT INTO ISCOR MAIN TAXI RANK, RETURN SAME ROUTE

7.1.1.1 ATTERIDGEVILLE MPHALANE MAIN TAXI RANK (Origin), SAUSVILLE STATION MAIN TAXI RANK (Destination) GPTSHASTOA0205(1000JT1000K100052583)FROM ATTRIDGEVILLE MAIN TAXI RANK,LOAD,TURN LEFT INTO
MAUNDE STREET,TURN RIGHT INTO MASUPA STREET,PROCEED STRAIGHT,PASS SAULSVILLE
STATION,DROP OFF AND LOAD,TURN RIGHT INTO SEKHU STREET,DROP OFF AND LOAD,TURN RIGHT INTO
MAUNDE STREET,ENTRE MPHALANE MAIN TAXI RANK.RETURN BACK USING THE SAME ROUTE

- 1) AOGPGP0117060 2) Mokwate Samuel Molewa 6211295344086 8381 MORULA VIEW, MABOPANE, PTA, 0190 Mabopane Winterveldt Klipgat Taxi Association
- 4) LGPGP0184075 Transfer of OL

5) 1 x 15 (Seating)

Gazette Number: GPGTSHW 686 (22 Jun 2015)

## 7.1.) Proposed List of Routes

7.1.1.) Minibus taxi-type service

7.1.1.1. Mabopane railway Station Taxi Rank(Brits) (Origin), Brits Taxi Rank (Destination) -

BRCNWMAWIKTA06(6000ZC6000Z800047428)From Mabopane Railway Station taxi rank through M17 Turn left into Rosslyn road turn right into Brits road to Brits taxi Rank.

From Mabopane Railway station through Morula Sun, Hebron, Ga Rankuwa, through Zone 16, Ramogodi tum right into Brits road to Brits Taxi rank and back.

7.1.1.2. Mabopane railway Station Taxi Rank(Brits) (Origin), Mafikeng (Destination) -

BRCNWMAWIKTA07(6000ZC6100O)10054639)FROM MABOPANE RAILWAY STATION THROUGH M17, TURN LEFT INTO ROSSLYN ROAD AT GA RANKUWA T JÚNCTION, TURN RIGHT INTO BRITS ROAD, TURN LEFT INTO HAARTEBEES ROAD TURN RIGHT INTO BAKWENA PLATINUM MINE HIGHWAY THROUGH RUSTERNBURG, SWARTRUGGENS, ZEERUST TO MAFIKENG TAXI RANK AND BACK.

ALTERNATIVE ROUTE

FROM MABOPANE RAILWAY STATION TRHOUGH M17 TURN LEFT INTO ROSSLYN ROAD AT GA-RANKUWA T JUNCTION, TURN RIGHT INTO BRITS ROAD, HARTEBEES ROAD, BAKWENA PLATINUM HIGHWAY, TURN LEFT INTO OLD RUSTERNBURG ROAD, REX ROADD, TURN LEFT INTO DERBY ROAD, RIGHT INTO KOSTER ROAD THROUGH LICHTERNBURG, ROOIGROND TO MAFIKENG TAXI RANK AND BACK.

7.1.1.3. Mabopane railway Station Taxi Rank(Brits) (Origin), Bloed Street Taxi Rank(Pretoria) (Destination) - BRCNWMAWIKTA08(6000ZC10010O10047802)From various parts of Winterveldt and Mabopane through Sun Valley,M17 into Ruth First into R80 Mabopane Highway, join Wellem street, Claremont street to Moot street, DF Malan street, Schubart street, Vermeulen street, DU Toit street, Beatrix street, Bloed street to Bloed street taxi rank and back. **ALTENATIVE 1** 

From Mabopane to Pretoria through Sun valley,M17 into Ruth First join Bremmer street into Wellem street connecting Claremont street to Moot street, DF Malan street into Bloed street to Bloed street taxi rank and back.

**ALTERNATIVE 2** 

From Mabopane through Onderstepoort, Pretoria North into DF Malan, Boom street, Andries street, Du Toit street into Bloed street to Bloed street taxi rank.

**ALTERNATIVE 3** 

From Mabopane through Onderstepoort into DF Malan, Boom street, PAUL kruger street, Andries street, Du Toit street into Bloed street to Bloed street taxi rank and back.

**ALTERNATIVE 4** 

Mabopane railway station taxi rank through M17, Ruth First turn right into Mabopane highway,turn left into N4 through N1 turn left into Atterbury turn left Menlyn Shopping Centre.

From Mabopane railway station rank through Sun Valley,M17,Ruth First turn right to Mabopane Highway, turn left into Witbank highway N4,N1,turn into Lyn East turn off into Stormvoel street, Denneboon railway station to Mamelodi and back

- 7.1.1.4. Mabopane railway Station Taxi Rank(Brits) (Origin), Rosslyn(Main Rank) (Piet Pretorius) (Destination) -BRCNWMAWIKTA05(6000ZC1000MV10047306)From Mabopane Railway Station taxi rank through M17,turn left into Rosslyn road, to Rosslyn taxi rank and back.
- 7.1.1.5. Mabopane railway Station Taxi Rank(Brits) (Origin), Klipgat (Brits Rural) (Destination) -

BRCNWMAWIKTA03(6000ZC62062N00047261)From Mabopane railway station taxi rank through Odi prison to Klipgat and back.

**ALTERNATIVE** 

From Mabopane railway station taxi rank through Ipeleng Multipurpose Centre, Morula Sun turn right to Odi hospital to Klipgat and back.

7.1.1.6. Mabopane railway Station Taxi Rank(Brits) (Origin), Winterveld (Destination) -

BRCNEMAWIKTA02(6000ZC1100MW10047258)From Mabopane Railway Station Taxi Rank through Makgatho, Flats, Nkuna, Checkers to Makaunyane and back.

## **ALTERNATIVE 1**

From Mabopane railway taxi rank through Manamelong School, Pinkies, Seloane, Mabitsela, Phalama, slovo and back.

## **ALTERNATIVE 2**

From Mabopane ailway station taxi rank through Jakalas, Maloka, Nonyane and back

## **ALTERNATIVE 3**

From Mabopane railway taxi rank through Cosmos, Boekenhout office, turn right at Anglican church straight

toWinterveldt,Beirut,Slovo,Lebanon,Block U through Malattheng to Terminus and back.

7.1.1.7. Mabopane railway Station Taxi Rank(Brits) (Origin), Ga-Rankuwa NU (Brits Rural) (Destination) - BRCNWMAWIKTA01(6000ZC6201FP00047255)

From Mabopane railway station taxi rank through Winterveld at Ipeleng,turn left into Mangope highway to Zone Morula Sun, Hebron, Zone 16, Ramogodi, Zone 1 to George Mokhari hospital and back.

### **ALTERNATIVE 1**

From Mabopane railway station taxi rank through Odi prison, Extention U,oDI hospital turn right into Hebron road, Zone 15, Garankuwa shopping complex, Sakkies road, Zone 2 to George Mokhari hospital and back.

## **ALTERNATIVE 2**

From Mabopane railway station taxi rank through Soshanguve, M17 at George Mokhari hospital and back.

- 1) AOGPGP0117056 2) SV DUBAZANE 7703075583080
- 4) LGPGP0165337 Transfer of OL
- 6)

- 3) 304 MIHLOTI STREET, MAHUBE VALLEY, PRETORIA, 0012 Mamelodi Local Long Distance Taxi Association
- 5) 1 x 13 (Seating)

- 7.1.) Proposed List of Routes
- 7.1.1.) Minibus taxi-type service
- 7.1.1.1. DENNEBOOM STATION MAIN TAXI RANK (Origin), KWANDEBELE KWA MHLANGA MAIN TAXI RANK\*
  (Destination) GPTSH(MALLDTA)2007.INP(1001MY10021R00056758)FROM DENNEBOOM STATION MAIN TAXI
  RANK, LOAD, TURN RIGHT INTO TSAMAYA ROAD, PROCEED AND TURN LEFT INTO HANS STRYDOM ROAD,
  PROCEED STRAIGHT R573, PROCEED AND TURN RIGHT INTO MOLOTO ROAD, PROCEED AND TURN LEFT
  INTO KWA MHLANGA TAXI RANK, OFFLOAD AND LOAD.

RETURN BACK USING SAME ROUTE.

7.1.1.2. DENNEBOOM STATION MAIN TAXI RANK (Origin), FALBANK MAIN TAXI RANK\* (Destination) GPTSH(MALLDTA)2008.INP(1001MY10021S00056759)FROM DENNEBOOM STATION MAIN TAXI RANK, LOAD,
TURN RIGHT INTO TSAMAYA ROAD, PROCEED AND TURN LEFT INTO HANS STRYDOM STREET, PROCEED
STRAIGHT INTO R573, PROCEED AND TURN RIGHT INTO MOLOTO ROAD, PROCEED TO MOLOTO VILLAGE,
OFFLOAD, PROCEED AND TURN INTO R568, PROCEED AND TURN LEFT INTO VALBANK ROAD, PROCEED AND
TURN RIGHT INTO VALBANK MAIN TAXI RANK. OFFLOAD AND LOAD.

RETURN BACK USING SAME ROUTE

7.1.1.3. DENNEBOOM STATION MAIN TAXI RANK (Origin), BRONKHORSPRUIT MAIN TAXI RANK (Destination) GPTSH(MALLDTA)2010.INP(1001MY10020800056761)FROM DENNEBOOM STATION MAIN TAXI RANK, LOAD,
TURN LEFT INTO MASAKHANE ROAD, PROCEED STRAIGHT INTO WATLOO ROAD, TURN LEFT INTO CHURCH
STREET, PROCEED SILVERTON, PROCEED INTO PRETORIA STREET, LOAD, PROCEED AND TURN LEFT INTO
KRUGER STREET, PROCEED AND TURN RIGHT INTO BRONKHOSPRUIT MAIN TAXI RANK, OFFLAOD AND LOAD,

RETURN USING THE SAME ROUTE.

7.1.1.4. DENNEBOOM STATION MAIN TAXI RANK (Origin), MACHIDING MAIN TAXI RANK\* (Destination) GPTSH(MALLDTA)2006.INP(1001MY10021Q00056755)FROM DENNEBOOM STATION MAIN TAXI RANK, LOAD,
TURN RIGHT INTO TSAMAYA ROAD, TURN LEFT INTO HANS STRYDOM ROAD, PROCEED STRAIGHT INTO R573,
PROCEED AND TURN RIGHT INTO MOLOTO ROAD, PROCEED AND PASS KWA MHLANGA, PROCEED AND TURN
RIGHT INTO DENILTON TAXI RANK, OFFLOAD ONLY, PROCEED AND TURN RIGHT INTO MOLOTO ROAD,
PROCEED AND TURN LEFT INTO MACHIDING ROAD, PROCEED AND TURN RIGHT INTO MACHIDING MAIN TAXI
RANK, OFFLOAD AND LOAD.

**RETURN BACK USING SAME ROUTE:** 

7.1.1.5. DENNEBOOM STATION MAIN TAXI RANK (Origin), BELLE OMBRE MAIN TAXI RANK (Destination) GPTSH(MALLDTA)2001.A1(1001MY1001R900056746)FROM DENNEBOOM STATION MAIN TAXI RANK, LOAD,
TURN LEFT INTO TSAMAYA ROAD, PROCEED INTO STORMVOEL ROAD, PROCEED TO WATLOO STATION,
OFFLOAD AND LOAD, PROCEED TO EERSTERUS STATION, OFFLOAD AND LOAD, PROCEED TO EASTLY
SHOPPING CENTER, OFFLOAD AND LOAD, PROCEED AND TURN LEFT INTO C.R SWART AVENUE, PROCEED
INTO MICHEAL BRINK STREET, PROCEED TO VILLERIA, DROP OFF AN DLOAD, PROCEED TO GEZINA, DROP
OFF AND LOAD, PROCEED AND TURN LEFT INTO HF VERWOERD 9TH AVENUE, DROP OFF AND LOAD,
RIGHT INTO DOCTOR SAVAGE ROAD, PROCEED TO HF VERWOERD HOSPITAL, DROP OFF AND LOAD,
PROCEED AND TURN RIGHT INTO BLOED STREET, PROCEED TO PRINSLOO TAXI RANK, OFFLOA, PROCEED
AND TURN RIGHT INTO JERUSALEM STREET, PROCEED AND TURN RIGHT INTO BOOM STREET, OFFLOAD,
PROCEED TO MARABASTAD/BELLE OMBRE MAIN TAXI RANK, OFFLOAD AND LOAD,

## **RETURN ROUTE:**

FROM MARABASTAD/BELLE OMBRE MAIN TAXI RANK, LOAD, TURN LEFT INTO BOOM STREET, TURN LEFT INTO VOORTEKKER ROAD, PROCEED AND TURN RIGHT INTO FREDERIKA STREET, OFFLOAD AND LOAD, TURN RIGHT INTO FRATES STRET, PROCEED AND TURN LEFT INTO MICHAEL BRINK STREET, OFFLOAD AND LOAD,... CONTINUE USING SAME ROUTE AS TAKEN WHEN COMING TO BELLE OMBRE, ALL THE WAY BACK TO DENNEBOOM STATIO MAIN TAXI RANK.

7.1.1.6. DENNEBOOM STATION MAIN TAXI RANK (Origin), BELLE OMBRE MAIN TAXI RANK (Destination) - GPTSH(MALLDTA)2001(1001MY1001R900056743)FROM DENNEBOOM STATION MAIN TAXI RANK, LOAD, TURN

1

LEFT INTO TSAMAYA ROAD, PROCEED INTO STORMVOEL ROAD, PROCEED TO WATLOO STATION, OFFLOAD AND LOAD, PROCEED TO EERSTERUS STATION, OFFLOAD AND LOAD, PROCEED TO EASTLY SHOPPING CENTER, OFFLOAD AND LOAD, PROCEED AND TURN LEFT INTO C.R SWART AVENUE, PROCEED TO KILNER PARK SHOPPING CENTER, OFFLOAD AND LOAD, PROCEED AND TURN RIGHT INTO SOUTPANSBERG ROAD, OFFLOAD AND LOAD, PROCEED TO QUEENSWOOD SHOPPING CENTER, OFFLOAD AND LOAD, PROCEED TO RIETEN DALE OLD AGE HOSPITAL, OFFLOAD AND LOAD, PROCEED STRAIGHT INTO DOCTOR SAVAGE ROAD, TURN RIGHT INTO BLOED STREET, PROCEED TO BLOED STREET TAXI RANK, OFFLOAD, PROCEED AND TURN RIGHT INTO JERUSALEM STREET, OFFLOAD, TURN RIGHT INTO BOOM STREET, OFFLOAD, PROCEED TO MARABASTAD/BELLE OMBRE MAIN TAXI RANK, OFFLOAD AND LOAD, RETURN BACK USING THE SAME ROUTE.

- 7.1.1.7. DENNEBOOM STATION MAIN TAXI RANK (Origin), MAMELODI DENNEBOOM TAXI RANK (Destination) GPTSH(MALLDTA)2005(1001MY1001KB00056751)FROM DENNEBOOM TAXI RANK TURN RIGHT INTO TSAMAYA
  ROAD , PROCEED AND TURN RIGHT INTO SHILOVANE STREET , PROCEED AND TURN LEFT INTO HANS
  STRYDOM STREET , PROCEED AND TURN RIGHT INTO HECTOR PETERSON , PROCEED AND PASS PHASE 5
  SECTION , PROCEED TO SECTION 11 , OFFLOAD AND LOAD , PROCEED TO SECTION EXTENTION 22 ,
  OFFLOAD AND LOAD AFTER TRAFFIC CIRCLE
  MAKE A U-TURN INTO HECTOR PETERSON AND
  RETURN USING THE SAME ROUTE.
- 7.1.1.8. DENNEBOOM STATION MAIN TAXI RANK (Origin), Pretorius & Van Der Waldt (Pretorius & Van Der Waldt)
  (Destination) GPTSH(MALLDTA)2002(1001MY1000L800056748)FROM DENNEBOOM STATION MAIN TAXI RANK,
  LOAD, TURN LEFT INTO MASAKHANE ROAD, PROCEED STRAIGHT INTO WATLOO ROAD, TURN RIGHT INTO
  PRETORIA STREET, PROCEED TO SILVERTON, OFFLOAD AND LOAD, PROCEED STRAIGHT INTO CHURCH
  STREET, OFFLOAD AND LOAD, PROCEED AND TURN RIGHT INTO VAN DER WALT STREET, OFFLOAD AND
  LOAD.

### RETURN ROUTE:

FROM PRETORIA VAN DER WALT STREET INFORMAL TAXI, LOAD, TURN RIGHT INTO BOOM STREET, TURN RIGHT INTO PRINSLOO STREET, PROCEED AND TURN LEFT INTO CHURCH STREET,... PROCEED USING THE SAME ROUTE BACK TO DENNEBOOM STATION MAIN TAXI RANK.

7.1.1.9. DENNEBOOM STATION MAIN TAXI RANK (Origin), MAMELODI DENNEBOOM TAXI RANK (Destination) GPTSH(MALLDTA)2003(1001MY1001KB00056749)FROM DENNEBOOM TAXI RANK LOAD AND PROCEED AND
TURN RIGHT INTO TSAMAYA, PROCEED AND TURN RIGHT INTO BUFFERZONE SECTION, OFFLOAD AND LOAD,
PROCEED TO IKAGENG SECTION, OFFLOAD AND LOAD, PROCEED TO EXTENTION 6, OFFLOAD AND LOAD ALL
THE WAY, PROCEED TO EXTENTION 5, OFFLOAD AND LOAD.

RETURN ROUTE, FROM EXTENTION 5 TO DENNEBOOOM, FROM EXTENTION FIVE LOAD, RETURN USING THE SAME ROUTE, LOADING AND OFFLOADING ALL THE WAY.

7.1.1.1 DENNEBOOM STATION MAIN TAXI RANK (Origin), MAMELODI DENNEBOOM TAXI RANK (Destination) GPTSH(MALLDTA)2004(1001MY1001KB00056750)FROM DENNEBOOM TAXI RANK, LOAD AND TURN RIGHT INTO
TSAMAYA ROAD, OFFLOAD AND LOAD, PROCEED TO MAHUBE VALLEY, TURN RIGHT INTO BOKAMOSO
ROAD, OFFLOAD AND LOAD, PROCEED AND TURN RIGHT INTO HECTOR PETERSON STREET, OFFLOAD AND
LOAD, PROCEED AND TURN LEFT INTO TSAMAYA ROAD, OFFLOADN AND LOAD ALONG THE WAY, AND
TURN LEFT INTO DENNEBOOM TAXI RANK, OFFLOAD AND LOAD.

RETURN USING SAME ROUTE

- 1) AOGPGP0116996 2) MB MALATJI 7812310699088
- 4) LGPGP0137504 Transfer of OL
- 6)

- 15 MXOLISI SOJANE STREET, MAMELODI EAST, MAMELODI, 0122 Mamelodi Local Long Distance Taxi Association
- 5) 1 x 15 (Seating)

- 7.1.) Proposed List of Routes
- 7.1.1.) Minibus taxi-type service
- 7.1.1.1. DENNEBOOM STATION MAIN TAXI RANK (Origin), MAMELODI DENNEBOOM TAXI RANK (Destination) GPTSH(MALLDTA)2005(1001MY1001KB00056751)FROM DENNEBOOM TAXI RANK TURN RIGHT INTO TSAMAYA
  ROAD , PROCEED AND TURN RIGHT INTO SHILOVANE STREET , PROCEED AND TURN LEFT INTO HANS
  STRYDOM STREET , PROCEED AND TURN RIGHT INTO HECTOR PETERSON , PROCEED AND PASS PHASE 5
  SECTION , PROCEED TO SECTION 11 ,OFFLOAD AND LOAD , PROCEED TO SECTION EXTENTION 22 ,
  OFFLOAD AND LOAD AFTER TRAFFIC CIRCLE
  MAKE A U-TURN INTO HECTOR PETERSON AND
  RETURN USING THE SAME ROUTE.
- 7.1.1.2. DENNEBOOM STATION MAIN TAXI RANK (Origin), MAMELODI DENNEBOOM TAXI RANK (Destination) GPTSH(MALLDTA)2004(1001MY1001KB00056750)FROM DENNEBOOM TAXI RANK, LOAD AND TURN RIGHT INTO
  TSAMAYA ROAD, OFFLOAD AND LOAD, PROCEED TO MAHUBE VALLEY, TURN RIGHT INTO BOKAMOSO
  ROAD, OFFLOAD AND LOAD, PROCEED AND TURN RIGHT INTO HECTOR PETERSON STREET, OFFLOAD AND
  LOAD, PROCEED AND TURN LEFT INTO TSAMAYA ROAD, OFFLOADN AND LOAD ALONG THE WAY, AND
  TURN LEFT INTO DENNEBOOM TAXI RANK, OFFLOAD AND LOAD.

RETURN USING SAME ROUTE

7.1.1.3. DENNEBOOM STATION MAIN TAXI RANK (Origin), MAMELODI DENNEBOOM TAXI RANK (Destination) -GPTSH(MALLDTA)2003(1001MY1001KB00056749)FROM DENNEBOOM TAXI RANK LOAD AND PROCEED AND TURN RIGHT INTO TSAMAYA, PROCEED AND TURN RIGHT INTO BUFFERZONE SECTION, OFFLOAD AND LOAD, PROCEED TO IKAGENG SECTION, OFFLOAD AND LOAD, PROCEED TO EXTENTION 6, OFFLOAD AND LOAD ALL THE WAY, PROCEED TO EXTENTION 5, OFFLOAD AND LOAD.

RETURN ROUTE, FROM EXTENTION 5 TO DENNEBOOOM, FROM EXTENTION FIVE LOAD, RETURN USING THE SAME ROUTE, LOADING AND OFFLOADING ALL THE WAY.

7.1.1.4. DENNEBOOM STATION MAIN TAXI RANK (Origin), Pretorius & Van Der Waldt (Pretorius & Van Der Waldt) (Destination) - GPTSH(MALLDTA)2002(1001MY1000L800056748)FROM DENNEBOOM STATION MAIN TAXI RANK, LOAD, TURN LEFT INTO MASAKHANE ROAD, PROCEED STRAIGHT INTO WATLOO ROAD, TURN RIGHT INTO PRETORIA STREET, PROCEED TO SILVERTON, OFFLOAD AND LOAD, PROCEED STRAIGHT INTO CHURCH STREET, OFFLOAD AND LOAD, PROCEED AND TURN RIGHT INTO VAN DER WALT STREET, OFFLOAD AND LOAD.

## RETURN ROUTE:

FROM PRETORIA VAN DER WALT STREET INFORMAL TAXI, LOAD, TURN RIGHT INTO BOOM STREET, TURN RIGHT INTO PRINSLOO STREET, PROCEED AND TURN LEFT INTO CHURCH STREET,...PROCEED USING THE SAME ROUTE BACK TO DENNEBOOM STATION MAIN TAXI RANK.

7.1.1.5. DENNEBOOM STATION MAIN TAXI RANK (Origin), BELLE OMBRE MAIN TAXI RANK (Destination) GPTSH(MALLDTA)2001.A1(1001MY1001R900056746)FROM DENNEBOOM STATION MAIN TAXI RANK, LOAD,
TURN LEFT INTO TSAMAYA ROAD, PROCEED INTO STORMVOEL ROAD, PROCEED TO WATLOO STATION,
OFFLOAD AND LOAD, PROCEED TO EERSTERUS STATION, OFFLOAD AND LOAD, PROCEED TO EASTLY
SHOPPING CENTER, OFFLOAD AND LOAD, PROCEED AND TURN LEFT INTO C.R SWART AVENUE, PROCEED
INTO MICHEAL BRINK STREET, PROCEED TO VILLERIA, DROP OFF AN DLOAD, PROCEED TO GEZINA, DROP
OFF AND LOAD, PROCEED AND TURN LEFT INTO HF VERWOERD 9TH AVENUE, DROP OFF AND LOAD,
RIGHT INTO DOCTOR SAVAGE ROAD, PROCEED TO HF VERWOERD HOSPITAL, DROP OFF AND LOAD,
PROCEED AND TURN RIGHT INTO BLOED STREET, PROCEED TO PRINSLOO TAXI RANK, OFFLOA, PROCEED
AND TURN RIGHT INTO JERUSALEM STREET, PROCEED AND TURN RIGHT INTO BOOM STREET, OFFLOAD,
PROCEED TO MARABASTAD/BELLE OMBRE MAIN TAXI RANK, OFFLOAD AND LOAD,

## **RETURN ROUTE**

FROM MARABASTAD/BELLE OMBRE MAIN TAXI RANK, LOAD, TURN LEFT INTO BOOM STREET, TURN LEFT INTO VOORTEKKER ROAD, PROCEED AND TURN RIGHT INTO FREDERIKA STREET, OFFLOAD AND LOAD, TURN RIGHT INTO FRATES STRET, PROCEED AND TURN LEFT INTO MICHAEL BRINK STREET, OFFLOAD AND LOAD,...CONTINUE USING SAME ROUTE AS TAKEN WHEN COMING TO BELLE OMBRE, ALL THE WAY BACK TO DENNEBOOM STATIO MAIN TAXI RANK.

7.1.1.6. DENNEBOOM STATION MAIN TAXI RANK (Origin), BELLE OMBRE MAIN TAXI RANK (Destination) GPTSH(MALLDTA)2001(1001MY1001R900056743)FROM DENNEBOOM STATION MAIN TAXI RANK, LOAD, TURN
LEFT INTO TSAMAYA ROAD, PROCEED INTO STORMVOEL ROAD, PROCEED TO WATLOO STATION, OFFLOAD
AND LOAD, PROCEED TO EERSTERUS STATION, OFFLOAD AND LOAD, PROCEED TO EASTLY SHOPPING
CENTER, OFFLOAD AND LOAD, PROCEED AND TURN LEFT INTO C.R SWART AVENUE, PROCEED TO KILNER
PARK SHOPPING CENTER, OFFLOAD AND LOAD, PROCEED AND TURN RIGHT INTO SOUTPANSBERG ROAD,
OFFLOAD AND LOAD, PROCEED TO QUEENSWOOD SHOPPING CENTER, OFFLOAD AND LOAD, PROCEED TO
RIETEN DALE OLD AGE HOSPITAL, OFFLOAD AND LOAD, PROCEED STRAIGHT INTO DOCTOR SAVAGE ROAD,
TURN RIGHT INTO BLOED STREET, PROCEED TO BLOED STREET TAXI RANK, OFFLOAD, PROCEED TO
MARABASTAD/BELLE OMBRE MAIN TAXI RANK, OFFLOAD AND LOAD,
RETURN BACK USING THE SAME ROUTE.

- 1) AOGPGP0116961 2) AARON VUSI NDULI 8708115828089 3) 27484 DLAMGAMANDLA STREET, P O RETHABILE-MAMELODI, TSHWANE, 0
  - 3) 27484 DLAMGAMANDLA STREET, P O RETHABILE-MAMELODI, TSHWANE, 0122 MAMELODI AMALGAMATED TAXI ASSOCIATION

4) LGPGP0111143 Transfer of OL

Gazette Number: GPGTSHW 686 (22 Jun 2015)

- 7.1.) Proposed List of Routes7.1.1.) Minibus taxi-type service
- 7.1.1.1. DENNEBOOM/MAMELODI EAST TAXI RANK (Origin), MARABASTAD VIA GEZINA/SOUTPAN/CHAMBELIN (Destination) GPTSHMATA1903A1(1001MY1001IF00052044)FROM DENNEBOOM TAXI RANK, LOAD, TURN LEFT INTO TSAMAYA ROAD, PROCEED TO STORMVOEL, PROCEED AND TURN LEFT INTO SOUTPAN ROAD, PROCEED TO BLOED STREET, OFFLOAD ONLY, TURN RIGHT INTO JERUSALEM STREET, PROCEED AND ENTER JERUSALEM TAXI RANK, OFFLOAD AND LOAD ALL THE WAY.

### **RETURN ROUTE:**

FROM JERUSALEM TAXI RANK, LOAD, TURN RIGHT INTO BOOM STREET, PROCEED TO DR SALVAGE, PROCEED TO SOUTPAN ROAD, PROCEED AND TURN LEFT INTO SOUTPAN, PROCEED INTO MICHAEL BRINK, PROCEED TO STORMVOEL, PROCEED TO MASAKHANE ROAD, PROCEED AND TURN RIGHT INTO ZASM STREET, TURN RIGHT INTO MASAKHANE STREET, PROCEED AND ENTER DENNEBOOM TAXI RANK, OFFLOAD AND LOAD ALL THE WAY.

5) 1 x 13 (Seating)

7.1.1.2. DENNEBOOM\MAMELODI MAIN TAXI RANK (Origin), PRETORIA CBD (Destination) GPTSHMATA1901A1(1001MY1001OL00052038)ALTERNATIVE 1.
FROM DENNEBOOM STATION MAIN TAXI RANK, PROCEED AND JOIN PRETORIUS STREET, COLBAYN,
PROCEED AND TURN LEFT INTO HEMILTON ROAD, TURN RIGHT IN EASLYN STREET, PROCEED TO
SUNNYSIDE, JOIN SKINNER STREET, TURN RIGHT VAN DER WALT STRET, PROCEED INTO BLOED STREET,
PROCEED TO BLOED STREET MAIN TAXI RANK, OFFLOAD ONLY,

### RETURN ROUTE:

FROM BLOED STREET MAIN TAXI RANK, TURN RIGHT INTO BOOM STREET, TURN RIGHT INTO PRINSLOO STREET, LOAD, PROCEED AND TURN LEFT INTO SCHOEMAN STREET, PROCEED STRAIGHT INTO N4 EAST, TURN LEFT INTO WATERMEYER STREET, PROCEED STRAIGHT INTO WATLOO ROAD, PROCEED AND TURN LEFT INTO ZASM STREET, PROCEED AND TURN RIGHT INTO MASAKHANE STREET, PROCEED AND ENTER DENNEBOOM STATION MAIN TAXI RANK. OFFLOAD AND LOAD.

7.1.1.3. DENNEBOOM STATION MAIN TAXI RANK (Origin), PRETORIA BLOED STREET MAIN TAXI RANK (Destination) GPTSHMATA1901(1001MY1001OL00052037)FROM DENNEBOOM/MAMELODI EAST TAXI RANK, LOAD, TURN
LEFT INTO TSAMAYA ROAD, PROCEED TO WATLOO ROAD, TURN RIGHT INTO OLD PRETORIA ROAD,
PROCEED INTO CHURCH STREET, PROCEED AND TURN LEFT INTO PRINSLOO STREET, TURN RIGHT INTO
PRETORIUS STREET, TURN RIGHT INTO VANDER WALT STREET, PROCEED AND TURN RIGHT INTO BLOED
STREET TAXI RANK, OFFLOAD AND LOAD. OFFLOAD AND LOAD ALL THE WAY.

## **RETURN ROUTE:**

FROM BLOED STREET MAIN TAXI RANK, LOAD, TURN RIGHT INTO PRINSLOO STREET, PROCEED AND TURN LEFT INTO VERMELEUN STREET, PROCEED INTO CHURCH STREET, PROCEED TO OLD PRETORIA ROAD, PROCEED AND TURN LEFT INTO WATLOO ROAD, TURN INTO ZASM STREET, TURN INTO MASAKHANE ROAD, PROCEED AND ENTER DENNEBOOM/ MAMELODI EAST TAXI RANK, OFFLOAD AND LOAD ALL THE WAY.

7.1.1.4. DENNEBOOM STATION MAIN TAXI RANK (Origin), SHELL GARAGE\PHOMOLONG\EXT 6 TEMPORARY ALLOCATED TAXI RANK (Destination) - GPTSHMATA1909(1001MY1000GX00052075)FROM DENNEBOOM STATION MAIN TAXI RANK, LOAD, TURN RIGHT INTO TSAMAYA ROAD PROCEED AND TURN RIGHT INTO HINTER LAND DRIVE PROCEED AND PASS HANS STRYDOM ROAD, DROP OFF AND LOAD, PROCEED AND CHANGE INTO MOHWELERENG STREET PROCEED UP TO HANS STRYDOM ROAD DROP OFF AND LOAD.

## **RETURN1:**

FROM MAHWELERENG TURN LEFT INTO HANS STRYDOM ROAD, PROCEED TURN RIGHT INTO HINTER LAND DRIVE, PROCEED TURN LEFT INTO TSAMAYA ROAD PROCEED TURN LEFT INTO DENNEBOOM MAIN TAXI RANK, DROP OFF AND LOAD.

7.1.1.5. DENNEBOOM STATION MAIN TAXI RANK (Origin), LION BRIDGEWOTIMALENYORA\EXT 4 TEMPORARY ALLOCATED TAXI RANK (Destination) - GPTSHMATA1910(1001MY1001MY00052076)FROM DENNEBOOM STATION MAIN TAXI RANK .TURN RIGHT INTO TSAMAYA ROAD PROCEED AND TURN RIGHT INTO PHIRI STREET PROCEED TURN LEFT INTO HINTER LAND DRIVE PROCEED AND TURN LEFT INTO BROADWAY DRIVE ,PROCEED AND JOIN PHATUDI STREET,PROCEED TURN LEFT INTO TSAMAYA ROAD ,PROCEED NAD TURN LEFT INTO THE DENNEBOOM MAIN TAXI RANK.DROP OFF AND LOAD.

1

7.1.1.6. DENNEBOOM STATION MAIN TAXI RANK (Origin), SANDS\MASEKO TEMPORARY ALLOCATED TAXI RANK (Destination) - GPTSHMATA1913(1001MY138EEQ00052086)FROM DENNEBOOM STATION MAIN TAXI RANK .TURN RIGHT INTO TSAMAYA ROAD PROCEED AND TURN LEFT INTO DR REBEIRO DRIVE, TURN RIGHT INTO SHABANGU STREET, AND PROCEED PASS MASEKO SHOPPING CENTRE, PROCEED AND JOIN TSOMO STREET, TURN LEFT INTO SIBANDA STREET, DROP OFF AND LOAD PROCEED TO WATERKLOOF STREET.THEN JOIN TSAMAYA ROAD, DROP OFF AND LOAD, THE PROCEED TO DENNEBOOM STATION MAIN TAXI RANK.

RETURN BACK USING THE SAME ROUTES.

7.1.1.7. DENNEBOOM STATION MAIN TAXI RANK (Origin), SANDS\KUBONE TEMPORARY ALLOCATED TAXI RANK (Destination) - GPTSHMATA1914(1001MY138AP600052094)FROM DENNEBOOM STATION MAIN TAXI RANK .TURN LEFT INTO TSAMAYA ROAD ,TURN RIGHT INTO MAKHUBELA STREET,DROP OFF AND LOAD ,JOIN KUBONE STREET,PROCEED INTO H.M PITJE STREET,TURN LEFT INTO TSOMO STREET DROP OFF AND LOAD.PROCEED TO BALEBOGENG CENTRE.DROP OFF AND LOAD.

RETURN BACK USING THE SAME ROUTES.

7.1.1.8. DENNEBOOM STATION MAIN TAXI RANK (Origin), NEW ROAD\B3 TEMPORARY ALLOCATED TAXI RANK (Destination) - GPTSHMATA1915(1001MY13743Y00052095)FROM DENNEBOOM STATION MAIN TAXI RANK LOAD, TURN LEFT INTO TSAMAYA ROAD, TURN RIGHT INTO MAKHUBELA STREET, DROP OFF AND LOAD, TURN RIGHT INTO SIBANDA STREET, DROP OFF AND LOAD, PROCEED AND TURN RIGHT INTO MASEHLE STREET, DROP OFF AND LOAD, TURN RIGHT INTO KUBONE STREET, DROP OFF AND LOAD,

#### RETURN

FROM KUBONE STREET, PROCEED INTO MAKHUBELA STREET, DROP OFF AND LOAD, PROCEED AND TURN LEFT INTO TSAMAYA ROAD, DROP OFF AND LOAD, TURN RIGHT INTO DENNEBOOM STATION MAIN TAXI RANK.DROP OFF AND LOAD.

7.1.1.9. DENNEBOOM STATION MAIN TAXI RANK (Origin), BOSMAN STATION TAXI RANK (Destination) GPTSHMATA1902(1001MY1001K100052041)FROM DENNEBOOM STATION MAIN TAXI RANK, LOAD, PROCEED
STRAIGHT INTO MASAKHANE ROAD, PROCEED STRAIGHT INTO WATLOO ROAD, PROCEED STRAIGHT INTO
WATERMEYER ROAD, PROCEED AND TURN RIGHT INTO N4 WEST, PROCEED STRAIGHT INTO PRETORIUS
STREET, PROCEED AND TURN LEFT INTO GORDON ROAD, LOAD AND OFFLOAD, PROCEED AND TURN RIGHT
INTO DUNCAN STREET, OFFLOAD ONLY, PROCEED AND TURN RIGHT INTO LYNWOOD ROAD, LOAD AND
OFFLOAD, PROCEED AND TURN RIGHT INTO PARK STREET, OFFLOAD, PROCEED AND PASS LOFTUS
STADIUM, PROCEED AND TURN LEFT INTO ANDRIES STREET OFFLOAD PROCEED AND TURN RIGHT INTO
BOSMAN STATION MAIN TAXI RANK, LOAD AND OFFLOAD.

**RETURN USING SAME ROUTE:** 

7.1.1.1 DENNEBOOM/MAMELODI EAST TAXI RANK (Origin), MARABASTAD VIA GEZINA/SOUTPAN/CHAMBELIN (Destination) - GPTSHMATA1903(1001MY1001IF00052042)(A)
FROM DENNEBOOM TAXI RANK, LOAD, TURN LEFT INTO TSAMAYA ROAD, PROCEED TO STORMVEOL ROAD, PROCEED TO MICHAEL BRINK STREET, TURN LEFT INTO D.F. MALAN, TURN RIGHT INTO H.F VERWOED DRIVE, PROCEED AND TURN RIGHT INTO DR SALVAGE ROAD, PROCEED TURN LEFT INTO BLOED STREET, PROCEED TURN RIGHT INTO JERUSALEM STREET, PROCEED AND ENTER JERUSALEM TAXI RANK, OFFLOAD AND LOAD ALL THE WAY.

## RETURN ROUTE:

FROM JERUSALEM TAXI RANK, LOAD, PROCEED TO BOOM STREET, PROCEED AND TURN LEFT INTO DR SALVAGE STREET, PROCEED AND TURN LEFT INTO VOORTREKKER ROAD, PROCEED TURN RIGHT INTO FREDERIKA STREET, PROCEED AND STURN RIGHT INTO FRATES STREET, PROCED AND TURN LEFT INTO MICHAEL BRIK, PROCEED TO STORMVOEL ROAD, PROCEED AND TURN RIGHT INTO MASAKHANE ROAD, PROCEED AND TURN RIGHT INTO ZASM STREET, TURN RIGHT INTO MASAKHANE STREET, PROCEED AND ENTER DENNEBOOM TAXI RANK, OFFLOAD AND LOAD ALL THE WAY.

7.1.1.1 DENNEBOOM/MAMELODI EAST TAXI RANK (Origin), MARABASTAD VIA GEZINA/SOUTPAN/CHAMBELIN (Destination) - GPTSHMATA1903A2(1001MY1001IF00052045)FROM DENNEBOOM TAXI RANK, TURN RIGHT INTO TSAMAYA ROAD, PROCEED TO STORMVOEL ROAD, PROCEED TO MICHAEL BRINK, TURN LEFT INTO CHAMBERLIAN ROAD, PROCEED TURN RIGHT INTO SOUTPAN ROAD, PROCEED TO BLOED STREET, OFFLOAD ONLY, TURN RIGHT INTO JERUSALEM STREET, PROCEED AND ENTER JERUSALEM TAXI RANK, OFFLOAD AND LOAD ALL THE WAY.

## **RETURN ROUTE:**

FROM JERUSALEM TAXI RANK, LOAD, TURN RIGHT INTO BOOM STREET, PROCEED TO DR SALVAGE, PROCEED TO SOUTPAN ROAD, PROCEED AND TURN LEFT INTO SOUTPAN, PROCEED TO STORMVOEL, PROCEED TO MASAKHANE ROAD, PROCEED AND TURN RIGHT INTO ZASM STREET, TURN RIGHT INTO MASAKHANE STREET, PROCEED AND ENTER DENNEBOOM TAXI RANK, OFFLOAD AND LOAD ALL THE WAY

7.1.1.1 NELLMAPIUS TAXI RANK (Origin), MARABASTADJERUSELEM TAXI RANK (Destination) GPTSHMATA1904(1000PO1001IF00052069)FROM NELLMAPIUS TOWNSHIP MAIN TAXI RANK, LOAD, PROCEED
TO ALWYN STREET, TURN RIGHT INTO OLD PRETORIA STREET, TURN RIGHT INTO HANS STRYDOM, TURN
RIGHT INTO N4 WEST, PROCEED TO PRETORIUS STREET, PROCEED AND TURN RIGHT INTO BOSMAN
STREET, PROCEED TURN LEFT INTO BLOEDSTREET, PROCEED TURN RIGHT INTO JERUSALEM STREET,
PROCEED AND ENTER JERUSALEM TAXI RANK, OFFLOAD AND LOAD.

#### RETURN ROUTE:

FROM JERUSALEM TAXI RANK, LOAD, PROCEED TO BOOM STREET, PROCEED AND TURN RIGHTY INTO ANDRIES STREET, PROCEED AND TUR NLEFT INTO SCHOEMAN STREET, PROCEED TO N2 EAST, PROCEED, TURN HANS STRYDOM STREET, PROCEED AND TURN LEFT INTO OLD PRETORIA ROAD, PROCEED AND TURN ALWYN STREET, PROCEED AND ENTER NELLMAPIUS TOWN, OFFLAOD AND LOAD ALL THE WAY.

7.1.1.1 NELLMAPIUS MAIN TAXI RANK (Origin), PRINSLOO TEMPORARY ALLOCATED TAXI RANK (Destination) GPTSHMATA1905(1000PN1000LT00052070)FROM NELLMAPIUS MAIN TAXI RANK, LOAD, PROCEED TO ALWYN
STREET, TURN RIGHT INTO OLD PRETORIA ROAD, PROCEED TO CHURCH STREET, PROCEED AND TUR
NLEFT IJNTO PRINSLOO STREET, TURN RIGHT INTO PRETORIA STREET, PROCEED AND TURN RIGHT INTO
VANDERWALT STREET, PROCEED TO BLOED TAXI RANK, OFFLOAD, PROCEED AND TURN RIGHT INTO BOOM
STREET, PROCEED INTO PRINSLOO STREET, AND ENTER PRINSLOO STREET TEMPORARY RANK, OFFLOAD
AND LOAD ALL THE WAY.

## **RETURN ROUTE:**

FROM PRINSLOO STREET TEMPORARY TAXI RANK, LOAD, PROCEED AND TURN LEFT INTO CHURCH STREET, PROCEED TO OLD PRETORIA ROAD, PROCEED AND TURN LEFT INTO ALWYN STREET, AND ENTER NELLMAPIUS TAXI RANK, OFFLOAD AND LOAD ALL THE WAY.

7.1.1.1 NELLMAPIUS MAIN TAXI RANK (Origin), BOSMAN STATION TAXI RANK (Destination) GPTSHMATA1906(1000PN10012J00052071)FROM NELLMAPIUS TAXI RANK, LOAD, PROCEED TO ALWYN
STREET, TURN LEFT INTO LESEDI STREET, PROCEED TO OLD PRETORIA ROAD, TURN LEFT INTO SIMON
VERMOTEN, PROCEED AND TURN RIGHT INTO N4, PROCEED TO PRETORIUS STREET, TURN LEFT INTO PAUL
KRUGER STREET, TURN RIGHT INTO SCHIDING STREET, PROCEED TO BOSMAN STATION, OFFLOAD,

RETURN BY TURNING RIGHT INTO JACOB MAREE STREET, TURN RIGHT INTO SCHOEMAN STREET, BACK INTO N4 EAST, PROCEED TURN LEFT INTO SIMON VERMOTEN, PROCEED AND TURN RIGHT INTO OLD PRETORIA ROAD, PROCEED AND ENTER NELLMAPIUS TAXI RANK, OFFLOAD AND LOAD ALL THE WAY.

7.1.1.1 NELLMAPIUS MAIN TAXI RANK (Origin), PRETORIA BLOED STREET MAIN TAXI RANK (Destination) GPTSHMATA1907(1000PN10010L00052072)FROM NELLMIPIUS TAXI RANK, LOAD, PROCEED INTO ALWYN
STREET, TURN RIGHT INTO OLD PRETORIA ROAD, PROCEED AND TURN LEFT INTO WATERMEYER ROAD,
PROCEED AND TURN RIGHT INTO N4 WEST, PROCEED TO PRETORIA STREET, PROCEED AND TURN RIGHT
INTO BEATRICE STREET, PROCEEDAND TURN LEFT INTO DR SALVAGE ROAD, PROCEED TO BLOED STREET,
OFFLOAD AND LOAD ALL THE WAY.

## **RETURN ROUTE:**

FROM BLOED STREET, LOAD, TURN RIGHT INTO BOOM STREET, PROCEED AND TURN RIGHT INTO PRINSLOO STREET, PROCEED AND TURN RIGHT INOT PRINSLOO STREET, PROCEED AND TURN LEFT INTO WATERMEYER ROAD, PROCEED AND TURN RIGHT INTO PRETORIA ROAD, PROCEED AND TURN LEFT INTO ALWYN STREET, PROCEED AND ENTER NELLMAPIUS TAXI RANK, OFFLOAD AND LOAD ALL THE WAY.

7.1.1.1 NELLMAPIUS MAIN TAXI RANK (Origin), PRETORIA BLOED STREET MAIN TAXI RANK (Destination) GPTSHMATA1907A1(1000PN1001OL00052073)FROM NELLMIPIUS TAXI RANK, LOAD, PROCEED ALWYN STREET,
TURN RIGHT INTO OLD PRETORIA ROAD, PROCEED TRURN RIGHT INTO SILVERTON OAKLAND ROAD,
PROCEED TO STORMVOEL ROAD, PROCEED TO MICHAEL BRINK ROAD, PROCEED AND TURN LEFT INTO H.F.
VERWOED DRIVE, PROCEED AND TURN RIGHT INTO DOCTOR SAVAGE ROAD, PROCEDD TO BLOED STREET
RANK OFFLOAD AND LOAD ALL THE WAY.

# RETURN ROUTE:

FROM BLOED STREET TAXI RANK, TURN RIGHT INTO BOOM STREET, PROCEED TO DR SALVAGE ROAD, TURN

LEFT INOT VOORTREKKER ROAD, PROCEED TURN RIGHT INTO FREDERIKA STREET, PROCEED AND TURN RIGHT INTO FRATES DRIVE, TURN LEFT INTO MICHAEL BRINK STREET, PROCEED TO STORMVOEL ROAD, PROCEED AND TURN RIGHT INTO SILVERTON AUCKLAND ROAD, PROCEED AND TURN RIGHT INTO PRETORIA ROAD, PROCEED AND TURN LEFT INTO ALWYN ROAD, PROCEED AND ENTER NELLMAPIUS TAXI RANK, OFFLOAD AND LOAD ALL THE WAY.

7.1.1.1 DENNEBOOM STATION MAIN TAXI RANK (Origin), BUFFERZONE/IKAGENG/PHOMOLONG/MAMELODI EXTENSION 6 TEMPORARY ALLOCATED TAXI RANK (Destination) GPTSHMATA1908(1001MY1000GX00052074)FROM DENNEBOOM STATION MAIN TAXI RANK, LOAD, TURN RIGHT INTO TSAMAYA ROAD PROCEED INTO SERAPENG STREET, PASS MAMELODI DAY HOSPITAL PROCEED, TURN LEFT INTO MOTIMALENYORA STREET, DROP OFF AND LOAD, PROCEED AND TURN RIGHT INTO POLOMETSI STREET, DROP OFF AND LOAD, TURN RIGHT INTO MOLOKOLOKO STREET DROP OFF AND LOAD, PROCEED TURN RIGHT INTO HINTER LAND DRIVE, PROCEED AND PASS HANS STRYDOM ROAD, DROP OFF AND LOAD, PROCEED AND CHANGE INTO MOHWELERENG STREET PROCEED UP TO HANS STRYDOM ROAD DROP OFF AND LOAD.

RETURN BACK USING THE SAME ROUTES LOAD.

7.1.1.1 DENNEBOOM STATION MAIN TAXI RANK (Origin), NELLMAPIUS\EXT1,2,3,4 (Destination) GPTSHMATA1916(1001MY1001PO00052312)FROM DENNEBOOM STATION MAIN TAXI RANK .TURN LEFT INTO
MASAKHANE ROAD, JOIN SIMON VERMOOTEN ROAD, DROP OFF AND LOAD, TURN LEFT INTO PRETORIA
ROAD, TURN LEFT INTO LOV DRIVE AVENUE INTO NELLMAPIUS. DROP OFF AND LOAD.

RETURN BACK THE SAME ROUTES.

7.1.1.1 DENNEBOOM/MAMELODI EAST TAXI RANK (Origin), SILVERLAKE TEMORARY ALLOCATED TAXI RANK (Destination) - GPTSHMATA1920(1001MY1000MM00052112)FROM DENNEBOOM/MAMELODI EAST TAXI RANK LOAD, PROCEED AND JOIN MASAKHANE ROAD, PROCEED AND JOIN SIMON VER MOOTEN ROAD DROP OFF AND LOAD, PROCEED AND TURN LEFT INTO LYNWOOD ROAD DROP OFF AND LOAD, PROCEED AND PASS HANSDRIJDOM ROAD, PROCEED STRAIGHT INTO SILVERLAKE TEMPORARY ALLOCATED TAXI RANK DROP OFF AND LOAD.

### RETURN

FROM SILVERLAKE TEMPORARY ALLOCATED TAXI RANK LOAD, PROCEED AND JOIN LYNWOOD ROAD, PROCEED STRAIGHT AND TURN RIGHT INTO SIMON VER MOOTEN ROAD DROP OFF AND LOAD, PROCEED AND JOIN ZASAM STREET DROP OFF AND LOAD, PROCEED AND TURN RIGHT INTO MASAKHANE ROAD, PROCEED INTO DENNEBOOM/MAMELODI EAST TAXI RANK.

7.1.1.2 DENNEBOOM/MAMELODI EAST TAXI RANK (Origin), ERASMUS KLOOF TAXI RANK (Destination) GPTSHMATA1919(1001MY10011Q00052099)FROM DENNEBOOM/MAMELODI EAST TAXI RANK LOAD, PROCEED
INTO MASAKHANE ROAD, TURN LEFT INTO SIMON VER MOOTEN ROAD DROP OFF AND LOAD, PROCEED
STRAIGHT AND TURN LEFT INTO LYNWOOD ROAD DROP OFF AND LOAD, TURN RIGHT INTO HANS STRYDOM
ROAD DROP OFF AND LOAD, PROCEED AND TURN LEFT INTO DELFY STREET DROP OFF AND LOAD,
PROCEED AND TURN RIGHT INTO RUBEN STEIN ROAD DROP OFF AND LOAD, PROCEED STRAIGHT INTO
ERASMUS KLOOF TAXI RANK DROP OFF AND LOAD.

RETURN BACK THE SAME ROUTE, AND DROPPING OFF AND LOAD.

7.1.1.2 DENNEBOOM/MAMELODI EAST TAXI RANK (Origin), WATERKLOOF VIA LYNWOOD ROAD (BROOKLYN SHOPPING CENTRE) (Destination) - GPTSHMATA1918(1001MY1205O400052098)FROM DENNEBOOM/MAMELODI EAST TAXI RANK LOAD, PROCEED INTO MASAKHANE ROAD, PROCEED AND JOIN WATLOO ROAD, PROCEED AND JOIN WATER MEYER ROAD DROP OFF AND LOAD, PROCEED AND JOIN LYNBURG STREET DROP OFF AND LOAD, PROCEED AND TURN LEFT INTO GLENWOOD ROAD DROP OFF AND LOAD, TURN RIGHT INTO LYNWOOD ROAD DROP OFF AND LOAD, PROCEED STRAIGHT AND TURN LEFT INTO DUNCAN ROAD DROP OFF AND LOAD, TURN LEFT INTO CROWN STREET DROP OFF AND LOAD, PROCEED AND TURN RIGHT INTO BROOKLYN SHOPPING CENTRE DROP OFF AND LOAD.

RETURN BACK THE SAME ROUTE, DROP OFF AND LOAD.

7.1.1.2 DENNEBOOM/MAMELODI EAST TAXI RANK (Origin), WATERKLOOF VIA HYPERAMA (INFORMALTAXI RANK)
(Destination) - GPTSHMATA1917(1001MY1205O400052097)FROM DENNEBOOM/MAMELODI EAST TAXI RANK
LOAD, PROCEED INTO MASAKHANE ROAD, DROP OFF AND LOAD PROCEED AND JOIN WATLOO ROAD, DROP
OFF AND LOAD, PROCEED AND JOIN WATER MEYER STREET, DROP OFF AND LOAD, TURN LEFT INTO
GLENWOOD ROAD, DROP OFF AND LOAD PROCEED AND TURN RIGHT INTO INGERSOL ROAD DROP OFF AND

LOAD, PROCEED AND JOIN LOIS AVENUE DROP OFF AND LOAD, PROCEED STRAIGHT AND TURN RIGHT INTO HYPERAMA SHOPPING CENTRE DROP OFF AND LOAD.

RETURN BACK THE SAME ROUTE TO DENNEBOOM/ MAMELODI EAST TAXI RANK DROP OFF AND LOAD.

- 7.1.1.2 DENNEBOOM STATION MAIN TAXI RANK (Origin), MAHUBE\EXT10\EXT17 TEMPORARY ALLOCATED TAXI RANK (Destination) GPTSHMATA1912(1001MY1000NP00052081)FROM DENNEBOOM STATION MAIN TAXI RANK .TURN RIGHT INTO TSAMAYA ROAD PROCEED AND TURN RIGHT INTO MALULEKE STREET, JOIN HANS STRYDOM, TURN LEFT IN TSAMAYA ROAD PROCEED AND TURN LEFT INTO DENNEBOOM STATION MAIN TAXI RANK.
- 7.1.1.2 DENNEBOOM STATION MAIN TAXI RANK (Origin), PHASE 5\RDP\LUSAKA\EXT11\EXT 5 TEMPORARY ALLOACTED TAXI RANK (Destination) GPTSHMATA1911(1001MY1205RN00052079)FROM DENNEBOOM STATION MAIN TAXI RANK .TURN RIGHT INTO TSAMAYA ROAD PROCEED AND TURN RIGHT INTO SHILOBANE STREET DROP OFF AND LOAD, PROCEED TURN LEFT INTO HANS STRYDOM ROAD, PROCEED AND TURN RIGHT INTO HECTOR PIETERSON DRIVE DROP OFF AND LOAD.

RETURN BACK USING THE SAME ROUTES.

7.1.1.2 DENNEBOOM/MAMELODI EAST TAXI RANK (Origin), MARABASTAD VIA GEZINA/SOUTPAN/CHAMBELIN (Destination) - GPTSHMATA1903A4(1001MY1001IF00052052)FROM MAMELODI EAST TAXI RANK, LOAD, TURN LEFT INTO TSAMAYA ROAD, TURN RIGHT INTO CROSS ROAD, PROCEED INTO LEDWABA STREET, PROCEED INTO SIBANDA STREET, TURN RIGHT INTO TSAMAYA ROAD, PASS DENNEBOOM TAXI RANK, PROCEED TO STORMVEOL ROAD, TURN LEFT INTO SOUTPAN ROAD, PROCEED TO DR SALVAGE ROAD, PROCEED STRAIGHT INTO BLOED STREET, OFFLOAD AND LOAD, PROCEED AND TURN RIGHT INTO JERUSALEM STREET, PROCEED AND ENTER MARABASTAD MAIN TAXI RANK, OFFLOAD AND LOAD.

**RETURN USING SAME ROUTE** 

7.1.1.2 DENNEBOOM/MAMELODI EAST TAXI RANK (Origin), MARABASTAD VIA GEZINA/SOUTPAN/CHAMBELIN (Destination) - GPTSHMATA1903A3(1001MY1001IF00052051)FROM MAMELODI EAST TAXI RANK, LOAD, TURN LEFT INTO TSAMAYA ROAD, TURN RIGHT INTO CROSS ROAD, PROCEED INTO LEDWABA STREET, PROCEED INTO SIBANDA STREET, TURN RIGHT INTO TSAMAYA ROAD, PASS DENNEBOOM TAXI RANK, PROCEED TO STORMVEOL ROAD, PROCEED TO MICHAEL BRINK STREET, TURN LEFT INTO D.F. MALAN, TURN RIGHT INTO H.F VERWOED DRIVE, PROCEED AND TURN RIGHT INTO DR SALVAGE ROAD, PROCEED TURN LEFT INTO BLOED STREET, PROCEED TURN RIGHT INTO JERUSALEM STREET, PROCEED AND ENTER JERUSALEM TAXI RANK, OFFLOAD AND LOAD ALL THE WAY.

## **RETURN ROUTE:**

FROM JERUSALEM TAXI RANK, LOAD, PROCEED TO BOOM STREET, PROCEED AND TURN LEFT INTO DR SALVAGE STREET, PROCEED AND TURN LEFT INTO VOORTREKKER ROAD, PROCEED TURN RIGHT INTO FREDERIKA STREET, PROCEED AND TURN RIGHT INTO FRATES STREET, PROCEED AND TURN LEFT INTO MICHAEL BRINK, PROCEED TO STORMVOEL ROAD, PROCEED AND TURN RIGHT INTO MASAKHANE ROAD, PROCEED INTO TSAMAYA ROAD, TURN LEFT INTO SIBANDA STREET, TURN RIGHT INTO LEDWABA STREET, PROCEED INTO CROSS ROAD, PROCEED AND TURN LEFT INTO TSAMAYA ROAD, PROCEED AND ENTER MAMELODI EAST TAXI RANK, OFFLOAD AND ALL THE WAY.

7.1.1.2 DENNEBOOM/MAMELODI EAST TAXI RANK (Origin), TEMBISA OAKMOOR TAXI RANK (Destination) GPTSHMATA1932A1(1001MY1001MK10052127)FROM DENNEBOOM/MAMELODI EAST TAXI RANK LOAD,
PROCEED AND JOIN MASAKHANE ROAD, PROCEED AND JOIN WATLOO ROAD, PROCEED AND JOIN WATER
MEYER ROAD, TURN RIGHT INTO N4 WEST, PROCEED AND TURN LEFT INTO N1 SOUTH, PROCEED TURN LEFT
INTO BOTHA AVENUE, DROP OFF AT IRENE STATION, PROCEED AND JOIN IRENE ROAD, PROCEED STRAIGHT
UNTIL AT OLIFANTS FONTEIN ROAD DROP OFF, PROCEED AND PASS TEMBISA HOSPITAL DROP OFF,
PROCEED AND JOIN BRIAN MAZIBUKO STREET, PROCEED STRAIGHT INTO TEMBISA OAKMOOR TAXI RANK
DROP OFF AND LOAD.

RETURN BACK THE SAME ROUTE.

7.1.1.2 DENNEBOOMMAMELODI EAST TAXI RANK (Origin), TEMBISA OAKMOOR TAXI RANK (Destination) GPTSHMATA1932(1001MY1001MK10052126)FROM DENNEBOOM/MAMELODI EAST TAXI RANK LOAD, PROCEED
AND JOIN MASAKHANE ROAD, PROCEED AND JOIN WATLOO ROAD, PROCEED AND JOIN WATER MEYER
ROAD, TURN RIGHT INTO N4 WEST, PROCEED AND TURN LEFT INTO N1 SOUTH, PROCEED TURN LEFT INTO
JAN SMUTS OFF RAMP (R21) PROCEED AND TURN LEFT INTO OLIFANTSFONTEIN OFF RAMP, TURN RIGHT

OLD KEMPTON PARK ROAD DROP OFF, PROCEED STRAIGHT AND TURN LEFT INTO OLD KEMPTON PARK DROP OFF ROAD, TURN RIGHT INTO TEMBISA SOUTH ROAD DROP OFF, PROCEED AND TURN LEFT INTO BRIAN MAZIBUKO STREET DROP OFF, PROCEED STRAIGHT INTO TEMBISA OAKMOOR TAXI RANK DROP OFF AND LOAD.

RETURN BACK THE SAME ROUTE.

7.1.1.2 DENNEBOOM/MAMELODI EAST TAXI RANK (Origin), WONDERBOOM STATION/WONDERPARK/ROSSLYN (Destination) - GPTSHMATA1931A1(1001MY1000N900052125)FROM DENNEBOOM/MAMELODI EAST TAXI RANK LOAD, INTO TSAMAYA ROAD PROCEED AND JOIN STORMVOEL PROCEED TURN RIGHT INTO N1 TO PIETERSBURG PROCEED TURN LEFT INTO ZAMBESI DRIVE PROCEED PASS KOLONADE, SINOVILLE PROCEED AND TURN RIGHT INTO LAVENDER ROAD, TURN LEFT INTO ONDERSTEPOORT, PROCEED AND PASS AKASIA, PROCEED AND JOIN BRITS ROAD PROCEED AND JOIN ROSSELYN ROAD, PROCEED STRAIGHT INTO ROSSLYN TAXI RANK DROP OFF AND LOAD.

RETURN BACK THE SAME ROUTE. DROP OFF AND LOAD.

7.1.1.3 DENNEBOOM/MAMELODI EAST TAXI RANK (Origin), WONDERBOOM STATION/WONDERPARK/ROSSLYN (Destination) - GPTSHMATA1931(1001MY1000N800052124)FROM DENNEBOOM/MAMELODI EAST TAXI RANK LOAD, INTO TSAMAYA ROAD PROCEED AND JOIN STORMVOEL PROCEED TURN RIGHT INTO N1 TO PIETERSBURG PROCEED TURN LEFT INTO ZAMBESI DRIVE PROCEED PASS KOLONADE, SINOVILLE PROCEED AND TURN RIGHT INTO LAVENDER ROAD, TURN LEFT INTO ONDERSTEPOORT ROAD TURN LEFT INTO M1 TO PRETORIA PROCEED UPTO WONDERBOOM STATION DROP OFF AND LOAD, TURN RIGHT INTO RACHEL DE BEER STREET PROCEED PASS THERESA PARK DROP OFF, PROCEED ON RACHEL DE BEER, PROCEED AND JOIN BRITS ROAD, CROSS OVER (R80) MABOPANE HIGHWAY TURN RIGHT INTO HEINRICH AVENUE TURN RIGHT INTO WONDERPARK SHOPPING CENTRE DROP OFF AND LOAD, FROM WONDERPARK SHOPPING CENTRE TURN LEFT INTO HEINRICH AVENUE TURN LEFT INTO BRITS ROAD PROCEED AND TURN LEFT INTO R80 MABOPANE HIGHWAY PROCEED UNTIL AT ROSSLYN OFF RAMP TURN LEFT INTO BRITS ROAD PROCEED AND JOIN ROSSLYN ROAD INTO ROSSLYN SHOPPING CENTRE DROP OFF AND LOAD,

RETURN BACK SAME ROUTE TO WONDERBOOM STATION, TURN RIGHT INTO ONDERSTEPOORT ROAD PROCEED AND TURN RIGHT INTO LAVENDER ROAD PROCEED AND TURN LEFT INTO ZAMBESI ROAD PROCEED, PASS SINOVILLE, PASS KOLONADE PROCEED AND TURN RIGHT INTO N1 SOUTH PROCEED AND TURN LEFT INTO STORNVOEL / MAMELODI OFF RAMP PROCEED AND TURN LEFT STORMVOEL ROAD TURN RIGHT INTO MASAKHANE ROAD TURN RIGHT INTO ZASM STREET, TURN RIGHT INTO DENNEBOOM STATION DROP OFF

7.1.1.3 DENNEBOOM STATION MAIN TAXI RANK (Origin), EKANGALA TEMPORARY ALLOCATED TAXI RANK (Destination) - GPTSHMATA1929(1001MY1201D410052123)FROM DENNEBOOM STATION LOAD, TURN RIGHT INTO TSAMAYA ROAD, PROCEED AND TURN LEFT INTO BAVIAAN ROAD, PROCEED AND RIGHT INTO CULLINAN ROAD, PROCEED AND PASS CULLINAN SHOPPING CENTRE, PROCEED AND TURN LEFT INTO BRONKORSPRUIT ROAD, PROCEED AND TURN RIGHT INTO EKANGALA TAXI RANK, OFFLOAD AND LOAD.

**RETURN SAME ROUTE** 

7.1.1.3 DENNEBOOM/MAMELODI EAST TAXI RANK (Origin), HAMMANSKRAAL/KOPANONG MAIN TAXI RANK (Destination)
- GPTSHMATA1928(1001MY1001N100052122)FROM DENNEBOOM STATION MAIN TAXI RANK, LOAD, TURN LEFT
INTO TSAMAYA ROAD, PROCEED STRAIGHT INTO STORMVOEL STREET, PROCEED AND TURN RIGHT INTO N1
NORTH, PROCEED TURN LEFT AT WALLMANSTHAL OFF RAMP, TURN RIGHT INTO R101 NORTH, PROCEED
AND CROSS DOUGLAS ROAD, PROCEED AND TURN LEFT INTO HAMMANSKRAAL/KOPANONG
MAIN TAXI RANK.

FROM HAMMANSKRAAL KOPANONG MAIN TAXI RANK, LOAD, TURN RIGHT INTO HERMAN STREET, TURN RIGHT INTO R101, TURN LEFT TOWARDS WALLMANSTHAL ROAD, PROCEED AND TURN RIGHT INTO N1 SOUTH, PROCEED AND TURN LEFT INTO STORMVOEL/MAMELODI OFF RAMP, PROCEED AND TURN LEFT STORMVOEL ROAD, PROCEED AND TURN RIGHT INTO MASAKHANE ROAD, TURN RIGHT INTO ZASM STREET, PROCEE INTO DENNEBOOM MAIN TAXI RANK. OFFLOAD AND LOAD

7.1.1.3 DENNEBOOM/MAMELODI EAST TAXI RANK (Origin), MIDRAND/ALEXANDRA/SANDTON CITY (Destination) GPTSHMATA1927(1001MY1001KO10052121)FROM DENNEBOOM/MAMELODI EAST MAIN TAXI RANK, LOAD,
PROCEED INTO MASAKHANE ROAD, PROCEED INTO WATLOO ROAD, PROCEED STRAIGHT INTO
WATERMEYER ROAD, PROCEED AND TURN RIGHT INTO N4 WEST, PROCEED AND TURN LEFT N1 SOUTH,
PROCEED AND PASS CENTURION, PROCEED TURN LEFT INTO OLD JOHANNESBURG ROAD, PROCEED AND
TURN RIGHT INTO BRAKFONTEIN ROAD, PROCEED AND TURN LEFT INTO OLD JOHANNESBURG ROAD,

PROCEED AND TURN RIGHT INTO R562 WEST, TURN LEFT INTO NOORDWYK LEYER ROAD, PLROCEED AND TURN LEFT INTO VODACOM BOULEVARD, OFFLOAD ONLY, TURN BACK INTO BOULEVARD ROAD, PROCEED AND TURN LEFT INTO NOORDWYK LEYER ROAD, PROCEED AND TURN LEFT INTO NEW ROAD AVENUE, PROCEED AND TURN RIGHT INTO OLD PRETORIA MAIN ROAD, PROCEED AND TURN LEFT INTO SUID STREET, PROCEED INTO MIDRAND TAXI RANK, OFFLOAD ONLY, TURN RIGHT INTO SUID STREET, TURN LEFT INTO OLD PRETORIA MAIN ROAD, PROCEED AND TURN LEFT MISOUTH, PROCEED AND OFFRAMP LEFT INTO WOODMEAD ROAD, PROCEED AND TURN LEFT INTO WOODMEAD DRIVE, PROCEED AND TURN RIGHT INTO PRETORIA MAIN ROAD, PROCEED AND TURN LEFT INTO WATT AVENUE, PROCEED AND TURN LEFT INTO WATT AVENUE, PROCEED AND TURN LEFT INTO THIRD AVENUE, PROCEED AND TURN LEFT INTO OLD PRETORIA MAIN ROAD, PROCEED AND TURN LEFT INTO OLD PRETORIA MAIN ROAD, PROCEED AND TURN RIGHT INTO THIRD AVENUE, PROCEED AND TURN LEFT INTO OLD PRETORIA MAIN ROAD, PROCEED AND TURN RIGHT INTO M85 (ARTRIGHT DRIVE), PROCEED AND TURN LEFT INTO OLD PRETORIA MAIN ROAD, PROCEED AND TURN RIGHT INTO M85 (ARTRIGHT DRIVE), PROCEED AND TURN LEFT INTO OLD PRETORIA MAIN ROAD, PROCEED AND TURN RIGHT SANDTON CITY MAIN TAXI RANK, OFFLOAD AND LOAD.

RETURN BACK USING SAME ROUTE.

7.1.1.3 DENNEBOOM/MAMELODI EAST TAXI RANK (Origin), CENTURION TAXI RANK (Destination) GPTSHMATA1926(1001MY1001KT00052120)FROM DENNEBOOM/MAMELODI EAST MAIN TAXI RANK, LOAD,
PROCEED INTO MASAKHANE ROAD, PROCEED INTO WATLOO ROAD, PROCEED INTO WATERMEYER ROAD,
PROCEED AND TURN RIGHT INTO N4 WEST, PROCEED AND TURN LEFT INTO N1 SOUTH, PROCEED AND
OFFRAMP LEFT INTO JOHN VOSTER DRIVE, PROCEED AND TURN RIGHT INTO LENCHEN AVENUE, TURN LEFT
INTO SOUTH STREET, TURN LEFT INTO CENTURION MAIN TAXI RANK, OFFLOAD AND LOAD.

## RETURN TRIP.

FROM CENTURION MAIN TAXI RANK, LOAD, TURN RIGHT INTO SOUTH STREET, PROCEED AND TURN RIGHT INTO HEUEEL STREET, PROCEED AND TURN LEFT INTO JOHN VOSTER DRIVE, PROCEED AND TURN LEFT INTO N1 NORTH, PROCEED AND TURN LEFT INTO N4 EAST, PROCEED AND TURN LEFT INTO WATERMEYER ROAD, PROCEED AINTO WATLOO ROAD, TURN LEFT INTO ZASM STREET, PROCEED AND TURN RIGHT INTO MASAKHANE ROAD, PROCEED AND ENTER DENNEBOOM STATION MAIN TAXI RANK, OFFLOAD AND LOAD,

7.1.1.3 DENNEBOOM/MAMELODI EAST TAXI RANK (Origin), BROOKLYN TAXI RANK (Destination) GPTSHMATA1925(1001MY1000L300052119)FROM DENNEBOOM/MAMELODI EAST TAXI RANK LOAD, PROCEED
AND JOIN MASAKHANE ROAD, PROCEED AND JOIN SIMON VER MOOTEN ROAD DROP OFF AND LOAD,
PROCEED AND TURN RIGHT INTO N4, TO PRETORIA, PROCEED AND TURN LEFT INTO GORDON ROAD DROP
OFF AND LOAD, PROCEED AND JOIN DUNCAN ROAD DROP OFF AND LOAD, PROCEED UPTO BROOKLYN
SHOPPING CENTRE TAXI RANK DROP OFF AND LOAD.

## RETURN ROUTE:

FROM BROOKLYN SHOPPING CENTRE TAXI RANK LOAD, PROCEED INTO DUNCAN STREET, PROCEED AND TURN RIGHT INTO LYNWOOD ROAD DROP OFF AND LOAD, PROCEED AND TURN LEFT INTO LYNBURN ROAD DROP OFF AND LOAD, PROCEED TURN RIGHT INTO WATER MEYER STREET DROP OFF AND LOAD, PROCEED AND JOIN WATLOO ROAD, TURN LEFT INTO ZASM ROAD, PROCEED STRAIGHT INTO DENNEBOOM/MAMELODI EAST TAXI RANK.

- 7.1.1.3 DENNEBOOM/MAMELODI EAST TAXI RANK (Origin), ONBEKEND/WELBEKEND TEMPORARY ALLOCATED TAXI RANK (Destination) GPTSHMATA1924(1001MY1205UD00052118)FROM DENNEBOOM/MAMELODI EAST TAXI RANK LOAD, PROCEED AND JOIN MASAKHANE ROAD, PROCEED AND JOIN SIMON VER MOOTEN ROAD DROP OFF AND LOAD, PROCEED AND TURN LEFT INTO LYWOOD ROAD DROP OFF AND LOAD, PROCEED AND TURN RIGHT INTO HANS STRYDOM ROAD DROP OFF AND LOAD, PROCEED AND TURN LEFT INTO GARSFONTEIN ROAD DROP OFF AND LOAD, PROCEED AND PASS PRETORIA EAST HOSPITAL DROP OFF AND LOAD, PASS WOODLANDS BOULEVARD, MOOIKLOOF, RIETFONTIEN, GROOTFONTEIN, TIERPOORT, PROCEED AND TURN LEFT INTO M6(LYNWOOD ROAD) DROP OFF AND LOAD.
  - RETURN BACK THE SAME ROUTE, DROP OFF AND LOAD.
- 7.1.1.3 DENNEBOOM/MAMELODI EAST TAXI RANK (Origin), WOODLOANDS/MORELETA EAST TEMPORARY ALLOCATED TAXI RANK (Destination) GPTSHMATA1923(1001MY1205MW00052116)FROM DENNEBOOM/MAMELODI EAST TAXI RANK LOAD, PROCEED AND JOIN MASAKHANE ROAD, TURN LEFT INTO SIMON VER MOOTEN ROAD DROP OFF AND LOAD, PROCEED AND TURN LEFT INTO OLD PRETORIA ROAD DROP OFF AND LOAD, PROCEED TURN RIGHT INTO LIBERTAS ROAD DROP OFF AND LOAD, PROCEED TURN LEFT INTO STELLENBERG AVENUE DROP OFF AND LOAD, PROCEED AND TURN RIGHT INTO HANS STRYDOM ROAD DROP OFF AND LOAD, PROCEED AND TURN LEFT INTO OLYMPUS DRIVE DROP OFF AND LOAD, PROCEED AND JOIN DEVILLE BOIS MARVIL DRIVE DROP OFF AND LOAD, PROCEED AND SOULEVARD AND GOLF COURT DROP OFF AND LOAD, PROCEED STRAIGHT UPTO OLIVEWOOD CENTRE DROP OFF AND LOAD, PROCEED STRAIGHT UPTO ELARDUS PARK SHOPPING CENTRE DROP OFF AND LOAD.

RETURN BACK THE SAME ROUTE, DROP OFF AND LOAD.

7.1.1.3 DENNEBOOM/MAMELODI EAST TAXI RANK (Origin), ELARDUSPARK VIA MORELETA PARK TEMPORARY ALLOCATED TAXI RANK (Destination) - GPTSHMATA1922(1001MY1205MT00052115)FROM DENNEBOOM/MAMELODI EAST TAXI RANK LOAD, PROCEED AND JOIN MASAKHANE ROAD, PROCEED AND JOIN WATLOO ROAD, PROCEED AND JOIN WATER MEYER STREET DROP OFF AND LOAD, PROCEED AND TURN RIGHT INTO CUSSONIA STREET DROP OFF AND LOAD, PROCEED AND TURN LEFT INTO MEIRING NAUDE STREET DROP OFF AND LOAD, PROCEED AND CROSS LYNWOOD ROAD, PROCEED STRAIGHT INTO N1 SOUTH, PROCEED STRIAGHT AND TURN LEFT INTO DELMAS OFF RAMP, TURN RIGHT INTO ELARDUS PARK SHOPPING CENTRE DROP OFF AND LOAD.

RETURN BACK THE SAME ROUTE, DROP OFF AND LOAD.

7.1.1.3 DENNEBOOM/MAMELODI EAST TAXI RANK (Origin), CONSTANTIA PARK TEMPORARY ALLOCATED TAXI RANK (Destination) - GPTSHMATA1921(1001MY1205OE00052114)FROM DENNEBOOM/MAMELODI EAST TAXI RANK LOAD, PROCEED AND JOIN MASAKHANE ROAD, PROCEED AND JOIN SIMON VER MOOTEN ROAD DROP OFF AND LOAD, PROCEED AND TURN RIGHT INTO LYNWOOD ROAD DROP OFF AND LOAD, PROCEED AND TURN LEFT INTO GENERAL LOUIS BOTHA AVENUE DROP OFF AND LOAD, PROCEED STRAIGHT AND TURN LEFT INTO ATTER BURY ROAD DROP OFF AND LOAD, PROCEED TURN RIGHT INTO WINDSOR DRIVE DROP OFF AND LOAD, PROCEED AND TURN RIGHT INTO JAQUELINE STREET DROP OFF AND LOAD, PROCEED TURN LEFT INTO ISIE SMUTS STREET DROP OFF AND LOAD, PROCEED AND TURN LEFT INTO ISIE SMUTS STREET DROP OFF AND LOAD, PROCEED AND TURN LEFT INTO DUVERNOY STREET DROP OFF AND LOAD, PROCEED STRAIGHT INTO CONSTANTIA PARK TEMPORARY ALLOCATED TAXI RANK DROP OFF AND LOAD.

RETURN BACK THE SAME ROUTE, DROP OFF AND LOAD.

7.1.1.4 DENNEBOOM/MAMELODI EAST TAXI RANK (Origin), SILVERLAKE TEMORARY ALLOCATED TAXI RANK (Destination) - GPTSHMATA1920A1(1001MY1000MM00052113)FROM DENNEBOOM/MAMELODI EAST TAXI RANK LOAD, PROCEED INTO MASAKHANE ROAD, PROCEED AND JOIN SIMON VER MOOTEN ROAD DROP OFF AND LOAD, PROCEED AND TURN LEFT INTO OLD PRETORIA ROAD DROP OFF AND LOAD, PROCEED AND TURN RIGHT INTO LIBERTAS ROAD DROP OFF AND LOAD, PROCEED AND TURN LEFT INTO STELLENBERG ROAD DROP OFF AND LOAD, PROCEED AND PASS HANSDRIJDOM ROAD, PROCEED INTO TRADE CENTRE DROP OFF AND LOAD.

RETURN BACK THE SAME ROUTE, DROP OFF AND LOAD.

- 1) AOGPGP0116958 2) MW NKOGATSE 6007165489088
- 4) LGPGP0126252 Transfer of OL
- 6)

- 3) 36406 EXT 22, MAMELODI EAST, PRETORIA, 0122 MAMELODI AMALGAMATED TAXI ASSOCIATION
- 5) 1 x 9 (Seating)

Gazette Number: GPGTSHW 686 (22 Jun 2015)

- 7.1.) Proposed List of Routes
- 7.1.1.) Minibus taxi-type service
- 7.1.1.1. DENNEBOOM/MAMELODI EAST TAXI RANK (Origin), MARABASTAD VIA GEZINA/SOUTPAN/CHAMBELIN (Destination) GPTSHMATA1903A4(1001MY1001IF00052052)FROM MAMELODI EAST TAXI RANK, LOAD, TURN LEFT INTO TSAMAYA ROAD, TURN RIGHT INTO CROSS ROAD, PROCEED INTO LEDWABA STREET, PROCEED INTO SIBANDA STREET, TURN RIGHT INTO TSAMAYA ROAD, PASS DENNEBOOM TAXI RANK, PROCEED TO STORMVEOL ROAD, TURN LEFT INTO SOUTPAN ROAD, PROCEED TO DR SALVAGE ROAD, PROCEED STRAIGHT INTO BLOED STREET, OFFLOAD AND LOAD, PROCEED AND TURN RIGHT INTO JERUSALEM STREET, PROCEED AND ENTER MARABASTAD MAIN TAXI RANK, OFFLOAD AND LOAD.

RETURN USING SAME ROUTE

7.1.1.2. NELLMAPIUS TAXI RANK (Origin), MARABASTADJERUSELEM TAXI RANK (Destination) GPTSHMATA1904(1000PO1001IF00052069)FROM NELLMAPIUS TOWNSHIP MAIN TAXI RANK, LOAD, PROCEED
TO ALWYN STREET, TURN RIGHT INTO OLD PRETORIA STREET, TURN RIGHT INTO HANS STRYDOM, TURN
RIGHT INTO N4 WEST, PROCEED TO PRETORIUS STREET, PROCEED AND TURN RIGHT INTO BOSMAN
STREET, PROCEED TURN LEFT INTO BLOEDSTREET, PROCEED TURN RIGHT INTO JERUSALEM STREET,
PROCEED AND ENTER JERUSALEM TAXI RANK, OFFLOAD AND LOAD.

## **RETURN ROUTE:**

FROM JERUSALEM TAXI RANK, LOAD, PROCEED TO BOOM STREET, PROCEED AND TURN RIGHTY INTO ANDRIES STREET, PROCEED AND TUR NLEFT INTO SCHOEMAN STREET, PROCEED TO N2 EAST, PROCEED, TURN HANS STRYDOM STREET, PROCEED AND TURN LEFT INTO OLD PRETORIA ROAD, PROCEED AND TURN ALWYN STREET, PROCEED AND ENTER NELLMAPIUS TOWN, OFFLAOD AND LOAD ALL THE WAY.

7.1.1.3. NELLMAPIUS MAIN TAXI RANK (Origin), PRINSLOO TEMPORARY ALLOCATED TAXI RANK (Destination) GPTSHMATA1905(1000PN1000LT00052070)FROM NELLMAPIUS MAIN TAXI RANK, LOAD, PROCEED TO ALWYN
STREET, TURN RIGHT INTO OLD PRETORIA ROAD, PROCEED TO CHURCH STREET, PROCEED AND TUR
NLEFT IJNTO PRINSLOO STREET, TURN RIGHT INTO PRETORIA STREET, PROCEED AND TURN RIGHT INTO
VANDERWALT STREET, PROCEED TO BLOED TAXI RANK, OFFLOAD, PROCEED AND TURN RIGHT INTO BOOM
STREET, PROCEED INTO PRINSLOO STREET, AND ENTER PRINSLOO STREET TEMPORARY RANK, OFFLOAD
AND LOAD ALL THE WAY.

# **RETURN ROUTE:**

FROM PRINSLOO STREET TEMPORARY TAXI RANK, LOAD, PROCEED AND TURN LEFT INTO CHURCH STREET, PROCEED TO OLD PRETORIA ROAD, PROCEED AND TURN LEFT INTO ALWYN STREET, AND ENTER NELLMAPIUS TAXI RANK, OFFLOAD AND LOAD ALL THE WAY.

7.1.1.4. NELLMAPIUS MAIN TAXI RANK (Origin), BOSMAN STATION TAXI RANK (Destination) GPTSHMATA1906(1000PN10012J00052071)FROM NELLMAPIUS TAXI RANK, LOAD, PROCEED TO ALWYN
STREET, TURN LEFT INTO LESEDI STREET, PROCEED TO OLD PRETORIA ROAD, TURN LEFT INTO SIMON
VERMOTEN, PROCEED AND TURN RIGHT INTO N4, PROCEED TO PRETORIUS STREET, TURN LEFT INTO PAUL
KRUGER STREET, TURN RIGHT INTO SCHIDING STREET, PROCEED TO BOSMAN STATION, OFFLOAD.

RETURN BY TURNING RIGHT INTO JACOB MAREE STREET, TURN RIGHT INTO SCHOEMAN STREET, BACK INTO N4 EAST, PROCEED TURN LEFT INTO SIMON VERMOTEN, PROCEED AND TURN RIGHT INTO OLD PRETORIA ROAD, PROCEED AND ENTER NELLMAPIUS TAXI RANK, OFFLOAD AND LOAD ALL THE WAY.

7.1.1.5. NELLMAPIUS MAIN TAXI RANK (Origin), PRETORIA BLOED STREET MAIN TAXI RANK (Destination) GPTSHMATA1907(1000PN10010L00052072)FROM NELLMIPIUS TAXI RANK, LOAD, PROCEED INTO ALWYN
STREET, TURN RIGHT INTO OLD PRETORIA ROAD, PROCEED AND TURN LEFT INTO WATERMEYER ROAD,
PROCEED AND TURN RIGHT INTO N4 WEST, PROCEED TO PRETORIA STREET, PROCEED AND TURN RIGHT
INTO BEATRICE STREET, PROCEEDAND TURN LEFT INTO DR SALVAGE ROAD, PROCEED TO BLOED STREET,
OFFLOAD AND LOAD ALL THE WAY.

# RETURN ROUTE:

FROM BLOED STREET, LOAD, TURN RIGHT INTO BOOM STREET, PROCEED AND TURN RIGHT INTO PRINSLOO STREET, PROCEED AND TURN RIGHT INOT PRINSLOO STREET, PROCEED AND TURN LEFT INTO WATERMEYER ROAD, PROCEED AND TURN RIGHT INTO PRETORIA ROAD, PROCEED AND TURN LEFT INTO ALWYN STREET, PROCEED AND ENTER NELLMAPIUS TAXI RANK, OFFLOAD AND LOAD ALL THE WAY.

1

7.1.1.6. NELLMAPIUS MAIN TAXI RANK (Origin), PRETORIA BLOED STREET MAIN TAXI RANK (Destination) GPTSHMATA1907A1(1000PN1001OL00052073)FROM NELLMIPIUS TAXI RANK, LOAD, PROCEED ALWYN STREET,
TURN RIGHT INTO OLD PRETORIA ROAD, PROCEED TRURN RIGHT INTO SILVERTON OAKLAND ROAD,
PROCEED TO STORMVOEL ROAD, PROCEED TO MICHAEL BRINK ROAD, PROCEED AND TURN LEFT INTO H.F.
VERWOED DRIVE, PROCEED AND TURN RIGHT INTO DOCTOR SAVAGE ROAD, PROCEDD TO BLOED STREET
RANK OFFLOAD AND LOAD ALL THE WAY.

### RETURN ROUTE:

FROM BLOED STREET TAXI RANK, TURN RIGHT INTO BOOM STREET, PROCEED TO DR SALVAGE ROAD, TURN LEFT INOT VOORTREKKER ROAD, PROCEED TURN RIGHT INTO FREDERIKA STREET, PROCEED AND TURN RIGHT INTO FRATES DRIVE, TURN LEFT INTO MICHAEL BRINK STREET, PROCEED TO STORMVOEL ROAD, PROCEED AND TURN RIGHT INTO SILVERTON AUCKLAND ROAD, PROCEED AND TURN RIGHT INTO PRETORIA ROAD, PROCEED AND TURN LEFT INTO ALWYN ROAD, PROCEED AND ENTER NELLMAPIUS TAXI RANK, OFFLOAD AND LOAD ALL THE WAY.

7.1.1.7. DENNEBOOM STATION MAIN TAXI RANK (Origin), BUFFERZONE/IKAGENG/PHOMOLONG/MAMELODI EXTENSION 6 TEMPORARY ALLOCATED TAXI RANK (Destination) GPTSHMATA1908(1001MY1000GX00052074)FROM DENNEBOOM STATION MAIN TAXI RANK, LOAD, TURN RIGHT INTO TSAMAYA ROAD PROCEED INTO SERAPENG STREET, PASS MAMELODI DAY HOSPITAL PROCEED, TURN LEFT INTO MOTIMALENYORA STREET, DROP OFF AND LOAD, PROCEED AND TURN RIGHT INTO POLOMETSI STREET, DROP OFF AND LOAD, TURN RIGHT INTO MOLOKOLOKO STREET DROP OFF AND LOAD, PROCEED TURN RIGHT INTO HINTER LAND DRIVE, PROCEED AND PASS HANS STRYDOM ROAD, DROP OFF AND LOAD, PROCEED AND CHANGE INTO MOHWELERENG STREET PROCEED UP TO HANS STRYDOM ROAD DROP OFF AND LOAD.

RETURN BACK USING THE SAME ROUTES LOAD.

7.1.1.8. DENNEBOOM STATION MAIN TAXI RANK (Origin), SHELL GARAGE\PHOMOLONG\EXT 6 TEMPORARY
ALLOCATED TAXI RANK (Destination) - GPTSHMATA1909(1001MY1000GX00052075)FROM DENNEBOOM STATION
MAIN TAXI RANK, LOAD, TURN RIGHT INTO TSAMAYA ROAD PROCEED AND TURN RIGHT INTO HINTER LAND
DRIVE PROCEED AND PASS HANS STRYDOM ROAD, DROP OFF AND LOAD, PROCEED AND CHANGE INTO
MOHWELERENG STREET PROCEED UP TO HANS STRYDOM ROAD DROP OFF AND LOAD.

### **RETURN1:**

FROM MAHWELERENG TURN LEFT INTO HANS STRYDOM ROAD, PROCEED TURN RIGHT INTO HINTER LAND DRIVE, PROCEED TURN LEFT INTO TSAMAYA ROAD PROCEED TURN LEFT INTO DENNEBOOM MAIN TAXI RANK, DROP OFF AND LOAD.

- 7.1.1.9. DENNEBOOM STATION MAIN TAXI RANK (Origin), LION BRIDGEWOTIMALENYORA\EXT 4 TEMPORARY ALLOCATED TAXI RANK (Destination) GPTSHMATA1910(1001MY1001MY00052076)FROM DENNEBOOM STATION MAIN TAXI RANK .TURN RIGHT INTO TSAMAYA ROAD PROCEED AND TURN RIGHT INTO PHIRI STREET PROCEED TURN LEFT INTO HINTER LAND DRIVE PROCEED AND TURN LEFT INTO BROADWAY DRIVE ,PROCEED AND JOIN PHATUDI STREET,PROCEED TURN LEFT INTO TSAMAYA ROAD ,PROCEED NAD TURN LEFT INTO THE DENNEBOOM MAIN TAXI RANK.DROP OFF AND LOAD.
- 7.1.1.1 DENNEBOOM STATION MAIN TAXI RANK (Origin), PHASE 5\RDP\LUSAKA\EXT11\EXT 5 TEMPORARY ALLOACTED TAXI RANK (Destination) GPTSHMATA1911(1001MY1205RN00052079)FROM DENNEBOOM STATION MAIN TAXI RANK .TURN RIGHT INTO TSAMAYA ROAD PROCEED AND TURN RIGHT INTO SHILOBANE STREET DROP OFF AND LOAD, PROCEED TURN LEFT INTO HANS STRYDOM ROAD, PROCEED AND TURN RIGHT INTO HECTOR PIETERSON DRIVE DROP OFF AND LOAD.

RETURN BACK USING THE SAME ROUTES.

- 7.1.1.1 DENNEBOOM STATION MAIN TAXI RANK (Origin), MAHUBE\EXT10\EXT17 TEMPORARY ALLOCATED TAXI RANK (Destination) GPTSHMATA1912(1001MY1000NP00052081)FROM DENNEBOOM STATION MAIN TAXI RANK .TURN RIGHT INTO TSAMAYA ROAD PROCEED AND TURN RIGHT INTO MALULEKE STREET, JOIN HANS STRYDOM,TURN LEFT IN TSAMAYA ROAD PROCEED AND TURN LEFT INTO DENNEBOOM STATION MAIN TAXI RANK.
- 7.1.1.1 DENNEBOOM STATION MAIN TAXI RANK (Origin), SANDSWASEKO TEMPORARY ALLOCATED TAXI RANK (Destination) GPTSHMATA1913(1001MY138EEQ00052086)FROM DENNEBOOM STATION MAIN TAXI RANK .TURN RIGHT INTO TSAMAYA ROAD PROCEED AND TURN LEFT INTO DR REBEIRO DRIVE, TURN RIGHT INTO

SHABANGU STREET, AND PROCEED PASS MASEKO SHOPPING CENTRE, PROCEED AND JOIN TSOMO STREET, TURN LEFT INTO SIBANDA STREET, DROP OFF AND LOAD PROCEED TO WATERKLOOF STREET. THEN JOIN TSAMAYA ROAD, DROP OFF AND LOAD, THE PROCEED TO DENNEBOOM STATION MAIN TAXI RANK,

RETURN BACK USING THE SAME ROUTES.

7.1.1.1 DENNEBOOM STATION MAIN TAXI RANK (Origin), SANDS\KUBONE TEMPORARY ALLOCATED TAXI RANK (Destination) - GPTSHMATA1914(1001MY138AP600052094)FROM DENNEBOOM STATION MAIN TAXI RANK .TURN LEFT INTO TSAMAYA ROAD ,TURN RIGHT INTO MAKHUBELA STREET,DROP OFF AND LOAD ,JOIN KUBONE STREET,PROCEED INTO H.M PITJE STREET,TURN LEFT INTO TSOMO STREET DROP OFF AND LOAD,PROCEED TO BALEBOGENG CENTRE,DROP OFF AND LOAD.

RETURN BACK USING THE SAME ROUTES.

7.1.1.1 DENNEBOOM STATION MAIN TAXI RANK (Origin), NEW ROAD\B3 TEMPORARY ALLOCATED TAXI RANK (Destination) - GPTSHMATA1915(1001MY13743Y00052095)FROM DENNEBOOM STATION MAIN TAXI RANK LOAD, TURN LEFT INTO TSAMAYA ROAD, TURN RIGHT INTO MAKHUBELA STREET, DROP OFF AND LOAD, TURN LEFT INTO SHABANGU STREET, DROP OFF AND LOAD, TURN RIGHT INTO SIBANDA STREET, DROP OFF AND LOAD, PROCEED AND TURN RIGHT INTO MASEHLE STREET, DROP OFF AND LOAD, TURN RIGHT INTO KUBONE STREET, DROP OFF AND LOAD.

#### RETURN

FROM KUBONE STREET, PROCEED INTO MAKHUBELA STREET, DROP OFF AND LOAD, PROCEED AND TURN LEFT INTO TSAMAYA ROAD, DROP OFF AND LOAD, TURN RIGHT INTO DENNEBOOM STATION MAIN TAXI RANK.DROP OFF AND LOAD.

7.1.1.1 DENNEBOOM/MAMELODI EAST TAXI RANK (Origin), WATERKLOOF VIA HYPERAMA (INFORMALTAXI RANK) (Destination) - GPTSHMATA1917(1001MY1205O400052097)FROM DENNEBOOM/MAMELODI EAST TAXI RANK LOAD, PROCEED INTO MASAKHANE ROAD, DROP OFF AND LOAD PROCEED AND JOIN WATLOO ROAD, DROP OFF AND LOAD, PROCEED AND JOIN WATER MEYER STREET, DROP OFF AND LOAD, TURN LEFT INTO GLENWOOD ROAD, DROP OFF AND LOAD PROCEED AND TURN RIGHT INTO INGERSOL ROAD DROP OFF AND LOAD, PROCEED AND JOIN LOIS AVENUE DROP OFF AND LOAD, PROCEED STRAIGHT AND TURN RIGHT INTO HYPERAMA SHOPPING CENTRE DROP OFF AND LOAD.

RETURN BACK THE SAME ROUTE TO DENNEBOOM/ MAMELODI EAST TAXI RANK DROP OFF AND LOAD.

7.1.1.1 DENNEBOOM/MAMELODI EAST TAXI RANK (Origin), WATERKLOOF VIA LYNWOOD ROAD (BROOKLYN SHOPPING CENTRE) (Destination) - GPTSHMATA1918(1001MY1205O400052098)FROM DENNEBOOM/MAMELODI EAST TAXI RANK LOAD, PROCEED INTO MASAKHANE ROAD, PROCEED AND JOIN WATLOO ROAD, PROCEED AND JOIN WATER MEYER ROAD DROP OFF AND LOAD, PROCEED AND JOIN LYNBURG STREET DROP OFF AND LOAD, PROCEED AND TURN LEFT INTO GLENWOOD ROAD DROP OFF AND LOAD, TURN RIGHT INTO LYNWOOD ROAD DROP OFF AND LOAD, PROCEED STRAIGHT AND TURN LEFT INTO DUNCAN ROAD DROP OFF AND LOAD, TURN LEFT INTO CROWN STREET DROP OFF AND LOAD, PROCEED AND TURN RIGHT INTO BROOKLYN SHOPPING CENTRE DROP OFF AND LOAD.

RETURN BACK THE SAME ROUTE, DROP OFF AND LOAD.

7.1.1.1 DENNEBOOM/MAMELODI EAST TAXI RANK (Origin), ERASMUS KLOOF TAXI RANK (Destination) GPTSHMATA1919(1001MY10011Q00052099)FROM DENNEBOOM/MAMELODI EAST TAXI RANK LOAD, PROCEED
INTO MASAKHANE ROAD, TURN LEFT INTO SIMON VER MOOTEN ROAD DROP OFF AND LOAD, PROCEED
STRAIGHT AND TURN LEFT INTO LYNWOOD ROAD DROP OFF AND LOAD, TURN RIGHT INTO HANS STRYDOM
ROAD DROP OFF AND LOAD, PROCEED AND TURN LEFT INTO DELFY STREET DROP OFF AND LOAD,
PROCEED AND TURN RIGHT INTO RUBEN STEIN ROAD DROP OFF AND LOAD, PROCEED STRAIGHT INTO
ERASMUS KLOOF TAXI RANK DROP OFF AND LOAD.

RETURN BACK THE SAME ROUTE, AND DROPPING OFF AND LOAD.

7.1.1.1 DENNEBOOM/MAMELODI EAST TAXI RANK (Origin), SILVERLAKE TEMORARY ALLOCATED TAXI RANK (Destination) - GPTSHMATA1920(1001MY1000MM00052112)FROM DENNEBOOM/MAMELODI EAST TAXI RANK LOAD, PROCEED AND JOIN MASAKHANE ROAD, PROCEED AND JOIN SIMON VER MOOTEN ROAD DROP OFF AND LOAD, PROCEED AND TURN LEFT INTO LYNWOOD ROAD DROP OFF AND LOAD, PROCEED AND PASS HANSDRIJDOM ROAD, PROCEED STRAIGHT INTO SILVERLAKE TEMPORARY ALLOCATED TAXI RANK DROP

OFF AND LOAD.

#### RETURN

FROM SILVERLAKE TEMPORARY ALLOCATED TAXI RANK LOAD, PROCEED AND JOIN LYNWOOD ROAD, PROCEED STRAIGHT AND TURN RIGHT INTO SIMON VER MOOTEN ROAD DROP OFF AND LOAD, PROCEED AND JOIN ZASAM STREET DROP OFF AND LOAD, PROCEED AND TURN RIGHT INTO MASAKHANE ROAD, PROCEED INTO DENNEBOOM/MAMELODI EAST TAXI RANK.

7.1.1.1 DENNEBOOM/MAMELODI EAST TAXI RANK (Origin), SILVERLAKE TEMORARY ALLOCATED TAXI RANK (Destination) - GPTSHMATA1920A1(1001MY1000MM00052113)FROM DENNEBOOM/MAMELODI EAST TAXI RANK LOAD, PROCEED INTO MASAKHANE ROAD, PROCEED AND JOIN SIMON VER MOOTEN ROAD DROP OFF AND LOAD, PROCEED AND TURN LEFT INTO OLD PRETORIA ROAD DROP OFF AND LOAD, PROCEED AND TURN RIGHT INTO LIBERTAS ROAD DROP OFF AND LOAD, PROCEED AND TURN LEFT INTO STELLENBERG ROAD DROP OFF AND LOAD, PROCEED AND PASS HANSDRIJDOM ROAD, PROCEED INTO TRADE CENTRE DROP OFF AND LOAD.

RETURN BACK THE SAME ROUTE, DROP OFF AND LOAD.

7.1.1.2 DENNEBOOM/MAMELODI EAST TAXI RANK (Origin), CONSTANTIA PARK TEMPORARY ALLOCATED TAXI RANK (Destination) - GPTSHMATA1921(1001MY1205OE00052114)FROM DENNEBOOM/MAMELODI EAST TAXI RANK LOAD, PROCEED AND JOIN MASAKHANE ROAD, PROCEED AND JOIN SIMON VER MOOTEN ROAD DROP OFF AND LOAD, PROCEED AND TURN RIGHT INTO LYNWOOD ROAD DROP OFF AND LOAD, PROCEED AND TURN LEFT INTO GENERAL LOUIS BOTHA AVENUE DROP OFF AND LOAD, PROCEED STRAIGHT AND TURN LEFT INTO ATTER BURY ROAD DROP OFF AND LOAD, PROCEED TURN RIGHT INTO WINDSOR DRIVE DROP OFF AND LOAD, PROCEED AND TURN RIGHT INTO JAQUELINE STREET DROP OFF AND LOAD, PROCEED TURN LEFT INTO ISIE SMUTS STREET DROP OFF AND LOAD, PROCEED AND TURN LEFT INTO DIVERNOY STREET DROP OFF AND LOAD, PROCEED STRAIGHT INTO CONSTANTIA PARK TEMPORARY ALLOCATED TAXI RANK DROP OFF AND LOAD.

RETURN BACK THE SAME ROUTE, DROP OFF AND LOAD.

7.1.1.2 DENNEBOOM/MAMELODI EAST TAXI RANK (Origin), ELARDUSPARK VIA MORELETA PARK TEMPORARY ALLOCATED TAXI RANK (Destination) - GPTSHMATA1922(1001MY1205MT00052115)FROM DENNEBOOM/MAMELODI EAST TAXI RANK LOAD, PROCEED AND JOIN MASAKHANE ROAD, PROCEED AND JOIN WATLOO ROAD, PROCEED AND JOIN WATER MEYER STREET DROP OFF AND LOAD, PROCEED AND TURN RIGHT INTO CUSSONIA STREET DROP OFF AND LOAD, PROCEED AND TURN LEFT INTO MEIRING NAUDE STREET DROP OFF AND LOAD, PROCEED AND CROSS LYNWOOD ROAD, PROCEED STRAIGHT INTO N1 SOUTH, PROCEED STRIAGHT AND TURN LEFT INTO DELMAS OFF RAMP, TURN RIGHT INTO ELARDUS PARK SHOPPING CENTRE DROP OFF AND LOAD.

RETURN BACK THE SAME ROUTE, DROP OFF AND LOAD.

7.1.1.2 DENNEBOOM/MAMELODI EAST TAXI RANK (Origin), WOODLOANDS/MORELETA EAST TEMPORARY ALLOCATED TAXI RANK (Destination) - GPTSHMATA1923(1001MY1205MW00052116)FROM DENNEBOOM/MAMELODI EAST TAXI RANK LOAD, PROCEED AND JOIN MASAKHANE ROAD, TURN LEFT INTO SIMON VER MOOTEN ROAD DROP OFF AND LOAD, PROCEED TURN RIGHT INTO LIBERTAS ROAD DROP OFF AND LOAD, PROCEED TURN LEFT INTO STELLENBERG AVENUE DROP OFF AND LOAD, PROCEED AND TURN RIGHT INTO HANS STRYDOM ROAD DROP OFF AND LOAD, PROCEED AND TURN LEFT INTO OLYMPUS DRIVE DROP OFF AND LOAD, PROCEED AND JOIN DEVILLE BOIS MARVIL DRIVE DROP OFF AND LOAD, PROCEED AND PASS WOOD LANDS BOULEVARD AND GOLF COURT DROP OFF AND LOAD, PROCEED STRAIGHT UPTO OLIVEWOOD CENTRE DROP OFF AND LOAD, PROCEED STRAIGHT UPTO DELARDUS PARK SHOPPING CENTRE DROP OFF AND LOAD.

RETURN BACK THE SAME ROUTE, DROP OFF AND LOAD.

7.1.1.2 DENNEBOOM/MAMELODI EAST TAXI RANK (Origin), ONBEKEND/WELBEKEND TEMPORARY ALLOCATED TAXI RANK (Destination) - GPTSHMATA1924(1001MY1205UD00052118)FROM DENNEBOOM/MAMELODI EAST TAXI RANK LOAD, PROCEED AND JOIN MASAKHANE ROAD, PROCEED AND JOIN SIMON VER MOOTEN ROAD DROP OFF AND LOAD, PROCEED AND TURN LEFT INTO LYWOOD ROAD DROP OFF AND LOAD, PROCEED AND TURN RIGHT INTO HANS STRYDOM ROAD DROP OFF AND LOAD, PROCEED AND TURN LEFT INTO GARSFONTEIN ROAD DROP OFF AND LOAD, PROCEED AND PASS PRETORIA EAST HOSPITAL DROP OFF AND LOAD, PASS WOODLANDS BOULEVARD, MOOIKLOOF, RIETFONTIEN, GROOTFONTEIN, TIERPOORT, PROCEED AND TURN LEFT INTO R25 TO BRONKHORSPRUIT, PROCEED AND TURN LEFT INTO M6(LYNWOOD ROAD) DROP OFF AND LOAD.

RETURN BACK THE SAME ROUTE, DROP OFF AND LOAD.

4

7.1.1.2 DENNEBOOM/MAMELODI EAST TAXI RANK (Origin), BROOKLYN TAXI RANK (Destination) GPTSHMATA1925(1001MY1000L300052119)FROM DENNEBOOM/MAMELODI EAST TAXI RANK LOAD, PROCEED
AND JOIN MASAKHANE ROAD, PROCEED AND JOIN SIMON VER MOOTEN ROAD DROP OFF AND LOAD,
PROCEED AND TURN RIGHT INTO N4, TO PRETORIA, PROCEED AND TURN LEFT INTO GORDON ROAD DROP
OFF AND LOAD, PROCEED AND JOIN DUNCAN ROAD DROP OFF AND LOAD, PROCEED UPTO BROOKLYN
SHOPPING CENTRE TAXI RANK DROP OFF AND LOAD.

### **RETURN ROUTE**

FROM BROOKLYN SHOPPING CENTRE TAXI RANK LOAD, PROCEED INTO DUNCAN STREET, PROCEED AND TURN RIGHT INTO LYNWOOD ROAD DROP OFF AND LOAD, PROCEED AND TURN LEFT INTO LYNBURN ROAD DROP OFF AND LOAD, PROCEED TURN RIGHT INTO WATER MEYER STREET DROP OFF AND LOAD, PROCEED AND JOIN WATLOO ROAD, TURN LEFT INTO ZASM ROAD, PROCEED STRAIGHT INTO DENNEBOOM/MAMELODI EAST TAXI RANK.

7.1.1.2 DENNEBOOM/MAMELODI EAST TAXI RANK (Origin), CENTURION TAXI RANK (Destination) GPTSHMATA1926(1001MY1001KT00052120)FROM DENNEBOOM/MAMELODI EAST MAIN TAXI RANK, LOAD,
PROCEED INTO MASAKHANE ROAD, PROCEED INTO WATLOO ROAD, PROCEED INTO WATERMEYER ROAD,
PROCEED AND TURN RIGHT INTO N4 WEST, PROCEED AND TURN LEFT INTO N1 SOUTH, PROCEED AND
OFFRAMP LEFT INTO JOHN VOSTER DRIVE, PROCEED AND TURN RIGHT INTO LENCHEN AVENUE, TURN LEFT
INTO SOUTH STREET, TURN LEFT INTO CENTURION MAIN TAXI RANK, OFFLOAD AND LOAD.

#### RETURN TRIP.

FROM CENTURION MAIN TAXI RANK, LOAD, TURN RIGHT INTO SOUTH STREET, PROCEED AND TURN RIGHT INTO HEUEEL STREET, PROCEED AND TURN LEFT INTO JOHN VOSTER DRIVE, PROCEED AND TURN LEFT INTO N1 NORTH, PROCEED AND TURN LEFT INTO N4 EAST, PROCEED AND TURN LEFT INTO WATERMEYER ROAD, PROCEED AINTO WATLOO ROAD, TURN LEFT INTO ZASM STREET, PROCEED AND TURN RIGHT INTO MASAKHANE ROAD, PROCEED AND ENTER DENNEBOOM STATION MAIN TAXI RANK, OFFLOAD AND LOAD,

7.1.1.2 DENNEBOOM/MAMELODI EAST TAXI RANK (Origin), MIDRAND/ALEXANDRA/SANDTON CITY (Destination) GPTSHMATA1927(1001MY1001KO10052121)FROM DENNEBOOM/MAMELODI EAST MAIN TAXI RANK, LOAD, PROCEED INTO MASAKHANE ROAD, PROCEED INTO WATLOO ROAD, PROCEED STRAIGHT INTO WATERMEYER ROAD, PROCEED AND TURN RIGHT INTO N4 WEST, PROCEED AND TURN LEFT N1 SOUTH, PROCEED AND PASS CENTURION, PROCEED TURN LEFT INTO OLD JOHANNESBURG ROAD, PROCEED AND TURN RIGHT INTO BRAKFONTEIN ROAD, PROCEED AND TURN LEFT INTO OLD JOHANNESBURG ROAD, PROCEED AND TURN RIGHT INTO R562 WEST, TURN LEFT INTO NOORDWYK LEYER ROAD, PLROCEED AND TURN LEFT INTO VODACOM BOULEVARD, OFFLOAD ONLY, TURN BACK INTO BOULEVARD ROAD, PROCEED AND TURN LEFT INTO NOORDWYK LEYER ROAD, PROCEED AND TURN LEFT INTO NEW ROAD AVENUE, PROCEED AND TURN RIGHT INTO OLD PRETORIA MAIN ROAD, PROCEED AND TURN LEFT INTO SUID STREET, PROCEED INTO MIDRAND TAXI RANK, OFFLOAD ONLY, TURN RIGHT INTO SUID STREET, TURN LEFT INTO OLD PRETORIA MAIN ROAD, PROCEED AND TURN RIGHT INTO ALLENDALE ROAD, TURN LEFT MI SOUTH, PROCEED AND OFFRAMP LEFT INTO WOODMEAD ROAD, PROCEED AND TURN LEFT INTO WOODMEAD DRIVE, PROCEED AND TURN RIGHT INTO PRETORIA MAIN ROAD, PROCEED AND TURN LEFT INTO WATT AVENUE, PROCEED AND TURN LEFT INTO THIRD AVENUE, PROCEED INTO ALEXANDER MAIN TAXI RANK, OFFLOAD ONLY, PROCEED AND TURN RIGHT INTO THIRD AVENUE, PROCEED AND TURN LEFT INTO OLD PRETORIA MAIN ROAD, PROCEED AND TURN RIGHT INTO M85 (ARTRIGHT DRIVE), PROCEED AND TURN LEFT INTO KATHERINE AVENUE, TURN RIGHT SANDTON CITY MAIN TAXI RANK, OFFLOAD AND LOAD.

RETURN BACK USING SAME ROUTE.

7.1.1.2 DENNEBOOM/MAMELODI EAST TAXI RANK (Origin), HAMMANSKRAAL/KOPANONG MAIN TAXI RANK (Destination)
- GPTSHMATA1928(1001MY1001N100052122)FROM DENNEBOOM STATION MAIN TAXI RANK, LOAD, TURN LEFT
INTO TSAMAYA ROAD, PROCEED STRAIGHT INTO STORMVOEL STREET, PROCEED AND TURN RIGHT INTO N1
NORTH, PROCEED TURN LEFT AT WALLMANSTHAL OFF RAMP, TURN RIGHT INTO R101 NORTH, PROCEED
AND CROSS DOUGLAS ROAD, PROCEED AND TURN LEFT INTO HAMMANSKRAAL/KOPANONG
MAIN TAXI RANK.

FROM HAMMANSKRAAL KOPANONG MAIN TAXI RANK, LOAD, TURN RIGHT INTO HERMAN STREET, TURN RIGHT INTO R101, TURN LEFT TOWARDS WALLMANSTHAL ROAD, PROCEED AND TURN RIGHT INTO N1 SOUTH, PROCEED AND TURN LEFT INTO STORMVOEL/MAMELODI OFF RAMP, PROCEED AND TURN LEFT STORMVOEL ROAD, PROCEED AND TURN RIGHT INTO MASAKHANE ROAD, TURN RIGHT INTO ZASM STREET, PROCEE INTO DENNEBOOM MAIN TAXI RANK. OFFLOAD AND LOAD

7.1.1.2 DENNEBOOM STATION MAIN TAXI RANK (Origin), EKANGALA TEMPORARY ALLOCATED TAXI RANK (Destination) - GPTSHMATA1929(1001MY1201D410052123)FROM DENNEBOOM STATION LOAD, TURN RIGHT INTO TSAMAYA ROAD, PROCEED AND TURN LEFT INTO BAVIAAN ROAD, PROCEED AND RIGHT INTO CULLINAN ROAD, PROCEED AND PASS CULLINAN SHOPPING CENTRE, PROCEED AND TURN LEFT INTO BRONKORSPRUIT ROAD, PROCEED AND TURN RIGHT INTO EKANGALA TAXI RANK, OFFLOAD AND LOAD.

**RETURN SAME ROUTE** 

7.1.1.2 DENNEBOOM/MAMELODI EAST TAXI RANK (Origin), WONDERBOOM STATION/WONDERPARK/ROSSLYN (Destination) - GPTSHMATA1931(1001MY1000N800052124)FROM DENNEBOOM/MAMELODI EAST TAXI RANK LOAD, INTO TSAMAYA ROAD PROCEED AND JOIN STORMVOEL PROCEED TURN RIGHT INTO N1 TO PIETERSBURG PROCEED TURN LEFT INTO ZAMBESI DRIVE PROCEED PASS KOLONADE, SINOVILLE PROCEED AND TURN RIGHT INTO LAVENDER ROAD, TURN LEFT INTO ONDERSTEPOORT ROAD TURN LEFT INTO M1 TO PRETORIA PROCEED UPTO WONDERBOOM STATION DROP OFF AND LOAD, TURN RIGHT INTO RACHEL DE BEER STREET PROCEED PASS THERESA PARK DROP OFF, PROCEED ON RACHEL DE BEER, PROCEED AND JOIN BRITS ROAD, CROSS OVER (R80) MABOPANE HIGHWAY TURN RIGHT INTO HEINRICH AVENUE TURN RIGHT INTO WONDERPARK SHOPPING CENTRE DROP OFF AND LOAD, FROM WONDERPARK SHOPPING CENTRE TURN LEFT INTO HEINRICH AVENUE TURN LEFT INTO BRITS ROAD PROCEED AND JOIN ROSSLYN ROAD INTO ROSSLYN SHOPPING CENTRE DROP OFF AND LOAD.

RETURN BACK SAME ROUTE TO WONDERBOOM STATION, TURN RIGHT INTO ONDERSTEPOORT ROAD PROCEED AND TURN RIGHT INTO LAVENDER ROAD PROCEED AND TURN LEFT INTO ZAMBESI ROAD PROCEED, PASS SINOVILLE, PASS KOLONADE PROCEED AND TURN RIGHT INTO N1 SOUTH PROCEED AND TURN LEFT INTO STORNVOEL / MAMELODI OFF RAMP PROCEED AND TURN LEFT STORMVOEL ROAD TURN RIGHT INTO MASAKHANE ROAD TURN RIGHT INTO ZASM STREET, TURN RIGHT INTO DENNEBOOM STATION DROP OFF.

7.1.1.3 DENNEBOOM/MAMELODI EAST TAXI RANK (Origin), WONDERBOOM STATION/WONDERPARK/ROSSLYN (Destination) - GPTSHMATA1931A1(1001MY1000N900052125)FROM DENNEBOOM/MAMELODI EAST TAXI RANK LOAD, INTO TSAMAYA ROAD PROCEED AND JOIN STORM/OEL PROCEED TURN RIGHT INTO N1 TO PIETERSBURG PROCEED TURN LEFT INTO ZAMBESI DRIVE PROCEED PASS KOLONADE, SINOVILLE PROCEED AND TURN RIGHT INTO LAVENDER ROAD, TURN LEFT INTO ONDERSTEPOORT, PROCEED AND PASS AKASIA, PROCEED AND JOIN BRITS ROAD PROCEED AND JOIN ROSSELYN ROAD, PROCEED STRAIGHT INTO ROSSLYN TAXI RANK DROP OFF AND LOAD.

RETURN BACK THE SAME ROUTE, DROP OFF AND LOAD.

7.1.1.3 DENNEBOOM/MAMELODI EAST TAXI RANK (Origin), TEMBISA OAKMOOR TAXI RANK (Destination) GPTSHMATA1932(1001MY1001MK10052126)FROM DENNEBOOM/MAMELODI EAST TAXI RANK LOAD, PROCEED
AND JOIN MASAKHANE ROAD, PROCEED AND JOIN WATLOO ROAD, PROCEED AND JOIN WATER MEYER
ROAD, TURN RIGHT INTO N4 WEST, PROCEED AND TURN LEFT INTO N1 SOUTH, PROCEED TURN LEFT INTO
JAN SMUTS OFF RAMP (R21) PROCEED AND TURN LEFT INTO OLIFANTSFONTEIN OFF RAMP, TURN RIGHT
OLD KEMPTON PARK ROAD DROP OFF, PROCEED STRAIGHT AND TURN LEFT INTO OLD KEMPTON PARK
DROP OFF ROAD, TURN RIGHT INTO TEMBISA SOUTH ROAD DROP OFF, PROCEED AND TURN LEFT INTO
BRIAN MAZIBUKO STREET DROP OFF, PROCEED STRAIGHT INTO TEMBISA OAKMOOR TAXI RANK DROP OFF
AND LOAD.

RETURN BACK THE SAME ROUTE.

7.1.1.3 DENNEBOOM/MAMELODI EAST TAXI RANK (Origin), TEMBISA OAKMOOR TAXI RANK (Destination) GPTSHMATA1932A1(1001MY1001MK10052127)FROM DENNEBOOM/MAMELODI EAST TAXI RANK LOAD,
PROCEED AND JOIN MASAKHANE ROAD, PROCEED AND JOIN WATLOO ROAD, PROCEED AND JOIN WATER
MEYER ROAD, TURN RIGHT INTO N4 WEST, PROCEED AND TURN LEFT INTO N1 SOUTH, PROCEED TURN LEFT
INTO BOTHA AVENUE, DROP OFF AT IRENE STATION, PROCEED AND JOIN IRENE ROAD, PROCEED STRAIGHT
UNTIL AT OLIFANTS FONTEIN ROAD DROP OFF, PROCEED AND PASS TEMBISA HOSPITAL DROP OFF,
PROCEED AND JOIN BRIAN MAZIBUKO STREET, PROCEED STRAIGHT INTO TEMBISA OAKMOOR TAXI RANK
DROP OFF AND LOAD.

RETURN BACK THE SAME ROUTE.

7.1.1.3 DENNEBOOM STATION MAIN TAXI RANK (Origin), NELLMAPIUS\EXT1,2,3,4 (Destination) GPTSHMATA1916(1001MY1001PO00052312)FROM DENNEBOOM STATION MAIN TAXI RANK .TURN LEFT INTO
MASAKHANE ROAD,JOIN SIMON VERMOOTEN ROAD,DROP OFF AND LOAD,TURN LEFT INTO PRETORIA

ROAD, TURN LEFT INTO LOV DRIVE AVENUE INTO NELLMAPIUS. DROP OFF AND LOAD.

RETURN BACK THE SAME ROUTES.

- 7.1.1.3 DENNEBOOM/MAMELODI EAST TAXI RANK (Origin), Cullinan (Oak Ave & R513) (Destination) GPTSH(MATA)1930(1001QA1000Q210120460)FROM DENNEBOOM/ MAMELODI EAST TAXI RANK LOAD, TURN
  RIGHT INTO TSAMAYA ROAD, PROCEED AND TURN LEFT INTO BAVIAAN ROAD, PROCEED AND RIGHT INTO
  CULLINAN ROAD, PROCEED STRAIGHT INTO CULLINAN SHOPPING CENTRE DROP OFF AND LOAD, AND
  RETURN BACK SAME ROUTE TO DENNEBOOM /MAMELODI EAST TAXI RANK.
- 7.1.1.3 DENNEBOOM STATION MAIN TAXI RANK (Origin), PRETORIA BLOED STREET MAIN TAXI RANK (Destination) GPTSHMATA1901(1001MY1001OL00052037)FROM DENNEBOOM/MAMELODI EAST TAXI RANK, LOAD, TURN
  LEFT INTO TSAMAYA ROAD, PROCEED TO WATLOO ROAD, TURN RIGHT INTO OLD PRETORIA ROAD,
  PROCEED INTO CHURCH STREET, PROCEED AND TURN LEFT INTO PRINSLOO STREET, TURN RIGHT INTO
  PRETORIUS STREET, TURN RIGHT INTO VANDER WALT STREET, PROCEED AND TURN RIGHT INTO BLOED
  STREET TAXI RANK, OFFLOAD AND LOAD, OFFLOAD AND LOAD ALL THE WAY.

### **RETURN ROUTE:**

FROM BLOED STREET MAIN TAXI RANK, LOAD, TURN RIGHT INTO PRINSLOO STREET, PROCEED AND TURN LEFT INTO VERMELEUN STREET, PROCEED INTO CHURCH STREET, PROCEED TO OLD PRETORIA ROAD, PROCEED AND TURN LEFT INTO WATLOO ROAD, TURN INTO ZASM STREET, TURN INTO MASAKHANE ROAD, PROCEED AND ENTER DENNEBOOM/ MAMELODI EAST TAXI RANK, OFFLOAD AND LOAD ALL THE WAY.

7.1.1.3 DENNEBOOM/MAMELODI MAIN TAXI RANK (Origin), PRETORIA CBD (Destination) GPTSHMATA1901A1(1001MY1001OL00052038)ALTERNATIVE 1.
FROM DENNEBOOM STATION MAIN TAXI RANK, PROCEED AND JOIN PRETORIUS STREET, COLBAYN,
PROCEED AND TURN LEFT INTO HEMILTON ROAD, TURN RIGHT IN EASLYN STREET, PROCEED TO
SUNNYSIDE, JOIN SKINNER STREET, TURN RIGHT VAN DER WALT STRET, PROCEED INTO BLOED STREET,
PROCEED TO BLOED STREET MAIN TAXI RANK, OFFLOAD ONLY,

### **RETURN ROUTE:**

FROM BLOED STREET MAIN TAXI RANK, TURN RIGHT INTO BOOM STREET, TURN RIGHT INTO PRINSLOO STREET, LOAD, PROCEED AND TURN LEFT INTO SCHOEMAN STREET, PROCEED STRAIGHT INTO N4 EAST, TURN LEFT INTO WATERMEYER STREET, PROCEED STRAIGHT INTO WATLOO ROAD, PROCEED AND TURN LEFT INTO ZASM STREET, PROCEED AND TURN RIGHT INTO MASAKHANE STREET, PROCEED AND ENTER DENNEBOOM STATION MAIN TAXI RANK, OFFLOAD AND LOAD.

7.1.1.3 DENNEBOOM STATION MAIN TAXI RANK (Origin), BOSMAN STATION TAXI RANK (Destination) GPTSHMATA1902(1001MY1001K100052041)FROM DENNEBOOM STATION MAIN TAXI RANK, LOAD, PROCEED
STRAIGHT INTO MASAKHANE ROAD, PROCEED STRAIGHT INTO WATLOO ROAD, PROCEED STRAIGHT INTO
WATERMEYER ROAD, PROCEED AND TURN RIGHT INTO N4 WEST, PROCEED STRAIGHT INTO PRETORIUS
STREET, PROCEED AND TURN LEFT INTO GORDON ROAD, LOAD AND OFFLOAD, PROCEED AND TURN RIGHT
INTO DUNCAN STREET, OFFLOAD ONLY, PROCEED AND TURN RIGHT INTO LYNWOOD ROAD, LOAD AND
OFFLOAD, PROCEED AND TURN RIGHT INTO PARK STREET, OFFLOAD, PROCEED AND PASS LOFTUS
STADIUM, PROCEED AND TURN LEFT INTO ANDRIES STREET OFFLOAD PROCEED AND TURN RIGHT INTO
BOSMAN STATION MAIN TAXI RANK, LOAD AND OFFLOAD.

**RETURN USING SAME ROUTE:** 

7.1.1.3 DENNEBOOM/MAMELODI EAST TAXI RANK (Origin), MARABASTAD VIA GEZINA/SOUTPAN/CHAMBELIN (Destination) - GPTSHMATA1903(1001MY1001IF00052042)(A)
FROM DENNEBOOM TAXI RANK, LOAD, TURN LEFT INTO TSAMAYA ROAD, PROCEED TO STORMVEOL ROAD, PROCEED TO MICHAEL BRINK STREET, TURN LEFT INTO D.F. MALAN, TURN RIGHT INTO H.F VERWOED DRIVE, PROCEED AND TURN RIGHT INTO DR SALVAGE ROAD, PROCEED TURN LEFT INTO BLOED STREET, PROCEED TURN RIGHT INTO JERUSALEM STREET, PROCEED AND ENTER JERUSALEM TAXI RANK, OFFLOAD AND LOAD ALL THE WAY.

# RETURN ROUTE:

FROM JERUSALEM TAXI RANK, LOAD, PROCEED TO BOOM STREET, PROCEED AND TURN LEFT INTO DR SALVAGE STREET, PROCEED AND TURN LEFT INTO VOORTREKKER ROAD, PROCEED TURN RIGHT INTO FREDERIKA STREET, PROCEED AND STURN RIGHT INTO FRATES STREET, PROCED AND TURN LEFT INTO MICHAEL BRIK, PROCEED TO STORMVOEL ROAD, PROCEED AND TURN RIGHT INTO MASAKHANE ROAD, PROCEED AND TURN RIGHT INTO ZASM STREET, TURN RIGHT INTO MASAKHANE STREET, PROCEED AND ENTER DENNEBOOM TAXI RANK, OFFLOAD AND LOAD ALL THE WAY.

7.1.1.3 DENNEBOOM/MAMELODI EAST TAXI RANK (Origin), MARABASTAD VIA GEZINA/SOUTPAN/CHAMBELIN

(Destination) - GPTSHMATA1903A1(1001MY1001IF00052044)FROM DENNEBOOM TAXI RANK, LOAD, TURN LEFT INTO TSAMAYA ROAD, PROCEED TO STORMVOEL, PROCEED AND TURN LEFT INTO SOUTPAN ROAD, PROCEED TO BLOED STREET, OFFLOAD ONLY, TURN RIGHT INTO JERUSALEM STREET, PROCEED AND ENTER JERUSALEM TAXI RANK, OFFLOAD AND LOAD ALL THE WAY.

## **RETURN ROUTE:**

FROM JERUSALEM TAXI RANK, LOAD, TURN RIGHT INTO BOOM STREET, PROCEED TO DR SALVAGE, PROCEED TO SOUTPAN ROAD, PROCEED AND TURN LEFT INTO SOUTPAN, PROCEED INTO MICHAEL BRINK, PROCEED TO STORMVOEL, PROCEED TO MASAKHANE ROAD, PROCEED AND TURN RIGHT INTO ZASM STREET, TURN RIGHT INTO MASAKHANE STREET, PROCEED AND ENTER DENNEBOOM TAXI RANK, OFFLOAD AND LOAD ALL THE WAY.

7.1.1.4 DENNEBOOM/MAMELODI EAST TAXI RANK (Origin), MARABASTAD VIA GEZINA/SOUTPAN/CHAMBELIN (Destination) - GPTSHMATA1903A2(1001MY1001IF00052045)FROM DENNEBOOM TAXI RANK, TURN RIGHT INTO TSAMAYA ROAD, PROCEED TO STORMVOEL ROAD, PROCEED TO MICHAEL BRINK, TURN LEFT INTO CHAMBERLIAN ROAD, PROCEED TURN RIGHT INTO SOUTPAN ROAD, PROCEED TO BLOED STREET, OFFLOAD ONLY, TURN RIGHT INTO JERUSALEM STREET, PROCEED AND ENTER JERUSALEM TAXI RANK, OFFLOAD AND LOAD ALL THE WAY.

## **RETURN ROUTE:**

FROM JERUSALEM TAXI RANK, LOAD, TURN RIGHT INTO BOOM STREET, PROCEED TO DR SALVAGE, PROCEED TO SOUTPAN ROAD, PROCEED AND TURN LEFT INTO SOUTPAN, PROCEED TO STORMVOEL, PROCEED TO MASAKHANE ROAD, PROCEED AND TURN RIGHT INTO ZASM STREET, TURN RIGHT INTO MASAKHANE STREET, PROCEED AND ENTER DENNEBOOM TAXI RANK, OFFLOAD AND LOAD ALL THE WAY

7.1.1.4 DENNEBOOM/MAMELODI EAST TAXI RANK (Origin), MARABASTAD VIA GEZINA/SOUTPAN/CHAMBELIN (Destination) - GPTSHMATA1903A3(1001MY1001IF00052051)FROM MAMELODI EAST TAXI RANK, LOAD, TURN LEFT INTO TSAMAYA ROAD, TURN RIGHT INTO CROSS ROAD, PROCEED INTO LEDWABA STREET, PROCEED INTO SIBANDA STREET, TURN RIGHT INTO TSAMAYA ROAD, PASS DENNEBOOM TAXI RANK, PROCEED TO STORMVEOL ROAD, PROCEED TO MICHAEL BRINK STREET, TURN LEFT INTO D.F. MALAN, TURN RIGHT INTO H.F VERWOED DRIVE, PROCEED AND TURN RIGHT INTO DR SALVAGE ROAD, PROCEED TURN LEFT INTO BLOED STREET, PROCEED TURN RIGHT INTO JERUSALEM STREET, PROCEED AND ENTER JERUSALEM TAXI RANK, OFFLOAD AND LOAD ALL THE WAY.

## **RETURN ROUTE:**

FROM JERUSALEM TAXI RANK, LOAD, PROCEED TO BOOM STREET, PROCEED AND TURN LEFT INTO DR SALVAGE STREET, PROCEED AND TURN LEFT INTO VOORTREKKER ROAD, PROCEED TURN RIGHT INTO FREDERIKA STREET, PROCEED AND TURN RIGHT INTO FRATES STREET, PROCEED AND TURN LEFT INTO MICHAEL BRINK, PROCEED TO STORMVOEL ROAD, PROCEED AND TURN RIGHT INTO MASAKHANE ROAD, PROCEED INTO TSAMAYA ROAD, TURN LEFT INTO SIBANDA STREET, TURN RIGHT INTO LEDWABA STREET, PROCEED INTO CROSS ROAD, PROCEED AND TURN LEFT INTO TSAMAYA ROAD, PROCEED AND ENTER MAMELODI EAST TAXI RANK, OFFLOAD AND ALL THE WAY.

- 1) AOGPGP0116925 2) LMF MORAKA 9105181022086 2
- 4) LGPGP0164596 Transfer of OL
- 6)

- 3) 98 ROOIBEKKIE STREET, JAN NERMAND PARK, PRETORIA, 0186 MAMELODI AMALGAMATED TAXI ASSOCIATION
- 5) 1 x 13 (Seating)

Gazette Number: GPGTSHW 686 (22 Jun 2015)

- 7.1.) Proposed List of Routes
- 7.1.1.) Minibus taxi-type service
- 7.1.1.1. DENNEBOOM/MAMELODI EAST TAXI RANK (Origin), MARABASTAD VIA GEZINA/SOUTPAN/CHAMBELIN (Destination) GPTSHMATA1903A4(1001MY1001IF00052052)FROM MAMELODI EAST TAXI RANK, LOAD, TURN LEFT INTO TSAMAYA ROAD, TURN RIGHT INTO CROSS ROAD, PROCEED INTO LEDWABA STREET, PROCEED INTO SIBANDA STREET, TURN RIGHT INTO TSAMAYA ROAD, PASS DENNEBOOM TAXI RANK, PROCEED TO STORMVEOL ROAD, TURN LEFT INTO SOUTPAN ROAD, PROCEED TO DR SALVAGE ROAD, PROCEED STRAIGHT INTO BLOED STREET, OFFLOAD AND LOAD, PROCEED AND TURN RIGHT INTO JERUSALEM STREET, PROCEED AND ENTER MARABASTAD MAIN TAXI RANK, OFFLOAD AND LOAD.

**RETURN USING SAME ROUTE** 

7.1.1.2. NELLMAPIUS TAXI RANK (Origin), MARABASTADJERUSELEM TAXI RANK (Destination) GPTSHMATA1904(1000PO1001IF00052069)FROM NELLMAPIUS TOWNSHIP MAIN TAXI RANK, LOAD, PROCEED
TO ALWYN STREET, TURN RIGHT INTO OLD PRETORIA STREET, TURN RIGHT INTO HANS STRYDOM, TURN
RIGHT INTO N4 WEST, PROCEED TO PRETORIUS STREET, PROCEED AND TURN RIGHT INTO BOSMAN
STREET, PROCEED TURN LEFT INTO BLOEDSTREET, PROCEED TURN RIGHT INTO JERUSALEM STREET,
PROCEED AND ENTER JERUSALEM TAXI RANK, OFFLOAD AND LOAD.

### RETURN ROUTE:

FROM JERUSALEM TAXI RANK, LOAD, PROCEED TO BOOM STREET, PROCEED AND TURN RIGHTY INTO ANDRIES STREET, PROCEED AND TUR NLEFT INTO SCHOEMAN STREET, PROCEED TO N2 EAST, PROCEED, TURN HANS STRYDOM STREET, PROCEED AND TURN LEFT INTO OLD PRETORIA ROAD, PROCEED AND TURN ALWYN STREET, PROCEED AND ENTER NELLMAPIUS TOWN, OFFLAOD AND LOAD ALL THE WAY.

7.1.1.3. NELLMAPIUS MAIN TAXI RANK (Origin), PRINSLOO TEMPORARY ALLOCATED TAXI RANK (Destination) GPTSHMATA1905(1000PN1000LT00052070)FROM NELLMAPIUS MAIN TAXI RANK, LOAD, PROCEED TO ALWYN
STREET, TURN RIGHT INTO OLD PRETORIA ROAD, PROCEED TO CHURCH STREET, PROCEED AND TUR
NLEFT IJNTO PRINSLOO STREET, TURN RIGHT INTO PRETORIA STREET, PROCEED AND TURN RIGHT INTO
VANDERWALT STREET, PROCEED TO BLOED TAXI RANK, OFFLOAD, PROCEED AND TURN RIGHT INTO BOOM
STREET, PROCEED INTO PRINSLOO STREET, AND ENTER PRINSLOO STREET TEMPORARY RANK, OFFLOAD
AND LOAD ALL THE WAY.

## RETURN ROUTE:

FROM PRINSLOO STREET TEMPORARY TAXI RANK, LOAD, PROCEED AND TURN LEFT INTO CHURCH STREET, PROCEED TO OLD PRETORIA ROAD, PROCEED AND TURN LEFT INTO ALWYN STREET, AND ENTER NELLMAPIUS TAXI RANK, OFFLOAD AND LOAD ALL THE WAY.

7.1.1.4. NELLMAPIUS MAIN TAXI RANK (Origin), BOSMAN STATION TAXI RANK (Destination) GPTSHMATA1906(1000PN10012J00052071)FROM NELLMAPIUS TAXI RANK, LOAD, PROCEED TO ALWYN
STREET, TURN LEFT INTO LESEDI STREET, PROCEED TO OLD PRETORIA ROAD, TURN LEFT INTO SIMON
VERMOTEN, PROCEED AND TURN RIGHT INTO N4, PROCEED TO PRETORIUS STREET, TURN LEFT INTO PAUL
KRUGER STREET, TURN RIGHT INTO SCHIDING STREET, PROCEED TO BOSMAN STATION, OFFLOAD,

RETURN BY TURNING RIGHT INTO JACOB MAREE STREET, TURN RIGHT INTO SCHOEMAN STREET, BACK INTO N4 EAST, PROCEED TURN LEFT INTO SIMON VERMOTEN, PROCEED AND TURN RIGHT INTO OLD PRETORIA ROAD, PROCEED AND ENTER NELLMAPIUS TAXI RANK, OFFLOAD AND LOAD ALL THE WAY.

7.1.1.5. NELLMAPIUS MAIN TAXI RANK (Origin), PRETORIA BLOED STREET MAIN TAXI RANK (Destination) GPTSHMATA1907(1000PN10010L00052072)FROM NELLMIPIUS TAXI RANK, LOAD, PROCEED INTO ALWYN
STREET, TURN RIGHT INTO OLD PRETORIA ROAD, PROCEED AND TURN LEFT INTO WATERMEYER ROAD,
PROCEED AND TURN RIGHT INTO N4 WEST, PROCEED TO PRETORIA STREET, PROCEED AND TURN RIGHT
INTO BEATRICE STREET, PROCEEDAND TURN LEFT INTO DR SALVAGE ROAD, PROCEED TO BLOED STREET,
OFFLOAD AND LOAD ALL THE WAY.

## RETURN ROUTE:

FROM BLOED STREET, LOAD, TURN RIGHT INTO BOOM STREET, PROCEED AND TURN RIGHT INTO PRINSLOO STREET, PROCEED AND TURN RIGHT INOT PRINSLOO STREET, PROCEED AND TURN LEFT INTO WATERMEYER ROAD, PROCEED AND TURN RIGHT INTO PRETORIA ROAD, PROCEED AND TURN LEFT INTO

1

ALWYN STREET, PROCEED AND ENTER NELLMAPIUS TAXI RANK, OFFLOAD AND LOAD ALL THE WAY.

7.1.1.6. NELLMAPIUS MAIN TAXI RANK (Origin), PRETORIA BLOED STREET MAIN TAXI RANK (Destination) GPTSHMATA1907A1(1000PN1001OL00052073)FROM NELLMIPIUS TAXI RANK, LOAD, PROCEED ALWYN STREET,
TURN RIGHT INTO OLD PRETORIA ROAD, PROCEED TRURN RIGHT INTO SILVERTON OAKLAND ROAD,
PROCEED TO STORMVOEL ROAD, PROCEED TO MICHAEL BRINK ROAD, PROCEED AND TURN LEFT INTO H.F.
VERWOED DRIVE, PROCEED AND TURN RIGHT INTO DOCTOR SAVAGE ROAD, PROCEDD TO BLOED STREET
RANK OFFLOAD AND LOAD ALL THE WAY.

### RETURN ROUTE:

FROM BLOED STREET TAXI RANK, TURN RIGHT INTO BOOM STREET, PROCEED TO DR SALVAGE ROAD, TURN LEFT INOT VOORTREKKER ROAD, PROCEED TURN RIGHT INTO FREDERIKA STREET, PROCEED AND TURN RIGHT INTO FRATES DRIVE, TURN LEFT INTO MICHAEL BRINK STREET, PROCEED TO STORMVOEL ROAD, PROCEED AND TURN RIGHT INTO SILVERTON AUCKLAND ROAD, PROCEED AND TURN RIGHT INTO PRETORIA ROAD, PROCEED AND TURN LEFT INTO ALWYN ROAD, PROCEED AND ENTER NELLMAPIUS TAXI RANK, OFFLOAD AND LOAD ALL THE WAY.

7.1.1.7. DENNEBOOM STATION MAIN TAXI RANK (Origin), BUFFERZONE/IKAGENG/PHOMOLONG/MAMELODI EXTENSION 6 TEMPORARY ALLOCATED TAXI RANK (Destination) GPTSHMATA1908(1001MY1000GX00052074)FROM DENNEBOOM STATION MAIN TAXI RANK, LOAD, TURN RIGHT INTO TSAMAYA ROAD PROCEED INTO SERAPENG STREET, PASS MAMELODI DAY HOSPITAL PROCEED, TURN LEFT INTO MOTIMALENYORA STREET, DROP OFF AND LOAD, PROCEED AND TURN RIGHT INTO POLOMETSI STREET, DROP OFF AND LOAD, TURN RIGHT INTO MOLOKOLOKO STREET DROP OFF AND LOAD, PROCEED TURN RIGHT INTO HINTER LAND DRIVE, PROCEED AND PASS HANS STRYDOM ROAD, DROP OFF AND LOAD, PROCEED AND CHANGE INTO MOHWELERENG STREET PROCEED UP TO HANS STRYDOM ROAD DROP OFF AND LOAD.

RETURN BACK USING THE SAME ROUTES LOAD.

7.1.1.8. DENNEBOOM STATION MAIN TAXI RANK (Origin), SHELL GARAGE\PHOMOLONG\EXT 6 TEMPORARY ALLOCATED TAXI RANK (Destination) - GPTSHMATA1909(1001MY1000GX00052075)FROM DENNEBOOM STATION MAIN TAXI RANK, LOAD, TURN RIGHT INTO TSAMAYA ROAD PROCEED AND TURN RIGHT INTO HINTER LAND DRIVE PROCEED AND PASS HANS STRYDOM ROAD, DROP OFF AND LOAD, PROCEED AND CHANGE INTO MOHWELERENG STREET PROCEED UP TO HANS STRYDOM ROAD DROP OFF AND LOAD.

## **RETURN1:**

FROM MAHWELERENG TURN LEFT INTO HANS STRYDOM ROAD, PROCEED TURN RIGHT INTO HINTER LAND DRIVE, PROCEED TURN LEFT INTO TSAMAYA ROAD PROCEED TURN LEFT INTO DENNEBOOM MAIN TAXI RANK DROP OFF AND LOAD.

- 7.1.1.9. DENNEBOOM STATION MAIN TAXI RANK (Origin), LION BRIDGEWOTIMALENYORA\EXT 4 TEMPORARY ALLOCATED TAXI RANK (Destination) GPTSHMATA1910(1001MY1001MY00052076)FROM DENNEBOOM STATION MAIN TAXI RANK .TURN RIGHT INTO TSAMAYA ROAD PROCEED AND TURN RIGHT INTO PHIRI STREET PROCEED TURN LEFT INTO HINTER LAND DRIVE PROCEED AND TURN LEFT INTO BROADWAY DRIVE ,PROCEED AND JOIN PHATUDI STREET,PROCEED TURN LEFT INTO TSAMAYA ROAD ,PROCEED NAD TURN LEFT INTO THE DENNEBOOM MAIN TAXI RANK.DROP OFF AND LOAD.
- 7.1.1.1 DENNEBOOM STATION MAIN TAXI RANK (Origin), PHASE 5\RDP\LUSAKA\EXT11\EXT 5 TEMPORARY ALLOACTED TAXI RANK (Destination) GPTSHMATA1911(1001MY1205RN00052079)FROM DENNEBOOM STATION MAIN TAXI RANK .TURN RIGHT INTO TSAMAYA ROAD PROCEED AND TURN RIGHT INTO SHILOBANE STREET DROP OFF AND LOAD, PROCEED TURN LEFT INTO HANS STRYDOM ROAD, PROCEED AND TURN RIGHT INTO HECTOR PIETERSON DRIVE DROP OFF AND LOAD.

RETURN BACK USING THE SAME ROUTES.

- 7.1.1.1 DENNEBOOM STATION MAIN TAXI RANK (Origin), MAHUBE\EXT10\EXT17 TEMPORARY ALLOCATED TAXI RANK (Destination) GPTSHMATA1912(1001MY1000NP00052081)FROM DENNEBOOM STATION MAIN TAXI RANK .TURN RIGHT INTO TSAMAYA ROAD PROCEED AND TURN RIGHT INTO MALULEKE STREET, JOIN HANS STRYDOM,TURN LEFT IN TSAMAYA ROAD PROCEED AND TURN LEFT INTO DENNEBOOM STATION MAIN TAXI RANK.
- 7.1.1.1 DENNEBOOM STATION MAIN TAXI RANK (Origin), SANDSWASEKO TEMPORARY ALLOCATED TAXI RANK (Destination) GPTSHMATA1913(1001MY138EEQ00052086)FROM DENNEBOOM STATION MAIN TAXI RANK .TURN

RIGHT INTO TSAMAYA ROAD PROCEED AND TURN LEFT INTO DR REBEIRO DRIVE, TURN RIGHT INTO SHABANGU STREET, AND PROCEED PASS MASEKO SHOPPING CENTRE, PROCEED AND JOIN TSOMO STREET, TURN LEFT INTO SIBANDA STREET, DROP OFF AND LOAD PROCEED TO WATERKLOOF STREET.THEN JOIN TSAMAYA ROAD, DROP OFF AND LOAD, THE PROCEED TO DENNEBOOM STATION MAIN TAXI RANK,

RETURN BACK USING THE SAME ROUTES.

7.1.1.1 DENNEBOOM STATION MAIN TAXI RANK (Origin), SANDS\KUBONE TEMPORARY ALLOCATED TAXI RANK (Destination) - GPTSHMATA1914(1001MY138AP600052094)FROM DENNEBOOM STATION MAIN TAXI RANK .TURN LEFT INTO TSAMAYA ROAD ,TURN RIGHT INTO MAKHUBELA STREET,DROP OFF AND LOAD ,JOIN KUBONE STREET,PROCEED INTO H.M PITJE STREET,TURN LEFT INTO TSOMO STREET DROP OFF AND LOAD,PROCEED TO BALEBOGENG CENTRE,DROP OFF AND LOAD.

RETURN BACK USING THE SAME ROUTES.

7.1.1.1 DENNEBOOM STATION MAIN TAXI RANK (Origin), NEW ROAD\B3 TEMPORARY ALLOCATED TAXI RANK (Destination) - GPTSHMATA1915(1001MY13743Y00052095)FROM DENNEBOOM STATION MAIN TAXI RANK LOAD, TURN LEFT INTO TSAMAYA ROAD, TURN RIGHT INTO MAKHUBELA STREET, DROP OFF AND LOAD, TURN RIGHT INTO SIBANDA STREET, DROP OFF AND LOAD, PROCEED AND TURN RIGHT INTO MASEHLE STREET, DROP OFF AND LOAD, TURN RIGHT INTO KUBONE STREET, DROP OFF AND LOAD.

#### RETURN

FROM KUBONE STREET, PROCEED INTO MAKHUBELA STREET, DROP OFF AND LOAD, PROCEED AND TURN LEFT INTO TSAMAYA ROAD, DROP OFF AND LOAD, TURN RIGHT INTO DENNEBOOM STATION MAIN TAX! RANK.DROP OFF AND LOAD.

7.1.1.1 DENNEBOOM/MAMELODI EAST TAXI RANK (Origin), WATERKLOOF VIA HYPERAMA (INFORMALTAXI RANK) (Destination) - GPTSHMATA1917(1001MY1205O400052097)FROM DENNEBOOM/MAMELODI EAST TAXI RANK LOAD, PROCEED INTO MASAKHANE ROAD, DROP OFF AND LOAD PROCEED AND JOIN WATLOO ROAD, DROP OFF AND LOAD, PROCEED AND JOIN WATER MEYER STREET, DROP OFF AND LOAD, TURN LEFT INTO GLENWOOD ROAD, DROP OFF AND LOAD PROCEED AND TURN RIGHT INTO INGERSOL ROAD DROP OFF AND LOAD, PROCEED AND JOIN LOIS AVENUE DROP OFF AND LOAD, PROCEED STRAIGHT AND TURN RIGHT INTO HYPERAMA SHOPPING CENTRE DROP OFF AND LOAD.

RETURN BACK THE SAME ROUTE TO DENNEBOOM/ MAMELODI EAST TAXI RANK DROP OFF AND LOAD.

7.1.1.1 DENNEBOOM/MAMELODI EAST TAXI RANK (Origin), WATERKLOOF VIA LYNWOOD ROAD (BROOKLYN SHOPPING CENTRE) (Destination) - GPTSHMATA1918(1001MY1205O400052098)FROM DENNEBOOM/MAMELODI EAST TAXI RANK LOAD, PROCEED INTO MASAKHANE ROAD, PROCEED AND JOIN WATLOO ROAD, PROCEED AND JOIN WATER MEYER ROAD DROP OFF AND LOAD, PROCEED AND JOIN LYNBURG STREET DROP OFF AND LOAD, PROCEED AND TURN LEFT INTO GLENWOOD ROAD DROP OFF AND LOAD, TURN RIGHT INTO LYNWOOD ROAD DROP OFF AND LOAD, TURN ROAD DROP OFF AND LOAD, TURN LEFT INTO CROWN STREET DROP OFF AND LOAD, PROCEED AND TURN RIGHT INTO BROOKLYN SHOPPING CENTRE DROP OFF AND LOAD.

RETURN BACK THE SAME ROUTE, DROP OFF AND LOAD.

7.1.1.1 DENNEBOOM/MAMELODI EAST TAXI RANK (Origin), ERASMUS KLOOF TAXI RANK (Destination) GPTSHMATA1919(1001MY10011Q00052099)FROM DENNEBOOM/MAMELODI EAST TAXI RANK LOAD, PROCEED
INTO MASAKHANE ROAD, TURN LEFT INTO SIMON VER MOOTEN ROAD DROP OFF AND LOAD, PROCEED
STRAIGHT AND TURN LEFT INTO LYNWOOD ROAD DROP OFF AND LOAD, TURN RIGHT INTO HANS STRYDOM
ROAD DROP OFF AND LOAD, PROCEED AND TURN LEFT INTO DELFY STREET DROP OFF AND LOAD,
PROCEED AND TURN RIGHT INTO RUBEN STEIN ROAD DROP OFF AND LOAD, PROCEED STRAIGHT INTO
ERASMUS KLOOF TAXI RANK DROP OFF AND LOAD.

RETURN BACK THE SAME ROUTE, AND DROPPING OFF AND LOAD.

7.1.1.1 DENNEBOOM/MAMELODI EAST TAXI RANK (Origin), MARABASTAD VIA GEZINA/SOUTPAN/CHAMBELIN (Destination) - GPTSHMATA1903A3(1001MY1001IF00052051)FROM MAMELODI EAST TAXI RANK, LOAD, TURN LEFT INTO TSAMAYA ROAD, TURN RIGHT INTO CROSS ROAD, PROCEED INTO LEDWABA STREET, PROCEED INTO SIBANDA STREET, TURN RIGHT INTO TSAMAYA ROAD, PASS DENNEBOOM TAXI RANK, PROCEED TO

STORMVEOL ROAD, PROCEED TO MICHAEL BRINK STREET, TURN LEFT INTO D.F. MALAN, TURN RIGHT INTO H.F VERWOED DRIVE, PROCEED AND TURN RIGHT INTO DR SALVAGE ROAD, PROCEED TURN LEFT INTO BLOED STREET, PROCEED TURN RIGHT INTO JERUSALEM STREET, PROCEED AND ENTER JERUSALEM TAXI RANK, OFFLOAD AND LOAD ALL THE WAY.

### RETURN ROUTE:

FROM JERUSALEM TAXI RANK, LOAD, PROCEED TO BOOM STREET, PROCEED AND TURN LEFT INTO DR SALVAGE STREET, PROCEED AND TURN LEFT INTO VOORTREKKER ROAD, PROCEED TURN RIGHT INTO FREDERIKA STREET, PROCEED AND TURN RIGHT INTO FRATES STREET, PROCEED AND TURN LEFT INTO MICHAEL BRINK, PROCEED TO STORMVOEL ROAD, PROCEED AND TURN RIGHT INTO MASAKHANE ROAD, PROCEED INTO TSAMAYA ROAD, TURN LEFT INTO SIBANDA STREET, TURN RIGHT INTO LEDWABA STREET, PROCEED INTO CROSS ROAD, PROCEED AND TURN LEFT INTO TSAMAYA ROAD, PROCEED AND ENTER MAMELODI EAST TAXI RANK, OFFLOAD AND ALL THE WAY.

7.1.1.1 DENNEBOOM/MAMELODI EAST TAXI RANK (Origin), SILVERLAKE TEMORARY ALLOCATED TAXI RANK (Destination) - GPTSHMATA1920A1(1001MY1000MM00052113)FROM DENNEBOOM/MAMELODI EAST TAXI RANK LOAD, PROCEED INTO MASAKHANE ROAD, PROCEED AND JOIN SIMON VER MOOTEN ROAD DROP OFF AND LOAD, PROCEED AND TURN LEFT INTO OLD PRETORIA ROAD DROP OFF AND LOAD, PROCEED AND TURN RIGHT INTO LIBERTAS ROAD DROP OFF AND LOAD, PROCEED AND TURN LEFT INTO STELLENBERG ROAD DROP OFF AND LOAD, PROCEED AND PASS HANSDRIJDOM ROAD, PROCEED INTO TRADE CENTRE DROP OFF AND LOAD.

RETURN BACK THE SAME ROUTE, DROP OFF AND LOAD.

7.1.1.2 DENNEBOOM/MAMELODI EAST TAXI RANK (Origin), CONSTANTIA PARK TEMPORARY ALLOCATED TAXI RANK (Destination) - GPTSHMATA1921(1001MY1205OE00052114)FROM DENNEBOOM/MAMELODI EAST TAXI RANK LOAD, PROCEED AND JOIN MASAKHANE ROAD, PROCEED AND JOIN SIMON VER MOOTEN ROAD DROP OFF AND LOAD, PROCEED AND TURN RIGHT INTO LYNWOOD ROAD DROP OFF AND LOAD, PROCEED AND TURN LEFT INTO GENERAL LOUIS BOTHA AVENUE DROP OFF AND LOAD, PROCEED STRAIGHT AND TURN LEFT INTO ATTER BURY ROAD DROP OFF AND LOAD, PROCEED TURN RIGHT INTO WINDSOR DRIVE DROP OFF AND LOAD, PROCEED AND TURN RIGHT INTO JAQUELINE STREET DROP OFF AND LOAD, PROCEED TURN LEFT INTO ISIE SMUTS STREET DROP OFF AND LOAD, PROCEED AND TURN LEFT INTO ISIE SMUTS STREET DROP OFF AND LOAD, PROCEED AND TURN LEFT INTO DUVERNOY STREET DROP OFF AND LOAD, PROCEED STRAIGHT INTO CONSTANTIA PARK TEMPORARY ALLOCATED TAXI RANK DROP OFF AND LOAD.

RETURN BACK THE SAME ROUTE, DROP OFF AND LOAD.

7.1.1.2 DENNEBOOM/MAMELODI EAST TAXI RANK (Origin), ELARDUSPARK VIA MORELETA PARK TEMPORARY ALLOCATED TAXI RANK (Destination) - GPTSHMATA1922(1001MY1205MT00052115)FROM DENNEBOOM/MAMELODI EAST TAXI RANK LOAD, PROCEED AND JOIN MASAKHANE ROAD, PROCEED AND JOIN WATLOO ROAD, PROCEED AND JOIN WATER MEYER STREET DROP OFF AND LOAD, PROCEED AND TURN RIGHT INTO CUSSONIA STREET DROP OFF AND LOAD, PROCEED AND TURN LEFT INTO MEIRING NAUDE STREET DROP OFF AND LOAD, PROCEED STRAIGHT INTO N1 SOUTH, PROCEED STRIAGHT AND TURN LEFT INTO DELMAS OFF RAMP, TURN RIGHT INTO ELARDUS PARK SHOPPING CENTRE DROP OFF AND LOAD.

RETURN BACK THE SAME ROUTE, DROP OFF AND LOAD.

7.1.1.2 DENNEBOOM/MAMELODI EAST TAXI RANK (Origin), WOODLOANDS/MORELETA EAST TEMPORARY ALLOCATED TAXI RANK (Destination) - GPTSHMATA1923(1001MY1205MW00052116)FROM DENNEBOOM/MAMELODI EAST TAXI RANK LOAD, PROCEED AND JOIN MASAKHANE ROAD, TURN LEFT INTO SIMON VER MOOTEN ROAD DROP OFF AND LOAD, PROCEED TURN RIGHT INTO LIBERTAS ROAD DROP OFF AND LOAD, PROCEED TURN LEFT INTO STELLENBERG AVENUE DROP OFF AND LOAD, PROCEED AND TURN RIGHT INTO HANS STRYDOM ROAD DROP OFF AND LOAD, PROCEED AND TURN RIGHT INTO HANS STRYDOM ROAD DROP OFF AND LOAD, PROCEED AND TURN LEFT INTO OLYMPUS DRIVE DROP OFF AND LOAD, PROCEED AND JOIN DEVILLE BOIS MARVIL DRIVE DROP OFF AND LOAD, PROCEED AND PASS WOOD LANDS BOULEVARD AND GOLF COURT DROP OFF AND LOAD, PROCEED STRAIGHT UPTO OLIVEWOOD CENTRE DROP OFF AND LOAD, PROCEED STRAIGHT UPTO OLIVEWOOD CENTRE

RETURN BACK THE SAME ROUTE, DROP OFF AND LOAD.

7.1.1.2 DENNEBOOM/MAMELODI EAST TAXI RANK (Origin), ONBEKEND/WELBEKEND TEMPORARY ALLOCATED TAXI RANK (Destination) - GPTSHMATA1924(1001MY1205UD00052118)FROM DENNEBOOM/MAMELODI EAST TAXI RANK LOAD, PROCEED AND JOIN MASAKHANE ROAD, PROCEED AND JOIN SIMON VER MOOTEN ROAD DROP

OFF AND LOAD, PROCEED AND TURN LEFT INTO LYWOOD ROAD DROP OFF AND LOAD, PROCEED AND TURN RIGHT INTO HANS STRYDOM ROAD DROP OFF AND LOAD, PROCEED AND TURN LEFT INTO GARSFONTEIN ROAD DROP OFF AND LOAD, PROCEED AND PASS PRETORIA EAST HOSPITAL DROP OFF AND LOAD, PASS WOODLANDS BOULEVARD, MOOIKLOOF, RIETFONTIEN, GROOTFONTEIN, TIERPOORT, PROCEED AND TURN LEFT INTO R25 TO BRONKHORSPRUIT, PROCEED AND TURN LEFT INTO M6(LYNWOOD ROAD) DROP OFF AND LOAD.

RETURN BACK THE SAME ROUTE, DROP OFF AND LOAD.

7.1.1.2 DENNEBOOM/MAMELODI EAST TAXI RANK (Origin), BROOKLYN TAXI RANK (Destination) GPTSHMATA1925(1001MY1000L300052119)FROM DENNEBOOM/MAMELODI EAST TAXI RANK LOAD, PROCEED
AND JOIN MASAKHANE ROAD, PROCEED AND JOIN SIMON VER MOOTEN ROAD DROP OFF AND LOAD,
PROCEED AND TURN RIGHT INTO N4, TO PRETORIA, PROCEED AND TURN LEFT INTO GORDON ROAD DROP
OFF AND LOAD, PROCEED AND JOIN DUNCAN ROAD DROP OFF AND LOAD, PROCEED UPTO BROOKLYN
SHOPPING CENTRE TAXI RANK DROP OFF AND LOAD.

## **RETURN ROUTE:**

FROM BROOKLYN SHOPPING CENTRE TAXI RANK LOAD, PROCEED INTO DUNCAN STREET, PROCEED AND TURN RIGHT INTO LYNWOOD ROAD DROP OFF AND LOAD, PROCEED AND TURN LEFT INTO LYNBURN ROAD DROP OFF AND LOAD, PROCEED TURN RIGHT INTO WATER MEYER STREET DROP OFF AND LOAD, PROCEED AND JOIN WATLOO ROAD, TURN LEFT INTO ZASM ROAD, PROCEED STRAIGHT INTO DENNEBOOM/MAMELODI EAST TAXI RANK.

7.1.1.2 DENNEBOOM/MAMELODI EAST TAXI RANK (Origin), CENTURION TAXI RANK (Destination) GPTSHMATA1926(1001MY1001KT00052120)FROM DENNEBOOM/MAMELODI EAST MAIN TAXI RANK, LOAD,
PROCEED INTO MASAKHANE ROAD, PROCEED INTO WATLOO ROAD, PROCEED INTO WATERMEYER ROAD,
PROCEED AND TURN RIGHT INTO N4 WEST, PROCEED AND TURN LEFT INTO N1 SOUTH, PROCEED AND
OFFRAMP LEFT INTO JOHN VOSTER DRIVE, PROCEED AND TURN RIGHT INTO LENCHEN AVENUE, TURN LEFT
INTO SOUTH STREET, TURN LEFT INTO CENTURION MAIN TAXI RANK, OFFLOAD AND LOAD.

### RETURN TRIP.

FROM CENTURION MAIN TAXI RANK, LOAD, TURN RIGHT INTO SOUTH STREET, PROCEED AND TURN RIGHT INTO HEUEEL STREET, PROCEED AND TURN LEFT INTO JOHN VOSTER DRIVE, PROCEED AND TURN LEFT INTO N1 NORTH, PROCEED AND TURN LEFT INTO N4 EAST, PROCEED AND TURN LEFT INTO WATERMEYER ROAD, PROCEED AINTO WATLOO ROAD, TURN LEFT INTO ZASM STREET, PROCEED AND TURN RIGHT INTO MASAKHANE ROAD, PROCEED AND ENTER DENNEBOOM STATION MAIN TAXI RANK, OFFLOAD AND LOAD,

7.1.1.2 DENNEBOOM/MAMELODI EAST TAXI RANK (Origin), MIDRAND/ALEXANDRA/SANDTON CITY (Destination) -GPTSHMATA1927(1001MY1001KO10052121)FROM DENNEBOOM/MAMELODI EAST MAIN TAXI RANK, LOAD, PROCEED INTO MASAKHANE ROAD, PROCEED INTO WATLOO ROAD, PROCEED STRAIGHT INTO WATERMEYER ROAD, PROCEED AND TURN RIGHT INTO N4 WEST, PROCEED AND TURN LEFT N1 SOUTH, PROCEED AND PASS CENTURION, PROCEED TURN LEFT INTO OLD JOHANNESBURG ROAD, PROCEED AND TURN RIGHT INTO BRAKFONTEIN ROAD, PROCEED AND TURN LEFT INTO OLD JOHANNESBURG ROAD, PROCEED AND TURN RIGHT INTO R562 WEST, TURN LEFT INTO NOORDWYK LEYER ROAD, PLROCEED AND TURN LEFT INTO VODACOM BOULEVARD, OFFLOAD ONLY, TURN BACK INTO BOULEVARD ROAD, PROCEED AND TURN LEFT INTO NOORDWYK LEYER ROAD, PROCEED AND TURN LEFT INTO NEW ROAD AVENUE, PROCEED AND TURN RIGHT INTO OLD PRETORIA MAIN ROAD, PROCEED AND TURN LEFT INTO SUID STREET, PROCEED INTO MIDRAND TAXI RANK, OFFLOAD ONLY, TURN RIGHT INTO SUID STREET, TURN LEFT INTO OLD PRETORIA MAIN ROAD, PROCEED AND TURN RIGHT INTO ALLENDALE ROAD, TURN LEFT MI SOUTH, PROCEED AND OFFRAMP LEFT INTO WOODMEAD ROAD, PROCEED AND TURN LEFT INTO WOODMEAD DRIVE, PROCEED AND TURN RIGHT INTO PRETORIA MAIN ROAD, PROCEED AND TURN LEFT INTO WATT AVENUE, PROCEED AND TURN LEFT INTO THIRD AVENUE, PROCEED INTO ALEXANDER MAIN TAXI RANK, OFFLOAD ONLY, PROCEED AND TURN RIGHT INTO THIRD AVENUE, PROCEED AND TURN LEFT INTO OLD PRETORIA MAIN ROAD, PROCEED AND TURN RIGHT INTO M85 (ARTRIGHT DRIVE), PROCEED AND TURN LEFT INTO KATHERINE AVENUE, TURN RIGHT SANDTON CITY MAIN TAXI RANK, OFFLOAD AND LOAD.

RETURN BACK USING SAME ROUTE.

7.1.1.2 DENNEBOOM/MAMELODI EAST TAXI RANK (Origin), HAMMANSKRAAL/KOPANONG MAIN TAXI RANK (Destination)
- GPTSHMATA1928(1001MY1001N100052122)FROM DENNEBOOM STATION MAIN TAXI RANK, LOAD, TURN LEFT
INTO TSAMAYA ROAD, PROCEED STRAIGHT INTO STORMVOEL STREET, PROCEED AND TURN RIGHT INTO N1
NORTH, PROCEED TURN LEFT AT WALLMANSTHAL OFF RAMP, TURN RIGHT INTO R101 NORTH, PROCEED
AND CROSS DOUGLAS ROAD, PROCEED AND TURN LEFT INTO HAMMANSKRAAL/KOPANONG
MAIN TAXI RANK.

FROM HAMMANSKRAAL KOPANONG MAIN TAX! RANK, LOAD, TURN RIGHT INTO HERMAN STREET, TURN RIGHT INTO R101, TURN LEFT TOWARDS WALLMANSTHAL ROAD, PROCEED AND TURN RIGHT INTO N1 SOUTH, PROCEED AND TURN LEFT INTO STORMVOEL/MAMELODI OFF RAMP, PROCEED AND TURN LEFT STORMVOEL ROAD, PROCEED AND TURN RIGHT INTO MASAKHANE ROAD, TURN RIGHT INTO ZASM STREET, PROCEE INTO DENNEBOOM MAIN TAXI RANK. OFFLOAD AND LOAD

7.1.1.2 DENNEBOOM STATION MAIN TAXI RANK (Origin), EKANGALA TEMPORARY ALLOCATED TAXI RANK (Destination) - GPTSHMATA1929(1001MY1201D410052123)FROM DENNEBOOM STATION LOAD, TURN RIGHT INTO TSAMAYA ROAD, PROCEED AND TURN LEFT INTO BAVIAAN ROAD, PROCEED AND RIGHT INTO CULLINAN ROAD, PROCEED AND PASS CULLINAN SHOPPING CENTRE, PROCEED AND TURN LEFT INTO BRONKORSPRUIT ROAD, PROCEED AND TURN RIGHT INTO EKANGALA TAXI RANK, OFFLOAD AND LOAD.

**RETURN SAME ROUTE** 

7.1.1.2 DENNEBOOM/MAMELODI EAST TAXI RANK (Origin), WONDERBOOM STATION/WONDERPARK/ROSSLYN (Destination) - GPTSHMATA1931(1001MY1000N800052124)FROM DENNEBOOM/MAMELODI EAST TAXI RANK LOAD, INTO TSAMAYA ROAD PROCEED AND JOIN STORMVOEL PROCEED TURN RIGHT INTO N1 TO PIETERSBURG PROCEED TURN LEFT INTO ZAMBESI DRIVE PROCEED PASS KOLONADE, SINOVILLE PROCEED AND TURN RIGHT INTO LAVENDER ROAD, TURN LEFT INTO ONDERSTEPOORT ROAD TURN LEFT INTO M1 TO PRETORIA PROCEED UPTO WONDERBOOM STATION DROP OFF AND LOAD, TURN RIGHT INTO RACHEL DE BEER STREET PROCEED PASS THERESA PARK DROP OFF, PROCEED ON RACHEL DE BEER, PROCEED AND JOIN BRITS ROAD, CROSS OVER (R80) MABOPANE HIGHWAY TURN RIGHT INTO HEINRICH AVENUE TURN RIGHT INTO WONDERPARK SHOPPING CENTRE DROP OFF AND LOAD, FROM WONDERPARK SHOPPING CENTRE TURN LEFT INTO HEINRICH AVENUE TURN LEFT INTO BRITS ROAD PROCEED AND TURN LEFT INTO R80 MABOPANE HIGHWAY PROCEED UNTIL AT ROSSLYN OFF RAMP TURN LEFT INTO BRITS ROAD PROCEED AND JOIN ROSSLYN ROAD INTO ROSSLYN SHOPPING CENTRE DROP OFF AND LOAD.

RETURN BACK SAME ROUTE TO WONDERBOOM STATION, TURN RIGHT INTO ONDERSTEPOORT ROAD PROCEED AND TURN RIGHT INTO LAVENDER ROAD PROCEED AND TURN LEFT INTO ZAMBESI ROAD PROCEED, PASS SINOVILLE, PASS KOLONADE PROCEED AND TURN RIGHT INTO N1 SOUTH PROCEED AND TURN LEFT INTO STORNVOEL / MAMELODI OFF RAMP PROCEED AND TURN LEFT STORMVOEL ROAD TURN RIGHT INTO MASAKHANE ROAD TURN RIGHT INTO ZASM STREET, TURN RIGHT INTO DENNEBOOM STATION DROP OFF.

7.1.1.3 DENNEBOOM/MAMELODI EAST TAXI RANK (Origin), WONDERBOOM STATION/WONDERPARK/ROSSLYN (Destination) - GPTSHMATA1931A1(1001MY1000N900052125)FROM DENNEBOOM/MAMELODI EAST TAXI RANK LOAD, INTO TSAMAYA ROAD PROCEED AND JOIN STORMVOEL PROCEED TURN RIGHT INTO N1 TO PIETERSBURG PROCEED TURN LEFT INTO ZAMBESI DRIVE PROCEED PASS KOLONADE, SINOVILLE PROCEED AND TURN RIGHT INTO LAVENDER ROAD, TURN LEFT INTO ONDERSTEPOORT, PROCEED AND PASS AKASIA, PROCEED AND JOIN BRITS ROAD PROCEED AND JOIN ROSSELYN ROAD, PROCEED STRAIGHT INTO ROSSLYN TAXI RANK DROP OFF AND LOAD.

RETURN BACK THE SAME ROUTE. DROP OFF AND LOAD.

7.1.1.3 DENNEBOOM/MAMELODI EAST TAXI RANK (Origin), TEMBISA OAKMOOR TAXI RANK (Destination) GPTSHMATA1932(1001MY1001MK10052126)FROM DENNEBOOM/MAMELODI EAST TAXI RANK LOAD, PROCEED
AND JOIN MASAKHANE ROAD, PROCEED AND JOIN WATLOO ROAD, PROCEED AND JOIN WATER MEYER
ROAD, TURN RIGHT INTO N4 WEST, PROCEED AND TURN LEFT INTO N1 SOUTH, PROCEED TURN LEFT INTO
JAN SMUTS OFF RAMP (R21) PROCEED AND TURN LEFT INTO OLIFANTSFONTEIN OFF RAMP, TURN RIGHT
OLD KEMPTON PARK ROAD DROP OFF, PROCEED STRAIGHT AND TURN LEFT INTO OLD KEMPTON PARK
DROP OFF ROAD, TURN RIGHT INTO TEMBISA SOUTH ROAD DROP OFF, PROCEED AND TURN LEFT INTO
BRIAN MAZIBUKO STREET DROP OFF, PROCEED STRAIGHT INTO TEMBISA OAKMOOR TAXI RANK DROP OFF
AND LOAD.

RETURN BACK THE SAME ROUTE.

7.1.1.3 DENNEBOOM/MAMELODI EAST TAXI RANK (Origin), TEMBISA OAKMOOR TAXI RANK (Destination) GPTSHMATA1932A1(1001MY1001MK10052127)FROM DENNEBOOM/MAMELODI EAST TAXI RANK LOAD,
PROCEED AND JOIN MASAKHANE ROAD, PROCEED AND JOIN WATLOO ROAD, PROCEED AND JOIN WATER
MEYER ROAD, TURN RIGHT INTO N4 WEST, PROCEED AND TURN LEFT INTO N1 SOUTH, PROCEED TURN LEFT
INTO BOTHA AVENUE, DROP OFF AT IRENE STATION, PROCEED AND JOIN IRENE ROAD, PROCEED STRAIGHT
UNTIL AT OLIFANTS FONTEIN ROAD DROP OFF, PROCEED AND PASS TEMBISA HOSPITAL DROP OFF,
PROCEED AND JOIN BRIAN MAZIBUKO STREET, PROCEED STRAIGHT INTO TEMBISA OAKMOOR TAXI RANK
DROP OFF AND LOAD.

RETURN BACK THE SAME ROUTE.

7.1.1.3 DENNEBOOM/MAMELODI EAST TAXI RANK (Origin), MARABASTAD VIA GEZINA/SOUTPAN/CHAMBELIN (Destination) - GPTSHMATA1903A2(1001MY1001IF00052045)FROM DENNEBOOM TAXI RANK, TURN RIGHT INTO TSAMAYA ROAD, PROCEED TO STORMVOEL ROAD, PROCEED TO MICHAEL BRINK, TURN LEFT INTO CHAMBERLIAN ROAD, PROCEED TURN RIGHT INTO SOUTPAN ROAD, PROCEED TO BLOED STREET, OFFLOAD ONLY, TURN RIGHT INTO JERUSALEM STREET, PROCEED AND ENTER JERUSALEM TAXI RANK, OFFLOAD AND LOAD ALL THE WAY.

### RETURN ROUTE:

FROM JERUSALEM TAXI RANK, LOAD, TURN RIGHT INTO BOOM STREET, PROCEED TO DR SALVAGE, PROCEED TO SOUTPAN ROAD, PROCEED AND TURN LEFT INTO SOUTPAN, PROCEED TO STORMVOEL, PROCEED TO MASAKHANE ROAD, PROCEED AND TURN RIGHT INTO ZASM STREET, TURN RIGHT INTO MASAKHANE STREET, PROCEED AND ENTER DENNEBOOM TAXI RANK, OFFLOAD AND LOAD ALL THE WAY

7.1.1.3 DENNEBOOM/MAMELODI EAST TAXI RANK (Origin), MARABASTAD VIA GEZINA/SOUTPAN/CHAMBELIN (Destination) - GPTSHMATA1903A1(1001MY1001IF00052044)FROM DENNEBOOM TAXI RANK, LOAD, TURN LEFT INTO TSAMAYA ROAD, PROCEED TO STORMVOEL, PROCEED AND TURN LEFT INTO SOUTPAN ROAD, PROCEED TO BLOED STREET, OFFLOAD ONLY, TURN RIGHT INTO JERUSALEM STREET, PROCEED AND ENTER JERUSALEM TAXI RANK, OFFLOAD AND LOAD ALL THE WAY.

### RETURN ROUTE:

FROM JERUSALEM TAXI RANK, LOAD, TURN RIGHT INTO BOOM STREET, PROCEED TO DR SALVAGE, PROCEED TO SOUTPAN ROAD, PROCEED AND TURN LEFT INTO SOUTPAN, PROCEED INTO MICHAEL BRINK, PROCEED TO STORMVOEL, PROCEED TO MASAKHANE ROAD, PROCEED AND TURN RIGHT INTO ZASM STREET, TURN RIGHT INTO MASAKHANE STREET, PROCEED AND ENTER DENNEBOOM TAXI RANK, OFFLOAD AND LOAD ALL THE WAY.

7.1.1.3 DENNEBOOM/MAMELODI EAST TAXI RANK (Origin), MARABASTAD VIA GEZINA/SOUTPAN/CHAMBELIN (Destination) - GPTSHMATA1903(1001MY1001IF00052042)(A)
FROM DENNEBOOM TAXI RANK, LOAD, TURN LEFT INTO TSAMAYA ROAD, PROCEED TO STORMVEOL ROAD, PROCEED TO MICHAEL BRINK STREET, TURN LEFT INTO D.F. MALAN, TURN RIGHT INTO H.F VERWOED DRIVE, PROCEED AND TURN RIGHT INTO DR SALVAGE ROAD, PROCEED TURN LEFT INTO BLOED STREET, PROCEED TURN RIGHT INTO JERUSALEM STREET, PROCEED AND ENTER JERUSALEM TAXI RANK, OFFLOAD AND LOAD ALL THE WAY.

# **RETURN ROUTE:**

FROM JERUSALEM TAXI RANK, LOAD, PROCEED TO BOOM STREET, PROCEED AND TURN LEFT INTO DR SALVAGE STREET, PROCEED AND TURN LEFT INTO VOORTREKKER ROAD, PROCEED TURN RIGHT INTO FREDERIKA STREET, PROCEED AND STURN RIGHT INTO FRATES STREET, PROCED AND TURN LEFT INTO MICHAEL BRIK, PROCEED TO STORMVOEL ROAD, PROCEED AND TURN RIGHT INTO MASAKHANE ROAD, PROCEED AND TURN RIGHT INTO ZASM STREET, TURN RIGHT INTO MASAKHANE STREET, PROCEED AND ENTER DENNEBOOM TAXI RANK, OFFLOAD AND LOAD ALL THE WAY.

7.1.1.3 DENNEBOOM STATION MAIN TAXI RANK (Origin), BOSMAN STATION TAXI RANK (Destination) GPTSHMATA1902(1001MY1001K100052041)FROM DENNEBOOM STATION MAIN TAXI RANK, LOAD, PROCEED
STRAIGHT INTO MASAKHANE ROAD, PROCEED STRAIGHT INTO WATLOO ROAD, PROCEED STRAIGHT INTO
WATERMEYER ROAD, PROCEED AND TURN RIGHT INTO N4 WEST, PROCEED STRAIGHT INTO PRETORIUS
STREET, PROCEED AND TURN LEFT INTO GORDON ROAD, LOAD AND OFFLOAD, PROCEED AND TURN RIGHT
INTO DUNCAN STREET, OFFLOAD ONLY, PROCEED AND TURN RIGHT INTO LYNWOOD ROAD, LOAD AND
OFFLOAD, PROCEED AND TURN RIGHT INTO PARK STREET, OFFLOAD, PROCEED AND PASS LOFTUS
STADIUM, PROCEED AND TURN LEFT INTO ANDRIES STREET OFFLOAD PROCEED AND TURN RIGHT INTO
BOSMAN STATION MAIN TAXI RANK, LOAD AND OFFLOAD.

RETURN USING SAME ROUTE:

7.1.1.3 DENNEBOOM\MAMELODI MAIN TAXI RANK (Origin), PRETORIA CBD (Destination) GPTSHMATA1901A1(1001MY1001OL00052038)ALTERNATIVE 1.
FROM DENNEBOOM STATION MAIN TAXI RANK, PROCEED AND JOIN PRETORIUS STREET, COLBAYN,
PROCEED AND TURN LEFT INTO HEMILTON ROAD, TURN RIGHT IN EASLYN STREET, PROCEED TO
SUNNYSIDE, JOIN SKINNER STREET, TURN RIGHT VAN DER WALT STRET, PROCEED INTO BLOED STREET,
PROCEED TO BLOED STREET MAIN TAXI RANK, OFFLOAD ONLY,

# **RETURN ROUTE:**

FROM BLOED STREET MAIN TAXI RANK, TURN RIGHT INTO BOOM STREET, TURN RIGHT INTO PRINSLOO

STREET, LOAD, PROCEED AND TURN LEFT INTO SCHOEMAN STREET, PROCEED STRAIGHT INTO N4 EAST, TURN LEFT INTO WATERMEYER STREET, PROCEED STRAIGHT INTO WATLOO ROAD, PROCEED AND TURN LEFT INTO ZASM STREET, PROCEED AND TURN RIGHT INTO MASAKHANE STREET, PROCEED AND ENTER DENNEBOOM STATION MAIN TAXI RANK. OFFLOAD AND LOAD.

7.1.1.3 DENNEBOOM STATION MAIN TAXI RANK (Origin), PRETORIA BLOED STREET MAIN TAXI RANK (Destination) GPTSHMATA1901(1001MY1001OL00052037)FROM DENNEBOOM/MAMELODI EAST TAXI RANK, LOAD, TURN
LEFT INTO TSAMAYA ROAD, PROCEED TO WATLOO ROAD, TURN RIGHT INTO OLD PRETORIA ROAD,
PROCEED INTO CHURCH STREET, PROCEED AND TURN LEFT INTO PRINSLOO STREET, TURN RIGHT INTO
PRETORIUS STREET, TURN RIGHT INTO VANDER WALT STREET, PROCEED AND TURN RIGHT INTO BLOED
STREET TAXI RANK, OFFLOAD AND LOAD. OFFLOAD AND LOAD ALL THE WAY.

### RETURN ROUTE:

FROM BLOED STREET MAIN TAXI RANK, LOAD, TURN RIGHT INTO PRINSLOO STREET, PROCEED AND TURN LEFT INTO VERMELEUN STREET, PROCEED INTO CHURCH STREET, PROCEED TO OLD PRETORIA ROAD, PROCEED AND TURN LEFT INTO WATLOO ROAD, TURN INTO ZASM STREET, TURN INTO MASAKHANE ROAD, PROCEED AND ENTER DENNEBOOM/ MAMELODI EAST TAXI RANK, OFFLOAD AND LOAD ALL THE WAY.

7.1.1.3 DENNEBOOM/MAMELODI EAST TAXI RANK (Origin), SILVERLAKE TEMORARY ALLOCATED TAXI RANK (Destination) - GPTSHMATA1920(1001MY1000MM00052112)FROM DENNEBOOM/MAMELODI EAST TAXI RANK LOAD, PROCEED AND JOIN MASAKHANE ROAD, PROCEED AND JOIN SIMON VER MOOTEN ROAD DROP OFF AND LOAD, PROCEED AND TURN LEFT INTO LYNWOOD ROAD DROP OFF AND LOAD, PROCEED AND PASS HANSDRIJDOM ROAD, PROCEED STRAIGHT INTO SILVERLAKE TEMPORARY ALLOCATED TAXI RANK DROP OFF AND LOAD.

### RETURN

FROM SILVERLAKE TEMPORARY ALLOCATED TAXI RANK LOAD, PROCEED AND JOIN LYNWOOD ROAD, PROCEED STRAIGHT AND TURN RIGHT INTO SIMON VER MOOTEN ROAD DROP OFF AND LOAD, PROCEED AND JOIN ZASAM STREET DROP OFF AND LOAD, PROCEED AND TURN RIGHT INTO MASAKHANE ROAD, PROCEED INTO DENNEBOOM/MAMELODI EAST TAXI RANK.

7.1.1.4 DENNEBOOM STATION MAIN TAXI RANK (Origin), NELLMAPIUS\EXT1,2,3,4 (Destination) GPTSHMATA1916(1001MY1001PO00052312)FROM DENNEBOOM STATION MAIN TAXI RANK .TURN LEFT INTO
MASAKHANE ROAD,JOIN SIMON VERMOOTEN ROAD,DROP OFF AND LOAD,TURN LEFT INTO PRETORIA
ROAD,TURN LEFT INTO LOV DRIVE AVENUE INTO NELLMAPIUS. DROP OFF AND LOAD.

RETURN BACK THE SAME ROUTES.

- 7.1.1.4 DENNEBOOM/MAMELODI EAST TAXI RANK (Origin), Cullinan (Oak Ave & R513) (Destination) GPTSH(MATA)1930(1001QA1000Q210120460)FROM DENNEBOOM/ MAMELODI EAST TAXI RANK LOAD, TURN
  RIGHT INTO TSAMAYA ROAD, PROCEED AND TURN LEFT INTO BAVIAAN ROAD, PROCEED AND RIGHT INTO
  CULLINAN ROAD, PROCEED STRAIGHT INTO CULLINAN SHOPPING CENTRE DROP OFF AND LOAD, AND
  RETURN BACK SAME ROUTE TO DENNEBOOM /MAMELODI EAST TAXI RANK.
- 7.1.1.4 MAMELODI EAST TEMPORARY ALLOCATED TAXI RANK (Origin), ROSSLYN MAIN TAXI RANK (Destination) GPTSH(MATA)1931A1(10024D1001Q600170903)From Mamelodi East informal Taxi Rank join Baviaan Road proceed
  and turn left into Zambezi/ cullinan Road proceed, drop and load at Baviaanspoort, kameeldrift, Zambezi Shopping mall,
  kolonade, Sinoville proceed and turn right into Lavender road, turn left into Onderstepoort, proceed and pass Akasia
  proceed and join Brits Road proceed and join Rosslyn road proceed and turn left into Rosslyn Shopping Centre proceed
  and turn left into Rosslyn Taxi Rank drop and load all the way.
- 7.1.1.4 DENNEBOOM\MAMELODI MAIN TAXI RANK (Origin), DE LA REY (Lyttleton Manor) (Destination) GPTSH(MATA)1938(1001P91372YD00170574)ALTERNATIVE

From Denneboom – Simon Ver Mooten turn left proceed – drop and load on corner Hans Strydom (M10) and R104 (
Bronkhorstpruit) proceed straight drop and load into Mooiplaas A.H. proceed into Pienaarspoort A.H. area drop and load proceed and turn right on R515 (R25) Kempton park.

Proceed into Bapstontein A.H. Road. Proceed drop & load in Donkerhoek A.H. area proceed drop/load in Boschkop A.H. area proceed drop/load in Kanana informal settlement area.

Proceed and turn left into R25 drop/load on Rietfontein A.H. area proceed drop/load in Dorstfontein A.H. area proceed drop/load in Vaalbank A.H. area. Proceed and turn left into Dela Ray street proceed turn right into Lamhan street informal taxi rank.

Return the same route drop off and load all the way.

**RETURN ROUTE** 

From Onbekend informal taxi rank proceed straight on R25 Bronkhorstpruit Road proceed and pass corner M6 and R25 informal taxi rank proceed on R25 north and turn left into R515 (R25) proceed and turn left into R104 proceed and turn right into Hans Strydom proceed into Mamelodi East taxi rank drop off and load all the way.

7.1.1.4 DENNEBOOM/MAMELODI EAST TAXI RANK (Origin), SOSHANGUVE (SOSHANGUVE) (Destination) GPTSH(MATA)1936A(1001QA1000MW00170899)From Denneboom Taxi Rank in Mamelodi via Stormvoel Road into N1
High way join to Bakwena Platinum Road- join Mabopane High Way (R80) – join Commissioner Street- proceed and turn
right into Buitekant Street – proceed and turn left into Rietgat Taxi Rank and back to Mamelodi using the same route off

From Rietgat Taxi rank in Soshanguve- turn right into Buitekant Street- proceed into Commissioner Street – join Mabopane High Way (R80) join Bakwena Platinum Road join N1 High Way into Stormvoel Road turn right into Denneboom Taxi rank off loading only and return back to Soshanguve using the same route.

ALTERNATIVE ROUTE

From Denneboom Taxi Rank in Mamelodi turn left into Stormvoel road, proceed with Stormvoel road, turn right into N1 Pietersburg High Way proceed and turn left into Walmanstal R163 road proceed and turn right into Hammanskraal R101 road, turn right into Rooival R101 road proceed and turn right into Soutpans M35 road, proceed and turn left into Soshanguve road and turn right into Commissioner road proceed and turn right into Buitekant Street proceed and turn left into Rietgat Taxi Rank in Soshanguve and return using the same route( back to denneboom taxi rank) in Mamelodi.

7.1.1.4 DENNEBOOM STATION MAIN TAXI RANK (Origin), DENNILTON MAIN TAXI RANK\* (Destination) GPSTH(MATA)1933 (1001MY10020G00170533)FROM DENNEBOOM/ MAMELODI EAST TAXI RANK LOAD, TURN
RIGHT INTO TSAMAYA ROAD, PROCEED AND TURN LEFT INTO BAVIAAN ROAD, PROCEED STRAIGHT AND
JOIN MOLOTO, PROCEED AND PASS MOLOTO VILLAGE, PROCEED AND TURN LEFT INTO KWAMHLANGA
TAXI RANK, OFF LOAD AND RETURN BACK TO MOLOTO ROAD, PROCEED AND TURN RIGHT INTO
DENNILTON ROAD, PROCEED AND OFFF LOAD AT MOTHETSI SHOPPING CENTER, PHILADELPHIA
HOSPITAL, TURN RIGHT INTO VERINA ROAD, TURN LEFT INTO DENNILTON TAXI RANK, OFFLOAD AND

RETURN BACK SAME ROUTE TO DENNEBOOM /MAMELODI EAST TAXI RANK.

- 7.1.1.4 DENNEBOOM STATION MAIN TAXI RANK (Origin), Gapamadi (Greater Groblersdal Rural) (Destination) GPSTH(MATA)1934 (1001MY52096L10170534)DENNEBOOM /MAMELODI EAST TAXI RANK. GA-GAPANE
  MAIN TAXI RANK FROM DENNEBOOM/MAMELODI EAST TAXI RANK, LOAD, TURN LEFT INTO TSAMAYA
  ROAD, PROCEED STRAIGHT AND JOIN STORMVOEL ROAD, TURN RIGHT INTO N1 NORTH, OFFRAMP INTO
  TZANEEN ROAD, PROCEED AND PASS PIETERSBURG, TURN RIGHT INTO SOLOMON DALE ROAD, PROCEED
  AND PASS MOEKETSI RAILWAY STATION, JOIN DUIWELKLOOF ROAD, TURN LEFT INTO MODJADJI DRIVE,
  TURN LEFT INTO GA-KGAPANE MAIN TAXI RANK. OFF-LOAD AND LOAD.
  RETURN BACK SAME ROUTE TO DENNEBOOM /MAMELODI EAST TAXI RANK.
- 7.1.1.4 DENNEBOOMMAMELODI MAIN TAXI RANK (Origin), CENTURION TAXI RANK (Destination) GPTSH(MATA)1935(1001P91001KT00170561)ALTERNATIVE: From N1 turn left into Rigel Avenue, turn right into Rigel
  Avenue proceed straight and turn left into Nepture street proceed and turn left into Orion street and turn right into
  Muskejaad street proceed turn right into Cliff street proceed into Skilpal street proceed and turn left into Elephant street
  proceed and turn left into Cliff street.

Proceed and off rand into Delmas Road turn right into Hans strydom proceed and join M10 Sunderland Ridge turn left into Kruger Avenue turn right into Hofmeyer turn left into Botha Avenue proceed and turn right into M19 Cantonment Road.

Proceed and join Rabie proceed and turn left into Jean Avenue proceed and turn right into Hendrick Verwoed Avenue. Proceed and turn left into Embarkment road proceed and turn right into Gordon Hood and turn left into Heuwel Avenue proceed and turn right into Mike Crawford street proceed into Centurion taxi rank.

RETURN ROUTE FROM CENTURION TO MAMELODI

Nellmapius to John Voster.

From Centurion main taxi rank proceed and turn right into South street proceed and turn right into Heuwel street proceed and turn left into John Voster proceed and turn left into Nellmapius road proceed straight pass R21 proceed and turn left into Delmas Road proceed and turn right into N1 north proceed and join N4 proceed and turn left into Water Meyer proceed and join Watloo Road proceed and turn right into Tsamaya Road, proceed and turn right into Denneboom main taxi rank.

- 7.1.1.4 Silverton (Old Pretoria Rd) (Origin), EASTLYN PLAZA MAIN TAXI RANK (Destination) GPTSH(MATA)1936(1000PH1001TZ00170565)From Silverton station on Moreleta street proceed straight towards west
  turn right into Dykor street proceed straight, turn left into Stormvoel street proceed straight turn right into Malgas road and
  - turn left into East Lynn taxi rank. Drop off and load all the way.

    B. From Silverton station on Moreleta street towards west proceed straight turn right into Cresswell street proceed turn left into koedoespoort street proceed straight into Baviaanspoort road and turn left into Malgas street and turn left into East Lynn taxi tank. Drop off and load all the way.
- 7.1.1.4 Silverton (Old Pretoria Rd) (Origin), Silverton (Old Pretoria Rd) (Destination) GPTSH(MATA)1937(1000PH1000PH00170570)FROM SILVERTON RAILWAY STATION TO AROUND SILVERTON
  AREA

From Silverton station on Moreleta street towards west proceed straight turn left into Cresswell street proceed turn right into Pretoria Road proceed straight turn left into Cussonia street proceed straight turn left into Onida street proceed join Fakkel street proceed straight turn left into Moreleta street to Silverton station load and off load. Drop off and load all the way

B. From Silverton station on Moreleta street toward west into Dykor street proceed straight turn left into Pretoria street

proceed and turn right into Fakkel street proceed and turn left into President street proceed straight turn left into Van wyk street proceed straight turn left into Jansmyn street proceed and turn right into Fountain street proceed turn left into Moreleta street. Proceed up to Silverton station informal taxi rank, drop off and load all the way.

1) AOGPGP0116522 2) ME MAKWAEBA 4712040302081

4) not available New OL

6)

3) 01 MASHIFANE STREET, ATTERIDGEVILLE, PRETORIA, 0008 SIMUNYE TAXI ASSOCIATION

5) 1 x 14 (Seating)

Gazette Number: GPGTSHW 686 (22 Jun 2015)

## 7.1.) Proposed List of Routes

7.1.1.) Minibus taxi-type service

7.1.1.1. BLOED STREET TAXI RANK (Origin), Esangweni (Esangweni) (Destination) GTSH(SITA)3307(1001051000JB10197755)FROM BLOED MALL TAXI RANK TURN RIGHT INTO BLOED STR, AND
TURN LEFT INTO SCHUBART STR. PROCEED TO CORRECTIONAL SERVICES. PROCEED WITH BEN SCHOEMAN
HIGHWAY. JOIN N14, PROCEED INTO N1(JHB) OFF -RAMP INTO ALLAN ROAD. PROCEED INTO
MODDERFONTEIN RD. PROCEED AND TURN LEFT INTO E.T MDAKA AVENUE, TURN LEFT INTO MADUNA
DRIVE. TURN LEFT INTO NYATHI STR. TURN LEFT INTO ANDREW MAPHETO DRIVE. TURN RIGHT INTO
BENDI STR. TURN LEFT INTO THITENG / ESANGWENI TAXI RANK. DROP-OFF AND LOAD.RETURN THE SAME
ROUTE.

FROM BLOED TAXI RANK TURN RIGHT INTO BLOED STR, TURN LEFT INTO ANDRIES STR. PROCEED AND TURN RIGHT INTO NELSON MANDELA DRIVE. PROCEED INTO M18 (CENTURION). TURN RIGHT INTO EUFEES RD (M7) IMMEDIATELY TURN LEFT INTO M14. PROCEED INTO N1 (JHB) OFF-RAMP INTO ERASMUS (OLD JHB RD). PROCEED AND TURN RIGHT INTO BRAKFONTEIN RD. (R562). PROCEED AND TURN RIGHT INTO MODDERFONTEIN RD. PROCEED AND TURN LEFT INTO E.T MDAKA AVENUE. TURN LEFT INTO MADUNA DRIVE. TURN LEFT INTO NYATHI STR. TURN LEFT INTO ANDREW MAPHETO DRIVE. TURN RIGHT INTO BENDI STR. TURN LEFT INTO THITENG / ESANGWENI TAXI RANK DROP -OFF AND LOAD.

ALTERNATIVE ROUTE: FROM BLOED MALL TAXI RANK TURN RIGHT INTO BLOED STR, TURN LEFT INTO THABO SEHUME (ANDRIES) STR. PROCEED TO M18 (OLIFANTSFONTEIN RD) TURN RIGHT INTO R562 (MIDRAND). PROCEED AND TURN LEFT INTO INDUSTRIAL RD. PROCEED INTO RTJ NAMANE DR. PROCEED AND RIGHT INTO ANDREW MAPHETO DR. PROCEED AND TURN LEFT INTO BENJAMIN STR. PROCEED AND TURN LEFT INTO THITENG TAXI RANK DROP-OFF AND LOAD.

7.1.1.2. BLOED STREET TAXI RANK (Origin), NATALSPRUIT HOSPITAL TAXI RANK (Destination) GTSH(SITA)3306(10010510024510197754)FROM BLOED MALL TAXI RANK TURN RIGHT INTO BLOED STR, AND
TURN LEFT INTO THABO SEHUME (ANDRIES) STR. PROCEED INTO NELSON MANDELA DRIVE, JOIN M3, JOIN
N14 AT THE TRAFFIC LIGHTS TURN RIGHT, IMMEDIATELY TURN LEFT INTO N14. PROCEED INTO N1(JHB)
PROCEED ALONG N1 (JHB) INTO N3, TURN LEFT INTO OLD HEIDELBURG RD, AND TURN RIGHT INTO BLACK
REEF RD. TURN RIGHT, PROCEED WITH BLACK REEF RD. JOIN KGOTSO STR, PROCEED INTO NATALSPRUIT
TAXI RANK DROP -OFF AND LOAD. RETURN THE SAME ROUTE.

ALTERNATIVE ROUTE: FROM BLOED MALL TAXI RANK TURN RIGHT INTO BLOED STR, AND LEFT INTO THABO SEHUME (ANDRIES) STR. PROCEED INTO NELSON MANDELA DRIVE, JOIN R21. PROCEED AND JOIN R24 (JHB) JOIN N3. TURN LEFT INTO OLD HEIDELBURG RD, AND TURN RIGHT INTO BLACK REEF RD, TURN RIGHT. PROCEED WITH BLACK REEF RD. JOIN KGOTSO STR, PROCEED INTO NATALSPRUIT TAXI RANK DROP-OFF AND LOAD.

- 7.1.1.3. HAMMANSKRAAL/KOPANONG MAIN TAXI RANK (Origin), Marapyane (Dr J S Moroka Rural) (Destination) GPTSH(SITA)3304A(1001Q08201M610196053)FROM HAMMANSKRAAL TAXI RANK TURN LEFT INTO MAMAKARA
  ROAD. TURN RIGHT INTO R101, PROCEED STRAIGHT AND JOIN PIENAARS, TURN RIGHT INTO RUST DE
  WINTER ROAD, TURN LEFT INTO PANKOP ROAD, PROCEED STRAIGHT OFF LOADING AND LOAD ALL THE WAY
  UNTIL MARAPYANE TAXI RANK OFF-LOAD AND LOAD AND BACK THE SAME ROUTE.
- 7.1.1.4. BELLE OMBRE MAIN TAXI RANK (Origin), Hoedspruit (Drakensberg Rural) (Destination) GPTSH(SITA)3302(1001R95209C510195973)FROM BELLE OMBRE TAXI RANK LOAD, TURN LEFT INTO BOOM
  STREET, PROCEED AND JOIN EDMOND STREET, TURN RIGHT INTO MANDELA DRIVE, TURN LEFT INTO
  SCHOEMAN STREET AD JOIN N14 HIGH WAY TOWARDS WITBANK AND TURN LEFT INTO BELLFAST AND RIHGT
  INTO DULLSTROOM ROAD AND PROCEED LYDENBURG, PROCEED TO OHRIGSTAD, PROCEED AND PASS
  THROUGH JG STRYDOM TUNNEL AND LEFT INTO TZANEEN ROAD, TURN LEFT INTO THE OAKS TAXI RANK
  FOOLOAD AND LOAD, RETURN THE SAME ROUTE UNTIL N4 AND JOIN PRETORIA STREET, TURN LEFT INTO
  PRISLOO STREET, TURN RIHGT NITO READ STREET, TURN RIGHT INTO WALKER STREET STREET THEN
  PROCEED INTO AND RIGHT INTO SCHEDING STREET, PROCEED INTO BOSMAN STREET, OFFLOAD AND
  TURN LEFT INTOBLOED STREET AND RIGHT INTO JERUSALEM STREET, OFFLOAD AND TURN RIGHT INTO
  BOOM STREET, TURN LEFT INTO POTGIETER STREET AND STRAIGHT INTO BELLE OMBRE TAXI RANK
  OFFLOAD AND LOAD.
- 7.1.1.5. BELLE OMBRE MAIN TAXI RANK (Origin), Giyani Taxi Rank (Destination) GPTSH(SITA)3305(1001R95001EP10195971)FROM BELLE OMBRE TAXI RANK LOAD, TURN RIGHT INTO
  SCHUBART STREET, TURN LEFT INTO SCHOEMAN STREET, PROCEED STRAIGHT AND JOIN N1

1

NORTH, PROCEED STRAIGHT INTO BAKWENA PLAZA TOLL GATE, PROCEED STAIGHT INTO CAROUSEL PLAZA, TURNLEFT INMTO R101, IN VAN RENSBURG, PROCEED STRAIGHT INTO PHIPHIRUST, PROCEED STRAIGHT ON N1 THROUGH PIETERSBURG, OFF RAMP INTO GROBLERS STREET, TURTNNLEFT INTO MARKET STREET, PROCEED STAIGHT AND JOIN N1, TO MATOKS DROP OFF, AT MASUBELELE TAXI RANK, PROCEED STRAIGHT WITH RAMPOKGOPA ROAD. OFF RAMP INTO MOEKETSI ROAD PROCEED STRAIGHT AND JOIN R81, PROCEED STRAIGHT INTO GIYANE SHELL GARAGE DROP OFF, PROCEED STRAIGHT INTO GIYANE TAXI RANK DROP OFF AND LOAD.

RETURN ROUTE: RETURN BACK SAME ROUTE UNTIL N1, PROCEED STRAIGHT AND JOIN N1, PROCEED STRAIGHT AND JOIN TO BELLE NM2 NORTH, NORTH PRETORIA STREET, TURN LEFT INTYO NELSON MANDELA DRIVE, TURN RIGHT INTO SKINNERT STREET, TURN LEFT INTO ANDRIES STREET, TURN RIGHT INTO SCHEIDING STREET, TURN RIGHT INTO BOSMAN STREET, DROP OFF, TURN LEFT INTO PRETOIUS STREET, TURN RIGHT INTO POT GIETER STREET, DROP OFF AT BELLE OMBRE TAXI RANK.

- 7.1.1.6. HAMMANSKRAAL/KOPANONG MAIN TAXI RANK (Origin), Marapyane (Dr J S Moroka Rural) (Destination) GPTSH(SITA)3304(1001Q08201M610195969)FROM HAMMANSKRAAL TAXI RANK TURN LEFT INTO MAMAKARA
  ROAD. TURN LEFT INTO RUSTE IWTER ROAD, TURN RIGHT INTO PANKOP ROAD, OFFLOAD AND PROCEED
  AND OFFLOAD IN PHAKE, PROCEED TO MAMETHLAKE AND OFFLOAD, PROCEED TO NOKENG AND OFFLOAD,
  TURN LEFT TOWARDS GA-SEABE AND OFFLOAD, TURN RIGHT TOWARDS GREENSIDE OFFLOAD AND
  PROCEED TO MARAPYANE, TURN RIGHT INTO MARAPYANE TAXI RANK OOFLOAD AND LOAD.
  RETURN THE SAME WAY BACK TO HAMMANSKRAAL TAXI RANK.
- 7.1.1.7. PRETORIA BLOED STREET MAIN TAXI RANK (Origin), Marapyane (Dr J S Moroka Rural) (Destination) GPTSH(SITA)3403(10010L8201M610120853)FROM PRETORIA BLOED WEST TAXI RANK LOAD, TURN LEFT INTO
  VAN DER WALT AND TURN RIGHT INTO BOOM STREET, TURN LEFT INTO DR SALVAGE, PROCEED STRAIGHT
  INTO SOUTPAN ROAD, TURN LEFT INTO C.R. SWART AVENUE, TURN RIGHT INTO STORMVOEL, TURN LEFT
  INTO N1 NORTH, OFF RAMP INTO PIENAARS RIVER TURN RIGHT INTO RUST DER VENTER, TURN LEFT INTO
  PANKOP VILLAGE, OFF LOAD, PROCEED STRAIGHT UNTIL PHAKE VILLAGE, OFF LOAD PROCEED STRAIGHT
  UNTIL MAMEHLAKE VILLAGE, OFF LOAD PROCEED STRAIGHT UNTIL NOKANENG VILLAGE OFF LOAD,
  PROCEED UNTIL SIABE VILLAGE OFF LOAD PROCEED STRAIGHT AND TURN RIGHT INTO MARAPIYANE TAX!
  RANK, OFF LOAD AND LAOD AND RETURN BACK THE SAME ROUT UNTIL PRINSLOO STREET. TURN RIGHT
  INTO BLOED STREET TURN RIGHT INTO RIET STREET, TURN RIGHTI INTO WALKER STREET TURN INTO
  SCHEIDING STREET AND PROCEED STRAIGHT INTO BOSMAN STREET OFF LOAD AND TURN LEFT INTO
  BLOED STREET PROCEED STRAIGHT AND TURN RIGHT INTO JERUSALEM STREET OFF LOAD AND TURN
  RIGHT INTO BOOM STRRET TURN LEFT INTO POTGIETER STREET, PROCEED INTO BELL OMBRE STREET OFF
  LOAD AND RETURN TO BOOM STREET TURN RIGHT INTO BLOEDWEST TAXI RANK.
- 7.1.1.8. BELLE OMBRE MAIN TAXI RANK (Origin), Giyani Taxi Rank (Destination) GPTSH(SITA)3402(1001R95001EP10120852)FROM GIYANE TAXI RANK LOAD, TURN RIGHT INTO SHIRBART
  STREET, TURN LEFT INTO SCHOEMAN STREET, JOIN N1 NORTH, PROCEED STRAIGHT INTO BAKWENA PLAZA
  TOLL GATE, PROCEED STRAIGHT INTO CAROUSEL PLAZA, TURN LEFT INTO R101 IN VAN RENSBURG,
  PROCEED STRAIGHT INTO PHIPHIRUST, PROCEED ON N1 THROUGH PIETERSBURG, OFF RAMP INTO
  GROBLERS STREET TURN LEFT INTO MARKET STEET, JOIN N1 STREET TO MATOKS, OFF LOAD AT
  MASUBELELE TAXI RANK PROCEED STRAIGHT INTO RAMOKGOPA ROAD, OFF RAMP INTO MOEKETSI ROAD,
  JOIN R81, PROCEED STRAIGHT INTO GIYANE SHELL GARAGE AND PROCEED STRAIGHT INTO GIYANE TAXI
  RANK OFF LOAD AND LOAD AND RETURN BACK SAME ROUTE UNTIL N1, JOIN N2 NORTH PRETORIA STREET
  AND TURN LEFT INTO NELSON MANDELA DRIVE, TURN RIGHT INTO SKINNER STREET, TURN LEFT INTO
  ANDRIES STREET, TURN RIGHT INTO SCHEIDING STREET, TURN RIGH INTO BOSMAN STREET OFF LOAD,
  TURN LEFT INTO PRETIORIUS STREET, TURN RIGHT INTO POTGIETER STREET, OFF LOAD AT BELLE OMBRE
  TAXI RANK.
- 7.1.1.9. BELLE OMBRE MAIN TAXI RANK (Origin), Burgersfort Taxi Rank (Destination) GPTSH(SITA)3401(1001R95000ZA10120851)FROM BELLE OMBRE RANK LOAD, TURN RIGHT INTO SHUBART
  STREET, TURN LEFT INTO SCHOEMAN STREET AND JOIN N4, PROCEED STRAIGHTAND OFF RAMP IN
  MIDDLEBURG R35, TURN RIGHT INTO ROSENEKAL OFF LOAD, PROCEED STRAIGHT ON R555, TO STEEL
  POORT OFF LOAD, TURN RIGHT INTO R37, PROCEED STRAIGHT AND TURN LEFT INTO BURGERSFORT TAXI
  RANK DROP OFF AND LOAD AND RETURN BACK SAME ROUTE STRAIGHT INTO PRETORUIS STREET TURN
  LEFT INTO MANDELA STREET AND TURN RIGHT INTO SKINNER STREET, AND TURN RIGHT INTO ANDRIES
  STREET, TURN RIGHT INTO SCHEIDING STREET, AND TURN RIGHT INTO BOSMAN STREET, OFF LOAD AND
  TURN LEFT INTO PRETORIUS STREET, TURN RIGHT INTO POTGIETER STREET AND PROCEED STREAIGHT
  INTO POTGIETER STREET AND PROCEED STRAIGHT INTO BELLE OMBRE TAXI RANK

- 1) AOGPGP0115852 2) B.S NDJISHE 7203255455084
- 4) not available New OL
- 6)

- 3) 16226 MAMELODI EAST, MAMELODI EAST, PRETORIA, 0122 MAMELODI AMALGAMATED TAXI ASSOCIATION
- 5) 1 x 18 (Seating)

Gazette Number: GPGTSHW 686 (22 Jun 2015)

- 7.1.) Proposed List of Routes
- 7.1.1.) Minibus taxi-type service
- 7.1.1.1. DENNEBOOM/MAMELODI EAST TAXI RANK (Origin), SILVERLAKE TEMORARY ALLOCATED TAXI RANK (Destination) GPTSHMATA1920A1(1001MY1000MM00052113)FROM DENNEBOOM/MAMELODI EAST TAXI RANK LOAD, PROCEED INTO MASAKHANE ROAD, PROCEED AND JOIN SIMON VER MOOTEN ROAD DROP OFF AND LOAD, PROCEED AND TURN LEFT INTO OLD PRETORIA ROAD DROP OFF AND LOAD, PROCEED AND TURN RIGHT INTO LIBERTAS ROAD DROP OFF AND LOAD, PROCEED AND TURN LEFT INTO STELLENBERG ROAD DROP OFF AND LOAD, PROCEED AND PASS HANSDRIJDOM ROAD, PROCEED INTO TRADE CENTRE DROP OFF AND LOAD.

RETURN BACK THE SAME ROUTE, DROP OFF AND LOAD.

7.1.1.2. DENNEBOOM/MAMELODI EAST TAXI RANK (Origin), SILVERLAKE TEMORARY ALLOCATED TAXI RANK (Destination) - GPTSHMATA1920(1001MY1000MM00052112)FROM DENNEBOOM/MAMELODI EAST TAXI RANK LOAD, PROCEED AND JOIN MASAKHANE ROAD, PROCEED AND JOIN SIMON VER MOOTEN ROAD DROP OFF AND LOAD, PROCEED AND TURN LEFT INTO LYNWOOD ROAD DROP OFF AND LOAD, PROCEED AND PASS HANSDRIJDOM ROAD, PROCEED STRAIGHT INTO SILVERLAKE TEMPORARY ALLOCATED TAXI RANK DROP OFF AND LOAD.

### RETURN

FROM SILVERLAKE TEMPORARY ALLOCATED TAXI RANK LOAD, PROCEED AND JOIN LYNWOOD ROAD, PROCEED STRAIGHT AND TURN RIGHT INTO SIMON VER MOOTEN ROAD DROP OFF AND LOAD, PROCEED AND JOIN ZASAM STREET DROP OFF AND LOAD, PROCEED AND TURN RIGHT INTO MASAKHANE ROAD, PROCEED INTO DENNEBOOM/MAMELODI EAST TAXI RANK.

7.1.1.3. DENNEBOOM/MAMELODI EAST TAXI RANK (Origin), HAMMANSKRAAL/KOPANONG MAIN TAXI RANK (Destination) - GPTSHMATA1928(1001MY1001N100052122)FROM DENNEBOOM STATION MAIN TAXI RANK, LOAD, TURN LEFT INTO TSAMAYA ROAD, PROCEED STRAIGHT INTO STORMVOEL STREET, PROCEED AND TURN RIGHT INTO N1 NORTH, PROCEED TURN LEFT AT WALLMANSTHAL OFF RAMP, TURN RIGHT INTO R101 NORTH, PROCEED AND CROSS DOUGLAS ROAD, PROCEED AND TURN LEFT INTO HAMMANSKRAAL/KOPANONG MAIN TAXI RANK.

FROM HAMMANSKRAAL KOPANONG MAIN TAXI RANK, LOAD, TURN RIGHT INTO HERMAN STREET, TURN RIGHT INTO R101, TURN LEFT TOWARDS WALLMANSTHAL ROAD, PROCEED AND TURN RIGHT INTO N1 SOUTH, PROCEED AND TURN LEFT INTO STORMVOEL/MAMELODI OFF RAMP, PROCEED AND TURN LEFT STORMVOEL ROAD, PROCEED AND TURN RIGHT INTO MASAKHANE ROAD, TURN RIGHT INTO ZASM STREET, PROCEE INTO DENNEBOOM MAIN TAXI RANK. OFFLOAD AND LOAD

7.1.1.4. DENNEBOOM STATION MAIN TAXI RANK (Origin), EKANGALA TEMPORARY ALLOCATED TAXI RANK (Destination) - GPTSHMATA1929(1001MY1201D410052123)FROM DENNEBOOM STATION LOAD, TURN RIGHT INTO TSAMAYA ROAD, PROCEED AND TURN LEFT INTO BAVIAAN ROAD, PROCEED AND RIGHT INTO CULLINAN ROAD, PROCEED AND PASS CULLINAN SHOPPING CENTRE, PROCEED AND TURN LEFT INTO BRONKORSPRUIT ROAD, PROCEED AND TURN RIGHT INTO EKANGALA TAXI RANK, OFFLOAD AND LOAD.

**RETURN SAME ROUTE** 

7.1.1.5. DENNEBOOM/MAMELODI EAST TAXI RANK (Origin), WONDERBOOM STATION/WONDERPARK/ROSSLYN (Destination) - GPTSHMATA1931(1001MY1000N800052124)FROM DENNEBOOM/MAMELODI EAST TAXI RANK LOAD, INTO TSAMAYA ROAD PROCEED AND JOIN STORMVOEL PROCEED TURN RIGHT INTO N1 TO PIETERSBURG PROCEED TURN LEFT INTO ZAMBESI DRIVE PROCEED PASS KOLONADE, SINOVILLE PROCEED AND TURN RIGHT INTO LAVENDER ROAD, TURN LEFT INTO ONDERSTEPOORT ROAD TURN LEFT INTO M1 TO PRETORIA PROCEED UPTO WONDERBOOM STATION DROP OFF AND LOAD, TURN RIGHT INTO RACHEL DE BEER STREET PROCEED PASS THERESA PARK DROP OFF, PROCEED ON RACHEL DE BEER, PROCEED AND JOIN BRITS ROAD, CROSS OVER (R80) MABOPANE HIGHWAY TURN RIGHT INTO HEINRICH AVENUE TURN RIGHT INTO WONDERPARK SHOPPING CENTRE DROP OFF AND LOAD, FROM WONDERPARK SHOPPING CENTRE TURN LEFT INTO HEINRICH AVENUE TURN LEFT INTO BRITS ROAD PROCEED AND TURN LEFT INTO R80 MABOPANE HIGHWAY PROCEED UNTIL AT ROSSLYN OFF RAMP TURN LEFT INTO BRITS ROAD PROCEED AND JOIN ROSSLYN ROAD INTO ROSSLYN SHOPPING CENTRE DROP OFF AND LOAD,

1

RETURN BACK SAME ROUTE TO WONDERBOOM STATION, TURN RIGHT INTO ONDERSTEPOORT ROAD PROCEED AND TURN RIGHT INTO LAVENDER ROAD PROCEED AND TURN LEFT INTO ZAMBESI ROAD PROCEED, PASS SINOVILLE, PASS KOLONADE PROCEED AND TURN RIGHT INTO N1 SOUTH PROCEED AND TURN LEFT INTO STORNVOEL / MAMELODI OFF RAMP PROCEED AND TURN LEFT STORMVOEL ROAD TURN RIGHT INTO MASAKHANE ROAD TURN RIGHT INTO ZASM STREET, TURN RIGHT INTO DENNEBOOM STATION DROP OFF.

7.1.1.6. DENNEBOOM/MAMELODI EAST TAXI RANK (Origin), WONDERBOOM STATION/WONDERPARK/ROSSLYN (Destination) - GPTSHMATA1931A1(1001MY1000N900052125)FROM DENNEBOOM/MAMELODI EAST TAXI RANK LOAD, INTO TSAMAYA ROAD PROCEED AND JOIN STORMVOEL PROCEED TURN RIGHT INTO N1 TO PIETERSBURG PROCEED TURN LEFT INTO ZAMBESI DRIVE PROCEED PASS KOLONADE, SINOVILLE PROCEED AND TURN RIGHT INTO LAVENDER ROAD, TURN LEFT INTO ONDERSTEPOORT, PROCEED AND PASS AKASIA, PROCEED AND JOIN BRITS ROAD PROCEED AND JOIN ROSSELYN ROAD, PROCEED STRAIGHT INTO ROSSLYN TAXI RANK DROP OFF AND LOAD.

RETURN BACK THE SAME ROUTE, DROP OFF AND LOAD.

7.1.1.7. DENNEBOOM/MAMELODI EAST TAXI RANK (Origin), TEMBISA OAKMOOR TAXI RANK (Destination) -GPTSHMATA1932(1001MY1001MK10052126)FROM DENNEBOOM/MAMELODI EAST TAXI RANK LOAD, PROCEED AND JOIN MASAKHANE ROAD, PROCEED AND JOIN WATLOO ROAD, PROCEED AND JOIN WATER MEYER ROAD, TURN RIGHT INTO N4 WEST, PROCEED AND TURN LEFT INTO N1 SOUTH, PROCEED TURN LEFT INTO JAN SMUTS OFF RAMP (R21) PROCEED AND TURN LEFT INTO OLIFANTSFONTEIN OFF RAMP, TURN RIGHT OLD KEMPTON PARK ROAD DROP OFF, PROCEED STRAIGHT AND TURN LEFT INTO OLD KEMPTON PARK DROP OFF ROAD, TURN RIGHT INTO TEMBISA SOUTH ROAD DROP OFF, PROCEED AND TURN LEFT INTO BRIAN MAZIBUKO STREET DROP OFF, PROCEED STRAIGHT INTO TEMBISA OAKMOOR TAXI RANK DROP OFF AND LOAD.

RETURN BACK THE SAME ROUTE.

7.1.1.8. DENNEBOOM/MAMELODI EAST TAXI RANK (Origin), TEMBISA OAKMOOR TAXI RANK (Destination) GPTSHMATA1932A1(1001MY1001MK10052127)FROM DENNEBOOM/MAMELODI EAST TAXI RANK LOAD,
PROCEED AND JOIN MASAKHANE ROAD, PROCEED AND JOIN WATLOO ROAD, PROCEED AND JOIN WATER
MEYER ROAD, TURN RIGHT INTO N4 WEST, PROCEED AND TURN LEFT INTO N1 SOUTH, PROCEED TURN LEFT
INTO BOTHA AVENUE, DROP OFF AT IRENE STATION, PROCEED AND JOIN IRENE ROAD, PROCEED STRAIGHT
UNTIL AT OLIFANTS FONTEIN ROAD DROP OFF, PROCEED AND PASS TEMBISA HOSPITAL DROP OFF,
PROCEED AND JOIN BRIAN MAZIBUKO STREET, PROCEED STRAIGHT INTO TEMBISA OAKMOOR TAXI RANK
DROP OFF AND LOAD.

RETURN BACK THE SAME ROUTE.

7.1.1.9. DENNEBOOM/MAMELODI EAST TAXI RANK (Origin), CONSTANTIA PARK TEMPORARY ALLOCATED TAXI RANK (Destination) - GPTSHMATA1921(1001MY12050E00052114)FROM DENNEBOOM/MAMELODI EAST TAXI RANK LOAD, PROCEED AND JOIN MASAKHANE ROAD, PROCEED AND JOIN SIMON VER MOOTEN ROAD DROP OFF AND LOAD, PROCEED AND TURN RIGHT INTO LYNWOOD ROAD DROP OFF AND LOAD, PROCEED STRAIGHT AND TURN LEFT INTO ATTER BURY ROAD DROP OFF AND LOAD, PROCEED TURN RIGHT INTO WINDSOR DRIVE DROP OFF AND LOAD, PROCEED AND TURN RIGHT INTO JAQUELINE STREET DROP OFF AND LOAD, PROCEED TURN LEFT INTO SERENE STREET DROP OFF AND LOAD, PROCEED AND TURN LEFT INTO ISIE SMUTS STREET DROP OFF AND LOAD, PROCEED AND TURN LEFT INTO DIVERNOY STREET DROP OFF AND LOAD, PROCEED STRAIGHT INTO CONSTANTIA PARK TEMPORARY ALLOCATED TAXI RANK DROP OFF AND LOAD.

RETURN BACK THE SAME ROUTE, DROP OFF AND LOAD.

7.1.1.1 DENNEBOOM/MAMELODI EAST TAXI RANK (Origin), ELARDUSPARK VIA MORELETA PARK TEMPORARY ALLOCATED TAXI RANK (Destination) - GPTSHMATA1922(1001MY1205MT00052115)FROM DENNEBOOM/MAMELODI EAST TAXI RANK LOAD, PROCEED AND JOIN MASAKHANE ROAD, PROCEED AND JOIN WATLOO ROAD, PROCEED AND JOIN WATER MEYER STREET DROP OFF AND LOAD, PROCEED AND TURN RIGHT INTO CUSSONIA STREET DROP OFF AND LOAD, PROCEED AND TURN LEFT INTO MEIRING NAUDE STREET DROP OFF AND LOAD, PROCEED AND CROSS LYNWOOD ROAD, PROCEED STRAIGHT INTO N1 SOUTH, PROCEED STRIAGHT AND TURN LEFT INTO DELMAS OFF RAMP, TURN RIGHT INTO ELARDUS PARK SHOPPING CENTRE DROP OFF AND LOAD.

RETURN BACK THE SAME ROUTE, DROP OFF AND LOAD.

7.1.1.1 DENNEBOOM/MAMELODI EAST TAXI RANK (Origin), WOODLOANDS/MORELETA EAST TEMPORARY ALLOCATED TAXI RANK (Destination) - GPTSHMATA1923(1001MY1205MW00052116)FROM DENNEBOOM/MAMELODI EAST TAXI RANK LOAD, PROCEED AND JOIN MASAKHANE ROAD, TURN LEFT INTO SIMON VER MOOTEN ROAD DROP OFF AND LOAD, PROCEED AND TURN LEFT INTO OLD PRETORIA ROAD DROP OFF AND LOAD, PROCEED TURN LEFT INTO STELLENBERG AVENUE DROP OFF AND LOAD, PROCEED AND TURN RIGHT INTO HANS STRYDOM ROAD DROP OFF AND LOAD, PROCEED AND TURN LEFT INTO OLYMPUS DRIVE DROP OFF AND LOAD, PROCEED AND JOIN DEVILLE BOIS MARVIL DRIVE DROP OFF AND LOAD, PROCEED AND PASS WOOD LANDS BOULEVARD AND GOLF COURT DROP OFF AND LOAD, PROCEED STRAIGHT UPTO OLIVEWOOD CENTRE DROP OFF AND LOAD, PROCEED STRAIGHT UPTO OLIVEWOOD CENTRE

RETURN BACK THE SAME ROUTE, DROP OFF AND LOAD.

7.1.1.1 DENNEBOOM/MAMELODI EAST TAXI RANK (Origin), ONBEKEND/WELBEKEND TEMPORARY ALLOCATED TAXI RANK (Destination) - GPTSHMATA1924(1001MY1205UD00052118)FROM DENNEBOOM/MAMELODI EAST TAXI RANK LOAD, PROCEED AND JOIN MASAKHANE ROAD, PROCEED AND JOIN SIMON VER MOOTEN ROAD DROP OFF AND LOAD, PROCEED AND TURN LEFT INTO LYWOOD ROAD DROP OFF AND LOAD, PROCEED AND TURN RIGHT INTO HANS STRYDOM ROAD DROP OFF AND LOAD, PROCEED AND PASS PRETORIA EAST HOSPITAL DROP OFF AND LOAD, PASS WOODLANDS BOULEVARD, MOOIKLOOF, RIETFONTIEN, GROOTFONTEIN, TIERPOORT, PROCEED AND TURN LEFT INTO R25 TO BRONKHORSPRUIT, PROCEED AND TURN LEFT INTO M6(LYNWOOD ROAD) DROP OFF AND LOAD.

RETURN BACK THE SAME ROUTE, DROP OFF AND LOAD.

7.1.1.1 DENNEBOOM/MAMELODI EAST TAXI RANK (Origin), BROOKLYN TAXI RANK (Destination) GPTSHMATA1925(1001MY1000L300052119)FROM DENNEBOOM/MAMELODI EAST TAXI RANK LOAD, PROCEED
AND JOIN MASAKHANE ROAD, PROCEED AND JOIN SIMON VER MOOTEN ROAD DROP OFF AND LOAD,
PROCEED AND TURN RIGHT INTO N4, TO PRETORIA, PROCEED AND TURN LEFT INTO GORDON ROAD DROP
OFF AND LOAD, PROCEED AND JOIN DUNCAN ROAD DROP OFF AND LOAD, PROCEED UPTO BROOKLYN
SHOPPING CENTRE TAXI RANK DROP OFF AND LOAD.

## **RETURN ROUTE:**

FROM BROOKLYN SHOPPING CENTRE TAXI RANK LOAD, PROCEED INTO DUNCAN STREET, PROCEED AND TURN RIGHT INTO LYNWOOD ROAD DROP OFF AND LOAD, PROCEED AND TURN LEFT INTO LYNBURN ROAD DROP OFF AND LOAD, PROCEED TURN RIGHT INTO WATER MEYER STREET DROP OFF AND LOAD, PROCEED AND JOIN WATLOO ROAD, TURN LEFT INTO ZASM ROAD, PROCEED STRAIGHT INTO DENNEBOOM/MAMELODI EAST TAXI RANK.

7.1.1.1 DENNEBOOM/MAMELODI EAST TAXI RANK (Origin), CENTURION TAXI RANK (Destination) GPTSHMATA1926(1001MY1001KT00052120)FROM DENNEBOOM/MAMELODI EAST MAIN TAXI RANK, LOAD,
PROCEED INTO MASAKHANE ROAD, PROCEED INTO WATLOO ROAD, PROCEED INTO WATERMEYER ROAD,
PROCEED AND TURN RIGHT INTO N4 WEST, PROCEED AND TURN LEFT INTO N1 SOUTH, PROCEED AND
OFFRAMP LEFT INTO JOHN VOSTER DRIVE, PROCEED AND TURN RIGHT INTO LENCHEN AVENUE, TURN LEFT
INTO SOUTH STREET, TURN LEFT INTO CENTURION MAIN TAXI RANK, OFFLOAD AND LOAD.

## RETURN TRIP.

FROM CENTURION MAIN TAXI RANK, LOAD, TURN RIGHT INTO SOUTH STREET, PROCEED AND TURN RIGHT INTO HEUEEL STREET, PROCEED AND TURN LEFT INTO JOHN VOSTER DRIVE, PROCEED AND TURN LEFT INTO N1 NORTH, PROCEED AND TURN LEFT INTO N4 EAST, PROCEED AND TURN LEFT INTO WATERMEYER ROAD, PROCEED AINTO WATLOO ROAD, TURN LEFT INTO ZASM STREET, PROCEED AND TURN RIGHT INTO MASAKHANE ROAD, PROCEED AND ENTER DENNEBOOM STATION MAIN TAXI RANK, OFFLOAD AND LOAD,

7.1.1.1 DENNEBOOM/MAMELODI EAST TAXI RANK (Origin), MIDRAND/ALEXANDRA/SANDTON CITY (Destination) GPTSHMATA1927(1001MY1001KO10052121)FROM DENNEBOOM/MAMELODI EAST MAIN TAXI RANK, LOAD,
PROCEED INTO MASAKHANE ROAD, PROCEED INTO WATLOO ROAD, PROCEED STRAIGHT INTO
WATERMEYER ROAD, PROCEED AND TURN RIGHT INTO NA WEST, PROCEED AND TURN LEFT N1 SOUTH,
PROCEED AND PASS CENTURION, PROCEED TURN LEFT INTO OLD JOHANNESBURG ROAD,
TURN RIGHT INTO BRAKFONTEIN ROAD, PROCEED AND TURN LEFT INTO OLD JOHANNESBURG ROAD,
PROCEED AND TURN RIGHT INTO R562 WEST, TURN LEFT INTO NOORDWYK LEYER ROAD, PLROCEED AND
TURN LEFT INTO VODACOM BOULEVARD, OFFLOAD ONLY. TURN BACK INTO BOULEVARD ROAD, PROCEED
AND TURN LEFT INTO NOORDWYK LEYER ROAD, PROCEED AND TURN LEFT INTO NEW ROAD AVENUE,
PROCEED AND TURN RIGHT INTO OLD PRETORIA MAIN ROAD, PROCEED AND TURN LEFT INTO SUID STREET,
PROCEED INTO MIDRAND TAXI RANK, OFFLOAD ONLY, TURN RIGHT INTO SUID STREET, TURN LEFT INTO OLD

PRETORIA MAIN ROAD, PROCEED AND TURN RIGHT INTO ALLENDALE ROAD, TURN LEFT MI SOUTH, PROCEED AND OFFRAMP LEFT INTO WOODMEAD ROAD, PROCEED AND TURN LEFT INTO WOODMEAD DRIVE, PROCEED AND TURN RIGHT INTO PRETORIA MAIN ROAD, PROCEED AND TURN LEFT INTO WATT AVENUE, PROCEED AND TURN LEFT INTO THIRD AVENUE, PROCEED INTO ALEXANDER MAIN TAXI RANK, OFFLOAD ONLY, PROCEED AND TURN RIGHT INTO THIRD AVENUE, PROCEED AND TURN LEFT INTO OLD PRETORIA MAIN ROAD, PROCEED AND TURN RIGHT INTO M85 (ARTRIGHT DRIVE), PROCEED AND TURN LEFT INTO KATHERINE AVENUE, TURN RIGHT SANDTON CITY MAIN TAXI RANK, OFFLOAD AND LOAD.

RETURN BACK USING SAME ROUTE.

7.1.1.1 DENNEBOOM STATION MAIN TAXI RANK (Origin), NELLMAPIUS\EXT1,2,3,4 (Destination) GPTSHMATA1916(1001MY1001PO00052312)FROM DENNEBOOM STATION MAIN TAXI RANK .TURN LEFT INTO
MASAKHANE ROAD,JOIN SIMON VERMOOTEN ROAD,DROP OFF AND LOAD,TURN LEFT INTO PRETORIA
ROAD,TURN LEFT INTO LOV DRIVE AVENUE INTO NELLMAPIUS. DROP OFF AND LOAD.

RETURN BACK THE SAME ROUTES.

7.1.1.1 NELLMAPIUS MAIN TAXI RANK (Origin), PRINSLOO TEMPORARY ALLOCATED TAXI RANK (Destination) GPTSHMATA1905(1000PN1000LT00052070)FROM NELLMAPIUS MAIN TAXI RANK, LOAD, PROCEED TO ALWYN
STREET, TURN RIGHT INTO OLD PRETORIA ROAD, PROCEED TO CHURCH STREET, PROCEED AND TUR
NLEFT IJNTO PRINSLOO STREET, TURN RIGHT INTO PRETORIA STREET, PROCEED AND TURN RIGHT INTO
VANDERWALT STREET, PROCEED TO BLOED TAXI RANK, OFFLOAD, PROCEED AND TURN RIGHT INTO BOOM
STREET, PROCEED INTO PRINSLOO STREET, AND ENTER PRINSLOO STREET TEMPORARY RANK, OFFLOAD
AND LOAD ALL THE WAY.

### RETURN ROUTE:

FROM PRINSLOO STREET TEMPORARY TAXI RANK, LOAD, PROCEED AND TURN LEFT INTO CHURCH STREET, PROCEED TO OLD PRETORIA ROAD, PROCEED AND TURN LEFT INTO ALWYN STREET, AND ENTER NELLMAPIUS TAXI RANK, OFFLOAD AND LOAD ALL THE WAY.

7.1.1.1 NELLMAPIUS TAXI RANK (Origin), MARABASTADJERUSELEM TAXI RANK (Destination) GPTSHMATA1904(1000PO1001IF00052069)FROM NELLMAPIUS TOWNSHIP MAIN TAXI RANK, LOAD, PROCEED
TO ALWYN STREET, TURN RIGHT INTO OLD PRETORIA STREET, TURN RIGHT INTO HANS STRYDOM, TURN
RIGHT INTO N4 WEST, PROCEED TO PRETORIUS STREET, PROCEED AND TURN RIGHT INTO BOSMAN
STREET, PROCEED TURN LEFT INTO BLOEDSTREET, PROCEED TURN RIGHT INTO JERUSALEM STREET,
PROCEED AND ENTER JERUSALEM TAXI RANK, OFFLOAD AND LOAD.

# RETURN ROUTE:

FROM JERUSALEM TAXI RANK, LOAD, PROCEED TO BOOM STREET, PROCEED AND TURN RIGHTY INTO ANDRIES STREET, PROCEED AND TUR NLEFT INTO SCHOEMAN STREET, PROCEED TO N2 EAST, PROCEED, TURN HANS STRYDOM STREET, PROCEED AND TURN LEFT INTO OLD PRETORIA ROAD, PROCEED AND TURN ALWYN STREET, PROCEED AND ENTER NELLMAPIUS TOWN, OFFLAOD AND LOAD ALL THE WAY.

7.1.1.1 DENNEBOOM/MAMELODI EAST TAXI RANK (Origin), MARABASTAD VIA GEZINA/SOUTPAN/CHAMBELIN (Destination) - GPTSHMATA1903A4(1001MY1001IF00052052)FROM MAMELODI EAST TAXI RANK, LOAD, TURN LEFT INTO TSAMAYA ROAD, TURN RIGHT INTO CROSS ROAD, PROCEED INTO LEDWABA STREET, PROCEED INTO SIBANDA STREET, TURN RIGHT INTO TSAMAYA ROAD, PASS DENNEBOOM TAXI RANK, PROCEED TO STORMVEOL ROAD, TURN LEFT INTO SOUTPAN ROAD, PROCEED TO DR SALVAGE ROAD, PROCEED STRAIGHT INTO BLOED STREET, OFFLOAD AND LOAD, PROCEED AND TURN RIGHT INTO JERUSALEM STREET, PROCEED AND ENTER MARABASTAD MAIN TAXI RANK, OFFLOAD AND LOAD.

RETURN USING SAME ROUTE

7.1.1.2 DENNEBOOM/MAMELODI EAST TAXI RANK (Origin), MARABASTAD VIA GEZINA/SOUTPAN/CHAMBELIN (Destination) - GPTSHMATA1903A3(1001MY1001IF00052051)FROM MAMELODI EAST TAXI RANK, LOAD, TURN LEFT INTO TSAMAYA ROAD, TURN RIGHT INTO CROSS ROAD, PROCEED INTO LEDWABA STREET, PROCEED INTO SIBANDA STREET, TURN RIGHT INTO TSAMAYA ROAD, PASS DENNEBOOM TAXI RANK, PROCEED TO STORMVEOL ROAD, PROCEED TO MICHAEL BRINK STREET, TURN LEFT INTO D.F. MALAN, TURN RIGHT INTO H.F VERWOED DRIVE, PROCEED AND TURN RIGHT INTO DR SALVAGE ROAD, PROCEED TURN LEFT INTO BLOED STREET, PROCEED TURN RIGHT INTO JERUSALEM STREET, PROCEED AND ENTER JERUSALEM TAXI RANK, OFFLOAD AND LOAD ALL THE WAY.

RETURN ROUTE:

FROM JERUSALEM TAXI RANK, LOAD, PROCEED TO BOOM STREET, PROCEED AND TURN LEFT INTO DR

4

SALVAGE STREET, PROCEED AND TURN LEFT INTO VOORTREKKER ROAD, PROCEED TURN RIGHT INTO FREDERIKA STREET, PROCEED AND TURN RIGHT INTO FRATES STREET, PROCEED AND TURN LEFT INTO MICHAEL BRINK, PROCEED TO STORMVOEL ROAD, PROCEED AND TURN RIGHT INTO MASAKHANE ROAD, PROCEED INTO TSAMAYA ROAD, TURN LEFT INTO SIBANDA STREET, TURN RIGHT INTO LEDWABA STREET, PROCEED INTO CROSS ROAD, PROCEED AND TURN LEFT INTO TSAMAYA ROAD, PROCEED AND ENTER MAMELODI EAST TAXI RANK, OFFLOAD AND ALL THE WAY.

7.1.1.2 DENNEBOOM/MAMELODI EAST TAXI RANK (Origin), WATERKLOOF VIA LYNWOOD ROAD (BROOKLYN SHOPPING CENTRE) (Destination) - GPTSHMATA1918(1001MY12050400052098)FROM DENNEBOOM/MAMELODI EAST TAXI RANK LOAD, PROCEED INTO MASAKHANE ROAD, PROCEED AND JOIN WATLOO ROAD, PROCEED AND JOIN WATER MEYER ROAD DROP OFF AND LOAD, PROCEED AND JOIN LYNBURG STREET DROP OFF AND LOAD, PROCEED AND TURN LEFT INTO GLENWOOD ROAD DROP OFF AND LOAD, TURN RIGHT INTO LYNWOOD ROAD DROP OFF AND LOAD, PROCEED STRAIGHT AND TURN LEFT INTO DUNCAN ROAD DROP OFF AND LOAD, TURN LEFT INTO CROWN STREET DROP OFF AND LOAD, PROCEED AND TURN RIGHT INTO BROOKLYN SHOPPING CENTRE DROP OFF AND LOAD.

RETURN BACK THE SAME ROUTE, DROP OFF AND LOAD.

7.1.1.2 DENNEBOOM/MAMELODI EAST TAXI RANK (Origin), WATERKLOOF VIA HYPERAMA (INFORMALTAXI RANK) (Destination) - GPTSHMATA1917(1001MY1205O400052097)FROM DENNEBOOM/MAMELODI EAST TAXI RANK LOAD, PROCEED INTO MASAKHANE ROAD, DROP OFF AND LOAD PROCEED AND JOIN WATLOO ROAD, DROP OFF AND LOAD, PROCEED AND JOIN WATER MEYER STREET, DROP OFF AND LOAD, TURN LEFT INTO GLENWOOD ROAD, DROP OFF AND LOAD PROCEED AND TURN RIGHT INTO INGERSOL ROAD DROP OFF AND LOAD, PROCEED AND JOIN LOIS AVENUE DROP OFF AND LOAD, PROCEED STRAIGHT AND TURN RIGHT INTO HYPERAMA SHOPPING CENTRE DROP OFF AND LOAD.

RETURN BACK THE SAME ROUTE TO DENNEBOOM/ MAMELODI EAST TAXI RANK DROP OFF AND LOAD.

7.1.1.2 DENNEBOOM STATION MAIN TAX! RANK (Origin), NEW ROAD\B3 TEMPORARY ALLOCATED TAXI RANK (Destination) - GPTSHMATA1915(1001MY13743Y00052095)FROM DENNEBOOM STATION MAIN TAXI RANK LOAD, TURN LEFT INTO TSAMAYA ROAD, TURN RIGHT INTO MAKHUBELA STREET, DROP OFF AND LOAD, TURN RIGHT INTO SHABANGU STREET, DROP OFF AND LOAD, TURN RIGHT INTO SIBANDA STREET, DROP OFF AND LOAD, PROCEED AND TURN RIGHT INTO MASEHLE STREET, DROP OFF AND LOAD, TURN RIGHT INTO KUBONE STREET, DROP OFF AND LOAD,

## RETURN

FROM KUBONE STREET, PROCEED INTO MAKHUBELA STREET, DROP OFF AND LOAD, PROCEED AND TURN LEFT INTO TSAMAYA ROAD, DROP OFF AND LOAD, TURN RIGHT INTO DENNEBOOM STATION MAIN TAXI RANK.DROP OFF AND LOAD.

7.1.1.2 DENNEBOOM STATION MAIN TAX! RANK (Origin), SANDS\KUBONE TEMPORARY ALLOCATED TAXI RANK (Destination) - GPTSHMATA1914(1001MY138AP600052094)FROM DENNEBOOM STATION MAIN TAXI RANK .TURN LEFT INTO TSAMAYA ROAD ,TURN RIGHT INTO MAKHUBELA STREET,DROP OFF AND LOAD ,JOIN KUBONE STREET,PROCEED INTO H.M PITJE STREET,TURN LEFT INTO TSOMO STREET DROP OFF AND LOAD,PROCEED TO BALEBOGENG CENTRE,DROP OFF AND LOAD.

RETURN BACK USING THE SAME ROUTES.

7.1.1.2 DENNEBOOM STATION MAIN TAXI RANK (Origin), SANDSWASEKO TEMPORARY ALLOCATED TAXI RANK (Destination) - GPTSHMATA1913(1001MY138EEQ00052086)FROM DENNEBOOM STATION MAIN TAXI RANK .TURN RIGHT INTO TSAMAYA ROAD PROCEED AND TURN LEFT INTO DR REBEIRO DRIVE, TURN RIGHT INTO SHABANGU STREET, AND PROCEED PASS MASEKO SHOPPING CENTRE, PROCEED AND JOIN TSOMO STREET, TURN LEFT INTO SIBANDA STREET, DROP OFF AND LOAD PROCEED TO WATERKLOOF STREET.THEN JOIN TSAMAYA ROAD, DROP OFF AND LOAD, THE PROCEED TO DENNEBOOM STATION MAIN TAXI RANK,

RETURN BACK USING THE SAME ROUTES.

7.1.1.2 DENNEBOOM STATION MAIN TAXI RANK (Origin), MAHUBE\EXT10\EXT17 TEMPORARY ALLOCATED TAXI RANK (Destination) - GPTSHMATA1912(1001MY1000NP00052081)FROM DENNEBOOM STATION MAIN TAXI RANK .TURN RIGHT INTO TSAMAYA ROAD PROCEED AND TURN RIGHT INTO MALULEKE STREET, JOIN HANS STRYDOM, TURN LEFT IN TSAMAYA ROAD PROCEED AND TURN LEFT INTO DENNEBOOM STATION MAIN TAXI RANK.

7.1.1.2 DENNEBOOM STATION MAIN TAX! RANK (Origin), PHASE 5\RDP\LUSAKA\EXT11\EXT 5 TEMPORARY ALLOACTED TAX! RANK (Destination) - GPTSHMATA1911(1001MY1205RN00052079)FROM DENNEBOOM STATION MAIN TAX! RANK .TURN RIGHT INTO TSAMAYA ROAD PROCEED AND TURN RIGHT INTO SHILOBANE STREET DROP OFF AND LOAD,PROCEED TURN LEFT INTO HANS STRYDOM ROAD,PROCEED AND TURN RIGHT INTO HECTOR PIETERSON DRIVE DROP OFF AND LOAD.

RETURN BACK USING THE SAME ROUTES.

7.1.1.2 DENNEBOOM/MAMELODI EAST TAXI RANK (Origin), MARABASTAD VIA GEZINA/SOUTPAN/CHAMBELIN (Destination) - GPTSHMATA1903A2(1001MY1001IF00052045)FROM DENNEBOOM TAXI RANK, TURN RIGHT INTO TSAMAYA ROAD, PROCEED TO STORMVOEL ROAD, PROCEED TO MICHAEL BRINK, TURN LEFT INTO CHAMBERLIAN ROAD, PROCEED TURN RIGHT INTO SOUTPAN ROAD, PROCEED TO BLOED STREET, OFFLOAD ONLY, TURN RIGHT INTO JERUSALEM STREET, PROCEED AND ENTER JERUSALEM TAXI RANK, OFFLOAD AND LOAD ALL THE WAY.

## **RETURN ROUTE:**

FROM JERUSALEM TAXI RANK, LOAD, TURN RIGHT INTO BOOM STREET, PROCEED TO DR SALVAGE, PROCEED TO SOUTPAN ROAD, PROCEED AND TURN LEFT INTO SOUTPAN, PROCEED TO STORMVOEL, PROCEED TO MASAKHANE ROAD, PROCEED AND TURN RIGHT INTO ZASM STREET, TURN RIGHT INTO MASAKHANE STREET, PROCEED AND ENTER DENNEBOOM TAXI RANK, OFFLOAD AND LOAD ALL THE WAY

7.1.1.2 DENNEBOOM/MAMELODI EAST TAXI RANK (Origin), MARABASTAD VIA GEZINA/SOUTPAN/CHAMBELIN (Destination) - GPTSHMATA1903A1(1001MY1001IF00052044)FROM DENNEBOOM TAXI RANK, LOAD, TURN LEFT INTO TSAMAYA ROAD, PROCEED TO STORMVOEL, PROCEED AND TURN LEFT INTO SOUTPAN ROAD, PROCEED TO BLOED STREET, OFFLOAD ONLY, TURN RIGHT INTO JERUSALEM STREET, PROCEED AND ENTER JERUSALEM TAXI RANK, OFFLOAD AND LOAD ALL THE WAY.

#### RETURN ROUTE:

FROM JERUSALEM TAXI RANK, LOAD, TURN RIGHT INTO BOOM STREET, PROCEED TO DR SALVAGE, PROCEED TO SOUTPAN ROAD, PROCEED AND TURN LEFT INTO SOUTPAN, PROCEED INTO MICHAEL BRINK, PROCEED TO STORMVOEL, PROCEED TO MASAKHANE ROAD, PROCEED AND TURN RIGHT INTO ZASM STREET, TURN RIGHT INTO MASAKHANE STREET, PROCEED AND ENTER DENNEBOOM TAXI RANK, OFFLOAD AND LOAD ALL THE WAY.

7.1.1.3 DENNEBOOM/MAMELODI EAST TAXI RANK (Origin), MARABASTAD VIA GEZINA/SOUTPAN/CHAMBELIN (Destination) - GPTSHMATA1903(1001MY1001IF00052042)(A)
FROM DENNEBOOM TAXI RANK, LOAD, TURN LEFT INTO TSAMAYA ROAD, PROCEED TO STORMVEOL ROAD, PROCEED TO MICHAEL BRINK STREET, TURN LEFT INTO D.F. MALAN, TURN RIGHT INTO H.F VERWOED DRIVE, PROCEED AND TURN RIGHT INTO DR SALVAGE ROAD, PROCEED TURN LEFT INTO BLOED STREET, PROCEED TURN RIGHT INTO JERUSALEM STREET, PROCEED AND ENTER JERUSALEM TAXI RANK, OFFLOAD AND LOAD ALL THE WAY.

# RETURN ROUTE:

FROM JERUSALEM TAXI RANK, LOAD, PROCEED TO BOOM STREET, PROCEED AND TURN LEFT INTO DR SALVAGE STREET, PROCEED AND TURN LEFT INTO VOORTREKKER ROAD, PROCEED TURN RIGHT INTO FREDERIKA STREET, PROCEED AND STURN RIGHT INTO FRATES STREET, PROCED AND TURN LEFT INTO MICHAEL BRIK, PROCEED TO STORMVOEL ROAD, PROCEED AND TURN RIGHT INTO MASAKHANE ROAD, PROCEED AND TURN RIGHT INTO ZASM STREET, TURN RIGHT INTO MASAKHANE STREET, PROCEED AND ENTER DENNEBOOM TAXI RANK, OFFLOAD AND LOAD ALL THE WAY.

7.1.1.3 DENNEBOOM STATION MAIN TAXI RANK (Origin), BOSMAN STATION TAXI RANK (Destination) GPTSHMATA1902(1001MY1001K100052041)FROM DENNEBOOM STATION MAIN TAXI RANK, LOAD, PROCEED
STRAIGHT INTO MASAKHANE ROAD, PROCEED STRAIGHT INTO WATLOO ROAD, PROCEED STRAIGHT INTO
WATERMEYER ROAD, PROCEED AND TURN RIGHT INTO N4 WEST, PROCEED STRAIGHT INTO PRETORIUS
STREET, PROCEED AND TURN LEFT INTO GORDON ROAD, LOAD AND OFFLOAD, PROCEED AND TURN RIGHT
INTO DUNCAN STREET, OFFLOAD ONLY, PROCEED AND TURN RIGHT INTO LYNWOOD ROAD, LOAD AND
OFFLOAD, PROCEED AND TURN RIGHT INTO PARK STREET, OFFLOAD, PROCEED AND PASS LOFTUS
STADIUM, PROCEED AND TURN LEFT INTO ANDRIES STREET OFFLOAD PROCEED AND TURN RIGHT INTO
BOSMAN STATION MAIN TAXI RANK, LOAD AND OFFLOAD.

**RETURN USING SAME ROUTE:** 

7.1.1.3 DENNEBOOM\MAMELODI MAIN TAXI RANK (Origin), PRETORIA CBD (Destination) - GPTSHMATA1901A1(1001MY1001OL00052038)ALTERNATIVE 1.

6

FROM DENNEBOOM STATION MAIN TAXI RANK, PROCEED AND JOIN PRETORIUS STREET, COLBAYN, PROCEED AND TURN LEFT INTO HEMILTON ROAD, TURN RIGHT IN EASLYN STREET, PROCEED TO SUNNYSIDE, JOIN SKINNER STREET, TURN RIGHT VAN DER WALT STRET, PROCEED INTO BLOED STREET, PROCEED TO BLOED STREET MAIN TAXI RANK, OFFLOAD ONLY,

### RETURN ROUTE:

FROM BLOED STREET MAIN TAXI RANK, TURN RIGHT INTO BOOM STREET, TURN RIGHT INTO PRINSLOO STREET, LOAD, PROCEED AND TURN LEFT INTO SCHOEMAN STREET, PROCEED STRAIGHT INTO N4 EAST, TURN LEFT INTO WATERMEYER STREET, PROCEED STRAIGHT INTO WATLOO ROAD, PROCEED AND TURN LEFT INTO ZASM STREET, PROCEED AND TURN RIGHT INTO MASAKHANE STREET, PROCEED AND ENTER DENNEBOOM STATION MAIN TAXI RANK. OFFLOAD AND LOAD.

7.1.1.3 DENNEBOOM STATION MAIN TAXI RANK (Origin), PRETORIA BLOED STREET MAIN TAXI RANK (Destination) GPTSHMATA1901(1001MY1001OL00052037)FROM DENNEBOOM/MAMELODI EAST TAXI RANK, LOAD, TURN
LEFT INTO TSAMAYA ROAD, PROCEED TO WATLOO ROAD, TURN RIGHT INTO OLD PRETORIA ROAD,
PROCEED INTO CHURCH STREET, PROCEED AND TURN LEFT INTO PRINSLOO STREET, TURN RIGHT INTO
PRETORIUS STREET, TURN RIGHT INTO VANDER WALT STREET, PROCEED AND TURN RIGHT INTO BLOED
STREET TAXI RANK, OFFLOAD AND LOAD. OFFLOAD AND LOAD ALL THE WAY.

### RETURN ROUTE:

FROM BLOED STREET MAIN TAXI RANK, LOAD, TURN RIGHT INTO PRINSLOO STREET, PROCEED AND TURN LEFT INTO VERMELEUN STREET, PROCEED INTO CHURCH STREET, PROCEED TO OLD PRETORIA ROAD, PROCEED AND TURN LEFT INTO WATLOO ROAD, TURN INTO ZASM STREET, TURN INTO MASAKHANE ROAD, PROCEED AND ENTER DENNEBOOM/ MAMELODI EAST TAXI RANK, OFFLOAD AND LOAD ALL THE WAY.

7.1.1.3 DENNEBOOM/MAMELODI EAST TAXI RANK (Origin), ERASMUS KLOOF TAXI RANK (Destination) GPTSHMATA1919(1001MY10011Q00052099)FROM DENNEBOOM/MAMELODI EAST TAXI RANK LOAD, PROCEED
INTO MASAKHANE ROAD, TURN LEFT INTO SIMON VER MOOTEN ROAD DROP OFF AND LOAD, PROCEED
STRAIGHT AND TURN LEFT INTO LYNWOOD ROAD DROP OFF AND LOAD, TURN RIGHT INTO HANS STRYDOM
ROAD DROP OFF AND LOAD, PROCEED AND TURN LEFT INTO DELFY STREET DROP OFF AND LOAD,
PROCEED AND TURN RIGHT INTO RUBEN STEIN ROAD DROP OFF AND LOAD, PROCEED STRAIGHT INTO
ERASMUS KLOOF TAXI RANK DROP OFF AND LOAD.

RETURN BACK THE SAME ROUTE, AND DROPPING OFF AND LOAD.

- 7.1.1.3 DENNEBOOM STATION MAIN TAXI RANK (Origin), LION BRIDGEWOTIMALENYORA\EXT 4 TEMPORARY ALLOCATED TAXI RANK (Destination) GPTSHMATA1910(1001MY1001MY00052076)FROM DENNEBOOM STATION MAIN TAXI RANK .TURN RIGHT INTO TSAMAYA ROAD PROCEED AND TURN RIGHT INTO PHIRI STREET PROCEED TURN LEFT INTO HINTER LAND DRIVE PROCEED AND TURN LEFT INTO BROADWAY DRIVE ,PROCEED AND JOIN PHATUDI STREET,PROCEED TURN LEFT INTO TSAMAYA ROAD ,PROCEED NAD TURN LEFT INTO THE DENNEBOOM MAIN TAXI RANK.DROP OFF AND LOAD.
- 7.1.1.3 DENNEBOOM STATION MAIN TAXI RANK (Origin), SHELL GARAGE\PHOMOLONG\EXT 6 TEMPORARY
  ALLOCATED TAXI RANK (Destination) GPTSHMATA1909(1001MY1000GX00052075)FROM DENNEBOOM STATION
  MAIN TAXI RANK, LOAD, TURN RIGHT INTO TSAMAYA ROAD PROCEED AND TURN RIGHT INTO HINTER LAND
  DRIVE PROCEED AND PASS HANS STRYDOM ROAD, DROP OFF AND LOAD, PROCEED AND CHANGE INTO
  MOHWELERENG STREET PROCEED UP TO HANS STRYDOM ROAD DROP OFF AND LOAD.

## RETURN1

FROM MAHWELERENG TURN LEFT INTO HANS STRYDOM ROAD, PROCEED TURN RIGHT INTO HINTER LAND DRIVE, PROCEED TURN LEFT INTO TSAMAYA ROAD PROCEED TURN LEFT INTO DENNEBOOM MAIN TAXI RANK, DROP OFF AND LOAD.

7.1.1.3 DENNEBOOM STATION MAIN TAXI RANK (Origin), BUFFERZONE/IKAGENG/PHOMOLONG/MAMELODI EXTENSION 6 TEMPORARY ALLOCATED TAXI RANK (Destination) GPTSHMATA1908(1001MY1000GX00052074)FROM DENNEBOOM STATION MAIN TAXI RANK, LOAD, TURN RIGHT INTO TSAMAYA ROAD PROCEED INTO SERAPENG STREET, PASS MAMELODI DAY HOSPITAL PROCEED TURN LEFT INTO MOTIMALENYORA STREET, DROP OFF AND LOAD,PROCEED AND TURN RIGHT INTO POLOMETSI STREET, DROP OFF AND LOAD,TURN RIGHT INTO MOLOKOLOKO STREET DROP OFF AND LOAD, PROCEED TURN RIGHT INTO HINTER LAND DRIVE,PROCEED AND PASS HANS STRYDOM ROAD, DROP OFF AND LOAD,PROCEED AND CHANGE INTO MOHWELERENG STREET PROCEED UP TO HANS STRYDOM ROAD DROP OFF AND LOAD.

RETURN BACK USING THE SAME ROUTES LOAD.

7.1.1.3 NELLMAPIUS MAIN TAXI RANK (Origin), PRETORIA BLOED STREET MAIN TAXI RANK (Destination) -GPTSHMATA1907A1(1000PN10010L00052073)FROM NELLMIPIUS TAXI RANK, LOAD, PROCEED ALWYN STREET, TURN RIGHT INTO OLD PRETORIA ROAD, PROCEED TRURN RIGHT INTO SILVERTON OAKLAND ROAD, PROCEED TO STORMVOEL ROAD, PROCEED TO MICHAEL BRINK ROAD, PROCEED AND TURN LEFT INTO H.F. VERWOED DRIVE, PROCEED AND TURN RIGHT INTO DOCTOR SAVAGE ROAD, PROCEDD TO BLOED STREET RANK OFFLOAD AND LOAD ALL THE WAY.

### RETURN ROUTE:

FROM BLOED STREET TAXI RANK, TURN RIGHT INTO BOOM STREET, PROCEED TO DR SALVAGE ROAD, TURN LEFT INOT VOORTREKKER ROAD, PROCEED TURN RIGHT INTO FREDERIKA STREET, PROCEED AND TURN RIGHT INTO FRATES DRIVE, TURN LEFT INTO MICHAEL BRINK STREET, PROCEED TO STORMVOEL ROAD, PROCEED AND TURN RIGHT INTO SILVERTON AUCKLAND ROAD, PROCEED AND TURN RIGHT INTO PRETORIA ROAD, PROCEED AND TURN LEFT INTO ALWYN ROAD, PROCEED AND ENTER NELLMAPIUS TAXI RANK, OFFLOAD AND LOAD ALL THE WAY.

7.1.1.3 NELLMAPIUS MAIN TAXI RANK (Origin), PRETORIA BLOED STREET MAIN TAXI RANK (Destination) GPTSHMATA1907(1000PN10010L00052072)FROM NELLMIPIUS TAXI RANK, LOAD, PROCEED INTO ALWYN STREET, TURN RIGHT INTO OLD PRETORIA ROAD, PROCEED AND TURN LEFT INTO WATERMEYER ROAD, PROCEED AND TURN RIGHT INTO N4 WEST, PROCEED TO PRETORIA STREET, PROCEED AND TURN RIGHT INTO BEATRICE STREET, PROCEEDAND TURN LEFT INTO DR SALVAGE ROAD, PROCEED TO BLOED STREET, OFFLOAD AND LOAD ALL THE WAY.

# RETURN ROUTE:

FROM BLOED STREET, LOAD, TURN RIGHT INTO BOOM STREET, PROCEED AND TURN RIGHT INTO PRINSLOO STREET, PROCEED AND TURN RIGHT INOT PRINSLOO STREET, PROCEED AND TURN LEFT INTO WATERMEYER ROAD, PROCEED AND TURN RIGHT INTO PRETORIA ROAD, PROCEED AND TURN LEFT INTO ALWYN STREET, PROCEED AND ENTER NELLMAPIUS TAXI RANK, OFFLOAD AND LOAD ALL THE WAY.

7.1.1.4 NELLMAPIUS MAIN TAXI RANK (Origin), BOSMAN STATION TAXI RANK (Destination) -GPTSHMATA1906(1000PN10012J00052071)FROM NELLMAPIUS TAXI RANK, LOAD, PROCEED TO ALWYN STREET, TURN LEFT INTO LESEDI STREET, PROCEED TO OLD PRETORIA ROAD, TURN LEFT INTO SIMON VERMOTEN, PROCEED AND TURN RIGHT INTO N4, PROCEED TO PRETORIUS STREET, TURN LEFT INTO PAUL KRUGER STREET, TURN RIGHT INTO SCHIDING STREET, PROCEED TO BOSMAN STATION, OFFLOAD,

RETURN BY TURNING RIGHT INTO JACOB MAREE STREET, TURN RIGHT INTO SCHOEMAN STREET, BACK INTO N4 EAST, PROCEED TURN LEFT INTO SIMON VERMOTEN, PROCEED AND TURN RIGHT INTO OLD PRETORIA ROAD, PROCEED AND ENTER NELLMAPIUS TAXI RANK, OFFLOAD AND LOAD ALL THE WAY.

7.1.1.4 DENNEBOOM\MAMELODI MAIN TAXI RANK (Origin), DE LA REY (Lyttleton Manor) (Destination) -GPTSH(MATA)1938(1001P91372YD00170574)ALTERNATIVE

From Denneboom - Simon Ver Mooten turn left proceed - drop and load on corner Hans Strydom (M10) and R104 ( Bronkhorstpruit) proceed straight drop and load into Mooiplaas A.H. proceed into Pienaarspoort A.H. area drop and load

proceed and turn right on R515 (R25) Kempton park.

Proceed into Bapsfontein A.H. Road. Proceed drop & load in Donkerhoek A.H. area proceed drop/load in Boschkop A.H. area proceed drop/load in Kanana informal settlement area.

Proceed and turn left into R25 drop/load on Rietfontein A.H. area proceed drop/load in Dorstfontein A.H. area proceed drop/load in Vaalbank A.H. area. Proceed and turn left into Dela Ray street proceed turn right into Lamhan street informal taxi rank.

Return the same route drop off and load all the way.

**RETURN ROUTE** 

From Onbekend informal taxi rank proceed straight on R25 Bronkhorstpruit Road proceed and pass corner M6 and R25 informal taxi rank proceed on R25 north and turn left into R515 (R25) proceed and turn left into R104 proceed and turn right into Hans Strydom proceed into Mamelodi East taxi rank drop off and load all the way.

7.1.1.4 Silverton (Old Pretoria Rd) (Origin), Silverton (Old Pretoria Rd) (Destination) -GPTSH(MATA)1937(1000PH1000PH00170570)FROM SILVERTON RAILWAY STATION TO AROUND SILVERTON AREA

From Silverton station on Moreleta street towards west proceed straight turn left into Cresswell street proceed turn right into Pretoria Road proceed straight turn left into Cussonia street proceed straight turn left into Onida street proceed join Fakkel street proceed straight turn left into Moreleta street to Silverton station load and off load. Drop off and load all the

B. From Silverton station on Moreleta street toward west into Dykor street proceed straight turn left into Pretoria street proceed and turn right into Fakkel street proceed and turn left into President street proceed straight turn left into Van wyk street proceed straight turn left into Jansmyn street proceed and turn right into Fountain street proceed turn left into Moreleta street. Proceed up to Silverton station informal taxi rank, drop off and load all the way.

7.1.1.4 Silverton (Old Pretoria Rd) (Origin), EASTLYN PLAZA MAIN TAXI RANK (Destination) -

GPTSH(MATA)1936(1000PH1001TZ00170565)From Silverton station on Moreleta street proceed straight towards west turn right into Dykor street proceed straight, turn left into Stormvoel street proceed straight turn right into Malgas road and turn left into East Lynn taxi rank. Drop off and load all the way.

B. From Silverton station on Moreleta street towards west proceed straight turn right into Cresswell street proceed turn left into koedoespoort street proceed straight into Baviaanspoort road and turn left into Malgas street and turn left into East Lynn taxi tank. Drop off and load all the way.

7.1.1.4 DENNEBOOMWAMELODI MAIN TAXI RANK (Origin), CENTURION TAXI RANK (Destination) GPTSH(MATA)1935(1001P91001KT00170561)ALTERNATIVE: From N1 turn left into Rigel Avenue, turn right into Rigel
Avenue proceed straight and turn left into Nepture street proceed and turn left into Orion street and turn right into
Muskejaad street proceed turn right into Cliff street proceed into Skilpal street proceed and turn left into Cliff street.

Proceed and off rand into Delmas Road turn right into Hans strydom proceed and join M10 Sunderland Ridge turn left into Kruger Avenue turn right into Hofmeyer turn left into Botha Avenue proceed and turn right into M19 Cantonment

Proceed and join Rabie proceed and turn left into Jean Avenue proceed and turn right into Hendrick Verwoed Avenue. Proceed and turn left into Embarkment road proceed and turn right into Gordon Hood and turn left into Heuwel Avenue proceed and turn right into Mike Crawford street proceed into Centurion taxi rank.

RETURN ROUTE FROM CENTURION TO MAMELODI

Nellmapius to John Voster.

From Centurion main taxi rank proceed and turn right into South street proceed and turn right into Heuwel street proceed and turn left into John Voster proceed and turn left into Nellmapius road proceed straight pass R21 proceed and turn left into Delmas Road proceed and turn right into N1 north proceed and join N4 proceed and turn left into Water Meyer proceed and join Watloo Road proceed and turn right into Tsamaya Road, proceed and turn right into Denneboom main taxi rank.

- 7.1.1.4 DENNEBOOM STATION MAIN TAXI RANK (Origin), Gapamadi (Greater Groblersdal Rural) (Destination) GPSTH(MATA)1934 (1001MY52096L10170534)DENNEBOOM /MAMELODI EAST TAXI RANK. GA-GAPANE
  MAIN TAXI RANK FROM DENNEBOOM/MAMELODI EAST TAXI RANK, LOAD, TURN LEFT INTO TSAMAYA
  ROAD, PROCEED STRAIGHT AND JOIN STORMVOEL ROAD, TURN RIGHT INTO N1 NORTH, OFFRAMP INTO
  TZANEEN ROAD, PROCEED AND PASS PIETERSBURG, TURN RIGHT INTO SOLOMON DALE ROAD, PROCEED
  AND PASS MOEKETSI RAILWAY STATION, JOIN DUIWELKLOOF ROAD, TURN LEFT INTO MODJADJI DRIVE,
  TURN LEFT INTO GA-KGAPANE MAIN TAXI RANK. OFF-LOAD AND LOAD.
  RETURN BACK SAME ROUTE TO DENNEBOOM /MAMELODI EAST TAXI RANK.
- 7.1.1.4 DENNEBOOM STATION MAIN TAXI RANK (Origin), DENNILTON MAIN TAXI RANK\* (Destination) GPSTH(MATA)1933 (1001MY10020G00170533)FROM DENNEBOOM/ MAMELODI EAST TAXI RANK LOAD, TURN
  RIGHT INTO TSAMAYA ROAD, PROCEED AND TURN LEFT INTO BAVIAAN ROAD, PROCEED STRAIGHT AND
  JOIN MOLOTO, PROCEED AND PASS MOLOTO VILLAGE, PROCEED AND TURN LEFT INTO KWAMHLANGA
  TAXI RANK, OFF LOAD AND RETURN BACK TO MOLOTO ROAD, PROCEED AND TURN RIGHT INTO
  DENNILTON ROAD, PROCEED AND OFFF LOAD AT MOTHETSI SHOPPING CENTER, PHILADELPHIA
  HOSPITAL, TURN RIGHT INTO VERINA ROAD, TURN LEFT INTO DENNILTON TAXI RANK, OFFLOAD AND
  LOAD.
  - RETURN BACK SAME ROUTE TO DENNEBOOM /MAMELODI EAST TAXI RANK.
- 7.1.1.4 MAMELODI EAST TEMPORARY ALLOCATED TAXI RANK (Origin), ROSSLYN MAIN TAXI RANK (Destination) GPTSH(MATA)1931A1(10024D1001Q600170903)From Mamelodi East informal Taxi Rank join Baviaan Road proceed
  and turn left into Zambezi/ cullinan Road proceed, drop and load at Baviaanspoort, kameeldrift, Zambezi Shopping mall,
  kolonade, Sinoville proceed and turn right into Lavender road, turn left into Onderstepoort, proceed and pass Akasia
  proceed and join Brits Road proceed and join Rosslyn road proceed and turn left into Rosslyn Shopping Centre proceed
  and turn left into Rosslyn Taxi Rank drop and load all the way.
- 7.1.1.4 DENNEBOOM/MAMELODI EAST TAXI RANK (Origin), SOSHANGUVE (SOSHANGUVE) (Destination) GPTSH(MATA)1936A(1001QA1000MW00170899)From Denneboom Taxi Rank in Mamelodi via Stormvoel Road into N1
  High way join to Bakwena Platinum Road- join Mabopane High Way (R80) join Commissioner Street- proceed and turn
  right into Buitekant Street proceed and turn left into Rietgat Taxi Rank and back to Mamelodi using the same route off
  loading only.

From Rietgat Taxi rank in Soshanguve- turn right into Buitekant Street- proceed into Commissioner Street – join Mabopane High Way (R80) join Bakwena Platinum Road join N1 High Way into Stormvoel Road turn right into Denneboom Taxi rank off loading only and return back to Soshanguve using the same route.

ALTERNATIVE ROUTE

From Denneboom Taxi Rank in Mamelodi turn left into Stormvoel road, proceed with Stormvoel road, turn right into N1 Pietersburg High Way proceed and turn left into Walmanstal R163 road proceed and turn right into Hammanskraal R101 road, turn right into Rooival R101 road proceed and turn right into Soutpans M35 road, proceed and turn left into Soshanguve road and turn right into Commissioner road proceed and turn right into Buitekant Street proceed and turn left into Rietgat Taxi Rank in Soshanguve and return using the same route( back to denneboom taxi rank) in Mamelodi.

7.1.1.4 DENNEBOOM/MAMELODI EAST TAXI RANK (Origin), Cullinan (Oak Ave & R513) (Destination) GPTSH(MATA)1930(1001QA1000Q210120460)FROM DENNEBOOM/ MAMELODI EAST TAXI RANK LOAD, TURN
RIGHT INTO TSAMAYA ROAD, PROCEED AND TURN LEFT INTO BAVIAAN ROAD, PROCEED AND RIGHT INTO

CULLINAN ROAD, PROCEED STRAIGHT INTO CULLINAN SHOPPING CENTRE DROP OFF AND LOAD, AND RETURN BACK SAME ROUTE TO DENNEBOOM /MAMELODI EAST TAXI RANK.

- 1) AOGPGP0115789 2) RESENGA SAMUEL NYALANGU 6 5205085459089
- 4) not available New OL

6)

- 3) SOSHANGUVE, BLOCK NN, SOSHANGUVE, 0164 SIMUNYE TAXI ASSOCIATION
- 5) 1 x 14 (Seating)

Gazette Number: GPGTSHW 676 (10 Mar 2015)

- 7.1.) Proposed List of Routes
- 7.1.1.) Minibus taxi-type service
- 7.1.1.1. HAMMANSKRAAL/KOPANONG MAIN TAXI RANK (Origin), Marapyane (Dr J S Moroka Rural) (Destination) GPTSH(SITA)3304(1001Q08201M610195969)FROM HAMMANSKRAAL TAXI RANK TURN LEFT INTO MAMAKARA
  ROAD. TURN LEFT INTO RUSTE IWTER ROAD, TURN RIGHT INTO PANKOP ROAD, OFFLOAD AND PROCEED
  AND OFFLOAD IN PHAKE, PROCEED TO MAMETHLAKE AND OFFLOAD, PROCEED TO NOKENG AND OFFLOAD,
  TURN LEFT TOWARDS GA-SEABE AND OFFLOAD, TURN RIGHT TOWARDS GREENSIDE OFFLOAD AND
  PROCEED TO MARAPYANE, TURN RIGHT INTO MARAPYANE TAXI RANK OOFLOAD AND LOAD.
  RETURN THE SAME WAY BACK TO HAMMANSKRAAL TAXI RANK.
- 7.1.1.2. BELLE OMBRE MAIN TAXI RANK (Origin), Giyani Taxi Rank (Destination) GPTSH(SITA)3305(1001R95001EP10195971)FROM BELLE OMBRE TAXI RANK LOAD, TURN RIGHT INTO
  SCHUBART STREET, TURN LEFT INTO SCHOEMAN STREET, PROCEED STRAIGHT AND JOIN N1
  NORTH, PROCEED STRAIGHT INTO BAKWENA PLAZA TOLL GATE, PROCEED STAIGHT INTO CAROUSEL
  PLAZA, TURNLEFT INMTO R101, IN VAN RENSBURG, PROCEED STRAIGHT INTO PHIPHIRUST, PROCEED
  STRAIGHT ON N1 THROUGH PIETERSBURG, OFF RAMP INTO GROBLERS STREET, TURTNNLEFT INTO MARKET
  STREET, PROCEED STAIGHT AND JOIN N1, TO MATOKS DROP OFF, AT MASUBELELE TAXI RANK, PROCEED
  STRAIGHT WITH RAMPOKGOPA ROAD. OFF RAMP INTO MOEKETSI ROAD PROCEED STRAIGHT AND JOIN
  R81, PROCEED STRAIGHT INTO GIYANE SHELL GARAGE DROP OFF, PROCEED STRAIGHT INTO GIYANE TAXI
  RANK DROP OFF AND LOAD.
  RETURN ROUTE: RETURN BACK SAME ROUTE UNTIL N1, PROCEED STRAIGHT AND JOIN N1, PROCEED
  STRAIGHT AND JOIN TO BELLE NM2 NORTH, NORTH PRETORIA STREET, TURN LEFT INTYO NELSON MANDELA
  DRIVE, TURN RIGHT INTO SKINNERT STREET, TURN LEFT INTO ANDRIES STREET, TURN RIGHT INTO
  SCHEIDING STREET, TURN RIGHT INTO BOSMAN STREET, DROP OFF, TURN LEFT INTO PRETOIUS
  STREET, TURN RIGHT INTO POT GIETER STREET, DROP OFF AT BELLE OMBRE TAXI RANK.
- 7.1.1.3. BELLE OMBRE MAIN TAXI RANK (Origin), Hoedspruit (Drakensberg Rural) (Destination) GPTSH(SITA)3302(1001R95209C510195973)FROM BELLE OMBRE TAXI RANK LOAD, TURN LEFT INTO BOOM
  STREET, PROCEED AND JOIN EDMOND STREET, TURN RIGHT INTO MANDELA DRIVE, TURN LEFT INTO
  SCHOEMAN STREET AD JOIN N14 HIGH WAY TOWARDS WITBANK AND TURN LEFT INTO BELLFAST AND RIHGT
  INTO DULLSTROOM ROAD AND PROCEED LYDENBURG, PROCEED TO OHRIGSTAD, PROCEED AND PASS
  THROUGH JG STRYDOM TUNNEL AND LEFT INTO TZANEEN ROAD, TURN LEFT INTO THE OAKS TAXI RANK
  FOOLOAD AND LOAD, RETURN THE SAME ROUTE UNTIL N4 AND JOIN PRETORIA STREET, TURN LEFT INTO
  PRISLOO STREET, TURN RIHGT NITO READ STREET, TURN RIGHT INTO WALKER STREET STREET THEN
  PROCEED INTO AND RIGHT INTO SCHEDING STREET, PROCEED INTO BOSMAN STREET, OFFLOAD AND
  TURN LEFT INTOBLOED STREET AND RIGHT INTO JERUSALEM STREET, OFFLOAD AND TURN RIGHT INTO
  BOOM STREET, TURN LEFT INTO POTGIETER STREET AND STRAIGHT INTO BELLE OMBRE TAXI RANK
  OFFLOAD AND LOAD.
- 7.1.1.4. HAMMANSKRAAL/KOPANONG MAIN TAXI RANK (Origin), Marapyane (Dr J S Moroka Rural) (Destination) GPTSH(SITA)3304A(1001Q08201M610196053)FROM HAMMANSKRAAL TAXI RANK TURN LEFT INTO MAMAKARA
  ROAD. TURN RIGHT INTO R101, PROCEED STRAIGHT AND JOIN PIENAARS, TURN RIGHT INTO RUST DE
  WINTER ROAD, TURN LEFT INTO PANKOP ROAD, PROCEED STRAIGHT OFF LOADING AND LOAD ALL THE WAY
  UNTIL MARAPYANE TAXI RANK OFF-LOAD AND LOAD AND BACK THE SAME ROUTE.
- 7.1.1.5. BLOED STREET TAXI RANK (Origin), NATALSPRUIT HOSPITAL TAXI RANK (Destination) GTSH(SITA)3306(10010510024510197754)FROM BLOED MALL TAXI RANK TURN RIGHT INTO BLOED STR, AND
  TURN LEFT INTO THABO SEHUME (ANDRIES) STR. PROCEED INTO NELSON MANDELA DRIVE, JOIN M3, JOIN
  N14 AT THE TRAFFIC LIGHTS TURN RIGHT, IMMEDIATELY TURN LEFT INTO N14. PROCEED INTO N1(JHB)
  PROCEED ALONG N1 (JHB) INTO N3, TURN LEFT INTO OLD HEIDELBURG RD, AND TURN RIGHT INTO BLACK
  REEF RD. TURN RIGHT, PROCEED WITH BLACK REEF RD. JOIN KGOTSO STR, PROCEED INTO NATALSPRUIT
  TAXI RANK DROP -OFF AND LOAD. RETURN THE SAME ROUTE.

ALTERNATIVE ROUTE: FROM BLOED MALL TAXI RANK TURN RIGHT INTO BLOED STR, AND LEFT INTO THABO SEHUME (ANDRIES) STR. PROCEED INTO NELSON MANDELA DRIVE, JOIN R21. PROCEED AND JOIN R24 (JHB) JOIN N3. TURN LEFT INTO OLD HEIDELBURG RD, AND TURN RIGHT INTO BLACK REEF RD, TURN RIGHT. PROCEED WITH BLACK REEF RD. JOIN KGOTSO STR, PROCEED INTO NATALSPRUIT TAXI RANK DROP-OFF AND LOAD.

7.1.1.6. BLOED STREET TAXI RANK (Origin), Esangweni (Esangweni) (Destination) -GTSH(SITA)3307(1001051000JB10197755)FROM BLOED MALL TAXI RANK TURN RIGHT INTO BLOED STR, AND TURN LEFT INTO SCHUBART STR. PROCEED TO CORRECTIONAL SERVICES. PROCEED WITH BEN SCHOEMAN

1

HIGHWAY, JOIN N14, PROCEED INTO N1(JHB) OFF -RAMP INTO ALLAN ROAD. PROCEED INTO MODDERFONTEIN RD. PROCEED AND TURN LEFT INTO E.T MDAKA AVENUE, TURN LEFT INTO MADUNA DRIVE. TURN LEFT INTO NYATHI STR. TURN LEFT INTO ANDREW MAPHETO DRIVE, TURN RIGHT INTO BENDI STR. TURN LEFT INTO THITENG / ESANGWENI TAXI RANK. DROP-OFF AND LOAD.RETURN THE SAME ROUTE.

FROM BLOED TAXI RANK TURN RIGHT INTO BLOED STR, TURN LEFT INTO ANDRIES STR. PROCEED AND TURN RIGHT INTO NELSON MANDELA DRIVE. PROCEED INTO M18 (CENTURION). TURN RIGHT INTO EUFEES RD (M7) IMMEDIATELY TURN LEFT INTO M14. PROCEED INTO N1 (JHB) OFF-RAMP INTO ERASMUS (OLD JHB RD). PROCEED AND TURN RIGHT INTO BRAKFONTEIN RD. (R562). PROCEED AND TURN RIGHT INTO MODDERFONTEIN RD. PROCEED AND TURN LEFT INTO E.T MDAKA AVENUE. TURN LEFT INTO MADUNA DRIVE. TURN LEFT INTO NYATHI STR. TURN LEFT INTO ANDREW MAPHETO DRIVE. TURN RIGHT INTO BENDI STR. TURN LEFT INTO THITENG / ESANGWENI TAXI RANK DROP -OFF AND LOAD.

ALTERNATIVE ROUTE: FROM BLOED MALL TAXI RANK TURN RIGHT INTO BLOED STR, TURN LEFT INTO THABO SEHUME (ANDRIES) STR. PROCEED TO M18 (OLIFANTSFONTEIN RD) TURN RIGHT INTO R562 (MIDRAND). PROCEED AND TURN LEFT INTO INDUSTRIAL RD. PROCEED INTO RTJ NAMANE DR. PROCEED AND RIGHT INTO ANDREW MAPHETO DR. PROCEED AND TURN LEFT INTO BENJAMIN STR. PROCEED AND TURN LEFT INTO THITENG TAXI RANK DROP-OFF AND LOAD.

- 7.1.1.7. BELLE OMBRE MAIN TAXI RANK (Origin), Giyani Taxi Rank (Destination) GPTSH(SITA)3402(1001R95001EP10120852)FROM GIYANE TAXI RANK LOAD, TURN RIGHT INTO SHIRBART
  STREET, TURN LEFT INTO SCHOEMAN STREET, JOIN N1 NORTH, PROCEED STRAIGHT INTO BAKWENA PLAZA
  TOLL GATE, PROCEED STRAIGHT INTO CAROUSEL PLAZA, TURN LEFT INTO R101 IN VAN RENSBURG,
  PROCEED STRAIGHT INTO PHIPHIRUST, PROCEED ON N1 THROUGH PIETERSBURG, OFF RAMP INTO
  GROBLERS STREET TURN LEFT INTO MARKET STEET, JOIN N1 STREET TO MATOKS, OFF LOAD AT
  MASUBELELE TAXI RANK PROCEED STRAIGHT INTO RAMOKGOPA ROAD, OFF RAMP INTO MOEKETSI ROAD,
  JOIN R81, PROCEED STRAIGHT INTO GIYANE SHELL GARAGE AND PROCEED STRAIGHT INTO GIYANE TAXI
  RANK OFF LOAD AND LOAD AND RETURN BACK SAME ROUTE UNTIL N1, JOIN N2 NORTH PRETORIA STREET
  AND TURN LEFT INTO NELSON MANDELA DRIVE, TURN RIGHT INTO SKINNER STREET, TURN LEFT INTO
  ANDRIES STREET, TURN RIGHT INTO SCHEIDING STREET, TURN RIGH INTO BOSMAN STREET OFF LOAD,
  TURN LEFT INTO PRETIORIUS STREET, TURN RIGHT INTO POTGIETER STREET, OFF LOAD AT BELLE OMBRE
  TAXI RANK.
- 7.1.1.8. PRETORIA BLOED STREET MAIN TAXI RANK (Origin), Marapyane (Dr J S Moroka Rural) (Destination) GPTSH(SITA)3403(10010L8201M610120853)FROM PRETORIA BLOED WEST TAXI RANK LOAD, TURN LEFT INTO
  VAN DER WALT AND TURN RIGHT INTO BOOM STREET, TURN LEFT INTO DR SALVAGE, PROCEED STRAIGHT
  INTO SOUTPAN ROAD, TURN LEFT INTO C.R. SWART AVENUE, TURN RIGHT INTO STORMVOEL, TURN LEFT
  INTO N1 NORTH, OFF RAMP INTO PIENAARS RIVER TURN RIGHT INTO RUST DER VENTER, TURN LEFT INTO
  PANKOP VILLAGE, OFF LOAD, PROCEED STRAIGHT UNTIL PHAKE VILLAGE, OFF LOAD PROCEED STRAIGHT
  UNTIL MAMEHLAKE VILLAGE, OFF LOAD PROCEED STRAIGHT UNITL NOKANENG VILLAGE OFF LOAD,
  PROCEED UNTIL SIABE VILLAGE OFF LOAD PROCEED STRAIGHT AND TURN RIGHT INTO MARAPIYANE TAXI
  RANK, OFF LOAD AND LAOD AND RETURN BACK THE SAME ROUT UNTIL PRINSLOO STREET. TURN RIGHT
  INTO BLOED STREET TURN RIGHT INTO RIET STREET, TURN RIGHTI INTO WALKER STREET TURN INTO
  SCHEIDING STREET AND PROCEED STRAIGHT INTO BOSMAN STREET OFF LOAD AND TURN LEFT INTO
  BLOED STREET PROCEED STRAIGHT AND TURN RIGHT INTO JERUSALEM STREET OFF LOAD AND TURN
  RIGHT INTO BOOM STRRET TURN LEFT INTO POTGIETER STREET, PROCEED INTO BELL OMBRE STREET OFF
  LOAD AND RETURN TO BOOM STREET TURN RIGHT INTO BLOEDWEST TAXI RANK.
- 7.1.1.9. BELLE OMBRE MAIN TAXI RANK (Origin), Burgersfort Taxi Rank (Destination) GPTSH(SITA)3401(1001R95000ZA10120851)FROM BELLE OMBRE RANK LOAD, TURN RIGHT INTO SHUBART
  STREET, TURN LEFT INTO SCHOEMAN STREET AND JOIN N4, PROCEED STRAIGHTAND OFF RAMP IN
  MIDDLEBURG R35, TURN RIGHT INTO ROSENEKAL OFF LOAD, PROCEED STRAIGHT ON R555, TO STEEL
  POORT OFF LOAD, TURN RIGHT INTO R37, PROCEED STRAIGHT AND TURN LEFT INTO BURGERSFORT TAXI
  RANK DROP OFF AND LOAD AND RETURN BACK SAME ROUTE STRAIGHT INTO PRETORUIS STREET TURN
  LEFT INTO MANDELA STREET AND TURN RIGHT INTO SKINNER STREET, AND TURN RIGHT INTO ANDRIES
  STREET, TURN RIGHT INTO SCHEIDING STREET, AND TURN RIGHT INTO BOSMAN STREET, OFF LOAD AND
  TURN LEFT INTO PRETORIUS STREET, TURN RIGHT INTO POTGIETER STREET AND PROCEED STREAIGHT
  INTO POTGIETER STREET AND PROCEED STRAIGHT INTO BELLE OMBRE TAXI RANK

- 1) AOGPGP0117070 2) NT MALEKA 6307235837088
- 4) not available New OL

6)

- 3) 5834 LOBISA STREET, EXT 4, NELLMAPIUS, 0162 MAMELODI AMALGAMATED TAXI ASSOCIATION
- 5) 1 x 18 (Seating)

GPGTSHW 686 (22 Jun 2015) Gazette Number:

# 7.1.) Proposed List of Routes

7.1.1.) Minibus taxi-type service

7.1.1.1 DENNEBOOM STATION MAIN TAXI RANK (Origin), PRETORIA BLOED STREET MAIN TAXI RANK (Destination) -GPTSHMATA1901(1001MY1001OL00052037)FROM DENNEBOOM/MAMELODI EAST TAXI RANK, LOAD, TURN LEFT INTO TSAMAYA ROAD, PROCEED TO WATLOO ROAD, TURN RIGHT INTO OLD PRETORIA ROAD, PROCEED INTO CHURCH STREET, PROCEED AND TURN LEFT INTO PRINSLOO STREET, TURN RIGHT INTO PRETORIUS STREET, TURN RIGHT INTO VANDER WALT STREET, PROCEED AND TURN RIGHT INTO BLOED STREET TAXI RANK, OFFLOAD AND LOAD. OFFLOAD AND LOAD ALL THE WAY.

## **RETURN ROUTE:**

FROM BLOED STREET MAIN TAXI RANK, LOAD, TURN RIGHT INTO PRINSLOO STREET, PROCEED AND TURN LEFT INTO VERMELEUN STREET, PROCEED INTO CHURCH STREET, PROCEED TO OLD PRETORIA ROAD, PROCEED AND TURN LEFT INTO WATLOO ROAD, TURN INTO ZASM STREET, TURN INTO MASAKHANE ROAD, PROCEED AND ENTER DENNEBOOM/ MAMELODI EAST TAXI RANK, OFFLOAD AND LOAD ALL THE WAY.

7.1.1.2. DENNEBOOM/MAMELODI MAIN TAXI RANK (Origin), PRETORIA CBD (Destination) -GPTSHMATA1901A1(1001MY1001OL00052038)ALTERNATIVE 1. FROM DENNEBOOM STATION MAIN TAXI RANK, PROCEED AND JOIN PRETORIUS STREET, COLBAYN, PROCEED AND TURN LEFT INTO HEMILTON ROAD, TURN RIGHT IN EASLYN STREET, PROCEED TO SUNNYSIDE, JOIN SKINNER STREET, TURN RIGHT VAN DER WALT STRET, PROCEED INTO BLOED STREET, PROCEED TO BLOED STREET MAIN TAXI RANK, OFFLOAD ONLY,

FROM BLOED STREET MAIN TAXI RANK, TURN RIGHT INTO BOOM STREET, TURN RIGHT INTO PRINSLOO STREET, LOAD, PROCEED AND TURN LEFT INTO SCHOEMAN STREET, PROCEED STRAIGHT INTO N4 EAST, TURN LEFT INTO WATERMEYER STREET, PROCEED STRAIGHT INTO WATLOO ROAD, PROCEED AND TURN LEFT INTO ZASM STREET, PROCEED AND TURN RIGHT INTO MASAKHANE STREET, PROCEED AND ENTER DENNEBOOM STATION MAIN TAXI RANK. OFFLOAD AND LOAD.

7.1.1.3. DENNEBOOM STATION MAIN TAXI RANK (Origin), BOSMAN STATION TAXI RANK (Destination) -GPTSHMATA1902(1001MY1001K100052041)FROM DENNEBOOM STATION MAIN TAXI RANK, LOAD, PROCEED STRAIGHT INTO MASAKHANE ROAD, PROCEED STRAIGHT INTO WATLOO ROAD, PROCEED STRAIGHT INTO WATERMEYER ROAD, PROCEED AND TURN RIGHT INTO N4 WEST, PROCEED STRAIGHT INTO PRETORIUS STREET, PROCEED AND TURN LEFT INTO GORDON ROAD, LOAD AND OFFLOAD, PROCEED AND TURN RIGHT INTO DUNCAN STREET, OFFLOAD ONLY, PROCEED AND TURN RIGHT INTO LYNWOOD ROAD, LOAD AND OFFLOAD, PROCEED AND TURN RIGHT INTO PARK STREET, OFFLOAD, PROCEED AND PASS LOFTUS STADIUM, PROCEED AND TURN LEFT INTO ANDRIES STREET OFFLOAD PROCEED AND TURN RIGHT INTO BOSMAN STATION MAIN TAXI RANK, LOAD AND OFFLOAD.

RETURN USING SAME ROUTE:

7.1.1.4. DENNEBOOM/MAMELODI EAST TAXI RANK (Origin), MARABASTAD VIA GEZINA/SOUTPAN/CHAMBELIN (Destination) - GPTSHMATA1903(1001MY1001IF00052042)(A) FROM DENNEBOOM TAXI RANK, LOAD, TURN LEFT INTO TSAMAYA ROAD, PROCEED TO STORMVEOL ROAD, PROCEED TO MICHAEL BRINK STREET, TURN LEFT INTO D.F. MALAN, TURN RIGHT INTO H.F VERWOED DRIVE, PROCEED AND TURN RIGHT INTO DR SALVAGE ROAD, PROCEED TURN LEFT INTO BLOED STREET, PROCEED TURN RIGHT INTO JERUSALEM STREET, PROCEED AND ENTER JERUSALEM TAXI RANK, OFFLOAD AND LOAD ALL THE WAY.

FROM JERUSALEM TAXI RANK, LOAD, PROCEED TO BOOM STREET, PROCEED AND TURN LEFT INTO DR SALVAGE STREET, PROCEED AND TURN LEFT INTO VOORTREKKER ROAD, PROCEED TURN RIGHT INTO FREDERIKA STREET, PROCEED AND STURN RIGHT INTO FRATES STREET, PROCED AND TURN LEFT INTO MICHAEL BRIK, PROCEED TO STORMVOEL ROAD, PROCEED AND TURN RIGHT INTO MASAKHANE ROAD, PROCEED AND TURN RIGHT INTO ZASM STREET, TURN RIGHT INTO MASAKHANE STREET, PROCEED AND ENTER DENNEBOOM TAXI RANK, OFFLOAD AND LOAD ALL THE WAY.

7.1.1.5. DENNEBOOM/MAMELODI EAST TAXI RANK (Origin), MARABASTAD VIA GEZINA/SOUTPAN/CHAMBELIN (Destination) - GPTSHMATA1903A1(1001MY1001IF00052044)FROM DENNEBOOM TAXI RANK, LOAD, TURN LEFT INTO TSAMAYA ROAD, PROCEED TO STORMVOEL, PROCEED AND TURN LEFT INTO SOUTPAN ROAD, PROCEED TO BLOED STREET, OFFLOAD ONLY, TURN RIGHT INTO JERUSALEM STREET, PROCEED AND ENTER JERUSALEM TAXI RANK, OFFLOAD AND LOAD ALL THE WAY.

FROM JERUSALEM TAXI RANK, LOAD, TURN RIGHT INTO BOOM STREET, PROCEED TO DR SALVAGE, PROCEED TO SOUTPAN ROAD, PROCEED AND TURN LEFT INTO SOUTPAN, PROCEED INTO MICHAEL BRINK, PROCEED TO STORMVOEL, PROCEED TO MASAKHANE ROAD, PROCEED AND TURN RIGHT INTO ZASM STREET, TURN RIGHT INTO MASAKHANE STREET, PROCEED AND ENTER DENNEBOOM TAXI RANK, OFFLOAD AND LOAD ALL THE WAY.

7.1.1.6. DENNEBOOM/MAMELODI EAST TAXI RANK (Origin), MARABASTAD VIA GEZINA/SOUTPAN/CHAMBELIN (Destination) - GPTSHMATA1903A2(1001MY1001IF00052045)FROM DENNEBOOM TAXI RANK, TURN RIGHT INTO TSAMAYA ROAD, PROCEED TO STORMVOEL ROAD, PROCEED TO MICHAEL BRINK, TURN LEFT INTO CHAMBERLIAN ROAD, PROCEED TURN RIGHT INTO SOUTPAN ROAD, PROCEED TO BLOED STREET, OFFLOAD ONLY, TURN RIGHT INTO JERUSALEM STREET, PROCEED AND ENTER JERUSALEM TAXI RANK, OFFLOAD AND LOAD ALL THE WAY

## RETURN ROUTE:

FROM JERUSALEM TAXI RANK, LOAD, TURN RIGHT INTO BOOM STREET, PROCEED TO DR SALVAGE, PROCEED TO SOUTPAN ROAD, PROCEED AND TURN LEFT INTO SOUTPAN, PROCEED TO STORMVOEL, PROCEED TO MASAKHANE ROAD, PROCEED AND TURN RIGHT INTO ZASM STREET, TURN RIGHT INTO MASAKHANE STREET, PROCEED AND ENTER DENNEBOOM TAXI RANK, OFFLOAD AND LOAD ALL THE WAY

7.1.1.7. DENNEBOOM/MAMELODI EAST TAXI RANK (Origin), MARABASTAD VIA GEZINA/SOUTPAN/CHAMBELIN (Destination) - GPTSHMATA1903A3(1001MY1001IF00052051)FROM MAMELODI EAST TAXI RANK, LOAD, TURN LEFT INTO TSAMAYA ROAD, TURN RIGHT INTO CROSS ROAD, PROCEED INTO LEDWABA STREET, PROCEED INTO SIBANDA STREET, TURN RIGHT INTO TSAMAYA ROAD, PASS DENNEBOOM TAXI RANK, PROCEED TO STORMVEOL ROAD, PROCEED TO MICHAEL BRINK STREET, TURN LEFT INTO D.F. MALAN, TURN RIGHT INTO H.F VERWOED DRIVE, PROCEED AND TURN RIGHT INTO DR SALVAGE ROAD, PROCEED TURN LEFT INTO BLOED STREET, PROCEED TURN RIGHT INTO JERUSALEM STREET, PROCEED AND ENTER JERUSALEM TAXI RANK, OFFLOAD AND LOAD ALL THE WAY.

# RETURN ROUTE:

FROM JERUSALEM TAXI RANK, LOAD, PROCEED TO BOOM STREET, PROCEED AND TURN LEFT INTO DR SALVAGE STREET, PROCEED AND TURN LEFT INTO VOORTREKKER ROAD, PROCEED TURN RIGHT INTO FREDERIKA STREET, PROCEED AND TURN RIGHT INTO FRATES STREET, PROCEED AND TURN LEFT INTO MICHAEL BRINK, PROCEED TO STORMVOEL ROAD, PROCEED AND TURN RIGHT INTO MASAKHANE ROAD, PROCEED INTO TSAMAYA ROAD, TURN LEFT INTO SIBANDA STREET, TURN RIGHT INTO LEDWABA STREET. PROCEED INTO CROSS ROAD, PROCEED AND TURN LEFT INTO TSAMAYA ROAD, PROCEED AND ENTER MAMELODI EAST TAXI RANK, OFFLOAD AND ALL THE WAY.

7.1.1.8. DENNEBOOM/MAMELODI EAST TAXI RANK (Origin), MARABASTAD VIA GEZINA/SOUTPAN/CHAMBELIN (Destination) - GPTSHMATA1903A4(1001MY1001IF00052052)FROM MAMELODI EAST TAXI RANK, LOAD, TURN LEFT INTO TSAMAYA ROAD, TURN RIGHT INTO CROSS ROAD, PROCEED INTO LEDWABA STREET, PROCEED INTO SIBANDA STREET, TURN RIGHT INTO TSAMAYA ROAD, PASS DENNEBOOM TAXI RANK, PROCEED TO STORMVEOL ROAD, TURN LEFT INTO SOUTPAN ROAD, PROCEED TO DR SALVAGE ROAD, PROCEED STRAIGHT INTO BLOED STREET, OFFLOAD AND LOAD, PROCEED AND TURN RIGHT INTO JERUSALEM STREET, PROCEED AND ENTER MARABASTAD MAIN TAXI RANK, OFFLOAD AND LOAD.

# RETURN USING SAME ROUTE

7.1.1.9. NELLMAPIUS TAXI RANK (Origin), MARABASTADUERUSELEM TAXI RANK (Destination) -GPTSHMATA1904(1000PO1001IF00052069)FROM NELLMAPIUS TOWNSHIP MAIN TAXI RANK, LOAD, PROCEED TO ALWYN STREET, TURN RIGHT INTO OLD PRETORIA STREET, TURN RIGHT INTO HANS STRYDOM , TURN RIGHT INTO N4 WEST ,PROCEED TO PRETORIUS STREET, PROCEED AND TURN RIGHT INTO BOSMAN STREET, PROCEED TURN LEFT INTO BLOEDSTREET, PROCEED TURN RIGHT INTO JERUSALEM STREET, PROCEED AND ENTER JERUSALEM TAXI RANK, OFFLOAD AND LOAD.

# RETURN ROUTE:

FROM JERUSALEM TAXI RANK, LOAD, PROCEED TO BOOM STREET, PROCEED AND TURN RIGHTY INTO ANDRIES STREET, PROCEED AND TUR NLEFT INTO SCHOEMAN STREET, PROCEED TO N2 EAST, PROCEED. TURN HANS STRYDOM STREET, PROCEED AN D TURN LEFT INTO OLD PRETORIA ROAD, PROCEED AND TURN ALWYN STREET, PROCEED AND ENTER NELLMAPIUS TOWN, OFFLAOD AND LOAD ALL THE WAY.

7.1.1.1 NELLMAPIUS MAIN TAXI RANK (Origin), PRINSLOO TEMPORARY ALLOCATED TAXI RANK (Destination) -GPTSHMATA1905(1000PN1000LT00052070)FROM NELLMAPIUS MAIN TAXI RANK, LOAD, PROCEED TO ALWYN STREET, TURN RIGHT INTO OLD PRETORIA ROAD, PROCEED TO CHURCH STREET, PROCEED AND TUR NLEFT IJNTO PRINSLOO STREET, TURN RIGHT INTO PRETORIA STREET, PROCEED AND TURN RIGHT INTO VANDERWALT STREET, PROCEED TO BLOED TAXI RANK, OFFLOAD, PROCEED AND TURN RIGHT INTO BOOM STREET, PROCEED INTO PRINSLOO STREET, AND ENTER PRINSLOO STREET TEMPORARY RANK, OFFLOAD AND LOAD ALL THE WAY.

FROM PRINSLOO STREET TEMPORARY TAXI RANK, LOAD, PROCEED AND TURN LEFT INTO CHURCH STREET, PROCEED TO OLD PRETORIA ROAD, PROCEED AND TURN LEFT INTO ALWYN STREET, AND ENTER NELLMAPIUS TAXI RANK, OFFLOAD AND LOAD ALL THE WAY.

7.1.1.1 NELLMAPIUS MAIN TAXI RANK (Origin), BOSMAN STATION TAXI RANK (Destination) -GPTSHMATA1906(1000PN10012J00052071)FROM NELLMAPIUS TAXI RANK, LOAD, PROCEED TO ALWYN STREET, TURN LEFT INTO LESEDI STREET, PROCEED TO OLD PRETORIA ROAD, TURN LEFT INTO SIMON VERMOTEN, PROCEED AND TURN RIGHT INTO N4, PROCEED TO PRETORIUS STREET, TURN LEFT INTO PAUL KRUGER STREET, TURN RIGHT INTO SCHIDING STREET, PROCEED TO BOSMAN STATION, OFFLOAD,

RETURN BY TURNING RIGHT INTO JACOB MAREE STREET, TURN RIGHT INTO SCHOEMAN STREET, BACK INTO N4 EAST, PROCEED TURN LEFT INTO SIMON VERMOTEN, PROCEED AND TURN RIGHT INTO OLD PRETORIA ROAD, PROCEED AND ENTER NELLMAPIUS TAXI RANK, OFFLOAD AND LOAD ALL THE WAY.

7.1.1.1 NELLMAPIUS MAIN TAXI RANK (Origin), PRETORIA BLOED STREET MAIN TAXI RANK (Destination) -GPTSHMATA1907(1000PN10010L00052072)FROM NELLMIPIUS TAXI RANK, LOAD, PROCEED INTO ALWYN STREET, TURN RIGHT INTO OLD PRETORIA ROAD, PROCEED AND TURN LEFT INTO WATERMEYER ROAD, PROCEED AND TURN RIGHT INTO N4 WEST, PROCEED TO PRETORIA STREET, PROCEED AND TURN RIGHT INTO BEATRICE STREET, PROCEEDAND TURN LEFT INTO DR SALVAGE ROAD, PROCEED TO BLOED STREET, OFFLOAD AND LOAD ALL THE WAY.

## RETURN ROUTE:

FROM BLOED STREET, LOAD, TURN RIGHT INTO BOOM STREET, PROCEED AND TURN RIGHT INTO PRINSLOO STREET, PROCEED AND TURN RIGHT INOT PRINSLOO STREET, PROCEED AND TURN LEFT INTO WATERMEYER ROAD, PROCEED AND TURN RIGHT INTO PRETORIA ROAD, PROCEED AND TURN LEFT INTO ALWYN STREET, PROCEED AND ENTER NELLMAPIUS TAXI RANK, OFFLOAD AND LOAD ALL THE WAY.

7.1.1.1 NELLMAPIUS MAIN TAXI RANK (Origin), PRETORIA BLOED STREET MAIN TAXI RANK (Destination) -GPTSHMATA1907A1(1000PN10010L00052073)FROM NELLMIPIUS TAXI RANK, LOAD, PROCEED ALWYN STREET, TURN RIGHT INTO OLD PRETORIA ROAD, PROCEED TRURN RIGHT INTO SILVERTON OAKLAND ROAD, PROCEED TO STORMVOEL ROAD, PROCEED TO MICHAEL BRINK ROAD, PROCEED AND TURN LEFT INTO H.F. VERWOED DRIVE, PROCEED AND TURN RIGHT INTO DOCTOR SAVAGE ROAD, PROCEDD TO BLOED STREET RANK OFFLOAD AND LOAD ALL THE WAY.

# RETURN ROUTE:

FROM BLOED STREET TAXI RANK, TURN RIGHT INTO BOOM STREET, PROCEED TO DR SALVAGE ROAD, TURN LEFT INOT VOORTREKKER ROAD, PROCEED TURN RIGHT INTO FREDERIKA STREET, PROCEED AND TURN RIGHT INTO FRATES DRIVE, TURN LEFT INTO MICHAEL BRINK STREET, PROCEED TO STORMVOEL ROAD, PROCEED AND TURN RIGHT INTO SILVERTON AUCKLAND ROAD, PROCEED AND TURN RIGHT INTO PRETORIA ROAD, PROCEED AND TURN LEFT INTO ALWYN ROAD, PROCEED AND ENTER NELLMAPIUS TAXI RANK, OFFLOAD AND LOAD ALL THE WAY.

7.1.1.1 DENNEBOOM STATION MAIN TAXI RANK (Origin), BUFFERZONE/IKAGENG/PHOMOLONG/MAMELODI EXTENSION 6 TEMPORARY ALLOCATED TAXI RANK (Destination) -GPTSHMATA1908(1001MY1000GX00052074)FROM DENNEBOOM STATION MAIN TAXI RANK, LOAD, TURN RIGHT INTO TSAMAYA ROAD PROCEED INTO SERAPENG STREET, PASS MAMELODI DAY HOSPITAL PROCEED ,TURN LEFT INTO MOTIMALENYORA STREET, DROP OFF AND LOAD,PROCEED AND TURN RIGHT INTO POLOMETSI STREET, DROP OFF AND LOAD, TURN RIGHT INTO MOLOKOLOKO STREET DROP OFF AND LOAD, PROCEED TURN RIGHT INTO HINTER LAND DRIVE, PROCEED AND PASS HANS STRYDOM ROAD, DROP OFF AND LOAD, PROCEED AND CHANGE INTO MOHWELERENG STREET PROCEED UP TO HANS STRYDOM ROAD DROP OFF AND LOAD.

RETURN BACK USING THE SAME ROUTES LOAD.

7.1.1.1 DENNEBOOM STATION MAIN TAXI RANK (Origin), SHELL GARAGE\PHOMOLONG\EXT 6 TEMPORARY ALLOCATED TAXI RANK (Destination) - GPTSHMATA1909(1001MY1000GX00052075)FROM DENNEBOOM STATION MAIN TAXI RANK, LOAD, TURN RIGHT INTO TSAMAYA ROAD PROCEED AND TURN RIGHT INTO HINTER LAND DRIVE PROCEED AND PASS HANS STRYDOM ROAD, DROP OFF AND LOAD, PROCEED AND CHANGE INTO

MOHWELERENG STREET PROCEED UP TO HANS STRYDOM ROAD DROP OFF AND LOAD.

FROM MAHWELERENG TURN LEFT INTO HANS STRYDOM ROAD, PROCEED TURN RIGHT INTO HINTER LAND DRIVE, PROCEED TURN LEFT INTO TSAMAYA ROAD PROCEED TURN LEFT INTO DENNEBOOM MAIN TAXI RANK, DROP OFF AND LOAD.

- 7.1.1.1 DENNEBOOM STATION MAIN TAXI RANK (Origin), LION BRIDGEWOTIMALENYORA\EXT 4 TEMPORARY ALLOCATED TAXI RANK (Destination) - GPTSHMATA1910(1001MY1001MY00052076)FROM DENNESOOM STATION MAIN TAX! RANK .TURN RIGHT INTO TSAMAYA ROAD PROCEED AND TURN RIGHT INTO PHIRI STREET PROCEED TURN LEFT INTO HINTER LAND DRIVE PROCEED AND TURN LEFT INTO BROADWAY DRIVE PROCEED AND JOIN PHATUDI STREET, PROCEED TURN LEFT INTO TSAMAYA ROAD PROCEED NAD TURN LEFT INTO THE DENNEBOOM MAIN TAX! RANK DROP OFF AND LOAD.
- 7.1.1.1 DENNEBOOM STATION MAIN TAXI RANK (Origin), PHASE 5\RDP\LUSAKA\EXT11\EXT 5 TEMPORARY ALLOACTED TAXI RANK (Destination) - GPTSHMATA1911(1001MY1205RN00052079)FROM DENNEBOOM STATION MAIN TAXI RANK TURN RIGHT INTO TSAMAYA ROAD PROCEED AND TURN RIGHT INTO SHILOBANE STREET DROP OFF AND LOAD, PROCEED TURN LEFT INTO HANS STRYDOM ROAD, PROCEED AND TURN RIGHT INTO HECTOR PIETERSON DRIVE DROP OFF AND LOAD.

RETURN BACK USING THE SAME ROUTES.

- 7.1.1.1 DENNEBOOM STATION MAIN TAXI RANK (Origin), MAHUBE\EXT10\EXT17 TEMPORARY ALLOCATED TAXI RANK (Destination) - GPTSHMATA1912(1001MY1000NP00052081)FROM DENNEBOOM STATION MAIN TAXI RANK TURN RIGHT INTO TSAMAYA ROAD PROCEED AND TURN RIGHT INTO MALULEKE STREET, JOIN HANS STRYDOM, TURN LEFT IN TSAMAYA ROAD PROCEED AND TURN LEFT INTO DENNEBOOM STATION MAIN TAXI RANK.
- 7.1.1.1 DENNEBOOM STATION MAIN TAXI RANK (Origin), SANDS/MASEKO TEMPORARY ALLOCATED TAXI RANK (Destination) - GPTSHMATA1913(1001MY138EEQ00052086)FROM DENNEBOOM STATION MAIN TAXI RANK TURN RIGHT INTO TSAMAYA ROAD PROCEED AND TURN LEFT INTO DR REBEIRO DRIVE, TURN RIGHT INTO SHABANGU STREET, AND PROCEED PASS MASEKO SHOPPING CENTRE, PROCEED AND JOIN TSOMO STREET, TURN LEFT INTO SIBANDA STREET, DROP OFF AND LOAD PROCEED TO WATERKLOOF STREET. THEN JOIN TSAMAYA ROAD, DROP OFF AND LOAD, THE PROCEED TO DENNEBOOM STATION MAIN TAXI RANK.

RETURN BACK USING THE SAME ROUTES.

7.1.1.2 DENNEBOOM STATION MAIN TAXI RANK (Origin), SANDS\KUBONE TEMPORARY ALLOCATED TAXI RANK (Destination) - GPTSHMATA1914(1001MY138AP600052094)FROM DENNEBOOM STATION MAIN TAXI RANK .TURN LEFT INTO TSAMAYA ROAD , TURN RIGHT INTO MAKHUBELA STREET, DROP OFF AND LOAD , JOIN KUBONE STREET, PROCEED INTO H.M. PITJE STREET, TURN LEFT INTO TSOMO STREET DROP OFF AND LOAD, PROCEED TO BALEBOGENG CENTRE, DROP OFF AND LOAD.

RETURN BACK USING THE SAME ROUTES.

7.1.1.2 DENNEBOOM STATION MAIN TAXI RANK (Origin), NEW ROAD\B3 TEMPORARY ALLOCATED TAXI RANK (Destination) - GPTSHMATA1915(1001MY13743Y00052095)FROM DENNEBOOM STATION MAIN TAXI RANK LOAD, TURN LEFT INTO TSAMAYA ROAD , TURN RIGHT INTO MAKHUBELA STREET, DROP OFF AND LOAD, TURN LEFT INTO SHABANGU STREET, DROP OFF AND LOAD, TURN RIGHT INTO SIBANDA STREET, DROP OFF AND LOAD, PROCEED AND TURN RIGHT INTO MASEHLE STREET, DROP OFF AND LOAD, TURN RIGHT INTO KUBONE STREET, DROP OFF AND LOAD,

# RETURN

FROM KUBONE STREET, PROCEED INTO MAKHUBELA STREET, DROP OFF AND LOAD, PROCEED AND TURN LEFT INTO TSAMAYA ROAD, DROP OFF AND LOAD, TURN RIGHT INTO DENNEBOOM STATION MAIN TAXI RANK DROP OFF AND LOAD

7.1.1.2 DENNEBOOM/MAMELODI EAST TAXI RANK (Origin), WATERKLOOF VIA HYPERAMA (INFORMALTAXI RANK) (Destination) - GPTSHMATA1917(1001MY1205O400052097)FROM DENNEBOOM/MAMELODI EAST TAXI RANK LOAD, PROCEED INTO MASAKHANE ROAD, DROP OFF AND LOAD PROCEED AND JOIN WATLOO ROAD, DROP OFF AND LOAD, PROCEED AND JOIN WATER MEYER STREET, DROP OFF AND LOAD, TURN LEFT INTO

GLENWOOD ROAD, DROP OFF AND LOAD PROCEED AND TURN RIGHT INTO INGERSOL ROAD DROP OFF AND LOAD, PROCEED AND JOIN LOIS AVENUE DROP OFF AND LOAD, PROCEED STRAIGHT AND TURN RIGHT INTO HYPERAMA SHOPPING CENTRE DROP OFF AND LOAD.

RETURN BACK THE SAME ROUTE TO DENNEBOOM/ MAMELODI EAST TAXI RANK DROP OFF AND LOAD.

7.1.1.2 DENNEBOOM/MAMELODI EAST TAXI RANK (Origin), WATERKLOOF VIA LYNWOOD ROAD (BROOKLYN SHOPPING CENTRE) (Destination) - GPTSHMATA1918(1001MY12050400052098)FROM DENNEBOOM/MAMELODI EAST TAXI RANK LOAD, PROCEED INTO MASAKHANE ROAD, PROCEED AND JOIN WATLOO ROAD, PROCEED AND JOIN WATER MEYER ROAD DROP OFF AND LOAD, PROCEED AND JOIN LYNBURG STREET DROP OFF AND LOAD, PROCEED AND TURN LEFT INTO GLENWOOD ROAD DROP OFF AND LOAD, TURN RIGHT INTO LYNWOOD ROAD DROP OFF AND LOAD, PROCEED STRAIGHT AND TURN LEFT INTO DUNCAN ROAD DROP OFF AND LOAD, TURN LEFT INTO CROWN STREET DROP OFF AND LOAD, PROCEED AND TURN RIGHT INTO BROOKLYN SHOPPING CENTRE DROP OFF AND LOAD.

RETURN BACK THE SAME ROUTE, DROP OFF AND LOAD.

7.1.1.2 DENNEBOOM/MAMELODI EAST TAXI RANK (Origin), ERASMUS KLOOF TAXI RANK (Destination) GPTSHMATA1919(1001MY10011Q00052099)FROM DENNEBOOM/MAMELODI EAST TAXI RANK LOAD, PROCEED
INTO MASAKHANE ROAD, TURN LEFT INTO SIMON VER MOOTEN ROAD DROP OFF AND LOAD, PROCEED
STRAIGHT AND TURN LEFT INTO LYNWOOD ROAD DROP OFF AND LOAD, TURN RIGHT INTO HANS STRYDOM
ROAD DROP OFF AND LOAD, PROCEED AND TURN LEFT INTO DELFY STREET DROP OFF AND LOAD,
PROCEED AND TURN RIGHT INTO RUBEN STEIN ROAD DROP OFF AND LOAD, PROCEED STRAIGHT INTO
ERASMUS KLOOF TAXI RANK DROP OFF AND LOAD.

RETURN BACK THE SAME ROUTE, AND DROPPING OFF AND LOAD.

7.1.1.2 DENNEBOOM/MAMELODI EAST TAXI RANK (Origin), SILVERLAKE TEMORARY ALLOCATED TAXI RANK (Destination) - GPTSHMATA1920(1001MY1000MM00052112)FROM DENNEBOOM/MAMELODI EAST TAXI RANK LOAD, PROCEED AND JOIN MASAKHANE ROAD, PROCEED AND JOIN SIMON VER MOOTEN ROAD DROP OFF AND LOAD, PROCEED AND TURN LEFT INTO LYNWOOD ROAD DROP OFF AND LOAD, PROCEED AND PASS HANSDRIJDOM ROAD, PROCEED STRAIGHT INTO SILVERLAKE TEMPORARY ALLOCATED TAXI RANK DROP OFF AND LOAD.

# RETURN

FROM SILVERLAKE TEMPORARY ALLOCATED TAXI RANK LOAD, PROCEED AND JOIN LYNWOOD ROAD, PROCEED STRAIGHT AND TURN RIGHT INTO SIMON VER MOOTEN ROAD DROP OFF AND LOAD, PROCEED AND JOIN ZASAM STREET DROP OFF AND LOAD, PROCEED AND TURN RIGHT INTO MASAKHANE ROAD, PROCEED INTO DENNEBOOM/MAMELODI EAST TAXI RANK.

7.1.1.2 DENNEBOOM/MAMELODI EAST TAXI RANK (Origin), SILVERLAKE TEMORARY ALLOCATED TAXI RANK (Destination) - GPTSHMATA1920A1(1001MY1000MM00052113)FROM DENNEBOOM/MAMELODI EAST TAXI RANK LOAD, PROCEED INTO MASAKHANE ROAD, PROCEED AND JOIN SIMON VER MOOTEN ROAD DROP OFF AND LOAD, PROCEED AND TURN LEFT INTO OLD PRETORIA ROAD DROP OFF AND LOAD, PROCEED AND TURN RIGHT INTO LIBERTAS ROAD DROP OFF AND LOAD, PROCEED AND TURN LEFT INTO STELLENBERG ROAD DROP OFF AND LOAD, PROCEED AND PASS HANSDRIJDOM ROAD, PROCEED INTO TRADE CENTRE DROP OFF AND LOAD.

RETURN BACK THE SAME ROUTE, DROP OFF AND LOAD.

7.1.1.2 DENNEBOOM/MAMELODI EAST TAXI RANK (Origin), CONSTANTIA PARK TEMPORARY ALLOCATED TAXI RANK (Destination) - GPTSHMATA1921(1001MY12050E00052114)FROM DENNEBOOM/MAMELODI EAST TAXI RANK LOAD, PROCEED AND JOIN MASAKHANE ROAD, PROCEED AND JOIN SIMON VER MOOTEN ROAD DROP OFF AND LOAD, PROCEED AND TURN RIGHT INTO LYNWOOD ROAD DROP OFF AND LOAD, PROCEED AND TURN LEFT INTO GENERAL LOUIS BOTHA AVENUE DROP OFF AND LOAD, PROCEED STRAIGHT AND TURN LEFT INTO ATTER BURY ROAD DROP OFF AND LOAD, PROCEED TURN RIGHT INTO WINDSOR DRIVE DROP OFF AND LOAD, PROCEED AND TURN RIGHT INTO JAQUELINE STREET DROP OFF AND LOAD, PROCEED TURN DROP OFF AND LOAD, PROCEED TURN DROP OFF AND LOAD, PROCEED AND TURN LEFT INTO ISIE SMUTS STREET STRAIGHT INTO CONSTANTIA PARK TEMPORARY ALLOCATED TAXI RANK DROP OFF AND LOAD.

RETURN BACK THE SAME ROUTE, DROP OFF AND LOAD.

7.1.1.2 DENNEBOOM/MAMELODI EAST TAXI RANK (Origin), ELARDUSPARK VIA MORELETA PARK TEMPORARY

ALLOCATED TAXI RANK (Destination) - GPTSHMATA1922(1001MY1205MT00052115)FROM DENNEBOOM/MAMELODI EAST TAXI RANK LOAD, PROCEED AND JOIN MASAKHANE ROAD, PROCEED AND JOIN WATLOO ROAD, PROCEED AND JOIN WATER MEYER STREET DROP OFF AND LOAD, PROCEED AND TURN RIGHT INTO CUSSONIA STREET DROP OFF AND LOAD, PROCEED AND TURN LEFT INTO MEIRING NAUDE STREET DROP OFF AND LOAD, PROCEED AND CROSS LYNWOOD ROAD, PROCEED STRAIGHT INTO N1 SOUTH, PROCEED STRIAGHT AND TURN LEFT INTO DELMAS OFF RAMP, TURN RIGHT INTO ELARDUS PARK SHOPPING CENTRE DROP OFF AND LOAD.

RETURN BACK THE SAME ROUTE, DROP OFF AND LOAD.

7.1.1.2 DENNEBOOM/MAMELODI EAST TAXI RANK (Origin), WOODLOANDS/MORELETA EAST TEMPORARY ALLOCATED TAXI RANK (Destination) - GPTSHMATA1923(1001MY1205MW00052116)FROM DENNEBOOM/MAMELODI EAST TAXI RANK LOAD, PROCEED AND JOIN MASAKHANE ROAD, TURN LEFT INTO SIMON VER MOOTEN ROAD DROP OFF AND LOAD, PROCEED TURN RIGHT INTO LIBERTAS ROAD DROP OFF AND LOAD, PROCEED TURN LEFT INTO STELLENBERG AVENUE DROP OFF AND LOAD, PROCEED AND TURN RIGHT INTO HANS STRYDOM ROAD DROP OFF AND LOAD, PROCEED AND TURN LEFT INTO OLYMPUS DRIVE DROP OFF AND LOAD, PROCEED AND JOIN DEVILLE BOIS MARVIL DRIVE DROP OFF AND LOAD, PROCEED AND PASS WOOD LANDS BOULEVARD AND GOLF COURT DROP OFF AND LOAD, PROCEED STRAIGHT UPTO OLIVEWOOD CENTRE DROP OFF AND LOAD, PROCEED STRAIGHT UPTO OLIVEWOOD CENTRE

RETURN BACK THE SAME ROUTE, DROP OFF AND LOAD.

- 7.1.1.3 DENNEBOOM/MAMELODI EAST TAXI RANK (Origin), ONBEKEND/WELBEKEND TEMPORARY ALLOCATED TAXI RANK (Destination) GPTSHMATA1924(1001MY1205UD00052118)FROM DENNEBOOM/MAMELODI EAST TAXI RANK LOAD, PROCEED AND JOIN MASAKHANE ROAD, PROCEED AND JOIN SIMON VER MOOTEN ROAD DROP OFF AND LOAD, PROCEED AND TURN LEFT INTO LYWOOD ROAD DROP OFF AND LOAD, PROCEED AND TURN RIGHT INTO HANS STRYDOM ROAD DROP OFF AND LOAD, PROCEED AND PASS PRETORIA EAST HOSPITAL DROP OFF AND LOAD, PASS WOODLANDS BOULEVARD, MOOIKLOOF, RIETFONTIEN, GROOTFONTEIN, TIERPOORT, PROCEED AND TURN LEFT INTO R25 TO BRONKHORSPRUIT, PROCEED AND TURN LEFT INTO M6(LYNWOOD ROAD) DROP OFF AND LOAD.

  RETURN BACK THE SAME ROUTE, DROP OFF AND LOAD.
- 7.1.1.3 DENNEBOOM/MAMELODI EAST TAXI RANK (Origin), BROOKLYN TAXI RANK (Destination) GPTSHMATA1925(1001MY1000L300052119)FROM DENNEBOOM/MAMELODI EAST TAXI RANK LOAD, PROCEED
  AND JOIN MASAKHANE ROAD, PROCEED AND JOIN SIMON VER MOOTEN ROAD DROP OFF AND LOAD,
  PROCEED AND TURN RIGHT INTO N4, TO PRETORIA, PROCEED AND TURN LEFT INTO GORDON ROAD DROP
  OFF AND LOAD, PROCEED AND JOIN DUNCAN ROAD DROP OFF AND LOAD, PROCEED UPTO BROOKLYN
  SHOPPING CENTRE TAXI RANK DROP OFF AND LOAD.

# RETURN ROUTE

FROM BROOKLYN SHOPPING CENTRE TAXI RANK LOAD, PROCEED INTO DUNCAN STREET, PROCEED AND TURN RIGHT INTO LYNWOOD ROAD DROP OFF AND LOAD, PROCEED AND TURN LEFT INTO LYNBURN ROAD DROP OFF AND LOAD, PROCEED TURN RIGHT INTO WATER MEYER STREET DROP OFF AND LOAD, PROCEED AND JOIN WATLOO ROAD, TURN LEFT INTO ZASM ROAD, PROCEED STRAIGHT INTO DENNEBOOM/MAMELODI EAST TAXI RANK.

7.1.1.3 DENNEBOOM/MAMELODI EAST TAXI RANK (Origin), CENTURION TAXI RANK (Destination) GPTSHMATA1926(1001MY1001KT00052120)FROM DENNEBOOM/MAMELODI EAST MAIN TAXI RANK, LOAD,
PROCEED INTO MASAKHANE ROAD, PROCEED INTO WATLOO ROAD, PROCEED INTO WATERMEYER ROAD,
PROCEED AND TURN RIGHT INTO N4 WEST, PROCEED AND TURN LEFT INTO N1 SOUTH, PROCEED AND
OFFRAMP LEFT INTO JOHN VOSTER DRIVE, PROCEED AND TURN RIGHT INTO LENCHEN AVENUE, TURN LEFT
INTO SOUTH STREET, TURN LEFT INTO CENTURION MAIN TAXI RANK, OFFLOAD AND LOAD.

# RETURN TRIP

FROM CENTURION MAIN TAXI RANK, LOAD, TURN RIGHT INTO SOUTH STREET, PROCEED AND TURN RIGHT INTO HEUEEL STREET, PROCEED AND TURN LEFT INTO JOHN VOSTER DRIVE, PROCEED AND TURN LEFT INTO N1 NORTH, PROCEED AND TURN LEFT INTO N4 EAST, PROCEED AND TURN LEFT INTO WATERMEYER ROAD, PROCEED AINTO WATLOO ROAD, TURN LEFT INTO ZASM STREET, PROCEED AND TURN RIGHT INTO MASAKHANE ROAD, PROCEED AND ENTER DENNEBOOM STATION MAIN TAXI RANK, OFFLOAD AND LOAD,

7.1.1.3 DENNEBOOM/MAMELODI EAST TAXI RANK (Origin), MIDRAND/ALEXANDRA/SANDTON CITY (Destination) -

GPTSHMATA1927(1001MY1001KO10052121)FROM DENNEBOOM/MAMELODI EAST MAIN TAXI RANK, LOAD, PROCEED INTO MASAKHANE ROAD, PROCEED INTO WATLOO ROAD, PROCEED STRAIGHT INTO WATERMEYER ROAD, PROCEED AND TURN RIGHT INTO N4 WEST, PROCEED AND TURN LEFT N1 SOUTH, WATERMEYER ROAD, PROCEED AND TURN RIGHT INTO OLD JOHANNESBURG ROAD, PROCEED AND PROCEED AND PROCEED AND PROCEED AND TURN RIGHT INTO BRAKFONTEIN ROAD, PROCEED AND TURN LEFT INTO OLD JOHANNESBURG ROAD, PROCEED AND TURN RIGHT INTO RESSET WEST, TURN LEFT INTO NOORDWYK LEYER ROAD, PROCEED AND TURN LEFT INTO VODACOM BOULEVARD, OFFLOAD ONLY, TURN BACK INTO BOULEVARD ROAD, PROCEED AND TURN LEFT INTO NEW ROAD AVENUE, PROCEED AND TURN RIGHT INTO OLD PRETORIA MAIN ROAD, PROCEED AND TURN LEFT INTO SUID STREET, PROCEED INTO MIDRAND TAXI RANK, OFFLOAD ONLY, TURN RIGHT INTO SUID STREET, TURN LEFT INTO OLD PRETORIA MAIN ROAD, PROCEED AND TURN LEFT INTO WOODMEAD ROAD, PROCEED AND TURN LEFT INTO WOODMEAD ROAD, PROCEED AND TURN LEFT INTO WOODMEAD DRIVE, PROCEED AND TURN RIGHT INTO PRETORIA MAIN ROAD, PROCEED AND TURN LEFT INTO WATT AVENUE, PROCEED AND TURN RIGHT INTO THIRD AVENUE, PROCEED AND TURN LEFT INTO WAT AVENUE, PROCEED AND TURN LEFT INTO HIRD AVENUE, PROCEED AND TURN LEFT INTO OLD PRETORIA MAIN ROAD, PROCEED AND TURN LEFT INTO OLD PRETORIA MAIN ROAD, PROCEED AND TURN LEFT INTO OLD PRETORIA MAIN ROAD, PROCEED AND TURN LEFT INTO OLD PRETORIA MAIN ROAD, PROCEED AND TURN LEFT INTO OLD PRETORIA MAIN ROAD, PROCEED AND TURN LEFT INTO OLD PRETORIA MAIN ROAD, PROCEED AND TURN LEFT INTO OLD PRETORIA MAIN ROAD, PROCEED AND TURN LEFT INTO OLD PRETORIA MAIN ROAD, PROCEED AND TURN LEFT INTO OLD PRETORIA MAIN ROAD, PROCEED AND TURN LEFT INTO OLD PRETORIA MAIN ROAD, PROCEED AND TURN LEFT INTO OLD PRETORIA MAIN ROAD, PROCEED AND TURN LEFT INTO HIRD AVENUE, PROCEED AND TURN LEFT INTO OLD PRETORIA MAIN ROAD, PROCEED AND TURN LEFT INTO OLD PRETORIA MAIN ROAD, PROCEED AND TURN LEFT INTO OLD PRETORIA MAIN ROAD, PROCEED AND TURN LEFT INTO DLD PRETORIA MAIN ROAD, PROCEED AND TURN LEFT INTO DLD PRETORI

RETURN BACK USING SAME ROUTE.

7.1.1.3 DENNEBOOM/MAMELODI EAST TAXI RANK (Origin), HAMMANSKRAAL/KOPANONG MAIN TAXI RANK (Destination) - GPTSHMATA1928(1001MY1001N100052122)FROM DENNEBOOM STATION MAIN TAXI RANK, LOAD, TURN LEFT INTO TSAMAYA ROAD, PROCEED STRAIGHT INTO STORMVOEL STREET, PROCEED AND TURN RIGHT INTO N1 NORTH, PROCEED TURN LEFT AT WALLMANSTHAL OFF RAMP, TURN RIGHT INTO R101 NORTH, PROCEED AND CROSS DOUGLAS ROAD, PROCEED AND TURN LEFT INTO HAMMANSKRAAL/KOPANONG MAIN TAXI RANK.

FROM HAMMANSKRAAL KOPANONG MAIN TAXI RANK, LOAD, TURN RIGHT INTO HERMAN STREET, TURN RIGHT INTO R101, TURN LEFT TOWARDS WALLMANSTHAL ROAD, PROCEED AND TURN RIGHT INTO N1 SOUTH, PROCEED AND TURN LEFT INTO STORMVOEL/MAMELODI OFF RAMP, PROCEED AND TURN LEFT STORMVOEL ROAD, PROCEED AND TURN RIGHT INTO MASAKHANE ROAD, TURN RIGHT INTO ZASM STREET, PROCEE INTO DENNEBOOM MAIN TAXI RANK, OFFLOAD AND LOAD

7.1.1.3 DENNEBOOM STATION MAIN TAXI RANK (Origin), EKANGALA TEMPORARY ALLOCATED TAXI RANK (Destination) - GPTSHMATA1929(1001MY1201D410052123)FROM DENNEBOOM STATION LOAD, TURN RIGHT INTO TSAMAYA ROAD, PROCEED AND TURN LEFT INTO BAVIAAN ROAD, PROCEED AND RIGHT INTO CULLINAN ROAD, PROCEED AND PASS CULLINAN SHOPPING CENTRE, PROCEED AND TURN LEFT INTO BRONKORSPRUIT ROAD, PROCEED AND TURN RIGHT INTO EKANGALA TAXI RANK, OFFLOAD AND LOAD.

RETURN SAME ROUTE

7.1.1.3 DENNEBOOM/MAMELODI EAST TAXI RANK (Origin), WONDERBOOM STATION/WONDERPARK/ROSSLYN (Destination) - GPTSHMATA1931(1001MY1000N800052124)FROM DENNEBOOM/MAMELODI EAST TAXI RANK LOAD, INTO TSAMAYA ROAD PROCEED AND JOIN STORMVOEL PROCEED TURN RIGHT INTO N1 TO PIETERSBURG PROCEED TURN LEFT INTO ZAMBESI DRIVE PROCEED PASS KOLONADE, SINOVILLE PROCEED AND TURN RIGHT INTO LAVENDER ROAD, TURN LEFT INTO ONDERSTEPOORT ROAD TURN LEFT INTO M1 TO PRETORIA PROCEED UPTO WONDERBOOM STATION DROP OFF AND LOAD, TURN RIGHT INTO RACHEL DE BEER STREET PROCEED PASS THERESA PARK DROP OFF, PROCEED ON RACHEL DE BEER, PROCEED AND JOIN BRITS ROAD, CROSS OVER (R80) MABOPANE HIGHWAY TURN RIGHT INTO HEINRICH AVENUE TURN CENTRE TURN LEFT INTO HEINRICH AVENUE TURN LEFT INTO BRITS ROAD PROCEED AND TURN LEFT INTO R80 MABOPANE HIGHWAY PROCEED UNTIL AT ROSSLYN OFF RAMP TURN LEFT INTO BRITS ROAD PROCEED AND JOIN ROSSLYN ROAD INTO ROSSLYN SHOPPING CENTRE DROP OFF AND LOAD,

RETURN BACK SAME ROUTE TO WONDERBOOM STATION, TURN RIGHT INTO ONDERSTEPOORT ROAD PROCEED AND TURN RIGHT INTO LAVENDER ROAD PROCEED AND TURN LEFT INTO ZAMBESI ROAD PROCEED, PASS SINOVILLE, PASS KOLONADE PROCEED AND TURN RIGHT INTO N1 SOUTH PROCEED AND TURN LEFT INTO STORNVOEL / MAMELODI OFF RAMP PROCEED AND TURN LEFT STORMVOEL ROAD TURN RIGHT INTO MASAKHANE ROAD TURN RIGHT INTO ZASM STREET, TURN RIGHT INTO DENNEBOOM STATION DROP OFF.

7.1.1.3 DENNEBOOM/MAMELODI EAST TAXI RANK (Origin), WONDERBOOM STATION/WONDERPARK/ROSSLYN (Destination) - GPTSHMATA1931A1(1001MY1000N900052125)FROM DENNEBOOM/MAMELODI EAST TAXI RANK LOAD, INTO TSAMAYA ROAD PROCEED AND JOIN STORMVOEL PROCEED TURN RIGHT INTO N1 TO PIETERSBURG PROCEED TURN LEFT INTO ZAMBESI DRIVE PROCEED PASS KOLONADE, SINOVILLE PROCEED AND TURN RIGHT INTO LAVENDER ROAD, TURN LEFT INTO ONDERSTEPOORT, PROCEED AND PASS AKASIA,

PROCEED AND JOIN BRITS ROAD PROCEED AND JOIN ROSSELYN ROAD, PROCEED STRAIGHT INTO ROSSLYN TAXI RANK DROP OFF AND LOAD.

RETURN BACK THE SAME ROUTE. DROP OFF AND LOAD.

7.1.1.3 DENNEBOOM/MAMELODI EAST TAXI RANK (Origin), TEMBISA OAKMOOR TAXI RANK (Destination) GPTSHMATA1932(1001MY1001MK10052126)FROM DENNEBOOM/MAMELODI EAST TAXI RANK LOAD, PROCEED
AND JOIN MASAKHANE ROAD, PROCEED AND JOIN WATLOO ROAD, PROCEED AND JOIN WATER MEYER
ROAD, TURN RIGHT INTO N4 WEST, PROCEED AND TURN LEFT INTO N1 SOUTH, PROCEED TURN LEFT INTO
JAN SMUTS OFF RAMP (R21) PROCEED AND TURN LEFT INTO OLIFANTSFONTEIN OFF RAMP, TURN RIGHT
OLD KEMPTON PARK ROAD DROP OFF, PROCEED STRAIGHT AND TURN LEFT INTO OLD KEMPTON PARK
DROP OFF ROAD, TURN RIGHT INTO TEMBISA SOUTH ROAD DROP OFF, PROCEED AND TURN LEFT INTO
BRIAN MAZIBUKO STREET DROP OFF, PROCEED STRAIGHT INTO TEMBISA OAKMOOR TAXI RANK DROP OFF
AND LOAD.

RETURN BACK THE SAME ROUTE.

7.1.1.3 DENNEBOOM/MAMELODI EAST TAXI RANK (Origin), TEMBISA OAKMOOR TAXI RANK (Destination) GPTSHMATA1932A1(1001MY1001MK10052127)FROM DENNEBOOM/MAMELODI EAST TAXI RANK LOAD,
PROCEED AND JOIN MASAKHANE ROAD, PROCEED AND JOIN WATLOO ROAD, PROCEED AND JOIN WATER
MEYER ROAD, TURN RIGHT INTO N4 WEST, PROCEED AND TURN LEFT INTO N1 SOUTH, PROCEED TURN LEFT
INTO BOTHA AVENUE, DROP OFF AT IRENE STATION, PROCEED AND JOIN IRENE ROAD, PROCEED STRAIGHT
UNTIL AT OLIFANTS FONTEIN ROAD DROP OFF, PROCEED AND PASS TEMBISA HOSPITAL DROP OFF,
PROCEED AND JOIN BRIAN MAZIBUKO STREET, PROCEED STRAIGHT INTO TEMBISA OAKMOOR TAXI RANK
DROP OFF AND LOAD.

RETURN BACK THE SAME ROUTE.

7.1.1.4 DENNEBOOM STATION MAIN TAXI RANK (Origin), NELLMAPIUS\EXT1,2,3,4 (Destination) GPTSHMATA1916(1001MY1001PO00052312)FROM DENNEBOOM STATION MAIN TAXI RANK .TURN LEFT INTO
MASAKHANE ROAD,JOIN SIMON VERMOOTEN ROAD,DROP OFF AND LOAD,TURN LEFT INTO PRETORIA
ROAD,TURN LEFT INTO LOV DRIVE AVENUE INTO NELLMAPIUS. DROP OFF AND LOAD.

RETURN BACK THE SAME ROUTES.

- 7.1.1.4 DENNEBOOM/MAMELODI EAST TAXI RANK (Origin), Cullinan (Oak Ave & R513) (Destination) GPTSH(MATA)1930(1001QA1000Q210120460)FROM DENNEBOOM/ MAMELODI EAST TAXI RANK LOAD, TURN
  RIGHT INTO TSAMAYA ROAD, PROCEED AND TURN LEFT INTO BAVIAAN ROAD, PROCEED AND RIGHT INTO
  CULLINAN ROAD, PROCEED STRAIGHT INTO CULLINAN SHOPPING CENTRE DROP OFF AND LOAD, AND
  RETURN BACK SAME ROUTE TO DENNEBOOM /MAMELODI EAST TAXI RANK.
- 7.1.1.4 DENNEBOOM STATION MAIN TAXI RANK (Origin), DENNILTON MAIN TAXI RANK\* (Destination) GPSTH(MATA)1933 (1001MY10020G00170533)FROM DENNEBOOM/ MAMELODI EAST TAXI RANK LOAD, TURN
  RIGHT INTO TSAMAYA ROAD, PROCEED AND TURN LEFT INTO BAVIAAN ROAD, PROCEED STRAIGHT AND
  JOIN MOLOTO, PROCEED AND PASS MOLOTO VILLAGE, PROCEED AND TURN LEFT INTO KWAMHLANGA
  TAXI RANK, OFF LOAD AND RETURN BACK TO MOLOTO ROAD, PROCEED AND TURN RIGHT INTO
  DENNILTON ROAD, PROCEED AND OFFF LOAD AT MOTHETS! SHOPPING CENTER, PHILADELPHIA
  HOSPITAL, TURN RIGHT INTO VERINA ROAD, TURN LEFT INTO DENNILTON TAXI RANK, OFFLOAD AND
  LOAD.
  RETURN BACK SAME ROUTE TO DENNEBOOM /MAMELODI EAST TAX! RANK.
- 7.1.1.4 DENNEBOOM STATION MAIN TAXI RANK (Origin), Gapamadi (Greater Groblersdal Rural) (Destination) GPSTH(MATA)1934 (1001MY52096L10170534)DENNEBOOM /MAMELODI EAST TAXI RANK. GA-GAPANE
  MAIN TAXI RANK FROM DENNEBOOM/MAMELODI EAST TAXI RANK, LOAD, TURN LEFT INTO TSAMAYA
  ROAD, PROCEED STRAIGHT AND JOIN STORMVOEL ROAD, TURN RIGHT INTO N1 NORTH, OFFRAMP INTO
  TZANEEN ROAD, PROCEED AND PASS PIETERSBURG, TURN RIGHT INTO SOLOMON DALE ROAD, PROCEED
  AND PASS MOEKETSI RAILWAY STATION, JOIN DUIWELKLOOF ROAD, TURN LEFT INTO MODJADJI DRIVE,
  TURN LEFT INTO GA-KGAPANE MAIN TAXI RANK. OFF-LOAD AND LOAD.
  RETURN BACK SAME ROUTE TO DENNEBOOM /MAMELODI EAST TAXI RANK.
- 7.1.1.4 DENNEBOOM\MAMELODI MAIN TAXI RANK (Origin), CENTURION TAXI RANK (Destination) GPTSH(MATA)1935(1001P91001KT00170561)ALTERNATIVE: From N1 turn left into Rigel Avenue, turn right into Rigel
  Avenue proceed straight and turn left into Nepture street proceed and turn left into Orion street and turn right into
  Muskejaad street proceed turn right into Cliff street proceed into Skilpal street proceed and turn left into Elephant street

Proceed and off rand into Delmas Road turn right into Hans strydom proceed and join M10 Sunderland Road turn into Kruger Avenue turn right into Hofmeyer turn left into Botha Avenue proceed and turn right into M19 Cantonment

Proceed and join Rabie proceed and turn left into Jean Avenue proceed and turn right into Hendrick Verwoed Avenue. Proceed and turn left into Embarkment road proceed and turn right into Gordon Hood and turn left into Heuwel Avenue proceed and turn right into Mike Crawford street proceed into Centurion taxi rank.

RETURN ROUTE FROM CENTURION TO MAMELODI

From Centurion main taxi rank proceed and turn right into South street proceed and turn right into Heuwel street proceed and turn left into John Voster proceed and turn left into Nellmapius road proceed straight pass R21 proceed and turn left into Delmas Road proceed and turn right into N1 north proceed and join N4 proceed and turn left into Water Meyer proceed and join Watloo Road proceed and turn right into Tsamaya Road, proceed and turn right into Denneboom main

- 7.1.1.4 Silverton (Old Pretoria Rd) (Origin), EASTLYN PLAZA MAIN TAXI RANK (Destination) -GPTSH(MATA)1936(1000PH1001TZ00170565)From Silverton station on Moreleta street proceed straight towards west turn right into Dykor street proceed straight, turn left into Stormvoel street proceed straight turn right into Malgas road and turn left into East Lynn taxi rank. Drop off and load all the way.
  - B. From Silverton station on Moreleta street towards west proceed straight turn right into Cresswell street proceed turn left into koedoespoort street proceed straight into Baviaanspoort road and turn left into Malgas street and turn left into East Lynn taxi tank. Drop off and load all the way.
- 7.1.1.4 Silverton (Old Pretoria Rd) (Origin), Silverton (Old Pretoria Rd) (Destination) -GPTSH(MATA)1937(1000PH1000PH00170570)FROM SILVERTON RAILWAY STATION TO AROUND SILVERTON

From Silverton station on Moreleta street towards west proceed straight turn left into Cresswell street proceed turn right into Pretoria Road proceed straight turn left into Cussonia street proceed straight turn left into Onida street proceed join Fakkel street proceed straight turn left into Moreleta street to Silverton station load and off load. Drop off and load all the

B. From Silverton station on Moreleta street toward west into Dykor street proceed straight turn left into Pretoria street proceed and turn right into Fakkel street proceed and turn left into President street proceed straight turn left into Van wyk street proceed straight turn left into Jansmyn street proceed and turn right into Fountain street proceed turn left into Moreleta street. Proceed up to Silverton station informal taxi rank, drop off and load all the way.

7.1.1.4 DENNEBOOM/MAMELODI MAIN TAXI RANK (Origin), DE LA REY (Lyttleton Manor) (Destination) -GPTSH(MATA)1938(1001P91372YD00170574)ALTERNATIVE

From Denneboom – Simon Ver Mooten turn left proceed – drop and load on corner Hans Strydom (M10) and R104 (
Bronkhorstpruit) proceed straight drop and load into Mooiplaas A.H. proceed into Pienaarspoort A.H. area drop and load proceed and turn right on R515 (R25) Kempton park.

Proceed into Bapsfontein A.H. Road. Proceed drop & load in Donkerhoek A.H. area proceed drop/load in Boschkop A.H. area proceed drop/load in Kanana informal settlement area.

Proceed and turn left into R25 drop/load on Rietfontein A.H. area proceed drop/load in Dorstfontein A.H. area proceed drop/load in Vaalbank A.H. area. Proceed and turn left into Dela Ray street proceed turn right into Lamhan street informal taxi rank.

Return the same route drop off and load all the way.

**RETURN ROUTE** 

From Onbekend informal taxi rank proceed straight on R25 Bronkhorstpruit Road proceed and pass comer M6 and R25 informal taxi rank proceed on R25 north and turn left into R515 (R25) proceed and turn left into R104 proceed and turn right into Hans Strydom proceed into Mamelodi East taxi rank drop off and load all the way.

7.1.1.4 DENNEBOOM/MAMELODI EAST TAXI RANK (Origin), SOSHANGUVE (SOSHANGUVE) (Destination) -GPTSH(MATA)1936A(1001QA1000MW00170899)From Denneboom Taxi Rank in Mamelodi via Stormvoel Road into N1 High way join to Bakwena Platinum Road- join Mabopane High Way (R80) - join Commissioner Street- proceed and turn right into Buitekant Street - proceed and turn left into Rietgat Taxi Rank and back to Mamelodi using the same route off

From Rietgat Taxi rank in Soshanguve- turn right into Buitekant Street- proceed into Commissioner Street - join Mabopane High Way (R80) join Bakwena Platinum Road join N1 High Way into Stormvoel Road turn right into Denneboom Taxi rank off loading only and return back to Soshanguve using the same route. ALTERNATIVE ROUTE

From Denneboom Taxi Rank in Mamelodi turn left into Stormvoel road, proceed with Stormvoel road, turn right into N1 Pietersburg High Way proceed and turn left into Walmanstal R163 road proceed and turn right into Hammanskraal R101 road, turn right into Rooival R101 road proceed and turn right into Soutpans M35 road, proceed and turn left into Soshanguve road and turn right into Commissioner road proceed and turn right into Buitekant Street proceed and turn left into Rietgat Taxi Rank in Soshanguve and return using the same route( back to denneboom taxi rank) in Mamelodi.

7.1.1.4 MAMELODI EAST TEMPORARY ALLOCATED TAXI RANK (Origin), ROSSLYN MAIN TAXI RANK (Destination) -GPTSH(MATA)1931A1(10024D1001Q600170903)From Mamelodi East informal Taxi Rank join Baviaan Road proceed and turn left into Zambezi/ cullinan Road proceed, drop and load at Baviaanspoort, kameeldrift, Zambezi Shopping mall, kolonade, Sinoville proceed and turn right into Lavender road, turn left into Onderstepoort, proceed and pass Akasia

proceed and join Brits Road proceed and join Rosslyn road proceed and turn left into Rosslyn Shopping Centre proceed and turn left into Rosslyn Taxi Rank drop and load all the way.

# **JOHANNESBURG**

Address to which representations must be submitted: The Secretary, Local Road Transportation Board, Private Bag X12, Johannesburg, 2000, and the respective applicant.

Adres waarheen vertoë gerig moet word: Die Sekretaris, Plaaslike Padvervoerraad, Privaat Sak X12, Johannesburg, 2000, en die betrokke applikant.

Full particulars in respect of each application are open to inspection at the Local Road Transportation Board's office.

Volle besonderhede ten opsigte van elke aansoek lê ter insae by die Plaaslike Padvervoerraad se kantoor.

# **GPGTSHW 697**

- AOGPGP0114134 2) Hlonki Sophie Maluleka 52080103970853) 1068 Zone 16, Ga-Rankuwa, Ga-Rankuwa, 0208
   Ga-Rankuwa United Taxi Association
- 4) LNWN/A26008 Amendment of Route 5) 1 x 13 (Seating)
- 6) Gazette Number: GPGTSHW 697 (28 Oct 2015)
- 7.1.) Proposed List of Routes
- 7.1.1.) Minibus taxi-type service
- 7.1.1.1. Ga-Rankuwa NU (Brits Rural) (Origin), Mabopane railway Station Taxi Rank(Brits) (Destination) BRCNWGUTA10(6201FP6000ZC00047800)From Ga-rankuwa hospital taxi rank through Zones 1,2,3,4,5,6,7,8 and Ga-rankuwa Heights,Ga-rankuwa view (RDP)Hebron, Morula View,Block B through Lovedy street,Terminus to Walter Garage,Lebanon,Malatlheng,Manamelong School to Mabopane Railway Station taxi rank and back.

#### AI TERNATIVE

From Ga-rankuwa hospital taxi rank through M17, Soshanguve to Mabopane station taxi rank and back.

7.1.1.2. Ga-Rankuwa NU (Brits Rural) (Origin), Van Der Waldt & Bloed (Van Der Waldt & Bloed) (Destination) - BRCNWGUTA03(6201FP1000LF10047307)From Ga-Rankuwa Taxi Rank to Pretoria Taxi Rank via Rosslyn, Orchards, Wonderpark via Pretoria North, Wonderboom, Park Town, Marabastad to Pretoria Taxi Rank(Van Der Waldt Street) and return

ALTERNATIVE 1 From Ga-rankuwa taxi rank through klerksoord, Wonderboom, D.F. Malan drive, Boom street, Schubart street, Paul Kruger street, Andries street, into Vermeulen street, Beatrix street ,Du Toit street into Bloed street to Bloed Street taxi rank and back.

- 7.1.1.3. Ga-Rankuwa NU (Brits Rural) (Origin), Mafikeng Taxi Rank (Destination) GPTSH(GUTA)4001(1201FP6000YX10152885)FROM GA-RANKUWA TAXI RANK TURN LEFT INTO PILANE STREET.
  PROCEED STRAIHGT AND TURN LEFT INTO KGWARE ROAD (M21), TURN RIGHT INTO (OLD N4) ROAD,
  PROCEED TO SPOORWEG R566,TURN RIGHT HERWOED(R511),TURN LEFT PIENAAR STREET,TURN LEFT
  DEWITS STREET INTO BRITS TAXI RANK OFFLOAD/LOAD BACK INTO RUGTER STREET, TURN RIGHT INTO(N4)
  PROCEEDTHROUGH SHELL ULTRA CITY MARIKANA TOLL PLAZA OFF RAMP(R30), NELSON MANDELA
  DRIVE,TURN RIGHT BOSCH STREET,PROCEED TURN LEFT.PRESS MBEKI STREET STRAIGHT INTO
  RUSTERNBURG TAXI RANK OFFLOAD /LOAD AND BACK INTO WATSONIA STREET, BACK INTO RUSTERNBURG
  KLOOF(N4), PROCEED STRAIGHT MOGWASE (R566)HIGHWAY LOST CITY (R566) PROCEED STRAIGHT INTO
  SWARTRUGENS (N4), TURN INTO (R509) PROCEED STRAIGHT TO TAXI RANK OFFLOAD, PROCEED STRAIGHT INTO (N4) HIGHWAY MAIN STREET TO MAFIKENG TURN LEFT GERRIT MARITS, TURN LEFT TO SHIPPART
  STREET (R49) TURN RIGHT INTO RISSIK STREET INTO MAFIKENG TAXI RANK AND RETURN THE SAME THE
  SAME ROUTE.
- 7.1.1.4. Ga-Rankuwa NU (Brits Rural) (Origin), Mafikeng Taxi Rank (Destination) -GPTSH(GUTA)4001A1(1201FP6000YX10152886)FROM GARANKUWA TAXI RANK THROUGH PILANE STREET TURN LEFT KGWARE ROAD ,JUMP OLD (N4) HIGHWAY ,DE WILD (R566) ROAD PROCEED STRAIGHT BRITS (R512) ROAD PROCEED STRAIGHT MARIKANA TOLL PLAZA ,PROCEED STRAIGHT RUSTERNBURG (R513) TURN LEFT KOSTER ROAD (R52) PROCEED STRAIGHT LICHTENBURG(R503) TURN RIGHT RISSIK STREET TURN RIGHT GERRIT MARITS(R18) DRIVE PROCEED STRAIGHT TURN LEFT ROOIGROUND (ITSOSENG)DRIVE TURN RIGHT BAKERVILLE (505) ROAD TURN RIGHT INTO SHIPPORT (R49) TURN LEFT INTO SLURRY ROAD INTO MAFIKENG TAXI RANK OFFLOAD/LOAD BACK INTO MOFOLO STREET LEFT INTO VALLEY STRAIGHT PROCEED TO MMABATHO TAXI RANK OFFLOAD/LOAD RETURN THE SAME ROUTE.
- 7.1.1.5. Ga-Rankuwa NU (Brits Rural) (Origin), Rustenburg Taxi Rank(Rustenburg) (Destination) GPTSH(GUTA)4002(1201FP6000YJ10152887)FROM GARANKUWA TAXI RANK TURN LEFT INTO PILANE STREET
  TURN LEFT INTO KGWARI ROAD (M21),TURN RIGHT INTO DE WILD (R566) ROAD PROCEED STRAIGHT
  BOKFONTEIN STREET TURN LEFT(R30) ROAD TURN RIGHT INTO (N4) FREEWAY NEXT TO SHELL GARAGE
  POROCEED STRAIGHT MOOI NOOI TOLL PLAZA,PROCEED INTO (N4) HIGHWAY INTO (R30) ROAD TURN LEFT
  ENGINE GARAGE ,LEFT INTO NELSON MANDELA DRIVE, STRAIGHT BETWEEN TWO BP GARAGE TURN
  LEFT,INTO MALAN STREET LEFT INTO RUSTERNBURG TAXI RANK OFFLOAD/LOAD AND RETURN THE SAME
  ROUTE.
- 7.1.1.6. Ga-Rankuwa NU (Brits Rural) (Origin), Rustenburg Taxi Rank(Rustenburg) (Destination) GPTSH(GUTA)4002A1(1201FP6000YJ10152888)FROM GARANKUWA TAXI RANK MOLOTLE STREET TURN LEFT
  PILANE STREET,TURN LEFT INTO KWARI ROAD(M21) PROCEED UP TO SKIETFONTEIN BUTCHERY TURN
  RIGHT INTO SILKAATSNEK STREET TURN LEFT XANADU ROAD(R512) PELINDABA TOLL PLAZA
  BROEDESTROOM ROAD(R512) TURN LEFT INTO (R512) TUNNEL PROCEED STRAIGHT NEXT TO IFAFA MALL
  TURN LEFT ECO-PARK STREET TURN RIGHT WESTLAKE STREET PROCEED STRAIGHT INTO
  RIETFONTEIN(CHARLES STREET) TURN RIGHT INTO BYEKOS STREET (R514) BEETHOVEN STREET (R511)
  TURN LEFT RUSTERNBURG ROAD THEN INTO SCOTT STREET HAKUNA MATATA TUNNEL NEXT TO ENGINE
  GARAGE PROCEED STRAIGHT(R512) ROAD TYHEN INTO MOOI NOOI ROAD(R104),BUFFELSFONTEIN STREET
  INTO MAJAKANENI STREET STRAIGHT INTO ELANDSDRIF ROAD (R104) AND PROCEED ALONG (R104) INTO
  (N4) FREEWAY OFFRAMP.TURN INTO VALENCIA STREET(R24) TURN RIGHT WATERVAL ROAD (R30) TURN
  LEFT MOLEM STREET INTO NELSON MANDELA DRIVE TURN RIGHT MALAN STREET LEFT INTO

1

RUSTERNBURG TAXI RANK OFFLOAD/LOAD RETURN THE SAME ROUTE.

- 7.1.1.7. Ga-Rankuwa NU (Brits Rural) (Origin), Brits Taxi Rank (Destination) GPTSH(GUTA)4004(1201FP1000Z800152889)FROM GOERGE MUKHARI HOSPITAL TAXI RANK LOAD, TURN RIGHT INTO PILANE STREET AND LEFT PROCEED STRAIGHT AND TURN LEFT INTO KGWARE ROAD PROCEED AND TURN RIGHT INTO (R566) PROCEED STRAIGHT INTO INDUSTRIAL SITE TURN RIGHT INTO KROKODIL DRIFT AVENUE PROCEED AND TURN RIGHT INTO PIET-PRETORIUS STREET PROCEED AND TURN LEFT INTO TARF STREET PROCEED AND TURN LEFT INTO MARTHINUS RUS STREET DROP OFF PROCEED TURN RIGHT INTO BRITS HENDRICK VERWOED AVENUE PROCEED STRAIGHT AND TURN RIGHT INTO BRITS MAIN TAXI RANK DROP OFF GO BACK AND JOIN CROCODILE, TURN RIGHT PROCEED, TURN LEFT INTO PIENAAR STREET BRITS C.B.D DROP OFF PROCEED AND TURN LEFT INTO BEHRENS STREET TURN LEFT INTO BEHRENS GARAGE, TAXI RANK DROP OFF/LOAD TURN RIGHT INTO BEHRENS STREET TURN LEFT INTO RAILWAY STREET PROCEED AND TURN RIGHT INTO RAILWAY LINE, TURN LEFT INTO TOM STREET PROCEED,STOP SIGN TURN INTO CAREL STREET PROCEED AND TURN LEFT INTO CROCODILE STREET PROCEED,ROBOT TURN RIGHT INTO HENDRIK VERWOED AVENUE GO BACK TO GARANKUWA USING THE SAME ROUTE.
- 7.1.1.8. Ga-Rankuwa NU (Brits Rural) (Origin), Mabopane railway Station Taxi Rank(Brits) (Destination) -GPTSH(GUTA)4005(1201FP1000ŽC00152890)FROM GARANKUWA TAXI RANK, LOAD, TUŔN LEFT INTO MOLOTLEGI STREET, TURN RIGHT INTO GARANKUWA SHOPPING COMPLEX. DROPOFF/LOAD, TURN INTO Various ZONES (1,2,3,4,5,6,7,8,15RDP,16 & 20) TURN BACK INTO MOLOTLEGI STREET PROCEED AND TURN RIGHT INTO LUCAS MANGOPE DRIVE (M21) DROP OFF/LOAD PROCEED THROUGH TSUNAMI VILLAGE.DROP OFF/LOAD PROCEED INTO UNIT 17 DROP OFF/LOAD PROCEED INTO GARANKUWA INDUSTRIAL SITE DOP OFF/LOAD.PROCEED INTO HEBRON DROP OFF/LOAD PROCEED INTO ODI HOSPITAL DROP OFF/LOAD. PROCEED STRAIGHT WITH ODINBURG ROAD, PROCEED TO KLIPGAT TAXI RAK OFFLOAD, BACK TO ODINBURG ROAD TURN LEFT TO ODI PRESON STREET, TURN BACK INTO LUCAS MANGOPE DRIVE PROCEED INTO MORULA SUN DROP OFF/LOAD, PROCEED INTO MABOPANE TOWNSHIP DROP OFF/LOAD PROCEED TURN LEFT INTO LUCAS MANGOPE ROAD DROP OFF/LOAD PROCEED TO LEBANON STREET. TURN RIGHT INTO NGAKA MASEKO HIGH SCHOOL. DROP OFF/LOAD PROCEED TURN RIGHT MATHLENG STREET .DROP OFF/LOAD PROCEED INTO SIAMISANG PRIMARY SCHOOL DROP OFF/LOAD. PROCEED AND TURN RIGHT AND LEFT DROP OFF/LOAD PROCEED INTO MABOPANE SHOPPING COMPLEX DROP OFF. PROCEED AND TURN RIGHT INTO MABOPANE STATION TAXI RANK.DROP OFF/LOAD TURN BACK THE SAME ROUTE TO GARANKUWA.
- 7.1.1.9. Ga-Rankuwa NU (Brits Rural) (Origin), BLOED STREET TAXI RANK (Destination) GPTSH(GUTA)4007(1201FP10010510152891)FROM GARANKUWA HOSPITAL TAXI RANK INTO PILANE PILANE
  STREET,TURN RIGHT INTO MOLOTLEGI,TURN RIGHT INTO(R566)ROSSLYN ROAD PROCEED STRAIGHT,TURN
  RIGHT INTO DOREEN ROAD(M20) SPAR COMPLEX.TURN LEFT TO DAAN DE WET NEL DRIVE INTO FIRST
  STREET TO PRETORIA NORTH INTO GERRIT MARITZ, TURN RIGHT KOOS DE LANEY DROP OFF/LOAD TURN
  LEFT PRESIDENT STEYN,TURN RIGHT TO RACHEL DE BEER STREET DROP OFF/LOAD,PAUL KRUGER TO
  WONDERBOOM DROP OFF/LOAD, DF MALAN(M1) DRIVE.TURN LEFT TO LAVENDER DRIVE,MAKRO TO LOUIS
  TRIECHARTT STREET, TO FRED NICHOLSON STREET, FRANCINAHSTREET, VOORTREKKER STREET,
  Y-JUNCTION,HF VERWOED STREET TO VOORTREKKER STREET(M5), DR SAVAGE STREET,SOUTPANSBERG
  STREET,BOOM STREET DROP OFF/LOAD AND TURN RIGHT INTO PRINSLOO STREET,TURN LEFT TO VAN DER
  WALDT STREET AND TO BLOED STREET TAXI RANK.
- 7.1.1.1 Ga-Rankuwa NU (Brits Rural) (Origin), Mothutlung Taxi Rank(Brits) (Destination) GPTSH(GUTA)4003(1201FP10010C00152892)FROM GARANKUWA OK TAXI RANK,LOAD,TURN RIGHT AND LEFT
  INTO KGWARE ROAD PROCEED STRAIGHT INTO ZONE 16,JEALOUS DOWN TURN RIGHT PROCEED-STRAIGHT
  INTO MMAKAU DROP OFF AND LOAD,PROCEED STRAIGHT TO MOUMONG DROP OFF/LOAD TURN RIGHT INTO
  MOTHUTLUNG DROPOFF/LOAD,PROCEED TO ENGEN GARAGE TURN LEFT DROP OFF/LOAD. PROCEED
  STRAIGHT AND TURN RIGHT DROP OFF/LOAD,PROCEED STRAIGHT TO STOP SIGN,TURN RIGHT DROP
  OFF/LOAD.PROCEED STRAIGHT BACK TO GARANKUWA SAME ROUTE.
- 7.1.1.1 Ga-Rankuwa Zone1 (Ga Rankuwa) (Origin), Soshanguve (Northern Pretoria) (Destination) GPTSH(GUTA)4006(12062012055T00202094)GARANKUWA TAXI RANK TO SOSHANGUVE:FROM GARANKUWA
  TAXI RANK AND GEORGE MUKHARI HOSPITAL LOAD AND TURN LEFT PASS MEDUNSA AND MEDUNSA
  STATION.PROCEED AND TURN LEFT INTO (M17) DROP OFF/LOAD.PROCEED INTO EXTENSION 10 AND 11
  DROP OFF/LOAD. PROCEED INTO T.T EXTENSION DROP OFF/LOAD. PROCEED INTO SOSHANGUVE EXT UU
  AND WW DROP OFF/LOAD. PROCEED TURN LEFT INTO BUITEKANT ROAD (LEBALENG) DROP OFF/LOAD
  PROCEED, TURN LEFT INTO SOSHANGUVE BLUE MAIN TAXI RANK DROP OFF/LOAD TURN BACK SAME ROUTE
  TO GARANKUWA TAXI RANK AND GEORGE MUKHARI HOSPITAL.
- 7.1.1.1 GA-RANKUWA MAIN TAXI RANK (Origin), Bloed Street Taxi Rank(Pretoria) (Destination) -GPTSH(GUTA)4013(10021A10010O00202146)From Ga-rankuwa taxi rank to Pretoria Bloed Street Taxi rank via Rosslyn, Orchards, Chantelle, WonderPark, Tereza Park, PTA North, Wonderboom, Park town, DF Malan, Capital Park, Paul Kruger St, Andries St, Vermeulen St, Du Toit St, Bloed Street Taxi Rank and Back.
- 7.1.1.1 Ga-Rankuwa Taxi Rank(Ga-Rankuwa) (Origin), Van Der Waldt & Bloed (Van Der Waldt & Bloed) (Destination) -

GPTSH(GUTA)4014(1000ZJ1000LF00202147)From Ga-Rankuwa taxi Rank to Pretoria Taxi Rank (Van der Walt Street) via Rosslyn, Orchards, WonderPark via R80, VanderHoff St, Marabastad to Pretoria Taxi Rank-Van Der Walt Street and return.ALTERNATIVE 1. From Ga-Rankuwa taxi Rank through Klersroord, Wonderboom, D.F. Malan drive, Boom Street, Schubart street, Paul Kruger, Andries street, into Vermeulen Street, Beatrix Street, Du Toit street into Bloed Street to Bloede Street Taxi Rank and Back.

## 7.2.) Current List of Routes

- 7.2.1.) Minibus taxi-type service
- 7.2.1.1. Ga-Rankuwa NU (Brits Rural) (Origin), Mabopane railway Station Taxi Rank(Brits) (Destination) -BRCNWGUTA10(6201FP6000ZC00047800)From Ga-rankuwa hospital taxi rank through Zones 1,2,3,4,5,6,7,8 and Ga-rankuwa Heights, Ga-rankuwa view (RDP)Hebron, Morula View, Block B through Lovedy street, Terminus to Walter Garage, Lebanon, Malatlheng, Manamelong School to Mabopane Railway Station taxi rank and back.

#### AI TERNATIVE

From Ga-rankuwa hospital taxi rank through M17, Soshanguve to Mabopane station taxi rank and back.

7.2.1.2. Ga-Rankuwa NU (Brits Rural) (Origin), Van Der Waldt & Bloed (Van Der Waldt & Bloed) (Destination) -BRCNWGUTA03(6201FP1000LF10047307)From Ga-Rankuwa Taxi Rank to Pretoria Taxi Rank via Rosslyn, Orchards, Wonderpark via Pretoria North, Wonderboom, Park Town, Marabastad to Pretoria Taxi Rank(Van Der Waldt Street) and

ALTERNATIVE 1 From Ga-rankuwa taxi rank through klerksoord. Wonderboom, D.F. Malan drive, Boom street, Schubart street, Paul Kruger street, Andries street, into Vermeulen street, Beatrix street, Du Toit street into Bloed street to Bloed Street taxi rank and back.

1) AOGPGP0114261 2) Presina Prescilla Modimola

5001030968088

Amendment of Route

4) LNWN/A77931

3) P.O.BOX 1919, Hammanskraal, Hammanskraal, 0400 Temba Taxi Association

5) 1 x 13 (Seating)

Gazette Number: GPGTSHW 697 (28 Oct 2015)

- 7.1.) Proposed List of Routes
- 7.1.1.) Minibus taxi-type service
- 7.1.1.1. Kopanong Shopping Complex (Origin), Temba NU (Moretele Rural) (Destination) -BRCNWTEMBA01(6001DE6201GD00046613)KOPANONG TAXI RANK THROUGH MAJANENG, LEPHENGVILLE, TWEEFONTEIN, DILOPYE, DRYGIN, MAROKOLONG, RAMOTSE, RENSTOWN, BOSPLAAS EAST ANS WEST CAROUSEL BABELEGI, SEKAMPANG, THABOVILLE, MANDELA VILLAGE POSITION 12,9, KEKANA GARDEN, LEHWELERENG KANANA, PIENAARSRIVIER, OPPERMAN THULWE, PRIEKA POTONE TO TEMBA CITY AND BACK. THE CORRECT ROUTE IS.
- 7.2.) Current List of Routes
- 7.2.1.) Minibus taxi-type service
- 7.2.1.1. Kopanong Shopping Complex (Origin), Temba NU (Moretele Rural) (Destination) -BRCNWTEMBA01(6001DE6201GD00046613)KOPANONG TAXI RANK THROUGH MAJANENG. LEPHENGVILLE. TWEEFONTEIN, DILOPYE, DRYGIN, MAROKOLONG, RAMOTSE, RENSTOWN, BOSPLAAS EAST ANS WEST CAROUSEL BABELEGI, SEKAMPANG, THABOVILLE, MANDELA VILLAGE POSITION 12,9, KEKANA GARDEN, LEHWELERENG KANANA, PIENAARSRIVIER, OPPERMAN THULWE, PRIEKA POTONE TO TEMBA CITY AND BACK. THE CORRECT ROUTE IS.
- 1) AOGPGP0114266 2) Fanki Stephens Khoza 6010225330086 3) P.o.Box 212, Mphebatho, Mphebatho"s Transport, 0421 Temba Taxi Association

4) LNWN/A65675 5) 1 x 15 (Seating) Amendment of Route

Gazette Number: GPGTSHW 697 (28 Oct 2015) 6)

- 7.1.) Proposed List of Routes
- 7.1.1.) Minibus taxi-type service
- 7.1.1.1. Kopanong Shopping Complex (Origin), Temba NU (Moretele Rural) (Destination) -GPTSH(TTA)3902(1001DE1201GD00152882)FROM KOPANONG SHOPPING COMPLEX TAXI RANK TURN LEFT INTO HARRY GWALA STREET, PROCEED STRAIHGT TO TEMBA, PASS THROUGH KANANA VILLGE (LEHWELERENG), TEMBA VILLAGE, TAMBO VILLAGE, UNIT D VILLAGE, UNIT 5,6 AND 7, ROCKVILL, LEBONENG, MAJANENG, LEPHENG VILLAGE, SUURMAN VILLAGE (TWEEFONTEIN), DILOPYE, DRYGIN, BOSPLAAS EAST

AND WEST, BABEGI, PROCEED AND JOIN R101 TO CAROUSEL, RAMOTSE, SEKAMPANENG, MAROKONG, POSION 9 AND 12, REFILWE, KEKANA GARDENS, RENS TOWN, MANDELA VILLAGE, PIENAARS RIVIER, MAUBANE VILLAGE, GREEN SIDE, ONE AND TEN, OPPERMAN, THULWE, PRISKA, POTOANE AND TEMBA CITY SHOPPING COMPLEX RETURN BACK THE SAME ROUTE.

- 7.1.1.2. Kopanong Shopping Complex (Origin), Makapanstad (Moretele Rural) (Destination) BRCNWTEMBA02(6001DE62056000046614)KOPANONG SHOPPING CENTER TAXI RANK THROUGH TEMBA CITY TAXI RANK, BOSPLAAS EAST, MAJANENG,BABELEGI, DAN HOUSE, DERTIG, MATHIBESTAD TO MAKAPANSTAD TAXI RANK AND RETURN.
- 7.1.1.3. Kopanong Shopping Complex (Origin), Makapanstad Taxi Rank (Destination) GPTSH(TTA)3901(1001DE10011H00152883)FROM KOPANONG SHOPPING COMPLEX TAXI RANK TURN LEFT
  INTO HARRY GWALA STREET, PROCEED STRAIHGT TO TEMBA, PASS THROUGH MAJANENG, BABELEGI,
  BOSPLAAS EAST, PROCEED TO DAN HOUSE VILLAGE, THOUGH MATHIBE STAD, AND PROCEED TO
  MAKANSTAD TAXI RANK AND RETURN BACK THE SAME ROUTE KOPANONG SHOPPING COMLEX TAXI RANK
- 7.1.1.4. Makapanstad Taxi Rank (Origin), HAMMANSKRAAL MAIN TAXI RANK (Destination) GPTSH(TTA)3903(10011H1001N110152884)From Makapanstad Taxi rank through Mathibistad, Dertig, Dan house bosplaas, Majaneng, Temba city, Kopanong to Hammanskraal taxi rank and return
- 7.1.1.5. TEMBA MAGISTRATE COURT TAXI RANK (Origin), Rustenburg Taxi Rank(Rustenburg) (Destination) GPTSH(TTA)3904(1001T66000YJ10199129)FROM TEMBA CITY TAXI RANK, TAMBOVILLE, SEKAMPANENG,
  SUURMAN, DILOPYE, STINKWATER,EERSTERUS F4, SOUTPAN, SOSHANGUVE, BAKWENA
  HIGHWAY (R4), RUSTENBURG TAXI RANK AND RETURN,ALTERNATIVE ROUTE: TEMBA CITY TAXI RANK
  THROUGH JUBILEE MALL AND KOPANONG TAXI RANK, INTO R101 PASS PETRONELLA, PASS
  VASFONTEIN, PASS PYRAMID, TURN LEFT AT BONACCORD INTO N4, BAKWENA
  HIGHWAY PROCEED TO RUSTENBURG LOAD/OFF LOAD AT RUSTENBURG AND RETURN USING THE SAME
  ROUTE TO TEMBA CITY TAXI RANK
- 7.1.1.6. TEMBA CITY (TEMBA) (Origin), Mmabatho Shopping Centre Terminus (Destination) -GPTSH(TTA)3905(1000NS60017G10199132)FROM TEMBA CITY TAXI RANK, INTO M17 ROAD PROCEED STRAIGHT PASS SEKAMPANENG, SUURMÁN, DILOPYE, STINKWATER, EERSTERUS F4, SOUTPAN, SOSHANGUVE, WINTERVELDT, MABOPANE, HEBRON, GA-RANKUWA TURN RIGHT INTO R566 PROCEED STRAIGHT TO BRITS TURN RIGHT INTO N4 BAKWENA INTO N4 RUSTENBURG LOAD/OFF LOAD, SWARTRUGGENS, ZEERUST M17, MAFIKENG. ALTERNATIVE ROUTE: TEMBA CITY TAXI RANK, THROUGH JUBILEEMALL, KOPANONG TAXI RANK, INTO R101, PASS PETRONELLA, PASS VASFONTEIN, PASS PYRAMID, TURN LEFT AT BONACCORD, INTO N4 BAKWEN HIGHWAY, PROCEED TO RUSTENBURG, LOAD/OFF LOAD PROCEED TO SWARTRUGGENS LOAD/OFF LOAD, PROCEED TO ZEERUST LOAD/OFF LOAD, PROCEED TO MAFIKENG LOAD/OFF LOAD RETURN USING SAME ROUTE RUSTENBURG FROM N4 TURN LEFT AT RUSTENBURG, INTO R52 KRUGERDORP ROAD PROCEED STRAIGHT TURN RIGHT. PROCEED STRAIGHT TO DERBY, TURN RIGHT INTO DERBY LOAD/OFF LOAD, PROCEED STRAIGHT INTO R52 TO KOSTER LOAD/OFF LOAD, PROCEED WITH R52 TO LICHTENBURG, TURN RIGHT TO MAFIKENG ROAD, PASS ITSOSENG OFF RAMP PROCEED TO ROOIGROND PRISON LOAD/OFF LOAD, PROCEED INTO MAFIKENG, TURN RIGHT INTO VRYBURG ROAD, TURN RIGHT TO MMABATHO TAXI RANK AND RETURN USING THE SAME ROUTE.
- 7.1.1.7. TEMBA CITY (TEMBA) (Origin), MABOPANE STATION TAXI RANK (Destination) GPTSH(TTA)3906(1000NS1001QI00199133)FROM TEMBA CITY TAXI RANK, TAMBOVILLE TURN INTO M17
  SEKAMPANENG LOAD/OFF LOAD, SUURMAN LOAD/OFF LOAD, DILOPYE LOAD/OFF LOAD, STINKWATER LOAD
  /OFF LOAD, EERSTERUS LOAD/OFF LOAD, F4, TURN LEFT INTO SOUTPAN ROAD, PROCEED RIGHT INTO
  SOSHANGUVE OFF LOAD, PROCEED STRAIGHT TO MABOPANE STATION TAXI RANK AND RETURN.
- 7.1.1.8. TEMBA CITY (TEMBA) (Origin), Kwamhlanga (Kwamahlanga) (Destination) -GPTSH(TTA)3907(1000NS8201D610199135)FROM TEMBA CITY RANK THROUGH JUBILEE MALL, RENBRO CENTRE, RUST DE VENTER, RENSTOWN, PROCEED STRAIGHT TO RUSTE VENTER ROAD, LOAD /OFF LOAD PORTION 12,/REFILWE, KEKANA GARDENS, KWALATA LODGE, KLIPDRIFT P SCHOOL, MPHIHLO MILLING, MONGENA GAME LODGE, SAFARI MALL/ELIFE P SCHOOL, DIDIMALA LODGE, DE WAGEN DRIFT, DOOREN SHOP, TURN LEFT INTO KORWE LODGE, ROOIBANK KALLAAGTE, MOLOTO MALL, MOLOTO ROAD LOAD/OFF LOAD AND PROCEED TO MHLANGA SHOPPING CENTRE AND RETURN.
- 7.2.) Current List of Routes
- 7.2.1.) Minibus taxi-type service

- 7.2.1.1. Kopanong Shopping Complex (Origin), Makapanstad (Moretele Rural) (Destination) -BRCNWTEMBA02(6001DE62056000046614)KOPANONG SHOPPING CENTER TAXI RANK THROUGH TEMBA CITY TAXI RANK, BOSPLAAS EAST, MAJANENG,BABELEGI, DAN HOUSE, DERTIG, MATHIBESTAD TO MAKAPANSTAD TAXI RANK AND RETURN.
- 7.2.1.2. Kopanong Shopping Complex (Origin), Temba NU (Moretele Rural) (Destination) -GPTSH(TTA)3902(1001DE1201GD00152882)FROM KOPANONG SHOPPING COMPLEX TAXI RANK TURN LEFT INTO HÀRRÝ GWÀLA STREET, PROCEED ŚTRAIHGT TO TEMBA, PASS THROUGH KANANA VILLGE (LEHWELERENG), TEMBA VILLAGE, TAMBO VILLAGE, UNIT D VILLAGE, UNIT 5,6 AND 7, ROCKVILL, LEBONENG, MAJANENG, LEPHENG VILLAGE, SUURMAN VILLAGE (TWEEFONTEIN), DILOPYE, DRYGIN, BOSPLAAS EAST AND WEST, BABEGI, PROCEED AND JOIN R101 TO CAROUSEL, RAMOTSE, SEKAMPANENG, MAROKONG, POSION 9 AND 12, REFILWE, KEKANA GARDENS, RENS TOWN, MANDELA VILLAGE, PIENAARS RIVIER, MAUBANE VILLAGE, GREEN SIDE, ONE AND TEN, OPPERMAN, THULWE, PRISKA, POTOANE AND TEMBA CITY SHOPPING COMPLEX RETURN BACK THE SAME ROUTE.
- 1) AOGPGP0114266 2) Mmammule Magdeline Masoga 6203061049080
- 3) 2166 Ramotse, Hammanskraal, Hammanskraal, 0400 Temba Taxi Association
- 4) LNWN/A19051 Amendment of Route
- 5) 1 x 13 (Seating)
- 6) Temba Taxi Association P O Box 177, Temba, Temba, 0407 Gazette Number: GPGTSHW 697 (28 Oct 2015)

- 7.1.) Proposed List of Routes
- 7.1.1.) Minibus taxi-type service
- 7.1.1.1. Kopanong Shopping Complex (Origin), Temba NU (Moretele Rural) (Destination) -BRCNWTEMBA01(6001DE6201GD00046613)KOPANONG TAXI RANK THROUGH MAJANENG, LEPHENGVILLE, TWEEFONTEIN, DÌLOPYE, DRYGIN, MAROKOLONG, RAMOTSE, RENSTOWN, BOSPLAAS EAST ANS WEST CAROUSEL BABELEGI, SEKAMPANG, THABOVILLE, MANDELA VILLAGE POSITION 12,9, KEKANA GARDEN, LEHWELERENG KANANA, PIENAARSRIVIER, OPPERMAN THULWE, PRIEKA POTONE TO TEMBA CITY AND BACK. THE CORRECT ROUTE IS.
- 7.1.1.2. Kopanong Shopping Complex (Origin), Temba NU (Moretele Rural) (Destination) -GPTSH(TTA)3902(1001DE1201GD00152882)FROM KOPANONG SHOPPING COMPLEX TAXI RANK TURN LEFT INTO HARRY GWALA STREET, PROCEED STRAIHGT TO TEMBA, PASS THROUGH KANANA VILLGE (LEHWELERENG), TEMBA VILLAGE, TAMBO VILLAGE, UNIT D VILLAGE, UNIT 5,6 AND 7, ROCKVILL, LEBONENG, MAJANENG, LEPHENG VILLAGE, SUURMAN VILLAGE (TWEEFONTEIN), DILOPYE, DRYGIN, BOSPLAAS EAST AND WEST, BABEGI, PROCEED AND JOIN R101 TO CAROUSEL, RAMOTSE, SEKAMPANENG, MAROKONG, POSION 9 AND 12, REFILWE, KEKANA GARDENS, RENS TOWN, MANDELA VILLAGE, PIENAARS RIVIER, MAUBANE VILLAGE, GREEN SIDE, ONE AND TEN, OPPERMAN, THULWE, PRISKA, POTOANE AND TEMBA CITY SHOPPING COMPLEX RETURN BACK THE SAME ROUTE.
- 7.1.1.3. Kopanong Shopping Complex (Origin), Makapanstad Taxi Rank (Destination) -GPTSH(TTA)3901(1001DE10011H00152883)FROM KOPANONG SHOPPING COMPLEX TAXI RANK TURN LEFT INTO HÀRRÝ GWÀLA STREET, PROCEED STRAIHGT TO TEMBA, PASS THROUGH MAJANENG, BABELEGI, BOSPLAAS EAST, PROCEED TO DAN HOUSE VILLAGE, THOUGH MATHIBE STAD, AND PROCEED TO MAKANSTAD TAXI RANK AND RETURN BACK THE SAME ROUTE KOPANONG SHOPPING COMLEX TAXI RANK
- 7.1.1.4. Makapanstad Taxi Rank (Origin), HAMMANSKRAAL MAIN TAXI RANK (Destination) -GPTSH(TTA)3903(10011H1001N110152884)From Makapanstad Taxi rank through Mathibistad, Dertig, Dan house bosplaas, Majaneng, Temba city, Kopanong to Hammanskraal taxi rank and return
- 7.1.1.5. TEMBA MAGISTRATE COURT TAXI RANK (Origin), Rustenburg Taxi Rank(Rustenburg) (Destination) GPTSH(TTA)3904(1001T66000YJ10199129)FROM TEMBA CITY TAXI RANK, TAMBOVILLE, SEKAMPANENG, SUURMAN, DILOPYE, STINKWATER, EERSTERUS F4, SOUTPAN, SOSHANGUVE, BAKWENA HIGHWAY (R4), RUSTENBURG TAXI RANK AND RETURN, ALTERNATIVE ROUTE: TEMBA CITY TAXI RANK MALL AND KOPANONG TAXI RANK, INTO R101 PASS PETRONELLA, PASS THROUGH JUBILEE VASFONTEIN, PASS PYRAMID, TURN LEFT AT BONACCORD INTO N4, BAKWENA HIGHWAY PROCEED TO RUSTENBURG LOAD/OFF LOAD AT RUSTENBURG AND RETURN USING THE SAME ROUTE TO TEMBA CITY TAXI RANK
- 7.1.1.6. TEMBA CITY (TEMBA) (Origin), Mmabatho Shopping Centre Terminus (Destination) -GPTSH(TTA)3905(1000NS60017G10199132)FROM TEMBA CITY TAXI RANK, INTO M17 ROAD PROCEED STRAIGHT PASS SEKAMPANENG, SUURMAN, DILOPYE, STINKWATER, EERSTERUS F4, SOUTPAN, SOSHANGUVE, WINTERVELDT, MABOPANE, HEBRON, GA-RANKUWA TURN RIGHT INTO R566 PROCEED STRAIGHT TO BRITS TURN RIGHT INTO N4 BAKWENA INTO N4 RUSTENBURG LOAD/OFF LOAD, SWARTRUGGENS, ZEERUST M17, MAFIKENG.

ALTERNATIVE ROUTE: TEMBA CITY TAXI RANK, THROUGH JUBILEEMALL, KOPANONG TAXI RANK, INTO R101, PASS PETRONELLA, PASS

VASFONTEIN, PASS PYRAMID, TURN LEFT AT BONACCORD, INTO N4 BAKWEN HIGHWAY, PROCEED TO RUSTENBURG, LOAD/OFF LOAD PROCEED TO

SWARTRUGGENS LOAD/OFF LOAD, PROCEED TO ZEERUST LOAD/OFF LOAD, PROCEED TO MAFIKENG LOAD/OFF LOAD RETURN USING SAME ROUTE RUSTENBURG

FROM N4 TURN LEFT AT RUSTENBURG, INTO R52 KRUGERDORP ROAD PROCEED STRAIGHT TURN RIGHT, PROCEED STRAIGHT TO DERBY, TURN RIGHT INTO DERBY LOAD/OFF LOAD, PROCEED STRAIGHT INTO R52 TO KOSTER LOAD/OFF LOAD, PROCEED WITH R52 TO LICHTENBURG, TURN RIGHT TO MAFIKENG ROAD, PASS ITSOSENG OFF RAMP PROCEED TO ROOIGROND PRISON LOAD/OFF LOAD, PROCEED INTO MAFIKENG, TURN RIGHT INTO VRYBURG ROAD, TURN RIGHT TO MMABATHO TAXI RANK AND RETURN USING THE SAME ROUTE.

- 7.1.1.7. TEMBA CITY (TEMBA) (Origin), MABOPANE STATION TAXI RANK (Destination) GPTSH(TTA)3906(1000NS1001QI00199133)FROM TEMBA CITY TAXI RANK, TAMBOVILLE TURN INTO M17
  SEKAMPANENG LOAD/OFF LOAD, SUURMAN LOAD/OFF LOAD, DILOPYE LOAD/OFF LOAD, STINKWATER LOAD
  /OFF LOAD, EERSTERUS LOAD/OFF LOAD, F4, TURN LEFT INTO SOUTPAN ROAD, PROCEED RIGHT INTO
  SOSHANGUVE OFF LOAD, PROCEED STRAIGHT TO MABOPANE STATION TAXI RANK AND RETURN.
- 7.1.1.8. TEMBA CITY (TEMBA) (Origin), Kwamhlanga (Kwamahlanga) (Destination) -GPTSH(TTA)3907(1000NS8201D610199135)FROM TEMBA CITY RANK THROUGH JUBILEE MALL, RENBRO CENTRE, RUST DE VENTER, RENSTOWN, PROCEED STRAIGHT TO RUSTE VENTER ROAD, LOAD /OFF LOAD PORTION 12,/REFILWE, KEKANA GARDENS, KWALATA LODGE, KLIPDRIFT P SCHOOL, MPHIHLO MILLING, MONGENA GAME LODGE, SAFARI MALL/ELIFE P SCHOOL, DIDIMALA LODGE, DE WAGEN DRIFT, DOOREN SHOP, TURN LEFT INTO KORWE LODGE, ROOIBANK KALLAAGTE, MOLOTO MALL, MOLOTO ROAD LOAD/OFF LOAD AND PROCEED TO MHLANGA SHOPPING CENTRE AND RETURN.
- 7.2.) Current List of Routes
- 7.2.1.) Minibus taxi-type service
- 7.2.1.1. Kopanong Shopping Complex (Origin), Temba NU (Moretele Rural) (Destination) BRCNWTEMBA01(6001DE6201GD00046613)KOPANONG TAXI RANK THROUGH MAJANENG, LEPHENGVILLE,
  TWEEFONTEIN, DILOPYE, DRYGIN, MAROKOLONG, RAMOTSE, RENSTOWN, BOSPLAAS EAST ANS WEST
  CAROUSEL BABELEGI, SEKAMPANG, THABOVILLE, MANDELA VILLAGE POSITION 12,9, KEKANA GARDEN,
  LEHWELERENG KANANA, PIENAARSRIVIER, OPPERMAN THULWE, PRIEKA POTONE TO TEMBA CITY AND
  BACK. THE CORRECT ROUTE IS.

1) AOGPGP0117826 2) CC LINDOKUHLE TAXI SERVICE 4 1998/036431/23 3) 2203 BLOCK F, SOSHANGUVE, TSHWANE, 0152 Pretoria Mabopane Pietersburg Taxi Association

4) not available New OL

5) 1 x 21 (Seating)

6)

Gazette Number: GPGTSHW 697 (28 Oct 2015)

- 7.1.) Proposed List of Routes
- 7.1.1.) Minibus taxi-type service
- 7.1.1.1. Dairy Mall (Bosmam Str) (Origin), Pietersburg Industrial (Pietersburg) (Destination) GPTSH(PMPTA)2701(1000L052083S10138202)FROM DAIRY MALL CENTRE TURN INTO BOSMAN STREET & RIGHT INTO SCHOEMAN STREET, TURN LEFT INTO N1 NORTH FREEWAY & PRCEED STRAIGHT, TURN LEFT INTO NABOOMSPRUIT, DRIVE THROUGH N1 TO MOKOPANE (POTGIETERSRUS). PASS MOKOPANE TOWN TO POLOKWANE ON N1 STILL. INTO GROBELAAR STREET, TURN LEFT INTO DAHL ST & RIGHT INTO EXCELSIOR ST, OFFLOAD & PROCEED ON THE SAME STREET, TURN RIGHT INTO PRESIDENT KRUGER ST TO THE RANK TO OFFLOAD. BACK ON THE SAME ROUTE TO PRETORIA & RIGHT INTO STORMVOEL RD (M8). LEFT INTO C.R. SWART HIGHWAY & TURN RIGHT INTO M5 SOUTPANBURG RD, PROCEED STRAIGHT INTO BLOED ST, TURN LEFT INTO ANDRIES ST & RJGHT INTO SCHEIDING ST, TURN RIGHT INTO BOSMAN ST & LEFT INTO THE DAIRY MALL CENTRE TAXI RANK. THE PURPOSE FOR DRIVING THROUGH THE STREETS IS TO OFFLOAD.
- 7.1.1.2. BOSMAN STREET/ DAIRY MALL TAXI RANK (Origin), Komatipoort (Komatiepoort) (Destination) GPTSH(PMPTA)2723(1001XR8201E110141488)BOSMAN (DAIRY MALL TAXI RANK) KOMATIPOORT
  KOMATIPOORTFROM DAIRY MALL CENTRE TURN LEFT INTO BOSMAN STREET AND RIGHT INTO SCHOEMAN
  STREET, PROCEED STRAIGHT INTO N4 PASS THE FOLLOWING TOWNS BROKONSPRUIT, WITBANK,
  MIDDLEBURG, BELFAST, WATERVAL BOVEN, NELSPRUIT ,KWANYAMAZANE, MATSULU, MALELANE &
  HECTORSPRUIT INTO KOMATIPOORT TURN LEFT INTO THE TAXI RANK. RETURN TO PRETORIA ON THE SAME
  ROUTE.
- 7.1.1.3. BOSMAN STREET/ DAIRY MALL TAXI RANK (Origin), DAVEYTON MAIN TAXI RANK (Destination) -

GPTSH(PMPTA)2909(1001XR1001K010141489)BOSMAN (DAIRY MALL TAXI RANK)DAVEYTON START AT DAIRY MALL CENTRE SITUATED ON C/O BOSMAN STREET AND JACOB MARE STREET. DRIVE INTO BOSMAN STREET TURN RIGHT INTO JACOB MARE STREET THEN TURN RIGHT AGAIN INTO ANDRIES STREET. TURN RIGHT INTO VAN BOESHOTEN AVENUE, PROCEED INTO R21 (JAN SMUTS HIGHWAY). OFF-RAMP INTO R23 (OLIFANTSFORNTEIN ROAD), TURN INTO ELMA STREET, BIRCH ROAD, M32 ZESFONTEIN ROAD, PRETORIA ROAD, GERDENHUIS ROAD, KERK STREET, LURIE ROAD, TUNTON ROAD, EISLEN STREET INTO DAVEYTON TAXI RANK. BACK TO PRETORIA ON THE SAME ROUTE INTO V/D WALT ST INTO BLOED ST TURN LEFT INTO ANDRIES ST. TURN RIGHT INTO SCHEIDING ST THEN RIGHT INTO BOSMAN ST & LEFT INTO DAIRY MALL TAXI RANK.

7.1.1.4. MABOPANE STATION MAIN TAXI RANK (Origin), Rustenburg Taxi Rank(Rustenburg) (Destination) GPTSH(PMPTA)2722(1001T96000YJ10141490)FROM MABOPANE STATION INTO M17 TURN LEFT INTO HOSPITAL
ROAD THEN RIGHT INTO R566. TURN LEFT INTO R512 THEN RIGHT INTO N4 FREEWAY TO THE WEST,
OFFRAMP ON R24 TO THE RIGHT THEN TURNS LEFT INTO NELSON MANDELA DRIVE. DRIVE THROUGH THE
TOWN ON THAT STREET TURN RIGHT INTO BETHLEHEM DRIVE THEN TURN LEFT INTO THE RANK AND
OFFLOAD.

RETURN TO MABOPANE: - TURN LEFT INTO BETHLEHEM DRIVE THEN RIGHT INTO OLIVER TAMBO DRIVE. TURN RIGHT INTO BOSCH STREET, TURN LEFT INTO FATIMA BAYAT DRIVE AND TURN RIGHT INTO R24 TO KRUGERSDORP. TURN LEFT INTO N4 TO THE EASTERN DIRECTION. OFFRAMP TO R512 THEN TURN RIGHT INTO 566. TURN LEFT INTO HOSPITAL ROAD THEN RIGHT INTO M17 TO MABOPANE STATION TAXI RANK.

- 7.1.1.5. MABOPANE STATION MAIN TAXI RANK (Origin), polokwane pick 'n pay taxi rank (Pietersburg) (Destination) GPTSH(PMPTA)2721(1001T9520AJX10141809)MABOPANE PIETERSBURG FROM MABOPANE TO HAMMANSKRAAL TURN LEFT INTO R101

  TO PIENAARSRIVIER TO JOIN N1 TO THE NORTH & PRCEED STRAIGHT, TURN LEFT INTO NABOOMSPRUIT, DRIVE THROUGH N1 TO MOKOPANE (POTGIETERSRUS). PASS MOKOPANE TOWN TO POLOKWANE [VEHICLE MAY USE N1 FREEWAY PENDING ON PASENGERS OFFLOADING]. INTO GROBELAAR STREET, TURN LEFT INTO DAHL ST & RIGHT INTO EXCELSIOR ST, OFFLOAD & PROCEED ON THE SAME STREET, TURN RIGHT INTO PRESIDENT KRUGER ST TO THE RANK TO OFFLOAD. BACK ON THE SAME ROUTE TO MABOPANE STATION.
- 7.1.1.6. BOSMAN STATION TAXI RANK (Origin), Makhado (Louis Trichardt Rural) (Destination) GPTSH(PMPTA)2719(1001PF5209EZ10141813)FROM DAIRYMALL CENTRE TURN LEFT INTO BOSMAN
  STREETAND RIGHT INTO SCHOEMAN STREET, TURN LEFT INTO N1 NORTH FREE WAY AND PROCEED
  STRAIGHT, TURN LEFT INTO NABOOMSPRUIT, DRIVE THROUGH N1 TO MOKOPANE PREVIOUSLY CALLED
  POTGIETERSRUS. PASS MOKOPANE TOWN INTO POLOKWANE THROUGH N1 AND INTO GROBELAAR STREET,
  TURN LEFT INTO LANDROS MAREE STREET AND REJOINT N1 TO THE NORTH, PASS MATOKS INTO MAKHADO.

TURN RIGHT INTO KINGFISHER STREET ANED LEFT INTO BONGENI TAXI RANK OFFLOADAND LOAD BACK THE SAME ROUTE TO TSHEWANE AND RIGHT INTO M8 STORMVOEL ROAD, LEFT INTO C.R SWART HIGHWAY AND TURN RIGHT INTO M5 SOUTPANSBURG, PROCEED STRAIGHT INTO DR SAVAGE STREET AND RIGHT INTO BLOED STREET, TURN LEFT INTO ANDREIES STREET AND RIGHT INTO SCHEIDING STREET, TURN RIGHT INTO BOSMAN STREET ANS LEFT INTO BOSMAN TAXI RANK.

- 7.1.1.7. Dairy Mall (Bosmam Str) (Origin), RANDFONTEIN MAIN TAXI RANK (Destination) GPTSH(PMPTA)2702(1000L01001G510141960)FROM DAIRY MALL CENTRE INTO BOSMAN ST TURN LEFT INTO
  JACOB MARE ST LEFT AGAIN INTO SCHUBART (R101). IT WILL AUTOMATICALLY TURN INTO BEN SCHOEMAN
  HIGHWAY (R28), OFF RAMP INTO N14 TO THE WEST. INTO R28 PAARDEKRAAL DR. TURN LEFT INTO
  VOORTREKKER RD THEN RIGHT INTO FREDERICK COOPER DR, PROCEED INTO CHAMDOR RD THEN RIGHT
  INTO ERASMUS ST & INTO LEOPARDVLEI TAXI RANK TO OFFLOAD. BACK ON THE SAME ROUTE INTO R28
  PAARDEKRAAL DR. PROCEED INTO MARKET ST & TURN RIGHT INTO KRUGERSDORP TAXI RANK TO
  OFFLOAD. BACK ON MARKET ST TURN RIGHT INTOMAIN REEF RD. TURN RIGHT INTO CEMETERY ROAD THEN
  TURN LEFT INTO RAILWAY ST RIGHT INTO 6TH ST THEN RIGHT INTO STATION ST AND TURN RIGHT INTO
  SUTHERLAND AVE INTO THE RANDFONTEIN TAXI RANK. RETURN BACK TO PRETORIA ON THE SAME ROUTE,
  ENTER THE TOWN WITH R101 POTGIETER ST. TURN RIGHT INTO BOOM ST INTO BLOED ST TURN LEFT INTO
  ANDRIES ST. TURN RIGHT INTO SCHEIDING ST THEN RIGHT INTO BOSMAN ST & LEFT INTO DAIRY MALL TAXI
  RANK.
- 7.1.1.8. Dairy Mall (Bosmam Str) (Origin), BENONI STATION TAXI RANK (Destination) GPTSH(PMPTA)2704(1000L01000P110141961)FROM DAIRY MALL CENTRE INTO BOSMAN ST TURN RIGHT INTO
  JACOB MARE ST RIGHT INTO ANDRIES ST TURN RIGHT INTO VAN BOESHOTENST AVE, PROCEED INTO R21
  JAN SMUTS HIGHWAY. OFF RAMP INTO R25 THEN HIGH RD, GREAT NORTH RD BUNYANE ST, ST HARPUR
  AVE, LIVERPOOL ST LUTTON RD, INTO BENONI TAXI RANK. BACK TO PTA ON THE SAME ROUTE INTO V/D
  WALT ST INTO BLOED ST TURN LEFT INTO ANDRIES ST. TURN RIGHT INTO SCHEIDING ST THEN RIGHT INTO
  BOSMAN ST & LEFT INTO DAIRY MALL TAXI RANK.
- 7.1.1.9. Dairy Mall (Bosmam Str) (Origin), Ellisras (Ellisras) (Destination) GPTSH(PMPTA)2706(1000L05201KK10141968)FROM DAIRY MALL CENTRE INTO BOSMAN ST & RIGHT INTO

SCHOEMAN ST, TURN LEFT TO N1 NORTH TURN LEFT INTO R33 INTO MODIMOLLE ON POTGIETER ST & PROCEED R33 TO VAALWATER PROCEED AGAIN ON R33 TO ELLISRUS TURN RIGHT INTO R517 LEFT INTO ELLISRUS LONG DIST TAXI RANK. BACK ON THE SAME ROUTE TO PRETORIA & RIGHT INTO STORMVOEL RD (M8). LEFT INTO C.R. SWART HIGHWAY & TURN RIGHT INTO M5 SOUTPANBURG RD, PROCEED STRAIGHT INTO BLOED ST, TURN LEFT INTO ANDRIES ST & RJGHT INTO SCHEIDING ST, TURN RIGHT INTO BOSMAN ST & LEFT INTO THE DAIRY MALL CENTRE TAXI RANK. THE PURPOSE FOR DRIVING THROUGH THE STREETS IS TO OFFLOAD.

7.1.1.1 Dairy Mall (Bosmam Str) (Origin), Vryburg (Vryburg) (Destination) GPTSH(PMPTA)2708(1000L062015Y10141969)START AT DAIRY MALL CENTRE SITUATED ON C/O BOSMAN
STREET AND JACOB MARE STREET. DRIVE INTO BOSMAN STREET TURN LEFT INTO JACOB MARE STREET
THEN TURN LEFT AGAIN INTO R101 SCHUBART STREET. IT WILL AUTOMATICALLY TURN INTO R28 – BEN
SCHOEMAN HIGHWAY OFFRAMP TO JOIN N14 TO THE EASTERN DIRECTION TILL YOU TURN RIGHT ON N14 TO
VENTERSDORPL PASS THE FOLLOWING TOWNS ON THE SAME ROUTE: COLIGNY, BESIESVLEI, SANNIESHOF,
AND DELAREYVILLE. STILL ON THE SAME ROUTE UNTIL YOU REACH A T-JUNCTION TURN RIGHT INTO R34
INTO VRYBURG. TURN LEFT INTO MOLOPE ROAD THEN RIGHT INTO THE TAXI RANK. PASSENGERS MAY BE
OFFLOADED ONT ROUTE AND NO PASSENGERS MAY BE LOADED ON THE ROUTE. LOAD AND RETURN ON
THE SAME ROUTE BACK TO PRETORIA, ENTER THE TOWN WITH R101- POTGIETER STREET. TURN RIGHT ON
BOOM STREET TO THE EAST, TURN RIGHT INTO BLOED STREET. DRIVE INTO THE RANK TO OFF-LOAD AND
BACK INTO BLOED STREET TURN LEFT INTO ANDRIES STREET. TURN RIGHT INTO SCHEIDING STREET THEN
TURN RIGHT INTO JACOB MARE STREET. BOSMAN STREET AND LEFT INTO THE RANK.

## ALTERNATIVE ROUTE TO VRYBURG

START AT DAIRY MALL CENTRE SITUATED ON THE C/O BOSMAN STREET AND JACOB MARE STREET. DRIVE INTO BOSMAN STREET TURN LEFT ON R104-CHURCH STREET TO THE EAST. PROCEED STRAIGHT ON THE SAME ROUTE INTO R27. TURN LEFT INTO R560. TURN LEFT ON R24 INTO MAGALIES TURN RIGHT INTO P47-2 TO DERBY AND PROCEED STRAIGHT THROUGH P47-2 TO KOSTER. TURN LEFT INTO R52 TO LITCHENBURG. TURN LEFT INTO R505 AND RIGHT BACK TO R52 PROCEED TO BESIESVLEI. TURN RIGHT INTO N14 PASSING THE SANNIESHOF & DELAREYVILLE ON THAT ROUTE. STILL ON THE SAME ROUTE UNTIL YOU REACH A TJUNCTION TURN RIGHT INTO R34 INTO VRYBURG. TURN LEFT INTO MOLOPE ROAD THEN RIGHT INTO THE TAXI RANK. LOAD AND RETURN ON THE SAME ROUTE BACK TO PRETORIA, ENTER THE TOWN WITH R104 – CHURCH STREET TURN LEFT INTO DF MALAN DRIVE. TURN RIGHT ON BOOM STREET TURN LEFT INTO DF MALAN DRIVE. TURN RIGHT ON BOOM STREET. DRIVE INTO THE RANK TO OFF-LOAD AND BACK INTO BLOED STREET TURN LEFT INTO ANDRIES STREET. TURN RIGHT INTO SCHEIDING STREET THEN TURN RIGHT BOSMAN STREET AND LEFT INTO THE RANK.

- 7.1.1.1 Dairy Mall (Bosmam Str) (Origin), Fetakgomo Rural (Destination) GPTSH(PMPTA)2709(1000L051005L10141971)BOSMAN (DAIRY MALL TAXI RANK) APPEL/GA-NKOANA FROM
  DAIRY MALL CENTRE INTO BOSMAN ST & RIGHT INTO SCHOEMAN ST, TURN LEFT TO N1 NORTH RIGHT TO
  ZAMBEZI DR LEFT TO MOLOTO RD (R573) PASS MOLOTO ,KWA-MHLANGA, KWAGGAFONTEIN,SIYABUSWA.
  PROCEED STRAIGHT THROUGH MARBLE HALL PROCEED INTO 1ST ST TURN RIGHT FICUSS ST PROCEED
  STRAIGHT ON THE GRAVEL ROAD TO APEL (GA-NKOANA) VILLAGE TAXI RANK. BACK ON THE SAME
  ROUTE TO PRETORIA & RIGHT INTO STORMVOEL RD (M8). LEFT INTO C.R. SWART HIGHWAY & TURN RIGHT
  INTO M5 SOUTPANBURG RD, PROCEED STRAIGHT INTO BLOED ST, TURN LEFT INTO ANDRIES ST & RJGHT
  INTO SCHEIDING ST, TURN RIGHT INTO BOSMAN ST & LEFT INTO THE DAIRY MALL CENTRE TAXI RANK. THE
  PURPOSE FOR DRIVING THROUGH THE STREETS IS TO OFFLOAD.
- 7.1.1.1 Dairy Mall (Bosmam Str) (Origin), Kimberley Taxi Rank (Destination) GPTSH(PMPTA)2710(1000L090011V10141972)FROM DAIRY MALL CENTRE INTO BOSMAN ST TURN LEFT INTO
  JACOB MARE ST LEFT AGAIN INTO SCHUBART (R101). IT WILL AUTOMATICALLY TURN INTO BEN SCHOEMAN
  HIGHWAY (R28), OFF RAMP INTO N14 TO THE WEST. INTO R28 PAARDEKRAAL DR. THEN TURN RIGHT INTO
  MAIN REEF ROAD TTHROUGH RANDFONTEIN TURN RIGHT INTO N12 PASSING THROUGH
  POTCHESTROOM,KLERKSDORP,
  WOLMARANSSTAD,BLOEMHOF,CHRISTIANA, WARRENTON INTO KIMBERLY USING THE EASIEST STREETS
  TO THE LONG DISTANCE TAXI RANK. BACK ON THE SAME ROUTE TO PRETORIA.
- 7.1.1.1 Dairy Mall (Bosmam Str) (Origin), Tzaneen (Tzaneen) (Destination) GPTSH(PMPTA)2711(1000L05208Q010141973)FROM DAIRY MALL CENTRE TURN LEFT INTO BOSMAN STREET
  AND RIGHT INTO SCHOEMAN STREET, TURN LEFT INTO N1 TO MOKOPANE (POTGIETERSRUS), PASS
  MAKOPANE TOWN INTO POLOKWANE THROUHG N1, PROCEED INTO GROBLER STREET, PROCEED INTO R71,
  PROCEED INTO BOYNE, OFF LOAD AND PROCEED TO HANNEBURG OFFLOAD AND PROCEED INTO
  MAKGOBASKLOOF, PROCEEED STRAIGHT THROUGH R71 TO TZANEEN AND TURN LEFT INTO AGATTA
  STREET, TURN RIHGT INTO CLAUDE WEATLEY STREET, TURN RIHGT INTO PICK N' PAY PUSELA TAXI RANK,
  OFF LOAD AND RETURN BACK THE SAME UNTIL TURN RIHGT INTO M8 STORMVOEL ROAD PRETORIA, TURN
  LEFT INTO CR SWART HIGH WAY AND TURN RIHGT INTO M5 SOUTPANSBURG, PROCEED STRAIHGT INTO DR.
  SAVAGE STREET AND RIGHT INTO BLOED STREET, TURN LEFT INTO ANDRIES STREET AND TURN RIGHT

INTO SCHEIDING STREET. TURN RIGHT INTO BOSMAN AND LEFT INTO BOSMAN TAXI RANK

#### ALTERNATIVE ROUTE

FROM DAIRY MALL CENTER TURN LEFT INTO BOSMAN STREET AND RIGHT INTO SCHOEMAN STREET, TURN LEFT INTO N1 NORTH FREE WAY AND PROCEED STRAIGHT, TURN LEFT INTO NABOOMSPRUIT, DRIVE THROUGH N1 TO MOKOPANE PREVIOUSLY CALLED POTGIETERSRUS. PASS MOKOPANE TOWN INTO POLOKWANE THROUGH N1 AND INTO GLOBERLAAR STREET, PROCEED STRAIGHT INTO R56, PROCEED STRAIGHT AND DROP OFF AT GA-SEKGOPO VILLAGE, PROCEED STRAIGHT INTO MOEKETSI VILLAGE, PROCEED STRAIGHT AND TURN LEFT INTO MODJADJI'S KRILL ROUTE, PROCEED AND TURN LEFT INTO GAKGAPANE VILLAGE, DROP OFF, RETURN TO MODJADJI'S KRAAL ROUTE AND PROCEED TO TURN LEFT INTO R526, PROCEED SOUTH WARDS INTO MODJADJI'S KLOOF, PROCEED STRAIGHT AND TURN LEFT INTO DANNIE JOUBERT STREET IN TZANEEN, TURN LEFT INTO AGATHA STREET PROCEED NORTHWARDS, AND TURN RIGHT INTO CLAUDE WHEATLEY STREET, AND TURN INTO PICK N PAY PUSELA TAXI RANK, OFF LOAD AND RETURN BACK THE SAME ROUTE TO PRETORIA AND TURN RIGHT INTO M8 STORMVOEL ROAD, LEFT INTO C.R SWART HIGH WAY AND TURN RIGHT INTO M5 SOUTPANSBURG, PROCEED STRAIGHT INTO DR. SAVAGE STREET AND RIGHT INTO BLOED STREET, TURN LEFT INTO ANDRIES STREET AND RIGHT INTO DS. SCHEIDING STREET, TURN RIGHT INTO BOSMAN STREET AND TURN LEFT INTO BOSMAN TAXI RANK. THE PURPOSE OF DRIVING THROUGH THE ABOVE

7.1.1.1 Dairy Mall (Bosmam Str) (Origin), Bushbuckridge (Bushbuckridge Rural) (Destination) - GPTSH(PMPTA)2712(1000L0820AMP10141974)FROM DAIRY MALL CENTRE TURN LEFT INTO BOSMAN STREET AND RIGHT INTO SCHOEMAN STREET, PROCEED STRAIGHT AND PASS THE FOLLOWING TOWNS BROKONSPRUIT, WITBANK, MIDDLEBURG, BELFAST, WATERVAL BOVEN, INTO NELSPRUIT THROUGH N4 AND TURN LEFT INTO GENERAL DAN PIENAAR(R40) AND TURN RIGHT INTO ANDREW STREET AND INTO HERSHAL STREET AND PROCEED INTO ANDREW STREET AND RIGHT INTO GENERAL DAN PIENAAR (R40) INTO WHITE RIVER PROCEED INTO KRUGER PARK STREET AND TURN RIGHT INTO THEO KLEINHANS STREET AND RIGHT INTO THE TAXI RANK. OFFLOAD AND BACK TO THEO KLEINHANS STREET (R538) PROCEED STRAIGHT INTO HAZYVIEW AND THE ROAD TURNS TO R40 AND PROCEED STRAIGHT WITH R40 PASS MARITI ON THE SAME ROUTE INTO BUSHBUCKRIDGE ON THAT ROUTE AND TURN LEFT INTO MAHIA TAXI RANK. PROCEED THROUGH R40 TO ACKON HOEK OFFLOAD AND LOAD BACK.

#### FROM BUSHBUCKRIDGE

INTO R40 VIA THE SAME ROUTE INTO WHITE RIVER TIL MIDDLEBURG TURN RIGHT TO FONTEIN ROAD. TURN LEFT INTO R555 AND OFFLOAD. TURN LEFT INTO KERK STREET AND PROCEED ON MIDDLEBURG ROAD R555 THEN INTO VOORTREKKER ROAD TURN RIGHT INTO MAIN STREET TURN RIGHT INTO EADIE STREET INTO THE TAXI RANK. BACK ON EADIE STREET AND PROCEED ON R555 INTO N4 TO THE WEST OF PRETORIA. OFFRAM ON R25 TO THE RIGHT. TURN LEFT INTO R104 –CHRUCH STREET AND OFFLOAD INSIDE THE TAXI RANK. PROCEED WITH R104 (CHURCH STREET) THEN TURN LEFT TO N4 INTO PRETORIUS STREET. TURN RIGHT INTO VAN DER WALT STREET OFFLOAD ON THE CORNER OF BLOED STREET AND TURN LEFT INTO BLOED STREET. TURN LEFT INTO BLOED STREET. TURN LEFT INTO JACOB MARE, RIGHT INTO DAIRY MALL TAXI RANK.

# ALTERNATIVE ROUTE

FROM BUSHBUCKRIDGE ON R533 AND INTO GRASKOP AND ROCKY RAPID STREET OUT ON R533. TURN LEFT INTO R36 LYDENBURG WITH VILJOEN STREET BACK INTO R36 LYDENBURG WITH VILJOEN STREET BACK INTO R36 LYDENBURG WITH VILJOEN STREET BACK INTO R36 TURN RIGHT R540 TO DULLSTROOM AND ON THE SAME ROUTE TO BELFAST IN VOORTREKKER STREET AND TURN LEFT INTO VERMOOTER STREET (R33) AND RIGHT INTO N4.

- 7.1.1.1 Dairy Mall (Bosmam Str) (Origin), Lebowakgomo (Lepelle-Nkumpi Rural) (Destination) GPTSH(PMPTA)2713(1000L052097V10141976)FROM DAIRY MALL CENTRE INTO BOSMAN ST TURN RIGHT INTO
  SCHOEMAN ST, TURN LEFT INTO N1 NORTH & PROCEED STRAIGHT TURN RIGHT R55 TO CONDRINGTON
  PASSING SETTLERS, TUINPLAAS, ROEDTAN, OFFLOAD ZEBIDIELA TAXI RANK. PROCEED TO
  LEBOWAKGOMO[ZONE F] TAXI RANK OFFLOAD & PROCEED TO[ZONEO A] TAXI RANK. BACK ON THE SAME
  ROUTE TO PRETORIA & RIGHT INTO STORMVOEL RD (M8). LEFT INTO C.R. SWART HIGHWAY & TURN RIGHT
  INTO M5 SOUTPANBURG RD, PROCEED STRAIGHTINTO BLOED ST, TURN LEFT INTO ANDRIES ST & RJGHT
  INTO SCHEIDING ST, TURN RIGHT INTO BOSMAN ST & LEFT INTO THE DAIRY MALL CENTRE TAXI RANK. THE
  PURPOSE FOR DRIVING THROUGH THE STREETS IS TO OFFLOAD.
- 7.1.1.1 Dairy Mall (Bosmam Str) (Origin), Giyani Taxi Rank (Destination) GPTSH(PMPTA)2715(1000L05001EP10141977)FROM DAIRY MALL CENTRE TURN INTO BOSMAN STREET &
  RIGHT INTO SCHOEMAN STREET , TURN LEFT INTO N1 NORTH FREEWAY & PRCEED STRAIGHT, TURN LEFT
  INTO NABOOMSPRUIT, DRIVE THROUGH N1 TO MOKOPANE (POTGIETERSRUS). PASS MOKOPANE TOWN TO
  POLOKWANE ON N1 STILL. INTO GROBELAAR STREET, TURN LEFT INTO R81 PROCEED STRAIGHT INTO
  THABAMOOPO, TURN RIGHT TO R36 & LEFT TO R81. STRAIGHT TO GIYANI TOWN TURN RIGHT INTO MAIN
  STREET RIGHT INTO THE GIYANI TAXI RANK. BACK ON THE SAME ROUTE TO PRETORIA & RIGHT INTO
  STORMVOEL RD (M8). LEFT INTO C.R. SWART HIGHWAY & TURN RIGHT INTO M5 SOUTPANBURG RD,

PROCEED STRAIGHTINTO BLOED ST, TURN LEFT INTO ANDRIES ST & RJGHT INTO SCHEIDING ST, TURN RIGHT INTO BOSMAN ST & LEFT INTO THE DAIRY MALL CENTRE TAXI RANK. THE PURPOSE FOR DRIVING THROUGH THE STREETS IS TO OFFLOAD.

7.1.1.1 Dairy Mall (Bosmam Str) (Origin), Ladybrand (Ladybrand) (Destination) -

GPTSH(PMPTA)2716(1000L072012T10141978)BOSMAN (DAIRY MALL TAXI RANK)- FICKSBURG START AT DAIRY MALL CENTRE SITUATED ON C/O BOSMAN STREET AND JACOB MARE STREET. DRIVE INTO BOSMAN STREET TURN LEFT INTO JACOB MARE STREET THEN TURN LEFT AGAIN INTO R101 0 SCHUBART STREET. IT WILL AUTOMATICALLY TURN INTO R28 – BEN SCHOEMAN HIGHWAY TURN LEFT INTO N3 AND TURN RIGHT INTO N12 AND TURN LEFT INTO R59 PROCEED STRAIGHT PASS VEREENIGING AND TURN LEFT INTO R716, TURN RIGHT INTO R82, THEN LEFT INTO R57 PASS HEILBRON TO PIETERSTEIN AND RIGHT INTO R707 PASS LENDLEY AND ARLINGTON INTO N5 AND RIGHT INTO R70 TO ROSENDAAL TAOWN RIGHT INTO R26 AND TURN LEFT INTO EINDE STREET AND LEFT INTO FICKSBURG TAXI RANK. OFFLOAD AND LOADBACK ON THE SAME ROUTE BACK TO PRETORIA, ENTER THE TOWN WITH R101 – POTGIETER STREET. TURN RIGHT INTO BOOM STREET TO THE EAST, TURN RIGHT INTO BOOD STREET. DRIVE INTO THE RANK TO OFFLOAD AND BACK INTO BLOED STREET TURN LEFT INTO ANDRIES STREET. TURN RIGHT INTO SCHEDING STREET THEN TURN RIGHT INTO BOSMAN STREET AND LEFT INTO THE TAXI RANK.

# ALTERNATIVE ROUTE

FROM PETURS STEYN PROCEED ON R57 REITZ AND TURN RIGHT INTO R26 TO BETHLEHAEM THEN PROCEED THROUGH KLOOF ROAD TO R26 INTO FOURIESBURG. PASS FOURISBURG THROUGH R26 TO FICKSBURG. AI TERNATIVE.

START AT DAIRY MALL CENTER SITUATED ON BOSMAN STREET AND JACOB MARE STREET. DRIVE INTO BOSMAN STREET TURN LEFT INTO JACOB MARE STREET AND TURN LEFT AGAIN INTO R101 SCHUBART STREET

IT WILL AUTOMATICALLY TURN INTO R28-BEN SCHOEMAN HIGH WAY THEN TURN LEFT INTO N3 AND TURN RIGHT INTO N12 AND TURN LEFT INTO R59 PROCEED STRAIGHT AND PASS VEREENIGING AND TURN LEFT INTO R716, TURN RIGHT INTO R82, THEN LEFT INTO R57 PASS HEILBRON TO PIETER STEIN AND RIGHT INTO R707 PASS LENDLEY AND ARLINGTON INTO N5 AND RIGHT INTO R70 TO ROSENDAAL TOWN AND TURN RIGHT INTO R26 AND TURN LEFT INTO EINDE STREET AND LEFT INTO FICKSBURG TAXI RANK. OFF LOAD AND LOAD BACK ON THE SAME ROUTE BACK TO PRETORIA, ENTER THE TOWN WITH THE R101 POTGIETER STREET. TURN RIGHT ON BOOM STREET TO THE EAST, TURN RIGHT INTO BLOED STREET. DRIVE INTO THE RANK TO OFF LOAD AND BACK TO BLOED STREET TURN LEFT INTO ANDRIES STREET. TURN RIGHT INTO SCHEINDING STREET THEN TURN RIGHT INTO BOSMAN STREET AND LEFT INTO THE

# ALTERNATIVE:

RANK.

FROM PETRUS STEYN PROCEED ONR57 REITZ AND TURN RIGHT INTO R26 TO BETHLEHEM THEN PROCEED THROUGH KLOOF ROAD TO R26 INTO FOURIESBURG. PASS FOURIESBURG THROUGH R26 TO FICKSBURG.

7.1.1.1 Dairy Mall (Bosmam Str) (Origin), GERMISTON STATION MAIN TAXI RANK (Destination) GPTSH(PMPTA)2703(1000L01001N310141980)FROM DAIRY MALL CENTRE INTO BOSMAN ST TURN LEFT INTO
JACOB MARE ST LEFT AGAIN INTO SCHUBART (R101). IT WILL AUTOMATICALLY TURN INTO BEN SCHOEMAN
HIGHWAY (R28), OFF RAMP INTO N3 & OFFRAMP TO M2. TURN RIGHT INTO REFINERY RD TURN LEFT INTO
JACK ST & WILL PROCEED INTO PARK AVE & TURN RIGHT INTO RAILWAY ST & LEFT INTO GERMISTON TAXI
RANK. RETURN BACK TO PRETORIA. INTO 1ST AVE TURN RIGHT INTO LELLPOIDT ST TURN LEFT INTO PARK
PROCEED INTO JACK ST INTO M2 THEN INTO N3 NORTH. JOIN N1 NORHT INTO R28(BEN SCHOEMAN

TURN RIGHT INTO BOOM ST INTO BLOED ST TURN LEFT INTO ANDRIES ST. TURN RIGHT INTO SCHEIDING ST THEN RIGHT INTO BOSMAN ST & LEFT INTO DAIRY MALL TAXI RANK.

1) AOGPGP0117922 2) CC LINDOKUHLE TAXI SERVICE

HIGHWAY) INTO R101 POTGIETER ST,

3 1998/036431/23

4) not available New OL

not available 14eW OL

3) 2203 BLOCK F, SOSHANGUVE, TSHWANE, 0152 Pretoria Mabopane Pietersburg Taxi Association

5) 1 x 22 (Seating)

Gazette Number: GPGTSHW 697 (28 Oct 2015)

7.1.) Proposed List of Routes

7.1.1.) Minibus taxi-type service

7.1.1.1. Dairy Mall (Bosmam Str) (Origin), Pietersburg Industrial (Pietersburg) (Destination) -GPTSH(PMPTA)2701(1000L052083S10138202)FROM DAIRY MALL CENTRE TURN INTO BOSMAN STREET & RIGHT INTO SCHOEMAN STREET , TURN LEFT INTO N1 NORTH FREEWAY & PRCEED STRAIGHT, TURN LEFT INTO NABOOMSPRUIT, DRIVE THROUGH N1 TO MOKOPANE (POTGIETERSRUS). PASS MOKOPANE TOWN TO POLOKWANE ON N1 STILL. INTO GROBELAAR STREET, TURN LEFT INTO DAHL ST & RIGHT INTO EXCELSIOR ST, OFFLOAD & PROCEED ON THE SAME STREET, TURN RIGHT INTO PRESIDENT KRUGER ST TO THE RANK TO OFFLOAD. BACK ON THE SAME ROUTE TO PRETORIA & RIGHT INTO STORMVOEL RD (M8). LEFT INTO C.R. SWART HIGHWAY & TURN RIGHT INTO M5 SOUTPANBURG RD, PROCEED STRAIGHT INTO BLOED ST, TURN LEFT INTO ANDRIES ST & RJGHT INTO SCHEIDING ST, TURN RIGHT INTO BOSMAN ST & LEFT INTO THE DAIRY MALL CENTRE TAXI RANK. THE PURPOSE FOR DRIVING THROUGH THE STREETS IS TO OFFLOAD.

- 7.1.1.2. BOSMAN STREET/ DAIRY MALL TAXI RANK (Origin), Komatipoort (Komatiepoort) (Destination) GPTSH(PMPTA)2723(1001XR8201E110141488)BOSMAN (DAIRY MALL TAXI RANK) KOMATIPOORT
  KOMATIPOORTFROM DAIRY MALL CENTRE TURN LEFT INTO BOSMAN STREET AND RIGHT INTO SCHOEMAN
  STREET, PROCEED STRAIGHT INTO N4 PASS THE FOLLOWING TOWNS BROKONSPRUIT, WITBANK,
  MIDDLEBURG, BELFAST, WATERVAL BOVEN, NELSPRUIT, KWANYAMAZANE, MATSULU, MALELANE &
  HECTORSPRUIT INTO KOMATIPOORT TURN LEFT INTO THE TAXI RANK. RETURN TO PRETORIA ON THE SAME
  ROUTE
- 7.1.1.3. BOSMAN STREET/ DAIRY MALL TAXI RANK (Origin), DAVEYTON MAIN TAXI RANK (Destination) GPTSH(PMPTA)2909(1001XR1001K010141489)BOSMAN (DAIRY MALL TAXI RANK)DAVEYTON START AT DAIRY MALL CENTRE SITUATED ON C/O BOSMAN STREET AND JACOB MARE STREET. DRIVE INTO BOSMAN STREET TURN RIGHT INTO JACOB MARE STREET THEN TURN RIGHT AGAIN INTO ANDRIES STREET. TURN RIGHT INTO VAN BOESHOTEN AVENUE, PROCEED INTO R21 (JAN SMUTS HIGHWAY). OFF-RAMP INTO R23 (OLIFANTSFORNTEIN ROAD), TURN INTO ELMA STREET, BIRCH ROAD, M32 ZESFONTEIN ROAD, PRETORIA ROAD, GERDENHUIS ROAD, KERK STREET, LURIE ROAD, TUNTON ROAD, EISLEN STREET INTO DAVEYTON TAXI RANK. BACK TO PRETORIA ON THE SAME ROUTE INTO V/D WALT ST INTO BLOED ST TURN LEFT INTO ANDRIES ST. TURN RIGHT INTO SCHEIDING ST THEN RIGHT INTO BOSMAN ST & LEFT INTO DAIRY MALL TAXI RANK.
- 7.1.1.4. MABOPANE STATION MAIN TAXI RANK (Origin), Rustenburg Taxi Rank(Rustenburg) (Destination) GPTSH(PMPTA)2722(1001T96000YJ10141490)FROM MABOPANE STATION INTO M17 TURN LEFT INTO HOSPITAL
  ROAD THEN RIGHT INTO R566. TURN LEFT INTO R512 THEN RIGHT INTO N4 FREEWAY TO THE WEST,
  OFFRAMP ON R24 TO THE RIGHT THEN TURNS LEFT INTO NELSON MANDELA DRIVE. DRIVE THROUGH THE
  TOWN ON THAT STREET TURN RIGHT INTO BETHLEHEM DRIVE THEN TURN LEFT INTO THE RANK AND
  OFFLOAD.

RETURN TO MABOPANE: - TURN LEFT INTO BETHLEHEM DRIVE THEN RIGHT INTO OLIVER TAMBO DRIVE. TURN RIGHT INTO BOSCH STREET, TURN LEFT INTO FATIMA BAYAT DRIVE AND TURN RIGHT INTO R24 TO KRUGERSDORP. TURN LEFT INTO N4 TO THE EASTERN DIRECTION. OFFRAMP TO R512 THEN TURN RIGHT INTO 566. TURN LEFT INTO HOSPITAL ROAD THEN RIGHT INTO M17 TO MABOPANE STATION TAXI RANK.

- 7.1.1.5. MABOPANE STATION MAIN TAXI RANK (Origin), polokwane pick 'n pay taxi rank (Pietersburg) (Destination) GPTSH(PMPTA)2721(1001T9520AJX10141809)MABOPANE PIETERSBURG FROM MABOPANE TO HAMMANSKRAAL TURN LEFT INTO R101

  TO PIENAARSRIVIER TO JOIN N1 TO THE NORTH & PRCEED STRAIGHT, TURN LEFT INTO NABOOMSPRUIT, DRIVE THROUGH N1 TO MOKOPANE (POTGIETERSRUS). PASS MOKOPANE TOWN TO POLOKWANE [VEHICLE MAY USE N1 FREEWAY PENDING ON PASENGERS OFFLOADING]. INTO GROBELAAR STREET, TURN LEFT INTO DAHL ST & RIGHT INTO EXCELSIOR ST, OFFLOAD & PROCEED ON THE SAME STREET, TURN RIGHT INTO PRESIDENT KRUGER ST TO THE RANK TO OFFLOAD. BACK ON THE SAME ROUTE TO MABOPANE STATION.
- 7.1.1.6. BOSMAN STATION TAXI RANK (Origin), Makhado (Louis Trichardt Rural) (Destination) GPTSH(PMPTA)2719(1001PF5209EZ10141813)FROM DAIRYMALL CENTRE TURN LEFT INTO BOSMAN
  STREETAND RIGHT INTO SCHOEMAN STREET, TURN LEFT INTO N1 NORTH FREE WAY AND PROCEED
  STRAIGHT, TURN LEFT INTO NABOOMSPRUIT, DRIVE THROUGH N1 TO MOKOPANE PREVIOUSLY CALLED
  POTGIETERSRUS. PASS MOKOPANE TOWN INTO POLOKWANE THROUGH N1 AND INTO GROBELAAR STREET,
  TURN LEFT INTO LANDROS MAREE STREET AND REJOINT N1 TO THE NORTH, PASS MATOKS INTO MAKHADO.

TURN RIGHT INTO KINGFISHER STREET ANED LEFT INTO BONGENI TAXI RANK OFFLOADAND LOAD BACK THE SAME ROUTE TO TSHEWANE AND RIGHT INTO M8 STORMVOEL ROAD, LEFT INTO C.R SWART HIGHWAY AND TURN RIGHT INTO M5 SOUTPANSBURG, PROCEED STRAIGHT INTO DR SAVAGE STREET AND RIGHT INTO BLOED STREET, TURN LEFT INTO ANDREIES STREET AND RIGHT INTO SCHEIDING STREET, TURN RIGHT INTO BOSMAN STREET ANS LEFT INTO BOSMAN TAXI RANK.

7.1.1.7. Dairy Mall (Bosmam Str) (Origin), RANDFONTEIN MAIN TAXI RANK (Destination) GPTSH(PMPTA)2702(1000L01001G510141960)FROM DAIRY MALL CENTRE INTO BOSMAN ST TURN LEFT INTO
JACOB MARE ST LEFT AGAIN INTO SCHUBART (R101). IT WILL AUTOMATICALLY TURN INTO BEN SCHOEMAN
HIGHWAY (R28), OFF RAMP INTO N14 TO THE WEST. INTO R28 PAARDEKRAAL DR. TURN LEFT INTO
VOORTREKKER RD THEN RIGHT INTO FREDERICK COOPER DR, PROCEED INTO CHAMDOR RD THEN RIGHT
INTO ERASMUS ST & INTO LEOPARDVLEI TAXI RANK TO OFFLOAD. BACK ON THE SAME ROUTE INTO R28
PAARDEKRAAL DR. PROCEED INTO MARKET ST & TURN RIGHT INTO KRUGERSDORP TAXI RANK TO
OFFLOAD. BACK ON MARKET ST TURN RIGHT INTOMAIN REEF RD. TURN RIGHT INTO CEMETERY ROAD THEN
TURN LEFT INTO RAILWAY ST RIGHT INTO 6TH ST THEN RIGHT INTO STATION ST AND TURN RIGHT INTO

SUTHERLAND AVE INTO THE RANDFONTEIN TAXI RANK. RETURN BACK TO PRETORIA ON THE SAME ROUTE, ENTER THE TOWN WITH R101 POTGIETER ST. TURN RIGHT INTO BOOM ST INTO BLOED ST TURN LEFT INTO ANDRIES ST. TURN RIGHT INTO SCHEIDING ST THEN RIGHT INTO BOSMAN ST & LEFT INTO DAIRY MALL TAXI RANK.

- 7.1.1.8. Dairy Mall (Bosmam Str) (Origin), BENONI STATION TAXI RANK (Destination) GPTSH(PMPTA)2704(1000L01000P110141961)FROM DAIRY MALL CENTRE INTO BOSMAN ST TURN RIGHT INTO
  JACOB MARE ST RIGHT INTO ANDRIES ST TURN RIGHT INTO VAN BOESHOTENST AVE, PROCEED INTO R21
  JAN SMUTS HIGHWAY. OFF RAMP INTO R25 THEN HIGH RD, GREAT NORTH RD BUNYANE ST, ST HARPUR
  AVE, LIVERPOOL ST LUTTON RD, INTO BENONI TAXI RANK. BACK TO PTA ON THE SAME ROUTE INTO V/D
  WALT ST INTO BLOED ST TURN LEFT INTO ANDRIES ST. TURN RIGHT INTO SCHEIDING ST THEN RIGHT INTO
  BOSMAN ST & LEFT INTO DAIRY MALL TAXI RANK.
- 7.1.1.9. Dairy Mall (Bosmam Str) (Origin), Ellisras (Ellisras) (Destination) -GPTSH(PMPTA)2706(1000L05201KK10141968)FROM DAIRY MALL CENTRE INTO BOSMAN ST & RIGHT INTO SCHOEMAN ST, TURN LEFT TO N1 NORTH TURN LEFT INTO R33 INTO MODIMOLLE ON POTGIETER ST & PROCEED R33 TO VAALWATER PROCEED AGAIN ON R33 TO ELLISRUS TURN RIGHT INTO R517 LEFT INTO ELLISRUS LONG DIST TAXI RANK. BACK ON THE SAME ROUTE TO PRETORIA & RIGHT INTO STORMVOEL RD (M8). LEFT INTO C.R. SWART HIGHWAY & TURN RIGHT INTO M5 SOUTPANBURG RD, PROCEED STRAIGHT INTO BLOED ST, TURN LEFT INTO ANDRIES ST & RJGHT INTO SCHEIDING ST, TURN RIGHT INTO BOSMAN ST & LEFT INTO THE DAIRY MALL CENTRE TAXI RANK. THE PURPOSE FOR DRIVING THROUGH THE STREETS IS TO OFFLOAD.
- 7.1.1.1 Dairy Mall (Bosmam Str) (Origin), Vryburg (Vryburg) (Destination) GPTSH(PMPTA)2708(1000L062015Y10141969)START AT DAIRY MALL CENTRE SITUATED ON C/O BOSMAN
  STREET AND JACOB MARE STREET. DRIVE INTO BOSMAN STREET TURN LEFT INTO JACOB MARE STREET
  THEN TURN LEFT AGAIN INTO R101 SCHUBART STREET. IT WILL AUTOMATICALLY TURN INTO R28 BEN
  SCHOEMAN HIGHWAY OFFRAMP TO JOIN N14 TO THE EASTERN DIRECTION TILL YOU TURN RIGHT ON N14 TO
  VENTERSDORPL PASS THE FOLLOWING TOWNS ON THE SAME ROUTE: COLIGNY, BESIESVLEI, SANNIESHOF,
  AND DELAREYVILLE. STILL ON THE SAME ROUTE UNTIL YOU REACH A T-JUNCTION TURN RIGHT INTO R34
  INTO VRYBURG. TURN LEFT INTO MOLOPE ROAD THEN RIGHT INTO THE TAXI RANK. PASSENGERS MAY BE
  OFFLOADED ONT ROUTE AND NO PASSENGERS MAY BE LOADED ON THE ROUTE. LOAD AND RETURN ON
  THE SAME ROUTE BACK TO PRETORIA, ENTER THE TOWN WITH R101- POTGIETER STREET. TURN RIGHT ON
  BOOM STREET TO THE EAST, TURN RIGHT INTO BLOED STREET. DRIVE INTO THE RANK. TO OFF-LOAD AND
  BACK INTO BLOED STREET TURN LEFT INTO ANDRIES STREET. TURN RIGHT INTO SCHEIDING STREET THEN
  TURN RIGHT INTO JACOB MARE STREET. BOSMAN STREET AND LEFT INTO THE RANK.

# ALTERNATIVE ROUTE TO VRYBURG

START AT DAIRY MALL CENTRE SITUATED ON THE C/O BOSMAN STREET AND JACOB MARE STREET. DRIVE INTO BOSMAN STREET TURN LEFT ON R104-CHURCH STREET TO THE EAST. PROCEED STRAIGHT ON THE SAME ROUTE INTO R27. TURN LEFT INTO R560. TURN LEFT ON R24 INTO MAGALIES TURN RIGHT INTO P47-2 TO DERBY AND PROCEED STRAIGHT THROUGH P47-2 TO KOSTER. TURN LEFT INTO R52 TO LITCHENBURG. TURN LEFT INTO R505 AND RIGHT BACK TO R52 PROCEED TO BESIESVLEI. TURN RIGHT INTO N14 PASSING THE SANNIESHOF & DELAREYVILLE ON THAT ROUTE. STILL ON THE SAME ROUTE UNTIL YOU REACH A T-JUNCTION TURN RIGHT INTO R34 INTO VRYBURG. TURN LEFT INTO MOLOPE ROAD THEN RIGHT INTO THE TAXI RANK. LOAD AND RETURN ON THE SAME ROUTE BACK TO PRETORIA, ENTER THE TOWN WITH R104 – CHURCH STREET TURN LEFT INTO DF MALAN DRIVE. TURN RIGHT ON BOOM STREET TURN LEFT INTO DF MALAN DRIVE. TURN RIGHT ON BOOM STREET. DRIVE INTO THE RANK TO OFF-LOAD AND BACK INTO BLOED STREET TURN LEFT INTO ANDRIES STREET. TURN RIGHT INTO SCHEIDING STREET THEN TURN RIGHT BOSMAN STREET AND LEFT INTO THE RANK.

- 7.1.1.1 Dairy Mall (Bosmam Str) (Origin), Fetakgomo Rural (Destination) GPTSH(PMPTA)2709(1000L051005L10141971)BOSMAN (DAIRY MALL TAXI RANK) APPEL/GA-NKOANA FROM
  DAIRY MALL CENTRE INTO BOSMAN ST & RIGHT INTO SCHOEMAN ST, TURN LEFT TO N1 NORTH RIGHT TO
  ZAMBEZI DR LEFT TO MOLOTO RD (R573) PASS MOLOTO, KWA-MHLANGA, KWAGGAFONTEIN,SIYABUSWA.
  PROCEED STRAIGHT THROUGH MARBLE HALL PROCEED INTO 1ST ST TURN RIGHT FICUSS ST PROCEED
  STRAIGHT ON THE GRAVEL ROAD TO APEL (GA-NKOANA) VILLAGE TAXI RANK. BACK ON THE SAME
  ROUTE TO PRETORIA & RIGHT INTO STORMVOEL RD (M8). LEFT INTO C.R. SWART HIGHWAY & TURN RIGHT
  INTO M5 SOUTPANBURG RD, PROCEED STRAIGHT INTO BLOED ST, TURN LEFT INTO ANDRIES ST & RJGHT
  INTO SCHEIDING ST, TURN RIGHT INTO BOSMAN ST & LEFT INTO THE DAIRY MALL CENTRE TAXI RANK. THE
  PURPOSE FOR DRIVING THROUGH THE STREETS IS TO OFFLOAD.
- 7.1.1.1 Dairy Mall (Bosmam Str) (Origin), Kimberley Taxi Rank (Destination) GPTSH(PMPTA)2710(1000L090011V10141972)FROM DAIRY MALL CENTRE INTO BOSMAN ST TURN LEFT INTO
  JACOB MARE ST LEFT AGAIN INTO SCHUBART (R101). IT WILL AUTOMATICALLY TURN INTO BEN SCHOEMAN
  HIGHWAY (R28), OFF RAMP INTO N14 TO THE WEST. INTO R28 PAARDEKRAAL DR. THEN TURN RIGHT INTO

MAIN REEF ROAD THROUGH RANDFONTEIN TURN RIGHT INTO N12 PASSING THROUGH POTCHESTROOM, KLERKSDORP,

WOLMARANSSTAD, BLOEMHOF, CHRISTIANA, WARRENTON INTO KIMBERLY USING THE EASIEST STREETS TO THE LONG DISTANCE TAXI RANK. BACK ON THE SAME ROUTE TO PRETORIA.

7.1.1.1 Dairy Mall (Bosmam Str) (Origin), Tzaneen (Tzaneen) (Destination) GPTSH(PMPTA)2711(1000L05208Q010141973)FROM DAIRY MALL CENTRE TURN LEFT INTO BOSMAN STREET
AND RIGHT INTO SCHOEMAN STREET, TURN LEFT INTO N1 TO MOKOPANE (POTGIETERSRUS), PASS
MAKOPANE TOWN INTO POLOKWANE THROUHG N1, PROCEED INTO GROBLER STREET, PROCEED INTO R71,
PROCEED INTO BOYNE, OFF LOAD AND PROCEED TO HANNEBURG OFFLOAD AND PROCEED INTO
MAKGOBASKLOOF, PROCEEED STRAIGHT THROUGH R71 TO TZANEEN AND TURN LEFT INTO AGATTA
STREET, TURN RIHGT INTO CLAUDE WEATLEY STREET, TURN RIHGT INTO PICK N' PAY PUSELA TAXI RANK,
OFF LOAD AND RETURN BACK THE SAME UNTIL TURN RIHGT INTO M8 STORMVOEL ROAD PRETORIA, TURN
LEFT INTO CR SWART HIGH WAY AND TURN RIHGT INTO M5 SOUTPANSBURG, PROCEED STRAIHGT INTO DR.
SAVAGE STREET AND RIGHT INTO BLOED STREET, TURN LEFT INTO ANDRIES STREET AND TURN RIGHT
INTO SCHEIDING STREET, TURN RIGHT INTO BOSMAN AND LEFT INTO BOSMAN TAXI RANK

## ALTERNATIVE ROUTE

FROM DAIRY MALL CENTER TURN LEFT INTO BOSMAN STREET AND RIGHT INTO SCHOEMAN STREET, TURN LEFT INTO N1 NORTH FREE WAY AND PROCEED STRAIGHT, TURN LEFT INTO NABOOMSPRUIT, DRIVE THROUGH N1 TO MOKOPANE PREVIOUSLY CALLED POTGIETERSRUS. PASS MOKOPANE TOWN INTO POLOKWANE THROUGH N1 AND INTO GLOBERLAAR STREET, PROCEED STRAIGHT INTO R56, PROCEED STRAIGHT AND DROP OFF AT GA-SEKGOPO VILLAGE, PROCEED STRAIGHT INTO MOEKETSI VILLAGE, PROCEED STRAIGHT AND TURN LEFT INTO GAKGAPANE VILLAGE, DROP OFF, RETURN TO MODJADJI'S KRILL ROUTE, PROCEED AND TURN LEFT INTO R526, PROCEED SOUTH WARDS INTO MODJADJI'S KLOOF, PROCEED STRAIGHT AND TURN LEFT INTO DANNIE JOUBERT STREET IN TZANEEN, TURN LEFT INTO AGATHA STREET PROCEED NORTHWARDS, AND TURN RIGHT INTO CLAUDE WHEATLEY STREET, AND TURN INTO PICK N PAY PUSELA TAXI RANK, OFF LOAD AND RETURN BACK THE SAME ROUTE TO PRETORIA AND TURN RIGHT INTO M8 STORMVOEL ROAD, LEFT INTO C.R SWART HIGH WAY AND TURN RIGHT INTO M5 SOUTPANSBURG, PROCEED STRAIGHT INTO DR. SAVAGE STREET AND RIGHT INTO BLOED STREET, TURN LEFT INTO ANDRIES STREET AND RIGHT INTO DR. SCHEIDING STREET, TURN RIGHT INTO BOSMAN STREET AND TURN LEFT INTO BOSMAN TAXI RANK. THE PURPOSE OF DRIVING THROUGH THE ABOVE

7.1.1.1 Dairy Mall (Bosmam Str) (Origin), Bushbuckridge (Bushbuckridge Rural) (Destination) - GPTSH(PMPTA)2712(1000L0820AMP10141974)FROM DAIRY MALL CENTRE TURN LEFT INTO BOSMAN STREET AND RIGHT INTO SCHOEMAN STREET, PROCEED STRAIGHT AND PASS THE FOLLOWING TOWNS BROKONSPRUIT, WITBANK, MIDDLEBURG, BELFAST, WATERVAL BOVEN, INTO NELSPRUIT THROUGH N4 AND TURN LEFT INTO GENERAL DAN PIENAAR(R40) AND TURN RIGHT INTO ANDREW STREET AND INTO HERSHAL STREET AND PROCEED INTO ANDREW STREET AND RIGHT INTO GENERAL DAN PIENAAR (R40) INTO WHITE RIVER PROCEED INTO KRUGER PARK STREET AND TURN RIGHT INTO THEO KLEINHANS STREET AND RIGHT INTO THE TAXI RANK. OFFLOAD AND BACK TO THEO KLEINHANS STREET (R538) PROCEED STRAIGHT INTO HAZYVIEW AND THE ROAD TURNS TO R40 AND PROCEED STRAIGHT WITH R40 PASS MARITI ON THE SAME ROUTE INTO BUSHBUCKRIDGE ON THAT ROUTE AND TURN LEFT INTO MAHIA TAXI RANK. PROCEED THROUGH R40 TO ACKON HOEK OFFLOAD AND LOAD BACK.

# FROM BUSHBUCKRIDGE

INTO R40 VIA THE SAME ROUTE INTO WHITE RIVER TIL MIDDLEBURG TURN RIGHT TO FONTEIN ROAD. TURN LEFT INTO R555 AND OFFLOAD. TURN LEFT INTO KERK STREET AND PROCEED ON MIDDLEBURG ROAD R555 THEN INTO VOORTREKKER ROAD TURN RIGHT INTO MAIN STREET TURN RIGHT INTO EADIE STREET INTO THE TAXI RANK. BACK ON EADIE STREET AND PROCEED ON R555 INTO N4 TO THE WEST OF PRETORIA. OFFRAM ON R25 TO THE RIGHT. TURN LEFT INTO R104 –CHRUCH STREET AND OFFLOAD INSIDE THE TAXI RANK. PROCEED WITH R104 (CHURCH STREET) THEN TURN LEFT TO N4 INTO PRETORIUS STREET. TURN RIGHT INTO VAN DER WALT STREET OFFLOAD ON THE CORNER OF BLOED STREET AND TURN LEFT INTO BLOED STREET. TURN LEFT INTO BLOED STREET. TURN LEFT INTO SCHUBART STREET AND LEFT INTO JACOB MARE, RIGHT INTO DAIRY MALL TAXI RANK.

# ALTERNATIVE ROUTE

FROM BUSHBUCKRIDGE ON R533 AND INTO GRASKOP AND ROCKY RAPID STREET OUT ON R533. TURN LEFT INTO R36 LYDENBURG WITH VILJOEN STREET BACK INTO R36 LYDENBURG WITH VILJOEN STREET BACK INTO R36 LYDENBURG WITH VILJOEN STREET BACK INTO R36 TURN RIGHT R540 TO DULLSTROOM AND ON THE SAME ROUTE TO BELFAST IN VOORTREKKER STREET AND TURN LEFT INTO VERMOOTER STREET (R33) AND RIGHT INTO N4.

7.1.1.1 Dairy Mall (Bosmam Str) (Origin), Lebowakgomo (Lepelle-Nkumpi Rural) (Destination) GPTSH(PMPTA)2713(1000L052097V10141976)FROM DAIRY MALL CENTRE INTO BOSMAN ST TURN RIGHT INTO
SCHOEMAN ST, TURN LEFT INTO N1 NORTH & PROCEED STRAIGHT TURN RIGHT R55 TO CONDRINGTON

PASSING SETTLERS, TUINPLAAS, ROEDTAN, OFFLOAD ZEBIDIELA TAXI RANK. PROCEED TO LEBOWAKGOMO[ZONE F] TAXI RANK OFFLOAD & PROCEED TO[ZONEO A] TAXI RANK. BACK ON THE SAME ROUTE TO PRETORIA & RIGHT INTO STORMVOEL RD (M8). LEFT INTO C.R. SWART HIGHWAY & TURN RIGHT INTO M5 SOUTPANBURG RD, PROCEED STRAIGHTINTO BLOED ST, TURN LEFT INTO ANDRIES ST & RJGHT INTO SCHEIDING ST, TURN RIGHT INTO BOSMAN ST & LEFT INTO THE DAIRY MALL CENTRE TAXI RANK. THE PURPOSE FOR DRIVING THROUGH THE STREETS IS TO OFFLOAD.

- 7.1.1.1 Dairy Mall (Bosmam Str) (Origin), Giyani Taxi Rank (Destination) GPTSH(PMPTA)2715(1000L05001EP10141977)FROM DAIRY MALL CENTRE TURN INTO BOSMAN STREET &
  RIGHT INTO SCHOEMAN STREET, TURN LEFT INTO N1 NORTH FREEWAY & PRCEED STRAIGHT, TURN LEFT
  INTO NABOOMSPRUIT, DRIVE THROUGH N1 TO MOKOPANE (POTGIETERSRUS). PASS MOKOPANE TOWN TO
  POLOKWANE ON N1 STILL. INTO GROBELAAR STREET, TURN LEFT INTO R81 PROCEED STRAIGHT INTO
  THABAMOOPO, TURN RIGHT TO R36 & LEFT TO R81. STRAIGHT TO GIYANI TOWN TURN RIGHT INTO MAIN
  STREET RIGHT INTO THE GIYANI TAXI RANK. BACK ON THE SAME ROUTE TO PRETORIA & RIGHT INTO
  STORMVOEL RD (M8). LEFT INTO C.R. SWART HIGHWAY & TURN RIGHT INTO M5 SOUTPANBURG RD,
  PROCEED STRAIGHTINTO BLOED ST, TURN LEFT INTO ANDRIES ST & RJGHT INTO SCHEIDING ST, TURN
  RIGHT INTO BOSMAN ST & LEFT INTO THE DAIRY MALL CENTRE TAXI RANK. THE PURPOSE FOR DRIVING
  THROUGH THE STREETS IS TO OFFLOAD.
- 7.1.1.1 Dairy Mall (Bosmam Str) (Origin), Ladybrand (Ladybrand) (Destination) GPTSH(PMPTA)2716(1000L072012T10141978)BOSMAN (DAIRY MALL TAXI RANK)- FICKSBURG START AT DAIRY MALL CENTRE SITUATED ON C/O BOSMAN STREET AND JACOB MARE STREET. DRIVE INTO BOSMAN STREET TURN LEFT INTO JACOB MARE STREET THEN TURN LEFT AGAIN INTO R101 0 SCHUBART STREET. IT WILL AUTOMATICALLY TURN INTO R28 BEN SCHOEMAN HIGHWAY TURN LEFT INTO N3 AND TURN RIGHT INTO N12 AND TURN LEFT INTO R59 PROCEED STRAIGHT PASS VEREENIGING AND TURN LEFT INTO R716, TURN RIGHT INTO R82, THEN LEFT INTO R57 PASS HEILBRON TO PIETERSTEIN AND RIGHT INTO R707 PASS LENDLEY AND ARLINGTON INTO N5 AND RIGHT INTO R70 TO ROSENDAAL TAOWN RIGHT INTO R26 AND TURN LEFT INTO EINDE STREET AND LEFT INTO FICKSBURG TAXI RANK. OFFLOAD AND LOADBACK ON THE SAME ROUTE BACK TO PRETORIA, ENTER THE TOWN WITH R101 POTGIETER STREET. TURN RIGHT INTO BOOM STREET TO THE EAST, TURN RIGHT INTO BLOED STREET. DRIVE INTO THE RANK TO OFFLOAD AND BACK INTO BLOED STREET TURN LEFT INTO ANDRIES STREET. TURN RIGHT INTO SCHEDING STREET THEN TURN RIGHT INTO BOSMAN STREET AND LEFT INTO THE TAXI RANK.

## ALTERNATIVE ROUTE

FROM PETURS STEYN PROCEED ON R57 REITZ AND TURN RIGHT INTO R26 TO BETHLEHAEM THEN PROCEED THROUGH KLOOF ROAD TO R26 INTO FOURIESBURG. PASS FOURISBURG THROUGH R26 TO FICKSBURG. ALTERNATIVE:

START AT DAIRY MALL CENTER SITUATED ON BOSMAN STREET AND JACOB MARE STREET. DRIVE INTO BOSMAN STREET TURN LEFT INTO JACOB MARE STREET AND TURN LEFT AGAIN INTO R101 SCHUBART STREET

IT WILL AUTOMATICALLY TURN INTO R28-BEN SCHOEMAN HIGH WAY THEN TURN LEFT INTO N3 AND TURN RIGHT INTO N12 AND TURN LEFT INTO R59 PROCEED STRAIGHT AND PASS VEREENIGING AND TURN LEFT INTO R716, TURN RIGHT INTO R82, THEN LEFT INTO R57 PASS HEILBRON TO PIETER STEIN AND RIGHT INTO R707 PASS LENDLEY AND ARLINGTON INTO N5 AND RIGHT INTO R70 TO ROSENDAAL TOWN AND TURN RIGHT INTO R26 AND TURN LEFT INTO EINDE STREET AND LEFT INTO FICKSBURG TAXI RANK. OFF LOAD AND LOAD BACK ON THE SAME ROUTE BACK TO PRETORIA, ENTER THE TOWN WITH THE R101 POTGIETER STREET. TURN RIGHT ON BOOM STREET TO THE EAST, TURN RIGHT INTO BLOED STREET. DRIVE INTO THE RANK TO OFF LOAD AND BACK TO BLOED STREET TURN LEFT INTO ANDRIES STREET. TURN RIGHT INTO SCHEINDING STREET THEN TURN RIGHT INTO BOSMAN STREET AND LEFT INTO THE RANK.

# ALTERNATIVE:

FROM PETRUS STEYN PROCEED ONR57 REITZ AND TURN RIGHT INTO R26 TO BETHLEHEM THEN PROCEED THROUGH KLOOF ROAD TO R26 INTO FOURIESBURG. PASS FOURIESBURG THROUGH R26 TO FICKSBURG.

7.1.1.1 Dairy Mall (Bosmam Str) (Origin), GERMISTON STATION MAIN TAXI RANK (Destination) GPTSH(PMPTA)2703(1000L01001N310141980)FROM DAIRY MALL CENTRE INTO BOSMAN ST TURN LEFT INTO
JACOB MARE ST LEFT AGAIN INTO SCHUBART (R101). IT WILL AUTOMATICALLY TURN INTO BEN SCHOEMAN
HIGHWAY (R28), OFF RAMP INTO N3 & OFFRAMP TO M2. TURN RIGHT INTO REFINERY RD TURN LEFT INTO
JACK ST & WILL PROCEED INTO PARK AVE & TURN RIGHT INTO RAILWAY ST & LEFT INTO GERMISTON TAXI
RANK. RETURN BACK TO PRETORIA. INTO 1ST AVE TURN RIGHT INTO LELLPOIDT ST TURN LEFT INTO PARK
PROCEED INTO JACK ST INTO M2 THEN INTO N3 NORTH. JOIN N1 NORHT INTO R28(BEN SCHOEMAN
HIGHWAY) INTO R101 POTGIETER ST,

TURN RIGHT INTO BOOM ST INTO BLOED ST TURN LEFT INTO ANDRIES ST. TURN RIGHT INTO SCHEIDING ST THEN RIGHT INTO BOSMAN ST & LEFT INTO DAIRY MALL TAXI RANK.

4) not available

1) AOGPGP0117922 2) CC LINDOKUHLE TAXI SERVICE

4 1998/036431/23

New OL

 2203 BLOCK F, SOSHANGUVE, TSHWANE, 0152 Pretoria Mabopane Pietersburg Taxi Association

5) 1 x 22 (Seating)

Gazette Number: GPGTSHW 697 (28 Oct 2015)

- 7.1.) Proposed List of Routes
- 7.1.1.) Minibus taxi-type service
- 7.1.1.1. Dairy Mall (Bosmam Str) (Origin), Pietersburg Industrial (Pietersburg) (Destination) GPTSH(PMPTA)2701(1000L052083S10138202)FROM DAIRY MALL CENTRE TURN INTO BOSMAN STREET & RIGHT INTO SCHOEMAN STREET, TURN LEFT INTO N1 NORTH FREEWAY & PRCEED STRAIGHT, TURN LEFT INTO NABOOMSPRUIT, DRIVE THROUGH N1 TO MOKOPANE (POTGIETERSRUS). PASS MOKOPANE TOWN TO POLOKWANE ON N1 STILL. INTO GROBELAAR STREET, TURN LEFT INTO DAHL ST & RIGHT INTO EXCELSIOR ST, OFFLOAD & PROCEED ON THE SAME STREET, TURN RIGHT INTO PRESIDENT KRUGER ST TO THE RANK TO OFFLOAD. BACK ON THE SAME ROUTE TO PRETORIA & RIGHT INTO STORMVOEL RD (M8). LEFT INTO C.R. SWART HIGHWAY & TURN RIGHT INTO M5 SOUTPANBURG RD, PROCEED STRAIGHT INTO BLOED ST, TURN LEFT INTO ANDRIES ST & RJGHT INTO SCHEIDING ST, TURN RIGHT INTO BOSMAN ST & LEFT INTO THE DAIRY MALL CENTRE TAXI RANK. THE PURPOSE FOR DRIVING THROUGH THE STREETS IS TO OFFLOAD.
- 7.1.1.2. BOSMAN STREET/ DAIRY MALL TAXI RANK (Origin), Komatipoort (Komatiepoort) (Destination) GPTSH(PMPTA)2723(1001XR8201E110141488)BOSMAN (DAIRY MALL TAXI RANK) KOMATIPOORT
  KOMATIPOORTFROM DAIRY MALL CENTRE TURN LEFT INTO BOSMAN STREET AND RIGHT INTO SCHOEMAN
  STREET, PROCEED STRAIGHT INTO N4 PASS THE FOLLOWING TOWNS BROKONSPRUIT, WITBANK,
  MIDDLEBURG, BELFAST, WATERVAL BOVEN, NELSPRUIT ,KWANYAMAZANE, MATSULU, MALELANE &
  HECTORSPRUIT INTO KOMATIPOORT TURN LEFT INTO THE TAXI RANK. RETURN TO PRETORIA ON THE SAME
- 7.1.1.3. BOSMAN STREET/ DAIRY MALL TAXI RANK (Origin), DAVEYTON MAIN TAXI RANK (Destination) GPTSH(PMPTA)2909(1001XR1001K010141489)BOSMAN (DAIRY MALL TAXI RANK)DAVEYTON START AT DAIRY
  MALL CENTRE SITUATED ON C/O BOSMAN STREET AND JACOB MARE STREET. DRIVE INTO BOSMAN STREET
  TURN RIGHT INTO JACOB MARE STREET THEN TURN RIGHT AGAIN INTO ANDRIES STREET. TURN RIGHT
  INTO VAN BOESHOTEN AVENUE, PROCEED INTO R21 (JAN SMUTS HIGHWAY). OFF-RAMP INTO R23
  (OLIFANTSFORNTEIN ROAD), TURN INTO ELMA STREET, BIRCH ROAD, M32 ZESFONTEIN ROAD, PRETORIA
  ROAD, GERDENHUIS ROAD, KERK STREET, LURIE ROAD, TUNTON ROAD, EISLEN STREET INTO DAVEYTON
  TAXI RANK. BACK TO PRETORIA ON THE SAME ROUTE INTO V/D WALT ST INTO BLOED ST TURN LEFT INTO
  ANDRIES ST. TURN RIGHT INTO SCHEIDING ST THEN RIGHT INTO BOSMAN ST & LEFT INTO DAIRY MALL TAXI
  RANK.
- 7.1.1.4. MABOPANE STATION MAIN TAXI RANK (Origin), Rustenburg Taxi Rank(Rustenburg) (Destination) GPTSH(PMPTA)2722(1001T96000YJ10141490)FROM MABOPANE STATION INTO M17 TURN LEFT INTO HOSPITAL
  ROAD THEN RIGHT INTO R566. TURN LEFT INTO R512 THEN RIGHT INTO N4 FREEWAY TO THE WEST,
  OFFRAMP ON R24 TO THE RIGHT THEN TURNS LEFT INTO NELSON MANDELA DRIVE. DRIVE THROUGH THE
  TOWN ON THAT STREET TURN RIGHT INTO BETHLEHEM DRIVE THEN TURN LEFT INTO THE RANK AND
  OFFLOAD.

RETURN TO MABOPANE: - TURN LEFT INTO BETHLEHEM DRIVE THEN RIGHT INTO OLIVER TAMBO DRIVE. TURN RIGHT INTO BOSCH STREET, TURN LEFT INTO FATIMA BAYAT DRIVE AND TURN RIGHT INTO R24 TO KRUGERSDORP. TURN LEFT INTO N4 TO THE EASTERN DIRECTION. OFFRAMP TO R512 THEN TURN RIGHT INTO 566. TURN LEFT INTO HOSPITAL ROAD THEN RIGHT INTO M17 TO MABOPANE STATION TAXI RANK.

- 7.1.1.5. MABOPANE STATION MAIN TAXI RANK (Origin), polokwane pick 'n pay taxi rank (Pietersburg) (Destination) GPTSH(PMPTA)2721(1001T9520AJX10141809)MABOPANE PIETERSBURG FROM MABOPANE TO
  HAMMANSKRAAL TURN LEFT INTO R101
  TO PIENAARSRIVIER TO JOIN N1 TO THE NORTH & PRCEED STRAIGHT, TURN LEFT INTO NABOOMSPRUIT,
  DRIVE THROUGH N1 TO MOKOPANE (POTGIETERSRUS). PASS MOKOPANE TOWN TO POLOKWANE [VEHICLE
  MAY USE N1 FREEWAY PENDING ON PASENGERS OFFLOADING]. INTO GROBELAAR STREET, TURN LEFT
  INTO DAHL ST & RIGHT INTO EXCELSIOR ST, OFFLOAD & PROCEED ON THE SAME STREET, TURN RIGHT INTO
  PRESIDENT KRUGER ST TO THE RANK TO OFFLOAD. BACK ON THE SAME ROUTE TO MABOPANE STATION.
- 7.1.1.6. BOSMAN STATION TAXI RANK (Origin), Makhado (Louis Trichardt Rural) (Destination) GPTSH(PMPTA)2719(1001PF5209EZ10141813)FROM DAIRYMALL CENTRE TURN LEFT INTO BOSMAN
  STREETAND RIGHT INTO SCHOEMAN STREET, TURN LEFT INTO N1 NORTH FREE WAY AND PROCEED
  STRAIGHT, TURN LEFT INTO NABOOMSPRUIT, DRIVE THROUGH N1 TO MOKOPANE PREVIOUSLY CALLED
  POTGIETERSRUS. PASS MOKOPANE TOWN INTO POLOKWANE THROUGH N1 AND INTO GROBELAAR STREET,
  TURN LEFT INTO LANDROS MAREE STREET AND REJOINT N1 TO THE NORTH, PASS MATOKS INTO MAKHADO.

TURN RIGHT INTO KINGFISHER STREET ANED LEFT INTO BONGENI TAXI RANK OFFLOADAND LOAD BACK THE SAME ROUTE TO TSHEWANE AND RIGHT INTO M8 STORMVOEL ROAD, LEFT INTO C.R SWART HIGHWAY AND TURN RIGHT INTO M5 SOUTPANSBURG, PROCEED STRAIGHT INTO DR SAVAGE STREET AND RIGHT INTO BLOED STREET, TURN LEFT INTO ANDREIES STREET AND RIGHT INTO SCHEIDING STREET, TURN RIGHT INTO BOSMAN STREET ANS LEFT INTO BOSMAN TAXI RANK.

- 7.1.1.7. Dairy Mall (Bosmam Str) (Origin), RANDFONTEIN MAIN TAXI RANK (Destination) GPTSH(PMPTA)2702(1000L01001G510141960)FROM DAIRY MALL CENTRE INTO BOSMAN ST TURN LEFT INTO
  JACOB MARE ST LEFT AGAIN INTO SCHUBART (R101). IT WILL AUTOMATICALLY TURN INTO BEN SCHOEMAN
  HIGHWAY (R28), OFF RAMP INTO N14 TO THE WEST. INTO R28 PAARDEKRAAL DR. TURN LEFT INTO
  VOORTREKKER RD THEN RIGHT INTO FREDERICK COOPER DR, PROCEED INTO CHAMDOR RD THEN RIGHT
  INTO ERASMUS ST & INTO LEOPARDVLEI TAXI RANK TO OFFLOAD. BACK ON THE SAME ROUTE INTO R28
  PAARDEKRAAL DR. PROCEED INTO MARKET ST & TURN RIGHT INTO KRUGERSDORP TAXI RANK TO
  OFFLOAD. BACK ON MARKET ST TURN RIGHT INTOMAIN REEF RD. TURN RIGHT INTO CEMETERY ROAD THEN
  TURN LEFT INTO RAILWAY ST RIGHT INTO 6TH ST THEN RIGHT INTO STATION ST AND TURN RIGHT INTO
  SUTHERLAND AVE INTO THE RANDFONTEIN TAXI RANK. RETURN BACK TO PRETORIA ON THE SAME ROUTE,
  ENTER THE TOWN WITH R101 POTGIETER ST. TURN RIGHT INTO BOOM ST INTO BLOED ST TURN LEFT INTO
  ANDRIES ST. TURN RIGHT INTO SCHEIDING ST THEN RIGHT INTO BOSMAN ST & LEFT INTO DAIRY MALL TAXI
  RANK.
- 7.1.1.8. Dairy Mall (Bosmam Str) (Origin), BENONI STATION TAXI RANK (Destination) GPTSH(PMPTA)2704(1000L01000P110141961)FROM DAIRY MALL CENTRE INTO BOSMAN ST TURN RIGHT INTO
  JACOB MARE ST RIGHT INTO ANDRIES ST TURN RIGHT INTO VAN BOESHOTENST AVE, PROCEED INTO R21
  JAN SMUTS HIGHWAY. OFF RAMP INTO R25 THEN HIGH RD, GREAT NORTH RD BUNYANE ST, ST HARPUR
  AVE, LIVERPOOL ST LUTTON RD, INTO BENONI TAXI RANK. BACK TO PTA ON THE SAME ROUTE INTO V/D
  WALT ST INTO BLOED ST TURN LEFT INTO ANDRIES ST. TURN RIGHT INTO SCHEIDING ST THEN RIGHT INTO
  BOSMAN ST & LEFT INTO DAIRY MALL TAXI RANK.
- 7.1.1.9. Dairy Mall (Bosmam Str) (Origin), Ellisras (Ellisras) (Destination) GPTSH(PMPTA)2706(1000L05201KK10141968)FROM DAIRY MALL CENTRE INTO BOSMAN ST & RIGHT INTO
  SCHOEMAN ST, TURN LEFT TO N1 NORTH TURN LEFT INTO R33 INTO MODIMOLLE ON POTGIETER ST &
  PROCEED R33 TO VAALWATER PROCEED AGAIN ON R33 TO ELLISRUS TURN RIGHT INTO R517 LEFT INTO
  ELLISRUS LONG DIST TAXI RANK. BACK ON THE SAME ROUTE TO PRETORIA & RIGHT INTO STORMVOEL RD
  (M8). LEFT INTO C.R. SWART HIGHWAY & TURN RIGHT INTO M5 SOUTPANBURG RD, PROCEED STRAIGHT
  INTO BLOED ST, TURN LEFT INTO ANDRIES ST & RJGHT INTO SCHEIDING ST, TURN RIGHT INTO BOSMAN ST &
  LEFT INTO THE DAIRY MALL CENTRE TAXI RANK. THE PURPOSE FOR DRIVING THROUGH THE STREETS IS TO
  OFFLOAD.
- 7.1.1.1 Dairy Mall (Bosmam Str) (Origin), Vryburg (Vryburg) (Destination) GPTSH(PMPTA)2708(1000L062015Y10141969)START AT DAIRY MALL CENTRE SITUATED ON C/O BOSMAN
  STREET AND JACOB MARE STREET. DRIVE INTO BOSMAN STREET TURN LEFT INTO JACOB MARE STREET
  THEN TURN LEFT AGAIN INTO R101 SCHUBART STREET. IT WILL AUTOMATICALLY TURN INTO R28 BEN
  SCHOEMAN HIGHWAY OFFRAMP TO JOIN N14 TO THE EASTERN DIRECTION TILL YOU TURN RIGHT ON N14 TO
  VENTERSDORPL PASS THE FOLLOWING TOWNS ON THE SAME ROUTE: COLIGNY, BESIESVLEI, SANNIESHOF,
  AND DELAREYVILLE. STILL ON THE SAME ROUTE UNTIL YOU REACH A T-JUNCTION TURN RIGHT INTO R34
  INTO VRYBURG. TURN LEFT INTO MOLOPE ROAD THEN RIGHT INTO THE TAXI RANK. PASSENGERS MAY BE
  OFFLOADED ONT ROUTE AND NO PASSENGERS MAY BE LOADED ON THE ROUTE. LOAD AND RETURN ON
  THE SAME ROUTE BACK TO PRETORIA, ENTER THE TOWN WITH R101- POTGIETER STREET. TURN RIGHT ON
  BOOM STREET TO THE EAST, TURN RIGHT INTO BLOED STREET. DRIVE INTO THE RANK TO OFF-LOAD AND
  BACK INTO BLOED STREET TURN LEFT INTO ANDRIES STREET. TURN RIGHT INTO SCHEIDING STREET THEN
  TURN RIGHT INTO JACOB MARE STREET. BOSMAN STREET AND LEFT INTO THE RANK.

# ALTERNATIVE ROUTE TO VRYBURG

START AT DAIRY MALL CENTRE SITUATED ON THE C/O BOSMAN STREET AND JACOB MARE STREET. DRIVE INTO BOSMAN STREET TURN LEFT ON R104-CHURCH STREET TO THE EAST. PROCEED STRAIGHT ON THE SAME ROUTE INTO R27. TURN LEFT INTO R560. TURN LEFT ON R24 INTO MAGALIES TURN RIGHT INTO P47-2 TO DERBY AND PROCEED STRAIGHT THROUGH P47-2 TO KOSTER. TURN LEFT INTO R52 TO LITCHENBURG. TURN LEFT INTO R505 AND RIGHT BACK TO R52 PROCEED TO BESIESVLEI. TURN RIGHT INTO N14 PASSING THE SANNIESHOF & DELAREYVILLE ON THAT ROUTE. STILL ON THE SAME ROUTE UNTIL YOU REACH A TJUNCTION TURN RIGHT INTO R34 INTO VRYBURG. TURN LEFT INTO MOLOPE ROAD THEN RIGHT INTO THE TAXI RANK. LOAD AND RETURN ON THE SAME ROUTE BACK TO PRETORIA, ENTER THE TOWN WITH R104 – CHURCH STREET TURN LEFT INTO DF MALAN DRIVE. TURN RIGHT ON BOOM STREET TURN LEFT INTO DF MALAN DRIVE. TURN RIGHT ON BOOM STREET. DRIVE INTO THE RANK TO OFF-LOAD AND BACK INTO BLOED STREET TURN LEFT INTO ANDRIES STREET. TURN RIGHT INTO SCHEIDING STREET THEN TURN RIGHT BOSMAN STREET AND LEFT INTO THE RANK.

7.1.1.1 Dairy Mall (Bosmam Str) (Origin), Fetakgomo Rural (Destination) -

GPTSH(PMPTA)2709(1000L051005L10141971)BOSMAN (DAIRY MALL TAXI RANK) APPEL/GA-NKOANA FROM DAIRY MALL CENTRE INTO BOSMAN ST & RIGHT INTO SCHOEMAN ST, TURN LEFT TO N1 NORTH RIGHT TO ZAMBEZI DR LEFT TO MOLOTO RD (R573) PASS MOLOTO ,KWA-MHLANGA, KWAGGAFONTEIN,SIYABUSWA. PROCEED STRAIGHT THROUGH MARBLE HALL PROCEED INTO 1ST ST TURN RIGHT FICUSS ST PROCEED STRAIGHT ON THE GRAVEL ROAD TO APEL (GA-NKOANA) VILLAGE TAXI RANK. BACK ON THE SAME ROUTE TO PRETORIA & RIGHT INTO STORMVOEL RD (M8). LEFT INTO C.R. SWART HIGHWAY & TURN RIGHT INTO M5 SOUTPANBURG RD, PROCEED STRAIGHT INTO BLOED ST, TURN LEFT INTO ANDRIES ST & RJGHT INTO SCHEIDING ST, TURN RIGHT INTO BOSMAN ST & LEFT INTO THE DAIRY MALL CENTRE TAXI RANK. THE PURPOSE FOR DRIVING THROUGH THE STREETS IS TO OFFLOAD.

7.1.1.1 Dairy Mall (Bosmam Str) (Origin), Kimberley Taxi Rank (Destination) -GPTSH(PMPTA)2710(1000L090011V10141972)FROM DAIRY MALL CENTRE INTO BOSMAN ST TURN LEFT INTO JACOB MARE ST LEFT AGAIN INTO SCHUBART (R101). IT WILL AUTOMATICALLY TURN INTO BEN SCHOEMAN HIGHWAY (R28), OFF RAMP INTO N14 TO THE WEST. INTO R28 PAARDEKRAAL DR. THEN TURN RIGHT INTO

HIGHWAY (R28), OFF RAMP INTO N14 TO THE WEST. INTO R28 PAARDEKRAAL DR. THEN TURN RIGHT INTO MAIN REEF ROAD TTHROUGH RANDFONTEIN TURN RIGHT INTO N12 PASSING THROUGH POTCHESTROOM, KLERKSDORP,

WOLMARANSSTAD, BLOEMHOF, CHRISTIANA, WARRENTON INTO KIMBERLY USING THE EASIEST STREETS TO THE LONG DISTANCE TAXI RANK. BACK ON THE SAME ROUTE TO PRETORIA.

7.1.1.1 Dairy Mall (Bosmam Str) (Origin), Tzaneen (Tzaneen) (Destination) GPTSH(PMPTA)2711(1000L05208Q010141973)FROM DAIRY MALL CENTRE TURN LEFT INTO BOSMAN STREET
AND RIGHT INTO SCHOEMAN STREET, TURN LEFT INTO N1 TO MOKOPANE (POTGIETERSRUS), PASS
MAKOPANE TOWN INTO POLOKWANE THROUHG N1, PROCEED INTO GROBLER STREET, PROCEED INTO R71,
PROCEED INTO BOYNE, OFF LOAD AND PROCEED TO HANNEBURG OFFLOAD AND PROCEED INTO
MAKGOBASKLOOF, PROCEEED STRAIGHT THROUGH R71 TO TZANEEN AND TURN LEFT INTO AGATTA
STREET, TURN RIHGT INTO CLAUDE WEATLEY STREET, TURN RIHGT INTO PICK N' PAY PUSELA TAXI RANK,
OFF LOAD AND RETURN BACK THE SAME UNTIL TURN RIHGT INTO M8 STORMVOEL ROAD PRETORIA, TURN
LEFT INTO CR SWART HIGH WAY AND TURN RIHGT INTO M5 SOUTPANSBURG, PROCEED STRAIHGT INTO DR.
SAVAGE STREET AND RIGHT INTO BLOED STREET, TURN LEFT INTO ANDRIES STREET AND TURN RIGHT
INTO SCHEIDING STREET, TURN RIGHT INTO BOSMAN AND LEFT INTO BOSMAN TAXI RANK

# ALTERNATIVE ROUTE

FROM DAIRY MALL CENTER TURN LEFT INTO BOSMAN STREET AND RIGHT INTO SCHOEMAN STREET, TURN LEFT INTO N1 NORTH FREE WAY AND PROCEED STRAIGHT, TURN LEFT INTO NABOOMSPRUIT, DRIVE THROUGH N1 TO MOKOPANE PREVIOUSLY CALLED POTGIETERSRUS. PASS MOKOPANE TOWN INTO POLOKWANE THROUGH N1 AND INTO GLOBERLAAR STREET, PROCEED STRAIGHT INTO R56, PROCEED STRAIGHT AND DROP OFF AT GA-SEKGOPO VILLAGE, PROCEED STRAIGHT INTO MOEKETSI VILLAGE, PROCEED STRAIGHT AND TURN LEFT INTO GAKGAPANE VILLAGE, DROP OFF, RETURN TO MODJADJI'S KRILL ROUTE, PROCEED AND TURN LEFT INTO R526, PROCEED SOUTH WARDS INTO MODJADJI'S KLOOF, PROCEED STRAIGHT AND TURN LEFT INTO DANNIE JOUBERT STREET IN TZANEEN, TURN LEFT INTO AGATHA STREET PROCEED NORTHWARDS, AND TURN RIGHT INTO CLAUDE WHEATLEY STREET, AND TURN RIGHT INTO PICK N PAY PUSELA TAXI RANK, OFF LOAD AND RETURN BACK THE SAME ROUTE TO PRETORIA AND TURN RIGHT INTO M8 STORMVOEL ROAD, LEFT INTO C.R SWART HIGH WAY AND TURN RIGHT INTO M5 SOUTPANSBURG, PROCEED STRAIGHT INTO DR. SAVAGE STREET AND RIGHT INTO BLOED STREET, TURN LEFT INTO ANDRIES STREET AND RIGHT INTO DR. SCHEIDING STREET, TURN RIGHT INTO BOSMAN STREET AND TURN LEFT INTO BOSMAN TAXI RANK. THE PURPOSE OF DRIVING THROUGH THE ABOVE

7.1.1.1 Dairy Mall (Bosmam Str) (Origin), Bushbuckridge (Bushbuckridge Rural) (Destination) - GPTSH(PMPTA)2712(1000L0820AMP10141974)FROM DAIRY MALL CENTRE TURN LEFT INTO BOSMAN STREET AND RIGHT INTO SCHOEMAN STREET, PROCEED STRAIGHT AND PASS THE FOLLOWING TOWNS BROKONSPRUIT, WITBANK, MIDDLEBURG, BELFAST, WATERVAL BOVEN, INTO NELSPRUIT THROUGH N4 AND TURN LEFT INTO GENERAL DAN PIENAAR(R40) AND TURN RIGHT INTO ANDREW STREET AND INTO HERSHAL STREET AND PROCEED INTO ANDREW STREET AND RIGHT INTO GENERAL DAN PIENAAR (R40) INTO WHITE RIVER PROCEED INTO KRUGER PARK STREET AND TURN RIGHT INTO THEO KLEINHANS STREET AND RIGHT INTO THE TAXI RANK. OFFLOAD AND BACK TO THEO KLEINHANS STREET (R538) PROCEED STRAIGHT INTO HAZYVIEW AND THE ROAD TURNS TO R40 AND PROCEED STRAIGHT WITH R40 PASS MARITI ON THE SAME ROUTE INTO BUSHBUCKRIDGE ON THAT ROUTE AND TURN LEFT INTO MAHIA TAXI RANK. PROCEED THROUGH R40 TO ACKON HOEK OFFLOAD AND LOAD BACK.

# FROM BUSHBUCKRIDGE

INTO R40 VIA THE SAME ROUTE INTO WHITE RIVER TIL MIDDLEBURG TURN RIGHT TO FONTEIN ROAD. TURN LEFT INTO R555 AND OFFLOAD. TURN LEFT INTO KERK STREET AND PROCEED ON MIDDLEBURG ROAD R555 THEN INTO VOORTREKKER ROAD TURN RIGHT INTO MAIN STREET TURN RIGHT INTO EADIE STREET INTO THE TAXI RANK. BACK ON EADIE STREET AND PROCEED ON R555 INTO N4 TO THE WEST OF PRETORIA. OFFRAM ON R25 TO THE RIGHT. TURN LEFT INTO R104 –CHRUCH STREET AND OFFLOAD INSIDE THE TAXI RANK. PROCEED WITH R104 (CHURCH STREET) THEN TURN LEFT TO N4 INTO PRETORIUS STREET. TURN

RIGHT INTO VAN DER WALT STREET OFFLOAD ON THE CORNER OF BLOED STREET AND TURN LEFT INTO BLOED STREET. TURN LEFT ON COWIE STREET AND THEN TURN RIGHT INTO BOOM STREET RIGHT INTO SCHUBART STREET AND LEFT INTO JACOB MARE, RIGHT INTO DAIRY MALL TAXI RANK.

#### ALTERNATIVE ROUTE

FROM BUSHBUCKRIDGE ON R533 AND INTO GRASKOP AND ROCKY RAPID STREET OUT ON R533. TURN LEFT INTO R36 LYDENBURG WITH VILJOEN STREET BACK INTO R36 LYDENBURG WITH VILJOEN STREET BACK INTO R36 LYDENBURG WITH VILJOEN STREET BACK INTO R36 TURN RIGHT R540 TO DULLSTROOM AND ON THE SAME ROUTE TO BELFAST IN VOORTREKKER STREET AND TURN LEFT INTO VERMOOTER STREET (R33) AND RIGHT INTO N4.

- 7.1.1.1 Dairy Mall (Bosmam Str) (Origin), Lebowakgomo (Lepelle-Nkumpi Rural) (Destination) GPTSH(PMPTA)2713(1000L052097V10141976)FROM DAIRY MALL CENTRE INTO BOSMAN ST TURN RIGHT INTO
  SCHOEMAN ST, TURN LEFT INTO N1 NORTH & PROCEED STRAIGHT TURN RIGHT R55 TO CONDRINGTON
  PASSING SETTLERS, TUINPLAAS, ROEDTAN, OFFLOAD ZEBIDIELA TAXI RANK. PROCEED TO
  LEBOWAKGOMO[ZONE F] TAXI RANK OFFLOAD & PROCEED TO[ZONEO A] TAXI RANK. BACK ON THE SAME
  ROUTE TO PRETORIA & RIGHT INTO STORMVOEL RD (M8). LEFT INTO C.R. SWART HIGHWAY & TURN RIGHT
  INTO M5 SOUTPANBURG RD, PROCEED STRAIGHTINTO BLOED ST, TURN LEFT INTO ANDRIES ST & RJGHT
  INTO SCHEIDING ST, TURN RIGHT INTO BOSMAN ST & LEFT INTO THE DAIRY MALL CENTRE TAXI RANK. THE
  PURPOSE FOR DRIVING THROUGH THE STREETS IS TO OFFLOAD.
- 7.1.1.1 Dairy Mall (Bosmam Str) (Origin), Giyani Taxi Rank (Destination) GPTSH(PMPTA)2715(1000L05001EP10141977)FROM DAIRY MALL CENTRE TURN INTO BOSMAN STREET &
  RIGHT INTO SCHOEMAN STREET, TURN LEFT INTO N1 NORTH FREEWAY & PRCEED STRAIGHT, TURN LEFT
  INTO NABOOMSPRUIT, DRIVE THROUGH N1 TO MOKOPANE (POTGIETERSRUS). PASS MOKOPANE TOWN TO
  POLOKWANE ON N1 STILL. INTO GROBELAAR STREET, TURN LEFT INTO R81 PROCEED STRAIGHT INTO
  THABAMOOPO, TURN RIGHT TO R36 & LEFT TO R81. STRAIGHT TO GIYANI TOWN TURN RIGHT INTO MAIN
  STREET RIGHT INTO THE GIYANI TAXI RANK. BACK ON THE SAME ROUTE TO PRETORIA & RIGHT INTO
  STORMVOEL RD (M8). LEFT INTO C.R. SWART HIGHWAY & TURN RIGHT INTO M5 SOUTPANBURG RD,
  PROCEED STRAIGHTINTO BLOED ST, TURN LEFT INTO ANDRIES ST & RJGHT INTO SCHEIDING ST, TURN
  RIGHT INTO BOSMAN ST & LEFT INTO THE DAIRY MALL CENTRE TAXI RANK. THE PURPOSE FOR DRIVING
  THROUGH THE STREETS IS TO OFFLOAD.
- 7.1.1.1 Dairy Mall (Bosmam Str) (Origin), Ladybrand (Ladybrand) (Destination) GPTSH(PMPTA)2716(1000L072012T10141978)BOSMAN (DAIRY MALL TAXI RANK)- FICKSBURG START AT DAIRY
  MALL CENTRE SITUATED ON C/O BOSMAN STREET AND JACOB MARE STREET. DRIVE INTO BOSMAN STREET
  TURN LEFT INTO JACOB MARE STREET THEN TURN LEFT AGAIN INTO R101 0 SCHUBART STREET. IT WILL
  AUTOMATICALLY TURN INTO R28 BEN SCHOEMAN HIGHWAY TURN LEFT INTO N3 AND TURN RIGHT INTO
  N12 AND TURN LEFT INTO R59 PROCEED STRAIGHT PASS VEREENIGING AND TURN LEFT INTO R716, TURN
  RIGHT INTO R82, THEN LEFT INTO R57 PASS HEILBRON TO PIETERSTEIN AND RIGHT INTO R707 PASS
  LENDLEY AND ARLINGTON INTO N5 AND RIGHT INTO R70 TO ROSENDAAL TAOWN RIGHT INTO R26 AND TURN
  LEFT INTO EINDE STREET AND LEFT INTO FICKSBURG TAXI RANK. OFFLOAD AND LOADBACK ON THE SAME
  ROUTE BACK TO PRETORIA, ENTER THE TOWN WITH R101 POTGIETER STREET. TURN RIGHT INTO BOOM
  STREET TO THE EAST, TURN RIGHT INTO BLOED STREET. DRIVE INTO THE RANK TO OFFLOAD AND BACK
  INTO BLOED STREET TURN LEFT INTO ANDRIES STREET. TURN RIGHT INTO SCHEDING STREET THEN TURN
  RIGHT INTO BOSMAN STREET AND LEFT INTO THE TAXI RANK.

# ALTERNATIVE ROUTE

FROM PETURS STEYN PROCEED ON R57 REITZ AND TURN RIGHT INTO R26 TO BETHLEHAEM THEN PROCEED THROUGH KLOOF ROAD TO R26 INTO FOURIESBURG. PASS FOURISBURG THROUGH R26 TO FICKSBURG. ALTERNATIVE:

START AT DAIRY MALL CENTER SITUATED ON BOSMAN STREET AND JACOB MARE STREET. DRIVE INTO BOSMAN STREET TURN LEFT INTO JACOB MARE STREET AND TURN LEFT AGAIN INTO R101 SCHUBART STREET.

IT WILL AUTOMATICALLY TURN INTO R28-BEN SCHOEMAN HIGH WAY THEN TURN LEFT INTO N3 AND TURN RIGHT INTO N12 AND TURN LEFT INTO R59 PROCEED STRAIGHT AND PASS VEREENIGING AND TURN LEFT INTO R716, TURN RIGHT INTO R82, THEN LEFT INTO R57 PASS HEILBRON TO PIETER STEIN AND RIGHT INTO R707 PASS LENDLEY AND ARLINGTON INTO N5 AND RIGHT INTO R70 TO ROSENDAAL TOWN AND TURN RIGHT INTO R26 AND TURN LEFT INTO EINDE STREET AND LEFT INTO FICKSBURG TAXI RANK. OFF LOAD AND LOAD BACK ON THE SAME ROUTE BACK TO PRETORIA, ENTER THE TOWN WITH THE R101 POTGIETER STREET. TURN RIGHT ON BOOM STREET TO THE EAST, TURN RIGHT INTO BLOED STREET.

DRIVE INTO THE RANK TO OFF LOAD AND BACK TO BLOED STREET TURN LEFT INTO ANDRIES STREET. TURN RIGHT INTO SCHEINDING STREET THEN TURN RIGHT INTO BOSMAN STREET AND LEFT INTO THE RANK.

# ALTERNATIVE:

FROM PETRUS STEYN PROCEED ONR57 REITZ AND TURN RIGHT INTO R26 TO BETHLEHEM THEN PROCEED THROUGH KLOOF ROAD TO R26 INTO FOURIESBURG.
PASS FOURIESBURG THROUGH R26 TO FICKSBURG.

7.1.1.1 Dairy Mall (Bosmam Str) (Origin), GERMISTON STATION MAIN TAXI RANK (Destination) GPTSH(PMPTA)2703(1000L01001N310141980)FROM DAIRY MALL CENTRE INTO BOSMAN ST TURN LEFT INTO
JACOB MARE ST LEFT AGAIN INTO SCHUBART (R101). IT WILL AUTOMATICALLY TURN INTO BEN SCHOEMAN
HIGHWAY (R28), OFF RAMP INTO N3 & OFFRAMP TO M2. TURN RIGHT INTO REFINERY RD TURN LEFT INTO
JACK ST & WILL PROCEED INTO PARK AVE & TURN RIGHT INTO RAILWAY ST & LEFT INTO GERMISTON TAXI
RANK. RETURN BACK TO PRETORIA. INTO 1ST AVE TURN RIGHT INTO LELLPOIDT ST TURN LEFT INTO PARK
PROCEED INTO JACK ST INTO M2 THEN INTO N3 NORTH. JOIN N1 NORHT INTO R28(BEN SCHOEMAN
HIGHWAY) INTO R101 POTGIETER ST,

TURN RIGHT INTO BOOM ST INTO BLOED ST TURN LEFT INTO ANDRIES ST. TURN RIGHT INTO SCHEIDING ST THEN RIGHT INTO BOSMAN ST & LEFT INTO DAIRY MALL TAXI RANK.

1) AOGPGP0117922 2) CC LINDOKUHLE TAXI SERVICE

5 1998/036431/23

4) not available New OL

6)

- 3) 2203 BLOCK F, SOSHANGUVE, TSHWANE, 0152 Pretoria Mabopane Pietersburg Taxi Association
- 5) 1 x 22 (Seating)

Gazette Number: GPGTSHW 697 (28 Oct 2015)

- 7.1.) Proposed List of Routes
- 7.1.1.) Minibus taxi-type service
- 7.1.1.1. BOSMAN STREET/ DAIRY MALL TAXI RANK (Origin), Komatipoort (Komatiepoort) (Destination) GPTSH(PMPTA)2723(1001XR8201E110141488)BOSMAN (DAIRY MALL TAXI RANK) KOMATIPOORT
  KOMATIPOORTFROM DAIRY MALL CENTRE TURN LEFT INTO BOSMAN STREET AND RIGHT INTO SCHOEMAN
  STREET, PROCEED STRAIGHT INTO N4 PASS THE FOLLOWING TOWNS BROKONSPRUIT, WITBANK,
  MIDDLEBURG, BELFAST, WATERVAL BOVEN, NELSPRUIT ,KWANYAMAZANE, MATSULU, MALELANE &
  HECTORSPRUIT INTO KOMATIPOORT TURN LEFT INTO THE TAXI RANK. RETURN TO PRETORIA ON THE SAME
  ROUTE.
- 7.1.1.2. BOSMAN STREET/ DAIRY MALL TAXI RANK (Origin), DAVEYTON MAIN TAXI RANK (Destination) GPTSH(PMPTA)2909(1001XR1001K010141489)BOSMAN (DAIRY MALL TAXI RANK)DAVEYTON START AT DAIRY
  MALL CENTRE SITUATED ON C/O BOSMAN STREET AND JACOB MARE STREET. DRIVE INTO BOSMAN STREET
  TURN RIGHT INTO JACOB MARE STREET THEN TURN RIGHT AGAIN INTO ANDRIES STREET. TURN RIGHT
  INTO VAN BOESHOTEN AVENUE, PROCEED INTO R21 (JAN SMUTS HIGHWAY). OFF-RAMP INTO R23
  (OLIFANTSFORNTEIN ROAD), TURN INTO ELMA STREET, BIRCH ROAD, M32 ZESFONTEIN ROAD, PRETORIA
  ROAD, GERDENHUIS ROAD, KERK STREET, LURIE ROAD, TUNTON ROAD, EISLEN STREET INTO DAVEYTON
  TAXI RANK. BACK TO PRETORIA ON THE SAME ROUTE INTO V/D WALT ST INTO BLOED ST TURN LEFT INTO
  ANDRIES ST. TURN RIGHT INTO SCHEIDING ST THEN RIGHT INTO BOSMAN ST & LEFT INTO DAIRY MALL TAXI
  RANK.
- 7.1.1.3. MABOPANE STATION MAIN TAXI RANK (Origin), Rustenburg Taxi Rank(Rustenburg) (Destination) GPTSH(PMPTA)2722(1001T96000YJ10141490)FROM MABOPANE STATION INTO M17 TURN LEFT INTO HOSPITAL
  ROAD THEN RIGHT INTO R566. TURN LEFT INTO R512 THEN RIGHT INTO N4 FREEWAY TO THE WEST,
  OFFRAMP ON R24 TO THE RIGHT THEN TURNS LEFT INTO NELSON MANDELA DRIVE. DRIVE THROUGH THE
  TOWN ON THAT STREET TURN RIGHT INTO BETHLEHEM DRIVE THEN TURN LEFT INTO THE RANK AND
  OFFLOAD.

RETURN TO MABOPANE: - TURN LEFT INTO BETHLEHEM DRIVE THEN RIGHT INTO OLIVER TAMBO DRIVE. TURN RIGHT INTO BOSCH STREET, TURN LEFT INTO FATIMA BAYAT DRIVE AND TURN RIGHT INTO R24 TO KRUGERSDORP. TURN LEFT INTO N4 TO THE EASTERN DIRECTION. OFFRAMP TO R512 THEN TURN RIGHT INTO 566. TURN LEFT INTO HOSPITAL ROAD THEN RIGHT INTO M17 TO MABOPANE STATION TAXI RANK.

- 7.1.1.4. MABOPANE STATION MAIN TAXI RANK (Origin), polokwane pick 'n pay taxi rank (Pietersburg) (Destination) GPTSH(PMPTA)2721(1001T9520AJX10141809)MABOPANE PIETERSBURG FROM MABOPANE TO
  HAMMANSKRAAL TURN LEFT INTO R101
  TO PIENAARSRIVIER TO JOIN N1 TO THE NORTH & PRCEED STRAIGHT, TURN LEFT INTO NABOOMSPRUIT,
  DRIVE THROUGH N1 TO MOKOPANE (POTGIETERSRUS). PASS MOKOPANE TOWN TO POLOKWANE [VEHICLE
  MAY USE N1 FREEWAY PENDING ON PASENGERS OFFLOADING]. INTO GROBELAAR STREET, TURN LEFT
  INTO DAHL ST & RIGHT INTO EXCELSIOR ST, OFFLOAD & PROCEED ON THE SAME STREET, TURN RIGHT INTO
  PRESIDENT KRUGER ST TO THE RANK TO OFFLOAD. BACK ON THE SAME ROUTE TO MABOPANE STATION.
- 7.1.1.5. BOSMAN STATION TAXI RANK (Origin), Makhado (Louis Trichardt Rural) (Destination) GPTSH(PMPTA)2719(1001PF5209EZ10141813)FROM DAIRYMALL CENTRE TURN LEFT INTO BOSMAN
  STREETAND RIGHT INTO SCHOEMAN STREET, TURN LEFT INTO N1 NORTH FREE WAY AND PROCEED

STRAIGHT, TURN LEFT INTO NABOOMSPRUIT, DRIVE THROUGH N1 TO MOKOPANE PREVIOUSLY CALLED POTGIETERSRUS. PASS MOKOPANE TOWN INTO POLOKWANE THROUGH N1 AND INTO GROBELAAR STREET, TURN LEFT INTO LANDROS MAREE STREET AND REJOINT N1 TO THE NORTH, PASS MATOKS INTO MAKHADO.

TURN RIGHT INTO KINGFISHER STREET ANED LEFT INTO BONGENI TAXI RANK OFFLOADAND LOAD BACK THE SAME ROUTE TO TSHEWANE AND RIGHT INTO M8 STORMVOEL ROAD, LEFT INTO C.R SWART HIGHWAY AND TURN RIGHT INTO M5 SOUTPANSBURG, PROCEED STRAIGHT INTO DR SAVAGE STREET AND RIGHT INTO BLOED STREET, TURN LEFT INTO ANDREIES STREET AND RIGHT INTO SCHEIDING STREET, TURN RIGHT INTO BOSMAN STREET ANS LEFT INTO BOSMAN TAXI RANK.

- 7.1.1.6. Dairy Mall (Bosmam Str) (Origin), RANDFONTEIN MAIN TAXI RANK (Destination) GPTSH(PMPTA)2702(1000L01001G510141960)FROM DAIRY MALL CENTRE INTO BOSMAN ST TURN LEFT INTO JACOB MARE ST LEFT AGAIN INTO SCHUBART (R101). IT WILL AUTOMATICALLY TURN INTO BEN SCHOEMAN HIGHWAY (R28), OFF RAMP INTO N14 TO THE WEST. INTO R28 PAARDEKRAAL DR. TURN LEFT INTO VOORTREKKER RD THEN RIGHT INTO FREDERICK COOPER DR, PROCEED INTO CHAMDOR RD THEN RIGHT INTO ERASMUS ST & INTO LEOPARDVLEI TAXI RANK TO OFFLOAD. BACK ON THE SAME ROUTE INTO R28 PAARDEKRAAL DR. PROCEED INTO MARKET ST & TURN RIGHT INTO KRUGERSDORP TAXI RANK TO OFFLOAD. BACK ON MARKET ST TURN RIGHT INTOMAIN REEF RD. TURN RIGHT INTO CEMETERY ROAD THEN TURN LEFT INTO RAILWAY ST RIGHT INTO 6TH ST THEN RIGHT INTO STATION ST AND TURN RIGHT INTO SUTHERLAND AVE INTO THE RANDFONTEIN TAXI RANK. RETURN BACK TO PRETORIA ON THE SAME ROUTE, ENTER THE TOWN WITH R101 POTGIETER ST. TURN RIGHT INTO BOOM ST INTO BLOED ST TURN LEFT INTO ANDRIES ST. TURN RIGHT INTO SCHEIDING ST THEN RIGHT INTO BOSMAN ST & LEFT INTO DAIRY MALL TAXI RANK
- 7.1.1.7. Dairy Mall (Bosmam Str) (Origin), BENONI STATION TAXI RANK (Destination) GPTSH(PMPTA)2704(1000L01000P110141961)FROM DAIRY MALL CENTRE INTO BOSMAN ST TURN RIGHT INTO
  JACOB MARE ST RIGHT INTO ANDRIES ST TURN RIGHT INTO VAN BOESHOTENST AVE, PROCEED INTO R21
  JAN SMUTS HIGHWAY. OFF RAMP INTO R25 THEN HIGH RD, GREAT NORTH RD BUNYANE ST, ST HARPUR
  AVE, LIVERPOOL ST LUTTON RD, INTO BENONI TAXI RANK. BACK TO PTA ON THE SAME ROUTE INTO V/D
  WALT ST INTO BLOED ST TURN LEFT INTO ANDRIES ST. TURN RIGHT INTO SCHEIDING ST THEN RIGHT INTO
  BOSMAN ST & LEFT INTO DAIRY MALL TAXI RANK.
- 7.1.1.8. Dairy Mall (Bosmam Str) (Origin), Pietersburg Industrial (Pietersburg) (Destination) GPTSH(PMPTA)2701(1000L052083S10138202)FROM DAIRY MALL CENTRE TURN INTO BOSMAN STREET &
  RIGHT INTO SCHOEMAN STREET, TURN LEFT INTO N1 NORTH FREEWAY & PRCEED STRAIGHT, TURN LEFT
  INTO NABOOMSPRUIT, DRIVE THROUGH N1 TO MOKOPANE (POTGIETERSRUS). PASS MOKOPANE TOWN TO
  POLOKWANE ON N1 STILL. INTO GROBELAAR STREET, TURN LEFT INTO DAHL ST & RIGHT INTO EXCELSIOR
  ST, OFFLOAD & PROCEED ON THE SAME STREET, TURN RIGHT INTO PRESIDENT KRUGER ST TO THE RANK
  TO OFFLOAD. BACK ON THE SAME ROUTE TO PRETORIA & RIGHT INTO STORMVOEL RD (M8). LEFT INTO C.R.
  SWART HIGHWAY & TURN RIGHT INTO M5 SOUTPANBURG RD, PROCEED STRAIGHT INTO BLOED ST, TURN
  LEFT INTO ANDRIES ST & RJGHT INTO SCHEIDING ST, TURN RIGHT INTO BOSMAN ST & LEFT INTO THE DAIRY
  MALL CENTRE TAXI RANK. THE PURPOSE FOR DRIVING THROUGH THE STREETS IS TO OFFLOAD.
- 7.1.1.9. Dairy Mall (Bosmam Str) (Origin), Ellisras (Ellisras) (Destination) GPTSH(PMPTA)2706(1000L05201KK10141968)FROM DAIRY MALL CENTRE INTO BOSMAN ST & RIGHT INTO
  SCHOEMAN ST, TURN LEFT TO N1 NORTH TURN LEFT INTO R33 INTO MODIMOLLE ON POTGIETER ST &
  PROCEED R33 TO VAALWATER PROCEED AGAIN ON R33 TO ELLISRUS TURN RIGHT INTO R517 LEFT INTO
  ELLISRUS LONG DIST TAXI RANK. BACK ON THE SAME ROUTE TO PRETORIA & RIGHT INTO STORMVOEL RD
  (M8). LEFT INTO C.R. SWART HIGHWAY & TURN RIGHT INTO MS SOUTPANBURG RD, PROCEED STRAIGHT
  INTO BLOED ST, TURN LEFT INTO ANDRIES ST & RJGHT INTO SCHEIDING ST, TURN RIGHT INTO BOSMAN ST &
  LEFT INTO THE DAIRY MALL CENTRE TAXI RANK. THE PURPOSE FOR DRIVING THROUGH THE STREETS IS TO
  OFFLOAD.
- 7.1.1.1 Dairy Mall (Bosmam Str) (Origin), Vryburg (Vryburg) (Destination) GPTSH(PMPTA)2708(1000L062015Y10141969)START AT DAIRY MALL CENTRE SITUATED ON C/O BOSMAN
  STREET AND JACOB MARE STREET. DRIVE INTO BOSMAN STREET TURN LEFT INTO JACOB MARE STREET
  THEN TURN LEFT AGAIN INTO R101 SCHUBART STREET. IT WILL AUTOMATICALLY TURN INTO R28 BEN
  SCHOEMAN HIGHWAY OFFRAMP TO JOIN N14 TO THE EASTERN DIRECTION TILL YOU TURN RIGHT ON N14 TO
  VENTERSDORPL PASS THE FOLLOWING TOWNS ON THE SAME ROUTE: COLIGNY, BESIESVLEI, SANNIESHOF,
  AND DELAREYVILLE. STILL ON THE SAME ROUTE UNTIL YOU REACH A T-JUNCTION TURN RIGHT INTO R34
  INTO VRYBURG. TURN LEFT INTO MOLOPE ROAD THEN RIGHT INTO THE TAXI RANK. PASSENGERS MAY BE
  OFFLOADED ONT ROUTE AND NO PASSENGERS MAY BE LOADED ON THE ROUTE. LOAD AND RETURN ON
  THE SAME ROUTE BACK TO PRETORIA, ENTER THE TOWN WITH R101- POTGIETER STREET. TURN RIGHT ON
  BOOM STREET TO THE EAST, TURN RIGHT INTO BLOED STREET. DRIVE INTO THE RANK. TO OFF-LOAD AND
  BACK INTO BLOED STREET TURN LEFT INTO ANDRIES STREET. TURN RIGHT INTO SCHEIDING STREET THEN
  TURN RIGHT INTO JACOB MARE STREET. BOSMAN STREET AND LEFT INTO THE RANK.

ALTERNATIVE ROUTE TO VRYBURG

START AT DAIRY MALL CENTRE SITUATED ON THE C/O BOSMAN STREET AND JACOB MARE STREET. DRIVE

INTO BOSMAN STREET TURN LEFT ON R104-CHURCH STREET TO THE EAST. PROCEED STRAIGHT ON THE SAME ROUTE INTO R27. TURN LEFT INTO R560. TURN LEFT ON R24 INTO MAGALIES TURN RIGHT INTO P47-2 TO DERBY AND PROCEED STRAIGHT THROUGH P47-2 TO KOSTER. TURN LEFT INTO R52 TO LITCHENBURG. TURN LEFT INTO R505 AND RIGHT BACK TO R52 PROCEED TO BESIESVLEI. TURN RIGHT INTO N14 PASSING THE SANNIESHOF & DELAREYVILLE ON THAT ROUTE. STILL ON THE SAME ROUTE UNTIL YOU REACH A TJUNCTION TURN RIGHT INTO R34 INTO VRYBURG. TURN LEFT INTO MOLOPE ROAD THEN RIGHT INTO THE TAXI RANK. LOAD AND RETURN ON THE SAME ROUTE BACK TO PRETORIA, ENTER THE TOWN WITH R104 – CHURCH STREET TURN LEFT INTO DF MALAN DRIVE. TURN RIGHT ON BOOM STREET TURN LEFT INTO DF MALAN DRIVE. TURN RIGHT ON BOOM STREET. DRIVE INTO THE RANK TO OFF-LOAD AND BACK INTO BLOED STREET TURN LEFT INTO ANDRIES STREET. TURN RIGHT INTO SCHEIDING STREET THEN TURN RIGHT BOSMAN STREET AND LEFT INTO THE RANK.

- 7.1.1.1 Dairy Mall (Bosmam Str) (Origin), Fetakgomo Rural (Destination) -GPTSH(PMPTA)2709(1000L051005L10141971)BOSMAN (DAIRY MALL TAXI RANK) APPEL/GA-NKOANA FROM DAIRY MALL CENTRE INTO BOSMAN ST & RIGHT INTO SCHOEMAN ST, TURN LEFT TO N1 NORTH RIGHT TO ZAMBEZI DR LEFT TO MOLOTO RD (R573) PASS MOLOTO ,KWA-MHLANGA, KWAGGAFONTEIN,SIYABUSWA. PROCEED STRAIGHT THROUGH MARBLE HALL PROCEED INTO 1ST ST TURN RIGHT FICUSS ST PROCEED STRAIGHT ON THE GRAVEL ROAD TO APEL (GA-NKOANA) VILLAGE TAXI RANK. BACK ON THE SAME ROUTE TO PRETORIA & RIGHT INTO STORMVOEL RD (M8). LEFT INTO C.R. SWART HIGHWAY & TURN RIGHT INTO M5 SOUTPANBURG RD, PROCEED STRAIGHT INTO BLOED ST, TURN LEFT INTO ANDRIES ST & RJGHT INTO SCHEIDING ST, TURN RIGHT INTO BOSMAN ST & LEFT INTO THE DAIRY MALL CENTRE TAXI RANK. THE PURPOSE FOR DRIVING THROUGH THE STREETS IS TO OFFLOAD.
- 7.1.1.1 Dairy Mall (Bosmam Str) (Origin), Kimberley Taxi Rank (Destination) GPTSH(PMPTA)2710(1000L090011V10141972)FROM DAIRY MALL CENTRE INTO BOSMAN ST TURN LEFT INTO
  JACOB MARE ST LEFT AGAIN INTO SCHUBART (R101). IT WILL AUTOMATICALLY TURN INTO BEN SCHOEMAN
  HIGHWAY (R28), OFF RAMP INTO N14 TO THE WEST. INTO R28 PAARDEKRAAL DR. THEN TURN RIGHT INTO
  MAIN REEF ROAD TTHROUGH RANDFONTEIN TURN RIGHT INTO N12 PASSING THROUGH
  POTCHESTROOM,KLERKSDORP,
  WOLMARANSSTAD,BLOEMHOF,CHRISTIANA, WARRENTON INTO KIMBERLY USING THE EASIEST STREETS
  TO THE LONG DISTANCE TAXI RANK. BACK ON THE SAME ROUTE TO PRETORIA.
- 7.1.1.1 Dairy Mall (Bosmam Str) (Origin), Tzaneen (Tzaneen) (Destination) GPTSH(PMPTA)2711(1000L05208Q010141973)FROM DAIRY MALL CENTRE TURN LEFT INTO BOSMAN STREET
  AND RIGHT INTO SCHOEMAN STREET, TURN LEFT INTO N1 TO MOKOPANE (POTGIETERSRUS), PASS
  MAKOPANE TOWN INTO POLOKWANE THROUHG N1, PROCEED INTO GROBLER STREET, PROCEED INTO R71,
  PROCEED INTO BOYNE, OFF LOAD AND PROCEED TO HANNEBURG OFFLOAD AND PROCEED INTO
  MAKGOBASKLOOF, PROCEEED STRAIGHT THROUGH R71 TO TZANEEN AND TURN LEFT INTO AGATTA
  STREET, TURN RIHGT INTO CLAUDE WEATLEY STREET, TURN RIHGT INTO PICK N' PAY PUSELA TAXI RANK,
  OFF LOAD AND RETURN BACK THE SAME UNTIL TURN RIHGT INTO M8 STORMVOEL ROAD PRETORIA, TURN
  LEFT INTO CR SWART HIGH WAY AND TURN RIHGT INTO M5 SOUTPANSBURG, PROCEED STRAIHGT INTO DR.
  SAVAGE STREET AND RIGHT INTO BLOED STREET, TURN LEFT INTO ANDRIES STREET AND TURN RIGHT
  INTO SCHEIDING STREET, TURN RIGHT INTO BOSMAN AND LEFT INTO BOSMAN TAXI RANK

# ALTERNATIVE ROUTE

FROM DAIRY MALL CENTER TURN LEFT INTO BOSMAN STREET AND RIGHT INTO SCHOEMAN STREET, TURN LEFT INTO N1 NORTH FREE WAY AND PROCEED STRAIGHT, TURN LEFT INTO NABOOMSPRUIT, DRIVE THROUGH N1 TO MOKOPANE PREVIOUSLY CALLED POTGIETERSRUS. PASS MOKOPANE TOWN INTO POLOKWANE THROUGH N1 AND INTO GLOBERLAAR STREET, PROCEED STRAIGHT INTO R56, PROCEED STRAIGHT AND DROP OFF AT GA-SEKGOPO VILLAGE, PROCEED STRAIGHT INTO MOEKETSI VILLAGE, PROCEED STRAIGHT AND TURN LEFT INTO GAKGAPANE VILLAGE, DROP OFF, RETURN TO MODJADJI'S KRILL ROUTE, PROCEED AND TURN LEFT INTO GAKGAPANE VILLAGE, DROP OFF, RETURN TO MODJADJI'S KRAAL ROUTE AND PROCEED TO TURN LEFT INTO R526, PROCEED SOUTH WARDS INTO MODJADJI'S KLOOF, PROCEED STRAIGHT AND TURN LEFT INTO DANNIE JOUBERT STREET IN TZANEEN, TURN LEFT INTO AGATHA STREET PROCEED NORTHWARDS, AND TURN RIGHT INTO CLAUDE WHEATLEY STREET, AND TURN INTO PICK N PAY PUSELA TAXI RANK, OFF LOAD AND RETURN BACK THE SAME ROUTE TO PRETORIA AND TURN RIGHT INTO M8 STORMVOEL ROAD, LEFT INTO C.R SWART HIGH WAY AND TURN RIGHT INTO M5 SOUTPANSBURG, PROCEED STRAIGHT INTO DR. SAVAGE STREET AND RIGHT INTO BLOED STREET, TURN LEFT INTO ANDRIES STREET AND RIGHT INTO DSCHEIDING STREET, TURN RIGHT INTO BOSMAN STREET AND TURN LEFT INTO BOSMAN TAXI RANK. THE PURPOSE OF DRIVING THROUGH THE ABOVE

7.1.1.1 Dairy Mall (Bosmam Str) (Origin), Bushbuckridge (Bushbuckridge Rural) (Destination) GPTSH(PMPTA)2712(1000L0820AMP10141974)FROM DAIRY MALL CENTRE TURN LEFT INTO BOSMAN STREET
AND RIGHT INTO SCHOEMAN STREET, PROCEED STRAIGHT AND PASS THE FOLLOWING TOWNS
BROKONSPRUIT, WITBANK, MIDDLEBURG, BELFAST, WATERVAL BOVEN, INTO NELSPRUIT THROUGH N4 AND
TURN LEFT INTO GENERAL DAN PIENAAR(R40) AND TURN RIGHT INTO ANDREW STREET AND INTO HERSHAL

STREET AND PROCEED INTO ANDREW STREET AND RIGHT INTO GENERAL DAN PIENAAR (R40) INTO WHITE RIVER PROCEED INTO KRUGER PARK STREET AND TURN RIGHT INTO THEO KLEINHANS STREET AND RIGHT INTO THE TAXI RANK. OFFLOAD AND BACK TO THEO KLEINHANS STREET (R538) PROCEED STRAIGHT INTO HAZYVIEW AND THE ROAD TURNS TO R40 AND PROCEED STRAIGHT WITH R40 PASS MARITI ON THE SAME ROUTE INTO BUSHBUCKRIDGE ON THAT ROUTE AND TURN LEFT INTO MAHIA TAXI RANK. PROCEED THROUGH R40 TO ACKON HOEK OFFLOAD AND LOAD BACK.

## FROM BUSHBUCKRIDGE

INTO R40 VIA THE SAME ROUTE INTO WHITE RIVER TIL MIDDLEBURG TURN RIGHT TO FONTEIN ROAD. TURN LEFT INTO R555 AND OFFLOAD. TURN LEFT INTO KERK STREET AND PROCEED ON MIDDLEBURG ROAD R555 THEN INTO VOORTREKKER ROAD TURN RIGHT INTO MAIN STREET TURN RIGHT INTO EADIE STREET INTO THE TAXI RANK. BACK ON EADIE STREET AND PROCEED ON R555 INTO N4 TO THE WEST OF PRETORIA. OFFRAM ON R25 TO THE RIGHT. TURN LEFT INTO R104 –CHRUCH STREET AND OFFLOAD INSIDE THE TAXI RANK. PROCEED WITH R104 (CHURCH STREET) THEN TURN LEFT TO N4 INTO PRETORIUS STREET. TURN RIGHT INTO VAN DER WALT STREET OFFLOAD ON THE CORNER OF BLOED STREET AND TURN LEFT INTO BLOED STREET. TURN LEFT INTO BLOED STREET. TURN LEFT INTO JACOB MARE, RIGHT INTO DAIRY MALL TAXI RANK.

## ALTERNATIVE ROUTE

FROM BUSHBUCKRIDGE ON R533 AND INTO GRASKOP AND ROCKY RAPID STREET OUT ON R533. TURN LEFT INTO R36 LYDENBURG WITH VILJOEN STREET BACK INTO R36 LYDENBURG WITH VILJOEN STREET BACK INTO R36 LYDENBURG WITH VILJOEN STREET BACK INTO R36 TURN RIGHT R540 TO DULLSTROOM AND ON THE SAME ROUTE TO BELFAST IN VOORTREKKER STREET AND TURN LEFT INTO VERMOOTER STREET (R33) AND RIGHT INTO N4.

- 7.1.1.1 Dairy Mall (Bosmam Str) (Origin), Lebowakgomo (Lepelle-Nkumpi Rural) (Destination) GPTSH(PMPTA)2713(1000L052097V10141976)FROM DAIRY MALL CENTRE INTO BOSMAN ST TURN RIGHT INTO
  SCHOEMAN ST, TURN LEFT INTO N1 NORTH & PROCEED STRAIGHT TURN RIGHT R55 TO CONDRINGTON
  PASSING SETTLERS, TUINPLAAS, ROEDTAN, OFFLOAD ZEBIDIELA TAXI RANK. PROCEED TO
  LEBOWAKGOMO[ZONE F] TAXI RANK OFFLOAD & PROCEED TO[ZONEO A] TAXI RANK. BACK ON THE SAME
  ROUTE TO PRETORIA & RIGHT INTO STORMVOEL RD (M8). LEFT INTO C.R. SWART HIGHWAY & TURN RIGHT
  INTO M5 SOUTPANBURG RD, PROCEED STRAIGHTINTO BLOED ST, TURN LEFT INTO ANDRIES ST & RJGHT
  INTO SCHEIDING ST, TURN RIGHT INTO BOSMAN ST & LEFT INTO THE DAIRY MALL CENTRE TAXI RANK. THE
  PURPOSE FOR DRIVING THROUGH THE STREETS IS TO OFFLOAD.
- 7.1.1.1 Dairy Mall (Bosmam Str) (Origin), Giyani Taxi Rank (Destination) GPTSH(PMPTA)2715(1000L05001EP10141977)FROM DAIRY MALL CENTRE TURN INTO BOSMAN STREET &
  RIGHT INTO SCHOEMAN STREET , TURN LEFT INTO N1 NORTH FREEWAY & PRCEED STRAIGHT, TURN LEFT
  INTO NABOOMSPRUIT, DRIVE THROUGH N1 TO MOKOPANE (POTGIETERSRUS). PASS MOKOPANE TOWN TO
  POLOKWANE ON N1 STILL. INTO GROBELAAR STREET, TURN LEFT INTO R81 PROCEED STRAIGHT INTO
  THABAMOOPO, TURN RIGHT TO R36 & LEFT TO R81. STRAIGHT TO GIYANI TOWN TURN RIGHT INTO MAIN
  STREET RIGHT INTO THE GIYANI TAXI RANK. BACK ON THE SAME ROUTE TO PRETORIA & RIGHT INTO
  STORMVOEL RD (M8). LEFT INTO C.R. SWART HIGHWAY & TURN RIGHT INTO M5 SOUTPANBURG RD,
  PROCEED STRAIGHTINTO BLOED ST, TURN LEFT INTO ANDRIES ST & RJGHT INTO SCHEIDING ST, TURN
  RIGHT INTO BOSMAN ST & LEFT INTO THE DAIRY MALL CENTRE TAXI RANK. THE PURPOSE FOR DRIVING
  THROUGH THE STREETS IS TO OFFLOAD.
- 7.1.1.1 Dairy Mall (Bosmam Str) (Origin), Ladybrand (Ladybrand) (Destination) GPTSH(PMPTA)2716(1000L072012T10141978)BOSMAN (DAIRY MALL TAXI RANK)- FICKSBURG START AT DAIRY
  MALL CENTRE SITUATED ON C/O BOSMAN STREET AND JACOB MARE STREET. DRIVE INTO BOSMAN STREET
  TURN LEFT INTO JACOB MARE STREET THEN TURN LEFT AGAIN INTO R101 0 SCHUBART STREET. IT WILL
  AUTOMATICALLY TURN INTO R28 BEN SCHOEMAN HIGHWAY TURN LEFT INTO N3 AND TURN RIGHT INTO
  N12 AND TURN LEFT INTO R59 PROCEED STRAIGHT PASS VEREENIGING AND TURN LEFT INTO R716, TURN
  RIGHT INTO R82, THEN LEFT INTO R57 PASS HEILBRON TO PIETERSTEIN AND RIGHT INTO R707 PASS
  LENDLEY AND ARLINGTON INTO N5 AND RIGHT INTO R70 TO ROSENDAAL TAOWN RIGHT INTO R26 AND TURN
  LEFT INTO EINDE STREET AND LEFT INTO FICKSBURG TAXI RANK. OFFLOAD AND LOADBACK ON THE SAME
  ROUTE BACK TO PRETORIA, ENTER THE TOWN WITH R101 POTGIETER STREET. TURN RIGHT INTO BOOM
  STREET TO THE EAST, TURN RIGHT INTO BLOED STREET. DRIVE INTO THE RANK TO OFFLOAD AND BACK
  INTO BLOED STREET TURN LEFT INTO ANDRIES STREET. TURN RIGHT INTO SCHEDING STREET THEN TURN
  RIGHT INTO BOSMAN STREET AND LEFT INTO THE TAXI RANK.

# ALTERNATIVE ROUTE

FROM PETURS STEYN PROCEED ON R57 REITZ AND TURN RIGHT INTO R26 TO BETHLEHAEM THEN PROCEED THROUGH KLOOF ROAD TO R26 INTO FOURIESBURG. PASS FOURISBURG THROUGH R26 TO FICKSBURG. ALTERNATIVE:

START AT DAIRY MALL CENTER SITUATED ON BOSMAN STREET AND JACOB MARE STREET. DRIVE INTO

BOSMAN STREET TURN LEFT INTO JACOB MARE STREET AND TURN LEFT AGAIN INTO R101 SCHUBART STREET

IT WILL AUTOMATICALLY TURN INTO R28-BEN SCHOEMAN HIGH WAY THEN TURN LEFT INTO N3 AND TURN RIGHT INTO N12 AND TURN LEFT INTO R59 PROCEED STRAIGHT AND PASS VEREENIGING AND TURN LEFT INTO R716, TURN RIGHT INTO R82, THEN LEFT INTO R57 PASS HEILBRON TO PIETER STEIN AND RIGHT INTO R707 PASS LENDLEY AND ARLINGTON INTO N5 AND RIGHT INTO R70 TO ROSENDAAL TOWN AND TURN RIGHT INTO R26 AND TURN LEFT INTO EINDE STREET AND LEFT INTO FICKSBURG TAXI RANK. OFF LOAD AND LOAD BACK ON THE SAME ROUTE BACK TO PRETORIA, ENTER THE TOWN WITH THE R101 POTGIETER STREET. TURN RIGHT ON BOOM STREET TO THE EAST, TURN RIGHT INTO BLOED STREET.

DRIVE INTO THE RANK TO OFF LOAD AND BACK TO BLOED STREET TURN LEFT INTO ANDRIES STREET. TURN RIGHT INTO SCHEINDING STREET THEN TURN RIGHT INTO BOSMAN STREET AND LEFT INTO THE RANK.

# ALTERNATIVE:

FROM PETRUS STEYN PROCEED ONR57 REITZ AND TURN RIGHT INTO R26 TO BETHLEHEM THEN PROCEED THROUGH KLOOF ROAD TO R26 INTO FOURIESBURG.
PASS FOURIESBURG THROUGH R26 TO FICKSBURG.

7.1.1.1 Dairy Mall (Bosmam Str) (Origin), GERMISTON STATION MAIN TAXI RANK (Destination) GPTSH(PMPTA)2703(1000L01001N310141980)FROM DAIRY MALL CENTRE INTO BOSMAN ST TURN LEFT INTO
JACOB MARE ST LEFT AGAIN INTO SCHUBART (R101). IT WILL AUTOMATICALLY TURN INTO BEN SCHOEMAN
HIGHWAY (R28), OFF RAMP INTO N3 & OFFRAMP TO M2. TURN RIGHT INTO REFINERY RD TURN LEFT INTO
JACK ST & WILL PROCEED INTO PARK AVE & TURN RIGHT INTO RAILWAY ST & LEFT INTO GERMISTON TAXI
RANK. RETURN BACK TO PRETORIA. INTO 1ST AVE TURN RIGHT INTO LELLPOIDT ST TURN LEFT INTO PARK
PROCEED INTO JACK ST INTO M2 THEN INTO N3 NORTH. JOIN N1 NORHT INTO R28(BEN SCHOEMAN
HIGHWAY) INTO R101 POTGIETER ST,

TURN RIGHT INTO BOOM ST INTO BLOED ST TURN LEFT INTO ANDRIES ST. TURN RIGHT INTO SCHEIDING ST THEN RIGHT INTO BOSMAN ST & LEFT INTO DAIRY MALL TAXI RANK.

1) AOGPGP0117922 2) DE MOILA 5508200623087

 70 KRISTANT STREET, BRONKHORSPRUIT, PRETORIA, 0001 Pretoria Mabopane Pietersburg Taxi Association

4) not available New OL

6)

5) 1 x 22 (Seating)
Gazette Number: GPGTSHW 697 (28 Oct 2015)

# 7.1.) Proposed List of Routes

- 7.1.1.) Scholar Transport
- 7.1.1.1. Pimville (Diepkloof / Meadowlands) (Origin), Eldorado Park (Diepkloof / Meadowlands) (Destination) -

GPBRCEDULABASE(12058Q12058D00212962)The conveyance of Education service:

National Route code:

Board route code:

Destination: CAVENDISH PRIMARY SCHOOL.

Origin: PIMVILLE.

Description: The Education service is specifically for the conveyance of learners, students, pre-school children, and supervisors between places of residence (their) and Education, institutions.

Time Tables: The schedules for this service is as follows:

Departure times:6H00 TO 8HOO

Return times:14H00 TO 16H00

Service conditions imposed by the Gauteng Provincial Regulatory Entity:

This operating license is subject to all relevant provisions of the National Land Transport Act 05 of 2009, the National Land Transport Regulations of 2009, the Regulations of Gauteng Public Transport Regulatory Entity of 2011, National Road Traffic Act 93 of 1996, Regulations in terms of the National Road Traffic Act, 1996 and all the by-laws relevant to the local authorities where the operator operates.

- 2. A valid certificate of fitness (COF) must be submitted to the Board on an annual basis, that is, one year from the date of issue.
- 3. The distinguishing mark issued with the operating licence must be displayed on the vehicle at all times in the manner prescribed.
- 4. The operator is also allowed to transport individuals or groups of passengers (Learners and educators) to and from their educational institution on unscheduled trips that are concerned exclusively with education-related activities.
- 5. The holder of this operating licence must have in their vehicle, at all times, a completed passenger list reflecting the name, contact person, contact number and address of each passenger.
- 6.The vehicle that was approved for the operations shall not be altered without the Gauteng Provincial Regulatory Entity approval.

7. The authority and conditions contained herein may be reviewed at any time.

NOTE: THESE CONDITIONS MUST BE DISPLAYED WITHIN THE VEHICLE AT ALL TIMES.

7.1.1.2. Johannesburg Other (Johannesburg South) (Origin), Johannesburg Other (Johannesburg South) (Destination) -GPBRCCHARTER(12059J12059J00204008)The conveyance: Charter type service.

National Route code:

Board route code:

Destination: To points with a common destination within the boundaries of the Republic of South Africa and back to points within the province of Gauteng.

Origin: From points situated within the Province of Gauteng.

Description: Trips must be between points situated within the Province of Gauteng to points with a common destination within the boundaries of the Republic of South Africa and transporting the same group back to the starting points within the Province of Gauteng.

Time Tables: Pre-arranged trips.

Service conditions imposed by the :

- 1. This operating license is subject to all relevant provisions of the National Land Transport Act 05 of 2009, the National Land Transport Regulations of 2009, the Regulations of Gauteng Public Transport Regulatory Entity of 2011, National Road Traffic Act 93 of 1996, Regulations in terms of the National Road Traffic Act, 1996 and all the by-laws relevant to the local authority within the applicant's area of operation.
- 2. A valid certificate of fitness (COF) must be submitted to the Gauteng Provincial Regulatory Entity on an annual basis, that is, one year from the date of issue.
- 3. The vehicle that was approved for the operations shall not be altered without the approval of the Gauteng Provincial Regulatory Entity.
- 4. The distinguishing mark issued with the operating licence must be displayed on the vehicle at all times in the manner prescribed.
- 5. This service is for the conveyance of groups of passengers on pre-arranged trips including special events with a chauffer driven vehicle.
- 6. A "special event" means a cultural, marriage, funerals, religious, sporting (supporters or participants), recreational event, or any entertainment, conference, exhibition or show, which is to occur or be held on a specific day or a number of specific consecutive days at a predetermined venue or venues.
- 7. The vehicle must be marked in the prescribed manner.
- 8. In the case of a long distance service the holder must keep in the vehicle a complete passenger list as prescribed, namely, name of passenger, contact person, contact number and address.
- 9. The authority and conditions contained herein may be reviewed at any time.

NOTE: THESE CONDITIONS MUST BE DISPLAYED WITHIN THE VEHICLE AT ALL TIMES.

- 1) AOGPGP0118095 2) T SIBISI 7003235667083
- 3) 735 BLOCK VV, SOSHANGUVE, TSHWANE, 0152 Bazaar Pretoria Local and Long Distance Taxi Association

4) LGPGP0162173 Transfer of OL

5) 1 x 15 (Seating)

Gazette Number: GPGTSHW 697 (28 Oct 2015)

7.1.) Proposed List of Routes

6)

- 7.1.1.) Minibus taxi-type service
- 7.1.1.1. MARABASTAD MAIN TAXI RANK (Origin), Marble Hall (Marblehall) (Via Point 1), Marble Hall (Marblehall) (Destination) -GPTSH(BPLALDTA)0303.INP(1001IF8201N610058112)0304 FROM MARABASTAD TAXI RANK, LOAD TURN LEFT INTO BOOM STREET, TURN LEFT INTO SOUTPAN ROAD, PROCEED AND ENTER THE CIRCLE, TURN LEFT INTO BAVIANSPOORT ROAD, PROCEED INTO MOLOTO ROAD, PROCEED INTO R573 IN MHLANGA, TURN LEFT INTO 15 BATALION ROAD, TURN RIGHT INTO VALBANK ROAD, PROCEED AND TURN LEFT INTO R573, PROCEED AND TURN LEFT INTO MARBLE HALL TAXI RANK.

RETURN USING SAME ROUTE

7.1.1.2. MARABASTAD MAIN TAXI RANK (Origin), Brits Taxi Rank (Destination) -

GPTSH(BPLALDTA)0303a.INP(1001IF6000Z810058114)0303 FROM PRETORIA MARABASTAD TAXI RANK, LOAD, TURN LEFT INTO COWIE STREET, PROCEED AND PASS BOOM STREET, TURN RIGHT INTO DF MALAN, OFFRAMP INTO VAN DER HOF ROAD, PROCEED STRAIGHT PASS SWARTSPRUIT, PROCEED AND PASS BOKENHOUTKLOOF ROAD, PROCEED AND PASS R511, PROCEED STRAIGHT INTO N4, PROCEED PASS R566, TURN RIGHT INTO CROCODILE STREET, PROCEED STRAIGHT INTO BRITS TAXI RANK. DROP OFF AND LOAD.

RETURN BACK USING THE SAME ROUTE.

ON RETURN: FROM VAN DER HOF ROAD, TURN LEFT INTO BAZAAR STREET, TURN RIGHT INTO COWIE STREET, PROCEED AND ENTER PRETORIA MARABASTAD TAXI RANK.

7.1.1.3. MARABASTAD MAIN TAXI RANK (Origin), SOSHANGUVE BLOCK T AND V (Destination) -GPTSH(BPLLDTA)0302(1001IF10021800058454)FROM PRETORIA MARABASTAD TAXI RANK, LOAD, TURN LEFT INTO COWIE STREET, PROCEED AND PASS BOOM STREET, TURN RIGHT INTO DF MALAN, PROCEED AND

TURN LEFT INTO PAUL KRUGER STREET, PROCEED TO WONDERBOOM ROAD, TURN LEFT INTO R566, AT THE ROBBOT TURN RIGHT INTO ONDERSTEPOORT RD, PROCEED AND ENTER SOSHANGUVE BLOCK MM, ENTER BLOCK P, ENTER BLOCK Y, R, X, W, S, T, V AND BLOCK KK, DROP OFF ONLY, TURN AT BLOCK T, DROP OFF AND LOAD AND RETURN BACK THE SAME ROUTE TO PRETORIA MARABASTAD TAXI RANK. PICK UP ALL THE WAY UP TO PRETORIA MARABASTAD TAXI RANK

#### ALTERNATIVELY:

FROM DF MALAN TURN LEFT INTO MABOPANE HIGHWAY, PROCEED AND PASS BLOCK XX, PROCEED AND PASS BLOCK L, TURN RIGHT AT TOTAL GARAGE, PROCEED STRAIGHT INTO BLOCK H, G, F, BB, GG. DROP OFF, PROCEED UNTIL BLOCK JJ DROP OFF AND LOAD. RETURN BACK THE SAME ROUTE

7.1.1.4. MARABASTAD MAIN TAXI RANK (Origin), MABOPANE STATION MAIN TAXI RANK (Destination) -GPTSH(BPLLDTA)0304(1001IF1001T900058456)FROM MARABASTAD MAIN TAXI RANK, LOAD, TURN LEFT INTO MABOPANE HIGHWAY, PROCEED STRAIGHT INTO COMMISSIONER STREET, PROCEED AND TURN RIGHT INTO BUITEKANT STREET, PROCEED AND TURN LEFT INTO MABOPANE STATION, OFFLOAD AND LOAD.

RETURN BACK THE SAME ROUTE

- 1) AOGPGP0118104 2) MF SHABANGU 5212205261080 2
- 4) not available
- 6)

New OL

- 3) 434 LETERE STREET, PRETORIA WEST, PRETORIA, 0117 Menlyn Taxi Association
- 5) 1 x 21 (Seating)

Gazette Number: GPGTSHW 697 (28 Oct 2015)

- 7.1.) Proposed List of Routes
- 7.1.1.) Minibus taxi-type service
- 7.1.1.1. BELLE OMBRE STATION MAIN TAXI RANK (Origin), GASFONTEIN MAIN TAXI RANK (Destination) -GPTSHMEPTA2302(1001RA1001UI00055451)FROM BELLE-OMBRE STATION MAIN TAXI RANK, LOAD, PROCEED INTO SCHUBART STREET, TURN LEFT INTO STRUBEN STREET, PROCEED AND TURN RIGHT INTO PRINSLOO STREET SUB-RANK, PROCEED WITH PRINSLOO STREET AND TURN LEFT INTO SCHOEMAN STREET, JOIN PARK STREET, LOAD AND OFF-LOAD, TURN RIGHT INTO KIRKNNESS STREET, LOAD AND OFF-LOAD, TURN LEFT INTO LYNWOOD ROAD, LOAD AND OFF-LOAD, PROCEED WITH LYNWOOD ROAD AND TURN RIGHT INTO GLENWOOD, ROAD LOAD AND OFF-LOAD, JOIN JACQUELINE ROAD AND PROCEED TO GARSFONTEIN EXTENSION 10 TAXI RANK, DROP OFF AND LOAD.

RETURN USING SAME ROUTE.

- 7.1.1.2. BELLE OMBRE STATION MAIN TAXI RANK (Origin), FARIE GLEN MAIN TAXI RANK (Destination) -GPTSHMEPTA2303(1001RA1001UJ00055453)FROM BELLE-OMBRE STATION MAIN TAXI RANK, LOAD, PROCEED INTO SCHUBART STREET, TURN LEFT INTO STRUBEN STREET, PROCEED AND TURN RIGHT INTO PRINSLOO STREET SUB-RANK, PROCEED WITH PRINSLOO STREET AND TURN LEFT INTO SCHOEMAN STREET, JOIN PARK STREET, LOAD AND OFF-LOAD, TURN RIGHT INTO KIRKNNESS STREET, LOAD AND OFF-LOAD, TURN LEFT INTO LYNWOOD ROAD, LOAD AND OFF-LOAD, PROCEED WITH LYNWOOD ROAD AND TURN RIGHT INTO ATTERBURY ROAD, OFFLOAD AND LOAD, TURN LEFT INTO CLIFFENDALE ROAD, PROCEED TO OLD FARM ROAD, TURN RIGHT INTO OBERON STREET, LOAD AND OFF-LOAD, TURN LEFT INTO ATTERBURY ROAD, LOAD AND OFF-LOAD, TURN RIGHT INTO HANS STRYDOM DRIVE. PROCEED AND TURN RIGHT INTO ATTEBURY ROAD. SAME ROUTE OPPOSITE TO BELLE-OMBRE USING THE SAME ROUTE UP TO SKINNER STREET. PROCEED WITH SKINNER STREET AND TURN RIGHT INTO VAN DER WALT STREET. PROCEED AND TURN LEFT INTO BLOED STREET. PROCEED AND TURN LEFT INTO JERUSALEM STREET. PROCEED AND TURN RIGHT INTO BOOM STREET. PROCEED AND TURN LEFT INTO BELLE-OMBRE STATION MAIN TAXI RANK.
- 7.1.1.3. BELLE OMBRE STATION MAIN TAXI RANK (Origin), CONSTANTIA PARK TAXI RANK (Destination) -GPTSHMEPTA2304(1001RA1001UK00055454)FROM BELLE-OMBRE STATION MAIN TAXI RANK, LOAD, PROCEED INTO SCHUBART STREET, TURN LEFT INTO STRUBEN STREET, PROCEED AND TURN RIGHT INTO TO PRINSLOO STREET SUB-RANK, PROCEED WITH PRINSLOO STREET, TURN LEFT INTO RISSIK STREET, LOAD AND OFF-LOAD, PROCEED WITH RISSIK STREET INTO WALKER STREET, LOAD AND OFF-LOAD, PROCEED TO CHARLES STREET, TURN RIGHT INTO FERHESEN STREET, LOAD AND OFF-LOAD AT BROOKLYN SQUARE, JOIN WATERKLOOF ROAD AND TURN LEFT INTO ALBERT STREET, TURN RIGHT INTO DELY ROAD, LOAD AND OFF-LOAD, PROCEED TO LOIS STREET AND TURN LEFT INTO ROSSLYN STREET, LOAD AND OFF-LOAD, TURN RIGHT AT GEN-LOUIS BOTHA DRIVE, TURN LEFT INTO ISSISMUTS STREET, LOAD AND OFF-LOAD, TURN LEFT

INTO GARSFONTEIN ROAD, PROCEED TO DELY ROAD, ENTER CONSTANTIA PARK TAXI RANK, OFFLOAD AND LOAD.

FOLLOW THE SAME ROUTE BACK TO BELLE-OMBRE VIA VAN DER WALT STREET, TURN LEFT INTO BLOED STREET, PROCEED AND JOIN JERUSALEM STREET. PROCEED AND TURN RIGHT INTO BOOM STREET. TURN LEFT INTO POTGIETER STREET, PROCEED INTO BELLE OMBRE STATION MAIN TAXI RANK.

- 7.1.1.4. BELLE OMBRE STATION MAIN TAXI RANK (Origin), MORELETA PARK TAXI RANK (Destination) GPTSHMEPTA2305(1001RA1001UL00055456)FROM BELLE-OMBRE STATION MAIN TAXI RANK, LOAD, JOIN
  SCHUBART STREET, TURN LEFT INTO STRUBEN STREET, PROCEED AND TURN RIGHT INTO TO PRINSLOO
  STREET SUB-RANK, PROCEED AND TURN LEFT INTO RISSIK STREET, LOAD AND OFF-LOAD PROCEED TO
  WALKER STREET, LOAD AND OFF-LOAD, PROCEED TO CHARLES STREET, LOAD AND OFF-LOAD, TURN RIGHT
  INTO ATTERBURY ROAD, LOAD AND OFF-LOAD AT MENLYN CENTRE, TURN RIGHT INTO LOIS STREET, TURN
  LEFT INTO GARSFONTEIN ROAD, LOAD AND OFF-LOAD, TURN RIGHT INTO JACQUES STREET,
  TURN LEFT INTO WEKKER STREET, LOAD AND OFF-LOAD, TURN RIGHT INTO JACQUES STREET,
  TURN LEFT INTO RUBENSTEIN ROAD, LOAD AND OFF-LOAD, TURN LEFT INTO HANS STRYDOM STREET, TURN
  LEFT INTO GEN. LOUIS BOTHA AVENUE, LOAD AND OFF-LOAD, TURN LEFT INTO GARSFONTEIN ROAD, TURN
  RIGHT INTO LOIS STREET, PROCEED INTO GARSFONTEIN ROAD TO MOOIKLOOF RIDGE, LOAD AND
  OFF-LOAD.
- 7.1.1.5. BELLE OMBRE MAIN TAXI RANK (Origin), WILLOWS SHOPPING COMPLEX INFORMAL TAXI RANK (Destination) GPTSH(MEPTA)2301(1001R91001R300058565)FROM BELLE OMBRE STATION MAINTAXI RANK, LOAD; PROCEED INTO PRINSLOO STREET SUB-RANK, PROCEED WITH PRINSLOO STREET, TURN LEFT INTO SCHOEMAN STREET, JOIN PARK STREET, LOAD AND OFF-LOAD, PROCEED WITH PARK STREET INTO BURNETT STREET OR TURN RIGHT INTO KIRKNESS STREET, LOAD AND OFF-LOAD, TURN LEFT INTO LYNWOOD STREET, LOAD AND OFF-LOAD, PROCEED WITH LYNWOOD ROAD, TURN RIGHT INTO SIMON VERMOOTEN STREET, TURN RIGHT INTO ROSSOUW STREET OR PROCEED STRAIGHT WITH LYNWOOD ROAD TO WAPADRAND.

THE SAME ROUTE BACK TO BELLE-OMBRE. USING SKINNER STREET, TURN RIGHT INTO VAN DER WALT STREET. PROCEED AND TURN LEFT INTO BLOED STREET. PROCEED INTO JERUSALEM STREET. TURN RIGHT INTO BOOM STREET AND TURN LEFT INTO POTGIETER STREET; PROCEED INTO BELLE-OMBRE STATION MAIN TAXI RANK.

- 1) AOGPGP0118108 2) LETTIE MEDENI SIBANYONI
  - 3 6501180307085
- 4) LGPGP0142559 Transfer of OL
- ,

- 3) 7653 EXTENSION 3B, SOSHANGUVE, TSHWANE, 0152 ERASMUS AKASIA TAXI ASSOCIATION
- 5) 1 x 15 (Seating)

Gazette Number: GPGTSHW 697 (28 Oct 2015)

- 7.1.) Proposed List of Routes
- 7.1.1.) Minibus taxi-type service
- 7.1.1.1 ERASMUS MAIN TAXI RANK (Origin), PRETORIA BLOED STREET MAIN TAXI RANK (Destination) GPTSHEATA1104(10011Q1001PA00052231)FROM ERASMUS MAIN TAXI RANK, LOAD, TURN RIGHT INTO M20,
  PROCEED AND CROSS M17 INTERSECTION, TURN RIGHT INTO AYANDA SCHOOL ROAD, PROCEED INTO
  EXTENTIONS 8, 9 AND 10, PROCEED AND TURN RIGHT INTO M20, TURN LEFT INTO R566, TURN LEFT INTO
  R80, PROCEED AND TURN LEFT INTO R55, TURN LEFT INTO WILLEM STREET, TURN LEFT INTO CLEREMONT
  STREET, TURN LEFT INTO MOOT STREET, TURN RIGHT INTO DF MALAN ROAD, TURN LEFT INTO BOOM
  STREET, TURN RIGHT INTO SCHUBBAT STREET TURN LEFT INTO VERMOELEN STREET, TURN LEFT INTO DU
  TOIT STREET, TURN LEFT INTO BLOED STREET, PROCEED AND TURN RIGHT INTO PRETORIA BLOED STREET
  MAIN TAXI RANK. DROP OFF AND LOAD

PASSENGERS WILL BE PICKED UP AND DROPPED OFF ALONG THIS ROUTE EXCEPT ON R80 AND R55 ROADS.

#### **RETURN ROUTE:**

FROM PRETORIA BLOED STREET MAIN TAXI RANK, LOAD, TURN RIGHT INTO BLOED STREET, TURN RIGHT INTO PAUL KRUGER STREET, TURN LEFT INTO R566, TURN RIGHT INTO M20, TURN LEFT INTO AYANDA SCHOOL ROAD, TURN LEFT INTO M20, PROCEED AND TURN LEFT INTO ERASMUS MAIN TAXI RANK.

PASSENGERS WILL BE PICKED UP AND DROPPED OFF ALONG THIS ROUTE EXCEPT ON R80 AND R55 ROADS.

#### ALTERNATIVE RETURN ROUTE: A1

FROM PRETORIA BLOED STREET MAIN TAXI RANK, LOAD, TURN RIGHT INTO BLOED STREET, PROCEED AND TURN RIGHT INTO DF MALAN, TURN LEFT INTO R80, TURN LEFT INTO HEBRON ROAD, PROCEED AND TURN LEFT INTO ERASMUS MAIN TAXI RANK. DROP OFF AND LOAD.

# **CONTINUES ON PAGE 258 - PART 3**



# Government Gazette Staatskoerant

REPUBLIC OF SOUTH AFRICA REPUBLIEK VAN SUID AFRIKA

Vol. 605

20 November November 2015

No. 39419

**PART 3 OF 9** 

N.B. The Government Printing Works will not be held responsible for the quality of "Hard Copies" or "Electronic Files" submitted for publication purposes ISSN 1682-5843





AIDS HELPLINE: 0800-0123-22 Prevention is the cure

PASSENGERS WILL BE PICKED UP AND DROPPED OFF ALONG THIS ROUTE EXCEPT ON R80 AND R55 ROADS.

7.1.1.2. ROSSLYN MAIN TAXI RANK (Origin), ERASMUS MAIN TAXI RANK (Destination) GPTSHEATA1101(1001Q610011Q00052225)FROM ROSSLYN TAXI RANK, LOAD TURN LEFT INTO PIET
PRETORIUS STREET, PROCEED AND TURN LEFT INTO M20, PROCEED AND CROSS M17, PROCEED AND TURN
LEFT INTO ERUSMUS TAXI RANK. DROP OFF AND LOAD
PICK UP AND DROP OFF ALONG THE ROUTE.

#### RETURN ROUTE:

FROM ERASMUS TAXI RANK, LOAD, TIRN RIGHT INTO M20, PROCEED AND CROSS M17, PROCEED AND TURN RIGHT INTO KITSHOF STREET, TURN LEFT INTO PIET RAUTEMBACH STREET, TURN LEFT INTO R566, TURN RIGHT INTO HAARDE MULLER STREET, TURN RIGHT INTO WILLIAM HOY STREET, TURN LEFT INTO HENDRIEK VAN DER BIJL STREET, TURN LEFT INTO HENDRIEK VAN ECK STREET, TURN RIGHT INTO HAARDE MULLER STREET, MAKE A U-TURN AT ROSSLYN STATION, BACK ONTO HAARDE MULLER STREET, TURN LEFT INTO HENDRIEK VAN ECK STREET, PROCEED STRAIGHT AND TURN RIGHT INTO ERNEST OPPENHEIMER STREET, TURN RIGHT INTO R566, PROCEED AND TURN LEFT INTO M20, TURN RIGHT INTO FRED OTTO STREET, MAKE A U-TURN AT AKASIA STATION AND REJOIN FRED OTTO STREET, TURN LEFT INTO DEVAAL STREET, PROCEED UNTIL YOU ENTER ROSSLYN TAXI RANK. DROP OFF AND LOAD PICK UP AND DROP OFF ALONG THE ROUTE

7.1.1.3. ERASMUS MAIN TAXI RANK (Origin), ROSSLYN MAIN TAXI RANK (Destination) GPTSHEATA1103(10011Q1001Q600052226)FROM ERASMUS TAXI RANK, LOAD, TURN RIGHT INTO M20,
PROCEED AND CROSS M17, PROCEED AND TURN RIGHT INTO KITSHOF STREET, TURN LEFT INTO PIET
RAUTEMBACH STREET, TURN LEFT INTO R566, TURN RIGHT INTO HAARDE MULLER STREET, TURN RIGHT
INTO WILLIAM HOY STREET, TURN LEFT INTO HENDRIEK VAN DER BIJL STREET, TURN LEFT INTO HENDRIEK
VAN ECK STREET, TURN RIGHT INTO HAARDE MULLER STREET, MAKE A U-TURN AT ROSSLYN STATION,
BACK ONTO HAARDE MULLER STREET, TURN LEFT INTO HENDRIEK VAN ECK STREET, PROCEED STRAIGHT
AND TURN RIGHT INTO ERNEST OPPENHEIMER STREET, TURN RIGHT INTO R566, PROCEED AND TURN LEFT
INTO M20, TURN RIGHT INTO FRED OTTO STREET, MAKE A U-TURN AT AKASIA STATION AND REJOIN FRED
OTTO STREET, TURN LEFT INTO DEVAAL STREET, PROCEED UNTIL YOU ENTER ROSSLYN TAXI RANK. DROP
OFF AND LOAD

PICK UP AND DROP OFF ALONG THE ROUTE

# RETURN ROUTE:

FROM ROSSLYN TAXI RANK, LOAD, TURN LEFT INTO PIET PRETORIUS STREET, PROCEED AND TURN LEFT INTO M20, PROCEED AND CROSS M17, PROCEED AND TURN LEFT INTO ERUSMUS MAIN TAXI RANK. PICK UP AND DROP OFF

PICK UP AND DROP OFF ALONG THE ROUTE

7.1.1.4. ERASMUS MAIN TAXI RANK (Origin), PRETORIA MARABASTAD STATION MAIN TAXI RANK (Destination) GPTSHEATA1102(10011Q1001N400052230)FROM ERASMUS MAIN TAXI RANK, LOAD, TURN RIGHT INTO M20,
TURN LEFT INTO SEKOKO ROAD, PROCEED AND TURN LEFT INTO M17, TURN LEFT INTO BLOCK TT, PROCEED
THROUGH EXTENTIONS 2,3 & 4, TURN LEFT INTO M20. PROCEED STRAIGHT AND CROSS R566
INTERSECTION, PROCEED AND INTO DOREEN AVENUE, TURN LEFT INTO DAN DE WET NEL ROAD, TURN LEFT
INTO GERT MARITZ STREET, PROCEED AND TURN RIGHT KOOS DE LA REY STREET, TURN LEFT INTO
RACHEL DE BEER STREET, TURN RIGHT INTO PAUL KRUGER STREET, PROCEED AND TURN RIGHT INTO DF
MALAN ROAD, TURN LEFT INOT BOOM STREET, TURN LEFT INTO POTGITER STREET, PROCEED AND ENTER
PRETORIA MARABASTAD MAIN TAXI RANK.DROP OFF AND LOAD.
PASSENGERS TO BE LOADED AND OFFLOADED ALONG THE ROUTE.

# **RETURN ROUTE:**

FROM PRETORIA MARABASTAD MAIN TAXI RANK, LOAD, TURN LEFT INTO BOOM STREET, TURN LEFT INTO PAUL KRUGER STREET, PROCEED AND TURN LEFT INTO RACHEL DE BEER STREET, TURN LEFT INTO BRITS ROAD, TURN RIGHT INTO DOREEN AVENUE, PROCEED STRAIGHT INTO M20, PROCEED AND CROSS M35, PROCEED INTO EXTENTIONS 2 AND 4, PROCEED INTO BLOCK TT, TURN LEFT INTO M17, TURN RIGHT INTO M20, PROCEED AND TURN LEFT INTO ERASMUS MAIN TAXI RANK. DROP OFF AND LOAD PASSENGERS WILL BE PICKED UP ALONG THE ROUTE:

# ALTERNATIVE A1

FROM ERASMUS MAIN TAXI RANK, LOAD, TURN RIGHT INTO M20, PROCEED TO ROSSLYN, TURN LEFT INTO R566, TURN RIGHT INTO PAUL KRUGER STREET, TURN LEFT INTO VERMOELEN STREET, TURN LEFT INTO BETRIX STREET, TURN LEFT INTO SOUTPANSBERG STREET, TURN LEFT INTO DOCTOR SAVAGE STREET, TURN RIGHT INTO BLOED STREET, PROCEED AND TURN RIGHT INTO POTGITER, PROCEED AND ENTER INTO PRETORIA MARABASTAD MAIN TAXI RANK. DROP OFF AND LOAD PASSENGERS WILL BE PICKED UP AND DROPPED OFF ALONG THE ROUTE.

#### RETURN ROUTE:

1) AOGPGP0118109 2) THABO HAPPY MOKGABUDI 9 7312315511081

4) LGPGP0131643 Transfer of OL

6)

3) 935 BLOCK M, SOSHANGUVE, TSHWANE, 0152 Soshanguve Taxi Owners Association

5) 1 x 15 (Seating)

Gazette Number: GPGTSHW 697 (28 Oct 2015)

- 7.1.) Proposed List of Routes
- 7.1.1.) Minibus taxi-type service
- 7.1.1.1. SOSHANGUVE RIETGAT MAIN TAXI RANK (Origin), PRETORIA BLOED STREET MAIN TAXI RANK (Destination) GPTSHSOTOA3601(1000MW1001FJ00051943)FROM SOSHANGUVE RIETGART MAIN TAXI RANK, LOAD, TURN RIGHT INTO BUITEKANT STREET, PROCEED AND TURN LEFT INTO COMMISSIONER STREET, LOAD, PROCEED INTO R80, PROCEED AND WONDERPARK SHOPPING COMPLEX, PROCEED AND TURN RIGHT INTO D.F MALAN ROAD, LOAD AND OFFLOD, TURN LEFT INTO BOOM STREET, LOAD AND OFFLOAD, PROCEED AND TURN RIGHT INTO SCHUBBART STREET, LOAD AND OFFLOAD, TURN LEFT INTO VERMUELEN STREET, OFFLOAD AND LOAD, TURN LEFT INTO DU TOIT STREET, OFFLOAD AND LOAD, TURN RIGHT INTO BLOED STREET MAIN TAXI RANK. DROP OFF AND LOAD.

#### RETURN ROUTE

FROM PRETORIA BLOED STREET MAIN TAXI RANK, LOAD, TURN RIGHT INTO BLOED STREET, RIGHT INTO D.F MALAN, PROCEED ON THE SAME ROUTE AS TAKEN ON FORWARD JOURNEY.

7.1.1.2. SOSHANGUVE RIETGAT MAIN TAXI RANK (Origin), PRETORIA BLOED STREET MAIN TAXI RANK (Destination) -GPTSHSOTOA3601A4(1000MW1001MX00051945)FROM SOSHANGUVE REIGART MAIN TAXI RANK, LOAD, TÚRN LEFT INTO BUITEKANT STREET, PROCEED TO BLOCK BB, OFF LOAD AND LOAD, PROCEED TO BLOCK FF, LOAD AND OFF LOAD, PROCEED TO BLOCK NN, OFFLOAD AND LOAD, PROCEED TO BLOCK GG AND LL, OFFLOAD AND LOAD, PROCEED AND PASS MANGOPE HIGHWAY, PROCEED TO BLOCK JJ AND HH, LOAD AND OFFLOAD, PROCEED STRAIGHT BETWEEN APLA AND BLOCK HH,OFFLOAD AND LOAD, PROCEED STRAIGHT ALONGSIDE BLOCK HH AND ACA JOE, OFFLOAD AND LOAD, PROCEED TO KOPANONG POLICE STATION, OFFLOAD AND LOAD, PROCEED STRAIGHT ALONG BLOCK GG, OFFLOAD AND LOAD, PROCEED ALONG BLOCK FF, OFFLOAD AND LOAD, PROCEED ALONG BLOCK BB AND BLOCK DD, OFFLOAD AND LOAD, PROCEED STRAIGHT BETWEEN BLOCK AA AND CC, OFFLOAD AND LOAD, PROCEED TO BLOCK G AND F, OFFLOAD AND LOAD, PROCEED BETWEEN BLOCK F ND H, OFFLOAD AND LOAD, TURN LEFT INTO TOTAL GARAGE, OFF LOAD AND LOAD, TURN LEFT INTO COMMISSIONER STREET, OFFLOAD AND LOAD, PROCEED TO TRANSFER TAXI RANK, OFFLOAD AND LOAD, TURN RIGHT INTO R80, PROCEED AND PASS WONDERPARK SHOPPING COMPLEX, PROCEED AND TURN RIGHT INTO D.F MALAN ROAD, LOAD AND OFFLOD, TURN LEFT INTO BOOM STREET, LOAD AND OFFLOAD, PROCEED AND TURN RIGHT INTO SCHUBBART STREET, LOAD AND OFFLOAD, TURN LEFT INTO VERMUELEN STREET, OFFLOAD AND LOAD, PROCEED STRAIGHT AND TURN LEFT INTO BEATRICE STREET, OFFLOAD AND LOAD, TURN LEFT INTO SOUTSPANBERG ROAD, OFFLOAD AND LOAD, PROCEED INTO DR SALVAGE ROAD, TURN RIGHT INTO BLOED STREET, PROCEED AND TURN RIGHT INTO PRETORIA BLOED STREET MAIN TAXI RANK OFF LOAD AND LOAD.

# RETURN ROUTE:

FROM PRETORIA BLOED STREETMAIN TAXI RANK, LOAD, TURN RIGHT INTO BLOED STREET, PROCEED AND TURN RIGHT INTO DF MALAN DRIVE, PROCEED ON SAME ROUTE AS TAKEN WHEN COMING, UP TO RIETGAT TAXI RANK.

7.1.1.3. SOSHANGUVE RIETGAT MAIN TAXI RANK (Origin), PRETORIA BLOED STREET MAIN TAXI RANK (Destination) - GPTSHSOTOA3601A1(1000MW1001MX00051946)ALTERNATIVE ROUTE:A1 FROM MABOPANE STATION REITGART TAXI RANK, LOAD, TURN LEFT INTO BUITEKANT STREET, TURN RIGHT INTO MASHAMAITE FOURWAY STOP, PROCEED TO BLOCK BB AND FF, LOAD AND OFFLOAD, PROCEED TO BLOCK KK, LOAD AND OFFLOAD, TURN LEFT INTO SOUTPAN ROAD,LOAD AND OFFLOAD, PROCEED AND TURN RIGHT INTO SOSHANGUVE BLOCK T, LOAD AND OFFLOAD, PROCEED TO BLOCK V, LOAD AND OFFLOAD, TURN RIGHT INTO LUCAS MANGOPE HIGHWAY, TURN LEFT INTO BLOCK W AND BLOCK S, PROCEED STRAIGHT BETWEEN BLOCK X AND BLOCK R, LOAD AND OFFLOAD, PROCEED TO BLOCK Y AND BLOCK P, LOAD AND OFFLOAD, TURN RIGHT BETWEEN BLOCK MM AND BLOCK P, LOAD AND OFFLOAD, TURN LEFT INTO M35 (SOUTPAN ROAD), LOAD AND OFFLOAD, PROCEED AND TURN LEFT INTO R566, LOAD AND OFFLOAD, TURN RIGHT INTO LAVENDER STREET, LOAD AND OFFLOAD, TURN LEFT INTO VOORTREKKER STREET, LOAD AND OFFLOAD, TURN RIGHT INTO DOCTOR SAVAGE ROAD, OFFLOAD AND LOAD, TURN RIGHT INTO PRETORIA BLOED STREET MAIN TAXI RANK. LOAD AND OFFLOAD.

# **RETURN ROUTE**

FROM BLOED STREET MAIN TAXI RANK. LOAD, TURN RIGHT INTO BLOED STREET, TURN RIGHT INTO VAN

DER WALT STREET, TURN RIGHT INTO BOOM STREET, TURN LEFT INTO DOCTOR SAVAGE STREET, CONTINUE ON SAME ROUTE AS TAKEN WHEN COMING LOADING AND OFFLOADING FROM THIS POINT.

7.1.1.4. SOSHANGUVE RIETGAT MAIN TAXI RANK (Origin), PRETORIA BLOED STREET MAIN TAXI RANK (Destination) -GPTSHSOTOA3601A3(1000MW1001MX00051947)ALTERNATIVE ROUTE: A3 FROM SOSHANGUVE RIETGAT MAIN TAXI RANK, LOAD, TURN RIGHT INTO BUITEKANT STREET, PROCEED AND PASS COMMISSIONER STREET, TURN RIGHT INTO RUTH FIRST STREET, OFFLOAD AND LOAD, TURN LEFT INTO M17, OFFLOAD AND LOAD, PROCEED AND TURN LEFT INTO M20, PROCEED TO BLOCK XX, LOAD AND OFFLOAD, AND TURN LEFT INTO R80, PROCEED AND TURN LEFT INTO BREMMER STREET, OFFLOAD ONLY, TURN LEFT INTO WILHELEM STREET, OFFLOAD ONLY, TURN LEFT INTO CLEREMONT STREET, OFFLOAD ONLY, TURN RIGHT INTO MOET STREET, OFFLOAD, TURN RIGHT INTO D.F MALAN STREET, OFFLOAD, TURN LEFT INTO BOOM STREET, OFFLOAD AND LOAD, PROCEED AND TURN RIGHT INTO BLOE STREET, PROCEED AND TURN RIGHT INTO BLOED STREET MAIN TAXI RANK, OFFLOAD AND LOAD.

#### RETURN ROUTE:

FORM PRETORIA BLOED STREET MAIN TAXI RANK, LOAD, TURN RIGHT INTO BLOED STREET, TURN RIGHT INTO D.F MALAN STREET,....PROCEED ON THE SOME ROUTE AS TAKEN WHEN COMING, UP UNTIL SOSHANGUVE REITGAT MAIN TAXI RANK,

7.1.1.5. SOSHANGUVE RIETGAT MAIN TAXI RANK (Origin), PRETORIA BLOED STREET MAIN TAXI RANK (Destination) -GPTSHSOTOA3601A2(1000MW1001MX00051948)ALTERNATIVE ROUTE A2: FROM SOSHANGUVE RIETGAT MAIN TAXI RANK, LOAD, TURN RIGHT INTO BUITEKANT STREET, PROCEED AND PASS COMMISSIONER STREET, PROCEED ALONG SIDE BLOCK M, OFFLOAD AND LOAD, TURN RIGHT INTO RUTH FIRST, OFFLOAD AND LOAD, TURN LEFT INTO M17 CENTRAL HOUSE ROAD, OFF LOAD AND LOAD, PROCEEDAND TURN LEFT INTO M20 BETWEEN EXT.8 AND 3, PROCEED AND TURN RIGHT INTO M20, BETWEEN EXT.4.5, AND 9, PROCEED STRAIGHT INTO ROSSLYN, PASS R566 INTO DOREEN STREET, OFFLOAD AND LOAD, TURN LEFT INTO FIRST ROAD, TURN RIGHT INTO HENDRICH STREET, PROCEED AND ENTER WONERPARK SHOPPING COMPLEX, OFFLOAD AND LOAD, TURN LEFT INTO HENDRICH STREET, PROCEED AND TURN LEFT INTO R513, PROCEED STRAIGHT INTO PRETORIA NORTH, OFFLOAD AND LOAD, TURN LEFT DAN DE WIT NEL, OFFLOAD AND LOAD, TURN RIGHT INTO GERT MARITZ STREET, LOAD AND OFFLOAD, TURN LEFT INTO EMILY HOPHOUSE STREET, TURN RIGHT PRETORIA NORTH SHOPRITE CHECKERS TEMPORARY ALLOCATED TAXI RANK, OFFLOAD AND LOAD, TURN LEFT INTO FERT MARITZ STREET, TURN RIGHT INTO KOOS DE LA REY STREET, OFFLOAD AND LOAD, TURN LEFT INTO RACHEL DE BEER, PROCEED STRAIGHT INTO WONDERBOOM INFORMAL TAXI RANK, DROP OFF AND LOAD, PROCEED INTO PAUL KRUGER STREET, TURN LEFT INTO BOOM STREET, OFFLOAD ONLY, TURN RIGHT INTO ADRIES STREET, OFFLOAD ONLY, LEFT INTO VERMUELEN, OFFFLOAD ONLY, TURN LEFT INTO VAN DER WALT STREET, OFFLOAD ONLY, TURN RIGHT INTO BOOM STREET, OFFLOAD ONLY, TURN RIGHT INTO BLOED STREET, PROCEED AND TURN RIGHT INTO BLOED STREET TAXI RANK, OFFLOAD AND LOAD,

#### RETURN ROUTE:

FROM BLOED STREET MAIN TAXI RANK, LOAD, TURN RIGHT INTO BLOED STREET, TURN RIGHT INTO PAUL KRUGER STREET, PROCEED ON SAME ROUTE AS TAKEN WHEN COMING, UP UNTIL SOSHANGUVE REITGAT MAIN TAXI RANK.

- 1) AOGPGP0118118 2) LAZARUS TSHEPO MALINGA 7609096242087
- 3) 9 WILLEM ZWAAN STREET, PHILLIP NEL, PRETORIA WEST, 0183 Soshanguve Taxi Owners Association

4) LGPGP0167001 Transfer of OL

5) 1 x 15 (Seating)

Gazette Number: GPGTSHW 697 (28 Oct 2015)

7.1.) Proposed List of Routes

6)

- 7.1.1.) Minibus taxi-type service
- 7.1.1.1. SOSHANGUVE RIETGAT MAIN TAXI RANK (Origin), PRETORIA BLOED STREET MAIN TAXI RANK (Destination) -GPTSHSOTOA3601(1000MW1001FJ00051943)FRÓM SOSHANGUVE RIETGART MAIN TAXI RANK, LOAD, TURN RIGHT INTO BUITEKANT STREET, PROCEED AND TURN LEFT INTO COMMISSIONER STREET, LOAD, PROCEED INTO R80, PROCEED AND WONDERPARK SHOPPING COMPLEX, PROCEED AND TURN RIGHT INTO D.F MALAN ROAD, LOAD AND OFFLOD, TURN LEFT INTO BOOM STREET, LOAD AND OFFLOAD, PROCEED AND TURN RIGHT INTO SCHUBBART STREET, LOAD AND OFFLOAD, TURN LEFT INTO VERMUELEN STREET, OFFLOAD AND LOAD, TURN LEFT INTO DU TOIT STREET, OFFLOAD AND LOAD, TURN RIGHT INTO BLOED STREET MAIN TAXI RANK. DROP OFF AND LOAD.

#### RETURN ROUTE

FROM PRETORIA BLOED STREET MAIN TAXI RANK, LOAD, TURN RIGHT INTO BLOED STREET, RIGHT INTO D.F. MALAN, PROCEED ON THE SAME ROUTE AS TAKEN ON FORWARD JOURNEY.

7.1.1.2. SOSHANGUVE RIETGAT MAIN TAXI RANK (Origin), PRETORIA BLOED STREET MAIN TAXI RANK (Destination) GPTSHSOTOA3601A4(1000MW1001MX00051945)FROM SOSHANGUVE REIGART MAIN TAXI RANK, LOAD, TURN LEFT INTO BUITEKANT STREET, PROCEED TO BLOCK BB, OFF LOAD AND LOAD, PROCEED TO BLOCK FF, LOAD AND OFF LOAD, PROCEED TO BLOCK NN, OFFLOAD AND LOAD, PROCEED TO BLOCK GG AND LL, OFFLOAD AND LOAD, PROCEED AND PASS MANGOPE HIGHWAY, PROCEED TO BLOCK JJ AND HH, LOAD AND OFFLOAD, PROCEED STRAIGHT BETWEEN APLA AND BLOCK HH, OFFLOAD AND LOAD, PROCEED STRAIGHT ALONGSIDE BLOCK HH AND ACA JOE, OFFLOAD AND LOAD, PROCEED TO KOPANONG POLICE STATION, OFFLOAD AND LOAD, PROCEED STRAIGHT ALONG BLOCK GG, OFFLOAD AND LOAD, PROCEED ALONG BLOCK FF, OFFLOAD AND LOAD, PROCEED ALONG BLOCK BB AND BLOCK DD, OFFLOAD AND LOAD, PROCEED STRAIGHT BETWEEN BLOCK AA AND CC, OFFLOAD AND LOAD, PROCEED TO BLOCK G AND F, OFFLOAD AND LOAD, PROCEED BETWEEN BLOCK F ND H, OFFLOAD AND LOAD, TURN LEFT INTO TOTAL GARAGE, OFF LOAD AND LOAD, TURN LEFT INTO COMMISSIONER STREET, OFFLOAD AND LOAD, PROCEED TO TRANSFER TAXI RANK, OFFLOAD AND LOAD, TURN RIGHT INTO R80, PROCEED AND PASS WONDERPARK SHOPPING COMPLEX, PROCEED AND TURN RIGHT INTO D.F MALAN ROAD, LOAD AND OFFLOD, TURN LEFT INTO BOOM STREET, LOAD AND OFFLOAD, PROCEED AND TURN RIGHT INTO SCHUBBART STREET, LOAD AND OFFLOAD, TURN LEFT INTO VERMUELEN STREET, OFFLOAD AND LOAD, PROCEED STRAIGHT AND TURN LEFT INTO BEATRICE STREET, OFFLOAD AND LOAD, TURN LEFT INTO SOUTSPANBERG ROAD, OFFLOAD AND LOAD, PROCEED INTO DR SALVAGE ROAD, TURN RIGHT INTO BLOED STREET, PROCEED AND TURN RIGHT INTO PRETORIA BLOED STREET MAIN TAXI RANK OFF LOAD AND LOAD.

#### RETURN ROUTE:

FROM PRETORIA BLOED STREETMAIN TAXI RANK, LOAD, TURN RIGHT INTO BLOED STREET, PROCEED AND TURN RIGHT INTO DF MALAN DRIVE, PROCEED ON SAME ROUTE AS TAKEN WHEN COMING, UP TO RIETGAT TAXI RANK

7.1.1.3. SOSHANGUVE RIETGAT MAIN TAXI RANK (Origin), PRETORIA BLOED STREET MAIN TAXI RANK (Destination) - GPTSHSOTOA3601A1(1000MW1001MX00051946)ALTERNATIVE ROUTE:A1 FROM MABOPANE STATION REITGART TAXI RANK, LOAD, TURN LEFT INTO BUITEKANT STREET, TURN RIGHT INTO MASHAMAITE FOURWAY STOP, PROCEED TO BLOCK BB AND FF, LOAD AND OFFLOAD, PROCEED TO BLOCK KK, LOAD AND OFFLOAD, TURN LEFT INTO SOUTPAN ROAD,LOAD AND OFFLOAD, PROCEED AND TURN RIGHT INTO SOSHANGUVE BLOCK T, LOAD AND OFFLOAD, PROCEED TO BLOCK V, LOAD AND OFFLOAD, TURN RIGHT INTO LUCAS MANGOPE HIGHWAY, TURN LEFT INTO BLOCK W AND BLOCK S, PROCEED STRAIGHT BETWEEN BLOCK X AND BLOCK R, LOAD AND OFFLOAD, PROCEED TO BLOCK Y AND BLOCK P, LOAD AND OFFLOAD, TURN RIGHT BETWEEN BLOCK MM AND BLOCK P, LOAD AND OFFLOAD, TURN LEFT INTO M35 (SOUTPAN ROAD), LOAD AND OFFLOAD, PROCEED AND TURN LEFT INTO R566, LOAD AND OFFLOAD, TURN RIGHT INTO LAVENDER STREET, LOAD AND OFFLOAD, TURN LEFT INTO VOORTREKKER STREET, LOAD AND OFFLOAD, TURN RIGHT INTO DOCTOR SAVAGE ROAD, OFFLOAD AND LOAD, TURN RIGHT INTO PRETORIA BLOED STREET MAIN TAXI RANK. LOAD AND OFFLOAD.

# RETURN ROUTE

FROM BLOED STREET MAIN TAXI RANK. LOAD, TURN RIGHT INTO BLOED STREET, TURN RIGHT INTO VAN DER WALT STREET, TURN RIGHT INTO BOOM STREET, TURN LEFT INTO DOCTOR SAVAGE STREET, CONTINUE ON SAME ROUTE AS TAKEN WHEN COMING LOADING AND OFFLOADING FROM THIS POINT.

7.1.1.4. SOSHANGUVE RIETGAT MAIN TAXI RANK (Origin), PRETORIA BLOED STREET MAIN TAXI RANK (Destination) - GPTSHSOTOA3601A3(1000MW1001MX00051947)ALTERNATIVE ROUTE: A3
FROM SOSHANGUVE RIETGAT MAIN TAXI RANK, LOAD, TURN RIGHT INTO BUITEKANT STREET, PROCEED AND PASS COMMISSIONER STREET, TURN RIGHT INTO RUTH FIRST STREET, OFFLOAD AND LOAD, TURN LEFT INTO M17, OFFLOAD AND LOAD, PROCEED AND TURN LEFT INTO M20, PROCEED TO BLOCK XX, LOAD AND OFFLOAD, AND TURN LEFT INTO R80, PROCEED AND TURN LEFT INTO BREMMER STREET, OFFLOAD ONLY, TURN LEFT INTO WILHELEM STREET, OFFLOAD ONLY, TURN LEFT INTO WILHELEM STREET, OFFLOAD, TURN RIGHT INTO D.F MALAN STREET, OFFLOAD, TURN LEFT INTO BOOM STREET, OFFLOAD AND LOAD, PROCEED AND TURN RIGHT INTO BLOE STREET, PROCEED AND TURN RIGHT INTO BLOE

#### **RETURN ROUTE:**

FORM PRETORIA BLOED STREET MAIN TAXI RANK, LOAD, TURN RIGHT INTO BLOED STREET, TURN RIGHT INTO D.F MALAN STREET,.....PROCEED ON THE SOME ROUTE AS TAKEN WHEN COMING, UP UNTIL SOSHANGUVE REITGAT MAIN TAXI RANK,

7.1.1.5. SOSHANGUVE RIETGAT MAIN TAXI RANK (Origin), PRETORIA BLOED STREET MAIN TAXI RANK (Destination) GPTSHSOTOA3601A2(1000MW1001MX00051948)ALTERNATIVE ROUTE A2:
FROM SOSHANGUVE RIETGAT MAIN TAXI RANK, LOAD, TURN RIGHT INTO BUITEKANT STREET, PROCEED
AND PASS COMMISSIONER STREET, PROCEED ALONG SIDE BLOCK M, OFFLOAD AND LOAD, TURN RIGHT
INTO RUTH FIRST, OFFLOAD AND LOAD, TURN LEFT INTO M17 CENTRAL HOUSE ROAD, OFF LOAD AND LOAD,

PROCEEDAND TURN LEFT INTO M20 BETWEEN EXT.8 AND 3, PROCEED AND TURN RIGHT INTO M20, BETWEEN EXT.4,5, AND 9, PROCEED STRAIGHT INTO ROSSLYN, PASS R566 INTO DOREEN STREET, OFFLOAD AND LOAD, TURN LEFT INTO FIRST ROAD, TURN RIGHT INTO HENDRICH STREET, PROCEED AND ENTER WONERPARK SHOPPING COMPLEX, OFFLOAD AND LOAD, TURN LEFT INTO HENDRICH STREET, PROCEED AND TURN LEFT INTO R513, PROCEED STRAIGHT INTO PRETORIA NORTH, OFFLOAD AND LOAD, TURN LEFT DAN DE WIT NEL, OFFLOAD AND LOAD, TURN RIGHT INTO GERT MARITZ STREET, LOAD AND OFFLOAD, TURN LEFT INTO EMILY HOPHOUSE STREET, TURN RIGHT PRETORIA NORTH SHOPPITE CHECKERS TEMPORARY ALLOCATED TAXI RANK, OFFLOAD AND LOAD, TURN LEFT INTO FERT MARITZ STREET, TURN RIGHT INTO KOOS DE LA REY STREET, OFFLOAD AND LOAD, TURN LEFT INTO RACHEL DE BEER, PROCEED STRAIGHT INTO WONDERBOOM INFORMAL TAXI RANK, DROP OFF AND LOAD, PROCEED INTO PAUL KRUGER STREET, TURN LEFT INTO BOOM STREET, OFFLOAD ONLY, TURN RIGHT INTO ADRIES STREET, OFFLOAD ONLY, LEFT INTO VERMUELEN, OFFFLOAD ONLY, TURN LEFT INTO VAN DER WALT STREET, OFFLOAD ONLY, TURN RIGHT INTO BOOM STREET, OFFLOAD ONLY, TURN RIGHT INTO BLOED STREET, PROCEED AND TURN RIGHT INTO BLOED STREET TAXI RANK, OFFLOAD AND LOAD,

#### **RETURN ROUTE:**

FROM BLOED STREET MAIN TAXI RANK, LOAD, TURN RIGHT INTO BLOED STREET, TURN RIGHT INTO PAUL KRUGER STREET, PROCEED ON SAME ROUTE AS TAKEN WHEN COMING, UP UNTIL SOSHANGUVE REITGAT MAIN TAXI RANK.

- 1) AOGPGP0118124 2) LA MABENA 6803165557084
  - 2
- 4) LGPGP0121058 Transfer of OL
- 6)

- 3) 282 BLOCK SS, SOSHANGUVE, PRETORIA, 0152
  - Soshanguve Taxi Owners Association
- 5) 1 x 13 (Seating)
- Gazette Number: GPGTSHW 697 (28 Oct 2015)

- 7.1.) Proposed List of Routes
- 7.1.1.) Minibus taxi-type service
- 7.1.1.1. SOSHANGUVE RIETGAT MAIN TAXI RANK (Origin), PRETORIA BLOED STREET MAIN TAXI RANK (Destination) GPTSHSOTOA3601(1000MW1001FJ00051943)FROM SOSHANGUVE RIETGART MAIN TAXI RANK, LOAD, TURN RIGHT INTO BUITEKANT STREET, PROCEED AND TURN LEFT INTO COMMISSIONER STREET, LOAD, PROCEED INTO R80, PROCEED AND WONDERPARK SHOPPING COMPLEX, PROCEED AND TURN RIGHT INTO D.F MALAN ROAD, LOAD AND OFFLOAD, TURN LEFT INTO BOOM STREET, LOAD AND OFFLOAD, PROCEED AND TURN RIGHT INTO SCHUBBART STREET, LOAD AND OFFLOAD, TURN LEFT INTO VERMUELEN STREET, OFFLOAD AND LOAD, TURN LEFT INTO DU TOIT STREET, OFFLOAD AND LOAD, TURN RIGHT INTO BLOED STREET MAIN TAXI RANK. DROP OFF AND LOAD.

# RETURN ROUTE

FROM PRETORIA BLOED STREET MAIN TAXI RANK, LOAD, TURN RIGHT INTO BLOED STREET, RIGHT INTO D.F MALAN, PROCEED ON THE SAME ROUTE AS TAKEN ON FORWARD JOURNEY.

7.1.1.2. SOSHANGUVE RIETGAT MAIN TAXI RANK (Origin), PRETORIA BLOED STREET MAIN TAXI RANK (Destination) -GPTSHSOTOA3601A4(1000MW1001MX00051945)FROM SOSHANGUVE REIGART MAIN TAXI RANK, LOAD, TURN LEFT INTO BUITEKANT STREET, PROCEED TO BLOCK BB, OFF LOAD AND LOAD, PROCEED TO BLOCK FF, LOAD AND OFF LOAD, PROCEED TO BLOCK NN, OFFLOAD AND LOAD, PROCEED TO BLOCK GG AND LL, OFFLOAD AND LOAD, PROCEED AND PASS MANGOPE HIGHWAY, PROCEED TO BLOCK JJ AND HH, LOAD AND OFFLOAD, PROCEED STRAIGHT BETWEEN APLA AND BLOCK HH, OFFLOAD AND LOAD, PROCEED STRAIGHT ALONGSIDE BLOCK HH AND ACA JOE, OFFLOAD AND LOAD, PROCEED TO KOPANONG POLICE STATION, OFFLOAD AND LOAD, PROCEED STRAIGHT ALONG BLOCK GG, OFFLOAD AND LOAD, PROCEED ALONG BLOCK FF, OFFLOAD AND LOAD, PROCEED ALONG BLOCK BB AND BLOCK DD, OFFLOAD AND LOAD, PROCEED STRAIGHT BETWEEN BLOCK AA AND CC, OFFLOAD AND LOAD, PROCEED TO BLOCK G AND F, OFFLOAD AND LOAD, PROCEED BETWEEN BLOCK F ND H, OFFLOAD AND LOAD, TURN LEFT INTO TOTAL GARAGE, OFF LOAD AND LOAD, TURN LEFT INTO COMMISSIONER STREET, OFFLOAD AND LOAD, PROCEED TO TRANSFER TAXI RANK, OFFLOAD AND LOAD, TURN RIGHT INTO R80, PROCEED AND PASS WONDERPARK SHOPPING COMPLEX, PROCEED AND TURN RIGHT INTO D.F MALAN ROAD, LOAD AND OFFLOD, TURN LEFT INTO BOOM STREET, LOAD AND OFFLOAD, PROCEED AND TURN RIGHT INTO SCHUBBART STREET, LOAD AND OFFLOAD, TURN LEFT INTO VERMUELEN STREET, OFFLOAD AND LOAD, PROCEED STRAIGHT AND TURN LEFT INTO BEATRICE STREET, OFFLOAD AND LOAD, TURN LEFT INTO SOUTSPANBERG ROAD, OFFLOAD AND LOAD, PROCEED INTO DR SALVAGE ROAD, TURN RIGHT INTO BLOED STREET, PROCEED AND TURN RIGHT INTO PRETORIA BLOED STREET MAIN TAXI RANK OFF LOAD AND LOAD.

# RETURN ROUTE:

FROM PRETORIA BLOED STREETMAIN TAXI RANK, LOAD, TURN RIGHT INTO BLOED STREET, PROCEED AND TURN RIGHT INTO DF MALAN DRIVE, PROCEED ON SAME ROUTE AS TAKEN WHEN COMING, UP TO RIETGAT TAXI RANK.

7.1.1.3. SOSHANGUVE RIETGAT MAIN TAXI RANK (Origin), PRETORIA BLOED STREET MAIN TAXI RANK (Destination) - GPTSHSOTOA3601A1(1000MW1001MX00051946)ALTERNATIVE ROUTE:A1
FROM MABOPANE STATION REITGART TAXI RANK, LOAD, TURN LEFT INTO BUITEKANT STREET, TURN RIGHT INTO MASHAMAITE FOURWAY STOP, PROCEED TO BLOCK BB AND FF, LOAD AND OFFLOAD, PROCEED TO BLOCK KK, LOAD AND OFFLOAD, TURN LEFT INTO SOSHANGUVE BLOCK T, LOAD AND OFFLOAD, PROCEED TO BLOCK V, LOAD AND OFFLOAD, TURN RIGHT INTO LUCAS MANGOPE HIGHWAY, TURN LEFT INTO BLOCK W AND BLOCK S, PROCEED STRAIGHT BETWEEN BLOCK X AND BLOCK R, LOAD AND OFFLOAD, PROCEED TO BLOCK Y AND BLOCK P, LOAD AND OFFLOAD, TURN RIGHT BETWEEN BLOCK MM AND BLOCK P, LOAD AND OFFLOAD, TURN LEFT INTO M35 (SOUTPAN ROAD), LOAD AND OFFLOAD, PROCEED AND TURN LEFT INTO R566, LOAD AND OFFLOAD, TURN RIGHT INTO LAVENDER STREET, LOAD AND OFFLOAD, TURN RIGHT INTO VOORTREKKER STREET, LOAD AND OFFLOAD, TURN RIGHT INTO DOCTOR SAVAGE ROAD, OFFLOAD AND LOAD, TURN RIGHT INTO PRETORIA BLOED STREET MAIN TAXI RANK. LOAD AND OFFLOAD.

#### RETURN ROUTE

FROM BLOED STREET MAIN TAXI RANK. LOAD, TURN RIGHT INTO BLOED STREET, TURN RIGHT INTO VAN DER WALT STREET, TURN RIGHT INTO BOOM STREET, TURN LEFT INTO DOCTOR SAVAGE STREET, CONTINUE ON SAME ROUTE AS TAKEN WHEN COMING LOADING AND OFFLOADING FROM THIS POINT.

7.1.1.4. SOSHANGUVE RIETGAT MAIN TAXI RANK (Origin), PRETORIA BLOED STREET MAIN TAXI RANK (Destination) - GPTSHSOTOA3601A3(1000MW1001MX00051947)ALTERNATIVE ROUTE: A3
FROM SOSHANGUVE RIETGAT MAIN TAXI RANK, LOAD, TURN RIGHT INTO BUITEKANT STREET, PROCEED AND PASS COMMISSIONER STREET, TURN RIGHT INTO RUTH FIRST STREET, OFFLOAD AND LOAD, TURN LEFT INTO M17, OFFLOAD AND LOAD, PROCEED AND TURN LEFT INTO M20, PROCEED TO BLOCK XX, LOAD AND OFFLOAD, AND TURN LEFT INTO R80, PROCEED AND TURN LEFT INTO BREMMER STREET, OFFLOAD ONLY, TURN LEFT INTO WILHELEM STREET, OFFLOAD ONLY, TURN LEFT INTO CLEREMONT STREET, OFFLOAD, TURN RIGHT INTO MOET STREET, OFFLOAD, TURN RIGHT INTO D.F MALAN STREET, OFFLOAD, TURN LEFT INTO BOOM STREET, OFFLOAD AND LOAD, PROCEED AND TURN RIGHT INTO BLOE STREET, PROCEED AND TURN RIGHT INTO BLOE STREET, PROCEED AND TURN RIGHT INTO BLOED STREET MAIN TAXI RANK, OFFLOAD AND LOAD.

#### **RETURN ROUTE:**

FORM PRETORIA BLOED STREET MAIN TAXI RANK, LOAD, TURN RIGHT INTO BLOED STREET, TURN RIGHT INTO D.F MALAN STREET,.....PROCEED ON THE SOME ROUTE AS TAKEN WHEN COMING, UP UNTIL SOSHANGUVE REITGAT MAIN TAXI RANK,

7.1.1.5. SOSHANGUVE RIETGAT MAIN TAXI RANK (Origin), PRETORIA BLOED STREET MAIN TAXI RANK (Destination) -GPTSHSOTOA3601A2(1000MW1001MX00051948)ALTERNATIVE ROUTE A2: FROM SOSHANGUVE RIETGAT MAIN TAXI RANK, LOAD, TURN RIGHT INTO BUITEKANT STREET, PROCEED AND PASS COMMISSIONER STREET, PROCEED ALONG SIDE BLOCK M, OFFLOAD AND LOAD, TURN RIGHT INTO RUTH FIRST, OFFLOAD AND LOAD, TURN LEFT INTO M17 CENTRAL HOUSE ROAD, OFF LOAD AND LOAD, PROCEEDAND TURN LEFT INTO M20 BETWEEN EXT.8 AND 3, PROCEED AND TURN RIGHT INTO M20, BETWEEN EXT.4,5, AND 9, PROCEED STRAIGHT INTO ROSSLYN, PASS R566 INTO DOREEN STREET, OFFLOAD AND LOAD, TURN LEFT INTO FIRST ROAD, TURN RIGHT INTO HENDRICH STREET, PROCEED AND ENTER WONERPARK SHOPPING COMPLEX, OFFLOAD AND LOAD, TURN LEFT INTO HENDRICH STREET, PROCEED AND TURN LEFT INTO R513, PROCEED STRAIGHT INTO PRETORIA NORTH, OFFLOAD AND LOAD, TURN LEFT DAN DE WIT NEL, OFFLOAD AND LOAD, TURN RIGHT INTO GERT MARITZ STREET, LOAD AND OFFLOAD, TURN LEFT INTO EMILY HOPHOUSE STREET, TURN RIGHT PRETORIA NORTH SHOPRITE CHECKERS TEMPORARY ALLOCATED TAXI RANK, OFFLOAD AND LOAD, TURN LEFT INTO FERT MARITZ STREET, TURN RIGHT INTO KOOS DE LA REY STREET, OFFLOAD AND LOAD, TURN LEFT INTO RACHEL DE BEER, PROCEED STRAIGHT INTO WONDERBOOM INFORMAL TAXI RANK, DROP OFF AND LOAD, PROCEED INTO PAUL KRUGER STREET, TURN LEFT INTO BOOM STREET, OFFLOAD ONLY, TURN RIGHT INTO ADRIES STREET, OFFLOAD ONLY, LEFT INTO VERMUELEN, OFFFLOAD ONLY, TURN LEFT INTO VAN DER WALT STREET, OFFLOAD ONLY, TURN RIGHT INTO BOOM STREET, OFFLOAD ONLY, TURN RIGHT INTO BLOED STREET, PROCEED AND TURN RIGHT INTO BLOED STREET TAXI RANK, OFFLOAD AND LOAD,

#### **RETURN ROUTE:**

FROM BLOED STREET MAIN TAXI RANK, LOAD, TURN RIGHT INTO BLOED STREET, TURN RIGHT INTO PAUL KRUGER STREET, PROCEED ON SAME ROUTE AS TAKEN WHEN COMING, UP UNTIL SOSHANGUVE REITGAT MAIN TAXI RANK.

- 1) AOGPGP0118127 2) LL MALOPE 8003205997089
- 37373 LETSOGO STREET, MAMELODI EAST, PRETORIA, 0122 Mamelodi Local Long Distance Taxi Association

4) LGPGP0163728 Transfer of OL

5) 1 x 15 (Seating)

6) Gazette Number: GPGTSHW 697 (28 Oct 2015)

- 7.1.) Proposed List of Routes
- 7.1.1.) Minibus taxi-type service
- 7.1.1.1 DENNEBOOM STATION MAIN TAXI RANK (Origin), MAMELODI DENNEBOOM TAXI RANK (Destination) GPTSH(MALLDTA)2005(1001MY1001KB00056751)FROM DENNEBOOM TAXI RANK TURN RIGHT INTO TSAMAYA
  ROAD , PROCEED AND TURN RIGHT INTO SHILOVANE STREET , PROCEED AND TURN LEFT INTO HANS
  STRYDOM STREET , PROCEED AND TURN RIGHT INTO HECTOR PETERSON , PROCEED AND PASS PHASE 5
  SECTION , PROCEED TO SECTION 11 ,OFFLOAD AND LOAD , PROCEED TO SECTION EXTENTION 22 ,
  OFFLOAD AND LOAD AFTER TRAFFIC CIRCLE
  MAKE A U-TURN INTO HECTOR PETERSON AND
  RETURN USING THE SAME ROUTE.
- 7.1.1.2. DENNEBOOM STATION MAIN TAXI RANK (Origin), MAMELODI DENNEBOOM TAXI RANK (Destination) GPTSH(MALLDTA)2004(1001MY1001KB00056750)FROM DENNEBOOM TAXI RANK , LOAD AND TURN RIGHT INTO TSAMAYA ROAD , OFFLOAD AND LOAD , PROCEED TO MAHUBE VALLEY , TURN RIGHT INTO BOKAMOSO ROAD , OFFLOAD AND LOAD , PROCEED AND TURN RIGHT INTO HECTOR PETERSON STREET , OFFLOAD AND LOAD , PROCEED AND TURN LEFT INTO TSAMAYA ROAD , OFFLOADN AND LOAD ALONG THE WAY ,AND TURN LEFT INTO DENNEBOOM TAXI RANK , OFFLOAD AND LOAD.

RETURN USING SAME ROUTE

7.1.1.3. DENNEBOOM STATION MAIN TAXI RANK (Origin), MAMELODI DENNEBOOM TAXI RANK (Destination) GPTSH(MALLDTA)2003(1001MY1001KB00056749)FROM DENNEBOOM TAXI RANK LOAD AND PROCEED AND
TURN RIGHT INTO TSAMAYA, PROCEED AND TURN RIGHT INTO BUFFERZONE SECTION, OFFLOAD AND LOAD,
PROCEED TO IKAGENG SECTION, OFFLOAD AND LOAD, PROCEED TO EXTENTION 6, OFFLOAD AND LOAD ALL
THE WAY, PROCEED TO EXTENTION 5, OFFLOAD AND LOAD.

RETURN ROUTE, FROM EXTENTION 5 TO DENNEBOOOM, FROM EXTENTION FIVE LOAD, RETURN USING THE SAME ROUTE, LOADING AND OFFLOADING ALL THE WAY.

7.1.1.4. DENNEBOOM STATION MAIN TAXI RANK (Origin), Pretorius & Van Der Waldt (Pretorius & Van Der Waldt) (Destination) - GPTSH(MALLDTA)2002(1001MY1000L800056748)FROM DENNEBOOM STATION MAIN TAXI RANK, LOAD, TURN LEFT INTO MASAKHANE ROAD, PROCEED STRAIGHT INTO WATLOO ROAD, TURN RIGHT INTO PRETORIA STREET, PROCEED TO SILVERTON, OFFLOAD AND LOAD, PROCEED STRAIGHT INTO CHURCH STREET, OFFLOAD AND LOAD, PROCEED AND TURN RIGHT INTO VAN DER WALT STREET, OFFLOAD AND LOAD.

### **RETURN ROUTE:**

FROM PRETORIA VAN DER WALT STREET INFORMAL TAXI, LOAD, TURN RIGHT INTO BOOM STREET, TURN RIGHT INTO PRINSLOO STREET, PROCEED AND TURN LEFT INTO CHURCH STREET,...PROCEED USING THE SAME ROUTE BACK TO DENNEBOOM STATION MAIN TAXI RANK.

7.1.1.5. DENNEBOOM STATION MAIN TAXI RANK (Origin), BELLE OMBRE MAIN TAXI RANK (Destination) GPTSH(MALLDTA)2001.A1(1001MY1001R900056746)FROM DENNEBOOM STATION MAIN TAXI RANK, LOAD,
TURN LEFT INTO TSAMAYA ROAD, PROCEED INTO STORMVOEL ROAD, PROCEED TO WATLOO STATION,
OFFLOAD AND LOAD, PROCEED TO EERSTERUS STATION, OFFLOAD AND LOAD, PROCEED TO EASTLY
SHOPPING CENTER, OFFLOAD AND LOAD, PROCEED AND TURN LEFT INTO C.R SWART AVENUE, PROCEED
INTO MICHEAL BRINK STREET, PROCEED TO VILLERIA, DROP OFF AN DLOAD, PROCEED TO GEZINA, DROP
OFF AND LOAD, PROCEED AND TURN LEFT INTO HF VERWOERD 9TH AVENUE, DROP OFF AND LOAD,
RIGHT INTO DOCTOR SAVAGE ROAD, PROCEED TO HF VERWOERD HOSPITAL, DROP OFF AND LOAD,
PROCEED AND TURN RIGHT INTO BLOED STREET, PROCEED TO PRINSLOO TAXI RANK, OFFLOAD,
PROCEED TO MARABASTAD/BELLE OMBRE MAIN TAXI RANK, OFFLOAD AND LOAD,

# **RETURN ROUTE:**

FROM MARABASTAD/BELLE OMBRE MAIN TAXI RANK, LOAD, TURN LEFT INTO BOOM STREET, TURN LEFT INTO VOORTEKKER ROAD, PROCEED AND TURN RIGHT INTO FREDERIKA STREET, OFFLOAD AND LOAD, TURN RIGHT INTO FRATES STRET, PROCEED AND TURN LEFT INTO MICHAEL BRINK STREET, OFFLOAD AND LOAD,...CONTINUE USING SAME ROUTE AS TAKEN WHEN COMING TO BELLE OMBRE, ALL THE WAY BACK TO DENNEBOOM STATIO MAIN TAXI RANK.

7.1.1.6. DENNEBOOM STATION MAIN TAXI RANK (Origin), BELLE OMBRE MAIN TAXI RANK (Destination) - GPTSH(MALLDTA)2001(1001MY1001R900056743)FROM DENNEBOOM STATION MAIN TAXI RANK, LOAD, TURN

LEFT INTO TSAMAYA ROAD, PROCEED INTO STORMVOEL ROAD, PROCEED TO WATLOO STATION, OFFLOAD AND LOAD, PROCEED TO EERSTERUS STATION, OFFLOAD AND LOAD, PROCEED TO EASTLY SHOPPING CENTER, OFFLOAD AND LOAD, PROCEED AND TURN LEFT INTO C.R SWART AVENUE, PROCEED TO KILNER PARK SHOPPING CENTER, OFFLOAD AND LOAD, PROCEED AND TURN RIGHT INTO SOUTPANSBERG ROAD, OFFLOAD AND LOAD, PROCEED TO QUEENSWOOD SHOPPING CENTER, OFFLOAD AND LOAD, PROCEED TO RIETEN DALE OLD AGE HOSPITAL, OFFLOAD AND LOAD, PROCEED STRAIGHT INTO DOCTOR SAVAGE ROAD, TURN RIGHT INTO BLOED STREET, PROCEED TO BLOED STREET TAXI RANK, OFFLOAD, PROCEED AND TURN RIGHT INTO JERUSALEM STREET, OFFLOAD, TURN RIGHT INTO BOOM STREET, OFFLOAD, PROCEED TO MARABASTAD/BELLE OMBRE MAIN TAXI RANK, OFFLOAD AND LOAD, RETURN BACK USING THE SAME ROUTE.

7.1.1.7. DENNEBOOM STATION MAIN TAXI RANK (Origin), KWANDEBELE – KWA MHLANGA MAIN TAXI RANK\* (Destination) - GPTSH(MALLDTA)2007.INP(1001MY10021R00056758)FROM DENNEBOOM STATION MAIN TAXI RANK, LOAD, TURN RIGHT INTO TSAMAYA ROAD, PROCEED AND TURN LEFT INTO HANS STRYDOM ROAD, PROCEED STRAIGHT R573, PROCEED AND TURN RIGHT INTO MOLOTO ROAD, PROCEED AND TURN LEFT INTO KWA MHLANGA TAXI RANK, OFFLOAD AND LOAD.

RETURN BACK USING SAME ROUTE.

7.1.1.8. DENNEBOOM STATION MAIN TAXI RANK (Origin), MACHIDING MAIN TAXI RANK\* (Destination) GPTSH(MALLDTA)2006.INP(1001MY10021Q00056755)FROM DENNEBOOM STATION MAIN TAXI RANK, LOAD,
TURN RIGHT INTO TSAMAYA ROAD, TURN LEFT INTO HANS STRYDOM ROAD, PROCEED STRAIGHT INTO R573,
PROCEED AND TURN RIGHT INTO MOLOTO ROAD, PROCEED AND PASS KWA MHLANGA, PROCEED AND TURN
RIGHT INTO DENILTON TAXI RANK, OFFLOAD ONLY, PROCEED AND TURN RIGHT INTO MOLOTO ROAD,
PROCEED AND TURN LEFT INTO MACHIDING ROAD, PROCEED AND TURN RIGHT INTO MACHIDING MAIN TAXI
RANK, OFFLOAD AND LOAD.

RETURN BACK USING SAME ROUTE:

7.1.1.9. DENNEBOOM STATION MAIN TAXI RANK (Origin), FALBANK MAIN TAXI RANK\* (Destination) GPTSH(MALLDTA)2008.INP(1001MY10021S00056759)FROM DENNEBOOM STATION MAIN TAXI RANK, LOAD,
TURN RIGHT INTO TSAMAYA ROAD, PROCEED AND TURN LEFT INTO HANS STRYDOM STREET, PROCEED
STRAIGHT INTO R573, PROCEED AND TURN RIGHT INTO MOLOTO ROAD, PROCEED TO MOLOTO VILLAGE,
OFFLOAD, PROCEED AND TURN INTO R568, PROCEED AND TURN LEFT INTO VALBANK ROAD, PROCEED AND
TURN RIGHT INTO VALBANK MAIN TAXI RANK. OFFLOAD AND LOAD.

RETURN BACK USING SAME ROUTE

7.1.1.1 DENNEBOOM STATION MAIN TAXI RANK (Origin), BRONKHORSPRUIT MAIN TAXI RANK (Destination) GPTSH(MALLDTA)2010.INP(1001MY10020800056761)FROM DENNEBOOM STATION MAIN TAXI RANK, LOAD,
TURN LEFT INTO MASAKHANE ROAD, PROCEED STRAIGHT INTO WATLOO ROAD, TURN LEFT INTO CHURCH
STREET, PROCEED SILVERTON, PROCEED INTO PRETORIA STREET, LOAD, PROCEED AND TURN LEFT INTO
KRUGER STREET, PROCEED AND TURN RIGHT INTO BRONKHOSPRUIT MAIN TAXI RANK, OFFLAOD AND LOAD,

RETURN USING THE SAME ROUTE.

1) AOGPGP0118128 2) CJ SKHOSANA 7401145325083

4) LGPGP0164452 Transfer of OL

6)

3) 6728 BLOCK S, MAMELODI WEST, PRETORIA, 0122 Mamelodi Local Long Distance Taxi Association

5) 1 x 13 (Seating)

Gazette Number: GPGTSHW 697 (28 Oct 2015)

- 7.1.) Proposed List of Routes
- 7.1.1.) Minibus taxi-type service
- 7.1.1.1. DENNEBOOM STATION MAIN TAXI RANK (Origin), BELLE OMBRE MAIN TAXI RANK (Destination) GPTSH(MALLDTA)2001(1001MY1001R900056743)FROM DENNEBOOM STATION MAIN TAXI RANK, LOAD, TURN LEFT INTO TSAMAYA ROAD, PROCEED INTO STORMVOEL ROAD, PROCEED TO WATLOO STATION, OFFLOAD AND LOAD, PROCEED TO EERSTERUS STATION, OFFLOAD AND LOAD, PROCEED TO EASTLY SHOPPING CENTER, OFFLOAD AND LOAD, PROCEED AND TURN LEFT INTO C.R SWART AVENUE, PROCEED TO KILNER PARK SHOPPING CENTER, OFFLOAD AND LOAD, PROCEED AND TURN RIGHT INTO SOUTPANSBERG ROAD, OFFLOAD AND LOAD, PROCEED TO QUEENSWOOD SHOPPING CENTER, OFFLOAD AND LOAD, PROCEED TO RIETEN DALE OLD AGE HOSPITAL, OFFLOAD AND LOAD, PROCEED STRAIGHT INTO DOCTOR SAVAGE ROAD, TURN RIGHT INTO BLOED STREET, PROCEED TO BLOED STREET TAXI RANK, OFFLOAD, PROCEED AND TURN

RIGHT INTO JERUSALEM STREET, OFFLOAD, TURN RIGHT INTO BOOM STREET, OFFLOAD, PROCEED TO MARABASTAD/BELLE OMBRE MAIN TAXI RANK, OFFLOAD AND LOAD, RETURN BACK USING THE SAME ROUTE.

7.1.1.2. DENNEBOOM STATION MAIN TAXI RANK (Origin), BELLE OMBRE MAIN TAXI RANK (Destination) GPTSH(MALLDTA)2001.A1(1001MY1001R900056746)FROM DENNEBOOM STATION MAIN TAXI RANK, LOAD,
TURN LEFT INTO TSAMAYA ROAD, PROCEED INTO STORMVOEL ROAD, PROCEED TO WATLOO STATION,
OFFLOAD AND LOAD, PROCEED TO EERSTERUS STATION, OFFLOAD AND LOAD, PROCEED TO EASTLY
SHOPPING CENTER, OFFLOAD AND LOAD, PROCEED AND TURN LEFT INTO C.R SWART AVENUE, PROCEED
INTO MICHEAL BRINK STREET, PROCEED TO VILLERIA, DROP OFF AN DLOAD, PROCEED TO GEZINA, DROP
OFF AND LOAD, PROCEED AND TURN LEFT INTO HF VERWOERD 9TH AVENUE, DROP OFF AND LOAD,
RIGHT INTO DOCTOR SAVAGE ROAD, PROCEED TO HF VERWOERD HOSPITAL, DROP OFF AND LOAD,
PROCEED AND TURN RIGHT INTO BLOED STREET, PROCEED TO PRINSLOO TAXI RANK, OFFLOA, PROCEED
AND TURN RIGHT INTO JERUSALEM STREET, PROCEED AND TURN RIGHT INTO BOOM STREET, OFFLOAD,
PROCEED TO MARABASTAD/BELLE OMBRE MAIN TAXI RANK, OFFLOAD AND LOAD,

#### **RETURN ROUTE:**

FROM MARABASTAD/BELLE OMBRE MAIN TAXI RANK, LOAD, TURN LEFT INTO BOOM STREET, TURN LEFT INTO VOORTEKKER ROAD, PROCEED AND TURN RIGHT INTO FREDERIKA STREET, OFFLOAD AND LOAD, TURN RIGHT INTO FRATES STRET, PROCEED AND TURN LEFT INTO MICHAEL BRINK STREET, OFFLOAD AND LOAD,...CONTINUE USING SAME ROUTE AS TAKEN WHEN COMING TO BELLE OMBRE, ALL THE WAY BACK TO DENNEBOOM STATIO MAIN TAXI RANK.

7.1.1.3. DENNEBOOM STATION MAIN TAXI RANK (Origin), Pretorius & Van Der Waldt (Pretorius & Van Der Waldt) (Destination) - GPTSH(MALLDTA)2002(1001MY1000L800056748)FROM DENNEBOOM STATION MAIN TAXI RANK, LOAD, TURN LEFT INTO MASAKHANE ROAD, PROCEED STRAIGHT INTO WATLOO ROAD, TURN RIGHT INTO PRETORIA STREET, PROCEED TO SILVERTON, OFFLOAD AND LOAD, PROCEED STRAIGHT INTO CHURCH STREET, OFFLOAD AND LOAD, PROCEED AND TURN RIGHT INTO VAN DER WALT STREET, OFFLOAD AND LOAD.

#### RETURN ROUTE:

FROM PRETORIA VAN DER WALT STREET INFORMAL TAXI, LOAD, TURN RIGHT INTO BOOM STREET, TURN RIGHT INTO PRINSLOO STREET, PROCEED AND TURN LEFT INTO CHURCH STREET,...PROCEED USING THE SAME ROUTE BACK TO DENNEBOOM STATION MAIN TAXI RANK.

7.1.1.4. DENNEBOOM STATION MAIN TAXI RANK (Origin), MAMELODI DENNEBOOM TAXI RANK (Destination) GPTSH(MALLDTA)2003(1001MY1001KB00056749)FROM DENNEBOOM TAXI RANK LOAD AND PROCEED AND
TURN RIGHT INTO TSAMAYA, PROCEED AND TURN RIGHT INTO BUFFERZONE SECTION, OFFLOAD AND LOAD,
PROCEED TO IKAGENG SECTION, OFFLOAD AND LOAD, PROCEED TO EXTENTION 6, OFFLOAD AND LOAD ALL
THE WAY, PROCEED TO EXTENTION 5, OFFLOAD AND LOAD.

RETURN ROUTE, FROM EXTENTION 5 TO DENNEBOOOM, FROM EXTENTION FIVE LOAD, RETURN USING THE SAME ROUTE, LOADING AND OFFLOADING ALL THE WAY.

7.1.1.5. DENNEBOOM STATION MAIN TAXI RANK (Origin), MAMELODI DENNEBOOM TAXI RANK (Destination) - GPTSH(MALLDTA)2004(1001MY1001KB00056750)FROM DENNEBOOM TAXI RANK , LOAD AND TURN RIGHT INTO TSAMAYA ROAD , OFFLOAD AND LOAD , PROCEED TO MAHUBE VALLEY , TURN RIGHT INTO BOKAMOSO ROAD , OFFLOAD AND LOAD , PROCEED AND TURN RIGHT INTO HECTOR PETERSON STREET , OFFLOAD AND LOAD , PROCEED AND TURN LEFT INTO TSAMAYA ROAD , OFFLOADN AND LOAD ALONG THE WAY ,AND TURN LEFT INTO DENNEBOOM TAXI RANK , OFFLOAD AND LOAD.

RETURN USING SAME ROUTE

- 7.1.1.6. DENNEBOOM STATION MAIN TAXI RANK (Origin), MAMELODI DENNEBOOM TAXI RANK (Destination) GPTSH(MALLDTA)2005(1001MY1001KB00056751)FROM DENNEBOOM TAXI RANK TURN RIGHT INTO TSAMAYA
  ROAD , PROCEED AND TURN RIGHT INTO SHILOVANE STREET , PROCEED AND TURN LEFT INTO HANS
  STRYDOM STREET , PROCEED AND TURN RIGHT INTO HECTOR PETERSON , PROCEED AND PASS PHASE 5
  SECTION , PROCEED TO SECTION 11 ,OFFLOAD AND LOAD , PROCEED TO SECTION EXTENTION 22 ,
  OFFLOAD AND LOAD AFTER TRAFFIC CIRCLE
  MAKE A U-TURN INTO HECTOR PETERSON AND
  RETURN USING THE SAME ROUTE.
- 7.1.1.7. DENNEBOOM STATION MAIN TAXI RANK (Origin), MACHIDING MAIN TAXI RANK\* (Destination) GPTSH(MALLDTA)2006.INP(1001MY10021Q00056755)FROM DENNEBOOM STATION MAIN TAXI RANK, LOAD,

TURN RIGHT INTO TSAMAYA ROAD, TURN LEFT INTO HANS STRYDOM ROAD, PROCEED STRAIGHT INTO R573, PROCEED AND TURN RIGHT INTO MOLOTO ROAD, PROCEED AND PASS KWA MHLANGA, PROCEED AND TURN RIGHT INTO DENILTON TAXI RANK, OFFLOAD ONLY, PROCEED AND TURN RIGHT INTO MOLOTO ROAD, PROCEED AND TURN LEFT INTO MACHIDING ROAD, PROCEED AND TURN RIGHT INTO MACHIDING MAIN TAXI RANK, OFFLOAD AND LOAD.

RETURN BACK USING SAME ROUTE:

7.1.1.8. DENNEBOOM STATION MAIN TAXI RANK (Origin), KWANDEBELE – KWA MHLANGA MAIN TAXI RANK\* (Destination) - GPTSH(MALLDTA)2007.INP(1001MY10021R00056758)FROM DENNEBOOM STATION MAIN TAXI RANK, LOAD, TURN RIGHT INTO TSAMAYA ROAD, PROCEED AND TURN LEFT INTO HANS STRYDOM ROAD, PROCEED STRAIGHT R573, PROCEED AND TURN RIGHT INTO MOLOTO ROAD, PROCEED AND TURN LEFT INTO KWA MHLANGA TAXI RANK. OFFLOAD AND LOAD.

RETURN BACK USING SAME ROUTE.

7.1.1.9. DENNEBOOM STATION MAIN TAXI RANK (Origin), FALBANK MAIN TAXI RANK\* (Destination) GPTSH(MALLDTA)2008.INP(1001MY10021S00056759)FROM DENNEBOOM STATION MAIN TAXI RANK, LOAD,
TURN RIGHT INTO TSAMAYA ROAD, PROCEED AND TURN LEFT INTO HANS STRYDOM STREET, PROCEED
STRAIGHT INTO R573, PROCEED AND TURN RIGHT INTO MOLOTO ROAD, PROCEED TO MOLOTO VILLAGE,
OFFLOAD, PROCEED AND TURN INTO R568, PROCEED AND TURN LEFT INTO VALBANK ROAD, PROCEED AND
TURN RIGHT INTO VALBANK MAIN TAXI RANK. OFFLOAD AND LOAD.

RETURN BACK USING SAME ROUTE

7.1.1.1 DENNEBOOM STATION MAIN TAXI RANK (Origin), BRONKHORSPRUIT MAIN TAXI RANK (Destination) GPTSH(MALLDTA)2010.INP(1001MY10020800056761)FROM DENNEBOOM STATION MAIN TAXI RANK, LOAD,
TURN LEFT INTO MASAKHANE ROAD, PROCEED STRAIGHT INTO WATLOO ROAD, TURN LEFT INTO CHURCH
STREET, PROCEED SILVERTON, PROCEED INTO PRETORIA STREET, LOAD, PROCEED AND TURN LEFT INTO
KRUGER STREET, PROCEED AND TURN RIGHT INTO BRONKHOSPRUIT MAIN TAXI RANK, OFFLAOD AND LOAD,

RETURN USING THE SAME ROUTE.

- 7.1.1.1 DENNEBOOM STATION MAIN TAXI RANK (Origin), Monsterloos (Greater Groblersdal Rural) (Destination) GPTSH(MALLDTA)2011(1001MY520B5S10170127)FROM DENNEBOOM TAXI RANK VIA TSAMAYA ROAD, TURN LEFT AT HANS STRYDJOM ROAD, PROCEED AND JOIN R573 ROAD, TURN RIGHT AT MOLOTO ROAD, PROCEED STRAIGHT PAST KWAMHLANGA, TURN RIGHT AT MOTETI ROAD PAST PHILADELPHIA HOSPITAL. TURN LEFT AT R25 ROAD, PROCEED RIGHT AT R33 ROAD AND PROCEED PAST GROBLERSOAL THROUGH JAN VAN RIEBECK STREET, TURN LEFT AT MOTETEMA ROAD, PROCEED PAST MOTETEMA, PROCEED PAST TAFELKOP, TURN RIGHT AT R759 ROAD PROCEED AND GET INTO MONSERLUS TAXI RANK, OFFLOAD AND LOAD RETURN BACK TO DENNEBOOM TAXI RANK USING THE SAME ROUTE.
- 7.1.1.1 MAMELODI DENNEBOOM TAXI RANK (Origin), Akasia (Northern Pretoria) (Destination) GPTSH(MALLDTA)2012(1001KB1201GG00170129)MAMELODI TO WONDERPARK FROM MAMELODI EAST TAXI RANK(MAHUBE) TURN RIGHT INTO HANS STRYDJOM, TURN LEFT INTO BAVIAANSPOORT WEG, PROCEED INTO ZAMBESI DRIVE, PROCEED PASS KOLONADE SHOPPING COMPLEX OFFLOADING, PROCEED PASS SINOVILLE. OFFLOAD AND PROCEED PASS WONDERBOOM STATION, OFFLOAD AND TURN LEFT INTO GERITZ MARITZ STREET, PROCEED AND TURN LEFT INTO BRITS ROAD, PROCEED AND TURN RIGHT INTO WONDERPARK SHOPPING CENTRE. OFFLOAD AND LOAD, RETURN BACK TO MAMELODI EAST (MAHUBE) TAXI RANK USING THE SAME ROUTE.
- 1) AOGPGP0118131 2) PH MOKGONATSE 7701155420082

6

6)

4) LGPGP0140536 Transfer of OL

3) 4479EXT 2, REFILWE CULINAN, PRETORIA, 1003 REFILWE CULLINAN TAXI ASSOCIATION

5) 1 x 13 (Seating)

Gazette Number: GPGTSHW 697 (28 Oct 2015)

- 7.1.) Proposed List of Routes
- 7.1.1.) Minibus taxi-type service
- 7.1.1.1. REFILWE MAIN TAXI RANK (Origin), ZONDERWATER HOSPITAL INFORMAL TAXI RANK (Destination) GPTSHRECUTA3203(1001SQ1001ST00054055)FROM REFILWE MAIN TAXI RANK, LOAD, TURN RIGHT INTO RUMO DRIVE, PROCEED AND TURN LEFT INTO R513 NORTH, TURN LEFT INTO TWEEFONTEIN ROAD,

OFFLOAD AND LOAD, PROCEED AND TURN LEFT INTO M10 SOUTH, OFF LOAD AND LOAD, PROCEED TO BYNESPOORT, OFF LOAD AND LOAD, PROCEED AND TURN LEFT INTO R513 EAST, OFF LOAD AND LOAD, PROCEED TO PREMIER MINE HOSTEL OFF LOAD AND LOAD, PROCEED AND TURN RIGHT INTO SHOPPING CENTRE, OFF LOAD AND LOAD, PROCEED AND TURN RIGHT INTO R513, EAST, PROCEED TO FOURWAYS MOTORS GERAGE, OFF LOAD AND LOAD, TURN RIGHT INTO R515 SOUTH, OFFLOAD AND LOAD PROCEED AND TURN RIGHT INTO ZONDERWATER HOSPITAL INFORMAIL TAXI RANK, OFF LOAD AND LOAD

BACK TO REFILWE USING THE SAME ROUTE.

7.1.1.2. CULLINAN/ZONDERWATER INFORMAL TAXI RANK (Origin), SPRINGS MAIN TAXI RANK (Destination) GPTSHRECUTA3210(1001SW1001OG10054062)FROM CULLINAN/ZONDERWATER COLLEGE INFORMAL TAXI
RANK, LOAD, TURN LEFT INTO R515 SOUTH, PROCEED AND TURN RIGHT INTO R51, PROCEED ACROSS
BAPSFONTEIN CROSSING, PROCEED AND PASS PETTIT TOWN, OFFLOAD, PROCEED TO SPRINGS AND TURN
LEFT INTO R29, PROCEED UNDER RAILWAY BRIDGE AND TURN RIGHT INTO SPRINGS MAIN TAXI RANK, OFF
LOAD AND LOAD.

RETURN BACK USING THE SAME ROUTE.

7.1.1.3. CULLINAN/ZONDERWATER INFORMAL TAXI RANK (Origin), BENONI STATION-LAKESIDE MAIN TAXI RANK (Destination) - GPTSHRECUTA3211(1001SW1001SY10054063)FROM CULLINAN/ZONDERWATER COLLEGE INFORMAL TAXI RANK, LOAD, TURN LEFT INTO R515 SOUTH, PROCEED AND TURN RIGHT INTO R51, PROCEED ACROSS BAPSFONTEIN CROSSING, PROCEED AND PASS PETTIT TOWN, OFFLOAD, PROCEED TO RYNFIELD, OFFLOAD, PROCEED INTO HEILDLEBURG ROAD, PROCEED AND TURN RIGHT TO BENONI CENTRAL STREET, OFFLOAD, TURN RIGHT INTO VOORTREKKER STREET, OFFLOAD, PROCEED AND TURN RIGHT INTO BENONI STATION-LAKE SIDE MAIN TAXI RANK, OFF LOAD AND LOAD.

RETURN BACK USING THE SAME ROUTE.

7.1.1.4. CULLINAN/ZONDERWATER INFORMAL TAXI RANK (Origin), PRETORIA BOSMAN STATION MAIN TAXI RANK (Destination) - GPTSHRECUTA3213(1001SW1001SX00054064)FROM CULLINAN/ZONDERWATER INFORMAL TAXI RANK, LOAD, TURN LEFT INTO R515 SOUTH, PROCEED AND PASS RAYTON, PROCEED AND TURN RIGHT INTO N4 WEST, PROCEED INTO PRETORIUS STREET, TURN LEFT INTO PAULKRUGER STREET, PROCEED INTO PRETORIA BOSMAN STATION MAIN TAXI RANK. OFF LOAD AND LOAD.

AND RETURN BACK USING PAULKRUGER STREET, TURN RIGHT INTO SCHOEMAN STREET, PROCEED INTO N4 EAST, PROCEED AND OFFRAMP LEFT INTO R515 NORTH PROCEED TO CULLINAN TAXI RANK.

7.1.1.5. CULLINAN/ZONDERWATER INFORMAL TAXI RANK (Origin), PRETORIA BOSMAN STATION MAIN TAXI RANK (Destination) - GPTSHRECUTA3213A1(1001SW1001SX00054065)ALTERNATIVE ROUTE: A1 FROM CULLINAN/ZONDERWATER INFORMAL TAXI RANK, LOAD, TURN LEFT INTO R515 SOUTH, PROCEED AND TURN RIGHT INTO R104 WEST, OFFLOAD AND LOAD, PROCEED TO DONKERHOEK SHOPPING CENTER, OFFLOAD AND LOAD, PROCEED AND CROSS HANS STRIJDOM ROAD, PROCEED TO SILVERTON, OFFLOAD ONLY, PROCEED AND TURN LEFT INTO PRINSLOE STREET, OFFLOAD ONLY, PROCEED AND TURN RIGHT INTO PRETORIUS STREET, OFFLOAD ONLY, TURN LEFT INTO PAUL KRUGER STREET, TURN RIGHT INTO SCHEIDING STREE, OFFLOAD ONLY, PROCEED INTO BOSMAN STATION MAIN TAXI RANK, OFFLOAD AND LOAD.

# RETURN ROUTE:

FROM PRETORIA BOSMAN STREET MAIN TAXI RANK, LOAD, TURN RIGHT INTO JACOB MARE STREET, PROCEED AND TURN LEFT INTO PAUL KRUGER STREET, TURN RIGHT INTO SKINNER STREET, PROCEED AND TURN RIGHT INTO CHURCH STREET, PROCEED AND PASS SILVERTON, PROCEED TO AND CROSS HANS STRIJDOM, OFFLOAD AND LOAD, TURN LEFT INTO R515, PROCEED UNTIL CULLINAN/ZONDERWATER INFORMAL TAXI RANK.

OFFLOAD AND LOAD

7.1.1.6. REFILWE MAIN TAXI RANK (Origin), PREMIER MINE HOSTEL INFORMAL TAXI RANK (Destination) GPTSHRECUTA3201(1001SQ1001SR00054053)FROM REFILWE MAIN TAXI RANK, LOAD, TURN RIGHT INTO
RUMO DRIVE, TURN LEFT INTO R513, PROCEED AND TURN RIGHT INTO BRANDWACHT ROAD, PROCEED
TURN LEFT INTO ONVERWAGHT, OFF LOAD AND LOAD, PROCEED AND TURN RIGHT INTO BRANDWACHT
ROAD, PROCEED AND TURN LEFT INTO R513 SOUTH, PROCEED TO FOURWAYS MOTORS GERAGE, OFF
LOAD AND LOAD, PROCEED AND TURN RIGHT INTO R513 WEST, PROCEED TO CULLINAN SHOPPING
CENTRE, OFF LOAD AND LOAD, PROCEED BACK ONTO R513 WEST, PROCEED TO PREMIER MINE HOSTEL,
OFF LOAD AND LOAD.

RETURN BACK TO REFILWE TAXI RANK USING THE SAME ROUTE.

- 7.1.1.7. REFILWE MAIN TAXI RANK (Origin), RAYTON SHOPPING CENTRE INFORMAL TAXI RANK (Destination) GPTSHRECUTA3202(1001SQ1001SS00054054)FROM REFILWE MAIN TAXI RANK, LOAD, RIGHT INTO RUMO DRIVE, PROCEED AND TURN RIGHT INTO R513 SOUTH, PROCEED TO FOURWAYS MOTOR GERAGE, OFF LOAD AND LOAD, PROCEED STRAIGHT INTO R515 SOUTH, TURN LEFT INTO MAGALIESOORD ROAD, OFFLOAD AND LOAD, PROCEED INTO MAGALIESOORD REHABILITATION CENTER, OFF LOAD AND LOAD, PROCEED TO R515 SOUTH, TURN LEFT INTO ZONDERWATER COLLEGE, OFF LOAD AND LOAD, PROCEED BACK ONTO R515 SOUTH, PROCEED AND TURN LEFT INTO RAYTON PICK N PAY, OFFLOAD AND LOAD, PROCEED BACK AND TURN RIGHT ONTO R515, PROCEED AND INTO RAYTON SHOPPING CENTRE, OFF LOAD AND LOAD, BACK USING THE SAME ROUTE.
- 7.1.1.8. REFILWE MAIN TAXI RANK (Origin), RETHABISENG INFORMAL TAXI RANK (Destination) GPTSHRECUTA3204(1001SQ1001SU00054057)FROM REFILWE MAIN TAXI RANK, LOAD, TURN RIGHT INTO
  RUMO DRIVE, PROCEED AND TURN RIGHT INTO R513 SOUTH, PROCEED FOURWAYS MOTORS, OFFLOAD AND
  LOAD, TURN LEFT INTO R513 EAST, PROCEED STAIGHT AND CROSS OVER R568, PROCEED TO RETHABISENG
  INFORMAL TAXI RANK, OFF LOAD AND LOAD,
  AND BACK USING THE SAME ROUTE.
- 7.1.1.9. REFILWE MAIN TAXI RANK (Origin), DENNEBOOM STATION MAIN TAXI RANK (Destination) GPTSHRECUTA3205(1001SQ1001MY00054058)FROM REFILWE MAIN TAXI RANK, LOAD, TURN RIGHT INTO
  RUMO DRIVE, PROCEED AND TURN RIGHT INTO R513 SOUTH, PROCEED TO FOURWAY MOTORS, OFFLOAD
  AND LOAD, TURN RIGHT INTO R513 WEST, PROCEED AND TURN LEFT INTO M10 SOUTH, OFF LOAD AND
  LOAD, PROCEED AND TURN RIGHT INTO M8 (TSAMAYA ROAD), PROCEED AND OFFLOAD ONLY, PROCEED
  TURN LEFT INTO DENNEBOOM STATION MAIN TAXI RANK. OFF LOAD AND LOAD.

BACK USING THE SAME ROUTE.

7.1.1.1 CULLINAN SHOPPING CENTRE INFORMAL TAXI RANK (Origin), DENNEBOOM STATION MAIN TAXI RANK (Destination) - GPTSHRECUTA3206 (1001SV1001MY00054059)FROM CULLINAN SHOPPING CENTRE INFORMAL TAXI RANK, LOAD, TURN RIGHT INTO R513 EAST, PROCEED TO FOURWAYS MOTOR, LOAD AND OFFLOAD, TURN BACK INTO R513 WEST, PROCEED TO PREMIER MINE HOSTEL, OFF LOAD AND LOAD, PROCEED AND TURN LEFT INTO M10 SOUTH, OFF LOAD AND LOAD, PROCEED AND TURN RIGHT INTO M8 WEST (TSAMAYA ROAD), OFF LOAD ONLY, PROCEED AND TURN LEFT INTO DENNEBOOM STATION MAIN TAXI RANK, OFF LOAD AND LOAD

RETURN BACK USING THE SAME ROUTE.

7.1.1.1 PREMIER MINE HOSTEL INFORMAL TAXI RANK (Origin), DENNEBOOM STATION MAIN TAXI RANK (Destination) GPTSHRECUTA3207(1001SR1001MY00054060)FROM PREMIER MINE HOSTEL INFORMAL TAXI RANK, LOAD,
TURN RIGHT INTO R513 WEST, PROCEED AND TURN LEFT INTO M10 SOUTH, OFF LOAD AND LOAD, PROCEED
AND TURN RIGHT INTO M8 WEST (TSAMAYA ROAD), OFF LOAD ONLY, PROCEED AND TURN LEFT INTO
DENNEBOOM STATION MAIN TAXI RANK, OFF LOAD AND LOAD,

RETURN BACK USING THE SAME ROUTE.

7.1.1.1 CULLINAN SHOPPING CENTRE INFORMAL TAXI RANK (Origin), BRONKHORSPRUIT MAIN TAXI RANK (Destination)
- GPTSHRECUTA3209(1001SV1001QQ10054061)FROM CULLINAN SHOPPING CENTER INFORMAL TAXI RANK,
LOAD, TURN RIGHT INTO R513 EAST, PROCEED AND TURN RIGHT INTO R568 SOUTH, LOAD AND OFFLOAD,
PROCEED TURN RIGHT INTO BRONKHORSPRUIT MAIN TAXI RANK,
OFF LOAD AND LOAD
AND USE THE SAME ROUTE BACK

1) AOGPGP0118132 2) SA MAHLANGU 5710175464089 2

3) 169 BLOCK FF, SOSHANGUVE, PRETORIA, 0152 Bazaar Pretoria Local and Long Distance Taxi Association

4) LGPGP0192779 Transfer of OL

5) 1 x 15 (Seating)

6)

Gazette Number: GPGTSHW 697 (28 Oct 2015)

7.1.) Proposed List of Routes7.1.1.) Minibus taxi-type service

7.1.1.1. MARABASTAD MAIN TAXI RANK (Origin), SOSHANGUVE BLOCK T AND V (Destination) GPTSH(BPLLDTA)0302(1001IF10021800058454)FROM PRETORIA MARABASTAD TAXI RANK, LOAD, TURN LEFT
INTO COWIE STREET, PROCEED AND PASS BOOM STREET, TURN RIGHT INTO DF MALAN, PROCEED AND
TURN LEFT INTO PAUL KRUGER STREET, PROCEED TO WONDERBOOM ROAD, TURN LEFT INTO R566, AT THE
ROBBOT TURN RIGHT INTO ONDERSTEPOORT RD, PROCEED AND ENTER SOSHANGUVE BLOCK MM, ENTER
BLOCK P, ENTER BLOCK Y, R, X, W, S, T, V AND BLOCK KK, DROP OFF ONLY, TURN AT BLOCK T, DROP OFF
AND LOAD AND RETURN BACK THE SAME ROUTE TO PRETORIA MARABASTAD TAXI RANK. PICK UP ALL THE
WAY UP TO PRETORIA MARABASTAD TAXI RANK

#### ALTERNATIVELY:

FROM DF MALAN TURN LEFT INTO MABOPANE HIGHWAY, PROCEED AND PASS BLOCK XX, PROCEED AND PASS BLOCK L, TURN RIGHT AT TOTAL GARAGE, PROCEED STRAIGHT INTO BLOCK H, G, F, BB, GG. DROP OFF, PROCEED UNTIL BLOCK JJ DROP OFF AND LOAD.
RETURN BACK THE SAME ROUTE

7.1.1.2. MARABASTAD MAIN TAXI RANK (Origin), MABOPANE STATION MAIN TAXI RANK (Destination) GPTSH(BPLLDTA)0304(1001IF1001T900058456)FROM MARABASTAD MAIN TAXI RANK, LOAD, TURN LEFT INTO
MABOPANE HIGHWAY,PROCEED STRAIGHT INTO COMMISSIONER STREET, PROCEED AND TURN RIGHT INTO
BUITEKANT STREET, PROCEED AND TURN LEFT INTO MABOPANE STATION, OFFLOAD AND LOAD.

RETURN BACK THE SAME ROUTE

1) AOGPGP0118132 2) Lazarus Duka Skosana 86090658320813) p.o.box710, Hammanskraal, Hammanskraal, 0400

3 Stinkwater Eersterus Taxi Association

4) LGPGP0178549 Transfer of OL

5) 1 x 14 (Seating)

Gazette Number: GPGTSHW 697 (28 Oct 2015)

- 7.1.) Proposed List of Routes
- 7.1.1.) Minibus taxi-type service
- 7.1.1.1. Kopanong Shopping Complex (Origin), Mabopane (Destination) BRCNWSETA01(6001DE1100CC10046914)From Kopanong through Kanana, Durabuild road, Temba Magistrate court, Sekampaneng, Tambo village, unit 7, unit 5, Suurman, Dilopye, Stinkwater, Refentse, Mogogelo, Eersterus, F4 and Soutpan to Mabopane Railway station and back with the same route.
- 1) AOGPGP0118132 2) Lazarus Duka Skosana 86090658320813) p.o.box710, Hammanskraal, Hammanskraal, 0400 4 Stinkwater Eersterus Taxi Association

4) LGPGP0178550 Transfer of OL

6) Gazette Number: GPGTSHW 697 (28 Oct 2015)

- 7.1.) Proposed List of Routes
- 7.1.1.) Minibus taxi-type service
- 7.1.1.1 Kopanong (Kopanong Center(Ruth First Rd)) (Origin), MABOPANE STATION MAIN TAXI RANK (Destination) GPTSH(SETA)3901A1(1000NT1001T900151750)MAIN TAXI RANK FROM KOPANONG SHOPPING COMPLEX TURN LEFT INTO R101,TURN LEFT INTO KUDUBE ROAD PROCEED TO KANANA VILLAGE DROP OF AND LOAD, PROCEED STRAIGHT TO SURUMANE VILLAGE PASS DILOPYE, STINKWATER VILLAGE, REFENTSE RDP HOUSES, DROP OFF AND LOAD PROCEED TO MOGOGELO VILLAGE DROP OFF AND LOAD, PROCEED TO EERSTERUST VILLAGE DROP OFF AND LOAD, PROCEED STRAIGHT TO F4 VILLAGE DROP OF AND LOAD, PASS SOUTPAN VILLAGE DROP OFF AND LOAD, TURN LEFT INTO SOUTPAN ROAD PROCEED STRAIGHT DROP OFF BLOCK V, BLOCK R DROP OFF, TURN RIGHT INTO BLOCK KK DROP OFF PROCEED STRAIGHT TO BLOCK DD DROP OFF BLOCK BB DROP OFF AND TURN LEFT INTO MANGOPE HIGHWAY DROP OFF PROCEED TO MABOPANE RAILWAY MAIN TAXI RANK. RETURN BACK SAME WAY TO KOPANONG SHOPPING COMPLEX
- 1) AOGPGP0118132 2) Lazarus Duka Skosana 86090658320813) p.o.box710, Hammanskraal, Hammanskraal, 0400 6 Stinkwater Eersterus Taxi Association

4) LGPGP0178548 Transfer of OL

5) 1 x 14 (Seating)

5) 1 x 14 (Seating)

Gazette Number: GPGTSHW 697 (28 Oct 2015)

- 7.1.) Proposed List of Routes
- 7.1.1.) Minibus taxi-type service
- 7.1.1.1. Kopanong Shopping Complex (Origin), Mabopane (Destination) BRCNWSETA01(6001DE1100CC10046914)From

Kopanong through Kanana, Durabuild road, Temba Magistrate court, Sekampaneng, Tambo village, unit 7, unit 5, Suurman, Dilopye, Stinkwater, Refentse, Mogogelo, Eersterus, F4 and Soutpan to Mabopane Railway station and back with the same route.

- 1) AOGPGP0118133 2) RM LUBISI 6106085683083
- 4) LGPGP0112248 Transfer of OL
- 6)

- 3) 1268 BLOCK GG, SOSHAGUVE, PRETORIA, 0152 Soshanguve Taxi Owners Association
- 5) 1 x 15 (Seating)

Gazette Number: GPGTSHW 697 (28 Oct 2015)

- 7.1.) Proposed List of Routes
- 7.1.1.) Minibus taxi-type service
- 7.1.1.1. SOSHANGUVE RIETGAT MAIN TAXI RANK (Origin), PRETORIA BLOED STREET MAIN TAXI RANK (Destination) GPTSHSOTOA3601(1000MW1001FJ00051943)FROM SOSHANGUVE RIETGART MAIN TAXI RANK, LOAD, TURN RIGHT INTO BUITEKANT STREET, PROCEED AND TURN LEFT INTO COMMISSIONER STREET, LOAD, PROCEED INTO R80, PROCEED AND WONDERPARK SHOPPING COMPLEX, PROCEED AND TURN RIGHT INTO D.F MALAN ROAD, LOAD AND OFFLOD, TURN LEFT INTO BOOM STREET, LOAD AND OFFLOAD, PROCEED AND TURN RIGHT INTO SCHUBBART STREET, LOAD AND OFFLOAD, TURN LEFT INTO VERMUELEN STREET, OFFLOAD AND LOAD, TURN LEFT INTO DU TOIT STREET, OFFLOAD AND LOAD, TURN RIGHT INTO BLOED STREET MAIN TAXI RANK. DROP OFF AND LOAD.

#### RETURN ROUTE

FROM PRETORIA BLOED STREET MAIN TAXI RANK, LOAD, TURN RIGHT INTO BLOED STREET, RIGHT INTO D.F MALAN, PROCEED ON THE SAME ROUTE AS TAKEN ON FORWARD JOURNEY.

7.1.1.2. SOSHANGUVE RIETGAT MAIN TAXI RANK (Origin), PRETORIA BLOED STREET MAIN TAXI RANK (Destination) -GPTSHSOTOA3601A4(1000MW1001MX00051945)FROM SOSHANGUVE REIGART MAIN TAXI RANK, LOAD, TÚRN LEFT INTO BUITEKANT STREET, PROCEED TO BLOCK BB, OFF LOAD AND LOAD, PROCEED TO BLOCK FF, LOAD AND OFF LOAD, PROCEED TO BLOCK NN, OFFLOAD AND LOAD, PROCEED TO BLOCK GG AND LL, OFFLOAD AND LOAD, PROCEED AND PASS MANGOPE HIGHWAY, PROCEED TO BLOCK JJ AND HH, LOAD AND OFFLOAD, PROCEED STRAIGHT BETWEEN APLA AND BLOCK HH,OFFLOAD AND LOAD, PROCEED STRAIGHT ALONGSIDE BLOCK HH AND ACA JOE, OFFLOAD AND LOAD, PROCEED TO KOPANONG POLICE STATION, OFFLOAD AND LOAD, PROCEED STRAIGHT ALONG BLOCK GG, OFFLOAD AND LOAD, PROCEED ALONG BLOCK FF, OFFLOAD AND LOAD, PROCEED ALONG BLOCK BB AND BLOCK DD, OFFLOAD AND LOAD, PROCEED STRAIGHT BETWEEN BLOCK AA AND CC, OFFLOAD AND LOAD, PROCEED TO BLOCK G AND F, OFFLOAD AND LOAD, PROCEED BETWEEN BLOCK F ND H, OFFLOAD AND LOAD, TURN LEFT INTO TOTAL GARAGE, OFF LOAD AND LOAD, TURN LEFT INTO COMMISSIONER STREET, OFFLOAD AND LOAD, PROCEED TO TRANSFER TAXI RANK, OFFLOAD AND LOAD, TURN RIGHT INTO R80, PROCEED AND PASS WONDERPARK SHOPPING COMPLEX, PROCEED AND TURN RIGHT INTO D.F MALAN ROAD, LOAD AND OFFLOD, TURN LEFT INTO BOOM STREET, LOAD AND OFFLOAD, PROCEED AND TURN RIGHT INTO SCHUBBART STREET, LOAD AND OFFLOAD, TURN LEFT INTO VERMUELEN STREET, OFFLOAD AND LOAD, PROCEED STRAIGHT AND TURN LEFT INTO BEATRICE STREET, OFFLOAD AND LOAD, TURN LEFT INTO SOUTSPANBERG ROAD, OFFLOAD AND LOAD, PROCEED INTO DR SALVAGE ROAD, TURN RIGHT INTO BLOED STREET, PROCEED AND TURN RIGHT INTO PRETORIA BLOED STREET MAIN TAXI RANK OFF LOAD AND LOAD.

# RETURN ROUTE:

FROM PRETORIA BLOED STREETMAIN TAXI RANK, LOAD, TURN RIGHT INTO BLOED STREET, PROCEED AND TURN RIGHT INTO DF MALAN DRIVE, PROCEED ON SAME ROUTE AS TAKEN WHEN COMING, UP TO RIETGAT TAXI RANK.

7.1.1.3. SOSHANGUVE RIETGAT MAIN TAXI RANK (Origin), PRETORIA BLOED STREET MAIN TAXI RANK (Destination) - GPTSHSOTOA3601A1(1000MW1001MX00051946)ALTERNATIVE ROUTE:A1 FROM MABOPANE STATION REITGART TAXI RANK, LOAD, TURN LEFT INTO BUITEKANT STREET, TURN RIGHT INTO MASHAMAITE FOURWAY STOP, PROCEED TO BLOCK BB AND FF, LOAD AND OFFLOAD, PROCEED TO BLOCK KK, LOAD AND OFFLOAD, TURN LEFT INTO SOUTPAN ROAD,LOAD AND OFFLOAD, PROCEED AND TURN RIGHT INTO SOSHANGUVE BLOCK T, LOAD AND OFFLOAD, PROCEED TO BLOCK V, LOAD AND OFFLOAD, TURN RIGHT INTO LUCAS MANGOPE HIGHWAY, TURN LEFT INTO BLOCK W AND BLOCK S, PROCEED STRAIGHT BETWEEN BLOCK X AND BLOCK R, LOAD AND OFFLOAD, PROCEED TO BLOCK Y AND BLOCK P, LOAD AND OFFLOAD, TURN RIGHT BETWEEN BLOCK MM AND BLOCK P, LOAD AND OFFLOAD, TURN LEFT INTO M35 (SOUTPAN ROAD), LOAD AND OFFLOAD, PROCEED AND TURN LEFT INTO R566, LOAD AND OFFLOAD, TURN RIGHT INTO LAVENDER STREET, LOAD AND OFFLOAD, TURN LEFT INTO VOORTREKKER STREET, LOAD AND OFFLOAD, TURN RIGHT INTO DOCTOR SAVAGE ROAD, OFFLOAD AND LOAD, TURN RIGHT INTO PRETORIA BLOED STREET MAIN TAXI RANK. LOAD AND OFFLOAD.

# **RETURN ROUTE**

FROM BLOED STREET MAIN TAXI RANK. LOAD, TURN RIGHT INTO BLOED STREET, TURN RIGHT INTO VAN

DER WALT STREET, TURN RIGHT INTO BOOM STREET, TURN LEFT INTO DOCTOR SAVAGE STREET, CONTINUE ON SAME ROUTE AS TAKEN WHEN COMING LOADING AND OFFLOADING FROM THIS POINT.

7.1.1.4. SOSHANGUVE RIETGAT MAIN TAXI RANK (Origin), PRETORIA BLOED STREET MAIN TAXI RANK (Destination) - GPTSHSOTOA3601A3(1000MW1001MX00051947)ALTERNATIVE ROUTE: A3
FROM SOSHANGUVE RIETGAT MAIN TAXI RANK, LOAD, TURN RIGHT INTO BUITEKANT STREET, PROCEED AND PASS COMMISSIONER STREET, TURN RIGHT INTO RUTH FIRST STREET, OFFLOAD AND LOAD, TURN LEFT INTO M17, OFFLOAD AND LOAD, PROCEED AND TURN LEFT INTO M20, PROCEED TO BLOCK XX, LOAD AND OFFLOAD, AND TURN LEFT INTO R80, PROCEED AND TURN LEFT INTO BREMMER STREET, OFFLOAD ONLY, TURN LEFT INTO WILHELEM STREET, OFFLOAD ONLY, TURN LEFT INTO MOET STREET, OFFLOAD, TURN RIGHT INTO D.F MALAN STREET, OFFLOAD, TURN LEFT INTO BOOM STREET, OFFLOAD AND LOAD, PROCEED AND TURN RIGHT INTO BLOE STREET, PROCEED AND TURN RIGHT INTO BLOE STREET, PROCEED AND TURN RIGHT INTO BLOE

#### RETURN ROUTE:

FORM PRETORIA BLOED STREET MAIN TAXI RANK, LOAD, TURN RIGHT INTO BLOED STREET, TURN RIGHT INTO D.F MALAN STREET,.....PROCEED ON THE SOME ROUTE AS TAKEN WHEN COMING, UP UNTIL SOSHANGUVE REITGAT MAIN TAXI RANK,

7.1.1.5. SOSHANGUVE RIETGAT MAIN TAXI RANK (Origin), PRETORIA BLOED STREET MAIN TAXI RANK (Destination) -GPTSHSOTOA3601A2(1000MW1001MX00051948)ALTERNATIVE ROUTE A2: FROM SOSHANGUVE RIETGAT MAIN TAXI RANK, LOAD, TURN RIGHT INTO BUITEKANT STREET, PROCEED AND PASS COMMISSIONER STREET, PROCEED ALONG SIDE BLOCK M, OFFLOAD AND LOAD, TURN RIGHT INTO RUTH FIRST, OFFLOAD AND LOAD, TURN LEFT INTO M17 CENTRAL HOUSE ROAD, OFF LOAD AND LOAD, PROCEEDAND TURN LEFT INTO M20 BETWEEN EXT.8 AND 3, PROCEED AND TURN RIGHT INTO M20, BETWEEN EXT.4.5, AND 9, PROCEED STRAIGHT INTO ROSSLYN, PASS R566 INTO DOREEN STREET, OFFLOAD AND LOAD, TURN LEFT INTO FIRST ROAD, TURN RIGHT INTO HENDRICH STREET, PROCEED AND ENTER WONERPARK SHOPPING COMPLEX, OFFLOAD AND LOAD, TURN LEFT INTO HENDRICH STREET, PROCEED AND TURN LEFT INTO R513, PROCEED STRAIGHT INTO PRETORIA NORTH, OFFLOAD AND LOAD, TURN LEFT DAN DE WIT NEL, OFFLOAD AND LOAD, TURN RIGHT INTO GERT MARITZ STREET, LOAD AND OFFLOAD, TURN LEFT INTO EMILY HOPHOUSE STREET, TURN RIGHT PRETORIA NORTH SHOPRITE CHECKERS TEMPORARY ALLOCATED TAXI RANK, OFFLOAD AND LOAD, TURN LEFT INTO FERT MARITZ STREET, TURN RIGHT INTO KOOS DE LA REY STREET, OFFLOAD AND LOAD, TURN LEFT INTO RACHEL DE BEER, PROCEED STRAIGHT INTO WONDERBOOM INFORMAL TAXI RANK, DROP OFF AND LOAD, PROCEED INTO PAUL KRUGER STREET, TURN LEFT INTO BOOM STREET, OFFLOAD ONLY, TURN RIGHT INTO ADRIES STREET, OFFLOAD ONLY, LEFT INTO VERMUELEN, OFFFLOAD ONLY, TURN LEFT INTO VAN DER WALT STREET, OFFLOAD ONLY, TURN RIGHT INTO BOOM STREET, OFFLOAD ONLY, TURN RIGHT INTO BLOED STREET, PROCEED AND TURN RIGHT INTO BLOED STREET TAXI RANK, OFFLOAD AND LOAD,

#### **RETURN ROUTE:**

FROM BLOED STREET MAIN TAXI RANK, LOAD, TURN RIGHT INTO BLOED STREET, TURN RIGHT INTO PAUL KRUGER STREET, PROCEED ON SAME ROUTE AS TAKEN WHEN COMING, UP UNTIL SOSHANGUVE REITGAT MAIN TAXI RANK.

- 1) AOGPGP0117823 2) LESTER RALF MARAIS 74060951190839) 271 ALLIE AVENUE, EERSTRUST, PRETORIA, 0022 9 EERSTERUST TAXI ASSOCIATION
- 4) not available New OL 5) 1 x 15 (Seating)

Gazette Number: GPGTSHW 697 (28 Oct 2015)

- 7.1.) Proposed List of Routes
- 7.1.1.) Minibus taxi-type service
- 7.1.1.1. EERSTERUST MAIN TAXI RANK (Origin), BLOED STREET RETAIL PARK MAIN TAXI RANK (Destination) GPTSHEETA0901(1000PP1001OL00052147)FROM EERSTERUST MAIN TAXI RANK, LOAD, TURN RIGHT INTO
  STORMVOEL ROAD, TURN LEFT INTO MOSAIC STREET, TURN LEFT INTO DYKOR STREET, TURN RIGHT INTO
  PRETORIA STREET, PROCEED INTO CHURCH STREET, TURN LEFT INTO PRINSLOO STREET, TURN RIGHT
  INTO PRETORIUS STREET, TURN RIGHT INTO VAN DE WALT STREET, PROCEED TO THE BLOED STREET
  RETAIL PARK MAIN TAXI RANK. DROP OFF AND LOAD
  PICK UP AND DROP OFF ALL THE WAY

#### **RETURN ROUTE:**

FROM BLOED STREET TAXI RANK, LOAD, TURN LEFT INTO ANDRIES STREET, LEFT INTO SCHOEMAN STREET, TURN LEFT INTO VAN DER WALT STREET, PICK UP AT CORNER VAN DE WALT AND CHURCH STREET, PROCEED AND TURN RIGHT INTO VERMEULEN STREET, PROCEED TO CHURCH STREET AND CONTINUE ON THE SAME ROUTE BACK TO EERSTERUST.

(PICK UP AND DROP OFF ALL THE WAY)

7.1.1.2. EERSTERUST MAIN TAXI RANK (Origin), BLOED STREET RETAIL PARK MAIN TAXI RANK (Destination) - GPTSHEETA0901A1(1000PP1001MX00052148)ALTERNATIVE A1:

FROM EERSTERUST MAIN TAXI RANK, LOAD, PROCEED OVER BRIDGE TO PETROLEUM STREET, TURN RIGHT INTO WATLOO ROAD, TURN RIGHT INTO PRETORIA STREET, PROCEED INTO CHURCH STREET, TURN LEFT INTO PRINSLOO STREET, TURN RIGHT INTO PRETORIUS STREET, TURN RIGHT INTO VAN DE WALT STREET, PROCEED TO THE BLOED STREET RETAIL PARK MAIN TAXI RANK. DROP OFF AND LOAD PICK UP AND DROP OFF ALL THE WAY.

#### **RETURN ROUTE:**

FROM BLOED STREET TAXI RANK, LOAD, TURN LEFT INTO ANDRIES STREET, LEFT INTO SCHOEMAN STREET, TURN LEFT INTO VAN DER WALT STREET, PICK UP AT CORNER VAN DE WALT AND CHURCH STREET, PROCEED AND TURN RIGHT INTO VERMEULEN STREET, PROCEED TO CHURCH STREET AND CONTINUE ON THE SAME ROUTE BACK TO EERSTERUST. (PICK UP AND DROP OFF ALL THE WAY)

7.1.1.3. EERSTERUST MAIN TAXI RANK (Origin), BLOED STREET RETAIL PARK MAIN TAXI RANK (Destination) - GPTSHEETA0901A2(1000PP1001MX00052149)ALTERNATIVE A2:

FROM EERSTERUST MAIN TAXI RANK, LOAD, PROCEED OVER BRIDGE TO PETROLEUM STREET, TURN RIGHT INTO WATLOO ROAD, TURN RIGHT PRETORIA STREET, PROCEED INTO CHURCH STREET, TURN LEFT INTO END STREET, PROCEED INTO PRETORIUS STREET, TURN RIGHT INTO VAN DE WALT STREET, PROCEED TO THE BLOED STREET MAIN TAXI RANK.

PICK UP AND DROP OFF ALONG THE ROUTE ALL THE WAY.

#### **RETURN ROUTE:**

FROM BLOED STREET TAXI RANK, LOAD, TURN LEFT INTO ANDRIES STREET, LEFT INTO SCHOEMAN STREET, TURN LEFT INTO VAN DER WALT STREET, PICK UP AT CORNER VAN DE WALT AND CHURCH STREET, TURN LEFT INTO VERMUELEN STREET, PROCEED TO CHURCH STREET, PROCEED TO PRETORIA ROAD, TURN LEFT INTO WATLOO ROAD, TURN LEFT INTO PETROLEUM STREET, PROCEED OVER THE BRIDGE, ENTER THE EERSTERUST TAXI RANK. DROP OFF AND LOAD. PICK UP AND DROP OFF ALL THE WAY.

7.1.1.4. EERSTERUST MAIN TAXI RANK (Origin), BLOED STREET RETAIL PARK MAIN TAXI RANK (Destination) - GPTSHEETA0901A3(1000PP1001MX00052150)ALTERNATIVE: A3

FROM EESTERUST MAIN TAXI RANK, PROCEED OVER BRIDGE INTO PETROLEUM ROAD TURN RIGHT INTO WATLOO ROAD, PROCEED TO WATERMEYER STREET, TURN RIGHT INTO CASSONIA ROAD, PROCEED TO PRETORIA ROAD, TURN RIGHT INTO VAN DER WALT STREET PROCEED TO THE BLOED STREET RETAIL PARK MAIN TAXI RANK. DROP OFF AND LOAD. PICK UP AND DROP OFF ALL THE WAY

#### RETURN ROUTE:

FROM BLOED STREET RETAIL PARK MAIN TAXI RANK, LOAD, TURN LEFT INTO ANDRIES STREET, TURN LEFT INTO SCHOEMAN STREET, TURN LEFT INTO DUNCAN STREET, TURN RIGHT INTO CHURCH STREET, TURN RIGHT INTO CASSONIA ROAD, TURN LEFT INTO WATERMEYER STREET, PROCEED TO WATLOO STREET, TURN LEFT INTO PETROLEUM STREET, PROCEED OVER THE BRIDGE TO EESTERUS TAXI RANK. DROP OFF

AND LOAD

PICK UP AND DROP OFF ALL THE WAY.

7.1.1.5. EERSTERUST MAIN TAXI RANK (Origin), BLOED STREET RETAIL PARK MAIN TAXI RANK (Destination) - GPTSHEETA0901A4(1000PP1001MX00052151)ALTERNATIVE A4:

FROM EERSTERUST MAIN TAXI RANK, LOAD, PROCEED OVER BRIDGE INTO PETROLEUM STREET, TURN RIGHT INTO WATLOO ROAD, TURN RIGHT INTO PRETORIA STREET, PROCEED INTO CHURCH STREET, TURN LEFT INTO END STREET, PROCEED INTO PRETORIUS STREET, TURN RIGHT INTO VAN DE WALT STREET, PROCEED TO THE BLOED STREET RETAIL PARK MAIN TAXI RANK PICK UP AND DROP OFF ALONG THE ROUTE ALL THE WAY.

#### **RETURN ROUTE:**

FROM BLOED STREET RETAIL PARK MAIN TAXI RANK, LOAD, TURN LEFT INTO ANDRIES STREET, TURN LEFT INTO SCHOEMAN STREET, TURN LEFT INTO VEN DER WALT STREET, PICK UP AT CORNER VAN DER WALT AND CHURCH STREET, TURN RIGHT INTO VERMUELEN STREET, TURN RIGHT INTO DU TOIT STREET, TURN LEFT INTO SCHOEMAN STREET, TURN LEFT INTO DUNCAN STREET, TURN RIGHT INTO CHURCH STREET, PROCEED INTO PRETORIA ROAD, TURN LEFT INTO DYKOR ROAD, TURN RIGHT INTO MOSAIC STREET, TURN RIGHT INTO STORMVOEL STREET, PROCEED AND TURN LEFT INTO EERSTERUST MAIN TAXI RANK. DROP OFF AND LOAD

PICK UP AND DROP OFF ALL THE WAY.

7.1.1.6. EERSTERUST MAIN TAXI RANK (Origin), BLOED STREET RETAIL PARK MAIN TAXI RANK (Destination) - GPTSHEETA0901A5(1000PP1001MX00052152)ALTERNATIVE A5:

FROM EERSTERUST MAIN TAXI RANK, LOAD, PROCEED OVER BRIDGE TO PETROLEUM STREET, TURN RIGHT INTO WATLOO ROAD, TURN RIGHT PRETORIA STREET, PROCEED TO CHURCH STREET, TURN LEFT INTO DU TOIT STREET, TURN RIGHT INTO PRETORIUS STREET, TURN RIGHT INTO VAN DER WALT STREET, PROCEED TO THE BLOED STREET MAIN TAXI RANK. DROP OFF AND LOAD. PICK UP AND DROP OFF ALL THE WAY

#### RETURN ROUTE:

FROM BLOED STREET MAIN TAXI RANK, LOAD, TURN LEFT INTO ANDRIES STREET, TURN RIGHT INTO SCHOEMAN STREET, TURN LEFT INTO VAN DER WALT STREET, PICK UP AT CORNER VAN DER WALT AND CHURCH STREET, TURN LEFT INTO DYKOR STREET TURN RIGHT INTO MOSAIC STREET, TURN RIGHT INTO STORMVOEL ROAD, PROCEED AND TURN LEFT INTO EERSTERUST MAIN TAXI RANK. DROP OFF AND LOAD. PICK UP AND DROP OFF ALL THE WAY.

7.1.1.7. EERSTERUST MAIN TAXI RANK (Origin), BLOED STREET RETAIL PARK MAIN TAXI RANK (Destination) - GPTSHEETA0901A6(1000PP1001MX00052153)ALTERNATIVE A6:

FROM EERSTERUST MAIN TAXI RANK, LOAD, TURN RIGHT INTO STORMVOEL ROAD, PROCEED INTO MICHAEL BRINK STREET, TURN LEFT INTO DF MALAN DRIVE, TURN RIGHT INTO DOCTOR SAVAGE DRIVE, TURN LEFT INTO PRINSLOO STREET, TURN LEFT INTO VERMEULEN STREET, TURN RIGHT INTO DU TOIT STREET, TURN RIGHT INTO PRETORIUS STREET, TURN RIGHT INTO CHURCH STREET, PROCEED AND ENTER BLOED STREET TAXI RANK. DROP OFF AND LOAD.

PICK UP AND DROP OFF ALL THE WAY.

# RETURN ROUTE:

FROM BLOED STREET TAXI RANK, TURN LEFT INTO ANDRIES, TURN LEFT INTO SCHOEMAN STREET, TURN LEFT INTO VAN DE WALT STREET, PICK UP AT CORNER VAN DE WALT AND CHURCH STREET, PROCEED STRAIGHT INTO BOOM STREET, TURN LEFT INTO DOCTOR SAVAGE, TURN LEFT INTO VOORTREKER STREET, TURN RIGHT INTO FREDERIKA STREET, TURN RIGHT INTO FRATAS STREET, TURN LEFT INTO MICHAEL BRINK STREET, PROCEED TO STORMVOEL ROAD, TURN LEFT INTO EERSTERUST MAIN TAXI RANK. DROP OFF AND LOAD.

7.1.1.8. EERSTERUST MAIN TAXI RANK (Origin), BLOED STREET RETAIL PARK MAIN TAXI RANK (Destination) - GPTSHEETA0901A7(1000PP1001MX00052154)ALTERNATIVE A7:

FROM EERSTERUST MAIN TAXI RANK, LOAD, TURN RIGHT INTO STORMVOEL ROAD, PROCEED TO MICHAEL BRINK ROAD, TURN LEFT INTO DF MALAN DRIVE, TURN LEFT INTO SOUTSPANSBERG ROAD, TURN LEFT INTO PRINSLOO STREET, TURN LEFT INTO VERMEULEN STREET, TURN RIGHT INTO DU TOIT STREET, TURN RIGHT INTO PRETORIUS STREET, TURN RIGHT INTO VAN DER WALT STREET, PROCEED AND ENTER BLOED STREET MAIN TAXI RANK. DROP OFF AND LOAD.

PICK UP AND DROP OFF ALL ALONG THE WAY.

RETURN ROUTE:

FROM BLOED STREET TAXI RANK, TURN LEFT INTO ANDRIES, TURN LEFT INTO SCHOEMAN STREET, TURN LEFT INTO VAN DE WALT STREET, PICK AT CNR VAN DE WALT AND CHURCH STREET, PROCEED STRAIGHT INTO BOOM STREET, PROCEED INTO SOUTPANSBERG ROAD, TURN LEFT AT CORNER SWART STREET, TURN RIGHT INTO STROMVOEL WEG, TURN LEFT INTO EERSTERUST MAIN TAXI RANK.

7.1.1.9. EERSTERUST MAIN TAXI RANK (Origin), BLOED STREET RETAIL PARK MAIN TAXI RANK (Destination) - GPTSHEETA0901A8(1000PP1001MX00052155)ALTERNATIVE A8:

FROM EERSTERUST MAIN TAXI RANK, LOAD, TURN RIGHT INTO STORMVOEL ROAD, TURN LEFT INTO C.R SWART STREET, TURN RIGHT INTO SOUTPANSBERG ROAD, TURN LEFT INTO GORDON ROAD, TURN RIGHT INTO CHURCH STREET, TURN LEFT INTO DU TOIT STREET, TURN RIGHT INTO PRETORIUS STREET, TURN RIGHT INTO VAN DE WALT STREET, PROCEED TO THE BLOED STREET RETAIL PARK MAIN TAXI RANK. DROP OFF AND LOAD

PICK UP AND DROP OF ALL THE WAY

#### RETURN ROUTE:

FROM BLOED STREET MAIN TAXI RANK, TURN LEFT INTO ANDRIES STREET, TURN LEFT INTO SCHOEMAN STREET, TURN LEFT INTO VAN DER WALT STREET, PICK UP AT CORNER VAN DE WALT AND CHURCH STREET, TURN RIGHT INTO VERMEULEN STREET, PROCEED INTO CHURCH STREET, TURN LEFT INTO KILNERTON STREET, PROCEED INTO C.R SWART STREET, TURN RIGHT INTO STRORMVOEL ROAD, TURN LEFT INTO EERSTERUST MAIN TAXI RANK. DROP OFF AND LOAD. PICK UP AND DROP OFF ALL THE WAY.

7.1.1.1 EERSTERUST MAIN TAXI RANK (Origin), BLOED STREET RETAIL PARK MAIN TAXI RANK (Destination) - GPTSHEETA0901A9(1000PP1001MX00052156)ALTERNATIVE A9:

FROM EERSTERUST MAIN TAXI RANK, LOAD, TURN RIGHT INTO STORMVOEL ROAD, TURN LEFT INTO C.R SWART STREET, TURN RIGHT INTO SOUTPANSBERG ROAD, TURN LEFT INTO HAMILTON STREET, TURN RIGHT INTO CHURCH STREET, TURN LEFT INTO DU TOIT STREET, TURN RIGHT INTO PRETORIUS, TURN RIGHT INTO VAN DER WALT STREET, PROCEED TO THE BLOED STREET RETAIL PARK MAIN TAXI RANK. DROP OFF AND LOAD

PICK UP AND DROP OF ALL THE WAY

#### **RETURN ROUTE:**

FROM BLOED STREET MAIN TAXI RANK, TURN LEFT INTO ANDRIES STREET, TURN LEFT INTO SCHOEMAN STREET, TURN LEFT INTO VAN DER WALT STREET, PICK UP AT CORNER VAN DER WALT AND CHURCH STREET, TURN RIGHT INTO VERMEULEN STREET, TURN LEFT INTO BEATRIX STREET, TURN RIGHT INTO SOUTPANSBERG ROAD, TURN LEFT INTO C.R SWART STREET, TURN RIGHT INTO STROMVOEL ROAD, PROCEED AND TURN LEFT INTO EERSTERUST MANI TAXI RANK. DROP OFF AND LOAD. PICK UP AND DROP OFF ALL ALONG THE WAY.

7.1.1.1 EERSTERUST MAIN TAXI RANK (Origin), ROSSLYN MAIN TAXI RANK (Destination) GPTSHEETA0902(1000PP1000MV00052157)FROM EERSTERUST MAIN TAXI RANK, LOAD, TURN RIGHT INTO
STORMVOEL ROAD, TURN RIGHT ONTO N1 HIGHWAY, OFFRAMP INTO ZAMBEZI DRIVE, TURN RIGHT INTO OLD
WARMBATHS ROAD, TURN LEFT INTO ONDERSTEPOORT ROAD, PROCEED INTO ROSSLYN MAIN TAXI RANK.
DROP OFF AND LOAD

RETURN USING THE SAME ROUTE.

PICK UP AND DROP OFF ALL ALONG THE ROUTE

7.1.1.1 EERSTERUST MAIN TAXI RANK (Origin), PRETORIA NORTH SHOPPING CENTRE MAIN TAXI RANK (Destination) - GPTSHEETA0903(1000PP1000MY00052158)FROM EERSTERUST MAIN TAXI RANK, LOAD, TURN RIGHT INTO STORMVOEL ROAD, TURN RIGHT INTO BAVIANSPOORT ROAD, TURN RIGHT INTO DERDEPOORT ROAD, TURN LEFT INTO ZAMBEZI ROAD, TURN RIGHT INTO WARMBATHS ROAD, TURN LEFT INTO ONDERSTEPOORT, TURN LEFT INTO WONDERBOOM ROAD, PROCEED AND TURN RIGHT INTO RACHEL DE BEER ROAD, PROCEED TO SHOPPING CENTER. DROP OFF AND LOAD PICK UP AND DROP OFF ALONG THE ROUTE.

RETURN USING THE SAME ROUTE

7.1.1.1 EERSTERUST MAIN TAXI RANK (Origin), NELMAPIUS STREET MAIN TAXI RANK (Destination) GPTSHEETA0904(1000PP1001PC00052159)FROM EERSTERUST MAIN TAXI RANK, LOAD, PROCEED OVER
BRIDGE INTO PETROLEUM STREET, TURN RIGHT INTO WATLOO ROAD, TURN LEFT INTO PRETORIA STREET,
PROCEED STRAIGHT INTO NELMAPIUS STREET MAIN TAXI RANK. DROP OFF AND LOAD.
PICK AND DROP OFF ALONG THE ROUTE.

RETURN USING THE SAME ROUTE

# **JOHANNESBURG**

Address to which representations must be submitted: The Secretary, Local Road Transportation Board, Private Bag X12, Johannesburg, 2000, and the respective applicant.

Adres waarheen vertoë gerig moet word: Die Sekretaris, Plaaslike Padvervoerraad, Privaat Sak X12, Johannesburg, 2000, en die betrokke applikant.

Full particulars in respect of each application are open to inspection at the Local Road Transportation Board's office.

Volle besonderhede ten opsigte van elke aansoek lê ter insae by die Plaaslike Padvervoerraad se kantoor.

# **GPGTSHW 698**

1) AOGPGP0115804 2) NKWANE MPHO MOGANEDI 4 8110145478086

4) not available New OL

6)

3) SUITE 193, PRIVATE BAG X4, TSHWANE, 0102 Pretoria Mabopane Pietersburg Taxi Association

5) 1 x 21 (Seating)

Gazette Number: GPGTSHW 698 (10 Nov 2015)

#### 7.1.) Proposed List of Routes

#### 7.1.1.) Minibus taxi-type service

7.1.1.1 Dairy Mall (Bosmam Str) (Origin), GERMISTON STATION MAIN TAXI RANK (Destination) GPTSH(PMPTA)2703(1000L01001N310141980)FROM DAIRY MALL CENTRE INTO BOSMAN ST TURN LEFT INTO
JACOB MARE ST LEFT AGAIN INTO SCHUBART (R101). IT WILL AUTOMATICALLY TURN INTO BEN SCHOEMAN
HIGHWAY (R28), OFF RAMP INTO N3 & OFFRAMP TO M2. TURN RIGHT INTO REFINERY RD TURN LEFT INTO
JACK ST & WILL PROCEED INTO PARK AVE & TURN RIGHT INTO RAILWAY ST & LEFT INTO GERMISTON TAXI
RANK. RETURN BACK TO PRETORIA. INTO 1ST AVE TURN RIGHT INTO LELLPOIDT ST TURN LEFT INTO PARK
PROCEED INTO JACK ST INTO M2 THEN INTO N3 NORTH. JOIN N1 NORHT INTO R28(BEN SCHOEMAN
HIGHWAY) INTO R101 POTGIETER ST.

TURN RIGHT INTO BOOM ST INTO BLOED ST TURN LEFT INTO ANDRIES ST. TURN RIGHT INTO SCHEIDING ST THEN RIGHT INTO BOSMAN ST & LEFT INTO DAIRY MALL TAXI RANK.

7.1.1.2. Dairy Mall (Bosmam Str) (Origin), Ladybrand (Ladybrand) (Destination) -

GPTSH(PMPTA)2716(1000L072012T10141978)BOSMAN (DAIRY MALL TAXI RANK)- FICKSBURG START AT DAIRY MALL CENTRE SITUATED ON C/O BOSMAN STREET AND JACOB MARE STREET. DRIVE INTO BOSMAN STREET TURN LEFT INTO JACOB MARE STREET THEN TURN LEFT AGAIN INTO R101 0 SCHUBART STREET. IT WILL AUTOMATICALLY TURN INTO R28 – BEN SCHOEMAN HIGHWAY TURN LEFT INTO N3 AND TURN RIGHT INTO N12 AND TURN LEFT INTO R59 PROCEED STRAIGHT PASS VEREENIGING AND TURN LEFT INTO R716, TURN RIGHT INTO R82, THEN LEFT INTO R57 PASS HEILBRON TO PIETERSTEIN AND RIGHT INTO R707 PASS LENDLEY AND ARLINGTON INTO N5 AND RIGHT INTO R70 TO ROSENDAAL TAOWN RIGHT INTO R26 AND TURN LEFT INTO EINDE STREET AND LEFT INTO FICKSBURG TAXI RANK. OFFLOAD AND LOADBACK ON THE SAME ROUTE BACK TO PRETORIA, ENTER THE TOWN WITH R101 – POTGIETER STREET. TURN RIGHT INTO BOOM STREET TO THE EAST, TURN RIGHT INTO BLOED STREET. DRIVE INTO THE RANK TO OFFLOAD AND BACK INTO BLOED STREET TURN LEFT INTO ANDRIES STREET. TURN RIGHT INTO SCHEDING STREET THEN TURN RIGHT INTO BOSMAN STREET AND LEFT INTO THE TAXI RANK.

#### ALTERNATIVE ROUTE

FROM PETURS STEYN PROCEED ON R57 REITZ AND TURN RIGHT INTO R26 TO BETHLEHAEM THEN PROCEED THROUGH KLOOF ROAD TO R26 INTO FOURIESBURG. PASS FOURISBURG THROUGH R26 TO FICKSBURG. ALTERNATIVE:

START AT DAIRY MALL CENTER SITUATED ON BOSMAN STREET AND JACOB MARE STREET. DRIVE INTO BOSMAN STREET TURN LEFT INTO JACOB MARE STREET AND TURN LEFT AGAIN INTO R101 SCHUBART STREET.

IT WILL AUTOMATICALLY TURN INTO R28-BEN SCHOEMAN HIGH WAY THEN TURN LEFT INTO N3 AND TURN RIGHT INTO N12 AND TURN LEFT INTO R59 PROCEED STRAIGHT AND PASS VEREENIGING AND TURN LEFT INTO R716, TURN RIGHT INTO R82, THEN LEFT INTO R57 PASS HEILBRON TO PIETER STEIN AND RIGHT INTO R707 PASS LENDLEY AND ARLINGTON INTO N5 AND RIGHT INTO R70 TO ROSENDAAL TOWN AND TURN RIGHT INTO R26 AND TURN LEFT INTO EINDE STREET AND LEFT INTO FICKSBURG TAXI RANK. OFF LOAD AND LOAD BACK ON THE SAME ROUTE BACK TO PRETORIA, ENTER THE TOWN WITH THE R101 POTGIETER STREET. TURN RIGHT ON BOOM STREET TO THE EAST, TURN RIGHT INTO BLOED STREET.

DRIVE INTO THE RANK TO OFF LOAD AND BACK TO BLOED STREET TURN LEFT INTO ANDRIES STREET. TURN RIGHT INTO SCHEINDING STREET THEN TURN RIGHT INTO BOSMAN STREET AND LEFT INTO THE RANK.

# ALTERNATIVE:

FROM PETRUS STEYN PROCEED ONR57 REITZ AND TURN RIGHT INTO R26 TO BETHLEHEM THEN PROCEED THROUGH KLOOF ROAD TO R26 INTO FOURIESBURG.
PASS FOURIESBURG THROUGH R26 TO FICKSBURG.

7.1.1.3. Dairy Mall (Bosmam Str) (Origin), Giyani Taxi Rank (Destination) -

GPTSH(PMPTA)2715(1000L05001EP10141977)FROM DAIRY MALL CENTRE TURN INTO BOSMAN STREET & RIGHT INTO SCHOEMAN STREET, TURN LEFT INTO N1 NORTH FREEWAY & PRCEED STRAIGHT, TURN LEFT INTO NABOOMSPRUIT, DRIVE THROUGH N1 TO MOKOPANE (POTGIETERSRUS). PASS MOKOPANE TOWN TO POLOKWANE ON N1 STILL. INTO GROBELAAR STREET, TURN LEFT INTO R81 PROCEED STRAIGHT INTO THABAMOOPO, TURN RIGHT TO R36 & LEFT TO R81. STRAIGHT TO GIYANI TOWN TURN RIGHT INTO MAIN STREET RIGHT INTO THE GIYANI TAXI RANK. BACK ON THE SAME ROUTE TO PRETORIA & RIGHT INTO STORMVOEL RD (M8). LEFT INTO C.R. SWART HIGHWAY & TURN RIGHT INTO M5 SOUTPANBURG RD, PROCEED STRAIGHTINTO BLOED ST, TURN LEFT INTO ANDRIES ST & RJGHT INTO SCHEIDING ST, TURN RIGHT INTO BOSMAN ST & LEFT INTO THE DAIRY MALL CENTRE TAXI RANK. THE PURPOSE FOR DRIVING THROUGH THE STREETS IS TO OFFLOAD.

- 7.1.1.4. Dairy Mall (Bosmam Str) (Origin), Lebowakgomo (Lepelle-Nkumpi Rural) (Destination) -GPTSH(PMPTA)2713(1000L052097V10141976)FROM DAIRY MALL CENTRE INTO BOSMAN ST TURN RIGHT INTO SCHOEMAN ST, TURN LEFT INTO N1 NORTH & PROCEED STRAIGHT TURN RIGHT R55 TO CONDRINGTON PASSING SETTLERS, TUINPLAAS, ROEDTAN, OFFLOAD ZEBIDIELA TAXI RANK. PROCEED TO LEBOWAKGOMO[ZONE F] TAXI RANK OFFLOAD & PROCEED TO[ZONEO A] TAXI RANK. BACK ON THE SAME ROUTE TO PRETORIA & RIGHT INTO STORMVOEL RD (M8). LEFT INTO C.R. SWART HIGHWAY & TURN RIGHT INTO M5 SOUTPANBURG RD, PROCEED STRAIGHTINTO BLOED ST, TURN LEFT INTO ANDRIES ST & RJGHT INTO SCHEIDING ST, TURN RIGHT INTO BOSMAN ST & LEFT INTO THE DAIRY MALL CENTRE TAXI RANK. THE PURPOSE FOR DRIVING THROUGH THE STREETS IS TO OFFLOAD.
- 7.1.1.5. Dairy Mall (Bosmam Str) (Origin), Bushbuckridge (Bushbuckridge Rural) (Destination) GPTSH(PMPTA)2712(1000L0820AMP10141974)FROM DAIRY MALL CENTRE TURN LEFT INTO BOSMAN STREET AND RIGHT INTO SCHOEMAN STREET, PROCEED STRAIGHT AND PASS THE FOLLOWING TOWNS BROKONSPRUIT, WITBANK, MIDDLEBURG, BELFAST, WATERVAL BOVEN, INTO NELSPRUIT THROUGH N4 AND TURN LEFT INTO GENERAL DAN PIENAAR(R40) AND TURN RIGHT INTO ANDREW STREET AND INTO HERSHAL STREET AND PROCEED INTO ANDREW STREET AND RIGHT INTO GENERAL DAN PIENAAR (R40) INTO WHITE RIVER PROCEED INTO KRUGER PARK STREET AND TURN RIGHT INTO THEO KLEINHANS STREET AND RIGHT INTO THE TAXI RANK. OFFLOAD AND BACK TO THEO KLEINHANS STREET (R538) PROCEED STRAIGHT INTO HAZYVIEW AND THE ROAD TURNS TO R40 AND PROCEED STRAIGHT WITH R40 PASS MARITI ON THE SAME ROUTE INTO BUSHBUCKRIDGE ON THAT ROUTE AND TURN LEFT INTO MAHIA TAXI RANK. PROCEED THROUGH R40 TO ACKON HOEK OFFLOAD AND LOAD BACK.

#### FROM BUSHBUCKRIDGE

INTO R40 VIA THE SAME ROUTE INTO WHITE RIVER TIL MIDDLEBURG TURN RIGHT TO FONTEIN ROAD. TURN LEFT INTO R555 AND OFFLOAD. TURN LEFT INTO KERK STREET AND PROCEED ON MIDDLEBURG ROAD R555 THEN INTO VOORTREKKER ROAD TURN RIGHT INTO MAIN STREET TURN RIGHT INTO EADIE STREET INTO THE TAXI RANK. BACK ON EADIE STREET AND PROCEED ON R555 INTO N4 TO THE WEST OF PRETORIA. OFFRAM ON R25 TO THE RIGHT. TURN LEFT INTO R104 –CHRUCH STREET AND OFFLOAD INSIDE THE TAXI RANK. PROCEED WITH R104 (CHURCH STREET) THEN TURN LEFT TO N4 INTO PRETORIUS STREET. TURN RIGHT INTO VAN DER WALT STREET OFFLOAD ON THE CORNER OF BLOED STREET AND TURN LEFT INTO BLOED STREET. TURN LEFT INTO BLOED STREET. TURN LEFT INTO SCHUBART STREET AND LEFT INTO JACOB MARE, RIGHT INTO DAIRY MALL TAXI RANK.

# ALTERNATIVE ROUTE

FROM BUSHBUCKRIDGE ON R533 AND INTO GRASKOP AND ROCKY RAPID STREET OUT ON R533. TURN LEFT INTO R36 LYDENBURG WITH VILJOEN STREET BACK INTO R36 LYDENBURG WITH VILJOEN STREET BACK INTO R36 LYDENBURG WITH VILJOEN STREET BACK INTO R36 TURN RIGHT R540 TO DULLSTROOM AND ON THE SAME ROUTE TO BELFAST IN VOORTREKKER STREET AND TURN LEFT INTO VERMOOTER STREET (R33) AND RIGHT INTO N4.

7.1.1.6. Dairy Mall (Bosmam Str) (Origin), Tzaneen (Tzaneen) (Destination) GPTSH(PMPTA)2711(1000L05208Q010141973)FROM DAIRY MALL CENTRE TURN LEFT INTO BOSMAN STREET
AND RIGHT INTO SCHOEMAN STREET, TURN LEFT INTO N1 TO MOKOPANE (POTGIETERSRUS), PASS
MAKOPANE TOWN INTO POLOKWANE THROUHG N1, PROCEED INTO GROBLER STREET, PROCEED INTO R71,
PROCEED INTO BOYNE, OFF LOAD AND PROCEED TO HANNEBURG OFFLOAD AND PROCEED INTO
MAKGOBASKLOOF, PROCEEED STRAIGHT THROUGH R71 TO TZANEEN AND TURN LEFT INTO AGATTA
STREET, TURN RIHGT INTO CLAUDE WEATLEY STREET, TURN RIHGT INTO PICK N' PAY PUSELA TAXI RANK,
OFF LOAD AND RETURN BACK THE SAME UNTIL TURN RIHGT INTO M8 STORMVOEL ROAD PRETORIA, TURN
LEFT INTO CR SWART HIGH WAY AND TURN RIHGT INTO M5 SOUTPANSBURG, PROCEED STRAIHGT INTO DR.
SAVAGE STREET AND RIGHT INTO BLOED STREET, TURN LEFT INTO ANDRIES STREET AND TURN RIGHT
INTO SCHEIDING STREET, TURN RIGHT INTO BOSMAN AND LEFT INTO BOSMAN TAXI RANK

#### ALTERNATIVE ROUTE

FROM DAIRY MALL CENTER TURN LEFT INTO BOSMAN STREET AND RIGHT INTO SCHOEMAN STREET, TURN LEFT INTO N1 NORTH FREE WAY AND PROCEED STRAIGHT, TURN LEFT INTO NABOOMSPRUIT, DRIVE THROUGH N1 TO MOKOPANE PREVIOUSLY CALLED POTGIETERSRUS. PASS MOKOPANE TOWN INTO POLOKWANE THROUGH N1 AND INTO GLOBERLAAR STREET, PROCEED STRAIGHT INTO R56, PROCEED STRAIGHT AND DROP OFF AT GA-SEKGOPO VILLAGE, PROCEED STRAIGHT INTO MOEKETSI VILLAGE, PROCEED STRAIGHT AND TURN LEFT INTO MODJADJI'S KRILL ROUTE, PROCEED AND TURN LEFT INTO GAKGAPANE VILLAGE, DROP OFF, RETURN TO MODJADJI'S KRAAL ROUTE AND PROCEED TO TURN LEFT INTO R526, PROCEED SOUTH WARDS INTO MODJADJI'S KLOOF, PROCEED STRAIGHT AND TURN LEFT INTO DANNIE JOUBERT STREET IN TZANEEN, TURN LEFT INTO AGATHA STREET PROCEED NORTHWARDS, AND TURN RIGHT INTO CLAUDE WHEATLEY STREET, AND TURN INTO PICK N PAY PUSELA TAXI RANK, OFF LOAD AND RETURN BACK THE SAME ROUTE TO PRETORIA AND TURN RIGHT INTO M8 STORMVOEL ROAD, LEFT INTO C.R SWART HIGH WAY AND TURN RIGHT INTO M5 SOUTPANSBURG, PROCEED STRAIGHT INTO DR. SAVAGE STREET AND RIGHT INTO BLOED STREET, TURN LEFT INTO ANDRIES STREET AND RIGHT INTO

SCHEIDING STREET, TURN RIGHT INTO BOSMAN STREET AND TURN LEFT INTO BOSMAN TAXI RANK. THE PURPOSE OF DRIVING THROUGH THE ABOVE

- 7.1.1.7. Dairy Mall (Bosmam Str) (Origin), Kimberley Taxi Rank (Destination) -
  - GPTSH(PMPTA)2710(1000L090011V10141972)FROM DAIRY MALL CENTRE INTO BOSMAN ST TURN LEFT INTO JACOB MARE ST LEFT AGAIN INTO SCHUBART (R101). IT WILL AUTOMATICALLY TURN INTO BEN SCHOEMAN HIGHWAY (R28), OFF RAMP INTO N14 TO THE WEST. INTO R28 PAARDEKRAAL DR. THEN TURN RIGHT INTO MAIN REEF ROAD TTHROUGH RANDFONTEIN TURN RIGHT INTO N12 PASSING THROUGH POTCHESTROOM, KLERKSDORP,
  - WOLMARANSSTAD, BLOEMHOF, CHRISTIANA, WARRENTON INTO KIMBERLY USING THE EASIEST STREETS TO THE LONG DISTANCE TAXI RANK. BACK ON THE SAME ROUTE TO PRETORIA.
- 7.1.1.8. Dairy Mall (Bosmam Str) (Origin), Fetakgomo Rural (Destination) GPTSH(PMPTA)2709(1000L051005L10141971)BOSMAN (DAIRY MALL TAXI RANK) APPEL/GA-NKOANA FROM
  DAIRY MALL CENTRE INTO BOSMAN ST & RIGHT INTO SCHOEMAN ST, TURN LEFT TO N1 NORTH RIGHT TO
  ZAMBEZI DR LEFT TO MOLOTO RD (R573) PASS MOLOTO ,KWA-MHLANGA, KWAGGAFONTEIN,SIYABUSWA.
  PROCEED STRAIGHT THROUGH MARBLE HALL PROCEED INTO 1ST ST TURN RIGHT FICUSS ST PROCEED
  STRAIGHT ON THE GRAVEL ROAD TO APEL (GA-NKOANA) VILLAGE TAXI RANK. BACK ON THE SAME
  ROUTE TO PRETORIA & RIGHT INTO STORMVOEL RD (M8). LEFT INTO C.R. SWART HIGHWAY & TURN RIGHT
  INTO M5 SOUTPANBURG RD, PROCEED STRAIGHT INTO BLOED ST, TURN LEFT INTO ANDRIES ST & RJGHT
  INTO SCHEIDING ST, TURN RIGHT INTO BOSMAN ST & LEFT INTO THE DAIRY MALL CENTRE TAXI RANK. THE
- 7.1.1.9. Dairy Mall (Bosmam Str) (Origin), Vryburg (Vryburg) (Destination) -

PURPOSE FOR DRIVING THROUGH THE STREETS IS TO OFFLOAD.

GPTSH(PMPTA)2708(1000L062015Y10141969)START AT DAIRY MALL CENTRE SITUATED ON C/O BOSMAN STREET AND JACOB MARE STREET. DRIVE INTO BOSMAN STREET TURN LEFT INTO JACOB MARE STREET THEN TURN LEFT AGAIN INTO R101 SCHUBART STREET. IT WILL AUTOMATICALLY TURN INTO R28 – BEN SCHOEMAN HIGHWAY OFFRAMP TO JOIN N14 TO THE EASTERN DIRECTION TILL YOU TURN RIGHT ON N14 TO VENTERSDORPL PASS THE FOLLOWING TOWNS ON THE SAME ROUTE: COLIGNY, BESIESVLEI, SANNIESHOF, AND DELAREYVILLE. STILL ON THE SAME ROUTE UNTIL YOU REACH A T-JUNCTION TURN RIGHT INTO R34 INTO VRYBURG. TURN LEFT INTO MOLOPE ROAD THEN RIGHT INTO THE TAXI RANK. PASSENGERS MAY BE OFFLOADED ONT ROUTE AND NO PASSENGERS MAY BE LOADED ON THE ROUTE. LOAD AND RETURN ON BOOM STREET TO THE EAST, TURN RIGHT INTO BLOED STREET. DRIVE INTO THE RANK. TO OFF-LOAD AND BACK INTO BLOED STREET TURN LEFT INTO ANDRIES STREET. TURN RIGHT INTO SCHEIDING STREET THEN TURN RIGHT INTO JACOB MARE STREET. BOSMAN STREET AND LEFT INTO THE RANK.

# ALTERNATIVE ROUTE TO VRYBURG

START AT DAIRY MALL CENTRE SITUATED ON THE C/O BOSMAN STREET AND JACOB MARE STREET. DRIVE INTO BOSMAN STREET TURN LEFT ON R104-CHURCH STREET TO THE EAST. PROCEED STRAIGHT ON THE SAME ROUTE INTO R27. TURN LEFT INTO R560. TURN LEFT ON R24 INTO MAGALIES TURN RIGHT INTO P47-2 TO DERBY AND PROCEED STRAIGHT THROUGH P47-2 TO KOSTER. TURN LEFT INTO R52 TO LITCHENBURG. TURN LEFT INTO R505 AND RIGHT BACK TO R52 PROCEED TO BESIESVLEI. TURN RIGHT INTO N14 PASSING THE SANNIESHOF & DELAREYVILLE ON THAT ROUTE. STILL ON THE SAME ROUTE UNTIL YOU REACH A TJUNCTION TURN RIGHT INTO R34 INTO VRYBURG. TURN LEFT INTO MOLOPE ROAD THEN RIGHT INTO THE TAXI RANK. LOAD AND RETURN ON THE SAME ROUTE BACK TO PRETORIA, ENTER THE TOWN WITH R104 – CHURCH STREET TURN LEFT INTO DF MALAN DRIVE. TURN RIGHT ON BOOM STREET TURN LEFT INTO DF MALAN DRIVE. TURN RIGHT ON BOOM STREET. DRIVE INTO THE RANK TO OFF-LOAD AND BACK INTO BLOED STREET TURN LEFT INTO ANDRIES STREET. TURN RIGHT INTO SCHEIDING STREET THEN TURN RIGHT BOSMAN STREET AND LEFT INTO THE RANK.

- 7.1.1.1 Dairy Mall (Bosmam Str) (Origin), Ellisras (Ellisras) (Destination) GPTSH(PMPTA)2706(1000L05201KK10141968)FROM DAIRY MALL CENTRE INTO BOSMAN ST & RIGHT INTO
  SCHOEMAN ST, TURN LEFT TO N1 NORTH TURN LEFT INTO R33 INTO MODIMOLLE ON POTGIETER ST &
  PROCEED R33 TO VAALWATER PROCEED AGAIN ON R33 TO ELLISRUS TURN RIGHT INTO R517 LEFT INTO
  ELLISRUS LONG DIST TAXI RANK. BACK ON THE SAME ROUTE TO PRETORIA & RIGHT INTO STORMVOEL RD
  (M8). LEFT INTO C.R. SWART HIGHWAY & TURN RIGHT INTO M5 SOUTPANBURG RD, PROCEED STRAIGHT
  INTO BLOED ST, TURN LEFT INTO ANDRIES ST & RJGHT INTO SCHEIDING ST, TURN RIGHT INTO BOSMAN ST &
  LEFT INTO THE DAIRY MALL CENTRE TAXI RANK. THE PURPOSE FOR DRIVING THROUGH THE STREETS IS TO
  OFFLOAD.
- 7.1.1.1 Dairy Mall (Bosmam Str) (Origin), BENONI STATION TAXI RANK (Destination) GPTSH(PMPTA)2704(1000L01000P110141961)FROM DAIRY MALL CENTRE INTO BOSMAN ST TURN RIGHT INTO
  JACOB MARE ST RIGHT INTO ANDRIES ST TURN RIGHT INTO VAN BOESHOTENST AVE, PROCEED INTO R21
  JAN SMUTS HIGHWAY. OFF RAMP INTO R25 THEN HIGH RD, GREAT NORTH RD BUNYANE ST, ST HARPUR
  AVE, LIVERPOOL ST LUTTON RD, INTO BENONI TAXI RANK. BACK TO PTA ON THE SAME ROUTE INTO V/D

WALT ST INTO BLOED ST TURN LEFT INTO ANDRIES ST. TURN RIGHT INTO SCHEIDING ST THEN RIGHT INTO BOSMAN ST & LEFT INTO DAIRY MALL TAXI RANK.

- 7.1.1.1 Dairy Mall (Bosmam Str) (Origin), RANDFONTEIN MAIN TAXI RANK (Destination) GPTSH(PMPTA)2702(1000L01001G510141960)FROM DAIRY MALL CENTRE INTO BOSMAN ST TURN LEFT INTO JACOB MARE ST LEFT AGAIN INTO SCHUBART (R101). IT WILL AUTOMATICALLY TURN INTO BEN SCHOEMAN HIGHWAY (R28), OFF RAMP INTO N14 TO THE WEST. INTO R28 PAARDEKRAAL DR. TURN LEFT INTO VOORTREKKER RD THEN RIGHT INTO FREDERICK COOPER DR, PROCEED INTO CHAMDOR RD THEN RIGHT INTO ERASMUS ST & INTO LEOPARDVLEI TAXI RANK TO OFFLOAD. BACK ON THE SAME ROUTE INTO R28 PAARDEKRAAL DR. PROCEED INTO MARKET ST & TURN RIGHT INTO KRUGERSDORP TAXI RANK TO OFFLOAD. BACK ON MARKET ST TURN RIGHT INTOMAIN REEF RD. TURN RIGHT INTO CEMETERY ROAD THEN TURN LEFT INTO RAILWAY ST RIGHT INTO 6TH ST THEN RIGHT INTO STATION ST AND TURN RIGHT INTO SUTHERLAND AVE INTO THE RANDFONTEIN TAXI RANK. RETURN BACK TO PRETORIA ON THE SAME ROUTE, ENTER THE TOWN WITH R101 POTGIETER ST. TURN RIGHT INTO BOOM ST INTO BLOED ST TURN LEFT INTO ANDRIES ST. TURN RIGHT INTO SCHEIDING ST THEN RIGHT INTO BOSMAN ST & LEFT INTO DAIRY MALL TAXI RANK.
- 7.1.1.1 BOSMAN STATION TAXI RANK (Origin), Makhado (Louis Trichardt Rural) (Destination) GPTSH(PMPTA)2719(1001PF5209EZ10141813)FROM DAIRYMALL CENTRE TURN LEFT INTO BOSMAN
  STREETAND RIGHT INTO SCHOEMAN STREET, TURN LEFT INTO N1 NORTH FREE WAY AND PROCEED
  STRAIGHT, TURN LEFT INTO NABOOMSPRUIT, DRIVE THROUGH N1 TO MOKOPANE PREVIOUSLY CALLED
  POTGIETERSRUS. PASS MOKOPANE TOWN INTO POLOKWANE THROUGH N1 AND INTO GROBELAAR STREET,
  TURN LEFT INTO LANDROS MAREE STREET AND REJOINT N1 TO THE NORTH, PASS MATOKS INTO MAKHADO.

TURN RIGHT INTO KINGFISHER STREET ANED LEFT INTO BONGENI TAXI RANK OFFLOADAND LOAD BACK THE SAME ROUTE TO TSHEWANE AND RIGHT INTO M8 STORMVOEL ROAD, LEFT INTO C.R SWART HIGHWAY AND TURN RIGHT INTO M5 SOUTPANSBURG, PROCEED STRAIGHT INTO DR SAVAGE STREET AND RIGHT INTO BLOED STREET, TURN LEFT INTO ANDREIES STREET AND RIGHT INTO SCHEIDING STREET, TURN RIGHT INTO BOSMAN STREET ANS LEFT INTO BOSMAN TAXI RANK.

7.1.1.1 MABOPANE STATION MAIN TAXI RANK (Origin), Rustenburg Taxi Rank(Rustenburg) (Destination) GPTSH(PMPTA)2722(1001T96000YJ10141490)FROM MABOPANE STATION INTO M17 TURN LEFT INTO HOSPITAL
ROAD THEN RIGHT INTO R566. TURN LEFT INTO R512 THEN RIGHT INTO N4 FREEWAY TO THE WEST,
OFFRAMP ON R24 TO THE RIGHT THEN TURNS LEFT INTO NELSON MANDELA DRIVE. DRIVE THROUGH THE
TOWN ON THAT STREET TURN RIGHT INTO BETHLEHEM DRIVE THEN TURN LEFT INTO THE RANK AND
OFFLOAD.

RETURN TO MABOPANE: - TURN LEFT INTO BETHLEHEM DRIVE THEN RIGHT INTO OLIVER TAMBO DRIVE. TURN RIGHT INTO BOSCH STREET, TURN LEFT INTO FATIMA BAYAT DRIVE AND TURN RIGHT INTO R24 TO KRUGERSDORP. TURN LEFT INTO N4 TO THE EASTERN DIRECTION. OFFRAMP TO R512 THEN TURN RIGHT INTO 566. TURN LEFT INTO HOSPITAL ROAD THEN RIGHT INTO M17 TO MABOPANE STATION TAXI RANK.

- 7.1.1.1 BOSMAN STREET/ DAIRY MALL TAXI RANK (Origin), DAVEYTON MAIN TAXI RANK (Destination) GPTSH(PMPTA)2909(1001XR1001K010141489)BOSMAN (DAIRY MALL TAXI RANK)DAVEYTON START AT DAIRY MALL CENTRE SITUATED ON C/O BOSMAN STREET AND JACOB MARE STREET. DRIVE INTO BOSMAN STREET TURN RIGHT INTO JACOB MARE STREET THEN TURN RIGHT AGAIN INTO ANDRIES STREET. TURN RIGHT INTO VAN BOESHOTEN AVENUE, PROCEED INTO R21 (JAN SMUTS HIGHWAY). OFF-RAMP INTO R23 (OLIFANTSFORNTEIN ROAD), TURN INTO ELMA STREET, BIRCH ROAD, M32 ZESFONTEIN ROAD, PRETORIA ROAD, GERDENHUIS ROAD, KERK STREET, LURIE ROAD, TUNTON ROAD, EISLEN STREET INTO DAVEYTON TAXI RANK. BACK TO PRETORIA ON THE SAME ROUTE INTO V/D WALT ST INTO BLOED ST TURN LEFT INTO ANDRIES ST. TURN RIGHT INTO SCHEIDING ST THEN RIGHT INTO BOSMAN ST & LEFT INTO DAIRY MALL TAXI RANK.
- 7.1.1.1 BOSMAN STREET/ DAIRY MALL TAXI RANK (Origin), Komatipoort (Komatiepoort) (Destination) GPTSH(PMPTA)2723(1001XR8201E110141488)BOSMAN (DAIRY MALL TAXI RANK) KOMATIPOORT
  KOMATIPOORTFROM DAIRY MALL CENTRE TURN LEFT INTO BOSMAN STREET AND RIGHT INTO SCHOEMAN
  STREET, PROCEED STRAIGHT INTO N4 PASS THE FOLLOWING TOWNS BROKONSPRUIT, WITBANK,
  MIDDLEBURG, BELFAST, WATERVAL BOVEN, NELSPRUIT, KWANYAMAZANE, MATSULU, MALELANE &
  HECTORSPRUIT INTO KOMATIPOORT TURN LEFT INTO THE TAXI RANK. RETURN TO PRETORIA ON THE SAME
  ROUTE.
- 7.1.1.1 Dairy Mall (Bosmam Str) (Origin), Pietersburg Industrial (Pietersburg) (Destination) GPTSH(PMPTA)2701(1000L052083S10138202)FROM DAIRY MALL CENTRE TURN INTO BOSMAN STREET &
  RIGHT INTO SCHOEMAN STREET, TURN LEFT INTO N1 NORTH FREEWAY & PRCEED STRAIGHT, TURN LEFT
  INTO NABOOMSPRUIT, DRIVE THROUGH N1 TO MOKOPANE (POTGIETERSRUS). PASS MOKOPANE TOWN TO
  POLOKWANE ON N1 STILL. INTO GROBELAAR STREET, TURN LEFT INTO DAHL ST & RIGHT INTO EXCELSIOR
  ST, OFFLOAD & PROCEED ON THE SAME STREET, TURN RIGHT INTO PRESIDENT KRUGER ST TO THE RANK
  TO OFFLOAD. BACK ON THE SAME ROUTE TO PRETORIA & RIGHT INTO STORMVOEL RD (M8). LEFT INTO C.R.

SWART HIGHWAY & TURN RIGHT INTO M5 SOUTPANBURG RD, PROCEED STRAIGHT INTO BLOED ST, TURN LEFT INTO ANDRIES ST & RJGHT INTO SCHEIDING ST, TURN RIGHT INTO BOSMAN ST & LEFT INTO THE DAIRY MALL CENTRE TAXI RANK. THE PURPOSE FOR DRIVING THROUGH THE STREETS IS TO OFFLOAD.

1) AOGPGP0115804 2) NKWANE MPHO MOGANEDI

5 8110145478086

4) not available New OL

6)

3) SUITE 193, PRIVATE BAG X4, TSHWANE, 0102 Pretoria Mabopane Pietersburg Taxi Association

5) 1 x 21 (Seating)

Gazette Number: GPGTSHW 698 (10 Nov 2015)

- 7.1.) Proposed List of Routes
- 7.1.1.) Minibus taxi-type service
- 7.1.1.1. BOSMAN STATION TAXI RANK (Origin), Makhado (Louis Trichardt Rural) (Destination) GPTSH(PMPTA)2719(1001PF5209EZ10141813)FROM DAIRYMALL CENTRE TURN LEFT INTO BOSMAN
  STREETAND RIGHT INTO SCHOEMAN STREET, TURN LEFT INTO N1 NORTH FREE WAY AND PROCEED
  STRAIGHT, TURN LEFT INTO NABOOMSPRUIT, DRIVE THROUGH N1 TO MOKOPANE PREVIOUSLY CALLED
  POTGIETERSRUS. PASS MOKOPANE TOWN INTO POLOKWANE THROUGH N1 AND INTO GROBELAAR STREET,
  TURN LEFT INTO LANDROS MAREE STREET AND REJOINT N1 TO THE NORTH, PASS MATOKS INTO MAKHADO.

TURN RIGHT INTO KINGFISHER STREET ANED LEFT INTO BONGENI TAXI RANK OFFLOADAND LOAD BACK THE SAME ROUTE TO TSHEWANE AND RIGHT INTO M8 STORMVOEL ROAD, LEFT INTO C.R SWART HIGHWAY AND TURN RIGHT INTO M5 SOUTPANSBURG, PROCEED STRAIGHT INTO DR SAVAGE STREET AND RIGHT INTO BLOED STREET, TURN LEFT INTO ANDREIES STREET AND RIGHT INTO SCHEIDING STREET, TURN RIGHT INTO BOSMAN STREET ANS LEFT INTO BOSMAN TAXI RANK.

- 7.1.1.2. Dairy Mall (Bosmam Str) (Origin), Pietersburg Industrial (Pietersburg) (Destination) GPTSH(PMPTA)2701(1000L052083S10138202)FROM DAIRY MALL CENTRE TURN INTO BOSMAN STREET & RIGHT INTO SCHOEMAN STREET, TURN LEFT INTO N1 NORTH FREEWAY & PRCEED STRAIGHT, TURN LEFT INTO NABOOMSPRUIT, DRIVE THROUGH N1 TO MOKOPANE (POTGIETERSRUS). PASS MOKOPANE TOWN TO POLOKWANE ON N1 STILL. INTO GROBELAAR STREET, TURN LEFT INTO DAHL ST & RIGHT INTO EXCELSIOR ST, OFFLOAD & PROCEED ON THE SAME STREET, TURN RIGHT INTO PRESIDENT KRUGER ST TO THE RANK TO OFFLOAD. BACK ON THE SAME ROUTE TO PRETORIA & RIGHT INTO STORMVOEL RD (M8). LEFT INTO C.R. SWART HIGHWAY & TURN RIGHT INTO M5 SOUTPANBURG RD, PROCEED STRAIGHT INTO BLOED ST, TURN LEFT INTO ANDRIES ST & RJGHT INTO SCHEIDING ST, TURN RIGHT INTO BOSMAN ST & LEFT INTO THE DAIRY MALL CENTRE TAXI RANK. THE PURPOSE FOR DRIVING THROUGH THE STREETS IS TO OFFLOAD.
- 7.1.1.3. Dairy Mall (Bosmam Str) (Origin), Bushbuckridge (Bushbuckridge Rural) (Destination) GPTSH(PMPTA)2712(1000L0820AMP10141974)FROM DAIRY MALL CENTRE TURN LEFT INTO BOSMAN STREET AND RIGHT INTO SCHOEMAN STREET, PROCEED STRAIGHT AND PASS THE FOLLOWING TOWNS BROKONSPRUIT, WITBANK, MIDDLEBURG, BELFAST, WATERVAL BOVEN, INTO NELSPRUIT THROUGH N4 AND TURN LEFT INTO GENERAL DAN PIENAAR(R40) AND TURN RIGHT INTO ANDREW STREET AND INTO HERSHAL STREET AND PROCEED INTO ANDREW STREET AND RIGHT INTO GENERAL DAN PIENAAR (R40) INTO WHITE RIVER PROCEED INTO KRUGER PARK STREET AND TURN RIGHT INTO THEO KLEINHANS STREET AND RIGHT INTO THE TAXI RANK. OFFLOAD AND BACK TO THEO KLEINHANS STREET (R538) PROCEED STRAIGHT INTO HAZYVIEW AND THE ROAD TURNS TO R40 AND PROCEED STRAIGHT WITH R40 PASS MARITI ON THE SAME ROUTE INTO BUSHBUCKRIDGE ON THAT ROUTE AND TURN LEFT INTO MAHIA TAXI RANK. PROCEED THROUGH R40 TO ACKON HOEK OFFLOAD AND LOAD BACK.

# FROM BUSHBUCKRIDGE

INTO R40 VIA THE SAME ROUTE INTO WHITE RIVER TIL MIDDLEBURG TURN RIGHT TO FONTEIN ROAD. TURN LEFT INTO R555 AND OFFLOAD. TURN LEFT INTO KERK STREET AND PROCEED ON MIDDLEBURG ROAD R555 THEN INTO VOORTREKKER ROAD TURN RIGHT INTO MAIN STREET TURN RIGHT INTO EADIE STREET INTO THE TAXI RANK. BACK ON EADIE STREET AND PROCEED ON R555 INTO N4 TO THE WEST OF PRETORIA. OFFRAM ON R25 TO THE RIGHT. TURN LEFT INTO R104 –CHRUCH STREET AND OFFLOAD INSIDE THE TAXI RANK. PROCEED WITH R104 (CHURCH STREET) THEN TURN LEFT TO N4 INTO PRETORIUS STREET. TURN RIGHT INTO VAN DER WALT STREET OFFLOAD ON THE CORNER OF BLOED STREET AND TURN LEFT INTO BLOED STREET. TURN LEFT INTO SCHUBART STREET AND LEFT INTO JACOB MARE, RIGHT INTO DAIRY MALL TAXI RANK.

# ALTERNATIVE ROUTE

FROM BUSHBUCKRIDGE ON R533 AND INTO GRASKOP AND ROCKY RAPID STREET OUT ON R533. TURN LEFT INTO R36 LYDENBURG WITH VILJOEN STREET BACK INTO R36 LYDENBURG WITH VILJOEN STREET BACKINTO R36 LYDENBURG WITH VILJOEN STREET BACK INTO R36 TURN RIGHT R540 TO DULLSTROOM AND ON THE SAME ROUTE TO BELFAST IN VOORTREKKER STREET AND TURN LEFT INTO VERMOOTER STREET (R33) AND RIGHT INTO N4.

7.1.1.4. Dairy Mall (Bosmam Str) (Origin), Tzaneen (Tzaneen) (Destination) -

GPTSH(PMPTA)2711(1000L05208Q010141973)FROM DAIRY MÁLL CENTRE TURN LEFT INTO BOSMAN STREET AND RIGHT INTO SCHOEMAN STREET, TURN LEFT INTO N1 TO MOKOPANE (POTGIETERSRUS), PASS MAKOPANE TOWN INTO POLOKWANE THROUHG N1, PROCEED INTO GROBLER STREET, PROCEED INTO R71, PROCEED INTO BOYNE, OFF LOAD AND PROCEED TO HANNEBURG OFFLOAD AND PROCEED INTO MAKGOBASKLOOF, PROCEED STRAIGHT THROUGH R71 TO TZANEEN AND TURN LEFT INTO AGATTA STREET, TURN RIHGT INTO CLAUDE WEATLEY STREET, TURN RIHGT INTO PICK N' PAY PUSELA TAXI RANK, OFF LOAD AND RETURN BACK THE SAME UNTIL TURN RIHGT INTO M8 STORMVOEL ROAD PRETORIA, TURN LEFT INTO CR SWART HIGH WAY AND TURN RIHGT INTO M5 SOUTPANSBURG, PROCEED STRAIHGT INTO DR. SAVAGE STREET AND RIGHT INTO BLOED STREET, TURN LEFT INTO ANDRIES STREET AND TURN RIGHT INTO SCHEIDING STREET, TURN RIGHT INTO BOSMAN AND LEFT INTO BOSMAN TAXI RANK

#### ALTERNATIVE ROUTE

FROM DAIRY MALL CENTER TURN LEFT INTO BOSMAN STREET AND RIGHT INTO SCHOEMAN STREET, TURN LEFT INTO N1 NORTH FREE WAY AND PROCEED STRAIGHT, TURN LEFT INTO NABOOMSPRUIT, DRIVE THROUGH N1 TO MOKOPANE PREVIOUSLY CALLED POTGIETERSRUS. PASS MOKOPANE TOWN INTO POLOKWANE THROUGH N1 AND INTO GLOBERLAAR STREET, PROCEED STRAIGHT INTO R56, PROCEED STRAIGHT AND DROP OFF AT GA-SEKGOPO VILLAGE, PROCEED STRAIGHT INTO MOEKETSI VILLAGE, PROCEED STRAIGHT AND TURN LEFT INTO MODJADJI'S KRILL ROUTE, PROCEED AND TURN LEFT INTO GAKGAPANE VILLAGE, DROP OFF, RETURN TO MODJADJI'S KRAAL ROUTE AND PROCEED TO TURN LEFT INTO R526, PROCEED SOUTH WARDS INTO MODJADJI'S KLOOF, PROCEED STRAIGHT AND TURN LEFT INTO DANNIE JOUBERT STREET IN TZANEEN, TURN LEFT INTO AGATHA STREET PROCEED NORTHWARDS, AND TURN RIGHT INTO CLAUDE WHEATLEY STREET, AND TURN RIGHT INTO M8 STORMVOEL ROAD, LEFT INTO C.R SWART HIGH WAY AND TURN RIGHT INTO M5 SOUTPANSBURG, PROCEED STRAIGHT INTO DR. SAVAGE STREET AND RIGHT INTO BOSMAN STREET, TURN LEFT INTO BOSMAN TAXI RANK. THE PURPOSE OF DRIVING THROUGH THE ABOVE

- 7.1.1.5. Dairy Mall (Bosmam Str) (Origin), Kimberley Taxi Rank (Destination) -
  - GPTSH(PMPTA)2710(1000L090011V10141972)FROM DAIRY MALL CENTRE INTO BOSMAN ST TURN LEFT INTO JACOB MARE ST LEFT AGAIN INTO SCHUBART (R101). IT WILL AUTOMATICALLY TURN INTO BEN SCHOEMAN HIGHWAY (R28), OFF RAMP INTO N14 TO THE WEST. INTO R28 PAARDEKRAAL DR. THEN TURN RIGHT INTO MAIN REEF ROAD TTHROUGH RANDFONTEIN TURN RIGHT INTO N12 PASSING THROUGH POTCHESTROOM,KLERKSDORP,
  - WOLMARANSSTAD, BLOEMHOF, CHRISTIANA, WARRENTON INTO KIMBERLY USING THE EASIEST STREETS TO THE LONG DISTANCE TAXI RANK. BACK ON THE SAME ROUTE TO PRETORIA.
- 7.1.1.6. Dairy Mall (Bosmam Str) (Origin), Fetakgomo Rural (Destination) -

GPTSH(PMPTA)2709(1000L051005L10141971)BOSMAN (DAIRY MALL TAXI RANK) APPEL/GA-NKOANA FROM DAIRY MALL CENTRE INTO BOSMAN ST & RIGHT INTO SCHOEMAN ST, TURN LEFT TO N1 NORTH RIGHT TO ZAMBEZI DR LEFT TO MOLOTO RD (R573) PASS MOLOTO ,KWA-MHLANGA, KWAGGAFONTEIN,SIYABUSWA. PROCEED STRAIGHT THROUGH MARBLE HALL PROCEED INTO 1ST ST TURN RIGHT FICUSS ST PROCEED STRAIGHT ON THE GRAVEL ROAD TO APEL (GA-NKOANA) VILLAGE TAXI RANK. BACK ON THE SAME ROUTE TO PRETORIA & RIGHT INTO STORMVOEL RD (M8). LEFT INTO C.R. SWART HIGHWAY & TURN RIGHT INTO M5 SOUTPANBURG RD, PROCEED STRAIGHT INTO BLOED ST, TURN LEFT INTO ANDRIES ST & RJGHT INTO SCHEIDING ST, TURN RIGHT INTO BOSMAN ST & LEFT INTO THE DAIRY MALL CENTRE TAXI RANK. THE PURPOSE FOR DRIVING THROUGH THE STREETS IS TO OFFLOAD.

7.1.1.7. Dairy Mall (Bosmam Str) (Origin), Vryburg (Vryburg) (Destination) -

GPTSH(PMPTA)2708(1000L062015Y10141969)START AT DAIRY MALL CENTRE SITUATED ON C/O BOSMAN STREET AND JACOB MARE STREET. DRIVE INTO BOSMAN STREET TURN LEFT INTO JACOB MARE STREET THEN TURN LEFT AGAIN INTO R101 SCHUBART STREET. IT WILL AUTOMATICALLY TURN INTO R28 – BEN SCHOEMAN HIGHWAY OFFRAMP TO JOIN N14 TO THE EASTERN DIRECTION TILL YOU TURN RIGHT ON N14 TO VENTERSDORPL PASS THE FOLLOWING TOWNS ON THE SAME ROUTE: COLIGNY, BESIESVLEI, SANNIESHOF, AND DELAREYVILLE. STILL ON THE SAME ROUTE UNTIL YOU REACH A T-JUNCTION TURN RIGHT INTO R34 INTO VRYBURG. TURN LEFT INTO MOLOPE ROAD THEN RIGHT INTO THE TAXI RANK. PASSENGERS MAY BE OFFLOADED ONT ROUTE AND NO PASSENGERS MAY BE LOADED ON THE ROUTE. LOAD AND RETURN ON THE SAME ROUTE BACK TO PRETORIA, ENTER THE TOWN WITH R101- POTGIETER STREET. TURN RIGHT ON BOOM STREET TO THE EAST, TURN RIGHT INTO BLOED STREET. DRIVE INTO THE RANK. TO OFF-LOAD AND BACK INTO BLOED STREET TURN LEFT INTO ANDRIES STREET. TURN RIGHT INTO SCHEIDING STREET THEN TURN RIGHT INTO JACOB MARE STREET. BOSMAN STREET AND LEFT INTO THE RANK.

# ALTERNATIVE ROUTE TO VRYBURG

START AT DAIRY MALL CENTRE SITUATED ON THE C/O BOSMAN STREET AND JACOB MARE STREET. DRIVE INTO BOSMAN STREET TURN LEFT ON R104-CHURCH STREET TO THE EAST. PROCEED STRAIGHT ON THE SAME ROUTE INTO R27. TURN LEFT INTO R560. TURN LEFT ON R24 INTO MAGALIES TURN RIGHT INTO P47-2

TO DERBY AND PROCEED STRAIGHT THROUGH P47-2 TO KOSTER. TURN LEFT INTO R52 TO LITCHENBURG. TURN LEFT INTO R505 AND RIGHT BACK TO R52 PROCEED TO BESIESVLEI. TURN RIGHT INTO N14 PASSING THE SANNIESHOF & DELAREYVILLE ON THAT ROUTE. STILL ON THE SAME ROUTE UNTIL YOU REACH A TJUNCTION TURN RIGHT INTO R34 INTO VRYBURG. TURN LEFT INTO MOLOPE ROAD THEN RIGHT INTO THE TAXI RANK. LOAD AND RETURN ON THE SAME ROUTE BACK TO PRETORIA, ENTER THE TOWN WITH R104 – CHURCH STREET TURN LEFT INTO DF MALAN DRIVE. TURN RIGHT ON BOOM STREET TURN LEFT INTO DF MALAN DRIVE. TURN RIGHT ON BOOM STREET. DRIVE INTO THE RANK TO OFF-LOAD AND BACK INTO BLOED STREET TURN LEFT INTO ANDRIES STREET. TURN RIGHT INTO SCHEIDING STREET THEN TURN RIGHT BOSMAN STREET AND LEFT INTO THE RANK.

- 7.1.1.8. Dairy Mall (Bosmam Str) (Origin), Ellisras (Ellisras) (Destination) GPTSH(PMPTA)2706(1000L05201KK10141968)FROM DAIRY MALL CENTRE INTO BOSMAN ST & RIGHT INTO
  SCHOEMAN ST, TURN LEFT TO N1 NORTH TURN LEFT INTO R33 INTO MODIMOLLE ON POTGIETER ST &
  PROCEED R33 TO VAALWATER PROCEED AGAIN ON R33 TO ELLISRUS TURN RIGHT INTO R517 LEFT INTO
  ELLISRUS LONG DIST TAXI RANK. BACK ON THE SAME ROUTE TO PRETORIA & RIGHT INTO STORMVOEL RD
  (M8). LEFT INTO C.R. SWART HIGHWAY & TURN RIGHT INTO M5 SOUTPANBURG RD, PROCEED STRAIGHT
  INTO BLOED ST, TURN LEFT INTO ANDRIES ST & RJGHT INTO SCHEIDING ST, TURN RIGHT INTO BOSMAN ST &
  LEFT INTO THE DAIRY MALL CENTRE TAXI RANK. THE PURPOSE FOR DRIVING THROUGH THE STREETS IS TO
  OFFLOAD
- 7.1.1.9. Dairy Mall (Bosmam Str) (Origin), BENONI STATION TAXI RANK (Destination) GPTSH(PMPTA)2704(1000L01000P110141961)FROM DAIRY MALL CENTRE INTO BOSMAN ST TURN RIGHT INTO
  JACOB MARE ST RIGHT INTO ANDRIES ST TURN RIGHT INTO VAN BOESHOTENST AVE, PROCEED INTO R21
  JAN SMUTS HIGHWAY. OFF RAMP INTO R25 THEN HIGH RD, GREAT NORTH RD BUNYANE ST, ST HARPUR
  AVE, LIVERPOOL ST LUTTON RD, INTO BENONI TAXI RANK. BACK TO PTA ON THE SAME ROUTE INTO V/D
  WALT ST INTO BLOED ST TURN LEFT INTO ANDRIES ST. TURN RIGHT INTO SCHEIDING ST THEN RIGHT INTO
  BOSMAN ST & LEFT INTO DAIRY MALL TAXI RANK.
- 7.1.1.1 Dairy Mall (Bosmam Str) (Origin), RANDFONTEIN MAIN TAXI RANK (Destination) GPTSH(PMPTA)2702(1000L01001G510141960)FROM DAIRY MALL CENTRE INTO BOSMAN ST TURN LEFT INTO
  JACOB MARE ST LEFT AGAIN INTO SCHUBART (R101). IT WILL AUTOMATICALLY TURN INTO BEN SCHOEMAN
  HIGHWAY (R28), OFF RAMP INTO N14 TO THE WEST. INTO R28 PAARDEKRAAL DR. TURN LEFT INTO
  VOORTREKKER RD THEN RIGHT INTO FREDERICK COOPER DR, PROCEED INTO CHAMDOR RD THEN RIGHT
  INTO ERASMUS ST & INTO LEOPARDVLEI TAXI RANK TO OFFLOAD. BACK ON THE SAME ROUTE INTO R28
  PAARDEKRAAL DR. PROCEED INTO MARKET ST & TURN RIGHT INTO KRUGERSDORP TAXI RANK TO
  OFFLOAD. BACK ON MARKET ST TURN RIGHT INTOMAIN REEF RD. TURN RIGHT INTO CEMETERY ROAD THEN
  TURN LEFT INTO RAILWAY ST RIGHT INTO 6TH ST THEN RIGHT INTO STATION ST AND TURN RIGHT INTO
  SUTHERLAND AVE INTO THE RANDFONTEIN TAXI RANK. RETURN BACK TO PRETORIA ON THE SAME ROUTE,
  ENTER THE TOWN WITH R101 POTGIETER ST. TURN RIGHT INTO BOOM ST INTO BLOED ST TURN LEFT INTO
  ANDRIES ST. TURN RIGHT INTO SCHEIDING ST THEN RIGHT INTO BOSMAN ST & LEFT INTO DAIRY MALL TAXI
  RANK.
- GPTSH(PMPTA)2703(1000L01001N310141980)FROM DAIRY MALL CENTRE INTO BOSMAN ST TURN LEFT INTO JACOB MARE ST LEFT AGAIN INTO SCHUBART (R101). IT WILL AUTOMATICALLY TURN INTO BEN SCHOEMAN HIGHWAY (R28), OFF RAMP INTO N3 & OFFRAMP TO M2. TURN RIGHT INTO REFINERY RD TURN LEFT INTO JACK ST & WILL PROCEED INTO PARK AVE & TURN RIGHT INTO RAILWAY ST & LEFT INTO GERMISTON TAXI RANK. RETURN BACK TO PRETORIA. INTO 1ST AVE TURN RIGHT INTO LELLPOIDT ST TURN LEFT INTO PARK PROCEED INTO JACK ST INTO M2 THEN INTO N3 NORTH. JOIN N1 NORHT INTO R28(BEN SCHOEMAN HIGHWAY) INTO R101 POTGIETER ST, TURN RIGHT INTO BOOM ST INTO BLOED ST TURN LEFT INTO ANDRIES ST. TURN RIGHT INTO SCHEIDING ST THEN RIGHT INTO BOSMAN ST & LEFT INTO DAIRY MALL TAXI RANK.

7.1.1.1 Dairy Mall (Bosmam Str) (Origin), GERMISTON STATION MAIN TAXI RANK (Destination) -

- 7.1.1.1 Dairy Mall (Bosmam Str) (Origin), Lebowakgomo (Lepelle-Nkumpi Rural) (Destination) GPTSH(PMPTA)2713(1000L052097V10141976)FROM DAIRY MALL CENTRE INTO BOSMAN ST TURN RIGHT INTO
  SCHOEMAN ST, TURN LEFT INTO N1 NORTH & PROCEED STRAIGHT TURN RIGHT R55 TO CONDRINGTON
  PASSING SETTLERS, TUINPLAAS, ROEDTAN, OFFLOAD ZEBIDIELA TAXI RANK. PROCEED TO
  LEBOWAKGOMO[ZONE F] TAXI RANK OFFLOAD & PROCEED TO[ZONEO A] TAXI RANK. BACK ON THE SAME
  ROUTE TO PRETORIA & RIGHT INTO STORMVOEL RD (M8). LEFT INTO C.R. SWART HIGHWAY & TURN RIGHT
  INTO M5 SOUTPANBURG RD, PROCEED STRAIGHTINTO BLOED ST, TURN LEFT INTO ANDRIES ST & RJGHT
  INTO SCHEIDING ST, TURN RIGHT INTO BOSMAN ST & LEFT INTO THE DAIRY MALL CENTRE TAXI RANK. THE
  PURPOSE FOR DRIVING THROUGH THE STREETS IS TO OFFLOAD.
- 7.1.1.1 Dairy Mall (Bosmam Str) (Origin), Giyani Taxi Rank (Destination) GPTSH(PMPTA)2715(1000L05001EP10141977)FROM DAIRY MALL CENTRE TURN INTO BOSMAN STREET &
  RIGHT INTO SCHOEMAN STREET, TURN LEFT INTO N1 NORTH FREEWAY & PRCEED STRAIGHT, TURN LEFT
  INTO NABOOMSPRUIT, DRIVE THROUGH N1 TO MOKOPANE (POTGIETERSRUS). PASS MOKOPANE TOWN TO
  POLOKWANE ON N1 STILL. INTO GROBELAAR STREET, TURN LEFT INTO R81 PROCEED STRAIGHT INTO

THABAMOOPO, TURN RIGHT TO R36 & LEFT TO R81. STRAIGHT TO GIYANI TOWN TURN RIGHT INTO MAIN STREET RIGHT INTO THE GIYANI TAXI RANK. BACK ON THE SAME ROUTE TO PRETORIA & RIGHT INTO STORMVOEL RD (M8). LEFT INTO C.R. SWART HIGHWAY & TURN RIGHT INTO M5 SOUTPANBURG RD, PROCEED STRAIGHTINTO BLOED ST, TURN LEFT INTO ANDRIES ST & RJGHT INTO SCHEIDING ST, TURN RIGHT INTO BOSMAN ST & LEFT INTO THE DAIRY MALL CENTRE TAXI RANK. THE PURPOSE FOR DRIVING THROUGH THE STREETS IS TO OFFLOAD.

7.1.1.1 Dairy Mall (Bosmam Str) (Origin), Ladybrand (Ladybrand) (Destination) GPTSH(PMPTA)2716(1000L072012T10141978)BOSMAN (DAIRY MALL TAXI RANK)- FICKSBURG START AT DAIRY
MALL CENTRE SITUATED ON C/O BOSMAN STREET AND JACOB MARE STREET. DRIVE INTO BOSMAN STREET
TURN LEFT INTO JACOB MARE STREET THEN TURN LEFT AGAIN INTO R101 0 SCHUBART STREET. IT WILL
AUTOMATICALLY TURN INTO R28 – BEN SCHOEMAN HIGHWAY TURN LEFT INTO N3 AND TURN RIGHT INTO
N12 AND TURN LEFT INTO R59 PROCEED STRAIGHT PASS VEREENIGING AND TURN LEFT INTO R716, TURN
RIGHT INTO R82, THEN LEFT INTO R57 PASS HEILBRON TO PIETERSTEIN AND RIGHT INTO R707 PASS
LENDLEY AND ARLINGTON INTO N5 AND RIGHT INTO R70 TO ROSENDAAL TAOWN RIGHT INTO R26 AND TURN
LEFT INTO EINDE STREET AND LEFT INTO FICKSBURG TAXI RANK. OFFLOAD AND LOADBACK ON THE SAME
ROUTE BACK TO PRETORIA, ENTER THE TOWN WITH R101 – POTGIETER STREET. TURN RIGHT INTO BOOM
STREET TO THE EAST, TURN RIGHT INTO BLOED STREET. DRIVE INTO THE RANK TO OFFLOAD AND BACK
INTO BLOED STREET TURN LEFT INTO ANDRIES STREET. TURN RIGHT INTO SCHEDING STREET THEN TURN
RIGHT INTO BOSMAN STREET AND LEFT INTO THE TAXI RANK.

#### ALTERNATIVE ROUTE

FROM PETURS STEYN PROCEED ON R57 REITZ AND TURN RIGHT INTO R26 TO BETHLEHAEM THEN PROCEED THROUGH KLOOF ROAD TO R26 INTO FOURIESBURG. PASS FOURISBURG THROUGH R26 TO FICKSBURG. ALTERNATIVE:

START AT DAIRY MALL CENTER SITUATED ON BOSMAN STREET AND JACOB MARE STREET. DRIVE INTO BOSMAN STREET TURN LEFT INTO JACOB MARE STREET AND TURN LEFT AGAIN INTO R101 SCHUBART STREET.

IT WILL AUTOMATICALLY TURN INTO R28-BEN SCHOEMAN HIGH WAY THEN TURN LEFT INTO N3 AND TURN RIGHT INTO N12 AND TURN LEFT INTO R59 PROCEED STRAIGHT AND PASS VEREENIGING AND TURN LEFT INTO R716, TURN RIGHT INTO R82, THEN LEFT INTO R57 PASS HEILBRON TO PIETER STEIN AND RIGHT INTO R707 PASS LENDLEY AND ARLINGTON INTO N5 AND RIGHT INTO R70 TO ROSENDAAL TOWN AND TURN RIGHT INTO R26 AND TURN LEFT INTO EINDE STREET AND LEFT INTO FICKSBURG TAXI RANK. OFF LOAD AND LOAD BACK ON THE SAME ROUTE BACK TO PRETORIA, ENTER THE TOWN WITH THE R101 POTGIETER STREET. TURN RIGHT ON BOOM STREET TO THE EAST, TURN RIGHT INTO BLOED STREET INTO ANDRIES STREET. TURN RIGHT INTO SCHEINDING STREET THEN TURN RIGHT INTO BOSMAN STREET AND LEFT INTO THE RANK.

# ALTERNATIVE:

FROM PETRUS STEYN PROCEED ONR57 REITZ AND TURN RIGHT INTO R26 TO BETHLEHEM THEN PROCEED THROUGH KLOOF ROAD TO R26 INTO FOURIESBURG.
PASS FOURIESBURG THROUGH R26 TO FICKSBURG.

7.1.1.1 MABOPANE STATION MAIN TAXI RANK (Origin), Rustenburg Taxi Rank(Rustenburg) (Destination) GPTSH(PMPTA)2722(1001T96000YJ10141490)FROM MABOPANE STATION INTO M17 TURN LEFT INTO HOSPITAL
ROAD THEN RIGHT INTO R566. TURN LEFT INTO R512 THEN RIGHT INTO N4 FREEWAY TO THE WEST,
OFFRAMP ON R24 TO THE RIGHT THEN TURNS LEFT INTO NELSON MANDELA DRIVE. DRIVE THROUGH THE
TOWN ON THAT STREET TURN RIGHT INTO BETHLEHEM DRIVE THEN TURN LEFT INTO THE RANK AND
OFFLOAD.

RETURN TO MABOPANE: - TURN LEFT INTO BETHLEHEM DRIVE THEN RIGHT INTO OLIVER TAMBO DRIVE. TURN RIGHT INTO BOSCH STREET, TURN LEFT INTO FATIMA BAYAT DRIVE AND TURN RIGHT INTO R24 TO KRUGERSDORP. TURN LEFT INTO N4 TO THE EASTERN DIRECTION. OFFRAMP TO R512 THEN TURN RIGHT INTO 566. TURN LEFT INTO HOSPITAL ROAD THEN RIGHT INTO M17 TO MABOPANE STATION TAXI RANK.

7.1.1.1 BOSMAN STREET/ DAIRY MALL TAXI RANK (Origin), DAVEYTON MAIN TAXI RANK (Destination) - GPTSH(PMPTA)2909(1001XR1001K010141489)BOSMAN (DAIRY MALL TAXI RANK)DAVEYTON START AT DAIRY MALL CENTRE SITUATED ON C/O BOSMAN STREET AND JACOB MARE STREET. DRIVE INTO BOSMAN STREET TURN RIGHT INTO JACOB MARE STREET THEN TURN RIGHT AGAIN INTO ANDRIES STREET. TURN RIGHT INTO VAN BOESHOTEN AVENUE, PROCEED INTO R21 (JAN SMUTS HIGHWAY). OFF-RAMP INTO R23 (OLIFANTSFORNTEIN ROAD), TURN INTO ELMA STREET, BIRCH ROAD, M32 ZESFONTEIN ROAD, PRETORIA ROAD, GERDENHUIS ROAD, KERK STREET, LURIE ROAD, TUNTON ROAD, EISLEN STREET INTO DAVEYTON TAXI RANK. BACK TO PRETORIA ON THE SAME ROUTE INTO V/D WALT ST INTO BLOED ST TURN LEFT INTO ANDRIES ST. TURN RIGHT INTO SCHEIDING ST THEN RIGHT INTO BOSMAN ST & LEFT INTO DAIRY MALL TAXI RANK.

- 7.1.1.1 BOSMAN STREET/ DAIRY MALL TAXI RANK (Origin), Komatipoort (Komatiepoort) (Destination) GPTSH(PMPTA)2723(1001XR8201E110141488)BOSMAN (DAIRY MALL TAXI RANK) KOMATIPOORT
  KOMATIPOORTFROM DAIRY MALL CENTRE TURN LEFT INTO BOSMAN STREET AND RIGHT INTO SCHOEMAN
  STREET, PROCEED STRAIGHT INTO N4 PASS THE FOLLOWING TOWNS BROKONSPRUIT, WITBANK,
  MIDDLEBURG, BELFAST, WATERVAL BOVEN, NELSPRUIT ,KWANYAMAZANE, MATSULU, MALELANE &
  HECTORSPRUIT INTO KOMATIPOORT TURN LEFT INTO THE TAXI RANK. RETURN TO PRETORIA ON THE SAME
  ROUTE.
- 7.1.1.1 MABOPANE STATION MAIN TAXI RANK (Origin), polokwane pick 'n pay taxi rank (Pietersburg) (Destination) GPTSH(PMPTA)2721(1001T9520AJX10141809)MABOPANE PIETERSBURG FROM MABOPANE TO HAMMANSKRAAL TURN LEFT INTO R101

  TO PIENAARSRIVIER TO JOIN N1 TO THE NORTH & PRCEED STRAIGHT, TURN LEFT INTO NABOOMSPRUIT, DRIVE THROUGH N1 TO MOKOPANE (POTGIETERSRUS). PASS MOKOPANE TOWN TO POLOKWANE [VEHICLE MAY USE N1 FREEWAY PENDING ON PASENGERS OFFLOADING]. INTO GROBELAAR STREET, TURN LEFT INTO DAHL ST & RIGHT INTO EXCELSIOR ST, OFFLOAD & PROCEED ON THE SAME STREET, TURN RIGHT INTO PRESIDENT KRUGER ST TO THE RANK TO OFFLOAD. BACK ON THE SAME ROUTE TO MABOPANE STATION.
- 1) AOGPGP0116508 2) DM SIBIYA 6603175496087
- 3) 3 INSPECTOR THERESA STREET, WEST PARK, PRETORIA, 0001 ELARDUS PARK TAXI ASSOCIATION

4) not available New OL

5) 1 x 15 (Seating)

6)

Gazette Number: GPGTSHW 698 (10 Nov 2015)

- 7.1.) Proposed List of Routes
- 7.1.1.) Minibus taxi-type service
- 7.1.1.1. DR SAVAGE MAIN TAXI RANK. (Origin), ELARDUS PARK 7 ELEVEN SHOPPING CENTER INFORMAL TAXI RANK. (Destination) - GPTSH(EPTA)1001(1001U41001U500054799)FROM DOCTOR SAVAGE MAIN TAXI RANK, LOAD, TURN RIGHT INTO PRINSLÓO STREET, PROCEED AND TÚRN LEFT INTO JACOB MAREE STREET, OFFLOAD AND LOAD, PROCEED INTO RISSIK STREET, OFFLOAD AND LOAD , PROCEED TO WALKER STREET, OFFLOAD AND LOAD , TURN RIGHT INTO QUEEN WELLEMINAH STREET, PROCEED STRAGHT AND TURN RIGHT INTO TITUS STREET, OFFLOAD AND LOAD, PROCEED AND TURN LEFT INTO GEORGE STORER STREET, OFFLOAD AND LOAD, PROCEED AND TURN RIGHT INTO QUEEN WILLEMINAH, OFFLOAD AND LOAD, PROCEED AND TURN LEFT RIGEL AVENUE, OFFLOAD AND LOAD, PROCEED AND TURN RIGHT INTO ERIDANUS STREET. OFFLOAD AND LOAD, PROCEED AND TURN RIGHT INTO SKILPAD STREET, OFFLOAD AND LOAD, PROCEED AND TURN LEFT INTO ELEPHANT STREET ,PROCEED AND TURN RIGHT INTO ORION STREET , PROCEED AND TURN RIGHT INTO MUSKETJAAT, OFFLOAD AND LOAD, PROCEED AND TURN LEFT INTO CLIFF AVENUE OFFLOAD AND LOAD , PROCEED AND TURN RIGHT KOEDOESNEK STREET , OFFLOAD AND LOAD , PROCEED AND TURN LEFT INTO HANS STRYDOM DRIVE , OFFLOAD AND LOAD , PROCEED AND TURN RIGHT INTO BOEING STREET, OFFLOAD AND LOAD, PROCEED AND TURN LEFT INTO ALLEN DALE STREET, OFFLOAD AND LOAD , PROCEED AND TURN LEFT INTO ALOETE STREET, OFFLOAD AND LOAD , PROCEED AND TURN LEFT VISCOT STREET, OFFLOAD AND LOAD, PROCEED AND TURN LEFT INTO PIERING STREET, OFFLOAD AND LOAD , PROCEED INTO DEVILLEBOSMAREE STREET ,DROP OFF AND LOAD , PROCEED AND TURN RIGHT INTO 7 ELVEN SHOPPING CENTRE INFORMAL TAXI RANK IN ELARDUS PARK, OFFLOAD AND LOAD.

RETURN TO DR SAVAGE USING THE SAME ROUTE.

7.1.1.2. DR SAVAGE MAIN TAXI RANK. (Origin), ELARDUS PARK 7 ELEVEN SHOPPING CENTER INFORMAL TAXI RANK. (Destination) - GPTSH(EPTA)1001.A1(1001U41001U500054800)FROM DOCTOR SAVAGE MAIN TAXI RANK, LOAD, TURN RIGHT INTO PRINSLOO STREET, TURN LEFT INTO DOCTOR MANDELA DRIVE, TURN LEFT INTO R21, PROCEED AND TURN LEFT INTO HANS STRYDOM DRIVE, OFFLOAD AND LOAD, PROCEED STRAIGHT WITH HANS STRYDOM AND TURN LEFT INTO ELARDUS PARK INFORMAL TAXI RANK, OFFLOAD AND LOAD.

RETURN USING SAME ROUTE

7.1.1.3. DR SAVAGE MAIN TAXI RANK. (Origin), ERUSMASKLOOF BARNARD STREET INFORMAL TAXI RANK. (Destination) - GPTSH(EPTA)1002(1001U41001U600054801)FROM DR SAVAGE TAXI RANK, TURN RIGHT INTO PRINSLOO STREET, TURN LEFT INTO JACOB MARE, OFFLOAD AND LOAD, PROCEED INTO RISSIK STREET, PROCEED INTO WALKER STREET, OFFLOAD AND LOAD, PROCEED AND TURN RIGHT INTO QUEEN WELLEMINA, PROCEED AND TURN RIGHT INTO TOTIUS STREET, OFFLOAD AND LOAD, PROCEED AND TURN LEFT INTO GEORGE STORRAR, OFFLOAD AND LOAD, PROCEED AND TURN RIGHT INTO QUEEN WILLEMIAH, OFFLOAD AND LOAD, PROCEED AND TURN RIGHT INTO NOSOB STREET, PROCEED AND TURN RIGHT INTO LOUIS STREET OFF LOAD AND LOAD, PROCEED INTO REUBEN STEYN, PROCEED AND TURN RIGHT INTO PEDI STREET, OFFLOAD AND LOAD,

PROCEED AND TURN RIGHT INTO KLIPBANK STREET, OFFLOAD AND LOAD , PROCEED AND TURN LEFT INTO BARNARD STREET , OFFLOAD AND LOAD .

**RETURN ROUTE** 

ERUSMASKLOOF TO DR SAVAGE. RETURN USING THE SAME ROUTE

1) AOGPGP0116520 2) JS MASANGO 6009135462088 8

3) PO BOX 40019, GARSFONTEIN EAST, MENLO PARK, 0060 ELARDUS PARK TAXI ASSOCIATION

4) not available New OL

5) 1 x 14 (Seating)

6)

Gazette Number: GPGTSHW 698 (10 Nov 2015)

- 7.1.) Proposed List of Routes
- 7.1.1.) Minibus taxi-type service
- 7.1.1.1. DR SAVAGE MAIN TAXI RANK. (Origin), ELARDUS PARK 7 ELEVEN SHOPPING CENTER INFORMAL TAXI RANK. (Destination) - GPTSH(EPTA)1001(1001U41001U500054799)FROM DOCTOR SAVAGE MAIN TAXI RANK, LOAD, TURN RIGHT INTO PRINSLÓO STREET, PROCEED AND TÚRN LEFT INTO JACOB MAREE STREET, OFFLOAD AND LOAD, PROCEED INTO RISSIK STREET, OFFLOAD AND LOAD, PROCEED TO WALKER STREET, OFFLOAD AND LOAD, TURN RIGHT INTO QUEEN WELLEMINAH STREET, PROCEED STRAGHT AND TURN RIGHT INTO TITUS STREET, OFFLOAD AND LOAD, PROCEED AND TURN LEFT INTO GEORGE STORER STREET, OFFLOAD AND LOAD, PROCEED AND TURN RIGHT INTO QUEEN WILLEMINAH, OFFLOAD AND LOAD, PROCEED AND TURN LEFT RIGEL AVENUE, OFFLOAD AND LOAD, PROCEED AND TURN RIGHT INTO ERIDANUS STREET OFFLOAD AND LOAD, PROCEED AND TURN RIGHT INTO SKILPAD STREET, OFFLOAD AND LOAD, PROCEED AND TURN LEFT INTO ELEPHANT STREET , PROCEED AND TURN RIGHT INTO ORION STREET , PROCEED AND TURN RIGHT INTO MUSKETJAAT, OFFLOAD AND LOAD, PROCEED AND TURN LEFT INTO CLIFF AVENUE OFFLOAD AND LOAD , PROCEED AND TURN RIGHT KOEDOESNEK STREET , OFFLOAD AND LOAD , PROCEED AND TURN LEFT INTO HANS STRYDOM DRIVE , OFFLOAD AND LOAD , PROCEED AND TURN RIGHT INTO BOEING STREET, OFFLOAD AND LOAD, PROCEED AND TURN LEFT INTO ALLEN DALE STREET, OFFLOAD AND LOAD, PROCEED AND TURN LEFT INTO ALOETE STREET, OFFLOAD AND LOAD, PROCEED AND TURN LEFT VISCOT STREET, OFFLOAD AND LOAD, PROCEED AND TURN LEFT INTO PIERING STREET, OFFLOAD AND LOAD , PROCEED INTO DEVILLEBOSMAREE STREET ,DROP OFF AND LOAD , PROCEED AND TURN RIGHT INTO 7 ELVEN SHOPPING CENTRE INFORMAL TAXI RANK IN ELARDUS PARK, OFFLOAD AND LOAD.

RETURN TO DR SAVAGE USING THE SAME ROUTE.

7.1.1.2. DR SAVAGE MAIN TAXI RANK. (Origin), ELARDUS PARK 7 ELEVEN SHOPPING CENTER INFORMAL TAXI RANK. (Destination) - GPTSH(EPTA)1001.A1(1001U41001U500054800)FROM DOCTOR SAVAGE MAIN TAXI RANK, LOAD, TURN RIGHT INTO PRINSLOO STREET, TURN LEFT INTO DOCTOR MANDELA DRIVE, TURN LEFT INTO R21, PROCEED AND TURN LEFT INTO HANS STRYDOM DRIVE, OFFLOAD AND LOAD, PROCEED STRAIGHT WITH HANS STRYDOM AND TURN LEFT INTO ELARDUS PARK INFORMAL TAXI RANK, OFFLOAD AND LOAD.

RETURN USING SAME ROUTE

7.1.1.3. DR SAVAGE MAIN TAXI RANK. (Origin), ERUSMASKLOOF BARNARD STREET INFORMAL TAXI RANK. (Destination) - GPTSH(EPTA)1002(1001U41001U600054801)FROM DR SAVAGE TAXI RANK, TURN RIGHT INTO PRINSLOO STREET, TURN LEFT INTO JACOB MARE, OFFLOAD AND LOAD, PROCEED INTO RISSIK STREET, PROCEED INTO WALKER STREET, OFFLOAD AND LOAD, PROCEED AND TURN RIGHT INTO QUEEN WELLEMINA, PROCEED AND TURN RIGHT INTO TOTIUS STREET, OFFLOAD AND LOAD, PROCEED AND TURN LEFT INTO GEORGE STORRAR, OFFLOAD AND LOAD, PROCEED AND TURN RIGHT INTO QUEEN WILLEMIAH, OFFLOAD AND LOAD, PROCEED AND TURN LEFT INTO RIGEL AVENUE NORTH, OFFLOAD AND LOAD PROCEED AND TURN RIGHT INTO NOSOB STREET, PROCEED AND TURN RIGHT INTO LOUIS STREET OFF LOAD AND LOAD, PROCEED INTO REUBEN STEYN, PROCEED AND TURN RIGHT INTO PEDI STREET, OFFLOAD AND LOAD, PROCEED AND TURN RIGHT INTO KLIPBANK STREET, OFFLOAD AND LOAD, PROCEED AND TURN LEFT INTO BARNARD STREET, OFFLOAD AND LOAD.

RETURN ROUTE

ERUSMASKLOOF TO DR SAVAGE. RETURN USING THE SAME ROUTE

7.1.1.4. DR SAVAGE MAIN TAXI RANK. (Origin), PIERRE VAN REYNEVELD INFORMAL TAXI RANK (Destination) - GPTSH(EPTA)1003(1001U41001U700054802)FROM DR SAVAGE TAXI RANK,LOAD, TURN RIGHT INTO PRINSLOO STREET, PROCEED AND TURN LEFT INTO JACOB MAREE STREET, OFFLOAD AND LOAD, PROCEED AND JOIN RISSIK STREET, OFFLOAD AND LOAD, PROCEED TO WALKER STREET, OFFLOAD AND LOAD, PROCEED

AND TURN RIGHT INTO QUEEN WILLEMINAH STREET , OFFLOAD AND LOAD , PROCEED AND TURN RIGHT INTO TITUS STREET, OFFLOAD AND LOAD, PROCEED AND TURN LEFT INTO GEORGE STORER ROAD, OFFLOAD AND LOAD, PROCEED AND TURN RIGHT INTO QUEEN WILLEMINAH, OFFLOAD AND LOAD PROCEED AND TURN LEFT INTO RIGEL STREET, OFFLOAD AND LOAD, PROCEED AND TURN RIGHT INTO ERIDANUS, OFFLOAD AND LOAD, PROCEED AND TURN RIGHT INTO SKILPAD STREET, OFFLOAD AND LOAD, PROCEED TO CLIFF STREET, OFFLOAD AND LOAD, PROCEED AND TURN TO THE RIGHT INTO KIERRIE KLAPPER STREET, OFFLOAD AND LOAD, PROCEED INTO PIERIE VAN RYNEVELD ROAD, OFFLOAD AND LOAD , PROCEED TURN RIGHT INTO HERTZOG STREET , OFFLOAD AND LOAD , PROCEED AND TURN LEFT INTO DANIE PIENAAR STREET, OFFLOAD AND LOAD, PROCEED AND TURN LEFT INTO PIERRE VAN RYNEVELD TEMPORARY TAXI RANK, OFFLOAD AND LOAD.

RETURN BACK TO DR SAVAGE TAXI RANK USING THE SAME ROUTE

7.1.1.5. DR SAVAGE MAIN TAXI RANK. (Origin), PIERRE VAN REYNEVELD INFORMAL TAXI RANK (Destination) -GPTSH(EPTA)1003.A1(1001U41001U700054803)ALTERNATIVE ROUTE A1: FROM DR SAVAGE TAXI RANK ,LOAD, TURN RIGHT INTO PRINSLOO, PROCEED AND TURN LEFT INTO JACOB MAREE STREET, OFFLOAD AND LOAD, PROCEED AND JOIN RISSIK STREET, OFFLOAD AND LOAD, PROCEED TO WALKER STREET, OFFLOAD AND LOAD, PROCEED AND TURN RIGHT INTO QUEEN WILLEMINAH STREET, OFFLOAD AND LOAD, PROCEED AND TURN RIGHT INTO TITUS STREET, OFFLOAD AND LOAD , PROCEED AND TURN LEFT INTO GEORGE STORER ROAD , OFFLOAD AND LOAD , PROCEED AND TURN RIGHT INTO QUEEN WILLEMINAH STREET , OFFLOAD AND LOAD , PROCEED AND TURN LEFT INTO RIGEL  ${\tt STREET\,,\,OFFLOAD\,\,AND\,\,LOAD\,\,,\,PROCEEDAND\,\,TURN\,\,RIGHT\,\,INTO\,\,ERIDANUS\,\,STREET\,,\,OFFLOAD\,\,AND\,\,LOAD}$ PROCEED AND TURN RIGHT INTO SKILPAD STREET, OFFLOAD AND LOAD, PROCEED AND TURN LEFT INTO ELEPHANT STREET, OFFLOAD AND LOAD, PROCEED AND TURN RIGHT INTO ORION STREET, OFFLOAD AND LOAD , PROCEED ANDRIGHT INTO MUSKEJAAT STREET , OFFLOAD AND LOAD, PROCEED AND TURN LEFT INTO CLIFF ROAD, OFFLOAD AND LOAD, PROCEED AND TURN RIGHT KIERRIE KLAPPER STREET, OFFLOAD AND LOAD . PROCEED INTO PIERRE VAN RYNEVELD ROAD TEMPORARY TAXI RANK . OFFLOAD AND LOAD .

RETURN BACK TO DR SAVAGE USING THE SAME ROUTE

7.1.1.6. DR SAVAGE MAIN TAXI RANK. (Origin), WATERKLOOF HEIGHTS CLUB STREET INFORMAL TAXI RANK (Destination) - GPTSH(EPTA)1004(1001U41001U800054804)FROM DR SAVAGE TAXI RANK LOAD, TURN RIGHT INTO PRINSLOO STREET, PROCEED TO JACOB MAREE, OFFLOAD AND LOAD, PROCEED AND JOIN RISSIK STREET, OFFLOAD AND LOAD, PROCEED INTO WALKER STREET, OFFLOAD AND LOAD, PROCEED AND TURN RIGHT INTO QUEEN WILLEMINAH STREET , OFFLOAD AND LOAD , PROCEED AND TURN RIGHT INTO TITUS STREET, OFFLOAD AND LOAD, PROCEED AND TURN LEFT INTO GEORGE STORER STREET, OFFLOAD AND LOAD, PROCEED AND TURN RIGHT INTO QUEEN WILLEMINAH STREET, OFFLOAD AND LOAD, PROCEED AND TURN LEFT INTO RIGEL STREET, OFFLOAD AND LOAD, PROCEED AND TURN LEFT INTO ERIDINUS STREET, OFFLOAD AND LOAD, PROCEED INTO TAURUS STREET, OFFLOAD AND LOAD, PROCEED AND TURN RIGHT INTO FORBES STREET, OFFFLOAD AND LOAD, PROCEED INTO CLUB STREET INFORMAL TAXI RANK . OFFLOAD AND LOAD .

RETURN ROUTE FROM CLUB STREET INFORMAL RANK TO DR SAVAGE TAXI RANK

RETURN USING THE SAME ROUTE

7.1.1.7. DR SAVAGE MAIN TAXI RANK. (Origin), Delmas NU (Delmas Rural) (Destination) -GPTSH(EPTA)1005(1001U48205RV10166817) DR SAVAGE MAIN TAXI RANK to MBALENHLE TAXI RANK (DELMAS) FROM DR. SAVAGE TAXI RANK TO PRINSLOO, STRAIGHT TO OR. TAMBO HIGH WAY, TURN LEFT TO HANSTRYDOM, TURN RIGHT INTO DELMAS ROAD OFFLOAD AND LOAD, PROCEED TO BAPSTONTEIN OFFLOAD AND LOAD, PROCEED STRAIGHT TO DELMAS OFFLOADD AND LOAD, PROCEED TO MBALENHLE AND RETURN BACK THE SAME ROUTE.

1) AOGPGP0117007 2) KJ MAHLANGU 6806305353082

4) not available

6)

New OL

- 3) 12 MARGARETA STREET, TSHWANE, TSHWANE, 0001 ELARDUS PARK TAXI ASSOCIATION
- 5) 1 x 14 (Seating)

Gazette Number: GPGTSHW 698 (10 Nov 2015)

- 7.1.) Proposed List of Routes
- 7.1.1.) Minibus taxi-type service
- 7.1.1.1. DR SAVAGE MAIN TAXI RANK. (Origin), ELARDUS PARK 7 ELEVEN SHOPPING CENTER INFORMAL TAXI RANK. (Destination) - GPTSH(EPTA)1001(1001U41001U500054799)FROM DOCTOR SAVAGE MAIN TAXI RANK, LOAD, TURN RIGHT INTO PRINSLÓO STREET, PROCEED AND TÚRN LEFT INTO JACOB MAREE STREET, OFFLOAD AND LOAD, PROCEED INTO RISSIK STREET, OFFLOAD AND LOAD, PROCEED TO WALKER STREET, OFFLOAD

AND LOAD , TURN RIGHT INTO QUEEN WELLEMINAH STREET, PROCEED STRAGHT AND TURN RIGHT INTO TITUS STREET, OFFLOAD AND LOAD, PROCEED AND TURN LEFT INTO GEORGE STORER STREET, OFFLOAD AND LOAD, PROCEED AND TURN RIGHT INTO QUEEN WILLEMINAH, OFFLOAD AND LOAD , PROCEED AND TURN LEFT RIGEL AVENUE, OFFLOAD AND LOAD , PROCEED AND TURN RIGHT INTO ERIDANUS STREET , OFFLOAD AND LOAD , PROCEED AND TURN RIGHT INTO ORION STREET , PROCEED AND TURN RIGHT INTO ORION STREET , PROCEED AND TURN RIGHT INTO MUSKETJAAT, OFFLOAD AND LOAD , PROCEED AND TURN LEFT INTO CLIFF AVENUE , OFFLOAD AND LOAD , PROCEED AND TURN RIGHT INTO HANS STRYDOM DRIVE , OFFLOAD AND LOAD , PROCEED AND TURN RIGHT INTO BOEING STREET , OFFLOAD AND LOAD , PROCEED AND TURN RIGHT INTO BOEING STREET , OFFLOAD AND LOAD , PROCEED AND TURN LEFT INTO ALOETE STREET, OFFLOAD AND LOAD , PROCEED AND TURN LEFT INTO ALOETE STREET, OFFLOAD AND LOAD , PROCEED AND TURN LEFT INTO PROCEED AND TURN RIGHT INTO 7 ELVEN SHOPPING CENTRE INFORMAL TAXI RANK IN ELARDUS PARK, OFFLOAD AND LOAD .

RETURN TO DR SAVAGE USING THE SAME ROUTE.

7.1.1.2. DR SAVAGE MAIN TAXI RANK. (Origin), ELARDUS PARK 7 ELEVEN SHOPPING CENTER INFORMAL TAXI RANK. (Destination) - GPTSH(EPTA)1001.A1(1001U41001U500054800)FROM DOCTOR SAVAGE MAIN TAXI RANK, LOAD, TURN RIGHT INTO PRINSLOO STREET, TURN LEFT INTO DOCTOR MANDELA DRIVE, TURN LEFT INTO R21, PROCEED AND TURN LEFT INTO HANS STRYDOM DRIVE, OFFLOAD AND LOAD, PROCEED STRAIGHT WITH HANS STRYDOM AND TURN LEFT INTO ELARDUS PARK INFORMAL TAXI RANK, OFFLOAD AND LOAD.

RETURN USING SAME ROUTE

7.1.1.3. DR SAVAGE MAIN TAXI RANK. (Origin), ERUSMASKLOOF BARNARD STREET INFORMAL TAXI RANK. (Destination) - GPTSH(EPTA)1002(1001U41001U600054801)FROM DR SAVAGE TAXI RANK, TURN RIGHT INTO PRINSLOO STREET, TURN LEFT INTO JACOB MARE, OFFLOAD AND LOAD, PROCEED INTO RISSIK STREET, PROCEED INTO WALKER STREET, OFFLOAD AND LOAD, PROCEED AND TURN RIGHT INTO QUEEN WELLEMINA, PROCEED AND TURN RIGHT INTO TOTIUS STREET, OFFLOAD AND LOAD, PROCEED AND TURN LEFT INTO GEORGE STORRAR, OFFLOAD AND LOAD, PROCEED AND TURN RIGHT INTO QUEEN WILLEMIAH, OFFLOAD AND LOAD, PROCEED AND TURN LEFT INTO RIGEL AVENUE NORTH, OFFLOAD AND LOAD PROCEED AND TURN RIGHT INTO NOSOB STREET, PROCEED AND TURN RIGHT INTO LOUIS STREET OFF LOAD AND LOAD, PROCEED INTO REUBEN STEYN, PROCEED AND TURN RIGHT INTO PEDI STREET, OFFLOAD AND LOAD, PROCEED AND TURN RIGHT INTO KLIPBANK STREET, OFFLOAD AND LOAD, PROCEED AND TURN LEFT INTO BARNARD STREET, OFFLOAD AND LOAD.

RETURN ROUTE
ERUSMASKLOOF TO DR SAVAGE. RETURN USING THE SAME ROUTE

7.1.1.4. DR SAVAGE MAIN TAXI RANK. (Origin), PIERRE VAN REYNEVELD INFORMAL TAXI RANK (Destination) GPTSH(EPTA)1003(1001U41001U700054802)FROM DR SAVAGE TAXI RANK,LOAD, TURN RIGHT INTO PRINSLOO
STREET, PROCEED AND TURN LEFT INTO JACOB MAREE STREET, OFFLOAD AND LOAD, PROCEED AND JOIN
RISSIK STREET, OFFLOAD AND LOAD, PROCEED TO WALKER STREET, OFFLOAD AND LOAD, PROCEED
AND TURN RIGHT INTO QUEEN WILLEMINAH STREET, OFFLOAD AND LOAD, PROCEED AND TURN RIGHT
INTO TITUS STREET, OFFLOAD AND LOAD, PROCEED AND TURN LEFT INTO GEORGE STORER ROAD,
OFFLOAD AND LOAD, PROCEED AND TURN RIGHT INTO QUEEN WILLEMINAH, OFFLOAD AND LOAD,
PROCEED AND TURN LEFT INTO RIGEL STREET, OFFLOAD AND LOAD, PROCEED AND TURN RIGHT INTO
ERIDANUS, OFFLOAD AND LOAD, PROCEED AND TURN RIGHT INTO SKILPAD STREET, OFFLOAD AND LOAD,
PROCEED TO CLIFF STREET, OFFLOAD AND LOAD, PROCEED AND TURN TO THE RIGHT INTO KIERRIE
KLAPPER STREET, OFFLOAD AND LOAD, PROCEED INTO PIERIE VAN RYNEVELD ROAD, OFFLOAD AND
LOAD, PROCEED TURN RIGHT INTO HERTZOG STREET, OFFLOAD AND LOAD, PROCEED AND TURN LEFT
INTO DANIE PIENAAR STREET, OFFLOAD AND LOAD, PROCEED AND TURN LEFT
INTO DANIE PIENAAR STREET, OFFLOAD AND LOAD, PROCEED AND TURN LEFT
INTO DANIE PIENAAR STREET, OFFLOAD AND LOAD, PROCEED AND TURN LEFT
INTO DANIE PIENAAR STREET, OFFLOAD AND LOAD, PROCEED AND TURN LEFT
INTO DANIE PIENAAR STREET, OFFLOAD AND LOAD, PROCEED AND TURN LEFT
INTO DANIE PIENAAR STREET, OFFLOAD AND LOAD, PROCEED AND TURN LEFT
INTO DANIE PIENAAR STREET, OFFLOAD AND LOAD, PROCEED AND TURN LEFT
INTO DANIE PIENAAR STREET, OFFLOAD AND LOAD, PROCEED AND TURN LEFT INTO PIERRE VAN
RYNEVELD TEMPORARY TAXI RANK, OFFLOAD AND LOAD.

RETURN BACK TO DR SAVAGE TAXI RANK USING THE SAME ROUTE

7.1.1.5. DR SAVAGE MAIN TAXI RANK. (Origin), PIERRE VAN REYNEVELD INFORMAL TAXI RANK (Destination) GPTSH(EPTA)1003.A1(1001U41001U700054803)ALTERNATIVE ROUTE A1:
FROM DR SAVAGE TAXI RANK ,LOAD, TURN RIGHT INTO PRINSLOO, PROCEED AND TURN LEFT INTO JACOB
MAREE STREET, OFFLOAD AND LOAD, PROCEED AND JOIN RISSIK STREET, OFFLOAD AND LOAD,
PROCEED TO WALKER STREET, OFFLOAD AND LOAD, PROCEED AND TURN RIGHT INTO QUEEN
WILLEMINAH STREET, OFFLOAD AND LOAD, PROCEED AND TURN RIGHT INTO TITUS STREET, OFFLOAD AND
LOAD, PROCEED AND TURN LEFT INTO GEORGE STORER ROAD, OFFLOAD AND LOAD, PROCEED AND TURN

RIGHT INTO QUEEN WILLEMINAH STREET, OFFLOAD AND LOAD, PROCEED AND TURN LEFT INTO RIGEL STREET, OFFLOAD AND LOAD, PROCEEDAND TURN RIGHT INTO ERIDANUS STREET, OFFLOAD AND LOAD, PROCEED AND TURN RIGHT INTO SKILPAD STREET, OFFLOAD AND LOAD, PROCEED AND TURN LEFT INTO ELEPHANT STREET, OFFLOAD AND LOAD, PROCEED AND TURN RIGHT INTO ORION STREET, OFFLOAD AND LOAD, PROCEED AND TURN LEFT INTO CLIFF ROAD, OFFLOAD AND LOAD, PROCEED AND TURN RIGHT KIERRIE KLAPPER STREET, OFFLOAD AND LOAD, PROCEED INTO PIERRE VAN RYNEVELD ROAD TEMPORARY TAXI RANK, OFFLOAD AND LOAD.

RETURN BACK TO DR SAVAGE USING THE SAME ROUTE

7.1.1.6. DR SAVAGE MAIN TAXI RANK. (Origin), WATERKLOOF HEIGHTS CLUB STREET INFORMAL TAXI RANK (Destination) - GPTSH(EPTA)1004(1001U41001U800054804)FROM DR SAVAGE TAXI RANK LOAD, TURN RIGHT INTO PRINSLOO STREET, PROCEED TO JACOB MAREE, OFFLOAD AND LOAD, PROCEED AND JOIN RISSIK STREET, OFFLOAD AND LOAD, PROCEED INTO WALKER STREET, OFFLOAD AND LOAD, PROCEED AND TURN RIGHT INTO QUEEN WILLEMINAH STREET, OFFLOAD AND LOAD, PROCEED AND TURN RIGHT INTO TITUS STREET, OFFLOAD AND LOAD, PROCEED AND TURN LEFT INTO GEORGE STORER STREET, OFFLOAD AND LOAD, PROCEED AND TURN LEFT INTO RIGHT INTO QUEEN WILLEMINAH STREET, OFFLOAD AND LOAD, PROCEED AND TURN LEFT INTO ERIDINUS STREET, OFFLOAD AND LOAD, PROCEED AND TURN LEFT INTO ERIDINUS STREET, OFFLOAD AND LOAD, PROCEED AND TURN RIGHT INTO FORBES STREET, OFFLOAD AND LOAD, PROCEED INTO CLUB STREET INFORMAL TAXI RANK, OFFLOAD AND LOAD.

RETURN ROUTE FROM CLUB STREET INFORMAL RANK TO DR SAVAGE TAXI RANK

RETURN USING THE SAME ROUTE

7.1.1.7. DR SAVAGE MAIN TAXI RANK. (Origin), Delmas NU (Delmas Rural) (Destination) GPTSH(EPTA)1005(1001U48205RV10166817) DR SAVAGE MAIN TAXI RANK to MBALENHLE TAXI RANK
(DELMAS) FROM DR. SAVAGE TAXI RANK TO PRINSLOO, STRAIGHT TO OR. TAMBO HIGH WAY, TURN LEFT
TO HANSTRYDOM, TURN RIGHT INTO DELMAS ROAD OFFLOAD AND LOAD, PROCEED TO BAPSTONTEIN
OFFLOAD AND LOAD, PROCEED STRAIGHT TO DELMAS OFFLOADD AND LOAD, PROCEED TO MBALENHLE
AND RETURN BACK THE SAME ROUTE.

1) AOGPGP0117018 2) SB MAHLANGU 6206220696089

3) 116 PROES STREET, SCHUBAPARK, PRETORIA, 0001 ELARDUS PARK TAXI ASSOCIATION

4) not available New OL

5) 1 x 15 (Seating)

6) Gazette Number: GPGTSHW 698 (10 Nov 2015)

- 7.1.) Proposed List of Routes
- 7.1.1.) Minibus taxi-type service
- 7.1.1.1. DR SAVAGE MAIN TAXI RANK. (Origin), ELARDUS PARK 7 ELEVEN SHOPPING CENTER INFORMAL TAXI RANK. (Destination) - GPTSH(EPTA)1001(1001U41001U500054799)FROM DOCTOR SAVAGE MAIN TAXI RANK, LOAD, TURN RIGHT INTO PRINSLOO STREET, PROCEED AND TURN LEFT INTO JACOB MAREE STREET, OFFLOAD AND LOAD, PROCEED INTO RISSIK STREET, OFFLOAD AND LOAD, PROCEED TO WALKER STREET, OFFLOAD AND LOAD , TURN RIGHT INTO QUEEN WELLEMINAH STREET, PROCEED STRAGHT AND TURN RIGHT INTO TITUS STREET, OFFLOAD AND LOAD, PROCEED AND TURN LEFT INTO GEORGE STORER STREET, OFFLOAD AND LOAD, PROCEED AND TURN RIGHT INTO QUEEN WILLEMINAH, OFFLOAD AND LOAD, PROCEED AND TURN LEFT RIGEL AVENUE, OFFLOAD AND LOAD , PROCEED AND TURN RIGHT INTO ERIDANUS STREET OFFLOAD AND LOAD, PROCEED AND TURN RIGHT INTO SKILPAD STREET, OFFLOAD AND LOAD, PROCEED AND TURN LEFT INTO ELEPHANT STREET , PROCEED AND TURN RIGHT INTO ORION STREET , PROCEED AND TURN RIGHT INTO MUSKETJAAT, OFFLOAD AND LOAD, PROCEED AND TURN LEFT INTO CLIFF AVENUE OFFLOAD AND LOAD, PROCEED AND TURN RIGHT KOEDOESNEK STREET, OFFLOAD AND LOAD, PROCEED AND TURN LEFT INTO HANS STRYDOM DRIVE , OFFLOAD AND LOAD , PROCEED AND TURN RIGHT INTO BOEING STREET, OFFLOAD AND LOAD, PROCEED AND TURN LEFT INTO ALLEN DALE STREET, OFFLOAD AND LOAD , PROCEED AND TURN LEFT INTO ALOETE STREET, OFFLOAD AND LOAD , PROCEED AND TURN LEFT VISCOT STREET, OFFLOAD AND LOAD, PROCEED AND TURN LEFT INTO PIERING STREET, OFFLOAD AND LOAD , PROCEED INTO DEVILLEBOSMAREE STREET, DROP OFF AND LOAD , PROCEED AND TURN RIGHT INTO 7 ELVEN SHOPPING CENTRE INFORMAL TAXI RANK IN ELARDUS PARK, OFFLOAD AND LOAD.

RETURN TO DR SAVAGE USING THE SAME ROUTE.

7.1.1.2. DR SAVAGE MAIN TAXI RANK. (Origin), ELARDUS PARK 7 ELEVEN SHOPPING CENTER INFORMAL TAXI RANK. (Destination) - GPTSH(EPTA)1001.A1(1001U41001U500054800)FROM DOCTOR SAVAGE MAIN TAXI RANK, LOAD, TURN RIGHT INTO PRINSLOO STREET, TURN LEFT INTO DOCTOR MANDELA DRIVE, TURN LEFT INTO R21, PROCEED AND TURN LEFT INTO HANS STRYDOM DRIVE, OFFLOAD AND LOAD, PROCEED STRAIGHT WITH

HANS STRYDOM AND TURN LEFT INTO ELARDUS PARK INFORMAL TAXI RANK, OFFLOAD AND LOAD.

RETURN USING SAME ROUTE

7.1.1.3. DR SAVAGE MAIN TAXI RANK. (Origin), ERUSMASKLOOF BARNARD STREET INFORMAL TAXI RANK. (Destination) - GPTSH(EPTA)1002(1001U41001U600054801)FROM DR SAVAGE TAXI RANK, TURN RIGHT INTO PRINSLOO STREET, TURN LEFT INTO JACOB MARE, OFFLOAD AND LOAD, PROCEED INTO RISSIK STREET,PROCEED INTO WALKER STREET, OFFLOAD AND LOAD, PROCEED AND TURN RIGHT INTO QUEEN WELLEMINA, PROCEED AND TURN RIGHT INTO TOTIUS STREET, OFFLOAD AND LOAD, PROCEED AND TURN LEFT INTO GEORGE STORRAR, OFFLOAD AND LOAD, PROCEED AND TURN RIGHT INTO QUEEN WILLEMIAH, OFFLOAD AND LOAD, PROCEED AND TURN LEFT INTO RIGEL AVENUE NORTH, OFFLOAD AND LOAD PROCEED AND TURN RIGHT INTO NOSOB STREET, PROCEED AND TURN RIGHT INTO LOUIS STREET OFF LOAD AND LOAD, PROCEED INTO REUBEN STEYN, PROCEED AND TURN RIGHT INTO PEDI STREET, OFFLOAD AND LOAD, PROCEED AND TURN RIGHT INTO KLIPBANK STREET, OFFLOAD AND LOAD, PROCEED AND TURN LEFT INTO BARNARD STREET, OFFLOAD AND LOAD.

RETURN ROUTE ERUSMASKLOOF TO DR SAVAGE. RETURN USING THE SAME ROUTE

7.1.1.4. DR SAVAGE MAIN TAXI RANK. (Origin), PIERRE VAN REYNEVELD INFORMAL TAXI RANK (Destination) - GPTSH(EPTA)1003(1001U41001U700054802)FROM DR SAVAGE TAXI RANK,LOAD, TURN RIGHT INTO PRINSLOO STREET, PROCEED AND TURN LEFT INTO JACOB MAREE STREET, OFFLOAD AND LOAD, PROCEED AND JOIN RISSIK STREET, OFFLOAD AND LOAD, PROCEED TO WALKER STREET, OFFLOAD AND LOAD, PROCEED AND TURN RIGHT INTO QUEEN WILLEMINAH STREET, OFFLOAD AND LOAD, PROCEED AND TURN RIGHT INTO TITUS STREET, OFFLOAD AND LOAD, PROCEED AND TURN RIGHT INTO QUEEN WILLEMINAH, OFFLOAD AND LOAD, PROCEED AND TURN LEFT INTO RIGEL STREET, OFFLOAD AND LOAD, PROCEED AND TURN RIGHT INTO ERIDANUS, OFFLOAD AND LOAD, PROCEED AND TURN RIGHT INTO SKILPAD STREET, OFFLOAD AND LOAD, PROCEED TO CLIFF STREET, OFFLOAD AND LOAD, PROCEED AND TURN TO THE RIGHT INTO KIERRIE KLAPPER STREET, OFFLOAD AND LOAD, PROCEED INTO PIERIE VAN RYNEVELD ROAD, OFFLOAD AND LOAD, PROCEED TURN RIGHT INTO HERTZOG STREET, OFFLOAD AND LOAD, PROCEED AND TURN LEFT INTO DANIE PIENAAR STREET, OFFLOAD AND LOAD, PROCEED AND TURN LEFT INTO PIERRE VAN RYNEVELD TEMPORARY TAXI RANK, OFFLOAD AND LOAD.

RETURN BACK TO DR SAVAGE TAXI RANK USING THE SAME ROUTE

7.1.1.5. DR SAVAGE MAIN TAXI RANK. (Origin), PIERRE VAN REYNEVELD INFORMAL TAXI RANK (Destination) - GPTSH(EPTA)1003.A1(1001U41001U700054803)ALTERNATIVE ROUTE A1:
FROM DR SAVAGE TAXI RANK ,LOAD, TURN RIGHT INTO PRINSLOO, PROCEED AND TURN LEFT INTO JACOB MAREE STREET, OFFLOAD AND LOAD, PROCEED AND JOIN RISSIK STREET, OFFLOAD AND LOAD, PROCEED TO WALKER STREET, OFFLOAD AND LOAD, PROCEED AND TURN RIGHT INTO QUEEN WILLEMINAH STREET, OFFLOAD AND LOAD, PROCEED AND TURN RIGHT INTO TITUS STREET, OFFLOAD AND LOAD, PROCEED AND TURN LEFT INTO GEORGE STORER ROAD, OFFLOAD AND LOAD, PROCEED AND TURN RIGHT INTO QUEEN WILLEMINAH STREET, OFFLOAD AND LOAD, PROCEED AND TURN LEFT INTO RIGEL STREET, OFFLOAD AND LOAD, PROCEED AND TURN RIGHT INTO SKILPAD STREET, OFFLOAD AND LOAD, PROCEED AND TURN RIGHT INTO SKILPAD STREET, OFFLOAD AND LOAD, PROCEED AND TURN LEFT INTO ELEPHANT STREET, OFFLOAD AND LOAD, PROCEED AND TURN LEFT INTO LOAD, PROCEED AND TURN LEFT INTO MUSKEJAAT STREET, OFFLOAD AND LOAD, PROCEED AND TURN LEFT INTO CLIFF ROAD, OFFLOAD AND LOAD, PROCEED AND TURN LEFT INTO CLIFF ROAD, OFFLOAD AND LOAD, PROCEED AND TURN RIGHT KIERRIE KLAPPER STREET, OFFLOAD AND LOAD, PROCEED INTO PIERRE VAN RYNEVELD ROAD TEMPORARY TAXI RANK, OFFLOAD AND LOAD.

RETURN BACK TO DR SAVAGE USING THE SAME ROUTE

7.1.1.6. DR SAVAGE MAIN TAXI RANK. (Origin), WATERKLOOF HEIGHTS CLUB STREET INFORMAL TAXI RANK (Destination) - GPTSH(EPTA)1004(1001U41001U800054804)FROM DR SAVAGE TAXI RANK LOAD, TURN RIGHT INTO PRINSLOO STREET, PROCEED TO JACOB MAREE, OFFLOAD AND LOAD, PROCEED AND JOIN RISSIK STREET, OFFLOAD AND LOAD, PROCEED INTO WALKER STREET, OFFLOAD AND LOAD, PROCEED AND TURN RIGHT INTO QUEEN WILLEMINAH STREET, OFFLOAD AND LOAD, PROCEED AND TURN RIGHT INTO TITUS STREET, OFFLOAD AND LOAD, PROCEED AND TURN LEFT INTO GEORGE STORER STREET, OFFLOAD AND LOAD, PROCEED AND TURN LEFT INTO RIGHT INTO QUEEN WILLEMINAH STREET, OFFLOAD AND LOAD, PROCEED AND TURN LEFT INTO ERIDINUS STREET, OFFLOAD AND LOAD, PROCEED INTO TAURUS STREET, OFFLOAD AND LOAD, PROCEED AND TURN RIGHT INTO FORBES STREET, OFFLOAD AND LOAD, PROCEED INTO CLUB STREET INFORMAL TAXI RANK, OFFLOAD AND LOAD.

RETURN ROUTE FROM CLUB STREET INFORMAL RANK TO DR SAVAGE TAXI RANK

RETURN USING THE SAME ROUTE

7.1.1.7. DR SAVAGE MAIN TAXI RANK. (Origin), Delmas NU (Delmas Rural) (Destination) GPTSH(EPTA)1005(1001U48205RV10166817) DR SAVAGE MAIN TAXI RANK to MBALENHLE TAXI RANK
(DELMAS) FROM DR. SAVAGE TAXI RANK TO PRINSLOO, STRAIGHT TO OR. TAMBO HIGH WAY, TURN LEFT
TO HANSTRYDOM, TURN RIGHT INTO DELMAS ROAD OFFLOAD AND LOAD, PROCEED TO BAPSTONTEIN
OFFLOAD AND LOAD, PROCEED STRAIGHT TO DELMAS OFFLOADD AND LOAD, PROCEED TO MBALENHLE
AND RETURN BACK THE SAME ROUTE.

1) AOGPGP0117035 2) LT MASANGO 6104015874088

3) 5683 BLOCK Q, MAMELODI EAST, PRETORIA, 0001 ELARDUS PARK TAXI ASSOCIATION

4) not available New OL

5) 1 x 15 (Seating)

6)

Gazette Number: GPGTSHW 698 (10 Nov 2015)

- 7.1.) Proposed List of Routes
- 7.1.1.) Minibus taxi-type service
- 7.1.1.1. DR SAVAGE MAIN TAXI RANK. (Origin), ELARDUS PARK 7 ELEVEN SHOPPING CENTER INFORMAL TAXI RANK. (Destination) - GPTSH(EPTA)1001(1001U41001U500054799)FROM DOCTOR SAVAGE MAIN TAXI RANK, LOAD, TURN RIGHT INTO PRINSLOO STREET, PROCEED AND TURN LEFT INTO JACOB MAREE STREET, OFFLOAD AND LOAD, PROCEED INTO RISSIK STREET, OFFLOAD AND LOAD, PROCEED TO WALKER STREET, OFFLOAD AND LOAD, TURN RIGHT INTO QUEEN WELLEMINAH STREET, PROCEED STRAGHT AND TURN RIGHT INTO TITUS STREET, OFFLOAD AND LOAD, PROCEED AND TURN LEFT INTO GEORGE STORER STREET, OFFLOAD AND LOAD, PROCEED AND TURN RIGHT INTO QUEEN WILLEMINAH, OFFLOAD AND LOAD, PROCEED AND TURN LEFT RIGEL AVENUE, OFFLOAD AND LOAD, PROCEED AND TURN RIGHT INTO ERIDANUS STREET OFFLOAD AND LOAD, PROCEED AND TURN RIGHT INTO SKILPAD STREET, OFFLOAD AND LOAD, PROCEED AND TURN LEFT INTO ELEPHANT STREET , PROCEED AND TURN RIGHT INTO ORION STREET , PROCEED AND TURN RIGHT INTO MUSKETJAAT, OFFLOAD AND LOAD, PROCEED AND TURN LEFT INTO CLIFF AVENUE OFFLOAD AND LOAD, PROCEED AND TURN RIGHT KOEDOESNEK STREET, OFFLOAD AND LOAD, PROCEED AND TURN LEFT INTO HANS STRYDOM DRIVE, OFFLOAD AND LOAD, PROCEED AND TURN RIGHT INTO BOEING STREET, OFFLOAD AND LOAD, PROCEED AND TURN LEFT INTO ALLEN DALE STREET, OFFLOAD AND LOAD , PROCEED AND TURN LEFT INTO ALOETE STREET, OFFLOAD AND LOAD , PROCEED AND TURN LEFT VISCOT STREET, OFFLOAD AND LOAD, PROCEED AND TURN LEFT INTO PIERING STREET, OFFLOAD AND LOAD , PROCEED INTO DEVILLEBOSMAREE STREET ,DROP OFF AND LOAD , PROCEED AND TURN RIGHT INTO 7 ELVEN SHOPPING CENTRE INFORMAL TAXI RANK IN ELARDUS PARK, OFFLOAD AND LOAD.

RETURN TO DR SAVAGE USING THE SAME ROUTE.

7.1.1.2. DR SAVAGE MAIN TAXI RANK. (Origin), ELARDUS PARK 7 ELEVEN SHOPPING CENTER INFORMAL TAXI RANK. (Destination) - GPTSH(EPTA)1001.A1(1001U41001U500054800)FROM DOCTOR SAVAGE MAIN TAXI RANK, LOAD, TURN RIGHT INTO PRINSLOO STREET, TURN LEFT INTO DOCTOR MANDELA DRIVE, TURN LEFT INTO R21, PROCEED AND TURN LEFT INTO HANS STRYDOM DRIVE, OFFLOAD AND LOAD, PROCEED STRAIGHT WITH HANS STRYDOM AND TURN LEFT INTO ELARDUS PARK INFORMAL TAXI RANK, OFFLOAD AND LOAD.

RETURN USING SAME ROUTE

7.1.1.3. DR SAVAGE MAIN TAXI RANK. (Origin), ERUSMASKLOOF BARNARD STREET INFORMAL TAXI RANK. (Destination) - GPTSH(EPTA)1002(1001U41001U600054801)FROM DR SAVAGE TAXI RANK, TURN RIGHT INTO PRINSLOO STREET, TURN LEFT INTO JACOB MARE, OFFLOAD AND LOAD, PROCEED INTO RISSIK STREET, PROCEED INTO WALKER STREET, OFFLOAD AND LOAD, PROCEED AND TURN RIGHT INTO QUEEN WELLEMINA, PROCEED AND TURN RIGHT INTO TOTIUS STREET, OFFLOAD AND LOAD, PROCEED AND TURN LEFT INTO GEORGE STORRAR, OFFLOAD AND LOAD, PROCEED AND TURN RIGHT INTO QUEEN WILLEMIAH, OFFLOAD AND LOAD, PROCEED AND TURN RIGHT INTO NOSOB STREET, PROCEED AND TURN RIGHT INTO LOUIS STREET OFF LOAD AND LOAD, PROCEED INTO REUBEN STEYN, PROCEED AND TURN RIGHT INTO PEDI STREET, OFFLOAD AND LOAD, PROCEED AND TURN RIGHT INTO KLIPBANK STREET, OFFLOAD AND LOAD, PROCEED AND TURN RIGHT INTO KLIPBANK STREET, OFFLOAD AND LOAD, PROCEED AND TURN RIGHT INTO KLIPBANK STREET, OFFLOAD AND LOAD, PROCEED AND TURN RIGHT INTO KLIPBANK STREET, OFFLOAD AND LOAD, PROCEED AND TURN RIGHT INTO KLIPBANK STREET, OFFLOAD AND LOAD, PROCEED AND TURN RIGHT INTO KLIPBANK STREET, OFFLOAD AND LOAD, PROCEED AND TURN LEFT INTO BARNARD STREET, OFFLOAD AND LOAD.

**RETURN ROUTE** 

ERUSMASKLOOF TO DR SAVAGE. RETURN USING THE SAME ROUTE

7.1.1.4. DR SAVAGE MAIN TAXI RANK. (Origin), PIERRE VAN REYNEVELD INFORMAL TAXI RANK (Destination) - GPTSH(EPTA)1003(1001U41001U700054802)FROM DR SAVAGE TAXI RANK,LOAD, TURN RIGHT INTO PRINSLOO STREET, PROCEED AND TURN LEFT INTO JACOB MAREE STREET, OFFLOAD AND LOAD, PROCEED AND JOIN RISSIK STREET, OFFLOAD AND LOAD, PROCEED TO WALKER STREET, OFFLOAD AND LOAD, PROCEED AND TURN RIGHT INTO QUEEN WILLEMINAH STREET, OFFLOAD AND LOAD, PROCEED AND TURN RIGHT INTO TITUS STREET, OFFLOAD AND LOAD, PROCEED AND TURN LEFT INTO GEORGE STORER ROAD, OFFLOAD AND LOAD, PROCEED AND TURN RIGHT INTO QUEEN WILLEMINAH, OFFLOAD AND LOAD, PROCEED AND TURN LEFT INTO RIGEL STREET, OFFLOAD AND LOAD, PROCEED AND TURN RIGHT INTO ERIDANUS, OFFLOAD AND LOAD, PROCEED AND TURN RIGHT INTO SKILPAD STREET, OFFLOAD AND LOAD, PROCEED TO CLIFF STREET, OFFLOAD AND LOAD, PROCEED AND TURN TO THE RIGHT INTO KIERRIE KLAPPER STREET, OFFLOAD AND LOAD, PROCEED INTO PIERIE VAN RYNEVELD ROAD, OFFLOAD AND LOAD, PROCEED TURN RIGHT INTO HERTZOG STREET, OFFLOAD AND LOAD, PROCEED AND TURN LEFT INTO DANIE PIENAAR STREET, OFFLOAD AND LOAD, PROCEED AND TURN LEFT INTO PIERRE VAN RYNEVELD TEMPORARY TAXI RANK, OFFLOAD AND LOAD.

RETURN BACK TO DR SAVAGE TAXI RANK USING THE SAME ROUTE

7.1.1.5. DR SAVAGE MAIN TAXI RANK. (Origin), PIERRE VAN REYNEVELD INFORMAL TAXI RANK (Destination) - GPTSH(EPTA)1003.A1(1001U41001U700054803)ALTERNATIVE ROUTE A1:
FROM DR SAVAGE TAXI RANK, LOAD, TURN RIGHT INTO PRINSLOO, PROCEED AND TURN LEFT INTO JACOB MAREE STREET, OFFLOAD AND LOAD, PROCEED AND JOIN RISSIK STREET, OFFLOAD AND LOAD, PROCEED TO WALKER STREET, OFFLOAD AND LOAD, PROCEED AND TURN RIGHT INTO QUEEN WILLEMINAH STREET, OFFLOAD AND LOAD, PROCEED AND TURN RIGHT INTO TITUS STREET, OFFLOAD AND LOAD, PROCEED AND TURN LEFT INTO GEORGE STORER ROAD, OFFLOAD AND LOAD, PROCEED AND TURN RIGHT INTO QUEEN WILLEMINAH STREET, OFFLOAD AND LOAD, PROCEED AND TURN RIGHT INTO RIGEL STREET, OFFLOAD AND LOAD, PROCEED AND TURN RIGHT INTO SKILPAD STREET, OFFLOAD AND LOAD, PROCEED AND TURN LEFT INTO ELEPHANT STREET, OFFLOAD AND LOAD, PROCEED AND TURN RIGHT INTO MUSKEJAAT STREET, OFFLOAD AND LOAD, PROCEED AND TURN LEFT INTO CLIFF ROAD, OFFLOAD AND LOAD, PROCEED AND TURN RIGHT KIERRIE KLAPPER STREET, OFFLOAD AND LOAD, PROCEED INTO PIERRE VAN RYNEVELD ROAD TEMPORARY TAXI RANK, OFFLOAD AND LOAD.

RETURN BACK TO DR SAVAGE USING THE SAME ROUTE

7.1.1.6. DR SAVAGE MAIN TAXI RANK. (Origin), WATERKLOOF HEIGHTS CLUB STREET INFORMAL TAXI RANK (Destination) - GPTSH(EPTA)1004(1001U41001U800054804)FROM DR SAVAGE TAXI RANK LOAD, TURN RIGHT INTO PRINSLOO STREET, PROCEED TO JACOB MAREE, OFFLOAD AND LOAD, PROCEED AND JOIN RISSIK STREET, OFFLOAD AND LOAD, PROCEED INTO WALKER STREET, OFFLOAD AND LOAD, PROCEED AND TURN RIGHT INTO QUEEN WILLEMINAH STREET, OFFLOAD AND LOAD, PROCEED AND TURN RIGHT INTO TITUS STREET, OFFLOAD AND LOAD, PROCEED AND TURN RIGHT INTO QUEEN WILLEMINAH STREET, OFFLOAD AND LOAD, PROCEED AND TURN LEFT INTO RIGEL STREET, OFFLOAD AND LOAD, PROCEED AND TURN LEFT INTO ERIDINUS STREET, OFFLOAD AND LOAD, PROCEED AND TURN LEFT INTO FORBES STREET, OFFLOAD AND LOAD, PROCEED AND TURN RIGHT INTO FORBES STREET, OFFLOAD AND LOAD, PROCEED INTO CLUB STREET INFORMAL TAXI RANK, OFFLOAD AND LOAD.

RETURN ROUTE FROM CLUB STREET INFORMAL RANK TO DR SAVAGE TAXI RANK

RETURN USING THE SAME ROUTE

7.1.1.7. DR SAVAGE MAIN TAXI RANK. (Origin), Delmas NU (Delmas Rural) (Destination) GPTSH(EPTA)1005(1001U48205RV10166817) DR SAVAGE MAIN TAXI RANK to MBALENHLE TAXI RANK
(DELMAS) FROM DR. SAVAGE TAXI RANK TO PRINSLOO, STRAIGHT TO OR. TAMBO HIGH WAY, TURN LEFT
TO HANSTRYDOM, TURN RIGHT INTO DELMAS ROAD OFFLOAD AND LOAD, PROCEED TO BAPSTONTEIN
OFFLOAD AND LOAD, PROCEED STRAIGHT TO DELMAS OFFLOADD AND LOAD, PROCEED TO MBALENHLE
AND RETURN BACK THE SAME ROUTE.

1) AOGPGP0117035 2) LT MASANGO 6104015874088 9

ELARDUS PARK TAXI ASSOCIATION

4) not available

New OL

5) 1 x 14 (Seating)

Gazette Number: GPGTSHW 698 (10 Nov 2015)

3) 5683 BLOCK Q, MAMELODI EAST, PRETORIA, 0001

7.1.) Proposed List of Routes

7.1.1.) Minibus taxi-type service

7.1.1.1. DR SAVAGE MAIN TAXI RANK. (Origin), ELARDUS PARK 7 ELEVEN SHOPPING CENTER INFORMAL TAXI RANK. (Destination) - GPTSH(EPTA)1001(1001U41001U500054799)FROM DOCTOR SAVAGE MAIN TAXI RANK, LOAD, TURN RIGHT INTO PRINSLOO STREET, PROCEED AND TURN LEFT INTO JACOB MAREE STREET, OFFLOAD AND LOAD, PROCEED INTO RISSIK STREET, OFFLOAD AND LOAD, PROCEED TO WALKER STREET, OFFLOAD AND LOAD, TURN RIGHT INTO QUEEN WELLEMINAH STREET, PROCEED STRAGHT AND TURN RIGHT INTO TITUS STREET, OFFLOAD AND LOAD, PROCEED AND TURN LEFT INTO GEORGE STORER STREET, OFFLOAD AND LOAD, PROCEED AND TURN RIGHT INTO QUEEN WILLEMINAH, OFFLOAD AND LOAD, PROCEED AND TURN LEFT RIGEL AVENUE, OFFLOAD AND LOAD, PROCEED AND TURN RIGHT INTO ERIDANUS STREET OFFLOAD AND LOAD, PROCEED AND TURN RIGHT INTO SKILPAD STREET, OFFLOAD AND LOAD, PROCEED AND TURN LEFT INTO ELEPHANT STREET ,PROCEED AND TURN RIGHT INTO ORION STREET , PROCEED AND TURN RIGHT INTO MUSKETJAAT, OFFLOAD AND LOAD, PROCEED AND TURN LEFT INTO CLIFF AVENUE OFFLOAD AND LOAD, PROCEED AND TURN RIGHT KOEDOESNEK STREET, OFFLOAD AND LOAD, PROCEED AND TURN LEFT INTO HANS STRYDOM DRIVE , OFFLOAD AND LOAD , PROCEED AND TURN RIGHT INTO BOEING STREET , OFFLOAD AND LOAD , PROCEED AND TURN LEFT INTO ALLEN DALE STREET , OFFLOAD AND LOAD, PROCEED AND TURN LEFT INTO ALOETE STREET, OFFLOAD AND LOAD, PROCEED AND TURN LEFT VISCOT STREET, OFFLOAD AND LOAD, PROCEED AND TURN LEFT INTO PIERING STREET, OFFLOAD AND LOAD , PROCEED INTO DEVILLEBOSMAREE STREET, DROP OFF AND LOAD , PROCEED AND TURN RIGHT INTO 7 ELVEN SHOPPING CENTRE INFORMAL TAXI RANK IN ELARDUS PARK, OFFLOAD AND LOAD.

RETURN TO DR SAVAGE USING THE SAME ROUTE.

7.1.1.2. DR SAVAGE MAIN TAXI RANK. (Origin), ELARDUS PARK 7 ELEVEN SHOPPING CENTER INFORMAL TAXI RANK. (Destination) - GPTSH(EPTA)1001.A1(1001U41001U500054800)FROM DOCTOR SAVAGE MAIN TAXI RANK, LOAD, TURN RIGHT INTO PRINSLOO STREET, TURN LEFT INTO DOCTOR MANDELA DRIVE, TURN LEFT INTO R21, PROCEED AND TURN LEFT INTO HANS STRYDOM DRIVE, OFFLOAD AND LOAD, PROCEED STRAIGHT WITH HANS STRYDOM AND TURN LEFT INTO ELARDUS PARK INFORMAL TAXI RANK, OFFLOAD AND LOAD.

RETURN USING SAME ROUTE

7.1.1.3. DR SAVAGE MAIN TAXI RANK. (Origin), ERUSMASKLOOF BARNARD STREET INFORMAL TAXI RANK. (Destination) - GPTSH(EPTA)1002(1001U41001U600054801)FROM DR SAVAGE TAXI RANK, TURN RIGHT INTO PRINSLOO STREET, TURN LEFT INTO JACOB MARE, OFFLOAD AND LOAD, PROCEED INTO RISSIK STREET, PROCEED INTO WALKER STREET, OFFLOAD AND LOAD, PROCEED AND TURN RIGHT INTO QUEEN WELLEMINA, PROCEED AND TURN RIGHT INTO TOTIUS STREET, OFFLOAD AND LOAD, PROCEED AND TURN LEFT INTO GEORGE STORRAR, OFFLOAD AND LOAD, PROCEED AND TURN RIGHT INTO QUEEN WILLEMIAH, OFFLOAD AND LOAD, PROCEED AND TURN RIGHT INTO NOSOB STREET, PROCEED AND TURN RIGHT INTO LOUIS STREET OFF LOAD AND LOAD, PROCEED INTO REUBEN STEYN, PROCEED AND TURN RIGHT INTO PEDI STREET, OFFLOAD AND LOAD, PROCEED AND TURN RIGHT INTO KLIPBANK STREET, OFFLOAD AND LOAD, PROCEED AND TURN RIGHT INTO KLIPBANK STREET, OFFLOAD AND LOAD, PROCEED AND TURN LEFT INTO BARNARD STREET, OFFLOAD AND LOAD.

RETURN ROUTE ERUSMASKLOOF TO DR SAVAGE. RETURN USING THE SAME ROUTE

7.1.1.4. DR SAVAGE MAIN TAXI RANK. (Origin), PIERRE VAN REYNEVELD INFORMAL TAXI RANK (Destination) - GPTSH(EPTA)1003(1001U41001U700054802)FROM DR SAVAGE TAXI RANK,LOAD, TURN RIGHT INTO PRINSLOO STREET, PROCEED AND TURN LEFT INTO JACOB MAREE STREET, OFFLOAD AND LOAD, PROCEED AND JOIN RISSIK STREET, OFFLOAD AND LOAD, PROCEED TO WALKER STREET, OFFLOAD AND LOAD, PROCEED AND TURN RIGHT INTO QUEEN WILLEMINAH STREET, OFFLOAD AND LOAD, PROCEED AND TURN RIGHT INTO TITUS STREET, OFFLOAD AND LOAD, PROCEED AND TURN RIGHT INTO QUEEN WILLEMINAH, OFFLOAD AND LOAD, PROCEED AND TURN LEFT INTO RIGEL STREET, OFFLOAD AND LOAD, PROCEED AND TURN RIGHT INTO ERIDANUS, OFFLOAD AND LOAD, PROCEED AND TURN RIGHT INTO SKILPAD STREET, OFFLOAD AND LOAD, PROCEED TO CLIFF STREET, OFFLOAD AND LOAD, PROCEED AND TURN TO THE RIGHT INTO KIERRIE KLAPPER STREET, OFFLOAD AND LOAD, PROCEED INTO PIERIE VAN RYNEVELD ROAD, OFFLOAD AND LOAD, PROCEED TURN RIGHT INTO HERTZOG STREET, OFFLOAD AND LOAD, PROCEED AND TURN LEFT INTO DANIE PIENAAR STREET, OFFLOAD AND LOAD, PROCEED AND TURN LEFT INTO DANIE PIENAAR STREET, OFFLOAD AND LOAD, PROCEED AND TURN LEFT INTO PIERRE VAN RYNEVELD TEMPORARY TAXI RANK, OFFLOAD AND LOAD.

RETURN BACK TO DR SAVAGE TAXI RANK USING THE SAME ROUTE

7.1.1.5. DR SAVAGE MAIN TAXI RANK. (Origin), PIERRE VAN REYNEVELD INFORMAL TAXI RANK (Destination) - GPTSH(EPTA)1003.A1(1001U41001U700054803)ALTERNATIVE ROUTE A1: FROM DR SAVAGE TAXI RANK ,LOAD, TURN RIGHT INTO PRINSLOO, PROCEED AND TURN LEFT INTO JACOB

MAREE STREET, OFFLOAD AND LOAD, PROCEED AND JOIN RISSIK STREET, OFFLOAD AND LOAD, PROCEED TO WALKER STREET, OFFLOAD AND LOAD, PROCEED AND TURN RIGHT INTO QUEEN WILLEMINAH STREET, OFFLOAD AND LOAD, PROCEED AND TURN RIGHT INTO TITUS STREET, OFFLOAD AND  $\mathsf{LOAD} \,, \mathsf{PROCEED} \,\,\mathsf{AND} \,\,\mathsf{TURN} \,\,\mathsf{LEFT} \,\,\mathsf{INTO} \,\,\mathsf{GEORGE} \,\,\mathsf{STORER} \,\,\mathsf{ROAD} \,, \mathsf{OFFLOAD} \,\,\mathsf{AND} \,\,\mathsf{LOAD} \,, \mathsf{PROCEED} \,\,\mathsf{AND} \,\,\mathsf{TURN}$ RIGHT INTO QUEEN WILLEMINAH STREET, OFFLOAD AND LOAD, PROCEED AND TURN LEFT INTO RIGEL STREET, OFFLOAD AND LOAD, PROCEEDAND TURN RIGHT INTO ERIDANUS STREET, OFFLOAD AND LOAD PROCEED AND TURN RIGHT INTO SKILPAD STREET, OFFLOAD AND LOAD, PROCEED AND TURN LEFT INTO ELEPHANT STREET, OFFLOAD AND LOAD, PROCEED AND TURN RIGHT INTO ORION STREET, OFFLOAD AND LOAD , PROCEED ANDRIGHT INTO MUSKEJAAT STREET , OFFLOAD AND LOAD, PROCEED AND TURN LEFT INTO CLIFF ROAD, OFFLOAD AND LOAD, PROCEED AND TURN RIGHT KIERRIE KLAPPER STREET, OFFLOAD AND LOAD , PROCEED INTO PIERRE VAN RYNEVELD ROAD TEMPORARY TAXI RANK , OFFLOAD AND LOAD .

RETURN BACK TO DR SAVAGE USING THE SAME ROUTE

7.1.1.6. DR SAVAGE MAIN TAXI RANK. (Origin), WATERKLOOF HEIGHTS CLUB STREET INFORMAL TAXI RANK (Destination) - GPTSH(EPTA)1004(1001U41001U800054804)FROM DR SAVAGE TAXI RANK LOAD, TURN RIGHT INTO PRINSLOO STREET, PROCEED TO JACOB MAREE, OFFLOAD AND LOAD, PROCEED AND JOIN RISSIK STREET, OFFLOAD AND LOAD, PROCEED INTO WALKER STREET, OFFLOAD AND LOAD, PROCEED AND TURN RIGHT INTO QUEEN WILLEMINAH STREET, OFFLOAD AND LOAD, PROCEED AND TURN RIGHT INTO TITUS STREET, OFFLOAD AND LOAD, PROCEED AND TURN LEFT INTO GEORGE STORER STREET, OFFLOAD AND LOAD, PROCEED AND TURN RIGHT INTO QUEEN WILLEMINAH STREET, OFFLOAD AND LOAD, PROCEED AND TURN LEFT INTO RIGEL STREET, OFFLOAD AND LOAD, PROCEED AND TURN LEFT INTO ERIDINUS STREET, OFFLOAD AND LOAD, PROCEED INTO TAURUS STREET, OFFLOAD AND LOAD, PROCEED AND TURN RIGHT INTO FORBES STREET, OFFFLOAD AND LOAD, PROCEED INTO CLUB STREET INFORMAL TAXI RANK . OFFLOAD AND LOAD .

RETURN ROUTE FROM CLUB STREET INFORMAL RANK TO DR SAVAGE TAXI RANK

RETURN USING THE SAME ROUTE

7.1.1.7. DR SAVAGE MAIN TAXI RANK. (Origin), Delmas NU (Delmas Rural) (Destination) -GPTSH(EPTA)1005(1001U48205RV10166817) DR SAVAGE MAIN TAXI RANK to MBALENHLE TAXI RANK (DELMAS) FROM DR. SAVAGE TAXI RANK TO PRINSLOO, STRAIGHT TO OR. TAMBO HIGH WAY, TURN LEFT TO HANSTRYDOM, TURN RIGHT INTO DELMAS ROAD OFFLOAD AND LOAD, PROCEED TO BAPSTONTEIN OFFLOAD AND LOAD, PROCEED STRAIGHT TO DELMAS OFFLOADD AND LOAD, PROCEED TO MBALENHLE AND RETURN BACK THE SAME ROUTE.

1) AOGPGP0117325 2) M MVELASE 6506075306084

3) 2807 VERMULEN STREET, PRETORIA, TSHWANE, 0002 Pretoria Station Taxi Association

New OL 4) not available

5) 1 x 15 (Seating)

Gazette Number: GPGTSHW 698 (10 Nov 2015)

- 7.1.) Proposed List of Routes
- 7.1.1.) Minibus taxi-type service
- 7.1.1.1. MARABASTAD/JERUSALEM TEMPORARY ALLOCATED TAXI RANK (Origin), WILLOWS SHOPPING COMPLEX INFORMAL TAXI RANK (Destination) - GPTSHPSTA3004(1001PB1205RD00052450)FROM MARABASTAD/JERUSALEM TEMPORARY TAXI RANK, LOAD, TURN LEFT INTO BOOM STREET, TURN RIGHT INTO SCHUBERT STREET, TURN LEFT INTO SCHOEMAN STREET, TURN RIGHT INTO PARK STREET, OFFLOAD AND LOAD, TURN LEFT INTO BENNET STREET, OFFLOAD AND LOAD, TURN RIGHT INTO DUNCAN STREET, TURN LEFT INTO LYNWOOD ROAD, OFFLOEAD AND LOAD, TURN LEFT INTO WILLOWS ROAD, OFFLOAD AND LOAD, U-TURN INTO WILLOWS SHOPPING COMPLEX, OFFLOAD AND LOAD.

# **RETURN ROUTE**

FROM WILLOWS SHOPPING COMPLEX INFORMAL TAXI RANK, LOAD, TURN RIGHT INTO WILLOWS ROAD, OFFLOAD AND LOAD, TURN LEFT INTO SKINNER STREET, TURN RIGHT INTO VAN DER WALT STREET, OFFLOAD, TURN LEFT INTO BLOED STREET, OFFLOAD, TURN RIGHT INTO POTGIETER STREET AND ENTERED BELLE OMBRE TAXI RANK, OFFLOAD, TURN RIGHT INTO MOGEL STREET PROCEED AND ENTER MARABASTAD/JERUSALEM TEMPORARY RANK, OFFLOAD AND LOAD.

7.1.1.2. PRETORIA STATION MAIN TAXI RANK (BOSMAN STREET) (Origin), MORELETA SHOPPING COMPLEX INFORMAL TAXI RANK (Destination) - GPTSHPSTA3003(1001FJ1205MW00052447)FROM PRETORIA STATION TAXI RANK, LOAD, TURN LEFT INTO BOSMAN STREET, TURN RIGHT INTO JACOB MARE AND TURN RIGHT INTO ANDRIES AND RIGHT INTO NELSON MANDELA PROCEED TO R21 AND TURN LEFT INTO HANS STRYDOM DRIVE AND TURN LEFT INTO BOEING STREET, OFFLOAD, TURN RIGHT INTO KRUGER STREET, PROCEED TO NOSSOB STREET, OFFLOAD AND LOAD, TURN RIGHT INTO LOIS AVENUE, PROCEED TORUBENSTEIN DRIVE, OFFLOAD AN LOAD, TURN RIGHT INTO WEKKER STREET, OFFLOAD AND LOAD, TURN RIGHT INTO TIMBAVATI STREET, OFFLOAD AND LOAD, TURN RIGHT INTO PAUL STREET, TURN LEFT INTO WEKKER STREET, OFFLOAD AND LOAD, TURN RIGHT INTO DE VILLA BOIS DRIVE, TURN RIGHT INTO GASFONTEIN ROAD, OFFLOAD AND LOAD, TURN LEFT INTO PHILADELPHIA STREET, PROCEED TO MORELETA SHOPPING COMPLEX INFORMAL TAXI RANK, OFFLOAD AND LOAD.

#### **RETURN ROUTE:**

FROM MORELETA SHOPPING COMPLEX INFORMAL TAXI RANK, LOAD, PROCEED INTO PHILADELPHIA STREET, TURN RIGHT INTO GASFONTEIN ROAD, OFFLOAD AND LOAD, TURN RIGHT INTO LOIS AVENUE AND TURN LEFT INTO ATTERBERRY ROAD, OFFLOAD AND LOAD, TURN LEFT INTO CHARLES STREET, OFFLOAD AND LOAD, PROCEED TO WALKER STREET, OFFLOAD AND LOAD, AND TURN RIGHT INTO VAN DER WALT STREET, OFFLOAD AND LOAD, TURN LEFT INTO SKINNER STREET, TURN RIGHT INTO BOSMAN STREET, AND TURN LEFT INTO PROES STREET, AND TURN RIGHT INTO POTGIETER STREET AND ENTERED INTO BELLE OMBRE TAXI RANK, OFFLOAD, TURN RIGHT INTO MOGEL STREET AND PROCEED AND ENTER JERUSALEM TEMPORARY TAXI RANK, OFFLOAD AND LOAD.

7.1.1.3. MARABASTAD/JERUSALEM INFORMAL TAXI RANK (Origin), UNISA INFORMAL TAXI RANK (Destination) GPTSHPSTA3002(1001PD1000LY00052446)FROM MARABASTAD/JERUSALEM TEMPORARY TAXI RANK, LOAD,
TURN RIGHT INTO JERUSALEM STREET, TURN LEFT INTO BOOM STREET, TURN RIGHT INTO ANDRIES
STREET, OFFLOAD AND LOAD, TURN RIGHT INTO SCHEIDING STREET, PROCEED AND TURN LEFT INTO
BOSMAN STATION, LOAD, PROCEED INTO PAUL KRUGER STREET, TURN RIGHT INTO ANDRIES STREET,
PROCEED STRAIGHT AND TURN LEFT INTO JEPPE STREET, PROCEED AND TURN RIGHT INTO UNISA,
OFFLOAD AND LOAD.

#### RETURN TRIP:

FROM UNISA, LOAD, TURN RIGHT INTO JEPPE STREET TURN LEFT INTO WALKER STREET, PROCEED TO SCHEIDING STREET AND ENTER PRETORIA STATION, OFFLOAD, PROCEED INTO BOSMAN STREET, OFFLOAD, TURN RIGHT INTO JACOB MARE STREET, TURN LEFT INTO VAN DER WALT STREET, OFFLOAD, TURN LEFT INTO BLOED STREET, OFFLOAD, TURN RIGHT INTO POTGIETER STREET AND ENTER INTO BELLE OMBRE TAXI RANK, OFFLOAD, TURN RIGHT INTO MOGEL STREET, PROCEED AND ENTER MARABASTAD / JERUSALEM TEMPORARY TAXI RANK, OFFLOAD AN LOAD.

7.1.1.4. PRETORIA STATION (Origin), MARABASTAD/JERUSALEM TEMPORARY ALLOCATED TAXI RANK (Destination) GPTSHPSTA3001A1(1001FJ1001PD00052445)ALTERNATIVE A1:
FROM PRETORIA STATION TAXI RANK, LOAD., TURN RIGHT INTO JACOB MAREE STREET, PROCEED TO
RISSIK STREET, TURN LEFT INTO LEYDS STREET, OFFLOAD AND LOAD, PROCEED AND TURN LEFT INTO
PARK STREET, OFFLOAD AND LOAD, TURN RIGHT INTO BEATRICE STREET, OFFLOAD AND LOAD, TURN LEFT
INTO PROES STREET, OFFLOAD AN LOAD, PROCEED AND TURN RIGHT INTO DU TOIT STREET, PROCEED AND
ENTER BLOED TAXI RANK, OFFLOAD AND LOAD, PROCEED AND ENTER MARABASTAD/JERUSALEM STREET,
OFFLOAD, TURN LEFT INTO MOGEL STREET, PROCEED AND ENTER MARABASTAD/JERUSALEM TAXI RANK,

# RETURN TRIP:

OFFLOAD AND LOAD.

FROM MARABASTAD/JERUSALEM TEMPORARY TAXI RANK, LOAD, TURN LEFT INTO COWIE STREET, PROCEED AND TURN LEFT INTO STROBE STREET, TURN RIGHT IN SCHURBART STREET, PROCEED AND TURN LEFT INTO JACOB MAREE AND TURN RIGHT INTO PAUL KRUGER AND ENTER THE PRETORIA STATION TAXI RANK, OFFLOAD AN LOAD.

7.1.1.5. PRETORIA STATION (Origin), MARABASTAD/JERUSALEM TEMPORARY ALLOCATED TAXI RANK (Destination) - GPTSHPSTA3001(1001FJ1001PD00052443)FROM PRETORIA STATION TAXI RANK, LOAD., TURN RIGHT INTO JACOB MAREE STREET, TURN LEFT INTO VAN DER WALT, OFFLOAD AND LOAD, TURN LEFT INTO BLOED STREET, OFFLOAD AND LOAD, TURN RIGHT INTO POTGIETER STREET PROCEED TO BELLE OMBRE TAXI RANK TURN RIGHT INTO MOGEL STREET AND U TURN AT CORNER JERUSALEM AND MOGEL STREET, PROCEED AND ENTER MARABASTAD/JERUSALEM TAXI RANK, OFFLOAD AND LOAD

# **RETURN TRIP:**

FROM MARABASTAD/JERUSALEM TEMPORARY TAXI RANK, LOAD, TURN LEFT INTO COWIE STREET, PROCEED AND TURN LEFT INTO STROBE STREET, TURN RIGHT IN SCHURBART STREET, PROCEED AND TURN LEFT INTO JACOB MAREE AND TURN RIGHT INTO PAUL KRUGER AND ENTER THE PRETORIA STATION TAXI RANK, OFFLOAD AN LOAD.

7.1.1.6. MARABASTAD/JERUSALEM TEMPORARY ALLOCATED TAXI RANK (Origin), GASFONTEIN EXTENSION 9 AND 10 INFORMAL TAXI RANK (Destination) - GPTSHPSTA3005(1001PD1205N900052451)FROM MARABASTAD/JERUSALEM TEMPORARY TAXI RANK, LOAD ,TURN LEFT INTO BOOM STREET, TURN RIGHT INTO SCHURBART STREET, AND TURN LEFT INTO JACOB MARE, LOAD, PROCEED INTO RISSIK STREET, LOAD, PROCEED INTO WALKER STREET, OFFLOAD AND LOAD, PROCEED INTO CHARLES STREET, OFFLOAD

AND LOAD, TURN RIGHT INTO ATTERBERRY ROAD , OFFLOAD AND LOAD, TURN RIGHT INTO HANSTRYDOM, OFFLOAD AND LOAD, PROCEED TO GASFONTEIN EXTENSION 9 AND 10 INFORMAL TAXI RANK OFFLOAD AND LOAD

### **RETURN ROUTE**

FROM GASFONTEIN EXTENSION 9 AND 10 INFORMAL TAXI RANK, LOAD, TURN LEFT INTO ATTERBERRY ROAD, TURN LEFT INTO CHARLES STREET, OFFLOAD AN LOAD, PROCEED TO WALKER STREET, OFFLOAD AND LOAD, PROCEED TO SCHEIDING STREET, OFFLOAD AND LOAD, TURN RIGHT INTO BOSMAN STREET, OFFLOAD, TURN LEFT INTO BLOED STREET, OFFLOAD, TURN RIGHT INTO POTGIETER STREET, ENTER INTO BELLE OMBRE TAXI RANK, OFFLOAD AND LOAD, TURN RIGHT INTO MOGEL STREET, PROCEED AND ENTER MARABASTAD/JERUSALEM TEMPORARY TAXI RANK, OFFLOAD AND LOAD.

7.1.1.7. PRETORIA STATION MAIN TAXI RANK (Origin), TEMBISA/OAKMORE STATION TAXI RANK (Destination) - GPTSHPSTA3006(1001FJ1001Q310052453)FROM PRETORIA STATION, LOAD, TURN RIGHT INTO JACOB MARE – TURN RIGHT INTO ANDRIES STREET, TURN RIGHT INTO NELSON MANDELA DRIVE, PROCEEDED INTO M18 ENTERED INTO CHRISTIAAN AVENUE PROCEED INTO BOTHA AVENUE, OFFLOAD AND LOAD, PROCEED INTO MAIN ROAD, OFFLOAD AND LOAD, PROCEED AND TURN RIGHT INTO R562, TURN RIGHT INTO AXLE DRIVE PROCEED TO NUTS AVENUE, OFFLOAD AND LOAD, TURN RIGHT INTO INDUSTRIAL ROAD, OFFLOAD AND LOAD, PROCEEDED TO REV. RTJ NAMANE DRIVE, OFFLOAD AND LOAD, PROCEED AND TURN LEFT INTO MBIZA STREET, AND ENTER OAKMORE STATION TAXI RANK, OFFLOAD AND LOAD.

#### RETURN TRIP:

OAK MORE STATION TAXI RANK, LOAD, PROCEED INTO MBIZA STREET, TURN RIGHT INTO REV RTJ NAMANE DRIVE, PROCEED INTO INDUSTRIAL ROAD, TURN LEFT INTO NUT AVENUE, TURN LEFT INTO AXLE DRIVE AND TURN LEFT INTO R562, TURN LEFT INTO MAIN ROAD, PROCEEDED TO BOTHA AVENUE, OFFLOAD, PROCEED AND ENTER CHRISTIAN AVENUE, OFFLOAD, PROCEED INTO M.18 TURN LEFT INTO RAILWAY STREET, TURN LEFT INTO SCHEIDING STREET AND ENTER PRETORIA STATION TAXI RANK, OFFLOAD AND LOAD.

7.1.1.8. JERUSALEM TEMPORARY ALLOCATED TAXI RANK (Origin), TEMBISA/OAKMORE STATION TAXI RANK (Destination) - GPTSHPSTA3007(1000KL1001Q310052454)FROM JERUSALEM TEMPORARY TAXI RANK, LOAD, TURN RIGHT INTO JERUSALEM STREET, TURN LEFT INTO BOOM STREET, TURN RIGHT INTO NELSON MANDELA STREET, PROCEED TO R21, TURN RIGHT INTO R562, TURN RIGHT INTO AXLE DRIVE, OFFLOAD AND LOAD, PROCEED TO NUTS AVENUE, OFFLOAD AND LOAD, TURN RIGHT INTO INDUSTRIAL ROAD, OFFLOAD AND LOAD, PROCEED TO REV RTJ NAMANE DRIVE, OFFLOAD AND LOAD, TURN LEFT INTO MBIZA STREET AND ENTER OAK MORE STATION TAXI RANK, OFFLOAD AND LOAD.

RETURN BACK USING THE SAME ROUTE.

# ALTERNATIVE RETURN TRIP:

FROM OAKMORE STATION TAXI RANK, LOAD, PROCEED INTO MBIZA STREET, TURN RIGHT INTO REV RTJ NAMANE DRIVE, OFFLOAD AND LOAD, PROCEED INTO INDUSTRIAL ROAD, OFFLOAD, TURN LEFT INTO NUT AVENUE, OFFLOAD, TURN LEFT INTO AXLE DRIVE, OFFLOAD, AND LEFT INTO R562 AND TURN LEFT INTO MAIN ROAD, PROCEED TO BOTHA AVENUE, OFFLOAD, PROCEED TO CHRISTIAAN AVENUE, OFFLOAD, AND PROCEED INTO M.18 TURN LEFT INTO RAILWAY STREET, OFFLOAD, TURN LEFT INTO SCHEIDING STREET, OFFLOAD, TURN RIGHT INTO BOSMAN STREET, OFFLOAD, AND TURN RIGHT INTO JACOB MARE AND TURN LEFT INTO VAN DER WALT, OFFLOAD, TURN LEFT INTO BLOED STREET, OFFLOAD, AND TURN RIGHT AND ENTER JERUSALEM/MARABASTAD TEMPORARY RANK, OFFLOAD AN LOAD.

- 1) AOGPGP0117380 2) KJ FENYANE 6603185657082
- 4) not available New OL

6)

- 3) EXTENSION 5, MAMELODI EAST, TSHWANE, 0122 Pretoria Station Taxi Association
- 5) 1 x 13 (Seating)

Gazette Number: GPGTSHW 698 (10 Nov 2015)

- 7.1.) Proposed List of Routes
- 7.1.1.) Minibus taxi-type service
- 7.1.1.1. PRETORIA STATION (Origin), MARABASTAD/JERUSALEM TEMPORARY ALLOCATED TAXI RANK (Destination) -GPTSHPSTA3001(1001FJ1001PD00052443)FROM PRETORIA STATION TAXI RANK, LOAD., TURN RIGHT INTO JACOB MAREE STREET, TURN LEFT INTO VAN DER WALT, OFFLOAD AND LOAD, TURN LEFT INTO BLOED STREET, OFFLOAD AND LOAD, TURN RIGHT INTO POTGIETER STREET PROCEED TO BELLE OMBRE TAXI RANK TURN RIGHT INTO MOGEL STREET AND U TURN AT CORNER JERUSALEM AND MOGEL STREET, PROCEED AND ENTER MARABASTAD/JERUSALEM TAXI RANK, OFFLOAD AND LOAD

# RETURN TRIP:

FROM MARABASTAD/JERUSALEM TEMPORARY TAXI RANK, LOAD, TURN LEFT INTO COWIE STREET,

PROCEED AND TURN LEFT INTO STROBE STREET, TURN RIGHT IN SCHURBART STREET, PROCEED AND TURN LEFT INTO JACOB MAREE AND TURN RIGHT INTO PAUL KRUGER AND ENTER THE PRETORIA STATION TAXI RANK, OFFLOAD AN LOAD.

7.1.1.2. PRETORIA STATION (Origin), MARABASTAD/JERUSALEM TEMPORARY ALLOCATED TAXI RANK (Destination) GPTSHPSTA3001A1(1001FJ1001PD00052445)ALTERNATIVE A1:
FROM PRETORIA STATION TAXI RANK, LOAD., TURN RIGHT INTO JACOB MAREE STREET, PROCEED TO
RISSIK STREET, TURN LEFT INTO LEYDS STREET, OFFLOAD AND LOAD, PROCEED AND TURN LEFT INTO
PARK STREET, OFFLOAD AND LOAD, TURN RIGHT INTO BEATRICE STREET, OFFLOAD AND LOAD, TURN LEFT
INTO PROES STREET, OFFLOAD AN LOAD, PROCEED AND TURN RIGHT INTO DU TOIT STREET, PROCEED AND
ENTER BLOED TAXI RANK, OFFLOAD AND LOAD, PROCEED AND TURN RIGHT INTO JERUSALEM STREET,

# **RETURN TRIP:**

OFFLOAD AND LOAD.

FROM MARABASTAD/JERUSALEM TEMPORARY TAXI RANK, LOAD, TURN LEFT INTO COWIE STREET, PROCEED AND TURN LEFT INTO STROBE STREET, TURN RIGHT IN SCHURBART STREET, PROCEED AND TURN LEFT INTO JACOB MAREE AND TURN RIGHT INTO PAUL KRUGER AND ENTER THE PRETORIA STATION TAXI RANK, OFFLOAD AN LOAD.

OFFLOAD, TURN LEFT INTO MOGEL STREET, PROCEED AND ENTER MARABASTAD/JERUSALEM TAXI RANK,

7.1.1.3. MARABASTAD/JERUSALEM INFORMAL TAXI RANK (Origin), UNISA INFORMAL TAXI RANK (Destination) GPTSHPSTA3002(1001PD1000LY00052446)FROM MARABASTAD/JERUSALEM TEMPORARY TAXI RANK, LOAD,
TURN RIGHT INTO JERUSALEM STREET, TURN LEFT INTO BOOM STREET, TURN RIGHT INTO ANDRIES
STREET, OFFLOAD AND LOAD, TURN RIGHT INTO SCHEIDING STREET, PROCEED AND TURN LEFT INTO
BOSMAN STATION, LOAD, PROCEED INTO PAUL KRUGER STREET, TURN RIGHT INTO ANDRIES STREET,
PROCEED STRAIGHT AND TURN LEFT INTO JEPPE STREET, PROCEED AND TURN RIGHT INTO UNISA,
OFFLOAD AND LOAD.

# **RETURN TRIP:**

FROM UNISA, LOAD, TURN RIGHT INTO JEPPE STREET TURN LEFT INTO WALKER STREET, PROCEED TO SCHEIDING STREET AND ENTER PRETORIA STATION, OFFLOAD, PROCEED INTO BOSMAN STREET, OFFLOAD, TURN RIGHT INTO JACOB MARE STREET, TURN LEFT INTO VAN DER WALT STREET, OFFLOAD, TURN LEFT INTO BLOED STREET, OFFLOAD, TURN RIGHT INTO POTGIETER STREET AND ENTER INTO BELLE OMBRE TAXI RANK, OFFLOAD, TURN RIGHT INTO MOGEL STREET, PROCEED AND ENTER MARABASTAD / JERUSALEM TEMPORARY TAXI RANK, OFFLOAD AN LOAD.

7.1.1.4. PRETORIA STATION MAIN TAXI RANK (BOSMAN STREET) (Origin), MORELETA SHOPPING COMPLEX INFORMAL TAXI RANK (Destination) - GPTSHPSTA3003(1001FJ1205MW00052447)FROM PRETORIA STATION TAXI RANK, LOAD, TURN LEFT INTO BOSMAN STREET, TURN RIGHT INTO JACOB MARE AND TURN RIGHT INTO ANDRIES AND RIGHT INTO NELSON MANDELA PROCEED TO R21 AND TURN LEFT INTO HANS STRYDOM DRIVE AND TURN LEFT INTO BOEING STREET, OFFLOAD, TURN RIGHT INTO KRUGER STREET, PROCEED TO NOSSOB STREET, OFFLOAD AND LOAD, TURN RIGHT INTO LOIS AVENUE, PROCEED TORUBENSTEIN DRIVE, OFFLOAD AN LOAD, TURN RIGHT INTO WEKKER STREET, OFFLOAD AND LOAD, TURN RIGHT INTO TIMBAVATI STREET ,OFFLOAD AND LOAD, TURN RIGHT INTO DE VILLA BOIS DRIVE, TURN RIGHT INTO GASFONTEIN ROAD, OFFLOAD AND LOAD, TURN LEFT INTO PHILADELPHIA STREET, PROCEED TO MORELETA SHOPPING COMPLEX INFORMAL TAXI RANK, OFFLOAD AND LOAD.

# **RETURN ROUTE:**

FROM MORELETA SHOPPING COMPLEX INFORMAL TAXI RANK, LOAD, PROCEED INTO PHILADELPHIA STREET, TURN RIGHT INTO GASFONTEIN ROAD, OFFLOAD AND LOAD, TURN RIGHT INTO LOIS AVENUE AND TURN LEFT INTO ATTERBERRY ROAD, OFFLOAD AND LOAD, TURN LEFT INTO CHARLES STREET, OFFLOAD AND LOAD, PROCEED TO WALKER STREET, OFFLOAD AND LOAD, AND TURN RIGHT INTO VAN DER WALT STREET, OFFLOAD AND LOAD, TURN LEFT INTO SKINNER STREET, TURN RIGHT INTO BOSMAN STREET, AND TURN LEFT INTO PROES STREET, AND TURN RIGHT INTO POTGIETER STREET AND ENTERED INTO BELLE OMBRE TAXI RANK, OFFLOAD, TURN RIGHT INTO MOGEL STREET AND PROCEED AND ENTER JERUSALEM TEMPORARY TAXI RANK, OFFLOAD AND LOAD.

7.1.1.5. MARABASTAD/JERUSALEM TEMPORARY ALLOCATED TAXI RANK (Origin), WILLOWS SHOPPING COMPLEX INFORMAL TAXI RANK (Destination) - GPTSHPSTA3004(1001PB1205RD00052450)FROM MARABASTAD/JERUSALEM TEMPORARY TAXI RANK, LOAD, TURN LEFT INTO BOOM STREET, TURN RIGHT INTO SCHUBERT STREET, TURN LEFT INTO SCHOEMAN STREET, TURN RIGHT INTO PARK STREET, OFFLOAD AND LOAD, TURN LEFT INTO BENNET STREET, OFFLOAD AND LOAD, TURN RIGHT INTO DUNCAN STREET, TURN LEFT INTO LYNWOOD ROAD, OFFLOAD AND LOAD, TURN LEFT INTO WILLOWS ROAD, OFFLOAD AND LOAD, U-TURN INTO WILLOWS SHOPPING COMPLEX, OFFLOAD AND LOAD.

### RETURN ROUTE

FROM WILLOWS SHOPPING COMPLEX INFORMAL TAXI RANK, LOAD, TURN RIGHT INTO WILLOWS ROAD, OFFLOAD AND LOAD, TURN LEFT INTO SKINNER STREET, TURN RIGHT INTO VAN DER WALT STREET, OFFLOAD, TURN LEFT INTO BLOED STREET, OFFLOAD, TURN RIGHT INTO POTGIETER STREET AND ENTERED BELLE OMBRE TAXI RANK, OFFLOAD, TURN RIGHT INTO MOGEL STREET PROCEED AND ENTER MARABASTAD/JERUSALEM TEMPORARY RANK, OFFLOAD AND LOAD.

7.1.1.6. MARABASTAD/JERUSALEM TEMPORARY ALLOCATED TAXI RANK (Origin), GASFONTEIN EXTENSION 9 AND 10 INFORMAL TAXI RANK (Destination) - GPTSHPSTA3005(1001PD1205N900052451)FROM MARABASTAD/JERUSALEM TEMPORARY TAXI RANK, LOAD ,TURN LEFT INTO BOOM STREET, TURN RIGHT INTO SCHURBART STREET, AND TURN LEFT INTO JACOB MARE, LOAD, PROCEED INTO RISSIK STREET, LOAD, PROCEED INTO WALKER STREET, OFFLOAD AND LOAD, TURN RIGHT INTO ATTERBERRY ROAD, OFFLOAD AND LOAD, TURN RIGHT INTO HANSTRYDOM, OFFLOAD AND LOAD, PROCEED TO GASFONTEIN EXTENSION 9 AND 10 INFORMAL TAXI RANK OFFLOAD AND LOAD

#### **RETURN ROUTE**

FROM GASFONTEIN EXTENSION 9 AND 10 INFORMAL TAXI RANK, LOAD, TURN LEFT INTO ATTERBERRY ROAD, TURN LEFT INTO CHARLES STREET, OFFLOAD AN LOAD, PROCEED TO WALKER STREET, OFFLOAD AND LOAD, PROCEED TO SCHEIDING STREET, OFFLOAD AND LOAD, TURN RIGHT INTO BOSMAN STREET, OFFLOAD, TURN LEFT INTO BLOED STREET, OFFLOAD, TURN RIGHT INTO POTGIETER STREET, ENTER INTO BELLE OMBRE TAXI RANK, OFFLOAD AND LOAD, TURN RIGHT INTO MOGEL STREET, PROCEED AND ENTER MARABASTAD/JERUSALEM TEMPORARY TAXI RANK, OFFLOAD AND LOAD.

7.1.1.7. PRETORIA STATION MAIN TAXI RANK (Origin), TEMBISA/OAKMORE STATION TAXI RANK (Destination) - GPTSHPSTA3006(1001FJ1001Q310052453)FROM PRETORIA STATION, LOAD, TURN RIGHT INTO JACOB MARE – TURN RIGHT INTO ANDRIES STREET, TURN RIGHT INTO NELSON MANDELA DRIVE, PROCEEDED INTO M18 ENTERED INTO CHRISTIAAN AVENUE PROCEED INTO BOTHA AVENUE, OFFLOAD AND LOAD, PROCEED INTO MAIN ROAD, OFFLOAD AND LOAD, PROCEED AND TURN RIGHT INTO R562, TURN RIGHT INTO AXLE DRIVE PROCEED TO NUTS AVENUE, OFFLOAD AND LOAD, TURN RIGHT INTO INDUSTRIAL ROAD, OFFLOAD AND LOAD, PROCEEDED TO REV. RTJ NAMANE DRIVE, OFFLOAD AND LOAD, PROCEED AND TURN LEFT INTO MBIZA STREET, AND ENTER OAKMORE STATION TAXI RANK, OFFLOAD AND LOAD.

#### **RETURN TRIP:**

OAK MORE STATION TAXI RANK, LOAD, PROCEED INTO MBIZA STREET, TURN RIGHT INTO REV RTJ NAMANE DRIVE, PROCEED INTO INDUSTRIAL ROAD, TURN LEFT INTO NUT AVENUE, TURN LEFT INTO AXLE DRIVE AND TURN LEFT INTO R562, TURN LEFT INTO MAIN ROAD, PROCEEDED TO BOTHA AVENUE, OFFLOAD, PROCEED AND ENTER CHRISTIAN AVENUE, OFFLOAD, PROCEED INTO M.18 TURN LEFT INTO RAILWAY STREET, TURN LEFT INTO SCHEIDING STREET AND ENTER PRETORIA STATION TAXI RANK. OFFLOAD AND LOAD.

7.1.1.8. JERUSALEM TEMPORARY ALLOCATED TAXI RANK (Origin), TEMBISA/OAKMORE STATION TAXI RANK (Destination) - GPTSHPSTA3007(1000KL1001Q310052454)FROM JERUSALEM TEMPORARY TAXI RANK, LOAD, TURN RIGHT INTO JERUSALEM STREET, TURN LEFT INTO BOOM STREET, TURN RIGHT INTO NELSON MANDELA STREET, PROCEED TO R21, TURN RIGHT INTO R562, TURN RIGHT INTO AXLE DRIVE, OFFLOAD AND LOAD, PROCEED TO NUTS AVENUE, OFFLOAD AND LOAD, TURN RIGHT INTO INDUSTRIAL ROAD, OFFLOAD AND LOAD, PROCEED TO REV RTJ NAMANE DRIVE, OFFLOAD AND LOAD, TURN LEFT INTO MBIZA STREET AND ENTER OAK MORE STATION TAXI RANK, OFFLOAD AND LOAD.

RETURN BACK USING THE SAME ROUTE.

# ALTERNATIVE RETURN TRIP:

FROM OAKMORE STATION TAXI RANK, LOAD, PROCEED INTO MBIZA STREET, TURN RIGHT INTO REV RTJ NAMANE DRIVE, OFFLOAD AND LOAD, PROCEED INTO INDUSTRIAL ROAD, OFFLOAD, TURN LEFT INTO NUT AVENUE, OFFLOAD , TURN LEFT INTO AXLE DRIVE, OFFLOAD, AND LEFT INTO R562 AND TURN LEFT INTO MAIN ROAD, PROCEED TO BOTHA AVENUE, OFFLOAD, PROCEED TO CHRISTIAAN AVENUE, OFFLOAD, AND PROCEED INTO M.18 TURN LEFT INTO RAILWAY STREET, OFFLOAD, TURN LEFT INTO SCHEIDING STREET, OFFLOAD, TURN RIGHT INTO JACOB MARE AND TURN LEFT INTO VAN DER WALT, OFFLOAD, TURN LEFT INTO BLOED STREET, OFFLOAD, AND TURN RIGHT AND ENTER JERUSALEM/MARABASTAD TEMPORARY RANK, OFFLOAD AN LOAD.

- 1) AOGPGP0117561 2) RK LEBALLO 4605065496087
- 4) LGPGP0112074 Transfer of OL
- 4) LGPGPUTT2074 TTATISTELUTOL

- 3) 9 MATLI STR, ATTERIDGEVILLE, PRETORIA, 0008 Atteridgeville Saulsville Taxi Owners Association
- 5) 1 x 15 (Seating)

Gazette Number: GPGTSHW 698 (10 Nov 2015)

#### 7.1.) Proposed List of Routes

### 7.1.1.) Minibus taxi-type service

7.1.1.1. MPHALANE MAIN TAXI RANK (Origin), PRETORIA RETAIL PARK MAIN TAXI RANK (Destination) GPTSHASTOA0210(1000K01001MX00052594)FROM MPHALANE MAIN TAXI RANK,TURN LEFT INTO MASUPA
STREET,TURN RIGHT INTO CHURCH STREET (R104),TURN LEFT INTO DF MALAN ROAD,TURN RIGHT INTO
BOOM STREET,TURN LEFT INTO MARABASTARD MAIN TAXI RANK,DROP OFF ONLY,TURN RIGHT INTO
ANDRIES STREET,TURN LEFT INTO VERMEULIN STREET,TURN LEFT INTO VANDER-WALT MAIN TAXI RANK.

#### RETURN

FROM WANDER- WALT MAIN TAXI RANK, LOAD, TURN LEFT INTO PROED STREET, RIGHT INTO DF MALAN ROAD, OFF-RAMP INTO T.U.T, TURN LEFT INTO VAN-DEMBERG STREET, TURN RIGHT INTO STAATSARTILLERIE STREET, TURN LEFT INTO DUPLESSI STREET, TURN LEFT INTO ALBERTINO STREET, TURN RIGHT INTO MOKEL STREET, TURN LEFT INTO SECHARACHANG STREET, TURN RIGHT INTO N4, OFFRAMP INTO ARCADIAN STREET, TURN LEFT INTO LAUTUS STREET, PROCEED TO LAUTUAS EXTENTION, TURN RIGHT JOIN R104, TURN LEFT INTO MASUPA STREET, TURN RIGHT INTO MAUNDE STREET, JOIN R511, TURN LEFT INTO R512, TURN LEFT INTO R104, PROCEED INTO BROEDERSTROOM TAXI RANK, DROP OFF AND LOAD, PROCEED AND TURN RIGHT INTO MPHALANE MAIN TAXI RANK.

- 7.1.1.2. MPHALANE MAIN TAXI RANK (Origin), EXTENSION 6,7&17;RAZAVILLE;PHOMOLONG (Destination) GPTSHASTOA0209(1000K01000GX00052593)FROM MPHALANE MAIN TAXI RANK,TURN LEFT INTO MAUNDE
  STREET,PROCEED,PASS PHOMOLONG SECTION,DROP OFF AND LOAD,BRAZAVILLE,SUPERMARKET DROP
  OFF AND LOAD,TURN LEFT INTO MASUPA STREET,TURN RIGHT INTO RAMOKGOPA STREET DROP OFF AND
  LOAD,TURN LEFT INTO KOMANE STREET,TURN RIGHT INTO MORWE STREET,RETURN BACK SAME ROUTE TO
  MPHALANE MAIN TAXI RANK.
- 7.1.1.3. MPHALANE MAIN TAXI RANK (Origin), ATTERIDGEVILLE STATION TAXI RANK (Destination) GPTSHASTOA0208(1000K01000JT00052592)FROM MPHALANE MAIN TAXI RANK, TURN RIGHT INTO MAUNDE
  STREET, TURN RIGHT INTO HLAHLA STREER, PROCEED STRAIGHT TURN LEFT INTO LETSWALO STREET, TURN
  LEFT INTO MADIBA STREET, DROP OFF AND LOAD, TURN RIGHT INTO MAGOMBANE STREET, TURN LEFT INTO
  MAUNDE STREET, TURN RIGHT INTO HLAHLA STREET, PROCEED STRIAGHT INTO MORWE STREET, TURN
  RIGHT ENTER ATTRIDGEVILLE STATION, DROP OFF AND LOAD, RETURN BACK SAME ROUTE BACK TO
  MPHALANE MAIN TAXI RANK.
- 7.1.1.4. MPHALANE MAIN TAXI RANK (Origin), LAUDIUM MAIN TAXI RANK (Destination) GPTSHASTOA0207(1000K01001QF00052590)FROM MPHALANE MAIN TAXI RANK,LOAD,TURN INTO RIGHT INTO
  MAUNDE STREET,DROP OFF AND LOAD,TURN RIGHT INTO KWAGA ROAD,TURN RIGHT INTO SCHURINEBERG
  STREET,ENTRE LADIUM MAIN TAXI RANK

# RETURN:

FROM LAUDIUM MAIN TAXI RANK,LOAD,TURN RIGHT INTO SCHURINEBERG STREET,TURN LEFT INTO KWAGA ROAD,TURN LEFT INTO MAUNDE STREET,DROP OFF AND LOAD,PROCEED INTO EXTENTION 6,7,17,DROP OFF AND LOAD,RETURN BACK TO MPHALANE MAIN TAXI RANK.

- 7.1.1.5. MPHALANE MAIN TAXI RANK (Origin), KALAFONG HOSPITAL TAXI RANK (Destination) GPTSHASTOA0206A1(1000K01000K300052589)ALTERNATIVE A1:
  FROM MPHALANE MAIN TAXI RANK,LOAD,TURN RIGHT INTO MAUNDE STREET,DROP OFF AND LOAD,TURN
  LEFT INTO HLAHLA STREET,TURN RIGHT INTO MAREKA STREET,JOIN SEEISO STREET,DFROP OFF AND
  LOAD,TURN RIGHT INTO KALAFONG HOSPITAL,DROP OFF AND LOAD,RETURN BACK SAME ROUTE TO
  MPHALANE MAIN TAXI RANK
- 7.1.1.6. MPHALANE MAIN TAXI RANK (Origin), KALAFONG HOSPITAL TAXI RANK (Destination) GPTSHASTOA0206(1000K01000K300052588)FROM MPHALANE MAIN TAXI RANK, ,TURN LEFT INTO MAUNDE
  STREET,TURN LEFT INTO KHOZA STREET,DROP OFF AND LOAD,PROCEED STRAIGHT TO TECHNICAL,DROP
  OFF AND LOAD,TURN RIGHT INTO KALAFONG MAIN TAXI RANK,RETURN BACK SAME ROUTE TO MPHALANE
  MAIN TAXI RANK
- 7.1.1.7. ATTERIDGEVILLE MPHALANE MAIN TAXI RANK (Origin), SAUSVILLE STATION MAIN TAXI RANK (Destination) GPSHASTOA0205A1(1000JS1000K100052586)ALTERNATIVE:A1
  FROM MPHALANE MAIN TAXI RANK ,LOAD,TURN LEFT INTO MAUNDE STREET,PROCEED STRAIGHT INTO PHOMOLONG SECTION,DROP OFF AND LOAD ,BRAZAVILLE, DROP OFF AND LOAD MABUNDA SECTION,DROP OFF AND LOAD,EXTENTION 17,DROP OFF AND LOAD,SUPERMAKET DROP OFF AND LOAD,TURN LEFT INTO MOJAJI STREET,TURN LEFT INTO TLHAKOLE STREET,TURN RIGHT INTO CHAUKE STREET, PROCEED TURN LEFT INTO MASUPA STREET,PROCEED STRAIGHT INTO SAUSVILLE STATION.RETUN BACK SAME ROUTE. BACK TO MPHALANE MAIN TAXI RANK.

- 7.1.1.8. ATTERIDGEVILLE MPHALANE MAIN TAXI RANK (Origin), SAUSVILLE STATION MAIN TAXI RANK (Destination) GPTSHASTOA0205(1000JT1000K100052583)FROM ATTRIDGEVILLE MAIN TAXI RANK,LOAD,TURN LEFT INTO
  MAUNDE STREET,TURN RIGHT INTO MASUPA STREET,PROCEED STRAIGHT,PASS SAULSVILLE
  STATION,DROP OFF AND LOAD,TURN RIGHT INTO SEKHU STREET,DROP OFF AND LOAD,TURN RIGHT INTO
  MAUNDE STREET,ENTRE MPHALANE MAIN TAXI RANK.RETURN BACK USING THE SAME ROUTE
- 7.1.1.9. MPHALANE MAIN TAXI RANK (Origin), ISCOR MAIN TAXI RANK (Destination) GPTSHASTOA0204(1000K01000K900052581)FROM MPHALANE MAIN TAXI RANK, TURN RIGHT INTO MAUNDE
  STREET, PROCEED STRAIGHT TURN LEFT INTO SEKHU STREET, TURN RIGHT INTO MORWE STREET, TURN
  LEFT INTO TLOU STREET, TURN RIGHT INTO R104, TURN LEFT INTO CITRON STREET, TURN LEFT INTO
  MAKHOSONKE STREET, TURN LEFT INTO RUTH FIRST, JOIN CITRON STREET, TURN LEFT INTO TLOU
  STREET, TURN RIGHT INTO MORWE STREET, TURN LEFT INTO SEKHU STREET, TURN LEFT INTO MAUNDE
  STREET, PROCEED STRAIGHT INTO ISCOR MAIN TAXI RANK,
  RETURN SAME ROUTE
- 7.1.1.1 ATTERIDGEVILLE MPHALANE MAIN TAXI RANK (Origin), LAUDIUM MAIN TAXI RANK (Destination) GPTSHASTOA0203(1000JT1001QF00052576)FROM MPHALANE MAIN TAXI RANK,LOAD,TURN RIGHT INTO
  MAUNDE STREET,PROCEED STRAIGHT INTO ISCOR TAXI RANK DROP ONLY,ALONG THE ROUTE OF DROP
  OFF AND LOAD,TURN LEFT INTO KWAGA ROAD,TURN RIGHT INTO TRANSORANGE STREET,DROP OFF AND
  LOAD,TURN LEFT INTO KWAGA ROAD,TURN RIGHT INTO JEWEL STREET,TURN RIGHT INTO TANGERINE
  STREET,PROCEED STRAIGHT TO 9TH STREET,ENTER LAUDIUM MAIN TAXI RANK.

#### RETURN:

FROM LAUDIUM MAIN TAXI RANK,LOAD,TURN LEFT INTO JEWEL STREET,PROCEED AND TURN LEFT INTO KWAGA ROAD,TURN LEFT INTO ISCOR TAXI RANK DROP OFF AND LOAD,TURN RIGHT INTO MAUNDE STREET,DROP OFF ONLY,PROCEED AND DROP OFF INTO BRAZAVILLE,EXTENTION 6,DROP OFF ONLY,EXTERNTION 17, PHOMOLONG DROP OFF ONLY,JOIN MAUNDE STREET, ENTER MPHALANE MAIN TAXI RANK.

7.1.1.1 MPHALANE MAIN TAXI RANK (Origin), VANDERWALT STREET TAXI RANK (Destination) GPTSHASTOA0202(1000K01000LC00052575)FROM MPHALANE MAIN TAXI RANK,LOAD,TURN RIGHT INTO
MAUNDE STREET,TURN LEFT INTO KWAGGA ROAD,TURN RIGHT INTO SOUTER STREET,DROP OFF AND
LOAD,JOIN SCHUMAN STREET,DROP OFF ONLY,PROCEED ,TURN LEFT INTO DU-TOIT STREET,DROP
OFF,TURN LEFT INTO PRETORIUS STREET,TURN RIGHT INTO WANDER-WALT STREET, WANDER WALT TAXI
RANK.

# RETURN:

FROM WANDER- WALT MAIN TAXI RANK,LOAD,TURN LEFT INTO PROES STREET,TURN LEFT INTO SCHURBAT STREET,TURN RIGHT INTO SKINNNER STREET, JOIN MICHEL STREET,DROP OFF AND LOAD,TURN LEFT INTO KWAGGA ROAD,DROP OFF AND LOAD,TURN RIHGT INTO MAUNDE STREET,ENTER MPHALANE MAIN TAXI RANK

# ALTERNATIVE RETURN:

FROM WANDER- WALT MAIN TAXI RANK, LOAD, TURN LEFT INTO PROES STREET, RIGHT INTO DF MALAN ROAD TURN LEFT INTO VOM-HAGEN STREET, JOIN N4 PROCEED INTO KWAGGA PLAZAAR, OFF-RAMP AND JOIN ACADIAN STREET, PROCEED INTO KALAFONG HOSPITAL , DROP OFF ONLY, TURN RIGHT INTO MORWE STREET, TURN LEFT INTO KOMANE STREET, TURN RIGHT INTO RAMUSHU STREET, DROP OFF ONLY, TURN LEFT INTO SEKHU STREET, TURN RIGHT INTO RAMOKGOPA STREET, ENTER MPHALANE MAIN TAXI RANK.

7.1.1.1 MPHALANE MAIN TAXI RANK (Origin), BLOED STREET RETAIL PARK MAIN TAXI RANK (Destination) GPTSHASTOA0201A1(1000K01001Q500052574)ALTERNATIVE:A1
FROM MPHALANE MAIN TAXI RANK,LOAD,TURN RIGHT INTO R104,TURN LEFT INTO PAND ROAD,DROP OFF
AND LOAD,PROCEED TO LUITUS TURN RIGHT INTO ARCADIAN,OFFRAMP INTO N4 TO KWAGAA PLAZA,JOIN
VOM HAGEN STREET,TURN RIGHT DF MALN ,TURN LEFT INTO STRUBEN STREET,TURN RIGHT INTO SHURBAT
STREET,TURN LEFT INTO VERMEULIN STREET,TURN LEFT INTO DU-TOIT STREET,ENTER BLOED STREET
RETAIL PARK MAIN TAXI RANK.

# RETURN:

FROM PRETORIA RETAIL PARK MAIN TAXI RANK,LOAD,TURN LEFT INTO BLOED STREET,TURN LEFT INTO DF MALAN ROAD,TURN LEFT INTO VOM-HAGEN STREET,JOIN N4,OFF-RAMP JOIN ARCADIAN STREET,PROCEED TURN LEFT INTO LAUTUS STREET,PASS LUITUS SECTION JOIN R104,DROP OFF,TURN LEFT INTO MASUPA STREET,ENTRE MPHALANE MAIN TAXI RANK.

7.1.1.1 MPHALANE MAIN TAXI RANK (Origin), BLOED STREET RETAIL PARK MAIN TAXI RANK (Destination) GPTSHASTOA0201(1000K01001Q500052573)FROM MPHALANE MAIN TAXI RANK,LOAD,TURN INTO RIGHT INTO
MAUNDE STREET,TURN LEFT INTO HLAHLA STREET,TURN RIGHT INTO MAREKA STREET,JOIN SEISO

STREET, TURN RIGHT INTO R104, PROCEED ,DROP OFF AND LOAD, TURN LEFT INTO BOOM STREET, TURN LEFT INTO ANDRIES STREET, TURN RIGHT INTO VERMEULIN STREET, TURN LEFT INTO DU-TOIT STREET, ENTER BLOED STREET RETAIL PARK MAIN TAXI RANK.

#### RETURN:

FROM PRETORIA RETAIL PARK MAIN TAXI RANK,LOAD,TURN LEFT INTO BLOED STREET,TURN LEFT INTO DF MALAN ROAD,TURN RIGHT INTO R104, DROP OFF AND LOAD,PROCEED STRAIGHT ,TURN LEFT INTO SEISO STREET,JOIN MAREKA STREET,TURN LEFT INTO HLAHLA STREET, TURN RIGHT MAUNDE STREET,DROP OFF AND LOAD ,PROCEED INTO EXTENTION 6,7,17 DROP OFF ONLY,RETURN BACK TO MPHALANE MAIN TAXI RANK

1) AOGPGP0117561 2) WM MDLULI 7612135610082

3) 20653 EXT 10, SOSHANGUVE, TSHWANE, 0152 MABOPANE WINTERVELDT KLIPGAT TAXI ASSOCIATION

4) LGPGP0169350 Transfer of OL

5) 1 x 15 (Seating)

6)

Gazette Number: GPGTSHW 698 (10 Nov 2015)

- 7.1.) Proposed List of Routes
- 7.1.1.) Minibus taxi-type service
- 7.1.1.1. Mabopane railway Station Taxi Rank(Brits) (Origin), Klipgat (Brits Rural) (Destination) -

GPTSH(MAWIKTA)4503(1000ZC12062N00152893)Mabopane railway Station taxi rank(Brits) Klipgat(Brits rural) From Mabopane railway station taxi rank through Odi prison to klipgat and back.

ALTERNATIVE

From Mabopane railway station taxi rank through Ipeleng Multipurpose centre Morula sun turn right into Odi hospital to klipgat and back

7.1.1.2. Mabopane railway Station Taxi Rank(Brits) (Origin), Winterveldt Ward11 (Winterveld) (Destination) -

GPTSH(MAWIKTA)4505(1000ZC12056F10153016)From Mabopane railway taxi rank through Makgatho,Flats,Nkuna, Checkers to Makaunyane and back.

**ALTERNATIVE 1** 

From Mabopane railway taxi rank through Manamelong School, Pinkies, Seloane, Mabitsela, Phalane, Slovo and back ALTERNATIVE 2

From Mabopane railway station taxi rank through Jakalas, Maloka, Nonyane and back ALTERNATIVE 3

From Mabopane railway station taxi rank through Cosmos, Boekenhout office, turn right at Anglican church straight to winterveldt, Beirut, Slovo, Lebanon, Block U through malathleng to Terminus and back.

7.1.1.3. MABOPANE STATION TAXI RANK (Origin), BLOED STREET TAXI RANK (Destination) -

GPTSH(MAWIKTA)4501(1001QI1001O500152753)Mabopane railway Station Taxi Rank(Brits) Bloed Street Taxi Rank(Pretoria) From various parts of Winterveldt and Mabopane through Sun valley,M17 into Ruth First into R80 Mabopane Highway joinWellen street,Claremont street to Moot street, DF Malan street,Schubart street,Vermuelen street.DU Toit street,Bloed street to Bloed street taxi rank and back.

**ALTERNATIVE 1** 

From Mabopane to Pretoria through Sun valley,M17 into Ruth First join Bremmer street into Wellen street connecting Claremont street to Moot street,DF Malan street into Bloed street to Bloed street Taxi Rank and back.

ALTERNATIVE 2

From mabopane through onderstepoort Pretoria north into DF Malan,Boom street,andries street,du toit street into bloed street to bloed street taxi rank.

**ALTERNATIVE 3** 

From Mabopane through onderstepoort into DF Malan,Boom street, paul kruger street,andries street,du doit street into bloed street to bloed street taxi rank and back.

**ALTERNATIVE 4** 

Mabopane railway station taxi rank through M17,Ruth First turn right into mabopane highway,turn left into N4 through N1 turn left into Atterbury turn left Menlyn Shopping Centre.

From Mabopane railway station rank through Sun valley,M17 Ruth first turn right to mabopane highway,turn left into Witbank highway N4,N1 turn into lyn east turn off into Stormvoel street,Denneboom railway station to mamelodi and back.

7.1.1.4. MABOPANE STATION MAIN TAXI RANK (Origin), Brits Taxi Rank (Destination) -

GPTSH(PSTA)4502(1001T91000Z810152754)From Mabopane Railway Station taxi rank through M17 Turn left into Rosslyn road turn right into Brits road to Brits taxi rank.

ALTERNATIVE ROUTE

From Mabopane railway station through Morula Sun, Hebron, Garankuwa through zone 16 Ramogodi turn right into Brits road to Brits Taxi rank and back.

7.1.1.5. MABOPANE STATION MAIN TAXI RANK (Origin), Mafikeng Taxi Rank (Destination) -

GPTSH(MAWIKTA)4504(1001T96000YX10152755)From Mabopane railway station through M17,turn left into Rosslyn

road at Garankuwa T junction, turn right into brits road, turn left into haartebees road turn right into Bakwena Platinum Mine highway through Rusternburg, Swartruggens, Zeerust to Mafikeng taxi Rank and Back. ALTERNATIVE ROUTE

From Mabopane railway station through M17 turn left into rosslyn road at Garankuwa T junction, turn right into Brits road,hartebeest road,bakwena Platinum highway,turn left into old rusternburg road,rex road,turn left into derby road,right into koster road through lichternburg,rooigrond to Mafikeng taxi rank and back.

1) AOGPGP0117826 2) CC LINDOKUHLE TAXI SERVICE 1998/036431/23

New OL

4) not available

Pretoria Mabopane Pietersburg Taxi Association 5) 1 x 21 (Seating)

Gazette Number: GPGTSHW 698 (10 Nov 2015)

3) 2203 BLOCK F, SOSHANGUVE, TSHWANE, 0152

- 7.1.) Proposed List of Routes
- 7.1.1.) Minibus taxi-type service
- 7.1.1.1. Dairy Mall (Bosmam Str) (Origin), Pietersburg Industrial (Pietersburg) (Destination) -GPTSH(PMPTA)2701(1000L052083S10138202)FROM DAIRY MALL CENTRE TURN INTO BOSMAN STREET & RIGHT INTO SCHOEMAN STREET , TURN LEFT INTO N1 NORTH FREEWAY & PRCEED STRAIGHT, TURN LEFT INTO NABOOMSPRUIT, DRIVE THROUGH N1 TO MOKOPANE (POTGIETERSRUS). PASS MOKOPANE TOWN TO POLOKWANE ON N1 STILL. INTO GROBELAAR STREET, TURN LEFT INTO DAHL ST & RIGHT INTO EXCELSIOR ST, OFFLOAD & PROCEED ON THE SAME STREET, TURN RIGHT INTO PRESIDENT KRUGER ST TO THE RANK TO OFFLOAD. BACK ON THE SAME ROUTE TO PRETORIA & RIGHT INTO STORMVOEL RD (M8). LEFT INTO C.R. SWART HIGHWAY & TURN RIGHT INTO M5 SOUTPANBURG RD, PROCEED STRAIGHT INTO BLOED ST, TURN LEFT INTO ANDRIES ST & RJGHT INTO SCHEIDING ST, TURN RIGHT INTO BOSMAN ST & LEFT INTO THE DAIRY MALL CENTRE TAXI RANK. THE PURPOSE FOR DRIVING THROUGH THE STREETS IS TO OFFLOAD.
- 7.1.1.2. BOSMAN STREET/ DAIRY MALL TAXI RANK (Origin), Komatipoort (Komatiepoort) (Destination) -GPTSH(PMPTA)2723(1001XR8201E110141488)BOSMAN (DAIRY MALL TAXI RANK) - KOMATIPOORT KOMATIPOORTFROM DAIRY MALL CENTRE TURN LEFT INTO BOSMAN STREET AND RIGHT INTO SCHOEMAN STREET, PROCEED STRAIGHT INTO N4 PASS THE FOLLOWING TOWNS BROKONSPRUIT, WITBANK, MIDDLEBURG, BELFAST, WATERVAL BOVEN, NELSPRUIT, KWANYAMAZANE, MATSULU, MALELANE & HECTORSPRUIT INTO KOMATIPOORT TURN LEFT INTO THE TAXI RANK. RETURN TO PRETORIA ON THE SAME ROUTE.
- 7.1.1.3. BOSMAN STREET/ DAIRY MALL TAXI RANK (Origin), DAVEYTON MAIN TAXI RANK (Destination) -GPTSH(PMPTA)2909(1001XR1001K010141489)BOSMAN (DAIRY MALL TAXI RANK)DAVEYTON START AT DAIRY MALL CENTRE SITUATED ON C/O BOSMAN STREET AND JACOB MARE STREET. DRIVE INTO BOSMAN STREET TURN RIGHT INTO JACOB MARE STREET THEN TURN RIGHT AGAIN INTO ANDRIES STREET. TURN RIGHT INTO VAN BOESHOTEN AVENUE, PROCEED INTO R21 (JAN SMUTS HIGHWAY). OFF-RAMP INTO R23 (OLIFANTSFORNTEIN ROAD), TURN INTO ELMA STREET, BIRCH ROAD, M32 ZESFONTEIN ROAD, PRETORIA ROAD, GERDENHUIS ROAD, KERK STREET, LURIE ROAD, TUNTON ROAD, EISLEN STREET INTO DAVEYTON TAXI RANK. BACK TO PRETORIA ON THE SAME ROUTE INTO V/D WALT ST INTO BLOED ST TURN LEFT INTO ANDRIES ST. TURN RIGHT INTO SCHEIDING ST THEN RIGHT INTO BOSMAN ST & LEFT INTO DAIRY MALL TAXI RANK.
- 7.1.1.4. MABOPANE STATION MAIN TAXI RANK (Origin), Rustenburg Taxi Rank(Rustenburg) (Destination) -GPTSH(PMPTA)2722(1001T96000YJ10141490)FROM MABOPANE STATION INTO M17 TURN LEFT INTO HOSPITAL ROAD THEN RIGHT INTO R566. TURN LEFT INTO R512 THEN RIGHT INTO N4 FREEWAY TO THE WEST, OFFRAMP ON R24 TO THE RIGHT THEN TURNS LEFT INTO NELSON MANDELA DRIVE. DRIVE THROUGH THE TOWN ON THAT STREET TURN RIGHT INTO BETHLEHEM DRIVE THEN TURN LEFT INTO THE RANK AND OFFLOAD.

RETURN TO MABOPANE: - TURN LEFT INTO BETHLEHEM DRIVE THEN RIGHT INTO OLIVER TAMBO DRIVE. TURN RIGHT INTO BOSCH STREET, TURN LEFT INTO FATIMA BAYAT DRIVE AND TURN RIGHT INTO R24 TO KRUGERSDORP. TURN LEFT INTO N4 TO THE EASTERN DIRECTION. OFFRAMP TO R512 THEN TURN RIGHT INTO 566. TURN LEFT INTO HOSPITAL ROAD THEN RIGHT INTO M17 TO MABOPANE STATION TAXI RANK.

7.1.1.5. MABOPANE STATION MAIN TAXI RANK (Origin), polokwane pick `n pay taxi rank (Pietersburg) (Destination) -GPTSH(PMPTA)2721(1001T9520AJX10141809)MABOPANE PIETERSBURG FROM MABOPANE TO HAMMANSKRAAL TURN LEFT INTO R101 TO PIENAARSRIVIER TO JOIN N1 TO THE NORTH & PRCEED STRAIGHT, TURN LEFT INTO NABOOMSPRUIT, DRIVE THROUGH N1 TO MOKOPANE (POTGIETERSRUS). PASS MOKOPANE TOWN TO POLOKWANE [VEHICLE MAY USE N1 FREEWAY PENDING ON PASENGERS OFFLOADING]. INTO GROBELAAR STREET, TURN LEFT INTO DAHL ST & RIGHT INTO EXCELSIOR ST, OFFLOAD & PROCEED ON THE SAME STREET, TURN RIGHT INTO PRESIDENT KRUGER ST TO THE RANK TO OFFLOAD, BACK ON THE SAME ROUTE TO MABOPANE STATION.

7.1.1.6. BOSMAN STATION TAXI RANK (Origin), Makhado (Louis Trichardt Rural) (Destination) GPTSH(PMPTA)2719(1001PF5209EZ10141813)FROM DAIRYMALL CENTRE TURN LEFT INTO BOSMAN
STREETAND RIGHT INTO SCHOEMAN STREET, TURN LEFT INTO N1 NORTH FREE WAY AND PROCEED
STRAIGHT, TURN LEFT INTO NABOOMSPRUIT, DRIVE THROUGH N1 TO MOKOPANE PREVIOUSLY CALLED
POTGIETERSRUS. PASS MOKOPANE TOWN INTO POLOKWANE THROUGH N1 AND INTO GROBELAAR STREET,
TURN LEFT INTO LANDROS MAREE STREET AND REJOINT N1 TO THE NORTH, PASS MATOKS INTO MAKHADO.

TURN RIGHT INTO KINGFISHER STREET ANED LEFT INTO BONGENI TAXI RANK OFFLOADAND LOAD BACK THE SAME ROUTE TO TSHEWANE AND RIGHT INTO M8 STORMVOEL ROAD, LEFT INTO C.R SWART HIGHWAY AND TURN RIGHT INTO M5 SOUTPANSBURG, PROCEED STRAIGHT INTO DR SAVAGE STREET AND RIGHT INTO BLOED STREET, TURN LEFT INTO ANDREIES STREET AND RIGHT INTO SCHEIDING STREET, TURN RIGHT INTO BOSMAN STREET ANS LEFT INTO BOSMAN TAXI RANK.

- 7.1.1.7. Dairy Mall (Bosmam Str) (Origin), RANDFONTEIN MAIN TAXI RANK (Destination) GPTSH(PMPTA)2702(1000L01001G510141960)FROM DAIRY MALL CENTRE INTO BOSMAN ST TURN LEFT INTO
  JACOB MARE ST LEFT AGAIN INTO SCHUBART (R101). IT WILL AUTOMATICALLY TURN INTO BEN SCHOEMAN
  HIGHWAY (R28), OFF RAMP INTO N14 TO THE WEST. INTO R28 PAARDEKRAAL DR. TURN LEFT INTO
  VOORTREKKER RD THEN RIGHT INTO FREDERICK COOPER DR, PROCEED INTO CHAMDOR RD THEN RIGHT
  INTO ERASMUS ST & INTO LEOPARDVLEI TAXI RANK TO OFFLOAD. BACK ON THE SAME ROUTE INTO R28
  PAARDEKRAAL DR. PROCEED INTO MARKET ST & TURN RIGHT INTO KRUGERSDORP TAXI RANK TO
  OFFLOAD. BACK ON MARKET ST TURN RIGHT INTOMAIN REEF RD. TURN RIGHT INTO CEMETERY ROAD THEN
  TURN LEFT INTO RAILWAY ST RIGHT INTO 6TH ST THEN RIGHT INTO STATION ST AND TURN RIGHT INTO
  SUTHERLAND AVE INTO THE RANDFONTEIN TAXI RANK. RETURN BACK TO PRETORIA ON THE SAME ROUTE,
  ENTER THE TOWN WITH R101 POTGIETER ST. TURN RIGHT INTO BOOM ST INTO BLOED ST TURN LEFT INTO
  ANDRIES ST. TURN RIGHT INTO SCHEIDING ST THEN RIGHT INTO BOSMAN ST & LEFT INTO DAIRY MALL TAXI
  RANK.
- 7.1.1.8. Dairy Mall (Bosmam Str) (Origin), BENONI STATION TAXI RANK (Destination) GPTSH(PMPTA)2704(1000L01000P110141961)FROM DAIRY MALL CENTRE INTO BOSMAN ST TURN RIGHT INTO
  JACOB MARE ST RIGHT INTO ANDRIES ST TURN RIGHT INTO VAN BOESHOTENST AVE, PROCEED INTO R21
  JAN SMUTS HIGHWAY. OFF RAMP INTO R25 THEN HIGH RD, GREAT NORTH RD BUNYANE ST, ST HARPUR
  AVE, LIVERPOOL ST LUTTON RD, INTO BENONI TAXI RANK. BACK TO PTA ON THE SAME ROUTE INTO V/D
  WALT ST INTO BLOED ST TURN LEFT INTO ANDRIES ST. TURN RIGHT INTO SCHEIDING ST THEN RIGHT INTO
  BOSMAN ST & LEFT INTO DAIRY MALL TAXI RANK.
- 7.1.1.9. Dairy Mall (Bosmam Str) (Origin), Ellisras (Ellisras) (Destination) GPTSH(PMPTA)2706(1000L05201KK10141968)FROM DAIRY MALL CENTRE INTO BOSMAN ST & RIGHT INTO
  SCHOEMAN ST, TURN LEFT TO N1 NORTH TURN LEFT INTO R33 INTO MODIMOLLE ON POTGIETER ST &
  PROCEED R33 TO VAALWATER PROCEED AGAIN ON R33 TO ELLISRUS TURN RIGHT INTO R517 LEFT INTO
  ELLISRUS LONG DIST TAXI RANK. BACK ON THE SAME ROUTE TO PRETORIA & RIGHT INTO STORMVOEL RD
  (M8). LEFT INTO C.R. SWART HIGHWAY & TURN RIGHT INTO M5 SOUTPANBURG RD, PROCEED STRAIGHT
  INTO BLOED ST, TURN LEFT INTO ANDRIES ST & RJGHT INTO SCHEIDING ST, TURN RIGHT INTO BOSMAN ST &
  LEFT INTO THE DAIRY MALL CENTRE TAXI RANK. THE PURPOSE FOR DRIVING THROUGH THE STREETS IS TO
  OFFLOAD.
- 7.1.1.1 Dairy Mall (Bosmam Str) (Origin), Vryburg (Vryburg) (Destination) GPTSH(PMPTA)2708(1000L062015Y10141969)START AT DAIRY MALL CENTRE SITUATED ON C/O BOSMAN
  STREET AND JACOB MARE STREET. DRIVE INTO BOSMAN STREET TURN LEFT INTO JACOB MARE STREET
  THEN TURN LEFT AGAIN INTO R101 SCHUBART STREET. IT WILL AUTOMATICALLY TURN INTO R28 BEN
  SCHOEMAN HIGHWAY OFFRAMP TO JOIN N14 TO THE EASTERN DIRECTION TILL YOU TURN RIGHT ON N14 TO
  VENTERSDORPL PASS THE FOLLOWING TOWNS ON THE SAME ROUTE: COLIGNY, BESIESVLEI, SANNIESHOF,
  AND DELAREYVILLE. STILL ON THE SAME ROUTE UNTIL YOU REACH A T-JUNCTION TURN RIGHT INTO R34
  INTO VRYBURG. TURN LEFT INTO MOLOPE ROAD THEN RIGHT INTO THE TAXI RANK. PASSENGERS MAY BE
  OFFLOADED ONT ROUTE AND NO PASSENGERS MAY BE LOADED ON THE ROUTE. LOAD AND RETURN ON
  THE SAME ROUTE BACK TO PRETORIA, ENTER THE TOWN WITH R101- POTGIETER STREET. TURN RIGHT ON
  BOOM STREET TO THE EAST, TURN RIGHT INTO BLOED STREET. DRIVE INTO THE RANK. TO OFF-LOAD AND
  BACK INTO BLOED STREET TURN LEFT INTO ANDRIES STREET. TURN RIGHT INTO SCHEIDING STREET THEN
  TURN RIGHT INTO JACOB MARE STREET. BOSMAN STREET AND LEFT INTO THE RANK.

# ALTERNATIVE ROUTE TO VRYBURG

START AT DAIRY MALL CENTRE SITUATED ON THE C/O BOSMAN STREET AND JACOB MARE STREET. DRIVE INTO BOSMAN STREET TURN LEFT ON R104-CHURCH STREET TO THE EAST. PROCEED STRAIGHT ON THE SAME ROUTE INTO R27. TURN LEFT INTO R560. TURN LEFT ON R24 INTO MAGALIES TURN RIGHT INTO P47-2 TO DERBY AND PROCEED STRAIGHT THROUGH P47-2 TO KOSTER. TURN LEFT INTO R52 TO LITCHENBURG. TURN LEFT INTO R505 AND RIGHT BACK TO R52 PROCEED TO BESIESVLEI. TURN RIGHT INTO N14 PASSING THE SANNIESHOF & DELAREYVILLE ON THAT ROUTE. STILL ON THE SAME ROUTE UNTIL YOU REACH A TJUNCTION TURN RIGHT INTO R34 INTO VRYBURG. TURN LEFT INTO MOLOPE ROAD THEN RIGHT INTO THE TAXI RANK. LOAD AND RETURN ON THE SAME ROUTE BACK TO PRETORIA, ENTER THE TOWN WITH R104 – CHURCH STREET TURN LEFT INTO DF MALAN DRIVE. TURN RIGHT ON BOOM STREET TURN LEFT INTO DF

MALAN DRIVE. TURN RIGHT ON BOOM STREET TO THE EAST, TURN RIGHT INTO BLOED STREET. DRIVE INTO THE RANK TO OFF-LOAD AND BACK INTO BLOED STREET TURN LEFT INTO ANDRIES STREET. TURN RIGHT INTO SCHEIDING STREET THEN TURN RIGHT BOSMAN STREET AND LEFT INTO THE RANK.

- 7.1.1.1 Dairy Mall (Bosmam Str) (Origin), Fetakgomo Rural (Destination) GPTSH(PMPTA)2709(1000L051005L10141971)BOSMAN (DAIRY MALL TAXI RANK) APPEL/GA-NKOANA FROM
  DAIRY MALL CENTRE INTO BOSMAN ST & RIGHT INTO SCHOEMAN ST, TURN LEFT TO N1 NORTH RIGHT TO
  ZAMBEZI DR LEFT TO MOLOTO RD (R573) PASS MOLOTO, KWA-MHLANGA, KWAGGAFONTEIN, SIYABUSWA.
  PROCEED STRAIGHT THROUGH MARBLE HALL PROCEED INTO 1ST ST TURN RIGHT FICUSS ST PROCEED
  STRAIGHT ON THE GRAVEL ROAD TO APEL (GA-NKOANA) VILLAGE TAXI RANK. BACK ON THE SAME
  ROUTE TO PRETORIA & RIGHT INTO STORMVOEL RD (M8). LEFT INTO C.R. SWART HIGHWAY & TURN RIGHT
  INTO M5 SOUTPANBURG RD, PROCEED STRAIGHT INTO BLOED ST, TURN LEFT INTO ANDRIES ST & RJGHT
  INTO SCHEIDING ST, TURN RIGHT INTO BOSMAN ST & LEFT INTO THE DAIRY MALL CENTRE TAXI RANK. THE
  PURPOSE FOR DRIVING THROUGH THE STREETS IS TO OFFLOAD.
- 7.1.1.1 Dairy Mall (Bosmam Str) (Origin), Kimberley Taxi Rank (Destination) GPTSH(PMPTA)2710(1000L090011V10141972)FROM DAIRY MALL CENTRE INTO BOSMAN ST TURN LEFT INTO
  JACOB MARE ST LEFT AGAIN INTO SCHUBART (R101). IT WILL AUTOMATICALLY TURN INTO BEN SCHOEMAN
  HIGHWAY (R28), OFF RAMP INTO N14 TO THE WEST. INTO R28 PAARDEKRAAL DR. THEN TURN RIGHT INTO
  MAIN REEF ROAD TTHROUGH RANDFONTEIN TURN RIGHT INTO N12 PASSING THROUGH
  POTCHESTROOM,KLERKSDORP,
  WOLMARANSSTAD,BLOEMHOF,CHRISTIANA, WARRENTON INTO KIMBERLY USING THE EASIEST STREETS
  TO THE LONG DISTANCE TAXI RANK. BACK ON THE SAME ROUTE TO PRETORIA.
- 7.1.1.1 Dairy Mall (Bosmam Str) (Origin), Tzaneen (Tzaneen) (Destination) GPTSH(PMPTA)2711(1000L05208Q010141973)FROM DAIRY MALL CENTRE TURN LEFT INTO BOSMAN STREET
  AND RIGHT INTO SCHOEMAN STREET, TURN LEFT INTO N1 TO MOKOPANE (POTGIETERSRUS), PASS
  MAKOPANE TOWN INTO POLOKWANE THROUHG N1, PROCEED INTO GROBLER STREET, PROCEED INTO R71,
  PROCEED INTO BOYNE, OFF LOAD AND PROCEED TO HANNEBURG OFFLOAD AND PROCEED INTO
  MAKGOBASKLOOF, PROCEEED STRAIGHT THROUGH R71 TO TZANEEN AND TURN LEFT INTO AGATTA
  STREET, TURN RIHGT INTO CLAUDE WEATLEY STREET, TURN RIHGT INTO PICK N' PAY PUSELA TAXI RANK,
  OFF LOAD AND RETURN BACK THE SAME UNTIL TURN RIHGT INTO M8 STORMVOEL ROAD PRETORIA, TURN
  LEFT INTO CR SWART HIGH WAY AND TURN RIHGT INTO M5 SOUTPANSBURG, PROCEED STRAIHGT INTO DR.
  SAVAGE STREET AND RIGHT INTO BLOED STREET, TURN LEFT INTO ANDRIES STREET AND TURN RIGHT
  INTO SCHEIDING STREET, TURN RIGHT INTO BOSMAN AND LEFT INTO BOSMAN TAXI RANK

# ALTERNATIVE ROUTE

FROM DAIRY MALL CENTER TURN LEFT INTO BOSMAN STREET AND RIGHT INTO SCHOEMAN STREET, TURN LEFT INTO N1 NORTH FREE WAY AND PROCEED STRAIGHT, TURN LEFT INTO NABOOMSPRUIT, DRIVE THROUGH N1 TO MOKOPANE PREVIOUSLY CALLED POTGIETERSRUS. PASS MOKOPANE TOWN INTO POLOKWANE THROUGH N1 AND INTO GLOBERLAAR STREET, PROCEED STRAIGHT INTO R56, PROCEED STRAIGHT AND DROP OFF AT GA-SEKGOPO VILLAGE, PROCEED STRAIGHT INTO MOEKETSI VILLAGE, PROCEED STRAIGHT AND TURN LEFT INTO MODJADJI'S KRILL ROUTE, PROCEED AND TURN LEFT INTO GAKGAPANE VILLAGE, DROP OFF, RETURN TO MODJADJI'S KRAAL ROUTE AND PROCEED TO TURN LEFT INTO R526, PROCEED SOUTH WARDS INTO MODJADJI'S KLOOF, PROCEED STRAIGHT AND TURN LEFT INTO DANNIE JOUBERT STREET IN TZANEEN, TURN LEFT INTO AGATHA STREET PROCEED NORTHWARDS, AND TURN RIGHT INTO CLAUDE WHEATLEY STREET, AND TURN INTO PICK N PAY PUSELA TAXI RANK, OFF LOAD AND RETURN BACK THE SAME ROUTE TO PRETORIA AND TURN RIGHT INTO M8 STORMVOEL ROAD, LEFT INTO C.R SWART HIGH WAY AND TURN RIGHT INTO M5 SOUTPANSBURG, PROCEED STRAIGHT INTO DR. SAVAGE STREET AND RIGHT INTO BLOED STREET, TURN LEFT INTO ANDRIES STREET AND RIGHT INTO DR. SCHEIDING STREET, TURN RIGHT INTO BOSMAN STREET AND TURN LEFT INTO BOSMAN TAXI RANK. THE PURPOSE OF DRIVING THROUGH THE ABOVE

7.1.1.1 Dairy Mall (Bosmam Str) (Origin), Bushbuckridge (Bushbuckridge Rural) (Destination) - GPTSH(PMPTA)2712(1000L0820AMP10141974)FROM DAIRY MALL CENTRE TURN LEFT INTO BOSMAN STREET AND RIGHT INTO SCHOEMAN STREET, PROCEED STRAIGHT AND PASS THE FOLLOWING TOWNS BROKONSPRUIT, WITBANK, MIDDLEBURG, BELFAST, WATERVAL BOVEN, INTO NELSPRUIT THROUGH N4 AND TURN LEFT INTO GENERAL DAN PIENAAR(R40) AND TURN RIGHT INTO ANDREW STREET AND INTO HERSHAL STREET AND PROCEED INTO ANDREW STREET AND RIGHT INTO GENERAL DAN PIENAAR (R40) INTO WHITE RIVER PROCEED INTO KRUGER PARK STREET AND TURN RIGHT INTO THEO KLEINHANS STREET AND RIGHT INTO THE TAXI RANK. OFFLOAD AND BACK TO THEO KLEINHANS STREET (R538) PROCEED STRAIGHT INTO HAZYVIEW AND THE ROAD TURNS TO R40 AND PROCEED STRAIGHT WITH R40 PASS MARITI ON THE SAME ROUTE INTO BUSHBUCKRIDGE ON THAT ROUTE AND TURN LEFT INTO MAHIA TAXI RANK. PROCEED THROUGH R40 TO ACKON HOEK OFFLOAD AND LOAD BACK.

FROM BUSHBUCKRIDGE

INTO R40 VIA THE SAME ROUTE INTO WHITE RIVER TIL MIDDLEBURG TURN RIGHT TO FONTEIN ROAD. TURN LEFT INTO R555 AND OFFLOAD. TURN LEFT INTO KERK STREET AND PROCEED ON MIDDLEBURG ROAD R555 THEN INTO VOORTREKKER ROAD TURN RIGHT INTO MAIN STREET TURN RIGHT INTO EADIE STREET INTO THE TAXI RANK. BACK ON EADIE STREET AND PROCEED ON R555 INTO N4 TO THE WEST OF PRETORIA. OFFRAM ON R25 TO THE RIGHT. TURN LEFT INTO R104 –CHRUCH STREET AND OFFLOAD INSIDE THE TAXI RANK. PROCEED WITH R104 (CHURCH STREET) THEN TURN LEFT TO N4 INTO PRETORIUS STREET. TURN RIGHT INTO VAN DER WALT STREET OFFLOAD ON THE CORNER OF BLOED STREET AND TURN LEFT INTO BLOED STREET. TURN LEFT ON COWIE STREET AND THEN TURN RIGHT INTO BOOM STREET RIGHT INTO SCHUBART STREET AND LEFT INTO JACOB MARE, RIGHT INTO DAIRY MALL TAXI RANK.

#### ALTERNATIVE ROUTE

FROM BUSHBUCKRIDGE ON R533 AND INTO GRASKOP AND ROCKY RAPID STREET OUT ON R533. TURN LEFT INTO R36 LYDENBURG WITH VILJOEN STREET BACK INTO R36 LYDENBURG WITH VILJOEN STREET BACK INTO R36 LYDENBURG WITH VILJOEN STREET BACK INTO R36 TURN RIGHT R540 TO DULLSTROOM AND ON THE SAME ROUTE TO BELFAST IN VOORTREKKER STREET AND TURN LEFT INTO VERMOOTER STREET (R33) AND RIGHT INTO N4.

- 7.1.1.1 Dairy Mall (Bosmam Str) (Origin), Lebowakgomo (Lepelle-Nkumpi Rural) (Destination) GPTSH(PMPTA)2713(1000L052097V10141976)FROM DAIRY MALL CENTRE INTO BOSMAN ST TURN RIGHT INTO
  SCHOEMAN ST, TURN LEFT INTO N1 NORTH & PROCEED STRAIGHT TURN RIGHT R55 TO CONDRINGTON
  PASSING SETTLERS, TUINPLAAS, ROEDTAN, OFFLOAD ZEBIDIELA TAXI RANK. PROCEED TO
  LEBOWAKGOMO[ZONE F] TAXI RANK OFFLOAD & PROCEED TO[ZONEO A] TAXI RANK. BACK ON THE SAME
  ROUTE TO PRETORIA & RIGHT INTO STORMVOEL RD (M8). LEFT INTO C.R. SWART HIGHWAY & TURN RIGHT
  INTO M5 SOUTPANBURG RD, PROCEED STRAIGHTINTO BLOED ST, TURN LEFT INTO ANDRIES ST & RJGHT
  INTO SCHEIDING ST, TURN RIGHT INTO BOSMAN ST & LEFT INTO THE DAIRY MALL CENTRE TAXI RANK. THE
  PURPOSE FOR DRIVING THROUGH THE STREETS IS TO OFFLOAD.
- 7.1.1.1 Dairy Mall (Bosmam Str) (Origin), Giyani Taxi Rank (Destination) GPTSH(PMPTA)2715(1000L05001EP10141977)FROM DAIRY MALL CENTRE TURN INTO BOSMAN STREET &
  RIGHT INTO SCHOEMAN STREET, TURN LEFT INTO N1 NORTH FREEWAY & PRCEED STRAIGHT, TURN LEFT
  INTO NABOOMSPRUIT, DRIVE THROUGH N1 TO MOKOPANE (POTGIETERSRUS). PASS MOKOPANE TOWN TO
  POLOKWANE ON N1 STILL. INTO GROBELAAR STREET, TURN LEFT INTO R81 PROCEED STRAIGHT INTO
  THABAMOOPO, TURN RIGHT TO R36 & LEFT TO R81. STRAIGHT TO GIYANI TOWN TURN RIGHT INTO MAIN
  STREET RIGHT INTO THE GIYANI TAXI RANK. BACK ON THE SAME ROUTE TO PRETORIA & RIGHT INTO
  STORMVOEL RD (M8). LEFT INTO C.R. SWART HIGHWAY & TURN RIGHT INTO M5 SOUTPANBURG RD,
  PROCEED STRAIGHTINTO BLOED ST, TURN LEFT INTO ANDRIES ST & RJGHT INTO SCHEIDING ST, TURN
  RIGHT INTO BOSMAN ST & LEFT INTO THE DAIRY MALL CENTRE TAXI RANK. THE PURPOSE FOR DRIVING
  THROUGH THE STREETS IS TO OFFLOAD.
- 7.1.1.1 Dairy Mall (Bosmam Str) (Origin), Ladybrand (Ladybrand) (Destination) GPTSH(PMPTA)2716(1000L072012T10141978)BOSMAN (DAIRY MALL TAXI RANK)- FICKSBURG START AT DAIRY
  MALL CENTRE SITUATED ON C/O BOSMAN STREET AND JACOB MARE STREET. DRIVE INTO BOSMAN STREET
  TURN LEFT INTO JACOB MARE STREET THEN TURN LEFT AGAIN INTO R101 0 SCHUBART STREET. IT WILL
  AUTOMATICALLY TURN INTO R28 BEN SCHOEMAN HIGHWAY TURN LEFT INTO N3 AND TURN RIGHT INTO
  N12 AND TURN LEFT INTO R59 PROCEED STRAIGHT PASS VEREENIGING AND TURN LEFT INTO R716, TURN
  RIGHT INTO R82, THEN LEFT INTO R57 PASS HEILBRON TO PIETERSTEIN AND RIGHT INTO R707 PASS
  LENDLEY AND ARLINGTON INTO N5 AND RIGHT INTO R70 TO ROSENDAAL TAOWN RIGHT INTO R26 AND TURN
  LEFT INTO EINDE STREET AND LEFT INTO FICKSBURG TAXI RANK. OFFLOAD AND LOADBACK ON THE SAME
  ROUTE BACK TO PRETORIA, ENTER THE TOWN WITH R101 POTGIETER STREET. TURN RIGHT INTO BOOM
  STREET TO THE EAST, TURN RIGHT INTO BLOED STREET. DRIVE INTO THE RANK TO OFFLOAD AND BACK
  INTO BLOED STREET TURN LEFT INTO ANDRIES STREET. TURN RIGHT INTO SCHEDING STREET THEN TURN
  RIGHT INTO BOSMAN STREET AND LEFT INTO THE TAXI RANK.

# ALTERNATIVE ROUTE

FROM PETURS STEYN PROCEED ON R57 REITZ AND TURN RIGHT INTO R26 TO BETHLEHAEM THEN PROCEED THROUGH KLOOF ROAD TO R26 INTO FOURIESBURG. PASS FOURISBURG THROUGH R26 TO FICKSBURG. ALTERNATIVE:

START AT DAIRY MALL CENTER SITUATED ON BOSMAN STREET AND JACOB MARE STREET. DRIVE INTO BOSMAN STREET TURN LEFT INTO JACOB MARE STREET AND TURN LEFT AGAIN INTO R101 SCHUBART STREET.

IT WILL AUTOMATICALLY TURN INTO R28-BEN SCHOEMAN HIGH WAY THEN TURN LEFT INTO N3 AND TURN RIGHT INTO N12 AND TURN LEFT INTO R59 PROCEED STRAIGHT AND PASS VEREENIGING AND TURN LEFT INTO R716, TURN RIGHT INTO R82, THEN LEFT INTO R57 PASS HEILBRON TO PIETER STEIN AND RIGHT INTO R707 PASS LENDLEY AND ARLINGTON INTO N5 AND RIGHT INTO R70 TO ROSENDAAL TOWN AND TURN RIGHT INTO R26 AND TURN LEFT INTO EINDE STREET AND LEFT INTO FICKSBURG TAXI RANK. OFF LOAD AND LOAD BACK ON THE SAME ROUTE BACK TO PRETORIA, ENTER THE TOWN WITH THE R101 POTGIETER STREET.

TURN RIGHT ON BOOM STREET TO THE EAST, TURN RIGHT INTO BLOED STREET. DRIVE INTO THE RANK TO OFF LOAD AND BACK TO BLOED STREET TURN LEFT INTO ANDRIES STREET. TURN RIGHT INTO SCHEINDING STREET THEN TURN RIGHT INTO BOSMAN STREET AND LEFT INTO THE RANK.

#### ALTERNATIVE:

FROM PETRUS STEYN PROCEED ONR57 REITZ AND TURN RIGHT INTO R26 TO BETHLEHEM THEN PROCEED THROUGH KLOOF ROAD TO R26 INTO FOURIESBURG. PASS FOURIESBURG THROUGH R26 TO FICKSBURG.

7.1.1.1 Dairy Mall (Bosmam Str) (Origin), GERMISTON STATION MAIN TAXI RANK (Destination) GPTSH(PMPTA)2703(1000L01001N310141980)FROM DAIRY MALL CENTRE INTO BOSMAN ST TURN LEFT INTO
JACOB MARE ST LEFT AGAIN INTO SCHUBART (R101). IT WILL AUTOMATICALLY TURN INTO BEN SCHOEMAN
HIGHWAY (R28), OFF RAMP INTO N3 & OFFRAMP TO M2. TURN RIGHT INTO REFINERY RD TURN LEFT INTO
JACK ST & WILL PROCEED INTO PARK AVE & TURN RIGHT INTO RAILWAY ST & LEFT INTO GERMISTON TAXI
RANK. RETURN BACK TO PRETORIA. INTO 1ST AVE TURN RIGHT INTO LELLPOIDT ST TURN LEFT INTO PARK
PROCEED INTO JACK ST INTO M2 THEN INTO N3 NORTH. JOIN N1 NORHT INTO R28(BEN SCHOEMAN
HIGHWAY) INTO R101 POTGIETER ST,

TURN RIGHT INTO BOOM ST INTO BLOED ST TURN LEFT INTO ANDRIES ST. TURN RIGHT INTO SCHEIDING ST THEN RIGHT INTO BOSMAN ST & LEFT INTO DAIRY MALL TAXI RANK.

- 1) AOGPGP0118142 2) EM HLALETHWA 4508180463083
  - \_
- 3) 3622 SECTION M, MAMELODI WEST, PRETORIA, 0122 MAMELODI AMALGAMATED TAXI ASSOCIATION
- 5) 1 x 13 (Seating)

Gazette Number: GPGTSHW 698 (10 Nov 2015)

- 4) not available New OL
- 7.1.) Proposed List of Routes
- 7.1.1.) Minibus taxi-type service7.1.1.1. DENNEBOOM STATION MAIN T
- 7.1.1.1. DENNEBOOM STATION MAIN TAXI RANK (Origin), PRETORIA BLOED STREET MAIN TAXI RANK (Destination) GPTSHMATA1901(1001MY1001OL00052037)FROM DENNEBOOM/MAMELODI EAST TAXI RANK, LOAD, TURN LEFT INTO TSAMAYA ROAD, PROCEED TO WATLOO ROAD, TURN RIGHT INTO OLD PRETORIA ROAD, PROCEED INTO CHURCH STREET, PROCEED AND TURN LEFT INTO PRINSLOO STREET, TURN RIGHT INTO PRETORIUS STREET, TURN RIGHT INTO VANDER WALT STREET, PROCEED AND TURN RIGHT INTO BLOED STREET TAXI RANK, OFFLOAD AND LOAD. OFFLOAD AND LOAD ALL THE WAY.

# RETURN ROUTE:

FROM BLOED STREET MAIN TAXI RANK, LOAD, TURN RIGHT INTO PRINSLOO STREET, PROCEED AND TURN LEFT INTO VERMELEUN STREET, PROCEED INTO CHURCH STREET, PROCEED TO OLD PRETORIA ROAD, PROCEED AND TURN LEFT INTO WATLOO ROAD, TURN INTO ZASM STREET, TURN INTO MASAKHANE ROAD, PROCEED AND ENTER DENNEBOOM/ MAMELODI EAST TAXI RANK, OFFLOAD AND LOAD ALL THE WAY.

7.1.1.2. DENNEBOOM\MAMELODI MAIN TAXI RANK (Origin), PRETORIA CBD (Destination) -

GPTSHMATA1901A1(1001MY1001OL00052038)ALTERNATIVE 1.

FROM DENNEBOOM STATION MAIN TAXI RANK, PROCEED AND JOIN PRETORIUS STREET, COLBAYN, PROCEED AND TURN LEFT INTO HEMILTON ROAD, TURN RIGHT IN EASLYN STREET, PROCEED TO SUNNYSIDE, JOIN SKINNER STREET, TURN RIGHT VAN DER WALT STRET, PROCEED INTO BLOED STREET, PROCEED TO BLOED STREET MAIN TAXI RANK, OFFLOAD ONLY,

# RETURN ROUTE:

FROM BLOED STREET MAIN TAXI RANK, TURN RIGHT INTO BOOM STREET, TURN RIGHT INTO PRINSLOO STREET, LOAD, PROCEED AND TURN LEFT INTO SCHOEMAN STREET, PROCEED STRAIGHT INTO N4 EAST, TURN LEFT INTO WATERMEYER STREET, PROCEED STRAIGHT INTO WATLOO ROAD, PROCEED AND TURN LEFT INTO ZASM STREET, PROCEED AND TURN RIGHT INTO MASAKHANE STREET, PROCEED AND ENTER DENNEBOOM STATION MAIN TAXI RANK. OFFLOAD AND LOAD.

7.1.1.3. DENNEBOOM STATION MAIN TAXI RANK (Origin), BOSMAN STATION TAXI RANK (Destination) GPTSHMATA1902(1001MY1001K100052041)FROM DENNEBOOM STATION MAIN TAXI RANK, LOAD, PROCEED
STRAIGHT INTO MASAKHANE ROAD, PROCEED STRAIGHT INTO WATLOO ROAD, PROCEED STRAIGHT INTO
WATERMEYER ROAD, PROCEED AND TURN RIGHT INTO N4 WEST, PROCEED STRAIGHT INTO PRETORIUS
STREET, PROCEED AND TURN LEFT INTO GORDON ROAD, LOAD AND OFFLOAD, PROCEED AND TURN RIGHT
INTO DUNCAN STREET, OFFLOAD ONLY, PROCEED AND TURN RIGHT INTO LYNWOOD ROAD, LOAD AND
OFFLOAD, PROCEED AND TURN RIGHT INTO PARK STREET, OFFLOAD, PROCEED AND TURN RIGHT INTO
STADIUM, PROCEED AND TURN LEFT INTO ANDRIES STREET OFFLOAD PROCEED AND TURN RIGHT INTO
BOSMAN STATION MAIN TAXI RANK, LOAD AND OFFLOAD.

#### RETURN USING SAME ROUTE:

7.1.1.4. DENNEBOOM/MAMELODI EAST TAXI RANK (Origin), MARABASTAD VIA GEZINA/SOUTPAN/CHAMBELIN (Destination) - GPTSHMATA1903(1001MY1001IF00052042)(A)
FROM DENNEBOOM TAXI RANK, LOAD, TURN LEFT INTO TSAMAYA ROAD, PROCEED TO STORMVEOL ROAD, PROCEED TO MICHAEL BRINK STREET, TURN LEFT INTO D.F. MALAN, TURN RIGHT INTO H.F VERWOED DRIVE, PROCEED AND TURN RIGHT INTO DR SALVAGE ROAD, PROCEED TURN LEFT INTO BLOED STREET, PROCEED TURN RIGHT INTO JERUSALEM STREET, PROCEED AND ENTER JERUSALEM TAXI RANK, OFFLOAD AND LOAD ALL THE WAY.

#### **RETURN ROUTE:**

FROM JERUSALEM TAXI RANK, LOAD, PROCEED TO BOOM STREET, PROCEED AND TURN LEFT INTO DR SALVAGE STREET, PROCEED AND TURN LEFT INTO VOORTREKKER ROAD, PROCEED TURN RIGHT INTO FREDERIKA STREET, PROCEED AND STURN RIGHT INTO FRATES STREET, PROCED AND TURN LEFT INTO MICHAEL BRIK, PROCEED TO STORMVOEL ROAD, PROCEED AND TURN RIGHT INTO MASAKHANE ROAD, PROCEED AND TURN RIGHT INTO ZASM STREET, TURN RIGHT INTO MASAKHANE STREET, PROCEED AND ENTER DENNEBOOM TAXI RANK, OFFLOAD AND LOAD ALL THE WAY.

7.1.1.5. DENNEBOOM/MAMELODI EAST TAXI RANK (Origin), MARABASTAD VIA GEZINA/SOUTPAN/CHAMBELIN (Destination) - GPTSHMATA1903A1(1001MY1001IF00052044)FROM DENNEBOOM TAXI RANK, LOAD, TURN LEFT INTO TSAMAYA ROAD, PROCEED TO STORMVOEL, PROCEED AND TURN LEFT INTO SOUTPAN ROAD, PROCEED TO BLOED STREET, OFFLOAD ONLY, TURN RIGHT INTO JERUSALEM STREET, PROCEED AND ENTER JERUSALEM TAXI RANK, OFFLOAD AND LOAD ALL THE WAY.

# RETURN ROUTE:

FROM JERUSALEM TAXI RANK, LOAD, TURN RIGHT INTO BOOM STREET, PROCEED TO DR SALVAGE, PROCEED TO SOUTPAN ROAD, PROCEED AND TURN LEFT INTO SOUTPAN, PROCEED INTO MICHAEL BRINK, PROCEED TO STORMVOEL, PROCEED TO MASAKHANE ROAD, PROCEED AND TURN RIGHT INTO ZASM STREET, TURN RIGHT INTO MASAKHANE STREET, PROCEED AND ENTER DENNEBOOM TAXI RANK, OFFLOAD AND LOAD ALL THE WAY.

7.1.1.6. DENNEBOOM/MAMELODI EAST TAXI RANK (Origin), MARABASTAD VIA GEZINA/SOUTPAN/CHAMBELIN (Destination) - GPTSHMATA1903A2(1001MY1001IF00052045)FROM DENNEBOOM TAXI RANK, TURN RIGHT INTO TSAMAYA ROAD, PROCEED TO STORMVOEL ROAD, PROCEED TO MICHAEL BRINK, TURN LEFT INTO CHAMBERLIAN ROAD, PROCEED TURN RIGHT INTO SOUTPAN ROAD, PROCEED TO BLOED STREET, OFFLOAD ONLY, TURN RIGHT INTO JERUSALEM STREET, PROCEED AND ENTER JERUSALEM TAXI RANK, OFFLOAD AND LOAD ALL THE WAY.

# **RETURN ROUTE:**

FROM JERUSALEM TAXI RANK, LOAD, TURN RIGHT INTO BOOM STREET, PROCEED TO DR SALVAGE, PROCEED TO SOUTPAN ROAD, PROCEED AND TURN LEFT INTO SOUTPAN, PROCEED TO STORMVOEL, PROCEED TO MASAKHANE ROAD, PROCEED AND TURN RIGHT INTO ZASM STREET, TURN RIGHT INTO MASAKHANE STREET, PROCEED AND ENTER DENNEBOOM TAXI RANK, OFFLOAD AND LOAD ALL THE WAY

7.1.1.7. DENNEBOOM/MAMELODI EAST TAXI RANK (Origin), MARABASTAD VIA GEZINA/SOUTPAN/CHAMBELIN (Destination) - GPTSHMATA1903A3(1001MY1001IF00052051)FROM MAMELODI EAST TAXI RANK, LOAD, TURN LEFT INTO TSAMAYA ROAD, TURN RIGHT INTO CROSS ROAD, PROCEED INTO LEDWABA STREET, PROCEED INTO SIBANDA STREET, TURN RIGHT INTO TSAMAYA ROAD, PASS DENNEBOOM TAXI RANK, PROCEED TO STORMVEOL ROAD, PROCEED TO MICHAEL BRINK STREET, TURN LEFT INTO D.F. MALAN, TURN RIGHT INTO H.F VERWOED DRIVE, PROCEED AND TURN RIGHT INTO DR SALVAGE ROAD, PROCEED TURN LEFT INTO BLOED STREET, PROCEED TURN RIGHT INTO JERUSALEM STREET, PROCEED AND ENTER JERUSALEM TAXI RANK, OFFLOAD AND LOAD ALL THE WAY.

# RETURN ROUTE:

FROM JERUSALEM TAXI RANK, LOAD, PROCEED TO BOOM STREET, PROCEED AND TURN LEFT INTO DR SALVAGE STREET, PROCEED AND TURN LEFT INTO VOORTREKKER ROAD, PROCEED TURN RIGHT INTO FREDERIKA STREET, PROCEED AND TURN RIGHT INTO FRATES STREET, PROCEED AND TURN LEFT INTO MICHAEL BRINK, PROCEED TO STORMVOEL ROAD, PROCEED AND TURN RIGHT INTO MASAKHANE ROAD, PROCEED INTO TSAMAYA ROAD, TURN LEFT INTO SIBANDA STREET, TURN RIGHT INTO LEDWABA STREET, PROCEED INTO CROSS ROAD, PROCEED AND TURN LEFT INTO TSAMAYA ROAD, PROCEED AND ENTER MAMELODI EAST TAXI RANK, OFFLOAD AND ALL THE WAY.

7.1.1.8. DENNEBOOM/MAMELODI EAST TAXI RANK (Origin), MARABASTAD VIA GEZINA/SOUTPAN/CHAMBELIN (Destination) - GPTSHMATA1903A4(1001MY1001IF00052052)FROM MAMELODI EAST TAXI RANK, LOAD, TURN

LEFT INTO TSAMAYA ROAD, TURN RIGHT INTO CROSS ROAD, PROCEED INTO LEDWABA STREET, PROCEED INTO SIBANDA STREET, TURN RIGHT INTO TSAMAYA ROAD, PASS DENNEBOOM TAXI RANK, PROCEED TO STORMVEOL ROAD, TURN LEFT INTO SOUTPAN ROAD, PROCEED TO DR SALVAGE ROAD, PROCEED STRAIGHT INTO BLOED STREET, OFFLOAD AND LOAD, PROCEED AND TURN RIGHT INTO JERUSALEM STREET, PROCEED AND ENTER MARABASTAD MAIN TAXI RANK, OFFLOAD AND LOAD.

RETURN USING SAME ROUTE

7.1.1.9. NELLMAPIUS TAXI RANK (Origin), MARABASTAD\JERUSELEM TAXI RANK (Destination) GPTSHMATA1904(1000PO1001IF00052069)FROM NELLMAPIUS TOWNSHIP MAIN TAXI RANK, LOAD, PROCEED
TO ALWYN STREET, TURN RIGHT INTO OLD PRETORIA STREET, TURN RIGHT INTO HANS STRYDOM, TURN
RIGHT INTO N4 WEST, PROCEED TO PRETORIUS STREET, PROCEED AND TURN RIGHT INTO BOSMAN
STREET, PROCEED TURN LEFT INTO BLOEDSTREET, PROCEED TURN RIGHT INTO JERUSALEM STREET,
PROCEED AND ENTER JERUSALEM TAXI RANK, OFFLOAD AND LOAD.

# **RETURN ROUTE:**

FROM JERUSALEM TAXI RANK, LOAD, PROCEED TO BOOM STREET, PROCEED AND TURN RIGHTY INTO ANDRIES STREET, PROCEED AND TUR NLEFT INTO SCHOEMAN STREET, PROCEED TO N2 EAST, PROCEED, TURN HANS STRYDOM STREET, PROCEED AND TURN LEFT INTO OLD PRETORIA ROAD, PROCEED AND TURN ALWYN STREET, PROCEED AND ENTER NELLMAPIUS TOWN, OFFLAOD AND LOAD ALL THE WAY.

7.1.1.1 NELLMAPIUS MAIN TAXI RANK (Origin), PRINSLOO TEMPORARY ALLOCATED TAXI RANK (Destination) - GPTSHMATA1905(1000PN1000LT00052070)FROM NELLMAPIUS MAIN TAXI RANK, LOAD, PROCEED TO ALWYN STREET, TURN RIGHT INTO OLD PRETORIA ROAD, PROCEED TO CHURCH STREET, PROCEED AND TUR NLEFT IJNTO PRINSLOO STREET, TURN RIGHT INTO PRETORIA STREET, PROCEED AND TURN RIGHT INTO VANDERWALT STREET, PROCEED TO BLOED TAXI RANK, OFFLOAD, PROCEED AND TURN RIGHT INTO BOOM STREET, PROCEED INTO PRINSLOO STREET, AND ENTER PRINSLOO STREET TEMPORARY RANK, OFFLOAD AND LOAD ALL THE WAY.

#### RETURN ROUTE:

FROM PRINSLOO STREET TEMPORARY TAXI RANK, LOAD, PROCEED AND TURN LEFT INTO CHURCH STREET, PROCEED TO OLD PRETORIA ROAD, PROCEED AND TURN LEFT INTO ALWYN STREET, AND ENTER NELLMAPIUS TAXI RANK, OFFLOAD AND LOAD ALL THE WAY.

7.1.1.1 NELLMAPIUS MAIN TAXI RANK (Origin), BOSMAN STATION TAXI RANK (Destination) GPTSHMATA1906(1000PN10012J00052071)FROM NELLMAPIUS TAXI RANK, LOAD, PROCEED TO ALWYN
STREET, TURN LEFT INTO LESEDI STREET, PROCEED TO OLD PRETORIA ROAD, TURN LEFT INTO SIMON
VERMOTEN, PROCEED AND TURN RIGHT INTO N4, PROCEED TO PRETORIUS STREET, TURN LEFT INTO PAUL
KRUGER STREET,TURN RIGHT INTO SCHIDING STREET,PROCEED TO BOSMAN STATION, OFFLOAD,

RETURN BY TURNING RIGHT INTO JACOB MAREE STREET, TURN RIGHT INTO SCHOEMAN STREET, BACK INTO N4 EAST, PROCEED TURN LEFT INTO SIMON VERMOTEN, PROCEED AND TURN RIGHT INTO OLD PRETORIA ROAD, PROCEED AND ENTER NELLMAPIUS TAXI RANK, OFFLOAD AND LOAD ALL THE WAY.

7.1.1.1 NELLMAPIUS MAIN TAXI RANK (Origin), PRETORIA BLOED STREET MAIN TAXI RANK (Destination) GPTSHMATA1907(1000PN1001OL00052072)FROM NELLMIPIUS TAXI RANK, LOAD, PROCEED INTO ALWYN
STREET, TURN RIGHT INTO OLD PRETORIA ROAD, PROCEED AND TURN LEFT INTO WATERMEYER ROAD,
PROCEED AND TURN RIGHT INTO N4 WEST, PROCEED TO PRETORIA STREET, PROCEED AND TURN RIGHT
INTO BEATRICE STREET, PROCEEDAND TURN LEFT INTO DR SALVAGE ROAD, PROCEED TO BLOED STREET,
OFFLOAD AND LOAD ALL THE WAY.

# **RETURN ROUTE:**

FROM BLOED STREET, LOAD, TURN RIGHT INTO BOOM STREET, PROCEED AND TURN RIGHT INTO PRINSLOO STREET, PROCEED AND TURN RIGHT INTO PRINSLOO STREET, PROCEED AND TURN LEFT INTO WATERMEYER ROAD, PROCEED AND TURN RIGHT INTO PRETORIA ROAD, PROCEED AND TURN LEFT INTO ALWYN STREET, PROCEED AND ENTER NELLMAPIUS TAXI RANK, OFFLOAD AND LOAD ALL THE WAY.

7.1.1.1 NELLMAPIUS MAIN TAXI RANK (Origin), PRETORIA BLOED STREET MAIN TAXI RANK (Destination) GPTSHMATA1907A1(1000PN1001OL00052073)FROM NELLMIPIUS TAXI RANK, LOAD, PROCEED ALWYN STREET,
TURN RIGHT INTO OLD PRETORIA ROAD, PROCEED TRURN RIGHT INTO SILVERTON OAKLAND ROAD,
PROCEED TO STORMVOEL ROAD, PROCEED TO MICHAEL BRINK ROAD, PROCEED AND TURN LEFT INTO H.F.
VERWOED DRIVE, PROCEED AND TURN RIGHT INTO DOCTOR SAVAGE ROAD, PROCEDD TO BLOED STREET
RANK OFFLOAD AND LOAD ALL THE WAY.

RETURN ROUTE:

FROM BLOED STREET TAXI RANK, TURN RIGHT INTO BOOM STREET, PROCEED TO DR SALVAGE ROAD, TURN LEFT INOT VOORTREKKER ROAD, PROCEED TURN RIGHT INTO FREDERIKA STREET, PROCEED AND TURN RIGHT INTO FRATES DRIVE, TURN LEFT INTO MICHAEL BRINK STREET, PROCEED TO STORMVOEL ROAD, PROCEED AND TURN RIGHT INTO SILVERTON AUCKLAND ROAD, PROCEED AND TURN RIGHT INTO PRETORIA ROAD, PROCEED AND TURN LEFT INTO ALWYN ROAD, PROCEED AND ENTER NELLMAPIUS TAXI RANK, OFFLOAD AND LOAD ALL THE WAY.

7.1.1.1 DENNEBOOM STATION MAIN TAXI RANK (Origin), BUFFERZONE/IKAGENG/PHOMOLONG/MAMELODI EXTENSION 6 TEMPORARY ALLOCATED TAXI RANK (Destination) GPTSHMATA1908(1001MY1000GX00052074)FROM DENNEBOOM STATION MAIN TAXI RANK, LOAD, TURN RIGHT INTO TSAMAYA ROAD PROCEED INTO SERAPENG STREET, PASS MAMELODI DAY HOSPITAL PROCEED ,TURN LEFT INTO MOTIMALENYORA STREET, DROP OFF AND LOAD,PROCEED AND TURN RIGHT INTO POLOMETSI STREET, DROP OFF AND LOAD,TURN RIGHT INTO MOLOKOLOKO STREET DROP OFF AND LOAD,PROCEED TURN RIGHT INTO HINTER LAND DRIVE,PROCEED AND PASS HANS STRYDOM ROAD, DROP OFF AND LOAD,PROCEED AND CHANGE INTO MOHWELERENG STREET PROCEED UP TO HANS STRYDOM ROAD DROP OFF AND LOAD.

RETURN BACK USING THE SAME ROUTES LOAD.

7.1.1.1 DENNEBOOM STATION MAIN TAXI RANK (Origin), SHELL GARAGE\PHOMOLONG\EXT 6 TEMPORARY ALLOCATED TAXI RANK (Destination) - GPTSHMATA1909(1001MY1000GX00052075)FROM DENNEBOOM STATION MAIN TAXI RANK, LOAD, TURN RIGHT INTO TSAMAYA ROAD PROCEED AND TURN RIGHT INTO HINTER LAND DRIVE PROCEED AND PASS HANS STRYDOM ROAD, DROP OFF AND LOAD, PROCEED AND CHANGE INTO MOHWELERENG STREET PROCEED UP TO HANS STRYDOM ROAD DROP OFF AND LOAD.

#### **RETURN1:**

FROM MAHWELERENG TURN LEFT INTO HANS STRYDOM ROAD, PROCEED TURN RIGHT INTO HINTER LAND DRIVE, PROCEED TURN LEFT INTO TSAMAYA ROAD PROCEED TURN LEFT INTO DENNEBOOM MAIN TAXI RANK, DROP OFF AND LOAD.

- 7.1.1.1 DENNEBOOM STATION MAIN TAXI RANK (Origin), LION BRIDGE\MOTIMALENYORA\EXT 4 TEMPORARY ALLOCATED TAXI RANK (Destination) GPTSHMATA1910(1001MY1001MY00052076)FROM DENNEBOOM STATION MAIN TAXI RANK .TURN RIGHT INTO TSAMAYA ROAD PROCEED AND TURN RIGHT INTO PHIRI STREET PROCEED TURN LEFT INTO HINTER LAND DRIVE PROCEED AND TURN LEFT INTO BROADWAY DRIVE ,PROCEED AND JOIN PHATUDI STREET,PROCEED TURN LEFT INTO TSAMAYA ROAD ,PROCEED NAD TURN LEFT INTO THE DENNEBOOM MAIN TAXI RANK.DROP OFF AND LOAD.
- 7.1.1.1 DENNEBOOM STATION MAIN TAXI RANK (Origin), PHASE 5\RDP\LUSAKA\EXT11\EXT 5 TEMPORARY ALLOACTED TAXI RANK (Destination) GPTSHMATA1911(1001MY1205RN00052079)FROM DENNEBOOM STATION MAIN TAXI RANK .TURN RIGHT INTO TSAMAYA ROAD PROCEED AND TURN RIGHT INTO SHILOBANE STREET DROP OFF AND LOAD,PROCEED TURN LEFT INTO HANS STRYDOM ROAD,PROCEED AND TURN RIGHT INTO HECTOR PIETERSON DRIVE DROP OFF AND LOAD.

RETURN BACK USING THE SAME ROUTES.

- 7.1.1.1 DENNEBOOM STATION MAIN TAXI RANK (Origin), MAHUBE\EXT10\EXT17 TEMPORARY ALLOCATED TAXI RANK (Destination) GPTSHMATA1912(1001MY1000NP00052081)FROM DENNEBOOM STATION MAIN TAXI RANK .TURN RIGHT INTO TSAMAYA ROAD PROCEED AND TURN RIGHT INTO MALULEKE STREET, JOIN HANS STRYDOM, TURN LEFT IN TSAMAYA ROAD PROCEED AND TURN LEFT INTO DENNEBOOM STATION MAIN TAXI RANK.
- 7.1.1.1 DENNEBOOM STATION MAIN TAXI RANK (Origin), SANDS\MASEKO TEMPORARY ALLOCATED TAXI RANK (Destination) GPTSHMATA1913(1001MY138EEQ00052086)FROM DENNEBOOM STATION MAIN TAXI RANK .TURN RIGHT INTO TSAMAYA ROAD PROCEED AND TURN LEFT INTO DR REBEIRO DRIVE, TURN RIGHT INTO SHABANGU STREET, AND PROCEED PASS MASEKO SHOPPING CENTRE, PROCEED AND JOIN TSOMO STREET, TURN LEFT INTO SIBANDA STREET, DROP OFF AND LOAD PROCEED TO WATERKLOOF STREET.THEN JOIN TSAMAYA ROAD, DROP OFF AND LOAD, THE PROCEED TO DENNEBOOM STATION MAIN TAXI RANK,

RETURN BACK USING THE SAME ROUTES.

7.1.1.2 DENNEBOOM STATION MAIN TAXI RANK (Origin), SANDS\KUBONE TEMPORARY ALLOCATED TAXI RANK (Destination) - GPTSHMATA1914(1001MY138AP600052094)FROM DENNEBOOM STATION MAIN TAXI RANK .TURN

LEFT INTO TSAMAYA ROAD ,TURN RIGHT INTO MAKHUBELA STREET,DROP OFF AND LOAD ,JOIN KUBONE STREET,PROCEED INTO H.M PITJE STREET,TURN LEFT INTO TSOMO STREET DROP OFF AND LOAD,PROCEED TO BALEBOGENG CENTRE,DROP OFF AND LOAD.

RETURN BACK USING THE SAME ROUTES.

7.1.1.2 DENNEBOOM STATION MAIN TAXI RANK (Origin), NEW ROAD\B3 TEMPORARY ALLOCATED TAXI RANK (Destination) - GPTSHMATA1915(1001MY13743Y00052095)FROM DENNEBOOM STATION MAIN TAXI RANK LOAD, TURN LEFT INTO TSAMAYA ROAD, TURN RIGHT INTO MAKHUBELA STREET, DROP OFF AND LOAD, TURN LEFT INTO SHABANGU STREET, DROP OFF AND LOAD, TURN RIGHT INTO SIBANDA STREET, DROP OFF AND LOAD, PROCEED AND TURN RIGHT INTO MASEHLE STREET, DROP OFF AND LOAD, TURN RIGHT INTO KUBONE STREET, DROP OFF AND LOAD,

#### **RETURN**

FROM KUBONE STREET, PROCEED INTO MAKHUBELA STREET, DROP OFF AND LOAD, PROCEED AND TURN LEFT INTO TSAMAYA ROAD, DROP OFF AND LOAD, TURN RIGHT INTO DENNEBOOM STATION MAIN TAXI RANK.DROP OFF AND LOAD.

7.1.1.2 DENNEBOOM/MAMELODI EAST TAXI RANK (Origin), WATERKLOOF VIA HYPERAMA (INFORMALTAXI RANK) (Destination) - GPTSHMATA1917(1001MY1205O400052097)FROM DENNEBOOM/MAMELODI EAST TAXI RANK LOAD, PROCEED INTO MASAKHANE ROAD, DROP OFF AND LOAD PROCEED AND JOIN WATLOO ROAD, DROP OFF AND LOAD, PROCEED AND JOIN WATER MEYER STREET, DROP OFF AND LOAD, TURN LEFT INTO GLENWOOD ROAD, DROP OFF AND LOAD PROCEED AND TURN RIGHT INTO INGERSOL ROAD DROP OFF AND LOAD, PROCEED AND JOIN LOIS AVENUE DROP OFF AND LOAD, PROCEED STRAIGHT AND TURN RIGHT INTO HYPERAMA SHOPPING CENTRE DROP OFF AND LOAD.

RETURN BACK THE SAME ROUTE TO DENNEBOOM/ MAMELODI EAST TAXI RANK DROP OFF AND LOAD.

7.1.1.2 DENNEBOOM/MAMELODI EAST TAXI RANK (Origin), WATERKLOOF VIA LYNWOOD ROAD (BROOKLYN SHOPPING CENTRE) (Destination) - GPTSHMATA1918(1001MY1205O400052098)FROM DENNEBOOM/MAMELODI EAST TAXI RANK LOAD, PROCEED INTO MASAKHANE ROAD, PROCEED AND JOIN WATLOO ROAD, PROCEED AND JOIN WATER MEYER ROAD DROP OFF AND LOAD, PROCEED AND JOIN LYNBURG STREET DROP OFF AND LOAD, PROCEED AND TURN LEFT INTO GLENWOOD ROAD DROP OFF AND LOAD, TURN RIGHT INTO LYNWOOD ROAD DROP OFF AND LOAD, PROCEED STRAIGHT AND TURN LEFT INTO DUNCAN ROAD DROP OFF AND LOAD, TURN LEFT INTO CROWN STREET DROP OFF AND LOAD, PROCEED AND TURN RIGHT INTO BROOKLYN SHOPPING CENTRE DROP OFF AND LOAD.

RETURN BACK THE SAME ROUTE, DROP OFF AND LOAD.

7.1.1.2 DENNEBOOM/MAMELODI EAST TAXI RANK (Origin), ERASMUS KLOOF TAXI RANK (Destination) GPTSHMATA1919(1001MY10011Q00052099)FROM DENNEBOOM/MAMELODI EAST TAXI RANK LOAD, PROCEED
INTO MASAKHANE ROAD, TURN LEFT INTO SIMON VER MOOTEN ROAD DROP OFF AND LOAD, PROCEED
STRAIGHT AND TURN LEFT INTO LYNWOOD ROAD DROP OFF AND LOAD, TURN RIGHT INTO HANS STRYDOM
ROAD DROP OFF AND LOAD, PROCEED AND TURN LEFT INTO DELFY STREET DROP OFF AND LOAD,
PROCEED AND TURN RIGHT INTO RUBEN STEIN ROAD DROP OFF AND LOAD, PROCEED STRAIGHT INTO
ERASMUS KLOOF TAXI RANK DROP OFF AND LOAD.

RETURN BACK THE SAME ROUTE. AND DROPPING OFF AND LOAD.

7.1.1.2 DENNEBOOM/MAMELODI EAST TAXI RANK (Origin), SILVERLAKE TEMORARY ALLOCATED TAXI RANK (Destination) - GPTSHMATA1920(1001MY1000MM00052112)FROM DENNEBOOM/MAMELODI EAST TAXI RANK LOAD, PROCEED AND JOIN MASAKHANE ROAD, PROCEED AND JOIN SIMON VER MOOTEN ROAD DROP OFF AND LOAD, PROCEED AND TURN LEFT INTO LYNWOOD ROAD DROP OFF AND LOAD, PROCEED AND PASS HANSDRIJDOM ROAD, PROCEED STRAIGHT INTO SILVERLAKE TEMPORARY ALLOCATED TAXI RANK DROP OFF AND LOAD.

# RETURN

FROM SILVERLAKE TEMPORARY ALLOCATED TAXI RANK LOAD, PROCEED AND JOIN LYNWOOD ROAD, PROCEED STRAIGHT AND TURN RIGHT INTO SIMON VER MOOTEN ROAD DROP OFF AND LOAD, PROCEED AND JOIN ZASAM STREET DROP OFF AND LOAD, PROCEED AND TURN RIGHT INTO MASAKHANE ROAD, PROCEED INTO DENNEBOOM/MAMELODI EAST TAXI RANK.

7.1.1.2 DENNEBOOM/MAMELODI EAST TAXI RANK (Origin), SILVERLAKE TEMORARY ALLOCATED TAXI RANK

(Destination) - GPTSHMATA1920A1(1001MY1000MM00052113)FROM DENNEBOOM/MAMELODI EAST TAXI RANK LOAD, PROCEED INTO MASAKHANE ROAD, PROCEED AND JOIN SIMON VER MOOTEN ROAD DROP OFF AND LOAD, PROCEED AND TURN LEFT INTO OLD PRETORIA ROAD DROP OFF AND LOAD, PROCEED AND TURN RIGHT INTO LIBERTAS ROAD DROP OFF AND LOAD, PROCEED AND TURN LEFT INTO STELLENBERG ROAD DROP OFF AND LOAD, PROCEED AND PASS HANSDRIJDOM ROAD, PROCEED INTO TRADE CENTRE DROP OFF AND LOAD.

RETURN BACK THE SAME ROUTE, DROP OFF AND LOAD.

7.1.1.2 DENNEBOOM/MAMELODI EAST TAXI RANK (Origin), CONSTANTIA PARK TEMPORARY ALLOCATED TAXI RANK (Destination) - GPTSHMATA1921(1001MY1205OE00052114)FROM DENNEBOOM/MAMELODI EAST TAXI RANK LOAD, PROCEED AND JOIN MASAKHANE ROAD, PROCEED AND JOIN SIMON VER MOOTEN ROAD DROP OFF AND LOAD, PROCEED AND TURN RIGHT INTO LYNWOOD ROAD DROP OFF AND LOAD, PROCEED AND TURN LEFT INTO GENERAL LOUIS BOTHA AVENUE DROP OFF AND LOAD, PROCEED STRAIGHT AND TURN LEFT INTO ATTER BURY ROAD DROP OFF AND LOAD, PROCEED TURN RIGHT INTO WINDSOR DRIVE DROP OFF AND LOAD, PROCEED AND TURN RIGHT INTO JAQUELINE STREET DROP OFF AND LOAD, PROCEED TURN LEFT INTO ISIE SMUTS STREET DROP OFF AND LOAD, PROCEED AND TURN LEFT INTO SERENE STREET DROP OFF AND LOAD, PROCEED STRAIGHT INTO CONSTANTIA PARK TEMPORARY ALLOCATED TAXI RANK DROP OFF AND LOAD.

RETURN BACK THE SAME ROUTE, DROP OFF AND LOAD.

7.1.1.2 DENNEBOOM/MAMELODI EAST TAXI RANK (Origin), ELARDUSPARK VIA MORELETA PARK TEMPORARY ALLOCATED TAXI RANK (Destination) - GPTSHMATA1922(1001MY1205MT00052115)FROM DENNEBOOM/MAMELODI EAST TAXI RANK LOAD, PROCEED AND JOIN MASAKHANE ROAD, PROCEED AND JOIN WATLOO ROAD, PROCEED AND JOIN WATER MEYER STREET DROP OFF AND LOAD, PROCEED AND TURN RIGHT INTO CUSSONIA STREET DROP OFF AND LOAD, PROCEED AND TURN LEFT INTO MEIRING NAUDE STREET DROP OFF AND LOAD, PROCEED AND CROSS LYNWOOD ROAD, PROCEED STRAIGHT INTO N1 SOUTH, PROCEED STRIAGHT AND TURN LEFT INTO DELMAS OFF RAMP, TURN RIGHT INTO ELARDUS PARK SHOPPING CENTRE DROP OFF AND LOAD.

RETURN BACK THE SAME ROUTE, DROP OFF AND LOAD.

7.1.1.2 DENNEBOOM/MAMELODI EAST TAXI RANK (Origin), WOODLOANDS/MORELETA EAST TEMPORARY ALLOCATED TAXI RANK (Destination) - GPTSHMATA1923(1001MY1205MW00052116)FROM DENNEBOOM/MAMELODI EAST TAXI RANK LOAD, PROCEED AND JOIN MASAKHANE ROAD, TURN LEFT INTO SIMON VER MOOTEN ROAD DROP OFF AND LOAD, PROCEED AND TURN LEFT INTO OLD PRETORIA ROAD DROP OFF AND LOAD, PROCEED TURN RIGHT INTO LIBERTAS ROAD DROP OFF AND LOAD, PROCEED TURN LEFT INTO STELLENBERG AVENUE DROP OFF AND LOAD, PROCEED AND TURN RIGHT INTO HANS STRYDOM ROAD DROP OFF AND LOAD, PROCEED AND TURN LEFT INTO OLYMPUS DRIVE DROP OFF AND LOAD, PROCEED AND JOIN DEVILLE BOIS MARVIL DRIVE DROP OFF AND LOAD, PROCEED AND PASS WOOD LANDS BOULEVARD AND GOLF COURT DROP OFF AND LOAD, PROCEED STRAIGHT UPTO OLIVEWOOD CENTRE DROP OFF AND LOAD, PROCEED STRAIGHT UPTO BLARDUS PARK SHOPPING CENTRE DROP OFF AND LOAD.

RETURN BACK THE SAME ROUTE, DROP OFF AND LOAD.

7.1.1.3 DENNEBOOM/MAMELODI EAST TAXI RANK (Origin), ONBEKEND/WELBEKEND TEMPORARY ALLOCATED TAXI RANK (Destination) - GPTSHMATA1924(1001MY1205UD00052118)FROM DENNEBOOM/MAMELODI EAST TAXI RANK LOAD, PROCEED AND JOIN MASAKHANE ROAD, PROCEED AND JOIN SIMON VER MOOTEN ROAD DROP OFF AND LOAD, PROCEED AND TURN LEFT INTO LYWOOD ROAD DROP OFF AND LOAD, PROCEED AND TURN RIGHT INTO HANS STRYDOM ROAD DROP OFF AND LOAD, PROCEED AND TURN LEFT INTO GARSFONTEIN ROAD DROP OFF AND LOAD, PROCEED AND PASS PRETORIA EAST HOSPITAL DROP OFF AND LOAD, PASS WOODLANDS BOULEVARD, MOOIKLOOF, RIETFONTIEN, GROOTFONTEIN, TIERPOORT, PROCEED AND TURN LEFT INTO R25 TO BRONKHORSPRUIT, PROCEED AND TURN LEFT INTO M6(LYNWOOD ROAD) DROP OFF AND LOAD.

RETURN BACK THE SAME ROUTE, DROP OFF AND LOAD.

7.1.1.3 DENNEBOOM/MAMELODI EAST TAXI RANK (Origin), BROOKLYN TAXI RANK (Destination) GPTSHMATA1925(1001MY1000L300052119)FROM DENNEBOOM/MAMELODI EAST TAXI RANK LOAD, PROCEED
AND JOIN MASAKHANE ROAD, PROCEED AND JOIN SIMON VER MOOTEN ROAD DROP OFF AND LOAD,
PROCEED AND TURN RIGHT INTO N4, TO PRETORIA, PROCEED AND TURN LEFT INTO GORDON ROAD DROP
OFF AND LOAD, PROCEED AND JOIN DUNCAN ROAD DROP OFF AND LOAD, PROCEED UPTO BROOKLYN
SHOPPING CENTRE TAXI RANK DROP OFF AND LOAD.

RETURN ROUTE:

FROM BROOKLYN SHOPPING CENTRE TAXI RANK LOAD, PROCEED INTO DUNCAN STREET, PROCEED AND TURN RIGHT INTO LYNWOOD ROAD DROP OFF AND LOAD, PROCEED AND TURN LEFT INTO LYNBURN ROAD DROP OFF AND LOAD, PROCEED TURN RIGHT INTO WATER MEYER STREET DROP OFF AND LOAD, PROCEED AND JOIN WATLOO ROAD, TURN LEFT INTO ZASM ROAD, PROCEED STRAIGHT INTO DENNEBOOM/MAMELODI EAST TAXI RANK.

7.1.1.3 DENNEBOOM/MAMELODI EAST TAXI RANK (Origin), CENTURION TAXI RANK (Destination) GPTSHMATA1926(1001MY1001KT00052120)FROM DENNEBOOM/MAMELODI EAST MAIN TAXI RANK, LOAD,
PROCEED INTO MASAKHANE ROAD, PROCEED INTO WATLOO ROAD, PROCEED INTO WATERMEYER ROAD,
PROCEED AND TURN RIGHT INTO N4 WEST, PROCEED ANDD TURN LEFT INTO N1 SOUTH, PROCEED AND
OFFRAMP LEFT INTO JOHN VOSTER DRIVE, PROCEED AND TURN RIGHT INTO LENCHEN AVENUE, TURN LEFT
INTO SOUTH STREET, TURN LEFT INTO CENTURION MAIN TAXI RANK, OFFLOAD AND LOAD.

### RETURN TRIP.

FROM CENTURION MAIN TAXI RANK, LOAD, TURN RIGHT INTO SOUTH STREET, PROCEED AND TURN RIGHT INTO HEUEL STREET, PROCEED AND TURN LEFT INTO JOHN VOSTER DRIVE, PROCEED AND TURN LEFT INTO N1 NORTH, PROCEED AND TURN LEFT INTO N4 EAST, PROCEED AND TURN LEFT INTO WATERMEYER ROAD, PROCEED AINTO WATLOO ROAD, TURN LEFT INTO ZASM STREET, PROCEED AND TURN RIGHT INTO MASAKHANE ROAD, PROCEED AND ENTER DENNEBOOM STATION MAIN TAXI RANK, OFFLOAD AND LOAD,

7.1.1.3 DENNEBOOM/MAMELODI EAST TAXI RANK (Origin), MIDRAND/ALEXANDRA/SANDTON CITY (Destination) -GPTSHMATA1927(1001MY1001KO10052121)FROM DENNEBOOM/MAMELODI EAST MAIN TAXI RANK, LOAD, PROCEED INTO MASAKHANE ROAD, PROCEED INTO WATLOO ROAD, PROCEED STRAIGHT INTO WATERMEYER ROAD, PROCEED AND TURN RIGHT INTO N4 WEST, PROCEED AND TURN LEFT N1 SOUTH, PROCEED AND PASS CENTURION, PROCEED TURN LEFT INTO OLD JOHANNESBURG ROAD, PROCEED AND TURN RIGHT INTO BRAKFONTEIN ROAD, PROCEED AND TURN LEFT INTO OLD JOHANNESBURG ROAD, PROCEED AND TURN RIGHT INTO R562 WEST, TURN LEFT INTO NOORDWYK LEYER ROAD, PLROCEED AND TURN LEFT INTO VODACOM BOULEVARD, OFFLOAD ONLY, TURN BACK INTO BOULEVARD ROAD, PROCEED AND TURN LEFT INTO NOORDWYK LEYER ROAD, PROCEED AND TURN LEFT INTO NEW ROAD AVENUE, PROCEED AND TURN RIGHT INTO OLD PRETORIA MAIN ROAD, PROCEED AND TURN LEFT INTO SUID STREET, PROCEED INTO MIDRAND TAXI RANK, OFFLOAD ONLY, TURN RIGHT INTO SUID STREET, TURN LEFT INTO OLD PRETORIA MAIN ROAD, PROCEED AND TURN RIGHT INTO ALLENDALE ROAD, TURN LEFT MI SOUTH, PROCEED AND OFFRAMP LEFT INTO WOODMEAD ROAD, PROCEED AND TURN LEFT INTO WOODMEAD DRIVE, PROCEED AND TURN RIGHT INTO PRETORIA MAIN ROAD, PROCEED AND TURN LEFT INTO WATT AVENUE, PROCEED AND TURN LEFT INTO THIRD AVENUE, PROCEED INTO ALEXANDER MAIN TAXI RANK, OFFLOAD ONLY, PROCEED AND TURN RIGHT INTO THIRD AVENUE, PROCEED AND TURN LEFT INTO OLD PRETORIA MAIN ROAD, PROCEED AND TURN RIGHT INTO M85 (ARTRIGHT DRIVE), PROCEED AND TURN LEFT INTO KATHERINE AVENUE, TURN RIGHT SANDTON CITY MAIN TAXI RANK, OFFLOAD AND LOAD.

RETURN BACK USING SAME ROUTE.

7.1.1.3 DENNEBOOM/MAMELODI EAST TAXI RANK (Origin), HAMMANSKRAAL/KOPANONG MAIN TAXI RANK (Destination) - GPTSHMATA1928(1001MY1001N100052122)FROM DENNEBOOM STATION MAIN TAXI RANK, LOAD, TURN LEFT INTO TSAMAYA ROAD, PROCEED STRAIGHT INTO STORMVOEL STREET, PROCEED AND TURN RIGHT INTO N1 NORTH, PROCEED TURN LEFT AT WALLMANSTHAL OFF RAMP, TURN RIGHT INTO R101 NORTH, PROCEED AND CROSS DOUGLAS ROAD, PROCEED AND TURN LEFT INTO HAMMANSKRAAL/KOPANONG MAIN TAXI RANK.

FROM HAMMANSKRAAL KOPANONG MAIN TAXI RANK, LOAD, TURN RIGHT INTO HERMAN STREET, TURN RIGHT INTO R101, TURN LEFT TOWARDS WALLMANSTHAL ROAD, PROCEED AND TURN RIGHT INTO N1 SOUTH, PROCEED AND TURN LEFT INTO STORMVOEL/MAMELODI OFF RAMP, PROCEED AND TURN LEFT STORMVOEL ROAD, PROCEED AND TURN RIGHT INTO MASAKHANE ROAD, TURN RIGHT INTO ZASM STREET, PROCEE INTO DENNEBOOM MAIN TAXI RANK. OFFLOAD AND LOAD

7.1.1.3 DENNEBOOM STATION MAIN TAXI RANK (Origin), EKANGALA TEMPORARY ALLOCATED TAXI RANK (Destination) - GPTSHMATA1929(1001MY1201D410052123)FROM DENNEBOOM STATION LOAD, TURN RIGHT INTO TSAMAYA ROAD, PROCEED AND TURN LEFT INTO BAVIAAN ROAD, PROCEED AND RIGHT INTO CULLINAN ROAD, PROCEED AND PASS CULLINAN SHOPPING CENTRE, PROCEED AND TURN LEFT INTO BRONKORSPRUIT ROAD, PROCEED AND TURN RIGHT INTO EKANGALA TAXI RANK, OFFLOAD AND LOAD.

RETURN SAME ROUTE

7.1.1.3 DENNEBOOM/MAMELODI EAST TAXI RANK (Origin), WONDERBOOM STATION/WONDERPARK/ROSSLYN

(Destination) - GPTSHMATA1931(1001MY1000N800052124)FROM DENNEBOOM/MAMELODI EAST TAXI RANK LOAD, INTO TSAMAYA ROAD PROCEED AND JOIN STORMVOEL PROCEED TURN RIGHT INTO N1 TO PIETERSBURG PROCEED TURN LEFT INTO ZAMBESI DRIVE PROCEED PASS KOLONADE, SINOVILLE PROCEED AND TURN RIGHT INTO LAVENDER ROAD, TURN LEFT INTO ONDERSTEPOORT ROAD TURN LEFT INTO M1 TO PRETORIA PROCEED UPTO WONDERBOOM STATION DROP OFF AND LOAD, TURN RIGHT INTO RACHEL DE BEER STREET PROCEED PASS THERESA PARK DROP OFF, PROCEED ON RACHEL DE BEER, PROCEED AND JOIN BRITS ROAD, CROSS OVER (R80) MABOPANE HIGHWAY TURN RIGHT INTO HEINRICH AVENUE TURN RIGHT INTO WONDERPARK SHOPPING CENTRE DROP OFF AND LOAD, FROM WONDERPARK SHOPPING CENTRE TURN LEFT INTO HEINRICH AVENUE TURN LEFT INTO BRITS ROAD PROCEED AND TURN LEFT INTO R80 MABOPANE HIGHWAY PROCEED UNTIL AT ROSSLYN OFF RAMP TURN LEFT INTO BRITS ROAD PROCEED AND JOIN ROSSLYN ROAD INTO ROSSLYN SHOPPING CENTRE DROP OFF AND LOAD,

RETURN BACK SAME ROUTE TO WONDERBOOM STATION, TURN RIGHT INTO ONDERSTEPOORT ROAD PROCEED AND TURN RIGHT INTO LAVENDER ROAD PROCEED AND TURN LEFT INTO ZAMBESI ROAD PROCEED, PASS SINOVILLE, PASS KOLONADE PROCEED AND TURN RIGHT INTO N1 SOUTH PROCEED AND TURN LEFT INTO STORNVOEL / MAMELODI OFF RAMP PROCEED AND TURN LEFT STORMVOEL ROAD TURN RIGHT INTO MASAKHANE ROAD TURN RIGHT INTO ZASM STREET, TURN RIGHT INTO DENNEBOOM STATION DROP OFF.

7.1.1.3 DENNEBOOM/MAMELODI EAST TAXI RANK (Origin), WONDERBOOM STATION/WONDERPARK/ROSSLYN (Destination) - GPTSHMATA1931A1(1001MY1000N900052125)FROM DENNEBOOM/MAMELODI EAST TAXI RANK LOAD, INTO TSAMAYA ROAD PROCEED AND JOIN STORMVOEL PROCEED TURN RIGHT INTO N1 TO PIETERSBURG PROCEED TURN LEFT INTO ZAMBESI DRIVE PROCEED PASS KOLONADE, SINOVILLE PROCEED AND TURN RIGHT INTO LAVENDER ROAD, TURN LEFT INTO ONDERSTEPOORT, PROCEED AND PASS AKASIA, PROCEED AND JOIN BRITS ROAD PROCEED AND JOIN ROSSELYN ROAD, PROCEED STRAIGHT INTO ROSSLYN TAXI RANK DROP OFF AND LOAD.

RETURN BACK THE SAME ROUTE. DROP OFF AND LOAD.

7.1.1.3 DENNEBOOM/MAMELODI EAST TAXI RANK (Origin), TEMBISA OAKMOOR TAXI RANK (Destination) - GPTSHMATA1932(1001MY1001MK10052126)FROM DENNEBOOM/MAMELODI EAST TAXI RANK LOAD, PROCEED AND JOIN MASAKHANE ROAD, PROCEED AND JOIN WATLOO ROAD, PROCEED AND JOIN WATER MEYER ROAD, TURN RIGHT INTO N4 WEST, PROCEED AND TURN LEFT INTO N1 SOUTH, PROCEED TURN LEFT INTO JAN SMUTS OFF RAMP (R21) PROCEED AND TURN LEFT INTO OLIFANTSFONTEIN OFF RAMP, TURN RIGHT OLD KEMPTON PARK ROAD DROP OFF, PROCEED STRAIGHT AND TURN LEFT INTO OLD KEMPTON PARK DROP OFF ROAD, TURN RIGHT INTO TEMBISA SOUTH ROAD DROP OFF, PROCEED AND TURN LEFT INTO BRIAN MAZIBUKO STREET DROP OFF, PROCEED STRAIGHT INTO TEMBISA OAKMOOR TAXI RANK DROP OFF AND LOAD.

RETURN BACK THE SAME ROUTE.

7.1.1.3 DENNEBOOM/MAMELODI EAST TAXI RANK (Origin), TEMBISA OAKMOOR TAXI RANK (Destination) GPTSHMATA1932A1(1001MY1001MK10052127)FROM DENNEBOOM/MAMELODI EAST TAXI RANK LOAD,
PROCEED AND JOIN MASAKHANE ROAD, PROCEED AND JOIN WATLOO ROAD, PROCEED AND JOIN WATER
MEYER ROAD, TURN RIGHT INTO N4 WEST, PROCEED AND TURN LEFT INTO N1 SOUTH, PROCEED TURN LEFT
INTO BOTHA AVENUE, DROP OFF AT IRENE STATION, PROCEED AND JOIN IRENE ROAD, PROCEED STRAIGHT
UNTIL AT OLIFANTS FONTEIN ROAD DROP OFF, PROCEED AND PASS TEMBISA HOSPITAL DROP OFF,
PROCEED AND JOIN BRIAN MAZIBUKO STREET, PROCEED STRAIGHT INTO TEMBISA OAKMOOR TAXI RANK
DROP OFF AND LOAD.

RETURN BACK THE SAME ROUTE.

7.1.1.4 DENNEBOOM STATION MAIN TAXI RANK (Origin), NELLMAPIUS\EXT1,2,3,4 (Destination) GPTSHMATA1916(1001MY1001PO00052312)FROM DENNEBOOM STATION MAIN TAXI RANK .TURN LEFT INTO
MASAKHANE ROAD,JOIN SIMON VERMOOTEN ROAD,DROP OFF AND LOAD,TURN LEFT INTO PRETORIA
ROAD,TURN LEFT INTO LOV DRIVE AVENUE INTO NELLMAPIUS. DROP OFF AND LOAD.

RETURN BACK THE SAME ROUTES.

7.1.1.4 DENNEBOOM/MAMELODI EAST TAXI RANK (Origin), Cullinan (Oak Ave & R513) (Destination) GPTSH(MATA)1930(1001QA1000Q210120460)FROM DENNEBOOM/ MAMELODI EAST TAXI RANK LOAD, TURN
RIGHT INTO TSAMAYA ROAD, PROCEED AND TURN LEFT INTO BAVIAAN ROAD, PROCEED AND RIGHT INTO
CULLINAN ROAD, PROCEED STRAIGHT INTO CULLINAN SHOPPING CENTRE DROP OFF AND LOAD,AND
RETURN BACK SAME ROUTE TO DENNEBOOM /MAMELODI EAST TAXI RANK.

- 7.1.1.4 DENNEBOOM STATION MAIN TAXI RANK (Origin), DENNILTON MAIN TAXI RANK\* (Destination) GPSTH(MATA)1933 (1001MY10020G00170533)FROM DENNEBOOM/ MAMELODI EAST TAXI RANK LOAD, TURN
  RIGHT INTO TSAMAYA ROAD, PROCEED AND TURN LEFT INTO BAVIAAN ROAD, PROCEED STRAIGHT AND
  JOIN MOLOTO, PROCEED AND PASS MOLOTO VILLAGE, PROCEED AND TURN LEFT INTO KWAMHLANGA
  TAXI RANK, OFF LOAD AND RETURN BACK TO MOLOTO ROAD, PROCEED AND TURN RIGHT INTO
  DENNILTON ROAD, PROCEED AND OFFF LOAD AT MOTHETSI SHOPPING CENTER, PHILADELPHIA
  HOSPITAL, TURN RIGHT INTO VERINA ROAD, TURN LEFT INTO DENNILTON TAXI RANK, OFFLOAD AND
  LOAD.
  - RETURN BACK SAME ROUTE TO DENNEBOOM /MAMELODI EAST TAXI RANK.
- 7.1.1.4 DENNEBOOM STATION MAIN TAXI RANK (Origin), Gapamadi (Greater Groblersdal Rural) (Destination) GPSTH(MATA)1934 (1001MY52096L10170534)DENNEBOOM /MAMELODI EAST TAXI RANK. GA-GAPANE
  MAIN TAXI RANK FROM DENNEBOOM/MAMELODI EAST TAXI RANK, LOAD, TURN LEFT INTO TSAMAYA
  ROAD, PROCEED STRAIGHT AND JOIN STORMVOEL ROAD, TURN RIGHT INTO N1 NORTH, OFFRAMP INTO
  TZANEEN ROAD, PROCEED AND PASS PIETERSBURG, TURN RIGHT INTO SOLOMON DALE ROAD, PROCEED
  AND PASS MOEKETSI RAILWAY STATION, JOIN DUIWELKLOOF ROAD, TURN LEFT INTO MODJADJI DRIVE,
  TURN LEFT INTO GA-KGAPANE MAIN TAXI RANK. OFF-LOAD AND LOAD.
  RETURN BACK SAME ROUTE TO DENNEBOOM /MAMELODI EAST TAXI RANK.
- 1) AOGPGP0118144 2) MS MAMPANE 5206040564088
- 4) LGPGP0111029 Transfer of OL
- 6)

- 3) PO BOX 352, CULLINAN, PRETORIA, 1000 REFILWE CULLINAN TAXI ASSOCIATION
- 5) 1 x 15 (Seating)
- Gazette Number: GPGTSHW 698 (10 Nov 2015)

- 7.1.) Proposed List of Routes
- 7.1.1.) Minibus taxi-type service
- 7.1.1.1. REFILWE MAIN TAXI RANK (Origin), PREMIER MINE HOSTEL INFORMAL TAXI RANK (Destination) GPTSHRECUTA3201(1001SQ1001SR00054053)FROM REFILWE MAIN TAXI RANK, LOAD, TURN RIGHT INTO RUMO DRIVE, TURN LEFT INTO R513, PROCEED AND TURN RIGHT INTO BRANDWACHT ROAD, PROCEED TURN LEFT INTO ONVERWAGHT, OFF LOAD AND LOAD, PROCEED AND TURN RIGHT INTO BRANDWACHT ROAD, PROCEED AND TURN LEFT INTO R513 SOUTH, PROCEED TO FOURWAYS MOTORS GERAGE, OFF LOAD AND LOAD, PROCEED AND TURN RIGHT INTO R513 WEST, PROCEED TO CULLINAN SHOPPING CENTRE, OFF LOAD AND LOAD, PROCEED BACK ONTO R513 WEST, PROCEED TO PREMIER MINE HOSTEL, OFF LOAD AND LOAD.

RETURN BACK TO REFILWE TAXI RANK USING THE SAME ROUTE.

- 7.1.1.2. REFILWE MAIN TAXI RANK (Origin), RAYTON SHOPPING CENTRE INFORMAL TAXI RANK (Destination) GPTSHRECUTA3202(1001SQ1001SS00054054)FROM REFILWE MAIN TAXI RANK, LOAD, RIGHT INTO RUMO
  DRIVE, PROCEED AND TURN RIGHT INTO R513 SOUTH, PROCEED TO FOURWAYS MOTOR GERAGE, OFF
  LOAD AND LOAD, PROCEED STRAIGHT INTO R515 SOUTH, TURN LEFT INTO MAGALIESOORD ROAD, OFFLOAD
  AND LOAD, PROCEED INTO MAGALIESOORD REHABILITATION CENTER, OFF LOAD AND LOAD, PROCEED TO
  R515 SOUTH, TURN LEFT INTO ZONDERWATER COLLEGE, OFF LOAD AND LOAD, PROCEED BACK ONTO R515
  SOUTH, PROCEED AND TURN LEFT INTO RAYTON PICK N PAY, OFFLOAD AND LOAD, PROCEED BACK AND
  TURN RIGHT ONTO R515, PROCEED AND INTO RAYTON SHOPPING CENTRE, OFF LOAD AND LOAD,
  BACK USING THE SAME ROUTE.
- 7.1.1.3. REFILWE MAIN TAXI RANK (Origin), ZONDERWATER HOSPITAL INFORMAL TAXI RANK (Destination) GPTSHRECUTA3203(1001SQ1001ST00054055)FROM REFILWE MAIN TAXI RANK, LOAD, TURN RIGHT INTO RUMO DRIVE, PROCEED AND TURN LEFT INTO R513 NORTH, TURN LEFT INTO TWEEFONTEIN ROAD, OFFLOAD AND LOAD, PROCEED AND TURN LEFT INTO M10 SOUTH, OFF LOAD AND LOAD, PROCEED TO BYNESPOORT, OFF LOAD AND LOAD, PROCEED AND TURN LEFT INTO R513 EAST, OFF LOAD AND LOAD, PROCEED TO PREMIER MINE HOSTEL OFF LOAD AND LOAD, PROCEED AND TURN RIGHT INTO SHOPPING CENTRE, OFF LOAD AND LOAD, PROCEED AND TURN RIGHT INTO R513, EAST, PROCEED TO FOURWAYS MOTORS GERAGE, OFF LOAD AND LOAD, TURN RIGHT INTO R515 SOUTH, OFFLOAD AND LOAD PROCEED AND TURN RIGHT INTO ZONDERWATER HOSPITAL INFORMAIL TAXI RANK, OFF LOAD AND LOAD

BACK TO REFILWE USING THE SAME ROUTE.

7.1.1.4. REFILWE MAIN TAXI RANK (Origin), RETHABISENG INFORMAL TAXI RANK (Destination) GPTSHRECUTA3204(1001SQ1001SU00054057)FROM REFILWE MAIN TAXI RANK, LOAD, TURN RIGHT INTO

RUMO DRIVE, PROCEED AND TURN RIGHT INTO R513 SOUTH, PROCEED FOURWAYS MOTORS, OFFLOAD AND LOAD, TURN LEFT INTO R513 EAST, PROCEED STAIGHT AND CROSS OVER R568, PROCEED TO RETHABISENG INFORMAL TAXI RANK, OFF LOAD AND LOAD, AND BACK USING THE SAME ROUTE.

7.1.1.5. REFILWE MAIN TAXI RANK (Origin), DENNEBOOM STATION MAIN TAXI RANK (Destination) GPTSHRECUTA3205(1001SQ1001MY00054058)FROM REFILWE MAIN TAXI RANK, LOAD, TURN RIGHT INTO
RUMO DRIVE, PROCEED AND TURN RIGHT INTO R513 SOUTH, PROCEED TO FOURWAY MOTORS, OFFLOAD
AND LOAD, TURN RIGHT INTO R513 WEST, PROCEED AND TURN LEFT INTO M10 SOUTH, OFF LOAD AND
LOAD, PROCEED AND TURN RIGHT INTO M8 (TSAMAYA ROAD), PROCEED AND OFFLOAD ONLY, PROCEED
TURN LEFT INTO DENNEBOOM STATION MAIN TAXI RANK, OFF LOAD AND LOAD.

BACK LISING THE SAME ROLLTE

7.1.1.6. CULLINAN SHOPPING CENTRE INFORMAL TAXI RANK (Origin), DENNEBOOM STATION MAIN TAXI RANK (Destination) - GPTSHRECUTA3206 (1001SV1001MY00054059)FROM CULLINAN SHOPPING CENTRE INFORMAL TAXI RANK, LOAD, TURN RIGHT INTO R513 EAST, PROCEED TO FOURWAYS MOTOR, LOAD AND OFFLOAD, TURN BACK INTO R513 WEST, PROCEED TO PREMIER MINE HOSTEL, OFF LOAD AND LOAD, PROCEED AND TURN LEFT INTO M10 SOUTH, OFF LOAD AND LOAD, PROCEED AND TURN RIGHT INTO M8 WEST (TSAMAYA ROAD), OFF LOAD ONLY, PROCEED AND TURN LEFT INTO DENNEBOOM STATION MAIN TAXI RANK, OFF LOAD AND LOAD

RETURN BACK USING THE SAME ROUTE.

7.1.1.7. PREMIER MINE HOSTEL INFORMAL TAXI RANK (Origin), DENNEBOOM STATION MAIN TAXI RANK (Destination) - GPTSHRECUTA3207(1001SR1001MY00054060)FROM PREMIER MINE HOSTEL INFORMAL TAXI RANK, LOAD, TURN RIGHT INTO R513 WEST, PROCEED AND TURN LEFT INTO M10 SOUTH, OFF LOAD AND LOAD, PROCEED AND TURN RIGHT INTO M8 WEST (TSAMAYA ROAD), OFF LOAD ONLY, PROCEED AND TURN LEFT INTO DENNEBOOM STATION MAIN TAXI RANK, OFF LOAD AND LOAD,

RETURN BACK USING THE SAME ROUTE.

- 7.1.1.8. CULLINAN SHOPPING CENTRE INFORMAL TAXI RANK (Origin), BRONKHORSPRUIT MAIN TAXI RANK (Destination)
   GPTSHRECUTA3209(1001SV1001QQ10054061)FROM CULLINAN SHOPPING CENTER INFORMAL TAXI RANK,
  LOAD, TURN RIGHT INTO R513 EAST, PROCEED AND TURN RIGHT INTO R568 SOUTH, LOAD AND OFFLOAD,
  PROCEED TURN RIGHT INTO BRONKHORSPRUIT MAIN TAXI RANK,
  OFF LOAD AND LOAD
  AND USE THE SAME ROUTE BACK
- 7.1.1.9. CULLINAN/ZONDERWATER INFORMAL TAXI RANK (Origin), SPRINGS MAIN TAXI RANK (Destination) GPTSHRECUTA3210(1001SW1001OG10054062)FROM CULLINAN/ZONDERWATER COLLEGE INFORMAL TAXI
  RANK, LOAD, TURN LEFT INTO R515 SOUTH, PROCEED AND TURN RIGHT INTO R51, PROCEED ACROSS
  BAPSFONTEIN CROSSING, PROCEED AND PASS PETTIT TOWN, OFFLOAD, PROCEED TO SPRINGS AND TURN
  LEFT INTO R29, PROCEED UNDER RAILWAY BRIDGE AND TURN RIGHT INTO SPRINGS MAIN TAXI RANK, OFF
  LOAD AND LOAD.

RETURN BACK USING THE SAME ROUTE.

7.1.1.1 CULLINAN/ZONDERWATER INFORMAL TAXI RANK (Origin), BENONI STATION-LAKESIDE MAIN TAXI RANK (Destination) - GPTSHRECUTA3211(1001SW1001SY10054063)FROM CULLINAN/ZONDERWATER COLLEGE INFORMAL TAXI RANK, LOAD, TURN LEFT INTO R515 SOUTH, PROCEED AND TURN RIGHT INTO R51, PROCEED ACROSS BAPSFONTEIN CROSSING, PROCEED AND PASS PETTIT TOWN, OFFLOAD, PROCEED TO RYNFIELD, OFFLOAD, PROCEED INTO HEILDLEBURG ROAD, PROCEED AND TURN RIGHT TO BENONI CENTRAL STREET, OFFLOAD, TURN RIGHT INTO VOORTREKKER STREET, OFFLOAD, PROCEED AND TURN RIGHT INTO BENONI STATION-LAKE SIDE MAIN TAXI RANK, OFF LOAD AND LOAD.

RETURN BACK USING THE SAME ROUTE.

7.1.1.1 CULLINAN/ZONDERWATER INFORMAL TAXI RANK (Origin), PRETORIA BOSMAN STATION MAIN TAXI RANK (Destination) - GPTSHRECUTA3213(1001SW1001SX00054064)FROM CULLINAN/ZONDERWATER INFORMAL TAXI RANK, LOAD, TURN LEFT INTO R515 SOUTH, PROCEED AND PASS RAYTON, PROCEED AND TURN RIGHT INTO N4 WEST, PROCEED INTO PRETORIUS STREET, TURN LEFT INTO PAULKRUGER STREET, PROCEED INTO PRETORIA BOSMAN STATION MAIN TAXI RANK, OFF LOAD AND LOAD.

AND RETURN BACK USING PAULKRUGER STREET, TURN RIGHT INTO SCHOEMAN STREET, PROCEED INTO N4

EAST, PROCEED AND OFFRAMP LEFT INTO R515 NORTH PROCEED TO CULLINAN TAXI RANK.

7.1.1.1 CULLINAN/ZONDERWATER INFORMAL TAXI RANK (Origin), PRETORIA BOSMAN STATION MAIN TAXI RANK (Destination) - GPTSHRECUTA3213A1(1001SW1001SX00054065)ALTERNATIVE ROUTE: A1 FROM CULLINAN/ZONDERWATER INFORMAL TAXI RANK, LOAD, TURN LEFT INTO R515 SOUTH, PROCEED AND TURN RIGHT INTO R104 WEST, OFFLOAD AND LOAD, PROCEED TO DONKERHOEK SHOPPING CENTER, OFFLOAD AND LOAD, PROCEED AND CROSS HANS STRIJDOM ROAD, PROCEED TO SILVERTON, OFFLOAD ONLY, PROCEED AND TURN LEFT INTO PRINSLOE STREET, OFFLOAD ONLY, PROCEED AND TURN RIGHT INTO PRETORIUS STREET, OFFLOAD ONLY, TURN LEFT INTO PAUL KRUGER STREET, TURN RIGHT INTO SCHEIDING STREE, OFFLOAD ONLY, PROCEED INTO BOSMAN STATION MAIN TAXI RANK, OFFLOAD AND

#### RETURN ROUTE:

FROM PRETORIA BOSMAN STREET MAIN TAXI RANK, LOAD, TURN RIGHT INTO JACOB MARE STREET, PROCEED AND TURN LEFT INTO PAUL KRUGER STREET, TURN RIGHT INTO SKINNER STREET, PROCEED AND TURN RIGHT INTO CHURCH STREET, PROCEED AND PASS SILVERTON, PROCEED TO AND CROSS HANS STRIJDOM, OFFLOAD AND LOAD, TURN LEFT INTO R515, PROCEED UNTIL CULLINAN/ZONDERWATER INFORMAL TAXI RANK.

OFFLOAD AND LOAD

- 1) AOGPGP0118146 2) PM MOKHONOANA 6312065946082
- 3) 1822 BLOCK F, SOSHANGUVE, TSHWANE, 0152 SOSHANGUVE LOCAL & LONG DISTANCE TAXI **ASSOCIATION**

4) LGPGP0169173 Transfer of OL

5) 1 x 15 (Seating)

7.1.) Proposed List of Routes

Gazette Number: GPGTSHW 698 (10 Nov 2015)

6)

- 7.1.1.) Minibus taxi-type service
- 7.1.1.1. SOSHANGUVE RIETGAT MAIN TAXI RANK (Origin), SOSHANGUVE BLOCK F, G AND H. (TRANSFER) (Destination) -GPTSH(SOLLDTA)3501(1001OK10020W00056681)FROM RIETGAT MAIN TAXI RANK, LOAD, TURN RIGHT INTO BUITEKANT STREET, TURN LEFT INTO F WEST ROUTE, PROCEED STRAIGHT, TURN LEFT INTO OLD OFFICE ROAD, AT 3 WAY STOP TURN LEFT INTO TOTAL GARAGE ROAD BLOCK F, PROCEED STRAIGHT BETWEEN BLOCK F AND H, PROCEED STRAIGHT PASS FALALA UNTIL ENGEN GARAGE, BLOCK CC. RETURN BACK LOADING AND OFFLOADING, TURN LEFT INTO VILAKAZI ROAD, PROCEED STRAIGHT AND TURN RIGHT INTO COLLEGE ROAD PROCEED STRAIGHT UNTIL TRANSFER, DROP OFF AND LOAD ALONG THE ROUTE.

RETURN BACK THE SAME ROUTE TO RIETGAT MAIN TAXI RANK.

7.1.1.2. SOSHANGUVE RIETGAT MAIN TAXI RANK (Origin), SOSHANGUVE BLOCK F, G AND H. (TRANSFER) (Destination) -GPTSH(SOLLDTA)3501.A1(1001OK10020W00056663)ALTERNATIVE: A1

FROM RIETGAT MAIN TAXI RANK, LOAD, PROCEED STRAIGHT INTO CARAVAN ROAD, TURN RIGHT INTO BLOCK AA, DROP OFF AND LOAD, PROCEED INTO NYATHIKAZI ROAD. DROP OFF AND LOAD, PROCEED AND TURN LEFT INTO BUITEKANT STREET, DROP OFF AND LOAD, TURN LEFT INTO F WEST ROAD, DROP OFF AND LOAD, PROCEED STRAIGHT AND TURN LEFT INTO OLD OFFICE ROAD, AT 3 WAY STOP TURN LEFT INTO TOTAL GARAGE ROAD BLOCK F, PROCEED STRAIGHT BETWEEN BLOCK F AND H, PROCEED STRAIGHT PASS FALALA UNTIL ENGEN GARAGE, BLOCK CC. RETURN BACK LOADING AND OFFLOADING, TURN LEFT INTO VILAKAZI ROAD, PROCEED STRAIGHT AND TURN RIGHT INTO COLLEGE ROAD PROCEED STRAIGHT UNTIL TRANSFER, DROP OFF AND LOAD ALONG THE ROUTE.

7.1.1.3. RIET-GAT TAXI RANK (MABOPANE) (Origin), SOSHANGUVE BLOCK K, L AND M ENDING AT CIRCUIT OFFICE (Destination) - GPTSH(SOLLDTA)3501.A3(1001KJ10020X00056672)ALTERNATIVE:3 FROM RIETGAT MAIN TAXI RANK, LOAD, TURN RIGHT INTO BUITERKANT STREET, PROCEED AND TURN RIGHT INTO BLOCK K, DROP OFF AND LOAD, PROCEED STRAIGHT INTO BLOCK M, DROP OFF AND LOAD, PROCEED UNTIL SOSHANGUVE TSHWANE UNIVERSITY OF TECHNOLOGY, DROP OFF AND LOAD, TURN RIGHT INTO T.U.T ROAD, PROCEED UNTIL CIRCUIT OFFICE, DROP OFF AND LOAD.

FROM CIRUIT OFFICE, LOAD, PROCEED STRAIGHT UNTIL T.U.T MAIN GATE, DROP OFF AND LOAD, PROCEED AND TURN RIGHT INTO PHILLIP ROAD, TURN RIGHT INTO BLOCK V V, PROCEED WITHIN BLOCK V V, TURN RIGHT INTO PHILLIP ROAD, PROCEED UNTIL TRANSFER ROAD, DROP OFF AND LOAD. PROCEED STRAIGHT AND RETURN BACK TO RIERGAT MAIN TAXI RANK.

7.1.1.4. RIET-GAT TAXI RANK (MABOPANE) (Origin), SOSHANGUVE BLOCK K, L AND M ENDING AT CIRCUIT OFFICE (Destination) - GPTSH(SOLLDTA)3501.A4(1001KJ10020X00056674)ALTERNATIVE:A4
FROM RIETGAT MAIN TAXI RANK, LOAD, TURN RIGHT INTO BUITERKANT STREET, PROCEED AND TURN RIGHT UNTIL BLOCK K (POWER STATION) PROCEED WITHIN BLOCK K, PROCEED AND PASS MASHIGO FUNERAL UNDERTAKER, PROCEED TURN RIGHT AT KALALA SHOPPING CENTRE (HILTOP), PROCEED STRAIGHT UNTIL T.JUNCTION AND TURN LEFT INTO T.U.T ROAD, TURN RIGHT AND PROCEED TOWARDS T.U.T MAIN GATE, PROCEED AND TURN LEFT INTO PHILLIP ROAD, DROP OFF AND LOAD, TURN RIGHT INTO BLOCK V V, PROCEED WITHIN BLOCK V V, TURN RIGHT INTO PHILLIP ROAD, PROCEED UNTIL TRANSFER ROAD, DROP OFF AND LOAD,

PROCEED STRAIGHT AND RETURN BACK TO RIERGAT MAIN TAXI RANK.

7.1.1.5. SOSHANGUVE RIETGAT MAIN TAXI RANK (Origin), SOSHANGUVE BLOCK F, G AND H. (TRANSFER) (Destination) - GPTSH(SOLLDTA)3501.A2(10010K10020W00056711)ALTERNATIVE:
FROM REITGAT MAIN TAXI RANK, LOAD, TURN RIGHT INTO BUITEKANT STREET, TURN LEFT AT GARDEN CENTRE, PROCEED STRAIGHT AND TURN LEFT INTO TOTAL GARAGE ROAD, PROCEED AND TURN RIGHT INTO HALALA ROAD, TURN RIGHT INTO COLLEGE ROAD. PROCEED STRAIGHT UNTIL TRANSFER, DROP OFF AND LOAD ALONG THE ROUTE.

RETURN BACK THE SAME ROUTE TO RIETGAT MAIN TAXI RANK.

- 7.1.1.6. SOSHANGUVE RIETGAT MAIN TAXI RANK (Origin), polokwane pick `n pay taxi rank (Pietersburg) (Destination) GPTSH(SOLLDTA)3525.INP(10010K520AJX10119560)FROM RIETGAT TAXI RANK LOAD, TURN LEFT INTO BUITEKANT STREET, TURN RIGHT INTO MASHMAID STREET, PROCEED STRAIGHT AND TURN LEFT INTO OUTLINE ROAD, PROCEED AND TURN RIGHT INTO LUCAS MANGOPE ROAD, PROCEED STRAIGHT UNTIL HAMMANSKRAAL AND TURN RIGHT INTO SAPS COLLEGE ROAD AND TURN RIGHT INTO R101, TURN LEFT INTO SECOND ROBOTS, PROCEED STRAIGHT AND TURN LEFT INTO N1 NORTH, PROCEED STRAIGHT AND PASS MANZOLE, MANTSOLE, OFF RAMP INTO MOKGOPONG, ON R101, PROCEED STRAIGHT ON MOKOPANE ON THABO MBEKI ROAD, PROCEED STRAIGHT ON R101 UNTIL POLOKWANE TURN LEFT INTO BOK STREET PROCEED STRAIGHT AND TURN RIGHT INTO RISSIK STREET, TURN RIGHT INTO PAUL KRUGER STREET UNTIL POLOKWANE PICK'N PAY TAXI RANK DROP OFF AND LOAD AND RETURN BACK SAME ROUTE TO RIETGAT TAXI RANK.
- 7.1.1.7. SOSHANGUVE RIETGAT MAIN TAXI RANK (Origin), polokwane pick `n pay taxi rank (Pietersburg) (Destination) GPTSH(SOLLDTA)3525.A1.INP(1001OK520AJX10119561)FROM RIETGAT TAXI RANK LOAD, TURN LEFT INTO BUITEKANT STREET, TURN RIGHT INTO MASHMAID STREET, PROCEED STRAIGHT AND TURN LEFT INTO OUTLINE ROAD, PROCEED AND TURN RIGHT INTO LUCAS MANGOPE ROAD, PROCEED STRAIGHT UNTIL HAMMANSKRAAL, PROCEED STRAIGHT ON LUCAS MANGOPE TURN RIGHT INTO TEMBA SHOPPING COMPLEX AND TURN RIGHT AN DPROCEED STRISGHT SND TURN LEFT INTO R101, PASS MOKOPONG, PROCEED STRAIGHT ON MOKOPANE ON THABO MBEKI ROAD, PROCEED STRAIGHT ON R101 UNTIL POLOKWANE TURN LEFT INTO BOK STREET PROCEED STRAIGHT AND TURN RIGHT INTO R101KRUGER STREET UNTIL POLOKWANE PICK'N PAY TAXI RANK DROP OFF AND LOAD AND RETURN BACK SAME ROUTE TO RIETGAT TAXI RANK.
- 7.1.1.8. SOSHANGUVE RIETGAT MAIN TAXI RANK (Origin), polokwane pick `n pay taxi rank (Pietersburg) (Destination) GPTSH(SOLLDTA)3525.A2.INP(1001OK520AJX10119562)FROM RIETGAT TAXI RANK LOAD, TURN LEFT INTO BUITEKANT STREET, TURN LEFT INTO COMMISIONER STREET, TURN LEFT INTI MOPANE STREET TUTN LEFT INTO ROOIVAAL ROAD, TURN LEFT INTO BUILT ROAD, TURN LEFT INTO LESHOF ROAD, TURN LEFT INTO WARMBATH ROAD TURN LEFT INTO MARRY HILL ROAD, TURN LEFT INTO N1 NORTH, PROCEED STRAIGHT INTO POLOKWANE PICK'N PAY TAXI RANK AND RETURN BACK SAME ROUTE TO RIETGAT TAXI RANK.
- 7.1.1.9. SOSHANGUVE RIETGAT MAIN TAXI RANK (Origin), Giyani Taxi Rank (Destination) GPTSH(SOLLDTA)3526.INP(10010K520AJX10119563)FROM RIETGAT TAXI RANK LOAD, TURN TURN LEFT INTO BUITEKANT STREET, TURN RIGHT INTO MASHMAID STREET, PROCEED STRAIGHT AND TURN LEFT INTO OUTLINE ROAD, PROCEED AND TURN RIGHT INTO LUCAS MANGOPE ROAD, PROCEED STRAIGHT UNTIL HAMMANSKRAAL AND TURN RIGHT INTO SAPS COLLEGE ROAD AND TURN RIGHT INTO R101, TURN LEFT INTO SECOND ROBOTS, PROCEED STRAIGHT AND PASS MANZOLE, MANTSOLE, OFF RAMP INTO MOKGOPONG, ON R101, PROCEED STRAIGHT ON MOKOPANE ON THABO MBEKI ROAD, PROCEED STRAIGHT ON R101 UNTIL POLOKWANE, PROCEED STRIGHT IN GROBLER STREET, TURN LEFT INTO MOKETSI ROAD, PROCEED STRIGHT INTO MAPALOLE AND PROCEED STRAIGHT INTO MAPAPATI VILLAGE, TURN RIGHT INTO GIYANE TAXI RANK LOFF LOAD AND LOAD AND RETURN BACK SAME ROUTE TO RIETGAT TAXI RANK.
- 7.1.1.1 SOSHANGUVE RIETGAT MAIN TAXI RANK (Origin), Kwamhlanga NU (Kwamahlanga) (Destination) GPTSH(SOLLDTA)3527(1001OK8201D510119564)3527 FROM RIETGAT TAXI RANK LOAD TURN RIGHT INTO

BUITEKANT STREET TURN LEFT INTO COMMISIONER TURNLEFT INTO MOPANE ROAD, TURN RIGHT INTO M35 SOUTPAN ROAD, TRUN LEFT INTO ROOIVAAL ROAD, TURN LEFT INTI WARMBATH ROAD, TURN LEFT INTO VAALMASDAL ROAD AND PASS VAALMANSDAL MILITARY BASE, PROCEED STRAIGHT AND TURN RIGHT INTO 573 ROAD MOLOTO ROAD, PROCEED STRAIGHT AND PASS MOLOTO PROCEED AND TURN INTO KWAMHLANGA TAXI RANK FROP OFF AND LOAD AND RETURN BACK SAME ROUTE TO RIETGAT TAXI RANK.

1) AOGPGP0118147 2) MW PHAKA 5607155674085

- 3) 1230MAMELODI EST, P.O. RETHABILE, PTETORIA, 0122 MAMELODI AMALGAMATED TAXI ASSOCIATION
- 4) LGPGP0114440 Amendment of Route

6)

5) 1 x 13 (Seating)

Gazette Number: GPGTSHW 698 (10 Nov 2015)

- 7.1.) Proposed List of Routes
- 7.1.1.) Minibus taxi-type service
- 7.1.1.1. NELLMAPIUS MAIN TAXI RANK (Origin), PRETORIA BLOED STREET MAIN TAXI RANK (Destination) GPTSHMATA1907(1000PN1001OL00052072)FROM NELLMIPIUS TAXI RANK, LOAD, PROCEED INTO ALWYN
  STREET, TURN RIGHT INTO OLD PRETORIA ROAD, PROCEED AND TURN LEFT INTO WATERMEYER ROAD,
  PROCEED AND TURN RIGHT INTO N4 WEST, PROCEED TO PRETORIA STREET, PROCEED AND TURN RIGHT
  INTO BEATRICE STREET, PROCEEDAND TURN LEFT INTO DR SALVAGE ROAD, PROCEED TO BLOED STREET,
  OFFLOAD AND LOAD ALL THE WAY.

#### RETURN ROUTE:

FROM BLOED STREET, LOAD, TURN RIGHT INTO BOOM STREET, PROCEED AND TURN RIGHT INTO PRINSLOO STREET, PROCEED AND TURN RIGHT INTO PRINSLOO STREET, PROCEED AND TURN LEFT INTO WATERMEYER ROAD, PROCEED AND TURN RIGHT INTO PRETORIA ROAD, PROCEED AND TURN LEFT INTO ALWYN STREET, PROCEED AND ENTER NELLMAPIUS TAXI RANK, OFFLOAD AND LOAD ALL THE WAY.

7.1.1.2. NELLMAPIUS MAIN TAXI RANK (Origin), PRETORIA BLOED STREET MAIN TAXI RANK (Destination) GPTSHMATA1907A1(1000PN1001OL00052073)FROM NELLMIPIUS TAXI RANK, LOAD, PROCEED ALWYN STREET,
TURN RIGHT INTO OLD PRETORIA ROAD, PROCEED TRURN RIGHT INTO SILVERTON OAKLAND ROAD,
PROCEED TO STORMVOEL ROAD, PROCEED TO MICHAEL BRINK ROAD, PROCEED AND TURN LEFT INTO H.F.
VERWOED DRIVE, PROCEED AND TURN RIGHT INTO DOCTOR SAVAGE ROAD, PROCEDD TO BLOED STREET
RANK OFFLOAD AND LOAD ALL THE WAY.

# RETURN ROUTE:

FROM BLOED STREET TAXI RANK, TURN RIGHT INTO BOOM STREET, PROCEED TO DR SALVAGE ROAD, TURN LEFT INOT VOORTREKKER ROAD, PROCEED TURN RIGHT INTO FREDERIKA STREET, PROCEED AND TURN RIGHT INTO FRATES DRIVE, TURN LEFT INTO MICHAEL BRINK STREET, PROCEED TO STORMVOEL ROAD, PROCEED AND TURN RIGHT INTO SILVERTON AUCKLAND ROAD, PROCEED AND TURN RIGHT INTO PRETORIA ROAD, PROCEED AND TURN LEFT INTO ALWYN ROAD, PROCEED AND ENTER NELLMAPIUS TAXI RANK, OFFLOAD AND LOAD ALL THE WAY.

7.1.1.3. DENNEBOOM STATION MAIN TAXI RANK (Origin), BUFFERZONE/IKAGENG/PHOMOLONG/MAMELODI EXTENSION 6 TEMPORARY ALLOCATED TAXI RANK (Destination) - GPTSHMATA1908(1001MY1000GX00052074)FROM DENNEBOOM STATION MAIN TAXI RANK, LOAD, TURN RIGHT INTO TSAMAYA ROAD PROCEED INTO SERAPENG STREET, PASS MAMELODI DAY HOSPITAL PROCEED ,TURN LEFT INTO MOTIMALENYORA STREET, DROP OFF AND LOAD,PROCEED AND TURN RIGHT INTO POLOMETSI STREET, DROP OFF AND LOAD,TURN RIGHT INTO MOLOKOLOKO STREET DROP OFF AND LOAD, PROCEED TURN RIGHT INTO HINTER LAND DRIVE,PROCEED AND PASS HANS STRYDOM ROAD, DROP OFF AND LOAD,PROCEED AND CHANGE INTO MOHWELERENG STREET PROCEED UP TO HANS STRYDOM ROAD DROP OFF AND LOAD.

RETURN BACK USING THE SAME ROUTES LOAD.

7.1.1.4. DENNEBOOM STATION MAIN TAXI RANK (Origin), SHELL GARAGE\PHOMOLONG\EXT 6 TEMPORARY ALLOCATED TAXI RANK (Destination) - GPTSHMATA1909(1001MY1000GX00052075)FROM DENNEBOOM STATION MAIN TAXI RANK, LOAD, TURN RIGHT INTO TSAMAYA ROAD PROCEED AND TURN RIGHT INTO HINTER LAND DRIVE PROCEED AND PASS HANS STRYDOM ROAD, DROP OFF AND LOAD, PROCEED AND CHANGE INTO MOHWELERENG STREET PROCEED UP TO HANS STRYDOM ROAD DROP OFF AND LOAD.

# RETURN1:

FROM MAHWELERENG TURN LEFT INTO HANS STRYDOM ROAD, PROCEED TURN RIGHT INTO HINTER LAND DRIVE, PROCEED TURN LEFT INTO TSAMAYA ROAD PROCEED TURN LEFT INTO DENNEBOOM MAIN TAXI RANK, DROP OFF AND LOAD.

- 7.1.1.5. DENNEBOOM STATION MAIN TAXI RANK (Origin), LION BRIDGE\MOTIMALENYORA\EXT 4 TEMPORARY ALLOCATED TAXI RANK (Destination) GPTSHMATA1910(1001MY1001MY00052076)FROM DENNEBOOM STATION MAIN TAXI RANK .TURN RIGHT INTO TSAMAYA ROAD PROCEED AND TURN RIGHT INTO PHIRI STREET PROCEED TURN LEFT INTO HINTER LAND DRIVE PROCEED AND TURN LEFT INTO BROADWAY DRIVE ,PROCEED AND JOIN PHATUDI STREET,PROCEED TURN LEFT INTO TSAMAYA ROAD ,PROCEED NAD TURN LEFT INTO THE DENNEBOOM MAIN TAXI RANK.DROP OFF AND LOAD.
- 7.1.1.6. DENNEBOOM STATION MAIN TAXI RANK (Origin), PHASE 5\RDP\LUSAKA\EXT11\EXT 5 TEMPORARY ALLOACTED TAXI RANK (Destination) GPTSHMATA1911(1001MY1205RN00052079)FROM DENNEBOOM STATION MAIN TAXI RANK .TURN RIGHT INTO TSAMAYA ROAD PROCEED AND TURN RIGHT INTO SHILOBANE STREET DROP OFF AND LOAD, PROCEED TURN LEFT INTO HANS STRYDOM ROAD, PROCEED AND TURN RIGHT INTO HECTOR PIETERSON DRIVE DROP OFF AND LOAD.

RETURN BACK USING THE SAME ROUTES.

- 7.1.1.7. DENNEBOOM STATION MAIN TAXI RANK (Origin), MAHUBE\EXT10\EXT17 TEMPORARY ALLOCATED TAXI RANK (Destination) GPTSHMATA1912(1001MY1000NP00052081)FROM DENNEBOOM STATION MAIN TAXI RANK .TURN RIGHT INTO TSAMAYA ROAD PROCEED AND TURN RIGHT INTO MALULEKE STREET, JOIN HANS STRYDOM, TURN LEFT IN TSAMAYA ROAD PROCEED AND TURN LEFT INTO DENNEBOOM STATION MAIN TAXI RANK.
- 7.1.1.8. DENNEBOOM STATION MAIN TAXI RANK (Origin), SANDS\MASEKO TEMPORARY ALLOCATED TAXI RANK (Destination) GPTSHMATA1913(1001MY138EEQ00052086)FROM DENNEBOOM STATION MAIN TAXI RANK .TURN RIGHT INTO TSAMAYA ROAD PROCEED AND TURN LEFT INTO DR REBEIRO DRIVE, TURN RIGHT INTO SHABANGU STREET, AND PROCEED PASS MASEKO SHOPPING CENTRE, PROCEED AND JOIN TSOMO STREET, TURN LEFT INTO SIBANDA STREET, DROP OFF AND LOAD PROCEED TO WATERKLOOF STREET.THEN JOIN TSAMAYA ROAD, DROP OFF AND LOAD, THE PROCEED TO DENNEBOOM STATION MAIN TAXI RANK,

RETURN BACK USING THE SAME ROUTES.

7.1.1.9. DENNEBOOM STATION MAIN TAXI RANK (Origin), SANDS\KUBONE TEMPORARY ALLOCATED TAXI RANK (Destination) - GPTSHMATA1914(1001MY138AP600052094)FROM DENNEBOOM STATION MAIN TAXI RANK .TURN LEFT INTO TSAMAYA ROAD ,TURN RIGHT INTO MAKHUBELA STREET,DROP OFF AND LOAD ,JOIN KUBONE STREET,PROCEED INTO H.M PITJE STREET,TURN LEFT INTO TSOMO STREET DROP OFF AND LOAD,PROCEED TO BALEBOGENG CENTRE,DROP OFF AND LOAD.

RETURN BACK USING THE SAME ROUTES.

7.1.1.1 DENNEBOOM STATION MAIN TAXI RANK (Origin), NEW ROAD\B3 TEMPORARY ALLOCATED TAXI RANK (Destination) - GPTSHMATA1915(1001MY13743Y00052095)FROM DENNEBOOM STATION MAIN TAXI RANK LOAD, TURN LEFT INTO TSAMAYA ROAD ,TURN RIGHT INTO MAKHUBELA STREET, DROP OFF AND LOAD,TURN LEFT INTO SHABANGU STREET, DROP OFF AND LOAD, TURN RIGHT INTO SIBANDA STREET, DROP OFF AND LOAD, PROCEED AND TURN RIGHT INTO MASEHLE STREET, DROP OFF AND LOAD, TURN RIGHT INTO KUBONE STREET, DROP OFF AND LOAD,

# RETURN

FROM KUBONE STREET, PROCEED INTO MAKHUBELA STREET, DROP OFF AND LOAD, PROCEED AND TURN LEFT INTO TSAMAYA ROAD, DROP OFF AND LOAD, TURN RIGHT INTO DENNEBOOM STATION MAIN TAXI RANK.DROP OFF AND LOAD.

7.1.1.1 DENNEBOOM/MAMELODI EAST TAXI RANK (Origin), WATERKLOOF VIA HYPERAMA (INFORMALTAXI RANK) (Destination) - GPTSHMATA1917(1001MY1205O400052097)FROM DENNEBOOM/MAMELODI EAST TAXI RANK LOAD, PROCEED INTO MASAKHANE ROAD, DROP OFF AND LOAD PROCEED AND JOIN WATLOO ROAD, DROP OFF AND LOAD, PROCEED AND JOIN WATER MEYER STREET, DROP OFF AND LOAD, TURN LEFT INTO GLENWOOD ROAD, DROP OFF AND LOAD PROCEED AND TURN RIGHT INTO INGERSOL ROAD DROP OFF AND LOAD, PROCEED AND JOIN LOIS AVENUE DROP OFF AND LOAD, PROCEED STRAIGHT AND TURN RIGHT INTO HYPERAMA SHOPPING CENTRE DROP OFF AND LOAD.

RETURN BACK THE SAME ROUTE TO DENNEBOOM/ MAMELODI EAST TAXI RANK DROP OFF AND LOAD.

7.1.1.1 DENNEBOOM/MAMELODI EAST TAXI RANK (Origin), WATERKLOOF VIA LYNWOOD ROAD (BROOKLYN SHOPPING CENTRE) (Destination) - GPTSHMATA1918(1001MY1205O400052098)FROM DENNEBOOM/MAMELODI EAST TAXI RANK LOAD, PROCEED INTO MASAKHANE ROAD, PROCEED AND JOIN WATLOO ROAD, PROCEED AND JOIN WATER MEYER ROAD DROP OFF AND LOAD, PROCEED AND JOIN LYNBURG STREET DROP OFF AND LOAD, PROCEED AND TURN LEFT INTO GLENWOOD ROAD DROP OFF AND LOAD, TURN RIGHT INTO LYNWOOD ROAD DROP OFF AND LOAD, PROCEED STRAIGHT AND TURN LEFT INTO DUNCAN ROAD DROP OFF AND LOAD, TURN LEFT INTO CROWN STREET DROP OFF AND LOAD, PROCEED AND TURN RIGHT INTO BROOKLYN SHOPPING CENTRE DROP OFF AND LOAD.

RETURN BACK THE SAME ROUTE, DROP OFF AND LOAD.

7.1.1.1 DENNEBOOM/MAMELODI EAST TAXI RANK (Origin), ERASMUS KLOOF TAXI RANK (Destination) GPTSHMATA1919(1001MY10011Q00052099)FROM DENNEBOOM/MAMELODI EAST TAXI RANK LOAD, PROCEED
INTO MASAKHANE ROAD, TURN LEFT INTO SIMON VER MOOTEN ROAD DROP OFF AND LOAD, PROCEED
STRAIGHT AND TURN LEFT INTO LYNWOOD ROAD DROP OFF AND LOAD, TURN RIGHT INTO HANS STRYDOM
ROAD DROP OFF AND LOAD, PROCEED AND TURN LEFT INTO DELFY STREET DROP OFF AND LOAD,
PROCEED AND TURN RIGHT INTO RUBEN STEIN ROAD DROP OFF AND LOAD, PROCEED STRAIGHT INTO
ERASMUS KLOOF TAXI RANK DROP OFF AND LOAD.

RETURN BACK THE SAME ROUTE, AND DROPPING OFF AND LOAD.

7.1.1.1 DENNEBOOM/MAMELODI EAST TAXI RANK (Origin), SILVERLAKE TEMORARY ALLOCATED TAXI RANK (Destination) - GPTSHMATA1920(1001MY1000MM00052112)FROM DENNEBOOM/MAMELODI EAST TAXI RANK LOAD, PROCEED AND JOIN MASAKHANE ROAD, PROCEED AND JOIN SIMON VER MOOTEN ROAD DROP OFF AND LOAD, PROCEED AND TURN LEFT INTO LYNWOOD ROAD DROP OFF AND LOAD, PROCEED AND PASS HANSDRIJDOM ROAD, PROCEED STRAIGHT INTO SILVERLAKE TEMPORARY ALLOCATED TAXI RANK DROP OFF AND LOAD.

# **RETURN**

FROM SILVERLAKE TEMPORARY ALLOCATED TAXI RANK LOAD, PROCEED AND JOIN LYNWOOD ROAD, PROCEED STRAIGHT AND TURN RIGHT INTO SIMON VER MOOTEN ROAD DROP OFF AND LOAD, PROCEED AND JOIN ZASAM STREET DROP OFF AND LOAD, PROCEED AND TURN RIGHT INTO MASAKHANE ROAD, PROCEED INTO DENNEBOOM/MAMELODI EAST TAXI RANK.

7.1.1.1 DENNEBOOM/MAMELODI EAST TAXI RANK (Origin), SILVERLAKE TEMORARY ALLOCATED TAXI RANK (Destination) - GPTSHMATA1920A1(1001MY1000MM00052113)FROM DENNEBOOM/MAMELODI EAST TAXI RANK LOAD, PROCEED INTO MASAKHANE ROAD, PROCEED AND JOIN SIMON VER MOOTEN ROAD DROP OFF AND LOAD, PROCEED AND TURN LEFT INTO OLD PRETORIA ROAD DROP OFF AND LOAD, PROCEED AND TURN RIGHT INTO LIBERTAS ROAD DROP OFF AND LOAD, PROCEED AND TURN LEFT INTO STELLENBERG ROAD DROP OFF AND LOAD, PROCEED AND PASS HANSDRIJDOM ROAD, PROCEED INTO TRADE CENTRE DROP OFF AND LOAD.

RETURN BACK THE SAME ROUTE, DROP OFF AND LOAD.

7.1.1.1 DENNEBOOM/MAMELODI EAST TAXI RANK (Origin), CONSTANTIA PARK TEMPORARY ALLOCATED TAXI RANK (Destination) - GPTSHMATA1921(1001MY1205OE00052114)FROM DENNEBOOM/MAMELODI EAST TAXI RANK LOAD, PROCEED AND JOIN MASAKHANE ROAD, PROCEED AND JOIN SIMON VER MOOTEN ROAD DROP OFF AND LOAD, PROCEED AND TURN RIGHT INTO LYNWOOD ROAD DROP OFF AND LOAD, PROCEED AND TURN LEFT INTO GENERAL LOUIS BOTHA AVENUE DROP OFF AND LOAD, PROCEED STRAIGHT AND TURN LEFT INTO ATTER BURY ROAD DROP OFF AND LOAD, PROCEED TURN RIGHT INTO WINDSOR DRIVE DROP OFF AND LOAD, PROCEED AND TURN RIGHT INTO JAQUELINE STREET DROP OFF AND LOAD, PROCEED TURN LEFT INTO SERENE STREET DROP OFF AND LOAD, PROCEED AND TURN LEFT INTO DIVERNOY STREET DROP OFF AND LOAD, PROCEED STRAIGHT INTO CONSTANTIA PARK TEMPORARY ALLOCATED TAXI RANK DROP OFF AND LOAD.

RETURN BACK THE SAME ROUTE, DROP OFF AND LOAD.

7.1.1.1 DENNEBOOM/MAMELODI EAST TAXI RANK (Origin), ELARDUSPARK VIA MORELETA PARK TEMPORARY ALLOCATED TAXI RANK (Destination) - GPTSHMATA1922(1001MY1205MT00052115)FROM DENNEBOOM/MAMELODI EAST TAXI RANK LOAD, PROCEED AND JOIN MASAKHANE ROAD, PROCEED AND JOIN WATLOO ROAD, PROCEED AND JOIN WATER MEYER STREET DROP OFF AND LOAD, PROCEED AND TURN RIGHT INTO CUSSONIA STREET DROP OFF AND LOAD, PROCEED AND TURN LEFT INTO MEIRING NAUDE STREET DROP OFF AND LOAD, PROCEED AND CROSS LYNWOOD ROAD, PROCEED STRAIGHT INTO N1 SOUTH, PROCEED STRIAGHT AND TURN LEFT INTO DELMAS OFF RAMP, TURN RIGHT INTO ELARDUS

PARK SHOPPING CENTRE DROP OFF AND LOAD.

RETURN BACK THE SAME ROUTE, DROP OFF AND LOAD.

7.1.1.1 DENNEBOOM/MAMELODI EAST TAXI RANK (Origin), WOODLOANDS/MORELETA EAST TEMPORARY ALLOCATED TAXI RANK (Destination) - GPTSHMATA1923(1001MY1205MW00052116)FROM DENNEBOOM/MAMELODI EAST TAXI RANK LOAD, PROCEED AND JOIN MASAKHANE ROAD, TURN LEFT INTO SIMON VER MOOTEN ROAD DROP OFF AND LOAD, PROCEED AND TURN LEFT INTO OLD PRETORIA ROAD DROP OFF AND LOAD, PROCEED TURN RIGHT INTO LIBERTAS ROAD DROP OFF AND LOAD, PROCEED TURN LEFT INTO STELLENBERG AVENUE DROP OFF AND LOAD, PROCEED AND TURN RIGHT INTO HANS STRYDOM ROAD DROP OFF AND LOAD, PROCEED AND TURN LEFT INTO OLYMPUS DRIVE DROP OFF AND LOAD, PROCEED AND JOIN DEVILLE BOIS MARVIL DRIVE DROP OFF AND LOAD, PROCEED AND SBOULEVARD AND GOLF COURT DROP OFF AND LOAD, PROCEED STRAIGHT UPTO OLIVEWOOD CENTRE DROP OFF AND LOAD, PROCEED STRAIGHT UPTO ELARDUS PARK SHOPPING CENTRE DROP OFF AND LOAD.

RETURN BACK THE SAME ROUTE, DROP OFF AND LOAD.

7.1.1.1 DENNEBOOM/MAMELODI EAST TAXI RANK (Origin), ONBEKEND/WELBEKEND TEMPORARY ALLOCATED TAXI RANK (Destination) - GPTSHMATA1924(1001MY1205UD00052118)FROM DENNEBOOM/MAMELODI EAST TAXI RANK LOAD, PROCEED AND JOIN MASAKHANE ROAD, PROCEED AND JOIN SIMON VER MOOTEN ROAD DROP OFF AND LOAD, PROCEED AND TURN LEFT INTO LYWOOD ROAD DROP OFF AND LOAD, PROCEED AND TURN RIGHT INTO HANS STRYDOM ROAD DROP OFF AND LOAD, PROCEED AND TURN LEFT INTO GARSFONTEIN ROAD DROP OFF AND LOAD, PROCEED AND PASS PRETORIA EAST HOSPITAL DROP OFF AND LOAD, PASS WOODLANDS BOULEVARD, MOOIKLOOF, RIETFONTIEN, GROOTFONTEIN, TIERPOORT, PROCEED AND TURN LEFT INTO R25 TO BRONKHORSPRUIT, PROCEED AND TURN LEFT INTO M6(LYNWOOD ROAD) DROP OFF AND LOAD.

RETURN BACK THE SAME ROUTE, DROP OFF AND LOAD.

7.1.1.2 DENNEBOOM/MAMELODI EAST TAXI RANK (Origin), BROOKLYN TAXI RANK (Destination) GPTSHMATA1925(1001MY1000L300052119)FROM DENNEBOOM/MAMELODI EAST TAXI RANK LOAD, PROCEED
AND JOIN MASAKHANE ROAD, PROCEED AND JOIN SIMON VER MOOTEN ROAD DROP OFF AND LOAD,
PROCEED AND TURN RIGHT INTO N4, TO PRETORIA, PROCEED AND TURN LEFT INTO GORDON ROAD DROP
OFF AND LOAD, PROCEED AND JOIN DUNCAN ROAD DROP OFF AND LOAD, PROCEED UPTO BROOKLYN
SHOPPING CENTRE TAXI RANK DROP OFF AND LOAD.

# RETURN ROUTE:

FROM BROOKLYN SHOPPING CENTRE TAXI RANK LOAD, PROCEED INTO DUNCAN STREET, PROCEED AND TURN RIGHT INTO LYNWOOD ROAD DROP OFF AND LOAD, PROCEED AND TURN LEFT INTO LYNBURN ROAD DROP OFF AND LOAD, PROCEED TURN RIGHT INTO WATER MEYER STREET DROP OFF AND LOAD, PROCEED AND JOIN WATLOO ROAD, TURN LEFT INTO ZASM ROAD, PROCEED STRAIGHT INTO DENNEBOOM/MAMELODI EAST TAXI RANK.

7.1.1.2 DENNEBOOM/MAMELODI EAST TAXI RANK (Origin), CENTURION TAXI RANK (Destination) GPTSHMATA1926(1001MY1001KT00052120)FROM DENNEBOOM/MAMELODI EAST MAIN TAXI RANK, LOAD,
PROCEED INTO MASAKHANE ROAD, PROCEED INTO WATLOO ROAD, PROCEED INTO WATERMEYER ROAD,
PROCEED AND TURN RIGHT INTO N4 WEST, PROCEED ANDD TURN LEFT INTO N1 SOUTH, PROCEED AND
OFFRAMP LEFT INTO JOHN VOSTER DRIVE, PROCEED AND TURN RIGHT INTO LENCHEN AVENUE, TURN LEFT
INTO SOUTH STREET, TURN LEFT INTO CENTURION MAIN TAXI RANK, OFFLOAD AND LOAD.

# RETURN TRIP.

FROM CENTURION MAIN TAXI RANK, LOAD, TURN RIGHT INTO SOUTH STREET, PROCEED AND TURN RIGHT INTO HEUEEL STREET, PROCEED AND TURN LEFT INTO JOHN VOSTER DRIVE, PROCEED AND TURN LEFT INTO N1 NORTH, PROCEED AND TURN LEFT INTO N4 EAST, PROCEED AND TURN LEFT INTO WATERMEYER ROAD, PROCEED AINTO WATLOO ROAD, TURN LEFT INTO ZASM STREET, PROCEED AND TURN RIGHT INTO MASAKHANE ROAD, PROCEED AND ENTER DENNEBOOM STATION MAIN TAXI RANK, OFFLOAD AND LOAD,

7.1.1.2 DENNEBOOM/MAMELODI EAST TAXI RANK (Origin), MIDRAND/ALEXANDRA/SANDTON CITY (Destination) GPTSHMATA1927(1001MY1001KO10052121)FROM DENNEBOOM/MAMELODI EAST MAIN TAXI RANK, LOAD,
PROCEED INTO MASAKHANE ROAD, PROCEED INTO WATLOO ROAD, PROCEED STRAIGHT INTO
WATERMEYER ROAD, PROCEED AND TURN RIGHT INTO N4 WEST, PROCEED AND TURN LEFT N1 SOUTH,
PROCEED AND PASS CENTURION, PROCEED TURN LEFT INTO OLD JOHANNESBURG ROAD,
TURN RIGHT INTO BRAKFONTEIN ROAD, PROCEED AND TURN LEFT INTO OLD JOHANNESBURG ROAD,
PROCEED AND TURN RIGHT INTO R562 WEST, TURN LEFT INTO NOORDWYK LEYER ROAD, PLROCEED AND

TURN LEFT INTO VODACOM BOULEVARD, OFFLOAD ONLY, TURN BACK INTO BOULEVARD ROAD, PROCEED AND TURN LEFT INTO NOORDWYK LEYER ROAD, PROCEED AND TURN LEFT INTO NEW ROAD AVENUE, PROCEED AND TURN RIGHT INTO OLD PRETORIA MAIN ROAD, PROCEED AND TURN LEFT INTO SUID STREET, PROCEED INTO MIDRAND TAXI RANK, OFFLOAD ONLY, TURN RIGHT INTO SUID STREET, TURN LEFT INTO OLD PRETORIA MAIN ROAD, PROCEED AND TURN RIGHT INTO ALLENDALE ROAD, TURN LEFT MI SOUTH, PROCEED AND OFFRAMP LEFT INTO WOODMEAD ROAD, PROCEED AND TURN LEFT INTO WOODMEAD DRIVE, PROCEED AND TURN RIGHT INTO PRETORIA MAIN ROAD, PROCEED AND TURN LEFT INTO WATT AVENUE, PROCEED AND TURN LEFT INTO THIRD AVENUE, PROCEED AND TURN LEFT INTO OLD PRETORIA MAIN ROAD, PROCEED AND TURN LEFT INTO OLD PRETORIA MAIN ROAD, PROCEED AND TURN LEFT INTO OLD PRETORIA MAIN ROAD, PROCEED AND TURN LEFT INTO SET INTO KATHERINE AVENUE, TURN RIGHT INTO M85 (ARTRIGHT DRIVE), PROCEED AND TURN LEFT INTO KATHERINE AVENUE, TURN RIGHT SANDTON CITY MAIN TAXI RANK, OFFLOAD AND LOAD.

RETURN BACK USING SAME ROUTE.

7.1.1.2 DENNEBOOM/MAMELODI EAST TAXI RANK (Origin), HAMMANSKRAAL/KOPANONG MAIN TAXI RANK (Destination)
- GPTSHMATA1928(1001MY1001N100052122)FROM DENNEBOOM STATION MAIN TAXI RANK, LOAD, TURN LEFT
INTO TSAMAYA ROAD, PROCEED STRAIGHT INTO STORMVOEL STREET, PROCEED AND TURN RIGHT INTO N1
NORTH, PROCEED TURN LEFT AT WALLMANSTHAL OFF RAMP, TURN RIGHT INTO R101 NORTH, PROCEED
AND CROSS DOUGLAS ROAD, PROCEED AND TURN LEFT INTO HAMMANSKRAAL/KOPANONG
MAIN TAXI RANK

FROM HAMMANSKRAAL KOPANONG MAIN TAXI RANK, LOAD, TURN RIGHT INTO HERMAN STREET, TURN RIGHT INTO R101, TURN LEFT TOWARDS WALLMANSTHAL ROAD, PROCEED AND TURN RIGHT INTO N1 SOUTH, PROCEED AND TURN LEFT INTO STORMVOEL/MAMELODI OFF RAMP, PROCEED AND TURN LEFT STORMVOEL ROAD, PROCEED AND TURN RIGHT INTO MASAKHANE ROAD, TURN RIGHT INTO ZASM STREET, PROCEE INTO DENNEBOOM MAIN TAXI RANK. OFFLOAD AND LOAD

7.1.1.2 DENNEBOOM STATION MAIN TAXI RANK (Origin), EKANGALA TEMPORARY ALLOCATED TAXI RANK (Destination) - GPTSHMATA1929(1001MY1201D410052123)FROM DENNEBOOM STATION LOAD, TURN RIGHT INTO TSAMAYA ROAD, PROCEED AND TURN LEFT INTO BAVIAAN ROAD,PROCEED AND RIGHT INTO CULLINAN ROAD, PROCEED AND PASS CULLINAN SHOPPING CENTRE, PROCEED AND TURN LEFT INTO BRONKORSPRUIT ROAD, PROCEED AND TURN RIGHT INTO EKANGALA TAXI RANK, OFFLOAD AND LOAD.

RETURN SAME ROUTE

7.1.1.2 DENNEBOOM/MAMELODI EAST TAXI RANK (Origin), WONDERBOOM STATION/WONDERPARK/ROSSLYN (Destination) - GPTSHMATA1931(1001MY1000N800052124)FROM DENNEBOOM/MAMELODI EAST TAXI RANK LOAD, INTO TSAMAYA ROAD PROCEED AND JOIN STORMVOEL PROCEED TURN RIGHT INTO N1 TO PIETERSBURG PROCEED TURN LEFT INTO ZAMBESI DRIVE PROCEED PASS KOLONADE, SINOVILLE PROCEED AND TURN RIGHT INTO LAVENDER ROAD, TURN LEFT INTO ONDERSTEPOORT ROAD TURN LEFT INTO M1 TO PRETORIA PROCEED UPTO WONDERBOOM STATION DROP OFF AND LOAD, TURN RIGHT INTO RACHEL DE BEER STREET PROCEED PASS THERESA PARK DROP OFF, PROCEED ON RACHEL DE BEER, PROCEED AND JOIN BRITS ROAD, CROSS OVER (R80) MABOPANE HIGHWAY TURN RIGHT INTO HEINRICH AVENUE TURN RIGHT INTO WONDERPARK SHOPPING CENTRE DROP OFF AND LOAD, FROM WONDERPARK SHOPPING CENTRE TURN LEFT INTO HEINRICH AVENUE TURN LEFT INTO R80 MABOPANE HIGHWAY PROCEED UNTIL AT ROSSLYN OFF RAMP TURN LEFT INTO BRITS ROAD PROCEED AND JOIN ROSSLYN ROAD INTO ROSSLYN SHOPPING CENTRE DROP OFF AND LOAD,

RETURN BACK SAME ROUTE TO WONDERBOOM STATION, TURN RIGHT INTO ONDERSTEPOORT ROAD PROCEED AND TURN RIGHT INTO LAVENDER ROAD PROCEED AND TURN LEFT INTO ZAMBESI ROAD PROCEED, PASS SINOVILLE, PASS KOLONADE PROCEED AND TURN RIGHT INTO N1 SOUTH PROCEED AND TURN LEFT INTO STORNVOEL / MAMELODI OFF RAMP PROCEED AND TURN LEFT STORMVOEL ROAD TURN RIGHT INTO MASAKHANE ROAD TURN RIGHT INTO ZASM STREET, TURN RIGHT INTO DENNEBOOM STATION DROP OFF.

7.1.1.2 DENNEBOOM/MAMELODI EAST TAXI RANK (Origin), WONDERBOOM STATION/WONDERPARK/ROSSLYN (Destination) - GPTSHMATA1931A1(1001MY1000N900052125)FROM DENNEBOOM/MAMELODI EAST TAXI RANK LOAD, INTO TSAMAYA ROAD PROCEED AND JOIN STORMVOEL PROCEED TURN RIGHT INTO N1 TO PIETERSBURG PROCEED TURN LEFT INTO ZAMBESI DRIVE PROCEED PASS KOLONADE, SINOVILLE PROCEED AND TURN RIGHT INTO LAVENDER ROAD, TURN LEFT INTO ONDERSTEPOORT, PROCEED AND PASS AKASIA, PROCEED AND JOIN BRITS ROAD PROCEED AND JOIN ROSSELYN ROAD, PROCEED STRAIGHT INTO ROSSLYN TAXI RANK DROP OFF AND LOAD.

RETURN BACK THE SAME ROUTE. DROP OFF AND LOAD.

7.1.1.2 DENNEBOOM/MAMELODI EAST TAXI RANK (Origin), TEMBISA OAKMOOR TAXI RANK (Destination) GPTSHMATA1932(1001MY1001MK10052126)FROM DENNEBOOM/MAMELODI EAST TAXI RANK LOAD, PROCEED
AND JOIN MASAKHANE ROAD, PROCEED AND JOIN WATLOO ROAD, PROCEED AND JOIN WATER MEYER
ROAD, TURN RIGHT INTO N4 WEST, PROCEED AND TURN LEFT INTO N1 SOUTH, PROCEED TURN LEFT INTO
JAN SMUTS OFF RAMP (R21) PROCEED AND TURN LEFT INTO OLIFANTSFONTEIN OFF RAMP, TURN RIGHT
OLD KEMPTON PARK ROAD DROP OFF, PROCEED STRAIGHT AND TURN LEFT INTO OLD KEMPTON PARK
DROP OFF ROAD, TURN RIGHT INTO TEMBISA SOUTH ROAD DROP OFF, PROCEED AND TURN LEFT INTO
BRIAN MAZIBUKO STREET DROP OFF, PROCEED STRAIGHT INTO TEMBISA OAKMOOR TAXI RANK DROP OFF
AND LOAD.

RETURN BACK THE SAME ROUTE.

7.1.1.2 DENNEBOOM/MAMELODI EAST TAXI RANK (Origin), TEMBISA OAKMOOR TAXI RANK (Destination) GPTSHMATA1932A1(1001MY1001MK10052127)FROM DENNEBOOM/MAMELODI EAST TAXI RANK LOAD,
PROCEED AND JOIN MASAKHANE ROAD, PROCEED AND JOIN WATLOO ROAD, PROCEED AND JOIN WATER
MEYER ROAD, TURN RIGHT INTO N4 WEST, PROCEED AND TURN LEFT INTO N1 SOUTH, PROCEED TURN LEFT
INTO BOTHA AVENUE, DROP OFF AT IRENE STATION, PROCEED AND JOIN IRENE ROAD, PROCEED STRAIGHT
UNTIL AT OLIFANTS FONTEIN ROAD DROP OFF, PROCEED AND PASS TEMBISA HOSPITAL DROP OFF,
PROCEED AND JOIN BRIAN MAZIBUKO STREET, PROCEED STRAIGHT INTO TEMBISA OAKMOOR TAXI RANK
DROP OFF AND LOAD.

RETURN BACK THE SAME ROUTE.

7.1.1.2 DENNEBOOM STATION MAIN TAXI RANK (Origin), NELLMAPIUS\EXT1,2,3,4 (Destination) GPTSHMATA1916(1001MY1001PO00052312)FROM DENNEBOOM STATION MAIN TAXI RANK .TURN LEFT INTO
MASAKHANE ROAD,JOIN SIMON VERMOOTEN ROAD,DROP OFF AND LOAD,TURN LEFT INTO PRETORIA
ROAD,TURN LEFT INTO LOV DRIVE AVENUE INTO NELLMAPIUS. DROP OFF AND LOAD.

RETURN BACK THE SAME ROUTES.

- 7.1.1.3 DENNEBOOM/MAMELODI EAST TAXI RANK (Origin), Cullinan (Oak Ave & R513) (Destination) GPTSH(MATA)1930(1001QA1000Q210120460)FROM DENNEBOOM/ MAMELODI EAST TAXI RANK LOAD, TURN
  RIGHT INTO TSAMAYA ROAD, PROCEED AND TURN LEFT INTO BAVIAAN ROAD, PROCEED AND RIGHT INTO
  CULLINAN ROAD, PROCEED STRAIGHT INTO CULLINAN SHOPPING CENTRE DROP OFF AND LOAD,AND
  RETURN BACK SAME ROUTE TO DENNEBOOM /MAMELODI EAST TAXI RANK.
- 7.1.1.3 DENNEBOOM STATION MAIN TAXI RANK (Origin), DENNILTON MAIN TAXI RANK\* (Destination) GPSTH(MATA)1933 (1001MY10020G00170533)FROM DENNEBOOM/ MAMELODI EAST TAXI RANK LOAD, TURN
  RIGHT INTO TSAMAYA ROAD, PROCEED AND TURN LEFT INTO BAVIAAN ROAD, PROCEED STRAIGHT AND
  JOIN MOLOTO, PROCEED AND PASS MOLOTO VILLAGE, PROCEED AND TURN LEFT INTO KWAMHLANGA
  TAXI RANK, OFF LOAD AND RETURN BACK TO MOLOTO ROAD, PROCEED AND TURN RIGHT INTO
  DENNILTON ROAD, PROCEED AND OFFF LOAD AT MOTHETSI SHOPPING CENTER, PHILADELPHIA
  HOSPITAL, TURN RIGHT INTO VERINA ROAD, TURN LEFT INTO DENNILTON TAXI RANK, OFFLOAD AND
  LOAD.
  RETURN BACK SAME ROUTE TO DENNEBOOM /MAMELODI EAST TAXI RANK.
- 7.1.1.3 DENNEBOOM STATION MAIN TAXI RANK (Origin), Gapamadi (Greater Groblersdal Rural) (Destination) GPSTH(MATA)1934 (1001MY52096L10170534)DENNEBOOM /MAMELODI EAST TAXI RANK. GA-GAPANE
  MAIN TAXI RANK FROM DENNEBOOM/MAMELODI EAST TAXI RANK, LOAD, TURN LEFT INTO TSAMAYA
  ROAD, PROCEED STRAIGHT AND JOIN STORMVOEL ROAD, TURN RIGHT INTO N1 NORTH, OFFRAMP INTO
  TZANEEN ROAD, PROCEED AND PASS PIETERSBURG, TURN RIGHT INTO SOLOMON DALE ROAD, PROCEED
  AND PASS MOEKETSI RAILWAY STATION, JOIN DUIWELKLOOF ROAD, TURN LEFT INTO MODJADJI DRIVE,
  TURN LEFT INTO GA-KGAPANE MAIN TAXI RANK. OFF-LOAD AND LOAD.
  RETURN BACK SAME ROUTE TO DENNEBOOM /MAMELODI EAST TAXI RANK.
- 7.1.1.3 DENNEBOOM\MAMELODI MAIN TAXI RANK (Origin), CENTURION TAXI RANK (Destination) GPTSH(MATA)1935(1001P91001KT00170561)ALTERNATIVE: From N1 turn left into Rigel Avenue, turn right into Rigel
  Avenue proceed straight and turn left into Nepture street proceed and turn left into Orion street and turn right into
  Muskejaad street proceed turn right into Cliff street proceed into Skilpal street proceed and turn left into Elephant street
  proceed and turn left into Cliff street.

Proceed and off rand into Delmas Road turn right into Hans strydom proceed and join M10 Sunderland Ridge turn left into Kruger Avenue turn right into Hofmeyer turn left into Botha Avenue proceed and turn right into M19 Cantonment Road

Proceed and join Rabie proceed and turn left into Jean Avenue proceed and turn right into Hendrick Verwoed Avenue. Proceed and turn left into Embarkment road proceed and turn right into Gordon Hood and turn left into Heuwel Avenue

proceed and turn right into Mike Crawford street proceed into Centurion taxi rank.

RETURN ROUTE FROM CENTURION TO MAMELODI

Nellmapius to John Voster.

From Centurion main taxi rank proceed and turn right into South street proceed and turn right into Heuwel street proceed and turn left into John Voster proceed and turn left into Nellmapius road proceed straight pass R21 proceed and turn left into Delmas Road proceed and turn right into N1 north proceed and join N4 proceed and turn left into Water Meyer proceed and join Watloo Road proceed and turn right into Tsamaya Road, proceed and turn right into Denneboom main taxi rank.

7.1.1.3 Silverton (Old Pretoria Rd) (Origin), EASTLYN PLAZA MAIN TAXI RANK (Destination) -

GPTSH(MATA)1936(1000PH1001TZ00170565)From Silverton station on Moreleta street proceed straight towards west turn right into Dykor street proceed straight, turn left into Stormvoel street proceed straight turn right into Malgas road and turn left into East Lynn taxi rank. Drop off and load all the way.

B. From Silverton station on Moreleta street towards west proceed straight turn right into Cresswell street proceed turn left into koedoespoort street proceed straight into Baviaanspoort road and turn left into Malgas street and turn left into East Lynn taxi tank. Drop off and load all the way.

7.1.1.3 Silverton (Old Pretoria Rd) (Origin), Silverton (Old Pretoria Rd) (Destination) -

GPTSH(MATA)1937(1000PH1000PH00170570)FROM SILVÉRTON RAILWAY STATION TO AROUND SILVERTON AREA

From Silverton station on Moreleta street towards west proceed straight turn left into Cresswell street proceed turn right into Pretoria Road proceed straight turn left into Cussonia street proceed straight turn left into Onida street proceed join Fakkel street proceed straight turn left into Moreleta street to Silverton station load and off load. Drop off and load all the way.

B. From Silverton station on Moreleta street toward west into Dykor street proceed straight turn left into Pretoria street proceed and turn right into Fakkel street proceed and turn left into President street proceed straight turn left into Van wyk street proceed straight turn left into Jansmyn street proceed and turn right into Fountain street proceed turn left into Moreleta street. Proceed up to Silverton station informal taxi rank, drop off and load all the way.

7.1.1.3 DENNEBOOM\MAMELODI MAIN TAXI RANK (Origin), DE LA REY (Lyttleton Manor) (Destination) - GPTSH(MATA)1938(1001P91372YD00170574)ALTERNATIVE

From Denneboom – Simon Ver Mooten turn left proceed – drop and load on corner Hans Strydom (M10) and R104 (Bronkhorstpruit) proceed straight drop and load into Mooiplaas A.H. proceed into Pienaarspoort A.H. area drop and load proceed and turn right on R515 (R25) Kempton park.

Proceed into Bapsfontein A.H. Road. Proceed drop & load in Donkerhoek A.H. area proceed drop/load in Boschkop A.H. area proceed drop/load in Kanana informal settlement area.

Proceed and turn left into R25 drop/load on Rietfontein A.H. area proceed drop/load in Dorstfontein A.H. area proceed drop/load in Vaalbank A.H. area. Proceed and turn left into Dela Ray street proceed turn right into Lamhan street informal taxi rank.

Return the same route drop off and load all the way.

**RETURN ROUTE** 

From Onbekend informal taxi rank proceed straight on R25 Bronkhorstpruit Road proceed and pass corner M6 and R25 informal taxi rank proceed on R25 north and turn left into R515 (R25) proceed and turn left into R104 proceed and turn right into Hans Strydom proceed into Mamelodi East taxi rank drop off and load all the way.

7.1.1.3 DENNEBOOM/MAMELODI EAST TAXI RANK (Origin), SOSHANGUVE (SOSHANGUVE) (Destination) GPTSH(MATA)1936A(1001QA1000MW00170899)From Denneboom Taxi Rank in Mamelodi via Stormvoel Road into N1
High way join to Bakwena Platinum Road- join Mabopane High Way (R80) – join Commissioner Street- proceed and turn
right into Buitekant Street – proceed and turn left into Rietgat Taxi Rank and back to Mamelodi using the same route off

loading only.

From Rietgat Taxi rank in Soshanguve- turn right into Buitekant Street- proceed into Commissioner Street – join Mabopane High Way (R80) join Bakwena Platinum Road join N1 High Way into Stormvoel Road turn right into

Denneboom Taxi rank off loading only and return back to Soshanguve using the same route. ALTERNATIVE ROUTE

From Denneboom Taxi Rank in Mamelodi turn left into Stormvoel road, proceed with Stormvoel road, turn right into N1 Pietersburg High Way proceed and turn left into Walmanstal R163 road proceed and turn right into Hammanskraal R101 road, turn right into Rooival R101 road proceed and turn right into Soutpans M35 road, proceed and turn left into Soshanguve road and turn right into Commissioner road proceed and turn right into Buitekant Street proceed and turn left into Rietgat Taxi Rank in Soshanguve and return using the same route( back to denneboom taxi rank) in Mamelodi.

- 7.1.1.3 MAMELODI EAST TEMPORARY ALLOCATED TAXI RANK (Origin), ROSSLYN MAIN TAXI RANK (Destination) GPTSH(MATA)1931A1(10024D1001Q600170903)From Mamelodi East informal Taxi Rank join Baviaan Road proceed and turn left into Zambezi/ cullinan Road proceed, drop and load at Baviaanspoort, kameeldrift, Zambezi Shopping mall, kolonade, Sinoville proceed and turn right into Lavender road, turn left into Onderstepoort, proceed and pass Akasia proceed and join Brits Road proceed and join Rosslyn road proceed and turn left into Rosslyn Shopping Centre proceed and turn left into Rosslyn Taxi Rank drop and load all the way.
- 7.1.1.3 NELLMAPIUS TAXI RANK (Origin), MARABASTAD\JERUSELEM TAXI RANK (Destination) GPTSHMATA1904(1000PO1001IF00052069)FROM NELLMAPIUS TOWNSHIP MAIN TAXI RANK, LOAD, PROCEED
  TO ALWYN STREET, TURN RIGHT INTO OLD PRETORIA STREET, TURN RIGHT INTO HANS STRYDOM, TURN

RIGHT INTO N4 WEST ,PROCEED TO PRETORIUS STREET, PROCEED AND TURN RIGHT INTO BOSMAN STREET,PROCEED TURN LEFT INTO BLOEDSTREET, PROCEED TURN RIGHT INTO JERUSALEM STREET, PROCEED AND ENTER JERUSALEM TAXI RANK, OFFLOAD AND LOAD.

#### RETURN ROUTE:

FROM JERUSALEM TAXI RANK, LOAD, PROCEED TO BOOM STREET, PROCEED AND TURN RIGHTY INTO ANDRIES STREET, PROCEED AND TUR NLEFT INTO SCHOEMAN STREET, PROCEED TO N2 EAST, PROCEED, TURN HANS STRYDOM STREET, PROCEED AND TURN LEFT INTO OLD PRETORIA ROAD, PROCEED AND TURN ALWYN STREET, PROCEED AND ENTER NELLMAPIUS TOWN, OFFLAOD AND LOAD ALL THE WAY.

7.1.1.4 NELLMAPIUS MAIN TAXI RANK (Origin), PRINSLOO TEMPORARY ALLOCATED TAXI RANK (Destination) GPTSHMATA1905(1000PN1000LT00052070)FROM NELLMAPIUS MAIN TAXI RANK, LOAD, PROCEED TO ALWYN
STREET, TURN RIGHT INTO OLD PRETORIA ROAD, PROCEED TO CHURCH STREET, PROCEED AND TUR
NLEFT IJNTO PRINSLOO STREET, TURN RIGHT INTO PRETORIA STREET, PROCEED AND TURN RIGHT INTO
VANDERWALT STREET, PROCEED TO BLOED TAXI RANK, OFFLOAD, PROCEED AND TURN RIGHT INTO BOOM
STREET, PROCEED INTO PRINSLOO STREET, AND ENTER PRINSLOO STREET TEMPORARY RANK, OFFLOAD
AND LOAD ALL THE WAY.

#### RETURN ROUTE:

FROM PRINSLOO STREET TEMPORARY TAXI RANK, LOAD, PROCEED AND TURN LEFT INTO CHURCH STREET, PROCEED TO OLD PRETORIA ROAD, PROCEED AND TURN LEFT INTO ALWYN STREET, AND ENTER NELLMAPIUS TAXI RANK, OFFLOAD AND LOAD ALL THE WAY.

7.1.1.4 NELLMAPIUS MAIN TAXI RANK (Origin), BOSMAN STATION TAXI RANK (Destination) GPTSHMATA1906(1000PN10012J00052071)FROM NELLMAPIUS TAXI RANK, LOAD, PROCEED TO ALWYN
STREET, TURN LEFT INTO LESEDI STREET, PROCEED TO OLD PRETORIA ROAD, TURN LEFT INTO SIMON
VERMOTEN, PROCEED AND TURN RIGHT INTO N4, PROCEED TO PRETORIUS STREET, TURN LEFT INTO PAUL
KRUGER STREET,TURN RIGHT INTO SCHIDING STREET,PROCEED TO BOSMAN STATION, OFFLOAD,

RETURN BY TURNING RIGHT INTO JACOB MAREE STREET, TURN RIGHT INTO SCHOEMAN STREET, BACK INTO N4 EAST, PROCEED TURN LEFT INTO SIMON VERMOTEN, PROCEED AND TURN RIGHT INTO OLD PRETORIA ROAD, PROCEED AND ENTER NELLMAPIUS TAXI RANK, OFFLOAD AND LOAD ALL THE WAY.

7.1.1.4 DENNEBOOM STATION MAIN TAXI RANK (Origin), PRETORIA BLOED STREET MAIN TAXI RANK (Destination) - GPTSHMATA1901(1001MY1001OL00052037)FROM DENNEBOOM/MAMELODI EAST TAXI RANK, LOAD, TURN LEFT INTO TSAMAYA ROAD, PROCEED TO WATLOO ROAD, TURN RIGHT INTO OLD PRETORIA ROAD, PROCEED INTO CHURCH STREET, PROCEED AND TURN LEFT INTO PRINSLOO STREET, TURN RIGHT INTO PRETORIUS STREET, TURN RIGHT INTO VANDER WALT STREET, PROCEED AND TURN RIGHT INTO BLOED STREET TAXI RANK, OFFLOAD AND LOAD. OFFLOAD AND LOAD ALL THE WAY.

# RETURN ROUTE:

FROM BLOED STREET MAIN TAXI RANK, LOAD, TURN RIGHT INTO PRINSLOO STREET, PROCEED AND TURN LEFT INTO VERMELEUN STREET, PROCEED INTO CHURCH STREET, PROCEED TO OLD PRETORIA ROAD, PROCEED AND TURN LEFT INTO WATLOO ROAD, TURN INTO ZASM STREET, TURN INTO MASAKHANE ROAD, PROCEED AND ENTER DENNEBOOM/ MAMELODI EAST TAXI RANK, OFFLOAD AND LOAD ALL THE WAY.

7.1.1.4 DENNEBOOM\MAMELODI MAIN TAXI RANK (Origin), PRETORIA CBD (Destination) - GPTSHMATA1901A1(1001MY1001OL00052038)ALTERNATIVE 1.

FROM DENNEBOOM STATION MAIN TAXI RANK, PROCEED AND JOIN PRETORIUS STREET, COLBAYN, PROCEED AND TURN LEFT INTO HEMILTON ROAD, TURN RIGHT IN EASLYN STREET, PROCEED TO SUNNYSIDE, JOIN SKINNER STREET, TURN RIGHT VAN DER WALT STRET, PROCEED INTO BLOED STREET, PROCEED TO BLOED STREET MAIN TAXI RANK, OFFLOAD ONLY.

# RETURN ROUTE:

FROM BLOED STREET MAIN TAXI RANK, TURN RIGHT INTO BOOM STREET, TURN RIGHT INTO PRINSLOO STREET, LOAD, PROCEED AND TURN LEFT INTO SCHOEMAN STREET, PROCEED STRAIGHT INTO N4 EAST, TURN LEFT INTO WATERMEYER STREET, PROCEED STRAIGHT INTO WATLOO ROAD, PROCEED AND TURN LEFT INTO ZASM STREET, PROCEED AND TURN RIGHT INTO MASAKHANE STREET, PROCEED AND ENTER DENNEBOOM STATION MAIN TAXI RANK. OFFLOAD AND LOAD.

7.1.1.4 DENNEBOOM STATION MAIN TAXI RANK (Origin), BOSMAN STATION TAXI RANK (Destination) GPTSHMATA1902(1001MY1001K100052041)FROM DENNEBOOM STATION MAIN TAXI RANK, LOAD, PROCEED
STRAIGHT INTO MASAKHANE ROAD, PROCEED STRAIGHT INTO WATLOO ROAD, PROCEED STRAIGHT INTO
WATERMEYER ROAD, PROCEED AND TURN RIGHT INTO N4 WEST, PROCEED STRAIGHT INTO PRETORIUS
STREET, PROCEED AND TURN LEFT INTO GORDON ROAD, LOAD AND OFFLOAD, PROCEED AND TURN RIGHT
INTO DUNCAN STREET, OFFLOAD ONLY, PROCEED AND TURN RIGHT INTO LYNWOOD ROAD, LOAD AND

OFFLOAD, PROCEED AND TURN RIGHT INTO PARK STREET, OFFLOAD, PROCEED AND PASS LOFTUS STADIUM, PROCEED AND TURN LEFT INTO ANDRIES STREET OFFLOAD PROCEED AND TURN RIGHT INTO BOSMAN STATION MAIN TAXI RANK, LOAD AND OFFLOAD.

#### RETURN USING SAME ROUTE:

7.1.1.4 DENNEBOOM/MAMELODI EAST TAXI RANK (Origin), MARABASTAD VIA GEZINA/SOUTPAN/CHAMBELIN (Destination) - GPTSHMATA1903(1001MY1001IF00052042)(A)
FROM DENNEBOOM TAXI RANK, LOAD, TURN LEFT INTO TSAMAYA ROAD, PROCEED TO STORMVEOL ROAD, PROCEED TO MICHAEL BRINK STREET, TURN LEFT INTO D.F. MALAN, TURN RIGHT INTO H.F VERWOED DRIVE, PROCEED AND TURN RIGHT INTO DR SALVAGE ROAD, PROCEED TURN LEFT INTO BLOED STREET, PROCEED TURN RIGHT INTO JERUSALEM STREET, PROCEED AND ENTER JERUSALEM TAXI RANK, OFFLOAD AND LOAD ALL THE WAY.

#### **RETURN ROUTE:**

FROM JERUSALEM TAXI RANK, LOAD, PROCEED TO BOOM STREET, PROCEED AND TURN LEFT INTO DR SALVAGE STREET, PROCEED AND TURN LEFT INTO VOORTREKKER ROAD, PROCEED TURN RIGHT INTO FREDERIKA STREET, PROCEED AND STURN RIGHT INTO FRATES STREET, PROCED AND TURN LEFT INTO MICHAEL BRIK, PROCEED TO STORMVOEL ROAD, PROCEED AND TURN RIGHT INTO MASAKHANE ROAD, PROCEED AND TURN RIGHT INTO ZASM STREET, TURN RIGHT INTO MASAKHANE STREET, PROCEED AND ENTER DENNEBOOM TAXI RANK, OFFLOAD AND LOAD ALL THE WAY.

7.1.1.4 DENNEBOOM/MAMELODI EAST TAXI RANK (Origin), MARABASTAD VIA GEZINA/SOUTPAN/CHAMBELIN (Destination) - GPTSHMATA1903A1(1001MY1001IF00052044)FROM DENNEBOOM TAXI RANK, LOAD, TURN LEFT INTO TSAMAYA ROAD, PROCEED TO STORMVOEL, PROCEED AND TURN LEFT INTO SOUTPAN ROAD, PROCEED TO BLOED STREET, OFFLOAD ONLY, TURN RIGHT INTO JERUSALEM STREET, PROCEED AND ENTER JERUSALEM TAXI RANK, OFFLOAD AND LOAD ALL THE WAY.

### RETURN ROUTE:

FROM JERUSALEM TAXI RANK, LOAD, TURN RIGHT INTO BOOM STREET, PROCEED TO DR SALVAGE, PROCEED TO SOUTPAN ROAD, PROCEED AND TURN LEFT INTO SOUTPAN, PROCEED INTO MICHAEL BRINK, PROCEED TO STORMVOEL, PROCEED TO MASAKHANE ROAD, PROCEED AND TURN RIGHT INTO ZASM STREET, TURN RIGHT INTO MASAKHANE STREET, PROCEED AND ENTER DENNEBOOM TAXI RANK, OFFLOAD AND LOAD ALL THE WAY.

7.1.1.4 DENNEBOOM/MAMELODI EAST TAXI RANK (Origin), MARABASTAD VIA GEZINA/SOUTPAN/CHAMBELIN (Destination) - GPTSHMATA1903A2(1001MY1001IF00052045)FROM DENNEBOOM TAXI RANK, TURN RIGHT INTO TSAMAYA ROAD, PROCEED TO STORMVOEL ROAD, PROCEED TO MICHAEL BRINK, TURN LEFT INTO CHAMBERLIAN ROAD, PROCEED TURN RIGHT INTO SOUTPAN ROAD, PROCEED TO BLOED STREET, OFFLOAD ONLY, TURN RIGHT INTO JERUSALEM STREET, PROCEED AND ENTER JERUSALEM TAXI RANK, OFFLOAD AND LOAD ALL THE WAY.

# RETURN ROUTE:

FROM JERUSALEM TAXI RANK, LOAD, TURN RIGHT INTO BOOM STREET, PROCEED TO DR SALVAGE, PROCEED TO SOUTPAN ROAD, PROCEED AND TURN LEFT INTO SOUTPAN, PROCEED TO STORMVOEL, PROCEED TO MASAKHANE ROAD, PROCEED AND TURN RIGHT INTO ZASM STREET, TURN RIGHT INTO MASAKHANE STREET, PROCEED AND ENTER DENNEBOOM TAXI RANK, OFFLOAD AND LOAD ALL THE WAY

7.1.1.4 DENNEBOOM/MAMELODI EAST TAXI RANK (Origin), MARABASTAD VIA GEZINA/SOUTPAN/CHAMBELIN (Destination) - GPTSHMATA1903A3(1001MY1001IF00052051)FROM MAMELODI EAST TAXI RANK, LOAD, TURN LEFT INTO TSAMAYA ROAD, TURN RIGHT INTO CROSS ROAD, PROCEED INTO LEDWABA STREET, PROCEED INTO SIBANDA STREET, TURN RIGHT INTO TSAMAYA ROAD, PASS DENNEBOOM TAXI RANK, PROCEED TO STORMVEOL ROAD, PROCEED TO MICHAEL BRINK STREET, TURN LEFT INTO D.F. MALAN, TURN RIGHT INTO H.F VERWOED DRIVE, PROCEED AND TURN RIGHT INTO DR SALVAGE ROAD, PROCEED TURN LEFT INTO BLOED STREET, PROCEED TURN RIGHT INTO JERUSALEM STREET, PROCEED AND ENTER JERUSALEM TAXI RANK, OFFLOAD AND LOAD ALL THE WAY.

### RETURN ROUTE:

FROM JERUSALEM TAXI RANK, LOAD, PROCEED TO BOOM STREET, PROCEED AND TURN LEFT INTO DR SALVAGE STREET, PROCEED AND TURN LEFT INTO VOORTREKKER ROAD, PROCEED TURN RIGHT INTO FREDERIKA STREET, PROCEED AND TURN RIGHT INTO FRATES STREET, PROCEED AND TURN LEFT INTO MICHAEL BRINK, PROCEED TO STORMVOEL ROAD, PROCEED AND TURN RIGHT INTO MASAKHANE ROAD, PROCEED INTO TSAMAYA ROAD, TURN LEFT INTO SIBANDA STREET, TURN RIGHT INTO LEDWABA STREET, PROCEED INTO CROSS ROAD, PROCEED AND TURN LEFT INTO TSAMAYA ROAD, PROCEED AND ENTER MAMELODI EAST TAXI RANK, OFFLOAD AND ALL THE WAY.

7.1.1.4 DENNEBOOM/MAMELODI EAST TAXI RANK (Origin), MARABASTAD VIA GEZINA/SOUTPAN/CHAMBELIN (Destination) - GPTSHMATA1903A4(1001MY1001IF00052052)FROM MAMELODI EAST TAXI RANK, LOAD, TURN LEFT INTO TSAMAYA ROAD, TURN RIGHT INTO CROSS ROAD, PROCEED INTO LEDWABA STREET, PROCEED INTO SIBANDA STREET, TURN RIGHT INTO TSAMAYA ROAD, PASS DENNEBOOM TAXI RANK, PROCEED TO STORMVEOL ROAD, TURN LEFT INTO SOUTPAN ROAD, PROCEED TO DR SALVAGE ROAD, PROCEED STRAIGHT INTO BLOED STREET, OFFLOAD AND LOAD, PROCEED AND TURN RIGHT INTO JERUSALEM STREET, PROCEED AND ENTER MARABASTAD MAIN TAXI RANK, OFFLOAD AND LOAD.

RETURN USING SAME ROUTE

- 7.2.) Current List of Routes
- 7.2.1.) Minibus taxi-type service
- 7.2.1.1. DENNEBOOM STATION MAIN TAXI RANK (Origin), NELLMAPIUS\EXT1,2,3,4 (Destination) GPTSHMATA1916(1001MY1001PO00052312)FROM DENNEBOOM STATION MAIN TAXI RANK .TURN LEFT INTO
  MASAKHANE ROAD,JOIN SIMON VERMOOTEN ROAD,DROP OFF AND LOAD,TURN LEFT INTO PRETORIA
  ROAD,TURN LEFT INTO LOV DRIVE AVENUE INTO NELLMAPIUS. DROP OFF AND LOAD.

RETURN BACK THE SAME ROUTES.

7.2.1.2. DENNEBOOM/MAMELODI EAST TAXI RANK (Origin), MARABASTAD VIA GEZINA/SOUTPAN/CHAMBELIN (Destination) - GPTSHMATA1903A3(1001MY1001IF00052051)FROM MAMELODI EAST TAXI RANK, LOAD, TURN LEFT INTO TSAMAYA ROAD, TURN RIGHT INTO CROSS ROAD, PROCEED INTO LEDWABA STREET, PROCEED INTO SIBANDA STREET, TURN RIGHT INTO TSAMAYA ROAD, PASS DENNEBOOM TAXI RANK, PROCEED TO STORMVEOL ROAD, PROCEED TO MICHAEL BRINK STREET, TURN LEFT INTO D.F. MALAN, TURN RIGHT INTO H.F VERWOED DRIVE, PROCEED AND TURN RIGHT INTO DR SALVAGE ROAD, PROCEED TURN LEFT INTO BLOED STREET, PROCEED TURN RIGHT INTO JERUSALEM STREET, PROCEED AND ENTER JERUSALEM TAXI RANK, OFFLOAD AND LOAD ALL THE WAY.

#### RETURN ROUTE:

FROM JERUSALEM TAXI RANK, LOAD, PROCEED TO BOOM STREET, PROCEED AND TURN LEFT INTO DR SALVAGE STREET, PROCEED AND TURN LEFT INTO VOORTREKKER ROAD, PROCEED TURN RIGHT INTO FREDERIKA STREET, PROCEED AND TURN RIGHT INTO FRATES STREET, PROCEED AND TURN LEFT INTO MICHAEL BRINK, PROCEED TO STORMVOEL ROAD, PROCEED AND TURN RIGHT INTO MASAKHANE ROAD, PROCEED INTO TSAMAYA ROAD, TURN LEFT INTO SIBANDA STREET, TURN RIGHT INTO LEDWABA STREET, PROCEED INTO CROSS ROAD, PROCEED AND TURN LEFT INTO TSAMAYA ROAD, PROCEED AND ENTER MAMELODI EAST TAXI RANK, OFFLOAD AND ALL THE WAY.

7.2.1.3. DENNEBOOM/MAMELODI EAST TAXI RANK (Origin), MARABASTAD VIA GEZINA/SOUTPAN/CHAMBELIN (Destination) - GPTSHMATA1903A2(1001MY1001IF00052045)FROM DENNEBOOM TAXI RANK, TURN RIGHT INTO TSAMAYA ROAD, PROCEED TO STORMVOEL ROAD, PROCEED TO MICHAEL BRINK, TURN LEFT INTO CHAMBERLIAN ROAD, PROCEED TURN RIGHT INTO SOUTPAN ROAD, PROCEED TO BLOED STREET, OFFLOAD ONLY, TURN RIGHT INTO JERUSALEM STREET, PROCEED AND ENTER JERUSALEM TAXI RANK, OFFLOAD AND LOAD ALL THE WAY.

# RETURN ROUTE:

FROM JERUSALEM TAXI RANK, LOAD, TURN RIGHT INTO BOOM STREET, PROCEED TO DR SALVAGE, PROCEED TO SOUTPAN ROAD, PROCEED AND TURN LEFT INTO SOUTPAN, PROCEED TO STORMVOEL, PROCEED TO MASAKHANE ROAD, PROCEED AND TURN RIGHT INTO ZASM STREET, TURN RIGHT INTO MASAKHANE STREET, PROCEED AND ENTER DENNEBOOM TAXI RANK, OFFLOAD AND LOAD ALL THE WAY

7.2.1.4. DENNEBOOM/MAMELODI EAST TAXI RANK (Origin), MARABASTAD VIA GEZINA/SOUTPAN/CHAMBELIN (Destination) - GPTSHMATA1903A1(1001MY1001IF00052044)FROM DENNEBOOM TAXI RANK, LOAD, TURN LEFT INTO TSAMAYA ROAD, PROCEED TO STORMVOEL, PROCEED AND TURN LEFT INTO SOUTPAN ROAD, PROCEED TO BLOED STREET, OFFLOAD ONLY, TURN RIGHT INTO JERUSALEM STREET, PROCEED AND ENTER JERUSALEM TAXI RANK, OFFLOAD AND LOAD ALL THE WAY.

### RETURN ROUTE:

FROM JERUSALEM TAXI RANK, LOAD, TURN RIGHT INTO BOOM STREET, PROCEED TO DR SALVAGE, PROCEED TO SOUTPAN ROAD, PROCEED AND TURN LEFT INTO SOUTPAN, PROCEED INTO MICHAEL BRINK, PROCEED TO STORMVOEL, PROCEED TO MASAKHANE ROAD, PROCEED AND TURN RIGHT INTO ZASM STREET, TURN RIGHT INTO MASAKHANE STREET, PROCEED AND ENTER DENNEBOOM TAXI RANK, OFFLOAD AND LOAD ALL THE WAY.

7.2.1.5. DENNEBOOM/MAMELODI EAST TAXI RANK (Origin), MARABASTAD VIA GEZINA/SOUTPAN/CHAMBELIN (Destination) - GPTSHMATA1903(1001MY1001IF00052042)(A)
FROM DENNEBOOM TAXI RANK, LOAD, TURN LEFT INTO TSAMAYA ROAD, PROCEED TO STORMVEOL ROAD, PROCEED TO MICHAEL BRINK STREET, TURN LEFT INTO D.F. MALAN, TURN RIGHT INTO H.F VERWOED DRIVE, PROCEED AND TURN RIGHT INTO DR SALVAGE ROAD, PROCEED TURN LEFT INTO BLOED STREET, PROCEED TURN RIGHT INTO JERUSALEM STREET, PROCEED AND ENTER JERUSALEM TAXI RANK, OFFLOAD AND LOAD ALL THE WAY.

#### RETURN ROUTE:

FROM JERUSALEM TAXI RANK, LOAD, PROCEED TO BOOM STREET, PROCEED AND TURN LEFT INTO DR SALVAGE STREET, PROCEED AND TURN LEFT INTO VOORTREKKER ROAD, PROCEED TURN RIGHT INTO FREDERIKA STREET, PROCEED AND STURN RIGHT INTO FRATES STREET, PROCED AND TURN LEFT INTO MICHAEL BRIK, PROCEED TO STORMVOEL ROAD, PROCEED AND TURN RIGHT INTO MASAKHANE ROAD, PROCEED AND TURN RIGHT INTO ZASM STREET, TURN RIGHT INTO MASAKHANE STREET, PROCEED AND ENTER DENNEBOOM TAXI RANK, OFFLOAD AND LOAD ALL THE WAY.

7.2.1.6. DENNEBOOM STATION MAIN TAXI RANK (Origin), BOSMAN STATION TAXI RANK (Destination) -GPTSHMATA1902(1001MY1001K100052041)FROM DENNEBOOM STATION MAIN TAXI RANK, LOAD, PROCEED STRAIGHT INTO MASAKHANE ROAD, PROCEED STRAIGHT INTO WATLOO ROAD, PROCEED STRAIGHT INTO WATERMEYER ROAD, PROCEED AND TURN RIGHT INTO N4 WEST, PROCEED STRAIGHT INTO PRETORIUS STREET, PROCEED AND TURN LEFT INTO GORDON ROAD, LOAD AND OFFLOAD, PROCEED AND TURN RIGHT INTO DUNCAN STREET, OFFLOAD ONLY, PROCEED AND TURN RIGHT INTO LYNWOOD ROAD, LOAD AND OFFLOAD, PROCEED AND TURN RIGHT INTO PARK STREET, OFFLOAD, PROCEED AND TURN RIGHT INTO STADIUM, PROCEED AND TURN LEFT INTO ANDRIES STREET OFFLOAD PROCEED AND TURN RIGHT INTO BOSMAN STATION MAIN TAXI RANK, LOAD AND OFFLOAD.

RETURN USING SAME ROUTE:

7.2.1.7. DENNEBOOM\MAMELODI MAIN TAXI RANK (Origin), PRETORIA CBD (Destination) GPTSHMATA1901A1(1001MY1001OL00052038)ALTERNATIVE 1.
FROM DENNEBOOM STATION MAIN TAXI RANK, PROCEED AND JOIN PRETORIUS STREET, COLBAYN,
PROCEED AND TURN LEFT INTO HEMILTON ROAD, TURN RIGHT IN EASLYN STREET, PROCEED TO
SUNNYSIDE, JOIN SKINNER STREET, TURN RIGHT VAN DER WALT STRET, PROCEED INTO BLOED STREET,
PROCEED TO BLOED STREET MAIN TAXI RANK, OFFLOAD ONLY,

## RETURN ROUTE:

FROM BLOED STREET MAIN TAXI RANK, TURN RIGHT INTO BOOM STREET, TURN RIGHT INTO PRINSLOO STREET, LOAD, PROCEED AND TURN LEFT INTO SCHOEMAN STREET, PROCEED STRAIGHT INTO N4 EAST, TURN LEFT INTO WATERMEYER STREET, PROCEED STRAIGHT INTO WATLOO ROAD, PROCEED AND TURN LEFT INTO ZASM STREET, PROCEED AND TURN RIGHT INTO MASAKHANE STREET, PROCEED AND ENTER DENNEBOOM STATION MAIN TAXI RANK. OFFLOAD AND LOAD.

7.2.1.8. DENNEBOOM STATION MAIN TAXI RANK (Origin), PRETORIA BLOED STREET MAIN TAXI RANK (Destination) - GPTSHMATA1901(1001MY1001OL00052037)FROM DENNEBOOM/MAMELODI EAST TAXI RANK, LOAD, TURN LEFT INTO TSAMAYA ROAD, PROCEED TO WATLOO ROAD, TURN RIGHT INTO OLD PRETORIA ROAD, PROCEED INTO CHURCH STREET, PROCEED AND TURN LEFT INTO PRINSLOO STREET, TURN RIGHT INTO PRETORIUS STREET, TURN RIGHT INTO VANDER WALT STREET, PROCEED AND TURN RIGHT INTO BLOED STREET TAXI RANK, OFFLOAD AND LOAD. OFFLOAD AND LOAD ALL THE WAY.

### RETURN ROUTE:

FROM BLOED STREET MAIN TAXI RANK, LOAD, TURN RIGHT INTO PRINSLOO STREET, PROCEED AND TURN LEFT INTO VERMELEUN STREET, PROCEED INTO CHURCH STREET, PROCEED TO OLD PRETORIA ROAD, PROCEED AND TURN LEFT INTO WATLOO ROAD, TURN INTO ZASM STREET, TURN INTO MASAKHANE ROAD, PROCEED AND ENTER DENNEBOOM/ MAMELODI EAST TAXI RANK, OFFLOAD AND LOAD ALL THE WAY.

7.2.1.9. DENNEBOOM/MAMELODI EAST TAXI RANK (Origin), ERASMUS KLOOF TAXI RANK (Destination) GPTSHMATA1919(1001MY10011Q00052099)FROM DENNEBOOM/MAMELODI EAST TAXI RANK LOAD, PROCEED
INTO MASAKHANE ROAD, TURN LEFT INTO SIMON VER MOOTEN ROAD DROP OFF AND LOAD, PROCEED
STRAIGHT AND TURN LEFT INTO LYNWOOD ROAD DROP OFF AND LOAD, TURN RIGHT INTO HANS STRYDOM
ROAD DROP OFF AND LOAD, PROCEED AND TURN LEFT INTO DELFY STREET DROP OFF AND LOAD,
PROCEED AND TURN RIGHT INTO RUBEN STEIN ROAD DROP OFF AND LOAD, PROCEED STRAIGHT INTO
ERASMUS KLOOF TAXI RANK DROP OFF AND LOAD.

RETURN BACK THE SAME ROUTE, AND DROPPING OFF AND LOAD.

7.2.1.1 DENNEBOOM/MAMELODI EAST TAXI RANK (Origin), WATERKLOOF VIA LYNWOOD ROAD (BROOKLYN SHOPPING CENTRE) (Destination) - GPTSHMATA1918(1001MY1205O400052098)FROM DENNEBOOM/MAMELODI EAST TAXI RANK LOAD, PROCEED INTO MASAKHANE ROAD, PROCEED AND JOIN WATLOO ROAD, PROCEED AND JOIN WATER MEYER ROAD DROP OFF AND LOAD, PROCEED AND JOIN LYNBURG STREET DROP OFF AND LOAD, PROCEED AND TURN LEFT INTO GLENWOOD ROAD DROP OFF AND LOAD, TURN RIGHT INTO LYNWOOD ROAD DROP OFF AND LOAD, PROCEED STRAIGHT AND TURN LEFT INTO DUNCAN ROAD DROP OFF AND LOAD, TURN LEFT INTO CROWN STREET DROP OFF AND LOAD, PROCEED AND TURN RIGHT INTO BROOKLYN SHOPPING CENTRE DROP OFF AND LOAD.

RETURN BACK THE SAME ROUTE, DROP OFF AND LOAD.

7.2.1.1 DENNEBOOM/MAMELODI EAST TAXI RANK (Origin), WATERKLOOF VIA HYPERAMA (INFORMALTAXI RANK) (Destination) - GPTSHMATA1917(1001MY1205O400052097)FROM DENNEBOOM/MAMELODI EAST TAXI RANK LOAD, PROCEED INTO MASAKHANE ROAD, DROP OFF AND LOAD PROCEED AND JOIN WATLOO ROAD, DROP OFF AND LOAD, PROCEED AND JOIN WATER MEYER STREET, DROP OFF AND LOAD, TURN LEFT INTO GLENWOOD ROAD, DROP OFF AND LOAD PROCEED AND TURN RIGHT INTO INGERSOL ROAD DROP OFF AND LOAD, PROCEED AND JOIN LOIS AVENUE DROP OFF AND LOAD, PROCEED STRAIGHT AND TURN RIGHT INTO HYPERAMA SHOPPING CENTRE DROP OFF AND LOAD.

RETURN BACK THE SAME ROUTE TO DENNEBOOM/ MAMELODI EAST TAXI RANK DROP OFF AND LOAD.

7.2.1.1 DENNEBOOM STATION MAIN TAXI RANK (Origin), NEW ROAD\B3 TEMPORARY ALLOCATED TAXI RANK (Destination) - GPTSHMATA1915(1001MY13743Y00052095)FROM DENNEBOOM STATION MAIN TAXI RANK LOAD, TURN LEFT INTO TSAMAYA ROAD ,TURN RIGHT INTO MAKHUBELA STREET, DROP OFF AND LOAD,TURN LEFT INTO SHABANGU STREET, DROP OFF AND LOAD, TURN RIGHT INTO SIBANDA STREET, DROP OFF AND LOAD, PROCEED AND TURN RIGHT INTO MASEHLE STREET, DROP OFF AND LOAD, TURN RIGHT INTO KUBONE STREET. DROP OFF AND LOAD.

### **RETURN**

FROM KUBONE STREET, PROCEED INTO MAKHUBELA STREET, DROP OFF AND LOAD, PROCEED AND TURN LEFT INTO TSAMAYA ROAD, DROP OFF AND LOAD, TURN RIGHT INTO DENNEBOOM STATION MAIN TAXI RANK,DROP OFF AND LOAD.

7.2.1.1 DENNEBOOM STATION MAIN TAXI RANK (Origin), SANDS\KUBONE TEMPORARY ALLOCATED TAXI RANK (Destination) - GPTSHMATA1914(1001MY138AP600052094)FROM DENNEBOOM STATION MAIN TAXI RANK .TURN LEFT INTO TSAMAYA ROAD ,TURN RIGHT INTO MAKHUBELA STREET,DROP OFF AND LOAD ,JOIN KUBONE STREET,PROCEED INTO H.M PITJE STREET,TURN LEFT INTO TSOMO STREET DROP OFF AND LOAD,PROCEED TO BALEBOGENG CENTRE,DROP OFF AND LOAD.

RETURN BACK USING THE SAME ROUTES.

7.2.1.1 DENNEBOOM STATION MAIN TAXI RANK (Origin), SANDS/MASEKO TEMPORARY ALLOCATED TAXI RANK (Destination) - GPTSHMATA1913(1001MY138EEQ00052086)FROM DENNEBOOM STATION MAIN TAXI RANK .TURN RIGHT INTO TSAMAYA ROAD PROCEED AND TURN LEFT INTO DR REBEIRO DRIVE, TURN RIGHT INTO SHABANGU STREET, AND PROCEED PASS MASEKO SHOPPING CENTRE, PROCEED AND JOIN TSOMO STREET, TURN LEFT INTO SIBANDA STREET, DROP OFF AND LOAD PROCEED TO WATERKLOOF STREET.THEN JOIN TSAMAYA ROAD, DROP OFF AND LOAD, THE PROCEED TO DENNEBOOM STATION MAIN TAXI RANK.

RETURN BACK USING THE SAME ROUTES.

- 7.2.1.1 DENNEBOOM STATION MAIN TAXI RANK (Origin), MAHUBE\EXT10\EXT17 TEMPORARY ALLOCATED TAXI RANK (Destination) GPTSHMATA1912(1001MY1000NP00052081)FROM DENNEBOOM STATION MAIN TAXI RANK .TURN RIGHT INTO TSAMAYA ROAD PROCEED AND TURN RIGHT INTO MALULEKE STREET, JOIN HANS STRYDOM, TURN LEFT IN TSAMAYA ROAD PROCEED AND TURN LEFT INTO DENNEBOOM STATION MAIN TAXI RANK.
- 7.2.1.1 DENNEBOOM STATION MAIN TAXI RANK (Origin), PHASE 5\RDP\LUSAKA\EXT11\EXT 5 TEMPORARY ALLOACTED TAXI RANK (Destination) GPTSHMATA1911(1001MY1205RN00052079)FROM DENNEBOOM STATION MAIN TAXI RANK .TURN RIGHT INTO TSAMAYA ROAD PROCEED AND TURN RIGHT INTO SHILOBANE STREET DROP OFF AND LOAD, PROCEED TURN LEFT INTO HANS STRYDOM ROAD, PROCEED AND TURN RIGHT INTO HECTOR PIETERSON DRIVE DROP OFF AND LOAD.

RETURN BACK USING THE SAME ROUTES.

- 7.2.1.1 DENNEBOOM STATION MAIN TAXI RANK (Origin), LION BRIDGE\MOTIMALENYORA\EXT 4 TEMPORARY ALLOCATED TAXI RANK (Destination) GPTSHMATA1910(1001MY1001MY00052076)FROM DENNEBOOM STATION MAIN TAXI RANK .TURN RIGHT INTO TSAMAYA ROAD PROCEED AND TURN RIGHT INTO PHIRI STREET PROCEED TURN LEFT INTO HINTER LAND DRIVE PROCEED AND TURN LEFT INTO BROADWAY DRIVE ,PROCEED AND JOIN PHATUDI STREET,PROCEED TURN LEFT INTO TSAMAYA ROAD ,PROCEED NAD TURN LEFT INTO THE DENNEBOOM MAIN TAXI RANK.DROP OFF AND LOAD.
- 7.2.1.1 DENNEBOOM STATION MAIN TAXI RANK (Origin), SHELL GARAGE\PHOMOLONG\EXT 6 TEMPORARY ALLOCATED TAXI RANK (Destination) GPTSHMATA1909(1001MY1000GX00052075)FROM DENNEBOOM STATION MAIN TAXI RANK, LOAD, TURN RIGHT INTO TSAMAYA ROAD PROCEED AND TURN RIGHT INTO HINTER LAND DRIVE PROCEED AND PASS HANS STRYDOM ROAD, DROP OFF AND LOAD, PROCEED AND CHANGE INTO MOHWELERENG STREET PROCEED UP TO HANS STRYDOM ROAD DROP OFF AND LOAD.

#### RETURN1:

FROM MAHWELERENG TURN LEFT INTO HANS STRYDOM ROAD, PROCEED TURN RIGHT INTO HINTER LAND DRIVE, PROCEED TURN LEFT INTO TSAMAYA ROAD PROCEED TURN LEFT INTO DENNEBOOM MAIN TAXI RANK, DROP OFF AND LOAD.

7.2.1.1 DENNEBOOM STATION MAIN TAXI RANK (Origin), BUFFERZONE/IKAGENG/PHOMOLONG/MAMELODI EXTENSION 6 TEMPORARY ALLOCATED TAXI RANK (Destination) - GPTSHMATA1908(1001MY1000GX00052074)FROM DENNEBOOM STATION MAIN TAXI RANK, LOAD, TURN RIGHT INTO TSAMAYA ROAD PROCEED INTO SERAPENG STREET, PASS MAMELODI DAY HOSPITAL PROCEED ,TURN LEFT INTO MOTIMALENYORA STREET, DROP OFF AND LOAD,PROCEED AND TURN RIGHT INTO POLOMETSI STREET, DROP OFF AND LOAD,TURN RIGHT INTO MOLOKOLOKO STREET DROP OFF AND LOAD, PROCEED TURN RIGHT INTO HINTER LAND DRIVE,PROCEED AND PASS HANS STRYDOM ROAD, DROP OFF AND LOAD,PROCEED AND CHANGE INTO MOHWELERENG STREET PROCEED UP TO HANS STRYDOM ROAD DROP OFF AND LOAD.

RETURN BACK USING THE SAME ROUTES LOAD.

7.2.1.2 NELLMAPIUS MAIN TAXI RANK (Origin), PRETORIA BLOED STREET MAIN TAXI RANK (Destination) GPTSHMATA1907A1(1000PN1001OL00052073)FROM NELLMIPIUS TAXI RANK, LOAD, PROCEED ALWYN STREET,
TURN RIGHT INTO OLD PRETORIA ROAD, PROCEED TRURN RIGHT INTO SILVERTON OAKLAND ROAD,
PROCEED TO STORMVOEL ROAD, PROCEED TO MICHAEL BRINK ROAD, PROCEED AND TURN LEFT INTO H.F.
VERWOED DRIVE, PROCEED AND TURN RIGHT INTO DOCTOR SAVAGE ROAD, PROCEDD TO BLOED STREET
RANK OFFLOAD AND LOAD ALL THE WAY.

# RETURN ROUTE:

FROM BLOED STREET TAXI RANK, TURN RIGHT INTO BOOM STREET, PROCEED TO DR SALVAGE ROAD, TURN LEFT INOT VOORTREKKER ROAD, PROCEED TURN RIGHT INTO FREDERIKA STREET, PROCEED AND TURN RIGHT INTO FRATES DRIVE, TURN LEFT INTO MICHAEL BRINK STREET, PROCEED TO STORMVOEL ROAD, PROCEED AND TURN RIGHT INTO SILVERTON AUCKLAND ROAD, PROCEED AND TURN RIGHT INTO PRETORIA ROAD, PROCEED AND TURN LEFT INTO ALWYN ROAD, PROCEED AND ENTER NELLMAPIUS TAXI RANK, OFFLOAD AND LOAD ALL THE WAY.

7.2.1.2 NELLMAPIUS MAIN TAXI RANK (Origin), PRETORIA BLOED STREET MAIN TAXI RANK (Destination) GPTSHMATA1907(1000PN10010L00052072)FROM NELLMIPIUS TAXI RANK, LOAD, PROCEED INTO ALWYN
STREET, TURN RIGHT INTO OLD PRETORIA ROAD, PROCEED AND TURN LEFT INTO WATERMEYER ROAD,
PROCEED AND TURN RIGHT INTO N4 WEST, PROCEED TO PRETORIA STREET, PROCEED AND TURN RIGHT
INTO BEATRICE STREET, PROCEEDAND TURN LEFT INTO DR SALVAGE ROAD, PROCEED TO BLOED STREET,
OFFLOAD AND LOAD ALL THE WAY.

# RETURN ROUTE:

FROM BLOED STREET, LOAD, TURN RIGHT INTO BOOM STREET, PROCEED AND TURN RIGHT INTO PRINSLOO STREET, PROCEED AND TURN RIGHT INTO PRINSLOO STREET, PROCEED AND TURN LEFT INTO WATERMEYER ROAD, PROCEED AND TURN RIGHT INTO PRETORIA ROAD, PROCEED AND TURN LEFT INTO ALWYN STREET, PROCEED AND ENTER NELLMAPIUS TAXI RANK, OFFLOAD AND LOAD ALL THE WAY.

7.2.1.2 NELLMAPIUS MAIN TAXI RANK (Origin), BOSMAN STATION TAXI RANK (Destination) GPTSHMATA1906(1000PN10012J00052071)FROM NELLMAPIUS TAXI RANK, LOAD, PROCEED TO ALWYN
STREET, TURN LEFT INTO LESEDI STREET, PROCEED TO OLD PRETORIA ROAD, TURN LEFT INTO SIMON
VERMOTEN, PROCEED AND TURN RIGHT INTO N4, PROCEED TO PRETORIUS STREET, TURN LEFT INTO PAUL

54

KRUGER STREET.TURN RIGHT INTO SCHIDING STREET.PROCEED TO BOSMAN STATION, OFFLOAD.

RETURN BY TURNING RIGHT INTO JACOB MAREE STREET, TURN RIGHT INTO SCHOEMAN STREET, BACK INTO N4 EAST, PROCEED TURN LEFT INTO SIMON VERMOTEN, PROCEED AND TURN RIGHT INTO OLD PRETORIA ROAD, PROCEED AND ENTER NELLMAPIUS TAXI RANK, OFFLOAD AND LOAD ALL THE WAY.

7.2.1.2 NELLMAPIUS MAIN TAXI RANK (Origin), PRINSLOO TEMPORARY ALLOCATED TAXI RANK (Destination) - GPTSHMATA1905(1000PN1000LT00052070)FROM NELLMAPIUS MAIN TAXI RANK, LOAD, PROCEED TO ALWYN STREET, TURN RIGHT INTO OLD PRETORIA ROAD, PROCEED TO CHURCH STREET, PROCEED AND TUR NLEFT IJNTO PRINSLOO STREET, TURN RIGHT INTO PRETORIA STREET, PROCEED AND TURN RIGHT INTO VANDERWALT STREET, PROCEED TO BLOED TAXI RANK, OFFLOAD, PROCEED AND TURN RIGHT INTO BOOM STREET, PROCEED INTO PRINSLOO STREET, AND ENTER PRINSLOO STREET TEMPORARY RANK, OFFLOAD AND LOAD ALL THE WAY.

### **RETURN ROUTE:**

FROM PRINSLOO STREET TEMPORARY TAXI RANK, LOAD, PROCEED AND TURN LEFT INTO CHURCH STREET, PROCEED TO OLD PRETORIA ROAD, PROCEED AND TURN LEFT INTO ALWYN STREET, AND ENTER NELLMAPIUS TAXI RANK, OFFLOAD AND LOAD ALL THE WAY.

7.2.1.2 NELLMAPIUS TAXI RANK (Origin), MARABASTAD\JERUSELEM TAXI RANK (Destination) GPTSHMATA1904(1000PO1001IF00052069)FROM NELLMAPIUS TOWNSHIP MAIN TAXI RANK, LOAD, PROCEED
TO ALWYN STREET, TURN RIGHT INTO OLD PRETORIA STREET, TURN RIGHT INTO HANS STRYDOM, TURN
RIGHT INTO N4 WEST, PROCEED TO PRETORIUS STREET, PROCEED AND TURN RIGHT INTO BOSMAN
STREET, PROCEED TURN LEFT INTO BLOEDSTREET, PROCEED TURN RIGHT INTO JERUSALEM STREET,
PROCEED AND ENTER JERUSALEM TAXI RANK, OFFLOAD AND LOAD.

#### **RETURN ROUTE:**

FROM JERUSALEM TAXI RANK, LOAD, PROCEED TO BOOM STREET, PROCEED AND TURN RIGHTY INTO ANDRIES STREET, PROCEED AND TUR NLEFT INTO SCHOEMAN STREET, PROCEED TO N2 EAST, PROCEED, TURN HANS STRYDOM STREET, PROCEED AND TURN LEFT INTO OLD PRETORIA ROAD, PROCEED AND TURN ALWYN STREET, PROCEED AND ENTER NELLMAPIUS TOWN, OFFLAOD AND LOAD ALL THE WAY.

7.2.1.2 DENNEBOOM/MAMELODI EAST TAXI RANK (Origin), MARABASTAD VIA GEZINA/SOUTPAN/CHAMBELIN (Destination) - GPTSHMATA1903A4(1001MY1001IF00052052)FROM MAMELODI EAST TAXI RANK, LOAD, TURN LEFT INTO TSAMAYA ROAD, TURN RIGHT INTO CROSS ROAD, PROCEED INTO LEDWABA STREET, PROCEED INTO SIBANDA STREET, TURN RIGHT INTO TSAMAYA ROAD, PASS DENNEBOOM TAXI RANK, PROCEED TO STORMVEOL ROAD, TURN LEFT INTO SOUTPAN ROAD, PROCEED TO DR SALVAGE ROAD, PROCEED STRAIGHT INTO BLOED STREET, OFFLOAD AND LOAD, PROCEED AND TURN RIGHT INTO JERUSALEM STREET, PROCEED AND ENTER MARABASTAD MAIN TAXI RANK, OFFLOAD AND LOAD.

RETURN USING SAME ROUTE

7.2.1.2 DENNEBOOM/MAMELODI EAST TAXI RANK (Origin), TEMBISA OAKMOOR TAXI RANK (Destination) GPTSHMATA1932A1(1001MY1001MK10052127)FROM DENNEBOOM/MAMELODI EAST TAXI RANK LOAD,
PROCEED AND JOIN MASAKHANE ROAD, PROCEED AND JOIN WATLOO ROAD, PROCEED AND JOIN WATER
MEYER ROAD, TURN RIGHT INTO N4 WEST, PROCEED AND TURN LEFT INTO N1 SOUTH, PROCEED TURN LEFT
INTO BOTHA AVENUE, DROP OFF AT IRENE STATION, PROCEED AND JOIN IRENE ROAD, PROCEED STRAIGHT
UNTIL AT OLIFANTS FONTEIN ROAD DROP OFF, PROCEED AND PASS TEMBISA HOSPITAL DROP OFF,
PROCEED AND JOIN BRIAN MAZIBUKO STREET, PROCEED STRAIGHT INTO TEMBISA OAKMOOR TAXI RANK
DROP OFF AND LOAD.

RETURN BACK THE SAME ROUTE.

7.2.1.2 DENNEBOOM/MAMELODI EAST TAXI RANK (Origin), TEMBISA OAKMOOR TAXI RANK (Destination) GPTSHMATA1932(1001MY1001MK10052126)FROM DENNEBOOM/MAMELODI EAST TAXI RANK LOAD, PROCEED
AND JOIN MASAKHANE ROAD, PROCEED AND JOIN WATLOO ROAD, PROCEED AND JOIN WATER MEYER
ROAD, TURN RIGHT INTO N4 WEST, PROCEED AND TURN LEFT INTO N1 SOUTH, PROCEED TURN LEFT INTO
JAN SMUTS OFF RAMP (R21) PROCEED AND TURN LEFT INTO OLIFANTSFONTEIN OFF RAMP, TURN RIGHT
OLD KEMPTON PARK ROAD DROP OFF, PROCEED STRAIGHT AND TURN LEFT INTO OLD KEMPTON PARK
DROP OFF ROAD, TURN RIGHT INTO TEMBISA SOUTH ROAD DROP OFF, PROCEED AND TURN LEFT INTO
BRIAN MAZIBUKO STREET DROP OFF, PROCEED STRAIGHT INTO TEMBISA OAKMOOR TAXI RANK DROP OFF
AND LOAD.

RETURN BACK THE SAME ROUTE.

7.2.1.2 DENNEBOOM/MAMELODI EAST TAXI RANK (Origin), WONDERBOOM STATION/WONDERPARK/ROSSLYN (Destination) - GPTSHMATA1931A1(1001MY1000N900052125)FROM DENNEBOOM/MAMELODI EAST TAXI RANK LOAD, INTO TSAMAYA ROAD PROCEED AND JOIN STORMVOEL PROCEED TURN RIGHT INTO N1 TO PIETERSBURG PROCEED TURN LEFT INTO ZAMBESI DRIVE PROCEED PASS KOLONADE, SINOVILLE PROCEED AND TURN RIGHT INTO LAVENDER ROAD, TURN LEFT INTO ONDERSTEPOORT, PROCEED AND PASS AKASIA, PROCEED AND JOIN BRITS ROAD PROCEED AND JOIN ROSSELYN ROAD, PROCEED STRAIGHT INTO ROSSLYN TAXI RANK DROP OFF AND LOAD.

RETURN BACK THE SAME ROUTE. DROP OFF AND LOAD.

7.2.1.2 DENNEBOOM/MAMELODI EAST TAXI RANK (Origin), WONDERBOOM STATION/WONDERPARK/ROSSLYN (Destination) - GPTSHMATA1931(1001MY1000N800052124)FROM DENNEBOOM/MAMELODI EAST TAXI RANK LOAD, INTO TSAMAYA ROAD PROCEED AND JOIN STORMVOEL PROCEED TURN RIGHT INTO N1 TO PIETERSBURG PROCEED TURN LEFT INTO ZAMBESI DRIVE PROCEED PASS KOLONADE, SINOVILLE PROCEED AND TURN RIGHT INTO LAVENDER ROAD, TURN LEFT INTO ONDERSTEPOORT ROAD TURN LEFT INTO M1 TO PRETORIA PROCEED UPTO WONDERBOOM STATION DROP OFF AND LOAD, TURN RIGHT INTO RACHEL DE BEER STREET PROCEED PASS THERESA PARK DROP OFF, PROCEED ON RACHEL DE BEER, PROCEED AND JOIN BRITS ROAD, CROSS OVER (R80) MABOPANE HIGHWAY TURN RIGHT INTO HEINRICH AVENUE TURN RIGHT INTO WONDERPARK SHOPPING CENTRE DROP OFF AND LOAD, FROM WONDERPARK SHOPPING CENTRE TURN LEFT INTO HEINRICH AVENUE TURN LEFT INTO R80 MABOPANE HIGHWAY PROCEED UNTIL AT ROSSLYN OFF RAMP TURN LEFT INTO BRITS ROAD PROCEED AND JOIN ROSSLYN ROAD INTO ROSSLYN SHOPPING CENTRE DROP OFF AND LOAD,

RETURN BACK SAME ROUTE TO WONDERBOOM STATION, TURN RIGHT INTO ONDERSTEPOORT ROAD PROCEED AND TURN RIGHT INTO LAVENDER ROAD PROCEED AND TURN LEFT INTO ZAMBESI ROAD PROCEED, PASS SINOVILLE, PASS KOLONADE PROCEED AND TURN RIGHT INTO N1 SOUTH PROCEED AND TURN LEFT INTO STORNVOEL / MAMELODI OFF RAMP PROCEED AND TURN LEFT STORMVOEL ROAD TURN RIGHT INTO MASAKHANE ROAD TURN RIGHT INTO ZASM STREET, TURN RIGHT INTO DENNEBOOM STATION DROP OFF.

7.2.1.3 DENNEBOOM STATION MAIN TAXI RANK (Origin), EKANGALA TEMPORARY ALLOCATED TAXI RANK (Destination) - GPTSHMATA1929(1001MY1201D410052123)FROM DENNEBOOM STATION LOAD, TURN RIGHT INTO TSAMAYA ROAD, PROCEED AND TURN LEFT INTO BAVIAAN ROAD, PROCEED AND RIGHT INTO CULLINAN ROAD, PROCEED AND PASS CULLINAN SHOPPING CENTRE, PROCEED AND TURN LEFT INTO BRONKORSPRUIT ROAD, PROCEED AND TURN RIGHT INTO EKANGALA TAXI RANK, OFFLOAD AND LOAD.

RETURN SAME ROUTE

7.2.1.3 DENNEBOOM/MAMELODI EAST TAXI RANK (Origin), HAMMANSKRAAL/KOPANONG MAIN TAXI RANK (Destination) - GPTSHMATA1928(1001MY1001N100052122)FROM DENNEBOOM STATION MAIN TAXI RANK, LOAD, TURN LEFT INTO TSAMAYA ROAD, PROCEED STRAIGHT INTO STORMVOEL STREET, PROCEED AND TURN RIGHT INTO N1 NORTH, PROCEED TURN LEFT AT WALLMANSTHAL OFF RAMP, TURN RIGHT INTO R101 NORTH, PROCEED AND CROSS DOUGLAS ROAD, PROCEED AND TURN LEFT INTO HAMMANSKRAAL/KOPANONG MAIN TAXI RANK.

FROM HAMMANSKRAAL KOPANONG MAIN TAXI RANK, LOAD, TURN RIGHT INTO HERMAN STREET, TURN RIGHT INTO R101, TURN LEFT TOWARDS WALLMANSTHAL ROAD, PROCEED AND TURN RIGHT INTO N1 SOUTH, PROCEED AND TURN LEFT INTO STORMVOEL/MAMELODI OFF RAMP, PROCEED AND TURN LEFT STORMVOEL ROAD, PROCEED AND TURN RIGHT INTO MASAKHANE ROAD, TURN RIGHT INTO ZASM STREET, PROCEE INTO DENNEBOOM MAIN TAXI RANK. OFFLOAD AND LOAD

7.2.1.3 DENNEBOOM/MAMELODI EAST TAXI RANK (Origin), MIDRAND/ALEXANDRA/SANDTON CITY (Destination) - GPTSHMATA1927(1001MY1001KO10052121)FROM DENNEBOOM/MAMELODI EAST MAIN TAXI RANK, LOAD, PROCEED INTO MASAKHANE ROAD, PROCEED INTO WATLOO ROAD, PROCEED STRAIGHT INTO WATERMEYER ROAD, PROCEED AND TURN RIGHT INTO N4 WEST, PROCEED AND TURN LEFT N1 SOUTH, PROCEED AND PASS CENTURION, PROCEED TURN LEFT INTO OLD JOHANNESBURG ROAD, PROCEED AND TURN RIGHT INTO BRAKFONTEIN ROAD, PROCEED AND TURN LEFT INTO OLD JOHANNESBURG ROAD, PROCEED AND TURN RIGHT INTO R562 WEST, TURN LEFT INTO NOORDWYK LEYER ROAD, PROCEED AND TURN LEFT INTO VODACOM BOULEVARD, OFFLOAD ONLY, TURN BACK INTO BOULEVARD ROAD, PROCEED AND TURN LEFT INTO NOORDWYK LEYER ROAD, PROCEED AND TURN LEFT INTO NEW ROAD AVENUE, PROCEED AND TURN RIGHT INTO OLD PRETORIA MAIN ROAD, PROCEED AND TURN LEFT INTO SUID STREET, PROCEED INTO MIDRAND TAXI RANK, OFFLOAD ONLY, TURN RIGHT INTO SUID STREET, TURN LEFT INTO OLD PRETORIA MAIN ROAD, PROCEED AND TURN LEFT INTO WOODMEAD DRIVE, PROCEED AND OFFRAMP LEFT INTO WOODMEAD ROAD, PROCEED AND TURN LEFT INTO WOODMEAD DRIVE,

PROCEED AND TURN RIGHT INTO PRETORIA MAIN ROAD, PROCEED AND TURN LEFT INTO WATT AVENUE, PROCEED AND TURN LEFT INTO THIRD AVENUE, PROCEED INTO ALEXANDER MAIN TAXI RANK, OFFLOAD ONLY, PROCEED AND TURN RIGHT INTO THIRD AVENUE, PROCEED AND TURN LEFT INTO OLD PRETORIA MAIN ROAD, PROCEED AND TURN RIGHT INTO M85 (ARTRIGHT DRIVE), PROCEED AND TURN LEFT INTO KATHERINE AVENUE, TURN RIGHT SANDTON CITY MAIN TAXI RANK, OFFLOAD AND LOAD.

RETURN BACK USING SAME ROUTE.

7.2.1.3 DENNEBOOM/MAMELODI EAST TAXI RANK (Origin), CENTURION TAXI RANK (Destination) GPTSHMATA1926(1001MY1001KT00052120)FROM DENNEBOOM/MAMELODI EAST MAIN TAXI RANK, LOAD,
PROCEED INTO MASAKHANE ROAD, PROCEED INTO WATLOO ROAD, PROCEED INTO WATERMEYER ROAD,
PROCEED AND TURN RIGHT INTO N4 WEST, PROCEED AND TURN LEFT INTO N1 SOUTH, PROCEED AND
OFFRAMP LEFT INTO JOHN VOSTER DRIVE, PROCEED AND TURN RIGHT INTO LENCHEN AVENUE, TURN LEFT
INTO SOUTH STREET, TURN LEFT INTO CENTURION MAIN TAXI RANK, OFFLOAD AND LOAD.

## RETURN TRIP.

FROM CENTURION MAIN TAXI RANK, LOAD, TURN RIGHT INTO SOUTH STREET, PROCEED AND TURN RIGHT INTO HEUEEL STREET, PROCEED AND TURN LEFT INTO JOHN VOSTER DRIVE, PROCEED AND TURN LEFT INTO N1 NORTH, PROCEED AND TURN LEFT INTO N4 EAST, PROCEED AND TURN LEFT INTO WATERMEYER ROAD, PROCEED AINTO WATLOO ROAD, TURN LEFT INTO ZASM STREET, PROCEED AND TURN RIGHT INTO MASAKHANE ROAD, PROCEED AND ENTER DENNEBOOM STATION MAIN TAXI RANK, OFFLOAD AND LOAD.

7.2.1.3 DENNEBOOM/MAMELODI EAST TAXI RANK (Origin), BROOKLYN TAXI RANK (Destination) GPTSHMATA1925(1001MY1000L300052119)FROM DENNEBOOM/MAMELODI EAST TAXI RANK LOAD, PROCEED
AND JOIN MASAKHANE ROAD, PROCEED AND JOIN SIMON VER MOOTEN ROAD DROP OFF AND LOAD,
PROCEED AND TURN RIGHT INTO N4, TO PRETORIA, PROCEED AND TURN LEFT INTO GORDON ROAD DROP
OFF AND LOAD, PROCEED AND JOIN DUNCAN ROAD DROP OFF AND LOAD, PROCEED UPTO BROOKLYN
SHOPPING CENTRE TAXI RANK DROP OFF AND LOAD.

## **RETURN ROUTE:**

FROM BROOKLYN SHOPPING CENTRE TAXI RANK LOAD, PROCEED INTO DUNCAN STREET, PROCEED AND TURN RIGHT INTO LYNWOOD ROAD DROP OFF AND LOAD, PROCEED AND TURN LEFT INTO LYNBURN ROAD DROP OFF AND LOAD, PROCEED TURN RIGHT INTO WATER MEYER STREET DROP OFF AND LOAD, PROCEED AND JOIN WATLOO ROAD, TURN LEFT INTO ZASM ROAD, PROCEED STRAIGHT INTO DENNEBOOM/MAMELODI EAST TAXI RANK.

7.2.1.3 DENNEBOOM/MAMELODI EAST TAXI RANK (Origin), ONBEKEND/WELBEKEND TEMPORARY ALLOCATED TAXI RANK (Destination) - GPTSHMATA1924(1001MY1205UD00052118)FROM DENNEBOOM/MAMELODI EAST TAXI RANK LOAD, PROCEED AND JOIN MASAKHANE ROAD, PROCEED AND JOIN SIMON VER MOOTEN ROAD DROP OFF AND LOAD, PROCEED AND TURN LEFT INTO LYWOOD ROAD DROP OFF AND LOAD, PROCEED AND TURN RIGHT INTO HANS STRYDOM ROAD DROP OFF AND LOAD, PROCEED AND TURN LEFT INTO GARSFONTEIN ROAD DROP OFF AND LOAD, PROCEED AND PASS PRETORIA EAST HOSPITAL DROP OFF AND LOAD, PASS WOODLANDS BOULEVARD, MOOIKLOOF, RIETFONTIEN, GROOTFONTEIN, TIERPOORT, PROCEED AND TURN LEFT INTO R25 TO BRONKHORSPRUIT, PROCEED AND TURN LEFT INTO M6(LYNWOOD ROAD) DROP OFF AND LOAD.

7.2.1.3 DENNEBOOM/MAMELODI EAST TAXI RANK (Origin), WOODLOANDS/MORELETA EAST TEMPORARY ALLOCATED TAXI RANK (Destination) - GPTSHMATA1923(1001MY1205MW00052116)FROM DENNEBOOM/MAMELODI EAST TAXI RANK LOAD, PROCEED AND JOIN MASAKHANE ROAD, TURN LEFT INTO SIMON VER MOOTEN ROAD DROP OFF AND LOAD, PROCEED AND TURN LEFT INTO OLD PRETORIA ROAD DROP OFF AND LOAD, PROCEED TURN RIGHT INTO LIBERTAS ROAD DROP OFF AND LOAD, PROCEED TURN LEFT INTO STELLENBERG AVENUE DROP OFF AND LOAD, PROCEED AND TURN RIGHT INTO HANS STRYDOM ROAD DROP OFF AND LOAD, PROCEED AND TURN LEFT INTO OLYMPUS DRIVE DROP OFF AND LOAD, PROCEED AND JOIN DEVILLE BOIS MARVIL DRIVE DROP OFF AND LOAD, PROCEED AND SBOULEVARD AND GOLF COURT DROP OFF AND LOAD, PROCEED STRAIGHT UPTO OLIVEWOOD CENTRE DROP OFF AND LOAD, PROCEED STRAIGHT UPTO ELARDUS PARK SHOPPING CENTRE DROP OFF AND LOAD.

RETURN BACK THE SAME ROUTE, DROP OFF AND LOAD.

7.2.1.3 DENNEBOOM/MAMELODI EAST TAXI RANK (Origin), ELARDUSPARK VIA MORELETA PARK TEMPORARY ALLOCATED TAXI RANK (Destination) - GPTSHMATA1922(1001MY1205MT00052115)FROM DENNEBOOM/MAMELODI EAST TAXI RANK LOAD, PROCEED AND JOIN MASAKHANE ROAD, PROCEED AND

JOIN WATLOO ROAD, PROCEED AND JOIN WATER MEYER STREET DROP OFF AND LOAD, PROCEED AND TURN RIGHT INTO CUSSONIA STREET DROP OFF AND LOAD, PROCEED AND TURN LEFT INTO MEIRING NAUDE STREET DROP OFF AND LOAD, PROCEED AND CROSS LYNWOOD ROAD, PROCEED STRAIGHT INTO N1 SOUTH, PROCEED STRIAGHT AND TURN LEFT INTO DELMAS OFF RAMP, TURN RIGHT INTO ELARDUS PARK SHOPPING CENTRE DROP OFF AND LOAD.

RETURN BACK THE SAME ROUTE, DROP OFF AND LOAD.

7.2.1.3 DENNEBOOM/MAMELODI EAST TAXI RANK (Origin), CONSTANTIA PARK TEMPORARY ALLOCATED TAXI RANK (Destination) - GPTSHMATA1921(1001MY1205OE00052114)FROM DENNEBOOM/MAMELODI EAST TAXI RANK LOAD, PROCEED AND JOIN MASAKHANE ROAD, PROCEED AND JOIN SIMON VER MOOTEN ROAD DROP OFF AND LOAD, PROCEED AND TURN RIGHT INTO LYNWOOD ROAD DROP OFF AND LOAD, PROCEED AND TURN LEFT INTO GENERAL LOUIS BOTHA AVENUE DROP OFF AND LOAD, PROCEED STRAIGHT AND TURN LEFT INTO ATTER BURY ROAD DROP OFF AND LOAD, PROCEED TURN RIGHT INTO WINDSOR DRIVE DROP OFF AND LOAD, PROCEED AND TURN RIGHT INTO JAQUELINE STREET DROP OFF AND LOAD, PROCEED TURN LEFT INTO SERENE STREET DROP OFF AND LOAD, PROCEED AND TURN LEFT INTO DIVERNOY STREET DROP OFF AND LOAD, PROCEED STRAIGHT INTO CONSTANTIA PARK TEMPORARY ALLOCATED TAXI RANK DROP OFF AND LOAD.

RETURN BACK THE SAME ROUTE, DROP OFF AND LOAD.

7.2.1.3 DENNEBOOM/MAMELODI EAST TAXI RANK (Origin), SILVERLAKE TEMORARY ALLOCATED TAXI RANK (Destination) - GPTSHMATA1920A1(1001MY1000MM00052113)FROM DENNEBOOM/MAMELODI EAST TAXI RANK LOAD, PROCEED INTO MASAKHANE ROAD, PROCEED AND JOIN SIMON VER MOOTEN ROAD DROP OFF AND LOAD, PROCEED AND TURN LEFT INTO OLD PRETORIA ROAD DROP OFF AND LOAD, PROCEED AND TURN RIGHT INTO LIBERTAS ROAD DROP OFF AND LOAD, PROCEED AND TURN LEFT INTO STELLENBERG ROAD DROP OFF AND LOAD, PROCEED AND PASS HANSDRIJDOM ROAD, PROCEED INTO TRADE CENTRE DROP OFF AND LOAD.

RETURN BACK THE SAME ROUTE, DROP OFF AND LOAD.

7.2.1.4 DENNEBOOM/MAMELODI EAST TAXI RANK (Origin), SILVERLAKE TEMORARY ALLOCATED TAXI RANK (Destination) - GPTSHMATA1920(1001MY1000MM00052112)FROM DENNEBOOM/MAMELODI EAST TAXI RANK LOAD, PROCEED AND JOIN MASAKHANE ROAD, PROCEED AND JOIN SIMON VER MOOTEN ROAD DROP OFF AND LOAD, PROCEED AND TURN LEFT INTO LYNWOOD ROAD DROP OFF AND LOAD, PROCEED AND PASS HANSDRIJDOM ROAD, PROCEED STRAIGHT INTO SILVERLAKE TEMPORARY ALLOCATED TAXI RANK DROP OFF AND LOAD.

### **RETURN**

FROM SILVERLAKE TEMPORARY ALLOCATED TAXI RANK LOAD, PROCEED AND JOIN LYNWOOD ROAD, PROCEED STRAIGHT AND TURN RIGHT INTO SIMON VER MOOTEN ROAD DROP OFF AND LOAD, PROCEED AND JOIN ZASAM STREET DROP OFF AND LOAD, PROCEED AND TURN RIGHT INTO MASAKHANE ROAD, PROCEED INTO DENNEBOOM/MAMELODI EAST TAXI RANK.

1) AOGPGP0118155 2) Mamarumo Deborah Maake 2 4610050508086 3) 4754 Block B, Mabopane, Mabopane, 0190 MABOPANE WINTERVELDT KLIPGAT TAXI ASSOCIATION

4) not available New OL

6)

5) 1 x 18 (Seating)
Gazette Number: GPGTSHW 698 (10 Nov 2015)

- 7.1.) Proposed List of Routes
- 7.1.1.) Minibus taxi-type service
- 7.1.1.1. Mabopane railway Station Taxi Rank(Brits) (Origin), Klipgat (Brits Rural) (Destination) -GPTSH(MAWIKTA)4503(1000ZC12062N00152893)Mabopane railway Station taxi rank(Brits) Klipgat(Brits rural) From Mabopane railway station taxi rank through Odi prison to klipgat and back. ALTERNATIVE

From Mabopane railway station taxi rank through Ipeleng Multipurpose centre Morula sun turn right into Odi hospital to klipgat and back

7.1.1.2. MABOPANE STATION MAIN TAXI RANK (Origin), Brits Taxi Rank (Destination) -GPTSH(PSTA)4502(1001T91000Z810152754)From Mabopane Railway Station taxi rank through M17 Turn left into Rosslyn road turn right into Brits road to Brits taxi rank. ALTERNATIVE ROUTE From Mabopane railway station through Morula Sun, Hebron, Garankuwa through zone 16 Ramogodi turn right into Brits road to Brits Taxi rank and back.

7.1.1.3. MABOPANE STATION MAIN TAXI RANK (Origin), Mafikeng Taxi Rank (Destination) -

GPTSH(MAWIKTA)4504(1001T96000YX10152755)From Mabopane railway station through M17,turn left into Rosslyn road at Garankuwa T junction, turn right into brits road, turn left into haartebees road turn right into Bakwena Platinum Mine highway through Rusternburg,Swartruggens,Zeerust to Mafikeng taxi Rank and Back.

ALTERNATIVE ROUTE

From Mabopane railway station through M17 turn left into rosslyn road at Garankuwa T junction,turn right into Brits road,hartebeest road,bakwena Platinum highway,turn left into old rusternburg road,rex road,turn left into derby road,right into koster road through lichternburg,rooigrond to Mafikeng taxi rank and back.

7.1.1.4. Mabopane railway Station Taxi Rank(Brits) (Origin), Winterveldt Ward11 (Winterveld) (Destination) -

GPTSH(MAWIKTA)4505(1000ZC12056F10153016)From Mabopane railway taxi rank through Makgatho,Flats,Nkuna, Checkers to Makaunyane and back.

**ALTERNATIVE 1** 

From Mabopane railway taxi rank through Manamelong School, Pinkies, Seloane, Mabitsela, Phalane, Slovo and back ALTERNATIVE 2

From Mabopane railway station taxi rank through Jakalas, Maloka, Nonyane and back ALTERNATIVE 3

From Mabopane railway station taxi rank through Cosmos,Boekenhout office,turn right at Anglican church straight to winterveldt,Beirut,Slovo,Lebanon,Block U through malathleng to Terminus and back.

7.1.1.5. MABOPANE STATION TAXI RANK (Origin), BLOED STREET TAXI RANK (Destination) -

GPTSH(MAWIKTA)4501(1001QI1001O500152753)Mabopane railway Station Taxi Rank(Brits) Bloed Street Taxi Rank(Pretoria) From various parts of Winterveldt and Mabopane through Sun valley,M17 into Ruth First into R80 Mabopane Highway joinWellen street,Claremont street to Moot street, DF Malan street,Schubart street,Vermuelen street.DU Toit street,Beatrix street,Bloed street to Bloed street taxi rank and back.

ALTERNATIVE 1

From Mabopane to Pretoria through Sun valley,M17 into Ruth First join Bremmer street into Wellen street connecting Claremont street to Moot street,DF Malan street into Bloed street to Bloed street Taxi Rank and back.

ALTERNATIVE 2

From mabopane through onderstepoort Pretoria north into DF Malan,Boom street,andries street,du toit street into bloed street to bloed street taxi rank.

ALTERNATIVE 3

From Mabopane through onderstepoort into DF Malan,Boom street, paul kruger street,andries street,du doit street into bloed street to bloed street taxi rank and back.

**ALTERNATIVE 4** 

Mabopane railway station taxi rank through M17,Ruth First turn right into mabopane highway,turn left into N4 through N1 turn left into Atterbury turn left Menlyn Shopping Centre.

From Mabopane railway station rank through Sun valley,M17 Ruth first turn right to mabopane highway,turn left into Witbank highway N4,N1 turn into lyn east turn off into Stormvoel street,Denneboom railway station to mamelodi and back.

- 1) AOGPGP0118163 2) ME MOGANEDI 6206125291085
  - 5
- 4) LGPGP0184246 Transfer of OL
- 6)

- 3) 25906 EXT 8, MAMELODI EAST, TSHWANE, 0122 MAMELODI AMALGAMATED TAXI ASSOCIATION
- 5) 1 x 15 (Seating)
- Gazette Number: GPGTSHW 698 (10 Nov 2015)

- 7.1.) Proposed List of Routes
- 7.1.1.) Minibus taxi-type service
- 7.1.1.1. MAMELODI EAST TEMPORARY ALLOCATED TAXI RANK (Origin), ROSSLYN MAIN TAXI RANK (Destination) GPTSH(MATA)1931A1(10024D1001Q600170903)From Mamelodi East informal Taxi Rank join Baviaan Road proceed and turn left into Zambezi/ cullinan Road proceed, drop and load at Baviaanspoort, kameeldrift, Zambezi Shopping mall, kolonade, Sinoville proceed and turn right into Lavender road, turn left into Onderstepoort, proceed and pass Akasia proceed and join Brits Road proceed and join Rosslyn road proceed and turn left into Rosslyn Shopping Centre proceed and turn left into Rosslyn Taxi Rank drop and load all the way.
- 7.1.1.2. DENNEBOOM STATION MAIN TAXI RANK (Origin), PRETORIA BLOED STREET MAIN TAXI RANK (Destination) GPTSHMATA1901(1001MY1001OL00052037)FROM DENNEBOOM/MAMELODI EAST TAXI RANK, LOAD, TURN LEFT INTO TSAMAYA ROAD, PROCEED TO WATLOO ROAD, TURN RIGHT INTO OLD PRETORIA ROAD, PROCEED INTO CHURCH STREET, PROCEED AND TURN LEFT INTO PRINSLOO STREET, TURN RIGHT INTO PRETORIUS STREET, TURN RIGHT INTO VANDER WALT STREET, PROCEED AND TURN RIGHT INTO BLOED STREET TAXI RANK, OFFLOAD AND LOAD. OFFLOAD AND LOAD ALL THE WAY.

RETURN ROUTE:

FROM BLOED STREET MAIN TAXI RANK, LOAD, TURN RIGHT INTO PRINSLOO STREET, PROCEED AND TURN

59

LEFT INTO VERMELEUN STREET, PROCEED INTO CHURCH STREET, PROCEED TO OLD PRETORIA ROAD, PROCEED AND TURN LEFT INTO WATLOO ROAD, TURN INTO ZASM STREET, TURN INTO MASAKHANE ROAD, PROCEED AND ENTER DENNEBOOM/ MAMELODI EAST TAXI RANK, OFFLOAD AND LOAD ALL THE WAY.

7.1.1.3. DENNEBOOM\MAMELODI MAIN TAXI RANK (Origin), PRETORIA CBD (Destination) GPTSHMATA1901A1(1001MY1001OL00052038)ALTERNATIVE 1.
FROM DENNEBOOM STATION MAIN TAXI RANK, PROCEED AND JOIN PRETORIUS STREET, COLBAYN,

PROCEED AND TURN LEFT INTO HEMILTON ROAD, TURN RIGHT IN EASLYN STREET, PROCEED TO SUNNYSIDE, JOIN SKINNER STREET, TURN RIGHT VAN DER WALT STRET, PROCEED INTO BLOED STREET, PROCEED TO BLOED STREET MAIN TAXI RANK, OFFLOAD ONLY,

#### **RETURN ROUTE:**

FROM BLOED STREET MAIN TAXI RANK, TURN RIGHT INTO BOOM STREET, TURN RIGHT INTO PRINSLOO STREET, LOAD, PROCEED AND TURN LEFT INTO SCHOEMAN STREET, PROCEED STRAIGHT INTO N4 EAST, TURN LEFT INTO WATERMEYER STREET, PROCEED STRAIGHT INTO WATLOO ROAD, PROCEED AND TURN LEFT INTO ZASM STREET, PROCEED AND TURN RIGHT INTO MASAKHANE STREET, PROCEED AND ENTER DENNEBOOM STATION MAIN TAXI RANK. OFFLOAD AND LOAD.

7.1.1.4. DENNEBOOM STATION MAIN TAXI RANK (Origin), BOSMAN STATION TAXI RANK (Destination) - GPTSHMATA1902(1001MY1001K100052041)FROM DENNEBOOM STATION MAIN TAXI RANK, LOAD, PROCEED STRAIGHT INTO MASAKHANE ROAD, PROCEED STRAIGHT INTO WATLOO ROAD, PROCEED STRAIGHT INTO WATERMEYER ROAD, PROCEED AND TURN RIGHT INTO N4 WEST, PROCEED STRAIGHT INTO PRETORIUS STREET, PROCEED AND TURN LEFT INTO GORDON ROAD, LOAD AND OFFLOAD, PROCEED AND TURN RIGHT INTO DUNCAN STREET, OFFLOAD ONLY, PROCEED AND TURN RIGHT INTO LYNWOOD ROAD, LOAD AND OFFLOAD, PROCEED AND TURN RIGHT INTO PARK STREET, OFFLOAD, PROCEED AND TURN RIGHT INTO BOSMAN STATION MAIN TAXI RANK, LOAD AND OFFLOAD.

### RETURN USING SAME ROUTE:

7.1.1.5. DENNEBOOM/MAMELODI EAST TAXI RANK (Origin), MARABASTAD VIA GEZINA/SOUTPAN/CHAMBELIN (Destination) - GPTSHMATA1903(1001MY1001IF00052042)(A)
FROM DENNEBOOM TAXI RANK, LOAD, TURN LEFT INTO TSAMAYA ROAD, PROCEED TO STORMVEOL ROAD, PROCEED TO MICHAEL BRINK STREET, TURN LEFT INTO D.F. MALAN, TURN RIGHT INTO H.F VERWOED DRIVE, PROCEED AND TURN RIGHT INTO DR SALVAGE ROAD, PROCEED TURN LEFT INTO BLOED STREET, PROCEED TURN RIGHT INTO JERUSALEM STREET, PROCEED AND ENTER JERUSALEM TAXI RANK, OFFLOAD AND LOAD ALL THE WAY.

# **RETURN ROUTE:**

FROM JERUSALEM TAXI RANK, LOAD, PROCEED TO BOOM STREET, PROCEED AND TURN LEFT INTO DR SALVAGE STREET, PROCEED AND TURN LEFT INTO VOORTREKKER ROAD, PROCEED TURN RIGHT INTO FREDERIKA STREET, PROCEED AND STURN RIGHT INTO FRATES STREET, PROCED AND TURN LEFT INTO MICHAEL BRIK, PROCEED TO STORMVOEL ROAD, PROCEED AND TURN RIGHT INTO MASAKHANE ROAD, PROCEED AND TURN RIGHT INTO ZASM STREET, TURN RIGHT INTO MASAKHANE STREET, PROCEED AND ENTER DENNEBOOM TAXI RANK, OFFLOAD AND LOAD ALL THE WAY.

7.1.1.6. DENNEBOOM/MAMELODI EAST TAXI RANK (Origin), MARABASTAD VIA GEZINA/SOUTPAN/CHAMBELIN (Destination) - GPTSHMATA1903A1(1001MY1001IF00052044)FROM DENNEBOOM TAXI RANK, LOAD, TURN LEFT INTO TSAMAYA ROAD, PROCEED TO STORMVOEL, PROCEED AND TURN LEFT INTO SOUTPAN ROAD, PROCEED TO BLOED STREET, OFFLOAD ONLY, TURN RIGHT INTO JERUSALEM STREET, PROCEED AND ENTER JERUSALEM TAXI RANK, OFFLOAD AND LOAD ALL THE WAY.

## **RETURN ROUTE:**

FROM JERUSALEM TAXI RANK, LOAD, TURN RIGHT INTO BOOM STREET, PROCEED TO DR SALVAGE, PROCEED TO SOUTPAN ROAD, PROCEED AND TURN LEFT INTO SOUTPAN, PROCEED INTO MICHAEL BRINK, PROCEED TO STORMVOEL, PROCEED TO MASAKHANE ROAD, PROCEED AND TURN RIGHT INTO ZASM STREET, TURN RIGHT INTO MASAKHANE STREET, PROCEED AND ENTER DENNEBOOM TAXI RANK, OFFLOAD AND LOAD ALL THE WAY.

7.1.1.7. DENNEBOOM/MAMELODI EAST TAXI RANK (Origin), MARABASTAD VIA GEZINA/SOUTPAN/CHAMBELIN (Destination) - GPTSHMATA1903A2(1001MY1001IF00052045)FROM DENNEBOOM TAXI RANK, TURN RIGHT INTO TSAMAYA ROAD, PROCEED TO STORMVOEL ROAD, PROCEED TO MICHAEL BRINK, TURN LEFT INTO CHAMBERLIAN ROAD, PROCEED TURN RIGHT INTO SOUTPAN ROAD, PROCEED TO BLOED STREET, OFFLOAD ONLY, TURN RIGHT INTO JERUSALEM STREET, PROCEED AND ENTER JERUSALEM TAXI RANK, OFFLOAD AND LOAD ALL THE WAY.

RETURN ROUTE:

FROM JERUSALEM TAXI RANK, LOAD, TURN RIGHT INTO BOOM STREET, PROCEED TO DR SALVAGE, PROCEED TO SOUTPAN ROAD, PROCEED AND TURN LEFT INTO SOUTPAN, PROCEED TO STORMVOEL, PROCEED TO MASAKHANE ROAD, PROCEED AND TURN RIGHT INTO ZASM STREET, TURN RIGHT INTO MASAKHANE STREET, PROCEED AND ENTER DENNEBOOM TAXI RANK, OFFLOAD AND LOAD ALL THE WAY

7.1.1.8. DENNEBOOM/MAMELODI EAST TAXI RANK (Origin), MARABASTAD VIA GEZINA/SOUTPAN/CHAMBELIN (Destination) - GPTSHMATA1903A3(1001MY1001IF00052051)FROM MAMELODI EAST TAXI RANK, LOAD, TURN LEFT INTO TSAMAYA ROAD, TURN RIGHT INTO CROSS ROAD, PROCEED INTO LEDWABA STREET, PROCEED INTO SIBANDA STREET, TURN RIGHT INTO TSAMAYA ROAD, PASS DENNEBOOM TAXI RANK, PROCEED TO STORMVEOL ROAD, PROCEED TO MICHAEL BRINK STREET, TURN LEFT INTO D.F. MALAN, TURN RIGHT INTO H.F VERWOED DRIVE, PROCEED AND TURN RIGHT INTO DR SALVAGE ROAD, PROCEED TURN LEFT INTO BLOED STREET, PROCEED TURN RIGHT INTO JERUSALEM STREET, PROCEED AND ENTER JERUSALEM TAXI RANK, OFFLOAD AND LOAD ALL THE WAY.

### **RETURN ROUTE:**

FROM JERUSALEM TAXI RANK, LOAD, PROCEED TO BOOM STREET, PROCEED AND TURN LEFT INTO DR SALVAGE STREET, PROCEED AND TURN LEFT INTO VOORTREKKER ROAD, PROCEED TURN RIGHT INTO FREDERIKA STREET, PROCEED AND TURN RIGHT INTO FRATES STREET, PROCEED AND TURN LEFT INTO MICHAEL BRINK, PROCEED TO STORMVOEL ROAD, PROCEED AND TURN RIGHT INTO MASAKHANE ROAD, PROCEED INTO TSAMAYA ROAD, TURN LEFT INTO SIBANDA STREET, TURN RIGHT INTO LEDWABA STREET, PROCEED INTO CROSS ROAD, PROCEED AND TURN LEFT INTO TSAMAYA ROAD, PROCEED AND ENTER MAMELODI EAST TAXI RANK, OFFLOAD AND ALL THE WAY.

7.1.1.9. DENNEBOOM/MAMELODI EAST TAXI RANK (Origin), MARABASTAD VIA GEZINA/SOUTPAN/CHAMBELIN (Destination) - GPTSHMATA1903A4(1001MY1001IF00052052)FROM MAMELODI EAST TAXI RANK, LOAD, TURN LEFT INTO TSAMAYA ROAD, TURN RIGHT INTO CROSS ROAD, PROCEED INTO LEDWABA STREET, PROCEED INTO SIBANDA STREET, TURN RIGHT INTO TSAMAYA ROAD, PASS DENNEBOOM TAXI RANK, PROCEED TO STORMVEOL ROAD, TURN LEFT INTO SOUTPAN ROAD, PROCEED TO DR SALVAGE ROAD, PROCEED STRAIGHT INTO BLOED STREET, OFFLOAD AND LOAD, PROCEED AND TURN RIGHT INTO JERUSALEM STREET, PROCEED AND ENTER MARABASTAD MAIN TAXI RANK, OFFLOAD AND LOAD.

RETURN USING SAME ROUTE

7.1.1.1 NELLMAPIUS TAXI RANK (Origin), MARABASTAD\JERUSELEM TAXI RANK (Destination) GPTSHMATA1904(1000PO1001IF00052069)FROM NELLMAPIUS TOWNSHIP MAIN TAXI RANK, LOAD, PROCEED
TO ALWYN STREET, TURN RIGHT INTO OLD PRETORIA STREET, TURN RIGHT INTO HANS STRYDOM, TURN
RIGHT INTO N4 WEST, PROCEED TO PRETORIUS STREET, PROCEED AND TURN RIGHT INTO BOSMAN
STREET, PROCEED TURN LEFT INTO BLOEDSTREET, PROCEED TURN RIGHT INTO JERUSALEM STREET,
PROCEED AND ENTER JERUSALEM TAXI RANK, OFFLOAD AND LOAD.

# RETURN ROUTE:

FROM JERUSALEM TAXI RANK, LOAD, PROCEED TO BOOM STREET, PROCEED AND TURN RIGHTY INTO ANDRIES STREET, PROCEED AND TUR NLEFT INTO SCHOEMAN STREET, PROCEED TO N2 EAST, PROCEED, TURN HANS STRYDOM STREET, PROCEED AND TURN LEFT INTO OLD PRETORIA ROAD, PROCEED AND TURN ALWYN STREET, PROCEED AND ENTER NELLMAPIUS TOWN, OFFLAOD AND LOAD ALL THE WAY.

7.1.1.1 NELLMAPIUS MAIN TAXI RANK (Origin), PRINSLOO TEMPORARY ALLOCATED TAXI RANK (Destination) GPTSHMATA1905(1000PN1000LT00052070)FROM NELLMAPIUS MAIN TAXI RANK, LOAD, PROCEED TO ALWYN
STREET, TURN RIGHT INTO OLD PRETORIA ROAD, PROCEED TO CHURCH STREET, PROCEED AND TUR
NLEFT IJNTO PRINSLOO STREET, TURN RIGHT INTO PRETORIA STREET, PROCEED AND TURN RIGHT INTO
VANDERWALT STREET, PROCEED TO BLOED TAXI RANK, OFFLOAD, PROCEED AND TURN RIGHT INTO BOOM
STREET, PROCEED INTO PRINSLOO STREET, AND ENTER PRINSLOO STREET TEMPORARY RANK, OFFLOAD
AND LOAD ALL THE WAY.

## **RETURN ROUTE:**

FROM PRINSLOO STREET TEMPORARY TAXI RANK, LOAD, PROCEED AND TURN LEFT INTO CHURCH STREET, PROCEED TO OLD PRETORIA ROAD, PROCEED AND TURN LEFT INTO ALWYN STREET, AND ENTER NELLMAPIUS TAXI RANK, OFFLOAD AND LOAD ALL THE WAY.

7.1.1.1 NELLMAPIUS MAIN TAXI RANK (Origin), BOSMAN STATION TAXI RANK (Destination) GPTSHMATA1906(1000PN10012J00052071)FROM NELLMAPIUS TAXI RANK, LOAD, PROCEED TO ALWYN
STREET, TURN LEFT INTO LESEDI STREET, PROCEED TO OLD PRETORIA ROAD, TURN LEFT INTO SIMON
VERMOTEN, PROCEED AND TURN RIGHT INTO N4, PROCEED TO PRETORIUS STREET, TURN LEFT INTO PAUL
KRUGER STREET,TURN RIGHT INTO SCHIDING STREET,PROCEED TO BOSMAN STATION, OFFLOAD,

RETURN BY TURNING RIGHT INTO JACOB MAREE STREET, TURN RIGHT INTO SCHOEMAN STREET, BACK INTO N4 EAST, PROCEED TURN LEFT INTO SIMON VERMOTEN, PROCEED AND TURN RIGHT INTO OLD PRETORIA ROAD, PROCEED AND ENTER NELLMAPIUS TAXI RANK, OFFLOAD AND LOAD ALL THE WAY.

7.1.1.1 NELLMAPIUS MAIN TAXI RANK (Origin), PRETORIA BLOED STREET MAIN TAXI RANK (Destination) GPTSHMATA1907(1000PN1001OL00052072)FROM NELLMIPIUS TAXI RANK, LOAD, PROCEED INTO ALWYN
STREET, TURN RIGHT INTO OLD PRETORIA ROAD, PROCEED AND TURN LEFT INTO WATERMEYER ROAD,
PROCEED AND TURN RIGHT INTO N4 WEST, PROCEED TO PRETORIA STREET, PROCEED AND TURN RIGHT
INTO BEATRICE STREET, PROCEEDAND TURN LEFT INTO DR SALVAGE ROAD, PROCEED TO BLOED STREET,
OFFLOAD AND LOAD ALL THE WAY.

## **RETURN ROUTE:**

FROM BLOED STREET, LOAD, TURN RIGHT INTO BOOM STREET, PROCEED AND TURN RIGHT INTO PRINSLOO STREET, PROCEED AND TURN RIGHT INTO PRINSLOO STREET, PROCEED AND TURN LEFT INTO WATERMEYER ROAD, PROCEED AND TURN RIGHT INTO PRETORIA ROAD, PROCEED AND TURN LEFT INTO ALWYN STREET, PROCEED AND ENTER NELLMAPIUS TAXI RANK, OFFLOAD AND LOAD ALL THE WAY.

7.1.1.1 NELLMAPIUS MAIN TAXI RANK (Origin), PRETORIA BLOED STREET MAIN TAXI RANK (Destination) GPTSHMATA1907A1(1000PN1001OL00052073)FROM NELLMIPIUS TAXI RANK, LOAD, PROCEED ALWYN STREET,
TURN RIGHT INTO OLD PRETORIA ROAD, PROCEED TRURN RIGHT INTO SILVERTON OAKLAND ROAD,
PROCEED TO STORMVOEL ROAD, PROCEED TO MICHAEL BRINK ROAD, PROCEED AND TURN LEFT INTO H.F.
VERWOED DRIVE, PROCEED AND TURN RIGHT INTO DOCTOR SAVAGE ROAD, PROCEDD TO BLOED STREET
RANK OFFLOAD AND LOAD ALL THE WAY.

#### **RETURN ROUTE:**

FROM BLOED STREET TAXI RANK, TURN RIGHT INTO BOOM STREET, PROCEED TO DR SALVAGE ROAD, TURN LEFT INOT VOORTREKKER ROAD, PROCEED TURN RIGHT INTO FREDERIKA STREET, PROCEED AND TURN RIGHT INTO FRATES DRIVE, TURN LEFT INTO MICHAEL BRINK STREET, PROCEED TO STORMVOEL ROAD, PROCEED AND TURN RIGHT INTO SILVERTON AUCKLAND ROAD, PROCEED AND TURN RIGHT INTO PRETORIA ROAD, PROCEED AND TURN LEFT INTO ALWYN ROAD, PROCEED AND ENTER NELLMAPIUS TAXI RANK, OFFLOAD AND LOAD ALL THE WAY.

7.1.1.1 DENNEBOOM STATION MAIN TAXI RANK (Origin), BUFFERZONE/IKAGENG/PHOMOLONG/MAMELODI EXTENSION 6 TEMPORARY ALLOCATED TAXI RANK (Destination) - GPTSHMATA1908(1001MY1000GX00052074)FROM DENNEBOOM STATION MAIN TAXI RANK, LOAD, TURN RIGHT INTO TSAMAYA ROAD PROCEED INTO SERAPENG STREET, PASS MAMELODI DAY HOSPITAL PROCEED ,TURN LEFT INTO MOTIMALENYORA STREET, DROP OFF AND LOAD,PROCEED AND TURN RIGHT INTO POLOMETSI STREET, DROP OFF AND LOAD,TURN RIGHT INTO MOLOKOLOKO STREET DROP OFF AND LOAD, PROCEED TURN RIGHT INTO HINTER LAND DRIVE,PROCEED AND PASS HANS STRYDOM ROAD, DROP OFF AND LOAD,PROCEED AND CHANGE INTO MOHWELERENG STREET PROCEED UP TO HANS STRYDOM ROAD DROP OFF AND LOAD.

RETURN BACK USING THE SAME ROUTES LOAD.

7.1.1.1 DENNEBOOM STATION MAIN TAXI RANK (Origin), SHELL GARAGE\PHOMOLONG\EXT 6 TEMPORARY ALLOCATED TAXI RANK (Destination) - GPTSHMATA1909(1001MY1000GX00052075)FROM DENNEBOOM STATION MAIN TAXI RANK, LOAD, TURN RIGHT INTO TSAMAYA ROAD PROCEED AND TURN RIGHT INTO HINTER LAND DRIVE PROCEED AND PASS HANS STRYDOM ROAD, DROP OFF AND LOAD, PROCEED AND CHANGE INTO MOHWELERENG STREET PROCEED UP TO HANS STRYDOM ROAD DROP OFF AND LOAD.

### RETURN1

FROM MAHWELERENG TURN LEFT INTO HANS STRYDOM ROAD, PROCEED TURN RIGHT INTO HINTER LAND DRIVE, PROCEED TURN LEFT INTO TSAMAYA ROAD PROCEED TURN LEFT INTO DENNEBOOM MAIN TAXI RANK, DROP OFF AND LOAD.

- 7.1.1.1 DENNEBOOM STATION MAIN TAXI RANK (Origin), LION BRIDGE\MOTIMALENYORA\EXT 4 TEMPORARY ALLOCATED TAXI RANK (Destination) GPTSHMATA1910(1001MY1001MY00052076)FROM DENNEBOOM STATION MAIN TAXI RANK .TURN RIGHT INTO TSAMAYA ROAD PROCEED AND TURN RIGHT INTO PHIRI STREET PROCEED TURN LEFT INTO HINTER LAND DRIVE PROCEED AND TURN LEFT INTO BROADWAY DRIVE ,PROCEED AND JOIN PHATUDI STREET,PROCEED TURN LEFT INTO TSAMAYA ROAD ,PROCEED NAD TURN LEFT INTO THE DENNEBOOM MAIN TAXI RANK.DROP OFF AND LOAD.
- 7.1.1.1 DENNEBOOM STATION MAIN TAXI RANK (Origin), PHASE 5\RDP\LUSAKA\EXT11\EXT 5 TEMPORARY ALLOACTED

TAXI RANK (Destination) - GPTSHMATA1911(1001MY1205RN00052079)FROM DENNEBOOM STATION MAIN TAXI RANK .TURN RIGHT INTO TSAMAYA ROAD PROCEED AND TURN RIGHT INTO SHILOBANE STREET DROP OFF AND LOAD,PROCEED TURN LEFT INTO HANS STRYDOM ROAD,PROCEED AND TURN RIGHT INTO HECTOR PIETERSON DRIVE DROP OFF AND LOAD.

RETURN BACK USING THE SAME ROUTES.

- 7.1.1.1 DENNEBOOM STATION MAIN TAXI RANK (Origin), MAHUBE\EXT10\EXT17 TEMPORARY ALLOCATED TAXI RANK (Destination) GPTSHMATA1912(1001MY1000NP00052081)FROM DENNEBOOM STATION MAIN TAXI RANK .TURN RIGHT INTO TSAMAYA ROAD PROCEED AND TURN RIGHT INTO MALULEKE STREET, JOIN HANS STRYDOM,TURN LEFT IN TSAMAYA ROAD PROCEED AND TURN LEFT INTO DENNEBOOM STATION MAIN TAXI RANK.
- 7.1.1.2 DENNEBOOM STATION MAIN TAXI RANK (Origin), SANDS\MASEKO TEMPORARY ALLOCATED TAXI RANK (Destination) GPTSHMATA1913(1001MY138EEQ00052086)FROM DENNEBOOM STATION MAIN TAXI RANK .TURN RIGHT INTO TSAMAYA ROAD PROCEED AND TURN LEFT INTO DR REBEIRO DRIVE, TURN RIGHT INTO SHABANGU STREET, AND PROCEED PASS MASEKO SHOPPING CENTRE, PROCEED AND JOIN TSOMO STREET, TURN LEFT INTO SIBANDA STREET, DROP OFF AND LOAD PROCEED TO WATERKLOOF STREET.THEN JOIN TSAMAYA ROAD, DROP OFF AND LOAD, THE PROCEED TO DENNEBOOM STATION MAIN TAXI RANK.

RETURN BACK USING THE SAME ROUTES.

7.1.1.2 DENNEBOOM STATION MAIN TAXI RANK (Origin), SANDS\KUBONE TEMPORARY ALLOCATED TAXI RANK (Destination) - GPTSHMATA1914(1001MY138AP600052094)FROM DENNEBOOM STATION MAIN TAXI RANK .TURN LEFT INTO TSAMAYA ROAD ,TURN RIGHT INTO MAKHUBELA STREET,DROP OFF AND LOAD ,JOIN KUBONE STREET,PROCEED INTO H.M PITJE STREET,TURN LEFT INTO TSOMO STREET DROP OFF AND LOAD,PROCEED TO BALEBOGENG CENTRE,DROP OFF AND LOAD.

RETURN BACK USING THE SAME ROUTES.

7.1.1.2 DENNEBOOM STATION MAIN TAXI RANK (Origin), NEW ROAD\B3 TEMPORARY ALLOCATED TAXI RANK (Destination) - GPTSHMATA1915(1001MY13743Y00052095)FROM DENNEBOOM STATION MAIN TAXI RANK LOAD, TURN LEFT INTO TSAMAYA ROAD ,TURN RIGHT INTO MAKHUBELA STREET, DROP OFF AND LOAD,TURN LEFT INTO SHABANGU STREET, DROP OFF AND LOAD, TURN RIGHT INTO SIBANDA STREET, DROP OFF AND LOAD, PROCEED AND TURN RIGHT INTO MASEHLE STREET, DROP OFF AND LOAD, TURN RIGHT INTO KUBONE STREET, DROP OFF AND LOAD,

### **RETURN**

FROM KUBONE STREET, PROCEED INTO MAKHUBELA STREET, DROP OFF AND LOAD, PROCEED AND TURN LEFT INTO TSAMAYA ROAD, DROP OFF AND LOAD, TURN RIGHT INTO DENNEBOOM STATION MAIN TAXI RANK.DROP OFF AND LOAD.

7.1.1.2 DENNEBOOM/MAMELODI EAST TAXI RANK (Origin), WATERKLOOF VIA HYPERAMA (INFORMALTAXI RANK) (Destination) - GPTSHMATA1917(1001MY1205O400052097)FROM DENNEBOOM/MAMELODI EAST TAXI RANK LOAD, PROCEED INTO MASAKHANE ROAD, DROP OFF AND LOAD PROCEED AND JOIN WATLOO ROAD, DROP OFF AND LOAD, PROCEED AND JOIN WATER MEYER STREET, DROP OFF AND LOAD, TURN LEFT INTO GLENWOOD ROAD, DROP OFF AND LOAD PROCEED AND TURN RIGHT INTO INGERSOL ROAD DROP OFF AND LOAD, PROCEED AND JOIN LOIS AVENUE DROP OFF AND LOAD, PROCEED STRAIGHT AND TURN RIGHT INTO HYPERAMA SHOPPING CENTRE DROP OFF AND LOAD.

RETURN BACK THE SAME ROUTE TO DENNEBOOM/ MAMELODI EAST TAXI RANK DROP OFF AND LOAD.

7.1.1.2 DENNEBOOM/MAMELODI EAST TAXI RANK (Origin), WATERKLOOF VIA LYNWOOD ROAD (BROOKLYN SHOPPING CENTRE) (Destination) - GPTSHMATA1918(1001MY1205O400052098)FROM DENNEBOOM/MAMELODI EAST TAXI RANK LOAD, PROCEED INTO MASAKHANE ROAD, PROCEED AND JOIN WATLOO ROAD, PROCEED AND JOIN WATER MEYER ROAD DROP OFF AND LOAD, PROCEED AND JOIN LYNBURG STREET DROP OFF AND LOAD, PROCEED AND TURN LEFT INTO GLENWOOD ROAD DROP OFF AND LOAD, TURN RIGHT INTO LYNWOOD ROAD DROP OFF AND LOAD, PROCEED STRAIGHT AND TURN LEFT INTO DUNCAN ROAD DROP OFF AND LOAD, TURN LEFT INTO CROWN STREET DROP OFF AND LOAD, PROCEED AND TURN RIGHT INTO BROOKLYN SHOPPING CENTRE DROP OFF AND LOAD.

RETURN BACK THE SAME ROUTE, DROP OFF AND LOAD.

7.1.1.2 DENNEBOOM/MAMELODI EAST TAXI RANK (Origin), ERASMUS KLOOF TAXI RANK (Destination) GPTSHMATA1919(1001MY10011Q00052099)FROM DENNEBOOM/MAMELODI EAST TAXI RANK LOAD, PROCEED
INTO MASAKHANE ROAD, TURN LEFT INTO SIMON VER MOOTEN ROAD DROP OFF AND LOAD, PROCEED
STRAIGHT AND TURN LEFT INTO LYNWOOD ROAD DROP OFF AND LOAD, TURN RIGHT INTO HANS STRYDOM
ROAD DROP OFF AND LOAD, PROCEED AND TURN LEFT INTO DELFY STREET DROP OFF AND LOAD,
PROCEED AND TURN RIGHT INTO RUBEN STEIN ROAD DROP OFF AND LOAD, PROCEED STRAIGHT INTO
ERASMUS KLOOF TAXI RANK DROP OFF AND LOAD.

RETURN BACK THE SAME ROUTE, AND DROPPING OFF AND LOAD.

7.1.1.2 DENNEBOOM/MAMELODI EAST TAXI RANK (Origin), SILVERLAKE TEMORARY ALLOCATED TAXI RANK (Destination) - GPTSHMATA1920(1001MY1000MM00052112)FROM DENNEBOOM/MAMELODI EAST TAXI RANK LOAD, PROCEED AND JOIN MASAKHANE ROAD, PROCEED AND JOIN SIMON VER MOOTEN ROAD DROP OFF AND LOAD, PROCEED AND TURN LEFT INTO LYNWOOD ROAD DROP OFF AND LOAD, PROCEED AND PASS HANSDRIJDOM ROAD, PROCEED STRAIGHT INTO SILVERLAKE TEMPORARY ALLOCATED TAXI RANK DROP OFF AND LOAD.

## **RETURN**

FROM SILVERLAKE TEMPORARY ALLOCATED TAXI RANK LOAD, PROCEED AND JOIN LYNWOOD ROAD, PROCEED STRAIGHT AND TURN RIGHT INTO SIMON VER MOOTEN ROAD DROP OFF AND LOAD, PROCEED AND JOIN ZASAM STREET DROP OFF AND LOAD, PROCEED AND TURN RIGHT INTO MASAKHANE ROAD, PROCEED INTO DENNEBOOM/MAMELODI EAST TAXI RANK.

7.1.1.2 DENNEBOOM/MAMELODI EAST TAXI RANK (Origin), SILVERLAKE TEMORARY ALLOCATED TAXI RANK (Destination) - GPTSHMATA1920A1(1001MY1000MM00052113)FROM DENNEBOOM/MAMELODI EAST TAXI RANK LOAD, PROCEED INTO MASAKHANE ROAD, PROCEED AND JOIN SIMON VER MOOTEN ROAD DROP OFF AND LOAD, PROCEED AND TURN LEFT INTO OLD PRETORIA ROAD DROP OFF AND LOAD, PROCEED AND TURN RIGHT INTO LIBERTAS ROAD DROP OFF AND LOAD, PROCEED AND TURN LEFT INTO STELLENBERG ROAD DROP OFF AND LOAD, PROCEED AND PASS HANSDRIJDOM ROAD, PROCEED INTO TRADE CENTRE DROP OFF AND LOAD.

RETURN BACK THE SAME ROUTE, DROP OFF AND LOAD.

7.1.1.2 DENNEBOOM/MAMELODI EAST TAXI RANK (Origin), CONSTANTIA PARK TEMPORARY ALLOCATED TAXI RANK (Destination) - GPTSHMATA1921(1001MY1205OE00052114)FROM DENNEBOOM/MAMELODI EAST TAXI RANK LOAD, PROCEED AND JOIN MASAKHANE ROAD, PROCEED AND JOIN SIMON VER MOOTEN ROAD DROP OFF AND LOAD, PROCEED AND TURN RIGHT INTO LYNWOOD ROAD DROP OFF AND LOAD, PROCEED AND TURN LEFT INTO GENERAL LOUIS BOTHA AVENUE DROP OFF AND LOAD, PROCEED STRAIGHT AND TURN LEFT INTO ATTER BURY ROAD DROP OFF AND LOAD, PROCEED TURN RIGHT INTO WINDSOR DRIVE DROP OFF AND LOAD, PROCEED AND TURN RIGHT INTO JAQUELINE STREET DROP OFF AND LOAD, PROCEED TURN LEFT INTO SERENE STREET DROP OFF AND LOAD, PROCEED AND TURN LEFT INTO DIVERNOY STREET DROP OFF AND LOAD, PROCEED STRAIGHT INTO CONSTANTIA PARK TEMPORARY ALLOCATED TAXI RANK DROP OFF AND LOAD.

RETURN BACK THE SAME ROUTE, DROP OFF AND LOAD.

7.1.1.2 DENNEBOOM/MAMELODI EAST TAXI RANK (Origin), ELARDUSPARK VIA MORELETA PARK TEMPORARY ALLOCATED TAXI RANK (Destination) - GPTSHMATA1922(1001MY1205MT00052115)FROM DENNEBOOM/MAMELODI EAST TAXI RANK LOAD, PROCEED AND JOIN MASAKHANE ROAD, PROCEED AND JOIN WATLOO ROAD, PROCEED AND JOIN WATER MEYER STREET DROP OFF AND LOAD, PROCEED AND TURN RIGHT INTO CUSSONIA STREET DROP OFF AND LOAD, PROCEED AND TURN LEFT INTO MEIRING NAUDE STREET DROP OFF AND LOAD, PROCEED AND CROSS LYNWOOD ROAD, PROCEED STRAIGHT INTO N1 SOUTH, PROCEED STRIAGHT AND TURN LEFT INTO DELMAS OFF RAMP, TURN RIGHT INTO ELARDUS PARK SHOPPING CENTRE DROP OFF AND LOAD.

RETURN BACK THE SAME ROUTE, DROP OFF AND LOAD.

7.1.1.3 DENNEBOOM/MAMELODI EAST TAXI RANK (Origin), WOODLOANDS/MORELETA EAST TEMPORARY ALLOCATED TAXI RANK (Destination) - GPTSHMATA1923(1001MY1205MW00052116)FROM DENNEBOOM/MAMELODI EAST TAXI RANK LOAD, PROCEED AND JOIN MASAKHANE ROAD, TURN LEFT INTO SIMON VER MOOTEN ROAD DROP OFF AND LOAD, PROCEED AND TURN LEFT INTO OLD PRETORIA ROAD DROP OFF AND LOAD, PROCEED TURN RIGHT INTO LIBERTAS ROAD DROP OFF AND LOAD, PROCEED TURN LEFT INTO STELLENBERG AVENUE DROP OFF AND LOAD, PROCEED AND TURN RIGHT INTO HANS STRYDOM ROAD

64

DROP OFF AND LOAD, PROCEED AND TURN LEFT INTO OLYMPUS DRIVE DROP OFF AND LOAD, PROCEED AND JOIN DEVILLE BOIS MARVIL DRIVE DROP OFF AND LOAD, PROCEED AND PASS WOOD LANDS BOULEVARD AND GOLF COURT DROP OFF AND LOAD, PROCEED STRAIGHT UPTO OLIVEWOOD CENTRE DROP OFF AND LOAD, PROCEED STRAIGHT UPTO ELARDUS PARK SHOPPING CENTRE DROP OFF AND LOAD.

RETURN BACK THE SAME ROUTE, DROP OFF AND LOAD.

7.1.1.3 DENNEBOOM/MAMELODI EAST TAXI RANK (Origin), ONBEKEND/WELBEKEND TEMPORARY ALLOCATED TAXI RANK (Destination) - GPTSHMATA1924(1001MY1205UD00052118)FROM DENNEBOOM/MAMELODI EAST TAXI RANK LOAD, PROCEED AND JOIN MASAKHANE ROAD, PROCEED AND JOIN SIMON VER MOOTEN ROAD DROP OFF AND LOAD, PROCEED AND TURN LEFT INTO LYWOOD ROAD DROP OFF AND LOAD, PROCEED AND TURN RIGHT INTO HANS STRYDOM ROAD DROP OFF AND LOAD, PROCEED AND TURN LEFT INTO GARSFONTEIN ROAD DROP OFF AND LOAD, PROCEED AND PASS PRETORIA EAST HOSPITAL DROP OFF AND LOAD, PASS WOODLANDS BOULEVARD, MOOIKLOOF, RIETFONTIEN, GROOTFONTEIN, TIERPOORT, PROCEED AND TURN LEFT INTO R25 TO BRONKHORSPRUIT, PROCEED AND TURN LEFT INTO M6(LYNWOOD ROAD) DROP OFF AND LOAD.

RETURN BACK THE SAME ROUTE, DROP OFF AND LOAD.

7.1.1.3 DENNEBOOM/MAMELODI EAST TAXI RANK (Origin), BROOKLYN TAXI RANK (Destination) GPTSHMATA1925(1001MY1000L300052119)FROM DENNEBOOM/MAMELODI EAST TAXI RANK LOAD, PROCEED
AND JOIN MASAKHANE ROAD, PROCEED AND JOIN SIMON VER MOOTEN ROAD DROP OFF AND LOAD,
PROCEED AND TURN RIGHT INTO N4, TO PRETORIA, PROCEED AND TURN LEFT INTO GORDON ROAD DROP
OFF AND LOAD, PROCEED AND JOIN DUNCAN ROAD DROP OFF AND LOAD, PROCEED UPTO BROOKLYN
SHOPPING CENTRE TAXI RANK DROP OFF AND LOAD.

#### **RETURN ROUTE:**

FROM BROOKLYN SHOPPING CENTRE TAXI RANK LOAD, PROCEED INTO DUNCAN STREET, PROCEED AND TURN RIGHT INTO LYNWOOD ROAD DROP OFF AND LOAD, PROCEED AND TURN LEFT INTO LYNBURN ROAD DROP OFF AND LOAD, PROCEED TURN RIGHT INTO WATER MEYER STREET DROP OFF AND LOAD, PROCEED AND JOIN WATLOO ROAD, TURN LEFT INTO ZASM ROAD, PROCEED STRAIGHT INTO DENNEBOOM/MAMELODI EAST TAXI RANK.

7.1.1.3 DENNEBOOM/MAMELODI EAST TAXI RANK (Origin), CENTURION TAXI RANK (Destination) GPTSHMATA1926(1001MY1001KT00052120)FROM DENNEBOOM/MAMELODI EAST MAIN TAXI RANK, LOAD,
PROCEED INTO MASAKHANE ROAD, PROCEED INTO WATLOO ROAD, PROCEED INTO WATERMEYER ROAD,
PROCEED AND TURN RIGHT INTO N4 WEST, PROCEED AND TURN LEFT INTO N1 SOUTH, PROCEED AND
OFFRAMP LEFT INTO JOHN VOSTER DRIVE, PROCEED AND TURN RIGHT INTO LENCHEN AVENUE, TURN LEFT
INTO SOUTH STREET, TURN LEFT INTO CENTURION MAIN TAXI RANK, OFFLOAD AND LOAD.

### RETURN TRIP.

FROM CENTURION MAIN TAXI RANK, LOAD, TURN RIGHT INTO SOUTH STREET, PROCEED AND TURN RIGHT INTO HEUEL STREET, PROCEED AND TURN LEFT INTO JOHN VOSTER DRIVE, PROCEED AND TURN LEFT INTO N1 NORTH, PROCEED AND TURN LEFT INTO N4 EAST, PROCEED AND TURN LEFT INTO WATERMEYER ROAD, PROCEED AINTO WATLOO ROAD, TURN LEFT INTO ZASM STREET, PROCEED AND TURN RIGHT INTO MASAKHANE ROAD, PROCEED AND ENTER DENNEBOOM STATION MAIN TAXI RANK, OFFLOAD AND LOAD,

7.1.1.3 DENNEBOOM/MAMELODI EAST TAXI RANK (Origin), MIDRAND/ALEXANDRA/SANDTON CITY (Destination) -GPTSHMATA1927(1001MY1001KO10052121)FROM DENNEBOOM/MAMELODI EAST MAIN TAXI RANK, LOAD, PROCEED INTO MASAKHANE ROAD, PROCEED INTO WATLOO ROAD, PROCEED STRAIGHT INTO WATERMEYER ROAD, PROCEED AND TURN RIGHT INTO N4 WEST, PROCEED AND TURN LEFT N1 SOUTH, PROCEED AND PASS CENTURION, PROCEED TURN LEFT INTO OLD JOHANNESBURG ROAD, PROCEED AND TURN RIGHT INTO BRAKFONTEIN ROAD, PROCEED AND TURN LEFT INTO OLD JOHANNESBURG ROAD, PROCEED AND TURN RIGHT INTO R562 WEST, TURN LEFT INTO NOORDWYK LEYER ROAD, PLROCEED AND TURN LEFT INTO VODACOM BOULEVARD, OFFLOAD ONLY, TURN BACK INTO BOULEVARD ROAD, PROCEED AND TURN LEFT INTO NOORDWYK LEYER ROAD, PROCEED AND TURN LEFT INTO NEW ROAD AVENUE PROCEED AND TURN RIGHT INTO OLD PRETORIA MAIN ROAD, PROCEED AND TURN LEFT INTO SUID STREET. PROCEED INTO MIDRAND TAXI RANK, OFFLOAD ONLY, TURN RIGHT INTO SUID STREET, TURN LEFT INTO OLD PRETORIA MAIN ROAD, PROCEED AND TURN RIGHT INTO ALLENDALE ROAD, TURN LEFT MI SOUTH, PROCEED AND OFFRAMP LEFT INTO WOODMEAD ROAD, PROCEED AND TURN LEFT INTO WOODMEAD DRIVE, PROCEED AND TURN RIGHT INTO PRETORIA MAIN ROAD, PROCEED AND TURN LEFT INTO WATT AVENUE, PROCEED AND TURN LEFT INTO THIRD AVENUE, PROCEED INTO ALEXANDER MAIN TAXI RANK, OFFLOAD ONLY, PROCEED AND TURN RIGHT INTO THIRD AVENUE, PROCEED AND TURN LEFT INTO OLD PRETORIA MAIN ROAD, PROCEED AND TURN RIGHT INTO M85 (ARTRIGHT DRIVE), PROCEED AND TURN LEFT INTO KATHERINE AVENUE, TURN RIGHT SANDTON CITY MAIN TAXI RANK, OFFLOAD AND LOAD.

RETURN BACK USING SAME ROUTE.

7.1.1.3 DENNEBOOM/MAMELODI EAST TAXI RANK (Origin), HAMMANSKRAAL/KOPANONG MAIN TAXI RANK (Destination) - GPTSHMATA1928(1001MY1001N100052122)FROM DENNEBOOM STATION MAIN TAXI RANK, LOAD, TURN LEFT INTO TSAMAYA ROAD, PROCEED STRAIGHT INTO STORMVOEL STREET, PROCEED AND TURN RIGHT INTO N1 NORTH, PROCEED TURN LEFT AT WALLMANSTHAL OFF RAMP, TURN RIGHT INTO R101 NORTH, PROCEED AND CROSS DOUGLAS ROAD, PROCEED AND TURN LEFT INTO HAMMANSKRAAL/KOPANONG MAIN TAXI RANK.

FROM HAMMANSKRAAL KOPANONG MAIN TAXI RANK, LOAD, TURN RIGHT INTO HERMAN STREET, TURN RIGHT INTO R101, TURN LEFT TOWARDS WALLMANSTHAL ROAD, PROCEED AND TURN RIGHT INTO N1 SOUTH, PROCEED AND TURN LEFT INTO STORMVOEL/MAMELODI OFF RAMP, PROCEED AND TURN LEFT STORMVOEL ROAD, PROCEED AND TURN RIGHT INTO MASAKHANE ROAD, TURN RIGHT INTO ZASM STREET, PROCEE INTO DENNEBOOM MAIN TAXI RANK. OFFLOAD AND LOAD

7.1.1.3 DENNEBOOM STATION MAIN TAXI RANK (Origin), EKANGALA TEMPORARY ALLOCATED TAXI RANK (Destination) - GPTSHMATA1929(1001MY1201D410052123)FROM DENNEBOOM STATION LOAD, TURN RIGHT INTO TSAMAYA ROAD, PROCEED AND TURN LEFT INTO BAVIAAN ROAD, PROCEED AND RIGHT INTO CULLINAN ROAD, PROCEED AND PASS CULLINAN SHOPPING CENTRE, PROCEED AND TURN LEFT INTO BRONKORSPRUIT ROAD, PROCEED AND TURN RIGHT INTO EKANGALA TAXI RANK, OFFLOAD AND LOAD.

RETURN SAME ROUTE

7.1.1.3 DENNEBOOM/MAMELODI EAST TAXI RANK (Origin), WONDERBOOM STATION/WONDERPARK/ROSSLYN (Destination) - GPTSHMATA1931(1001MY1000N800052124)FROM DENNEBOOM/MAMELODI EAST TAXI RANK LOAD, INTO TSAMAYA ROAD PROCEED AND JOIN STORMVOEL PROCEED TURN RIGHT INTO N1 TO PIETERSBURG PROCEED TURN LEFT INTO ZAMBESI DRIVE PROCEED PASS KOLONADE, SINOVILLE PROCEED AND TURN RIGHT INTO LAVENDER ROAD, TURN LEFT INTO ONDERSTEPOORT ROAD TURN LEFT INTO M1 TO PRETORIA PROCEED UPTO WONDERBOOM STATION DROP OFF AND LOAD, TURN RIGHT INTO RACHEL DE BEER STREET PROCEED PASS THERESA PARK DROP OFF, PROCEED ON RACHEL DE BEER, PROCEED AND JOIN BRITS ROAD, CROSS OVER (R80) MABOPANE HIGHWAY TURN RIGHT INTO HEINRICH AVENUE TURN RIGHT INTO WONDERPARK SHOPPING CENTRE DROP OFF AND LOAD, FROM WONDERPARK SHOPPING CENTRE TURN LEFT INTO HEINRICH AVENUE TURN LEFT INTO R80 MABOPANE HIGHWAY PROCEED UNTIL AT ROSSLYN OFF RAMP TURN LEFT INTO BRITS ROAD PROCEED AND JOIN ROSSLYN ROAD INTO ROSSLYN SHOPPING CENTRE DROP OFF AND LOAD,

RETURN BACK SAME ROUTE TO WONDERBOOM STATION, TURN RIGHT INTO ONDERSTEPOORT ROAD PROCEED AND TURN RIGHT INTO LAVENDER ROAD PROCEED AND TURN LEFT INTO ZAMBESI ROAD PROCEED, PASS SINOVILLE, PASS KOLONADE PROCEED AND TURN RIGHT INTO N1 SOUTH PROCEED AND TURN LEFT INTO STORNVOEL / MAMELODI OFF RAMP PROCEED AND TURN LEFT STORMVOEL ROAD TURN RIGHT INTO MASAKHANE ROAD TURN RIGHT INTO ZASM STREET, TURN RIGHT INTO DENNEBOOM STATION DROP OFF.

7.1.1.3 DENNEBOOM/MAMELODI EAST TAXI RANK (Origin), WONDERBOOM STATION/WONDERPARK/ROSSLYN (Destination) - GPTSHMATA1931A1(1001MY1000N900052125)FROM DENNEBOOM/MAMELODI EAST TAXI RANK LOAD, INTO TSAMAYA ROAD PROCEED AND JOIN STORMVOEL PROCEED TURN RIGHT INTO N1 TO PIETERSBURG PROCEED TURN LEFT INTO ZAMBESI DRIVE PROCEED PASS KOLONADE, SINOVILLE PROCEED AND TURN RIGHT INTO LAVENDER ROAD, TURN LEFT INTO ONDERSTEPOORT, PROCEED AND PASS AKASIA, PROCEED AND JOIN BRITS ROAD PROCEED AND JOIN ROSSELYN ROAD, PROCEED STRAIGHT INTO ROSSLYN TAXI RANK DROP OFF AND LOAD.

RETURN BACK THE SAME ROUTE. DROP OFF AND LOAD.

7.1.1.3 DENNEBOOM/MAMELODI EAST TAXI RANK (Origin), TEMBISA OAKMOOR TAXI RANK (Destination) - GPTSHMATA1932(1001MY1001MK10052126)FROM DENNEBOOM/MAMELODI EAST TAXI RANK LOAD, PROCEED AND JOIN MASAKHANE ROAD, PROCEED AND JOIN WATLOO ROAD, PROCEED AND JOIN WATER MEYER ROAD, TURN RIGHT INTO N4 WEST, PROCEED AND TURN LEFT INTO N1 SOUTH, PROCEED TURN LEFT INTO JAN SMUTS OFF RAMP (R21) PROCEED AND TURN LEFT INTO OLIFANTSFONTEIN OFF RAMP, TURN RIGHT OLD KEMPTON PARK ROAD DROP OFF, PROCEED STRAIGHT AND TURN LEFT INTO OLD KEMPTON PARK DROP OFF ROAD, TURN RIGHT INTO TEMBISA SOUTH ROAD DROP OFF, PROCEED AND TURN LEFT INTO BRIAN MAZIBUKO STREET DROP OFF, PROCEED STRAIGHT INTO TEMBISA OAKMOOR TAXI RANK DROP OFF AND LOAD.

RETURN BACK THE SAME ROUTE.

7.1.1.4 DENNEBOOM/MAMELODI EAST TAXI RANK (Origin), TEMBISA OAKMOOR TAXI RANK (Destination) GPTSHMATA1932A1(1001MY1001MK10052127)FROM DENNEBOOM/MAMELODI EAST TAXI RANK LOAD,
PROCEED AND JOIN MASAKHANE ROAD, PROCEED AND JOIN WATLOO ROAD, PROCEED AND JOIN WATER
MEYER ROAD, TURN RIGHT INTO N4 WEST, PROCEED AND TURN LEFT INTO N1 SOUTH, PROCEED TURN LEFT
INTO BOTHA AVENUE, DROP OFF AT IRENE STATION, PROCEED AND JOIN IRENE ROAD, PROCEED STRAIGHT
UNTIL AT OLIFANTS FONTEIN ROAD DROP OFF, PROCEED AND PASS TEMBISA HOSPITAL DROP OFF,
PROCEED AND JOIN BRIAN MAZIBUKO STREET, PROCEED STRAIGHT INTO TEMBISA OAKMOOR TAXI RANK
DROP OFF AND LOAD.

RETURN BACK THE SAME ROUTE.

7.1.1.4 DENNEBOOM STATION MAIN TAXI RANK (Origin), NELLMAPIUS\EXT1,2,3,4 (Destination) GPTSHMATA1916(1001MY1001PO00052312)FROM DENNEBOOM STATION MAIN TAXI RANK .TURN LEFT INTO
MASAKHANE ROAD,JOIN SIMON VERMOOTEN ROAD,DROP OFF AND LOAD,TURN LEFT INTO PRETORIA
ROAD,TURN LEFT INTO LOV DRIVE AVENUE INTO NELLMAPIUS. DROP OFF AND LOAD.

RETURN BACK THE SAME ROUTES.

- 7.1.1.4 DENNEBOOM/MAMELODI EAST TAXI RANK (Origin), Cullinan (Oak Ave & R513) (Destination) GPTSH(MATA)1930(1001QA1000Q210120460)FROM DENNEBOOM/ MAMELODI EAST TAXI RANK LOAD, TURN
  RIGHT INTO TSAMAYA ROAD, PROCEED AND TURN LEFT INTO BAVIAAN ROAD, PROCEED AND RIGHT INTO
  CULLINAN ROAD, PROCEED STRAIGHT INTO CULLINAN SHOPPING CENTRE DROP OFF AND LOAD,AND
  RETURN BACK SAME ROUTE TO DENNEBOOM /MAMELODI EAST TAXI RANK.
- 7.1.1.4 DENNEBOOM STATION MAIN TAXI RANK (Origin), DENNILTON MAIN TAXI RANK\* (Destination) GPSTH(MATA)1933 (1001MY10020G00170533)FROM DENNEBOOM/ MAMELODI EAST TAXI RANK LOAD, TURN
  RIGHT INTO TSAMAYA ROAD, PROCEED AND TURN LEFT INTO BAVIAAN ROAD, PROCEED STRAIGHT AND
  JOIN MOLOTO, PROCEED AND PASS MOLOTO VILLAGE, PROCEED AND TURN LEFT INTO KWAMHLANGA
  TAXI RANK, OFF LOAD AND RETURN BACK TO MOLOTO ROAD, PROCEED AND TURN RIGHT INTO
  DENNILTON ROAD, PROCEED AND OFFF LOAD AT MOTHETSI SHOPPING CENTER, PHILADELPHIA
  HOSPITAL, TURN RIGHT INTO VERINA ROAD, TURN LEFT INTO DENNILTON TAXI RANK, OFFLOAD AND
  LOAD.
  RETURN BACK SAME ROUTE TO DENNEBOOM /MAMELODI EAST TAXI RANK.
- 7.1.1.4 DENNEBOOM STATION MAIN TAXI RANK (Origin), Gapamadi (Greater Groblersdal Rural) (Destination) GPSTH(MATA)1934 (1001MY52096L10170534)DENNEBOOM /MAMELODI EAST TAXI RANK. GA-GAPANE
  MAIN TAXI RANK FROM DENNEBOOM/MAMELODI EAST TAXI RANK, LOAD, TURN LEFT INTO TSAMAYA
  ROAD, PROCEED STRAIGHT AND JOIN STORMVOEL ROAD, TURN RIGHT INTO N1 NORTH, OFFRAMP INTO
  TZANEEN ROAD, PROCEED AND PASS PIETERSBURG, TURN RIGHT INTO SOLOMON DALE ROAD, PROCEED
  AND PASS MOEKETSI RAILWAY STATION, JOIN DUIWELKLOOF ROAD, TURN LEFT INTO MODJADJI DRIVE,
  TURN LEFT INTO GA-KGAPANE MAIN TAXI RANK. OFF-LOAD AND LOAD.
  RETURN BACK SAME ROUTE TO DENNEBOOM /MAMELODI EAST TAXI RANK.
- 7.1.1.4 DENNEBOOM\MAMELODI MAIN TAXI RANK (Origin), CENTURION TAXI RANK (Destination) GPTSH(MATA)1935(1001P91001KT00170561)ALTERNATIVE: From N1 turn left into Rigel Avenue, turn right into Rigel
  Avenue proceed straight and turn left into Nepture street proceed and turn left into Orion street and turn right into
  Muskejaad street proceed turn right into Cliff street proceed into Skilpal street proceed and turn left into Elephant street
  proceed and turn left into Cliff street.

Proceed and off rand into Delmas Road turn right into Hans strydom proceed and join M10 Sunderland Ridge turn left into Kruger Avenue turn right into Hofmeyer turn left into Botha Avenue proceed and turn right into M19 Cantonment Road

Proceed and join Rabie proceed and turn left into Jean Avenue proceed and turn right into Hendrick Verwoed Avenue. Proceed and turn left into Embarkment road proceed and turn right into Gordon Hood and turn left into Heuwel Avenue proceed and turn right into Mike Crawford street proceed into Centurion taxi rank.

RETURN ROUTE FROM CENTURION TO MAMELODI

Nellmapius to John Voster.

From Centurion main taxi rank proceed and turn right into South street proceed and turn right into Heuwel street proceed and turn left into John Voster proceed and turn left into Nellmapius road proceed straight pass R21 proceed and turn left into Delmas Road proceed and turn right into N1 north proceed and join N4 proceed and turn left into Water Meyer proceed and join Watloo Road proceed and turn right into Tsamaya Road, proceed and turn right into Denneboom main taxi rank.

7.1.1.4 Silverton (Old Pretoria Rd) (Origin), EASTLYN PLAZA MAIN TAXI RANK (Destination) - GPTSH(MATA)1936(1000PH1001TZ00170565)From Silverton station on Moreleta street proceed straight towards west

turn right into Dykor street proceed straight, turn left into Stormvoel street proceed straight turn right into Malgas road and turn left into East Lynn taxi rank. Drop off and load all the way.

B. From Silverton station on Moreleta street towards west proceed straight turn right into Cresswell street proceed turn left into koedoespoort street proceed straight into Baviaanspoort road and turn left into Malgas street and turn left into East Lynn taxi tank. Drop off and load all the way.

7.1.1.4 Silverton (Old Pretoria Rd) (Origin), Silverton (Old Pretoria Rd) (Destination) -

GPTSH(MATA)1937(1000PH1000PH00170570)FROM SILVERTON RAILWAY STATION TO AROUND SILVERTON AREA

From Silverton station on Moreleta street towards west proceed straight turn left into Cresswell street proceed turn right into Pretoria Road proceed straight turn left into Cussonia street proceed straight turn left into Onida street proceed join Fakkel street proceed straight turn left into Moreleta street to Silverton station load and off load. Drop off and load all the way.

B. From Silverton station on Moreleta street toward west into Dykor street proceed straight turn left into Pretoria street proceed and turn right into Fakkel street proceed and turn left into President street proceed straight turn left into Van wyk street proceed straight turn left into Jansmyn street proceed and turn right into Fountain street proceed turn left into Moreleta street. Proceed up to Silverton station informal taxi rank, drop off and load all the way.

7.1.1.4 DENNEBOOM\MAMELODI MAIN TAXI RANK (Origin), DE LA REY (Lyttleton Manor) (Destination) - GPTSH(MATA)1938(1001P91372YD00170574)ALTERNATIVE

From Denneboom – Simon Ver Mooten turn left proceed – drop and load on corner Hans Strydom (M10) and R104 (Bronkhorstpruit) proceed straight drop and load into Mooiplaas A.H. proceed into Pienaarspoort A.H. area drop and load proceed and turn right on R515 (R25) Kempton park.

Proceed into Bapsfontein A.H. Road. Proceed drop & load in Donkerhoek A.H. area proceed drop/load in Boschkop A.H. area proceed drop/load in Kanana informal settlement area.

Proceed and turn left into R25 drop/load on Rietfontein A.H. area proceed drop/load in Dorstfontein A.H. area proceed drop/load in Vaalbank A.H. area. Proceed and turn left into Dela Ray street proceed turn right into Lamhan street informal taxi rank.

Return the same route drop off and load all the way.

**RETURN ROUTE** 

From Onbekend informal taxi rank proceed straight on R25 Bronkhorstpruit Road proceed and pass corner M6 and R25 informal taxi rank proceed on R25 north and turn left into R515 (R25) proceed and turn left into R104 proceed and turn right into Hans Strydom proceed into Mamelodi East taxi rank drop off and load all the way.

7.1.1.4 DENNEBOOM/MAMELODI EAST TAXI RANK (Origin), SOSHANGUVE (SOSHANGUVE) (Destination) GPTSH(MATA)1936A(1001QA1000MW00170899)From Denneboom Taxi Rank in Mamelodi via Stormvoel Road into N1
High way join to Bakwena Platinum Road- join Mabopane High Way (R80) – join Commissioner Street- proceed and turn right into Buitekant Street – proceed and turn left into Rietgat Taxi Rank and back to Mamelodi using the same route off

From Rietgat Taxi rank in Soshanguve- turn right into Buitekant Street- proceed into Commissioner Street – join Mabopane High Way (R80) join Bakwena Platinum Road join N1 High Way into Stormvoel Road turn right into Denneboom Taxi rank off loading only and return back to Soshanguve using the same route.

ALTERNATIVE ROUTE

From Denneboom Taxi Rank in Mamelodi turn left into Stormvoel road, proceed with Stormvoel road, turn right into N1 Pietersburg High Way proceed and turn left into Walmanstal R163 road proceed and turn right into Hammanskraal R101 road, turn right into Rooival R101 road proceed and turn right into Soutpans M35 road, proceed and turn left into Soshanguve road and turn right into Commissioner road proceed and turn right into Buitekant Street proceed and turn left into Rietgat Taxi Rank in Soshanguve and return using the same route( back to denneboom taxi rank) in Mamelodi.

1) AOGPGP0118163 2) Kgomotso Mathews Mokhukwane 7 6208015914081

3) 4996 Zone 4, Garankuwa, GARANKUWA, 0201 Ga-Rankuwa United Taxi Association

4) not available New OL

5) 1 x 21 (Seating)

Gazette Number: GPGTSHW 698 (10 Nov 2015)

- 7.1.) Proposed List of Routes
- 7.1.1.) Minibus taxi-type service
- 7.1.1.1. Ga-Rankuwa NU (Brits Rural) (Origin), Mafikeng Taxi Rank (Destination) GPTSH(GUTA)4001(1201FP6000YX10152885)FROM GA-RANKUWA TAXI RANK TURN LEFT INTO PILANE STREET.
  PROCEED STRAIHGT AND TURN LEFT INTO KGWARE ROAD (M21), TURN RIGHT INTO (OLD N4) ROAD,
  PROCEED TO SPOORWEG R566,TURN RIGHT HERWOED(R511),TURN LEFT PIENAAR STREET,TURN LEFT
  DEWITS STREET INTO BRITS TAXI RANK OFFLOAD/LOAD BACK INTO RUGTER STREET, TURN RIGHT INTO(N4)
  PROCEEDTHROUGH SHELL ULTRA CITY MARIKANA TOLL PLAZA OFF RAMP(R30), NELSON MANDELA
  DRIVE,TURN RIGHT BOSCH STREET,PROCEED TURN LEFT.PRESS MBEKI STREET STRAIGHT INTO
  RUSTERNBURG TAXI RANK OFFLOAD /LOAD AND BACK INTO WATSONIA STREET, BACK INTO RUSTERNBURG
  KLOOF(N4), PROCEED STRAIGHT MOGWASE (R566)HIGHWAY LOST CITY (R566) PROCEED STRAIGHT INTO
  SWARTRUGENS (N4), TURN INTO (R509) PROCEED STRAIGHT TO TAXI RANK OFFLOAD, PROCEED STRAIGHT
  INTO (N4) HIGHWAY MAIN STREET TO MAFIKENG TURN LEFT GERRIT MARITS, TURN LEFT TO SHIPPART

68

STREET (R49) TURN RIGHT INTO RISSIK STREET INTO MAFIKENG TAXI RANK AND RETURN THE SAME THE SAME ROUTE.

- 7.1.1.2. Ga-Rankuwa NU (Brits Rural) (Origin), Mafikeng Taxi Rank (Destination) GPTSH(GUTA)4001A1(1201FP6000YX10152886)FROM GARANKUWA TAXI RANK THROUGH PILANE STREET
  TURN LEFT KGWARE ROAD ,JUMP OLD (N4) HIGHWAY ,DE WILD (R566) ROAD PROCEED STRAIGHT BRITS
  (R512) ROAD PROCEED STRAIGHT MARIKANA TOLL PLAZA ,PROCEED STRAIGHT RUSTERNBURG (R513) TURN
  LEFT KOSTER ROAD (R52) PROCEED STRAIGHT LICHTENBURG(R503) TURN RIGHT RISSIK STREET TURN
  RIGHT GERRIT MARITS(R18) DRIVE PROCEED STRAIGHT TURN LEFT ROOIGROUND (ITSOSENG)DRIVE TURN
  RIGHT BAKERVILLE (505) ROAD TURN RIGHT INTO SHIPPORT (R49) TURN LEFT INTO SLURRY ROAD INTO
  MAFIKENG TAXI RANK OFFLOAD/LOAD BACK INTO MOFOLO STREET LEFT INTO VALLEY STRAIGHT PROCEED
  TO MMABATHO TAXI RANK OFFLOAD/LOAD RETURN THE SAME ROUTE.
- 7.1.1.3. Ga-Rankuwa NU (Brits Rural) (Origin), Rustenburg Taxi Rank(Rustenburg) (Destination) GPTSH(GUTA)4002(1201FP6000YJ10152887)FROM GARANKUWA TAXI RANK TURN LEFT INTO PILANE STREET
  TURN LEFT INTO KGWARI ROAD (M21),TURN RIGHT INTO DE WILD (R566) ROAD PROCEED STRAIGHT
  BOKFONTEIN STREET TURN LEFT(R30) ROAD TURN RIGHT INTO (N4) FREEWAY NEXT TO SHELL GARAGE
  POROCEED STRAIGHT MOOI NOOI TOLL PLAZA,PROCEED INTO (N4) HIGHWAY INTO (R30) ROAD TURN LEFT
  ENGINE GARAGE ,LEFT INTO NELSON MANDELA DRIVE, STRAIGHT BETWEEN TWO BP GARAGE TURN
  LEFT,INTO MALAN STREET LEFT INTO RUSTERNBURG TAXI RANK OFFLOAD/LOAD AND RETURN THE SAME
  ROUTE.
- 7.1.1.4. Ga-Rankuwa NU (Brits Rural) (Origin), Rustenburg Taxi Rank(Rustenburg) (Destination) GPTSH(GUTA)4002A1(1201FP6000YJ10152888)FROM GARANKUWA TAXI RANK MOLOTLE STREET TURN LEFT
  PILANE STREET,TURN LEFT INTO KWARI ROAD(M21) PROCEED UP TO SKIETFONTEIN BUTCHERY TURN
  RIGHT INTO SILKAATSNEK STREET TURN LEFT XANADU ROAD(R512) PELINDABA TOLL PLAZA
  BROEDESTROOM ROAD(R512) TURN LEFT INTO (R512) TUNNEL PROCEED STRAIGHT NEXT TO IFAFA MALL
  TURN LEFT ECO-PARK STREET TURN RIGHT WESTLAKE STREET PROCEED STRAIGHT INTO
  RIETFONTEIN(CHARLES STREET) TURN RIGHT INTO BYEKOS STREET (R514) BEETHOVEN STREET (R511)
  TURN LEFT RUSTERNBURG ROAD THEN INTO SCOTT STREET HAKUNA MATATA TUNNEL NEXT TO ENGINE
  GARAGE PROCEED STRAIGHT(R512) ROAD TYHEN INTO MOOI NOOI ROAD(R104), BUFFELSFONTEIN STREET
  INTO MAJAKANENI STREET STRAIGHT INTO ELANDSDRIF ROAD (R104) AND PROCEED ALONG (R104) INTO
  (N4) FREEWAY OFFRAMP.TURN INTO VALENCIA STREET(R24) TURN RIGHT WATERVAL ROAD (R30) TURN
  LEFT MOLEM STREET INTO NELSON MANDELA DRIVE TURN RIGHT MALAN STREET LEFT INTO
  RUSTERNBURG TAXI RANK OFFLOAD/LOAD RETURN THE SAME ROUTE.
- 7.1.1.5. Ga-Rankuwa NU (Brits Rural) (Origin), Brits Taxi Rank (Destination) GPTSH(GUTA)4004(1201FP1000Z800152889)FROM GOERGE MUKHARI HOSPITAL TAXI RANK LOAD, TURN
  RIGHT INTO PILANE STREET AND LEFT PROCEED STRAIGHT AND TURN LEFT INTO KGWARE ROAD PROCEED
  AND TURN RIGHT INTO (R566) PROCEED STRAIGHT INTO INDUSTRIAL SITE TURN RIGHT INTO KROKODIL
  DRIFT AVENUE PROCEED AND TURN RIGHT INTO PIET-PRETORIUS STREET PROCEED AND TURN LEFT INTO
  TARF STREET PROCEED AND TURN LEFT INTO MARTHINUS RUS STREET DROP OFF PROCEED TURN RIGHT
  INTO BRITS HENDRICK VERWOED AVENUE PROCEED STRAIGHT AND TURN RIGHT INTO BRITS MAIN TAXI
  RANK DROP OFF GO BACK AND JOIN CROCODILE, TURN RIGHT PROCEED, TURN LEFT INTO PIENAAR STREET
  BRITS C.B.D DROP OFF PROCEED AND TURN LEFT INTO BEHRENS STREET PROCEED TURN RIGHT INTO
  BEHRENS GARAGE, TAXI RANK DROP OFF/LOAD TURN RIGHT INTO BEHRENS STREET TURN LEFT INTO
  RAILWAY STREET PROCEED AND TURN RIGHT INTO RAILWAY LINE, TURN LEFT INTO TOM STREET
  PROCEED, STOP SIGN TURN INTO CAREL STREET PROCEED AND TURN LEFT INTO CROCODILE STREET
  PROCEED, ROBOT TURN RIGHT INTO HENDRIK VERWOED AVENUE GO BACK TO GARANKUWA USING THE
  SAME ROUTE.
- 7.1.1.6. Ga-Rankuwa NU (Brits Rural) (Origin), Mabopane railway Station Taxi Rank(Brits) (Destination) -GPTSH(GUTA)4005(1201FP1000ZC00152890)FROM GARANKUWA TAXI RANK, LOAD, TURN LEFT INTO MOLOTLEGI STREET, TURN RIGHT INTO GARANKUWA SHOPPING COMPLEX. DROPOFF/LOAD, TURN INTO Various ZONES (1,2,3,4,5,6,7,8,15RDP,16 & 20) TURN BACK INTO MOLOTLEGI STREET PROCEED AND TURN RIGHT INTO LUCAS MANGOPE DRIVE (M21) DROP OFF/LOAD PROCEED THROUGH TSUNAMI VILLAGE.DROP OFF/LOAD PROCEED INTO UNIT 17 DROP OFF/LOAD PROCEED INTO GARANKUWA INDUSTRIAL SITE DOP OFF/LOAD.PROCEED INTO HEBRON DROP OFF/LOAD PROCEED INTO ODI HOSPITAL DROP OFF/LOAD. PROCEED STRAIGHT WITH ODINBURG ROAD, PROCEED TO KLIPGAT TAXI RAK OFFLOAD, BACK TO ODINBURG ROAD TURN LEFT TO ODI PRESON STREET, TURN BACK INTO LUCAS MANGOPE DRIVE PROCEED INTO MORULA SUN DROP OFF/LOAD, PROCEED INTO MABOPANE TOWNSHIP DROP OFF/LOAD PROCEED TURN LEFT INTO LUCAS MANGOPE ROAD DROP OFF/LOAD PROCEED TO LEBANON STREET. TURN RIGHT INTO NGAKA MASEKO HIGH SCHOOL, DROP OFF/LOAD PROCEED TURN RIGHT MATHLENG STREET, DROP OFF/LOAD PROCEED INTO SIAMISANG PRIMARY SCHOOL DROP OFF/LOAD. PROCEED AND TURN RIGHT AND LEFT DROP OFF/LOAD PROCEED INTO MABOPANE SHOPPING COMPLEX DROP OFF. PROCEED AND TURN RIGHT INTO MABOPANE STATION TAXI RANK.DROP OFF/LOAD TURN BACK THE SAME ROUTE TO GARANKUWA.
- 7.1.1.7. Ga-Rankuwa NU (Brits Rural) (Origin), BLOED STREET TAXI RANK (Destination) -

GPTSH(GUTA)4007(1201FP1001O510152891)FROM GARANKUWA HOSPITAL TAXI RANK INTO PILANE PILANE STREET,TURN RIGHT INTO MOLOTLEGI,TURN RIGHT INTO(R566)ROSSLYN ROAD PROCEED STRAIGHT,TURN RIGHT INTO DOREEN ROAD(M20) SPAR COMPLEX.TURN LEFT TO DAAN DE WET NEL DRIVE INTO FIRST STREET TO PRETORIA NORTH INTO GERRIT MARITZ, TURN RIGHT KOOS DE LANEY DROP OFF/LOAD TURN LEFT PRESIDENT STEYN,TURN RIGHT TO RACHEL DE BEER STREET DROP OFF/LOAD,PAUL KRUGER TO WONDERBOOM DROP OFF/LOAD, DF MALAN(M1) DRIVE.TURN LEFT TO LAVENDER DRIVE,MAKRO TO LOUIS TRIECHARTT STREET, TO FRED NICHOLSON STREET, FRANCINAHSTREET, VOORTREKKER STREET, Y-JUNCTION,HF VERWOED STREET TO VOORTREKKER STREET(M5), DR SAVAGE STREET,SOUTPANSBERG STREET,BOOM STREET DROP OFF/LOAD AND TURN RIGHT INTO PRINSLOO STREET,TURN LEFT TO VAN DER WALDT STREET AND TO BLOED STREET TAXI RANK.

- 7.1.1.8. Ga-Rankuwa NU (Brits Rural) (Origin), Mothutlung Taxi Rank(Brits) (Destination) -GPTSH(GUTA)4003(1201FP10010C00152892)FROM GARANKUWA OK TAXI RANK,LOAD,TURN RIGHT AND LEFT INTO KGWARE ROAD PROCEED STRAIGHT INTO ZONE 16,JEALOUS DOWN TURN RIGHT PROCEED-STRAIGHT INTO MMAKAU DROP OFF AND LOAD,PROCEED STRAIGHT TO MOUMONG DROP OFF/LOAD TURN RIGHT INTO MOTHUTLUNG DROPOFF/LOAD,PROCEED TO ENGEN GARAGE TURN LEFT DROP OFF/LOAD. PROCEED STRAIGHT AND TURN RIGHT DROP OFF/ LOAD,PROCEED STRAIGHT TO STOP SIGN,TURN RIGHT DROP OFF/LOAD.PROCEED STRAIGHT BACK TO GARANKUWA SAME ROUTE.
- 7.1.1.9. Ga-Rankuwa Zone1 (Ga Rankuwa) (Origin), Soshanguve (Northern Pretoria) (Destination) GPTSH(GUTA)4006(12062012055T00202094)GARANKUWA TAXI RANK TO SOSHANGUVE:FROM GARANKUWA
  TAXI RANK AND GEORGE MUKHARI HOSPITAL LOAD AND TURN LEFT PASS MEDUNSA AND MEDUNSA
  STATION.PROCEED AND TURN LEFT INTO (M17) DROP OFF/LOAD.PROCEED INTO EXTENSION 10 AND 11
  DROP OFF/LOAD. PROCEED INTO T.T EXTENSION DROP OFF/LOAD. PROCEED INTO SOSHANGUVE EXT UU
  AND WW DROP OFF/LOAD. PROCEED TURN LEFT INTO BUITEKANT ROAD (LEBALENG) DROP OFF/LOAD
  PROCEED, TURN LEFT INTO SOSHANGUVE BLUE MAIN TAXI RANK DROP OFF/LOAD TURN BACK SAME ROUTE
  TO GARANKUWA TAXI RANK AND GEORGE MUKHARI HOSPITAL.
- 7.1.1.1 Ga-Rankuwa Taxi Rank(Ga-Rankuwa) (Origin), Van Der Waldt & Bloed (Van Der Waldt & Bloed) (Destination) GPTSH(GUTA)4014(1000ZJ1000LF00202147)From Ga-Rankuwa taxi Rank to Pretoria Taxi Rank (Van der Walt Street)
  via Rosslyn, Orchards, WonderPark via R80, VanderHoff St, Marabastad to Pretoria Taxi Rank-Van Der Walt Street and
  return.ALTERNATIVE 1. From Ga-Rankuwa taxi Rank through Klersroord, Wonderboom, D.F. Malan drive, Boom Street,
  Schubart street, Paul Kruger, Andries street, into Vermeulen Street, Beatrix Street, Du Toit street into Bloed Street to
  Bloede Street Taxi Rank and Back
- 7.1.1.1 GA-RANKUWA MAIN TAXI RANK (Origin), Bloed Street Taxi Rank(Pretoria) (Destination) -GPTSH(GUTA)4013(10021A10010O00202146)From Ga-rankuwa taxi rank to Pretoria Bloed Street Taxi rank via Rosslyn, Orchards, Chantelle, WonderPark, Tereza Park, PTA North, Wonderboom, Park town, DF Malan, Capital Park, Paul Kruger St, Andries St, Vermeulen St, Du Toit St, Bloed Street Taxi Rank and Back.
- 1) AOGPGP0118166 2) MA MODISHA 5310255454082
- 4) LGPGP0115261 Transfer of OL
- 6)

- 3) PO BOX 161, MAMELODI WEST, PRETORIA, 0101 MAMELODI AMALGAMATED TAXI ASSOCIATION
- 5) 1 x 15 (Seating)

Gazette Number: GPGTSHW 698 (10 Nov 2015)

- 7.1.) Proposed List of Routes
- 7.1.1.) Minibus taxi-type service
- 7.1.1.1. DENNEBOOM\MAMELODI MAIN TAXI RANK (Origin), PRETORIA CBD (Destination) GPTSHMATA1901A1(1001MY1001OL00052038)ALTERNATIVE 1.
  FROM DENNEBOOM STATION MAIN TAXI RANK, PROCEED AND JOIN PRETORIUS STREET, COLBAYN,
  PROCEED AND TURN LEFT INTO HEMILTON ROAD, TURN RIGHT IN EASLYN STREET, PROCEED TO
  SUNNYSIDE, JOIN SKINNER STREET, TURN RIGHT VAN DER WALT STRET, PROCEED INTO BLOED STREET,
  PROCEED TO BLOED STREET MAIN TAXI RANK, OFFLOAD ONLY,

### RETURN ROUTE:

FROM BLOED STREET MAIN TAXI RANK, TURN RIGHT INTO BOOM STREET, TURN RIGHT INTO PRINSLOO STREET, LOAD, PROCEED AND TURN LEFT INTO SCHOEMAN STREET, PROCEED STRAIGHT INTO N4 EAST, TURN LEFT INTO WATERMEYER STREET, PROCEED STRAIGHT INTO WATLOO ROAD, PROCEED AND TURN LEFT INTO ZASM STREET, PROCEED AND TURN RIGHT INTO MASAKHANE STREET, PROCEED AND ENTER DENNEBOOM STATION MAIN TAXI RANK. OFFLOAD AND LOAD.

7.1.1.2. DENNEBOOM STATION MAIN TAXI RANK (Origin), PRETORIA BLOED STREET MAIN TAXI RANK (Destination) -GPTSHMATA1901(1001MY1001OL00052037)FROM DENNEBOOM/MAMELODI EAST TAXI RANK, LOAD, TURN LEFT INTO TSAMAYA ROAD,PROCEED TO WATLOO ROAD, TURN RIGHT INTO OLD PRETORIA ROAD, PROCEED INTO CHURCH STREET, PROCEED AND TURN LEFT INTO PRINSLOO STREET,TURN RIGHT INTO PRETORIUS STREET, TURN RIGHT INTO VANDER WALT STREET, PROCEED AND TURN RIGHT INTO BLOED STREET TAXI RANK, OFFLOAD AND LOAD, OFFLOAD AND LOAD ALL THE WAY.

### **RETURN ROUTE:**

FROM BLOED STREET MAIN TAXI RANK, LOAD, TURN RIGHT INTO PRINSLOO STREET, PROCEED AND TURN LEFT INTO VERMELEUN STREET, PROCEED INTO CHURCH STREET, PROCEED TO OLD PRETORIA ROAD, PROCEED AND TURN LEFT INTO WATLOO ROAD, TURN INTO ZASM STREET, TURN INTO MASAKHANE ROAD, PROCEED AND ENTER DENNEBOOM/ MAMELODI EAST TAXI RANK, OFFLOAD AND LOAD ALL THE WAY.

7.1.1.3. DENNEBOOM/MAMELODI EAST TAXI RANK (Origin), MARABASTAD VIA GEZINA/SOUTPAN/CHAMBELIN (Destination) - GPTSHMATA1903A2(1001MY1001IF00052045)FROM DENNEBOOM TAXI RANK, TURN RIGHT INTO TSAMAYA ROAD, PROCEED TO STORMVOEL ROAD, PROCEED TO MICHAEL BRINK, TURN LEFT INTO CHAMBERLIAN ROAD, PROCEED TURN RIGHT INTO SOUTPAN ROAD, PROCEED TO BLOED STREET, OFFLOAD ONLY, TURN RIGHT INTO JERUSALEM STREET, PROCEED AND ENTER JERUSALEM TAXI RANK, OFFLOAD AND LOAD ALL THE WAY.

### **RETURN ROUTE:**

FROM JERUSALEM TAXI RANK, LOAD, TURN RIGHT INTO BOOM STREET, PROCEED TO DR SALVAGE, PROCEED TO SOUTPAN ROAD, PROCEED AND TURN LEFT INTO SOUTPAN, PROCEED TO STORMVOEL, PROCEED TO MASAKHANE ROAD, PROCEED AND TURN RIGHT INTO ZASM STREET, TURN RIGHT INTO MASAKHANE STREET, PROCEED AND ENTER DENNEBOOM TAXI RANK, OFFLOAD AND LOAD ALL THE WAY

7.1.1.4. DENNEBOOM/MAMELODI EAST TAXI RANK (Origin), MARABASTAD VIA GEZINA/SOUTPAN/CHAMBELIN (Destination) - GPTSHMATA1903A3(1001MY1001IF00052051)FROM MAMELODI EAST TAXI RANK, LOAD, TURN LEFT INTO TSAMAYA ROAD, TURN RIGHT INTO CROSS ROAD, PROCEED INTO LEDWABA STREET, PROCEED INTO SIBANDA STREET, TURN RIGHT INTO TSAMAYA ROAD, PASS DENNEBOOM TAXI RANK, PROCEED TO STORMVEOL ROAD, PROCEED TO MICHAEL BRINK STREET, TURN LEFT INTO D.F. MALAN, TURN RIGHT INTO H.F VERWOED DRIVE, PROCEED AND TURN RIGHT INTO DR SALVAGE ROAD, PROCEED TURN LEFT INTO BLOED STREET, PROCEED TURN RIGHT INTO JERUSALEM STREET, PROCEED AND ENTER JERUSALEM TAXI RANK, OFFLOAD AND LOAD ALL THE WAY.

#### RETURN ROUTE:

FROM JERUSALEM TAXI RANK, LOAD, PROCEED TO BOOM STREET, PROCEED AND TURN LEFT INTO DR SALVAGE STREET, PROCEED AND TURN LEFT INTO VOORTREKKER ROAD, PROCEED TURN RIGHT INTO FREDERIKA STREET, PROCEED AND TURN RIGHT INTO FRATES STREET, PROCEED AND TURN LEFT INTO MICHAEL BRINK, PROCEED TO STORMVOEL ROAD, PROCEED AND TURN RIGHT INTO MASAKHANE ROAD, PROCEED INTO TSAMAYA ROAD, TURN LEFT INTO SIBANDA STREET, TURN RIGHT INTO LEDWABA STREET, PROCEED INTO CROSS ROAD, PROCEED AND TURN LEFT INTO TSAMAYA ROAD, PROCEED AND ENTER MAMELODI EAST TAXI RANK, OFFLOAD AND ALL THE WAY.

7.1.1.5. DENNEBOOM/MAMELODI EAST TAXI RANK (Origin), MARABASTAD VIA GEZINA/SOUTPAN/CHAMBELIN (Destination) - GPTSHMATA1903A4(1001MY1001IF00052052)FROM MAMELODI EAST TAXI RANK, LOAD, TURN LEFT INTO TSAMAYA ROAD, TURN RIGHT INTO CROSS ROAD, PROCEED INTO LEDWABA STREET, PROCEED INTO SIBANDA STREET, TURN RIGHT INTO TSAMAYA ROAD, PASS DENNEBOOM TAXI RANK, PROCEED TO STORMVEOL ROAD, TURN LEFT INTO SOUTPAN ROAD, PROCEED TO DR SALVAGE ROAD, PROCEED STRAIGHT INTO BLOED STREET, OFFLOAD AND LOAD, PROCEED AND TURN RIGHT INTO JERUSALEM STREET, PROCEED AND ENTER MARABASTAD MAIN TAXI RANK, OFFLOAD AND LOAD.

RETURN USING SAME ROUTE

7.1.1.6. NELLMAPIUS TAXI RANK (Origin), MARABASTAD\JERUSELEM TAXI RANK (Destination) GPTSHMATA1904(1000PO1001IF00052069)FROM NELLMAPIUS TOWNSHIP MAIN TAXI RANK, LOAD, PROCEED
TO ALWYN STREET, TURN RIGHT INTO OLD PRETORIA STREET, TURN RIGHT INTO HANS STRYDOM, TURN
RIGHT INTO N4 WEST, PROCEED TO PRETORIUS STREET, PROCEED AND TURN RIGHT INTO BOSMAN
STREET, PROCEED TURN LEFT INTO BLOEDSTREET, PROCEED TURN RIGHT INTO JERUSALEM STREET,
PROCEED AND ENTER JERUSALEM TAXI RANK, OFFLOAD AND LOAD.

## **RETURN ROUTE:**

FROM JERUSALEM TAXI RANK, LOAD, PROCEED TO BOOM STREET, PROCEED AND TURN RIGHTY INTO ANDRIES STREET, PROCEED AND TUR NLEFT INTO SCHOEMAN STREET, PROCEED TO N2 EAST, PROCEED, TURN HANS STRYDOM STREET, PROCEED AND TURN LEFT INTO OLD PRETORIA ROAD, PROCEED AND TURN ALWYN STREET, PROCEED AND ENTER NELLMAPIUS TOWN, OFFLAOD AND LOAD ALL THE WAY.

7.1.1.7. DENNEBOOM/MAMELODI EAST TAXI RANK (Origin), MARABASTAD VIA GEZINA/SOUTPAN/CHAMBELIN (Destination) - GPTSHMATA1903(1001MY1001IF00052042)(A)

FROM DENNEBOOM TAXI RANK, LOAD, TURN LEFT INTO TSAMAYA ROAD, PROCEED TO STORMVEOL ROAD, PROCEED TO MICHAEL BRINK STREET, TURN LEFT INTO D.F. MALAN, TURN RIGHT INTO H.F VERWOED DRIVE, PROCEED AND TURN RIGHT INTO DR SALVAGE ROAD, PROCEED TURN LEFT INTO BLOED STREET, PROCEED TURN RIGHT INTO JERUSALEM STREET, PROCEED AND ENTER JERUSALEM TAXI RANK, OFFLOAD AND LOAD ALL THE WAY.

#### **RETURN ROUTE:**

FROM JERUSALEM TAXI RANK, LOAD, PROCEED TO BOOM STREET, PROCEED AND TURN LEFT INTO DR SALVAGE STREET, PROCEED AND TURN LEFT INTO VOORTREKKER ROAD, PROCEED TURN RIGHT INTO FREDERIKA STREET, PROCEED AND STURN RIGHT INTO FRATES STREET, PROCED AND TURN LEFT INTO MICHAEL BRIK, PROCEED TO STORMVOEL ROAD, PROCEED AND TURN RIGHT INTO MASAKHANE ROAD, PROCEED AND TURN RIGHT INTO ZASM STREET, TURN RIGHT INTO MASAKHANE STREET, PROCEED AND ENTER DENNEBOOM TAXI RANK, OFFLOAD AND LOAD ALL THE WAY.

7.1.1.8. DENNEBOOM/MAMELODI EAST TAXI RANK (Origin), MARABASTAD VIA GEZINA/SOUTPAN/CHAMBELIN (Destination) - GPTSHMATA1903A1(1001MY1001IF00052044)FROM DENNEBOOM TAXI RANK, LOAD, TURN LEFT INTO TSAMAYA ROAD, PROCEED TO STORMVOEL, PROCEED AND TURN LEFT INTO SOUTPAN ROAD, PROCEED TO BLOED STREET, OFFLOAD ONLY, TURN RIGHT INTO JERUSALEM STREET, PROCEED AND ENTER JERUSALEM TAXI RANK, OFFLOAD AND LOAD ALL THE WAY.

#### **RETURN ROUTE:**

FROM JERUSALEM TAXI RANK, LOAD, TURN RIGHT INTO BOOM STREET, PROCEED TO DR SALVAGE, PROCEED TO SOUTPAN ROAD, PROCEED AND TURN LEFT INTO SOUTPAN, PROCEED INTO MICHAEL BRINK, PROCEED TO STORMVOEL, PROCEED TO MASAKHANE ROAD, PROCEED AND TURN RIGHT INTO ZASM STREET, TURN RIGHT INTO MASAKHANE STREET, PROCEED AND ENTER DENNEBOOM TAXI RANK, OFFLOAD AND LOAD ALL THE WAY.

7.1.1.9. DENNEBOOM STATION MAIN TAXI RANK (Origin), BOSMAN STATION TAXI RANK (Destination) GPTSHMATA1902(1001MY1001K100052041)FROM DENNEBOOM STATION MAIN TAXI RANK, LOAD, PROCEED
STRAIGHT INTO MASAKHANE ROAD, PROCEED STRAIGHT INTO WATLOO ROAD, PROCEED STRAIGHT INTO
WATERMEYER ROAD, PROCEED AND TURN RIGHT INTO N4 WEST, PROCEED STRAIGHT INTO PRETORIUS
STREET, PROCEED AND TURN LEFT INTO GORDON ROAD, LOAD AND OFFLOAD, PROCEED AND TURN RIGHT
INTO DUNCAN STREET, OFFLOAD ONLY, PROCEED AND TURN RIGHT INTO LYNWOOD ROAD, LOAD AND
OFFLOAD, PROCEED AND TURN RIGHT INTO PARK STREET, OFFLOAD, PROCEED AND TURN RIGHT INTO
STADIUM, PROCEED AND TURN LEFT INTO ANDRIES STREET OFFLOAD PROCEED AND TURN RIGHT INTO
BOSMAN STATION MAIN TAXI RANK, LOAD AND OFFLOAD.

RETURN USING SAME ROUTE:

7.1.1.1 DENNEBOOM/MAMELODI EAST TAXI RANK (Origin), SILVERLAKE TEMORARY ALLOCATED TAXI RANK (Destination) - GPTSHMATA1920A1(1001MY1000MM00052113)FROM DENNEBOOM/MAMELODI EAST TAXI RANK LOAD, PROCEED INTO MASAKHANE ROAD, PROCEED AND JOIN SIMON VER MOOTEN ROAD DROP OFF AND LOAD, PROCEED AND TURN LEFT INTO OLD PRETORIA ROAD DROP OFF AND LOAD, PROCEED AND TURN RIGHT INTO LIBERTAS ROAD DROP OFF AND LOAD, PROCEED AND TURN LEFT INTO STELLENBERG ROAD DROP OFF AND LOAD, PROCEED AND PASS HANSDRIJDOM ROAD, PROCEED INTO TRADE CENTRE DROP OFF AND LOAD.

RETURN BACK THE SAME ROUTE, DROP OFF AND LOAD.

7.1.1.1 DENNEBOOM/MAMELODI EAST TAXI RANK (Origin), CONSTANTIA PARK TEMPORARY ALLOCATED TAXI RANK (Destination) - GPTSHMATA1921(1001MY1205OE00052114)FROM DENNEBOOM/MAMELODI EAST TAXI RANK LOAD, PROCEED AND JOIN MASAKHANE ROAD, PROCEED AND JOIN SIMON VER MOOTEN ROAD DROP OFF AND LOAD, PROCEED AND TURN RIGHT INTO LYNWOOD ROAD DROP OFF AND LOAD, PROCEED AND TURN LEFT INTO GENERAL LOUIS BOTHA AVENUE DROP OFF AND LOAD, PROCEED STRAIGHT AND TURN LEFT INTO ATTER BURY ROAD DROP OFF AND LOAD, PROCEED TURN RIGHT INTO WINDSOR DRIVE DROP OFF AND LOAD, PROCEED AND TURN LEFT INTO SERENE STREET DROP OFF AND LOAD, PROCEED AND TURN LEFT INTO ISIE SMUTS STREET DROP OFF AND LOAD, PROCEED AND TURN LEFT INTO DUVERNOY STREET DROP OFF AND LOAD, PROCEED STRAIGHT INTO CONSTANTIA PARK TEMPORARY ALLOCATED TAXI RANK DROP OFF AND LOAD.

RETURN BACK THE SAME ROUTE, DROP OFF AND LOAD.

7.1.1.1 DENNEBOOM/MAMELODI EAST TAXI RANK (Origin), ELARDUSPARK VIA MORELETA PARK TEMPORARY ALLOCATED TAXI RANK (Destination) - GPTSHMATA1922(1001MY1205MT00052115)FROM DENNEBOOM/MAMELODI EAST TAXI RANK LOAD, PROCEED AND JOIN MASAKHANE ROAD, PROCEED AND JOIN WATLOO ROAD, PROCEED AND JOIN WATER MEYER STREET DROP OFF AND LOAD, PROCEED AND

TURN RIGHT INTO CUSSONIA STREET DROP OFF AND LOAD, PROCEED AND TURN LEFT INTO MEIRING NAUDE STREET DROP OFF AND LOAD, PROCEED AND CROSS LYNWOOD ROAD, PROCEED STRAIGHT INTO N1 SOUTH, PROCEED STRIAGHT AND TURN LEFT INTO DELMAS OFF RAMP, TURN RIGHT INTO ELARDUS PARK SHOPPING CENTRE DROP OFF AND LOAD.

RETURN BACK THE SAME ROUTE, DROP OFF AND LOAD.

7.1.1.1 DENNEBOOM/MAMELODI EAST TAXI RANK (Origin), WOODLOANDS/MORELETA EAST TEMPORARY ALLOCATED TAXI RANK (Destination) - GPTSHMATA1923(1001MY1205MW00052116)FROM DENNEBOOM/MAMELODI EAST TAXI RANK LOAD, PROCEED AND JOIN MASAKHANE ROAD, TURN LEFT INTO SIMON VER MOOTEN ROAD DROP OFF AND LOAD, PROCEED TURN RIGHT INTO LIBERTAS ROAD DROP OFF AND LOAD, PROCEED TURN LEFT INTO STELLENBERG AVENUE DROP OFF AND LOAD, PROCEED AND TURN RIGHT INTO HANS STRYDOM ROAD DROP OFF AND LOAD, PROCEED AND TURN LEFT INTO OLYMPUS DRIVE DROP OFF AND LOAD, PROCEED AND JOIN DEVILLE BOIS MARVIL DRIVE DROP OFF AND LOAD, PROCEED AND SBOULEVARD AND GOLF COURT DROP OFF AND LOAD, PROCEED STRAIGHT UPTO OLIVEWOOD CENTRE DROP OFF AND LOAD, PROCEED STRAIGHT UPTO BLARDUS PARK SHOPPING CENTRE DROP OFF AND LOAD.

RETURN BACK THE SAME ROUTE, DROP OFF AND LOAD.

7.1.1.1 DENNEBOOM/MAMELODI EAST TAXI RANK (Origin), ONBEKEND/WELBEKEND TEMPORARY ALLOCATED TAXI RANK (Destination) - GPTSHMATA1924(1001MY1205UD00052118)FROM DENNEBOOM/MAMELODI EAST TAXI RANK LOAD, PROCEED AND JOIN MASAKHANE ROAD, PROCEED AND JOIN SIMON VER MOOTEN ROAD DROP OFF AND LOAD, PROCEED AND TURN LEFT INTO LYWOOD ROAD DROP OFF AND LOAD, PROCEED AND TURN RIGHT INTO HANS STRYDOM ROAD DROP OFF AND LOAD, PROCEED AND TURN LEFT INTO GARSFONTEIN ROAD DROP OFF AND LOAD, PROCEED AND PASS PRETORIA EAST HOSPITAL DROP OFF AND LOAD, PASS WOODLANDS BOULEVARD, MOOIKLOOF, RIETFONTIEN, GROOTFONTEIN, TIERPOORT, PROCEED AND TURN LEFT INTO R25 TO BRONKHORSPRUIT, PROCEED AND TURN LEFT INTO M6(LYNWOOD ROAD) DROP OFF AND LOAD

RETURN BACK THE SAME ROUTE, DROP OFF AND LOAD.

7.1.1.1 DENNEBOOM/MAMELODI EAST TAXI RANK (Origin), BROOKLYN TAXI RANK (Destination) GPTSHMATA1925(1001MY1000L300052119)FROM DENNEBOOM/MAMELODI EAST TAXI RANK LOAD, PROCEED
AND JOIN MASAKHANE ROAD, PROCEED AND JOIN SIMON VER MOOTEN ROAD DROP OFF AND LOAD,
PROCEED AND TURN RIGHT INTO N4, TO PRETORIA, PROCEED AND TURN LEFT INTO GORDON ROAD DROP
OFF AND LOAD, PROCEED AND JOIN DUNCAN ROAD DROP OFF AND LOAD, PROCEED UPTO BROOKLYN
SHOPPING CENTRE TAXI RANK DROP OFF AND LOAD.

### **RETURN ROUTE:**

FROM BROOKLYN SHOPPING CENTRE TAXI RANK LOAD, PROCEED INTO DUNCAN STREET, PROCEED AND TURN RIGHT INTO LYNWOOD ROAD DROP OFF AND LOAD, PROCEED AND TURN LEFT INTO LYNBURN ROAD DROP OFF AND LOAD, PROCEED TURN RIGHT INTO WATER MEYER STREET DROP OFF AND LOAD, PROCEED AND JOIN WATLOO ROAD, TURN LEFT INTO ZASM ROAD, PROCEED STRAIGHT INTO DENNEBOOM/MAMELODI EAST TAXI RANK.

7.1.1.1 DENNEBOOM/MAMELODI EAST TAXI RANK (Origin), CENTURION TAXI RANK (Destination) GPTSHMATA1926(1001MY1001KT00052120)FROM DENNEBOOM/MAMELODI EAST MAIN TAXI RANK, LOAD,
PROCEED INTO MASAKHANE ROAD, PROCEED INTO WATLOO ROAD, PROCEED INTO WATERMEYER ROAD,
PROCEED AND TURN RIGHT INTO N4 WEST, PROCEED AND TURN LEFT INTO N1 SOUTH, PROCEED AND
OFFRAMP LEFT INTO JOHN VOSTER DRIVE, PROCEED AND TURN RIGHT INTO LENCHEN AVENUE, TURN LEFT
INTO SOUTH STREET, TURN LEFT INTO CENTURION MAIN TAXI RANK, OFFLOAD AND LOAD.

# RETURN TRIP.

FROM CENTURION MAIN TAXI RANK, LOAD, TURN RIGHT INTO SOUTH STREET, PROCEED AND TURN RIGHT INTO HEUEEL STREET, PROCEED AND TURN LEFT INTO JOHN VOSTER DRIVE, PROCEED AND TURN LEFT INTO N1 NORTH, PROCEED AND TURN LEFT INTO N4 EAST, PROCEED AND TURN LEFT INTO WATERMEYER ROAD, PROCEED AINTO WATLOO ROAD, TURN LEFT INTO ZASM STREET, PROCEED AND TURN RIGHT INTO MASAKHANE ROAD, PROCEED AND ENTER DENNEBOOM STATION MAIN TAXI RANK, OFFLOAD AND LOAD.

7.1.1.1 DENNEBOOM/MAMELODI EAST TAXI RANK (Origin), MIDRAND/ALEXANDRA/SANDTON CITY (Destination) - GPTSHMATA1927(1001MY1001KO10052121)FROM DENNEBOOM/MAMELODI EAST MAIN TAXI RANK, LOAD, PROCEED INTO MASAKHANE ROAD, PROCEED INTO WATLOO ROAD, PROCEED STRAIGHT INTO WATERMEYER ROAD, PROCEED AND TURN RIGHT INTO N4 WEST, PROCEED AND TURN LEFT N1 SOUTH,

PROCEED AND PASS CENTURION, PROCEED TURN LEFT INTO OLD JOHANNESBURG ROAD, PROCEED AND TURN RIGHT INTO BRAKFONTEIN ROAD, PROCEED AND TURN LEFT INTO OLD JOHANNESBURG ROAD, PROCEED AND TURN RIGHT INTO R562 WEST, TURN LEFT INTO NOORDWYK LEYER ROAD, PLROCEED AND TURN LEFT INTO VODACOM BOULEVARD, OFFLOAD ONLY, TURN BACK INTO BOULEVARD ROAD, PROCEED AND TURN LEFT INTO NOORDWYK LEYER ROAD, PROCEED AND TURN LEFT INTO NEW ROAD AVENUE, PROCEED AND TURN RIGHT INTO OLD PRETORIA MAIN ROAD, PROCEED AND TURN LEFT INTO SUID STREET, PROCEED INTO MIDRAND TAXI RANK, OFFLOAD ONLY, TURN RIGHT INTO SUID STREET, TURN LEFT INTO OLD PRETORIA MAIN ROAD, PROCEED AND TURN LEFT INTO WOODMEAD ROAD, PROCEED AND TURN LEFT INTO WOODMEAD ROAD, PROCEED AND TURN LEFT INTO WOODMEAD ROAD, PROCEED AND TURN LEFT INTO WATT AVENUE, PROCEED AND TURN LEFT INTO THIRD AVENUE, PROCEED AND TURN LEFT INTO OLD PRETORIA MAIN ROAD, PROCEED AND TURN RIGHT INTO THIRD AVENUE, PROCEED AND TURN LEFT INTO OLD PRETORIA MAIN ROAD, PROCEED AND TURN LEFT INTO OLD PRETORIA MAIN ROAD, PROCEED AND TURN LEFT INTO OLD PRETORIA MAIN ROAD, PROCEED AND TURN LEFT INTO DLA PRETORIA MAIN ROAD, PROCEED AND TURN LEFT INTO OLD PRETORIA MAIN ROAD, PROCEED AND TURN LEFT INTO OLD PRETORIA MAIN ROAD, PROCEED AND TURN LEFT INTO OLD PRETORIA MAIN ROAD, PROCEED AND TURN LEFT INTO OLD PRETORIA MAIN ROAD, PROCEED AND TURN LEFT INTO OLD PRETORIA MAIN ROAD, PROCEED AND TURN LEFT INTO M85 (ARTRIGHT DRIVE), PROCEED AND TURN LEFT INTO KATHERINE AVENUE, TURN RIGHT SANDTON CITY MAIN TAXI RANK, OFFLOAD AND LOAD.

RETURN BACK USING SAME ROUTE.

7.1.1.1 NELLMAPIUS MAIN TAXI RANK (Origin), PRETORIA BLOED STREET MAIN TAXI RANK (Destination) GPTSHMATA1907(1000PN1001OL00052072)FROM NELLMIPIUS TAXI RANK, LOAD, PROCEED INTO ALWYN
STREET, TURN RIGHT INTO OLD PRETORIA ROAD, PROCEED AND TURN LEFT INTO WATERMEYER ROAD,
PROCEED AND TURN RIGHT INTO N4 WEST, PROCEED TO PRETORIA STREET, PROCEED AND TURN RIGHT
INTO BEATRICE STREET, PROCEEDAND TURN LEFT INTO DR SALVAGE ROAD, PROCEED TO BLOED STREET,
OFFLOAD AND LOAD ALL THE WAY.

#### RETURN ROUTE:

FROM BLOED STREET, LOAD, TURN RIGHT INTO BOOM STREET, PROCEED AND TURN RIGHT INTO PRINSLOO STREET, PROCEED AND TURN RIGHT INTO PRINSLOO STREET, PROCEED AND TURN LEFT INTO WATERMEYER ROAD, PROCEED AND TURN RIGHT INTO PRETORIA ROAD, PROCEED AND TURN LEFT INTO ALWYN STREET, PROCEED AND ENTER NELLMAPIUS TAXI RANK, OFFLOAD AND LOAD ALL THE WAY.

7.1.1.1 NELLMAPIUS MAIN TAXI RANK (Origin), PRETORIA BLOED STREET MAIN TAXI RANK (Destination) GPTSHMATA1907A1(1000PN1001OL00052073)FROM NELLMIPIUS TAXI RANK, LOAD, PROCEED ALWYN STREET,
TURN RIGHT INTO OLD PRETORIA ROAD, PROCEED TRURN RIGHT INTO SILVERTON OAKLAND ROAD,
PROCEED TO STORMVOEL ROAD, PROCEED TO MICHAEL BRINK ROAD, PROCEED AND TURN LEFT INTO H.F.
VERWOED DRIVE, PROCEED AND TURN RIGHT INTO DOCTOR SAVAGE ROAD, PROCEDD TO BLOED STREET
RANK OFFLOAD AND LOAD ALL THE WAY.

### **RETURN ROUTE:**

FROM BLOED STREET TAXI RANK, TURN RIGHT INTO BOOM STREET, PROCEED TO DR SALVAGE ROAD, TURN LEFT INOT VOORTREKKER ROAD, PROCEED TURN RIGHT INTO FREDERIKA STREET, PROCEED AND TURN RIGHT INTO FRATES DRIVE, TURN LEFT INTO MICHAEL BRINK STREET, PROCEED TO STORMVOEL ROAD, PROCEED AND TURN RIGHT INTO SILVERTON AUCKLAND ROAD, PROCEED AND TURN RIGHT INTO PRETORIA ROAD, PROCEED AND TURN LEFT INTO ALWYN ROAD, PROCEED AND ENTER NELLMAPIUS TAXI RANK, OFFLOAD AND LOAD ALL THE WAY.

7.1.1.2 DENNEBOOM STATION MAIN TAXI RANK (Origin), BUFFERZONE/IKAGENG/PHOMOLONG/MAMELODI EXTENSION 6 TEMPORARY ALLOCATED TAXI RANK (Destination) - GPTSHMATA1908(1001MY1000GX00052074)FROM DENNEBOOM STATION MAIN TAXI RANK, LOAD, TURN RIGHT INTO TSAMAYA ROAD PROCEED INTO SERAPENG STREET, PASS MAMELODI DAY HOSPITAL PROCEED ,TURN LEFT INTO MOTIMALENYORA STREET, DROP OFF AND LOAD,PROCEED AND TURN RIGHT INTO POLOMETSI STREET, DROP OFF AND LOAD,TURN RIGHT INTO MOLOKOLOKO STREET DROP OFF AND LOAD, PROCEED TURN RIGHT INTO HINTER LAND DRIVE,PROCEED AND PASS HANS STRYDOM ROAD, DROP OFF AND LOAD,PROCEED AND CHANGE INTO MOHWELERENG STREET PROCEED UP TO HANS STRYDOM ROAD DROP OFF AND LOAD.

RETURN BACK USING THE SAME ROUTES LOAD.

7.1.1.2 DENNEBOOM STATION MAIN TAXI RANK (Origin), SHELL GARAGE\PHOMOLONG\EXT 6 TEMPORARY ALLOCATED TAXI RANK (Destination) - GPTSHMATA1909(1001MY1000GX00052075)FROM DENNEBOOM STATION MAIN TAXI RANK, LOAD, TURN RIGHT INTO TSAMAYA ROAD PROCEED AND TURN RIGHT INTO HINTER LAND DRIVE PROCEED AND PASS HANS STRYDOM ROAD, DROP OFF AND LOAD, PROCEED AND CHANGE INTO MOHWELERENG STREET PROCEED UP TO HANS STRYDOM ROAD DROP OFF AND LOAD.

### RETURN1:

FROM MAHWELERENG TURN LEFT INTO HANS STRYDOM ROAD, PROCEED TURN RIGHT INTO HINTER LAND DRIVE, PROCEED TURN LEFT INTO TSAMAYA ROAD PROCEED TURN LEFT INTO DENNEBOOM MAIN TAXI

74

RANK, DROP OFF AND LOAD.

- 7.1.1.2 DENNEBOOM STATION MAIN TAXI RANK (Origin), LION BRIDGE\MOTIMALENYORA\EXT 4 TEMPORARY ALLOCATED TAXI RANK (Destination) GPTSHMATA1910(1001MY1001MY00052076)FROM DENNEBOOM STATION MAIN TAXI RANK .TURN RIGHT INTO TSAMAYA ROAD PROCEED AND TURN RIGHT INTO PHIRI STREET PROCEED TURN LEFT INTO HINTER LAND DRIVE PROCEED AND TURN LEFT INTO BROADWAY DRIVE ,PROCEED AND JOIN PHATUDI STREET,PROCEED TURN LEFT INTO TSAMAYA ROAD ,PROCEED NAD TURN LEFT INTO THE DENNEBOOM MAIN TAXI RANK.DROP OFF AND LOAD.
- 7.1.1.2 DENNEBOOM STATION MAIN TAXI RANK (Origin), PHASE 5\RDP\LUSAKA\EXT11\EXT 5 TEMPORARY ALLOACTED TAXI RANK (Destination) GPTSHMATA1911(1001MY1205RN00052079)FROM DENNEBOOM STATION MAIN TAXI RANK .TURN RIGHT INTO TSAMAYA ROAD PROCEED AND TURN RIGHT INTO SHILOBANE STREET DROP OFF AND LOAD, PROCEED TURN LEFT INTO HANS STRYDOM ROAD, PROCEED AND TURN RIGHT INTO HECTOR PIETERSON DRIVE DROP OFF AND LOAD.

RETURN BACK USING THE SAME ROUTES.

- 7.1.1.2 DENNEBOOM STATION MAIN TAXI RANK (Origin), MAHUBE\EXT10\EXT17 TEMPORARY ALLOCATED TAXI RANK (Destination) GPTSHMATA1912(1001MY1000NP00052081)FROM DENNEBOOM STATION MAIN TAXI RANK .TURN RIGHT INTO TSAMAYA ROAD PROCEED AND TURN RIGHT INTO MALULEKE STREET, JOIN HANS STRYDOM, TURN LEFT IN TSAMAYA ROAD PROCEED AND TURN LEFT INTO DENNEBOOM STATION MAIN TAXI RANK.
- 7.1.1.2 DENNEBOOM STATION MAIN TAXI RANK (Origin), SANDS\MASEKO TEMPORARY ALLOCATED TAXI RANK (Destination) GPTSHMATA1913(1001MY138EEQ00052086)FROM DENNEBOOM STATION MAIN TAXI RANK .TURN RIGHT INTO TSAMAYA ROAD PROCEED AND TURN LEFT INTO DR REBEIRO DRIVE, TURN RIGHT INTO SHABANGU STREET, AND PROCEED PASS MASEKO SHOPPING CENTRE, PROCEED AND JOIN TSOMO STREET, TURN LEFT INTO SIBANDA STREET, DROP OFF AND LOAD PROCEED TO WATERKLOOF STREET.THEN JOIN TSAMAYA ROAD, DROP OFF AND LOAD, THE PROCEED TO DENNEBOOM STATION MAIN TAXI RANK.

RETURN BACK USING THE SAME ROUTES.

7.1.1.2 DENNEBOOM/MAMELODI EAST TAXI RANK (Origin), ERASMUS KLOOF TAXI RANK (Destination) GPTSHMATA1919(1001MY10011Q00052099)FROM DENNEBOOM/MAMELODI EAST TAXI RANK LOAD, PROCEED
INTO MASAKHANE ROAD, TURN LEFT INTO SIMON VER MOOTEN ROAD DROP OFF AND LOAD, PROCEED
STRAIGHT AND TURN LEFT INTO LYNWOOD ROAD DROP OFF AND LOAD, TURN RIGHT INTO HANS STRYDOM
ROAD DROP OFF AND LOAD, PROCEED AND TURN LEFT INTO DELFY STREET DROP OFF AND LOAD,
PROCEED AND TURN RIGHT INTO RUBEN STEIN ROAD DROP OFF AND LOAD, PROCEED STRAIGHT INTO
ERASMUS KLOOF TAXI RANK DROP OFF AND LOAD.

RETURN BACK THE SAME ROUTE, AND DROPPING OFF AND LOAD.

7.1.1.2 DENNEBOOM/MAMELODI EAST TAXI RANK (Origin), SILVERLAKE TEMORARY ALLOCATED TAXI RANK (Destination) - GPTSHMATA1920(1001MY1000MM00052112)FROM DENNEBOOM/MAMELODI EAST TAXI RANK LOAD, PROCEED AND JOIN MASAKHANE ROAD, PROCEED AND JOIN SIMON VER MOOTEN ROAD DROP OFF AND LOAD, PROCEED AND TURN LEFT INTO LYNWOOD ROAD DROP OFF AND LOAD, PROCEED AND PASS HANSDRIJDOM ROAD, PROCEED STRAIGHT INTO SILVERLAKE TEMPORARY ALLOCATED TAXI RANK DROP OFF AND LOAD.

## **RETURN**

FROM SILVERLAKE TEMPORARY ALLOCATED TAXI RANK LOAD, PROCEED AND JOIN LYNWOOD ROAD, PROCEED STRAIGHT AND TURN RIGHT INTO SIMON VER MOOTEN ROAD DROP OFF AND LOAD, PROCEED AND JOIN ZASAM STREET DROP OFF AND LOAD, PROCEED AND TURN RIGHT INTO MASAKHANE ROAD, PROCEED INTO DENNEBOOM/MAMELODI EAST TAXI RANK.

7.1.1.2 NELLMAPIUS MAIN TAXI RANK (Origin), PRINSLOO TEMPORARY ALLOCATED TAXI RANK (Destination) - GPTSHMATA1905(1000PN1000LT00052070)FROM NELLMAPIUS MAIN TAXI RANK, LOAD, PROCEED TO ALWYN STREET, TURN RIGHT INTO OLD PRETORIA ROAD, PROCEED TO CHURCH STREET, PROCEED AND TUR NLEFT IJNTO PRINSLOO STREET, TURN RIGHT INTO PRETORIA STREET, PROCEED AND TURN RIGHT INTO VANDERWALT STREET, PROCEED TO BLOED TAXI RANK, OFFLOAD, PROCEED AND TURN RIGHT INTO BOOM STREET, PROCEED INTO PRINSLOO STREET, AND ENTER PRINSLOO STREET TEMPORARY RANK, OFFLOAD AND LOAD ALL THE WAY.

**RETURN ROUTE:** 

FROM PRINSLOO STREET TEMPORARY TAXI RANK, LOAD, PROCEED AND TURN LEFT INTO CHURCH STREET, PROCEED TO OLD PRETORIA ROAD, PROCEED AND TURN LEFT INTO ALWYN STREET, AND ENTER NELLMAPIUS TAXI RANK, OFFLOAD AND LOAD ALL THE WAY.

7.1.1.2 NELLMAPIUS MAIN TAXI RANK (Origin), BOSMAN STATION TAXI RANK (Destination) GPTSHMATA1906(1000PN10012J00052071)FROM NELLMAPIUS TAXI RANK, LOAD, PROCEED TO ALWYN
STREET, TURN LEFT INTO LESEDI STREET, PROCEED TO OLD PRETORIA ROAD, TURN LEFT INTO SIMON
VERMOTEN, PROCEED AND TURN RIGHT INTO N4, PROCEED TO PRETORIUS STREET, TURN LEFT INTO PAUL
KRUGER STREET, TURN RIGHT INTO SCHIDING STREET, PROCEED TO BOSMAN STATION, OFFLOAD.

RETURN BY TURNING RIGHT INTO JACOB MAREE STREET, TURN RIGHT INTO SCHOEMAN STREET, BACK INTO N4 EAST, PROCEED TURN LEFT INTO SIMON VERMOTEN, PROCEED AND TURN RIGHT INTO OLD PRETORIA ROAD, PROCEED AND ENTER NELLMAPIUS TAXI RANK, OFFLOAD AND LOAD ALL THE WAY.

7.1.1.3 DENNEBOOM/MAMELODI EAST TAXI RANK (Origin), HAMMANSKRAAL/KOPANONG MAIN TAXI RANK (Destination) - GPTSHMATA1928(1001MY1001N100052122)FROM DENNEBOOM STATION MAIN TAXI RANK, LOAD, TURN LEFT INTO TSAMAYA ROAD, PROCEED STRAIGHT INTO STORMVOEL STREET, PROCEED AND TURN RIGHT INTO N1 NORTH, PROCEED TURN LEFT AT WALLMANSTHAL OFF RAMP, TURN RIGHT INTO R101 NORTH, PROCEED AND CROSS DOUGLAS ROAD, PROCEED AND TURN LEFT INTO HAMMANSKRAAL/KOPANONG MAIN TAXI RANK.

FROM HAMMANSKRAAL KOPANONG MAIN TAXI RANK, LOAD, TURN RIGHT INTO HERMAN STREET, TURN RIGHT INTO R101, TURN LEFT TOWARDS WALLMANSTHAL ROAD, PROCEED AND TURN RIGHT INTO N1 SOUTH, PROCEED AND TURN LEFT INTO STORMVOEL/MAMELODI OFF RAMP, PROCEED AND TURN LEFT STORMVOEL ROAD, PROCEED AND TURN RIGHT INTO MASAKHANE ROAD, TURN RIGHT INTO ZASM STREET, PROCEE INTO DENNEBOOM MAIN TAXI RANK. OFFLOAD AND LOAD

7.1.1.3 DENNEBOOM STATION MAIN TAXI RANK (Origin), EKANGALA TEMPORARY ALLOCATED TAXI RANK (Destination) - GPTSHMATA1929(1001MY1201D410052123)FROM DENNEBOOM STATION LOAD, TURN RIGHT INTO TSAMAYA ROAD, PROCEED AND TURN LEFT INTO BAVIAAN ROAD, PROCEED AND RIGHT INTO CULLINAN ROAD, PROCEED AND PASS CULLINAN SHOPPING CENTRE, PROCEED AND TURN LEFT INTO BRONKORSPRUIT ROAD, PROCEED AND TURN RIGHT INTO EKANGALA TAXI RANK, OFFLOAD AND LOAD.

RETURN SAME ROUTE

7.1.1.3 DENNEBOOM/MAMELODI EAST TAXI RANK (Origin), WONDERBOOM STATION/WONDERPARK/ROSSLYN (Destination) - GPTSHMATA1931(1001MY1000N800052124)FROM DENNEBOOM/MAMELODI EAST TAXI RANK LOAD, INTO TSAMAYA ROAD PROCEED AND JOIN STORMVOEL PROCEED TURN RIGHT INTO N1 TO PIETERSBURG PROCEED TURN LEFT INTO ZAMBESI DRIVE PROCEED PASS KOLONADE, SINOVILLE PROCEED AND TURN RIGHT INTO LAVENDER ROAD, TURN LEFT INTO ONDERSTEPOORT ROAD TURN LEFT INTO M1 TO PRETORIA PROCEED UPTO WONDERBOOM STATION DROP OFF AND LOAD, TURN RIGHT INTO RACHEL DE BEER STREET PROCEED PASS THERESA PARK DROP OFF, PROCEED ON RACHEL DE BEER, PROCEED AND JOIN BRITS ROAD, CROSS OVER (R80) MABOPANE HIGHWAY TURN RIGHT INTO HEINRICH AVENUE TURN RIGHT INTO WONDERPARK SHOPPING CENTRE DROP OFF AND LOAD, FROM WONDERPARK SHOPPING CENTRE TURN LEFT INTO HEINRICH AVENUE TURN LEFT INTO BRITS ROAD PROCEED AND TURN LEFT INTO R80 MABOPANE HIGHWAY PROCEED UNTIL AT ROSSLYN OFF RAMP TURN LEFT INTO BRITS ROAD PROCEED AND JOIN ROSSLYN ROAD INTO ROSSLYN SHOPPING CENTRE DROP OFF AND LOAD,

RETURN BACK SAME ROUTE TO WONDERBOOM STATION, TURN RIGHT INTO ONDERSTEPOORT ROAD PROCEED AND TURN RIGHT INTO LAVENDER ROAD PROCEED AND TURN LEFT INTO ZAMBESI ROAD PROCEED, PASS SINOVILLE, PASS KOLONADE PROCEED AND TURN RIGHT INTO N1 SOUTH PROCEED AND TURN LEFT INTO STORNVOEL / MAMELODI OFF RAMP PROCEED AND TURN LEFT STORMVOEL ROAD TURN RIGHT INTO MASAKHANE ROAD TURN RIGHT INTO ZASM STREET, TURN RIGHT INTO DENNEBOOM STATION DROP OFF.

7.1.1.3 DENNEBOOM/MAMELODI EAST TAXI RANK (Origin), WONDERBOOM STATION/WONDERPARK/ROSSLYN (Destination) - GPTSHMATA1931A1(1001MY1000N900052125)FROM DENNEBOOM/MAMELODI EAST TAXI RANK LOAD, INTO TSAMAYA ROAD PROCEED AND JOIN STORMVOEL PROCEED TURN RIGHT INTO N1 TO PIETERSBURG PROCEED TURN LEFT INTO ZAMBESI DRIVE PROCEED PASS KOLONADE, SINOVILLE PROCEED AND TURN RIGHT INTO LAVENDER ROAD, TURN LEFT INTO ONDERSTEPOORT, PROCEED AND PASS AKASIA, PROCEED AND JOIN BRITS ROAD PROCEED AND JOIN ROSSELYN ROAD, PROCEED STRAIGHT INTO ROSSLYN TAXI RANK DROP OFF AND LOAD.

RETURN BACK THE SAME ROUTE. DROP OFF AND LOAD.

7.1.1.3 DENNEBOOM/MAMELODI EAST TAXI RANK (Origin), TEMBISA OAKMOOR TAXI RANK (Destination) - GPTSHMATA1932(1001MY1001MK10052126)FROM DENNEBOOM/MAMELODI EAST TAXI RANK LOAD, PROCEED AND JOIN MASAKHANE ROAD, PROCEED AND JOIN WATLOO ROAD, PROCEED AND JOIN WATER MEYER ROAD, TURN RIGHT INTO N4 WEST, PROCEED AND TURN LEFT INTO N1 SOUTH, PROCEED TURN LEFT INTO JAN SMUTS OFF RAMP (R21) PROCEED AND TURN LEFT INTO OLIFANTSFONTEIN OFF RAMP, TURN RIGHT OLD KEMPTON PARK ROAD DROP OFF, PROCEED STRAIGHT AND TURN LEFT INTO OLD KEMPTON PARK DROP OFF ROAD, TURN RIGHT INTO TEMBISA SOUTH ROAD DROP OFF, PROCEED AND TURN LEFT INTO BRIAN MAZIBUKO STREET DROP OFF, PROCEED STRAIGHT INTO TEMBISA OAKMOOR TAXI RANK DROP OFF AND LOAD.

RETURN BACK THE SAME ROUTE

7.1.1.3 DENNEBOOM/MAMELODI EAST TAXI RANK (Origin), TEMBISA OAKMOOR TAXI RANK (Destination) GPTSHMATA1932A1(1001MY1001MK10052127)FROM DENNEBOOM/MAMELODI EAST TAXI RANK LOAD,
PROCEED AND JOIN MASAKHANE ROAD, PROCEED AND JOIN WATLOO ROAD, PROCEED AND JOIN WATER
MEYER ROAD, TURN RIGHT INTO N4 WEST, PROCEED AND TURN LEFT INTO N1 SOUTH, PROCEED TURN LEFT
INTO BOTHA AVENUE, DROP OFF AT IRENE STATION, PROCEED AND JOIN IRENE ROAD, PROCEED STRAIGHT
UNTIL AT OLIFANTS FONTEIN ROAD DROP OFF, PROCEED AND PASS TEMBISA HOSPITAL DROP OFF,
PROCEED AND JOIN BRIAN MAZIBUKO STREET, PROCEED STRAIGHT INTO TEMBISA OAKMOOR TAXI RANK
DROP OFF AND LOAD.

RETURN BACK THE SAME ROUTE.

7.1.1.3 DENNEBOOM STATION MAIN TAXI RANK (Origin), NELLMAPIUS\EXT1,2,3,4 (Destination) GPTSHMATA1916(1001MY1001PO00052312)FROM DENNEBOOM STATION MAIN TAXI RANK .TURN LEFT INTO
MASAKHANE ROAD,JOIN SIMON VERMOOTEN ROAD,DROP OFF AND LOAD,TURN LEFT INTO PRETORIA
ROAD,TURN LEFT INTO LOV DRIVE AVENUE INTO NELLMAPIUS. DROP OFF AND LOAD.

RETURN BACK THE SAME ROUTES.

7.1.1.3 DENNEBOOM STATION MAIN TAXI RANK (Origin), SANDS\KUBONE TEMPORARY ALLOCATED TAXI RANK (Destination) - GPTSHMATA1914(1001MY138AP600052094)FROM DENNEBOOM STATION MAIN TAXI RANK .TURN LEFT INTO TSAMAYA ROAD ,TURN RIGHT INTO MAKHUBELA STREET,DROP OFF AND LOAD ,JOIN KUBONE STREET,PROCEED INTO H.M PITJE STREET,TURN LEFT INTO TSOMO STREET DROP OFF AND LOAD,PROCEED TO BALEBOGENG CENTRE,DROP OFF AND LOAD.

RETURN BACK USING THE SAME ROUTES

7.1.1.3 DENNEBOOM STATION MAIN TAXI RANK (Origin), NEW ROAD\B3 TEMPORARY ALLOCATED TAXI RANK (Destination) - GPTSHMATA1915(1001MY13743Y00052095)FROM DENNEBOOM STATION MAIN TAXI RANK LOAD, TURN LEFT INTO TSAMAYA ROAD ,TURN RIGHT INTO MAKHUBELA STREET, DROP OFF AND LOAD,TURN LEFT INTO SHABANGU STREET, DROP OFF AND LOAD, TURN RIGHT INTO SIBANDA STREET, DROP OFF AND LOAD, PROCEED AND TURN RIGHT INTO MASEHLE STREET, DROP OFF AND LOAD, TURN RIGHT INTO KUBONE STREET, DROP OFF AND LOAD,

### RETURN

FROM KUBONE STREET, PROCEED INTO MAKHUBELA STREET, DROP OFF AND LOAD, PROCEED AND TURN LEFT INTO TSAMAYA ROAD, DROP OFF AND LOAD, TURN RIGHT INTO DENNEBOOM STATION MAIN TAXI RANK.DROP OFF AND LOAD.

7.1.1.3 DENNEBOOM/MAMELODI EAST TAXI RANK (Origin), WATERKLOOF VIA HYPERAMA (INFORMALTAXI RANK) (Destination) - GPTSHMATA1917(1001MY1205O400052097)FROM DENNEBOOM/MAMELODI EAST TAXI RANK LOAD, PROCEED INTO MASAKHANE ROAD, DROP OFF AND LOAD PROCEED AND JOIN WATLOO ROAD, DROP OFF AND LOAD, PROCEED AND JOIN WATER MEYER STREET, DROP OFF AND LOAD, TURN LEFT INTO GLENWOOD ROAD, DROP OFF AND LOAD PROCEED AND TURN RIGHT INTO INGERSOL ROAD DROP OFF AND LOAD, PROCEED AND JOIN LOIS AVENUE DROP OFF AND LOAD, PROCEED STRAIGHT AND TURN RIGHT INTO HYPERAMA SHOPPING CENTRE DROP OFF AND LOAD.

RETURN BACK THE SAME ROUTE TO DENNEBOOM/ MAMELODI EAST TAXI RANK DROP OFF AND LOAD.

7.1.1.4 DENNEBOOM/MAMELODI EAST TAXI RANK (Origin), WATERKLOOF VIA LYNWOOD ROAD (BROOKLYN SHOPPING CENTRE) (Destination) - GPTSHMATA1918(1001MY1205O400052098)FROM DENNEBOOM/MAMELODI EAST TAXI RANK LOAD, PROCEED INTO MASAKHANE ROAD, PROCEED AND JOIN WATLOO ROAD, PROCEED AND JOIN WATER MEYER ROAD DROP OFF AND LOAD, PROCEED AND JOIN LYNBURG STREET DROP OFF AND LOAD, PROCEED AND TURN LEFT INTO GLENWOOD ROAD DROP OFF AND LOAD, TURN RIGHT INTO LYNWOOD ROAD DROP OFF AND LOAD, PROCEED STRAIGHT AND TURN LEFT INTO DUNCAN ROAD DROP OFF AND LOAD, TURN LEFT INTO CROWN STREET DROP OFF AND LOAD, PROCEED AND TURN RIGHT INTO BROOKLYN SHOPPING CENTRE DROP OFF AND LOAD.

RETURN BACK THE SAME ROUTE, DROP OFF AND LOAD.

1) AOGPGP0118166 2) Edward Makoboto Masenya 6 6011035195081

6011035195081 Association ansfer of OL 5) 1 x 15 (Seating)

4) LNWN/A15190 Transfer of OL

6) Gazette Number: GPGTSHW 698 (10 Nov 2015)

- 7.1.) Proposed List of Routes
- 7.1.1.) Minibus taxi-type service
- 7.1.1.1. Kopanong Shopping Complex (Origin), Makapanstad (Moretele Rural) (Destination) BRCNWTEMBA02(6001DE62056000046614)KOPANONG SHOPPING CENTER TAXI RANK THROUGH TEMBA CITY
  TAXI RANK, BOSPLAAS EAST, MAJANENG,BABELEGI, DAN HOUSE, DERTIG, MATHIBESTAD TO MAKAPANSTAD
  TAXI RANK AND RETURN.
- 1) AOGPGP0118168 2) AJ NDEZA 8008015956084
- 4) LGPGP0117722 Transfer of OL
- 4) LOI OI OI III ZZ TIANSIEI OI OL

- 3) 1481/24 BLOCK FF, SOSHANGUVE, TSHWANE, 0152 Soshanguve Taxi Owners Association
- 5) 1 x 15 (Seating)

Gazette Number: GPGTSHW 698 (10 Nov 2015)

3) 837 Unit D, Temba, Temba, 0407 Temba Taxi

- 7.1.) Proposed List of Routes
- 7.1.1.) Minibus taxi-type service
- 7.1.1.1. SOSHANGUVE RIETGAT MAIN TAXI RANK (Origin), PRETORIA BLOED STREET MAIN TAXI RANK (Destination) GPTSHSOTOA3601A3(1000MW1001MX00051947)ALTERNATIVE ROUTE: A3 FROM SOSHANGUVE RIETGAT MAIN TAXI RANK, LOAD, TURN RIGHT INTO BUITEKANT STREET, PROCEED AND PASS COMMISSIONER STREET, TURN RIGHT INTO RUTH FIRST STREET, OFFLOAD AND LOAD, TURN LEFT INTO M17, OFFLOAD AND LOAD, PROCEED AND TURN LEFT INTO M20, PROCEED TO BLOCK XX, LOAD AND OFFLOAD, AND TURN LEFT INTO R80, PROCEED AND TURN LEFT INTO BREMMER STREET, OFFLOAD ONLY, TURN LEFT INTO WILHELEM STREET, OFFLOAD ONLY, TURN RIGHT INTO MOET STREET, OFFLOAD, TURN RIGHT INTO D.F MALAN STREET, OFFLOAD, TURN LEFT INTO BLOED STREET, OFFLOAD AND LOAD, PROCEED AND TURN RIGHT INTO BLOE STREET, PROCEED AND TURN RIGHT INTO BLOED STREET MAIN TAXI RANK, OFFLOAD AND LOAD.

## **RETURN ROUTE:**

FORM PRETORIA BLOED STREET MAIN TAXI RANK, LOAD, TURN RIGHT INTO BLOED STREET, TURN RIGHT INTO D.F MALAN STREET,.....PROCEED ON THE SOME ROUTE AS TAKEN WHEN COMING, UP UNTIL SOSHANGUVE REITGAT MAIN TAXI RANK,

7.1.1.2. SOSHANGUVE RIETGAT MAIN TAXI RANK (Origin), PRETORIA BLOED STREET MAIN TAXI RANK (Destination) - GPTSHSOTOA3601A2(1000MW1001MX00051948)ALTERNATIVE ROUTE A2:
FROM SOSHANGUVE RIETGAT MAIN TAXI RANK, LOAD, TURN RIGHT INTO BUITEKANT STREET, PROCEED AND PASS COMMISSIONER STREET, PROCEED ALONG SIDE BLOCK M, OFFLOAD AND LOAD, TURN RIGHT INTO RUTH FIRST, OFFLOAD AND LOAD, TURN LEFT INTO M17 CENTRAL HOUSE ROAD, OFF LOAD AND LOAD, PROCEEDAND TURN LEFT INTO M20 BETWEEN EXT.8 AND 3, PROCEED AND TURN RIGHT INTO M20, BETWEEN EXT.4,5, AND 9, PROCEED STRAIGHT INTO ROSSLYN, PASS R566 INTO DOREEN STREET, OFFLOAD AND LOAD, TURN LEFT INTO FIRST ROAD, TURN RIGHT INTO HENDRICH STREET, PROCEED AND ENTER WONERPARK SHOPPING COMPLEX, OFFLOAD AND LOAD, TURN LEFT INTO HENDRICH STREET, PROCEED AND TURN LEFT INTO R513, PROCEED STRAIGHT INTO PRETORIA NORTH, OFFLOAD AND LOAD, TURN LEFT DAN DE WIT NEL, OFFLOAD AND LOAD, TURN RIGHT INTO GERT MARITZ STREET, LOAD AND OFFLOAD, TURN LEFT INTO EMILY HOPHOUSE STREET, TURN RIGHT PRETORIA NORTH SHOPPITE CHECKERS TEMPORARY ALLOCATED TAXI RANK, OFFLOAD AND LOAD, TURN LEFT INTO FRET MARITZ STREET, TURN RIGHT INTO KOOS DE LA REY STREET, OFFLOAD AND LOAD, TURN LEFT INTO RACHEL DE BEER, PROCEED STRAIGHT INTO WONDERBOOM INFORMAL TAXI RANK, DROP OFF AND LOAD, PROCEED INTO PAUL KRUGER STREET,

TURN LEFT INTO BOOM STREET, OFFLOAD ONLY, TURN RIGHT INTO ADRIES STREET, OFFLOAD ONLY, LEFT INTO VERMUELEN, OFFFLOAD ONLY, TURN LEFT INTO VAN DER WALT STREET, OFFLOAD ONLY, TURN RIGHT INTO BOOM STREET, OFFLOAD ONLY, TURN RIGHT INTO BLOED STREET, PROCEED AND TURN RIGHT INTO BLOED STREET TAXI RANK, OFFLOAD AND LOAD,

#### RETURN ROUTE:

FROM BLOED STREET MAIN TAXI RANK, LOAD, TURN RIGHT INTO BLOED STREET, TURN RIGHT INTO PAUL KRUGER STREET, PROCEED ON SAME ROUTE AS TAKEN WHEN COMING, UP UNTIL SOSHANGUVE REITGAT MAIN TAXI RANK.

7.1.1.3. SOSHANGUVE RIETGAT MAIN TAXI RANK (Origin), PRETORIA BLOED STREET MAIN TAXI RANK (Destination) - GPTSHSOTOA3601A1(1000MW1001MX00051946)ALTERNATIVE ROUTE:A1
FROM MABOPANE STATION REITGART TAXI RANK, LOAD, TURN LEFT INTO BUITEKANT STREET, TURN RIGHT INTO MASHAMAITE FOURWAY STOP, PROCEED TO BLOCK BB AND FF, LOAD AND OFFLOAD, PROCEED TO BLOCK KK, LOAD AND OFFLOAD, TURN LEFT INTO SOUTPAN ROAD,LOAD AND OFFLOAD, PROCEED AND TURN RIGHT INTO SOSHANGUVE BLOCK T, LOAD AND OFFLOAD, PROCEED TO BLOCK V, LOAD AND OFFLOAD, TURN RIGHT INTO LUCAS MANGOPE HIGHWAY, TURN LEFT INTO BLOCK W AND BLOCK S, PROCEED STRAIGHT BETWEEN BLOCK X AND BLOCK R, LOAD AND OFFLOAD, PROCEED TO BLOCK Y AND BLOCK P, LOAD AND OFFLOAD, TURN RIGHT BETWEEN BLOCK MM AND BLOCK P, LOAD AND OFFLOAD, TURN LEFT INTO M35 (SOUTPAN ROAD), LOAD AND OFFLOAD, PROCEED AND TURN LEFT INTO R566, LOAD AND OFFLOAD, TURN RIGHT INTO LAVENDER STREET, LOAD AND OFFLOAD, TURN RIGHT INTO VOORTREKKER STREET, LOAD AND OFFLOAD, TURN RIGHT INTO DOCTOR SAVAGE ROAD, OFFLOAD AND LOAD, TURN RIGHT INTO PRETORIA BLOED STREET MAIN TAXI RANK. LOAD AND OFFLOAD.

#### RETURN ROUTE

FROM BLOED STREET MAIN TAXI RANK. LOAD, TURN RIGHT INTO BLOED STREET, TURN RIGHT INTO VAN DER WALT STREET, TURN RIGHT INTO BOOM STREET, TURN LEFT INTO DOCTOR SAVAGE STREET, CONTINUE ON SAME ROUTE AS TAKEN WHEN COMING LOADING AND OFFLOADING FROM THIS POINT.

7.1.1.4. SOSHANGUVE RIETGAT MAIN TAXI RANK (Origin), PRETORIA BLOED STREET MAIN TAXI RANK (Destination) GPTSHSOTOA3601A4(1000MW1001MX00051945)FROM SOSHANGUVE REIGART MAIN TAXI RANK, LOAD, TURN LEFT INTO BUITEKANT STREET, PROCEED TO BLOCK BB, OFF LOAD AND LOAD, PROCEED TO BLOCK FF, LOAD AND OFF LOAD, PROCEED TO BLOCK NN, OFFLOAD AND LOAD, PROCEED TO BLOCK GG AND LL, OFFLOAD AND LOAD, PROCEED AND PASS MANGOPE HIGHWAY, PROCEED TO BLOCK JJ AND HH, LOAD AND OFFLOAD, PROCEED STRAIGHT BETWEEN APLA AND BLOCK HH, OFFLOAD AND LOAD, PROCEED STRAIGHT ALONGSIDE BLOCK HH AND ACA JOE, OFFLOAD AND LOAD, PROCEED TO KOPANONG POLICE STATION, OFFLOAD AND LOAD, PROCEED STRAIGHT ALONG BLOCK GG, OFFLOAD AND LOAD, PROCEED ALONG BLOCK FF, OFFLOAD AND LOAD, PROCEED ALONG BLOCK BB AND BLOCK DD, OFFLOAD AND LOAD, PROCEED STRAIGHT BETWEEN BLOCK AA AND CC, OFFLOAD AND LOAD, PROCEED TO BLOCK G AND F, OFFLOAD AND LOAD, PROCEED BETWEEN BLOCK F ND H, OFFLOAD AND LOAD, TURN LEFT INTO TOTAL GARAGE, OFF LOAD AND LOAD, TURN LEFT INTO COMMISSIONER STREET, OFFLOAD AND LOAD, PROCEED TO TRANSFER TAXI RANK, OFFLOAD AND LOAD, TURN RIGHT INTO R80, PROCEED AND PASS WONDERPARK SHOPPING COMPLEX, PROCEED AND TURN RIGHT INTO D.F MALAN ROAD, LOAD AND OFFLOD, TURN LEFT INTO BOOM STREET, LOAD AND OFFLOAD, PROCEED AND TURN RIGHT INTO SCHUBBART STREET, LOAD AND OFFLOAD, TURN LEFT INTO VERMUELEN STREET, OFFLOAD AND LOAD, PROCEED STRAIGHT AND TURN LEFT INTO BEATRICE STREET, OFFLOAD AND LOAD, TURN LEFT INTO SOUTSPANBERG ROAD, OFFLOAD AND LOAD, PROCEED INTO DR SALVAGE ROAD, TURN RIGHT INTO BLOED STREET, PROCEED AND TURN RIGHT INTO PRETORIA BLOED STREET MAIN TAXI RANK OFF LOAD AND LOAD.

### RETURN ROUTE:

FROM PRETORIA BLOED STREETMAIN TAXI RANK, LOAD, TURN RIGHT INTO BLOED STREET, PROCEED AND TURN RIGHT INTO DF MALAN DRIVE, PROCEED ON SAME ROUTE AS TAKEN WHEN COMING, UP TO RIETGAT TAXI RANK.

7.1.1.5. SOSHANGUVE RIETGAT MAIN TAXI RANK (Origin), PRETORIA BLOED STREET MAIN TAXI RANK (Destination) - GPTSHSOTOA3601(1000MW1001FJ00051943)FROM SOSHANGUVE RIETGART MAIN TAXI RANK, LOAD, TURN RIGHT INTO BUITEKANT STREET, PROCEED AND TURN LEFT INTO COMMISSIONER STREET, LOAD, PROCEED INTO R80, PROCEED AND WONDERPARK SHOPPING COMPLEX, PROCEED AND TURN RIGHT INTO D.F MALAN ROAD, LOAD AND OFFLOD, TURN LEFT INTO BOOM STREET, LOAD AND OFFLOAD, PROCEED AND TURN RIGHT INTO SCHUBBART STREET, LOAD AND OFFLOAD, TURN LEFT INTO VERMUELEN STREET, OFFLOAD AND LOAD, TURN LEFT INTO DU TOIT STREET, OFFLOAD AND LOAD, TURN RIGHT INTO BLOED STREET MAIN TAXI RANK. DROP OFF AND LOAD.

# RETURN ROUTE

FROM PRETORIA BLOED STREET MAIN TAXI RANK, LOAD, TURN RIGHT INTO BLOED STREET, RIGHT INTO D.F MALAN, PROCEED ON THE SAME ROUTE AS TAKEN ON FORWARD JOURNEY.

1) AOGPGP0118171 2) THABELO IDAH MPHILO 82042508300**30)** 41 MOTLOPI STREET, LOTUS GARDENS, 2 TSHWANE, 0005 Atteridgeville Saulsville Taxi Owners

Association

4) LGPGP0117732 Transfer of OL

5) 1 x 14 (Seating)

6)

Gazette Number: GPGTSHW 698 (10 Nov 2015)

### 7.1.) Proposed List of Routes

## 7.1.1.) Minibus taxi-type service

7.1.1.1. MPHALANE MAIN TAXI RANK (Origin), BLOED STREET RETAIL PARK MAIN TAXI RANK (Destination) GPTSHASTOA0201A1(1000K01001Q500052574)ALTERNATIVE:A1
FROM MPHALANE MAIN TAXI RANK,LOAD,TURN RIGHT INTO R104,TURN LEFT INTO PAND ROAD,DROP OFF
AND LOAD,PROCEED TO LUITUS TURN RIGHT INTO ARCADIAN,OFFRAMP INTO N4 TO KWAGAA PLAZA,JOIN
VOM HAGEN STREET,TURN RIGHT DF MALN ,TURN LEFT INTO STRUBEN STREET,TURN RIGHT INTO SHURBAT
STREET,TURN LEFT INTO VERMEULIN STREET,TURN LEFT INTO DU-TOIT STREET,ENTER BLOED STREET
RETAIL PARK MAIN TAXI RANK.

#### RETURN:

FROM PRETORIA RETAIL PARK MAIN TAXI RANK,LOAD,TURN LEFT INTO BLOED STREET,TURN LEFT INTO DF MALAN ROAD,TURN LEFT INTO VOM-HAGEN STREET,JOIN N4,OFF-RAMP JOIN ARCADIAN STREET,PROCEED TURN LEFT INTO LAUTUS STREET,PASS LUITUS SECTION JOIN R104,DROP OFF,TURN LEFT INTO MASUPA STREET,ENTRE MPHALANE MAIN TAXI RANK.

7.1.1.2. MPHALANE MAIN TAXI RANK (Origin), VANDERWALT STREET TAXI RANK (Destination) GPTSHASTOA0202(1000K01000LC00052575)FROM MPHALANE MAIN TAXI RANK,LOAD,TURN RIGHT INTO
MAUNDE STREET,TURN LEFT INTO KWAGGA ROAD,TURN RIGHT INTO SOUTER STREET,DROP OFF AND
LOAD,JOIN SCHUMAN STREET,DROP OFF ONLY,PROCEED ,TURN LEFT INTO DU-TOIT STREET,DROP
OFF,TURN LEFT INTO PRETORIUS STREET,TURN RIGHT INTO WANDER-WALT STREET, WANDER WALT TAXI
RANK.

### RETURN:

FROM WANDER- WALT MAIN TAXI RANK,LOAD,TURN LEFT INTO PROES STREET,TURN LEFT INTO SCHURBAT STREET,TURN RIGHT INTO SKINNNER STREET, JOIN MICHEL STREET,DROP OFF AND LOAD,TURN LEFT INTO KWAGGA ROAD,DROP OFF AND LOAD,TURN RIHGT INTO MAUNDE STREET,ENTER MPHALANE MAIN TAXI RANK.

## ALTERNATIVE RETURN:

FROM WANDER- WALT MAIN TAXI RANK, LOAD, TURN LEFT INTO PROES STREET, RIGHT INTO DF MALAN ROAD TURN LEFT INTO VOM-HAGEN STREET, JOIN N4 PROCEED INTO KWAGGA PLAZAAR, OFF-RAMP AND JOIN ACADIAN STREET, PROCEED INTO KALAFONG HOSPITAL , DROP OFF ONLY, TURN RIGHT INTO MORWE STREET, TURN LEFT INTO KOMANE STREET, TURN RIGHT INTO RAMUSHU STREET, DROP OFF ONLY, TURN LEFT INTO SEKHU STREET, TURN RIGHT INTO RAMOKGOPA STREET, ENTER MPHALANE MAIN TAXI RANK.

7.1.1.3. ATTERIDGEVILLE MPHALANE MAIN TAXI RANK (Origin), LAUDIUM MAIN TAXI RANK (Destination) GPTSHASTOA0203(1000JT1001QF00052576)FROM MPHALANE MAIN TAXI RANK,LOAD,TURN RIGHT INTO
MAUNDE STREET,PROCEED STRAIGHT INTO ISCOR TAXI RANK DROP ONLY,ALONG THE ROUTE OF DROP
OFF AND LOAD,TURN LEFT INTO KWAGA ROAD,TURN RIGHT INTO TRANSORANGE STREET,DROP OFF AND
LOAD,TURN LEFT INTO KWAGA ROAD,TURN RIGHT INTO JEWEL STREET,TURN RIGHT INTO TANGERINE
STREET,PROCEED STRAIGHT TO 9TH STREET,ENTER LAUDIUM MAIN TAXI RANK.

### RETURN:

FROM LAUDIUM MAIN TAXI RANK,LOAD,TURN LEFT INTO JEWEL STREET,PROCEED AND TURN LEFT INTO KWAGA ROAD,TURN LEFT INTO ISCOR TAXI RANK DROP OFF AND LOAD,TURN RIGHT INTO MAUNDE STREET,DROP OFF ONLY,PROCEED AND DROP OFF INTO BRAZAVILLE,EXTENTION 6,DROP OFF ONLY,EXTERNTION 17, PHOMOLONG DROP OFF ONLY,JOIN MAUNDE STREET, ENTER MPHALANE MAIN TAXI RANK.

7.1.1.4. MPHALANE MAIN TAXI RANK (Origin), ISCOR MAIN TAXI RANK (Destination) GPTSHASTOA0204(1000K01000K900052581)FROM MPHALANE MAIN TAXI RANK, TURN RIGHT INTO MAUNDE
STREET, PROCEED STRAIGHT TURN LEFT INTO SEKHU STREET, TURN RIGHT INTO MORWE STREET, TURN
LEFT INTO TLOU STREET, TURN RIGHT INTO R104, TURN LEFT INTO CITRON STREET, TURN LEFT INTO
MAKHOSONKE STREET, TURN LEFT INTO RUTH FIRST, JOIN CITRON STREET, TURN LEFT INTO TLOU
STREET, TURN RIGHT INTO MORWE STREET, TURN LEFT INTO SEKHU STREET, TUNR LEFT INTO MAUNDE
STREET, PROCEED STRAIGHT INTO ISCOR MAIN TAXI RANK,
RETURN SAME ROUTE

- 7.1.1.5. ATTERIDGEVILLE MPHALANE MAIN TAXI RANK (Origin), SAUSVILLE STATION MAIN TAXI RANK (Destination) GPTSHASTOA0205(1000JT1000K100052583)FROM ATTRIDGEVILLE MAIN TAXI RANK,LOAD,TURN LEFT INTO
  MAUNDE STREET,TURN RIGHT INTO MASUPA STREET,PROCEED STRAIGHT,PASS SAULSVILLE
  STATION,DROP OFF AND LOAD,TURN RIGHT INTO SEKHU STREET,DROP OFF AND LOAD,TURN RIGHT INTO
  MAUNDE STREET,ENTRE MPHALANE MAIN TAXI RANK.RETURN BACK USING THE SAME ROUTE
- 7.1.1.6. ATTERIDGEVILLE MPHALANE MAIN TAXI RANK (Origin), SAUSVILLE STATION MAIN TAXI RANK (Destination) GPSHASTOA0205A1(1000JS1000K100052586)ALTERNATIVE:A1
  FROM MPHALANE MAIN TAXI RANK ,LOAD,TURN LEFT INTO MAUNDE STREET,PROCEED STRAIGHT INTO PHOMOLONG SECTION,DROP OFF AND LOAD ,BRAZAVILLE, DROP OFF AND LOAD MABUNDA SECTION,DROP OFF AND LOAD,EXTENTION 17,DROP OFF AND LOAD,SUPERMAKET DROP OFF AND LOAD,TURN LEFT INTO MOJAJI STREET,TURN LEFT INTO TLHAKOLE STREET,TURN RIGHT INTO CHAUKE STREET, PROCEED TURN LEFT INTO MASUPA STREET,PROCEED STRAIGHT INTO SAUSVILLE STATION.RETUN BACK SAME ROUTE. BACK TO MPHALANE MAIN TAXI RANK.
- 7.1.1.7. MPHALANE MAIN TAXI RANK (Origin), KALAFONG HOSPITAL TAXI RANK (Destination) GPTSHASTOA0206(1000K01000K300052588)FROM MPHALANE MAIN TAXI RANK, ,TURN LEFT INTO MAUNDE
  STREET,TURN LEFT INTO KHOZA STREET,DROP OFF AND LOAD,PROCEED STRAIGHT TO TECHNICAL,DROP
  OFF AND LOAD,TURN RIGHT INTO KALAFONG MAIN TAXI RANK,RETURN BACK SAME ROUTE TO MPHALANE
  MAIN TAXI RANK
- 7.1.1.8. MPHALANE MAIN TAXI RANK (Origin), KALAFONG HOSPITAL TAXI RANK (Destination) GPTSHASTOA0206A1(1000K01000K300052589)ALTERNATIVE A1:
  FROM MPHALANE MAIN TAXI RANK,LOAD,TURN RIGHT INTO MAUNDE STREET,DROP OFF AND LOAD,TURN
  LEFT INTO HLAHLA STREET,TURN RIGHT INTO MAREKA STREET,JOIN SEEISO STREET,DFROP OFF AND
  LOAD,TURN RIGHT INTO KALAFONG HOSPITAL,DROP OFF AND LOAD,RETURN BACK SAME ROUTE TO
  MPHALANE MAIN TAXI RANK
- 7.1.1.9. MPHALANE MAIN TAXI RANK (Origin), LAUDIUM MAIN TAXI RANK (Destination) GPTSHASTOA0207(1000K01001QF00052590)FROM MPHALANE MAIN TAXI RANK,LOAD,TURN INTO RIGHT INTO
  MAUNDE STREET,DROP OFF AND LOAD,TURN RIGHT INTO KWAGA ROAD,TURN RIGHT INTO SCHURINEBERG
  STREET,ENTRE LADIUM MAIN TAXI RANK

#### RETURN:

FROM LAUDIUM MAIN TAXI RANK,LOAD,TURN RIGHT INTO SCHURINEBERG STREET,TURN LEFT INTO KWAGA ROAD,TURN LEFT INTO MAUNDE STREET,DROP OFF AND LOAD,PROCEED INTO EXTENTION 6,7,17,DROP OFF AND LOAD,RETURN BACK TO MPHALANE MAIN TAXI RANK.

- 7.1.1.1 MPHALANE MAIN TAXI RANK (Origin), ATTERIDGEVILLE STATION TAXI RANK (Destination) GPTSHASTOA0208(1000K01000JT00052592)FROM MPHALANE MAIN TAXI RANK, TURN RIGHT INTO MAUNDE
  STREET, TURN RIGHT INTO HLAHLA STREER, PROCEED STRAIGHT TURN LEFT INTO LETSWALO STREET, TURN
  LEFT INTO MADIBA STREET, DROP OFF AND LOAD, TURN RIGHT INTO MAGOMBANE STREET, TURN LEFT INTO
  MAUNDE STREET, TURN RIGHT INTO HLAHLA STREET, PROCEED STRIAGHT INTO MORWE STREET, TURN
  RIGHT ENTER ATTRIDGEVILLE STATION, DROP OFF AND LOAD, RETURN BACK SAME ROUTE BACK TO
  MPHALANE MAIN TAXI RANK.
- 7.1.1.1 MPHALANE MAIN TAXI RANK (Origin), EXTENSION 6,7&17;RAZAVILLE;PHOMOLONG (Destination) GPTSHASTOA0209(1000K01000GX00052593)FROM MPHALANE MAIN TAXI RANK,TURN LEFT INTO MAUNDE
  STREET,PROCEED,PASS PHOMOLONG SECTION,DROP OFF AND LOAD,BRAZAVILLE,SUPERMARKET DROP
  OFF AND LOAD,TURN LEFT INTO MASUPA STREET,TURN RIGHT INTO RAMOKGOPA STREET DROP OFF AND
  LOAD,TURN LEFT INTO KOMANE STREET,TURN RIGHT INTO MORWE STREET,RETURN BACK SAME ROUTE TO
  MPHALANE MAIN TAXI RANK.
- 7.1.1.1 MPHALANE MAIN TAXI RANK (Origin), PRETORIA RETAIL PARK MAIN TAXI RANK (Destination) GPTSHASTOA0210(1000K01001MX00052594)FROM MPHALANE MAIN TAXI RANK,TURN LEFT INTO MASUPA
  STREET,TURN RIGHT INTO CHURCH STREET (R104),TURN LEFT INTO DF MALAN ROAD,TURN RIGHT INTO
  BOOM STREET,TURN LEFT INTO MARABASTARD MAIN TAXI RANK,DROP OFF ONLY,TURN RIGHT INTO
  ANDRIES STREET,TURN LEFT INTO VERMEULIN STREET,TURN LEFT INTO VANDER-WALT MAIN TAXI RANK.

### RETURN

FROM WANDER- WALT MAIN TAXI RANK, LOAD, TURN LEFT INTO PROED STREET, RIGHT INTO DF MALAN ROAD, OFF-RAMP INTO T.U.T, TURN LEFT INTO VAN-DEMBERG STREET, TURN RIGHT INTO STAATSARTILLERIE STREET, TURN LEFT INTO DUPLESSI STREET, TURN LEFT INTO ALBERTINO STREET, TURN RIGHT INTO MOKEL STREET, TURN LEFT INTO SECHARACHANG STREET, TURN RIGHT INTO N4, OFFRAMP INTO ARCADIAN STREET, TURN LEFT INTO LAUTUS STREET, PROCEED TO LAUTUAS EXTENTION, TURN RIGHT JOIN R104, TURN

LEFT INTO MASUPA STREET, TURN RIGHT INTO MAUNDE STREET, JOIN R511, TURN LEFT INTO R512, TURN LEFT INTO R104, PROCEED INTO BROEDERSTROOM TAXI RANK, DROP OFF AND LOAD, PROCEED AND TURN RIGHT INTO MPHALANE MAIN TAXI RANK.

7.1.1.1 MPHALANE MAIN TAXI RANK (Origin), BLOED STREET RETAIL PARK MAIN TAXI RANK (Destination) GPTSHASTOA0201(1000K01001Q500052573)FROM MPHALANE MAIN TAXI RANK,LOAD,TURN INTO RIGHT INTO
MAUNDE STREET,TURN LEFT INTO HLAHLA STREET,TURN RIGHT INTO MAREKA STREET,JOIN SEISO
STREET,TURN RIGHT INTO R104, PROCEED ,DROP OFF AND LOAD,TURN LEFT INTO BOOM STREET,TURN
LEFT INTO ANDRIES STREET,TURN RIGHT INTO VERMEULIN STREET,TURN LEFT INTO DU-TOIT STREET,
ENTER BLOED STREET RETAIL PARK MAIN TAXI RANK.

#### **RETURN:**

FROM PRETORIA RETAIL PARK MAIN TAXI RANK,LOAD,TURN LEFT INTO BLOED STREET,TURN LEFT INTO DF MALAN ROAD,TURN RIGHT INTO R104, DROP OFF AND LOAD,PROCEED STRAIGHT,TURN LEFT INTO SEISO STREET,JOIN MAREKA STREET,TURN LEFT INTO HLAHLA STREET, TURN RIGHT MAUNDE STREET,DROP OFF AND LOAD,PROCEED INTO EXTENTION 6,7,17 DROP OFF ONLY,RETURN BACK TO MPHALANE MAIN TAXI RANK.

- 1) AOGPGP0118173 2) KHALA MALULEKA 6604175270084
- 4) LGPGP0165145 Transfer of OL
- 4) LGFGF0103143 Transier of OL

- 3) 112E BLOCK XX, SOSHANGUVE EAST, TSHWANE, 0152 ERASMUS AKASIA TAXI ASSOCIATION
- 5) 1 x 15 (Seating)

Gazette Number: GPGTSHW 698 (10 Nov 2015)

- 7.1.) Proposed List of Routes
- 7.1.1.) Minibus taxi-type service
- 7.1.1.1. ERASMUS MAIN TAXI RANK (Origin), ROSSLYN MAIN TAXI RANK (Destination) -GPTSHEATA1103(10011Q1001Q600052226)FROM ERASMUS TAXI RANK, LOAD, TURN RIGHT INTO M20, PROCEED AND CROSS M17, PROCEED AND TURN RIGHT INTO KITSHOF STREET, TURN LEFT INTO PIET RAUTEMBACH STREET, TURN LEFT INTO R566, TURN RIGHT INTO HAARDE MULLER STREET, TURN RIGHT INTO WILLIAM HOY STREET, TURN LEFT INTO HENDRIEK VAN DER BIJL STREET, TURN LEFT INTO HENDRIEK VAN ECK STREET, TURN RIGHT INTO HAARDE MULLER STREET, MAKE A U-TURN AT ROSSLYN STATION, BACK ONTO HAARDE MULLER STREET, TURN LEFT INTO HENDRIEK VAN ECK STREET, PROCEED STRAIGHT AND TURN RIGHT INTO ERNEST OPPENHEIMER STREET, TURN RIGHT INTO R566, PROCEED AND TURN LEFT INTO M20, TURN RIGHT INTO FRED OTTO STREET, MAKE A U-TURN AT AKASIA STATION AND REJOIN FRED OTTO STREET, TURN LEFT INTO DEVAAL STREET, PROCEED UNTIL YOU ENTER ROSSLYN TAXI RANK. DROP OFF AND LOAD

PICK UP AND DROP OFF ALONG THE ROUTE

# RETURN ROUTE:

FROM ROSSLYN TAXI RANK, LOAD, TURN LEFT INTO PIET PRETORIUS STREET, PROCEED AND TURN LEFT INTO M20, PROCEED AND CROSS M17, PROCEED AND TURN LEFT INTO ERUSMUS MAIN TAXI RANK. PICK UP AND DROP OFF

PICK UP AND DROP OFF ALONG THE ROUTE

7.1.1.2. ROSSLYN MAIN TAXI RANK (Origin), ERASMUS MAIN TAXI RANK (Destination) GPTSHEATA1101(1001Q610011Q00052225)FROM ROSSLYN TAXI RANK, LOAD TURN LEFT INTO PIET
PRETORIUS STREET, PROCEED AND TURN LEFT INTO M20, PROCEED AND CROSS M17, PROCEED AND TURN
LEFT INTO ERUSMUS TAXI RANK. DROP OFF AND LOAD
PICK UP AND DROP OFF ALONG THE ROUTE.

# RETURN ROUTE:

FROM ERASMUS TAXI RANK, LOAD, TIRN RIGHT INTO M20, PROCEED AND CROSS M17, PROCEED AND TURN RIGHT INTO KITSHOF STREET, TURN LEFT INTO PIET RAUTEMBACH STREET, TURN LEFT INTO R566, TURN RIGHT INTO HAARDE MULLER STREET, TURN RIGHT INTO WILLIAM HOY STREET, TURN LEFT INTO HENDRIEK VAN DER BIJL STREET, TURN LEFT INTO HENDRIEK VAN ECK STREET, TURN RIGHT INTO HAARDE MULLER STREET, MAKE A U-TURN AT ROSSLYN STATION, BACK ONTO HAARDE MULLER STREET, TURN LEFT INTO HENDRIEK VAN ECK STREET, PROCEED STRAIGHT AND TURN RIGHT INTO ERNEST OPPENHEIMER STREET, TURN RIGHT INTO R566, PROCEED AND TURN LEFT INTO M20, TURN RIGHT INTO FRED OTTO STREET, MAKE A U-TURN AT AKASIA STATION AND REJOIN FRED OTTO STREET, TURN LEFT INTO DEVAAL STREET, PROCEED UNTIL YOU ENTER ROSSLYN TAXI RANK. DROP OFF AND LOAD PICK UP AND DROP OFF ALONG THE ROUTE

7.1.1.3. ERASMUS MAIN TAXI RANK (Origin), Brits Taxi Rank (Destination) GPTSH(EATA)1105(1001QJ6000Z810169663)FROM ERASMUS TAXI RANK TURN LEFT INTO M20, PROCEED AND

82

TURN RIGHT INTO M17, TURN RIGHT INTO R566, PROCEED AND TURN LEFT INTO BEHRENS AVENUE, PROCEED STRAIGHT AND TURN LEFT INTO BEHRENS TAXI RANK BRITS

#### ALTERNATIVE RETURN ROUTE:A1

FROM ERASMUS TAXI RANK TURN LEFT INTO M20, PROCEED STRAIGHT TO MANGOPE, HEBRON, KGABALATSANE, RABOKALA, OSKRAAL, CENTREVILLE TO LETLHABILE, TURN LEFT INTO LETLHABILE NEW ROAD, TURN RIGHT INTO R566, RIGHT INTO R511 AND LEFT INTO PIENAAR STREET, TURN LEFT INTO BEHRENS AVENUE TO BEHRENS TAXI RANK, RETURN BACK THE SAME ROUTE.

- 7.1.1.4. ERASMUS MAIN TAXI RANK (Origin), Central City(ok) (Central City(ok)) (Destination) GPTSH(EATA)1106(1001QJ1000N000168192)FROM ERASMUS TAXI RANK TURN LEFT INTO M20, PROCEED AND
  TURN LEFT INTO M17, PROCEED STRAIGHT AND TURN LEFT INTO CENTRAL CITY TAXI RANK, ALTERNATIVELY
  PROCEED FROM M20 TO MANGOPE HIGH-WAY, PROCEED STRAIGHT AND TURN RIGHT AT IPELENG TRAFFIC
  DEPARTMENT, TURN RIGHT INTO M17, TURN RIGHT INTO CENTRAL CITY TAXI RANK, RETURN BACK THE
  SAME ROUTE.
- 7.1.1.5. ERASMUS MAIN TAXI RANK (Origin), STEVE BIKO HOSPITAL TAXI RANK (Destination) GPTSH(EATA)1107(1001QJ10024B00168191)FROM ERASMUS TAXI RANK TURN LEFT INTO M20, PROCEED AND
  TURN LEFT INTO M17, PROCEED STRAIGHT AND TURN LEFT INTO GA-RANKUWA ROAD, PROCEED STRAIGHT
  AND TURN RIGHT INTO R566, PROCEED AND TURN LEFT INTO M17, TURN LEFT VAN DER HOFF STREET,
  TURN RIGHT INTO DF MALAN DRIVE, TURN LEFT INTO BOOM STREET, TURN LEFT INTO DR. SAVAGE DRIVE,
  TURN LEFT INTO VOORTREKKER ROAD, PROCEED INTO STEVE BIKO ACADEMIC HOSPITAL, RETURN BACK
  THE SAME ROUTE.

ALTERNATIVE1: FROM ERASMUS TAXI RANK TURN LEFT INTO M20, PROCEED AND TURN LEFT INTO R556, TURN RIGHT INTO PAUL KRUGER STREET, TURN LEFT INTO LOUIS TRICHARDT STREET, TURN RIGHT INTO VOORTREKKER STREET AND PROCEED STRAIGHT AND TURN RIGHT INTO STEVE BIKO ACADEMIC HOSPITAL. RETURN ROUTE: FROM STEVE BIKO LOAD, TURN LEFT INTO VOORTREKKER STREET, TURN LEFT INTO LOUIS TRICHARDT STREET, TURN RIGHT INTO PAUL KRUGER, TURN RIGHT INTO R566, TURN RIGHT INTO DOREEN AVENUE AND LEFT INTO M20, LEFT INTO ERASMUS TAXI RANK

- 7.1.1.6. ERASMUS MAIN TAXI RANK (Origin), PRETORIA NORTH SHOPPING CENTRE MAIN TAXI RANK (Destination) GPTSH(EATA)1108(1001QJ1001Q700168188)FROM ERASMUS TAXI RANK TURN LEFT INTO M20, TURN RIGHT INTO DOREEN AVENUE, TURN RIGHT INTO DAN DE WET NEL ROAD, PROCEED AND JOIN ORCHARDS STREET, TURN RIGHT INTO MISPEL AVENUE, PROCEED AND JOIN RAILWAY AVENUE THROUGH EXTENTION 21,22,23,42,43,46,47 AND 48 INTO LONGMORE STREET, TURN LEFT INTO HULTON STREET, TURN RIGHT INTO DOREEN ROAD, TURN LEFT INTO FIRST AVENUERIGHT INTO HEINRICK AVENUE, LEFT INTO R513, PROCEED TO RACHEL DE BEER THROUGH TO KAREN PARK, THERESA PARK TO FLORAUNA INTO PRETORIA NORTH, TURN LEFT INTO KOOS DE LA REY STREET AND LEFT INTO GERRIT MARITZ STREET, PROCEED INTO DAN DE WET NEL ROAD AND RIGHT INTO DOREEN AVENUE, PROCEED INTO M20 AND TURN LEFT INTO ERASMUS TAXI RANK
- 7.1.1.7. ERASMUS MAIN TAXI RANK (Origin), WONDERBOOM STATION MAIN TAXI RANK (Destination) GPTSH(EATA)1109(1001QJ1001U300168187)FROM ERASMUS TAXI RANK TURN LEFT INTO M20, PROCEED AND
  JOIN DOREEN AVENUE IN ROSSLYN AND TURN LEFT INTO R566, TURN RIGHT INTO PAUL KRUGER STREET,
  TURN LEFT INTO LAVENDER ROAD, PROCEED AND TURN LEFT INTO WONDERBOOM JUNCTION MALL.
  ALTERNATIVE1: FROM ERASMUS TAXI RANK TURN LEFT INTO M20, PROCEED AND JOIN DOREEN AVENUE,
  TURN LEFT INTO R566, TURN LEFT INTO LAVENDER ROAD, PROCEED AND TURN RIGHT INTO WONDERBOOM
  JUNCTION MALL.
  RETURN ROUTE: FROM WONDERBOOM JUNCTION TURN RIGHT INTO LAVENDER ROAD, TURN RIGHT INTO
  PAUL KRUGER STREET, PROCEED STRAIGHT AND TURN LEFT INTO R566, TURN RIGHT INTO DOREEN
  AVENUE, PROCEED STRAIGHT AND TURN LEFT INTO M20 AND LEFT INTO R566, TURN LEFT INTO
  WONDERBOOM JUNCTION TURN RIGHT INTO LAVENDER ROAD AND LEFT INTO R566, TURN LEFT INTO

DOREEN AVENUE, PROCEED STRAIGHT AND TURN LEFT INTO M20 AND LEFT INTO ERASMUS TAXI RANK

7.1.1.8. ERASMUS MAIN TAXI RANK (Origin), PRETORIA BLOED STREET MAIN TAXI RANK (Destination) - GPTSH(EATA)1104(1001QJ1001OL00168185)
FROM ERASMUS MAIN TAXI RANK, LOAD, TURN RIGHT INTO M20, PROCEED AND CROSS M17 INTERSECTION, TURN RIGHT INTO AYANDA SCHOOL ROAD, PROCEED INTO EXTENTIONS 8, 9 AND 10, PROCEED AND TURN RIGHT INTO M20, TURN LEFT INTO R566, TURN LEFT INTO R80, PROCEED AND TURN LEFT INTO R55, TURN LEFT INTO WILLEM STREET, TURN LEFT INTO CLEREMONT STREET, TURN LEFT INTO MOOT STREET, TURN RIGHT INTO DF MALAN ROAD, TURN LEFT INTO BOOM STREET, TURN RIGHT INTO SCHUBBAT STREET TURN LEFT INTO VERMOELEN STREET, TURN LEFT INTO DU TOIT STREET, TURN LEFT INTO BLOED STREET, PROCEED AND TURN RIGHT INTO PRETORIA BLOED STREET MAIN TAXI RANK. DROP OFF AND LOAD

PASSENGERS WILL BE PICKED UP AND DROPPED OFF ALONG THIS ROUTE EXCEPT ON R80 AND R55 ROADS.

## **RETURN ROUTE:**

FROM PRETORIA BLOED STREET MAIN TAXI RANK, LOAD, TURN RIGHT INTO BLOED STREET, TURN RIGHT INTO PAUL KRUGER STREET, TURN LEFT INTO R566, TURN RIGHT INTO M20, TURN LEFT INTO AYANDA

83

SCHOOL ROAD, TURN LEFT INTO M20, PROCEED AND TURN LEFT INTO ERASMUS MAIN TAXI RANK.

PASSENGERS WILL BE PICKED UP AND DROPPED OFF ALONG THIS ROUTE EXCEPT ON R80 AND R55 ROADS.

#### ALTERNATIVE RETURN ROUTE:A1

FROM PRETORIA BLOED STREET MAIN TAXI RANK, LOAD, TURN RIGHT INTO BLOED STREET, PROCEED AND TURN RIGHT INTO DF MALAN, TURN LEFT INTO R80, TURN LEFT INTO HEBRON ROAD, PROCEED AND TURN LEFT INTO ERASMUS MAIN TAXI RANK. DROP OFF AND LOAD.

PASSENGERS WILL BE PICKED UP AND DROPPED OFF ALONG THIS ROUTE EXCEPT ON R80 AND R55 ROADS.

7.1.1.9. ERASMUS MAIN TAXI RANK (Origin), PRETORIA MARABASTAD STATION MAIN TAXI RANK (Destination) - GPTSH(EATA)1102(1001QJ1001QC00168184)FROM ERASMUS MAIN TAXI RANK, LOAD, TURN RIGHT INTO M20, TURN LEFT INTO SEKOKO ROAD, PROCEED AND TURN LEFT INTO M17, TURN LEFT INTO BLOCK TT, PROCEED THROUGH EXTENTIONS 2,3 & 4, TURN LEFT INTO M20. PROCEED STRAIGHT AND CROSS R566 INTERSECTION, PROCEED AND INTO DOREEN AVENUE, TURN LEFT INTO DAN DE WET NEL ROAD, TURN LEFT INTO GERT MARITZ STREET, PROCEED AND TURN RIGHT KOOS DE LA REY STREET, TURN LEFT INTO RACHEL DE BEER STREET, TURN RIGHT INTO PAUL KRUGER STREET, PROCEED AND TURN RIGHT INTO DF MALAN ROAD, TURN LEFT INOT BOOM STREET, TURN LEFT INTO POTGITER STREET, PROCEED AND ENTER PRETORIA MARABASTAD MAIN TAXI RANK.DROP OFF AND LOAD.
PASSENGERS TO BE LOADED AND OFFLOADED ALONG THE ROUTE.

#### **RETURN ROUTE:**

FROM PRETORIA MARABASTAD MAIN TAXI RANK, LOAD, TURN LEFT INTO BOOM STREET, TURN LEFT INTO PAUL KRUGER STREET, PROCEED AND TURN LEFT INTO RACHEL DE BEER STREET, TURN LEFT INTO BRITS ROAD, TURN RIGHT INTO DOREEN AVENUE, PROCEED STRAIGHT INTO M20, PROCEED AND CROSS M35, PROCEED INTO EXTENTIONS 2 AND 4, PROCEED INTO BLOCK TT, TURN LEFT INTO M17, TURN RIGHT INTO M20, PROCEED AND TURN LEFT INTO ERASMUS MAIN TAXI RANK. DROP OFF AND LOAD PASSENGERS WILL BE PICKED UP ALONG THE ROUTE:

#### **ALTERNATIVE A1**

FROM ERASMUS MAIN TAXI RANK, LOAD, TURN RIGHT INTO M20, PROCEED TO ROSSLYN, TURN LEFT INTO R566, TURN RIGHT INTO PAUL KRUGER STREET, TURN LEFT INTO VERMOELEN STREET, TURN LEFT INTO BETRIX STREET, TURN LEFT INTO SOUTPANSBERG STREET, TURN LEFT INTO DOCTOR SAVAGE STREET, TURN RIGHT INTO BLOED STREET, PROCEED AND TURN RIGHT INTO POTGITER, PROCEED AND ENTER INTO PRETORIA MARABASTAD MAIN TAXI RANK. DROP OFF AND LOAD PASSENGERS WILL BE PICKED UP AND DROPPED OFF ALONG THE ROUTE.

**RETURN ROUTE:** 

- 1) AOGPGP0118175 2) MJ SETE 5508165233088
- 4) not available New OL

6)

- 3) 34424 LENGANA STREET, MAMELODI EAST, TSHWANE, 0122 MAMELODI AMALGAMATED TAXI ASSOCIATION
- 5) 1 x 21 (Seating)

Gazette Number: GPGTSHW 698 (10 Nov 2015)

- 7.1.) Proposed List of Routes
- 7.1.1.) Minibus taxi-type service
- 7.1.1.1. DENNEBOOM/MAMELODI EAST TAXI RANK (Origin), WATERKLOOF VIA LYNWOOD ROAD (BROOKLYN SHOPPING CENTRE) (Destination) GPTSHMATA1918(1001MY1205O400052098)FROM DENNEBOOM/MAMELODI EAST TAXI RANK LOAD, PROCEED INTO MASAKHANE ROAD, PROCEED AND JOIN WATLOO ROAD, PROCEED AND JOIN WATER MEYER ROAD DROP OFF AND LOAD, PROCEED AND JOIN LYNBURG STREET DROP OFF AND LOAD, PROCEED AND TURN LEFT INTO GLENWOOD ROAD DROP OFF AND LOAD, TURN RIGHT INTO LYNWOOD ROAD DROP OFF AND LOAD, PROCEED STRAIGHT AND TURN LEFT INTO DUNCAN ROAD DROP OFF AND LOAD, TURN LEFT INTO CROWN STREET DROP OFF AND LOAD, PROCEED AND TURN RIGHT INTO BROOKLYN SHOPPING CENTRE DROP OFF AND LOAD.

RETURN BACK THE SAME ROUTE, DROP OFF AND LOAD.

7.1.1.2. DENNEBOOM/MAMELODI EAST TAXI RANK (Origin), ERASMUS KLOOF TAXI RANK (Destination) GPTSHMATA1919(1001MY10011Q00052099)FROM DENNEBOOM/MAMELODI EAST TAXI RANK LOAD, PROCEED
INTO MASAKHANE ROAD, TURN LEFT INTO SIMON VER MOOTEN ROAD DROP OFF AND LOAD, PROCEED

STRAIGHT AND TURN LEFT INTO LYNWOOD ROAD DROP OFF AND LOAD, TURN RIGHT INTO HANS STRYDOM ROAD DROP OFF AND LOAD, PROCEED AND TURN LEFT INTO DELFY STREET DROP OFF AND LOAD, PROCEED AND TURN RIGHT INTO RUBEN STEIN ROAD DROP OFF AND LOAD, PROCEED STRAIGHT INTO ERASMUS KLOOF TAXI RANK DROP OFF AND LOAD.

RETURN BACK THE SAME ROUTE, AND DROPPING OFF AND LOAD.

7.1.1.3. DENNEBOOM STATION MAIN TAXI RANK (Origin), NEW ROAD\B3 TEMPORARY ALLOCATED TAXI RANK (Destination) - GPTSHMATA1915(1001MY13743Y00052095)FROM DENNEBOOM STATION MAIN TAXI RANK LOAD, TURN LEFT INTO TSAMAYA ROAD, TURN RIGHT INTO MAKHUBELA STREET, DROP OFF AND LOAD, TURN LEFT INTO SHABANGU STREET, DROP OFF AND LOAD, TURN RIGHT INTO SIBANDA STREET, DROP OFF AND LOAD, PROCEED AND TURN RIGHT INTO MASEHLE STREET, DROP OFF AND LOAD, TURN RIGHT INTO KUBONE STREET, DROP OFF AND LOAD.

#### **RETURN**

FROM KUBONE STREET, PROCEED INTO MAKHUBELA STREET, DROP OFF AND LOAD, PROCEED AND TURN LEFT INTO TSAMAYA ROAD, DROP OFF AND LOAD, TURN RIGHT INTO DENNEBOOM STATION MAIN TAXI RANK.DROP OFF AND LOAD.

7.1.1.4. DENNEBOOM/MAMELODI EAST TAXI RANK (Origin), WATERKLOOF VIA HYPERAMA (INFORMALTAXI RANK) (Destination) - GPTSHMATA1917(1001MY1205O400052097)FROM DENNEBOOM/MAMELODI EAST TAXI RANK LOAD, PROCEED INTO MASAKHANE ROAD, DROP OFF AND LOAD PROCEED AND JOIN WATLOO ROAD, DROP OFF AND LOAD, PROCEED AND JOIN WATER MEYER STREET, DROP OFF AND LOAD, TURN LEFT INTO GLENWOOD ROAD, DROP OFF AND LOAD PROCEED AND TURN RIGHT INTO INGERSOL ROAD DROP OFF AND LOAD, PROCEED AND JOIN LOIS AVENUE DROP OFF AND LOAD, PROCEED STRAIGHT AND TURN RIGHT INTO HYPERAMA SHOPPING CENTRE DROP OFF AND LOAD.

RETURN BACK THE SAME ROUTE TO DENNEBOOM/ MAMELODI EAST TAXI RANK DROP OFF AND LOAD.

- 7.1.1.5. MAMELODI EAST TEMPORARY ALLOCATED TAXI RANK (Origin), ROSSLYN MAIN TAXI RANK (Destination) GPTSH(MATA)1931A1(10024D1001Q600170903)From Mamelodi East informal Taxi Rank join Baviaan Road proceed and turn left into Zambezi/ cullinan Road proceed, drop and load at Baviaanspoort, kameeldrift, Zambezi Shopping mall, kolonade, Sinoville proceed and turn right into Lavender road, turn left into Onderstepoort, proceed and pass Akasia proceed and join Brits Road proceed and join Rosslyn road proceed and turn left into Rosslyn Shopping Centre proceed and turn left into Rosslyn Taxi Rank drop and load all the way.
- 7.1.1.6. DENNEBOOM/MAMELODI EAST TAXI RANK (Origin), MIDRAND/ALEXANDRA/SANDTON CITY (Destination) -GPTSHMATA1927(1001MY1001KO10052121)FROM DENNEBOOM/MAMELODI EAST MAIN TAXI RANK, LOAD, PROCEED INTO MASAKHANE ROAD, PROCEED INTO WATLOO ROAD, PROCEED STRAIGHT INTO WATERMEYER ROAD, PROCEED AND TURN RIGHT INTO N4 WEST, PROCEED AND TURN LEFT N1 SOUTH, PROCEED AND PASS CENTURION, PROCEED TURN LEFT INTO OLD JOHANNESBURG ROAD, PROCEED AND TURN RIGHT INTO BRAKFONTEIN ROAD, PROCEED AND TURN LEFT INTO OLD JOHANNESBURG ROAD, PROCEED AND TURN RIGHT INTO R562 WEST, TURN LEFT INTO NOORDWYK LEYER ROAD, PLROCEED AND TURN LEFT INTO VODACOM BOULEVARD, OFFLOAD ONLY, TURN BACK INTO BOULEVARD ROAD, PROCEED AND TURN LEFT INTO NOORDWYK LEYER ROAD, PROCEED AND TURN LEFT INTO NEW ROAD AVENUE. PROCEED AND TURN RIGHT INTO OLD PRETORIA MAIN ROAD, PROCEED AND TURN LEFT INTO SUID STREET, PROCEED INTO MIDRAND TAXI RANK, OFFLOAD ONLY, TURN RIGHT INTO SUID STREET, TURN LEFT INTO OLD PRETORIA MAIN ROAD, PROCEED AND TURN RIGHT INTO ALLENDALE ROAD, TURN LEFT MI SOUTH, PROCEED AND OFFRAMP LEFT INTO WOODMEAD ROAD, PROCEED AND TURN LEFT INTO WOODMEAD DRIVE, PROCEED AND TURN RIGHT INTO PRETORIA MAIN ROAD, PROCEED AND TURN LEFT INTO WATT AVENUE, PROCEED AND TURN LEFT INTO THIRD AVENUE, PROCEED INTO ALEXANDER MAIN TAXI RANK, OFFLOAD ONLY, PROCEED AND TURN RIGHT INTO THIRD AVENUE, PROCEED AND TURN LEFT INTO OLD PRETORIA MAIN ROAD, PROCEED AND TURN RIGHT INTO M85 (ARTRIGHT DRIVE), PROCEED AND TURN LEFT INTO KATHERINE AVENUE, TURN RIGHT SANDTON CITY MAIN TAXI RANK, OFFLOAD AND LOAD.

RETURN BACK USING SAME ROUTE.

7.1.1.7. DENNEBOOM/MAMELODI EAST TAXI RANK (Origin), HAMMANSKRAAL/KOPANONG MAIN TAXI RANK (Destination) - GPTSHMATA1928(1001MY1001N100052122)FROM DENNEBOOM STATION MAIN TAXI RANK, LOAD, TURN LEFT INTO TSAMAYA ROAD, PROCEED STRAIGHT INTO STORMVOEL STREET, PROCEED AND TURN RIGHT INTO N1 NORTH, PROCEED TURN LEFT AT WALLMANSTHAL OFF RAMP, TURN RIGHT INTO R101 NORTH, PROCEED AND CROSS DOUGLAS ROAD, PROCEED AND TURN LEFT INTO HAMMANSKRAAL/KOPANONG MAIN TAXI RANK.

FROM HAMMANSKRAAL KOPANONG MAIN TAXI RANK, LOAD, TURN RIGHT INTO HERMAN STREET, TURN

RIGHT INTO R101, TURN LEFT TOWARDS WALLMANSTHAL ROAD, PROCEED AND TURN RIGHT INTO N1 SOUTH, PROCEED AND TURN LEFT INTO STORMVOEL/MAMELODI OFF RAMP, PROCEED AND TURN LEFT STORMVOEL ROAD, PROCEED AND TURN RIGHT INTO MASAKHANE ROAD, TURN RIGHT INTO ZASM STREET, PROCEE INTO DENNEBOOM MAIN TAXI RANK. OFFLOAD AND LOAD

7.1.1.8. DENNEBOOM/MAMELODI EAST TAXI RANK (Origin), BROOKLYN TAXI RANK (Destination) GPTSHMATA1925(1001MY1000L300052119)FROM DENNEBOOM/MAMELODI EAST TAXI RANK LOAD, PROCEED
AND JOIN MASAKHANE ROAD, PROCEED AND JOIN SIMON VER MOOTEN ROAD DROP OFF AND LOAD,
PROCEED AND TURN RIGHT INTO N4, TO PRETORIA, PROCEED AND TURN LEFT INTO GORDON ROAD DROP
OFF AND LOAD, PROCEED AND JOIN DUNCAN ROAD DROP OFF AND LOAD, PROCEED UPTO BROOKLYN
SHOPPING CENTRE TAXI RANK DROP OFF AND LOAD.

#### RETURN ROUTE:

FROM BROOKLYN SHOPPING CENTRE TAXI RANK LOAD, PROCEED INTO DUNCAN STREET, PROCEED AND TURN RIGHT INTO LYNWOOD ROAD DROP OFF AND LOAD, PROCEED AND TURN LEFT INTO LYNBURN ROAD DROP OFF AND LOAD, PROCEED TURN RIGHT INTO WATER MEYER STREET DROP OFF AND LOAD, PROCEED AND JOIN WATLOO ROAD, TURN LEFT INTO ZASM ROAD, PROCEED STRAIGHT INTO DENNEBOOM/MAMELODI EAST TAXI RANK.

7.1.1.9. DENNEBOOM/MAMELODI EAST TAXI RANK (Origin), CENTURION TAXI RANK (Destination) GPTSHMATA1926(1001MY1001KT00052120)FROM DENNEBOOM/MAMELODI EAST MAIN TAXI RANK, LOAD,
PROCEED INTO MASAKHANE ROAD, PROCEED INTO WATLOO ROAD, PROCEED INTO WATERMEYER ROAD,
PROCEED AND TURN RIGHT INTO N4 WEST, PROCEED ANDD TURN LEFT INTO N1 SOUTH, PROCEED AND
OFFRAMP LEFT INTO JOHN VOSTER DRIVE, PROCEED AND TURN RIGHT INTO LENCHEN AVENUE, TURN LEFT
INTO SOUTH STREET, TURN LEFT INTO CENTURION MAIN TAXI RANK, OFFLOAD AND LOAD.

#### RETURN TRIP

FROM CENTURION MAIN TAXI RANK, LOAD, TURN RIGHT INTO SOUTH STREET, PROCEED AND TURN RIGHT INTO HEUEEL STREET, PROCEED AND TURN LEFT INTO JOHN VOSTER DRIVE, PROCEED AND TURN LEFT INTO N1 NORTH, PROCEED AND TURN LEFT INTO N4 EAST, PROCEED AND TURN LEFT INTO WATERMEYER ROAD, PROCEED AINTO WATLOO ROAD, TURN LEFT INTO ZASM STREET, PROCEED AND TURN RIGHT INTO MASAKHANE ROAD, PROCEED AND ENTER DENNEBOOM STATION MAIN TAXI RANK, OFFLOAD AND LOAD,

7.1.1.1 DENNEBOOM/MAMELODI EAST TAXI RANK (Origin), WOODLOANDS/MORELETA EAST TEMPORARY ALLOCATED TAXI RANK (Destination) - GPTSHMATA1923(1001MY1205MW00052116)FROM DENNEBOOM/MAMELODI EAST TAXI RANK LOAD, PROCEED AND JOIN MASAKHANE ROAD, TURN LEFT INTO SIMON VER MOOTEN ROAD DROP OFF AND LOAD, PROCEED AND TURN LEFT INTO OLD PRETORIA ROAD DROP OFF AND LOAD, PROCEED TURN RIGHT INTO LIBERTAS ROAD DROP OFF AND LOAD, PROCEED TURN LEFT INTO STELLENBERG AVENUE DROP OFF AND LOAD, PROCEED AND TURN RIGHT INTO HANS STRYDOM ROAD DROP OFF AND LOAD, PROCEED AND TURN LEFT INTO OLYMPUS DRIVE DROP OFF AND LOAD, PROCEED AND JOIN DEVILLE BOIS MARVIL DRIVE DROP OFF AND LOAD, PROCEED AND PASS WOOD LANDS BOULEVARD AND GOLF COURT DROP OFF AND LOAD, PROCEED STRAIGHT UPTO OLIVEWOOD CENTRE DROP OFF AND LOAD, PROCEED STRAIGHT UPTO BLARDUS PARK SHOPPING CENTRE DROP OFF AND LOAD.

RETURN BACK THE SAME ROUTE, DROP OFF AND LOAD.

7.1.1.1 DENNEBOOM/MAMELODI EAST TAXI RANK (Origin), ONBEKEND/WELBEKEND TEMPORARY ALLOCATED TAXI RANK (Destination) - GPTSHMATA1924(1001MY1205UD00052118)FROM DENNEBOOM/MAMELODI EAST TAXI RANK LOAD, PROCEED AND JOIN MASAKHANE ROAD, PROCEED AND JOIN SIMON VER MOOTEN ROAD DROP OFF AND LOAD, PROCEED AND TURN LEFT INTO LYWOOD ROAD DROP OFF AND LOAD, PROCEED AND TURN RIGHT INTO HANS STRYDOM ROAD DROP OFF AND LOAD, PROCEED AND TURN LEFT INTO GARSFONTEIN ROAD DROP OFF AND LOAD, PROCEED AND PASS PRETORIA EAST HOSPITAL DROP OFF AND LOAD, PASS WOODLANDS BOULEVARD, MOOIKLOOF, RIETFONTIEN, GROOTFONTEIN, TIERPOORT, PROCEED AND TURN LEFT INTO R25 TO BRONKHORSPRUIT, PROCEED AND TURN LEFT INTO M6(LYNWOOD ROAD) DROP OFF AND LOAD.

RETURN BACK THE SAME ROUTE, DROP OFF AND LOAD.

7.1.1.1 DENNEBOOM/MAMELODI EAST TAXI RANK (Origin), CONSTANTIA PARK TEMPORARY ALLOCATED TAXI RANK (Destination) - GPTSHMATA1921(1001MY1205OE00052114)FROM DENNEBOOM/MAMELODI EAST TAXI RANK LOAD, PROCEED AND JOIN MASAKHANE ROAD, PROCEED AND JOIN SIMON VER MOOTEN ROAD DROP OFF AND LOAD, PROCEED AND TURN RIGHT INTO LYNWOOD ROAD DROP OFF AND LOAD, PROCEED AND TURN LEFT INTO GENERAL LOUIS BOTHA AVENUE DROP OFF AND LOAD, PROCEED STRAIGHT AND TURN LEFT INTO ATTER BURY ROAD DROP OFF AND LOAD, PROCEED TURN RIGHT INTO WINDSOR DRIVE DROP OFF

AND LOAD, PROCEED AND TURN RIGHT INTO JAQUELINE STREET DROP OFF AND LOAD, PROCEED TURN LEFT INTO SERENE STREET DROP OFF AND LOAD, PROCEED AND TURN LEFT INTO ISIE SMUTS STREET DROP OFF AND LOAD, PROCEED AND TURN LEFT INTO DUVERNOY STREET DROP OFF AND LOAD, PROCEED STRAIGHT INTO CONSTANTIA PARK TEMPORARY ALLOCATED TAXI RANK DROP OFF AND LOAD.

RETURN BACK THE SAME ROUTE, DROP OFF AND LOAD.

7.1.1.1 DENNEBOOM/MAMELODI EAST TAXI RANK (Origin), ELARDUSPARK VIA MORELETA PARK TEMPORARY ALLOCATED TAXI RANK (Destination) - GPTSHMATA1922(1001MY1205MT00052115)FROM DENNEBOOM/MAMELODI EAST TAXI RANK LOAD, PROCEED AND JOIN MASAKHANE ROAD, PROCEED AND JOIN WATLOO ROAD, PROCEED AND JOIN WATER MEYER STREET DROP OFF AND LOAD, PROCEED AND TURN RIGHT INTO CUSSONIA STREET DROP OFF AND LOAD, PROCEED AND TURN LEFT INTO MEIRING NAUDE STREET DROP OFF AND LOAD, PROCEED AND CROSS LYNWOOD ROAD, PROCEED STRAIGHT INTO N1 SOUTH, PROCEED STRIAGHT AND TURN LEFT INTO DELMAS OFF RAMP, TURN RIGHT INTO ELARDUS PARK SHOPPING CENTRE DROP OFF AND LOAD.

RETURN BACK THE SAME ROUTE, DROP OFF AND LOAD.

7.1.1.1 DENNEBOOM STATION MAIN TAXI RANK (Origin), BOSMAN STATION TAXI RANK (Destination) GPTSHMATA1902(1001MY1001K100052041)FROM DENNEBOOM STATION MAIN TAXI RANK, LOAD, PROCEED
STRAIGHT INTO MASAKHANE ROAD, PROCEED STRAIGHT INTO WATLOO ROAD, PROCEED STRAIGHT INTO
WATERMEYER ROAD, PROCEED AND TURN RIGHT INTO N4 WEST, PROCEED STRAIGHT INTO PRETORIUS
STREET, PROCEED AND TURN LEFT INTO GORDON ROAD, LOAD AND OFFLOAD, PROCEED AND TURN RIGHT
INTO DUNCAN STREET, OFFLOAD ONLY, PROCEED AND TURN RIGHT INTO LYNWOOD ROAD, LOAD AND
OFFLOAD, PROCEED AND TURN RIGHT INTO PARK STREET, OFFLOAD, PROCEED AND TURN RIGHT INTO
STADIUM, PROCEED AND TURN LEFT INTO ANDRIES STREET OFFLOAD PROCEED AND TURN RIGHT INTO
BOSMAN STATION MAIN TAXI RANK, LOAD AND OFFLOAD.

RETURN USING SAME ROUTE:

7.1.1.1 DENNEBOOM/MAMELODI EAST TAXI RANK (Origin), MARABASTAD VIA GEZINA/SOUTPAN/CHAMBELIN (Destination) - GPTSHMATA1903(1001MY1001IF00052042)(A)
FROM DENNEBOOM TAXI RANK, LOAD, TURN LEFT INTO TSAMAYA ROAD, PROCEED TO STORMVEOL ROAD, PROCEED TO MICHAEL BRINK STREET, TURN LEFT INTO D.F. MALAN, TURN RIGHT INTO H.F VERWOED DRIVE, PROCEED AND TURN RIGHT INTO DR SALVAGE ROAD, PROCEED TURN LEFT INTO BLOED STREET, PROCEED TURN RIGHT INTO JERUSALEM STREET, PROCEED AND ENTER JERUSALEM TAXI RANK, OFFLOAD AND LOAD ALL THE WAY.

# **RETURN ROUTE:**

FROM JERUSALEM TAXI RANK, LOAD, PROCEED TO BOOM STREET, PROCEED AND TURN LEFT INTO DR SALVAGE STREET, PROCEED AND TURN LEFT INTO VOORTREKKER ROAD, PROCEED TURN RIGHT INTO FREDERIKA STREET, PROCEED AND STURN RIGHT INTO FRATES STREET, PROCED AND TURN LEFT INTO MICHAEL BRIK, PROCEED TO STORMVOEL ROAD, PROCEED AND TURN RIGHT INTO MASAKHANE ROAD, PROCEED AND TURN RIGHT INTO ZASM STREET, TURN RIGHT INTO MASAKHANE STREET, PROCEED AND ENTER DENNEBOOM TAXI RANK, OFFLOAD AND LOAD ALL THE WAY.

7.1.1.1 DENNEBOOM/MAMELODI EAST TAXI RANK (Origin), MARABASTAD VIA GEZINA/SOUTPAN/CHAMBELIN (Destination) - GPTSHMATA1903A1(1001MY1001IF00052044)FROM DENNEBOOM TAXI RANK, LOAD, TURN LEFT INTO TSAMAYA ROAD, PROCEED TO STORMVOEL, PROCEED AND TURN LEFT INTO SOUTPAN ROAD, PROCEED TO BLOED STREET, OFFLOAD ONLY, TURN RIGHT INTO JERUSALEM STREET, PROCEED AND ENTER JERUSALEM TAXI RANK, OFFLOAD AND LOAD ALL THE WAY.

# **RETURN ROUTE:**

FROM JERUSALEM TAXI RANK, LOAD, TURN RIGHT INTO BOOM STREET, PROCEED TO DR SALVAGE, PROCEED TO SOUTPAN ROAD, PROCEED AND TURN LEFT INTO SOUTPAN, PROCEED INTO MICHAEL BRINK, PROCEED TO STORMVOEL, PROCEED TO MASAKHANE ROAD, PROCEED AND TURN RIGHT INTO ZASM STREET, TURN RIGHT INTO MASAKHANE STREET, PROCEED AND ENTER DENNEBOOM TAXI RANK, OFFLOAD AND LOAD ALL THE WAY.

7.1.1.1 DENNEBOOM/MAMELODI EAST TAXI RANK (Origin), MARABASTAD VIA GEZINA/SOUTPAN/CHAMBELIN (Destination) - GPTSHMATA1903A2(1001MY1001IF00052045)FROM DENNEBOOM TAXI RANK, TURN RIGHT INTO TSAMAYA ROAD, PROCEED TO STORMVOEL ROAD, PROCEED TO MICHAEL BRINK, TURN LEFT INTO CHAMBERLIAN ROAD, PROCEED TURN RIGHT INTO SOUTPAN ROAD, PROCEED TO BLOED STREET, OFFLOAD ONLY, TURN RIGHT INTO JERUSALEM STREET, PROCEED AND ENTER JERUSALEM TAXI RANK, OFFLOAD AND LOAD ALL THE WAY.

#### **RETURN ROUTE:**

FROM JERUSALEM TAXI RANK, LOAD, TURN RIGHT INTO BOOM STREET, PROCEED TO DR SALVAGE, PROCEED TO SOUTPAN ROAD, PROCEED AND TURN LEFT INTO SOUTPAN, PROCEED TO STORMVOEL, PROCEED TO MASAKHANE ROAD, PROCEED AND TURN RIGHT INTO ZASM STREET, TURN RIGHT INTO MASAKHANE STREET, PROCEED AND ENTER DENNEBOOM TAXI RANK, OFFLOAD AND LOAD ALL THE WAY

7.1.1.1 NELLMAPIUS TAXI RANK (Origin), MARABASTAD\JERUSELEM TAXI RANK (Destination) GPTSHMATA1904(1000PO1001IF00052069)FROM NELLMAPIUS TOWNSHIP MAIN TAXI RANK, LOAD, PROCEED
TO ALWYN STREET, TURN RIGHT INTO OLD PRETORIA STREET, TURN RIGHT INTO HANS STRYDOM, TURN
RIGHT INTO N4 WEST, PROCEED TO PRETORIUS STREET, PROCEED AND TURN RIGHT INTO BOSMAN
STREET, PROCEED TURN LEFT INTO BLOEDSTREET, PROCEED TURN RIGHT INTO JERUSALEM STREET,
PROCEED AND ENTER JERUSALEM TAXI RANK, OFFLOAD AND LOAD.

#### **RETURN ROUTE:**

FROM JERUSALEM TAXI RANK, LOAD, PROCEED TO BOOM STREET, PROCEED AND TURN RIGHTY INTO ANDRIES STREET, PROCEED AND TUR NLEFT INTO SCHOEMAN STREET, PROCEED TO N2 EAST, PROCEED, TURN HANS STRYDOM STREET, PROCEED AND TURN LEFT INTO OLD PRETORIA ROAD, PROCEED AND TURN ALWYN STREET, PROCEED AND ENTER NELLMAPIUS TOWN, OFFLAOD AND LOAD ALL THE WAY.

7.1.1.1 NELLMAPIUS MAIN TAXI RANK (Origin), PRINSLOO TEMPORARY ALLOCATED TAXI RANK (Destination) - GPTSHMATA1905(1000PN1000LT00052070)FROM NELLMAPIUS MAIN TAXI RANK, LOAD, PROCEED TO ALWYN STREET, TURN RIGHT INTO OLD PRETORIA ROAD, PROCEED TO CHURCH STREET, PROCEED AND TUR NLEFT IJNTO PRINSLOO STREET, TURN RIGHT INTO PRETORIA STREET, PROCEED AND TURN RIGHT INTO VANDERWALT STREET, PROCEED TO BLOED TAXI RANK, OFFLOAD, PROCEED AND TURN RIGHT INTO BOOM STREET, PROCEED INTO PRINSLOO STREET, AND ENTER PRINSLOO STREET TEMPORARY RANK, OFFLOAD AND LOAD ALL THE WAY.

# RETURN ROUTE:

FROM PRINSLOO STREET TEMPORARY TAXI RANK, LOAD, PROCEED AND TURN LEFT INTO CHURCH STREET, PROCEED TO OLD PRETORIA ROAD, PROCEED AND TURN LEFT INTO ALWYN STREET, AND ENTER NELLMAPIUS TAXI RANK, OFFLOAD AND LOAD ALL THE WAY.

7.1.1.2 DENNEBOOM/MAMELODI EAST TAXI RANK (Origin), MARABASTAD VIA GEZINA/SOUTPAN/CHAMBELIN (Destination) - GPTSHMATA1903A3(1001MY1001IF00052051)FROM MAMELODI EAST TAXI RANK, LOAD, TURN LEFT INTO TSAMAYA ROAD, TURN RIGHT INTO CROSS ROAD, PROCEED INTO LEDWABA STREET, PROCEED INTO SIBANDA STREET, TURN RIGHT INTO TSAMAYA ROAD, PASS DENNEBOOM TAXI RANK, PROCEED TO STORMVEOL ROAD, PROCEED TO MICHAEL BRINK STREET, TURN LEFT INTO D.F. MALAN, TURN RIGHT INTO H.F VERWOED DRIVE, PROCEED AND TURN RIGHT INTO DR SALVAGE ROAD, PROCEED TURN LEFT INTO BLOED STREET, PROCEED TURN RIGHT INTO JERUSALEM STREET, PROCEED AND ENTER JERUSALEM TAXI RANK, OFFLOAD AND LOAD ALL THE WAY.

# RETURN ROUTE:

FROM JERUSALEM TAXI RANK, LOAD, PROCEED TO BOOM STREET, PROCEED AND TURN LEFT INTO DR SALVAGE STREET, PROCEED AND TURN LEFT INTO VOORTREKKER ROAD, PROCEED TURN RIGHT INTO FREDERIKA STREET, PROCEED AND TURN RIGHT INTO FRATES STREET, PROCEED AND TURN LEFT INTO MICHAEL BRINK, PROCEED TO STORMVOEL ROAD, PROCEED AND TURN RIGHT INTO MASAKHANE ROAD, PROCEED INTO TSAMAYA ROAD, TURN LEFT INTO SIBANDA STREET, TURN RIGHT INTO LEDWABA STREET, PROCEED INTO CROSS ROAD, PROCEED AND TURN LEFT INTO TSAMAYA ROAD, PROCEED AND ENTER MAMELODI EAST TAXI RANK, OFFLOAD AND ALL THE WAY.

7.1.1.2 DENNEBOOM/MAMELODI EAST TAXI RANK (Origin), MARABASTAD VIA GEZINA/SOUTPAN/CHAMBELIN (Destination) - GPTSHMATA1903A4(1001MY1001IF00052052)FROM MAMELODI EAST TAXI RANK, LOAD, TURN LEFT INTO TSAMAYA ROAD, TURN RIGHT INTO CROSS ROAD, PROCEED INTO LEDWABA STREET, PROCEED INTO SIBANDA STREET, TURN RIGHT INTO TSAMAYA ROAD, PASS DENNEBOOM TAXI RANK, PROCEED TO STORMVEOL ROAD, TURN LEFT INTO SOUTPAN ROAD, PROCEED TO DR SALVAGE ROAD, PROCEED STRAIGHT INTO BLOED STREET, OFFLOAD AND LOAD, PROCEED AND TURN RIGHT INTO JERUSALEM STREET, PROCEED AND ENTER MARABASTAD MAIN TAXI RANK, OFFLOAD AND LOAD.

RETURN USING SAME ROUTE

7.1.1.2 DENNEBOOM STATION MAIN TAXI RANK (Origin), PRETORIA BLOED STREET MAIN TAXI RANK (Destination) GPTSHMATA1901(1001MY1001OL00052037)FROM DENNEBOOM/MAMELODI EAST TAXI RANK, LOAD, TURN
LEFT INTO TSAMAYA ROAD, PROCEED TO WATLOO ROAD, TURN RIGHT INTO OLD PRETORIA ROAD,
PROCEED INTO CHURCH STREET, PROCEED AND TURN LEFT INTO PRINSLOO STREET, TURN RIGHT INTO

PRETORIUS STREET, TURN RIGHT INTO VANDER WALT STREET, PROCEED AND TURN RIGHT INTO BLOED STREET TAXI RANK, OFFLOAD AND LOAD. OFFLOAD AND LOAD ALL THE WAY.

#### RETURN ROUTE:

FROM BLOED STREET MAIN TAXI RANK, LOAD, TURN RIGHT INTO PRINSLOO STREET, PROCEED AND TURN LEFT INTO VERMELEUN STREET, PROCEED INTO CHURCH STREET, PROCEED TO OLD PRETORIA ROAD, PROCEED AND TURN LEFT INTO WATLOO ROAD, TURN INTO ZASM STREET, TURN INTO MASAKHANE ROAD, PROCEED AND ENTER DENNEBOOM/ MAMELODI EAST TAXI RANK, OFFLOAD AND LOAD ALL THE WAY.

7.1.1.2 DENNEBOOM\MAMELODI MAIN TAXI RANK (Origin), PRETORIA CBD (Destination) GPTSHMATA1901A1(1001MY1001OL00052038)ALTERNATIVE 1.
FROM DENNEBOOM STATION MAIN TAXI RANK, PROCEED AND JOIN PRETORIUS STREET, COLBAYN,
PROCEED AND TURN LEFT INTO HEMILTON ROAD, TURN RIGHT IN EASLYN STREET, PROCEED TO
SUNNYSIDE, JOIN SKINNER STREET, TURN RIGHT VAN DER WALT STRET, PROCEED INTO BLOED STREET,
PROCEED TO BLOED STREET MAIN TAXI RANK, OFFLOAD ONLY,

#### RETURN ROUTE:

FROM BLOED STREET MAIN TAXI RANK, TURN RIGHT INTO BOOM STREET, TURN RIGHT INTO PRINSLOO STREET, LOAD, PROCEED AND TURN LEFT INTO SCHOEMAN STREET, PROCEED STRAIGHT INTO N4 EAST, TURN LEFT INTO WATERMEYER STREET, PROCEED STRAIGHT INTO WATLOO ROAD, PROCEED AND TURN LEFT INTO ZASM STREET, PROCEED AND TURN RIGHT INTO MASAKHANE STREET, PROCEED AND ENTER DENNEBOOM STATION MAIN TAXI RANK. OFFLOAD AND LOAD.

7.1.1.2 DENNEBOOM STATION MAIN TAXI RANK (Origin), DENNILTON MAIN TAXI RANK\* (Destination) GPSTH(MATA)1933 (1001MY10020G00170533)FROM DENNEBOOM/ MAMELODI EAST TAXI RANK LOAD, TURN
RIGHT INTO TSAMAYA ROAD, PROCEED AND TURN LEFT INTO BAVIAAN ROAD, PROCEED STRAIGHT AND
JOIN MOLOTO, PROCEED AND PASS MOLOTO VILLAGE, PROCEED AND TURN LEFT INTO KWAMHLANGA
TAXI RANK, OFF LOAD AND RETURN BACK TO MOLOTO ROAD, PROCEED AND TURN RIGHT INTO
DENNILTON ROAD, PROCEED AND OFFF LOAD AT MOTHETSI SHOPPING CENTER, PHILADELPHIA
HOSPITAL, TURN RIGHT INTO VERINA ROAD, TURN LEFT INTO DENNILTON TAXI RANK, OFFLOAD AND
LOAD.

RETURN BACK SAME ROUTE TO DENNEBOOM /MAMELODI EAST TAXI RANK.

7.1.1.2 DENNEBOOM/MAMELODI EAST TAXI RANK (Origin), TEMBISA OAKMOOR TAXI RANK (Destination) GPTSHMATA1932A1(1001MY1001MK10052127)FROM DENNEBOOM/MAMELODI EAST TAXI RANK LOAD,
PROCEED AND JOIN MASAKHANE ROAD, PROCEED AND JOIN WATLOO ROAD, PROCEED AND JOIN WATER
MEYER ROAD, TURN RIGHT INTO N4 WEST, PROCEED AND TURN LEFT INTO N1 SOUTH, PROCEED TURN LEFT
INTO BOTHA AVENUE, DROP OFF AT IRENE STATION, PROCEED AND JOIN IRENE ROAD, PROCEED STRAIGHT
UNTIL AT OLIFANTS FONTEIN ROAD DROP OFF, PROCEED AND PASS TEMBISA HOSPITAL DROP OFF,
PROCEED AND JOIN BRIAN MAZIBUKO STREET, PROCEED STRAIGHT INTO TEMBISA OAKMOOR TAXI RANK
DROP OFF AND LOAD.

RETURN BACK THE SAME ROUTE.

7.1.1.2 DENNEBOOM STATION MAIN TAXI RANK (Origin), NELLMAPIUS\EXT1,2,3,4 (Destination) GPTSHMATA1916(1001MY1001PO00052312)FROM DENNEBOOM STATION MAIN TAXI RANK .TURN LEFT INTO
MASAKHANE ROAD,JOIN SIMON VERMOOTEN ROAD,DROP OFF AND LOAD,TURN LEFT INTO PRETORIA
ROAD,TURN LEFT INTO LOV DRIVE AVENUE INTO NELLMAPIUS. DROP OFF AND LOAD.

RETURN BACK THE SAME ROUTES.

7.1.1.2 DENNEBOOM/MAMELODI EAST TAXI RANK (Origin), WONDERBOOM STATION/WONDERPARK/ROSSLYN (Destination) - GPTSHMATA1931A1(1001MY1000N900052125)FROM DENNEBOOM/MAMELODI EAST TAXI RANK LOAD, INTO TSAMAYA ROAD PROCEED AND JOIN STORMVOEL PROCEED TURN RIGHT INTO N1 TO PIETERSBURG PROCEED TURN LEFT INTO ZAMBESI DRIVE PROCEED PASS KOLONADE, SINOVILLE PROCEED AND TURN RIGHT INTO LAVENDER ROAD, TURN LEFT INTO ONDERSTEPOORT, PROCEED AND PASS AKASIA, PROCEED AND JOIN BRITS ROAD PROCEED AND JOIN ROSSELYN ROAD, PROCEED STRAIGHT INTO ROSSLYN TAXI RANK DROP OFF AND LOAD.

RETURN BACK THE SAME ROUTE. DROP OFF AND LOAD.

7.1.1.2 DENNEBOOM/MAMELODI EAST TAXI RANK (Origin), TEMBISA OAKMOOR TAXI RANK (Destination) GPTSHMATA1932(1001MY1001MK10052126)FROM DENNEBOOM/MAMELODI EAST TAXI RANK LOAD, PROCEED
AND JOIN MASAKHANE ROAD, PROCEED AND JOIN WATLOO ROAD, PROCEED AND JOIN WATER MEYER
ROAD, TURN RIGHT INTO N4 WEST, PROCEED AND TURN LEFT INTO N1 SOUTH, PROCEED TURN LEFT INTO
JAN SMUTS OFF RAMP (R21) PROCEED AND TURN LEFT INTO OLIFANTSFONTEIN OFF RAMP, TURN RIGHT

OLD KEMPTON PARK ROAD DROP OFF, PROCEED STRAIGHT AND TURN LEFT INTO OLD KEMPTON PARK DROP OFF ROAD, TURN RIGHT INTO TEMBISA SOUTH ROAD DROP OFF, PROCEED AND TURN LEFT INTO BRIAN MAZIBUKO STREET DROP OFF, PROCEED STRAIGHT INTO TEMBISA OAKMOOR TAXI RANK DROP OFF AND LOAD.

RETURN BACK THE SAME ROUTE.

7.1.1.2 DENNEBOOM STATION MAIN TAXI RANK (Origin), EKANGALA TEMPORARY ALLOCATED TAXI RANK (Destination) - GPTSHMATA1929(1001MY1201D410052123)FROM DENNEBOOM STATION LOAD, TURN RIGHT INTO TSAMAYA ROAD, PROCEED AND TURN LEFT INTO BAVIAAN ROAD, PROCEED AND RIGHT INTO CULLINAN ROAD, PROCEED AND PASS CULLINAN SHOPPING CENTRE, PROCEED AND TURN LEFT INTO BRONKORSPRUIT ROAD, PROCEED AND TURN RIGHT INTO EKANGALA TAXI RANK, OFFLOAD AND LOAD.

RETURN SAME ROUTE

7.1.1.3 DENNEBOOM/MAMELODI EAST TAXI RANK (Origin), WONDERBOOM STATION/WONDERPARK/ROSSLYN (Destination) - GPTSHMATA1931(1001MY1000N800052124)FROM DENNEBOOM/MAMELODI EAST TAXI RANK LOAD, INTO TSAMAYA ROAD PROCEED AND JOIN STORMVOEL PROCEED TURN RIGHT INTO N1 TO PIETERSBURG PROCEED TURN LEFT INTO ZAMBESI DRIVE PROCEED PASS KOLONADE, SINOVILLE PROCEED AND TURN RIGHT INTO LAVENDER ROAD, TURN LEFT INTO ONDERSTEPOORT ROAD TURN LEFT INTO M1 TO PRETORIA PROCEED UPTO WONDERBOOM STATION DROP OFF AND LOAD, TURN RIGHT INTO RACHEL DE BEER STREET PROCEED PASS THERESA PARK DROP OFF, PROCEED ON RACHEL DE BEER, PROCEED AND JOIN BRITS ROAD, CROSS OVER (R80) MABOPANE HIGHWAY TURN RIGHT INTO HEINRICH AVENUE TURN RIGHT INTO WONDERPARK SHOPPING CENTRE DROP OFF AND LOAD, FROM WONDERPARK SHOPPING CENTRE TURN LEFT INTO HEINRICH AVENUE TURN LEFT INTO BRITS ROAD PROCEED AND TURN LEFT INTO R80 MABOPANE HIGHWAY PROCEED UNTIL AT ROSSLYN OFF RAMP TURN LEFT INTO BRITS ROAD PROCEED AND JOIN ROSSLYN ROAD INTO ROSSLYN SHOPPING CENTRE DROP OFF AND LOAD,

RETURN BACK SAME ROUTE TO WONDERBOOM STATION, TURN RIGHT INTO ONDERSTEPOORT ROAD PROCEED AND TURN RIGHT INTO LAVENDER ROAD PROCEED AND TURN LEFT INTO ZAMBESI ROAD PROCEED, PASS SINOVILLE, PASS KOLONADE PROCEED AND TURN RIGHT INTO N1 SOUTH PROCEED AND TURN LEFT INTO STORNVOEL / MAMELODI OFF RAMP PROCEED AND TURN LEFT STORMVOEL ROAD TURN RIGHT INTO MASAKHANE ROAD TURN RIGHT INTO ZASM STREET, TURN RIGHT INTO DENNEBOOM STATION DROP OFF.

7.1.1.3 NELLMAPIUS MAIN TAXI RANK (Origin), BOSMAN STATION TAXI RANK (Destination) GPTSHMATA1906(1000PN10012J00052071)FROM NELLMAPIUS TAXI RANK, LOAD, PROCEED TO ALWYN
STREET, TURN LEFT INTO LESEDI STREET, PROCEED TO OLD PRETORIA ROAD, TURN LEFT INTO SIMON
VERMOTEN, PROCEED AND TURN RIGHT INTO N4, PROCEED TO PRETORIUS STREET, TURN LEFT INTO PAUL
KRUGER STREET,TURN RIGHT INTO SCHIDING STREET,PROCEED TO BOSMAN STATION, OFFLOAD,

RETURN BY TURNING RIGHT INTO JACOB MAREE STREET, TURN RIGHT INTO SCHOEMAN STREET, BACK INTO N4 EAST, PROCEED TURN LEFT INTO SIMON VERMOTEN, PROCEED AND TURN RIGHT INTO OLD PRETORIA ROAD, PROCEED AND ENTER NELLMAPIUS TAXI RANK, OFFLOAD AND LOAD ALL THE WAY.

7.1.1.3 NELLMAPIUS MAIN TAXI RANK (Origin), PRETORIA BLOED STREET MAIN TAXI RANK (Destination) GPTSHMATA1907(1000PN1001OL00052072)FROM NELLMIPIUS TAXI RANK, LOAD, PROCEED INTO ALWYN
STREET, TURN RIGHT INTO OLD PRETORIA ROAD, PROCEED AND TURN LEFT INTO WATERMEYER ROAD,
PROCEED AND TURN RIGHT INTO N4 WEST, PROCEED TO PRETORIA STREET, PROCEED AND TURN RIGHT
INTO BEATRICE STREET, PROCEEDAND TURN LEFT INTO DR SALVAGE ROAD, PROCEED TO BLOED STREET,
OFFLOAD AND LOAD ALL THE WAY.

# RETURN ROUTE:

FROM BLOED STREET, LOAD, TURN RIGHT INTO BOOM STREET, PROCEED AND TURN RIGHT INTO PRINSLOO STREET, PROCEED AND TURN RIGHT INTO PRINSLOO STREET, PROCEED AND TURN LEFT INTO WATERMEYER ROAD, PROCEED AND TURN RIGHT INTO PRETORIA ROAD, PROCEED AND TURN LEFT INTO ALWYN STREET, PROCEED AND ENTER NELLMAPIUS TAXI RANK, OFFLOAD AND LOAD ALL THE WAY.

7.1.1.3 DENNEBOOM\MAMELODI MAIN TAXI RANK (Origin), DE LA REY (Lyttleton Manor) (Destination) - GPTSH(MATA)1938(1001P91372YD00170574)ALTERNATIVE

From Denneboom – Simon Ver Mooten turn left proceed – drop and load on corner Hans Strydom (M10) and R104 (Bronkhorstpruit) proceed straight drop and load into Mooiplaas A.H. proceed into Pienaarspoort A.H. area drop and load proceed and turn right on R515 (R25) Kempton park.

Proceed into Bapsfontein A.H. Road. Proceed drop & load in Donkerhoek A.H. area proceed drop/load in Boschkop A.H.

area proceed drop/load in Kanana informal settlement area.

Proceed and turn left into R25 drop/load on Rietfontein A.H. area proceed drop/load in Dorstfontein A.H. area proceed drop/load in Vaalbank A.H. area. Proceed and turn left into Dela Ray street proceed turn right into Lamhan street informal taxi rank.

Return the same route drop off and load all the way.

**RETURN ROUTE** 

From Onbekend informal taxi rank proceed straight on R25 Bronkhorstpruit Road proceed and pass corner M6 and R25 informal taxi rank proceed on R25 north and turn left into R515 (R25) proceed and turn left into R104 proceed and turn right into Hans Strydom proceed into Mamelodi East taxi rank drop off and load all the way.

7.1.1.3 DENNEBOOM/MAMELODI EAST TAXI RANK (Origin), SOSHANGUVE (SOSHANGUVE) (Destination) GPTSH(MATA)1936A(1001QA1000MW00170899)From Denneboom Taxi Rank in Mamelodi via Stormvoel Road into N1
High way join to Bakwena Platinum Road- join Mabopane High Way (R80) – join Commissioner Street- proceed and turn
right into Buitekant Street – proceed and turn left into Rietgat Taxi Rank and back to Mamelodi using the same route off

From Rietgat Taxi rank in Soshanguve- turn right into Buitekant Street- proceed into Commissioner Street – join Mabopane High Way (R80) join Bakwena Platinum Road join N1 High Way into Stormvoel Road turn right into Denneboom Taxi rank off loading only and return back to Soshanguve using the same route. ALTERNATIVE ROUTE

From Denneboom Taxi Rank in Mamelodi turn left into Stormvoel road, proceed with Stormvoel road, turn right into N1 Pietersburg High Way proceed and turn left into Walmanstal R163 road proceed and turn right into Hammanskraal R101 road, turn right into Rooival R101 road proceed and turn right into Soutpans M35 road, proceed and turn left into Soshanguve road and turn right into Commissioner road proceed and turn right into Buitekant Street proceed and turn left into Rietgat Taxi Rank in Soshanguve and return using the same route( back to denneboom taxi rank) in Mamelodi.

- 7.1.1.3 DENNEBOOM STATION MAIN TAXI RANK (Origin), Gapamadi (Greater Groblersdal Rural) (Destination) GPSTH(MATA)1934 (1001MY52096L10170534)DENNEBOOM /MAMELODI EAST TAXI RANK. GA-GAPANE
  MAIN TAXI RANK FROM DENNEBOOM/MAMELODI EAST TAXI RANK, LOAD, TURN LEFT INTO TSAMAYA
  ROAD, PROCEED STRAIGHT AND JOIN STORMVOEL ROAD, TURN RIGHT INTO N1 NORTH, OFFRAMP INTO
  TZANEEN ROAD, PROCEED AND PASS PIETERSBURG, TURN RIGHT INTO SOLOMON DALE ROAD, PROCEED
  AND PASS MOEKETSI RAILWAY STATION, JOIN DUIWELKLOOF ROAD, TURN LEFT INTO MODJADJI DRIVE,
  TURN LEFT INTO GA-KGAPANE MAIN TAXI RANK. OFF-LOAD AND LOAD.
  RETURN BACK SAME ROUTE TO DENNEBOOM /MAMELODI EAST TAXI RANK.
- 7.1.1.3 DENNEBOOM\MAMELODI MAIN TAXI RANK (Origin), CENTURION TAXI RANK (Destination) GPTSH(MATA)1935(1001P91001KT00170561)ALTERNATIVE: From N1 turn left into Rigel Avenue, turn right into Rigel
  Avenue proceed straight and turn left into Nepture street proceed and turn left into Orion street and turn right into
  Muskejaad street proceed turn right into Cliff street proceed into Skilpal street proceed and turn left into Elephant street
  proceed and turn left into Cliff street.

Proceed and off rand into Delmas Road turn right into Hans strydom proceed and join M10 Sunderland Ridge turn left into Kruger Avenue turn right into Hofmeyer turn left into Botha Avenue proceed and turn right into M19 Cantonment Road

Proceed and join Rabie proceed and turn left into Jean Avenue proceed and turn right into Hendrick Verwoed Avenue. Proceed and turn left into Embarkment road proceed and turn right into Gordon Hood and turn left into Heuwel Avenue proceed and turn right into Mike Crawford street proceed into Centurion taxi rank.

RETURN ROUTE FROM CENTURION TO MAMELODI

Nellmapius to John Voster.

From Centurion main taxi rank proceed and turn right into South street proceed and turn right into Heuwel street proceed and turn left into John Voster proceed and turn left into Nellmapius road proceed straight pass R21 proceed and turn left into Delmas Road proceed and turn right into N1 north proceed and join N4 proceed and turn left into Water Meyer proceed and join Watloo Road proceed and turn right into Tsamaya Road, proceed and turn right into Denneboom main taxi rank.

- 7.1.1.3 Silverton (Old Pretoria Rd) (Origin), EASTLYN PLAZA MAIN TAXI RANK (Destination) -
  - GPTSH(MATA)1936(1000PH1001TZ00170565)From Silverton station on Moreleta street proceed straight towards west turn right into Dykor street proceed straight, turn left into Stormvoel street proceed straight turn right into Malgas road and turn left into East Lynn taxi rank. Drop off and load all the way.
  - B. From Silverton station on Moreleta street towards west proceed straight turn right into Cresswell street proceed turn left into koedoespoort street proceed straight into Baviaanspoort road and turn left into Malgas street and turn left into East Lynn taxi tank. Drop off and load all the way.
- 7.1.1.3 Silverton (Old Pretoria Rd) (Origin), Silverton (Old Pretoria Rd) (Destination) GPTSH(MATA)1937(1000PH1000PH00170570)FROM SILVERTON RAILWAY STATION TO AROUND SILVERTON
  AREA

From Silverton station on Moreleta street towards west proceed straight turn left into Cresswell street proceed turn right into Pretoria Road proceed straight turn left into Cussonia street proceed straight turn left into Onida street proceed join Fakkel street proceed straight turn left into Moreleta street to Silverton station load and off load. Drop off and load all the way.

B. From Silverton station on Moreleta street toward west into Dykor street proceed straight turn left into Pretoria street proceed and turn right into Fakkel street proceed and turn left into President street proceed straight turn left into Van wyk

street proceed straight turn left into Jansmyn street proceed and turn right into Fountain street proceed turn left into Moreleta street. Proceed up to Silverton station informal taxi rank, drop off and load all the way.

7.1.1.3 DENNEBOOM/MAMELODI EAST TAXI RANK (Origin), SILVERLAKE TEMORARY ALLOCATED TAXI RANK (Destination) - GPTSHMATA1920(1001MY1000MM00052112)FROM DENNEBOOM/MAMELODI EAST TAXI RANK LOAD, PROCEED AND JOIN MASAKHANE ROAD, PROCEED AND JOIN SIMON VER MOOTEN ROAD DROP OFF AND LOAD, PROCEED AND TURN LEFT INTO LYNWOOD ROAD DROP OFF AND LOAD, PROCEED AND PASS HANSDRIJDOM ROAD, PROCEED STRAIGHT INTO SILVERLAKE TEMPORARY ALLOCATED TAXI RANK DROP OFF AND LOAD.

#### **RFTURN**

FROM SILVERLAKE TEMPORARY ALLOCATED TAXI RANK LOAD, PROCEED AND JOIN LYNWOOD ROAD, PROCEED STRAIGHT AND TURN RIGHT INTO SIMON VER MOOTEN ROAD DROP OFF AND LOAD, PROCEED AND JOIN ZASAM STREET DROP OFF AND LOAD, PROCEED AND TURN RIGHT INTO MASAKHANE ROAD, PROCEED INTO DENNEBOOM/MAMELODI EAST TAXI RANK.

7.1.1.4 DENNEBOOM/MAMELODI EAST TAXI RANK (Origin), SILVERLAKE TEMORARY ALLOCATED TAXI RANK (Destination) - GPTSHMATA1920A1(1001MY1000MM00052113)FROM DENNEBOOM/MAMELODI EAST TAXI RANK LOAD, PROCEED INTO MASAKHANE ROAD, PROCEED AND JOIN SIMON VER MOOTEN ROAD DROP OFF AND LOAD, PROCEED AND TURN LEFT INTO OLD PRETORIA ROAD DROP OFF AND LOAD, PROCEED AND TURN RIGHT INTO LIBERTAS ROAD DROP OFF AND LOAD, PROCEED AND PASS HANSDRIJDOM ROAD, PROCEED INTO TRADE CENTRE DROP OFF AND LOAD.

RETURN BACK THE SAME ROUTE, DROP OFF AND LOAD.

- 7.1.1.4 DENNEBOOM/MAMELODI EAST TAXI RANK (Origin), Cullinan (Oak Ave & R513) (Destination) GPTSH(MATA)1930(1001QA1000Q210120460)FROM DENNEBOOM/ MAMELODI EAST TAXI RANK LOAD, TURN
  RIGHT INTO TSAMAYA ROAD, PROCEED AND TURN LEFT INTO BAVIAAN ROAD, PROCEED AND RIGHT INTO
  CULLINAN ROAD, PROCEED STRAIGHT INTO CULLINAN SHOPPING CENTRE DROP OFF AND LOAD, AND
  RETURN BACK SAME ROUTE TO DENNEBOOM /MAMELODI EAST TAXI RANK.
- 7.1.1.4 DENNEBOOM STATION MAIN TAXI RANK (Origin), SANDS\MASEKO TEMPORARY ALLOCATED TAXI RANK (Destination) GPTSHMATA1913(1001MY138EEQ00052086)FROM DENNEBOOM STATION MAIN TAXI RANK .TURN RIGHT INTO TSAMAYA ROAD PROCEED AND TURN LEFT INTO DR REBEIRO DRIVE, TURN RIGHT INTO SHABANGU STREET, AND PROCEED PASS MASEKO SHOPPING CENTRE, PROCEED AND JOIN TSOMO STREET, TURN LEFT INTO SIBANDA STREET, DROP OFF AND LOAD PROCEED TO WATERKLOOF STREET.THEN JOIN TSAMAYA ROAD, DROP OFF AND LOAD, THE PROCEED TO DENNEBOOM STATION MAIN TAXI RANK.

RETURN BACK USING THE SAME ROUTES.

7.1.1.4 DENNEBOOM STATION MAIN TAXI RANK (Origin), SANDS\KUBONE TEMPORARY ALLOCATED TAXI RANK (Destination) - GPTSHMATA1914(1001MY138AP600052094)FROM DENNEBOOM STATION MAIN TAXI RANK .TURN LEFT INTO TSAMAYA ROAD ,TURN RIGHT INTO MAKHUBELA STREET,DROP OFF AND LOAD ,JOIN KUBONE STREET,PROCEED INTO H.M PITJE STREET,TURN LEFT INTO TSOMO STREET DROP OFF AND LOAD,PROCEED TO BALEBOGENG CENTRE,DROP OFF AND LOAD.

RETURN BACK USING THE SAME ROUTES.

7.1.1.4 DENNEBOOM STATION MAIN TAXI RANK (Origin), PHASE 5\RDP\LUSAKA\EXT11\EXT 5 TEMPORARY ALLOACTED TAXI RANK (Destination) - GPTSHMATA1911(1001MY1205RN00052079)FROM DENNEBOOM STATION MAIN TAXI RANK .TURN RIGHT INTO TSAMAYA ROAD PROCEED AND TURN RIGHT INTO SHILOBANE STREET DROP OFF AND LOAD, PROCEED TURN LEFT INTO HANS STRYDOM ROAD, PROCEED AND TURN RIGHT INTO HECTOR PIETERSON DRIVE DROP OFF AND LOAD.

RETURN BACK USING THE SAME ROUTES.

7.1.1.4 DENNEBOOM STATION MAIN TAXI RANK (Origin), MAHUBE\EXT10\EXT17 TEMPORARY ALLOCATED TAXI RANK (Destination) - GPTSHMATA1912(1001MY1000NP00052081)FROM DENNEBOOM STATION MAIN TAXI RANK .TURN RIGHT INTO TSAMAYA ROAD PROCEED AND TURN RIGHT INTO MALULEKE STREET, JOIN HANS STRYDOM, TURN LEFT IN TSAMAYA ROAD PROCEED AND TURN LEFT INTO DENNEBOOM STATION MAIN TAXI RANK.

7.1.1.4 DENNEBOOM STATION MAIN TAXI RANK (Origin), SHELL GARAGE\PHOMOLONG\EXT 6 TEMPORARY
ALLOCATED TAXI RANK (Destination) - GPTSHMATA1909(1001MY1000GX00052075)FROM DENNEBOOM STATION
MAIN TAXI RANK, LOAD, TURN RIGHT INTO TSAMAYA ROAD PROCEED AND TURN RIGHT INTO HINTER LAND
DRIVE PROCEED AND PASS HANS STRYDOM ROAD, DROP OFF AND LOAD, PROCEED AND CHANGE INTO
MOHWELERENG STREET PROCEED UP TO HANS STRYDOM ROAD DROP OFF AND LOAD.

#### **RETURN1:**

FROM MAHWELERENG TURN LEFT INTO HANS STRYDOM ROAD, PROCEED TURN RIGHT INTO HINTER LAND DRIVE, PROCEED TURN LEFT INTO TSAMAYA ROAD PROCEED TURN LEFT INTO DENNEBOOM MAIN TAXI RANK, DROP OFF AND LOAD.

- 7.1.1.4 DENNEBOOM STATION MAIN TAXI RANK (Origin), LION BRIDGE\MOTIMALENYORA\EXT 4 TEMPORARY ALLOCATED TAXI RANK (Destination) GPTSHMATA1910(1001MY1001MY00052076)FROM DENNEBOOM STATION MAIN TAXI RANK .TURN RIGHT INTO TSAMAYA ROAD PROCEED AND TURN RIGHT INTO PHIRI STREET PROCEED TURN LEFT INTO HINTER LAND DRIVE PROCEED AND TURN LEFT INTO BROADWAY DRIVE ,PROCEED AND JOIN PHATUDI STREET,PROCEED TURN LEFT INTO TSAMAYA ROAD ,PROCEED NAD TURN LEFT INTO THE DENNEBOOM MAIN TAXI RANK.DROP OFF AND LOAD.
- 7.1.1.4 NELLMAPIUS MAIN TAXI RANK (Origin), PRETORIA BLOED STREET MAIN TAXI RANK (Destination) GPTSHMATA1907A1(1000PN1001OL00052073)FROM NELLMIPIUS TAXI RANK, LOAD, PROCEED ALWYN STREET,
  TURN RIGHT INTO OLD PRETORIA ROAD, PROCEED TRURN RIGHT INTO SILVERTON OAKLAND ROAD,
  PROCEED TO STORMVOEL ROAD, PROCEED TO MICHAEL BRINK ROAD, PROCEED AND TURN LEFT INTO H.F.
  VERWOED DRIVE, PROCEED AND TURN RIGHT INTO DOCTOR SAVAGE ROAD, PROCEDD TO BLOED STREET
  RANK OFFLOAD AND LOAD ALL THE WAY.

#### **RETURN ROUTE:**

FROM BLOED STREET TAXI RANK, TURN RIGHT INTO BOOM STREET, PROCEED TO DR SALVAGE ROAD, TURN LEFT INOT VOORTREKKER ROAD, PROCEED TURN RIGHT INTO FREDERIKA STREET, PROCEED AND TURN RIGHT INTO FRATES DRIVE, TURN LEFT INTO MICHAEL BRINK STREET, PROCEED TO STORMVOEL ROAD, PROCEED AND TURN RIGHT INTO SILVERTON AUCKLAND ROAD, PROCEED AND TURN RIGHT INTO PRETORIA ROAD, PROCEED AND TURN LEFT INTO ALWYN ROAD, PROCEED AND ENTER NELLMAPIUS TAXI RANK, OFFLOAD AND LOAD ALL THE WAY.

7.1.1.4 DENNEBOOM STATION MAIN TAXI RANK (Origin), BUFFERZONE/IKAGENG/PHOMOLONG/MAMELODI EXTENSION 6 TEMPORARY ALLOCATED TAXI RANK (Destination) - GPTSHMATA1908(1001MY1000GX00052074)FROM DENNEBOOM STATION MAIN TAXI RANK, LOAD, TURN RIGHT INTO TSAMAYA ROAD PROCEED INTO SERAPENG STREET, PASS MAMELODI DAY HOSPITAL PROCEED ,TURN LEFT INTO MOTIMALENYORA STREET, DROP OFF AND LOAD,PROCEED AND TURN RIGHT INTO POLOMETSI STREET, DROP OFF AND LOAD,TURN RIGHT INTO MOLOKOLOKO STREET DROP OFF AND LOAD, PROCEED TURN RIGHT INTO HINTER LAND DRIVE,PROCEED AND PASS HANS STRYDOM ROAD, DROP OFF AND LOAD,PROCEED AND CHANGE INTO MOHWELERENG STREET PROCEED UP TO HANS STRYDOM ROAD DROP OFF AND LOAD.

RETURN BACK USING THE SAME ROUTES LOAD.

1) AOGPGP0118197 2) KM SEBOTSANE 6312285806082 6

4) LGPGP0167462 Transfer of OL

5)

3) 9934ZONE1, GARANKUWA, PRETORIA, 0208 Ga-Rankuwa United Taxi Association

5) 1 x 15 (Seating)

Gazette Number: GPGTSHW 698 (10 Nov 2015)

- 7.1.) Proposed List of Routes
- 7.1.1.) Minibus taxi-type service
- 7.1.1.1. Ga-Rankuwa NU (Brits Rural) (Origin), Mafikeng Taxi Rank (Destination) GPTSH(GUTA)4001(1201FP6000YX10152885)FROM GA-RANKUWA TAXI RANK TURN LEFT INTO PILANE STREET.
  PROCEED STRAIHGT AND TURN LEFT INTO KGWARE ROAD (M21), TURN RIGHT INTO (OLD N4) ROAD,
  PROCEED TO SPOORWEG R566,TURN RIGHT HERWOED(R511),TURN LEFT PIENAAR STREET,TURN LEFT
  DEWITS STREET INTO BRITS TAXI RANK OFFLOAD/LOAD BACK INTO RUGTER STREET, TURN RIGHT INTO(N4)
  PROCEEDTHROUGH SHELL ULTRA CITY MARIKANA TOLL PLAZA OFF RAMP(R30), NELSON MANDELA
  DRIVE,TURN RIGHT BOSCH STREET,PROCEED TURN LEFT.PRESS MBEKI STREET STRAIGHT INTO
  RUSTERNBURG TAXI RANK OFFLOAD /LOAD AND BACK INTO WATSONIA STREET, BACK INTO RUSTERNBURG
  KLOOF(N4), PROCEED STRAIGHT MOGWASE (R566)HIGHWAY LOST CITY (R566) PROCEED STRAIGHT INTO
  SWARTRUGENS (N4), TURN INTO (R509) PROCEED STRAIGHT TO TAXI RANK OFFLOAD, PROCEED STRAIGHT

INTO (N4) HIGHWAY MAIN STREET TO MAFIKENG TURN LEFT GERRIT MARITS , TURN LEFT TO SHIPPART STREET (R49) TURN RIGHT INTO RISSIK STREET INTO MAFIKENG TAXI RANK AND RETURN THE SAME THE SAME ROUTE.

- 7.1.1.2. Ga-Rankuwa NU (Brits Rural) (Origin), Mothutlung Taxi Rank(Brits) (Destination) GPTSH(GUTA)4003(1201FP10010C00152892)FROM GARANKUWA OK TAXI RANK,LOAD,TURN RIGHT AND LEFT
  INTO KGWARE ROAD PROCEED STRAIGHT INTO ZONE 16,JEALOUS DOWN TURN RIGHT PROCEED-STRAIGHT
  INTO MMAKAU DROP OFF AND LOAD,PROCEED STRAIGHT TO MOUMONG DROP OFF/LOAD TURN RIGHT INTO
  MOTHUTLUNG DROPOFF/LOAD,PROCEED TO ENGEN GARAGE TURN LEFT DROP OFF/LOAD. PROCEED
  STRAIGHT AND TURN RIGHT DROP OFF/LOAD,PROCEED STRAIGHT TO STOP SIGN,TURN RIGHT DROP
  OFF/LOAD.PROCEED STRAIGHT BACK TO GARANKUWA SAME ROUTE.
- 7.1.1.3. Ga-Rankuwa NU (Brits Rural) (Origin), Mabopane railway Station Taxi Rank(Brits) (Destination) -GPTSH(GUTA)4005(1201FP1000ŽC00152890)FROM GARANKUWA TAXI RANK, LOAD, TURN LEFT INTO MOLOTLEGI STREET, TURN RIGHT INTO GARANKUWA SHOPPING COMPLEX. DROPOFF/LOAD, TURN INTO Various ZONES (1,2,3,4,5,6,7,8,15RDP,16 & 20) TURN BACK INTO MOLOTLEGI STREET PROCEED AND TURN RIGHT INTO LUCAS MANGOPE DRIVE (M21) DROP OFF/LOAD PROCEED THROUGH TSUNAMI VILLAGE.DROP OFF/LOAD PROCEED INTO UNIT 17 DROP OFF/LOAD PROCEED INTO GARANKUWA INDUSTRIAL SITE DOP OFF/LOAD.PROCEED INTO HEBRON DROP OFF/LOAD PROCEED INTO ODI HOSPITAL DROP OFF/LOAD. PROCEED STRAIGHT WITH ODINBURG ROAD, PROCEED TO KLIPGAT TAXI RAK OFFLOAD, BACK TO ODINBURG ROAD TURN LEFT TO ODI PRESON STREET, TURN BACK INTO LUCAS MANGOPE DRIVE PROCEED INTO MORULA SUN DROP OFF/LOAD, PROCEED INTO MABOPANE TOWNSHIP DROP OFF/LOAD PROCEED TURN LEFT INTO LUCAS MANGOPE ROAD DROP OFF/LOAD PROCEED TO LEBANON STREET. TURN RIGHT INTO NGAKA MASEKO HIGH SCHOOL, DROP OFF/LOAD PROCEED TURN RIGHT MATHLENG STREET, DROP OFF/LOAD PROCEED INTO SIAMISANG PRIMARY SCHOOL DROP OFF/LOAD. PROCEED AND TURN RIGHT AND LEFT DROP OFF/LOAD PROCEED INTO MABOPANE SHOPPING COMPLEX DROP OFF. PROCEED AND TURN RIGHT INTO MABOPANE STATION TAXI RANK.DROP OFF/LOAD TURN BACK THE SAME ROUTE TO GARANKUWA.
- 7.1.1.4. Ga-Rankuwa NU (Brits Rural) (Origin), BLOED STREET TAXI RANK (Destination) GPTSH(GUTA)4007(1201FP10010510152891)FROM GARANKUWA HOSPITAL TAXI RANK INTO PILANE PILANE
  STREET,TURN RIGHT INTO MOLOTLEGI,TURN RIGHT INTO(R566)ROSSLYN ROAD PROCEED STRAIGHT,TURN
  RIGHT INTO DOREEN ROAD(M20) SPAR COMPLEX.TURN LEFT TO DAAN DE WET NEL DRIVE INTO FIRST
  STREET TO PRETORIA NORTH INTO GERRIT MARITZ, TURN RIGHT KOOS DE LANEY DROP OFF/LOAD TURN
  LEFT PRESIDENT STEYN,TURN RIGHT TO RACHEL DE BEER STREET DROP OFF/LOAD,PAUL KRUGER TO
  WONDERBOOM DROP OFF/LOAD, DF MALAN(M1) DRIVE.TURN LEFT TO LAVENDER DRIVE,MAKRO TO LOUIS
  TRIECHARTT STREET, TO FRED NICHOLSON STREET, FRANCINAHSTREET, VOORTREKKER STREET,
  Y-JUNCTION,HF VERWOED STREET TO VOORTREKKER STREET(M5), DR SAVAGE STREET,SOUTPANSBERG
  STREET,BOOM STREET DROP OFF/LOAD AND TURN RIGHT INTO PRINSLOO STREET,TURN LEFT TO VAN DER
  WALDT STREET AND TO BLOED STREET TAXI RANK.
- 7.1.1.5. Ga-Rankuwa NU (Brits Rural) (Origin), Rustenburg Taxi Rank(Rustenburg) (Destination) GPTSH(GUTA)4002A1(1201FP6000YJ10152888)FROM GARANKUWA TAXI RANK MOLOTLE STREET TURN LEFT
  PILANE STREET, TURN LEFT INTO KWARI ROAD(M21) PROCEED UP TO SKIETFONTEIN BUTCHERY TURN
  RIGHT INTO SILKAATSNEK STREET TURN LEFT XANADU ROAD(R512) PELINDABA TOLL PLAZA
  BROEDESTROOM ROAD(R512) TURN LEFT INTO (R512) TUNNEL PROCEED STRAIGHT NEXT TO IFAFA MALL
  TURN LEFT ECO-PARK STREET TURN RIGHT WESTLAKE STREET PROCEED STRAIGHT INTO
  RIETFONTEIN(CHARLES STREET) TURN RIGHT INTO BYEKOS STREET (R514) BEETHOVEN STREET (R511)
  TURN LEFT RUSTERNBURG ROAD THEN INTO SCOTT STREET HAKUNA MATATA TUNNEL NEXT TO ENGINE
  GARAGE PROCEED STRAIGHT(R512) ROAD TYHEN INTO MOOI NOOI ROAD(R104),BUFFELSFONTEIN STREET
  INTO MAJAKANENI STREET STRAIGHT INTO ELANDSDRIF ROAD (R104) AND PROCEED ALONG (R104) INTO
  (N4) FREEWAY OFFRAMP.TURN INTO VALENCIA STREET(R24) TURN RIGHT WATERVAL ROAD (R30) TURN
  LEFT MOLEM STREET INTO NELSON MANDELA DRIVE TURN RIGHT MALAN STREET LEFT INTO
  RUSTERNBURG TAXI RANK OFFLOAD/LOAD RETURN THE SAME ROUTE.
- 7.1.1.6. Ga-Rankuwa NU (Brits Rural) (Origin), Brits Taxi Rank (Destination) GPTSH(GUTA)4004(1201FP1000Z800152889)FROM GOERGE MUKHARI HOSPITAL TAXI RANK LOAD, TURN
  RIGHT INTO PILANE STREET AND LEFT PROCEED STRAIGHT AND TURN LEFT INTO KGWARE ROAD PROCEED
  AND TURN RIGHT INTO (R566) PROCEED STRAIGHT INTO INDUSTRIAL SITE TURN RIGHT INTO KROKODIL
  DRIFT AVENUE PROCEED AND TURN RIGHT INTO PIET-PRETORIUS STREET PROCEED AND TURN LEFT INTO
  TARF STREET PROCEED AND TURN LEFT INTO MARTHINUS RUS STREET DROP OFF PROCEED TURN RIGHT
  INTO BRITS HENDRICK VERWOED AVENUE PROCEED STRAIGHT AND TURN RIGHT INTO BRITS MAIN TAXI
  RANK DROP OFF GO BACK AND JOIN CROCODILE, TURN RIGHT PROCEED, TURN LEFT INTO PIENAAR STREET
  BRITS C.B.D DROP OFF PROCEED AND TURN LEFT INTO BEHRENSSTREET PROCEED TURN RRIGHT INTO
  BEHRENS GARAGE, TAXI RANK DROP OFF/LOAD TURN RIGHT INTO BEHRENS STREET TURN LEFT INTO
  RAILWAY STREET PROCEED AND TURN RIGHT INTO RAILWAY LINE, TURN LEFT INTO CROCODILE STREET
  PROCEED, STOP SIGN TURN INTO CAREL STREET PROCEED AND TURN LEFT INTO CROCODILE STREET
  PROCEED, ROBOT TURN RIGHT INTO HENDRIK VERWOED AVENUE GO BACK TO GARANKUWA USING THE

SAME ROUTE.

- 7.1.1.7. Ga-Rankuwa NU (Brits Rural) (Origin), Mafikeng Taxi Rank (Destination) GPTSH(GUTA)4001A1(1201FP6000YX10152886)FROM GARANKUWA TAXI RANK THROUGH PILANE STREET
  TURN LEFT KGWARE ROAD ,JUMP OLD (N4) HIGHWAY ,DE WILD (R566) ROAD PROCEED STRAIGHT BRITS
  (R512) ROAD PROCEED STRAIGHT MARIKANA TOLL PLAZA ,PROCEED STRAIGHT RUSTERNBURG (R513) TURN
  LEFT KOSTER ROAD (R52) PROCEED STRAIGHT LICHTENBURG(R503) TURN RIGHT RISSIK STREET TURN
  RIGHT GERRIT MARITS(R18) DRIVE PROCEED STRAIGHT TURN LEFT ROOIGROUND (ITSOSENG)DRIVE TURN
  RIGHT BAKERVILLE (505) ROAD TURN RIGHT INTO SHIPPORT (R49) TURN LEFT INTO SLURRY ROAD INTO
  MAFIKENG TAXI RANK OFFLOAD/LOAD BACK INTO MOFOLO STREET LEFT INTO VALLEY STRAIGHT PROCEED
  TO MMABATHO TAXI RANK OFFLOAD/LOAD RETURN THE SAME ROUTE.
- 7.1.1.8. Ga-Rankuwa NU (Brits Rural) (Origin), Rustenburg Taxi Rank(Rustenburg) (Destination) GPTSH(GUTA)4002(1201FP6000YJ10152887)FROM GARANKUWA TAXI RANK TURN LEFT INTO PILANE STREET
  TURN LEFT INTO KGWARI ROAD (M21),TURN RIGHT INTO DE WILD (R566) ROAD PROCEED STRAIGHT
  BOKFONTEIN STREET TURN LEFT(R30) ROAD TURN RIGHT INTO (N4) FREEWAY NEXT TO SHELL GARAGE
  POROCEED STRAIGHT MOOI NOOI TOLL PLAZA,PROCEED INTO (N4) HIGHWAY INTO (R30) ROAD TURN LEFT
  ENGINE GARAGE ,LEFT INTO NELSON MANDELA DRIVE, STRAIGHT BETWEEN TWO BP GARAGE TURN
  LEFT,INTO MALAN STREET LEFT INTO RUSTERNBURG TAXI RANK OFFLOAD/LOAD AND RETURN THE SAME
  ROUTF
- 1) AOGPGP0118198 2) EN NKOSI 5705240252089

not available

e New OL

6)

- 3) 401 ZIERVOGEL FLAT, PRETORIA, TSHWANE, 0002 Pretoria Mabopane Pietersburg Taxi Association
- 5) 1 x 21 (Seating)

Gazette Number: GPGTSHW 698 (10 Nov 2015)

- 7.1.) Proposed List of Routes
- 7.1.1.) Minibus taxi-type service
- 7.1.1.1. BOSMAN STATION TAXI RANK (Origin), Makhado (Louis Trichardt Rural) (Destination) GPTSH(PMPTA)2719(1001PF5209EZ10141813)FROM DAIRYMALL CENTRE TURN LEFT INTO BOSMAN
  STREETAND RIGHT INTO SCHOEMAN STREET, TURN LEFT INTO N1 NORTH FREE WAY AND PROCEED
  STRAIGHT, TURN LEFT INTO NABOOMSPRUIT, DRIVE THROUGH N1 TO MOKOPANE PREVIOUSLY CALLED
  POTGIETERSRUS. PASS MOKOPANE TOWN INTO POLOKWANE THROUGH N1 AND INTO GROBELAAR STREET,
  TURN LEFT INTO LANDROS MAREE STREET AND REJOINT N1 TO THE NORTH, PASS MATOKS INTO MAKHADO.

TURN RIGHT INTO KINGFISHER STREET ANED LEFT INTO BONGENI TAXI RANK OFFLOADAND LOAD BACK THE SAME ROUTE TO TSHEWANE AND RIGHT INTO M8 STORMVOEL ROAD, LEFT INTO C.R SWART HIGHWAY AND TURN RIGHT INTO M5 SOUTPANSBURG, PROCEED STRAIGHT INTO DR SAVAGE STREET AND RIGHT INTO BLOED STREET, TURN LEFT INTO ANDREIES STREET AND RIGHT INTO SCHEIDING STREET, TURN RIGHT INTO BOSMAN STREET ANS LEFT INTO BOSMAN TAXI RANK.

- 7.1.1.2. Dairy Mall (Bosmam Str) (Origin), RANDFONTEIN MAIN TAXI RANK (Destination) GPTSH(PMPTA)2702(1000L01001G510141960)FROM DAIRY MALL CENTRE INTO BOSMAN ST TURN LEFT INTO
  JACOB MARE ST LEFT AGAIN INTO SCHUBART (R101). IT WILL AUTOMATICALLY TURN INTO BEN SCHOEMAN
  HIGHWAY (R28), OFF RAMP INTO N14 TO THE WEST. INTO R28 PAARDEKRAAL DR. TURN LEFT INTO
  VOORTREKKER RD THEN RIGHT INTO FREDERICK COOPER DR, PROCEED INTO CHAMDOR RD THEN RIGHT
  INTO ERASMUS ST & INTO LEOPARDVLEI TAXI RANK TO OFFLOAD. BACK ON THE SAME ROUTE INTO R28
  PAARDEKRAAL DR. PROCEED INTO MARKET ST & TURN RIGHT INTO KRUGERSDORP TAXI RANK TO
  OFFLOAD. BACK ON MARKET ST TURN RIGHT INTOMAIN REEF RD. TURN RIGHT INTO CEMETERY ROAD THEN
  TURN LEFT INTO RAILWAY ST RIGHT INTO 6TH ST THEN RIGHT INTO STATION ST AND TURN RIGHT INTO
  SUTHERLAND AVE INTO THE RANDFONTEIN TAXI RANK. RETURN BACK TO PRETORIA ON THE SAME ROUTE,
  ENTER THE TOWN WITH R101 POTGIETER ST. TURN RIGHT INTO BOOM ST INTO BLOED ST TURN LEFT INTO
  ANDRIES ST. TURN RIGHT INTO SCHEIDING ST THEN RIGHT INTO BOSMAN ST & LEFT INTO DAIRY MALL TAXI
  RANK.
- 7.1.1.3. Dairy Mall (Bosmam Str) (Origin), BENONI STATION TAXI RANK (Destination) GPTSH(PMPTA)2704(1000L01000P110141961)FROM DAIRY MALL CENTRE INTO BOSMAN ST TURN RIGHT INTO
  JACOB MARE ST RIGHT INTO ANDRIES ST TURN RIGHT INTO VAN BOESHOTENST AVE, PROCEED INTO R21
  JAN SMUTS HIGHWAY. OFF RAMP INTO R25 THEN HIGH RD, GREAT NORTH RD BUNYANE ST, ST HARPUR
  AVE, LIVERPOOL ST LUTTON RD, INTO BENONI TAXI RANK. BACK TO PTA ON THE SAME ROUTE INTO V/D
  WALT ST INTO BLOED ST TURN LEFT INTO ANDRIES ST. TURN RIGHT INTO SCHEIDING ST THEN RIGHT INTO
  BOSMAN ST & LEFT INTO DAIRY MALL TAXI RANK.
- 7.1.1.4. Dairy Mall (Bosmam Str) (Origin), Ellisras (Ellisras) (Destination) GPTSH(PMPTA)2706(1000L05201KK10141968)FROM DAIRY MALL CENTRE INTO BOSMAN ST & RIGHT INTO
  SCHOEMAN ST, TURN LEFT TO N1 NORTH TURN LEFT INTO R33 INTO MODIMOLLE ON POTGIETER ST &
  PROCEED R33 TO VAALWATER PROCEED AGAIN ON R33 TO ELLISRUS TURN RIGHT INTO R517 LEFT INTO

ELLISRUS LONG DIST TAXI RANK. BACK ON THE SAME ROUTE TO PRETORIA & RIGHT INTO STORMVOEL RD (M8). LEFT INTO C.R. SWART HIGHWAY & TURN RIGHT INTO M5 SOUTPANBURG RD, PROCEED STRAIGHT INTO BLOED ST, TURN LEFT INTO ANDRIES ST & RJGHT INTO SCHEIDING ST, TURN RIGHT INTO BOSMAN ST & LEFT INTO THE DAIRY MALL CENTRE TAXI RANK. THE PURPOSE FOR DRIVING THROUGH THE STREETS IS TO OFFLOAD.

7.1.1.5. Dairy Mall (Bosmam Str) (Origin), Vryburg (Vryburg) (Destination) GPTSH(PMPTA)2708(1000L062015Y10141969)START AT DAIRY MALL CENTRE SITUATED ON C/O BOSMAN
STREET AND JACOB MARE STREET. DRIVE INTO BOSMAN STREET TURN LEFT INTO JACOB MARE STREET
THEN TURN LEFT AGAIN INTO R101 SCHUBART STREET. IT WILL AUTOMATICALLY TURN INTO R28 – BEN
SCHOEMAN HIGHWAY OFFRAMP TO JOIN N14 TO THE EASTERN DIRECTION TILL YOU TURN RIGHT ON N14 TO
VENTERSDORPL PASS THE FOLLOWING TOWNS ON THE SAME ROUTE: COLIGNY, BESIESVLEI, SANNIESHOF,
AND DELAREYVILLE. STILL ON THE SAME ROUTE UNTIL YOU REACH A T-JUNCTION TURN RIGHT INTO R34
INTO VRYBURG. TURN LEFT INTO MOLOPE ROAD THEN RIGHT INTO THE TAXI RANK. PASSENGERS MAY BE
OFFLOADED ONT ROUTE AND NO PASSENGERS MAY BE LOADED ON THE ROUTE. LOAD AND RETURN ON
THE SAME ROUTE BACK TO PRETORIA, ENTER THE TOWN WITH R101- POTGIETER STREET. TURN RIGHT ON
BOOM STREET TO THE EAST, TURN RIGHT INTO BLOED STREET. DRIVE INTO THE RANK TO OFF-LOAD AND
BACK INTO BLOED STREET TURN LEFT INTO ANDRIES STREET. TURN RIGHT INTO SCHEIDING STREET THEN
TURN RIGHT INTO JACOB MARE STREET. BOSMAN STREET AND LEFT INTO THE RANK.

#### ALTERNATIVE ROUTE TO VRYBURG

START AT DAIRY MALL CENTRE SITUATED ON THE C/O BOSMAN STREET AND JACOB MARE STREET. DRIVE INTO BOSMAN STREET TURN LEFT ON R104-CHURCH STREET TO THE EAST. PROCEED STRAIGHT ON THE SAME ROUTE INTO R27. TURN LEFT INTO R560. TURN LEFT ON R24 INTO MAGALIES TURN RIGHT INTO P47-2 TO DERBY AND PROCEED STRAIGHT THROUGH P47-2 TO KOSTER. TURN LEFT INTO R52 TO LITCHENBURG. TURN LEFT INTO R505 AND RIGHT BACK TO R52 PROCEED TO BESIESVLEI. TURN RIGHT INTO N14 PASSING THE SANNIESHOF & DELAREYVILLE ON THAT ROUTE. STILL ON THE SAME ROUTE UNTIL YOU REACH A T-JUNCTION TURN RIGHT INTO R34 INTO VRYBURG. TURN LEFT INTO MOLOPE ROAD THEN RIGHT INTO THE TAXI RANK. LOAD AND RETURN ON THE SAME ROUTE BACK TO PRETORIA, ENTER THE TOWN WITH R104 – CHURCH STREET TURN LEFT INTO DF MALAN DRIVE. TURN RIGHT ON BOOM STREET TURN LEFT INTO DF MALAN DRIVE. TURN RIGHT ON BOOM STREET. DRIVE INTO THE RANK TO OFF-LOAD AND BACK INTO BLOED STREET TURN LEFT INTO ANDRIES STREET. TURN RIGHT INTO SCHEIDING STREET THEN TURN RIGHT BOSMAN STREET AND LEFT INTO THE RANK.

- 7.1.1.6. Dairy Mall (Bosmam Str) (Origin), Fetakgomo Rural (Destination) -GPTSH(PMPTA)2709(1000L051005L10141971)BOSMAN (DAIRY MALL TAXI RANK) APPEL/GA-NKOANA FROM DAIRY MALL CENTRE INTO BOSMAN ST & RIGHT INTO SCHOEMAN ST, TURN LEFT TO N1 NORTH RIGHT TO ZAMBEZI DR LEFT TO MOLOTO RD (R573) PASS MOLOTO ,KWA-MHLANGA, KWAGGAFONTEIN,SIYABUSWA. PROCEED STRAIGHT THROUGH MARBLE HALL PROCEED INTO 1ST ST TURN RIGHT FICUSS ST PROCEED STRAIGHT ON THE GRAVEL ROAD TO APEL (GA-NKOANA) VILLAGE TAXI RANK. BACK ON THE SAME ROUTE TO PRETORIA & RIGHT INTO STORMVOEL RD (M8). LEFT INTO C.R. SWART HIGHWAY & TURN RIGHT INTO M5 SOUTPANBURG RD, PROCEED STRAIGHT INTO BLOED ST, TURN LEFT INTO ANDRIES ST & RJGHT INTO SCHEIDING ST, TURN RIGHT INTO BOSMAN ST & LEFT INTO THE DAIRY MALL CENTRE TAXI RANK. THE PURPOSE FOR DRIVING THROUGH THE STREETS IS TO OFFLOAD.
- 7.1.1.7. Dairy Mall (Bosmam Str) (Origin), Kimberley Taxi Rank (Destination) GPTSH(PMPTA)2710(1000L090011V10141972)FROM DAIRY MALL CENTRE INTO BOSMAN ST TURN LEFT INTO
  JACOB MARE ST LEFT AGAIN INTO SCHUBART (R101). IT WILL AUTOMATICALLY TURN INTO BEN SCHOEMAN
  HIGHWAY (R28), OFF RAMP INTO N14 TO THE WEST. INTO R28 PAARDEKRAAL DR. THEN TURN RIGHT INTO
  MAIN REEF ROAD TTHROUGH RANDFONTEIN TURN RIGHT INTO N12 PASSING THROUGH
  POTCHESTROOM,KLERKSDORP,
  WOLMARANSSTAD,BLOEMHOF,CHRISTIANA, WARRENTON INTO KIMBERLY USING THE EASIEST STREETS
  TO THE LONG DISTANCE TAXI RANK. BACK ON THE SAME ROUTE TO PRETORIA.
- 7.1.1.8. Dairy Mall (Bosmam Str) (Origin), Tzaneen (Tzaneen) (Destination) GPTSH(PMPTA)2711(1000L05208Q010141973)FROM DAIRY MALL CENTRE TURN LEFT INTO BOSMAN STREET
  AND RIGHT INTO SCHOEMAN STREET, TURN LEFT INTO N1 TO MOKOPANE (POTGIETERSRUS), PASS
  MAKOPANE TOWN INTO POLOKWANE THROUHG N1, PROCEED INTO GROBLER STREET, PROCEED INTO R71,
  PROCEED INTO BOYNE, OFF LOAD AND PROCEED TO HANNEBURG OFFLOAD AND PROCEED INTO
  MAKGOBASKLOOF, PROCEEED STRAIGHT THROUGH R71 TO TZANEEN AND TURN LEFT INTO AGATTA
  STREET, TURN RIHGT INTO CLAUDE WEATLEY STREET, TURN RIHGT INTO PICK N' PAY PUSELA TAXI RANK,
  OFF LOAD AND RETURN BACK THE SAME UNTIL TURN RIHGT INTO M8 STORMVOEL ROAD PRETORIA, TURN
  LEFT INTO CR SWART HIGH WAY AND TURN RIHGT INTO M5 SOUTPANSBURG, PROCEED STRAIHGT INTO DR.
  SAVAGE STREET AND RIGHT INTO BLOED STREET, TURN LEFT INTO ANDRIES STREET AND TURN RIGHT
  INTO SCHEIDING STREET, TURN RIGHT INTO BOSMAN AND LEFT INTO BOSMAN TAXI RANK

#### ALTERNATIVE ROUTE

FROM DAIRY MALL CENTER TURN LEFT INTO BOSMAN STREET AND RIGHT INTO SCHOEMAN STREET, TURN LEFT INTO N1 NORTH FREE WAY AND PROCEED STRAIGHT, TURN LEFT INTO NABOOMSPRUIT, DRIVE THROUGH N1 TO MOKOPANE PREVIOUSLY CALLED POTGIETERSRUS. PASS MOKOPANE TOWN INTO POLOKWANE THROUGH N1 AND INTO GLOBERLAAR STREET, PROCEED STRAIGHT INTO R56, PROCEED STRAIGHT AND DROP OFF AT GA-SEKGOPO VILLAGE, PROCEED STRAIGHT INTO MOEKETSI VILLAGE, PROCEED STRAIGHT AND TURN LEFT INTO GAKGAPANE VILLAGE, DROP OFF, RETURN TO MODJADJI'S KRILL ROUTE, PROCEED AND TURN LEFT INTO R526, PROCEED SOUTH WARDS INTO MODJADJI'S KLOOF, PROCEED STRAIGHT AND TURN LEFT INTO DANNIE JOUBERT STREET IN TZANEEN, TURN LEFT INTO AGATHA STREET PROCEED NORTHWARDS, AND TURN RIGHT INTO CLAUDE WHEATLEY STREET, AND TURN INTO PICK N PAY PUSELA TAXI RANK, OFF LOAD AND RETURN BACK THE SAME ROUTE TO PRETORIA AND TURN RIGHT INTO M8 STORMVOEL ROAD, LEFT INTO C.R SWART HIGH WAY AND TURN RIGHT INTO M5 SOUTPANSBURG, PROCEED STRAIGHT INTO DR. SAVAGE STREET AND RIGHT INTO BLOED STREET, TURN LEFT INTO ANDRIES STREET AND RIGHT INTO DR. SCHEIDING STREET, TURN RIGHT INTO BOSMAN STREET AND TURN LEFT INTO BOSMAN TAXI RANK. THE PURPOSE OF DRIVING THROUGH THE ABOVE

7.1.1.9. Dairy Mall (Bosmam Str) (Origin), Bushbuckridge (Bushbuckridge Rural) (Destination) - GPTSH(PMPTA)2712(1000L0820AMP10141974)FROM DAIRY MALL CENTRE TURN LEFT INTO BOSMAN STREET AND RIGHT INTO SCHOEMAN STREET, PROCEED STRAIGHT AND PASS THE FOLLOWING TOWNS BROKONSPRUIT, WITBANK, MIDDLEBURG, BELFAST, WATERVAL BOVEN, INTO NELSPRUIT THROUGH N4 AND TURN LEFT INTO GENERAL DAN PIENAAR(R40) AND TURN RIGHT INTO ANDREW STREET AND INTO HERSHAL STREET AND PROCEED INTO ANDREW STREET AND RIGHT INTO GENERAL DAN PIENAAR (R40) INTO WHITE RIVER PROCEED INTO KRUGER PARK STREET AND TURN RIGHT INTO THEO KLEINHANS STREET AND RIGHT INTO THE TAXI RANK. OFFLOAD AND BACK TO THEO KLEINHANS STREET (R538) PROCEED STRAIGHT INTO HAZYVIEW AND THE ROAD TURNS TO R40 AND PROCEED STRAIGHT WITH R40 PASS MARITI ON THE SAME ROUTE INTO BUSHBUCKRIDGE ON THAT ROUTE AND TURN LEFT INTO MAHIA TAXI RANK. PROCEED THROUGH R40 TO ACKON HOEK OFFLOAD AND LOAD BACK.

# FROM BUSHBUCKRIDGE

INTO R40 VIA THE SAME ROUTE INTO WHITE RIVER TIL MIDDLEBURG TURN RIGHT TO FONTEIN ROAD. TURN LEFT INTO R555 AND OFFLOAD. TURN LEFT INTO KERK STREET AND PROCEED ON MIDDLEBURG ROAD R555 THEN INTO VOORTREKKER ROAD TURN RIGHT INTO MAIN STREET TURN RIGHT INTO EADIE STREET INTO THE TAXI RANK. BACK ON EADIE STREET AND PROCEED ON R555 INTO N4 TO THE WEST OF PRETORIA. OFFRAM ON R25 TO THE RIGHT. TURN LEFT INTO R104 –CHRUCH STREET AND OFFLOAD INSIDE THE TAXI RANK. PROCEED WITH R104 (CHURCH STREET) THEN TURN LEFT TO N4 INTO PRETORIUS STREET. TURN RIGHT INTO VAN DER WALT STREET OFFLOAD ON THE CORNER OF BLOED STREET AND TURN LEFT INTO BLOED STREET. TURN LEFT INTO BLOED STREET. TURN LEFT INTO SCHUBART STREET AND LEFT INTO JACOB MARE, RIGHT INTO DAIRY MALL TAXI RANK.

# ALTERNATIVE ROUTE

FROM BUSHBUCKRIDGE ON R533 AND INTO GRASKOP AND ROCKY RAPID STREET OUT ON R533. TURN LEFT INTO R36 LYDENBURG WITH VILJOEN STREET BACK INTO R36 LYDENBURG WITH VILJOEN STREET BACK INTO R36 LYDENBURG WITH VILJOEN STREET BACK INTO R36 TURN RIGHT R540 TO DULLSTROOM AND ON THE SAME ROUTE TO BELFAST IN VOORTREKKER STREET AND TURN LEFT INTO VERMOOTER STREET (R33) AND RIGHT INTO N4.

- 7.1.1.1 Dairy Mall (Bosmam Str) (Origin), Lebowakgomo (Lepelle-Nkumpi Rural) (Destination) GPTSH(PMPTA)2713(1000L052097V10141976)FROM DAIRY MALL CENTRE INTO BOSMAN ST TURN RIGHT INTO
  SCHOEMAN ST, TURN LEFT INTO N1 NORTH & PROCEED STRAIGHT TURN RIGHT R55 TO CONDRINGTON
  PASSING SETTLERS, TUINPLAAS, ROEDTAN, OFFLOAD ZEBIDIELA TAXI RANK. PROCEED TO
  LEBOWAKGOMO[ZONE F] TAXI RANK OFFLOAD & PROCEED TO[ZONEO A] TAXI RANK. BACK ON THE SAME
  ROUTE TO PRETORIA & RIGHT INTO STORMVOEL RD (M8). LEFT INTO C.R. SWART HIGHWAY & TURN RIGHT
  INTO M5 SOUTPANBURG RD, PROCEED STRAIGHTINTO BLOED ST, TURN LEFT INTO ANDRIES ST & RJGHT
  INTO SCHEIDING ST, TURN RIGHT INTO BOSMAN ST & LEFT INTO THE DAIRY MALL CENTRE TAXI RANK. THE
  PURPOSE FOR DRIVING THROUGH THE STREETS IS TO OFFLOAD.
- 7.1.1.1 Dairy Mall (Bosmam Str) (Origin), Giyani Taxi Rank (Destination) GPTSH(PMPTA)2715(1000L05001EP10141977)FROM DAIRY MALL CENTRE TURN INTO BOSMAN STREET &
  RIGHT INTO SCHOEMAN STREET, TURN LEFT INTO N1 NORTH FREEWAY & PRCEED STRAIGHT, TURN LEFT
  INTO NABOOMSPRUIT, DRIVE THROUGH N1 TO MOKOPANE (POTGIETERSRUS). PASS MOKOPANE TOWN TO
  POLOKWANE ON N1 STILL. INTO GROBELAAR STREET, TURN LEFT INTO R81 PROCEED STRAIGHT INTO
  THABAMOOPO, TURN RIGHT TO R36 & LEFT TO R81. STRAIGHT TO GIYANI TOWN TURN RIGHT INTO MAIN
  STREET RIGHT INTO THE GIYANI TAXI RANK. BACK ON THE SAME ROUTE TO PRETORIA & RIGHT INTO
  STORMVOEL RD (M8). LEFT INTO C.R. SWART HIGHWAY & TURN RIGHT INTO M5 SOUTPANBURG RD,
  PROCEED STRAIGHTINTO BLOED ST, TURN LEFT INTO ANDRIES ST & RJGHT INTO SCHEIDING ST, TURN
  RIGHT INTO BOSMAN ST & LEFT INTO THE DAIRY MALL CENTRE TAXI RANK. THE PURPOSE FOR DRIVING

THROUGH THE STREETS IS TO OFFLOAD.

7.1.1.1 Dairy Mall (Bosmam Str) (Origin), Ladybrand (Ladybrand) (Destination) -

GPTSH(PMPTA)2716(1000L072012T10141978)BOSMAN (DAIRY MALL TAXI RANK)- FICKSBURG START AT DAIRY MALL CENTRE SITUATED ON C/O BOSMAN STREET AND JACOB MARE STREET. DRIVE INTO BOSMAN STREET TURN LEFT INTO JACOB MARE STREET THEN TURN LEFT AGAIN INTO R101 0 SCHUBART STREET. IT WILL AUTOMATICALLY TURN INTO R28 – BEN SCHOEMAN HIGHWAY TURN LEFT INTO N3 AND TURN RIGHT INTO N12 AND TURN LEFT INTO R59 PROCEED STRAIGHT PASS VEREENIGING AND TURN LEFT INTO R716, TURN RIGHT INTO R82, THEN LEFT INTO R57 PASS HEILBRON TO PIETERSTEIN AND RIGHT INTO R707 PASS LENDLEY AND ARLINGTON INTO N5 AND RIGHT INTO R70 TO ROSENDAAL TAOWN RIGHT INTO R26 AND TURN LEFT INTO EINDE STREET AND LEFT INTO FICKSBURG TAXI RANK. OFFLOAD AND LOADBACK ON THE SAME ROUTE BACK TO PRETORIA, ENTER THE TOWN WITH R101 – POTGIETER STREET. TURN RIGHT INTO BOOM STREET TO THE EAST, TURN RIGHT INTO BLOED STREET. DRIVE INTO THE RANK TO OFFLOAD AND BACK INTO BLOED STREET TURN LEFT INTO ANDRIES STREET. TURN RIGHT INTO SCHEDING STREET THEN TURN RIGHT INTO BOSMAN STREET AND LEFT INTO THE TAXI RANK.

#### ALTERNATIVE ROUTE

FROM PETURS STEYN PROCEED ON R57 REITZ AND TURN RIGHT INTO R26 TO BETHLEHAEM THEN PROCEED THROUGH KLOOF ROAD TO R26 INTO FOURIESBURG. PASS FOURISBURG THROUGH R26 TO FICKSBURG. ALTERNATIVE:

START AT DAIRY MALL CENTER SITUATED ON BOSMAN STREET AND JACOB MARE STREET. DRIVE INTO BOSMAN STREET TURN LEFT INTO JACOB MARE STREET AND TURN LEFT AGAIN INTO R101 SCHUBART STREET.

IT WILL AUTOMATICALLY TURN INTO R28-BEN SCHOEMAN HIGH WAY THEN TURN LEFT INTO N3 AND TURN RIGHT INTO N12 AND TURN LEFT INTO R59 PROCEED STRAIGHT AND PASS VEREENIGING AND TURN LEFT INTO R716, TURN RIGHT INTO R82, THEN LEFT INTO R57 PASS HEILBRON TO PIETER STEIN AND RIGHT INTO R707 PASS LENDLEY AND ARLINGTON INTO N5 AND RIGHT INTO R70 TO ROSENDAAL TOWN AND TURN RIGHT INTO R26 AND TURN LEFT INTO EINDE STREET AND LEFT INTO FICKSBURG TAXI RANK. OFF LOAD AND LOAD BACK ON THE SAME ROUTE BACK TO PRETORIA, ENTER THE TOWN WITH THE R101 POTGIETER STREET. TURN RIGHT ON BOOM STREET TO THE EAST, TURN RIGHT INTO BLOED STREET. DRIVE INTO THE RANK TO OFF LOAD AND BACK TO BLOED STREET TURN LEFT INTO ANDRIES STREET. TURN RIGHT INTO SCHEINDING STREET THEN TURN RIGHT INTO BOSMAN STREET AND LEFT INTO THE RANK.

# ALTERNATIVE:

FROM PETRUS STEYN PROCEED ONR57 REITZ AND TURN RIGHT INTO R26 TO BETHLEHEM THEN PROCEED THROUGH KLOOF ROAD TO R26 INTO FOURIESBURG.
PASS FOURIESBURG THROUGH R26 TO FICKSBURG.

- 7.1.1.1 Dairy Mall (Bosmam Str) (Origin), GERMISTON STATION MAIN TAXI RANK (Destination) GPTSH(PMPTA)2703(1000L01001N310141980)FROM DAIRY MALL CENTRE INTO BOSMAN ST TURN LEFT INTO
  JACOB MARE ST LEFT AGAIN INTO SCHUBART (R101). IT WILL AUTOMATICALLY TURN INTO BEN SCHOEMAN
  HIGHWAY (R28), OFF RAMP INTO N3 & OFFRAMP TO M2. TURN RIGHT INTO REFINERY RD TURN LEFT INTO
  JACK ST & WILL PROCEED INTO PARK AVE & TURN RIGHT INTO RAILWAY ST & LEFT INTO GERMISTON TAXI
  RANK. RETURN BACK TO PRETORIA. INTO 1ST AVE TURN RIGHT INTO LELLPOIDT ST TURN LEFT INTO PARK
  PROCEED INTO JACK ST INTO M2 THEN INTO N3 NORTH. JOIN N1 NORHT INTO R28(BEN SCHOEMAN
  HIGHWAY) INTO R101 POTGIETER ST,
  - TURN RIGHT INTO BOOM ST INTO BLOED ST TURN LEFT INTO ANDRIES ST. TURN RIGHT INTO SCHEIDING ST THEN RIGHT INTO BOSMAN ST & LEFT INTO DAIRY MALL TAXI RANK.
- 7.1.1.1 Dairy Mall (Bosmam Str) (Origin), Pietersburg Industrial (Pietersburg) (Destination) GPTSH(PMPTA)2701(1000L052083S10138202)FROM DAIRY MALL CENTRE TURN INTO BOSMAN STREET & RIGHT INTO SCHOEMAN STREET, TURN LEFT INTO N1 NORTH FREEWAY & PRCEED STRAIGHT, TURN LEFT INTO NABOOMSPRUIT, DRIVE THROUGH N1 TO MOKOPANE (POTGIETERSRUS). PASS MOKOPANE TOWN TO POLOKWANE ON N1 STILL. INTO GROBELAAR STREET, TURN LEFT INTO DAHL ST & RIGHT INTO EXCELSIOR ST, OFFLOAD & PROCEED ON THE SAME STREET, TURN RIGHT INTO PRESIDENT KRUGER ST TO THE RANK TO OFFLOAD. BACK ON THE SAME ROUTE TO PRETORIA & RIGHT INTO STORMVOEL RD (M8). LEFT INTO C.R. SWART HIGHWAY & TURN RIGHT INTO M5 SOUTPANBURG RD, PROCEED STRAIGHT INTO BLOED ST, TURN LEFT INTO ANDRIES ST & RJGHT INTO SCHEIDING ST, TURN RIGHT INTO BOSMAN ST & LEFT INTO THE DAIRY MALL CENTRE TAXI RANK. THE PURPOSE FOR DRIVING THROUGH THE STREETS IS TO OFFLOAD.
- 7.1.1.1 BOSMAN STREET/ DAIRY MALL TAXI RANK (Origin), Komatipoort (Komatiepoort) (Destination) GPTSH(PMPTA)2723(1001XR8201E110141488)BOSMAN (DAIRY MALL TAXI RANK) KOMATIPOORT
  KOMATIPOORTFROM DAIRY MALL CENTRE TURN LEFT INTO BOSMAN STREET AND RIGHT INTO SCHOEMAN
  STREET, PROCEED STRAIGHT INTO N4 PASS THE FOLLOWING TOWNS BROKONSPRUIT, WITBANK,
  MIDDLEBURG, BELFAST, WATERVAL BOVEN, NELSPRUIT, KWANYAMAZANE, MATSULU, MALELANE &
  HECTORSPRUIT INTO KOMATIPOORT TURN LEFT INTO THE TAXI RANK. RETURN TO PRETORIA ON THE SAME

ROUTE.

- 7.1.1.1 BOSMAN STREET/ DAIRY MALL TAXI RANK (Origin), DAVEYTON MAIN TAXI RANK (Destination) GPTSH(PMPTA)2909(1001XR1001K010141489)BOSMAN (DAIRY MALL TAXI RANK)DAVEYTON START AT DAIRY MALL CENTRE SITUATED ON C/O BOSMAN STREET AND JACOB MARE STREET. DRIVE INTO BOSMAN STREET TURN RIGHT INTO JACOB MARE STREET THEN TURN RIGHT AGAIN INTO ANDRIES STREET. TURN RIGHT INTO VAN BOESHOTEN AVENUE, PROCEED INTO R21 (JAN SMUTS HIGHWAY). OFF-RAMP INTO R23 (OLIFANTSFORNTEIN ROAD), TURN INTO ELMA STREET, BIRCH ROAD, M32 ZESFONTEIN ROAD, PRETORIA ROAD, GERDENHUIS ROAD, KERK STREET, LURIE ROAD, TUNTON ROAD, EISLEN STREET INTO DAVEYTON TAXI RANK. BACK TO PRETORIA ON THE SAME ROUTE INTO V/D WALT ST INTO BLOED ST TURN LEFT INTO ANDRIES ST. TURN RIGHT INTO SCHEIDING ST THEN RIGHT INTO BOSMAN ST & LEFT INTO DAIRY MALL TAXI RANK.
- 7.1.1.1 MABOPANE STATION MAIN TAXI RANK (Origin), Rustenburg Taxi Rank(Rustenburg) (Destination) GPTSH(PMPTA)2722(1001T96000YJ10141490)FROM MABOPANE STATION INTO M17 TURN LEFT INTO HOSPITAL
  ROAD THEN RIGHT INTO R566. TURN LEFT INTO R512 THEN RIGHT INTO N4 FREEWAY TO THE WEST,
  OFFRAMP ON R24 TO THE RIGHT THEN TURNS LEFT INTO NELSON MANDELA DRIVE. DRIVE THROUGH THE
  TOWN ON THAT STREET TURN RIGHT INTO BETHLEHEM DRIVE THEN TURN LEFT INTO THE RANK AND
  OFFLOAD.

RETURN TO MABOPANE: - TURN LEFT INTO BETHLEHEM DRIVE THEN RIGHT INTO OLIVER TAMBO DRIVE. TURN RIGHT INTO BOSCH STREET, TURN LEFT INTO FATIMA BAYAT DRIVE AND TURN RIGHT INTO R24 TO KRUGERSDORP. TURN LEFT INTO N4 TO THE EASTERN DIRECTION. OFFRAMP TO R512 THEN TURN RIGHT INTO 566. TURN LEFT INTO HOSPITAL ROAD THEN RIGHT INTO M17 TO MABOPANE STATION TAXI RANK.

7.1.1.1 MABOPANE STATION MAIN TAXI RANK (Origin), polokwane pick 'n pay taxi rank (Pietersburg) (Destination) - GPTSH(PMPTA)2721(1001T9520AJX10141809)MABOPANE PIETERSBURG FROM MABOPANE TO HAMMANSKRAAL TURN LEFT INTO R101

TO PIENAARSRIVIER TO JOIN N1 TO THE NORTH & PRCEED STRAIGHT, TURN LEFT INTO NABOOMSPRUIT, DRIVE THROUGH N1 TO MOKOPANE (POTGIETERSRUS). PASS MOKOPANE TOWN TO POLOKWANE [VEHICLE MAY USE N1 FREEWAY PENDING ON PASENGERS OFFLOADING]. INTO GROBELAAR STREET, TURN LEFT INTO DAHL ST & RIGHT INTO EXCELSIOR ST, OFFLOAD & PROCEED ON THE SAME STREET, TURN RIGHT INTO PRESIDENT KRUGER ST TO THE RANK TO OFFLOAD. BACK ON THE SAME ROUTE TO MABOPANE STATION.

1) AOGPGP0118201 2) MJ MFETE 5002165810087

0

4) LNWN/A22150 Transfer of OL

6)

 115 BLOCK U, MABOPANE, TSHWANE, 0196 Mabopane Winterveldt Klipgat Taxi Association

5) 1 x 15 (Seating)

Gazette Number: GPGTSHW 698 (10 Nov 2015)

- 7.1.) Proposed List of Routes
- 7.1.1.) Minibus taxi-type service
- 7.1.1.1. Mabopane railway Station Taxi Rank(Brits) (Origin), Rosslyn(Main Rank) (Piet Pretorius) (Destination) BRCNWMAWIKTA05(6000ZC1000MV10047306)From Mabopane Railway Station taxi rank through M17,turn left into Rosslyn road, to Rosslyn taxi rank and back.

1) AOGPGP0118203 2) RM PHALANE 4912240598088 7

- 3) 15125 MALINDI STREET, MAMELODI EAST, MAMELODI EAST, 0122 MAMELODI AMALGAMATED TAXI ASSOCIATION
- 4) LGPGP0118329 Amendment of Route

6)

5) 1 x 14 (Seating)

Gazette Number: GPGTSHW 698 (10 Nov 2015)

- 7.1.) Proposed List of Routes
- 7.1.1.) Minibus taxi-type service
- 7.1.1.1. DENNEBOOM/MAMELODI EAST TAXI RANK (Origin), Cullinan (Oak Ave & R513) (Destination) GPTSH(MATA)1930(1001QA1000Q210120460)FROM DENNEBOOM/ MAMELODI EAST TAXI RANK LOAD, TURN
  RIGHT INTO TSAMAYA ROAD, PROCEED AND TURN LEFT INTO BAVIAAN ROAD, PROCEED AND RIGHT INTO
  CULLINAN ROAD, PROCEED STRAIGHT INTO CULLINAN SHOPPING CENTRE DROP OFF AND LOAD,AND
  RETURN BACK SAME ROUTE TO DENNEBOOM /MAMELODI EAST TAXI RANK.
- 7.1.1.2. Silverton (Old Pretoria Rd) (Origin), Silverton (Old Pretoria Rd) (Destination) GPTSH(MATA)1937(1000PH1000PH00170570)FROM SILVERTON RAILWAY STATION TO AROUND SILVERTON

#### AREA

From Silverton station on Moreleta street towards west proceed straight turn left into Cresswell street proceed turn right into Pretoria Road proceed straight turn left into Cussonia street proceed straight turn left into Onida street proceed join Fakkel street proceed straight turn left into Moreleta street to Silverton station load and off load. Drop off and load all the way.

B. From Silverton station on Moreleta street toward west into Dykor street proceed straight turn left into Pretoria street proceed and turn right into Fakkel street proceed and turn left into President street proceed straight turn left into Van wyk street proceed straight turn left into Jansmyn street proceed and turn right into Fountain street proceed turn left into Moreleta street. Proceed up to Silverton station informal taxi rank, drop off and load all the way.

# 7.1.1.3. DENNEBOOM\MAMELODI MAIN TAXI RANK (Origin), DE LA REY (Lyttleton Manor) (Destination) - GPTSH(MATA)1938(1001P91372YD00170574)ALTERNATIVE

From Denneboom – Simon Ver Mooten turn left proceed – drop and load on corner Hans Strydom (M10) and R104 (Bronkhorstpruit) proceed straight drop and load into Mooiplaas A.H. proceed into Pienaarspoort A.H. area drop and load proceed and turn right on R515 (R25) Kempton park.

Proceed into Bapsfontein A.H. Road. Proceed drop & load in Donkerhoek A.H. area proceed drop/load in Boschkop A.H. area proceed drop/load in Kanana informal settlement area.

Proceed and turn left into R25 drop/load on Rietfontein A.H. area proceed drop/load in Dorstfontein A.H. area proceed drop/load in Vaalbank A.H. area. Proceed and turn left into Dela Ray street proceed turn right into Lamhan street informal taxi rank.

Return the same route drop off and load all the way.

# **RETURN ROUTE**

From Onbekend informal taxi rank proceed straight on R25 Bronkhorstpruit Road proceed and pass corner M6 and R25 informal taxi rank proceed on R25 north and turn left into R515 (R25) proceed and turn left into R104 proceed and turn right into Hans Strydom proceed into Mamelodi East taxi rank drop off and load all the way.

# 7.1.1.4. DENNEBOOM\MAMELODI MAIN TAXI RANK (Origin), CENTURION TAXI RANK (Destination) -

GPTSH(MATA)1935(1001P91001KT00170561)ALTERNATIVE: From N1 turn left into Rigel Avenue, turn right into Rigel Avenue proceed straight and turn left into Nepture street proceed and turn left into Orion street and turn right into Muskejaad street proceed turn right into Cliff street proceed into Skilpal street proceed and turn left into Elephant street proceed and turn left into Cliff street.

Proceed and off rand into Delmas Road turn right into Hans strydom proceed and join M10 Sunderland Ridge turn left into Kruger Avenue turn right into Hofmeyer turn left into Botha Avenue proceed and turn right into M19 Cantonment Road.

Proceed and join Rabie proceed and turn left into Jean Avenue proceed and turn right into Hendrick Verwoed Avenue. Proceed and turn left into Embarkment road proceed and turn right into Gordon Hood and turn left into Heuwel Avenue proceed and turn right into Mike Crawford street proceed into Centurion taxi rank.

RETURN ROUTE FROM CENTURION TO MAMELODI

Nellmapius to John Voster.

From Centurion main taxi rank proceed and turn right into South street proceed and turn right into Heuwel street proceed and turn left into John Voster proceed and turn left into Nellmapius road proceed straight pass R21 proceed and turn left into Delmas Road proceed and turn right into N1 north proceed and join N4 proceed and turn left into Water Meyer proceed and join Watloo Road proceed and turn right into Tsamaya Road, proceed and turn right into Denneboom main taxi rank.

# 7.1.1.5. Silverton (Old Pretoria Rd) (Origin), EASTLYN PLAZA MAIN TAXI RANK (Destination) -

GPTSH(MATA)1936(1000PH1001TZ00170565)From Silverton station on Moreleta street proceed straight towards west turn right into Dykor street proceed straight, turn left into Stormvoel street proceed straight turn right into Malgas road and turn left into East Lynn taxi rank. Drop off and load all the way.

B. From Silverton station on Moreleta street towards west proceed straight turn right into Cresswell street proceed turn left into koedoespoort street proceed straight into Baviaanspoort road and turn left into Malgas street and turn left into East Lynn taxi tank. Drop off and load all the way.

# 7.1.1.6. DENNEBOOM/MAMELODI EAST TAXI RANK (Origin), SOSHANGUVE (SOSHANGUVE) (Destination) -

GPTSH(MATA)1936A(1001QA1000MW00170899)From Denneboom Taxi Rank in Mamelodi via Stormvoel Road into N1 High way join to Bakwena Platinum Road- join Mabopane High Way (R80) – join Commissioner Street- proceed and turn right into Buitekant Street – proceed and turn left into Rietgat Taxi Rank and back to Mamelodi using the same route off loading only.

From Rietgat Taxi rank in Soshanguve- turn right into Buitekant Street- proceed into Commissioner Street – join Mabopane High Way (R80) join Bakwena Platinum Road join N1 High Way into Stormvoel Road turn right into Denneboom Taxi rank off loading only and return back to Soshanguve using the same route.

ALTERNATIVE ROUTE

From Denneboom Taxi Rank in Mamelodi turn left into Stormvoel road, proceed with Stormvoel road, turn right into N1 Pietersburg High Way proceed and turn left into Walmanstal R163 road proceed and turn right into Hammanskraal R101 road, turn right into Rooival R101 road proceed and turn right into Soutpans M35 road, proceed and turn left into Soshanguve road and turn right into Commissioner road proceed and turn right into Buitekant Street proceed and turn left into Rietgat Taxi Rank in Soshanguve and return using the same route( back to denneboom taxi rank) in Mamelodi.

7.1.1.7. MAMELODI EAST TEMPORARY ALLOCATED TAXI RANK (Origin), ROSSLYN MAIN TAXI RANK (Destination) - GPTSH(MATA)1931A1(10024D1001Q600170903)From Mamelodi East informal Taxi Rank join Baviaan Road proceed

and turn left into Zambezi/ cullinan Road proceed, drop and load at Baviaanspoort, kameeldrift, Zambezi Shopping mall, kolonade, Sinoville proceed and turn right into Lavender road, turn left into Onderstepoort, proceed and pass Akasia proceed and join Brits Road proceed and join Rosslyn road proceed and turn left into Rosslyn Shopping Centre proceed and turn left into Rosslyn Taxi Rank drop and load all the way.

7.1.1.8. DENNEBOOM STATION MAIN TAXI RANK (Origin), DENNILTON MAIN TAXI RANK\* (Destination) GPSTH(MATA)1933 (1001MY10020G00170533)FROM DENNEBOOM/ MAMELODI EAST TAXI RANK LOAD, TURN
RIGHT INTO TSAMAYA ROAD, PROCEED AND TURN LEFT INTO BAVIAAN ROAD, PROCEED STRAIGHT AND
JOIN MOLOTO, PROCEED AND PASS MOLOTO VILLAGE, PROCEED AND TURN LEFT INTO KWAMHLANGA
TAXI RANK, OFF LOAD AND RETURN BACK TO MOLOTO ROAD, PROCEED AND TURN RIGHT INTO
DENNILTON ROAD, PROCEED AND OFFF LOAD AT MOTHETSI SHOPPING CENTER, PHILADELPHIA
HOSPITAL, TURN RIGHT INTO VERINA ROAD, TURN LEFT INTO DENNILTON TAXI RANK, OFFLOAD AND
LOAD.

RETURN BACK SAME ROUTE TO DENNEBOOM /MAMELODI EAST TAXI RANK.

- 7.1.1.9. DENNEBOOM STATION MAIN TAXI RANK (Origin), Gapamadi (Greater Groblersdal Rural) (Destination) GPSTH(MATA)1934 (1001MY52096L10170534)DENNEBOOM /MAMELODI EAST TAXI RANK. GA-GAPANE
  MAIN TAXI RANK FROM DENNEBOOM/MAMELODI EAST TAXI RANK, LOAD, TURN LEFT INTO TSAMAYA
  ROAD, PROCEED STRAIGHT AND JOIN STORMVOEL ROAD, TURN RIGHT INTO N1 NORTH, OFFRAMP INTO
  TZANEEN ROAD, PROCEED AND PASS PIETERSBURG, TURN RIGHT INTO SOLOMON DALE ROAD, PROCEED
  AND PASS MOEKETSI RAILWAY STATION, JOIN DUIWELKLOOF ROAD, TURN LEFT INTO MODJADJI DRIVE,
  TURN LEFT INTO GA-KGAPANE MAIN TAXI RANK. OFF-LOAD AND LOAD.
  RETURN BACK SAME ROUTE TO DENNEBOOM /MAMELODI EAST TAXI RANK.
- 7.1.1.1 DENNEBOOM STATION MAIN TAXI RANK (Origin), SHELL GARAGE\PHOMOLONG\EXT 6 TEMPORARY ALLOCATED TAXI RANK (Destination) GPTSHMATA1909(1001MY1000GX00052075)FROM DENNEBOOM STATION MAIN TAXI RANK, LOAD, TURN RIGHT INTO TSAMAYA ROAD PROCEED AND TURN RIGHT INTO HINTER LAND DRIVE PROCEED AND PASS HANS STRYDOM ROAD, DROP OFF AND LOAD, PROCEED AND CHANGE INTO MOHWELERENG STREET PROCEED UP TO HANS STRYDOM ROAD DROP OFF AND LOAD.

# **RETURN1**:

FROM MAHWELERENG TURN LEFT INTO HANS STRYDOM ROAD, PROCEED TURN RIGHT INTO HINTER LAND DRIVE, PROCEED TURN LEFT INTO TSAMAYA ROAD PROCEED TURN LEFT INTO DENNEBOOM MAIN TAXI RANK, DROP OFF AND LOAD.

- 7.1.1.1 DENNEBOOM STATION MAIN TAXI RANK (Origin), LION BRIDGE\MOTIMALENYORA\EXT 4 TEMPORARY ALLOCATED TAXI RANK (Destination) GPTSHMATA1910(1001MY1001MY00052076)FROM DENNEBOOM STATION MAIN TAXI RANK .TURN RIGHT INTO TSAMAYA ROAD PROCEED AND TURN RIGHT INTO PHIRI STREET PROCEED TURN LEFT INTO HINTER LAND DRIVE PROCEED AND TURN LEFT INTO BROADWAY DRIVE ,PROCEED AND JOIN PHATUDI STREET,PROCEED TURN LEFT INTO TSAMAYA ROAD ,PROCEED NAD TURN LEFT INTO THE DENNEBOOM MAIN TAXI RANK.DROP OFF AND LOAD.
- 7.1.1.1 DENNEBOOM STATION MAIN TAXI RANK (Origin), PHASE 5\RDP\LUSAKA\EXT11\EXT 5 TEMPORARY ALLOACTED TAXI RANK (Destination) GPTSHMATA1911(1001MY1205RN00052079)FROM DENNEBOOM STATION MAIN TAXI RANK .TURN RIGHT INTO TSAMAYA ROAD PROCEED AND TURN RIGHT INTO SHILOBANE STREET DROP OFF AND LOAD,PROCEED TURN LEFT INTO HANS STRYDOM ROAD,PROCEED AND TURN RIGHT INTO HECTOR PIETERSON DRIVE DROP OFF AND LOAD.

RETURN BACK USING THE SAME ROUTES.

- 7.1.1.1 DENNEBOOM STATION MAIN TAXI RANK (Origin), MAHUBE\EXT10\EXT17 TEMPORARY ALLOCATED TAXI RANK (Destination) GPTSHMATA1912(1001MY1000NP00052081)FROM DENNEBOOM STATION MAIN TAXI RANK .TURN RIGHT INTO TSAMAYA ROAD PROCEED AND TURN RIGHT INTO MALULEKE STREET, JOIN HANS STRYDOM, TURN LEFT IN TSAMAYA ROAD PROCEED AND TURN LEFT INTO DENNEBOOM STATION MAIN TAXI RANK.
- 7.1.1.1 DENNEBOOM STATION MAIN TAXI RANK (Origin), SANDS\MASEKO TEMPORARY ALLOCATED TAXI RANK (Destination) GPTSHMATA1913(1001MY138EEQ00052086)FROM DENNEBOOM STATION MAIN TAXI RANK .TURN RIGHT INTO TSAMAYA ROAD PROCEED AND TURN LEFT INTO DR REBEIRO DRIVE, TURN RIGHT INTO SHABANGU STREET, AND PROCEED PASS MASEKO SHOPPING CENTRE, PROCEED AND JOIN TSOMO STREET, TURN LEFT INTO SIBANDA STREET, DROP OFF AND LOAD PROCEED TO WATERKLOOF STREET.THEN JOIN TSAMAYA ROAD, DROP OFF AND LOAD, THE PROCEED TO DENNEBOOM STATION MAIN TAXI RANK.

RETURN BACK USING THE SAME ROUTES.

7.1.1.1 DENNEBOOM STATION MAIN TAXI RANK (Origin), SANDS\KUBONE TEMPORARY ALLOCATED TAXI RANK (Destination) - GPTSHMATA1914(1001MY138AP600052094)FROM DENNEBOOM STATION MAIN TAXI RANK .TURN LEFT INTO TSAMAYA ROAD ,TURN RIGHT INTO MAKHUBELA STREET,DROP OFF AND LOAD ,JOIN KUBONE STREET,PROCEED INTO H.M PITJE STREET,TURN LEFT INTO TSOMO STREET DROP OFF AND LOAD.PROCEED TO BALEBOGENG CENTRE,DROP OFF AND LOAD.

RETURN BACK USING THE SAME ROUTES.

7.1.1.1 DENNEBOOM STATION MAIN TAXI RANK (Origin), NEW ROAD\B3 TEMPORARY ALLOCATED TAXI RANK (Destination) - GPTSHMATA1915(1001MY13743Y00052095)FROM DENNEBOOM STATION MAIN TAXI RANK LOAD, TURN LEFT INTO TSAMAYA ROAD ,TURN RIGHT INTO MAKHUBELA STREET, DROP OFF AND LOAD,TURN LEFT INTO SHABANGU STREET, DROP OFF AND LOAD, TURN RIGHT INTO SIBANDA STREET, DROP OFF AND LOAD, PROCEED AND TURN RIGHT INTO MASEHLE STREET, DROP OFF AND LOAD, TURN RIGHT INTO KUBONE STREET, DROP OFF AND LOAD,

#### RETURN

FROM KUBONE STREET, PROCEED INTO MAKHUBELA STREET, DROP OFF AND LOAD, PROCEED AND TURN LEFT INTO TSAMAYA ROAD, DROP OFF AND LOAD, TURN RIGHT INTO DENNEBOOM STATION MAIN TAXI RANK.DROP OFF AND LOAD.

7.1.1.1 DENNEBOOM/MAMELODI EAST TAXI RANK (Origin), WATERKLOOF VIA HYPERAMA (INFORMALTAXI RANK) (Destination) - GPTSHMATA1917(1001MY1205O400052097)FROM DENNEBOOM/MAMELODI EAST TAXI RANK LOAD, PROCEED INTO MASAKHANE ROAD, DROP OFF AND LOAD PROCEED AND JOIN WATLOO ROAD, DROP OFF AND LOAD, PROCEED AND JOIN WATER MEYER STREET, DROP OFF AND LOAD, TURN LEFT INTO GLENWOOD ROAD, DROP OFF AND LOAD PROCEED AND TURN RIGHT INTO INGERSOL ROAD DROP OFF AND LOAD, PROCEED AND JOIN LOIS AVENUE DROP OFF AND LOAD, PROCEED STRAIGHT AND TURN RIGHT INTO HYPERAMA SHOPPING CENTRE DROP OFF AND LOAD.

RETURN BACK THE SAME ROUTE TO DENNEBOOM/ MAMELODI EAST TAXI RANK DROP OFF AND LOAD.

7.1.1.1 DENNEBOOM/MAMELODI EAST TAXI RANK (Origin), WATERKLOOF VIA LYNWOOD ROAD (BROOKLYN SHOPPING CENTRE) (Destination) - GPTSHMATA1918(1001MY1205O400052098)FROM DENNEBOOM/MAMELODI EAST TAXI RANK LOAD, PROCEED INTO MASAKHANE ROAD, PROCEED AND JOIN WATLOO ROAD, PROCEED AND JOIN WATER MEYER ROAD DROP OFF AND LOAD, PROCEED AND JOIN LYNBURG STREET DROP OFF AND LOAD, PROCEED AND TURN LEFT INTO GLENWOOD ROAD DROP OFF AND LOAD, TURN RIGHT INTO LYNWOOD ROAD DROP OFF AND LOAD, PROCEED STRAIGHT AND TURN LEFT INTO DUNCAN ROAD DROP OFF AND LOAD, TURN LEFT INTO CROWN STREET DROP OFF AND LOAD, PROCEED AND TURN RIGHT INTO BROOKLYN SHOPPING CENTRE DROP OFF AND LOAD.

RETURN BACK THE SAME ROUTE, DROP OFF AND LOAD.

7.1.1.1 DENNEBOOM/MAMELODI EAST TAXI RANK (Origin), ERASMUS KLOOF TAXI RANK (Destination) GPTSHMATA1919(1001MY10011Q00052099)FROM DENNEBOOM/MAMELODI EAST TAXI RANK LOAD, PROCEED
INTO MASAKHANE ROAD, TURN LEFT INTO SIMON VER MOOTEN ROAD DROP OFF AND LOAD, PROCEED
STRAIGHT AND TURN LEFT INTO LYNWOOD ROAD DROP OFF AND LOAD, TURN RIGHT INTO HANS STRYDOM
ROAD DROP OFF AND LOAD, PROCEED AND TURN LEFT INTO DELFY STREET DROP OFF AND LOAD,
PROCEED AND TURN RIGHT INTO RUBEN STEIN ROAD DROP OFF AND LOAD, PROCEED STRAIGHT INTO
ERASMUS KLOOF TAXI RANK DROP OFF AND LOAD.

RETURN BACK THE SAME ROUTE, AND DROPPING OFF AND LOAD.

7.1.1.2 DENNEBOOM/MAMELODI EAST TAXI RANK (Origin), SILVERLAKE TEMORARY ALLOCATED TAXI RANK (Destination) - GPTSHMATA1920(1001MY1000MM00052112)FROM DENNEBOOM/MAMELODI EAST TAXI RANK LOAD, PROCEED AND JOIN MASAKHANE ROAD, PROCEED AND JOIN SIMON VER MOOTEN ROAD DROP OFF AND LOAD, PROCEED AND TURN LEFT INTO LYNWOOD ROAD DROP OFF AND LOAD, PROCEED AND PASS HANSDRIJDOM ROAD, PROCEED STRAIGHT INTO SILVERLAKE TEMPORARY ALLOCATED TAXI RANK DROP OFF AND LOAD.

# RETURN

FROM SILVERLAKE TEMPORARY ALLOCATED TAXI RANK LOAD, PROCEED AND JOIN LYNWOOD ROAD, PROCEED STRAIGHT AND TURN RIGHT INTO SIMON VER MOOTEN ROAD DROP OFF AND LOAD, PROCEED AND JOIN ZASAM STREET DROP OFF AND LOAD, PROCEED AND TURN RIGHT INTO MASAKHANE ROAD, PROCEED INTO DENNEBOOM/MAMELODI EAST TAXI RANK.

7.1.1.2 DENNEBOOM/MAMELODI EAST TAXI RANK (Origin), SILVERLAKE TEMORARY ALLOCATED TAXI RANK (Destination) - GPTSHMATA1920A1(1001MY1000MM00052113)FROM DENNEBOOM/MAMELODI EAST TAXI RANK LOAD, PROCEED INTO MASAKHANE ROAD, PROCEED AND JOIN SIMON VER MOOTEN ROAD DROP OFF AND LOAD, PROCEED AND TURN LEFT INTO OLD PRETORIA ROAD DROP OFF AND LOAD, PROCEED AND TURN RIGHT INTO LIBERTAS ROAD DROP OFF AND LOAD, PROCEED AND TURN LEFT INTO STELLENBERG ROAD DROP OFF AND LOAD, PROCEED AND PASS HANSDRIJDOM ROAD, PROCEED INTO TRADE CENTRE DROP OFF AND LOAD.

RETURN BACK THE SAME ROUTE, DROP OFF AND LOAD.

7.1.1.2 DENNEBOOM/MAMELODI EAST TAXI RANK (Origin), CONSTANTIA PARK TEMPORARY ALLOCATED TAXI RANK (Destination) - GPTSHMATA1921(1001MY1205OE00052114)FROM DENNEBOOM/MAMELODI EAST TAXI RANK LOAD, PROCEED AND JOIN MASAKHANE ROAD, PROCEED AND JOIN SIMON VER MOOTEN ROAD DROP OFF AND LOAD, PROCEED AND TURN RIGHT INTO LYNWOOD ROAD DROP OFF AND LOAD, PROCEED AND TURN LEFT INTO GENERAL LOUIS BOTHA AVENUE DROP OFF AND LOAD, PROCEED STRAIGHT AND TURN LEFT INTO ATTER BURY ROAD DROP OFF AND LOAD, PROCEED TURN RIGHT INTO WINDSOR DRIVE DROP OFF AND LOAD, PROCEED AND TURN RIGHT INTO JAQUELINE STREET DROP OFF AND LOAD, PROCEED TURN LEFT INTO SERENE STREET DROP OFF AND LOAD, PROCEED AND TURN LEFT INTO ISIE SMUTS STREET DROP OFF AND LOAD, PROCEED AND TURN LEFT INTO DUVERNOY STREET DROP OFF AND LOAD, PROCEED STRAIGHT INTO CONSTANTIA PARK TEMPORARY ALLOCATED TAXI RANK DROP OFF AND LOAD.

RETURN BACK THE SAME ROUTE, DROP OFF AND LOAD.

7.1.1.2 DENNEBOOM/MAMELODI EAST TAXI RANK (Origin), ELARDUSPARK VIA MORELETA PARK TEMPORARY ALLOCATED TAXI RANK (Destination) - GPTSHMATA1922(1001MY1205MT00052115)FROM DENNEBOOM/MAMELODI EAST TAXI RANK LOAD, PROCEED AND JOIN MASAKHANE ROAD, PROCEED AND JOIN WATLOO ROAD, PROCEED AND JOIN WATER MEYER STREET DROP OFF AND LOAD, PROCEED AND TURN RIGHT INTO CUSSONIA STREET DROP OFF AND LOAD, PROCEED AND TURN LEFT INTO MEIRING NAUDE STREET DROP OFF AND LOAD, PROCEED AND CROSS LYNWOOD ROAD, PROCEED STRAIGHT INTO N1 SOUTH, PROCEED STRIAGHT AND TURN LEFT INTO DELMAS OFF RAMP, TURN RIGHT INTO ELARDUS PARK SHOPPING CENTRE DROP OFF AND LOAD.

RETURN BACK THE SAME ROUTE, DROP OFF AND LOAD.

7.1.1.2 DENNEBOOM/MAMELODI EAST TAXI RANK (Origin), WOODLOANDS/MORELETA EAST TEMPORARY ALLOCATED TAXI RANK (Destination) - GPTSHMATA1923(1001MY1205MW00052116)FROM DENNEBOOM/MAMELODI EAST TAXI RANK LOAD, PROCEED AND JOIN MASAKHANE ROAD, TURN LEFT INTO SIMON VER MOOTEN ROAD DROP OFF AND LOAD, PROCEED AND TURN LEFT INTO OLD PRETORIA ROAD DROP OFF AND LOAD, PROCEED TURN RIGHT INTO LIBERTAS ROAD DROP OFF AND LOAD, PROCEED TURN RIGHT INTO HANS STRYDOM ROAD DROP OFF AND LOAD, PROCEED AND TURN RIGHT INTO HANS STRYDOM ROAD DROP OFF AND LOAD, PROCEED AND TURN LEFT INTO OLYMPUS DRIVE DROP OFF AND LOAD, PROCEED AND JOIN DEVILLE BOIS MARVIL DRIVE DROP OFF AND LOAD, PROCEED AND SOULEVARD AND GOLF COURT DROP OFF AND LOAD, PROCEED STRAIGHT UPTO OLIVEWOOD CENTRE DROP OFF AND LOAD, PROCEED STRAIGHT UPTO ELARDUS PARK SHOPPING CENTRE DROP OFF AND LOAD.

RETURN BACK THE SAME ROUTE, DROP OFF AND LOAD.

7.1.1.2 DENNEBOOM/MAMELODI EAST TAXI RANK (Origin), ONBEKEND/WELBEKEND TEMPORARY ALLOCATED TAXI RANK (Destination) - GPTSHMATA1924(1001MY1205UD00052118)FROM DENNEBOOM/MAMELODI EAST TAXI RANK LOAD, PROCEED AND JOIN MASAKHANE ROAD, PROCEED AND JOIN SIMON VER MOOTEN ROAD DROP OFF AND LOAD, PROCEED AND TURN LEFT INTO LYWOOD ROAD DROP OFF AND LOAD, PROCEED AND TURN RIGHT INTO HANS STRYDOM ROAD DROP OFF AND LOAD, PROCEED AND TURN LEFT INTO GARSFONTEIN ROAD DROP OFF AND LOAD, PROCEED AND PASS PRETORIA EAST HOSPITAL DROP OFF AND LOAD, PASS WOODLANDS BOULEVARD, MOOIKLOOF, RIETFONTIEN, GROOTFONTEIN, TIERPOORT, PROCEED AND TURN LEFT INTO R25 TO BRONKHORSPRUIT, PROCEED AND TURN LEFT INTO M6(LYNWOOD ROAD) DROP OFF AND LOAD.

RETURN BACK THE SAME ROUTE, DROP OFF AND LOAD.

7.1.1.2 DENNEBOOM/MAMELODI EAST TAXI RANK (Origin), BROOKLYN TAXI RANK (Destination) GPTSHMATA1925(1001MY1000L300052119)FROM DENNEBOOM/MAMELODI EAST TAXI RANK LOAD, PROCEED
AND JOIN MASAKHANE ROAD, PROCEED AND JOIN SIMON VER MOOTEN ROAD DROP OFF AND LOAD,
PROCEED AND TURN RIGHT INTO N4, TO PRETORIA, PROCEED AND TURN LEFT INTO GORDON ROAD DROP
OFF AND LOAD, PROCEED AND JOIN DUNCAN ROAD DROP OFF AND LOAD, PROCEED UPTO BROOKLYN

SHOPPING CENTRE TAXI RANK DROP OFF AND LOAD.

# **RETURN ROUTE:**

FROM BROOKLYN SHOPPING CENTRE TAXI RANK LOAD, PROCEED INTO DUNCAN STREET, PROCEED AND TURN RIGHT INTO LYNWOOD ROAD DROP OFF AND LOAD, PROCEED AND TURN LEFT INTO LYNBURN ROAD DROP OFF AND LOAD, PROCEED TURN RIGHT INTO WATER MEYER STREET DROP OFF AND LOAD, PROCEED AND JOIN WATLOO ROAD, TURN LEFT INTO ZASM ROAD, PROCEED STRAIGHT INTO DENNEBOOM/MAMELODI EAST TAXI RANK.

7.1.1.2 DENNEBOOM/MAMELODI EAST TAXI RANK (Origin), CENTURION TAXI RANK (Destination) GPTSHMATA1926(1001MY1001KT00052120)FROM DENNEBOOM/MAMELODI EAST MAIN TAXI RANK, LOAD,
PROCEED INTO MASAKHANE ROAD, PROCEED INTO WATLOO ROAD, PROCEED INTO WATERMEYER ROAD,
PROCEED AND TURN RIGHT INTO N4 WEST, PROCEED ANDD TURN LEFT INTO N1 SOUTH, PROCEED AND
OFFRAMP LEFT INTO JOHN VOSTER DRIVE, PROCEED AND TURN RIGHT INTO LENCHEN AVENUE, TURN LEFT
INTO SOUTH STREET, TURN LEFT INTO CENTURION MAIN TAXI RANK, OFFLOAD AND LOAD.

#### RETURN TRIP.

FROM CENTURION MAIN TAXI RANK, LOAD, TURN RIGHT INTO SOUTH STREET, PROCEED AND TURN RIGHT INTO HEUEL STREET, PROCEED AND TURN LEFT INTO JOHN VOSTER DRIVE, PROCEED AND TURN LEFT INTO N1 NORTH, PROCEED AND TURN LEFT INTO N4 EAST, PROCEED AND TURN LEFT INTO WATERMEYER ROAD, PROCEED AINTO WATLOO ROAD, TURN LEFT INTO ZASM STREET, PROCEED AND TURN RIGHT INTO MASAKHANE ROAD, PROCEED AND ENTER DENNEBOOM STATION MAIN TAXI RANK, OFFLOAD AND LOAD,

7.1.1.2 DENNEBOOM/MAMELODI EAST TAXI RANK (Origin), MIDRAND/ALEXANDRA/SANDTON CITY (Destination) GPTSHMATA1927(1001MY1001KO10052121)FROM DENNEBOOM/MAMELODI EAST MAIN TAXI RANK, LOAD, PROCEED INTO MASAKHANE ROAD, PROCEED INTO WATLOO ROAD, PROCEED STRAIGHT INTO WATERMEYER ROAD, PROCEED AND TURN RIGHT INTO N4 WEST, PROCEED AND TURN LEFT N1 SOUTH, PROCEED AND PASS CENTURION, PROCEED TURN LEFT INTO OLD JOHANNESBURG ROAD, PROCEED AND TURN RIGHT INTO BRAKFONTEIN ROAD, PROCEED AND TURN LEFT INTO OLD JOHANNESBURG ROAD, PROCEED AND TURN RIGHT INTO R562 WEST, TURN LEFT INTO NOORDWYK LEYER ROAD, PLROCEED AND TURN LEFT INTO VODACOM BOULEVARD, OFFLOAD ONLY, TURN BACK INTO BOULEVARD ROAD, PROCEED AND TURN LEFT INTO NOORDWYK LEYER ROAD, PROCEED AND TURN LEFT INTO NEW ROAD AVENUE, PROCEED AND TURN RIGHT INTO OLD PRETORIA MAIN ROAD, PROCEED AND TURN LEFT INTO SUID STREET, PROCEED INTO MIDRAND TAXI RANK, OFFLOAD ONLY, TURN RIGHT INTO SUID STREET, TURN LEFT INTO OLD PRETORIA MAIN ROAD, PROCEED AND TURN RIGHT INTO ALLENDALE ROAD, TURN LEFT MI SOUTH, PROCEED AND OFFRAMP LEFT INTO WOODMEAD ROAD, PROCEED AND TURN LEFT INTO WOODMEAD DRIVE, PROCEED AND TURN RIGHT INTO PRETORIA MAIN ROAD, PROCEED AND TURN LEFT INTO WATT AVENUE. PROCEED AND TURN LEFT INTO THIRD AVENUE, PROCEED INTO ALEXANDER MAIN TAXI RANK, OFFLOAD ONLY, PROCEED AND TURN RIGHT INTO THIRD AVENUE, PROCEED AND TURN LEFT INTO OLD PRETORIA MAIN ROAD, PROCEED AND TURN RIGHT INTO M85 (ARTRIGHT DRIVE), PROCEED AND TURN LEFT INTO KATHERINE AVENUE, TURN RIGHT SANDTON CITY MAIN TAXI RANK, OFFLOAD AND LOAD.

RETURN BACK USING SAME ROUTE.

7.1.1.2 DENNEBOOM/MAMELODI EAST TAXI RANK (Origin), HAMMANSKRAAL/KOPANONG MAIN TAXI RANK (Destination) - GPTSHMATA1928(1001MY1001N100052122)FROM DENNEBOOM STATION MAIN TAXI RANK, LOAD, TURN LEFT INTO TSAMAYA ROAD, PROCEED STRAIGHT INTO STORMVOEL STREET, PROCEED AND TURN RIGHT INTO N1 NORTH, PROCEED TURN LEFT AT WALLMANSTHAL OFF RAMP, TURN RIGHT INTO R101 NORTH, PROCEED AND CROSS DOUGLAS ROAD, PROCEED AND TURN LEFT INTO HAMMANSKRAAL/KOPANONG MAIN TAXI RANK.

FROM HAMMANSKRAAL KOPANONG MAIN TAXI RANK, LOAD, TURN RIGHT INTO HERMAN STREET, TURN RIGHT INTO R101, TURN LEFT TOWARDS WALLMANSTHAL ROAD, PROCEED AND TURN RIGHT INTO N1 SOUTH, PROCEED AND TURN LEFT INTO STORMVOEL/MAMELODI OFF RAMP, PROCEED AND TURN LEFT STORMVOEL ROAD, PROCEED AND TURN RIGHT INTO MASAKHANE ROAD, TURN RIGHT INTO ZASM STREET, PROCEE INTO DENNEBOOM MAIN TAXI RANK. OFFLOAD AND LOAD

7.1.1.3 DENNEBOOM STATION MAIN TAXI RANK (Origin), EKANGALA TEMPORARY ALLOCATED TAXI RANK (Destination) - GPTSHMATA1929(1001MY1201D410052123)FROM DENNEBOOM STATION LOAD, TURN RIGHT INTO TSAMAYA ROAD, PROCEED AND TURN LEFT INTO BAVIAAN ROAD, PROCEED AND RIGHT INTO CULLINAN ROAD, PROCEED AND PASS CULLINAN SHOPPING CENTRE, PROCEED AND TURN LEFT INTO BRONKORSPRUIT ROAD, PROCEED AND TURN RIGHT INTO EKANGALA TAXI RANK, OFFLOAD AND LOAD.

RETURN SAME ROUTE

7.1.1.3 DENNEBOOM/MAMELODI EAST TAXI RANK (Origin), WONDERBOOM STATION/WONDERPARK/ROSSLYN (Destination) - GPTSHMATA1931(1001MY1000N800052124)FROM DENNEBOOM/MAMELODI EAST TAXI RANK LOAD, INTO TSAMAYA ROAD PROCEED AND JOIN STORMVOEL PROCEED TURN RIGHT INTO N1 TO PIETERSBURG PROCEED TURN LEFT INTO ZAMBESI DRIVE PROCEED PASS KOLONADE, SINOVILLE PROCEED AND TURN RIGHT INTO LAVENDER ROAD, TURN LEFT INTO ONDERSTEPOORT ROAD TURN LEFT INTO M1 TO PRETORIA PROCEED UPTO WONDERBOOM STATION DROP OFF AND LOAD, TURN RIGHT INTO RACHEL DE BEER STREET PROCEED PASS THERESA PARK DROP OFF, PROCEED ON RACHEL DE BEER, PROCEED AND JOIN BRITS ROAD, CROSS OVER (R80) MABOPANE HIGHWAY TURN RIGHT INTO HEINRICH AVENUE TURN RIGHT INTO WONDERPARK SHOPPING CENTRE DROP OFF AND LOAD, FROM WONDERPARK SHOPPING CENTRE TURN LEFT INTO HEINRICH AVENUE TURN LEFT INTO BRITS ROAD PROCEED AND JOIN ROSSLYN ROAD INTO ROSSLYN SHOPPING CENTRE DROP OFF AND LOAD,

RETURN BACK SAME ROUTE TO WONDERBOOM STATION, TURN RIGHT INTO ONDERSTEPOORT ROAD PROCEED AND TURN RIGHT INTO LAVENDER ROAD PROCEED AND TURN LEFT INTO ZAMBESI ROAD PROCEED, PASS SINOVILLE, PASS KOLONADE PROCEED AND TURN RIGHT INTO N1 SOUTH PROCEED AND TURN LEFT INTO STORNVOEL / MAMELODI OFF RAMP PROCEED AND TURN LEFT STORMVOEL ROAD TURN RIGHT INTO MASAKHANE ROAD TURN RIGHT INTO ZASM STREET, TURN RIGHT INTO DENNEBOOM STATION DROP OFF.

7.1.1.3 DENNEBOOM/MAMELODI EAST TAXI RANK (Origin), WONDERBOOM STATION/WONDERPARK/ROSSLYN (Destination) - GPTSHMATA1931A1(1001MY1000N900052125)FROM DENNEBOOM/MAMELODI EAST TAXI RANK LOAD, INTO TSAMAYA ROAD PROCEED AND JOIN STORMVOEL PROCEED TURN RIGHT INTO N1 TO PIETERSBURG PROCEED TURN LEFT INTO ZAMBESI DRIVE PROCEED PASS KOLONADE, SINOVILLE PROCEED AND TURN RIGHT INTO LAVENDER ROAD, TURN LEFT INTO ONDERSTEPOORT, PROCEED AND PASS AKASIA, PROCEED AND JOIN BRITS ROAD PROCEED AND JOIN ROSSELYN ROAD, PROCEED STRAIGHT INTO ROSSLYN TAXI RANK DROP OFF AND LOAD.

RETURN BACK THE SAME ROUTE, DROP OFF AND LOAD.

7.1.1.3 DENNEBOOM/MAMELODI EAST TAXI RANK (Origin), TEMBISA OAKMOOR TAXI RANK (Destination) - GPTSHMATA1932(1001MY1001MK10052126)FROM DENNEBOOM/MAMELODI EAST TAXI RANK LOAD, PROCEED AND JOIN MASAKHANE ROAD, PROCEED AND JOIN WATLOO ROAD, PROCEED AND JOIN WATER MEYER ROAD, TURN RIGHT INTO N4 WEST, PROCEED AND TURN LEFT INTO N1 SOUTH, PROCEED TURN LEFT INTO JAN SMUTS OFF RAMP (R21) PROCEED AND TURN LEFT INTO OLIFANTSFONTEIN OFF RAMP, TURN RIGHT OLD KEMPTON PARK ROAD DROP OFF, PROCEED STRAIGHT AND TURN LEFT INTO OLD KEMPTON PARK DROP OFF ROAD, TURN RIGHT INTO TEMBISA SOUTH ROAD DROP OFF, PROCEED AND TURN LEFT INTO BRIAN MAZIBUKO STREET DROP OFF, PROCEED STRAIGHT INTO TEMBISA OAKMOOR TAXI RANK DROP OFF AND LOAD.

RETURN BACK THE SAME ROUTE.

7.1.1.3 DENNEBOOM/MAMELODI EAST TAXI RANK (Origin), TEMBISA OAKMOOR TAXI RANK (Destination) GPTSHMATA1932A1(1001MY1001MK10052127)FROM DENNEBOOM/MAMELODI EAST TAXI RANK LOAD,
PROCEED AND JOIN MASAKHANE ROAD, PROCEED AND JOIN WATLOO ROAD, PROCEED AND JOIN WATER
MEYER ROAD, TURN RIGHT INTO N4 WEST, PROCEED AND TURN LEFT INTO N1 SOUTH, PROCEED TURN LEFT
INTO BOTHA AVENUE, DROP OFF AT IRENE STATION, PROCEED AND JOIN IRENE ROAD, PROCEED STRAIGHT
UNTIL AT OLIFANTS FONTEIN ROAD DROP OFF, PROCEED AND PASS TEMBISA HOSPITAL DROP OFF,
PROCEED AND JOIN BRIAN MAZIBUKO STREET, PROCEED STRAIGHT INTO TEMBISA OAKMOOR TAXI RANK
DROP OFF AND LOAD.

RETURN BACK THE SAME ROUTE.

7.1.1.3 DENNEBOOM STATION MAIN TAXI RANK (Origin), NELLMAPIUS\EXT1,2,3,4 (Destination) GPTSHMATA1916(1001MY1001PO00052312)FROM DENNEBOOM STATION MAIN TAXI RANK .TURN LEFT INTO
MASAKHANE ROAD,JOIN SIMON VERMOOTEN ROAD,DROP OFF AND LOAD,TURN LEFT INTO PRETORIA
ROAD,TURN LEFT INTO LOV DRIVE AVENUE INTO NELLMAPIUS. DROP OFF AND LOAD.

RETURN BACK THE SAME ROUTES.

7.1.1.3 DENNEBOOM STATION MAIN TAXI RANK (Origin), PRETORIA BLOED STREET MAIN TAXI RANK (Destination) - GPTSHMATA1901(1001MY1001OL00052037)FROM DENNEBOOM/MAMELODI EAST TAXI RANK, LOAD, TURN

LEFT INTO TSAMAYA ROAD, PROCEED TO WATLOO ROAD, TURN RIGHT INTO OLD PRETORIA ROAD, PROCEED INTO CHURCH STREET, PROCEED AND TURN LEFT INTO PRINSLOO STREET, TURN RIGHT INTO PRETORIUS STREET, TURN RIGHT INTO VANDER WALT STREET, PROCEED AND TURN RIGHT INTO BLOED STREET TAXI RANK, OFFLOAD AND LOAD. OFFLOAD AND LOAD ALL THE WAY.

#### RETURN ROUTE:

FROM BLOED STREET MAIN TAXI RANK, LOAD, TURN RIGHT INTO PRINSLOO STREET, PROCEED AND TURN LEFT INTO VERMELEUN STREET, PROCEED INTO CHURCH STREET, PROCEED TO OLD PRETORIA ROAD, PROCEED AND TURN LEFT INTO WATLOO ROAD, TURN INTO ZASM STREET, TURN INTO MASAKHANE ROAD, PROCEED AND ENTER DENNEBOOM/ MAMELODI EAST TAXI RANK, OFFLOAD AND LOAD ALL THE WAY.

7.1.1.3 DENNEBOOM\MAMELODI MAIN TAXI RANK (Origin), PRETORIA CBD (Destination) - GPTSHMATA1901A1(1001MY1001OL00052038)ALTERNATIVE 1.

FROM DENNEBOOM STATION MAIN TAXI RANK, PROCEED AND JOIN PRETORIUS STREET, COLBAYN, PROCEED AND TURN LEFT INTO HEMILTON ROAD, TURN RIGHT IN EASLYN STREET, PROCEED TO SUNNYSIDE, JOIN SKINNER STREET, TURN RIGHT VAN DER WALT STRET, PROCEED INTO BLOED STREET, PROCEED TO BLOED STREET MAIN TAXI RANK, OFFLOAD ONLY,

#### RETURN ROUTE:

FROM BLOED STREET MAIN TAXI RANK, TURN RIGHT INTO BOOM STREET, TURN RIGHT INTO PRINSLOO STREET, LOAD, PROCEED AND TURN LEFT INTO SCHOEMAN STREET, PROCEED STRAIGHT INTO N4 EAST, TURN LEFT INTO WATERMEYER STREET, PROCEED STRAIGHT INTO WATLOO ROAD, PROCEED AND TURN LEFT INTO ZASM STREET, PROCEED AND TURN RIGHT INTO MASAKHANE STREET, PROCEED AND ENTER DENNEBOOM STATION MAIN TAXI RANK. OFFLOAD AND LOAD.

7.1.1.3 DENNEBOOM STATION MAIN TAXI RANK (Origin), BOSMAN STATION TAXI RANK (Destination) GPTSHMATA1902(1001MY1001K100052041)FROM DENNEBOOM STATION MAIN TAXI RANK, LOAD, PROCEED
STRAIGHT INTO MASAKHANE ROAD, PROCEED STRAIGHT INTO WATLOO ROAD, PROCEED STRAIGHT INTO
WATERMEYER ROAD, PROCEED AND TURN RIGHT INTO N4 WEST, PROCEED STRAIGHT INTO PRETORIUS
STREET, PROCEED AND TURN LEFT INTO GORDON ROAD, LOAD AND OFFLOAD, PROCEED AND TURN RIGHT
INTO DUNCAN STREET, OFFLOAD ONLY, PROCEED AND TURN RIGHT INTO LYNWOOD ROAD, LOAD AND
OFFLOAD, PROCEED AND TURN RIGHT INTO PARK STREET, OFFLOAD, PROCEED AND TURN RIGHT INTO
STADIUM, PROCEED AND TURN LEFT INTO ANDRIES STREET OFFLOAD PROCEED AND TURN RIGHT INTO
BOSMAN STATION MAIN TAXI RANK, LOAD AND OFFLOAD.

RETURN USING SAME ROUTE:

7.1.1.3 DENNEBOOM/MAMELODI EAST TAXI RANK (Origin), MARABASTAD VIA GEZINA/SOUTPAN/CHAMBELIN (Destination) - GPTSHMATA1903(1001MY1001IF00052042)(A)
FROM DENNEBOOM TAXI RANK, LOAD, TURN LEFT INTO TSAMAYA ROAD, PROCEED TO STORMVEOL ROAD, PROCEED TO MICHAEL BRINK STREET, TURN LEFT INTO D.F. MALAN, TURN RIGHT INTO H.F VERWOED DRIVE, PROCEED AND TURN RIGHT INTO DR SALVAGE ROAD, PROCEED TURN LEFT INTO BLOED STREET, PROCEED TURN RIGHT INTO JERUSALEM STREET, PROCEED AND ENTER JERUSALEM TAXI RANK, OFFLOAD AND LOAD ALL THE WAY.

# **RETURN ROUTE:**

FROM JERUSALEM TAXI RANK, LOAD, PROCEED TO BOOM STREET, PROCEED AND TURN LEFT INTO DR SALVAGE STREET, PROCEED AND TURN LEFT INTO VOORTREKKER ROAD, PROCEED TURN RIGHT INTO FREDERIKA STREET, PROCEED AND STURN RIGHT INTO FRATES STREET, PROCED AND TURN LEFT INTO MICHAEL BRIK, PROCEED TO STORMVOEL ROAD, PROCEED AND TURN RIGHT INTO MASAKHANE ROAD, PROCEED AND TURN RIGHT INTO ZASM STREET, TURN RIGHT INTO MASAKHANE STREET, PROCEED AND ENTER DENNEBOOM TAXI RANK, OFFLOAD AND LOAD ALL THE WAY.

7.1.1.4 DENNEBOOM/MAMELODI EAST TAXI RANK (Origin), MARABASTAD VIA GEZINA/SOUTPAN/CHAMBELIN (Destination) - GPTSHMATA1903A1(1001MY1001IF00052044)FROM DENNEBOOM TAXI RANK, LOAD, TURN LEFT INTO TSAMAYA ROAD, PROCEED TO STORMVOEL, PROCEED AND TURN LEFT INTO SOUTPAN ROAD, PROCEED TO BLOED STREET, OFFLOAD ONLY, TURN RIGHT INTO JERUSALEM STREET, PROCEED AND ENTER JERUSALEM TAXI RANK, OFFLOAD AND LOAD ALL THE WAY.

# **RETURN ROUTE:**

FROM JERUSALEM TAXI RANK, LOAD, TURN RIGHT INTO BOOM STREET, PROCEED TO DR SALVAGE, PROCEED TO SOUTPAN ROAD, PROCEED AND TURN LEFT INTO SOUTPAN, PROCEED INTO MICHAEL BRINK, PROCEED TO STORMVOEL, PROCEED TO MASAKHANE ROAD, PROCEED AND TURN RIGHT INTO ZASM STREET, TURN RIGHT INTO MASAKHANE STREET, PROCEED AND ENTER DENNEBOOM TAXI RANK, OFFLOAD AND LOAD ALL THE WAY.

7.1.1.4 DENNEBOOM/MAMELODI EAST TAXI RANK (Origin), MARABASTAD VIA GEZINA/SOUTPAN/CHAMBELIN

# **CONTINUES ON PAGE 386 - PART 4**



# Government Gazette Staatskoerant

REPUBLIC OF SOUTH AFRICA REPUBLIEK VAN SUID AFRIKA

Vol. 605

20 November November 2015

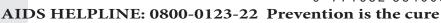
No. 39419

**PART 4 OF 9** 

N.B. The Government Printing Works will not be held responsible for the quality of "Hard Copies" or "Electronic Files" submitted for publication purposes ISSN 1682-5843







(Destination) - GPTSHMATA1903A2(1001MY1001IF00052045)FROM DENNEBOOM TAXI RANK, TURN RIGHT INTO TSAMAYA ROAD, PROCEED TO STORMVOEL ROAD, PROCEED TO MICHAEL BRINK, TURN LEFT INTO CHAMBERLIAN ROAD, PROCEED TURN RIGHT INTO SOUTPAN ROAD, PROCEED TO BLOED STREET, OFFLOAD ONLY, TURN RIGHT INTO JERUSALEM STREET, PROCEED AND ENTER JERUSALEM TAXI RANK, OFFLOAD AND LOAD ALL THE WAY.

#### **RETURN ROUTE:**

FROM JERUSALEM TAXI RANK, LOAD, TURN RIGHT INTO BOOM STREET, PROCEED TO DR SALVAGE, PROCEED TO SOUTPAN ROAD, PROCEED AND TURN LEFT INTO SOUTPAN, PROCEED TO STORMVOEL, PROCEED TO MASAKHANE ROAD, PROCEED AND TURN RIGHT INTO ZASM STREET, TURN RIGHT INTO MASAKHANE STREET, PROCEED AND ENTER DENNEBOOM TAXI RANK, OFFLOAD AND LOAD ALL THE WAY

7.1.1.4 DENNEBOOM/MAMELODI EAST TAXI RANK (Origin), MARABASTAD VIA GEZINA/SOUTPAN/CHAMBELIN (Destination) - GPTSHMATA1903A3(1001MY1001IF00052051)FROM MAMELODI EAST TAXI RANK, LOAD, TURN LEFT INTO TSAMAYA ROAD, TURN RIGHT INTO CROSS ROAD, PROCEED INTO LEDWABA STREET, PROCEED INTO SIBANDA STREET, TURN RIGHT INTO TSAMAYA ROAD, PASS DENNEBOOM TAXI RANK, PROCEED TO STORMVEOL ROAD, PROCEED TO MICHAEL BRINK STREET, TURN LEFT INTO D.F. MALAN, TURN RIGHT INTO H.F VERWOED DRIVE, PROCEED AND TURN RIGHT INTO DR SALVAGE ROAD, PROCEED TURN LEFT INTO BLOED STREET, PROCEED TURN RIGHT INTO JERUSALEM STREET, PROCEED AND ENTER JERUSALEM TAXI RANK, OFFLOAD AND LOAD ALL THE WAY.

#### RETURN ROUTE:

FROM JERUSALEM TAXI RANK, LOAD, PROCEED TO BOOM STREET, PROCEED AND TURN LEFT INTO DR SALVAGE STREET, PROCEED AND TURN LEFT INTO VOORTREKKER ROAD, PROCEED TURN RIGHT INTO FREDERIKA STREET, PROCEED AND TURN RIGHT INTO FRATES STREET, PROCEED AND TURN LEFT INTO MICHAEL BRINK, PROCEED TO STORMVOEL ROAD, PROCEED AND TURN RIGHT INTO MASAKHANE ROAD, PROCEED INTO TSAMAYA ROAD, TURN LEFT INTO SIBANDA STREET, TURN RIGHT INTO LEDWABA STREET, PROCEED INTO CROSS ROAD, PROCEED AND TURN LEFT INTO TSAMAYA ROAD, PROCEED AND ENTER MAMELODI EAST TAXI RANK, OFFLOAD AND ALL THE WAY.

7.1.1.4 DENNEBOOM/MAMELODI EAST TAXI RANK (Origin), MARABASTAD VIA GEZINA/SOUTPAN/CHAMBELIN (Destination) - GPTSHMATA1903A4(1001MY1001IF00052052)FROM MAMELODI EAST TAXI RANK, LOAD, TURN LEFT INTO TSAMAYA ROAD, TURN RIGHT INTO CROSS ROAD, PROCEED INTO LEDWABA STREET, PROCEED INTO SIBANDA STREET, TURN RIGHT INTO TSAMAYA ROAD, PASS DENNEBOOM TAXI RANK, PROCEED TO STORMVEOL ROAD, TURN LEFT INTO SOUTPAN ROAD, PROCEED TO DR SALVAGE ROAD, PROCEED STRAIGHT INTO BLOED STREET, OFFLOAD AND LOAD, PROCEED AND TURN RIGHT INTO JERUSALEM STREET, PROCEED AND ENTER MARABASTAD MAIN TAXI RANK, OFFLOAD AND LOAD.

RETURN USING SAME ROUTE

7.1.1.4 NELLMAPIUS TAXI RANK (Origin), MARABASTAD\JERUSELEM TAXI RANK (Destination) GPTSHMATA1904(1000PO1001IF00052069)FROM NELLMAPIUS TOWNSHIP MAIN TAXI RANK, LOAD, PROCEED
TO ALWYN STREET, TURN RIGHT INTO OLD PRETORIA STREET, TURN RIGHT INTO HANS STRYDOM, TURN
RIGHT INTO N4 WEST, PROCEED TO PRETORIUS STREET, PROCEED AND TURN RIGHT INTO BOSMAN
STREET, PROCEED TURN LEFT INTO BLOEDSTREET, PROCEED TURN RIGHT INTO JERUSALEM STREET,
PROCEED AND ENTER JERUSALEM TAXI RANK, OFFLOAD AND LOAD.

# **RETURN ROUTE:**

FROM JERUSALEM TAXI RANK, LOAD, PROCEED TO BOOM STREET, PROCEED AND TURN RIGHTY INTO ANDRIES STREET, PROCEED AND TUR NLEFT INTO SCHOEMAN STREET, PROCEED TO N2 EAST, PROCEED, TURN HANS STRYDOM STREET, PROCEED AND TURN LEFT INTO OLD PRETORIA ROAD, PROCEED AND TURN ALWYN STREET, PROCEED AND ENTER NELLMAPIUS TOWN, OFFLAOD AND LOAD ALL THE WAY.

7.1.1.4 NELLMAPIUS MAIN TAXI RANK (Origin), PRINSLOO TEMPORARY ALLOCATED TAXI RANK (Destination) GPTSHMATA1905(1000PN1000LT00052070)FROM NELLMAPIUS MAIN TAXI RANK, LOAD, PROCEED TO ALWYN
STREET, TURN RIGHT INTO OLD PRETORIA ROAD, PROCEED TO CHURCH STREET, PROCEED AND TUR
NLEFT IJNTO PRINSLOO STREET, TURN RIGHT INTO PRETORIA STREET, PROCEED AND TURN RIGHT INTO
VANDERWALT STREET, PROCEED TO BLOED TAXI RANK, OFFLOAD, PROCEED AND TURN RIGHT INTO BOOM
STREET, PROCEED INTO PRINSLOO STREET, AND ENTER PRINSLOO STREET TEMPORARY RANK, OFFLOAD
AND LOAD ALL THE WAY.

# **RETURN ROUTE:**

FROM PRINSLOO STREET TEMPORARY TAXI RANK, LOAD, PROCEED AND TURN LEFT INTO CHURCH STREET, PROCEED TO OLD PRETORIA ROAD, PROCEED AND TURN LEFT INTO ALWYN STREET, AND ENTER NELLMAPIUS TAXI RANK, OFFLOAD AND LOAD ALL THE WAY.

7.1.1.4 NELLMAPIUS MAIN TAXI RANK (Origin), BOSMAN STATION TAXI RANK (Destination) GPTSHMATA1906(1000PN10012J00052071)FROM NELLMAPIUS TAXI RANK, LOAD, PROCEED TO ALWYN
STREET, TURN LEFT INTO LESEDI STREET, PROCEED TO OLD PRETORIA ROAD, TURN LEFT INTO SIMON
VERMOTEN, PROCEED AND TURN RIGHT INTO N4, PROCEED TO PRETORIUS STREET, TURN LEFT INTO PAUL
KRUGER STREET.TURN RIGHT INTO SCHIDING STREET.PROCEED TO BOSMAN STATION. OFFLOAD.

RETURN BY TURNING RIGHT INTO JACOB MAREE STREET, TURN RIGHT INTO SCHOEMAN STREET, BACK INTO N4 EAST, PROCEED TURN LEFT INTO SIMON VERMOTEN, PROCEED AND TURN RIGHT INTO OLD PRETORIA ROAD, PROCEED AND ENTER NELLMAPIUS TAXI RANK, OFFLOAD AND LOAD ALL THE WAY.

7.1.1.4 NELLMAPIUS MAIN TAXI RANK (Origin), PRETORIA BLOED STREET MAIN TAXI RANK (Destination) GPTSHMATA1907(1000PN1001OL00052072)FROM NELLMIPIUS TAXI RANK, LOAD, PROCEED INTO ALWYN
STREET, TURN RIGHT INTO OLD PRETORIA ROAD, PROCEED AND TURN LEFT INTO WATERMEYER ROAD,
PROCEED AND TURN RIGHT INTO N4 WEST, PROCEED TO PRETORIA STREET, PROCEED AND TURN RIGHT
INTO BEATRICE STREET, PROCEEDAND TURN LEFT INTO DR SALVAGE ROAD, PROCEED TO BLOED STREET,
OFFLOAD AND LOAD ALL THE WAY.

#### **RETURN ROUTE:**

FROM BLOED STREET, LOAD, TURN RIGHT INTO BOOM STREET, PROCEED AND TURN RIGHT INTO PRINSLOO STREET, PROCEED AND TURN RIGHT INTO PRINSLOO STREET, PROCEED AND TURN LEFT INTO WATERMEYER ROAD, PROCEED AND TURN RIGHT INTO PRETORIA ROAD, PROCEED AND TURN LEFT INTO ALWYN STREET, PROCEED AND ENTER NELLMAPIUS TAXI RANK, OFFLOAD AND LOAD ALL THE WAY.

7.1.1.4 NELLMAPIUS MAIN TAXI RANK (Origin), PRETORIA BLOED STREET MAIN TAXI RANK (Destination) GPTSHMATA1907A1(1000PN1001OL00052073)FROM NELLMIPIUS TAXI RANK, LOAD, PROCEED ALWYN STREET,
TURN RIGHT INTO OLD PRETORIA ROAD, PROCEED TRURN RIGHT INTO SILVERTON OAKLAND ROAD,
PROCEED TO STORMVOEL ROAD, PROCEED TO MICHAEL BRINK ROAD, PROCEED AND TURN LEFT INTO H.F.
VERWOED DRIVE, PROCEED AND TURN RIGHT INTO DOCTOR SAVAGE ROAD, PROCEDD TO BLOED STREET
RANK OFFLOAD AND LOAD ALL THE WAY.

#### RETURN ROUTE:

FROM BLOED STREET TAXI RANK, TURN RIGHT INTO BOOM STREET, PROCEED TO DR SALVAGE ROAD, TURN LEFT INOT VOORTREKKER ROAD, PROCEED TURN RIGHT INTO FREDERIKA STREET, PROCEED AND TURN RIGHT INTO FRATES DRIVE, TURN LEFT INTO MICHAEL BRINK STREET, PROCEED TO STORMVOEL ROAD, PROCEED AND TURN RIGHT INTO SILVERTON AUCKLAND ROAD, PROCEED AND TURN RIGHT INTO PRETORIA ROAD, PROCEED AND TURN LEFT INTO ALWYN ROAD, PROCEED AND ENTER NELLMAPIUS TAXI RANK, OFFLOAD AND LOAD ALL THE WAY.

7.1.1.4 DENNEBOOM STATION MAIN TAXI RANK (Origin), BUFFERZONE/IKAGENG/PHOMOLONG/MAMELODI EXTENSION 6 TEMPORARY ALLOCATED TAXI RANK (Destination) GPTSHMATA1908(1001MY1000GX00052074)FROM DENNEBOOM STATION MAIN TAXI RANK, LOAD, TURN RIGHT INTO TSAMAYA ROAD PROCEED INTO SERAPENG STREET, PASS MAMELODI DAY HOSPITAL PROCEED ,TURN LEFT INTO MOTIMALENYORA STREET, DROP OFF AND LOAD,PROCEED AND TURN RIGHT INTO POLOMETSI STREET, DROP OFF AND LOAD,TURN RIGHT INTO MOLOKOLOKO STREET DROP OFF AND LOAD ,PROCEED TURN RIGHT INTO HINTER LAND DRIVE,PROCEED AND PASS HANS STRYDOM ROAD, DROP OFF AND LOAD,PROCEED AND CHANGE INTO MOHWELERENG STREET PROCEED UP TO HANS STRYDOM ROAD DROP OFF AND LOAD.

RETURN BACK USING THE SAME ROUTES LOAD.

- 7.2.) Current List of Routes
- 7.2.1.) Minibus taxi-type service
- 7.2.1.1. DENNEBOOM/MAMELODI EAST TAXI RANK (Origin), MIDRAND/ALEXANDRA/SANDTON CITY (Destination) GPTSHMATA1927(1001MY1001KO10052121)FROM DENNEBOOM/MAMELODI EAST MAIN TAXI RANK, LOAD,
  PROCEED INTO MASAKHANE ROAD, PROCEED INTO WATLOO ROAD, PROCEED STRAIGHT INTO
  WATERMEYER ROAD, PROCEED AND TURN RIGHT INTO N4 WEST, PROCEED AND TURN LEFT N1 SOUTH,
  PROCEED AND PASS CENTURION, PROCEED TURN LEFT INTO OLD JOHANNESBURG ROAD,
  TURN RIGHT INTO BRAKFONTEIN ROAD, PROCEED AND TURN LEFT INTO OLD JOHANNESBURG ROAD,
  PROCEED AND TURN RIGHT INTO R562 WEST, TURN LEFT INTO NOORDWYK LEYER ROAD, PROCEED AND
  TURN LEFT INTO VODACOM BOULEVARD, OFFLOAD ONLY, TURN BACK INTO BOULEVARD ROAD, PROCEED
  AND TURN LEFT INTO NOORDWYK LEYER ROAD, PROCEED AND TURN LEFT INTO NEW ROAD AVENUE,

PROCEED AND TURN RIGHT INTO OLD PRETORIA MAIN ROAD, PROCEED AND TURN LEFT INTO SUID STREET, PROCEED INTO MIDRAND TAXI RANK, OFFLOAD ONLY, TURN RIGHT INTO SUID STREET, TURN LEFT INTO OLD PRETORIA MAIN ROAD, PROCEED AND TURN RIGHT INTO ALLENDALE ROAD, TURN LEFT MI SOUTH, PROCEED AND OFFRAMP LEFT INTO WOODMEAD ROAD, PROCEED AND TURN LEFT INTO WOODMEAD DRIVE, PROCEED AND TURN RIGHT INTO PRETORIA MAIN ROAD, PROCEED AND TURN LEFT INTO WATT AVENUE, PROCEED AND TURN LEFT INTO THIRD AVENUE, PROCEED AND TURN LEFT INTO OLD PRETORIA MAIN ROAD, PROCEED AND TURN RIGHT INTO THIRD AVENUE, PROCEED AND TURN LEFT INTO OLD PRETORIA MAIN ROAD, PROCEED AND TURN RIGHT INTO M85 (ARTRIGHT DRIVE), PROCEED AND TURN LEFT INTO KATHERINE AVENUE, TURN RIGHT SANDTON CITY MAIN TAXI RANK, OFFLOAD AND LOAD.

RETURN BACK USING SAME ROUTE.

7.2.1.2. DENNEBOOM/MAMELODI EAST TAXI RANK (Origin), HAMMANSKRAAL/KOPANONG MAIN TAXI RANK (Destination) - GPTSHMATA1928(1001MY1001N100052122)FROM DENNEBOOM STATION MAIN TAXI RANK, LOAD, TURN LEFT INTO TSAMAYA ROAD, PROCEED STRAIGHT INTO STORMVOEL STREET, PROCEED AND TURN RIGHT INTO N1 NORTH, PROCEED TURN LEFT AT WALLMANSTHAL OFF RAMP, TURN RIGHT INTO R101 NORTH, PROCEED AND CROSS DOUGLAS ROAD, PROCEED AND TURN LEFT INTO HAMMANSKRAAL/KOPANONG MAIN TAXI RANK.

FROM HAMMANSKRAAL KOPANONG MAIN TAXI RANK, LOAD, TURN RIGHT INTO HERMAN STREET, TURN RIGHT INTO R101, TURN LEFT TOWARDS WALLMANSTHAL ROAD, PROCEED AND TURN RIGHT INTO N1 SOUTH, PROCEED AND TURN LEFT INTO STORMVOEL/MAMELODI OFF RAMP, PROCEED AND TURN LEFT STORMVOEL ROAD, PROCEED AND TURN RIGHT INTO MASAKHANE ROAD, TURN RIGHT INTO ZASM STREET, PROCEE INTO DENNEBOOM MAIN TAXI RANK. OFFLOAD AND LOAD

7.2.1.3. DENNEBOOM STATION MAIN TAXI RANK (Origin), EKANGALA TEMPORARY ALLOCATED TAXI RANK (Destination) - GPTSHMATA1929(1001MY1201D410052123)FROM DENNEBOOM STATION LOAD, TURN RIGHT INTO TSAMAYA ROAD, PROCEED AND TURN LEFT INTO BAVIAAN ROAD, PROCEED AND RIGHT INTO CULLINAN ROAD, PROCEED AND PASS CULLINAN SHOPPING CENTRE, PROCEED AND TURN LEFT INTO BRONKORSPRUIT ROAD, PROCEED AND TURN RIGHT INTO EKANGALA TAXI RANK, OFFLOAD AND LOAD.

RETURN SAME ROUTE

7.2.1.4. DENNEBOOM/MAMELODI EAST TAXI RANK (Origin), WONDERBOOM STATION/WONDERPARK/ROSSLYN (Destination) - GPTSHMATA1931(1001MY1000N800052124)FROM DENNEBOOM/MAMELODI EAST TAXI RANK LOAD, INTO TSAMAYA ROAD PROCEED AND JOIN STORMVOEL PROCEED TURN RIGHT INTO N1 TO PIETERSBURG PROCEED TURN LEFT INTO ZAMBESI DRIVE PROCEED PASS KOLONADE, SINOVILLE PROCEED AND TURN RIGHT INTO LAVENDER ROAD, TURN LEFT INTO ONDERSTEPOORT ROAD TURN LEFT INTO M1 TO PRETORIA PROCEED UPTO WONDERBOOM STATION DROP OFF AND LOAD, TURN RIGHT INTO RACHEL DE BEER STREET PROCEED PASS THERESA PARK DROP OFF, PROCEED ON RACHEL DE BEER, PROCEED AND JOIN BRITS ROAD, CROSS OVER (R80) MABOPANE HIGHWAY TURN RIGHT INTO HEINRICH AVENUE TURN RIGHT INTO WONDERPARK SHOPPING CENTRE DROP OFF AND LOAD, FROM WONDERPARK SHOPPING CENTRE TURN LEFT INTO HEINRICH AVENUE TURN LEFT INTO BRITS ROAD PROCEED AND JOIN ROSSLYN ROAD INTO ROSSLYN SHOPPING CENTRE DROP OFF AND LOAD,

RETURN BACK SAME ROUTE TO WONDERBOOM STATION, TURN RIGHT INTO ONDERSTEPOORT ROAD PROCEED AND TURN RIGHT INTO LAVENDER ROAD PROCEED AND TURN LEFT INTO ZAMBESI ROAD PROCEED, PASS SINOVILLE, PASS KOLONADE PROCEED AND TURN RIGHT INTO N1 SOUTH PROCEED AND TURN LEFT INTO STORNVOEL / MAMELODI OFF RAMP PROCEED AND TURN LEFT STORMVOEL ROAD TURN RIGHT INTO MASAKHANE ROAD TURN RIGHT INTO ZASM STREET, TURN RIGHT INTO DENNEBOOM STATION DROP OFF.

7.2.1.5. DENNEBOOM/MAMELODI EAST TAXI RANK (Origin), WONDERBOOM STATION/WONDERPARK/ROSSLYN (Destination) - GPTSHMATA1931A1(1001MY1000N900052125)FROM DENNEBOOM/MAMELODI EAST TAXI RANK LOAD, INTO TSAMAYA ROAD PROCEED AND JOIN STORMVOEL PROCEED TURN RIGHT INTO N1 TO PIETERSBURG PROCEED TURN LEFT INTO ZAMBESI DRIVE PROCEED PASS KOLONADE, SINOVILLE PROCEED AND TURN RIGHT INTO LAVENDER ROAD, TURN LEFT INTO ONDERSTEPOORT, PROCEED AND PASS AKASIA, PROCEED AND JOIN BRITS ROAD PROCEED AND JOIN ROSSELYN ROAD, PROCEED STRAIGHT INTO ROSSLYN TAXI RANK DROP OFF AND LOAD.

RETURN BACK THE SAME ROUTE. DROP OFF AND LOAD.

7.2.1.6. DENNEBOOM/MAMELODI EAST TAXI RANK (Origin), TEMBISA OAKMOOR TAXI RANK (Destination) - GPTSHMATA1932(1001MY1001MK10052126)FROM DENNEBOOM/MAMELODI EAST TAXI RANK LOAD, PROCEED

AND JOIN MASAKHANE ROAD, PROCEED AND JOIN WATLOO ROAD, PROCEED AND JOIN WATER MEYER ROAD, TURN RIGHT INTO N4 WEST, PROCEED AND TURN LEFT INTO N1 SOUTH, PROCEED TURN LEFT INTO JAN SMUTS OFF RAMP (R21) PROCEED AND TURN LEFT INTO OLIFANTSFONTEIN OFF RAMP, TURN RIGHT OLD KEMPTON PARK ROAD DROP OFF, PROCEED STRAIGHT AND TURN LEFT INTO OLD KEMPTON PARK DROP OFF ROAD, TURN RIGHT INTO TEMBISA SOUTH ROAD DROP OFF, PROCEED AND TURN LEFT INTO BRIAN MAZIBUKO STREET DROP OFF, PROCEED STRAIGHT INTO TEMBISA OAKMOOR TAXI RANK DROP OFF AND LOAD.

RETURN BACK THE SAME ROUTE.

7.2.1.7. DENNEBOOM/MAMELODI EAST TAXI RANK (Origin), TEMBISA OAKMOOR TAXI RANK (Destination) GPTSHMATA1932A1(1001MY1001MK10052127)FROM DENNEBOOM/MAMELODI EAST TAXI RANK LOAD,
PROCEED AND JOIN MASAKHANE ROAD, PROCEED AND JOIN WATLOO ROAD, PROCEED AND JOIN WATER
MEYER ROAD, TURN RIGHT INTO N4 WEST, PROCEED AND TURN LEFT INTO N1 SOUTH, PROCEED TURN LEFT
INTO BOTHA AVENUE, DROP OFF AT IRENE STATION, PROCEED AND JOIN IRENE ROAD, PROCEED STRAIGHT
UNTIL AT OLIFANTS FONTEIN ROAD DROP OFF, PROCEED AND PASS TEMBISA HOSPITAL DROP OFF,
PROCEED AND JOIN BRIAN MAZIBUKO STREET, PROCEED STRAIGHT INTO TEMBISA OAKMOOR TAXI RANK
DROP OFF AND LOAD

RETURN BACK THE SAME ROUTE.

7.2.1.8. DENNEBOOM STATION MAIN TAXI RANK (Origin), NELLMAPIUS\EXT1,2,3,4 (Destination) GPTSHMATA1916(1001MY1001PO00052312)FROM DENNEBOOM STATION MAIN TAXI RANK .TURN LEFT INTO
MASAKHANE ROAD,JOIN SIMON VERMOOTEN ROAD,DROP OFF AND LOAD,TURN LEFT INTO PRETORIA
ROAD,TURN LEFT INTO LOV DRIVE AVENUE INTO NELLMAPIUS. DROP OFF AND LOAD.

RETURN BACK THE SAME ROUTES.

7.2.1.9. DENNEBOOM/MAMELODI EAST TAXI RANK (Origin), SILVERLAKE TEMORARY ALLOCATED TAXI RANK (Destination) - GPTSHMATA1920(1001MY1000MM00052112)FROM DENNEBOOM/MAMELODI EAST TAXI RANK LOAD, PROCEED AND JOIN MASAKHANE ROAD, PROCEED AND JOIN SIMON VER MOOTEN ROAD DROP OFF AND LOAD, PROCEED AND TURN LEFT INTO LYNWOOD ROAD DROP OFF AND LOAD, PROCEED AND PASS HANSDRIJDOM ROAD, PROCEED STRAIGHT INTO SILVERLAKE TEMPORARY ALLOCATED TAXI RANK DROP OFF AND LOAD.

# RETURN

FROM SILVERLAKE TEMPORARY ALLOCATED TAXI RANK LOAD, PROCEED AND JOIN LYNWOOD ROAD, PROCEED STRAIGHT AND TURN RIGHT INTO SIMON VER MOOTEN ROAD DROP OFF AND LOAD, PROCEED AND JOIN ZASAM STREET DROP OFF AND LOAD, PROCEED AND TURN RIGHT INTO MASAKHANE ROAD, PROCEED INTO DENNEBOOM/MAMELODI EAST TAXI RANK.

7.2.1.1 DENNEBOOM/MAMELODI EAST TAXI RANK (Origin), MARABASTAD VIA GEZINA/SOUTPAN/CHAMBELIN (Destination) - GPTSHMATA1903A4(1001MY1001IF00052052)FROM MAMELODI EAST TAXI RANK, LOAD, TURN LEFT INTO TSAMAYA ROAD, TURN RIGHT INTO CROSS ROAD, PROCEED INTO LEDWABA STREET, PROCEED INTO SIBANDA STREET, TURN RIGHT INTO TSAMAYA ROAD, PASS DENNEBOOM TAXI RANK, PROCEED TO STORMVEOL ROAD, TURN LEFT INTO SOUTPAN ROAD, PROCEED TO DR SALVAGE ROAD, PROCEED STRAIGHT INTO BLOED STREET, OFFLOAD AND LOAD, PROCEED AND TURN RIGHT INTO JERUSALEM STREET, PROCEED AND ENTER MARABASTAD MAIN TAXI RANK, OFFLOAD AND LOAD.

RETURN USING SAME ROUTE

7.2.1.1 DENNEBOOM/MAMELODI EAST TAXI RANK (Origin), MARABASTAD VIA GEZINA/SOUTPAN/CHAMBELIN (Destination) - GPTSHMATA1903A3(1001MY1001IF00052051)FROM MAMELODI EAST TAXI RANK, LOAD, TURN LEFT INTO TSAMAYA ROAD, TURN RIGHT INTO CROSS ROAD, PROCEED INTO LEDWABA STREET, PROCEED INTO SIBANDA STREET, TURN RIGHT INTO TSAMAYA ROAD, PASS DENNEBOOM TAXI RANK, PROCEED TO STORMVEOL ROAD, PROCEED TO MICHAEL BRINK STREET, TURN LEFT INTO D.F. MALAN, TURN RIGHT INTO H.F VERWOED DRIVE, PROCEED AND TURN RIGHT INTO DR SALVAGE ROAD, PROCEED TURN LEFT INTO BLOED STREET, PROCEED TURN RIGHT INTO JERUSALEM STREET, PROCEED AND ENTER JERUSALEM TAXI RANK, OFFLOAD AND LOAD ALL THE WAY.

# RETURN ROUTE:

FROM JERUSALEM TAXI RANK, LOAD, PROCEED TO BOOM STREET, PROCEED AND TURN LEFT INTO DR SALVAGE STREET, PROCEED AND TURN LEFT INTO VOORTREKKER ROAD, PROCEED TURN RIGHT INTO

FREDERIKA STREET, PROCEED AND TURN RIGHT INTO FRATES STREET, PROCEED AND TURN LEFT INTO MICHAEL BRINK, PROCEED TO STORMVOEL ROAD, PROCEED AND TURN RIGHT INTO MASAKHANE ROAD, PROCEED INTO TSAMAYA ROAD, TURN LEFT INTO SIBANDA STREET, TURN RIGHT INTO LEDWABA STREET, PROCEED INTO CROSS ROAD, PROCEED AND TURN LEFT INTO TSAMAYA ROAD, PROCEED AND ENTER MAMELODI EAST TAXI RANK, OFFLOAD AND ALL THE WAY.

7.2.1.1 NELLMAPIUS TAXI RANK (Origin), MARABASTAD\JERUSELEM TAXI RANK (Destination) GPTSHMATA1904(1000PO1001IF00052069)FROM NELLMAPIUS TOWNSHIP MAIN TAXI RANK, LOAD, PROCEED
TO ALWYN STREET, TURN RIGHT INTO OLD PRETORIA STREET, TURN RIGHT INTO HANS STRYDOM, TURN
RIGHT INTO N4 WEST, PROCEED TO PRETORIUS STREET, PROCEED AND TURN RIGHT INTO BOSMAN
STREET, PROCEED TURN LEFT INTO BLOEDSTREET, PROCEED TURN RIGHT INTO JERUSALEM STREET,
PROCEED AND ENTER JERUSALEM TAXI RANK, OFFLOAD AND LOAD.

#### **RETURN ROUTE:**

FROM JERUSALEM TAXI RANK, LOAD, PROCEED TO BOOM STREET, PROCEED AND TURN RIGHTY INTO ANDRIES STREET, PROCEED AND TUR NLEFT INTO SCHOEMAN STREET, PROCEED TO N2 EAST, PROCEED, TURN HANS STRYDOM STREET, PROCEED AND TURN LEFT INTO OLD PRETORIA ROAD, PROCEED AND TURN ALWYN STREET, PROCEED AND ENTER NELLMAPIUS TOWN, OFFLAOD AND LOAD ALL THE WAY.

7.2.1.1 DENNEBOOM STATION MAIN TAXI RANK (Origin), PRETORIA BLOED STREET MAIN TAXI RANK (Destination) - GPTSHMATA1901(1001MY1001OL00052037)FROM DENNEBOOM/MAMELODI EAST TAXI RANK, LOAD, TURN LEFT INTO TSAMAYA ROAD, PROCEED TO WATLOO ROAD, TURN RIGHT INTO OLD PRETORIA ROAD, PROCEED INTO CHURCH STREET, PROCEED AND TURN LEFT INTO PRINSLOO STREET, TURN RIGHT INTO PRETORIUS STREET, TURN RIGHT INTO VANDER WALT STREET, PROCEED AND TURN RIGHT INTO BLOED STREET TAXI RANK, OFFLOAD AND LOAD. OFFLOAD AND LOAD ALL THE WAY.

#### **RETURN ROUTE:**

FROM BLOED STREET MAIN TAXI RANK, LOAD, TURN RIGHT INTO PRINSLOO STREET, PROCEED AND TURN LEFT INTO VERMELEUN STREET, PROCEED INTO CHURCH STREET, PROCEED TO OLD PRETORIA ROAD, PROCEED AND TURN LEFT INTO WATLOO ROAD, TURN INTO ZASM STREET, TURN INTO MASAKHANE ROAD, PROCEED AND ENTER DENNEBOOM/ MAMELODI EAST TAXI RANK, OFFLOAD AND LOAD ALL THE WAY.

7.2.1.1 DENNEBOOM/MAMELODI EAST TAXI RANK (Origin), SILVERLAKE TEMORARY ALLOCATED TAXI RANK (Destination) - GPTSHMATA1920A1(1001MY1000MM00052113)FROM DENNEBOOM/MAMELODI EAST TAXI RANK LOAD, PROCEED INTO MASAKHANE ROAD, PROCEED AND JOIN SIMON VER MOOTEN ROAD DROP OFF AND LOAD, PROCEED AND TURN LEFT INTO OLD PRETORIA ROAD DROP OFF AND LOAD, PROCEED AND TURN RIGHT INTO LIBERTAS ROAD DROP OFF AND LOAD, PROCEED AND PASS HANSDRIJDOM ROAD, PROCEED INTO TRADE CENTRE DROP OFF AND LOAD.

RETURN BACK THE SAME ROUTE, DROP OFF AND LOAD.

7.2.1.1 DENNEBOOM/MAMELODI EAST TAXI RANK (Origin), CONSTANTIA PARK TEMPORARY ALLOCATED TAXI RANK (Destination) - GPTSHMATA1921(1001MY1205OE00052114)FROM DENNEBOOM/MAMELODI EAST TAXI RANK LOAD, PROCEED AND JOIN MASAKHANE ROAD, PROCEED AND JOIN SIMON VER MOOTEN ROAD DROP OFF AND LOAD, PROCEED AND TURN RIGHT INTO LYNWOOD ROAD DROP OFF AND LOAD, PROCEED AND TURN LEFT INTO GENERAL LOUIS BOTHA AVENUE DROP OFF AND LOAD, PROCEED STRAIGHT AND TURN LEFT INTO ATTER BURY ROAD DROP OFF AND LOAD, PROCEED TURN RIGHT INTO WINDSOR DRIVE DROP OFF AND LOAD, PROCEED AND TURN RIGHT INTO JAQUELINE STREET DROP OFF AND LOAD, PROCEED TURN LEFT INTO ISIE SMUTS STREET DROP OFF AND LOAD, PROCEED AND TURN LEFT INTO DUVERNOY STREET DROP OFF AND LOAD, PROCEED STRAIGHT INTO CONSTANTIA PARK TEMPORARY ALLOCATED TAXI RANK DROP OFF AND LOAD.

RETURN BACK THE SAME ROUTE, DROP OFF AND LOAD.

7.2.1.1 DENNEBOOM/MAMELODI EAST TAXI RANK (Origin), ELARDUSPARK VIA MORELETA PARK TEMPORARY ALLOCATED TAXI RANK (Destination) - GPTSHMATA1922(1001MY1205MT00052115)FROM DENNEBOOM/MAMELODI EAST TAXI RANK LOAD, PROCEED AND JOIN MASAKHANE ROAD, PROCEED AND JOIN WATLOO ROAD, PROCEED AND JOIN WATER MEYER STREET DROP OFF AND LOAD, PROCEED AND TURN RIGHT INTO CUSSONIA STREET DROP OFF AND LOAD, PROCEED AND TURN LEFT INTO MEIRING NAUDE STREET DROP OFF AND LOAD, PROCEED AND CROSS LYNWOOD ROAD, PROCEED STRAIGHT INTO N1 SOUTH, PROCEED STRIAGHT AND TURN LEFT INTO DELMAS OFF RAMP, TURN RIGHT INTO ELARDUS PARK SHOPPING CENTRE DROP OFF AND LOAD.

RETURN BACK THE SAME ROUTE, DROP OFF AND LOAD.

7.2.1.1 DENNEBOOM/MAMELODI EAST TAXI RANK (Origin), WOODLOANDS/MORELETA EAST TEMPORARY ALLOCATED TAXI RANK (Destination) - GPTSHMATA1923(1001MY1205MW00052116)FROM DENNEBOOM/MAMELODI EAST TAXI RANK LOAD, PROCEED AND JOIN MASAKHANE ROAD, TURN LEFT INTO SIMON VER MOOTEN ROAD DROP OFF AND LOAD, PROCEED AND TURN LEFT INTO OLD PRETORIA ROAD DROP OFF AND LOAD, PROCEED TURN RIGHT INTO LIBERTAS ROAD DROP OFF AND LOAD, PROCEED TURN LEFT INTO STELLENBERG AVENUE DROP OFF AND LOAD, PROCEED AND TURN RIGHT INTO HANS STRYDOM ROAD DROP OFF AND LOAD, PROCEED AND TURN LEFT INTO OLYMPUS DRIVE DROP OFF AND LOAD, PROCEED AND JOIN DEVILLE BOIS MARVIL DRIVE DROP OFF AND LOAD, PROCEED AND PASS WOOD LANDS BOULEVARD AND GOLF COURT DROP OFF AND LOAD, PROCEED STRAIGHT UPTO OLIVEWOOD CENTRE DROP OFF AND LOAD, PROCEED STRAIGHT UPTO BLARDUS PARK SHOPPING CENTRE DROP OFF AND LOAD.

RETURN BACK THE SAME ROUTE. DROP OFF AND LOAD.

7.2.1.1 DENNEBOOM/MAMELODI EAST TAXI RANK (Origin), MARABASTAD VIA GEZINA/SOUTPAN/CHAMBELIN (Destination) - GPTSHMATA1903A1(1001MY1001IF00052044)FROM DENNEBOOM TAXI RANK, LOAD, TURN LEFT INTO TSAMAYA ROAD, PROCEED TO STORMVOEL, PROCEED AND TURN LEFT INTO SOUTPAN ROAD, PROCEED TO BLOED STREET, OFFLOAD ONLY, TURN RIGHT INTO JERUSALEM STREET, PROCEED AND ENTER JERUSALEM TAXI RANK, OFFLOAD AND LOAD ALL THE WAY.

#### **RETURN ROUTE:**

FROM JERUSALEM TAXI RANK, LOAD, TURN RIGHT INTO BOOM STREET, PROCEED TO DR SALVAGE, PROCEED TO SOUTPAN ROAD, PROCEED AND TURN LEFT INTO SOUTPAN, PROCEED INTO MICHAEL BRINK, PROCEED TO STORMVOEL, PROCEED TO MASAKHANE ROAD, PROCEED AND TURN RIGHT INTO ZASM STREET, TURN RIGHT INTO MASAKHANE STREET, PROCEED AND ENTER DENNEBOOM TAXI RANK, OFFLOAD AND LOAD ALL THE WAY.

7.2.1.1 DENNEBOOM/MAMELODI EAST TAXI RANK (Origin), MARABASTAD VIA GEZINA/SOUTPAN/CHAMBELIN (Destination) - GPTSHMATA1903(1001MY1001IF00052042)(A)
FROM DENNEBOOM TAXI RANK, LOAD, TURN LEFT INTO TSAMAYA ROAD, PROCEED TO STORMVEOL ROAD, PROCEED TO MICHAEL BRINK STREET, TURN LEFT INTO D.F. MALAN, TURN RIGHT INTO H.F VERWOED DRIVE, PROCEED AND TURN RIGHT INTO DR SALVAGE ROAD, PROCEED TURN LEFT INTO BLOED STREET, PROCEED TURN RIGHT INTO JERUSALEM STREET, PROCEED AND ENTER JERUSALEM TAXI RANK, OFFLOAD AND LOAD ALL THE WAY.

# RETURN ROUTE:

FROM JERUSALEM TAXI RANK, LOAD, PROCEED TO BOOM STREET, PROCEED AND TURN LEFT INTO DR SALVAGE STREET, PROCEED AND TURN LEFT INTO VOORTREKKER ROAD, PROCEED TURN RIGHT INTO FREDERIKA STREET, PROCEED AND STURN RIGHT INTO FRATES STREET, PROCED AND TURN LEFT INTO MICHAEL BRIK, PROCEED TO STORMVOEL ROAD, PROCEED AND TURN RIGHT INTO MASAKHANE ROAD, PROCEED AND TURN RIGHT INTO ZASM STREET, TURN RIGHT INTO MASAKHANE STREET, PROCEED AND ENTER DENNEBOOM TAXI RANK, OFFLOAD AND LOAD ALL THE WAY.

7.2.1.2 DENNEBOOM STATION MAIN TAXI RANK (Origin), BOSMAN STATION TAXI RANK (Destination) GPTSHMATA1902(1001MY1001K100052041)FROM DENNEBOOM STATION MAIN TAXI RANK, LOAD, PROCEED
STRAIGHT INTO MASAKHANE ROAD, PROCEED STRAIGHT INTO WATLOO ROAD, PROCEED STRAIGHT INTO
WATERMEYER ROAD, PROCEED AND TURN RIGHT INTO N4 WEST, PROCEED STRAIGHT INTO PRETORIUS
STREET, PROCEED AND TURN LEFT INTO GORDON ROAD, LOAD AND OFFLOAD, PROCEED AND TURN RIGHT
INTO DUNCAN STREET, OFFLOAD ONLY, PROCEED AND TURN RIGHT INTO LYNWOOD ROAD, LOAD AND
OFFLOAD, PROCEED AND TURN RIGHT INTO PARK STREET, OFFLOAD, PROCEED AND TURN RIGHT INTO
STADIUM, PROCEED AND TURN LEFT INTO ANDRIES STREET OFFLOAD PROCEED AND TURN RIGHT INTO
BOSMAN STATION MAIN TAXI RANK, LOAD AND OFFLOAD.

RETURN USING SAME ROUTE:

7.2.1.2 DENNEBOOM\MAMELODI MAIN TAXI RANK (Origin), PRETORIA CBD (Destination) GPTSHMATA1901A1(1001MY1001OL00052038)ALTERNATIVE 1.
FROM DENNEBOOM STATION MAIN TAXI RANK, PROCEED AND JOIN PRETORIUS STREET, COLBAYN,
PROCEED AND TURN LEFT INTO HEMILTON ROAD, TURN RIGHT IN EASLYN STREET, PROCEED TO
SUNNYSIDE, JOIN SKINNER STREET, TURN RIGHT VAN DER WALT STRET, PROCEED INTO BLOED STREET,
PROCEED TO BLOED STREET MAIN TAXI RANK, OFFLOAD ONLY,

# RETURN ROUTE:

FROM BLOED STREET MAIN TAXI RANK, TURN RIGHT INTO BOOM STREET, TURN RIGHT INTO PRINSLOO STREET, LOAD, PROCEED AND TURN LEFT INTO SCHOEMAN STREET, PROCEED STRAIGHT INTO N4 EAST, TURN LEFT INTO WATERMEYER STREET, PROCEED STRAIGHT INTO WATLOO ROAD, PROCEED AND TURN

LEFT INTO ZASM STREET, PROCEED AND TURN RIGHT INTO MASAKHANE STREET, PROCEED AND ENTER DENNEBOOM STATION MAIN TAXI RANK. OFFLOAD AND LOAD.

7.2.1.2 DENNEBOOM/MAMELODI EAST TAXI RANK (Origin), ONBEKEND/WELBEKEND TEMPORARY ALLOCATED TAXI RANK (Destination) - GPTSHMATA1924(1001MY1205UD00052118)FROM DENNEBOOM/MAMELODI EAST TAXI RANK LOAD, PROCEED AND JOIN MASAKHANE ROAD, PROCEED AND JOIN SIMON VER MOOTEN ROAD DROP OFF AND LOAD, PROCEED AND TURN LEFT INTO LYWOOD ROAD DROP OFF AND LOAD, PROCEED AND TURN RIGHT INTO HANS STRYDOM ROAD DROP OFF AND LOAD, PROCEED AND TURN LEFT INTO GARSFONTEIN ROAD DROP OFF AND LOAD, PROCEED AND PASS PRETORIA EAST HOSPITAL DROP OFF AND LOAD, PASS WOODLANDS BOULEVARD, MOOIKLOOF, RIETFONTIEN, GROOTFONTEIN, TIERPOORT, PROCEED AND TURN LEFT INTO R25 TO BRONKHORSPRUIT, PROCEED AND TURN LEFT INTO M6(LYNWOOD ROAD) DROP OFF AND LOAD.

RETURN BACK THE SAME ROUTE, DROP OFF AND LOAD.

7.2.1.2 DENNEBOOM/MAMELODI EAST TAXI RANK (Origin), BROOKLYN TAXI RANK (Destination) GPTSHMATA1925(1001MY1000L300052119)FROM DENNEBOOM/MAMELODI EAST TAXI RANK LOAD, PROCEED
AND JOIN MASAKHANE ROAD, PROCEED AND JOIN SIMON VER MOOTEN ROAD DROP OFF AND LOAD,
PROCEED AND TURN RIGHT INTO N4, TO PRETORIA, PROCEED AND TURN LEFT INTO GORDON ROAD DROP
OFF AND LOAD, PROCEED AND JOIN DUNCAN ROAD DROP OFF AND LOAD, PROCEED UPTO BROOKLYN
SHOPPING CENTRE TAXI RANK DROP OFF AND LOAD.

#### RETURN ROUTE:

FROM BROOKLYN SHOPPING CENTRE TAXI RANK LOAD, PROCEED INTO DUNCAN STREET, PROCEED AND TURN RIGHT INTO LYNWOOD ROAD DROP OFF AND LOAD, PROCEED AND TURN LEFT INTO LYNBURN ROAD DROP OFF AND LOAD, PROCEED TURN RIGHT INTO WATER MEYER STREET DROP OFF AND LOAD, PROCEED AND JOIN WATLOO ROAD, TURN LEFT INTO ZASM ROAD, PROCEED STRAIGHT INTO DENNEBOOM/MAMELODI EAST TAXI RANK.

7.2.1.2 DENNEBOOM/MAMELODI EAST TAXI RANK (Origin), CENTURION TAXI RANK (Destination) GPTSHMATA1926(1001MY1001KT00052120)FROM DENNEBOOM/MAMELODI EAST MAIN TAXI RANK, LOAD,
PROCEED INTO MASAKHANE ROAD, PROCEED INTO WATLOO ROAD, PROCEED INTO WATERMEYER ROAD,
PROCEED AND TURN RIGHT INTO N4 WEST, PROCEED ANDD TURN LEFT INTO N1 SOUTH, PROCEED AND
OFFRAMP LEFT INTO JOHN VOSTER DRIVE, PROCEED AND TURN RIGHT INTO LENCHEN AVENUE, TURN LEFT
INTO SOUTH STREET, TURN LEFT INTO CENTURION MAIN TAXI RANK, OFFLOAD AND LOAD.

# RETURN TRIP.

FROM CENTURION MAIN TAXI RANK, LOAD, TURN RIGHT INTO SOUTH STREET, PROCEED AND TURN RIGHT INTO HEUEEL STREET, PROCEED AND TURN LEFT INTO JOHN VOSTER DRIVE, PROCEED AND TURN LEFT INTO N1 NORTH, PROCEED AND TURN LEFT INTO N4 EAST, PROCEED AND TURN LEFT INTO WATERMEYER ROAD, PROCEED AINTO WATLOO ROAD, TURN LEFT INTO ZASM STREET, PROCEED AND TURN RIGHT INTO MASAKHANE ROAD, PROCEED AND ENTER DENNEBOOM STATION MAIN TAXI RANK, OFFLOAD AND LOAD.

7.2.1.2 DENNEBOOM/MAMELODI EAST TAXI RANK (Origin), MARABASTAD VIA GEZINA/SOUTPAN/CHAMBELIN (Destination) - GPTSHMATA1903A2(1001MY1001IF00052045)FROM DENNEBOOM TAXI RANK, TURN RIGHT INTO TSAMAYA ROAD, PROCEED TO STORMVOEL ROAD, PROCEED TO MICHAEL BRINK, TURN LEFT INTO CHAMBERLIAN ROAD, PROCEED TURN RIGHT INTO SOUTPAN ROAD, PROCEED TO BLOED STREET, OFFLOAD ONLY, TURN RIGHT INTO JERUSALEM STREET, PROCEED AND ENTER JERUSALEM TAXI RANK, OFFLOAD AND LOAD ALL THE WAY.

# **RETURN ROUTE:**

FROM JERUSALEM TAXI RANK, LOAD, TURN RIGHT INTO BOOM STREET, PROCEED TO DR SALVAGE, PROCEED TO SOUTPAN ROAD, PROCEED AND TURN LEFT INTO SOUTPAN, PROCEED TO STORMVOEL, PROCEED TO MASAKHANE ROAD, PROCEED AND TURN RIGHT INTO ZASM STREET, TURN RIGHT INTO MASAKHANE STREET, PROCEED AND ENTER DENNEBOOM TAXI RANK, OFFLOAD AND LOAD ALL THE WAY

7.2.1.2 NELLMAPIUS MAIN TAXI RANK (Origin), PRINSLOO TEMPORARY ALLOCATED TAXI RANK (Destination) GPTSHMATA1905(1000PN1000LT00052070)FROM NELLMAPIUS MAIN TAXI RANK, LOAD, PROCEED TO ALWYN
STREET, TURN RIGHT INTO OLD PRETORIA ROAD, PROCEED TO CHURCH STREET, PROCEED AND TUR
NLEFT IJNTO PRINSLOO STREET, TURN RIGHT INTO PRETORIA STREET, PROCEED AND TURN RIGHT INTO
VANDERWALT STREET, PROCEED TO BLOED TAXI RANK, OFFLOAD, PROCEED AND TURN RIGHT INTO BOOM
STREET, PROCEED INTO PRINSLOO STREET, AND ENTER PRINSLOO STREET TEMPORARY RANK, OFFLOAD
AND LOAD ALL THE WAY.

RETURN ROUTE:

FROM PRINSLOO STREET TEMPORARY TAXI RANK, LOAD, PROCEED AND TURN LEFT INTO CHURCH STREET, PROCEED TO OLD PRETORIA ROAD, PROCEED AND TURN LEFT INTO ALWYN STREET, AND ENTER NELLMAPIUS TAXI RANK, OFFLOAD AND LOAD ALL THE WAY.

7.2.1.2 NELLMAPIUS MAIN TAXI RANK (Origin), BOSMAN STATION TAXI RANK (Destination) GPTSHMATA1906(1000PN10012J00052071)FROM NELLMAPIUS TAXI RANK, LOAD, PROCEED TO ALWYN
STREET, TURN LEFT INTO LESEDI STREET, PROCEED TO OLD PRETORIA ROAD, TURN LEFT INTO SIMON
VERMOTEN, PROCEED AND TURN RIGHT INTO N4, PROCEED TO PRETORIUS STREET, TURN LEFT INTO PAUL
KRUGER STREET,TURN RIGHT INTO SCHIDING STREET,PROCEED TO BOSMAN STATION, OFFLOAD,

RETURN BY TURNING RIGHT INTO JACOB MAREE STREET, TURN RIGHT INTO SCHOEMAN STREET, BACK INTO N4 EAST, PROCEED TURN LEFT INTO SIMON VERMOTEN, PROCEED AND TURN RIGHT INTO OLD PRETORIA ROAD, PROCEED AND ENTER NELLMAPIUS TAXI RANK, OFFLOAD AND LOAD ALL THE WAY.

7.2.1.2 NELLMAPIUS MAIN TAXI RANK (Origin), PRETORIA BLOED STREET MAIN TAXI RANK (Destination) GPTSHMATA1907(1000PN1001OL00052072)FROM NELLMIPIUS TAXI RANK, LOAD, PROCEED INTO ALWYN
STREET, TURN RIGHT INTO OLD PRETORIA ROAD, PROCEED AND TURN LEFT INTO WATERMEYER ROAD,
PROCEED AND TURN RIGHT INTO N4 WEST, PROCEED TO PRETORIA STREET, PROCEED AND TURN RIGHT
INTO BEATRICE STREET, PROCEEDAND TURN LEFT INTO DR SALVAGE ROAD, PROCEED TO BLOED STREET,
OFFLOAD AND LOAD ALL THE WAY.

# **RETURN ROUTE:**

FROM BLOED STREET, LOAD, TURN RIGHT INTO BOOM STREET, PROCEED AND TURN RIGHT INTO PRINSLOO STREET, PROCEED AND TURN RIGHT INTO PRINSLOO STREET, PROCEED AND TURN LEFT INTO WATERMEYER ROAD, PROCEED AND TURN RIGHT INTO PRETORIA ROAD, PROCEED AND TURN LEFT INTO ALWYN STREET, PROCEED AND ENTER NELLMAPIUS TAXI RANK, OFFLOAD AND LOAD ALL THE WAY.

7.2.1.2 NELLMAPIUS MAIN TAXI RANK (Origin), PRETORIA BLOED STREET MAIN TAXI RANK (Destination) GPTSHMATA1907A1(1000PN1001OL00052073)FROM NELLMIPIUS TAXI RANK, LOAD, PROCEED ALWYN STREET,
TURN RIGHT INTO OLD PRETORIA ROAD, PROCEED TRURN RIGHT INTO SILVERTON OAKLAND ROAD,
PROCEED TO STORMVOEL ROAD, PROCEED TO MICHAEL BRINK ROAD, PROCEED AND TURN LEFT INTO H.F.
VERWOED DRIVE, PROCEED AND TURN RIGHT INTO DOCTOR SAVAGE ROAD, PROCEDD TO BLOED STREET
RANK OFFLOAD AND LOAD ALL THE WAY.

# RETURN ROUTE:

FROM BLOED STREET TAXI RANK, TURN RIGHT INTO BOOM STREET, PROCEED TO DR SALVAGE ROAD, TURN LEFT INOT VOORTREKKER ROAD, PROCEED TURN RIGHT INTO FREDERIKA STREET, PROCEED AND TURN RIGHT INTO FRATES DRIVE, TURN LEFT INTO MICHAEL BRINK STREET, PROCEED TO STORMVOEL ROAD, PROCEED AND TURN RIGHT INTO SILVERTON AUCKLAND ROAD, PROCEED AND TURN RIGHT INTO PRETORIA ROAD, PROCEED AND TURN LEFT INTO ALWYN ROAD, PROCEED AND ENTER NELLMAPIUS TAXI RANK, OFFLOAD AND LOAD ALL THE WAY.

7.2.1.3 DENNEBOOM STATION MAIN TAXI RANK (Origin), BUFFERZONE/IKAGENG/PHOMOLONG/MAMELODI EXTENSION 6 TEMPORARY ALLOCATED TAXI RANK (Destination) GPTSHMATA1908(1001MY1000GX00052074)FROM DENNEBOOM STATION MAIN TAXI RANK, LOAD, TURN RIGHT INTO TSAMAYA ROAD PROCEED INTO SERAPENG STREET, PASS MAMELODI DAY HOSPITAL PROCEED ,TURN LEFT INTO MOTIMALENYORA STREET, DROP OFF AND LOAD,PROCEED AND TURN RIGHT INTO POLOMETSI STREET, DROP OFF AND LOAD,TURN RIGHT INTO MOLOKOLOKO STREET DROP OFF AND LOAD,PROCEED TURN RIGHT INTO HINTER LAND DRIVE,PROCEED AND PASS HANS STRYDOM ROAD, DROP OFF AND LOAD,PROCEED AND CHANGE INTO MOHWELERENG STREET PROCEED UP TO HANS STRYDOM ROAD DROP OFF AND LOAD.

RETURN BACK USING THE SAME ROUTES LOAD.

7.2.1.3 DENNEBOOM STATION MAIN TAXI RANK (Origin), SHELL GARAGE\PHOMOLONG\EXT 6 TEMPORARY ALLOCATED TAXI RANK (Destination) - GPTSHMATA1909(1001MY1000GX00052075)FROM DENNEBOOM STATION MAIN TAXI RANK, LOAD, TURN RIGHT INTO TSAMAYA ROAD PROCEED AND TURN RIGHT INTO HINTER LAND DRIVE PROCEED AND PASS HANS STRYDOM ROAD, DROP OFF AND LOAD, PROCEED AND CHANGE INTO MOHWELERENG STREET PROCEED UP TO HANS STRYDOM ROAD DROP OFF AND LOAD.

# RETURN1:

FROM MAHWELERENG TURN LEFT INTO HANS STRYDOM ROAD, PROCEED TURN RIGHT INTO HINTER LAND DRIVE, PROCEED TURN LEFT INTO TSAMAYA ROAD PROCEED TURN LEFT INTO DENNEBOOM MAIN TAXI RANK, DROP OFF AND LOAD.

- 7.2.1.3 DENNEBOOM STATION MAIN TAXI RANK (Origin), LION BRIDGE\MOTIMALENYORA\EXT 4 TEMPORARY ALLOCATED TAXI RANK (Destination) GPTSHMATA1910(1001MY1001MY00052076)FROM DENNEBOOM STATION MAIN TAXI RANK .TURN RIGHT INTO TSAMAYA ROAD PROCEED AND TURN RIGHT INTO PHIRI STREET PROCEED TURN LEFT INTO HINTER LAND DRIVE PROCEED AND TURN LEFT INTO BROADWAY DRIVE ,PROCEED AND JOIN PHATUDI STREET,PROCEED TURN LEFT INTO TSAMAYA ROAD ,PROCEED NAD TURN LEFT INTO THE DENNEBOOM MAIN TAXI RANK.DROP OFF AND LOAD.
- 7.2.1.3 DENNEBOOM STATION MAIN TAXI RANK (Origin), PHASE 5\RDP\LUSAKA\EXT11\EXT 5 TEMPORARY ALLOACTED TAXI RANK (Destination) GPTSHMATA1911(1001MY1205RN00052079)FROM DENNEBOOM STATION MAIN TAXI RANK .TURN RIGHT INTO TSAMAYA ROAD PROCEED AND TURN RIGHT INTO SHILOBANE STREET DROP OFF AND LOAD,PROCEED TURN LEFT INTO HANS STRYDOM ROAD,PROCEED AND TURN RIGHT INTO HECTOR PIETERSON DRIVE DROP OFF AND LOAD.

RETURN BACK USING THE SAME ROUTES.

- 7.2.1.3 DENNEBOOM STATION MAIN TAXI RANK (Origin), MAHUBE\EXT10\EXT17 TEMPORARY ALLOCATED TAXI RANK (Destination) GPTSHMATA1912(1001MY1000NP00052081)FROM DENNEBOOM STATION MAIN TAXI RANK .TURN RIGHT INTO TSAMAYA ROAD PROCEED AND TURN RIGHT INTO MALULEKE STREET, JOIN HANS STRYDOM, TURN LEFT IN TSAMAYA ROAD PROCEED AND TURN LEFT INTO DENNEBOOM STATION MAIN TAXI RANK
- 7.2.1.3 DENNEBOOM STATION MAIN TAXI RANK (Origin), SANDS\MASEKO TEMPORARY ALLOCATED TAXI RANK (Destination) GPTSHMATA1913(1001MY138EEQ00052086)FROM DENNEBOOM STATION MAIN TAXI RANK .TURN RIGHT INTO TSAMAYA ROAD PROCEED AND TURN LEFT INTO DR REBEIRO DRIVE, TURN RIGHT INTO SHABANGU STREET, AND PROCEED PASS MASEKO SHOPPING CENTRE, PROCEED AND JOIN TSOMO STREET, TURN LEFT INTO SIBANDA STREET, DROP OFF AND LOAD PROCEED TO WATERKLOOF STREET.THEN JOIN TSAMAYA ROAD, DROP OFF AND LOAD, THE PROCEED TO DENNEBOOM STATION MAIN TAXI RANK,

RETURN BACK USING THE SAME ROUTES.

7.2.1.3 DENNEBOOM STATION MAIN TAXI RANK (Origin), SANDS\KUBONE TEMPORARY ALLOCATED TAXI RANK (Destination) - GPTSHMATA1914(1001MY138AP600052094)FROM DENNEBOOM STATION MAIN TAXI RANK .TURN LEFT INTO TSAMAYA ROAD ,TURN RIGHT INTO MAKHUBELA STREET,DROP OFF AND LOAD ,JOIN KUBONE STREET,PROCEED INTO H.M PITJE STREET,TURN LEFT INTO TSOMO STREET DROP OFF AND LOAD,PROCEED TO BALEBOGENG CENTRE,DROP OFF AND LOAD.

RETURN BACK USING THE SAME ROUTES.

7.2.1.3 DENNEBOOM STATION MAIN TAXI RANK (Origin), NEW ROAD\B3 TEMPORARY ALLOCATED TAXI RANK (Destination) - GPTSHMATA1915(1001MY13743Y00052095)FROM DENNEBOOM STATION MAIN TAXI RANK LOAD, TURN LEFT INTO TSAMAYA ROAD ,TURN RIGHT INTO MAKHUBELA STREET, DROP OFF AND LOAD,TURN LEFT INTO SHABANGU STREET, DROP OFF AND LOAD, TURN RIGHT INTO SIBANDA STREET, DROP OFF AND LOAD, PROCEED AND TURN RIGHT INTO MASEHLE STREET, DROP OFF AND LOAD, TURN RIGHT INTO KUBONE STREET, DROP OFF AND LOAD,

# **RETURN**

FROM KUBONE STREET, PROCEED INTO MAKHUBELA STREET, DROP OFF AND LOAD, PROCEED AND TURN LEFT INTO TSAMAYA ROAD, DROP OFF AND LOAD, TURN RIGHT INTO DENNEBOOM STATION MAIN TAXI RANK.DROP OFF AND LOAD.

7.2.1.3 DENNEBOOM/MAMELODI EAST TAXI RANK (Origin), WATERKLOOF VIA HYPERAMA (INFORMALTAXI RANK) (Destination) - GPTSHMATA1917(1001MY1205O400052097)FROM DENNEBOOM/MAMELODI EAST TAXI RANK LOAD, PROCEED INTO MASAKHANE ROAD, DROP OFF AND LOAD PROCEED AND JOIN WATLOO ROAD, DROP OFF AND LOAD, PROCEED AND JOIN WATER MEYER STREET, DROP OFF AND LOAD, TURN LEFT INTO GLENWOOD ROAD, DROP OFF AND LOAD PROCEED AND TURN RIGHT INTO INGERSOL ROAD DROP OFF AND LOAD, PROCEED AND JOIN LOIS AVENUE DROP OFF AND LOAD, PROCEED STRAIGHT AND TURN RIGHT INTO HYPERAMA SHOPPING CENTRE DROP OFF AND LOAD.

RETURN BACK THE SAME ROUTE TO DENNEBOOM/ MAMELODI EAST TAXI RANK DROP OFF AND LOAD.

7.2.1.3 DENNEBOOM/MAMELODI EAST TAXI RANK (Origin), WATERKLOOF VIA LYNWOOD ROAD (BROOKLYN SHOPPING CENTRE) (Destination) - GPTSHMATA1918(1001MY1205O400052098)FROM DENNEBOOM/MAMELODI EAST TAXI RANK LOAD, PROCEED INTO MASAKHANE ROAD, PROCEED AND JOIN WATLOO ROAD, PROCEED AND JOIN WATER MEYER ROAD DROP OFF AND LOAD, PROCEED AND JOIN LYNBURG STREET DROP OFF AND LOAD, PROCEED AND TURN LEFT INTO GLENWOOD ROAD DROP OFF AND LOAD, TURN RIGHT INTO LYNWOOD ROAD DROP OFF AND LOAD, PROCEED STRAIGHT AND TURN LEFT INTO DUNCAN ROAD DROP OFF AND LOAD, TURN LEFT INTO CROWN STREET DROP OFF AND LOAD, PROCEED AND TURN RIGHT INTO BROOKLYN SHOPPING CENTRE DROP OFF AND LOAD.

RETURN BACK THE SAME ROUTE, DROP OFF AND LOAD.

7.2.1.4 DENNEBOOM/MAMELODI EAST TAXI RANK (Origin), ERASMUS KLOOF TAXI RANK (Destination) GPTSHMATA1919(1001MY10011Q00052099)FROM DENNEBOOM/MAMELODI EAST TAXI RANK LOAD, PROCEED
INTO MASAKHANE ROAD, TURN LEFT INTO SIMON VER MOOTEN ROAD DROP OFF AND LOAD, PROCEED
STRAIGHT AND TURN LEFT INTO LYNWOOD ROAD DROP OFF AND LOAD, TURN RIGHT INTO HANS STRYDOM
ROAD DROP OFF AND LOAD, PROCEED AND TURN LEFT INTO DELFY STREET DROP OFF AND LOAD,
PROCEED AND TURN RIGHT INTO RUBEN STEIN ROAD DROP OFF AND LOAD, PROCEED STRAIGHT INTO
ERASMUS KLOOF TAXI RANK DROP OFF AND LOAD.

RETURN BACK THE SAME ROUTE, AND DROPPING OFF AND LOAD.

1) AOGPGP0118206 2) FZ MONONYANE 5303305402086

3) 2982 SECTION K, MAMELODI WEST, PRETORIA, 0122 MAMELODI AMALGAMATED TAXI ASSOCIATION

4) not available New OL

5) 1 x 21 (Seating)

6)

Gazette Number: GPGTSHW 698 (10 Nov 2015)

- 7.1.) Proposed List of Routes
- 7.1.1.) Minibus taxi-type service
- 7.1.1.1. DENNEBOOM\MAMELODI MAIN TAXI RANK (Origin), PRETORIA CBD (Destination) GPTSHMATA1901A1(1001MY1001OL00052038)ALTERNATIVE 1.
  FROM DENNEBOOM STATION MAIN TAXI RANK, PROCEED AND JOIN PRETORIUS STREET, COLBAYN,

PROCEED AND TURN LEFT INTO HEMILTON ROAD, TURN RIGHT IN EASLYN STREET, PROCEED TO SUNNYSIDE, JOIN SKINNER STREET, TURN RIGHT VAN DER WALT STREET, PROCEED INTO BLOED STREET, PROCEED TO BLOED STREET MAIN TAXI RANK, OFFLOAD ONLY,

# RETURN ROUTE:

FROM BLOED STREET MAIN TAXI RANK, TURN RIGHT INTO BOOM STREET, TURN RIGHT INTO PRINSLOO STREET, LOAD, PROCEED AND TURN LEFT INTO SCHOEMAN STREET, PROCEED STRAIGHT INTO N4 EAST, TURN LEFT INTO WATERMEYER STREET, PROCEED STRAIGHT INTO WATLOO ROAD, PROCEED AND TURN LEFT INTO ZASM STREET, PROCEED AND TURN RIGHT INTO MASAKHANE STREET, PROCEED AND ENTER DENNEBOOM STATION MAIN TAXI RANK. OFFLOAD AND LOAD.

7.1.1.2. DENNEBOOM STATION MAIN TAXI RANK (Origin), BOSMAN STATION TAXI RANK (Destination) GPTSHMATA1902(1001MY1001K100052041)FROM DENNEBOOM STATION MAIN TAXI RANK, LOAD, PROCEED
STRAIGHT INTO MASAKHANE ROAD, PROCEED STRAIGHT INTO WATLOO ROAD, PROCEED STRAIGHT INTO
WATERMEYER ROAD, PROCEED AND TURN RIGHT INTO N4 WEST, PROCEED STRAIGHT INTO PRETORIUS
STREET, PROCEED AND TURN LEFT INTO GORDON ROAD, LOAD AND OFFLOAD, PROCEED AND TURN RIGHT
INTO DUNCAN STREET, OFFLOAD ONLY, PROCEED AND TURN RIGHT INTO LYNWOOD ROAD, LOAD AND
OFFLOAD, PROCEED AND TURN RIGHT INTO PARK STREET, OFFLOAD, PROCEED AND TURN RIGHT INTO
STADIUM, PROCEED AND TURN LEFT INTO ANDRIES STREET OFFLOAD PROCEED AND TURN RIGHT INTO
BOSMAN STATION MAIN TAXI RANK, LOAD AND OFFLOAD.

RETURN USING SAME ROUTE:

7.1.1.3. DENNEBOOM STATION MAIN TAXI RANK (Origin), PRETORIA BLOED STREET MAIN TAXI RANK (Destination) - GPTSHMATA1901(1001MY1001OL00052037)FROM DENNEBOOM/MAMELODI EAST TAXI RANK, LOAD, TURN LEFT INTO TSAMAYA ROAD, PROCEED TO WATLOO ROAD, TURN RIGHT INTO OLD PRETORIA ROAD, PROCEED INTO CHURCH STREET, PROCEED AND TURN LEFT INTO PRINSLOO STREET, TURN RIGHT INTO PRETORIUS STREET, TURN RIGHT INTO VANDER WALT STREET, PROCEED AND TURN RIGHT INTO BLOED STREET TAXI RANK, OFFLOAD AND LOAD. OFFLOAD AND LOAD ALL THE WAY.

# RETURN ROUTE:

FROM BLOED STREET MAIN TAXI RANK, LOAD, TURN RIGHT INTO PRINSLOO STREET, PROCEED AND TURN LEFT INTO VERMELEUN STREET, PROCEED INTO CHURCH STREET, PROCEED TO OLD PRETORIA ROAD,

PROCEED AND TURN LEFT INTO WATLOO ROAD, TURN INTO ZASM STREET, TURN INTO MASAKHANE ROAD, PROCEED AND ENTER DENNEBOOM/ MAMELODI EAST TAXI RANK, OFFLOAD AND LOAD ALL THE WAY.

7.1.1.4. DENNEBOOM/MAMELODI EAST TAXI RANK (Origin), MARABASTAD VIA GEZINA/SOUTPAN/CHAMBELIN (Destination) - GPTSHMATA1903(1001MY1001IF00052042)(A)
FROM DENNEBOOM TAXI RANK, LOAD, TURN LEFT INTO TSAMAYA ROAD, PROCEED TO STORMVEOL ROAD, PROCEED TO MICHAEL BRINK STREET, TURN LEFT INTO D.F. MALAN, TURN RIGHT INTO H.F VERWOED DRIVE, PROCEED AND TURN RIGHT INTO DR SALVAGE ROAD, PROCEED TURN LEFT INTO BLOED STREET, PROCEED TURN RIGHT INTO JERUSALEM STREET, PROCEED AND ENTER JERUSALEM TAXI RANK, OFFLOAD AND LOAD ALL THE WAY.

#### **RETURN ROUTE:**

FROM JERUSALEM TAXI RANK, LOAD, PROCEED TO BOOM STREET, PROCEED AND TURN LEFT INTO DR SALVAGE STREET, PROCEED AND TURN LEFT INTO VOORTREKKER ROAD, PROCEED TURN RIGHT INTO FREDERIKA STREET, PROCEED AND STURN RIGHT INTO FRATES STREET, PROCED AND TURN LEFT INTO MICHAEL BRIK, PROCEED TO STORMVOEL ROAD, PROCEED AND TURN RIGHT INTO MASAKHANE ROAD, PROCEED AND TURN RIGHT INTO ZASM STREET, TURN RIGHT INTO MASAKHANE STREET, PROCEED AND ENTER DENNEBOOM TAXI RANK, OFFLOAD AND LOAD ALL THE WAY.

7.1.1.5. DENNEBOOM/MAMELODI EAST TAXI RANK (Origin), MARABASTAD VIA GEZINA/SOUTPAN/CHAMBELIN (Destination) - GPTSHMATA1903A1(1001MY1001IF00052044)FROM DENNEBOOM TAXI RANK, LOAD, TURN LEFT INTO TSAMAYA ROAD, PROCEED TO STORMVOEL, PROCEED AND TURN LEFT INTO SOUTPAN ROAD, PROCEED TO BLOED STREET, OFFLOAD ONLY, TURN RIGHT INTO JERUSALEM STREET, PROCEED AND ENTER JERUSALEM TAXI RANK, OFFLOAD AND LOAD ALL THE WAY.

#### **RETURN ROUTE:**

FROM JERUSALEM TAXI RANK, LOAD, TURN RIGHT INTO BOOM STREET, PROCEED TO DR SALVAGE, PROCEED TO SOUTPAN ROAD, PROCEED AND TURN LEFT INTO SOUTPAN, PROCEED INTO MICHAEL BRINK, PROCEED TO STORMVOEL, PROCEED TO MASAKHANE ROAD, PROCEED AND TURN RIGHT INTO ZASM STREET, TURN RIGHT INTO MASAKHANE STREET, PROCEED AND ENTER DENNEBOOM TAXI RANK, OFFLOAD AND LOAD ALL THE WAY.

7.1.1.6. DENNEBOOM/MAMELODI EAST TAXI RANK (Origin), MARABASTAD VIA GEZINA/SOUTPAN/CHAMBELIN (Destination) - GPTSHMATA1903A2(1001MY1001IF00052045)FROM DENNEBOOM TAXI RANK, TURN RIGHT INTO TSAMAYA ROAD, PROCEED TO STORMVOEL ROAD, PROCEED TO MICHAEL BRINK, TURN LEFT INTO CHAMBERLIAN ROAD, PROCEED TURN RIGHT INTO SOUTPAN ROAD, PROCEED TO BLOED STREET, OFFLOAD ONLY, TURN RIGHT INTO JERUSALEM STREET, PROCEED AND ENTER JERUSALEM TAXI RANK, OFFLOAD AND LOAD ALL THE WAY.

# **RETURN ROUTE:**

FROM JERUSALEM TAXI RANK, LOAD, TURN RIGHT INTO BOOM STREET, PROCEED TO DR SALVAGE, PROCEED TO SOUTPAN ROAD, PROCEED AND TURN LEFT INTO SOUTPAN, PROCEED TO STORMVOEL, PROCEED TO MASAKHANE ROAD, PROCEED AND TURN RIGHT INTO ZASM STREET, TURN RIGHT INTO MASAKHANE STREET, PROCEED AND ENTER DENNEBOOM TAXI RANK, OFFLOAD AND LOAD ALL THE WAY

7.1.1.7. DENNEBOOM/MAMELODI EAST TAXI RANK (Origin), MARABASTAD VIA GEZINA/SOUTPAN/CHAMBELIN (Destination) - GPTSHMATA1903A3(1001MY1001IF00052051)FROM MAMELODI EAST TAXI RANK, LOAD, TURN LEFT INTO TSAMAYA ROAD, TURN RIGHT INTO CROSS ROAD, PROCEED INTO LEDWABA STREET, PROCEED INTO SIBANDA STREET, TURN RIGHT INTO TSAMAYA ROAD, PASS DENNEBOOM TAXI RANK, PROCEED TO STORMVEOL ROAD, PROCEED TO MICHAEL BRINK STREET, TURN LEFT INTO D.F. MALAN, TURN RIGHT INTO H.F VERWOED DRIVE, PROCEED AND TURN RIGHT INTO DR SALVAGE ROAD, PROCEED TURN LEFT INTO BLOED STREET, PROCEED TURN RIGHT INTO JERUSALEM STREET, PROCEED AND ENTER JERUSALEM TAXI RANK, OFFLOAD AND LOAD ALL THE WAY.

# RETURN ROUTE:

FROM JERUSALEM TAXI RANK, LOAD, PROCEED TO BOOM STREET, PROCEED AND TURN LEFT INTO DR SALVAGE STREET, PROCEED AND TURN LEFT INTO VOORTREKKER ROAD, PROCEED TURN RIGHT INTO FREDERIKA STREET, PROCEED AND TURN RIGHT INTO FRATES STREET, PROCEED AND TURN LEFT INTO MICHAEL BRINK, PROCEED TO STORMVOEL ROAD, PROCEED AND TURN RIGHT INTO MASAKHANE ROAD, PROCEED INTO TSAMAYA ROAD, TURN LEFT INTO SIBANDA STREET, TURN RIGHT INTO LEDWABA STREET, PROCEED INTO CROSS ROAD, PROCEED AND TURN LEFT INTO TSAMAYA ROAD, PROCEED AND ENTER MAMELODI EAST TAXI RANK, OFFLOAD AND ALL THE WAY.

7.1.1.8. DENNEBOOM/MAMELODI EAST TAXI RANK (Origin), MARABASTAD VIA GEZINA/SOUTPAN/CHAMBELIN

(Destination) - GPTSHMATA1903A4(1001MY1001IF00052052)FROM MAMELODI EAST TAXI RANK, LOAD, TURN LEFT INTO TSAMAYA ROAD, TURN RIGHT INTO CROSS ROAD, PROCEED INTO LEDWABA STREET, PROCEED INTO SIBANDA STREET, TURN RIGHT INTO TSAMAYA ROAD, PASS DENNEBOOM TAXI RANK, PROCEED TO STORMVEOL ROAD, TURN LEFT INTO SOUTPAN ROAD, PROCEED TO DR SALVAGE ROAD, PROCEED STRAIGHT INTO BLOED STREET, OFFLOAD AND LOAD, PROCEED AND TURN RIGHT INTO JERUSALEM STREET, PROCEED AND ENTER MARABASTAD MAIN TAXI RANK, OFFLOAD AND LOAD.

RETURN USING SAME ROUTE

7.1.1.9. NELLMAPIUS TAXI RANK (Origin), MARABASTAD\JERUSELEM TAXI RANK (Destination) GPTSHMATA1904(1000PO1001IF00052069)FROM NELLMAPIUS TOWNSHIP MAIN TAXI RANK, LOAD, PROCEED
TO ALWYN STREET, TURN RIGHT INTO OLD PRETORIA STREET, TURN RIGHT INTO HANS STRYDOM, TURN
RIGHT INTO N4 WEST, PROCEED TO PRETORIUS STREET, PROCEED AND TURN RIGHT INTO BOSMAN
STREET, PROCEED TURN LEFT INTO BLOEDSTREET, PROCEED TURN RIGHT INTO JERUSALEM STREET,
PROCEED AND ENTER JERUSALEM TAXI RANK, OFFLOAD AND LOAD.

#### **RETURN ROUTE:**

FROM JERUSALEM TAXI RANK, LOAD, PROCEED TO BOOM STREET, PROCEED AND TURN RIGHTY INTO ANDRIES STREET, PROCEED AND TUR NLEFT INTO SCHOEMAN STREET, PROCEED TO N2 EAST, PROCEED, TURN HANS STRYDOM STREET, PROCEED AND TURN LEFT INTO OLD PRETORIA ROAD, PROCEED AND TURN ALWYN STREET, PROCEED AND ENTER NELLMAPIUS TOWN, OFFLAOD AND LOAD ALL THE WAY.

7.1.1.1 NELLMAPIUS MAIN TAXI RANK (Origin), PRINSLOO TEMPORARY ALLOCATED TAXI RANK (Destination) - GPTSHMATA1905(1000PN1000LT00052070)FROM NELLMAPIUS MAIN TAXI RANK, LOAD, PROCEED TO ALWYN STREET, TURN RIGHT INTO OLD PRETORIA ROAD, PROCEED TO CHURCH STREET, PROCEED AND TUR NLEFT IJNTO PRINSLOO STREET, TURN RIGHT INTO PRETORIA STREET, PROCEED AND TURN RIGHT INTO VANDERWALT STREET, PROCEED TO BLOED TAXI RANK, OFFLOAD, PROCEED AND TURN RIGHT INTO BOOM STREET, PROCEED INTO PRINSLOO STREET, AND ENTER PRINSLOO STREET TEMPORARY RANK, OFFLOAD AND LOAD ALL THE WAY.

#### RETURN ROUTE:

FROM PRINSLOO STREET TEMPORARY TAXI RANK, LOAD, PROCEED AND TURN LEFT INTO CHURCH STREET, PROCEED TO OLD PRETORIA ROAD, PROCEED AND TURN LEFT INTO ALWYN STREET, AND ENTER NELLMAPIUS TAXI RANK, OFFLOAD AND LOAD ALL THE WAY.

7.1.1.1 NELLMAPIUS MAIN TAXI RANK (Origin), BOSMAN STATION TAXI RANK (Destination) GPTSHMATA1906(1000PN10012J00052071)FROM NELLMAPIUS TAXI RANK, LOAD, PROCEED TO ALWYN
STREET, TURN LEFT INTO LESEDI STREET, PROCEED TO OLD PRETORIA ROAD, TURN LEFT INTO SIMON
VERMOTEN, PROCEED AND TURN RIGHT INTO N4, PROCEED TO PRETORIUS STREET, TURN LEFT INTO PAUL
KRUGER STREET,TURN RIGHT INTO SCHIDING STREET,PROCEED TO BOSMAN STATION, OFFLOAD.

RETURN BY TURNING RIGHT INTO JACOB MAREE STREET, TURN RIGHT INTO SCHOEMAN STREET, BACK INTO N4 EAST, PROCEED TURN LEFT INTO SIMON VERMOTEN, PROCEED AND TURN RIGHT INTO OLD PRETORIA ROAD, PROCEED AND ENTER NELLMAPIUS TAXI RANK, OFFLOAD AND LOAD ALL THE WAY.

7.1.1.1 NELLMAPIUS MAIN TAXI RANK (Origin), PRETORIA BLOED STREET MAIN TAXI RANK (Destination) GPTSHMATA1907(1000PN1001OL00052072)FROM NELLMIPIUS TAXI RANK, LOAD, PROCEED INTO ALWYN
STREET, TURN RIGHT INTO OLD PRETORIA ROAD, PROCEED AND TURN LEFT INTO WATERMEYER ROAD,
PROCEED AND TURN RIGHT INTO N4 WEST, PROCEED TO PRETORIA STREET, PROCEED AND TURN RIGHT
INTO BEATRICE STREET, PROCEEDAND TURN LEFT INTO DR SALVAGE ROAD, PROCEED TO BLOED STREET,
OFFLOAD AND LOAD ALL THE WAY.

## RETURN ROUTE:

FROM BLOED STREET, LOAD, TURN RIGHT INTO BOOM STREET, PROCEED AND TURN RIGHT INTO PRINSLOO STREET, PROCEED AND TURN RIGHT INTO PRINSLOO STREET, PROCEED AND TURN LEFT INTO WATERMEYER ROAD, PROCEED AND TURN RIGHT INTO PRETORIA ROAD, PROCEED AND TURN LEFT INTO ALWYN STREET, PROCEED AND ENTER NELLMAPIUS TAXI RANK, OFFLOAD AND LOAD ALL THE WAY.

7.1.1.1 NELLMAPIUS MAIN TAXI RANK (Origin), PRETORIA BLOED STREET MAIN TAXI RANK (Destination) GPTSHMATA1907A1(1000PN1001OL00052073)FROM NELLMIPIUS TAXI RANK, LOAD, PROCEED ALWYN STREET,
TURN RIGHT INTO OLD PRETORIA ROAD, PROCEED TRURN RIGHT INTO SILVERTON OAKLAND ROAD,
PROCEED TO STORMVOEL ROAD, PROCEED TO MICHAEL BRINK ROAD, PROCEED AND TURN LEFT INTO H.F.
VERWOED DRIVE, PROCEED AND TURN RIGHT INTO DOCTOR SAVAGE ROAD, PROCEDD TO BLOED STREET
RANK OFFLOAD AND LOAD ALL THE WAY.

#### **RETURN ROUTE:**

FROM BLOED STREET TAXI RANK, TURN RIGHT INTO BOOM STREET, PROCEED TO DR SALVAGE ROAD, TURN LEFT INOT VOORTREKKER ROAD, PROCEED TURN RIGHT INTO FREDERIKA STREET, PROCEED AND TURN RIGHT INTO FRATES DRIVE, TURN LEFT INTO MICHAEL BRINK STREET, PROCEED TO STORMVOEL ROAD, PROCEED AND TURN RIGHT INTO SILVERTON AUCKLAND ROAD, PROCEED AND TURN RIGHT INTO PRETORIA ROAD, PROCEED AND TURN LEFT INTO ALWYN ROAD, PROCEED AND ENTER NELLMAPIUS TAXI RANK, OFFLOAD AND LOAD ALL THE WAY.

7.1.1.1 DENNEBOOM STATION MAIN TAXI RANK (Origin), BUFFERZONE/IKAGENG/PHOMOLONG/MAMELODI EXTENSION 6 TEMPORARY ALLOCATED TAXI RANK (Destination) GPTSHMATA1908(1001MY1000GX00052074)FROM DENNEBOOM STATION MAIN TAXI RANK, LOAD, TURN RIGHT INTO TSAMAYA ROAD PROCEED INTO SERAPENG STREET, PASS MAMELODI DAY HOSPITAL PROCEED ,TURN LEFT INTO MOTIMALENYORA STREET, DROP OFF AND LOAD,PROCEED AND TURN RIGHT INTO POLOMETSI STREET, DROP OFF AND LOAD,TURN RIGHT INTO MOLOKOLOKO STREET DROP OFF AND LOAD, PROCEED TURN RIGHT INTO HINTER LAND DRIVE,PROCEED AND PASS HANS STRYDOM ROAD, DROP OFF AND LOAD,PROCEED AND CHANGE INTO MOHWELERENG STREET PROCEED UP TO HANS STRYDOM ROAD DROP OFF AND LOAD.

RETURN BACK USING THE SAME ROUTES LOAD.

7.1.1.1 DENNEBOOM STATION MAIN TAXI RANK (Origin), SHELL GARAGE\PHOMOLONG\EXT 6 TEMPORARY ALLOCATED TAXI RANK (Destination) - GPTSHMATA1909(1001MY1000GX00052075)FROM DENNEBOOM STATION MAIN TAXI RANK, LOAD, TURN RIGHT INTO TSAMAYA ROAD PROCEED AND TURN RIGHT INTO HINTER LAND DRIVE PROCEED AND PASS HANS STRYDOM ROAD, DROP OFF AND LOAD, PROCEED AND CHANGE INTO MOHWELERENG STREET PROCEED UP TO HANS STRYDOM ROAD DROP OFF AND LOAD.

#### RFTURN1:

FROM MAHWELERENG TURN LEFT INTO HANS STRYDOM ROAD, PROCEED TURN RIGHT INTO HINTER LAND DRIVE, PROCEED TURN LEFT INTO TSAMAYA ROAD PROCEED TURN LEFT INTO DENNEBOOM MAIN TAXI RANK, DROP OFF AND LOAD.

- 7.1.1.1 DENNEBOOM STATION MAIN TAXI RANK (Origin), LION BRIDGE\MOTIMALENYORA\EXT 4 TEMPORARY ALLOCATED TAXI RANK (Destination) GPTSHMATA1910(1001MY1001MY00052076)FROM DENNEBOOM STATION MAIN TAXI RANK .TURN RIGHT INTO TSAMAYA ROAD PROCEED AND TURN RIGHT INTO PHIRI STREET PROCEED TURN LEFT INTO HINTER LAND DRIVE PROCEED AND TURN LEFT INTO BROADWAY DRIVE ,PROCEED AND JOIN PHATUDI STREET,PROCEED TURN LEFT INTO TSAMAYA ROAD ,PROCEED NAD TURN LEFT INTO THE DENNEBOOM MAIN TAXI RANK.DROP OFF AND LOAD.
- 7.1.1.1 DENNEBOOM STATION MAIN TAXI RANK (Origin), PHASE 5\RDP\LUSAKA\EXT11\EXT 5 TEMPORARY ALLOACTED TAXI RANK (Destination) GPTSHMATA1911(1001MY1205RN00052079)FROM DENNEBOOM STATION MAIN TAXI RANK .TURN RIGHT INTO TSAMAYA ROAD PROCEED AND TURN RIGHT INTO SHILOBANE STREET DROP OFF AND LOAD,PROCEED TURN LEFT INTO HANS STRYDOM ROAD,PROCEED AND TURN RIGHT INTO HECTOR PIETERSON DRIVE DROP OFF AND LOAD.

RETURN BACK USING THE SAME ROUTES.

- 7.1.1.1 DENNEBOOM STATION MAIN TAXI RANK (Origin), MAHUBE\EXT10\EXT17 TEMPORARY ALLOCATED TAXI RANK (Destination) GPTSHMATA1912(1001MY1000NP00052081)FROM DENNEBOOM STATION MAIN TAXI RANK .TURN RIGHT INTO TSAMAYA ROAD PROCEED AND TURN RIGHT INTO MALULEKE STREET, JOIN HANS STRYDOM, TURN LEFT IN TSAMAYA ROAD PROCEED AND TURN LEFT INTO DENNEBOOM STATION MAIN TAXI RANK.
- 7.1.1.1 DENNEBOOM STATION MAIN TAXI RANK (Origin), SANDS\MASEKO TEMPORARY ALLOCATED TAXI RANK (Destination) GPTSHMATA1913(1001MY138EEQ00052086)FROM DENNEBOOM STATION MAIN TAXI RANK .TURN RIGHT INTO TSAMAYA ROAD PROCEED AND TURN LEFT INTO DR REBEIRO DRIVE, TURN RIGHT INTO SHABANGU STREET, AND PROCEED PASS MASEKO SHOPPING CENTRE, PROCEED AND JOIN TSOMO STREET, TURN LEFT INTO SIBANDA STREET, DROP OFF AND LOAD PROCEED TO WATERKLOOF STREET.THEN JOIN TSAMAYA ROAD, DROP OFF AND LOAD, THE PROCEED TO DENNEBOOM STATION MAIN TAXI RANK.

RETURN BACK USING THE SAME ROUTES.

7.1.1.2 DENNEBOOM STATION MAIN TAXI RANK (Origin), SANDS\KUBONE TEMPORARY ALLOCATED TAXI RANK

(Destination) - GPTSHMATA1914(1001MY138AP600052094)FROM DENNEBOOM STATION MAIN TAXI RANK .TURN LEFT INTO TSAMAYA ROAD ,TURN RIGHT INTO MAKHUBELA STREET,DROP OFF AND LOAD ,JOIN KUBONE STREET,PROCEED INTO H.M PITJE STREET,TURN LEFT INTO TSOMO STREET DROP OFF AND LOAD,PROCEED TO BALEBOGENG CENTRE,DROP OFF AND LOAD.

RETURN BACK USING THE SAME ROUTES.

7.1.1.2 DENNEBOOM STATION MAIN TAXI RANK (Origin), NEW ROAD\B3 TEMPORARY ALLOCATED TAXI RANK (Destination) - GPTSHMATA1915(1001MY13743Y00052095)FROM DENNEBOOM STATION MAIN TAXI RANK LOAD, TURN LEFT INTO TSAMAYA ROAD, TURN RIGHT INTO MAKHUBELA STREET, DROP OFF AND LOAD, TURN LEFT INTO SHABANGU STREET, DROP OFF AND LOAD, TURN RIGHT INTO SIBANDA STREET, DROP OFF AND LOAD, PROCEED AND TURN RIGHT INTO MASEHLE STREET, DROP OFF AND LOAD, TURN RIGHT INTO KUBONE STREET, DROP OFF AND LOAD.

#### **RETURN**

FROM KUBONE STREET, PROCEED INTO MAKHUBELA STREET, DROP OFF AND LOAD, PROCEED AND TURN LEFT INTO TSAMAYA ROAD, DROP OFF AND LOAD, TURN RIGHT INTO DENNEBOOM STATION MAIN TAXI RANK.DROP OFF AND LOAD.

7.1.1.2 DENNEBOOM/MAMELODI EAST TAXI RANK (Origin), WATERKLOOF VIA HYPERAMA (INFORMALTAXI RANK) (Destination) - GPTSHMATA1917(1001MY1205O400052097)FROM DENNEBOOM/MAMELODI EAST TAXI RANK LOAD, PROCEED INTO MASAKHANE ROAD, DROP OFF AND LOAD PROCEED AND JOIN WATLOO ROAD, DROP OFF AND LOAD, PROCEED AND JOIN WATER MEYER STREET, DROP OFF AND LOAD, TURN LEFT INTO GLENWOOD ROAD, DROP OFF AND LOAD PROCEED AND TURN RIGHT INTO INGERSOL ROAD DROP OFF AND LOAD, PROCEED AND JOIN LOIS AVENUE DROP OFF AND LOAD, PROCEED STRAIGHT AND TURN RIGHT INTO HYPERAMA SHOPPING CENTRE DROP OFF AND LOAD.

RETURN BACK THE SAME ROUTE TO DENNEBOOM/ MAMELODI EAST TAXI RANK DROP OFF AND LOAD.

7.1.1.2 DENNEBOOM/MAMELODI EAST TAXI RANK (Origin), WATERKLOOF VIA LYNWOOD ROAD (BROOKLYN SHOPPING CENTRE) (Destination) - GPTSHMATA1918(1001MY1205O400052098)FROM DENNEBOOM/MAMELODI EAST TAXI RANK LOAD, PROCEED INTO MASAKHANE ROAD, PROCEED AND JOIN WATLOO ROAD, PROCEED AND JOIN WATER MEYER ROAD DROP OFF AND LOAD, PROCEED AND JOIN LYNBURG STREET DROP OFF AND LOAD, PROCEED AND TURN LEFT INTO GLENWOOD ROAD DROP OFF AND LOAD, TURN RIGHT INTO LYNWOOD ROAD DROP OFF AND LOAD, PROCEED STRAIGHT AND TURN LEFT INTO DUNCAN ROAD DROP OFF AND LOAD, TURN LEFT INTO CROWN STREET DROP OFF AND LOAD, PROCEED AND TURN RIGHT INTO BROOKLYN SHOPPING CENTRE DROP OFF AND LOAD.

RETURN BACK THE SAME ROUTE, DROP OFF AND LOAD.

7.1.1.2 DENNEBOOM/MAMELODI EAST TAXI RANK (Origin), ERASMUS KLOOF TAXI RANK (Destination) GPTSHMATA1919(1001MY10011Q00052099)FROM DENNEBOOM/MAMELODI EAST TAXI RANK LOAD, PROCEED
INTO MASAKHANE ROAD, TURN LEFT INTO SIMON VER MOOTEN ROAD DROP OFF AND LOAD, PROCEED
STRAIGHT AND TURN LEFT INTO LYNWOOD ROAD DROP OFF AND LOAD, TURN RIGHT INTO HANS STRYDOM
ROAD DROP OFF AND LOAD, PROCEED AND TURN LEFT INTO DELFY STREET DROP OFF AND LOAD,
PROCEED AND TURN RIGHT INTO RUBEN STEIN ROAD DROP OFF AND LOAD, PROCEED STRAIGHT INTO
ERASMUS KLOOF TAXI RANK DROP OFF AND LOAD.

RETURN BACK THE SAME ROUTE, AND DROPPING OFF AND LOAD.

7.1.1.2 DENNEBOOM/MAMELODI EAST TAXI RANK (Origin), SILVERLAKE TEMORARY ALLOCATED TAXI RANK (Destination) - GPTSHMATA1920(1001MY1000MM00052112)FROM DENNEBOOM/MAMELODI EAST TAXI RANK LOAD, PROCEED AND JOIN MASAKHANE ROAD, PROCEED AND JOIN SIMON VER MOOTEN ROAD DROP OFF AND LOAD, PROCEED AND TURN LEFT INTO LYNWOOD ROAD DROP OFF AND LOAD, PROCEED AND PASS HANSDRIJDOM ROAD, PROCEED STRAIGHT INTO SILVERLAKE TEMPORARY ALLOCATED TAXI RANK DROP OFF AND LOAD.

## RETURN

FROM SILVERLAKE TEMPORARY ALLOCATED TAXI RANK LOAD, PROCEED AND JOIN LYNWOOD ROAD, PROCEED STRAIGHT AND TURN RIGHT INTO SIMON VER MOOTEN ROAD DROP OFF AND LOAD, PROCEED AND JOIN ZASAM STREET DROP OFF AND LOAD, PROCEED AND TURN RIGHT INTO MASAKHANE ROAD, PROCEED INTO DENNEBOOM/MAMELODI EAST TAXI RANK.

7.1.1.2 DENNEBOOM/MAMELODI EAST TAXI RANK (Origin), SILVERLAKE TEMORARY ALLOCATED TAXI RANK (Destination) - GPTSHMATA1920A1(1001MY1000MM00052113)FROM DENNEBOOM/MAMELODI EAST TAXI RANK LOAD, PROCEED INTO MASAKHANE ROAD, PROCEED AND JOIN SIMON VER MOOTEN ROAD DROP OFF AND LOAD, PROCEED AND TURN LEFT INTO OLD PRETORIA ROAD DROP OFF AND LOAD, PROCEED AND TURN RIGHT INTO LIBERTAS ROAD DROP OFF AND LOAD, PROCEED AND TURN LEFT INTO STELLENBERG ROAD DROP OFF AND LOAD, PROCEED AND PASS HANSDRIJDOM ROAD, PROCEED INTO TRADE CENTRE DROP OFF AND LOAD.

RETURN BACK THE SAME ROUTE, DROP OFF AND LOAD.

7.1.1.2 DENNEBOOM/MAMELODI EAST TAXI RANK (Origin), CONSTANTIA PARK TEMPORARY ALLOCATED TAXI RANK (Destination) - GPTSHMATA1921(1001MY1205OE00052114)FROM DENNEBOOM/MAMELODI EAST TAXI RANK LOAD, PROCEED AND JOIN MASAKHANE ROAD, PROCEED AND JOIN SIMON VER MOOTEN ROAD DROP OFF AND LOAD, PROCEED AND TURN RIGHT INTO LYNWOOD ROAD DROP OFF AND LOAD, PROCEED AND TURN LEFT INTO GENERAL LOUIS BOTHA AVENUE DROP OFF AND LOAD, PROCEED STRAIGHT AND TURN LEFT INTO ATTER BURY ROAD DROP OFF AND LOAD, PROCEED TURN RIGHT INTO WINDSOR DRIVE DROP OFF AND LOAD, PROCEED AND TURN RIGHT INTO JAQUELINE STREET DROP OFF AND LOAD, PROCEED TURN LEFT INTO SERENE STREET DROP OFF AND LOAD, PROCEED AND TURN LEFT INTO DIVERNOY STREET DROP OFF AND LOAD, PROCEED STRAIGHT INTO CONSTANTIA PARK TEMPORARY ALLOCATED TAXI RANK DROP OFF AND LOAD.

RETURN BACK THE SAME ROUTE, DROP OFF AND LOAD.

7.1.1.2 DENNEBOOM/MAMELODI EAST TAXI RANK (Origin), ELARDUSPARK VIA MORELETA PARK TEMPORARY ALLOCATED TAXI RANK (Destination) - GPTSHMATA1922(1001MY1205MT00052115)FROM DENNEBOOM/MAMELODI EAST TAXI RANK LOAD, PROCEED AND JOIN MASAKHANE ROAD, PROCEED AND JOIN WATLOO ROAD, PROCEED AND JOIN WATER MEYER STREET DROP OFF AND LOAD, PROCEED AND TURN RIGHT INTO CUSSONIA STREET DROP OFF AND LOAD, PROCEED AND TURN LEFT INTO MEIRING NAUDE STREET DROP OFF AND LOAD, PROCEED AND CROSS LYNWOOD ROAD, PROCEED STRAIGHT INTO N1 SOUTH, PROCEED STRIAGHT AND TURN LEFT INTO DELMAS OFF RAMP, TURN RIGHT INTO ELARDUS PARK SHOPPING CENTRE DROP OFF AND LOAD.

RETURN BACK THE SAME ROUTE, DROP OFF AND LOAD.

7.1.1.2 DENNEBOOM/MAMELODI EAST TAXI RANK (Origin), WOODLOANDS/MORELETA EAST TEMPORARY ALLOCATED TAXI RANK (Destination) - GPTSHMATA1923(1001MY1205MW00052116)FROM DENNEBOOM/MAMELODI EAST TAXI RANK LOAD, PROCEED AND JOIN MASAKHANE ROAD, TURN LEFT INTO SIMON VER MOOTEN ROAD DROP OFF AND LOAD, PROCEED TURN RIGHT INTO LIBERTAS ROAD DROP OFF AND LOAD, PROCEED TURN LEFT INTO STELLENBERG AVENUE DROP OFF AND LOAD, PROCEED AND TURN RIGHT INTO HANS STRYDOM ROAD DROP OFF AND LOAD, PROCEED AND TURN LEFT INTO OLYMPUS DRIVE DROP OFF AND LOAD, PROCEED AND JOIN DEVILLE BOIS MARVIL DRIVE DROP OFF AND LOAD, PROCEED AND PROCEED AND SOULEVARD AND GOLF COURT DROP OFF AND LOAD, PROCEED STRAIGHT UPTO OLIVEWOOD CENTRE DROP OFF AND LOAD, PROCEED STRAIGHT UPTO DROP OFF AND LOAD.

RETURN BACK THE SAME ROUTE, DROP OFF AND LOAD.

7.1.1.3 DENNEBOOM/MAMELODI EAST TAXI RANK (Origin), ONBEKEND/WELBEKEND TEMPORARY ALLOCATED TAXI RANK (Destination) - GPTSHMATA1924(1001MY1205UD00052118)FROM DENNEBOOM/MAMELODI EAST TAXI RANK LOAD, PROCEED AND JOIN MASAKHANE ROAD, PROCEED AND JOIN SIMON VER MOOTEN ROAD DROP OFF AND LOAD, PROCEED AND TURN LEFT INTO LYWOOD ROAD DROP OFF AND LOAD, PROCEED AND TURN RIGHT INTO HANS STRYDOM ROAD DROP OFF AND LOAD, PROCEED AND TURN LEFT INTO GARSFONTEIN ROAD DROP OFF AND LOAD, PROCEED AND PASS PRETORIA EAST HOSPITAL DROP OFF AND LOAD, PASS WOODLANDS BOULEVARD, MOOIKLOOF, RIETFONTIEN, GROOTFONTEIN, TIERPOORT, PROCEED AND TURN LEFT INTO R25 TO BRONKHORSPRUIT, PROCEED AND TURN LEFT INTO M6(LYNWOOD ROAD) DROP OFF AND LOAD.

RETURN BACK THE SAME ROUTE, DROP OFF AND LOAD.

7.1.1.3 DENNEBOOM/MAMELODI EAST TAXI RANK (Origin), BROOKLYN TAXI RANK (Destination) GPTSHMATA1925(1001MY1000L300052119)FROM DENNEBOOM/MAMELODI EAST TAXI RANK LOAD, PROCEED
AND JOIN MASAKHANE ROAD, PROCEED AND JOIN SIMON VER MOOTEN ROAD DROP OFF AND LOAD,
PROCEED AND TURN RIGHT INTO N4, TO PRETORIA, PROCEED AND TURN LEFT INTO GORDON ROAD DROP
OFF AND LOAD, PROCEED AND JOIN DUNCAN ROAD DROP OFF AND LOAD, PROCEED UPTO BROOKLYN
SHOPPING CENTRE TAXI RANK DROP OFF AND LOAD.

#### **RETURN ROUTE:**

FROM BROOKLYN SHOPPING CENTRE TAXI RANK LOAD, PROCEED INTO DUNCAN STREET, PROCEED AND TURN RIGHT INTO LYNWOOD ROAD DROP OFF AND LOAD, PROCEED AND TURN LEFT INTO LYNBURN ROAD DROP OFF AND LOAD, PROCEED TURN RIGHT INTO WATER MEYER STREET DROP OFF AND LOAD, PROCEED AND JOIN WATLOO ROAD, TURN LEFT INTO ZASM ROAD, PROCEED STRAIGHT INTO DENNEBOOM/MAMELODI EAST TAXI RANK.

7.1.1.3 DENNEBOOM/MAMELODI EAST TAXI RANK (Origin), CENTURION TAXI RANK (Destination) GPTSHMATA1926(1001MY1001KT00052120)FROM DENNEBOOM/MAMELODI EAST MAIN TAXI RANK, LOAD,
PROCEED INTO MASAKHANE ROAD, PROCEED INTO WATLOO ROAD, PROCEED INTO WATERMEYER ROAD,
PROCEED AND TURN RIGHT INTO N4 WEST, PROCEED ANDD TURN LEFT INTO N1 SOUTH, PROCEED AND
OFFRAMP LEFT INTO JOHN VOSTER DRIVE, PROCEED AND TURN RIGHT INTO LENCHEN AVENUE, TURN LEFT
INTO SOUTH STREET, TURN LEFT INTO CENTURION MAIN TAXI RANK, OFFLOAD AND LOAD.

## RETURN TRIP.

FROM CENTURION MAIN TAXI RANK, LOAD, TURN RIGHT INTO SOUTH STREET, PROCEED AND TURN RIGHT INTO HEUEEL STREET, PROCEED AND TURN LEFT INTO JOHN VOSTER DRIVE, PROCEED AND TURN LEFT INTO N1 NORTH, PROCEED AND TURN LEFT INTO N4 EAST, PROCEED AND TURN LEFT INTO WATERMEYER ROAD, PROCEED AINTO WATLOO ROAD, TURN LEFT INTO ZASM STREET, PROCEED AND TURN RIGHT INTO MASAKHANE ROAD, PROCEED AND ENTER DENNEBOOM STATION MAIN TAXI RANK, OFFLOAD AND LOAD,

7.1.1.3 DENNEBOOM/MAMELODI EAST TAXI RANK (Origin), MIDRAND/ALEXANDRA/SANDTON CITY (Destination) -GPTSHMATA1927(1001MY1001KO10052121)FROM DENNEBOOM/MAMELODI EAST MAIN TAXI RANK, LOAD, PROCEED INTO MASAKHANE ROAD, PROCEED INTO WATLOO ROAD, PROCEED STRAIGHT INTO WATERMEYER ROAD, PROCEED AND TURN RIGHT INTO N4 WEST, PROCEED AND TURN LEFT N1 SOUTH. PROCEED AND PASS CENTURION, PROCEED TURN LEFT INTO OLD JOHANNESBURG ROAD, PROCEED AND TURN RIGHT INTO BRAKFONTEIN ROAD, PROCEED AND TURN LEFT INTO OLD JOHANNESBURG ROAD, PROCEED AND TURN RIGHT INTO R562 WEST, TURN LEFT INTO NOORDWYK LEYER ROAD, PLROCEED AND TURN LEFT INTO VODACOM BOULEVARD, OFFLOAD ONLY, TURN BACK INTO BOULEVARD ROAD, PROCEED AND TURN LEFT INTO NOORDWYK LEYER ROAD, PROCEED AND TURN LEFT INTO NEW ROAD AVENUE, PROCEED AND TURN RIGHT INTO OLD PRETORIA MAIN ROAD, PROCEED AND TURN LEFT INTO SUID STREET, PROCEED INTO MIDRAND TAXI RANK, OFFLOAD ONLY, TURN RIGHT INTO SUID STREET, TURN LEFT INTO OLD PRETORIA MAIN ROAD, PROCEED AND TURN RIGHT INTO ALLENDALE ROAD, TURN LEFT MI SOUTH, PROCEED AND OFFRAMP LEFT INTO WOODMEAD ROAD, PROCEED AND TURN LEFT INTO WOODMEAD DRIVE, PROCEED AND TURN RIGHT INTO PRETORIA MAIN ROAD, PROCEED AND TURN LEFT INTO WATT AVENUE, PROCEED AND TURN LEFT INTO THIRD AVENUE, PROCEED INTO ALEXANDER MAIN TAXI RANK, OFFLOAD ONLY, PROCEED AND TURN RIGHT INTO THIRD AVENUE, PROCEED AND TURN LEFT INTO OLD PRETORIA MAIN ROAD, PROCEED AND TURN RIGHT INTO M85 (ARTRIGHT DRIVE), PROCEED AND TURN LEFT INTO KATHERINE AVENUE, TURN RIGHT SANDTON CITY MAIN TAXI RANK, OFFLOAD AND LOAD.

RETURN BACK USING SAME ROUTE.

7.1.1.3 DENNEBOOM/MAMELODI EAST TAXI RANK (Origin), HAMMANSKRAAL/KOPANONG MAIN TAXI RANK (Destination) - GPTSHMATA1928(1001MY1001N100052122)FROM DENNEBOOM STATION MAIN TAXI RANK, LOAD, TURN LEFT INTO TSAMAYA ROAD, PROCEED STRAIGHT INTO STORMVOEL STREET, PROCEED AND TURN RIGHT INTO N1 NORTH, PROCEED TURN LEFT AT WALLMANSTHAL OFF RAMP, TURN RIGHT INTO R101 NORTH, PROCEED AND CROSS DOUGLAS ROAD, PROCEED AND TURN LEFT INTO HAMMANSKRAAL/KOPANONG MAIN TAXI RANK.

FROM HAMMANSKRAAL KOPANONG MAIN TAXI RANK, LOAD, TURN RIGHT INTO HERMAN STREET, TURN RIGHT INTO R101, TURN LEFT TOWARDS WALLMANSTHAL ROAD, PROCEED AND TURN RIGHT INTO N1 SOUTH, PROCEED AND TURN LEFT INTO STORMVOEL/MAMELODI OFF RAMP, PROCEED AND TURN LEFT STORMVOEL ROAD, PROCEED AND TURN RIGHT INTO MASAKHANE ROAD, TURN RIGHT INTO ZASM STREET, PROCEE INTO DENNEBOOM MAIN TAXI RANK. OFFLOAD AND LOAD

7.1.1.3 DENNEBOOM STATION MAIN TAXI RANK (Origin), EKANGALA TEMPORARY ALLOCATED TAXI RANK (Destination) - GPTSHMATA1929(1001MY1201D410052123)FROM DENNEBOOM STATION LOAD, TURN RIGHT INTO TSAMAYA ROAD, PROCEED AND TURN LEFT INTO BAVIAAN ROAD,PROCEED AND RIGHT INTO CULLINAN ROAD, PROCEED AND PASS CULLINAN SHOPPING CENTRE, PROCEED AND TURN LEFT INTO BRONKORSPRUIT ROAD, PROCEED AND TURN RIGHT INTO EKANGALA TAXI RANK, OFFLOAD AND LOAD.

RETURN SAME ROUTE

7.1.1.3 DENNEBOOM/MAMELODI EAST TAXI RANK (Origin), WONDERBOOM STATION/WONDERPARK/ROSSLYN (Destination) - GPTSHMATA1931(1001MY1000N800052124)FROM DENNEBOOM/MAMELODI EAST TAXI RANK LOAD, INTO TSAMAYA ROAD PROCEED AND JOIN STORMVOEL PROCEED TURN RIGHT INTO N1 TO PIETERSBURG PROCEED TURN LEFT INTO ZAMBESI DRIVE PROCEED PASS KOLONADE, SINOVILLE PROCEED AND TURN RIGHT INTO LAVENDER ROAD, TURN LEFT INTO ONDERSTEPOORT ROAD TURN LEFT INTO M1 TO PRETORIA PROCEED UPTO WONDERBOOM STATION DROP OFF AND LOAD, TURN RIGHT INTO RACHEL DE BEER STREET PROCEED PASS THERESA PARK DROP OFF, PROCEED ON RACHEL DE BEER, PROCEED AND JOIN BRITS ROAD, CROSS OVER (R80) MABOPANE HIGHWAY TURN RIGHT INTO HEINRICH AVENUE TURN RIGHT INTO WONDERPARK SHOPPING CENTRE DROP OFF AND LOAD, FROM WONDERPARK SHOPPING CENTRE TURN LEFT INTO HEINRICH AVENUE TURN LEFT INTO R80 MABOPANE HIGHWAY PROCEED UNTIL AT ROSSLYN OFF RAMP TURN LEFT INTO BRITS ROAD PROCEED AND JOIN ROSSLYN ROAD INTO ROSSLYN SHOPPING CENTRE DROP OFF AND LOAD,

RETURN BACK SAME ROUTE TO WONDERBOOM STATION, TURN RIGHT INTO ONDERSTEPOORT ROAD PROCEED AND TURN RIGHT INTO LAVENDER ROAD PROCEED AND TURN LEFT INTO ZAMBESI ROAD PROCEED, PASS SINOVILLE, PASS KOLONADE PROCEED AND TURN RIGHT INTO N1 SOUTH PROCEED AND TURN LEFT INTO STORNVOEL / MAMELODI OFF RAMP PROCEED AND TURN LEFT STORMVOEL ROAD TURN RIGHT INTO MASAKHANE ROAD TURN RIGHT INTO ZASM STREET, TURN RIGHT INTO DENNEBOOM STATION DROP OFF.

7.1.1.3 DENNEBOOM/MAMELODI EAST TAXI RANK (Origin), WONDERBOOM STATION/WONDERPARK/ROSSLYN (Destination) - GPTSHMATA1931A1(1001MY1000N900052125)FROM DENNEBOOM/MAMELODI EAST TAXI RANK LOAD, INTO TSAMAYA ROAD PROCEED AND JOIN STORMVOEL PROCEED TURN RIGHT INTO N1 TO PIETERSBURG PROCEED TURN LEFT INTO ZAMBESI DRIVE PROCEED PASS KOLONADE, SINOVILLE PROCEED AND TURN RIGHT INTO LAVENDER ROAD, TURN LEFT INTO ONDERSTEPOORT, PROCEED AND PASS AKASIA, PROCEED AND JOIN BRITS ROAD PROCEED AND JOIN ROSSELYN ROAD, PROCEED STRAIGHT INTO ROSSLYN TAXI RANK DROP OFF AND LOAD.

RETURN BACK THE SAME ROUTE. DROP OFF AND LOAD.

7.1.1.3 DENNEBOOM/MAMELODI EAST TAXI RANK (Origin), TEMBISA OAKMOOR TAXI RANK (Destination) - GPTSHMATA1932(1001MY1001MK10052126)FROM DENNEBOOM/MAMELODI EAST TAXI RANK LOAD, PROCEED AND JOIN MASAKHANE ROAD, PROCEED AND JOIN WATLOO ROAD, PROCEED AND JOIN WATER MEYER ROAD, TURN RIGHT INTO N4 WEST, PROCEED AND TURN LEFT INTO N1 SOUTH, PROCEED TURN LEFT INTO JAN SMUTS OFF RAMP (R21) PROCEED AND TURN LEFT INTO OLIFANTSFONTEIN OFF RAMP, TURN RIGHT OLD KEMPTON PARK ROAD DROP OFF, PROCEED STRAIGHT AND TURN LEFT INTO OLD KEMPTON PARK DROP OFF ROAD, TURN RIGHT INTO TEMBISA SOUTH ROAD DROP OFF, PROCEED AND TURN LEFT INTO BRIAN MAZIBUKO STREET DROP OFF, PROCEED STRAIGHT INTO TEMBISA OAKMOOR TAXI RANK DROP OFF AND LOAD.

RETURN BACK THE SAME ROUTE.

7.1.1.3 DENNEBOOM/MAMELODI EAST TAXI RANK (Origin), TEMBISA OAKMOOR TAXI RANK (Destination) GPTSHMATA1932A1(1001MY1001MK10052127)FROM DENNEBOOM/MAMELODI EAST TAXI RANK LOAD,
PROCEED AND JOIN MASAKHANE ROAD, PROCEED AND JOIN WATLOO ROAD, PROCEED AND JOIN WATER
MEYER ROAD, TURN RIGHT INTO N4 WEST, PROCEED AND TURN LEFT INTO N1 SOUTH, PROCEED TURN LEFT
INTO BOTHA AVENUE, DROP OFF AT IRENE STATION, PROCEED AND JOIN IRENE ROAD, PROCEED STRAIGHT
UNTIL AT OLIFANTS FONTEIN ROAD DROP OFF, PROCEED AND PASS TEMBISA HOSPITAL DROP OFF,
PROCEED AND JOIN BRIAN MAZIBUKO STREET, PROCEED STRAIGHT INTO TEMBISA OAKMOOR TAXI RANK
DROP OFF AND LOAD.

RETURN BACK THE SAME ROUTE.

7.1.1.4 DENNEBOOM STATION MAIN TAXI RANK (Origin), NELLMAPIUS\EXT1,2,3,4 (Destination) GPTSHMATA1916(1001MY1001PO00052312)FROM DENNEBOOM STATION MAIN TAXI RANK .TURN LEFT INTO
MASAKHANE ROAD,JOIN SIMON VERMOOTEN ROAD,DROP OFF AND LOAD,TURN LEFT INTO PRETORIA
ROAD,TURN LEFT INTO LOV DRIVE AVENUE INTO NELLMAPIUS. DROP OFF AND LOAD.

RETURN BACK THE SAME ROUTES.

7.1.1.4 DENNEBOOM/MAMELODI EAST TAXI RANK (Origin), Cullinan (Oak Ave & R513) (Destination) GPTSH(MATA)1930(1001QA1000Q210120460)FROM DENNEBOOM/ MAMELODI EAST TAXI RANK LOAD, TURN
RIGHT INTO TSAMAYA ROAD, PROCEED AND TURN LEFT INTO BAVIAAN ROAD, PROCEED AND RIGHT INTO
CULLINAN ROAD, PROCEED STRAIGHT INTO CULLINAN SHOPPING CENTRE DROP OFF AND LOAD,AND

#### RETURN BACK SAME ROUTE TO DENNEBOOM /MAMELODI EAST TAXI RANK.

7.1.1.4 DENNEBOOM\MAMELODI MAIN TAXI RANK (Origin), DE LA REY (Lyttleton Manor) (Destination) -

GPTSH(MATA)1938(1001P91372YD00170574)ALTERNATIVE
From Denneboom – Simon Ver Mooten turn left proceed – drop and load on corner Hans Strydom (M10) and R104 (

From Denneboom – Simon Ver Mooten turn left proceed – drop and load on corner Hans Strydom (M10) and R104 (
Bronkhorstpruit) proceed straight drop and load into Mooiplaas A.H. proceed into Pienaarspoort A.H. area drop and load proceed and turn right on R515 (R25) Kempton park.

Proceed into Bapsfontein A.H. Road. Proceed drop & load in Donkerhoek A.H. area proceed drop/load in Boschkop A.H. area proceed drop/load in Kanana informal settlement area.

Proceed and turn left into R25 drop/load on Rietfontein A.H. area proceed drop/load in Dorstfontein A.H. area proceed drop/load in Vaalbank A.H. area. Proceed and turn left into Dela Ray street proceed turn right into Lamhan street informal taxi rank.

Return the same route drop off and load all the way.

**RETURN ROUTE** 

From Onbekend informal taxi rank proceed straight on R25 Bronkhorstpruit Road proceed and pass corner M6 and R25 informal taxi rank proceed on R25 north and turn left into R515 (R25) proceed and turn left into R104 proceed and turn right into Hans Strydom proceed into Mamelodi East taxi rank drop off and load all the way.

- 7.1.1.4 MAMELODI EAST TEMPORARY ALLOCATED TAXI RANK (Origin), ROSSLYN MAIN TAXI RANK (Destination) GPTSH(MATA)1931A1(10024D1001Q600170903)From Mamelodi East informal Taxi Rank join Baviaan Road proceed and turn left into Zambezi/ cullinan Road proceed, drop and load at Baviaanspoort, kameeldrift, Zambezi Shopping mall, kolonade, Sinoville proceed and turn right into Lavender road, turn left into Onderstepoort, proceed and pass Akasia proceed and join Brits Road proceed and join Rosslyn road proceed and turn left into Rosslyn Shopping Centre proceed and turn left into Rosslyn Taxi Rank drop and load all the way.
- 7.1.1.4 DENNEBOOM/MAMELODI EAST TAXI RANK (Origin), SOSHANGUVE (SOSHANGUVE) (Destination) GPTSH(MATA)1936A(1001QA1000MW00170899)From Denneboom Taxi Rank in Mamelodi via Stormvoel Road into N1
  High way join to Bakwena Platinum Road- join Mabopane High Way (R80) join Commissioner Street- proceed and turn
  right into Buitekant Street proceed and turn left into Rietgat Taxi Rank and back to Mamelodi using the same route off
  loading only.

From Rietgat Taxi rank in Soshanguve- turn right into Buitekant Street- proceed into Commissioner Street – join Mabopane High Way (R80) join Bakwena Platinum Road join N1 High Way into Stormvoel Road turn right into Denneboom Taxi rank off loading only and return back to Soshanguve using the same route.

ALTERNATIVE ROUTE

From Denneboom Taxi Rank in Mamelodi turn left into Stormvoel road, proceed with Stormvoel road, turn right into N1 Pietersburg High Way proceed and turn left into Walmanstal R163 road proceed and turn right into Hammanskraal R101 road, turn right into Rooival R101 road proceed and turn right into Soutpans M35 road, proceed and turn left into Soshanguve road and turn right into Commissioner road proceed and turn right into Buitekant Street proceed and turn left into Rietgat Taxi Rank in Soshanguve and return using the same route( back to denneboom taxi rank) in Mamelodi.

7.1.1.4 DENNEBOOM\MAMELODI MAIN TAXI RANK (Origin), CENTURION TAXI RANK (Destination) GPTSH(MATA)1935(1001P91001KT00170561)ALTERNATIVE: From N1 turn left into Rigel Avenue, turn right into Rigel
Avenue proceed straight and turn left into Nepture street proceed and turn left into Orion street and turn right into
Muskejaad street proceed turn right into Cliff street proceed into Skilpal street proceed and turn left into Elephant street
proceed and turn left into Cliff street.

Proceed and off rand into Delmas Road turn right into Hans strydom proceed and join M10 Sunderland Ridge turn left into Kruger Avenue turn right into Hofmeyer turn left into Botha Avenue proceed and turn right into M19 Cantonment Road

Proceed and join Rabie proceed and turn left into Jean Avenue proceed and turn right into Hendrick Verwoed Avenue. Proceed and turn left into Embarkment road proceed and turn right into Gordon Hood and turn left into Heuwel Avenue proceed and turn right into Mike Crawford street proceed into Centurion taxi rank.

RETURN ROUTE FROM CENTURION TO MAMELODI

Nellmapius to John Voster.

From Centurion main taxi rank proceed and turn right into South street proceed and turn right into Heuwel street proceed and turn left into John Voster proceed and turn left into Nellmapius road proceed straight pass R21 proceed and turn left into Delmas Road proceed and turn right into N1 north proceed and join N4 proceed and turn left into Water Meyer proceed and join Watloo Road proceed and turn right into Tsamaya Road, proceed and turn right into Denneboom main taxi rank.

- 7.1.1.4 DENNEBOOM STATION MAIN TAXI RANK (Origin), Gapamadi (Greater Groblersdal Rural) (Destination) GPSTH(MATA)1934 (1001MY52096L10170534)DENNEBOOM /MAMELODI EAST TAXI RANK. GA-GAPANE
  MAIN TAXI RANK FROM DENNEBOOM/MAMELODI EAST TAXI RANK, LOAD, TURN LEFT INTO TSAMAYA
  ROAD, PROCEED STRAIGHT AND JOIN STORMVOEL ROAD, TURN RIGHT INTO N1 NORTH, OFFRAMP INTO
  TZANEEN ROAD, PROCEED AND PASS PIETERSBURG, TURN RIGHT INTO SOLOMON DALE ROAD, PROCEED
  AND PASS MOEKETSI RAILWAY STATION, JOIN DUIWELKLOOF ROAD, TURN LEFT INTO MODJADJI DRIVE,
  TURN LEFT INTO GA-KGAPANE MAIN TAXI RANK. OFF-LOAD AND LOAD.
  RETURN BACK SAME ROUTE TO DENNEBOOM /MAMELODI EAST TAXI RANK.
- 7.1.1.4 DENNEBOOM STATION MAIN TAXI RANK (Origin), DENNILTON MAIN TAXI RANK\* (Destination) -

124

GPSTH(MATA)1933 (1001MY10020G00170533)FROM DENNEBOOM/ MAMELODI EAST TAXI RANK LOAD, TURN RIGHT INTO TSAMAYA ROAD, PROCEED AND TURN LEFT INTO BAVIAAN ROAD, PROCEED STRAIGHT AND JOIN MOLOTO , PROCEED AND PASS MOLOTO VILLAGE, PROCEED AND TURN LEFT INTO KWAMHLANGA TAXI RANK, OFF LOAD AND RETURN BACK TO MOLOTO ROAD, PROCEED AND TURN RIGHT INTO DENNILTON ROAD, PROCEED AND OFFF LOAD AT MOTHETSI SHOPPING CENTER, PHILADELPHIA HOSPITAL, TURN RIGHT INTO VERINA ROAD, TURN LEFT INTO DENNILTON TAXI RANK, OFFLOAD AND LOAD.

RETURN BACK SAME ROUTE TO DENNEBOOM /MAMELODI EAST TAXI RANK.

1) AOGPGP0118218 2) EN NKOSI 5705240252089

3) 401 ZIERVOGEL FLAT, PRETORIA, TSHWANE, 0002 Pretoria Mabopane Pietersburg Taxi Association

4) not available New OL

5) 1 x 21 (Seating)

6)

Gazette Number: GPGTSHW 698 (10 Nov 2015)

- 7.1.) Proposed List of Routes
- 7.1.1.) Minibus taxi-type service
- 7.1.1.1. Dairy Mall (Bosmam Str) (Origin), Pietersburg Industrial (Pietersburg) (Destination) GPTSH(PMPTA)2701(1000L052083S10138202)FROM DAIRY MALL CENTRE TURN INTO BOSMAN STREET & RIGHT INTO SCHOEMAN STREET, TURN LEFT INTO N1 NORTH FREEWAY & PRCEED STRAIGHT, TURN LEFT INTO NABOOMSPRUIT, DRIVE THROUGH N1 TO MOKOPANE (POTGIETERSRUS). PASS MOKOPANE TOWN TO POLOKWANE ON N1 STILL. INTO GROBELAAR STREET, TURN LEFT INTO DAHL ST & RIGHT INTO EXCELSIOR ST, OFFLOAD & PROCEED ON THE SAME STREET, TURN RIGHT INTO PRESIDENT KRUGER ST TO THE RANK TO OFFLOAD. BACK ON THE SAME ROUTE TO PRETORIA & RIGHT INTO STORMVOEL RD (M8). LEFT INTO C.R. SWART HIGHWAY & TURN RIGHT INTO M5 SOUTPANBURG RD, PROCEED STRAIGHT INTO BLOED ST, TURN LEFT INTO ANDRIES ST & RJGHT INTO SCHEIDING ST, TURN RIGHT INTO BOSMAN ST & LEFT INTO THE DAIRY MALL CENTRE TAXI RANK. THE PURPOSE FOR DRIVING THROUGH THE STREETS IS TO OFFLOAD.
- 7.1.1.2. BOSMAN STREET/ DAIRY MALL TAXI RANK (Origin), Komatipoort (Komatiepoort) (Destination) GPTSH(PMPTA)2723(1001XR8201E110141488)BOSMAN (DAIRY MALL TAXI RANK) KOMATIPOORT
  KOMATIPOORTFROM DAIRY MALL CENTRE TURN LEFT INTO BOSMAN STREET AND RIGHT INTO SCHOEMAN
  STREET, PROCEED STRAIGHT INTO N4 PASS THE FOLLOWING TOWNS BROKONSPRUIT, WITBANK,
  MIDDLEBURG, BELFAST, WATERVAL BOVEN, NELSPRUIT, KWANYAMAZANE, MATSULU, MALELANE &
  HECTORSPRUIT INTO KOMATIPOORT TURN LEFT INTO THE TAXI RANK. RETURN TO PRETORIA ON THE SAME
  ROUTE.
- 7.1.1.3. BOSMAN STREET/ DAIRY MALL TAXI RANK (Origin), DAVEYTON MAIN TAXI RANK (Destination) GPTSH(PMPTA)2909(1001XR1001K010141489)BOSMAN (DAIRY MALL TAXI RANK)DAVEYTON START AT DAIRY MALL CENTRE SITUATED ON C/O BOSMAN STREET AND JACOB MARE STREET. DRIVE INTO BOSMAN STREET TURN RIGHT INTO JACOB MARE STREET THEN TURN RIGHT AGAIN INTO ANDRIES STREET. TURN RIGHT INTO VAN BOESHOTEN AVENUE, PROCEED INTO R21 (JAN SMUTS HIGHWAY). OFF-RAMP INTO R23 (OLIFANTSFORNTEIN ROAD), TURN INTO ELMA STREET, BIRCH ROAD, M32 ZESFONTEIN ROAD, PRETORIA ROAD, GERDENHUIS ROAD, KERK STREET, LURIE ROAD, TUNTON ROAD, EISLEN STREET INTO DAVEYTON TAXI RANK. BACK TO PRETORIA ON THE SAME ROUTE INTO V/D WALT ST INTO BLOED ST TURN LEFT INTO ANDRIES ST. TURN RIGHT INTO SCHEIDING ST THEN RIGHT INTO BOSMAN ST & LEFT INTO DAIRY MALL TAXI RANK.
- 7.1.1.4. MABOPANE STATION MAIN TAXI RANK (Origin), Rustenburg Taxi Rank(Rustenburg) (Destination) GPTSH(PMPTA)2722(1001T96000YJ10141490)FROM MABOPANE STATION INTO M17 TURN LEFT INTO HOSPITAL
  ROAD THEN RIGHT INTO R566. TURN LEFT INTO R512 THEN RIGHT INTO N4 FREEWAY TO THE WEST,
  OFFRAMP ON R24 TO THE RIGHT THEN TURNS LEFT INTO NELSON MANDELA DRIVE. DRIVE THROUGH THE
  TOWN ON THAT STREET TURN RIGHT INTO BETHLEHEM DRIVE THEN TURN LEFT INTO THE RANK AND
  OFFLOAD.

RETURN TO MABOPANE: - TURN LEFT INTO BETHLEHEM DRIVE THEN RIGHT INTO OLIVER TAMBO DRIVE. TURN RIGHT INTO BOSCH STREET, TURN LEFT INTO FATIMA BAYAT DRIVE AND TURN RIGHT INTO R24 TO KRUGERSDORP. TURN LEFT INTO N4 TO THE EASTERN DIRECTION. OFFRAMP TO R512 THEN TURN RIGHT INTO 566. TURN LEFT INTO HOSPITAL ROAD THEN RIGHT INTO M17 TO MABOPANE STATION TAXI RANK.

7.1.1.5. MABOPANE STATION MAIN TAXI RANK (Origin), polokwane pick `n pay taxi rank (Pietersburg) (Destination) GPTSH(PMPTA)2721(1001T9520AJX10141809)MABOPANE PIETERSBURG FROM MABOPANE TO
HAMMANSKRAAL TURN LEFT INTO R101
TO PIENAARSRIVIER TO JOIN N1 TO THE NORTH & PRCEED STRAIGHT, TURN LEFT INTO NABOOMSPRUIT,
DRIVE THROUGH N1 TO MOKOPANE (POTGIETERSRUS). PASS MOKOPANE TOWN TO POLOKWANE [VEHICLE

MAY USE N1 FREEWAY PENDING ON PASENGERS OFFLOADING]. INTO GROBELAAR STREET, TURN LEFT INTO DAHL ST & RIGHT INTO EXCELSIOR ST, OFFLOAD & PROCEED ON THE SAME STREET, TURN RIGHT INTO

125

PRESIDENT KRUGER ST TO THE RANK TO OFFLOAD. BACK ON THE SAME ROUTE TO MABOPANE STATION.

7.1.1.6. BOSMAN STATION TAXI RANK (Origin), Makhado (Louis Trichardt Rural) (Destination) GPTSH(PMPTA)2719(1001PF5209EZ10141813)FROM DAIRYMALL CENTRE TURN LEFT INTO BOSMAN
STREETAND RIGHT INTO SCHOEMAN STREET, TURN LEFT INTO N1 NORTH FREE WAY AND PROCEED
STRAIGHT, TURN LEFT INTO NABOOMSPRUIT, DRIVE THROUGH N1 TO MOKOPANE PREVIOUSLY CALLED
POTGIETERSRUS. PASS MOKOPANE TOWN INTO POLOKWANE THROUGH N1 AND INTO GROBELAAR STREET,
TURN LEFT INTO LANDROS MAREE STREET AND REJOINT N1 TO THE NORTH, PASS MATOKS INTO MAKHADO.

TURN RIGHT INTO KINGFISHER STREET ANED LEFT INTO BONGENI TAXI RANK OFFLOADAND LOAD BACK THE SAME ROUTE TO TSHEWANE AND RIGHT INTO M8 STORMVOEL ROAD, LEFT INTO C.R SWART HIGHWAY AND TURN RIGHT INTO M5 SOUTPANSBURG, PROCEED STRAIGHT INTO DR SAVAGE STREET AND RIGHT INTO BLOED STREET, TURN LEFT INTO ANDREIES STREET AND RIGHT INTO SCHEIDING STREET, TURN RIGHT INTO BOSMAN STREET ANS LEFT INTO BOSMAN TAXI RANK.

- 7.1.1.7. Dairy Mall (Bosmam Str) (Origin), RANDFONTEIN MAIN TAXI RANK (Destination) GPTSH(PMPTA)2702(1000L01001G510141960)FROM DAIRY MALL CENTRE INTO BOSMAN ST TURN LEFT INTO
  JACOB MARE ST LEFT AGAIN INTO SCHUBART (R101). IT WILL AUTOMATICALLY TURN INTO BEN SCHOEMAN
  HIGHWAY (R28), OFF RAMP INTO N14 TO THE WEST. INTO R28 PAARDEKRAAL DR. TURN LEFT INTO
  VOORTREKKER RD THEN RIGHT INTO FREDERICK COOPER DR, PROCEED INTO CHAMDOR RD THEN RIGHT
  INTO ERASMUS ST & INTO LEOPARDVLEI TAXI RANK TO OFFLOAD. BACK ON THE SAME ROUTE INTO R28
  PAARDEKRAAL DR. PROCEED INTO MARKET ST & TURN RIGHT INTO KRUGERSDORP TAXI RANK TO
  OFFLOAD. BACK ON MARKET ST TURN RIGHT INTOMAIN REEF RD. TURN RIGHT INTO CEMETERY ROAD THEN
  TURN LEFT INTO RAILWAY ST RIGHT INTO 6TH ST THEN RIGHT INTO STATION ST AND TURN RIGHT INTO
  SUTHERLAND AVE INTO THE RANDFONTEIN TAXI RANK. RETURN BACK TO PRETORIA ON THE SAME ROUTE,
  ENTER THE TOWN WITH R101 POTGIETER ST. TURN RIGHT INTO BOOM ST INTO BLOED ST TURN LEFT INTO
  ANDRIES ST. TURN RIGHT INTO SCHEIDING ST THEN RIGHT INTO BOSMAN ST & LEFT INTO DAIRY MALL TAXI
  RANK.
- 7.1.1.8. Dairy Mall (Bosmam Str) (Origin), BENONI STATION TAXI RANK (Destination) GPTSH(PMPTA)2704(1000L01000P110141961)FROM DAIRY MALL CENTRE INTO BOSMAN ST TURN RIGHT INTO
  JACOB MARE ST RIGHT INTO ANDRIES ST TURN RIGHT INTO VAN BOESHOTENST AVE, PROCEED INTO R21
  JAN SMUTS HIGHWAY. OFF RAMP INTO R25 THEN HIGH RD, GREAT NORTH RD BUNYANE ST, ST HARPUR
  AVE, LIVERPOOL ST LUTTON RD, INTO BENONI TAXI RANK. BACK TO PTA ON THE SAME ROUTE INTO V/D
  WALT ST INTO BLOED ST TURN LEFT INTO ANDRIES ST. TURN RIGHT INTO SCHEIDING ST THEN RIGHT INTO
  BOSMAN ST & LEFT INTO DAIRY MALL TAXI RANK.
- 7.1.1.9. Dairy Mall (Bosmam Str) (Origin), Ellisras (Ellisras) (Destination) GPTSH(PMPTA)2706(1000L05201KK10141968)FROM DAIRY MALL CENTRE INTO BOSMAN ST & RIGHT INTO
  SCHOEMAN ST, TURN LEFT TO N1 NORTH TURN LEFT INTO R33 INTO MODIMOLLE ON POTGIETER ST &
  PROCEED R33 TO VAALWATER PROCEED AGAIN ON R33 TO ELLISRUS TURN RIGHT INTO R517 LEFT INTO
  ELLISRUS LONG DIST TAXI RANK. BACK ON THE SAME ROUTE TO PRETORIA & RIGHT INTO STORMVOEL RD
  (M8). LEFT INTO C.R. SWART HIGHWAY & TURN RIGHT INTO M5 SOUTPANBURG RD, PROCEED STRAIGHT
  INTO BLOED ST, TURN LEFT INTO ANDRIES ST & RJGHT INTO SCHEIDING ST, TURN RIGHT INTO BOSMAN ST &
  LEFT INTO THE DAIRY MALL CENTRE TAXI RANK. THE PURPOSE FOR DRIVING THROUGH THE STREETS IS TO
  OFFLOAD.
- 7.1.1.1 Dairy Mall (Bosmam Str) (Origin), Vryburg (Vryburg) (Destination) GPTSH(PMPTA)2708(1000L062015Y10141969)START AT DAIRY MALL CENTRE SITUATED ON C/O BOSMAN
  STREET AND JACOB MARE STREET. DRIVE INTO BOSMAN STREET TURN LEFT INTO JACOB MARE STREET
  THEN TURN LEFT AGAIN INTO R101 SCHUBART STREET. IT WILL AUTOMATICALLY TURN INTO R28 BEN
  SCHOEMAN HIGHWAY OFFRAMP TO JOIN N14 TO THE EASTERN DIRECTION TILL YOU TURN RIGHT ON N14 TO
  VENTERSDORPL PASS THE FOLLOWING TOWNS ON THE SAME ROUTE: COLIGNY, BESIESVLEI, SANNIESHOF,
  AND DELAREYVILLE. STILL ON THE SAME ROUTE UNTIL YOU REACH A T-JUNCTION TURN RIGHT INTO R34
  INTO VRYBURG. TURN LEFT INTO MOLOPE ROAD THEN RIGHT INTO THE TAXI RANK. PASSENGERS MAY BE
  OFFLOADED ONT ROUTE AND NO PASSENGERS MAY BE LOADED ON THE ROUTE. LOAD AND RETURN ON
  THE SAME ROUTE BACK TO PRETORIA, ENTER THE TOWN WITH R101- POTGIETER STREET. TURN RIGHT ON
  BOOM STREET TO THE EAST, TURN RIGHT INTO BLOED STREET. DRIVE INTO THE RANK. TO OFF-LOAD AND
  BACK INTO BLOED STREET TURN LEFT INTO ANDRIES STREET. TURN RIGHT INTO SCHEIDING STREET THEN
  TURN RIGHT INTO JACOB MARE STREET. BOSMAN STREET AND LEFT INTO THE RANK.

## ALTERNATIVE ROUTE TO VRYBURG

START AT DAIRY MALL CENTRE SITUATED ON THE C/O BOSMAN STREET AND JACOB MARE STREET. DRIVE INTO BOSMAN STREET TURN LEFT ON R104-CHURCH STREET TO THE EAST. PROCEED STRAIGHT ON THE SAME ROUTE INTO R27. TURN LEFT INTO R560. TURN LEFT ON R24 INTO MAGALIES TURN RIGHT INTO P47-2 TO DERBY AND PROCEED STRAIGHT THROUGH P47-2 TO KOSTER. TURN LEFT INTO R52 TO LITCHENBURG. TURN LEFT INTO R505 AND RIGHT BACK TO R52 PROCEED TO BESIESVLEI. TURN RIGHT INTO N14 PASSING THE SANNIESHOF & DELAREYVILLE ON THAT ROUTE. STILL ON THE SAME ROUTE UNTIL YOU REACH A TJUNCTION TURN RIGHT INTO R34 INTO VRYBURG. TURN LEFT INTO MOLOPE ROAD THEN RIGHT INTO THE

TAXI RANK. LOAD AND RETURN ON THE SAME ROUTE BACK TO PRETORIA, ENTER THE TOWN WITH R104 – CHURCH STREET TURN LEFT INTO DF MALAN DRIVE. TURN RIGHT ON BOOM STREET TURN LEFT INTO DF MALAN DRIVE. TURN RIGHT ON BOOM STREET TO THE EAST, TURN RIGHT INTO BLOED STREET. DRIVE INTO THE RANK TO OFF-LOAD AND BACK INTO BLOED STREET TURN LEFT INTO ANDRIES STREET. TURN RIGHT INTO SCHEIDING STREET THEN TURN RIGHT BOSMAN STREET AND LEFT INTO THE RANK.

- 7.1.1.1 Dairy Mall (Bosmam Str) (Origin), Fetakgomo Rural (Destination) GPTSH(PMPTA)2709(1000L051005L10141971)BOSMAN (DAIRY MALL TAXI RANK) APPEL/GA-NKOANA FROM DAIRY MALL CENTRE INTO BOSMAN ST & RIGHT INTO SCHOEMAN ST, TURN LEFT TO N1 NORTH RIGHT TO ZAMBEZI DR LEFT TO MOLOTO RD (R573) PASS MOLOTO ,KWA-MHLANGA, KWAGGAFONTEIN,SIYABUSWA. PROCEED STRAIGHT THROUGH MARBLE HALL PROCEED INTO 1ST ST TURN RIGHT FICUSS ST PROCEED STRAIGHT ON THE GRAVEL ROAD TO APEL (GA-NKOANA) VILLAGE TAXI RANK. BACK ON THE SAME ROUTE TO PRETORIA & RIGHT INTO STORMVOEL RD (M8). LEFT INTO C.R. SWART HIGHWAY & TURN RIGHT INTO M5 SOUTPANBURG RD, PROCEED STRAIGHT INTO BLOED ST, TURN LEFT INTO ANDRIES ST & RJGHT INTO SCHEIDING ST, TURN RIGHT INTO BOSMAN ST & LEFT INTO THE DAIRY MALL CENTRE TAXI RANK. THE PURPOSE FOR DRIVING THROUGH THE STREETS IS TO OFFLOAD.
- 7.1.1.1 Dairy Mall (Bosmam Str) (Origin), Kimberley Taxi Rank (Destination) -GPTSH(PMPTA)2710(1000L090011V10141972)FROM DAIRY MALL CENTRE INTO BOSMAN ST TURN LEFT INTO JACOB MARE ST LEFT AGAIN INTO SCHUBART (R101). IT WILL AUTOMATICALLY TURN INTO BEN SCHOEMAN HIGHWAY (R28), OFF RAMP INTO N14 TO THE WEST. INTO R28 PAARDEKRAAL DR. THEN TURN RIGHT INTO MAIN REEF ROAD TTHROUGH RANDFONTEIN TURN RIGHT INTO N12 PASSING THROUGH POTCHESTROOM,KLERKSDORP, WOLMARANSSTAD,BLOEMHOF,CHRISTIANA, WARRENTON INTO KIMBERLY USING THE EASIEST STREETS TO THE LONG DISTANCE TAXI RANK. BACK ON THE SAME ROUTE TO PRETORIA.
- 7.1.1.1 Dairy Mall (Bosmam Str) (Origin), Tzaneen (Tzaneen) (Destination) GPTSH(PMPTA)2711(1000L05208Q010141973)FROM DAIRY MALL CENTRE TURN LEFT INTO BOSMAN STREET
  AND RIGHT INTO SCHOEMAN STREET, TURN LEFT INTO N1 TO MOKOPANE (POTGIETERSRUS), PASS
  MAKOPANE TOWN INTO POLOKWANE THROUHG N1, PROCEED INTO GROBLER STREET, PROCEED INTO R71,
  PROCEED INTO BOYNE, OFF LOAD AND PROCEED TO HANNEBURG OFFLOAD AND PROCEED INTO
  MAKGOBASKLOOF, PROCEEED STRAIGHT THROUGH R71 TO TZANEEN AND TURN LEFT INTO AGATTA
  STREET, TURN RIHGT INTO CLAUDE WEATLEY STREET, TURN RIHGT INTO PICK N' PAY PUSELA TAXI RANK,
  OFF LOAD AND RETURN BACK THE SAME UNTIL TURN RIHGT INTO M8 STORMVOEL ROAD PRETORIA, TURN
  LEFT INTO CR SWART HIGH WAY AND TURN RIHGT INTO M5 SOUTPANSBURG, PROCEED STRAIHGT INTO DR.
  SAVAGE STREET AND RIGHT INTO BLOED STREET, TURN LEFT INTO ANDRIES STREET AND TURN RIGHT
  INTO SCHEIDING STREET, TURN RIGHT INTO BOSMAN AND LEFT INTO BOSMAN TAXI RANK

## ALTERNATIVE ROUTE

FROM DAIRY MALL CENTER TURN LEFT INTO BOSMAN STREET AND RIGHT INTO SCHOEMAN STREET, TURN LEFT INTO N1 NORTH FREE WAY AND PROCEED STRAIGHT, TURN LEFT INTO NABOOMSPRUIT, DRIVE THROUGH N1 TO MOKOPANE PREVIOUSLY CALLED POTGIETERSRUS. PASS MOKOPANE TOWN INTO POLOKWANE THROUGH N1 AND INTO GLOBERLAAR STREET, PROCEED STRAIGHT INTO R56, PROCEED STRAIGHT AND DROP OFF AT GA-SEKGOPO VILLAGE, PROCEED STRAIGHT INTO MOEKETSI VILLAGE, PROCEED STRAIGHT AND TURN LEFT INTO MODJADJI'S KRILL ROUTE, PROCEED AND TURN LEFT INTO GAKGAPANE VILLAGE, DROP OFF, RETURN TO MODJADJI'S KRAAL ROUTE AND PROCEED TO TURN LEFT INTO R526, PROCEED SOUTH WARDS INTO MODJADJI'S KLOOF, PROCEED STRAIGHT AND TURN LEFT INTO DANNIE JOUBERT STREET IN TZANEEN, TURN LEFT INTO ASTREET PROCEED NORTHWARDS, AND TURN RIGHT INTO CLAUDE WHEATLEY STREET, AND TURN INTO PICK N PAY PUSELA TAXI RANK, OFF LOAD AND RETURN BACK THE SAME ROUTE TO PRETORIA AND TURN RIGHT INTO M8 STORMVOEL ROAD, LEFT INTO C.R SWART HIGH WAY AND TURN RIGHT INTO M5 SOUTPANSBURG, PROCEED STRAIGHT INTO DR. SAVAGE STREET AND RIGHT INTO BLOED STREET, TURN LEFT INTO ANDRIES STREET AND RIGHT INTO SCHEIDING STREET, TURN RIGHT INTO BOSMAN STREET AND TURN LEFT INTO BOSMAN TAXI RANK. THE PURPOSE OF DRIVING THROUGH THE ABOVE

7.1.1.1 Dairy Mall (Bosmam Str) (Origin), Bushbuckridge (Bushbuckridge Rural) (Destination) GPTSH(PMPTA)2712(1000L0820AMP10141974)FROM DAIRY MALL CENTRE TURN LEFT INTO BOSMAN STREET
AND RIGHT INTO SCHOEMAN STREET, PROCEED STRAIGHT AND PASS THE FOLLOWING TOWNS
BROKONSPRUIT, WITBANK, MIDDLEBURG, BELFAST, WATERVAL BOVEN, INTO NELSPRUIT THROUGH N4 AND
TURN LEFT INTO GENERAL DAN PIENAAR(R40) AND TURN RIGHT INTO ANDREW STREET AND INTO HERSHAL
STREET AND PROCEED INTO ANDREW STREET AND RIGHT INTO GENERAL DAN PIENAAR (R40) INTO WHITE
RIVER PROCEED INTO KRUGER PARK STREET AND TURN RIGHT INTO THEO KLEINHANS STREET AND RIGHT
INTO THE TAXI RANK. OFFLOAD AND BACK TO THEO KLEINHANS STREET (R538) PROCEED STRAIGHT INTO
HAZYVIEW AND THE ROAD TURNS TO R40 AND PROCEED STRAIGHT WITH R40 PASS MARITI ON THE SAME
ROUTE INTO BUSHBUCKRIDGE ON THAT ROUTE AND TURN LEFT INTO MAHIA TAXI RANK. PROCEED
THROUGH R40 TO ACKON HOEK OFFLOAD AND LOAD BACK.

#### FROM BUSHBUCKRIDGE

INTO R40 VIA THE SAME ROUTE INTO WHITE RIVER TIL MIDDLEBURG TURN RIGHT TO FONTEIN ROAD. TURN LEFT INTO R555 AND OFFLOAD. TURN LEFT INTO KERK STREET AND PROCEED ON MIDDLEBURG ROAD R555 THEN INTO VOORTREKKER ROAD TURN RIGHT INTO MAIN STREET TURN RIGHT INTO EADIE STREET INTO THE TAXI RANK. BACK ON EADIE STREET AND PROCEED ON R555 INTO N4 TO THE WEST OF PRETORIA. OFFRAM ON R25 TO THE RIGHT. TURN LEFT INTO R104 –CHRUCH STREET AND OFFLOAD INSIDE THE TAXI RANK. PROCEED WITH R104 (CHURCH STREET) THEN TURN LEFT TO N4 INTO PRETORIUS STREET. TURN RIGHT INTO VAN DER WALT STREET OFFLOAD ON THE CORNER OF BLOED STREET AND TURN LEFT INTO BLOED STREET. TURN LEFT ON COWIE STREET AND THEN TURN RIGHT INTO BOOM STREET RIGHT INTO SCHUBART STREET AND LEFT INTO JACOB MARE, RIGHT INTO DAIRY MALL TAXI RANK.

#### ALTERNATIVE ROUTE

FROM BUSHBUCKRIDGE ON R533 AND INTO GRASKOP AND ROCKY RAPID STREET OUT ON R533. TURN LEFT INTO R36 LYDENBURG WITH VILJOEN STREET BACK INTO R36 LYDENBURG WITH VILJOEN STREET BACK INTO R36 LYDENBURG WITH VILJOEN STREET BACK INTO R36 TURN RIGHT R540 TO DULLSTROOM AND ON THE SAME ROUTE TO BELFAST IN VOORTREKKER STREET AND TURN LEFT INTO VERMOOTER STREET (R33) AND RIGHT INTO N4.

- 7.1.1.1 Dairy Mall (Bosmam Str) (Origin), Lebowakgomo (Lepelle-Nkumpi Rural) (Destination) GPTSH(PMPTA)2713(1000L052097V10141976)FROM DAIRY MALL CENTRE INTO BOSMAN ST TURN RIGHT INTO
  SCHOEMAN ST, TURN LEFT INTO N1 NORTH & PROCEED STRAIGHT TURN RIGHT R55 TO CONDRINGTON
  PASSING SETTLERS, TUINPLAAS, ROEDTAN, OFFLOAD ZEBIDIELA TAXI RANK. PROCEED TO
  LEBOWAKGOMO[ZONE F] TAXI RANK OFFLOAD & PROCEED TO[ZONEO A] TAXI RANK. BACK ON THE SAME
  ROUTE TO PRETORIA & RIGHT INTO STORMVOEL RD (M8). LEFT INTO C.R. SWART HIGHWAY & TURN RIGHT
  INTO M5 SOUTPANBURG RD, PROCEED STRAIGHTINTO BLOED ST, TURN LEFT INTO ANDRIES ST & RJGHT
  INTO SCHEIDING ST, TURN RIGHT INTO BOSMAN ST & LEFT INTO THE DAIRY MALL CENTRE TAXI RANK. THE
  PURPOSE FOR DRIVING THROUGH THE STREETS IS TO OFFLOAD.
- 7.1.1.1 Dairy Mall (Bosmam Str) (Origin), Giyani Taxi Rank (Destination) GPTSH(PMPTA)2715(1000L05001EP10141977)FROM DAIRY MALL CENTRE TURN INTO BOSMAN STREET &
  RIGHT INTO SCHOEMAN STREET, TURN LEFT INTO N1 NORTH FREEWAY & PRCEED STRAIGHT, TURN LEFT
  INTO NABOOMSPRUIT, DRIVE THROUGH N1 TO MOKOPANE (POTGIETERSRUS). PASS MOKOPANE TOWN TO
  POLOKWANE ON N1 STILL. INTO GROBELAAR STREET, TURN LEFT INTO R81 PROCEED STRAIGHT INTO
  THABAMOOPO, TURN RIGHT TO R36 & LEFT TO R81. STRAIGHT TO GIYANI TOWN TURN RIGHT INTO MAIN
  STREET RIGHT INTO THE GIYANI TAXI RANK. BACK ON THE SAME ROUTE TO PRETORIA & RIGHT INTO
  STORMVOEL RD (M8). LEFT INTO C.R. SWART HIGHWAY & TURN RIGHT INTO M5 SOUTPANBURG RD,
  PROCEED STRAIGHTINTO BLOED ST, TURN LEFT INTO ANDRIES ST & RJGHT INTO SCHEIDING ST, TURN
  RIGHT INTO BOSMAN ST & LEFT INTO THE DAIRY MALL CENTRE TAXI RANK. THE PURPOSE FOR DRIVING
  THROUGH THE STREETS IS TO OFFLOAD.
- 7.1.1.1 Dairy Mall (Bosmam Str) (Origin), Ladybrand (Ladybrand) (Destination) GPTSH(PMPTA)2716(1000L072012T10141978)BOSMAN (DAIRY MALL TAXI RANK)- FICKSBURG START AT DAIRY
  MALL CENTRE SITUATED ON C/O BOSMAN STREET AND JACOB MARE STREET. DRIVE INTO BOSMAN STREET
  TURN LEFT INTO JACOB MARE STREET THEN TURN LEFT AGAIN INTO R101 0 SCHUBART STREET. IT WILL
  AUTOMATICALLY TURN INTO R28 BEN SCHOEMAN HIGHWAY TURN LEFT INTO N3 AND TURN RIGHT INTO
  N12 AND TURN LEFT INTO R59 PROCEED STRAIGHT PASS VEREENIGING AND TURN LEFT INTO R716, TURN
  RIGHT INTO R82, THEN LEFT INTO R57 PASS HEILBRON TO PIETERSTEIN AND RIGHT INTO R707 PASS
  LENDLEY AND ARLINGTON INTO N5 AND RIGHT INTO R70 TO ROSENDAAL TAOWN RIGHT INTO R26 AND TURN
  LEFT INTO EINDE STREET AND LEFT INTO FICKSBURG TAXI RANK. OFFLOAD AND LOADBACK ON THE SAME
  ROUTE BACK TO PRETORIA, ENTER THE TOWN WITH R101 POTGIETER STREET. TURN RIGHT INTO BOOM
  STREET TO THE EAST, TURN RIGHT INTO BLOED STREET. DRIVE INTO THE RANK TO OFFLOAD AND BACK
  INTO BLOED STREET TURN LEFT INTO ANDRIES STREET. TURN RIGHT INTO SCHEDING STREET THEN TURN
  RIGHT INTO BOSMAN STREET AND LEFT INTO THE TAXI RANK.

# ALTERNATIVE ROUTE

FROM PETURS STEYN PROCEED ON R57 REITZ AND TURN RIGHT INTO R26 TO BETHLEHAEM THEN PROCEED THROUGH KLOOF ROAD TO R26 INTO FOURIESBURG. PASS FOURISBURG THROUGH R26 TO FICKSBURG. ALTERNATIVE:

START AT DAIRY MALL CENTER SITUATED ON BOSMAN STREET AND JACOB MARE STREET. DRIVE INTO BOSMAN STREET TURN LEFT INTO JACOB MARE STREET AND TURN LEFT AGAIN INTO R101 SCHUBART STREET

IT WILL AUTOMATICALLY TURN INTO R28-BEN SCHOEMAN HIGH WAY THEN TURN LEFT INTO N3 AND TURN RIGHT INTO N12 AND TURN LEFT INTO R59 PROCEED STRAIGHT AND PASS VEREENIGING AND TURN LEFT INTO R716, TURN RIGHT INTO R82, THEN LEFT INTO R57 PASS HEILBRON TO PIETER STEIN AND RIGHT INTO R707 PASS LENDLEY AND ARLINGTON INTO N5 AND RIGHT INTO R70 TO ROSENDAAL TOWN AND TURN RIGHT

INTO R26 AND TURN LEFT INTO EINDE STREET AND LEFT INTO FICKSBURG TAXI RANK. OFF LOAD AND LOAD BACK ON THE SAME ROUTE BACK TO PRETORIA, ENTER THE TOWN WITH THE R101 POTGIETER STREET. TURN RIGHT ON BOOM STREET TO THE EAST, TURN RIGHT INTO BLOED STREET. DRIVE INTO THE RANK TO OFF LOAD AND BACK TO BLOED STREET TURN LEFT INTO ANDRIES STREET. TURN RIGHT INTO SCHEINDING STREET THEN TURN RIGHT INTO BOSMAN STREET AND LEFT INTO THE RANK.

## ALTERNATIVE:

FROM PETRUS STEYN PROCEED ONR57 REITZ AND TURN RIGHT INTO R26 TO BETHLEHEM THEN PROCEED THROUGH KLOOF ROAD TO R26 INTO FOURIESBURG.
PASS FOURIESBURG THROUGH R26 TO FICKSBURG.

7.1.1.1 Dairy Mall (Bosmam Str) (Origin), GERMISTON STATION MAIN TAXI RANK (Destination) GPTSH(PMPTA)2703(1000L01001N310141980)FROM DAIRY MALL CENTRE INTO BOSMAN ST TURN LEFT INTO
JACOB MARE ST LEFT AGAIN INTO SCHUBART (R101). IT WILL AUTOMATICALLY TURN INTO BEN SCHOEMAN
HIGHWAY (R28), OFF RAMP INTO N3 & OFFRAMP TO M2. TURN RIGHT INTO REFINERY RD TURN LEFT INTO
JACK ST & WILL PROCEED INTO PARK AVE & TURN RIGHT INTO RAILWAY ST & LEFT INTO GERMISTON TAXI
RANK. RETURN BACK TO PRETORIA. INTO 1ST AVE TURN RIGHT INTO LELLPOIDT ST TURN LEFT INTO PARK
PROCEED INTO JACK ST INTO M2 THEN INTO N3 NORTH. JOIN N1 NORHT INTO R28(BEN SCHOEMAN
HIGHWAY) INTO R101 POTGIETER ST,

TURN RIGHT INTO BOOM ST INTO BLOED ST TURN LEFT INTO ANDRIES ST. TURN RIGHT INTO SCHEIDING ST THEN RIGHT INTO BOSMAN ST & LEFT INTO DAIRY MALL TAXI RANK.

- 1) AOGPGP0118222 2) ANDILE NGAKI 5802085648081
- 525 CHRISTOFFEL STREET, PRETORIA WEST, TSHWANE, 0183 Atteridgeville Saulsville Taxi Owners Association

4) LGPGP0190608 Transfer of OL

5) 1 x 15 (Seating)

6)

Gazette Number: GPGTSHW 698 (10 Nov 2015)

- 7.1.) Proposed List of Routes
- 7.1.1.) Minibus taxi-type service
- 7.1.1.1. MPHALANE MAIN TAXI RANK (Origin), PRETORIA RETAIL PARK MAIN TAXI RANK (Destination) GPTSHASTOA0210(1000K01001MX00052594)FROM MPHALANE MAIN TAXI RANK,TURN LEFT INTO MASUPA
  STREET,TURN RIGHT INTO CHURCH STREET (R104),TURN LEFT INTO DF MALAN ROAD,TURN RIGHT INTO
  BOOM STREET,TURN LEFT INTO MARABASTARD MAIN TAXI RANK,DROP OFF ONLY,TURN RIGHT INTO
  ANDRIES STREET,TURN LEFT INTO VERMEULIN STREET,TURN LEFT INTO VANDER-WALT MAIN TAXI RANK.

## RETURN.

FROM WANDER- WALT MAIN TAXI RANK, LOAD, TURN LEFT INTO PROED STREET, RIGHT INTO DF MALAN ROAD, OFF-RAMP INTO T.U.T, TURN LEFT INTO VAN-DEMBERG STREET, TURN RIGHT INTO STAATSARTILLERIE STREET, TURN LEFT INTO DUPLESSI STREET, TURN LEFT INTO ALBERTINO STREET, TURN RIGHT INTO MOKEL STREET, TURN LEFT INTO SECHARACHANG STREET, TURN RIGHT INTO N4, OFFRAMP INTO ARCADIAN STREET, TURN LEFT INTO LAUTUS STREET, PROCEED TO LAUTUAS EXTENTION, TURN RIGHT JOIN R104, TURN LEFT INTO MASUPA STREET, TURN RIGHT INTO MAUNDE STREET, JOIN R511, TURN LEFT INTO R512, TURN LEFT INTO R104, PROCEED INTO BROEDERSTROOM TAXI RANK, DROP OFF AND LOAD, PROCEED AND TURN RIGHT INTO MPHALANE MAIN TAXI RANK.

- 7.1.1.2. MPHALANE MAIN TAXI RANK (Origin), ATTERIDGEVILLE STATION TAXI RANK (Destination) GPTSHASTOA0208(1000K01000JT00052592)FROM MPHALANE MAIN TAXI RANK, TURN RIGHT INTO MAUNDE
  STREET, TURN RIGHT INTO HLAHLA STREER, PROCEED STRAIGHT TURN LEFT INTO LETSWALO STREET, TURN
  LEFT INTO MADIBA STREET, DROP OFF AND LOAD, TURN RIGHT INTO MAGOMBANE STREET, TURN LEFT INTO
  MAUNDE STREET, TURN RIGHT INTO HLAHLA STREET, PROCEED STRIAGHT INTO MORWE STREET, TURN
  RIGHT ENTER ATTRIDGEVILLE STATION, DROP OFF AND LOAD, RETURN BACK SAME ROUTE BACK TO
  MPHALANE MAIN TAXI RANK.
- 7.1.1.3. MPHALANE MAIN TAXI RANK (Origin), EXTENSION 6,7&17;RAZAVILLE;PHOMOLONG (Destination) GPTSHASTOA0209(1000K01000GX00052593)FROM MPHALANE MAIN TAXI RANK,TURN LEFT INTO MAUNDE
  STREET,PROCEED,PASS PHOMOLONG SECTION,DROP OFF AND LOAD,BRAZAVILLE,SUPERMARKET DROP
  OFF AND LOAD,TURN LEFT INTO MASUPA STREET,TURN RIGHT INTO RAMOKGOPA STREET DROP OFF AND
  LOAD,TURN LEFT INTO KOMANE STREET,TURN RIGHT INTO MORWE STREET,RETURN BACK SAME ROUTE TO
  MPHALANE MAIN TAXI RANK.
- 7.1.1.4. MPHALANE MAIN TAXI RANK (Origin), KALAFONG HOSPITAL TAXI RANK (Destination) -

GPTSHASTOA0206A1(1000K01000K300052589)ALTERNATIVE A1:

FROM MPHALANE MAIN TAXI RANK,LOAD,TURN RIGHT INTO MAUNDE STREET,DROP OFF AND LOAD,TURN LEFT INTO HLAHLA STREET,TURN RIGHT INTO MAREKA STREET,JOIN SEEISO STREET,DFROP OFF AND LOAD,TURN RIGHT INTO KALAFONG HOSPITAL,DROP OFF AND LOAD,RETURN BACK SAME ROUTE TO MPHALANE MAIN TAXI RANK

7.1.1.5. MPHALANE MAIN TAXI RANK (Origin), LAUDIUM MAIN TAXI RANK (Destination) GPTSHASTOA0207(1000K01001QF00052590)FROM MPHALANE MAIN TAXI RANK,LOAD,TURN INTO RIGHT INTO
MAUNDE STREET,DROP OFF AND LOAD,TURN RIGHT INTO KWAGA ROAD,TURN RIGHT INTO SCHURINEBERG
STREET,ENTRE LADIUM MAIN TAXI RANK

#### RETURN:

FROM LAUDIUM MAIN TAXI RANK,LOAD,TURN RIGHT INTO SCHURINEBERG STREET,TURN LEFT INTO KWAGA ROAD,TURN LEFT INTO MAUNDE STREET,DROP OFF AND LOAD,PROCEED INTO EXTENTION 6,7,17,DROP OFF AND LOAD,RETURN BACK TO MPHALANE MAIN TAXI RANK.

- 7.1.1.6. ATTERIDGEVILLE MPHALANE MAIN TAXI RANK (Origin), SAUSVILLE STATION MAIN TAXI RANK (Destination) GPSHASTOA0205A1(1000JS1000K100052586)ALTERNATIVE:A1
  FROM MPHALANE MAIN TAXI RANK ,LOAD,TURN LEFT INTO MAUNDE STREET,PROCEED STRAIGHT INTO PHOMOLONG SECTION,DROP OFF AND LOAD ,BRAZAVILLE, DROP OFF AND LOAD MABUNDA SECTION,DROP OFF AND LOAD,EXTENTION 17,DROP OFF AND LOAD,SUPERMAKET DROP OFF AND LOAD,TURN LEFT INTO MOJAJI STREET,TURN LEFT INTO THAKOLE STREET,TURN RIGHT INTO CHAUKE STREET, PROCEED TURN LEFT INTO MASUPA STREET,PROCEED STRAIGHT INTO SAUSVILLE STATION.RETUN BACK SAME ROUTE. BACK TO MPHALANE MAIN TAXI RANK.
- 7.1.1.7. MPHALANE MAIN TAXI RANK (Origin), KALAFONG HOSPITAL TAXI RANK (Destination) GPTSHASTOA0206(1000K01000K300052588)FROM MPHALANE MAIN TAXI RANK, ,TURN LEFT INTO MAUNDE
  STREET,TURN LEFT INTO KHOZA STREET,DROP OFF AND LOAD,PROCEED STRAIGHT TO TECHNICAL,DROP
  OFF AND LOAD,TURN RIGHT INTO KALAFONG MAIN TAXI RANK,RETURN BACK SAME ROUTE TO MPHALANE
  MAIN TAXI RANK
- 7.1.1.8. MPHALANE MAIN TAXI RANK (Origin), ISCOR MAIN TAXI RANK (Destination) GPTSHASTOA0204(1000K01000K900052581)FROM MPHALANE MAIN TAXI RANK, TURN RIGHT INTO MAUNDE
  STREET, PROCEED STRAIGHT TURN LEFT INTO SEKHU STREET, TURN RIGHT INTO MORWE STREET, TURN
  LEFT INTO TLOU STREET, TURN RIGHT INTO R104, TURN LEFT INTO CITRON STREET, TURN LEFT INTO
  MAKHOSONKE STREET, TURN LEFT INTO RUTH FIRST, JOIN CITRON STREET, TURN LEFT INTO TLOU
  STREET, TURN RIGHT INTO MORWE STREET, TURN LEFT INTO SEKHU STREET, TURN LEFT INTO MAUNDE
  STREET, PROCEED STRAIGHT INTO ISCOR MAIN TAXI RANK,
  RETURN SAME ROUTE
- 7.1.1.9. ATTERIDGEVILLE MPHALANE MAIN TAXI RANK (Origin), SAUSVILLE STATION MAIN TAXI RANK (Destination) GPTSHASTOA0205(1000JT1000K100052583)FROM ATTRIDGEVILLE MAIN TAXI RANK,LOAD,TURN LEFT INTO
  MAUNDE STREET,TURN RIGHT INTO MASUPA STREET,PROCEED STRAIGHT,PASS SAULSVILLE
  STATION,DROP OFF AND LOAD,TURN RIGHT INTO SEKHU STREET,DROP OFF AND LOAD,TURN RIGHT INTO
  MAUNDE STREET,ENTRE MPHALANE MAIN TAXI RANK.RETURN BACK USING THE SAME ROUTE
- 7.1.1.1 MPHALANE MAIN TAXI RANK (Origin), VANDERWALT STREET TAXI RANK (Destination) GPTSHASTOA0202(1000K01000LC00052575)FROM MPHALANE MAIN TAXI RANK,LOAD,TURN RIGHT INTO
  MAUNDE STREET,TURN LEFT INTO KWAGGA ROAD,TURN RIGHT INTO SOUTER STREET,DROP OFF AND
  LOAD,JOIN SCHUMAN STREET,DROP OFF ONLY,PROCEED ,TURN LEFT INTO DU-TOIT STREET,DROP
  OFF,TURN LEFT INTO PRETORIUS STREET,TURN RIGHT INTO WANDER-WALT STREET, WANDER WALT TAXI
  RANK.

## **RETURN**

FROM WANDER- WALT MAIN TAXI RANK,LOAD,TURN LEFT INTO PROES STREET,TURN LEFT INTO SCHURBAT STREET,TURN RIGHT INTO SKINNNER STREET, JOIN MICHEL STREET,DROP OFF AND LOAD,TURN LEFT INTO KWAGGA ROAD,DROP OFF AND LOAD,TURN RIHGT INTO MAUNDE STREET,ENTER MPHALANE MAIN TAXI RANK.

## ALTERNATIVE RETURN:

FROM WANDER- WALT MAIN TAXI RANK, LOAD, TURN LEFT INTO PROES STREET, RIGHT INTO DF MALAN ROAD TURN LEFT INTO VOM-HAGEN STREET, JOIN N4 PROCEED INTO KWAGGA PLAZAAR, OFF-RAMP AND JOIN ACADIAN STREET, PROCEED INTO KALAFONG HOSPITAL , DROP OFF ONLY, TURN RIGHT INTO MORWE STREET, TURN LEFT INTO KOMANE STREET, TURN RIGHT INTO RAMUSHU STREET, DROP OFF ONLY, TURN LEFT INTO SEKHU STREET, TURN RIGHT INTO RAMOKGOPA STREET, ENTER MPHALANE MAIN TAXI RANK.

7.1.1.1 ATTERIDGEVILLE MPHALANE MAIN TAXI RANK (Origin), LAUDIUM MAIN TAXI RANK (Destination) -

130

GPTSHASTOA0203(1000JT1001QF00052576)FROM MPHALANE MAIN TAXI RANK,LOAD,TURN RIGHT INTO MAUNDE STREET,PROCEED STRAIGHT INTO ISCOR TAXI RANK DROP ONLY,ALONG THE ROUTE OF DROP OFF AND LOAD,TURN LEFT INTO KWAGA ROAD,TURN RIGHT INTO TRANSORANGE STREET,DROP OFF AND LOAD,TURN LEFT INTO KWAGA ROAD,TURN RIGHT INTO JEWEL STREET,TURN RIGHT INTO TANGERINE STREET,PROCEED STRAIGHT TO 9TH STREET,ENTER LAUDIUM MAIN TAXI RANK.

#### RETURN:

FROM LAUDIUM MAIN TAXI RANK,LOAD,TURN LEFT INTO JEWEL STREET,PROCEED AND TURN LEFT INTO KWAGA ROAD,TURN LEFT INTO ISCOR TAXI RANK DROP OFF AND LOAD,TURN RIGHT INTO MAUNDE STREET,DROP OFF ONLY,PROCEED AND DROP OFF INTO BRAZAVILLE,EXTENTION 6,DROP OFF ONLY,EXTERNTION 17, PHOMOLONG DROP OFF ONLY,JOIN MAUNDE STREET, ENTER MPHALANE MAIN TAXI RANK.

7.1.1.1 MPHALANE MAIN TAXI RANK (Origin), BLOED STREET RETAIL PARK MAIN TAXI RANK (Destination) GPTSHASTOA0201(1000K01001Q500052573)FROM MPHALANE MAIN TAXI RANK,LOAD,TURN INTO RIGHT INTO
MAUNDE STREET,TURN LEFT INTO HLAHLA STREET,TURN RIGHT INTO MAREKA STREET,JOIN SEISO
STREET,TURN RIGHT INTO R104, PROCEED ,DROP OFF AND LOAD,TURN LEFT INTO BOOM STREET,TURN
LEFT INTO ANDRIES STREET,TURN RIGHT INTO VERMEULIN STREET,TURN LEFT INTO DU-TOIT STREET,
ENTER BLOED STREET RETAIL PARK MAIN TAXI RANK.

#### RETURN:

FROM PRETORIA RETAIL PARK MAIN TAXI RANK, LOAD, TURN LEFT INTO BLOED STREET, TURN LEFT INTO DF MALAN ROAD, TURN RIGHT INTO R104, DROP OFF AND LOAD, PROCEED STRAIGHT, TURN LEFT INTO SEISO STREET, JOIN MAREKA STREET, TURN LEFT INTO HLAHLA STREET, TURN RIGHT MAUNDE STREET, DROP OFF AND LOAD, PROCEED INTO EXTENTION 6,7,17 DROP OFF ONLY, RETURN BACK TO MPHALANE MAIN TAXI RANK.

7.1.1.1 MPHALANE MAIN TAXI RANK (Origin), BLOED STREET RETAIL PARK MAIN TAXI RANK (Destination) GPTSHASTOA0201A1(1000K01001Q500052574)ALTERNATIVE:A1
FROM MPHALANE MAIN TAXI RANK,LOAD,TURN RIGHT INTO R104,TURN LEFT INTO PAND ROAD,DROP OFF
AND LOAD,PROCEED TO LUITUS TURN RIGHT INTO ARCADIAN,OFFRAMP INTO N4 TO KWAGAA PLAZA,JOIN
VOM HAGEN STREET,TURN RIGHT DF MALN ,TURN LEFT INTO STRUBEN STREET,TURN RIGHT INTO SHURBAT
STREET,TURN LEFT INTO VERMEULIN STREET,TURN LEFT INTO DU-TOIT STREET,ENTER BLOED STREET
RETAIL PARK MAIN TAXI RANK.

#### RETURN:

FROM PRETORIA RETAIL PARK MAIN TAXI RANK,LOAD,TURN LEFT INTO BLOED STREET,TURN LEFT INTO DF MALAN ROAD,TURN LEFT INTO VOM-HAGEN STREET,JOIN N4,OFF-RAMP JOIN ARCADIAN STREET,PROCEED TURN LEFT INTO LAUTUS STREET,PASS LUITUS SECTION JOIN R104,DROP OFF,TURN LEFT INTO MASUPA STREET,ENTRE MPHALANE MAIN TAXI RANK.

- 1) AOGPGP0118222 2) MH SHOBA 7801065619086
- 4) LGPGP0135487 Transfer of OL
- 6)

- 3) 13 CINDI STREET, SAUSEVILLE, PRETORIA, 0182 Atteridgeville Saulsville Taxi Owners Association
- 5) 1 x 15 (Seating)

Gazette Number: GPGTSHW 698 (10 Nov 2015)

- 7.1.) Proposed List of Routes
- 7.1.1.) Minibus taxi-type service
- 7.1.1.1. MPHALANE MAIN TAXI RANK (Origin), BLOED STREET RETAIL PARK MAIN TAXI RANK (Destination) GPTSHASTOA0201A1(1000K01001Q500052574)ALTERNATIVE:A1
  FROM MPHALANE MAIN TAXI RANK,LOAD,TURN RIGHT INTO R104,TURN LEFT INTO PAND ROAD,DROP OFF
  AND LOAD,PROCEED TO LUITUS TURN RIGHT INTO ARCADIAN,OFFRAMP INTO N4 TO KWAGAA PLAZA,JOIN
  VOM HAGEN STREET,TURN RIGHT DF MALN ,TURN LEFT INTO STRUBEN STREET,TURN RIGHT INTO SHURBAT
  STREET,TURN LEFT INTO VERMEULIN STREET,TURN LEFT INTO DU-TOIT STREET,ENTER BLOED STREET
  RETAIL PARK MAIN TAXI RANK.

## RETURN

FROM PRETORIA RETAIL PARK MAIN TAXI RANK,LOAD,TURN LEFT INTO BLOED STREET,TURN LEFT INTO DF MALAN ROAD,TURN LEFT INTO VOM-HAGEN STREET,JOIN N4,OFF-RAMP JOIN ARCADIAN STREET,PROCEED TURN LEFT INTO LAUTUS STREET,PASS LUITUS SECTION JOIN R104,DROP OFF,TURN LEFT INTO MASUPA STREET,ENTRE MPHALANE MAIN TAXI RANK.

7.1.1.2. MPHALANE MAIN TAXI RANK (Origin), VANDERWALT STREET TAXI RANK (Destination) GPTSHASTOA0202(1000K01000LC00052575)FROM MPHALANE MAIN TAXI RANK,LOAD,TURN RIGHT INTO
MAUNDE STREET,TURN LEFT INTO KWAGGA ROAD,TURN RIGHT INTO SOUTER STREET,DROP OFF AND
LOAD,JOIN SCHUMAN STREET,DROP OFF ONLY,PROCEED ,TURN LEFT INTO DU-TOIT STREET,DROP

OFF, TURN LEFT INTO PRETORIUS STREET, TURN RIGHT INTO WANDER-WALT STREET, WANDER WALT TAXI RANK.

#### RETURN:

FROM WANDER- WALT MAIN TAXI RANK,LOAD,TURN LEFT INTO PROES STREET,TURN LEFT INTO SCHURBAT STREET,TURN RIGHT INTO SKINNNER STREET, JOIN MICHEL STREET,DROP OFF AND LOAD,TURN LEFT INTO KWAGGA ROAD,DROP OFF AND LOAD,TURN RIHGT INTO MAUNDE STREET,ENTER MPHALANE MAIN TAXI RANK

## ALTERNATIVE RETURN:

FROM WANDER- WALT MAIN TAXI RANK, LOAD, TURN LEFT INTO PROES STREET, RIGHT INTO DF MALAN ROAD TURN LEFT INTO VOM-HAGEN STREET, JOIN N4 PROCEED INTO KWAGGA PLAZAAR, OFF-RAMP AND JOIN ACADIAN STREET, PROCEED INTO KALAFONG HOSPITAL , DROP OFF ONLY, TURN RIGHT INTO MORWE STREET, TURN LEFT INTO KOMANE STREET, TURN RIGHT INTO RAMUSHU STREET, DROP OFF ONLY, TURN LEFT INTO SEKHU STREET, TURN RIGHT INTO RAMOKGOPA STREET, ENTER MPHALANE MAIN TAXI RANK.

7.1.1.3. ATTERIDGEVILLE MPHALANE MAIN TAXI RANK (Origin), LAUDIUM MAIN TAXI RANK (Destination) GPTSHASTOA0203(1000JT1001QF00052576)FROM MPHALANE MAIN TAXI RANK,LOAD,TURN RIGHT INTO
MAUNDE STREET,PROCEED STRAIGHT INTO ISCOR TAXI RANK DROP ONLY,ALONG THE ROUTE OF DROP
OFF AND LOAD,TURN LEFT INTO KWAGA ROAD,TURN RIGHT INTO TRANSORANGE STREET,DROP OFF AND
LOAD,TURN LEFT INTO KWAGA ROAD,TURN RIGHT INTO JEWEL STREET,TURN RIGHT INTO TANGERINE
STREET,PROCEED STRAIGHT TO 9TH STREET,ENTER LAUDIUM MAIN TAXI RANK.

#### **RETURN**

FROM LAUDIUM MAIN TAXI RANK,LOAD,TURN LEFT INTO JEWEL STREET,PROCEED AND TURN LEFT INTO KWAGA ROAD,TURN LEFT INTO ISCOR TAXI RANK DROP OFF AND LOAD,TURN RIGHT INTO MAUNDE STREET,DROP OFF ONLY,PROCEED AND DROP OFF INTO BRAZAVILLE,EXTENTION 6,DROP OFF ONLY,EXTERNTION 17, PHOMOLONG DROP OFF ONLY,JOIN MAUNDE STREET, ENTER MPHALANE MAIN TAXI RANK.

- 7.1.1.4. MPHALANE MAIN TAXI RANK (Origin), ISCOR MAIN TAXI RANK (Destination) GPTSHASTOA0204(1000K01000K900052581)FROM MPHALANE MAIN TAXI RANK, TURN RIGHT INTO MAUNDE
  STREET, PROCEED STRAIGHT TURN LEFT INTO SEKHU STREET, TURN RIGHT INTO MORWE STREET, TURN
  LEFT INTO TLOU STREET, TURN RIGHT INTO R104, TURN LEFT INTO CITRON STREET, TURN LEFT INTO
  MAKHOSONKE STREET, TURN LEFT INTO RUTH FIRST, JOIN CITRON STREET, TURN LEFT INTO TLOU
  STREET, TURN RIGHT INTO MORWE STREET, TURN LEFT INTO SEKHU STREET, TURN LEFT INTO MAUNDE
  STREET, PROCEED STRAIGHT INTO ISCOR MAIN TAXI RANK,
  RETURN SAME ROUTE
- 7.1.1.5. ATTERIDGEVILLE MPHALANE MAIN TAXI RANK (Origin), SAUSVILLE STATION MAIN TAXI RANK (Destination) GPTSHASTOA0205(1000JT1000K100052583)FROM ATTRIDGEVILLE MAIN TAXI RANK,LOAD,TURN LEFT INTO MAUNDE STREET,TURN RIGHT INTO MASUPA STREET,PROCEED STRAIGHT,PASS SAULSVILLE STATION,DROP OFF AND LOAD,TURN RIGHT INTO SEKHU STREET,DROP OFF AND LOAD,TURN RIGHT INTO MAUNDE STREET,ENTRE MPHALANE MAIN TAXI RANK.RETURN BACK USING THE SAME ROUTE
- 7.1.1.6. ATTERIDGEVILLE MPHALANE MAIN TAXI RANK (Origin), SAUSVILLE STATION MAIN TAXI RANK (Destination) GPSHASTOA0205A1(1000JS1000K100052586)ALTERNATIVE:A1
  FROM MPHALANE MAIN TAXI RANK ,LOAD,TURN LEFT INTO MAUNDE STREET,PROCEED STRAIGHT INTO PHOMOLONG SECTION,DROP OFF AND LOAD ,BRAZAVILLE, DROP OFF AND LOAD MABUNDA SECTION,DROP OFF AND LOAD,EXTENTION 17,DROP OFF AND LOAD,SUPERMAKET DROP OFF AND LOAD,TURN LEFT INTO MOJAJI STREET,TURN LEFT INTO TLHAKOLE STREET,TURN RIGHT INTO CHAUKE STREET, PROCEED TURN LEFT INTO MASUPA STREET,PROCEED STRAIGHT INTO SAUSVILLE STATION.RETUN BACK SAME ROUTE. BACK TO MPHALANE MAIN TAXI RANK.
- 7.1.1.7. MPHALANE MAIN TAXI RANK (Origin), KALAFONG HOSPITAL TAXI RANK (Destination) GPTSHASTOA0206(1000K01000K300052588)FROM MPHALANE MAIN TAXI RANK, ,TURN LEFT INTO MAUNDE
  STREET,TURN LEFT INTO KHOZA STREET,DROP OFF AND LOAD,PROCEED STRAIGHT TO TECHNICAL,DROP
  OFF AND LOAD,TURN RIGHT INTO KALAFONG MAIN TAXI RANK,RETURN BACK SAME ROUTE TO MPHALANE
  MAIN TAXI RANK
- 7.1.1.8. MPHALANE MAIN TAXI RANK (Origin), KALAFONG HOSPITAL TAXI RANK (Destination) GPTSHASTOA0206A1(1000K01000K300052589)ALTERNATIVE A1:
  FROM MPHALANE MAIN TAXI RANK,LOAD,TURN RIGHT INTO MAUNDE STREET,DROP OFF AND LOAD,TURN
  LEFT INTO HLAHLA STREET,TURN RIGHT INTO MAREKA STREET,JOIN SEEISO STREET,DFROP OFF AND
  LOAD,TURN RIGHT INTO KALAFONG HOSPITAL,DROP OFF AND LOAD,RETURN BACK SAME ROUTE TO
  MPHALANE MAIN TAXI RANK

7.1.1.9. MPHALANE MAIN TAXI RANK (Origin), LAUDIUM MAIN TAXI RANK (Destination) GPTSHASTOA0207(1000K01001QF00052590)FROM MPHALANE MAIN TAXI RANK,LOAD,TURN INTO RIGHT INTO
MAUNDE STREET,DROP OFF AND LOAD,TURN RIGHT INTO KWAGA ROAD,TURN RIGHT INTO SCHURINEBERG
STREET,ENTRE LADIUM MAIN TAXI RANK

#### RETURN.

FROM LAUDIUM MAIN TAXI RANK,LOAD,TURN RIGHT INTO SCHURINEBERG STREET,TURN LEFT INTO KWAGA ROAD,TURN LEFT INTO MAUNDE STREET,DROP OFF AND LOAD,PROCEED INTO EXTENTION 6,7,17,DROP OFF AND LOAD,RETURN BACK TO MPHALANE MAIN TAXI RANK.

- 7.1.1.1 MPHALANE MAIN TAXI RANK (Origin), ATTERIDGEVILLE STATION TAXI RANK (Destination) GPTSHASTOA0208(1000K01000JT00052592)FROM MPHALANE MAIN TAXI RANK, TURN RIGHT INTO MAUNDE
  STREET, TURN RIGHT INTO HLAHLA STREER, PROCEED STRAIGHT TURN LEFT INTO LETSWALO STREET, TURN
  LEFT INTO MADIBA STREET, DROP OFF AND LOAD, TURN RIGHT INTO MAGOMBANE STREET, TURN LEFT INTO
  MAUNDE STREET, TURN RIGHT INTO HLAHLA STREET, PROCEED STRIAGHT INTO MORWE STREET, TURN
  RIGHT ENTER ATTRIDGEVILLE STATION, DROP OFF AND LOAD, RETURN BACK SAME ROUTE BACK TO
  MPHALANE MAIN TAXI RANK.
- 7.1.1.1 MPHALANE MAIN TAXI RANK (Origin), EXTENSION 6,7&17;RAZAVILLE;PHOMOLONG (Destination) GPTSHASTOA0209(1000K01000GX00052593)FROM MPHALANE MAIN TAXI RANK,TURN LEFT INTO MAUNDE
  STREET,PROCEED,PASS PHOMOLONG SECTION,DROP OFF AND LOAD,BRAZAVILLE,SUPERMARKET DROP
  OFF AND LOAD,TURN LEFT INTO MASUPA STREET,TURN RIGHT INTO RAMOKGOPA STREET DROP OFF AND
  LOAD,TURN LEFT INTO KOMANE STREET,TURN RIGHT INTO MORWE STREET,RETURN BACK SAME ROUTE TO
  MPHALANE MAIN TAXI RANK.
- 7.1.1.1 MPHALANE MAIN TAXI RANK (Origin), PRETORIA RETAIL PARK MAIN TAXI RANK (Destination) GPTSHASTOA0210(1000K01001MX00052594)FROM MPHALANE MAIN TAXI RANK,TURN LEFT INTO MASUPA
  STREET,TURN RIGHT INTO CHURCH STREET (R104),TURN LEFT INTO DF MALAN ROAD,TURN RIGHT INTO
  BOOM STREET,TURN LEFT INTO MARABASTARD MAIN TAXI RANK,DROP OFF ONLY,TURN RIGHT INTO
  ANDRIES STREET,TURN LEFT INTO VERMEULIN STREET,TURN LEFT INTO VANDER-WALT MAIN TAXI RANK.

#### RETURN

FROM WANDER- WALT MAIN TAXI RANK, LOAD, TURN LEFT INTO PROED STREET, RIGHT INTO DF MALAN ROAD, OFF-RAMP INTO T.U.T, TURN LEFT INTO VAN-DEMBERG STREET, TURN RIGHT INTO STAATSARTILLERIE STREET, TURN LEFT INTO DUPLESSI STREET, TURN LEFT INTO ALBERTINO STREET, TURN RIGHT INTO MOKEL STREET, TURN LEFT INTO SECHARACHANG STREET, TURN RIGHT INTO N4, OFFRAMP INTO ARCADIAN STREET, TURN LEFT INTO LAUTUS STREET, PROCEED TO LAUTUAS EXTENTION, TURN RIGHT JOIN R104, TURN LEFT INTO MASUPA STREET, TURN RIGHT INTO MAUNDE STREET, JOIN R511, TURN LEFT INTO R512, TURN LEFT INTO R104, PROCEED INTO BROEDERSTROOM TAXI RANK, DROP OFF AND LOAD, PROCEED AND TURN RIGHT INTO MPHALANE MAIN TAXI RANK.

7.1.1.1 MPHALANE MAIN TAXI RANK (Origin), BLOED STREET RETAIL PARK MAIN TAXI RANK (Destination) GPTSHASTOA0201(1000K01001Q500052573)FROM MPHALANE MAIN TAXI RANK,LOAD,TURN INTO RIGHT INTO
MAUNDE STREET,TURN LEFT INTO HLAHLA STREET,TURN RIGHT INTO MAREKA STREET,JOIN SEISO
STREET,TURN RIGHT INTO R104, PROCEED ,DROP OFF AND LOAD,TURN LEFT INTO BOOM STREET,TURN
LEFT INTO ANDRIES STREET,TURN RIGHT INTO VERMEULIN STREET,TURN LEFT INTO DU-TOIT STREET,
ENTER BLOED STREET RETAIL PARK MAIN TAXI RANK.

## RETURN:

FROM PRETORIA RETAIL PARK MAIN TAXI RANK,LOAD,TURN LEFT INTO BLOED STREET,TURN LEFT INTO DF MALAN ROAD,TURN RIGHT INTO R104, DROP OFF AND LOAD,PROCEED STRAIGHT ,TURN LEFT INTO SEISO STREET,JOIN MAREKA STREET,TURN LEFT INTO HLAHLA STREET, TURN RIGHT MAUNDE STREET,DROP OFF AND LOAD ,PROCEED INTO EXTENTION 6,7,17 DROP OFF ONLY,RETURN BACK TO MPHALANE MAIN TAXI RANK.

# **JOHANNESBURG**

Address to which representations must be submitted: The Secretary, Local Road Transportation Board, Private Bag X12, Johannesburg, 2000, and the respective applicant.

Adres waarheen vertoë gerig moet word: Die Sekretaris, Plaaslike Padvervoerraad, Privaat Sak X12, Johannesburg, 2000, en die betrokke applikant.

Full particulars in respect of each application are open to inspection at the Local Road Transportation Board's office.

Volle besonderhede ten opsigte van elke aansoek lê ter insae by die Plaaslike Padvervoerraad se kantoor.

# GPGWR164

- 1) AOGPGP0117266 2) N.L DIAMOND 5010230308086 5
- 4) not available New OL

6)

- 3) 6007 ZONE 12 EXT, SEBOKENG, SEDIBENG, 1983 VAAL INTERPROVINCIAL TAXI ASSOCIATION
- 5) 1 x 15 (Seating)

Gazette Number: GPGWR164 (28 Sep 2015)

- 7.1.) Proposed List of Routes
- 7.1.1.) Minibus taxi-type service
- 7.1.1.1. VEREENIGING MAIN TAXI RANK (Origin), Klerksdorp Taxi Rank(Klerksdorp) (Destination) GPSDM(VITA)1401(1001GD6000XZ10139732)FROM VEREENIGING TAXIDO JUNCTION TAXI RANK LOAD TURN
  RIGHT INTO SENATOR MARKS AVENUE TURN RIGHT INTO BOTHA STREET AND TURN LEFT INTO
  BEACONSFIELD AVENUE PROCEED STRAIGHT AND JOIN BOY-LOUW ROAD PROCEED STRAIGHT AND JOIN
  R28 POTCHEFSTROOM ROAD CORNER FRIKKIE MEYER EXTENSION & R28 DROP OFF AND LOAD JOIN R54
  PROCEED STRAIGHT AND TURN LEFT INTO R29 PROCEED STRAIGHT TURN RIGHT INTO RIVER STREET
  PROCEED STRAIGHT UNTIL POTCHEFSTROOM TAXI RANK DROP OFF AND LOAD BACK INTO RIVER STREET
  TURN RIGHT INTO R29 PROCEED STRAIGHT TO STILFONTEIN ALONG THE DROP OFF AND LOAD PROCEED
  ON R29 TURN LEFT INTO DESMOND TUTU ROAD AND TURN LEFT INTO NORTH STREET INTO KLERKSDORP
  TAXI RANK (TERMINUS) DROP OFF AND LOAD RETURN BACK THE SAME ROUTE TO VEREENIGING TAXIDO
  JUNCTION TAXI RANK.
- 7.1.1.2. MOTLALEPULA TAXI RANK (Origin), Klerksdorp Taxi Rank(Klerksdorp) (Destination) GPSDM(VITA)1401A1(1001LF6000XZ10139743)MOTLALEPULA TAXI RANK KLERKSDORP TAXI RANK
  (TERMINUS) FROM MOTLALEPULA TAXI RANK LOAD TURN RIGHT AND TURN LEFT AND TURN LEFT INTO
  MOSHOESHOE STREET JOIN FRIKKIE MEYER EXTENSION TURN RIGHT AT CORNER FRIKKIE MEYER
  EXTENSION & R28 DROP OFF AND LOAD JOIN R54 PROCEED STRAIGHT AND TURN LEFT INTO R29 PROCEED
  STRAIGHT TURN RIGHT INTO RIVER STREET PROCEED STRAIGHT UNTIL POTCHEFSTROOM TAXI RANK DROP
  OFF AND LOAD BACK INTO RIVER STREET TURN RIGHT INTO R29 PROCEED STRAIGHT TO STILFONTEIN
  ALONG THE DROP OFF AND LOAD PROCEED ON R29 TURN LEFT INTO DESMOND TUTU ROAD AND TURN
  LEFT INTO NORTH STREET INTO KLERKSDORP TAXI RANK (TERMINUS) DROP OFF AND LOAD RETURN BACK
  THE SAME ROUTE TO MOTLALEPULA TAXI RANK.
- 7.1.1.3. BOPHELONG TAXI RANK (Origin), Zamdela taxi rank, Lekoa Street, Zamdela(Sasolburg) (Destination) -GPSDM(VITA)1402 (1001IX7000TA10139746)FROM BOPHELONG TAXI RANK LOAD TURN LEFT INTO JABAVU STREET AND JOIN MOSAKA STREET JOIN DUBE STREET PROCEED STRAIGHT AND JOIN CURRIE BLVD CORNER R57 & CURRIE BLVD TURN RIGHT AND DROP OFF AND LOAD PROCEED STRAIGHT ALONG R57 CORNER R57 & R42 BARRAGE ROAD DROP OFF AND LOAD PROCEED STRAIGHT, AT ASSEMBLYS OF GOD DROP OFF AND LOAD ON RAMP LEFT ONTO RAVEL STREET AND TURN RIGHT INTO BEETHOVEN STREET DROP OFF AND LOAD TURN RIGHT INTO WENNING STREET PROCEED STRAIGHT ALONG THE ROUTE DROP OFF AND LOAD TURN LEFT INTO VAAL ROAD ALONG THE ROUTE DROP OFF AND LOAD TURN LEFT INTO MINAAR STREET DROP OFF AND LOAD AND OFF RAMP RIGHT INTO R57 NEXT TO D.P DE VILLIERS STADIUM DROP OFF AND LOAD PROCEED AND JOIN ERIC LOUW ALONG THE ROUTE DROP OFF AND LOAD TURN RIGHT AND INTO J.B LE ROUX AND TURN LEFT INTO SASOLBURG TAXI RANK DROP OFF AND LOAD AND JOIN FICHARD STREET TURN LEFT INTO DUTTAN STREET/BAIN STREET DROP OFF AND LOAD TURN LEFT INTO ERIC LOUW STREET ALONG THE ROUTE AT ZIO CASH CARRY DROP OFF AND LOAD AT SASOLBURG FACTORY DROP OFF AND LOAD TURN RIGHT INTO LEKOA STREET TURN LEFT INTO ZAMDELA TAXI RANK DROP OFF AND LOAD PROCEED ON LEKOA STREET DROP OFF AT SNAKE PARK BACK TO ZAMDELA TAXI RANK LOAD RETURN BACK THE SAME ROUTE TO BOPHELONG TAXI RANK.
- 7.1.1.4. BOPHELONG TAXI RANK (Origin), Zamdela taxi rank, Lekoa Street, Zamdela(Sasolburg) (Destination) -GPSDM(VITA)1402A1(1001IX7000TA10139748)FROM BOPHELONG TAXI RANK LOAD TURN LEFT INTO JABAVU STREET AND JOIN MOSAKA STREET JOIN DUBE STREET PROCEED STRAIGHT AND JOIN CURRIE BLVD CORNER R57 & CURRIE BLVD TURN RIGHT AND DROP OFF AND LOAD PROCEED STRAIGHT ALONG R57 CORNER R57 & R42 BARRAGE ROAD DROP OFF AND LOAD PROCEED STRAIGHT, AT ASSEMBLYS OF GOD DROP OFF AND LOAD ON RAMP LEFT ONTO RAVEL STREET AND TURN RIGHT INTO BEETHOVEN STREET DROP OFF AND LOAD TURN RIGHT INTO WENNING STREET PROCEED STRAIGHT ALONG THE ROUTE DROP OFF AND LOAD TURN LEFT INTO VAAL ROAD ALONG THE ROUTE DROP OFF AND LOAD TURN LEFT INTO MINAAR STREET DROP OFF AND LOAD AND OFF RAMP RIGHT INTO R57 ON RAMP ONTO R59 PARYS ROAD TURN LEFT INTO PARYS ROAD ALONG THE ROUTE DROP OFF AND LOAD TURN RIGHT INTO D. F MALAN ROAD TURN RIGHT INTO RIGHT AND INTO J.B LE ROUX AND TURN LEFT INTO SASOLBURG TAXI RANK DROP OFF AND LOAD AND JOIN FICHARD STREET TURN LEFT INTO DUTTAN STREET/BAIN STREET DROP OFF AND LOAD TURN LEFT INTO ERIC LOUW STREET ALONG THE ROUTE AT ZIO CASH CARRY DROP OFF AND LOAD AT SASOLBURG FACTORY DROP OFF AND LOAD TURN RIGHT INTO LEKOA STREET TURN LEFT INTO ZAMDELA TAXI RANK DROP OFF AND LOAD PROCEED ON LEKOA STREET DROP OFF AT SNAKE PARK BACK TO ZAMDELA TAXI RANK LOAD RETURN BACK THE SAME ROUTE TO BOPHELONG TAXI RANK.
- 7.1.1.5. BOPHELONG TAXI RANK (Origin), Zamdela taxi rank, Lekoa Street, Zamdela(Sasolburg) (Destination) -

GPSDM(VITA)1402A2(1001IX7000TA10139751)FROM BOPHELONG TAXI RANK LOAD TURN LEFT INTO JABAVU STREET AND JOIN MOSAKA STREET JOIN DUBE STREET PROCEED STRAIGHT AND JOIN CURRIE BLVD CORNER R57 & CURRIE BLVD TURN RIGHT AND DROP OFF AND LOAD PROCEED STRAIGHT ALONG R57 CORNER R57 & R42 BARRAGE ROAD DROP OFF AND LOAD PROCEED STRAIGHT, AT ASSEMBLYS OF GOD DROP OFF AND LOAD ON RAMP LEFT ONTO RAVEL STREET AND TURN RIGHT INTO BEETHOVEN STREET DROP OFF AND LOAD TURN RIGHT INTO WENNING STREET PROCEED STRAIGHT ALONG THE ROUTE DROP OFF AND LOAD TURN LEFT INTO VAAL ROAD ALONG THE ROUTE DROP OFF AND LOAD TURN LEFT INTO MINAAR STREET PASS ABRAMSRUS RESORT PROCEED STRAIGHT TURN RIGHT TO PARDEBERG STREET ALONG THE ROUTE DROP OFF AND LOAD PROCEED STRAIGHT TURN LEFT INTO JAN HAAK STREET TURN RIGHT INTO SASOLBURG INDUSTRIAL AREAS (NATREF SASOL/SASOLPOLYMERS TURN LEFT INTO ERIC LOUW STREET PROCEED STRAIGHT TURN RIGHT INTO LEKOA STREET PROCEED STRAIGHT TURN LEFT INTO ZAMDELA TAXI RANK AND RETURN BACK THE SAME ROUTE TO BOPHELONG TAXI RANK.

- 7.1.1.6. Vaal Technikon Taxi Rank (Vaal Triangle Technikon) (Origin), Zamdela taxi rank, Lekoa Street, Zamdela(Sasolburg) (Destination) GPSDM(VITA)1403(10001K7000TA10139753)FROM VAAL UNIVERSITY OF TECHNOLOGY TAXI RANK LOAD TURN RIGHT INTO ANDRIES POTGIETER BLVD, PROCEED STRAIGHT AND TURN RIGHT INTO HENDRICK VAN ECK BLVD, TURN RIGHT INTO BEETHOVEN BLVD JOIN RAVEL STREET AND TURN LEFT INTO BEETHOVEN STREET DROP OFF AND LOAD TURN RIGHT INTO WENNING STREET PROCEED STRAIGHT ALONG THE ROUTE DROP OFF AND LOAD TURN LEFT INTO WAAL ROAD ALONG THE ROUTE DROP OFF AND LOAD TURN LEFT INTO MINAAR STREET DROP OFF AND LOAD AND OFF RAMP RIGHT INTO R57 NEXT TO D.P DE VILLIERS STADIUM DROP OFF AND LOAD PROCEED AND JOIN ERIC LOUW ALONG THE ROUTE DROP OFF AND LOAD TURN RIGHT AND INTO J.B LE ROUX AND TURN LEFT INTO SASOLBURG TAXI RANK DROP OFF AND LOAD TURN LEFT INTO ERIC LOUW STREET TURN LEFT INTO DUTTAN STREET/BAIN STREET DROP OFF AND LOAD TURN LEFT INTO ERIC LOUW STREET ALONG THE ROUTE AT ZIO CASH CARRY DROP OFF AND LOAD AT SASOLBURG FACTORY DROP OFF AND LOAD TURN RIGHT INTO LEKOA STREET TURN LEFT INTO ZAMDELA TAXI RANK DROP OFF AND LOAD PROCEED ON LEKOA STREET DROP OFF AT SNAKE PARK BACK TO ZAMDELA TAXI RANK LOAD RETURN BACK THE SAME ROUTE TO VAAL UNIVERSITY OF TECHNOLOGY TAXI RANK.
- 7.1.1.7. PARK SQUARE TEMPORARY ALLOCATED TAXI RANK (Origin), Zamdela taxi rank, Lekoa Street, Zamdela(Sasolburg) (Destination) - GPSDM(VITA)1404 (1001LY7000TA10139755)FROM PARK SQUARE CIVIC CENTRE TAXI RANK LOAD TURN RIGHT INTO HANS STRIJDOM STREET PROCEED STRAIGHT TURN RIGHT INTO JAN VAN RIEBEECK STREET TURN LEFT INTO FRIKKIE MEYER BLVD TURN RIGHT INTO R42 BARRAGE ROAD CORNER R57 & R42 BARRAGE ROAD DROP OFF AND LOAD PROCEED STRAIGHT, AT ASSEMBLYS OF GOD DROP OFF AND LOAD ON RAMP LEFT ONTO RAVEL STREET AND TURN RIGHT INTO BEETHOVEN STREET DROP OFF AND LOAD TURN RIGHT INTO WENNING STREET PROCEED STRAIGHT ALONG THE ROUTE DROP OFF AND LOAD TURN LEFT INTO VAAL ROAD ALONG THE ROUTE DROP OFF AND LOAD TURN LEFT INTO MINAAR STREET DROP OFF AND LOAD AND OFF RAMP RIGHT INTO R57 NEXT TO D.P DE VILLIERS STADIUM DROP OFF AND LOAD PROCEED AND JOIN ERIC LOUW ALONG THE ROUTE DROP OFF AND LOAD TURN RIGHT AND INTO J.B LE ROUX AND TURN LEFT INTO SASOLBURG TAXI RANK DROP OFF AND LOAD AND JOIN FICHARD STREET TURN RIGHT INTO DUTTAN STREET/BAIN STREET DROP OFF AND LOAD TURN LEFT INTO ERIC LOUW STREET ALONG THE ROUTE AT ZIO CASH CARRY DROP OFF AND LOAD AT SASOLBURG FACTORY DROP OFF AND LOAD TURN RIGHT INTO LEKOA STREET TURN LEFT INTO ZAMDELA TAXI RANK DROP OFF AND LOAD PROCEED ON LEKOA STREET DROP OFF AT SNAKE PARK BACK TO ZAMDELA TAXI RANK LOAD RETURN BACK THE SAME ROUTE TO PARK SQUARE CIVIC CENTRE TAXI RANK.
- 7.1.1.8. RESIDENSIA STATION TEMPORARY ALLOCATED TAXI RANK (Origin), Zamdela taxi rank, Lekoa Street, Zamdela(Sasolburg) (Destination) GPSDM(VITA)1405 (1001JK7000TA10139758)FROM RESIDENSIA TEMPORARY ALLOCATED RANK LOAD, TURN RIGHT INTO ZONE 3 DROP OFF AND LOAD, PROCEED STRAIGHT INTO ADAMS ROAD DROP OFF AND LOAD ALONG THE ROUTE, PROCEED STRAIGHT INTO EXTENSION 11 AND 15 DROP OFF AND LOAD, PROCEED STRAIGHT INTO GOLDEN HIGHWAY DROP OFF AND LOAD, PROCEED STRAIGHT INTO BOITUMELO DROP OFF AND LOAD, PROCEED STRAIGHT INTO POLOKONG DROP OFF AND LOAD, PROCEED STRAIGHT INTO BOPHELONG DROP OFF AND LOAD, PROCEED STRAIGHT INTO GOLDEN HIGHWAY DROP OFF AND LOAD ALONG THE ROUTE, PROCEED STRAIGHT INTO FLORA GARDENS DROP OFF AND LOAD, PROCEED STRAIGHT INTO HOLIDAY INN DROP OFF AND LOAD ALONG THE ROUTE, PROCEED STRAIGHT INTO ERIC LOUW DROP OFF AND LOAD, PROCEED STRAIGHT INTO SASOLBURG FACTORIES DROP OFF AND LOAD, PROCEED STRAIGHT INTO SASOLBURG FACTORIES DROP OFF AND LOAD, PROCEED STRAIGHT INTO SASOLBURG FACTORIES DROP OFF AND LOAD, PROCEED STRAIGHT INTO ZAMDELA TAXI RANK DROP OFF AND LOAD, AND RETURN BACK SAME ROUTE TO RESIDENSIA TEMPORARY ALLOCATED TAXI RANK.
- 7.1.1.9. RESIDENSIA STATION TEMPORARY ALLOCATED TAXI RANK (Origin), Zamdela taxi rank, Lekoa Street, Zamdela(Sasolburg) (Destination) GPSDM(VITA)1406 (1001JK7000TA10139759)FROM RESIDENSIA TEMPORARY ALLOCATED TAXI RANK LOAD, PROCEED STRAIGHT INTO ZONE 6 DROP OFF AND LOAD, PROCEED STRAIGHT INTO ZONE 7 DROP OFF AND LOAD, TURN RIGHT INTO ZONE 10 AND 12 DROP OFF AND LOAD, PROCEED STRAIGHT INTO ZONE 11 DROP OFF AND LOAD, PROCEED STRAIGHT AND JOIN MOSHOESHOE STREET DROP

OFF AND LOAD ALONG THE ROUTE, PROCEED STRAIGHT INTO MOTLALEPULE TAXI RANK DROP OFF AND LOAD, RETURN BACK TO MOSHOESHOE STREET, TURN LEFT INTO HOUTKOP ROAD, PROCEED STRAIGHT INTO HOUTKOP FOURWAY STOP, TURN RIGHT INTO POTCHEFSTFROOM ROAD, TURN LEFT INTO GOLDEN HIGHWAY STRAIGHT INTO VANDERBIJL PARK FACTORIES DROP OFF AND LOAD, PROCEED STRAIGHT INTO BOPHELONG DROP OFF AND LOAD, PROCEED STRAIGHT INTO GOLDEN HIGHWAY DROP OFF AND LOAD ALONG THE ROUTE, PROCEED STRAIGHT INTO FLORA GARDENS DROP OFF AND LOAD, PROCEED STRAIGHT INTO FLORA GARDENS DROP OFF AND LOAD, PROCEED STRAIGHT INTO ERIC LOUW DROP OFF AND LOAD, PROCEED STRAIGHT INTO SASOLBURG FACTORIES DROP OFF AND LOAD, PROCEED STRAIGHT INTO SASOLBURG TAXI RANK DROP OFF AND LOAD, PROCEED STRAIGHT INTO ZAMDELA TAXI RANK DROP OFF AND LOAD, AND RETURN BACK SAME ROUTE TO RESIDENSIA TEMPORARY ALLOCATED TAXI RANK.

- 7.1.1.1 MOTLALEPULA TAXI RANK (Origin), Umtata Main Rank (Destination) GPSDM(VITA)1407
  INP(1001LF30014B10139762)FROM MOTLALEPULE TAXI RANK LOAD, TURN RIGHT AND TURN LEFT INTO
  MOSHOESHOE STREET, PROCEED STRAIGHT INTO HOUTKOP ROAD TURN LEFT AND JOIN R54 TO VILLIERS,
  TURN RIGHT AND JOIN N3 TO WARDEN, PROCEED STRAIGHT AND OFF RAMP INTO LADYSMITH TO ESCOURT
  OFF LOAD, PROCEED STRAIGHT WITH N3 TO MOOIRIVER, PROCEED STRAIGHT INTO PIETERMARITZBURG
  OFF RAMP AT DUNCAN MC. KENZIE, PROCEED STRAIGHT AND JOIN HOWICK ROAD, PROCEED INTO
  COMMERCIAL STREET, TURN RIGHT INTO ALEXANDER STREET R56, PROCEED STRAIGHT INTO RICHMOND,
  PROCEESD STRAIGHT INTO IXOPO OFF LOAD, PROCEED STRAIGHT INTO UMZIMKHULU OFF LOAD, OFF RAMP
  INTO HARDING ROAD OFF LOAD AND RETURN TO R56 OFF LOAD, PROCEED STRAIGHT CERDAVILLE OFF
  LOAD, PROCEED STRAIGHT TO MATATIELE OFF LOAD, PROCEED STRAIGHT AND JOIN N2 TO MOUNT AYLIFF
  OFF LOAD,OFF RAMP INTO NTABANKULU OFF LOAD, PROCEED STRAIGHT INTO MOUNT FRERE, OFF LOAD,
  PROCEED STRAIGHT TO QUMBU OFF LOAD, PROCEED STRAIGHT INTO TSOLO OFF LOAD AND PROCEED
  STRAIGHT INTO UMTATA TAXI RANK OFF LOAD AND LOAD AN RETURN BACK SAME ROUTE AND LOAD AT
  TSOLO, QUMBU,MOUNT FRERE, KOKSTAD,MATATIELE,UMZIMKHULU AND BACK TO MOTLALEPULE TAXI RANK
  IN SEBOKENG.
- 7.1.1.1 MOTLALEPULA TAXI RANK (Origin), Umtata Main Rank (Destination) GPSDM(VITA)1408A1(1001LF30014B10139770)FROM MOTLALEPULE TAXI RANK IN SEBOKENG PLAZA
  LOAD, TURN RIGHT AND TURN LEFT INTO MOSHOESHOE, PROCEED STRAIGHT INTO HOUTKOP ROAD, TURN
  RIGHT TO JOIN R54, TURN RIGHT INTO GOLDEN HIGHWAY R57 TURN LEFT INTO R57, JOIN R42, JOIN NI TO
  KROONSTAD, PROCEED STRAIGHT INTO BLOEMFONTEIN, OFF RAMP TO REDDESBURG, PROCEED STRAIGHT
  INTO SMITHFIELD, PROCEESD STRAIGHT INTI ROUXVILLE, PROCEEDF STRAIGHT INTO SOMERSET STREET
  IN ALIWAL NORTH OFF LOAD, PROCEED STRAIGHT INTO JAMESTOWN OFF LOAD, PROCEED STRAIGHT INTO
  QUEENSTOWN OFF LOAD, PROCEED STRAIGHT ON N6, OFF RAMP TO R61, COFIMVABA OFF LOAD, OFF RAMP
  ON R61 INTO TSOMO OFF LOAD, PROCEED STRAIGHT INTO NQAMAKHWE OFF LOAD, PROCEED STRAIGHT N2
  BUTTERWORTH OFF LOAD, PROCEED STRAIGHT TO IDUTYWA OFF LOAD, PROCEED STRAIGHT INTO
  VIDGESVILLE OFF LOAD, PROCEED STRAIGHT INTO UMTATA TAXI RANK OFF LOAD AND LOAD AND RETRUN
  BACK SAME ROUTE AN LOAD AT IDUTWA, BUTTERWORTH, NQAMAKHWE, TSOMO,
  COFIMVABA AND RETURN BACK TO MOTLALEPULE TAXI RANK IN SEBOKENG PLAZA.

1) AOGPGP0117415 2) WG Vava 4209240313083

3) 431 PIGEON ST, SWANEVILLE, KRUGERSDORP, 1739 KAGISO JHB BARA TRANSPORT SERVICES

4) not available New OL

5) 1 x 13 (Seating)

• /

Gazette Number: GPGWR164 (28 Sep 2015)

7.1.) Proposed List of Routes

7.1.1.) Minibus taxi-type service

7.1.1.1. TSEPISONG LOCATION EXT 1 MAIN TAXI RANK (Origin), BARAGWANATH MAIN TAXI RANK (JOHANNESBURG)

(Destination) - GPWRDMKJBTS0615(1001HI1001GE00053962)FROM TSEPISONG LOCATION EXT 1 MAIN TAXI RANK, PROCEED TO EXT 2 MAIN RANK PICK UP POINT,

PROCEED INTO IMPALA ROAD RIGHT THROUGH UP TO PROTEA GLEN, TURN LEFT INTO BOULEVARD ROAD, PROCEED TO MDLALOSE ROAD, TURN RIGHT INTO NDABA STREET, TURN LEFT INTO M68, PROCEED RIGHT THROUGH UP TO BARAGWANATH HOSPTAL MAIN TAXI RANK.

RETURN USING SAME ROUTE

DURING THE TRIPS TO BARAGWANATH HOSPITAL MAIN TAXI RANK THERE IS ONLY OFFLOADING AND PICK-UPS ON RETURN TRIPS ONLY.

7.1.1.2. TSEPISONG LOCATION EXT 1 MAIN TAXI RANK (Origin), JOHANNESBURG (FRAZER STREET) TEMPORARY ALLOCATED STREET (Destination) - GPWRDMKJBTS0616(1001HI1001RY00053963)FROM TSIPISONG LOCATION EXT 1 MAIN TAXI RANK, PROCEED TO EXT 2 MAIN RANK PICK UP POINT, PROCEED AND TURN LEFT INTO TO IMPALA RD, TURN RIGHT INTO MAIN REEF RD, PROCEED PASS ROODEPOORT, PASS ROBERTSVILLE, PASS STORMHILL, PASS HIGH GATE SHOPPING CENTER, PROCEED WITH R41 PASS CRISIS, PAS FORDSBURG, PROCEDD PASS JHB CENTRAL POLICE STATION INTO MARKET STREET, TURN LEFT INTO SOUR STREET, PROCEED AND TURN RIGHT INTO BREE STREET, TURN RIGHT INTO FRAZER STREET, ENTER TEMPORARY ALLOCATED TAXI RANK.

RETURN TRIP, TURN RIGHT INTO JEPPE, TURN RIGHT INTO SAUER STREET, STRAIGHT ALONG QUEEN ELIZABERTH BRIDGE, PROCEED AND TURN LEFT INTO WOLMARANS STREET, PROCEED AND TURN RIGHT INTO MI SOUTH, TURN RIGHT INTO M2 WEST ROODEPORT, PROCEED INTO MAIN REEF ROAD. TURN LEFT INTO IMPALA AND RIGHT INTO TSEPISONG LOCATION EXT 2 PICK UP POINT AND PROCEED TO EXT 1 MAIN TAXI RANK.

ON BACKWARD TRIP PICK UP FROM HIGHGATE. FORWARD TRIP ONLY OFFLOAD FROM HIGHGATE TO JHB

7.1.1.3. TSEPISONG LOCATION EXT 1 MAIN TAXI RANK (Origin), LENASIA MAIN TAXI RANK (Destination) GPWRDMKJBTS0617(1001HI1001HJ00053964)FROM TSEPISONG LOCATION EXT 1 MAIN TAXI RANK, PROCEED
TO EXT 2 MAIN RANK PICK UP POINT, ENTER INTO IMPALA ROAD, PROCEED INTO R558, PASS GREEN VILLAGE
AND PROTEA GLEN T-JUCTION, TURN LEFT INTO R559, CROSS POTCH ROAD. TURN LEFT INTO R558 TO
LENZ/SYFERFONTEIN. PROCEED ON R558 LENS ROAD, CROSS OVER RAIL LINE AND TURN RIGHT INTO
LENASIA DRIVE - INTO THE LENASIA STATION MAIN RANK ON THE LEFT.
RETURN BACK THE SAME ROUTE

VARIOUS PICK-UPS AND DROP-OFFS ALONG THE ROAD TO AND FROM

7.1.1.4. SWANNEVILLE (LUSAKA) EXT 2&3 MAIN TAXI RANK (Origin), LERATONG HOSPITAL MAIN TAXI RANK (Destination) - GPWRDMKJBTS0612(1001HF1001FB00053958)FROM SWANNEVILLE (LUSAKA) MAIN TAXI RANK EXT 2 & 3 , TURN RIGHT INTO 3RD, TURN LEFT INTO 1ST AVE, TURN RIGHT INTO R41 MAIN REEF RD, PASS EXT12, PROCEED TO LERATONG HOSPITAL, TURN LEFT INTO ADCOCK, TURN LEFT INTO LERATONG HOSPITAL MAIN TAXI RANK

## RETURN ROUTE.

FROM THE LERATON HOSPITAL MAIN TAXI RANK, TURN RIGHT INTO ADCOCK, TURN RIGHT INTO MAIN REEF R41, PROCEED ALONG R41, TURN LEFT INTO 1ST, TURN RIGHT INTO 3RD AVE AND ENTER ENTER SWANNEVILLE (LUSAKA) MAIN TAXI RANK EXT 2 & 3

FORWARD AND RETURN TRIPS DROP OFFS AND PICK UPS ALONG THE ROUTE

7.1.1.5. SWANEVILLE (LUSAKA) TEMPORARY ALLOCATED TAXI RANK AT THE BEGINNING OF SAN PIPER STREET (Origin), ROODEPOORT AT LAPIES TEMPORARY TAXI RANK IN VAN WYK STREET (Destination) - GPWRDMKJBTS0613(1001HF1001HI10053959)FROM SWANNEVILLE TEMPORARY ALLOCATED TAXI RANK AT THE BEGINNING OF SAN PIPER STREET, PROCEED AND TURN RIGHT INTO GEBA STREET, PASS EXT 12 TURN RIGHT INTO MAIN REEF RD R41, PASS WITPOORTJIE INTO ROODEPOORT, TURN LEFT INTO DURBAN DEEP CROSSING INTO GUSTAV RD, TURN LEFT INTO GOUD, JOIN HADEL STREET, TURN RIGHT INTO PRESIDENT SQUARE STREET, JOIN VAN WYK, ENTER TEMPORARY RANK AT CONER VAN WYK AND GOVERNMENT STREETS.

## RETURN,

FROM ROODEPOORT AT LAPIES TEMPORARY TAXI RAXI RANK IN VAN WYK STREET TURN RIGHT INTO GOV STREET, TURN RIGHT INTO MARE STREET, TURN LEFT INTO GUSTAV, TURN RIGHT INTO MAIN REEF RD R41, PROCEED ALONG R41, TURN LEFT INTO GEBA STREET, TURN LEFT INTO SAN PIPER AND ENTER SWANNEVILLE TEMPORARY ALLOCATED TAXI RANK AT THE BEGINNING OF SAN PIPER STREET

PICK UPS AND DROP OFFS ON BOTH FORWARD AND RETURN TRIPS ALONG THE ROUTE

7.1.1.6. SWANEVILLE (LUSAKA) TEMPORARY ALLOCATED TAXI RANK AT THE BEGINNING OF SAN PIPER STREET (Origin), JOHANNESBURG PARK CITY MAIN TAXI RANK (Destination) -

GPWRDMKJBTS0604(1001HF1001KS10053950)DEPART FROM SWANEVILLE(LUSAKA) TEMPORARY ALLOCATED TAXI RANK AT THE BEGINNING OF SAN PIPER STREET, PROCEED AND TURN RIGHT INTO GEBA STREET, PROCEED AND TURN RIGHT INTO MAIN REEF ROAD RIGHT THROUGH TO JHB, PROCEED INTO MARKET STREET AND TURN LEFT INTO SAUER STREET, TURN RIGHT INTO BREE STREET AND TURN LEFT INTO RISSIK, TURN RIGHT INTO DE VILLIERS AND LEFT INTO WANDERES, TURN LEFT INTO THE PARK CITY MAIN TAXI RANK

#### **RETURN TRIP:**

FROM JHB PARK CITY MAIN TAXI RANK, TURN RIGHT INTO WANDERERS STREET, TURN RIGHT INTO DE VILIERS, TURN RIGHT INTO RISSIK STREET, PROCEED AND TURN LEFT INTO WOLMARANS STREET, PROCEED AND TURN RIGHT INTO M1 SOUTH, PROCEED AND TURN RIGHT INTO M2 WEST, PROCEED AND TURN LEFT INTO MAIN REEF ROAD STRAIGHT RIGHT THROUGH UNTILL YOU TURN LEFT INTO GEBA STREET, TURN LEFT INTO SAN PIPER STREET, PROCEED TO SWANEVILLE (LUSAKA) TEMPORARY ALLOCATED TAXI RANK AT THE BEGINNING OF SAN PIPER STREET.

DURING THE TRIPS, BOTH TO AND FROM THERE ARE DROP OFFS AND PICK-UPS, UP-TO HIGHGATE AND AFTER HIGHGATE ON RETURN TRIPS.

- 7.1.1.7. LERATONG HOSPITAL MAIN TAXI RANK (Origin), BARAGWANATH MAIN TAXI RANK (JOHANNESBURG) (Destination) GPWRDMKJBTS0605(1001FB1001GE10053951)DEPART FROM LERATONG HOSPITAL MAIN TAXI RANK, TURN RIGHT INTO ADCOCK ROAD, PROCEED INTO IMPALA ROAD RIGHT THROUGH UP TO PROTEA GLEN, TURN LEFT BOULEVARD ROAD, PROCEED TO MDLALOSE ROAD, TURN RIGHT INTO NDABA STREET, TURN LEFT INTO M68, PROCEED RIGHT THROUGH UP TO BARAGWANATH HOSPTAL MAIN TAXI RANK. RETURN USING SAME ROUTE DURING THE TRIPS TO BARAGWANATH HOSPITAL MAIN TAXI RANK THERE IS ONLY OFFLOADING AND PICK-UPS ON RETURN TRIPS ONLY.
- 7.1.1.8. SWANEVILLE (LUSAKA) TEMPORARY ALLOCATED TAXI RANK AT THE BEGINNING OF SAN PIPER STREET (Origin), BARAGWANATH MAIN TAXI RANK (JOHANNESBURG) (Destination) GPWRDMKJBTS0606(1001HF1001GE10053952)DEPART FROM SWANNEVILLE (LUSAKA) TEMPORARY ALLOCATED TAXI RANK AT THE BEGINNING OF SAN PIPER STREET, PROCEED AND TURN RIGHT INTO MAIN REEF ROAD, PRCEED AND TURN LEFT INTO IMPALA ROAD RIGHT THROUGH UP TO PROTEA GLEN, TURN LEFT INTO BOULEVARD ROAD, PROCEED TO MDLALOSE ROAD, TURN RIGHT INTO INDABA DRIVE, TURN LEFT INTO M68, PROCEED RIGHT THROUGH UP TO BARAGWANATH HOSPTAL MAIN TAXI RANK. RETURN USING SAME ROUTE DURING THE TRIPS TO BARAGWANATH HOSPITAL MAIN TAXI RANK THERE IS ONLY OFFLOADING AND PICK-UPS ON RETURN TRIPS ONLY.
- 7.1.1.9. LERATONG HOSPITAL MAIN TAXI RANK (Origin), LENASIA STATION MAIN TAXI RANK (Destination) GPWRDMKJBTS0607(1001FB1001HJ10053953)DEPART FROM LERATONG MAIN TAXI RANK, TURN RIGHT INTO
  ADCOCK ROAD, ENTER INTO IMPALA ROAD, PROCEED INTO R558, PASS GREEN VILLAGE AND PROTEA GLEN
  T-JUCTION, TURN LEFT INTO R559, CROSS POTCH ROAD. TURN LEFT INTO R558 TO LENZ/SYFERFONTEIN.
  PROCEED ON R558 LENS ROAD, CROSS OVER RAIL LINE AND TURN RIGHT INTO LENASIA DRIVE INTO THE
  LENASIA STATION MAIN RANK ON THE LEFT.
  VARIOUS PICK-UPS AND DROP-OFFS ALONG THE ROAD TO AND FROM
- 7.1.1.1 SWANEVILLE (LUSAKA) TEMPORARY ALLOCATED TAXI RANK AT THE BEGINNING OF SAN PIPER STREET (Origin), RANDFONTEIN MAIN TAXI RANK (Destination) GPWRDMKJBTS0608(1001HF1001G510053954)FROM SWANEVILLE MAIN TAXI RANK ROAD PASS EXT 12, ENTER GEBA STREET INTO KAGISO AVENUE, TURN LEFT INTO MAIN REEF ROAD, R41, PROCEED AND TURN RIGHT INTO M13, ALTERNATIVELY STRAIGHT THROUGHT R41 UNTIL YOU ENTER OLD MAIN REEF ROAD, ENTER AZAADVILLE, TURN LEFT INTO TAJ MAHAL, TURN RIGHT INTO AZAADVILE AVE, TURN RIGHT INTO OLD MAIN REEF ROAD, PASS PONGWENI, TURN LEFT INTO MAIN REEF R28, TURN INTO CEMETRY RD, LEFT INTO RAILWAY STREET, TURN RIGHT INTO SUTHERLAND, TURN RIGHT INTO THE STATION MAIN TAXI RANK. RETURN BACK THE SAME ROUTE.

DROP OFF IN AZAADVILLE ON FORWARD TRIP AND PICK UP ON RETURN TRIP.

7.1.1.1 SWANEVILLE (LUSAKA) TEMPORARY ALLOCATED TAXI RANK AT THE BEGINNING OF SAN PIPER STREET (Origin), LERATONG HOSPITAL MAIN TAXI RANK (Destination) -

GPWRDMKJBTS0611(1001HF1001FB00053957)FROM SWANEVILLE (LUSAKA) TEMPORARY ALLOCATED TAXI RANKB AT THE BEGINNING OF SAN PIPER STREET, ENTER SAN PIPER, PASS EXT 12, TURN RIGHT GEBA STREET, TURN RIGHT INTO MAIN REEF RD R41, TURN LEFT INTO ADCOCK, TURN LEFT INTO THE LERATONG HOSPITAL MAIN TAXI RANK

FROM, TURN RIGHT INTO ADCOCK, TURN RIGHT INTO MAIN REEF RD R41, TURN LEFT INTO GEBA TREET, TURN LEFT INTO SAN PIPER AND ENTER THE SWANNEVILLVE (LUSAKA) TEMPORARY ALLOCATED MAIN TAXI RANK AT THE BEGINING

LEFT ONTO SWANEVILLE ROAD VIA EXTENSION 12, TURN RIGHT INTO MAIN REEF ROAD R41, TURN LEFT INTO IMPALA ROAD RANK ON THE LEFT SIDE SAME IN RETURN.

PICK UP ON FORWARD TRIP AND RETURN TRIP ALONG THE ROUTE

7.1.1.1 LERATONG HOSPITAL MAIN TAXI RANK (Origin), JOHANNESBURG PARK CITY MAIN TAXI RANK (Destination) - GPWRDMKJBTS0601(1001H91001KS10053947)DEPART FROM LERATONG HOSPITAL MAIN TAXI RANK, TURN RIGHT INTO ADCOCK STREET, PROCEED TO THE INTERCECTION AND TURN LEFT INTO MAIN REEF ROAD, PROCEED PASS ROODEPOORT, PASS ROBERTSVILLE, PASS STORMHILL, PASS HIGH GATE SHOPPING CENTER, PROCEED WITH R41 PASS CRISIS, PAS FORDSBURG, PROCEDD PASS JHB CENTRAL POLICE STATION INTO MARKET STREET, TURN LEFT INTO SOUR STREET, PROCEED AND TURN RIGHT INTO BREE STREE, PROCEED AND TURN LEFT INTO RISSIK STREET, TURN RIGHT INTO DE VILLIERS STREET, TURN LEFT INTO WANDERES STREET, PROCEED INTO JHB PARK CITY MAIN TAXI RANK.

RETURN TRIP: TURN RIGHT INTO WONDERES STREET, TURN RIGHT INTO DE VILLIERS, TURN RIGHT INTO RISSKIK, PROCEED AND TURN LEFT INTO WOLMARANS STREET, PROCEED AND TURN RIGHT INTO MI SOUTH, TURN RIGHT INTO M2 WEST ROODEPORT, PROCEED INTO MAIN REEF ROAD AND TURN RIGHT INTO ADCOCK STREET AND TURN LEFT INTO LERATONG HOSPITAL MAIN TAXI RANK DURING THE TRIPS, BOTH TO AND FROM THERE ARE DROP OFFS AND LOADS.

7.1.1.1 KRUGERSDORP STATION MAIN TAXI RANK (Origin), JOHANNESBURG PARK CENTRAL TAXI RANK/JACK MINCER (Destination) - GPWRDMKJBTS0602(1000CE1001KS10053948)DEPART FROM KRUGERSDORP STATION MAIN TAXI RANK,TURN RIGHT INTO MARKET STREET, PROCEED AND TURN RIGHT INTO LUIPARD STREET, PROCEED INTO MAIN ROAD, PROCEED AND PASS LUIPARDSVLEI STATION, PROCEED AND TURN RIGHT INTO ONDERKKERS ROAD, PROCEED RIGHT UP TO BRAAMFONTEIN, PROCEED INTO SMITH STREET, TURN RIGHT INTO HARRISON, TURN LEFT INTO DEVILLIERS, TURN LEFT INTO WONDERES AND LEFT INTO JHB PARK CITY MAIN TAXI RANK. BACK THE SAME ROUTE

DURING THE TRIPS, BOTH TO AND FROM THERE ARE DROP OFFS AND PICK-UPS, UP-TO AND AFTER HENDRIEK POTGIETER.

7.1.1.1 SWANNEVILLE (LUSAKA) EXT 2&3 MAIN TAXI RANK (Origin), JOHANNESBURG PARK CITY MAIN TAXI RANK (Destination) - GPWRDMKJBTS0603(1001HF1001KS10053949)DEPART FROM SWANNEVILLE (LUSAKA) EXT 2 AND 3, TURN RIGHT INTO THIRD AVENUE, PROCEED AND TURN LEFT INTO FIRST AVENUE, PROCEED AND TURN RIGHT INTO MAIN REEF ROAD RIGHT THROUGH TO JHB, PROCEED INTO MARKET STREET AND TURN LEFT INTO SOUR STREET, TURN RIGHT INTO BREE STREET AND TURN LEFT INTO RISSIK AND LEFT INTO WANDERES, TURN LEFT INTO THE PARK CITY MAIN TAXI RANK

# RETURN TRIP:

FROM JHB PARK CITY MAIN TAXI RANK, TURN RIGHT INTO WANDERERS STREET, TURN RIGHT INTO DE VILIERS, TURN RIGHT INTO RISSIK STREET, PROCEED AND TURN LEFT INTO WOLMARANS STREET, PROCEED AND TURN RIGHT INTO M1 SOUTH, PROCEED AND TURN RIGHT INTO M2 WEST, PROCEED AND TURN LEFT INTO MAIN REEF ROAD STRAIGHT RIGHT THROUGH UNTILL YOU TURN LEFT INTO FIRST AVENUE, TURN RIGHT INTO THIRD AVENUE, TURN LEFT INTO THE SWANNEVILLE (LUSAKA) MAIN TAXI RANK EXT 2 AND

DURING THE TRIPS, BOTH TO AND FROM THERE ARE DROP OFFS AND PICK-UPS, UP-TO AND AFTER HIGH GATE SHOPPNG CENTER.

7.1.1.1 SWANNEVILLE (LUSAKA) EXT 2&3 MAIN TAXI RANK (Origin), KRUGERSDORP (PRETORIUS STREET) TAXI RANK (Destination) - GPWRDMKJBTS0614(1001HF1000CE00053960)FROM RIETVLEI EXT 1 VIA EXT 2 & 3, TURN RIGHT INTO MAIN REEF ROAD, LEFT INTO K13 TO KRUGERSDORP, PRETORIUS STREET TAXI RANK. SAME IN RETURN

CANCELLED REFER TO ROUTE WRDM0152

7.1.1.1 SWANNEVILLE (LUSAKA) EXT 2&3 MAIN TAXI RANK (Origin), RANDFONTEIN STATION MAIN TAXI RANK (Destination) - GPWRDMKJBTS0609(1001HF1001G110053955)FORM SWANNEVILLE (LUSAKA) EXT2 & 3 MAIN TAXI RANK, TURN RIGHT INTO THIRD AVE, TURN LEFT INTO FIRST AVE, TURN LEFT INTO MAIN FEEF RD R41, PROCEED AND TURN LEFT INTO MALGHUM RD, PASS RANDFONTEIN POLICE STATION INTO SUTHERLAND AVE. TURN RIGHT INTO STATION RD INTO MAIN RANK

RETURN ROUTE: FROM THE STATION MAIN RANK TURN LEFT INTPO STATION MAIN RD, ENTER RAILWAY STREET, TURN RIGHT INTO 9TH STREET TURN LEFT INTO MAIN REEF RD R28, TURN RIGHT INTO MAIN REEF RD R41, TURN RIGHT INTO FIRST AVE, TURN RIGHT INTO THIRD AVE AND ENTER THE MAIN RANK

FROM MALGHUM RD DROP OFF ONLY ALONG THE RD ON THE FOWARD TRI, BACK TRIPS PICK-UPS ONLY AS FROM R41  $\,$ 

7.1.1.1 SWANNEVILLE (LUSAKA) EXT 2&3 MAIN TAXI RANK (Origin), KRUGERSDORP PRETORIA STREET MAIN TAXI RANK (Destination) - GPWRDMKJBTS0610(1001HF1001GA00053956)FROM SWANNEVILLE (LUSAKA) MAIN TAXI RANK EXT 2 & 3, TURN RIGHT INTO FIRST AVENUE, PROCEED TO THE T-JUNCTION AND TURN RIGHT INTO R41, TURN LEFT INTO M13, PROCEED TO R28 AND TURN LEFT, TURN RIGHT INTO MONUMENT STREET, TURN RIGHT INTO KRUGER STREET, TURN LEFT INTO COMMISSIONER STREET, TURN RIGHT INTO FOUNTAIN STREET AND ENTER THE KRUGERSDORP PRETORIA STREET MAIN TAXI RANK.

#### **RETURN TRIP**

FROM KRUGERSDORP PRETORIA STREET MAIN TAXI RANK, TURN LEFT INTO PRETOIA STREET, TURN RIGHT INTO PARDEKRAAL AVENUE, PROCEED TO M13, TURN RIGHT INTO MAIN REEF RD R41, TURN LEFT INTO FIRST AVE, TURN RIGHT INTO THIRD AVE LEADING TO THE SWANNEVILLE (LUSAKA) MAIN TAXI RANK EXT 2 AND 3

FORWAD PICK UP ALONG THE ROUTE TO KRUGERSDORP, ON RETURN TRIP START PICK UP FROM M13.

- 1) AOGPGP0117418 2) S ROBERTS 3711275128089
- 4) not available New OL
- 6)

- 3) POSBUS 632, CARLETONVILLE, CARLTONVILLE, 2500 CARLETONVILLE UNITED TAXI ASSOCIATION
- 5) 1 x 15 (Seating)
- Gazette Number: GPGWR164 (28 Sep 2015)

- 7.1.) Proposed List of Routes
- 7.1.1.) Minibus taxi-type service
- 7.1.1.1. CARLETONVILLE MAIN TAXI RANK (Origin), JOHANNESBURG PARK CITY MAIN TAXI RANK (Destination) GPWRDM(CUTA)0313(10000M1001S010119737)FROM CARLETONVILLE MAIN TAXI RANK)TURN RIGHT INTO ONYX DRIVE, PROCEED INTO AGATE STR, TURN RIGHT INTO AGNEW ROAD, TURN LEFT INTO N12 TO JOHANNESBURG, TURN RIGHT INTO R558, TURN LEFT AND PROCEED ACROSS RAILWAY LINE INTO LENASIA DRIVE, ENTER LENASIA MAIN TAXI RANK DROP OFF AND PROCEED INTO NERVANE DRIVE, TURN RIGHT INTO N12, TURN LEFT INTO SOUTH GATE SHOPPING MALL MAIN TAXI RANK, DROP OFF ONLY, RETURN TO N12, PROCEED AND TURN LEFT INTO RISSIK STREET, PROCEED AND TURN RIGHT INTO DARK CITY MAIN TAXI RANK DROP OFF LOAD

AND BACK SAME ROUTE.

7.1.1.2. CARLETONVILLE MAIN TAXI RANK (Origin), KHUTSONG EXTENSION 3 MAIN TAXI RANK (NXUMALO STREET) (Destination) - GPWRDMCUTA0303(10000M10000E00049932)FROM CARLETONVILLE MAIN TAXI RANK)TURN RIGHT INTO ONYX DRIVE, PROCEED INTO AGATE STR, TURN RIGHT INTO AGNEW ROAD, TURN LEFT INTO N12 TO JOHANNESBURG, TURN RIGHT INTO R558, TURN LEFT AND PROCEED ACROSS RAILWAY LINE INTO LENASIA DRIVE, ENTER LENASIA MAIN TAXI RANK DROP OFF AND PROCEED INTO NERVANE DRIVE, TURN RIGHT INTO N12, TURN LEFT INTO SOUTH GATE SHOPPING MALL MAIN TAXI RANK, DROP OFF ONLY, RETURN TO N12, PROCEED AND TURN LEFT INTO RISSIK STREET, PROCEED AND TURN RIGHT INTO DE VILLIERS STR.. PROCEED AND TURN LEFT INTO WANDERES STREET, PROCEED AND TURN LEFT INTO PARK CITY MAIN TAXI RANK DROP OFF LOAD

AND BACK SAME ROUTE.

7.1.1.3. CARLETONVILLE MAIN TAXI RANK (Origin), Deelkraal Mine Taxi Rank (Deelkraal) (Destination) GPWRDMCUTA0319(10000M10000700049935)FROM CARLETONVILLE MAIN TAXI RANK, TURN LEFT INTO ONYX
DRIVE. PROCEED AND TURN RIGHT INTO N12/ R29, TURN LEFT INTO WELVERDIEND / EANDSRAND
DRIVE, PROCEED AND TURN RIGHT INTO DEELKRAAL DRIVE, PROCEED AND TURN LEFT INTO DEELKRAAL
VILLAGE, DROP OFF AND PICK UP AND PROCEED INTO DEELKRAAL MINE MAIN TAXI RANK DROP PICKUP

AND BACK SAME ROUTE.

7.1.1.4. CARLETONVILLE MAIN TAXI RANK (Origin), Blyvoor Mine Taxi Rank (Blyvoor Rank) (Destination) GPWRDMCUTA0305(10000M10000C00049937)FROM CARLETONVILLE MAIN TAXI RANK, TURN LEFT, INTO ONYX
DRIVE, PROCEED, TURN LEFT INTO DOLOMITE DRIVE, PROCEED AND TURN RIGHT INTO N12 / R 29, TURN
LEFT INTO BLYVOOR DRIVE, TURN LEFT INTO BLYVOOR VILLAGE MAIN TAXI RANK, DROP OFF AND PICKUP,
PROCEED TO NEW VILLAGE SETTLEMENT, TURN RIGHT INTO VALHALLA STREET DROP OFF AND PICK UP,
PROCEED INTO 40TH AVE, PROCEED AND CURVE INTO 35TH AVENUE, PROCEED INTO NO. 2 AND NO. 3 MINE
TAXI RANK DROP OFF PICKUP

AND BACK SAME ROUTE.

7.1.1.5. CARLETONVILLE MAIN TAXI RANK (Origin), Tshwane Main Taxi Rank (Bloed Street) (Destination) - GPWRDMCUTA0345(10000M1001EV10049938)FROM CARLETONVILLE MAIN TAXI RANK, TURN RIGHT INTO ONYX DRIVE, TURN LEFT INTO ANNAN ROAD, TURN LEFT INTO STATION STREET, TURN LEFT INTO TARLTON, PROCEED INTO R500 PASS TRAFFIC DEPARTMENT, PASS DE PAN SETTLEMENT, TURN RIGHT INTO N14, TURN RIGHT AT THE T-JUNCTION INTO HEKPOORT/KRUGERSDORP ROAD, TURN LEFT TO REJOIN N14, TURN LEFT AT 4 WAY- STOP AT MULDERSDRIFT GARAGE, DROP OFF ONLY PROCEED AND TURN LEFT INTO CENTURION MAIN TAXI RANK, DROP OFF ONLY, PROCEED INTO R28 AND ENTER BOSMAN STREET TURN RIGHT INTO SOUTHPANSBERG STREET AND ENTER BLOED STREET MAIN TAXI RANK DROP OFF.

RETURN: TURN LEFT INTO SCHUBBAT STREET, PROCEED TO R28, PROCEED AND RETURN BACK THE SAME ROUTE

7.1.1.6. CARLETONVILLE MAIN TAXI RANK (Origin), Baragwanath Hospital Main Taxi Rank (old Potchefstroom Road) (Destination) - GPWRDMCUTA0312(10000M10008210049939)FROM CARLETONVILLE MAIN TAXI RANK, TURN RIGHT INTO ONYX DRIVE, PROCEED INTO AGATE STREET, TURN RIGHT INTO AGNEW ROAD, TURN LEFT INTO N12 TO JOHANNESBURG, TURN LEFT INTO R68, TURN RIGHT INTO OLD POTCH RD (SOWETO), PROCEED PASS MOROKA POLICE STATION INTO BARAGWANATH HOSPITAL MAIN TAXI RANK, DROP OFF AND LOAD

AND BACK SAME ROUTE.

7.1.1.7. CARLETONVILLE MAIN TAXI RANK (Origin), Leratong Hospital Main Taxi Rank (Destination) - GPWRDMCUTA0315(10000M1000CO10049941)FROM CARLETONVILLE MAIN TAXI RANK, TURN RIGHT INTO ONYX DRIVE. PROCEED INTO AGATE STREET. TURN RIGHT INTO AGNEW ROAD, TURN LEFT INTO N12 TO JOHANNESBURG, TURN LEFT INTO R28, PROCEED PASS RANDFONTEIN INTO MAIN REEF ROAD TO KRUGERSDORP, TURN LEFT INTO MONUMENT ROAD, PROCEED INTO KRUGER STREET, TURN LEFT INTO LUIPAARD MAIN TAXI RANK DROP OFF ONLY AND PROCEED LEFT INTO PRETORIA STREET, PROCEED INTO KRUGERSDORP MAIN TAXI RANK, DROP OFF ONLY, PROCEED AND TURN RIGHT INTO R558, PROCEED INTO ADCOCK ROAD, PROCEED INTO LERATONG HOSPITAL MAIN TAXI RANK DROP AND LOAD.

BACK THE SAME ROUTE

7.1.1.8. CARLETONVILLE MAIN TAXI RANK (Origin), WESTONARIA MAIN TAXI RANK (DAVIES STREET) (Destination) GPWRDMCUTA0338(10000M1000VO10049942)FROM CARLETONVILLE MAIN TAXI RANK, TURN RIGHT INTO
ONYX DRIVE, PROCEED INTO AGATE STREET. TURN RIGHT INTO AGNEW ROAD, TURN LEFT INTO N12,
PROCEED AND TURN RIGHT INTO BLIGNAUT LAAN, PROCEED INTO VAN REEBECK STREET, TURN LEFT INTO
DAVIE STREET, PROCEED AND ENTER THE WESTONARIA MAIN TAXI RANK,

RETURN THE SAME ROUTE

7.1.1.9. CARLETONVILLE MAIN TAXI RANK (Origin), COROBRICKOR MAIN TAXI RANK (Destination) GPWRDMCUTA0328(10000M1001F000049944)FROM CARLETONVILLE MAIN TAXI RANK, TURN RIGHT INTO
ONYX DRIVE, PROCEED INTO AGATE STREET. TURN RIGHT INTO AGNEW ROAD, TURN LEFT INTO N12,
PROCEED TO CEMENTATION, DROP OFF ONLY, PROCEED AND TURN RIGHT INTO LEEUWPOORT DRIVE,
PROCEED TO LEEUWPOORT SQUATERS CAMP, PROCEED TO LEEUWPOORT MAIN TAXI RANK, DROP-PICKUP,
AND REJOIN LEEUWPOORT DR. TURN RIGHT INTO N12, TURN LEFT INTO COROBRICKOR MAIN TAXI RANK

AND BACK THE SAME ROUTE

7.1.1.1 CARLETONVILLE MAIN TAXI RANK (Origin), WELVERDIEND MAIN TAXI RANK (on 10th Avenue) (Destination) GPWRDMCUTA0304(10000M10000100049945)FROM CARLETONVILLE MAIN TAXI RANK, TURN RIGHT INTO
ONYX DRIVE, TURN LEFT INTO ANNAN ROAD, AND TURN LEFT INTO STATION STREET. PROCEED INTO
OBERHOLZER MAIN TAXI RANK PICKUP ONLY, AND PROCEED PASS FRIENDLY SUPERMARKET, PROCEED
INTO R501, PROCEED PASS WELVERDIEND POLICE STATION, OFFLOAD AND PICK UP, MAKE A U-TURN AT
POLICE STATION AND REJOIN R501, TURN LEFT AND CROSS RAIL-LINE INTO 17TH AVENUE, TURN LEFT INTO
10TH AVENUE, TURN RIGHT INTO WELVERDIEND MAIN TAXI RANK AND

## RETURN USING SAME ROUTE

7.1.1.1 CARLETONVILLE MAIN TAXI RANK (Origin), EAST DRIEFONTEIN MINE TAXI RANK (Driefontein) (Destination) GPWRDMCUTA0321(10000M10000P00049946)FROM CARLETONVILLE MAIN TAXI RANK, TURN RIGHT INTO ONYX
DRIVE, PROCEED INTO AGATE STREET, TURN RIGHT INTO AGNEW ROAD, TURN LEFT INTO N12, PROCEED TO
CEMENTATION, DROP OFF, PROCEED AND TURN RIGHT INTO LEEUWPOORT DRIVE, TURN RIGHT INTO EAST
DRIEFONTEIN MINE TAXI RANK AND

BACK THE SAME ROUTE.

- 7.1.1.1 CARLETONVILLE MAIN TAXI RANK (Origin), WESTDRIEFONTEIN MINE TAXI RANK (Westdriefontein) (Destination) GPWRDMCUTA0322(10000M10000Q00049947)FROM CARLETONVILLE MAIN TAXI RANK, TURN RIGHT INTO ONYX DRIVE, PROCEED INTO AGATE STREET, TURN RIGHT INTO AGNEW ROAD, TURN LEFT INTO N12, TURN RIGHT INTO PRIVATE ROAD, DROP OFF AT MARRIED COUTERS, PROCEED TO NO. 4 MINE TAXI RANK, DROP OFF AND PICK UP, RETURN THE SAME ROUTE
- 7.1.1.1 CARLETONVILLE MAIN TAXI RANK (Origin), KHUTSONG EXTENSION 3 MAIN TAXI RANK (NXUMALO STREET) (Destination) GPWRDMCUTA0331(10000M10000E00049948)FROM CARLTONVILLE MAIN TAXI RANK, LOAD, TURN RIGHT INTO ONYX DRIVE, TURN LEFT ANNAN ROAD, TURN LEFT INTO SOUTH STREET, TURN RIGHT INTO ADA STREET, PROCEED AND TURN LEFT INTO WELVERDIEND ROAD, TURN LEFT INTO KHUTSONG SOUTH MAIN TAXI RANK. DROP AND PICK UP, TURN RIGHT INTO SOMPANO STREET, PROCEED AND TURN LEFT INTO MOFOBE STREET, TURN LEFT INTO NXUMALO DRIVE, PROCEED AND TURN RIGHT INTO NZWANZWA DRIVE, TURN LEFT INTO NXUMALO DRIVE, PROCEED INTO KHUTSONG MAIN TAXI RANK ON NXUMALO STREET, DROP OFF AND LOAD,

RETURN THE SAME ROUTE

- 7.1.1.1 CARLETONVILLE MAIN TAXI RANK (Origin), Khutsong South Taxi Rank (Khutsong South) (Destination) GPWRDMCUTA0303A(10000M10000800049949)FROM CARLTONVILLE MAIN TAXI RANK, LOAD, TURN RIGHT
  INTO ONYX DRIVE, TURN LEFT INTO ANNAN ROAD, PROCEED AND TURN LEFT INTO SOUTH STREET, TURN
  RIGHT INTO ADA STREET, PROCEED AND TURN RIGHT INTO OBERHOLZER MAIN TAXI RANK, LOAD AND
  PROCEED PASS TRAFFIC DEPARTMENT AND JOIN R500, TURN LEFT INTO WELVERDIEND ROAD AND
  PROCEED TO WATERSEDGE GARAGE, DROP OFF, PROCEED TO LIVING GOLD, DROP OFF AND LOAD,
  PROCEED AND TURN LEFT INTO KHUTSONG SOUTH MAIN TAXI RANK, DROP OFF AND LOAD
  ALTERNATE TO ROUTE GPWRDMCUTA0303
- 7.1.1.1 CARLETONVILLE MAIN TAXI RANK (Origin), MPONENG MINE TAXI RANK (Western Deep levels South) (Destination) GPWRDMCUTA0324(10000M1001EZ00049950)FROM CARLTONVILLE MAIN TAXI RANK, TURN RIGHT INTO ONYX
  DRIVE, TURN RIGHT INTO ANNAN ROAD, PROCEED INTO R500, PROCEED TO WALMASERU SETTLEMENT,
  DROP OFF AND PICK UP, TURN RIGHT INTO PRIVATE ROAD AND PROCEED TO MPONENG MINE TAXI RANK
  AND

RETURN THE SAME ROUTE

- 7.1.1.1 CARLETONVILLE MAIN TAXI RANK (Origin), DEPAN FARMS AND BRANDVLEI FARMS (Destination) GPWRDMCUTA0329(10000M1001F100049951)FROM CARLTONVILLE MAIN TAXI RANK, TURN RIGHT ONXY
  DRIVE, TURN RIGHT INTO ANNAN ROAD, PROCEED INTO STATION STREET, TURN LEFT INTO VAN ZYL
  STREET, LOAD, TURN LEFT INTO ADA ROAD, PROCEED INTO R500, PROCEED TO DEPAN FARMS, DROP OFF
  AND LOAD, PROCEED PASS FOURWAY STOP, TURN RIGHT INTO KRUGERSDORP ROAD, PROCEED TO
  BRANDTVLEI, DROP OFF AND PICK UP AT BRANDTVLEI GARAGE, MAKE A U-TURN AND RETURN BACK THE
  SAME ROUTE
- 7.1.1.1 CARLETONVILLE MAIN TAXI RANK (Origin), NEW INDUSTRIAL (HAWLAGE STREET TAXI RANK) (Destination) GPWRDMCUTA0333(10000M1001EX00049952)FROM CARLTONVILLE MAIN TAXI RANK,TURN RIGHT INTO ONYX DRIVE, PROCEED INTO ARGATE STREET, TURN RIGHT INTO AGNEW ROAD, PROCEED ACROSS RAILWAY LINE, TURN LEFT INTO HAWLAGE STREET, PROCEED AND ENTER INTO INDUSTRIA AREA HAWLAGE STREET TAXI RANK,

RETURN THE SAME ROUTE

7.1.1.1 KHUTSONG EXTENSION 3 MAIN TAXI RANK (NXUMALO STREET) (Origin), WELVERDIEND MAIN TAXI RANK (ON 10th Avenue) (Destination) - GPWRDMCUTA0336(10000E10000100049953)FROM KHUTSONG MAIN TAXI RANK ON NXUMALO STREET, TURN LEFT INTO NZWANZWA DRIVE, PROCEED AND TURN RIGHT INTO SOMPANE DRIVE, PROCEED AND TURN RIGHT INTO WEVERDIEND ROAD, DROP OFF AND LOAD, PROCEED AND TURN LEFT INTO SEVENTEETH AVENUE, TURN RIGHT INTO TENTH AVENUE, PROCEED AND ENTER THE WELVERDIEND MAIN TAXI RANK ON 10TH AVENUE,

#### RETURN BACK THE SAME ROUTE

7.1.1.1 KHUTSONG EXTENSION 3 MAIN TAXI RANK (NXUMALO STREET) (Origin), Carletonville Taxi Rank (EXT 7& 9) (Destination) - GPWRDMCUTA0334(10000E1001EW00049954)FROM KHUTSONG MAIN TAXI RANK ON NXUMALO STREET, TURN LEFT INTO NZWANZWA DRIVE, PROCEED AND TURN RIGHT INTO SOMPANE DRIVE, TURN LEFT INTO WELVERDIEND ROAD, PROCEED AND TURN RIGHT INTO R500, PROCEED AND TURN LEFT AFTER THE BRIDGE INTO STATION STREET, PROCEED AND TURN LEFT INTO PAUL KRUGER STREET, TURN RIGHT INTO ONYX DRIVE, TURN RIGHT INTO CORRONATION STREET, TURN LEFT INTO BLOUBERG STREET, DROP OFF AND PICK UP ALL THE WAY

AND RETURN ALONG THE SAME ROUTE

7.1.1.2 KHUTSONG EXTENSION 3 MAIN TAXI RANK (NXUMALO STREET) (Origin), Carletonville Taxi Rank (EXT 7& 9) (Destination) - GPWRDMCUTA0335(10000E1001EW00049955)FROM KHUTSONG MAIN TAXI RANK ON NXUMALO STREET, TURN LEFT INTO NZWANZWA DRIVE, PROCEED AND TURN RIGHT INTO SOMPANE DRIVE, TURN LEFT INTO WELVERDIEND ROAD, PROCEED AND TURN RIGHT INTO R500, PROCEED AND TURN LEFT AFTER THE BRIDGE INTO STATION STREET, PROCEED AND TURN LEFT INTO PAUL KRUGER STREET, TURN RIGHT INTO ONYX DRIVE, TURN RIGHT INTO CORRONATION STREET, TURN LEFT INTO BLOUBERG STREET, DROP OFF, PICK UP ALL THE WAY

ON RETURN DROP OFF AND PICK UP AT CHECKER'S STORE

AND RETURN ALONG THE SAME ROUTE

7.1.1.2 CARLETONVILLE MAIN TAXI RANK (Origin), HARMONY GOLD MINE TAXI RANK (Destination) GPWRDMCUTA0337(10000M1001EY00049956)FROM THE CARLETONVILLE MAIN TAXI RANK, TURN LEFT INTO
ONYX DRIVE. PROCEED TO CHECKERS, DROP OFF AND LOAD, PROCEED AND TURN RIGHT INTO N12 / R29,
PROCEED AND TURN LEFT INTO HARMONEY DRIVE, PROCEED INTO HARMONY MINE NO.1 TAXI RANK, DROP
OFF AND PICK UP, RETURN TO HARMONY DRIVE AND PROCEED TO HARMONY MINE NO. 3 TAXI RANK DROP
AND PICK UP,

RETURN THE SAME ROUTE

1) AOGPGP0117435 2) AS BUTHELEZI 5203150712086

6

4) not available New OL

6)

- 3) HOUSE S371, SHARPVILLE, SEDIBENG, 1933 Sharpeville Vereeniging Vanderbijlpark Taxi Association
   5) 1 x 13 (Seating)
- Gazette Number: GPGWR164 (28 Sep 2015)

- 7.1.) Proposed List of Routes
- 7.1.1.) Minibus taxi-type service
- 7.1.1.1. SHARPVILLE (VUKA TAXI RANK) (Origin), RESIDENSIA TEMPORARY ALLOCATED TAXI RANK (Destination) GPEMMSVVTA1313A2(1001101001HT00051494)FROM SHARPEVILLE (VUKA TAXI RANK) LOAD TURN LEFT INTO DUBULA DRIVE DROP OFF AND LOAD JOIN SEEISO STREET ALONG THE ROUTE DROP OFF AND LOAD TURN LEFT INTO RAMOKHOASE STREET JOIN GOVAN MBEKI ROAD DROP OFF AND LOAD TURN RIGHT INTO ANDRIES POTGIETER STREET TURN LEFT INTO R28 PROCEED AND TURN RIGHT INTO FRIKKIE MEYER BLVD. EXTENSION JOIN MOSHOESHOE STREET DROP OFF AND LOAD ALONG THE ROUTE TURN RIGHT INTO HOUTKOP ROAD AND LEFT INTO LEBOHANG MAHATA STREET ALONG THE ROUTE AT THE FOLLOWING POINTS KWAGGASTROOM STATION DROP OFF AND LOAD, EATONSIDE STATION DROP OFF AND LOAD AND JOIN EASTERN BYPASS AT RESIDENSIA STATION DROP OFF AND LOAD ANS JOIN SEBE STREET INTO RESIDENSIA TEMPORARY ALLOCATED TAXI RANK AND BACK THE SAME ROUTE TO SHARPEVILLE VUKA TAXI RANK
- 7.1.1.2. SHARPVILLE (VUKA TAXI RANK) (Origin), VEREENIGING TAXIDO JUCTION TAXI RANK (Destination) GPSDMSVVTA1305(1001l01001l300050949)FROM SHARPEVILLE (VUKA TAXI RANK) LOAD TURN RIGHT INTO
  DUBULA DRIVE ALONG THE ROUTE DROP OFF AND LOAD TURN LEFT INTO NHLAPO STREET DROP OFF AND
  LOAD TURN LEFT INTO ZWANE STREET DROP OFF AND LOAD TURN RIGHT PASS CLINIC, POLICE STATION,
  POST OFFICE, PRECINCT, SHOPPING CENTRE AND LIBRARY DROP OFF AND LOAD TURN RIGHT INTO SEEISO
  STREET ALONG THE ROUTE DROP OFF AND LOAD TURN LEFT INTO LAGER STREET TURN RIGHT INTO BOY
  LOUW ROAD PROCEED, AT CORNER BEACONSFIELD AVENUE & VAN RIEBEECK DROP OFF AND LOAD ALONG
  BEACONSFIELD AVENUE DROP OFF AND LOAD AT CORNER BOTHA STREET & LESLEY AVENUE
  VOORTREKKER STREET PROCEED TO TAXIDO JUNCTION TAXI RANK DROP OFF AND LOAD AND RETURN
  BACK BY TURNING RIGHT INTO SENATOR MARKS AVENUE TURN RIGHT INTO BOTHA STREET TURN LEFT
  INTO BEACONSFIELD AVENUE RETURN BACK THE SAME ROUTE UPTO SEEISO STREET TURN RIGHT INTO
  SETLHATLHOLE STREET DROP OFF AND LOAD TURN RIGHT INTO NHLAPO STREET DROP
  OFF AND LOAD TURN RIGHT INTO DUBULA DRIVE DROP OFF AND LOAD AND TURN LEFT INTO SHARPEVILLE

VUKA TAXI RANK DROP OFF AND LOAD.

- 7.1.1.3. SHARPVILLE (VUKA TAXI RANK) (Origin), VEREENIGING TAXIDO JUCTION TAXI RANK (Destination) GPSDMSVVTA1305A(1001I01001I300050951)FROM SHARPEVILLE STADIUM TEMPORARY ALLOCATED TAXI RANK LOAD JOIN MAREKA STREET DROP OFF AND LOAD TURN RIGHT INTO RAMOKHOASE STREET ALONG THE ROUTE DROP OFF AND LOAD TURN LEFT INTO SEEISO STREET DROP OFF AND LOAD TURN LEFT INTO LAGER STREET TURN RIGHT INTO BOY LOUW ROAD PROCEED, AT CORNER BEACONSFIELD AVENUE & VAN RIEBEECK DROP OFF AND LOAD ALONG BEACONSFIELD AVENUE DROP OFF AND LOAD AT CORNER BOTHA STREET & LESLEY AVENUE VOORTREKKER STREET PROCEED TO TAXIDO JUNCTION TAXI RANK DROP OFF AND LOAD AND RETURN BACK BY TURNING RIGHT INTO SENATOR MARKS AVENUE TURN RIGHT INTO BOTHA STREET TURN LEFT INTO BEACONSFIELD AVENUE RETURN BACK THE SAME ROUTE UPTO SHARPEVILLE STADIUM TEMPORARY ALLOCATED TAXI RANK.
- 7.1.1.4. SHARPVILLE (VUKA TAXI RANK) (Origin), VEREENIGING TAXIDO JUCTION TAXI RANK (Destination) GPSDMSVVTA1305A1(1001I01001I300050952)FROM SHARPEVILLE (VUKA TAXI RANK) LOAD TURN LEFT INTO DUBULA DRIVE DROP OFF AND LOAD JOIN SEEISO STREET ALONG THE ROUTE DROP OFF AND LOAD TURN LEFT INTO LAGER STREET TURN RIGHT INTO BOY LOUW ROAD PROCEED, AT CORNER BEACONSFIELD AVENUE & VAN RIEBEECK DROP OFF AND LOAD ALONG BEACONSFIELD AVENUE DROP OFF AND LOAD AT CORNER BOTHA STREET & LESLEY AVENUE VOORTREKKER STREET PROCEED TO TAXIDO JUNCTION TAXI RANK DROP OFF AND LOAD AND RETURN BACK BY TURNING RIGHT INTO SENATOR MARKS AVENUE TURN RIGHT INTO BOTHA STREET TURN LEFT INTO BEACONSFIELD AVENUE RETURN BACK THE SAME ROUTE UPTO SHARPEVILLE VUKA TAXI RANK.
- 7.1.1.5. VEREENIGING TAXIDO JUCTION TAXI RANK (Origin), THREE RIVERS SQUARE TAXI RANK (Destination) GPSDMSVVTA1306(1001I31001IQ00050953)FROM VEREENIGING TAXIDO JUNCTION TAXI RANK LOAD TURN
  LEFT INTO UNION STREET TURN LEFT INTO VICTORIA STREET TURN LEFT INTO MARIO MILANI STREET DROP
  OFF AND LOAD PROCEED AND JOIN GENERAL HERTZOG STREET DROP OFF AND LOAD CORNER NILE &
  G.HERTZOG DROP OFF AND LOAD PROCEED TURN RIGHT INTO HAWTHORN DRIVE DROP OFF AND LOAD
  PROCEED AND TURN LEFT INTO FLAMINGO ROAD DROP OFF AND LOAD AT CORNER FLAMINGO ROAD &
  MARIBOU ROAD DROP OFF AND LOAD TURN LEFT INTO MARIBOU ROAD AT FOURWAYS SPAR DROP OFF AND
  LOAD TURN RIGHT INTO BLACK WOOD STREET ALONG THE ROUTE DROP OFF AND LOAD TURN RIGHT INTO
  HEFER STREET DROP OFF AND LOAD TURN LEFT INTO RISI STREET DROP OFF AND LOAD TURN LEFT INTO
  BROCKETT STREET DROP OFF AND LOAD PROCEED TO LIMPOPO STREET DROP OFF AND LOAD TURN LEFT
  INTO GENERAL HERTZOG DROP OFF AND LOAD TURN RIGHT INTO NILE DRIVE DROP OFF AND LOAD IN
  THREE RIVERS SQUARE TAXI AND RETURN BACK THE SAME ROUTE TO VEREENIGING TAXIDO JUNCTION
  TAXI RANK PLATFORM 45 & 46.
- 7.1.1.6. SHARPVILLE (VUKA TAXI RANK) (Origin), POWERVILLE TONY TAKE AWAYS TEMPORARY ALLOCATED TAXI RANK (Destination) GPSDMSVVTA1307(10011010011700050954)FROM SHARPEVILLE VUKA TAXI RANK LOAD TURN LEFT INTO DUBULA DRIVE DROP OFF AND LOAD JOIN SEEISO STREET ALONG THE ROUTE DROP OFF AND LOAD PROCEED TO COLENSO STREET DROP OFF AND LOAD TURN LEFT INTO KELVIN STREET DROP OFF AND LOAD TURN RIGHT INTO ROSHERVILLE STREET DROP OFF AND LOAD UP TO POWERVILLE TONY TAKE AWAYS TEMPORARY ALLOCATED TAXI RANK DROP-OFF AND LOAD AND RETURN BACK THE SAME ROUTE TO SHARPEVILLE VUKA TAXI RANK.
- 7.1.1.7. POWERVILLE TONY TAKE AWAYS TEMPORARY ALLOCATED TAXI RANK (Origin), VEREENIGING TAXIDO JUCTION TAXI RANK (Destination) GPSDMSVVTA1306A(1001I71001I300050956)FROM POWERVILLE TONY TAKE AWAYS TEMPORARY ALLOCATED TAXI RANK LOAD TURN LEFT INTO KARIBA STREET DROP OFF AND LOAD TURN RIGHT INTO VAN RIEBEECK STREET DROP OFF AND LOAD TURN LEFT INTO LEWIS STREET DROP OFF AND LOAD TURN LEFT INTO VOORTREKKER STREET DROP OFF AND LOAD TURN RIGHT INTO BEACONSFIELD AVENUE DROP OFF AND LOAD PROCEED TO VEREENIGING TAXIDO JUNCTION TAXI RANK DROP OFF AND LOAD RETURN BACK BY TURNING LEFT INTO UNION STREET TURN RIGHT INTO LEWIS STREET AND BACK THE SAME ROUTE TO POWERVILLE TONY TAKE AWAYS TEMPORARY ALLOCATED TAXI RANKH
- 7.1.1.8. VEREENIGING TAXIDO JUCTION TAXI RANK (Origin), VEREENIGING MAIN TAXI RANK (Destination) GPSDMSVVTA1308(1001131001GD00050959)FROM POWERVILLE TONY TAKE AWAYS TEMPORARY ALLOCATED
  TAXI RANK LOAD TURN LEFT INTO KARIBA STREET DROP OFF AND LOAD TURN RIGHT INTO VAN RIEBEECK
  STREET DROP OFF AND LOAD TURN RIGHT INTO LEWIS STREET DROP OFF AND LOAD TURN LEFT INTO
  VOORTREKKER STREET DROP OFF AND LOAD TURN RIGHT INTO BEACONSFIELD AVENUE DROP OFF AND
  LOAD PROCEED TO VEREENIGING TAXIDO JUNCTION TAXI RANK DROP OFF AND LOAD RETURN BACK BY
  TURNING LEFT INTO UNION STREET TURN RIGHT INTO LEWIS STREET AND BACK THE SAME ROUTE TO
  POWERVILLE TONY TAKE AWAYS TEMPORARY ALLOCATED TAXI RANKH

- 7.1.1.9. VEREENIGING TAXIDO JUCTION TAXI RANK (Origin), THREE RIVERS SQUARE TAXI RANK (Destination) GPSDMSVVTA1309(10011310011000050961)FROM VEREENIGING TAXIDO JUNCTION TAXI RANK PLATFORM 45 & 46 LOAD TURN LEFT INTO UNION STREET TURN LEFT INTO VICTORIA STREET TURN LEFT INTO MARIO MILANI STREET DROP OFF AND LOAD PROCEED AND JOIN GENERAL HERTZOG STREET DROP OFF AND LOAD CORNER NILE & G.HERTZOG DROP OFF AND LOAD PROCEED TURN RIGHT INTO MARIBOU ROAD DROP OFF AND LOAD JOIN VILLIERS ROAD DROP OFF AND LOAD PROCEED AND TURN RIGHT INTO HEIDELBERG ROAD R54 ALONG THE ROUTE DROP OFF AND LOAD AT THE FOLLOWING FARMS: VELDENVLEI DROP OFF AND LOAD, GROENDENNE DROP OFF AND LOAD KOLFONTEIN DROP OFF AND LOAD RABERSDAL & GOEIEHOEK FARM DROP OFF AND LOAD, BLOEMENDAL DROP OFF AND LOAD, RUSOORD KRUGER DROP OFF AND LOAD & BALTON DROP OFF AND LOAD AND RETURN BACK THE SAME ROUTE TO THREE RIVERS SQUARE TAXI RANK DROP OFF AND LOAD BACK TO VEREENIGING TAXIDO JUNCTION TAXI RANK PLATFORM 45 & 46.
- 7.1.1.1 SHARPVILLE (VUKA TAXI RANK) (Origin), BOPHELONG SUPERMAKERT TEMPORARY ALLOCATED TAXI RANK (Destination) GPSDMSVVTA1312(1001I01001J000051495)FROM SHARPEVILLE VUKA TAXI RANK LOAD TURN LEFT INTO DUBULA DRIVE ALONG THE ROUTE DROP OFF AND LOAD TURN LEFT INTO RAMOKHOASE JOIN GORVEN MBEKI DRIVE ALONG THE ROUTE DROP OFF AND LOAD TURN LEFT INTO ANDRIES POTGIETER STREET AND TURN RIGHT INTO DELFOS STREET PROCEED STRAIGHT ALONG THE ROUTE DROP OFF AND LOAD TURN LEFT INTO NELSON MANDELA DRIVE TURN LEFT INTO CURRIE STREET INTO BOPHELONG SUPERMARKET TEMPORARY ALLOCATED TAXI RANK DROP OFF AND LOAD RETURN AND RETURN BACK THE SAME ROUTE TO SHARPEVILLE VUKA TAXI RANK.
- 7.1.1.1 SHARPVILLE (VUKA TAXI RANK) (Origin), RESIDENSIA TEMPORARY ALLOCATED TAXI RANK (Destination) GPEMMSVVTA1313(1001l01001HT00051496)FROM SHARPEVILLE VUKA TAXI RANK LOAD TURN LEFT INTO DUBULA DRIVE DROP OFF AND LOAD JOIN SEEISO STREET ALONG THE ROUTE DROP OFF AND LOAD TURN LEFT INTO RAMOKHOASE STREET JOIN GOVAN MBEKI ROAD DROP OFF AND LOAD TURN RIGHT INTO ANDRIES POTGIETER STREET TURN LEFT INTO R28 PROCEED AND TURN RIGHT INTO FRIKKIE MEYER BLVD. EXTENSION JOIN MOSHOESHOE STREET DROP OFF AND LOAD ALONG THE ROUTE TURN LEFT INTO ZONE 14 SHOPPING COMPLEX ALONG THE ROUTE DROP OFF AND LOAD TURN RIGHT AND TURN LEFT INTO ZONE 13 PROCEED STRAIGHT AND TURN RIGHT INTO LEROTHODI STREET PROCEED AND TURN LEFT INTO MOSHOESHOE ROAD PROCEED AND TURN RIGHT INTO WESSELS MOTA STREET PROCEED STRAIGHT AND TURN LEFT INTO VILAKAZI STREET ALONG THE ROUTE DROP OFF AND LOAD AND TURN RIGHT INTO VAN DER MERWE STREET PROCEED AND TURN LEFT INTO SEBE STREET INTO RESIDENSIA TEMPORARY ALLOCATED TAXI RANK AND BACK THE SAME ROUTE TO SHARPEVILLE VUKA TAXI RANK.
- 7.1.1.1 SHARPVILLE (VUKA TAXI RANK) (Origin), RESIDENSIA TEMPORARY ALLOCATED TAXI RANK (Destination) GPEMMSVVTA1313A1(1001I01001HT00051497)FROM SHARPEVILLE VUKA TAXI RANK LOAD TURN LEFT INTO DUBULA DRIVE DROP OFF AND LOAD JOIN SEEISO STREET ALONG THE ROUTE DROP OFF AND LOAD TURN LEFT INTO RAMOKHOASE STREET JOIN GOVAN MBEKI ROAD DROP OFF AND LOAD TURN RIGHT INTO ANDRIES POTGIETER STREET TURN LEFT INTO R28 PROCEED AND TURN RIGHT INTO FRIKKIE MEYER BLVD. EXTENSION JOIN MOSHOESHOE STREET DROP OFF AND LOAD ALONG THE ROAD TURN RIGHT INTO ADAMS ROAD ALONG THE ROUTE DROP OFF AND LOAD TURN RIGHT INTO UNION ROAD DROP OFF AND LOAD UNTIL TO RESIDENSIA TEMPORARY ALLOCATED TAXI RANK AND BACK THE SAME ROUTE TO SHARPEVILLE VUKA TAXI RANK.
- 7.1.1.1 VEREENING TAXIDO JUNCTION TAXI RANK (PLATFORM 47, 48 & 49) (Origin), THREE RIVERS SQUARE TAXI RANK (Destination) GPSDMSVVTA1310(1001I21001IQ00051501)FROM VEREENIGING TAXIDO JUNCTION TAXI RANK PLATFORM 45 & 46 LOAD TURN LEFT INTO UNION STREET TURN LEFT INTO VICTORIA STREET TURN LEFT INTO MARIO MILANI STREET DROP OFF AND LOAD PROCEED AND JOIN GENERAL HERTZOG STREET DROP OFF AND LOAD CORNER NILE & G.HERTZOG DROP OFF AND LOAD PROCEED TURN RIGHT INTO MARIBOU ROAD DROP OFF AND LOAD JOIN VILLIERS ROAD DROP OFF AND LOAD AT UITVLUGT PROCEED JOIN BALFOUR ROAD DROP OFF AND LOAD PROCEED TO BLESBOK SPRUIT DROP OFF AND LOAD, VLAKFONTEIN DROP OFF AND LOAD, PANVLEI DROP OFF AND LOAD & HARTEBEESFONTEIN DROP OFF AND LOAD BACK TO VEREENIGING TAXIDO JUNCTION TAXI RANK PLATFORM 45 & 46.
- 7.1.1.1 VEREENIGING TAXIDO JUCTION TAXI RANK (Origin), THREE RIVERS SQUARE TAXI RANK (Destination) GPSDMSVVTA1311(1001I31001IQ00051503)FROM VEREENIGING TAXIDO JUNCTION TAXI RANK PLATFORM 45 &
  46 LOAD TURN LEFT INTO UNION STREET TURN LEFT INTO VICTORIA STREET TURN LEFT INTO MARIO MILANI
  STREET DROP OFF AND LOAD PROCEED AND JOIN GENERAL HERTZOG STREET DROP OFF AND LOAD
  CORNER NILE & GHERTZOG DROP OFF AND LOAD PROCEED TURN RIGHT INTO MARIBOU ROAD DROP OFF
  AND LOAD JOIN VILLIERS ROAD DROP OFF AND LOAD PROCEED AND TURN RIGHT INTO HEIDELBERG ROAD
  R54 ALONG THE ROUTE DROP OFF AND LOAD AT THE FOLLOWING FARMS: VELDENVLEI DROP OFF AND
  LOAD, GROENDENNE DROP OFF AND LOAD KOLFONTEIN DROP OFF AND LOAD RABERSDAL & GOEIEHOEK
  FARM DROP OFF AND LOAD, BLOEMENDAL DROP OFF AND LOAD, RUSOORD KRUGER DROP OFF AND LOAD

& BALTON DROP OFF AND LOAD AND RETURN BACK THE SAME ROUTE TO THREE RIVERS SQUARE TAXI RANK DROP OFF AND LOAD BACK TO VEREENIGING TAXIDO JUNCTION TAXI RANK PLATFORM 45 & 46.

- 7.1.1.1 Tshepiso Taxi Rank (Tshepiso) (Origin), POWERVILLE TONY TAKE AWAYS TEMPORARY ALLOCATED TAXI RANK (Destination) GPSDMSVVTA1316(10001010011700051506)FROM TSHEPISO TEMPORARY ALLOCATED TAXI RANK LOAD TURN RIGHT INTO GORVEN MBEKI ROAD ALONG THE ROUTE DROP OFF AND LOAD TURN LEFT INTO MAREKA STREET ALONG THE ROUTE DROP OFF AND LOAD TURN RIGHT INTO BOY LOUW ROAD AT CORNER LAGER STREET AND BOY LOUW ROAD DROP OFF AND LOAD TURN LEFT INTO LAGER STREET TURN LEFT INTO COLENSO STREET DROP OFF AND LOAD TURN LEFT INTO KELVIN STREET DROP OFF AND LOAD TURN RIGHT INTO ROSHERVILLE STREET DROP OFF AND LOAD UP TO POWERVILLE TONY TAKE AWAYS TEMPORARY ALLOCATED TAXI RANK DROP-OFF AND LOAD AND RETURN BACK THE SAME ROUTE TO TSHEPISO TEMPORARY ALLOCATED TAXI RANK.
- 7.1.1.1 Tshepiso Taxi Rank (Tshepiso) (Origin), VEREENIGING TAXIDO JUCTION TAXI RANK (Destination) GPSDMSVVTA1314(10001O1001I300051507)FROM TSHEPISO TEMPORARY ALLOCATED TAXI RANK LOAD TURN
  RIGHT INTO GORVEN MBEKI ROAD ALONG THE ROUTE DROP OFF AND LOAD TURN LEFT INTO MAREKA
  STREET ALONG THE ROUTE DROP OFF AND LOAD TURN RIGHT INTO BOY LOUW ROAD AT CORNER LAGER
  STREET AND BOY LOUW ROAD DROP OFF AND LOAD JOIN BEACONSFIELD AVENUE AT CORNER
  BEACONSFIELD AVENUE & VAN RIEBEECK DROP OFF AND LOAD ALONG BEACONSFIELD AVENUE DROP OFF
  AND LOAD AT CORNER BOTHA STREET & BEACONSFIELD DROP OFF AND LOAD LESLEY AVENUE &
  BEACONSFIELD DROP OFF AND LOAD VOORTREKKER STREET & BEACONSFIELD DROP OFF AND LOAD
  PROCEED TO TAXIDO JUNCTION TAXI RANK DROP OFF AND LOAD AND RETURN BACK BY TURNING RIGHT
  INTO SENATOR MARKS AVENUE TURN RIGHT INTO BOTHA STREET TURN LEFT INTO BEACONSFIELD AVENUE
  RETURN BACK THE SAME ROUTE TO TSHEPISO TEMPORARY ALLOCATED TAXI RANK.
- 7.1.1.1 Tshepiso Taxi Rank (Tshepiso) (Origin), VANDERBIJLPARK CIVIC CENTRE TAXI RANK (Destination) GPSDMSVVTA1315(10001O1001IT00051508)FROM TSHEPISO TEMPORARY ALLOCATED TAXI RANK LOAD TURN
  LEFT INTO GORVEN MBEKI ROAD ALONG THE ROUTE DROP OFF AND LOAD TURN RIGHT INTO ANDRIES
  POTGIETER STREET ALONG THE ROUTE DROP OFF AND LOAD JOIN GAVENDISH STREET ALONG THE ROUTE
  DROP OFF AND LOAD TURN RIGHT INTO BOY LOUW STREET PROCEED TURN LEFT INTO MAREKA STREET
  ALONG THE ROUTE DROP OFF AND LOAD TURN LEFT INTO ANDRIES POTGIETER STREET TURN RIGHT INTO
  COLONEL GORDON STREET TURN LEFT INTO VAAL UNIVERSITY OF TECHNOLOGY TAXI RANK DROP-OFF AND
  LOAD TURN RIGHT INTO COLONEL GORDON STREET TURN LEFT INTO ANDRIES POTGIETER STREET TURN
  LEFT INTO PLAYFAIR BLVD / EDISON BLVD DROP OFF AND LOAD TURN RIGHT INTO LIVINGSTONE BLVD
  DROP OFF AND LOAD TURN LEFT INTO HANS STRIJDOM STREET DROP-OFF AND LOAD AT VANDERBIJLPARK
  CIVIC CENTRE TAXI RANK TURN LEFT INTO GENERAL SMUTS STREET PROCEED TO PLAYFAIR BLVD/EDISON
  BLVD AND BACK THE SAME ROUTE TO TSHEPISO TEMPORARY ALLOCATED TAXI RANK.
- 7.1.1.1 Tshepiso Taxi Rank (Tshepiso) (Origin), VEREENIGING TAXIDO JUCTION TAXI RANK (Destination) GPSDMSVVTA1314A1(10001010011300051509)FROM TSHEPISO TEMPORARY ALLOCATED TAXI RANK LOAD TURN LEFT INTO GORVEN MBEKI ROAD ALONG THE ROUTE DROP OFF AND LOAD TURN RIGHT INTO ANDRIES POTGIETER STREET ALONG THE ROUTE DROP OFF AND LOAD JOIN GAVENDISH STREET DROP OFF AND LOAD TURN RIGHT INTO BOY LOUW ROAD AT CORNER LAGER STREET AND BOY LOUW ROAD DROP OFF AND LOAD JOIN BEACONSFIELD AVENUE AT CORNER BEACONSFIELD AVENUE & VAN RIEBEECK DROP OFF AND LOAD ALONG BEACONSFIELD AVENUE DROP OFF AND LOAD AT CORNER BOTHA STREET & BEACONSFIELD DROP OFF AND LOAD VOORTREKKER STREET & BEACONSFIELD DROP OFF AND LOAD PROCEED TO TAXIDO JUNCTION TAXI RANK DROP OFF AND LOAD AND RETURN BACK BY TURNING RIGHT INTO SENATOR MARKS AVENUE TURN RIGHT INTO BOTHA STREET TURN LEFT INTO BEACONSFIELD AVENUE RETURN BACK THE SAME ROUTE TO TSHEPISO TEMPORARY ALLOCATED TAXI RANK.
- 7.1.1.1 Tshepiso Taxi Rank (Tshepiso) (Origin), POWERVILLE TONY TAKE AWAYS TEMPORARY ALLOCATED TAXI RANK (Destination) GPSDMSVVTA1316A1(10001010011700051510)FROM TSHEPISO TEMPORARY ALLOCATED TAXI RANK LOAD TURN LEFT INTO GORVEN MBEKI ROAD ALONG THE ROUTE DROP OFF AND LOAD TURN RIGHT INTO ANDRIES POTGIETER STREET ALONG THE ROUTE DROP OFF AND LOAD JOIN GAVENDISH STREET DROP OFF AND LOAD TURN RIGHT INTO BOY LOUW ROAD AT CORNER LAGER STREET AND BOY LOUW ROAD DROP OFF TURN RIGHT INTO LAGER STREET TURN LEFT INTO COLENSO STREET DROP OFF AND LOAD TURN LEFT INTO KELVIN STREET DROP OFF AND LOAD TURN RIGHT INTO ROSHERVILLE STREET DROP OFF AND LOAD UP TO POWERVILLE TONY TAKE AWAYS TEMPORARY ALLOCATED TAXI RANK DROP-OFF AND LOAD AND RETURN BACK THE SAME ROUTE TO TSHEPISO TEMPORARY ALLOCATED TAXI RANK.
- 7.1.1.2 SHARPVILLE (VUKA TAXI RANK) (Origin), Vaal Technikon Taxi Rank (Vaal Triangle Technikon) (Destination) GPSDMSVVTA1304(1001101000X800050945)FROM SHARPEVILLE (VUKA TAXI RANK) LOAD TURN RIGHT INTO
  DUBULA DRIVE DROP OFF AND LOAD TURN LEFT INTO NHLAPO STREET DROP OFF AND LOAD TURN RIGHT
  INTO ZWANE STREET DROP OFF AND LOAD TURN LEFT INTO HULWANA STREET ALONG THE ROUTE DROP
  OFF AND LOAD TURN RIGHT INTO MAREKA STREET DROP OFF AND LOAD TURN RIGHT INTO RAMOKHOASE
  STREET ALONG THE ROUTE DROP OFF AND LOAD TURN RIGHT INTO SECONT ROAD
  DROP OFF AND LOAD TURN RIGHT INTO DUBULA DRIVE DROP OFF AND LOAD TURN RIGHT INTO ASCOT ROAD
  DROP OFF AND LOAD TURN RIGHT INTO BARRAGE ROAD (R42) DROP OFF AND LOAD TURN LEFT INTO

ANDRIES POTGIETER STREET TURN RIGHT INTO COLONEL GORDON STREET TURN LEFT INTO VANDERBIJLPARK VAAL UNIVERSITY OF TECHNOLOGY TAXI RANK DROP-OFF AND LOAD RETURN BACK THE SAME ROUTE TO SHARPEVILLE VUKA TAXI RANK.

- 7.1.1.2 SHARPVILLE (VUKA TAXI RANK) (Origin), STEEL (Steelpark) (Destination) GPSDMSVVTA1303(10011010011000050944)FROM SHARPEVILLE VUKA TAXI RANK LOAD TURN LEFT INTO DUBULA DRIVE JOIN SEEISO STREET ALONG THE ROUTE DROP OFF AND LOAD JOIN LAGER STREET TURN RIGHT INTO BOY-LOUW ROAD AT GENERAL SMUTS HIGH SCHOOL DROP OFF AND LOAD TURN LEFT INTO VAN RIEBEECK ALONG THE ROUTE DROP OFF AND LOAD CROSS R82 JOHANNESBURG ROAD AND JOIN SCHONLAND STREET DROP OFF AND LOAD PROCEED DROP OFF AND LOAD ALONG THE ROUTE TURN LEFT INTO FARRADAY STREET DROP OFF AND LOAD TURN RIGHT INTO R82 JOHANNESBURG ROAD AND TURN RIGHT INTO LEEUWENHOEK AND TURN LEFT INTO BESSEMER STREET ALONG THE ROUTE DROP OFF AND LOAD RETURN BACK THE SAME ROUTE TO R82 JOHANNESBURG ROAD TURN RIGHT TURN RIGHT INTO HOUTKOP WEG ALONG THE ROUTE DROP OFF AND LOAD UP UNTIL USCOR TEMPORARY ALLOCATED TAXI RANK RETURN BACK THE SAME ROUTE SHARPEVILLE VUKA TAXI RANK.
- 7.1.1.2 SHARPVILLE (VUKA TAXI RANK) (Origin), Arcon Park Taxi Rank (Arcon Park (Lee & Arum) (3) 14h00) (Destination) GPSDMSVVTA1302A(1001I010002H00050943)FROM SHARPEVILLE VUKA TAXI RANK LOAD TURN LEFT INTO DUBULA DRIVE JOIN SEEISO STREET ALONG THE ROUTE DROP OFF AND LOAD JOIN LAGER STREET TURN RIGHT INTO BOY-LOUW ROAD AT GENERAL SMUTS HIGH SCHOOL DROP OFF AND LOAD TURN LEFT INTO VAN RIEBEECK ALONG THE ROUTE DROP OFF AND LOAD TURN LEFT INTO GENERAL SMUTS ROAD ALONG THE ROUTE DROP OFF AND LOAD TURN LEFT INTO EISENHOWER STREET DROP OFF AND LOAD U-TURN JOIN SPRINGBOK STREET INTO SENATOR ROOD AVENUE DROP OFF AND JOIN CASSIONO STREET AT KOPANONG HOSPITAL DROP OFF AND LOAD PROCEED AND TURN RIGHT INTO LEEUKUIL CROSS R82 JOHANNESBURG ROAD AND JOIN RING ROAD TURN LEFT INTO ARCON PARK CHERCKERS TEMPORARY ALLOCATED TAXI RANK DROP OFF PROCEED TO LEE AVENUE DROP OFF AND LOAD RIGHT INTO ZEA ROAD AND PROCEED TO DAVE NURSE DROP OFF AND LOAD TURN LEFT TO HERBY TAILOR STREET TURN LEFT INTO BENNIE OSLER BACK TO CHERCKERS TEMPORARY ALLOCATED TAXI RANK LOAD AND RETURN BACK THE SAME ROUTE TO SHARPEVILLE VUKA TAXI RANK.
- 7.1.1.2 SHARPVILLE (VUKA TAXI RANK) (Origin), Arcon Park Taxi Rank (Arcon Park (Lee & Arum) (3) 14h00) (Destination) GPSDMSVVTA1302(1001l010002H00050942)FROM SHARPEVILLE VUKA TAXI RANK LOAD TURN LEFT INTO DUBULA DRIVE JOIN SEEISO STREET ALONG THE ROUTE DROP OFF AND LOAD JOIN LAGER STREET TURN RIGHT INTO BOY-LOUW ROAD TURN LEFT INTO R59 PROCEED TO OFF-RAMP ON TO VAN RIEBEECK ROAD TURN RIGHT INTO VAN RIEBEECK STREET PROCEED AND JOIN LEEUKUIL TURN LEFT INTO CASSINO STREET DROP OFF AND LOAD AT KOPANONG HOSPITAL U-TURN AND RETURN BACK TO LEEUKUIL CROSS R82 JOHANNESBURG ROAD AND JOIN RING ROAD TURN LEFT INTO ARCON PARK CHERCKERS TEMPORARY ALLOCATED TAXI RANK DROP OFF AND LOAD AND RETURN BACK THE SAME ROUTE TO SHARPEVILLE VUKA TAXI RANK.
- 7.1.1.2 SHARPVILLE (VUKA TAXI RANK) (Origin), VANDERBIJLPARK CIVIC CENTRE TAXI RANK (Destination) GPSDMSVVTA1301A(1001I01001IT00050941)FROM SHARPEVILLE (VUKA TAXI RANK) LOAD TURN RIGHT INTO DUBULA DRIVE DROP OFF AND LOAD TURN LEFT INTO NHLAPO STREET DROP OFF AND LOAD TURN RIGHT INTO ZWANE STREET DROP OFF AND LOAD TURN LEFT INTO HULWANA STREET ALONG THE ROUTE DROP OFF AND LOAD TURN RIGHT INTO MAREKA STREET DROP OFF AND LOAD TURN RIGHT INTO RAMOKHOASE STREET ALONG THE ROUTE DROP OFF AND LOAD TURN LEFT INTO DUBULA DRIVE DROP OFF AND LOAD TURN RIGHT INTO ASCOT ROAD DROP OFF AND LOAD AT PICK 'N PAY PROCEED TO ASCOT ROAD TURN RIGHT INTO HENDRIK VAN ECK DROP OFF AND LOAD AT NORTH WEST UNIVERSITY VAAL CAMPUS PROCEED ON HENDRIK VAN ECK BLVD. TURN RIGHT INTO FRIKKIE MEYER BLVD DROP OFF AND LOAD TURN RIGHT INTO BARRAGE ROAD (R42) TURN LEFT INTO PRIKKIE MEYER BLVD DROP OFF AND LOAD TURN RIGHT INTO JAN VAN RIEBEECK BLVD.TURN LEFT INTO D.F.MALAN STREET DROP OFF AND LOAD TURN RIGHT INTO KLASIE HAVENGA STREET TURN RIGHT INTO HANS STRIJDOM STREET DROP-OFF AND LOAD AT VANDERBIJLPARK CIVIC CENTRE TAXI RANK AND RETURN BACK THE SAME ROUTE TO SHARPEVILLE VUKA TAXI RANK.
- 7.1.1.2 SHARPVILLE (VUKA TAXI RANK) (Origin), VANDERBIJLPARK CIVIC CENTRE TAXI RANK (Destination) GPSDMSVVTA1301(1001010101010050940)FROM SHARPEVILLE (VUKA TAXI RANK) LOAD TURN RIGHT INTO
  DUBULA DRIVE DROP OFF AND LOAD TURN LEFT INTO NHLAPO STREET DROP OFF AND LOAD TURN RIGHT
  INTO ZWANE STREET DROP OFF AND LOAD TURN LEFT INTO HULWANA STREET ALONG THE ROUTE DROP
  OFF AND LOAD TURN RIGHT INTO MAREKA STREET DROP OFF AND LOAD TURN RIGHT INTO RAMOKHOASE
  STREET ALONG THE ROUTE DROP OFF AND LOAD TURN RIGHT INTO SEEISO STREET ALONG THE ROUTE
  DROP OFF AND LOAD TURN LEFT INTO DUBULA DRIVE DROP OFF AND LOAD TURN RIGHT INTO ASCOT ROAD

DROP OFF AND LOAD TURN RIGHT INTO BARRAGE ROAD (R42) DROP OFF AND LOAD TURN LEFT INTO ANDRIES POTGIETER STREET TURN RIGHT INTO COLONEL GORDON STREET TURN LEFT INTO VAAL UNIVERSITY OF TECHNOLOGY TAXI RANK DROP-OFF AND LOAD TURN RIGHT INTO COLONEL GORDON STREET TURN LEFT INTO ANDRIES POTGIETER STREET TURN LEFT INTO PLAYFAIR BLVD / EDISON BLVD DROP OFF AND LOAD TURN RIGHT INTO LIVINGSTONE BLVD DROP OFF AND LOAD TURN LEFT INTO HANS STRIJDOM STREET DROP-OFF AND LOAD AT VANDERBIJLPARK CIVIC CENTRE TAXI RANK TURN LEFT INTO GENERAL SMUTS STREET PROCEED TO PLAYFAIR BLVD/EDISON BLVD AND BACK THE SAME ROUTE TO SHARPEVILLE VUKA TAXI RANK.

1) AOGPGP0117441 2) M MOFOKENG 5411010231086

3) 3153 RIETVLEI EXT 2, MOHLAKENG, RANDFONTEIN, 1753 RANDFONTEIN TAXI OWNERS ASSOCIATION

4) not available New OL

6)

5) 1 x 13 (Seating)
Gazette Number: GPGWR164 (28 Sep 2015)

- 7.1.) Proposed List of Routes
- 7.1.1.) Minibus taxi-type service
- 7.1.1.1. RANDFONTEIN STATION MAIN TAXI RANK (Origin), RIETVLEI EXT 1 & 2 TAXI RANK (Destination) -GPWRDMRATOA1605(1001G11001G400050237)REITVLEI 1

FROM RANDFONTEIN STATION MAIN TAXI RANK, LOAD, TURN LEFT INTO RAILWAY STREET, TURN RIGHT INTO 9TH STREET, TURN LEFT INTO MAIN REEF ROAD, TURN RIGHT INTO R41 ROAD, PROCEED PASS REITVALLEI EXT 2&3, TURN RIGHT INTO SAN PIPER, PROCEED AND TURN LEFT INTO SWANNEVILL MAIN TAXI RANK, DROP OFF AND LOAD.

RETURN USING THE SAME ROUTE.

**REITVLEI 2** 

FROM RANDFONTEIN STATION MAIN TAXI RANK, LOAD TURN LEFT INTO RAILWAY STREET, TURN RIGHT INTO 9TH STREET, TURN LEFT INTO MAIN REEF ROAD, TURN RIGHT INTO R41 ROAD, PROCEED AND TURN RIGHT INTO BASHAAD AVENUE, DROP OFF, TURN RIGHT INTO THIRD AVENUE, DROP OFF, PROCEED AND TURN LEFT INTO REITVALEI MAIN TAXI RANK, DROP OFF AND LOAD BACK THE SAME ROUTE.

7.1.1.2. RANDFONTEIN STATION MAIN TAXI RANK (Origin), PARK CITY MAIN TAXI RANK (Johannesburg) (Destination) - GPWRDMRATOA1604(1001G11000Z710050239)DEPARTURE FROM RANDFONTEIN STATION MAIN TAXI RANK, LOAD, TURN LEFT INTO RAILWAY STREET, PROCEED AND TURN RIGHT INTO NINETH STREET PROCEED AND TURN LEFT INTO R28 (MAIN REEF ROAD) UP TO THE ROBOTS, TURN RIGHT INTO R41, PROCEED AND PASS RIETVALLEI, PROCEED PASS LERATONG FOUR-WAY STOP, PROCEED PASS WITPOORTJIE, PROCEED PASS ROODEPOORT, PROCEED PASS ROBERTVILLE DROP OFF, PROCEED HIGHGATE DROP OFF, PROCEED PASS CRISIS STATION DROP OFF, PROCEED PASS LANGLAAGTE STATION, PROCEED PASS FORDSBURG, DROP OFF, PROCEED INTO MARKET STREET, PROCEED PASS WEST STREET DROP OFF, PROCEED PASS SOUR STREET, PROCEED PASS TO LOVEDAY STREET DROP OFF, PROCEED TO RISSIK STREET, DROP OFF, PROCEED TO KERK STREET DROP OFF, PROCEED AND TURN RIGHT INTO DE VILILERS, TURN LEFT INTO WANDERERS MAIN TAXI RANK, DROP OFF AND LOAD.

RETURN FROM PARK CITY TAXI RANK, TURN LEFT INTO WANDERERS STREET LEFT INTO WOLMARANS, PROCEED AND JOIN SMITH STREET, PROCEED AND JOIN M2 WEST, PROCEED TO MAIN REEF ROAD IN ROODEPOORT, PROCEED TO R41 UP TO RANDFONTEIN MAIN REEF ROAD, TURN LEFT INTO R28, TURN RIGHT INTO 8TH STREET TURN LEFT INTO RAILWAY STREET, TURN RIGHT INTO RANDFONTEIN MAIN TAXI RANK.

7.1.1.3. MOHLAKENG MAIN TAXI RANK (@ Four Square shopping complex) (Origin), RANDFONTEIN STATION MAIN TAXI RANK (and Village Street Taxi Rank) (Destination) - GPWRDMRATOA1601(1001FZ1001G000050240)FROM MOHLAKENG FOUR SQUARE MAIN TAXI RANK, LOAD, TURN LEFT INTO RALERATA STREET AND PROCEED THROUGH RALERATA STREET AND TURN LEFT INTO R559, AT 4-WAY STOP TURN RIGHT INTO R28, TURN RIGHT INTO FIRST STREET, PROCEED AND TURN LEFT INTO FEDLER STREET, TURN LEFT INTO RANDFONTEIN STATION MAIN TAXI RANK, DROP OFF AND LOAD.

ALTERNATIVELY AFTER R28, PROCEED AND TURN LEFT INTO SECOND STREET, TURN RIGHT INTO VILLAGE STREET, DROP OFF AND LOAD AT VILLAGE TAXI RANK, PROCEED AND TURN LEFT INTO SUTHERLAND STREET, PROCEED AND TURN RIGHT INTO FEDLER STREET AND TURN LEFT INTO THE RANDFONTEIN STATION MAIN TAXI RANK, DROP OFF AND LOAD.

AND RETURN BACK ON THE SAME ROUTE.

7.1.1.4. MOHLAKENG MAIN TAXI RANK (@ Four Square shopping complex) (Origin), KRUGERSDORP STATION MAIN TAXI RANK (Destination) - GPWRDMRATOA1627(1001FZ1001GA10050242)FROM MOHLAKENG FOUR SQUARE MAIN TAXI RANK, LOAD, TURN LEFT INTO RALERATA STREET, PROCEED AND TURN LEFT INTO R559, PROCEED TO FOURWAY STOP, TURN RIGHT INTO R28, PROCEED AND TURN LEFT INTO FIRST STREET, PROCEED TO T-JUNCTION, TURN RIGHT INTO FEDLER STREET, PROCEED INTO RAILWAY STREET, PROCEED TO DELMAS 3-WAY STOP, TURN LEFT INTO R28, PROCEED PASS UNCLE HARRY'S ROADHOUSE, PROCEED PASS ROBENSON STATION, PROCEED MILLSIDE STATION, DROP OFF AND LOAD, PROCEED TO WESTRAND MINE, DROP OFF AND LOAD, TURN LEFT INTO MONUMENT STREET, PROCEED AND TURN RIGHT INTO STATION STREET, DROP OFF AND LOAD, PROCEED AND TURN LEFT INTO KRUGERSDORP STATION MAIN TAXI RANK, PROCEED AND TURN LEFT INTO MARKET STREET, PROCEED AND TURN LEFT INTO COMMISSIONER STREET, PROCEED TO ACKERMANS STORE DROP OFF, PROCEED AND TURN LEFT INTO MONUMENT STREET, PROCEED TO KRUGERSDORP STATION MAIN TAXI RANK, DROP OFF AND LOAD.

#### RETURN ON SAME ROUTE

- 7.1.1.5. MOHLAKENG MAIN TAXI RANK (@ Four Square shopping complex) (Origin), GREENHILLS/ RANDGATE MAIN TAXI RANK (Destination) GPWRDMRATOA1624(1001FZ1001G900050244)FROM MOHLAKENG MAIN TAXI RANK AT FOURSQUARE SHOPPING MALL, LOAD, TURN LEFT INTO RALERATA STREET, PROCEED AND EXIT MOHLAKENG TOWNSHIP, TURN LEFT INTO R559, PROCEED AND TURN LEFT INTO R28 PROCEED AND JOIN MAIN REEF ROAD, PROCEED AND PASS RANDFONTEIN TOWN, PROCEED TO CENTRAL SHOPPING COMPLEX, DROP OFF AND LOAD, PROCEED TO DELMAS MILLING COMPNY, DROP OFF AND LOAD, TURN LEFT INTO CEMETARY ROAD, PROCEED AND TURN RIGHT INTO NOORD STREET, PROCEED OVER THE BRIDGE, PASS HOMESTEAD AVENUE, PROCEED AND TURN LEFT INTO GREENHILL AVENUE, DROP OFF AND LOAD, PROCEED TO GREENHILLS MAIN TAXI RANK, DROP OFF AND LOAD, PROCEED AND TURN RIGHT INTO STEGMAN STREET, DROP OFF AND LOAD, PROCEED AND TURN LEFT INTO UNIE STREET, PROCEED TO RANGRATE SPAR, DROP OFF AND LOAD, TURN LEFT INTO LAZAAR STREET, PROCEED INTO 6TH STREET, TURN RIGHT INTO TUBBS STREET, PROCEED AND TURN RIGHT INTO SUTHERLAND, PROCEED AND TURN RIGHT INTO TUBBS STREET, TOROLED AND TURN RIGHT INTO SUTHERLAND, PROCEED AND TURN RIGHT FEDLER STREET, TURN LEFT INTO RANDFONTEIN STATION MAIN TAXI RANK.
- 7.1.1.6. MOHLAKENG MAIN TAXI RANK (@ Four Square shopping complex) (Origin), RANDFONTEIN STATION MAIN TAXI RANK (VIA AUREUS INDUSTRIAL AREA) (Destination) GPWRDMRATOA1623(1001FZ1001GB00050245)FROM MOHLAKENG MAIN TAXI RANK AT FOUR SQUARE SHOPPING MALL, LOAD, TURN LEFT INTO RALERATA STREET, PROCEED PAST MUNICIPALITY OFFICES, PROCEED EXITING MOHLAKENG LOCATION, TURN LEFT INTO R559, PROCEED AND CROSS R28 FOURWAY-STOP, PROCEED TURN LEFT INTO DODGE STREET, PROCEED TURN LEFT INTO STEYER STREET, PROCEED TO AUREUS, PROCEED TO PANELBEATERS, DROP OFF AND LOAD, PROCEED INTO FEDLER STREET, DROP OFF AND LOAD, PROCEED TURN LEFT INTO THE RANDFONTEIN STATION MAIN TAXI RANK, DROP OFF AND LOAD

ALTERNATIVELY: FROM R559; PROCEED WITH R559 PASS DODGE STREET AND TURN RIGHT INTO BUSSING STREET DROP OFF AND LOAD, PROCEED TO AUREUS, PROCEED AND TURN RIGHT INTO MERCEDES STREET, PROCEED TURN LEFT INTO FEDLER, PROCEED AND TURN LEFT INTO RANDFONTEIN MAIN TAXI RANK, DROP OFF AND LOAD.BACK THE SAME ROUTE

- 7.1.1.7. MOHLAKENG MAIN TAXI RANK (@ Four Square shopping complex) (Origin), COOKE 1,2 & 3 MINE MINI TAXI RANK (Destination) GPWRDMRATOA1622(1001FZ1001G800050248)FROM MOHLAKENG MAIN TAXI RANK AT FOURSQUARE SHOPPING MALL, LOAD, TURN RIGHT INTO RALERATA STREET, PROCEED PASS MUNICIPALITY OFFICES, PROCEED EXITING MOHLAKENG TOWNSHIP, TURN RIGHT INTO ZUURBEKOM ROAD, PROCEED PASS TOEKOMSRUS, PROCEED PASS MOHLAKENG EXTENSION SEVEN, PROCEED TURN RIGHT INTO COOKE 1 MINI TAXI RANK, DROP OFF AND LOAD, AND TURN BACK TO ZUURBEKOM ROAD, TURN RIGHT INTO ZUURBEKOM ROAD, PROCEED TURN RIGHT INTO COOKE 2 MINI TAXI RANK, DROP OFF AND LOAD, PROCEED TO COOKE 3 MINI TAXI RANK, DROP OFF AND LOAD, PROCEED TO COOKE 3 MINI TAXI RANK, DROP OFF AND LOAD.BACK SAME ROUTE.
- 7.1.1.8. MOHLAKENG MINI TAXI RANK (Origin), LERATONG HOSPITAL MAIN TAXI RANK (Destination) GPWRDMRATOA1603(1001G31001FB10050249)FROM MOHLAKENG MINI RANK AT RALERATA STREET, LOAD, PROCEED TO RALERATA STREET, TURN LEFT INTO R559 AND AT 4-WAY STOP TURN RIGHT INTO R28, PROCEED TO MAIN REEF ROAD, TURN RIGHT INTO LISTER STREET, DROP OFF AND LOAD AT SIR ALBERT HOSPITAL, PROCEED TO BHONGWENI VILLAGE, DROP OFF AND LOAD, PROCEED AND TURN RIGHT INTO OLD MAIN REEF ROAD, PROCEED TO AZAADVILLE, DROP OFF AND LOAD, PROCEED PASS POWER STATION, DROP OFF AND LOAD AT KAGISO MALL, PROCEED, PROCEED UNTILL T-JUNCTION, TURN RIGHT INTO GEBA ROAD, PROCEED TO THE ROBOTS, DROP OFF AND LOAD, TURN LEFT INTO MAIN REEF ROAD. PROCEED AND TURN LEFT INTO ADCOCK ROAD, PROCEED AND TURN LEFT INTO LERATONG HOSPITAL MAIN TAXI RANK, DROP OFF AND LOAD.

AND BACK THE SAME ROUTE

ALTERNATIVELY FROM MAIN REEF ROAD, PROCEED PASS LISTER STREET, PROCEED AND TURN RIGHT INTO OLD MAIN REEF ROAD AT UNCLE HARRY'S, PROCEED TO AZAADVILLE, DROP OFF AND LOAD, PROCEED PASS POWER STATION, DROP OFF AND LOAD AT KAGISO MALL, PROCEED, PROCEED UNTILL T-JUNCTION, TURN RIGHT INTO GEBA ROAD, PROCEED TO THE ROBOTS, DROP OFF AND LOAD, TURN LEFT INTO MAIN REEF ROAD. PROCEED AND TURN LEFT INTO ADCOCK ROAD, PROCEED AND TURN LEFT INTO LERATONG HOSPITAL MAIN TAXI RANK, DROP OFF AND LOAD. AND BACK THE SAME ROUTE

AFTER 8:30 AM: DEPARTURE COMMENSES FROM RANDFONTEIN STATION MAIN TAXI RANK AS FOLLOWS: TURN LEFT INTO RAILWAY STREET, PROCEED AND TURN LEFT INTO MAIN REEF ROAD. PROCEED AND TURN RIGHT INTO OLD MAIN REEF, PROCEED TO AZAADVILLE, DROP OFF AND LOAD, PROCEED PASS POWER STATION, DROP OFF AND LOAD AT KAGISO MALL, PROCEED, PROCEED UNTILL T-JUNCTION, TURN RIGHT INTO GEBA ROAD, PROCEED TO THE ROBOTS, DROP OFF AND LOAD, TURN LEFT INTO MAIN REEF ROAD. PROCEED AND TURN LEFT INTO ADCOCK ROAD, PROCEED AND TURN LEFT INTO LERATONG HOSPITAL MAIN TAXI RANK, DROP OFF AND LOAD AND BACK THE SAME ROUTE

- 7.1.1.9. RANDFONTEIN STATION MAIN TAXI RANK (Origin), KRUGERSDORP STATION MAIN TAXI RANK (Destination) GPWRDMRATOA1619(1001G11001GA10050250)FROM RANDFONTEIN STATION MAIN TAXI RANK, LOAD, TURN LEFT INTO RAILWAY STREET, PROCEED TO DELMAS 3-WAY STOP, TURN LEFT INTO R28 PASS UNCLE HARRY'S ROADHOUSE, DROP OFF AND LOAD, PROCEED TO ROBENSON STATION, DROP OFF AND LOAD, PROCEED TO MILLSIDE, DROP OFF AND LOAD, PROCEED TO WESTRAND MINE, DROP OFF AND LOAD, PROCEED AND TURN LEFT INTO MONUMENT STREET, PROCEED AND TURN RIGHT INTO STATION STREET, PROCEED TO KRUGERSDORP STATION RANK, PROCEED AND TURN LEFT INTO MARKET STREET, DROP OFF, PROCEED AND TURN LEFT INTO COMMISSIONER, PROCEED TO ACKERMANS STORE, DROP OFF, PROCEED AND TURN LEFT INTO MONUMENT STREET, PROCEED AND ENTER THE KRUGERSDORP STATION MAIN TAXI RANK, DROP OFF AND LOAD.

  BACK THE SAME ROUTE
- 7.1.1.1 RANDFONTEIN STATION MAIN TAXI RANK (Origin), WESTGATE SHOPPING MALL MAIN TAXI RANK (Destination) GPWRDMRATOA1602(1001G11001GC10050251)FROM RANDFONTEIN STATION MAIN TAXI RANK, LOAD, TURN LEFT INTO RAILWAY STREET, TURN LEFT INTO MAIN REEF ROAD R28 AND PROCEED UNTIL ROBOTS, PROCEED AND JOIN WINDSOR ROAD, PROCEED AND TURN RIGHT INTO MAIN REEF ROAD TO ROODEPOORT, TURN LEFT INTO WILGESPRUIT ROAD, TURN RIGHT INTO WESTGATE SHOPPING COMPLEX AND TURN RIGHT AGAIN INTO THE WESTGATE MALL MAIN TAXI RANK, DROP OFF AND LOAD.RETURN USING SAME ROUTE
- 7.1.1.1 RANDFONTEIN STATION MAIN TAXI RANK (Origin), FINSBURY TEMPORARY ALLOCATED TAXI RANK (Destination) GPWRDMRATOA1612(1001G11001G700050253)FROM RANDFONTEIN STATION MAIN TAXI RANK, LOAD, TURN RIGHT INTO STATION STREET, PROCEED AND TURN RIGHT INTO STATION STREET, PROCEED AND TURN RIGHT INTO FEDLER STREET, PROCEED AND TURN RIGHT INTO MERCEDES ROAD, PROCEED AND TURN RIGHT INTO R559, PROCEED UNTIL FOURWAY-STOP, TURN RIGHT KOPER STREET, TURN LEFT INTO AMATOLA STREET, DROP OFF AND LOAD, PROCEED AND TURN RIGHT INTO BLOUBERG STREET, DROP OFF AND LOAD, PROCEED AND TURN RIGHT INTO DRAKENSBURG STREET, DROP OFF AND LOAD, PROCEED TO MARK STREET PASS FINSBURY TAXI RANK, DROP OFF AND LOAD, PROCEED AND TURN LEFT INTO PEACEHEAVEN TAXI RANK, DROP OFF AND LOAD, TURN RIGHT AND JOIN MARK STREET, PROCEED AND TURN RIGHT INTO STATION STREET, DROP OFF AND LOAD, PROCEED TO VLEIKOP, DROP OFF AND LOAD, PROCEED TAXI RANK AND BACK TO RANDFONTEIN STATION MAIN TAXI RANK.
- 7.1.1.1 RANDFONTEIN STATION MAIN TAXI RANK (Origin), WESTONARIA MAIN TAXI RANK (DAVIES STREET) (Destination) GPWRDMRATOA1618(1001G11000VO10050255)FROM RANDFONTEIN STATION MAIN TAXI RANK, LOAD, TURN RIGHT INTO STATION STREET, PROCEED AND TURN LEFT INTO SUTHERLAND STREET, PROCEED AND TURN RIGHT INTO MAIN REEF ROAD PROCEED EXITING RANDFONTEIN TOWN, PROCEED PASS MOHLAKENG, PROCEED PASS DONALDSON DAM, PROCEED PASS BEKKERSDAL ROAD, PROCEED AND TURN RIGHT INTO EDWARD STREET, DROP OFF, PROCEED TO FOURWAY STOP, DROP OFF, PROCEED PASS FOURWAY STOP, PROCEED INTO EDWARD STREET AND ENTER WESTONARIA MAIN TAXI RANK, DROP OFF AND LOAD.

# RETURN ROUTE:

TURN RIGHT INTO FORBES STREET, TURN LEFT INTO BOTHA STREET, TURN RIGHT INTO EDWARDS, AND PROCEED ON SAME ROUTE AS ON FORWARD TRIP FROM HERE ONWARDS.

7.1.1.1 RANDFONTEIN MAIN TAXI RANK (Origin), LENASIA MAIN TAXI RANK (JOHANNESBURG) (Destination) - GPWRDMRATOA1606(1001G51001FY10050256)FROM RANDFONTEIN STATION MAIN TAXI RANK, LOAD, TURN RIGHT INTO STATION STREET, TURN LEFT INTO SUTHERLAND STREET, PROCEED AND TURN RIGHT INTO

R28. PROCEED AND TURN LEFT INTO R559. PROCEED AND TURN RIGHT INTO R558. PROCEED AND TURN LEFT INTO LENASIA ROAD, PROCEED AND CROSS RAILWAY LINE, PROCEED AND TURN RIGHT INTO LENASIA DRIVE, DROP OFF, PROCEED AND TURN LEFT INTO ROSE AVENUE, DROP OFF, TURN LEFT INTO LENASIA MAIN TAXI RANK. DROP OFF AND LOAD.RETURN SAME ROUTE

- 7.1.1.1 RANDFONTEIN STATION MAIN TAXI RANK (Origin), VEREENIGING MAIN TAXI RANK (Destination) -GPWRDMRATOA1611(1001G11001GD10050257)FROM RANDFONTEIN STATION MAIN TAXI RANK, LOAD, TURN RIGHT INTO STATION STREET, TURN LEFT INTO SUTHERLAND STREET, PROCEED AND TURN RIGHT INTO R28, PROCEED PASS MOHLAKENG TOWNSHIP, PROCEED PASS WESTONARIA, PROCEED PASS POORTJIE, PROCEED UNTIL T-JUNCTION, TURN RIGHT INTO GOLDEN HIGHWAY, TURN LEFT INTO MOSHOESHOE STREET IMMEDIATELY TURN RIGHT INTO ADAM ROAD, DROP OFF AND LOAD, PROCEED STRAIGHT TO SEBOKENG ZONE 14, DROP OFF AND LOAD, PROCEED TO VEREENIGING MAIN TAXI RANK ON BASE 24, DROP OFF AND LOAD.RETURN BACK WITH SAME ROUTE.
- 7.1.1.1 RANDFONTEIN STATION MAIN TAXI RANK (Origin), BRANDVLEI MINI TEMPORARY ALLOCATED TAXI RANK (Destination) - GPWRDMRATOA1609(1001G11001G600050258)FROM RANDFONTEIN STATION MAIN TAXI RANK, LOAD, TURN RIGHT INTO STATION STREET, TURN LEFT INTO SUTHERLAND STREET, PROCEED TURN LEFT INTO POLLOCK STREET, PROCEED INTO 6TH STREET, PROCEED, TURN RIGHT INTO UNIE STREET IN RANDGATE, DROP OFF AND LOAD, PROCEED TURN LEFT INTO STEGMAN, PROCEED TURN RIGHT INTO BOTHA, PROCEED JOIN R41 PAST MASTER SHOPPING COMPLEX, DROP OFF AND LOAD, PROCEED PAST SUNGATE, DROP OFF AND LOAD, PROCEED PAST ELANDSVLEI DROP OFF AND LOAD, PROCEED PAST RAND RIDGE DROP OFF AND LOAD, PROCEED UP TO FOURWAY STOP, PROCEED PASS BRADVLEI TEMPORARY ALLOCATED TAXI RANK AND TURN LEFT INTO N14, DROP OFF AND LOAD AT SUNRISE SUPERMARKERT, PROCEED WITH N14 PAST DENNY'S MUSHROOM, DROP OFF AND LOAD, PROCEED TURN LEFT TO VOLSTRUISE R41, PROCEED PAST BOTHA FARM DROP OFF AND LOAD, RETURN TO BRANVLEI TEMPORARY ALLOCATED TAXI RANK, DROP OFF AND LOAD AND BACK SAME ROUTE TO RANDFONTEIN STATION MAIN TAXI RANK
- 7.1.1.1 RANDFONTEIN STATION MAIN TAXI RANK (Origin), CARLETONVILLE MAIN TAXI RANK (Destination) -GPWRDMRATOA1613(1001G110000M10050259)FROM RANDFONTEIN STATION MAIN TAXI RANK, LOAD, TURN RIGHT INTO STATION STREET, TURN LEFT INTO SUTHERLAND STREET, TURN RIGHT INTO FEDLER, PROCEED AND TURN RIGHT INTO MERCEDES ROAD, PROCEED AND TURN RIGHT INTO R559, PROCEED PASS FINSBURY, PROCEED PASS HIGHWAY SPAR, PROCEED PASS VLEIKOP, PROCEED AND TURN RIGHT INTO R501, PROCEED PASS BLYBANK, PROCEED AND JOIN RAILWAY STREET, PROCEED AND TURN LEFT INTO ANNAN ROAD, PROCEED AND TURN RIGHT AT FOURWAY STOP INTO ONYX DRIVE, TURN LEFT INTO CARLTONVILLE MAIN TAXI RANK, DROP OFF AND LOAD.RETURN USING SAME ROUTE
- 7.1.1.1 RANDFONTEIN STATION MAIN TAXI RANK (Origin), BARAGWANATH MAIN TAXI RANK (JOHANNESBURG) (Destination) - GPWRDMRATOA1620(1001G11001GE10050260)FROM RANDFONTEIN STATION MAIN TAXI RANK, LOAD, TURN RIGHT INTO STATION STREET, TURN LEFT INTO SUTHERLAND, PROCEED AND TURN RIGHT INTO R28, PROCEED AND TURN LEFT INTO R559, PROCEED AND TURN LEFT INTO ROODEPOORT ROAD, PROCEED UNTIL T-JUNCTION, TURN RIGHT INTO R558, PROCEED TO PROTEA GLEN, DROP OFF, PROCEED AND TURN LEFT INTO REDCURREN STREET, DROP OFF, PROCEED INTO NDABA ROAD, PROCEED TO T-JUNCTION, DROP OFF, TURN LEFT INTO OLD POSCHEFSTROOM ROAD, PROCEED AND TURN LEFT INTO BARAGWANATH MAIN TAXI RANK, DROP OFF AND LOAD.

RETURN BACK USING SAME ROUTE.

1) AOGPGP0117441 2) SAP NAMANE 7402245402087

New OL

4) not available 6)

3) 20347 ZONE 14, SEBOKENG, SEBOKENG, 1983 Civic Centre Taxi Association

5) 1 x 13 (Seating)

Gazette Number: GPGWR164 (28 Sep 2015)

- 7.1.) Proposed List of Routes
- 7.1.1.) Minibus taxi-type service
- 7.1.1.1. RESIDENSIA TEMPORARY ALLOCATED TAXI RANK (Origin), VANDERBIJLPARK BOIPATONG TJHABATSATSI TAXI RANK (Destination) - GPSDMCCTA0101A4(1001HT1001IT00051601)FROM RESIDENSIA TEMPORARY ALLOCATED TAXI RANK LOAD JOIN SEBE STREET PROCEED STRAIGHT SELBOURNE ROAD ALONG THE ROUTE DROP OFF AND LOAD PASS ZONE 7 CLINIC INTO SMALL FARM EVATON (ZONE 8) PROCEED STRAIGHT AND TURN LEFT INTO BOUNDARY ROAD PASS MAKGALEMELE SHOPPING CENTRE TILL JOIN MOSHOESHOE ROAD TURN LEFT INTO MOSHOESHOE ROAD DROP OFF AND LOAD PROCEEDING ALONG THIS ROUTE DROP OFF AND LOAD AT FOLLOWING POINTS: ZONE 12, 11, 10, MASOHENG POST OFFICE, SEBOKENG HOSTEL,

SEBOKENG HOSPITAL, HOUTHEUWEL SOCIAL WELFARE DEPARTMENT AND AT CLINIX PROCEED STRAIGHT ON FRIKKIE MEYER EXTENSION JOIN FRIKKIE MEYER BLVD ALONG THE ROUTE DROP OFF AND LOAD UNTIL BOIPATONG FACTORIES DROP OFF AND LOAD TURN LEFT INTO NOBLE BLVD DROP OFF AND LOAD AND PROCEED STRAIGHT TO BOIPATONG TJHABATSATSI TAXI RANK DROP OFF AND LOAD PICKING UP AT ZONE 4 PICKING UP AND FEEDING TJHABATSATSI TAXI RANK AND RETURN BACK THE SAME ROUTE TO RESIDESIA TEMPORARY ALLOCATED TAXI RANK.

- 7.1.1.2. RESIDENSIA TEMPORARY ALLOCATED TAXI RANK (Origin), VANDERBIJLPARK PARK SQUARE CIVIC CENTRE TAXI RANK (Destination) GPSDMCCTA0103A1(1001HT1001IT00051602)FROM RESIDENSIA TEMPORARY ALLOCATED TAXI LOAD RANK JOIN SEBE STREET PROCEED STRIAGHT INTO EASTERN BY-PASS LOADING ALONG THE ROUTE JOIN LEBOHANG MAHATA STREET PASS EARTONSIDE STATION PROCEED TO KWAGASTROOM STATION PROCEED TO CORNER LEBOHANG MAHATA AND HOUTKOP WEG TURN LEFT INTO HOUTKOP WEG TURN RIGHT INTO HOUTKOP WEG AND TURN LEFT INTO MOSHOESHOE ROAD ALONG THE ROUTE DROP OFF AND LOAD AT MASOHENG POST OFFICE, SEBOKENG HOSTEL, SEBOKENG HOSPITAL, HOUTHEUWEL SOCIAL WELFARE DEPARTMENT AND AT CLINIX PROCEED STRAIGHT ON FRIKKIE MEYER EXTENSION JOIN FRIKKIE MEYER BLVD ALONG THE ROUTE DROP OFF AND LOAD UNTIL BOIPATONG FACTORIES DROP OFF AND LOAD PROCEED PASS TRAFFIC TESTING GROUND CORNER DELFOS & FRIKKIE MEYER DROP OFF AND LOAD AT LICENCE DEPARTMENT DROP OFF AND LOAD TURN LEFT INTO KLASSIE HAVENGA/LIVING STONE STREET AT LIBRARY BUS STOP DROP OFF AND LOAD TURN RIGHT INTO HANS STRYDOM AND TURN RIGHT INTO ERIC LOUW TURN RIGHT INTO VANDERBIJLPARK PARK SQUARE CIVIC CENTRE TAXI RANK DROP OFF AND LOAD RETURN BACK THE SAME ROUTE TO RESIDENSIA TEMPORARY ALLOCATED TAXI RANK
- 7.1.1.3. RESIDENSIA TEMPORARY ALLOCATED TAXI RANK (Origin), VANDERBIJLPARK CIVIC CENTRE TAXI RANK (Destination) GPSDMCCTA0101A2(1001HT1001IT00051603)FROM RESIDENSIA TEMPORARY ALLOCATED TAXI LOAD RANK JOIN SEBE STREET PROCEED STRIAGHT INTO EASTERN BY-PASS LOADING ALONG THE ROUTE JOIN LEBOHANG MAHATA STREET PASS EARTONSIDE STATION PROCEED TO KWAGASTROOM STATION PROCEED TO CORNER LEBOHANG MAHATA AND HOUTKOP WEG TURN LEFT INTO HOUTKOP WEG TURN RIGHT INTO HOUTKOP WEG AND TURN LEFT INTO MOSHOESHOE ROAD ALONG THE ROUTE DROP OFF AND LOAD AT MASOHENG POST OFFICE, SEBOKENG HOSTEL, SEBOKENG HOSPITAL, HOUTHEUWEL SOCIAL WELFARE DEPARTMENT AND AT CLINIX PROCEED STRAIGHT ON FRIKKIE MEYER EXTENSION JOIN FRIKKIE MEYER BLVD ALONG THE ROUTE DROP OFF AND LOAD UNTIL BOIPATONG FACTORIES DROP OFF AND LOAD TURN LEFT INTO NOBLE BLVD DROP OFF AND LOAD AND PROCEED STRAIGHT TO BOIPATONG TJHABATSATSI TAXI RANK DROP OFF AND LOAD PICKING UP AT ZONE 4 PICKING UP AND FEEDING TJHABATSATSI TAXI RANK AND RETURN BACK THE SAME ROUTE TO RESIDESIA TEMPORARY ALLOCATED TAXI RANK.
- 7.1.1.4. PALM SPRINGS TEMPORARY ALLOCATED TAXI RANK (Origin), VANDERBIJLPARK BOIPATONG TJHABATSATSI TAXI RANK (Destination) GPSDMCCTA0102(1001J81001IT00051604)FROM PALM SPRINGS TEMPORARY ALLOCATED TAXI RANK LOAD TURN RIGHT INTO WELGEVONDEN ROAD DROP OFF AND LOAD AT LAKESIDE ESTATE DROP OFF AND LOAD TURN RIGHT INTO 53RD ROAD DROP OFF AND LOAD JOIN SEBE STREET PROCEED STRIAGHT INTO EASTERN BY-PASS LOADING ALONG THE ROUTE JOIN LEBOHANG MAHATA STREET PASS EARTONSIDE STATION PROCEED TO KWAGASTROOM STATION PROCEED TO CORNER LEBOHANG MAHATA AND HOUTKOP WEG TURN LEFT INTO HOUTKOP WEG AND TURN LEFT INTO MOSHOESHOE ROAD ALONG THE ROUTE DROP OFF AND LOAD AT MASOHENG POST OFFICE, SEBOKENG HOSTEL, SEBOKENG HOSPITAL, HOUTHEUWEL SOCIAL WELFARE DEPARTMENT AND AT CLINIX PROCEED STRAIGHT ON FRIKKIE MEYER EXTENSION JOIN FRIKKIE MEYER BLVD ALONG THE ROUTE DROP OFF AND LOAD UNTIL BOIPATONG FACTORIES DROP OFF AND LOAD TURN LEFT INTO NOBLE BLVD DROP OFF AND LOAD AND PROCEED STRAIGHT TO BOIPATONG TJHABATSATSI TAXI RANK DROP OFF AND LOAD PICKING UP AT ZONE 4 PICKING UP AND FEEDING TJHABATSATSI TAXI RANK AND RETURN BACK THE SAME ROUTE TO PALM SPRINGS TEMPORARY ALLOCATED TAXI RANK.
- 7.1.1.5. RESIDENSIA TEMPORARY ALLOCATED TAXI RANK (Origin), VANDERBIJLPARK BOIPATONG TJHABATSATSI TAXI RANK (Destination) GPSDMCCTA0101A6(1001HT1001IT00051593)FROM RESIDENSIA TEMPORARY ALLOCATED TAXI RANK LOAD TURN RIGHT INTO UNION ROAD PROCEED AND TURN RIGHT INTO UNION ROAD DROP OFF AND LOAD TURN LEFT INTO ADAMS ROAD DROP OFF AND LOAD ALONG THE ROUTE DROP OFF AND LOAD TURN LEFT INTO MOSHOESHOE ROAD DROP OFF AND LOAD AT KENANA PROCEEDING ALONG THIS ROUTE DROP OFF AND LOAD AT FOLLOWING POINTS: ZONE 12, 11, 10, MASOHENG POST OFFICE, SEBOKENG HOSTEL, SEBOKENG HOSPITAL, HOUTHEUWEL SOCIAL WELFARE DEPARTMENT AND AT CLINIX PROCEED STRAIGHT ON FRIKKIE MEYER EXTENSION JOIN FRIKKIE MEYER BLVD ALONG THE ROUTE DROP OFF AND LOAD UNTIL BOIPATONG FACTORIES DROP OFF AND LOAD PROCEED PASS TRAFFIC TESTING GROUND CORNER DELFOS & FRIKKIE MEYER DROP OFF AND LOAD AT LICENCE DEPARTMENT DROP OFF AND LOAD TURN LEFT INTO KLASSIE HAVENGA/LIVING STONE STREET AT LIBRARY BUS STOP DROP OFF AND LOAD TURN RIGHT INTO HANS STRYDOM AND TURN RIGHT INTO ERIC LOUW TURN RIGHT INTO VANDERBIJLPARK PARK SQUARE CIVIC CENTRE TAXI RANK DROP OFF AND LOAD RETURN BACK THE SAME ROUTE TO RESIDENSIA TEMPORARY ALLOCATED TAXI RANK.

- 7.1.1.6. RESIDENSIA TEMPORARY ALLOCATED TAXI RANK (Origin), VANDERBIJLPARK BOIPATONG TJHABATSATSI TAXI RANK (Destination) GPSDMCCTA0101(1001HT1001IT00051594)FROM RESIDENSIA TEMPORARY ALLOCATED TAXI RANK LOAD TURN RIGHT INTO UNION ROAD PROCEED AND TURN RIGHT INTO UNION ROAD DROP OFF AND LOAD TURN LEFT INTO ADAMS ROAD DROP OFF AND LOAD ALONG THE ROUTE DROP OFF AND LOAD TURN LEFT INTO MOSHOESHOE ROAD DROP OFF AND LOAD AT KANANA PROCEEDING ALONG THIS ROUTE DROP OFF AND LOAD AT FOLLOWING POINTS: ZONE 12, 11, 10, MASOHENG POST OFFICE, SEBOKENG HOSTEL, SEBOKENG HOSPITAL, HOUTHEUWEL SOCIAL WELFARE DEPARTMENT AND AT CLINIX PROCEED STRAIGHT ON FRIKKIE MEYER EXTENSION JOIN FRIKKIE MEYER BLVD ALONG THE ROUTE DROP OFF AND LOAD UNTIL BOIPATONG FACTORIES DROP OFF AND LOAD TURN LEFT INTO NOBLE BLVD DROP OFF AND LOAD AND PROCEED STRAIGHT TO BOIPATONG TJHABATSATSI TAXI RANK DROP OFF AND LOAD PICKING UP AT ZONE 4 PICKING UP AND FEEDING TJHABATSATSI TAXI RANK AND RETURN BACK THE SAME ROUTE TO RESIDESIA TEMPORARY ALLOCATED TAXI RANK.
- 7.1.1.7. RESIDENSIA TEMPORARY ALLOCATED TAXI RANK (Origin), VANDERBIJLPARK PARK SQUARE CIVIC CENTRE TAXI RANK (Destination) - GPSDMCCTA0103A4(1001HT1001IT00051595)FROM RESIDENSIA TEMPORARY ALLOCATED TAXI RANK LOAD JOIN SEBE STREET TURN RIGHT INTO JOHAN VAN DER MERWE STREET TURN LEFT INTO VILAKAZI STREET AND LOADING ALONG THE FOLLOWING ZONES: 6, 7, 8 JOIN WESSILS MMOTA STREET AND LOAD ALONG ZONE 10,11 AND 12 DROP OFF AND LOAD TURN LEFT INTO MOSHOESHOE ROAD DROP OFF AND LOAD TURN RIGHT INTO LEROTHODI STREET AT THE CLINIC TURN LEFT INTO ZONE 13 AND JOIN MONNAFELA STREET PROCEED STRAIGHT AND TURN RIGHT AND LEFT INTO ZONE 14 TURN RIGHT PASS BOTEBOTSEBO HIGH SCHOOL ALONG THE ROUTE DROP OFF AND LOAD AT THE FOURWAYS STOP TURN LEFT AND PROCEED TURN LEFT AND PROCEED STRAIGHT DROP OFF AND LOAD AT ZONE 16 AND 17 PROCEED PASS COMMUNITY HALL UNTIL MOSHOESHOE ROAD FOURWAYS STOP AT MASOHENG POST OFFICE TURN RIGHT, SEBOKENG HOSTEL, SEBOKENG HOSPITAL, HOUTHEUWEL SOCIAL WELFARE DEPARTMENT AND AT CLINIX PROCEED STRAIGHT ON FRIKKIE MEYER EXTENSION JOIN FRIKKIE MEYER BLVD ALONG THE ROUTE DROP OFF AND LOAD UNTIL BOIPATONG FACTORIES DROP OFF AND LOAD PROCEED PASS TRAFFIC TESTING GROUND CORNER DELFOS & FRIKKIE MEYER DROP OFF AND LOAD AT LICENCE DEPARTMENT DROP OFF AND LOAD TURN LEFT INTO KLASSIE HAVENGA/LIVING STONE STREET AT LIBRARY BUS STOP DROP OFF AND LOAD TURN RIGHT INTO HANS STRYDOM AND TURN RIGHT INTO ERIC LOUW TURN RIGHT INTO VANDERBIJLPARK PARK SQUARE CIVIC CENTRE TAXI RANK DROP OFF AND LOAD RETURN BACK THE SAME ROUTE TO RESIDENSIA TEMPORARY ALLOCATED TAXI RANK.
- 7.1.1.8. RESIDENSIA TEMPORARY ALLOCATED TAXI RANK (Origin), VANDERBIJLPARK PARK SQUARE CIVIC CENTRE TAXI RANK (Destination) - GPSDMCCTA0103A2(1001HT1001IT00051596)FROM RESIDENSIA TEMPORARY ALLOCATED TAXI RANK LOAD JOIN SEBE STREET TURN RIGHT INTO JOHAN VAN DER MERWE STREET TURN LEFT INTO VILAKAZI STREET AND LOADING ALONG THE FOLLOWING ZONES: 6, 7, 8 JOIN WESSILS MMOTA STREET AND LOAD ALONG ZONE 10,11 AND 12 DROP OFF AND LOAD TURN LEFT INTO MOSHOESHOE ROAD DROP OFF AND LOAD TURN RIGHT INTO LEROTHODI STREET AT THE CLINIC TURN LEFT INTO ZONE 13 PROCEED STRAIGHT AND TURN RIGHT AND LEFT INTO ZONE 14 TURN LEFT AT ZONE 14 SHOPPING COMPLEX ALONG THE ROUTE DROP OFF AND LOAD TURN RIGHT INTO MOSHOESHOE ROAD DROP OFF AND LOAD AT MASOHENG POST OFFICE, SEBOKENG HOSTEL, SEBOKENG HOSPITAL, HOUTHEUWEL SOCIAL WELFARE DEPARTMENT AND AT CLINIX PROCEED STRAIGHT ON FRIKKIE MEYER EXTENSION JOIN FRIKKIE MEYER BLVD ALONG THE ROUTE DROP OFF AND LOAD UNTIL BOIPATONG FACTORIES DROP OFF AND LOAD PROCEED PASS TRAFFIC TESTING GROUND CORNER DELFOS & FRIKKIE MEYER DROP OFF AND LOAD AT LICENCE DEPARTMENT DROP OFF AND LOAD TURN LEFT INTO KLASSIE HAVENGA/LIVING STONE STREET AT LIBRARY BUS STOP DROP OFF AND LOAD TURN RIGHT INTO HANS STRYDOM AND TURN RIGHT INTO ERIC LOUW TURN RIGHT INTO VANDERBIJLPARK PARK SQUARE CIVIC CENTRE TAXI RANK DROP OFF AND LOAD RETURN BACK THE SAME ROUTE TO RESIDENSIA TEMPORARY ALLOCATED TAXI RANK.
- 7.1.1.9. RESIDENSIA TEMPORARY ALLOCATED TAXI RANK (Origin), VANDERBIJLPARK PARK SQUARE CIVIC CENTRE TAXI RANK (Destination) GPSDMCCTA0103(1001HT1001IT00051597)FROM RESIDENSIA TEMPORARY ALLOCATED TAXI RANK LOAD JOIN SEBE STREET TURN RIGHT INTO JOHAN VAN DER MERWE STREET TURN LEFT INTO VILAKAZI STREET AND LOADING ALONG THE FOLLOWING ZONES: 6, 7, 8 JOIN WESSILS MMOTA STREET AND LOAD ALONG ZONE 10,11 AND 12 DROP OFF AND LOAD TURN LEFT INTO MOSHOESHOE ROAD DROP OFF AND LOAD PROCEEDING ALONG THIS ROUTE DROP OFF AND LOAD AT FOLLOWING POINTS: ZONE 11, 10, MASOHENG POST OFFICE, SEBOKENG HOSTEL, SEBOKENG HOSPITAL, HOUTHEUWEL SOCIAL WELFARE DEPARTMENT AND AT CLINIX PROCEED STRAIGHT ON FRIKKIE MEYER EXTENSION JOIN FRIKKIE MEYER BLVD ALONG THE ROUTE DROP OFF AND LOAD UNTIL BOIPATONG FACTORIES DROP OFF AND LOAD PROCEED PASS TRAFFIC TESTING GROUND CORNER DELFOS & FRIKKIE MEYER DROP OFF AND LOAD AT LICENCE DEPARTMENT DROP OFF AND LOAD TURN LEFT INTO KLASSIE HAVENGA/LIVING STONE STREET AT LIBRARY BUS STOP DROP OFF AND LOAD TURN RIGHT INTO HANS STRYDOM AND TURN RIGHT INTO ERIC LOUW TURN RIGHT INTO VANDERBIJLPARK PARK SQUARE CIVIC CENTRE TAXI RANK DROP OFF AND LOAD RETURN BACK THE SAME ROUTE TO RESIDENSIA TEMPORARY ALLOCATED TAXI RANK.
- 7.1.1.1 RESIDENSIA TEMPORARY ALLOCATED TAXI RANK (Origin), VANDERBIJLPARK BOIPATONG TJHABATSATSI

TAXI RANK (Destination) - GPSDMCCTA0101A5(1001HT1001IT00051598)FROM RESIDENSIA TEMPORARY ALLOCATED TAXI RANK LOAD JOIN SEBE STREET TURN RIGHT INTO JOHAN VAN DER MERWE STREET TURN LEFT INTO VILAKAZI STREET AND LOADING ALONG THE FOLLOWING ZONES: 6, 7, 8 JOIN WESSILS MMOTA STREET AND LOAD ALONG ZONE 10,11 AND 12 DROP OFF AND LOAD TURN LEFT INTO MOSHOESHOE ROAD DROP OFF AND LOAD TURN RIGHT INTO LEROTHODI STREET AT THE CLINIC TURN LEFT INTO ZONE 13 AND JOIN MONNAFELA STREET PROCEED STRAIGHT AND TURN RIGHT AND LEFT INTO ZONE 14 TURN RIGHT PASS BOTEBOTSEBO HIGH SCHOOL ALONG THE ROUTE DROP OFF AND LOAD AT THE FOURWAYS STOP TURN LEFT AND PROCEED TURN LEFT AND PROCEED STRAIGHT DROP OFF AND LOAD AT ZONE 16 AND 17 PROCEED PASS COMMUNITY HALL UNTIL MOSHOESHOE ROAD FOURWAYS STOP AT MASOHENG POST OFFICE TURN RIGHT, SEBOKENG HOSTEL, SEBOKENG HOSPITAL, HOUTHEUWEL SOCIAL WELFARE DEPARTMENT AND AT CLINIX PROCEED STRAIGHT ON FRIKKIE MEYER EXTENSION JOIN FRIKKIE MEYER BLVD ALONG THE ROUTE DROP OFF AND LOAD UNTIL BOIPATONG FACTORIES DROP OFF AND LOAD TURN LEFT INTO NOBLE BLVD DROP OFF AND LOAD AND PROCEED STRAIGHT TO VANDERBIJLPARK BOIPATONG TJHABATSATSI TAXI RANK DROP OFF AND LOAD PICKING UP AT ZONE 4 PICKING UP AND FEEDING TJHABATSATSI TAXI RANK AND RETURN BACK THE SAME ROUTE TO RESIDESIA TEMPORARY ALLOCATED TAXI RANK.

- 7.1.1.1 RESIDENSIA TEMPORARY ALLOCATED TAXI RANK (Origin), VANDERBIJLPARK PARK SQUARE CIVIC CENTRE TAXI RANK (Destination) GPSDMCCTA0103A3(1001HT1001IT00051599)FROM RESIDENSIA TEMPORARY ALLOCATED TAXI RANK LOAD JOIN SEBE STREET PROCEED STRAIGHT SELBOURNE ROAD ALONG THE ROUTE DROP OFF AND LOAD PASS ZONE 7 CLINIC INTO SMALL FARM EVATON (ZONE 8) PROCEED STRAIGHT AND TURN LEFT INTO BOUNDARY ROAD PASS MAKGALEMELE SHOPPING CENTRE TILL JOIN MOSHOESHOE ROAD TURN LEFT INTO MOSHOESHOE ROAD DROP OFF AND LOAD PROCEEDING ALONG THIS ROUTE DROP OFF AND LOAD AT FOLLOWING POINTS: ZONE 12, 11, 10, MASOHENG POST OFFICE, SEBOKENG HOSTEL, SEBOKENG HOSPITAL, HOUTHEUWEL SOCIAL WELFARE DEPARTMENT AND AT CLINIX PROCEED STRAIGHT ON FRIKKIE MEYER EXTENSION JOIN FRIKKIE MEYER BLVD ALONG THE ROUTE DROP OFF AND LOAD UNTIL BOIPATONG FACTORIES DROP OFF AND LOAD PROCEED PASS TRAFFIC TESTING GROUND CORNER DELFOS & FRIKKIE MEYER DROP OFF AND LOAD AT LICENCE DEPARTMENT DROP OFF AND LOAD TURN LEFT INTO KLASSIE HAVENGA/LIVING STONE STREET AT LIBRARY BUS STOP DROP OFF AND LOAD TURN RIGHT INTO HANS STRYDOM AND TURN RIGHT INTO ERIC LOUW TURN RIGHT INTO VANDERBIJLPARK PARK SQUARE CIVIC CENTRE TAXI RANK DROP OFF AND LOAD RETURN BACK THE SAME ROUTE TO RESIDENSIA TEMPORARY ALLOCATED TAXI RANK.
- 7.1.1.1 RESIDENSIA TEMPORARY ALLOCATED TAXI RANK (Origin), VANDERBIJLPARK BOIPATONG TJHABATSATSI TAXI RANK (Destination) GPSDMCCTA0101A1(1001HT1001HT00051600)FROM RESIDENSIA TEMPORARY ALLOCATED TAXI RANK LOAD JOIN SEBE STREET TURN RIGHT INTO JOHAN VAN DER MERWE STREET TURN LEFT INTO VILAKAZI STREET AND LOADING ALONG THE FOLLOWING ZONES: 6, 7, 8 JOIN WESSILS MMOTA STREET AND LOAD ALONG ZONE 10,11 AND 12 DROP OFF AND LOAD TURN LEFT INTO MOSHOESHOE ROAD DROP OFF AND LOAD PROCEEDING ALONG THIS ROUTE DROP OFF AND LOAD AT FOLLOWING POINTS: ZONE 11, 10, MASOHENG POST OFFICE, SEBOKENG HOSTEL, SEBOKENG HOSPITAL, HOUTHEUWEL SOCIAL WELFARE DEPARTMENT AND AT CLINIX PROCEED STRAIGHT ON FRIKKIE MEYER EXTENSION JOIN FRIKKIE MEYER BLVD ALONG THE ROUTE DROP OFF AND LOAD UNTIL BOIPATONG FACTORIES DROP OFF AND LOAD TURN LEFT INTO NOBLE BLVD DROP OFF AND LOAD AND PROCEED STRAIGHT TO BOIPATONG TJHABATSATSI TAXI RANK DROP OFF AND LOAD PICKING UP AT ZONE 4 PICKING UP AND FEEDING TJHABATSATSI TAXI RANK AND RETURN BACK THE SAME ROUTE TO RESIDESIA TEMPORARY ALLOCATED TAXI RANK.
- 7.1.1.1 PALM SPRINGS TEMPORARY ALLOCATED TAXI RANK (Origin), VANDERBIJLPARK BOIPATONG TJHABATSATSI TAXI RANK (Destination) GPSDMCCTA0102A1(1001J81001IT00051605)FROM PALM SPRINGS TEMPORARY ALLOCATED TAXI RANK LOAD TURN LEFT INTO WOLGEVONDEN STREET TURN LEFT INTO R553 GOLDEN HIGHWAY ALONG THE ROUTE DROP OFF AND LOAD CORNER R553 & EASTERN ROAD DROP OFF AND LOAD CORNER SABELO PHAMA & R553 DROP OFF AND LOAD CORNER FOCHVILLE ROAD & R553 DROP OFF AND LOAD PROCEED STRAIGHT TO CORNER MAKHULUNG & R553 DROP OFF AND LOAD PROCEED CORNER R28 & R553 TURN LEFT PROCEED AND TURN RIGHT INTO FRIKKIE MEYER BLVD ALONG THE ROUTE DROP OFF AND LOAD UNTIL BOIPATONG FACTORIES DROP OFF AND LOAD TURN LEFT INTO NOBLE BLVD DROP OFF AND LOAD AND PROCEED STRAIGHT TO BOIPATONG TJHABATSATSI TAXI RANK DROP OFF AND LOAD PICKING UP AT ZONE 4 PICKING UP AND FEEDING TJHABATSATSI TAXI RANK AND RETURN BACK THE SAME ROUTE TO PALM SPRINGS TEMPORARY ALLOCATED TAXI RANK.
- 7.1.1.1 EXTENSION 11 TEMPORARY ALLOCATED TAXI RANK (Origin), BOIPATONG TEMPORARY ALLOCATED TAXI RANK (Destination) GPSDMCCTA0104(10001V1001IU00051606)FROM EXTENSION 11 TEMPORARY ALLOCATED TAXI RANK LOAD, TURN RIGHT INTO GOLDEN HIGHWAY(R553),PROCEED STRAIGHT AND PASS BEVERLEY HILLS DROP OFF AND LOAD,PROCEED STRAIGHT INTO BOITUMELO FOURWAY STOP DROP OFF AND LOAD,PROCEED STRAIGHT INTO POLOKONG DROP OFF AND LOAD,PROCEED STRAIGHT INTO POTCHEFSTROOM ROAD,R26,TURN RIGHT INTO FRIKKIE MEYER BOULEVARD DROP OFF AND LOAD, PASSING THE FIRST ROBOT DROP OFF AND

LOAD, TURN RIGHT INTO YSCOR DROP OFF AND LOAD, RETURN BACK TO FRIKKIE MEYER, TURN LEFT ON THE SECOND ROBOT TO NOBLE BOULEVARD DROP OFF AND LOAD, PROCEED STRAIGHT INTO TJHABATSATSI TAXI RANK DROP OFF AND LOAD, PROCEED STREAIGHT INTO BOIPATONG TEMPORARY ALLOCATED TAXI RANK DROP OFF AND LOAD AND RETURN BACK SAME ROUTE TO EXTENSION 11 TEMPORARY ALLOCATED TAXI RANK.

- 7.1.1.1 EXTENSION 15 TEMPORARY ALLOCATED TAXI RANK (Origin), BOPHELONG TEMPORARY ALLOCATED TAXI RANK (Destination) GPSDMCCTA0109(10001V1001IZ00051607)FROM EXTENSION 15 TEMPORARY ALLOCATED TAXI RANK LOAD, TURN RIGHT INTO R28, PROCEED STRAIGHT AND TURN RIGHT INTO GOLDEN HIGHWAY DROP OFF AND LOAD, PROCEED STRAIGHT INTO BOITUMELO FOURWAY STOP DROP OFF AND LOAD, PROCEED STRAIGHT INTO WESTSIDE PARK DROP OFF AND LOAD, PROCEED STRAIGHT INTO POLOKONG DROP OFF AND LOAD, PROCEED STRAIGHT INTO BOPHELONG FACTORIES DROP OFF AND LOAD, PROCEED STRAIGHT INTO BOPHELONG EXTENSION TEMPORARY ALLOCATED TAXI RANK DROP OFF AND LOAD AND RETURN BACK SAME ROUTE TO EXTENSION 15 TEMPORARY ALLOCATED TAXI RANK.
- 7.1.1.1 EXTENSION 11 TEMPORARY ALLOCATED TAXI RANK (Origin), BOPHELONG EXTENSION TEMPORARY ALLOCATED TAXI RANK (Destination) GPSDMCCTA0108(10001V1001IZ00051608)FROM EXTENSION 11 TEMPORARY ALLOCATED TAXI RANK LOAD, TURN RIGHT INTO GOLDEN HIGHWAY(R553),PROCEED STRAIGHT AND PASS BEVERLEY HILLS DROP OFF AND LOAD,PROCEED STRAIGHT INTO BOITUMELO FOURWAY STOP DROP OFF AND LOAD,PROCEED STRAIGHT INTO WESTSIDE PARK DROP OFF AND LOAD,PROCEED STRAIGHT INTO POLOKONG DROP OFF AND LOAD,PROCEED STRAIGHT INTO R26,PROCEED STRAIGHT INTO BOPHELONG FACTORIES DROP OFF AND LOAD,PROCEED STRAIGHT INTO BOPHELONG EXTENSION TEMPORARY ALLOCATE DTAXI RANK DROP OFF AND LOAD AND RETURN BACK SAME ROUTE TO EXTENSION 11 TEMPORARY ALLOCATED TAXI RANK.
- 7.1.1.1 PALM SPRINGS TEMPORARY ALLOCATED TAXI RANK (Origin), PARK SQUARE TEMPORARY ALLOCATED TAXI RANK (Destination) GPSDMCCTA0106(1001J81001IJ00051609)FROM PALM SPRINGS TEMPORARY ALLOCATED TAXI RANK LOAD, TURN RIGHT INTO WELGEVONDEN ROAD, PROCEED STRAIGHT AND TURN RIGHT INTO LEBOHANG MAHATA DRIVE, PROCEED STRAIGHT INTO RESIDENSIA TEMPORARY ALLOCATED TAXI RANK DROP OFF AND LOAD, PROCEED STRAIGHT AND PASS EATONSIDE RAILWAY STATION DROP OFF AND LOAD, PROCEED STRAIGHT INTO KWAGGASTROOM DROP OFF AND LOAD, PROCEED STRAIGHT AND TURN RIGHT INTO FOURWAY STOP, TURN LEFT INTO MOSHOESHOE STREET, DROP OFF AND LOAD, PROCEED STRAIGHT INTO PARK SQUARE TEMPORARY ALLOCATED TAXI RANK DROP OFF AND LOAD AND RETURN BACK SAME ROUTE TO PALM SPRINGS TEMPORARY ALLOCATED TAXI RANK.
- 7.1.1.1 EXTENSION 15 TEMPORARY ALLOCATED TAXI RANK (Origin), BOIPATONG TEMPORARY ALLOCATED TAXI RANK (Destination) GPSDMCCTA0105(10001V1001IU00051610)FROM EXTENSION 15 TEMPORARY ALLOCATED TAXI RANK LOAD, TURN RIGHT INTO R28, PROCEED STRAIGHT AND TURN RIGHT INTO GOLDEN HIGHWAY DROP OFF AND LOAD, PROCEED STRAIGHT INTO BOITUMELO FOURWAY STOP DROP OFF AND LOAD, PROCEED STRAIGHT INTO POLOKONG DROP OFF AND LOAD, PROCEED STRAIGHT INTO POLOKONG DROP OFF AND LOAD, PROCEED STRAIGHT INTO FRIKKIE MEYER BOULEVARD DROP OFF AND LOAD, PASSING THE FIRST ROBOT DROP OFF AND LOAD, TURN RIGHT INTO YSCOR DROP OFF AND LOAD, RETURN BACK TO FRIKKIE MEYER, TURN LEFT ON THE SECOND ROBOT TO NOBLE BOULEVARD DROP OFF AND LOAD, PROCEED STRAIGHT INTO TJHABATSATSI TAXI RANK DROP OFF AND LOAD, PROCEED STREAIGHT INTO BOIPATONG TEMPORARY ALLOCATED TAXI RANK DROP OFF AND LOAD AND RETURN BACK SAME ROUTE TO EXTENSION 15 TEMPORARY ALLOCATED TAXI RANK.
- 7.1.1.1 EXTENSION 15 TEMPORARY ALLOCATED TAXI RANK (Origin), PARK SQUARE TEMPORARY ALLOCATED TAXI RANK (Destination) GPSDMCCTA0107(10001V1001IJ00051611)FROM EXTENSION 15 TEMPORARY ALLOCATED TAXI RANK LOAD, TURN RIGHT INTO R28, PROCEED STRAIGHT AND TURN RIGHT INTO GOLDEN HIGHWAY DROP OFF AND LOAD, PROCEED STRAIGHT INTO BOITUMELO FOURWAY STOP DROP OFF AND LOAD, PROCEED STRAIGHT INTO POLOKONG DROP OFF AND LOAD, TURN LEFT INTO POTCHEFSTROOM ROAD, R26, TURN RIGHT INTO FRIKKIE MEYER BOULEVARD DROP OFF AND LOAD, PASS THE FIRST ROBOT DROP OFF AND LOAD, PROCEED STRAIGHT AND PASS TRAFFIC TESTING GROUND CORNER DELFOS & FRIKKIE MEYER DROP OFF AND LOAD, AT LICENCE DEPARTMENT DROP OFF AND LOAD TURN LEFT INTO KLASSIE HAVENGA/LIVING STONE STREET AT LIBRARY BUS STOP DROP OFF AND LOAD TURN RIGHT INTO HANS STRYDOM, TURN RIGHT INTO ERIC LOUW, TURN RIGHT INTO PARK SQUARE TEMPORARY ALLOCATED TAXI RANK DROP OFF AND LOAD AND RETURN BACK THE SAME ROUTE TO EXTENSION 11 TEMPORARY ALLOCATED TAXI RANK.
- 7.1.1.2 RESIDENSIA TEMPORARY ALLOCATED TAXI RANK (Origin), VANDERBIJLPARK BOIPATONG TJHABATSATSI TAXI RANK (Destination) GPSDMCCTA0101A3(1001HT1001IT00051612)FROM RESIDENSIA TEMPORARY ALLOCATED TAXI RANK LOAD JOIN SEBE STREET TURN RIGHT INTO JOHAN VAN DER MERWE STREET TURN LEFT INTO VILAKAZI STREET AND LOADING ALONG THE FOLLOWING ZONES: 6, 7, 8 JOIN WESSILS MMOTA STREET AND LOAD ALONG ZONE 10,11 AND 12 DROP OFF AND LOAD TURN LEFT INTO MOSHOESHOE ROAD

DROP OFF AND LOAD TURN RIGHT INTO LEROTHODI STREET AT THE CLINIC TURN LEFT INTO ZONE 13 PROCEED STRAIGHT AND TURN RIGHT AND LEFT INTO ZONE 14 TURN LEFT AT ZONE 14 SHOPPING COMPLEX ALONG THE ROUTE DROP OFF AND LOAD TURN RIGHT INTO MOSHOESHOE ROAD DROP OFF AND LOAD AT MASOHENG POST OFFICE, SEBOKENG HOSTEL, SEBOKENG HOSPITAL, HOUTHEUWEL SOCIAL WELFARE DEPARTMENT AND AT CLINIX PROCEED STRAIGHT ON FRIKKIE MEYER EXTENSION JOIN FRIKKIE MEYER BLVD ALONG THE ROUTE DROP OFF AND LOAD UNTIL BOIPATONG FACTORIES DROP OFF AND LOAD TURN LEFT INTO NOBLE BLVD DROP OFF AND LOAD AND PROCEED STRAIGHT TO BOIPATONG TJHABATSATSI TAXI RANK DROP OFF AND LOAD PICKING UP AT ZONE 4 PICKING UP AND FEEDING TJHABATSATSI TAXI RANK AND RETURN BACK THE SAME ROUTE TO RESIDESIA TEMPORARY ALLOCATED TAXI RANK.

1) AOGPGP0117444 2) K.P RATSAKA 4907185665082

3) 11192 EXT6, KAGISO, KRUGERSDORP, 1754 GREATER KRUGERSDORP TAXI ASSOCIATION

4) not available New OL

5) 1 x 13 (Seating)

6)

Gazette Number: GPGWR164 (28 Sep 2015)

- 7.1.) Proposed List of Routes
- 7.1.1.) Minibus taxi-type service
- 7.1.1.1. Kagiso Ext 12 Main Taxi Rank (Origin), Leratong Hospital Main Taxi Rank (Destination) GPWRDMGKTA0418(1001FC1000CO00050130)FROM KAGISO EXT 12 MAIN TAXI RANK, LOAD, TURN RIGHT INTO
  GEBA STREET, PROCEED AND TURN RIGHT INTO MAIN REEF ROAD, PROCEED AND TURN LEFT INTO ADCOCK
  STREET, TURN LEFT INTO THE LERATONG HOSPITAL MAIN TAXI RANK, DROP OFF AND LOAD.RETURN BACK
  USING SAME ROUTE
- 7.1.1.2. Kagiso Ext 12 Main Taxi Rank (Origin), CHAMDOR PILLANS STREET DROP OFF AND PICK UP POINT (Destination) GPWRDMGKTA0419(1001FC1001FE00050131)FROM KAGISO EXT 12 MAIN TAXI RANK, LOAD, TURN RIGHT INTO GEBA STREET, TURN LEFT INTO JACOB STREET, PROCEED AND TURN RIGHT INTO FRANSEN STREET, TURN LEFT INTO MCLEAN STREET AND TURN LEFT INTO PILLANS STREET, DROP OFF AND LOAD, PROCEED AND TURN LEFT INTO JACOB STREET, TURN RIGHT INTO GEBA AND PROCEED TO KAGISO EXT 12 MAIN TAXI RANK.
- 7.1.1.3. KAGISO EXT 12, 13, 14 MAIN TAXI RANK AT GEBA STREET (Origin), Monument Shopping Center Taxi Rank (Krugersdorp) (Destination) GPWRDMGKTA0417(1001FF1000CW00050132)FROM KAGISO EXT 12, 13, 14 MAIN TAXI RANK AT GEBA STREET, LOAD, TURN RIGHT INTO GEBA STREET, TURN LEFT INTO JACOB STREET, AND TURN RIGHT FRASEN STREET, TURN RIGHT INTO MCLEAN, TURN LEFT INTO ADCOCK STREET, PROCEED PASS MAIN STREET, TURN RIGHT INTO BARRAT STREET, TURN LEFT INTO VOORTREKKER ROAD, PROCEED AND TURN RIGHT INTO MONUMENT SHOPPING COMPLEX MAIN TAXI RANK, DROP OFF AND LOAD, RETURN USING THE SAME ROUTE BACK TO KAGISO EXT 12, 13 AND 14 TAXI RANK AT GEBA STREET.
- 7.1.1.4. KAGISO EXT 6 TEMPORARY ALLOCATED TAXI RANK (BOMENO STREET) (Origin), LERATONG HOSPITAL MAIN TAXI RANK (Destination) GPWRDMGKTA0421(1001FH1001FB00050133)FROM KAGISO EXT 6 TEMPORARY ALLOCATED TAXI RANK, LOAD, PROCEED INTO BOMENO STREET, TURN LEFT INTO UTHWANONG STREET, PROCEED AND TURN RIGHT INTO GEBA STREET, TURN LEFT INTO MAIN REEF ROAD, TURN LEFT INTO ADCOCK STREET, PROCEED AND TURN LEFT INTO LERATONG HOSPITAL MAIN TAXI RANK, DROP OFF AND LOAD.RETURN USING SAME ROUTE.
- 7.1.1.5. Kagiso Ext 12 Main Taxi Rank (Origin), LUIPAARDSVLEI STATION MAIN TAXI RANK (Destination) GPWRDMGKTA0416(1001FC1000CV00050134)FROM KAGISO EXT.12 MAIN TAXI RANK, LOAD, TURN RIGHT INTO
  GEBA STREET, PROCEED AND TURN LEFT INTO JACOB STREET, PROCEED AND TURN RIGHT INTO FRANSEN
  STREET, PROCEED AND TURN RIGHT INTO MACLEAN STREET, PROCEED AND TURN LEFT INTO ADCOCK
  STREET, PROCEED PASS MAIN REEF ROAD, TURN LEFT INTO BARRAT ROAD, TURN LEFT INTO THE
  LUIPAARDSVLEI STATION MAIN TAXI RANK, DROP OFF AND LOAD.
  RETURN USING THE SAME ROUTE BACK TO KAGISO MAIN TAXI RANK
- 7.1.1.6. Kagiso Main Taxi Rank (Kagiso) (Origin), Leratong Hospital Main Taxi Rank (Destination) GPWRDMGKTA0423(1000CB1000CO00050135)FROM KAGISO MAIN TAXI RANK, LOAD, TURN LEFT INTO KAGISO
  AVENUE, PROCEED TO KAGISO MALL, DROP OFF, TURN LEFT INTO MAIN REEF AND TURN LEFT NTO ADCOCK
  STREET, PROCEED AND TURN LEFT INTO LERATONG HOSPITAL MAIN TAXI RANK, DROP OFF AND LOAD.
  RETURN USING SAME ROUTE.
- 7.1.1.7. KAGISO MAIN TAXI RANK (SONOP GARAGE) (Origin), Johannesburg Temporary allocated Taxi Rank (C/o Plein and King George Street) (Destination) GPWRDMGKTA0404(1001F91001F710050136)FROM KAGISO MAIN TAXI RANK, LOAD, TURN RIGHT INTO KAGISO AVENUE, PROCEED AND JOIN TUDOR ROAD. TURN LEFT INTO STATION STREET AND TURN RIGHT INTO WINDSOR ROAD, PROCEED AND TURN LEFT INTO LUIPAARD STREET, TURN RIGHT INTO BARRAT ROAD, PROCEED INTO ONTDEKKERS ROAD, PROCEED INTO SMITH STREET, TURN RIGHT INTO KING GEORGE STREET, TURN RIGHT INTO NOORD STREET, DROP OFF AND LOAD.

- 7.1.1.8. Kagiso Main Taxi Rank (Kagiso) (Origin), Chamdor Industrial area (\* Round route back to origin) (Destination) -GPWRDMGKTA0403(1000CB1001F600050137)FROM KAGISO MAIN TAXI RANK, LOAD, TURN RIGHT INTO KAGISO AVENUE, TURN RIGHT INTO JACOB STREET, PROCEED AND TURN LEFT INTO FRANSEN STREET, PROCEED AND TURN RIGHT INTO MACLEAN STREET, TURN RIGHT INTO ADCOCK STREET IN CHAMDOR, DROP OFF AND LOAD, TURN BACK AND RETURN BACK USING SAME ROUTE TO KAGISO MAIN TAXI RANK.
- 7.1.1.9. Leratong Hospital Main Taxi Rank (Origin), WITPOORTJIE SHOPPING CENTER MAIN TAXI RANK (Destination) GPWRDMGKTA0420(1000CO1001FI00050138)FROM LERATONG HOSPITAL MAIN TAXI RANK, LOAD, TURN LEFT
  INTO ADCOCK STREET, TURN RIGHT INTO SHANNON STREET, TURN LEFT INTO BELL STREET, TURN RIGHT
  INTO DUBLIN STREET AND TURN RIGHT INTO OLIVER STREET, PROCEED UNTIL PICK N' PAY SHOPPING
  CENTRE, DROP OFF AND LOAD. RETURN BACK USING SAME ROUTE
- 7.1.1.1 Leratong Hospital Main Taxi Rank (Origin), CHAMDOR DROP OFF AND PICK UP POINT AT FRANSEN STREET (Destination) GPWRDMGKTA0412(1000CO1001FD00050139)FROM LERATONG HOSPITAL MAIN TAXI RANK, LOAD, TURN LEFT INTO ADCOCK STREET, TURN LEFT INTO MCLEAN STREET, PROCEED AND TURN LEFT INTO FRANSEN STREET, TURN LEFT INTO JACOB STREET AND TURN RIGHT INTO ADCOCK AVENUE, PROCEED AND TURN RIGHT INTO LERATONG HOSPITAL MAIN TAXI RANK.DROP OFF AND PICK UP ALONG THE ROUTE
- 7.1.1.1 KAGISO MAIN TAXI RANK (SONOP GARAGE) (Origin), LERATONG HOSPITAL MAIN TAXI RANK (Destination) GPWRDMGKTA0410(1001F91001FB00050140)FROM KAGISO SONOP MAIN TAXI RANK, LOAD, TURN RIGHT INTO SEBENZISA STREET, TURN LEFT INTO MOOROSI, TURN LEFT INTO THEMBA STREET, AND TURN LEFT INTO KAGISO AVENUE, AND TURN RIGHT INTO SEBENZISA STREET, AND TURN LEFT INTO GEBA STREET, AND TURN RIGHT INTO JACOB STREET, AND TURN RIGHT INTO ADCOCK STREET, AND ENTER THE LERATONG HOSPITAL MAIN TAXI RANK, DROP OFF AND LOAD AND RETURN USING SAME ROUTE.
- 7.1.1.1 KAGISO MAIN TAXI RANK (SONOP GARAGE) (Origin), PRETORIA STATION MAIN TAXI RANK (BOSMAN STREET) (Destination) GPWRDMGKTA0407(1001F91001FJ10050141)FROM KAGISO SONOP MAIN TAXI RANK, LOAD, TURN RIGHT INTO KAGISO AVENUE, TURN LEFT INTO STATION ROAD, TURN LEFT INTO WINDSOR STREET, TURN RIGHT INTO PARDEKRAAL ROAD, TURN LEFT INTO LUIPAARD STREET, TURN RIGHT INTO MARKET, PROCEED INTO R28, PROCEED AND JOIN N14, PROCEED UNTIL YOU ENTER BEN SCHOEMAN ROAD, PROCEED AND ENTER PRETORIA AT C-MAXIMUM PRISON ON POTGIETER STREET, TURN RIGHT INTO JACOB MAREE STREET, PROCEED AND ENTER BOSMAN STREET MAIN TAXI RANK, DROP OFF AND LOAD,

ALTENATIVELY,

FROM POTGIETER STREET, TURN LEFT INTO PROES STREET, TURN LEFT INTO JERUSALEM STREET AND PROCEED TO MARABASTAD TAXI RANK, OFFLOAD ONLY AND RETURN BACK TO BOSMAN STATION MAIN TAXI RANK.RETURN BACK THE SAME ROUTE TO KAGISO SONOP MAIN TAXI RANK

7.1.1.1 KAGISO MAIN TAXI RANK (SONOP GARAGE) (Origin), KRUGERSDORP MAIN TAXI RANK (Pretoria Street) (Destination) - GPWRDMGKTA0409(1001F91000CD00050142)FROM KAGISO SONOP MAIN TAXI RANK, LOAD, TURN RIGHT INTO KAGISO AVENUE, PROCEED TO KAGISO 1, TURN RIGHT INTO DASTILE STREET, PROCEED AND TURN LEFT INTO AINSLIE AVENUE, PROCEED AND TURN LEFT INTO MACLEAN STREET, PROCEED AND TURN RIGHT INTO TUDOR ROAD, PROCEED AND TURN LEFT INTO STATION ROAD, PROCEED AND TURN LEFT INTO WINSOR ROAD, PROCEED AND TURN RIGHT INTO R28 PAARDEKRAAL ROAD, TURN LEFT INTO COMMISSIONER STREET, TURN RIGHT INTO FOUNTAIN STREET, PROCEED AND TURN RIGHT INTO PRETORIA STREET, PROCEED AND ENTER THE KRUGERSDORP PRETORIA STREET MAIN TAXI RANK, DROP OF AND LOAD.

**ALTERNATIVE ROUTE:** 

FROM CNR SEBENZISA AND KAGISO DRIVE MINI RANK, TURN LEFT INTO SEBENZISA DRIVE, PROCEED AND PASS KAGISO AVENUE, PROCEED AND TURN LEFT INTO MOOROSI STREET, PROCEED AND TURN LEFT INTO THEMBA DRIVE, PROCEED AND TURN LEFT INTO KAGISO AVENUE, PROCEED AND TURN LEFT INTO OTLEGA DRIVE, PROCEED AND TURN RIGHT INTO K13, PROCEED INTO PAARDEKRAAL DRIVE R28, PROCEED AND TURN LEFT INTO LUIPAARD STREET, PROCEED AND TURN RIGHT INTO MARKET STREET, PROCEED AND TURN LEFT INTO COMMISSIONER STREET, PROCEED AND TURN RIGHT INTO FOUNTAIN STREET, PROCEED AND TURN RIGHT INTO PRETORIA STREET, PROCEED AND ENTER THE KRUGERSDORP PRETORIA STREET MAIN TAXI RANK.

RETURN USING SAME ROUTES

7.1.1.1 KAGISO MAIN TAXI RANK (SONOP GARAGE) (Origin), LUIPAARDSVLEI STATION MAIN TAXI RANK (Destination) - GPWRDMGKTA0408(1001F91000CV00050143)FROM KAGISO SONOP MAIN TAXI RANK, LOAD, TURN RIGHT INTO KAGISO AVENUE, PROCEED TO KAGISO 1, TURN RIGHT INTO DASTILE STREET, PROCEED AND TURN LEFT INTO AINSLIE AVENUE, PROCEED AND TURN LEFT INTO MACLEAN STREET, PROCEED AND TURN RIGHT INTO TUDOR ROAD, PROCEED AND TURN LEFT INTO STATION ROAD, PROCEED AND TURN RIGHT INTO WINSOR ROAD, PROCEED AND TURN LEFT MAIN REEF ROAD, PROCEED AND TURN RIGHT INTO BARRAT ROAD, PROCEED AND TURN RIGHT INTO THE LUIPAARDSVLEI STATION MAIN TAXI RANK, DROP OFF AND LOAD.

RETURN THE SAME ROUTE DROP OFF AND PICK UP ALONG THE ROUTE.

- 7.1.1.1 KAGISO MAIN TAXI RANK (SONOP GARAGE) (Origin), Monument Shopping Center Taxi Rank (Krugersdorp) (Destination) GPWRDMGKTA0405(1001F91000CW00050144)FROM KAGISO SONOP MAIN TAXI RANK, LOAD, TURN RIGHT INTO KAGISO AVENUE, PROCEED TO KAGISO 1, TURN RIGHT INTO DASTILE STREET, PROCEED AND TURN LEFT INTO AINSLIE AVE, PROCEED AND TURN LEFT INTO MACLEAN STREET, PROCEED AND TURN RIGHT INTO TUDOR ROAD, PROCEED AND TURN LEFT INTO STATION ROAD, PROCEED AND TURN RIGHT INTO WINSOR ROAD, PROCEED AND TURN LEFT MAIN REEF ROAD, PROCEED AND TURN RIGHT INTO BARRAT ROAD, TURN LEFT RESNICK STREET, PROCEED AND TURN LEFT INTO VOORTREKKER ROAD, PROCEED AND TURN RIGHT INTO ATHOS CENTER TEMPORARY ALLOCATED TAXI RANK DROP OFF AND LOAD AND RETURN BACK USING SAME ROUTE.
- 7.1.1.1 KAGISO MAIN TAXI RANK (SONOP GARAGE) (Origin), Westgate Main Taxi Rank (Roodepoort) (Destination) GPWRDMGKTA0406(1001F91001F810050145)FROM KAGISO SONOP MAIN TAXI RANK, LOAD, TURN RIGHT INTO
  KAGISO AVENUE, PROCEED INTO TUDOR ROAD, PROCEED AND TURN LEFT INTO STATION STREET, TURN
  LEFT INTO WINDSOR ROAD, AND TURN LEFT INTO LUIPAARD ROAD, PROCEED AND TURN RIGHT INTO
  BARRAT ROAD, TURN RIGHT INTO ONTDEKKERS ROAD, PROCEED AND TURN RIGHT INTO BOONEY-DOONE
  STREET, TURN RIGHT INTO WEST GATE SHOPPING CENTRE MAIN TAXI RANK. DROP OFF AND LOAD.RETURN
  BACK USING SAME ROUTE DROP OFF AND LOAD AT WILRO GATE AND PRINCESS CROSSING ON FORWARD
  AND RETURN TRIPS.
- 7.1.1.1 KAGISO MAIN TAXI RANK (SONOP GARAGE) (Origin), Kagiso Ext 12 Main Taxi Rank (Destination) GPWRDMGKTA0411(1001F91001FC00050146)FROM KAGISO SONOP MAIN RANK, LOAD TURN RIGHT INTO
  SEBENZISA STREET, TURN RIGHT TO GEBA STREET, PROCEED PASS MAIN REEF ROAD UNTIL KAGISO EXT 12
  MAIN TAXI RANK, DROP OFF AND PICK UP, TURN LEFT INTO SANPIPER STREET, PROCEED TO SWANNEVILLE
  AND DROP OFF ALONG THE ROUTE. RETURN TO KAGISO SONOP ON THE SAME ROUTE
- 7.1.1.1 Kagiso Main Taxi Rank (Kagiso) (Origin), Witpoortjie Shopping Center Temporary allocated Taxi Rank (Destination) GPWRDMGKTA0402(1000CB1001F500050147)FROM KAGISO MAIN TAXI RANK, LOAD, TURN RIGHT INTO SEBENZISA DRIVE, TURN LEFT INTO GEBA STREET, TURN RIGHT INTO ADCOCK STREET, TURN RIGHT INTO SHANON STREET, TURN LEFT INTO BELL STREET, PROCEED AND TURN RIGHT INTO DUBLIN STREET, PROCEED AND TURN RIGHT INTO OLIVER STREET, TURN RIGHT INTO WITPOORTJIE SHOPPING CENTER TEMPORARY ALLOCATED TAXI RANK. DROP OFF AND LOAD AND RETURN BACK USING SAME ROUTE.
- 7.1.1.1 Kagiso Main Taxi Rank (Kagiso) (Origin), Vlakfontein Temporary Allocated Taxi Rank (Destination) GPWRDMGKTA0401(1000CB1001F310050148)FROM KAGISO MAIN TAXI RANK, LOAD, TURN RIGHT INTO
  SEBENZISA DRIVE, TURN LEFT INTO GEBA STREET, PROCEED AND TURN RIGHT INTO JACOB STREET, TURN
  RIGHT INTO ADCOCK STREET, PROCEED INTO IMPALA ROAD, PROCEED TO VLAKFONTEIN TEMPORARY
  ALLOCATED TAXI RANK, DROP OFF AND LOAD AND RETURN USING SAME ROUTE
- 7.1.1.2 KAGISO EXT 8 TEMPORARY ALLOCATED TAXI RANK (OTLEGA STREET) (Origin), Leratong Hospital Main Taxi Rank (Destination) GPWRDMGKTA0422(1001FG1000C000050149)FROM KAGISO EXT 8 TEMPORARY ALLOCATED TAXI RANK, LOAD, PROCEED INTO OTLEGA STREET, TURN LEFT INTO GEBA STREET, TURN RIGHT INTO JACOB STREET, TURN RIGHT INTO ADCOCK STREET, TURN RIGHT INTO LERATONG HOSPITAL MAIN TAXI RANK, DROP OFF AND LOAD.RETURN USING THE SAME ROUTE
- 1) AOGPGP0117447 2) M MNQWANE 6802295529088
- 3) P.O.BOX 98, WESTONARIA, WESTONARIA, 1780 GREATER WESTONARIA TRANSPORT SERVICES

4) not available New OL

5) 1 x 15 (Seating)

0)

Gazette Number: GPGWR164 (28 Sep 2015)

- 7.1.) Proposed List of Routes
- 7.1.1.) Minibus taxi-type service
- 7.1.1.1. BEKKERSDAL MAIN TAXI RANK KHOMO-EA-HLABA (Origin), LIBANON MINE TAXI RANK (Destination) GPWRDMGWTS0513(1001H51001GZ00050376)FROM BEKEKRSDAL MAIN RANK, LOAD, TURN LEFT INTO
  KHOMO-EA-HLABA STREET, PROCEED TO R28 ROAD, TURN LEFT INTO R28, TURN RIGHT INTO VANDERBIJL
  STREET, TURN LEFT AND PROCEED OVER THE RAIL-WAY CROSSING, THEN TURN RIGHT AND LEFT THEN
  PROCEED STRAIGHT AND TURN RIGHT INTO BRIDGES STREET, PROCEED STRAIGHT TO LIBANON MINE TAXI
  RANK, DROP OFF AND LOAD
  RETURN USING SAME ROUTE BACK TO BEKKERSDAL
- 7.1.1.2. BEKKERSDAL MAIN TAXI RANK KHOMO-EA-HLABA (Origin), POORTJIE MAIN TAXI RANK (Destination) GWRDMGWTS0539(1001H51001H000050377)FROM BEKKERSDAL KHOMO-EA-HLABA TAXI RANK, LOAD, TURN

LEFT INTO KHOMO-EA-HLABA STREET, PROCEED AND TURN LEFT INTO R28, PROCEED PASS FOURWAY STOP (JHB-POTCH), PROCEED ON R28 AND ENTER POORTJIE MAIN TAXI RANK, DROP OFF AND LOAD AND BACK USING SAME ROUTE TO BEKKERSDAL VIA WESTONARIA

- 7.1.1.3. BEKKERSDAL MAIN TAXI RANK KHOMO-EA-HLABA (Origin), KLOOF MINE TAXI RANK (Destination) GPWRDMGWTS0519(1001H51001GX00050378)FROM BEKKERSDAL MAIN RANK INTO KHOMO-EA-HLABA STREET, LOAD, TURN LEFT INTO R28, PROCEED PAST SIMUNYE SETTLEMENT INTO FOURWAY STOP, THEN TURN RIGHT INTO N12, PROCEED TILL PROTEA, DROP OFF AND LOAD ALONG THE ROAD, PROCEED TILL LIBANON PRIVATE ROAD, DROP OFF AND PICK UP ALONG THE ROAD, PROCEED AND TURN LEFT INTO GLENHARVIE PRIVATE ROAD, PROCEED AND TURN LEFT INTO BARNSKLOOF DRIVE, DROP OFF AND PICK UP NEXT TO TOTAL GARAGE, PROCEED AND DROP OFF ALONG THE ROAD TILL STOP SIGN, THEN TURN LEFT INTO WATERSKLOOF STREET, PROCEED PASSING FOUR-WAY STOP, TURN RIGHT INTO BLOMSKLOOF STREET, DROP OFF AND PICK UP AT SPAR, PROCEED AND TURN RIGHT INTO DEVILLIERS KLOOF STREET, DROP OFF AND PICK UP TILL T-JUNCTION, TURN LEFT INTO PROTEA STREET, PROCEED AND DROP OFF/PICK UP TILL PINE STREET AND RETURN THE SAME ROUTE, TURN LEFT INTO GLENHARVIE/KLOOF PRIVATE ROAD, PROCEED PASS KLOOF MINE OFFICES, DROP OFF AND PICK UP ALONG THE ROAD, PROCEED TO THREE WAY STOP AND TURN LEFT INTO KLOOF MINE TAXI RANK, DROP OFF AND LOAD AND BACK THE SAME ROUTE.
- 7.1.1.4. BEKKERSDAL MAIN TAXI RANK KHOMO-EA-HLABA (Origin), ELISBURG MINE TAXI RANK (Destination) GPWRDMGWTS0518(1000141001GW00050379)FROM BEKKERSDAL MAIN RANK INTO KHOMO-EA-HLABA
  STREET, LOAD; PROCEED TO R28 ROAD, TURN LEFT INTO R28, THEN PROCEED STRAIGHT AND CROSS THE
  FOUR WAY STOP, DROP OFF AND PICK UP, THEN TURN RIGHT INTO A ROAD WHICH PASSES HILLSHAVEN,
  THEN TURN LEFT INTO A ROAD LEADING TOWARD THE MINE AND TURN LEFT INTO A PRIVATE MINE ROAD
  LEADING TO ELISBURG MINE RANK
  AND RETURN THE SAME ROUTE
- 7.1.1.5. BEKKERSDAL MAIN TAXI RANK KHOMO-EA-HLABA (Origin), POORTJIE MAIN TAXI RANK (Destination) GPWRDMGWTS0516(1000141001H000050380)FROM BEKKERSDAL MAIN RANK KHOMO-EA-HLABA STREET, LOAD, TURN LEFT INTO R28, PROCEED PAST SIMUNYE SETTLEMENT, PROCEED PASS FOUR WAY STOP, PROCEED ALONG R28 TO ENGEN GARAGE, DROP OFF AND PICK UP, THEN PROCEED STRAIGHT ALONG A ROAD LEADING TO VEREENIGING THEN TURN LEFT INTO A ROAD LEADING TO POORTJIE TAXI RANK, DROP OFF AND LOAD AND RETURN THE SAME ROUTE.
- 7.1.1.6. WESTONARIA MAIN TAXI RANK (DAVIES STREET) (Origin), WESTERN AREAS MINE MAIN TAXI RANK (Destination) GPWRDMGWTS0508(1000141001GV00050381)FROM WESTONARIA DAVIES STREET RANK, LOAD, PROCEED INTO PRESIDENT STREET, PROCEED INTO VAN RIEBECK STREET, PROCEED INTO NEPTUNUS STREET, THEN TURN RIGHT INTO R28, PROCEED AND TURN LEFT INTO N12, THEN TURN RIGHT INTO A PRIVATE ROAD LEADING STRAIGHT TO WESTERN AREAS MINE TAXI RANK, DROP OFF AND LOAD AND RETURN THE SAME ROUTE.
- 7.1.1.7. BEKKERSDAL MAIN TAXI RANK KHOMO-EA-HLABA (Origin), LEEUDOORN MINE TAXI RANK (Destination) GPWRDMGWTS0533(1000141001GY00050382)FROM BEKKERSDAL MAIN RANK, LOAD, TURN LEFT INTO
  KHOMO-EA-HLABA STREET, PROCEED AND TURN LEFT INTO R28, THEN TURN RIGHT INTO N12, TURN LEFT
  INTO PRIVATE ROAD PASSING GLENHARVIE, THEN TURN RIGHT INTO LEEUDORN MINE TAXI RANK, DROP
  OFF AND LOAD.
  AND RETURN SAME ROUTE
- 7.1.1.8. BEKKERSDAL MAIN TAXI RANK KHOMO-EA-HLABA (Origin), LIBANON MINE TAXI RANK (Destination) GPWRDMGWTS0534(1000141001GZ00050383)FROM BEKEKRSDAL MAIN RANK, LOAD, TURN LEFT INTO
  KHOMO-EA-HLABA STREET, PROCEED AND TURN LEFT INTO R28, TURN RIGHT INTO VANDERBIJL STREET,
  TURN LEFT AND PROCEED OVER RAILWAY LINE, TURN RIGHT INTO BRIDGES STREET, THEN PROCEED
  STRAIGHT TO LIBANON MINE TAXI RANK, DROP OFF AND LOAD
  RETURN USING SAME ROUTE BACK TO BEKKERSDAL
- 7.1.1.9. BEKKERSDAL MAIN TAXI RANK KHOMO-EA-HLABA (Origin), KLOOF MINE TAXI RANK (Destination) GWRDMGWTS0536(1000141001GX00050384)FROM BEKKERSDAL MAIN RANK, LOAD, TURN LEFT INTO
  KHOMO-EA-HLABA STREET, PROCEED AND TURN LEFT INTO R28, TURN RIGHT INTO N12, THEN TURN LEFT
  INTO ROAD PASSING GLENHARVIE, THEN TURN LEFT INTO PRIVATE ROAD LEADING STRAIGHT TO KLOOF
  MINE TAXI RANK, DROP OFF AND LOAD AND RETURN BACK SAME ROUTE
- 7.1.1.1 BEKKERSDAL MAIN TAXI RANK KHOMO-EA-HLABA (Origin), CARLETONVILLE MAIN TAXI RANK (Destination) GPWRDMGWTS0535(10001410000M10050385)FROM BEKKERSDAL MAIN RANK, LOAD, TURN LEFT INTO

KHOMO-EA-HLABA STREET, PROCEED AND TURN LEFT INTO R28, PROCEED TILL FOUR-WAY STOP (JHB-POTCH), TURN RIGHT INTO N12 WEST, PROCEED AND TURN RIGHT INTO R501, PROCEED UNTIL FOUR-WAY STOP, TURN RIGHT INTO ADNEW STREET, PROCEED OVER RAILWAY LINE INTO AGATE STREET, PROCEED ACROSS ANNAN ROAD, PROCEED INTO ONXY AVENUE, THEN TURN LEFT INTO CARLETONVILLE TAXI RANK, DROP OFF AND LOAD AND BACK THE SAME ROUTE

- 7.1.1.1 BEKKERSDAL MAIN TAXI RANK KHOMO-EA-HLABA (Origin), ELISBURG MINE TAXI RANK (Destination) GPWRDMGWTS0537(1000141001GW00050386)FROM BEKKERSDAL MAIN RANK, LOAD, TURN LEFT INTO
  KHOMO-EA-HLABA STREET, PROCEED AND TURN LEFT INTO R28,TURN RIGHT INTO N12, PROCEED STRAIGHT
  UNTIL TURNING RIGHT INTO ROAD PASSING HILLSHAVEN, TURN LEFT INTO ROAD LEADING TO ELISBURG
  MINE TAXI RANK, DROP OFF AND LOAD AND RETURN BACK TO BEKKERSDAL PASS WESTONARIA
- 7.1.1.1 BEKKERSDAL MAIN TAXI RANK KHOMO-EA-HLABA (Origin), VENTERSPOST AND TOWNSHIP PICK UP POINT NEXT TO POST OFFICE (Destination) GPWRDMGWTS0532(1000141001H100050387)FROM BEKKERSDAL MAIN RANK, LOAD, TURN LEFT INTO KHOMO-EA-HLABA STREET, PROCEED STRAIGHT AND PASS THE R28, TURN RIGHT INTO A ROAD LEADING TO VENTERSPOST, PROCEED AND DROP OFF AT STOP SIGN, TURN RIGHT INTO VENTERSPOST PRIVATE ROAD, PROCEED AND ENTER VENTERSPOST TOWNSHIP TEMPORARY TAXI RANK NEXT TO POST OFFICE, DROP OFF AND LOAD. RETURN BACK THE SAME ROUTE
- 7.1.1.1 BEKKERSDAL MAIN TAXI RANK KHOMO-EA-HLABA (Origin), LERATON HOSPITAL TAXI RANK (Destination) GPWRDMGWTS0531(1000141001H910050388)FROM BEKKERSDAL MAIN RANK, LOAD, TURN LEFT INTO
  KHOMO-EA-HLABA STREET, TURN LEFT INTO PANYA-PANYA STREET, PROCEED TO THE NORTH WEST EXIT,
  TURN RIGHT INTO THE ROAD BETWEEN R28 & R558, THEN STRAIGHT AND TURN LEFT INTO R559. THEN
  STRAIGHT AND PASS A FOURWAY STOP, AND LEFT INTO LERATONG HOSPITAL MAIN TAXI RANK, DROP OFF
  AND LOAD.
  AND RETURN SAME ROUTE
- 7.1.1.1 BEKKERSDAL MAIN TAXI RANK KHOMO-EA-HLABA (Origin), COOKE 1, 2,3 & DOORNKOP MINE TAXI RANK (Destination) GPWRDMGWTS0530(1000141001HA10050389)FROM BEKKERSDAL MAIN RANK, LOAD, TURN LEFT INTO KHOMO-EA-HLABA STREET, TURN LEFT INTO PANYA-PANYA STREET, THEN PROCEED TOWARDS THE NORTH-WEST, EXIT INTO THE ROAD BETWEEN R28 & R559, THEN TURN RIGHT INTO COOKE 2 MINE RANK, DROP OFF AND LOAD, PROCEED TO COOKE 3 MINE RANK, DROP OFF AND LOAD, PROCEED TO COOKE 1 MINE RANK, DROP OFF AND LOAD, RETURN BACK TO R559, PROCEED AND TURN LEFT INTO R558, PROCEED AND RETURN THE SAME ROUTE TO BEKKERSDAL
- 7.1.1.1 BEKKERSDAL MAIN TAXI RANK KHOMO-EA-HLABA (Origin), LENASIA & BARA MAIN TAXI RANK (STATRADE ROUTE MALL) (Destination) GPWRDMGWTS0521(1000141001H200050390)FROM BEKKERSDAL MAIN RANK, RIGHT INTO KHOMO-EA-HLABA STREET, LOAD, THEN TURN LEFT INTO R28, THEN TURN LEFT INTO N12 LEADING TO JOHANNESBURG, THEN TURN RIGHT INTO R558 LEADING TO LENASIA, THEN TURN LEFT AND PROCEED OVER THE RAILWAY CROSSING, PROCEED TO MAIN RANK TRADE ROUTE MALL, DROP OFF, THEN BACK TO N12 LEADING TO JOHANNESBURG, THEN TURN LEFT INTO OLD POTCHEFSTROOM ROAD, STRAIGHT, PASS PROTEA GARDENS MALL, DROP OFF, PROCEED TO MOROKA POLICE STATION, DROP OFF ALONG THE ROAD, PROCEED TO PIMVILLE, DROP OFF, PROCEED TO BARAGWANATH TAXI RANK, DROP OFF AND LOAD AND RETURN THE SAME ROUTE.
- 7.1.1.1 BEKKERSDAL MAIN TAXI RANK KHOMO-EA-HLABA (Origin), WESTERN AREAS MINE MAIN TAXI RANK (Destination) GPWRDMGWTS0517(1000141001GV00050391)FROM BEKKERSDAL MAIN RANK KHOMO-EA-HLABA STREET, LOAD, TURN LEFT INTO R28 PROCEED, PROCEED PAST SIMUNYE SETTLEMENT, PROCEED TO FOUR WAY STOP, DROP OFF AND LOAD THEN TURN LEFT INTO N12, THEN TURN RIGHT INTO A PRIVATE ROAD LEADING STRAIGHT TO WESTERN AREAS MINE TAXI RANK, DROP OFF AND LOAD AND RETURN THE SAME ROUTE
- 7.1.1.1 BEKKERSDAL MAIN TAXI RANK KHOMO-EA-HLABA (Origin), WESTONARIA MAIN TAXI RANK (EDWARD STREET) (Destination) GPWRDMGWTS0505(1000141001GU00050392)FROM BEKKERSDAL MAIN TAXI RANK, LOAD, TURN RIGHT INTO KHOMO-EA-HLABA STREET, PROCEED AND TURN LEFT INTO R28, PROCEED AND TURN RIGHT INTO VAN DER BEIJL STREET. DROP OFF AND PICK UP, PROCEED TO GRINAKER, DROP OFF AND PICK UP, THEN TURN LEFT TO RAILWAY CROSSING, THEN TURN RIGHT INTO INDUSTRIAL AREA INTO DARFCALL STREET, PROCEED AND TURN LEFT INTO EDWARD AVENUE, PROCEED AND TURN RIGHT INTO THE WESTONARIA EDWARD STREET TAXI RANK. DROP OFF AND LOAD.

RETURN THE SAM EROUTE

ALTERNATIVELY: FROM R28, DROP OFF AT REAKAGA ROAD, PROCEED AND TURN BACK INTO EDWARD STREET, PROCEED ON EDWARD AND DROP OFF ALONG THE ROAD, PROCEED UNTIL YOU EBTER THE WESTONARION EDWARD STREET TAXI RANK

RETURN: TURN RIGHT INTO FORBES STREET, TURN LEFT INTO BOTHA STREET, TURN RIGHT INTO EDWARD STREET, AND PROCEED THROUGH THE SAME ROUTE TO BEKKERSDAL MAIN TAXI RANK.

- 7.1.1.1 BEKKERSDAL MAIN TAXI RANK KHOMO-EA-HLABA (Origin), CARLETONVILLE MAIN TAXI RANK (Destination) GPWRDMGWTS0529(10001410000M10050393)FROM BEKKERSDAL TAXI RANK ON KHOMO-EA-HLABA STREET, LOAD, TURN LEFT INTO R28, PROCEED PAST SIMUNYE SETTLEMENT UNTIL FOURWAY STOP (JOHANNESBURG-POTCHEFSTROOM). TURN RIGHT INTO N12 WEST, PROCEED AND TURN RIGHT INTO R501, PROCEED TO COROBRICK, DROP OFF, PROCEED TO EAST-DRIEFONTEIN ROAD, DROP OFF, PROCEED TO WEST-DRIEFONTEIN ROAD, DROP OFF, PROCEED TO FOURWAY STOP, TURN RIGHT INTO AGNEW ROAD, PROCEED OVER RAILWAY LINE INTO AGATE STREET, PROCEED PASS ANNAN ROAD, THEN TURN INTO ONXY AVENUE, AND THEN TURN LEFT INTO CARLETONVILLE TAXI RANK, DROP OFF AND LOAD AND BACK THE SAME ROUTE
- 7.1.1.1 BEKKERSDAL MAIN TAXI RANK KHOMO-EA-HLABA (Origin), JOHANNESBURG WANDERES MAIN RANK (Destination) GPWRDMGWTS0524(1000141001H600050394)FROM BEKKERSDAL TAXI RANK, LOAD, PROCEED INTO KHOMO-EA-HLABA STREET, PROCEED PASS BEKKERSDAL WEST CLINIC UNTIL STOP SIGN, TURN RIGHT INTO R28. AT THE FOUR-WAY STOP, TURN LEFT INTO N12, PROCEED PASS ZUURBEKOM GARAGE, DROP OFF AND PICK UP, PROCEED TO LENZ N12 ROBOT, DROP OFF ALONG THE ROAD, PROCEED PASS THE SOWETO TURN-OFF, PROCEED ON N12, TURN LEFT INTO M2 EAST AND THEN TURN INTO RISSIK STREET. TURN RIGHT INTO BREE STREET AND THEN TURN LEFT INTO WANDERERS STREET, PROCEED AND ENTER WANDERES TAXI RANK. DROP OFF AND LOAD AND BACK THE SAME ROUTE.
- 7.1.1.2 BEKKERSDAL MAIN TAXI RANK KHOMO-EA-HLABA (Origin), MACHAENENG TAXI RANK (Destination) GPWRDMGWTS0547(1000141001H800050395)FROM BEKKERSDAL TAXI RANK, LOAD, TURN LEFT INTO
  KHOMO-EA-HLABA STREET, PROCEED AND TURN LEFT INTO R28 TO VEREENIGING, PROCEED AND PASS THE
  JHB-POTCH FOUR-WAY STOP. PROCEED ON R28 AND TURN LEFT INTO GOLDEN HIGHWAY, AND TURN RIGHT
  INTO EVATON. COLLECT HAWKERS FROM THE FOLLOWING ADDRESS 293 AVENDAL RD, 276 BATES ROAD,
  293 WEST ROAD, 380 AVONDAL ROAD, 277 AVONDAL RD BACK THE SAME ROUTE
- 7.1.1.2 WESTONARIA MAIN TAXI RANK (FORGES STREET) (Origin), RANDFONTEIN STATION MAIN TAXI RANK (Destination) GPWRDMGWTS0501(1001GT1001G110050397)FROM WESTONARIA FORBES STREET MAIN TAXI RANK, LOAD, PROCEED INTO FORBES STREET, PROCEED INTO BOTHA STREET, PROCEED TO EDWARD STREET, PROCEED INTO R28, DROP-OFF AND LOAD NEXT TO SEGAETSHO ROAD, PROCEED TO NGQONYELA STREET, DROP -OFF AND PICK UP, PROCEED TO FOUR WAYS STOP, DROP OFF, PROCEED TO RANDFONTEIN MAIN REEF ROAD AND THEN TURN LEFT INTO TWEEDE STREET, TURN RIGHT INTO VILLAGE STREET, DROP OFF, PROCEED TO SUTHERLAND STREET, TURN RIGHT INTO RANDFONTEIN STATION MAIN TAXI RANK, DROP OFF AND LOAD.

  RETURN THE SAME ROUTE
- 7.1.1.2 BEKKERSDAL MAIN TAXI RANK KHOMO-EA-HLABA (Origin), RANDFONTEIN STATION MAIN TAXI RANK (Destination) GPWRDMGWTS0525(1000141001G110050398)FROM KHOMO-EA-HLABA STREET, LOAD, TURN RIGHT INTO R28 TO RANDFONTEIN, PROCEED TO PELZVALLEY ROAD, DROP OFF AND PICK UP ALONG THE ROAD, PROCEED TO SEGAETSHO ROAD, DROP OFF AND PICK UP, PROCEED TO NGQONYELA STREET, DROP OFF AND PICK UP, PROCEED TO FOUR WAY STOP, DROP OFF, PROCEED TO RANDFONTEIN MAIN REEF ROAD, TURN LEFT INTO TWEEDE STREET, AND TURN RIGHT INTO VILLAGE STREET, DROP OFF, PROCEED TO SUTHERLAND STREET, TURN LEFT AND ENTER RANDFONTEIN STATION MAIN TAXI RANK, DROP OFF AND LOAD AND RETURN SAME ROUTE.
- 7.1.1.2 WESTONARIA MAIN TAXI RANK (DAVIES STREET) (Origin), LEEUDOORN MINE TAXI RANK (Destination) GPWRDMGWTS0512(1000VO1001GY00050399)FROM WESTONARIA DAVIES STREET MAIN RANK, LOAD, TURN
  LEFT INTO PRESIDENT STEIN STREET, PROCEED AND TURN RIGHT INTO VAN BIEBEEK STREET, TURN RIGHT
  INTO JAN BLIGNAUT ROAD, PROCEED AND JOIN N12 LEADING TO POTCEFSTROOM, THEN TURN LEFT INTO A
  PRIVATE ROAD, DROP OFF AND LOAD, PROCEED PASS GLENHARVIE, THEN TURN RIGHT INTO A PRIVATE
  ROAD LEADING TO LEEUDORN MINE TAXI RANK, DROP OFF AND LOAD AND RETURN THE SAME ROUTE
- 7.1.1.2 WESTONARIA MAIN TAXI RANK (DAVIES STREET) (Origin), POORTJIE MAIN TAXI RANK (Destination) GPWRDMGWTS0515(1000VO1001H000050400)FROM WESTONARIA DAVIES STREET RANK, LOAD, PROCEED
  INTO PRESIDENT STREET, PROCEED INTO NEPTUNUS STREET, THEN TURN RIGHT INTO R28, PROCEED PASS
  FOUR WAY STOP, ALONG R28 DROP OFF, PROCEED TO ENGEN GARAGE DROP OFF AND PICK UP, PROCEED
  TO JACHFONTEIN, DROP OFF AND PICK UP, PROCEED AND TURN LEFT INTO A ROAD LEADING TO POORTJIE
  MAIN RANK, DROP OFF AND LOAD AND RETURN THE SAME ROUTE

- 7.1.1.2 BEKKERSDAL MAIN TAXI RANK KHOMO-EA-HLABA (Origin), WESTERN AREAS MINE MAIN TAXI RANK (Destination) GPWRDMGWTS0538(1000VO1001GV00050401)FROM BEKKERSDAL MAIN TAXI RANK, LOAD, TURN LEFT INTO KHOMO-EA-HLABA STREET, TURN LEFT INTO R28, PROCEED PAST SIMUNYE SETTLEMENT, TURN LEFT INTO N12, THEN TURN RIGHT INTO PRIVATE ROAD LEADING TO WESTERN AREAS MINE TAXI RANK, DROP OFF AND LOAD.

  AND RETURN THE SAME ROUTE
- 7.1.1.2 WESTONARIA MAIN TAXI RANK (DAVIES STREET) (Origin), ELISBURG MINE TAXI RANK (Destination) GPWRDMGWTS0509(1000VO1001GW00050402)FROM WESTONARIA DAVIES STREET RANK, LOAD, PROCEED
  INTO PRESIDENT STREET, PROCEED INTO VAN RIEBEECK STREET, PROCEED INTO NEPTUNUS STREET,
  THEN TURN RIGHT INTO R28, PROCEED PASS FOUR WAY STOP, DROP OFF AND PICK UP ALONG R28,
  PROCEED INTO R28 ROAD LEADING TO VEREENIGING, THEN TURN RIGHT INTO A PRIVATE ROAD PASSING
  HILLSHAVEN, DROP OFF AND PICK UP, THEN PROCEED INTO D1520 ROAD, TURN LEFT INTO A PRIVATE ROAD
  LEADING TO ELISBURG MINE TAXI RANK. DROP OFF AND LOAD AND RETURN THE SAME ROUTE.
- 7.1.1.2 WESTONARIA MAIN TAXI RANK (DAVIES STREET) (Origin), LENASIA & BARA STATION MAIN TAXI RANK (TRADE ROUTE MALL) (Destination) GPWRDMGWTS0522(1000VO1001H300050403)FROM WESTONARIA DAVIES STREET RANK, LOAD, PROCEED INTO PRESIDENT STREET, PROCEED INTO VAN RIEBEECK STREET, PROCEED INTO NEPUTUNUS STREET, TURN RIGHT INTO R28, THEN LEFT INTO N12, PROCEED TO ZUURBEKOM GARAGE, DROP OFF AND LOAD, PROCEED INTO R558, LEADING TO LENASIA, PROCEED OVER THE RAILWAY CROSSING, PROCEED TO TRADE ROUTE MALL MAIN RANK, DROP OFF BACK, RETURN BACK TO N12 LEADING TO JOHANNESBURG, THEN TURN LEFT INTO OLD POTCHEFSTROOM ROAD, PROCEED TO PROTEA GARDEN MALL, DROP OFF, PROCEED TO MOROKA POLICE STATION, DROP OFF ALONG THE ROAD, PROCEED TO PIMVILLE, DROP OFF ALONG THE ROAD , PROCEED TO BARAGWANATH TAXI RANK, DROP OFF AND LOAD.

  AND RETURN THE SAME ROUTE
- 7.1.1.2 WESTONARIA MAIN TAXI RANK (DAVIES STREET) (Origin), KLOOF MINE TAXI RANK (Destination) GPWRDMGWTS0510(1000VO1001GX00050404)FROM WESTONARIA DAVIES STREET TAXI RANK, LOAD, TURN
  LEFT INTO PRESIDENT STYN STREET, TURN RIGHT INTO VAN RIEBEECK STREET, TURN RIGHT INTO JAN
  BLIGNAUT STREET, THEN TURN RIGHT INTO N12 LEADING TO POTCHEFSTROOM, THEN TURN LEFT INTO A
  PRIVATE ROAD, DROP OFF AND PICK UP, TURN LEFT INTO BURNSKLOOF DRIVE, DROP OFF NEXT TO TOTAL
  GARAGE, PROCEED AND TURN LEFT INTO WATERKLOOF STREET, PROCEED PASS FOURWAY STOP, TURN
  RIGHT INTO BLOMSKLOOF DRIVE, PROCEED AND DROP OFF AND PICK UP AT SPAR, PROCEED AND TURN
  RIGHT INTO DE VILLIERSKLOOF STREET, DROP OFF, PROCEED AND TURN LEFT INTO PROTEA AVENUE,
  DROP OFF, TURN BACK AT PINE STREET AND RETURN ALONG PROTEA AVENUE, TURN LEFT INTO
  GLENHARVIE ROAD, PROCEED PASS KLOOF MINE MAIN OFFICES, PROCEED AND TURN LEFT NEXT TO THE
  KLOOF OLD POST OFFICES, PROCEED AND TURN RIGHT INTO THE MINE MAIN GATE, PROCEED INTO THE
  MINE TAXI RANK, DROP OFF AND LOAD.RETURN THE SAME ROUTE
- 7.1.1.2 WESTONARIA MAIN TAXI RANK (EDWARD STREET) (Origin), COOKE 3 MINE TAXI RANK (Destination) GPWRDMGWTS0527(1001GU1001HB10050405)FROM WESTONARIA EDWARD STREET MAIN TAXI RANK, LOAD,
  TURN RIGHT FORBES STREET, PROCEED AND TURN LEFT INTO VAN REEBIEK STREET, TURN LEFT INTO
  NEPTUNUS STREET, TURN RIGHT INTO R28, TURN LEFT INTO N12, PROCEED PASS SIMUNYE EXT 4, TURN
  LEFT INTO COOK SECTION PRIVATE RD, PROCEED ACROSS RAILWAY LINE, PROCEED AND ENTER COOK 3
  MINE TAXI RANK, DROP OFF AND LOAD.
  RETURN THE SAME ROUTE
- 7.1.1.3 WESTONARIA MAIN TAXI RANK (DAVIES STREET) (Origin), VENTERSPOST AND TOWNSHIP PICK UP POINT NEXT TO POST OFFICE (Destination) GPWRDMGWTS0520(1001GU1001H100050406)FROM WESTONARIA FORBES RANK, LOAD, TURN LEFT INTO FORBES STREET, THEN LEFT INTO CONDRINGTON STREET, THEN RIGHT OVER THE RAILWAY CROSSING, PROCEED AND TURN LEFT INTO VANDERBIJL STREET, PROCEED STRAIGHT TO VENTERPOST MINE, DROP OFF AND LOAD, THEN PROCEED TO VENTERPOST TOWNSHIP, DROP OFF AND LOAD.

  AND RETURN THE SAME ROUTE.
- 7.1.1.3 WESTONARIA MAIN TAXI RANK (DAVIES STREET) (Origin), RANDFONTEIN STATION MAIN TAXI RANK (Destination) GPWRDMGWTS0526(1001GT1001G110050407)FROM FORBES STREET TAXI RANK, LOAD, PROCEED INTO FORBES STREET, PROCEED INTO BOTHA STREET, PROCEED UP TO EDWARDS STREET, TURN RIGHT INTO R28, PROCEED TO PEZVALLEY ROAD, DROP OFF, PROCEED TO SEGAETSHO ROAD DROP OFF, PROCEED TO NGQONYELA STREET, DROP OFF, PROCEED TO FOUR-WAY STOP, DROP OFF, PROCEED TO MAIN REEF ROAD IN RANDFONTEIN, TURN LEFT INTO TWEEDE STREET, TURN RIGHT INTO VILLAGE

STREET, DROP OFF, PROCEED TO SUTHERLAND STREET, TURN LEFT INTO RANDFONTEIN STATION TAXI RANK, DROP OFF AND LOAD AND RETURN THE SAME ROUTE.

- 7.1.1.3 BEKKERSDAL MAIN TAXI RANK KHOMO-EA-HLABA (Origin), LEEUDOORN MINE TAXI RANK (Destination) GPWRDMGWTS0511(1001H51001GY00051613)FROM BEKKERSDAL MAIN TAXI RANK, LOAD, TURN RIGHT INTO
  KHOMO-EA-HLABA STREET, PROCEED TO R28 ROAD, TURN LEFT INTO R28, THEN TURN RIGHT INTO N12,
  LEADING TO POTCHEFSTROOM, THEN TURN LEFT INTO A PRIVATE ROAD, DROP OFF AND LOAD, PROCEED
  PASS GLENHARVIE, THEN TURN RIGHT INTO A PRIVATE ROAD LEADING TO LEEUDORN MINE TAXI RANK
  DROP OFF AND LOAD AND RETURN THE SAME ROUTE.
- 7.1.1.3 WESTONARIA MAIN TAXI RANK (DAVIES STREET) (Origin), LIBANON MINE TAXI RANK (Destination) GPWRDMGWTS0514(1000VO1001GZ00051614)FROM WESTONARIA DAVIES STREET TAXI RANK, LOAD, TURN
  LEFT INTO PRESIDENT STYN STREET, TURN RIGHT INTO BOTHA STREET WHICH JOINS BRIDGES STREET,
  THEN PROCEED STRAIGHT TO LIBANON MINE TAXI RANK. DROP OFF AND LOAD.
  AND RETURN THE SAME ROUTE
- 7.1.1.3 WESTONARIA MAIN TAXI RANK (DAVIES STREET) (Origin), CARLETONVILLE MAIN TAXI RANK (Destination) GPWRDMGWTS0528(1000VO10000M10051617)FROM DAVIES STREET TAXI RANK, LOAD, PROCEED INTO ALLEN STREET, TURN RIGHT INTO BOTHA STREET, TURN LEFT INTO LIBANON GOLD MINE PRIVATE ROAD, THEN TURN RIGHT INTO N12 (JOHANNESBURG-POTCHEFSTROOM ROAD), THEN TURN RIGHT INTO R501, PROCEED PASS COROBRICK, DROP OFF, PROCEED TO EAST-DRIEFONTEIN ROAD, DROP OFF, PROCEED TO WEST-DRIEFONTEIN ROAD, DROP OFF, PROCEED TO FOUR WAY STOP, TURN INTO AGNEW STREET, PROCEED OVER RAILWAY LINE INTO AGATE STREET, PROCEED PASS ANNAN ROAD, THEN TURN INTO ONYX AVENUE, THEN TURN LEFT INTO CARLETONVILLE TAXI RANK, DROP OFF AND LOAD.
- 1) AOGPGP0117498 2) JB DLAMINI 5510105834082
- 3) 883 GODLO STREET, WATTVILLE, BENONI, 1501 Benoni Taxi Association

4) not available New OL

5) 1 x 15 (Seating)

6)

Gazette Number: GPGWR164 (28 Sep 2015)

- 7.1.) Proposed List of Routes
- 7.1.1.) Minibus taxi-type service
- 7.1.1.1. DAVEYTON CENTRAL TAXI RANK (Origin), ETWATWA EAST LASVEGAS TAXI RANK (Destination) GPEMMBTA0158(1000P61001JI00051307)FROM DAVEYTON MAIN TAXI RANK LOAD, TURN LEFT INTO EISELEN
  STREET,TURN RIGHT INTO EISELEN STREET,TURN LEFT INTO KOPPIE MOTIBANG STREET DROP OFF AND
  LOAD,PROCEED STRAIGHT INTO LONDON CITY STREET DROP OFF AND LOAD,TURN LEFT INTO
  NGUNGUNYANE STREET DROP OFF AND LOD,TURN RIGHT ITO EMPILWENI STREET DROP OFF AND
  LOAD,PROCEED STRAIGHT INTO STATION STREET DROP OFF AND LOAD,TURN LEFT INTO EISELEN STREET
  DROP OFF AND LOAD,TURN LEFT INTO CHRIS HANI DRIVE DROP OFF AND LOAD, TURN RIGHT INTO
  MADIKIZELA ROAD DROP OFF AND LOAD,TURN RIGHT INTO GUINEA FOUL STREET DROP OFF AND
  LOAD,PROCEED STRAIGHT INTO MAIN STREET DROP OFF AND LOAD,TURN LEFT INTO EISELEN STREET
  DROP OFF AND LOAD TURN RIGHT INTO ETWATWA EAST (LASVEGAS) TAXI RANK DROP OFF AND LOAD AND
  RETURN BACK SAME ROUTE TO DAVEYTON MAIN TAXI RANK.
- 7.1.1.2. DAVEYTON MAIN TAXI RANK (Origin), PRETORIA LONG DISTANCE TAX RANK (Destination) GPEMMBTA0156(1000P81001FJ10051306)FROM DAVEYTON TAXI RANK LOAD, PROCEED STRAIGHT INTO
  EISELEN STREET, TURN LEFT INTO TURTON STREET, PROCEED STRAIGHT INTO LURRIE ROAD, TURN RIGHT
  INTO KERK STREET, TURN LEFT INTO GELDENHUIS STREET R32, PROCEED STRAIGHT INTO BIRCH
  ROAD, PROCEED STRAIGHT AND JOIN ELMA ROAD, PROCEED STRAIGHT AND JOIN THIRD STREET, TURN
  RIGHT INTO R23, TURN RIGHT INTO R21, PROCEED STRAIGHT INTO MANDELA DRIVE, TURN LEFT INTO
  BOSMAN STREET, PROCEED STRAIGHT INTO PRETORIA LONG DISTANCE TAXI RANK DROP OFF AND
  LOAD, AND RETURN BACK SAME ROUTE TO DAVEYTON TAXI RANK.
- 7.1.1.3. BARCELONA TAXI RANK (Origin), RYNFIELD TEMPORARY ALLOCATED TAXI RANK (Destination) GPEMMBTA0155(1000PD1203E900051305)FROM BARCELONA TAXI RANK LOAD,PROCEED STRAIGHT INTO
  MORGAN MTEBATEBA ROAD,PROCEED STRAIGHT INTO DURANT ROAD, PROCEED STRAIGHT INTO SPRINGS
  ROAD DROP OFF AND LOAD,TURN LEFT INTO PRETORIA ROAD DROP OFF AND LOAD,PROCEED STRAIGHT
  INTO HASSIE PARK IN RYNFIELD DROP OFF AND LOAD AND RETURN BACK SAME ROUTE TO BARCELONA
  TAXI RANK.
- 7.1.1.4. BARCELONA TAXI RANK (Origin), DUNSWART STATION TAXI RANK (Destination) GPEMMBTA0111(1000P81000J100050971)FROM BARCELONA TAXI RANK LOAD, PROCEED STRAIGHT INTO
  ETWATWA WEST TAXI RANK LOAD, PROCEED STRAIGHT INTO KOPIE MOTEBANG AVENUE, TURN RIGHT INTO
  HOLLFONTEIN ROAD, TURN RIGHT INTO N12, OFF RAMP INTO ATLAS ROAD, TURN RIGHT INTO COMMISIONER

STREET, PROCEED STRAIGHT INTO DUNSWARD STATION TAXI RANK DROP OFF AND LOAD AND RETURN BACK SAME ROUTE TO BARCELONA TAXI RANK.

- 7.1.1.5. DAVEYTON MAIN TAXI RANK (Origin), DUNSWART STATION TAXI RANK (Destination) GPEMMBTA0112(1000XP1000P800050972)FROM DAVEYTON MAIN TAXI RANK LOAD, PROCEED STRAIGHT INTO
  EISELEN STREET, PROCEED STRAIGHT AND JOIN HEALD STREET, PROCEED STRAIGHT INTO DAVEYTON
  ROAD, TURN RIGHT INTO NEW MODDER ROAD, PROCEED STRAIGHT AND JOIN AMPHILL AVENUE, PROCEED
  STRAIGHT AND JOIN MAIN REEF ROAD, TURN LEFT INTO COMMISSIONER STREET, TURN RIGHT INTO
  DUNSWART TAXI RANK DROP OFF AND LOAD AND RETURN BACK SAME ROUTE TO DAVEYTON MAIN TAXI
  RANK.
- 7.1.1.6. BENONI MARKET TAXI RANK (Origin), MAMKELI STREET TEMPORARY ALLOCATED TAXI RANK (WATTVILLE) (Destination) GPEMMBTA0115(1000XP1000P100050973)FROM BENONI MARKET TAXI RANK LOAD, TURN RIGHT INTO LURTON ROAD, TURN LEFT INTO BIRMINGHAM ROAD, TURN RIGHT INTO READING ROAD, PROCEED STRAIGHT AND JOIN MABUYA STREET DROP OFF AND LOAD, TURN LEFT INTO DUBE STREET DROP OFF AND LOAD, PROCEED STRAIGHT AND TURN RIGHT INTO XABA STREET DROP OFF AND LOAD, PROCEED STRAIGHT INTO MAMKELI STREET DROP OFF AND LOAD AND RETURN BACK SAME ROUTE TO BENONI MARKET TAXI RANK.
- 7.1.1.7. BENONI STATION TAXI RANK (Origin), DAVEYTON MAIN TAXI RANK (Destination) GPEMMBTA0113(1000XP1001FJ10050974)FROM BENONI STATION TAXI RANK LOAD, TURN LEFT INTO
  LIVERPOOL ROAD, TURN RIGHT INTO HARPER AVENUE, TURN RIGHT INTO VOORTREKKER STREET, TURN
  LEFT INTO SNAKE ROAD, TURN RIGHT INTO MAIN REEF ROAD, TURN LEFT INTO DAVEYTON ROAD, PROCEED
  STRAIGHT AND JOIN HEALD STREET, PROCEED STRAIGHT INTO PHASWANE STREET DROP OFF AND
  LOAD, PROCEED STRAIGHT INTO NGOMANE STREET DROP OFF AND LOAD, PROCEED STRAIGHT INTO
  DUNGENI STREET DROP OFF AND LOAD, PROCEED STRAIGHT INTO SEHOKO STREET DROP OFF AND
  LOAD, PROCEED STRAIGHT INTO MOCKE STREET DROP OFF AND LOAD, PROCEED STRAIGHT INTO RAMZA
  STREET DROP OFF AND LOAD, PROCEED STRAIGHT INTO GIMEDE STREET DROP
  OFF AND LOAD, PROCEED STRAIGHT INTO TURTON STREET DROP OFF AND LOAD, PROCEED STRAIGHT INTO
  MOLOKO STREET DROP OFF AND LOAD, PROCEED STRAIGHT INTO BURDED STRAIGHT INTO
  MOLOKO STREET DROP OFF AND LOAD, PROCEED STRAIGHT INTO INAMA
  STREET, TURN LEFT INTO SEYISO STREET, TURN RIGHT INTO MOLOKO STREET, TURN RIGHT INTO INAMA
  STREET, TURN LEFT INTO EISELEN STREET, PROCEED STRAIGHT INTO DAVEYTON MAIN TAXI RANK DROP
  OFF AND LOAD AND RETURN BACK SAME ROUTE TO BENONI STATION TAXI RANK.
- 7.1.1.8. BENONI STATION TAXI RANK (Origin), PRETORIA BOSMAN STATION TAXI RANK (Destination) GPEMMBTA0114(1000P71000L810050975)FROM BENONI STATION TAXI RANK LOAD, PROCEED STRAIGHT INTO
  LURTON ROAD, TURN LEFT INTO LIVERPOOL STREET, TURN RIGHT INTO HARPUR AVENUE, TURN LEFT INTO
  BUNYAN STREET, PROCEED STRAIGHT AND JOIN GREAT NORTH ROAD, TURN RIGHT INTO HIGH
  ROAD, PROCEED STRAIGHT AND JOIN R25 (OLIFANTS ROAD) TURN RIGHT INTO FREEWAY R21, PROCEED
  STRAIGHT INTO MANDELA DRIVE, TURN LEFT INTO BOSMAN STREET, PROCEED STRAIGHT INTO BOSMAN
  STATION TAXI RANK DROP OFF AND LOAD AND RETURN BACK SAME ROUTE TO BENONI TAXI RANK.
- 7.1.1.9. DAVEYTON MAIN TAXI RANK (Origin), NORTHMEAD TAXI RANK (Destination) GPEMMBTA0131(1205LB1000P500050976)FROM DAVEYTON TAXI RANK LOAD, PROCEED STRAIGHT INTO
  TURTON STREET, PROCEED STRAIGHT INTO LURRIE ROAD, TURN LEFT INTO KERK STREET, TURN LEFT INTO
  R51, TURN RIGHT INTO PUTFONTEIN ROAD, TURN RIGHT INTO N12, OFF RAMP INTO SNAKE ROAD, TURN RIGHT
  INTO PRETORIA ROAD, TURN LEFT INTO ELEVENTH STREET, TURN RIGHT INTO O'LERRYMEIL
  STREET, PROCEED STRAIGHT INTO STOCKROSS STREET, PROCEED STRAIGHT AND JOIN HANNEKOM
  STREET, PROCEED STRAIGHT INTO WEBB STREET DROP OFF AND LOAD, TURN RIGHT INTO GREAT NBORTH
  ROAD DROP OFF AND LOAD, TURN LEFT INTO HOSPITAL ROAD DROP OFF AND LOAD, TURN LEFT INTO
  NORTHMEAD TAXI RANK DROP OFF AND LOAD AND RETURN BACK SAME ROUTE TO DAVEYTON TAXI RANK.
- 7.1.1.1 ETWATWA EAST LASVEGAS TAXI RANK (Origin), BENONI TRAFFIC CIRCLE CORNER OF LIVERPOOL, BIRNMINGHAM & READING STREET (Destination) GPEMMBTA0116(1000P81000XP00050977)FROM ETWATWA EAST LASVEGAS TAXI RANK LOAD,INTO EISELEN STREET,PROCEED STRAIGHT AND TURN RIGHT INTO MADIKIZELA STREET,TURN RIGHT INTO HOLLFONTEIN PROCEED STRAIGHT AND JOIN N12, OFF RAMP INTO SNAKE ROAD TURN RIGHT INTO NEW MODDER ROAD,PROCEED STRAIGHT AND JOIN AMPHILL ROAD DROP OFF AND LOAD, TURN LEFT INTO TOM JONES STREET DROP OFF AND LOAD,TURN RIGHT INTO HAPUR AVENUE DROP OFF AND LOAD, TURN LEFT INTO LIVERPOOL ROAD,TURN RIGHT INTO LURTON ROAD DROP OFF AND LOAD,TURN LEFT INTO BIRMINGHAM ROAD DROP OFF AND LOAD,PROCEED STRAIGHT INTO TRAFFIC CIRCLE AT BIRMINGHAM,LIVERPOOL AND READING DROP OFF AND LOAD AND RETURN BACK SAME ROUTE TO ETWATWA EAST LASVEGAS TAXI RANK.
- 7.1.1.1 DAVEYTON MAIN TAXI RANK (Origin), OAKMORE STATION TAXI RANK (Destination) GPEMMBTA0118(1000J21000J300050980)FROM DAVEYTON MAIN TAXI RANK LOAD, TURN RIGHT INTO EISELEN
  STREET, PROCEED STRAIGHT INTO HEALD STREET, TURN RIGHT INTO KINGSWAY ROAD, TURN RIGHT INTO
  R51, TURN LEFT INTO SPRINGS ROAD, PROCEED STRAIGHT AND TURN RIGHT INTO PRETORIA ROAD, TURN

LEFT INTO PUTFONTEIN ROAD, TURN RIGHT INTO R23, TURN RIGHT INTO OLD PRETORIA ROAD, TURN LEFT INTO OAKMOOR STATION TAXI RANK DROP OFF AND LOAD AND RETURN BACK SAME ROUTE TO DAVEYTON MAIN TAXI RANK .

- 7.1.1.1 BENONI STATION TAXI RANK (Origin), BARCELONA TAXI RANK (Destination) GPEMMBTA0119(1000P11000PD00050981)FROM BENONI STATION TAXI RANK LOAD, TURN LEFT INTO LURTON
  ROAD, TURN LEFT INTO LIVERPOOL ROAD, TURN RIGHT INTO HAPUR AVENUE, TURN LEFT INTO BUNYAN
  STREET, TURN RIGHT INTO N12, OFF-RAMP AND TURN LEFT INTO PUTFONTEIN ROAD DROP OFF AND
  LOAD, TURN LEFT INTO R51 DROP OFF AND LOAD, PROCEED STRAIGHT INTO DURANT ROAD DROP OFF AND
  LOAD, PROCEED STRAIGHT INTO MORGAN TEBATABA ROAD DROP OFF AND LOAD, PROCEED STRAIGHT INTO
  BARCELONA TAXI RANK DROP OFF AND LOAD AND RETURN BACK SAME ROUTE TO BENONI STATION TAXI
  RANK.
- 7.1.1.1 LAKESIDE TAXI RANK (Lake Side Mall) (Origin), DUNGENI (Daveyton) (Destination) GPEMMBTA0102(1000P21383T900050992)FROM LAKESIDE MALL TAXI RANK LOAD, TURN LEFT INTO
  VOORTREKKER STREET, TURN LEFT INTO KEMPSTON STREET, TURN RIGHT INTO WILLSTEAD STREET, TURN
  LEFT INTO PRINCESS STREET, PROCEED STRAIGHT AND JOIN NEW MODDE ROAD, TURN LEFT INTO
  DAVEYTON ROAD, PROCEED STRAIGHT INTO HEALD STREET DROP OFF AND LOAD, PROCEED STRAIGHT
  INTO MATHEWSON STREET DROP OFF AND LOAD, PROCEED STRAIGHT INTO BRITS STREET DROP OFF AND
  LOAD, U-TURN AT MATHEWSON STREET, TURN LEFT INTO SEHOKO STREET DROP OFF AND LOAD, PROCEED
  STRAIGHT INTO THONGA STREET DROP OFF AND LOAD, TURN LEFT INTO DUNGENI STREET DROP OFF AND
  LOAD, U-TURN AT DUNGENI STREET, INTO EISELEN STREET DROP OFF AND LOAD AND RETURN BACK SAME
  ROUTE TO LAKESIDE TAXI RANK.
- 7.1.1.1 LAS VEGAS TAXI RANK (ETWATWA) (Origin), SPRINGS STATION MAIN TAXI RANK (Destination) GPEMMBTA0132(1000BX1000P500050993)FROM LASVEGAS TAXI RANK (ETWATWA) LOAD, TURN LEFT INTO
  EISELEN STREET, TURN RIGHT INTO R555, PROCEED STRAIGHT INTO PANSY STREET, PROCEED STRAIGHT
  INTO MAIN WELGEDACHT DROP OFF AND LOAD, TURN LEFT INTO R29 SPRINGS ROAD DROP OFF AND
  LOAD, TURN RIGHT INTO SECOND STREET DROP OFF AND LOAD, PROCEED STRAIGHT INTO SPRINGS
  STATION TAXI RANK DROP OFF AND LOAD AND RETURN BACK SAME ROUTE TO LASVEGAS TAXI
  RANK(ETWATWA).
- 7.1.1.1 BARCELONA TAXI RANK (Origin), RYNFIELD TEMPORARY ALLOCATED TAXI RANK (Destination) GPEMMBTA0133(1000PD1203E900050994)FROM BARCELONA TAXI RANK LOAD,PROCEED STRAIGHT INTO
  MORGAN MTEBATEBA ROAD,PROCEED STRAIGHT INTO DURANT ROAD, PROCEED STRAIGHT INTO SPRINGS
  ROAD DROP OFF AND LOAD,TURN LEFT INTO PRETORIA ROAD DROP OFF AND LOAD,PROCEED STRAIGHT
  INTO HASSIE PARK IN RYNFIELD DROP OFF AND LOAD AND RETURN BACK SAME ROUTE TO BARCELONA
  TAXI RANK.
- 7.1.1.1 DAVEYTON CENTRAL TAXI RANK (Origin), ATLASVILLE TAXI RANK (Destination) GPEMMBTA0134(1000P81000P700050995)FROM DAVEYTON CENTRAL TAXI RANK LOAD, PROCEED STRAIGHT
  INTO TURTON STREET, PROCEED STRAIGHT AND JOIN LURRIE ROAD, TURN LEFT INTO KERK STREET, TURN
  LEFT INTO R51 PAUL KRUGER ROAD, DROP OFF AND LOAD, TURN RIGHT INTO BEDFONTEIN ROAD DROP OFF
  AND LOAD, TURN RIGHT INTO N12, OFF RAMP AND TURN RIGHT INTO ATLAS ROAD DROP OFF AND LOAD
  ALONG THE ROUTE, TURN RIGHT INTO FINCH ROAD, TURN LEFT INTO ATLAS TAXI RANK DROP OFF AND LOAD
  AND RETURN BACK SAME ROUTE TO DAVEYTON CENTRAL TAXI RANK.
- 7.1.1.1 LAKESIDE TAXI RANK (Lake Side Mall) (Origin), SEYISO & EISELEN STREET TEMPORARY ALLOCATED TAXI RANK (DAVEYTON) (Destination) - GPEMMBTA0103(1384361A2UYM00050996)FROM TEMPORARY ALLOCATED TAXI RANK NEXT TO LAKESIDE MALL IN BENONI LOAD TURN LEFT INTO VOORTREKKER STREET TURN LEFT INTO KEMPSTON STREET, TURN RIGHT INTO WILLSTEAD STREET, TURN LEFT INTO PRINCESS STREET, PROCEED STRAIGHT AND JOIN NEW MODDER ROAD, TURN LEFT INTO DAVEYTON ROAD, PROCEED STRAIGHT INTO HEALD STREET DROP OFF AND LOAD, PROCEED STRAIGHT INTO MATHEWSON STREET DROP OFF AND LOAD PROCEED STRAIGHT INTO PHASWANA STREET DROP OFF AND LOAD PROCEED STREET INTO NGOMANE STREET DROP OFF AND LOAD, PROCEED STRAIGHT INTO MPISANE STREET DROP OFF AND LOAD, PROCEED STRAIGHT INTO TRAFFIC CIRCLE DROP OFF AND LOAD, PROCEED STRAIGHT INTO EISELEN STREEET DROP OFF AND LOAD, PROCEED STRAIGHT INTO DAVEYTON MALL TAXI RANK DROP OFF AND LOAD, PROCEED STRAIGHT INTO EISELEN AND DUNGENI STREET DROP OFF AND LOAD, PROCEED STRAIGHT INTO WESLEY, PROCEED STRAIGHT INTO GUMEDE STREET, PROCEED STRAIGHT INTO THITHA THEATRE DROP OFF AND LOAD, PROCEED STRAIGHT INTO TUTON STREET DROP OFF AND LOAD, PROCEED STRAIGHT INTO CATHOLIC CHURCH DROP OFF AND LOAD, PROCEED STRAIGHT INTO GUMBI STREET DROP OFF AND LOAD, PROCEEED STRAIGHT INTO KWA KHUMALO SHOP DROP OFF AND LOAD, PROCEED STRAIGHT INTO POLONY PASSAGE DROP OFF AND LOAD , PROCEED STRAIGHT INTO NKABINDE STREET DROP OFF AND LOAD, PROCEED STRAIGHT INTO BHEKUZULU AND EISELEN STREET DROP OFF AND LOAD, PROCEED STRAIGHT INTO INAMA STREET DROP OFF AND LOAD, PROCEED STRAIGHT INTO SEYISO AND EISELEN TEMPORARY ALLOCATED TAXI RANK DROP- OFF AND LOAD AND RETURN BACK SAME ROUTE TO LAKESIDE TAXI RANK.
- 7.1.1.1 BENONI STATION TAXI RANK (Origin), OAKMOOR A (OAKMOOR STATION) (Destination) -

GPEMMBTA0121(1000P11000J000050997)FROM BENONI STATION TAXI RANK LOAD, TURN LEFT INTO LURTON ROAD, TURN LEFT INTO LIVERPOOL ROAD, TURN RIGHT INTO HARPUR AVENUE, TURN LEFT INTO BUNYAN STREET, PROCEED STRAIGHT INTO GREAT NORTH ROAD, TURN RIGHT INTO HIGH ROAD, PROCEED STRAIGHT INTO R23, TURN RIGHT INTO WORTHS STREET, TURN LEFT INTO OAKMORE STATION TAXI RANK DROP OFF AND LOAD AND RETURN BACK SAME ROUTE TO BENONI STATION TAXI RANK.

- 7.1.1.1 DUNSWART STATION TAXI RANK (Origin), ATLAS TAXI RANK (Destination) GPEMMBTA0123(1000P81000J400050998)FROM DUNSWART STATION TAXI RANK LOAD, TURN LEFT INTO
  COMMISIONER STREET, TURN RIGHT INTO MAIN REEF ROAD, TURN LEFT INTO EDWARD STREET DROP OFF
  AND LOAD, TURN RIGHT INTO SUNNYSIDE STREET DROP OFF AND LOAD, TURN RIGHT INTO LAKEFIELD ROAD
  DROP OFF AND LOAD, PROCEED STRAIGHT INTO MAIN REEF ROAD DROP OFF AND LOAD, TURN LEFT INTO
  FUELED STREET DROP OFF AND LOAD, PROCEED STRAIGHT INTO MERCURY STREET DROP OFF AND
  LOAD, PROCEED STRAIGHT INTO ATLAS TAXI RANK DROP OFF AND LOAD AND RETURN BACK SAME ROUTE
  TO DUNSWART STATION TAXI RANK.
- 7.1.1.2 LAS VEGAS TAXI RANK (ETWATWA) (Origin), SPRINGS STATION MAIN TAXI RANK (Destination) GPEMMBTA0124(1000PE1000OS00051000)FROM LASVEGAS TAXI RANK (ETHWATHWA) LOAD, TURN LEFT INTO
  EISELEN STREET, TURN RIGHT INTO R555, PROCEED STRAIGHT INTO PANSY STREET, PROCEED STRAIGHT
  INTO MAIN WELGEDACHT DROP OFF AND LOAD, TURN LEFT INTO R29 SPRINGS ROAD DROP OFF AND
  LOAD, TURN RIGHT INTO SECOND STREET DROP OFF AND LOAD, PROCEED STRAIGHT INTO SPRINGS
  STATION TAXI RANK DROP OFF AND LOAD AND RETURN BACK SAME ROUTE TO LASVEGAS TAXI
  RANK(ETHWATHWA).
- 7.1.1.2 DAVEYTON CENTRAL TAXI RANK (Origin), ATLASVILLE TAXI RANK (Destination) GPEMMBTA0125(1000P81205L100051002)FROM DAVEYTON CENTRAL TAXI RANK LOAD, PROCEED STRAIGHT
  INTO TURTON STREET, PROCEED STRAIGHT AND JOIN LURRIE ROAD, TURN LEFT INTO KERK STREET, TURN
  LEFT INTO R51 PAUL KRUGER ROAD, DROP OFF AND LOAD, TURN RIGHT INTO BEDFONTEIN ROAD DROP OFF
  AND LOAD, TURN RIGHT INTO N12, OFF RAMP AND TURN RIGHT INTO ATLAS ROAD DROP OFF AND LOAD
  ALONG THE ROUTE, TURN RIGHT INTO FINCH ROAD, TURN LEFT INTO ATLAS TAXI RANK DROP OFF AND LOAD
  AND RETURN BACK SAME ROUTE TO DAVEYTON CENTRAL TAXI RANK.
- 7.1.1.2 LAS VEGAS TAXI RANK (ETWATWA) (Origin), ATLASVILLE TAXI RANK (Destination) GPEMMBTA0126(1000PE1205LI00051004)FROM LASVEGAS TAXI RANK(ETWATWA) LOAD, TURN LEFT INTO
  EISELEN STREET, TURN RIGHT INTO MADIKIZELA STREET, TURN RIGHT INTO HOLLFONTEIN ROAD, TURN
  RIGHT INTO N12, OFF RAMP AND TURN RIGHT INTO ATLAS ROAD DROP OFF AND LOAD, TURN RIGHT INTO
  FINCH ROAD, TURN LEFT INTO FINCH ROAD DROP OFF AND LOAD AND RETURN BACK SAME ROUTE TO
  ETWATWA TAXI RANK (ETWATWA).
- 7.1.1.2 BENONI STATION TAXI RANK (Origin), BARCELONA TAXI RANK (Destination) GPEMMBTA0127(1000P81000PM10051005)FROM BENONI STATION TAXI RANK LOAD, TURN LEFT INTO LURTON
  ROAD, TURN LEFT INTO LIVERPOOL ROAD, TURN RIGHT INTO HAPUR AVENUE, TURN LEFT INTO BUNYAN
  STREET, TURN RIGHT INTO N12, OFF-RAMP AND TURN LEFT INTO PUTFONTEIN ROAD DROP OFF AND
  LOAD, TURN LEFT INTO R51 DROP OFF AND LOAD, PROCEED STRAIGHT INTO DURANT ROAD DROP OFF AND
  LOAD, PROCEED STRAIGHT INTO MORGAN TEBATABA ROAD DROP OFF AND LOAD, PROCEED STRAIGHT INTO
  BARCELONA TAXI RANK DROP OFF AND LOAD AND RETURN BACK SAME ROUTE TO BENONI STATION TAXI
  RANK.
- 7.1.1.2 BENONI STATION TAXI RANK (Origin), KEMPTON PARK STATION TAXI RANK (Destination) GPEMMBTA0128(1000J41000P800051006)FROM BENONI STATION TAXI RANK LOAD, TURN LEFT INTO LURTON
  ROAD, TURN LEFT INTO LIVERPOOL ROAD, TURN RIGHT INTO HAPUR AVENUE, TURN LEFT INTO BUNYAN
  STREET, PROCEED STRAIGHT INTO GREAT NORTH ROAD, POMONA M32, TURN LEFT INTO ALBERTROSS
  ROAD, TURN RIGHT INTO LANGHOVEN STREET, TURN LEFT INTO CENTRAL AVENUE, TURN LEFT INTO
  PRETORIA ROAD, TURN RIGHT INTO KEPMTON PARK STATION TAXI RANK DROP OFF AND LOAD AND
  RETURN BACK SAME ROUTE TO BENONI STATION TAXI RANK.
- 7.1.1.2 BENONI STATION TAXI RANK (Origin), OAKMORE STATION TAXI RANK (Destination) GPEMMBTA0129(1000P81000OS00051007)FROM BENONI STATION TAXI RANK LOAD, TURN LEFT INTO LURTON
  ROAD, TURN LEFT INTO LIVERPOOL ROAD, TURN RIGHT INTO HARPUR AVENUE, TURN LEFT INTO BUNYAN
  STREET, PROCEED STRAIGHT INTO GREAT NORTH ROAD, TURN RIGHT INTO HIGH ROAD, PROCEED
  STRAIGHT INTO R23, TURN RIGHT INTO WORTHS STREET, TURN LEFT INTO OAKMORE STATION TAXI RANK
  DROP OFF AND LOAD AND RETURN BACK SAME ROUTE TO BENONI STATION TAXI RANK.
- 7.1.1.2 DAVEYTON MAIN TAXI RANK (Origin), APEX-INDUSTRIES TAXI RANK (Destination) GPEMMBTA0130(1000J11000P500051009)FROM DAVEYTON TAXI RANK LOAD, TURN RIGHT INTO EISELEN
  STREET, PROCEED STRAIGHT INTO HEALD STREET, PROCEED STRAIGHT INTO DAVEYTON ROAD, TURN LEFT
  INTO MAIN REEF ROAD, TURN RIGHT INTO APEX ROAD DROP OFF AND LOAD, TURN LEFT INTO DE TROIT
  ROAD, TURN RIGHT INTO APEX STREET, IN APEX INDUSTRIES DROP OFF AND LOAD AND RETURN BACK SAME
  ROUTE TO DAVEYTON TAXI RANK.

- 7.1.1.2 LAKESIDE TAXI RANK (Lake Side Mall) (Origin), SEYISO & EISELEN STREET TEMPORARY ALLOCATED TAXI RANK (DAVEYTON) (Destination) GPEMMBTA0103A1(1000P21000P800051265)FROM TEMPORARY ALLOCATED TAXI RANK NEXT TO LAKESIDE MALL IN BENONI LOAD, TURN LEFT INTO VOORTREKKER STREET, TURN LEFT INTO KEMPSTON STREET, TURN RIGHT INTO WILLSTEAD STREET, TURN LEFT INTO PRINCESS STREET, PROCEED STRAIGHT AND JOIN NEW MODDER ROAD, TURN LEFT INTO DAVEYTON ROAD, PROCEED STRAIGHT INTO HEALD STREET DROP OFF AND LOAD, PROCEED STRAIGHT INTO MATHEWSON STREET DROP OFF AND LOAD, PROCEED STRAIGHT INTO BRITS STREET DROP OFF AND LOAD, U-TURN AT MATHEWSON STREET, TURN LEFT INTO SEHOKO STREET DROP OFF AND LOAD, PROCEED STRAIGHT INTO THONGA STREET DROP OFF AND LOAD, TURN LEFT INTO DUNGENI STREET DROP OFF AND LOAD, U-TURN AT DUNGENI STREET, INTO EISELEN STREET TEMPORARY ALLOCATED TAXI RANK DROP OFF AND LOAD AND RETURN BACK SAME ROUTE TO LAKESIDE TAXI RANK.
- 7.1.1.2 LAKESIDE TAXI RANK (Lake Side Mall) (Origin), SEYISO & EISELEN STREET TEMPORARY ALLOCATED TAXI RANK (DAVEYTON) (Destination) GPEMMBTA0103A2(1000P21000P800051268)FROM TEMPORARY ALLOCATED TAXI RANK NEXT TO LAKESIDE MALL IN BENONI LOAD, TURN LEFT INTO VOORTREKKER STREET, TURN LEFT INTO KEMPSTON STREET, TURN RIGHT INTO WILLSTEAD STREET, TURN LEFT INTO PRINCESS STREET, PROCEED STRAIGHT AND JOIN NEW MODDER ROAD, TURN LEFT INTO DAVEYTON ROAD, PROCEED STRAIGHT INTO HEALD STREET DROP OFF AND LOAD, PROCEED STRAIGHT INTO MATHEWSON STREET DROP OFF AND LOAD, TURN LEFT INTO PHASWANA STREET DROP OFF AND LOAD, PROCEED STRAIGHT AND TURN RIGHT INTO SEHOKO STREET DROP OFF AND LOAD, PROCEED STRAIGHT AND TURN RIGHT INTO GUMEDE STREET DROP-OFF AND LOAD, TURN LEFT INTO MOCKE STREET DROP OFF AND LOAD, TURN LEFT INTO EISELEN STREET DROP-OFF AND LOAD, PROCEED STRAIGHT INTO EISELEN STREET TEMPORARY ALLOCATED TAXI RANK DROP OFF AND LOAD AND RETURN BACK SAME ROUTE TO LAKESIDE MALL TAXI RANK (BENONI).
- 7.1.1.2 LAKESIDE TAXI RANK (Lake Side Mall) (Origin), SEYISO & EISELEN STREET TEMPORARY ALLOCATED TAXI RANK (DAVEYTON) (Destination) GPEMMBTA0103A3(1000P21000P800051269)FROM TEMPORARY ALLOCATED TAXI RANK NEXT TO LAKESIDE MALL IN BENONI LOAD, TURN LEFT INTO VOORTREKKER STREET, TURN LEFT INTO KEMPSTON STREET, TURN RIGHT INTO WILLSTEAD STREET, TURN LEFT INTO PRINCESS STREET, PROCEED STRAIGHT AND JOIN NEW MODDER ROAD, TURN LEFT INTO DAVEYTON ROAD, PROCEED STRAIGHT INTO HEALD STREET DROP OFF AND LOAD, TURN RIGHT INTO ISGALO STREET DROP OFF AND LOAD, TURN RIGHT INTI GIJA STREET DROP-OFF AND LOAD, PROCEED STRAIGHT INTO HLAKWANE STREET DROP OFF AND LOAD, PROCEED STRAIGHT AND TURN LEFT INTO TUTON STREET DROP-OFF AND LOAD, PROCEED STRAIGHT INTO EISELEN DROP OFF AND LOAD, PROCEED STRAIGHT INTO SEYISO AND EISELEN STREET TEMPORARY ALLCATED TAXI RANK DROP OFF AND LOAD AND RETURN BACK SAME ROUTE TO LAKESIDE MALL TAXI RANK (BENONI).
- 7.1.1.3 LAKESIDE TAXI RANK (Lake Side Mall) (Origin), SEYISO & EISELEN STREET TEMPORARY ALLOCATED TAXI RANK (DAVEYTON) (Destination) GPEMMBTA0103A4(1000P21000P800051271)FROM TEMPORARY ALLOCATED TAXI RANK NEXT TO LAKESIDE MALL LOAD, TURN LEFT INTO VOORTREKKER STREET, TURN LEFT INTO KEMPSTON STREET, TURN RIGHT INTO WILLSTEAD STREET, TURN LEFT INTO PRINCESS STREET, PROCEED STRAIGHT AND JOIN NEW MODDE ROAD, TURN LEFT INTO DAVEYTON ROAD, PROCEED STRAIGHT INTO HEALD STREET DROP OFF AND LOAD, PROCEED STRAIGHT AND JOIN EISELEN STREET, TURTN LEFT INTO MOCKE STREET DROP OFF AND LOAD, PROCEED STRAIGHT AND TURN LEFT INTO EISELEN STREET, PROCEED STRAIGHT INTO SEYISO AND EISELEN TEMPORARY ALLOCATED TAXI RANK DROP OFF AND LOAD, AND RETURN BACK SAME ROUTE TO LAKESIDE TAXI RANK.
- 7.1.1.3 LAKESIDE TAXI RANK (Lake Side Mall) (Origin), SEYISO & EISELEN STREET TEMPORARY ALLOCATED TAXI RANK (DAVEYTON) (Destination) GPEMMBTA0103A5(1000P21000P800051272)FROM TEMPORARY ALLOCATED TAXI RANK NEXT TO LAKESIDE MALL IN BENONI LOAD, TURN RIGHT INTO VOORTREKKER STREET, PROCEED STRAIGHT AND JOIN 7TH STREET, TURN RIGHT INTO 5TH STREEET, TURN LEFT INTO 2ND STREET DROP OFF AND LOAD, TURN RIGHT INTO ELEVENTH STREET DROP OFF AND LOAD, TURN LEFT INTO PRETORIA ROAD DROP OFF AND LOAD, TURN RIGHT INTO SPRINGS ROAD R51 DROP OFF AND LOAD, TURN RIGHT INTO CONCOURT STREET/SENTRAST STREET DROP OFF AND LOAD, TURN LEFT INTO TOTIUS STREET DROP OFF AND LOAD, TURN RIGHT AND JOIN SPRINGS ROAD DROP OFF AND LOAD, TURN RIGHT AND JOIN SPRINGS ROAD DROP OFF AND LOAD AND PROCEED STRAIGHT INTO VARIOUS ALTERNATIVES, DROP OFF AND LOAD AND RETURN BACK TO LAKESIDE TAXI RANK.
- 7.1.1.3 SEYISO & EISELEN STREET TEMPORARY ALLOCATED TAXI RANK (DAVEYTON) (Origin), BENONI TRAFFIC CIRCLE CORNER OF LIVERPOOL, BIRNMINGHAM & READING STREET (Destination) GPEMMBTA0104(1000P81000XP00051273)FROM SEYISO & EISELEN TEMPORARY ALLOCATED TAXI RANK LOAD, TURN RIGHT INTO MOCKE STREET, TURN RIGHT5 INTO EISELEN STREET, PROCEED STRAIGHT INTO HEALD STREET, PROCEED STRAIGHT INTO DAVEYTON ROAD, TURN RIGHT INTO NEW MODDER ROAD, TURN RIGHT INTO AMPHILL AVENUE DROP OFF AND LOAD ALONG THE ROUTE, PROCEED STRAIGHT INTO KIMBOLTON ROAD DROP OFF ANHD LOAD ALONG THE ROUTE, PROCEED STRAIGHT INTO LIVERPOOL ROAD, TURN RIGHT INTO LUTON ROAD DROP OFF AND LOAD ALONG THE ROUTE, PROCEED STRAIGHT AND TURN LEFT INTO BIRMINGHAM ROAD DROP OFF AND LOAD, PROCEED STRAIGHT INTO TRAFRIC CIRCLE CORNER OF LIVERPOOL, BIRMINGHSAM AND READING STREET DROP OFF AND LOAD AND RETRUN BACK

SAME ROUTE TO SEYISO & EISELEN TEMPORARY ALLOCATED TAXI RANK. ORIGIN & DESTINATION VISA VERSA????????

- 7.1.1.3 ETWATWA EAST LASVEGAS TAXI RANK (Origin), HOSPITAL ROAD TAXI RANK (FARAMEYER) (Destination) GPEMMBTA0105(1001JI1000KP00051274)FROM ETWATWA EAST LASVEGAS TAXI RANK LOAD,PROCEED
  STRAIGHT EISELEN STREET,TURN RIGHT INTO MADIKIZELA STREET,PROCEED STRAIGHT AND TURN RIGHT
  INTO HOLLFONTEIN ROAD,TURN RIGHT INTO N12,OFF RAMP INTO TOM JONES,TURN RIGHT INTO GREAT
  NORTH ROAD,TURN LEFT INTO MAIN STREET,TURN RIGHT INTO BAYLEY STREET,PROCEED STRAIGHT INTO
  SOUTH STREET,PROCEED STRAIGHT INTO KEI ROAD,TURN LEFT INTO HOSPITAL ROAD TAXI RANK DROP
  OFF AND LOAD AND RETURN BACK SAME ROUTE TO THWATHWA EAST LASVEGAS TAXI RANK.
- 7.1.1.3 BARCELONA TAXI RANK & ETWATWA WEST TAXI RANK (Origin), HOSPITAL ROAD TAXI RANK (FARAMEYER) (Destination) GPEMMBTA0105A1(1000PD1000KP00051275)FROM BARCELONA TAXI RANK LOAD,PROCEED STRAIGHT INTO ETWATWA WEST TAXI RANK LOAD,PROCEED STRAIGHT INTO KOPIE MOTEBANG AVENUE,TURN RIGHT INTO HOLLFONTEIN ROAD,TURN RIGHT INTO N12,OFF RAMP INTO TOM JONES,TURN RIGHT INTO GREAT NORTH ROAD,TURN LEFT INTO MAIN STREET,TURN RIGHT INTO BAYLEY STREET,PROCEED STRAIGHT INTO SOUTHY STREET,PROCEED STRAIGHT INTO KEI ROAD,TURN LEFT INTO HOSPITAL ROAD TAXI RANK DROP OFF AND LOAD AND RETURN BACK SAME ROUTE TO THWATHWA EAST LASVEGAS TAXI RANK.
- 7.1.1.3 ETWATWA EAST LASVEGAS TAXI RANK (Origin), HOSPITAL ROAD TAXI RANK (NORTHMEAD) (Destination) GPEMMBTA0106(1001JI1000KP00051276)FROM ETWATWA EAST LASVEGAS TAXI RANK LOAD,PROCEED STRAIGHT INTO EISELEN STREET, TURN RIGHT INTO MADIKIZELA STREET,TURN RIGHT INTO HOLLFONTEIN ROAD TURN RIGHT INTO N12,OFF RAMP INTO SNAKE ROAD,TURN RIGHT INTO PRETORIA ROAD,TURN LEFT INTO 11TH STREET,TURN RIGHT INTO O'LLERYMEIL STREET DROP- OFF AND LOAD,PROCEED STRAIGHT INTO STOCKROS STREET,DROP OFF AND LOAD,PROCEED STRAIGHT INTO HANNEKOM STREET DROP OFF AND LOAD ALONG THE ROUTE,PROCEED STRAIGHT INTO OAKS STREET DROP OFF AND LOAD ALONG THE ROUTE,PROCEED STRAIGHT INTO HOSPITAL ROAD DROP OFF,PROCEED STRAIGHT INTO HOSPITAL ROAD DROP OFF,PROCEED STRAIGHT INTO HOSPITAL ROAD TAXI RANK DROP OFF AND LOAD AND RETURN BACK SAME ROUTE TO ETWATWA EAST LASVEGAS TAXI RANK.
- 7.1.1.3 ETWATWA WEST TAXI RANK (Origin), HOSPITAL ROAD TAXI RANK (NORTHMEAD) (Destination) GPEMMBTA0106A1(1001JI1000KP00051277)FROM BARCELONA TAXI RANK LOAD,PROCEED STRAIGHT INTO
  ETWATWA WEST TAXI RANK LOAD,PROCEED STRAIGHT INTO KOPIE MOTEBANG AVENUE,TURN RIGHT INTO
  HOLLFONTEIN ROAD,TURN RIGHT INTO N12,OFF RAMP INTO SNAKE ROAD,TURN RIGHT INTO PRETORIA
  ROAD,TURN LEFT INTO 11TH STREET,TURN RIGHT INTO O'LLERYMEIL STREET DROP- OFF AND
  LOAD,PROCEED STRAIGHT INTO STOCKROS STREET,DROP OFF AND LOAD,PROCEED STRAIGHT INTO
  HANNEKOM STREET DROP OFF AND LOAD ALONG THE ROUTE,PROCEED STRAIGHT INTO OAKS STREET
  DROP OFF AND LOAD ALONG THE ROUTE,PROCEED STRAIGHT INTO GREAT NORTH ROAD DROP OFF
  ALONG THE ROUTE,PROCEED STRAIGHT INTO HOSPITAL ROAD DROP OFF,PROCEED STRAIGHT INTO WEBB
  STREET DROP OFF,PROCEED STRAIGHT INTO HOSPITAL ROAD TAXI RANK DROP OFF AND LOAD AND
  RETURN BACK SAME ROUTE TO ETWATWA WEST TAXI RANK.
- 7.1.1.3 ETWATWA EAST LASVEGAS TAXI RANK (Origin), DUNSWART STATION TAXI RANK (Destination) GPEMMBTA0107(1001JI1000J200051278)FROM ETWATWA EAST LASVEGAS TAXI RANK LOAD,PROCEED
  STRAIGHT INTO EISELEN STREET,TURN RIGHT INTO MADIKIZELA STREET,PROCEED STRAIGHT AND TURN
  RIGHT INTO HOLLFONTEIN ROAD,TURN RIGHT INTO N12,OFF RAMP INTO ATLAS ROAD,TURN RIGHT INTO
  COMMISIONER STREET,PROCEED STRAIGHT INTO DUNSWARD STATION TAXI RANK DROP OFF AND LOAD
  AND RETURN BACK SAME ROUTE TO THWATHWA EAST LASVEGAS TAXI RANK.
- 7.1.1.3 ETWATWA WEST TAXI RANK (Origin), DUNSWART STATION TAXI RANK (Destination) GPEMMBTA0107A1(1001JI1000J300051279)FROM BARCELONA TAXI RANK LOAD,PROCEED STRAIGHT INTO
  TWATWA WEST TAXI RANK LOAD,PROCEED STRAIGHT INTO KOPIE MOTEBANG AVENUE,TURN RIGHT INTO
  HOLLFONTEIN ROAD,TURN RIGHT INTO N12,OFF RAMP INTO ATLAS ROAD, TURN RIGHT INTO COMMISIONER
  STREET,PROCEED STRAIGHT INTO DUNSWARD STATION TAXI RANK DROP OFF AND LOAD AND RETURN
  BACK SAME ROUTE TO TWATWA WEST TAXI RANK.
- 7.1.1.3 DAVEYTON CENTRAL TAXI RANK (Origin), FARAMEYER HOSPITAL ROAD TAXI RANK (Destination) GPEMMBTA0108(1000P81000KP00051280)FROM DAVEYTON CENTRAL TAXI RANK LOAD, PROCEED STRAIGHT
  INTO TURTON STREET, PROCEED STRAIGHT AND JOIN LURRIE ROAD, TURN LEFT INTO KERK
  STREET, PROCEED STRAIGHT INTO KINGSWAY ROAD, TURN RIGHT INTO PUTFONTEIN, PROCEED STRAIGHT
  INTO N12, TURN LEFT INTO TOM JONES STREET, TURN RIGHT INTO GREAT NORTH ROAD, TURN LEFT INTO
  MAIN ROAD, TURN RIGHT INTO BAILEY ROAD, PROCEED STRAIGHT AND JOIN MERCURY STREET, TURN RIGHT
  INTO SOUTHY STREET, PROCEED STRAIGHT INTO KEI STREET, PROCEED STRAIGHT INTO HOSPITAL ROAD
  TURN LEFT INTO HOSPITAL TAXI RANK DROP OFF AND LOAD AND RETURN BACK SAME ROUTE TO
  DAVEYTON CENTRAL TAXI RANK.
- 7.1.1.4 LAKESIDE TAXI RANK (Lake Side Mall) (Origin), NORTHMEAD TAXI RANK (Destination) GPEMMBTA0109(1000P21000J400051281)FROM BENONI LAKESIDE TAXI RANK LOAD, PROCEED STRAIGHT

INTO KEMPSTON STREET, TURN RIGHT INTO VOORTREKKER STREET, PROCEED STRAIGHT AND JOIN SEVENTH STREET, TURN RIGHT INTO WEBB STREET, PROCEED STRAIGHT AND JOIN HANNEKOM STREET, TURN LEFT INTO OAK STREET, PROCEED STRAIGHT AND JOIN BENONI ROAD, TURN RIGHT INTO QUEENSBERRY STREET DROP OFF AND LOAD, TURN LEFT AND TURN RIGHT INTO HIGH ROAD, PROCEED STRAIGHT INTO GREAT NORTH ROAD DROP OFF AND LOAD, TURN RIGHT INTO BAILEY STREET DROP OFF AND LOAD, PROCEED STRAIGHT INTO SOUTHY STREET DROP OFF AND LOAD, PROCEED STRAIGHT INTO MAIN ROAD, PROCEED STRAIGHT INTO NORTHMEAD TAXI RANK DROP OFF AND LOAD AND RETURN BACK SAME ROUTE BACK TO BENONI LAKESIDE TAXI RANK.

- 7.1.1.4 LAKESIDE TAXI RANK (Lake Side Mall) (Origin), FOURWAY STOP BP GARAGE TEMPORARY ALLOCATED TAXI RANK (BAPSFONTEIN) (Destination) GPEMMBTA0110(1000P21000P800051282)FROM BENONI LAKESIDE TAXI RANK LOAD, TURN RIGHT INTO VOORTREKKER STREET, PROCEED AND JOIN SEVENTH STREET, TURN RIGHT INTO FIFTH STREET, TURN LEFT INTO PRETORIA ROAD, PROCEED STRAIGHT INTO BAPSFONTEIN FOURWAY STOP BP GARAGE TEMPORARY ALLOCATED TAXI RANK DROP OFF AND LOAD AND RETURN BACK SAME ROUTE TO BENONI LAKESIDE TAXI RANK.
- 7.1.1.4 ETWATWA WEST TAXI RANK (Origin), BENONI TRAFFIC CIRCLE CORNER OF LIVERPOOL, BIRNMINGHAM & READING STREET (Destination) GPEMMBTA0116A1(1001JI1000XP00051288)FROM BARCELONA TAXI RANK LOAD, PROCEED STRAIGHT INTO ETWATWA WEST TAXI RANK LOAD, PROCEED STRAIGHT INTO KOPIE MOTEBANG AVENUE, TURN RIGHT INTO HOLLFONTEIN ROAD, TURN RIGHT INTO N12, OFF RAMP INTO TOM JONES, TURN RIGHT INTO HARPUR STREET DROP OFF AND LOAD, TURN LEFT INTO LIVERPOOL STREET DROP OFF AND LOAD, TURN LEFT INTO BIRMINGHAM ROAD DROP OFF AND LOAD, PROCEED STRAIGHT INTO TRAFFIC CIRCLE AT BIRMINGHAM, LIVERPOOL AND READING STREET DROP OFF AND LOAD AND RETURN BACK SAME ROUTE TO ETWATWA WEST TAXI RANK.
- 7.1.1.4 ETWATWA WEST TAXI RANK (Origin), BENONI TRAFFIC CIRCLE CORNER OF LIVERPOOL, BIRNMINGHAM & READING STREET (Destination) GPEMMBTA0116A2(1001JI1000XP00051289)FROM BARCELONA TAXI RANK LOAD, PROCEED STRAIGHT INTO ETWATWA WEST TAXI RANK LOAD, PROCEED STRAIGHT INTO KOPIE MOTEBANG AVENUE, TURN RIGHT INTO HOLLFONTEIN ROAD, TURN RIGHT INTO N12, OFF RAMP INTO SNAKE ROAD, TURN RIGHT INTO NEW MODDER ROAD, PROCEED STRAIGHT AND JOIN AMPHILL ROAD DROP OFF AND LOAD, TURN LEFT INTO KIMBOLTON ROAD DROP OFF AND LOAD, PROCEED STRAIGHT AND JOIN LIVERPOOL ROAD, TURN RIGHT INTO LURTON ROAD DROP OFF AND LOAD, TURN LEFT INTO BIRMINGHAM ROAD DROP OFF AND LOAD, PROCEED STRAIGHT INTO TRAFFIC CIRCLE AT BIRMINGHAM, LIVERPOOL AND READING STREET DROP OFF AND LOAD AND RETURN BACK SAME ROUTE TO ETWATWA WEST TAXI RANK.
- 7.1.1.4 LAS VEGAS TAXI RANK (ETWATWA) (Origin), ATLAS TAXI RANK (Destination) GPEMMBTA0135(1000PE1205LI00051298)FROM LASVEGAS TAXI RANK(ETWATWA) LOAD, TURN LEFT INTO
  EISELEN STREET, TURN RIGHT INTO MADIKIZELA STREET, TURN RIGHT INTO HOLLFONTEIN ROAD, TURN
  RIGHT INTO N12,OFF RAMP AND TURN RIGHT INTO ATLAS ROAD DROP OFF AND LOAD, TURN RIGHT INTO
  FINCH ROAD, TURN LEFT INTO FINCH ROADAT ATLAS TAXI RANK DROP OFF AND LOAD AND RETURN BACK
  SAME ROUTE TO LASVEGAS TAXI RANK(ETWATWA).
- 7.1.1.4 DAVEYTON MAIN TAXI RANK (Origin), MAMELODI DENNEBOOM TAXI RANK (Destination) GPEMMBTA0136(1000P81000PM10051299)FROM DAVEYTON MAIN TAXI RANK LOAD, TURN LEFT INTO EISELEN
  STREET, TURN LEFT INTO TURTON STREET PROCEED STRAIGHT AND JOIN LURRIE ROAD, TURN RIGHT INTO
  KERK STREET, TURN LEFT INTO GELDENHUIS ROAD, TURN RIGHT INTO R25 BAPSFONTEIN ROAD, TURN LEFT
  INTO WAPADRAND LYNWOOD ROAD, PROCEED STRAIGHT INTO SIMON VERMOOD ROAD, TURN RIGHT INTO
  WATLOO ROAD TURN RIGHT INTO TSAMAYA ROAD, TURN RIGHT INTO MAMELODI DENNEBOOM TAXI RANK
  DROP 0FF AND LOAD AND RETURN BACK SAME TO DAVEYTON MAIN TAXI RANK.
- 7.1.1.4 NORTHMEAD MALL TAXI RANK (Origin), DAVEYTON MAIN TAXI RANK (Destination) -GPEMMBTA0139(1000J41000P800051300)FROM NORTHMEAD MALL TAXI RANK LOAD, PROCEED STRAIGHT INTO SECOND STREET, TURN LEFT INTO FIFTH STREET, TURN RIGHT INTO SNAKE ROAD, TURN LEFT INTO N12, OFF-RAMP AND TURN LEFT INTO R51 PAUL KRUGER ROAD, TURN RIGHT INTO KINGSWAY ROAD, TURN LEFT INTO HEALD ROAD DROP OFF AND LOAD, TURN LEFT INTO PASWANE STREET DROP OFF AND LOAD, TURN LEFT INTO NGOMANE STREET DROP OFF AND LOAD, TURN RIGHT INTO SEHOKO STREET DROP OFF AND LOAD, PROCEED STRAIGHT INTO SIGALO STREET DROP OFF AND LOAD ALONG THE ROUTE, PROCEED STRAIGHT INTO TONGA STREET DROP 0FF ALONG THE ROUTE .PROCEED STRAIGHT INTO RAMZA STREET DROP OFF AND LOAD ALONG THE ROUTE, PROCEED STRAIGHT INTO DUNGENI STREET DROP OFF AND LOAD ALONG THE ROUTE, TURN RIGHT INTO GUMEDE STREETDROP OFF AND LOAD ALONG THE ROUTE, PROCEED STRAIGHT INTO TURTON STREET DROP OFF AND LOAD, PROCEED STRAIGHT INTO MOCKE STREET DROP OFF AND LOAD ALONG THE ROUTE, PROCEED STRAIGHT INTO EISELEN STREET DROP OFF AND LOAD, TURN RIGHT INTO SEYISO STREET DROP OFF AND LOAD, TURN RIGHT INTO MOLOKO STREET DROP OFF AND LOAD, TURN RIGHT INTO INAMA STREET DROP OFF AND LOAD, TURN LEFT INTO EISELEN STREET DROP OFF AND LOAD ALONG THE ROUTE, PROCEED STRAIGHT INTO DAVEYTON MAIN TAXI RANK DROP OFF AND LOAD AND RETURN BACK SAME ROUTE TO NORTHMEAD MALL TAXI RANK.

- 7.1.1.4 DAVEYTON MAIN TAXI RANK (Origin), SPRINGS STATION MAIN TAXI RANK (Destination) GPEMMBTA0142(1000P81000OS00051301)FROM DAVEYTON STATION TAXI RANK LOAD, TURN RIGHT INTO
  EISELEN STREET, PROCEED STRAIGHT INTO HEALD ROAD, TURN RIGHT INTO KINGSWAY ROAD, TURN LEFT
  INTO R51 PAUL KRUGER ROAD, TURN LEFT INTO FOURTH AVENUE DROP OFF AND LOAD, TURN RIGHT INTO
  FIRST AVENUE DROP OFF AND LOAD, TURN LEFT INTO FIRST STREET DROP OFF AND LOAD, PROCEED
  STRAIGHT INTO SPRINGS STATION TAXI RANK DROP OFF AND LOAD AND RETURN BACK SAME ROUTE TO
  DAVEYTON MAIN TAXI RANK.
- 7.1.1.4 DUNSWART STATION TAXI RANK (Origin), KINGSWAY TAXI RANK (Destination) GPEMMBTA0151(1000J31000P500051302)FROM DUNSWART STATION TAXI RANK LOAD, TURN LEFT INTO
  LINCOLN STREET, TURN RIGHT INTO BENLEY STREET, TURN LEFT INTO READING ROAD, TURN LEFT INTO
  LANCASTER STREET, TURN LEFT INTO R23, TURN RIGHT INTO MAIN REEF ROAD, TURN LEFT INTO R29, TURN
  LEFT INTO R51, DROP OFF AND LOAD, TURN LEFT INTO KINGSWAY TAXI RANK DROP OFF LOAD AND RETURN
  BACK SAME ROUTE TO DUNSWART STATION TAXI RANK.
- 7.1.1.4 ACTONVILLE CIRCLE TAXI RANK (Origin), KINGSWAY TAXI RANK (Destination) GPEMMBTA0153(1000BW1000P500051303)FROM ACTONVILLE CIRCLE TAXI RANK LOAD,PROCEED STRAIGHT
  INTO READING ROAD,TURN LEFT INTO LANCASTER ROAD,TURN LEFT INTO R23,TURN RTGHT INTO MAIN
  REEF ROAD,TURN LOEFT INTO R29,TURN LEFT INTO R51, DROP OFF AND LOAD,TURN LEFT INTO KINGSWAY
  TAXI RANK DROP OFF AND LOAD AND RETURN BACK SAME ROUTE TO ACTONVILLE CIRCLE TAXI RANK.
- 7.1.1.5 MAHAMBA TAXI RANK (Origin), KINGSWAY TAXI RANK (Destination) GPEMMBTA0154(1000BX1000P500051304)FROM APEX INDUSTRIAL TEMPORARY ALLOCATED TAXI RANK
  LOAD, PROCEED STRAIGHT INTO APEX STREET, TURN RIGHT INTO DE TROIT ROAD, PROCEED STRAIGHT
  INTO APEX ROAD, TURN LEFT INTO MAIN REEF ROAD, TURN RIGHT INTO R29, TURN LEFT INTO R51 DROP
  OFF AND LOAD, TURN LEFT INTO KINGSWAY TAXI RANK DROP OFF AND LOAD AND RETURN BACK SAME
  ROUTE TO APEX INDUSTRIAL TEMPORARY ALLOCATED TAXI RANK...

1) AOGPGP0117501 2) TJ MASENYA 5508025412088

 14 GOERGE DUFF STR, CEI, VANDERBAIJLPAKR, 1911

4) not available New OL

5) 1 x 22 (Seating)

6) Gazette Number: GPGWR164 (28 Sep 2015)

- 7.1.) Proposed List of Routes
- 7.1.1.) Scholar Transport
- 7.1.1.1. Vanderbijlpark (Vereeniging Rural) (Origin), Vanderbijlpark (Vereeniging Rural) (Destination) GPBRCEDUMASENYATJ1(1204UU1204UU00215008)THE CONVEYANCE OF EDUCATION SERVICES:
  NATIONAL ROUTE CODE:

BOARD ROUTE CODE:GPBRCEDUMASENYATJ

DESTINATION: To POLOKONG PRIMARY SCHOOL, LUMERIE PRIMARY SCHOOL, VAALPARK HIGH SCHOOL. ORIGIN: From SEBOKENG AND EVATON ares in Gauteng Province.

DESCRPTION: The Education service is specifically for the conveyance of learners, students, pre-school children, and supervisors between places of residence (their) and Education, institutions.

TIME-TABLES: The schedules for this service is as follows:

DEPARTURE TIMES:05H00 AM - 07H15 AM

RETURN TIMES:14H00 PM - 17H30 PM.

DETAILED ROUTE DESCRIPTION:

Departure from at 05H20, house no 14 George Duff street at Vanderbijlpark CE1. Proceed to Frikkie Meyer Boulevard, proceed towards North to Moshoeshoe Road at Sebokeng Township, load learner passengers at Sebokeng Hostel at 05h35, proceed to Cnr Sefatsa and lethale Streets to pick up learners, proceed to corner Bonatla and Moshoeshoe street for another pick up at 05h45, then proceed to Mataereng street next to Moloantoa garage for pick up at 05h50, then proceed straight to Lengweleng street into Zone 7, Vilakazi Street (Masenkeng) for another pick up of learners, proceed to Sebe street next Nkuta garage for another pick up at 06h00, then proceed to Bubezi street into Adams road for pick up, proceed straight to Mafatsane street at corner Wardroad for pick up at 06h10, then turn into corner Frederic street and Chemberlain street for pick up at 06h15, then proceed to corner Muthi House to pick up and proceed to Golden Highway and pick up, then on-ramp into Golden Highway towards Palm Springs, then into Palm springs Extension 1 pickup learners, proceed to Bervely Hills in Evaton Extension 3 and Ext 7 for another Pick up at 06h30. Then proceed to Extension 15 for pick up, then proceed straight to Boitumelo Section for another pick up at 06h45, then proceed to Polokong Section for pick up at 06h50 and Drop off at POLOKONG PRIMARY SCHOOL, then last pick up at Golden garden Section at 07h00, then proceed to the LUMIERE PRIMARY SCHOOL for drop off at 07h15 am. The return the same route in reverse at 14h30 pm to drop off learners at places of residence, last drop off at 17h30 pm. SERVICES CONDITIONS IMPOSED BY GAUTENG PROVINCIAL REGULATORY ENTITY:

1. This operating license is subject to all relevant provisions of the National Land Transport Act 05 of 2009, the National Land Transport Regulations of 2009, the Regulations of Gauteng Public Transport Regulatory Entity of 2011, National Road Traffic Act 93 of 1996, Regulations in terms of the National Road Traffic Act, 1996 and all the by-laws relevant to the local authorities where the operator operates.

- 2. A valid certificate of fitness (COF) must be submitted to the Board on an annual basis, that is, one year from the date of issue.
- 3. The distinguishing mark issued with the operating licence must be displayed on the vehicle at all times in the manner prescribed.
- 4. The operator is also allowed to transport individuals or groups of passengers (Learners and educators) to and from their educational institution on unscheduled trips that are concerned exclusively with education-related activities.
- 6. The holder of this operating licence must have in their vehicle, at all times, a completed passenger list reflecting the name, contact person, contact number and address of each passenger.
- 7. The vehicle that was approved for the operations shall not be altered without the the Gauteng Provincial Regulatory Entity approval.
- 8. The authority and conditions contained herein may be reviewed at any time.

NOTE: THESE CONDITIONS MUST BE DISPLAYED WITHIN THE VEHICLE AT ALL TIMES.

## 7.1.2.) Charter service

7.1.2.1. Pretoria (Origin), Pretoria (Destination) - GPBRCCHARTER02(1100HM1100HM00210425)THE CONVEYANCE OF : CHARTER TYPE SERVICES.

NATIONAL ROUTE CODE:

BOARD ROUTE CODE: GPBRCCHARTER02

DESTINATION: To points with a common destination within the boundaries of the Republic of South Africa and back to points within the province of Gauteng.

ORIGIN: From points situated within the Province of Gauteng.

DESCRIPTION: Trips must be between points situated within the Province of Gauteng to points with a common destination within the boundaries of the Republic of South Africa and transporting the same group back to the starting points within the Province of Gauteng.

. TIME-TABLE: Pre-arranged trips.

SERVICE CONDITIONS IMPOSED BY GAUTENG PROVINCIAL REGULATORY ENTITY:

- 1. This operating license is subject to all relevant provisions of the National Land Transport Act 05 of 2009, the National Land Transport Regulations of 2009, the Regulations of Gauteng Public Transport Regulatory Entity of 2011, National Road Traffic Act 93 of 1996, Regulations in terms of the National Road Traffic Act, 1996 and all the by-laws relevant to the local authority within the applicant's area of operation.
- 2. A valid certificate of fitness (COF) must be submitted to the Gauteng Provincial Regulatory Entity on an annual basis, that is, one year from the date of issue.
- 3. The vehicle that was approved for the operations shall not be altered without the approval of the Gauteng Provincial Regulatory Entity.
- 4. The distinguishing mark issued with the operating licence must be displayed on the vehicle at all times in the manner prescribed.
- 5. This service is for the conveyance of groups of passengers on pre-arranged trips including special events with a chauffer driven vehicle.
- 6. A "special event" means a cultural, marriage, funerals, religious, sporting (supporters or participants), recreational event, or any entertainment, conference, exhibition or show, which is to occur or be held on a specific day or a number of specific consecutive days at a predetermined venue or venues.
- 7. The vehicle must be marked in the prescribed manner.
- 8. In the case of a long distance service the holder must keep in the vehicle a complete passenger list as prescribed, namely, name of passenger, contact person, contact number and address.
- 9. The authority and conditions contained herein may be reviewed at any time.

NOTE: THESE CONDITIONS MUST BE DISPLAYED WITHIN THE VEHICLE AT ALL TIMES.

1) AOGPGP0117512 2) WT MATABOGE 6303010608083 6

3) PO BOX 5114, MOHLAKENG, CARLETONVILLE, 1766 RANDFONTEIN TAXI OWNERS ASSOCIATION

4) not available New OL

5) 1 x 13 (Seating)
Gazette Number: GPGWR164 (28 Sep 2015)

7.1.) Proposed List of Routes

7.1.1.) Minibus taxi-type service

7.1.1.1. RANDFONTEIN STATION MAIN TAXI RANK (Origin), RIETVLEI EXT 1 & 2 TAXI RANK (Destination) - GPWRDMRATOA1605(1001G11001G400050237)REITVLEI 1

FROM RANDFONTEIN STATION MAIN TAXI RANK, LOAD, TURN LEFT INTO RAILWAY STREET, TURN RIGHT INTO 9TH STREET, TURN LEFT INTO MAIN REEF ROAD, TURN RIGHT INTO R41 ROAD, PROCEED PASS REITVALLEI EXT 2&3, TURN RIGHT INTO SAN PIPER, PROCEED AND TURN LEFT INTO SWANNEVILL MAIN TAXI RANK, DROP OFF AND LOAD.

RETURN USING THE SAME ROUTE.

**REITVLEI 2** 

FROM RANDFONTEIN STATION MAIN TAXI RANK, LOAD TURN LEFT INTO RAILWAY STREET, TURN RIGHT INTO 9TH STREET, TURN LEFT INTO MAIN REEF ROAD, TURN RIGHT INTO R41 ROAD, PROCEED AND TURN RIGHT INTO BASHAAD AVENUE, DROP OFF, TURN RIGHT INTO THIRD AVENUE, DROP OFF, PROCEED AND TURN LEFT INTO REITVALEI MAIN TAXI RANK, DROP OFF AND LOAD

38

BACK THE SAME ROUTE.

7.1.1.2. RANDFONTEIN STATION MAIN TAXI RANK (Origin), PARK CITY MAIN TAXI RANK (Johannesburg) (Destination) - GPWRDMRATOA1604(1001G11000Z710050239)DEPARTURE FROM RANDFONTEIN STATION MAIN TAXI RANK, LOAD, TURN LEFT INTO RAILWAY STREET, PROCEED AND TURN RIGHT INTO NINETH STREET PROCEED AND TURN LEFT INTO R28 (MAIN REEF ROAD) UP TO THE ROBOTS, TURN RIGHT INTO R41, PROCEED AND PASS RIETVALLEI, PROCEED PASS LERATONG FOUR-WAY STOP, PROCEED PASS WITPOORTJIE, PROCEED PASS RODDEPOORT, PROCEED PASS ROBERTVILLE DROP OFF, PROCEED HIGHGATE DROP OFF, PROCEED PASS CRISIS STATION DROP OFF, PROCEED PASS LANGLAAGTE STATION, PROCEED PASS FORDSBURG, DROP OFF, PROCEED INTO MARKET STREET, PROCEED PASS WEST STREET DROP OFF, PROCEED PASS SOUR STREET, PROCEED PASS TO LOVEDAY STREET DROP OFF, PROCEED TO RISSIK STREET, DROP OFF, PROCEED TO KERK STREET DROP OFF, PROCEED AND TURN RIGHT INTO DE VILILERS, TURN LEFT INTO WANDERERS MAIN TAXI RANK, DROP OFF AND LOAD.

RETURN FROM PARK CITY TAXI RANK, TURN LEFT INTO WANDERERS STREET LEFT INTO WOLMARANS, PROCEED AND JOIN SMITH STREET, PROCEED AND JOIN M2 WEST, PROCEED TO MAIN REEF ROAD IN ROODEPOORT, PROCEED TO R41 UP TO RANDFONTEIN MAIN REEF ROAD, TURN LEFT INTO R28, TURN RIGHT INTO 8TH STREET TURN LEFT INTO RAILWAY STREET, TURN RIGHT INTO RANDFONTEIN MAIN TAXI RANK.

7.1.1.3. MOHLAKENG MAIN TAXI RANK (@ Four Square shopping complex) (Origin), RANDFONTEIN STATION MAIN TAXI RANK (and Village Street Taxi Rank) (Destination) - GPWRDMRATOA1601(1001FZ1001G000050240)FROM MOHLAKENG FOUR SQUARE MAIN TAXI RANK, LOAD, TURN LEFT INTO RALERATA STREET AND PROCEED THROUGH RALERATA STREET AND TURN LEFT INTO R559, AT 4-WAY STOP TURN RIGHT INTO R28, TURN RIGHT INTO FIRST STREET, PROCEED AND TURN LEFT INTO FEDLER STREET, TURN LEFT INTO RANDFONTEIN STATION MAIN TAXI RANK, DROP OFF AND LOAD.

ALTERNATIVELY AFTER R28, PROCEED AND TURN LEFT INTO SECOND STREET, TURN RIGHT INTO VILLAGE STREET, DROP OFF AND LOAD AT VILLAGE TAXI RANK, PROCEED AND TURN LEFT INTO SUTHERLAND STREET, PROCEED AND TURN RIGHT INTO FEDLER STREET AND TURN LEFT INTO THE RANDFONTEIN STATION MAIN TAXI RANK, DROP OFF AND LOAD.

AND RETURN BACK ON THE SAME ROUTE.

7.1.1.4. MOHLAKENG MAIN TAXI RANK (@ Four Square shopping complex) (Origin), KRUGERSDORP STATION MAIN TAXI RANK (Destination) - GPWRDMRATOA1627(1001FZ1001GA10050242)FROM MOHLAKENG FOUR SQUARE MAIN TAXI RANK, LOAD, TURN LEFT INTO RALERATA STREET, PROCEED AND TURN LEFT INTO R559, PROCEED TO FOURWAY STOP, TURN RIGHT INTO R28, PROCEED AND TURN LEFT INTO FIRST STREET, PROCEED TO T-JUNCTION, TURN RIGHT INTO FEDLER STREET, PROCEED INTO RAILWAY STREET, PROCEED TO DELMAS 3-WAY STOP, TURN LEFT INTO R28, PROCEED PASS UNCLE HARRY'S ROADHOUSE, PROCEED PASS ROBENSON STATION, PROCEED MILLSIDE STATION, DROP OFF AND LOAD, PROCEED TO WESTRAND MINE, DROP OFF AND LOAD, TURN LEFT INTO MONUMENT STREET, PROCEED AND TURN RIGHT INTO STATION STREET, DROP OFF AND LOAD, PROCEED AND TURN LEFT INTO KRUGERSDORP STATION MAIN TAXI RANK, PROCEED AND TURN LEFT INTO MARKET STREET, PROCEED AND TURN LEFT INTO MONUMENT STREET, PROCEED TO ACKERMANS STORE DROP OFF, PROCEED AND TURN LEFT INTO MONUMENT STREET, PROCEED TO KRUGERSDORP STATION MAIN TAXI RANK, DROP OFF AND LOAD.

RETURN ON SAME ROUTE

- 7.1.1.5. MOHLAKENG MAIN TAXI RANK (@ Four Square shopping complex) (Origin), GREENHILLS/ RANDGATE MAIN TAXI RANK (Destination) GPWRDMRATOA1624(1001FZ1001G900050244)FROM MOHLAKENG MAIN TAXI RANK AT FOURSQUARE SHOPPING MALL, LOAD, TURN LEFT INTO RALERATA STREET, PROCEED AND EXIT MOHLAKENG TOWNSHIP, TURN LEFT INTO R559, PROCEED AND TURN LEFT INTO R28 PROCEED AND JOIN MAIN REEF ROAD, PROCEED AND PASS RANDFONTEIN TOWN, PROCEED TO CENTRAL SHOPPING COMPLEX, DROP OFF AND LOAD, PROCEED TO DELMAS MILLING COMPNY, DROP OFF AND LOAD, TURN LEFT INTO CEMETARY ROAD, PROCEED AND TURN RIGHT INTO NOORD STREET, PROCEED OVER THE BRIDGE, PASS HOMESTEAD AVENUE, PROCEED AND TURN LEFT INTO GREENHILL AVENUE, DROP OFF AND LOAD, PROCEED TO GREENHILLS MAIN TAXI RANK, DROP OFF AND LOAD, PROCEED AND TURN RIGHT INTO STEGMAN STREET, DROP OFF AND LOAD, PROCEED AND TURN LEFT INTO UNIE STREET, PROCEED TO RANGRATE SPAR, DROP OFF AND LOAD, TURN LEFT INTO LAZAAR STREET, PROCEED INTO 6TH STREET, TURN RIGHT INTO TUBBS STREET, PROCEED AND TURN RIGHT INTO SUTHERLAND, PROCEED AND TURN RIGHT INTO TUBBS STREET, TURN LEFT INTO RANDFONTEIN STATION MAIN TAXI RANK. RETURN BACK USING SAME ROUTE
- 7.1.1.6. MOHLAKENG MAIN TAXI RANK (@ Four Square shopping complex) (Origin), RANDFONTEIN STATION MAIN TAXI

RANK ( VIA AUREUS INDUSTRIAL AREA) (Destination) - GPWRDMRATOA1623(1001FZ1001GB00050245)FROM MOHLAKENG MAIN TAXI RANK AT FOUR SQUARE SHOPPING MALL, LOAD, TURN LEFT INTO RALERATA STREET, PROCEED PAST MUNICIPALITY OFFICES, PROCEED EXITING MOHLAKENG LOCATION, TURN LEFT INTO R559, PROCEED AND CROSS R28 FOURWAY-STOP, PROCEED TURN LEFT INTO DODGE STREET, PROCEED TURN LEFT INTO STEYER STREET, PROCEED TO AUREUS, PROCEED TO PANELBEATERS, DROP OFF AND LOAD, PROCEED INTO FEDLER STREET, DROP OFF AND LOAD, PROCEED TURN LEFT INTO THE RANDFONTEIN STATION MAIN TAXI RANK, DROP OFF AND LOAD

ALTERNATIVELY: FROM R559; PROCEED WITH R559 PASS DODGE STREET AND TURN RIGHT INTO BUSSING STREET DROP OFF AND LOAD, PROCEED TO AUREUS, PROCEED AND TURN RIGHT INTO MERCEDES STREET, PROCEED TURN LEFT INTO FEDLER, PROCEED AND TURN LEFT INTO RANDFONTEIN MAIN TAXI RANK, DROP OFF AND LOAD.BACK THE SAME ROUTE

- 7.1.1.7. MOHLAKENG MAIN TAXI RANK (@ Four Square shopping complex) (Origin), COOKE 1,2 & 3 MINE MINI TAXI RANK (Destination) GPWRDMRATOA1622(1001FZ1001G800050248)FROM MOHLAKENG MAIN TAXI RANK AT FOURSQUARE SHOPPING MALL, LOAD, TURN RIGHT INTO RALERATA STREET, PROCEED PASS MUNICIPALITY OFFICES, PROCEED EXITING MOHLAKENG TOWNSHIP, TURN RIGHT INTO ZUURBEKOM ROAD, PROCEED PASS TOEKOMSRUS, PROCEED PASS MOHLAKENG EXTENSION SEVEN, PROCEED TURN RIGHT INTO COOKE 1 MINI TAXI RANK, DROP OFF AND LOAD, AND TURN BACK TO ZUURBEKOM ROAD, TURN RIGHT INTO ZUURBEKOM ROAD, PROCEED TURN RIGHT INTO ZUURBEKOM ROAD, PROCEED TURN RIGHT INTO COOKE 2 MINI TAXI RANK, DROP OFF AND LOAD, PROCEED TO COOKE 3 MINI TAXI RANK, DROP OFF AND LOAD, PROCEED TO COOKE 3 MINI TAXI RANK, DROP OFF AND LOAD.BACK SAME ROUTE.
- 7.1.1.8. MOHLAKENG MINI TAXI RANK (Origin), LERATONG HOSPITAL MAIN TAXI RANK (Destination) GPWRDMRATOA1603(1001G31001FB10050249)FROM MOHLAKENG MINI RANK AT RALERATA STREET, LOAD, PROCEED TO RALERATA STREET, TURN LEFT INTO R559 AND AT 4-WAY STOP TURN RIGHT INTO R28, PROCEED TO MAIN REEF ROAD, TURN RIGHT INTO LISTER STREET, DROP OFF AND LOAD AT SIR ALBERT HOSPITAL, PROCEED TO BHONGWENI VILLAGE, DROP OFF AND LOAD, PROCEED AND TURN RIGHT INTO OLD MAIN REEF ROAD, PROCEED TO AZAADVILLE, DROP OFF AND LOAD, PROCEED PASS POWER STATION, DROP OFF AND LOAD AT KAGISO MALL, PROCEED, PROCEED UNTILL T-JUNCTION, TURN RIGHT INTO GEBA ROAD, PROCEED TO THE ROBOTS, DROP OFF AND LOAD, TURN LEFT INTO MAIN REEF ROAD. PROCEED AND TURN LEFT INTO ADCOCK ROAD, PROCEED AND TURN LEFT INTO LERATONG HOSPITAL MAIN TAXI RANK, DROP OFF AND LOAD.

AND BACK THE SAME ROUTE

ALTERNATIVELY FROM MAIN REEF ROAD, PROCEED PASS LISTER STREET, PROCEED AND TURN RIGHT INTO OLD MAIN REEF ROAD AT UNCLE HARRY'S, PROCEED TO AZAADVILLE, DROP OFF AND LOAD, PROCEED PASS POWER STATION, DROP OFF AND LOAD AT KAGISO MALL, PROCEED, PROCEED UNTILL T-JUNCTION, TURN RIGHT INTO GEBA ROAD, PROCEED TO THE ROBOTS, DROP OFF AND LOAD, TURN LEFT INTO MAIN REEF ROAD. PROCEED AND TURN LEFT INTO ADCOCK ROAD, PROCEED AND TURN LEFT INTO LERATONG HOSPITAL MAIN TAXI RANK, DROP OFF AND LOAD. AND BACK THE SAME ROUTE

AFTER 8:30 AM: DEPARTURE COMMENSES FROM RANDFONTEIN STATION MAIN TAXI RANK AS FOLLOWS: TURN LEFT INTO RAILWAY STREET, PROCEED AND TURN LEFT INTO MAIN REEF ROAD. PROCEED AND TURN RIGHT INTO OLD MAIN REEF, PROCEED TO AZAADVILLE, DROP OFF AND LOAD, PROCEED PASS POWER STATION, DROP OFF AND LOAD AT KAGISO MALL, PROCEED, PROCEED UNTILL T-JUNCTION, TURN RIGHT INTO GEBA ROAD, PROCEED TO THE ROBOTS, DROP OFF AND LOAD, TURN LEFT INTO MAIN REEF ROAD. PROCEED AND TURN LEFT INTO ADCOCK ROAD, PROCEED AND TURN LEFT INTO LERATONG HOSPITAL MAIN TAXI RANK, DROP OFF AND LOAD AND BACK THE SAME ROUTE

- 7.1.1.9. RANDFONTEIN STATION MAIN TAXI RANK (Origin), KRUGERSDORP STATION MAIN TAXI RANK (Destination) GPWRDMRATOA1619(1001G11001GA10050250)FROM RANDFONTEIN STATION MAIN TAXI RANK, LOAD, TURN LEFT INTO RAILWAY STREET, PROCEED TO DELMAS 3-WAY STOP, TURN LEFT INTO R28 PASS UNCLE HARRY'S ROADHOUSE, DROP OFF AND LOAD, PROCEED TO ROBENSON STATION, DROP OFF AND LOAD, PROCEED TO MILLSIDE, DROP OFF AND LOAD, PROCEED TO WESTRAND MINE, DROP OFF AND LOAD, PROCEED AND TURN LEFT INTO MONUMENT STREET, PROCEED AND TURN RIGHT INTO STATION STREET, PROCEED TO KRUGERSDORP STATION RANK, PROCEED AND TURN LEFT INTO MARKET STREET, DROP OFF, PROCEED AND TURN LEFT INTO COMMISSIONER, PROCEED TO ACKERMANS STORE, DROP OFF, PROCEED AND TURN LEFT INTO MONUMENT STREET, PROCEED AND ENTER THE KRUGERSDORP STATION MAIN TAXI RANK, DROP OFF AND LOAD.

  BACK THE SAME ROUTE
- 7.1.1.1 RANDFONTEIN STATION MAIN TAXI RANK (Origin), WESTGATE SHOPPING MALL MAIN TAXI RANK (Destination) GPWRDMRATOA1602(1001G11001GC10050251)FROM RANDFONTEIN STATION MAIN TAXI RANK, LOAD, TURN LEFT INTO RAILWAY STREET, TURN LEFT INTO MAIN REEF ROAD R28 AND PROCEED UNTIL ROBOTS,

PROCEED AND JOIN WINDSOR ROAD, PROCEED AND TURN RIGHT INTO MAIN REEF ROAD TO ROODEPOORT, TURN LEFT INTO WILGESPRUIT ROAD, TURN RIGHT INTO WESTGATE SHOPPING COMPLEX AND TURN RIGHT AGAIN INTO THE WESTGATE MALL MAIN TAXI RANK, DROP OFF AND LOAD.RETURN USING SAME ROUTE

- 7.1.1.1 RANDFONTEIN STATION MAIN TAXI RANK (Origin), FINSBURY TEMPORARY ALLOCATED TAXI RANK (Destination) GPWRDMRATOA1612(1001G11001G700050253)FROM RANDFONTEIN STATION MAIN TAXI RANK, LOAD, TURN RIGHT INTO STATION STREET, PROCEED AND TURN RIGHT INTO STATION STREET, PROCEED AND TURN RIGHT INTO FEDLER STREET, PROCEED AND TURN RIGHT INTO MERCEDES ROAD, PROCEED AND TURN RIGHT INTO R559, PROCEED UNTIL FOURWAY-STOP, TURN RIGHT KOPER STREET, TURN LEFT INTO AMATOLA STREET, DROP OFF AND LOAD, PROCEED AND TURN RIGHT INTO BLOUBERG STREET, DROP OFF AND LOAD, PROCEED AND TURN RIGHT INTO DRAKENSBURG STREET, DROP OFF AND LOAD, PROCEED TO MARK STREET PASS FINSBURY TAXI RANK, DROP OFF AND LOAD, PROCEED AND TURN LEFT INTO PEACEHEAVEN TAXI RANK, DROP OFF AND LOAD, TURN RIGHT AND JOIN MARK STREET, PROCEED AND TURN RIGHT INTO STATION STREET, DROP OFF AND LOAD, PROCEED TO VLEIKOP, DROP OFF AND LOAD, PROCEED TAXI RANK AND BACK TO RANDFONTEIN STATION MAIN TAXI RANK.
- 7.1.1.1 RANDFONTEIN STATION MAIN TAXI RANK (Origin), WESTONARIA MAIN TAXI RANK (DAVIES STREET) (Destination) GPWRDMRATOA1618(1001G11000VO10050255)FROM RANDFONTEIN STATION MAIN TAXI RANK, LOAD, TURN RIGHT INTO STATION STREET, PROCEED AND TURN LEFT INTO SUTHERLAND STREET, PROCEED AND TURN RIGHT INTO MAIN REEF ROAD PROCEED EXITING RANDFONTEIN TOWN, PROCEED PASS MOHLAKENG, PROCEED PASS DONALDSON DAM, PROCEED PASS BEKKERSDAL ROAD, PROCEED AND TURN RIGHT INTO EDWARD STREET, DROP OFF, PROCEED TO FOURWAY STOP, DROP OFF, PROCEED PASS FOURWAY STOP, PROCEED INTO EDWARD STREET AND ENTER WESTONARIA MAIN TAXI RANK, DROP OFF AND LOAD.

## **RETURN ROUTE:**

TURN RIGHT INTO FORBES STREET, TURN LEFT INTO BOTHA STREET, TURN RIGHT INTO EDWARDS, AND PROCEED ON SAME ROUTE AS ON FORWARD TRIP FROM HERE ONWARDS.

- 7.1.1.1 RANDFONTEIN MAIN TAXI RANK (Origin), LENASIA MAIN TAXI RANK (JOHANNESBURG) (Destination) GPWRDMRATOA1606(1001G51001FY10050256)FROM RANDFONTEIN STATION MAIN TAXI RANK, LOAD, TURN
  RIGHT INTO STATION STREET, TURN LEFT INTO SUTHERLAND STREET, PROCEED AND TURN RIGHT INTO
  R28, PROCEED AND TURN LEFT INTO R559, PROCEED AND TURN RIGHT INTO R558, PROCEED AND TURN
  LEFT INTO LENASIA ROAD, PROCEED AND CROSS RAILWAY LINE, PROCEED AND TURN RIGHT INTO LENASIA
  DRIVE, DROP OFF, PROCEED AND TURN LEFT INTO ROSE AVENUE, DROP OFF, TURN LEFT INTO LENASIA
  MAIN TAXI RANK. DROP OFF AND LOAD.RETURN SAME ROUTE
- 7.1.1.1 RANDFONTEIN STATION MAIN TAXI RANK (Origin), VEREENIGING MAIN TAXI RANK (Destination) GPWRDMRATOA1611(1001G11001GD10050257)FROM RANDFONTEIN STATION MAIN TAXI RANK, LOAD, TURN RIGHT INTO STATION STREET, TURN LEFT INTO SUTHERLAND STREET, PROCEED AND TURN RIGHT INTO R28, PROCEED PASS MOHLAKENG TOWNSHIP, PROCEED PASS WESTONARIA, PROCEED PASS POORTJIE, PROCEED UNTIL T-JUNCTION, TURN RIGHT INTO GOLDEN HIGHWAY, TURN LEFT INTO MOSHOESHOE STREET IMMEDIATELY TURN RIGHT INTO ADAM ROAD, DROP OFF AND LOAD, PROCEED STRAIGHT TO SEBOKENG ZONE 14, DROP OFF AND LOAD, PROCEED TO VEREENIGING MAIN TAXI RANK ON BASE 24, DROP OFF AND LOAD.RETURN BACK WITH SAME ROUTE.
- 7.1.1.1 RANDFONTEIN STATION MAIN TAXI RANK (Origin), BRANDVLEI MINI TEMPORARY ALLOCATED TAXI RANK (Destination) GPWRDMRATOA1609(1001G11001G600050258)FROM RANDFONTEIN STATION MAIN TAXI RANK, LOAD, TURN RIGHT INTO STATION STREET, TURN LEFT INTO SUTHERLAND STREET, PROCEED TURN LEFT INTO POLLOCK STREET, PROCEED INTO 6TH STREET, PROCEED, TURN RIGHT INTO UNIE STREET IN RANDGATE, DROP OFF AND LOAD, PROCEED TURN LEFT INTO STEGMAN, PROCEED TURN RIGHT INTO BOTHA, PROCEED JOIN R41 PAST MASTER SHOPPING COMPLEX, DROP OFF AND LOAD, PROCEED PAST SUNGATE, DROP OFF AND LOAD, PROCEED PAST ELANDSVLEI DROP OFF AND LOAD, PROCEED PAST RAND RIDGE DROP OFF AND LOAD, PROCEED UP TO FOUWAY STOP, PROCEED PASS BRADVLEI TEMPORARY ALLOCATED TAXI RANK AND TURN LEFT INTO N14, DROP OFF AND LOAD AT SUNRISE SUPERMARKERT, PROCEED WITH N14 PAST DENNY'S MUSHROOM, DROP OFF AND LOAD, PROCEED TURN LEFT TO VOLSTRUISE R41, PROCEED PAST BOTHA FARM DROP OFF AND LOAD, RETURN TO BRANVLEI TEMPORARY ALLOCATED TAXI RANK, DROP OFF AND LOAD AND BACK SAME ROUTE TO RANDFONTEIN STATION MAIN TAXI RANK
- 7.1.1.1 RANDFONTEIN STATION MAIN TAXI RANK (Origin), CARLETONVILLE MAIN TAXI RANK (Destination) GPWRDMRATOA1613(1001G110000M10050259)FROM RANDFONTEIN STATION MAIN TAXI RANK, LOAD, TURN

RIGHT INTO STATION STREET, TURN LEFT INTO SUTHERLAND STREET, TURN RIGHT INTO FEDLER, PROCEED AND TURN RIGHT INTO MERCEDES ROAD, PROCEED AND TURN RIGHT INTO R559, PROCEED PASS FINSBURY, PROCEED PASS HIGHWAY SPAR, PROCEED PASS VLEIKOP, PROCEED AND TURN RIGHT INTO R501, PROCEED PASS BLYBANK, PROCEED AND JOIN RAILWAY STREET, PROCEED AND TURN LEFT INTO ANNAN ROAD, PROCEED AND TURN RIGHT AT FOURWAY STOP INTO ONYX DRIVE, TURN LEFT INTO CARLTONVILLE MAIN TAXI RANK, DROP OFF AND LOAD.RETURN USING SAME ROUTE

7.1.1.1 RANDFONTEIN STATION MAIN TAXI RANK (Origin), BARAGWANATH MAIN TAXI RANK (JOHANNESBURG) (Destination) - GPWRDMRATOA1620(1001G11001GE10050260)FROM RANDFONTEIN STATION MAIN TAXI RANK, LOAD, TURN RIGHT INTO STATION STREET, TURN LEFT INTO SUTHERLAND, PROCEED AND TURN RIGHT INTO R28, PROCEED AND TURN LEFT INTO R559, PROCEED AND TURN LEFT INTO ROODEPOORT ROAD, PROCEED UNTIL T-JUNCTION, TURN RIGHT INTO R558, PROCEED TO PROTEA GLEN, DROP OFF, PROCEED AND TURN LEFT INTO REDCURREN STREET, DROP OFF, PROCEED INTO NDABA ROAD, PROCEED TO T-JUNCTION, DROP OFF, TURN LEFT INTO OLD POSCHEFSTROOM ROAD, PROCEED AND TURN LEFT INTO BARAGWANATH MAIN TAXI RANK, DROP OFF AND LOAD.

RETURN BACK USING SAME ROUTE.

- 1) AOGPGP0117596 2) DP MAKHOBA 5512165672089
- 4) LGPGP0114383 Transfer of OL
- 6)

- 3) 239 KLAPSPRUNGER ROAD, GERMISTON, EKURHULENI, 1401 GREATER GERMISTON TAXI ASSOCIATION
- 5) 1 x 15 (Seating)

Gazette Number: GPGWR164 (28 Sep 2015)

- 7.1.) Proposed List of Routes
- 7.1.1.) Minibus taxi-type service
- 7.1.1.1. EASTGATE MAIN TAXI RANK @ THE SHOPPING CENTRE (Origin), ELANDSFONTEIN STATION TAXI RANK (Destination) GPEMM(GGTA)0901.A2(1001LD1000IP00055579)FROM EASTGATE SHOPPING CENTRE TAXI RANK LOAD, TURN LEFT INTO BRAADFORD ROAD, PROCEED STRAIGHT INTO N12, PROCEED STRAIGHT AND TURN LEFT INTO KRAFT ROAD, TURN LEFT INTO AMBER ROAD, TURN RIGHT INTO ELANDSFONTEIN STATION TAXI RANK.

RETURN ROUTE: TURN RIGHT INTO AMBER ROAD, TURN LEFT ITNO SERENADE STREET, TURN RIGHT INTO ATLAS ROAD, AND RETURN BACK SAME ROUTE TO EASTGATE SHOPPING CENTRE TAXI RANK.

7.1.1.2. EASTGATE MAIN TAXI RANK @ THE SHOPPING CENTRE (Origin), ELANDSFONTEIN STATION TAXI RANK (Destination) - GPEMM(GGTA)0901.A1(1001LD1000IP00055578)FROM EASTGATE SHOPPING CENTRE TAXI RANK LOAD, TURN RIGHT INTO BRAADFORD ROAD, TURN LEFT INTO NICOL ROAD, TURN RIGHT INTO ABROATH ROAD, TURN LEFT INTO SMITH ROAD, PROCEED STRAIGHT AND JOIN KLOOF, TURN LEFT INTO VAN BUREN STREET DROP OFF AND LOAD, PROCEED STRAIGHT AND JOIN NORTH REEF ROAD DROP OFF AND LOAD, TURN LEFT INTO SAM GREEN ROAD DROP OFF AND LOAD, PROCEED STRAIGHT AND JOIN TUNEY STREET, TURN LEFT INTO BARBARA STREET, TURN RIGHT INTO OLIFANTS STREET, PROCEED STRAIGHT AND JOIN SERENADE ROAD, TURN LEFT INTO ELANDFONTEIN STATION TAXI RANK DROP OFF AND LOAD.

RETURN ROUTE: TURN RIGHT INTO AMBER ROAD, TURN LEFT ITNO SERENADE STREET, TURN RIGHT INTO ATLAS ROAD, AND RETURN BACK SAME ROUTE TO EASTGATE SHOPPING CENTRE TAXI RANK.

7.1.1.3. EASTGATE MAIN TAXI RANK @ THE SHOPPING CENTRE (Origin), EDENMALL TAXI RANK (Destination) - GPEMM(GGTA)0902(1001LD1001MN00055580)FROM EAST GATE SHOPPING CENTRE TAXI RANK LOAD, TURN LEFT INTO BRAAD FORD STREET, TURN RIGHT INTO VISCOUNT ROAD, TURN LEFT INTO ABROATH ROAD, TURN LET INTO VAN DER LINDEN ROAD DROP OFF AND LOAD, TURN RIGHT INTO BOEING WEST DROP OFF AND LOAD, PROCEED STRAIGHT INTO CIVIC DRIVE DROP OFF AND LOAD, TURN LEFT INTO PEN HURST STREET DROP OFF AND LOAD, TURN RIGHT INTO FAIRWAY AVENUE DROP OFF AND LOAD, TURN RIGHT INTO MARAIS STREET DROP OFF AND LOAD, TURN LEFT INTO 1ST STREET DROP OFF AND LOAD, TURN RIGHT INTO 2ND STREET DROP OFF AND LOAD, TURN LEFT INTO VOORTREKKER STREET DROP OFF AND LOAD, TURN LEFT INTO EDENMALL TAXI RANK DROP OFF AND LOAD.

RETURN ROUTE: FROM EDENMALL TAXI RANK, TURN RIGHT INTO VOORTREKKER STREET, TURN RIGHT INTO 3RD STREET, TURN LEFT INTO 8TH STREET LOAD, TURN RIGHT INTO HOWARD ROAD DROP OFF AND LOAD, TURN LEFT INTO 1ST STREET AND RETURN BACK SAME ROUTE TO EASTGATE SHOPPING CENTRE TAXI RANK.

7.1.1.4. EASTGATE MAIN TAXI RANK @ THE SHOPPING CENTRE (Origin), ELANDSFONTEIN STATION TAXI RANK

42

(Destination) - GPEMM(GGTA)0901(1001LD1000IP00055577)FROM EASTGATE SHOPPING CENTRE TAXI RANK LOAD, TURN RIGHT INTO BRAADFORD ROAD, TURN LEFT INTO SMITH ROAD DROP OFF AND LOAD, PROCEED STRAIGHT INTO KLOOF STREET DROP OFF AND LOAD, TURN LEFT INTO VAN BUREN STREET DROP OFF AND LOAD, PROCEED STRAIGHT AND JOIN NORTH REEF ROAD DROP OFF AND LOAD, TURN LEFT INTO BARBARA ROAD DROP OFF AND LOAD, TURN RIGHT INTO ATLAS ROAD DROP OFF AND LOAD, TURN LEFT INTO CRAFT ROAD DROP OFF AND LOAD, TURN LEFT INTO AMBER STREET DROP OFF AND LOAD, TURN RIGHT INTO ELANDFONTEIN STATION TAXI RANK DROP OFF AND LOAD.

RETURN ROUTE: TURN RIGHT INTO AMBER ROAD, TURN LEFT INTO SERENADE STREET, TURN RIGHT INTO ATLAS ROAD, AND RETURN BACK SAME ROUTE TO EASTGATE SHOPPING CENTRE TAXI RANK.

7.1.1.5. GERMISTON STATION MAIN TAXI RANK (Origin), EASTGATE MAIN TAXI RANK @ THE SHOPPING CENTRE (Destination) - GPEMM(GGTA)0908(1001N31001LD00055596)FROM GERMISTON STATION TAXI RANK LOAD, TURN RIGHT INTO PLANTATION STREET, TURN RIGHT INTO RAND ROAD, TURN LEFT INTO PARK STREET , TURN LEFT INTO JACK STREET, TURN RIGHT INTO MEYER STREET, TURN LEFT INTO EXODUS STREET, TURN LEFT INTO MAIN REEF ROAD, PROCEED STRAIGHT AND JOIN STANHOPE STREET, TURN RIGHT INTO MULLINS STREET, TURN RIGHT INTO OXFORD ROAD DROP OFF AND LOAD, TURN LEFT INTO SMITH ROAD DROP OFF AND LOAD, TURN RIGHT INTO BRAADFORD ROAD DROP OFF , TURN LEFT INTO VISCOUNT ROAD, TURN LEFT INTO EASTGATE SHOPPING CENTRE TAXI RANK DROP OFF AND LOAD,

RETURN ROUTE: RETURN BACK SAME ROUTE UNTIL EXODUS STREET, PROCEED STRAIGHT AND JOIN VICTORIA STREET, TURN LEFT INTO JACK STREET, PROCEED STRAIGHT AND JOIN RAILWAY STREET, TURN LEFT INTO GERMISTON STATION TAXI RANK.

ALTERNATIVE RETURN ROUTE: FROM EASTGATE TAXI RANK, TURN LEFT INTO BRAAD FORD STREET, PROCEED STRAIGHT INTO N12, PROCEED STRAIGHT AND JOIN N3, OFF RAMP INTO REFINERY, TURN LEFT INTO JACK STREET AND RETURN BACK SAME ROUTE TO GERMISTON STATION TAXI RANK.

- 7.1.1.6. GERMISTON STATION MAIN TAXI RANK (Origin), EASTGATE MAIN TAXI RANK @ THE SHOPPING CENTRE (Destination) GPEMM(GGTA)0908.A1(1001N31001LD00055597)FROM GERMISTON STATION TAXI RANK LOAD, TURN RIGHT INTO HIGH ROAD, TURN RIGHT INTO PARK ROAD, TURN RIGHT INTO JOUBERT STREET, TURN LEFT INTO ODENDAAL ROAD, TURN RIGHT INTO MEYER STREET, PROCEED STRAIGHT AND JOIN RISSIK STREET, TURN LEFT INTO MAIN REEF ROAD DROP OFF AND LOAD, PROCEED STRAIGHT AND JOIN SHAMROCK ROAD DROP OFF AND LOAD, PROCEED STRAIGHT AND JOIN A.G. DE WET ROAD, DROP OFF AND LOAD, TURN LEFT INTO KLOOF ROAD DROP OFF AND LOAD, TURN RIGHT INTO KINGSROAD DROP OFF AND LOAD, TURN LEFT INTO VAN BUREN ROAD DROP OFF, TURN LEFT INTO VISCOUNT ROAD TURN LEFT INTO EASTGATE SHOPPING CENTRE TAXI RANK DROP OFF AND LOAD, AND RETURN BACK SAME ROUTE TO GERMISTON STATION TAXI RANK.
- 7.1.1.7. GERMISTON STATION MAIN TAXI RANK (Origin), EASTGATE MAIN TAXI RANK @ THE SHOPPING CENTRE (Destination) GPEMM(GGTA)0908.A2(1001N31001LD00055599)FROM GERMISTON STATION TAXI RANK LOAD, PROCEED STRAIGHT AND JOIN PLANTATION ROAD, TURN RIGHT INTO RAND ROAD, TURN LEFT INTO PARK STREET, TURN LEFT INTO JACK STREET, PROCEED STRAIGHT AND JOIN M2 WEST, PROCEED STRAIGHT AND JOIN N3 NORTH, VAN BUREN OFF RAMP DROP OFF AND LOAD, PROCEED STRSIGHT AND JOIN VANDEN LINDEN ROAD DROP OFF AND LOAD, TUTRN LEFT ITNO SMITH ROAD DROP OFF AND LOAD, TUTRN LEFT ITNO VISCOUNT ROAD, TURN LEFT INTO EAST GATE SHOPPING CENTRE DROP OFF AND LOAD AND RREWTURNBACK SAME ROUTE TO GERMISTON STATION TAXI RANK.
- 1) AOGPGP0117614 2) T MOYO 6611145335087

4) not available New OL

3) 1960 B ZOLA 2, P.O KWA-XUMA, SOWETO, 1868 MEADOWLANDS DUBE NOORD TAXI OWNERS ASSOCIATION

5) 1 x 13 (Seating)

Gazette Number: GPGWR164 (28 Sep 2015)

- 7.1.) Proposed List of Routes
- 7.1.1.) Minibus taxi-type service
- 7.1.1.1. Meadowlands (Zone1-10) (Diepkloof / Meadowlands) (Origin), BICCARD (Johannesburg CBD) (Destination) GPCOJ(MDN)5617(12058T1360LE00058532)FROM MEADOWLANDS SAUNDERS TEMPORARY ALLOCATED TAXI
  RANK(MANXUMALO) LOAD, PROCEED STRAIGHT INTO SAUNDERS STREET DROP OFF AND LOAD, TURN
  RIGHT INTO HEKROODT CIRCLE, TURN RIGHT AND JOIN SAUNDERS STREET DROP OFF AND LOAD, TURN
  RIGHT INTO MODISE STREET DROP OFF AND LOAD, PROCEED STRAIGHT INTO SOWETO HIGHWAY, TURN
  LEFT INTO MAIN ROAD, DROP OFF AND LOAD, PROCEED STRAIGHT INTO NEW CANADA ROAD DROP OFF

AND LOAD, TURN RIGHT INTO MAIN REEF ROAD DROP OFF AND LOAD, PROCEED STRAIGHT INTO COMMISSIONER STREET, PROCEED STRAIGHT INTO MARKET STREET, TURN LEFT INTO SAUER STREET, PROCEED STRAIGHT INTO QUEEN ELIZABETH STREET, TURN RIGHT INTO LEYDS STREET, TURN LEFT INTO BICAARD STREET TEMPORARY ALLOCATED TAXI RANK DROP OFF AND LOAD.

RETURN ROUTE: FROM TAXI RANK TURN LEFT INTO LEYDS STREET, TURN RIGHT INTO HARRISON STREET, TURN RIGHT INTO ANDERSON STREET, TURN LEFT INTO SIMMONDS STREET, TURN LEFT INTO BOOYENS ROAD, TURN RIGHT INTO HILLIARD STREET, TURN LEFT INTO EARP STREET, TURN RIGHT INTO OPHIR BOOYSENS ROAD, PROCEED STRAIGHT AND JOIN SOWETO HIGHWAY, PROCEED STRAIGHT INTO MODISE STREET, PROCEED STRAIGHT INTO VINCENT ROAD, TURN RIGHT INTO HEALD STREET, TURN LEFT INTO MASERU STREET, TURN RIGHT INTO FORBES STREET, PROCEED STRAIGHT INTO SOTEBA ZONE 9 TEMPORARY ALLOCATED TAXI RANK DROP OFF AND LOAD.

7.1.1.2. DUBE STATION (Origin), VAN ONSELEN (Meadowlands (Zone1-10)) (Destination) GPCOJ(MDN)5601(1001YE133N8000058475)FROM DUBE STATION TEMPORARY ALLOCATED TAXI RANK
LOAD,TURN RIGHT INTO UMKUZE STREET (CNR UMKHUZE AND BICKLEY STR), TURN LEFT FORBES
STREET,PROCEED STRAIGHT AND TURN LEFT INTOVAN ONSELEN ROAD,PROCEED STRAIGHT INTO MEZODO
TEMPORARY ALLOCATED TAXI RANK DROP OFF AND LOAD.

RETURN ROUTE: FROM TAXI RANK, TURN LEFT INTO VAN ONSELEN STREET CORNER VAN ONSELEN AND ROODEPOORT RD, TURN LEFT INTO BEER HALL, TURN RIGHT INTOI MASEU STREET DROP OFF AND LOAD, TURN RIGHT INTO FORBES STREET, PROCEED STRAIGHT AND JOIN VAN ONSELEN STREET, TURN LEFT INTO FORBES STREET, TURN RIGHT OINTO ODENDAAL ROAD DROP OFF AND LOAD, INTO DUBE STATION TEMPORARY ALLOCATED TAXI RANK.

7.1.1.3. DUBE STATION (Origin), VAN ONSELEN (Meadowlands (Zone1-10)) (Destination) GPCOJ(MDN)5601.A1(1001YE133N8000058511)5602 FROM DUBE STATION TEMPORARY ALLOCATED TAXI RANK
LOAD, TURN RIGHT INTO MKHUZE STREET, TURN LEFT INTO FORBES STREET, PROCEED STRAIGHT AND
TURN RIGHT INTO HEALD STREET DROP OFF AND LOAD, PROCEED STRAIGHT AND TURN LEFT INTO MASERU
STREET, PROCEED AND TURN LEFT AT THE WHITE CHURCH DROP OFF AND LOAD, TURN RIGHT INTO VAN
ONSELEN ROAD TO MEZODO TAXI RANK DROP OFF AND LOAD.

RETURN ROUTE:RETURN BACK THE SAME UNTIL CORNER FORBES STREET AND ODENDAAL ROAD, TURN RIGHT INTO ODENDAAL ROAD OR PROCEED STRAIGHT INTO CORNER BICKLEY AND NDLOVU ROAD.

- 7.1.1.4. DUBE STATION TAXI RANK @ c/o Kumalo Main Rd. and Xorile Street) (Origin), VAN ONSELEN (Meadowlands (Zone1-10)) (Destination) GPCOJ(MDN)5601.A2(1001YD133N8000058514)5602.A1 FROM DUBE STATION TEMPORARY ALLOCATED TAXI RANK LOAD, TURN RIGHT INTO MKHUZE STREET, TURN LEFT INTO FORBES STREET, PROCEED STRAIGHT AND TURN LEFT INTO VAN ONSELEN ROAD, PROCEED STRAIGHT INTO MEZODO TECHNICAL COLLEGE TEMPORARY ALLOCATED TAXI RANK(DOBSONVILLE) DROP OFF AND LOAD AND RETURN BACK SAME ROUTE TO DUBE STATION TEMPORARY ALLOCATED TAXI RANK.
- 7.1.1.5. Mzimhlophe Hostel (Modise & Fox Lake str) (Origin), VAN ONSELEN (Dobsonville) (Destination) GPCOJ(MDN)5602(10007H133Q0Y00058515)FROM MZIMHLOPHE HOSTEL TEMPORARY ALLOCATED TAXI RANK
  LOAD,TURN RIGHT INTO MODISE STREET,TURN LEFT INTO SAUNDERS ROAD,TURN LEFT INTO HEKROODT
  CIRCLE,TURN LEFT INTO SAUNDERS ROAD DROP OFF AND LOAD,TURN RIGHT INTO FORBES ROAD DROP
  OFF AND LOAD,TURN LEFT INTO VINCENT ROAD,TURN RIGHT INTO MNISI STREET DROP OFF AND
  LOAD,TURN RIGHT INTO MATLALA STREET,TURN LEFT INTO SIBEKO STREET,TURN RIGHT INTO VUZANE
  STREET,PROCEED STRAIGHT INTO MEZODO TECHNICAL COLLEGE TEMPORARY ALLOCATED TAXI
  RANK(DOBSONVILLE) DROP OFF AND LOAD.

RETURN ROUTE: FROM MEZODO TAXI RANK,PROCEED STRAIGHT INTO VAN ONSELEN STREET,TURN LEFT INTO VINCENT ROAD,PROCEED STRAIGHT AND JOIN MODISE STREET,TURN LEFT INTO MZIMHLOPHE HOSTEL.

7.1.1.6. Mzimhlophe Hostel (Modise & Fox Lake str) (Origin), VAN ONSELEN (Dobsonville) (Destination) - GPCOJ(MDN)5602.A1(10007H133Q0Y00058516)FROM MZIMHLOPHE HOSTEL TEMPORARY ALLOCATED TAXI RANK LOAD, TURN RIGHT INTO MODISE STREET, TURN LEFT INTO SAUNDERS ROAD, TURN LEFT INTO HEKROODT CIRCLE, TURN LEFT INTO SAUNDERS ROAD DROP OFF AND LOAD, TURN RIGHT INTO FORBES ROAD DROP OFF AND LOAD, PROCEED STRAIGHT INTO VAN ONSELEN ROAD, INTO MEZODO TECHNICAL COLLEGE TEMPORARY ALLOCATED TAXI RANK DOBSONVILLE DROP OFF AND LOAD.

RETURN ROUTE: FROM MEZODO TAXI RANK,PROCEED STRAIGHT INTO VAN ONSELEN STREET,TURN LEFT INTO VINCENT ROAD,PROCEED STRAIGHT AND JOIN MODISE STREET,TURN LEFT INTO MZIMHLOPHE HOSTEL.

7.1.1.7. ROODEPOORT - VAN ONSELEN (Origin), BARAGWANATH HOSPITAL MAIN TAXI RANK (Destination) - GPCOJ(MDN)5603(1A2S2D1001S300058517)FROM MEZODO TECHNICAL COLLEGE TEMPORARY ALLOCATED

TAXI RANK CORNER VAN ONSELEN AND ROODEPOORT ROAD LOAD,
ONSELEN STREET PROCEED STRAIGHT INTO VAN ONSELEN ROAD DROP OFF AND LOAD, TURN LEFT INTO
VINCENT ROAD DROP OFF AND LOAD, TURN RIGHT INTO ODENDAAL ROAD DROP OFF AND LOAD, TURN LEFT
INTO HEKROODT CIRCLE DROP OFF AND LOAD, TURN LEFT INTO MARSH STREET DROP OFF AND
LOAD, TURN LEFT INTO KENANG STREET, PROCEED STRAIGHT INTO HLONGWANE STREET, TURN RIGHT
INOT HENNESSY STREET DROP OFF AND LOAD, TURN LEFT INTO OLIVER STREET DROP OFF AND
LOAD, TURN LEFT INTO MOPHIRING STREET DROP OFF AND LOAD, TURN RIGHT INTO NKWANCA STREET
DROP OFF AND LOAD, TURN LEFT INTO ARMITAGE STREET DROP OFF AND LOAD, TURN RIGHT NKWANCA
STREET, TURN LEFT INTO MARTHA LOUW STREET, TURN RIGHT MOOKI STREET DROP OFF AND LOAD, TURN
LEFT INTO MASUPHA STREET DROP OFF , TURN RIGHT INTO IMMINK DRIVE DROP OFF AND LOAD, PROCEED
STRAIGHT AND TURN LEFT INTO "BARAGWANATH ROAD", TURN RIGHT INTO MOHLALA STREET, TURN LEFT
INTO "KENTUCKY" TURN LEFT INTO CHRIS HANI BARAGWANATH HOSPITALTAXI RANK DROP OFF AND LOAD.

RETURN ROUTE: FROM TAXI RANK TURN LEFT INTO :BARAGWANATH ROAD"TURN RIGHT INTO IMMINK ROAD, PROCEED STRAIGHT INTO IMMINK DRIVE, TURN LEFT INTO EBEN CUYLER AND PROCEED INTO JACK KLIPIN PROCEED INTO MASUPHA STREET AND TURN RIGHT INTO MOOKI STREET, TURN LEFT INTO MARTHA LOUW, TURN RIGHT INTO NKWANCA STREET, TURN LEFT INTO MOPHIRING STREET, TURN RIGHT INTO OLIVER STREET, TURN RIGHT INTO HENNESSY STREET, TURN LEFT INTO HLONGWANE STREET AND PROCEED INTO KENANG STREET AND TURN RIGHT INTO MASH STREET, TURN RIGHT INTO HEKROODT CIRCLE AND TURN RIGHT ODENDAAL STREET, TURN LEFT INTO VINCENT ROAD, TURN RIGHT INTO HEALD ROAD, TURN RIGHT INTO MASERU STREET, PROCEED AND TURN LEFT AT THE WHITE CHURCH, TURN RIGHT INTO VAN ONSELEN ROAD TO MEZODO TAXI RANK.

ALTENATIVE RETURN ROUTE: FROM TAXI RANK ,TURN LEFT INTO "BARAGWANATH ROAD",TURN RIGHT INTO IMMINK DRIVE, TURN LEFT INTO EBEN CUYLER PROCEED AND TURN LEFT INTO SOWETO HIGHWAY PROCEED STRAIGHT INTO VINCENT ROAD AND TURN RIGHT INTO HEALD ROAD ,TURN LEFT INTO MASERU STREET ,PROCEED AND TURN LEFT AT THE WHITE CHURCH ,TURN RIGHT INTO VAN ONSELEN ROAD TO MEZODO TAXI RANK .

SECOND ALTENATIVE RETURN ROUTE: FROM TAXI RANK TURN LEFT INTO :BARAGWANATH ROAD"TURN RIGHT INTO IMMINK ROAD, PROCEED STRAIGHT INTO IMMINK DRIVE, TURN LEFT INTO BEN NAUDE DRIVE, INTO JACK KLIPIN PROCEED INTO MASUPHA STREET AND TURN RIGHT INTO MOOKI STREET, TURN LEFT INTO MARTHA LOUW, TURN RIGHT INTO NKWANCA STREET, TURN LEFT INTO MOPHIRING STREET, TURN RIGHT INTO OLIVER STREET, TURN RIGHT INTO HENNESSY STREET PROCEED INTO VINCENT ROAD UNTIL MEZODO TAXI RANK.

- 7.1.1.8. PHEFENI TAXI RANK (Origin), HIGHGATE SHOPPING CENTRE TAXI RANK (Destination) GPCOJ(MDN)5604(1001VK1001XC00058518)FROM PHEFENI TAXI RANK CORNER NDLOVU AND BICKLEY ROAD
  LOAD, TURN LEFT INTO NDLOVU ROAD, PROCEED STRAIGHT AND TURN RIGHT INTO ODENDAAL ROAD DROP
  OFF AND LOAD, PROCEED STRAIGHT AND TURN RIGHT INTO HEKROODT CIRCLE DROP OFF AND LOAD, TURN
  RIGHT SAUNDERS ROAD DROP OFF AND LOAD, PROCEED STRAIGHT INTO MODISE ROAD DROP OFF AND
  LOAD, PROCEED STRAIGHT INTO SOWETO HIGHWAY, TURN LEFT INTO MAIN ROAD, PROCEED STRAIGHT
  INTO NEW CANADA ROAD DROP OFF AND LOAD, PROCEED STRAIGHT INTO COMMANDO ROAD, TURN LEFT
  INTO HIGHGATE TAXI RANK DROP OFF AND LOAD AND RETURN BACK SAME ROUTE TO PHEFENI TAXI RANK
  CORNER NDLOVU AND BICKLEY ROAD.
- 7.1.1.9. PHEFENI TAXI RANK (Origin), Croesus B (Edison & Kelvin) (Destination) GPCOJ(MDN)5605(1001VK1000E100058519)FROM PHEFENI TAXI RANK CORNER NDLOVU AND BICKLEY ROAD
  LOAD, TURN LEFT INTO NDLOVU ROAD,PROCEED STRAIGHT AND TURN RIGHT INTO ODENDAAL ROAD DROP
  OFF AND LOAD,PROCEED STRAIGHT AND TURN RIGHT INTO HEKROODT CIRCLE DROP OFF AND LOAD,
  TURN RIGHT SANDERS ROAD DROP OFF AND LOAD, PROCEED STRAIGHT INTO MODISE ROAD DROP OFF
  AND LOAD, PROCEED STRAIGHT INTO SOWETO HIGHWAY, TURN LEFT INTO MAIN ROAD, PROCEED
  STRAIGHT INTO NEW CANADA ROAD DROP OFF AND LOAD, PROCEED STRAIGHT INTO COMMANDO ROAD
  DROP OFF AND LOAD,TURN RIGHT MARAISBURG ROAD DROP OFF AND LOAD, TURN RIGHT INTO CORNER
  KELVIN STREET KELVIN AND EDISON ROAD AT CROESUS TEMPORARY ALLOCATED TAXI RANK DROP OFF
  AND LOAD AND RETURN BACK SAME ROUTE UNTIL SOWETO HIGHWAY AND JOIN VINCENT ROAD,TURN
  LEFT INTO ODENDAAL ROAD,PROCEED STRAIGHT AND TURN LEFT INTO HEKROODT CIRCLE,TURN LEFT
  INTO ODENDAAL ROAD,TURN LEFT INTO NDLOVU ROAD INTO TAXI RANK.
- 7.1.1.1 ROODEPOORT VAN ONSELEN (Origin), Johannesburg Taxi Rank (Destination) GPCOJ(MDN)5606(1A2S2D1000Z300058520)FROM MEZODO TECHNICAL COLLEGE TEMPORARY ALLOCATED TAXI RANK (DOBSONVILLE) LOAD, TURN RIGHT INTO VAN ONSELEN STREET, TURN LEFT INTO VAN ONSELEN CIRCLE DROP OFF AND LOAD, PROCEED STRAIGHT AND JOIN VAN ONSELEN STREET TURN LEFT INTO VINCENT STREET DROP OFF AND LOAD, PROCEED STRAIGHT INTO MODISE STREET, PROCEED STRAIGHT AND JOIN SOWETO HIGHWAY, TURN LEFT INTO MAIN ROAD, PROCEED STRAIGHT AND JOIN NEW CANADA ROAD, TURN RIGHT INTO MAIN REEF ROAD DROP OFF AND LOAD, TURN LEFT INTO LINK ROAD, TURN RIGHT INTO NEW CLARE ROAD, PROCEED STRAIGHT AND JOIN DEVILLE ROAD, PROCEED STRAIGHT AND JOIN PAARLSHOOP ROAD DROP OFF AND LOAD, PROCEED STRAIGHT AND JOIN MAIN ROAD DROP OFF AND LOAD, PROCEED STRAIGHT AND JOIN MAIN ROAD DROP OFF AND LOAD, PROCEED STRAIGHT AND JOIN MARKET STREET DROP OFF AND LOAD, TURN LEFT INTO NTEMI PILISO STREET DROP OFF AND LOAD, TURN

RIGHT IN TO BREE STREET DROP OFF AND LOAD, TURN LEFT INTO WANDERERS STREET DROP OFF AND LOAD, TURN RIGHT INTO PLEIN STREET, TURN LEFT INTO KLEIN STREET DROP OFF, TURN LEFT INTO THE BRIDGE TAXI RANK DROP OFF AND LOAD.

RETURN ROUTE: FROM TAXI RANK TURN LEFT INTO WANDERERS STREET, TURN RIGHT INTO DE VILIERS STREET, TURN LEFT INTO LOVEDAY STREET OR HARRISON STREET, TURN RIGHT INTO JEPPE STREET, TURN LEFT INTO MIRRIAM MAKEBA STREET, TURN RIGHT INTO PRESIDENT STREET, TURN LEFT INTO GOCH STREET, TURN RIGHT INTO MAIN STREET AND RETURN BACK SAME ROUTE TO MEZODO TECHNICAL COLLEGE TEMPORARY ALLOCATED TAXI RANK (DOBSONVILLE).

ALTERNATIVE RETURN ROUTE: FROM THE BRIDGE TAXI RANK, TURN LEFT INTO KING GEORGE STREET, TURN LEFT INTO WOLMARANS STREET, TURN LEFT INTO BICCARD STREET, PROCEED STRAIGHT AND JOIN SIMMONDS STREET, TURN RIGHT INTO COMMISSIONER STREET, PROCEED STRAIGHT AND JOIN MAIN REEF ROAD, TURN LEFT INTO NEW CANADA STREET, TURN RIGHT INTO SOWETO HIGHWAY, TURN LEFT INTO MPINGA STREET, TURN LEFT INTO HENNIS STREET, TURN RIGHT INTO RAMU STREET, PROCEED STRAIGHT AND JOIN MLAMBO STREET, TURN LEFT INTO MABITSELA STREET, TURN RIGHT INTO BICKLEY STREET AND NDLOVU STREET INTO THE TAXI RANK.

SECOND ALTERNATIVE RETURN ROUTE: FROM THE BRIDGE TAXI RANK, TURN LEFT INTO KING GEORGE STREET, TURN LEFT INTO WOLMARANS STREET, PROCEED STRAIGHT INTO M1 SOUTH, PROCEED STRAIGHT INTO M2 WEST, TURN LEFT INTO MAIN REEF ROAD DROP OFF AND LOAD, PROCEED STRAIGHT AND TURN LEFT INTO ROODEPOORT ROAD DROP OFF AND LOAD, TURN LEFT INTO MASERU STREET DROP OFF.

- 7.1.1.1 Ndingilizi B (Matlala Drive) (Origin), JOHANNESBURG METRO MALL TAXI RANK (Destination) -GPCOJ(MDN)5607(10006i1001RW00058521)FROM DOROTHY NYEMBE PARK (NDINGILIZA) TEMPORARY ALLOCÀTED TAXI RANK LOAD, TURN LEFT INTO MNISI STREET, TURN LEFT INTO VINCENT STREET, TURN RIGHT INTO FORBES ROAD, TURN LEFT INTO SAUNDERS ROAD DROP OFF AND LOAD, TURN RIGHT INTO HEKROODT CIRCLE, PROCEED STRAIGHT AND JOIN SAUNDERS ROAD, TURN RIGHT INTO MODISE STREET, PROCEED STRAIGHT AND JOIN SOWETO FREEWAY PROCEED STRAIGHT AND JOIN OPHIR BOYSEEN STREET, TURN LEFT INTO OPHIR STREET, PROCEED STRAIGHT INTO EARP STREET, PROCEED STRAIGHT AND JOIN WERBER, PROCEED STRAIGHT A ND JOIN WESTEX STREET, PROCEED STRAIGHT AND JOIN NTEMI PILISO STREET, TURN RIGHT INTO BREE STREET INTO METRO MALL TAXI RANK DROP OFF AND LOAD. RETURN ROUTE: FROM METRO MALL TAXI RANK TURN LEFT INTO PIM STREET, TURN LEFT INTO NTEMI PILISO STREET, TURN RIGHT INTO ANDERSON STREET, TURN LEFT INTO PAT MBATHA STREET TURN LEFT INTO FRASER STREET.TURN RIGHT INTO SOWETO HIGHWAY.PROCEED STRAIGHT AND TURN LEFT INTO KLIPSPRUIT VALLEY, TURN RIGHT INTO MARTHA LOUW, TURN RIGHT INTO NKWANCA STREET, TURN RIGHT INTO ARMITAGE STREET, PROCEED STRAIGHT AND JOIN MOKHELE STREET, .TURN LEFT INTO MNGOMEZULU STREET, TURN RIGHT INTO NTOMBELA STREET, TURN LEFT INTO NKWANCA STREET, TURN RIGHT INTO MOPHIRING STREET, TURN RIGHT INTO OLIVER STREET, PROCEED STRAIGHT INTO RAMU STREET TEMPORARY ALLOCATED TAXI RANK DROP OFF AND LOAD.
- 7.1.1.1 Meadowlands (Zone1-10) (Diepkloof / Meadowlands) (Origin), RANDBURG TAXI RANK (Destination) GPCOJ(MDN)5608(12058T1001NU00058522)FROM BEER HALL TEMPORARY ALLOCATED TAXI RANK(MEADOWLANDS) LOAD, TURN RIGHT INTO VAN ONSELEN STREET, PROCEED STRAIGHT INTO VINCENT STREET, PROCEED STRAIGHT AND JOIN MODISE STREET, PROCEED STRAIGHT AND JOIN SOWETO HIGHWAY ,PROCEED STRAIGHT AND JOIN N1 SOUTH, OFF RAMP INTO NASREC ,AND TURN RIGHT INTO RAND SHOW ROAD, TURN RIGHT INTO N1 NORTH PROCEED AND OFF RAMP AND TURN RIGHT INTO HANS STRYDOM DRIVE DROP OFF AND LOAD, PROCEED AND TURN LEFT INTO HILL STREET AND TURN RIGHT INTO KENT STREET, TURN LEFT INTO HARLEY STREET, PROCEED STRAIGHT INTO SELKIRK STREET ,TURN LEFT INTO JAN SMUTS STREET, TURN LEFT INTO RANDBURG TAXI RANK DROP OFF AND LOAD AND RETURN BACK SAME ROUTE TO BEER HALL TEMPORARY ALLOCATED TAXI RANK ,
- 7.1.1.1 Meadowlands (Zone1-10) (Diepkloof / Meadowlands) (Origin), RANDBURG TAXI RANK (Destination) GPCOJ(MDN)5608.A1(12058T1001NU00058523)FROM BEER HALL TEMPORARY ALLOCATED TAXI RANK(MEADOWLANDS) LOAD, TURN RIGHT INTO VAN ONSELEN STREET, PROCEED STRAIGHT INTO VINCENT STREET, PROCEED STRAIGHT AND JOIN MODISE STREET, PROCEED STRAIGHT AND JOIN SOWETO HIGHWAY, TURN LEFT INTO MAIN ROAD, PROCEED STRAIGHT I NTO NEW CANADA STREET, PROCEED STRAIGHT INTO COMMANDO STREET DROP OFF AND LOAD, TURN LEFT INTO MARAISBURG ROAD DROP OFF AND LOAD, ON RAMP INTO N 1 NORTH, AND OFF RAMP INTO HANS STRYDOM DRIVE DROP OFF AND LOAD, PROCEED STRAIGHT AND TURN LEFT INTO HILL STREET AND TURN RIGHT INTO KENT STREET DROP OFF AND LOAD, TURN LEFT INTO HARLEY STREET, PROCEED STRAIGHT INTO SELKIRK STREET, TURN LEFT INTO JAN SMUTS STREET, TURN LEFT INTO RANDBURG TAXI RANK DROP OFF AND LOAD AND RETURN BACK SAME ROUTE TO BEER HALL TEMPORARY ALLOCATED TAXI RANK,
- 7.1.1.1 Fordsburg (Central Region) (Origin), Johannesburg Taxi Rank (Destination) GPCOJ(MDN)5609(1205G61000Z300058524)FROM ORIENTAL PLAZA TEMPORARY ALLOCATED TAXI RANK AT
  MAIN STREET LOAD, TURN LEFT INTO GOCH STREET, TURN RIGHT INTO BREE STREET, PROCEED STRAIGHT
  AND TURN LEFT INTO WANDERERS STREET, TURN RIGHT INTO PLEIN STREET, TURN LEFT INTO KLEIN
  STREET, TURN LEFT INTO NOORD STREET AT THE BRIDGE DROP OFF AND LOAD AND RETURN BACK SAME
  ROUTE TO PLAZA TEMPORARY ALLOCATED TAXI RANK..

RETURN ROUTE: FROM THE BRIDGE TAXI RANK, TURN LEFT INTO KING GEORGE STREET, TURN LEFT INTO WOLMARANS STREET, PROCEED STRAIGHT INTO M1 SOUTH, PROCEED STRAIGHT INTO M2 WEST, TURN LEFT INTO MAIN REEF ROAD DROP OFF AND LOAD AT LEA GLEN, PROCEED STRAIGHT AND TURN LEFT INTO ROODEPOORT ROAD DROP OFF AND LOAD, TURN LEFT INTO MASERU STREET DROP OFF.

7.1.1.1 HEKROODT (Meadowlands (Zone1-10)) (Origin), JEPPE STATION TAXI RANK @ c/o John Page Drive and Main Street) (Destination) - GPCOJ(MDN)5610(134TST1001Y500058525)FROM HEKROODT CIRCLE TEMPORARY ALLOCATED TAXI RANK LOAD, TURN RIGHT INTO HEKROODT ROAD, TURN RIGHT INTO MARSH ROAD, TURN LEFT INTO KENANG STREET, PROCEED STRAIGHT AND JOIN HLONGWANE STREET, TURN RIGHT INTO HENNESSY STREET, TURN LEFT INTO RAMU STREET, TURN RIGHT INTO POKA STREET, TURN LEFT INTO CARR STREET, TURN RIGHT INTO MODISE ROAD, PROCEED STRAIGHT INTO SOWETO HIGHWAY, PROCEED STRAIGHT AND JOIN OPHIR BOYSENS STREET, TURN LEFT INTO OPHIR STREET, PROCEED STRAIGHT AND JOIN WESTEX STREET, TURN RIGHT INTO VILLAGE STREET, PROCEED STRAIGHT AND JOIN WEMMER JUBILLE STREET, TURN LEFT INTO END STREET, TURN RIGHT INTO MAIN STREET, PROCEED STRAIGHT AND TURN LEFT INTO JEPPE STATION TAXI RANK DROP OFF AND LOAD.

RETURN ROUTE:FROM THE TAXI RANK TURN LEFT INTO COMMISSIONER STREET, TURN LEFT INTO BETTY STREET, TURN RIGHT INTO PARK STREET, TURN LEFT INTO M2 WEST, OFF RAMP INTO SELBY /RISSIK STREET, PROCEED STRAIGHT INTO TRUMP STREET, TURN LEFT INTO BOOYSENS ROAD, TURN RIGHT INTO MERTZ STREET, TURN LEFT INTO SOWETO HIGHWAY, PROCEED STRAIGHT INTO MODISE STREET, PROCEED STRAIGHT INTO SAUNDERS ROAD, PROCEED STRAIGHT AND TURN LEFT INTO HEKROODT CIRCLE, TURN LEFT INTO SAUNDERS ROAD, TURN RIGHT INTO FORBES STREET, TURN LEFT INTO VINCENT STREET, TURN RIGHT INTO MNISI STREET, TURN RIGHT INTO MATLALA STREET, TURN LEFT INTO SIBEKO STREET, TURN RIGHT INTO VUZANI STREET INTO MEZODO TECHNICAL COLLEGE TEMPORARY ALLOCATED TAXI RANK.

7.1.1.1 CARR (Orlando West) (Origin), Nugget & Commissioner (Nugget & Commissioner) (Destination) GPCOJ(MDN)5611(134IEQ1000H300058526)FROM CARR TEMPORARY ALLOCATED TAXI RANK LOAD, TURN
RIGHT INTO VINCENT ROAD, PROCEED STRAIGHT INTO SOWETO HIGHWAY, PROCEED STRAIGHT AND JOIN
OPHIR BOYSENS STREET, TURN LEFT INTO OPHIR STREET, PROCEED STRAIGHT AND JOIN EARP
STREET, PROCEED STRAIGHT AND JOIN WESTEX STREET, PROCEED STRAIGHT INTO NTEMI PILISO STREET,
TURN RIGHT INTO MARKET STREET, TURN RIGHT INTO NUGGET STREET TEMPORARY ALLOCATED TAXI
RANK DROP OFF AND LOAD.

RETURN ROUTE: FROM TEMPORARY ALLOCATED TAXI RANK, TURN LEFT INTO COMMISSIONER STREET, TURN LEFT INTO SIMMONDS STREET, TURN LEFT INTO BOOYENS ROAD, TURN RIGHT INTO HILLIARD STREET, TURN LEFT INTO EARP STREET, TURN RIGHT INTO OPHIR BOOYSENS ROAD, PROCEED STRAIGHT AND JOIN SOWETO HIGHWAY, TURN LEFT INTO CARR STREET TEMPORARY ALLOCATED TAXI RANK.

7.1.1.1 PHEFENI TAXI RANK (Origin), JOHANNESBURG METRO MALL TAXI RANK (Destination) GPCOJ(MDN)5612(1001VK1001RW00058527)5614 FROM PHEFENI TAXI RANK CORNER NDLOVU AND BICKLEY
ROAD LOAD, TURN LEFT INTO NDLOVU ROAD, PROCEED STRAIGHT AND TURN RIGHT INTO ODENDAAL ROAD
DROP OFF AND LOAD, PROCEED STRAIGHT AND TURN RIGHT INTO HEKROODT CIRCLE DROP OFF AND
LOAD, TURN RIGHT SANDERS ROAD DROP OFF AND LOAD, PROCEED STRAIGHT INTO MODISE ROAD DROP
OFF AND LOAD, PROCEED STRAIGHT AND JOIN SOWETO FREEWAY, PROCEED STRAIGHT AND JOIN OPHIR
BOYSEEN STREET, TURN LEFT INTO OPHIR STREET, PROCEED STRAIGHT INTO EARP STREET, PROCEED
STRAIGHT AND JOIN WERBER, PROCEED STRAIGHT AND JOIN NTEMI PILISO STREET, TURN RIGHT INTO BREE STREET INTO METRO MALL TAXI RANK DROP OFF AND
LOAD.

RETURN ROUTE: FROM METRO MALL TAXI RANK TURN LEFT INTO PIM STREET, TURN LEFT INTO NTEMI PILISO STREET, TURN RIGHT INTO ANDERSON STREET, TURN LEFT INTO PAT MBATHA STREET TURN LEFT INTO FRASER STREET, TURN RIGHT INTO SOWETO HIGHWAY, TURN LEFT INTO MPINGA STREET, TURN LEFT INTO HENNIS STREET, TURN RIGHT INTO RAMU STREET, PROCEED STRAIGHT AND JOIN MLAMBO STREET, TURN LEFT INTO MABITSELA STREET, TURN RIGHT INTO BICKLEY STREET AND NDLOVU STREET INTO THE TAXI RANK,

- 7.1.1.1 Meadowlands (Zone1-10) (Diepkloof / Meadowlands) (Origin), Booysens C (Booysens & Menz) (Destination) GPCOJ(MDN)5613(12058T10009C00058528)FROM MANXUMALO TEMPORARY ALLOCATED TAXI RANK LOAD, PROCEED STRAIGHT AND JOIN HEKROODT CIRCLE DROP OF AND LOAD, TURN RIGHT INTO SAUNDERS ROAD DROP OFF AND LOAD, TURN RIGHT INTO MODISE ROAD DROP OFF AND LOAD, PROCEED STRAIGHT AND JOIN SOWETO HIGHWAY, TURN RIGHT INTO MERTZ STREET DROP OFF AND LOAD, TURN RIGHT INTO BOOYSENS TEMPORARY ALLOCATED TAXI RANK DROP OFF AND LOAD AND RETURN BACK SAME ROUTE TO MANXUMALO TEMPORARY ALLOCATED TAXI RANK.
- 7.1.1.1 Meadowlands (Zone1-10) (Diepkloof / Meadowlands) (Origin), END JEPPE (Destination) GPCOJ(MDN)5614(12058T1A4P8W00058529)FROM ZONE 5 SHOPS IN NDLOVU ROAD,TURN RIGHT INTO ODENDAAL TURN RIGHT INTO HEKROODT CIRCLE,TURN RIGHT AND JOIN SAUNDERS STREET DROP OFF AND

LOAD, TURN RIGHT INTO MODISE STREET DROP OFF AND LOAD, PROCEED STRAIGHT INTO SOWETO HIGHWAY, TURN LEFT INTO MAIN ROAD, DROP OFF AND LOAD, PROCEED STRAIGHT INTO NEW CANADA ROAD DROP OFF AND LOAD, TURN RIGHT INTO MAIN REEF ROAD DROP OFF AND LOAD, PROCEED STRAIGHT INTO COMMISSIONER STREET, PROCEED STRAIGHT INTO MARKET STREET, DROP OFF AND LOAD AND PROCEED AND TURN LEFT INTO END STREET AND TURN LEFT INTO JEPPE STREET DROP OFF AND LOAD TEMPORARY ALLOCATED TAXI RANK.

RETURN ROUTE :FROM JEPPE AND END TEMPORARY ALLOCATED TAXI RANK PROCEED INTO JEPPE STREET AND TURN LEFT INTO MOOI STREET AND ON RAMP INTO M2 WEST ,OFF RAMP INTO RISSIK /SELBY ,PROCEED STRAIGHT INTO TRUMP STREET,TURN LEFT INTO BOOYSENS ROAD,TURN RIGHT INTO MERTZ STREET,TURN LEFT INTO SOWETO HIGHWAY,PROCEED AND TURN LEFT INTO MABASOTHO,PROCEED INTO MPINGA AND TURN LEFT INTO HENNESSY STREET,TURN RIGHT INTO RAMU STREET ,PROCEED INTO MLAMBO STREET AND TURN LEFT INTO MABITSELA STREET AND TURN RIGHT INTO BICKLEY STREET,TURN RIGHT INTO NDLOVU DROP OFF LOAD AT ROAD TEMPORARY ALLOCATED TAXI RANK.

- 7.1.1.2 Meadowlands (Zone1-10) (Diepkloof / Meadowlands) (Origin), Fordsburg (Central Region) (Destination) GPCOJ(MDN)5615(12058T1205G600058530)FROM MEADOWLANDS GAS HOUSE LOAD, TURN LEFT INTO VINCENT ROAD, PROCEED STRAIGHT INTO MODISE STREET, PROCEED STRAIGHT INTO SOWETO HIGHWAY, TURN LEFT INTO MAIN ROAD DROP OFF AND LOAD, PROCEED STRAIGHT INTO NEW CANADA ROAD, TURN RIGHT INTO MAIN REEF ROAD, TURN LEFT INTO PRODUCTION STREET, OR CHURCH STREET, TURN RIGHT INTO INDUSTRIAL STREET, TURN LEFT INTO CHURCH STREET, TURN RIGHT INTO CENTRAL ROAD, PROCEED STRAIGHT INTO MAIN STREET DROP OFF AND LOAD AND RETURN BACK SAME ROUTE TO GAS HOUSE TEMPORARY ALLOCATED TAXI RANK.
- 7.1.1.2 Meadowlands (Zone1-10) (Diepkloof / Meadowlands) (Origin), Johannesburg Taxi Rank (Destination) GPCOJ(MDN)5616(12058T1000Z300058531)FROM MARKET TEMPORARY ALLOCATED TAXI RANK, TURN RIGHT
  INTO SHINKHOVA STREET AND TURN LEFT INTO VINCENT STREET, TURN RIGHT INTO FORBES ROAD, TURN
  LEFT INTO SAUNDERS ROAD DROP OFF AND LOAD, TURN RIGHT INTO HEKROODT CIRCLE, PROCEED
  STRAIGHT AND JOIN SAUNDERS ROAD, TURN RIGHT INTO MODISE STREET, PROCEED STRAIGHT AND JOIN
  SOWETO FREEWAY, PROCEED STRAIGHT AND JOIN OPHIR BOYSEEN STREET, TURN LEFT INTO OPHIR
  STREET, PROCEED STRAIGHT INTO EARP STREET, PROCEED STRAIGHT AND JOIN WERBER, PROCEED
  STRAIGHT AND JOIN WESTEX STREET, PROCEED STRAIGHT AND JOIN NTEMI PILISO STREET, TURN RIGHT
  INTO BREE STREET, PROCEED AND TURN LEFT INTO KLEIN STREET DROP OFF LOAD AT THE BRIDGE TAXI
  RANK

RETURN ROUTE: FROM THE BRIDGE TAXI RANK, TURN LEFT INTO KING GEORGE STREET, TURN LEFT INTO WOLMARANS STREET, TURN LEFT INTO BICCARD STREET, PROCEED STRAIGHT AND JOIN SIMMONDS STREET, TURN LEFT INTO BOOYENS ROAD, TURN RIGHT INTO HILLIARD STREET, TURN LEFT INTO EARP STREET, TURN RIGHT INTO OPHIR BOOYSENS ROAD, PROCEED STRAIGHT AND JOIN SOWETO HIGHWAY, PROCEED STRAIGHT INTO MODISE STREET, PROCEED STRAIGHT INTO SAUNDERS ROAD, TURN RIGHT INTO HEKROODT CICLE, TURN RIGHT VAN ONSELEN STREET AND LEFT INTO SHINKOVA STREET AND TURN RIGHT INTO FORBES, LEFT INTO MKHARI, LEFT INTO ZONE 10 COMMUNITY HALL, RIGHT INTO SINKHOVA INTO TEMPORARY ALLOCATED MARKET TAXI RANK AND DROP OFF AND LOAD.

- 1) AOGPGP0117617 2) MN MBATHA 5604025258082
  - 6
- 4) LGPGP0159325 Amendment of Route
- 6)

- 3) 688 EXTENSION 1, ORANGEFARM, ORANGEFARM, 1805 ORANGE FARM UNITED TAXI ASSOCIATION
- 5) 1 x 15 (Seating)

Gazette Number: GPGWR164 (28 Sep 2015)

- 7.1.) Proposed List of Routes
- 7.1.1.) Minibus taxi-type service
- 7.1.1.1. Stredsford Station (Stretsford Station) (Origin), EVATON MAIN TAXI RANK(BUS TERMINUS) (Destination) -GPCOJ(OFUTA)6318(1000351001JB10058550)FROM STREDFORD STATION TAXI RANK, LOAD, PROCEED INTO STATION ROAD, TURN LEFT INTO GOLDEN HIGHWAY, PROCEED INTO TIRO ROAD, PROCEED INTO ADAMS ROAD, PROCEED TO MACHAINENG / LAKESIDE AND BACK USING SAME ROUTE
- 7.1.1.2. ORANGE FARM BLUE TAXI RANK (Origin), Orange Farm (Ennerdale / Orange Farm) (Destination) -GPCOJ(OFUTA)6319(10021H1205TQ00058551)FROM ORANGE FARM BLUE TAXI RANK, STRATFORD STATION, TO ALL EXTENSIONS OF ORANGE FARM, DRIEZIEK, LAKESIDE AND BACK.
- 7.1.1.3. ORANGE FARM BLUE TAXI RANK (Origin), Lenasia B (Lenasia & Rose) (Destination) GPCOJ(OFUTA)6314(10021H10003M00119637)FROM ORANGE FARM BLUE TAXI RANK, LOAD, TURN RIGHT INTO
  LINK ROAD, PROCEED AND TURN RIGHT INTO GOLDEN HIGHWAY, PASS FINETOWN, PAS LENASIA SOUTH,
  PASS LAWLEY, PROCEED INTO LENASIA B TAXI RANK DROP OFF AND LOAD
- 7.1.1.4. Thulamtwana (Weilers farm) (Origin), LENASIA STATION MAIN TAXI RANK (Destination) GPCOJ(OFUTA)6315(10003C1001HJ00119638)FROM THULAMNTWANA TAXI RANK, LOAD, PROCEED AND TURN

48

LEFT INTO WALKERVILLE ROAD, PROCEED AND TURN LEFT INTO GRASMERE ROAD, PROCEED AND TURN RIGHT INTO TOWN ROAD, PASS MAGSON MANNOR, AND CROSS GOLDEN HIGHWAY ROBBOTS, PROCEED TO FINETOWN ROBOTS, TURN RIGHT INTO K43, PASS LENASIA SOUTH, PASS, LAWLEY AND PROCEED INTO LENASIA STATION TAXI RANK, OFFLOAD AND LOAD.

7.1.1.5. ORANGE FARM BLUE TAXI RANK (Origin), CROESUS TAXI RANK (Destination) GPCOJ(OFUTA)6301(10021H1001VR00058534)FROM ORANGE FARM EXTENSION 2 BLUE TAXI RANK, LOAD,
TURN RIGHT INTO GOLDEN HIGHWAY, TURN RIGHT INTO R557, TURN LEFT INTO N1, PROCEED AND TURN
RIGHT INTO MARAISBURG ROAD, TURN RIGHT INTO KELVIN STREET, TURN LEFT INTO EDISON ROAD, TURN
RIGHT INTO NEW 3 ROAD, TURN RIGHT INTO MAIN REEF ROAD, PROCEED TO CROESUS TAXI RANK, (CNR
MAIN REEF AND KELVIN STREET) DROP OFF AND LOAD.

#### RETURN

FROM CROESUS TAXI RANK, LOAD, TURN LFTE INTO MAIN REEF ROAD, TURN LEFT INTO NEW 3 ROAD, TURN RIGHT INTOKELVIN STREET, TURN LEFT INTO MARAISBERG ROAD, TURN LEFT INTO N1, PROCEED AND TURN RIGHT INTO R557, MAKE A U-TURN ON R557 AND TURN LEFT INTO GOLDEN HIGHWAY, TURN LEFT INTO STREET, PROCEED AND ENTER ORANGE FARM EXTENSION 2 BLUE TAXI RANK, DROP OFF AND LOAD.

- 7.1.1.6. Finetown B (Tweedelaan & Phillip str) (Origin), BREE NUGGET (Destination) GPCOJ(OFUTA)6302(10003B1A4P8V00058535)FROM ORANGE FARM FINE TOWN B TAXI RANK, LOAD, PROCEED
  INTO BROAD ROAD, TURN RIGHT INTO FIFTH AVENUE, PROCEED INTO PHILLIPS AVENUE, TURN RIGHT INTO
  R557, TURN LEFT INTO GOLDEN HIGHWAY, PROCEED INTO M1 NORTH, PROCEED INTO M2 EAST, PROCEED
  AND TURN LEFT INTO WEST STREET, PROCEED INTO VILLAGE ROAD, PROCED INTO SAUER STREET, TURN
  RIGHT INTO BREE STREET, PROCEED TO TAXI RANK, (CNR BREE AND NUGGET STREET)
- 7.1.1.7. ORANGE FARM BLUE TAXI RANK (Origin), THOKOZA HOSPITAL TAXI RANK (Destination) GPCOJ(OFUTA)6303(10021H1001YN10058536)6303 FROM EXTENSION 2 BLUE TAXI RANK, LOAD, PROCEED
  INTO STREET, TURN RIGHT INTO GOLDEN HIGHWAY, TURN RIGHT INTOR554, TURN LEFT INTOR26, PROCEED
  INTO VEREENIGING ROAD, TURN RIGHT INTO MAIN ROAD, PROCEED INTO DUIKER ROAD, PROCEED INTO
  SWARTKOPIES ROAD, PROCEED AND TURN RIGHT INTO POTGIETER STREET, TURN RIGHT INTO BOSWORTH
  STREET, PROCEED INTO KUMALO STREET, PROCEED AND ENTER THOKOZA TAXI RANK, (CNR POTGIETER
  AND BOSWORTH STREET), DROP OFF AND LOAD.

RETURN BACK USING SAME ROUTE

7.1.1.8. ORANGE FARM TAXI RANK (Origin), BANKET - HANCOCK (Destination) GPCOJ(OFUTA)6304(1001YY1A441N00058537)FROM EXTENSION 10 ORANGE FARM, LOAD, PROCEED INTO
STREET, TURN RIGHT INTO R551, TURN RIGHT INTO GOLDEN HIGHWAY, PROCEED INTO M1 NORTH,
PROCEED AND TURN LEFT INTO BOOYSENS ROAD, PROCEED INTO SAUER STREET, TURN LEFT INTO JEPPE
STREET, TURN RIGHT INTO WEST STREET, TURN RIGHT INTO BREE STREET, TURN LEFT INTO NUGGET
STREET, TURN LEFT INTO HANCOCK STREET, PROCEED AND ENTER HANCOCK AND CLAIM STREET TAXI
RANK, DROP OFF AND LOAD.

# RETURN ROUTE

FROM JOHANNESBURG CBD, HANCOCK AND BANKETT STREET TAXI RANK, LOAD, PROCEED INTO HANCOCK STREET, TURN LEFT INTO CLAIM STREET, PROCEED INTO MOOI STREET, TURN RIGHT INTO M2 WEST, PROCEED INTO M1 SOUTH, PROCEED INTO N12 WEST, PROCEED INTO GOLDEN HIGHWAY, TURN LEFT INTO R551, TURN LEFT INTO UNKNOWN STREET, PROCEED AND ENTER ORANGE FARM EXTENSION 10 TAXI RANK, DROP OFF AND LOAD.

7.1.1.9. ORANGE FARM TAXI RANK (Origin), JOHANNESBURG METRO MALL TAXI RANK (Destination) GPCOJ(OFUTA)6305(1001YY1001RW00058538)FROM EXTENSION 10 ORANGE FARM, LOAD, PROCEED INTO
STREET, TURN RIGHT INTO R551, TURN RIGHT INTO GOLDEN HIGHWAY, PROCEED INTO M1 NORTH,
PROCEED AND TURN LEFT INTO BOOYSENS ROAD, PROCEED INTO SAUER STREET, TURN LEFT INTO JEPPE
STREET, TURN RIGHT INTO WEST STREET, TURN RIGHT INTO BREE STREET, TURN LEFT INTO SAUER
STREET, PROCEED AND ENTER JHB METRO MALL TAXI RANK, (CNR SAUER AND PIM STREET), DROP OFF
AND LOAD.

## RETURN ROUTE

FROM JOHANNESBURG CBD MTRO MALL TAXI RANK, LOAD, TURN LEFT INTO PIM STREET, TURN LEFT INTO WEST STREET, TURN LEFT INTO HALL STREET, TURN RIGHT INTO SAUER STREET, PROCEED INTO BOOYSENS ROAD, PROCEED INTO M1 SOUTH, PROCEED INTO N12 WEST, PROCEED INTO GOLDEN HIGHWAY, TURN LEFT INTO R551, TURN LEFT INTO UNKNOWN STREET, PROCEED AND ENTER ORANGE FARM EXTENSION 10 TAXI RANK, DROP OFF AND LOAD.

7.1.1.1 ORANGE FARM TAXI RANK (Origin), JOHANNESBURG METRO MALL TAXI RANK (Destination) - GPCOJ(OFUTA)6305.A1(1001YY1001RX00058539)FROM EXTENSION 10 ORANGE FARM, LOAD, PROCEED INTO STREET, TURN RIGHT INTO R551, TURN RIGHT INTO GOLDEN HIGHWAY, PROCEED INTO STREET, TURN LEFT INTO ROAD, TURN LEFT INTO STREET, PROCEED INTO ROAD, PROCEED INTO ROAD, PROCEED INTO

**4**0

STREET, TURN RIGHT INTO ROAD, TURN RIGHT INTO STREET, TURN RIGHT INTO GOLDEN HIGHWAY, PROCEED INTO M1 NORTH, PROCEED AND TURN LEFT INTO BOOYSENS ROAD, PROCEED INTO SAUER STREET, TURN LEFT INTO JEPPE STREET, TURN RIGHT INTO WEST STREET, PROCEED AND JHB ENTER METRO MALL TAXI RANK, DROP OFF.

7.1.1.1 ORANGE FARM TAXI RANK (Origin), VEREENIGING TAXIDO JUCTION TAXI RANK (Destination) GPCOJ(OFUTA)6306(1001YY1001I310058540)FROM ORANGE FARM EXTENSION 10 TAXI RANK, LOAD,
PROCEED INTO UKNOWN STREET, TURN LEFT INTO ST PATRICK (R551) ROAD, PROCEED INTO ROSE ROAD,
PROCEED AND TURN LEFT INTO R551, TURN RIGHT INTO WERPNER STREET, PROCEED INTO EVATON ROAD,
PROCEED AND TURN LEFT INTO VEREENIGING ROAD, TURN RIGHT INTO R82, PROCEED INTO VOORTREKKER
AVENUE, TURN LEFT INTO BEACONSFIELD ROAD, PROCEED AND ENTER VEREENIGING TUXIDO JUNXION
TAXI RANK, DROP OFF AND LOAD,

#### RETURN ROUTE

FROM VEREENIGING TUXIDO JUNXION TAXI RANK, LOAD, PROCEED INTO UNION STREET, TURN LEFT INTO DE VILLIERS AVENUE, TURN RIGHT INTO VOORTREKKER AVENUE, PROCEED INTO R82, TURN LEFT INTO VEREENIGING ROAD, TURN RIGHT INTO WERPNER STREET, TURN LEFT INTO R551, TURN RIGHT INTO ST. PATRICK ROAD, PROCEED INTO ROSE ROAD, PROCEED AND TURN RIGHT INTO UNKNOWN STREET, PROCEED AND ENTER ORANGE FARM EXTENSION 10 TAXI RANK, DROP OFF AND LOAD.

7.1.1.1 ORANGE FARM TAXI RANK (Origin), MEYERTON TAXI RANK (MEYERTON) (Destination) GPCOJ(OFUTA)6307(1001YY10002J10058541)6307 FROM ORANGE FARM EXTENSION 10 TAXI RANK, LOAD,
PROCEED INTO UKNOWN STREET, TURN LEFT INTO ST PATRICK (R551) ROAD, TURN RIGHT INTO DE DEUR
STREET, TURN RIGHT INTO VAN DER MERWE ROAD, PROCEED INTO WEILBACK ROAD, PROCEED INTO R551,
PROCEED INTO JOHAN ROUX ROAD, TURN LEFT INTO MEYER STREET, PROCEED AND ENTER MEYERTON
TAXI RANK,(CNR MEYER RD AND BOET KRUGER STREET) DROP OFF AND LOAD.

RETURN USING SAME ROUTE

7.1.1.1 Finetown B (Tweedelaan & Phillip str) (Origin), JOHANNESBURG METRO MALL TAXI RANK (Destination) - GPCOJ(OFUTA)6308(1001YY1001RY00058542)6308 FROM FINETOWN B TAXI RANK, LOAD, PROCEED INTO BROAD STREET, TURN RIGHT INTO FIFTH AVENUE, PROCEED INTO PHILLIPS AVENUE, TURN RIGHT INTO R557, TURN LEFT INTO GOLDEN HIGHWAY, PROCEED INTO M1 TURN RIGHT INTO M2 EAST, PROCEED AND TURN LEFT INTO WEST STREET, PROCEED INTO VILLAGE ROAD, TURN LEFT INTO SAUER STREET, PROCEED AND ENTER JHB METRO MALL TAXI RANK, DROP OFF AND LOAD.

RETURN USING SAME ROUTE

7.1.1.1 Finetown B (Tweedelaan & Phillip str) (Origin), JOHANNESBURG METRO MALL TAXI RANK (Destination) GPCOJ(OFUTA)6308.A1(10003B10021Z00058543)FROM FINETOWN B TAXI RANK, LOAD, PROCEED INTO BROAD
STREET, TURN RIGHT INTO FIFTH AVENUE, PROCEED INTO PHILLIPS AVENUE, TURN RIGHT INTO R557, TURN
LEFT INTO GOLDEN HIGHWAY, PROCEED INTO M1, PROCEED AND TURN LEFT INTO BOOYSENS ROAD,
PROCEED INTO SAUER STREET, TURN LEFT INTO JEPPE STREET, TURN RIGHT INTO WEST STREET,
PROCEED AND JHB ENTER METRO MALL TAXI RANK, DROP OFF.

RETURN USING SAME ROUTE

7.1.1.1 ORANGE FARM BLUE TAXI RANK (Origin), BANKET - HANCOCK (Destination) GPCOJ(OFUTA)6309(10021H1A441N00058544)FROM ORANGE FARM EXTENSION 2 BLUE TAXI RANK, LOAD,
TURN RIGHT INTO GOLDEN HIGHWAY, PROCEED INTO M1 NORTH, PROCEED AND TURN LEFT INTO
BOOYSENS ROAD, PROCEED INTO SAUER STREET, TURN RIGHT INTO BREE STREET, TURN LEFT INTO
NUGGET STREET, TURN LEFT INTO HANCOCK STREET, PROCEED AND ENTER HANCOCK AND CLAIM STREET
TAXI RANK, DROP OFF AND LOAD.

## **RETURN ROUTE**

FROM JOHANNESBURG CBD, HANCOCK AND BANKETT STREET TAXI RANK, LOAD, PROCEED INTO HANCOCK STREET, TURN LEFT INTO CLAIM STREET, PROCEED INTO MOOI STREET, TURN RIGHT INTO M2 WEST, PROCEED INTO M1 SOUTH, PROCEED INTO N12 WEST, PROCEED INTO GOLDEN HIGHWAY, TURN LEFT INTO STREET, PROCEED AND ENTER ORANGE FARM EXTENSION 2 BLUE TAXI RANK, DROP OFF AND LOAD.

7.1.1.1 ORANGE FARM BLUE TAXI RANK (Origin), BANKET - HANCOCK (Destination) GPCOJ(OFUTA)6309.A1(10021H1A441N00058545)FROM ORANGE FARM EXTENSION 2 BLUE TAXI RANK, LOAD,
TURN RIGHT INTO GOLDEN HIGHWAY, PROCEED INTO M1 NORTH, PROCEED AND TURN LEFT INTO
BOOYSENS ROAD, PROCEED INTO SAUER STREET, TURN RIGHT INTO BREE STREET, TURN LEFT INTO
NUGGET STREET, TURN LEFT INTO HANCOCK STREET, PROCEED AND ENTER HANCOCK AND CLAIM STREET
TAXI RANK, DROP OFF AND LOAD.

RETURN USING SAME ROUTE

7.1.1.1 ORANGE FARM BLUE TAXI RANK (Origin), JOHANNESBURG METRO MALL TAXI RANK (Destination) - GPCOJ(OFUTA)6310(10021H1001RW00058546)FROM ORANGE FARM EXTENSION 2 BLUE TAXI RANK, LOAD, TURN RIGHT INTO GOLDEN HIGHWAY, PROCEED INTO M1 NORTH, PROCEED AND TURN LEFT INTO BOOYSENS ROAD, PROCEED INTO SAUER STREET, PROCEED AND ENTER JHB METRO MALL TAXI RANK. DROP OFF AND LOAD.

### **RETURN ROUTE**

FROM JOHANNESBURG METRO MALL TAXI RANK, LOAD, TURN RIGHT INTO PIM STREET, TURN RIGHT INTO SIMMONDS STREET, TURN LEFT INTO BREE STREET, TURN RIGHT INTO CLAIM STREET, PROCEED INTO MOOI STREET, TURN RIGHT INTO M2 WEST, PROCEED AND TURN LEFT INTO TRUMP STREET, TURN LEFT INTO BOOYSENS ROAD, PROCEED INTO M1 SOUTH ONRAMP, PROCEED INTO N12 WEST, PROCEED INTO GOLDEN HIGHWAY, TURN LEFT INTO UNKNOWN STREET, PROCEED AND ENTER ORANGE FARM EXTENSION 2 BLUE TAXI RANK, DROP OFF AND LOAD

7.1.1.1 ORANGE FARM BLUE TAXI RANK (Origin), FARADAY TAXI RANK (Destination) GPCOJ(OFUTA)6311(10021H1001OY00058547)FROM ORANGE FARM EXTENSION 2 BLUE TAXI RANK, LOAD,
TURN RIGHT INTO GOLDEN HIGHWAY, PROCEED INTO M1 NORTH, PROCEED AND TURN LEFT INTO
BOOYSENS ROAD, TURN RIGHT INTO VILLAGE ROAD, PROCEED INTO FARADAY STREET, PROCEED AND
ENTER FARADAY TAXI RANK, DROP OFF AND LOAD

### **RETURN ROUTE**

FROM FARADAY TAXI RANK, LOAD, PROCEED INTO SCOTT STREET, PROCEED INTO TRUMP STREET, TURN LEFT INTO BOOYSENS ROAD, PROCEED INTO M1 SOUTH, PROCEED INTO N12 WEST, PROCEED INTO GOLDEN HIGHWAY, TURN LEFT INTO UNKNOWN STREET, PROCEED AND ENTER ORANGE FARM EXTENSION 2 BLUE TAXI RANK, DROP OFF AND LOAD

7.1.1.1 ORANGE FARM BLUE TAXI RANK (Origin), BARAGWANATH HOSPITAL MAIN TAXI RANK (Destination) - GPCOJ(OFUTA)6312(10021H1001S300058548)FROM ORANGE FARM EXTENSION 2 BLUE TAXI RANK, LOAD, TURN RIGHT INTO GOLDEN HIGHWAY, TURN LEFT INTO EAST STREET, PROCEED INTO DYNAMO STREET, TURN RIGHT INTO OLD POTCHEFSTROOM ROAD, PROCEED AND TURN LEFT INTO BARAGWANATH TAXI RANK, DROP OFF AND LOAD.

RETURN USING SAME ROUTE

7.1.1.2 ORANGE FARM TAXI RANK (Origin), BOIPATONG TAXI RANK (Destination) GPCOJ(OFUTA)6313(1001YY1001IU10058549)FROM ORANGE FARM EXTENSION 10 TAXI RANK, LOAD,
PROCEED INTO UNKNOWN STREET, TURN LEFT INTO GOLDEN HIGHWAY, PROCEED INTO R553, TURN LEFT
INTO R57, TURN LEFT INTO DELFOS BOULEVARD, TURN RIGHT INTO HERTZ BOULEVARD, PROCEED INTO
KELVIN BOULEVARD, PROCEED INTO KLASIE HAVENGA STREET, TURN RIGHT INTO HANS STRIJDOM STREET,
TURN RIGHT INTO ERIC LOUW STREET, PROCEED AND ENTER VANDERBIJLPARK BOIPATONG CIVIC CENTER
TAXI RANK, DROP OFF AND LOAD.

## RETURN ROUTE

FROM VANDERBIJLPARK BOIPATONG CIVIC CENTER TAXI RANK, LOAD, PROCEED INTO D.F. MALAN STREET, TURN LEFT INTO LIVINGSTON BOULEVARD, TURN LEFT INTO FRIKKIE MEYER STREET, TURN RIGHT INTO KELVIN BOULEVARD, PROCEED INTO HERTZ BOULEVARD, TURN LEFT INTO DELFOS BOULEVARD TURN RIGHT INTO R57, TURN RIGHT INTO R553, PROCEED INTO GOLDEN HIGHWAY, TURN RIGHT INTO R551, PROCEED AND ENTER ORANGE FARM EXTENSION 10 TAXI RANK, DROP OFF AND LOAD

- 7.2.) Current List of Routes
- 7.2.1.) Minibus taxi-type service
- 7.2.1.1. Thulamtwana (Weilers farm) (Origin), LENASIA STATION MAIN TAXI RANK (Destination) GPCOJ(OFUTA)6315(10003C1001HJ00119638)FROM THULAMNTWANA TAXI RANK, LOAD, PROCEED AND TURN LEFT INTO WALKERVILLE ROAD, PROCEED AND TURN LEFT INTO GRASMERE ROAD, PROCEED AND TURN RIGHT INTO TOWN ROAD, PASS MAGSON MANNOR, AND CROSS GOLDEN HIGHWAY ROBBOTS, PROCEED TO FINETOWN ROBOTS, TURN RIGHT INTO K43, PASS LENASIA SOUTH, PASS, LAWLEY AND PROCEED INTO LENASIA STATION TAXI RANK, OFFLOAD AND LOAD.
- 7.2.1.2. ORANGE FARM BLUE TAXI RANK (Origin), Lenasia B (Lenasia & Rose) (Destination) GPCOJ(OFUTA)6314(10021H10003M00119637)FROM ORANGE FARM BLUE TAXI RANK, LOAD, TURN RIGHT INTO
  LINK ROAD, PROCEED AND TURN RIGHT INTO GOLDEN HIGHWAY, PASS FINETOWN, PAS LENASIA SOUTH,
  PASS LAWLEY, PROCEED INTO LENASIA B TAXI RANK DROP OFF AND LOAD
- 7.2.1.3. ORANGE FARM BLUE TAXI RANK (Origin), Orange Farm (Ennerdale / Orange Farm) (Destination) -GPCOJ(OFUTA)6319(10021H1205TQ00058551)FROM ORANGE FARM BLUE TAXI RANK, STRATFORD STATION,

TO ALL EXTENSIONS OF ORANGE FARM, DRIEZIEK, LAKESIDE AND BACK.

7.2.1.4. Stredsford Station (Stretsford Station) (Origin), EVATON MAIN TAXI RANK(BUS TERMINUS) (Destination) GPCOJ(OFUTA)6318(1000351001JB10058550)FROM STREDFORD STATION TAXI RANK, LOAD, PROCEED INTO
STATION ROAD, TURN LEFT INTO GOLDEN HIGHWAY, PROCEED INTO TIRO ROAD, PROCEED INTO ADAMS
ROAD, PROCEED TO MACHAINENG / LAKESIDE AND BACK USING SAME ROUTE

1) AOGPGP0117617 2) NA MOLIBELI 4201220168082

3) P.O BOX 1252, RANDFONTEIN, WESTONARIA, 1760 GREATER WESTONARIA TRANSPORT SERVICES

4) not available New OL

5) 1 x 13 (Seating)

TIOT AVAILABLE TYCK

Gazette Number: GPGWR164 (28 Sep 2015)

- 7.1.) Proposed List of Routes
- 7.1.1.) Minibus taxi-type service
- 7.1.1.1. BEKKERSDAL MAIN TAXI RANK KHOMO-EA-HLABA (Origin), LIBANON MINE TAXI RANK (Destination) GPWRDMGWTS0513(1001H51001GZ00050376)FROM BEKEKRSDAL MAIN RANK, LOAD, TURN LEFT INTO
  KHOMO-EA-HLABA STREET, PROCEED TO R28 ROAD, TURN LEFT INTO R28, TURN RIGHT INTO VANDERBIJL
  STREET, TURN LEFT AND PROCEED OVER THE RAIL-WAY CROSSING, THEN TURN RIGHT AND LEFT THEN
  PROCEED STRAIGHT AND TURN RIGHT INTO BRIDGES STREET, PROCEED STRAIGHT TO LIBANON MINE TAXI
  RANK, DROP OFF AND LOAD
  RETURN USING SAME ROUTE BACK TO BEKKERSDAL
- 7.1.1.2. BEKKERSDAL MAIN TAXI RANK KHOMO-EA-HLABA (Origin), POORTJIE MAIN TAXI RANK (Destination) GWRDMGWTS0539(1001H51001H000050377)FROM BEKKERSDAL KHOMO-EA-HLABA TAXI RANK, LOAD, TURN
  LEFT INTO KHOMO-EA-HLABA STREET, PROCEED AND TURN LEFT INTO R28, PROCEED PASS FOURWAY
  STOP (JHB-POTCH), PROCEED ON R28 AND ENTER POORTJIE MAIN TAXI RANK, DROP OFF AND LOAD AND
  BACK USING SAME ROUTE TO BEKKERSDAL VIA WESTONARIA
- 7.1.1.3. BEKKERSDAL MAIN TAXI RANK KHOMO-EA-HLABA (Origin), KLOOF MINE TAXI RANK (Destination) GPWRDMGWTS0519(1001H51001GX00050378)FROM BEKKERSDAL MAIN RANK INTO KHOMO-EA-HLABA STREET, LOAD, TURN LEFT INTO R28, PROCEED PAST SIMUNYE SETTLEMENT INTO FOURWAY STOP, THEN TURN RIGHT INTO N12, PROCEED TILL PROTEA, DROP OFF AND LOAD ALONG THE ROAD, PROCEED TILL LIBANON PRIVATE ROAD, DROP OFF AND PICK UP ALONG THE ROAD, PROCEED AND TURN LEFT INTO GLENHARVIE PRIVATE ROAD, PROCEED AND TURN LEFT INTO BARNSKLOOF DRIVE, DROP OFF AND PICK UP NEXT TO TOTAL GARAGE, PROCEED AND DROP OFF ALONG THE ROAD TILL STOP SIGN, THEN TURN LEFT INTO WATERSKLOOF STREET, PROCEED PASSING FOUR-WAY STOP, TURN RIGHT INTO BLOMSKLOOF STREET, DROP OFF AND PICK UP AT SPAR, PROCEED AND TURN RIGHT INTO DEVILLIERS KLOOF STREET, DROP OFF AND PICK UP TILL T-JUNCTION, TURN LEFT INTO PROTEA STREET, PROCEED AND DROP OFF/PICK UP TILL PINE STREET AND RETURN THE SAME ROUTE, TURN LEFT INTO GLENHARVIE/KLOOF PRIVATE ROAD, PROCEED PASS KLOOF MINE OFFICES, DROP OFF AND PICK UP ALONG THE ROAD, PROCEED TO THREE WAY STOP AND TURN LEFT INTO KLOOF MINE TAXI RANK, DROP OFF AND LOAD AND BACK THE SAME ROUTE.
- 7.1.1.4. BEKKERSDAL MAIN TAXI RANK KHOMO-EA-HLABA (Origin), ELISBURG MINE TAXI RANK (Destination) GPWRDMGWTS0518(1000141001GW00050379)FROM BEKKERSDAL MAIN RANK INTO KHOMO-EA-HLABA
  STREET, LOAD; PROCEED TO R28 ROAD, TURN LEFT INTO R28, THEN PROCEED STRAIGHT AND CROSS THE
  FOUR WAY STOP, DROP OFF AND PICK UP, THEN TURN RIGHT INTO A ROAD WHICH PASSES HILLSHAVEN,
  THEN TURN LEFT INTO A ROAD LEADING TOWARD THE MINE AND TURN LEFT INTO A PRIVATE MINE ROAD
  LEADING TO ELISBURG MINE RANK
  AND RETURN THE SAME ROUTE
- 7.1.1.5. BEKKERSDAL MAIN TAXI RANK KHOMO-EA-HLABA (Origin), POORTJIE MAIN TAXI RANK (Destination) GPWRDMGWTS0516(1000141001H000050380)FROM BEKKERSDAL MAIN RANK KHOMO-EA-HLABA STREET, LOAD, TURN LEFT INTO R28, PROCEED PAST SIMUNYE SETTLEMENT, PROCEED PASS FOUR WAY STOP, PROCEED ALONG R28 TO ENGEN GARAGE, DROP OFF AND PICK UP, THEN PROCEED STRAIGHT ALONG A ROAD LEADING TO VEREENIGING THEN TURN LEFT INTO A ROAD LEADING TO POORTJIE TAXI RANK, DROP OFF AND LOAD AND RETURN THE SAME ROUTE.
- 7.1.1.6. WESTONARIA MAIN TAXI RANK (DAVIES STREET) (Origin), WESTERN AREAS MINE MAIN TAXI RANK (Destination)
   GPWRDMGWTS0508(1000141001GV00050381)FROM WESTONARIA DAVIES STREET RANK, LOAD, PROCEED
  INTO PRESIDENT STREET, PROCEED INTO VAN RIEBECK STREET, PROCEED INTO NEPTUNUS STREET, THEN
  TURN RIGHT INTO R28, PROCEED AND TURN LEFT INTO N12, THEN TURN RIGHT INTO A PRIVATE ROAD

52

LEADING STRAIGHT TO WESTERN AREAS MINE TAXI RANK, DROP OFF AND LOAD AND RETURN THE SAME ROUTE.

- 7.1.1.7. BEKKERSDAL MAIN TAXI RANK KHOMO-EA-HLABA (Origin), LEEUDOORN MINE TAXI RANK (Destination) GPWRDMGWTS0533(1000141001GY00050382)FROM BEKKERSDAL MAIN RANK, LOAD, TURN LEFT INTO
  KHOMO-EA-HLABA STREET, PROCEED AND TURN LEFT INTO R28, THEN TURN RIGHT INTO N12, TURN LEFT
  INTO PRIVATE ROAD PASSING GLENHARVIE, THEN TURN RIGHT INTO LEEUDORN MINE TAXI RANK, DROP
  OFF AND LOAD.
  AND RETURN SAME ROUTE
- 7.1.1.8. BEKKERSDAL MAIN TAXI RANK KHOMO-EA-HLABA (Origin), LIBANON MINE TAXI RANK (Destination) GPWRDMGWTS0534(1000141001GZ00050383)FROM BEKEKRSDAL MAIN RANK, LOAD, TURN LEFT INTO
  KHOMO-EA-HLABA STREET, PROCEED AND TURN LEFT INTO R28, TURN RIGHT INTO VANDERBIJL STREET,
  TURN LEFT AND PROCEED OVER RAILWAY LINE, TURN RIGHT INTO BRIDGES STREET, THEN PROCEED
  STRAIGHT TO LIBANON MINE TAXI RANK, DROP OFF AND LOAD
  RETURN USING SAME ROUTE BACK TO BEKKERSDAL
- 7.1.1.9. BEKKERSDAL MAIN TAXI RANK KHOMO-EA-HLABA (Origin), KLOOF MINE TAXI RANK (Destination) GWRDMGWTS0536(1000141001GX00050384)FROM BEKKERSDAL MAIN RANK, LOAD, TURN LEFT INTO
  KHOMO-EA-HLABA STREET, PROCEED AND TURN LEFT INTO R28, TURN RIGHT INTO N12, THEN TURN LEFT
  INTO ROAD PASSING GLENHARVIE, THEN TURN LEFT INTO PRIVATE ROAD LEADING STRAIGHT TO KLOOF
  MINE TAXI RANK, DROP OFF AND LOAD AND RETURN BACK SAME ROUTE
- 7.1.1.1 BEKKERSDAL MAIN TAXI RANK KHOMO-EA-HLABA (Origin), CARLETONVILLE MAIN TAXI RANK (Destination) GPWRDMGWTS0535(10001410000M10050385)FROM BEKKERSDAL MAIN RANK, LOAD, TURN LEFT INTO
  KHOMO-EA-HLABA STREET, PROCEED AND TURN LEFT INTO R28, PROCEED TILL FOUR-WAY STOP
  (JHB-POTCH), TURN RIGHT INTO N12 WEST, PROCEED AND TURN RIGHT INTO R501, PROCEED UNTIL
  FOUR-WAY STOP, TURN RIGHT INTO ADNEW STREET, PROCEED OVER RAILWAY LINE INTO AGATE STREET,
  PROCEED ACROSS ANNAN ROAD, PROCEED INTO ONXY AVENUE, THEN TURN LEFT INTO CARLETONVILLE
  TAXI RANK, DROP OFF AND LOAD
  AND BACK THE SAME ROUTE
- 7.1.1.1 BEKKERSDAL MAIN TAXI RANK KHOMO-EA-HLABA (Origin), ELISBURG MINE TAXI RANK (Destination) GPWRDMGWTS0537(1000141001GW00050386)FROM BEKKERSDAL MAIN RANK, LOAD, TURN LEFT INTO
  KHOMO-EA-HLABA STREET, PROCEED AND TURN LEFT INTO R28,TURN RIGHT INTO N12, PROCEED STRAIGHT
  UNTIL TURNING RIGHT INTO ROAD PASSING HILLSHAVEN, TURN LEFT INTO ROAD LEADING TO ELISBURG
  MINE TAXI RANK, DROP OFF AND LOAD AND RETURN BACK TO BEKKERSDAL PASS WESTONARIA
- 7.1.1.1 BEKKERSDAL MAIN TAXI RANK KHOMO-EA-HLABA (Origin), VENTERSPOST AND TOWNSHIP PICK UP POINT NEXT TO POST OFFICE (Destination) GPWRDMGWTS0532(1000141001H100050387)FROM BEKKERSDAL MAIN RANK, LOAD, TURN LEFT INTO KHOMO-EA-HLABA STREET, PROCEED STRAIGHT AND PASS THE R28, TURN RIGHT INTO A ROAD LEADING TO VENTERSPOST, PROCEED AND DROP OFF AT STOP SIGN, TURN RIGHT INTO VENTERSPOST PRIVATE ROAD, PROCEED AND ENTER VENTERSPOST TOWNSHIP TEMPORARY TAXI RANK NEXT TO POST OFFICE, DROP OFF AND LOAD. RETURN BACK THE SAME ROUTE
- 7.1.1.1 BEKKERSDAL MAIN TAXI RANK KHOMO-EA-HLABA (Origin), LERATON HOSPITAL TAXI RANK (Destination) GPWRDMGWTS0531(1000141001H910050388)FROM BEKKERSDAL MAIN RANK, LOAD, TURN LEFT INTO
  KHOMO-EA-HLABA STREET, TURN LEFT INTO PANYA-PANYA STREET, PROCEED TO THE NORTH WEST EXIT,
  TURN RIGHT INTO THE ROAD BETWEEN R28 & R558, THEN STRAIGHT AND TURN LEFT INTO R559. THEN
  STRAIGHT AND PASS A FOURWAY STOP, AND LEFT INTO LERATONG HOSPITAL MAIN TAXI RANK, DROP OFF
  AND LOAD.
  AND RETURN SAME ROUTE
- 7.1.1.1 BEKKERSDAL MAIN TAXI RANK KHOMO-EA-HLABA (Origin), COOKE 1, 2,3 & DOORNKOP MINE TAXI RANK (Destination) GPWRDMGWTS0530(1000141001HA10050389)FROM BEKKERSDAL MAIN RANK, LOAD, TURN LEFT INTO KHOMO-EA-HLABA STREET, TURN LEFT INTO PANYA-PANYA STREET, THEN PROCEED TOWARDS THE NORTH-WEST, EXIT INTO THE ROAD BETWEEN R28 & R559, THEN TURN RIGHT INTO COOKE 2 MINE RANK, DROP OFF AND LOAD, PROCEED TO COOKE 3 MINE RANK, DROP OFF AND LOAD, PROCEED TO COOKE 1 MINE RANK, DROP OFF AND LOAD, RETURN BACK TO R559, PROCEED AND TURN LEFT INTO R558, PROCEED AND RETURN THE SAME ROUTE TO BEKKERSDAL
- 7.1.1.1 BEKKERSDAL MAIN TAXI RANK KHOMO-EA-HLABA (Origin), LENASIA & BARA MAIN TAXI RANK (STATRADE

ROUTE MALL) (Destination) - GPWRDMGWTS0521(1000141001H200050390)FROM BEKKERSDAL MAIN RANK, RIGHT INTO KHOMO-EA-HLABA STREET, LOAD, THEN TURN LEFT INTO R28, THEN TURN LEFT INTO N12 LEADING TO JOHANNESBURG, THEN TURN RIGHT INTO R558 LEADING TO LENASIA, THEN TURN LEFT AND PROCEED OVER THE RAILWAY CROSSING, PROCEED TO MAIN RANK TRADE ROUTE MALL, DROP OFF, THEN BACK TO N12 LEADING TO JOHANNESBURG, THEN TURN LEFT INTO OLD POTCHEFSTROOM ROAD, STRAIGHT, PASS PROTEA GARDENS MALL, DROP OFF, PROCEED TO MOROKA POLICE STATION, DROP OFF ALONG THE ROAD, PROCEED TO PIMVILLE, DROP OFF, PROCEED TO BARAGWANATH TAXI RANK, DROP OFF AND LOAD AND RETURN THE SAME ROUTE.

- 7.1.1.1 BEKKERSDAL MAIN TAXI RANK KHOMO-EA-HLABA (Origin), WESTERN AREAS MINE MAIN TAXI RANK (Destination) GPWRDMGWTS0517(1000141001GV00050391)FROM BEKKERSDAL MAIN RANK KHOMO-EA-HLABA STREET, LOAD, TURN LEFT INTO R28 PROCEED, PROCEED PAST SIMUNYE SETTLEMENT, PROCEED TO FOUR WAY STOP, DROP OFF AND LOAD THEN TURN LEFT INTO N12, THEN TURN RIGHT INTO A PRIVATE ROAD LEADING STRAIGHT TO WESTERN AREAS MINE TAXI RANK, DROP OFF AND LOAD AND RETURN THE SAME ROUTE
- 7.1.1.1 BEKKERSDAL MAIN TAXI RANK KHOMO-EA-HLABA (Origin), WESTONARIA MAIN TAXI RANK (EDWARD STREET) (Destination) GPWRDMGWTS0505(1000141001GU00050392)FROM BEKKERSDAL MAIN TAXI RANK, LOAD, TURN RIGHT INTO KHOMO-EA-HLABA STREET, PROCEED AND TURN LEFT INTO R28, PROCEED AND TURN RIGHT INTO VAN DER BEIJL STREET. DROP OFF AND PICK UP, PROCEED TO GRINAKER, DROP OFF AND PICK UP, THEN TURN LEFT TO RAILWAY CROSSING, THEN TURN RIGHT INTO INDUSTRIAL AREA INTO DARFCALL STREET, PROCEED AND TURN LEFT INTO EDWARD AVENUE, PROCEED AND TURN RIGHT INTO THE WESTONARIA EDWARD STREET TAXI RANK. DROP OFF AND LOAD.

RETURN THE SAM EROUTE

ALTERNATIVELY: FROM R28, DROP OFF AT REAKAGA ROAD, PROCEED AND TURN BACK INTO EDWARD STREET, PROCEED ON EDWARD AND DROP OFF ALONG THE ROAD, PROCEED UNTIL YOU EBTER THE WESTONARION EDWARD STREET TAXI RANK

RETURN: TURN RIGHT INTO FORBES STREET, TURN LEFT INTO BOTHA STREET, TURN RIGHT INTO EDWARD STREET, AND PROCEED THROUGH THE SAME ROUTE TO BEKKERSDAL MAIN TAXI RANK.

- 7.1.1.1 BEKKERSDAL MAIN TAXI RANK KHOMO-EA-HLABA (Origin), CARLETONVILLE MAIN TAXI RANK (Destination) GPWRDMGWTS0529(10001410000M10050393)FROM BEKKERSDAL TAXI RANK ON KHOMO-EA-HLABA STREET, LOAD, TURN LEFT INTO R28, PROCEED PAST SIMUNYE SETTLEMENT UNTIL FOURWAY STOP (JOHANNESBURG-POTCHEFSTROOM). TURN RIGHT INTO N12 WEST, PROCEED AND TURN RIGHT INTO R501, PROCEED TO COROBRICK, DROP OFF, PROCEED TO EAST-DRIEFONTEIN ROAD, DROP OFF, PROCEED TO WEST-DRIEFONTEIN ROAD, DROP OFF, PROCEED TO FOURWAY STOP, TURN RIGHT INTO AGNEW ROAD, PROCEED OVER RAILWAY LINE INTO AGATE STREET, PROCEED PASS ANNAN ROAD, THEN TURN INTO ONXY AVENUE, AND THEN TURN LEFT INTO CARLETONVILLE TAXI RANK, DROP OFF AND LOAD AND BACK THE SAME ROUTE
- 7.1.1.1 BEKKERSDAL MAIN TAXI RANK KHOMO-EA-HLABA (Origin), JOHANNESBURG WANDERES MAIN RANK (Destination) GPWRDMGWTS0524(1000141001H600050394)FROM BEKKERSDAL TAXI RANK, LOAD, PROCEED INTO KHOMO-EA-HLABA STREET, PROCEED PASS BEKKERSDAL WEST CLINIC UNTIL STOP SIGN, TURN RIGHT INTO R28. AT THE FOUR-WAY STOP, TURN LEFT INTO N12, PROCEED PASS ZUURBEKOM GARAGE, DROP OFF AND PICK UP, PROCEED TO LENZ N12 ROBOT, DROP OFF ALONG THE ROAD, PROCEED PASS THE SOWETO TURN-OFF, PROCEED ON N12, TURN LEFT INTO M2 EAST AND THEN TURN INTO RISSIK STREET. TURN RIGHT INTO BREE STREET AND THEN TURN LEFT INTO WANDERERS STREET, PROCEED AND ENTER WANDERES TAXI RANK. DROP OFF AND LOAD AND BACK THE SAME ROUTE.
- 7.1.1.2 BEKKERSDAL MAIN TAXI RANK KHOMO-EA-HLABA (Origin), MACHAENENG TAXI RANK (Destination) GPWRDMGWTS0547(1000141001H800050395)FROM BEKKERSDAL TAXI RANK, LOAD, TURN LEFT INTO
  KHOMO-EA-HLABA STREET, PROCEED AND TURN LEFT INTO R28 TO VEREENIGING, PROCEED AND PASS THE
  JHB-POTCH FOUR-WAY STOP. PROCEED ON R28 AND TURN LEFT INTO GOLDEN HIGHWAY, AND TURN RIGHT
  INTO EVATON. COLLECT HAWKERS FROM THE FOLLOWING ADDRESS 293 AVENDAL RD, 276 BATES ROAD,
  293 WEST ROAD, 380 AVONDAL ROAD, 277 AVONDAL RD BACK THE SAME ROUTE
- 7.1.1.2 WESTONARIA MAIN TAXI RANK (FORGES STREET) (Origin), RANDFONTEIN STATION MAIN TAXI RANK (Destination) GPWRDMGWTS0501(1001GT1001G110050397)FROM WESTONARIA FORBES STREET MAIN TAXI RANK, LOAD, PROCEED INTO FORBES STREET, PROCEED INTO BOTHA STREET, PROCEED TO EDWARD STREET, PROCEED INTO R28, DROP-OFF AND LOAD NEXT TO SEGAETSHO ROAD, PROCEED TO NGQONYELA STREET, DROP -OFF AND PICK UP, PROCEED TO FOUR WAYS STOP, DROP OFF, PROCEED TO RANDFONTEIN MAIN REEF ROAD AND THEN TURN LEFT INTO TWEEDE STREET, TURN RIGHT INTO VILLAGE STREET, DROP

54

OFF, PROCEED TO SUTHERLAND STREET, TURN RIGHT INTO RANDFONTEIN STATION MAIN TAXI RANK, DROP OFF AND LOAD.
RETURN THE SAME ROUTE

- 7.1.1.2 BEKKERSDAL MAIN TAXI RANK KHOMO-EA-HLABA (Origin), RANDFONTEIN STATION MAIN TAXI RANK (Destination) GPWRDMGWTS0525(1000141001G110050398)FROM KHOMO-EA-HLABA STREET, LOAD, TURN RIGHT INTO R28 TO RANDFONTEIN, PROCEED TO PELZVALLEY ROAD, DROP OFF AND PICK UP ALONG THE ROAD, PROCEED TO SEGAETSHO ROAD, DROP OFF AND PICK UP, PROCEED TO NGQONYELA STREET, DROP OFF AND PICK UP, PROCEED TO FOUR WAY STOP, DROP OFF, PROCEED TO RANDFONTEIN MAIN REEF ROAD, TURN LEFT INTO TWEEDE STREET, AND TURN RIGHT INTO VILLAGE STREET, DROP OFF, PROCEED TO SUTHERLAND STREET, TURN LEFT AND ENTER RANDFONTEIN STATION MAIN TAXI RANK, DROP OFF AND LOAD AND RETURN SAME ROUTE.
- 7.1.1.2 WESTONARIA MAIN TAXI RANK (DAVIES STREET) (Origin), LEEUDOORN MINE TAXI RANK (Destination) GPWRDMGWTS0512(1000VO1001GY00050399)FROM WESTONARIA DAVIES STREET MAIN RANK, LOAD, TURN
  LEFT INTO PRESIDENT STEIN STREET, PROCEED AND TURN RIGHT INTO VAN BIEBEEK STREET, TURN RIGHT
  INTO JAN BLIGNAUT ROAD, PROCEED AND JOIN N12 LEADING TO POTCEFSTROOM, THEN TURN LEFT INTO A
  PRIVATE ROAD, DROP OFF AND LOAD, PROCEED PASS GLENHARVIE, THEN TURN RIGHT INTO A PRIVATE
  ROAD LEADING TO LEEUDORN MINE TAXI RANK, DROP OFF AND LOAD AND RETURN THE SAME ROUTE
- 7.1.1.2 WESTONARIA MAIN TAXI RANK (DAVIES STREET) (Origin), POORTJIE MAIN TAXI RANK (Destination) GPWRDMGWTS0515(1000VO1001H000050400)FROM WESTONARIA DAVIES STREET RANK, LOAD, PROCEED
  INTO PRESIDENT STREET, PROCEED INTO NEPTUNUS STREET, THEN TURN RIGHT INTO R28, PROCEED PASS
  FOUR WAY STOP, ALONG R28 DROP OFF, PROCEED TO ENGEN GARAGE DROP OFF AND PICK UP, PROCEED
  TO JACHFONTEIN, DROP OFF AND PICK UP, PROCEED AND TURN LEFT INTO A ROAD LEADING TO POORTJIE
  MAIN RANK, DROP OFF AND LOAD AND RETURN THE SAME ROUTE
- 7.1.1.2 BEKKERSDAL MAIN TAXI RANK KHOMO-EA-HLABA (Origin), WESTERN AREAS MINE MAIN TAXI RANK (Destination) GPWRDMGWTS0538(1000VO1001GV00050401)FROM BEKKERSDAL MAIN TAXI RANK, LOAD, TURN LEFT INTO KHOMO-EA-HLABA STREET, TURN LEFT INTO R28, PROCEED PAST SIMUNYE SETTLEMENT, TURN LEFT INTO N12, THEN TURN RIGHT INTO PRIVATE ROAD LEADING TO WESTERN AREAS MINE TAXI RANK, DROP OFF AND LOAD.

  AND RETURN THE SAME ROUTE
- 7.1.1.2 WESTONARIA MAIN TAXI RANK (DAVIES STREET) (Origin), ELISBURG MINE TAXI RANK (Destination) GPWRDMGWTS0509(1000VO1001GW00050402)FROM WESTONARIA DAVIES STREET RANK, LOAD, PROCEED
  INTO PRESIDENT STREET, PROCEED INTO VAN RIEBEECK STREET, PROCEED INTO NEPTUNUS STREET,
  THEN TURN RIGHT INTO R28, PROCEED PASS FOUR WAY STOP, DROP OFF AND PICK UP ALONG R28,
  PROCEED INTO R28 ROAD LEADING TO VEREENIGING, THEN TURN RIGHT INTO A PRIVATE ROAD PASSING
  HILLSHAVEN, DROP OFF AND PICK UP, THEN PROCEED INTO D1520 ROAD, TURN LEFT INTO A PRIVATE ROAD
  LEADING TO ELISBURG MINE TAXI RANK. DROP OFF AND LOAD AND RETURN THE SAME ROUTE.
- 7.1.1.2 WESTONARIA MAIN TAXI RANK (DAVIES STREET) (Origin), LENASIA & BARA STATION MAIN TAXI RANK (TRADE ROUTE MALL) (Destination) GPWRDMGWTS0522(1000VO1001H300050403)FROM WESTONARIA DAVIES STREET RANK, LOAD, PROCEED INTO PRESIDENT STREET, PROCEED INTO VAN RIEBEECK STREET, PROCEED INTO NEPUTUNUS STREET, TURN RIGHT INTO R28, THEN LEFT INTO N12, PROCEED TO ZUURBEKOM GARAGE, DROP OFF AND LOAD, PROCEED INTO R558, LEADING TO LENASIA, PROCEED OVER THE RAILWAY CROSSING, PROCEED TO TRADE ROUTE MALL MAIN RANK, DROP OFF BACK, RETURN BACK TO N12 LEADING TO JOHANNESBURG, THEN TURN LEFT INTO OLD POTCHEFSTROOM ROAD, PROCEED TO PROTEA GARDEN MALL, DROP OFF, PROCEED TO MOROKA POLICE STATION, DROP OFF ALONG THE ROAD, PROCEED TO PIMVILLE, DROP OFF ALONG THE ROAD , PROCEED TO BARAGWANATH TAXI RANK, DROP OFF AND LOAD.

  AND RETURN THE SAME ROUTE
- 7.1.1.2 WESTONARIA MAIN TAXI RANK (DAVIES STREET) (Origin), KLOOF MINE TAXI RANK (Destination) GPWRDMGWTS0510(1000VO1001GX00050404)FROM WESTONARIA DAVIES STREET TAXI RANK, LOAD, TURN
  LEFT INTO PRESIDENT STYN STREET, TURN RIGHT INTO VAN RIEBEECK STREET, TURN RIGHT INTO JAN
  BLIGNAUT STREET, THEN TURN RIGHT INTO N12 LEADING TO POTCHEFSTROOM, THEN TURN LEFT INTO A
  PRIVATE ROAD, DROP OFF AND PICK UP, TURN LEFT INTO BURNSKLOOF DRIVE, DROP OFF NEXT TO TOTAL
  GARAGE, PROCEED AND TURN LEFT INTO WATERKLOOF STREET, PROCEED PASS FOURWAY STOP, TURN
  RIGHT INTO BLOMSKLOOF DRIVE, PROCEED AND DROP OFF AND PICK UP AT SPAR, PROCEED AND TURN
  RIGHT INTO DE VILLIERSKLOOF STREET, DROP OFF, PROCEED AND TURN LEFT INTO PROTEA AVENUE,
  DROP OFF, TURN BACK AT PINE STREET AND RETURN ALONG PROTEA AVENUE, TURN LEFT INTO
  GLENHARVIE ROAD, PROCEED PASS KLOOF MINE MAIN OFFICES, PROCEED AND TURN LEFT NEXT TO THE

KLOOF OLD POST OFFICES, PROCEED AND TURN RIGHT INTO THE MINE MAIN GATE, PROCEED INTO THE MINE TAXI RANK, DROP OFF AND LOAD.RETURN THE SAME ROUTE

- 7.1.1.2 WESTONARIA MAIN TAXI RANK (EDWARD STREET) (Origin), COOKE 3 MINE TAXI RANK (Destination) GPWRDMGWTS0527(1001GU1001HB10050405)FROM WESTONARIA EDWARD STREET MAIN TAXI RANK, LOAD,
  TURN RIGHT FORBES STREET, PROCEED AND TURN LEFT INTO VAN REEBIEK STREET, TURN LEFT INTO
  NEPTUNUS STREET, TURN RIGHT INTO R28, TURN LEFT INTO N12, PROCEED PASS SIMUNYE EXT 4, TURN
  LEFT INTO COOK SECTION PRIVATE RD, PROCEED ACROSS RAILWAY LINE, PROCEED AND ENTER COOK 3
  MINE TAXI RANK, DROP OFF AND LOAD.
  RETURN THE SAME ROUTE
- 7.1.1.3 WESTONARIA MAIN TAXI RANK (DAVIES STREET) (Origin), VENTERSPOST AND TOWNSHIP PICK UP POINT NEXT TO POST OFFICE (Destination) GPWRDMGWTS0520(1001GU1001H100050406)FROM WESTONARIA FORBES RANK, LOAD, TURN LEFT INTO FORBES STREET, THEN LEFT INTO CONDRINGTON STREET, THEN RIGHT OVER THE RAILWAY CROSSING, PROCEED AND TURN LEFT INTO VANDERBIJL STREET, PROCEED STRAIGHT TO VENTERPOST MINE, DROP OFF AND LOAD, THEN PROCEED TO VENTERPOST TOWNSHIP, DROP OFF AND LOAD.

  AND RETURN THE SAME ROUTE.
- 7.1.1.3 WESTONARIA MAIN TAXI RANK (DAVIES STREET) (Origin), RANDFONTEIN STATION MAIN TAXI RANK (Destination) GPWRDMGWTS0526(1001GT1001G110050407)FROM FORBES STREET TAXI RANK, LOAD, PROCEED INTO FORBES STREET, PROCEED INTO BOTHA STREET, PROCEED UP TO EDWARDS STREET, TURN RIGHT INTO R28, PROCEED TO PEZVALLEY ROAD, DROP OFF, PROCEED TO SEGAETSHO ROAD DROP OFF, PROCEED TO NGQONYELA STREET, DROP OFF, PROCEED TO FOUR-WAY STOP, DROP OFF, PROCEED TO MAIN REEF ROAD IN RANDFONTEIN, TURN LEFT INTO TWEEDE STREET, TURN RIGHT INTO VILLAGE STREET, DROP OFF, PROCEED TO SUTHERLAND STREET, TURN LEFT INTO RANDFONTEIN STATION TAXI RANK, DROP OFF AND LOAD AND RETURN THE SAME ROUTE.
- 7.1.1.3 BEKKERSDAL MAIN TAXI RANK KHOMO-EA-HLABA (Origin), LEEUDOORN MINE TAXI RANK (Destination) GPWRDMGWTS0511(1001H51001GY00051613)FROM BEKKERSDAL MAIN TAXI RANK, LOAD, TURN RIGHT INTO
  KHOMO-EA-HLABA STREET, PROCEED TO R28 ROAD, TURN LEFT INTO R28, THEN TURN RIGHT INTO N12,
  LEADING TO POTCHEFSTROOM, THEN TURN LEFT INTO A PRIVATE ROAD, DROP OFF AND LOAD, PROCEED
  PASS GLENHARVIE, THEN TURN RIGHT INTO A PRIVATE ROAD LEADING TO LEEUDORN MINE TAXI RANK
  DROP OFF AND LOAD AND RETURN THE SAME ROUTE.
- 7.1.1.3 WESTONARIA MAIN TAXI RANK (DAVIES STREET) (Origin), LIBANON MINE TAXI RANK (Destination) GPWRDMGWTS0514(1000VO1001GZ00051614)FROM WESTONARIA DAVIES STREET TAXI RANK, LOAD, TURN
  LEFT INTO PRESIDENT STYN STREET, TURN RIGHT INTO BOTHA STREET WHICH JOINS BRIDGES STREET,
  THEN PROCEED STRAIGHT TO LIBANON MINE TAXI RANK. DROP OFF AND LOAD.
  AND RETURN THE SAME ROUTE
- 7.1.1.3 WESTONARIA MAIN TAXI RANK (DAVIES STREET) (Origin), CARLETONVILLE MAIN TAXI RANK (Destination) GPWRDMGWTS0528(1000VO10000M10051617)FROM DAVIES STREET TAXI RANK, LOAD, PROCEED INTO ALLEN STREET, TURN RIGHT INTO BOTHA STREET, TURN LEFT INTO LIBANON GOLD MINE PRIVATE ROAD, THEN TURN RIGHT INTO N12 (JOHANNESBURG-POTCHEFSTROOM ROAD), THEN TURN RIGHT INTO R501, PROCEED PASS COROBRICK, DROP OFF, PROCEED TO EAST-DRIEFONTEIN ROAD, DROP OFF, PROCEED TO WEST-DRIEFONTEIN ROAD, DROP OFF, PROCEED TO FOUR WAY STOP, TURN INTO AGNEW STREET, PROCEED OVER RAILWAY LINE INTO AGATE STREET, PROCEED PASS ANNAN ROAD, THEN TURN INTO ONYX AVENUE, THEN TURN LEFT INTO CARLETONVILLE TAXI RANK, DROP OFF AND LOAD.
- 1) AOGPGP0117643 2) MP MOTSOENENG 6501040317084
- 317084 3) 19339 ZONE 14, SEBOKENG, VEREENIGING, 1930
- 4) LGPGP0172743 Replacement of Vehicle

6)

- MORNING STAR TAXI ASSOCIATION
- 5) 1 x 18 (Seating)

Gazette Number: GPGWR164 (28 Sep 2015)

- 7.1.) Proposed List of Routes
- 7.1.1.) Minibus taxi-type service
- 7.1.1.1. WESTONARIA MAIN TAXI RANK (DAVIES STREET) (Origin), Maseru Bridge Taxi Rank(Ladybrand) (Destination) GPSDMMSTA1014(1000VO7000VD10153402)FROM WESTONARIA ENGEN GARAGE TEMPORARY ALLOCATED
  TAXI RANK LOAD, PROCEED INTO DA GAMA STREET, TURN LEFT INTO HARLEM STREET, TURN RIHGT INTO
  VAN RIEBEECK STREET, TURN LEFT INTO NEPTUNUS STREET, TURN RIGHT INTO R28, TURN RIHGT INTO
  N12, PROCEED STRAIHGT INTO R500, TURN RIHGT INTO BREE STREET AT PARYS, PROCEED AND JOIN R59 TO

TO VREEDEFORD AND JOIN VOORTREKER STREET, PROCEED AND JOIN R721 TO KROONSTART, TURN LEFT INTO N1, OFF RAMP FROM N1 INTO R76 TO STEYNSRUS, PROCEED STRAIHGT AND TURN RIHGT INTO R720, PROCEED AND TURN LEFT INTO R708, PROCEED STRAIHGT AND TURN LEFT IN TO N5, JOIN VOORTREKER STREET IN SENEKAL OFF LOAD, TURN BACK TO N5, PROCEED AND TURN LEFT INTO R707, PROCEED STRAIHGT UNTIL MARQUARD DROP OFF, PROCEED AND TURN LEFT INTO R708 TO CLOCOLAN AND TURN RIHGT INTO EERSTE STRAAT SUID AND PROCEED UNTIL SHELL GARAGE DROP OFF, TURN LEFT TO EESTE STRAAT SUID, TURN RIHGT INTO R708, TURN RIHGT INTO R26, PROCEED STRAIHGT TO LADYBRAND AND TURN RIHGT TO JOUBERT STREET, TURN LEFT INTO PIET RETIEF STREET DROP OFF, PROCEED STRAIHGT INTO R26, PROCEED AND TURN LEFT INTO N8, PROCEED STRAIHGT INTO LADYBRAND RSA BORDER TAXI DROP OFF AND LOAD RETURN BACK THE SAME ROUTE TO WESTONAREA TAXI RANK.

- 7.1.1.2. CARLETONVILLE MAIN TAXI RANK (Origin), Maseru Bridge Taxi Rank(Ladybrand) (Destination) GPSDMMSTA1011(10000M7000VD10153401)FROM CARLTONVILLE TAXI RANK TURN RIHGT INTO ONYX DRIVE , TURN RIGHT INTO ANNAN ROAD, PROCEED INTO R500, TURN LEFT INTO N12 AND PROCEED STRAIHGT AND TURN RIHGT INTO R28 TO POORTJIE, PROCEED STRAIGHT AND TURN RIHGT TO N1, PROCEED STRAIHGT AND OFF RAMP TO R57 TO VANDERBIJLPARK, PROCEED TO SASOLBURG, PROCEED TO HEILBRON, TURN LEFT INTO LANDMARK STREET, PROCEED AND JOIN R57 TO PIETRUS STYN, TURN RIHGT TO R707 TO LINDLEY, PROCEED PASS ARLINGTON, PRCOCEED UNTIL T JUNTION AND TURN RIHGT TO N5, PRCOEED STRAIHGT AND JOIN VOORTREKER STREET SENEKAL DROP OFF, TURN BACK AND JOIN N5, TURN RIHGT INTO R70, PROCEED TO ROSENDAL DROP OFF, PROCEED AND TURN RIHGT INTO R26, PROCEED AND TURN LEFT INTO END STREET, PROCEED STRAIHGT INTO FICKSBURG RSA BORDER TAXI RANK DROP OFF AND LOAD, RETURN BACK THE SAME ROUTE TO CARLTONVILLE TAXI RANK.
- 7.1.1.3. CARLETONVILLE MAIN TAXI RANK (Origin), Ficksburg Bridge Taxi Rank(Ficksburg) (Destination) GPSDMMSTA1013(10000M7000RB10153251)FROM CARLETONVILLE TAXI RANK LOAD, TURN RIGHT INTO ONYX DRIVE, TURN RIGHT INTO ANNAN ROAD, PROCEED INTO R500 TURN RIGHT INTO BREE STREET AT PARYS, PROCEED AND JOIN R59 TO VREEDEFORD AND JOIN VOORTREKER STREET, PROCEED AND JOIN R721 TO KROONSTAD, TURN LEFT INTO N1, OFF RAMP FROM N1 INTO R76 TO STEYNSRUS, PROCEED STRAIGHT AND TURN RIGHT INTO R720, PROCEED AND TURN LEFT INTO R708, PROCEED STRAIGHT AND TURN LEFT IN TO N5,TURN RIGHT INTO R70, PROCEED STRAIGHT INTO ROSENDAL DROP OFF, PROCEED STRAIGHT AND TURN RIGHT INTO R26, TURN LEFT INTO BLOEM STREET, PROCEED STRAIGHT INTO FICKSBURG RSA BORDER POST, DROP OFF AND LOAD AND RETURN BACK SAME ROUTE TO VEREENIGING TAXIDO JUNCTION TAXI RANK.
- 7.1.1.4. VEREENIGING MAIN TAXI RANK (Origin), Maseru Bridge Taxi Rank(Ladybrand) (Destination) GPSDMMSTA1010(1001GD7000VD10153252)FROM CARLETONVILLE TAXI RANK LOAD, TURN RIGHT INTO ONYX
  DRIVE, TURN RIGHT INTO ANNAN ROAD, PROCEED INTO R500 TURN RIHGT INTO BREE STREET AT PARYS,
  PROCEED AND JOIN R59 TO VREEDEFORD AND JOIN VOORTREKER STREET, PROCEED AND JOIN R721 TO
  KROONSTAD, TURN LEFT INTO N1, OFF RAMP FROM N1 INTO R76 TO STEYNSRUS, PROCEED STRAIHGT AND
  TURN RIGHT INTO R720, PROCEED AND TURN LEFT INTO R708, PROCEED STRAIHGT AND TURN LEFT IN TO
  N5, JOIN VOORTREKER STREET IN SENEKAL OFF LOAD, TURN BACK TO N5, PROCEED AND TURN LEFT INTO
  R707, PROCEED STRAIGHT UNTIL MARQUARD DROP OFF, PROCEED AND TURN LEFT INTO R708 TO
  CLOCOLAN AND TURN RIGHT INTO EERSTE STRAAT SUID AND PROCEED UNTIL SHELL GARAGE DROP OFF,
  TURN LEFT TO EESTE STRAAT SUID, TURN RIGHT INTO R708, TURN RIHGT INTO R26, PROCEED STRAIGHT TO
  MASERU RSA BORDER AND TURN RIGHT TO JOUBERT STREET, TURN LEFT INTO PIET RETIEF STREET DROP
  OFF, PROCEED STRAIHGT INTO R26, PROCEED AND TURN LEFT INTO N8, PROCEED STRAIHGT INTO MASERU
  RSA BORDER TAXI DROP OFF AND LOAD RETURN BACK THE SAME ROUTE TO CARLTONVILLE TAXI RANK.
- 7.1.1.5. VEREENIGING TAXIDO JUCTION TAXI RANK (Origin), Maseru Bridge Taxi Rank(Ladybrand) (Destination) GPSDMMSTA1012(1001I37000VD10051530)FROM VEREENIGING TAXIDO JUNTION TAXI RANK LOAD, PROCEED
  STRAIGHT INTO STANLEY STREET, TURN LEFT INTO UNION STREET, LEFT INTO VICTORIA STREET, PROCEED
  STRAIGHT AND JOIN R82,PROCEED STRAIGHT INTO FOURWAY STOP,TURN LEFT INTO R57,PROCEED
  STRAIGHT AND TURN LEFT INTO LANGMAK STREET,PROCEED STRAIGHT AND JOIN R57,TURN RIGHT INTO
  R707,TURN RIGHT INTO LERATSOANA TAXI RANK DROP OFF AND LOAD,PROCEED STRAIGHT AND TURN
  RIGHT INTO R707,TURN RIGHT INTO N5,PROCEED STRAIGHT INTO VOORTREKKER STREET,TURN LEFT INTO
  R707,PROCEED STRAIGHT AND TURN LEFT INTO R708,TURN RIGHT INTO EERSTE STRAAT SUID,PROCEED
  STRAIGHT AND TURN RIGHT INTO SHELL GARAGE DROP OFF,TURN LEFT INTO EERSTE STREET SUID,TURN
  RIGHT INTO R708,TURN RIGHT INTO R26, TURN LEFT INTO N8,PROCEED STRAIGHT INTO MASERU RSA
  BORDER POST DROP OFF AND LOAD AND
  RETURN BACK SAME ROUTE TO VEREENIGING TAXIDO JUNCTION TAXI RANK.
- 7.1.1.6. VEREENIGING TAXIDO JUCTION TAXI RANK (Origin), Ficksburg Bridge Taxi Rank(Ficksburg) (Destination) GPSDMMSTA1011A(1001I37000RB10051531)FROM VEREENIGING TAXIDO JUNTION TAXI RANK LOAD,
  PROCEED STRAIGHT INTO STANLEY STREET, TURN LEFT INTO UNION STREET, LEFT INTO VICTORIA
  STREET, PROCEED STRAIGHT AND JOIN R82, PROCEED STRAIGHT INTO FOURWAY STOP, TURN LEFT INTO

R57,PROCEED STRAIGHT AND TURN LEFT INTO LANGMAK STREET,PROCEED STRAIGHT AND JOIN R57,TURN RIGHT INTO R26,PROCEED STRAIGHT AND TURN RIGHT INTO KERK STREET,TURN RIGHT INTO COMMISIONER STREET,PROCEED STRAIGHT AND JOIN CAMBRIDGE STREET,PROCEED STRAIGHT INTO R26,TURN LEFT AND RIGHT INTO CARLEDONSPOORT BORDER POST DROP OFF,RETURN BACK AND TURN LEFT INTO R26,TURN LEFT INTO BLOEM STREET,PROCEED STRAIGHT INTO FICKSBURG RSA BORDER POST TAXI RANK DROP OFF AND LOAD AND RETURN ACK SAME ROUTE TO VEREENIGING TAXIDO JUCTION TAXI RANK

7.1.1.7. VEREENIGING TAXIDO JUCTION TAXI RANK (Origin), Bethlehem (Bethlehem) (Destination) GPSDMMSTA1002(1001I37203BZ10051532)FROM VEREENIGING TAXIDO JUNTION TAXI RANK LOAD, PROCEED
STRAIGHT INTO STANLEY STREET, TURN LEFT INTO UNION STREET, LEFT INTO VICTORIA STREET,PROCEED
STRAIGHT AND JOIN R82,PROCEED STRAIGHT INTO FOURWAY STOP,TURN LEFT INTO R57,PROCEED
STRAIGHT AND TURN LEFT INTO LANGMAK STREET,PROCEED STRAIGHT AND JOIN R57,TURN RIGHT INTO
R26,PROCEED STRAIGHT AND TURN RIGHT INTO KERK STREET,TURN RIGHT INTO COMMISIONER
STREET,PROCEED STRAIGHT INTO BETHLEHEM TAXI RANK DROP OFF AND LOAD,
RETURN ROUTE:FROM BETHLEHEM TAXI RANK PROCEED STRAIGHT INTO COMMISIONER STREET,
PROCEED STRAIGHT INTO N5,OFF RAMP INTO KESTEL AND LEFT JOIN R57, TURN RIGHT INTO B.P.GARAGE
DROP OFF, PROCEED STRAIGHT AND TURN RIGHT INTO MAMPOI STREET DROP OFF AND LOAD, TURN LEFT
INTO SETSING TAXI RANK DROP AND LOAD.

### ALTERNATIVE RETURN ROUTE:

FROM BETHLEHEM TAXI RANK PROCEED STRAIGHT INTO COMMISIONER STREET, PROCEED STRAIGHT INTO N5, OFF RAMP INTO KESTEL AND LEFT JOIN R57, PROCEED STRAIGHTAN TURN LEFT INTO BURGURS STREET, TURN LEFT INTO NEWTON STREET, TURN LEFT INTO ZAMDELA TAXI RANK DROP OFF, RETURN BACK UNTIL 57, TURN LEFT INTO R57, PROCEED STRAIGHT AND TURN LEFT INTO R82, PROCEED STRAIGHT AND JOIN VICTORIA STREET, TURN RIGHT INTO UNION STREET, TURN RIGHT INTO STANLEY STREET. INTO TURN RIGHT INTO B.P.GARAGE DROP OFF, PROCEED STRAIGHT AND TURN RIGHT INTO MAMPOI STREET DROP OFF AND LOAD, TURN LEFT INTO SETSING TAXI RANK DROP AND LOAD.

# SECOND ALTERNATIVE RETURN ROUTE:

FROM BETHLEHEM TAXI RANK PROCEED STRAIGHT INTO COMMISIONER STREET, PROCEED STRAIGHT INTO N5, OFF RAMP INTO KESTEL AND LEFT JOIN R57, PROCEED STRAIGHTAN TURN LEFT INTO BURGURS STREET, TURN LEFT INTO NEWTON STREET, TURN LEFT INTO ZAMDELA TAXI RANK DROP OFF, RETURN BACK UNTIL 57, TURN LEFT INTO R57, TURN LEFT INTO VEREEINIGING OFF RAMP, PROCEED STRAIGHT AND TURN RIGHT INTO R59, PROCEED STRAIGHT AND OFF RAMP INTO VOORTREKKER STREET, TURN RIGHT INTO LEWIS STREET, PROCEED STRAIGHT INTO UNION STREET, TURN RIGHT INTO STANLEY STREET.

- 7.1.1.8. VEREENIGING TAXIDO JUCTION TAXI RANK (Origin), Setsing Taxi Rank cnr. Mampoi and Motebang Streets(Phuthaditjhaba) (Destination) GPSDMMSTA1001A(1001I37000X010051533)FROM VEREENIGING TAXIDO JUNTION TAXI RANK LOAD, PROCEED STRAIGHT INTO STANLEY STREET, TURN LEFT INTO UNION STREET, LEFT INTO VICTORIA STREET, PROCEED STRAIGHT AND JOIN R82, PROCEED STRAIGHT INTO FOURWAY STOP, TURN LEFT INTO R57, PROCEED STRAIGHT AND TURN LEFT INTO LANGMAK STREET, PROCEED STRAIGHT AND JOIN R57, TURN RIGHT INTO R26, PROCEED STRAIGHT INTO BETHLEHEM TAXI RANK DROP OFF, TURN LEFT INTO COMMISIONER STREET, PROCEED STRAIGHT INTO BETHLEHEM TAXI RANK DROP OFF, TURN LEFT INTO COMMISIONER STREET, PROCEED STRAIGHT INTO R26, PROCEED STRAIGHT INTO N5, OFF RAMP INTO KESTEL STREET, TURN RIGHT INTO R57, PROCEED STRAIGHT AND TURN RGHT INTO MAMPOI STREET, PROCEED STRAIGHT AND TURN LEFT INTO SETSING TAXI RANK AND RETURN BACK SAME ROUTE LOADING AT BETHLEHEM TAXI RANK, AND BACK TO VEREEINGING TAXIDO JUNCTION TAXI RANK.
- 7.1.1.9. VEREENIGING TAXIDO JUCTION TAXI RANK (Origin), Setsing Taxi Rank cnr. Mampoi and Motebang Streets(Phuthaditjhaba) (Destination) GPSDMMSTA1001(1001I37000X010051534)FROM VEREENIGING TAXIDO JUNTION TAXI RANK LOAD, PROCEED STRAIGHT INTO STANLEY STREET, TURN LEFT INTO UNION STREET, LEFT INTO VICTORIA STREET, PROCEED STRAIGHT AND JOIN R82,PROCEED STRAIGHT INTO FOURWAY STOP, TURN LEFT INTO R57,PROCEED STRAIGHT AND TURN LEFT INTO LANGMAK STREET,PROCEED STRAIGHT AND JOIN R57,TURN RIGHT INTO MAMAFUBEDU TAXI RANK IN PETRUS STEYN DROP OFF AND LOAD, RETURN BACK TO R57, PROCEED TO REITS DROP OFF,PROCEED STRAIGHT INTO VOORTREKKER STREET,PROCEED STRAIGHT INTO R57, PROCEED STRAIGHT AND PASS AFRICAN SKOP, PROCEED STRAIGHT AND TURN RIGHT INTO KERSTEL B.P. GARAGE DROP OFF, RETURN BACK TO R57, PROCEED STRAIGHT TURN RIGHT INTO MAMPOI STREET,PROCEED STRAIGHT AND TURN LEFT INTO SETSING TAXI RANK DROP OFF AND LOAD AND RETURN BACK THE SAME ROUTE.
- 7.1.1.1 VEREENIGING TAXIDO JUCTION TAXI RANK (Origin), Senekal Taxi Rank(Senekal) (Destination) GPSDM(MSTA)1003(1001I37000RO10120468)1003 FROM VEREENIGING TAXIDO JUNCTION TAXI RANK LOAD,
  PROCEED STRAIGHT INTO STANLEY STREET, TURN LEFT INTO UNION STREET, LEFT INTO VICTORIA STREET,
  PROCEED STRAIGHT AND JOIN R82, PROCEED STRAIGHT INTO FOURWAY STOP, TURN LEFT INTO
  R57,PROCEED STRAIGHT AND TURN LEFT INTO LANGMAK STREET, PROCEED STRAIGHT AND JOIN R57,

TURN RIGHT INTO R707, TURN RIGHT INTO LERATSOANA TAXI RANK DROP OFF, PROCEED STRAIGHT AND TURN RIGHT INTO R707, TURN RIGHT INTO N5,PROCEED STRAIGHT INTO VOORTREKKER STREET, TURN LEFT INTO WARDEN STREET, TURN LEFT INTO SENEKAL TAXI RANK DROP OFF AND LOAD AND RETURN BACK SAME ROUTE TO VEREENIGING TAXIDO JUNCTION TAXI RANK.

- 7.1.1.1 VEREENIGING TAXIDO JUCTION TAXI RANK (Origin), Lindley (Lindley) (Destination) GPSDM(MSTA)1004(1001I37204VN10120470)1004 FROM VEREENIGING TAXIDO JUNCTION TAXI RANK LOAD,
  PROCEED STRAIGHT INTO STANLEY STREET, TURN LEFT INTO UNION STREET, TURN LEFT INTO VICTORIA
  STREET, PROCEED STRAIGHT AND JOIN R82, PROCEED STRAIGHT INTO FOURWAY STOP, TURN LEFT INTO
  R57, PROCEED STRAIGHT AND TURN LEFT INTO LANGMAK STREET, PROCEED STRAIGHT AND JOIN R57,
  TURN RIGHT INTO R707, TURN RIGHT INTO NTHA STREET, PROCEED STRAIGHT AND TURN LEFT INTO NTHA
  TAXI RANK DROP OFF AND LOAD AND RETURN BACK SAME ROUTE TO VEREENIGING TAXI RANK.
- 7.1.1.1 VEREENIGING TAXIDO JUCTION TAXI RANK (Origin), Thabong (Welkom) (Destination) GPSDM(MSTA)1005(1001137204X010120473)1005 FROM VEREENIGING TAXIDO JUNCTION TAXI RANK LOAD, PROCEED STRAIGHT INTO STANLEY STREET, TURN LEFT INTO UNION STREET, TURN LEFT INTO VICTORIA STREET, PROCEED STRAIGHT AND JOIN R82,PROCEED STRAIGHT AND PASS KOPIES, PROCEED STRAIGHT AND TURN INTO EDENVILLE ROAD, TURN RIGHT AND PASS ROOIVAAL STATION, JORDAN STATION,LESLEY STATION,AMERICA STATION, TURN RIGHT INTO R59, ON RAMP INTO N1 SOUTH, OFF RAMP AND TURN RIGHT INTO R34, PROCEED STRAIGHT AND TURN LEFT INTO MENNIES TAXI RANK DROP OFF, TURN RIGHT INTO R30, TURN LEFT INTO MTHUSI ROAD, PROCEED STRAIGHT AND TURN RIGHT INTO THABONG TAXI RANK DROP OFF AND LOAD AND RETURN BACK SAME ROUTE TO VEREENIGING TAXI RANK.

ALTERNATIVE RETURN ROUTE: FROM VEREENIGING TAXIDO JUNTION TAXI RANK LOAD, PROCEED STRAIGHT INTO STANLEY STREET, TURN LEFT INTO UNION STREET, TURN LEFT INTO VICTORIA STREET, PROCEED STRAIGHT AND JOIN R82, PROCEED STRAIGHT AND PASS KOPIES, PROCEED STRAIGHT AND TURN INTO EDENVILLE ROAD, TURN RIGHT AND PASS ROOIVAAL STATION, JORDAN STATION, LESLEY STATION, AMERICA STATION, TURN RIGHT INTO R59, ON RAMP INTO N1 SOUTH, OFF RAMP AND TURN RIGHT INTO R34, PROCEED STRAIGHT AND TURN LEFT INTO MENNIES TAXI RANK DROP OFF, TURN RIGHT INTO R30,

- 7.1.1.1 VEREENIGING TAXIDO JUCTION TAXI RANK (Origin), Kroonstad Central (Kroonstad) (Destination) GPSDM(MSTA)1006(1001137204XF10120474)1006 FROM VEREENIGING TAXIDO JUNCTION TAXI RANK LOAD, PROCEED STRAIGHT INTO STANLEY STREET, TURN LEFT INTO UNION STREET, TURN LEFT INTO VICTORIA STREET, PROCEED STRAIGHT AND JOIN R82, PROCEED STRAIGHT AND PASS KOPIES, PROCEED STRAIGHT AND TURN INTO EDENVILLE ROAD, TURN RIGHT AND PASS ROOIVAAL STATION, JORDAN STATION, LESLEY STATION,AMERICA STATION, TURN RIGHT INTO R59, ON RAMP INTO N1 SOUTH, OFF RAMP AND TURN RIGHT INTO RIES STREET, TURN RIGHT INTO RAILWAY STATION STREET, PROCEED STRAIGHT AND TURN LEFT INTO KROONSTAD RAILWAY STATION TAXI RANK DROP OFF AND LOAD AND RETURN BACK SAME ROUTE TO VEREENIGING TAXIDO JUNCTION TAXI RANK.
- 7.1.1.1 VEREENIGING TAXIDO JUCTION TAXI RANK (Origin), Tumahole (Parys) (Destination) GPSDM(MSTA)1007(1001)37203CP10120476)1007 FROM VEREENIGING TAXIDO JUNCTION TAXI RANK LOAD,
  PROCEED STRAIGHT INTO STANLEY STREET, TURN LEFT INTO UNION STREET, PROCEED STRAIGHT AND
  TURN RIGHT INTO LEWIS STREET, TURN LEFT INTO VOORTREKKER STREET, PROCEED STRAIGHT AND
  TURN LEFT INTO R59, PROCEED STRAIGHT AND PASS VAAL PARK, PROCEED STRAIGHT INTO PARYS,
  PROCEED STRAIGHT INTO LOOP STREET, TURN LEFT INTO WESSELS STREET, TURN RIGHT INTO VAN DER
  MERWE,TURN LEFT INTO SHOCHET STREET, TURN LEFT INTO GIBON STREET, PROCEED STRAIGHT INTO
  RAMPAST STREET, TURN LEFT INTO TUMAHOLE TAXI RANK DROP OFF AND LOAD AND RETURN BACK SAME
  ROUTE TO VEREENIGING TAXIDO JUNCTION TAXI RANK.
- 7.1.1.1 VEREENIGING TAXIDO JUCTION TAXI RANK (Origin), Tumahole (Parys) (Destination) GPSDM(MSTA)1007.A1(1001I37203CP10120477)1007.A1 FROM VEREENIGING TAXIDO JUNCTION TAXI RANK
  LOAD, PROCEED STRAIGHT INTO STANLEY STREET, TURN LEFT INTO UNION STREET, PROCEED STRAIGHT
  AND TURN RIGHT INTO LEWIS STREET, TURN LEFT INTO VOORTREKKER STREET, PROCEED STRAIGHT INTO
  R42, OFF RAMP INTO R42, PROCEED STRAIGHT AND TURN RIGHT INTO R59,PR5OCEEFD STRAIGHT INTO
  LOOP STREET, TURN LEFT INTO WESSELS STREET,TURN RIGHT INTO VAN DER MERWE,TURN LEFT INTO
  SHOCHET STREET,TURN LEFT INTO GIBON STREET,PROCEED STRAIGHT INTO RAMPAST STREET,TURN LEFT
  INTO TUMAHOLE TAXI RANK DROP OFF AND LOAD AND RETURN BACK SAME ROUTE TO VEREENIGING
  TAXIDO JUNCTION TAXI RANK.
- 7.1.1.1 VEREENIGING TAXIDO JUCTION TAXI RANK (Origin), Koppies (Ngwathe Rural) (Destination) -

GPSDM(MSTA)1008(1001137203CQ10120480)1008 FROM VEREENIGING TAXIDO JUNCTION TAXI RANK LOAD, PROCEED STRAIGHT INTO STANLEY STREET, TURN LEFT INTO UNION STREET, TURN LEFT INTO VICTORIA STREET, PROCEED STRAIGHT AND JOIN R82, PROCEED STRAIGHT AND TURN LEFT INTO STATION STREET, TURN LEFT INTO KOPPIES RAILWAY STATION TAXI RANK DROP OFF AND LOAD AND RETRUN BACK SAME ROUTE TO VEREENIGING TAXIDO JUCTION TAXI RANK.

7.1.1.1 VEREENIGING TAXIDO JUCTION TAXI RANK (Origin), Heilbron (Heilbron) (Destination) GPSDM(MSTA)1009(1001I37204VU10120482)1009 FROM VEREENIGING TAXIDO JUNCTION TAXI RANK LOAD,
PROCEED STRAIGHT INTO STANLEY STREET, TURN LEFT INTO UNION STREET, LEFT INTO VICTORIA STREET,
PROCEED STRAIGHT AND JOIN R82, PROCEED STRAIGHT INTO FOURWAY STOP, TURN LEFT INTO R57,
PROCEED STRAIGHT AND TURN LEFT INTO LANGMAK STREET, TURN LEFT INTO HEIBRON TAXI RANK DROP
OFF AND LOAD AND RETRUN BACK SAME ROUTE TO VEREENIGING TAXIDO JUNCTION TAXI RANK.

1) AOGPGP0117645 2) MAPULE LENAH LESITO 590603068408) 219 SEROBABETSE STREET, KOKOSI, FOCHVILLE, 0 2515 GREATER FOCHVILLE TRANSPORT

SERVICES

4) LGPGP0183005 Transfer of OL

5) 1 x 13 (Seating)

6)

Gazette Number: GPGWR164 (28 Sep 2015)

- 7.1.) Proposed List of Routes
- 7.1.1.) Minibus taxi-type service
- 7.1.1.1. FOCHVILLE MAIN TAXI RANK (Origin), VEREENIGING TAXIDO JUCTION TAXI RANK (Destination) GPWRDM(KTA)0705(1001FX1001I310187307)FROM FOCHVILLE LOSBERG TAXI RANK TO LOOPSPRUIT STREET, INTO R500 TO R54 INTO R553 AND TURN RIGHT UNTIL TO VEREENIGING TAXI RANK.OFF LOAD AND GO BACK THE SAME WAY.
- 7.1.1.2. Kokosi EXT 1 (Mogale Street) (Origin), FOCHVILLE MAIN TAXI RANK (Destination) GPWRDM(KTA)0704(10000S1001FX00187308)FROM KOKOSI TAXI RANK (BEN SHIBURI STREET) INTO CHURCH
  STREET AND TURN RIGHT INTO DU PREEZ STREET, TURN LEFT INTO SKOOL STREET, TURN RIGHT INTO
  LOSBERG STREET AND TURN LEFT INTO FOCHVILLE TAXI RANK AND GO BACK THE SAME WAY AFTER OFF
  LOADING AND LOADING.
- 7.1.1.3. FOCHVILLE MAIN TAXI RANK (Origin), CARLETONVILLE MAIN TAXI RANK (Destination) GPWRDM(KTA)0703(1001FX10000M10187310)FROM FOCHVILLE LOSBERG TAXI RANK TO LOSBERG STREET ,INTO R500,PROCEED UNTILL N12 FOURWAY STOP,DRIVE STRAIGHT PAST UP TO CARLTONVILLE AND TURN LEFT INTO CARLTONVILLE TAXI RANK,OFF LOAD AND LOAD AND DRIVE BACK THE SAME ROUTE.
- 7.1.1.4. FOCHVILLE MAIN TAXI RANK (Origin), JOHANNESBURG WANDERES MAIN RANK (Destination) GPWRDM(KTA)0701(1001FX1001M410187311)FROM FOCHVILLE LOSBERG TAXI RANK PROCEED STRAIGHT
  WITH LOSBERG STREET TO R500 INTO N12 EAST AND, JOIN M1 NORTH DRIVE UNTIL M2 EAST TO RISSIK
  STREET OFF RAMP PROCEED STRAIGHT AND TURN RIGHT INTO BREE STR.AND THEN LEFT INTO
  WANDERERS TAXI RANK.OFF LOAD AND LOAD GO BACK THROUGH WOLMARANS STR. ONTO M2 WEST TILL
  N12 AND STREIGHT BACK TO FOCHVILLE THE SAME WAY.
- 7.1.1.5. MPONENG MINE TAXI RANK (Western Deep levels South) (Origin), Ladybrand (Ladybrand) (Destination) GPWRDM(GFTS)0709(1001EZ72012T10208339)DEPARTURE FROM MPONENG-MINE TO DESTINATION MASERU
   BORDER

FROM MPONENG MINE TAXI RANK TURN LEFT INTO N12, PROCEED ON ROUTE TURN RIGHT INTO R500 PROCEED ENTER PARYS TOWN PROCEED ON BREE STREET THROUGH VREDEFORD PROCEED ON R72 TO KROONSTAD JOIN N1 HIGHWAY PROCEED ON R76 PROCEED ON R720 VIA STEYNSRUS PROCEED ON R70 VIA SENEGAL PROCEED ON R707 VIA MARGUAD PROCEED ON R708 VIA CLOCOLAN PROCEED ON R26 VIA PREHISTORIC ROCK PRINTINGS VIA LADYBRAND STRAIGHT TO MASERU BORDER IN THE REPUBLIC OF SOUTH AFRICA AND RETURN.

7.1.1.6. FOCHVILLE MAIN TAXI RANK (Origin), Potchefstroom Taxi Rank (Destination) GPWRDM(GFTS)0708(1001HD60011A10208338)DEPARTURE FROM GREATER FOCHVILLE TAXI RANK TO
DESTINATION POTCHEFSROOM

FROM FOCHVILLE TAXI RANK INTO TO LOSBERG STREET PROCEED TURN LEFT INTO SKOOL STREET PROCEED TURN RIGHT INTO COIN STREET PROCEED TURN LEFT INTO CHURCH STREET PROCEED TURN LEFT INTO N12 PROCEED STRAIGHT INTO POTCHEFSTROOM TOWN TURN RIGHT INTO POTGIETER STREET PROCEED INTO GOUW STRAIGHT INTO MAIN TAXI RANK AND RETURN.

7.1.1.7. FOCHVILLE MAIN TAXI RANK (Origin), Mafikeng Taxi Rank (Destination) GPWRDM(GFTS)0706(1001HD6000YX10208333)DEPARTURE FROM GREATER FOCHVILLE TAXI RANK TO
DESTINATION MAHIKENG

FROM FOCHVILLE TAXI RANK INTO LOSBERG STREET PROCEED TURN LEFT INTO SKOOL STREET PROCEED TURN RIGHT INTO COIN STREET PROCEED TURN LEFT INTO CHURCH STREET PROCEED LEFT INTO N12 PROCEED TRUN RIGHT INTO BLYVOOR MINE PROCEED TURN LEFT TO WELVERDIND PROCEED WELVERDIEND STRAIGHT TO KLERKSKRAAL PROCEED LEFT TO VENTERSDORP PROCEED STRAIGHT TO COLIGNY PROCEED STRAIGHT TO LICHTENBERG PROCEED STRAIGHT TO ITSOSENG PROCEED STRAIGHT TO MAHIKENG MAIN TAXI RANK AND RETURN.

1) AOGPGP0117653 2) JT THEKO 8004047038082

3) 6224 EXT 03, KHUTSONG LOCATION, CARLETONVILLE, 2499 CARLETONVILLE UNITED TAXI ASSOCIATION

4) LGPGP016334 Transfer of OL

5) 1 x 13 (Seating)

6)

Gazette Number: GPGWR164 (28 Sep 2015)

- 7.1.) Proposed List of Routes
- 7.1.1.) Minibus taxi-type service
- 7.1.1.1. CARLETONVILLE MAIN TAXI RANK (Origin), Tshwane Main Taxi Rank (Bloed Street) (Destination) GPWRDMCUTA0345(10000M1001EV10049938)FROM CARLETONVILLE MAIN TAXI RANK, TURN RIGHT
  INTO ONYX DRIVE, TURN LEFT INTO ANNAN ROAD, TURN LEFT INTO STATION STREET, TURN LEFT INTO
  TARLTON, PROCEED INTO R500 PASS TRAFFIC DEPARTMENT, PASS DE PAN SETTLEMENT, TURN RIGHT INTO
  N14, TURN RIGHT AT THE T-JUNCTION INTO HEKPOORT/KRUGERSDORP ROAD, TURN LEFT TO REJOIN N14,
  TURN LEFT AT 4 WAY- STOP AT MULDERSDRIFT GARAGE, DROP OFF ONLY PROCEED AND TURN LEFT INTO
  CENTURION MAIN TAXI RANK, DROP OFF ONLY, PROCEED INTO R28 AND ENTER BOSMAN STREET TURN
  RIGHT INTO SOUTHPANSBERG STREET AND ENTER BLOED STREET MAIN TAXI RANK DROP OFF,

RETURN: TURN LEFT INTO SCHUBBAT STREET, PROCEED TO R28, PROCEED AND RETURN BACK THE SAME ROUTE

7.1.1.2. CARLETONVILLE MAIN TAXI RANK (Origin), Baragwanath Hospital Main Taxi Rank (old Potchefstroom Road) (Destination) - GPWRDMCUTA0312(10000M10008210049939)FROM CARLETONVILLE MAIN TAXI RANK, TURN RIGHT INTO ONYX DRIVE, PROCEED INTO AGATE STREET, TURN RIGHT INTO AGNEW ROAD, TURN LEFT INTO N12 TO JOHANNESBURG, TURN LEFT INTO R68, TURN RIGHT INTO OLD POTCH RD (SOWETO), PROCEED PASS MOROKA POLICE STATION INTO BARAGWANATH HOSPITAL MAIN TAXI RANK, DROP OFF AND LOAD

AND BACK SAME ROUTE.

7.1.1.3. CARLETONVILLE MAIN TAXI RANK (Origin), Leratong Hospital Main Taxi Rank (Destination) GPWRDMCUTA0315(10000M1000CO10049941)FROM CARLETONVILLE MAIN TAXI RANK, TURN RIGHT INTO
ONYX DRIVE. PROCEED INTO AGATE STREET. TURN RIGHT INTO AGNEW ROAD, TURN LEFT INTO N12 TO
JOHANNESBURG, TURN LEFT INTO R28, PROCEED PASS RANDFONTEIN INTO MAIN REEF ROAD TO
KRUGERSDORP, TURN LEFT INTO MONUMENT ROAD, PROCEED INTO KRUGER STREET, TURN LEFT INTO
LUIPAARD MAIN TAXI RANK DROP OFF ONLY AND PROCEED LEFT INTO PRETORIA STREET, PROCEED INTO
KRUGERSDORP MAIN TAXI RANK, DROP OFF ONLY, PROCEED AND TURN RIGHT INTO R558, PROCEED INTO
ADCOCK ROAD, PROCEED INTO LERATONG HOSPITAL MAIN TAXI RANK DROP AND LOAD,

BACK THE SAME ROUTE

7.1.1.4. CARLETONVILLE MAIN TAXI RANK (Origin), WESTONARIA MAIN TAXI RANK (DAVIES STREET) (Destination) GPWRDMCUTA0338(10000M1000VO10049942)FROM CARLETONVILLE MAIN TAXI RANK, TURN RIGHT INTO
ONYX DRIVE, PROCEED INTO AGATE STREET. TURN RIGHT INTO AGNEW ROAD, TURN LEFT INTO N12,
PROCEED AND TURN RIGHT INTO BLIGNAUT LAAN, PROCEED INTO VAN REEBECK STREET, TURN LEFT INTO
DAVIE STREET, PROCEED AND ENTER THE WESTONARIA MAIN TAXI RANK,

RETURN THE SAME ROUTE

- 1) AOGPGP0117880 2) B XESIBE 5703215763081
- 4) LGPGP0130197 Transfer of OL

6)

- 3) 4374 SIMUNYE STREET, WESTONARIA, WESTONARIA, 1779 GREATER WESTONARIA TRANSPORT SERVICES
- 5) 1 x 14 (Seating)

Gazette Number: GPGWR164 (28 Sep 2015)

- 7.1.) Proposed List of Routes
- 7.1.1.) Minibus taxi-type service
- 7.1.1.1. WESTONARIA MAIN TAXI RANK (FORGES STREET) (Origin), RANDFONTEIN STATION MAIN TAXI RANK (Destination) GPWRDMGWTS0501(1001GT1001G110050397)FROM WESTONARIA FORBES STREET MAIN TAXI RANK, LOAD, PROCEED INTO FORBES STREET, PROCEED INTO BOTHA STREET, PROCEED TO EDWARD STREET, PROCEED INTO R28, DROP-OFF AND LOAD NEXT TO SEGAETSHO ROAD, PROCEED TO NGQONYELA STREET, DROP -OFF AND PICK UP, PROCEED TO FOUR WAYS STOP, DROP OFF, PROCEED TO RANDFONTEIN MAIN REEF ROAD AND THEN TURN LEFT INTO TWEEDE STREET, TURN RIGHT INTO VILLAGE STREET, DROP OFF, PROCEED TO SUTHERLAND STREET, TURN RIGHT INTO RANDFONTEIN STATION MAIN TAXI RANK, DROP OFF AND LOAD.

  RETURN THE SAME ROUTE
- 7.1.1.2. BEKKERSDAL MAIN TAXI RANK KHOMO-EA-HLABA (Origin), LEEUDOORN MINE TAXI RANK (Destination) GPWRDMGWTS0511(1001H51001GY00051613)FROM BEKKERSDAL MAIN TAXI RANK, LOAD, TURN RIGHT INTO
  KHOMO-EA-HLABA STREET, PROCEED TO R28 ROAD, TURN LEFT INTO R28, THEN TURN RIGHT INTO N12,
  LEADING TO POTCHEFSTROOM, THEN TURN LEFT INTO A PRIVATE ROAD, DROP OFF AND LOAD, PROCEED
  PASS GLENHARVIE, THEN TURN RIGHT INTO A PRIVATE ROAD LEADING TO LEEUDORN MINE TAXI RANK
  DROP OFF AND LOAD AND RETURN THE SAME ROUTE.
- 7.1.1.3. BEKKERSDAL MAIN TAXI RANK KHOMO-EA-HLABA (Origin), ELISBURG MINE TAXI RANK (Destination) GPWRDMGWTS0518(1000141001GW00050379)FROM BEKKERSDAL MAIN RANK INTO KHOMO-EA-HLABA STREET, LOAD; PROCEED TO R28 ROAD, TURN LEFT INTO R28, THEN PROCEED STRAIGHT AND CROSS THE FOUR WAY STOP, DROP OFF AND PICK UP, THEN TURN RIGHT INTO A ROAD WHICH PASSES HILLSHAVEN, THEN TURN LEFT INTO A ROAD LEADING TOWARD THE MINE AND TURN LEFT INTO A PRIVATE MINE ROAD LEADING TO ELISBURG MINE RANK AND RETURN THE SAME ROUTE
- 7.1.1.4. BEKKERSDAL MAIN TAXI RANK KHOMO-EA-HLABA (Origin), RANDFONTEIN STATION MAIN TAXI RANK (Destination) GPWRDMGWTS0525(1000141001G110050398)FROM KHOMO-EA-HLABA STREET, LOAD, TURN RIGHT INTO R28 TO RANDFONTEIN, PROCEED TO PELZVALLEY ROAD, DROP OFF AND PICK UP ALONG THE ROAD, PROCEED TO SEGAETSHO ROAD, DROP OFF AND PICK UP, PROCEED TO NGQONYELA STREET, DROP OFF AND PICK UP, PROCEED TO FOUR WAY STOP, DROP OFF, PROCEED TO RANDFONTEIN MAIN REEF ROAD, TURN LEFT INTO TWEEDE STREET, AND TURN RIGHT INTO VILLAGE STREET, DROP OFF, PROCEED TO SUTHERLAND STREET, TURN LEFT AND ENTER RANDFONTEIN STATION MAIN TAXI RANK, DROP OFF AND LOAD AND RETURN SAME ROUTE.
- 7.1.1.5. WESTONARIA MAIN TAXI RANK (DAVIES STREET) (Origin), ELISBURG MINE TAXI RANK (Destination) GPWRDMGWTS0509(1000VO1001GW00050402)FROM WESTONARIA DAVIES STREET RANK, LOAD, PROCEED INTO PRESIDENT STREET, PROCEED INTO VAN RIEBEECK STREET, PROCEED INTO NEPTUNUS STREET, THEN TURN RIGHT INTO R28, PROCEED PASS FOUR WAY STOP, DROP OFF AND PICK UP ALONG R28, PROCEED INTO R28 ROAD LEADING TO VEREENIGING, THEN TURN RIGHT INTO A PRIVATE ROAD PASSING HILLSHAVEN, DROP OFF AND PICK UP, THEN PROCEED INTO D1520 ROAD, TURN LEFT INTO A PRIVATE ROAD LEADING TO ELISBURG MINE TAXI RANK. DROP OFF AND LOAD AND RETURN THE SAME ROUTE.
- 7.1.1.6. BEKKERSDAL MAIN TAXI RANK KHOMO-EA-HLABA (Origin), MACHAENENG TAXI RANK (Destination) GPWRDMGWTS0547(1000141001H800050395)FROM BEKKERSDAL TAXI RANK, LOAD, TURN LEFT INTO
  KHOMO-EA-HLABA STREET, PROCEED AND TURN LEFT INTO R28 TO VEREENIGING, PROCEED AND PASS THE
  JHB-POTCH FOUR-WAY STOP. PROCEED ON R28 AND TURN LEFT INTO GOLDEN HIGHWAY, AND TURN RIGHT
  INTO EVATON. COLLECT HAWKERS FROM THE FOLLOWING ADDRESS 293 AVENDAL RD, 276 BATES ROAD,
  293 WEST ROAD, 380 AVONDAL ROAD, 277 AVONDAL RD BACK THE SAME ROUTE
- 7.1.1.7. BEKKERSDAL MAIN TAXI RANK KHOMO-EA-HLABA (Origin), JOHANNESBURG WANDERES MAIN RANK (Destination) GPWRDMGWTS0524(1000141001H600050394)FROM BEKKERSDAL TAXI RANK, LOAD, PROCEED INTO KHOMO-EA-HLABA STREET, PROCEED PASS BEKKERSDAL WEST CLINIC UNTIL STOP SIGN, TURN RIGHT INTO R28. AT THE FOUR-WAY STOP, TURN LEFT INTO N12, PROCEED PASS ZUURBEKOM GARAGE, DROP OFF AND PICK UP, PROCEED TO LENZ N12 ROBOT, DROP OFF ALONG THE ROAD, PROCEED PASS THE SOWETO TURN-OFF, PROCEED ON N12, TURN LEFT INTO M2 EAST AND THEN TURN INTO RISSIK STREET. TURN RIGHT INTO BREE STREET AND THEN TURN LEFT INTO WANDERERS STREET, PROCEED AND ENTER WANDERES TAXI RANK. DROP OFF AND LOAD AND BACK THE SAME ROUTE.
- 7.1.1.8. BEKKERSDAL MAIN TAXI RANK KHOMO-EA-HLABA (Origin), CARLETONVILLE MAIN TAXI RANK (Destination) GPWRDMGWTS0529(10001410000M10050393)FROM BEKKERSDAL TAXI RANK ON KHOMO-EA-HLABA STREET, LOAD, TURN LEFT INTO R28, PROCEED PAST SIMUNYE SETTLEMENT UNTIL FOURWAY STOP (JOHANNESBURG-POTCHEFSTROOM). TURN RIGHT INTO N12 WEST, PROCEED AND TURN RIGHT INTO R501,

PROCEED TO COROBRICK, DROP OFF, PROCEED TO EAST-DRIEFONTEIN ROAD, DROP OFF, PROCEED TO WEST-DRIEFONTEIN ROAD, DROP OFF, PROCEED TO FOURWAY STOP, TURN RIGHT INTO AGNEW ROAD, PROCEED OVER RAILWAY LINE INTO AGATE STREET, PROCEED PASS ANNAN ROAD, THEN TURN INTO ONXY AVENUE, AND THEN TURN LEFT INTO CARLETONVILLE TAXI RANK, DROP OFF AND LOAD AND BACK THE SAME ROUTE

7.1.1.9. BEKKERSDAL MAIN TAXI RANK KHOMO-EA-HLABA (Origin), WESTONARIA MAIN TAXI RANK (EDWARD STREET) (Destination) - GPWRDMGWTS0505(1000141001GU00050392)FROM BEKKERSDAL MAIN TAXI RANK, LOAD, TURN RIGHT INTO KHOMO-EA-HLABA STREET, PROCEED AND TURN LEFT INTO R28, PROCEED AND TURN RIGHT INTO VAN DER BEIJL STREET. DROP OFF AND PICK UP, PROCEED TO GRINAKER, DROP OFF AND PICK UP, THEN TURN LEFT TO RAILWAY CROSSING, THEN TURN RIGHT INTO INDUSTRIAL AREA INTO DARFCALL STREET, PROCEED AND TURN LEFT INTO EDWARD AVENUE, PROCEED AND TURN RIGHT INTO THE WESTONARIA EDWARD STREET TAXI RANK, DROP OFF AND LOAD.

## RETURN THE SAM EROUTE

ALTERNATIVELY: FROM R28, DROP OFF AT REAKAGA ROAD, PROCEED AND TURN BACK INTO EDWARD STREET, PROCEED ON EDWARD AND DROP OFF ALONG THE ROAD, PROCEED UNTIL YOU EBTER THE WESTONARION EDWARD STREET TAXI RANK

RETURN: TURN RIGHT INTO FORBES STREET, TURN LEFT INTO BOTHA STREET, TURN RIGHT INTO EDWARD STREET, AND PROCEED THROUGH THE SAME ROUTE TO BEKKERSDAL MAIN TAXI RANK.

- 7.1.1.1 BEKKERSDAL MAIN TAXI RANK KHOMO-EA-HLABA (Origin), WESTERN AREAS MINE MAIN TAXI RANK (Destination) GPWRDMGWTS0517(1000141001GV00050391)FROM BEKKERSDAL MAIN RANK KHOMO-EA-HLABA STREET, LOAD, TURN LEFT INTO R28 PROCEED, PROCEED PAST SIMUNYE SETTLEMENT, PROCEED TO FOUR WAY STOP, DROP OFF AND LOAD THEN TURN LEFT INTO N12, THEN TURN RIGHT INTO A PRIVATE ROAD LEADING STRAIGHT TO WESTERN AREAS MINE TAXI RANK, DROP OFF AND LOAD AND RETURN THE SAME ROUTE
- 7.1.1.1 BEKKERSDAL MAIN TAXI RANK KHOMO-EA-HLABA (Origin), LENASIA & BARA MAIN TAXI RANK (STATRADE ROUTE MALL) (Destination) GPWRDMGWTS0521(1000141001H200050390)FROM BEKKERSDAL MAIN RANK, RIGHT INTO KHOMO-EA-HLABA STREET, LOAD, THEN TURN LEFT INTO R28, THEN TURN LEFT INTO N12 LEADING TO JOHANNESBURG, THEN TURN RIGHT INTO R558 LEADING TO LENASIA, THEN TURN LEFT AND PROCEED OVER THE RAILWAY CROSSING, PROCEED TO MAIN RANK TRADE ROUTE MALL, DROP OFF, THEN BACK TO N12 LEADING TO JOHANNESBURG, THEN TURN LEFT INTO OLD POTCHEFSTROOM ROAD, STRAIGHT, PASS PROTEA GARDENS MALL, DROP OFF, PROCEED TO MOROKA POLICE STATION, DROP OFF ALONG THE ROAD, PROCEED TO PIMVILLE, DROP OFF, PROCEED TO BARAGWANATH TAXI RANK, DROP OFF AND LOAD AND RETURN THE SAME ROUTE.
- 7.1.1.1 BEKKERSDAL MAIN TAXI RANK KHOMO-EA-HLABA (Origin), COOKE 1, 2,3 & DOORNKOP MINE TAXI RANK (Destination) GPWRDMGWTS0530(1000141001HA10050389)FROM BEKKERSDAL MAIN RANK, LOAD, TURN LEFT INTO KHOMO-EA-HLABA STREET, TURN LEFT INTO PANYA-PANYA STREET, THEN PROCEED TOWARDS THE NORTH-WEST, EXIT INTO THE ROAD BETWEEN R28 & R559, THEN TURN RIGHT INTO COOKE 2 MINE RANK, DROP OFF AND LOAD, PROCEED TO COOKE 3 MINE RANK, DROP OFF AND LOAD, PROCEED TO COOKE 1 MINE RANK, DROP OFF AND LOAD, RETURN BACK TO R559, PROCEED AND TURN LEFT INTO R558, PROCEED AND RETURN THE SAME ROUTE TO BEKKERSDAL
- 7.1.1.1 BEKKERSDAL MAIN TAXI RANK KHOMO-EA-HLABA (Origin), LERATON HOSPITAL TAXI RANK (Destination) GPWRDMGWTS0531(1000141001H910050388)FROM BEKKERSDAL MAIN RANK, LOAD, TURN LEFT INTO
  KHOMO-EA-HLABA STREET, TURN LEFT INTO PANYA-PANYA STREET, PROCEED TO THE NORTH WEST EXIT,
  TURN RIGHT INTO THE ROAD BETWEEN R28 & R558, THEN STRAIGHT AND TURN LEFT INTO R559. THEN
  STRAIGHT AND PASS A FOURWAY STOP, AND LEFT INTO LERATONG HOSPITAL MAIN TAXI RANK, DROP OFF
  AND LOAD.
  AND RETURN SAME ROUTE
- 7.1.1.1 BEKKERSDAL MAIN TAXI RANK KHOMO-EA-HLABA (Origin), VENTERSPOST AND TOWNSHIP PICK UP POINT NEXT TO POST OFFICE (Destination) GPWRDMGWTS0532(1000141001H100050387)FROM BEKKERSDAL MAIN RANK, LOAD, TURN LEFT INTO KHOMO-EA-HLABA STREET, PROCEED STRAIGHT AND PASS THE R28, TURN RIGHT INTO A ROAD LEADING TO VENTERSPOST, PROCEED AND DROP OFF AT STOP SIGN, TURN RIGHT INTO VENTERSPOST PRIVATE ROAD, PROCEED AND ENTER VENTERSPOST TOWNSHIP TEMPORARY TAXI RANK NEXT TO POST OFFICE, DROP OFF AND LOAD. RETURN BACK THE SAME ROUTE
- 7.1.1.1 BEKKERSDAL MAIN TAXI RANK KHOMO-EA-HLABA (Origin), ELISBURG MINE TAXI RANK (Destination) -

GPWRDMGWTS0537(1000141001GW00050386)FROM BEKKERSDAL MAIN RANK, LOAD, TURN LEFT INTO KHOMO-EA-HLABA STREET, PROCEED AND TURN LEFT INTO R28,TURN RIGHT INTO N12, PROCEED STRAIGHT UNTIL TURNING RIGHT INTO ROAD PASSING HILLSHAVEN, TURN LEFT INTO ROAD LEADING TO ELISBURG MINE TAXI RANK, DROP OFF AND LOAD AND RETURN BACK TO BEKKERSDAL PASS WESTONARIA

- 7.1.1.1 BEKKERSDAL MAIN TAXI RANK KHOMO-EA-HLABA (Origin), CARLETONVILLE MAIN TAXI RANK (Destination) GPWRDMGWTS0535(10001410000M10050385)FROM BEKKERSDAL MAIN RANK, LOAD, TURN LEFT INTO
  KHOMO-EA-HLABA STREET, PROCEED AND TURN LEFT INTO R28, PROCEED TILL FOUR-WAY STOP
  (JHB-POTCH), TURN RIGHT INTO N12 WEST, PROCEED AND TURN RIGHT INTO R501, PROCEED UNTIL
  FOUR-WAY STOP, TURN RIGHT INTO ADNEW STREET, PROCEED OVER RAILWAY LINE INTO AGATE STREET,
  PROCEED ACROSS ANNAN ROAD, PROCEED INTO ONXY AVENUE, THEN TURN LEFT INTO CARLETONVILLE
  TAXI RANK, DROP OFF AND LOAD
  AND BACK THE SAME ROUTE
- 7.1.1.1 BEKKERSDAL MAIN TAXI RANK KHOMO-EA-HLABA (Origin), KLOOF MINE TAXI RANK (Destination) GWRDMGWTS0536(1000141001GX00050384)FROM BEKKERSDAL MAIN RANK, LOAD, TURN LEFT INTO
  KHOMO-EA-HLABA STREET, PROCEED AND TURN LEFT INTO R28, TURN RIGHT INTO N12, THEN TURN LEFT
  INTO ROAD PASSING GLENHARVIE, THEN TURN LEFT INTO PRIVATE ROAD LEADING STRAIGHT TO KLOOF
  MINE TAXI RANK, DROP OFF AND LOAD AND RETURN BACK SAME ROUTE
- 7.1.1.1 BEKKERSDAL MAIN TAXI RANK KHOMO-EA-HLABA (Origin), LIBANON MINE TAXI RANK (Destination) GPWRDMGWTS0534(1000141001GZ00050383)FROM BEKEKRSDAL MAIN RANK, LOAD, TURN LEFT INTO
  KHOMO-EA-HLABA STREET, PROCEED AND TURN LEFT INTO R28, TURN RIGHT INTO VANDERBIJL STREET,
  TURN LEFT AND PROCEED OVER RAILWAY LINE, TURN RIGHT INTO BRIDGES STREET, THEN PROCEED
  STRAIGHT TO LIBANON MINE TAXI RANK, DROP OFF AND LOAD
  RETURN USING SAME ROUTE BACK TO BEKKERSDAL
- 7.1.1.1 WESTONARIA MAIN TAXI RANK (DAVIES STREET) (Origin), RANDFONTEIN STATION MAIN TAXI RANK (Destination) GPWRDMGWTS0526(1001GT1001G110050407)FROM FORBES STREET TAXI RANK, LOAD, PROCEED INTO FORBES STREET, PROCEED INTO BOTHA STREET, PROCEED UP TO EDWARDS STREET, TURN RIGHT INTO R28, PROCEED TO PEZVALLEY ROAD, DROP OFF, PROCEED TO SEGAETSHO ROAD DROP OFF, PROCEED TO NGQONYELA STREET, DROP OFF, PROCEED TO FOUR-WAY STOP, DROP OFF, PROCEED TO MAIN REEF ROAD IN RANDFONTEIN, TURN LEFT INTO TWEEDE STREET, TURN RIGHT INTO VILLAGE STREET, DROP OFF, PROCEED TO SUTHERLAND STREET, TURN LEFT INTO RANDFONTEIN STATION TAXI RANK, DROP OFF AND LOAD AND RETURN THE SAME ROUTE.
- 7.1.1.2 WESTONARIA MAIN TAXI RANK (DAVIES STREET) (Origin), VENTERSPOST AND TOWNSHIP PICK UP POINT NEXT TO POST OFFICE (Destination) GPWRDMGWTS0520(1001GU1001H100050406)FROM WESTONARIA FORBES RANK, LOAD, TURN LEFT INTO FORBES STREET, THEN LEFT INTO CONDRINGTON STREET, THEN RIGHT OVER THE RAILWAY CROSSING, PROCEED AND TURN LEFT INTO VANDERBIJL STREET, PROCEED STRAIGHT TO VENTERPOST MINE, DROP OFF AND LOAD, THEN PROCEED TO VENTERPOST TOWNSHIP, DROP OFF AND LOAD.

  AND RETURN THE SAME ROUTE.
- 7.1.1.2 WESTONARIA MAIN TAXI RANK (EDWARD STREET) (Origin), COOKE 3 MINE TAXI RANK (Destination) GPWRDMGWTS0527(1001GU1001HB10050405)FROM WESTONARIA EDWARD STREET MAIN TAXI RANK, LOAD,
  TURN RIGHT FORBES STREET, PROCEED AND TURN LEFT INTO VAN REEBIEK STREET, TURN LEFT INTO
  NEPTUNUS STREET, TURN RIGHT INTO R28, TURN LEFT INTO N12, PROCEED PASS SIMUNYE EXT 4, TURN
  LEFT INTO COOK SECTION PRIVATE RD, PROCEED ACROSS RAILWAY LINE, PROCEED AND ENTER COOK 3
  MINE TAXI RANK, DROP OFF AND LOAD.
  RETURN THE SAME ROUTE
- 7.1.1.2 WESTONARIA MAIN TAXI RANK (DAVIES STREET) (Origin), LIBANON MINE TAXI RANK (Destination) GPWRDMGWTS0514(1000VO1001GZ00051614)FROM WESTONARIA DAVIES STREET TAXI RANK, LOAD, TURN
  LEFT INTO PRESIDENT STYN STREET, TURN RIGHT INTO BOTHA STREET WHICH JOINS BRIDGES STREET,
  THEN PROCEED STRAIGHT TO LIBANON MINE TAXI RANK. DROP OFF AND LOAD.
  AND RETURN THE SAME ROUTE
- 7.1.1.2 WESTONARIA MAIN TAXI RANK (DAVIES STREET) (Origin), KLOOF MINE TAXI RANK (Destination) GPWRDMGWTS0510(1000VO1001GX00050404)FROM WESTONARIA DAVIES STREET TAXI RANK, LOAD, TURN
  LEFT INTO PRESIDENT STYN STREET, TURN RIGHT INTO VAN RIEBEECK STREET, TURN RIGHT INTO JAN
  BLIGNAUT STREET, THEN TURN RIGHT INTO N12 LEADING TO POTCHEFSTROOM, THEN TURN LEFT INTO A
  PRIVATE ROAD, DROP OFF AND PICK UP, TURN LEFT INTO BURNSKLOOF DRIVE, DROP OFF NEXT TO TOTAL
  GARAGE, PROCEED AND TURN LEFT INTO WATERKLOOF STREET, PROCEED PASS FOURWAY STOP, TURN

RIGHT INTO BLOMSKLOOF DRIVE, PROCEED AND DROP OFF AND PICK UP AT SPAR, PROCEED AND TURN RIGHT INTO DE VILLIERSKLOOF STREET, DROP OFF, PROCEED AND TURN LEFT INTO PROTEA AVENUE, DROP OFF, TURN BACK AT PINE STREET AND RETURN ALONG PROTEA AVENUE, TURN LEFT INTO GLENHARVIE ROAD, PROCEED PASS KLOOF MINE MAIN OFFICES, PROCEED AND TURN LEFT NEXT TO THE KLOOF OLD POST OFFICES, PROCEED AND TURN RIGHT INTO THE MINE MAIN GATE, PROCEED INTO THE MINE TAXI RANK, DROP OFF AND LOAD.RETURN THE SAME ROUTE

- 7.1.1.2 WESTONARIA MAIN TAXI RANK (DAVIES STREET) (Origin), LENASIA & BARA STATION MAIN TAXI RANK (TRADE ROUTE MALL) (Destination) GPWRDMGWTS0522(1000VO1001H300050403)FROM WESTONARIA DAVIES STREET RANK, LOAD, PROCEED INTO PRESIDENT STREET, PROCEED INTO VAN RIEBEECK STREET, PROCEED INTO NEPUTUNUS STREET, TURN RIGHT INTO R28, THEN LEFT INTO N12, PROCEED TO ZUURBEKOM GARAGE, DROP OFF AND LOAD, PROCEED INTO R558, LEADING TO LENASIA, PROCEED OVER THE RAILWAY CROSSING, PROCEED TO TRADE ROUTE MALL MAIN RANK, DROP OFF BACK, RETURN BACK TO N12 LEADING TO JOHANNESBURG, THEN TURN LEFT INTO OLD POTCHEFSTROOM ROAD, PROCEED TO PROTEA GARDEN MALL, DROP OFF, PROCEED TO MOROKA POLICE STATION, DROP OFF ALONG THE ROAD, PROCEED TO PIMVILLE, DROP OFF ALONG THE ROAD, PROCEED TO BARAGWANATH TAXI RANK, DROP OFF AND LOAD.

  AND RETURN THE SAME ROUTE
- 7.1.1.2 BEKKERSDAL MAIN TAXI RANK KHOMO-EA-HLABA (Origin), LEEUDOORN MINE TAXI RANK (Destination) GPWRDMGWTS0533(1000141001GY00050382)FROM BEKKERSDAL MAIN RANK, LOAD, TURN LEFT INTO
  KHOMO-EA-HLABA STREET, PROCEED AND TURN LEFT INTO R28, THEN TURN RIGHT INTO N12, TURN LEFT
  INTO PRIVATE ROAD PASSING GLENHARVIE, THEN TURN RIGHT INTO LEEUDORN MINE TAXI RANK, DROP
  OFF AND LOAD.
  AND RETURN SAME ROUTE
- 7.1.1.2 WESTONARIA MAIN TAXI RANK (DAVIES STREET) (Origin), WESTERN AREAS MINE MAIN TAXI RANK (Destination) GPWRDMGWTS0508(1000141001GV00050381)FROM WESTONARIA DAVIES STREET RANK, LOAD, PROCEED INTO PRESIDENT STREET, PROCEED INTO VAN RIEBECK STREET, PROCEED INTO NEPTUNUS STREET, THEN TURN RIGHT INTO R28, PROCEED AND TURN LEFT INTO N12, THEN TURN RIGHT INTO A PRIVATE ROAD LEADING STRAIGHT TO WESTERN AREAS MINE TAXI RANK, DROP OFF AND LOAD AND RETURN THE SAME ROUTE
- 7.1.1.2 BEKKERSDAL MAIN TAXI RANK KHOMO-EA-HLABA (Origin), POORTJIE MAIN TAXI RANK (Destination) GPWRDMGWTS0516(1000141001H000050380)FROM BEKKERSDAL MAIN RANK KHOMO-EA-HLABA STREET,
  LOAD, TURN LEFT INTO R28, PROCEED PAST SIMUNYE SETTLEMENT, PROCEED PASS FOUR WAY STOP,
  PROCEED ALONG R28 TO ENGEN GARAGE, DROP OFF AND PICK UP, THEN PROCEED STRAIGHT ALONG A
  ROAD LEADING TO VEREENIGING THEN TURN LEFT INTO A ROAD LEADING TO POORTJIE TAXI RANK, DROP
  OFF AND LOAD AND RETURN THE SAME ROUTE.
- 7.1.1.2 WESTONARIA MAIN TAXI RANK (DAVIES STREET) (Origin), LEEUDOORN MINE TAXI RANK (Destination) GPWRDMGWTS0512(1000VO1001GY00050399)FROM WESTONARIA DAVIES STREET MAIN RANK, LOAD, TURN
  LEFT INTO PRESIDENT STEIN STREET, PROCEED AND TURN RIGHT INTO VAN BIEBEEK STREET, TURN RIGHT
  INTO JAN BLIGNAUT ROAD, PROCEED AND JOIN N12 LEADING TO POTCEFSTROOM, THEN TURN LEFT INTO A
  PRIVATE ROAD, DROP OFF AND LOAD, PROCEED PASS GLENHARVIE, THEN TURN RIGHT INTO A PRIVATE
  ROAD LEADING TO LEEUDORN MINE TAXI RANK, DROP OFF AND LOAD AND RETURN THE SAME ROUTE
- 7.1.1.2 WESTONARIA MAIN TAXI RANK (DAVIES STREET) (Origin), POORTJIE MAIN TAXI RANK (Destination) GPWRDMGWTS0515(1000VO1001H000050400)FROM WESTONARIA DAVIES STREET RANK, LOAD, PROCEED
  INTO PRESIDENT STREET, PROCEED INTO NEPTUNUS STREET, THEN TURN RIGHT INTO R28, PROCEED PASS
  FOUR WAY STOP, ALONG R28 DROP OFF, PROCEED TO ENGEN GARAGE DROP OFF AND PICK UP, PROCEED
  TO JACHFONTEIN, DROP OFF AND PICK UP, PROCEED AND TURN LEFT INTO A ROAD LEADING TO POORTJIE
  MAIN RANK, DROP OFF AND LOAD AND RETURN THE SAME ROUTE
- 7.1.1.3 BEKKERSDAL MAIN TAXI RANK KHOMO-EA-HLABA (Origin), WESTERN AREAS MINE MAIN TAXI RANK (Destination) GPWRDMGWTS0538(1000VO1001GV00050401)FROM BEKKERSDAL MAIN TAXI RANK, LOAD, TURN LEFT INTO KHOMO-EA-HLABA STREET, TURN LEFT INTO R28, PROCEED PAST SIMUNYE SETTLEMENT, TURN LEFT INTO N12, THEN TURN RIGHT INTO PRIVATE ROAD LEADING TO WESTERN AREAS MINE TAXI RANK, DROP OFF AND LOAD.

  AND RETURN THE SAME ROUTE
- 7.1.1.3 BEKKERSDAL MAIN TAXI RANK KHOMO-EA-HLABA (Origin), KLOOF MINE TAXI RANK (Destination) GPWRDMGWTS0519(1001H51001GX00050378)FROM BEKKERSDAL MAIN RANK INTO KHOMO-EA-HLABA

STREET, LOAD, TURN LEFT INTO R28, PROCEED PAST SIMUNYE SETTLEMENT INTO FOURWAY STOP, THEN TURN RIGHT INTO N12, PROCEED TILL PROTEA, DROP OFF AND LOAD ALONG THE ROAD, PROCEED TILL LIBANON PRIVATE ROAD, DROP OFF AND PICK UP ALONG THE ROAD, PROCEED AND TURN LEFT INTO GLENHARVIE PRIVATE ROAD, PROCEED AND TURN LEFT INTO BARNSKLOOF DRIVE, DROP OFF AND PICK UP NEXT TO TOTAL GARAGE, PROCEED AND DROP OFF ALONG THE ROAD TILL STOP SIGN, THEN TURN LEFT INTO WATERSKLOOF STREET, PROCEED PASSING FOUR-WAY STOP, TURN RIGHT INTO BLOMSKLOOF STREET, DROP OFF AND PICK UP AT SPAR, PROCEED AND TURN RIGHT INTO DEVILLIERS KLOOF STREET, DROP OFF AND PICK UP TILL T-JUNCTION, TURN LEFT INTO PROTEA STREET, PROCEED AND DROP OFF/PICK UP TILL PINE STREET AND RETURN THE SAME ROUTE, TURN LEFT INTO GLENHARVIE/KLOOF PRIVATE ROAD, PROCEED PASS KLOOF MINE OFFICES, DROP OFF AND PICK UP ALONG THE ROAD, PROCEED TO THREE WAY STOP AND TURN LEFT INTO KLOOF MINE TAXI RANK, DROP OFF AND LOAD AND BACK THE SAME ROUTE.

- 7.1.1.3 BEKKERSDAL MAIN TAXI RANK KHOMO-EA-HLABA (Origin), POORTJIE MAIN TAXI RANK (Destination) GWRDMGWTS0539(1001H51001H000050377)FROM BEKKERSDAL KHOMO-EA-HLABA TAXI RANK, LOAD, TURN
  LEFT INTO KHOMO-EA-HLABA STREET, PROCEED AND TURN LEFT INTO R28, PROCEED PASS FOURWAY
  STOP (JHB-POTCH), PROCEED ON R28 AND ENTER POORTJIE MAIN TAXI RANK, DROP OFF AND LOAD AND
  BACK USING SAME ROUTE TO BEKKERSDAL VIA WESTONARIA
- 7.1.1.3 BEKKERSDAL MAIN TAXI RANK KHOMO-EA-HLABA (Origin), LIBANON MINE TAXI RANK (Destination) GPWRDMGWTS0513(1001H51001GZ00050376)FROM BEKEKRSDAL MAIN RANK, LOAD, TURN LEFT INTO
  KHOMO-EA-HLABA STREET, PROCEED TO R28 ROAD, TURN LEFT INTO R28, TURN RIGHT INTO VANDERBIJL
  STREET, TURN LEFT AND PROCEED OVER THE RAIL-WAY CROSSING, THEN TURN RIGHT AND LEFT THEN
  PROCEED STRAIGHT AND TURN RIGHT INTO BRIDGES STREET, PROCEED STRAIGHT TO LIBANON MINE TAXI
  RANK, DROP OFF AND LOAD
  RETURN USING SAME ROUTE BACK TO BEKKERSDAL
- 7.1.1.3 WESTONARIA MAIN TAXI RANK (DAVIES STREET) (Origin), CARLETONVILLE MAIN TAXI RANK (Destination) GPWRDMGWTS0528(1000VO10000M10051617)FROM DAVIES STREET TAXI RANK, LOAD, PROCEED INTO ALLEN STREET, TURN RIGHT INTO BOTHA STREET, TURN LEFT INTO LIBANON GOLD MINE PRIVATE ROAD, THEN TURN RIGHT INTO N12 (JOHANNESBURG-POTCHEFSTROOM ROAD), THEN TURN RIGHT INTO R501, PROCEED PASS COROBRICK, DROP OFF, PROCEED TO EAST-DRIEFONTEIN ROAD, DROP OFF, PROCEED TO WEST-DRIEFONTEIN ROAD, DROP OFF, PROCEED TO FOUR WAY STOP, TURN INTO AGNEW STREET, PROCEED OVER RAILWAY LINE INTO AGATE STREET,PROCEED PASS ANNAN ROAD, THEN TURN INTO ONYX AVENUE, THEN TURN LEFT INTO CARLETONVILLE TAXI RANK, DROP OFF AND LOAD.
  AND BACK SAME ROUTE.

1) AOGPGP0117885 2) H MARIBE 4111245164083

3) 102 DLAMINI STREET, MOHLAKENG, RANDFONTEIN, 1759 RANDFONTEIN TAXI OWNERS ASSOCIATION

4) LGPGP0121367 Amendment of Route

6)

5) 1 x 15 (Seating)
Gazette Number: GPGWR164 (28 Sep 2015)

- 7.1.) Proposed List of Routes
- 7.1.1.) Minibus taxi-type service
- 7.1.1.1. MOHLAKENG MAIN TAXI RANK (@ Four Square shopping complex) (Origin), GREENHILLS/ RANDGATE MAIN TAXI RANK (Destination) GPWRDMRATOA1624(1001FZ1001G900050244)FROM MOHLAKENG MAIN TAXI RANK AT FOURSQUARE SHOPPING MALL, LOAD, TURN LEFT INTO RALERATA STREET, PROCEED AND EXIT MOHLAKENG TOWNSHIP, TURN LEFT INTO R559, PROCEED AND TURN LEFT INTO R28 PROCEED AND JOIN MAIN REEF ROAD, PROCEED AND PASS RANDFONTEIN TOWN, PROCEED TO CENTRAL SHOPPING COMPLEX, DROP OFF AND LOAD, PROCEED TO DELMAS MILLING COMPNY, DROP OFF AND LOAD, TURN LEFT INTO CEMETARY ROAD, PROCEED AND TURN RIGHT INTO NOORD STREET, PROCEED OVER THE BRIDGE, PASS HOMESTEAD AVENUE, PROCEED AND TURN LEFT INTO GREENHILL AVENUE, DROP OFF AND LOAD, PROCEED TO GREENHILLS MAIN TAXI RANK, DROP OFF AND LOAD, PROCEED AND TURN RIGHT INTO STEGMAN STREET, DROP OFF AND LOAD, PROCEED AND TURN LEFT INTO LAZAAR STREET, PROCEED INTO 6TH STREET, TURN RIGHT INTO TUBBS STREET, PROCEED AND TURN RIGHT INTO SUTHERLAND, PROCEED AND TURN RIGHT INTO TUBBS STREET, TOROEED AND TURN RIGHT INTO SUTHERLAND, PROCEED AND TURN RIGHT INTO SAME ROUTE
- 7.1.1.2. MOHLAKENG MAIN TAXI RANK (@ Four Square shopping complex) (Origin), RANDFONTEIN STATION MAIN TAXI RANK (and Village Street Taxi Rank) (Destination) GPWRDMRATOA1601(1001FZ1001G000050240)FROM

MOHLAKENG FOUR SQUARE MAIN TAXI RANK, LOAD, TURN LEFT INTO RALERATA STREET AND PROCEED THROUGH RALERATA STREET AND TURN LEFT INTO R559, AT 4-WAY STOP TURN RIGHT INTO R28, TURN RIGHT INTO FIRST STREET, PROCEED AND TURN LEFT INTO FEDLER STREET, TURN LEFT INTO RANDFONTEIN STATION MAIN TAXI RANK, DROP OFF AND LOAD.

RETURN SAME ROUTE

ALTERNATIVELY AFTER R28, PROCEED AND TURN LEFT INTO SECOND STREET, TURN RIGHT INTO VILLAGE STREET, DROP OFF AND LOAD AT VILLAGE TAXI RANK, PROCEED AND TURN LEFT INTO SUTHERLAND STREET, PROCEED AND TURN RIGHT INTO FEDLER STREET AND TURN LEFT INTO THE RANDFONTEIN STATION MAIN TAXI RANK, DROP OFF AND LOAD.

AND RETURN BACK ON THE SAME ROUTE.

7.1.1.3. MOHLAKENG MAIN TAXI RANK (@ Four Square shopping complex) (Origin), KRUGERSDORP STATION MAIN TAXI RANK (Destination) - GPWRDMRATOA1627(1001FZ1001GA10050242)FROM MOHLAKENG FOUR SQUARE MAIN TAXI RANK, LOAD, TURN LEFT INTO RALERATA STREET, PROCEED AND TURN LEFT INTO R559, PROCEED TO FOURWAY STOP, TURN RIGHT INTO R28, PROCEED AND TURN LEFT INTO FIRST STREET, PROCEED TO T-JUNCTION, TURN RIGHT INTO FEDLER STREET, PROCEED INTO RAILWAY STREET, PROCEED TO DELMAS 3-WAY STOP, TURN LEFT INTO R28, PROCEED PASS UNCLE HARRY'S ROADHOUSE, PROCEED PASS ROBENSON STATION, PROCEED MILLSIDE STATION, DROP OFF AND LOAD, PROCEED TO WESTRAND MINE, DROP OFF AND LOAD, TURN LEFT INTO MONUMENT STREET, PROCEED AND TURN RIGHT INTO STATION STREET, DROP OFF AND LOAD, PROCEED AND TURN LEFT INTO KRUGERSDORP STATION MAIN TAXI RANK, PROCEED AND TURN LEFT INTO MARKET STREET, PROCEED AND TURN LEFT INTO COMMISSIONER STREET, PROCEED TO ACKERMANS STORE DROP OFF, PROCEED AND TURN LEFT INTO MONUMENT STREET, PROCEED TO KRUGERSDORP STATION MAIN TAXI RANK, DROP OFF AND LOAD.

RETURN ON SAME ROUTE

- 7.1.1.4. MOHLAKENG MAIN TAXI RANK (@ Four Square shopping complex) (Origin), COOKE 1,2 & 3 MINE MINI TAXI RANK (Destination) GPWRDMRATOA1622(1001FZ1001G800050248)FROM MOHLAKENG MAIN TAXI RANK AT FOURSQUARE SHOPPING MALL, LOAD, TURN RIGHT INTO RALERATA STREET, PROCEED PASS MUNICIPALITY OFFICES, PROCEED EXITING MOHLAKENG TOWNSHIP, TURN RIGHT INTO ZUURBEKOM ROAD, PROCEED PASS TOEKOMSRUS, PROCEED PASS MOHLAKENG EXTENSION SEVEN, PROCEED TURN RIGHT INTO COOKE 1 MINI TAXI RANK, DROP OFF AND LOAD, AND TURN BACK TO ZUURBEKOM ROAD, TURN RIGHT INTO ZUURBEKOM ROAD, PROCEED TURN RIGHT INTO COOKE 2 MINI TAXI RANK, DROP OFF AND LOAD, PROCEED TO COOKE 3 MINI TAXI RANK, DROP OFF AND LOAD, PROCEED TO COOKE 3 MINI TAXI RANK, DROP OFF AND LOAD.BACK SAME ROUTE.
- 7.1.1.5. MOHLAKENG MINI TAXI RANK (Origin), LERATONG HOSPITAL MAIN TAXI RANK (Destination) GPWRDMRATOA1603(1001G31001FB10050249)FROM MOHLAKENG MINI RANK AT RALERATA STREET, LOAD,
  PROCEED TO RALERATA STREET, TURN LEFT INTO R559 AND AT 4-WAY STOP TURN RIGHT INTO R28,
  PROCEED TO MAIN REEF ROAD, TURN RIGHT INTO LISTER STREET, DROP OFF AND LOAD AT SIR ALBERT
  HOSPITAL, PROCEED TO BHONGWENI VILLAGE, DROP OFF AND LOAD, PROCEED AND TURN RIGHT INTO OLD
  MAIN REEF ROAD, PROCEED TO AZAADVILLE, DROP OFF AND LOAD, PROCEED PASS POWER STATION, DROP
  OFF AND LOAD AT KAGISO MALL, PROCEED, PROCEED UNTILL T-JUNCTION, TURN RIGHT INTO GEBA ROAD,
  PROCEED TO THE ROBOTS, DROP OFF AND LOAD, TURN LEFT INTO MAIN REEF ROAD. PROCEED AND TURN
  LEFT INTO ADCOCK ROAD, PROCEED AND TURN LEFT INTO LERATONG HOSPITAL MAIN TAXI RANK, DROP
  OFF AND LOAD.

AND BACK THE SAME ROUTE

ALTERNATIVELY FROM MAIN REEF ROAD, PROCEED PASS LISTER STREET, PROCEED AND TURN RIGHT INTO OLD MAIN REEF ROAD AT UNCLE HARRY'S, PROCEED TO AZAADVILLE, DROP OFF AND LOAD, PROCEED PASS POWER STATION, DROP OFF AND LOAD AT KAGISO MALL, PROCEED, PROCEED UNTILL T-JUNCTION, TURN RIGHT INTO GEBA ROAD, PROCEED TO THE ROBOTS, DROP OFF AND LOAD, TURN LEFT INTO MAIN REEF ROAD. PROCEED AND TURN LEFT INTO ADCOCK ROAD, PROCEED AND TURN LEFT INTO LERATONG HOSPITAL MAIN TAXI RANK, DROP OFF AND LOAD.

AND BACK THE SAME ROUTE

AFTER 8:30 AM: DEPARTURE COMMENSES FROM RANDFONTEIN STATION MAIN TAXI RANK AS FOLLOWS: TURN LEFT INTO RAILWAY STREET, PROCEED AND TURN LEFT INTO MAIN REEF ROAD. PROCEED AND TURN RIGHT INTO OLD MAIN REEF, PROCEED TO AZAADVILLE, DROP OFF AND LOAD, PROCEED PASS POWER STATION, DROP OFF AND LOAD AT KAGISO MALL, PROCEED, PROCEED UNTILL T-JUNCTION, TURN RIGHT INTO GEBA ROAD, PROCEED TO THE ROBOTS, DROP OFF AND LOAD, TURN LEFT INTO MAIN REEF ROAD. PROCEED AND TURN LEFT INTO ADCOCK ROAD, PROCEED AND TURN LEFT INTO LERATONG HOSPITAL MAIN TAXI RANK, DROP OFF AND LOAD AND BACK THE SAME ROUTE

7.1.1.6. RANDFONTEIN STATION MAIN TAXI RANK (Origin), CARLETONVILLE MAIN TAXI RANK (Destination) - GPWRDMRATOA1613(1001G110000M10050259)FROM RANDFONTEIN STATION MAIN TAXI RANK, LOAD, TURN

RIGHT INTO STATION STREET, TURN LEFT INTO SUTHERLAND STREET, TURN RIGHT INTO FEDLER, PROCEED AND TURN RIGHT INTO MERCEDES ROAD, PROCEED AND TURN RIGHT INTO R559, PROCEED PASS FINSBURY, PROCEED PASS HIGHWAY SPAR, PROCEED PASS VLEIKOP, PROCEED AND TURN RIGHT INTO R501, PROCEED PASS BLYBANK, PROCEED AND JOIN RAILWAY STREET, PROCEED AND TURN LEFT INTO ANNAN ROAD, PROCEED AND TURN RIGHT AT FOURWAY STOP INTO ONYX DRIVE, TURN LEFT INTO CARLTONVILLE MAIN TAXI RANK, DROP OFF AND LOAD.RETURN USING SAME ROUTE

- 7.1.1.7. RANDFONTEIN STATION MAIN TAXI RANK (Origin), BRANDVLEI MINI TEMPORARY ALLOCATED TAXI RANK (Destination) GPWRDMRATOA1609(1001G11001G600050258)FROM RANDFONTEIN STATION MAIN TAXI RANK, LOAD, TURN RIGHT INTO STATION STREET, TURN LEFT INTO SUTHERLAND STREET, PROCEED TURN LEFT INTO POLLOCK STREET, PROCEED INTO 6TH STREET, PROCEED, TURN RIGHT INTO UNIE STREET IN RANDGATE, DROP OFF AND LOAD, PROCEED TURN LEFT INTO STEGMAN, PROCEED TURN RIGHT INTO BOTHA, PROCEED JOIN R41 PAST MASTER SHOPPING COMPLEX, DROP OFF AND LOAD, PROCEED PAST SUNGATE, DROP OFF AND LOAD, PROCEED PAST ELANDSVLEI DROP OFF AND LOAD, PROCEED PAST RAND RIDGE DROP OFF AND LOAD, PROCEED UP TO FOURWAY STOP, PROCEED PASS BRADVLEI TEMPORARY ALLOCATED TAXI RANK AND TURN LEFT INTO N14, DROP OFF AND LOAD AT SUNRISE SUPERMARKERT, PROCEED WITH N14 PAST DENNY'S MUSHROOM, DROP OFF AND LOAD, PROCEED TURN LEFT TO VOLSTRUISE R41, PROCEED PAST BOTHA FARM DROP OFF AND LOAD, RETURN TO BRANVLEI TEMPORARY ALLOCATED TAXI RANK, DROP OFF AND LOAD AND BACK SAME ROUTE TO RANDFONTEIN STATION MAIN TAXI RANK
- 7.1.1.8. RANDFONTEIN STATION MAIN TAXI RANK (Origin), BARAGWANATH MAIN TAXI RANK (JOHANNESBURG) (Destination) GPWRDMRATOA1620(1001G11001GE10050260)FROM RANDFONTEIN STATION MAIN TAXI RANK, LOAD, TURN RIGHT INTO STATION STREET, TURN LEFT INTO SUTHERLAND, PROCEED AND TURN RIGHT INTO R28, PROCEED AND TURN LEFT INTO R559, PROCEED AND TURN LEFT INTO ROODEPOORT ROAD, PROCEED UNTIL T-JUNCTION, TURN RIGHT INTO R558, PROCEED TO PROTEA GLEN, DROP OFF, PROCEED AND TURN LEFT INTO REDCURREN STREET, DROP OFF, PROCEED INTO NDABA ROAD, PROCEED TO T-JUNCTION, DROP OFF, TURN LEFT INTO OLD POSCHEFSTROOM ROAD, PROCEED AND TURN LEFT INTO BARAGWANATH MAIN TAXI RANK, DROP OFF AND LOAD.

RETURN BACK USING SAME ROUTE.

7.1.1.9. RANDFONTEIN STATION MAIN TAXI RANK (Origin), RIETVLEI EXT 1 & 2 TAXI RANK (Destination) -

GPWRDMRATOA1605(1001G11001G400050237)RÉITVLEI 1

FROM RANDFONTEIN STATION MAIN TAXI RANK, LOAD, TURN LEFT INTO RAILWAY STREET, TURN RIGHT INTO 9TH STREET, TURN LEFT INTO MAIN REEF ROAD, TURN RIGHT INTO R41 ROAD, PROCEED PASS REITVALLEI EXT 2&3, TURN RIGHT INTO SAN PIPER, PROCEED AND TURN LEFT INTO SWANNEVILL MAIN TAXI RANK, DROP OFF AND LOAD.

RETURN USING THE SAME ROUTE.

**REITVLEI 2** 

FROM RANDFONTEIN STATION MAIN TAXI RANK, LOAD TURN LEFT INTO RAILWAY STREET, TURN RIGHT INTO 9TH STREET, TURN LEFT INTO MAIN REEF ROAD, TURN RIGHT INTO R41 ROAD, PROCEED AND TURN RIGHT INTO BASHAAD AVENUE, DROP OFF, TURN RIGHT INTO THIRD AVENUE, DROP OFF, PROCEED AND TURN LEFT INTO REITVALEI MAIN TAXI RANK, DROP OFF AND LOAD BACK THE SAME ROUTE.

- 7.1.1.1 RANDFONTEIN STATION MAIN TAXI RANK (Origin), KRUGERSDORP STATION MAIN TAXI RANK (Destination) GPWRDMRATOA1619(1001G11001GA10050250)FROM RANDFONTEIN STATION MAIN TAXI RANK, LOAD, TURN LEFT INTO RAILWAY STREET, PROCEED TO DELMAS 3-WAY STOP, TURN LEFT INTO R28 PASS UNCLE HARRY'S ROADHOUSE, DROP OFF AND LOAD, PROCEED TO ROBENSON STATION, DROP OFF AND LOAD, PROCEED TO MILLSIDE, DROP OFF AND LOAD, PROCEED TO WESTRAND MINE, DROP OFF AND LOAD, PROCEED AND TURN LEFT INTO MONUMENT STREET, PROCEED AND TURN RIGHT INTO STATION STREET, PROCEED TO KRUGERSDORP STATION RANK, PROCEED AND TURN LEFT INTO MARKET STREET, DROP OFF, PROCEED AND TURN LEFT INTO COMMISSIONER, PROCEED TO ACKERMANS STORE, DROP OFF, PROCEED AND TURN LEFT INTO MONUMENT STREET, PROCEED AND ENTER THE KRUGERSDORP STATION MAIN TAXI RANK, DROP OFF AND LOAD.

  BACK THE SAME ROUTE
- 7.1.1.1 RANDFONTEIN STATION MAIN TAXI RANK (Origin), WESTGATE SHOPPING MALL MAIN TAXI RANK (Destination) GPWRDMRATOA1602(1001G11001GC10050251)FROM RANDFONTEIN STATION MAIN TAXI RANK, LOAD, TURN
  LEFT INTO RAILWAY STREET, TURN LEFT INTO MAIN REEF ROAD R28 AND PROCEED UNTIL ROBOTS,
  PROCEED AND JOIN WINDSOR ROAD, PROCEED AND TURN RIGHT INTO MAIN REEF ROAD TO ROODEPOORT,
  TURN LEFT INTO WILGESPRUIT ROAD, TURN RIGHT INTO WESTGATE SHOPPING COMPLEX AND TURN RIGHT
  AGAIN INTO THE WESTGATE MALL MAIN TAXI RANK, DROP OFF AND LOAD.RETURN USING SAME ROUTE

- 7.1.1.1 RANDFONTEIN STATION MAIN TAXI RANK (Origin), FINSBURY TEMPORARY ALLOCATED TAXI RANK (Destination) GPWRDMRATOA1612(1001G11001G700050253)FROM RANDFONTEIN STATION MAIN TAXI RANK, LOAD, TURN RIGHT INTO STATION STREET, PROCEED AND TURN RIGHT INTO STATION STREET, PROCEED AND TURN RIGHT INTO FEDLER STREET, PROCEED AND TURN RIGHT INTO MERCEDES ROAD, PROCEED AND TURN RIGHT INTO R559, PROCEED UNTIL FOURWAY-STOP, TURN RIGHT KOPER STREET, TURN LEFT INTO AMATOLA STREET, DROP OFF AND LOAD, PROCEED AND TURN RIGHT INTO BLOUBERG STREET, DROP OFF AND LOAD, PROCEED AND TURN RIGHT INTO DRAKENSBURG STREET, DROP OFF AND LOAD, PROCEED TO MARK STREET PASS FINSBURY TAXI RANK, DROP OFF AND LOAD, PROCEED AND TURN LEFT INTO PEACEHEAVEN TAXI RANK, DROP OFF AND LOAD, TURN RIGHT AND JOIN MARK STREET, PROCEED AND TURN RIGHT INTO STATION STREET, DROP OFF AND LOAD, PROCEED AND TURN LEFT INTO R559, PROCEED PASS HIGHWAY SPAR, DROP OFF AND LOAD, PROCEED TO VLEIKOP, DROP OFF AND LOAD, PROCEED TO VLEIKOP, DROP OFF AND LOAD, PROCEED TAXI RANK AND BACK TO RANDFONTEIN STATION MAIN TAXI RANK.
- 7.1.1.1 RANDFONTEIN STATION MAIN TAXI RANK (Origin), WESTONARIA MAIN TAXI RANK (DAVIES STREET) (Destination) GPWRDMRATOA1618(1001G11000VO10050255)FROM RANDFONTEIN STATION MAIN TAXI RANK, LOAD, TURN RIGHT INTO STATION STREET, PROCEED AND TURN LEFT INTO SUTHERLAND STREET, PROCEED AND TURN RIGHT INTO MAIN REEF ROAD PROCEED EXITING RANDFONTEIN TOWN, PROCEED PASS MOHLAKENG, PROCEED PASS DONALDSON DAM, PROCEED PASS BEKKERSDAL ROAD, PROCEED AND TURN RIGHT INTO EDWARD STREET, DROP OFF, PROCEED TO FOURWAY STOP, DROP OFF, PROCEED PASS FOURWAY STOP, PROCEED INTO EDWARD STREET AND ENTER WESTONARIA MAIN TAXI RANK, DROP OFF AND LOAD.

## **RETURN ROUTE:**

TURN RIGHT INTO FORBES STREET, TURN LEFT INTO BOTHA STREET, TURN RIGHT INTO EDWARDS, AND PROCEED ON SAME ROUTE AS ON FORWARD TRIP FROM HERE ONWARDS.

7.1.1.1 MOHLAKENG MAIN TAXI RANK (@ Four Square shopping complex) (Origin), RANDFONTEIN STATION MAIN TAXI RANK (VIA AUREUS INDUSTRIAL AREA) (Destination) - GPWRDMRATOA1623(1001FZ1001GB00050245)FROM MOHLAKENG MAIN TAXI RANK AT FOUR SQUARE SHOPPING MALL, LOAD, TURN LEFT INTO RALERATA STREET, PROCEED PAST MUNICIPALITY OFFICES, PROCEED EXITING MOHLAKENG LOCATION, TURN LEFT INTO R559, PROCEED AND CROSS R28 FOURWAY-STOP, PROCEED TURN LEFT INTO DODGE STREET, PROCEED TURN LEFT INTO STEYER STREET, PROCEED TO AUREUS, PROCEED TO PANELBEATERS, DROP OFF AND LOAD, PROCEED INTO FEDLER STREET, DROP OFF AND LOAD, PROCEED TURN LEFT INTO THE RANDFONTEIN STATION MAIN TAXI RANK, DROP OFF AND LOAD

ALTERNATIVELY: FROM R559; PROCEED WITH R559 PASS DODGE STREET AND TURN RIGHT INTO BUSSING STREET DROP OFF AND LOAD, PROCEED TO AUREUS, PROCEED AND TURN RIGHT INTO MERCEDES STREET, PROCEED TURN LEFT INTO FEDLER, PROCEED AND TURN LEFT INTO RANDFONTEIN MAIN TAXI RANK, DROP OFF AND LOAD.BACK THE SAME ROUTE

- 7.1.1.1 RANDFONTEIN MAIN TAXI RANK (Origin), LENASIA MAIN TAXI RANK (JOHANNESBURG) (Destination) GPWRDMRATOA1606(1001G51001FY10050256)FROM RANDFONTEIN STATION MAIN TAXI RANK, LOAD, TURN
  RIGHT INTO STATION STREET, TURN LEFT INTO SUTHERLAND STREET, PROCEED AND TURN RIGHT INTO
  R28, PROCEED AND TURN LEFT INTO R559, PROCEED AND TURN RIGHT INTO R558, PROCEED AND TURN
  LEFT INTO LENASIA ROAD, PROCEED AND CROSS RAILWAY LINE, PROCEED AND TURN RIGHT INTO LENASIA
  DRIVE, DROP OFF, PROCEED AND TURN LEFT INTO ROSE AVENUE, DROP OFF, TURN LEFT INTO LENASIA
  MAIN TAXI RANK. DROP OFF AND LOAD.RETURN SAME ROUTE
- 7.1.1.1 RANDFONTEIN STATION MAIN TAXI RANK (Origin), PARK CITY MAIN TAXI RANK (Johannesburg) (Destination) GPWRDMRATOA1604(1001G11000Z710050239)DEPARTURE FROM RANDFONTEIN STATION MAIN TAXI RANK, LOAD, TURN LEFT INTO RAILWAY STREET, PROCEED AND TURN RIGHT INTO NINETH STREET PROCEED AND TURN LEFT INTO R28 (MAIN REEF ROAD) UP TO THE ROBOTS, TURN RIGHT INTO R41, PROCEED AND PASS RIETVALLEI, PROCEED PASS LERATONG FOUR-WAY STOP, PROCEED PASS WITPOORTJIE, PROCEED PASS ROODEPOORT, PROCEED PASS ROBERTVILLE DROP OFF, PROCEED HIGHGATE DROP OFF, PROCEED PASS CRISIS STATION DROP OFF, PROCEED PASS LANGLAAGTE STATION, PROCEED PASS FORDSBURG, DROP OFF, PROCEED INTO MARKET STREET, PROCEED PASS WEST STREET DROP OFF, PROCEED PASS SOUR STREET, PROCEED PASS TO LOVEDAY STREET DROP OFF, PROCEED TO RISSIK STREET, DROP OFF, PROCEED TO KERK STREET DROP OFF, PROCEED AND TURN RIGHT INTO DE VILILERS, TURN LEFT INTO WANDERERS MAIN TAXI RANK, DROP OFF AND LOAD.

RETURN FROM PARK CITY TAXI RANK, TURN LEFT INTO WANDERERS STREET LEFT INTO WOLMARANS, PROCEED AND JOIN SMITH STREET, PROCEED AND JOIN M2 WEST, PROCEED TO MAIN REEF ROAD IN ROODEPOORT, PROCEED TO R41 UP TO RANDFONTEIN MAIN REEF ROAD, TURN LEFT INTO R28, TURN RIGHT INTO 8TH STREET TURN LEFT INTO RAILWAY STREET, TURN RIGHT INTO RANDFONTEIN MAIN TAXI RANK.

- 7.1.1.1 RANDFONTEIN STATION MAIN TAXI RANK (Origin), VEREENIGING MAIN TAXI RANK (Destination) GPWRDMRATOA1611(1001G11001GD10050257)FROM RANDFONTEIN STATION MAIN TAXI RANK, LOAD, TURN
  RIGHT INTO STATION STREET, TURN LEFT INTO SUTHERLAND STREET, PROCEED AND TURN RIGHT INTO
  R28, PROCEED PASS MOHLAKENG TOWNSHIP, PROCEED PASS WESTONARIA, PROCEED PASS POORTJIE,
  PROCEED UNTIL T-JUNCTION, TURN RIGHT INTO GOLDEN HIGHWAY, TURN LEFT INTO MOSHOESHOE
  STREET IMMEDIATELY TURN RIGHT INTO ADAM ROAD, DROP OFF AND LOAD, PROCEED STRAIGHT TO
  SEBOKENG ZONE 14, DROP OFF AND LOAD, PROCEED TO VEREENIGING MAIN TAXI RANK ON BASE 24, DROP
  OFF AND LOAD.RETURN BACK WITH SAME ROUTE.
- 7.2.) Current List of Routes
- 7.2.1.) Minibus taxi-type service
- 7.2.1.1. MOHLAKENG MAIN TAXI RANK (@ Four Square shopping complex) (Origin), RANDFONTEIN STATION MAIN TAXI RANK (and Village Street Taxi Rank) (Destination) GPWRDMRATOA1601(1001FZ1001G000050240)FROM MOHLAKENG FOUR SQUARE MAIN TAXI RANK, LOAD, TURN LEFT INTO RALERATA STREET AND PROCEED THROUGH RALERATA STREET AND TURN LEFT INTO R559, AT 4-WAY STOP TURN RIGHT INTO R28, TURN RIGHT INTO FIRST STREET, PROCEED AND TURN LEFT INTO FEDLER STREET, TURN LEFT INTO RANDFONTEIN STATION MAIN TAXI RANK, DROP OFF AND LOAD.

ALTERNATIVELY AFTER R28, PROCEED AND TURN LEFT INTO SECOND STREET, TURN RIGHT INTO VILLAGE STREET, DROP OFF AND LOAD AT VILLAGE TAXI RANK, PROCEED AND TURN LEFT INTO SUTHERLAND STREET, PROCEED AND TURN RIGHT INTO FEDLER STREET AND TURN LEFT INTO THE RANDFONTEIN STATION MAIN TAXI RANK, DROP OFF AND LOAD.

AND RETURN BACK ON THE SAME ROUTE.

- 7.2.1.2. MOHLAKENG MAIN TAXI RANK (@ Four Square shopping complex) (Origin), GREENHILLS/ RANDGATE MAIN TAXI RANK (Destination) GPWRDMRATOA1624(1001FZ1001G900050244)FROM MOHLAKENG MAIN TAXI RANK AT FOURSQUARE SHOPPING MALL, LOAD, TURN LEFT INTO RALERATA STREET, PROCEED AND EXIT MOHLAKENG TOWNSHIP, TURN LEFT INTO R559, PROCEED AND TURN LEFT INTO R28 PROCEED AND JOIN MAIN REEF ROAD, PROCEED AND PASS RANDFONTEIN TOWN, PROCEED TO CENTRAL SHOPPING COMPLEX, DROP OFF AND LOAD, PROCEED TO DELMAS MILLING COMPNY, DROP OFF AND LOAD, TURN LEFT INTO CEMETARY ROAD, PROCEED AND TURN RIGHT INTO NOORD STREET, PROCEED OVER THE BRIDGE, PASS HOMESTEAD AVENUE, PROCEED AND TURN LEFT INTO GREENHILL AVENUE, DROP OFF AND LOAD, PROCEED TO GREENHILLS MAIN TAXI RANK, DROP OFF AND LOAD, PROCEED AND TURN RIGHT INTO STEGMAN STREET, DROP OFF AND LOAD, PROCEED AND TURN LEFT INTO LAZAAR STREET, PROCEED INTO 6TH STREET, TURN RIGHT INTO TUBBS STREET, PROCEED AND TURN RIGHT INTO SUTHERLAND, PROCEED AND TURN RIGHT INTO TUBBS STREET, TURN LEFT INTO RANDFONTEIN STATION MAIN TAXI RANK. RETURN BACK USING SAME ROUTE
- 7.2.1.3. MOHLAKENG MAIN TAXI RANK (@ Four Square shopping complex) (Origin), RANDFONTEIN STATION MAIN TAXI RANK (VIA AUREUS INDUSTRIAL AREA) (Destination) GPWRDMRATOA1623(1001FZ1001GB00050245)FROM MOHLAKENG MAIN TAXI RANK AT FOUR SQUARE SHOPPING MALL, LOAD, TURN LEFT INTO RALERATA STREET, PROCEED PAST MUNICIPALITY OFFICES, PROCEED EXITING MOHLAKENG LOCATION, TURN LEFT INTO R559, PROCEED AND CROSS R28 FOURWAY-STOP, PROCEED TURN LEFT INTO DODGE STREET, PROCEED TURN LEFT INTO STEYER STREET, PROCEED TO AUREUS, PROCEED TO PANELBEATERS, DROP OFF AND LOAD, PROCEED INTO FEDLER STREET, DROP OFF AND LOAD, PROCEED TURN LEFT INTO THE RANDFONTEIN STATION MAIN TAXI RANK, DROP OFF AND LOAD

ALTERNATIVELY: FROM R559; PROCEED WITH R559 PASS DODGE STREET AND TURN RIGHT INTO BUSSING STREET DROP OFF AND LOAD, PROCEED TO AUREUS, PROCEED AND TURN RIGHT INTO MERCEDES STREET, PROCEED TURN LEFT INTO FEDLER, PROCEED AND TURN LEFT INTO RANDFONTEIN MAIN TAXI RANK, DROP OFF AND LOAD.BACK THE SAME ROUTE

7.2.1.4. RANDFONTEIN STATION MAIN TAXI RANK (Origin), CARLETONVILLE MAIN TAXI RANK (Destination) GPWRDMRATOA1613(1001G110000M10050259)FROM RANDFONTEIN STATION MAIN TAXI RANK, LOAD, TURN
RIGHT INTO STATION STREET, TURN LEFT INTO SUTHERLAND STREET, TURN RIGHT INTO FEDLER, PROCEED
AND TURN RIGHT INTO MERCEDES ROAD, PROCEED AND TURN RIGHT INTO R559, PROCEED PASS
FINSBURY, PROCEED PASS HIGHWAY SPAR, PROCEED PASS VLEIKOP, PROCEED AND TURN RIGHT INTO

R501, PROCEED PASS BLYBANK, PROCEED AND JOIN RAILWAY STREET, PROCEED AND TURN LEFT INTO ANNAN ROAD, PROCEED AND TURN RIGHT AT FOURWAY STOP INTO ONYX DRIVE, TURN LEFT INTO CARLTONVILLE MAIN TAXI RANK, DROP OFF AND LOAD.RETURN USING SAME ROUTE

1) AOGPGP0117890 2) Christina LEBURU 4508080625088 8

3) 383 SEBENZISA DRIVE, KAKGISO, MOGALE CITY, 1754 GREATER KRUGERSDORP TAXI ASSOCIATION

5) 1 x 13 (Seating)

Gazette Number: GPGWR164 (28 Sep 2015)

4) not available New OL

6)

- 7.1.) Proposed List of Routes
- 7.1.1) Minibus taxi-type service
- 7.1.1.1. Leratong Hospital Main Taxi Rank (Origin), CHAMDOR DROP OFF AND PICK UP POINT AT FRANSEN STREET (Destination) GPWRDMGKTA0412(1000CO1001FD00050139)FROM LERATONG HOSPITAL MAIN TAXI RANK, LOAD, TURN LEFT INTO ADCOCK STREET, TURN LEFT INTO MCLEAN STREET, PROCEED AND TURN LEFT INTO FRANSEN STREET, TURN LEFT INTO JACOB STREET AND TURN RIGHT INTO ADCOCK AVENUE, PROCEED AND TURN RIGHT INTO LERATONG HOSPITAL MAIN TAXI RANK.DROP OFF AND PICK UP ALONG THE ROUTE
- 7.1.1.2. Kagiso Ext 12 Main Taxi Rank (Origin), Leratong Hospital Main Taxi Rank (Destination) GPWRDMGKTA0418(1001FC1000C000050130)FROM KAGISO EXT 12 MAIN TAXI RANK, LOAD, TURN RIGHT INTO
  GEBA STREET, PROCEED AND TURN RIGHT INTO MAIN REEF ROAD, PROCEED AND TURN LEFT INTO ADCOCK
  STREET, TURN LEFT INTO THE LERATONG HOSPITAL MAIN TAXI RANK, DROP OFF AND LOAD.RETURN BACK
  USING SAME ROUTE
- 7.1.1.3. Kagiso Ext 12 Main Taxi Rank (Origin), CHAMDOR PILLANS STREET DROP OFF AND PICK UP POINT (Destination) GPWRDMGKTA0419(1001FC1001FE00050131)FROM KAGISO EXT 12 MAIN TAXI RANK, LOAD, TURN RIGHT INTO GEBA STREET, TURN LEFT INTO JACOB STREET, PROCEED AND TURN RIGHT INTO FRANSEN STREET, TURN LEFT INTO MCLEAN STREET AND TURN LEFT INTO PILLANS STREET, DROP OFF AND LOAD, PROCEED AND TURN LEFT INTO JACOB STREET, TURN RIGHT INTO GEBA AND PROCEED TO KAGISO EXT 12 MAIN TAXI RANK.
- 7.1.1.4. KAGISO EXT 12, 13, 14 MAIN TAXI RANK AT GEBA STREET (Origin), Monument Shopping Center Taxi Rank (Krugersdorp) (Destination) GPWRDMGKTA0417(1001FF1000CW00050132)FROM KAGISO EXT 12, 13, 14 MAIN TAXI RANK AT GEBA STREET, LOAD, TURN RIGHT INTO GEBA STREET, TURN LEFT INTO JACOB STREET, AND TURN RIGHT FRASEN STREET, TURN RIGHT INTO MCLEAN, TURN LEFT INTO ADCOCK STREET, PROCEED PASS MAIN STREET, TURN RIGHT INTO BARRAT STREET, TURN LEFT INTO VOORTREKKER ROAD, PROCEED AND TURN RIGHT INTO MONUMENT SHOPPING COMPLEX MAIN TAXI RANK, DROP OFF AND LOAD, RETURN USING THE SAME ROUTE BACK TO KAGISO EXT 12, 13 AND 14 TAXI RANK AT GEBA STREET.
- 7.1.1.5. KAGISO EXT 6 TEMPORARY ALLOCATED TAXI RANK (BOMENO STREET) (Origin), LERATONG HOSPITAL MAIN TAXI RANK (Destination) GPWRDMGKTA0421(1001FH1001FB00050133)FROM KAGISO EXT 6 TEMPORARY ALLOCATED TAXI RANK, LOAD, PROCEED INTO BOMENO STREET, TURN LEFT INTO UTHWANONG STREET, PROCEED AND TURN RIGHT INTO GEBA STREET, TURN LEFT INTO MAIN REEF ROAD, TURN LEFT INTO ADCOCK STREET, PROCEED AND TURN LEFT INTO LERATONG HOSPITAL MAIN TAXI RANK, DROP OFF AND LOAD.RETURN USING SAME ROUTE.
- 7.1.1.6. Kagiso Ext 12 Main Taxi Rank (Origin), LUIPAARDSVLEI STATION MAIN TAXI RANK (Destination) GPWRDMGKTA0416(1001FC1000CV00050134)FROM KAGISO EXT.12 MAIN TAXI RANK, LOAD, TURN RIGHT INTO
  GEBA STREET, PROCEED AND TURN LEFT INTO JACOB STREET, PROCEED AND TURN RIGHT INTO FRANSEN
  STREET, PROCEED AND TURN RIGHT INTO MACLEAN STREET, PROCEED AND TURN LEFT INTO ADCOCK
  STREET, PROCEED PASS MAIN REEF ROAD, TURN LEFT INTO BARRAT ROAD, TURN LEFT INTO THE
  LUIPAARDSVLEI STATION MAIN TAXI RANK, DROP OFF AND LOAD.
  RETURN USING THE SAME ROUTE BACK TO KAGISO MAIN TAXI RANK
- 7.1.1.7. Kagiso Main Taxi Rank (Kagiso) (Origin), Leratong Hospital Main Taxi Rank (Destination) -GPWRDMGKTA0423(1000CB1000CO00050135)FROM KAGISO MAIN TAXI RANK, LOAD, TURN LEFT INTO KAGISO AVENUE, PROCEED TO KAGISO MALL, DROP OFF, TURN LEFT INTO MAIN REEF AND TURN LEFT NTO ADCOCK STREET, PROCEED AND TURN LEFT INTO LERATONG HOSPITAL MAIN TAXI RANK, DROP OFF AND LOAD. RETURN USING SAME ROUTE.
- 7.1.1.8. KAGISO MAIN TAXI RANK (SONOP GARAGE) (Origin), Johannesburg Temporary allocated Taxi Rank (C/o Plein and King George Street) (Destination) GPWRDMGKTA0404(1001F91001F710050136)FROM KAGISO MAIN TAXI RANK, LOAD, TURN RIGHT INTO KAGISO AVENUE, PROCEED AND JOIN TUDOR ROAD. TURN LEFT INTO STATION STREET AND TURN RIGHT INTO WINDSOR ROAD, PROCEED AND TURN LEFT INTO LUIPAARD STREET, TURN RIGHT INTO BARRAT ROAD, PROCEED INTO ONTDEKKERS ROAD, PROCEED INTO SMITH STREET, TURN

RIGHT INTO KING GEORGE STREET, TURN RIGHT INTO NOORD STREET, DROP OFF AND LOAD.

- 7.1.1.9. Kagiso Main Taxi Rank (Kagiso) (Origin), Chamdor Industrial area (\* Round route back to origin) (Destination) GPWRDMGKTA0403(1000CB1001F600050137)FROM KAGISO MAIN TAXI RANK, LOAD, TURN RIGHT INTO KAGISO AVENUE, TURN RIGHT INTO JACOB STREET, PROCEED AND TURN LEFT INTO FRANSEN STREET, PROCEED AND TURN RIGHT INTO MACLEAN STREET, TURN RIGHT INTO ADCOCK STREET IN CHAMDOR, DROP OFF AND LOAD, TURN BACK AND RETURN BACK USING SAME ROUTE TO KAGISO MAIN TAXI RANK.
- 7.1.1.1 Leratong Hospital Main Taxi Rank (Origin), WITPOORTJIE SHOPPING CENTER MAIN TAXI RANK (Destination) GPWRDMGKTA0420(1000CO1001FI00050138)FROM LERATONG HOSPITAL MAIN TAXI RANK, LOAD, TURN LEFT
  INTO ADCOCK STREET, TURN RIGHT INTO SHANNON STREET, TURN LEFT INTO BELL STREET, TURN RIGHT
  INTO DUBLIN STREET AND TURN RIGHT INTO OLIVER STREET, PROCEED UNTIL PICK N' PAY SHOPPING
  CENTRE, DROP OFF AND LOAD. RETURN BACK USING SAME ROUTE
- 7.1.1.1 KAGISO MAIN TAXI RANK (SONOP GARAGE) (Origin), Monument Shopping Center Taxi Rank (Krugersdorp) (Destination) GPWRDMGKTA0405(1001F91000CW00050144)FROM KAGISO SONOP MAIN TAXI RANK, LOAD, TURN RIGHT INTO KAGISO AVENUE, PROCEED TO KAGISO 1, TURN RIGHT INTO DASTILE STREET, PROCEED AND TURN LEFT INTO AINSLIE AVE, PROCEED AND TURN LEFT INTO MACLEAN STREET, PROCEED AND TURN RIGHT INTO TUDOR ROAD, PROCEED AND TURN LEFT INTO STATION ROAD, PROCEED AND TURN RIGHT INTO WINSOR ROAD, PROCEED AND TURN LEFT MAIN REEF ROAD, PROCEED AND TURN RIGHT INTO BARRAT ROAD, TURN LEFT RESNICK STREET, PROCEED AND TURN LEFT INTO VOORTREKKER ROAD, PROCEED AND TURN RIGHT INTO ATHOS CENTER TEMPORARY ALLOCATED TAXI RANK DROP OFF AND LOAD AND RETURN BACK USING SAME ROUTE.
- 7.1.1.1 KAGISO MAIN TAXI RANK (SONOP GARAGE) (Origin), KRUGERSDORP MAIN TAXI RANK (Pretoria Street) (Destination) GPWRDMGKTA0409(1001F91000CD00050142)FROM KAGISO SONOP MAIN TAXI RANK, LOAD, TURN RIGHT INTO KAGISO AVENUE, PROCEED TO KAGISO 1, TURN RIGHT INTO DASTILE STREET, PROCEED AND TURN LEFT INTO MACLEAN STREET, PROCEED AND TURN RIGHT INTO TUDOR ROAD, PROCEED AND TURN LEFT INTO STATION ROAD, PROCEED AND TURN LEFT INTO WINSOR ROAD, PROCEED AND TURN RIGHT INTO R28 PAARDEKRAAL ROAD, TURN LEFT INTO COMMISSIONER STREET, TURN RIGHT INTO FOUNTAIN STREET, PROCEED AND TURN RIGHT INTO PRETORIA STREET, PROCEED AND ENTER THE KRUGERSDORP PRETORIA STREET MAIN TAXI RANK, DROP OF AND LOAD.

ALTERNATIVE ROUTE:

FROM CNR SEBENZISA AND KAGISO DRIVE MINI RANK, TURN LEFT INTO SEBENZISA DRIVE, PROCEED AND PASS KAGISO AVENUE, PROCEED AND TURN LEFT INTO MOOROSI STREET, PROCEED AND TURN LEFT INTO THEMBA DRIVE, PROCEED AND TURN LEFT INTO KAGISO AVENUE, PROCEED AND TURN LEFT INTO OTLEGA DRIVE, PROCEED AND TURN RIGHT INTO K13, PROCEED INTO PAARDEKRAAL DRIVE R28, PROCEED AND TURN LEFT INTO LUIPAARD STREET, PROCEED AND TURN RIGHT INTO MARKET STREET, PROCEED AND TURN LEFT INTO COMMISSIONER STREET, PROCEED AND TURN RIGHT INTO FOUNTAIN STREET, PROCEED AND TURN RIGHT INTO PRETORIA STREET, PROCEED AND ENTER THE KRUGERSDORP PRETORIA STREET MAIN TAXI RANK.

RETURN USING SAME ROUTES

- 7.1.1.1 KAGISO MAIN TAXI RANK (SONOP GARAGE) (Origin), LUIPAARDSVLEI STATION MAIN TAXI RANK (Destination) GPWRDMGKTA0408(1001F91000CV00050143)FROM KAGISO SONOP MAIN TAXI RANK, LOAD, TURN RIGHT INTO KAGISO AVENUE, PROCEED TO KAGISO 1, TURN RIGHT INTO DASTILE STREET, PROCEED AND TURN LEFT INTO AINSLIE AVENUE, PROCEED AND TURN LEFT INTO MACLEAN STREET, PROCEED AND TURN RIGHT INTO TUDOR ROAD, PROCEED AND TURN LEFT INTO STATION ROAD, PROCEED AND TURN RIGHT INTO WINSOR ROAD, PROCEED AND TURN LEFT MAIN REEF ROAD, PROCEED AND TURN RIGHT INTO THE LUIPAARDSVLEI STATION MAIN TAXI RANK, DROP OFF AND LOAD. RETURN THE SAME ROUTE DROP OFF AND PICK UP ALONG THE ROUTE.
- 7.1.1.1 KAGISO MAIN TAXI RANK (SONOP GARAGE) (Origin), LERATONG HOSPITAL MAIN TAXI RANK (Destination) GPWRDMGKTA0410(1001F91001FB00050140)FROM KAGISO SONOP MAIN TAXI RANK, LOAD, TURN RIGHT INTO SEBENZISA STREET, TURN LEFT INTO MOOROSI, TURN LEFT INTO THEMBA STREET, AND TURN LEFT INTO KAGISO AVENUE, AND TURN RIGHT INTO SEBENZISA STREET, AND TURN LEFT INTO GEBA STREET, AND TURN RIGHT INTO JACOB STREET, AND TURN RIGHT INTO ADCOCK STREET, AND ENTER THE LERATONG HOSPITAL MAIN TAXI RANK, DROP OFF AND LOAD AND RETURN USING SAME ROUTE.
- 7.1.1.1 KAGISO MAIN TAXI RANK (SONOP GARAGE) (Origin), PRETORIA STATION MAIN TAXI RANK (BOSMAN STREET) (Destination) GPWRDMGKTA0407(1001F91001FJ10050141)FROM KAGISO SONOP MAIN TAXI RANK, LOAD, TURN RIGHT INTO KAGISO AVENUE, TURN LEFT INTO STATION ROAD, TURN LEFT INTO WINDSOR STREET, TURN RIGHT INTO PARDEKRAAL ROAD, TURN LEFT INTO LUIPAARD STREET, TURN RIGHT INTO MARKET, PROCEED INTO R28, PROCEED AND JOIN N14, PROCEED UNTIL YOU ENTER BEN SCHOEMAN ROAD, PROCEED AND ENTER PRETORIA AT C-MAXIMUM PRISON ON POTGIETER STREET, TURN RIGHT INTO JACOB MAREE STREET, PROCEED AND ENTER BOSMAN STREET MAIN TAXI RANK, DROP OFF AND LOAD.

72

ALTENATIVELY,

FROM POTGIETER STREET, TURN LEFT INTO PROES STREET, TURN LEFT INTO JERUSALEM STREET AND PROCEED TO MARABASTAD TAXI RANK, OFFLOAD ONLY AND RETURN BACK TO BOSMAN STATION MAIN TAXI RANK.RETURN BACK THE SAME ROUTE TO KAGISO SONOP MAIN TAXI RANK

- 7.1.1.1 KAGISO MAIN TAXI RANK (SONOP GARAGE) (Origin), Westgate Main Taxi Rank (Roodepoort) (Destination) GPWRDMGKTA0406(1001F91001F810050145)FROM KAGISO SONOP MAIN TAXI RANK, LOAD, TURN RIGHT INTO
  KAGISO AVENUE, PROCEED INTO TUDOR ROAD, PROCEED AND TURN LEFT INTO STATION STREET, TURN
  LEFT INTO WINDSOR ROAD, AND TURN LEFT INTO LUIPAARD ROAD, PROCEED AND TURN RIGHT INTO
  BARRAT ROAD, TURN RIGHT INTO ONTDEKKERS ROAD, PROCEED AND TURN RIGHT INTO BOONEY-DOONE
  STREET, TURN RIGHT INTO WEST GATE SHOPPING CENTRE MAIN TAXI RANK. DROP OFF AND LOAD.RETURN
  BACK USING SAME ROUTE DROP OFF AND LOAD AT WILRO GATE AND PRINCESS CROSSING ON FORWARD
  AND RETURN TRIPS.
- 7.1.1.1 KAGISO MAIN TAXI RANK (SONOP GARAGE) (Origin), Kagiso Ext 12 Main Taxi Rank (Destination) GPWRDMGKTA0411(1001F91001FC00050146)FROM KAGISO SONOP MAIN RANK, LOAD TURN RIGHT INTO
  SEBENZISA STREET, TURN RIGHT TO GEBA STREET, PROCEED PASS MAIN REEF ROAD UNTIL KAGISO EXT 12
  MAIN TAXI RANK, DROP OFF AND PICK UP, TURN LEFT INTO SANPIPER STREET, PROCEED TO SWANNEVILLE
  AND DROP OFF ALONG THE ROUTE. RETURN TO KAGISO SONOP ON THE SAME ROUTE
- 7.1.1.1 Kagiso Main Taxi Rank (Kagiso) (Origin), Witpoortjie Shopping Center Temporary allocated Taxi Rank (Destination) GPWRDMGKTA0402(1000CB1001F500050147)FROM KAGISO MAIN TAXI RANK, LOAD, TURN RIGHT INTO SEBENZISA DRIVE, TURN LEFT INTO GEBA STREET, TURN RIGHT INTO ADCOCK STREET, TURN RIGHT INTO SHANON STREET, TURN LEFT INTO BELL STREET, PROCEED AND TURN RIGHT INTO DUBLIN STREET, PROCEED AND TURN RIGHT INTO OLIVER STREET, TURN RIGHT INTO WITPOORTJIE SHOPPING CENTER TEMPORARY ALLOCATED TAXI RANK, DROP OFF AND LOAD AND RETURN BACK USING SAME ROUTE.
- 7.1.1.1 Kagiso Main Taxi Rank (Kagiso) (Origin), Vlakfontein Temporary Allocated Taxi Rank (Destination) GPWRDMGKTA0401(1000CB1001F310050148)FROM KAGISO MAIN TAXI RANK, LOAD, TURN RIGHT INTO
  SEBENZISA DRIVE, TURN LEFT INTO GEBA STREET, PROCEED AND TURN RIGHT INTO JACOB STREET, TURN
  RIGHT INTO ADCOCK STREET, PROCEED INTO IMPALA ROAD, PROCEED TO VLAKFONTEIN TEMPORARY
  ALLOCATED TAXI RANK, DROP OFF AND LOAD AND RETURN USING SAME ROUTE
- 7.1.1.2 KAGISO EXT 8 TEMPORARY ALLOCATED TAXI RANK (OTLEGA STREET) (Origin), Leratong Hospital Main Taxi Rank (Destination) GPWRDMGKTA0422(1001FG1000C000050149)FROM KAGISO EXT 8 TEMPORARY ALLOCATED TAXI RANK, LOAD, PROCEED INTO OTLEGA STREET, TURN LEFT INTO GEBA STREET, TURN RIGHT INTO JACOB STREET, TURN RIGHT INTO ADCOCK STREET, TURN RIGHT INTO LERATONG HOSPITAL MAIN TAXI RANK, DROP OFF AND LOAD.RETURN USING THE SAME ROUTE

1) AOGPGP0117893 2) MP MOFOKENG 6706285239089

3) 11 QWAQWA STREET, SEBOKENG, VANDERBAIJLPARK, 1911 MORNING STAR TAXI ASSOCIATION

4) not available New OL

6)

Gazette Number: GPGWR164 (28 Sep 2015)

5) 1 x 21 (Seating)

- 7.1.) Proposed List of Routes
- 7.1.1.) Minibus taxi-type service
- 7.1.1.1. CARLETONVILLE MAIN TAXI RANK (Origin), Ficksburg Bridge Taxi Rank(Ficksburg) (Destination) GPSDMMSTA1013(10000M7000RB10153251)FROM CARLETONVILLE TAXI RANK LOAD, TURN RIGHT INTO ONYX DRIVE, TURN RIGHT INTO ANNAN ROAD, PROCEED INTO R500 TURN RIGHT INTO BREE STREET AT PARYS, PROCEED AND JOIN R59 TO VREEDEFORD AND JOIN VOORTREKER STREET, PROCEED AND JOIN R721 TO KROONSTAD, TURN LEFT INTO N1, OFF RAMP FROM N1 INTO R76 TO STEYNSRUS, PROCEED STRAIGHT AND TURN RIGHT INTO R720, PROCEED AND TURN LEFT INTO R708, PROCEED STRAIGHT AND TURN LEFT IN TO N5,TURN RIGHT INTO R70, PROCEED STRAIGHT INTO ROSENDAL DROP OFF, PROCEED STRAIGHT AND TURN RIGHT INTO R26, TURN LEFT INTO BLOEM STREET, PROCEED STRAIGHT INTO FICKSBURG RSA BORDER POST, DROP OFF AND LOAD AND RETURN BACK SAME ROUTE TO VEREENIGING TAXIDO JUNCTION TAXI RANK.
- 7.1.1.2. CARLETONVILLE MAIN TAXI RANK (Origin), Maseru Bridge Taxi Rank(Ladybrand) (Destination) GPSDMMSTA1011(10000M7000VD10153401)FROM CARLTONVILLE TAXI RANK TURN RIHGT INTO ONYX DRIVE,
  TURN RIGHT INTO ANNAN ROAD, PROCEED INTO R500, TURN LEFT INTO N12 AND PROCEED STRAIHGT AND
  TURN RIHGT INTO R28 TO POORTJIE, PROCEED STRAIGHT

AND TURN RIHGT TO N1, PROCEED STRAIHGT AND OFF RAMP TO R57 TO VANDERBIJLPARK, PROCEED TO SASOLBURG, PROCEED TO HEILBRON, TURN LEFT INTO LANDMARK STREET, PROCEED AND JOIN R57 TO PIETRUS STYN, TURN RIHGT TO R707 TO LINDLEY, PROCEED PASS ARLINGTON, PROCEED UNTIL T JUNTION AND TURN RIHGT TO N5, PROCEED STRAIHGT AND JOIN VOORTREKER STREET SENEKAL DROP OFF, TURN BACK AND JOIN N5, TURN RIHGT INTO R70, PROCEED TO ROSENDAL DROP OFF, PROCEED AND TURN RIHGT INTO R26, PROCEED AND TURN LEFT INTO END STREET, PROCEED STRAIHGT INTO FICKSBURG RSA BORDER TAXI RANK DROP OFF AND LOAD, RETURN BACK THE SAME ROUTE TO CARLTONVILLE TAXI RANK.

- 7.1.1.3. WESTONARIA MAIN TAXI RANK (DAVIES STREET) (Origin), Maseru Bridge Taxi Rank (Ladybrand) (Destination) GPSDMMSTA1014(1000VO7000VD10153402)FROM WESTONARIA ENGEN GARAGE TEMPORARY ALLOCATED TAXI RANK LOAD, PROCEED INTO DA GAMA STREET, TURN LEFT INTO HARLEM STREET, TURN RIHGT INTO VAN RIEBEECK STREET, TURN LEFT INTO NEPTUNUS STREET, TURN RIGHT INTO R28, TURN RIHGT INTO N12, PROCEED STRAIHGT INTO R500, TURN RIHGT INTO BREE STREET AT PARYS, PROCEED AND JOIN R59 TO TO VREEDEFORD AND JOIN VOORTREKER STREET, PROCEED AND JOIN R721 TO KROONSTART, TURN LEFT INTO N1, OFF RAMP FROM N1 INTO R76 TO STEYNSRUS, PROCEED STRAIHGT AND TURN RIHGT INTO R720, PROCEED AND TURN LEFT INTO R708, PROCEED STRAIHGT AND TURN LEFT IN TO N5, JOIN VOORTREKER STREET IN SENEKAL OFF LOAD, TURN BACK TO N5, PROCEED AND TURN LEFT INTO R707, PROCEED STRAIHGT UNTIL MARQUARD DROP OFF, PROCEED AND TURN LEFT INTO R708 TO CLOCOLAN AND TURN RIHGT INTO EERSTE STRAAT SUID AND PROCEED UNTIL SHELL GARAGE DROP OFF, TURN LEFT TO EESTE STRAAT SUID, TURN RIHGT INTO R708, TURN RIHGT INTO R26, PROCEED STRAIHGT TO LADYBRAND AND TURN RIHGT TO JOUBERT STREET, TURN LEFT INTO PIET RETIEF STREET DROP OFF, PROCEED STRAIHGT INTO R26, PROCEED AND TURN LEFT INTO N8, PROCEED STRAIHGT INTO LADYBRAND RSA BORDER TAXI DROP OFF AND LOAD RETURN BACK THE SAME ROUTE TO WESTONAREA TAXI RANK.
- 7.1.1.4. VEREENIGING TAXIDO JUNCTION TAXI RANK (Origin), Deneysville (Metsimaholo Rural) (Destination) GPSDM(MSTA)1015(1001IW72057310121813)FROM VEREENIGING TAXIDO JUNCTION TAXI RANK LOAD, PROCEED STRAIGHT INTO STANLEY STREET, TURN LEFT INTO UNION STREET, TURN LEFT INTO VICTORIA STREET, PROCEED STRAIGHT AND JOIN R82, PROCEED STRAIGHT TO RICHMOND DROP OFF AND LOAD, PROCEED STRAIGHT TO COUNTRY BUTCHERY DROP OFF LOAD, TURN RIGHT INTO VAAL RACE COURSE DROP OFF AND LOAD, RETURN BACK TO R82, TURN RIGHT INTO R82, TURN LEFT INTO R716, TURN LEFT INTO LETHABO POWER STATION DROP OFF AND LOAD, PROCEED STRAIGHT INTO NEW VAAL VILLAGE DROP OFF AND LOAD, PROCEED STRAIGHT INTO BERTHA VILLAGE DROP OFF AND LOAD, RETURN BACK TO R716, TURN LEFT INTO R716, TURN LEFT INTO R716, TURN LEFT INTO HUNTERS FIELD VILLAGE DROP OFF AND LOAD.
  RETURN ROUTE: FROM HUNTERSVILLE TURN RIGHT AND PROCEED STRAIGHT AND TURN RIGHT INTO R82 AND BACK SAME ROUTE TO VEREENIGING TAXIDO JUNCTION TAXI RANK.
- 7.1.1.5. VEREENIGING TAXIDO JUCTION TAXI RANK (Origin), Thabong (Welkom) (Destination) GPSDM(MSTA)1005(1001137204X010120473)1005 FROM VEREENIGING TAXIDO JUNCTION TAXI RANK LOAD, PROCEED STRAIGHT INTO STANLEY STREET, TURN LEFT INTO UNION STREET, TURN LEFT INTO VICTORIA STREET, PROCEED STRAIGHT AND JOIN R82,PROCEED STRAIGHT AND PASS KOPIES, PROCEED STRAIGHT AND TURN INTO EDENVILLE ROAD, TURN RIGHT AND PASS ROOIVAAL STATION, JORDAN STATION,LESLEY STATION,AMERICA STATION, TURN RIGHT INTO R59, ON RAMP INTO N1 SOUTH, OFF RAMP AND TURN RIGHT INTO R34, PROCEED STRAIGHT AND TURN LEFT INTO MENNIES TAXI RANK DROP OFF, TURN RIGHT INTO R30, TURN LEFT INTO MTHUSI ROAD, PROCEED STRAIGHT AND TURN RIGHT INTO THABONG TAXI RANK DROP OFF AND LOAD AND RETURN BACK SAME ROUTE TO VEREENIGING TAXI RANK.

ALTERNATIVE RETURN ROUTE: FROM VEREENIGING TAXIDO JUNTION TAXI RANK LOAD, PROCEED STRAIGHT INTO STANLEY STREET, TURN LEFT INTO UNION STREET, TURN LEFT INTO VICTORIA STREET, PROCEED STRAIGHT AND JOIN R82, PROCEED STRAIGHT AND PASS KOPIES, PROCEED STRAIGHT AND TURN INTO EDENVILLE ROAD, TURN RIGHT AND PASS ROOIVAAL STATION, JORDAN STATION, LESLEY STATION, AMERICA STATION, TURN RIGHT INTO R59, ON RAMP INTO N1 SOUTH, OFF RAMP AND TURN RIGHT INTO R34, PROCEED STRAIGHT AND TURN LEFT INTO MENNIES TAXI RANK DROP OFF, TURN RIGHT INTO R30.

- 7.1.1.6. VEREENIGING TAXIDO JUCTION TAXI RANK (Origin), Kroonstad Central (Kroonstad) (Destination) GPSDM(MSTA)1006(1001137204XF10120474)1006 FROM VEREENIGING TAXIDO JUNCTION TAXI RANK LOAD, PROCEED STRAIGHT INTO STANLEY STREET, TURN LEFT INTO UNION STREET, TURN LEFT INTO VICTORIA STREET, PROCEED STRAIGHT AND JOIN R82, PROCEED STRAIGHT AND PASS KOPIES, PROCEED STRAIGHT AND TURN INTO EDENVILLE ROAD, TURN RIGHT AND PASS ROOIVAAL STATION, JORDAN STATION, LESLEY STATION,AMERICA STATION, TURN RIGHT INTO R59, ON RAMP INTO N1 SOUTH, OFF RAMP AND TURN RIGHT INTO RIETS STREET, TURN RIGHT INTO RAILWAY STATION STREET, PROCEED STRAIGHT AND TURN LEFT INTO KROONSTAD RAILWAY STATION TAXI RANK DROP OFF AND LOAD AND RETURN BACK SAME ROUTE TO VEREENIGING TAXIDO JUNCTION TAXI RANK.
- 7.1.1.7. VEREENIGING TAXIDO JUCTION TAXI RANK (Origin), Tumahole (Parys) (Destination) -

GPSDM(MSTA)1007(1001I37203CP10120476)1007 FROM VEREENIGING TAXIDO JUNCTION TAXI RANK LOAD, PROCEED STRAIGHT INTO STANLEY STREET, TURN LEFT INTO UNION STREET, PROCEED STRAIGHT AND TURN RIGHT INTO LEWIS STREET, TURN LEFT INTO VOORTREKKER STREET, PROCEED STRAIGHT AND TURN LEFT INTO R59, PROCEED STRAIGHT AND PASS VAAL PARK, PROCEED STRAIGHT INTO PARYS, PROCEED STRAIGHT INTO LOOP STREET, TURN LEFT INTO WESSELS STREET, TURN RIGHT INTO VAN DER MERWE, TURN LEFT INTO SHOCHET STREET, TURN LEFT INTO GIBON STREET, PROCEED STRAIGHT INTO RAMPAST STREET, TURN LEFT INTO TUMAHOLE TAXI RANK DROP OFF AND LOAD AND RETURN BACK SAME ROUTE TO VEREENIGING TAXIDO JUNCTION TAXI RANK.

- 7.1.1.8. VEREENIGING TAXIDO JUCTION TAXI RANK (Origin), Tumahole (Parys) (Destination) GPSDM(MSTA)1007.A1(1001I37203CP10120477)1007.A1 FROM VEREENIGING TAXIDO JUNCTION TAXI RANK
  LOAD, PROCEED STRAIGHT INTO STANLEY STREET, TURN LEFT INTO UNION STREET, PROCEED STRAIGHT
  AND TURN RIGHT INTO LEWIS STREET, TURN LEFT INTO VOORTREKKER STREET, PROCEED STRAIGHT INTO
  R42, OFF RAMP INTO R42, PROCEED STRAIGHT AND TURN RIGHT INTO R59,PR5OCEEFD STRAIGHT INTO
  LOOP STREET, TURN LEFT INTO WESSELS STREET,TURN RIGHT INTO VAN DER MERWE,TURN LEFT INTO
  SHOCHET STREET,TURN LEFT INTO GIBON STREET,PROCEED STRAIGHT INTO RAMPAST STREET,TURN LEFT
  INTO TUMAHOLE TAXI RANK DROP OFF AND LOAD AND RETURN BACK SAME ROUTE TO VEREENIGING
  TAXIDO JUNCTION TAXI RANK.
- 7.1.1.9. VEREENIGING MAIN TAXI RANK (Origin), Maseru Bridge Taxi Rank(Ladybrand) (Destination) GPSDMMSTA1010(1001GD7000VD10153252)FROM CARLETONVILLE TAXI RANK LOAD, TURN RIGHT INTO ONYX
  DRIVE, TURN RIGHT INTO ANNAN ROAD, PROCEED INTO R500 TURN RIHGT INTO BREE STREET AT PARYS,
  PROCEED AND JOIN R59 TO VREEDEFORD AND JOIN VOORTREKER STREET, PROCEED AND JOIN R721 TO
  KROONSTAD, TURN LEFT INTO N1, OFF RAMP FROM N1 INTO R76 TO STEYNSRUS, PROCEED STRAIHGT AND
  TURN RIGHT INTO R720, PROCEED AND TURN LEFT INTO R708, PROCEED STRAIHGT AND TURN LEFT IN TO
  N5, JOIN VOORTREKER STREET IN SENEKAL OFF LOAD, TURN BACK TO N5, PROCEED AND TURN LEFT INTO
  R707, PROCEED STRAIGHT UNTIL MARQUARD DROP OFF, PROCEED AND TURN LEFT INTO R708 TO
  CLOCOLAN AND TURN RIGHT INTO EERSTE STRAAT SUID AND PROCEED UNTIL SHELL GARAGE DROP OFF,
  TURN LEFT TO EESTE STRAAT SUID, TURN RIGHT INTO R708, TURN RIHGT INTO R26, PROCEED STRAIGHT TO
  MASERU RSA BORDER AND TURN RIGHT TO JOUBERT STREET, TURN LEFT INTO PIET RETIEF STREET DROP
  OFF, PROCEED STRAIHGT INTO R26, PROCEED AND TURN LEFT INTO N8, PROCEED STRAIHGT INTO MASERU
  RSA BORDER TAXI DROP OFF AND LOAD RETURN BACK THE SAME ROUTE TO CARLTONVILLE TAXI RANK.
- 7.1.1.1 VEREENIGING TAXIDO JUCTION TAXI RANK (Origin), Setsing Taxi Rank cnr. Mampoi and Motebang Streets(Phuthaditjhaba) (Destination) GPSDMMSTA1001(1001I37000X010051534)FROM VEREENIGING TAXIDO JUNTION TAXI RANK LOAD, PROCEED STRAIGHT INTO STANLEY STREET, TURN LEFT INTO UNION STREET, LEFT INTO VICTORIA STREET, PROCEED STRAIGHT AND JOIN R82,PROCEED STRAIGHT INTO FOURWAY STOP,TURN LEFT INTO R57,PROCEED STRAIGHT AND TURN LEFT INTO LANGMAK STREET,PROCEED STRAIGHT AND JOIN R57,TURN RIGHT INTO MAMAFUBEDU TAXI RANK IN PETRUS STEYN DROP OFF AND LOAD, RETURN BACK TO R57, PROCEED TO REITS DROP OFF,PROCEED STRAIGHT INTO VOORTREKKER STREET,PROCEED STRAIGHT INTO R57, PROCEED STRAIGHT AND PASS AFRICAN SKOP, PROCEED STRAIGHT AND TURN RIGHT INTO KERSTEL B.P. GARAGE DROP OFF, RETURN BACK TO R57, PROCEED STRAIGHT TURN RIGHT INTO MAMPOI STREET,PROCEED STRAIGHT AND TURN LEFT INTO SETSING TAXI RANK DROP OFF AND LOAD AND RETURN BACK THE SAME ROUTE.
- 7.1.1.1 VEREENIGING TAXIDO JUCTION TAXI RANK (Origin), Setsing Taxi Rank cnr. Mampoi and Motebang Streets(Phuthaditjhaba) (Destination) GPSDMMSTA1001A(1001I37000X010051533)FROM VEREENIGING TAXIDO JUNTION TAXI RANK LOAD, PROCEED STRAIGHT INTO STANLEY STREET, TURN LEFT INTO UNION STREET, LEFT INTO VICTORIA STREET, PROCEED STRAIGHT AND JOIN R82,PROCEED STRAIGHT INTO FOURWAY STOP, TURN LEFT INTO R57,PROCEED STRAIGHT AND TURN LEFT INTO LANGMAK STREET,PROCEED STRAIGHT AND JOIN R57,TURN RIGHT INTO R26,PROCEED STRAIGHT AND TURN RIGHT INTO KERK STREET,TURN RIGHT INTO COMMISIONER STREET,PROCEED STRAIGHT INTO BETHLEHEM TAXI RANK DROP OFF,TURN LEFT INTO COMMISIONER STREET,PROCEED STRAIGHT INTO R26,PROCEED STRAIGHT INTO N5,OFF RAMP INTO KESTEL STREET,TURN RIGHT INTO R57, PROCEED STRAIGHT AND TURN RGHT INTO MAMPOI STREET,PROCEED STRAIGHT AND TURN RGHT INTO MAMPOI STREET,PROCEED STRAIGHT AND TURN LEFT INTO SETSING TAXI RANK AND RETURN BACK SAME ROUTE LOADING AT BETHLEHEM TAXI RANK,AND BACK TO VEREEINGING TAXIDO JUNCTION TAXI RANK.
- 7.1.1.1 VEREENIGING TAXIDO JUCTION TAXI RANK (Origin), Bethlehem (Bethlehem) (Destination) GPSDMMSTA1002(1001I37203BZ10051532)FROM VEREENIGING TAXIDO JUNTION TAXI RANK LOAD, PROCEED
  STRAIGHT INTO STANLEY STREET, TURN LEFT INTO UNION STREET, LEFT INTO VICTORIA STREET,PROCEED
  STRAIGHT AND JOIN R82,PROCEED STRAIGHT INTO FOURWAY STOP,TURN LEFT INTO R57,PROCEED
  STRAIGHT AND TURN LEFT INTO LANGMAK STREET,PROCEED STRAIGHT AND JOIN R57,TURN RIGHT INTO
  R26,PROCEED STRAIGHT AND TURN RIGHT INTO KERK STREET,TURN RIGHT INTO COMMISIONER
  STREET,PROCEED STRAIGHT INTO BETHLEHEM TAXI RANK DROP OFF AND LOAD,

RETURN ROUTE:FROM BETHLEHEM TAXI RANK PROCEED STRAIGHT INTO COMMISIONER STREET, PROCEED STRAIGHT INTO N5,0FF RAMP INTO KESTEL AND LEFT JOIN R57, TURN RIGHT INTO B.P.GARAGE DROP OFF, PROCEED STRAIGHT AND TURN RIGHT INTO MAMPOI STREET DROP OFF AND LOAD, TURN LEFT INTO SETSING TAXI RANK DROP AND LOAD.

## ALTERNATIVE RETURN ROUTE:

FROM BETHLEHEM TAXI RANK PROCEED STRAIGHT INTO COMMISIONER STREET, PROCEED STRAIGHT INTO N5, OFF RAMP INTO KESTEL AND LEFT JOIN R57, PROCEED STRAIGHTAN TURN LEFT INTO BURGURS STREET, TURN LEFT INTO NEWTON STREET, TURN LEFT INTO ZAMDELA TAXI RANK DROP OFF, RETURN BACK UNTIL 57, TURN LEFT INTO R57, PROCEED STRAIGHT AND TURN LEFT INTO R82, PROCEED STRAIGHT AND JOIN VICTORIA STREET, TURN RIGHT INTO UNION STREET, TURN RIGHT INTO STANLEY STREET. INTO TURN RIGHT INTO B.P.GARAGE DROP OFF, PROCEED STRAIGHT AND TURN RIGHT INTO MAMPOI STREET DROP OFF AND LOAD, TURN LEFT INTO SETSING TAXI RANK DROP AND LOAD.

## SECOND ALTERNATIVE RETURN ROUTE:

FROM BETHLEHEM TAXI RANK PROCEED STRAIGHT INTO COMMISIONER STREET, PROCEED STRAIGHT INTO N5, OFF RAMP INTO KESTEL AND LEFT JOIN R57, PROCEED STRAIGHTAN TURN LEFT INTO BURGURS STREET, TURN LEFT INTO NEWTON STREET, TURN LEFT INTO ZAMDELA TAXI RANK DROP OFF, RETURN BACK UNTIL 57, TURN LEFT INTO R57, TURN LEFT INTO VEREEINIGING OFF RAMP, PROCEED STRAIGHT AND TURN RIGHT INTO R59, PROCEED STRAIGHT AND OFF RAMP INTO VOORTREKKER STREET, TURN RIGHT INTO LEWIS STREET, PROCEED STRAIGHT INTO UNION STREET, TURN RIGHT INTO STANLEY STREET.

- 7.1.1.1 VEREENIGING TAXIDO JUCTION TAXI RANK (Origin), Ficksburg Bridge Taxi Rank(Ficksburg) (Destination) GPSDMMSTA1011A(1001I37000RB10051531)FROM VEREENIGING TAXIDO JUNTION TAXI RANK LOAD,
  PROCEED STRAIGHT INTO STANLEY STREET, TURN LEFT INTO UNION STREET, LEFT INTO VICTORIA
  STREET,PROCEED STRAIGHT AND JOIN R82,PROCEED STRAIGHT INTO FOURWAY STOP,TURN LEFT INTO
  R57,PROCEED STRAIGHT AND TURN LEFT INTO LANGMAK STREET,PROCEED STRAIGHT AND JOIN R57,TURN
  RIGHT INTO R26,PROCEED STRAIGHT AND TURN RIGHT INTO KERK STREET,TURN RIGHT INTO
  COMMISIONER STREET,PROCEED STRAIGHT AND JOIN CAMBRIDGE STREET,PROCEED STRAIGHT INTO
  R26,TURN LEFT AND RIGHT INTO CARLEDONSPOORT BORDER POST DROP OFF,RETURN BACK AND TURN
  LEFT INTO R26,TURN LEFT INTO BLOEM STREET,PROCEED STRAIGHT INTO FICKSBURG RSA BORDER POST
  TAXI RANK DROP OFF AND LOAD AND RETURN ACK SAME ROUTE TO VEREENIGING TAXIDO JUCTION TAXI
  PANK
- 7.1.1.1 VEREENIGING TAXIDO JUCTION TAXI RANK (Origin), Maseru Bridge Taxi Rank(Ladybrand) (Destination) GPSDMMSTA1012(1001137000VD10051530)FROM VEREENIGING TAXIDO JUNTION TAXI RANK LOAD, PROCEED STRAIGHT INTO STANLEY STREET, TURN LEFT INTO UNION STREET, LEFT INTO VICTORIA STREET, PROCEED STRAIGHT AND JOIN R82,PROCEED STRAIGHT INTO FOURWAY STOP,TURN LEFT INTO R57,PROCEED STRAIGHT AND TURN LEFT INTO LANGMAK STREET,PROCEED STRAIGHT AND JOIN R57,TURN RIGHT INTO R707,TURN RIGHT INTO LERATSOANA TAXI RANK DROP OFF AND LOAD, PROCEED STRAIGHT AND TURN RIGHT INTO R707,TURN RIGHT INTO N5,PROCEED STRAIGHT INTO VOORTREKKER STREET,TURN LEFT INTO R707,PROCEED STRAIGHT AND TURN LEFT INTO R708,TURN RIGHT INTO EERSTE STRAAT SUID,PROCEED STRAIGHT AND TURN RIGHT INTO SHELL GARAGE DROP OFF,TURN LEFT INTO EERSTE STREET SUID,TURN RIGHT INTO R708,TURN RIGHT INTO R26, TURN LEFT INTO N8,PROCEED STRAIGHT INTO MASERU RSA BORDER POST DROP OFF AND LOAD AND RETURN BACK SAME ROUTE TO VEREENIGING TAXIDO JUNCTION TAXI RANK.
- 7.1.1.1 VEREENIGING TAXIDO JUCTION TAXI RANK (Origin), Senekal Taxi Rank(Senekal) (Destination) GPSDM(MSTA)1003(1001I37000RO10120468)1003 FROM VEREENIGING TAXIDO JUNCTION TAXI RANK LOAD,
  PROCEED STRAIGHT INTO STANLEY STREET, TURN LEFT INTO UNION STREET, LEFT INTO VICTORIA STREET,
  PROCEED STRAIGHT AND JOIN R82, PROCEED STRAIGHT INTO FOURWAY STOP, TURN LEFT INTO
  R57,PROCEED STRAIGHT AND TURN LEFT INTO LANGMAK STREET, PROCEED STRAIGHT AND JOIN R57,
  TURN RIGHT INTO R707, TURN RIGHT INTO LERATSOANA TAXI RANK DROP OFF, PROCEED STRAIGHT AND
  TURN RIGHT INTO R707, TURN RIGHT INTO N5,PROCEED STRAIGHT INTO VOORTREKKER STREET, TURN
  LEFT INTO WARDEN STREET, TURN LEFT INTO SENEKAL TAXI RANK DROP OFF AND LOAD AND RETURN
  BACK SAME ROUTE TO VEREENIGING TAXIDO JUNCTION TAXI RANK.
- 7.1.1.1 VEREENIGING TAXIDO JUCTION TAXI RANK (Origin), Lindley (Lindley) (Destination) GPSDM(MSTA)1004(1001I37204VN10120470)1004 FROM VEREENIGING TAXIDO JUNCTION TAXI RANK LOAD,
  PROCEED STRAIGHT INTO STANLEY STREET, TURN LEFT INTO UNION STREET, TURN LEFT INTO VICTORIA
  STREET, PROCEED STRAIGHT AND JOIN R82, PROCEED STRAIGHT INTO FOURWAY STOP, TURN LEFT INTO
  R57, PROCEED STRAIGHT AND TURN LEFT INTO LANGMAK STREET, PROCEED STRAIGHT AND JOIN R57,
  TURN RIGHT INTO R707, TURN RIGHT INTO NTHA STREET, PROCEED STRAIGHT AND TURN LEFT INTO NTHA
  TAXI RANK DROP OFF AND LOAD AND RETURN BACK SAME ROUTE TO VEREENIGING TAXI RANK.

- 7.1.1.1 VEREENIGING TAXIDO JUCTION TAXI RANK (Origin), Koppies (Ngwathe Rural) (Destination) GPSDM(MSTA)1008(1001I37203CQ10120480)1008 FROM VEREENIGING TAXIDO JUNCTION TAXI RANK LOAD,
  PROCEED STRAIGHT INTO STANLEY STREET, TURN LEFT INTO UNION STREET, TURN LEFT INTO VICTORIA
  STREET, PROCEED STRAIGHT AND JOIN R82, PROCEED STRAIGHT AND TURN LEFT INTO STATION STREET,
  TURN LEFT INTO KOPPIES RAILWAY STATION TAXI RANK DROP OFF AND LOAD AND RETRUN BACK SAME
  ROUTE TO VEREENIGING TAXIDO JUCTION TAXI RANK.
- 7.1.1.1 VEREENIGING TAXIDO JUCTION TAXI RANK (Origin), Heilbron (Heilbron) (Destination) GPSDM(MSTA)1009(1001137204VU10120482)1009 FROM VEREENIGING TAXIDO JUNCTION TAXI RANK LOAD,
  PROCEED STRAIGHT INTO STANLEY STREET, TURN LEFT INTO UNION STREET, LEFT INTO VICTORIA STREET,
  PROCEED STRAIGHT AND JOIN R82, PROCEED STRAIGHT INTO FOURWAY STOP, TURN LEFT INTO R57,
  PROCEED STRAIGHT AND TURN LEFT INTO LANGMAK STREET, TURN LEFT INTO HEIBRON TAXI RANK DROP
  OFF AND LOAD AND RETRUN BACK SAME ROUTE TO VEREENIGING TAXIDO JUNCTION TAXI RANK.
- 1) AOGPGP0117897 2) WA SMITH 7305085066088
- 3) 7 REDDERBURG STR, ELDORADO PARK, EXT 2, 1812 JOHANNESBURG SOUTHERN SUBURBS TRANSPORT SERVICES

4) LGPGP0175149 Transfer of OL

5) 1 x 13 (Seating)

Gazette Number: GPGWR164 (28 Sep 2015)

- 7.1.) Proposed List of Routes
- 7.1.1.) Minibus taxi-type service
- 7.1.1.1. KLIPSPRUIT WEST TAXI RANK (Origin), SOUTHGATE SHOPPING CENTER TAXI RANK (Destination) GPCOJ(JSSTA)4020(10022410022700056778)FROM KLIPSPRUIT WEST SHOPPING CENTRE VIA UNION ROAD, ST. ETTIENE STREET VIA FUSCHIA ROAD, INTO BRIDGE STREET VIA KLIPTOWN POST OFFICE, UNION ROAD ONTO GOLDEN HIGHWAY TURN LEFT INTO GOLDEN HIGHWAY, PASS DEVELAND, DIEPKLOOF PRISON, PROCEED TO SOUTHGATE MALL, DROP OFF AND LOAD.
- 7.1.1.2. KLIPSPRUIT WEST TAXI RANK (Origin), BRAAMFONTEIN INFORMAL TAXI RANK (Destination) GPCOJ(JSSTA)4017(10022410022500056774)FROM KLIPSPRUIT WEST SHOPPING CENTER TAXI RANK, LOAD,
  PROCEED INTO ST.ETTIENNE STREET, TURN LEFT INTO KLIPSPRUIT VALLEY ROAD, PROCEED INTO MAIN
  ROAD, PROCEED INTO HOOF ROAD, PROCEED INTO JAN DE NECKER DRIVE, TURN RIGHT INTO ROAD FROM
  VEREENIGING, TURN RIGHT INTO UNKNOWN STREET, PROCEED INTO HEFER STREET, TURN LEFT INTO
  NICOL AVENUE, TURN RIGHT INTO HEFER STREET, TURN LEFT INOT MALTA STREET, TURN RIGHT INTO JAN
  DER NECKER AVENUE, TURN LEFT INTO FLORA STREET, TURN RIGHT INTO AMIN ROAD, PROCEED INTO
  RIFLE RANGE ROAD, TURN LEFT INTO SHAKESPEARE AVENUE, TURN RIGHT INTO ALWEN WEST STREET,
  PROCEED INTO DORADO ROAD, TURN RIGHT INTO NORTHERN PARKWAY ROAD, PROCEED INTO ALEMIEN
  ROAD, TURN RIGHT INTO LANDSBROUGH STREET, TURN RIGHT INTO BOOYSENS ROAD, PROCEED INTO
  SAUER STREET RIGHT INTO BREE STREET IN BREE STREET TURN RIGHT INTO BE RISSIK STREET, LEFT TO
  BRAAMFONTEIN AND LEFT INTO DE KORTE UNTIL STATION ROAD, TURNING LEFT AT STATION ROAD AND
  RIGHT INTO WOLMARANS AND RIGHT ONTO THE M1 SOUTH ON RAMP RETURN TRIP.
- 7.1.1.3. FREEDOM PARK TAXI RANK (Origin), DOORNFONTEIN INFORMAL TAXI RANK (Destination) GPCOJ(JSSTA)4018(10021V10022600056775)FROM FREEDOM PARK OLD VEREENIN\GING ROAD INTO GOLDEN
  HIGHWAY PASS (SUNCITY) DIEPLKOOF PRISON VIA MEREDALE MAIN ROAD INTO SOUTHGATE VIA RIFLE
  RANGE, LEFT INTO SHAKESPEARE, INTO ALWEN WEST PASS WITPOS AND GOLD REEF CITY, SOUTHDALE
  SHOPPING CENTRE, BOOYSENS ROAD VIA SELBY INTO SAUER STREET, RIGHT INTO BREE STREET,
  PROCEED TO DOORNFONTEIN.

ALTERNATIVELY FROM BREE STREET, TURN LEFT INTO RISSIK STREET, TURN LEFT INTO DE KORTE STREET, PROCEED TO BRAAMFONTEIN, DROP OFF AND LOAD.

7.1.1.4. NATURENA TAXI RANK/ SUNCITY (Origin), DOORNFONTEIN INFORMAL TAXI RANK (Destination) GPCOJ(JSSTA)4024(10022D10022600056784)FROM NATURENA TAXI RANK, LOAD, TURN RIGHT INTO JAN DE
NECKER STREET, RIGHT INTO MAIN RAOD, PROCEED ONTO RIFLE RANGE ROAD, TURN LEFT ONTO
SHAKEPEARE ROAD, PROCEED ONTO NORTHERN PARKWAY ROAD PROCEED PASS GOLD REEF CITY ,
PROCEED ONTO ALEMEIN STREET, TURN LEFT ONTO LANDSBROUGH ROAD, TURN RIGHT ONTO BOOYSENS
ROAD, PROCEED ONTO SAUER STREET, TURN RIGHT ONTO BREE STREET UNTIL DOORNFONTEIN TAXI RANK

RETURN TRIP THE SAME

- 7.1.1.5. BUSHKOPPIES ELDORADO PARK (Origin), JOHANNESBURG BRAAMFONTEIN (Destination) -GPCOJ(JSSTA)4023(10022B10022C00056782)FROM BUSHKOPPIES TAXI RANK ON THE CORNER OF STOCKWELL AND PALMERSTON STREET, PROCEED ON STEVE WEG, THROUGH BUSHKOPPIES ESTATES, TURNING LEFT INTO MALBOROUGH STREET, JOINING CONCORDE ROAD, TURNING RIGHT ONTO CONCORDE ROAD, JOINING MAIN ROAD, TURN RIGHT, PROCEED UP TO GOLDEN HIGHWAY PROCEED AND JOIN N1 NORTH, PROCEED AND JOIN N12 EAST, PROCEED AND JOIN M1 NORTH, PROCEED AND TURN LEFT INTO BOOYSENS ROAD, PROCEED INTO SAUER STREET, PROCEED AND ENTER JOHANNESBURG METRO MALL TAXI RANK. DROP OFF AND LOAD.
- 7.1.1.6. SOUTHGATE SHOPPING CENTER TAXI RANK (Origin), CORRONATIONVILLE TAXI RANK (Destination) GPCOJ(JSSTA)4022(10022710022A00056780)EXIT SOUTHGATE ONTO RIFLE RANGE ROAD TURNING RIGHT, PROCEED TURNING LEFT ONTO NASREC ROAD, PROCEED PAST FNB STADIUM, PROCEED STRIGHT UP TO MAIN REEF ROAD, TURN LEFT ON MAIN REEF ROAD, TURN RIGHT AT LINK ROAD, PROCEED TO NEWCLARE ROAD, PROCEEDING ON PRICE STREET, TURN RIGHT INTO FUEL ROAD, TURN RIGHT INTO OUDSHORING STREET AT THE TAXI RANK.

RETURN TRIP THE SAME.

7.1.1.7. ELDORADO PARK/ KLIPTOWN TAXI RANK (Origin), JOHANNESBURG / DOORNFONTEIN/ BRAAMFONTEIN (Destination) - GPCOJ(JSSTA)4021(10022810022900056779)FROM EXTENSION 9 KLIPSPRUIT WEST, EXECTRA INTO MAIN ROAD, CROSSING GOLDEN HIGHWAY INTO FREEDOM PARK ALONG OLD VEREENIGING ROAD. RIGHT INTO NATURENA EXTENSION VIA FLORA STREET, STRIAGHT INTO SUNCITY DIEPKLOOF PRISON, INTO MAIN ROAD TO SOUTHGATE SHOPPING CENTRE, INTO RIFLE RANGE ROAD, LEFT INTO SHAKSPEARE VIA WITSPOS, GOLD REEF CITY INTO SOUTHDALE SHOPPING CENTRE, LEFT INTO LANDSBOROUGH STREET, INTO BOOYSENS ROAD, TO SELBY INTO SAUER STREET, RIGHT INTO BREE STREET, PROCEED TO DOORNFONTEIN.

ALTERNATIVELY FROM BREE STREET, TURN LEFT INTO RISSIK STREET, TURN LEFT INTO DE KORTE STREET, PROCEED TO BRAAMFONTEIN, DROP OFF AND LOAD.

7.1.1.8. KLIPTOWN TAXI RANK / ELDORADO PARK (Origin), TO VLAKFONTEIN TAXI RANK (Destination) - GPCOJ(JSSTA)4016(10022010022300056773)FROM KLIPTOWN TAXI RANK PROCEED TO UNION ROAD AT KLIPTOWN POST OFFICE. AT POST OFFICE TURN RIGHT INTO BOUNDRY ROAD PROCEED DOWN TO NANCEFIELD INDUSTRIAL AREA JOINING THE GOLDEN HIGHWAY. AT GOLDEN HIGHWAY TURN RIGHT AND PROCEED TO EIKENHOF FOURWAY STOP. AT FOURWAY STOP AT EIKENHOF PROCEED ON THE GOLDEN HIGHWAY UP TO ZACHARIA PARK. AT ZACHARIA PARK FILLING STATION (CALTEX) TURN LEFT OFF THE GOLDEN HIGHWAY ONTO TUMARIC DRIVE. DRIVE STRAIGHT AND TURN RIGHT ONTO CLOVE DRIVE PROCEED STRAIGHT AND TURN RIGHT IN BORAGE STREET. DRIVES ALONG THE ROAD UNTIL BY THE T-JUNCTION TURN LEFT INTO VLAKFONTEIN. NEXT TO JUNCTION TURN LEFT INTO THE NEXT INTERSECTION AT THE TERMINAL.

RETURN TRIP THE SAME

7.1.1.9. KLIPTOWN TAXI RANK / ELDORADO PARK (Origin), TO EDGARDALE TAXI RANK (Destination) GPCOJ(JSSTA)4015(10022010022200056772)PROCEED ON THE N1 NORTH TAKE ROODEPOORT TURN OFF
LEFT AND JOINS IN TO MAIN REEF ROAD TURN INTO PRESS STREET JOIN UP WITH LOKOMOTIVE STREET
TURN LEFT FROM LOKOMOTIVE STREET TURN LEFT INTO HOOP STREET LEADING UP TO EDGARDALE.

RETURN ON SAME ROUTE.

7.1.1.1 KLIPTOWN TAXI RANK / ELDORADO PARK (Origin), TO NASREC FNB SOCCER STADIUM/ ORMONDE VIEW / AEROTON (Destination) - GPCOJ(JSSTA)4014(10022010022100056771)FROM KLIPTOWN/ ELDORADO PARK TAXI RANK, LOAD, PROCEED ON TO UNION ROAD. TURN LEFT INTO THE GOLDEN HIGHWAY AND PROCEED ON THE R553 JOINING ADCOCK INGHAM AND TURN RIGHT JOINING NASREC ROAD. PROCEED LEFT DOWN NASREC ROAD PASSING THE EXIBITION CENTRE AND TURN LEFT INTO NASREC.

RETURN ON SAME ROUTE

7.1.1.1 SLOVO PARK TAXI RANK / ELDORADO PARK (Origin), JOHANNESBURG METRO MALL TAXI RANK / BRAAMFONTEIN (Destination) - GPCOJ(JSSTA)4013(10021Y10021Z00056770)FROM SLOVO PARK TAXI RANK, LOAD, PROCEED INTO STOCKWELL AVENUE, TURN LEFT INTO CONCORDE TURN RIGHT INTO HOOF ROAD, GOLDEN HIGHWAY, PROCEED AND JOIN M1 NORTH, PROCEED AND TURN LEFT INTO BOOYSENS ROAD, PROCEED STRAIGHT INTO SAUER STREET, PROCEED AND ENTER JOHANNESBURG METRO MALL TAXI RANK, DROP OFF AND LOAD

## **RETURN ROUTE**

FROM JOHANNESBURG METRO MALL TAXI RANK, LOAD, PROCEED AND TURN RIGHT INTO PIM STREET, TURN RIGHT INTO SIMMONDS STREET, TURN RIGHT INTO ANDERSON STREET, TURN LEFT INTO SAUER STREET, PROCEED INTO BOOYSENS ROAD, PROCEED INTO KIMBERLEY ROAD, PROCEED INTO M1 NORTH, PROCEED INTO GOLDEN HIGHWAY, TURN RIGHT INTO HOOF ROAD, TURN LEFT INTO CONCORDE ROAD, TURN RIGHT INTO STOCKWELL AVENUE, PROCEED AND ENTER SLOVO PARK TAXI RANK, DROP OFF AND LOAD.

7.1.1.1 KLIPTOWN POST OFFICE WALTER SISULU SQUARE TAXI RANK / ELDORADO PARK (Origin), FREEDOM PARK KLIPTOWN TAXI RANK / NATURENA (Destination) - GPOCJ(JSSTA)4012(10021W10021X00056769)FROM KLIPTOWN WALTER SISULU SQUARE TAXI RANK, LOAD, PROCEED INTO UNION AVENUE, TURN RIGHT INTO MILNERTON STREET, TURN LEFT INTO MAPELABERG ROAD, TURN LEFT INTO WITTERBERG AVENUE, TURN RIGHT INTO UNION AVENUE, TURN LEFT INTO GOLDEN HIGHWAY, TURN LEFT INTO JAN DE NECKER DRIVE, TURN LEFT INTO PARKWAY DRIVE, PROCEED INTO CONVENYOR ROAD, TURN RIGHT INTO FURNACE STREET, TURN RIGHT INTO FOUNDRY STREET, TURN RIGHT INTO AMBEELD STREET, TURN RIGHT INTO FUSIE STREET, TURN RIGHT INTO CONVERYOR ROAD, PROCEED INTO PARKWAY DRIVE, TURN RIGHT INTO JAN DE NECKER DRIVE, PROCEED INTO HOOF ROAD, TURN LEFT INTO CONCORDE ROAD, PROCEED INTO CAVENDISH ROAD, TURN RIGHT INTO KIMBERLEY AVENUE, TURN RIGHT INTO EAST ROAD, PROCEED INTO BOUNDARY ROAD, PROCEED AND ENTER FREEDOM PARK KLIPTOWN TAXI RANK, DROP OFF AND LOAD.

RETURN USING SAME ROUTE

7.1.1.1 FREEDOM PARK TAXI RANK (Origin), ORANGE FARM BLUE TAXI RANK (Destination) GPOCJ(JSSTA)4011(10021V10021H00056768)FREEDOM PARK SHOPRITE TAXI RANK, LOAD, PROCEED INTO
JAN DE NECKER DRIVE, PROCEED INTO HOOF ROAD, TURN LEFT INTO CONCORDE ROAD, PROCEED INTO
CAVENDISH ROAD, PROCEED AND TURN RIGHT INTO GOLDEN HIGHWAY, TURN LEFT INTO UNKNOWN
STREET, PROCEED AND ENTER ORANGE FARM BLUE TAXI RANK. DROP OFF AND LOAD

#### RETURN ROUTE

FROM ORANGE FARM BLUE TAXI RANK, LOAD, TURN RIGHT INTO UNKNOWN STREET, TURN RIGHT INTO GOLDEN HIGHWAY, TURN LEFT INTO UNKNOWN ROAD, PROCEED INTO CAVENDISH ROAD, PROCEED AND TURN RIGHT INTO HOOF ROAD, PROCEED INTO JAN DE NECKER DRIVE, PROCEED AND ENTER FREEDOM PARK TAXI RANK, DROP OFF AND LOAD.

7.1.1.1 ZAKARIA PARK TAXI RANK (Origin), JOHANNESBURG METRO MALL TAXI RANK (Destination) GPOCJ(JSSTA)4010(10021U1001RW00056767)FROM ZAKARIA PARK TAXI RANK, LOAD, PROCEED INTO
TUMERIC AVENUE, PROCEED INTO CHILLE STREET, TURN RIGHT INTO GOLDEN HIGHWAY, TURN RIGHT INTO
JAN DE NECKER DRIVE, PROCEED INTO OLD VEREENIGING ROAD, TURN RIGHT INTO GOLDEN HIGHWAY,
TURN RIGHT INTO COLUMBINE AVENUE, TURN LEFT INTO M1 NORTH, PROCEED AND TURN LEFT INTO
BOOYSENS ROAD, PROCEED INTO SAUER STREET, PROCEED AND ENTER JOHANNESBURG METRO MALL
TAXI RANK, DROP OFF AND LOAD

RETURN USING SAME ROUTE

7.1.1.1 SOUTHGATE MALL TAXI RANK (Origin), JOHANNESBURG DOORNFONTEIN TAXI RANK/ BRAAMFONTEIN/
COMMISSIONER STREET TAXI RANK (Destination) - GPOCJ(JSSTA)4009(1001YK10021T00056766)FROM
SOUTHGATE MALL TAXI RANK, LOAD, TURN RIGHT INTO RIFLE RANGE ROAD, TURN LEFT INTO
SHAKESPEARE AV EVENUE, TURN RIGHT INTO ALWEN WEST ROAD, PROCEED INTO DORADO AVENUE, TURN
RIGHT INTO NORTHERN PARK WAY, PROCEED INTO ALAMEIN ROAD, TURN LEFT INTO LANDSBOROUGH
STREET, TURN RIGHT INTO BOOYSENS ROAD, PROCEED INTO SAUER STREET, TURN RIGHT INTO BREE
STREET, TURN LEFT INTO END STREET, TURN RIGHT INTO ROCKY STREET, PROCEED INTO ERROR STREET,
TURN RIGHT INTO STAIB STREET, PROCEED AND ENTER DOORNFONTEIN TAXI RANK, (CNR STAIB STREET
AND ANGLE STREET), DROP OFF AND LOAD.

RETURN USING SAME ROUTE

7.1.1.1 FREEDOM PARK (SHOPRITE) TAXI RANK (Origin), LENASIA TAXI RANK (Destination) GPOCJ(JSSTA)4008(10021010021P00056765)FREEDOM PARK SHOPRITE TAXI RANK, LOAD, PROCEED INTO
JAN DE NECKER DRIVE, PROCEED INTO HOOF ROAD, TURN LEFT INTO CONCORDE ROAD, PROCEED INTO
CAVENDISH ROAD, TURN RIGHT INTO KIMBERLEY AVENUE, TURN RIGHT INTO EAST ROAD, TURN LEFT INTO
MAIN ROAD, PROCEED INTO KLIPSPRUIT VALLEY ROAD, TIRN RIGHT INTO NIRVANA DRIVE, TURN LEFT INTO
LENASIA DRIVE, TURN LEFT INTO ROSE AVENUE, TURN RIGHT INTO ELAND STREET, TURN LEFT INTO
ANEMONE AVENUE, PROCEED AND ENTER LENASIA TAXI RANK. (CNR ANEMONE AVENUE AND GEMSBOK
STREET)

RETURN USING SAME ROUTE

7.1.1.1 KLIPSPRUIT WEST SHOPPING CENTER TAXI RANK (Origin), JOHANNESBURG METRO MALL TAXI RANK (Destination) - GPOCJ(JSSTA)4007.A1(10021M1001RW00056764)FROM KLIPSPRUIT WEST SHOPPING CENTER TAXI RANK, LOAD, PROCEED INTO ST. ETIENNE STREET, TURN LEFT INTO KLIPSPRUIT VALLEY ROAD, TURN LEFT INTO FUSCIA ROAD, TURN RIGHT INTO BRIDGE ROAD, TURN LEFT INTO MAIN ROAD, TURN RIGHT INTO UNION AVENUE, PROCEED AND TURN LEFT INTO GOLDEN HIGHWAY, PROCEED AND JOIN N1 NORTH, PROCEED AND JOIN N12 EAST, PROCEED AND JOIN M1 NORTH, PROCEED AND TURN LEFT INTO BOOYSENS ROAD, PROCEED INTO SAUER STREET, PROCEED AND ENTER JOHANNESBURG METRO MALL TAXI RANK, DROP OFF AND LOAD.

RETURN USING SAME ROUTE

7.1.1.1 KLIPSPRUIT WEST SHOPPING CENTER TAXI RANK (Origin), JOHANNESBURG/ NATURENA / DOORNFONTEIN/ SOUTHGATE (Destination) - GPOCJ(JSSTA)4007(10021M10021N00056763)FROM KLIPSPRUIT WEST SHOPPING CENTER TAXI RANK, LOAD, PROCEED INTO ST. ETIENNE STREET, TURN LEFT INTO KLIPSPRUIT VALLEY ROAD, PROCEED INTO MAIN ROAD, PROCEED INTO HOOF ROAD, PROCEED INTO JAN DE NECKER DRIVE, TURN RIGHT INTO ROAD FROM VEREENIGING, TURN RIGHT INTO UNKNOWN STREET, PROCEED INTO HEFER STREET, TURN LEFT INTO NICOL AVENUE, TURN RIGHT INTO HEFER STREET, TURN LEFT INTO MALTER STREET, TURN RIGHT INTO JAN DE NECKER AVENUE, TURN LEFT INTO FLORA STREET, TURN RIGHT INTO MAIN ROAD, PROCEED INTO RIFLE RANGE ROAD, TURN LEFT INTO SHAKESPEARE AVENUE, TURN RIGHT INTO ALWEN WEST ROAD, PROCEED INTO DORADO ROAD, TURN RIGHT INTO NORTHERN PARKWAY ROAD, PROCEED INTO ALAMEIN ROAD, TURN LEFT INTO LANDSBOROUGH STREET, TURN RIGHT INTO BOOYSENS ROAD, PROCEED INTO SUAER STREET, PROCEED AND ENTER JOHANNESBURG METRO MALL TAXI RANK, DROP OFF AND LOAD.

RETURN USING SAME ROUTE

7.1.1.1 KLIPTOWN STATION TAXI RANK (Origin), KLIPTOWN INDUSTRY TAXI RANK (Destination) GPOCJ(JSSTA)4006(10021K10021L00056762)FROM KLIPTOWN STATION TAXI RANK, LOAD, PROCEED INTO
STOCKWELL AVENUE, TURN LEFT INTO EAST ROAD, TURN LEFT INTO KIMBERLEY AVENUE, TURN LEFT INTO
CAVENDISH ROAD, TURN RIGHT INTO STOCKWELL AVENUE, DROP OFF AND LOAD,

RETURN BACK USING SAME ROUTE

7.1.1.2 SOUTHGATE MALL TAXI RANK (Origin), ENNERDALE 1ST AGAAT TAXI RANK (Destination) GPOCJ(JSSTA)4005(1001YK10021J00056760)FROM SOUTHGATE MALL TAXI RANK, LOAD, TURN LEFT INTO
RIFLE RANGE ROAD, PROCEED AND TURN RIGHT INTO COLUMBINE AVENUE, TURN LEFT INTO GOLDEN
HIGHWAY, TURN RIGHT INTO R557, TURN RIGHT INTO JAMES STREET, TURN LEFT INTO CARINA ROAD, TURN
LEFT INTO POSEIDON STREET, PROCEED AND TURN LEFT INTO PERCY STREET, TURN RIGHT INTO SEVENTH
AVENUE, TURN LEFT INTO UNKNOWN STREET, PROCEED INTO OLIVEN STREET, PROCEED INTO GEORGE
STREET, TURN LEFT INTO MIMETIET STREET, PROCEED AND ENTER AGAAT ROAD ENNERDALE TAXI RANK,
DROP OFF AND LOAD.

RETURN USING SAME ROUTE

7.1.1.2 SOUTHGATE MALL TAXI RANK (Origin), ELDORADO PARK EXTENSION 5 TAXI RANK / KLIPTOWN TAXI RANK / NATURENA (Destination) - GPOCJ(JSSTA)4004.A1(1001YK10021I00056757)FROM SOUTHGATE MALL TAXI RANK, LOAD, PROCEED AND TURN RIGHT INTO COLUMBINE AVENUE, PROCEED AND LEFT INTO GOLDEN HIGHWAY, TURN RIGHT INTO HOOF ROAD, PROCEED AND ENTER ELDORADO PARK EXT. 5 TAXI RANK, DROP OFF AND LOAD.

RETURN BACK USING SAME ROUTE

7.1.1.2 SOUTHGATE MALL TAXI RANK (Origin), ELDORADO PARK EXTENSION 5 TAXI RANK / KLIPTOWN TAXI RANK / NATURENA (Destination) - GPCOJ(JSSTA)4004(1001YK10021I00056756)FROM SOUTHGATE MALL TAXI RANK, LOAD, PROCEED AND TURN RIGHT INTO COLUMBINE AVENUE, TURN LEFT INTO MAIN ROAD, TURN LEFT INTO FLORA STREET, TURN RIGHT INTO JAN DE NECKER AVENUE, TURN LEFT INTO MALTA ROAD, TURN RIGHT INTO HEFER STREET, TURN LEFT INTO NICOL AVENUE, TURN RIGHT INTO HEFER STREET, PROCEED AND TURN LEFT INTO ROAD FROM VEREENIGING, TURN LEFT INTO JAN DE NECKER AVENUE, PROCEED INTO HOOF ROAD, PROCEED AND ENTER ELDORADO PARK EXT. 5 TAXI RANK, DROP OFF AND LOAD.

RETURN USING SAME ROUTE

7.1.1.2 KLIPTOWN (WALTER SISULU SQUARE TAXI RANK) / ELDORADO PARK (Origin), LENASIA TAXI RANK (Destination) - GPCOJ(JSSTA)4003(10021G10021P00056754)FROM KLIPTON WALTER SISULU SQUARE TAXI RANK, LOAD, PROCEED INTO MAIN ROAD, TURN RIGHT INTO BRIDGE ROAD, TURN LEFT INTO FUSCIA ROAD, TURN RIGHT INTO KLIPSPRUIT VALLEY ROAD, TURN RIGHT INTO NIRVANA DRIVE, TURN LEFT INTO LENASIA DRIVE, TURN LEFT INTO ROSE AVENUE, TURN RIGHT INTO ELAND STREET, TURN RIGHT INTO ANEMONE AVENUE, PROCEED AND ENTER LENASIA TAXI RANK, (CNR ANEMONE AVENUE AND GEMSBOK STREET), DROP OFF AND LOAD.

RETURN USING SAME ROUTE

7.1.1.2 KLIPTOWN (WALTER SISULU SQUARE TAXI RANK) / ELDORADO PARK (Origin), ORANGE FARM BLUE TAXI RANK (Destination) - GPCOJ(JSSTA)4002(10021G10021H00056753)FROM KLPTOWN WALTER SISULU SQUARE TAXI RANK, LOAD, PROCEED INTO MAIN ROAD, TURN RIGHT INTO BRIDGE ROAD, TURN LEFT INTO FUSCHIA ROAD, TURN RIGHT INTO KLIPSPRUIT VALLEY ROAD, PROCEED INTO R558, TURN LEFT INTO R557, TURN RIGHT INTO GOLDEN HIGHWAY, TURN LEFT INTO UNKNOWN STREET, PROCEED AND ENTER ORANGE FARM BLUE TAXI RANK, DROP OFF AND LOAD.

RETURNING USING SAME ROUTE:

7.1.1.2 ELDORADO PARK EXT 9 TAXI RANK / KLIPTOWN TAXI RANK (Origin), JOHANNESBURG DOORNFONTEIN TAXI RANK (Destination) - GPCOJ(JSSTA)4001(10021E10021F00056752)FROM ELDORADO PARK EXTENSION 9 TAXI RANK, LOAD, PROCEED INTO ST.VINCENT STREET, TURN LET INTO EAST ROAD, PROCEED INTO BOUNDARY ROAD, TURN RIGHT INTO UNION AVENUE, TURN RIGHT INTO BUCKINGHAM AVENUE, TURN LEFT INTO ANYESBURY AVENUE, TURN RIGHT INTO SYD MOLENA STREET, TURN LEFT INTO GEORGE ELLIOT AVENUE, PROCEED AND TURN LEFT INTO CAVENDISH STREET, TURN RIGHT INTO UNION AVENUE, TURN RIGHT INTO MILNERTON STREET, TURN LEFT INTO MAPELABERG ROAD, TUN LEFT INTO WITTEBERG AVENUE, TURN RIGHT INTO UNION AVENUE, TURN LEFT INTO GOLDEN HIGHWAY, TURN RIGHT INTO MAIN ROAD, TURN RIGHT INTO COLUMBINE AVENUE, TURN LEFT INTO M1 NORTH, PROCEED AND RETURN LEFT INTO CROWNWOOD ROAD, TURN RIGHT INTO NORTHERN PARKWAY ROAD, PROCEED INTO ALEMEIN ROAD, TURN LEFT INTO LANDBROUGH STREET, TURN RIGHT INTO BOOYSENS ROAD, PROCEED INTO SAUER STREET, TURN RIGHT INTO BREE STREET, TURN LEFT INTO END STREET, TURN RIGHT INTO ROCKY STREET, PROCEED INTO ERROR STREET, TURN RIGHT INTO STAIB STREET, PROCEED AND ENTER DOORNFONTEIN TAXI RANK, (CNR. STAIB AND ANGLE STREET)

## RETURN ROUTE:

FROM DOORNFONTEIN TAXI RANK, LOAD PROCEED INTO ANGLE STREET, TURN RIGHT INTO VAN BEEK STREET, TURN LEFT INTO ERROR STREET, TURN LEFT INTO HEIDELBERG STREET, PROCEED AND JOIN M2 WEST, PROCEED AND JOIN GOLDEN HIHGWAY, TURN RIGHT INTO UNION AVENUE, TURN LEFT INTO WITTEBERG AVENUE, TURN RIGHT INTO MAPELBERG ROAD, TURN RIGHT INTO MILNERTON STREET, TURN LEFT INTO UNION AVENUE, TURN LEFT INTO BOUNDARY ROAD, PROCEED INTO EAST ROAD, TURN RIGHT INTO ST. VINCENT STREET, PROCEED AND ENTER ELDORADO PARK EXT 9 TAXI RANK, DROP OFF AND LOAD.

7.1.1.2 VLAKFONTEIN TAXI RANK (Origin), SOUTHGATE MALL TAXI RANK (Destination) GPCOJ(JSSTA)4025(10020R1001YK00058553)FROM VLAKFONTEIN TAXI RANK, LOAD, TURN RIGHT INTO
GOLDEN HIGHWAY, PROCEED AND PASS ELDORADO PARK, DEVLAND, VIKING AND TURN RIGHT INTO
COLUMBINE AVENUE, TURN LEFT INTO SOUTHGATE MALL TAXI RANK, DROP OFF AND LOAD.

# RETURN USING SAME ROUTE

FROM VLAKFONTEIN TURN RIGHT INTO GOLDEN HIGHWAY, PROCEED INTO JAN DE NECKER, TURN RIGHT INTO HEFER ROAD, PROCEED INTO NATURENA, TURN LEFT INTO MALTA ROAD, TURN RIGHT INTO JAN DE NECKER ROAD, TURN LEFT INTO FLORA STREET, TURN RIGHT INTO MAIN ROAD, TURN RIGHT INTO COLUMBINE ROAD, TURN LEFT INTO SOUTHGATE.

7.1.1.2 SOUTHGATE SHOPPING CENTER TAXI RANK (Origin), ELDORADO PARK/ KLIPTOWN TAXI RANK (Destination) - GPCOJ(JSSTA)4019(10022710022800056776)FROM SOUTHGATE VIA NATURENA ONTO MAIN ROAD TO 2 ALTERNATIVE TURNS. STRAIGHT WITH MAIN ROAD OR RIGHT INTO COLUMBINE, LEFT ONTO GOLDEN HIGHWAY, DOWN MAIN ROAD, LEFT AT FLORA STREET, INTO NATURENA, THROUGH TO OLD VEREENIGING ROAD, TO FREEDOM PARK ACROSS GOLDEN HIGHWAY, INTO MAIN ROAD, INTO EXTENSION AND KLIPSPRUIT WEST, GOLDEN HIGHWAY, PAS DEVLAND, TURN RIGHT AT UNION ROAD TO ELDORADO EXTENSION 2, 6, 7, PROCEED TO KLIPTOWN AND KLIPSPRUIT WEST, DROP OFF AND LOAD.

<sup>1)</sup> AOGPGP0117898 2) AS MAMPANE 6408086322087

<sup>3) 392</sup> KHUTSON LOCATION, CARLETONVILLE, RANDFONTEIN, 2499 CARLETONVILLE UNITED TAXI ASSOCIATION

4) LGPGP0193174 Transfer of OL

5) 1 x 13 (Seating)

Gazette Number: GPGWR164 (28 Sep 2015)

7.1.) Proposed List of Routes

6)

- 7.1.1.) Minibus taxi-type service
- 7.1.1.1. CARLETONVILLE MAIN TAXI RANK (Origin), WESTDRIEFONTEIN MINE TAXI RANK (Westdriefontein) (Destination) GPWRDMCUTA0322(10000M10000Q00049947)FROM CARLETONVILLE MAIN TAXI RANK, TURN RIGHT INTO ONYX DRIVE, PROCEED INTO AGATE STREET, TURN RIGHT INTO AGNEW ROAD, TURN LEFT INTO N12, TURN RIGHT INTO PRIVATE ROAD, DROP OFF AT MARRIED COUTERS, PROCEED TO NO. 4 MINE TAXI RANK, DROP OFF AND PICK UP, RETURN THE SAME ROUTE
- 7.1.1.2. CARLETONVILLE MAIN TAXI RANK (Origin), KHUTSONG EXTENSION 3 MAIN TAXI RANK (NXUMALO STREET) (Destination) GPWRDMCUTA0331(10000M10000E00049948)FROM CARLTONVILLE MAIN TAXI RANK, LOAD, TURN RIGHT INTO ONYX DRIVE, TURN LEFT ANNAN ROAD, TURN LEFT INTO SOUTH STREET, TURN RIGHT INTO ADA STREET, PROCEED AND TURN LEFT INTO WELVERDIEND ROAD, TURN LEFT INTO KHUTSONG SOUTH MAIN TAXI RANK. DROP AND PICK UP, TURN RIGHT INTO SOMPANO STREET, PROCEED AND TURN LEFT INTO MOFOBE STREET, TURN LEFT INTO NXUMALO DRIVE, PROCEED AND TURN RIGHT INTO NZWANZWA DRIVE, TURN LEFT INTO NXUMALO DRIVE, PROCEED INTO KHUTSONG MAIN TAXI RANK ON NXUMALO STREET, DROP OFF AND LOAD,

RETURN THE SAME ROUTE

- 7.1.1.3. CARLETONVILLE MAIN TAXI RANK (Origin), Khutsong South Taxi Rank (Khutsong South) (Destination) GPWRDMCUTA0303A(10000M10000800049949)FROM CARLTONVILLE MAIN TAXI RANK, LOAD, TURN RIGHT INTO ONYX DRIVE, TURN LEFT INTO ANNAN ROAD, PROCEED AND TURN LEFT INTO SOUTH STREET, TURN RIGHT INTO ADA STREET, PROCEED AND TURN RIGHT INTO OBERHOLZER MAIN TAXI RANK, LOAD AND PROCEED PASS TRAFFIC DEPARTMENT AND JOIN R500, TURN LEFT INTO WELVERDIEND ROAD AND PROCEED TO WATERSEDGE GARAGE, DROP OFF, PROCEED TO LIVING GOLD, DROP OFF AND LOAD, PROCEED AND TURN LEFT INTO KHUTSONG SOUTH MAIN TAXI RANK,DROP OFF AND LOAD ALTERNATE TO ROUTE GPWRDMCUTA0303
- 7.1.1.4. KHUTSONG EXTENSION 3 MAIN TAXI RANK (NXUMALO STREET) (Origin), WELVERDIEND MAIN TAXI RANK (ON 10th Avenue) (Destination) GPWRDMCUTA0336(10000E10000100049953)FROM KHUTSONG MAIN TAXI RANK ON NXUMALO STREET, TURN LEFT INTO NZWANZWA DRIVE, PROCEED AND TURN RIGHT INTO SOMPANE DRIVE, PROCEED AND TURN RIGHT INTO WEVERDIEND ROAD, DROP OFF AND LOAD, PROCEED AND TURN LEFT INTO SEVENTEETH AVENUE, TURN RIGHT INTO TENTH AVENUE, PROCEED AND ENTER THE WELVERDIEND MAIN TAXI RANK ON 10TH AVENUE.

RETURN BACK THE SAME ROUTE

7.1.1.5. KHUTSONG EXTENSION 3 MAIN TAXI RANK (NXUMALO STREET) (Origin), Carletonville Taxi Rank (EXT 7& 9) (Destination) - GPWRDMCUTA0334(10000E1001EW00049954)FROM KHUTSONG MAIN TAXI RANK ON NXUMALO STREET, TURN LEFT INTO NZWANZWA DRIVE, PROCEED AND TURN RIGHT INTO SOMPANE DRIVE, TURN LEFT INTO WELVERDIEND ROAD, PROCEED AND TURN RIGHT INTO R500, PROCEED AND TURN LEFT AFTER THE BRIDGE INTO STATION STREET, PROCEED AND TURN LEFT INTO PAUL KRUGER STREET, TURN RIGHT INTO ONYX DRIVE, TURN RIGHT INTO CORRONATION STREET, TURN LEFT INTO BLOUBERG STREET, DROP OFF AND PICK UP ALL THE WAY

AND RETURN ALONG THE SAME ROUTE

7.1.1.6. KHUTSONG EXTENSION 3 MAIN TAXI RANK (NXUMALO STREET) (Origin), Carletonville Taxi Rank (EXT 7& 9) (Destination) - GPWRDMCUTA0335(10000E1001EW00049955)FROM KHUTSONG MAIN TAXI RANK ON NXUMALO STREET, TURN LEFT INTO NZWANZWA DRIVE, PROCEED AND TURN RIGHT INTO SOMPANE DRIVE, TURN LEFT INTO WELVERDIEND ROAD, PROCEED AND TURN RIGHT INTO R500, PROCEED AND TURN LEFT AFTER THE BRIDGE INTO STATION STREET, PROCEED AND TURN LEFT INTO PAUL KRUGER STREET, TURN RIGHT INTO ONYX DRIVE, TURN RIGHT INTO CORRONATION STREET, TURN LEFT INTO BLOUBERG STREET, DROP OFF, PICK UP ALL THE WAY ON RETURN DROP OFF AND PICK UP AT CHECKER'S STORE

AND RETURN ALONG THE SAME ROUTE

7.1.1.7. CARLETONVILLE MAIN TAXI RANK (Origin), KHUTSONG EXTENSION 3 MAIN TAXI RANK (NXUMALO STREET) (Destination) - GPWRDMCUTA0303(10000M10000E00049932)FROM CARLETONVILLE MAIN TAXI RANK)TURN RIGHT INTO ONYX DRIVE, PROCEED INTO AGATE STR, TURN RIGHT INTO AGNEW ROAD, TURN LEFT INTO N12 TO JOHANNESBURG, TURN RIGHT INTO R558, TURN LEFT AND PROCEED ACROSS RAILWAY LINE INTO LENASIA DRIVE, ENTER LENASIA MAIN TAXI RANK DROP OFF AND PROCEED INTO NERVANE DRIVE, TURN RIGHT INTO N12, TURN LEFT INTO SOUTH GATE SHOPPING MALL MAIN TAXI RANK, DROP OFF ONLY, RETURN TO N12, PROCEED AND TURN LEFT INTO RISSIK STREET, PROCEED AND TURN RIGHT INTO DE VILLIERS STR...

82

PROCEED AND TURN LEFT INTO WANDERES STREET, PROCEED AND TURN LEFT INTO PARK CITY MAIN TAXI RANK DROP OFF LOAD

AND BACK SAME ROUTE.

7.1.1.8. CARLETONVILLE MAIN TAXI RANK (Origin), EAST DRIEFONTEIN MINE TAXI RANK (Driefontein) (Destination) GPWRDMCUTA0321(10000M10000P00049946)FROM CARLETONVILLE MAIN TAXI RANK, TURN RIGHT INTO ONYX
DRIVE, PROCEED INTO AGATE STREET, TURN RIGHT INTO AGNEW ROAD, TURN LEFT INTO N12, PROCEED TO
CEMENTATION, DROP OFF, PROCEED AND TURN RIGHT INTO LEEUWPOORT DRIVE, TURN RIGHT INTO EAST
DRIEFONTEIN MINE TAXI RANK AND

BACK THE SAME ROUTE.

7.1.1.9. CARLETONVILLE MAIN TAXI RANK (Origin), WELVERDIEND MAIN TAXI RANK (on 10th Avenue) (Destination) GPWRDMCUTA0304(10000M10000100049945)FROM CARLETONVILLE MAIN TAXI RANK, TURN RIGHT INTO
ONYX DRIVE, TURN LEFT INTO ANNAN ROAD, AND TURN LEFT INTO STATION STREET. PROCEED INTO
OBERHOLZER MAIN TAXI RANK PICKUP ONLY, AND PROCEED PASS FRIENDLY SUPERMARKET, PROCEED
INTO R501, PROCEED PASS WELVERDIEND POLICE STATION, OFFLOAD AND PICK UP, MAKE A U-TURN AT
POLICE STATION AND REJOIN R501, TURN LEFT AND CROSS RAIL-LINE INTO 17TH AVENUE, TURN LEFT INTO
10TH AVENUE, TURN RIGHT INTO WELVERDIEND MAIN TAXI RANK AND

RETURN USING SAME ROUTE

7.1.1.1 CARLETONVILLE MAIN TAXI RANK (Origin), Blyvoor Mine Taxi Rank (Blyvoor Rank) (Destination) GPWRDMCUTA0305(10000M10000C00049937)FROM CARLETONVILLE MAIN TAXI RANK, TURN LEFT, INTO ONYX
DRIVE, PROCEED, TURN LEFT INTO DOLOMITE DRIVE, PROCEED AND TURN RIGHT INTO N12 / R 29, TURN
LEFT INTO BLYVOOR DRIVE, TURN LEFT INTO BLYVOOR VILLAGE MAIN TAXI RANK, DROP OFF AND PICKUP,
PROCEED TO NEW VILLAGE SETTLEMENT, TURN RIGHT INTO VALHALLA STREET DROP OFF AND PICK UP,
PROCEED INTO 40TH AVE, PROCEED AND CURVE INTO 35TH AVENUE, PROCEED INTO NO. 2 AND NO. 3 MINE
TAXI RANK DROP OFF PICKUP

AND BACK SAME ROUTE.

7.1.1.1 CARLETONVILLE MAIN TAXI RANK (Origin), WESTONARIA MAIN TAXI RANK (DAVIES STREET) (Destination) GPWRDMCUTA0338(10000M1000VO10049942)FROM CARLETONVILLE MAIN TAXI RANK, TURN RIGHT INTO
ONYX DRIVE, PROCEED INTO AGATE STREET. TURN RIGHT INTO AGNEW ROAD, TURN LEFT INTO N12,
PROCEED AND TURN RIGHT INTO BLIGNAUT LAAN, PROCEED INTO VAN REEBECK STREET, TURN LEFT INTO
DAVIE STREET, PROCEED AND ENTER THE WESTONARIA MAIN TAXI RANK,

RETURN THE SAME ROUTE

7.1.1.1 CARLETONVILLE MAIN TAXI RANK (Origin), Leratong Hospital Main Taxi Rank (Destination) GPWRDMCUTA0315(10000M1000CO10049941)FROM CARLETONVILLE MAIN TAXI RANK, TURN RIGHT INTO
ONYX DRIVE. PROCEED INTO AGATE STREET. TURN RIGHT INTO AGNEW ROAD, TURN LEFT INTO N12 TO
JOHANNESBURG, TURN LEFT INTO R28, PROCEED PASS RANDFONTEIN INTO MAIN REEF ROAD TO
KRUGERSDORP, TURN LEFT INTO MONUMENT ROAD, PROCEED INTO KRUGER STREET, TURN LEFT INTO
LUIPAARD MAIN TAXI RANK DROP OFF ONLY AND PROCEED LEFT INTO PRETORIA STREET, PROCEED INTO
KRUGERSDORP MAIN TAXI RANK, DROP OFF ONLY, PROCEED AND TURN RIGHT INTO R558, PROCEED INTO
ADCOCK ROAD, PROCEED INTO LERATONG HOSPITAL MAIN TAXI RANK DROP AND LOAD,

BACK THE SAME ROUTE

7.1.1.1 CARLETONVILLE MAIN TAXI RANK (Origin), Baragwanath Hospital Main Taxi Rank (old Potchefstroom Road) (Destination) - GPWRDMCUTA0312(10000M10008210049939)FROM CARLETONVILLE MAIN TAXI RANK, TURN RIGHT INTO ONYX DRIVE, PROCEED INTO AGATE STREET, TURN RIGHT INTO AGNEW ROAD, TURN LEFT INTO N12 TO JOHANNESBURG, TURN LEFT INTO R68, TURN RIGHT INTO OLD POTCH RD (SOWETO), PROCEED PASS MOROKA POLICE STATION INTO BARAGWANATH HOSPITAL MAIN TAXI RANK, DROP OFF AND LOAD

AND BACK SAME ROUTE.

7.1.1.1 CARLETONVILLE MAIN TAXI RANK (Origin), Tshwane Main Taxi Rank (Bloed Street) (Destination) GPWRDMCUTA0345(10000M1001EV10049938)FROM CARLETONVILLE MAIN TAXI RANK, TURN RIGHT
INTO ONYX DRIVE, TURN LEFT INTO ANNAN ROAD, TURN LEFT INTO STATION STREET, TURN LEFT INTO
TARLTON, PROCEED INTO R500 PASS TRAFFIC DEPARTMENT, PASS DE PAN SETTLEMENT, TURN RIGHT INTO
N14, TURN RIGHT AT THE T-JUNCTION INTO HEKPOORT/KRUGERSDORP ROAD, TURN LEFT TO REJOIN N14,
TURN LEFT AT 4 WAY- STOP AT MULDERSDRIFT GARAGE, DROP OFF ONLY PROCEED AND TURN LEFT INTO
CENTURION MAIN TAXI RANK, DROP OFF ONLY, PROCEED INTO R28 AND ENTER BOSMAN STREET TURN
RIGHT INTO SOUTHPANSBERG STREET AND ENTER BLOED STREET MAIN TAXI RANK DROP OFF,

RETURN: TURN LEFT INTO SCHUBBAT STREET, PROCEED TO R28, PROCEED AND RETURN BACK THE SAME ROUTE

7.1.1.1 CARLETONVILLE MAIN TAXI RANK (Origin), Deelkraal Mine Taxi Rank (Deelkraal) (Destination) GPWRDMCUTA0319(10000M10000700049935)FROM CARLETONVILLE MAIN TAXI RANK, TURN LEFT INTO ONYX
DRIVE. PROCEED AND TURN RIGHT INTO N12/ R29, TURN LEFT INTO WELVERDIEND / EANDSRAND
DRIVE, PROCEED AND TURN RIGHT INTO DEELKRAAL DRIVE, PROCEED AND TURN LEFT INTO DEELKRAAL
VILLAGE, DROP OFF AND PICK UP AND PROCEED INTO DEELKRAAL MINE MAIN TAXI RANK DROP PICKUP

AND BACK SAME ROUTE.

# **JOHANNESBURG**

Address to which representations must be submitted: The Secretary, Local Road Transportation Board, Private Bag X12, Johannesburg, 2000, and the respective applicant.

Adres waarheen vertoë gerig moet word: Die Sekretaris, Plaaslike Padvervoerraad, Privaat Sak X12, Johannesburg, 2000, en die betrokke applikant.

Full particulars in respect of each application are open to inspection at the Local Road Transportation Board's office.

Volle besonderhede ten opsigte van elke aansoek lê ter insae by die Plaaslike Padvervoerraad se kantoor.

# **GPGWR165**

- 1) AOGPGP0116289 2) M S MOTSEPA 6206170272089
- 4) LGPGP0187340 New OL
- 6)

- 3) 7408EXT6, KHUTSONG, CARLRTONVIILE, 2499 CARLETONVILLE UNITED TAXI ASSOCIATION
- 5) 1 x 13 (Seating)
- Gazette Number: GPGWR165 (02 Oct 2015)

- 7.1.) Proposed List of Routes
- 7.1.1.) Minibus taxi-type service
- 7.1.1.1. CARLETONVILLE MAIN TAXI RANK (Origin), KHUTSONG EXTENSION 3 MAIN TAXI RANK (NXUMALO STREET) (Destination) GPWRDMCUTA0303(10000M10000E00049932)FROM CARLETONVILLE MAIN TAXI RANK)TURN RIGHT INTO ONYX DRIVE, PROCEED INTO AGATE STR, TURN RIGHT INTO AGNEW ROAD, TURN LEFT INTO N12 TO JOHANNESBURG, TURN RIGHT INTO R558, TURN LEFT AND PROCEED ACROSS RAILWAY LINE INTO LENASIA DRIVE, ENTER LENASIA MAIN TAXI RANK DROP OFF AND PROCEED INTO NERVANE DRIVE, TURN RIGHT INTO N12, TURN LEFT INTO SOUTH GATE SHOPPING MALL MAIN TAXI RANK, DROP OFF ONLY, RETURN TO N12, PROCEED AND TURN LEFT INTO RISSIK STREET, PROCEED AND TURN RIGHT INTO DE VILLIERS STR.. PROCEED AND TURN LEFT INTO WANDERES STREET, PROCEED AND TURN LEFT INTO PARK CITY MAIN TAXI RANK DROP OFF LOAD

AND BACK SAME ROUTE.

7.1.1.2. CARLETONVILLE MAIN TAXI RANK (Origin), Deelkraal Mine Taxi Rank (Deelkraal) (Destination) GPWRDMCUTA0319(10000M10000700049935)FROM CARLETONVILLE MAIN TAXI RANK, TURN LEFT INTO ONYX
DRIVE. PROCEED AND TURN RIGHT INTO N12/ R29, TURN LEFT INTO WELVERDIEND / EANDSRAND
DRIVE, PROCEED AND TURN RIGHT INTO DEELKRAAL DRIVE, PROCEED AND TURN LEFT INTO DEELKRAAL
VILLAGE, DROP OFF AND PICK UP AND PROCEED INTO DEELKRAAL MINE MAIN TAXI RANK DROP PICKUP

AND BACK SAME ROUTE.

7.1.1.3. CARLETONVILLE MAIN TAXI RANK (Origin), Blyvoor Mine Taxi Rank (Blyvoor Rank) (Destination) GPWRDMCUTA0305(10000M10000C00049937)FROM CARLETONVILLE MAIN TAXI RANK, TURN LEFT, INTO ONYX
DRIVE, PROCEED, TURN LEFT INTO DOLOMITE DRIVE, PROCEED AND TURN RIGHT INTO N12 / R 29, TURN
LEFT INTO BLYVOOR DRIVE, TURN LEFT INTO BLYVOOR VILLAGE MAIN TAXI RANK, DROP OFF AND PICKUP,
PROCEED TO NEW VILLAGE SETTLEMENT, TURN RIGHT INTO VALHALLA STREET DROP OFF AND PICK UP,
PROCEED INTO 40TH AVE, PROCEED AND CURVE INTO 35TH AVENUE, PROCEED INTO NO. 2 AND NO. 3 MINE
TAXI RANK DROP OFF PICKUP

AND BACK SAME ROUTE

7.1.1.4. CARLETONVILLE MAIN TAXI RANK (Origin), Tshwane Main Taxi Rank (Bloed Street) (Destination) GPWRDMCUTA0345(10000M1001EV10049938)FROM CARLETONVILLE MAIN TAXI RANK, TURN RIGHT
INTO ONYX DRIVE, TURN LEFT INTO ANNAN ROAD, TURN LEFT INTO STATION STREET, TURN LEFT INTO
TARLTON, PROCEED INTO R500 PASS TRAFFIC DEPARTMENT, PASS DE PAN SETTLEMENT, TURN RIGHT INTO
N14, TURN RIGHT AT THE T-JUNCTION INTO HEKPOORT/KRUGERSDORP ROAD, TURN LEFT TO REJOIN N14,
TURN LEFT AT 4 WAY- STOP AT MULDERSDRIFT GARAGE, DROP OFF ONLY PROCEED AND TURN LEFT INTO
CENTURION MAIN TAXI RANK, DROP OFF ONLY, PROCEED INTO R28 AND ENTER BOSMAN STREET TURN
RIGHT INTO SOUTHPANSBERG STREET AND ENTER BLOED STREET MAIN TAXI RANK DROP OFF,

RETURN: TURN LEFT INTO SCHUBBAT STREET, PROCEED TO R28, PROCEED AND RETURN BACK THE SAME ROUTE

7.1.1.5. CARLETONVILLE MAIN TAXI RANK (Origin), Baragwanath Hospital Main Taxi Rank (old Potchefstroom Road) (Destination) - GPWRDMCUTA0312(10000M10008210049939)FROM CARLETONVILLE MAIN TAXI RANK, TURN RIGHT INTO ONYX DRIVE, PROCEED INTO AGATE STREET, TURN RIGHT INTO AGNEW ROAD, TURN LEFT INTO N12 TO JOHANNESBURG, TURN LEFT INTO R68, TURN RIGHT INTO OLD POTCH RD (SOWETO), PROCEED PASS MOROKA POLICE STATION INTO BARAGWANATH HOSPITAL MAIN TAXI RANK, DROP OFF AND LOAD

AND BACK SAME ROUTE.

7.1.1.6. CARLETONVILLE MAIN TAXI RANK (Origin), WESTONARIA MAIN TAXI RANK (DAVIES STREET) (Destination) - GPWRDMCUTA0338(10000M1000VO10049942)FROM CARLETONVILLE MAIN TAXI RANK, TURN RIGHT INTO ONYX DRIVE, PROCEED INTO AGATE STREET. TURN RIGHT INTO AGNEW ROAD, TURN LEFT INTO N12, PROCEED AND TURN RIGHT INTO BLIGNAUT LAAN, PROCEED INTO VAN REEBECK STREET, TURN LEFT INTO DAVIE STREET, PROCEED AND ENTER THE WESTONARIA MAIN TAXI RANK,

RETURN THE SAME ROUTE

7.1.1.7. CARLETONVILLE MAIN TAXI RANK (Origin), COROBRICKOR MAIN TAXI RANK (Destination) - GPWRDMCUTA0328(10000M1001F000049944)FROM CARLETONVILLE MAIN TAXI RANK, TURN RIGHT INTO

1

ONYX DRIVE, PROCEED INTO AGATE STREET. TURN RIGHT INTO AGNEW ROAD, TURN LEFT INTO N12, PROCEED TO CEMENTATION, DROP OFF ONLY, PROCEED AND TURN RIGHT INTO LEEUWPOORT DRIVE, PROCEED TO LEEUWPOORT SQUATERS CAMP, PROCEED TO LEEUWPOORT MAIN TAXI RANK, DROP-PICKUP, AND REJOIN LEEUWPOORT DR. TURN RIGHT INTO N12, TURN LEFT INTO COROBRICKOR MAIN TAXI RANK

AND BACK THE SAME ROUTE

7.1.1.8. CARLETONVILLE MAIN TAXI RANK (Origin), WELVERDIEND MAIN TAXI RANK (on 10th Avenue) (Destination) - GPWRDMCUTA0304(10000M10000100049945)FROM CARLETONVILLE MAIN TAXI RANK, TURN RIGHT INTO ONYX DRIVE, TURN LEFT INTO ANNAN ROAD, AND TURN LEFT INTO STATION STREET. PROCEED INTO OBERHOLZER MAIN TAXI RANK PICKUP ONLY, AND PROCEED PASS FRIENDLY SUPERMARKET, PROCEED INTO R501, PROCEED PASS WELVERDIEND POLICE STATION, OFFLOAD AND PICK UP, MAKE A U-TURN AT POLICE STATION AND REJOIN R501, TURN LEFT AND CROSS RAIL-LINE INTO 17TH AVENUE, TURN LEFT INTO 10TH AVENUE, TURN RIGHT INTO WELVERDIEND MAIN TAXI RANK AND

RETURN USING SAME ROUTE

7.1.1.9. CARLETONVILLE MAIN TAXI RANK (Origin), EAST DRIEFONTEIN MINE TAXI RANK (Driefontein) (Destination) GPWRDMCUTA0321(10000M10000P00049946)FROM CARLETONVILLE MAIN TAXI RANK,TURN RIGHT INTO ONYX
DRIVE, PROCEED INTO AGATE STREET, TURN RIGHT INTO AGNEW ROAD, TURN LEFT INTO N12, PROCEED TO
CEMENTATION, DROP OFF, PROCEED AND TURN RIGHT INTO LEEUWPOORT DRIVE, TURN RIGHT INTO EAST
DRIEFONTEIN MINE TAXI RANK AND

BACK THE SAME ROUTE.

- 7.1.1.1 CARLETONVILLE MAIN TAXI RANK (Origin), WESTDRIEFONTEIN MINE TAXI RANK (Westdriefontein) (Destination) GPWRDMCUTA0322(10000M10000Q00049947)FROM CARLETONVILLE MAIN TAXI RANK, TURN RIGHT INTO ONYX DRIVE, PROCEED INTO AGATE STREET, TURN RIGHT INTO AGNEW ROAD, TURN LEFT INTO N12, TURN RIGHT INTO PRIVATE ROAD, DROP OFF AT MARRIED COUTERS, PROCEED TO NO. 4 MINE TAXI RANK, DROP OFF AND PICK UP, RETURN THE SAME ROUTE
- 7.1.1.1 CARLETONVILLE MAIN TAXI RANK (Origin), KHUTSONG EXTENSION 3 MAIN TAXI RANK (NXUMALO STREET) (Destination) GPWRDMCUTA0331(10000M10000E00049948)FROM CARLTONVILLE MAIN TAXI RANK, LOAD, TURN RIGHT INTO ONYX DRIVE, TURN LEFT ANNAN ROAD, TURN LEFT INTO SOUTH STREET, TURN RIGHT INTO ADA STREET, PROCEED AND TURN LEFT INTO WELVERDIEND ROAD, TURN LEFT INTO KHUTSONG SOUTH MAIN TAXI RANK. DROP AND PICK UP, TURN RIGHT INTO SOMPANO STREET, PROCEED AND TURN LEFT INTO MOFOBE STREET, TURN LEFT INTO NXUMALO DRIVE, PROCEED AND TURN RIGHT INTO NZWANZWA DRIVE, TURN LEFT INTO NXUMALO DRIVE, PROCEED INTO KHUTSONG MAIN TAXI RANK ON NXUMALO STREET, DROP OFF AND LOAD,

RETURN THE SAME ROUTE

- 7.1.1.1 CARLETONVILLE MAIN TAXI RANK (Origin), Khutsong South Taxi Rank (Khutsong South) (Destination) GPWRDMCUTA0303A(10000M10000800049949)FROM CARLTONVILLE MAIN TAXI RANK, LOAD, TURN RIGHT
  INTO ONYX DRIVE, TURN LEFT INTO ANNAN ROAD, PROCEED AND TURN LEFT INTO SOUTH STREET, TURN
  RIGHT INTO ADA STREET, PROCEED AND TURN RIGHT INTO OBERHOLZER MAIN TAXI RANK, LOAD AND
  PROCEED PASS TRAFFIC DEPARTMENT AND JOIN R500, TURN LEFT INTO WELVERDIEND ROAD AND
  PROCEED TO WATERSEDGE GARAGE, DROP OFF, PROCEED TO LIVING GOLD, DROP OFF AND LOAD,
  PROCEED AND TURN LEFT INTO KHUTSONG SOUTH MAIN TAXI RANK, DROP OFF AND LOAD
  ALTERNATE TO ROUTE GPWRDMCUTA0303
- 7.1.1.1 CARLETONVILLE MAIN TAXI RANK (Origin), MPONENG MINE TAXI RANK (Western Deep levels South) (Destination) GPWRDMCUTA0324(10000M1001EZ00049950)FROM CARLTONVILLE MAIN TAXI RANK, TURN RIGHT INTO ONYX
  DRIVE, TURN RIGHT INTO ANNAN ROAD, PROCEED INTO R500, PROCEED TO WALMASERU SETTLEMENT,
  DROP OFF AND PICK UP, TURN RIGHT INTO PRIVATE ROAD AND PROCEED TO MPONENG MINE TAXI RANK
  AND

RETURN THE SAME ROUTE

- 7.1.1.1 CARLETONVILLE MAIN TAXI RANK (Origin), DEPAN FARMS AND BRANDVLEI FARMS (Destination) GPWRDMCUTA0329(10000M1001F100049951)FROM CARLTONVILLE MAIN TAXI RANK, TURN RIGHT ONXY
  DRIVE, TURN RIGHT INTO ANNAN ROAD, PROCEED INTO STATION STREET, TURN LEFT INTO VAN ZYL
  STREET, LOAD, TURN LEFT INTO ADA ROAD, PROCEED INTO R500, PROCEED TO DEPAN FARMS, DROP OFF
  AND LOAD, PROCEED PASS FOURWAY STOP, TURN RIGHT INTO KRUGERSDORP ROAD, PROCEED TO
  BRANDTVLEI, DROP OFF AND PICK UP AT BRANDTVLEI GARAGE, MAKE A U-TURN AND RETURN BACK THE
  SAME ROUTE
- 7.1.1.1 CARLETONVILLE MAIN TAXI RANK (Origin), NEW INDUSTRIAL (HAWLAGE STREET TAXI RANK) (Destination) GPWRDMCUTA0333(10000M1001EX00049952)FROM CARLTONVILLE MAIN TAXI RANK, TURN RIGHT INTO ONYX

DRIVE, PROCEED INTO ARGATE STREET, TURN RIGHT INTO AGNEW ROAD, PROCEED ACROSS RAILWAY LINE, TURN LEFT INTO HAWLAGE STREET, PROCEED AND ENTER INTO INDUSTRIA AREA HAWLAGE STREET TAXI RANK,

RETURN THE SAME ROUTE

7.1.1.1 KHUTSONG EXTENSION 3 MAIN TAXI RANK (NXUMALO STREET) (Origin), WELVERDIEND MAIN TAXI RANK (ON 10th Avenue) (Destination) - GPWRDMCUTA0336(10000E10000100049953)FROM KHUTSONG MAIN TAXI RANK ON NXUMALO STREET, TURN LEFT INTO NZWANZWA DRIVE, PROCEED AND TURN RIGHT INTO SOMPANE DRIVE, PROCEED AND TURN RIGHT INTO WEVERDIEND ROAD, DROP OFF AND LOAD, PROCEED AND TURN LEFT INTO SEVENTEETH AVENUE, TURN RIGHT INTO TENTH AVENUE, PROCEED AND ENTER THE WELVERDIEND MAIN TAXI RANK ON 10TH AVENUE.

RETURN BACK THE SAME ROUTE

7.1.1.1 KHUTSONG EXTENSION 3 MAIN TAXI RANK (NXUMALO STREET) (Origin), Carletonville Taxi Rank (EXT 7& 9) (Destination) - GPWRDMCUTA0334(10000E1001EW00049954)FROM KHUTSONG MAIN TAXI RANK ON NXUMALO STREET, TURN LEFT INTO NZWANZWA DRIVE, PROCEED AND TURN RIGHT INTO SOMPANE DRIVE, TURN LEFT INTO WELVERDIEND ROAD, PROCEED AND TURN RIGHT INTO R500, PROCEED AND TURN LEFT AFTER THE BRIDGE INTO STATION STREET, PROCEED AND TURN LEFT INTO PAUL KRUGER STREET, TURN RIGHT INTO ONYX DRIVE, TURN RIGHT INTO CORRONATION STREET, TURN LEFT INTO BLOUBERG STREET, DROP OFF AND PICK UP ALL THE WAY

AND RETURN ALONG THE SAME ROUTE

7.1.1.1 KHUTSONG EXTENSION 3 MAIN TAXI RANK (NXUMALO STREET) (Origin), Carletonville Taxi Rank (EXT 7& 9) (Destination) - GPWRDMCUTA0335(10000E1001EW00049955)FROM KHUTSONG MAIN TAXI RANK ON NXUMALO STREET, TURN LEFT INTO NZWANZWA DRIVE, PROCEED AND TURN RIGHT INTO SOMPANE DRIVE, TURN LEFT INTO WELVERDIEND ROAD, PROCEED AND TURN RIGHT INTO R500, PROCEED AND TURN LEFT AFTER THE BRIDGE INTO STATION STREET, PROCEED AND TURN LEFT INTO PAUL KRUGER STREET, TURN RIGHT INTO ONYX DRIVE, TURN RIGHT INTO CORRONATION STREET, TURN LEFT INTO BLOUBERG STREET, DROP OFF, PICK UP ALL THE WAY

ON RETURN DROP OFF AND PICK UP AT CHECKER'S STORE

AND RETURN ALONG THE SAME ROUTE

7.1.1.1 CARLETONVILLE MAIN TAXI RANK (Origin), HARMONY GOLD MINE TAXI RANK (Destination) GPWRDMCUTA0337(10000M1001EY00049956)FROM THE CARLETONVILLE MAIN TAXI RANK, TURN LEFT INTO
ONYX DRIVE. PROCEED TO CHECKERS, DROP OFF AND LOAD, PROCEED AND TURN RIGHT INTO N12 / R29,
PROCEED AND TURN LEFT INTO HARMONEY DRIVE, PROCEED INTO HARMONY MINE NO.1 TAXI RANK, DROP
OFF AND PICK UP, RETURN TO HARMONY DRIVE AND PROCEED TO HARMONY MINE NO. 3 TAXI RANK DROP
AND PICK UP,

RETURN THE SAME ROUTE

7.1.1.2 CARLETONVILLE MAIN TAXI RANK (Origin), JOHANNESBURG PARK CITY MAIN TAXI RANK (Destination) - GPWRDM(CUTA)0313(10000M1001S010119737)FROM CARLETONVILLE MAIN TAXI RANK)TURN RIGHT INTO ONYX DRIVE, PROCEED INTO AGATE STR, TURN RIGHT INTO AGNEW ROAD, TURN LEFT INTO N12 TO JOHANNESBURG, TURN RIGHT INTO R558, TURN LEFT AND PROCEED ACROSS RAILWAY LINE INTO LENASIA DRIVE, ENTER LENASIA MAIN TAXI RANK DROP OFF AND PROCEED INTO NERVANE DRIVE, TURN RIGHT INTO N12, TURN LEFT INTO SOUTH GATE SHOPPING MALL MAIN TAXI RANK, DROP OFF ONLY, RETURN TO N12, PROCEED AND TURN LEFT INTO RISSIK STREET, PROCEED AND TURN RIGHT INTO DARK CITY MAIN TAXI RANK DROP OFF LOAD

AND BACK SAME ROUTE.

1) AOGPGP0117249 2) CAJ GOODGALL 4706275086088 3  1398 ORANGE RIVER STR, TOEKOMSRUS, EVATON, 1759 Randfontein Toekomsrus Taxi Association

4) not available New OL

5) 1 x 13 (Seating)

6)

Gazette Number: GPGWR165 (02 Oct 2015)

7.1.) Proposed List of Routes

3

## 7.1.1.) Minibus taxi-type service

7.1.1.1 TOEKOMSRUS TEMPORARY ALLOCATED TAXI RANK (DIAMANT STREET) (Origin), RANDFONTEIN STATION MAIN TAXI RANK (Destination) - GPWRDMRTTA1701(1001HQ1001G100050572)FROM TOEKOMSRUS DIAMANT STREET TAXI RANK, LOAD, TURN RIGHT INTO RETIEF SRTEET, TURN RIGHT INTO MAIN REEF ROAD, TURN LEFT INTO SECOND STREET, TURN RIGHT INTO VILLAGE STREET, DROP OFF, PROCEED AND TURN LEFT INTO SUTHERLAND AVENUE, DROP OFF AT STUBB STREET, TURN LEFT INTO RAILWAY STREET, ENTER INTO THE RANDFONTEIN STATION MAIN TAXI RANK, DROP OFF AND LOAD.

RETURN. AS FOLLOWS: ENTER RAILWAY STREET, TURN LEFT INTO SECOND STREET, TURN RIGHT INTO FEDLER STREET, TURN LEFT INTO FIRST STREET, TURN RIGHT INTO MAIN REEF ROAD, TURN LEFT INTO RETIEF STREET, TURN LEFT INTO TOEKOMSRUS DIAMANT STREET TAXI RANK.

ALTERNATE ROUTE: FROM DAIMANT STREET, TURN RIGHT INTO RETIEF STREET, PROCEED INTO MAIN REEF ROAD, TURN RIGHT AND PROCEED TO CBD VILLAGE STREET TAXI RANK, DROP OFF AND LOAD. RETURN THE SAME ROUTE

- 7.1.1.2. TOEKOMSRUS TEMPORARY ALLOCATED TAXI RANK (DIAMANT STREET) (Origin), KRUGERSDORP TEMPORARY ALLOCATED TAXI RANK (COMMISSIONER STREET) (Destination) GPWRDMRTTA1703(1001HQ1001HS10050574)FROM TOEKOMSRUS DIAMANT STREET TAXI RANK, LOAD, TURN RIGHT INTO RETIEF STREET, TURN RIGHT INTO MAIN REEF ROAD, PROCEED ONTO THE R28, TURN LEFT INTO MILLS STREET, PROCEED AND TURN LEFT INTO KRUGER STREET, DROP OFF, PROCEED ACROSS LUIPAARD STREET. DROP OFF, PROCEED ACROSS OCKER STREET, DROP OFF, PROCEED AND TURN RIGHT INTO KRUGERSDORP COMMISSIONER STREET TEMPORARY ALLOCATED TAXI RANK, DROP OFF AND LOAD. AND RETURN SAME ROUTE.
- 7.1.1.3. TOEKOMSRUS TEMPORARY ALLOCATED TAXI RANK (DIAMANT STREET) (Origin), RANDFONTEIN STATION MAIN TAXI RANK (VIA AUREUS INDUSTRIAL AREA) (Destination) GPWRDMRTTA1702(1001HQ1001GB00051207)FROM TOEKOMSRUS DIAMANT STREET TAXI RANK, LOAD, TURN RIGHT INTO RETIEF STREET, PROCEED INTO AUREUS INDUSTRIAL AREA ON VOLVO STREET. PROCEED TO CHRYSLER STREET, TURN RIGHT INTO FIAT STREET, TURN LEFT INTO HONDA STREET TURN RIGHT INTO FEDLER STREET, AND TURN LEFT INTO SECOND STREET, TURN RIGHT INTO RAILWAY STREET AND ENTER RANDFONTEIN STATION TAXI RANK, DROP OFF AND LOAD.

#### RETURN:

PROCEED INTO STATION STREET, TURN RIGHT INTO SEVENTH STREET, PROCEED TO VILLAGE SQUARE, TURN RIGHT INTO PARK STREET, TURN LEFT INTO FEDLER STREET, TURN RIGHT INTO MAIN REEF ROAD, TURN LEFT INTO RETIEF STREET, TURN LEFT INTO TOEKOMSRUS DIAMANT STREET TAXI RANK, DROP OFF AND LOAD.

- 7.1.1.4. MOHLAKENG MAIN TAXI RANK (@ Four Square shopping complex) (Origin), HARMONY GOLD MINE TAXI RANK (Destination) GPWRDMRTTA1705(1001FZ135GO000051209)FROM MOHLAKENG MAIN TAXI RANK AT FOURSQUARE SHOPPING MALL, LOAD, TURN RIGHT INTO RALERATO STREET, PROCEED PASS MUNICIPALITY OFFICES, PROCEED AND EXIT MOHLAKENG TOWNSHIP, TURN RIGHT INTO ZUURBEKOM ROAD, PROCEED PASS TOEKOMSRUS, PROCEED PASS MOHLAKENG EXTENSION SEVEN, PROCEED AND TURN RIGHT INTO COOKE 1 MINE TAXI RANK, DROP OFF AND LOAD, AND TURN BACK TO ZUURBEKOM ROAD, TURN RIGHT INTO ZUURBEKOM ROAD, PROCEED AND TURN RIGHT INTO COOKE 2 MINE TAXI RANK, DROP OFF AND LOAD, PROCEED TO COOKE 3 MINE TAXI RANK, DROP OFF AND LOAD. RETURN BACK ON SAME ROUTE.
- 7.1.1.5. RANDFONTEIN STATION MAIN TAXI RANK (Origin), LERATON HOSPITAL TAXI RANK (Destination) GPWRDMRTTA1706(1001G11001G500051210)FROM RANDFONTEIN STATION MAIN TAXI RANK, LOAD, TURN
  LEFT INTO RAILWAY STREET, PROCEED AND TURN LEFT INTO MAIN REEF ROAD. PROCEED AND TURN RIGHT
  INTO OLD MAIN REEF, PROCEED TO AZAADVILLE, DROP OFF AND LOAD, PROCEED PASS POWER STATION,
  DROP OFF AND LOAD AT KAGISO MALL, PROCEED, PROCEED UNTILL T-JUNCTION, TURN RIGHT INTO GEBA
  ROAD, PROCEED TO THE ROBOTS, DROP OFF AND LOAD, TURN LEFT INTO MAIN REEF ROAD. PROCEED AND
  TURN LEFT INTO ADCOCK ROAD, PROCEED AND TURN LEFT INTO LERATONG HOSPITAL MAIN TAXI RANK,
  DROP OFF AND LOAD
  BACK THE SAME ROUTE
- 7.1.1.6. TOEKOMSRUS TEMPORARY ALLOCATED TAXI RANK (DIAMANT STREET) (Origin), DEVLAND INDUSTRIAL AREA @ METRO SHOPPING MALL (Destination) GPWRDMRTTA1707(1001HQ1001HR00051212)FROM TOEKOMSRUS TEMPORARY ALLOCATED TAXI RANK AT DIAMONT STREET, LOAD, TURN LEFT INTO GOLD STREET, PROCEED AND TURN LEFT INTO R559, TURN RIGHT INTO R558, TURN LEFT INTO N12, PROCEED ONTO MAIN ROAD, DROP OFF, TURN LEFT INTO GOLDEN HIGHWAY, TURN LEFT INTO THE DEVLAND INDUSTRIAL AREA AT METRO SHOPPING CENTER, DROP OFF AND LOAD. RETURN USING SAME ROUTE

7.1.1.7. RANDFONTEIN STATION MAIN TAXI RANK (Origin), CARLETONVILLE MAIN TAXI RANK (Destination) GPWRDMRTTA1711(1001G110000M10051214)FROM RANDFONTEIN STATION MAIN TAXI RANK, LOAD, TURN
RIGHT INTO STATION STREET, TURN LEFT INTO SUTHERLAND STREET, TURN RIGHT INTO FEDLER STREET,
PROCEED AND TURN RIGHT INTO MERCEDES ROAD, PROCEED AND TURN RIGHT INTO R559, PROCEED PASS
FINSBURY, PROCEED PASS HIGHWAY SPAR, PROCEED PASS VLEIKOP, PROCEED AND TURN RIGHT INTO
R501, PROCEED PASS BLYBANK, PROCEED AND JOIN RAILWAY STREET, PROCEED AND TURN LEFT INTO
ANNAN ROAD, PROCEED AND TURN RIGHT AT FOURWAY STOP INTO ONYX DRIVE, TURN LEFT INTO
CARLTONVILLE MAIN TAXI RANK, DROP OFF AND LOAD.
RETURN USING SAME ROUTE

1) AOGPGP0117657 2) ISRAEL CEBEKHULU 7604056365085 3) 13722 ELOFF STREET, TOKOZA EXT 5,

GERMISTON, 1426

5) 1 x 4 (Seating)

4) not available New OL

6) Gazette Number: GPGWR165 (02 Oct 2015)

- 7.1.) Proposed List of Routes
- 7.1.1.) Charter service
- 7.1.1.1. Johannesburg Other (Johannesburg South) (Origin), Johannesburg Other (Johannesburg South) (Destination) -GPBRCCHARTER(12059J12059J00204008)The conveyance: Charter type service.

National Route code:

Board route code:

Destination: To points with a common destination within the boundaries of the Republic of South Africa and back to points within the province of Gauteng.

Origin: From points situated within the Province of Gauteng.

Description: Trips must be between points situated within the Province of Gauteng to points with a common destination within the boundaries of the Republic of South Africa and transporting the same group back to the starting points within the Province of Gauteng.

Time Tables: Pre-arranged trips.

Service conditions imposed by the:

- 1. This operating license is subject to all relevant provisions of the National Land Transport Act 05 of 2009, the National Land Transport Regulations of 2009, the Regulations of Gauteng Public Transport Regulatory Entity of 2011, National Road Traffic Act 93 of 1996, Regulations in terms of the National Road Traffic Act, 1996 and all the by-laws relevant to the local authority within the applicant's area of operation.
- 2. A valid certificate of fitness (COF) must be submitted to the Gauteng Provincial Regulatory Entity on an annual basis, that is, one year from the date of issue.
- 3. The vehicle that was approved for the operations shall not be altered without the approval of the Gauteng Provincial Regulatory Entity.
- 4. The distinguishing mark issued with the operating licence must be displayed on the vehicle at all times in the manner prescribed.
- 5. This service is for the conveyance of groups of passengers on pre-arranged trips including special events with a chauffer driven vehicle.
- 6. A "special event" means a cultural, marriage, funerals, religious, sporting (supporters or participants), recreational event, or any entertainment, conference, exhibition or show, which is to occur or be held on a specific day or a number of specific consecutive days at a predetermined venue or venues.
- 7. The vehicle must be marked in the prescribed manner.
- 8. In the case of a long distance service the holder must keep in the vehicle a complete passenger list as prescribed, namely, name of passenger, contact person, contact number and address.
- 9. The authority and conditions contained herein may be reviewed at any time.

NOTE: THESE CONDITIONS MUST BE DISPLAYED WITHIN THE VEHICLE AT ALL TIMES.

- 1) AOGPGP0117791 2) DGD CHEMANE 6608095236083 0
- 4) LGPGP015683 Change of Particulars

6)

- 3) 14528 EXT 11, MOHLAKENG, RANFONTEIN, 1759 RANDFONTEIN TAXI OWNERS ASSOCIATION
- 5) 1 x 13 (Seating)

Gazette Number: GPGWR165 (02 Oct 2015)

- 7.1.) Proposed List of Routes
- 7.1.1.) Minibus taxi-type service
- 7.1.1.1. MOHLAKENG MAIN TAXI RANK (@ Four Square shopping complex) (Origin), RANDFONTEIN STATION MAIN TAXI RANK (and Village Street Taxi Rank) (Destination) GPWRDMRATOA1601(1001FZ1001G000050240)FROM MOHLAKENG FOUR SQUARE MAIN TAXI RANK, LOAD, TURN LEFT INTO RALERATA STREET AND PROCEED THROUGH RALERATA STREET AND TURN LEFT INTO R559, AT 4-WAY STOP TURN RIGHT INTO R28, TURN RIGHT INTO FIRST STREET, PROCEED AND TURN LEFT INTO FEDLER STREET, TURN LEFT INTO

RANDFONTEIN STATION MAIN TAXI RANK, DROP OFF AND LOAD. RETURN SAME ROUTE

ALTERNATIVELY AFTER R28, PROCEED AND TURN LEFT INTO SECOND STREET, TURN RIGHT INTO VILLAGE STREET, DROP OFF AND LOAD AT VILLAGE TAXI RANK, PROCEED AND TURN LEFT INTO SUTHERLAND STREET, PROCEED AND TURN RIGHT INTO FEDLER STREET AND TURN LEFT INTO THE RANDFONTEIN STATION MAIN TAXI RANK, DROP OFF AND LOAD.

AND RETURN BACK ON THE SAME ROUTE.

- 7.1.1.2. RANDFONTEIN MAIN TAXI RANK (Origin), LENASIA MAIN TAXI RANK (JOHANNESBURG) (Destination) GPWRDMRATOA1606(1001G51001FY10050256)FROM RANDFONTEIN STATION MAIN TAXI RANK, LOAD, TURN
  RIGHT INTO STATION STREET, TURN LEFT INTO SUTHERLAND STREET, PROCEED AND TURN RIGHT INTO
  R28, PROCEED AND TURN LEFT INTO R559, PROCEED AND TURN RIGHT INTO R558, PROCEED AND TURN
  LEFT INTO LENASIA ROAD, PROCEED AND CROSS RAILWAY LINE, PROCEED AND TURN RIGHT INTO LENASIA
  DRIVE, DROP OFF, PROCEED AND TURN LEFT INTO ROSE AVENUE, DROP OFF, TURN LEFT INTO LENASIA
  MAIN TAXI RANK. DROP OFF AND LOAD.RETURN SAME ROUTE
- 7.1.1.3. RANDFONTEIN STATION MAIN TAXI RANK (Origin), BARAGWANATH MAIN TAXI RANK (JOHANNESBURG) (Destination) GPWRDMRATOA1620(1001G11001GE10050260)FROM RANDFONTEIN STATION MAIN TAXI RANK, LOAD, TURN RIGHT INTO STATION STREET, TURN LEFT INTO SUTHERLAND, PROCEED AND TURN RIGHT INTO R28, PROCEED AND TURN LEFT INTO R559, PROCEED AND TURN LEFT INTO ROODEPOORT ROAD, PROCEED UNTIL T-JUNCTION, TURN RIGHT INTO R558, PROCEED TO PROTEA GLEN, DROP OFF, PROCEED AND TURN LEFT INTO REDCURREN STREET, DROP OFF, PROCEED INTO NDABA ROAD, PROCEED TO T-JUNCTION, DROP OFF, TURN LEFT INTO OLD POSCHEFSTROOM ROAD, PROCEED AND TURN LEFT INTO BARAGWANATH MAIN TAXI RANK, DROP OFF AND LOAD.

RETURN BACK USING SAME ROUTE.

- 1) AOGPGP0117869 2) T JACOBS 4508035043080
- 4) not available New OL
- 6)

- 3) 26 RIETSOL, RUSTEVAAL, VEREEENIGING, 1938 MORNING STAR TAXI ASSOCIATION
- 5) 1 x 22 (Seating)

Gazette Number: GPGWR165 (02 Oct 2015)

- 7.1.) Proposed List of Routes
- 7.1.1.) Minibus taxi-type service
- 7.1.1.1. WESTONARIA MAIN TAXI RANK (DAVIES STREET) (Origin), Maseru Bridge Taxi Rank(Ladybrand) (Destination) GPSDMMSTA1014(1000VO7000VD10153402)FROM WESTONARIA ENGEN GARAGE TEMPORARY ALLOCATED TAXI RANK LOAD, PROCEED INTO DA GAMA STREET, TURN LEFT INTO HARLEM STREET, TURN RIHGT INTO VAN RIEBEECK STREET, TURN LEFT INTO NEPTUNUS STREET, TURN RIGHT INTO R28, TURN RIHGT INTO N12, PROCEED STRAIHGT INTO R500, TURN RIHGT INTO BREE STREET AT PARYS, PROCEED AND JOIN R59 TO TO VREEDEFORD AND JOIN VOORTREKER STREET, PROCEED AND JOIN R721 TO KROONSTART, TURN LEFT INTO N1, OFF RAMP FROM N1 INTO R76 TO STEYNSRUS, PROCEED STRAIHGT AND TURN RIHGT INTO R720, PROCEED AND TURN LEFT INTO R708, PROCEED STRAIHGT AND TURN LEFT IN TO N5, JOIN VOORTREKER STREET IN SENEKAL OFF LOAD, TURN BACK TO N5, PROCEED AND TURN LEFT INTO R707, PROCEED STRAIHGT UNTIL MARQUARD DROP OFF, PROCEED AND TURN LEFT INTO R708 TO CLOCOLAN AND TURN RIHGT INTO EERSTE STRAAT SUID AND PROCEED UNTIL SHELL GARAGE DROP OFF, TURN LEFT TO EESTE STRAAT SUID, TURN RIHGT INTO R708, TURN RIHGT INTO R26, PROCEED STRAIHGT TO LADYBRAND AND TURN RIHGT TO JOUBERT STREET, TURN LEFT INTO PIET RETIEF STREET DROP OFF, PROCEED STRAIHGT INTO R26, PROCEED AND TURN LEFT INTO N8, PROCEED STRAIHGT INTO LADYBRAND RSA BORDER TAXI DROP OFF AND LOAD RETURN BACK THE SAME ROUTE TO WESTONAREA TAXI RANK.
- 7.1.1.2. CARLETONVILLE MAIN TAXI RANK (Origin), Ficksburg Bridge Taxi Rank(Ficksburg) (Destination) GPSDMMSTA1013(10000M7000RB10153251)FROM CARLETONVILLE TAXI RANK LOAD, TURN RIGHT INTO ONYX DRIVE, TURN RIGHT INTO ANNAN ROAD, PROCEED INTO R500 TURN RIGHT INTO BREE STREET AT PARYS, PROCEED AND JOIN R59 TO VREEDEFORD AND JOIN VOORTREKER STREET, PROCEED AND JOIN R721 TO KROONSTAD, TURN LEFT INTO N1, OFF RAMP FROM N1 INTO R76 TO STEYNSRUS, PROCEED STRAIGHT AND TURN RIGHT INTO R720, PROCEED AND TURN LEFT INTO R708, PROCEED STRAIGHT AND TURN LEFT IN TO N5,TURN RIGHT INTO R70, PROCEED STRAIGHT INTO ROSENDAL DROP OFF, PROCEED STRAIGHT AND TURN RIGHT INTO R26, TURN LEFT INTO BLOEM STREET, PROCEED STRAIGHT INTO FICKSBURG RSA BORDER POST, DROP OFF AND LOAD AND RETURN BACK SAME ROUTE TO VEREENIGING TAXIDO JUNCTION TAXI RANK.
- 7.1.1.3. VEREENIGING TAXIDO JUCTION TAXI RANK (Origin), Maseru Bridge Taxi Rank(Ladybrand) (Destination) -

GPSDMMSTA1012(1001137000VD10051530)FROM VEREENIGING TAXIDO JUNTION TAXI RANK LOAD, PROCEED STRAIGHT INTO STANLEY STREET, TURN LEFT INTO UNION STREET, LEFT INTO VICTORIA STREET, PROCEED STRAIGHT AND JOIN R82,PROCEED STRAIGHT INTO FOURWAY STOP, TURN LEFT INTO R57,PROCEED STRAIGHT AND TURN LEFT INTO LANGMAK STREET,PROCEED STRAIGHT AND JOIN R57,TURN RIGHT INTO R707,TURN RIGHT INTO LERATSOANA TAXI RANK DROP OFF AND LOAD, PROCEED STRAIGHT AND TURN RIGHT INTO R707,TURN RIGHT INTO N5,PROCEED STRAIGHT INTO VOORTREKKER STREET,TURN LEFT INTO R707,PROCEED STRAIGHT AND TURN LEFT INTO R708,TURN RIGHT INTO EERSTE STRAAT SUID,PROCEED STRAIGHT AND TURN RIGHT INTO SHELL GARAGE DROP OFF,TURN LEFT INTO EERSTE STREET SUID,TURN RIGHT INTO R708,TURN RIGHT INTO R26, TURN LEFT INTO N8,PROCEED STRAIGHT INTO MASERU RSA BORDER POST DROP OFF AND LOAD AND RETURN BACK SAME ROUTE TO VEREENIGING TAXIDO JUNCTION TAXI RANK.

- 7.1.1.4. VEREENIGING TAXIDO JUCTION TAXI RANK (Origin), Ficksburg Bridge Taxi Rank(Ficksburg) (Destination) GPSDMMSTA1011A(1001I37000RB10051531)FROM VEREENIGING TAXIDO JUNTION TAXI RANK LOAD, PROCEED STRAIGHT INTO STANLEY STREET, TURN LEFT INTO UNION STREET, LEFT INTO VICTORIA STREET,PROCEED STRAIGHT AND JOIN R82,PROCEED STRAIGHT INTO FOURWAY STOP,TURN LEFT INTO R57,PROCEED STRAIGHT AND TURN LEFT INTO LANGMAK STREET,PROCEED STRAIGHT AND JOIN R57,TURN RIGHT INTO R26,PROCEED STRAIGHT AND TURN RIGHT INTO KERK STREET,TURN RIGHT INTO COMMISIONER STREET,PROCEED STRAIGHT AND JOIN CAMBRIDGE STREET,PROCEED STRAIGHT INTO R26,TURN LEFT AND RIGHT INTO CARLEDONSPOORT BORDER POST DROP OFF,RETURN BACK AND TURN LEFT INTO R26,TURN LEFT INTO BLOEM STREET,PROCEED STRAIGHT INTO FICKSBURG RSA BORDER POST TAXI RANK DROP OFF AND LOAD AND RETURN ACK SAME ROUTE TO VEREENIGING TAXIDO JUCTION TAXI RANK.
- 7.1.1.5. VEREENIGING TAXIDO JUCTION TAXI RANK (Origin), Bethlehem (Bethlehem) (Destination) GPSDMMSTA1002(1001I37203BZ10051532)FROM VEREENIGING TAXIDO JUNTION TAXI RANK LOAD, PROCEED
  STRAIGHT INTO STANLEY STREET, TURN LEFT INTO UNION STREET, LEFT INTO VICTORIA STREET,PROCEED
  STRAIGHT AND JOIN R82,PROCEED STRAIGHT INTO FOURWAY STOP,TURN LEFT INTO R57,PROCEED
  STRAIGHT AND TURN LEFT INTO LANGMAK STREET,PROCEED STRAIGHT AND JOIN R57,TURN RIGHT INTO
  R26,PROCEED STRAIGHT AND TURN RIGHT INTO KERK STREET,TURN RIGHT INTO COMMISIONER
  STREET,PROCEED STRAIGHT INTO BETHLEHEM TAXI RANK DROP OFF AND LOAD,
  RETURN ROUTE:FROM BETHLEHEM TAXI RANK PROCEED STRAIGHT INTO COMMISIONER STREET,
  PROCEED STRAIGHT INTO N5,OFF RAMP INTO KESTEL AND LEFT JOIN R57, TURN RIGHT INTO B.P.GARAGE
  DROP OFF, PROCEED STRAIGHT AND TURN RIGHT INTO MAMPOI STREET DROP OFF AND LOAD, TURN LEFT
  INTO SETSING TAXI RANK DROP AND LOAD.

# ALTERNATIVE RETURN ROUTE:

FROM BETHLEHEM TAXI RANK PROCEED STRAIGHT INTO COMMISIONER STREET, PROCEED STRAIGHT INTO N5, OFF RAMP INTO KESTEL AND LEFT JOIN R57, PROCEED STRAIGHTAN TURN LEFT INTO BURGURS STREET, TURN LEFT INTO NEWTON STREET, TURN LEFT INTO ZAMDELA TAXI RANK DROP OFF, RETURN BACK UNTIL 57, TURN LEFT INTO R57, PROCEED STRAIGHT AND TURN LEFT INTO R82, PROCEED STRAIGHT AND JOIN VICTORIA STREET, TURN RIGHT INTO UNION STREET, TURN RIGHT INTO STANLEY STREET. INTO TURN RIGHT INTO B.P.GARAGE DROP OFF, PROCEED STRAIGHT AND TURN RIGHT INTO MAMPOI STREET DROP OFF AND LOAD, TURN LEFT INTO SETSING TAXI RANK DROP AND LOAD.

# SECOND ALTERNATIVE RETURN ROUTE:

FROM BETHLEHEM TAXI RANK PROCEED STRAIGHT INTO COMMISIONER STREET, PROCEED STRAIGHT INTO N5, OFF RAMP INTO KESTEL AND LEFT JOIN R57, PROCEED STRAIGHTAN TURN LEFT INTO BURGURS STREET, TURN LEFT INTO NEWTON STREET, TURN LEFT INTO ZAMDELA TAXI RANK DROP OFF, RETURN BACK UNTIL 57, TURN LEFT INTO R57, TURN LEFT INTO VEREEINIGING OFF RAMP, PROCEED STRAIGHT AND TURN RIGHT INTO R59, PROCEED STRAIGHT AND OFF RAMP INTO VOORTREKKER STREET, TURN RIGHT INTO LEWIS STREET, PROCEED STRAIGHT INTO UNION STREET, TURN RIGHT INTO STANLEY STREET.

- 7.1.1.6. VEREENIGING TAXIDO JUCTION TAXI RANK (Origin), Setsing Taxi Rank cnr. Mampoi and Motebang Streets(Phuthaditjhaba) (Destination) GPSDMMSTA1001A(1001I37000X010051533)FROM VEREENIGING TAXIDO JUNTION TAXI RANK LOAD, PROCEED STRAIGHT INTO STANLEY STREET, TURN LEFT INTO UNION STREET, LEFT INTO VICTORIA STREET, PROCEED STRAIGHT AND JOIN R82,PROCEED STRAIGHT INTO FOURWAY STOP, TURN LEFT INTO R57,PROCEED STRAIGHT AND TURN LEFT INTO LANGMAK STREET,PROCEED STRAIGHT AND JOIN R57,TURN RIGHT INTO R26,PROCEED STRAIGHT AND TURN RIGHT INTO KERK STREET,TURN RIGHT INTO COMMISIONER STREET,PROCEED STRAIGHT INTO BETHLEHEM TAXI RANK DROP OFF,TURN LEFT INTO COMMISIONER STREET,PROCEED STRAIGHT INTO R26,PROCEED STRAIGHT INTO N5,OFF RAMP INTO KESTEL STREET,TURN RIGHT INTO R57, PROCEED STRAIGHT AND TURN RGHT INTO MAMPOI STREET,PROCEED STRAIGHT AND TURN RGHT INTO MAMPOI STREET,PROCEED STRAIGHT AND TURN BACK SAME ROUTE LOADING AT BETHLEHEM TAXI RANK,AND BACK TO VEREEINGING TAXIDO JUNCTION TAXI RANK.
- 7.1.1.7. VEREENIGING TAXIDO JUCTION TAXI RANK (Origin), Setsing Taxi Rank cnr. Mampoi and Motebang

Streets(Phuthaditjhaba) (Destination) - GPSDMMSTA1001(1001I37000X010051534)FROM VEREENIGING TAXIDO JUNTION TAXI RANK LOAD, PROCEED STRAIGHT INTO STANLEY STREET, TURN LEFT INTO UNION STREET, LEFT INTO VICTORIA STREET, PROCEED STRAIGHT AND JOIN R82, PROCEED STRAIGHT INTO FOURWAY STOP, TURN LEFT INTO R57, PROCEED STRAIGHT AND TURN LEFT INTO LANGMAK STREET, PROCEED STRAIGHT AND JOIN R57, TURN RIGHT INTO MAMAFUBEDU TAXI RANK IN PETRUS STEYN DROP OFF AND LOAD, RETURN BACK TO R57, PROCEED TO REITS DROP OFF, PROCEED STRAIGHT INTO VOORTREKKER STREET, PROCEED STRAIGHT INTO R57, PROCEED STRAIGHT AND TURN RIGHT INTO KERSTEL B.P. GARAGE DROP OFF, RETURN BACK TO R57, PROCEED STRAIGHT TURN RIGHT INTO MAMPOI STREET, PROCEED STRAIGHT AND TURN LEFT INTO SETSING TAXI RANK DROP OFF AND LOAD AND RETURN BACK THE SAME ROUTE.

- 7.1.1.8. VEREENIGING TAXIDO JUCTION TAXI RANK (Origin), Senekal Taxi Rank(Senekal) (Destination) GPSDM(MSTA)1003(1001I37000RO10120468)1003 FROM VEREENIGING TAXIDO JUNCTION TAXI RANK LOAD,
  PROCEED STRAIGHT INTO STANLEY STREET, TURN LEFT INTO UNION STREET, LEFT INTO VICTORIA STREET,
  PROCEED STRAIGHT AND JOIN R82, PROCEED STRAIGHT INTO FOURWAY STOP, TURN LEFT INTO
  R57,PROCEED STRAIGHT AND TURN LEFT INTO LANGMAK STREET, PROCEED STRAIGHT AND JOIN R57,
  TURN RIGHT INTO R707, TURN RIGHT INTO LERATSOANA TAXI RANK DROP OFF, PROCEED STRAIGHT AND
  TURN RIGHT INTO R707, TURN RIGHT INTO N5,PROCEED STRAIGHT INTO VOORTREKKER STREET, TURN
  LEFT INTO WARDEN STREET, TURN LEFT INTO SENEKAL TAXI RANK DROP OFF AND LOAD AND RETURN
  BACK SAME ROUTE TO VEREENIGING TAXIDO JUNCTION TAXI RANK.
- 7.1.1.9. VEREENIGING TAXIDO JUCTION TAXI RANK (Origin), Lindley (Lindley) (Destination) GPSDM(MSTA)1004(1001I37204VN10120470)1004 FROM VEREENIGING TAXIDO JUNCTION TAXI RANK LOAD,
  PROCEED STRAIGHT INTO STANLEY STREET, TURN LEFT INTO UNION STREET, TURN LEFT INTO VICTORIA
  STREET, PROCEED STRAIGHT AND JOIN R82, PROCEED STRAIGHT INTO FOURWAY STOP, TURN LEFT INTO
  R57, PROCEED STRAIGHT AND TURN LEFT INTO LANGMAK STREET, PROCEED STRAIGHT AND JOIN R57,
  TURN RIGHT INTO R707, TURN RIGHT INTO NTHA STREET, PROCEED STRAIGHT AND TURN LEFT INTO NTHA
  TAXI RANK DROP OFF AND LOAD AND RETURN BACK SAME ROUTE TO VEREENIGING TAXI RANK.
- 7.1.1.1 VEREENIGING TAXIDO JUCTION TAXI RANK (Origin), Thabong (Welkom) (Destination) GPSDM(MSTA)1005(1001137204X010120473)1005 FROM VEREENIGING TAXIDO JUNCTION TAXI RANK LOAD, PROCEED STRAIGHT INTO STANLEY STREET, TURN LEFT INTO UNION STREET, TURN LEFT INTO VICTORIA STREET, PROCEED STRAIGHT AND JOIN R82,PROCEED STRAIGHT AND PASS KOPIES, PROCEED STRAIGHT AND TURN INTO EDENVILLE ROAD, TURN RIGHT AND PASS ROOIVAAL STATION, JORDAN STATION,LESLEY STATION,AMERICA STATION, TURN RIGHT INTO R59, ON RAMP INTO N1 SOUTH, OFF RAMP AND TURN RIGHT INTO R34, PROCEED STRAIGHT AND TURN LEFT INTO MENNIES TAXI RANK DROP OFF, TURN RIGHT INTO R30, TURN LEFT INTO MTHUSI ROAD, PROCEED STRAIGHT AND TURN RIGHT INTO THABONG TAXI RANK DROP OFF AND LOAD AND RETURN BACK SAME ROUTE TO VEREENIGING TAXI RANK.

ALTERNATIVE RETURN ROUTE: FROM VEREENIGING TAXIDO JUNTION TAXI RANK LOAD, PROCEED STRAIGHT INTO STANLEY STREET, TURN LEFT INTO UNION STREET, TURN LEFT INTO VICTORIA STREET, PROCEED STRAIGHT AND JOIN R82, PROCEED STRAIGHT AND PASS KOPIES, PROCEED STRAIGHT AND TURN INTO EDENVILLE ROAD, TURN RIGHT AND PASS ROOIVAAL STATION, JORDAN STATION, LESLEY STATION, AMERICA STATION, TURN RIGHT INTO R59, ON RAMP INTO N1 SOUTH, OFF RAMP AND TURN RIGHT INTO R34, PROCEED STRAIGHT AND TURN LEFT INTO MENNIES TAXI RANK DROP OFF, TURN RIGHT INTO R30,

- 7.1.1.1 VEREENIGING TAXIDO JUCTION TAXI RANK (Origin), Kroonstad Central (Kroonstad) (Destination) GPSDM(MSTA)1006(1001137204XF10120474)1006 FROM VEREENIGING TAXIDO JUNCTION TAXI RANK LOAD, PROCEED STRAIGHT INTO STANLEY STREET, TURN LEFT INTO UNION STREET, TURN LEFT INTO VICTORIA STREET, PROCEED STRAIGHT AND JOIN R82, PROCEED STRAIGHT AND PASS KOPIES, PROCEED STRAIGHT AND TURN INTO EDENVILLE ROAD, TURN RIGHT AND PASS ROOIVAAL STATION, JORDAN STATION, LESLEY STATION, AMERICA STATION, TURN RIGHT INTO R59, ON RAMP INTO N1 SOUTH, OFF RAMP AND TURN RIGHT INTO RIETS STREET, TURN RIGHT INTO RAILWAY STATION STREET, PROCEED STRAIGHT AND TURN LEFT INTO KROONSTAD RAILWAY STATION TAXI RANK DROP OFF AND LOAD AND RETURN BACK SAME ROUTE TO VEREENIGING TAXIDO JUNCTION TAXI RANK.
- 7.1.1.1 VEREENIGING TAXIDO JUCTION TAXI RANK (Origin), Tumahole (Parys) (Destination) GPSDM(MSTA)1007(1001I37203CP10120476)1007 FROM VEREENIGING TAXIDO JUNCTION TAXI RANK LOAD,
  PROCEED STRAIGHT INTO STANLEY STREET, TURN LEFT INTO UNION STREET, PROCEED STRAIGHT AND
  TURN RIGHT INTO LEWIS STREET, TURN LEFT INTO VOORTREKKER STREET, PROCEED STRAIGHT AND
  TURN LEFT INTO R59, PROCEED STRAIGHT AND PASS VAAL PARK, PROCEED STRAIGHT INTO PARYS,
  PROCEED STRAIGHT INTO LOOP STREET, TURN LEFT INTO WESSELS STREET, TURN RIGHT INTO VAN DER

MERWE, TURN LEFT INTO SHOCHET STREET, TURN LEFT INTO GIBON STREET, PROCEED STRAIGHT INTO RAMPAST STREET, TURN LEFT INTO TUMAHOLE TAXI RANK DROP OFF AND LOAD AND RETURN BACK SAME ROUTE TO VEREENIGING TAXIDO JUNCTION TAXI RANK.

- 7.1.1.1 VEREENIGING TAXIDO JUCTION TAXI RANK (Origin), Tumahole (Parys) (Destination) GPSDM(MSTA)1007.A1(1001I37203CP10120477)1007.A1 FROM VEREENIGING TAXIDO JUNCTION TAXI RANK LOAD, PROCEED STRAIGHT INTO STANLEY STREET, TURN LEFT INTO UNION STREET, PROCEED STRAIGHT AND TURN RIGHT INTO LEWIS STREET, TURN LEFT INTO VOORTREKKER STREET, PROCEED STRAIGHT INTO R42, OFF RAMP INTO R42, PROCEED STRAIGHT AND TURN RIGHT INTO R59,PR5OCEEFD STRAIGHT INTO LOOP STREET, TURN LEFT INTO WESSELS STREET,TURN RIGHT INTO VAN DER MERWE,TURN LEFT INTO SHOCHET STREET,TURN LEFT INTO GIBON STREET,PROCEED STRAIGHT INTO RAMPAST STREET,TURN LEFT INTO TUMAHOLE TAXI RANK DROP OFF AND LOAD AND RETURN BACK SAME ROUTE TO VEREENIGING TAXIDO JUNCTION TAXI RANK.
- 7.1.1.1 VEREENIGING TAXIDO JUCTION TAXI RANK (Origin), Koppies (Ngwathe Rural) (Destination) GPSDM(MSTA)1008(1001I37203CQ10120480)1008 FROM VEREENIGING TAXIDO JUNCTION TAXI RANK LOAD,
  PROCEED STRAIGHT INTO STANLEY STREET, TURN LEFT INTO UNION STREET, TURN LEFT INTO VICTORIA
  STREET, PROCEED STRAIGHT AND JOIN R82, PROCEED STRAIGHT AND TURN LEFT INTO STATION STREET,
  TURN LEFT INTO KOPPIES RAILWAY STATION TAXI RANK DROP OFF AND LOAD AND RETRUN BACK SAME
  ROUTE TO VEREENIGING TAXIDO JUCTION TAXI RANK.
- 7.1.1.1 VEREENIGING TAXIDO JUCTION TAXI RANK (Origin), Heilbron (Heilbron) (Destination) GPSDM(MSTA)1009(1001I37204VU10120482)1009 FROM VEREENIGING TAXIDO JUNCTION TAXI RANK LOAD,
  PROCEED STRAIGHT INTO STANLEY STREET, TURN LEFT INTO UNION STREET, LEFT INTO VICTORIA STREET,
  PROCEED STRAIGHT AND JOIN R82, PROCEED STRAIGHT INTO FOURWAY STOP, TURN LEFT INTO R57,
  PROCEED STRAIGHT AND TURN LEFT INTO LANGMAK STREET, TURN LEFT INTO HEIBRON TAXI RANK DROP
  OFF AND LOAD AND RETRUN BACK SAME ROUTE TO VEREENIGING TAXIDO JUNCTION TAXI RANK.
- 7.1.1.1 VEREENIGING TAXIDO JUNCTION TAXI RANK (Origin), Deneysville (Metsimaholo Rural) (Destination) GPSDM(MSTA)1015(1001IW72057310121813)FROM VEREENIGING TAXIDO JUNCTION TAXI RANK LOAD, PROCEED STRAIGHT INTO STANLEY STREET, TURN LEFT INTO UNION STREET, TURN LEFT INTO VICTORIA STREET, PROCEED STRAIGHT AND JOIN R82, PROCEED STRAIGHT TO RICHMOND DROP OFF AND LOAD, PROCEED STRAIGHT TO COUNTRY BUTCHERY DROP OFF LOAD, TURN RIGHT INTO VAAL RACE COURSE DROP OFF AND LOAD, RETURN BACK TO R82, TURN RIGHT INTO R82, TURN LEFT INTO R716, TURN LEFT INTO LETHABO POWER STATION DROP OFF AND LOAD, PROCEED STRAIGHT INTO NEW VAAL VILLAGE DROP OFF AND LOAD, PROCEED STRAIGHT INTO BERTHA VILLAGE DROP OFF AND LOAD, RETURN BACK TO R716, TURN LEFT INTO R716, TURN LEFT INTO HONTERS FIELD VILLAGE DROP OFF AND LOAD.
  RETURN ROUTE: FROM HUNTERS FIELD VILLAGE DROP OFF AND LOAD.
  RETURN ROUTE: FROM HUNTERSVILLE TURN RIGHT AND PROCEED STRAIGHT AND TURN RIGHT INTO R82 AND BACK SAME ROUTE TO VEREENIGING TAXIDO JUNCTION TAXI RANK.
- 7.1.1.1 VEREENIGING MAIN TAXI RANK (Origin), Maseru Bridge Taxi Rank(Ladybrand) (Destination) GPSDMMSTA1010(1001GD7000VD10153252)FROM CARLETONVILLE TAXI RANK LOAD, TURN RIGHT INTO ONYX
  DRIVE, TURN RIGHT INTO ANNAN ROAD, PROCEED INTO R500 TURN RIHGT INTO BREE STREET AT PARYS,
  PROCEED AND JOIN R59 TO VREEDEFORD AND JOIN VOORTREKER STREET, PROCEED AND JOIN R721 TO
  KROONSTAD, TURN LEFT INTO N1, OFF RAMP FROM N1 INTO R76 TO STEYNSRUS, PROCEED STRAIHGT AND
  TURN RIGHT INTO R720, PROCEED AND TURN LEFT INTO R708, PROCEED STRAIHGT AND TURN LEFT IN TO
  N5, JOIN VOORTREKER STREET IN SENEKAL OFF LOAD, TURN BACK TO N5, PROCEED AND TURN LEFT INTO
  R707, PROCEED STRAIGHT UNTIL MARQUARD DROP OFF, PROCEED AND TURN LEFT INTO R708 TO
  CLOCOLAN AND TURN RIGHT INTO EERSTE STRAAT SUID AND PROCEED UNTIL SHELL GARAGE DROP OFF,
  TURN LEFT TO EESTE STRAAT SUID, TURN RIGHT INTO R708, TURN RIHGT INTO R26, PROCEED STRAIGHT TO
  MASERU RSA BORDER AND TURN RIGHT TO JOUBERT STREET, TURN LEFT INTO PIET RETIEF STREET DROP
  OFF, PROCEED STRAIHGT INTO R26, PROCEED AND TURN LEFT INTO N8, PROCEED STRAIHGT INTO MASERU
  RSA BORDER TAXI DROP OFF AND LOAD RETURN BACK THE SAME ROUTE TO CARLTONVILLE TAXI RANK.
- 7.1.1.1 CARLETONVILLE MAIN TAXI RANK (Origin), Maseru Bridge Taxi Rank(Ladybrand) (Destination) GPSDMMSTA1011(10000M7000VD10153401)FROM CARLTONVILLE TAXI RANK TURN RIHGT INTO ONYX DRIVE,
  TURN RIGHT INTO ANNAN ROAD, PROCEED INTO R500, TURN LEFT INTO N12 AND PROCEED STRAIHGT AND
  TURN RIHGT INTO R28 TO POORTJIE, PROCEED STRAIGHT
  AND TURN RIHGT TO N1, PROCEED STRAIHGT AND OFF RAMP TO R57 TO VANDERBIJLPARK, PROCEED TO
  SASOLBURG, PROCEED TO HEILBRON, TURN LEFT INTO LANDMARK STREET, PROCEED AND JOIN R57 TO
  PIETRUS STYN, TURN RIHGT TO R707 TO LINDLEY, PROCEED PASS ARLINGTON, PROCEED UNTIL T
  JUNTION AND TURN RIHGT TO N5, PROCEED STRAIHGT AND JOIN VOORTREKER STREET SENEKAL DROP
  OFF, TURN BACK AND JOIN N5, TURN RIHGT INTO R70, PROCEED TO ROSENDAL DROP OFF, PROCEED AND
  TURN RIHGT INTO R26, PROCEED AND TURN LEFT INTO END STREET, PROCEED STRAIHGT INTO FICKSBURG

RSA BORDER TAXI RANK DROP OFF AND LOAD, RETURN BACK THE SAME ROUTE TO CARLTONVILLE TAXI RANK.

1) AOGPGP0117885 2) H MARIBE 4111245164083

5

3) 102 DLAMINI STREET, MOHLAKENG, RANDFONTEIN, 1759 RANDFONTEIN TAXI OWNERS ASSOCIATION

4) LGPGP0121370 Amendment of Route

6)

5) 1 x 15 (Seating)

Gazette Number: GPGWR165 (02 Oct 2015)

- 7.1.) Proposed List of Routes
- 7.1.1.) Minibus taxi-type service
- 7.1.1.1. RANDFONTEIN STATION MAIN TAXI RANK (Origin), RIETVLEI EXT 1 & 2 TAXI RANK (Destination) GPWRDMRATOA1605(1001G11001G400050237)REITVLEI 1

FROM RANDFONTEIN STATION MAIN TAXI RANK, LOAD, TURN LEFT INTO RAILWAY STREET, TURN RIGHT INTO 9TH STREET, TURN LEFT INTO MAIN REEF ROAD, TURN RIGHT INTO R41 ROAD, PROCEED PASS REITVALLEI EXT 2&3, TURN RIGHT INTO SAN PIPER, PROCEED AND TURN LEFT INTO SWANNEVILL MAIN TAXI RANK, DROP OFF AND LOAD.

RETURN USING THE SAME ROUTE.

REITVLEI 2

FROM RANDFONTEIN STATION MAIN TAXI RANK, LOAD TURN LEFT INTO RAILWAY STREET, TURN RIGHT INTO 9TH STREET, TURN LEFT INTO MAIN REEF ROAD, TURN RIGHT INTO R41 ROAD, PROCEED AND TURN RIGHT INTO BASHAAD AVENUE, DROP OFF, TURN RIGHT INTO THIRD AVENUE, DROP OFF, PROCEED AND TURN LEFT INTO REITVALEI MAIN TAXI RANK, DROP OFF AND LOAD BACK THE SAME ROUTE.

7.1.1.2. RANDFONTEIN STATION MAIN TAXI RANK (Origin), PARK CITY MAIN TAXI RANK (Johannesburg) (Destination) - GPWRDMRATOA1604(1001G11000Z710050239)DEPARTURE FROM RANDFONTEIN STATION MAIN TAXI RANK, LOAD, TURN LEFT INTO RAILWAY STREET, PROCEED AND TURN RIGHT INTO NINETH STREET PROCEED AND TURN LEFT INTO R28 (MAIN REEF ROAD) UP TO THE ROBOTS, TURN RIGHT INTO R41, PROCEED AND PASS RIETVALLEI, PROCEED PASS LERATONG FOUR-WAY STOP, PROCEED PASS WITPOORTJIE, PROCEED PASS ROODEPOORT, PROCEED PASS ROBERTVILLE DROP OFF, PROCEED HIGHGATE DROP OFF, PROCEED PASS CRISIS STATION DROP OFF, PROCEED PASS LANGLAAGTE STATION, PROCEED PASS FORDSBURG, DROP OFF, PROCEED INTO MARKET STREET, PROCEED PASS WEST STREET DROP OFF, PROCEED PASS SOUR STREET, PROCEED PASS TO LOVEDAY STREET DROP OFF, PROCEED TO RISSIK STREET, DROP OFF, PROCEED TO KERK STREET DROP OFF, PROCEED AND TURN RIGHT INTO DE VILILERS, TURN LEFT INTO WANDERERS MAIN TAXI RANK, DROP OFF AND LOAD.

RETURN FROM PARK CITY TAXI RANK, TURN LEFT INTO WANDERERS STREET LEFT INTO WOLMARANS, PROCEED AND JOIN SMITH STREET, PROCEED AND JOIN M2 WEST, PROCEED TO MAIN REEF ROAD IN ROODEPOORT, PROCEED TO R41 UP TO RANDFONTEIN MAIN REEF ROAD, TURN LEFT INTO R28, TURN RIGHT INTO 8TH STREET TURN LEFT INTO RAILWAY STREET, TURN RIGHT INTO RANDFONTEIN MAIN TAXI RANK.

7.1.1.3. MOHLAKENG MAIN TAXI RANK (@ Four Square shopping complex) (Origin), KRUGERSDORP STATION MAIN TAXI RANK (Destination) - GPWRDMRATOA1627(1001FZ1001GA10050242)FROM MOHLAKENG FOUR SQUARE MAIN TAXI RANK, LOAD, TURN LEFT INTO RALERATA STREET, PROCEED AND TURN LEFT INTO R559, PROCEED TO FOURWAY STOP, TURN RIGHT INTO R28, PROCEED AND TURN LEFT INTO FIRST STREET, PROCEED TO T-JUNCTION, TURN RIGHT INTO FEDLER STREET, PROCEED INTO RAILWAY STREET, PROCEED TO DELMAS 3-WAY STOP, TURN LEFT INTO R28, PROCEED PASS UNCLE HARRY'S ROADHOUSE, PROCEED PASS ROBENSON STATION, PROCEED MILLSIDE STATION, DROP OFF AND LOAD, PROCEED TO WESTRAND MINE, DROP OFF AND LOAD, TURN LEFT INTO MONUMENT STREET, PROCEED AND TURN RIGHT INTO STATION STREET, DROP OFF AND LOAD, PROCEED AND TURN LEFT INTO KRUGERSDORP STATION MAIN TAXI RANK, PROCEED AND TURN LEFT INTO MARKET STREET, PROCEED AND TURN LEFT INTO MONUMENT STREET, PROCEED TO ACKERMANS STORE DROP OFF, PROCEED AND TURN LEFT INTO MONUMENT STREET, PROCEED TO KRUGERSDORP STATION MAIN TAXI RANK, DROP OFF AND LOAD.

RETURN ON SAME ROUTE

7.1.1.4. MOHLAKENG MAIN TAXI RANK (@ Four Square shopping complex) (Origin), GREENHILLS/ RANDGATE MAIN TAXI RANK (Destination) - GPWRDMRATOA1624(1001FZ1001G900050244)FROM MOHLAKENG MAIN TAXI RANK AT FOURSQUARE SHOPPING MALL, LOAD, TURN LEFT INTO RALERATA STREET, PROCEED AND EXIT MOHLAKENG TOWNSHIP, TURN LEFT INTO R559, PROCEED AND TURN LEFT INTO R28 PROCEED AND JOIN MAIN REEF ROAD, PROCEED AND PASS RANDFONTEIN TOWN, PROCEED TO CENTRAL SHOPPING COMPLEX, DROP OFF AND LOAD, PROCEED TO DELMAS MILLING COMPNY, DROP OFF AND LOAD, TURN LEFT INTO

CEMETARY ROAD, PROCEED AND TURN RIGHT INTO NOORD STREET, PROCEED OVER THE BRIDGE, PASS HOMESTEAD AVENUE, PROCEED AND TURN LEFT INTO GREENHILL AVENUE, DROP OFF AND LOAD, PROCEED TO GREENHILLS MAIN TAXI RANK, DROP OFF AND LOAD, PROCEED AND TURN RIGHT INTO STEGMAN STREET, DROP OFF AND LOAD, PROCEED AND TURN LEFT INTO UNIE STREET, PROCEED TO RANGRATE SPAR, DROP OFF AND LOAD, TURN LEFT INTO LAZARR STREET, PROCEED INTO 6TH STREET, TURN RIGHT INTO TUBBS STREET, PROCEED AND TURN RIGHT INTO SUTHERLAND, PROCEED AND TURN RIGHT FEDLER STREET, TURN LEFT INTO RANDFONTEIN STATION MAIN TAXI RANK. RETURN BACK USING SAME ROUTE

- 7.1.1.5. MOHLAKENG MAIN TAXI RANK (@ Four Square shopping complex) (Origin), COOKE 1,2 & 3 MINE MINI TAXI RANK (Destination) GPWRDMRATOA1622(1001FZ1001G800050248)FROM MOHLAKENG MAIN TAXI RANK AT FOURSQUARE SHOPPING MALL, LOAD, TURN RIGHT INTO RALERATA STREET, PROCEED PASS MUNICIPALITY OFFICES, PROCEED EXITING MOHLAKENG TOWNSHIP, TURN RIGHT INTO ZUURBEKOM ROAD, PROCEED PASS TOEKOMSRUS, PROCEED PASS MOHLAKENG EXTENSION SEVEN, PROCEED TURN RIGHT INTO COOKE 1 MINI TAXI RANK, DROP OFF AND LOAD, AND TURN BACK TO ZUURBEKOM ROAD, TURN RIGHT INTO ZUURBEKOM ROAD, PROCEED TURN RIGHT INTO ZUURBEKOM ROAD, PROCEED TURN RIGHT INTO COOKE 2 MINI TAXI RANK, DROP OFF AND LOAD, PROCEED TO COOKE 3 MINI TAXI RANK, DROP OFF AND LOAD, PROCEED TO COOKE 3 MINI TAXI RANK, DROP OFF AND LOAD.BACK SAME ROUTE.
- 7.1.1.6. MOHLAKENG MINI TAXI RANK (Origin), LERATONG HOSPITAL MAIN TAXI RANK (Destination) GPWRDMRATOA1603(1001G31001FB10050249)FROM MOHLAKENG MINI RANK AT RALERATA STREET, LOAD,
  PROCEED TO RALERATA STREET, TURN LEFT INTO R559 AND AT 4-WAY STOP TURN RIGHT INTO R28,
  PROCEED TO MAIN REEF ROAD, TURN RIGHT INTO LISTER STREET, DROP OFF AND LOAD AT SIR ALBERT
  HOSPITAL, PROCEED TO BHONGWENI VILLAGE, DROP OFF AND LOAD, PROCEED AND TURN RIGHT INTO OLD
  MAIN REEF ROAD, PROCEED TO AZAADVILLE, DROP OFF AND LOAD, PROCEED PASS POWER STATION, DROP
  OFF AND LOAD AT KAGISO MALL, PROCEED, PROCEED UNTILL T-JUNCTION, TURN RIGHT INTO GEBA ROAD,
  PROCEED TO THE ROBOTS, DROP OFF AND LOAD, TURN LEFT INTO MAIN REEF ROAD. PROCEED AND TURN
  LEFT INTO ADCOCK ROAD, PROCEED AND TURN LEFT INTO LERATONG HOSPITAL MAIN TAXI RANK, DROP
  OFF AND LOAD.
  AND BACK THE SAME ROUTE

ALTERNATIVELY FROM MAIN REEF ROAD, PROCEED PASS LISTER STREET, PROCEED AND TURN RIGHT INTO OLD MAIN REEF ROAD AT UNCLE HARRY'S, PROCEED TO AZAADVILLE, DROP OFF AND LOAD, PROCEED PASS POWER STATION, DROP OFF AND LOAD AT KAGISO MALL, PROCEED, PROCEED UNTILL T-JUNCTION, TURN RIGHT INTO GEBA ROAD, PROCEED TO THE ROBOTS, DROP OFF AND LOAD, TURN LEFT INTO MAIN REEF ROAD. PROCEED AND TURN LEFT INTO ADCOCK ROAD, PROCEED AND TURN LEFT INTO LERATONG HOSPITAL MAIN TAXI RANK, DROP OFF AND LOAD. AND BACK THE SAME ROUTE

AFTER 8:30 AM: DEPARTURE COMMENSES FROM RANDFONTEIN STATION MAIN TAXI RANK AS FOLLOWS: TURN LEFT INTO RAILWAY STREET, PROCEED AND TURN LEFT INTO MAIN REEF ROAD. PROCEED AND TURN RIGHT INTO OLD MAIN REEF, PROCEED TO AZAADVILLE, DROP OFF AND LOAD, PROCEED PASS POWER STATION, DROP OFF AND LOAD AT KAGISO MALL, PROCEED, PROCEED UNTILL T-JUNCTION, TURN RIGHT INTO GEBA ROAD, PROCEED TO THE ROBOTS, DROP OFF AND LOAD, TURN LEFT INTO MAIN REEF ROAD. PROCEED AND TURN LEFT INTO ADCOCK ROAD, PROCEED AND TURN LEFT INTO LERATONG HOSPITAL MAIN TAXI RANK, DROP OFF AND LOAD AND BACK THE SAME ROUTE

- 7.1.1.7. RANDFONTEIN STATION MAIN TAXI RANK (Origin), KRUGERSDORP STATION MAIN TAXI RANK (Destination) GPWRDMRATOA1619(1001G11001GA10050250)FROM RANDFONTEIN STATION MAIN TAXI RANK, LOAD, TURN LEFT INTO RAILWAY STREET, PROCEED TO DELMAS 3-WAY STOP, TURN LEFT INTO R28 PASS UNCLE HARRY'S ROADHOUSE, DROP OFF AND LOAD, PROCEED TO ROBENSON STATION, DROP OFF AND LOAD, PROCEED TO MILLSIDE, DROP OFF AND LOAD, PROCEED TO WESTRAND MINE, DROP OFF AND LOAD, PROCEED AND TURN LEFT INTO MONUMENT STREET, PROCEED AND TURN RIGHT INTO STATION STREET, PROCEED TO KRUGERSDORP STATION RANK, PROCEED AND TURN LEFT INTO MARKET STREET, DROP OFF, PROCEED AND TURN LEFT INTO COMMISSIONER, PROCEED TO ACKERMANS STORE, DROP OFF, PROCEED AND TURN LEFT INTO MONUMENT STREET, PROCEED AND ENTER THE KRUGERSDORP STATION MAIN TAXI RANK, DROP OFF AND LOAD.

  BACK THE SAME ROUTE
- 7.1.1.8. RANDFONTEIN STATION MAIN TAXI RANK (Origin), WESTGATE SHOPPING MALL MAIN TAXI RANK (Destination) GPWRDMRATOA1602(1001G11001GC10050251)FROM RANDFONTEIN STATION MAIN TAXI RANK, LOAD, TURN LEFT INTO RAILWAY STREET, TURN LEFT INTO MAIN REEF ROAD R28 AND PROCEED UNTIL ROBOTS, PROCEED AND JOIN WINDSOR ROAD, PROCEED AND TURN RIGHT INTO MAIN REEF ROAD TO ROODEPOORT, TURN LEFT INTO WILGESPRUIT ROAD, TURN RIGHT INTO WESTGATE SHOPPING COMPLEX AND TURN RIGHT AGAIN INTO THE WESTGATE MALL MAIN TAXI RANK, DROP OFF AND LOAD.RETURN USING SAME ROUTE

- 7.1.1.9. RANDFONTEIN STATION MAIN TAXI RANK (Origin), FINSBURY TEMPORARY ALLOCATED TAXI RANK (Destination) GPWRDMRATOA1612(1001G11001G700050253)FROM RANDFONTEIN STATION MAIN TAXI RANK, LOAD, TURN RIGHT INTO STATION STREET, PROCEED AND TURN RIGHT INTO PEDLER STREET, PROCEED AND TURN RIGHT INTO MERCEDES ROAD, PROCEED AND TURN RIGHT INTO R559, PROCEED UNTIL FOURWAY-STOP, TURN RIGHT KOPER STREET, TURN LEFT INTO AMATOLA STREET, DROP OFF AND LOAD, PROCEED AND TURN RIGHT INTO BLOUBERG STREET, DROP OFF AND LOAD, PROCEED AND TURN LEFT INTO HEXRIVIER, DROP OFF AND LOAD, PROCEED AND TURN RIGHT INTO DRAKENSBURG STREET, DROP OFF AND LOAD, PROCEED TO MARK STREET PASS FINSBURY TAXI RANK, DROP OFF AND LOAD, PROCEED AND TURN LEFT INTO PEACEHEAVEN TAXI RANK, DROP OFF AND LOAD, PROCEED AND TURN RIGHT INTO STATION STREET, DROP OFF AND LOAD, PROCEED TO VLEIKOP, DROP OFF AND LOAD, PROCEED TAXI RANK AND BACK TO RANDFONTEIN STATION MAIN TAXI RANK.
- 7.1.1.1 RANDFONTEIN STATION MAIN TAXI RANK (Origin), WESTONARIA MAIN TAXI RANK (DAVIES STREET) (Destination) GPWRDMRATOA1618(1001G11000VO10050255)FROM RANDFONTEIN STATION MAIN TAXI RANK, LOAD, TURN RIGHT INTO STATION STREET, PROCEED AND TURN LEFT INTO SUTHERLAND STREET, PROCEED AND TURN RIGHT INTO MAIN REEF ROAD PROCEED EXITING RANDFONTEIN TOWN, PROCEED PASS MOHLAKENG, PROCEED PASS DONALDSON DAM, PROCEED PASS BEKKERSDAL ROAD, PROCEED AND TURN RIGHT INTO EDWARD STREET, DROP OFF, PROCEED TO FOURWAY STOP, DROP OFF, PROCEED PASS FOURWAY STOP, PROCEED INTO EDWARD STREET AND ENTER WESTONARIA MAIN TAXI RANK, DROP OFF AND LOAD.

#### **RETURN ROUTE:**

TURN RIGHT INTO FORBES STREET, TURN LEFT INTO BOTHA STREET, TURN RIGHT INTO EDWARDS, AND PROCEED ON SAME ROUTE AS ON FORWARD TRIP FROM HERE ONWARDS.

- 7.1.1.1 RANDFONTEIN MAIN TAXI RANK (Origin), LENASIA MAIN TAXI RANK (JOHANNESBURG) (Destination) GPWRDMRATOA1606(1001G51001FY10050256)FROM RANDFONTEIN STATION MAIN TAXI RANK, LOAD, TURN
  RIGHT INTO STATION STREET, TURN LEFT INTO SUTHERLAND STREET, PROCEED AND TURN RIGHT INTO
  R28, PROCEED AND TURN LEFT INTO R559, PROCEED AND TURN RIGHT INTO R558, PROCEED AND TURN
  LEFT INTO LENASIA ROAD, PROCEED AND CROSS RAILWAY LINE, PROCEED AND TURN RIGHT INTO LENASIA
  DRIVE, DROP OFF, PROCEED AND TURN LEFT INTO ROSE AVENUE, DROP OFF, TURN LEFT INTO LENASIA
  MAIN TAXI RANK. DROP OFF AND LOAD.RETURN SAME ROUTE
- 7.1.1.1 RANDFONTEIN STATION MAIN TAXI RANK (Origin), VEREENIGING MAIN TAXI RANK (Destination) GPWRDMRATOA1611(1001G11001GD10050257)FROM RANDFONTEIN STATION MAIN TAXI RANK, LOAD, TURN
  RIGHT INTO STATION STREET, TURN LEFT INTO SUTHERLAND STREET, PROCEED AND TURN RIGHT INTO
  R28, PROCEED PASS MOHLAKENG TOWNSHIP, PROCEED PASS WESTONARIA, PROCEED PASS POORTJIE,
  PROCEED UNTIL T-JUNCTION, TURN RIGHT INTO GOLDEN HIGHWAY, TURN LEFT INTO MOSHOESHOE
  STREET IMMEDIATELY TURN RIGHT INTO ADAM ROAD, DROP OFF AND LOAD, PROCEED STRAIGHT TO
  SEBOKENG ZONE 14, DROP OFF AND LOAD, PROCEED TO VEREENIGING MAIN TAXI RANK ON BASE 24, DROP
  OFF AND LOAD.RETURN BACK WITH SAME ROUTE.
- 7.1.1.1 RANDFONTEIN STATION MAIN TAXI RANK (Origin), BRANDVLEI MINI TEMPORARY ALLOCATED TAXI RANK (Destination) GPWRDMRATOA1609(1001G11001G600050258)FROM RANDFONTEIN STATION MAIN TAXI RANK, LOAD, TURN RIGHT INTO STATION STREET, TURN LEFT INTO SUTHERLAND STREET, PROCEED TURN LEFT INTO POLLOCK STREET, PROCEED INTO 6TH STREET, PROCEED, TURN RIGHT INTO UNIE STREET IN RANDGATE, DROP OFF AND LOAD, PROCEED TURN LEFT INTO STEGMAN, PROCEED TURN RIGHT INTO BOTHA, PROCEED JOIN R41 PAST MASTER SHOPPING COMPLEX, DROP OFF AND LOAD, PROCEED PAST SUNGATE, DROP OFF AND LOAD, PROCEED PAST ELANDSVLEI DROP OFF AND LOAD, PROCEED PAST RAND RIDGE DROP OFF AND LOAD, PROCEED UP TO FOURWAY STOP, PROCEED PASS BRADVLEI TEMPORARY ALLOCATED TAXI RANK AND TURN LEFT INTO N14, DROP OFF AND LOAD, PROCEED TURN LEFT TO VOLSTRUISE R41, PROCEED PAST BOTHA FARM DROP OFF AND LOAD, RETURN TO BRANVLEI TEMPORARY ALLOCATED TAXI RANK, DROP OFF AND LOAD AND BACK SAME ROUTE TO RANDFONTEIN STATION MAIN TAXI RANK
- 7.1.1.1 RANDFONTEIN STATION MAIN TAXI RANK (Origin), BARAGWANATH MAIN TAXI RANK (JOHANNESBURG) (Destination) GPWRDMRATOA1620(1001G11001GE10050260)FROM RANDFONTEIN STATION MAIN TAXI RANK, LOAD, TURN RIGHT INTO STATION STREET, TURN LEFT INTO SUTHERLAND, PROCEED AND TURN RIGHT INTO R28, PROCEED AND TURN LEFT INTO R559, PROCEED AND TURN LEFT INTO ROODEPOORT ROAD, PROCEED UNTIL T-JUNCTION, TURN RIGHT INTO R558, PROCEED TO PROTEA GLEN, DROP OFF, PROCEED AND TURN LEFT INTO REDCURREN STREET, DROP OFF, PROCEED INTO NDABA ROAD, PROCEED TO T-JUNCTION, DROP

OFF, TURN LEFT INTO OLD POSCHEFSTROOM ROAD, PROCEED AND TURN LEFT INTO BARAGWANATH MAIN TAXI RANK, DROP OFF AND LOAD.

RETURN BACK USING SAME ROUTE.

7.1.1.1 MOHLAKENG MAIN TAXI RANK (@ Four Square shopping complex) (Origin), RANDFONTEIN STATION MAIN TAXI RANK (and Village Street Taxi Rank) (Destination) - GPWRDMRATOA1601(1001FZ1001G000050240)FROM MOHLAKENG FOUR SQUARE MAIN TAXI RANK, LOAD, TURN LEFT INTO RALERATA STREET AND PROCEED THROUGH RALERATA STREET AND TURN LEFT INTO R559, AT 4-WAY STOP TURN RIGHT INTO R28, TURN RIGHT INTO FIRST STREET, PROCEED AND TURN LEFT INTO FEDLER STREET, TURN LEFT INTO RANDFONTEIN STATION MAIN TAXI RANK, DROP OFF AND LOAD.

ALTERNATIVELY AFTER R28, PROCEED AND TURN LEFT INTO SECOND STREET, TURN RIGHT INTO VILLAGE STREET, DROP OFF AND LOAD AT VILLAGE TAXI RANK, PROCEED AND TURN LEFT INTO SUTHERLAND STREET, PROCEED AND TURN RIGHT INTO FEDLER STREET AND TURN LEFT INTO THE RANDFONTEIN STATION MAIN TAXI RANK, DROP OFF AND LOAD.

AND RETURN BACK ON THE SAME ROUTE.

7.1.1.1 MOHLAKENG MAIN TAXI RANK (@ Four Square shopping complex) (Origin), RANDFONTEIN STATION MAIN TAXI RANK ( VIA AUREUS INDUSTRIAL AREA) (Destination) - GPWRDMRATOA1623(1001FZ1001GB00050245)FROM MOHLAKENG MAIN TAXI RANK AT FOUR SQUARE SHOPPING MALL, LOAD, TURN LEFT INTO RALERATA STREET, PROCEED PAST MUNICIPALITY OFFICES, PROCEED EXITING MOHLAKENG LOCATION, TURN LEFT INTO R559, PROCEED AND CROSS R28 FOURWAY-STOP, PROCEED TURN LEFT INTO DODGE STREET, PROCEED TURN LEFT INTO STEYER STREET, PROCEED TO AUREUS, PROCEED TO PANELBEATERS, DROP OFF AND LOAD, PROCEED INTO FEDLER STREET, DROP OFF AND LOAD, PROCEED TURN LEFT INTO THE RANDFONTEIN STATION MAIN TAXI RANK, DROP OFF AND LOAD

ALTERNATIVELY: FROM R559; PROCEED WITH R559 PASS DODGE STREET AND TURN RIGHT INTO BUSSING STREET DROP OFF AND LOAD, PROCEED TO AUREUS, PROCEED AND TURN RIGHT INTO MERCEDES STREET, PROCEED TURN LEFT INTO FEDLER, PROCEED AND TURN LEFT INTO RANDFONTEIN MAIN TAXI RANK, DROP OFF AND LOAD.BACK THE SAME ROUTE

- 7.1.1.1 RANDFONTEIN STATION MAIN TAXI RANK (Origin), CARLETONVILLE MAIN TAXI RANK (Destination) GPWRDMRATOA1613(1001G110000M10050259)FROM RANDFONTEIN STATION MAIN TAXI RANK, LOAD, TURN
  RIGHT INTO STATION STREET, TURN LEFT INTO SUTHERLAND STREET, TURN RIGHT INTO FEDLER, PROCEED
  AND TURN RIGHT INTO MERCEDES ROAD, PROCEED AND TURN RIGHT INTO R559, PROCEED PASS
  FINSBURY, PROCEED PASS HIGHWAY SPAR, PROCEED PASS VLEIKOP, PROCEED AND TURN RIGHT INTO
  R501, PROCEED PASS BLYBANK, PROCEED AND JOIN RAILWAY STREET, PROCEED AND TURN LEFT INTO
  ANNAN ROAD, PROCEED AND TURN RIGHT AT FOURWAY STOP INTO ONYX DRIVE, TURN LEFT INTO
  CARLTONVILLE MAIN TAXI RANK, DROP OFF AND LOAD.RETURN USING SAME ROUTE
- 7.2.) Current List of Routes
- 7.2.1.) Minibus taxi-type service
- 7.2.1.1. MOHLAKENG MAIN TAXI RANK (@ Four Square shopping complex) (Origin), RANDFONTEIN STATION MAIN TAXI RANK (and Village Street Taxi Rank) (Destination) GPWRDMRATOA1601(1001FZ1001G000050240)FROM MOHLAKENG FOUR SQUARE MAIN TAXI RANK, LOAD, TURN LEFT INTO RALERATA STREET AND PROCEED THROUGH RALERATA STREET AND TURN LEFT INTO R559, AT 4-WAY STOP TURN RIGHT INTO R28, TURN RIGHT INTO FIRST STREET, PROCEED AND TURN LEFT INTO FEDLER STREET, TURN LEFT INTO RANDFONTEIN STATION MAIN TAXI RANK, DROP OFF AND LOAD.

ALTERNATIVELY AFTER R28, PROCEED AND TURN LEFT INTO SECOND STREET, TURN RIGHT INTO VILLAGE STREET, DROP OFF AND LOAD AT VILLAGE TAXI RANK, PROCEED AND TURN LEFT INTO SUTHERLAND STREET, PROCEED AND TURN RIGHT INTO FEDLER STREET AND TURN LEFT INTO THE RANDFONTEIN STATION MAIN TAXI RANK, DROP OFF AND LOAD.

AND RETURN BACK ON THE SAME ROUTE.

7.2.1.2. MOHLAKENG MAIN TAXI RANK (@ Four Square shopping complex) (Origin), RANDFONTEIN STATION MAIN TAXI RANK (VIA AUREUS INDUSTRIAL AREA) (Destination) - GPWRDMRATOA1623(1001FZ1001GB00050245)FROM MOHLAKENG MAIN TAXI RANK AT FOUR SQUARE SHOPPING MALL, LOAD, TURN LEFT INTO RALERATA STREET, PROCEED PAST MUNICIPALITY OFFICES, PROCEED EXITING MOHLAKENG LOCATION, TURN LEFT

# **CONTINUES ON PAGE 514 - PART 5**



# Government Gazette Staatskoerant

REPUBLIC OF SOUTH AFRICA REPUBLIEK VAN SUID AFRIKA

Vol. 605

November November 2015

No. 39419

**PART 5 OF 9** 

N.B. The Government Printing Works will not be held responsible for the quality of "Hard Copies" or "Electronic Files" submitted for publication purposes ISSN 1682-5843







AIDS HELPLINE: 0800-0123-22 Prevention is the cure

INTO R559, PROCEED AND CROSS R28 FOURWAY-STOP, PROCEED TURN LEFT INTO DODGE STREET, PROCEED TURN LEFT INTO STEYER STREET, PROCEED TO AUREUS, PROCEED TO PANELBEATERS, DROP OFF AND LOAD, PROCEED INTO FEDLER STREET, DROP OFF AND LOAD, PROCEED TURN LEFT INTO THE RANDFONTEIN STATION MAIN TAXI RANK, DROP OFF AND LOAD

ALTERNATIVELY: FROM R559; PROCEED WITH R559 PASS DODGE STREET AND TURN RIGHT INTO BUSSING STREET DROP OFF AND LOAD, PROCEED TO AUREUS, PROCEED AND TURN RIGHT INTO MERCEDES STREET, PROCEED TURN LEFT INTO FEDLER, PROCEED AND TURN LEFT INTO RANDFONTEIN MAIN TAXI RANK, DROP OFF AND LOAD.BACK THE SAME ROUTE

7.2.1.3. RANDFONTEIN STATION MAIN TAXI RANK (Origin), CARLETONVILLE MAIN TAXI RANK (Destination) GPWRDMRATOA1613(1001G110000M10050259)FROM RANDFONTEIN STATION MAIN TAXI RANK, LOAD, TURN
RIGHT INTO STATION STREET, TURN LEFT INTO SUTHERLAND STREET, TURN RIGHT INTO FEDLER, PROCEED
AND TURN RIGHT INTO MERCEDES ROAD, PROCEED AND TURN RIGHT INTO R559, PROCEED PASS
FINSBURY, PROCEED PASS HIGHWAY SPAR, PROCEED PASS VLEIKOP, PROCEED AND TURN RIGHT INTO
R501, PROCEED PASS BLYBANK, PROCEED AND JOIN RAILWAY STREET, PROCEED AND TURN LEFT INTO
ANNAN ROAD, PROCEED AND TURN RIGHT AT FOURWAY STOP INTO ONYX DRIVE, TURN LEFT INTO
CARLTONVILLE MAIN TAXI RANK, DROP OFF AND LOAD.RETURN USING SAME ROUTE

- 1) AOGPGP0117885 2) JRS MARIBE 7408265310084
- 4) LGPGP0121485 Amendment of Route
- 6)

- 3) 95 MOHAPI STR, MOHLAKENG, RANDFONTEIN, 1759 RANDFONTEIN TAXI OWNERS ASSOCIATION
- 5) 1 x 14 (Seating)
- Gazette Number: GPGWR165 (02 Oct 2015)

- 7.1.) Proposed List of Routes
- 7.1.1.) Minibus taxi-type service
- 7.1.1.1. MOHLAKENG MAIN TAXI RANK (@ Four Square shopping complex) (Origin), RANDFONTEIN STATION MAIN TAXI RANK (and Village Street Taxi Rank) (Destination) GPWRDMRATOA1601(1001FZ1001G000050240)FROM MOHLAKENG FOUR SQUARE MAIN TAXI RANK, LOAD, TURN LEFT INTO RALERATA STREET AND PROCEED THROUGH RALERATA STREET AND TURN LEFT INTO R559, AT 4-WAY STOP TURN RIGHT INTO R28, TURN RIGHT INTO FIRST STREET, PROCEED AND TURN LEFT INTO FEDLER STREET, TURN LEFT INTO RANDFONTEIN STATION MAIN TAXI RANK, DROP OFF AND LOAD.

ALTERNATIVELY AFTER R28, PROCEED AND TURN LEFT INTO SECOND STREET, TURN RIGHT INTO VILLAGE STREET, DROP OFF AND LOAD AT VILLAGE TAXI RANK, PROCEED AND TURN LEFT INTO SUTHERLAND STREET, PROCEED AND TURN RIGHT INTO FEDLER STREET AND TURN LEFT INTO THE RANDFONTEIN STATION MAIN TAXI RANK, DROP OFF AND LOAD.

AND RETURN BACK ON THE SAME ROUTE.

- 7.1.1.2. MOHLAKENG MAIN TAXI RANK (@ Four Square shopping complex) (Origin), GREENHILLS/ RANDGATE MAIN TAXI RANK (Destination) GPWRDMRATOA1624(1001FZ1001G900050244)FROM MOHLAKENG MAIN TAXI RANK AT FOURSQUARE SHOPPING MALL, LOAD, TURN LEFT INTO RALERATA STREET, PROCEED AND EXIT MOHLAKENG TOWNSHIP, TURN LEFT INTO R559, PROCEED AND TURN LEFT INTO R28 PROCEED AND JOIN MAIN REEF ROAD, PROCEED AND PASS RANDFONTEIN TOWN, PROCEED TO CENTRAL SHOPPING COMPLEX, DROP OFF AND LOAD, PROCEED TO DELMAS MILLING COMPNY, DROP OFF AND LOAD, TURN LEFT INTO CEMETARY ROAD, PROCEED AND TURN RIGHT INTO NOORD STREET, PROCEED OVER THE BRIDGE, PASS HOMESTEAD AVENUE, PROCEED AND TURN LEFT INTO GREENHILL AVENUE, DROP OFF AND LOAD, PROCEED TO GREENHILLS MAIN TAXI RANK, DROP OFF AND LOAD, PROCEED AND TURN RIGHT INTO STEGMAN STREET, DROP OFF AND LOAD, PROCEED AND TURN LEFT INTO UNIE STREET, PROCEED TO RANGRATE SPAR, DROP OFF AND LOAD, TURN LEFT INTO LAZAAR STREET, PROCEED INTO 6TH STREET, TURN RIGHT INTO TUBBS STREET, PROCEED AND TURN RIGHT INTO SUTHERLAND, PROCEED AND TURN RIGHT FEDLER STREET, TURN LEFT INTO RANDFONTEIN STATION MAIN TAXI RANK. RETURN BACK USING SAME ROUTE
- 7.1.1.3. MOHLAKENG MAIN TAXI RANK (@ Four Square shopping complex) (Origin), RANDFONTEIN STATION MAIN TAXI RANK (VIA AUREUS INDUSTRIAL AREA) (Destination) GPWRDMRATOA1623(1001FZ1001GB00050245)FROM MOHLAKENG MAIN TAXI RANK AT FOUR SQUARE SHOPPING MALL, LOAD, TURN LEFT INTO RALERATA STREET, PROCEED PAST MUNICIPALITY OFFICES, PROCEED EXITING MOHLAKENG LOCATION, TURN LEFT INTO R559, PROCEED AND CROSS R28 FOURWAY-STOP, PROCEED TURN LEFT INTO DODGE STREET, PROCEED TURN LEFT INTO STEYER STREET, PROCEED TO AUREUS, PROCEED TO PANELBEATERS, DROP OFF AND LOAD, PROCEED INTO FEDLER STREET, DROP OFF AND LOAD, PROCEED TURN LEFT INTO THE RANDFONTEIN STATION MAIN TAXI RANK, DROP OFF AND LOAD

ALTERNATIVELY: FROM R559; PROCEED WITH R559 PASS DODGE STREET AND TURN RIGHT INTO BUSSING STREET DROP OFF AND LOAD, PROCEED TO AUREUS, PROCEED AND TURN RIGHT INTO MERCEDES STREET, PROCEED TURN LEFT INTO FEDLER, PROCEED AND TURN LEFT INTO RANDFONTEIN MAIN TAXI RANK, DROP OFF AND LOAD.BACK THE SAME ROUTE

7.1.1.4. RANDFONTEIN STATION MAIN TAXI RANK (Origin), RIETVLEI EXT 1 & 2 TAXI RANK (Destination) - GPWRDMRATOA1605(1001G11001G400050237)REITVLEI 1

FROM RANDFONTEIN STATION MAIN TAXI RANK, LOAD, TURN LEFT INTO RAILWAY STREET, TURN RIGHT INTO 9TH STREET, TURN LEFT INTO MAIN REEF ROAD, TURN RIGHT INTO R41 ROAD, PROCEED PASS REITVALLEI EXT 2&3, TURN RIGHT INTO SAN PIPER, PROCEED AND TURN LEFT INTO SWANNEVILL MAIN TAXI RANK, DROP OFF AND LOAD.

RETURN USING THE SAME ROUTE.

REITVLEI 2

FROM RANDFONTEIN STATION MAIN TAXI RANK, LOAD TURN LEFT INTO RAILWAY STREET, TURN RIGHT INTO 9TH STREET, TURN LEFT INTO MAIN REEF ROAD, TURN RIGHT INTO R41 ROAD, PROCEED AND TURN RIGHT INTO BASHAAD AVENUE, DROP OFF, TURN RIGHT INTO THIRD AVENUE, DROP OFF, PROCEED AND TURN LEFT INTO REITVALEI MAIN TAXI RANK, DROP OFF AND LOAD BACK THE SAME ROUTE.

7.1.1.5. RANDFONTEIN STATION MAIN TAXI RANK (Origin), PARK CITY MAIN TAXI RANK (Johannesburg) (Destination) - GPWRDMRATOA1604(1001G11000Z710050239)DEPARTURE FROM RANDFONTEIN STATION MAIN TAXI RANK, LOAD, TURN LEFT INTO RAILWAY STREET, PROCEED AND TURN RIGHT INTO NINETH STREET PROCEED AND TURN LEFT INTO R28 (MAIN REEF ROAD) UP TO THE ROBOTS, TURN RIGHT INTO R41, PROCEED AND PASS RIETVALLEI, PROCEED PASS LERATONG FOUR-WAY STOP, PROCEED PASS WITPOORTJIE, PROCEED PASS ROODEPOORT, PROCEED PASS ROBERTVILLE DROP OFF, PROCEED HIGHGATE DROP OFF, PROCEED PASS CRISIS STATION DROP OFF, PROCEED PASS LANGLAAGTE STATION, PROCEED PASS FORDSBURG, DROP OFF, PROCEED INTO MARKET STREET, PROCEED PASS WEST STREET DROP OFF, PROCEED PASS SOUR STREET, PROCEED PASS TO LOVEDAY STREET DROP OFF, PROCEED TO RISSIK STREET, DROP OFF, PROCEED TO KERK STREET DROP OFF, PROCEED AND TURN RIGHT INTO DE VILILERS, TURN LEFT INTO WANDERERS MAIN TAXI RANK, DROP OFF AND LOAD.

RETURN FROM PARK CITY TAXI RANK, TURN LEFT INTO WANDERERS STREET LEFT INTO WOLMARANS, PROCEED AND JOIN SMITH STREET, PROCEED AND JOIN M2 WEST, PROCEED TO MAIN REEF ROAD IN ROODEPOORT, PROCEED TO R41 UP TO RANDFONTEIN MAIN REEF ROAD, TURN LEFT INTO R28, TURN RIGHT INTO 8TH STREET TURN LEFT INTO RAILWAY STREET, TURN RIGHT INTO RANDFONTEIN MAIN TAXI RANK.

7.1.1.6. MOHLAKENG MAIN TAXI RANK (@ Four Square shopping complex) (Origin), KRUGERSDORP STATION MAIN TAXI RANK (Destination) - GPWRDMRATOA1627(1001FZ1001GA10050242)FROM MOHLAKENG FOUR SQUARE MAIN TAXI RANK, LOAD, TURN LEFT INTO RALERATA STREET, PROCEED AND TURN LEFT INTO R559, PROCEED TO FOURWAY STOP, TURN RIGHT INTO R28, PROCEED AND TURN LEFT INTO FIRST STREET, PROCEED TO T-JUNCTION, TURN RIGHT INTO FEDLER STREET, PROCEED INTO RAILWAY STREET, PROCEED TO DELMAS 3-WAY STOP, TURN LEFT INTO R28, PROCEED PASS UNCLE HARRY'S ROADHOUSE, PROCEED PASS ROBENSON STATION, PROCEED MILLSIDE STATION, DROP OFF AND LOAD, PROCEED TO WESTRAND MINE, DROP OFF AND LOAD, TURN LEFT INTO MONUMENT STREET, PROCEED AND TURN RIGHT INTO STATION STREET, DROP OFF AND LOAD, PROCEED AND TURN LEFT INTO KRUGERSDORP STATION MAIN TAXI RANK, PROCEED AND TURN LEFT INTO MARKET STREET, PROCEED AND TURN LEFT INTO COMMISSIONER STREET, PROCEED TO ACKERMANS STORE DROP OFF, PROCEED AND TURN LEFT INTO MONUMENT STREET, PROCEED TO KRUGERSDORP STATION MAIN TAXI RANK, DROP OFF AND LOAD.

# RETURN ON SAME ROUTE

- 7.1.1.7. MOHLAKENG MAIN TAXI RANK (@ Four Square shopping complex) (Origin), COOKE 1,2 & 3 MINE MINI TAXI RANK (Destination) GPWRDMRATOA1622(1001FZ1001G800050248)FROM MOHLAKENG MAIN TAXI RANK AT FOURSQUARE SHOPPING MALL, LOAD, TURN RIGHT INTO RALERATA STREET, PROCEED PASS MUNICIPALITY OFFICES, PROCEED EXITING MOHLAKENG TOWNSHIP, TURN RIGHT INTO ZUURBEKOM ROAD, PROCEED PASS TOEKOMSRUS, PROCEED PASS MOHLAKENG EXTENSION SEVEN, PROCEED TURN RIGHT INTO COOKE 1 MINI TAXI RANK, DROP OFF AND LOAD, AND TURN BACK TO ZUURBEKOM ROAD, TURN RIGHT INTO ZUURBEKOM ROAD, PROCEED TURN RIGHT INTO ZUURBEKOM ROAD, PROCEED TURN RIGHT INTO COOKE 2 MINI TAXI RANK, DROP OFF AND LOAD, PROCEED TO COOKE 3 MINI TAXI RANK, DROP OFF AND LOAD.BACK SAME ROUTE.
- 7.1.1.8. MOHLAKENG MINI TAXI RANK (Origin), LERATONG HOSPITAL MAIN TAXI RANK (Destination) GPWRDMRATOA1603(1001G31001FB10050249)FROM MOHLAKENG MINI RANK AT RALERATA STREET, LOAD,

PROCEED TO RALERATA STREET, TURN LEFT INTO R559 AND AT 4-WAY STOP TURN RIGHT INTO R28, PROCEED TO MAIN REEF ROAD, TURN RIGHT INTO LISTER STREET, DROP OFF AND LOAD AT SIR ALBERT HOSPITAL, PROCEED TO BHONGWENI VILLAGE, DROP OFF AND LOAD, PROCEED AND TURN RIGHT INTO OLD MAIN REEF ROAD, PROCEED TO AZAADVILLE, DROP OFF AND LOAD, PROCEED PASS POWER STATION, DROP OFF AND LOAD AT KAGISO MALL, PROCEED, PROCEED UNTILL T-JUNCTION, TURN RIGHT INTO GEBA ROAD, PROCEED TO THE ROBOTS, DROP OFF AND LOAD, TURN LEFT INTO MAIN REEF ROAD. PROCEED AND TURN LEFT INTO ADCOCK ROAD, PROCEED AND TURN LEFT INTO LERATONG HOSPITAL MAIN TAXI RANK, DROP OFF AND LOAD.

AND BACK THE SAME ROUTE

ALTERNATIVELY FROM MAIN REEF ROAD, PROCEED PASS LISTER STREET, PROCEED AND TURN RIGHT INTO OLD MAIN REEF ROAD AT UNCLE HARRY'S, PROCEED TO AZAADVILLE, DROP OFF AND LOAD, PROCEED PASS POWER STATION, DROP OFF AND LOAD AT KAGISO MALL, PROCEED, PROCEED UNTILL T-JUNCTION, TURN RIGHT INTO GEBA ROAD, PROCEED TO THE ROBOTS, DROP OFF AND LOAD, TURN LEFT INTO MAIN REEF ROAD. PROCEED AND TURN LEFT INTO ADCOCK ROAD, PROCEED AND TURN LEFT INTO LERATONG HOSPITAL MAIN TAXI RANK, DROP OFF AND LOAD.

AND BACK THE SAME ROUTE

AFTER 8:30 AM: DEPARTURE COMMENSES FROM RANDFONTEIN STATION MAIN TAXI RANK AS FOLLOWS: TURN LEFT INTO RAILWAY STREET, PROCEED AND TURN LEFT INTO MAIN REEF ROAD. PROCEED AND TURN RIGHT INTO OLD MAIN REEF, PROCEED TO AZAADVILLE, DROP OFF AND LOAD, PROCEED PASS POWER STATION, DROP OFF AND LOAD AT KAGISO MALL, PROCEED, PROCEED UNTILL T-JUNCTION, TURN RIGHT INTO GEBA ROAD, PROCEED TO THE ROBOTS, DROP OFF AND LOAD, TURN LEFT INTO MAIN REEF ROAD. PROCEED AND TURN LEFT INTO ADCOCK ROAD, PROCEED AND TURN LEFT INTO LERATONG HOSPITAL MAIN TAXI RANK, DROP OFF AND LOAD AND BACK THE SAME ROUTE

- 7.1.1.9. RANDFONTEIN STATION MAIN TAXI RANK (Origin), KRUGERSDORP STATION MAIN TAXI RANK (Destination) GPWRDMRATOA1619(1001G11001GA10050250)FROM RANDFONTEIN STATION MAIN TAXI RANK, LOAD, TURN LEFT INTO RAILWAY STREET, PROCEED TO DELMAS 3-WAY STOP, TURN LEFT INTO R28 PASS UNCLE HARRY'S ROADHOUSE, DROP OFF AND LOAD, PROCEED TO ROBENSON STATION, DROP OFF AND LOAD, PROCEED TO MILLSIDE, DROP OFF AND LOAD, PROCEED TO WESTRAND MINE, DROP OFF AND LOAD, PROCEED AND TURN LEFT INTO MONUMENT STREET, PROCEED AND TURN RIGHT INTO STATION STREET, PROCEED TO KRUGERSDORP STATION RANK, PROCEED AND TURN LEFT INTO MARKET STREET, DROP OFF, PROCEED AND TURN LEFT INTO COMMISSIONER, PROCEED TO ACKERMANS STORE, DROP OFF, PROCEED AND TURN LEFT INTO MONUMENT STREET, PROCEED AND ENTER THE KRUGERSDORP STATION MAIN TAXI RANK, DROP OFF AND LOAD.

  BACK THE SAME ROUTE
- 7.1.1.1 RANDFONTEIN STATION MAIN TAXI RANK (Origin), WESTGATE SHOPPING MALL MAIN TAXI RANK (Destination) GPWRDMRATOA1602(1001G11001GC10050251)FROM RANDFONTEIN STATION MAIN TAXI RANK, LOAD, TURN LEFT INTO RAILWAY STREET, TURN LEFT INTO MAIN REEF ROAD R28 AND PROCEED UNTIL ROBOTS, PROCEED AND JOIN WINDSOR ROAD, PROCEED AND TURN RIGHT INTO MAIN REEF ROAD TO ROODEPOORT, TURN LEFT INTO WILGESPRUIT ROAD, TURN RIGHT INTO WESTGATE SHOPPING COMPLEX AND TURN RIGHT AGAIN INTO THE WESTGATE MALL MAIN TAXI RANK, DROP OFF AND LOAD.RETURN USING SAME ROUTE
- 7.1.1.1 RANDFONTEIN STATION MAIN TAXI RANK (Origin), FINSBURY TEMPORARY ALLOCATED TAXI RANK (Destination) GPWRDMRATOA1612(1001G11001G700050253)FROM RANDFONTEIN STATION MAIN TAXI RANK, LOAD, TURN RIGHT INTO STATION STREET, PROCEED AND TURN RIGHT INTO STATION STREET, PROCEED AND TURN RIGHT INTO FEDLER STREET, PROCEED AND TURN RIGHT INTO MERCEDES ROAD, PROCEED AND TURN RIGHT INTO R559, PROCEED UNTIL FOURWAY-STOP, TURN RIGHT KOPER STREET, TURN LEFT INTO AMATOLA STREET, DROP OFF AND LOAD, PROCEED AND TURN RIGHT INTO BLOUBERG STREET, DROP OFF AND LOAD, PROCEED AND TURN RIGHT INTO DRAKENSBURG STREET, DROP OFF AND LOAD, PROCEED TO MARK STREET PASS FINSBURY TAXI RANK, DROP OFF AND LOAD, PROCEED AND TURN LEFT INTO PEACEHEAVEN TAXI RANK, DROP OFF AND LOAD, TURN RIGHT AND JOIN MARK STREET, PROCEED AND TURN RIGHT INTO STATION STREET, DROP OFF AND LOAD, PROCEED TO VLEIKOP, DROP OFF AND LOAD, PROCEED TAXI RANK AND BACK TO RANDFONTEIN STATION MAIN TAXI RANK.
- 7.1.1.1 RANDFONTEIN STATION MAIN TAXI RANK (Origin), WESTONARIA MAIN TAXI RANK (DAVIES STREET) (Destination) GPWRDMRATOA1618(1001G11000VO10050255)FROM RANDFONTEIN STATION MAIN TAXI RANK, LOAD, TURN RIGHT INTO STATION STREET, PROCEED AND TURN LEFT INTO SUTHERLAND STREET, PROCEED AND TURN RIGHT INTO MAIN REEF ROAD PROCEED EXITING RANDFONTEIN TOWN, PROCEED PASS MOHLAKENG, PROCEED PASS DONALDSON DAM, PROCEED PASS BEKKERSDAL ROAD, PROCEED AND TURN RIGHT INTO EDWARD STREET, DROP OFF, PROCEED TO FOURWAY STOP, DROP OFF, PROCEED PASS

FOURWAY STOP, PROCEED INTO EDWARD STREET AND ENTER WESTONARIA MAIN TAXI RANK, DROP OFF AND LOAD.

#### **RETURN ROUTE:**

TURN RIGHT INTO FORBES STREET, TURN LEFT INTO BOTHA STREET, TURN RIGHT INTO EDWARDS, AND PROCEED ON SAME ROUTE AS ON FORWARD TRIP FROM HERE ONWARDS.

- 7.1.1.1 RANDFONTEIN MAIN TAXI RANK (Origin), LENASIA MAIN TAXI RANK (JOHANNESBURG) (Destination) GPWRDMRATOA1606(1001G51001FY10050256)FROM RANDFONTEIN STATION MAIN TAXI RANK, LOAD, TURN
  RIGHT INTO STATION STREET, TURN LEFT INTO SUTHERLAND STREET, PROCEED AND TURN RIGHT INTO
  R28, PROCEED AND TURN LEFT INTO R559, PROCEED AND TURN RIGHT INTO R558, PROCEED AND TURN
  LEFT INTO LENASIA ROAD, PROCEED AND CROSS RAILWAY LINE, PROCEED AND TURN RIGHT INTO LENASIA
  DRIVE, DROP OFF, PROCEED AND TURN LEFT INTO ROSE AVENUE, DROP OFF, TURN LEFT INTO LENASIA
  MAIN TAXI RANK. DROP OFF AND LOAD.RETURN SAME ROUTE
- 7.1.1.1 RANDFONTEIN STATION MAIN TAXI RANK (Origin), VEREENIGING MAIN TAXI RANK (Destination) GPWRDMRATOA1611(1001G11001GD10050257)FROM RANDFONTEIN STATION MAIN TAXI RANK, LOAD, TURN
  RIGHT INTO STATION STREET, TURN LEFT INTO SUTHERLAND STREET, PROCEED AND TURN RIGHT INTO
  R28, PROCEED PASS MOHLAKENG TOWNSHIP, PROCEED PASS WESTONARIA, PROCEED PASS POORTJIE,
  PROCEED UNTIL T-JUNCTION, TURN RIGHT INTO GOLDEN HIGHWAY, TURN LEFT INTO MOSHOESHOE
  STREET IMMEDIATELY TURN RIGHT INTO ADAM ROAD, DROP OFF AND LOAD, PROCEED STRAIGHT TO
  SEBOKENG ZONE 14, DROP OFF AND LOAD, PROCEED TO VEREENIGING MAIN TAXI RANK ON BASE 24, DROP
  OFF AND LOAD.RETURN BACK WITH SAME ROUTE.
- 7.1.1.1 RANDFONTEIN STATION MAIN TAXI RANK (Origin), BRANDVLEI MINI TEMPORARY ALLOCATED TAXI RANK (Destination) GPWRDMRATOA1609(1001G11001G600050258)FROM RANDFONTEIN STATION MAIN TAXI RANK, LOAD, TURN RIGHT INTO STATION STREET, TURN LEFT INTO SUTHERLAND STREET, PROCEED TURN LEFT INTO POLLOCK STREET, PROCEED INTO 6TH STREET, PROCEED, TURN RIGHT INTO UNIE STREET IN RANDGATE, DROP OFF AND LOAD, PROCEED TURN LEFT INTO STEGMAN, PROCEED TURN RIGHT INTO BOTHA, PROCEED JOIN R41 PAST MASTER SHOPPING COMPLEX, DROP OFF AND LOAD, PROCEED PAST SUNGATE, DROP OFF AND LOAD, PROCEED PAST ELANDSVLEI DROP OFF AND LOAD, PROCEED PAST RAND RIDGE DROP OFF AND LOAD, PROCEED UP TO FOURWAY STOP, PROCEED PASS BRADVLEI TEMPORARY ALLOCATED TAXI RANK AND TURN LEFT INTO N14, DROP OFF AND LOAD AT SUNRISE SUPERMARKERT, PROCEED WITH N14 PAST DENNY'S MUSHROOM, DROP OFF AND LOAD, PROCEED TURN LEFT TO VOLSTRUISE R41, PROCEED PAST BOTHA FARM DROP OFF AND LOAD, RETURN TO BRANVLEI TEMPORARY ALLOCATED TAXI RANK, DROP OFF AND LOAD AND BACK SAME ROUTE TO RANDFONTEIN STATION MAIN TAXI RANK
- 7.1.1.1 RANDFONTEIN STATION MAIN TAXI RANK (Origin), CARLETONVILLE MAIN TAXI RANK (Destination) GPWRDMRATOA1613(1001G110000M10050259)FROM RANDFONTEIN STATION MAIN TAXI RANK, LOAD, TURN
  RIGHT INTO STATION STREET, TURN LEFT INTO SUTHERLAND STREET, TURN RIGHT INTO FEDLER, PROCEED
  AND TURN RIGHT INTO MERCEDES ROAD, PROCEED AND TURN RIGHT INTO R559, PROCEED PASS
  FINSBURY, PROCEED PASS HIGHWAY SPAR, PROCEED PASS VLEIKOP, PROCEED AND TURN RIGHT INTO
  R501, PROCEED PASS BLYBANK, PROCEED AND JOIN RAILWAY STREET, PROCEED AND TURN LEFT INTO
  ANNAN ROAD, PROCEED AND TURN RIGHT AT FOURWAY STOP INTO ONYX DRIVE, TURN LEFT INTO
  CARLTONVILLE MAIN TAXI RANK, DROP OFF AND LOAD.RETURN USING SAME ROUTE
- 7.1.1.1 RANDFONTEIN STATION MAIN TAXI RANK (Origin), BARAGWANATH MAIN TAXI RANK (JOHANNESBURG) (Destination) GPWRDMRATOA1620(1001G11001GE10050260)FROM RANDFONTEIN STATION MAIN TAXI RANK, LOAD, TURN RIGHT INTO STATION STREET, TURN LEFT INTO SUTHERLAND, PROCEED AND TURN RIGHT INTO R28, PROCEED AND TURN LEFT INTO R559, PROCEED AND TURN LEFT INTO ROODEPOORT ROAD, PROCEED UNTIL T-JUNCTION, TURN RIGHT INTO R558, PROCEED TO PROTEA GLEN, DROP OFF, PROCEED AND TURN LEFT INTO REDCURREN STREET, DROP OFF, PROCEED INTO NDABA ROAD, PROCEED TO T-JUNCTION, DROP OFF, TURN LEFT INTO OLD POSCHEFSTROOM ROAD, PROCEED AND TURN LEFT INTO BARAGWANATH MAIN TAXI RANK, DROP OFF AND LOAD.

RETURN BACK USING SAME ROUTE.

- 7.2.) Current List of Routes
- 7.2.1.) Minibus taxi-type service
- 7.2.1.1. MOHLAKENG MAIN TAXI RANK (@ Four Square shopping complex) (Origin), RANDFONTEIN STATION MAIN TAXI RANK (and Village Street Taxi Rank) (Destination) GPWRDMRATOA1601(1001FZ1001G000050240)FROM

MOHLAKENG FOUR SQUARE MAIN TAXI RANK, LOAD, TURN LEFT INTO RALERATA STREET AND PROCEED THROUGH RALERATA STREET AND TURN LEFT INTO R559, AT 4-WAY STOP TURN RIGHT INTO R28, TURN RIGHT INTO FIRST STREET, PROCEED AND TURN LEFT INTO FEDLER STREET, TURN LEFT INTO RANDFONTEIN STATION MAIN TAXI RANK, DROP OFF AND LOAD. RETURN SAME ROUTE

ALTERNATIVELY AFTER R28, PROCEED AND TURN LEFT INTO SECOND STREET, TURN RIGHT INTO VILLAGE STREET, DROP OFF AND LOAD AT VILLAGE TAXI RANK, PROCEED AND TURN LEFT INTO SUTHERLAND STREET, PROCEED AND TURN RIGHT INTO FEDLER STREET AND TURN LEFT INTO THE RANDFONTEIN STATION MAIN TAXI RANK, DROP OFF AND LOAD.

AND RETURN BACK ON THE SAME ROUTE.

- 7.2.1.2. MOHLAKENG MAIN TAXI RANK (@ Four Square shopping complex) (Origin), GREENHILLS/ RANDGATE MAIN TAXI RANK (Destination) - GPWRDMRATOA1624(1001FZ1001G900050244)FROM MOHLAKENG MAIN TAXI RANK AT FOURSQUARE SHOPPING MALL, LOAD, TURN LEFT INTO RALERATA STREET, PROCEED AND EXIT MOHLAKENG TOWNSHIP, TURN LEFT INTO R559, PROCEED AND TURN LEFT INTO R28 PROCEED AND JOIN MAIN REEF ROAD, PROCEED AND PASS RANDFONTEIN TOWN, PROCEED TO CENTRAL SHOPPING COMPLEX, DROP OFF AND LOAD, PROCEED TO DELMAS MILLING COMPNY, DROP OFF AND LOAD, TURN LEFT INTO CEMETARY ROAD, PROCEED AND TURN RIGHT INTO NOORD STREET, PROCEED OVER THE BRIDGE, PASS HOMESTEAD AVENUE, PROCEED AND TURN LEFT INTO GREENHILL AVENUE, DROP OFF AND LOAD, PROCEED TO GREENHILLS MAIN TAXI RANK, DROP OFF AND LOAD, PROCEED AND TURN RIGHT INTO STEGMAN STREET, DROP OFF AND LOAD, PROCEED AND TURN LEFT INTO UNIE STREET, PROCEED TO RANGRATE SPAR, DROP OFF AND LOAD, TURN LEFT INTO LAZAAR STREET, PROCEED INTO 6TH STREET, TURN RIGHT INTO TUBBS STREET, PROCEED AND TURN RIGHT INTO SUTHERLAND, PROCEED AND TURN RIGHT FEDLER STREET, TURN LEFT INTO RANDFONTEIN STATION MAIN TAXI RANK. RETURN BACK USING SAME ROUTE
- 7.2.1.3. MOHLAKENG MAIN TAXI RANK (@ Four Square shopping complex) (Origin), RANDFONTEIN STATION MAIN TAXI RANK ( VIA AUREUS INDUSTRIAL AREA) (Destination) - GPWRDMRATOA1623(1001FZ1001GB00050245)FROM MOHLÀKENG MAIN TAXI RANK AT FOUR SQUARE SHOPPING MALL, LOAD, TURN LEFT INTO RALERÁTA STREET, PROCEED PAST MUNICIPALITY OFFICES, PROCEED EXITING MOHLAKENG LOCATION, TURN LEFT INTO R559, PROCEED AND CROSS R28 FOURWAY-STOP, PROCEED TURN LEFT INTO DODGE STREET, PROCEED TURN LEFT INTO STEYER STREET, PROCEED TO AUREUS, PROCEED TO PANELBEATERS, DROP OFF AND LOAD, PROCEED INTO FEDLER STREET, DROP OFF AND LOAD, PROCEED TURN LEFT INTO THE RANDFONTEIN STATION MAIN TAXI RANK, DROP OFF AND LOAD

ALTERNATIVELY: FROM R559; PROCEED WITH R559 PASS DODGE STREET AND TURN RIGHT INTO BUSSING STREET DROP OFF AND LOAD, PROCEED TO AUREUS, PROCEED AND TURN RIGHT INTO MERCEDES STREET. PROCEED TURN LEFT INTO FEDLER. PROCEED AND TURN LEFT INTO RANDFONTEIN MAIN TAXI RANK, DROP OFF AND LOAD.BACK THE SAME ROUTE

1) AOGPGP0117893 2) M.L.N NHLAPO 5002210218088

3) 5364 PHOMOLONG SECTION, SHARPVILLE, VEREENIGING, 1928 MORNING STAR TAXI **ASSOCIATION** 

4) not available New OL 5) 1 x 22 (Seating)

6)

Gazette Number: GPGWR165 (02 Oct 2015)

- 7.1.) Proposed List of Routes
- 7.1.1.) Minibus taxi-type service
- 7.1.1.1. VEREENIGING TAXIDO JUCTION TAXI RANK (Origin), Maseru Bridge Taxi Rank(Ladybrand) (Destination) -GPSDMMSTA1012(1001|37000VD10051530)FROM VÉREENIGING TAXIDO JUNTION TAXÍ RANK LOAD, PROCEED STRAIGHT INTO STANLEY STREET, TURN LEFT INTO UNION STREET, LEFT INTO VICTORIA STREET, PROCEED STRAIGHT AND JOIN R82, PROCEED STRAIGHT INTO FOURWAY STOP, TURN LEFT INTO R57, PROCEED STRAIGHT AND TURN LEFT INTO LANGMAK STREET PROCEED STRAIGHT AND JOIN R57 TURN RIGHT INTO R707, TURN RIGHT INTO LERATSOANA TAXI RANK DROP OFF AND LOAD , PROCEED STRAIGHT AND TURN RIGHT INTO R707, TURN RIGHT INTO N5, PROCEED STRAIGHT INTO VOORTREKKER STREET, TURN LEFT INTO R707, PROCEED STRAIGHT AND TURN LEFT INTO R708, TURN RIGHT INTO EERSTE STRAAT SUID, PROCEED STRAIGHT AND TURN RIGHT INTO SHELL GARAGE DROP OFF, TURN LEFT INTO EERSTE STREET SUID, TURN RIGHT INTO R708, TURN RIGHT INTO R26, TURN LEFT INTO N8, PROCEED STRAIGHT INTO MASERU RSA BORDER POST DROP OFF AND LOAD AND

RETURN BACK SAME ROUTE TO VEREENIGING TAXIDO JUNCTION TAXI RANK.

7.1.1.2. VEREENIGING TAXIDO JUCTION TAXI RANK (Origin), Ficksburg Bridge Taxi Rank(Ficksburg) (Destination) -

GPSDMMSTA1011A(1001I37000RB10051531)FROM VEREENIGING TAXIDO JUNTION TAXI RANK LOAD, PROCEED STRAIGHT INTO STANLEY STREET, TURN LEFT INTO UNION STREET, LEFT INTO VICTORIA STREET, PROCEED STRAIGHT AND JOIN R82, PROCEED STRAIGHT INTO FOURWAY STOP, TURN LEFT INTO R57, PROCEED STRAIGHT AND TURN LEFT INTO LANGMAK STREET, PROCEED STRAIGHT AND JOIN R57, TURN RIGHT INTO R26, PROCEED STRAIGHT AND TURN RIGHT INTO KERK STREET, TURN RIGHT INTO COMMISIONER STREET, PROCEED STRAIGHT AND JOIN CAMBRIDGE STREET, PROCEED STRAIGHT INTO R26, TURN LEFT AND RIGHT INTO CARLEDONSPOORT BORDER POST DROP OFF, RETURN BACK AND TURN LEFT INTO BLOEM STREET, PROCEED STRAIGHT INTO FICKSBURG RSA BORDER POST TAXI RANK DROP OFF AND LOAD AND RETURN ACK SAME ROUTE TO VEREENIGING TAXIDO JUCTION TAXI RANK.

7.1.1.3. VEREENIGING TAXIDO JUCTION TAXI RANK (Origin), Bethlehem (Bethlehem) (Destination) GPSDMMSTA1002(1001I37203BZ10051532)FROM VEREENIGING TAXIDO JUNTION TAXI RANK LOAD, PROCEED
STRAIGHT INTO STANLEY STREET, TURN LEFT INTO UNION STREET, LEFT INTO VICTORIA STREET,PROCEED
STRAIGHT AND JOIN R82,PROCEED STRAIGHT INTO FOURWAY STOP,TURN LEFT INTO R57,PROCEED
STRAIGHT AND TURN LEFT INTO LANGMAK STREET,PROCEED STRAIGHT AND JOIN R57,TURN RIGHT INTO
R26,PROCEED STRAIGHT AND TURN RIGHT INTO KERK STREET,TURN RIGHT INTO COMMISIONER
STREET,PROCEED STRAIGHT INTO BETHLEHEM TAXI RANK PROCEED STRAIGHT INTO COMMISIONER STREET,
PROCEED STRAIGHT INTO N5,OFF RAMP INTO KESTEL AND LEFT JOIN R57, TURN RIGHT INTO B.P.GARAGE
DROP OFF, PROCEED STRAIGHT AND TURN RIGHT INTO MAMPOI STREET DROP OFF AND LOAD, TURN LEFT
INTO SETSING TAXI RANK DROP AND LOAD.

# ALTERNATIVE RETURN ROUTE:

FROM BETHLEHEM TAXI RANK PROCEED STRAIGHT INTO COMMISIONER STREET, PROCEED STRAIGHT INTO N5, OFF RAMP INTO KESTEL AND LEFT JOIN R57, PROCEED STRAIGHTAN TURN LEFT INTO BURGURS STREET, TURN LEFT INTO NEWTON STREET, TURN LEFT INTO ZAMDELA TAXI RANK DROP OFF, RETURN BACK UNTIL 57, TURN LEFT INTO R57, PROCEED STRAIGHT AND TURN LEFT INTO R82, PROCEED STRAIGHT AND JOIN VICTORIA STREET, TURN RIGHT INTO UNION STREET, TURN RIGHT INTO STANLEY STREET. INTO TURN RIGHT INTO B.P.GARAGE DROP OFF, PROCEED STRAIGHT AND TURN RIGHT INTO MAMPOI STREET DROP OFF AND LOAD, TURN LEFT INTO SETSING TAXI RANK DROP AND LOAD.

#### SECOND ALTERNATIVE RETURN ROUTE:

FROM BETHLEHEM TAXI RANK PROCEED STRAIGHT INTO COMMISIONER STREET, PROCEED STRAIGHT INTO N5, OFF RAMP INTO KESTEL AND LEFT JOIN R57, PROCEED STRAIGHTAN TURN LEFT INTO BURGURS STREET, TURN LEFT INTO NEWTON STREET, TURN LEFT INTO ZAMDELA TAXI RANK DROP OFF, RETURN BACK UNTIL 57, TURN LEFT INTO R57, TURN LEFT INTO VEREEINIGING OFF RAMP, PROCEED STRAIGHT AND TURN RIGHT INTO R59, PROCEED STRAIGHT AND OFF RAMP INTO VOORTREKKER STREET, TURN RIGHT INTO LEWIS STREET, PROCEED STRAIGHT INTO UNION STREET, TURN RIGHT INTO STANLEY STREET.

- 7.1.1.4. VEREENIGING TAXIDO JUCTION TAXI RANK (Origin), Setsing Taxi Rank cnr. Mampoi and Motebang Streets(Phuthaditjhaba) (Destination) GPSDMMSTA1001A(1001I37000X010051533)FROM VEREENIGING TAXIDO JUNTION TAXI RANK LOAD, PROCEED STRAIGHT INTO STANLEY STREET, TURN LEFT INTO UNION STREET, LEFT INTO VICTORIA STREET, PROCEED STRAIGHT AND JOIN R82,PROCEED STRAIGHT INTO FOURWAY STOP, TURN LEFT INTO R57,PROCEED STRAIGHT AND TURN LEFT INTO LANGMAK STREET,PROCEED STRAIGHT AND JOIN R57,TURN RIGHT INTO R26,PROCEED STRAIGHT AND TURN RIGHT INTO KERK STREET,TURN RIGHT INTO COMMISIONER STREET,PROCEED STRAIGHT INTO BETHLEHEM TAXI RANK DROP OFF,TURN LEFT INTO COMMISIONER STREET,PROCEED STRAIGHT INTO R26,PROCEED STRAIGHT INTO N5,OFF RAMP INTO KESTEL STREET,TURN RIGHT INTO R57, PROCEED STRAIGHT AND TURN RGHT INTO MAMPOI STREET,PROCEED STRAIGHT AND TURN LEFT INTO SETSING TAXI RANK AND RETURN BACK SAME ROUTE LOADING AT BETHLEHEM TAXI RANK,AND BACK TO VEREEINGING TAXIDO JUNCTION TAXI RANK.
- 7.1.1.5. VEREENIGING TAXIDO JUCTION TAXI RANK (Origin), Setsing Taxi Rank cnr. Mampoi and Motebang Streets(Phuthaditjhaba) (Destination) GPSDMMSTA1001(1001I37000X010051534)FROM VEREENIGING TAXIDO JUNTION TAXI RANK LOAD, PROCEED STRAIGHT INTO STANLEY STREET, TURN LEFT INTO UNION STREET, LEFT INTO VICTORIA STREET, PROCEED STRAIGHT AND JOIN R82,PROCEED STRAIGHT INTO FOURWAY STOP, TURN LEFT INTO R57,PROCEED STRAIGHT AND TURN LEFT INTO LANGMAK STREET,PROCEED STRAIGHT AND JOIN R57,TURN RIGHT INTO MAMAFUBEDU TAXI RANK IN PETRUS STEYN DROP OFF AND LOAD, RETURN BACK TO R57, PROCEED TO REITS DROP OFF,PROCEED STRAIGHT INTO VOORTREKKER STREET,PROCEED STRAIGHT INTO R57, PROCEED STRAIGHT AND PASS AFRICAN SKOP, PROCEED STRAIGHT AND TURN RIGHT INTO KERSTEL B.P. GARAGE DROP OFF, RETURN BACK TO R57, PROCEED STRAIGHT TURN RIGHT INTO MAMPOI STREET,PROCEED STRAIGHT AND TURN LEFT INTO SETSING TAXI RANK DROP OFF AND LOAD AND RETURN BACK THE SAME ROUTE.
- 7.1.1.6. VEREENIGING TAXIDO JUCTION TAXI RANK (Origin), Senekal Taxi Rank(Senekal) (Destination) GPSDM(MSTA)1003(1001I37000RO10120468)1003 FROM VEREENIGING TAXIDO JUNCTION TAXI RANK LOAD,

PROCEED STRAIGHT INTO STANLEY STREET, TURN LEFT INTO UNION STREET, LEFT INTO VICTORIA STREET, PROCEED STRAIGHT AND JOIN R82, PROCEED STRAIGHT INTO FOURWAY STOP, TURN LEFT INTO R57, PROCEED STRAIGHT AND TURN LEFT INTO LANGMAK STREET, PROCEED STRAIGHT AND JOIN R57, TURN RIGHT INTO R707, TURN RIGHT INTO LERATSOANA TAXI RANK DROP OFF, PROCEED STRAIGHT AND TURN RIGHT INTO R707, TURN RIGHT INTO N5, PROCEED STRAIGHT INTO VOORTREKKER STREET, TURN LEFT INTO WARDEN STREET, TURN LEFT INTO SENEKAL TAXI RANK DROP OFF AND LOAD AND RETURN BACK SAME ROUTE TO VEREENIGING TAXIDO JUNCTION TAXI RANK.

- 7.1.1.7. VEREENIGING TAXIDO JUCTION TAXI RANK (Origin), Lindley (Lindley) (Destination) GPSDM(MSTA)1004(1001I37204VN10120470)1004 FROM VEREENIGING TAXIDO JUNCTION TAXI RANK LOAD,
  PROCEED STRAIGHT INTO STANLEY STREET, TURN LEFT INTO UNION STREET, TURN LEFT INTO VICTORIA
  STREET, PROCEED STRAIGHT AND JOIN R82, PROCEED STRAIGHT INTO FOURWAY STOP, TURN LEFT INTO
  R57, PROCEED STRAIGHT AND TURN LEFT INTO LANGMAK STREET, PROCEED STRAIGHT AND JOIN R57,
  TURN RIGHT INTO R707, TURN RIGHT INTO NTHA STREET, PROCEED STRAIGHT AND TURN LEFT INTO NTHA
  TAXI RANK DROP OFF AND LOAD AND RETURN BACK SAME ROUTE TO VEREENIGING TAXI RANK.
- 7.1.1.8. VEREENIGING TAXIDO JUCTION TAXI RANK (Origin), Thabong (Welkom) (Destination) GPSDM(MSTA)1005(1001137204X010120473)1005 FROM VEREENIGING TAXIDO JUNCTION TAXI RANK LOAD, PROCEED STRAIGHT INTO STANLEY STREET, TURN LEFT INTO UNION STREET, TURN LEFT INTO VICTORIA STREET, PROCEED STRAIGHT AND JOIN R82,PROCEED STRAIGHT AND PASS KOPIES, PROCEED STRAIGHT AND TURN INTO EDENVILLE ROAD, TURN RIGHT AND PASS ROOIVAAL STATION, JORDAN STATION,LESLEY STATION,AMERICA STATION, TURN RIGHT INTO R59, ON RAMP INTO N1 SOUTH, OFF RAMP AND TURN RIGHT INTO R34, PROCEED STRAIGHT AND TURN LEFT INTO MENNIES TAXI RANK DROP OFF, TURN RIGHT INTO R30, TURN LEFT INTO MTHUSI ROAD, PROCEED STRAIGHT AND TURN RIGHT INTO THABONG TAXI RANK DROP OFF AND LOAD AND RETURN BACK SAME ROUTE TO VEREENIGING TAXI RANK.

ALTERNATIVE RETURN ROUTE: FROM VEREENIGING TAXIDO JUNTION TAXI RANK LOAD, PROCEED STRAIGHT INTO STANLEY STREET, TURN LEFT INTO UNION STREET, TURN LEFT INTO VICTORIA STREET, PROCEED STRAIGHT AND JOIN R82, PROCEED STRAIGHT AND PASS KOPIES, PROCEED STRAIGHT AND TURN INTO EDENVILLE ROAD, TURN RIGHT AND PASS ROOIVAAL STATION, JORDAN STATION, LESLEY STATION, AMERICA STATION, TURN RIGHT INTO R59, ON RAMP INTO N1 SOUTH, OFF RAMP AND TURN RIGHT INTO R34, PROCEED STRAIGHT AND TURN LEFT INTO MENNIES TAXI RANK DROP OFF, TURN RIGHT INTO R30,

- 7.1.1.9. VEREENIGING TAXIDO JUCTION TAXI RANK (Origin), Kroonstad Central (Kroonstad) (Destination) GPSDM(MSTA)1006(1001137204XF10120474)1006 FROM VEREENIGING TAXIDO JUNCTION TAXI RANK LOAD, PROCEED STRAIGHT INTO STANLEY STREET, TURN LEFT INTO UNION STREET, TURN LEFT INTO VICTORIA STREET, PROCEED STRAIGHT AND JOIN R82, PROCEED STRAIGHT AND PASS KOPIES, PROCEED STRAIGHT AND TURN INTO EDENVILLE ROAD, TURN RIGHT AND PASS ROOIVAAL STATION, JORDAN STATION, LESLEY STATION, AMERICA STATION, TURN RIGHT INTO R59, ON RAMP INTO N1 SOUTH, OFF RAMP AND TURN RIGHT INTO RIETS STREET, TURN RIGHT INTO RAILWAY STATION STREET, PROCEED STRAIGHT AND TURN LEFT INTO KROONSTAD RAILWAY STATION TAXI RANK DROP OFF AND LOAD AND RETURN BACK SAME ROUTE TO VEREENIGING TAXIDO JUNCTION TAXI RANK.
- 7.1.1.1 VEREENIGING TAXIDO JUCTION TAXI RANK (Origin), Tumahole (Parys) (Destination) GPSDM(MSTA)1007(1001I37203CP10120476)1007 FROM VEREENIGING TAXIDO JUNCTION TAXI RANK LOAD,
  PROCEED STRAIGHT INTO STANLEY STREET, TURN LEFT INTO UNION STREET, PROCEED STRAIGHT AND
  TURN RIGHT INTO LEWIS STREET, TURN LEFT INTO VOORTREKKER STREET, PROCEED STRAIGHT AND
  TURN LEFT INTO R59, PROCEED STRAIGHT AND PASS VAAL PARK, PROCEED STRAIGHT INTO PARYS,
  PROCEED STRAIGHT INTO LOOP STREET, TURN LEFT INTO WESSELS STREET, TURN RIGHT INTO VAN DER
  MERWE, TURN LEFT INTO SHOCHET STREET, TURN LEFT INTO GIBON STREET, PROCEED STRAIGHT INTO
  RAMPAST STREET, TURN LEFT INTO TUMAHOLE TAXI RANK DROP OFF AND LOAD AND RETURN BACK SAME
  ROUTE TO VEREENIGING TAXIDO JUNCTION TAXI RANK.
- 7.1.1.1 VEREENIGING TAXIDO JUCTION TAXI RANK (Origin), Tumahole (Parys) (Destination) GPSDM(MSTA)1007.A1(1001I37203CP10120477)1007.A1 FROM VEREENIGING TAXIDO JUNCTION TAXI RANK
  LOAD, PROCEED STRAIGHT INTO STANLEY STREET, TURN LEFT INTO UNION STREET, PROCEED STRAIGHT
  AND TURN RIGHT INTO LEWIS STREET, TURN LEFT INTO VOORTREKKER STREET, PROCEED STRAIGHT INTO
  R42, OFF RAMP INTO R42, PROCEED STRAIGHT AND TURN RIGHT INTO R59,PR5OCEEFD STRAIGHT INTO
  LOOP STREET, TURN LEFT INTO WESSELS STREET,TURN RIGHT INTO VAN DER MERWE,TURN LEFT INTO
  SHOCHET STREET,TURN LEFT INTO GIBON STREET,PROCEED STRAIGHT INTO RAMPAST STREET,TURN LEFT
  INTO TUMAHOLE TAXI RANK DROP OFF AND LOAD AND RETURN BACK SAME ROUTE TO VEREENIGING
  TAXIDO JUNCTION TAXI RANK.

- 7.1.1.1 VEREENIGING TAXIDO JUCTION TAXI RANK (Origin), Koppies (Ngwathe Rural) (Destination) GPSDM(MSTA)1008(1001I37203CQ10120480)1008 FROM VEREENIGING TAXIDO JUNCTION TAXI RANK LOAD,
  PROCEED STRAIGHT INTO STANLEY STREET, TURN LEFT INTO UNION STREET, TURN LEFT INTO VICTORIA
  STREET, PROCEED STRAIGHT AND JOIN R82, PROCEED STRAIGHT AND TURN LEFT INTO STATION STREET,
  TURN LEFT INTO KOPPIES RAILWAY STATION TAXI RANK DROP OFF AND LOAD AND RETRUN BACK SAME
  ROUTE TO VEREENIGING TAXIDO JUCTION TAXI RANK.
- 7.1.1.1 VEREENIGING TAXIDO JUCTION TAXI RANK (Origin), Heilbron (Heilbron) (Destination) GPSDM(MSTA)1009(1001137204VU10120482)1009 FROM VEREENIGING TAXIDO JUNCTION TAXI RANK LOAD,
  PROCEED STRAIGHT INTO STANLEY STREET, TURN LEFT INTO UNION STREET, LEFT INTO VICTORIA STREET,
  PROCEED STRAIGHT AND JOIN R82, PROCEED STRAIGHT INTO FOURWAY STOP, TURN LEFT INTO R57,
  PROCEED STRAIGHT AND TURN LEFT INTO LANGMAK STREET, TURN LEFT INTO HEIBRON TAXI RANK DROP
  OFF AND LOAD AND RETRUN BACK SAME ROUTE TO VEREENIGING TAXIDO JUNCTION TAXI RANK.
- 7.1.1.1 VEREENIGING TAXIDO JUNCTION TAXI RANK (Origin), Deneysville (Metsimaholo Rural) (Destination) GPSDM(MSTA)1015(1001IW72057310121813)FROM VEREENIGING TAXIDO JUNCTION TAXI RANK LOAD, PROCEED STRAIGHT INTO STANLEY STREET, TURN LEFT INTO UNION STREET, TURN LEFT INTO VICTORIA STREET, PROCEED STRAIGHT AND JOIN R82, PROCEED STRAIGHT TO RICHMOND DROP OFF AND LOAD, PROCEED STRAIGHT TO COUNTRY BUTCHERY DROP OFF LOAD, TURN RIGHT INTO VAAL RACE COURSE DROP OFF AND LOAD, RETURN BACK TO R82, TURN RIGHT INTO R82, TURN LEFT INTO R716, TURN LEFT INTO LETHABO POWER STATION DROP OFF AND LOAD, PROCEED STRAIGHT INTO NEW VAAL VILLAGE DROP OFF AND LOAD, PROCEED STRAIGHT INTO BERTHA VILLAGE DROP OFF AND LOAD, RETURN BACK TO R716, TURN LEFT INTO R716, TURN LEFT INTO HUNTERS FIELD VILLAGE DROP OFF AND LOAD.
  RETURN ROUTE: FROM HUNTERSVILLE TURN RIGHT AND PROCEED STRAIGHT AND TURN RIGHT INTO R82 AND BACK SAME ROUTE TO VEREENIGING TAXIDO JUNCTION TAXI RANK.
- 7.1.1.1 WESTONARIA MAIN TAXI RANK (DAVIES STREET) (Origin), Maseru Bridge Taxi Rank(Ladybrand) (Destination) GPSDMMSTA1014(1000VO7000VD10153402)FROM WESTONARIA ENGEN GARAGE TEMPORARY ALLOCATED TAXI RANK LOAD, PROCEED INTO DA GAMA STREET, TURN LEFT INTO HARLEM STREET, TURN RIHGT INTO VAN RIEBEECK STREET, TURN LEFT INTO NEPTUNUS STREET, TURN RIGHT INTO R28, TURN RIHGT INTO N12, PROCEED STRAIHGT INTO R500, TURN RIHGT INTO BREE STREET AT PARYS, PROCEED AND JOIN R59 TO TO VREEDEFORD AND JOIN VOORTREKER STREET, PROCEED AND JOIN R721 TO KROONSTART, TURN LEFT INTO N1, OFF RAMP FROM N1 INTO R76 TO STEYNSRUS, PROCEED STRAIHGT AND TURN RIHGT INTO R720, PROCEED AND TURN LEFT INTO R708, PROCEED STRAIHGT AND TURN LEFT IN TO N5, JOIN VOORTREKER STREET IN SENEKAL OFF LOAD, TURN BACK TO N5, PROCEED AND TURN LEFT INTO R707, PROCEED STRAIHGT UNTIL MARQUARD DROP OFF, PROCEED AND TURN LEFT INTO R708 TO CLOCOLAN AND TURN RIHGT INTO EERSTE STRAAT SUID AND PROCEED UNTIL SHELL GARAGE DROP OFF, TURN LEFT TO EESTE STRAAT SUID, TURN RIHGT INTO R708, TURN RIHGT INTO R26, PROCEED STRAIHGT TO LADYBRAND AND TURN RIHGT TO JOUBERT STREET, TURN LEFT INTO PIET RETIEF STREET DROP OFF, PROCEED STRAIHGT INTO R26, PROCEED AND TURN LEFT INTO N8, PROCEED STRAIHGT INTO LADYBRAND RSA BORDER TAXI DROP OFF AND LOAD RETURN BACK THE SAME ROUTE TO WESTONAREA TAXI RANK.
- 7.1.1.1 VEREENIGING MAIN TAXI RANK (Origin), Maseru Bridge Taxi Rank(Ladybrand) (Destination) GPSDMMSTA1010(1001GD7000VD10153252)FROM CARLETONVILLE TAXI RANK LOAD, TURN RIGHT INTO ONYX
  DRIVE, TURN RIGHT INTO ANNAN ROAD, PROCEED INTO R500 TURN RIHGT INTO BREE STREET AT PARYS,
  PROCEED AND JOIN R59 TO VREEDEFORD AND JOIN VOORTREKER STREET, PROCEED AND JOIN R721 TO
  KROONSTAD, TURN LEFT INTO N1, OFF RAMP FROM N1 INTO R76 TO STEYNSRUS, PROCEED STRAIHGT AND
  TURN RIGHT INTO R720, PROCEED AND TURN LEFT INTO R708, PROCEED STRAIHGT AND TURN LEFT IN TO
  N5, JOIN VOORTREKER STREET IN SENEKAL OFF LOAD, TURN BACK TO N5, PROCEED AND TURN LEFT INTO
  R707, PROCEED STRAIGHT UNTIL MARQUARD DROP OFF, PROCEED AND TURN LEFT INTO R708 TO
  CLOCOLAN AND TURN RIGHT INTO EERSTE STRAAT SUID AND PROCEED UNTIL SHELL GARAGE DROP OFF,
  TURN LEFT TO EESTE STRAAT SUID, TURN RIGHT INTO R708, TURN RIHGT INTO R26, PROCEED STRAIHGT TO
  MASERU RSA BORDER AND TURN RIGHT TO JOUBERT STREET, TURN LEFT INTO PIET RETIEF STREET DROP
  OFF, PROCEED STRAIHGT INTO R26, PROCEED AND TURN LEFT INTO N8, PROCEED STRAIHGT INTO MASERU
  RSA BORDER TAXI DROP OFF AND LOAD RETURN BACK THE SAME ROUTE TO CARLTONVILLE TAXI RANK.
- 7.1.1.1 CARLETONVILLE MAIN TAXI RANK (Origin), Ficksburg Bridge Taxi Rank(Ficksburg) (Destination) GPSDMMSTA1013(10000M7000RB10153251)FROM CARLETONVILLE TAXI RANK LOAD, TURN RIGHT INTO ONYX
  DRIVE, TURN RIGHT INTO ANNAN ROAD, PROCEED INTO R500 TURN RIGHT INTO BREE STREET AT PARYS,
  PROCEED AND JOIN R59 TO VREEDEFORD AND JOIN VOORTREKER STREET, PROCEED AND JOIN R721 TO
  KROONSTAD, TURN LEFT INTO N1, OFF RAMP FROM N1 INTO R76 TO STEYNSRUS, PROCEED STRAIGHT AND
  TURN RIGHT INTO R720, PROCEED AND TURN LEFT INTO R708, PROCEED STRAIGHT AND TURN
  RIGHT INTO R70, PROCEED STRAIGHT INTO ROSENDAL DROP OFF, PROCEED STRAIGHT AND TURN
  RIGHT INTO R26, TURN LEFT INTO BLOEM STREET, PROCEED STRAIGHT INTO FICKSBURG RSA BORDER

POST, DROP OFF AND LOAD AND RETURN BACK SAME ROUTE TO VEREENIGING TAXIDO JUNCTION TAXIRANK.

7.1.1.1 CARLETONVILLE MAIN TAXI RANK (Origin), Maseru Bridge Taxi Rank(Ladybrand) (Destination) - GPSDMMSTA1011(10000M7000VD10153401)FROM CARLTONVILLE TAXI RANK TURN RIHGT INTO ONYX DRIVE, TURN RIGHT INTO ANNAN ROAD, PROCEED INTO R500, TURN LEFT INTO N12 AND PROCEED STRAIHGT AND TURN RIHGT INTO R28 TO POORTJIE, PROCEED STRAIHGT AND OFF RAMP TO R57 TO VANDERBIJLPARK, PROCEED TO SASOLBURG, PROCEED TO HEILBRON, TURN LEFT INTO LANDMARK STREET, PROCEED AND JOIN R57 TO PIETRUS STYN, TURN RIHGT TO R707 TO LINDLEY, PROCEED PASS ARLINGTON, PROCEED UNTIL T JUNTION AND TURN RIHGT TO N5, PROCEED STRAIHGT AND JOIN VOORTREKER STREET SENEKAL DROP OFF, TURN BACK AND JOIN N5, TURN RIHGT INTO R70, PROCEED TO ROSENDAL DROP OFF, PROCEED AND TURN RIHGT INTO R26, PROCEED AND TURN BACK THE SAME ROUTE TO CARLTONVILLE TAXI RANK.

1) AOGPGP0117894 2) T JACOBS 4508035043080

3) 26 RIETSOL, RUSTEVAAL, VEREEENIGING, 1938 MORNING STAR TAXI ASSOCIATION

4) not available New OL

5) 1 x 21 (Seating)

6)

Gazette Number: GPGWR165 (02 Oct 2015)

- 7.1.) Proposed List of Routes
- 7.1.1.) Minibus taxi-type service
- 7.1.1.1. CARLETONVILLE MAIN TAXI RANK (Origin), Ficksburg Bridge Taxi Rank(Ficksburg) (Destination) GPSDMMSTA1013(10000M7000RB10153251)FROM CARLETONVILLE TAXI RANK LOAD, TURN RIGHT INTO ONYX DRIVE, TURN RIGHT INTO ANNAN ROAD, PROCEED INTO R500 TURN RIGHT INTO BREE STREET AT PARYS, PROCEED AND JOIN R59 TO VREEDEFORD AND JOIN VOORTREKER STREET, PROCEED AND JOIN R721 TO KROONSTAD, TURN LEFT INTO N1, OFF RAMP FROM N1 INTO R76 TO STEYNSRUS, PROCEED STRAIGHT AND TURN RIGHT INTO R720, PROCEED AND TURN LEFT INTO R708, PROCEED STRAIGHT AND TURN LEFT IN TO N5,TURN RIGHT INTO R70, PROCEED STRAIGHT INTO ROSENDAL DROP OFF, PROCEED STRAIGHT AND TURN RIGHT INTO R26, TURN LEFT INTO BLOEM STREET, PROCEED STRAIGHT INTO FICKSBURG RSA BORDER POST, DROP OFF AND LOAD AND RETURN BACK SAME ROUTE TO VEREENIGING TAXIDO JUNCTION TAXI RANK.
- 7.1.1.2. CARLETONVILLE MAIN TAXI RANK (Origin), Maseru Bridge Taxi Rank(Ladybrand) (Destination) GPSDMMSTA1011(10000M7000VD10153401)FROM CARLTONVILLE TAXI RANK TURN RIHGT INTO ONYX DRIVE, TURN RIGHT INTO ANNAN ROAD, PROCEED INTO R500, TURN LEFT INTO N12 AND PROCEED STRAIHGT AND TURN RIHGT INTO R28 TO POORTJIE, PROCEED STRAIGHT AND TURN RIHGT TO N1, PROCEED STRAIHGT AND OFF RAMP TO R57 TO VANDERBIJLPARK, PROCEED TO SASOLBURG, PROCEED TO HEILBRON, TURN LEFT INTO LANDMARK STREET, PROCEED AND JOIN R57 TO PIETRUS STYN, TURN RIHGT TO R707 TO LINDLEY, PROCEED PASS ARLINGTON, PRCOCEED UNTIL T JUNTION AND TURN RIHGT TO N5, PRCOEED STRAIHGT AND JOIN VOORTREKER STREET SENEKAL DROP OFF, TURN BACK AND JOIN N5, TURN RIHGT INTO R70, PROCEED TO ROSENDAL DROP OFF, PROCEED AND TURN RIHGT INTO R26, PROCEED AND TURN LEFT INTO END STREET, PROCEED STRAIHGT INTO FICKSBURG RSA BORDER TAXI RANK DROP OFF AND LOAD, RETURN BACK THE SAME ROUTE TO CARLTONVILLE TAXI RANK.
- 7.1.1.3. WESTONARIA MAIN TAXI RANK (DAVIES STREET) (Origin), Maseru Bridge Taxi Rank(Ladybrand) (Destination) GPSDMMSTA1014(1000VO7000VD10153402)FROM WESTONARIA ENGEN GARAGE TEMPORARY ALLOCATED TAXI RANK LOAD, PROCEED INTO DA GAMA STREET, TURN LEFT INTO HARLEM STREET, TURN RIHGT INTO VAN RIEBEECK STREET, TURN LEFT INTO NEPTUNUS STREET, TURN RIGHT INTO R28, TURN RIHGT INTO N12, PROCEED STRAIHGT INTO R500,TURN RIHGT INTO BREE STREET AT PARYS, PROCEED AND JOIN R59 TO TO VREEDEFORD AND JOIN VOORTREKER STREET, PROCEED AND JOIN R721 TO KROONSTART, TURN LEFT INTO N1, OFF RAMP FROM N1 INTO R76 TO STEYNSRUS, PROCEED STRAIHGT AND TURN RIHGT INTO R720, PROCEED AND TURN LEFT INTO R708, PROCEED STRAIHGT AND TURN LEFT IN TO N5, JOIN VOORTREKER STREET IN SENEKAL OFF LOAD, TURN BACK TO N5, PROCEED AND TURN LEFT INTO R707, PROCEED STRAIHGT UNTIL MARQUARD DROP OFF, PROCEED AND TURN LEFT INTO R708 TO CLOCOLAN AND TURN RIHGT INTO EERSTE STRAAT SUID AND PROCEED UNTIL SHELL GARAGE DROP OFF, TURN LEFT TO EESTE STRAAT SUID, TURN RIHGT INTO R708, TURN RIHGT INTO R26, PROCEED STRAIHGT TO LADYBRAND AND TURN RIHGT TO JOUBERT STREET, TURN LEFT INTO PIET RETIEF STREET DROP OFF, PROCEED STRAIHGT INTO R26, PROCEED AND TURN LEFT INTO N8, PROCEED STRAIHGT INTO LADYBRAND RSA BORDER TAXI DROP OFF AND LOAD RETURN BACK THE SAME ROUTE TO WESTONAREA TAXI RANK.
- 7.1.1.4. VEREENIGING MAIN TAXI RANK (Origin), Maseru Bridge Taxi Rank(Ladybrand) (Destination) GPSDMMSTA1010(1001GD7000VD10153252)FROM CARLETONVILLE TAXI RANK LOAD, TURN RIGHT INTO ONYX

DRIVE, TURN RIGHT INTO ANNAN ROAD, PROCEED INTO R500 TURN RIHGT INTO BREE STREET AT PARYS, PROCEED AND JOIN R59 TO VREEDEFORD AND JOIN VOORTREKER STREET, PROCEED AND JOIN R721 TO KROONSTAD, TURN LEFT INTO N1, OFF RAMP FROM N1 INTO R76 TO STEYNSRUS, PROCEED STRAIHGT AND TURN RIGHT INTO R720, PROCEED AND TURN LEFT INTO R708, PROCEED STRAIHGT AND TURN LEFT IN TO N5, JOIN VOORTREKER STREET IN SENEKAL OFF LOAD, TURN BACK TO N5, PROCEED AND TURN LEFT INTO R707, PROCEED STRAIGHT UNTIL MARQUARD DROP OFF, PROCEED AND TURN LEFT INTO R708 TO CLOCOLAN AND TURN RIGHT INTO EERSTE STRAAT SUID AND PROCEED UNTIL SHELL GARAGE DROP OFF, TURN LEFT TO EESTE STRAAT SUID, TURN RIGHT INTO R708, TURN RIHGT INTO R26, PROCEED STRAIGHT TO MASERU RSA BORDER AND TURN RIGHT TO JOUBERT STREET, TURN LEFT INTO PIET RETIEF STREET DROP OFF, PROCEED STRAIHGT INTO R26, PROCEED AND TURN LEFT INTO N8, PROCEED STRAIHGT INTO MASERU RSA BORDER TAXI DROP OFF AND LOAD RETURN BACK THE SAME ROUTE TO CARLTONVILLE TAXI RANK.

- 7.1.1.5. VEREENIGING TAXIDO JUCTION TAXI RANK (Origin), Maseru Bridge Taxi Rank(Ladybrand) (Destination) GPSDMMSTA1012(1001I37000VD10051530)FROM VEREENIGING TAXIDO JUNTION TAXI RANK LOAD, PROCEED
  STRAIGHT INTO STANLEY STREET, TURN LEFT INTO UNION STREET, LEFT INTO VICTORIA STREET,PROCEED
  STRAIGHT AND JOIN R82,PROCEED STRAIGHT INTO FOURWAY STOP,TURN LEFT INTO R57,PROCEED
  STRAIGHT AND TURN LEFT INTO LANGMAK STREET,PROCEED STRAIGHT AND JOIN R57,TURN RIGHT INTO
  R707,TURN RIGHT INTO LERATSOANA TAXI RANK DROP OFF AND LOAD,PROCEED STRAIGHT AND TURN
  RIGHT INTO R707,TURN RIGHT INTO N5,PROCEED STRAIGHT INTO VOORTREKKER STREET,TURN LEFT INTO
  R707,PROCEED STRAIGHT AND TURN LEFT INTO R708,TURN RIGHT INTO EERSTE STRAAT SUID,PROCEED
  STRAIGHT AND TURN RIGHT INTO SHELL GARAGE DROP OFF,TURN LEFT INTO EERSTE STREET SUID,TURN
  RIGHT INTO R708,TURN RIGHT INTO R26, TURN LEFT INTO N8,PROCEED STRAIGHT INTO MASERU RSA
  BORDER POST DROP OFF AND LOAD AND
  RETURN BACK SAME ROUTE TO VEREENIGING TAXIDO JUNCTION TAXI RANK.
- 7.1.1.6. VEREENIGING TAXIDO JUCTION TAXI RANK (Origin), Ficksburg Bridge Taxi Rank(Ficksburg) (Destination) GPSDMMSTA1011A(1001I37000RB10051531)FROM VEREENIGING TAXIDO JUNTION TAXI RANK LOAD, PROCEED STRAIGHT INTO STANLEY STREET, TURN LEFT INTO UNION STREET, LEFT INTO VICTORIA STREET,PROCEED STRAIGHT AND JOIN R82,PROCEED STRAIGHT INTO FOURWAY STOP,TURN LEFT INTO R57,PROCEED STRAIGHT AND TURN LEFT INTO LANGMAK STREET,PROCEED STRAIGHT AND JOIN R57,TURN RIGHT INTO R26,PROCEED STRAIGHT AND TURN RIGHT INTO KERK STREET,TURN RIGHT INTO COMMISIONER STREET,PROCEED STRAIGHT AND JOIN CAMBRIDGE STREET,PROCEED STRAIGHT INTO R26,TURN LEFT AND RIGHT INTO CARLEDONSPOORT BORDER POST DROP OFF,RETURN BACK AND TURN LEFT INTO R26,TURN LEFT INTO BLOEM STREET,PROCEED STRAIGHT INTO FICKSBURG RSA BORDER POST TAXI RANK DROP OFF AND LOAD AND RETURN ACK SAME ROUTE TO VEREENIGING TAXIDO JUCTION TAXI RANK.
- 7.1.1.7. VEREENIGING TAXIDO JUCTION TAXI RANK (Origin), Bethlehem (Bethlehem) (Destination) GPSDMMSTA1002(1001137203BZ10051532)FROM VEREENIGING TAXIDO JUNTION TAXI RANK LOAD, PROCEED
  STRAIGHT INTO STANLEY STREET, TURN LEFT INTO UNION STREET, LEFT INTO VICTORIA STREET,PROCEED
  STRAIGHT AND JOIN R82,PROCEED STRAIGHT INTO FOURWAY STOP,TURN LEFT INTO R57,PROCEED
  STRAIGHT AND TURN LEFT INTO LANGMAK STREET,PROCEED STRAIGHT AND JOIN R57,TURN RIGHT INTO
  R26,PROCEED STRAIGHT AND TURN RIGHT INTO KERK STREET,TURN RIGHT INTO COMMISIONER
  STREET,PROCEED STRAIGHT INTO BETHLEHEM TAXI RANK DROP OFF AND LOAD,
  RETURN ROUTE:FROM BETHLEHEM TAXI RANK PROCEED STRAIGHT INTO COMMISIONER STREET,
  PROCEED STRAIGHT INTO N5,OFF RAMP INTO KESTEL AND LEFT JOIN R57, TURN RIGHT INTO B.P.GARAGE
  DROP OFF, PROCEED STRAIGHT AND TURN RIGHT INTO MAMPOI STREET DROP OFF AND LOAD, TURN LEFT
  INTO SETSING TAXI RANK DROP AND LOAD.

# ALTERNATIVE RETURN ROUTE:

FROM BETHLEHEM TAXI RANK PROCEED STRAIGHT INTO COMMISIONER STREET, PROCEED STRAIGHT INTO N5, OFF RAMP INTO KESTEL AND LEFT JOIN R57, PROCEED STRAIGHTAN TURN LEFT INTO BURGURS STREET, TURN LEFT INTO NEWTON STREET, TURN LEFT INTO ZAMDELA TAXI RANK DROP OFF, RETURN BACK UNTIL 57, TURN LEFT INTO R57, PROCEED STRAIGHT AND TURN LEFT INTO R82, PROCEED STRAIGHT AND JOIN VICTORIA STREET, TURN RIGHT INTO UNION STREET, TURN RIGHT INTO STANLEY STREET. INTO TURN RIGHT INTO B.P.GARAGE DROP OFF, PROCEED STRAIGHT AND TURN RIGHT INTO MAMPOI STREET DROP OFF AND LOAD, TURN LEFT INTO SETSING TAXI RANK DROP AND LOAD.

# SECOND ALTERNATIVE RETURN ROUTE:

FROM BETHLEHEM TAXI RANK PROCEED STRAIGHT INTO COMMISIONER STREET, PROCEED STRAIGHT INTO N5, OFF RAMP INTO KESTEL AND LEFT JOIN R57, PROCEED STRAIGHTAN TURN LEFT INTO BURGURS STREET, TURN LEFT INTO NEWTON STREET, TURN LEFT INTO ZAMDELA TAXI RANK DROP OFF, RETURN BACK UNTIL 57, TURN LEFT INTO R57, TURN LEFT INTO VEREEINIGING OFF RAMP, PROCEED STRAIGHT AND TURN RIGHT INTO R59, PROCEED STRAIGHT AND OFF RAMP INTO VOORTREKKER STREET, TURN RIGHT INTO LEWIS STREET, PROCEED STRAIGHT INTO UNION STREET, TURN RIGHT INTO STANLEY STREET.

- 7.1.1.8. VEREENIGING TAXIDO JUCTION TAXI RANK (Origin), Setsing Taxi Rank cnr. Mampoi and Motebang Streets(Phuthaditjhaba) (Destination) GPSDMMSTA1001A(1001I37000X010051533)FROM VEREENIGING TAXIDO JUNTION TAXI RANK LOAD, PROCEED STRAIGHT INTO STANLEY STREET, TURN LEFT INTO UNION STREET, LEFT INTO VICTORIA STREET,PROCEED STRAIGHT AND JOIN R82,PROCEED STRAIGHT INTO FOURWAY STOP, TURN LEFT INTO R57,PROCEED STRAIGHT AND TURN LEFT INTO LANGMAK STREET,PROCEED STRAIGHT AND JOIN R57,TURN RIGHT INTO R26,PROCEED STRAIGHT AND TURN RIGHT INTO KERK STREET,TURN RIGHT INTO COMMISIONER STREET,PROCEED STRAIGHT INTO BETHLEHEM TAXI RANK DROP OFF,TURN LEFT INTO COMMISIONER STREET,PROCEED STRAIGHT INTO R26,PROCEED STRAIGHT INTO N5,OFF RAMP INTO KESTEL STREET,TURN RIGHT INTO R57, PROCEED STRAIGHT AND TURN RGHT INTO MAMPOI STREET,PROCEED STRAIGHT AND TURN LEFT INTO SETSING TAXI RANK AND RETURN BACK SAME ROUTE LOADING AT BETHLEHEM TAXI RANK,AND BACK TO VEREEINGING TAXIDO JUNCTION TAXI RANK.
- 7.1.1.9. VEREENIGING TAXIDO JUCTION TAXI RANK (Origin), Setsing Taxi Rank cnr. Mampoi and Motebang Streets(Phuthaditjhaba) (Destination) GPSDMMSTA1001(1001I37000X010051534)FROM VEREENIGING TAXIDO JUNTION TAXI RANK LOAD, PROCEED STRAIGHT INTO STANLEY STREET, TURN LEFT INTO UNION STREET, LEFT INTO VICTORIA STREET, PROCEED STRAIGHT AND JOIN R82,PROCEED STRAIGHT INTO FOURWAY STOP,TURN LEFT INTO R57,PROCEED STRAIGHT AND TURN LEFT INTO LANGMAK STREET,PROCEED STRAIGHT AND JOIN R57,TURN RIGHT INTO MAMAFUBEDU TAXI RANK IN PETRUS STEYN DROP OFF AND LOAD, RETURN BACK TO R57, PROCEED TO REITS DROP OFF,PROCEED STRAIGHT INTO VOORTREKKER STREET,PROCEED STRAIGHT INTO R57, PROCEED STRAIGHT AND PASS AFRICAN SKOP, PROCEED STRAIGHT AND TURN RIGHT INTO KERSTEL B.P. GARAGE DROP OFF, RETURN BACK TO R57, PROCEED STRAIGHT TURN RIGHT INTO MAMPOI STREET,PROCEED STRAIGHT AND TURN LEFT INTO SETSING TAXI RANK DROP OFF AND LOAD AND RETURN BACK THE SAME ROUTE.
- 7.1.1.1 VEREENIGING TAXIDO JUCTION TAXI RANK (Origin), Senekal Taxi Rank(Senekal) (Destination) GPSDM(MSTA)1003(1001I37000RO10120468)1003 FROM VEREENIGING TAXIDO JUNCTION TAXI RANK LOAD,
  PROCEED STRAIGHT INTO STANLEY STREET, TURN LEFT INTO UNION STREET, LEFT INTO VICTORIA STREET,
  PROCEED STRAIGHT AND JOIN R82, PROCEED STRAIGHT INTO FOURWAY STOP, TURN LEFT INTO
  R57,PROCEED STRAIGHT AND TURN LEFT INTO LANGMAK STREET, PROCEED STRAIGHT AND JOIN R57,
  TURN RIGHT INTO R707, TURN RIGHT INTO LERATSOANA TAXI RANK DROP OFF, PROCEED STRAIGHT AND
  TURN RIGHT INTO R707, TURN RIGHT INTO N5,PROCEED STRAIGHT INTO VOORTREKKER STREET, TURN
  LEFT INTO WARDEN STREET, TURN LEFT INTO SENEKAL TAXI RANK DROP OFF AND LOAD AND RETURN
  BACK SAME ROUTE TO VEREENIGING TAXIDO JUNCTION TAXI RANK.
- 7.1.1.1 VEREENIGING TAXIDO JUCTION TAXI RANK (Origin), Lindley (Lindley) (Destination) GPSDM(MSTA)1004(1001I37204VN10120470)1004 FROM VEREENIGING TAXIDO JUNCTION TAXI RANK LOAD,
  PROCEED STRAIGHT INTO STANLEY STREET, TURN LEFT INTO UNION STREET, TURN LEFT INTO VICTORIA
  STREET, PROCEED STRAIGHT AND JOIN R82, PROCEED STRAIGHT INTO FOURWAY STOP, TURN LEFT INTO
  R57, PROCEED STRAIGHT AND TURN LEFT INTO LANGMAK STREET, PROCEED STRAIGHT AND JOIN R57,
  TURN RIGHT INTO R707, TURN RIGHT INTO NTHA STREET, PROCEED STRAIGHT AND TURN LEFT INTO NTHA
  TAXI RANK DROP OFF AND LOAD AND RETURN BACK SAME ROUTE TO VEREENIGING TAXI RANK.
- 7.1.1.1 VEREENIGING TAXIDO JUCTION TAXI RANK (Origin), Thabong (Welkom) (Destination) GPSDM(MSTA)1005(1001137204X010120473)1005 FROM VEREENIGING TAXIDO JUNCTION TAXI RANK LOAD,
  PROCEED STRAIGHT INTO STANLEY STREET, TURN LEFT INTO UNION STREET, TURN LEFT INTO VICTORIA
  STREET, PROCEED STRAIGHT AND JOIN R82,PROCEED STRAIGHT AND PASS KOPIES, PROCEED STRAIGHT
  AND TURN INTO EDENVILLE ROAD, TURN RIGHT AND PASS ROOIVAAL STATION, JORDAN STATION,LESLEY
  STATION,AMERICA STATION, TURN RIGHT INTO R59, ON RAMP INTO N1 SOUTH, OFF RAMP AND TURN RIGHT
  INTO R34, PROCEED STRAIGHT AND TURN LEFT INTO R30, PROCEED STRAIGHT AND TURN LEFT INTO
  MENNIES TAXI RANK DROP OFF, TURN RIGHT INTO R30, TURN LEFT INTO MTHUSI ROAD, PROCEED
  STRAIGHT AND TURN RIGHT INTO THABONG TAXI RANK DROP OFF AND LOAD AND RETURN BACK SAME
  ROUTE TO VEREENIGING TAXI RANK.

ALTERNATIVE RETURN ROUTE: FROM VEREENIGING TAXIDO JUNTION TAXI RANK LOAD, PROCEED STRAIGHT INTO STANLEY STREET, TURN LEFT INTO UNION STREET, TURN LEFT INTO VICTORIA STREET, PROCEED STRAIGHT AND JOIN R82, PROCEED STRAIGHT AND PASS KOPIES, PROCEED STRAIGHT AND TURN INTO EDENVILLE ROAD, TURN RIGHT AND PASS ROOIVAAL STATION, JORDAN STATION, LESLEY STATION, AMERICA STATION, TURN RIGHT INTO R59, ON RAMP INTO N1 SOUTH, OFF RAMP AND TURN RIGHT INTO R34, PROCEED STRAIGHT AND TURN LEFT INTO MENNIES TAXI RANK DROP OFF, TURN RIGHT INTO R30,

7.1.1.1 VEREENIGING TAXIDO JUCTION TAXI RANK (Origin), Kroonstad Central (Kroonstad) (Destination) - GPSDM(MSTA)1006(1001I37204XF10120474)1006 FROM VEREENIGING TAXIDO JUNCTION TAXI RANK LOAD,

PROCEED STRAIGHT INTO STANLEY STREET, TURN LEFT INTO UNION STREET, TURN LEFT INTO VICTORIA STREET, PROCEED STRAIGHT AND JOIN R82, PROCEED STRAIGHT AND PASS KOPIES, PROCEED STRAIGHT AND TURN INTO EDENVILLE ROAD, TURN RIGHT AND PASS ROOIVAAL STATION, JORDAN STATION, LESLEY STATION, AMERICA STATION, TURN RIGHT INTO R59, ON RAMP INTO N1 SOUTH, OFF RAMP AND TURN RIGHT INTO RIETS STREET, TURN RIGHT INTO RAILWAY STATION STREET, PROCEED STRAIGHT AND TURN LEFT INTO KROONSTAD RAILWAY STATION TAXI RANK DROP OFF AND LOAD AND RETURN BACK SAME ROUTE TO VEREENIGING TAXIDO JUNCTION TAXI RANK.

- 7.1.1.1 VEREENIGING TAXIDO JUCTION TAXI RANK (Origin), Tumahole (Parys) (Destination) GPSDM(MSTA)1007(1001I37203CP10120476)1007 FROM VEREENIGING TAXIDO JUNCTION TAXI RANK LOAD,
  PROCEED STRAIGHT INTO STANLEY STREET, TURN LEFT INTO UNION STREET, PROCEED STRAIGHT AND
  TURN RIGHT INTO LEWIS STREET, TURN LEFT INTO VOORTREKKER STREET, PROCEED STRAIGHT AND
  TURN LEFT INTO R59, PROCEED STRAIGHT AND PASS VAAL PARK, PROCEED STRAIGHT INTO PARYS,
  PROCEED STRAIGHT INTO LOOP STREET, TURN LEFT INTO WESSELS STREET, TURN RIGHT INTO VAN DER
  MERWE,TURN LEFT INTO SHOCHET STREET, TURN LEFT INTO GIBON STREET, PROCEED STRAIGHT INTO
  RAMPAST STREET, TURN LEFT INTO TUMAHOLE TAXI RANK DROP OFF AND LOAD AND RETURN BACK SAME
  ROUTE TO VEREENIGING TAXIDO JUNCTION TAXI RANK.
- 7.1.1.1 VEREENIGING TAXIDO JUCTION TAXI RANK (Origin), Tumahole (Parys) (Destination) GPSDM(MSTA)1007.A1(1001I37203CP10120477)1007.A1 FROM VEREENIGING TAXIDO JUNCTION TAXI RANK
  LOAD, PROCEED STRAIGHT INTO STANLEY STREET, TURN LEFT INTO UNION STREET, PROCEED STRAIGHT
  AND TURN RIGHT INTO LEWIS STREET, TURN LEFT INTO VOORTREKKER STREET, PROCEED STRAIGHT INTO
  R42, OFF RAMP INTO R42, PROCEED STRAIGHT AND TURN RIGHT INTO R59,PR5OCEEFD STRAIGHT INTO
  LOOP STREET, TURN LEFT INTO WESSELS STREET,TURN RIGHT INTO VAN DER MERWE,TURN LEFT INTO
  SHOCHET STREET,TURN LEFT INTO GIBON STREET,PROCEED STRAIGHT INTO RAMPAST STREET,TURN LEFT
  INTO TUMAHOLE TAXI RANK DROP OFF AND LOAD AND RETURN BACK SAME ROUTE TO VEREENIGING
  TAXIDO JUNCTION TAXI RANK.
- 7.1.1.1 VEREENIGING TAXIDO JUCTION TAXI RANK (Origin), Koppies (Ngwathe Rural) (Destination) GPSDM(MSTA)1008(1001I37203CQ10120480)1008 FROM VEREENIGING TAXIDO JUNCTION TAXI RANK LOAD,
  PROCEED STRAIGHT INTO STANLEY STREET, TURN LEFT INTO UNION STREET, TURN LEFT INTO VICTORIA
  STREET, PROCEED STRAIGHT AND JOIN R82, PROCEED STRAIGHT AND TURN LEFT INTO STATION STREET,
  TURN LEFT INTO KOPPIES RAILWAY STATION TAXI RANK DROP OFF AND LOAD AND RETRUN BACK SAME
  ROUTE TO VEREENIGING TAXIDO JUCTION TAXI RANK.
- 7.1.1.1 VEREENIGING TAXIDO JUCTION TAXI RANK (Origin), Heilbron (Heilbron) (Destination) GPSDM(MSTA)1009(1001I37204VU10120482)1009 FROM VEREENIGING TAXIDO JUNCTION TAXI RANK LOAD,
  PROCEED STRAIGHT INTO STANLEY STREET, TURN LEFT INTO UNION STREET, LEFT INTO VICTORIA STREET,
  PROCEED STRAIGHT AND JOIN R82, PROCEED STRAIGHT INTO FOURWAY STOP, TURN LEFT INTO R57,
  PROCEED STRAIGHT AND TURN LEFT INTO LANGMAK STREET, TURN LEFT INTO HEIBRON TAXI RANK DROP
  OFF AND LOAD AND RETRUN BACK SAME ROUTE TO VEREENIGING TAXIDO JUNCTION TAXI RANK.
- 7.1.1.1 VEREENIGING TAXIDO JUNCTION TAXI RANK (Origin), Deneysville (Metsimaholo Rural) (Destination) GPSDM(MSTA)1015(1001IW72057310121813)FROM VEREENIGING TAXIDO JUNCTION TAXI RANK LOAD, PROCEED STRAIGHT INTO STANLEY STREET, TURN LEFT INTO UNION STREET, TURN LEFT INTO VICTORIA STREET, PROCEED STRAIGHT AND JOIN R82, PROCEED STRAIGHT TO RICHMOND DROP OFF AND LOAD, PROCEED STRAIGHT TO COUNTRY BUTCHERY DROP OFF LOAD, TURN RIGHT INTO VAAL RACE COURSE DROP OFF AND LOAD, RETURN BACK TO R82, TURN RIGHT INTO R82, TURN LEFT INTO R716, TURN LEFT INTO LETHABO POWER STATION DROP OFF AND LOAD, PROCEED STRAIGHT INTO NEW VAAL VILLAGE DROP OFF AND LOAD, PROCEED STRAIGHT INTO BERTHA VILLAGE DROP OFF AND LOAD, RETURN BACK TO R716, TURN LEFT INTO R716, TURN LEFT INTO HUNTERS FIELD VILLAGE DROP OFF AND LOAD.
  RETURN ROUTE: FROM HUNTERSVILLE TURN RIGHT AND PROCEED STRAIGHT AND TURN RIGHT INTO R82 AND BACK SAME ROUTE TO VEREENIGING TAXIDO JUNCTION TAXI RANK.

1) AOGPGP0117896 2) F.T MAHLANGU 6312105522083 5

3) P.O BOX 339, LANSERIA, LANSERIA, 1748 RANDBURG UNITED LOCAL & LONG DISTANCE

4) not available New OL

5) 1 x 15 (Seating)

6)

Gazette Number: GPGWR165 (02 Oct 2015)

7.1.) Proposed List of Routes

7.1.1.) Minibus taxi-type service

7.1.1.1. DIEPSLOOT MAIN TAXI RANK (Origin), ALEXANDRA PAN AFRICA TAXI RANK (Destination) -

GPCOJ(RULLDTA)7236(1001RE1001NM00058505)7236 FROM DIEPSLOOT TAXI RANK TURN LEFT ON MAIN ROAD AND TURN RIGHT ON R511 PROCEED TO WILLIAM NICOL DR AND TURN LEFT ON WITKOPPEN ROAD AND PROCEED AND TURN ON WOODMEAD DR AND TURN RIGHT ON M1 SOUTH AND TURN LEFT ON MALBORO DR AND TURN ON OLD PRETORIA ROAD AND TURN STRINGO STREET AND TURN RIGHT ON 1ST AVE AND TURN RIGHT ON 3RD STREET INTO ALEXANDRA TAXI RANK. SAME WAY BACK

- 7.1.1.2. Post Office(Lanseria Airport) (Next to Lanseria Airport) (Origin), RANDBURG MALL TAXI RANK @ JAN SMUTS & HENDRICK VERWOERD DRIVE (Destination) GPCOJ(RULLDTA)7225(1000GQ1001L800058504)FROM LANSERIA AIRPORT TAXI RANK TURN LEFT ON R512 PROCEED TO HANS STRYDOM DR AND TURN LEFT ON HILL STREET AND TURN LEFT ON KENT STREET AND TURN RIGHT ON DOVER STREET AND TURN RIGHT ON HENDRICK VERWOERD DR AND TURN LEFT ON JANS SMUTS AND TURN RIGHT INTO RANDBURG MALL TAXI RANK. SAME WAY BACK.
- 7.1.1.3. RANDBURG MAIN TAXI RANK (Origin), Olievenhoutbosch (Olievenhoutbosch) (Destination) GPCOJ(RULLDTA)7222(1001RB135MO400058501)FROM RANDBURG MALL TAXI RANK TURN RIGHT ON JAN
  SMUTS AVE AND TURN RIGHT ON HENDRICK VERWOERD DR PROCEED TO M71 MAIN ROAD TURN LEFT ON
  R55 PROCEED STRAIGHT TO OLIEVENHOUTBOSCH TAXI RANK. SAME WAY BACK
- 7.1.1.4. Zewefontein (Zewefontein) (Origin), JOHANNESBURG METRO MALL TAXI RANK (Destination) GPCOJ(RULLDTA)7220(1000GG1001RW00058500)FROM ZEVENFONTEIN TAXI RANK TURN LEFT ON CEDAR
  ROAD PROCEED STRAIGHT AND LEFT ON WITKOPPEN ROAD AND PROCEED TO RIVONIA ROAD TURN LEFT
  ON N1 NORTH AND TURN RIGHT ON M1 SOUTH ON BEN SCHOEMAN FREEWAY PROCEED AND TURN LEFT ON
  HOUGHTON DR TURN RIGHT LOUIS BOTHA AVE TURN LEFT ON CLAIM STREET TURN RIGHT PLEIN STREET
  AND TURN RIGHT TO QUARTZ TAXI RANK. SAME WAY BACK.
- 7.1.1.5. DIEPSLOOT MAIN TAXI RANK (Origin), RIVONIA (Destination) GPCOJ(RULLDTA)7218(1001RE1001TX00058499)FROM DIEPSLOOT TAXI RANK TURN LEFT ON MAIN ROAD AND
  TURN RIGHT ON R511 PROCEED TO WILLIAM NICOL DR AND TURN LEFT ON WITKOPPEN ROAD TURN RIGHT
  ON RIVONIA ROAD TURN LEFT ON MUTUAL STREET AND TURN LEFT ON RIVONIA BOULEVARD INTO RIVONIA
  MEWS SAME WAY BACK.
- 7.1.1.6. Zewefontein (Zewefontein) (Origin), RANDBURG MALL TAXI RANK @ JAN SMUTS & HENDRICK VERWOERD DRIVE (Destination) GPCOJ(RULLDTA)7216(1000GG1001L800058498)7216 FROM ZEVENFONTEIN TAXI RANK TURN LEFT ON CEDAR ROAD CARRY ON STRAIGHT AND TURN LEFT ON WILLIAM NICOL DR PROCEED AND TURN RIGHT TO MAIN ROAD PROCEED STRAIGHT INTO HENDRICK VERWOERD DR CARRY ON AND TURN LEFT ON JAN SMUTS AVE TURN RIGHT INTO RANDBURG MALL TAXI RANK SAME WAY BACK.
- 7.1.1.7. DIEPSLOOT MAIN TAXI RANK (Origin), FOURWAYS SHOPPING CENTRE MAIN TAXI RANK (Destination) GPCOJ(RULLDTA)7214(1001RE1001LE00058497)7214 FROM DIEPSLOOT TAXI RANK TURN LEFT ON MAIN ROAD
  AND TURN RIGHT ON R511 PROCEED TO WILLIAM NICOL AND TURN LEFT ON LESLIE STREET IN DESIGN
  QUARTER SHOPPING MALL. SAME WAY BACK.
- 7.1.1.8. DIEPSLOOT MAIN TAXI RANK (Origin), JUSKEI PARK (Destination) GPCOJ(RULLDTA)7213.A1(1001RE1001TW00058496)FROM DIEPSLOOT TAXI RANK TURN RIGHT ON MAIN ROAD
  AND TURN RIGHT ON EXT 4 PROCEED TO EXT 9 AND TURN LEFT ON R114 PROCEED TO LION PARK PRODUCE
  AND TURN LEFT ON CEDAR CARRY ON STRAIGHT AND TURN RIGHT ON R564 WITKOPPEN ROAD AND TURN
  LEFT ON PRITCHARD STREET CARRY ON STRAIGHT AND TURN RIGHT ON HYPERON STREET AND TURN LEFT
  ON BELLARIS DR AND DRIVE UP TO BELL AIR SHOPPING MALL SAME WAY BACK.
- 7.1.1.9. DIEPSLOOT MAIN TAXI RANK (Origin), JUSKEI PARK (Destination) GPCOJ(RULLDTA)7213(1001RE1001TW00058495)FROM DIEPSLOOT TAXI RANK TURN LEFT ON MAIN ROAD AND
  TURN RIGHT ON R511 PROCEED TO WILLIAM NICOL DR TURN RIGHT ON R564 WITKOPPEN ROAD PROCEED
  STRAIGHT AND TURN LEFT ON PRITCHARD STREET CARRY ON STRAIGHT AND TURN RIGHT ON HYPERON
  STREET AND TURN LEFT ON BELLARIS DR AND DRIVE UP TO BELL AIR SHOPPING MALL SAME WAY BACK.
- 7.1.1.1 DIEPSLOOT MAIN TAXI RANK (Origin), PLEIN QUARTZ (Destination) GPCOJ(RULLDTA)7209(1001RE1A43VI00058494)FROM DIEPSLOOT TAXI RANK TURN LEFT ON MAIN ROAD AND
  TURN RIGHT ON R511 WILLIAM NICOL DR TURN LEFT ON WITKOPPEN ROAD TURN RIGHT ON RIVONIA ROAD
  AND TURN LEFT N1 NORTH AND TURN RIGHT ON M1 SOUTH PROCEED AND TURN OFF ON JOSLOVO DR AND
  RIGHT INTO LOUIS BOTHA ROAD AND LEFT ON CLAIM STRAIGHT AND RIGHT ON PLEIN STREET TO QUARDTZ
  AND BACK VIA TWIST STREET AND TURN LEFT TO M1 NORTH PROCEED AND TURN LEFT ON CONCRETE
  FREE WAY TO ROODEPORT AND TURN OF ON RIVONIA OFF RAMP TURN RIGHT ON RIVONIA ROAD AND TURN
  LEFT ON WITKOPPEN ROAD PROCEED STRAIGHT AND TURN RIGHT ON MAIN ROAD AND TURN LEFT ON
  LONEHILL BOULEVARD PROCEED TO MURLBARTON DR TURN RIGHT ON R511 TO DIEPSLOOT.
- 7.1.1.1 DIEPSLOOT MAIN TAXI RANK (Origin), Inanda (Kya Sand Road) (Destination) GPCOJ(RULLDTA)7207.A1(1001RE1000GF00058493)7207.A1 FROM DIEPSLOOT TAXI RANK TURN RIGHT ON
  MAIN ROAD AND TURN RIGHT AT EXT 4 AND PROCEED TO EXT 9 TURN LEFT ON R114 CARRY ON STRAIGHT
  AND TURN LEFT ON R512 HANS STRYDOM DR PROCEED STRAIGHT AND TURN LEFT RIVER ROAD IN AND OUT

KYASAND INDUSTRIAL AND TURN LEFT ON HOME STEAD ROAD AND TURN RIGHT SPESBONA ROAD PROCEED TO NORTH ROAD AND RIGHT ON MAIN ROAD AND RIGHT KYASAND ROAD INTO INANDA SAME WAY BACK.

- 7.1.1.1 DIEPSLOOT MAIN TAXI RANK (Origin), Inanda (Kya Sand Road) (Destination) GPCOJRULLDTA)7207(1001RE1000GF00058492)7207 FROM DIEPSLOOT TAXI RANK TURN LEFT ON MAIN ROAD
  TURN RIGHT ON R511 PROCEED TO WILLIAM NICOL DR TURN RIGHT ON R564 WITKOPPEN ROAD PROCEED
  AND TURN RIGHT ON R512 HANSTRYDOM DR AND TURN RIGHT ON RIVER BEND AND TURN LEFT ON HOME
  STEAD ROAD AND TURN LEFT SPESBONA ROAD PROCEED TO NORTH ROAD AND RIGHT ON MAIN ROAD AND
  RIGHT KYASAND ROAD INTO INANDA SAME WAY BACK.
- 7.1.1.1 DIEPSLOOT MAIN TAXI RANK (Origin), RANDBURG MAIN TAXI RANK (Destination) GPCOJ(RULLDTA7206.A2(1001RE1001RB00058491)FROM DIEPSLOOT TAXI RANK TURN LEFT ON MAIN ROAD
  TURN LEFT ON R511 TURN LEFT ON R114 PASS KOELDOE CAFÉ PROCEED STRAIGHT UP TO LION PARK
  SUPER MARKET AND TURN LEFT ON R512 PROCEED STRAIGHT TO HANSTRYDOM DR AND TURN LEFT
  OXFORD AND TURN RIGHT ON MAIN AVE AND TURN LEFT BOND STREET AND TURN RIGHT HENDRICK
  VERWOERD AND TURN LEFT JAN SMUTH AVE AND TURN RIGHT INTO RANDBURG MALL TAXI RANK SAME
  WAY BACK.
- 7.1.1.1 DIEPSLOOT MAIN TAXI RANK (Origin), RANDBURG MAIN TAXI RANK (Destination) GPCOJRULLDTA)7206.A1(1001RE1001RB00058490)FROM DIEPSLOOT TAXI RANK TURN LEFT ON MAIN ROAD
  TURN LEFT ON R511 TURN LEFT ON R114 PASS KOELDOE CAFÉ PROCEED STRAIGHT UP TO LION PARK
  PRODUCE AND TURN LEFT ON CEDAR ROAD CARRY ON STRAIGHT PASS CHARTWELL AND TURN LEFT ON
  WITKOPPEN ROAD AND TURN RIGHT ON WILLIAM NICOL PROCEED AND TURN RIGHT ON MAIN ROAD
  PROCEED TO HENDRICK VERWOERD DR AND TURN LEFT ON JAN SMUTS AVE AND RIGHT INTO RANDBURG
  MALL TAXI RANK SAME WAY BACK.
- 7.1.1.1 RANDBURG MAIN TAXI RANK (Origin), DIEPSLOOT MAIN TAXI RANK (Destination) GPCOJRULLDTA7206(1001RB1001RE00058489)FROM DIEPSLOOT TAXI RANK TURN LEFT ON MAIN ROAD AND
  TURN RIGHT R511 PROCEED STRAIGHT INTO WILLIAM NICOL DR AND TURN RIGHT ON MAIN ROAD PROCEED
  TO HENDRICK VERWOERD DR AND TURN LEFT ON JAN SMUTS AVE TURN RIGHT INTO RANDBURG MALL TAXI
  RANK SAME WAY BACK.
- 7.1.1.1 RANDBURG MAIN TAXI RANK (Origin), Inanda (Kya Sand Road) (Destination) GPCOJRULLDTA7205(1001RB1000GF00058488)FROM RANDURG TAXI MALL LEFT ON JAN SMUTS AVE RIGHT
  ON HENDRICK VERWOERD DR TURN LEFT ON DOVER STREET RIGHT ON MAIN AVE AND LEFT ON OXFORD
  ROAD PROCEED STRAIGHT TO HANS STRYDOM DR AND TURN ON WITKOPPEN ROAD AND LEFT ON RIVER
  BAND ROAD AND LEFT ON VLOOT AND LEFT ON AQULHAS STREET TO BRIDGE TOWN GATE WESTERN SIDE
  AND TURN BACK AGAIN ON RIVER BAND RIGHT AGAIN TO INANDA AND KYASAND INDUSTRIAL AND SAME
  WAY BACK
- 7.1.1.1 RANDBURG MALL TAXI RANK @ JAN SMUTS & HENDRICK VERWOERD DRIVE (Origin), BRIDGETOWN TAXI RANK (Destination) GPCOJ(RTSS--RULLDTA) 6802(1001L81000GC00174762)Start JAN SMUTS AVENUE (c/o JAN SMUTS AV and SELKIRK AV), Continue HENDRIK VERWOERD DRIVE, Continue HENDRIK VERVOERD DRIVE, Turn Right PETER PLACE, Turn Left WILLIAM NICOL DRIVE, Turn Right BALLYCLARE DRIVE, Turn Left OUTSPAN ROAD, Turn Left RIVONIA ROAD, Turn Right ALON ROAD, Turn Left EAST ROAD, Turn Right RIDGEWAY DRIVE, Turn Left BLACKFORD ROAD, Turn Left BOWLING AVENUE, Backtrack BOWLING AVENUE, Turn Left KELVIN DRIVE, Turn Left WOODLANDS DRIVE, End (c/o WOODLANDS Dr and WESTERN Rd)

# **RETURN ROUTE**

Start WOODLANDS DRIVE (c/o WOODLANDS Dr and WESTERN Rd), Turn Right KELVIN DRIVE, Turn Right BOWLING AVENUE, Backtrack BOWLING AVENUE, Turn Right BLACKFORD ROAD, Turn Right RIDGEWAY DRIVE, Turn Left EAST ROAD, Turn Right ALON ROAD, Turn Left RIVONIA ROAD, Turn Right OUTSPAN ROAD, Turn Right BALLYCLARE DRIVE, Turn Left WILLIAM NICOL DRIVE, Turn Right PETER PLACE, Turn Left HENDRIK VERVOERD DRIVE, Continue HENDRIK VERWOERD DRIVE, Continue JAN SMUTS AVENUE, End (c/o JAN SMUTS AV and SELKIRK Av)

7.1.1.1 RANDBURG MALL TAXI RANK @ JAN SMUTS & HENDRICK VERWOERD DRIVE (Origin), BRIDGETOWN TAXI RANK (Destination) - GPCOJ(RTSS-RULLDTA)6801(1001L81000GC00174772)Start JAN SMUTS AVENUE (c/o JAN SMUTS AV and SELKIRK AV), Continue HENDRIK VERWOERD DRIVE, Continue HENDRIK VERVOERD DRIVE, Turn Left HOMESTEAD AVENUE, Turn Right BRYANSTON DRIVE, Turn Left GROSVENOR ROAD, Continue DOUGLAS ROAD, Turn Left WITKOPPEN ROAD, Turn Right MARKET STREET, Turn Left GOVERNMENT ROAD, Turn Right CONDUIT STREET, Turn Left OOSTERLAND AVENUE, Turn Left REIGER AVENUE, Continue TEUTON AVENUE, Turn Right DROMMEDARIS AVENUE, Turn Left AGULHAS ROAD, Turn Right VLOOT STREET, Backtrack VLOOT STREET, Turn Left AGULHAS ROAD, End (c/o AGULHAS Rd and SEAFARER Place)

# RETURN ROUTE

Start AGULHAS ROAD (c/o AGULHAS Rd and SEAFARER Place), Turn Right DROMMEDARIS AVENUE, Turn Left TEUTON AVENUE, Continue REIGER AVENUE, Turn Right OOSTERLAND AVENUE, Turn Right CONDUIT STREET, Turn Left GOVERNMENT ROAD, Turn Right MARKET STREET, Turn Left WITKOPPEN ROAD, Turn Right DOUGLAS

ROAD, Continue GROSVENOR ROAD, Turn Left BRYANSTON DRIVE, Continue HOMESTEAD AVENUE, Turn Right HENDRIK VERVOERD DRIVE, Continue HENDRIK VERWOERD DRIVE, Continue JAN SMUTS AVENUE, End (c/o JAN SMUTS AV and SELKIRK AV)

7.1.1.1 RANDBURG MALL TAXI RANK @ JAN SMUTS & HENDRICK VERWOERD DRIVE (Origin), KYALAMI (Destination) - GPCOJ(RTSS-RULLDTA)6808(1001L81001TY00174770)Start JAN SMUTS AVENUE (c/o JAN SMUTS AV and SELKIRK AV), Turn Left REPUBLIC ROAD, Turn Left WILLIAM NICOL DRIVE, Turn Right BALLYCLARE DRIVE, Turn Left COLERAINE DRIVE, Turn Right EAST PONT ROAD, Continue SEVENTH AVENUE, Turn Left RIVONIA ROAD, Turn Right NAIVASHA ROAD, Continue NAIVASHA ROAD, Turn Right MALINDI ROAD, Turn Left KIPLING ROAD, Turn Right BOVENEY ROAD, Turn Right DYTCHLEY ROAD, End (c/o DYTCHLEY Rd and PITTS AV)

#### **RETURN ROUTE**

Start DYTCHLEY ROAD (c/o DYTCHLEY Rd and PITTS Av), Turn Left BOVENEY ROAD, Turn Left KIPLING ROAD, Turn Right MALINDI ROAD, Turn Left NAIVASHA ROAD, Continue NAIVASHA ROAD, Turn Left RIVONIA ROAD, Turn Right SEVENTH AVENUE, Turn Left COLERAINE DRIVE, Turn Right BALLYCLARE DRIVE, Turn Left WILLIAM NICOL DRIVE, Turn Right REPUBLIC ROAD, Turn Right JAN SMUTS AVENUE, End (c/o JAN SMUTS AV and SELKIRK Av)

- 7.1.1.2 RANDBURG MALL TAXI RANK @ JAN SMUTS & HENDRICK VERWOERD DRIVE (Origin), RIVONIA (Destination) GPCOJRTSS 6807(1001L81001TX00174769)Start JAN SMUTS AVENUE (c/o JAN SMUTS AV and SELKIRK AV), Continue HENDRIK VERWOERD DRIVE, Continue HENDRIK VERVOERD DRIVE, Turn Right PETER PLACE, Turn Left WILLIAM NICOL DRIVE, Turn Right BALLYCLARE DRIVE, Turn Left OUTSPAN ROAD, Turn Left RIVONIA ROAD, End (c/o RIVONIA and WITKOPPEN Rd)
- 7.1.1.2 RANDBURG MALL TAXI RANK @ JAN SMUTS & HENDRICK VERWOERD DRIVE (Origin), JUSKEI PARK (Destination) GPCOJ(RTSS-RULLDTA)6806(1001L81001TW00174767)Start JAN SMUTS AVENUE (c/o JAN SMUTS AV and SELKIRK AV), Continue HENDRIK VERWOERD DRIVE, Continue HENDRIK VERVOERD DRIVE, Turn Left HOMESTEAD AVENUE, Continue CUMBERLAND AVENUE, Turn Left GROSVENOR ROAD, Continue DOUGLAS ROAD, Turn Left LESLIE AVENUE, Continue MANGAAN STREET, Turn Right JUWEEL STREET, Turn Left PLATINA STREET, Turn Right BIOKSIET STREET, Continue MAUDEHURST STREET, Turn Left CHURCH STREET, End (c/o CHURCH St and CHRISTO Av)
- 7.1.1.2 RANDBURG MALL TAXI RANK @ JAN SMUTS & HENDRICK VERWOERD DRIVE (Origin), MANOR-BAKER / FERNDALE (RANDBURG MALL TAXI RANK (Destination) GPCOJ(RTSS-RULLDTA)6805(1001L81001TV00174766)Start ISIPINGO ROAD (c/o ISIPINGO and HLUHLUWE Rd), Backtrack ISIPINGO ROAD, Turn Right BRACKENHILL ROAD, Turn Right UMHLANGA AVENUE, Turn Right WITKOPPEN ROAD, Turn Left MAIN ROAD, Continue HENDRIK VERVOERD DRIVE, Continue HENDRIK VERWOERD DRIVE, End (c/o JAN SMUTS Av and HENDRIK VERWOERD Dr)
- 7.1.1.2 RANDBURG MALL TAXI RANK @ JAN SMUTS & HENDRICK VERWOERD DRIVE (Origin), OLIVE DALE MOTORS TAXI RANK (Christo Street (Next to BP Garage)) (Destination) GPCOJRTSS 6804(1001L81000GB00174765)Start ISIPINGO ROAD (c/o ISIPINGO and HLUHLUWE Rd), Backtrack ISIPINGO ROAD, Turn Right BRACKENHILL ROAD, Turn Right UMHLANGA AVENUE, Turn Right WITKOPPEN ROAD, Turn Left MAIN ROAD, Continue HENDRIK VERVOERD DRIVE, Continue HENDRIK VERWOERD DRIVE, End (c/o JAN SMUTS Av and HENDRIK VERWOERD Dr)
- 7.1.1.2 RANDBURG MALL TAXI RANK @ JAN SMUTS & HENDRICK VERWOERD DRIVE (Origin), GALLO MANOR TAXI RANK (Bowling and Letaba RD) (Destination) GPCOJ(RTSS-RULLDTA) 6803(1001L810001500174763)Start JAN SMUTS AVENUE (c/o JAN SMUTS AV and SELKIRK AV), Turn Right HENDRIK VERWOERD DRIVE, Continue HENDRIK VERVOERD DRIVE, Turn Left HOMESTEAD AVENUE, Turn Right BRYANSTON DRIVE, Turn Left GROSVENOR ROAD, Continue DOUGLAS ROAD, Turn Left LESLIE AVENUE, Continue MANGAAN STREET, Turn Right JUWEEL STREET, Turn Left PLATINA STREET, Turn Right BIOKSIET STREET, Continue MAUDEHURST STREET, Turn Left CHURCH STREET, Turn Right CHRISTO AVENUE, Turn Left PRES FOUCHE DRIVE, Continue PRES FOUCHE ROAD, Backtrack PRES FOUCHE ROAD, Continue PRES FOUCHE DRIVE, Turn Left WINDISOR WAY AVENUE, Turn Right BLANDFORD ROAD, Turn Left BELLAIRS DRIVE, End (c/o BELLAIRS Dr and HANS STRIJDOM Dr)

# RETURN ROUTE

Start BELLAIRS DRIVE (c/o BELLAIRS Dr and HANS STRIJDOM Dr), Turn Right BLANDFORD ROAD, Turn Left WINDISOR WAY AVENUE, Turn Right PRES FOUCHE DRIVE, Continue PRES FOUCHE ROAD, Backtrack PRES FOUCHE ROAD, Continue PRES FOUCHE DRIVE, Turn Right CHRISTO AVENUE, Turn Left CHURCH STREET, Turn Right MAUDEHURST STREET, Continue BIOKSIET STREET, Turn Left PLATINA STREET, Turn Right JUWEEL STREET, Turn Left MANGAAN STREET, Continue LESLIE AVENUE, Turn Right DOUGLAS ROAD, Continue GROSVENOR ROAD, Turn Right BRYANSTON DRIVE, Continue HOMESTEAD AVENUE, Turn Right HENDRIK VERVOERD DRIVE, Continue HENDRIK VERWOERD DRIVE, Turn Left JAN SMUTS AVENUE, End (c/o JAN SMUTS AV and SELKIRK AV)

7.1.1.2 DIEPSLOOT MAIN TAXI RANK (Origin), Atteridgeville (Pretoria) (Destination) GPCOJ(RULLDTA)7258(1001RE1205TT10127147)FROM DIEPSLOOT TAXI RANK TURN LEFT ON MAIN RD AND
TURN LEFT ON R511 AND TURN LEFT ON HARTEBEESPORT RD, PROCEED STRAIGHT AND TURN RIGHT ON
SCHURVEBERG RD CARRY ON STRAIGHT INTO INFORMAL SETTLEMENT. SAME WAY BACK

- 7.1.1.2 DIEPSLOOT MAIN TAXI RANK (Origin), Sunnnghill (Midrand / Ivory Park) (Destination) GPCOJ(RULLDTA)7249(1001RE1205J700127036)FROM DIEPSLOOT TAXI RANK TURN RIGHT ON R511 PROCEED
  AND TURN LEFT ON ERLING ROAD, TURN LEFT ON LYNX ROAD, TURN RIGHT ON CARACAL ROAD AND TURN
  LEFT ON M71, CARRY ON STRAIGHT AND TURN RIGHT ON M55, PROCEED PASS KYALAMI AND TURN RIGHT
  ON SHAKESPEAR ROAD, TURN LEFT ON MAIN ROAD PROCEED TO MALINDI ROAD AND PROCEED INTO
  LEEUWKOP ROAD TURN LEFT ON TANA ROAD PROCEED TO NAIVASHA ROAD AT SUNNINGHILL SHOPPING
  COMPLEX SAME WAY BACK.
- 7.1.1.2 DIEPSLOOT MAIN TAXI RANK (Origin), CENTURION TAXI RANK (Destination) GPCOJ(RULLDTA)7248(1001RE1001KT10127035)FROM DIEPSLOOT TAXI RANK TURN LEFT ON MAIN RD AND
  TURN LEFT R511 AND TURN RIGHT ON R114 AND TURN LEFT ON GARDEN ROSS WEST STR AND PROCEED
  STRAIGHT AND JOINT R114 PROCEED INTO KNOPPIESLAAGTE SECTION PROCEED IN AND OUT WIERDPARK
  TAXI RANK, SAME WAY BACK.
- 7.1.1.2 Randburg (Sandton / Rosebank) (Origin), PRETORIA MARABASTAD STATION MAIN TAXI RANK (Destination) GPCOJ(RULLDTA)7247(1205HG1001QC10127033)FROM SANDSPRUIT TAXI RANK TURN RIGHT ON M67 PETER RD PROCEED AND TURN RIGHT ON R114 CARRY ON STRAIGHT PASS KOELDOE CAFÉ TURN LEFT ON R511 PROCEED STRAIGHT ON M34 PASS ERASMIA AND TURN LEFT ON R55 AND TURN RIGHT ON CHURCH STR AND TURN LEFT ON BOSMAN STR AND TURN RIGHT VERMIULEN STR AND TURN LEFT ON VANDERVALT STR AND TURN LEFT ON BLOOD STR STRAIGHT AND TURN RIGHT ON COWIE STR PROCEED TO MARABASTAD TAXI RANK. SAME WAY BACK.
- 7.1.1.2 Randburg (Sandton / Rosebank) (Origin), RANDBURG MAIN TAXI RANK (Destination) GPCOJ(RULLDTA)7259(1205HG1001RB00127149)FROM COSMO CITY TAXI RANK TURN LEFT ON UNITED
  STATES OF AMERICA DRIVE, TURN LEFT ON SOUTH AFRICA DRIVE, TURN RIGHT ON R512 HANS STRIJDOM
  DRIVE PROCEED STRAIGHT AND TURN LEFT ON HILL STR AND TURN RIGHT ON KENT STR AND TURN LEFT
  ON HARLEY STR AND TURN LEFT ON HENDRICK VERWOERD DR PROCEED AND TURN LEFT ON JAN SMUTS
  AVE AND TURN RIGHT INTO RANDURG MALL TAXI RANK. SAME WAY BACK.
- 7.1.1.3 Randburg (Sandton / Rosebank) (Origin), Strijdompark A (Hans Strijdom Dr) (Destination) GPCOJ(RULLDTA)7260(1205HG1000GA00127150)FROM COSMO CITY TAXI RANK TURN LEFT ON UNITED
  STATES OF AMERICA DRIVE, TURN LEFT ON SOUTH AFRICA DRIVE, TURN RIGHT ON R512 HANS STRIJDOM
  DRIVE PROCEED STRAIGHT OVER THE FREE WAY AND TURN RIGHT ON CR. SWART DR AND LEFT ON
  GERHARDUS STR INTO STRIJDOM PARK TAXI RANK. SAME WAY BACK.
- 7.1.1.3 Randburg (Sandton / Rosebank) (Origin), Pretoria West (Pretoria) (Destination) GPCOJ(RULLDTA)7257(1205HG1205UD10127144)FROM COSMO CITY TAXI RANK TURN LEFT ON UNITED
  STATES OF AMERICA DRIVE, TURN LEFT ON SOUTH AFRICA DRIVE, TURN LEFT ON R512 HANS STRIJDOM
  DRIVE PROCEED STRAIGHT AND TURN RIGHT ON R104 CHURCH STR AND TURN RIGHT ON SOCISO STR AND
  TURN LEFT ON KHOZA STR AND TURN LEFT ON KALAFONG RD PROCEED TO KALAFONG HOSPITAL. SAME
  WAY BACK.
- 7.1.1.3 Randburg (Sandton / Rosebank) (Origin), CENTURION TAXI RANK (Destination) GPCOJ(RULLDTA)7256(1205HG1001KT10127141)FROM COSMO CITY TAXI RANK TURN LEFT ON UNITED
  STATES OF AMERICA DRIVE, TURN LEFT ON SOUTH AFRICA DRIVE, TURN LEFT ON R512 HANS STRIJDOM
  DRIVE AND TURN AND RIGHT N14 PROCEED STRAIGHT AND PASS BENS SCHOEMAN FREEWAY CARRY ON
  STRAIGHT AND TURN LEFT ON M19 JOHN VORSTER AND TURN RIGHT HEUWEL STR AND TURN LEFT ON
  SOUTH STR PROCEED TO THE TAXI RANK. SAME WAY BACK.
- 7.1.1.3 Olievenhoutbosch (Olievenhoutbosch) (Origin), RANDBURG MALL TAXI RANK @ JAN SMUTS & HENDRICK VERWOERD DRIVE (Destination) GPCOJ(RULLDTA)7224(1000JQ1001L810058503)FROM RANDBURG MALL TAXI RANK TURN LEFT JAN SMUTS AVE AND TURN RIGHT ON HENDRICK VERWOERD DR PROCEED TO MAIN ROAD AND TURN LEFT WILLIAM NICOL DR PROCEED TO R511 AND TURN RIGHT TO MNANDI AND TURN RIGHT ON R562 AND TURN LEFT ON R55 TO OLIEVENHOUTBOSCH TAXI RANK. SAME WAY BACK.
- 7.1.1.3 Olievenhoutbosch (Olievenhoutbosch) (Origin), RANDBURG MAIN TAXI RANK (Destination) GPCOJ(RULLDTA)7223(1000JQ1001RB10058502)FROM OLIEVENHOUTBOSCH TAXI RANK TURN LEFT ON R55
  PROCEED STRAIGHT AND RIGHT ON M71 PROCEED TO MAIN ROAD CARRY ON AND JOIN HENDRICK
  VERWOERD DR AND TURN LEFT ON JAN SMUTS AVE AND TURN RIGHT INTO RANDBURG MALL TAXI RANK.
  SAME WAY BACK.
- 7.1.1.3 DIEPSLOOT MAIN TAXI RANK (Origin), Johannesburg Other (Johannesburg South) (Via Point 1), Johannesburg Other (Johannesburg South) (Stopping Point 1), Lonehill (Midrand / Ivory Park) (Destination) -

GPCOJ(RULLDTA)7217.A1(1001RE12059J00058064)FROM DIEPSLOOT TAXI RANK TURN LEFT ON R511 PROCEED AND TURN LEFT ON ERLING ROAD, TURN LEFT ON LYNX ROAD, TURN RIGHT ON CARACAL ROAD AND TURN RIGHT ON M71(MAIN ROAD) CARRY ON STRAIGHT AND TURN RIGHT ON LONEHILL BOULEVARD, AND PROCEED STRAIGHT AND TURN LEFT INTO LONEHILL SHOPPING CENTRE.

#### RETURN USING SAME ROUTE

7.1.1.3 Zewefontein (Zewefontein) (Origin), MIDRAND MAIN TAXI RANK (Via Point 1), MIDRAND MAIN TAXI RANK (Destination) - GPCOJ(RULLDTA)7237(11008Z1001KO00057985)FROM ZEVENFONTEN TAXI RANK TURN LEFT ON CEDAR ROAD AND TURN LEFT ON URANIUM STREET AND PROCEED TO MULBARTON DR STRAIGHT INTO LONEHILL BOULEVARD AND TURN LEFT ON M71 PROCEED STRAIGHT AND TURN LEFT ON R55 AND AGAIN TURN RIGHT ON AUTHER AVE PROCEED INTO WALTON STREET PROCEED INTO NEW ROAD AND TURN RIGHT ON OLD PRETORIA ROAD AND TURN LEFT ON CHURCH STREET AND TURN RIGHT ON MARKET STREET INTO MIDRAND TAXI RANK, SAME WAY BACK

# RETURN USING SAME ROUTE

7.1.1.3 Zewefontein (Zewefontein) (Origin), Johannesburg South (Via Point 1), Johannesburg South (Stopping Point 1), Lonehill (Midrand / Ivory Park) (Destination) - GPCOJ(RULLDTA)7211(12060P11008Z00057984)FROM ZEVENFONTIEN TAXI RANK TURN LEFT ON CEDAR ROAD PROCEED STRAIGHT AND TURN LEFT ON URANIUM STREET PROCEED TO MURLBARTON DR PROCEED TO LONEHILL BOULEVARD TURN RIGHT INTO LONEHILL COMPLEX SAME WAY BACK.

RETURN USING SAME ROUTE

7.1.1.3 DIEPSLOOT MAIN TAXI RANK (Origin), MIDRAND MAIN TAXI RANK @ HALFWAY HOUSE (Destination) GPCOJ(RULLDTA)7215(1001RE1001KN00058075)FROM DIEPSLOOT TAXI RANK TURN LEFT ON MAIN ROAD AND
TURN LEFT ON R511 PROCEED TURN RIGHT ON R562 CARRY ON STRAIGHT TURN RIGHT ON M55 PROCEED
STRAIGHT AND TURN LEFT ON ARTHUR AVE PROCEED TO WALTON STREET TO NEW ROAD PROCEED
STRAIGHT TURN RIGHT ON OLD PRETORIA MAIN ROAD CARRY ON STRAIGHT TURN LEFT ON CHURCH
STREET TURN RIGHT ON MARKET STREET STRAIGHT INTO MIDRAND TAXI RANK. SAME WAY BACK.

RETURN USING SAME ROUTE

- 7.1.1.3 DIEPSLOOT MAIN TAXI RANK (Origin), Randburg Other (Diepsloot) (Via Point 1), Randburg Other (Diepsloot) (Stopping Point 1), Strijdompark B (Gerhard Street) (Destination) GPCOJ(RULLDTA)7219(1001RE12060000058072)FROM DIEPSLOOT TAXI RANK TURN LEFT ON MAIN ROAD AND RIGHT ON R511 PROCEED AND TURN RIGHT ON WILLIAM NICOL FREEWAY CARRY ON AND TURN OFF AT HANSTRYDOM OFF RAMP AND TURN LEFT ON HANSTRYDOM DR AND TURN LEFT ON CR SWART DR PROCEED AND TURN LEFT GERHARDUS STREET INTO TAXI RANK. SAME WAY BACK.

  RETURN USING SAME ROUTE
- 7.1.1.4 DIEPSLOOT MAIN TAXI RANK (Origin), Johannesburg South (Stopping Point 1), HONEYDEW (Destination) GPCOJ(RULLDTA)7212(1001RE11008Z00058070)FROM DIEPSLOOT TAXI RANK TURN LEFT ON MAIN AND TURN
  RIGHT ON R511 PROCEED STRAIGHT AND TURN RIGHT ON R564 WITKOPPEN ROAD CARRY ON STRAIGHT
  PROCEED TO NORTHTHUMBERLAND AVE AND TURN RIGHT ON BEYERSNAUDE DR AND TURN RIGHT ON
  PETER ROAD INTO SANDSPRUIT TAXI RANK. SAME WAY BACK

# RETURN USING SAME ROUTE

- 7.1.1.4 Zewefontein (Diepsloot) (Origin), Johannesburg Industrial (Northcliff) (Via Point 1), Johannesburg Industrial (Northcliff) (Stopping Point 1), Inanda (Sandton / Rosebank) (Destination) GPCOJ(RULLDTA)7208(12060P1205FI00057989)FROM ZEVENFONTEIN TAXI RANK TURN RIGHT ON CEDAR
  ROAD AND TURN LEFT ON R114 PROCEED AND TURN LEFT ON R512 AND TURN LEFT ON RIVER BEND ROAD INTO KYASAND INDUSTRIAL AREA SAME WAY BACK.
  RETURN USING SAME ROUTE
- 7.1.1.4 Zewefontein (Zewefontein) (Origin), HONEYDEW (Via Point 1), HONEYDEW (Via Point 2), HONEYDEW (Stopping Point 1), HONEYDEW (Destination) GPCOJ(RULLDTA)7221(12060P1001ZF00057986)FROM ZEVENFONTEIN TURN LEFT ON CEDAR ROAD PROCEED AND TURN RIGHT ON WITKOPPEN ROAD CARRY ON STRAIGHT AND TURN RIGHT ON HANS STRYDOM DR TURN RIGHT ON RIVER BAND STREET INTO KYASAND AND OUT AGAIN ON RIVER BAND STREET TURN LEFT ON HANS STRYDOM DR AND TURN RIGHT ON WITKOPPEN ROAD PROCEED AND TURN RIGHT ON PETER ROAD INTO SANDSPRUIT. SAME WAY BACK.

# RETURN USING SAME ROUTE

7.1.1.4 RANDBURG MALL TAXI RANK @ JAN SMUTS & HENDRICK VERWOERD DRIVE (Origin), North Riding Shopping Centre (Hanstrijdom RLYN) (Destination) - GPCOJ(RULLDTA)7232(1001L81000G900057268)Start JAN SMUTS AVENUE (c/o JAN SMUTS AV and SELKIRK St), Continue HENDRIK VERWOERD DRIVE, Turn Left STREET, Continue BOND STREET, Turn Right MAIN AVENUE, Turn Left OXFORD STREET, Turn Right HANS STRIJDOM DRIVE, Turn Left C.R. SWART DRIVE, Continue PUTTICK AVENUE, Turn Right DENNE STREET, Turn Left HARDEKOOL STREET,

Continue KEURBOOM STREET, Turn Right TAURUS ROAD, Turn Left DRYSDALE ROAD, Continue OLIEVENHOUT AVENUE, Continue NORTHGATE STREET, End (c/o NORTHGATE St and NORTHGATE St)

#### RETURN ROUTE

Start NORTHGATE STREET (c/o NORTHGATE St and NORTHGATE St), Continue OLIEVENHOUT AVENUE, Continue DRYSDALE ROAD, Turn Right TAURUS ROAD, Turn Left KEURBOOM STREET, Continue HARDEKOOL STREET, Turn Right DENNE STREET, Turn Left PUTTICK AVENUE, Continue C.R. SWART DRIVE, Turn Right HANS STRIJDOM DRIVE, Turn Left OXFORD STREET, Turn Right MAIN AVENUE, Turn Left BOND STREET, Continue STREET, Turn Right HENDRIK VERWOERD DRIVE, Continue JAN SMUTS AVENUE, End (c/o JAN SMUTS AV and SELKIRK St)

- 7.1.1.4 RANDBURG MALL TAXI RANK @ JAN SMUTS & HENDRICK VERWOERD DRIVE (Origin), Johannesburg Other (Johannesburg South) (Destination) GPCOJ(RULLDTA)7231(1001L81000F100057267)FROM RANDBURG TAXI MALL TURN LEFT ON JAN SMUTS AVENUE AND TURN RIGHT ON HENDRICK VERWOERD DRIVE PROCEED STRAIGHT TO MAIN ROAD, CARRY ON STRAIGHT TURN LEFT ON WILLIAM NICOL DRIVE PROCEED STRAIGHT TO R511 UP TO PELINDABA TURN LEFT ON CHURCH STREET PROCEED STRAIGHT TO SANGIRO CHICKEN FARM SAME WAY BACK.
- 7.1.1.4 DIEPSLOOT MAIN TAXI RANK (Origin), POLOKWANE CENTRE TAXI RANK\* (Destination) GPCOJ(RULLDTA)7242(1001RE1001XX00056300)FROM DIEPSLOOT TAXI RANK LOAD, TURN LEFT INTO R511, PROCEED STRAIGHT AND TURN RIGHT INTO N14, PROCEED STRAIGHT AND JOIN N1 NORTH, PROCEED STRAIGHT AND PASS PRETORIA, PHUMLANI, CAROUSEL, KRANSKOP TOLL GATE, OFF RAMP INTO R101, PROCEED STRAIGHT INTO NABOOMSPRUIT, PASS POTGIETERSUS DROP OFF AT THABO MBEKI DRIVE, PROCEED STRAIGHT INTO POLOKWANE ON R101, TURN LEFT INTO NELSON MANDELA DRIVE, PROCEED STRAIGHT AND JOIN R521, TURN RIGHT INTO FLUOORSPAR STREET, TURN RIGHT IN TO BLAUBERG STREET, PROCEED STRAIGHT INTO POLOKWANE CENTRE DROP OFF AND LOAD AND RETURN BACK SAME ROUTE TO DIEPSLOOT TAXI RANK.
- 7.1.1.4 DIEPSLOOT MAIN TAXI RANK (Origin), POLOKWANE CENTRE TAXI RANK\* (Destination) GPCOJ(RULLDTA)7242.A1(1001RE1001XX00056301)FROM DIEPSLOOT TAXI RANK LOAD,TURN LEFT INTO
  R511,PROCEED STRAIGHT AND TURN RIGHT INTO N14,PROCEED STRAIGHT AND JOIN N1 NORTH,PROCEED
  STRAIGHT AND PASS PRETORIA,PHUMLANI,CAROUSEL ,KRANSKOP TOLL GATE,PROCEED STRAIGHT AND
  PASS ZEBEDIELA PLAZA,PROCEED STRAIGHT INTO POLOKWANE,TURN LEFT INTO NELSON MANDELA
  DRIVE,PROCEED STRAIGHT AND JOIN R521,TURN RIGHT INTO FLUOORSPAR STREET,TURN RIGHT INTO
  BLAWBERG STREET,PROCEED STRAIGHT INTO POLOKWANE CENTRE TAXI RANK DROP OFF AND LOAD AND
  RETURN BACK SAME ROUTE TO DIEPSLOOT TAXI RANK.
- 7.1.1.4 DIEPSLOOT MAIN TAXI RANK (Origin), INDIAN CENTRE TAXI RANK (LOUIS TRICHARD)\* (Destination) GPCOJ(RULLDTA)7243(1001RE1001XY00056302)FROM DIEPSLOOT TAXI RANK LOAD, TURN LEFT INTO R511,PROCEED STRAIGHT AND TURN RIGHT INTO N14,PROCEED STRAIGHT AND JOIN N1 NORTH,PROCEED STRAIGHT AND PASS PRETORIA,PHUMLANI,CAROUSEL, KRANSKOP TOLL GATE,PROCEED STRAIGHT AND PASS ZEBEDIELA PLAZA,PROCEED STRAIGHT INTO POLOKWANE ANDN JOIN GROBLERS STREET,TURN LEFT INTO MARKET STREET DROP OFF,PROCEED STRAIGHT AND JOIN N1 NORTH,PASS BOTLOKWA AND CAPRICON TOLL GATE,PROCEED STRAIGHT INTO LOUIS TRICHARD,TURN RIGHT INTO SIBASA ROAD,TURN RIGHT INTO ORANGE STREET,TURN LEFT INTO INDIAN CENTRE TAXI RANK DROP OFF AND LOAD AND RETURN BACK SAME ROUTE TO DIEPSLOOT TAXI RANK.
- 7.1.1.4 RANDBURG MALL TAXI RANK @ JAN SMUTS & HENDRICK VERWOERD DRIVE (Origin), Strijdompark A (Hans Strijdom Dr) (Destination) GPCOJ(RULLDTA)7201(1001L81000GA00057252)Start JAN SMUTS AVENUE (c/o JAN SMUTS AV and SELKIRK St), Continue HENDRIK VERWOERD DRIVE, Turn Left DOVER STREET, Turn Right YORK AVENUE, Turn Left BOND STREET, Continue ETON AVENUE, Turn Left OXFORD STREET, End (c/o C.R SWART Dr and HANS STRIJDOM Dr)
- 7.1.1.4 RANDBURG MALL TAXI RANK @ JAN SMUTS & HENDRICK VERWOERD DRIVE (Origin), FOURWAYS TEMPORARY ALLOCATED TAXI RANK (Destination) GPCOJ(RULLDTA)7202(1001L81001NS00057253)Start JAN SMUTS AVENUE (c/o JAN SMUTS AV and SELIKIRK St), Continue HENDRIK VERVOERD DRIVE, Continue MAIN ROAD, Continue WILLIAM NICOL DRIVE, Turn Left FOURWAYS BOULEVARD, Turn Right CEDAR AVENUE, Turn Right URANIUM STREET, Turn Left BUSHWILLOW AVENUE, End (c/o BUSHWILLOW AV and RICHARD Rd)
- 7.1.1.5 RANDBURG MALL TAXI RANK @ JAN SMUTS & HENDRICK VERWOERD DRIVE (Origin), Lonehill (Midrand / Ivory Park) (Destination) GPCOJ(RULLDTA)7203(1001L81000GA00057254)FROM RANDURG MALL TAXI RANK TURN RIGHT ON JAN SMUTS AVE AND TURN RIGHT ON SELKIRK STREET AND TURN RIGHT ON HENDRICK VERWOERD DR PROCEED STRAIGHT AND TURN LEFT WILLIAM NICOL DR CARRY ON STRAIGHT AND TURN RIGHT WITKOPPEN ROAD TURN LEFT ON LESLIE AVE TURN RIGHT TURLEY ROAD AND TURN LEFT ON CHEYNEY ROAD PROCEED TO CONCOURSE CR AND TURN LEFT BOULEVARD UP TO LONEHILL SHOPPING

COMPLEX SAME WAY BACK.

- 7.1.1.5 HONEYDEW (Origin), FOURWAYS TEMPORARY ALLOCATED TAXI RANK (Destination) GPCOJ(RULLDTA)7204(1001ZF1001NS00057255)Start EUREKA STREET (c/o EUREKA St and MARINA St), Turn Left
  ALEXANDER STREET, Turn Right CONSTANTIA STREET, Turn Right BOUNDARY ROAD, Turn Right HONEYDEW
  WEST ROAD, Turn Left MAIN (M5) ROAD, Turn Left NORTHUMBERLAND AVENUE, Continue WITKOPPEN ROAD,
  Turn Left CEDAR AVENUE, Turn Right FOURWAYS BOULEVARD, End (c/o FOURWAYS BIVd and WILLIAM NICOL Dr)
- 7.1.1.5 DIEPSLOOT MAIN TAXI RANK (Origin), Bree A (Bree Street) (Destination) GPCOJ(RULLDTA)7210(1001RE1000F100057256)Start WEST STREET (c/o WEST St and BREE St), Continue QUEEN
  ELIZABETH, Continue BERTHA STREET, Continue JAN SMUTS AVENUE, Continue JAN SMUTS AVENUE, Continue
  JAN SMUTS AVENUE, Continue JAN SMUTS AVENUE, Turn Right WILLIAM NICOL
  DRIVE, Continue WILLIAM NICOL DRIVE, Continue WILLIAM NICOL DRIVE, End (c/o WILLIAM NICOL Dr and
  SLOANE St)
- 7.1.1.5 DIEPSLOOT MAIN TAXI RANK (Origin), Bree A (Bree Street) (Destination) GPCOJ(RULLDTA)7210.A1(1001RE1000F100057257)Start WEST STREET (c/o WEST ST and BREE St), Continue QUEEN ELIZABETH, Continue BERTHA STREET, Continue JAN SMUTS AVENUE, Continue WILLIAM NICOL DRIVE, Continue MAIN ROAD, Turn Left WITKOPPEN ROAD, Turn Left WILLIAM NICOL DRIVE (and Continue Right), End (c/o WILLIAM NICOL Dr and FOURWAYS BIVd) RETURN ROUTE Start WILLIAM NICOL DRIVE (c/o WILLIAM NICOL DRIVE (c/o WILLIAM NICOL DRIVE, Continue JAN SMUTS AVENUE, Continue BERTHA STREET, Continue QUEEN ELIZABETH, Continue WEST STREET, End (c/o WEST ST and BREE St
- 7.1.1.5 DIEPSLOOT MAIN TAXI RANK (Origin), Lonehill (Midrand / Ivory Park) (Destination) GPCOJ(RULLDTA)7217(1001RE1000GA00057258)FROM DIEPSLOOT TAXI RANK TURN LEFT ON MAIN ROAD
  AND TURN RIGHT ON R511 PROCEED TO WILLIAM NICOL DR TURN LEFT ON MULBURTON DR PROCEED TO
  LONEHILL BOULAVARD AND TURN RIGHT INTO LONEHILL SHOPPING CENTRE. SAME WAY BACK.
- 7.1.1.5 Cresta Rank(Pendoring-North) (Pendoring Road) (Origin), RANDBURG MALL TAXI RANK @ JAN SMUTS & HENDRICK VERWOERD DRIVE (Destination) GPCOJ(RULLDTA)7226(1000EK1001L800057259)Start BEYERS NAUDE DRIVE (c/o BEYERS NAUDE and PASTEUR Rd), Turn Right PENDORING ROAD, Turn Left REPUBLIC ROAD, Turn Left HENDRIK VERWOERD DRIVE, Turn Right JAN SMUTS AVENUE, End JAN SMUTS AVENUE (c/o JAN SMUTS AV and SELKIRK St)

# RETURN ROUTE

Start JAN SMUTS AVENUE (c/o JAN SMUTS Av and SELKIRK Av), Turn Left HENDRIK VERWOERD DRIVE, Turn Right REPUBLIC ROAD, Continue REPUBLIC ROAD, Turn Right PENDORING ROAD, Turn Left BEYERS NAUDE DRIVE, End (c/o BEYERS NAUDE Dr and PASTEUR Rd)

7.1.1.5 Cresta Mall (Beyers Naude Street) (Origin), RANDBURG MALL TAXI RANK @ JAN SMUTS & HENDRICK VERWOERD DRIVE (Destination) - GPCOJ(RULLDTA)7226.A1(1000EL1001L800057260)Start ARBOR ROAD, Turn Right WELTEVREDEN ROAD, Turn Right BEYERS NAUDE DRIVE, Turn Right PENDORING ROAD, Turn Left REPUBLIC ROAD, Turn Left HENDRIK VERWOERD DRIVE, Turn Right SELKIRK AVENUE, Turn Left JAN SMUTS AVENUE, End (c/o JAN SMUTS AV and HENDRIK VERWOERD Dr)

# RETURN ROUTE

Start JAN SMUTS AVENUE (c/o JAN SMUTS AV and HENDRIK VERWOERD Dr), Turn Right SELKIRK AVENUE, Turn Left HENDRIK VERWOERD DRIVE, Turn Right REPUBLIC ROAD, Turn Right PENDORING ROAD, Turn Left BEYERS NAUDE DRIVE, Turn Left WELTEVREDEN ROAD, Turn Left ARBOR ROAD, End (ARBOR Rd)

7.1.1.5 RANDBURG MALL TAXI RANK @ JAN SMUTS & HENDRICK VERWOERD DRIVE (Origin), SPAR (HONEYDEW TAXI RANK) (Destination) - GPCOJ(RULLDTA)7227(1001L81001ZG00057261)Start JAN SMUTS AVENUE (c/o JAN SMUTS AV and HENDRIK VERWOERD Dr), Turn Right SELKIRK AVENUE, Continue HARLEY STREET, Turn Right SURREY AVENUE, Turn Left HILL STREET, Continue HANS SCHOEMAN STREET, Turn Right PRES FOUCHE STREET, Turn Left KELLY AVENUE, Turn Right YSTERHOUT DRIVE, Turn Right BEYERS NAUDE DRIVE, Continue MAIN (M5) ROAD, End (c/o MAIN Rd and BLUEBERRY Rd)

# RETURN ROUTE

Start MAIN (M5) ROAD (c/o MAIN Rd and BLUEBERRY Rd), Continue BEYERS NAUDE DRIVE, Turn Left YSTERHOUT DRIVE, Turn Left KELLY AVENUE, Turn Right PRES FOUCHE STREET, Turn Left HANS SCHOEMAN STREET, Continue HILL STREET, Turn Right SURREY AVENUE, Turn Left HARLEY STREET, Continue SELKIRK

AVENUE, Turn Left JAN SMUTS AVENUE, End (c/o JAN SMUTS Av and HENDRIK VERWOERD Dr)

- 7.1.1.5 RANDBURG MALL TAXI RANK @ JAN SMUTS & HENDRICK VERWOERD DRIVE (Origin), Hillfox Rank (Hendrick Potgieter Road) (Destination) GPCOJ(RULLDTA)7228(1001L81000EB00057262)Start JAN SMUTS AVENUE (c/o JAN SMUTS Av and SELKIRK St), Continue HENDRIK VERWOERD DRIVE, Turn Left DOVER STREET, Turn Right MAIN AVENUE, Turn Left OXFORD STREET, Turn Left HANS STRIJDOM DRIVE, Turn Right HANS SCHOEMAN STREET, Continue YSTERHOUT DRIVE, Turn Left BEYERS NAUDE DRIVE, Turn Right JIM FOUCHE ROAD, Turn Left HENDRIK POTGIETER ROAD, Turn Left ALBERT STREET, End (c/o ALBERT St and GANSIEBOS St)
- 7.1.1.5 RANDBURG MALL TAXI RANK @ JAN SMUTS & HENDRICK VERWOERD DRIVE (Origin), Hillfox Rank (Hendrick Potgieter Road) (Destination) GPCOJ(RULLDTA)7228.A1(1001L81000EB00057263)Start HENDRIK VERWOERD DRIVE (c/o JAN SMUTS Av and HENDRIK VERWOERD Dr.), Turn Right REPUBLIC ROAD, Turn Right HANS STRIJDOM DRIVE, Turn Left HANS SCHOEMAN STREET, Continue YSTERHOUT DRIVE, Turn Left BEYERS NAUDE DRIVE, Turn Right JIM FOUCHE ROAD, Turn Left HENDRIK POTGIETER ROAD, Turn Left ALBERT STREET, Turn Right GANSIEBOS STREET, Turn Right OUPITJIE AVENUE, End (c/o OUPITJIE Av)
- 7.1.1.6 RANDBURG MALL TAXI RANK @ JAN SMUTS & HENDRICK VERWOERD DRIVE (Origin), Trade Centre (Trade Centre(Constatia Kloof)) (Destination) GPCOJ(RULLDTA)7228.A2(1001L81000EC00057264)Start JAN SMUTS AVENUE (c/o JAN SMUTS AV and HENDRIK VERWOERD Dr), Turn Right SELKIRK AVENUE, Continue HARLEY STREET, Turn Right SURREY AVENUE, Turn Left HILL STREET, Continue HANS SCHOEMAN STRE, Continue YSTERHOUT DRIVE, Turn Left MOLOPE ROAD, Turn Left BEYERS NAUDE DRIVE, Turn Right JIM FOUCHE ROAD, Turn Left J G STRIJDOM ROAD, Turn Left CORNELIUS STREET, Backtrack CORNELIUS STREET, Turn Left J G STRIJDOM ROAD, Turn Right SPRINGHAAS ROAD, Turn Left RHINOCEROS ROAD, End (c/o RHINOCEROS Rd and HENDRIK POTGIETER Rd)

#### RETURN ROUTE

Start RHINOCEROS ROAD (c/o RHINOCEROS Rd and HENDRIK POTGIETER Rd), Turn Right SPRINGHAAS ROAD, Turn Left J G STRIJDOM ROAD, Turn Right CORNELIUS STREET, Backtrack CORNELIUS STREET, Turn Right J G STRIJDOM ROAD, Turn Right JIM FOUCHE ROAD, Turn Left BEYERS NAUDE DRIVE, Turn Right MOLOPE ROAD, Turn Right YSTERHOUT DRIVE, Continue HANS SCHOEMAN STREET, Continue HILL STREET, Turn Right SURREY AVENUE, Turn Left HARLEY STREET, Continue SELKIRK AVENUE, Turn Left JAN SMUTS AVENUE, End (c/o JAN SMUTS AV and HENDRIK VERWOERD Dr)

- 7.1.1.6 RANDBURG MALL TAXI RANK @ JAN SMUTS & HENDRICK VERWOERD DRIVE (Origin), Boskruin (Roodepoort) (Destination) GPCOJ(RULLDTA)7229(1001L81000F100057265)FROM RANDBURG MALL TAXI RANK TURN LEFT ON JAN SMUTS AVE AND TURN LEFT HENDRICK VERWOERD DR AND TURN RIGHT HARLEY ROAD AND TURN RIGHT ON SURREY STREET AND TURN LEFT ON HILL STREET PROCEED TO HANS SCHOEMAN, YSTERHOUT DR, AND TURN RIGHT ON KELLY STREET INTO BOSKRUIN. SAME WAY BACK.
- 7.1.1.6 RANDBURG MALL TAXI RANK @ JAN SMUTS & HENDRICK VERWOERD DRIVE (Origin), Johannesburg Other (Johannesburg South) (Destination) GPCOJ(RULLDTA)7230(1001L81000F100057266)FROM RANDBURG MALL TAXI RANK TURN LEFT ON JAN SMUTS AVE AND TURN RIGHT ON HENDRICK VERWOERD DR AND TURN LEFT ON DOVE STREET AND TURN LEFT ON KENT STREET AND TURN RIGHT HILL STREET AND TURN RIGHT ON HANS STRYDOM DR PROCEED TO R512 CARRY ON STRAIGHT AND PASS LANSERIA AIRPORT. DROP OFF AND LOAD.

# RETURN USING SAME ROUTE

- 7.1.1.6 RANDBURG MALL TAXI RANK @ JAN SMUTS & HENDRICK VERWOERD DRIVE (Origin), North Riding Shopping Centre (Hanstrijdom RLYN) (Destination) GPCOJ(RULLDTA)7232.A1(1001L81000G900057269)Start OLIEVENHOUT AVENUE (c/o OLIEVENHOUT Av and STREET), Turn Right HANS STRIJDOM DRIVE, Turn Left OXFORD STREET, Turn Right MAIN AVENUE, Turn Left BOND STREET, Continue STREET, Turn Right HENDRIK VERWOERD DRIVE, Continue JAN SMUTS AVENUE, End (c/o JAN SMUTS Av and SELKIRK Av)
- 7.1.1.6 RANDBURG MALL TAXI RANK @ JAN SMUTS & HENDRICK VERWOERD DRIVE (Origin), Vuras (Rock Cottage) (Hans Road) (Destination) GPCOJ(RULLDTA)7233(1001L81000DN00057270)FROM RANDBURG MALL TAXI RANK TURN LEFT ON JAN SMUTS AND TURN LEFT ON HENDRICK VERWOERD DR AND TURN RIGHT ON HARLEY STREET AND TURN RIGHT SURREY STREET AND TURN LEFT ON HILL STREET PROCEED TO HANS SCHOEMAN DR AND JOINT YSTERHOUT DR, JOHN VORSTER ROAD , TAYLOR AVE AND TURN LEFT ON PAUL KRUGER ROAD INTO HONEYDEW RIDGE SHOPPING CENTRE. SAME WAY BACK.
- 7.1.1.6 RANDBURG MALL TAXI RANK @ JAN SMUTS & HENDRICK VERWOERD DRIVE (Origin), Lion park(Lanseria) (Next to Lanseria Airport) (Destination) GPCOJ(RULLDTA)7234(1001L81000GE00057271)Start JAN SMUTS AVENUE (c/o JAN SMUTS Av and SELKIRK Av), Continue HENDRIK VERWOERD DRIVE, Continue HENDRIK VERVOERD DRIVE, Continue MAIN ROAD, Continue WILLIAM NICOL DRIVE, Turn Left URANIUM STREET, Turn Right CEDAR AVENUE,

Continue RIETVALLEI ROAD, Continue SIXTH ROAD, Turn Left M34 ROAD, Turn Right SIXTH ROAD, Turn Left MIDDEL (R512) STREET, Continue R512, Continue R512 ROAD, End (c/o R512 Rd and M34 Rd)

#### RETURN ROUTE

Start R512 ROAD (c/o R512 Rd and M34 Rd), Continue R512, Continue MIDDEL (R512) STREET, Turn Right SIXTH ROAD, Turn Left M34 ROAD, Turn Right SIXTH ROAD, Continue SIXTH ROAD, Continue RIETVALLEI ROAD, Continue CEDAR AVENUE, Turn Left URANIUM STREET, Continue WILLIAM NICOL DRIVE, Turn Right MAIN ROAD, Continue HENDRIK VERVOERD DRIVE, Continue HENDRIK VERWOERD DRIVE, Continue JAN SMUTS AVENUE, End (c/o JAN SMUTS Av and SELKIRK Av)

- 7.1.1.6 RANDBURG MALL TAXI RANK @ JAN SMUTS & HENDRICK VERWOERD DRIVE (Origin), BRYANSTON TEMPORARY ALLOCATED TAXI RANK (Destination) GPCOJ(RULLDTA)7235(1001L81001L000057276)Start HENDRIK VERWOERD DRIVE (c/o HENDRIK VERWOERD Dr and JAN SMUTS Av), Turn Left REPUBLIC ROAD, Turn Left WILLIAM NICOL DRIVE, End (c/o WILLIAM NICOL Dr and GROSVENOR Rd)
- 7.1.1.6 RANDBURG MALL TAXI RANK @ JAN SMUTS & HENDRICK VERWOERD DRIVE (Origin), MARINA (Rand Park Ridge) (Destination) GPCOJ(RULLDTA)7238(1001L81000EB00057277)Start JAN SMUTS AVENUE (c/o JAN SMUTS AV and HENDRIK VERWOERD Dr), Turn Right SELKIRK AVENUE, Continue HARLEY STREET, Turn Right SURREY AVENUE, Turn Left HILL STREET, Continue HANS SCHOEMAN STREET, Continue YSTERHOUT DRIVE, Turn Right BEYERS NAUDE DRIVE, Continue MAIN (M5) ROAD, Turn Right MARINA STREET, Backtrack MARINA STREET, End (c/o MARINA St and ROAD)

#### **RETURN ROUTE**

Start MARINA STREET (c/o MARINA St and ROAD), Turn Left MAIN (M5) ROAD, Continue BEYERS NAUDE DRIVE, Turn Left YSTERHOUT DRIVE, Continue HANS SCHOEMAN STREET, Continue HILL STREET, Turn Right SURREY AVENUE, Turn Left HARLEY STREET, Continue SELKIRK AVENUE, Turn Left JAN SMUTS AVENUE, End (c/o JAN SMUTS AV and HENDRIK VERWOERD Dr)

7.1.1.6 SANDRINGHAM MAIN TAXI RANK (Origin), Strydom Park Taxi Rank (Randburg) (Destination) GPCOJ(RULLDTA)7240(1001KV10017P00057278)Start MAIN (M5) ROAD (MAIN Rd and PETER Rd), Continue
BEYERS NAUDE DRIVE, Turn Left C.R. SWART DRIVE, Continue ROCKY STREET, End (c/o ROCKY St and HANS
STRIJDOM Dr)

# **RETURN ROUTE**

Start ROCKY STREET (c/o ROCKY St and HANS STRIJDOM Dr), Continue C.R. SWART DRIVE, Turn Right BEYERS NAUDE DRIVE, Continue MAIN (M5) ROAD, End (c/o MAIN Rd and PETER Rd)

- 7.1.1.6 PETER (Rand Park Ridge) (Origin), Kya sand (Bennie & Precision) (Destination) GPCOJ(RULLDTA)7239(1350MJ1000G800058506)FROM SANDSPRUIT TAXI RANK TURN LEFT ON BEYERS
  NAUDE AND TURN LEFT ON JUICE STREET AND TURN LEFT ON BOUNDARY AVE AND TURN LEFT ON HANS
  STRYDOM DR AND TURN RIGHT ON RIVER BAND INTO KYASAND TAXI RANK. SAME WAY BACK.
- 7.1.1.7 Post Office(Lanseria Airport) (Next to Lanseria Airport) (Origin), PLEIN QUARTZ (Destination) GPCOJ(RULLDTA)7241(1000GQ1A43VI00058507)FROM LANSERIA TAXI RANK TURN LEFT ON R512 PROCEED TO HANS STRYDOM DR CARRY ON N1 NORTH AND TURN LEFT ON M1 SOUTH PROCEED ON BEN SCHOEMAN FREEWAY AND TURN LEFT ON JOE SLOVO DR, HOUGHTON DR TURN RIGHT LOUIS BOTHA AVE TURN LEFT ON CLAIM STREET TURN RIGHT PLEIN STREET AND TURN RIGHT TO QUARTZ TAXI RANK. SAME WAY BACK VIA TWIST STREET
- 7.1.1.7 Randburg (Sandton / Rosebank) (Origin), HAMMANSKRAAL/KOPANONG SHOPPING COMPLEX MAIN TAXI RANK (Destination) GPCOJ(RULLDTA)7255(1205HG1001O410127139)FROM COSMO CITY TAXI RANK TURN LEFT ON UNITED STATES OF AMERICA DRIVE, TURN LEFT ON SOUTH AFRICA DRIVE, TURN LEFT ON R512 HANS STRIJDOM DRIVE, AND TURN AND RIGHT N14 PROCEED STRAIGHT AND PASS BENS SCHOEMAN FREEWAY CARRY ON STRAIGHT AND TURN OFF TO HAMMANSKRAAL AND PROCEED TO HAMMANSKRAAL TAXI RANK. SAME WAY BACK.
- 7.1.1.7 Randburg (Sandton / Rosebank) (Origin), ALEXANDRA MAIN TAXI RANK @ 15TH AVENUE (Destination) GPCOJ(RULLDTA)7252(1205HG1001KI00127040)FROM COSMO CITY TAXI RANK, TURN LEFT ON U.S.A DRIVE AND TURN LEFT .S.A.DRIVE TURN RIGHT ON R512 MALIBONGWE DRIVE, PROCEED STRAIGHT AND TURN LEFT ON N1 NORTH, CARRY ON AND TURN LEFT ON M1 SOUTH, PROCEED AND TURN OF MARLBORO DRIVE THEN TURN RIGHT TO OLD PRETORIA ROAD, TURN LEFT ON WATT STREET TO PAN AFRICA RANK AND SAME WAY BACK
- 7.1.1.7 DIEPSLOOT MAIN TAXI RANK (Origin), ALEXANDRA PAN AFRICA TAXI RANK (Destination) -

GPCOJ(RULLDTA)7251(1001RE1001NM00127039)FROM COSMO CITY TAXI RANK TURN LEFT ON UNITED STATES OF AMERICA DRIVE, TURN LEFT ON SOUTH AFRICA DRIVE, TURN RIGHT ON R512 HANS STRIJDOM DRIVE, PROCEED AND TURN LEFT ON N1 NORTH TURN RIGHT ON N3 FREEWAY AND TURN RIGHT LONDON RD

- 7.1.1.7 Randburg (Sandton / Rosebank) (Origin), Johannesburg CBD (Central Region) (Destination) GPCOJ(RULLDTA)7250(1205HG1205GJ00127038)FROM COSMO CITY TAXI RANK TURN LEFT ON UNITED
  STATES OF AMERICA DRIVE, TURN LEFT ON SOUTH AFRICA DRIVE, TURN RIGHT ON R512 HANS STRIJDOM
  DRIVE, PROCEED STRAIGHT AND TURN LEFT ON N1 NORTH, CARRY ON STRAIGHT AND TURN LEFT ON M1
  SOUTH, PROCEED STRAIGHT AND TURN LEFT ON JOE SLOVO DRIVE, AND TURN RIGHT ON LOUIS BOTHA
  AVENUE, TURN LEFT ON CLAIM STREET AND TURN RIGHT ON PLEIN STREET, STRAIGHT INTO QUARTZ
  STREET TAXI RANK. SAME WAY BACK VIA TWIST STREET.
- 7.1.1.7 DIEPSLOOT MAIN TAXI RANK (Origin), Sunnnghill (Midrand / Ivory Park) (Destination) GPCOJ(RULLDTA)7249.A1(1001RE1205J700127037)FROM DIEPSLOOT TAXI RANK TURN RIGHT ON R511,
  PROCEED AND TURN LEFT ON ERLING ROAD, TURN LET ON LYNX ROAD, TURN RIGHT ON CARACAL ROAD
  AND TURN LEFT ON M71, CARRY ON STRAIGHT AND TURN RIGHT ON M55, PASS KYALAMI PROCEED INTO
  WOODMEAD DRIVE, CARRY ON STRAIGHT TO WOODMEAD MALL TAXI RANK SAME WAY BACK
- 7.1.1.7 Kya sand (Bennie & Precision) (Origin), JOHANNESBURG METRO MALL TAXI RANK (Destination) GPCOJ(RULLDTA)7245(1000G81001RW00126937)FROM KYASAND TAXI RANK PROCEED ON RIVER RD AND TURN LEFT ON MALIBONGWE DRIVE, PROCEED STRAIGHT AND TURN LEFT ON EPSOM AVENUE AND TURN RIGHT ON MEW MARKET ROAD PROCEED TO HYPERION DRIVE CARRY ON STRAIGHT AND TURN RIGHT ON BELLAIRS DRIVE AND TURN LEFT ON BLANDFORD ROAD, CARRY ON STRAIGHT AND TURN RIGHT ON JIM FOUCHE DRIVE TURN LEFT ON MALIBONGWE DRIVE PROCEED STRAIGHT AND PASS STRYDOM PARK AND TURN LEFT ON SOUTH RD AND TURN RIGHT ON 1ST AVE AND TURN LEFT ON 1ST AVE LINDEN PROCEED TO RUSTENBURG RD PROCEED TO BARRY HERTZOG AVE AND JOINT ANNET RD AND TURN LEFT ON ENOCH SONTONGA DR PROCEED TO JORISSEN STR AND TURN ON BERTHA STR OVER MANDELA BRIDGE INTO BREE STREET TAXI RANK. SAME WAY BACK.
- 7.1.1.7 Randburg (Sandton / Rosebank) (Origin), JOHANNESBURG METRO MALL TAXI RANK (Destination) GPCOJ(RULLDTA)7244(1205HG1001RW00126923)FROM COSMO CITY TAXI RANK TURN LEFT ON SOUTH AFRICA RD AND TURN RIGHT ON HANS STRYDOM DR AND TURN RIGHT BOUNDARY RD PROCEED STRAIGHT AND TURN RIGHT JUICE STR AND TURN LEFT ON BEYER NAUDE AND CARRY ON STRAIGHT AND TURN LEFT ON JUDITH RD AND TURN RIGHT ON BARRY HERTZOG AVE PROCEED AND TURN LEFT ON EMPIRE RD AND TURN RIGHT ON JAN SMUTS AVE PROCEED OVER MANDELA BRIDGE INTO BREE STREET TAXI RANK. SAME WAY BACK.
- 7.1.1.7 Randburg (Sandton / Rosebank) (Origin), SANDTON TAXI RANK (Destination) GPCOJ(RULLDTA)7261(1205HG1001NO00127151)FROM COSMO CITY TAXI RANK TURN LEFT ON UNITED
  STATES OF AMERICA DRIVE, TURN LEFT ON SOUTH AFRICA DRIVE, TURN RIGHT ON R512 HANS STRIJDOM
  DRIVE AND TURN LEFT ON R564 WITKOPPEN RD AND TURN RIGHT ON WILLIAM NICOL DR PROCEED
  STRAIGHT AND TURN LEFT ON SANDTON DR PROCEED TO SANDTON CITY SHOPPING CENTRE. SAME WAY
  BACK.
- 7.1.1.7 Randburg (Sandton / Rosebank) (Origin), MIDRAND MAIN TAXI RANK (Destination) GPCOJ(RULLDTA)7253(1205HG1001KO00127072)FROM COSMO CITY TAXI RANK TURN LEFT ON UNITED
  STATES OF AMERICA DRIVE, TURN LEFT ON SOUTH AFRICA DRIVE, TURN RIGHT ON R512 HANS STRIJDOM
  DRIVE, PROCEED AND TURN LEFT ON R564 WITKOPPEN RD PROCEED AND TURN RIGHT ON RIVONIA RD AND
  TURN LEFT ON N1 NORTH PROCEED STRAIGHT AND TURN OFF ON M71 AND TURN RIGHT ON NEW RD
  PROCEED AND TURN RIGHT ON OLD PRETORIA MAIN RD CARRY ON STRAIGHT AND TURN LEFT ON CHURCH
  STR AND TURN RIGHT ON MARKET STR PROCEED TO MIDRAND TAXI RANK. SAME WAY BACK.
- 7.1.1.8 Randburg (Sandton / Rosebank) (Origin), Randburg (Sandton / Rosebank) (Destination) -GPCOJ(RULLDTA)7278(1205HG1205HG00127308)FROM COSMO CITY TAXI RANK – EXTENSION 1 TO EXTENSION 10
- 7.1.1.8 DIEPSLOOT MAIN TAXI RANK (Origin), Bromhof (Roodepoort) (Destination) GPCOJ(RULLDTA)7276(1001RE12061N00127304)FROM DIEPSLOOT TAXI RANK TURN RIGHT ON MAIN ROAD
  PROCEED TO EXT 4 TURN RIGHT TO EXT 9 TURN LEFT ON R114 PROCEED AND TURN LEFT ON R512 HANS
  STRIJDOM DRIVE TURN RIGHT ON PRESIDENT FOUCHE DRIVE PROCEED TO BROMHOF SHOPPING COMPLEX
  SAME WAY BACK

- 7.1.1.8 Diepsloot Informal (Diepsloot) (Origin), Diepsloot Informal (Diepsloot) (Destination) GPCOJ(RULLDTA)7277(1205I11205I100127306)FROM DIEPSLOOT EXTENSION 1 UP TO EXTENSION 12
- 7.1.1.8 Randburg (Sandton / Rosebank) (Origin), PRETORIA DAIRY MALL MAIN TAXI RANK (Destination) GPCOJ(RULLDTA)7246(1205HG1001YH10127023)FROM COSMO CITY TAXI RANK TURN LEFT ON UNITED
  STATES OF AMERICA DRIVE, TURN LEFT ON SOUTH AFRICA DRIVE, TURN RIGHT ON R512 HANS STRIJDOM
  DRIVE,PROCEED STRAIGHT TURN RIGHT ON N14 CARRY ON STRAIGHT INTO N1 NORTH PROCEED STRAIGHT
  TURN LEFT ON BENSCHOEMAN HIGH WAY PROCEED STRAIGHT TO PORGIETER STREET CARRY ON
  STRAIGHT TURN RIGHT ON JACOB MARE STREET PROCEED STRAIGHT TURN RIGHT INTO DAIRY MALL TAXI
  RANK. SAME WAY BACK.
- 7.1.1.8 Kya sand (Bennie & Precision) (Origin), JOHANNESBURG METRO MALL TAXI RANK (Destination) GPCOJ(RULLDTA)7245.A1(1000G81001RW00127022)FROM KYASAND TAXI RANK PROCEED ON RIVER RD AND
  TURN LEFT ON HANS STRYDOM DR AND RIGHT ON NORTH THUMBERLAND RD PROCEED AND TURN LEFT ON
  BEYERS NAUDE DR PROCEED TO MAIN RD, UNIVERSITY RD AND TURN LEFT ON ANNET RD PROCEED AND
  TURN LEFT ON ENOCH SONTONGA DR PROCEED TO JORISSEN STR AND TURN ON BERTHA STR OVER
  MANDELA BRIDGE INTO BREE STREET TAXI RANK. SAME WAY BACK.
- 1) AOGPGP0117903 2) RC BENSON 7706185118085
- 14020 ORANJERIVIER STREET, TOEKOMSRUS, RANDFONTEIN, 1760 Randfontein Toekomsrus Taxi Association
- 4) not available New OL

5) 1 x 13 (Seating)

6)

Gazette Number: GPGWR165 (02 Oct 2015)

- 7.1.) Proposed List of Routes
- 7.1.1.) Minibus taxi-type service
- 7.1.1.1. MOHLAKENG MAIN TAXI RANK (@ Four Square shopping complex) (Origin), HARMONY GOLD MINE TAXI RANK (Destination) GPWRDMRTTA1705(1001FZ135GO000051209)FROM MOHLAKENG MAIN TAXI RANK AT FOURSQUARE SHOPPING MALL, LOAD, TURN RIGHT INTO RALERATO STREET, PROCEED PASS MUNICIPALITY OFFICES, PROCEED AND EXIT MOHLAKENG TOWNSHIP, TURN RIGHT INTO ZUURBEKOM ROAD, PROCEED PASS TOEKOMSRUS, PROCEED PASS MOHLAKENG EXTENSION SEVEN, PROCEED AND TURN RIGHT INTO COOKE 1 MINE TAXI RANK, DROP OFF AND LOAD, AND TURN BACK TO ZUURBEKOM ROAD, TURN RIGHT INTO ZUURBEKOM ROAD, PROCEED AND TURN RIGHT INTO ZUURBEKOM ROAD, PROCEED AND TURN RIGHT INTO R28 (WESTONARIA ROAD), PROCEED AND TURN LEFT INTO COOKE 2 MINE TAXI RANK, DROP OFF AND LOAD, PROCEED TO COOKE 3 MINE TAXI RANK, DROP OFF AND LOAD. RETURN BACK ON SAME ROUTE.
- 7.1.1.2. TOEKOMSRUS TEMPORARY ALLOCATED TAXI RANK (DIAMANT STREET) (Origin), RANDFONTEIN STATION MAIN TAXI RANK (VIA AUREUS INDUSTRIAL AREA) (Destination) GPWRDMRTTA1702(1001HQ1001GB00051207)FROM TOEKOMSRUS DIAMANT STREET TAXI RANK, LOAD, TURN RIGHT INTO RETIEF STREET, PROCEED INTO AUREUS INDUSTRIAL AREA ON VOLVO STREET. PROCEED TO CHRYSLER STREET, TURN RIGHT INTO FIAT STREET, TURN LEFT INTO HONDA STREET TURN RIGHT INTO FEDLER STREET, AND TURN LEFT INTO SECOND STREET, TURN RIGHT INTO RAILWAY STREET AND ENTER RANDFONTEIN STATION TAXI RANK, DROP OFF AND LOAD.

# **RETURN**

PROCEED INTO STATION STREET, TURN RIGHT INTO SEVENTH STREET, PROCEED TO VILLAGE SQUARE, TURN RIGHT INTO PARK STREET, TURN LEFT INTO FEDLER STREET, TURN RIGHT INTO MAIN REEF ROAD, TURN LEFT INTO RETIEF STREET, TURN LEFT INTO TOEKOMSRUS DIAMANT STREET TAXI RANK, DROP OFF AND LOAD.

7.1.1.3. RANDFONTEIN STATION MAIN TAXI RANK (Origin), LERATON HOSPITAL TAXI RANK (Destination) GPWRDMRTTA1706(1001G11001G500051210)FROM RANDFONTEIN STATION MAIN TAXI RANK, LOAD, TURN
LEFT INTO RAILWAY STREET, PROCEED AND TURN LEFT INTO MAIN REEF ROAD. PROCEED AND TURN RIGHT
INTO OLD MAIN REEF, PROCEED TO AZAADVILLE, DROP OFF AND LOAD, PROCEED PASS POWER STATION,
DROP OFF AND LOAD AT KAGISO MALL, PROCEED, PROCEED UNTILL T-JUNCTION, TURN RIGHT INTO GEBA
ROAD, PROCEED TO THE ROBOTS, DROP OFF AND LOAD, TURN LEFT INTO MAIN REEF ROAD. PROCEED AND
TURN LEFT INTO ADCOCK ROAD, PROCEED AND TURN LEFT INTO LERATONG HOSPITAL MAIN TAXI RANK,
DROP OFF AND LOAD
BACK THE SAME ROUTE

7.1.1.4. TOEKOMSRUS TEMPORARY ALLOCATED TAXI RANK (DIAMANT STREET) (Origin), RANDFONTEIN STATION MAIN TAXI RANK (Destination) - GPWRDMRTTA1701(1001HQ1001G100050572)FROM TOEKOMSRUS DIAMANT STREET TAXI RANK, LOAD, TURN RIGHT INTO RETIEF SRTEET, TURN RIGHT INTO MAIN REEF ROAD, TURN LEFT INTO SECOND STREET, TURN RIGHT INTO VILLAGE STREET, DROP OFF, PROCEED AND TURN LEFT INTO SUTHERLAND AVENUE, DROP OFF AT STUBB STREET, TURN LEFT INTO RAILWAY STREET, ENTER INTO THE RANDFONTEIN STATION MAIN TAXI RANK, DROP OFF AND LOAD.

RETURN. AS FOLLOWS: ENTER RAILWAY STREET, TURN LEFT INTO SECOND STREET, TURN RIGHT INTO FEDLER STREET, TURN LEFT INTO FIRST STREET, TURN RIGHT INTO MAIN REEF ROAD, TURN LEFT INTO RETIEF STREET, TURN LEFT INTO TOEKOMSRUS DIAMANT STREET TAXI RANK.

ALTERNATE ROUTE: FROM DAIMANT STREET, TURN RIGHT INTO RETIEF STREET, PROCEED INTO MAIN REEF ROAD, TURN RIGHT AND PROCEED TO CBD VILLAGE STREET TAXI RANK, DROP OFF AND LOAD. RETURN THE SAME ROUTE

- 7.1.1.5. TOEKOMSRUS TEMPORARY ALLOCATED TAXI RANK (DIAMANT STREET) (Origin), KRUGERSDORP TEMPORARY ALLOCATED TAXI RANK (COMMISSIONER STREET) (Destination) GPWRDMRTTA1703(1001HQ1001HS10050574)FROM TOEKOMSRUS DIAMANT STREET TAXI RANK, LOAD, TURN RIGHT INTO RETIEF STREET, TURN RIGHT INTO MAIN REEF ROAD, PROCEED ONTO THE R28, TURN LEFT INTO MILLS STREET, PROCEED AND TURN LEFT INTO KRUGER STREET, DROP OFF, PROCEED ACROSS LUIPAARD STREET. DROP OFF, PROCEED ACROSS OCKER STREET, DROP OFF, PROCEED AND TURN RIGHT INTO KRUGERSDORP COMMISSIONER STREET TEMPORARY ALLOCATED TAXI RANK, DROP OFF AND LOAD. AND RETURN SAME ROUTE.
- 7.1.1.6. TOEKOMSRUS TEMPORARY ALLOCATED TAXI RANK (DIAMANT STREET) (Origin), DEVLAND INDUSTRIAL AREA @ METRO SHOPPING MALL (Destination) GPWRDMRTTA1707(1001HQ1001HR00051212)FROM TOEKOMSRUS TEMPORARY ALLOCATED TAXI RANK AT DIAMONT STREET, LOAD, TURN LEFT INTO GOLD STREET, PROCEED AND TURN LEFT INTO R559, TURN RIGHT INTO R558, TURN LEFT INTO N12, PROCEED ONTO MAIN ROAD, DROP OFF, TURN LEFT INTO GOLDEN HIGHWAY, TURN LEFT INTO THE DEVLAND INDUSTRIAL AREA AT METRO SHOPPING CENTER, DROP OFF AND LOAD.

  RETURN USING SAME ROUTE
- 7.1.1.7. RANDFONTEIN STATION MAIN TAXI RANK (Origin), CARLETONVILLE MAIN TAXI RANK (Destination) GPWRDMRTTA1711(1001G110000M10051214)FROM RANDFONTEIN STATION MAIN TAXI RANK, LOAD, TURN
  RIGHT INTO STATION STREET, TURN LEFT INTO SUTHERLAND STREET, TURN RIGHT INTO FEDLER STREET,
  PROCEED AND TURN RIGHT INTO MERCEDES ROAD, PROCEED AND TURN RIGHT INTO R559, PROCEED PASS
  FINSBURY, PROCEED PASS HIGHWAY SPAR, PROCEED PASS VLEIKOP, PROCEED AND TURN RIGHT INTO
  R501, PROCEED PASS BLYBANK, PROCEED AND JOIN RAILWAY STREET, PROCEED AND TURN LEFT INTO
  ANNAN ROAD, PROCEED AND TURN RIGHT AT FOURWAY STOP INTO ONYX DRIVE, TURN LEFT INTO
  CARLTONVILLE MAIN TAXI RANK, DROP OFF AND LOAD.
  RETURN USING SAME ROUTE
- 1) AOGPGP0117906 2) DS MANOTO 7301220379080
- 4) LGPGP0166557 Transfer of OL
- 6)

- PO BOX 29, SHARPVILLE, SEDIBENG, 1928 Sharpeville Vereeniging Vanderbijlpark Taxi Association
- 5) 1 x 14 (Seating)

Gazette Number: GPGWR165 (02 Oct 2015)

- 7.1.) Proposed List of Routes
- 7.1.1.) Minibus taxi-type service
- 7.1.1.1. SHARPVILLE (VUKA TAXI RANK) (Origin), VANDERBIJLPARK CIVIC CENTRE TAXI RANK (Destination) GPSDMSVVTA1301(10011010011T00050940)FROM SHARPEVILLE (VUKA TAXI RANK) LOAD TURN RIGHT INTO DUBULA DRIVE DROP OFF AND LOAD TURN LEFT INTO NHLAPO STREET DROP OFF AND LOAD TURN RIGHT INTO ZWANE STREET DROP OFF AND LOAD TURN LEFT INTO HULWANA STREET ALONG THE ROUTE DROP OFF AND LOAD TURN RIGHT INTO MAREKA STREET DROP OFF AND LOAD TURN RIGHT INTO RAMOKHOASE STREET ALONG THE ROUTE DROP OFF AND LOAD TURN LEFT INTO DUBULA DRIVE DROP OFF AND LOAD TURN RIGHT INTO ASCOT ROAD DROP OFF AND LOAD TURN RIGHT INTO BARRAGE ROAD (R42) DROP OFF AND LOAD TURN LEFT INTO ANDRIES POTGIETER STREET TURN RIGHT INTO COLONEL GORDON STREET TURN LEFT INTO VAAL UNIVERSITY OF TECHNOLOGY TAXI RANK DROP-OFF AND LOAD TURN RIGHT INTO COLONEL GORDON STREET TURN LEFT INTO ANDRIES POTGIETER STREET TURN LEFT INTO PLAYFAIR BLVD / EDISON BLVD DROP OFF AND LOAD TURN RIGHT INTO LIVINGSTONE BLVD DROP OFF AND LOAD TURN LEFT INTO HANS STRIJDOM STREET DROP-OFF AND LOAD AT VANDERBIJLPARK CIVIC CENTRE TAXI RANK TURN LEFT INTO GENERAL SMUTS STREET PROCEED TO PLAYFAIR BLVD/EDISON BLVD AND BACK THE SAME ROUTE TO SHARPEVILLE VUKA TAXI RANK.

- 7.1.1.2. SHARPVILLE (VUKA TAXI RANK) (Origin), VANDERBIJLPARK CIVIC CENTRE TAXI RANK (Destination) GPSDMSVVTA1301A(1001I01001IT00050941)FROM SHARPEVILLE (VUKA TAXI RANK) LOAD TURN RIGHT INTO DUBULA DRIVE DROP OFF AND LOAD TURN LEFT INTO NHLAPO STREET DROP OFF AND LOAD TURN RIGHT INTO ZWANE STREET DROP OFF AND LOAD TURN LEFT INTO HULWANA STREET ALONG THE ROUTE DROP OFF AND LOAD TURN RIGHT INTO MAREKA STREET DROP OFF AND LOAD TURN RIGHT INTO RAMOKHOASE STREET ALONG THE ROUTE DROP OFF AND LOAD TURN LEFT INTO DUBULA DRIVE DROP OFF AND LOAD TURN RIGHT INTO ASCOT ROAD DROP OFF AND LOAD AT PICK 'N PAY PROCEED TO ASCOT ROAD TURN RIGHT INTO HENDRIK VAN ECK DROP OFF AND LOAD AT NORTH WEST UNIVERSITY VAAL CAMPUS PROCEED ON HENDRIK VAN ECK BLVD. TURN RIGHT INTO FRIKKIE MEYER BLVD DROP OFF AND LOAD TURN RIGHT INTO BARRAGE ROAD (R42) TURN LEFT INTO FRIKKIE MEYER BLVD DROP OFF AND LOAD TURN RIGHT INTO JAN VAN RIEBEECK BLVD.TURN LEFT INTO D.F.MALAN STREET DROP OFF AND LOAD TURN RIGHT INTO JAN VAN RIEBEECK BLVD.TURN LEFT INTO D.F.MALAN STREET DROP OFF AND LOAD TURN RIGHT INTO KLASIE HAVENGA STREET TURN RIGHT INTO HANS STRIJDOM STREET DROP-OFF AND LOAD AT VANDERBIJLPARK CIVIC CENTRE TAXI RANK AND RETURN BACK THE SAME ROUTE TO SHARPEVILLE VUKA TAXI RANK.
- 7.1.1.3. SHARPVILLE (VUKA TAXI RANK) (Origin), Arcon Park Taxi Rank (Arcon Park (Lee & Arum) (3) 14h00) (Destination) GPSDMSVVTA1302(1001l010002H00050942)FROM SHARPEVILLE VUKA TAXI RANK LOAD TURN LEFT INTO DUBULA DRIVE JOIN SEEISO STREET ALONG THE ROUTE DROP OFF AND LOAD JOIN LAGER STREET TURN RIGHT INTO BOY-LOUW ROAD TURN LEFT INTO R59 PROCEED TO OFF-RAMP ON TO VAN RIEBEECK ROAD TURN RIGHT INTO VAN RIEBEECK STREET PROCEED AND JOIN LEEUKUIL TURN LEFT INTO CASSINO STREET DROP OFF AND LOAD AT KOPANONG HOSPITAL U-TURN AND RETURN BACK TO LEEUKUIL CROSS R82 JOHANNESBURG ROAD AND JOIN RING ROAD TURN LEFT INTO ARCON PARK CHERCKERS TEMPORARY ALLOCATED TAXI RANK DROP OFF AND LOAD AND RETURN BACK THE SAME ROUTE TO SHARPEVILLE VUKA TAXI RANK.
- 7.1.1.4. SHARPVILLE (VUKA TAXI RANK) (Origin), Arcon Park Taxi Rank (Arcon Park (Lee & Arum) (3) 14h00) (Destination) GPSDMSVVTA1302A(1001I010002H00050943)FROM SHARPEVILLE VUKA TAXI RANK LOAD TURN LEFT INTO DUBULA DRIVE JOIN SEEISO STREET ALONG THE ROUTE DROP OFF AND LOAD JOIN LAGER STREET TURN RIGHT INTO BOY-LOUW ROAD AT GENERAL SMUTS HIGH SCHOOL DROP OFF AND LOAD TURN LEFT INTO VAN RIEBEECK ALONG THE ROUTE DROP OFF AND LOAD TURN LEFT INTO GENERAL SMUTS ROAD ALONG THE ROUTE DROP OFF AND LOAD TURN LEFT INTO EISENHOWER STREET DROP OFF AND LOAD U-TURN JOIN SPRINGBOK STREET INTO SENATOR ROOD AVENUE DROP OFF AND JOIN CASSIONO STREET AT KOPANONG HOSPITAL DROP OFF AND LOAD PROCEED AND TURN RIGHT INTO LEEUKUIL CROSS R82 JOHANNESBURG ROAD AND JOIN RING ROAD TURN LEFT INTO ARCON PARK CHERCKERS TEMPORARY ALLOCATED TAXI RANK DROP OFF PROCEED TO LEE AVENUE DROP OFF AND LOAD RIGHT INTO ZEA ROAD AND PROCEED TO DAVE NURSE DROP OFF AND LOAD TURN LEFT TO HERBY TAILOR STREET TURN LEFT INTO BENNIE OSLER BACK TO CHERCKERS TEMPORARY ALLOCATED TAXI RANK LOAD AND RETURN BACK THE SAME ROUTE TO SHARPEVILLE VUKA TAXI RANK.
- 7.1.1.5. SHARPVILLE (VUKA TAXI RANK) (Origin), STEEL (Steelpark) (Destination) GPSDMSVVTA1303(1001l01001l000050944)FROM SHARPEVILLE VUKA TAXI RANK LOAD TURN LEFT INTO
  DUBULA DRIVE JOIN SEEISO STREET ALONG THE ROUTE DROP OFF AND LOAD JOIN LAGER STREET TURN
  RIGHT INTO BOY-LOUW ROAD AT GENERAL SMUTS HIGH SCHOOL DROP OFF AND LOAD TURN LEFT INTO
  VAN RIEBEECK ALONG THE ROUTE DROP OFF AND LOAD TURN RIGHT AT GENERAL SMUTS STREET ALONG
  THE ROUTE DROP OFF AND LOAD CROSS R82 JOHANNESBURG ROAD AND JOIN SCHONLAND STREET DROP
  OFF AND LOAD PROCEED DROP OFF AND LOAD ALONG THE ROUTE TURN LEFT INTO FARRADAY STREET
  DROP OFF AND LOAD TURN RIGHT INTO R82 JOHANNESBURG ROAD AND TURN RIGHT INTO LEEUWENHOEK
  AND TURN LEFT INTO BESSEMER STREET ALONG THE ROUTE DROP OFF AND LOAD RETURN BACK THE
  SAME ROUTE TO R82 JOHANNESBURG ROAD TURN RIGHT PROCEED STRAIGHT TURN RIGHT INTO HOUTKOP
  WEG ALONG THE ROUTE DROP OFF AND LOAD AND TURN RIGHT INTO STEEL ROAD ALONG THE ROUTE
  DROP OFF AND LOAD UP UNTIL USCOR TEMPORARY ALLOCATED TAXI RANK RETURN BACK THE SAME
  ROUTE SHARPEVILLE VUKA TAXI RANK.
- 7.1.1.6. SHARPVILLE (VUKA TAXI RANK) (Origin), Vaal Technikon Taxi Rank (Vaal Triangle Technikon) (Destination) GPSDMSVVTA1304(1001l01000X800050945)FROM SHARPEVILLE (VUKA TAXI RANK) LOAD TURN RIGHT INTO DUBULA DRIVE DROP OFF AND LOAD TURN LEFT INTO NHLAPO STREET DROP OFF AND LOAD TURN RIGHT INTO ZWANE STREET DROP OFF AND LOAD TURN LEFT INTO HULWANA STREET ALONG THE ROUTE DROP OFF AND LOAD TURN RIGHT INTO RAMOKHOASE STREET ALONG THE ROUTE DROP OFF AND LOAD TURN RIGHT INTO SEEISO STREET ALONG THE ROUTE DROP OFF AND LOAD TURN LEFT INTO DUBULA DRIVE DROP OFF AND LOAD TURN RIGHT INTO ASCOT ROAD DROP OFF AND LOAD TURN RIGHT INTO BARRAGE ROAD (R42) DROP OFF AND LOAD TURN LEFT INTO ANDRIES POTGIETER STREET TURN RIGHT INTO COLONEL GORDON STREET TURN LEFT INTO VANDERBIJLPARK VAAL UNIVERSITY OF TECHNOLOGY TAXI RANK DROP-OFF AND LOAD RETURN BACK THE SAME ROUTE TO SHARPEVILLE VUKA TAXI RANK.

- 7.1.1.7. SHARPVILLE (VUKA TAXI RANK) (Origin), VEREENIGING TAXIDO JUCTION TAXI RANK (Destination) GPSDMSVVTA1305(10011010011300050949)FROM SHARPEVILLE (VUKA TAXI RANK) LOAD TURN RIGHT INTO DUBULA DRIVE ALONG THE ROUTE DROP OFF AND LOAD TURN LEFT INTO NHLAPO STREET DROP OFF AND LOAD TURN LEFT INTO ZWANE STREET DROP OFF AND LOAD TURN RIGHT PASS CLINIC, POLICE STATION, POST OFFICE, PRECINCT, SHOPPING CENTRE AND LIBRARY DROP OFF AND LOAD TURN RIGHT INTO SEEISO STREET ALONG THE ROUTE DROP OFF AND LOAD TURN LEFT INTO LAGER STREET TURN RIGHT INTO BOY LOUW ROAD PROCEED, AT CORNER BEACONSFIELD AVENUE & VAN RIEBEECK DROP OFF AND LOAD ALONG BEACONSFIELD AVENUE DROP OFF AND LOAD AT CORNER BOTHA STREET & LESLEY AVENUE VOORTREKKER STREET PROCEED TO TAXIDO JUNCTION TAXI RANK DROP OFF AND LOAD AND RETURN BACK BY TURNING RIGHT INTO SENATOR MARKS AVENUE TURN RIGHT INTO BOTHA STREET TURN LEFT INTO BEACONSFIELD AVENUE RETURN BACK THE SAME ROUTE UPTO SEEISO STREET TURN RIGHT INTO SETLHATLHOLE STREET DROP OFF AND LOAD TURN RIGHT INTO KHABASHEANE STREET DROP OFF AND LOAD TURN LEFT INTO HULWANA STREET DROP OFF AND LOAD TURN LEFT INTO NHLAPO STREET DROP OFF AND LOAD TURN RIGHT INTO DUBULA DRIVE DROP OFF AND LOAD AND TURN LEFT INTO SHARPEVILLE VUKA TAXI RANK DROP OFF AND LOAD.
- 7.1.1.8. SHARPVILLE (VUKA TAXI RANK) (Origin), VEREENIGING TAXIDO JUCTION TAXI RANK (Destination) GPSDMSVVTA1305A(1001I0101300050951)FROM SHARPEVILLE STADIUM TEMPORARY ALLOCATED TAXI RANK LOAD JOIN MAREKA STREET DROP OFF AND LOAD TURN RIGHT INTO RAMOKHOASE STREET ALONG THE ROUTE DROP OFF AND LOAD TURN LEFT INTO SEEISO STREET DROP OFF AND LOAD TURN LEFT INTO LAGER STREET TURN RIGHT INTO BOY LOUW ROAD PROCEED, AT CORNER BEACONSFIELD AVENUE & VAN RIEBEECK DROP OFF AND LOAD ALONG BEACONSFIELD AVENUE DROP OFF AND LOAD AT CORNER BOTHA STREET & LESLEY AVENUE VOORTREKKER STREET PROCEED TO TAXIDO JUNCTION TAXI RANK DROP OFF AND LOAD AND RETURN BACK BY TURNING RIGHT INTO SENATOR MARKS AVENUE TURN RIGHT INTO BOTHA STREET TURN LEFT INTO BEACONSFIELD AVENUE RETURN BACK THE SAME ROUTE UPTO SHARPEVILLE STADIUM TEMPORARY ALLOCATED TAXI RANK.
- 7.1.1.9. SHARPVILLE (VUKA TAXI RANK) (Origin), VEREENIGING TAXIDO JUCTION TAXI RANK (Destination) GPSDMSVVTA1305A1(1001I01001I300050952)FROM SHARPEVILLE (VUKA TAXI RANK) LOAD TURN LEFT INTO DUBULA DRIVE DROP OFF AND LOAD JOIN SEEISO STREET ALONG THE ROUTE DROP OFF AND LOAD TURN LEFT INTO LAGER STREET TURN RIGHT INTO BOY LOUW ROAD PROCEED, AT CORNER BEACONSFIELD AVENUE & VAN RIEBEECK DROP OFF AND LOAD ALONG BEACONSFIELD AVENUE DROP OFF AND LOAD AT CORNER BOTHA STREET & LESLEY AVENUE VOORTREKKER STREET PROCEED TO TAXIDO JUNCTION TAXI RANK DROP OFF AND LOAD AND RETURN BACK BY TURNING RIGHT INTO SENATOR MARKS AVENUE TURN RIGHT INTO BOTHA STREET TURN LEFT INTO BEACONSFIELD AVENUE RETURN BACK THE SAME ROUTE UPTO SHARPEVILLE VUKA TAXI RANK.
- 7.1.1.1 VEREENIGING TAXIDO JUCTION TAXI RANK (Origin), THREE RIVERS SQUARE TAXI RANK (Destination) GPSDMSVVTA1306(1001I31001IQ00050953)FROM VEREENIGING TAXIDO JUNCTION TAXI RANK LOAD TURN LEFT INTO UNION STREET TURN LEFT INTO VICTORIA STREET TURN LEFT INTO MARIO MILANI STREET DROP OFF AND LOAD PROCEED AND JOIN GENERAL HERTZOG STREET DROP OFF AND LOAD CORNER NILE & G.HERTZOG DROP OFF AND LOAD PROCEED TURN RIGHT INTO HAWTHORN DRIVE DROP OFF AND LOAD PROCEED AND TURN LEFT INTO FLAMINGO ROAD DROP OFF AND LOAD AT CORNER FLAMINGO ROAD & MARIBOU ROAD DROP OFF AND LOAD TURN LEFT INTO MARIBOU ROAD AT FOURWAYS SPAR DROP OFF AND LOAD TURN RIGHT INTO HEFER STREET DROP OFF AND LOAD TURN LEFT INTO RISI STREET DROP OFF AND LOAD TURN LEFT INTO BROCKETT STREET DROP OFF AND LOAD TURN LEFT INTO RISI STREET DROP OFF AND LOAD TURN LEFT INTO GENERAL HERTZOG DROP OFF AND LOAD TURN RIGHT INTO NILE DRIVE DROP OFF AND LOAD TURN LEFT INTO GENERAL HERTZOG DROP OFF AND LOAD TURN RIGHT INTO NILE DRIVE DROP OFF AND LOAD IN THREE RIVERS SQUARE TAXI AND RETURN BACK THE SAME ROUTE TO VEREENIGING TAXIDO JUNCTION TAXI RANK PLATFORM 45 & 46.
- 7.1.1.1 SHARPVILLE (VUKA TAXI RANK) (Origin), POWERVILLE TONY TAKE AWAYS TEMPORARY ALLOCATED TAXI RANK (Destination) GPSDMSVVTA1307(1001I01001I700050954)FROM SHARPEVILLE VUKA TAXI RANK LOAD TURN LEFT INTO DUBULA DRIVE DROP OFF AND LOAD JOIN SEEISO STREET ALONG THE ROUTE DROP OFF AND LOAD PROCEED TO COLENSO STREET DROP OFF AND LOAD TURN LEFT INTO KELVIN STREET DROP OFF AND LOAD TURN RIGHT INTO ROSHERVILLE STREET DROP OFF AND LOAD UP TO POWERVILLE TONY TAKE AWAYS TEMPORARY ALLOCATED TAXI RANK DROP-OFF AND LOAD AND RETURN BACK THE SAME ROUTE TO SHARPEVILLE VUKA TAXI RANK.
- 7.1.1.1 POWERVILLE TONY TAKE AWAYS TEMPORARY ALLOCATED TAXI RANK (Origin), VEREENIGING TAXIDO JUCTION TAXI RANK (Destination) GPSDMSVVTA1306A(1001I71001I300050956)FROM POWERVILLE TONY TAKE AWAYS TEMPORARY ALLOCATED TAXI RANK LOAD TURN LEFT INTO KARIBA STREET DROP OFF AND LOAD TURN RIGHT INTO VAN RIEBEECK STREET DROP OFF AND LOAD TURN LEFT INTO LEWIS STREET DROP OFF AND LOAD TURN RIGHT INTO BEACONSFIELD

AVENUE DROP OFF AND LOAD PROCEED TO VEREENIGING TAXIDO JUNCTION TAXI RANK DROP OFF AND LOAD RETURN BACK BY TURNING LEFT INTO UNION STREET TURN RIGHT INTO LEWIS STREET AND BACK THE SAME ROUTE TO POWERVILLE TONY TAKE AWAYS TEMPORARY ALLOCATED TAXI RANKH

- 7.1.1.1 VEREENIGING TAXIDO JUCTION TAXI RANK (Origin), VEREENIGING MAIN TAXI RANK (Destination) GPSDMSVVTA1308(1001I31001GD00050959)FROM POWERVILLE TONY TAKE AWAYS TEMPORARY ALLOCATED
  TAXI RANK LOAD TURN LEFT INTO KARIBA STREET DROP OFF AND LOAD TURN RIGHT INTO VAN RIEBEECK
  STREET DROP OFF AND LOAD TURN RIGHT INTO LEWIS STREET DROP OFF AND LOAD TURN LEFT INTO
  VOORTREKKER STREET DROP OFF AND LOAD TURN RIGHT INTO BEACONSFIELD AVENUE DROP OFF AND
  LOAD PROCEED TO VEREENIGING TAXIDO JUNCTION TAXI RANK DROP OFF AND LOAD RETURN BACK BY
  TURNING LEFT INTO UNION STREET TURN RIGHT INTO LEWIS STREET AND BACK THE SAME ROUTE TO
  POWERVILLE TONY TAKE AWAYS TEMPORARY ALLOCATED TAXI RANKH
- 7.1.1.1 VEREENIGING TAXIDO JUCTION TAXI RANK (Origin), THREE RIVERS SQUARE TAXI RANK (Destination) GPSDMSVVTA1309(1001I31001I000050961)FROM VEREENIGING TAXIDO JUNCTION TAXI RANK PLATFORM 45 &
  46 LOAD TURN LEFT INTO UNION STREET TURN LEFT INTO VICTORIA STREET TURN LEFT INTO MARIO
  MILANI STREET DROP OFF AND LOAD PROCEED AND JOIN GENERAL HERTZOG STREET DROP OFF AND
  LOAD CORNER NILE & G.HERTZOG DROP OFF AND LOAD PROCEED TURN RIGHT INTO MARIBOU ROAD DROP
  OFF AND LOAD JOIN VILLIERS ROAD DROP OFF AND LOAD PROCEED AND TURN RIGHT INTO HEIDELBERG
  ROAD R54 ALONG THE ROUTE DROP OFF AND LOAD AT THE FOLLOWING FARMS: VELDENVLEI DROP OFF
  AND LOAD, GROENDENNE DROP OFF AND LOAD KOLFONTEIN DROP OFF AND LOAD RABERSDAL &
  GOEIEHOEK FARM DROP OFF AND LOAD, BLOEMENDAL DROP OFF AND LOAD, RUSOORD KRUGER DROP
  OFF AND LOAD & BALTON DROP OFF AND LOAD AND RETURN BACK THE SAME ROUTE TO THREE RIVERS
  SQUARE TAXI RANK DROP OFF AND LOAD BACK TO VEREENIGING TAXIDO JUNCTION TAXI RANK PLATFORM
  45 & 46
- 7.1.1.1 SHARPVILLE (VUKA TAXI RANK) (Origin), RESIDENSIA TEMPORARY ALLOCATED TAXI RANK (Destination) GPEMMSVVTA1313A2(1001I01001HT00051494)FROM SHARPEVILLE (VUKA TAXI RANK) LOAD TURN LEFT INTO DUBULA DRIVE DROP OFF AND LOAD JOIN SEEISO STREET ALONG THE ROUTE DROP OFF AND LOAD TURN LEFT INTO RAMOKHOASE STREET JOIN GOVAN MBEKI ROAD DROP OFF AND LOAD TURN RIGHT INTO ANDRIES POTGIETER STREET TURN LEFT INTO R28 PROCEED AND TURN RIGHT INTO FRIKKIE MEYER BLVD. EXTENSION JOIN MOSHOESHOE STREET DROP OFF AND LOAD ALONG THE ROUTE TURN RIGHT INTO HOUTKOP ROAD AND LEFT INTO LEBOHANG MAHATA STREET ALONG THE ROUTE AT THE FOLLOWING POINTS KWAGGASTROOM STATION DROP OFF AND LOAD, EATONSIDE STATION DROP OFF AND LOAD AND JOIN EASTERN BYPASS AT RESIDENSIA STATION DROP OFF AND LOAD ANS JOIN SEBE STREET INTO RESIDENSIA TEMPORARY ALLOCATED TAXI RANK AND BACK THE SAME ROUTE TO SHARPEVILLE VUKA TAXI RANK
- 7.1.1.1 SHARPVILLE (VUKA TAXI RANK) (Origin), BOPHELONG SUPERMAKERT TEMPORARY ALLOCATED TAXI RANK (Destination) GPSDMSVVTA1312(1001I01001J000051495)FROM SHARPEVILLE VUKA TAXI RANK LOAD TURN LEFT INTO DUBULA DRIVE ALONG THE ROUTE DROP OFF AND LOAD TURN LEFT INTO RAMOKHOASE JOIN GORVEN MBEKI DRIVE ALONG THE ROUTE DROP OFF AND LOAD TURN LEFT INTO ANDRIES POTGIETER STREET AND TURN RIGHT INTO DELFOS STREET PROCEED STRAIGHT ALONG THE ROUTE DROP OFF AND LOAD TURN LEFT INTO NELSON MANDELA DRIVE TURN LEFT INTO CURRIE STREET INTO BOPHELONG SUPERMARKET TEMPORARY ALLOCATED TAXI RANK DROP OFF AND LOAD RETURN AND RETURN BACK THE SAME ROUTE TO SHARPEVILLE VUKA TAXI RANK.
- 7.1.1.1 SHARPVILLE (VUKA TAXI RANK) (Origin), RESIDENSIA TEMPORARY ALLOCATED TAXI RANK (Destination) GPEMMSVVTA1313(1001l01001HT00051496)FROM SHARPEVILLE VUKA TAXI RANK LOAD TURN LEFT INTO DUBULA DRIVE DROP OFF AND LOAD JOIN SEEISO STREET ALONG THE ROUTE DROP OFF AND LOAD TURN LEFT INTO RAMOKHOASE STREET JOIN GOVAN MBEKI ROAD DROP OFF AND LOAD TURN RIGHT INTO ANDRIES POTGIETER STREET TURN LEFT INTO R28 PROCEED AND TURN RIGHT INTO FRIKKIE MEYER BLVD. EXTENSION JOIN MOSHOESHOE STREET DROP OFF AND LOAD ALONG THE ROUTE TURN LEFT INTO ZONE 14 SHOPPING COMPLEX ALONG THE ROUTE DROP OFF AND LOAD TURN RIGHT AND TURN LEFT INTO ZONE 13 PROCEED STRAIGHT AND TURN RIGHT INTO LEROTHODI STREET PROCEED AND TURN LEFT INTO MOSHOESHOE ROAD PROCEED AND TURN RIGHT INTO WESSELS MOTA STREET PROCEED STRAIGHT AND TURN LEFT INTO VILAKAZI STREET ALONG THE ROUTE DROP OFF AND LOAD AND TURN RIGHT INTO VAN DER MERWE STREET PROCEED AND TURN LEFT INTO SEBE STREET INTO RESIDENSIA TEMPORARY ALLOCATED TAXI RANK AND BACK THE SAME ROUTE TO SHARPEVILLE VUKA TAXI RANK.
- 7.1.1.1 SHARPVILLE (VUKA TAXI RANK) (Origin), RESIDENSIA TEMPORARY ALLOCATED TAXI RANK (Destination) GPEMMSVVTA1313A1(1001I01001HT00051497)FROM SHARPEVILLE VUKA TAXI RANK LOAD TURN LEFT INTO
  DUBULA DRIVE DROP OFF AND LOAD JOIN SEEISO STREET ALONG THE ROUTE DROP OFF AND LOAD TURN
  LEFT INTO RAMOKHOASE STREET JOIN GOVAN MBEKI ROAD DROP OFF AND LOAD TURN RIGHT INTO

ANDRIES POTGIETER STREET TURN LEFT INTO R28 PROCEED AND TURN RIGHT INTO FRIKKIE MEYER BLVD. EXTENSION JOIN MOSHOESHOE STREET DROP OFF AND LOAD ALONG THE ROAD TURN RIGHT INTO ADAMS ROAD ALONG THE ROUTE DROP OFF AND LOAD TURN RIGHT INTO UNION ROAD DROP OFF AND LOAD UNTIL TO RESIDENSIA TEMPORARY ALLOCATED TAXI RANK AND BACK THE SAME ROUTE TO SHARPEVILLE VUKA TAXI RANK

- 7.1.1.1 VEREENING TAXIDO JUNCTION TAXI RANK (PLATFORM 47, 48 & 49) (Origin), THREE RIVERS SQUARE TAXI RANK (Destination) GPSDMSVVTA1310(1001I21001IQ00051501)FROM VEREENIGING TAXIDO JUNCTION TAXI RANK PLATFORM 45 & 46 LOAD TURN LEFT INTO UNION STREET TURN LEFT INTO VICTORIA STREET TURN LEFT INTO MARIO MILANI STREET DROP OFF AND LOAD PROCEED AND JOIN GENERAL HERTZOG STREET DROP OFF AND LOAD CORNER NILE & G.HERTZOG DROP OFF AND LOAD PROCEED TURN RIGHT INTO MARIBOU ROAD DROP OFF AND LOAD JOIN VILLIERS ROAD DROP OFF AND LOAD AT UITVLUGT PROCEED JOIN BALFOUR ROAD DROP OFF AND LOAD PROCEED TO BLESBOK SPRUIT DROP OFF AND LOAD, VLAKFONTEIN DROP OFF AND LOAD, PANVLEI DROP OFF AND LOAD & HARTEBEESFONTEIN DROP OFF AND LOAD RETURN BACK THE SAME ROUTE TO THREE RIVERS SQUARE TAXI RANK DROP OFF AND LOAD BACK TO VEREENIGING TAXIDO JUNCTION TAXI RANK PLATFORM 45 & 46.
- 7.1.1.2 VEREENIGING TAXIDO JUCTION TAXI RANK (Origin), THREE RIVERS SQUARE TAXI RANK (Destination) GPSDMSVVTA1311(1001I31001IQ00051503)FROM VEREENIGING TAXIDO JUNCTION TAXI RANK PLATFORM 45 & 46 LOAD TURN LEFT INTO UNION STREET TURN LEFT INTO VICTORIA STREET TURN LEFT INTO MARIO MILANI STREET DROP OFF AND LOAD PROCEED AND JOIN GENERAL HERTZOG STREET DROP OFF AND LOAD CORNER NILE & G.HERTZOG DROP OFF AND LOAD PROCEED TURN RIGHT INTO MARIBOU ROAD DROP OFF AND LOAD JOIN VILLIERS ROAD DROP OFF AND LOAD PROCEED AND TURN RIGHT INTO HEIDELBERG ROAD R54 ALONG THE ROUTE DROP OFF AND LOAD AT THE FOLLOWING FARMS: VELDENVLEI DROP OFF AND LOAD, GROENDENNE DROP OFF AND LOAD KOLFONTEIN DROP OFF AND LOAD RABERSDAL & GOEIEHOEK FARM DROP OFF AND LOAD, BLOEMENDAL DROP OFF AND LOAD, RUSOORD KRUGER DROP OFF AND LOAD & BALTON DROP OFF AND LOAD AND RETURN BACK THE SAME ROUTE TO THREE RIVERS SQUARE TAXI RANK DROP OFF AND LOAD BACK TO VEREENIGING TAXIDO JUNCTION TAXI RANK PLATFORM 45 & 46.
- 7.1.1.2 Tshepiso Taxi Rank (Tshepiso) (Origin), POWERVILLE TONY TAKE AWAYS TEMPORARY ALLOCATED TAXI RANK (Destination) GPSDMSVVTA1316(10001010011700051506)FROM TSHEPISO TEMPORARY ALLOCATED TAXI RANK LOAD TURN RIGHT INTO GORVEN MBEKI ROAD ALONG THE ROUTE DROP OFF AND LOAD TURN LEFT INTO MAREKA STREET ALONG THE ROUTE DROP OFF AND LOAD TURN RIGHT INTO BOY LOUW ROAD AT CORNER LAGER STREET AND BOY LOUW ROAD DROP OFF AND LOAD TURN LEFT INTO LAGER STREET TURN LEFT INTO COLENSO STREET DROP OFF AND LOAD TURN LEFT INTO KELVIN STREET DROP OFF AND LOAD TURN RIGHT INTO ROSHERVILLE STREET DROP OFF AND LOAD UP TO POWERVILLE TONY TAKE AWAYS TEMPORARY ALLOCATED TAXI RANK DROP-OFF AND LOAD AND RETURN BACK THE SAME ROUTE TO TSHEPISO TEMPORARY ALLOCATED TAXI RANK.
- 7.1.1.2 Tshepiso Taxi Rank (Tshepiso) (Origin), VEREENIGING TAXIDO JUCTION TAXI RANK (Destination) GPSDMSVVTA1314(10001O1001I300051507)FROM TSHEPISO TEMPORARY ALLOCATED TAXI RANK LOAD TURN
  RIGHT INTO GORVEN MBEKI ROAD ALONG THE ROUTE DROP OFF AND LOAD TURN LEFT INTO MAREKA
  STREET ALONG THE ROUTE DROP OFF AND LOAD TURN RIGHT INTO BOY LOUW ROAD AT CORNER LAGER
  STREET AND BOY LOUW ROAD DROP OFF AND LOAD JOIN BEACONSFIELD AVENUE AT CORNER
  BEACONSFIELD AVENUE & VAN RIEBEECK DROP OFF AND LOAD ALONG BEACONSFIELD AVENUE DROP OFF
  AND LOAD AT CORNER BOTHA STREET & BEACONSFIELD DROP OFF AND LOAD LOAD
  PROCEED TO TAXIDO JUNCTION TAXI RANK DROP OFF AND LOAD AND RETURN BACK BY TURNING RIGHT
  INTO SENATOR MARKS AVENUE TURN RIGHT INTO BOTHA STREET TURN LEFT INTO BEACONSFIELD AVENUE
  RETURN BACK THE SAME ROUTE TO TSHEPISO TEMPORARY ALLOCATED TAXI RANK.
- 7.1.1.2 Tshepiso Taxi Rank (Tshepiso) (Origin), VANDERBIJLPARK CIVIC CENTRE TAXI RANK (Destination) GPSDMSVVTA1315(10001010011T00051508)FROM TSHEPISO TEMPORARY ALLOCATED TAXI RANK LOAD TURN
  LEFT INTO GORVEN MBEKI ROAD ALONG THE ROUTE DROP OFF AND LOAD TURN RIGHT INTO ANDRIES
  POTGIETER STREET ALONG THE ROUTE DROP OFF AND LOAD JOIN GAVENDISH STREET ALONG THE ROUTE
  DROP OFF AND LOAD TURN RIGHT INTO BOY LOUW STREET PROCEED TURN LEFT INTO MAREKA STREET
  ALONG THE ROUTE DROP OFF AND LOAD TURN LEFT INTO ANDRIES POTGIETER STREET TURN RIGHT INTO
  COLONEL GORDON STREET TURN LEFT INTO VAAL UNIVERSITY OF TECHNOLOGY TAXI RANK DROP-OFF AND
  LOAD TURN RIGHT INTO COLONEL GORDON STREET TURN LEFT INTO ANDRIES POTGIETER STREET TURN
  LEFT INTO PLAYFAIR BLVD / EDISON BLVD DROP OFF AND LOAD TURN RIGHT INTO LIVINGSTONE BLVD
  DROP OFF AND LOAD TURN LEFT INTO HANS STRIJDOM STREET DROP-OFF AND LOAD AT VANDERBIJLPARK
  CIVIC CENTRE TAXI RANK TURN LEFT INTO GENERAL SMUTS STREET PROCEED TO PLAYFAIR BLVD/EDISON
  BLVD AND BACK THE SAME ROUTE TO TSHEPISO TEMPORARY ALLOCATED TAXI RANK.
- 7.1.1.2 Tshepiso Taxi Rank (Tshepiso) (Origin), VEREENIGING TAXIDO JUCTION TAXI RANK (Destination) GPSDMSVVTA1314A1(10001O1001I300051509)FROM TSHEPISO TEMPORARY ALLOCATED TAXI RANK LOAD
  TURN LEFT INTO GORVEN MBEKI ROAD ALONG THE ROUTE DROP OFF AND LOAD TURN RIGHT INTO

ANDRIES POTGIETER STREET ALONG THE ROUTE DROP OFF AND LOAD JOIN GAVENDISH STREET DROP OFF AND LOAD TURN RIGHT INTO BOY LOUW ROAD AT CORNER LAGER STREET AND BOY LOUW ROAD DROP OFF AND LOAD JOIN BEACONSFIELD AVENUE AT CORNER BEACONSFIELD AVENUE & VAN RIEBEECK DROP OFF AND LOAD ALONG BEACONSFIELD AVENUE DROP OFF AND LOAD AT CORNER BOTHA STREET & BEACONSFIELD DROP OFF AND LOAD LESLEY AVENUE & BEACONSFIELD DROP OFF AND LOAD VOORTREKKER STREET & BEACONSFIELD DROP OFF AND LOAD PROCEED TO TAXIDO JUNCTION TAXI RANK DROP OFF AND LOAD AND RETURN BACK BY TURNING RIGHT INTO SENATOR MARKS AVENUE TURN RIGHT INTO BOTHA STREET TURN LEFT INTO BEACONSFIELD AVENUE RETURN BACK THE SAME ROUTE TO TSHEPISO TEMPORARY ALLOCATED TAXI RANK.

7.1.1.2 Tshepiso Taxi Rank (Tshepiso) (Origin), POWERVILLE TONY TAKE AWAYS TEMPORARY ALLOCATED TAXI RANK (Destination) - GPSDMSVVTA1316A1(10001010011700051510)FROM TSHEPISO TEMPORARY ALLOCATED TAXI RANK LOAD TURN LEFT INTO GORVEN MBEKI ROAD ALONG THE ROUTE DROP OFF AND LOAD TURN RIGHT INTO ANDRIES POTGIETER STREET ALONG THE ROUTE DROP OFF AND LOAD JOIN GAVENDISH STREET DROP OFF AND LOAD TURN RIGHT INTO BOY LOUW ROAD AT CORNER LAGER STREET AND BOY LOUW ROAD DROP OFF TURN RIGHT INTO LAGER STREET TURN LEFT INTO COLENSO STREET DROP OFF AND LOAD TURN LEFT INTO KELVIN STREET DROP OFF AND LOAD TURN RIGHT INTO ROSHERVILLE STREET DROP OFF AND LOAD UP TO POWERVILLE TONY TAKE AWAYS TEMPORARY ALLOCATED TAXI RANK DROP-OFF AND LOAD AND RETURN BACK THE SAME ROUTE TO TSHEPISO TEMPORARY ALLOCATED TAXI RANK.

1) AOGPGP0117907 2) M.P LEKGATLE 4404165136086

- 3) 2259 MZILIKAZI STREET, MOHLAKENG, RANDFONTEIN, 1759 RANDFONTEIN TAXI OWNERS ASSOCIATION
- 4) LGPGP015682 Amendment of Route 5) 1 x 14 (Seating)
- 6) Gazette Number: GPGWR165 (02 Oct 2015)
- 7.1.) Proposed List of Routes
- 7.1.1.) Minibus taxi-type service
- 7.1.1.1. MOHLAKENG MAIN TAXI RANK (@ Four Square shopping complex) (Origin), RANDFONTEIN STATION MAIN TAXI RANK (and Village Street Taxi Rank) (Destination) GPWRDMRATOA1601(1001FZ1001G000050240)FROM MOHLAKENG FOUR SQUARE MAIN TAXI RANK, LOAD, TURN LEFT INTO RALERATA STREET AND PROCEED THROUGH RALERATA STREET AND TURN LEFT INTO R559, AT 4-WAY STOP TURN RIGHT INTO R28, TURN RIGHT INTO FIRST STREET, PROCEED AND TURN LEFT INTO FEDLER STREET, TURN LEFT INTO RANDFONTEIN STATION MAIN TAXI RANK, DROP OFF AND LOAD.

ALTERNATIVELY AFTER R28, PROCEED AND TURN LEFT INTO SECOND STREET, TURN RIGHT INTO VILLAGE STREET, DROP OFF AND LOAD AT VILLAGE TAXI RANK, PROCEED AND TURN LEFT INTO SUTHERLAND STREET, PROCEED AND TURN RIGHT INTO FEDLER STREET AND TURN LEFT INTO THE RANDFONTEIN STATION MAIN TAXI RANK, DROP OFF AND LOAD.

AND RETURN BACK ON THE SAME ROUTE.

- 7.1.1.2. RANDFONTEIN STATION MAIN TAXI RANK (Origin), CARLETONVILLE MAIN TAXI RANK (Destination) GPWRDMRATOA1613(1001G110000M10050259)FROM RANDFONTEIN STATION MAIN TAXI RANK, LOAD, TURN
  RIGHT INTO STATION STREET, TURN LEFT INTO SUTHERLAND STREET, TURN RIGHT INTO FEDLER, PROCEED
  AND TURN RIGHT INTO MERCEDES ROAD, PROCEED AND TURN RIGHT INTO R559, PROCEED PASS
  FINSBURY, PROCEED PASS HIGHWAY SPAR, PROCEED PASS VLEIKOP, PROCEED AND TURN RIGHT INTO
  R501, PROCEED PASS BLYBANK, PROCEED AND JOIN RAILWAY STREET, PROCEED AND TURN LEFT INTO
  ANNAN ROAD, PROCEED AND TURN RIGHT AT FOURWAY STOP INTO ONYX DRIVE, TURN LEFT INTO
  CARLTONVILLE MAIN TAXI RANK, DROP OFF AND LOAD.RETURN USING SAME ROUTE
- 7.1.1.3. RANDFONTEIN STATION MAIN TAXI RANK (Origin), RIETVLEI EXT 1 & 2 TAXI RANK (Destination) GPWRDMRATOA1605(1001G11001G400050237)REITVLEI 1

FROM RANDFONTEIN STATION MAIN TAXI RANK, LOAD, TURN LEFT INTO RAILWAY STREET, TURN RIGHT INTO 9TH STREET, TURN LEFT INTO MAIN REEF ROAD, TURN RIGHT INTO R41 ROAD, PROCEED PASS REITVALLEI EXT 2&3, TURN RIGHT INTO SAN PIPER, PROCEED AND TURN LEFT INTO SWANNEVILL MAIN TAXI RANK, DROP OFF AND LOAD.

RETURN USING THE SAME ROUTE.

**REITVLEI 2** 

FROM RANDFONTEIN STATION MAIN TAXI RANK, LOAD TURN LEFT INTO RAILWAY STREET, TURN RIGHT INTO 9TH STREET, TURN LEFT INTO MAIN REEF ROAD, TURN RIGHT INTO R41 ROAD, PROCEED AND TURN RIGHT INTO BASHAAD AVENUE, DROP OFF, TURN RIGHT INTO THIRD AVENUE, DROP OFF, PROCEED AND TURN LEFT INTO REITVALEI MAIN TAXI RANK, DROP OFF AND LOAD BACK THE SAME ROUTE.

7.1.1.4. RANDFONTEIN STATION MAIN TAXI RANK (Origin), PARK CITY MAIN TAXI RANK (Johannesburg) (Destination) - GPWRDMRATOA1604(1001G11000Z710050239)DEPARTURE FROM RANDFONTEIN STATION MAIN TAXI RANK, LOAD, TURN LEFT INTO RAILWAY STREET, PROCEED AND TURN RIGHT INTO NINETH STREET PROCEED AND TURN LEFT INTO R28 (MAIN REEF ROAD) UP TO THE ROBOTS, TURN RIGHT INTO R41, PROCEED AND PASS RIETVALLEI, PROCEED PASS LERATONG FOUR-WAY STOP, PROCEED PASS WITPOORTJIE, PROCEED PASS ROODEPOORT, PROCEED PASS ROBERTVILLE DROP OFF, PROCEED HIGHGATE DROP OFF, PROCEED PASS CRISIS STATION DROP OFF, PROCEED PASS LANGLAAGTE STATION, PROCEED PASS FORDSBURG, DROP OFF, PROCEED INTO MARKET STREET, PROCEED PASS WEST STREET DROP OFF, PROCEED PASS SOUR STREET, PROCEED PASS TO LOVEDAY STREET DROP OFF, PROCEED TO RISSIK STREET, DROP OFF, PROCEED TO KERK STREET DROP OFF, PROCEED AND TURN RIGHT INTO DE VILILERS, TURN LEFT INTO WANDERERS MAIN TAXI RANK, DROP OFF AND LOAD.

RETURN FROM PARK CITY TAXI RANK, TURN LEFT INTO WANDERERS STREET LEFT INTO WOLMARANS, PROCEED AND JOIN SMITH STREET, PROCEED AND JOIN M2 WEST, PROCEED TO MAIN REEF ROAD IN ROODEPOORT, PROCEED TO R41 UP TO RANDFONTEIN MAIN REEF ROAD, TURN LEFT INTO R28, TURN RIGHT INTO 8TH STREET TURN LEFT INTO RAILWAY STREET, TURN RIGHT INTO RANDFONTEIN MAIN TAXI RANK.

7.1.1.5. MOHLAKENG MAIN TAXI RANK (@ Four Square shopping complex) (Origin), KRUGERSDORP STATION MAIN TAXI RANK (Destination) - GPWRDMRATOA1627(1001FZ1001GA10050242)FROM MOHLAKENG FOUR SQUARE MAIN TAXI RANK, LOAD, TURN LEFT INTO RALERATA STREET, PROCEED AND TURN LEFT INTO R559, PROCEED TO FOURWAY STOP, TURN RIGHT INTO R28, PROCEED AND TURN LEFT INTO FIRST STREET, PROCEED TO T-JUNCTION, TURN RIGHT INTO FEDLER STREET, PROCEED INTO RAILWAY STREET, PROCEED TO DELMAS 3-WAY STOP, TURN LEFT INTO R28, PROCEED PASS ROBENSON STATION, PROCEED MILLSIDE STATION, DROP OFF AND LOAD, PROCEED TO WESTRAND MINE, DROP OFF AND LOAD, TURN LEFT INTO MONUMENT STREET, PROCEED AND TURN RIGHT INTO STATION STREET, DROP OFF AND LOAD, PROCEED AND TURN LEFT INTO KRUGERSDORP STATION MAIN TAXI RANK, PROCEED AND TURN LEFT INTO MARKET STREET, PROCEED AND TURN LEFT INTO MONUMENT STREET, PROCEED TO ACKERMANS STORE DROP OFF, PROCEED AND TURN LEFT INTO MONUMENT STREET, PROCEED TO KRUGERSDORP STATION MAIN TAXI RANK, DROP OFF AND LOAD.

# RETURN ON SAME ROUTE

- 7.1.1.6. MOHLAKENG MAIN TAXI RANK (@ Four Square shopping complex) (Origin), GREENHILLS/ RANDGATE MAIN TAXI RANK (Destination) GPWRDMRATOA1624(1001FZ1001G900050244)FROM MOHLAKENG MAIN TAXI RANK AT FOURSQUARE SHOPPING MALL, LOAD, TURN LEFT INTO RALERATA STREET, PROCEED AND EXIT MOHLAKENG TOWNSHIP, TURN LEFT INTO R559, PROCEED AND TURN LEFT INTO R28 PROCEED AND JOIN MAIN REEF ROAD, PROCEED AND PASS RANDFONTEIN TOWN, PROCEED TO CENTRAL SHOPPING COMPLEX, DROP OFF AND LOAD, PROCEED TO DELMAS MILLING COMPNY, DROP OFF AND LOAD, TURN LEFT INTO CEMETARY ROAD, PROCEED AND TURN RIGHT INTO NOORD STREET, PROCEED OVER THE BRIDGE, PASS HOMESTEAD AVENUE, PROCEED AND TURN LEFT INTO GREENHILL AVENUE, DROP OFF AND LOAD, PROCEED TO GREENHILLS MAIN TAXI RANK, DROP OFF AND LOAD, PROCEED AND TURN RIGHT INTO STEGMAN STREET, DROP OFF AND LOAD, PROCEED AND TURN LEFT INTO UNIE STREET, PROCEED TO RANGRATE SPAR, DROP OFF AND LOAD, TURN LEFT INTO LAZAAR STREET, PROCEED INTO 6TH STREET, TURN RIGHT INTO TUBBS STREET, PROCEED AND TURN RIGHT INTO SUTHERLAND, PROCEED AND TURN RIGHT INTO TUBBS STREET, TURN LEFT INTO RANDFONTEIN STATION MAIN TAXI RANK. RETURN BACK USING SAME ROUTE
- 7.1.1.7. MOHLAKENG MAIN TAXI RANK (@ Four Square shopping complex) (Origin), RANDFONTEIN STATION MAIN TAXI RANK ( VIA AUREUS INDUSTRIAL AREA) (Destination) GPWRDMRATOA1623(1001FZ1001GB00050245)FROM MOHLAKENG MAIN TAXI RANK AT FOUR SQUARE SHOPPING MALL, LOAD, TURN LEFT INTO RALERATA STREET, PROCEED PAST MUNICIPALITY OFFICES, PROCEED EXITING MOHLAKENG LOCATION, TURN LEFT INTO R559, PROCEED AND CROSS R28 FOURWAY-STOP, PROCEED TURN LEFT INTO DODGE STREET, PROCEED TURN LEFT INTO STEYER STREET, PROCEED TO AUREUS, PROCEED TO PANELBEATERS, DROP OFF AND LOAD, PROCEED INTO FEDLER STREET, DROP OFF AND LOAD, PROCEED TURN LEFT INTO THE RANDFONTEIN STATION MAIN TAXI RANK, DROP OFF AND LOAD

ALTERNATIVELY: FROM R559; PROCEED WITH R559 PASS DODGE STREET AND TURN RIGHT INTO BUSSING STREET DROP OFF AND LOAD, PROCEED TO AUREUS, PROCEED AND TURN RIGHT INTO MERCEDES STREET, PROCEED TURN LEFT INTO FEDLER, PROCEED AND TURN LEFT INTO RANDFONTEIN MAIN TAXI RANK, DROP OFF AND LOAD.BACK THE SAME ROUTE

7.1.1.8. MOHLAKENG MAIN TAXI RANK (@ Four Square shopping complex) (Origin), COOKE 1,2 & 3 MINE MINI TAXI RANK (Destination) - GPWRDMRATOA1622(1001FZ1001G800050248)FROM MOHLAKENG MAIN TAXI RANK AT FOURSQUARE SHOPPING MALL, LOAD, TURN RIGHT INTO RALERATA STREET, PROCEED PASS

AND BACK THE SAME ROUTE

MUNICIPALITY OFFICES, PROCEED EXITING MOHLAKENG TOWNSHIP, TURN RIGHT INTO ZUURBEKOM ROAD, PROCEED PASS TOEKOMSRUS, PROCEED PASS MOHLAKENG EXTENSION SEVEN, PROCEED TURN RIGHT INTO COOKE 1 MINI TAXI RANK, DROP OFF AND LOAD, AND TURN BACK TO ZUURBEKOM ROAD, TURN RIGHT INTO ZUURBEKOM ROAD, PROCEED TURN RIGHT INTO R28 (WESTONARIA ROAD), PROCEED AND TURN LEFT INTO COOKE 2 MINI TAXI RANK, DROP OFF AND LOAD, PROCEED TO COOKE 3 MINI TAXI RANK, DROP OFF AND LOAD.BACK SAME ROUTE.

7.1.1.9. MOHLAKENG MINI TAXI RANK (Origin), LERATONG HOSPITAL MAIN TAXI RANK (Destination) GPWRDMRATOA1603(1001G31001FB10050249)FROM MOHLAKENG MINI RANK AT RALERATA STREET, LOAD,
PROCEED TO RALERATA STREET, TURN LEFT INTO R559 AND AT 4-WAY STOP TURN RIGHT INTO R28,
PROCEED TO MAIN REEF ROAD, TURN RIGHT INTO LISTER STREET, DROP OFF AND LOAD AT SIR ALBERT
HOSPITAL, PROCEED TO BHONGWENI VILLAGE, DROP OFF AND LOAD, PROCEED AND TURN RIGHT INTO OLD
MAIN REEF ROAD, PROCEED TO AZAADVILLE, DROP OFF AND LOAD, PROCEED PASS POWER STATION, DROP
OFF AND LOAD AT KAGISO MALL, PROCEED, PROCEED UNTILL T-JUNCTION, TURN RIGHT INTO GEBA ROAD,
PROCEED TO THE ROBOTS, DROP OFF AND LOAD, TURN LEFT INTO MAIN REEF ROAD. PROCEED AND TURN
LEFT INTO ADCOCK ROAD, PROCEED AND TURN LEFT INTO LERATONG HOSPITAL MAIN TAXI RANK, DROP
OFF AND LOAD.
AND BACK THE SAME ROUTE

ALTERNATIVELY FROM MAIN REEF ROAD, PROCEED PASS LISTER STREET, PROCEED AND TURN RIGHT INTO OLD MAIN REEF ROAD AT UNCLE HARRY'S, PROCEED TO AZAADVILLE, DROP OFF AND LOAD, PROCEED PASS POWER STATION, DROP OFF AND LOAD AT KAGISO MALL, PROCEED, PROCEED UNTILL T-JUNCTION, TURN RIGHT INTO GEBA ROAD, PROCEED TO THE ROBOTS, DROP OFF AND LOAD, TURN LEFT INTO MAIN REEF ROAD. PROCEED AND TURN LEFT INTO ADCOCK ROAD, PROCEED AND TURN LEFT INTO LERATONG HOSPITAL MAIN TAXI RANK, DROP OFF AND LOAD.

AFTER 8:30 AM: DEPARTURE COMMENSES FROM RANDFONTEIN STATION MAIN TAXI RANK AS FOLLOWS: TURN LEFT INTO RAILWAY STREET, PROCEED AND TURN LEFT INTO MAIN REEF ROAD. PROCEED AND TURN RIGHT INTO OLD MAIN REEF, PROCEED TO AZAADVILLE, DROP OFF AND LOAD, PROCEED PASS POWER STATION, DROP OFF AND LOAD AT KAGISO MALL, PROCEED, PROCEED UNTILL T-JUNCTION, TURN RIGHT INTO GEBA ROAD, PROCEED TO THE ROBOTS, DROP OFF AND LOAD, TURN LEFT INTO MAIN REEF ROAD. PROCEED AND TURN LEFT INTO ADCOCK ROAD, PROCEED AND TURN LEFT INTO LERATONG HOSPITAL MAIN TAXI RANK, DROP OFF AND LOAD AND BACK THE SAME ROUTE

- 7.1.1.1 RANDFONTEIN STATION MAIN TAXI RANK (Origin), KRUGERSDORP STATION MAIN TAXI RANK (Destination) GPWRDMRATOA1619(1001G11001GA10050250)FROM RANDFONTEIN STATION MAIN TAXI RANK, LOAD, TURN LEFT INTO RAILWAY STREET, PROCEED TO DELMAS 3-WAY STOP, TURN LEFT INTO R28 PASS UNCLE HARRY'S ROADHOUSE, DROP OFF AND LOAD, PROCEED TO ROBENSON STATION, DROP OFF AND LOAD, PROCEED TO MILLSIDE, DROP OFF AND LOAD, PROCEED TO WESTRAND MINE, DROP OFF AND LOAD, PROCEED AND TURN LEFT INTO MONUMENT STREET, PROCEED AND TURN RIGHT INTO STATION STREET, PROCEED TO KRUGERSDORP STATION RANK, PROCEED AND TURN LEFT INTO MARKET STREET, DROP OFF, PROCEED AND TURN LEFT INTO COMMISSIONER, PROCEED TO ACKERMANS STORE, DROP OFF, PROCEED AND TURN LEFT INTO MONUMENT STREET, PROCEED AND ENTER THE KRUGERSDORP STATION MAIN TAXI RANK, DROP OFF AND LOAD.

  BACK THE SAME ROUTE
- 7.1.1.1 RANDFONTEIN STATION MAIN TAXI RANK (Origin), WESTGATE SHOPPING MALL MAIN TAXI RANK (Destination) GPWRDMRATOA1602(1001G11001GC10050251)FROM RANDFONTEIN STATION MAIN TAXI RANK, LOAD, TURN LEFT INTO RAILWAY STREET, TURN LEFT INTO MAIN REEF ROAD R28 AND PROCEED UNTIL ROBOTS, PROCEED AND JOIN WINDSOR ROAD, PROCEED AND TURN RIGHT INTO MAIN REEF ROAD TO ROODEPOORT, TURN LEFT INTO WILGESPRUIT ROAD, TURN RIGHT INTO WESTGATE SHOPPING COMPLEX AND TURN RIGHT AGAIN INTO THE WESTGATE MALL MAIN TAXI RANK, DROP OFF AND LOAD.RETURN USING SAME ROUTE
- 7.1.1.1 RANDFONTEIN STATION MAIN TAXI RANK (Origin), FINSBURY TEMPORARY ALLOCATED TAXI RANK (Destination) GPWRDMRATOA1612(1001G11001G700050253)FROM RANDFONTEIN STATION MAIN TAXI RANK, LOAD, TURN RIGHT INTO STATION STREET, PROCEED AND TURN RIGHT INTO STATION STREET, PROCEED AND TURN RIGHT INTO MERCEDES ROAD, PROCEED AND TURN RIGHT INTO R559, PROCEED UNTIL FOURWAY-STOP, TURN RIGHT KOPER STREET, TURN LEFT INTO AMATOLA STREET, DROP OFF AND LOAD, PROCEED AND TURN RIGHT INTO BLOUBERG STREET, DROP OFF AND LOAD, PROCEED AND TURN RIGHT INTO DRAKENSBURG STREET, DROP OFF AND LOAD, PROCEED TO MARK STREET PASS FINSBURY TAXI RANK, DROP OFF AND LOAD, PROCEED AND TURN RIGHT INTO PEACEHEAVEN TAXI RANK, DROP OFF AND JOIN MARK STREET, PROCEED AND TURN RIGHT INTO STATION STREET, DROP OFF AND LOAD, PROCEED AND TURN RIGHT INTO STATION STREET, DROP OFF AND LOAD, PROCEED TO VLEIKOP, DROP OFF AND LOAD, PROCEED UNTILL MARTINS FUNERAL PARLOUR. RETURN

BACK THE SAME ROUTE, THROUGH FINSBURY TEMPORARY ALLOCATED TAXI RANK AND BACK TO RANDFONTEIN STATION MAIN TAXI RANK.

7.1.1.1 RANDFONTEIN STATION MAIN TAXI RANK (Origin), WESTONARIA MAIN TAXI RANK (DAVIES STREET) (Destination) - GPWRDMRATOA1618(1001G11000VO10050255)FROM RANDFONTEIN STATION MAIN TAXI RANK, LOAD, TURN RIGHT INTO STATION STREET, PROCEED AND TURN LEFT INTO SUTHERLAND STREET, PROCEED AND TURN RIGHT INTO MAIN REEF ROAD PROCEED EXITING RANDFONTEIN TOWN, PROCEED PASS MOHLAKENG, PROCEED PASS DONALDSON DAM, PROCEED PASS BEKKERSDAL ROAD, PROCEED AND TURN RIGHT INTO EDWARD STREET, DROP OFF, PROCEED TO FOURWAY STOP, DROP OFF, PROCEED PASS FOURWAY STOP, PROCEED INTO EDWARD STREET AND ENTER WESTONARIA MAIN TAXI RANK, DROP OFF AND LOAD.

# **RETURN ROUTE:**

TURN RIGHT INTO FORBES STREET, TURN LEFT INTO BOTHA STREET, TURN RIGHT INTO EDWARDS, AND PROCEED ON SAME ROUTE AS ON FORWARD TRIP FROM HERE ONWARDS.

- 7.1.1.1 RANDFONTEIN MAIN TAXI RANK (Origin), LENASIA MAIN TAXI RANK (JOHANNESBURG) (Destination) GPWRDMRATOA1606(1001G51001FY10050256)FROM RANDFONTEIN STATION MAIN TAXI RANK, LOAD, TURN
  RIGHT INTO STATION STREET, TURN LEFT INTO SUTHERLAND STREET, PROCEED AND TURN RIGHT INTO
  R28, PROCEED AND TURN LEFT INTO R559, PROCEED AND TURN RIGHT INTO R558, PROCEED AND TURN
  LEFT INTO LENASIA ROAD, PROCEED AND CROSS RAILWAY LINE, PROCEED AND TURN RIGHT INTO LENASIA
  DRIVE, DROP OFF, PROCEED AND TURN LEFT INTO ROSE AVENUE, DROP OFF, TURN LEFT INTO LENASIA
  MAIN TAXI RANK. DROP OFF AND LOAD.RETURN SAME ROUTE
- 7.1.1.1 RANDFONTEIN STATION MAIN TAXI RANK (Origin), VEREENIGING MAIN TAXI RANK (Destination) GPWRDMRATOA1611(1001G11001GD10050257)FROM RANDFONTEIN STATION MAIN TAXI RANK, LOAD, TURN
  RIGHT INTO STATION STREET, TURN LEFT INTO SUTHERLAND STREET, PROCEED AND TURN RIGHT INTO
  R28, PROCEED PASS MOHLAKENG TOWNSHIP, PROCEED PASS WESTONARIA, PROCEED PASS POORTJIE,
  PROCEED UNTIL T-JUNCTION, TURN RIGHT INTO GOLDEN HIGHWAY, TURN LEFT INTO MOSHOESHOE
  STREET IMMEDIATELY TURN RIGHT INTO ADAM ROAD, DROP OFF AND LOAD, PROCEED STRAIGHT TO
  SEBOKENG ZONE 14, DROP OFF AND LOAD, PROCEED TO VEREENIGING MAIN TAXI RANK ON BASE 24, DROP
  OFF AND LOAD.RETURN BACK WITH SAME ROUTE.
- 7.1.1.1 RANDFONTEIN STATION MAIN TAXI RANK (Origin), BRANDVLEI MINI TEMPORARY ALLOCATED TAXI RANK (Destination) GPWRDMRATOA1609(1001G11001G600050258)FROM RANDFONTEIN STATION MAIN TAXI RANK, LOAD, TURN RIGHT INTO STATION STREET, TURN LEFT INTO SUTHERLAND STREET, PROCEED TURN LEFT INTO POLLOCK STREET, PROCEED INTO 6TH STREET, PROCEED, TURN RIGHT INTO UNIE STREET IN RANDGATE, DROP OFF AND LOAD, PROCEED TURN LEFT INTO STEGMAN, PROCEED TURN RIGHT INTO BOTHA, PROCEED JOIN R41 PAST MASTER SHOPPING COMPLEX, DROP OFF AND LOAD, PROCEED PAST SUNGATE, DROP OFF AND LOAD, PROCEED PAST ELANDSVLEI DROP OFF AND LOAD, PROCEED PAST RAND RIDGE DROP OFF AND LOAD, PROCEED UP TO FOURWAY STOP, PROCEED PASS BRADVLEI TEMPORARY ALLOCATED TAXI RANK AND TURN LEFT INTO N14, DROP OFF AND LOAD AT SUNRISE SUPERMARKERT, PROCEED WITH N14 PAST DENNY'S MUSHROOM, DROP OFF AND LOAD, PROCEED TURN LEFT TO VOLSTRUISE R41, PROCEED PAST BOTHA FARM DROP OFF AND LOAD, RETURN TO BRANVLEI TEMPORARY ALLOCATED TAXI RANK, DROP OFF AND LOAD AND BACK SAME ROUTE TO RANDFONTEIN STATION MAIN TAXI RANK
- 7.1.1.1 RANDFONTEIN STATION MAIN TAXI RANK (Origin), BARAGWANATH MAIN TAXI RANK (JOHANNESBURG) (Destination) GPWRDMRATOA1620(1001G11001GE10050260)FROM RANDFONTEIN STATION MAIN TAXI RANK, LOAD, TURN RIGHT INTO STATION STREET, TURN LEFT INTO SUTHERLAND, PROCEED AND TURN RIGHT INTO R28, PROCEED AND TURN LEFT INTO R559, PROCEED AND TURN LEFT INTO ROODEPOORT ROAD, PROCEED UNTIL T-JUNCTION, TURN RIGHT INTO R558, PROCEED TO PROTEA GLEN, DROP OFF, PROCEED AND TURN LEFT INTO REDCURREN STREET, DROP OFF, PROCEED INTO NDABA ROAD, PROCEED TO T-JUNCTION, DROP OFF, TURN LEFT INTO OLD POSCHEFSTROOM ROAD, PROCEED AND TURN LEFT INTO BARAGWANATH MAIN TAXI RANK, DROP OFF AND LOAD.

RETURN BACK USING SAME ROUTE.

- 7.2.) Current List of Routes
- 7.2.1.) Minibus taxi-type service
- 7.2.1.1. MOHLAKENG MAIN TAXI RANK (@ Four Square shopping complex) (Origin), RANDFONTEIN STATION MAIN TAXI RANK (and Village Street Taxi Rank) (Destination) GPWRDMRATOA1601(1001FZ1001G000050240)FROM

MOHLAKENG FOUR SQUARE MAIN TAXI RANK, LOAD, TURN LEFT INTO RALERATA STREET AND PROCEED THROUGH RALERATA STREET AND TURN LEFT INTO R559, AT 4-WAY STOP TURN RIGHT INTO R28, TURN RIGHT INTO FIRST STREET, PROCEED AND TURN LEFT INTO FEDLER STREET, TURN LEFT INTO RANDFONTEIN STATION MAIN TAXI RANK, DROP OFF AND LOAD.

RETURN SAME ROUTE

ALTERNATIVELY AFTER R28, PROCEED AND TURN LEFT INTO SECOND STREET, TURN RIGHT INTO VILLAGE STREET, DROP OFF AND LOAD AT VILLAGE TAXI RANK, PROCEED AND TURN LEFT INTO SUTHERLAND STREET, PROCEED AND TURN RIGHT INTO FEDLER STREET AND TURN LEFT INTO THE RANDFONTEIN STATION MAIN TAXI RANK, DROP OFF AND LOAD.

AND RETURN BACK ON THE SAME ROUTE.

7.2.1.2. RANDFONTEIN STATION MAIN TAXI RANK (Origin), CARLETONVILLE MAIN TAXI RANK (Destination) GPWRDMRATOA1613(1001G110000M10050259)FROM RANDFONTEIN STATION MAIN TAXI RANK, LOAD, TURN
RIGHT INTO STATION STREET, TURN LEFT INTO SUTHERLAND STREET, TURN RIGHT INTO FEDLER, PROCEED
AND TURN RIGHT INTO MERCEDES ROAD, PROCEED AND TURN RIGHT INTO R559, PROCEED PASS
FINSBURY, PROCEED PASS HIGHWAY SPAR, PROCEED PASS VLEIKOP, PROCEED AND TURN RIGHT INTO
R501, PROCEED PASS BLYBANK, PROCEED AND JOIN RAILWAY STREET, PROCEED AND TURN LEFT INTO
ANNAN ROAD, PROCEED AND TURN RIGHT AT FOURWAY STOP INTO ONYX DRIVE, TURN LEFT INTO
CARLTONVILLE MAIN TAXI RANK, DROP OFF AND LOAD.RETURN USING SAME ROUTE

1) AOGPGP0117907 2) M.P LEKGATLE 4404165136086 5

- 3) 2259 MZILIKAZI STREET, MOHLAKENG, RANDFONTEIN, 1759 RANDFONTEIN TAXI OWNERS ASSOCIATION
- 4) LGPGP0121362 Amendment of Route
- 5) 1 x 13 (Seating)

7.1.) Proposed List of Routes

Gazette Number: GPGWR165 (02 Oct 2015)

7.1.) Nieibus tavi tura samia

6)

- 7.1.1.) Minibus taxi-type service
- 7.1.1.1. MOHLAKENG MAIN TAXI RANK (@ Four Square shopping complex) (Origin), RANDFONTEIN STATION MAIN TAXI RANK (and Village Street Taxi Rank) (Destination) GPWRDMRATOA1601(1001FZ1001G000050240)FROM MOHLAKENG FOUR SQUARE MAIN TAXI RANK, LOAD, TURN LEFT INTO RALERATA STREET AND PROCEED THROUGH RALERATA STREET AND TURN LEFT INTO R559, AT 4-WAY STOP TURN RIGHT INTO R28, TURN RIGHT INTO FIRST STREET, PROCEED AND TURN LEFT INTO FEDLER STREET, TURN LEFT INTO RANDFONTEIN STATION MAIN TAXI RANK, DROP OFF AND LOAD. RETURN SAME ROUTE

ALTERNATIVELY AFTER R28, PROCEED AND TURN LEFT INTO SECOND STREET, TURN RIGHT INTO VILLAGE STREET, DROP OFF AND LOAD AT VILLAGE TAXI RANK, PROCEED AND TURN LEFT INTO SUTHERLAND STREET, PROCEED AND TURN RIGHT INTO FEDLER STREET AND TURN LEFT INTO THE RANDFONTEIN STATION MAIN TAXI RANK, DROP OFF AND LOAD.

AND RETURN BACK ON THE SAME ROUTE.

7.1.1.2. MOHLAKENG MAIN TAXI RANK (@ Four Square shopping complex) (Origin), RANDFONTEIN STATION MAIN TAXI RANK (VIA AUREUS INDUSTRIAL AREA) (Destination) - GPWRDMRATOA1623(1001FZ1001GB00050245)FROM MOHLAKENG MAIN TAXI RANK AT FOUR SQUARE SHOPPING MALL, LOAD, TURN LEFT INTO RALERATA STREET, PROCEED PAST MUNICIPALITY OFFICES, PROCEED EXITING MOHLAKENG LOCATION, TURN LEFT INTO R559, PROCEED AND CROSS R28 FOURWAY-STOP, PROCEED TURN LEFT INTO DODGE STREET, PROCEED TURN LEFT INTO STEYER STREET, PROCEED TO AUREUS, PROCEED TO PANELBEATERS, DROP OFF AND LOAD, PROCEED INTO FEDLER STREET, DROP OFF AND LOAD, PROCEED TURN LEFT INTO THE RANDFONTEIN STATION MAIN TAXI RANK, DROP OFF AND LOAD

ALTERNATIVELY: FROM R559; PROCEED WITH R559 PASS DODGE STREET AND TURN RIGHT INTO BUSSING STREET DROP OFF AND LOAD, PROCEED TO AUREUS, PROCEED AND TURN RIGHT INTO MERCEDES STREET, PROCEED TURN LEFT INTO FEDLER, PROCEED AND TURN LEFT INTO RANDFONTEIN MAIN TAXI RANK, DROP OFF AND LOAD.BACK THE SAME ROUTE

7.1.1.3. RANDFONTEIN STATION MAIN TAXI RANK (Origin), CARLETONVILLE MAIN TAXI RANK (Destination) GPWRDMRATOA1613(1001G110000M10050259)FROM RANDFONTEIN STATION MAIN TAXI RANK, LOAD, TURN
RIGHT INTO STATION STREET, TURN LEFT INTO SUTHERLAND STREET, TURN RIGHT INTO FEDLER, PROCEED
AND TURN RIGHT INTO MERCEDES ROAD, PROCEED AND TURN RIGHT INTO R559, PROCEED PASS
FINSBURY, PROCEED PASS HIGHWAY SPAR, PROCEED PASS VLEIKOP, PROCEED AND TURN RIGHT INTO
R501, PROCEED PASS BLYBANK, PROCEED AND JOIN RAILWAY STREET, PROCEED AND TURN LEFT INTO

ANNAN ROAD, PROCEED AND TURN RIGHT AT FOURWAY STOP INTO ONYX DRIVE, TURN LEFT INTO CARLTONVILLE MAIN TAXI RANK, DROP OFF AND LOAD.RETURN USING SAME ROUTE

7.1.1.4. RANDFONTEIN STATION MAIN TAXI RANK (Origin), RIETVLEI EXT 1 & 2 TAXI RANK (Destination) - GPWRDMRATOA1605(1001G11001G400050237)REITVLEI 1

FROM RANDFONTEIN STATION MAIN TAXI RANK, LOAD, TURN LEFT INTO RAILWAY STREET, TURN RIGHT INTO 9TH STREET, TURN LEFT INTO MAIN REEF ROAD, TURN RIGHT INTO R41 ROAD, PROCEED PASS REITVALLEI EXT 2&3, TURN RIGHT INTO SAN PIPER, PROCEED AND TURN LEFT INTO SWANNEVILL MAIN TAXI RANK, DROP OFF AND LOAD.

RETURN USING THE SAME ROUTE.

**REITVLEI 2** 

FROM RANDFONTEIN STATION MAIN TAXI RANK, LOAD TURN LEFT INTO RAILWAY STREET, TURN RIGHT INTO 9TH STREET, TURN LEFT INTO MAIN REEF ROAD, TURN RIGHT INTO R41 ROAD, PROCEED AND TURN RIGHT INTO BASHAAD AVENUE, DROP OFF, TURN RIGHT INTO THIRD AVENUE, DROP OFF, PROCEED AND TURN LEFT INTO REITVALEI MAIN TAXI RANK, DROP OFF AND LOAD BACK THE SAME ROUTE.

7.1.1.5. RANDFONTEIN STATION MAIN TAXI RANK (Origin), PARK CITY MAIN TAXI RANK (Johannesburg) (Destination) - GPWRDMRATOA1604(1001G11000Z710050239)DEPARTURE FROM RANDFONTEIN STATION MAIN TAXI RANK, LOAD, TURN LEFT INTO RAILWAY STREET, PROCEED AND TURN RIGHT INTO NINETH STREET PROCEED AND TURN LEFT INTO R28 (MAIN REEF ROAD) UP TO THE ROBOTS, TURN RIGHT INTO R41, PROCEED AND PASS RIETVALLEI, PROCEED PASS LERATONG FOUR-WAY STOP, PROCEED PASS WITPOORTJIE, PROCEED PASS ROODEPOORT, PROCEED PASS ROBERTVILLE DROP OFF, PROCEED HIGHGATE DROP OFF, PROCEED PASS CRISIS STATION DROP OFF, PROCEED PASS LANGLAAGTE STATION, PROCEED PASS FORDSBURG, DROP OFF, PROCEED INTO MARKET STREET, PROCEED PASS WEST STREET DROP OFF, PROCEED PASS SOUR STREET, PROCEED PASS TO LOVEDAY STREET DROP OFF, PROCEED TO RISSIK STREET, DROP OFF, PROCEED TO KERK STREET DROP OFF, PROCEED AND TURN RIGHT INTO DE VILILERS, TURN LEFT INTO WANDERERS MAIN TAXI RANK, DROP OFF AND LOAD.

RETURN FROM PARK CITY TAXI RANK, TURN LEFT INTO WANDERERS STREET LEFT INTO WOLMARANS, PROCEED AND JOIN SMITH STREET, PROCEED AND JOIN M2 WEST, PROCEED TO MAIN REEF ROAD IN ROODEPOORT, PROCEED TO R41 UP TO RANDFONTEIN MAIN REEF ROAD, TURN LEFT INTO R28, TURN RIGHT INTO 8TH STREET TURN LEFT INTO RAILWAY STREET, TURN RIGHT INTO RANDFONTEIN MAIN TAXI RANK.

7.1.1.6. MOHLAKENG MAIN TAXI RANK (@ Four Square shopping complex) (Origin), KRUGERSDORP STATION MAIN TAXI RANK (Destination) - GPWRDMRATOA1627(1001FZ1001GA10050242)FROM MOHLAKENG FOUR SQUARE MAIN TAXI RANK, LOAD, TURN LEFT INTO RALERATA STREET, PROCEED AND TURN LEFT INTO R559, PROCEED TO FOURWAY STOP, TURN RIGHT INTO R28, PROCEED AND TURN LEFT INTO FIRST STREET, PROCEED TO T-JUNCTION, TURN RIGHT INTO FEDLER STREET, PROCEED INTO RAILWAY STREET, PROCEED TO DELMAS 3-WAY STOP, TURN LEFT INTO R28, PROCEED PASS UNCLE HARRY'S ROADHOUSE, PROCEED PASS ROBENSON STATION, PROCEED MILLSIDE STATION, DROP OFF AND LOAD, PROCEED TO WESTRAND MINE, DROP OFF AND LOAD, TURN LEFT INTO MONUMENT STREET, PROCEED AND TURN RIGHT INTO STATION STREET, DROP OFF AND LOAD, PROCEED AND TURN LEFT INTO KRUGERSDORP STATION MAIN TAXI RANK, PROCEED AND TURN LEFT INTO MARKET STREET, PROCEED AND TURN LEFT INTO COMMISSIONER STREET, PROCEED TO ACKERMANS STORE DROP OFF, PROCEED AND TURN LEFT INTO MONUMENT STREET, PROCEED TO KRUGERSDORP STATION MAIN TAXI RANK, DROP OFF AND LOAD.

RETURN ON SAME ROUTE

7.1.1.7. MOHLAKENG MAIN TAXI RANK (@ Four Square shopping complex) (Origin), GREENHILLS/ RANDGATE MAIN TAXI RANK (Destination) - GPWRDMRATOA1624(1001FZ1001G900050244)FROM MOHLAKENG MAIN TAXI RANK AT FOURSQUARE SHOPPING MALL, LOAD, TURN LEFT INTO RALERATA STREET, PROCEED AND EXIT MOHLAKENG TOWNSHIP, TURN LEFT INTO R559, PROCEED AND TURN LEFT INTO R28 PROCEED AND JOIN MAIN REEF ROAD, PROCEED AND PASS RANDFONTEIN TOWN, PROCEED TO CENTRAL SHOPPING COMPLEX, DROP OFF AND LOAD, PROCEED TO DELMAS MILLING COMPNY, DROP OFF AND LOAD, TURN LEFT INTO CEMETARY ROAD, PROCEED AND TURN RIGHT INTO NOORD STREET, PROCEED OVER THE BRIDGE, PASS HOMESTEAD AVENUE, PROCEED AND TURN LEFT INTO GREENHILL AVENUE, DROP OFF AND LOAD, PROCEED TO GREENHILLS MAIN TAXI RANK, DROP OFF AND LOAD, PROCEED AND TURN RIGHT INTO STEGMAN STREET, DROP OFF AND LOAD, PROCEED AND TURN LEFT INTO UNIE STREET, PROCEED TO RANGRATE SPAR, DROP OFF AND LOAD, TURN LEFT INTO LAZAAR STREET, PROCEED INTO 6TH STREET, TURN RIGHT INTO TUBBS STREET, PROCEED AND TURN RIGHT INTO SUTHERLAND, PROCEED AND TURN RIGHT INTO TUBBS STREET, TORCEED AND TURN RIGHT INTO SUTHERLAND, PROCEED AND TURN RIGHT INTO SUTHERLAND.

- 7.1.1.8. MOHLAKENG MAIN TAXI RANK (@ Four Square shopping complex) (Origin), COOKE 1,2 & 3 MINE MINI TAXI RANK (Destination) GPWRDMRATOA1622(1001FZ1001G800050248)FROM MOHLAKENG MAIN TAXI RANK AT FOURSQUARE SHOPPING MALL, LOAD, TURN RIGHT INTO RALERATA STREET, PROCEED PASS MUNICIPALITY OFFICES, PROCEED EXITING MOHLAKENG TOWNSHIP, TURN RIGHT INTO ZUURBEKOM ROAD, PROCEED PASS TOEKOMSRUS, PROCEED PASS MOHLAKENG EXTENSION SEVEN, PROCEED TURN RIGHT INTO COOKE 1 MINI TAXI RANK, DROP OFF AND LOAD, AND TURN BACK TO ZUURBEKOM ROAD, TURN RIGHT INTO ZUURBEKOM ROAD, PROCEED TURN RIGHT INTO ZUURBEKOM ROAD, PROCEED TURN RIGHT INTO COOKE 2 MINI TAXI RANK, DROP OFF AND LOAD, PROCEED TO COOKE 3 MINI TAXI RANK, DROP OFF AND LOAD, PROCEED TO COOKE 3 MINI TAXI RANK, DROP OFF AND LOAD.BACK SAME ROUTE.
- 7.1.1.9. MOHLAKENG MINI TAXI RANK (Origin), LERATONG HOSPITAL MAIN TAXI RANK (Destination) GPWRDMRATOA1603(1001G31001FB10050249)FROM MOHLAKENG MINI RANK AT RALERATA STREET, LOAD, PROCEED TO RALERATA STREET, TURN LEFT INTO R559 AND AT 4-WAY STOP TURN RIGHT INTO R28, PROCEED TO MAIN REEF ROAD, TURN RIGHT INTO LISTER STREET, DROP OFF AND LOAD AT SIR ALBERT HOSPITAL, PROCEED TO BHONGWENI VILLAGE, DROP OFF AND LOAD, PROCEED AND TURN RIGHT INTO OLD MAIN REEF ROAD, PROCEED TO AZAADVILLE, DROP OFF AND LOAD, PROCEED PASS POWER STATION, DROP OFF AND LOAD AT KAGISO MALL, PROCEED, PROCEED UNTILL T-JUNCTION, TURN RIGHT INTO GEBA ROAD, PROCEED TO THE ROBOTS, DROP OFF AND LOAD, TURN LEFT INTO MAIN REEF ROAD. PROCEED AND TURN LEFT INTO ADCOCK ROAD, PROCEED AND TURN LEFT INTO LERATONG HOSPITAL MAIN TAXI RANK, DROP OFF AND LOAD.

AND BACK THE SAME ROUTE

ALTERNATIVELY FROM MAIN REEF ROAD, PROCEED PASS LISTER STREET, PROCEED AND TURN RIGHT INTO OLD MAIN REEF ROAD AT UNCLE HARRY'S, PROCEED TO AZAADVILLE, DROP OFF AND LOAD, PROCEED PASS POWER STATION, DROP OFF AND LOAD AT KAGISO MALL, PROCEED, PROCEED UNTILL T-JUNCTION, TURN RIGHT INTO GEBA ROAD, PROCEED TO THE ROBOTS, DROP OFF AND LOAD, TURN LEFT INTO MAIN REEF ROAD. PROCEED AND TURN LEFT INTO ADCOCK ROAD, PROCEED AND TURN LEFT INTO LERATONG HOSPITAL MAIN TAXI RANK, DROP OFF AND LOAD.

AND BACK THE SAME ROUTE

AFTER 8:30 AM: DEPARTURE COMMENSES FROM RANDFONTEIN STATION MAIN TAXI RANK AS FOLLOWS: TURN LEFT INTO RAILWAY STREET, PROCEED AND TURN LEFT INTO MAIN REEF ROAD. PROCEED AND TURN RIGHT INTO OLD MAIN REEF, PROCEED TO AZAADVILLE, DROP OFF AND LOAD, PROCEED PASS POWER STATION, DROP OFF AND LOAD AT KAGISO MALL, PROCEED, PROCEED UNTILL T-JUNCTION, TURN RIGHT INTO GEBA ROAD, PROCEED TO THE ROBOTS, DROP OFF AND LOAD, TURN LEFT INTO MAIN REEF ROAD. PROCEED AND TURN LEFT INTO ADCOCK ROAD, PROCEED AND TURN LEFT INTO LERATONG HOSPITAL MAIN TAXI RANK, DROP OFF AND LOAD AND BACK THE SAME ROUTE

- 7.1.1.1 RANDFONTEIN STATION MAIN TAXI RANK (Origin), KRUGERSDORP STATION MAIN TAXI RANK (Destination) GPWRDMRATOA1619(1001G11001GA10050250)FROM RANDFONTEIN STATION MAIN TAXI RANK, LOAD, TURN LEFT INTO RAILWAY STREET, PROCEED TO DELMAS 3-WAY STOP, TURN LEFT INTO R28 PASS UNCLE HARRY'S ROADHOUSE, DROP OFF AND LOAD, PROCEED TO ROBENSON STATION, DROP OFF AND LOAD, PROCEED TO MILLSIDE, DROP OFF AND LOAD, PROCEED TO WESTRAND MINE, DROP OFF AND LOAD, PROCEED AND TURN LEFT INTO MONUMENT STREET, PROCEED AND TURN RIGHT INTO STATION STREET, PROCEED TO KRUGERSDORP STATION RANK, PROCEED AND TURN LEFT INTO MARKET STREET, DROP OFF, PROCEED AND TURN LEFT INTO MONUMENT STREET, PROCEED TO ACKERMANS STORE, DROP OFF, PROCEED AND TURN LEFT INTO MONUMENT STREET, PROCEED AND ENTER THE KRUGERSDORP STATION MAIN TAXI RANK, DROP OFF AND LOAD.

  BACK THE SAME ROUTE
- 7.1.1.1 RANDFONTEIN STATION MAIN TAXI RANK (Origin), WESTGATE SHOPPING MALL MAIN TAXI RANK (Destination) GPWRDMRATOA1602(1001G11001GC10050251)FROM RANDFONTEIN STATION MAIN TAXI RANK, LOAD, TURN LEFT INTO RAILWAY STREET, TURN LEFT INTO MAIN REEF ROAD R28 AND PROCEED UNTIL ROBOTS, PROCEED AND JOIN WINDSOR ROAD, PROCEED AND TURN RIGHT INTO MAIN REEF ROAD TO ROODEPOORT, TURN LEFT INTO WILGESPRUIT ROAD, TURN RIGHT INTO WESTGATE SHOPPING COMPLEX AND TURN RIGHT AGAIN INTO THE WESTGATE MALL MAIN TAXI RANK, DROP OFF AND LOAD.RETURN USING SAME ROUTE
- 7.1.1.1 RANDFONTEIN STATION MAIN TAXI RANK (Origin), FINSBURY TEMPORARY ALLOCATED TAXI RANK (Destination) GPWRDMRATOA1612(1001G11001G700050253)FROM RANDFONTEIN STATION MAIN TAXI RANK, LOAD, TURN RIGHT INTO STATION STREET, PROCEED AND TURN LEFT INTO 2ND STREET, PROCEED AND TURN RIGHT INTO FEDLER STREET, PROCEED AND TURN RIGHT INTO MERCEDES ROAD, PROCEED AND TURN RIGHT INTO R559, PROCEED UNTIL FOURWAY-STOP, TURN RIGHT KOPER STREET, TURN LEFT INTO AMATOLA STREET, DROP OFF AND LOAD, PROCEED AND TURN RIGHT INTO BLOUBERG STREET, DROP OFF AND LOAD, PROCEED AND TURN LEFT INTO HEXRIVIER, DROP OFF AND LOAD, PROCEED AND TURN RIGHT INTO DRAKENSBURG STREET, DROP OFF AND LOAD, PROCEED TO MARK STREET PASS FINSBURY TAXI RANK, DROP OFF AND LOAD, PROCEED AND TURN LEFT INTO PEACEHEAVEN TAXI RANK, DROP OFF AND LOAD,

TURN RIGHT AND JOIN MARK STREET, PROCEED AND TURN RIGHT INTO STATION STREET, DROP OFF AND LOAD, PROCEED AND TURN LEFT INTO R559, PROCEED PASS HIGHWAY SPAR, DROP OFF AND LOAD, PROCEED TO VLEIKOP, DROP OFF AND LOAD, PROCEED UNTILL MARTINS FUNERAL PARLOUR. RETURN BACK THE SAME ROUTE, THROUGH FINSBURY TEMPORARY ALLOCATED TAXI RANK AND BACK TO RANDFONTEIN STATION MAIN TAXI RANK.

7.1.1.1 RANDFONTEIN STATION MAIN TAXI RANK (Origin), WESTONARIA MAIN TAXI RANK (DAVIES STREET) (Destination) - GPWRDMRATOA1618(1001G11000VO10050255)FROM RANDFONTEIN STATION MAIN TAXI RANK, LOAD, TURN RIGHT INTO STATION STREET, PROCEED AND TURN LEFT INTO SUTHERLAND STREET, PROCEED AND TURN RIGHT INTO MAIN REEF ROAD PROCEED EXITING RANDFONTEIN TOWN, PROCEED PASS MOHLAKENG, PROCEED PASS DONALDSON DAM, PROCEED PASS BEKKERSDAL ROAD, PROCEED AND TURN RIGHT INTO EDWARD STREET, DROP OFF, PROCEED TO FOURWAY STOP, DROP OFF, PROCEED PASS FOURWAY STOP, PROCEED INTO EDWARD STREET AND ENTER WESTONARIA MAIN TAXI RANK, DROP OFF AND LOAD.

## RETURN ROUTE:

TURN RIGHT INTO FORBES STREET, TURN LEFT INTO BOTHA STREET, TURN RIGHT INTO EDWARDS, AND PROCEED ON SAME ROUTE AS ON FORWARD TRIP FROM HERE ONWARDS.

- 7.1.1.1 RANDFONTEIN MAIN TAXI RANK (Origin), LENASIA MAIN TAXI RANK (JOHANNESBURG) (Destination) GPWRDMRATOA1606(1001G51001FY10050256)FROM RANDFONTEIN STATION MAIN TAXI RANK, LOAD, TURN
  RIGHT INTO STATION STREET, TURN LEFT INTO SUTHERLAND STREET, PROCEED AND TURN RIGHT INTO
  R28, PROCEED AND TURN LEFT INTO R559, PROCEED AND TURN RIGHT INTO R558, PROCEED AND TURN
  LEFT INTO LENASIA ROAD, PROCEED AND CROSS RAILWAY LINE, PROCEED AND TURN RIGHT INTO LENASIA
  DRIVE, DROP OFF, PROCEED AND TURN LEFT INTO ROSE AVENUE, DROP OFF, TURN LEFT INTO LENASIA
  MAIN TAXI RANK. DROP OFF AND LOAD.RETURN SAME ROUTE
- 7.1.1.1 RANDFONTEIN STATION MAIN TAXI RANK (Origin), VEREENIGING MAIN TAXI RANK (Destination) GPWRDMRATOA1611(1001G11001GD10050257)FROM RANDFONTEIN STATION MAIN TAXI RANK, LOAD, TURN
  RIGHT INTO STATION STREET, TURN LEFT INTO SUTHERLAND STREET, PROCEED AND TURN RIGHT INTO
  R28, PROCEED PASS MOHLAKENG TOWNSHIP, PROCEED PASS WESTONARIA, PROCEED PASS POORTJIE,
  PROCEED UNTIL T-JUNCTION, TURN RIGHT INTO GOLDEN HIGHWAY, TURN LEFT INTO MOSHOESHOE
  STREET IMMEDIATELY TURN RIGHT INTO ADAM ROAD, DROP OFF AND LOAD, PROCEED STRAIGHT TO
  SEBOKENG ZONE 14, DROP OFF AND LOAD, PROCEED TO VEREENIGING MAIN TAXI RANK ON BASE 24, DROP
  OFF AND LOAD.RETURN BACK WITH SAME ROUTE.
- 7.1.1.1 RANDFONTEIN STATION MAIN TAXI RANK (Origin), BRANDVLEI MINI TEMPORARY ALLOCATED TAXI RANK (Destination) GPWRDMRATOA1609(1001G11001G600050258)FROM RANDFONTEIN STATION MAIN TAXI RANK, LOAD, TURN RIGHT INTO STATION STREET, TURN LEFT INTO SUTHERLAND STREET, PROCEED TURN LEFT INTO POLLOCK STREET, PROCEED INTO 6TH STREET, PROCEED, TURN RIGHT INTO UNIE STREET IN RANDGATE, DROP OFF AND LOAD, PROCEED TURN LEFT INTO STEGMAN, PROCEED TURN RIGHT INTO BOTHA, PROCEED JOIN R41 PAST MASTER SHOPPING COMPLEX, DROP OFF AND LOAD, PROCEED PAST SUNGATE, DROP OFF AND LOAD, PROCEED PAST ELANDSVLEI DROP OFF AND LOAD, PROCEED PAST RAND RIDGE DROP OFF AND LOAD, PROCEED UP TO FOURWAY STOP, PROCEED PASS BRADVLEI TEMPORARY ALLOCATED TAXI RANK AND TURN LEFT INTO N14, DROP OFF AND LOAD AT SUNRISE SUPERMARKERT, PROCEED WITH N14 PAST DENNY'S MUSHROOM, DROP OFF AND LOAD, PROCEED TURN LEFT TO VOLSTRUISE R41, PROCEED PAST BOTHA FARM DROP OFF AND LOAD, RETURN TO BRANVLEI TEMPORARY ALLOCATED TAXI RANK, DROP OFF AND LOAD AND BACK SAME ROUTE TO RANDFONTEIN STATION MAIN TAXI RANK
- 7.1.1.1 RANDFONTEIN STATION MAIN TAXI RANK (Origin), BARAGWANATH MAIN TAXI RANK (JOHANNESBURG) (Destination) GPWRDMRATOA1620(1001G11001GE10050260)FROM RANDFONTEIN STATION MAIN TAXI RANK, LOAD, TURN RIGHT INTO STATION STREET, TURN LEFT INTO SUTHERLAND, PROCEED AND TURN RIGHT INTO R28, PROCEED AND TURN LEFT INTO ROODEPOORT ROAD, PROCEED UNTIL T-JUNCTION, TURN RIGHT INTO R558, PROCEED TO PROTEA GLEN, DROP OFF, PROCEED AND TURN LEFT INTO REDCURREN STREET, DROP OFF, PROCEED INTO NDABA ROAD, PROCEED TO T-JUNCTION, DROP OFF, TURN LEFT INTO OLD POSCHEFSTROOM ROAD, PROCEED AND TURN LEFT INTO BARAGWANATH MAIN TAXI RANK, DROP OFF AND LOAD.

RETURN BACK USING SAME ROUTE.

- 7.2.) Current List of Routes
- 7.2.1.) Minibus taxi-type service

7.2.1.1. MOHLAKENG MAIN TAXI RANK (@ Four Square shopping complex) (Origin), RANDFONTEIN STATION MAIN TAXI RANK (and Village Street Taxi Rank) (Destination) - GPWRDMRATOA1601(1001FZ1001G000050240)FROM MOHLAKENG FOUR SQUARE MAIN TAXI RANK, LOAD, TURN LEFT INTO RALERATA STREET AND PROCEED THROUGH RALERATA STREET AND TURN LEFT INTO R559, AT 4-WAY STOP TURN RIGHT INTO R28, TURN RIGHT INTO FIRST STREET, PROCEED AND TURN LEFT INTO FEDLER STREET, TURN LEFT INTO RANDFONTEIN STATION MAIN TAXI RANK, DROP OFF AND LOAD.

ALTERNATIVELY AFTER R28, PROCEED AND TURN LEFT INTO SECOND STREET, TURN RIGHT INTO VILLAGE STREET, DROP OFF AND LOAD AT VILLAGE TAXI RANK, PROCEED AND TURN LEFT INTO SUTHERLAND STREET, PROCEED AND TURN RIGHT INTO FEDLER STREET AND TURN LEFT INTO THE RANDFONTEIN STATION MAIN TAXI RANK, DROP OFF AND LOAD.

AND RETURN BACK ON THE SAME ROUTE.

7.2.1.2. MOHLAKENG MAIN TAXI RANK (@ Four Square shopping complex) (Origin), RANDFONTEIN STATION MAIN TAXI RANK (VIA AUREUS INDUSTRIAL AREA) (Destination) - GPWRDMRATOA1623(1001FZ1001GB00050245)FROM MOHLAKENG MAIN TAXI RANK AT FOUR SQUARE SHOPPING MALL, LOAD, TURN LEFT INTO RALERATA STREET, PROCEED PAST MUNICIPALITY OFFICES, PROCEED EXITING MOHLAKENG LOCATION, TURN LEFT INTO R559, PROCEED AND CROSS R28 FOURWAY-STOP, PROCEED TURN LEFT INTO DODGE STREET, PROCEED TURN LEFT INTO STEYER STREET, PROCEED TO AUREUS, PROCEED TO PANELBEATERS, DROP OFF AND LOAD, PROCEED INTO FEDLER STREET, DROP OFF AND LOAD, PROCEED TURN LEFT INTO THE RANDFONTEIN STATION MAIN TAXI RANK, DROP OFF AND LOAD

ALTERNATIVELY: FROM R559; PROCEED WITH R559 PASS DODGE STREET AND TURN RIGHT INTO BUSSING STREET DROP OFF AND LOAD, PROCEED TO AUREUS, PROCEED AND TURN RIGHT INTO MERCEDES STREET, PROCEED TURN LEFT INTO FEDLER, PROCEED AND TURN LEFT INTO RANDFONTEIN MAIN TAXI RANK, DROP OFF AND LOAD.BACK THE SAME ROUTE

7.2.1.3. RANDFONTEIN STATION MAIN TAXI RANK (Origin), CARLETONVILLE MAIN TAXI RANK (Destination) GPWRDMRATOA1613(1001G110000M10050259)FROM RANDFONTEIN STATION MAIN TAXI RANK, LOAD, TURN
RIGHT INTO STATION STREET, TURN LEFT INTO SUTHERLAND STREET, TURN RIGHT INTO FEDLER, PROCEED
AND TURN RIGHT INTO MERCEDES ROAD, PROCEED AND TURN RIGHT INTO R559, PROCEED PASS
FINSBURY, PROCEED PASS HIGHWAY SPAR, PROCEED PASS VLEIKOP, PROCEED AND TURN RIGHT INTO
R501, PROCEED PASS BLYBANK, PROCEED AND JOIN RAILWAY STREET, PROCEED AND TURN LEFT INTO
ANNAN ROAD, PROCEED AND TURN RIGHT AT FOURWAY STOP INTO ONYX DRIVE, TURN LEFT INTO
CARLTONVILLE MAIN TAXI RANK, DROP OFF AND LOAD.RETURN USING SAME ROUTE

1) AOGPGP0117914 2) MASHUDU MUSINYALI 810112573408\$) 177 KENNETH ROAD, GREENHILLS, RANDFONTEIN, 6

4) not available New OL 5) 1 x 4 (Seating)

6) Gazette Number: GPGWR165 (02 Oct 2015)

- 7.1.) Proposed List of Routes
- 7.1.1.) Charter service
- 7.1.1.1. Johannesburg Other (Johannesburg South) (Origin), Johannesburg Other (Johannesburg South) (Destination) GPBRCCHARTER(12059J12059J00204008)The conveyance: Charter type service.

National Route code:

Board route code:

Destination: To points with a common destination within the boundaries of the Republic of South Africa and back to points within the province of Gautena.

Origin: From points situated within the Province of Gauteng.

Description: Trips must be between points situated within the Province of Gauteng to points with a common destination within the boundaries of the Republic of South Africa and transporting the same group back to the starting points within the Province of Gauteng.

Time Tables: Pre-arranged trips.

Service conditions imposed by the :

- 1. This operating license is subject to all relevant provisions of the National Land Transport Act 05 of 2009, the National Land Transport Regulations of 2009, the Regulations of Gauteng Public Transport Regulatory Entity of 2011, National Road Traffic Act 93 of 1996, Regulations in terms of the National Road Traffic Act, 1996 and all the by-laws relevant to the local authority within the applicant's area of operation.
- 2. A valid certificate of fitness (COF) must be submitted to the Gauteng Provincial Regulatory Entity on an annual basis, that is, one year from the date of issue.
- 3. The vehicle that was approved for the operations shall not be altered without the approval of the Gauteng Provincial Regulatory Entity.

50

- 4. The distinguishing mark issued with the operating licence must be displayed on the vehicle at all times in the manner prescribed.
- 5. This service is for the conveyance of groups of passengers on pre-arranged trips including special events with a chauffer driven vehicle.
- 6. A "special event" means a cultural, marriage, funerals, religious, sporting (supporters or participants), recreational event, or any entertainment, conference, exhibition or show, which is to occur or be held on a specific day or a number of specific consecutive days at a predetermined venue or venues.
- 7. The vehicle must be marked in the prescribed manner.
- 8. In the case of a long distance service the holder must keep in the vehicle a complete passenger list as prescribed, namely, name of passenger, contact person, contact number and address.
- 9. The authority and conditions contained herein may be reviewed at any time.

NOTE: THESE CONDITIONS MUST BE DISPLAYED WITHIN THE VEHICLE AT ALL TIMES.

1) AOGPGP0117916 2) D MNCUBE 6109235802082

4

4) LGPGP0183388 Replacement of Vehicle

6)

- 3) 531A PHIRI STREET, PO CHIAWELO, SOWETO, 1818 SOWETO TAXI SERVICES
- 5) 1 x 15 (Seating)

Gazette Number: GPGWR165 (02 Oct 2015)

- 7.1.) Proposed List of Routes
- 7.1.1.) Minibus taxi-type service
- 7.1.1.1. LENASIA MAIN TAXI RANK (Origin), Protea Glen (Doornkop / Soweto) (Destination) -GPCOJ(STS)7422(1001SA12057R00121853)FROM STATION PLAZA STREET TURN LEFT INTO GERMSBOK STREET TURN RIGHT INTO NIRVANA DR AND TURN LEFT INTO LANASIA LINK TURN LEFT INTO N12 WEST ON RAMP PROCEED STRAIGHT TURN RIGHT INTO R558 PROCEED STRAIGHT AND TURN RIGHT INTO EXT 8 PROTEA GLEN THROUGH ALL EXT 7,6,5,4,3,2 AND 1.CROSS IMPALA RD R558 TO EXT 11,12,13,14,16, PROTEA GLEN. RETURN BACK.
- 7.1.1.2. BARAGWANATH HOSPITAL MAIN TAXI RANK (Origin), Protea South (Doornkop / Soweto) (Destination) GPCOJ(STS)7418(1001S312057Q00121849)TURN RIGHT INTO OLD POTCH RD PROCEED STRAIGHT PASS MIDWAY GARAGE AND PROTEA GARDEN MALL INTO PROTEA SOUTH TURN RIGHT INTO EMPIRE ROAD.
- 7.1.1.3. LENASIA TAXI RANK (Origin), Zuurbekom (Westonaria) (Destination) GPCOJ(STS)7419(10021P12056V10121850)FROM STATION PLAZA STREET TURN RIGHT INTO GEMSBOK
  STREET TURN RIGHT INTO NIRVANA RD TURN LEFT INTO LENASIA LINK TURN LEFT INTO N12 ON RAMP
  PROCEED STRAIGHT AT 2ND AVE AND TURN 2ND AVE .TO MODISE CHURCH FROM MODISE CHURCH CROSS
  N12 TO5TH AVE SHEMBHE CHURCH
- 7.1.1.4. LENASIA MAIN TAXI RANK (Origin), Westonaria Mines taxi rank(Westonaria) (Destination) GPCOJ(STS)7420(1001SA1000WN10121851)FROM STATION PLAZA STREET TURN RIGHT INTO GERMSBOK
  STREET .TURN RIGHT INTO NIRVANA RD TURN LEFT INTO LENASIA LINK AND TURN LEFT INTO N12 WEST ON
  RAMP PROCEED STRAIGHT TURN RIGHT INTO 17 SHAFT PROCEED STRAIGHT WESTONARIA / BEKKERSDAL
- 7.1.1.5. LENASIA MAIN TAXI RANK (Origin), RANDFONTEIN STATION MAIN TAXI RANK (Destination) GPCOJ(STS)7421(1001SA1001G110121852)FROM STATION PLAZA STREET TURN LEFT INTO GERMSBOK
  STREET TURN RIGHT INTO NIRVANA PROCEED TO LENASIA LINK TURN LEFT TO N12 ON RAMP PROCEED
  STRAIGHT TURN RIGHT ON R558 AND TURN LEFT INTO R559 PROCEED STRAIGHT TOWARDS TOEKOMRUS
  AND MOHLAKENG AND RANDFONTEIN STATION TAXI RANK.
- 7.1.1.6. Mofolo-Central (Diepkloof / Meadowlands) (Origin), Merafe Station (Next to Mapetla Bottle Store) (Destination) GPCOJ(STS)7434(12058O10004D00122082)FROM CROSS RD TURN RIGHT INTO RODEPOORT RD TURN RIGHT INTO OLD POTCH RD PROCEED TO ZENEX GARAGE AND TURN RIGHT INTO MABALANE STREET AND CONTINUE TO MERAFE STATION TAXI RANK.
- 7.1.1.7. HIGHGATE SHOPPING CENTRE TAXI RANK (Origin), Emdeni (Doornkop / Soweto) (Destination) GPCOJ(STS)7435(1001XC12057U00122083)FROM HIGHGATE TURN RIGHT INTO COMANDO RD CROSS MAIN
  REEF RD INTO NEW CANANDA RD TURN RIGHT INTO SOWETO HIGHWAY TURN LEFT INTO KLIPVALLEY RD
  PASS NANCEFIELD HOSTEL TURN RIGHT INTO OLD POTCH RD TURN RIGHT RODEPOORT RD TURN LEFT
  INTOPHELA STREET JOIN THE BARA –NALEDI –EMDENI TERMINUS ROUTE. ALTERNATIVE ROUTE TURN RIGHT
  AT NANCEFIELD HOSTEL INTO MOROKA NANCEFIELD RD JOIN THE MAIN ROUTE IN PHELA STREET AND
  PROCEED TO EMDENI TERMINUS.
- 7.1.1.8. HIGHGATE SHOPPING CENTRE TAXI RANK (Origin), Merafe Station (Next to Mapetla Bottle Store) (Destination) GPCOJ(STS)7436(1001XC10004D00122084)FROM HIGHGATE TURN RIGHT INTO COMMANDO DR CROSS MAIN
  REEF RD INTO NEW CANANDA RD PROCEED TO SOWETO HIGHWAY AND TURN RIGHT TURN LEFT INTO
  KLIPSPRUIT VALLEY RD PROCEED AND TURN RIGHT INTO OLD POTCH RD PASS MOROKA SAPS TURN RIGHT

INTO MABALANE STREET AND PROCEED TO MERAFE STATION TAXI RANK.

- 7.1.1.9. HIGHGATE SHOPPING CENTRE TAXI RANK (Origin), KLIPTOWN TAXI RANK (Destination) GPCOJ(STS)7437(1001XC10020S00122085)FROM HIGHGATE TURN RIGHT INTO COMMANDORD CROSS MAIN
  REEF RD INTO NEW CANANDA RD TURN RIGHT INTO SOWETO HIGHWAY TURN LEFT INTO KLIPSPRUIT
  VALLEY RD PROCEED AND TURN LEFT INTO MOROKA NANCEFIELD TURN LEFT INTO OLD POTCH RD TURN
  RIGHT INTOMOROLA STREET PROCEED TO MODJADJI STREET, TURN LEFT INTO KLIPSPRUIT VALLEY RD
  TURN AT SISULU SQUARE TURN LEFT INTO KLIPTOWN TAXI RANK.
- 7.1.1.1 KLIPTOWN TAXI RANK (Origin), Emdeni (Doornkop / Soweto) (Destination) GPCOJ(STS)7433(10020S12057U00122081)FROM KLIPTOWN TAXI RANK TURN RIGHT TO KLIPVALLEY RD TURN
  RIGHT INTO MODJADJI STREET PROCEED TO PIMVILLE CLINIK AND TURN LEFT CONTINUE TO KENNY"S
  BRICKS (BLUE FLAME) TURN LEFT INTO OLD POTCH RD PROCEED TO ROODEPORT RD AND TURN RIGHT
  PROCEED TO CROSS RD AND TURN LEFT INTO PHELA STREET JOIN BARAGWANATH TO EMDENI
  TERMINUS.ALTINATIVE ROUTE FROM KLIPTOWN TAXI RANK TURN RIGHT INTO KLIPVALLEY RD PROCEED
  STRAIGHT TO OLD POTCH RD AND TURN LEFT JOIN THE MAIN ROUTE.
- 7.1.1.1 LENASIA TAXI RANK (Origin), Mofolo-Central (Diepkloof / Meadowlands) (Destination) GPCOJ(STS)7432(10021P12058O00122078)STATION PLAA TURN LEFT GERMSBOK TURN RIGHT INTO NIRVANA
  TURN LEFT INTO LENASIA LINK CROSS N12 INTO OLD POTCH RD TURN RIGHT POTCH RD PROCEED
  STRAIGHT INTO ROODEPOORT RD TURN LEFT AND PROCEED STRAIGHT TO PHERA ROADD AT CROSS ROAD
  C.W.J.
- 7.1.1.1 Baragwanath Hospital Main Taxi Rank (old Potchefstroom Road) (Origin), Green Village (Shenza St) (Destination) GPCOJ(STS)7431(10008210003Z00122075)FROM BARA TURN RIGHT INTO OLD POTCH STRAIGHT TO CHIAWELO AND TURN INTO TSIAND STREET TO TSITHUTHUNE STREET INTO KUNENE STREET AND TURN RIGHT NDABA DRIVE TURN RIGHT INTO MDLALOSE DR TURN LEFT INTO RADEBE DR PROCEED STRAIGHT INTO LETSATSI STREET PROCEED STRAIGHT INTO PROTEA STRAIGHT TO NALEDI EXT 2 CROSS THE BRIGE INTO PROTEA GLEN AND TURN RIGHT AT TOKOLOGO DAY CARE CENTER.
- 7.1.1.1 BARAGWANATH HOSPITAL MAIN TAXI RANK (Origin), Chiawelo (Doornkop / Soweto) (Destination) GPCOJ(STS)7430(1001S312058700121994)FROM BARA TURN RIGHT INTO OLD POTCH RD PROCEED STRAIGHT
  TO CHIAWELO TURN RIGHT INTO TSIANDA STREET TSITHUTHUNI STREET INTO KUNENE TO TURN RIGHT
  INTO NDABA DR TURN INTO MDLALOSE DR TURN LEFT INTO RADEBE DR PROCEED STRAIGHT INTO LETSATSI
  STREET PROCEED STRAIGHT TO NALEDI EXT 2.
- 7.1.1.1 BARAGWANATH HOSPITAL MAIN TAXI RANK (Origin), RANDFONTEIN MAIN TAXI RANK (Destination) GPCOJ(STS)7417(1001S312057Q00121847)FROM BARA TAXI RANK TURN RIGHT INTO POTCH RD PROCEED
  STRAIGHT INTO LENASIA LINK TURN RIGHT INTO N12 WEST TURN RIGHT INTO R558 AND LEFT ONTO R559
  PROCEED STRAIGHT INTO TOEKOMSRUS AND MOHLAKENG INTO MAIN REEF RD TOWARDS RANDFONTEIN
  TAXI RANK.
- 7.1.1.1 BARAGWANATH HOSPITAL MAIN TAXI RANK (Origin), BEKKERSDAL MAIN TAXI RANK (WESTONARIA) (Destination) GPCOJ(STS)7516(1001S310001410121844)TURN RIGHT INTO POTCH RD AND PROCEED STRAIGHT INTO LENASIA LINK TURN RIGHT INTO N12 WEST PROCEED STRAIGHT PASS CALTEX GARAGE MOROKA BY PASS TURN RIGHT INTO BEKKERSDAL ONR28 WEST RAND A.H. INTO BEKKERSDAL TAXI RANK.
- 7.1.1.1 BARAGWANATH HOSPITAL MAIN TAXI RANK (Origin), Zuurbekom (Westonaria) (Destination) GPCOJ(STS)7415(1001S310001410121843)TURN RIGHT INTO POTCH RD AND PROCEED STRAIGHT INTO
  LENASIA LINK TURN LEFT INTO N12 WEST TURN RIGHT ON N12 WEST PROCEED STRAIGHT TURN RIGHT
  INTO CALTEX GARAGE AT ZUURBERKOM AT 2ND AVE TO MODISE CHURCH, FROM MODISE CHURCH CROSS
  N12 INTO 5TH STREET TO SHEMBHE CHURCH.
- 7.1.1.1 BARAGWANATH HOSPITAL MAIN TAXI RANK (Origin), CARLETONVILLE MAIN TAXI RANK (Destination) GPCOJ(STS)7414(1001S310000M10119528)FROM BARAGWANATH HOSPITAL TAXI RANK, LOAD, TURN RIGHT
  INTO POTCH AND PROCEED STRAIGHT INTO LENASIA LINK TURN LEFT INTO N12 WEST PROCEED STRAIGHT
  TOWARDS CARLTONVILLE DIRECTION TURN RIGHT INTO CARLTONVILLE RD PROCEED STRAIGHT INTO
  CARTONVILLE TAXI RANK. DROP OFF AND LOAD

RETURN USING SAME ROUTE

7.1.1.1 Naledi Ext 2 (Naledi Ext 2) (Origin), LENASIA TAXI RANK (Destination) GPCOJ(STS)7413(10003V10021P00119527)FROM NALEDI EXTENSION 2 TAXI RANK, PROCEED INTO LETSATSI
STREET, PROCEED INTO RADEBE DRIVE, TURN RIGHT INTO MDLALOSE TURN LEFT INTO NDABA DR INTO

ALKHINE STREET .TURN RIGHT INTO OLD POTCH RD TURN LEFT INTO LENASIA LINK TURN RIGHT INTO NIVARNA STREET TURN LEFT INTO ROSE AVE TURN RIGHT STATION PLAZA STREET INTO THE TAXI RANK .ALTERNATIVELY ROUTE FROM NIVARNA DR TO FLAMINGO STREET TURN RIGHT INTO ROSE AVE TURN RIGHT INTO STATION PLAZA STREET INTO THE TAXI RANK. DROP OFF AND LOAD

- 7.1.1.1 Zola Office (Bendile) (Origin), LENASIA TAXI RANK (Destination) GPCOJ(STS)7412(10004P10021P00119526)FROM ZOLA OFFICE TAXI RANK, LOAD, TURN RIGHT INTO JABAVU RD JOIN MAPHANGO STREET TURN LEFT INTO BOLANI RD TURN RIGHT INTO KOMA RD .TURN RIGHT INTO KHAMA STREET TURN LEFT INTO MABALANE STREET TURN RIGHT INTO KOMATI STREET TURN RIGHT INTO OLD POTCH RD PROCEED TO LENASIA LINK CROSS N12 HIGH WAY TURN RIGHT INTO NIVARNA RD TURN LEFT INTO ROSE AVE TURN RIGHT INTO STATION PLAZA INTO THE TAXI RANK. DROP OFF AND LOAD
- 7.1.1.2 KLIPTOWN TAXI RANK (Origin), LENASIA TAXI RANK (Destination) GPCOJ(STS)7411(10020S10021P00119525)FROM KLIPTOWN TAXI RANK TURN RIGHT INTO KLIPVALLEY RD TURN LEFT AND CROSS RAILWAY BRIDGE CROSS KLIPRIVER TURN LEFT INTO MNTAMBO STREET .PROCEED TO MHLABA TURN LEFT INTO MBOLEKWA TURN LEFT INTO NEMATSWERAME INTO TSHARITSE STREET, TURN LEFT MAVISAUKELA STREET INTO VIKE STREET TURN RIGHT MHLABA TURN LEFT INTO WISANI STREET PROCEED TO KALINDE STREET AND TURN LEFT INTO OLD POTCH RD PROCEED AND TURN LEFT INTO LENASIA LINK TURN RIGHT INTO NIVARNA DR TURN LEFT INTO GEMSBOK STREET TURN RIGHT STATION PLAZA INTO THE TAXI RANK. ALTERNATIVELY FROM NIVARNA INTERSESSION INTO FLAMINGO RD TURN RIGHT INTO ROSE AVE CROSS GEMSBOK TURN RIGHT INTO STATION PLAZA STREET INTO LENASIA TAXI RANK. DROP OFF AND LOAD
- 7.1.1.2 KLIPTOWN TAXI RANK (Origin), Zola Office (Bendile) (Destination) GPCOJ(STS)7410(10020S10004P00119523)FROM KLIPTOWN TAXI RANK TURN RIGHT INTO KLIPVALLEY RD
  TURN LEFT AND CROSS RAILWAY LINE THEN CROSS KLIPRIVER INTO MTAMBO STREET TURN RIGHT
  NGOASE STREET TURN RIGHT INTO MBOLEKWA STREET TO POTCH RD TURN RIGHT INTO MABALANE
  STREET PROCEED UP TO MERAFE STATION. PROCEED INTO KHAMA STREET TURN LEFT INTO KOMA STREET
  PROCEED AND TURN LEFT INTO BOLANI RD TURN RIGHT INTO NTSUNYAMA STREET INTO JABAVU RD UP TO
  MAHOLWANE RD AT ZOLA OFFICE TAXI RANK. DROP OFF AND LOAD.
- 7.1.1.2 KLIPTOWN TAXI RANK (Origin), Merafe Station (Next to Mapetla Bottle Store) (Destination) GPCOJ(STS)7409(10020S10004D00119522)FROM KLIPTOWN TAXI RANK TURN RIGHT INTO KLIPVALLEY RD
  TURN LEFT AND CROSS RAILWAY LINE THEN CROSS KLIPRIVER INTO MTAMBO STREET TURN RIGHT
  NGOASE STREET TURN RIGHT INTO MBOLEKWA STREET TO POTCH RD TURN RIGHT INTO MABALANE
  STREET PROCEED UP TO MERAFE STATION. DROP OFF AND LOAD.
- 7.1.1.2 BARAGWANATH HOSPITAL MAIN TAXI RANK (Origin), Protea Glen (Doornkop / Soweto) (Destination) GPCOJ(STS)7408(1001S312057R00119521)Start LENASIA DRIVE (c/o LENASIA St and GEMSBOK St), Turn Left
  R558 ROAD, Continue ADCOCK (R558) STREET, Continue ADCOCK STREET, End (c/o ADCOCK St and R41 MAIN
  Rd)

# RETURN ROUTE

Start ADCOCK STREET (c/o ADCOCK St and R41 MAIN Rd), Continue ADCOCK (R558) STREET, Continue R558 ROAD, Turn Right LENASIA DRIVE, End (c/o LENASIA St and GEMSBOK St)

7.1.1.2 Naledi Ext 2 (Naledi Ext 2) (Origin), JOHANNESBURG METRO MALL TAXI RANK (Destination) - GPCOJ(STS)7407(10003V1001RW00119520)FROM NALEDI EXT 2 INTO LETSATSI STREET RADEBE DR TURN RIGHT INTO MDLALOSE STREET TURN LEFT INTO NDABA STREET TURN LEFT INTO KUNENE STREET PROCEED TO TSHITHUTHUNE AVE JOIN TSHIANDA STREET TURN LEFT INTO OLD POTCH RD PROCEED TO CHRIS HANI BARA HOSPITAL INTO N12 HIGHWAY TO M1 NORTH HIGHWAY PASS SELBY INTO VILLAGE MAIN TO SAUER STREET .ALTERNATIVELY OFF RAMP INTO BOOYSEN RD AND JOIN SAUER STREET TURN RIGHT INTO PRESIDENT STREET TO END STREET.

## RETURN ROUTE

FROM SAUER STREET TURN RIGHT INTO BREE STREET TO END STREET TURN RIGHT INTO ROCKEY STREET CROSS SEIMENT ROAD TO ERROR STREET TURN RIGHT INTO STAIB STREET TURN RIGHT INTO VAN BEECK STREET PROCEED TO ERROR STREET TURN LEFT INTO RIVERWRIGHT AVE INTO MOSELEY STREET TURN RIGHT INTO JEPPE STREET PROCEED TO SAURER STREET AND TURN RIGHT THEN TURN LEFT INTO GWIGWI MRWEBI STREET, TURN LEFT INTO GWIGWI MRWEBI STREET TURN RIGHT INTO NTEMI PILISO STREET TURN LEFT INTO CARR STREET TURN RIGHT INTO M1 SOUTH ON RAMP STRAIGHT TO M2 SOUTH JOIN N12 WEST OFF RAMP TO OLD POTCH RD TURN RIGHT AND PROCEED TO NALEDI EXT 2 TAXI RANK .

7.1.1.2 JOHANNESBURG VON BRANDIS TEMPORARY ALLOCATED TAXI RANK (Origin), Merafe Station (Next to Mapetla Bottle Store) (Destination) - GPCOJ(STS)7406(1001LH10004D00119519)TURN RIGHT INTO ANDERSON STREET.TURN LEFT INTO ELLOF STREET PROCEED TO ELOFF EXT TURN RIGHT INTO STOTT STREET TURN RIGHT INTO M1 WEST ON RAMP TO M2 SOUTH TO N12 HIGHWAY OFF RAMP INTO OLD POTCH RD TURN RIGHT AND PROCEED TO MERAFI STATION TAXI RANK.

7.1.1.2 JOHANNESBURG (JEPPE & POLLY TAXI RANK) (Origin), Merafe Station (Next to Mapetla Bottle Store) (Destination) - GPCOJ(STS)7405(1001ZL10004D00119508)FROM JOHANNESBURG POLLY STREET TAXI RANK, LOAD TURN LEFT INTO ANDERSON STREET TURN LEFT INTO VON WELIGH STREETTURN RIGHT INTO WEMMER JUBILEE STREET TO ELLOFF STREET EXT TURN RIGHT INTO STOTT STREET TO M1 WEST ON RAMP TO M2 SOUTH TO N12 HIGHWAY OFF RAMP INTO OLD POTCH TURN RIGHT AND PROCEED TO MERAFI STATION TAXI RANK. DROP OFF AND LOAD

## RETURN USING SAME ROUTE

7.1.1.2 Merafe Station (Next to Mapetla Bottle Store) (Origin), JOHANNESBURG METRO MALL TAXI RANK (Destination) GPCOJ(STS)7404(10004D1001RW00119505)FROM MERAFE STATION SOUTH INTO MABALANE STREET TURN
LEFT INTO OLD POTCH RD TO CHRISHANI BARANGWANATH TO N12 EAST HIGHWAY TO M1 NORTH HIGHWAY
PASS SELBY INTO VILLAGE MAIN INTO SAURER. ALTERNATIVELY BOOYSEN OFF RAMP INTO BOOYSEN RD
AND JOIN SAUER STREET TURN RIGHT INTO PRESIDENT STREET INTO END STREET. DROP OFF AND LOAD.

## **RETURN ROUTE**

FROM SAUER STREET TURN RIGHT BREE STREET AND PROCEED TO END STREET CROSS SIEMENT RD TO ERROR STREET TURN INTO STIAB STREET TURN RIGHT INTO VAN BEECK STREET PROCEED TO ERROR STREET TURN LEFT TO SIVERWRIGHT AVE INTO MOSELEY STREET TURN RIGHT INTO JEPPE STREET AND TURN SAUER AND TURN LEFT INTO GWIGWI MRWEBI STREET ,TURN LEFT INTO BREE STREET TAXI MALL RETURN BACK:TURN LEFT INTO GWIGWI MRWEBI STREET TURN RIGHT INTO NTEMI PILISO STREET TURN LEFT INTO CARR STREET TURN RIGHT INTO M1 SOUTH AND INTO N12 OFF RAMP INTO OLD POTCH RD STRAIGHT MERAFI STATION TAXI RANK.

7.1.1.2 JOHANNESBURG VON BRANDIS TEMPORARY ALLOCATED TAXI RANK (Origin), Emdeni (Doornkop / Soweto) (Destination) - GPCOJ(STS)7403(1001LH12057U00119504)FROM JOHANNESBURG VON BRANDIS TEMPORARY ALLOCATED TAXI RANK, LOAD, TURN RIGHT INTO ANDERSON STREET TURN LEFT INTO ELOFF STREET PROCEED TO ELOFF EXT TURN RIGHT INTO STOTT STREET TURN RIGHT INTO M1 WEST ON RAMP TO M2 SOUTH TO N12 HIGHWAY OFF RAMP INTO OLD POTCH TURN RIGHT AND PROCEED TO NALEDI BUS TERMINUS. DROP OFF AND LOAD.

## RETURN USING SAME ROUTE

7.1.1.2 JOHANNESBURG (JEPPE & POLLY TAXI RANK) (Origin), Emdeni (Doornkop / Soweto) (Destination) GPCOJ(STS)7402(1001ZL12057U00119503)FROM POLLY STREET TURN LEFT INTO ANDERSON STREET TURN
LEFT INTO VON WEILLIGH STREET RIGHT INTO TURN WEMMER JUBILES RD TO ELOF EXT TURN RIGHT INTO
STOTT STREET TO M2 SOUTH TO N12 HIGHWAY OFF RAMP INTO OLD POTCH RD AND PROCEED TO EMDENI
BUS TERMINUS

## RETURN USING SAME ROUTE

7.1.1.3 Emdeni (Doornkop / Soweto) (Origin), JOHANNESBURG METRO MALL TAXI RANK (Destination) GPCOJ(STS)7401(12057U1001RW00119494)FROM EMDENI BUS TERMINUS INTO LEGWALE STREET PASS
NALEDI DRIE HOEK PASS NALEDI SAPS ZENEX GARAGE TO TLADI LOCATION PASS TLADI CLINIC TO
MOLETSANE PASS ENTOKOZWENI TO JABULANI FLATS TURN RIGHT INTO KOMA ROAD PASS BP GARAGE
AND RAILWAY BRIDGE PASS MOLAPO AND MAPETLA LOCATION PASS ROCKVILLE AND CALTEX GARAGE
PASS MOROKA SAPS TURN LEFT INTO POTCH ROAD PROCEED STRAIGHT TO CHIRIS HANI BARAGWANATH
HOSPITAL TO N12 EAST HIGHWAY TO M1 NORTH HIGHWAY PASS SELBY INTO VILLAGE MAIN INTO SAURER
STREET. ALTERNATIVELY BOOYSEN OFF RAMP INTO BOOYSEN ROAD AND JOIN SAURER STREET.TURN
RIGHT INTO PRESIDENT STREET TO END STREET.

# **RETURN ROUTE**

FROM SAUER STREET TURN RIGHT INTO BREE STREET AND PROCEED TO END STREET TURN RIGHT TO ROKECY STREET CROSS SIEMENT ROAD TO ERROR STREET TURN RIGHT TO STAIB STREET TURN RIGHT INTO VAN BEEK STREET PROCEED TO ERROR STREET TURN LEFT TO SIVERWRIGHT AVE INTO MOSELEY STREET TURN RIGHT INTO JEEPE STREET PROCEED TO SAURER STREET TURN LEFT INTO BREE STREET TAXI MALL. RETURN JOURNEY TURN LEFT INTO GWIGWI MRWEBI STREET TURN RIGHT INTO NTEMI PILISO STREET TURN LEFT INTO CARR STREET TURN RIGHT INTO M1 SOUTH ON RAMP STRAIGHT TO M2 SOUTH AND BACK TO NALEDI BUS TURMINUS.

7.1.1.3 BARAGWANATH HOSPITAL MAIN TAXI RANK (Origin), LENASIA MAIN TAXI RANK (Destination) GPCOJ(STS)7429(1001S31001SA00121973)7429 FROM BARA TURN RIGHT INTO OLD POTCH PRCEED
STRAIGHT INTO PROTEA GARDENS MALL TURN LEFT INTO LENASIA LINK TURN RIGHT NIVARNA DR PROCEED
GERMSBOK STREET TURN RIGHT INTO STATION PLAZA STREET .ALTERNATIVELY FROM LENASIA LINK
PROCEED INTO ROSE AVE TURN RIGHT INTO STATION PLAZA STREET TO THE TAXI RANK.RETURN BACK

- 7.1.1.3 BARAGWANATH HOSPITAL MAIN TAXI RANK (Origin), KLIPTOWN TAXI RANK (Destination) GPCOJ(STS)7428(1001S310020S00121972)TURN RIGHT INTO OLD POTCH RD TURN LEFT INTO MOROLA
  STREET PROCEED INTO MODJADJI STREET INTO KLIPTOWN RD INTO KLIPTOWN TAXI MALL .ALTERNATIVELY
  TURN LEFT INTO MAROSADILEPE STREET PASS ROMA CHURCH PASS DR KHOA AND BACK TO MDJADJI
  STREET TO KLIPTOWN TAXI MALL.
- 7.1.1.3 BARAGWANATH HOSPITAL MAIN TAXI RANK (Origin), Merafe Station (Next to Mapetla Bottle Store) (Destination) GPCOJ(STS)7427(1001S310004D00121971)FROM BARA TURN RIGHT INTO OLD POTCH RD PROCEED STRAIGHT TO ZENEX (ESSO) GARAGE TURN RIGHT INTO MABALANE STREET TO MERAFE STATION.RETURN BACK.
- 7.1.1.3 BARAGWANATH HOSPITAL MAIN TAXI RANK (Origin), Emdeni (Doornkop / Soweto) (Destination) GPCOJ(STS)7426(1001S312057U00121970)BARA TAXI RANK TURN RIGHT INTO OLD POTCH PROCEED AND
  TURN RIGHT INTO ROODEPOORT RD AND TURN LEFT INTO PHERA STREET JOIN SIBIS STREET .MALIZA DR
  TURN LEFT INTO MOFOKENG STREET TURN RIGHT MPHAHLELE STREET TURN LEFT INTO MAISANE STREET
  TURN RIGHT INTO KOMA RD TURN LEFT INTO LEGWALE STREET PROCEED STRAIGHT INTO EMDENI BUS
  TERMINUS .ALTERNATIVELY FROM OLD POTCH TURN INTO SAFA SIMBA STADIUM PROCEED MOROKA
  NANCEFIELD RD JOIN PHERA STREET AT CROSS RD TO EMDENI TERMINUS.
- 7.1.1.3 Chiawelo (Doornkop / Soweto) (Origin), BARAGWANATH HOSPITAL MAIN TAXI RANK (Destination) GPCOJ(STS)7425(1205871001S300121968)FROM ALKHINE STREET TO CHIAWELO EXT 4/5 VIA CHIAWELO POST
  OFFICE INTO MBOLEKWA STREET TURN RIGHT INTO MASHONGOLORO STREET TO KLIPTOWN STATION
  WEST VIA PIMVILLE CIRCLE TO MODJADJI STREET PIMVILLE AND JOIN MOROLA STREET TO OLD POTCH RD
  INTO BARA TAXI RANK.
- 7.1.1.3 KLIPTOWN TAXI RANK (Origin), JOHANNESBURG METRO MALL TAXI RANK (Destination) GPCOJ(STS)7424(10020S1001RW00121958)FROM KLIPTOWN TAXI MALL INTO KLIPVALLEY RD TO TRAFFIC
  CIRCLE INTO MODJADJI RD AND JOIN MOOKA RD TO OLD POCTH .ALTERNATIVELY TURN RIGHT INTO
  MAROBADIPELE STREET PASS DR KHOZA PASS ST PETERS CHURCH INTO MODJADJI STREET TO OLD
  POTCH RD TO CHIRS HANI BARAGWANATH TO N12 HIGHWAY JOIN NALEDI, MERAFE, PROTEA NORTH AND
  SOUTH AND PROTEA GLEN ALL EXT TO VON BRANDIS POLLY STREET AND BREE STREET TAXI MALL AND
  RETURN BACK JOURNEY.
- 7.1.1.3 FANANI temporary allocated Taxi Rank @ c/o/ Potchefstroom Main Rd. and Sibasa Street in Chiawelo) (O, UNCLE TOMS HALL TAXI RANK (Destination) GPCOJ(STS)7423(1001YA10022M00121956)FROM FANANANI GREEN CHURCH TAXI RANK TURN LEFT INTO POTCH RD TURN LEFT INTO NTULI STREET TURN RIGHT INTO VUNDLA DR TURN RIGHT INTO PHERA STREET PROCEED TO CROSS RD TURN LEFT INTO ROODPOORT RD TURN LEFT INTO MACHABA STREET TURN RIGHT INTO MAHALEFELA RD PROCEED TO PELA STREET PASS HECTOR PERTERSON MUSEUM PARK TO HOME AFFAIRS DEPARTMENT.
- 7.1.1.3 Mofolo-Central (Diepkloof / Meadowlands) (Origin), ORANGE FARM TAXI RANK (Destination) GPCOJ(STS)74442(12058O1001YY00122135)FROM CROSS RD INTO RODEPOORT RD TURN RIGHT INTO OLD
  POTCH PROCEED TO MOROKA SAPS PASS BP MANGALANI GARAGE TO PROTEA GARDENS MALL TURN LEFT
  INTO LENASIA LINK TURN LEFT INTO NIVANA RD PROCEED TO FRUIT EN VAGE TURN RIGHT INTO KLIPSPRUIT
  VALLEY PASS LENMED CLINIC TO LENASIA SOUTH TURN ITO R553 GOLDEN HIGHWAY TURN RIGHT AND
  PROCEED STRAIGHT TO ORANGE FARM TAXI RANK. RETURN BACK
- 7.1.1.3 Protea (Doornkop / Soweto) (Origin), Protea (Doornkop / Soweto) (Destination) GPCOJ(STS)7443(12057X12057X00122136)FROM THE TAXI RANK INTO OLD POTCH RD TURN LEFT INTO
  ALKHINE STREET INTO NDABA DR TURN RIGHT INTO MDLALOSE STREET TURN LEFT INTO RADEBE DR JOIN
  LETSATSI STREET PROCEED TO NALEDI EXT 2RETURN JOURNEY SAME ROUTE .ALTERNATIVELY ROUTE
  FROM MDLALOSE STREET TURN LEFT AND PROCEED TO CASBAN TURN LEFT INTO PROTEA GLEN EXT 1-8
  OR TURN RIGHT TO WILD CHESTNUT CROSS IMPALA RD TO PRETEA GLEN EXT 11, 12, 13 AND GREEN
  VILLAGE VIA IMPALA RD.RETURN BACK.
- 7.1.1.4 Naledi Station (Nkadimeng st) (Origin), Protea Glen (Doornkop / Soweto) (Destination) GPCOJ(STS)7444(10004612057R00122137)FROM NALEDI STATION TURN RIGHT INTO LETSATSI STREET TURN
  LEFT TO PROTE GLEN AT TOKOLOGO TURN RIGHT TO GREEN VILLAGE .ALTERNATIVELY TURN LEFT TO
  PROTEA GLEN EXT 1-2, 3, 4
- 7.1.1.4 KLIPTOWN TAXI RANK (Origin), Protea Glen (Doornkop / Soweto) (Destination) GPCOJ(STS)7445(10020S12057R00122143)TURN RIGHT AT KLIPTOWN AND TURN LEFT TO MDJADJI STREET TO

MNITAMBO STREET TURN LEFT INTO MBOLEKWA STREET TURN LEFT INTO MAVISAUKELA INTO VIKE STREET TURN LEFT INTO MHLABA STREET TURN RIGHT INTO WISANI PROCEED TO KALINDE CROSS POTCH RD INTO ALKHINE PROCEED STRAIGHT PASSSAPS PROTEA MDLALOSE STREET TURN RIGHT AND TURN LEFT RADEBE STREET PROCEED INTO LETSATSI STREET STRAIGHT INTO NALEDI EXT PASS NALEDI STATION SOUTH CROSS THE BRIDGE INTO PROTEA GLEN EXT 1 TURN RIGHT INTO TOKTLOGO DAY CARE PASS THUBELISHA INTO MINI CLINIC AT GREEN VILLEGE AND RETURN BACK THE SAME ROUTE TO KLIPTOWN.

- 7.1.1.4 KLIPTOWN TAXI RANK (Origin), Nancefield (Ennerdale / Orange Farm) (Destination) GPCOJ(STS)7446(10020S12058C00122146)FROM KLIPTOWN TURN RIGHT INTO KLIPTOWN RD AND TURN
  RIGHT INTO MDJADJI STREET PROCEED STRAIGHT INTO SOWETO COLLEGE CROSS OLD POTCH RD INTO
  MBAMRISA RD INTO LOEMBE STREET TURN RIGHT INTO TSOLO STREET PROCEED STRAIGHT AND CROSS
  RIVER INTO RAILWAY CROSS AND RETURN BACK TO KLIPTOWN
- 7.1.1.4 BARAGWANATH HOSPITAL MAIN TAXI RANK (Origin), LERATONG TAXI RANK (Destination) GPCOJ(STS)7447(1001S31001ZN00122150)FROM BARA TURN RIGHT INTO OLD POTCH RD PROCEED
  STRAIGHT TO INTO PROTEA GARDENS AND TURN RIGHT INTO ALKHINE STREET PROCEED STRAIGHT INTO
  MDLALOSE STREET AND TURN LEFT INTO PROTEA GLEN EXT 2 ON PROTEA BLVD STREET INTO R558
  KRUGERSDORP PROCEED STRAIGHT CROSS MAIN REEF RD INTO LERATONG HOSPITAL TAXI RANK AND
  RETURN BACK
- 7.1.1.4 HIGHGATE SHOPPING CENTRE TAXI RANK (Origin), Protea Glen (Doornkop / Soweto) (Destination) GPCOJ(STS)7438(1001XC12057R00122087)FROM HIGHGATE TURN RIGHT INTO COMMANDO RD CROSS MAIN
  REEF RD ,PROCEED TO NEW CANANDA RD AND TURN RIGHT INTO SOWETO HIGHWAY TURN LEFT INTO
  KLIPSPRUIT VALLEY RD TURN RIGHT INTO OLD POTCH RD PROCEED TO MOROKA (SAPS ) AND CHIAWELO
  AND BP MANGALANI GARAGE TURN RIGHT INTO TSHIANDA STREET PROCEED TO TSHITHUTHUNI STREET
  JOIN KUNENE STREET TURN RIGHT INTO NDABA STREET TURN RIGHT INTO MDLALOSE STREET TURN LEFT
  INTO RADEBE DR PROCEED TO LETSATSI STREET TURN LEFT AND PROCEED TO TOKOLOGO CENTER AND
  TURN RIGHT EXT 11,12,13AND PROCEED TO PROTEA GLEN EXT 1,2,3.4,5,6,7 AND 8.
- 7.1.1.4 VON BRANDIS STREET TEMPORARY ALLOCATED TAXI RANK (JOHANNESBURG) (Origin), CHIAWELO FANANANI (ESO RANK) (Destination) GPCOJ(STS)7457(1001FU10022I00122262)FROM VON BRANDIS STREET TURN RIGHT ITO ANDRERSON STREET TURN LEFT INTO ELOFF STREET PROCEEDSTRAIGHT TO ELOFF EXT TURN RIGHT INTO STOTT STREET TURN RIGHT INTO M1 WEST ON RAMP TO M2 SOUTH TO N12 HIGHWAY OFF RAMP INTO OLD POTCH PROCEED STRAIGHT TURN RIGHT INTO KLIPSPRUIT VALLEY TURN LEFT INTO MOROLA STREET JOIN MNTAMBO STREET PROCEED TO MHLABA TURN LEFT INTO MBOLEKWA TURN LEFT INTO VIKE STREET TURN RIGHT INTO WISANI JOIN KALINDE STREET TURN LEFT INTO MVISAUKELA STREET INTO VIKE STREET TURN RIGHT INTO WISANI JOIN KALINDE STREET INTO OLD POTCH RD RETURN BACK TO JOHANNESBURG CBD.
- 7.1.1.4 LENASIA TAXI RANK (Origin), CARLETONVILLE MAIN TAXI RANK (Destination) GPCOJ(STS)7453(10021P60000M10122261)FROM LENASIA TAXI RANK TURN RIGHT INTO STATION PLAZA
  STREET TURN LEFT INTO GERMBOK STREET TURN RIGHT INTO NIRVANA DR PROCEED STRAIGHT TURN
  LEFT LENASIA LINK INTO N12WEST PASS ZUURBEKOM PASS LEBANON TURN RIGHT TURN RIGHT INTO
  CARLTONVILLE TURN RIGHT INTO WEST DREIFONTEIN MINES CROSS RAILWAY LINE CROSS MAIN STREET
  TURN LEFT INTO TAXI RANK.
- 7.1.1.4 POLLY (Johannesburg CBD) (Origin), Chiawelo (Doornkop / Soweto) (Destination) GPCOJ(STS)7456(135KE512058700122260)FROM POLLY STREET TAXI RANK –FARADAY TURN LEFT INTO
  ANDERSON STREET TURN LEFT INTO VON WELLIGHT STREET TURN RIGHT INTO WEMMER JUBILEE RD TO
  ELOFF STREET TURN RIGHT INTO STOTT STREET TO M2 WEST HIGHWAY OFF RAMP INTO OLD POTCH RD
  PROCEED STRAIGHT TURN RIGHT INTO KLIPSPRUIT VALLY TURN LEFT INTO MOROLA STREET JOIN
  MNTAMBO STREET PROCEED TO MHLABA TURN LEFT INTO MBOLEKWA TURN LEFT INTO NEMATSWERANE
  INTO TSHARITSE STREET TURN LEFT INTO MAVISAUKELA STREET INTO VIKE STREET TURN RIGHT INTO
  WISANI JOIN KALINDE STREET INTO OLD POTCH RD RETURN BACK TO J.H.B. C.BA.D AREA
- 7.1.1.4 Bree A (Bree Street) (Origin), Chiawelo (Doornkop / Soweto) (Destination) GPCOJ(STS)7455(1000F112058700122259)FROM BREE STREET TAXI RANK TURN LEFT INTO GWIGWI MRWEBI
  STREET TURN RIGHT INTO NTEMI PILISO STREET TURN LEFT INTO CARR STREET TURN RIGHT INTO MIRRAM
  MAKEBA STREET JOIN M2 SOUTH FREEWAY JOIN N12 WEST OFF RAMP INTO DOORNKOP MILITARY CAMP
  TURN RIGHT INTO OLD POTCH RD PROCEED STRAIGHT TURN LEFT INTO KLIPSPRUIT VALLEY TURN RIGHT
  INTO MOROLA STREET JOIN MNTAMBO STREET TURN LEFT PROCEED TO MHLABA TURN LEFT INTO
  MBOLEKWE TURN LEFT INTO NEMATSWERANE INTO TSHARITSE STREET LEFT MAVISAUKELA STREET INTO
  VIKE STREET TURN RIGHT WISANI JOIN KALINDE STREET INTO OLD POTCH RD RETURN BACK TO

JOHANNESBURG C.B.D AREA.

-

- 7.1.1.4 LENASIA TAXI RANK (Origin), Protea (Doornkop / Soweto) (Destination) GPCOJ(STS)7454(10021P12057X00122258)FROM LENASIA TAXI RANK TURN LEFT INTO STATION PLAZA
  STREET TURN LEFT INTO GERMSBOK TURN RIGHT INTO NIRVANA DR PROCEED STRAIGHT TURN LEFT INTO
  LENASIA LINK N12 WEST INTO TURN RIGHT INTO R558 KRUGERSDORP TURN LEFT INTO R558 RANDFONTEIN
  PROCEED STRAIGHT PASS PROTEA GLEN EXT GLEN 12 &13 TURN RIGHT INTO MAIN ENTRANCE.
- 7.1.1.5 LENASIA TAXI RANK (Origin), FOCHVILLE MAIN TAXI RANK (Destination) GPCOJ(STS)7452(10021P1001FX10122256)FROM LENZ TO STATION PLAZA STREET INTO GERMSBOK STREET
  TURN RIGHT TO NIRVANA DRIVE TO LENASIA LINK TURN LEFT INTO N12 WEST PROCEED STRAIGHT INTO
  FOCHVILLE CROSS TURN LEFT PROCEED TO PRESIDENT STREET INTO CIRCLE OPPOSITE ZENEX GARAGE
  AND SHELL GARAGE INTO KOKOSI TAXI RANK AND RETURN BACK TO LENASIA STATION
- 7.1.1.5 BARAGWANATH HOSPITAL MAIN TAXI RANK (Origin), FOCHVILLE MAIN TAXI RANK (Destination) GPCOJ(STS)7451(1001S36001HD10122237)FROM BARA TURN RIGHT INTO OLD POTCH ROAD PROCEED
  STRAIGHT INTO LENASIA LINK TURN LEFT INTO N12 WEST PASS ZUURBEKOM PASS LEBANON MINES TURN
  LEFT INTO CROSS ROAD FOCHVILLE AND CARLTONVILLE ROAD TURN RIGHT TO PRESIDENT STREET INTO
  CIRCLE OPPOSITE ZENNEX GARAGE AND SHELL GARAGE INTO KOKOSI TAXI RANK. RETURN BACK
- 7.1.1.5 Protea Glen (Doornkop / Soweto) (Origin), ORANGE FARM TAXI RANK (Destination) GPCOJ(STS)7450(12057R1001YY00122229)FROM THUBELISHA TO MINI CLINIC INTO R558 KRUGERSDORP
  TURN LEFT PROCEED STRAIGHT INTO N12 EAST OFF RAMP ON KLIPSPRUIT VALLEY CROSS NIRVANA DR
  EAST R554 PASS LENMED CLINIC INTO GRASMERE INTERSECTION FINE TOWN TURN LEFT AND TURN RIGHT
  INTO GOLDEN HIGHWAY R553 PASS MAGSON MANOR PASS MNTANI MINI MARKET TURN LEFT INTO ORANGE
  FARM EXT2 PASS SKHUMBUZO HIGH SCHOOL AND TURN LEFT INTO THE TAXI RANK.
- 7.1.1.5 Klipspruit Ext 2 (Francis & Adams Ave) (Origin), JOHANNESBURG METRO MALL TAXI RANK (Destination) GPCOJ(STS)7449(1000501001RW00122228)FROM KLIPSRUIT TURN RIGHT INTO KLIP VALLELY RD TURN LEFT INTO MOROKA NANCEFIELD RD CROO THE RAILWAY LINE INTO PIMVOLLE TURN LEFT INTO MBABISA DR PROCEED STRAIGHT INTO OLD POTCH RD TURN LEFT INTO POTCH RD PASS BARAGWANATH HOSPITAL INTO N12 EAST PASS BOOYSEN OFF RAMP PROCEED STRAIGHT INTO SELBY OFF RAMP INTO VILLAGE MAIN STREET TURN LEFT INTO SAURE STREET AND TURN RIGHT PRESIDENT STREET UP TO END STREET AND TURN LEFT INTO JEPPE STREET PROCEED STRAIGHT INTO SAUER STREET TURN RIGHT INTO SAUER TURN LEFT INTO GWIGWI MRWEBI STREET INTO METRO MALL TAXI RANK AND RETURN BACK TO (FRED CLARK) KLIPSRUIT EXT 2.
- 7.1.1.5 LENASIA TAXI RANK (Origin), Protea Glen (Doornkop / Soweto) (Destination) GPCOJ(STS)7448(10021P12057R00122226)FROM STATION PLAZA STREET TURN LEFT INTO GERMSBOK
  STREET TURN RIGHT INTO NIRVANA DR TURN LEFT INTO LENASIA LINK AND TURN LEFT INTO N12 WEST
  PROCEED STRAIGHT AND TURN RIGHT INTO R558 KRUGERSDORP RD TURN RIGHT INTO UBAMBO GLEN EXT
  1-8TURN LEFT INTO WILD CHESTNUT STREET INTO PROTEA BLVD STREET CROSS R558 INTO PROTEA GLEN
  EXT 11. 12. 13 AND 16.RETURN BACK.
- 7.1.1.5 BARAGWANATH HOSPITAL MAIN TAXI RANK (Origin), Klipspruit Ext 2 (Francis & Adams Ave) (Destination) GPCOJ(STS)7440(1001S310005000122133)FROM BREE STREET MALL TURN LEFT INTO GWIGWI MRWEBI STREET TURN RIGHT NTEMI PILISO STREET TURN LEFT INTO CARR STREET PROCEED TO M1 WEST ON RAMP TURN INTO M2 SOUTH PROCEED TO N12 HIGHWAY OFF RAMP AT OLD POTCH RD ANG TURN RIGHT AND PROCEED TO BARA TAXI RANK PAS ORLAND GARAGE TO KLIPSPRUIT TURN RIGHT INTO MOKOENA STRJOIN MOROKA NANCEFIELD RD PASS NANCEFIELD HOSTEL TURN LEFT INTO KLIPSPRUIT VALLEY RD AND TURN LEFT INTO KLIPSPRUIT EXT 2 (FRED CLARK).
- 7.1.1.5 BARAGWANATH HOSPITAL MAIN TAXI RANK (Origin), Protea Glen (Doornkop / Soweto) (Destination) GPCOJ(STS)7439(1001S312057R00122129)FROM BARA TURN RIGHT INTO OLD POTCH RD PROCEED TO
  CHIAWELO AND PROTEA NORTH PASS PROTEA GLEN INTO IMPALA RD TURN RIGHT INTO R 559 PASS WATER
  WORKS INTO GLEN RIGDE AND EXT 9.RETURN BACK
- 7.1.1.5 LENASIA TAXI RANK (Origin), LERATONG TAXI RANK (Destination) GPCOJ(STS)7441(10021P1001ZN00122134)FROM LENASIA TAXI RANK INTO STATION PLAZA STREET TURN
  LEFT INTO GEMSOBOK STREET TURN RIGHT INTO NIVANA RD PROCEED TO BP GARAGE AND TURN LEFT
  INTO LENASIA LINK TURN LEFT AND N12 HIGHWAY TURN RIGHT AT WATER WORK AND JOIN IMPALA RD R558
  PASS PROTEA GLEN EXT 11 PASS GREEN VILLAGE PROCEED AND CROSSMAIN REEF RD TURN LEFT INTO

LERATONG TAXI RANK RETURN JOURNEY SAME ROUTE.

- 1) AOGPGP0117916 2) K.J MAWETSA 5010125410088
- 4) LGPGP0110707 Amendment of Route
- 4) Lot of ottoror Amendment of Road
- 3) 435 LEMBEDE STR, MOHLAKENG, RANDFONTEIN, 1759 RANDFONTEIN TAXI OWNERS ASSOCIATION
- 5) 1 x 13 (Seating)

Gazette Number: GPGWR165 (02 Oct 2015)

- 7.1.) Proposed List of Routes
- 7.1.1.) Minibus taxi-type service
- 7.1.1.1. RANDFONTEIN STATION MAIN TAXI RANK (Origin), RIETVLEI EXT 1 & 2 TAXI RANK (Destination) GPWRDMRATOA1605(1001G11001G400050237)REITVLEI 1

FROM RANDFONTEIN STATION MAIN TAXI RANK, LOAD, TURN LEFT INTO RAILWAY STREET, TURN RIGHT INTO 9TH STREET, TURN LEFT INTO MAIN REEF ROAD, TURN RIGHT INTO R41 ROAD, PROCEED PASS REITVALLEI EXT 2&3, TURN RIGHT INTO SAN PIPER, PROCEED AND TURN LEFT INTO SWANNEVILL MAIN TAXI RANK, DROP OFF AND LOAD.

RETURN USING THE SAME ROUTE.

**REITVLEI 2** 

FROM RANDFONTEIN STATION MAIN TAXI RANK, LOAD TURN LEFT INTO RAILWAY STREET, TURN RIGHT INTO 9TH STREET, TURN LEFT INTO MAIN REEF ROAD, TURN RIGHT INTO R41 ROAD, PROCEED AND TURN RIGHT INTO BASHAAD AVENUE, DROP OFF, TURN RIGHT INTO THIRD AVENUE, DROP OFF, PROCEED AND TURN LEFT INTO REITVALEI MAIN TAXI RANK, DROP OFF AND LOAD BACK THE SAME ROUTE.

7.1.1.2. RANDFONTEIN STATION MAIN TAXI RANK (Origin), PARK CITY MAIN TAXI RANK (Johannesburg) (Destination) - GPWRDMRATOA1604(1001G11000Z710050239)DEPARTURE FROM RANDFONTEIN STATION MAIN TAXI RANK, LOAD, TURN LEFT INTO RAILWAY STREET, PROCEED AND TURN RIGHT INTO NINETH STREET PROCEED AND TURN LEFT INTO R28 (MAIN REEF ROAD) UP TO THE ROBOTS, TURN RIGHT INTO R41, PROCEED AND PASS RIETVALLEI, PROCEED PASS LERATONG FOUR-WAY STOP, PROCEED PASS WITPOORTJIE, PROCEED PASS ROODEPOORT, PROCEED PASS ROBERTVILLE DROP OFF, PROCEED HIGHGATE DROP OFF, PROCEED PASS CRISIS STATION DROP OFF, PROCEED PASS LANGLAAGTE STATION, PROCEED PASS FORDSBURG, DROP OFF, PROCEED INTO MARKET STREET, PROCEED PASS WEST STREET DROP OFF, PROCEED PASS SOUR STREET, PROCEED PASS TO LOVEDAY STREET DROP OFF, PROCEED TO RISSIK STREET, DROP OFF, PROCEED TO KERK STREET DROP OFF, PROCEED AND TURN RIGHT INTO DE VILILERS, TURN LEFT INTO WANDERERS MAIN TAXI RANK, DROP OFF AND LOAD.

RETURN FROM PARK CITY TAXI RANK, TURN LEFT INTO WANDERERS STREET LEFT INTO WOLMARANS, PROCEED AND JOIN SMITH STREET, PROCEED AND JOIN M2 WEST, PROCEED TO MAIN REEF ROAD IN ROODEPOORT, PROCEED TO R41 UP TO RANDFONTEIN MAIN REEF ROAD, TURN LEFT INTO R28, TURN RIGHT INTO 8TH STREET TURN LEFT INTO RAILWAY STREET, TURN RIGHT INTO RANDFONTEIN MAIN TAXI RANK.

7.1.1.3. MOHLAKENG MAIN TAXI RANK (@ Four Square shopping complex) (Origin), KRUGERSDORP STATION MAIN TAXI RANK (Destination) - GPWRDMRATOA1627(1001FZ1001GA10050242)FROM MOHLAKENG FOUR SQUARE MAIN TAXI RANK, LOAD, TURN LEFT INTO RALERATA STREET, PROCEED AND TURN LEFT INTO R559, PROCEED TO FOURWAY STOP, TURN RIGHT INTO R28, PROCEED AND TURN LEFT INTO FIRST STREET, PROCEED TO T-JUNCTION, TURN RIGHT INTO FEDLER STREET, PROCEED INTO RAILWAY STREET, PROCEED TO DELMAS 3-WAY STOP, TURN LEFT INTO R28, PROCEED PASS ROBENSON STATION, PROCEED MILLSIDE STATION, DROP OFF AND LOAD, PROCEED TO WESTRAND MINE, DROP OFF AND LOAD, TURN LEFT INTO MONUMENT STREET, PROCEED AND TURN RIGHT INTO STATION STREET, DROP OFF AND LOAD, PROCEED AND TURN LEFT INTO KRUGERSDORP STATION MAIN TAXI RANK, PROCEED AND TURN LEFT INTO MARKET STREET, PROCEED AND TURN LEFT INTO MONUMENT STREET, PROCEED TO ACKERMANS STORE DROP OFF, PROCEED AND TURN LEFT INTO MONUMENT STREET, PROCEED TO KRUGERSDORP STATION MAIN TAXI RANK, DROP OFF AND LOAD.

RETURN ON SAME ROUTE

7.1.1.4. MOHLAKENG MAIN TAXI RANK (@ Four Square shopping complex) (Origin), GREENHILLS/ RANDGATE MAIN TAXI RANK (Destination) - GPWRDMRATOA1624(1001FZ1001G900050244)FROM MOHLAKENG MAIN TAXI RANK AT FOURSQUARE SHOPPING MALL, LOAD, TURN LEFT INTO RALERATA STREET, PROCEED AND EXIT MOHLAKENG TOWNSHIP, TURN LEFT INTO R559, PROCEED AND TURN LEFT INTO R28 PROCEED AND JOIN

MAIN REEF ROAD, PROCEED AND PASS RANDFONTEIN TOWN, PROCEED TO CENTRAL SHOPPING COMPLEX. DROP OFF AND LOAD, PROCEED TO DELMAS MILLING COMPNY, DROP OFF AND LOAD, TURN LEFT INTO CEMETARY ROAD, PROCEED AND TURN RIGHT INTO NOORD STREET, PROCEED OVER THE BRIDGE, PASS HOMESTEAD AVENUE, PROCEED AND TURN LEFT INTO GREENHILL AVENUE, DROP OFF AND LOAD, PROCEED TO GREENHILLS MAIN TAXI RANK, DROP OFF AND LOAD, PROCEED AND TURN RIGHT INTO STEGMAN STREET, DROP OFF AND LOAD, PROCEED AND TURN LEFT INTO UNIE STREET, PROCEED TO RANGRATE SPAR, DROP OFF AND LOAD, TURN LEFT INTO LAZAAR STREET, PROCEED INTO 6TH STREET, TURN RIGHT INTO TUBBS STREET, PROCEED AND TURN RIGHT INTO SUTHERLAND, PROCEED AND TURN RIGHT FEDLER STREET, TURN LEFT INTO RANDFONTEIN STATION MAIN TAXI RANK. RETURN BACK USING SAME ROUTE

7.1.1.5. MOHLAKENG MAIN TAXI RANK (@ Four Square shopping complex) (Origin), RANDFONTEIN STATION MAIN TAXI RANK ( VIA AUREUS INDUSTRIAL AREA) (Destination) - GPWRDMRATOA1623(1001FZ1001GB00050245)FROM MOHLÀKENG MAIN TAXI RANK AT FOUR SQUARE SHOPPING MALL, LOAD, TURN LEFT INTO RALERATA STREET, PROCEED PAST MUNICIPALITY OFFICES, PROCEED EXITING MOHLAKENG LOCATION, TURN LEFT INTO R559, PROCEED AND CROSS R28 FOURWAY-STOP, PROCEED TURN LEFT INTO DODGE STREET, PROCEED TURN LEFT INTO STEYER STREET, PROCEED TO AUREUS, PROCEED TO PANELBEATERS, DROP OFF AND LOAD, PROCEED INTO FEDLER STREET, DROP OFF AND LOAD, PROCEED TURN LEFT INTO THE RANDFONTEIN STATION MAIN TAXI RANK, DROP OFF AND LOAD

ALTERNATIVELY: FROM R559: PROCEED WITH R559 PASS DODGE STREET AND TURN RIGHT INTO BUSSING STREET DROP OFF AND LOAD, PROCEED TO AUREUS, PROCEED AND TURN RIGHT INTO MERCEDES STREET, PROCEED TURN LEFT INTO FEDLER, PROCEED AND TURN LEFT INTO RANDFONTEIN MAIN TAXI RANK, DROP OFF AND LOAD.BACK THE SAME ROUTE

- 7.1.1.6. MOHLAKENG MAIN TAXI RANK (@ Four Square shopping complex) (Origin), COOKE 1,2 & 3 MINE MINI TAXI RANK (Destination) - GPWRDMRATOA1622(1001FZ1001G800050248)FROM MOHLAKENG MAIN TAXI RANK AT FOURSQUARE SHOPPING MALL, LOAD, TURN RIGHT INTO RALERATA STREET, PROCEED PASS MUNICIPALITY OFFICES, PROCEED EXITING MOHLAKENG TOWNSHIP, TURN RIGHT INTO ZUURBEKOM ROAD, PROCEED PASS TOEKOMSRUS, PROCEED PASS MOHLAKENG EXTENSION SEVEN, PROCEED TURN RIGHT INTO COOKE 1 MINI TAXI RANK, DROP OFF AND LOAD, AND TURN BACK TO ZUURBEKOM ROAD, TURN RIGHT INTO ZUURBEKOM ROAD, PROCEED TURN RIGHT INTO R28 (WESTONARIA ROAD), PROCEED AND TURN LEFT INTO COOKE 2 MINI TAXI RANK, DROP OFF AND LOAD, PROCEED TO COOKE 3 MINI TAXI RANK, DROP OFF AND LOAD.BACK SAME ROUTE.
- 7.1.1.7. MOHLAKENG MINI TAXI RANK (Origin), LERATONG HOSPITAL MAIN TAXI RANK (Destination) -GPWRDMRATOA1603(1001G31001FB10050249)FROM MOHLAKENG MINI RANK AT RALERATA STREET, LOAD, PROCEED TO RALERATA STREET, TURN LEFT INTO R559 AND AT 4-WAY STOP TURN RIGHT INTO R28, PROCEED TO MAIN REEF ROAD, TURN RIGHT INTO LISTER STREET, DROP OFF AND LOAD AT SIR ALBERT HOSPITAL, PROCEED TO BHONGWENI VILLAGE, DROP OFF AND LOAD, PROCEED AND TURN RIGHT INTO OLD MAIN REEF ROAD, PROCEED TO AZAADVILLE, DROP OFF AND LOAD, PROCEED PASS POWER STATION, DROP OFF AND LOAD AT KAGISO MALL, PROCEED, PROCEED UNTILL T-JUNCTION, TURN RIGHT INTO GEBA ROAD, PROCEED TO THE ROBOTS, DROP OFF AND LOAD, TURN LEFT INTO MAIN REEF ROAD. PROCEED AND TURN LEFT INTO ADCOCK ROAD, PROCEED AND TURN LEFT INTO LERATONG HOSPITAL MAIN TAXI RANK, DROP OFF AND LOAD. AND BACK THE SAME ROUTE

ALTERNATIVELY FROM MAIN REEF ROAD, PROCEED PASS LISTER STREET, PROCEED AND TURN RIGHT INTO OLD MAIN REEF ROAD AT UNCLE HARRY'S, PROCEED TO AZAADVILLE, DROP OFF AND LOAD, PROCEED PASS POWER STATION, DROP OFF AND LOAD AT KAGISO MALL, PROCEED, PROCEED UNTILL T-JUNCTION, TURN RIGHT INTO GEBA ROAD, PROCEED TO THE ROBOTS, DROP OFF AND LOAD, TURN LEFT INTO MAIN REEF ROAD. PROCEED AND TURN LEFT INTO ADCOCK ROAD, PROCEED AND TURN LEFT INTO LERATONG HOSPITAL MAIN TAXI RANK, DROP OFF AND LOAD. AND BACK THE SAME ROUTE

AFTER 8:30 AM: DEPARTURE COMMENSES FROM RANDFONTEIN STATION MAIN TAXI RANK AS FOLLOWS: TURN LEFT INTO RAILWAY STREET, PROCEED AND TURN LEFT INTO MAIN REEF ROAD. PROCEED AND TURN RIGHT INTO OLD MAIN REEF, PROCEED TO AZAADVILLE, DROP OFF AND LOAD, PROCEED PASS POWER STATION, DROP OFF AND LOAD AT KAGISO MALL, PROCEED, PROCEED UNTILL T-JUNCTION, TURN RIGHT INTO GEBA ROAD, PROCEED TO THE ROBOTS, DROP OFF AND LOAD, TURN LEFT INTO MAIN REEF ROAD. PROCEED AND TURN LEFT INTO ADCOCK ROAD, PROCEED AND TURN LEFT INTO LERATONG HOSPITAL MAIN TAXI RANK, DROP OFF AND LOAD AND BACK THE SAME ROUTE

7.1.1.8. RANDFONTEIN STATION MAIN TAXI RANK (Origin), KRUGERSDORP STATION MAIN TAXI RANK (Destination) -GPWRDMRATOA1619(1001G11001GA10050250)FROM RANDFONTEIN STATION MAIN TAXI RANK, LOAD, TÚRN LEFT INTO RAILWAY STREET, PROCEED TO DELMAS 3-WAY STOP, TURN LEFT INTO R28 PASS UNCLE

HARRY'S ROADHOUSE, DROP OFF AND LOAD, PROCEED TO ROBENSON STATION, DROP OFF AND LOAD, PROCEED TO MILLSIDE, DROP OFF AND LOAD, PROCEED TO WESTRAND MINE, DROP OFF AND LOAD, PROCEED AND TURN LEFT INTO MONUMENT STREET, PROCEED AND TURN RIGHT INTO STATION STREET, PROCEED TO KRUGERSDORP STATION RANK, PROCEED AND TURN LEFT INTO MARKET STREET, DROP OFF, PROCEED AND TURN LEFT INTO COMMISSIONER, PROCEED TO ACKERMANS STORE, DROP OFF, PROCEED AND TURN LEFT INTO MONUMENT STREET, PROCEED AND ENTER THE KRUGERSDORP STATION MAIN TAXI RANK, DROP OFF AND LOAD.

BACK THE SAME ROUTE

- 7.1.1.9. RANDFONTEIN STATION MAIN TAXI RANK (Origin), WESTGATE SHOPPING MALL MAIN TAXI RANK (Destination) GPWRDMRATOA1602(1001G11001GC10050251)FROM RANDFONTEIN STATION MAIN TAXI RANK, LOAD, TURN LEFT INTO RAILWAY STREET, TURN LEFT INTO MAIN REEF ROAD R28 AND PROCEED UNTIL ROBOTS, PROCEED AND JOIN WINDSOR ROAD, PROCEED AND TURN RIGHT INTO MAIN REEF ROAD TO ROODEPOORT, TURN LEFT INTO WILGESPRUIT ROAD, TURN RIGHT INTO WESTGATE SHOPPING COMPLEX AND TURN RIGHT AGAIN INTO THE WESTGATE MALL MAIN TAXI RANK, DROP OFF AND LOAD.RETURN USING SAME ROUTE
- 7.1.1.1 RANDFONTEIN STATION MAIN TAXI RANK (Origin), FINSBURY TEMPORARY ALLOCATED TAXI RANK (Destination) GPWRDMRATOA1612(1001G11001G700050253)FROM RANDFONTEIN STATION MAIN TAXI RANK, LOAD, TURN RIGHT INTO STATION STREET, PROCEED AND TURN RIGHT INTO STATION STREET, PROCEED AND TURN RIGHT INTO FEDLER STREET, PROCEED AND TURN RIGHT INTO MERCEDES ROAD, PROCEED AND TURN RIGHT INTO R559, PROCEED UNTIL FOURWAY-STOP, TURN RIGHT KOPER STREET, TURN LEFT INTO AMATOLA STREET, DROP OFF AND LOAD, PROCEED AND TURN RIGHT INTO BLOUBERG STREET, DROP OFF AND LOAD, PROCEED AND TURN RIGHT INTO DRAKENSBURG STREET, DROP OFF AND LOAD, PROCEED TO MARK STREET PASS FINSBURY TAXI RANK, DROP OFF AND LOAD, PROCEED AND TURN LEFT INTO PEACEHEAVEN TAXI RANK, DROP OFF AND LOAD, TURN RIGHT AND JOIN MARK STREET, PROCEED AND TURN RIGHT INTO STATION STREET, DROP OFF AND LOAD, PROCEED TO VLEIKOP, DROP OFF AND LOAD, PROCEED TAXI RANK AND BACK TO RANDFONTEIN STATION MAIN TAXI RANK.
- 7.1.1.1 RANDFONTEIN STATION MAIN TAXI RANK (Origin), WESTONARIA MAIN TAXI RANK (DAVIES STREET) (Destination) GPWRDMRATOA1618(1001G11000VO10050255)FROM RANDFONTEIN STATION MAIN TAXI RANK, LOAD, TURN RIGHT INTO STATION STREET, PROCEED AND TURN LEFT INTO SUTHERLAND STREET, PROCEED AND TURN RIGHT INTO MAIN REEF ROAD PROCEED EXITING RANDFONTEIN TOWN, PROCEED PASS MOHLAKENG, PROCEED PASS DONALDSON DAM, PROCEED PASS BEKKERSDAL ROAD, PROCEED AND TURN RIGHT INTO EDWARD STREET, DROP OFF, PROCEED TO FOURWAY STOP, DROP OFF, PROCEED PASS FOURWAY STOP, PROCEED INTO EDWARD STREET AND ENTER WESTONARIA MAIN TAXI RANK, DROP OFF AND LOAD.

# RETURN ROUTE:

TURN RIGHT INTO FORBES STREET, TURN LEFT INTO BOTHA STREET, TURN RIGHT INTO EDWARDS, AND PROCEED ON SAME ROUTE AS ON FORWARD TRIP FROM HERE ONWARDS.

- 7.1.1.1 RANDFONTEIN MAIN TAXI RANK (Origin), LENASIA MAIN TAXI RANK (JOHANNESBURG) (Destination) GPWRDMRATOA1606(1001G51001FY10050256)FROM RANDFONTEIN STATION MAIN TAXI RANK, LOAD, TURN
  RIGHT INTO STATION STREET, TURN LEFT INTO SUTHERLAND STREET, PROCEED AND TURN RIGHT INTO
  R28, PROCEED AND TURN LEFT INTO R559, PROCEED AND TURN RIGHT INTO R558, PROCEED AND TURN
  LEFT INTO LENASIA ROAD, PROCEED AND CROSS RAILWAY LINE, PROCEED AND TURN RIGHT INTO LENASIA
  DRIVE, DROP OFF, PROCEED AND TURN LEFT INTO ROSE AVENUE, DROP OFF, TURN LEFT INTO LENASIA
  MAIN TAXI RANK. DROP OFF AND LOAD.RETURN SAME ROUTE
- 7.1.1.1 RANDFONTEIN STATION MAIN TAXI RANK (Origin), VEREENIGING MAIN TAXI RANK (Destination) GPWRDMRATOA1611(1001G11001GD10050257)FROM RANDFONTEIN STATION MAIN TAXI RANK, LOAD, TURN
  RIGHT INTO STATION STREET, TURN LEFT INTO SUTHERLAND STREET, PROCEED AND TURN RIGHT INTO
  R28, PROCEED PASS MOHLAKENG TOWNSHIP, PROCEED PASS WESTONARIA, PROCEED PASS POORTJIE,
  PROCEED UNTIL T-JUNCTION, TURN RIGHT INTO GOLDEN HIGHWAY, TURN LEFT INTO MOSHOESHOE
  STREET IMMEDIATELY TURN RIGHT INTO ADAM ROAD, DROP OFF AND LOAD, PROCEED STRAIGHT TO
  SEBOKENG ZONE 14, DROP OFF AND LOAD, PROCEED TO VEREENIGING MAIN TAXI RANK ON BASE 24, DROP
  OFF AND LOAD.RETURN BACK WITH SAME ROUTE.
- 7.1.1.1 RANDFONTEIN STATION MAIN TAXI RANK (Origin), BRANDVLEI MINI TEMPORARY ALLOCATED TAXI RANK (Destination) GPWRDMRATOA1609(1001G11001G600050258)FROM RANDFONTEIN STATION MAIN TAXI RANK, LOAD, TURN RIGHT INTO STATION STREET, TURN LEFT INTO SUTHERLAND STREET, PROCEED TURN LEFT INTO POLLOCK STREET, PROCEED INTO 6TH STREET, PROCEED, TURN RIGHT INTO UNIE STREET IN

RANDGATE, DROP OFF AND LOAD, PROCEED TURN LEFT INTO STEGMAN, PROCEED TURN RIGHT INTO BOTHA, PROCEED JOIN R41 PAST MASTER SHOPPING COMPLEX, DROP OFF AND LOAD, PROCEED PAST SUNGATE, DROP OFF AND LOAD, PROCEED PAST ELANDSVLEI DROP OFF AND LOAD, PROCEED PAST RAND RIDGE DROP OFF AND LOAD, PROCEED UP TO FOURWAY STOP, PROCEED PASS BRADVLEI TEMPORARY ALLOCATED TAXI RANK AND TURN LEFT INTO N14, DROP OFF AND LOAD AT SUNRISE SUPERMARKERT, PROCEED WITH N14 PAST DENNY'S MUSHROOM, DROP OFF AND LOAD, PROCEED TURN LEFT TO VOLSTRUISE R41, PROCEED PAST BOTHA FARM DROP OFF AND LOAD, RETURN TO BRANVLEI TEMPORARY ALLOCATED TAXI RANK, DROP OFF AND LOAD AND BACK SAME ROUTE TO RANDFONTEIN STATION MAIN TAXI RANK

- 7.1.1.1 RANDFONTEIN STATION MAIN TAXI RANK (Origin), CARLETONVILLE MAIN TAXI RANK (Destination) GPWRDMRATOA1613(1001G110000M10050259)FROM RANDFONTEIN STATION MAIN TAXI RANK, LOAD, TURN
  RIGHT INTO STATION STREET, TURN LEFT INTO SUTHERLAND STREET, TURN RIGHT INTO FEDLER, PROCEED
  AND TURN RIGHT INTO MERCEDES ROAD, PROCEED AND TURN RIGHT INTO R559, PROCEED PASS
  FINSBURY, PROCEED PASS HIGHWAY SPAR, PROCEED PASS VLEIKOP, PROCEED AND TURN RIGHT INTO
  R501, PROCEED PASS BLYBANK, PROCEED AND JOIN RAILWAY STREET, PROCEED AND TURN LEFT INTO
  ANNAN ROAD, PROCEED AND TURN RIGHT AT FOURWAY STOP INTO ONYX DRIVE, TURN LEFT INTO
  CARLTONVILLE MAIN TAXI RANK, DROP OFF AND LOAD.RETURN USING SAME ROUTE
- 7.1.1.1 RANDFONTEIN STATION MAIN TAXI RANK (Origin), BARAGWANATH MAIN TAXI RANK (JOHANNESBURG) (Destination) GPWRDMRATOA1620(1001G11001GE10050260)FROM RANDFONTEIN STATION MAIN TAXI RANK, LOAD, TURN RIGHT INTO STATION STREET, TURN LEFT INTO SUTHERLAND, PROCEED AND TURN RIGHT INTO R28, PROCEED AND TURN LEFT INTO ROODEPOORT ROAD, PROCEED UNTIL T-JUNCTION, TURN RIGHT INTO R559, PROCEED TO PROTEA GLEN, DROP OFF, PROCEED AND TURN LEFT INTO REDCURREN STREET, DROP OFF, PROCEED INTO NDABA ROAD, PROCEED TO T-JUNCTION, DROP OFF, TURN LEFT INTO OLD POSCHEFSTROOM ROAD, PROCEED AND TURN LEFT INTO BARAGWANATH MAIN TAXI RANK, DROP OFF AND LOAD.

RETURN BACK USING SAME ROUTE.

7.1.1.1 MOHLAKENG MAIN TAXI RANK (@ Four Square shopping complex) (Origin), RANDFONTEIN STATION MAIN TAXI RANK (and Village Street Taxi Rank) (Destination) - GPWRDMRATOA1601(1001FZ1001G000050240)FROM MOHLAKENG FOUR SQUARE MAIN TAXI RANK, LOAD, TURN LEFT INTO RALERATA STREET AND PROCEED THROUGH RALERATA STREET AND TURN LEFT INTO R559, AT 4-WAY STOP TURN RIGHT INTO R28, TURN RIGHT INTO FIRST STREET, PROCEED AND TURN LEFT INTO FEDLER STREET, TURN LEFT INTO RANDFONTEIN STATION MAIN TAXI RANK, DROP OFF AND LOAD.

ALTERNATIVELY AFTER R28, PROCEED AND TURN LEFT INTO SECOND STREET, TURN RIGHT INTO VILLAGE STREET, DROP OFF AND LOAD AT VILLAGE TAXI RANK, PROCEED AND TURN LEFT INTO SUTHERLAND STREET, PROCEED AND TURN RIGHT INTO FEDLER STREET AND TURN LEFT INTO THE RANDFONTEIN STATION MAIN TAXI RANK, DROP OFF AND LOAD.

AND RETURN BACK ON THE SAME ROUTE.

- 7.2.) Current List of Routes
- 7.2.1.) Minibus taxi-type service
- 7.2.1.1. MOHLAKENG MAIN TAXI RANK (@ Four Square shopping complex) (Origin), RANDFONTEIN STATION MAIN TAXI RANK (and Village Street Taxi Rank) (Destination) GPWRDMRATOA1601(1001FZ1001G000050240)FROM MOHLAKENG FOUR SQUARE MAIN TAXI RANK, LOAD, TURN LEFT INTO RALERATA STREET AND PROCEED THROUGH RALERATA STREET AND TURN LEFT INTO R559, AT 4-WAY STOP TURN RIGHT INTO R28, TURN RIGHT INTO FIRST STREET, PROCEED AND TURN LEFT INTO FEDLER STREET, TURN LEFT INTO RANDFONTEIN STATION MAIN TAXI RANK, DROP OFF AND LOAD.

ALTERNATIVELY AFTER R28, PROCEED AND TURN LEFT INTO SECOND STREET, TURN RIGHT INTO VILLAGE STREET, DROP OFF AND LOAD AT VILLAGE TAXI RANK, PROCEED AND TURN LEFT INTO SUTHERLAND STREET, PROCEED AND TURN RIGHT INTO FEDLER STREET AND TURN LEFT INTO THE RANDFONTEIN STATION MAIN TAXI RANK, DROP OFF AND LOAD.

AND RETURN BACK ON THE SAME ROUTE.

2

PHEFENI WESCOL TAXI ASSOCIATION

4) LGPGP0127382 Change of Particulars 5) 1 x 13 (Seating)

Gazette Number: GPGWR165 (02 Oct 2015)

# 7.1.) Proposed List of Routes

7.1.1.) Minibus taxi-type service

7.1.1.1. PHEFENI TAXI RANK (Origin), NEWLANDS TAXI RANK (Destination) GPCOJ(PWTA)6502(1001VK1001VN00056102)Start BICKLEY STREET (c/o BICKLEY St and TSHIDZOMBA St), Turn
Right NDLOVU STREET, Turn Right ODENDAAL STREET, Turn Left HEKROODT CIRCLE, Turn Left ODENDAAL
STREET, Turn Right VINCENT STREET, Continue MODISE STREET, Continue SOWETO HIGHWAY, Turn Left MAIN

ROAD, Continue NEW CANADA ROAD, Continue COMMANDO ROAD, Continue FUEL ROAD, Continue HARMONY STREET, Continue PERTH ROAD, End (c/o PERTH Rd and LINKNOWN St)

STREET, Continue PERTH ROAD, End (c/o PERTH Rd and UNKNOWN  $\operatorname{St}$ )

## RETURN ROUTE

Start PERTH ROAD (c/o PERTH Rd and UNKNOWN St), Continue HARMONY STREET, Continue FUEL ROAD, Continue COMMANDO ROAD, Continue NEW CANADA ROAD, Continue MAIN ROAD, Turn Right SOWETO HIGHWAY, Continue MODISE STREET, Continue VINCENT STREET, Turn Left ODENDAAL STREET, Turn Left HEKROODT CIRCLE, Turn Left ODENDAAL STREET, Turn Left NDLOVU STREET, Turn Left BICKLEY STREET, End (c/o BICKLEY St and TSHIDZOMBA St)

7.1.1.2. PHEFENI TAXI RANK (Origin), NEWLANDS TAXI RANK (Destination) -

GPCOJ(PWTA)6502.A1(1001VK1001VN00056103)Start BICKLEY STREET (c/o BICKLEY St and TSHIDZOMBA St), Turn Right NDLOVU STREET, Turn Right ODENDAAL STREET, Turn Left HEKROODT CIRCLE, Turn Left ODENDAAL STREET, Turn Right VINCENT STREET, Continue MODISE STREET, Turn Right HENNESSY STREET, Turn Left OLIVER STREET, Turn Left MOPHIRING STREET, Turn Right MOLELEKI STREET, Turn Left MARTHA LOUW STREET, Turn Left MOOKI STREET, Continue MAIN ROAD, Continue NEW CANADA ROAD, Continue COMMANDO ROAD, Continue FUEL ROAD, Continue HARMONY STREET, Turn Left MAIN ROAD, Turn Right MILLAR STREET, Turn Right EDWARD ROAD, Turn Left GOOD STREET, Backtrack GOOD STREET, Turn Right EDWARD ROAD, Turn Left MILLAR STREET, Turn Right MAIN ROAD, Turn Left ERIC STREET, Turn Left STEYTLER ROAD, Turn Left DOWLING AVENUE, End (c/o DOWLING AV and MACMILLAN St)

## **RETURN ROUTE**

Start DOWLING AVENUE (c/o DOWLING Av and MACMILLAN St), Turn Right STEYTLER ROAD, Turn Right ERIC STREET, Turn Right MAIN ROAD, Turn Left MILLAR STREET, Turn Right EDWARD ROAD, Turn Left GOOD STREET, Backtrack GOOD STREET, Turn Right EDWARD ROAD, Turn Left MILLAR STREET, Turn Left MAIN ROAD, Turn Right HARMONY STREET, Continue FUEL ROAD, Continue COMMANDO ROAD, Continue NEW CANADA ROAD, Continue MAIN ROAD, Continue MOOKI STREET, Turn Right MARTHA LOUW STREET, Turn Right MOLELEKI STREET, Turn Left MOPHIRING STREET, Turn Right OLIVER STREET, Turn Right HENNESSY STREET, Turn Left MODISE STREET, Continue VINCENT STREET, Turn Left ODENDAAL STREET, Turn Left HEKROODT CIRCLE, Turn Left ODENDAAL STREET, Turn Left NDLOVU STREET, Turn Left BICKLEY STREET, End (c/o BICKLEY St and TSHIDZOMBA St)

- 7.1.1.3. PHEFENI TAXI RANK (Origin), RAND PARK (Destination) GPCOJ(PWTA)6503(1001VK1001VO00056105)Start BICKLEY STREET (c/o BICKLEY St and TSHIDZOMBA St), Turn Right NDLOVU STREET, Turn Right ODENDAAL STREET, Turn Right HEKROODT CIRCLE, Turn Right ODENDAAL STREET, Turn Right VINCENT STREET, Continue MODISE STREET, Continue SOWETO HIGHWAY, Turn Left MAIN ROAD, Continue NEW CANADA ROAD, Continue COMMANDO ROAD, Continue FUEL ROAD, Continue HARMONY STREET, Turn Left MAIN ROAD, Continue EIGHTH STREET, Turn Right LONG ROAD, Continue FIFTH STREET, Continue MILNER AVENUE, Turn Left BEYERS NAUDE DRIVE, End (c/o BEYERS NAUDE Dr and WILSON St)
- 7.1.1.4. PHEFENI TAXI RANK (Origin), RAND PARK (Destination) GPCOJ(PWTA)6503.A1(1001VK1001VO00056123)F Start BICKLEY STREET (c/o BICKLEY St and TSHIDZOMBA St), Turn Right NDLOVU STREET, Turn Right ODENDAAL STREET, Turn Left HEKROODT CIRCLE, Turn Left ODENDAAL STREET, Turn Right VINCENT STREET, Continue MODISE STREET, Turn Right HENNESSY STREET, Turn Left OLIVER STREET, Turn Left MOPHIRING STREET, Turn Right MOLELEKI STREET, Turn Left MARTHA LOUW STREET, Turn Left MOOKI STREET, Continue MAIN ROAD, Continue NEW CANADA ROAD, Continue COMMANDO ROAD, Continue FUEL ROAD, Continue HARMONY STREET, Turn Left MAIN ROAD, Continue EIGHTH STREET, Turn Right LONG ROAD, Continue FIFTH STREET, Continue MILNER AVENUE, Turn Left BEYERS NAUDE DRIVE, End (c/o BEYERS NAUDE Dr and WILSON St)
- 7.1.1.5. PHEFENI TAXI RANK (Origin), JORISSEN TAXI RANK (Destination) GPCOJ(PWTA)6504(1001VK1001VP00056124)Start BICKLEY STREET (c/o BICKLEY St and TSHIDZOMBA St), Turn
  Right NDLOVU STREET, Turn Right ODENDAAL STREET, Turn Left HEKROODT CIRCLE, Turn Left ODENDAAL
  STREET, Turn Right VINCENT STREET, Continue MODISE STREET, Turn Right HENNESSY STREET, Turn Left
  OLIVER STREET, Turn Left MOPHIRING STREET, Turn Right MOLELEKI STREET, Turn Left MARTHA LOUW
  STREET, Turn Left MOOKI STREET, Continue MAIN ROAD, Continue NEW CANADA ROAD, Continue COMMANDO

ROAD, Continue FUEL ROAD, Continue HARMONY STREET, Turn Right PORTLAND AVENUE, Turn Left COLLINS STREET, Continue FULHAM ROAD, Continue CAROLINE STREET, Continue EIGHTH STREET, Continue ENOCH SONTONGA AVENUE, Continue JORISSEN STREET, End (c/o JORISSEN St and DE BEER St)

### **RETURN ROUTE**

Start DE BEER STREET (c/o DE BEER St and JORRISON St), Turn Right DE KORTE STREET, Continue ENOCH SONTONGA AVENUE, Continue EIGHTH STREET, Continue CAROLINE STREET, Turn Left SYMONS ROAD, Turn Right COLLINS STREET, Turn Right WIMBLEDON ROAD, Turn Left CAROLINE STREET, Continue FULHAM ROAD, Continue COLLINS STREET, Turn Right PORTLAND AVENUE, Turn Left HARMONY STREET, Continue FUEL ROAD, Continue COMMANDO ROAD, Continue NEW CANADA ROAD, Continue MAIN ROAD, Continue MOOKI STREET, Turn Right MARTHA LOUW STREET, Turn Right MOLELEKI STREET, Turn Left MOPHIRING STREET, Turn Right OLIVER STREET, Turn Right HENNESSY STREET, Turn Left MODISE STREET, Continue VINCENT STREET, Turn Left ODENDAAL STREET, Turn Left NDLOVU STREET, Turn Left BICKLEY STREET, End (c/o BICKLEY St and TSHIDZOMBA St)

- 7.1.1.6. PHEFENI TAXI RANK (Origin), JORISSEN TAXI RANK (Destination) GPCOJ(PWTA)6504.A1(1001VK1001VP00056125)Start BICKLEY STR
  - GPCOJ(PWTA)6504.A1(1001VK1001VP00056125)Start BICKLEY STREET (c/o BICKLEY St and TSHIDZOMBA St), Turn Right NDLOVU STREET, Turn Right ODENDAAL STREET, Turn Left HEKROODT CIRCLE, Turn Left ODENDAAL STREET, Turn Right VINCENT STREET, Continue MODISE STREET, Turn Right HENNESSY STREET, Turn Left OLIVER STREET, Turn Left MOPHIRING STREET, Turn Right MOLELEKI STREET, Turn Left MARTHA LOUW STREET, Turn Left MOOKI STREET, Continue MAIN ROAD, Continue NEW CANADA ROAD, Continue COMMANDO ROAD, Continue FUEL ROAD, Continue HARMONY STREET, Turn Right PORTLAND AVENUE, Turn Left COLLINS STREET, Continue FULHAM ROAD, Continue CAROLINE STREET, Continue EIGHTH STREET, Continue ENOCH SONTONGA AVENUE, Continue JORISSEN STREET, End (c/o JORISSEN St and DE BEER St) RETURN ROUTE

Start DE BEER STREET (c/o DE BEER St and JORRISON St), Turn Right DE KORTE STREET, Continue ENOCH SONTONGA AVENUE, Continue EIGHTH STREET, Continue CAROLINE STREET, Turn Left SYMONS ROAD, Turn Right COLLINS STREET, Turn Right WIMBLEDON ROAD, Turn Left CAROLINE STREET, Continue FULHAM ROAD, Continue COLLINS STREET, Turn Right PORTLAND AVENUE, Turn Left HARMONY STREET, Continue FUEL ROAD, Continue COMMANDO ROAD, Continue NEW CANADA ROAD, Continue MAIN ROAD, Continue MOOKI STREET, Turn Right MARTHA LOUW STREET, Turn Right MOLELEKI STREET, Turn Left MOPHIRING STREET, Turn Right OLIVER STREET, Turn Right HENNESSY STREET, Turn Left MODISE STREET, Continue VINCENT STREET, Turn Left ODENDAAL STREET, Turn Left NDLOVU STR

- 7.1.1.7. PHEFENI TAXI RANK (Origin), ROBERTSVILLE TAXI RANK (LEA GLEN) (Destination) GPCOJ(PWTA)6505(1001VK1001VQ00056126)Start BICKLEY STREET (c/o BICKLEY St and TSHIDZOMBA St), Turn
  Right NDLOVU STREET, Turn Right ODENDAAL STREET, Turn Left HEKROODT CIRCLE, Turn Left ODENDAAL
  STREET, Turn Right VINCENT STREET, Continue MODISE STREET, Continue SOWETO HIGHWAY, Turn Left MAIN
  ROAD, Continue NEW CANADA ROAD, Turn Left MAIN REEF ROAD, Turn Left SHAFT STREET, Backtrack SHAFT
  STREET, Turn Left MAIN REEF ROAD, Turn Left GRANVILLE AVENUE, End (c/o GRANVILLE Av and YARON Av)
- 7.1.1.8. PHEFENI TAXI RANK (Origin), CROESUS TAXI RANK (Destination) GPCOJ(PWTA)6506(1001VK1001VR00056127)Start BICKLEY STREET (c/o BICKLEY St and TSHIDZOMBA St), Turn
  Right NDLOVU STREET, Turn Right ODENDAAL STREET, Turn Left HEKROODT CIRCLE, Turn Left ODENDAAL
  STREET, Turn Right VINCENT STREET, Continue MODISE STREET, Continue SOWETO HIGHWAY, Turn Left MAIN
  ROAD, Continue NEW CANADA ROAD, Continue COMMANDO ROAD, Turn Right MARAISBURG ROAD, End (c/o
  MARAISBURG Rd and KELVIN St)
- 7.1.1.9. PHEFENI TAXI RANK (Origin), AUCKLAND PARK (Destination) GPCOJ(PWTA)6507(1001VK1001VS00056128)Start BICKLEY STREET (c/o BICKLEY St and TSHIDZOMBA St), Turn Right NDLOVU STREET, Turn Right ODENDAAL STREET, Turn Left HEKROODT CIRCLE, Turn Left ODENDAAL STREET, Turn Right VINCENT STREET, Continue MODISE STREET, Continue SOWETO HIGHWAY, Turn Left MAIN ROAD, Continue NEW CANADA ROAD, Continue COMMANDO ROAD, Continue FUEL ROAD, Continue HARMONY STREET, Continue PERTH ROAD, Continue KINGS WAY, Continue STANLEY AVENUE, Continue STANLEY ROAD, Turn Left BARRY HERTZOG AVENUE, End BARRY HERTZOG AVENUE

# RETURN ROUTE

Start BARRY HERTZOG AVENUE, Turn Right STANLEY ROAD, Continue STANLEY AVENUE, Continue STANLEY STREET, Turn Right ANNET ROAD, Continue KINGS WAY, Continue PERTH ROAD, Continue HARMONY STREET, Continue FUEL ROAD, Continue COMMANDO ROAD, Continue NEW CANADA ROAD, Continue MAIN ROAD, Turn Right SOWETO HIGHWAY, Continue MODISE STREET, Continue VINCENT STREET, Turn Left ODENDAAL STREET, Turn Left HEKROODT CIRCLE, Turn Left ODENDAAL STREET, Turn Left NDLOVU STREET, Turn Left BICKLEY STREET, End (c/o BICKLEY St and TSHIDZOMBA St)

7.1.1.1 PHEFENI TAXI RANK (Origin), Orlando Stadium (Orlando Stadium) (Destination) GPCOJ(PWTA)6508(1001VK10008A00056129)Start BICKLEY STREET (c/o BICKLEY St and TSHIDZOMBA St), Turn
Right NDLOVU STREET, Turn Right ODENDAAL STREET, Turn Left HEKROODT CIRCLE, Turn Left ODENDAAL
STREET, Turn Right VINCENT STREET, Continue MODISE STREET, Turn Right HENNESSY STREET, Turn Left
OLIVER STREET, Turn Left MOPHIRING STREET, Turn Right MOLELEKI STREET, Turn Left MARTHA LOUW
STREET, Turn Left MOOKI STREET, End (c/o MOOKI St and SOWETO HIGHWAY)

### RETURN ROUTE

Start MOOKI STREET (c/o MOOKI St and SOWETO HIGHWAY), Turn Right MARTHA LOUW STREET, Turn Right MOLELEKI STREET, Turn Left MOPHIRING STREET, Turn Right OLIVER STREET, Turn Right HENNESSY STREET, Turn Left MODISE STREET, Continue VINCENT STREET, Turn Left ODENDAAL STREET, Turn Left HEKROODT CIRCLE, Turn Left ODENDAAL STREET, Turn Left NDLOVU STREET, Turn Left BICKLEY STREET, End (c/o BICKLEY St and TSHIDZOMBA St)

7.1.1.1 PHEFENI TAXI RANK (Origin), MZIMHLOPHE STATION (Destination) GPCOJ(PWTA)6509(1001VK1001VU00056130)Start BICKLEY STREET (c/o BICKLEY St and TSHIDZOMBA St), Turn
Right NDLOVU STREET, Turn Right ODENDAAL STREET, Turn Left HEKROODT CIRCLE, Turn Left ODENDAAL
STREET, Turn Right VINCENT STREET, Continue MODISE STREET, Turn Right CARR STREET, Turn Left MOHALE
STREET, End (c/o MOHALE St and POOE St)

#### RETURN ROUTE

Start MOHALE STREET (c/o MOHALE St and POOE St), Turn Right CARR STREET, Turn Left MABASOTHO STREET, Continue MPINGA STREET, Turn Left HENNESSY STREET, Continue RAMUSHU STREET, Continue MARITSELA STREET, Turn Right BICKLEY STREET, End (c/o BICKLEY St and TSHIDZOMBA St)

7.1.1.1 CORONATION (Origin), ROBERTSVILLE TAXI RANK (LEA GLEN) (Destination) GPCOJ(PWTA)6511(1001VV1001VQ00056131)Start PERTH ROAD (c/o PERTH Rd and UNKOWN Rd), Continue
HARMONY STREET, Continue FUEL ROAD, Continue COMMANDO ROAD, Turn Right MAIN REEF ROAD, Turn Left
SHAFT STREET, Backtrack SHAFT STREET, Turn Left MAIN REEF ROAD, Turn Left GRANVILLE AVENUE, End (c/o
GRANVILLE AV and YARON AV)

### **RETURN ROUTE**

Start GRANVILLE AVENUE (c/o GRANVILLE Av and YARON Av), Turn Right MAIN REEF ROAD, Turn Right SHAFT STREET, Backtrack SHAFT STREET, Turn Right MAIN REEF ROAD, Turn Left COMMANDO ROAD, Continue FUEL ROAD, Continue HARMONY STREET, Continue PERTH ROAD, End (c/o PERTH Rd and UNKOWN Rd), Direction Street, Start BICKLEY STREET (c/o BICKLEY St and TSHIDZOMBA St), Turn Left TWALA STREET

7.1.1.1 PHEFENI TAXI RANK (Origin), BOSMONT STATION TAXI RANK (Destination) GPCOJ(PWTA)6501.A1(1001VK1001VL00056097)Start BICKLEY STREET (c/o BICKLEY St and TSHIDZOMBA St),
Turn Right NDLOVU STREET, Turn Right ODENDAAL STREET, Turn Left HEKROODT CIRCLE, Turn Left ODENDAAL
STREET, Turn Right VINCENT STREET, Continue MODISE STREET, Turn Right HENNESSY STREET, Turn Left
OLIVER STREET, Turn Left MOPHIRING STREET, Turn Right NKWANCA STREET, Turn Left ARMITAGE STREET,
Turn Right NKWANCA STREET, Turn Left MARTHA LOUW STREET, Turn Left MOOKI STREET, Continue MAIN
ROAD, Continue NEW CANADA ROAD, Continue COMMANDO ROAD, Continue FUEL ROAD, Turn Left HAMILTON
STREET, Turn Left CHARLES STREET, Turn Right BANFIELD ROAD, End (c/o BANFIELD Rd and FACTORY St)

## **RETURN ROUTE**

Start BANFIELD ROAD (c/o BANFIELD Rd and FACTORY Rd), Turn Left CHARLES STREET, Turn Right HAMILTON STREET, Turn Right FUEL ROAD, Continue COMMANDO ROAD, Continue NEW CANADA ROAD, Continue MAIN ROAD, Continue MOOKI STREET, Turn Right MARTHA LOUW STREET, Turn Right NKWANCA STREET, Turn Left ARMITAGE STREET, Turn Right NKWANCA STREET, Turn Left MOPHIRING STREET, Turn Right OLIVER STREET, Turn Right HENNESSY STREET, Turn Left MODISE STREET, Continue VINCENT STREET, Turn Left ODENDAAL STREET, Turn Left HEKROODT CIRCLE, Turn Left ODENDAAL STREET, Turn Left NDLOVU STREET, Turn Left BICKLEY STREET, End BICKLEY STREET (c/o BICKLEY St and TSHIDZOMBA St)

7.1.1.1 PHEFENI TAXI RANK (Origin), BOSMONT STATION TAXI RANK (Destination) GPCOJ(PWTA)6501(1001VK1001VL00056094)Start BICKLEY STREET (c/o BICKLEY St and TSHIDZOMBA St), Turn
Right NDLOVU STREET, Turn Right ODENDAAL STREET, Turn Left HEKROODT CIRCLE, Turn Left ODENDAAL
STREET, Turn Right VINCENT STREET, Continue MODISE STREET, Continue SOWETO HIGHWAY, Turn Left MAIN
ROAD, Continue NEW CANADA ROAD, Continue COMMANDO ROAD, Turn Left MARAISBURG ROAD, Turn Right
DENNEBOOM AVENUE, Continue SEDERBERG AVENUE, Continue DENNEBOOM AVENUE, Turn Right MOEPEL
STREET, End (c/o MOEPEL St and TAFELBERG Av)

- 1) AOGPGP0117919 2) MJ MABILETSA 4806015638089 6
- 4) not available New OL
- 6)

3) 936 KINGFISHER ROAD, SWANEVILLE, KRUGERSDORP, 1739 Lusaka United Taxi Association

5) 1 x 13 (Seating)

Gazette Number: GPGWR165 (02 Oct 2015)

- 7.1.) Proposed List of Routes
- 7.1.1.) Minibus taxi-type service
- 7.1.1.1. SWANNEVILLE MAIN TAXI RANK (LUSAKA) (Origin), LUIPAARDSVLEI STATION MAIN TAXI RANK (Destination) GPWRDMLUTA1205(1001HF1000CV00050486)FROM SWANNEVILLE (LUSAKA) MAIN TAXI RANK, LOAD, TURN RIGHT INTO SAN PIPER ROAD, PROCEED INTO KAGISO AVENUE, PROCEED AND PASS KAGISO EXTENSION 12, TURN RIGHT INTO GEBA STREET, PROCEED TO CHAMDOR AND TURN RIGHT INTO FRANSEN STREET, TURN RIGHT INTO MACLEAN STREET, TURN LEFT INTO ADCOCK ROAD, TURN LEFT INTO BARRAT ROAD, TURN LEFT AGAIN INTO LUIPARRDSVLEI STATION MAIN TAXI RANK, DROP OFF AND LOAD.RETURN ROUTE: SAME ROUTE BACK TO SWANNEVILLE (LUSAKA) MAIN TAXI RANK
- 7.1.1.2. SWANNEVILLE MAIN TAXI RANK (LUSAKA) (Origin), LERATONG HOSPITAL MAIN TAXI RANK (Destination) GPWRDMLUTA1203(1001HF1001FB00050487)FROM SWANNEVILLE (LUSAKA) MAIN TAXI RANK, LOAD, TURN RIGHT INTO SAN PIPER STREET, PROCEED TO KAGISO EXT 12, DROP OFF, TURN RIGHT INTO GEBA STREET, PROCEED AND TURN RIGHT INTO MAIN REEF ROAD, TURN LEFT INTO ADCOCK ROAD AND TURN LEFT INTO LERATONG HOSPITAL MAIN TAXI RANK, DROP OFF AND LOAD AND BACK THE SAME ROUTE TO SWANNEVILLE (LUSAKA) MAIN TAXI RANK. ON RETURN TRIP THE DROP POINTS ARE PICK UP POINTS.
- 7.1.1.3. SWANNEVILLE MAIN TAXI RANK (LUSAKA) (Origin), WESTGATE COMPLEX MAIN TAXI RANK (Destination) GPWRDMLUTA1206(1001HF1001HH00050513)FROM SWANNEVILLE (LUSAKA) MAIN TAXI RANK, LOAD, TURN RIGHT INTO SAN PIPER ROAD, PROCEED INTO KAGISO AVENUE, PROCEED AND PASS KAGISO EXTENSION 12, TURN RIGHT INTO GEBA STREET, TURN RIGHT TO MAIN REEF ROAD, TURN LEFT INTO ADCOCK STREET, PROCEED TO CHAMDOR, TURN RIGHT INTO MAIN ROAD, PROCEED TO WITPOORTJIE, OFFLOAD; PROCEED INTO MAIN ROAD TO HORIZON STATION, OFFLOAD; PROCEED ON MAIN ROAD, PROCEED TO WILGESPRUIT DRIVE, DROP OFF, PROCEED TO BONNE-DOONE DRIVE, DROP OFF AND PROCEED INTO WESTGATE SHOPPING COMPLEX MAIN TAXI RANK, DROP OFF AND LOAD RETURN ROUTE: SAME ROUTE BACK TO SWANNEVILLE (LUSAKA) MAIN TAXI RANK
- 7.1.1.4. SWANNEVILLE MAIN TAXI RANK (LUSAKA) (Origin), KAGISO MAIN TAXI RANK (SONOP GARAGE) (Destination) GPWRDMLUTA1204(1001HF1001F900050511)FROM SWANNEVILLE( LUSAKA) MAIN TAXI RANK, LOAD, TURN RIGHT INTO SAN PIPER ROAD, PROCEED INTO KAGISO AVENUE, PROCEED AND PASS KAGISO EXTENSION 12, EXTENSION 14 AND EXTENSION 9, PROCEED INTO KAGISO AVENUE, PROCEED AND TURN AROUND AT NEW SHOP SUPERMARKET, PROCEED TO KAGISO AVENUE, TURN LEFT INTO KAGISO (SONOP GARAGE) MAIN TAXI RANK, DROP OFF AND LOAD.

RETURN ROUTE AS FOLLOWS:

TURN RIGHT INTO KAGISO AVENUE, PROCEED TO EXTENSION 9,14,12; PROCEED TO SAN PIPER STREET, TURN LEFT INTO SWANNEVILLE (LUSAKA) MAIN TAXI RANK

ON RETURN TRIPS THEY PICK UP PASSENGERS FROM KAGISO MALL AND BEYOND.

7.1.1.5. SWANNEVILLE MAIN TAXI RANK (LUSAKA) (Origin), KRUGERSDORP MAIN TAXI RANK (Pretoria Street) (Destination) - GPWRDMLUTA1201(1001HF1000CD00050510)FROM SWANNEVILLE( LUSAKA) MAIN TAXI RANK, LOAD, TURN RIGHT INTO SAN PIPER ROAD, PROCEED INTO KAGISO AVENUE, PROCEED AND PASS KAGISO EXT12, EXT14, AND EXT 9, TURN LEFT INTO OLD RANDFONTEIN ROAD, PASS KAGISO EXTENSION 6, TURN RIGHT INTO K13, PASS KAGISO EXTENSION 8, PROCEED TO PERDEKRAAL ROAD, TURN LEFT INTO COMMISSIONER STREET, DROP OFF AT BUS STOP OPPOSITE FIRE STATION IN KRUGERDORP, PROCEED INTO COMMISSIONER STREET, DROP OFF AT ACKERMANS STORE DROP OFF POINT, PROCEED INTO COMMISSIONER STREET, TURN RIGHT INTO FOUNTAIN STREET, DROP OFF AT DROP OFF POINT NEXT TO TRAFFIC DEPARTMENT, PROCEED INTO FOUNTAIN STREET, TURN RIGHT INTO PRETORIA STREET INTO KRUGERSDORP PRETORIA STREET MAIN TAXI RANK, DROP OFF; PROCEED INTO PRETORIA STREET, TURN LEFT INTO MARKET STREET, TURN LEFT INTO KEYWEST SHOPPING MALL, DROP OFF.

RETURN TRIP TO THE KRUGERSDORP PRETORIA STREET MAIN TAXI RANK FROM KEY-WEST MALL TURN RIGHT INTO R28, TURN RIGHT INTO MARKET STREET, TURN RIGHT INTO PRETORIA STREET INTO KRUGERSDORP PRETORIA STREET MAIN TAXI RANK

RETURN TRIP TO SWANNEVILLE LUSAKA MAIN TAXI RANK: LOAD, TURN LEFT INTO PRETORIA STREET, PROCEED INTO FOUNTAIN STREET, TURN LEFT INTO COMMISSIONER STREET, TURN RIGHT INTO PERDEKRAAL STREET, PROCEED INTO K13, PASS KAGISO EXTENSION 8, TURN LEFT INTO OLD RANDFONTEIN ROAD, TURN RIGHT INTO KAGISO AVENUE, DROP OFF AT EXTENSION 9, 14, 12; PROCEED AND TURN LEFT INTO SAN PIPER STREET, TURN LEFT INTO SWANNEVILLE (LUSAKA) MAIN TAXI RANK.

7.1.1.6. SWANNEVILLE MAIN TAXI RANK (LUSAKA) (Origin), CHAMDOR TEMPORARY ALLOCATED TAXI RANK ( @ JACKOB STREET) (Destination) - GPWRDMLUTA1202(1001HF1001HG00050509)FROM SWANNEVILLE MAIN TAXI RANK, LOAD TURN RIGHT INTO SAN PIPER STREET, PROCEED TO KAGISO EXT 12, DROP OFF, TURN RIGHT INTO GEBA STREET, PROCEED TO KAGISO EXTENSION 6, DROP OFF, PROCEED TO KAGISO EAST PARK, DROP OFF, PROCEED TO KAGISO TSAKANI, DROP OFF, TURN LEFT INTO JACOB STREET, TURN RIGHT INTO CHAMDOR (TEMPORARY ALLOCATED TAXI RANK) AT JACOB STREET, DROP OFF AND LOAD.BACK THE SAME ROUTE TO SWANNEVILLE MAIN TAXI RANK

1) AOGPGP0117926 2) M.N. MQWATHI 5101060542082

 S1530 SHARPEVILLE, SHARPEVILLE, VEREENIGING, 1852 Sharpeville Vereeniging Vanderbijlpark Taxi Association

4) not available New OL

5) 1 x 13 (Seating)

6)

Gazette Number: GPGWR165 (02 Oct 2015)

- 7.1.) Proposed List of Routes
- 7.1.1.) Minibus taxi-type service
- 7.1.1.1. SHARPVILLE (VUKA TAXI RANK) (Origin), VANDERBIJLPARK CIVIC CENTRE TAXI RANK (Destination) GPSDMSVVTA1301(10011010011T00050940)FROM SHARPEVILLE (VUKA TAXI RANK) LOAD TURN RIGHT INTO DUBULA DRIVE DROP OFF AND LOAD TURN LEFT INTO NHLAPO STREET DROP OFF AND LOAD TURN RIGHT INTO ZWANE STREET DROP OFF AND LOAD TURN LEFT INTO HULWANA STREET ALONG THE ROUTE DROP OFF AND LOAD TURN RIGHT INTO MAREKA STREET DROP OFF AND LOAD TURN RIGHT INTO RAMOKHOASE STREET ALONG THE ROUTE DROP OFF AND LOAD TURN LEFT INTO DUBULA DRIVE DROP OFF AND LOAD TURN RIGHT INTO ASCOT ROAD DROP OFF AND LOAD TURN RIGHT INTO BARRAGE ROAD (R42) DROP OFF AND LOAD TURN LEFT INTO ANDRIES POTGIETER STREET TURN RIGHT INTO COLONEL GORDON STREET TURN LEFT INTO VAAL UNIVERSITY OF TECHNOLOGY TAXI RANK DROP-OFF AND LOAD TURN RIGHT INTO COLONEL GORDON STREET TURN LEFT INTO ANDRIES POTGIETER STREET TURN LEFT INTO PLAYFAIR BLVD / EDISON BLVD DROP OFF AND LOAD TURN RIGHT INTO LIVINGSTONE BLVD DROP OFF AND LOAD TURN LEFT INTO HANS STRIJDOM STREET DROP-OFF AND LOAD AT VANDERBIJLPARK CIVIC CENTRE TAXI RANK TURN LEFT INTO GENERAL SMUTS STREET PROCEED TO PLAYFAIR BLVD/EDISON BLVD AND BACK THE SAME ROUTE TO SHARPEVILLE VUKA TAXI RANK.
- 7.1.1.2. SHARPVILLE (VUKA TAXI RANK) (Origin), VANDERBIJLPARK CIVIC CENTRE TAXI RANK (Destination) GPSDMSVVTA1301A(1001I01001IT00050941)FROM SHARPEVILLE (VUKA TAXI RANK) LOAD TURN RIGHT INTO DUBULA DRIVE DROP OFF AND LOAD TURN LEFT INTO NHLAPO STREET DROP OFF AND LOAD TURN RIGHT INTO ZWANE STREET DROP OFF AND LOAD TURN LEFT INTO HULWANA STREET ALONG THE ROUTE DROP OFF AND LOAD TURN RIGHT INTO MAREKA STREET DROP OFF AND LOAD TURN RIGHT INTO RAMOKHOASE STREET ALONG THE ROUTE DROP OFF AND LOAD TURN LEFT INTO DUBULA DRIVE DROP OFF AND LOAD TURN RIGHT INTO ASCOT ROAD DROP OFF AND LOAD AT PICK 'N PAY PROCEED TO ASCOT ROAD TURN RIGHT INTO HENDRIK VAN ECK DROP OFF AND LOAD AT NORTH WEST UNIVERSITY VAAL CAMPUS PROCEED ON HENDRIK VAN ECK BLVD. TURN RIGHT INTO FRIKKIE MEYER BLVD DROP OFF AND LOAD TURN RIGHT INTO FRIKKIE MEYER BLVD DROP OFF AND LOAD TURN RIGHT INTO BARRAGE ROAD (R42) TURN LEFT INTO FRIKKIE MEYER BLVD DROP OFF AND LOAD TURN RIGHT INTO JAN VAN RIEBEECK BLVD. TURN LEFT INTO D.F. MALAN STREET DROP OFF AND LOAD TURN RIGHT INTO KLASIE HAVENGA STREET TURN RIGHT INTO HANS STRIJDOM STREET DROP-OFF AND LOAD AT VANDERBIJLPARK CIVIC CENTRE TAXI RANK AND RETURN BACK THE SAME ROUTE TO SHARPEVILLE VUKA TAXI RANK.
- 7.1.1.3. SHARPVILLE (VUKA TAXI RANK) (Origin), Arcon Park Taxi Rank (Arcon Park (Lee & Arum) (3) 14h00) (Destination) GPSDMSVVTA1302(1001I010002H00050942)FROM SHARPEVILLE VUKA TAXI RANK LOAD TURN LEFT INTO DUBULA DRIVE JOIN SEEISO STREET ALONG THE ROUTE DROP OFF AND LOAD JOIN LAGER STREET TURN RIGHT INTO BOY-LOUW ROAD TURN LEFT INTO R59 PROCEED TO OFF-RAMP ON TO VAN RIEBEECK ROAD TURN RIGHT INTO VAN RIEBEECK STREET PROCEED AND JOIN LEEUKUIL TURN LEFT INTO CASSINO STREET DROP OFF AND LOAD AT KOPANONG HOSPITAL U-TURN AND RETURN BACK TO LEEUKUIL CROSS R82 JOHANNESBURG ROAD AND JOIN RING ROAD TURN LEFT INTO ARCON PARK CHERCKERS TEMPORARY ALLOCATED TAXI RANK DROP OFF AND LOAD AND RETURN BACK THE SAME ROUTE TO SHARPEVILLE VUKA
- 7.1.1.4. SHARPVILLE (VUKA TAXI RANK) (Origin), Arcon Park Taxi Rank (Arcon Park (Lee & Arum) (3) 14h00) (Destination) GPSDMSVVTA1302A(1001I010002H00050943)FROM SHARPEVILLE VUKA TAXI RANK LOAD TURN LEFT INTO DUBULA DRIVE JOIN SEEISO STREET ALONG THE ROUTE DROP OFF AND LOAD JOIN LAGER STREET TURN RIGHT INTO BOY-LOUW ROAD AT GENERAL SMUTS HIGH SCHOOL DROP OFF AND LOAD TURN LEFT INTO VAN RIEBEECK ALONG THE ROUTE DROP OFF AND LOAD TURN LEFT INTO GENERAL SMUTS ROAD ALONG

THE ROUTE DROP OFF AND LOAD TURN LEFT INTO EISENHOWER STREET DROP OFF AND LOAD U-TURN JOIN SPRINGBOK STREET INTO SENATOR ROOD AVENUE DROP OFF AND JOIN CASSIONO STREET AT KOPANONG HOSPITAL DROP OFF AND LOAD PROCEED AND TURN RIGHT INTO LEEUKUIL CROSS R82 JOHANNESBURG ROAD AND JOIN RING ROAD TURN LEFT INTO ARCON PARK CHERCKERS TEMPORARY ALLOCATED TAXI RANK DROP OFF PROCEED TO LEE AVENUE DROP OFF AND LOAD RIGHT INTO ZEA ROAD AND PROCEED TO DAVE NURSE DROP OFF AND LOAD TURN LEFT TO HERBY TAILOR STREET TURN LEFT INTO BENNIE OSLER BACK TO CHERCKERS TEMPORARY ALLOCATED TAXI RANK LOAD AND RETURN BACK THE SAME ROUTE TO SHARPEVILLE VUKA TAXI RANK.

- 7.1.1.5. SHARPVILLE (VUKA TAXI RANK) (Origin), STEEL (Steelpark) (Destination) GPSDMSVVTA1303(10011010011000050944)FROM SHARPEVILLE VUKA TAXI RANK LOAD TURN LEFT INTO DUBULA DRIVE JOIN SEEISO STREET ALONG THE ROUTE DROP OFF AND LOAD JOIN LAGER STREET TURN RIGHT INTO BOY-LOUW ROAD AT GENERAL SMUTS HIGH SCHOOL DROP OFF AND LOAD TURN LEFT INTO VAN RIEBEECK ALONG THE ROUTE DROP OFF AND LOAD CROSS R82 JOHANNESBURG ROAD AND JOIN SCHONLAND STREET DROP OFF AND LOAD PROCEED DROP OFF AND LOAD ALONG THE ROUTE TURN LEFT INTO FARRADAY STREET DROP OFF AND LOAD TURN RIGHT INTO R82 JOHANNESBURG ROAD AND TURN RIGHT INTO LEEUWENHOEK AND TURN LEFT INTO BESSEMER STREET ALONG THE ROUTE DROP OFF AND LOAD RETURN BACK THE SAME ROUTE TO R82 JOHANNESBURG ROAD TURN RIGHT TURN RIGHT INTO HOUTKOP WEG ALONG THE ROUTE DROP OFF AND LOAD UP UNTIL USCOR TEMPORARY ALLOCATED TAXI RANK RETURN BACK THE SAME ROUTE SHARPEVILLE VUKA TAXI RANK.
- 7.1.1.6. SHARPVILLE (VUKA TAXI RANK) (Origin), Vaal Technikon Taxi Rank (Vaal Triangle Technikon) (Destination) GPSDMSVVTA1304(1001l01000X800050945)FROM SHARPEVILLE (VUKA TAXI RANK) LOAD TURN RIGHT INTO DUBULA DRIVE DROP OFF AND LOAD TURN LEFT INTO NHLAPO STREET DROP OFF AND LOAD TURN RIGHT INTO ZWANE STREET DROP OFF AND LOAD TURN LEFT INTO HULWANA STREET ALONG THE ROUTE DROP OFF AND LOAD TURN RIGHT INTO RAMOKHOASE STREET ALONG THE ROUTE DROP OFF AND LOAD TURN RIGHT INTO SEEISO STREET ALONG THE ROUTE DROP OFF AND LOAD TURN LEFT INTO DUBULA DRIVE DROP OFF AND LOAD TURN RIGHT INTO ASCOT ROAD DROP OFF AND LOAD TURN RIGHT INTO BARRAGE ROAD (R42) DROP OFF AND LOAD TURN LEFT INTO ANDRIES POTGIETER STREET TURN RIGHT INTO COLONEL GORDON STREET TURN LEFT INTO VANDERBIJLPARK VAAL UNIVERSITY OF TECHNOLOGY TAXI RANK DROP-OFF AND LOAD RETURN BACK THE SAME ROUTE TO SHARPEVILLE VUKA TAXI RANK.
- 7.1.1.7. SHARPVILLE (VUKA TAXI RANK) (Origin), VEREENIGING TAXIDO JUCTION TAXI RANK (Destination) GPSDMSVVTA1305(10011010011300050949)FROM SHARPEVILLE (VUKA TAXI RANK) LOAD TURN RIGHT INTO
  DUBULA DRIVE ALONG THE ROUTE DROP OFF AND LOAD TURN LEFT INTO NHLAPO STREET DROP OFF AND
  LOAD TURN LEFT INTO ZWANE STREET DROP OFF AND LOAD TURN RIGHT PASS CLINIC, POLICE STATION,
  POST OFFICE, PRECINCT, SHOPPING CENTRE AND LIBRARY DROP OFF AND LOAD TURN RIGHT INTO SEEISO
  STREET ALONG THE ROUTE DROP OFF AND LOAD TURN LEFT INTO LAGER STREET TURN RIGHT INTO BOY
  LOUW ROAD PROCEED, AT CORNER BEACONSFIELD AVENUE & VAN RIEBEECK DROP OFF AND LOAD ALONG
  BEACONSFIELD AVENUE DROP OFF AND LOAD AT CORNER BOTHA STREET & LESLEY AVENUE
  VOORTREKKER STREET PROCEED TO TAXIDO JUNCTION TAXI RANK DROP OFF AND LOAD AND RETURN
  BACK BY TURNING RIGHT INTO SENATOR MARKS AVENUE TURN RIGHT INTO BOTHA STREET TURN RIGHT INTO
  SETLHATLHOLE STREET DROP OFF AND LOAD TURN RIGHT INTO KHABASHEANE STREET DROP OFF AND
  LOAD TURN LEFT INTO HULWANA STREET DROP OFF AND LOAD TURN LEFT INTO NHLAPO STREET DROP
  OFF AND LOAD TURN RIGHT INTO DUBULA DRIVE DROP OFF AND LOAD AND TURN LEFT INTO SHARPEVILLE
  VUKA TAXI RANK DROP OFF AND LOAD.
- 7.1.1.8. SHARPVILLE (VUKA TAXI RANK) (Origin), VEREENIGING TAXIDO JUCTION TAXI RANK (Destination) GPSDMSVVTA1305A(1001I01001I300050951)FROM SHARPEVILLE STADIUM TEMPORARY ALLOCATED TAXI RANK LOAD JOIN MAREKA STREET DROP OFF AND LOAD TURN RIGHT INTO RAMOKHOASE STREET ALONG THE ROUTE DROP OFF AND LOAD TURN LEFT INTO SEEISO STREET DROP OFF AND LOAD TURN LEFT INTO LAGER STREET TURN RIGHT INTO BOY LOUW ROAD PROCEED, AT CORNER BEACONSFIELD AVENUE & VAN RIEBEECK DROP OFF AND LOAD ALONG BEACONSFIELD AVENUE DROP OFF AND LOAD AT CORNER BOTHA STREET & LESLEY AVENUE VOORTREKKER STREET PROCEED TO TAXIDO JUNCTION TAXI RANK DROP OFF AND LOAD AND RETURN BACK BY TURNING RIGHT INTO SENATOR MARKS AVENUE TURN RIGHT INTO BOTHA STREET TURN LEFT INTO BEACONSFIELD AVENUE RETURN BACK THE SAME ROUTE UPTO SHARPEVILLE STADIUM TEMPORARY ALLOCATED TAXI RANK.
- 7.1.1.9. SHARPVILLE (VUKA TAXI RANK) (Origin), VEREENIGING TAXIDO JUCTION TAXI RANK (Destination) GPSDMSVVTA1305A1(1001I01001I300050952)FROM SHARPEVILLE (VUKA TAXI RANK) LOAD TURN LEFT INTO DUBULA DRIVE DROP OFF AND LOAD JOIN SEEISO STREET ALONG THE ROUTE DROP OFF AND LOAD TURN

LEFT INTO LAGER STREET TURN RIGHT INTO BOY LOUW ROAD PROCEED, AT CORNER BEACONSFIELD AVENUE & VAN RIEBEECK DROP OFF AND LOAD ALONG BEACONSFIELD AVENUE DROP OFF AND LOAD AT CORNER BOTHA STREET & LESLEY AVENUE VOORTREKKER STREET PROCEED TO TAXIDO JUNCTION TAXI RANK DROP OFF AND LOAD AND RETURN BACK BY TURNING RIGHT INTO SENATOR MARKS AVENUE TURN RIGHT INTO BOTHA STREET TURN LEFT INTO BEACONSFIELD AVENUE RETURN BACK THE SAME ROUTE UPTO SHARPEVILLE VUKA TAXI RANK.

- 7.1.1.1 VEREENIGING TAXIDO JUCTION TAXI RANK (Origin), THREE RIVERS SQUARE TAXI RANK (Destination) GPSDMSVVTA1306(10011310011Q00050953)FROM VEREENIGING TAXIDO JUNCTION TAXI RANK LOAD TURN
  LEFT INTO UNION STREET TURN LEFT INTO VICTORIA STREET TURN LEFT INTO MARIO MILANI STREET DROP
  OFF AND LOAD PROCEED AND JOIN GENERAL HERTZOG STREET DROP OFF AND LOAD CORNER NILE &
  G.HERTZOG DROP OFF AND LOAD PROCEED TURN RIGHT INTO HAWTHORN DRIVE DROP OFF AND LOAD
  PROCEED AND TURN LEFT INTO FLAMINGO ROAD DROP OFF AND LOAD AT CORNER FLAMINGO ROAD &
  MARIBOU ROAD DROP OFF AND LOAD TURN LEFT INTO MARIBOU ROAD AT FOURWAYS SPAR DROP OFF AND
  LOAD TURN RIGHT INTO BLACK WOOD STREET ALONG THE ROUTE DROP OFF AND LOAD TURN RIGHT INTO
  HEFER STREET DROP OFF AND LOAD TURN LEFT INTO RISI STREET DROP OFF AND LOAD TURN LEFT
  INTO GENERAL HERTZOG DROP OFF AND LOAD TURN RIGHT INTO NILE DRIVE DROP OFF AND LOAD TURN LEFT
  INTO GENERAL HERTZOG DROP OFF AND LOAD TURN RIGHT INTO NILE DRIVE DROP OFF AND LOAD IN
  THREE RIVERS SQUARE TAXI AND RETURN BACK THE SAME ROUTE TO VEREENIGING TAXIDO JUNCTION
  TAXI RANK PLATFORM 45 & 46.
- 7.1.1.1 SHARPVILLE (VUKA TAXI RANK) (Origin), POWERVILLE TONY TAKE AWAYS TEMPORARY ALLOCATED TAXI RANK (Destination) GPSDMSVVTA1307(10011010011700050954)FROM SHARPEVILLE VUKA TAXI RANK LOAD TURN LEFT INTO DUBULA DRIVE DROP OFF AND LOAD JOIN SEEISO STREET ALONG THE ROUTE DROP OFF AND LOAD PROCEED TO COLENSO STREET DROP OFF AND LOAD TURN LEFT INTO KELVIN STREET DROP OFF AND LOAD TURN RIGHT INTO ROSHERVILLE STREET DROP OFF AND LOAD UP TO POWERVILLE TONY TAKE AWAYS TEMPORARY ALLOCATED TAXI RANK DROP-OFF AND LOAD AND RETURN BACK THE SAME ROUTE TO SHARPEVILLE VUKA TAXI RANK.
- 7.1.1.1 POWERVILLE TONY TAKE AWAYS TEMPORARY ALLOCATED TAXI RANK (Origin), VEREENIGING TAXIDO JUCTION TAXI RANK (Destination) GPSDMSVVTA1306A(1001I71001I300050956)FROM POWERVILLE TONY TAKE AWAYS TEMPORARY ALLOCATED TAXI RANK LOAD TURN LEFT INTO KARIBA STREET DROP OFF AND LOAD TURN RIGHT INTO VAN RIEBEECK STREET DROP OFF AND LOAD TURN LEFT INTO LEWIS STREET DROP OFF AND LOAD TURN RIGHT INTO BEACONSFIELD AVENUE DROP OFF AND LOAD PROCEED TO VEREENIGING TAXIDO JUNCTION TAXI RANK DROP OFF AND LOAD RETURN BACK BY TURNING LEFT INTO UNION STREET TURN RIGHT INTO LEWIS STREET AND BACK THE SAME ROUTE TO POWERVILLE TONY TAKE AWAYS TEMPORARY ALLOCATED TAXI RANKH
- 7.1.1.1 VEREENIGING TAXIDO JUCTION TAXI RANK (Origin), VEREENIGING MAIN TAXI RANK (Destination) GPSDMSVVTA1308(1001I31001GD00050959)FROM POWERVILLE TONY TAKE AWAYS TEMPORARY ALLOCATED
  TAXI RANK LOAD TURN LEFT INTO KARIBA STREET DROP OFF AND LOAD TURN RIGHT INTO VAN RIEBEECK
  STREET DROP OFF AND LOAD TURN RIGHT INTO LEWIS STREET DROP OFF AND LOAD TURN LEFT INTO
  VOORTREKKER STREET DROP OFF AND LOAD TURN RIGHT INTO BEACONSFIELD AVENUE DROP OFF AND
  LOAD PROCEED TO VEREENIGING TAXIDO JUNCTION TAXI RANK DROP OFF AND LOAD RETURN BACK BY
  TURNING LEFT INTO UNION STREET TURN RIGHT INTO LEWIS STREET AND BACK THE SAME ROUTE TO
  POWERVILLE TONY TAKE AWAYS TEMPORARY ALLOCATED TAXI RANKH
- 7.1.1.1 VEREENIGING TAXIDO JUCTION TAXI RANK (Origin), THREE RIVERS SQUARE TAXI RANK (Destination) GPSDMSVVTA1309(10011310011000050961)FROM VEREENIGING TAXIDO JUNCTION TAXI RANK PLATFORM 45 &
  46 LOAD TURN LEFT INTO UNION STREET TURN LEFT INTO VICTORIA STREET TURN LEFT INTO MARIO
  MILANI STREET DROP OFF AND LOAD PROCEED AND JOIN GENERAL HERTZOG STREET DROP OFF AND
  LOAD CORNER NILE & G.HERTZOG DROP OFF AND LOAD PROCEED TURN RIGHT INTO MARIBOU ROAD DROP
  OFF AND LOAD JOIN VILLIERS ROAD DROP OFF AND LOAD PROCEED AND TURN RIGHT INTO HEIDELBERG
  ROAD R54 ALONG THE ROUTE DROP OFF AND LOAD AT THE FOLLOWING FARMS: VELDENVLEI DROP OFF
  AND LOAD, GROENDENNE DROP OFF AND LOAD KOLFONTEIN DROP OFF AND LOAD RABERSDAL &
  GOEIEHOEK FARM DROP OFF AND LOAD, BLOEMENDAL DROP OFF AND LOAD, RUSOORD KRUGER DROP
  OFF AND LOAD & BALTON DROP OFF AND LOAD AND RETURN BACK THE SAME ROUTE TO THREE RIVERS
  SQUARE TAXI RANK DROP OFF AND LOAD BACK TO VEREENIGING TAXIDO JUNCTION TAXI RANK PLATFORM
  45 & 46.
- 7.1.1.1 SHARPVILLE (VUKA TAXI RANK) (Origin), RESIDENSIA TEMPORARY ALLOCATED TAXI RANK (Destination) GPEMMSVVTA1313A2(1001I01001HT00051494)FROM SHARPEVILLE (VUKA TAXI RANK) LOAD TURN LEFT INTO
  DUBULA DRIVE DROP OFF AND LOAD JOIN SEEISO STREET ALONG THE ROUTE DROP OFF AND LOAD TURN
  LEFT INTO RAMOKHOASE STREET JOIN GOVAN MBEKI ROAD DROP OFF AND LOAD TURN RIGHT INTO

ANDRIES POTGIETER STREET TURN LEFT INTO R28 PROCEED AND TURN RIGHT INTO FRIKKIE MEYER BLVD. EXTENSION JOIN MOSHOESHOE STREET DROP OFF AND LOAD ALONG THE ROUTE TURN RIGHT INTO HOUTKOP ROAD AND LEFT INTO LEBOHANG MAHATA STREET ALONG THE ROUTE AT THE FOLLOWING POINTS KWAGGASTROOM STATION DROP OFF AND LOAD, EATONSIDE STATION DROP OFF AND LOAD AND JOIN EASTERN BYPASS AT RESIDENSIA STATION DROP OFF AND LOAD ANS JOIN SEBE STREET INTO RESIDENSIA TEMPORARY ALLOCATED TAXI RANK AND BACK THE SAME ROUTE TO SHARPEVILLE VUKA TAXI RANK

- 7.1.1.1 SHARPVILLE (VUKA TAXI RANK) (Origin), BOPHELONG SUPERMAKERT TEMPORARY ALLOCATED TAXI RANK (Destination) GPSDMSVVTA1312(1001I01001J000051495)FROM SHARPEVILLE VUKA TAXI RANK LOAD TURN LEFT INTO DUBULA DRIVE ALONG THE ROUTE DROP OFF AND LOAD TURN LEFT INTO RAMOKHOASE JOIN GORVEN MBEKI DRIVE ALONG THE ROUTE DROP OFF AND LOAD TURN LEFT INTO ANDRIES POTGIETER STREET AND TURN RIGHT INTO DELFOS STREET PROCEED STRAIGHT ALONG THE ROUTE DROP OFF AND LOAD TURN LEFT INTO NELSON MANDELA DRIVE TURN LEFT INTO CURRIE STREET INTO BOPHELONG SUPERMARKET TEMPORARY ALLOCATED TAXI RANK DROP OFF AND LOAD RETURN AND RETURN BACK THE SAME ROUTE TO SHARPEVILLE VUKA TAXI RANK.
- 7.1.1.1 SHARPVILLE (VUKA TAXI RANK) (Origin), RESIDENSIA TEMPORARY ALLOCATED TAXI RANK (Destination) GPEMMSVVTA1313(1001I01001HT00051496)FROM SHARPEVILLE VUKA TAXI RANK LOAD TURN LEFT INTO DUBULA DRIVE DROP OFF AND LOAD JOIN SEEISO STREET ALONG THE ROUTE DROP OFF AND LOAD TURN LEFT INTO RAMOKHOASE STREET JOIN GOVAN MBEKI ROAD DROP OFF AND LOAD TURN RIGHT INTO ANDRIES POTGIETER STREET TURN LEFT INTO R28 PROCEED AND TURN RIGHT INTO FRIKKIE MEYER BLVD. EXTENSION JOIN MOSHOESHOE STREET DROP OFF AND LOAD ALONG THE ROUTE TURN LEFT INTO ZONE 14 SHOPPING COMPLEX ALONG THE ROUTE DROP OFF AND LOAD TURN RIGHT AND TURN LEFT INTO ZONE 13 PROCEED STRAIGHT AND TURN RIGHT INTO LEROTHODI STREET PROCEED AND TURN LEFT INTO MOSHOESHOE ROAD PROCEED AND TURN RIGHT INTO WESSELS MOTA STREET PROCEED STRAIGHT AND TURN LEFT INTO VILAKAZI STREET ALONG THE ROUTE DROP OFF AND LOAD AND TURN RIGHT INTO VAN DER MERWE STREET PROCEED AND TURN LEFT INTO SEBE STREET INTO RESIDENSIA TEMPORARY ALLOCATED TAXI RANK AND BACK THE SAME ROUTE TO SHARPEVILLE VUKA TAXI RANK.
- 7.1.1.1 SHARPVILLE (VUKA TAXI RANK) (Origin), RESIDENSIA TEMPORARY ALLOCATED TAXI RANK (Destination) GPEMMSVVTA1313A1(1001I01001HT00051497)FROM SHARPEVILLE VUKA TAXI RANK LOAD TURN LEFT INTO DUBULA DRIVE DROP OFF AND LOAD JOIN SEEISO STREET ALONG THE ROUTE DROP OFF AND LOAD TURN LEFT INTO RAMOKHOASE STREET JOIN GOVAN MBEKI ROAD DROP OFF AND LOAD TURN RIGHT INTO ANDRIES POTGIETER STREET TURN LEFT INTO R28 PROCEED AND TURN RIGHT INTO FRIKKIE MEYER BLVD. EXTENSION JOIN MOSHOESHOE STREET DROP OFF AND LOAD ALONG THE ROAD TURN RIGHT INTO ADAMS ROAD ALONG THE ROUTE DROP OFF AND LOAD TURN RIGHT INTO UNION ROAD DROP OFF AND LOAD UNTIL TO RESIDENSIA TEMPORARY ALLOCATED TAXI RANK AND BACK THE SAME ROUTE TO SHARPEVILLE VUKA TAXI RANK.
- 7.1.1.1 VEREENING TAXIDO JUNCTION TAXI RANK (PLATFORM 47, 48 & 49) (Origin), THREE RIVERS SQUARE TAXI RANK (Destination) GPSDMSVVTA1310(1001I21001IQ00051501)FROM VEREENIGING TAXIDO JUNCTION TAXI RANK PLATFORM 45 & 46 LOAD TURN LEFT INTO UNION STREET TURN LEFT INTO VICTORIA STREET TURN LEFT INTO MARIO MILANI STREET DROP OFF AND LOAD PROCEED AND JOIN GENERAL HERTZOG STREET DROP OFF AND LOAD CORNER NILE & G.HERTZOG DROP OFF AND LOAD PROCEED TURN RIGHT INTO MARIBOU ROAD DROP OFF AND LOAD JOIN VILLIERS ROAD DROP OFF AND LOAD AT UITVLUGT PROCEED JOIN BALFOUR ROAD DROP OFF AND LOAD PROCEED TO BLESBOK SPRUIT DROP OFF AND LOAD, VLAKFONTEIN DROP OFF AND LOAD, PANVLEI DROP OFF AND LOAD & HARTEBEESFONTEIN DROP OFF AND LOAD RETURN BACK THE SAME ROUTE TO THREE RIVERS SQUARE TAXI RANK DROP OFF AND LOAD BACK TO VEREENIGING TAXIDO JUNCTION TAXI RANK PLATFORM 45 & 46.
- 7.1.1.2 VEREENIGING TAXIDO JUCTION TAXI RANK (Origin), THREE RIVERS SQUARE TAXI RANK (Destination) GPSDMSVVTA1311(1001I31001IQ00051503)FROM VEREENIGING TAXIDO JUNCTION TAXI RANK PLATFORM 45 & 46 LOAD TURN LEFT INTO UNION STREET TURN LEFT INTO VICTORIA STREET TURN LEFT INTO MARIO MILANI STREET DROP OFF AND LOAD PROCEED AND JOIN GENERAL HERTZOG STREET DROP OFF AND LOAD CORNER NILE & G.HERTZOG DROP OFF AND LOAD PROCEED TURN RIGHT INTO MARIBOU ROAD DROP OFF AND LOAD JOIN VILLIERS ROAD DROP OFF AND LOAD PROCEED AND TURN RIGHT INTO HEIDELBERG ROAD R54 ALONG THE ROUTE DROP OFF AND LOAD AT THE FOLLOWING FARMS: VELDENVLEI DROP OFF AND LOAD, GROENDENNE DROP OFF AND LOAD KOLFONTEIN DROP OFF AND LOAD RABERSDAL & GOEIEHOEK FARM DROP OFF AND LOAD, BLOEMENDAL DROP OFF AND LOAD, RUSOORD KRUGER DROP OFF AND LOAD & BALTON DROP OFF AND LOAD AND RETURN BACK THE SAME ROUTE TO THREE RIVERS SQUARE TAXI RANK DROP OFF AND LOAD BACK TO VEREENIGING TAXIDO JUNCTION TAXI RANK PLATFORM 45 & 46.
- 7.1.1.2 Tshepiso Taxi Rank (Tshepiso) (Origin), POWERVILLE TONY TAKE AWAYS TEMPORARY ALLOCATED TAXI RANK

(Destination) - GPSDMSVVTA1316(10001010011700051506)FROM TSHEPISO TEMPORARY ALLOCATED TAXI RANK LOAD TURN RIGHT INTO GORVEN MBEKI ROAD ALONG THE ROUTE DROP OFF AND LOAD TURN LEFT INTO MAREKA STREET ALONG THE ROUTE DROP OFF AND LOAD TURN RIGHT INTO BOY LOUW ROAD AT CORNER LAGER STREET AND BOY LOUW ROAD DROP OFF AND LOAD TURN LEFT INTO LAGER STREET TURN LEFT INTO COLENSO STREET DROP OFF AND LOAD TURN LEFT INTO KELVIN STREET DROP OFF AND LOAD TURN RIGHT INTO ROSHERVILLE STREET DROP OFF AND LOAD UP TO POWERVILLE TONY TAKE AWAYS TEMPORARY ALLOCATED TAXI RANK DROP-OFF AND LOAD AND RETURN BACK THE SAME ROUTE TO TSHEPISO TEMPORARY ALLOCATED TAXI RANK.

- 7.1.1.2 Tshepiso Taxi Rank (Tshepiso) (Origin), VEREENIGING TAXIDO JUCTION TAXI RANK (Destination) GPSDMSVVTA1314(10001O1001I300051507)FROM TSHEPISO TEMPORARY ALLOCATED TAXI RANK LOAD TURN
  RIGHT INTO GORVEN MBEKI ROAD ALONG THE ROUTE DROP OFF AND LOAD TURN LEFT INTO MAREKA
  STREET ALONG THE ROUTE DROP OFF AND LOAD TURN RIGHT INTO BOY LOUW ROAD AT CORNER LAGER
  STREET AND BOY LOUW ROAD DROP OFF AND LOAD JOIN BEACONSFIELD AVENUE AT CORNER
  BEACONSFIELD AVENUE & VAN RIEBEECK DROP OFF AND LOAD ALONG BEACONSFIELD AVENUE DROP OFF
  AND LOAD AT CORNER BOTHA STREET & BEACONSFIELD DROP OFF AND LOAD LESLEY AVENUE &
  BEACONSFIELD DROP OFF AND LOAD VOORTREKKER STREET & BEACONSFIELD DROP OFF AND LOAD
  PROCEED TO TAXIDO JUNCTION TAXI RANK DROP OFF AND LOAD AND RETURN BACK BY TURNING RIGHT
  INTO SENATOR MARKS AVENUE TURN RIGHT INTO BOTHA STREET TURN LEFT INTO BEACONSFIELD AVENUE
  RETURN BACK THE SAME ROUTE TO TSHEPISO TEMPORARY ALLOCATED TAXI RANK.
- 7.1.1.2 Tshepiso Taxi Rank (Tshepiso) (Origin), VANDERBIJLPARK CIVIC CENTRE TAXI RANK (Destination) GPSDMSVVTA1315(10001O1001IT00051508)FROM TSHEPISO TEMPORARY ALLOCATED TAXI RANK LOAD TURN
  LEFT INTO GORVEN MBEKI ROAD ALONG THE ROUTE DROP OFF AND LOAD TURN RIGHT INTO ANDRIES
  POTGIETER STREET ALONG THE ROUTE DROP OFF AND LOAD JOIN GAVENDISH STREET ALONG THE ROUTE
  DROP OFF AND LOAD TURN RIGHT INTO BOY LOUW STREET PROCEED TURN LEFT INTO MAREKA STREET
  ALONG THE ROUTE DROP OFF AND LOAD TURN LEFT INTO ANDRIES POTGIETER STREET TURN RIGHT INTO
  COLONEL GORDON STREET TURN LEFT INTO VAAL UNIVERSITY OF TECHNOLOGY TAXI RANK DROP-OFF AND
  LOAD TURN RIGHT INTO COLONEL GORDON STREET TURN LEFT INTO ANDRIES POTGIETER STREET TURN
  LEFT INTO PLAYFAIR BLVD / EDISON BLVD DROP OFF AND LOAD TURN RIGHT INTO LIVINGSTONE BLVD
  DROP OFF AND LOAD TURN LEFT INTO HANS STRIJDOM STREET DROP-OFF AND LOAD AT VANDERBIJLPARK
  CIVIC CENTRE TAXI RANK TURN LEFT INTO GENERAL SMUTS STREET PROCEED TO PLAYFAIR BLVD/EDISON
  BLVD AND BACK THE SAME ROUTE TO TSHEPISO TEMPORARY ALLOCATED TAXI RANK.
- 7.1.1.2 Tshepiso Taxi Rank (Tshepiso) (Origin), VEREENIGING TAXIDO JUCTION TAXI RANK (Destination) GPSDMSVVTA1314A1(10001O1001I300051509)FROM TSHEPISO TEMPORARY ALLOCATED TAXI RANK LOAD TURN LEFT INTO GORVEN MBEKI ROAD ALONG THE ROUTE DROP OFF AND LOAD TURN RIGHT INTO ANDRIES POTGIETER STREET ALONG THE ROUTE DROP OFF AND LOAD JOIN GAVENDISH STREET DROP OFF AND LOAD TURN RIGHT INTO BOY LOUW ROAD AT CORNER LAGER STREET AND BOY LOUW ROAD DROP OFF AND LOAD JOIN BEACONSFIELD AVENUE AT CORNER BEACONSFIELD AVENUE & VAN RIEBEECK DROP OFF AND LOAD ALONG BEACONSFIELD AVENUE DROP OFF AND LOAD AT CORNER BOTHA STREET & BEACONSFIELD DROP OFF AND LOAD TO TAXIDO JUNCTION TAXI RANK DROP OFF AND LOAD AND RETURN BACK BY TURNING RIGHT INTO SENATOR MARKS AVENUE TURN RIGHT INTO BOTHA STREET TURN LEFT INTO BEACONSFIELD AVENUE RETURN BACK THE SAME ROUTE TO TSHEPISO TEMPORARY ALLOCATED TAXI RANK.
- 7.1.1.2 Tshepiso Taxi Rank (Tshepiso) (Origin), POWERVILLE TONY TAKE AWAYS TEMPORARY ALLOCATED TAXI RANK (Destination) GPSDMSVVTA1316A1(10001010011700051510)FROM TSHEPISO TEMPORARY ALLOCATED TAXI RANK LOAD TURN LEFT INTO GORVEN MBEKI ROAD ALONG THE ROUTE DROP OFF AND LOAD TURN RIGHT INTO ANDRIES POTGIETER STREET ALONG THE ROUTE DROP OFF AND LOAD JOIN GAVENDISH STREET DROP OFF AND LOAD TURN RIGHT INTO BOY LOUW ROAD AT CORNER LAGER STREET AND BOY LOUW ROAD DROP OFF TURN RIGHT INTO LAGER STREET TURN LEFT INTO COLENSO STREET DROP OFF AND LOAD TURN LEFT INTO KELVIN STREET DROP OFF AND LOAD TURN RIGHT INTO ROSHERVILLE STREET DROP OFF AND LOAD UP TO POWERVILLE TONY TAKE AWAYS TEMPORARY ALLOCATED TAXI RANK DROP-OFF AND LOAD AND RETURN BACK THE SAME ROUTE TO TSHEPISO TEMPORARY ALLOCATED TAXI RANK.

1) AOGPGP0117926 2) M.E MOSINA 4710250226081

7

4) not available New OL

6)

3) S - VAKA, P.O. SHARPVILLE, VEREENIGING, 1928 Sharpeville Vereeniging Vanderbijlpark Taxi Association

5) 1 x 12 (Seating)

Gazette Number: GPGWR165 (02 Oct 2015)

- 7.1.) Proposed List of Routes
- 7.1.1.) Minibus taxi-type service
- 7.1.1.1. SHARPVILLE (VUKA TAXI RANK) (Origin), RESIDENSIA TEMPORARY ALLOCATED TAXI RANK (Destination) GPEMMSVVTA1313A2(1001I01001HT00051494)FROM SHARPEVILLE (VUKA TAXI RANK) LOAD TURN LEFT INTO DUBULA DRIVE DROP OFF AND LOAD JOIN SEEISO STREET ALONG THE ROUTE DROP OFF AND LOAD TURN

LEFT INTO RAMOKHOASE STREET JOIN GOVAN MBEKI ROAD DROP OFF AND LOAD TURN RIGHT INTO ANDRIES POTGIETER STREET TURN LEFT INTO R28 PROCEED AND TURN RIGHT INTO FRIKKIE MEYER BLVD. EXTENSION JOIN MOSHOESHOE STREET DROP OFF AND LOAD ALONG THE ROUTE TURN RIGHT INTO HOUTKOP ROAD AND LEFT INTO LEBOHANG MAHATA STREET ALONG THE ROUTE AT THE FOLLOWING POINTS KWAGGASTROOM STATION DROP OFF AND LOAD, EATONSIDE STATION DROP OFF AND LOAD AND JOIN EASTERN BYPASS AT RESIDENSIA STATION DROP OFF AND LOAD ANS JOIN SEBE STREET INTO RESIDENSIA TEMPORARY ALLOCATED TAXI RANK AND BACK THE SAME ROUTE TO SHARPEVILLE VUKA TAXI RANK

- 7.1.1.2. SHARPVILLE (VUKA TAXI RANK) (Origin), BOPHELONG SUPERMAKERT TEMPORARY ALLOCATED TAXI RANK (Destination) GPSDMSVVTA1312(1001I01001J000051495)FROM SHARPEVILLE VUKA TAXI RANK LOAD TURN LEFT INTO DUBULA DRIVE ALONG THE ROUTE DROP OFF AND LOAD TURN LEFT INTO RAMOKHOASE JOIN GORVEN MBEKI DRIVE ALONG THE ROUTE DROP OFF AND LOAD TURN LEFT INTO ANDRIES POTGIETER STREET AND TURN RIGHT INTO DELFOS STREET PROCEED STRAIGHT ALONG THE ROUTE DROP OFF AND LOAD TURN LEFT INTO NELSON MANDELA DRIVE TURN LEFT INTO CURRIE STREET INTO BOPHELONG SUPERMARKET TEMPORARY ALLOCATED TAXI RANK DROP OFF AND LOAD RETURN AND RETURN BACK THE SAME ROUTE TO SHARPEVILLE VUKA TAXI RANK.
- 7.1.1.3. SHARPVILLE (VUKA TAXI RANK) (Origin), RESIDENSIA TEMPORARY ALLOCATED TAXI RANK (Destination) GPEMMSVVTA1313(1001101001HT00051496)FROM SHARPEVILLE VUKA TAXI RANK LOAD TURN LEFT INTO DUBULA DRIVE DROP OFF AND LOAD JOIN SEEISO STREET ALONG THE ROUTE DROP OFF AND LOAD TURN LEFT INTO RAMOKHOASE STREET JOIN GOVAN MBEKI ROAD DROP OFF AND LOAD TURN RIGHT INTO ANDRIES POTGIETER STREET TURN LEFT INTO R28 PROCEED AND TURN RIGHT INTO FRIKKIE MEYER BLVD. EXTENSION JOIN MOSHOESHOE STREET DROP OFF AND LOAD ALONG THE ROUTE TURN LEFT INTO ZONE 14 SHOPPING COMPLEX ALONG THE ROUTE DROP OFF AND LOAD TURN RIGHT AND TURN LEFT INTO ZONE 13 PROCEED STRAIGHT AND TURN RIGHT INTO LEROTHODI STREET PROCEED AND TURN LEFT INTO MOSHOESHOE ROAD PROCEED AND TURN RIGHT INTO WESSELS MOTA STREET PROCEED STRAIGHT AND TURN LEFT INTO VILAKAZI STREET ALONG THE ROUTE DROP OFF AND LOAD AND TURN RIGHT INTO VAN DER MERWE STREET PROCEED AND TURN LEFT INTO SEBE STREET INTO RESIDENSIA TEMPORARY ALLOCATED TAXI RANK AND BACK THE SAME ROUTE TO SHARPEVILLE VUKA TAXI RANK.
- 7.1.1.4. SHARPVILLE (VUKA TAXI RANK) (Origin), RESIDENSIA TEMPORARY ALLOCATED TAXI RANK (Destination) GPEMMSVVTA1313A1(1001I01001HT00051497)FROM SHARPEVILLE VUKA TAXI RANK LOAD TURN LEFT INTO DUBULA DRIVE DROP OFF AND LOAD JOIN SEEISO STREET ALONG THE ROUTE DROP OFF AND LOAD TURN LEFT INTO RAMOKHOASE STREET JOIN GOVAN MBEKI ROAD DROP OFF AND LOAD TURN RIGHT INTO ANDRIES POTGIETER STREET TURN LEFT INTO R28 PROCEED AND TURN RIGHT INTO FRIKKIE MEYER BLVD. EXTENSION JOIN MOSHOESHOE STREET DROP OFF AND LOAD ALONG THE ROAD TURN RIGHT INTO ADAMS ROAD ALONG THE ROUTE DROP OFF AND LOAD TURN RIGHT INTO UNION ROAD DROP OFF AND LOAD UNTIL TO RESIDENSIA TEMPORARY ALLOCATED TAXI RANK AND BACK THE SAME ROUTE TO SHARPEVILLE VUKA TAXI RANK.
- 7.1.1.5. VEREENING TAXIDO JUNCTION TAXI RANK (PLATFORM 47, 48 & 49) (Origin), THREE RIVERS SQUARE TAXI RANK (Destination) GPSDMSVVTA1310(1001I21001IQ00051501)FROM VEREENIGING TAXIDO JUNCTION TAXI RANK PLATFORM 45 & 46 LOAD TURN LEFT INTO UNION STREET TURN LEFT INTO VICTORIA STREET TURN LEFT INTO MARIO MILANI STREET DROP OFF AND LOAD PROCEED AND JOIN GENERAL HERTZOG STREET DROP OFF AND LOAD CORNER NILE & G.HERTZOG DROP OFF AND LOAD PROCEED TURN RIGHT INTO MARIBOU ROAD DROP OFF AND LOAD JOIN VILLIERS ROAD DROP OFF AND LOAD AT UITVLUGT PROCEED JOIN BALFOUR ROAD DROP OFF AND LOAD PROCEED TO BLESBOK SPRUIT DROP OFF AND LOAD, VLAKFONTEIN DROP OFF AND LOAD, PANVLEI DROP OFF AND LOAD & HARTEBEESFONTEIN DROP OFF AND LOAD RETURN BACK THE SAME ROUTE TO THREE RIVERS SQUARE TAXI RANK DROP OFF AND LOAD BACK TO VEREENIGING TAXIDO JUNCTION TAXI RANK PLATFORM 45 & 46.
- 7.1.1.6. VEREENIGING TAXIDO JUCTION TAXI RANK (Origin), THREE RIVERS SQUARE TAXI RANK (Destination) GPSDMSVVTA1311(1001I31001IQ00051503)FROM VEREENIGING TAXIDO JUNCTION TAXI RANK PLATFORM 45 &
  46 LOAD TURN LEFT INTO UNION STREET TURN LEFT INTO VICTORIA STREET TURN LEFT INTO MARIO MILANI
  STREET DROP OFF AND LOAD PROCEED AND JOIN GENERAL HERTZOG STREET DROP OFF AND LOAD
  CORNER NILE & G.HERTZOG DROP OFF AND LOAD PROCEED TURN RIGHT INTO MARIBOU ROAD DROP OFF
  AND LOAD JOIN VILLIERS ROAD DROP OFF AND LOAD PROCEED AND TURN RIGHT INTO HEIDELBERG ROAD
  R54 ALONG THE ROUTE DROP OFF AND LOAD AT THE FOLLOWING FARMS: VELDENVLEI DROP OFF AND
  LOAD, GROENDENNE DROP OFF AND LOAD KOLFONTEIN DROP OFF AND LOAD RABERSDAL & GOEIEHOEK
  FARM DROP OFF AND LOAD, BLOEMENDAL DROP OFF AND LOAD, RUSOORD KRUGER DROP OFF AND LOAD
  & BALTON DROP OFF AND LOAD AND RETURN BACK THE SAME ROUTE TO THREE RIVERS SQUARE TAXI
  RANK DROP OFF AND LOAD BACK TO VEREENIGING TAXIDO JUNCTION TAXI RANK PLATFORM 45 & 46.

- 7.1.1.7. Tshepiso Taxi Rank (Tshepiso) (Origin), POWERVILLE TONY TAKE AWAYS TEMPORARY ALLOCATED TAXI RANK (Destination) GPSDMSVVTA1316(10001010011700051506)FROM TSHEPISO TEMPORARY ALLOCATED TAXI RANK LOAD TURN RIGHT INTO GORVEN MBEKI ROAD ALONG THE ROUTE DROP OFF AND LOAD TURN LEFT INTO MAREKA STREET ALONG THE ROUTE DROP OFF AND LOAD TURN RIGHT INTO BOY LOUW ROAD AT CORNER LAGER STREET AND BOY LOUW ROAD DROP OFF AND LOAD TURN LEFT INTO LAGER STREET TURN LEFT INTO COLENSO STREET DROP OFF AND LOAD TURN LEFT INTO KELVIN STREET DROP OFF AND LOAD TURN RIGHT INTO ROSHERVILLE STREET DROP OFF AND LOAD UP TO POWERVILLE TONY TAKE AWAYS TEMPORARY ALLOCATED TAXI RANK DROP-OFF AND LOAD AND RETURN BACK THE SAME ROUTE TO TSHEPISO TEMPORARY ALLOCATED TAXI RANK.
- 7.1.1.8. Tshepiso Taxi Rank (Tshepiso) (Origin), VEREENIGING TAXIDO JUCTION TAXI RANK (Destination) GPSDMSVVTA1314(10001010011300051507)FROM TSHEPISO TEMPORARY ALLOCATED TAXI RANK LOAD TURN RIGHT INTO GORVEN MBEKI ROAD ALONG THE ROUTE DROP OFF AND LOAD TURN LEFT INTO MAREKA STREET ALONG THE ROUTE DROP OFF AND LOAD TURN RIGHT INTO BOY LOUW ROAD AT CORNER LAGER STREET AND BOY LOUW ROAD DROP OFF AND LOAD JOIN BEACONSFIELD AVENUE AT CORNER BEACONSFIELD AVENUE & VAN RIEBEECK DROP OFF AND LOAD ALONG BEACONSFIELD AVENUE DROP OFF AND LOAD AT CORNER BOTHA STREET & BEACONSFIELD DROP OFF AND LOAD LESLEY AVENUE & BEACONSFIELD DROP OFF AND LOAD VOORTREKKER STREET & BEACONSFIELD DROP OFF AND LOAD PROCEED TO TAXIDO JUNCTION TAXI RANK DROP OFF AND LOAD AND RETURN BACK BY TURNING RIGHT INTO SENATOR MARKS AVENUE TURN RIGHT INTO BOTHA STREET TURN LEFT INTO BEACONSFIELD AVENUE RETURN BACK THE SAME ROUTE TO TSHEPISO TEMPORARY ALLOCATED TAXI RANK.
- 7.1.1.9. Tshepiso Taxi Rank (Tshepiso) (Origin), VANDERBIJLPARK CIVIC CENTRE TAXI RANK (Destination) GPSDMSVVTA1315(10001010011T00051508)FROM TSHEPISO TEMPORARY ALLOCATED TAXI RANK LOAD TURN LEFT INTO GORVEN MBEKI ROAD ALONG THE ROUTE DROP OFF AND LOAD TURN RIGHT INTO ANDRIES POTGIETER STREET ALONG THE ROUTE DROP OFF AND LOAD TURN RIGHT INTO BOY LOUW STREET PROCEED TURN LEFT INTO MAREKA STREET ALONG THE ROUTE DROP OFF AND LOAD TURN LEFT INTO ANDRIES POTGIETER STREET TURN RIGHT INTO COLONEL GORDON STREET TURN LEFT INTO VAAL UNIVERSITY OF TECHNOLOGY TAXI RANK DROP-OFF AND LOAD TURN RIGHT INTO COLONEL GORDON STREET TURN LEFT INTO ANDRIES POTGIETER STREET TURN LEFT INTO PLAYFAIR BLVD / EDISON BLVD DROP OFF AND LOAD TURN RIGHT INTO LIVINGSTONE BLVD DROP OFF AND LOAD TURN LEFT INTO HANS STRIJDOM STREET DROP-OFF AND LOAD AT VANDERBIJLPARK CIVIC CENTRE TAXI RANK TURN LEFT INTO GENERAL SMUTS STREET PROCEED TO PLAYFAIR BLVD/EDISON BLVD AND BACK THE SAME ROUTE TO TSHEPISO TEMPORARY ALLOCATED TAXI RANK.
- 7.1.1.1 Tshepiso Taxi Rank (Tshepiso) (Origin), VEREENIGING TAXIDO JUCTION TAXI RANK (Destination) GPSDMSVVTA1314A1(10001010011300051509)FROM TSHEPISO TEMPORARY ALLOCATED TAXI RANK LOAD TURN LEFT INTO GORVEN MBEKI ROAD ALONG THE ROUTE DROP OFF AND LOAD TURN RIGHT INTO ANDRIES POTGIETER STREET ALONG THE ROUTE DROP OFF AND LOAD JOIN GAVENDISH STREET DROP OFF AND LOAD TURN RIGHT INTO BOY LOUW ROAD AT CORNER LAGER STREET AND BOY LOUW ROAD DROP OFF AND LOAD JOIN BEACONSFIELD AVENUE AT CORNER BEACONSFIELD AVENUE & VAN RIEBEECK DROP OFF AND LOAD ALONG BEACONSFIELD AVENUE DROP OFF AND LOAD AT CORNER BOTHA STREET & BEACONSFIELD DROP OFF AND LOAD PROPOFF AND LOAD VOORTREKKER STREET & BEACONSFIELD DROP OFF AND LOAD PROCEED TO TAXIDO JUNCTION TAXI RANK DROP OFF AND LOAD AND RETURN BACK BY TURNING RIGHT INTO SENATOR MARKS AVENUE TURN RIGHT INTO BOTHA STREET TURN LEFT INTO BEACONSFIELD AVENUE RETURN BACK THE SAME ROUTE TO TSHEPISO TEMPORARY ALLOCATED TAXI RANK.
- 7.1.1.1 Tshepiso Taxi Rank (Tshepiso) (Origin), POWERVILLE TONY TAKE AWAYS TEMPORARY ALLOCATED TAXI RANK (Destination) GPSDMSVVTA1316A1(10001O1001I700051510)FROM TSHEPISO TEMPORARY ALLOCATED TAXI RANK LOAD TURN LEFT INTO GORVEN MBEKI ROAD ALONG THE ROUTE DROP OFF AND LOAD TURN RIGHT INTO ANDRIES POTGIETER STREET ALONG THE ROUTE DROP OFF AND LOAD JOIN GAVENDISH STREET DROP OFF AND LOAD TURN RIGHT INTO BOY LOUW ROAD AT CORNER LAGER STREET AND BOY LOUW ROAD DROP OFF TURN RIGHT INTO LAGER STREET TURN LEFT INTO COLENSO STREET DROP OFF AND LOAD TURN LEFT INTO KELVIN STREET DROP OFF AND LOAD TURN RIGHT INTO ROSHERVILLE STREET DROP OFF AND LOAD UP TO POWERVILLE TONY TAKE AWAYS TEMPORARY ALLOCATED TAXI RANK DROP-OFF AND LOAD AND RETURN BACK THE SAME ROUTE TO TSHEPISO TEMPORARY ALLOCATED TAXI RANK.
- 7.1.1.1 VEREENIGING TAXIDO JUCTION TAXI RANK (Origin), THREE RIVERS SQUARE TAXI RANK (Destination) GPSDMSVVTA1306(10011310011Q00050953)FROM VEREENIGING TAXIDO JUNCTION TAXI RANK LOAD TURN
  LEFT INTO UNION STREET TURN LEFT INTO VICTORIA STREET TURN LEFT INTO MARIO MILANI STREET DROP
  OFF AND LOAD PROCEED AND JOIN GENERAL HERTZOG STREET DROP OFF AND LOAD CORNER NILE &
  G.HERTZOG DROP OFF AND LOAD PROCEED TURN RIGHT INTO HAWTHORN DRIVE DROP OFF AND LOAD
  PROCEED AND TURN LEFT INTO FLAMINGO ROAD DROP OFF AND LOAD AT CORNER FLAMINGO ROAD &
  MARIBOU ROAD DROP OFF AND LOAD TURN LEFT INTO MARIBOU ROAD AT FOURWAYS SPAR DROP OFF AND
  LOAD TURN RIGHT INTO BLACK WOOD STREET ALONG THE ROUTE DROP OFF AND LOAD TURN RIGHT INTO
  HEFER STREET DROP OFF AND LOAD TURN LEFT INTO RISI STREET DROP OFF AND LOAD TURN LEFT INTO
  BROCKETT STREET DROP OFF AND LOAD PROCEED TO LIMPOPO STREET DROP OFF AND LOAD TURN LEFT
  INTO GENERAL HERTZOG DROP OFF AND LOAD TURN RIGHT INTO NILE DRIVE DROP OFF AND LOAD IN
  THREE RIVERS SQUARE TAXI AND RETURN BACK THE SAME ROUTE TO VEREENIGING TAXIDO JUNCTION

TAXI RANK PLATFORM 45 & 46.

- 7.1.1.1 SHARPVILLE (VUKA TAXI RANK) (Origin), POWERVILLE TONY TAKE AWAYS TEMPORARY ALLOCATED TAXI RANK (Destination) GPSDMSVVTA1307(1001I01001I700050954)FROM SHARPEVILLE VUKA TAXI RANK LOAD TURN LEFT INTO DUBULA DRIVE DROP OFF AND LOAD JOIN SEEISO STREET ALONG THE ROUTE DROP OFF AND LOAD PROCEED TO COLENSO STREET DROP OFF AND LOAD TURN LEFT INTO KELVIN STREET DROP OFF AND LOAD TURN RIGHT INTO ROSHERVILLE STREET DROP OFF AND LOAD UP TO POWERVILLE TONY TAKE AWAYS TEMPORARY ALLOCATED TAXI RANK DROP-OFF AND LOAD AND RETURN BACK THE SAME ROUTE TO SHARPEVILLE VUKA TAXI RANK.
- 7.1.1.1 POWERVILLE TONY TAKE AWAYS TEMPORARY ALLOCATED TAXI RANK (Origin), VEREENIGING TAXIDO JUCTION TAXI RANK (Destination) GPSDMSVVTA1306A(1001I71001I300050956)FROM POWERVILLE TONY TAKE AWAYS TEMPORARY ALLOCATED TAXI RANK LOAD TURN LEFT INTO KARIBA STREET DROP OFF AND LOAD TURN RIGHT INTO VAN RIEBEECK STREET DROP OFF AND LOAD TURN LEFT INTO LEWIS STREET DROP OFF AND LOAD TURN LEFT INTO VOORTREKKER STREET DROP OFF AND LOAD TURN RIGHT INTO BEACONSFIELD AVENUE DROP OFF AND LOAD PROCEED TO VEREENIGING TAXIDO JUNCTION TAXI RANK DROP OFF AND LOAD RETURN BACK BY TURNING LEFT INTO UNION STREET TURN RIGHT INTO LEWIS STREET AND BACK THE SAME ROUTE TO POWERVILLE TONY TAKE AWAYS TEMPORARY ALLOCATED TAXI RANKH
- 7.1.1.1 VEREENIGING TAXIDO JUCTION TAXI RANK (Origin), VEREENIGING MAIN TAXI RANK (Destination) GPSDMSVVTA1308(1001I31001GD00050959)FROM POWERVILLE TONY TAKE AWAYS TEMPORARY ALLOCATED
  TAXI RANK LOAD TURN LEFT INTO KARIBA STREET DROP OFF AND LOAD TURN RIGHT INTO VAN RIEBEECK
  STREET DROP OFF AND LOAD TURN RIGHT INTO LEWIS STREET DROP OFF AND LOAD TURN LEFT INTO
  VOORTREKKER STREET DROP OFF AND LOAD TURN RIGHT INTO BEACONSFIELD AVENUE DROP OFF AND
  LOAD PROCEED TO VEREENIGING TAXIDO JUNCTION TAXI RANK DROP OFF AND LOAD RETURN BACK BY
  TURNING LEFT INTO UNION STREET TURN RIGHT INTO LEWIS STREET AND BACK THE SAME ROUTE TO
  POWERVILLE TONY TAKE AWAYS TEMPORARY ALLOCATED TAXI RANKH
- 7.1.1.1 VEREENIGING TAXIDO JUCTION TAXI RANK (Origin), THREE RIVERS SQUARE TAXI RANK (Destination) GPSDMSVVTA1309(10011310011000050961)FROM VEREENIGING TAXIDO JUNCTION TAXI RANK PLATFORM 45 & 46 LOAD TURN LEFT INTO UNION STREET TURN LEFT INTO VICTORIA STREET TURN LEFT INTO MARIO MILANI STREET DROP OFF AND LOAD PROCEED AND JOIN GENERAL HERTZOG STREET DROP OFF AND LOAD CORNER NILE & G.HERTZOG DROP OFF AND LOAD PROCEED TURN RIGHT INTO MARIBOU ROAD DROP OFF AND LOAD JOIN VILLIERS ROAD DROP OFF AND LOAD PROCEED AND TURN RIGHT INTO HEIDELBERG ROAD R54 ALONG THE ROUTE DROP OFF AND LOAD AT THE FOLLOWING FARMS: VELDENVLEI DROP OFF AND LOAD, GROENDENNE DROP OFF AND LOAD KOLFONTEIN DROP OFF AND LOAD RABERSDAL & GOEIEHOEK FARM DROP OFF AND LOAD, BLOEMENDAL DROP OFF AND LOAD, RUSOORD KRUGER DROP OFF AND LOAD & BALTON DROP OFF AND LOAD AND RETURN BACK THE SAME ROUTE TO THREE RIVERS SQUARE TAXI RANK DROP OFF AND LOAD BACK TO VEREENIGING TAXIDO JUNCTION TAXI RANK PLATFORM 45 & 46
- 7.1.1.1 SHARPVILLE (VUKA TAXI RANK) (Origin), VANDERBIJLPARK CIVIC CENTRE TAXI RANK (Destination) GPSDMSVVTA1301(10011010011T00050940)FROM SHARPEVILLE (VUKA TAXI RANK) LOAD TURN RIGHT INTO DUBULA DRIVE DROP OFF AND LOAD TURN LEFT INTO NHLAPO STREET DROP OFF AND LOAD TURN RIGHT INTO ZWANE STREET DROP OFF AND LOAD TURN LEFT INTO HULWANA STREET ALONG THE ROUTE DROP OFF AND LOAD TURN RIGHT INTO MAREKA STREET DROP OFF AND LOAD TURN RIGHT INTO RAMOKHOASE STREET ALONG THE ROUTE DROP OFF AND LOAD TURN LEFT INTO DUBULA DRIVE DROP OFF AND LOAD TURN RIGHT INTO ASCOT ROAD DROP OFF AND LOAD TURN RIGHT INTO DUBULA DRIVE DROP OFF AND LOAD TURN LEFT INTO ANDRIES POTGIETER STREET TURN RIGHT INTO COLONEL GORDON STREET TURN LEFT INTO VAAL UNIVERSITY OF TECHNOLOGY TAXI RANK DROP-OFF AND LOAD TURN RIGHT INTO COLONEL GORDON STREET TURN LEFT INTO ANDRIES POTGIETER STREET TURN LEFT INTO PLAYFAIR BLVD / EDISON BLVD DROP OFF AND LOAD TURN RIGHT INTO LIVINGSTONE BLVD DROP OFF AND LOAD TURN LEFT INTO HANS STRIJDOM STREET DROP-OFF AND LOAD AT VANDERBIJLPARK CIVIC CENTRE TAXI RANK TURN LEFT INTO GENERAL SMUTS STREET PROCEED TO PLAYFAIR BLVD/EDISON BLVD AND BACK THE SAME ROUTE TO SHARPEVILLE VUKA TAXI RANK.
- 7.1.1.1 SHARPVILLE (VUKA TAXI RANK) (Origin), VANDERBIJLPARK CIVIC CENTRE TAXI RANK (Destination) GPSDMSVVTA1301A(1001I01001IT00050941)FROM SHARPEVILLE (VUKA TAXI RANK) LOAD TURN RIGHT INTO
  DUBULA DRIVE DROP OFF AND LOAD TURN LEFT INTO NHLAPO STREET DROP OFF AND LOAD TURN RIGHT
  INTO ZWANE STREET DROP OFF AND LOAD TURN LEFT INTO HULWANA STREET ALONG THE ROUTE DROP
  OFF AND LOAD TURN RIGHT INTO MAREKA STREET DROP OFF AND LOAD TURN RIGHT INTO RAMOKHOASE
  STREET ALONG THE ROUTE DROP OFF AND LOAD TURN RIGHT INTO SEEISO STREET ALONG THE ROUTE
  DROP OFF AND LOAD TURN LEFT INTO DUBULA DRIVE DROP OFF AND LOAD TURN RIGHT INTO ASCOT ROAD

DROP OFF AND LOAD AT PICK 'N PAY PROCEED TO ASCOT ROAD TURN RIGHT INTO HENDRIK VAN ECK DROP OFF AND LOAD AT NORTH WEST UNIVERSITY VAAL CAMPUS PROCEED ON HENDRIK VAN ECK BLVD. TURN RIGHT INTO FRIKKIE MEYER BLVD DROP OFF AND LOAD TURN LEFT INTO ROSSINI BLVD CORNER ROSSINI & R42 DROP OFF AND LOAD TURN RIGHT INTO BARRAGE ROAD (R42) TURN LEFT INTO FRIKKIE MEYER BLVD DROP OFF AND LOAD TURN RIGHT INTO JAN VAN RIEBEECK BLVD.TURN LEFT INTO D.F.MALAN STREET DROP OFF AND LOAD TURN RIGHT INTO KLASIE HAVENGA STREET TURN RIGHT INTO HANS STRIJDOM STREET DROP-OFF AND LOAD AT VANDERBIJLPARK CIVIC CENTRE TAXI RANK AND RETURN BACK THE SAME ROUTE TO SHARPEVILLE VUKA TAXI RANK.

- 7.1.1.1 SHARPVILLE (VUKA TAXI RANK) (Origin), Arcon Park Taxi Rank (Arcon Park (Lee & Arum) (3) 14h00) (Destination) GPSDMSVVTA1302(1001I010002H00050942)FROM SHARPEVILLE VUKA TAXI RANK LOAD TURN LEFT INTO DUBULA DRIVE JOIN SEEISO STREET ALONG THE ROUTE DROP OFF AND LOAD JOIN LAGER STREET TURN RIGHT INTO BOY-LOUW ROAD TURN LEFT INTO R59 PROCEED TO OFF-RAMP ON TO VAN RIEBEECK ROAD TURN RIGHT INTO VAN RIEBEECK STREET PROCEED AND JOIN LEEUKUIL TURN LEFT INTO CASSINO STREET DROP OFF AND LOAD AT KOPANONG HOSPITAL U-TURN AND RETURN BACK TO LEEUKUIL CROSS R82 JOHANNESBURG ROAD AND JOIN RING ROAD TURN LEFT INTO ARCON PARK CHERCKERS TEMPORARY ALLOCATED TAXI RANK DROP OFF AND LOAD AND RETURN BACK THE SAME ROUTE TO SHARPEVILLE VUKA TAXI RANK.
- 7.1.1.2 SHARPVILLE (VUKA TAXI RANK) (Origin), Arcon Park Taxi Rank (Arcon Park (Lee & Arum) (3) 14h00) (Destination) GPSDMSVVTA1302A(1001I010002H00050943)FROM SHARPEVILLE VUKA TAXI RANK LOAD TURN LEFT INTO DUBULA DRIVE JOIN SEEISO STREET ALONG THE ROUTE DROP OFF AND LOAD JOIN LAGER STREET TURN RIGHT INTO BOY-LOUW ROAD AT GENERAL SMUTS HIGH SCHOOL DROP OFF AND LOAD TURN LEFT INTO VAN RIEBEECK ALONG THE ROUTE DROP OFF AND LOAD TURN LEFT INTO GENERAL SMUTS ROAD ALONG THE ROUTE DROP OFF AND LOAD TURN LEFT INTO EISENHOWER STREET DROP OFF AND LOAD U-TURN JOIN SPRINGBOK STREET INTO SENATOR ROOD AVENUE DROP OFF AND JOIN CASSIONO STREET AT KOPANONG HOSPITAL DROP OFF AND LOAD PROCEED AND TURN RIGHT INTO LEEUKUIL CROSS R82 JOHANNESBURG ROAD AND JOIN RING ROAD TURN LEFT INTO ARCON PARK CHERCKERS TEMPORARY ALLOCATED TAXI RANK DROP OFF PROCEED TO LEE AVENUE DROP OFF AND LOAD RIGHT INTO ZEA ROAD AND PROCEED TO DAVE NURSE DROP OFF AND LOAD TURN LEFT TO HERBY TAILOR STREET TURN LEFT INTO BENNIE OSLER BACK TO CHERCKERS TEMPORARY ALLOCATED TAXI RANK LOAD AND RETURN BACK THE SAME ROUTE TO SHARPEVILLE VUKA TAXI RANK.
- 7.1.1.2 SHARPVILLE (VUKA TAXI RANK) (Origin), STEEL (Steelpark) (Destination) GPSDMSVVTA1303(10011010011000050944)FROM SHARPEVILLE VUKA TAXI RANK LOAD TURN LEFT INTO DUBULA DRIVE JOIN SEEISO STREET ALONG THE ROUTE DROP OFF AND LOAD JOIN LAGER STREET TURN RIGHT INTO BOY-LOUW ROAD AT GENERAL SMUTS HIGH SCHOOL DROP OFF AND LOAD TURN LEFT INTO VAN RIEBEECK ALONG THE ROUTE DROP OFF AND LOAD CROSS R82 JOHANNESBURG ROAD AND JOIN SCHONLAND STREET DROP OFF AND LOAD PROCEED DROP OFF AND LOAD ALONG THE ROUTE TURN LEFT INTO FARRADAY STREET DROP OFF AND LOAD TURN RIGHT INTO R82 JOHANNESBURG ROAD AND TURN RIGHT INTO LEEUWENHOEK AND TURN LEFT INTO BESSEMER STREET ALONG THE ROUTE DROP OFF AND LOAD RETURN BACK THE SAME ROUTE TO R82 JOHANNESBURG ROAD TURN RIGHT TURN RIGHT INTO HOUTKOP WEG ALONG THE ROUTE DROP OFF AND LOAD UP UNTIL USCOR TEMPORARY ALLOCATED TAXI RANK RETURN BACK THE SAME ROUTE SHARPEVILLE VUKA TAXI RANK.
- 7.1.1.2 SHARPVILLE (VUKA TAXI RANK) (Origin), Vaal Technikon Taxi Rank (Vaal Triangle Technikon) (Destination) GPSDMSVVTA1304(1001l01000X800050945)FROM SHARPEVILLE (VUKA TAXI RANK) LOAD TURN RIGHT INTO DUBULA DRIVE DROP OFF AND LOAD TURN LEFT INTO NHLAPO STREET DROP OFF AND LOAD TURN RIGHT INTO ZWANE STREET DROP OFF AND LOAD TURN LEFT INTO HULWANA STREET ALONG THE ROUTE DROP OFF AND LOAD TURN RIGHT INTO RAMOKHOASE STREET ALONG THE ROUTE DROP OFF AND LOAD TURN RIGHT INTO SEEISO STREET ALONG THE ROUTE DROP OFF AND LOAD TURN LEFT INTO DUBULA DRIVE DROP OFF AND LOAD TURN RIGHT INTO ASCOT ROAD DROP OFF AND LOAD TURN RIGHT INTO BARRAGE ROAD (R42) DROP OFF AND LOAD TURN LEFT INTO ANDRIES POTGIETER STREET TURN RIGHT INTO COLONEL GORDON STREET TURN LEFT INTO VANDERBIJLPARK VAAL UNIVERSITY OF TECHNOLOGY TAXI RANK DROP-OFF AND LOAD RETURN BACK THE SAME ROUTE TO SHARPEVILLE VUKA TAXI RANK.
- 7.1.1.2 SHARPVILLE (VUKA TAXI RANK) (Origin), VEREENIGING TAXIDO JUCTION TAXI RANK (Destination) GPSDMSVVTA1305(1001l01001l300050949)FROM SHARPEVILLE (VUKA TAXI RANK) LOAD TURN RIGHT INTO
  DUBULA DRIVE ALONG THE ROUTE DROP OFF AND LOAD TURN LEFT INTO NHLAPO STREET DROP OFF AND
  LOAD TURN LEFT INTO ZWANE STREET DROP OFF AND LOAD TURN RIGHT PASS CLINIC, POLICE STATION,
  POST OFFICE, PRECINCT, SHOPPING CENTRE AND LIBRARY DROP OFF AND LOAD TURN RIGHT INTO SEEISO
  STREET ALONG THE ROUTE DROP OFF AND LOAD TURN LEFT INTO LAGER STREET TURN RIGHT INTO BOY

LOUW ROAD PROCEED, AT CORNER BEACONSFIELD AVENUE & VAN RIEBEECK DROP OFF AND LOAD ALONG BEACONSFIELD AVENUE DROP OFF AND LOAD AT CORNER BOTHA STREET & LESLEY AVENUE VOORTREKKER STREET PROCEED TO TAXIDO JUNCTION TAXI RANK DROP OFF AND LOAD AND RETURN BACK BY TURNING RIGHT INTO SENATOR MARKS AVENUE TURN RIGHT INTO BOTHA STREET TURN LEFT INTO BEACONSFIELD AVENUE RETURN BACK THE SAME ROUTE UPTO SEEISO STREET TURN RIGHT INTO SETLHATLHOLE STREET DROP OFF AND LOAD TURN RIGHT INTO KHABASHEANE STREET DROP OFF AND LOAD TURN LEFT INTO HULWANA STREET DROP OFF AND LOAD TURN LEFT INTO NHLAPO STREET DROP OFF AND LOAD TURN RIGHT INTO DUBULA DRIVE DROP OFF AND LOAD AND TURN LEFT INTO SHARPEVILLE VUKA TAXI RANK DROP OFF AND LOAD.

- 7.1.1.2 SHARPVILLE (VUKA TAXI RANK) (Origin), VEREENIGING TAXIDO JUCTION TAXI RANK (Destination) GPSDMSVVTA1305A(1001I0101I300050951)FROM SHARPEVILLE STADIUM TEMPORARY ALLOCATED TAXI RANK LOAD JOIN MAREKA STREET DROP OFF AND LOAD TURN RIGHT INTO RAMOKHOASE STREET ALONG THE ROUTE DROP OFF AND LOAD TURN LEFT INTO SEEISO STREET DROP OFF AND LOAD TURN LEFT INTO LAGER STREET TURN RIGHT INTO BOY LOUW ROAD PROCEED, AT CORNER BEACONSFIELD AVENUE & VAN RIEBEECK DROP OFF AND LOAD ALONG BEACONSFIELD AVENUE DROP OFF AND LOAD AT CORNER BOTHA STREET & LESLEY AVENUE VOORTREKKER STREET PROCEED TO TAXIDO JUNCTION TAXI RANK DROP OFF AND LOAD AND RETURN BACK BY TURNING RIGHT INTO SENATOR MARKS AVENUE TURN RIGHT INTO BOTHA STREET TURN LEFT INTO BEACONSFIELD AVENUE RETURN BACK THE SAME ROUTE UPTO SHARPEVILLE STADIUM TEMPORARY ALLOCATED TAXI RANK.
- 7.1.1.2 SHARPVILLE (VUKA TAXI RANK) (Origin), VEREENIGING TAXIDO JUCTION TAXI RANK (Destination) GPSDMSVVTA1305A1(1001I01001I300050952)FROM SHARPEVILLE (VUKA TAXI RANK) LOAD TURN LEFT INTO DUBULA DRIVE DROP OFF AND LOAD JOIN SEEISO STREET ALONG THE ROUTE DROP OFF AND LOAD TURN LEFT INTO LAGER STREET TURN RIGHT INTO BOY LOUW ROAD PROCEED, AT CORNER BEACONSFIELD AVENUE & VAN RIEBEECK DROP OFF AND LOAD ALONG BEACONSFIELD AVENUE DROP OFF AND LOAD AT CORNER BOTHA STREET & LESLEY AVENUE VOORTREKKER STREET PROCEED TO TAXIDO JUNCTION TAXI RANK DROP OFF AND LOAD AND RETURN BACK BY TURNING RIGHT INTO SENATOR MARKS AVENUE TURN RIGHT INTO BOTHA STREET TURN LEFT INTO BEACONSFIELD AVENUE RETURN BACK THE SAME ROUTE UPTO SHARPEVILLE VUKA TAXI RANK.
- 1) AOGPGP0117931 2) MF RAMARUMO 5303095571082

3) PO BOX1147, RANDBURG, RANDBURG, 2090

0

6)

4) not available New OL

5) 1 x 15 (Seating)

Gazette Number: GPGWR165 (02 Oct 2015)

- 7.1.) Proposed List of Routes
- 7.1.1.) Charter service
- 7.1.1.1. Johannesburg Other (Johannesburg South) (Origin), Johannesburg Other (Johannesburg South) (Destination) -GPBRCCHARTER(12059J12059J00204008)The conveyance: Charter type service.

National Route code:

Board route code:

Destination: To points with a common destination within the boundaries of the Republic of South Africa and back to points within the province of Gauteng.

Origin: From points situated within the Province of Gauteng.

Description: Trips must be between points situated within the Province of Gauteng to points with a common destination within the boundaries of the Republic of South Africa and transporting the same group back to the starting points within the Province of Gauteng.

Time Tables: Pre-arranged trips.

Service conditions imposed by the :

- 1. This operating license is subject to all relevant provisions of the National Land Transport Act 05 of 2009, the National Land Transport Regulations of 2009, the Regulations of Gauteng Public Transport Regulatory Entity of 2011, National Road Traffic Act 93 of 1996, Regulations in terms of the National Road Traffic Act, 1996 and all the by-laws relevant to the local authority within the applicant's area of operation.
- 2. A valid certificate of fitness (COF) must be submitted to the Gauteng Provincial Regulatory Entity on an annual basis, that is, one year from the date of issue.
- 3. The vehicle that was approved for the operations shall not be altered without the approval of the Gauteng Provincial Regulatory Entity.
- 4. The distinguishing mark issued with the operating licence must be displayed on the vehicle at all times in the manner prescribed.
- 5. This service is for the conveyance of groups of passengers on pre-arranged trips including special events with a chauffer driven vehicle.
- 6. A "special event" means a cultural, marriage, funerals, religious, sporting (supporters or participants), recreational event, or any entertainment, conference, exhibition or show, which is to occur or be held on a specific day or a number of

75

specific consecutive days at a predetermined venue or venues. 7. The vehicle must be marked in the prescribed manner.

- 8. In the case of a long distance service the holder must keep in the vehicle a complete passenger list as prescribed, namely, name of passenger, contact person, contact number and address.

  9. The authority and conditions contained herein may be reviewed at any time.

  NOTE: THESE CONDITIONS MUST BE DISPLAYED WITHIN THE VEHICLE AT ALL TIMES.

### **JOHANNESBURG**

Address to which representations must be submitted: The Secretary, Local Road Transportation Board, Private Bag X12, Johannesburg, 2000, and the respective applicant.

Adres waarheen vertoë gerig moet word: Die Sekretaris, Plaaslike Padvervoerraad, Privaat Sak X12, Johannesburg, 2000, en die betrokke applikant.

Full particulars in respect of each application are open to inspection at the Local Road Transportation Board's office.

Volle besonderhede ten opsigte van elke aansoek lê ter insae by die Plaaslike Padvervoerraad se kantoor.

6)

# GPGWR167

- 1) AOGPGP0117431 2) S.S MLANGENI 4612275355087 8
- 3) 2088 THABETHE STR, MOHLAKENG, RANDFONTEIN, 1756 RANDFONTEIN TAXI OWNERS ASSOCIATION
- 4) not available New OL 5) 1 x 15 (Seating)

Gazette Number: GPGWR167 (06 Oct 2015)

- 7.1.) Proposed List of Routes
- 7.1.1.) Minibus taxi-type service
- 7.1.1.1. RANDFONTEIN MAIN TAXI RANK (Origin), Taung Taxi Rank (Destination) GPWRDM(RATOA)1615 INP(1001H76000RK10193384)FROM RANDFONTEIN MAIN TAXI RANK LOAD, TURN RIGHT INTO STATION STREET, PROCEED AND TURN LEFT INTO SECOND STREET, TURN RIGHT INTO FEDLER STREET, TURN RIGHT INTO MERCEDES ROAD, PROCEED AND TURN RIGHT INTO R559,PROCEED AND PASS FINSBURY, PROCEED STRAIGHT AND PASS VLEIKOP,PROCEED STRAIGHT AND PASS CARLETONVILLE,PASS WELFONTEIN,PROCEED STRAIGHT INTO R501, PROCEED AN DPASS BOSKOP,PROCEED AINTO KERK STREET,TURN RIGHT INTO VANDERT WALT STREET, TURN LEFT INTO KRUGER STRREET ,TURN RIGHT INTO POTGIETER STREET, PROCEED INTO N12,PROCEED AND PASS STLLFONTEIN,PROCEED INTO JOE SLOVO, PROCEED STRAIGHT INTO R29 INTO WOLMARANSTAD,PROCEED AINOT BARDEN STREET, PROCEED AND TURN RIGHT INTO KRUGER STREET PROCEED INTO R504,TO SCHWEIZERENEK,PPROCEES AND ENTER INTO SSCHWEIZER STREET,TIURN LEFT INTO OLIVIE3R STREET,PROCEED AND TURN RIGHT INTO R506 TO CHRISTIA,PROCEED STRAIGHT AND TUTRN RIGHT INTO MATSHENG ROAD R 372,PROCFEED AND PASS MATSHING, PASS MANTHE,TAUNG COMMUNITY HALL PROCEED STRAIGHT INTO TAUNG MAIN TAXI RANK DROP OFF AND LOAD.

RETURN BACK SAME ROUTE.

- 7.1.1.2. RANDFONTEIN MAIN TAXI RANK (Origin), Vryburg Town Rank(Vryburg) (Destination) GPWRDM(RATOA)1616 INP(1001H76000Z510193383)FROM RANDFONTEIN MAIN TAXI RANK LOAD, TURN RIGHT INTO STATION STREET, TURN LEFT INTO SUTHERLAND STREET, TURN LEFT INTO POLLOCK STREET, PROCEED STRAIGHT INTO 6TH STREET,PROCEED INTO LAZAAR STREET, PROCEED AND TURN RIGHT INTOM POTTER STTREET,PROCEED STRAIGHT INTO R41,ELANGSVLEI,PROCEED STRAIGHT UNTIL BRANDVLEI FOURWAY STOP TURN LEFT INTO N14, PROCEED UNTIL VENTERDORP FOURWAYSTOP, PROCEED STRAIGHT INTO COLLEN . TURN LEFT INTO BESIESVLEI PASS SUNNYSHOF,GENERAL STREET INTO DELAREYVLLE,PROCEED AND TURN RIGHT INTO N14,PROCED AND TURN RIGHT INTO MARKET STREE, TURN LEFT INTO MOLOPO STREET, TURN RIGHT INTO VRYBURG MAIN TAXI RANK DROP OFF AND LOAD.
- 7.1.1.3. RANDFONTEIN MAIN TAXI RANK (Origin), Delareyville Taxi Rank(Delareyville) (Destination) GPWRDM(RATOA 1617 INP(1001H76000YW10193388)FROM RANDFONTEIN MAIN TAXI RANK LOAD, TURN RIGHT INTO STATION STREET, TURN LEFT INTO SUTHERLAND STREET, TURN LEFT INTO POLLOCK STREET, PROCEED STRAIGHT INTO 6TH STREET, PROCEED INTO LAZAAR STREET, PROCEED AND TURN RIGHT INTOM POTTER STTREET, PROCEED STRAIGHT INTO R41, ELANGSVLEI, PROCEED STRAIGHT UNTIL BRANDVLEI FOURWAY STOP TURN LEFT INTO N14, PROCEED UNTIL VENTERDORP FOURWAYSTOP, PROCEED STRAIGHT INTO COLLEN . TURN LEFT INTO BESIESVLEI PASS SUNNYSHOF, GENERAL STREET INTO DELAREYVLLE, PROCEED AND TURN RIGHT INTO DUTOIT STREET, TURN LEFT INTO VENTER STREET AMND TURN RIGHT INTO DELAREYVILLE TAXI RANKDROP OFF AND LOAD.
- 7.1.1.4. RANDFONTEIN MAIN TAXI RANK (Origin), Mafikeng Taxi Rank (Destination) GPWRDM(RATOA) 1621 INP(1001H76000YX10193387)FROM RANDFONTEIN MAIN TAXI RANK LOAD, TURN RIGHT INTO STATION STREET, TURN LEFT INTO SUTHERLAND STREET, TURN LEFT INTO POLLOCK STREET, PROCEED STRAIGHT INTO 6TH STREET, PROCEED INTO LAZAAR STREET, PROCEED AND TURN RIGHT INTOM POTTER STTREET, PROCEED STRAIGHT INTO R41, ELANGSVLEI, PROCEED STRAIGHT UNTIL BRANDVLEI FOURWAY STOP TURN LEFT INTO N14, PROCEED UNTIL VENTERDORP FOURWAYSTOP PROCEED STRAIGHT INTO VENTERSDORP, PASS COLLIGNY, TURN LEFT INTO DE LANGE, TURN RIGHT INTO BUITE STREET, PROCEED AN DTURN LEFT INTO N14, PROCEED STRAIGHT INTO NELSON MANDEL ADRIVE, TURN LEFT INTO AOCHASRD STREET, PROCEED STRAIGHT INTO MAFIKENG MAIN TAXI RANK.

RETURN BACK SAME ROUTE.

7.1.1.5. RANDFONTEIN MAIN TAXI RANK (Origin), Klerksdorp Taxi Rank(Klerksdorp) (Destination) - GPWRDM(RATOA)1607 INP(1001H76000XZ10193386)FROM RANDFONTEIN MAIN TAXI RANK LOAD, TURN RIGHT INTO STATION STREET, PROCEED AND TURN LEFT INTO SECOND STREET, TURN RIGHT INTO FEDLER STREET, TURN RIGHT INTO MERCEDES ROAD, PROCEED AND TURN RIGHT INTO R559,PROCEED AND PASS FINSBURY, PROCEED STRAIGHT AND PASS VLEIKOP,PROCEED STRAIGHT AND PASS CARLETONVILLE,PASS WELFONTEIN,PROCEED STRAIGHT INTO R501, PROCEED AND PASS BOSKOP,PROCEED INTO KERK STREET,TURN RIGHT INTO VANDER WALT STREET, TURN LEFT INTO KRUGER STRREET,TURN RIGHT INTO POTGIETER STREET, PROCEED INTO N12,PROCEED AND PASS STLLFONTEIN,PROCEED INTO JOE SLOVO,TURN LEFT INTO DESMOND TUTU DRIVE,AND TURN LEFT INTO KLERKSFORP MAIN TAXI RANK.

RETURN BACK SAME ROUTE.

7.1.1.6. RANDFONTEIN MAIN TAXI RANK (Origin), Rustenburg Taxi Rank(Rustenburg) (Destination) - GPWRDM(RATOA)1614 INP(1001H76000YJ10193385)FROM RANDFONTEIN MAIN TAXI RANK LOAD, TURN RIGHT INTO STATION STREET, TURN LEFT INTO SUTHERLAND STREET, TURN LEFT INTO POLLOCK STREET, PROCEED STRAIGHT INTO 6TH STREET, PROCEED INTO LAZAAR STREET, PROCEED AND TURN RIGHT INTO POTTER STREET, PROCEED STRAIGHT INTO R41, ELANGSVLEI, PROCEED STRAIGHT UNTIL BRANDVLEI FOURWAY STOP, PROCEED STRAIGHT AND PASS GOLDEN HARVEST, PROCEED AND TURN LEFT TO R24, PROCEED TO TARLTON, PASS MAGALIESBURG VIA MANHARRAND, PROCEED ON R24, TURN LEFT INTO VAN STADEN STREET, PROCEED AND TURN RIGHT INTO PLEIN STREET, PROCEED AND TURN LEFT INTO TO RUSTENBURG MAIN TAXI RANK, DROP OFF AND LOAD AND RETURN BACK SAME ROUTE.

1) AOGPGP0117907 2) K.J MAWETSA 5010125410088

4) LGPGP0110708 Amendment of Route

6)

3) 435 LEMBEDE STR, MOHLAKENG, RANDFONTEIN, 1759 RANDFONTEIN TAXI OWNERS ASSOCIATION

5) 1 x 13 (Seating)

Gazette Number: GPGWR167 (06 Oct 2015)

- 7.1.) Proposed List of Routes
- 7.1.1.) Minibus taxi-type service
- 7.1.1.1. MOHLAKENG MAIN TAXI RANK (@ Four Square shopping complex) (Origin), RANDFONTEIN STATION MAIN TAXI RANK (and Village Street Taxi Rank) (Destination) - GPWRDMRATOA1601(1001FZ1001G000050240)FROM MOHLAKENG FOUR SQUARE MAIN TAXI RANK, LOAD, TURN LEFT INTO RALERATA STREET AND PROCEED THROUGH RALERATA STREET AND TURN LEFT INTO R559, AT 4-WAY STOP TURN RIGHT INTO R28, TURN RIGHT INTO FIRST STREET, PROCEED AND TURN LEFT INTO FEDLER STREET, TURN LEFT INTO RANDFONTEIN STATION MAIN TAXI RANK, DROP OFF AND LOAD. RETURN SAME ROUTE

ALTERNATIVELY AFTER R28, PROCEED AND TURN LEFT INTO SECOND STREET, TURN RIGHT INTO VILLAGE STREET, DROP OFF AND LOAD AT VILLAGE TAXI RANK, PROCEED AND TURN LEFT INTO SUTHERLAND STREET, PROCEED AND TURN RIGHT INTO FEDLER STREET AND TURN LEFT INTO THE RANDFONTEIN STATION MAIN TAXI RANK, DROP OFF AND LOAD.

AND RETURN BACK ON THE SAME ROUTE.

- 7.2.) Current List of Routes
- 7.2.1.) Minibus taxi-type service
- 7.2.1.1. MOHLAKENG MAIN TAXI RANK (@ Four Square shopping complex) (Origin), RANDFONTEIN STATION MAIN TAXI RANK (and Village Street Taxi Rank) (Destination) - GPWRDMRATOA1601(1001FZ1001G000050240)FROM MOHLAKENG FOUR SQUARE MAIN TAXI RANK, LOAD, TURN LEFT INTO RALERATA STREET AND PROCEED THROUGH RALERATA STREET AND TURN LEFT INTO R559, AT 4-WAY STOP TURN RIGHT INTO R28, TURN RIGHT INTO FIRST STREET, PROCEED AND TURN LEFT INTO FEDLER STREET, TURN LEFT INTO RANDFONTEIN STATION MAIN TAXI RANK, DROP OFF AND LOAD. RETURN SAME ROUTE

ALTERNATIVELY AFTER R28, PROCEED AND TURN LEFT INTO SECOND STREET, TURN RIGHT INTO VILLAGE STREET, DROP OFF AND LOAD AT VILLAGE TAXI RANK, PROCEED AND TURN LEFT INTO SUTHERLAND STREET, PROCEED AND TURN RIGHT INTO FEDLER STREET AND TURN LEFT INTO THE RANDFONTEIN STATION MAIN TAXI RANK, DROP OFF AND LOAD.

AND RETURN BACK ON THE SAME ROUTE.

1) AOGPGP0117914 2) DS MANOTO 7301220379080 8

4) not available New OL

3) PO BOX 29, SHARPVILLE, SEDIBENG, 1928 Sharpeville Vereeniging Vanderbijlpark Taxi Association

5) 1 x 14 (Seating)

Gazette Number: GPGWR167 (06 Oct 2015)

7.1.) Proposed List of Routes

- 7.1.1.) Minibus taxi-type service
- 7.1.1.1. Tshepiso Taxi Rank (Tshepiso) (Origin), POWERVILLE TONY TAKE AWAYS TEMPORARY ALLOCATED TAXI RANK

(Destination) - GPSDMSVVTA1316A1(10001O1001I700051510)FROM TSHEPISO TEMPORARY ALLOCATED TAXI RANK LOAD TURN LEFT INTO GORVEN MBEKI ROAD ALONG THE ROUTE DROP OFF AND LOAD TURN RIGHT INTO ANDRIES POTGIETER STREET ALONG THE ROUTE DROP OFF AND LOAD JOIN GAVENDISH STREET DROP OFF AND LOAD TURN RIGHT INTO BOY LOUW ROAD AT CORNER LAGER STREET AND BOY LOUW ROAD DROP OFF TURN RIGHT INTO LAGER STREET TURN LEFT INTO COLENSO STREET DROP OFF AND LOAD TURN LEFT INTO KELVIN STREET DROP OFF AND LOAD TURN RIGHT INTO ROSHERVILLE STREET DROP OFF AND LOAD UP TO POWERVILLE TONY TAKE AWAYS TEMPORARY ALLOCATED TAXI RANK DROP-OFF AND LOAD AND RETURN BACK THE SAME ROUTE TO TSHEPISO TEMPORARY ALLOCATED TAXI RANK.

- 7.1.1.2. Tshepiso Taxi Rank (Tshepiso) (Origin), VEREENIGING TAXIDO JUCTION TAXI RANK (Destination) GPSDMSVVTA1314A1(10001O101011300051509)FROM TSHEPISO TEMPORARY ALLOCATED TAXI RANK LOAD TURN LEFT INTO GORVEN MBEKI ROAD ALONG THE ROUTE DROP OFF AND LOAD TURN RIGHT INTO ANDRIES POTGIETER STREET ALONG THE ROUTE DROP OFF AND LOAD JOIN GAVENDISH STREET DROP OFF AND LOAD TURN RIGHT INTO BOY LOUW ROAD AT CORNER LAGER STREET AND BOY LOUW ROAD DROP OFF AND LOAD JOIN BEACONSFIELD AVENUE AT CORNER BEACONSFIELD AVENUE & VAN RIEBEECK DROP OFF AND LOAD ALONG BEACONSFIELD AVENUE DROP OFF AND LOAD AT CORNER BOTHA STREET & BEACONSFIELD DROP OFF AND LOAD TO TAXIDO JUNCTION TAXI RANK DROP OFF AND LOAD AND RETURN BACK BY TURNING RIGHT INTO SENATOR MARKS AVENUE TURN RIGHT INTO BOTHA STREET TURN LEFT INTO BEACONSFIELD AVENUE RETURN BACK THE SAME ROUTE TO TSHEPISO TEMPORARY ALLOCATED TAXI RANK.
- 7.1.1.3. Tshepiso Taxi Rank (Tshepiso) (Origin), VANDERBIJLPARK CIVIC CENTRE TAXI RANK (Destination) GPSDMSVVTA1315(10001010011T00051508)FROM TSHEPISO TEMPORARY ALLOCATED TAXI RANK LOAD TURN LEFT INTO GORVEN MBEKI ROAD ALONG THE ROUTE DROP OFF AND LOAD TURN RIGHT INTO ANDRIES POTGIETER STREET ALONG THE ROUTE DROP OFF AND LOAD TURN RIGHT INTO BOY LOUW STREET PROCEED TURN LEFT INTO MAREKA STREET ALONG THE ROUTE DROP OFF AND LOAD TURN LEFT INTO ANDRIES POTGIETER STREET TURN RIGHT INTO COLONEL GORDON STREET TURN LEFT INTO VAAL UNIVERSITY OF TECHNOLOGY TAXI RANK DROP-OFF AND LOAD TURN RIGHT INTO COLONEL GORDON STREET TURN LEFT INTO ANDRIES POTGIETER STREET TURN LEFT INTO PLAYFAIR BLVD / EDISON BLVD DROP OFF AND LOAD TURN RIGHT INTO LIVINGSTONE BLVD DROP OFF AND LOAD TURN LEFT INTO HANS STRIJDOM STREET DROP-OFF AND LOAD AT VANDERBIJLPARK CIVIC CENTRE TAXI RANK TURN LEFT INTO GENERAL SMUTS STREET PROCEED TO PLAYFAIR BLVD/EDISON BLVD AND BACK THE SAME ROUTE TO TSHEPISO TEMPORARY ALLOCATED TAXI RANK.
- 7.1.1.4. Tshepiso Taxi Rank (Tshepiso) (Origin), VEREENIGING TAXIDO JUCTION TAXI RANK (Destination) GPSDMSVVTA1314(10001O1001I300051507)FROM TSHEPISO TEMPORARY ALLOCATED TAXI RANK LOAD TURN
  RIGHT INTO GORVEN MBEKI ROAD ALONG THE ROUTE DROP OFF AND LOAD TURN LEFT INTO MAREKA
  STREET ALONG THE ROUTE DROP OFF AND LOAD TURN RIGHT INTO BOY LOUW ROAD AT CORNER LAGER
  STREET AND BOY LOUW ROAD DROP OFF AND LOAD JOIN BEACONSFIELD AVENUE AT CORNER
  BEACONSFIELD AVENUE & VAN RIEBEECK DROP OFF AND LOAD ALONG BEACONSFIELD AVENUE DROP OFF
  AND LOAD AT CORNER BOTHA STREET & BEACONSFIELD DROP OFF AND LOAD LESLEY AVENUE &
  BEACONSFIELD DROP OFF AND LOAD VOORTREKKER STREET & BEACONSFIELD DROP OFF AND LOAD
  PROCEED TO TAXIDO JUNCTION TAXI RANK DROP OFF AND LOAD AND RETURN BACK BY TURNING RIGHT
  INTO SENATOR MARKS AVENUE TURN RIGHT INTO BOTHA STREET TURN LEFT INTO BEACONSFIELD AVENUE
  RETURN BACK THE SAME ROUTE TO TSHEPISO TEMPORARY ALLOCATED TAXI RANK.
- 7.1.1.5. Tshepiso Taxi Rank (Tshepiso) (Origin), POWERVILLE TONY TAKE AWAYS TEMPORARY ALLOCATED TAXI RANK (Destination) GPSDMSVVTA1316(10001010101010151506)FROM TSHEPISO TEMPORARY ALLOCATED TAXI RANK LOAD TURN RIGHT INTO GORVEN MBEKI ROAD ALONG THE ROUTE DROP OFF AND LOAD TURN LEFT INTO MAREKA STREET ALONG THE ROUTE DROP OFF AND LOAD TURN RIGHT INTO BOY LOUW ROAD AT CORNER LAGER STREET AND BOY LOUW ROAD DROP OFF AND LOAD TURN LEFT INTO LAGER STREET TURN LEFT INTO COLENSO STREET DROP OFF AND LOAD TURN LEFT INTO KELVIN STREET DROP OFF AND LOAD TURN RIGHT INTO ROSHERVILLE STREET DROP OFF AND LOAD UP TO POWERVILLE TONY TAKE AWAYS TEMPORARY ALLOCATED TAXI RANK DROP-OFF AND LOAD AND RETURN BACK THE SAME ROUTE TO TSHEPISO TEMPORARY ALLOCATED TAXI RANK.
- 7.1.1.6. VEREENIGING TAXIDO JUCTION TAXI RANK (Origin), THREE RIVERS SQUARE TAXI RANK (Destination) GPSDMSVVTA1311(10011310011Q00051503)FROM VEREENIGING TAXIDO JUNCTION TAXI RANK PLATFORM 45 &
  46 LOAD TURN LEFT INTO UNION STREET TURN LEFT INTO VICTORIA STREET TURN LEFT INTO MARIO MILANI
  STREET DROP OFF AND LOAD PROCEED AND JOIN GENERAL HERTZOG STREET DROP OFF AND LOAD
  CORNER NILE & G.HERTZOG DROP OFF AND LOAD PROCEED TURN RIGHT INTO MARIBOU ROAD DROP OFF
  AND LOAD JOIN VILLIERS ROAD DROP OFF AND LOAD PROCEED AND TURN RIGHT INTO HEIDELBERG ROAD
  R54 ALONG THE ROUTE DROP OFF AND LOAD AT THE FOLLOWING FARMS: VELDENVLEI DROP OFF AND
  LOAD, GROENDENNE DROP OFF AND LOAD KOLFONTEIN DROP OFF AND LOAD RABERSDAL & GOEIEHOEK
  FARM DROP OFF AND LOAD, BLOEMENDAL DROP OFF AND LOAD, RUSOORD KRUGER DROP OFF AND LOAD
  & BALTON DROP OFF AND LOAD AND RETURN BACK THE SAME ROUTE TO THREE RIVERS SQUARE TAXI
  RANK DROP OFF AND LOAD BACK TO VEREENIGING TAXIDO JUNCTION TAXI RANK PLATFORM 45 & 46.

- 7.1.1.7. VEREENING TAXIDO JUNCTION TAXI RANK (PLATFORM 47, 48 & 49) (Origin), THREE RIVERS SQUARE TAXI RANK (Destination) GPSDMSVVTA1310(1001I21001IQ00051501)FROM VEREENIGING TAXIDO JUNCTION TAXI RANK PLATFORM 45 & 46 LOAD TURN LEFT INTO UNION STREET TURN LEFT INTO VICTORIA STREET TURN LEFT INTO MARIO MILANI STREET DROP OFF AND LOAD PROCEED AND JOIN GENERAL HERTZOG STREET DROP OFF AND LOAD CORNER NILE & G.HERTZOG DROP OFF AND LOAD PROCEED TURN RIGHT INTO MARIBOU ROAD DROP OFF AND LOAD JOIN VILLIERS ROAD DROP OFF AND LOAD AT UITVLUGT PROCEED JOIN BALFOUR ROAD DROP OFF AND LOAD PROCEED TO BLESBOK SPRUIT DROP OFF AND LOAD, VLAKFONTEIN DROP OFF AND LOAD, PANVLEI DROP OFF AND LOAD & HARTEBEESFONTEIN DROP OFF AND LOAD RETURN BACK THE SAME ROUTE TO THREE RIVERS SQUARE TAXI RANK DROP OFF AND LOAD BACK TO VEREENIGING TAXIDO JUNCTION TAXI RANK PLATFORM 45 & 46.
- 7.1.1.8. SHARPVILLE (VUKA TAXI RANK) (Origin), RESIDENSIA TEMPORARY ALLOCATED TAXI RANK (Destination) GPEMMSVVTA1313A1(1001101001HT00051497)FROM SHARPEVILLE VUKA TAXI RANK LOAD TURN LEFT INTO DUBULA DRIVE DROP OFF AND LOAD JOIN SEEISO STREET ALONG THE ROUTE DROP OFF AND LOAD TURN LEFT INTO RAMOKHOASE STREET JOIN GOVAN MBEKI ROAD DROP OFF AND LOAD TURN RIGHT INTO ANDRIES POTGIETER STREET TURN LEFT INTO R28 PROCEED AND TURN RIGHT INTO FRIKKIE MEYER BLVD. EXTENSION JOIN MOSHOESHOE STREET DROP OFF AND LOAD ALONG THE ROAD TURN RIGHT INTO ADAMS ROAD ALONG THE ROUTE DROP OFF AND LOAD TURN RIGHT INTO UNION ROAD DROP OFF AND LOAD UNTIL TO RESIDENSIA TEMPORARY ALLOCATED TAXI RANK AND BACK THE SAME ROUTE TO SHARPEVILLE VUKA TAXI RANK
- 7.1.1.9. SHARPVILLE (VUKA TAXI RANK) (Origin), RESIDENSIA TEMPORARY ALLOCATED TAXI RANK (Destination) GPEMMSVVTA1313(1001101001HT00051496)FROM SHARPEVILLE VUKA TAXI RANK LOAD TURN LEFT INTO DUBULA DRIVE DROP OFF AND LOAD JOIN SEEISO STREET ALONG THE ROUTE DROP OFF AND LOAD TURN LEFT INTO RAMOKHOASE STREET JOIN GOVAN MBEKI ROAD DROP OFF AND LOAD TURN RIGHT INTO ANDRIES POTGIETER STREET TURN LEFT INTO R28 PROCEED AND TURN RIGHT INTO FRIKKIE MEYER BLVD. EXTENSION JOIN MOSHOESHOE STREET DROP OFF AND LOAD ALONG THE ROUTE TURN LEFT INTO ZONE 14 SHOPPING COMPLEX ALONG THE ROUTE DROP OFF AND LOAD TURN RIGHT AND TURN LEFT INTO ZONE 13 PROCEED STRAIGHT AND TURN RIGHT INTO LEROTHODI STREET PROCEED AND TURN LEFT INTO MOSHOESHOE ROAD PROCEED AND TURN RIGHT INTO WESSELS MOTA STREET PROCEED STRAIGHT AND TURN LEFT INTO VILAKAZI STREET ALONG THE ROUTE DROP OFF AND LOAD AND TURN RIGHT INTO VAN DER MERWE STREET PROCEED AND TURN LEFT INTO SEBE STREET INTO RESIDENSIA TEMPORARY ALLOCATED TAXI RANK AND BACK THE SAME ROUTE TO SHARPEVILLE VUKA TAXI RANK.
- 7.1.1.1 SHARPVILLE (VUKA TAXI RANK) (Origin), BOPHELONG SUPERMAKERT TEMPORARY ALLOCATED TAXI RANK (Destination) GPSDMSVVTA1312(1001l01001J000051495)FROM SHARPEVILLE VUKA TAXI RANK LOAD TURN LEFT INTO DUBULA DRIVE ALONG THE ROUTE DROP OFF AND LOAD JOIN SEEISO ALONG THE ROUTE DROP OFF AND LOAD TURN LEFT INTO RAMOKHOASE JOIN GORVEN MBEKI DRIVE ALONG THE ROUTE DROP OFF AND LOAD TURN LEFT INTO ANDRIES POTGIETER STREET AND TURN RIGHT INTO DELFOS STREET PROCEED STRAIGHT ALONG THE ROUTE DROP OFF AND LOAD TURN LEFT INTO NELSON MANDELA DRIVE TURN LEFT INTO CURRIE STREET INTO BOPHELONG SUPERMARKET TEMPORARY ALLOCATED TAXI RANK DROP OFF AND LOAD RETURN AND RETURN BACK THE SAME ROUTE TO SHARPEVILLE VUKA TAXI RANK.
- 7.1.1.1 SHARPVILLE (VUKA TAXI RANK) (Origin), RESIDENSIA TEMPORARY ALLOCATED TAXI RANK (Destination) GPEMMSVVTA1313A2(1001101001HT00051494)FROM SHARPEVILLE (VUKA TAXI RANK) LOAD TURN LEFT INTO DUBULA DRIVE DROP OFF AND LOAD JOIN SEEISO STREET ALONG THE ROUTE DROP OFF AND LOAD TURN LEFT INTO RAMOKHOASE STREET JOIN GOVAN MBEKI ROAD DROP OFF AND LOAD TURN RIGHT INTO ANDRIES POTGIETER STREET TURN LEFT INTO R28 PROCEED AND TURN RIGHT INTO FRIKKIE MEYER BLVD. EXTENSION JOIN MOSHOESHOE STREET DROP OFF AND LOAD ALONG THE ROUTE TURN RIGHT INTO HOUTKOP ROAD AND LEFT INTO LEBOHANG MAHATA STREET ALONG THE ROUTE AT THE FOLLOWING POINTS KWAGGASTROOM STATION DROP OFF AND LOAD, EATONSIDE STATION DROP OFF AND LOAD AND JOIN EASTERN BYPASS AT RESIDENSIA STATION DROP OFF AND LOAD ANS JOIN SEBE STREET INTO RESIDENSIA TEMPORARY ALLOCATED TAXI RANK AND BACK THE SAME ROUTE TO SHARPEVILLE VUKA TAXI RANK
- 7.1.1.1 VEREENIGING TAXIDO JUCTION TAXI RANK (Origin), THREE RIVERS SQUARE TAXI RANK (Destination) GPSDMSVVTA1309(1001I31001I000050961)FROM VEREENIGING TAXIDO JUNCTION TAXI RANK PLATFORM 45 &
  46 LOAD TURN LEFT INTO UNION STREET TURN LEFT INTO VICTORIA STREET TURN LEFT INTO MARIO
  MILANI STREET DROP OFF AND LOAD PROCEED AND JOIN GENERAL HERTZOG STREET DROP OFF AND
  LOAD CORNER NILE & G.HERTZOG DROP OFF AND LOAD PROCEED TURN RIGHT INTO MARIBOU ROAD DROP
  OFF AND LOAD JOIN VILLIERS ROAD DROP OFF AND LOAD PROCEED AND TURN RIGHT INTO HEIDELBERG
  ROAD R54 ALONG THE ROUTE DROP OFF AND LOAD AT THE FOLLOWING FARMS: VELDENVLEI DROP OFF
  AND LOAD, GROENDENNE DROP OFF AND LOAD KOLFONTEIN DROP OFF AND LOAD RABERSDAL &
  GOEIEHOEK FARM DROP OFF AND LOAD, BLOEMENDAL DROP OFF AND LOAD, RUSOORD KRUGER DROP
  OFF AND LOAD & BALTON DROP OFF AND LOAD AND RETURN BACK THE SAME ROUTE TO THREE RIVERS

SQUARE TAXI RANK DROP OFF AND LOAD BACK TO VEREENIGING TAXIDO JUNCTION TAXI RANK PLATFORM 45 & 46.

- 7.1.1.1 VEREENIGING TAXIDO JUCTION TAXI RANK (Origin), VEREENIGING MAIN TAXI RANK (Destination) GPSDMSVVTA1308(1001I31001GD00050959)FROM POWERVILLE TONY TAKE AWAYS TEMPORARY ALLOCATED
  TAXI RANK LOAD TURN LEFT INTO KARIBA STREET DROP OFF AND LOAD TURN RIGHT INTO VAN RIEBEECK
  STREET DROP OFF AND LOAD TURN RIGHT INTO LEWIS STREET DROP OFF AND LOAD TURN LEFT INTO
  VOORTREKKER STREET DROP OFF AND LOAD TURN RIGHT INTO BEACONSFIELD AVENUE DROP OFF AND
  LOAD PROCEED TO VEREENIGING TAXIDO JUNCTION TAXI RANK DROP OFF AND LOAD RETURN BACK BY
  TURNING LEFT INTO UNION STREET TURN RIGHT INTO LEWIS STREET AND BACK THE SAME ROUTE TO
  POWERVILLE TONY TAKE AWAYS TEMPORARY ALLOCATED TAXI RANKH
- 7.1.1.1 POWERVILLE TONY TAKE AWAYS TEMPORARY ALLOCATED TAXI RANK (Origin), VEREENIGING TAXIDO JUCTION TAXI RANK (Destination) GPSDMSVVTA1306A(1001I71001I300050956)FROM POWERVILLE TONY TAKE AWAYS TEMPORARY ALLOCATED TAXI RANK LOAD TURN LEFT INTO KARIBA STREET DROP OFF AND LOAD TURN RIGHT INTO VAN RIEBEECK STREET DROP OFF AND LOAD TURN LEFT INTO LEWIS STREET DROP OFF AND LOAD TURN RIGHT INTO BEACONSFIELD AVENUE DROP OFF AND LOAD PROCEED TO VEREENIGING TAXIDO JUNCTION TAXI RANK DROP OFF AND LOAD RETURN BACK BY TURNING LEFT INTO UNION STREET TURN RIGHT INTO LEWIS STREET AND BACK THE SAME ROUTE TO POWERVILLE TONY TAKE AWAYS TEMPORARY ALLOCATED TAXI RANKH
- 7.1.1.1 SHARPVILLE (VUKA TAXI RANK) (Origin), POWERVILLE TONY TAKE AWAYS TEMPORARY ALLOCATED TAXI RANK (Destination) GPSDMSVVTA1307(10011010011700050954)FROM SHARPEVILLE VUKA TAXI RANK LOAD TURN LEFT INTO DUBULA DRIVE DROP OFF AND LOAD JOIN SEEISO STREET ALONG THE ROUTE DROP OFF AND LOAD PROCEED TO COLENSO STREET DROP OFF AND LOAD TURN LEFT INTO KELVIN STREET DROP OFF AND LOAD TURN RIGHT INTO ROSHERVILLE STREET DROP OFF AND LOAD UP TO POWERVILLE TONY TAKE AWAYS TEMPORARY ALLOCATED TAXI RANK DROP-OFF AND LOAD AND RETURN BACK THE SAME ROUTE TO SHARPEVILLE VUKA TAXI RANK.
- 7.1.1.1 VEREENIGING TAXIDO JUCTION TAXI RANK (Origin), THREE RIVERS SQUARE TAXI RANK (Destination) GPSDMSVVTA1306(10011310011Q00050953)FROM VEREENIGING TAXIDO JUNCTION TAXI RANK LOAD TURN
  LEFT INTO UNION STREET TURN LEFT INTO VICTORIA STREET TURN LEFT INTO MARIO MILANI STREET DROP
  OFF AND LOAD PROCEED AND JOIN GENERAL HERTZOG STREET DROP OFF AND LOAD CORNER NILE &
  G.HERTZOG DROP OFF AND LOAD PROCEED TURN RIGHT INTO HAWTHORN DRIVE DROP OFF AND LOAD
  PROCEED AND TURN LEFT INTO FLAMINGO ROAD DROP OFF AND LOAD AT CORNER FLAMINGO ROAD &
  MARIBOU ROAD DROP OFF AND LOAD TURN LEFT INTO MARIBOU ROAD AT FOURWAYS SPAR DROP OFF AND
  LOAD TURN RIGHT INTO BLACK WOOD STREET ALONG THE ROUTE DROP OFF AND LOAD TURN RIGHT INTO
  HEFER STREET DROP OFF AND LOAD TURN LEFT INTO RISI STREET DROP OFF AND LOAD TURN LEFT
  INTO GENERAL HERTZOG DROP OFF AND LOAD TURN RIGHT INTO NILE DRIVE DROP OFF AND LOAD TURN LEFT
  INTO GENERAL HERTZOG DROP OFF AND LOAD TURN RIGHT INTO NILE DRIVE DROP OFF AND LOAD IN
  THREE RIVERS SQUARE TAXI AND RETURN BACK THE SAME ROUTE TO VEREENIGING TAXIDO JUNCTION
  TAXI RANK PLATFORM 45 & 46.
- 7.1.1.1 SHARPVILLE (VUKA TAXI RANK) (Origin), VEREENIGING TAXIDO JUCTION TAXI RANK (Destination) GPSDMSVVTA1305A1(1001I01001I300050952)FROM SHARPEVILLE (VUKA TAXI RANK) LOAD TURN LEFT INTO DUBULA DRIVE DROP OFF AND LOAD JOIN SEEISO STREET ALONG THE ROUTE DROP OFF AND LOAD TURN LEFT INTO LAGER STREET TURN RIGHT INTO BOY LOUW ROAD PROCEED, AT CORNER BEACONSFIELD AVENUE & VAN RIEBEECK DROP OFF AND LOAD ALONG BEACONSFIELD AVENUE DROP OFF AND LOAD AT CORNER BOTHA STREET & LESLEY AVENUE VOORTREKKER STREET PROCEED TO TAXIDO JUNCTION TAXI RANK DROP OFF AND LOAD AND RETURN BACK BY TURNING RIGHT INTO SENATOR MARKS AVENUE TURN RIGHT INTO BOTHA STREET TURN LEFT INTO BEACONSFIELD AVENUE RETURN BACK THE SAME ROUTE UPTO SHARPEVILLE VUKA TAXI RANK.
- 7.1.1.1 SHARPVILLE (VUKA TAXI RANK) (Origin), VEREENIGING TAXIDO JUCTION TAXI RANK (Destination) GPSDMSVVTA1305A(1001I01001I300050951)FROM SHARPEVILLE STADIUM TEMPORARY ALLOCATED TAXI RANK LOAD JOIN MAREKA STREET DROP OFF AND LOAD TURN RIGHT INTO RAMOKHOASE STREET ALONG THE ROUTE DROP OFF AND LOAD TURN LEFT INTO SEEISO STREET DROP OFF AND LOAD TURN LEFT INTO LAGER STREET TURN RIGHT INTO BOY LOUW ROAD PROCEED, AT CORNER BEACONSFIELD AVENUE & VAN RIEBEECK DROP OFF AND LOAD ALONG BEACONSFIELD AVENUE DROP OFF AND LOAD AT CORNER BOTHA STREET & LESLEY AVENUE VOORTREKKER STREET PROCEED TO TAXIDO JUNCTION TAXI RANK DROP OFF AND LOAD AND RETURN BACK BY TURNING RIGHT INTO SENATOR MARKS AVENUE TURN RIGHT INTO BOTHA STREET TURN LEFT INTO BEACONSFIELD AVENUE RETURN BACK THE SAME ROUTE UPTO SHARPEVILLE STADIUM TEMPORARY ALLOCATED TAXI RANK.

- 7.1.1.1 SHARPVILLE (VUKA TAXI RANK) (Origin), VEREENIGING TAXIDO JUCTION TAXI RANK (Destination) GPSDMSVVTA1305(1001I01001I300050949)FROM SHARPEVILLE (VUKA TAXI RANK) LOAD TURN RIGHT INTO DUBULA DRIVE ALONG THE ROUTE DROP OFF AND LOAD TURN LEFT INTO NHLAPO STREET DROP OFF AND LOAD TURN LEFT INTO ZWANE STREET DROP OFF AND LOAD TURN RIGHT PASS CLINIC, POLICE STATION, POST OFFICE, PRECINCT, SHOPPING CENTRE AND LIBRARY DROP OFF AND LOAD TURN RIGHT INTO SEEISO STREET ALONG THE ROUTE DROP OFF AND LOAD TURN LEFT INTO LAGER STREET TURN RIGHT INTO BOY LOUW ROAD PROCEED, AT CORNER BEACONSFIELD AVENUE & VAN RIEBEECK DROP OFF AND LOAD ALONG BEACONSFIELD AVENUE DROP OFF AND LOAD AT CORNER BOTHA STREET & LESLEY AVENUE VOORTREKKER STREET PROCEED TO TAXIDO JUNCTION TAXI RANK DROP OFF AND LOAD AND RETURN BACK BY TURNING RIGHT INTO SENATOR MARKS AVENUE TURN RIGHT INTO BOTHA STREET TURN LEFT INTO BEACONSFIELD AVENUE RETURN BACK THE SAME ROUTE UPTO SEEISO STREET TURN RIGHT INTO SETLHATLHOLE STREET DROP OFF AND LOAD TURN RIGHT INTO KHABASHEANE STREET DROP OFF AND LOAD TURN RIGHT INTO HILAPO STREET DROP OFF AND LOAD TURN RIGHT INTO NHLAPO STREET DROP OFF AND LOAD TURN RIGHT INTO DUBULA DRIVE DROP OFF AND LOAD TURN LEFT INTO SHARPEVILLE VUKA TAXI RANK DROP OFF AND LOAD.
- 7.1.1.2 SHARPVILLE (VUKA TAXI RANK) (Origin), Vaal Technikon Taxi Rank (Vaal Triangle Technikon) (Destination) GPSDMSVVTA1304(1001l01000X800050945)FROM SHARPEVILLE (VUKA TAXI RANK) LOAD TURN RIGHT INTO DUBULA DRIVE DROP OFF AND LOAD TURN LEFT INTO NHLAPO STREET DROP OFF AND LOAD TURN RIGHT INTO ZWANE STREET DROP OFF AND LOAD TURN LEFT INTO HULWANA STREET ALONG THE ROUTE DROP OFF AND LOAD TURN RIGHT INTO MAREKA STREET DROP OFF AND LOAD TURN RIGHT INTO RAMOKHOASE STREET ALONG THE ROUTE DROP OFF AND LOAD TURN LEFT INTO DUBULA DRIVE DROP OFF AND LOAD TURN RIGHT INTO ASCOT ROAD DROP OFF AND LOAD TURN RIGHT INTO BARRAGE ROAD (R42) DROP OFF AND LOAD TURN LEFT INTO ANDRIES POTGIETER STREET TURN RIGHT INTO COLONEL GORDON STREET TURN LEFT INTO VANDERBIJLPARK VAAL UNIVERSITY OF TECHNOLOGY TAXI RANK DROP-OFF AND LOAD RETURN BACK THE SAME ROUTE TO SHARPEVILLE VUKA TAXI RANK.
- 7.1.1.2 SHARPVILLE (VUKA TAXI RANK) (Origin), STEEL (Steelpark) (Destination) GPSDMSVVTA1303(10011010011000050944)FROM SHARPEVILLE VUKA TAXI RANK LOAD TURN LEFT INTO
  DUBULA DRIVE JOIN SEEISO STREET ALONG THE ROUTE DROP OFF AND LOAD JOIN LAGER STREET TURN
  RIGHT INTO BOY-LOUW ROAD AT GENERAL SMUTS HIGH SCHOOL DROP OFF AND LOAD TURN LEFT INTO
  VAN RIEBEECK ALONG THE ROUTE DROP OFF AND LOAD TURN RIGHT AT GENERAL SMUTS STREET ALONG
  THE ROUTE DROP OFF AND LOAD CROSS R82 JOHANNESBURG ROAD AND JOIN SCHONLAND STREET DROP
  OFF AND LOAD PROCEED DROP OFF AND LOAD ALONG THE ROUTE TURN LEFT INTO FARRADAY STREET
  DROP OFF AND LOAD TURN RIGHT INTO R82 JOHANNESBURG ROAD AND TURN RIGHT INTO LEEUWENHOEK
  AND TURN LEFT INTO BESSEMER STREET ALONG THE ROUTE DROP OFF AND LOAD RETURN BACK THE
  SAME ROUTE TO R82 JOHANNESBURG ROAD TURN RIGHT PROCEED STRAIGHT TURN RIGHT INTO HOUTKOP
  WEG ALONG THE ROUTE DROP OFF AND LOAD AND TURN RIGHT INTO STEEL ROAD ALONG THE ROUTE
  DROP OFF AND LOAD UP UNTIL USCOR TEMPORARY ALLOCATED TAXI RANK RETURN BACK THE SAME
  ROUTE SHARPEVILLE VUKA TAXI RANK.
- 7.1.1.2 SHARPVILLE (VUKA TAXI RANK) (Origin), Arcon Park Taxi Rank (Arcon Park (Lee & Arum) (3) 14h00) (Destination) GPSDMSVVTA1302A(1001I010002H00050943)FROM SHARPEVILLE VUKA TAXI RANK LOAD TURN LEFT INTO DUBULA DRIVE JOIN SEEISO STREET ALONG THE ROUTE DROP OFF AND LOAD JOIN LAGER STREET TURN RIGHT INTO BOY-LOUW ROAD AT GENERAL SMUTS HIGH SCHOOL DROP OFF AND LOAD TURN LEFT INTO VAN RIEBEECK ALONG THE ROUTE DROP OFF AND LOAD TURN LEFT INTO GENERAL SMUTS ROAD ALONG THE ROUTE DROP OFF AND LOAD TURN LEFT INTO EISENHOWER STREET DROP OFF AND LOAD U-TURN JOIN SPRINGBOK STREET INTO SENATOR ROOD AVENUE DROP OFF AND JOIN CASSIONO STREET AT KOPANONG HOSPITAL DROP OFF AND LOAD PROCEED AND TURN RIGHT INTO LEEUKUIL CROSS R82 JOHANNESBURG ROAD AND JOIN RING ROAD TURN LEFT INTO ARCON PARK CHERCKERS TEMPORARY ALLOCATED TAXI RANK DROP OFF PROCEED TO LEE AVENUE DROP OFF AND LOAD RIGHT INTO ZEA ROAD AND PROCEED TO DAVE NURSE DROP OFF AND LOAD TURN LEFT TO HERBY TAILOR STREET TURN LEFT INTO BENNIE OSLER BACK TO CHERCKERS TEMPORARY ALLOCATED TAXI RANK LOAD AND RETURN BACK THE SAME ROUTE TO SHARPEVILLE VUKA TAXI RANK.
- 7.1.1.2 SHARPVILLE (VUKA TAXI RANK) (Origin), Arcon Park Taxi Rank (Arcon Park (Lee & Arum) (3) 14h00) (Destination) GPSDMSVVTA1302(1001l010002H00050942)FROM SHARPEVILLE VUKA TAXI RANK LOAD TURN LEFT INTO DUBULA DRIVE JOIN SEEISO STREET ALONG THE ROUTE DROP OFF AND LOAD JOIN LAGER STREET TURN RIGHT INTO BOY-LOUW ROAD TURN LEFT INTO R59 PROCEED TO OFF-RAMP ON TO VAN RIEBEECK ROAD TURN RIGHT INTO VAN RIEBEECK STREET PROCEED AND JOIN LEEUKUIL TURN LEFT INTO CASSINO STREET DROP OFF AND LOAD AT KOPANONG HOSPITAL U-TURN AND RETURN BACK TO LEEUKUIL CROSS R82 JOHANNESBURG ROAD AND JOIN RING ROAD TURN LEFT INTO ARCON PARK CHERCKERS TEMPORARY ALLOCATED TAXI RANK DROP OFF AND LOAD AND RETURN BACK THE SAME ROUTE TO SHARPEVILLE VUKA TAXI RANK

- 7.1.1.2 SHARPVILLE (VUKA TAXI RANK) (Origin), VANDERBIJLPARK CIVIC CENTRE TAXI RANK (Destination) -GPSDMSVVTA1301A(1001I01001IT00050941)FROM SHARPEVILLE (VUKA TAXI RANK) LOAD TURN RIGHT INTO DUBULA DRIVE DROP OFF AND LOAD TURN LEFT INTO NHLAPO STREET DROP OFF AND LOAD TURN RIGHT INTO ZWANE STREET DROP OFF AND LOAD TURN LEFT INTO HULWANA STREET ALONG THE ROUTE DROP OFF AND LOAD TURN RIGHT INTO MAREKA STREET DROP OFF AND LOAD TURN RIGHT INTO RAMOKHOASE STREET ALONG THE ROUTE DROP OFF AND LOAD TURN RIGHT INTO SEEISO STREET ALONG THE ROUTE DROP OFF AND LOAD TURN LEFT INTO DUBULA DRIVE DROP OFF AND LOAD TURN RIGHT INTO ASCOT ROAD DROP OFF AND LOAD AT PICK 'N PAY PROCEED TO ASCOT ROAD TURN RIGHT INTO HENDRIK VAN ECK DROP OFF AND LOAD AT NORTH WEST UNIVERSITY VAAL CAMPUS PROCEED ON HENDRIK VAN ECK BLVD. TURN RIGHT INTO FRIKKIE MEYER BLVD DROP OFF AND LOAD TURN LEFT INTO ROSSINI BLVD CORNER ROSSINI & R42 DROP OFF AND LOAD TURN RIGHT INTO BARRAGE ROAD (R42) TURN LEFT INTO FRIKKIE MEYER BLVD DROP OFF AND LOAD TURN RIGHT INTO JAN VAN RIEBEECK BLVD.TURN LEFT INTO D.F.MALAN STREET DROP OFF AND LOAD TURN RIGHT INTO KLASIE HAVENGA STREET TURN RIGHT INTO HANS STRIJDOM STREET DROP-OFF AND LOAD AT VANDERBIJLPARK CIVIC CENTRE TAXI RANK AND RETURN BACK THE SAME ROUTE TO SHARPEVILLE VUKA TAXI RANK.
- 7.1.1.2 SHARPVILLE (VUKA TAXI RANK) (Origin), VANDERBIJLPARK CIVIC CENTRE TAXI RANK (Destination) -GPSDMSVVTA1301(1001l01001lT00050940)FROM SHARPEVILLE (VUKA TAXI RANK) LOAD TURN RIGHT INTO DUBULA DRIVE DROP OFF AND LOAD TURN LEFT INTO NHLAPO STREET DROP OFF AND LOAD TURN RIGHT INTO ZWANE STREET DROP OFF AND LOAD TURN LEFT INTO HULWANA STREET ALONG THE ROUTE DROP OFF AND LOAD TURN RIGHT INTO MAREKA STREET DROP OFF AND LOAD TURN RIGHT INTO RAMOKHOASE STREET ALONG THE ROUTE DROP OFF AND LOAD TURN RIGHT INTO SEEISO STREET ALONG THE ROUTE DROP OFF AND LOAD TURN LEFT INTO DUBULA DRIVE DROP OFF AND LOAD TURN RIGHT INTO ASCOT ROAD DROP OFF AND LOAD TURN RIGHT INTO BARRAGE ROAD (R42) DROP OFF AND LOAD TURN LEFT INTO ANDRIES POTGIETER STREET TURN RIGHT INTO COLONEL GORDON STREET TURN LEFT INTO VAAL UNIVERSITY OF TECHNOLOGY TAXI RANK DROP-OFF AND LOAD TURN RIGHT INTO COLONEL GORDON STREET TURN LEFT INTO ANDRIES POTGIETER STREET TURN LEFT INTO PLAYFAIR BLVD / EDISON BLVD DROP OFF AND LOAD TURN RIGHT INTO LIVINGSTONE BLVD DROP OFF AND LOAD TURN LEFT INTO HANS STRIJDOM STREET DROP-OFF AND LOAD AT VANDERBIJLPARK CIVIC CENTRE TAXI RANK TURN LEFT INTO GENERAL SMUTS STREET PROCEED TO PLAYFAIR BLVD/EDISON BLVD AND BACK THE SAME ROUTE TO SHARPEVILLE VUKA TAXI RANK.
- 1) AOGPGP0117941 2) MANDLAKAYISE NGCOBO 7408085821088
- 4) LGPGP0124358 Transfer of OL

6)

- 3) 8713 LESOLANG ST, ORLANDO WEST, ORLANDO, 1804 MEADOWLANDS DUBE NOORD TAXI **OWNERS ASSOCIATION**
- 5) 1 x 13 (Seating)

Gazette Number: GPGWR167 (06 Oct 2015)

- 7.1.) Proposed List of Routes
- 7.1.1.) Minibus taxi-type service
- 7.1.1.1. Meadowlands (Zone1-10) (Diepkloof / Meadowlands) (Origin), BICCARD (Johannesburg CBD) (Destination) -GPCOJ(MDN)5617(12058T1360LE00058532)FROM MEADOWLANDS SAUNDERS TEMPORARY ALLOCATED TAXI RANK(MANXUMALO) LOAD, PROCEED STRAIGHT INTO SAUNDERS STREET DROP OFF AND LOAD, TURN RIGHT INTO HEKROODT CIRCLE, TURN RIGHT AND JOIN SAUNDERS STREET DROP OFF AND LOAD, TURN RIGHT INTO MODISE STREET DROP OFF AND LOAD, PROCEED STRAIGHT INTO SOWETO HIGHWAY, TURN LEFT INTO MAIN ROAD, DROP OFF AND LOAD, PROCEED STRAIGHT INTO NEW CANADA ROAD DROP OFF AND LOAD, TURN RIGHT INTO MAIN REEF ROAD DROP OFF AND LOAD, PROCEED STRAIGHT INTO COMMISSIONER STREET, PROCEED STRAIGHT INTO MARKET STREET, TURN LEFT INTO SAUER STREET, PROCEED STRAIGHT INTO QUEEN ELIZABETH STREET, TURN RIGHT INTO LEYDS STREET, TURN LEFT INTO BICAARD STREET TEMPORARY ALLOCATED TAXI RANK DROP OFF AND LOAD.

RETURN ROUTE: FROM TAXI RANK TURN LEFT INTO LEYDS STREET, TURN RIGHT INTO HARRISON STREET, TURN RIGHT INTO ANDERSON STREET, TURN LEFT INTO SIMMONDS STREET, TURN LEFT INTO BOOYENS ROAD, TURN RIGHT INTO HILLIARD STREET, TURN LEFT INTO EARP STREET, TURN RIGHT INTO OPHIR BOOYSENS ROAD, PROCEED STRAIGHT AND JOIN SOWETO HIGHWAY, PROCEED STRAIGHT INTO MODISE STREET, PROCEED STRAIGHT INTO VINCENT ROAD, TURN RIGHT INTO HEALD STREET, TURN LEFT INTO MASERU STREET, TURN RIGHT INTO FORBES STREET, PROCEED STRAIGHT INTO SOTEBA ZONE 9 TEMPORARY ALLOCATED TAXI RANK DROP OFF AND LOAD,

7.1.1.2. Fordsburg (Central Region) (Origin), Johannesburg Taxi Rank (Destination) -GPCOJ(MDN)5609(1205G61000Z300058524)FROM ORIENTAL PLAZA TEMPORARY ALLOCATED TAXI RANK AT MAIN STREET LOAD, TURN LEFT INTO GOCH STREET, TURN RIGHT INTO BREE STREET, PROCEED STRAIGHT AND TURN LEFT INTO WANDERERS STREET, TURN RIGHT INTO PLEIN STREET, TURN LEFT INTO KLEIN STREET, TURN LEFT INTO NOORD STREET AT THE BRIDGE DROP OFF AND LOAD AND RETURN BACK SAME ROUTE TO PLAZA TEMPORARY ALLOCATED TAXI RANK..

RETURN ROUTE: FROM THE BRIDGE TAXI RANK, TURN LEFT INTO KING GEORGE STREET, TURN LEFT INTO WOLMARANS STREET, PROCEED STRAIGHT INTO M1 SOUTH, PROCEED STRAIGHT INTO M2 WEST, TURN LEFT INTO MAIN REEF ROAD DROP OFF AND LOAD AT LEA GLEN, PROCEED STRAIGHT AND TURN LEFT INTO ROODEPOORT ROAD DROP OFF AND LOAD, TURN LEFT INTO MASERU STREET DROP OFF.

- 7.1.1.3. Meadowlands (Zone1-10) (Diepkloof / Meadowlands) (Origin), RANDBURG TAXI RANK (Destination) GPCOJ(MDN)5608.A1(12058T1001NU00058523)FROM BEER HALL TEMPORARY ALLOCATED TAXI RANK (MEADOWLANDS) LOAD, TURN RIGHT INTO VAN ONSELEN STREET, PROCEED STRAIGHT INTO VINCENT STREET, PROCEED STRAIGHT AND JOIN MODISE STREET, PROCEED STRAIGHT AND JOIN SOWETO HIGHWAY, TURN LEFT INTO MAIN ROAD, PROCEED STRAIGHT I NTO NEW CANADA STREET, PROCEED STRAIGHT INTO COMMANDO STREET DROP OFF AND LOAD, TURN LEFT INTO MARAISBURG ROAD DROP OFF AND LOAD, ON RAMP INTO N 1 NORTH, AND OFF RAMP INTO HANS STRYDOM DRIVE DROP OFF AND LOAD, PROCEED STRAIGHT AND TURN LEFT INTO HILL STREET AND TURN RIGHT INTO KENT STREET DROP OFF AND LOAD, TURN LEFT INTO HARLEY STREET, PROCEED STRAIGHT INTO SELKIRK STREET, TURN LEFT INTO JAN SMUTS STREET, TURN LEFT INTO RANDBURG TAXI RANK DROP OFF AND LOAD AND RETURN BACK SAME ROUTE TO BEER HALL TEMPORARY ALLOCATED TAXI RANK
- 7.1.1.4. Meadowlands (Zone1-10) (Diepkloof / Meadowlands) (Origin), RANDBURG TAXI RANK (Destination) GPCOJ(MDN)5608(12058T1001NU00058522)FROM BEER HALL TEMPORARY ALLOCATED TAXI RANK(MEADOWLANDS) LOAD, TURN RIGHT INTO VAN ONSELEN STREET, PROCEED STRAIGHT INTO VINCENT STREET, PROCEED STRAIGHT AND JOIN MODISE STREET, PROCEED STRAIGHT AND JOIN SOWETO HIGHWAY ,PROCEED STRAIGHT AND JOIN N1 SOUTH, OFF RAMP INTO NASREC ,AND TURN RIGHT INTO RAND SHOW ROAD, TURN RIGHT INTO N1 NORTH PROCEED AND OFF RAMP AND TURN RIGHT INTO HANS STRYDOM DRIVE DROP OFF AND LOAD, PROCEED AND TURN LEFT INTO HILL STREET AND TURN RIGHT INTO KENT STREET, TURN LEFT INTO HARLEY STREET, PROCEED STRAIGHT INTO SELKIRK STREET ,TURN LEFT INTO JAN SMUTS STREET, TURN LEFT INTO RANDBURG TAXI RANK DROP OFF AND LOAD AND RETURN BACK SAME ROUTE TO BEER HALL TEMPORARY ALLOCATED TAXI RANK ,
- 7.1.1.5. Ndingilizi B (Matlala Drive) (Origin), JOHANNESBURG METRO MALL TAXI RANK (Destination) -GPCOJ(MDN)5607(10006l1001RW00058521)FROM DOROTHY NYEMBE PARK (NDINGILIZA) TEMPORARY ALLOCATED TAXI RANK LOAD, TURN LEFT INTO MNISI STREET, TURN LEFT INTO VINCENT STREET, TURN RIGHT INTO FORBES ROAD, TURN LEFT INTO SAUNDERS ROAD DROP OFF AND LOAD, TURN RIGHT INTO HEKROODT CIRCLE, PROCEED STRAIGHT AND JOIN SAUNDERS ROAD, TURN RIGHT INTO MODISE STREET, PROCEED STRAIGHT AND JOIN SOWETO FREEWAY, PROCEED STRAIGHT AND JOIN OPHIR BOYSEEN STREET, TURN LEFT INTO OPHIR STREET, PROCEED STRAIGHT INTO EARP STREET, PROCEED STRAIGHT AND JOIN WERBER, PROCEED STRAIGHT A ND JOIN WESTEX STREET, PROCEED STRAIGHT AND JOIN NTEMI PILISO STREET, TURN RIGHT INTO BREE STREET INTO METRO MALL TAXI RANK DROP OFF AND LOAD. RETURN ROUTE: FROM METRO MALL TAXI RANK TURN LEFT INTO PIM STREET, TURN LEFT INTO NTEMI PILISO STREET.TURN RIGHT INTO ANDERSON STREET.TURN LEFT INTO PAT MBATHA STREET TURN LEFT INTO FRASER STREET, TURN RIGHT INTO SOWETO HIGHWAY, PROCEED STRAIGHT AND TURN LEFT INTO KLIPSPRUIT VALLEY, TURN RIGHT INTO MARTHA LOUW, TURN RIGHT INTO NKWANCA STREET, TURN RIGHT INTO ARMITAGE STREET, PROCEED STRAIGHT AND JOIN MOKHELE STREET, .TURN LEFT INTO MNGOMEZULU STREET, TURN RIGHT INTO NTOMBELA STREET, TURN LEFT INTO NKWANCA STREET, TURN RIGHT INTO MOPHIRING STREET, TURN RIGHT INTO OLIVER STREET, PROCEED STRAIGHT INTO RAMU STREET TEMPORARY ALLOCATED TAXI RANK DROP OFF AND LOAD.
- 7.1.1.6. ROODEPOORT VAN ONSELEN (Origin), Johannesburg Taxi Rank (Destination) GPCOJ(MDN)5606(1A2S2D1000Z300058520)FROM MEZODO TECHNICAL COLLEGE TEMPORARY ALLOCATED TAXI RANK (DOBSONVILLE) LOAD, TURN RIGHT INTO VAN ONSELEN STREET, TURN LEFT INTO VAN ONSELEN CIRCLE DROP OFF AND LOAD, PROCEED STRAIGHT AND JOIN VAN ONSELEN STREET TURN LEFT INTO VINCENT STREET DROP OFF AND LOAD, PROCEED STRAIGHT INTO MODISE STREET, PROCEED STRAIGHT AND JOIN SOWETO HIGHWAY, TURN LEFT INTO MAIN ROAD, PROCEED STRAIGHT AND JOIN NEW CANADA ROAD, TURN RIGHT INTO MAIN REEF ROAD DROP OFF AND LOAD, TURN LEFT INTO LINK ROAD, TURN RIGHT INTO NEW CLARE ROAD, PROCEED STRAIGHT AND JOIN DEVILLE ROAD, PROCEED STRAIGHT AND JOIN PAARLSHOOP ROAD DROP OFF AND LOAD, PROCEED STRAIGHT AND JOIN MAIN ROAD DROP OFF AND LOAD, PROCEED STRAIGHT AND JOIN MAIN ROAD DROP OFF AND LOAD, PROCEED STRAIGHT AND JOIN MAIN ROAD DROP OFF AND LOAD, PROCEED STRAIGHT AND JOIN MAIN ROAD DROP OFF AND LOAD, TURN RIGHT INTO BREE STREET DROP OFF AND LOAD, TURN LEFT INTO WANDERERS STREET DROP OFF AND LOAD, TURN RIGHT INTO PLEIN STREET, TURN LEFT INTO KLEIN STREET DROP OFF, TURN LEFT INTO THE BRIDGE TAXI RANK DROP OFF AND LOAD.

RETURN ROUTE: FROM TAXI RANK TURN LEFT INTO WANDERERS STREET, TURN RIGHT INTO DE VILIERS STREET, TURN LEFT INTO LOVEDAY STREET OR HARRISON STREET, TURN RIGHT INTO JEPPE STREET, TURN LEFT INTO MIRRIAM MAKEBA STREET, TURN RIGHT INTO PRESIDENT STREET, TURN LEFT INTO GOCH STREET, TURN RIGHT INTO MAIN STREET AND RETURN BACK SAME ROUTE TO MEZODO TECHNICAL COLLEGE TEMPORARY ALLOCATED TAXI RANK (DOBSONVILLE).

ALTERNATIVE RETURN ROUTE: FROM THE BRIDGE TAXI RANK, TURN LEFT INTO KING GEORGE STREET, TURN LEFT INTO WOLMARANS STREET, TURN LEFT INTO BICCARD STREET, PROCEED STRAIGHT AND JOIN SIMMONDS STREET, TURN RIGHT INTO COMMISSIONER STREET, PROCEED STRAIGHT AND JOIN MAIN REEF ROAD, TURN LEFT INTO NEW CANADA STREET, TURN RIGHT INTO SOWETO HIGHWAY, TURN LEFT INTO MPINGA STREET, TURN LEFT INTO HENNIS STREET, TURN RIGHT INTO RAMU STREET, PROCEED STRAIGHT AND JOIN MLAMBO STREET, TURN LEFT INTO MABITSELA STREET, TURN RIGHT INTO BICKLEY STREET AND NDLOVU STREET INTO THE TAXI RANK.

SECOND ALTERNATIVE RETURN ROUTE: FROM THE BRIDGE TAXI RANK, TURN LEFT INTO KING GEORGE STREET, TURN LEFT INTO WOLMARANS STREET, PROCEED STRAIGHT INTO M1 SOUTH, PROCEED STRAIGHT INTO M2 WEST, TURN LEFT INTO MAIN REEF ROAD DROP OFF AND LOAD, PROCEED STRAIGHT AND TURN LEFT INTO ROODEPOORT ROAD DROP OFF AND LOAD, TURN LEFT INTO MASERU STREET DROP OFF.

- 7.1.1.7. PHEFENI TAXI RANK (Origin), Croesus B (Edison & Kelvin) (Destination) GPCOJ(MDN)5605(1001VK1000E100058519)FROM PHEFENI TAXI RANK CORNER NDLOVU AND BICKLEY ROAD LOAD, TURN LEFT INTO NDLOVU ROAD,PROCEED STRAIGHT AND TURN RIGHT INTO ODENDAAL ROAD DROP OFF AND LOAD,PROCEED STRAIGHT AND TURN RIGHT INTO MODISE ROAD DROP OFF AND LOAD, PROCEED STRAIGHT INTO MODISE ROAD DROP OFF AND LOAD, PROCEED STRAIGHT INTO SOWETO HIGHWAY, TURN LEFT INTO MAIN ROAD, PROCEED STRAIGHT INTO NEW CANADA ROAD DROP OFF AND LOAD, PROCEED STRAIGHT INTO COMMANDO ROAD DROP OFF AND LOAD,TURN RIGHT MARAISBURG ROAD DROP OFF AND LOAD, TURN RIGHT INTO CORNER KELVIN STREET KELVIN AND EDISON ROAD AT CROESUS TEMPORARY ALLOCATED TAXI RANK DROP OFF AND LOAD AND RETURN BACK SAME ROUTE UNTIL SOWETO HIGHWAY AND JOIN VINCENT ROAD,TURN LEFT INTO ODENDAAL ROAD,PROCEED STRAIGHT AND TURN LEFT INTO HEKROODT CIRCLE,TURN LEFT INTO ODENDAAL ROAD,TURN LEFT INTO NDLOVU ROAD INTO TAXI RANK.
- 7.1.1.8. PHEFENI TAXI RANK (Origin), HIGHGATE SHOPPING CENTRE TAXI RANK (Destination) GPCOJ(MDN)5604(1001VK1001XC00058518)FROM PHEFENI TAXI RANK CORNER NDLOVU AND BICKLEY ROAD
  LOAD, TURN LEFT INTO NDLOVU ROAD, PROCEED STRAIGHT AND TURN RIGHT INTO ODENDAAL ROAD DROP
  OFF AND LOAD, PROCEED STRAIGHT AND TURN RIGHT INTO HEKROODT CIRCLE DROP OFF AND LOAD, TURN
  RIGHT SAUNDERS ROAD DROP OFF AND LOAD, PROCEED STRAIGHT INTO MODISE ROAD DROP OFF AND
  LOAD, PROCEED STRAIGHT INTO SOWETO HIGHWAY, TURN LEFT INTO MAIN ROAD, PROCEED STRAIGHT
  INTO NEW CANADA ROAD DROP OFF AND LOAD, PROCEED STRAIGHT INTO COMMANDO ROAD, TURN LEFT
  INTO HIGHGATE TAXI RANK DROP OFF AND LOAD AND RETURN BACK SAME ROUTE TO PHEFENI TAXI RANK
  CORNER NDLOVU AND BICKLEY ROAD.
- 7.1.1.9. ROODEPOORT VAN ONSELEN (Origin), BARAGWANATH HOSPITAL MAIN TAXI RANK (Destination) GPCOJ(MDN)5603(1A2S2D1001S300058517)FROM MEZODO TECHNICAL COLLEGE TEMPORARY ALLOCATED TAXI RANK CORNER VAN ONSELEN AND ROODEPOORT ROAD LOAD,
  ONSELEN STREET PROCEED STRAIGHT INTO VAN ONSELEN ROAD DROP OFF AND LOAD, TURN LEFT INTO VINCENT ROAD DROP OFF AND LOAD, TURN RIGHT INTO ODENDAAL ROAD DROP OFF AND LOAD, TURN LEFT INTO HEKROODT CIRCLE DROP OFF AND LOAD, TURN LEFT INTO MARSH STREET DROP OFF AND LOAD, TURN LEFT INTO KENANG STREET, PROCEED STRAIGHT INTO HLONGWANE STREET, TURN RIGHT INOT HENNESSY STREET DROP OFF AND LOAD, TURN LEFT INTO OLIVER STREET DROP OFF AND LOAD, TURN LEFT INTO MOPHIRING STREET DROP OFF AND LOAD, TURN RIGHT INTO NKWANCA STREET DROP OFF AND LOAD, TURN LEFT INTO ARMITAGE STREET DROP OFF AND LOAD, TURN RIGHT INTO MASUPHA STREET DROP OFF , TURN RIGHT INTO IMMINK DRIVE DROP OFF AND LOAD, PROCEED STRAIGHT AND TURN LEFT INTO "BARAGWANATH ROAD", TURN RIGHT INTO MOHLALA STREET, TURN LEFT INTO "KENTUCKY" TURN LEFT INTO CHRIS HANI BARAGWANATH HOSPITALTAXI RANK DROP OFF AND LOAD.

RETURN ROUTE: FROM TAXI RANK TURN LEFT INTO :BARAGWANATH ROAD"TURN RIGHT INTO IMMINK ROAD, PROCEED STRAIGHT INTO IMMINK DRIVE, TURN LEFT INTO EBEN CUYLER AND PROCEED INTO JACK KLIPIN PROCEED INTO MASUPHA STREET AND TURN RIGHT INTO MOOKI STREET, TURN LEFT INTO MARTHA LOUW, TURN RIGHT INTO NKWANCA STREET, TURN LEFT INTO MOPHIRING STREET, TURN RIGHT INTO OLIVER STREET, TURN RIGHT INTO HENNESSY STREET, TURN LEFT INTO HLONGWANE STREET AND PROCEED INTO KENANG STREET AND TURN RIGHT INTO MASH STREET, TURN RIGHT INTO HEKROODT CIRCLE AND TURN RIGHT ODENDAAL STREET, TURN LEFT INTO VINCENT ROAD, TURN RIGHT INTO HEALD ROAD, TURN LEFT INTO MASERU STREET, PROCEED AND TURN LEFT AT THE WHITE CHURCH, TURN RIGHT INTO VAN ONSELEN ROAD TO MEZODO TAXI RANK.

ALTENATIVE RETURN ROUTE: FROM TAXI RANK ,TURN LEFT INTO "BARAGWANATH ROAD",TURN RIGHT INTO IMMINK DRIVE, TURN LEFT INTO EBEN CUYLER PROCEED AND TURN LEFT INTO SOWETO HIGHWAY PROCEED STRAIGHT INTO VINCENT ROAD AND TURN RIGHT INTO HEALD ROAD ,TURN LEFT INTO MASERU STREET ,PROCEED AND TURN LEFT AT THE WHITE CHURCH ,TURN RIGHT INTO VAN ONSELEN ROAD TO MEZODO TAXI RANK .

SECOND ALTENATIVE RETURN ROUTE: FROM TAXI RANK TURN LEFT INTO :BARAGWANATH ROAD"TURN RIGHT INTO IMMINK ROAD, PROCEED STRAIGHT INTO IMMINK DRIVE, TURN LEFT INTO BEN NAUDE DRIVE,

INTO JACK KLIPIN PROCEED INTO MASUPHA STREET AND TURN RIGHT INTO MOOKI STREET, TURN LEFT INTO MARTHA LOUW, TURN RIGHT INTO NKWANCA STREET, TURN LEFT INTO MOPHIRING STREET, TURN RIGHT INTO OLIVER STREET, TURN RIGHT INTO HENNESSY STREET PROCEED INTO VINCENT ROAD UNTIL MEZODO TAXI RANK.

7.1.1.1 Mzimhlophe Hostel (Modise & Fox Lake str) (Origin), VAN ONSELEN (Dobsonville) (Destination) - GPCOJ(MDN)5602.A1(10007H133Q0Y00058516)FROM MZIMHLOPHE HOSTEL TEMPORARY ALLOCATED TAXI RANK LOAD, TURN RIGHT INTO MODISE STREET, TURN LEFT INTO SAUNDERS ROAD, TURN LEFT INTO HEKROODT CIRCLE, TURN LEFT INTO SAUNDERS ROAD DROP OFF AND LOAD, TURN RIGHT INTO FORBES ROAD DROP OFF AND LOAD, PROCEED STRAIGHT INTO VAN ONSELEN ROAD, INTO MEZODO TECHNICAL COLLEGE TEMPORARY ALLOCATED TAXI RANK DOBSONVILLE DROP OFF AND LOAD.

RETURN ROUTE: FROM MEZODO TAXI RANK,PROCEED STRAIGHT INTO VAN ONSELEN STREET,TURN LEFT INTO VINCENT ROAD,PROCEED STRAIGHT AND JOIN MODISE STREET,TURN LEFT INTO MZIMHLOPHE HOSTEL.

7.1.1.1 Mzimhlophe Hostel (Modise & Fox Lake str) (Origin), VAN ONSELEN (Dobsonville) (Destination) - GPCOJ(MDN)5602(10007H133Q0Y00058515)FROM MZIMHLOPHE HOSTEL TEMPORARY ALLOCATED TAXI RANK LOAD, TURN RIGHT INTO MODISE STREET, TURN LEFT INTO SAUNDERS ROAD, TURN LEFT INTO HEKROODT CIRCLE, TURN LEFT INTO SAUNDERS ROAD DROP OFF AND LOAD, TURN RIGHT INTO FORBES ROAD DROP OFF AND LOAD, TURN LEFT INTO VINCENT ROAD, TURN RIGHT INTO MNISI STREET DROP OFF AND LOAD, TURN RIGHT INTO MATLALA STREET, TURN LEFT INTO SIBEKO STREET, TURN RIGHT INTO VUZANE STREET, PROCEED STRAIGHT INTO MEZODO TECHNICAL COLLEGE TEMPORARY ALLOCATED TAXI RANK(DOBSONVILLE) DROP OFF AND LOAD.

RETURN ROUTE: FROM MEZODO TAXI RANK,PROCEED STRAIGHT INTO VAN ONSELEN STREET,TURN LEFT INTO VINCENT ROAD,PROCEED STRAIGHT AND JOIN MODISE STREET,TURN LEFT INTO MZIMHLOPHE HOSTEL.

- 7.1.1.1 DUBE STATION TAXI RANK @ c/o Kumalo Main Rd. and Xorile Street) (Origin), VAN ONSELEN (Meadowlands (Zone1-10)) (Destination) GPCOJ(MDN)5601.A2(1001YD133N8000058514)5602.A1 FROM DUBE STATION TEMPORARY ALLOCATED TAXI RANK LOAD, TURN RIGHT INTO MKHUZE STREET, TURN LEFT INTO FORBES STREET, PROCEED STRAIGHT AND TURN LEFT INTO VAN ONSELEN ROAD, PROCEED STRAIGHT INTO MEZODO TECHNICAL COLLEGE TEMPORARY ALLOCATED TAXI RANK(DOBSONVILLE) DROP OFF AND LOAD AND RETURN BACK SAME ROUTE TO DUBE STATION TEMPORARY ALLOCATED TAXI RANK.
- 7.1.1.1 Meadowlands (Zone1-10) (Diepkloof / Meadowlands) (Origin), Johannesburg Taxi Rank (Destination) GPCOJ(MDN)5616(12058T1000Z300058531)FROM MARKET TEMPORARY ALLOCATED TAXI RANK, TURN RIGHT INTO SHINKHOVA STREET AND TURN LEFT INTO VINCENT STREET, TURN RIGHT INTO FORBES ROAD, TURN LEFT INTO SAUNDERS ROAD DROP OFF AND LOAD, TURN RIGHT INTO HEKROODT CIRCLE, PROCEED STRAIGHT AND JOIN SAUNDERS ROAD, TURN RIGHT INTO MODISE STREET, PROCEED STRAIGHT AND JOIN SOWETO FREEWAY, PROCEED STRAIGHT AND JOIN OPHIR BOYSEEN STREET, TURN LEFT INTO OPHIR STREET, PROCEED STRAIGHT INTO EARP STREET, PROCEED STRAIGHT AND JOIN WERBER, PROCEED STRAIGHT AND JOIN WERBER, PROCEED STRAIGHT AND JOIN WESTEX STREET, TURN RIGHT INTO BREE STREET, PROCEED AND TURN LEFT INTO KLEIN STREET DROP OFF LOAD AT THE BRIDGE TAXI RANK.

RETURN ROUTE: FROM THE BRIDGE TAXI RANK, TURN LEFT INTO KING GEORGE STREET, TURN LEFT INTO WOLMARANS STREET, TURN LEFT INTO BICCARD STREET, PROCEED STRAIGHT AND JOIN SIMMONDS STREET, TURN LEFT INTO BOOYENS ROAD, TURN RIGHT INTO HILLIARD STREET, TURN LEFT INTO EARP STREET, TURN RIGHT INTO OPHIR BOOYSENS ROAD, PROCEED STRAIGHT AND JOIN SOWETO HIGHWAY, PROCEED STRAIGHT INTO MODISE STREET, PROCEED STRAIGHT INTO SAUNDERS ROAD, TURN RIGHT INTO HEKROODT CICLE, TURN RIGHT VAN ONSELEN STREET AND LEFT INTO SHINKOVA STREET AND TURN RIGHT INTO FORBES, LEFT INTO MKHARI, LEFT INTO ZONE 10 COMMUNITY HALL, RIGHT INTO SINKHOVA INTO TEMPORARY ALLOCATED MARKET TAXI RANK AND DROP OFF AND LOAD.

- 7.1.1.1 Meadowlands (Zone1-10) (Diepkloof / Meadowlands) (Origin), Fordsburg (Central Region) (Destination) GPCOJ(MDN)5615(12058T1205G600058530)FROM MEADOWLANDS GAS HOUSE LOAD, TURN LEFT INTO VINCENT ROAD, PROCEED STRAIGHT INTO MODISE STREET, PROCEED STRAIGHT INTO SOWETO HIGHWAY, TURN LEFT INTO MAIN ROAD DROP OFF AND LOAD, PROCEED STRAIGHT INTO NEW CANADA ROAD, TURN RIGHT INTO MAIN REEF ROAD, TURN LEFT INTO PRODUCTION STREET, OR CHURCH STREET, TURN RIGHT INTO INDUSTRIAL STREET, TURN LEFT INTO CHURCH STREET, TURN RIGHT INTO CENTRAL ROAD, PROCEED STRAIGHT INTO MAIN STREET DROP OFF AND LOAD AND RETURN BACK SAME ROUTE TO GAS HOUSE TEMPORARY ALLOCATED TAXI RANK.
- 7.1.1.1 HEKROODT (Meadowlands (Zone1-10)) (Origin), JEPPE STATION TAXI RANK @ c/o John Page Drive and Main Street) (Destination) GPCOJ(MDN)5610(134TST1001Y500058525)FROM HEKROODT CIRCLE TEMPORARY ALLOCATED TAXI RANK LOAD, TURN RIGHT INTO HEKROODT ROAD, TURN RIGHT INTO MARSH ROAD, TURN LEFT INTO KENANG STREET, PROCEED STRAIGHT AND JOIN HLONGWANE STREET, TURN RIGHT INTO

HENNESSY STREET, TURN LEFT INTO RAMU STREET, TURN RIGHT INTO POKA STREET, TURN LEFT INTO CARR STREET, TURN RIGHT INTO MODISE ROAD, PROCEED STRAIGHT INTO SOWETO HIGHWAY, PROCEED STRAIGHT AND JOIN OPHIR BOYSENS STREET, TURN LEFT INTO OPHIR STREET, PROCEED STRAIGHT AND JOIN EARP STREET, PROCEED STRAIGHT AND JOIN WESTEX STREET, TURN RIGHT INTO VILLAGE STREET, PROCEED STRAIGHT AND JOIN WEMMER JUBILLE STREET, TURN LEFT INTO END STREET, TURN RIGHT INTO MAIN STREET, PROCEED STRAIGHT AND TURN LEFT INTO JEPPE STATION TAXI RANK DROP OFF AND LOAD.

RETURN ROUTE:FROM THE TAXI RANK TURN LEFT INTO COMMISSIONER STREET, TURN LEFT INTO BETTY STREET, TURN RIGHT INTO PARK STREET, TURN LEFT INTO M2 WEST, OFF RAMP INTO SELBY /RISSIK STREET, PROCEED STRAIGHT INTO TRUMP STREET, TURN LEFT INTO BOOYSENS ROAD, TURN RIGHT INTO MERTZ STREET, TURN LEFT INTO SOWETO HIGHWAY, PROCEED STRAIGHT INTO MODISE STREET, PROCEED STRAIGHT INTO SAUNDERS ROAD, PROCEED STRAIGHT AND TURN LEFT INTO HEKROODT CIRCLE, TURN LEFT INTO SAUNDERS ROAD, TURN RIGHT INTO FORBES STREET, TURN LEFT INTO VINCENT STREET, TURN RIGHT INTO MNISI STREET, TURN RIGHT INTO MATLALA STREET, TURN LEFT INTO SIBEKO STREET, TURN RIGHT INTO VUZANI STREET INTO MEZODO TECHNICAL COLLEGE TEMPORARY ALLOCATED TAXI RANK.

7.1.1.1 DUBE STATION (Origin), VAN ONSELEN (Meadowlands (Zone1-10)) (Destination) GPCOJ(MDN)5601.A1(1001YE133N8000058511)5602 FROM DUBE STATION TEMPORARY ALLOCATED TAXI RANK
LOAD, TURN RIGHT INTO MKHUZE STREET, TURN LEFT INTO FORBES STREET, PROCEED STRAIGHT AND
TURN RIGHT INTO HEALD STREET DROP OFF AND LOAD, PROCEED STRAIGHT AND TURN LEFT INTO MASERU
STREET, PROCEED AND TURN LEFT AT THE WHITE CHURCH DROP OFF AND LOAD, TURN RIGHT INTO VAN
ONSELEN ROAD TO MEZODO TAXI RANK DROP OFF AND LOAD.

RETURN ROUTE:RETURN BACK THE SAME UNTIL CORNER FORBES STREET AND ODENDAAL ROAD, TURN RIGHT INTO ODENDAAL ROAD OR PROCEED STRAIGHT INTO CORNER BICKLEY AND NDLOVU ROAD,

7.1.1.1 DUBE STATION (Origin), VAN ONSELEN (Meadowlands (Zone1-10)) (Destination) GPCOJ(MDN)5601(1001YE133N8000058475)FROM DUBE STATION TEMPORARY ALLOCATED TAXI RANK
LOAD, TURN RIGHT INTO UMKUZE STREET (CNR UMKHUZE AND BICKLEY STR), TURN LEFT FORBES
STREET, PROCEED STRAIGHT AND TURN LEFT INTOVAN ONSELEN ROAD, PROCEED STRAIGHT INTO MEZODO
TEMPORARY ALLOCATED TAXI RANK DROP OFF AND LOAD.

RETURN ROUTE: FROM TAXI RANK, TURN LEFT INTO VAN ONSELEN STREET CORNER VAN ONSELEN AND ROODEPOORT RD, TURN LEFT INTO BEER HALL, TURN RIGHT INTOI MASEU STREET DROP OFF AND LOAD, TURN RIGHT INTO FORBES STREET, PROCEED STRAIGHT AND JOIN VAN ONSELEN STREET, TURN LEFT INTO FORBES STREET, TURN RIGHT OINTO ODENDAAL ROAD DROP OFF AND LOAD, INTO DUBE STATION TEMPORARY ALLOCATED TAXI RANK.

7.1.1.1 Meadowlands (Zone1-10) (Diepkloof / Meadowlands) (Origin), END - JEPPE (Destination) - GPCOJ(MDN)5614(12058T1A4P8W00058529)FROM ZONE 5 SHOPS IN NDLOVU ROAD,TURN RIGHT INTO ODENDAAL TURN RIGHT INTO HEKROODT CIRCLE,TURN RIGHT AND JOIN SAUNDERS STREET DROP OFF AND LOAD,TURN RIGHT INTO MODISE STREET DROP OFF AND LOAD,PROCEED STRAIGHT INTO SOWETO HIGHWAY,TURN LEFT INTO MAIN ROAD,DROP OFF AND LOAD, PROCEED STRAIGHT INTO NEW CANADA ROAD DROP OFF AND LOAD,TURN RIGHT INTO MAIN REEF ROAD DROP OFF AND LOAD, PROCEED STRAIGHT INTO COMMISSIONER STREET,PROCEED STRAIGHT INTO MARKET STREET,DROP OFF AND LOAD AND PROCEED AND TURN LEFT INTO END STREET AND TURN LEFT INTO JEPPE STREET DROP OFF AND LOAD TEMPORARY ALLOCATED TAXI RANK.

RETURN ROUTE :FROM JEPPE AND END TEMPORARY ALLOCATED TAXI RANK PROCEED INTO JEPPE STREET AND TURN LEFT INTO MOOI STREET AND ON RAMP INTO M2 WEST ,OFF RAMP INTO RISSIK /SELBY ,PROCEED STRAIGHT INTO TRUMP STREET,TURN LEFT INTO BOOYSENS ROAD,TURN RIGHT INTO MERTZ STREET,TURN LEFT INTO SOWETO HIGHWAY,PROCEED AND TURN LEFT INTO MABASOTHO,PROCEED INTO MPINGA AND TURN LEFT INTO HENNESSY STREET,TURN RIGHT INTO RAMU STREET ,PROCEED INTO MLAMBO STREET AND TURN LEFT INTO MABITSELA STREET AND TURN RIGHT INTO BICKLEY STREET,TURN RIGHT INTO NDLOVU DROP OFF LOAD AT ROAD TEMPORARY ALLOCATED TAXI RANK.

- 7.1.1.1 Meadowlands (Zone1-10) (Diepkloof / Meadowlands) (Origin), Booysens C (Booysens & Menz) (Destination) GPCOJ(MDN)5613(12058T10009C00058528)FROM MANXUMALO TEMPORARY ALLOCATED TAXI RANK LOAD, PROCEED STRAIGHT AND JOIN HEKROODT CIRCLE DROP OF AND LOAD, TURN RIGHT INTO SAUNDERS ROAD DROP OFF AND LOAD, TURN RIGHT INTO MODISE ROAD DROP OFF AND LOAD, PROCEED STRAIGHT AND JOIN SOWETO HIGHWAY, TURN RIGHT INTO MERTZ STREET DROP OFF AND LOAD, TURN RIGHT INTO BOOYSENS TEMPORARY ALLOCATED TAXI RANK DROP OFF AND LOAD AND RETURN BACK SAME ROUTE TO MANXUMALO TEMPORARY ALLOCATED TAXI RANK.
- 7.1.1.2 PHEFENI TAXI RANK (Origin), JOHANNESBURG METRO MALL TAXI RANK (Destination) GPCOJ(MDN)5612(1001VK1001RW00058527)5614 FROM PHEFENI TAXI RANK CORNER NDLOVU AND BICKLEY
  ROAD LOAD, TURN LEFT INTO NDLOVU ROAD, PROCEED STRAIGHT AND TURN RIGHT INTO ODENDAAL ROAD
  DROP OFF AND LOAD, PROCEED STRAIGHT AND TURN RIGHT INTO HEKROODT CIRCLE DROP OFF AND
  LOAD, TURN RIGHT SANDERS ROAD DROP OFF AND LOAD, PROCEED STRAIGHT INTO MODISE ROAD DROP
  OFF AND LOAD, PROCEED STRAIGHT AND JOIN SOWETO FREEWAY, PROCEED STRAIGHT AND JOIN OPHIR

BOYSEEN STREET,TURN LEFT INTO OPHIR STREET,PROCEED STRAIGHT INTO EARP STREET,PROCEED STRAIGHT AND JOIN WERBER,PROCEED STRAIGHT AND JOIN WESTEX STREET,PROCEED STRAIGHT AND JOIN NTEMI PILISO STREET,TURN RIGHT INTO BREE STREET INTO METRO MALL TAXI RANK DROP OFF AND LOAD.

RETURN ROUTE: FROM METRO MALL TAXI RANK TURN LEFT INTO PIM STREET, TURN LEFT INTO NTEMI PILISO STREET, TURN RIGHT INTO ANDERSON STREET, TURN LEFT INTO PAT MBATHA STREET TURN LEFT INTO FRASER STREET, TURN RIGHT INTO SOWETO HIGHWAY,

TURN LEFT INTO MPINGA STREET, TURN LEFT INTO HENNIS STREET, TURN RIGHT INTO RAMU STREET, PROCEED STRAIGHT AND JOIN MLAMBO STREET, TURN LEFT INTO MABITSELA STREET, TURN RIGHT INTO BICKLEY STREET AND NDLOVU STREET INTO THE TAXI RANK,

7.1.1.2 CARR (Orlando West) (Origin), Nugget & Commissioner (Nugget & Commissioner) (Destination) GPCOJ(MDN)5611(134IEQ1000H300058526)FROM CARR TEMPORARY ALLOCATED TAXI RANK LOAD, TURN
RIGHT INTO VINCENT ROAD, PROCEED STRAIGHT INTO SOWETO HIGHWAY, PROCEED STRAIGHT AND JOIN
OPHIR BOYSENS STREET, TURN LEFT INTO OPHIR STREET, PROCEED STRAIGHT AND JOIN EARP
STREET, PROCEED STRAIGHT AND JOIN WESTEX STREET, PROCEED STRAIGHT INTO NTEMI PILISO STREET,
TURN RIGHT INTO MARKET STREET, TURN RIGHT INTO NUGGET STREET TEMPORARY ALLOCATED TAXI
RANK DROP OFF AND LOAD.

RETURN ROUTE: FROM TEMPORARY ALLOCATED TAXI RANK, TURN LEFT INTO COMMISSIONER STREET, TURN LEFT INTO SIMMONDS STREET, TURN LEFT INTO BOOYENS ROAD, TURN RIGHT INTO HILLIARD STREET, TURN LEFT INTO EARP STREET, TURN RIGHT INTO OPHIR BOOYSENS ROAD, PROCEED STRAIGHT AND JOIN SOWETO HIGHWAY, TURN LEFT INTO CARR STREET TEMPORARY ALLOCATED TAXI RANK.

1) AOGPGP0117947 2) MOREKI DAWID LEPELESANE 2 7508035423081 3) 2823 MAHUNA STREET, MOHLAKENG, RANDFONTEIN, 1759 RANDFONTEIN TAXI OWNERS ASSOCIATION

4) LGPGP015942 Transfer of OL

5) 1 x 13 (Seating)

6)

Gazette Number: GPGWR167 (06 Oct 2015)

- 7.1.) Proposed List of Routes
- 7.1.1.) Minibus taxi-type service
- 7.1.1.1. MOHLAKENG MAIN TAXI RANK (@ Four Square shopping complex) (Origin), RANDFONTEIN STATION MAIN TAXI RANK (and Village Street Taxi Rank) (Destination) GPWRDMRATOA1601(1001FZ1001G000050240)FROM MOHLAKENG FOUR SQUARE MAIN TAXI RANK, LOAD, TURN LEFT INTO RALERATA STREET AND PROCEED THROUGH RALERATA STREET AND TURN LEFT INTO R559, AT 4-WAY STOP TURN RIGHT INTO R28, TURN RIGHT INTO FIRST STREET, PROCEED AND TURN LEFT INTO FEDLER STREET, TURN LEFT INTO RANDFONTEIN STATION MAIN TAXI RANK, DROP OFF AND LOAD.

ALTERNATIVELY AFTER R28, PROCEED AND TURN LEFT INTO SECOND STREET, TURN RIGHT INTO VILLAGE STREET, DROP OFF AND LOAD AT VILLAGE TAXI RANK, PROCEED AND TURN LEFT INTO SUTHERLAND STREET, PROCEED AND TURN RIGHT INTO FEDLER STREET AND TURN LEFT INTO THE RANDFONTEIN STATION MAIN TAXI RANK, DROP OFF AND LOAD.

AND RETURN BACK ON THE SAME ROUTE.

7.1.1.2. RANDFONTEIN STATION MAIN TAXI RANK (Origin), VEREENIGING MAIN TAXI RANK (Destination) GPWRDMRATOA1611(1001G11001GD10050257)FROM RANDFONTEIN STATION MAIN TAXI RANK, LOAD, TURN
RIGHT INTO STATION STREET, TURN LEFT INTO SUTHERLAND STREET, PROCEED AND TURN RIGHT INTO
R28, PROCEED PASS MOHLAKENG TOWNSHIP, PROCEED PASS WESTONARIA, PROCEED PASS POORTJIE,
PROCEED UNTIL T-JUNCTION, TURN RIGHT INTO GOLDEN HIGHWAY, TURN LEFT INTO MOSHOESHOE
STREET IMMEDIATELY TURN RIGHT INTO ADAM ROAD, DROP OFF AND LOAD, PROCEED STRAIGHT TO
SEBOKENG ZONE 14, DROP OFF AND LOAD, PROCEED TO VEREENIGING MAIN TAXI RANK ON BASE 24, DROP
OFF AND LOAD.RETURN BACK WITH SAME ROUTE.

1) AOGPGP0117953 2) Z.E MAZIBUKO 4301105339087

3) 1943 SEME STR, MOHLAKENG, RANDFONTEIN, 1759 RANDFONTEIN TAXI OWNERS ASSOCIATION

4) not available New OL

5) 1 x 13 (Seating)

6)

Gazette Number: GPGWR167 (06 Oct 2015)

- 7.1.) Proposed List of Routes
- 7.1.1.) Minibus taxi-type service
- 7.1.1.1. RANDFONTEIN STATION MAIN TAXI RANK (Origin), BARAGWANATH MAIN TAXI RANK (JOHANNESBURG) (Destination) GPWRDMRATOA1620(1001G11001GE10050260)FROM RANDFONTEIN STATION MAIN TAXI RANK, LOAD, TURN RIGHT INTO STATION STREET, TURN LEFT INTO SUTHERLAND, PROCEED AND TURN RIGHT INTO R28, PROCEED AND TURN LEFT INTO ROODEPOORT ROAD, PROCEED UNTIL T-JUNCTION, TURN RIGHT INTO R558, PROCEED TO PROTEA GLEN, DROP OFF, PROCEED AND TURN LEFT INTO REDCURREN STREET, DROP OFF, PROCEED INTO NDABA ROAD, PROCEED TO T-JUNCTION, DROP OFF, TURN LEFT INTO OLD POSCHEFSTROOM ROAD, PROCEED AND TURN LEFT INTO BARAGWANATH MAIN TAXI RANK, DROP OFF AND LOAD.

RETURN BACK USING SAME ROUTE.

- 7.1.1.2. RANDFONTEIN STATION MAIN TAXI RANK (Origin), CARLETONVILLE MAIN TAXI RANK (Destination) GPWRDMRATOA1613(1001G110000M10050259)FROM RANDFONTEIN STATION MAIN TAXI RANK, LOAD, TURN
  RIGHT INTO STATION STREET, TURN LEFT INTO SUTHERLAND STREET, TURN RIGHT INTO FEDLER, PROCEED
  AND TURN RIGHT INTO MERCEDES ROAD, PROCEED AND TURN RIGHT INTO R559, PROCEED PASS
  FINSBURY, PROCEED PASS HIGHWAY SPAR, PROCEED PASS VLEIKOP, PROCEED AND TURN RIGHT INTO
  R501, PROCEED PASS BLYBANK, PROCEED AND JOIN RAILWAY STREET, PROCEED AND TURN LEFT INTO
  ANNAN ROAD, PROCEED AND TURN RIGHT AT FOURWAY STOP INTO ONYX DRIVE, TURN LEFT INTO
  CARLTONVILLE MAIN TAXI RANK, DROP OFF AND LOAD.RETURN USING SAME ROUTE
- 7.1.1.3. RANDFONTEIN STATION MAIN TAXI RANK (Origin), BRANDVLEI MINI TEMPORARY ALLOCATED TAXI RANK (Destination) GPWRDMRATOA1609(1001G11001G600050258)FROM RANDFONTEIN STATION MAIN TAXI RANK, LOAD, TURN RIGHT INTO STATION STREET, TURN LEFT INTO SUTHERLAND STREET, PROCEED TURN LEFT INTO POLLOCK STREET, PROCEED INTO 6TH STREET, PROCEED, TURN RIGHT INTO UNIE STREET IN RANDGATE, DROP OFF AND LOAD, PROCEED TURN LEFT INTO STEGMAN, PROCEED TURN RIGHT INTO BOTHA, PROCEED JOIN R41 PAST MASTER SHOPPING COMPLEX, DROP OFF AND LOAD, PROCEED PAST SUNGATE, DROP OFF AND LOAD, PROCEED PAST ELANDSVLEI DROP OFF AND LOAD, PROCEED PAST RAND RIDGE DROP OFF AND LOAD, PROCEED UP TO FOURWAY STOP, PROCEED PASS BRADVLEI TEMPORARY ALLOCATED TAXI RANK AND TURN LEFT INTO N14, DROP OFF AND LOAD, AT SUNRISE SUPERMARKERT, PROCEED WITH N14 PAST DENNY'S MUSHROOM, DROP OFF AND LOAD, RETURN TO BRANVLEI TEMPORARY ALLOCATED TAXI RANK, DROP OFF AND LOAD AND BACK SAME ROUTE TO RANDFONTEIN STATION MAIN TAXI RANK
- 7.1.1.4. MOHLAKENG MINI TAXI RANK (Origin), LERATONG HOSPITAL MAIN TAXI RANK (Destination) GPWRDMRATOA1603(1001G31001FB10050249)FROM MOHLAKENG MINI RANK AT RALERATA STREET, LOAD,
  PROCEED TO RALERATA STREET, TURN LEFT INTO R559 AND AT 4-WAY STOP TURN RIGHT INTO R28,
  PROCEED TO MAIN REEF ROAD, TURN RIGHT INTO LISTER STREET, DROP OFF AND LOAD AT SIR ALBERT
  HOSPITAL, PROCEED TO BHONGWENI VILLAGE, DROP OFF AND LOAD, PROCEED AND TURN RIGHT INTO OLD
  MAIN REEF ROAD, PROCEED TO AZAADVILLE, DROP OFF AND LOAD, PROCEED PASS POWER STATION, DROP
  OFF AND LOAD AT KAGISO MALL, PROCEED, PROCEED UNTILL T-JUNCTION, TURN RIGHT INTO GEBA ROAD,
  PROCEED TO THE ROBOTS, DROP OFF AND LOAD, TURN LEFT INTO MAIN REEF ROAD. PROCEED AND TURN
  LEFT INTO ADCOCK ROAD, PROCEED AND TURN LEFT INTO LERATONG HOSPITAL MAIN TAXI RANK, DROP
  OFF AND LOAD.

AND BACK THE SAME ROUTE

ALTERNATIVELY FROM MAIN REEF ROAD, PROCEED PASS LISTER STREET, PROCEED AND TURN RIGHT INTO OLD MAIN REEF ROAD AT UNCLE HARRY'S, PROCEED TO AZAADVILLE, DROP OFF AND LOAD, PROCEED PASS POWER STATION, DROP OFF AND LOAD AT KAGISO MALL, PROCEED, PROCEED UNTILL T-JUNCTION, TURN RIGHT INTO GEBA ROAD, PROCEED TO THE ROBOTS, DROP OFF AND LOAD, TURN LEFT INTO MAIN REEF ROAD. PROCEED AND TURN LEFT INTO ADCOCK ROAD, PROCEED AND TURN LEFT INTO LERATONG HOSPITAL MAIN TAXI RANK, DROP OFF AND LOAD. AND BACK THE SAME ROUTE

AFTER 8:30 AM: DEPARTURE COMMENSES FROM RANDFONTEIN STATION MAIN TAXI RANK AS FOLLOWS: TURN LEFT INTO RAILWAY STREET, PROCEED AND TURN LEFT INTO MAIN REEF ROAD. PROCEED AND TURN RIGHT INTO OLD MAIN REEF, PROCEED TO AZAADVILLE, DROP OFF AND LOAD, PROCEED PASS POWER STATION, DROP OFF AND LOAD AT KAGISO MALL, PROCEED, PROCEED UNTILL T-JUNCTION, TURN RIGHT INTO GEBA ROAD, PROCEED TO THE ROBOTS, DROP OFF AND LOAD, TURN LEFT INTO MAIN REEF ROAD. PROCEED AND TURN LEFT INTO ADCOCK ROAD, PROCEED AND TURN LEFT INTO LERATONG HOSPITAL MAIN TAXI RANK, DROP OFF AND LOAD AND BACK THE SAME ROUTE

7.1.1.5. MOHLAKENG MAIN TAXI RANK (@ Four Square shopping complex) (Origin), COOKE 1,2 & 3 MINE MINI TAXI RANK

(Destination) - GPWRDMRATOA1622(1001FZ1001G800050248)FROM MOHLAKENG MAIN TAXI RANK AT FOURSQUARE SHOPPING MALL, LOAD, TURN RIGHT INTO RALERATA STREET, PROCEED PASS MUNICIPALITY OFFICES, PROCEED EXITING MOHLAKENG TOWNSHIP, TURN RIGHT INTO ZUURBEKOM ROAD, PROCEED PASS TOEKOMSRUS, PROCEED PASS MOHLAKENG EXTENSION SEVEN, PROCEED TURN RIGHT INTO COOKE 1 MINI TAXI RANK, DROP OFF AND LOAD, AND TURN BACK TO ZUURBEKOM ROAD, TURN RIGHT INTO ZUURBEKOM ROAD, PROCEED TURN RIGHT INTO COOKE 2 MINI TAXI RANK, DROP OFF AND LOAD, PROCEED TO COOKE 3 MINI TAXI RANK, DROP OFF AND LOAD.BACK SAME ROUTE.

7.1.1.6. MOHLAKENG MAIN TAXI RANK (@ Four Square shopping complex) (Origin), RANDFONTEIN STATION MAIN TAXI RANK ( VIA AUREUS INDUSTRIAL AREA) (Destination) - GPWRDMRATOA1623(1001FZ1001GB00050245)FROM MOHLAKENG MAIN TAXI RANK AT FOUR SQUARE SHOPPING MALL, LOAD, TURN LEFT INTO RALERATA STREET, PROCEED PAST MUNICIPALITY OFFICES, PROCEED EXITING MOHLAKENG LOCATION, TURN LEFT INTO R559, PROCEED AND CROSS R28 FOURWAY-STOP, PROCEED TURN LEFT INTO DODGE STREET, PROCEED TURN LEFT INTO STEYER STREET, PROCEED TO AUREUS, PROCEED TO PANELBEATERS, DROP OFF AND LOAD, PROCEED INTO FEDLER STREET, DROP OFF AND LOAD, PROCEED TURN LEFT INTO THE RANDFONTEIN STATION MAIN TAXI RANK, DROP OFF AND LOAD

ALTERNATIVELY: FROM R559; PROCEED WITH R559 PASS DODGE STREET AND TURN RIGHT INTO BUSSING STREET DROP OFF AND LOAD, PROCEED TO AUREUS, PROCEED AND TURN RIGHT INTO MERCEDES STREET, PROCEED TURN LEFT INTO FEDLER, PROCEED AND TURN LEFT INTO RANDFONTEIN MAIN TAXI RANK, DROP OFF AND LOAD.BACK THE SAME ROUTE

7.1.1.7. RANDFONTEIN STATION MAIN TAXI RANK (Origin), RIETVLEI EXT 1 & 2 TAXI RANK (Destination) - GPWRDMRATOA1605(1001G11001G400050237)REITVLEI 1

FROM RANDFONTEIN STATION MAIN TAXI RANK, LOAD, TURN LEFT INTO RAILWAY STREET, TURN RIGHT INTO 9TH STREET, TURN LEFT INTO MAIN REEF ROAD, TURN RIGHT INTO R41 ROAD, PROCEED PASS REITVALLEI EXT 2&3, TURN RIGHT INTO SAN PIPER, PROCEED AND TURN LEFT INTO SWANNEVILL MAIN TAXI RANK, DROP OFF AND LOAD.

RETURN USING THE SAME ROUTE.

**REITVLEI 2** 

FROM RANDFONTEIN STATION MAIN TAXI RANK, LOAD TURN LEFT INTO RAILWAY STREET, TURN RIGHT INTO 9TH STREET, TURN LEFT INTO MAIN REEF ROAD, TURN RIGHT INTO R41 ROAD, PROCEED AND TURN RIGHT INTO BASHAAD AVENUE, DROP OFF, TURN RIGHT INTO THIRD AVENUE, DROP OFF, PROCEED AND TURN LEFT INTO REITVALEI MAIN TAXI RANK, DROP OFF AND LOAD BACK THE SAME ROUTE.

7.1.1.8. RANDFONTEIN STATION MAIN TAXI RANK (Origin), PARK CITY MAIN TAXI RANK (Johannesburg) (Destination) - GPWRDMRATOA1604(1001G11000Z710050239)DEPARTURE FROM RANDFONTEIN STATION MAIN TAXI RANK, LOAD, TURN LEFT INTO RAILWAY STREET, PROCEED AND TURN RIGHT INTO NINETH STREET PROCEED AND TURN LEFT INTO R28 (MAIN REEF ROAD) UP TO THE ROBOTS, TURN RIGHT INTO R41, PROCEED AND PASS RIETVALLEI, PROCEED PASS LERATONG FOUR-WAY STOP, PROCEED PASS WITPOORTJIE, PROCEED PASS ROODEPOORT, PROCEED PASS ROBERTVILLE DROP OFF, PROCEED HIGHGATE DROP OFF, PROCEED PASS CRISIS STATION DROP OFF, PROCEED PASS LANGLAAGTE STATION, PROCEED PASS FORDSBURG, DROP OFF, PROCEED INTO MARKET STREET, PROCEED PASS WEST STREET DROP OFF, PROCEED PASS SOUR STREET, PROCEED PASS TO LOVEDAY STREET DROP OFF, PROCEED TO RISSIK STREET, DROP OFF, PROCEED TO KERK STREET DROP OFF, PROCEED AND TURN RIGHT INTO DE VILILERS, TURN LEFT INTO WANDERERS MAIN TAXI RANK, DROP OFF AND LOAD.

RETURN FROM PARK CITY TAXI RANK, TURN LEFT INTO WANDERERS STREET LEFT INTO WOLMARANS, PROCEED AND JOIN SMITH STREET, PROCEED AND JOIN M2 WEST, PROCEED TO MAIN REEF ROAD IN ROODEPOORT, PROCEED TO R41 UP TO RANDFONTEIN MAIN REEF ROAD, TURN LEFT INTO R28, TURN RIGHT INTO 8TH STREET TURN LEFT INTO RAILWAY STREET, TURN RIGHT INTO RANDFONTEIN MAIN TAXI RANK.

7.1.1.9. MOHLAKENG MAIN TAXI RANK (@ Four Square shopping complex) (Origin), RANDFONTEIN STATION MAIN TAXI RANK (and Village Street Taxi Rank) (Destination) - GPWRDMRATOA1601(1001FZ1001G000050240)FROM MOHLAKENG FOUR SQUARE MAIN TAXI RANK, LOAD, TURN LEFT INTO RALERATA STREET AND PROCEED THROUGH RALERATA STREET AND TURN LEFT INTO R559, AT 4-WAY STOP TURN RIGHT INTO R28, TURN RIGHT INTO FIRST STREET, PROCEED AND TURN LEFT INTO FEDLER STREET, TURN LEFT INTO RANDFONTEIN STATION MAIN TAXI RANK, DROP OFF AND LOAD.

ALTERNATIVELY AFTER R28, PROCEED AND TURN LEFT INTO SECOND STREET, TURN RIGHT INTO VILLAGE STREET, DROP OFF AND LOAD AT VILLAGE TAXI RANK, PROCEED AND TURN LEFT INTO SUTHERLAND

STREET, PROCEED AND TURN RIGHT INTO FEDLER STREET AND TURN LEFT INTO THE RANDFONTEIN STATION MAIN TAXI RANK, DROP OFF AND LOAD.

AND RETURN BACK ON THE SAME ROUTE.

7.1.1.1 MOHLAKENG MAIN TAXI RANK (@ Four Square shopping complex) (Origin), KRUGERSDORP STATION MAIN TAXI RANK (Destination) - GPWRDMRATOA1627(1001FZ1001GA10050242)FROM MOHLAKENG FOUR SQUARE MAIN TAXI RANK, LOAD, TURN LEFT INTO RALERATA STREET, PROCEED AND TURN LEFT INTO R559, PROCEED TO FOURWAY STOP, TURN RIGHT INTO R28, PROCEED AND TURN LEFT INTO FIRST STREET, PROCEED TO T-JUNCTION, TURN RIGHT INTO FEDLER STREET, PROCEED INTO RAILWAY STREET, PROCEED TO DELMAS 3-WAY STOP, TURN LEFT INTO R28, PROCEED PASS UNCLE HARRY'S ROADHOUSE, PROCEED PASS ROBENSON STATION, PROCEED MILLSIDE STATION, DROP OFF AND LOAD, PROCEED TO WESTRAND MINE, DROP OFF AND LOAD, TURN LEFT INTO MONUMENT STREET, PROCEED AND TURN RIGHT INTO STATION STREET, DROP OFF AND LOAD, PROCEED AND TURN LEFT INTO KRUGERSDORP STATION MAIN TAXI RANK, PROCEED AND TURN LEFT INTO MARKET STREET, PROCEED AND TURN LEFT INTO MONUMENT STREET, PROCEED TO ACKERMANS STORE DROP OFF, PROCEED AND TURN LEFT INTO MONUMENT STREET, PROCEED TO KRUGERSDORP STATION MAIN TAXI RANK, DROP OFF AND LOAD.

### RETURN ON SAME ROUTE

- 7.1.1.1 MOHLAKENG MAIN TAXI RANK (@ Four Square shopping complex) (Origin), GREENHILLS/ RANDGATE MAIN TAXI RANK (Destination) GPWRDMRATOA1624(1001FZ1001G900050244)FROM MOHLAKENG MAIN TAXI RANK AT FOURSQUARE SHOPPING MALL, LOAD, TURN LEFT INTO RALERATA STREET, PROCEED AND EXIT MOHLAKENG TOWNSHIP, TURN LEFT INTO R559, PROCEED AND TURN LEFT INTO R28 PROCEED AND JOIN MAIN REEF ROAD, PROCEED AND PASS RANDFONTEIN TOWN, PROCEED TO CENTRAL SHOPPING COMPLEX, DROP OFF AND LOAD, PROCEED TO DELMAS MILLING COMPNY, DROP OFF AND LOAD, TURN LEFT INTO CEMETARY ROAD, PROCEED AND TURN RIGHT INTO NOORD STREET, PROCEED OVER THE BRIDGE, PASS HOMESTEAD AVENUE, PROCEED AND TURN LEFT INTO GREENHILL AVENUE, DROP OFF AND LOAD, PROCEED TO GREENHILLS MAIN TAXI RANK, DROP OFF AND LOAD, PROCEED AND TURN RIGHT INTO STEGMAN STREET, DROP OFF AND LOAD, PROCEED AND TURN LEFT INTO UNIE STREET, PROCEED TO RANGRATE SPAR, DROP OFF AND LOAD, TURN LEFT INTO LAZAAR STREET, PROCEED INTO 6TH STREET, TURN RIGHT INTO TUBBS STREET, PROCEED AND TURN RIGHT INTO SUTHERLAND, PROCEED AND TURN RIGHT INTO TUBBS STREET, TURN LEFT INTO RANDFONTEIN STATION MAIN TAXI RANK. RETURN BACK USING SAME ROUTE
- 7.1.1.1 RANDFONTEIN STATION MAIN TAXI RANK (Origin), KRUGERSDORP STATION MAIN TAXI RANK (Destination) GPWRDMRATOA1619(1001G11001GA10050250)FROM RANDFONTEIN STATION MAIN TAXI RANK, LOAD, TURN LEFT INTO RAILWAY STREET, PROCEED TO DELMAS 3-WAY STOP, TURN LEFT INTO R28 PASS UNCLE HARRY'S ROADHOUSE, DROP OFF AND LOAD, PROCEED TO ROBENSON STATION, DROP OFF AND LOAD, PROCEED TO MILLSIDE, DROP OFF AND LOAD, PROCEED TO WESTRAND MINE, DROP OFF AND LOAD, PROCEED AND TURN LEFT INTO MONUMENT STREET, PROCEED AND TURN RIGHT INTO STATION STREET, PROCEED TO KRUGERSDORP STATION RANK, PROCEED AND TURN LEFT INTO MONUMENT STREET, PROCEED TO ACKERMANS STORE, DROP OFF, PROCEED AND TURN LEFT INTO MONUMENT STREET, PROCEED AND ENTER THE KRUGERSDORP STATION MAIN TAXI RANK, DROP OFF AND LOAD.

  BACK THE SAME ROUTE
- 7.1.1.1 RANDFONTEIN STATION MAIN TAXI RANK (Origin), WESTGATE SHOPPING MALL MAIN TAXI RANK (Destination) GPWRDMRATOA1602(1001G11001GC10050251)FROM RANDFONTEIN STATION MAIN TAXI RANK, LOAD, TURN LEFT INTO RAILWAY STREET, TURN LEFT INTO MAIN REEF ROAD R28 AND PROCEED UNTIL ROBOTS, PROCEED AND JOIN WINDSOR ROAD, PROCEED AND TURN RIGHT INTO MAIN REEF ROAD TO ROODEPOORT, TURN LEFT INTO WILGESPRUIT ROAD, TURN RIGHT INTO WESTGATE SHOPPING COMPLEX AND TURN RIGHT AGAIN INTO THE WESTGATE MALL MAIN TAXI RANK, DROP OFF AND LOAD.RETURN USING SAME ROUTE
- 7.1.1.1 RANDFONTEIN STATION MAIN TAXI RANK (Origin), FINSBURY TEMPORARY ALLOCATED TAXI RANK (Destination) GPWRDMRATOA1612(1001G11001G700050253)FROM RANDFONTEIN STATION MAIN TAXI RANK, LOAD, TURN RIGHT INTO STATION STREET, PROCEED AND TURN RIGHT INTO STATION STREET, PROCEED AND TURN RIGHT INTO FEDLER STREET, PROCEED AND TURN RIGHT INTO MERCEDES ROAD, PROCEED AND TURN RIGHT INTO R559, PROCEED UNTIL FOURWAY-STOP, TURN RIGHT KOPER STREET, TURN LEFT INTO AMATOLA STREET, DROP OFF AND LOAD, PROCEED AND TURN RIGHT INTO BLOUBERG STREET, DROP OFF AND LOAD, PROCEED AND TURN RIGHT INTO DRAKENSBURG STREET, DROP OFF AND LOAD, PROCEED AND TURN RIGHT INTO DRAKENSBURG STREET, DROP OFF AND LOAD, PROCEED TO MARK STREET PASS FINSBURY TAXI RANK, DROP OFF AND LOAD, PROCEED AND TURN LEFT INTO PEACEHEAVEN TAXI RANK, DROP OFF AND LOAD, TURN RIGHT AND JOIN MARK STREET, PROCEED AND TURN RIGHT INTO STATION STREET, DROP OFF AND LOAD, PROCEED AND TURN LEFT INTO R559, PROCEED PASS HIGHWAY SPAR, DROP OFF AND LOAD, PROCEED TO VLEIKOP, DROP OFF AND LOAD, PROCEED TO VLEIKOP, DROP OFF AND LOAD, PROCEED TO VLEIKOP, DROP OFF AND LOAD, PROCEED UNTILL MARTINS FUNERAL PARLOUR. RETURN BACK THE SAME ROUTE, THROUGH FINSBURY TEMPORARY ALLOCATED TAXI RANK AND BACK TO

RANDFONTEIN STATION MAIN TAXI RANK.

7.1.1.1 RANDFONTEIN STATION MAIN TAXI RANK (Origin), WESTONARIA MAIN TAXI RANK (DAVIES STREET) (Destination) - GPWRDMRATOA1618(1001G11000VO10050255)FROM RANDFONTEIN STATION MAIN TAXI RANK, LOAD, TURN RIGHT INTO STATION STREET, PROCEED AND TURN LEFT INTO SUTHERLAND STREET, PROCEED AND TURN RIGHT INTO MAIN REEF ROAD PROCEED EXITING RANDFONTEIN TOWN, PROCEED PASS MOHLAKENG, PROCEED PASS DONALDSON DAM, PROCEED PASS BEKKERSDAL ROAD, PROCEED AND TURN RIGHT INTO EDWARD STREET, DROP OFF, PROCEED TO FOURWAY STOP, DROP OFF, PROCEED PASS FOURWAY STOP, PROCEED INTO EDWARD STREET AND ENTER WESTONARIA MAIN TAXI RANK, DROP OFF AND LOAD.

#### **RETURN ROUTE:**

TURN RIGHT INTO FORBES STREET, TURN LEFT INTO BOTHA STREET, TURN RIGHT INTO EDWARDS, AND PROCEED ON SAME ROUTE AS ON FORWARD TRIP FROM HERE ONWARDS.

- 7.1.1.1 RANDFONTEIN MAIN TAXI RANK (Origin), LENASIA MAIN TAXI RANK (JOHANNESBURG) (Destination) GPWRDMRATOA1606(1001G51001FY10050256)FROM RANDFONTEIN STATION MAIN TAXI RANK, LOAD, TURN
  RIGHT INTO STATION STREET, TURN LEFT INTO SUTHERLAND STREET, PROCEED AND TURN RIGHT INTO
  R28, PROCEED AND TURN LEFT INTO R559, PROCEED AND TURN RIGHT INTO R558, PROCEED AND TURN
  LEFT INTO LENASIA ROAD, PROCEED AND CROSS RAILWAY LINE, PROCEED AND TURN RIGHT INTO LENASIA
  DRIVE, DROP OFF, PROCEED AND TURN LEFT INTO ROSE AVENUE, DROP OFF, TURN LEFT INTO LENASIA
  MAIN TAXI RANK. DROP OFF AND LOAD.RETURN SAME ROUTE
- 7.1.1.1 RANDFONTEIN STATION MAIN TAXI RANK (Origin), VEREENIGING MAIN TAXI RANK (Destination) GPWRDMRATOA1611(1001G11001GD10050257)FROM RANDFONTEIN STATION MAIN TAXI RANK, LOAD, TURN
  RIGHT INTO STATION STREET, TURN LEFT INTO SUTHERLAND STREET, PROCEED AND TURN RIGHT INTO
  R28, PROCEED PASS MOHLAKENG TOWNSHIP, PROCEED PASS WESTONARIA, PROCEED PASS POORTJIE,
  PROCEED UNTIL T-JUNCTION, TURN RIGHT INTO GOLDEN HIGHWAY, TURN LEFT INTO MOSHOESHOE
  STREET IMMEDIATELY TURN RIGHT INTO ADAM ROAD, DROP OFF AND LOAD, PROCEED STRAIGHT TO
  SEBOKENG ZONE 14, DROP OFF AND LOAD, PROCEED TO VEREENIGING MAIN TAXI RANK ON BASE 24, DROP
  OFF AND LOAD.RETURN BACK WITH SAME ROUTE.
- 1) AOGPGP0117962 2) ER MAKELO 7901170592085
- 3) 14 CHERT STREET, ELANDSRIDGE, CARLETONVILLE, 2499 WEDELA TAXI ASSOCIATION

4) LGPGP0140214 Transfer of OL

5) 1 x 14 (Seating)

6)

Gazette Number: GPGWR167 (06 Oct 2015)

- 7.1.) Proposed List of Routes
- 7.1.1.) Minibus taxi-type service
- 7.1.1.1. ELANDSRAND GOLD MINE TAXI RANK (Origin), FOCHVILLE MAIN TAXI RANK (Destination) GPWRDMWETA1913(1001HC1001HD00050429)FROM ELANDSRAND D MINE TAXI RANK, PROCEED AND TURN
  LEFT INTO BLYVOOR ROAD, PROCEED AND TURN LEFT INTO N12, TURN RIGHT INTO
  ELANDSFONTEIN/FOCHVILLE ROAD, PROCEED AND TURN RIGHT INTO KOKOSI TOWNSHIP, TURN LEFT INTO
  BEN SHIBURU STREET, PROCEED INTO KOKOSI TAXI RANK, DROP OFF AND LOAD, RETURN BACK INTO
  ELANDSFONTEIN/FOCHVILLE ROAD, PROCEED TO ZENEX GARAGE DROP OFF AND LOAD, TURN RIGHT INTO
  STEYN STREET, TURN LEFT INTO SKOOL STREET, PROCEED INTO FOCHVILLE MAIN TAXI RANK, DROP OFF
  AND LOAD AND BACK THE SAME ROUTE.
- 7.1.1.2. ELANDSRAND GOLD MINE TAXI RANK (Origin), KHUTSONG EXTENSION 3 MAIN TAXI RANK (NXUMALO STREET) (Destination) GPWRDMWETA1919(1001HC10000E00050430)FROM ELANDSRAND GOLD MINE MAIN TAXI RANK, LOAD, PROCEED AND TURN LEFT INTO BLYVOOR ROAD, AND TURN RIGHT INTO DEELKRAAL /WELDVERDIEND ROAD, PROCEEED AND TURN LEFT INTO DEELKRAAL MAIN ROAD, DROP OFF AT DEELKRAAL VILLAGE, PROCEED TO DEELKRAAL MAIN TAXI RANK, DROP OFF AND LOAD, AND RETURN BACK ONTO DEELKRAL/WELVERDIEND ROAD, PROCEED AND TURN RIGHT INTO WELVERDIEND/CARLETONVILLE ROAD AND TURN LEFT INTO SEVENTEENTH AVENUE, TURN RIGHT INTO 15TH AVENUE, TURN LEFT INTO SOMPANNE DRIVE, TURN LEFT INTO NZWANZWA DRIVE, AND PROCEED UP TO EXT 3 TAXI RANK, DROP OFF, PROCEED TO CARLTONVILLE MAIN TAXI RANK, DROP OFF AND LOAD.

RETURN ROUTE, FROM CARLTONVILLE MAIN TAXI RANK, TURN RIGHT INTO OSMIUM STREET, TURN RIGHT INTO KAOLINE STREET, PROCEED AND TURN LEFT INTO DOLLOMITE STREET, TURN RIGHT INTO R501, TURN LEFT INTO BLYVOOR ROAD, PROCEED TO NEW VILLAGE, DROP OFF AND LOAD, PROCEED TO BLYVOOR SPAR DROP OFF AND LOAD, PROCEDD TO ELLANDSRAND MINE, DROP OFF AND LOAD AT MAIN TAXI RANK, PROCEED TO WEDELA ON WEDELA/ELANDSRAND MINE ROAD. ENTER WEDELA AT SECOND AVENUE, TURN

RIGHT INTO THIRD AVENUE. TURN LEFT INTO FIRST AVENUE. ENTER THE WEDELA MAIN TAXI RANK

- 7.1.1.3. ELANDSRAND GOLD MINE TAXI RANK (Origin), CARLETONVILLE MAIN TAXI RANK (Destination) GPWRDMWETA1903(1001HC10000M00050431)FROM ELANDSRAND TAXI RANK, LOAD, PROCEED AND TURN
  RIGHT INTO BLYVOOR ROAD, DROP OFF AND LOAD AT BLYVOOR SPAR, PROCEED TO NEW VILLAGE, DROP
  OFF AND LOAD, PROCEED AND PASS BLYVOOR LAERSKOOL AND POST OFFICE, TURN RIGHT INTO R501
  TURN LEFT INTO DOLOMITE STREET, TURN RIGHT INTO KAOLIN STREET, TURN LEFT AT OLD OK STORE,
  TURN RIGHT INTO ONYX DRIVE, PROCEED AND TURN RIGHT INTO CARLTONVILLE MAIN TAXI RANK, DROP
  OFF AND LOAD AND BACK THE SAME ROUTE.
- 7.1.1.4. WEDELA MAIN TAXI RANK (Origin), CARLETONVILLE MAIN TAXI RANK (Destination) GPWRDMWETA1902(10000B10000M00050432)FROM WEDELA MAIN TAXI RANK, LOAD PROCEED TO
  ELANDSRAND, TURN RIGHT INTO BLYVOOR ROAD, DROP OFF AND LOAD, PROCEED PASS BLYVOOR MINES,
  TURN RIGHT INTO R501 TURN LEFT INTO DOLOMITE STREET, TURN RIGHT INTO KAOLIN STREET, TURN LEFT
  AT OLD OK STORE, TURN RIGHT INTO ONYX DRIVE, TURN RIGHT INTO CARLTONVILLE MAIN TAXI RANK,
  DROP OFF AND LOAD AND BACK THE SAME ROUTE
- 7.1.1.5. WEDELA MAIN TAXI RANK (Origin), FOCHVILLE MAIN TAXI RANK (Destination) GPWRDMWETA1912(10000B1001HD00050433)FROM WEDELA MAIN TAXI RANK, LOAD, PROCEED PASS EXT-3,
  PROCEED AND TURN LEFT INTO BLYVOOR ROAD, TURN LEFT INTO N12, PROCEED AND TURN RIGHT INTO
  ELANDSFONTEIN, FOCHVILLE ROAD, PROCEED AND TURN RIGHT INTO KOKOSI TOWNSHIP, TURN LEFT INTO
  BEN SHIBURU STREET AND PROCEED TO KOKOSI TAXI RANK, DROP OFF, TURN BACK INTO ELANDSFONTEIN
  AND FOCHVILLE ROAD, PROCEED TO ZENEX GARAGE, DROP OFF AND LOAD, TURN RIGHT INTO STEYN
  STREET, TURN LEFT INTO SKOOL STREET, PROCEED INTO FOCHVILLE MAIN TAXI RANK, DROP OFF AND
  LOAD.RETURN THE SAME ROUTE.
- 7.1.1.6. WEDELA MAIN TAXI RANK (Origin), CARLETONVILLE MAIN TAXI RANK (Destination) GPWRDMWETA1914(10000B10000M00050434)FROM WEDELA MAIN TAXI RANK, LOAD, PROCEED TO SAVUKA
  MINE, PASS EKHAYELIHLE RESIDENCE, PROCEED AND TURN LEFT INTO R500, DROP OFF AT LESLEY
  WILLIAMS HOSPITAL, PROCEED INTO ANNAN ROAD, DROP OFF AT 007 SHOPPING COMPLEX, PROCEED TO
  CARLETON JONES HIGH SCHOOL, PROCEED AND TURN LEFT INTO ONYX DRIVE, TURN LEFT INTO
  CARLTONVILLE MAIN TAXI RANK, DROP OFF AND LOAD AND BACK THE SAME ROUTE ALSO ALTERNATIVE TO
  ROUTE: GPWRDMWETA1902
- 7.1.1.7. WEDELA MAIN TAXI RANK (Origin), WESTERN DEEP LEVEL MINE TAXI RANK (Destination) GPWRDMWETA1904(10000B1001HE00050435)FROM WEDELA MAIN TAXI RANK, LOAD, PROCEED TO WESTERN
  DEEP LEVELS; MPONENG MINE AND SAVUKA MINE, DROP OFF AND LOAD, PROCEED TO EKHAYELIHLE
  SETTLEMENT, DROP OFF AND LOAD, PROCEED TO TAUTONA MINE DROP OFF AND LOAD.RETURN THE SAME
  ROUTE.

1) AOGPGP0117962 2) DR TSHALATSI 6306015387082

3) 1795 ASTEROID STREET, TOEKOMRUS, RANDFONTEIN, 1760 RANDFONTEIN TAXI OWNERS ASSOCIATION

4) not available New OL

6)

5) 1 x 13 (Seating)
Gazette Number: GPGWR167 (06 Oct 2015)

- 7.1.) Proposed List of Routes
- 7.1.1.) Minibus taxi-type service
- 7.1.1.1. RANDFONTEIN STATION MAIN TAXI RANK (Origin), RIETVLEI EXT 1 & 2 TAXI RANK (Destination) GPWRDMRATOA1605(1001G11001G400050237)REITVLEI 1

FROM RANDFONTEIN STATION MAIN TAXI RANK, LOAD, TURN LEFT INTO RAILWAY STREET, TURN RIGHT INTO 9TH STREET, TURN LEFT INTO MAIN REEF ROAD, TURN RIGHT INTO R41 ROAD, PROCEED PASS REITVALLEI EXT 2&3, TURN RIGHT INTO SAN PIPER, PROCEED AND TURN LEFT INTO SWANNEVILL MAIN TAXI RANK, DROP OFF AND LOAD.

RETURN USING THE SAME ROUTE.

REITVLEI 2

FROM RANDFONTEIN STATION MAIN TAXI RANK, LOAD TURN LEFT INTO RAILWAY STREET, TURN RIGHT INTO 9TH STREET, TURN LEFT INTO MAIN REEF ROAD, TURN RIGHT INTO R41 ROAD, PROCEED AND TURN RIGHT INTO BASHAAD AVENUE, DROP OFF, TURN RIGHT INTO THIRD AVENUE, DROP OFF, PROCEED AND TURN LEFT INTO REITVALEI MAIN TAXI RANK, DROP OFF AND LOAD BACK THE SAME ROUTE.

7.1.1.2. RANDFONTEIN STATION MAIN TAXI RANK (Origin), PARK CITY MAIN TAXI RANK (Johannesburg) (Destination) - GPWRDMRATOA1604(1001G11000Z710050239)DEPARTURE FROM RANDFONTEIN STATION MAIN TAXI RANK, LOAD, TURN LEFT INTO RAILWAY STREET, PROCEED AND TURN RIGHT INTO NINETH STREET PROCEED AND

TURN LEFT INTO R28 (MAIN REEF ROAD) UP TO THE ROBOTS, TURN RIGHT INTO R41, PROCEED AND PASS RIETVALLEI, PROCEED PASS LERATONG FOUR-WAY STOP, PROCEED PASS WITPOORTJIE, PROCEED PASS ROODEPOORT, PROCEED PASS ROBERTVILLE DROP OFF, PROCEED HIGHGATE DROP OFF, PROCEED PASS CRISIS STATION DROP OFF, PROCEED PASS LANGLAAGTE STATION, PROCEED PASS FORDSBURG, DROP OFF, PROCEED INTO MARKET STREET, PROCEED PASS WEST STREET DROP OFF, PROCEED PASS SOUR STREET, PROCEED PASS TO LOVEDAY STREET DROP OFF, PROCEED TO RISSIK STREET, DROP OFF, PROCEED TO KERK STREET DROP OFF, PROCEED AND TURN RIGHT INTO DE VILILERS, TURN LEFT INTO WANDERERS MAIN TAXI RANK, DROP OFF AND LOAD.

RETURN FROM PARK CITY TAXI RANK, TURN LEFT INTO WANDERERS STREET LEFT INTO WOLMARANS, PROCEED AND JOIN SMITH STREET, PROCEED AND JOIN M2 WEST, PROCEED TO MAIN REEF ROAD IN ROODEPOORT, PROCEED TO R41 UP TO RANDFONTEIN MAIN REEF ROAD, TURN LEFT INTO R28, TURN RIGHT INTO 8TH STREET TURN LEFT INTO RAILWAY STREET, TURN RIGHT INTO RANDFONTEIN MAIN TAXI RANK.

7.1.1.3. MOHLAKENG MAIN TAXI RANK (@ Four Square shopping complex) (Origin), RANDFONTEIN STATION MAIN TAXI RANK (and Village Street Taxi Rank) (Destination) - GPWRDMRATOA1601(1001FZ1001G000050240)FROM MOHLAKENG FOUR SQUARE MAIN TAXI RANK, LOAD, TURN LEFT INTO RALERATA STREET AND PROCEED THROUGH RALERATA STREET AND TURN LEFT INTO R559, AT 4-WAY STOP TURN RIGHT INTO R28, TURN RIGHT INTO FIRST STREET, PROCEED AND TURN LEFT INTO FEDLER STREET, TURN LEFT INTO RANDFONTEIN STATION MAIN TAXI RANK, DROP OFF AND LOAD.

ALTERNATIVELY AFTER R28, PROCEED AND TURN LEFT INTO SECOND STREET, TURN RIGHT INTO VILLAGE STREET, DROP OFF AND LOAD AT VILLAGE TAXI RANK, PROCEED AND TURN LEFT INTO SUTHERLAND STREET, PROCEED AND TURN RIGHT INTO FEDLER STREET AND TURN LEFT INTO THE RANDFONTEIN STATION MAIN TAXI RANK, DROP OFF AND LOAD.

AND RETURN BACK ON THE SAME ROUTE.

7.1.1.4. MOHLAKENG MAIN TAXI RANK (@ Four Square shopping complex) (Origin), KRUGERSDORP STATION MAIN TAXI RANK (Destination) - GPWRDMRATOA1627(1001FZ1001GA10050242)FROM MOHLAKENG FOUR SQUARE MAIN TAXI RANK, LOAD, TURN LEFT INTO RALERATA STREET, PROCEED AND TURN LEFT INTO R559, PROCEED TO FOURWAY STOP, TURN RIGHT INTO R28, PROCEED AND TURN LEFT INTO FIRST STREET, PROCEED TO T-JUNCTION, TURN RIGHT INTO FEDLER STREET, PROCEED INTO RAILWAY STREET, PROCEED TO DELMAS 3-WAY STOP, TURN LEFT INTO R28, PROCEED PASS UNCLE HARRY'S ROADHOUSE, PROCEED PASS ROBENSON STATION, PROCEED MILLSIDE STATION, DROP OFF AND LOAD, PROCEED TO WESTRAND MINE, DROP OFF AND LOAD, TURN LEFT INTO MONUMENT STREET, PROCEED AND TURN RIGHT INTO STATION STREET, DROP OFF AND LOAD, PROCEED AND TURN LEFT INTO KRUGERSDORP STATION MAIN TAXI RANK, PROCEED AND TURN LEFT INTO MARKET STREET, PROCEED AND TURN LEFT INTO COMMISSIONER STREET, PROCEED TO ACKERMANS STORE DROP OFF, PROCEED AND TURN LEFT INTO MONUMENT STREET, PROCEED TO KRUGERSDORP STATION MAIN TAXI RANK, DROP OFF AND LOAD.

### RETURN ON SAME ROUTE

- 7.1.1.5. MOHLAKENG MAIN TAXI RANK (@ Four Square shopping complex) (Origin), GREENHILLS/ RANDGATE MAIN TAXI RANK (Destination) GPWRDMRATOA1624(1001FZ1001G900050244)FROM MOHLAKENG MAIN TAXI RANK AT FOURSQUARE SHOPPING MALL, LOAD, TURN LEFT INTO RALERATA STREET, PROCEED AND EXIT MOHLAKENG TOWNSHIP, TURN LEFT INTO R559, PROCEED AND TURN LEFT INTO R28 PROCEED AND JOIN MAIN REEF ROAD, PROCEED AND PASS RANDFONTEIN TOWN, PROCEED TO CENTRAL SHOPPING COMPLEX, DROP OFF AND LOAD, PROCEED TO DELMAS MILLING COMPNY, DROP OFF AND LOAD, TURN LEFT INTO CEMETARY ROAD, PROCEED AND TURN RIGHT INTO NOORD STREET, PROCEED OVER THE BRIDGE, PASS HOMESTEAD AVENUE, PROCEED AND TURN LEFT INTO GREENHILL AVENUE, DROP OFF AND LOAD, PROCEED TO GREENHILLS MAIN TAXI RANK, DROP OFF AND LOAD, PROCEED AND TURN RIGHT INTO STEGMAN STREET, DROP OFF AND LOAD, PROCEED AND TURN LEFT INTO UNIE STREET, PROCEED TO RANGRATE SPAR, DROP OFF AND LOAD, TURN LEFT INTO LAZAAR STREET, PROCEED INTO 6TH STREET, TURN RIGHT INTO TUBBS STREET, PROCEED AND TURN RIGHT INTO SUTHERLAND, PROCEED AND TURN RIGHT INTO TUBBS STREET, TURN LEFT INTO RANDFONTEIN STATION MAIN TAXI RANK. RETURN BACK USING SAME ROUTE
- 7.1.1.6. MOHLAKENG MAIN TAXI RANK (@ Four Square shopping complex) (Origin), RANDFONTEIN STATION MAIN TAXI RANK ( VIA AUREUS INDUSTRIAL AREA) (Destination) GPWRDMRATOA1623(1001FZ1001GB00050245)FROM MOHLAKENG MAIN TAXI RANK AT FOUR SQUARE SHOPPING MALL, LOAD, TURN LEFT INTO RALERATA STREET, PROCEED PAST MUNICIPALITY OFFICES, PROCEED EXITING MOHLAKENG LOCATION, TURN LEFT INTO R559, PROCEED AND CROSS R28 FOURWAY-STOP, PROCEED TURN LEFT INTO DODGE STREET, PROCEED TURN LEFT INTO STEYER STREET, PROCEED TO AUREUS, PROCEED TO PANELBEATERS, DROP OFF AND LOAD, PROCEED INTO FEDLER STREET, DROP OFF AND LOAD, PROCEED TURN LEFT INTO THE

RANDFONTEIN STATION MAIN TAXI RANK, DROP OFF AND LOAD

ALTERNATIVELY: FROM R559; PROCEED WITH R559 PASS DODGE STREET AND TURN RIGHT INTO BUSSING STREET DROP OFF AND LOAD, PROCEED TO AUREUS, PROCEED AND TURN RIGHT INTO MERCEDES STREET, PROCEED TURN LEFT INTO FEDLER, PROCEED AND TURN LEFT INTO RANDFONTEIN MAIN TAXI RANK, DROP OFF AND LOAD.BACK THE SAME ROUTE

- 7.1.1.7. MOHLAKENG MAIN TAXI RANK (@ Four Square shopping complex) (Origin), COOKE 1,2 & 3 MINE MINI TAXI RANK (Destination) GPWRDMRATOA1622(1001FZ1001G800050248)FROM MOHLAKENG MAIN TAXI RANK AT FOURSQUARE SHOPPING MALL, LOAD, TURN RIGHT INTO RALERATA STREET, PROCEED PASS MUNICIPALITY OFFICES, PROCEED EXITING MOHLAKENG TOWNSHIP, TURN RIGHT INTO ZUURBEKOM ROAD, PROCEED PASS TOEKOMSRUS, PROCEED PASS MOHLAKENG EXTENSION SEVEN, PROCEED TURN RIGHT INTO COOKE 1 MINI TAXI RANK, DROP OFF AND LOAD, AND TURN BACK TO ZUURBEKOM ROAD, TURN RIGHT INTO ZUURBEKOM ROAD, PROCEED TURN RIGHT INTO COOKE 2 MINI TAXI RANK, DROP OFF AND LOAD, PROCEED TO COOKE 3 MINI TAXI RANK, DROP OFF AND LOAD, PROCEED TO COOKE 3 MINI TAXI RANK, DROP OFF AND LOAD.BACK SAME ROUTE.
- 7.1.1.8. MOHLAKENG MINI TAXI RANK (Origin), LERATONG HOSPITAL MAIN TAXI RANK (Destination) GPWRDMRATOA1603(1001G31001FB10050249)FROM MOHLAKENG MINI RANK AT RALERATA STREET, LOAD, PROCEED TO RALERATA STREET, TURN LEFT INTO R559 AND AT 4-WAY STOP TURN RIGHT INTO R28, PROCEED TO MAIN REEF ROAD, TURN RIGHT INTO LISTER STREET, DROP OFF AND LOAD AT SIR ALBERT HOSPITAL, PROCEED TO BHONGWENI VILLAGE, DROP OFF AND LOAD, PROCEED AND TURN RIGHT INTO OLD MAIN REEF ROAD, PROCEED TO AZAADVILLE, DROP OFF AND LOAD, PROCEED PASS POWER STATION, DROP OFF AND LOAD AT KAGISO MALL, PROCEED, PROCEED UNTILL T-JUNCTION, TURN RIGHT INTO GEBA ROAD, PROCEED TO THE ROBOTS, DROP OFF AND LOAD, TURN LEFT INTO MAIN REEF ROAD. PROCEED AND TURN LEFT INTO ADCOCK ROAD, PROCEED AND TURN LEFT INTO LERATONG HOSPITAL MAIN TAXI RANK, DROP OFF AND LOAD.

AND BACK THE SAME ROUTE

ALTERNATIVELY FROM MAIN REEF ROAD, PROCEED PASS LISTER STREET, PROCEED AND TURN RIGHT INTO OLD MAIN REEF ROAD AT UNCLE HARRY'S, PROCEED TO AZAADVILLE, DROP OFF AND LOAD, PROCEED PASS POWER STATION, DROP OFF AND LOAD AT KAGISO MALL, PROCEED, PROCEED UNTILL T-JUNCTION, TURN RIGHT INTO GEBA ROAD, PROCEED TO THE ROBOTS, DROP OFF AND LOAD, TURN LEFT INTO MAIN REEF ROAD. PROCEED AND TURN LEFT INTO ADCOCK ROAD, PROCEED AND TURN LEFT INTO LERATONG HOSPITAL MAIN TAXI RANK, DROP OFF AND LOAD.

AND BACK THE SAME ROUTE

AFTER 8:30 AM: DEPARTURE COMMENSES FROM RANDFONTEIN STATION MAIN TAXI RANK AS FOLLOWS: TURN LEFT INTO RAILWAY STREET, PROCEED AND TURN LEFT INTO MAIN REEF ROAD. PROCEED AND TURN RIGHT INTO OLD MAIN REEF, PROCEED TO AZAADVILLE, DROP OFF AND LOAD, PROCEED PASS POWER STATION, DROP OFF AND LOAD AT KAGISO MALL, PROCEED, PROCEED UNTILL T-JUNCTION, TURN RIGHT INTO GEBA ROAD, PROCEED TO THE ROBOTS, DROP OFF AND LOAD, TURN LEFT INTO MAIN REEF ROAD. PROCEED AND TURN LEFT INTO ADCOCK ROAD, PROCEED AND TURN LEFT INTO LERATONG HOSPITAL MAIN TAXI RANK, DROP OFF AND LOAD AND BACK THE SAME ROUTE

- 7.1.1.9. RANDFONTEIN STATION MAIN TAXI RANK (Origin), KRUGERSDORP STATION MAIN TAXI RANK (Destination) GPWRDMRATOA1619(1001G11001GA10050250)FROM RANDFONTEIN STATION MAIN TAXI RANK, LOAD, TURN LEFT INTO RAILWAY STREET, PROCEED TO DELMAS 3-WAY STOP, TURN LEFT INTO R28 PASS UNCLE HARRY'S ROADHOUSE, DROP OFF AND LOAD, PROCEED TO ROBENSON STATION, DROP OFF AND LOAD, PROCEED TO MILLSIDE, DROP OFF AND LOAD, PROCEED TO WESTRAND MINE, DROP OFF AND LOAD, PROCEED AND TURN LEFT INTO MONUMENT STREET, PROCEED AND TURN RIGHT INTO STATION STREET, PROCEED TO KRUGERSDORP STATION RANK, PROCEED AND TURN LEFT INTO MARKET STREET, DROP OFF, PROCEED AND TURN LEFT INTO COMMISSIONER, PROCEED TO ACKERMANS STORE, DROP OFF, PROCEED AND TURN LEFT INTO MONUMENT STREET, PROCEED AND ENTER THE KRUGERSDORP STATION MAIN TAXI RANK, DROP OFF AND LOAD.

  BACK THE SAME ROUTE
- 7.1.1.1 RANDFONTEIN STATION MAIN TAXI RANK (Origin), WESTGATE SHOPPING MALL MAIN TAXI RANK (Destination) GPWRDMRATOA1602(1001G11001GC10050251)FROM RANDFONTEIN STATION MAIN TAXI RANK, LOAD, TURN LEFT INTO RAILWAY STREET, TURN LEFT INTO MAIN REEF ROAD R28 AND PROCEED UNTIL ROBOTS, PROCEED AND JOIN WINDSOR ROAD, PROCEED AND TURN RIGHT INTO MAIN REEF ROAD TO ROODEPOORT, TURN LEFT INTO WILGESPRUIT ROAD, TURN RIGHT INTO WESTGATE SHOPPING COMPLEX AND TURN RIGHT AGAIN INTO THE WESTGATE MALL MAIN TAXI RANK, DROP OFF AND LOAD.RETURN USING SAME ROUTE
- 7.1.1.1 RANDFONTEIN STATION MAIN TAXI RANK (Origin), FINSBURY TEMPORARY ALLOCATED TAXI RANK (Destination)

- GPWRDMRATOA1612(1001G11001G700050253)FROM RANDFONTEIN STATION MAIN TAXI RANK, LOAD, TURN RIGHT INTO STATION STREET, PROCEED AND TURN LEFT INTO 2ND STREET, PROCEED AND TURN RIGHT INTO FEDLER STREET, PROCEED AND TURN RIGHT INTO MERCEDES ROAD, PROCEED AND TURN RIGHT INTO R559, PROCEED UNTIL FOURWAY-STOP, TURN RIGHT KOPER STREET, TURN LEFT INTO AMATOLA STREET, DROP OFF AND LOAD, PROCEED AND TURN LEFT INTO HEXRIVIER, DROP OFF AND LOAD, PROCEED AND TURN RIGHT INTO DRAKENSBURG STREET, DROP OFF AND LOAD, PROCEED TO MARK STREET PASS FINSBURY TAXI RANK, DROP OFF AND LOAD, PROCEED AND TURN LEFT INTO PEACEHEAVEN TAXI RANK, DROP OFF AND LOAD, TURN RIGHT AND JOIN MARK STREET, PROCEED AND TURN RIGHT INTO STATION STREET, DROP OFF AND LOAD, PROCEED AND TURN RIGHT INTO STATION STREET, DROP OFF AND LOAD, PROCEED TO VLEIKOP, DROP OFF AND LOAD, PROCEED UNTILL MARTINS FUNERAL PARLOUR. RETURN BACK THE SAME ROUTE, THROUGH FINSBURY TEMPORARY ALLOCATED TAXI RANK AND BACK TO RANDFONTEIN STATION MAIN TAXI RANK.
- 7.1.1.1 RANDFONTEIN STATION MAIN TAXI RANK (Origin), WESTONARIA MAIN TAXI RANK (DAVIES STREET) (Destination) GPWRDMRATOA1618(1001G11000VO10050255)FROM RANDFONTEIN STATION MAIN TAXI RANK, LOAD, TURN RIGHT INTO STATION STREET, PROCEED AND TURN LEFT INTO SUTHERLAND STREET, PROCEED AND TURN RIGHT INTO MAIN REEF ROAD PROCEED EXITING RANDFONTEIN TOWN, PROCEED PASS MOHLAKENG, PROCEED PASS DONALDSON DAM, PROCEED PASS BEKKERSDAL ROAD, PROCEED AND TURN RIGHT INTO EDWARD STREET, DROP OFF, PROCEED TO FOURWAY STOP, DROP OFF, PROCEED PASS FOURWAY STOP, PROCEED INTO EDWARD STREET AND ENTER WESTONARIA MAIN TAXI RANK, DROP OFF AND LOAD.

### **RETURN ROUTE:**

TURN RIGHT INTO FORBES STREET, TURN LEFT INTO BOTHA STREET, TURN RIGHT INTO EDWARDS, AND PROCEED ON SAME ROUTE AS ON FORWARD TRIP FROM HERE ONWARDS.

- 7.1.1.1 RANDFONTEIN MAIN TAXI RANK (Origin), LENASIA MAIN TAXI RANK (JOHANNESBURG) (Destination) GPWRDMRATOA1606(1001G51001FY10050256)FROM RANDFONTEIN STATION MAIN TAXI RANK, LOAD, TURN
  RIGHT INTO STATION STREET, TURN LEFT INTO SUTHERLAND STREET, PROCEED AND TURN RIGHT INTO
  R28, PROCEED AND TURN LEFT INTO R559, PROCEED AND TURN RIGHT INTO R558, PROCEED AND TURN
  LEFT INTO LENASIA ROAD, PROCEED AND CROSS RAILWAY LINE, PROCEED AND TURN RIGHT INTO LENASIA
  DRIVE, DROP OFF, PROCEED AND TURN LEFT INTO ROSE AVENUE, DROP OFF, TURN LEFT INTO LENASIA
  MAIN TAXI RANK. DROP OFF AND LOAD.RETURN SAME ROUTE
- 7.1.1.1 RANDFONTEIN STATION MAIN TAXI RANK (Origin), VEREENIGING MAIN TAXI RANK (Destination) GPWRDMRATOA1611(1001G11001GD10050257)FROM RANDFONTEIN STATION MAIN TAXI RANK, LOAD, TURN
  RIGHT INTO STATION STREET, TURN LEFT INTO SUTHERLAND STREET, PROCEED AND TURN RIGHT INTO
  R28, PROCEED PASS MOHLAKENG TOWNSHIP, PROCEED PASS WESTONARIA, PROCEED PASS POORTJIE,
  PROCEED UNTIL T-JUNCTION, TURN RIGHT INTO GOLDEN HIGHWAY, TURN LEFT INTO MOSHOESHOE
  STREET IMMEDIATELY TURN RIGHT INTO ADAM ROAD, DROP OFF AND LOAD, PROCEED STRAIGHT TO
  SEBOKENG ZONE 14, DROP OFF AND LOAD, PROCEED TO VEREENIGING MAIN TAXI RANK ON BASE 24, DROP
  OFF AND LOAD.RETURN BACK WITH SAME ROUTE.
- 7.1.1.1 RANDFONTEIN STATION MAIN TAXI RANK (Origin), BRANDVLEI MINI TEMPORARY ALLOCATED TAXI RANK (Destination) GPWRDMRATOA1609(1001G11001G600050258)FROM RANDFONTEIN STATION MAIN TAXI RANK, LOAD, TURN RIGHT INTO STATION STREET, TURN LEFT INTO SUTHERLAND STREET, PROCEED TURN LEFT INTO POLLOCK STREET, PROCEED INTO 6TH STREET, PROCEED, TURN RIGHT INTO UNIE STREET IN RANDGATE, DROP OFF AND LOAD, PROCEED TURN LEFT INTO STEGMAN, PROCEED TURN RIGHT INTO BOTHA, PROCEED JOIN R41 PAST MASTER SHOPPING COMPLEX, DROP OFF AND LOAD, PROCEED PAST SUNGATE, DROP OFF AND LOAD, PROCEED PAST ELANDSVLEI DROP OFF AND LOAD, PROCEED PAST RAND RIDGE DROP OFF AND LOAD, PROCEED UP TO FOUWAY STOP, PROCEED PASS BRADVLEI TEMPORARY ALLOCATED TAXI RANK AND TURN LEFT INTO N14, DROP OFF AND LOAD AT SUNRISE SUPERMARKERT, PROCEED WITH N14 PAST DENNY'S MUSHROOM, DROP OFF AND LOAD, PROCEED TURN LEFT TO VOLSTRUISE R41, PROCEED PAST BOTHA FARM DROP OFF AND LOAD, RETURN TO BRANVLEI TEMPORARY ALLOCATED TAXI RANK, DROP OFF AND LOAD AND BACK SAME ROUTE TO RANDFONTEIN STATION MAIN TAXI RANK
- 7.1.1.1 RANDFONTEIN STATION MAIN TAXI RANK (Origin), CARLETONVILLE MAIN TAXI RANK (Destination) GPWRDMRATOA1613(1001G110000M10050259)FROM RANDFONTEIN STATION MAIN TAXI RANK, LOAD, TURN
  RIGHT INTO STATION STREET, TURN LEFT INTO SUTHERLAND STREET, TURN RIGHT INTO FEDLER, PROCEED
  AND TURN RIGHT INTO MERCEDES ROAD, PROCEED AND TURN RIGHT INTO R559, PROCEED PASS
  FINSBURY, PROCEED PASS HIGHWAY SPAR, PROCEED PASS VLEIKOP, PROCEED AND TURN RIGHT INTO
  R501, PROCEED PASS BLYBANK, PROCEED AND JOIN RAILWAY STREET, PROCEED AND TURN LEFT INTO
  ANNAN ROAD, PROCEED AND TURN RIGHT AT FOURWAY STOP INTO ONYX DRIVE, TURN LEFT INTO
  CARLTONVILLE MAIN TAXI RANK, DROP OFF AND LOAD.RETURN USING SAME ROUTE

7.1.1.1 RANDFONTEIN STATION MAIN TAXI RANK (Origin), BARAGWANATH MAIN TAXI RANK (JOHANNESBURG) (Destination) - GPWRDMRATOA1620(1001G11001GE10050260)FROM RANDFONTEIN STATION MAIN TAXI RANK, LOAD, TURN RIGHT INTO STATION STREET, TURN LEFT INTO SUTHERLAND, PROCEED AND TURN RIGHT INTO R28, PROCEED AND TURN LEFT INTO R559, PROCEED AND TURN LEFT INTO ROODEPOORT ROAD, PROCEED UNTIL T-JUNCTION, TURN RIGHT INTO R558, PROCEED TO PROTEA GLEN, DROP OFF, PROCEED AND TURN LEFT INTO REDCURREN STREET, DROP OFF, PROCEED INTO NDABA ROAD, PROCEED TO T-JUNCTION, DROP OFF, TURN LEFT INTO OLD POSCHEFSTROOM ROAD, PROCEED AND TURN LEFT INTO BARAGWANATH MAIN TAXI RANK, DROP OFF AND LOAD.

RETURN BACK USING SAME ROUTE.

1) AOGPGP0117970 2) MZUZEPHI JOHN MNGUNI 0 6504295587088  4315 TSHEPISO EXT 1, VERRENINGING, VERRENINGING, 1928 Sharpeville Vereeniging Vanderbijlpark Taxi Association

4) not available New OL

5) 1 x 14 (Seating)

6)

Gazette Number: GPGWR167 (06 Oct 2015)

- 7.1.) Proposed List of Routes
- 7.1.1.) Minibus taxi-type service
- 7.1.1.1. SHARPVILLE (VUKA TAXI RANK) (Origin), BOPHELONG SUPERMAKERT TEMPORARY ALLOCATED TAXI RANK (Destination) GPSDMSVVTA1312(1001101001J000051495)FROM SHARPEVILLE VUKA TAXI RANK LOAD TURN LEFT INTO DUBULA DRIVE ALONG THE ROUTE DROP OFF AND LOAD TURN LEFT INTO RAMOKHOASE JOIN GORVEN MBEKI DRIVE ALONG THE ROUTE DROP OFF AND LOAD TURN LEFT INTO ANDRIES POTGIETER STREET AND TURN RIGHT INTO DELFOS STREET PROCEED STRAIGHT ALONG THE ROUTE DROP OFF AND LOAD TURN LEFT INTO NELSON MANDELA DRIVE TURN LEFT INTO CURRIE STREET INTO BOPHELONG SUPERMARKET TEMPORARY ALLOCATED TAXI RANK DROP OFF AND LOAD RETURN AND RETURN BACK THE SAME ROUTE TO SHARPEVILLE VUKA TAXI RANK.
- 7.1.1.2. SHARPVILLE (VUKA TAXI RANK) (Origin), RESIDENSIA TEMPORARY ALLOCATED TAXI RANK (Destination) GPEMMSVVTA1313(1001l01001HT00051496)FROM SHARPEVILLE VUKA TAXI RANK LOAD TURN LEFT INTO DUBULA DRIVE DROP OFF AND LOAD JOIN SEEISO STREET ALONG THE ROUTE DROP OFF AND LOAD TURN LEFT INTO RAMOKHOASE STREET JOIN GOVAN MBEKI ROAD DROP OFF AND LOAD TURN RIGHT INTO ANDRIES POTGIETER STREET TURN LEFT INTO R28 PROCEED AND TURN RIGHT INTO FRIKKIE MEYER BLVD. EXTENSION JOIN MOSHOESHOE STREET DROP OFF AND LOAD ALONG THE ROUTE TURN LEFT INTO ZONE 14 SHOPPING COMPLEX ALONG THE ROUTE DROP OFF AND LOAD TURN RIGHT AND TURN LEFT INTO ZONE 13 PROCEED STRAIGHT AND TURN RIGHT INTO LEROTHODI STREET PROCEED AND TURN LEFT INTO MOSHOESHOE ROAD PROCEED AND TURN RIGHT INTO WESSELS MOTA STREET PROCEED STRAIGHT AND TURN LEFT INTO VILAKAZI STREET ALONG THE ROUTE DROP OFF AND LOAD AND TURN RIGHT INTO VAN DER MERWE STREET PROCEED AND TURN LEFT INTO SEBE STREET INTO RESIDENSIA TEMPORARY ALLOCATED TAXI RANK AND BACK THE SAME ROUTE TO SHARPEVILLE VUKA TAXI RANK.
- 7.1.1.3. SHARPVILLE (VUKA TAXI RANK) (Origin), RESIDENSIA TEMPORARY ALLOCATED TAXI RANK (Destination) GPEMMSVVTA1313A1(1001l01001HT00051497)FROM SHARPEVILLE VUKA TAXI RANK LOAD TURN LEFT INTO DUBULA DRIVE DROP OFF AND LOAD JOIN SEEISO STREET ALONG THE ROUTE DROP OFF AND LOAD TURN LEFT INTO RAMOKHOASE STREET JOIN GOVAN MBEKI ROAD DROP OFF AND LOAD TURN RIGHT INTO ANDRIES POTGIETER STREET TURN LEFT INTO R28 PROCEED AND TURN RIGHT INTO FRIKKIE MEYER BLVD. EXTENSION JOIN MOSHOESHOE STREET DROP OFF AND LOAD ALONG THE ROAD TURN RIGHT INTO ADAMS ROAD ALONG THE ROUTE DROP OFF AND LOAD TURN RIGHT INTO UNION ROAD DROP OFF AND LOAD UNTIL TO RESIDENSIA TEMPORARY ALLOCATED TAXI RANK AND BACK THE SAME ROUTE TO SHARPEVILLE VUKA TAXI RANK.
- 7.1.1.4. VEREENING TAXIDO JUNCTION TAXI RANK (PLATFORM 47, 48 & 49) (Origin), THREE RIVERS SQUARE TAXI RANK (Destination) GPSDMSVVTA1310(1001I21001IQ00051501)FROM VEREENIGING TAXIDO JUNCTION TAXI RANK PLATFORM 45 & 46 LOAD TURN LEFT INTO UNION STREET TURN LEFT INTO VICTORIA STREET TURN LEFT INTO MARIO MILANI STREET DROP OFF AND LOAD PROCEED AND JOIN GENERAL HERTZOG STREET DROP OFF AND LOAD CORNER NILE & G.HERTZOG DROP OFF AND LOAD PROCEED TURN RIGHT INTO MARIBOU ROAD DROP OFF AND LOAD JOIN VILLIERS ROAD DROP OFF AND LOAD AT UITVLUGT PROCEED JOIN BALFOUR ROAD DROP OFF AND LOAD PROCEED TO BLESBOK SPRUIT DROP OFF AND LOAD, VLAKFONTEIN DROP OFF AND LOAD, PANVLEI DROP OFF AND LOAD & HARTEBEESFONTEIN DROP OFF AND LOAD RETURN BACK THE SAME ROUTE TO THREE RIVERS SQUARE TAXI RANK DROP OFF AND LOAD BACK TO VEREENIGING TAXIDO JUNCTION TAXI RANK PLATFORM 45 & 46.

- 7.1.1.5. SHARPVILLE (VUKA TAXI RANK) (Origin), VEREENIGING TAXIDO JUCTION TAXI RANK (Destination) GPSDMSVVTA1305(1001I01001I300050949)FROM SHARPEVILLE (VUKA TAXI RANK) LOAD TURN RIGHT INTO DUBULA DRIVE ALONG THE ROUTE DROP OFF AND LOAD TURN LEFT INTO NHLAPO STREET DROP OFF AND LOAD TURN LEFT INTO ZWANE STREET DROP OFF AND LOAD TURN RIGHT PASS CLINIC, POLICE STATION, POST OFFICE, PRECINCT, SHOPPING CENTRE AND LIBRARY DROP OFF AND LOAD TURN RIGHT INTO SEEISO STREET ALONG THE ROUTE DROP OFF AND LOAD TURN LEFT INTO LAGER STREET TURN RIGHT INTO BOY LOUW ROAD PROCEED, AT CORNER BEACONSFIELD AVENUE & VAN RIEBEECK DROP OFF AND LOAD ALONG BEACONSFIELD AVENUE DROP OFF AND LOAD AT CORNER BOTHA STREET & LESLEY AVENUE VOORTREKKER STREET PROCEED TO TAXIDO JUNCTION TAXI RANK DROP OFF AND LOAD AND RETURN BACK BY TURNING RIGHT INTO SENATOR MARKS AVENUE TURN RIGHT INTO BOTHA STREET TURN LEFT INTO BEACONSFIELD AVENUE RETURN BACK THE SAME ROUTE UPTO SEEISO STREET TURN RIGHT INTO SETLHATLHOLE STREET DROP OFF AND LOAD TURN RIGHT INTO KHABASHEANE STREET DROP OFF AND LOAD TURN RIGHT INTO HULWANA STREET DROP OFF AND LOAD TURN LEFT INTO NHLAPO STREET DROP OFF AND LOAD TURN RIGHT INTO DUBULA DRIVE DROP OFF AND LOAD TURN LEFT INTO SHARPEVILLE VUKA TAXI RANK DROP OFF AND LOAD.
- 7.1.1.6. SHARPVILLE (VUKA TAXI RANK) (Origin), VEREENIGING TAXIDO JUCTION TAXI RANK (Destination) GPSDMSVVTA1305A1(1001I01001I300050952)FROM SHARPEVILLE (VUKA TAXI RANK) LOAD TURN LEFT INTO DUBULA DRIVE DROP OFF AND LOAD JOIN SEEISO STREET ALONG THE ROUTE DROP OFF AND LOAD TURN LEFT INTO LAGER STREET TURN RIGHT INTO BOY LOUW ROAD PROCEED, AT CORNER BEACONSFIELD AVENUE & VAN RIEBEECK DROP OFF AND LOAD ALONG BEACONSFIELD AVENUE DROP OFF AND LOAD AT CORNER BOTHA STREET & LESLEY AVENUE VOORTREKKER STREET PROCEED TO TAXIDO JUNCTION TAXI RANK DROP OFF AND LOAD AND RETURN BACK BY TURNING RIGHT INTO SENATOR MARKS AVENUE TURN RIGHT INTO BOTHA STREET TURN LEFT INTO BEACONSFIELD AVENUE RETURN BACK THE SAME ROUTE UPTO SHARPEVILLE VUKA TAXI RANK.
- 7.1.1.7. VEREENIGING TAXIDO JUCTION TAXI RANK (Origin), THREE RIVERS SQUARE TAXI RANK (Destination) GPSDMSVVTA1306(1001I31001IQ00050953)FROM VEREENIGING TAXIDO JUNCTION TAXI RANK LOAD TURN
  LEFT INTO UNION STREET TURN LEFT INTO VICTORIA STREET TURN LEFT INTO MARIO MILANI STREET DROP
  OFF AND LOAD PROCEED AND JOIN GENERAL HERTZOG STREET DROP OFF AND LOAD CORNER NILE &
  G.HERTZOG DROP OFF AND LOAD PROCEED TURN RIGHT INTO HAWTHORN DRIVE DROP OFF AND LOAD
  PROCEED AND TURN LEFT INTO FLAMINGO ROAD DROP OFF AND LOAD AT CORNER FLAMINGO ROAD &
  MARIBOU ROAD DROP OFF AND LOAD TURN LEFT INTO MARIBOU ROAD AT FOURWAYS SPAR DROP OFF AND
  LOAD TURN RIGHT INTO BLACK WOOD STREET ALONG THE ROUTE DROP OFF AND LOAD TURN RIGHT INTO
  HEFER STREET DROP OFF AND LOAD TURN LEFT INTO RISI STREET DROP OFF AND LOAD TURN LEFT
  INTO GENERAL HERTZOG DROP OFF AND LOAD TURN RIGHT INTO NILE DRIVE DROP OFF AND LOAD TURN LEFT
  INTO GENERAL HERTZOG DROP OFF AND LOAD TURN RIGHT INTO NILE DRIVE DROP OFF AND LOAD IN
  THREE RIVERS SQUARE TAXI AND RETURN BACK THE SAME ROUTE TO VEREENIGING TAXIDO JUNCTION
  TAXI RANK PLATFORM 45 & 46.
- 7.1.1.8. SHARPVILLE (VUKA TAXI RANK) (Origin), POWERVILLE TONY TAKE AWAYS TEMPORARY ALLOCATED TAXI RANK (Destination) GPSDMSVVTA1307(1001I01001I700050954)FROM SHARPEVILLE VUKA TAXI RANK LOAD TURN LEFT INTO DUBULA DRIVE DROP OFF AND LOAD JOIN SEEISO STREET ALONG THE ROUTE DROP OFF AND LOAD PROCEED TO COLENSO STREET DROP OFF AND LOAD TURN LEFT INTO KELVIN STREET DROP OFF AND LOAD TURN RIGHT INTO ROSHERVILLE STREET DROP OFF AND LOAD UP TO POWERVILLE TONY TAKE AWAYS TEMPORARY ALLOCATED TAXI RANK DROP-OFF AND LOAD AND RETURN BACK THE SAME ROUTE TO SHARPEVILLE VUKA TAXI RANK.
- 7.1.1.9. SHARPVILLE (VUKA TAXI RANK) (Origin), VANDERBIJLPARK CIVIC CENTRE TAXI RANK (Destination) GPSDMSVVTA1301(10011010011T00050940)FROM SHARPEVILLE (VUKA TAXI RANK) LOAD TURN RIGHT INTO DUBULA DRIVE DROP OFF AND LOAD TURN LEFT INTO NHLAPO STREET DROP OFF AND LOAD TURN RIGHT INTO ZWANE STREET DROP OFF AND LOAD TURN LEFT INTO HULWANA STREET ALONG THE ROUTE DROP OFF AND LOAD TURN RIGHT INTO MAREKA STREET DROP OFF AND LOAD TURN RIGHT INTO RAMOKHOASE STREET ALONG THE ROUTE DROP OFF AND LOAD TURN LEFT INTO DUBULA DRIVE DROP OFF AND LOAD TURN RIGHT INTO ASCOT ROAD DROP OFF AND LOAD TURN RIGHT INTO BARRAGE ROAD (R42) DROP OFF AND LOAD TURN LEFT INTO ANDRIES POTGIETER STREET TURN RIGHT INTO COLONEL GORDON STREET TURN LEFT INTO VAAL UNIVERSITY OF TECHNOLOGY TAXI RANK DROP-OFF AND LOAD TURN RIGHT INTO COLONEL GORDON STREET TURN LEFT INTO ANDRIES POTGIETER STREET TURN LEFT INTO PLAYFAIR BLVD / EDISON BLVD DROP OFF AND LOAD TURN RIGHT INTO LIVINGSTONE BLVD DROP OFF AND LOAD TURN LEFT INTO HANS STRIJDOM STREET DROP-OFF AND LOAD AT VANDERBIJLPARK CIVIC CENTRE TAXI RANK TURN LEFT INTO GENERAL SMUTS STREET PROCEED TO PLAYFAIR BLVD/EDISON BLVD AND BACK THE SAME ROUTE TO SHARPEVILLE VUKA TAXI RANK.

- 7.1.1.1 SHARPVILLE (VUKA TAXI RANK) (Origin), VEREENIGING TAXIDO JUCTION TAXI RANK (Destination) GPSDMSVVTA1305A(1001I01001I300050951)FROM SHARPEVILLE STADIUM TEMPORARY ALLOCATED TAXI RANK LOAD JOIN MAREKA STREET DROP OFF AND LOAD TURN RIGHT INTO RAMOKHOASE STREET ALONG THE ROUTE DROP OFF AND LOAD TURN LEFT INTO SEEISO STREET DROP OFF AND LOAD TURN LEFT INTO LAGER STREET TURN RIGHT INTO BOY LOUW ROAD PROCEED, AT CORNER BEACONSFIELD AVENUE & VAN RIEBEECK DROP OFF AND LOAD ALONG BEACONSFIELD AVENUE DROP OFF AND LOAD AT CORNER BOTHA STREET & LESLEY AVENUE VOORTREKKER STREET PROCEED TO TAXIDO JUNCTION TAXI RANK DROP OFF AND LOAD AND RETURN BACK BY TURNING RIGHT INTO SENATOR MARKS AVENUE TURN RIGHT INTO BOTHA STREET TURN LEFT INTO BEACONSFIELD AVENUE RETURN BACK THE SAME ROUTE UPTO SHARPEVILLE STADIUM TEMPORARY ALLOCATED TAXI RANK.
- 7.1.1.1 SHARPVILLE (VUKA TAXI RANK) (Origin), RESIDENSIA TEMPORARY ALLOCATED TAXI RANK (Destination) GPEMMSVVTA1313A2(1001I01001HT00051494)FROM SHARPEVILLE (VUKA TAXI RANK) LOAD TURN LEFT INTO DUBULA DRIVE DROP OFF AND LOAD JOIN SEEISO STREET ALONG THE ROUTE DROP OFF AND LOAD TURN LEFT INTO RAMOKHOASE STREET JOIN GOVAN MBEKI ROAD DROP OFF AND LOAD TURN RIGHT INTO ANDRIES POTGIETER STREET TURN LEFT INTO R28 PROCEED AND TURN RIGHT INTO FRIKKIE MEYER BLVD. EXTENSION JOIN MOSHOESHOE STREET DROP OFF AND LOAD ALONG THE ROUTE TURN RIGHT INTO HOUTKOP ROAD AND LEFT INTO LEBOHANG MAHATA STREET ALONG THE ROUTE AT THE FOLLOWING POINTS KWAGGASTROOM STATION DROP OFF AND LOAD, EATONSIDE STATION DROP OFF AND LOAD AND JOIN EASTERN BYPASS AT RESIDENSIA STATION DROP OFF AND LOAD ANS JOIN SEBE STREET INTO RESIDENSIA TEMPORARY ALLOCATED TAXI RANK AND BACK THE SAME ROUTE TO SHARPEVILLE VUKA TAXI RANK
- 7.1.1.1 POWERVILLE TONY TAKE AWAYS TEMPORARY ALLOCATED TAXI RANK (Origin), VEREENIGING TAXIDO JUCTION TAXI RANK (Destination) GPSDMSVVTA1306A(1001I71001I300050956)FROM POWERVILLE TONY TAKE AWAYS TEMPORARY ALLOCATED TAXI RANK LOAD TURN LEFT INTO KARIBA STREET DROP OFF AND LOAD TURN RIGHT INTO VAN RIEBEECK STREET DROP OFF AND LOAD TURN LEFT INTO LEWIS STREET DROP OFF AND LOAD TURN LEFT INTO VOORTREKKER STREET DROP OFF AND LOAD TURN RIGHT INTO BEACONSFIELD AVENUE DROP OFF AND LOAD PROCEED TO VEREENIGING TAXIDO JUNCTION TAXI RANK DROP OFF AND LOAD RETURN BACK BY TURNING LEFT INTO UNION STREET TURN RIGHT INTO LEWIS STREET AND BACK THE SAME ROUTE TO POWERVILLE TONY TAKE AWAYS TEMPORARY ALLOCATED TAXI RANKH
- 7.1.1.1 VEREENIGING TAXIDO JUCTION TAXI RANK (Origin), VEREENIGING MAIN TAXI RANK (Destination) GPSDMSVVTA1308(1001I31001GD00050959)FROM POWERVILLE TONY TAKE AWAYS TEMPORARY ALLOCATED
  TAXI RANK LOAD TURN LEFT INTO KARIBA STREET DROP OFF AND LOAD TURN RIGHT INTO VAN RIEBEECK
  STREET DROP OFF AND LOAD TURN RIGHT INTO LEWIS STREET DROP OFF AND LOAD TURN LEFT INTO
  VOORTREKKER STREET DROP OFF AND LOAD TURN RIGHT INTO BEACONSFIELD AVENUE DROP OFF AND
  LOAD PROCEED TO VEREENIGING TAXIDO JUNCTION TAXI RANK DROP OFF AND LOAD RETURN BACK BY
  TURNING LEFT INTO UNION STREET TURN RIGHT INTO LEWIS STREET AND BACK THE SAME ROUTE TO
  POWERVILLE TONY TAKE AWAYS TEMPORARY ALLOCATED TAXI RANKH
- 7.1.1.1 VEREENIGING TAXIDO JUCTION TAXI RANK (Origin), THREE RIVERS SQUARE TAXI RANK (Destination) GPSDMSVVTA1309(1001I31001I000050961)FROM VEREENIGING TAXIDO JUNCTION TAXI RANK PLATFORM 45 & 46 LOAD TURN LEFT INTO UNION STREET TURN LEFT INTO VICTORIA STREET TURN LEFT INTO MARIO MILANI STREET DROP OFF AND LOAD PROCEED AND JOIN GENERAL HERTZOG STREET DROP OFF AND LOAD CORNER NILE & G.HERTZOG DROP OFF AND LOAD PROCEED TURN RIGHT INTO MARIBOU ROAD DROP OFF AND LOAD JOIN VILLIERS ROAD DROP OFF AND LOAD PROCEED AND TURN RIGHT INTO HEIDELBERG ROAD R54 ALONG THE ROUTE DROP OFF AND LOAD AT THE FOLLOWING FARMS: VELDENVLEI DROP OFF AND LOAD, GROENDENNE DROP OFF AND LOAD KOLFONTEIN DROP OFF AND LOAD RABERSDAL & GOEIEHOEK FARM DROP OFF AND LOAD, BLOEMENDAL DROP OFF AND LOAD, RUSOORD KRUGER DROP OFF AND LOAD & BALTON DROP OFF AND LOAD AND RETURN BACK THE SAME ROUTE TO THREE RIVERS SQUARE TAXI RANK DROP OFF AND LOAD BACK TO VEREENIGING TAXIDO JUNCTION TAXI RANK PLATFORM 45 & 46.
- 7.1.1.1 SHARPVILLE (VUKA TAXI RANK) (Origin), Vaal Technikon Taxi Rank (Vaal Triangle Technikon) (Destination) GPSDMSVVTA1304(1001l01000X800050945)FROM SHARPEVILLE (VUKA TAXI RANK) LOAD TURN RIGHT INTO
  DUBULA DRIVE DROP OFF AND LOAD TURN LEFT INTO NHLAPO STREET DROP OFF AND LOAD TURN RIGHT
  INTO ZWANE STREET DROP OFF AND LOAD TURN LEFT INTO HULWANA STREET ALONG THE ROUTE DROP
  OFF AND LOAD TURN RIGHT INTO MAREKA STREET DROP OFF AND LOAD TURN RIGHT INTO RAMOKHOASE
  STREET ALONG THE ROUTE DROP OFF AND LOAD TURN RIGHT INTO SEEISO STREET ALONG THE ROUTE
  DROP OFF AND LOAD TURN LEFT INTO DUBULA DRIVE DROP OFF AND LOAD TURN RIGHT INTO ASCOT ROAD
  DROP OFF AND LOAD TURN RIGHT INTO BARRAGE ROAD (R42) DROP OFF AND LOAD TURN LEFT INTO
  ANDRIES POTGIETER STREET TURN RIGHT INTO COLONEL GORDON STREET TURN LEFT INTO
  VANDERBIJLPARK VAAL UNIVERSITY OF TECHNOLOGY TAXI RANK DROP-OFF AND LOAD RETURN BACK THE

SAME ROUTE TO SHARPEVILLE VUKA TAXI RANK.

- 7.1.1.1 SHARPVILLE (VUKA TAXI RANK) (Origin), STEEL (Steelpark) (Destination) GPSDMSVVTA1303(10011010011000050944)FROM SHARPEVILLE VUKA TAXI RANK LOAD TURN LEFT INTO DUBULA DRIVE JOIN SEEISO STREET ALONG THE ROUTE DROP OFF AND LOAD JOIN LAGER STREET TURN RIGHT INTO BOY-LOUW ROAD AT GENERAL SMUTS HIGH SCHOOL DROP OFF AND LOAD TURN LEFT INTO VAN RIEBEECK ALONG THE ROUTE DROP OFF AND LOAD CROSS R82 JOHANNESBURG ROAD AND JOIN SCHONLAND STREET DROP OFF AND LOAD PROCEED DROP OFF AND LOAD ALONG THE ROUTE TURN LEFT INTO FARRADAY STREET DROP OFF AND LOAD TURN RIGHT INTO R82 JOHANNESBURG ROAD AND TURN RIGHT INTO LEEUWENHOEK AND TURN LEFT INTO BESSEMER STREET ALONG THE ROUTE DROP OFF AND LOAD RETURN BACK THE SAME ROUTE TO R82 JOHANNESBURG ROAD TURN RIGHT TURN RIGHT INTO HOUTKOP WEG ALONG THE ROUTE DROP OFF AND LOAD UP UNTIL USCOR TEMPORARY ALLOCATED TAXI RANK RETURN BACK THE SAME ROUTE SHARPEVILLE VUKA TAXI RANK.
- 7.1.1.1 SHARPVILLE (VUKA TAXI RANK) (Origin), Arcon Park Taxi Rank (Arcon Park (Lee & Arum) (3) 14h00) (Destination) GPSDMSVVTA1302A(1001I010002H00050943)FROM SHARPEVILLE VUKA TAXI RANK LOAD TURN LEFT INTO DUBULA DRIVE JOIN SEEISO STREET ALONG THE ROUTE DROP OFF AND LOAD JOIN LAGER STREET TURN RIGHT INTO BOY-LOUW ROAD AT GENERAL SMUTS HIGH SCHOOL DROP OFF AND LOAD TURN LEFT INTO VAN RIEBEECK ALONG THE ROUTE DROP OFF AND LOAD TURN LEFT INTO GENERAL SMUTS ROAD ALONG THE ROUTE DROP OFF AND LOAD TURN LEFT INTO EISENHOWER STREET DROP OFF AND LOAD U-TURN JOIN SPRINGBOK STREET INTO SENATOR ROOD AVENUE DROP OFF AND JOIN CASSIONO STREET AT KOPANONG HOSPITAL DROP OFF AND LOAD PROCEED AND TURN RIGHT INTO LEEUKUIL CROSS R82 JOHANNESBURG ROAD AND JOIN RING ROAD TURN LEFT INTO ARCON PARK CHERCKERS TEMPORARY ALLOCATED TAXI RANK DROP OFF PROCEED TO LEE AVENUE DROP OFF AND LOAD RIGHT INTO ZEA ROAD AND PROCEED TO DAVE NURSE DROP OFF AND LOAD TURN LEFT TO HERBY TAILOR STREET TURN LEFT INTO BENNIE OSLER BACK TO CHERCKERS TEMPORARY ALLOCATED TAXI RANK LOAD AND RETURN BACK THE SAME ROUTE TO SHARPEVILLE VUKA TAXI RANK.
- 7.1.1.1 SHARPVILLE (VUKA TAXI RANK) (Origin), Arcon Park Taxi Rank (Arcon Park (Lee & Arum) (3) 14h00) (Destination) GPSDMSVVTA1302(1001l010002H00050942)FROM SHARPEVILLE VUKA TAXI RANK LOAD TURN LEFT INTO DUBULA DRIVE JOIN SEEISO STREET ALONG THE ROUTE DROP OFF AND LOAD JOIN LAGER STREET TURN RIGHT INTO BOY-LOUW ROAD TURN LEFT INTO R59 PROCEED TO OFF-RAMP ON TO VAN RIEBEECK ROAD TURN RIGHT INTO VAN RIEBEECK STREET PROCEED AND JOIN LEEUKUIL TURN LEFT INTO CASSINO STREET DROP OFF AND LOAD AT KOPANONG HOSPITAL U-TURN AND RETURN BACK TO LEEUKUIL CROSS R82 JOHANNESBURG ROAD AND JOIN RING ROAD TURN LEFT INTO ARCON PARK CHERCKERS TEMPORARY ALLOCATED TAXI RANK DROP OFF AND LOAD AND RETURN BACK THE SAME ROUTE TO SHARPEVILLE VUKA TAXI RANK.
- 7.1.1.1 SHARPVILLE (VUKA TAXI RANK) (Origin), VANDERBIJLPARK CIVIC CENTRE TAXI RANK (Destination) GPSDMSVVTA1301A(1001I01001IT00050941)FROM SHARPEVILLE (VUKA TAXI RANK) LOAD TURN RIGHT INTO DUBULA DRIVE DROP OFF AND LOAD TURN LEFT INTO NHLAPO STREET DROP OFF AND LOAD TURN RIGHT INTO ZWANE STREET DROP OFF AND LOAD TURN LEFT INTO HULWANA STREET ALONG THE ROUTE DROP OFF AND LOAD TURN RIGHT INTO MAREKA STREET DROP OFF AND LOAD TURN RIGHT INTO RAMOKHOASE STREET ALONG THE ROUTE DROP OFF AND LOAD TURN LEFT INTO DUBULA DRIVE DROP OFF AND LOAD TURN RIGHT INTO ASCOT ROAD DROP OFF AND LOAD AT PICK 'N PAY PROCEED TO ASCOT ROAD TURN RIGHT INTO HENDRIK VAN ECK DROP OFF AND LOAD AT NORTH WEST UNIVERSITY VAAL CAMPUS PROCEED ON HENDRIK VAN ECK BLVD. TURN RIGHT INTO FRIKKIE MEYER BLVD DROP OFF AND LOAD TURN RIGHT INTO BARRAGE ROAD (R42) TURN LEFT INTO PRIKKIE MEYER BLVD DROP OFF AND LOAD TURN RIGHT INTO JAN VAN RIEBEECK BLVD.TURN LEFT INTO D.F.MALAN STREET DROP OFF AND LOAD TURN RIGHT INTO JAN VAN RIEBEECK BLVD.TURN LEFT INTO D.F.MALAN STREET DROP OFF AND LOAD TURN RIGHT INTO KLASIE HAVENGA STREET TURN RIGHT INTO HANS STRIJDOM STREET DROP-OFF AND LOAD AT VANDERBIJLPARK CIVIC CENTRE TAXI RANK AND RETURN BACK THE SAME ROUTE TO SHARPEVILLE VUKA TAXI RANK.
- 7.1.1.2 VEREENIGING TAXIDO JUCTION TAXI RANK (Origin), THREE RIVERS SQUARE TAXI RANK (Destination) GPSDMSVVTA1311(1001I31001IQ00051503)FROM VEREENIGING TAXIDO JUNCTION TAXI RANK PLATFORM 45 &
  46 LOAD TURN LEFT INTO UNION STREET TURN LEFT INTO VICTORIA STREET TURN LEFT INTO MARIO MILANI
  STREET DROP OFF AND LOAD PROCEED AND JOIN GENERAL HERTZOG STREET DROP OFF AND LOAD
  CORNER NILE & GHERTZOG DROP OFF AND LOAD PROCEED TURN RIGHT INTO MARIBOU ROAD DROP OFF
  AND LOAD JOIN VILLIERS ROAD DROP OFF AND LOAD PROCEED AND TURN RIGHT INTO HEIDELBERG ROAD
  R54 ALONG THE ROUTE DROP OFF AND LOAD AT THE FOLLOWING FARMS: VELDENVLEI DROP OFF AND
  LOAD, GROENDENNE DROP OFF AND LOAD KOLFONTEIN DROP OFF AND LOAD RABERSDAL & GOEIEHOEK
  FARM DROP OFF AND LOAD, BLOEMENDAL DROP OFF AND LOAD, RUSOORD KRUGER DROP OFF AND LOAD

& BALTON DROP OFF AND LOAD AND RETURN BACK THE SAME ROUTE TO THREE RIVERS SQUARE TAXI RANK DROP OFF AND LOAD BACK TO VEREENIGING TAXIDO JUNCTION TAXI RANK PLATFORM 45 & 46.

- 7.1.1.2 Tshepiso Taxi Rank (Tshepiso) (Origin), POWERVILLE TONY TAKE AWAYS TEMPORARY ALLOCATED TAXI RANK (Destination) GPSDMSVVTA1316(10001010011700051506)FROM TSHEPISO TEMPORARY ALLOCATED TAXI RANK LOAD TURN RIGHT INTO GORVEN MBEKI ROAD ALONG THE ROUTE DROP OFF AND LOAD TURN LEFT INTO MAREKA STREET ALONG THE ROUTE DROP OFF AND LOAD TURN RIGHT INTO BOY LOUW ROAD AT CORNER LAGER STREET AND BOY LOUW ROAD DROP OFF AND LOAD TURN LEFT INTO LAGER STREET TURN LEFT INTO COLENSO STREET DROP OFF AND LOAD TURN LEFT INTO KELVIN STREET DROP OFF AND LOAD TURN RIGHT INTO ROSHERVILLE STREET DROP OFF AND LOAD UP TO POWERVILLE TONY TAKE AWAYS TEMPORARY ALLOCATED TAXI RANK DROP-OFF AND LOAD AND RETURN BACK THE SAME ROUTE TO TSHEPISO TEMPORARY ALLOCATED TAXI RANK.
- 7.1.1.2 Tshepiso Taxi Rank (Tshepiso) (Origin), VEREENIGING TAXIDO JUCTION TAXI RANK (Destination) GPSDMSVVTA1314(10001O1001I300051507)FROM TSHEPISO TEMPORARY ALLOCATED TAXI RANK LOAD TURN
  RIGHT INTO GORVEN MBEKI ROAD ALONG THE ROUTE DROP OFF AND LOAD TURN LEFT INTO MAREKA
  STREET ALONG THE ROUTE DROP OFF AND LOAD TURN RIGHT INTO BOY LOUW ROAD AT CORNER LAGER
  STREET AND BOY LOUW ROAD DROP OFF AND LOAD JOIN BEACONSFIELD AVENUE AT CORNER
  BEACONSFIELD AVENUE & VAN RIEBEECK DROP OFF AND LOAD ALONG BEACONSFIELD AVENUE DROP OFF
  AND LOAD AT CORNER BOTHA STREET & BEACONSFIELD DROP OFF AND LOAD LESLEY AVENUE &
  BEACONSFIELD DROP OFF AND LOAD VOORTREKKER STREET & BEACONSFIELD DROP OFF AND LOAD
  PROCEED TO TAXIDO JUNCTION TAXI RANK DROP OFF AND LOAD AND RETURN BACK BY TURNING RIGHT
  INTO SENATOR MARKS AVENUE TURN RIGHT INTO BOTHA STREET TURN LEFT INTO BEACONSFIELD AVENUE
  RETURN BACK THE SAME ROUTE TO TSHEPISO TEMPORARY ALLOCATED TAXI RANK.
- 7.1.1.2 Tshepiso Taxi Rank (Tshepiso) (Origin), VANDERBIJLPARK CIVIC CENTRE TAXI RANK (Destination) GPSDMSVVTA1315(10001010011T00051508)FROM TSHEPISO TEMPORARY ALLOCATED TAXI RANK LOAD TURN
  LEFT INTO GORVEN MBEKI ROAD ALONG THE ROUTE DROP OFF AND LOAD TURN RIGHT INTO ANDRIES
  POTGIETER STREET ALONG THE ROUTE DROP OFF AND LOAD JOIN GAVENDISH STREET ALONG THE ROUTE
  DROP OFF AND LOAD TURN RIGHT INTO BOY LOUW STREET PROCEED TURN LEFT INTO MAREKA STREET
  ALONG THE ROUTE DROP OFF AND LOAD TURN LEFT INTO ANDRIES POTGIETER STREET TURN RIGHT INTO
  COLONEL GORDON STREET TURN LEFT INTO VAAL UNIVERSITY OF TECHNOLOGY TAXI RANK DROP-OFF AND
  LOAD TURN RIGHT INTO COLONEL GORDON STREET TURN LEFT INTO ANDRIES POTGIETER STREET TURN
  LEFT INTO PLAYFAIR BLVD / EDISON BLVD DROP OFF AND LOAD TURN RIGHT INTO LIVINGSTONE BLVD
  DROP OFF AND LOAD TURN LEFT INTO HANS STRIJDOM STREET DROP-OFF AND LOAD AT VANDERBIJLPARK
  CIVIC CENTRE TAXI RANK TURN LEFT INTO GENERAL SMUTS STREET PROCEED TO PLAYFAIR BLVD/EDISON
  BLVD AND BACK THE SAME ROUTE TO TSHEPISO TEMPORARY ALLOCATED TAXI RANK.
- 7.1.1.2 Tshepiso Taxi Rank (Tshepiso) (Origin), VEREENIGING TAXIDO JUCTION TAXI RANK (Destination) GPSDMSVVTA1314A1(10001010011300051509)FROM TSHEPISO TEMPORARY ALLOCATED TAXI RANK LOAD TURN LEFT INTO GORVEN MBEKI ROAD ALONG THE ROUTE DROP OFF AND LOAD TURN RIGHT INTO ANDRIES POTGIETER STREET ALONG THE ROUTE DROP OFF AND LOAD JOIN GAVENDISH STREET DROP OFF AND LOAD TURN RIGHT INTO BOY LOUW ROAD AT CORNER LAGER STREET AND BOY LOUW ROAD DROP OFF AND LOAD JOIN BEACONSFIELD AVENUE AT CORNER BEACONSFIELD AVENUE & VAN RIEBEECK DROP OFF AND LOAD ALONG BEACONSFIELD AVENUE DROP OFF AND LOAD AT CORNER BOTHA STREET & BEACONSFIELD DROP OFF AND LOAD AT CORNER BOTHA STREET & BEACONSFIELD DROP OFF AND LOAD PROCEED TO TAXIDO JUNCTION TAXI RANK DROP OFF AND LOAD AND RETURN BACK BY TURNING RIGHT INTO SENATOR MARKS AVENUE TURN RIGHT INTO BOTHA STREET TURN LEFT INTO BEACONSFIELD AVENUE RETURN BACK THE SAME ROUTE TO TSHEPISO TEMPORARY ALLOCATED TAXI RANK.
- 7.1.1.2 Tshepiso Taxi Rank (Tshepiso) (Origin), POWERVILLE TONY TAKE AWAYS TEMPORARY ALLOCATED TAXI RANK (Destination) GPSDMSVVTA1316A1(10001010011700051510)FROM TSHEPISO TEMPORARY ALLOCATED TAXI RANK LOAD TURN LEFT INTO GORVEN MBEKI ROAD ALONG THE ROUTE DROP OFF AND LOAD TURN RIGHT INTO ANDRIES POTGIETER STREET ALONG THE ROUTE DROP OFF AND LOAD JOIN GAVENDISH STREET DROP OFF AND LOAD TURN RIGHT INTO BOY LOUW ROAD AT CORNER LAGER STREET AND BOY LOUW ROAD DROP OFF TURN RIGHT INTO LAGER STREET TURN LEFT INTO COLENSO STREET DROP OFF AND LOAD TURN LEFT INTO KELVIN STREET DROP OFF AND LOAD TURN RIGHT INTO ROSHERVILLE STREET DROP OFF AND LOAD UP TO POWERVILLE TONY TAKE AWAYS TEMPORARY ALLOCATED TAXI RANK DROP-OFF AND LOAD AND RETURN BACK THE SAME ROUTE TO TSHEPISO TEMPORARY ALLOCATED TAXI RANK.

# **JOHANNESBURG**

Address to which representations must be submitted: The Secretary, Local Road Transportation Board, Private Bag X12, Johannesburg, 2000, and the respective applicant.

Adres waarheen vertoë gerig moet word: Die Sekretaris, Plaaslike Padvervoerraad, Privaat Sak X12, Johannesburg, 2000, en die betrokke applikant.

Full particulars in respect of each application are open to inspection at the Local Road Transportation Board's office.

Volle besonderhede ten opsigte van elke aansoek lê ter insae by die Plaaslike Padvervoerraad se kantoor.

# GPGWR169

- 1) AOGPGP0117634 2) F MANGENA 7012100427085
- 1
- 4) LGPGP0110906 Transfer of OL
- 6)

- 3) 12833 PATRICK LUMUMBA STREET, MOGALE CITY, WESTRAND, 1754 GREATER KRUGERSDORP TAXI ASSOCIATION
- 5) 1 x 14 (Seating)

Gazette Number: GPGWR169 (16 Oct 2015)

- 7.1.) Proposed List of Routes
- 7.1.1.) Minibus taxi-type service
- 7.1.1.1. KAGISO MAIN TAXI RANK (SONOP GARAGE) (Origin), Johannesburg Temporary allocated Taxi Rank (C/o Plein and King George Street) (Destination) GPWRDMGKTA0404(1001F91001F710050136)FROM KAGISO MAIN TAXI RANK, LOAD, TURN RIGHT INTO KAGISO AVENUE, PROCEED AND JOIN TUDOR ROAD. TURN LEFT INTO STATION STREET AND TURN RIGHT INTO WINDSOR ROAD, PROCEED AND TURN LEFT INTO LUIPAARD STREET, TURN RIGHT INTO BARRAT ROAD, PROCEED INTO ONTDEKKERS ROAD, PROCEED INTO SMITH STREET, TURN RIGHT INTO KING GEORGE STREET, TURN RIGHT INTO NOORD STREET, DROP OFF AND LOAD.
- 7.1.1.2. KAGISO MAIN TAXI RANK (SONOP GARAGE) (Origin), PRETORIA STATION MAIN TAXI RANK (BOSMAN STREET) (Destination) GPWRDMGKTA0407(1001F91001FJ10050141)FROM KAGISO SONOP MAIN TAXI RANK, LOAD, TURN RIGHT INTO KAGISO AVENUE, TURN LEFT INTO STATION ROAD, TURN LEFT INTO WINDSOR STREET, TURN RIGHT INTO PARDEKRAAL ROAD, TURN LEFT INTO LUIPAARD STREET, TURN RIGHT INTO MARKET, PROCEED INTO R28, PROCEED AND JOIN N14, PROCEED UNTIL YOU ENTER BEN SCHOEMAN ROAD, PROCEED AND ENTER PRETORIA AT C-MAXIMUM PRISON ON POTGIETER STREET, TURN RIGHT INTO JACOB MAREE STREET, PROCEED AND ENTER BOSMAN STREET MAIN TAXI RANK, DROP OFF AND LOAD,

ALTENATIVELY.

FROM POTGIETER STREET, TURN LEFT INTO PROES STREET, TURN LEFT INTO JERUSALEM STREET AND PROCEED TO MARABASTAD TAXI RANK, OFFLOAD ONLY AND RETURN BACK TO BOSMAN STATION MAIN TAXI RANK.RETURN BACK THE SAME ROUTE TO KAGISO SONOP MAIN TAXI RANK

1) AOGPGP0117978 2) JM SEBEKA 5909230680081

3) 2800 JOHNSON STR, BEKKERSDAL, BEKKERSDAL, 1779 GREATER WESTONARIA TRANSPORT SERVICES

4) not available New OL

6)

- 5) 1 x 14 (Seating)
- Gazette Number: GPGWR169 (16 Oct 2015)

- 7.1.) Proposed List of Routes
- 7.1.1.) Minibus taxi-type service
- 7.1.1.1. BEKKERSDAL MAIN TAXI RANK KHOMO-EA-HLABA (Origin), LIBANON MINE TAXI RANK (Destination) GPWRDMGWTS0534(1000141001GZ00050383)FROM BEKEKRSDAL MAIN RANK, LOAD, TURN LEFT INTO
  KHOMO-EA-HLABA STREET, PROCEED AND TURN LEFT INTO R28, TURN RIGHT INTO VANDERBIJL STREET,
  TURN LEFT AND PROCEED OVER RAILWAY LINE, TURN RIGHT INTO BRIDGES STREET, THEN PROCEED
  STRAIGHT TO LIBANON MINE TAXI RANK, DROP OFF AND LOAD
  RETURN USING SAME ROUTE BACK TO BEKKERSDAL
- 7.1.1.2. BEKKERSDAL MAIN TAXI RANK KHOMO-EA-HLABA (Origin), LEEUDOORN MINE TAXI RANK (Destination) GPWRDMGWTS0533(1000141001GY00050382)FROM BEKKERSDAL MAIN RANK, LOAD, TURN LEFT INTO KHOMO-EA-HLABA STREET, PROCEED AND TURN LEFT INTO R28, THEN TURN RIGHT INTO N12, TURN LEFT INTO PRIVATE ROAD PASSING GLENHARVIE, THEN TURN RIGHT INTO LEEUDORN MINE TAXI RANK, DROP OFF AND LOAD.

AND RETURN SAME ROUTE

- 7.1.1.3. WESTONARIA MAIN TAXI RANK (DAVIES STREET) (Origin), WESTERN AREAS MINE MAIN TAXI RANK (Destination)
   GPWRDMGWTS0508(1000141001GV00050381)FROM WESTONARIA DAVIES STREET RANK, LOAD, PROCEED
  INTO PRESIDENT STREET, PROCEED INTO VAN RIEBECK STREET, PROCEED INTO NEPTUNUS STREET, THEN
  TURN RIGHT INTO R28, PROCEED AND TURN LEFT INTO N12, THEN TURN RIGHT INTO A PRIVATE ROAD
  LEADING STRAIGHT TO WESTERN AREAS MINE TAXI RANK, DROP OFF AND LOAD AND RETURN THE SAME
  ROUTE.
- 7.1.1.4. BEKKERSDAL MAIN TAXI RANK KHOMO-EA-HLABA (Origin), POORTJIE MAIN TAXI RANK (Destination) GPWRDMGWTS0516(1000141001H000050380)FROM BEKKERSDAL MAIN RANK KHOMO-EA-HLABA STREET, LOAD, TURN LEFT INTO R28, PROCEED PAST SIMUNYE SETTLEMENT, PROCEED PASS FOUR WAY STOP, PROCEED ALONG R28 TO ENGEN GARAGE, DROP OFF AND PICK UP, THEN PROCEED STRAIGHT ALONG A ROAD LEADING TO VEREENIGING THEN TURN LEFT INTO A ROAD LEADING TO POORTJIE TAXI RANK, DROP OFF AND LOAD AND RETURN THE SAME ROUTE.

1

- 7.1.1.5. BEKKERSDAL MAIN TAXI RANK KHOMO-EA-HLABA (Origin), ELISBURG MINE TAXI RANK (Destination) GPWRDMGWTS0518(1000141001GW00050379)FROM BEKKERSDAL MAIN RANK INTO KHOMO-EA-HLABA STREET, LOAD; PROCEED TO R28 ROAD, TURN LEFT INTO R28, THEN PROCEED STRAIGHT AND CROSS THE FOUR WAY STOP, DROP OFF AND PICK UP, THEN TURN RIGHT INTO A ROAD WHICH PASSES HILLSHAVEN, THEN TURN LEFT INTO A ROAD LEADING TOWARD THE MINE AND TURN LEFT INTO A PRIVATE MINE ROAD LEADING TO ELISBURG MINE RANK AND RETURN THE SAME ROUTE
- 7.1.1.6. BEKKERSDAL MAIN TAXI RANK KHOMO-EA-HLABA (Origin), KLOOF MINE TAXI RANK (Destination) GPWRDMGWTS0519(1001H51001GX00050378)FROM BEKKERSDAL MAIN RANK INTO KHOMO-EA-HLABA STREET, LOAD, TURN LEFT INTO R28, PROCEED PAST SIMUNYE SETTLEMENT INTO FOURWAY STOP, THEN TURN RIGHT INTO N12, PROCEED TILL PROTEA, DROP OFF AND LOAD ALONG THE ROAD, PROCEED TILL LIBANON PRIVATE ROAD, DROP OFF AND PICK UP ALONG THE ROAD, PROCEED AND TURN LEFT INTO GLENHARVIE PRIVATE ROAD, PROCEED AND TURN LEFT INTO BARNSKLOOF DRIVE, DROP OFF AND PICK UP NEXT TO TOTAL GARAGE, PROCEED AND DROP OFF ALONG THE ROAD TILL STOP SIGN, THEN TURN LEFT INTO WATERSKLOOF STREET, PROCEED PASSING FOUR-WAY STOP, TURN RIGHT INTO BLOMSKLOOF STREET, DROP OFF AND PICK UP AT SPAR, PROCEED AND TURN RIGHT INTO DEVILLIERS KLOOF STREET, DROP OFF AND PICK UP TILL T-JUNCTION, TURN LEFT INTO PROTEA STREET, PROCEED AND DROP OFF/PICK UP TILL PINE STREET AND RETURN THE SAME ROUTE, TURN LEFT INTO GLENHARVIE/KLOOF PRIVATE ROAD, PROCEED PASS KLOOF MINE OFFICES, DROP OFF AND PICK UP ALONG THE ROAD, PROCEED TO THREE WAY STOP AND TURN LEFT INTO KLOOF MINE TAXI RANK, DROP OFF AND LOAD AND BACK THE SAME ROUTE.
- 7.1.1.7. BEKKERSDAL MAIN TAXI RANK KHOMO-EA-HLABA (Origin), POORTJIE MAIN TAXI RANK (Destination) GWRDMGWTS0539(1001H51001H000050377)FROM BEKKERSDAL KHOMO-EA-HLABA TAXI RANK, LOAD, TURN
  LEFT INTO KHOMO-EA-HLABA STREET, PROCEED AND TURN LEFT INTO R28, PROCEED PASS FOURWAY
  STOP (JHB-POTCH), PROCEED ON R28 AND ENTER POORTJIE MAIN TAXI RANK, DROP OFF AND LOAD AND
  BACK USING SAME ROUTE TO BEKKERSDAL VIA WESTONARIA
- 7.1.1.8. BEKKERSDAL MAIN TAXI RANK KHOMO-EA-HLABA (Origin), LIBANON MINE TAXI RANK (Destination) GPWRDMGWTS0513(1001H51001GZ00050376)FROM BEKEKRSDAL MAIN RANK, LOAD, TURN LEFT INTO
  KHOMO-EA-HLABA STREET, PROCEED TO R28 ROAD, TURN LEFT INTO R28, TURN RIGHT INTO VANDERBIJL
  STREET, TURN LEFT AND PROCEED OVER THE RAIL-WAY CROSSING, THEN TURN RIGHT AND LEFT THEN
  PROCEED STRAIGHT AND TURN RIGHT INTO BRIDGES STREET, PROCEED STRAIGHT TO LIBANON MINE TAXI
  RANK, DROP OFF AND LOAD
  RETURN USING SAME ROUTE BACK TO BEKKERSDAL
- 7.1.1.9. WESTONARIA MAIN TAXI RANK (DAVIES STREET) (Origin), LIBANON MINE TAXI RANK (Destination) GPWRDMGWTS0514(1000VO1001GZ00051614)FROM WESTONARIA DAVIES STREET TAXI RANK, LOAD, TURN
  LEFT INTO PRESIDENT STYN STREET, TURN RIGHT INTO BOTHA STREET WHICH JOINS BRIDGES STREET,
  THEN PROCEED STRAIGHT TO LIBANON MINE TAXI RANK. DROP OFF AND LOAD.
  AND RETURN THE SAME ROUTE
- 7.1.1.1 BEKKERSDAL MAIN TAXI RANK KHOMO-EA-HLABA (Origin), LEEUDOORN MINE TAXI RANK (Destination) GPWRDMGWTS0511(1001H51001GY00051613)FROM BEKKERSDAL MAIN TAXI RANK, LOAD, TURN RIGHT INTO
  KHOMO-EA-HLABA STREET, PROCEED TO R28 ROAD, TURN LEFT INTO R28, THEN TURN RIGHT INTO N12,
  LEADING TO POTCHEFSTROOM, THEN TURN LEFT INTO A PRIVATE ROAD, DROP OFF AND LOAD, PROCEED
  PASS GLENHARVIE, THEN TURN RIGHT INTO A PRIVATE ROAD LEADING TO LEEUDORN MINE TAXI RANK
  DROP OFF AND LOAD AND RETURN THE SAME ROUTE.
- 7.1.1.1 WESTONARIA MAIN TAXI RANK (DAVIES STREET) (Origin), CARLETONVILLE MAIN TAXI RANK (Destination) GPWRDMGWTS0528(1000VO10000M10051617)FROM DAVIES STREET TAXI RANK, LOAD, PROCEED INTO ALLEN STREET, TURN RIGHT INTO BOTHA STREET, TURN LEFT INTO LIBANON GOLD MINE PRIVATE ROAD, THEN TURN RIGHT INTO N12 (JOHANNESBURG-POTCHEFSTROOM ROAD), THEN TURN RIGHT INTO R501, PROCEED PASS COROBRICK, DROP OFF, PROCEED TO EAST-DRIEFONTEIN ROAD, DROP OFF, PROCEED TO WEST-DRIEFONTEIN ROAD, DROP OFF, PROCEED TO FOUR WAY STOP, TURN INTO AGNEW STREET, PROCEED OVER RAILWAY LINE INTO AGATE STREET, PROCEED PASS ANNAN ROAD, THEN TURN INTO ONYX AVENUE, THEN TURN LEFT INTO CARLETONVILLE TAXI RANK, DROP OFF AND LOAD.
- 7.1.1.1 BEKKERSDAL MAIN TAXI RANK KHOMO-EA-HLABA (Origin), WESTONARIA MAIN TAXI RANK (EDWARD STREET) (Destination) GPWRDMGWTS0505(1000141001GU00050392)FROM BEKKERSDAL MAIN TAXI RANK, LOAD, TURN RIGHT INTO KHOMO-EA-HLABA STREET, PROCEED AND TURN LEFT INTO R28, PROCEED AND TURN RIGHT

INTO VAN DER BEIJL STREET. DROP OFF AND PICK UP, PROCEED TO GRINAKER, DROP OFF AND PICK UP, THEN TURN LEFT TO RAILWAY CROSSING, THEN TURN RIGHT INTO INDUSTRIAL AREA INTO DARFCALL STREET, PROCEED AND TURN LEFT INTO EDWARD AVENUE, PROCEED AND TURN RIGHT INTO THE WESTONARIA EDWARD STREET TAXI RANK. DROP OFF AND LOAD.

RETURN THE SAM EROUTE

ALTERNATIVELY: FROM R28, DROP OFF AT REAKAGA ROAD, PROCEED AND TURN BACK INTO EDWARD STREET, PROCEED ON EDWARD AND DROP OFF ALONG THE ROAD, PROCEED UNTIL YOU EBTER THE WESTONARION EDWARD STREET TAXI RANK

RETURN: TURN RIGHT INTO FORBES STREET, TURN LEFT INTO BOTHA STREET, TURN RIGHT INTO EDWARD STREET, AND PROCEED THROUGH THE SAME ROUTE TO BEKKERSDAL MAIN TAXI RANK.

- 7.1.1.1 BEKKERSDAL MAIN TAXI RANK KHOMO-EA-HLABA (Origin), WESTERN AREAS MINE MAIN TAXI RANK (Destination) GPWRDMGWTS0517(1000141001GV00050391)FROM BEKKERSDAL MAIN RANK KHOMO-EA-HLABA STREET, LOAD, TURN LEFT INTO R28 PROCEED, PROCEED PAST SIMUNYE SETTLEMENT, PROCEED TO FOUR WAY STOP, DROP OFF AND LOAD THEN TURN LEFT INTO N12, THEN TURN RIGHT INTO A PRIVATE ROAD LEADING STRAIGHT TO WESTERN AREAS MINE TAXI RANK, DROP OFF AND LOAD AND RETURN THE SAME ROUTE
- 7.1.1.1 BEKKERSDAL MAIN TAXI RANK KHOMO-EA-HLABA (Origin), LENASIA & BARA MAIN TAXI RANK (STATRADE ROUTE MALL) (Destination) GPWRDMGWTS0521(1000141001H200050390)FROM BEKKERSDAL MAIN RANK, RIGHT INTO KHOMO-EA-HLABA STREET, LOAD, THEN TURN LEFT INTO R28, THEN TURN LEFT INTO N12 LEADING TO JOHANNESBURG, THEN TURN RIGHT INTO R558 LEADING TO LENASIA, THEN TURN LEFT AND PROCEED OVER THE RAILWAY CROSSING, PROCEED TO MAIN RANK TRADE ROUTE MALL, DROP OFF, THEN BACK TO N12 LEADING TO JOHANNESBURG, THEN TURN LEFT INTO OLD POTCHEFSTROOM ROAD, STRAIGHT, PASS PROTEA GARDENS MALL, DROP OFF, PROCEED TO MOROKA POLICE STATION, DROP OFF ALONG THE ROAD, PROCEED TO PIMVILLE, DROP OFF, PROCEED TO BARAGWANATH TAXI RANK, DROP OFF AND LOAD AND RETURN THE SAME ROUTE.
- 7.1.1.1 BEKKERSDAL MAIN TAXI RANK KHOMO-EA-HLABA (Origin), COOKE 1, 2,3 & DOORNKOP MINE TAXI RANK (Destination) GPWRDMGWTS0530(1000141001HA10050389)FROM BEKKERSDAL MAIN RANK, LOAD, TURN LEFT INTO KHOMO-EA-HLABA STREET, TURN LEFT INTO PANYA-PANYA STREET, THEN PROCEED TOWARDS THE NORTH-WEST, EXIT INTO THE ROAD BETWEEN R28 & R559, THEN TURN RIGHT INTO COOKE 2 MINE RANK, DROP OFF AND LOAD, PROCEED TO COOKE 3 MINE RANK, DROP OFF AND LOAD, PROCEED TO COOKE 1 MINE RANK, DROP OFF AND LOAD, RETURN BACK TO R559, PROCEED AND TURN LEFT INTO R558, PROCEED AND RETURN THE SAME ROUTE TO BEKKERSDAL
- 7.1.1.1 BEKKERSDAL MAIN TAXI RANK KHOMO-EA-HLABA (Origin), LERATON HOSPITAL TAXI RANK (Destination) GPWRDMGWTS0531(1000141001H910050388)FROM BEKKERSDAL MAIN RANK, LOAD, TURN LEFT INTO KHOMO-EA-HLABA STREET, TURN LEFT INTO PANYA-PANYA STREET, PROCEED TO THE NORTH WEST EXIT, TURN RIGHT INTO THE ROAD BETWEEN R28 & R558, THEN STRAIGHT AND TURN LEFT INTO R559. THEN STRAIGHT AND PASS A FOURWAY STOP, AND LEFT INTO LERATONG HOSPITAL MAIN TAXI RANK, DROP OFF AND LOAD.

AND RETURN SAME ROUTE

- 7.1.1.1 BEKKERSDAL MAIN TAXI RANK KHOMO-EA-HLABA (Origin), VENTERSPOST AND TOWNSHIP PICK UP POINT NEXT TO POST OFFICE (Destination) GPWRDMGWTS0532(1000141001H100050387)FROM BEKKERSDAL MAIN RANK, LOAD, TURN LEFT INTO KHOMO-EA-HLABA STREET, PROCEED STRAIGHT AND PASS THE R28, TURN RIGHT INTO A ROAD LEADING TO VENTERSPOST, PROCEED AND DROP OFF AT STOP SIGN, TURN RIGHT INTO VENTERSPOST PRIVATE ROAD, PROCEED AND ENTER VENTERSPOST TOWNSHIP TEMPORARY TAXI RANK NEXT TO POST OFFICE, DROP OFF AND LOAD. RETURN BACK THE SAME ROUTE
- 7.1.1.1 WESTONARIA MAIN TAXI RANK (FORGES STREET) (Origin), RANDFONTEIN STATION MAIN TAXI RANK (Destination) GPWRDMGWTS0501(1001GT1001G110050397)FROM WESTONARIA FORBES STREET MAIN TAXI RANK, LOAD, PROCEED INTO FORBES STREET, PROCEED INTO BOTHA STREET, PROCEED TO EDWARD STREET, PROCEED INTO R28, DROP-OFF AND LOAD NEXT TO SEGAETSHO ROAD, PROCEED TO NGQONYELA STREET, DROP -OFF AND PICK UP, PROCEED TO FOUR WAYS STOP, DROP OFF, PROCEED TO RANDFONTEIN MAIN REEF ROAD AND THEN TURN LEFT INTO TWEEDE STREET, TURN RIGHT INTO VILLAGE STREET, DROP OFF, PROCEED TO SUTHERLAND STREET, TURN RIGHT INTO RANDFONTEIN STATION MAIN TAXI RANK, DROP OFF AND LOAD.

  RETURN THE SAME ROUTE
- 7.1.1.1 WESTONARIA MAIN TAXI RANK (DAVIES STREET) (Origin), KLOOF MINE TAXI RANK (Destination) -

GPWRDMGWTS0510(1000VO1001GX00050404)FROM WESTONARIA DAVIES STREET TAXI RANK, LOAD, TURN LEFT INTO PRESIDENT STYN STREET, TURN RIGHT INTO VAN RIEBEECK STREET, TURN RIGHT INTO JAN BLIGNAUT STREET, THEN TURN RIGHT INTO N12 LEADING TO POTCHEFSTROOM, THEN TURN LEFT INTO A PRIVATE ROAD, DROP OFF AND PICK UP, TURN LEFT INTO BURNSKLOOF DRIVE, DROP OFF NEXT TO TOTAL GARAGE, PROCEED AND TURN LEFT INTO WATERKLOOF STREET, PROCEED PASS FOURWAY STOP, TURN RIGHT INTO BLOMSKLOOF DRIVE, PROCEED AND DROP OFF AND PICK UP AT SPAR, PROCEED AND TURN RIGHT INTO DE VILLIERSKLOOF STREET, DROP OFF, PROCEED AND TURN LEFT INTO PROTEA AVENUE, DROP OFF, TURN BACK AT PINE STREET AND RETURN ALONG PROTEA AVENUE, TURN LEFT INTO GLENHARVIE ROAD, PROCEED PASS KLOOF MINE MAIN OFFICES, PROCEED AND TURN LEFT NEXT TO THE KLOOF OLD POST OFFICES, PROCEED AND TURN RIGHT INTO THE MINE MAIN GATE, PROCEED INTO THE MINE TAXI RANK, DROP OFF AND LOAD.RETURN THE SAME ROUTE

- 7.1.1.2 BEKKERSDAL MAIN TAXI RANK KHOMO-EA-HLABA (Origin), JOHANNESBURG WANDERES MAIN RANK (Destination) GPWRDMGWTS0524(1000141001H600050394)FROM BEKKERSDAL TAXI RANK, LOAD, PROCEED INTO KHOMO-EA-HLABA STREET, PROCEED PASS BEKKERSDAL WEST CLINIC UNTIL STOP SIGN, TURN RIGHT INTO R28. AT THE FOUR-WAY STOP, TURN LEFT INTO N12, PROCEED PASS ZUURBEKOM GARAGE, DROP OFF AND PICK UP, PROCEED TO LENZ N12 ROBOT, DROP OFF ALONG THE ROAD, PROCEED PASS THE SOWETO TURN-OFF, PROCEED ON N12, TURN LEFT INTO M2 EAST AND THEN TURN INTO RISSIK STREET. TURN RIGHT INTO BREE STREET AND THEN TURN LEFT INTO WANDERERS STREET, PROCEED AND ENTER WANDERES TAXI RANK. DROP OFF AND LOAD AND BACK THE SAME ROUTE.
- 7.1.1.2 BEKKERSDAL MAIN TAXI RANK KHOMO-EA-HLABA (Origin), CARLETONVILLE MAIN TAXI RANK (Destination) GPWRDMGWTS0529(10001410000M10050393)FROM BEKKERSDAL TAXI RANK ON KHOMO-EA-HLABA STREET, LOAD, TURN LEFT INTO R28, PROCEED PAST SIMUNYE SETTLEMENT UNTIL FOURWAY STOP (JOHANNESBURG-POTCHEFSTROOM). TURN RIGHT INTO N12 WEST, PROCEED AND TURN RIGHT INTO R501, PROCEED TO COROBRICK, DROP OFF, PROCEED TO EAST-DRIEFONTEIN ROAD, DROP OFF, PROCEED TO WEST-DRIEFONTEIN ROAD, DROP OFF, PROCEED TO FOURWAY STOP, TURN RIGHT INTO AGNEW ROAD, PROCEED OVER RAILWAY LINE INTO AGATE STREET, PROCEED PASS ANNAN ROAD, THEN TURN INTO ONXY AVENUE, AND THEN TURN LEFT INTO CARLETONVILLE TAXI RANK, DROP OFF AND LOAD AND BACK THE SAME ROUTE
- 7.1.1.2 WESTONARIA MAIN TAXI RANK (DAVIES STREET) (Origin), RANDFONTEIN STATION MAIN TAXI RANK (Destination) GPWRDMGWTS0526(1001GT1001G110050407)FROM FORBES STREET TAXI RANK, LOAD, PROCEED INTO FORBES STREET, PROCEED INTO BOTHA STREET, PROCEED UP TO EDWARDS STREET, TURN RIGHT INTO R28, PROCEED TO PEZVALLEY ROAD, DROP OFF, PROCEED TO SEGAETSHO ROAD DROP OFF, PROCEED TO NGQONYELA STREET, DROP OFF, PROCEED TO FOUR-WAY STOP, DROP OFF, PROCEED TO MAIN REEF ROAD IN RANDFONTEIN, TURN LEFT INTO TWEEDE STREET, TURN RIGHT INTO VILLAGE STREET, DROP OFF, PROCEED TO SUTHERLAND STREET, TURN LEFT INTO RANDFONTEIN STATION TAXI RANK, DROP OFF AND LOAD AND RETURN THE SAME ROUTE.
- 7.1.1.2 WESTONARIA MAIN TAXI RANK (DAVIES STREET) (Origin), VENTERSPOST AND TOWNSHIP PICK UP POINT NEXT TO POST OFFICE (Destination) GPWRDMGWTS0520(1001GU1001H100050406)FROM WESTONARIA FORBES RANK, LOAD, TURN LEFT INTO FORBES STREET, THEN LEFT INTO CONDRINGTON STREET, THEN RIGHT OVER THE RAILWAY CROSSING, PROCEED AND TURN LEFT INTO VANDERBIJL STREET, PROCEED STRAIGHT TO VENTERPOST MINE, DROP OFF AND LOAD, THEN PROCEED TO VENTERPOST TOWNSHIP, DROP OFF AND LOAD.

  AND RETURN THE SAME ROUTE.
- 7.1.1.2 WESTONARIA MAIN TAXI RANK (EDWARD STREET) (Origin), COOKE 3 MINE TAXI RANK (Destination) GPWRDMGWTS0527(1001GU1001HB10050405)FROM WESTONARIA EDWARD STREET MAIN TAXI RANK, LOAD,
  TURN RIGHT FORBES STREET, PROCEED AND TURN LEFT INTO VAN REEBIEK STREET, TURN LEFT INTO
  NEPTUNUS STREET, TURN RIGHT INTO R28, TURN LEFT INTO N12, PROCEED PASS SIMUNYE EXT 4, TURN
  LEFT INTO COOK SECTION PRIVATE RD, PROCEED ACROSS RAILWAY LINE, PROCEED AND ENTER COOK 3
  MINE TAXI RANK, DROP OFF AND LOAD.
  RETURN THE SAME ROUTE
- 7.1.1.2 BEKKERSDAL MAIN TAXI RANK KHOMO-EA-HLABA (Origin), ELISBURG MINE TAXI RANK (Destination) GPWRDMGWTS0537(1000141001GW00050386)FROM BEKKERSDAL MAIN RANK, LOAD, TURN LEFT INTO
  KHOMO-EA-HLABA STREET, PROCEED AND TURN LEFT INTO R28,TURN RIGHT INTO N12, PROCEED STRAIGHT
  UNTIL TURNING RIGHT INTO ROAD PASSING HILLSHAVEN, TURN LEFT INTO ROAD LEADING TO ELISBURG
  MINE TAXI RANK, DROP OFF AND LOAD AND RETURN BACK TO BEKKERSDAL PASS WESTONARIA
- 7.1.1.2 BEKKERSDAL MAIN TAXI RANK KHOMO-EA-HLABA (Origin), CARLETONVILLE MAIN TAXI RANK (Destination) GPWRDMGWTS0535(10001410000M10050385)FROM BEKKERSDAL MAIN RANK, LOAD, TURN LEFT INTO

KHOMO-EA-HLABA STREET, PROCEED AND TURN LEFT INTO R28, PROCEED TILL FOUR-WAY STOP (JHB-POTCH), TURN RIGHT INTO N12 WEST, PROCEED AND TURN RIGHT INTO R501, PROCEED UNTIL FOUR-WAY STOP, TURN RIGHT INTO ADNEW STREET, PROCEED OVER RAILWAY LINE INTO AGATE STREET, PROCEED ACROSS ANNAN ROAD, PROCEED INTO ONXY AVENUE, THEN TURN LEFT INTO CARLETONVILLE TAXI RANK, DROP OFF AND LOAD AND BACK THE SAME ROUTE

- 7.1.1.2 BEKKERSDAL MAIN TAXI RANK KHOMO-EA-HLABA (Origin), KLOOF MINE TAXI RANK (Destination) GWRDMGWTS0536(1000141001GX00050384)FROM BEKKERSDAL MAIN RANK, LOAD, TURN LEFT INTO
  KHOMO-EA-HLABA STREET, PROCEED AND TURN LEFT INTO R28, TURN RIGHT INTO N12, THEN TURN LEFT
  INTO ROAD PASSING GLENHARVIE, THEN TURN LEFT INTO PRIVATE ROAD LEADING STRAIGHT TO KLOOF
  MINE TAXI RANK, DROP OFF AND LOAD AND RETURN BACK SAME ROUTE
- 7.1.1.2 BEKKERSDAL MAIN TAXI RANK KHOMO-EA-HLABA (Origin), MACHAENENG TAXI RANK (Destination) GPWRDMGWTS0547(1000141001H800050395)FROM BEKKERSDAL TAXI RANK, LOAD, TURN LEFT INTO
  KHOMO-EA-HLABA STREET, PROCEED AND TURN LEFT INTO R28 TO VEREENIGING, PROCEED AND PASS THE
  JHB-POTCH FOUR-WAY STOP. PROCEED ON R28 AND TURN LEFT INTO GOLDEN HIGHWAY, AND TURN RIGHT
  INTO EVATON. COLLECT HAWKERS FROM THE FOLLOWING ADDRESS 293 AVENDAL RD, 276 BATES ROAD,
  293 WEST ROAD, 380 AVONDAL ROAD, 277 AVONDAL RD BACK THE SAME ROUTE
- 7.1.1.2 WESTONARIA MAIN TAXI RANK (DAVIES STREET) (Origin), LENASIA & BARA STATION MAIN TAXI RANK (TRADE ROUTE MALL) (Destination) GPWRDMGWTS0522(1000VO1001H300050403)FROM WESTONARIA DAVIES STREET RANK, LOAD, PROCEED INTO PRESIDENT STREET, PROCEED INTO VAN RIEBEECK STREET, PROCEED INTO NEPUTUNUS STREET, TURN RIGHT INTO R28, THEN LEFT INTO N12, PROCEED TO ZUURBEKOM GARAGE, DROP OFF AND LOAD, PROCEED INTO R558, LEADING TO LENASIA, PROCEED OVER THE RAILWAY CROSSING, PROCEED TO TRADE ROUTE MALL MAIN RANK, DROP OFF BACK, RETURN BACK TO N12 LEADING TO JOHANNESBURG, THEN TURN LEFT INTO OLD POTCHEFSTROOM ROAD, PROCEED TO PROTEA GARDEN MALL, DROP OFF, PROCEED TO MOROKA POLICE STATION, DROP OFF ALONG THE ROAD, PROCEED TO PIMVILLE, DROP OFF ALONG THE ROAD , PROCEED TO BARAGWANATH TAXI RANK, DROP OFF AND LOAD.

AND RETURN THE SAME ROUTE

- 7.1.1.3 WESTONARIA MAIN TAXI RANK (DAVIES STREET) (Origin), ELISBURG MINE TAXI RANK (Destination) GPWRDMGWTS0509(1000VO1001GW00050402)FROM WESTONARIA DAVIES STREET RANK, LOAD, PROCEED
  INTO PRESIDENT STREET, PROCEED INTO VAN RIEBEECK STREET, PROCEED INTO NEPTUNUS STREET,
  THEN TURN RIGHT INTO R28, PROCEED PASS FOUR WAY STOP, DROP OFF AND PICK UP ALONG R28,
  PROCEED INTO R28 ROAD LEADING TO VEREENIGING, THEN TURN RIGHT INTO A PRIVATE ROAD PASSING
  HILLSHAVEN, DROP OFF AND PICK UP, THEN PROCEED INTO D1520 ROAD, TURN LEFT INTO A PRIVATE ROAD
  LEADING TO ELISBURG MINE TAXI RANK. DROP OFF AND LOAD AND RETURN THE SAME ROUTE.
- 7.1.1.3 WESTONARIA MAIN TAXI RANK (DAVIES STREET) (Origin), LEEUDOORN MINE TAXI RANK (Destination) GPWRDMGWTS0512(1000VO1001GY00050399)FROM WESTONARIA DAVIES STREET MAIN RANK, LOAD, TURN
  LEFT INTO PRESIDENT STEIN STREET, PROCEED AND TURN RIGHT INTO VAN BIEBEEK STREET, TURN RIGHT
  INTO JAN BLIGNAUT ROAD, PROCEED AND JOIN N12 LEADING TO POTCEFSTROOM, THEN TURN LEFT INTO A
  PRIVATE ROAD, DROP OFF AND LOAD, PROCEED PASS GLENHARVIE, THEN TURN RIGHT INTO A PRIVATE
  ROAD LEADING TO LEEUDORN MINE TAXI RANK, DROP OFF AND LOAD AND RETURN THE SAME ROUTE
- 7.1.1.3 BEKKERSDAL MAIN TAXI RANK KHOMO-EA-HLABA (Origin), WESTERN AREAS MINE MAIN TAXI RANK (Destination) GPWRDMGWTS0538(1000VO1001GV00050401)FROM BEKKERSDAL MAIN TAXI RANK, LOAD, TURN LEFT INTO KHOMO-EA-HLABA STREET, TURN LEFT INTO R28, PROCEED PAST SIMUNYE SETTLEMENT, TURN LEFT INTO N12, THEN TURN RIGHT INTO PRIVATE ROAD LEADING TO WESTERN AREAS MINE TAXI RANK, DROP OFF AND LOAD.

  AND RETURN THE SAME ROUTE
- 7.1.1.3 WESTONARIA MAIN TAXI RANK (DAVIES STREET) (Origin), POORTJIE MAIN TAXI RANK (Destination) GPWRDMGWTS0515(1000VO1001H000050400)FROM WESTONARIA DAVIES STREET RANK, LOAD, PROCEED
  INTO PRESIDENT STREET, PROCEED INTO NEPTUNUS STREET, THEN TURN RIGHT INTO R28, PROCEED PASS
  FOUR WAY STOP, ALONG R28 DROP OFF, PROCEED TO ENGEN GARAGE DROP OFF AND PICK UP, PROCEED
  TO JACHFONTEIN, DROP OFF AND PICK UP, PROCEED AND TURN LEFT INTO A ROAD LEADING TO POORTJIE
  MAIN RANK, DROP OFF AND LOAD AND RETURN THE SAME ROUTE
- 7.1.1.3 BEKKERSDAL MAIN TAXI RANK KHOMO-EA-HLABA (Origin), RANDFONTEIN STATION MAIN TAXI RANK

(Destination) - GPWRDMGWTS0525(1000141001G110050398)FROM KHOMO-EA-HLABA STREET, LOAD, TURN RIGHT INTO R28 TO RANDFONTEIN, PROCEED TO PELZVALLEY ROAD, DROP OFF AND PICK UP ALONG THE ROAD, PROCEED TO SEGAETSHO ROAD, DROP OFF AND PICK UP, PROCEED TO NGQONYELA STREET, DROP OFF AND PICK UP, PROCEED TO FOUR WAY STOP, DROP OFF, PROCEED TO RANDFONTEIN MAIN REEF ROAD, TURN LEFT INTO TWEEDE STREET, AND TURN RIGHT INTO VILLAGE STREET, DROP OFF, PROCEED TO SUTHERLAND STREET, TURN LEFT AND ENTER RANDFONTEIN STATION MAIN TAXI RANK, DROP OFF AND LOAD AND RETURN SAME ROUTE.

- 1) AOGPGP0117982 2) VERNON GERARD STRAIGHTFILL 0 7809105099086
- 3) 04 DIENS AVENUE, ELDORADO PARK, JOHANNESBURG, 1813 JOHANNESBURG SOUTHERN SUBURBS TRANSPORT SERVICES

- 4) LGPGP0118922 Transfer of OL
- 6)

- 5) 1 x 15 (Seating)
- Gazette Number: GPGWR169 (16 Oct 2015)

- 7.1.) Proposed List of Routes
- 7.1.1.) Minibus taxi-type service
- 7.1.1.1. SLOVO PARK TAXI RANK / ELDORADO PARK (Origin), JOHANNESBURG METRO MALL TAXI RANK / BRAAMFONTEIN (Destination) GPCOJ(JSSTA)4013(10021Y10021Z00056770)FROM SLOVO PARK TAXI RANK, LOAD, PROCEED INTO STOCKWELL AVENUE, TURN LEFT INTO CONCORDE TURN RIGHT INTO HOOF ROAD, GOLDEN HIGHWAY, PROCEED AND JOIN M1 NORTH, PROCEED AND TURN LEFT INTO BOOYSENS ROAD, PROCEED STRAIGHT INTO SAUER STREET, PROCEED AND ENTER JOHANNESBURG METRO MALL TAXI RANK, DROP OFF AND LOAD

#### **RETURN ROUTE**

FROM JOHANNESBURG METRO MALL TAXI RANK, LOAD, PROCEED AND TURN RIGHT INTO PIM STREET, TURN RIGHT INTO SIMMONDS STREET, TURN RIGHT INTO ANDERSON STREET, TURN LEFT INTO SAUER STREET, PROCEED INTO BOOYSENS ROAD, PROCEED INTO KIMBERLEY ROAD, PROCEED INTO M1 NORTH, PROCEED INTO GOLDEN HIGHWAY, TURN RIGHT INTO HOOF ROAD, TURN LEFT INTO CONCORDE ROAD, TURN RIGHT INTO STOCKWELL AVENUE, PROCEED AND ENTER SLOVO PARK TAXI RANK, DROP OFF AND LOAD.

7.1.1.2. KLIPTOWN POST OFFICE WALTER SISULU SQUARE TAXI RANK / ELDORADO PARK (Origin), FREEDOM PARK KLIPTOWN TAXI RANK / NATURENA (Destination) - GPOCJ(JSSTA)4012(10021W10021X00056769)FROM KLIPTOWN WALTER SISULU SQUARE TAXI RANK, LOAD, PROCEED INTO UNION AVENUE, TURN RIGHT INTO MILNERTON STREET, TURN LEFT INTO MAPELABERG ROAD, TURN LEFT INTO WITTERBERG AVENUE, TURN RIGHT INTO UNION AVENUE, TURN LEFT INTO GOLDEN HIGHWAY, TURN LEFT INTO JAN DE NECKER DRIVE, TURN LEFT INTO PARKWAY DRIVE, PROCEED INTO CONVENYOR ROAD, TURN RIGHT INTO FURNACE STREET, TURN RIGHT INTO FOUNDRY STREET, TURN RIGHT INTO AMBEELD STREET, TURN RIGHT INTO FUSIE STREET, TURN RIGHT INTO CONVERYOR ROAD, PROCEED INTO PARKWAY DRIVE, TURN RIGHT INTO JAN DE NECKER DRIVE, PROCEED INTO HOOF ROAD, TURN LEFT INTO CONCORDE ROAD, PROCEED INTO CAVENDISH ROAD, TURN RIGHT INTO KIMBERLEY AVENUE, TURN RIGHT INTO EAST ROAD, PROCEED INTO BOUNDARY ROAD, PROCEED AND ENTER FREEDOM PARK KLIPTOWN TAXI RANK, DROP OFF AND LOAD.

RETURN USING SAME ROUTE

7.1.1.3. FREEDOM PARK TAXI RANK (Origin), ORANGE FARM BLUE TAXI RANK (Destination) GPOCJ(JSSTA)4011(10021V10021H00056768)FREEDOM PARK SHOPRITE TAXI RANK, LOAD, PROCEED INTO
JAN DE NECKER DRIVE, PROCEED INTO HOOF ROAD, TURN LEFT INTO CONCORDE ROAD, PROCEED INTO
CAVENDISH ROAD, PROCEED AND TURN RIGHT INTO GOLDEN HIGHWAY, TURN LEFT INTO UNKNOWN
STREET, PROCEED AND ENTER ORANGE FARM BLUE TAXI RANK. DROP OFF AND LOAD

### **RETURN ROUTE**

FROM ORANGE FARM BLUE TAXI RANK, LOAD, TURN RIGHT INTO UNKNOWN STREET, TURN RIGHT INTO GOLDEN HIGHWAY, TURN LEFT INTO UNKNOWN ROAD, PROCEED INTO CAVENDISH ROAD, PROCEED AND TURN RIGHT INTO HOOF ROAD, PROCEED INTO JAN DE NECKER DRIVE, PROCEED AND ENTER FREEDOM PARK TAXI RANK, DROP OFF AND LOAD.

7.1.1.4. ZAKARIA PARK TAXI RANK (Origin), JOHANNESBURG METRO MALL TAXI RANK (Destination) GPOCJ(JSSTA)4010(10021U1001RW00056767)FROM ZAKARIA PARK TAXI RANK, LOAD, PROCEED INTO
TUMERIC AVENUE, PROCEED INTO CHILLE STREET, TURN RIGHT INTO GOLDEN HIGHWAY, TURN RIGHT INTO
JAN DE NECKER DRIVE, PROCEED INTO OLD VEREENIGING ROAD, TURN RIGHT INTO GOLDEN HIGHWAY,
TURN RIGHT INTO COLUMBINE AVENUE, TURN LEFT INTO M1 NORTH, PROCEED AND TURN LEFT INTO
BOOYSENS ROAD, PROCEED INTO SAUER STREET, PROCEED AND ENTER JOHANNESBURG METRO MALL

TAXI RANK, DROP OFF AND LOAD

RETURN USING SAME ROUTE

7.1.1.5. SOUTHGATE MALL TAXI RANK (Origin), JOHANNESBURG DOORNFONTEIN TAXI RANK/ BRAAMFONTEIN/ COMMISSIONER STREET TAXI RANK (Destination) - GPOCJ(JSSTA)4009(1001YK10021T00056766)FROM SOUTHGATE MALL TAXI RANK, LOAD, TURN RIGHT INTO RIFLE RANGE ROAD, TURN LEFT INTO SHAKESPEARE AV EVENUE, TURN RIGHT INTO ALWEN WEST ROAD, PROCEED INTO DORADO AVENUE, TURN RIGHT INTO NORTHERN PARK WAY, PROCEED INTO ALAMEIN ROAD, TURN LEFT INTO LANDSBOROUGH STREET, TURN RIGHT INTO BOOYSENS ROAD, PROCEED INTO SAUER STREET, TURN RIGHT INTO BREE STREET, TURN LEFT INTO END STREET, TURN RIGHT INTO ROCKY STREET, PROCEED INTO ERROR STREET, TURN RIGHT INTO STAIB STREET, PROCEED AND ENTER DOORNFONTEIN TAXI RANK, (CNR STAIB STREET AND ANGLE STREET), DROP OFF AND LOAD.

RETURN USING SAME ROUTE

7.1.1.6. FREEDOM PARK (SHOPRITE) TAXI RANK (Origin), LENASIA TAXI RANK (Destination) GPOCJ(JSSTA)4008(10021010021P00056765)FREEDOM PARK SHOPRITE TAXI RANK, LOAD, PROCEED INTO
JAN DE NECKER DRIVE, PROCEED INTO HOOF ROAD, TURN LEFT INTO CONCORDE ROAD, PROCEED INTO
CAVENDISH ROAD, TURN RIGHT INTO KIMBERLEY AVENUE, TURN RIGHT INTO EAST ROAD, TURN LEFT INTO
MAIN ROAD, PROCEED INTO KLIPSPRUIT VALLEY ROAD, TIRN RIGHT INTO NIRVANA DRIVE, TURN LEFT INTO
LENASIA DRIVE, TURN LEFT INTO ROSE AVENUE, TURN RIGHT INTO ELAND STREET, TURN LEFT INTO
ANEMONE AVENUE, PROCEED AND ENTER LENASIA TAXI RANK. (CNR ANEMONE AVENUE AND GEMSBOK
STREET)

RETURN USING SAME ROUTE

7.1.1.7. KLIPSPRUIT WEST SHOPPING CENTER TAXI RANK (Origin), JOHANNESBURG METRO MALL TAXI RANK (Destination) - GPOCJ(JSSTA)4007.A1(10021M1001RW00056764)FROM KLIPSPRUIT WEST SHOPPING CENTER TAXI RANK, LOAD, PROCEED INTO ST. ETIENNE STREET, TURN LEFT INTO KLIPSPRUIT VALLEY ROAD, TURN LEFT INTO FUSCIA ROAD, TURN RIGHT INTO BRIDGE ROAD, TURN LEFT INTO MAIN ROAD, TURN RIGHT INTO UNION AVENUE, PROCEED AND TURN LEFT INTO GOLDEN HIGHWAY, PROCEED AND JOIN N1 NORTH, PROCEED AND JOIN N12 EAST, PROCEED AND JOIN M1 NORTH, PROCEED AND TURN LEFT INTO BOOYSENS ROAD, PROCEED INTO SAUER STREET, PROCEED AND ENTER JOHANNESBURG METRO MALL TAXI RANK, DROP OFF AND LOAD.

RETURN USING SAME ROUTE

7.1.1.8. KLIPSPRUIT WEST SHOPPING CENTER TAXI RANK (Origin), JOHANNESBURG/ NATURENA / DOORNFONTEIN/ SOUTHGATE (Destination) - GPOCJ(JSSTA)4007(10021M10021N00056763)FROM KLIPSPRUIT WEST SHOPPING CENTER TAXI RANK, LOAD, PROCEED INTO ST. ETIENNE STREET, TURN LEFT INTO KLIPSPRUIT VALLEY ROAD, PROCEED INTO MAIN ROAD, PROCEED INTO HOOF ROAD, PROCEED INTO JAN DE NECKER DRIVE, TURN RIGHT INTO ROAD FROM VEREENIGING, TURN RIGHT INTO UNKNOWN STREET, PROCEED INTO HEFER STREET, TURN LEFT INTO NICOL AVENUE, TURN RIGHT INTO HEFER STREET, TURN LEFT INTO MALTER STREET, TURN RIGHT INTO JAN DE NECKER AVENUE, TURN LEFT INTO FLORA STREET, TURN RIGHT INTO MAIN ROAD, PROCEED INTO RIFLE RANGE ROAD, TURN LEFT INTO SHAKESPEARE AVENUE, TURN RIGHT INTO ALWEN WEST ROAD, PROCEED INTO DORADO ROAD, TURN RIGHT INTO NORTHERN PARKWAY ROAD, PROCEED INTO ALAMEIN ROAD, TURN LEFT INTO LANDSBOROUGH STREET, TURN RIGHT INTO BOOYSENS ROAD, PROCEED INTO SUAER STREET, PROCEED AND ENTER JOHANNESBURG METRO MALL TAXI RANK, DROP OFF AND LOAD.

RETURN USING SAME ROUTE

7.1.1.9. KLIPTOWN STATION TAXI RANK (Origin), KLIPTOWN INDUSTRY TAXI RANK (Destination) GPOCJ(JSSTA)4006(10021K10021L00056762)FROM KLIPTOWN STATION TAXI RANK, LOAD, PROCEED INTO
STOCKWELL AVENUE, TURN LEFT INTO EAST ROAD, TURN LEFT INTO KIMBERLEY AVENUE, TURN LEFT INTO
CAVENDISH ROAD, TURN RIGHT INTO STOCKWELL AVENUE, DROP OFF AND LOAD,

RETURN BACK USING SAME ROUTE

7.1.1.1 SOUTHGATE MALL TAXI RANK (Origin), ENNERDALE 1ST AGAAT TAXI RANK (Destination) GPOCJ(JSSTA)4005(1001YK10021J00056760)FROM SOUTHGATE MALL TAXI RANK, LOAD, TURN LEFT INTO
RIFLE RANGE ROAD, PROCEED AND TURN RIGHT INTO COLUMBINE AVENUE, TURN LEFT INTO GOLDEN
HIGHWAY, TURN RIGHT INTO R557, TURN RIGHT INTO JAMES STREET, TURN LEFT INTO CARINA ROAD, TURN
LEFT INTO POSEIDON STREET, PROCEED AND TURN LEFT INTO PERCY STREET, TURN RIGHT INTO SEVENTH

AVENUE, TURN LEFT INTO UNKNOWN STREET, PROCEED INTO OLIVEN STREET, PROCEED INTO GEORGE STREET, TURN LEFT INTO MIMETIET STREET, PROCEED AND ENTER AGAAT ROAD ENNERDALE TAXI RANK, DROP OFF AND LOAD.

RETURN USING SAME ROUTE

7.1.1.1 SOUTHGATE MALL TAXI RANK (Origin), ELDORADO PARK EXTENSION 5 TAXI RANK / KLIPTOWN TAXI RANK / NATURENA (Destination) - GPOCJ(JSSTA)4004.A1(1001YK10021I00056757)FROM SOUTHGATE MALL TAXI RANK, LOAD, PROCEED AND TURN RIGHT INTO COLUMBINE AVENUE, PROCEED AND LEFT INTO GOLDEN HIGHWAY, TURN RIGHT INTO HOOF ROAD, PROCEED AND ENTER ELDORADO PARK EXT. 5 TAXI RANK, DROP OFF AND LOAD.

RETURN BACK USING SAME ROUTE

7.1.1.1 SOUTHGATE MALL TAXI RANK (Origin), ELDORADO PARK EXTENSION 5 TAXI RANK / KLIPTOWN TAXI RANK / NATURENA (Destination) - GPCOJ(JSSTA)4004(1001YK10021I00056756)FROM SOUTHGATE MALL TAXI RANK, LOAD, PROCEED AND TURN RIGHT INTO COLUMBINE AVENUE, TURN LEFT INTO MAIN ROAD, TURN LEFT INTO FLORA STREET, TURN RIGHT INTO JAN DE NECKER AVENUE, TURN LEFT INTO MALTA ROAD, TURN RIGHT INTO HEFER STREET, TURN LEFT INTO NICOL AVENUE, TURN RIGHT INTO HEFER STREET, PROCEED AND TURN LEFT INTO ROAD FROM VEREENIGING, TURN LEFT INTO JAN DE NECKER AVENUE, PROCEED INTO HOOF ROAD, PROCEED AND ENTER ELDORADO PARK EXT. 5 TAXI RANK, DROP OFF AND LOAD.

RETURN USING SAME ROUTE

7.1.1.1 KLIPTOWN (WALTER SISULU SQUARE TAXI RANK) / ELDORADO PARK (Origin), LENASIA TAXI RANK (Destination) - GPCOJ(JSSTA)4003(10021G10021P00056754)FROM KLIPTON WALTER SISULU SQUARE TAXI RANK, LOAD, PROCEED INTO MAIN ROAD, TURN RIGHT INTO BRIDGE ROAD, TURN LEFT INTO FUSCIA ROAD, TURN RIGHT INTO KLIPSPRUIT VALLEY ROAD, TURN RIGHT INTO NIRVANA DRIVE, TURN LEFT INTO LENASIA DRIVE, TURN LEFT INTO ROSE AVENUE, TURN RIGHT INTO ELAND STREET, TURN RIGHT INTO ANEMONE AVENUE, PROCEED AND ENTER LENASIA TAXI RANK, (CNR ANEMONE AVENUE AND GEMSBOK STREET), DROP OFF AND LOAD.

RETURN USING SAME ROUTE

7.1.1.1 KLIPTOWN (WALTER SISULU SQUARE TAXI RANK) / ELDORADO PARK (Origin), ORANGE FARM BLUE TAXI RANK (Destination) - GPCOJ(JSSTA)4002(10021G10021H00056753)FROM KLPTOWN WALTER SISULU SQUARE TAXI RANK, LOAD, PROCEED INTO MAIN ROAD, TURN RIGHT INTO BRIDGE ROAD, TURN LEFT INTO FUSCHIA ROAD, TURN RIGHT INTO KLIPSPRUIT VALLEY ROAD, PROCEED INTO R558, TURN LEFT INTO R557, TURN RIGHT INTO GOLDEN HIGHWAY, TURN LEFT INTO UNKNOWN STREET, PROCEED AND ENTER ORANGE FARM BLUE TAXI RANK, DROP OFF AND LOAD.

RETURNING USING SAME ROUTE:

7.1.1.1 ELDORADO PARK EXT 9 TAXI RANK / KLIPTOWN TAXI RANK (Origin), JOHANNESBURG DOORNFONTEIN TAXI RANK (Destination) - GPCOJ(JSSTA)4001(10021E10021F00056752)FROM ELDORADO PARK EXTENSION 9 TAXI RANK, LOAD, PROCEED INTO ST.VINCENT STREET, TURN LET INTO EAST ROAD, PROCEED INTO BOUNDARY ROAD, TURN RIGHT INTO UNION AVENUE, TURN RIGHT INTO BUCKINGHAM AVENUE, TURN LEFT INTO ANYESBURY AVENUE, TURN RIGHT INTO SYD MOLENA STREET, TURN LEFT INTO GEORGE ELLIOT AVENUE, PROCEED AND TURN LEFT INTO CAVENDISH STREET, TURN RIGHT INTO UNION AVENUE, TURN RIGHT INTO MILNERTON STREET, TURN LEFT INTO MAPELABERG ROAD, TUN LEFT INTO WITTEBERG AVENUE, TURN RIGHT INTO UNION AVENUE, TURN LEFT INTO GOLDEN HIGHWAY, TURN RIGHT INTO MAIN ROAD, TURN RIGHT INTO COLUMBINE AVENUE, TURN LEFT INTO M1 NORTH, PROCEED AND RETURN LEFT INTO CROWNWOOD ROAD, TURN RIGHT INTO NORTHERN PARKWAY ROAD, PROCEED INTO ALEMEIN ROAD, TURN LEFT INTO LANDBROUGH STREET, TURN RIGHT INTO BOOYSENS ROAD, PROCEED INTO SAUER STREET, TURN RIGHT INTO BREE STREET, TURN LEFT INTO END STREET, TURN RIGHT INTO ROCKY STREET, PROCEED INTO ERROR STREET, TURN RIGHT INTO STAIB STREET, PROCEED AND ENTER DOORNFONTEIN TAXI RANK, (CNR. STAIB AND ANGLE STREET)

## RETURN ROUTE:

FROM DOORNFONTEIN TAXI RANK, LOAD PROCEED INTO ANGLE STREET, TURN RIGHT INTO VAN BEEK STREET, TURN LEFT INTO ERROR STREET, TURN LEFT INTO HEIDELBERG STREET, PROCEED AND JOIN M2 WEST, PROCEED AND JOIN GOLDEN HIHGWAY, TURN RIGHT INTO UNION AVENUE, TURN LEFT INTO WITTEBERG AVENUE, TURN RIGHT INTO MAPELBERG ROAD, TURN RIGHT INTO MILNERTON STREET, TURN LEFT INTO UNION AVENUE, TURN LEFT INTO BOUNDARY ROAD, PROCEED INTO EAST ROAD, TURN RIGHT INTO ST. VINCENT STREET, PROCEED AND ENTER ELDORADO PARK EXT 9 TAXI RANK, DROP OFF AND LOAD.

7.1.1.1 VLAKFONTEIN TAXI RANK (Origin), SOUTHGATE MALL TAXI RANK (Destination) GPCOJ(JSSTA)4025(10020R1001YK00058553)FROM VLAKFONTEIN TAXI RANK, LOAD, TURN RIGHT INTO
GOLDEN HIGHWAY, PROCEED AND PASS ELDORADO PARK, DEVLAND, VIKING AND TURN RIGHT INTO
COLUMBINE AVENUE, TURN LEFT INTO SOUTHGATE MALL TAXI RANK, DROP OFF AND LOAD.

RETURN USING SAME ROUTE

FROM VLAKFONTEIN TURN RIGHT INTO GOLDEN HIGHWAY, PROCEED INTO JAN DE NECKER, TURN RIGHT INTO HEFER ROAD, PROCEED INTO NATURENA, TURN LEFT INTO MALTA ROAD, TURN RIGHT INTO JAN DE NECKER ROAD, TURN LEFT INTO FLORA STREET, TURN RIGHT INTO MAIN ROAD, TURN RIGHT INTO COLUMBINE ROAD, TURN LEFT INTO SOUTHGATE.

7.1.1.1 NATURENA TAXI RANK/ SUNCITY (Origin), DOORNFONTEIN INFORMAL TAXI RANK (Destination) GPCOJ(JSSTA)4024(10022D10022600056784)FROM NATURENA TAXI RANK, LOAD, TURN RIGHT INTO JAN DE
NECKER STREET, RIGHT INTO MAIN RAOD, PROCEED ONTO RIFLE RANGE ROAD, TURN LEFT ONTO
SHAKEPEARE ROAD, PROCEED ONTO NORTHERN PARKWAY ROAD PROCEED PASS GOLD REEF CITY ,
PROCEED ONTO ALEMEIN STREET, TURN LEFT ONTO LANDSBROUGH ROAD, TURN RIGHT ONTO BOOYSENS
ROAD, PROCEED ONTO SAUER STREET, TURN RIGHT ONTO BREE STREET UNTIL DOORNFONTEIN TAXI RANK

RETURN TRIP THE SAME

- 7.1.1.1 BUSHKOPPIES ELDORADO PARK (Origin), JOHANNESBURG BRAAMFONTEIN (Destination) GPCOJ(JSSTA)4023(10022B10022C00056782)FROM BUSHKOPPIES TAXI RANK ON THE CORNER OF
  STOCKWELL AND PALMERSTON STREET, PROCEED ON STEVE WEG, THROUGH BUSHKOPPIES ESTATES,
  TURNING LEFT INTO MALBOROUGH STREET, JOINING CONCORDE ROAD, TURNING RIGHT ONTO CONCORDE
  ROAD, JOINING MAIN ROAD, TURN RIGHT, PROCEED UP TO GOLDEN HIGHWAY PROCEED AND JOIN N1
  NORTH, PROCEED AND JOIN N12 EAST, PROCEED AND JOIN M1 NORTH, PROCEED AND TURN LEFT INTO
  BOOYSENS ROAD, PROCEED INTO SAUER STREET, PROCEED AND ENTER JOHANNESBURG METRO MALL
  TAXI RANK, DROP OFF AND LOAD.
- 7.1.1.1 SOUTHGATE SHOPPING CENTER TAXI RANK (Origin), CORRONATIONVILLE TAXI RANK (Destination) GPCOJ(JSSTA)4022(10022710022A00056780)EXIT SOUTHGATE ONTO RIFLE RANGE ROAD TURNING RIGHT, PROCEED TURNING LEFT ONTO NASREC ROAD, PROCEED PAST FNB STADIUM, PROCEED STRIGHT UP TO MAIN REEF ROAD, TURN LEFT ON MAIN REEF ROAD, TURN RIGHT AT LINK ROAD, PROCEED TO NEWCLARE ROAD, PROCEEDING ON PRICE STREET, TURN RIGHT INTO FUEL ROAD, TURN RIGHT INTO OUDSHORING STREET AT THE TAXI RANK.

RETURN TRIP THE SAME.

7.1.1.2 ELDORADO PARK/ KLIPTOWN TAXI RANK (Origin), JOHANNESBURG / DOORNFONTEIN/ BRAAMFONTEIN (Destination) - GPCOJ(JSSTA)4021(10022810022900056779)FROM EXTENSION 9 KLIPSPRUIT WEST, EXECTRA INTO MAIN ROAD, CROSSING GOLDEN HIGHWAY INTO FREEDOM PARK ALONG OLD VEREENIGING ROAD. RIGHT INTO NATURENA EXTENSION VIA FLORA STREET, STRIAGHT INTO SUNCITY DIEPKLOOF PRISON, INTO MAIN ROAD TO SOUTHGATE SHOPPING CENTRE, INTO RIFLE RANGE ROAD, LEFT INTO SHAKSPEARE VIA WITSPOS, GOLD REEF CITY INTO SOUTHDALE SHOPPING CENTRE, LEFT INTO LANDSBOROUGH STREET, INTO BOOYSENS ROAD, TO SELBY INTO SAUER STREET, RIGHT INTO BREE STREET, PROCEED TO DOORNFONTEIN.

ALTERNATIVELY FROM BREE STREET, TURN LEFT INTO RISSIK STREET, TURN LEFT INTO DE KORTE STREET, PROCEED TO BRAAMFONTEIN, DROP OFF AND LOAD.

7.1.1.2 KLIPTOWN TAXI RANK / ELDORADO PARK (Origin), TO NASREC FNB SOCCER STADIUM/ ORMONDE VIEW / AEROTON (Destination) - GPCOJ(JSSTA)4014(10022010022100056771)FROM KLIPTOWN/ ELDORADO PARK TAXI RANK, LOAD, PROCEED ON TO UNION ROAD. TURN LEFT INTO THE GOLDEN HIGHWAY AND PROCEED ON THE R553 JOINING ADCOCK INGHAM AND TURN RIGHT JOINING NASREC ROAD. PROCEED LEFT DOWN NASREC ROAD PASSING THE EXIBITION CENTRE AND TURN LEFT INTO NASREC.

RETURN ON SAME ROUTE

7.1.1.2 KLIPTOWN TAXI RANK / ELDORADO PARK (Origin), TO EDGARDALE TAXI RANK (Destination) GPCOJ(JSSTA)4015(10022010022200056772)PROCEED ON THE N1 NORTH TAKE ROODEPOORT TURN OFF
LEFT AND JOINS IN TO MAIN REEF ROAD TURN INTO PRESS STREET JOIN UP WITH LOKOMOTIVE STREET
TURN LEFT FROM LOKOMOTIVE STREET TURN LEFT INTO HOOP STREET LEADING UP TO EDGARDALE.

RETURN ON SAME ROUTE.

7.1.1.2 KLIPTOWN TAXI RANK / ELDORADO PARK (Origin), TO VLAKFONTEIN TAXI RANK (Destination) - GPCOJ(JSSTA)4016(10022010022300056773)FROM KLIPTOWN TAXI RANK PROCEED TO UNION ROAD AT KLIPTOWN POST OFFICE. AT POST OFFICE TURN RIGHT INTO BOUNDRY ROAD PROCEED DOWN TO NANCEFIELD INDUSTRIAL AREA JOINING THE GOLDEN HIGHWAY. AT GOLDEN HIGHWAY TURN RIGHT AND PROCEED TO EIKENHOF FOURWAY STOP. AT FOURWAY STOP AT EIKENHOF PROCEED ON THE GOLDEN HIGHWAY UP TO ZACHARIA PARK. AT ZACHARIA PARK FILLING STATION (CALTEX) TURN LEFT OFF THE GOLDEN HIGHWAY ONTO TUMARIC DRIVE. DRIVE STRAIGHT AND TURN RIGHT ONTO CLOVE DRIVE PROCEED STRAIGHT AND TURN RIGHT IN BORAGE STREET. DRIVES ALONG THE ROAD UNTIL BY THE T-JUNCTION TURN LEFT INTO VLAKFONTEIN. NEXT TO JUNCTION TURN LEFT INTO THE NEXT INTERSECTION AT THE TERMINAL.

RETURN TRIP THE SAME

- 7.1.1.2 KLIPSPRUIT WEST TAXI RANK (Origin), BRAAMFONTEIN INFORMAL TAXI RANK (Destination) GPCOJ(JSSTA)4017(10022410022500056774)FROM KLIPSPRUIT WEST SHOPPING CENTER TAXI RANK, LOAD, PROCEED INTO ST.ETTIENNE STREET, TURN LEFT INTO KLIPSPRUIT VALLEY ROAD, PROCEED INTO MAIN ROAD, PROCEED INTO HOOF ROAD, PROCEED INTO JAN DE NECKER DRIVE, TURN RIGHT INTO ROAD FROM VEREENIGING, TURN RIGHT INTO UNKNOWN STREET, PROCEED INTO HEFER STREET, TURN LEFT INTO NICOL AVENUE, TURN RIGHT INTO HEFER STREET, TURN LEFT INOT MALTA STREET, TURN RIGHT INTO JAN DER NECKER AVENUE, TURN LEFT INTO FLORA STREET, TURN RIGHT INTO MAIN ROAD, PROCEED INTO RIFLE RANGE ROAD, TURN LEFT INTO SHAKESPEARE AVENUE, TURN RIGHT INTO ALWEN WEST STREET, PROCEED INTO DORADO ROAD, TURN RIGHT INTO NORTHERN PARKWAY ROAD, PROCEED INTO ALEMIEN ROAD, TURN RIGHT INTO LANDSBROUGH STREET, TURN RIGHT INTO BOOYSENS ROAD, PROCEED INTO SAUER STREET RIGHT INTO BREE STREET IN BREE STREET TURN RIGHT INTO BE RISSIK STREET, LEFT TO BRAAMFONTEIN AND LEFT INTO DE KORTE UNTIL STATION ROAD, TURNING LEFT AT STATION ROAD AND RIGHT INTO WOLMARANS AND RIGHT ONTO THE M1 SOUTH ON RAMP RETURN TRIP.
- 7.1.1.2 FREEDOM PARK TAXI RANK (Origin), DOORNFONTEIN INFORMAL TAXI RANK (Destination) GPCOJ(JSSTA)4018(10021V10022600056775)FROM FREEDOM PARK OLD VEREENIN\GING ROAD INTO GOLDEN
  HIGHWAY PASS (SUNCITY) DIEPLKOOF PRISON VIA MEREDALE MAIN ROAD INTO SOUTHGATE VIA RIFLE
  RANGE, LEFT INTO SHAKESPEARE, INTO ALWEN WEST PASS WITPOS AND GOLD REEF CITY, SOUTHDALE
  SHOPPING CENTRE, BOOYSENS ROAD VIA SELBY INTO SAUER STREET, RIGHT INTO BREE STREET,
  PROCEED TO DOORNFONTEIN.

ALTERNATIVELY FROM BREE STREET, TURN LEFT INTO RISSIK STREET, TURN LEFT INTO DE KORTE STREET, PROCEED TO BRAAMFONTEIN, DROP OFF AND LOAD.

- 7.1.1.2 SOUTHGATE SHOPPING CENTER TAXI RANK (Origin), ELDORADO PARK/ KLIPTOWN TAXI RANK (Destination) GPCOJ(JSSTA)4019(10022710022800056776)FROM SOUTHGATE VIA NATURENA ONTO MAIN ROAD TO 2 ALTERNATIVE TURNS. STRAIGHT WITH MAIN ROAD OR RIGHT INTO COLUMBINE, LEFT ONTO GOLDEN HIGHWAY, DOWN MAIN ROAD, LEFT AT FLORA STREET, INTO NATURENA, THROUGH TO OLD VEREENIGING ROAD, TO FREEDOM PARK ACROSS GOLDEN HIGHWAY, INTO MAIN ROAD, INTO EXTENSION AND KLIPSPRUIT WEST, GOLDEN HIGHWAY, PAS DEVLAND, TURN RIGHT AT UNION ROAD TO ELDORADO EXTENSION 2, 6, 7, PROCEED TO KLIPTOWN AND KLIPSPRUIT WEST, DROP OFF AND LOAD.
- 7.1.1.2 KLIPSPRUIT WEST TAXI RANK (Origin), SOUTHGATE SHOPPING CENTER TAXI RANK (Destination) GPCOJ(JSSTA)4020(10022410022700056778)FROM KLIPSPRUIT WEST SHOPPING CENTRE VIA UNION ROAD, ST. ETTIENE STREET VIA FUSCHIA ROAD, INTO BRIDGE STREET VIA KLIPTOWN POST OFFICE, UNION ROAD ONTO GOLDEN HIGHWAY TURN LEFT INTO GOLDEN HIGHWAY, PASS DEVELAND, DIEPKLOOF PRISON, PROCEED TO SOUTHGATE MALL, DROP OFF AND LOAD.
- 1) AOGPGP0117984 2) K.D MOTLHASEDI 7406250394089

3) 1745 MKGALEFA STREET, MOHLAKENG, RANDFONTEIN, 1759 RANDFONTEIN TAXI OWNERS ASSOCIATION

4) LGPGP015673 Amendment of Route

5) 1 x 14 (Seating)

7.1.) Proposed List of Routes

Gazette Number: GPGWR169 (16 Oct 2015)

7.1.) Proposed List of Routes

7.1.1.) Minibus taxi-type service

7.1.1.1. MOHLAKENG MAIN TAXI RANK (@ Four Square shopping complex) (Origin), COOKE 1,2 & 3 MINE MINI TAXI RANK

(Destination) - GPWRDMRATOA1622(1001FZ1001G800050248)FROM MOHLAKENG MAIN TAXI RANK AT FOURSQUARE SHOPPING MALL, LOAD, TURN RIGHT INTO RALERATA STREET, PROCEED PASS MUNICIPALITY OFFICES, PROCEED EXITING MOHLAKENG TOWNSHIP, TURN RIGHT INTO ZUURBEKOM ROAD, PROCEED PASS TOEKOMSRUS, PROCEED PASS MOHLAKENG EXTENSION SEVEN, PROCEED TURN RIGHT INTO COOKE 1 MINI TAXI RANK, DROP OFF AND LOAD, AND TURN BACK TO ZUURBEKOM ROAD, TURN RIGHT INTO ZUURBEKOM ROAD, PROCEED TURN RIGHT INTO COOKE 2 MINI TAXI RANK, DROP OFF AND LOAD, PROCEED TO COOKE 3 MINI TAXI RANK, DROP OFF AND LOAD, PROCEED TO COOKE 3 MINI TAXI RANK, DROP OFF AND LOAD, PROCEED TO COOKE 3 MINI TAXI RANK, DROP OFF AND LOAD.BACK SAME ROUTE.

7.1.1.2. MOHLAKENG MINI TAXI RANK (Origin), LERATONG HOSPITAL MAIN TAXI RANK (Destination) -GPWRDMRATOA1603(1001G31001FB10050249)FROM MOHLAKENG MINI RANK AT RALERATA STREET, LOAD, PROCEED TO RALERATA STREET, TURN LEFT INTO R559 AND AT 4-WAY STOP TURN RIGHT INTO R28, PROCEED TO MAIN REEF ROAD, TURN RIGHT INTO LISTER STREET, DROP OFF AND LOAD AT SIR ALBERT HOSPITAL, PROCEED TO BHONGWENI VILLAGE, DROP OFF AND LOAD, PROCEED AND TURN RIGHT INTO OLD MAIN REEF ROAD, PROCEED TO AZAADVILLE, DROP OFF AND LOAD, PROCEED PASS POWER STATION, DROP OFF AND LOAD AT KAGISO MALL, PROCEED, PROCEED UNTILL T-JUNCTION, TURN RIGHT INTO GEBA ROAD, PROCEED TO THE ROBOTS, DROP OFF AND LOAD, TURN LEFT INTO MAIN REEF ROAD. PROCEED AND TURN LEFT INTO ADCOCK ROAD, PROCEED AND TURN LEFT INTO LERATONG HOSPITAL MAIN TAXI RANK, DROP OFF AND LOAD.

AND BACK THE SAME ROUTE

ALTERNATIVELY FROM MAIN REEF ROAD, PROCEED PASS LISTER STREET, PROCEED AND TURN RIGHT INTO OLD MAIN REEF ROAD AT UNCLE HARRY'S, PROCEED TO AZAADVILLE, DROP OFF AND LOAD, PROCEED PASS POWER STATION, DROP OFF AND LOAD AT KAGISO MALL, PROCEED, PROCEED UNTILL T-JUNCTION, TURN RIGHT INTO GEBA ROAD, PROCEED TO THE ROBOTS, DROP OFF AND LOAD, TURN LEFT INTO MAIN REEF ROAD. PROCEED AND TURN LEFT INTO ADCOCK ROAD, PROCEED AND TURN LEFT INTO LERATONG HOSPITAL MAIN TAXI RANK, DROP OFF AND LOAD. AND BACK THE SAME ROUTE

AFTER 8:30 AM: DEPARTURE COMMENSES FROM RANDFONTEIN STATION MAIN TAXI RANK AS FOLLOWS: TURN LEFT INTO RAILWAY STREET, PROCEED AND TURN LEFT INTO MAIN REEF ROAD. PROCEED AND TURN RIGHT INTO OLD MAIN REEF, PROCEED TO AZAADVILLE, DROP OFF AND LOAD, PROCEED PASS POWER STATION, DROP OFF AND LOAD AT KAGISO MALL, PROCEED, PROCEED UNTILL T-JUNCTION, TURN RIGHT INTO GEBA ROAD, PROCEED TO THE ROBOTS, DROP OFF AND LOAD, TURN LEFT INTO MAIN REEF ROAD. PROCEED AND TURN LEFT INTO ADCOCK ROAD, PROCEED AND TURN LEFT INTO LERATONG HOSPITAL MAIN TAXI RANK, DROP OFF AND LOAD AND BACK THE SAME ROUTE

7.1.1.3. RANDFONTEIN STATION MAIN TAXI RANK (Origin), RIETVLEI EXT 1 & 2 TAXI RANK (Destination) - GPWRDMRATOA1605(1001G11001G400050237)REITVLEI 1

FROM RANDFONTEIN STATION MAIN TAXI RANK, LOAD, TURN LEFT INTO RAILWAY STREET, TURN RIGHT INTO 9TH STREET, TURN LEFT INTO MAIN REEF ROAD, TURN RIGHT INTO R41 ROAD, PROCEED PASS REITVALLEI EXT 2&3, TURN RIGHT INTO SAN PIPER, PROCEED AND TURN LEFT INTO SWANNEVILL MAIN TAXI RANK, DROP OFF AND LOAD.

RETURN USING THE SAME ROUTE.

**REITVLEI 2** 

FROM RANDFONTEIN STATION MAIN TAXI RANK, LOAD TURN LEFT INTO RAILWAY STREET, TURN RIGHT INTO 9TH STREET, TURN LEFT INTO MAIN REEF ROAD, TURN RIGHT INTO R41 ROAD, PROCEED AND TURN RIGHT INTO BASHAAD AVENUE, DROP OFF, TURN RIGHT INTO THIRD AVENUE, DROP OFF, PROCEED AND TURN LEFT INTO REITVALEI MAIN TAXI RANK, DROP OFF AND LOAD BACK THE SAME ROUTE.

7.1.1.4. MOHLAKENG MAIN TAXI RANK (@ Four Square shopping complex) (Origin), RANDFONTEIN STATION MAIN TAXI RANK (VIA AUREUS INDUSTRIAL AREA) (Destination) - GPWRDMRATOA1623(1001FZ1001GB00050245)FROM MOHLAKENG MAIN TAXI RANK AT FOUR SQUARE SHOPPING MALL, LOAD, TURN LEFT INTO RALERATA STREET, PROCEED PAST MUNICIPALITY OFFICES, PROCEED EXITING MOHLAKENG LOCATION, TURN LEFT INTO R559, PROCEED AND CROSS R28 FOURWAY-STOP, PROCEED TURN LEFT INTO DODGE STREET, PROCEED TURN LEFT INTO STEYER STREET, PROCEED TO AUREUS, PROCEED TO PANELBEATERS, DROP OFF AND LOAD, PROCEED INTO FEDLER STREET, DROP OFF AND LOAD, PROCEED TURN LEFT INTO THE RANDFONTEIN STATION MAIN TAXI RANK, DROP OFF AND LOAD

ALTERNATIVELY: FROM R559; PROCEED WITH R559 PASS DODGE STREET AND TURN RIGHT INTO BUSSING STREET DROP OFF AND LOAD, PROCEED TO AUREUS, PROCEED AND TURN RIGHT INTO MERCEDES STREET, PROCEED TURN LEFT INTO FEDLER, PROCEED AND TURN LEFT INTO RANDFONTEIN MAIN TAXI RANK, DROP OFF AND LOAD.BACK THE SAME ROUTE

7.1.1.5. RANDFONTEIN STATION MAIN TAXI RANK (Origin), BRANDVLEI MINI TEMPORARY ALLOCATED TAXI RANK

(Destination) - GPWRDMRATOA1609(1001G11001G600050258)FROM RANDFONTEIN STATION MAIN TAXI RANK, LOAD, TURN RIGHT INTO STATION STREET, TURN LEFT INTO SUTHERLAND STREET, PROCEED TURN LEFT INTO POLLOCK STREET, PROCEED INTO 6TH STREET, PROCEED, TURN RIGHT INTO UNIE STREET IN RANDGATE, DROP OFF AND LOAD, PROCEED TURN LEFT INTO STEGMAN, PROCEED TURN RIGHT INTO BOTHA, PROCEED JOIN R41 PAST MASTER SHOPPING COMPLEX, DROP OFF AND LOAD, PROCEED PAST SUNGATE, DROP OFF AND LOAD, PROCEED PAST ELANDSVLEI DROP OFF AND LOAD, PROCEED PAST RAND RIDGE DROP OFF AND LOAD, PROCEED UP TO FOURWAY STOP, PROCEED PASS BRADVLEI TEMPORARY ALLOCATED TAXI RANK AND TURN LEFT INTO N14, DROP OFF AND LOAD AT SUNRISE SUPERMARKERT, PROCEED WITH N14 PAST DENNY'S MUSHROOM, DROP OFF AND LOAD, PROCEED TURN LEFT TO VOLSTRUISE R41, PROCEED PAST BOTHA FARM DROP OFF AND LOAD, RETURN TO BRANVLEI TEMPORARY ALLOCATED TAXI RANK, DROP OFF AND LOAD AND BACK SAME ROUTE TO RANDFONTEIN STATION MAIN TAXI RANK

- 7.1.1.6. RANDFONTEIN STATION MAIN TAXI RANK (Origin), CARLETONVILLE MAIN TAXI RANK (Destination) GPWRDMRATOA1613(1001G110000M10050259)FROM RANDFONTEIN STATION MAIN TAXI RANK, LOAD, TURN
  RIGHT INTO STATION STREET, TURN LEFT INTO SUTHERLAND STREET, TURN RIGHT INTO FEDLER, PROCEED
  AND TURN RIGHT INTO MERCEDES ROAD, PROCEED AND TURN RIGHT INTO R559, PROCEED PASS
  FINSBURY, PROCEED PASS HIGHWAY SPAR, PROCEED PASS VLEIKOP, PROCEED AND TURN RIGHT INTO
  R501, PROCEED PASS BLYBANK, PROCEED AND JOIN RAILWAY STREET, PROCEED AND TURN LEFT INTO
  ANNAN ROAD, PROCEED AND TURN RIGHT AT FOURWAY STOP INTO ONYX DRIVE, TURN LEFT INTO
  CARLTONVILLE MAIN TAXI RANK, DROP OFF AND LOAD.RETURN USING SAME ROUTE
- 7.1.1.7. RANDFONTEIN STATION MAIN TAXI RANK (Origin), BARAGWANATH MAIN TAXI RANK (JOHANNESBURG) (Destination) GPWRDMRATOA1620(1001G11001GE10050260)FROM RANDFONTEIN STATION MAIN TAXI RANK, LOAD, TURN RIGHT INTO STATION STREET, TURN LEFT INTO SUTHERLAND, PROCEED AND TURN RIGHT INTO R28, PROCEED AND TURN LEFT INTO R559, PROCEED AND TURN LEFT INTO ROODEPOORT ROAD, PROCEED UNTIL T-JUNCTION, TURN RIGHT INTO R558, PROCEED TO PROTEA GLEN, DROP OFF, PROCEED AND TURN LEFT INTO REDCURREN STREET, DROP OFF, PROCEED INTO NDABA ROAD, PROCEED TO T-JUNCTION, DROP OFF, TURN LEFT INTO OLD POSCHEFSTROOM ROAD, PROCEED AND TURN LEFT INTO BARAGWANATH MAIN TAXI RANK, DROP OFF AND LOAD.

RETURN BACK USING SAME ROUTE.

- 7.1.1.8. RANDFONTEIN STATION MAIN TAXI RANK (Origin), KRUGERSDORP STATION MAIN TAXI RANK (Destination) GPWRDMRATOA1619(1001G11001GA10050250)FROM RANDFONTEIN STATION MAIN TAXI RANK, LOAD, TURN LEFT INTO RAILWAY STREET, PROCEED TO DELMAS 3-WAY STOP, TURN LEFT INTO R28 PASS UNCLE HARRY'S ROADHOUSE, DROP OFF AND LOAD, PROCEED TO ROBENSON STATION, DROP OFF AND LOAD, PROCEED TO MILLSIDE, DROP OFF AND LOAD, PROCEED TO WESTRAND MINE, DROP OFF AND LOAD, PROCEED AND TURN LEFT INTO MONUMENT STREET, PROCEED AND TURN RIGHT INTO STATION STREET, PROCEED TO KRUGERSDORP STATION RANK, PROCEED AND TURN LEFT INTO MONUMENT STREET, PROCEED TO ACKERMANS STORE, DROP OFF, PROCEED AND TURN LEFT INTO MONUMENT STREET, PROCEED AND ENTER THE KRUGERSDORP STATION MAIN TAXI RANK, DROP OFF AND LOAD.

  BACK THE SAME ROUTE
- 7.1.1.9. RANDFONTEIN STATION MAIN TAXI RANK (Origin), WESTGATE SHOPPING MALL MAIN TAXI RANK (Destination) GPWRDMRATOA1602(1001G11001GC10050251)FROM RANDFONTEIN STATION MAIN TAXI RANK, LOAD, TURN LEFT INTO RAILWAY STREET, TURN LEFT INTO MAIN REEF ROAD R28 AND PROCEED UNTIL ROBOTS, PROCEED AND JOIN WINDSOR ROAD, PROCEED AND TURN RIGHT INTO MAIN REEF ROAD TO ROODEPOORT, TURN LEFT INTO WILGESPRUIT ROAD, TURN RIGHT INTO WESTGATE SHOPPING COMPLEX AND TURN RIGHT AGAIN INTO THE WESTGATE MALL MAIN TAXI RANK, DROP OFF AND LOAD.RETURN USING SAME ROUTE
- 7.1.1.1 RANDFONTEIN STATION MAIN TAXI RANK (Origin), FINSBURY TEMPORARY ALLOCATED TAXI RANK (Destination) GPWRDMRATOA1612(1001G11001G700050253)FROM RANDFONTEIN STATION MAIN TAXI RANK, LOAD, TURN RIGHT INTO STATION STREET, PROCEED AND TURN RIGHT INTO STATION STREET, PROCEED AND TURN RIGHT INTO FEDLER STREET, PROCEED AND TURN RIGHT INTO MERCEDES ROAD, PROCEED AND TURN RIGHT INTO R559, PROCEED UNTIL FOURWAY-STOP, TURN RIGHT KOPER STREET, TURN LEFT INTO AMATOLA STREET, DROP OFF AND LOAD, PROCEED AND TURN RIGHT INTO BLOUBERG STREET, DROP OFF AND LOAD, PROCEED AND TURN RIGHT INTO DRAKENSBURG STREET, DROP OFF AND LOAD, PROCEED AND TURN RIGHT INTO DRAKENSBURG STREET, DROP OFF AND LOAD, PROCEED TO MARK STREET PASS FINSBURY TAXI RANK, DROP OFF AND LOAD, PROCEED AND TURN LEFT INTO PEACEHEAVEN TAXI RANK, DROP OFF AND LOAD, TURN RIGHT AND JOIN MARK STREET, PROCEED AND TURN RIGHT INTO STATION STREET, DROP OFF AND LOAD, PROCEED TO VLEIKOP, DROP OFF AND LOAD, PROCEED TO VLEIKOP, DROP OFF AND LOAD, PROCEED UNTILL MARTINS FUNERAL PARLOUR. RETURN BACK THE SAME ROUTE, THROUGH FINSBURY TEMPORARY ALLOCATED TAXI RANK AND BACK TO

RANDFONTEIN STATION MAIN TAXI RANK.

7.1.1.1 RANDFONTEIN STATION MAIN TAXI RANK (Origin), WESTONARIA MAIN TAXI RANK (DAVIES STREET) (Destination) - GPWRDMRATOA1618(1001G11000VO10050255)FROM RANDFONTEIN STATION MAIN TAXI RANK, LOAD, TURN RIGHT INTO STATION STREET, PROCEED AND TURN LEFT INTO SUTHERLAND STREET, PROCEED AND TURN RIGHT INTO MAIN REEF ROAD PROCEED EXITING RANDFONTEIN TOWN, PROCEED PASS MOHLAKENG, PROCEED PASS DONALDSON DAM, PROCEED PASS BEKKERSDAL ROAD, PROCEED AND TURN RIGHT INTO EDWARD STREET, DROP OFF, PROCEED TO FOURWAY STOP, DROP OFF, PROCEED PASS FOURWAY STOP, PROCEED INTO EDWARD STREET AND ENTER WESTONARIA MAIN TAXI RANK, DROP OFF AND LOAD.

#### **RETURN ROUTE:**

TURN RIGHT INTO FORBES STREET, TURN LEFT INTO BOTHA STREET, TURN RIGHT INTO EDWARDS, AND PROCEED ON SAME ROUTE AS ON FORWARD TRIP FROM HERE ONWARDS.

- 7.1.1.1 RANDFONTEIN STATION MAIN TAXI RANK (Origin), VEREENIGING MAIN TAXI RANK (Destination) GPWRDMRATOA1611(1001G11001GD10050257)FROM RANDFONTEIN STATION MAIN TAXI RANK, LOAD, TURN
  RIGHT INTO STATION STREET, TURN LEFT INTO SUTHERLAND STREET, PROCEED AND TURN RIGHT INTO
  R28, PROCEED PASS MOHLAKENG TOWNSHIP, PROCEED PASS WESTONARIA, PROCEED PASS POORTJIE,
  PROCEED UNTIL T-JUNCTION, TURN RIGHT INTO GOLDEN HIGHWAY, TURN LEFT INTO MOSHOESHOE
  STREET IMMEDIATELY TURN RIGHT INTO ADAM ROAD, DROP OFF AND LOAD, PROCEED STRAIGHT TO
  SEBOKENG ZONE 14, DROP OFF AND LOAD, PROCEED TO VEREENIGING MAIN TAXI RANK ON BASE 24, DROP
  OFF AND LOAD.RETURN BACK WITH SAME ROUTE.
- 7.1.1.1 RANDFONTEIN STATION MAIN TAXI RANK (Origin), PARK CITY MAIN TAXI RANK (Johannesburg) (Destination) GPWRDMRATOA1604(1001G11000Z710050239)DEPARTURE FROM RANDFONTEIN STATION MAIN TAXI RANK, LOAD, TURN LEFT INTO RAILWAY STREET, PROCEED AND TURN RIGHT INTO NINETH STREET PROCEED AND TURN LEFT INTO R28 (MAIN REEF ROAD) UP TO THE ROBOTS, TURN RIGHT INTO R41, PROCEED AND PASS RIETVALLEI, PROCEED PASS LERATONG FOUR-WAY STOP, PROCEED PASS WITPOORTJIE, PROCEED PASS ROODEPOORT, PROCEED PASS ROBERTVILLE DROP OFF, PROCEED HIGHGATE DROP OFF, PROCEED PASS CRISIS STATION DROP OFF, PROCEED PASS LANGLAAGTE STATION, PROCEED PASS FORDSBURG, DROP OFF, PROCEED INTO MARKET STREET, PROCEED PASS WEST STREET DROP OFF, PROCEED PASS SOUR STREET, PROCEED PASS TO LOVEDAY STREET DROP OFF, PROCEED TO RISSIK STREET, DROP OFF, PROCEED TO KERK STREET DROP OFF, PROCEED AND TURN RIGHT INTO DE VILILERS, TURN LEFT INTO WANDERERS MAIN TAXI RANK, DROP OFF AND LOAD.

RETURN FROM PARK CITY TAXI RANK, TURN LEFT INTO WANDERERS STREET LEFT INTO WOLMARANS, PROCEED AND JOIN SMITH STREET, PROCEED AND JOIN M2 WEST, PROCEED TO MAIN REEF ROAD IN ROODEPOORT, PROCEED TO R41 UP TO RANDFONTEIN MAIN REEF ROAD, TURN LEFT INTO R28, TURN RIGHT INTO 8TH STREET TURN LEFT INTO RAILWAY STREET, TURN RIGHT INTO RANDFONTEIN MAIN TAXI RANK.

7.1.1.1 MOHLAKENG MAIN TAXI RANK (@ Four Square shopping complex) (Origin), RANDFONTEIN STATION MAIN TAXI RANK (and Village Street Taxi Rank) (Destination) - GPWRDMRATOA1601(1001FZ1001G000050240)FROM MOHLAKENG FOUR SQUARE MAIN TAXI RANK, LOAD, TURN LEFT INTO RALERATA STREET AND PROCEED THROUGH RALERATA STREET AND TURN LEFT INTO R559, AT 4-WAY STOP TURN RIGHT INTO R28, TURN RIGHT INTO FIRST STREET, PROCEED AND TURN LEFT INTO FEDLER STREET, TURN LEFT INTO RANDFONTEIN STATION MAIN TAXI RANK, DROP OFF AND LOAD.

ALTERNATIVELY AFTER R28, PROCEED AND TURN LEFT INTO SECOND STREET, TURN RIGHT INTO VILLAGE STREET, DROP OFF AND LOAD AT VILLAGE TAXI RANK, PROCEED AND TURN LEFT INTO SUTHERLAND STREET, PROCEED AND TURN RIGHT INTO FEDLER STREET AND TURN LEFT INTO THE RANDFONTEIN STATION MAIN TAXI RANK, DROP OFF AND LOAD.

AND RETURN BACK ON THE SAME ROUTE.

7.1.1.1 MOHLAKENG MAIN TAXI RANK (@ Four Square shopping complex) (Origin), KRUGERSDORP STATION MAIN TAXI RANK (Destination) - GPWRDMRATOA1627(1001FZ1001GA10050242)FROM MOHLAKENG FOUR SQUARE MAIN TAXI RANK, LOAD, TURN LEFT INTO RALERATA STREET, PROCEED AND TURN LEFT INTO R559, PROCEED TO FOURWAY STOP, TURN RIGHT INTO R28, PROCEED AND TURN LEFT INTO FIRST STREET, PROCEED TO T-JUNCTION, TURN RIGHT INTO FEDLER STREET, PROCEED INTO RAILWAY STREET, PROCEED TO DELMAS 3-WAY STOP, TURN LEFT INTO R28, PROCEED PASS UNCLE HARRY'S ROADHOUSE, PROCEED PASS ROBENSON STATION, PROCEED MILLSIDE STATION, DROP OFF AND LOAD, TURN LEFT INTO MONUMENT STREET, PROCEED AND TURN RIGHT INTO STATION STREET, DROP OFF AND LOAD, PROCEED AND TURN LEFT INTO KRUGERSDORP STATION MAIN TAXI RANK,

PROCEED AND TURN LEFT INTO MARKET STREET, PROCEED AND TURN LEFT INTO COMMISSIONER STREET, PROCEED TO ACKERMANS STORE DROP OFF, PROCEED AND TURN LEFT INTO MONUMENT STREET, PROCEED TO KRUGERSDORP STATION MAIN TAXI RANK, DROP OFF AND LOAD.

#### RETURN ON SAME ROUTE

- 7.1.1.1 MOHLAKENG MAIN TAXI RANK (@ Four Square shopping complex) (Origin), GREENHILLS/ RANDGATE MAIN TAXI RANK (Destination) GPWRDMRATOA1624(1001FZ1001G900050244)FROM MOHLAKENG MAIN TAXI RANK AT FOURSQUARE SHOPPING MALL, LOAD, TURN LEFT INTO RALERATA STREET, PROCEED AND EXIT MOHLAKENG TOWNSHIP, TURN LEFT INTO R559, PROCEED AND TURN LEFT INTO R28 PROCEED AND JOIN MAIN REEF ROAD, PROCEED AND PASS RANDFONTEIN TOWN, PROCEED TO CENTRAL SHOPPING COMPLEX, DROP OFF AND LOAD, PROCEED TO DELMAS MILLING COMPNY, DROP OFF AND LOAD, TURN LEFT INTO CEMETARY ROAD, PROCEED AND TURN RIGHT INTO NOORD STREET, PROCEED OVER THE BRIDGE, PASS HOMESTEAD AVENUE, PROCEED AND TURN LEFT INTO GREENHILL AVENUE, DROP OFF AND LOAD, PROCEED TO GREENHILLS MAIN TAXI RANK, DROP OFF AND LOAD, PROCEED AND TURN RIGHT INTO STEGMAN STREET, DROP OFF AND LOAD, PROCEED AND TURN LEFT INTO UNIE STREET, PROCEED TO RANGRATE SPAR, DROP OFF AND LOAD, TURN LEFT INTO LAZAAR STREET, PROCEED INTO 6TH STREET, TURN RIGHT INTO TUBBS STREET, PROCEED AND TURN RIGHT INTO SUTHERLAND, PROCEED AND TURN RIGHT INTO TUBBS STREET, TURN LEFT INTO RANDFONTEIN STATION MAIN TAXI RANK. RETURN BACK USING SAME ROUTE
- 7.1.1.1 RANDFONTEIN MAIN TAXI RANK (Origin), LENASIA MAIN TAXI RANK (JOHANNESBURG) (Destination) GPWRDMRATOA1606(1001G51001FY10050256)FROM RANDFONTEIN STATION MAIN TAXI RANK, LOAD, TURN
  RIGHT INTO STATION STREET, TURN LEFT INTO SUTHERLAND STREET, PROCEED AND TURN RIGHT INTO
  R28, PROCEED AND TURN LEFT INTO R559, PROCEED AND TURN RIGHT INTO R558, PROCEED AND TURN
  LEFT INTO LENASIA ROAD, PROCEED AND CROSS RAILWAY LINE, PROCEED AND TURN RIGHT INTO LENASIA
  DRIVE, DROP OFF, PROCEED AND TURN LEFT INTO ROSE AVENUE, DROP OFF, TURN LEFT INTO LENASIA
  MAIN TAXI RANK, DROP OFF AND LOAD.RETURN SAME ROUTE
- 7.2.) Current List of Routes
- 7.2.1.) Minibus taxi-type service
- 7.2.1.1. RANDFONTEIN MAIN TAXI RANK (Origin), LENASIA MAIN TAXI RANK (JOHANNESBURG) (Destination) GPWRDMRATOA1606(1001G51001FY10050256)FROM RANDFONTEIN STATION MAIN TAXI RANK, LOAD, TURN RIGHT INTO STATION STREET, TURN LEFT INTO SUTHERLAND STREET, PROCEED AND TURN RIGHT INTO R28, PROCEED AND TURN LEFT INTO R559, PROCEED AND TURN RIGHT INTO R558, PROCEED AND TURN LEFT INTO LENASIA DRIVE, DROP OFF, PROCEED AND TURN LEFT INTO ROSE AVENUE, DROP OFF, TURN LEFT INTO LENASIA MAIN TAXI RANK. DROP OFF AND LOAD.RETURN SAME ROUTE
- 7.2.1.2. MOHLAKENG MAIN TAXI RANK (@ Four Square shopping complex) (Origin), RANDFONTEIN STATION MAIN TAXI RANK (and Village Street Taxi Rank) (Destination) GPWRDMRATOA1601(1001FZ1001G000050240)FROM MOHLAKENG FOUR SQUARE MAIN TAXI RANK, LOAD, TURN LEFT INTO RALERATA STREET AND PROCEED THROUGH RALERATA STREET AND TURN LEFT INTO R559, AT 4-WAY STOP TURN RIGHT INTO R28, TURN RIGHT INTO FIRST STREET, PROCEED AND TURN LEFT INTO FEDLER STREET, TURN LEFT INTO RANDFONTEIN STATION MAIN TAXI RANK, DROP OFF AND LOAD.

ALTERNATIVELY AFTER R28, PROCEED AND TURN LEFT INTO SECOND STREET, TURN RIGHT INTO VILLAGE STREET, DROP OFF AND LOAD AT VILLAGE TAXI RANK, PROCEED AND TURN LEFT INTO SUTHERLAND STREET, PROCEED AND TURN RIGHT INTO FEDLER STREET AND TURN LEFT INTO THE RANDFONTEIN STATION MAIN TAXI RANK, DROP OFF AND LOAD.

AND RETURN BACK ON THE SAME ROUTE.

1) AOGPGP0117984 2) K.D MOTLHASEDI 7406250394089 8

3) 1745 MKGALEFA STREET, MOHLAKENG, RANDFONTEIN, 1759 RANDFONTEIN TAXI OWNERS ASSOCIATION

4) LGPGP016784 Amendment of Route

5) 1 x 13 (Seating)

7.1.) Proposed List of Routes

6)

Gazette Number: GPGWR169 (16 Oct 2015)

7.1.1.) Minibus taxi-type service

14

7.1.1.1. MOHLAKENG MAIN TAXI RANK (@ Four Square shopping complex) (Origin), RANDFONTEIN STATION MAIN TAXI RANK (and Village Street Taxi Rank) (Destination) - GPWRDMRATOA1601(1001FZ1001G000050240)FROM MOHLAKENG FOUR SQUARE MAIN TAXI RANK, LOAD, TURN LEFT INTO RALERATA STREET AND PROCEED THROUGH RALERATA STREET AND TURN LEFT INTO R559, AT 4-WAY STOP TURN RIGHT INTO R28, TURN RIGHT INTO FIRST STREET, PROCEED AND TURN LEFT INTO FEDLER STREET, TURN LEFT INTO RANDFONTEIN STATION MAIN TAXI RANK, DROP OFF AND LOAD. RETURN SAME ROUTE

ALTERNATIVELY AFTER R28, PROCEED AND TURN LEFT INTO SECOND STREET, TURN RIGHT INTO VILLAGE STREET, DROP OFF AND LOAD AT VILLAGE TAXI RANK, PROCEED AND TURN LEFT INTO SUTHERLAND STREET, PROCEED AND TURN RIGHT INTO FEDLER STREET AND TURN LEFT INTO THE RANDFONTEIN STATION MAIN TAXI RANK, DROP OFF AND LOAD.

AND RETURN BACK ON THE SAME ROUTE.

7.1.1.2. RANDFONTEIN STATION MAIN TAXI RANK (Origin), RIETVLEI EXT 1 & 2 TAXI RANK (Destination) - GPWRDMRATOA1605(1001G11001G400050237)REITVLEI 1

FROM RANDFONTEIN STATION MAIN TAXI RANK, LOAD, TURN LEFT INTO RAILWAY STREET, TURN RIGHT INTO 9TH STREET, TURN LEFT INTO MAIN REEF ROAD, TURN RIGHT INTO R41 ROAD, PROCEED PASS REITVALLEI EXT 2&3, TURN RIGHT INTO SAN PIPER, PROCEED AND TURN LEFT INTO SWANNEVILL MAIN TAXI RANK, DROP OFF AND LOAD.

RETURN USING THE SAME ROUTE.

RFITVI FI 2

FROM RANDFONTEIN STATION MAIN TAXI RANK, LOAD TURN LEFT INTO RAILWAY STREET, TURN RIGHT INTO 9TH STREET, TURN LEFT INTO MAIN REEF ROAD, TURN RIGHT INTO R41 ROAD, PROCEED AND TURN RIGHT INTO BASHAAD AVENUE, DROP OFF, TURN RIGHT INTO THIRD AVENUE, DROP OFF, PROCEED AND TURN LEFT INTO REITVALEI MAIN TAXI RANK, DROP OFF AND LOAD BACK THE SAME ROUTE.

7.1.1.3. RANDFONTEIN STATION MAIN TAXI RANK (Origin), PARK CITY MAIN TAXI RANK (Johannesburg) (Destination) - GPWRDMRATOA1604(1001G11000Z710050239)DEPARTURE FROM RANDFONTEIN STATION MAIN TAXI RANK, LOAD, TURN LEFT INTO RAILWAY STREET, PROCEED AND TURN RIGHT INTO NINETH STREET PROCEED AND TURN LEFT INTO R28 (MAIN REEF ROAD) UP TO THE ROBOTS, TURN RIGHT INTO R41, PROCEED AND PASS RIETVALLEI, PROCEED PASS LERATONG FOUR-WAY STOP, PROCEED PASS WITPOORTJIE, PROCEED PASS ROODEPOORT, PROCEED PASS ROBERTVILLE DROP OFF, PROCEED HIGHGATE DROP OFF, PROCEED PASS CRISIS STATION DROP OFF, PROCEED PASS LANGLAAGTE STATION, PROCEED PASS FORDSBURG, DROP OFF, PROCEED INTO MARKET STREET, PROCEED PASS WEST STREET DROP OFF, PROCEED PASS SOUR STREET, PROCEED PASS TO LOVEDAY STREET DROP OFF, PROCEED TO RISSIK STREET, DROP OFF, PROCEED TO KERK STREET DROP OFF, PROCEED AND TURN RIGHT INTO DE VILILERS, TURN LEFT INTO WANDERERS MAIN TAXI RANK, DROP OFF AND LOAD.

RETURN FROM PARK CITY TAXI RANK, TURN LEFT INTO WANDERERS STREET LEFT INTO WOLMARANS, PROCEED AND JOIN SMITH STREET, PROCEED AND JOIN M2 WEST, PROCEED TO MAIN REEF ROAD IN ROODEPOORT, PROCEED TO R41 UP TO RANDFONTEIN MAIN REEF ROAD, TURN LEFT INTO R28, TURN RIGHT INTO 8TH STREET TURN LEFT INTO RAILWAY STREET, TURN RIGHT INTO RANDFONTEIN MAIN TAXI RANK.

7.1.1.4. MOHLAKENG MAIN TAXI RANK (@ Four Square shopping complex) (Origin), KRUGERSDORP STATION MAIN TAXI RANK (Destination) - GPWRDMRATOA1627(1001FZ1001GA10050242)FROM MOHLAKENG FOUR SQUARE MAIN TAXI RANK, LOAD, TURN LEFT INTO RALERATA STREET, PROCEED AND TURN LEFT INTO R559, PROCEED TO FOURWAY STOP, TURN RIGHT INTO R28, PROCEED AND TURN LEFT INTO FIRST STREET, PROCEED TO T-JUNCTION, TURN RIGHT INTO FEDLER STREET, PROCEED INTO RAILWAY STREET, PROCEED TO DELMAS 3-WAY STOP, TURN LEFT INTO R28, PROCEED PASS UNCLE HARRY'S ROADHOUSE, PROCEED PASS ROBENSON STATION, PROCEED MILLSIDE STATION, DROP OFF AND LOAD, PROCEED TO WESTRAND MINE, DROP OFF AND LOAD, TURN LEFT INTO MONUMENT STREET, PROCEED AND TURN RIGHT INTO STATION STREET, DROP OFF AND LOAD, PROCEED AND TURN LEFT INTO KRUGERSDORP STATION MAIN TAXI RANK, PROCEED AND TURN LEFT INTO MARKET STREET, PROCEED AND TURN LEFT INTO COMMISSIONER STREET, PROCEED TO ACKERMANS STORE DROP OFF, PROCEED AND TURN LEFT INTO MONUMENT STREET, PROCEED TO KRUGERSDORP STATION MAIN TAXI RANK, DROP OFF AND LOAD.

RETURN ON SAME ROUTE

7.1.1.5. MOHLAKENG MAIN TAXI RANK (@ Four Square shopping complex) (Origin), GREENHILLS/ RANDGATE MAIN TAXI RANK (Destination) - GPWRDMRATOA1624(1001FZ1001G900050244)FROM MOHLAKENG MAIN TAXI RANK AT FOURSQUARE SHOPPING MALL, LOAD, TURN LEFT INTO RALERATA STREET, PROCEED AND EXIT MOHLAKENG TOWNSHIP, TURN LEFT INTO R559, PROCEED AND TURN LEFT INTO R28 PROCEED AND JOIN MAIN REEF ROAD, PROCEED AND PASS RANDFONTEIN TOWN, PROCEED TO CENTRAL SHOPPING COMPLEX,

DROP OFF AND LOAD, PROCEED TO DELMAS MILLING COMPNY, DROP OFF AND LOAD, TURN LEFT INTO CEMETARY ROAD, PROCEED AND TURN RIGHT INTO NOORD STREET, PROCEED OVER THE BRIDGE, PASS HOMESTEAD AVENUE, PROCEED AND TURN LEFT INTO GREENHILL AVENUE, DROP OFF AND LOAD, PROCEED TO GREENHILLS MAIN TAXI RANK, DROP OFF AND LOAD, PROCEED AND TURN RIGHT INTO STEGMAN STREET, DROP OFF AND LOAD, PROCEED AND TURN LEFT INTO UNIE STREET, PROCEED TO RANGRATE SPAR, DROP OFF AND LOAD, TURN LEFT INTO LAZAAR STREET, PROCEED INTO 6TH STREET, TURN RIGHT INTO TUBBS STREET, PROCEED AND TURN RIGHT INTO SUTHERLAND, PROCEED AND TURN RIGHT FEDLER STREET, TURN LEFT INTO RANDFONTEIN STATION MAIN TAXI RANK. RETURN BACK USING SAME ROUTE

7.1.1.6. MOHLAKENG MAIN TAXI RANK (@ Four Square shopping complex) (Origin), RANDFONTEIN STATION MAIN TAXI RANK (VIA AUREUS INDUSTRIAL AREA) (Destination) - GPWRDMRATOA1623(1001FZ1001GB00050245)FROM MOHLAKENG MAIN TAXI RANK AT FOUR SQUARE SHOPPING MALL, LOAD, TURN LEFT INTO RALERATA STREET, PROCEED PAST MUNICIPALITY OFFICES, PROCEED EXITING MOHLAKENG LOCATION, TURN LEFT INTO R559, PROCEED AND CROSS R28 FOURWAY-STOP, PROCEED TURN LEFT INTO DODGE STREET, PROCEED TURN LEFT INTO STEYER STREET, PROCEED TO AUREUS, PROCEED TO PANELBEATERS, DROP OFF AND LOAD, PROCEED INTO FEDLER STREET, DROP OFF AND LOAD, PROCEED TURN LEFT INTO THE RANDFONTEIN STATION MAIN TAXI RANK, DROP OFF AND LOAD

ALTERNATIVELY: FROM R559; PROCEED WITH R559 PASS DODGE STREET AND TURN RIGHT INTO BUSSING STREET DROP OFF AND LOAD, PROCEED TO AUREUS, PROCEED AND TURN RIGHT INTO MERCEDES STREET, PROCEED TURN LEFT INTO FEDLER, PROCEED AND TURN LEFT INTO RANDFONTEIN MAIN TAXI RANK, DROP OFF AND LOAD.BACK THE SAME ROUTE

- 7.1.1.7. MOHLAKENG MAIN TAXI RANK (@ Four Square shopping complex) (Origin), COOKE 1,2 & 3 MINE MINI TAXI RANK (Destination) GPWRDMRATOA1622(1001FZ1001G800050248)FROM MOHLAKENG MAIN TAXI RANK AT FOURSQUARE SHOPPING MALL, LOAD, TURN RIGHT INTO RALERATA STREET, PROCEED PASS MUNICIPALITY OFFICES, PROCEED EXITING MOHLAKENG TOWNSHIP, TURN RIGHT INTO ZUURBEKOM ROAD, PROCEED PASS TOEKOMSRUS, PROCEED PASS MOHLAKENG EXTENSION SEVEN, PROCEED TURN RIGHT INTO COOKE 1 MINI TAXI RANK, DROP OFF AND LOAD, AND TURN BACK TO ZUURBEKOM ROAD, TURN RIGHT INTO ZUURBEKOM ROAD, PROCEED TURN RIGHT INTO COOKE 2 MINI TAXI RANK, DROP OFF AND LOAD, PROCEED TO COOKE 3 MINI TAXI RANK, DROP OFF AND LOAD, PROCEED TO COOKE 3 MINI TAXI RANK, DROP OFF AND LOAD, BACK SAME ROUTE.
- 7.1.1.8. MOHLAKENG MINI TAXI RANK (Origin), LERATONG HOSPITAL MAIN TAXI RANK (Destination) GPWRDMRATOA1603(1001G31001FB10050249)FROM MOHLAKENG MINI RANK AT RALERATA STREET, LOAD, PROCEED TO RALERATA STREET, TURN LEFT INTO R559 AND AT 4-WAY STOP TURN RIGHT INTO R28, PROCEED TO MAIN REEF ROAD, TURN RIGHT INTO LISTER STREET, DROP OFF AND LOAD AT SIR ALBERT HOSPITAL, PROCEED TO BHONGWENI VILLAGE, DROP OFF AND LOAD, PROCEED AND TURN RIGHT INTO OLD MAIN REEF ROAD, PROCEED TO AZAADVILLE, DROP OFF AND LOAD, PROCEED PASS POWER STATION, DROP OFF AND LOAD AT KAGISO MALL, PROCEED, PROCEED UNTILL T-JUNCTION, TURN RIGHT INTO GEBA ROAD, PROCEED TO THE ROBOTS, DROP OFF AND LOAD, TURN LEFT INTO MAIN REEF ROAD. PROCEED AND TURN LEFT INTO ADCOCK ROAD, PROCEED AND TURN LEFT INTO LERATONG HOSPITAL MAIN TAXI RANK, DROP OFF AND LOAD.

AND BACK THE SAME ROUTE

ALTERNATIVELY FROM MAIN REEF ROAD, PROCEED PASS LISTER STREET, PROCEED AND TURN RIGHT INTO OLD MAIN REEF ROAD AT UNCLE HARRY'S, PROCEED TO AZAADVILLE, DROP OFF AND LOAD, PROCEED PASS POWER STATION, DROP OFF AND LOAD AT KAGISO MALL, PROCEED, PROCEED UNTILL T-JUNCTION, TURN RIGHT INTO GEBA ROAD, PROCEED TO THE ROBOTS, DROP OFF AND LOAD, TURN LEFT INTO MAIN REEF ROAD. PROCEED AND TURN LEFT INTO ADCOCK ROAD, PROCEED AND TURN LEFT INTO LERATONG HOSPITAL MAIN TAXI RANK, DROP OFF AND LOAD.

AND BACK THE SAME ROUTE

AFTER 8:30 AM: DEPARTURE COMMENSES FROM RANDFONTEIN STATION MAIN TAXI RANK AS FOLLOWS: TURN LEFT INTO RAILWAY STREET, PROCEED AND TURN LEFT INTO MAIN REEF ROAD. PROCEED AND TURN RIGHT INTO OLD MAIN REEF, PROCEED TO AZAADVILLE, DROP OFF AND LOAD, PROCEED PASS POWER STATION, DROP OFF AND LOAD AT KAGISO MALL, PROCEED, PROCEED UNTILL T-JUNCTION, TURN RIGHT INTO GEBA ROAD, PROCEED TO THE ROBOTS, DROP OFF AND LOAD, TURN LEFT INTO MAIN REEF ROAD. PROCEED AND TURN LEFT INTO ADCOCK ROAD, PROCEED AND TURN LEFT INTO LERATONG HOSPITAL MAIN TAXI RANK, DROP OFF AND LOAD AND BACK THE SAME ROUTE

7.1.1.9. RANDFONTEIN STATION MAIN TAXI RANK (Origin), KRUGERSDORP STATION MAIN TAXI RANK (Destination) - GPWRDMRATOA1619(1001G11001GA10050250)FROM RANDFONTEIN STATION MAIN TAXI RANK, LOAD, TURN LEFT INTO RAILWAY STREET, PROCEED TO DELMAS 3-WAY STOP, TURN LEFT INTO R28 PASS UNCLE HARRY'S ROADHOUSE, DROP OFF AND LOAD, PROCEED TO ROBENSON STATION, DROP OFF AND LOAD,

PROCEED TO MILLSIDE, DROP OFF AND LOAD, PROCEED TO WESTRAND MINE, DROP OFF AND LOAD, PROCEED AND TURN LEFT INTO MONUMENT STREET, PROCEED AND TURN RIGHT INTO STATION STREET, PROCEED TO KRUGERSDORP STATION RANK, PROCEED AND TURN LEFT INTO MARKET STREET, DROP OFF, PROCEED AND TURN LEFT INTO COMMISSIONER, PROCEED TO ACKERMANS STORE, DROP OFF, PROCEED AND TURN LEFT INTO MONUMENT STREET, PROCEED AND ENTER THE KRUGERSDORP STATION MAIN TAXI RANK, DROP OFF AND LOAD.

BACK THE SAME ROUTE

- 7.1.1.1 RANDFONTEIN STATION MAIN TAXI RANK (Origin), WESTGATE SHOPPING MALL MAIN TAXI RANK (Destination) GPWRDMRATOA1602(1001G11001GC10050251)FROM RANDFONTEIN STATION MAIN TAXI RANK, LOAD, TURN LEFT INTO RAILWAY STREET, TURN LEFT INTO MAIN REEF ROAD R28 AND PROCEED UNTIL ROBOTS, PROCEED AND JOIN WINDSOR ROAD, PROCEED AND TURN RIGHT INTO MAIN REEF ROAD TO ROODEPOORT, TURN LEFT INTO WILGESPRUIT ROAD, TURN RIGHT INTO WESTGATE SHOPPING COMPLEX AND TURN RIGHT AGAIN INTO THE WESTGATE MALL MAIN TAXI RANK, DROP OFF AND LOAD.RETURN USING SAME ROUTE
- 7.1.1.1 RANDFONTEIN STATION MAIN TAXI RANK (Origin), FINSBURY TEMPORARY ALLOCATED TAXI RANK (Destination) GPWRDMRATOA1612(1001G11001G700050253)FROM RANDFONTEIN STATION MAIN TAXI RANK, LOAD, TURN RIGHT INTO STATION STREET, PROCEED AND TURN RIGHT INTO STATION STREET, PROCEED AND TURN RIGHT INTO FEDLER STREET, PROCEED AND TURN RIGHT INTO MERCEDES ROAD, PROCEED AND TURN RIGHT INTO R559, PROCEED UNTIL FOURWAY-STOP, TURN RIGHT KOPER STREET, TURN LEFT INTO AMATOLA STREET, DROP OFF AND LOAD, PROCEED AND TURN RIGHT INTO BLOUBERG STREET, DROP OFF AND LOAD, PROCEED AND TURN RIGHT INTO DRAKENSBURG STREET, DROP OFF AND LOAD, PROCEED TO MARK STREET PASS FINSBURY TAXI RANK, DROP OFF AND LOAD, PROCEED AND TURN LEFT INTO PEACEHEAVEN TAXI RANK, DROP OFF AND LOAD, TURN RIGHT AND JOIN MARK STREET, PROCEED AND TURN RIGHT INTO STATION STREET, DROP OFF AND LOAD, PROCEED TO VLEIKOP, DROP OFF AND LOAD, PROCEED TO VLEIKOP, DROP OFF AND LOAD, PROCEED TO VLEIKOP, DROP OFF AND LOAD, PROCEED TAXI RANK AND BACK TO RANDFONTEIN STATION MAIN TAXI RANK.
- 7.1.1.1 RANDFONTEIN STATION MAIN TAXI RANK (Origin), WESTONARIA MAIN TAXI RANK (DAVIES STREET) (Destination) GPWRDMRATOA1618(1001G11000VO10050255)FROM RANDFONTEIN STATION MAIN TAXI RANK, LOAD, TURN RIGHT INTO STATION STREET, PROCEED AND TURN LEFT INTO SUTHERLAND STREET, PROCEED AND TURN RIGHT INTO MAIN REEF ROAD PROCEED EXITING RANDFONTEIN TOWN, PROCEED PASS MOHLAKENG, PROCEED PASS DONALDSON DAM, PROCEED PASS BEKKERSDAL ROAD, PROCEED AND TURN RIGHT INTO EDWARD STREET, DROP OFF, PROCEED TO FOURWAY STOP, DROP OFF, PROCEED PASS FOURWAY STOP, PROCEED INTO EDWARD STREET AND ENTER WESTONARIA MAIN TAXI RANK, DROP OFF AND LOAD.

#### **RETURN ROUTE:**

TURN RIGHT INTO FORBES STREET, TURN LEFT INTO BOTHA STREET, TURN RIGHT INTO EDWARDS, AND PROCEED ON SAME ROUTE AS ON FORWARD TRIP FROM HERE ONWARDS.

- 7.1.1.1 RANDFONTEIN MAIN TAXI RANK (Origin), LENASIA MAIN TAXI RANK (JOHANNESBURG) (Destination) GPWRDMRATOA1606(1001G51001FY10050256)FROM RANDFONTEIN STATION MAIN TAXI RANK, LOAD, TURN
  RIGHT INTO STATION STREET, TURN LEFT INTO SUTHERLAND STREET, PROCEED AND TURN RIGHT INTO
  R28, PROCEED AND TURN LEFT INTO R559, PROCEED AND TURN RIGHT INTO R558, PROCEED AND TURN
  LEFT INTO LENASIA ROAD, PROCEED AND CROSS RAILWAY LINE, PROCEED AND TURN RIGHT INTO LENASIA
  DRIVE, DROP OFF, PROCEED AND TURN LEFT INTO ROSE AVENUE, DROP OFF, TURN LEFT INTO LENASIA
  MAIN TAXI RANK. DROP OFF AND LOAD.RETURN SAME ROUTE
- 7.1.1.1 RANDFONTEIN STATION MAIN TAXI RANK (Origin), VEREENIGING MAIN TAXI RANK (Destination) GPWRDMRATOA1611(1001G11001GD10050257)FROM RANDFONTEIN STATION MAIN TAXI RANK, LOAD, TURN
  RIGHT INTO STATION STREET, TURN LEFT INTO SUTHERLAND STREET, PROCEED AND TURN RIGHT INTO
  R28, PROCEED PASS MOHLAKENG TOWNSHIP, PROCEED PASS WESTONARIA, PROCEED PASS POORTJIE,
  PROCEED UNTIL T-JUNCTION, TURN RIGHT INTO GOLDEN HIGHWAY, TURN LEFT INTO MOSHOESHOE
  STREET IMMEDIATELY TURN RIGHT INTO ADAM ROAD, DROP OFF AND LOAD, PROCEED STRAIGHT TO
  SEBOKENG ZONE 14, DROP OFF AND LOAD, PROCEED TO VEREENIGING MAIN TAXI RANK ON BASE 24, DROP
  OFF AND LOAD.RETURN BACK WITH SAME ROUTE.
- 7.1.1.1 RANDFONTEIN STATION MAIN TAXI RANK (Origin), BRANDVLEI MINI TEMPORARY ALLOCATED TAXI RANK (Destination) GPWRDMRATOA1609(1001G11001G600050258)FROM RANDFONTEIN STATION MAIN TAXI RANK, LOAD, TURN RIGHT INTO STATION STREET, TURN LEFT INTO SUTHERLAND STREET, PROCEED TURN LEFT INTO POLLOCK STREET, PROCEED INTO 6TH STREET, PROCEED, TURN RIGHT INTO UNIE STREET IN RANDGATE, DROP OFF AND LOAD, PROCEED TURN LEFT INTO STEGMAN, PROCEED TURN RIGHT INTO

BOTHA, PROCEED JOIN R41 PAST MASTER SHOPPING COMPLEX, DROP OFF AND LOAD, PROCEED PAST SUNGATE, DROP OFF AND LOAD, PROCEED PAST ELANDSVLEI DROP OFF AND LOAD, PROCEED PAST RAND RIDGE DROP OFF AND LOAD, PROCEED UP TO FOURWAY STOP, PROCEED PASS BRADVLEI TEMPORARY ALLOCATED TAXI RANK AND TURN LEFT INTO N14, DROP OFF AND LOAD AT SUNRISE SUPERMARKERT, PROCEED WITH N14 PAST DENNY'S MUSHROOM, DROP OFF AND LOAD, PROCEED TURN LEFT TO VOLSTRUISE R41, PROCEED PAST BOTHA FARM DROP OFF AND LOAD, RETURN TO BRANVLEI TEMPORARY ALLOCATED TAXI RANK, DROP OFF AND LOAD AND BACK SAME ROUTE TO RANDFONTEIN STATION MAIN TAXI RANK

- 7.1.1.1 RANDFONTEIN STATION MAIN TAXI RANK (Origin), CARLETONVILLE MAIN TAXI RANK (Destination) GPWRDMRATOA1613(1001G110000M10050259)FROM RANDFONTEIN STATION MAIN TAXI RANK, LOAD, TURN
  RIGHT INTO STATION STREET, TURN LEFT INTO SUTHERLAND STREET, TURN RIGHT INTO FEDLER, PROCEED
  AND TURN RIGHT INTO MERCEDES ROAD, PROCEED AND TURN RIGHT INTO R559, PROCEED PASS
  FINSBURY, PROCEED PASS HIGHWAY SPAR, PROCEED PASS VLEIKOP, PROCEED AND TURN RIGHT INTO
  R501, PROCEED PASS BLYBANK, PROCEED AND JOIN RAILWAY STREET, PROCEED AND TURN LEFT INTO
  ANNAN ROAD, PROCEED AND TURN RIGHT AT FOURWAY STOP INTO ONYX DRIVE, TURN LEFT INTO
  CARLTONVILLE MAIN TAXI RANK, DROP OFF AND LOAD.RETURN USING SAME ROUTE
- 7.1.1.1 RANDFONTEIN STATION MAIN TAXI RANK (Origin), BARAGWANATH MAIN TAXI RANK (JOHANNESBURG) (Destination) GPWRDMRATOA1620(1001G11001GE10050260)FROM RANDFONTEIN STATION MAIN TAXI RANK, LOAD, TURN RIGHT INTO STATION STREET, TURN LEFT INTO SUTHERLAND, PROCEED AND TURN RIGHT INTO R28, PROCEED AND TURN LEFT INTO ROODEPOORT ROAD, PROCEED UNTIL T-JUNCTION, TURN RIGHT INTO R558, PROCEED TO PROTEA GLEN, DROP OFF, PROCEED AND TURN LEFT INTO REDCURREN STREET, DROP OFF, PROCEED INTO NDABA ROAD, PROCEED TO T-JUNCTION, DROP OFF, TURN LEFT INTO OLD POSCHEFSTROOM ROAD, PROCEED AND TURN LEFT INTO BARAGWANATH MAIN TAXI RANK, DROP OFF AND LOAD.

RETURN BACK USING SAME ROUTE.

- 7.2.) Current List of Routes
- 7.2.1.) Minibus taxi-type service
- 7.2.1.1. MOHLAKENG MAIN TAXI RANK (@ Four Square shopping complex) (Origin), RANDFONTEIN STATION MAIN TAXI RANK (and Village Street Taxi Rank) (Destination) GPWRDMRATOA1601(1001FZ1001G000050240)FROM MOHLAKENG FOUR SQUARE MAIN TAXI RANK, LOAD, TURN LEFT INTO RALERATA STREET AND PROCEED THROUGH RALERATA STREET AND TURN LEFT INTO R559, AT 4-WAY STOP TURN RIGHT INTO R28, TURN RIGHT INTO FIRST STREET, PROCEED AND TURN LEFT INTO FEDLER STREET, TURN LEFT INTO RANDFONTEIN STATION MAIN TAXI RANK, DROP OFF AND LOAD.

ALTERNATIVELY AFTER R28, PROCEED AND TURN LEFT INTO SECOND STREET, TURN RIGHT INTO VILLAGE STREET, DROP OFF AND LOAD AT VILLAGE TAXI RANK, PROCEED AND TURN LEFT INTO SUTHERLAND STREET, PROCEED AND TURN RIGHT INTO FEDLER STREET AND TURN LEFT INTO THE RANDFONTEIN STATION MAIN TAXI RANK, DROP OFF AND LOAD.

AND RETURN BACK ON THE SAME ROUTE.

- 1) AOGPGP0117985 2) MR NETSHITHUTHUNI 49101454190873) 1214 EXT 6, LUSAKA, KRUGERSDORP, 1739

  GREATER KRUGERSDORP TAXI ASSOCIATION
- 4) not available New OL 5) 1 x 22 (Seating)

6) Gazette Number: GPGWR169 (16 Oct 2015)

- 7.1.) Proposed List of Routes
- 7.1.1.) Minibus taxi-type service
- 7.1.1.1. KAGISO MAIN TAXI RANK (SONOP GARAGE) (Origin), PRETORIA STATION MAIN TAXI RANK (BOSMAN STREET) (Destination) GPWRDMGKTA0407(1001F91001FJ10050141)FROM KAGISO SONOP MAIN TAXI RANK, LOAD, TURN RIGHT INTO KAGISO AVENUE, TURN LEFT INTO STATION ROAD, TURN LEFT INTO WINDSOR STREET, TURN RIGHT INTO PARDEKRAAL ROAD, TURN LEFT INTO LUIPAARD STREET, TURN RIGHT INTO MARKET, PROCEED INTO R28, PROCEED AND JOIN N14, PROCEED UNTIL YOU ENTER BEN SCHOEMAN ROAD, PROCEED AND ENTER PRETORIA AT C-MAXIMUM PRISON ON POTGIETER STREET, TURN RIGHT INTO JACOB MAREE STREET, PROCEED AND ENTER BOSMAN STREET MAIN TAXI RANK, DROP OFF AND LOAD,

ALTENATIVELY,

FROM POTGIETER STREET, TURN LEFT INTO PROES STREET, TURN LEFT INTO JERUSALEM STREET AND PROCEED TO MARABASTAD TAXI RANK, OFFLOAD ONLY AND RETURN BACK TO BOSMAN STATION MAIN TAXI RANK.RETURN BACK THE SAME ROUTE TO KAGISO SONOP MAIN TAXI RANK

7.1.1.2. KAGISO MAIN TAXI RANK (SONOP GARAGE) (Origin), KRUGERSDORP MAIN TAXI RANK (Pretoria Street) (Destination) - GPWRDMGKTA0409(1001F91000CD00050142)FROM KAGISO SONOP MAIN TAXI RANK, LOAD, TURN RIGHT INTO KAGISO AVENUE, PROCEED TO KAGISO 1, TURN RIGHT INTO DASTILE STREET, PROCEED AND TURN LEFT INTO AINSLIE AVENUE, PROCEED AND TURN LEFT INTO MACLEAN STREET, PROCEED AND TURN RIGHT INTO TUDOR ROAD, PROCEED AND TURN LEFT INTO STATION ROAD, PROCEED AND TURN LEFT INTO WINSOR ROAD, PROCEED AND TURN RIGHT INTO R28 PAARDEKRAAL ROAD, TURN LEFT INTO COMMISSIONER STREET, TURN RIGHT INTO FOUNTAIN STREET, PROCEED AND TURN RIGHT INTO PRETORIA STREET, PROCEED AND ENTER THE KRUGERSDORP PRETORIA STREET MAIN TAXI RANK, DROP OF AND LOAD

ALTERNATIVE ROUTE:

FROM CNR SEBENZISA AND KAGISO DRIVE MINI RANK, TURN LEFT INTO SEBENZISA DRIVE, PROCEED AND PASS KAGISO AVENUE, PROCEED AND TURN LEFT INTO MOOROSI STREET, PROCEED AND TURN LEFT INTO THEMBA DRIVE, PROCEED AND TURN LEFT INTO KAGISO AVENUE, PROCEED AND TURN LEFT INTO OTLEGA DRIVE, PROCEED AND TURN RIGHT INTO K13, PROCEED INTO PAARDEKRAAL DRIVE R28, PROCEED AND TURN LEFT INTO LUIPAARD STREET, PROCEED AND TURN RIGHT INTO MARKET STREET, PROCEED AND TURN LEFT INTO COMMISSIONER STREET, PROCEED AND TURN RIGHT INTO FOUNTAIN STREET, PROCEED AND TURN RIGHT INTO PRETORIA STREET, PROCEED AND ENTER THE KRUGERSDORP PRETORIA STREET MAIN TAXI RANK.

RETURN USING SAME ROUTES

- 7.1.1.3. KAGISO MAIN TAXI RANK (SONOP GARAGE) (Origin), LUIPAARDSVLEI STATION MAIN TAXI RANK (Destination) GPWRDMGKTA0408(1001F91000CV00050143)FROM KAGISO SONOP MAIN TAXI RANK, LOAD, TURN RIGHT INTO KAGISO AVENUE, PROCEED TO KAGISO 1, TURN RIGHT INTO DASTILE STREET, PROCEED AND TURN LEFT INTO AINSLIE AVENUE, PROCEED AND TURN LEFT INTO MACLEAN STREET, PROCEED AND TURN RIGHT INTO TUDOR ROAD, PROCEED AND TURN LEFT INTO STATION ROAD, PROCEED AND TURN RIGHT INTO WINSOR ROAD, PROCEED AND TURN LEFT MAIN REEF ROAD, PROCEED AND TURN RIGHT INTO BARRAT ROAD, PROCEED AND TURN RIGHT INTO THE LUIPAARDSVLEI STATION MAIN TAXI RANK, DROP OFF AND LOAD. RETURN THE SAME ROUTE DROP OFF AND PICK UP ALONG THE ROUTE.
- 7.1.1.4. Kagiso Ext 12 Main Taxi Rank (Origin), Leratong Hospital Main Taxi Rank (Destination) GPWRDMGKTA0418(1001FC1000C000050130)FROM KAGISO EXT 12 MAIN TAXI RANK, LOAD, TURN RIGHT INTO
  GEBA STREET, PROCEED AND TURN RIGHT INTO MAIN REEF ROAD, PROCEED AND TURN LEFT INTO ADCOCK
  STREET, TURN LEFT INTO THE LERATONG HOSPITAL MAIN TAXI RANK, DROP OFF AND LOAD.RETURN BACK
  USING SAME ROUTE
- 7.1.1.5. Kagiso Ext 12 Main Taxi Rank (Origin), CHAMDOR PILLANS STREET DROP OFF AND PICK UP POINT (Destination) GPWRDMGKTA0419(1001FC1001FE00050131)FROM KAGISO EXT 12 MAIN TAXI RANK, LOAD, TURN RIGHT INTO GEBA STREET, TURN LEFT INTO JACOB STREET, PROCEED AND TURN RIGHT INTO FRANSEN STREET, TURN LEFT INTO MCLEAN STREET AND TURN LEFT INTO PILLANS STREET, DROP OFF AND LOAD, PROCEED AND TURN LEFT INTO JACOB STREET, TURN RIGHT INTO GEBA AND PROCEED TO KAGISO EXT 12 MAIN TAXI RANK.
- 7.1.1.6. KAGISO EXT 12, 13, 14 MAIN TAXI RANK AT GEBA STREET (Origin), Monument Shopping Center Taxi Rank (Krugersdorp) (Destination) GPWRDMGKTA0417(1001FF1000CW00050132)FROM KAGISO EXT 12, 13, 14 MAIN TAXI RANK AT GEBA STREET, LOAD, TURN RIGHT INTO GEBA STREET, TURN LEFT INTO JACOB STREET, AND TURN RIGHT FRASEN STREET, TURN RIGHT INTO MCLEAN, TURN LEFT INTO ADCOCK STREET, PROCEED PASS MAIN STREET, TURN RIGHT INTO BARRAT STREET, TURN LEFT INTO VOORTREKKER ROAD, PROCEED AND TURN RIGHT INTO MONUMENT SHOPPING COMPLEX MAIN TAXI RANK, DROP OFF AND LOAD, RETURN USING THE SAME ROUTE BACK TO KAGISO EXT 12, 13 AND 14 TAXI RANK AT GEBA STREET.
- 7.1.1.7. KAGISO EXT 6 TEMPORARY ALLOCATED TAXI RANK (BOMENO STREET) (Origin), LERATONG HOSPITAL MAIN TAXI RANK (Destination) GPWRDMGKTA0421(1001FH1001FB00050133)FROM KAGISO EXT 6 TEMPORARY ALLOCATED TAXI RANK, LOAD, PROCEED INTO BOMENO STREET, TURN LEFT INTO UTHWANONG STREET, PROCEED AND TURN RIGHT INTO GEBA STREET, TURN LEFT INTO MAIN REEF ROAD, TURN LEFT INTO ADCOCK STREET, PROCEED AND TURN LEFT INTO LERATONG HOSPITAL MAIN TAXI RANK, DROP OFF AND LOAD.RETURN USING SAME ROUTE.
- 7.1.1.8. Kagiso Ext 12 Main Taxi Rank (Origin), LUIPAARDSVLEI STATION MAIN TAXI RANK (Destination) GPWRDMGKTA0416(1001FC1000CV00050134)FROM KAGISO EXT.12 MAIN TAXI RANK, LOAD, TURN RIGHT INTO
  GEBA STREET, PROCEED AND TURN LEFT INTO JACOB STREET, PROCEED AND TURN RIGHT INTO FRANSEN
  STREET, PROCEED AND TURN RIGHT INTO MACLEAN STREET, PROCEED AND TURN LEFT INTO ADCOCK
  STREET, PROCEED PASS MAIN REEF ROAD, TURN LEFT INTO BARRAT ROAD, TURN LEFT INTO THE
  LUIPAARDSVLEI STATION MAIN TAXI RANK, DROP OFF AND LOAD.

#### RETURN USING THE SAME ROUTE BACK TO KAGISO MAIN TAXI RANK

- 7.1.1.9. Kagiso Main Taxi Rank (Kagiso) (Origin), Leratong Hospital Main Taxi Rank (Destination) -GPWRDMGKTA0423(1000CB1000CO00050135)FROM KAGISO MAIN TAXI RANK, LOAD, TURN LEFT INTO KAGISO AVENUE, PROCEED TO KAGISO MALL, DROP OFF, TURN LEFT INTO MAIN REEF AND TURN LEFT NTO ADCOCK STREET, PROCEED AND TURN LEFT INTO LERATONG HOSPITAL MAIN TAXI RANK, DROP OFF AND LOAD. RETURN USING SAME ROUTE.
- 7.1.1.1 KAGISO MAIN TAXI RANK (SONOP GARAGE) (Origin), Johannesburg Temporary allocated Taxi Rank (C/o Plein and King George Street) (Destination) GPWRDMGKTA0404(1001F91001F710050136)FROM KAGISO MAIN TAXI RANK, LOAD, TURN RIGHT INTO KAGISO AVENUE, PROCEED AND JOIN TUDOR ROAD. TURN LEFT INTO STATION STREET AND TURN RIGHT INTO WINDSOR ROAD, PROCEED AND TURN LEFT INTO LUIPAARD STREET, TURN RIGHT INTO BARRAT ROAD, PROCEED INTO ONTDEKKERS ROAD, PROCEED INTO SMITH STREET, TURN RIGHT INTO KING GEORGE STREET, TURN RIGHT INTO NOORD STREET, DROP OFF AND LOAD.
- 7.1.1.1 Kagiso Main Taxi Rank (Kagiso) (Origin), Chamdor Industrial area (\* Round route back to origin) (Destination) GPWRDMGKTA0403(1000CB1001F600050137)FROM KAGISO MAIN TAXI RANK, LOAD, TURN RIGHT INTO
  KAGISO AVENUE, TURN RIGHT INTO JACOB STREET, PROCEED AND TURN LEFT INTO FRANSEN STREET,
  PROCEED AND TURN RIGHT INTO MACLEAN STREET, TURN RIGHT INTO ADCOCK STREET IN CHAMDOR,
  DROP OFF AND LOAD, TURN BACK AND RETURN BACK USING SAME ROUTE TO KAGISO MAIN TAXI RANK.
- 7.1.1.1 Leratong Hospital Main Taxi Rank (Origin), WITPOORTJIE SHOPPING CENTER MAIN TAXI RANK (Destination) GPWRDMGKTA0420(1000CO1001FI00050138)FROM LERATONG HOSPITAL MAIN TAXI RANK, LOAD, TURN LEFT
  INTO ADCOCK STREET, TURN RIGHT INTO SHANNON STREET, TURN LEFT INTO BELL STREET, TURN RIGHT
  INTO DUBLIN STREET AND TURN RIGHT INTO OLIVER STREET, PROCEED UNTIL PICK N' PAY SHOPPING
  CENTRE, DROP OFF AND LOAD. RETURN BACK USING SAME ROUTE
- 7.1.1.1 KAGISO MAIN TAXI RANK (SONOP GARAGE) (Origin), Monument Shopping Center Taxi Rank (Krugersdorp) (Destination) GPWRDMGKTA0405(1001F91000CW00050144)FROM KAGISO SONOP MAIN TAXI RANK, LOAD, TURN RIGHT INTO KAGISO AVENUE, PROCEED TO KAGISO 1, TURN RIGHT INTO DASTILE STREET, PROCEED AND TURN LEFT INTO AINSLIE AVE, PROCEED AND TURN LEFT INTO MACLEAN STREET, PROCEED AND TURN RIGHT INTO TUDOR ROAD, PROCEED AND TURN LEFT INTO STATION ROAD, PROCEED AND TURN RIGHT INTO WINSOR ROAD, PROCEED AND TURN LEFT MAIN REEF ROAD, PROCEED AND TURN RIGHT INTO BARRAT ROAD, TURN LEFT RESNICK STREET, PROCEED AND TURN LEFT INTO VOORTREKKER ROAD, PROCEED AND TURN RIGHT INTO ATHOS CENTER TEMPORARY ALLOCATED TAXI RANK DROP OFF AND LOAD AND RETURN BACK USING SAME ROUTE.
- 7.1.1.1 KAGISO MAIN TAXI RANK (SONOP GARAGE) (Origin), Westgate Main Taxi Rank (Roodepoort) (Destination) GPWRDMGKTA0406(1001F91001F810050145)FROM KAGISO SONOP MAIN TAXI RANK, LOAD, TURN RIGHT INTO KAGISO AVENUE, PROCEED INTO TUDOR ROAD, PROCEED AND TURN LEFT INTO STATION STREET, TURN LEFT INTO WINDSOR ROAD, AND TURN LEFT INTO LUIPAARD ROAD, PROCEED AND TURN RIGHT INTO BARRAT ROAD, TURN RIGHT INTO ONTDEKKERS ROAD, PROCEED AND TURN RIGHT INTO BOONEY-DOONE STREET, TURN RIGHT INTO WEST GATE SHOPPING CENTRE MAIN TAXI RANK. DROP OFF AND LOAD.RETURN BACK USING SAME ROUTE DROP OFF AND LOAD AT WILRO GATE AND PRINCESS CROSSING ON FORWARD AND RETURN TRIPS.
- 7.1.1.1 KAGISO MAIN TAXI RANK (SONOP GARAGE) (Origin), Kagiso Ext 12 Main Taxi Rank (Destination) GPWRDMGKTA0411(1001F91001FC00050146)FROM KAGISO SONOP MAIN RANK, LOAD TURN RIGHT INTO
  SEBENZISA STREET, TURN RIGHT TO GEBA STREET, PROCEED PASS MAIN REEF ROAD UNTIL KAGISO EXT 12
  MAIN TAXI RANK, DROP OFF AND PICK UP, TURN LEFT INTO SANPIPER STREET, PROCEED TO SWANNEVILLE
  AND DROP OFF ALONG THE ROUTE. RETURN TO KAGISO SONOP ON THE SAME ROUTE
- 7.1.1.1 Kagiso Main Taxi Rank (Kagiso) (Origin), Witpoortjie Shopping Center Temporary allocated Taxi Rank (Destination) GPWRDMGKTA0402(1000CB1001F500050147)FROM KAGISO MAIN TAXI RANK, LOAD, TURN RIGHT INTO SEBENZISA DRIVE, TURN LEFT INTO GEBA STREET, TURN RIGHT INTO ADCOCK STREET, TURN RIGHT INTO SHANON STREET, TURN LEFT INTO BELL STREET, PROCEED AND TURN RIGHT INTO DUBLIN STREET, PROCEED AND TURN RIGHT INTO OLIVER STREET, TURN RIGHT INTO WITPOORTJIE SHOPPING CENTER TEMPORARY ALLOCATED TAXI RANK. DROP OFF AND LOAD AND RETURN BACK USING SAME ROUTE.
- 7.1.1.1 Kagiso Main Taxi Rank (Kagiso) (Origin), Vlakfontein Temporary Allocated Taxi Rank (Destination) GPWRDMGKTA0401(1000CB1001F310050148)FROM KAGISO MAIN TAXI RANK, LOAD, TURN RIGHT INTO
  SEBENZISA DRIVE, TURN LEFT INTO GEBA STREET, PROCEED AND TURN RIGHT INTO JACOB STREET, TURN
  RIGHT INTO ADCOCK STREET, PROCEED INTO IMPALA ROAD, PROCEED TO VLAKFONTEIN TEMPORARY
  ALLOCATED TAXI RANK, DROP OFF AND LOAD AND RETURN USING SAME ROUTE
- 7.1.1.1 KAGISO EXT 8 TEMPORARY ALLOCATED TAXI RANK (OTLEGA STREET) (Origin), Leratong Hospital Main Taxi Rank

(Destination) - GPWRDMGKTA0422(1001FG1000CO00050149)FROM KAGISO EXT 8 TEMPORARY ALLOCATED TAXI RANK, LOAD, PROCEED INTO OTLEGA STREET, TURN LEFT INTO GEBA STREET, TURN RIGHT INTO JACOB STREET, TURN RIGHT INTO ADCOCK STREET, TURN RIGHT INTO LERATONG HOSPITAL MAIN TAXI RANK, DROP OFF AND LOAD.RETURN USING THE SAME ROUTE

- 7.1.1.1 KAGISO MAIN TAXI RANK (SONOP GARAGE) (Origin), LERATONG HOSPITAL MAIN TAXI RANK (Destination) -GPWRDMGKTA0410(1001F91001FB00050140)FROM KAGISO SONOP MAIN TAXI RANK, LOAD, TURN RIGHT INTO SEBENZISA STREET, TURN LEFT INTO MOOROSI, TURN LEFT INTO THEMBA STREET, AND TURN LEFT INTO KAGISO AVENUE, AND TURN RIGHT INTO SEBENZISA STREET, AND TURN LEFT INTO GEBA STREET, AND TURN RIGHT INTO JACOB STREET, AND TURN RIGHT INTO ADCOCK STREET, AND ENTER THE LERATONG HOSPITAL MAIN TAXI RANK, DROP OFF AND LOAD AND RETURN USING SAME ROUTE.
- 7.1.1.2 Leratong Hospital Main Taxi Rank (Origin), CHAMDOR DROP OFF AND PICK UP POINT AT FRANSEN STREET (Destination) - GPWRDMGKTA0412(1000CO1001FD00050139)FROM LERATONG HOSPITAL MAIN TAXI RANK, LOAD, TURN LEFT INTO ADCOCK STREET, TURN LEFT INTO MCLEAN STREET, PROCEED AND TURN LEFT INTO FRANSEN STREET, TURN LEFT INTO JACOB STREET AND TURN RIGHT INTO ADCOCK AVENUE, PROCEED AND TURN RIGHT INTO LERATONG HOSPITAL MAIN TAXI RANK.DROP OFF AND PICK UP ALONG THE ROUTE

1) AOGPGP0118002 2) MOSITLI MBAMBO 6505090410087

3) 9 COBALT STREET, STEELPARK, VEREENIGING,

1939

5) 1 x 13 (Seating)

4) not available New OL

Gazette Number: GPGWR169 (16 Oct 2015)

- 7.1.) Proposed List of Routes
- 7.1.1.) Charter service
- 7.1.1.1. Johannesburg Other (Johannesburg South) (Origin), Johannesburg Other (Johannesburg South) (Destination) -GPBRCCHARTER(12059J12059J00204008)The conveyance: Charter type service.

National Route code:

Board route code:

Destination: To points with a common destination within the boundaries of the Republic of South Africa and back to points within the province of Gauteng

Origin: From points situated within the Province of Gauteng.

Description: Trips must be between points situated within the Province of Gauteng to points with a common destination within the boundaries of the Republic of South Africa and transporting the same group back to the starting points within the Province of Gauteng.

Time Tables: Pre-arranged trips.

Service conditions imposed by the:

- 1. This operating license is subject to all relevant provisions of the National Land Transport Act 05 of 2009, the National Land Transport Regulations of 2009, the Regulations of Gauteng Public Transport Regulatory Entity of 2011, National Road Traffic Act 93 of 1996, Regulations in terms of the National Road Traffic Act, 1996 and all the by-laws relevant to the local authority within the applicant's area of operation.
- 2. A valid certificate of fitness (COF) must be submitted to the Gauteng Provincial Regulatory Entity on an annual basis, that is, one year from the date of issue.
- 3. The vehicle that was approved for the operations shall not be altered without the approval of the Gauteng Provincial Regulatory Entity
- 4. The distinguishing mark issued with the operating licence must be displayed on the vehicle at all times in the manner prescribed.
- 5. This service is for the conveyance of groups of passengers on pre-arranged trips including special events with a chauffer driven vehicle.
- 6. A "special event" means a cultural, marriage, funerals, religious, sporting (supporters or participants), recreational event, or any entertainment, conference, exhibition or show, which is to occur or be held on a specific day or a number of specific consecutive days at a predetermined venue or venues.
- 7. The vehicle must be marked in the prescribed manner.
- 8. In the case of a long distance service the holder must keep in the vehicle a complete passenger list as prescribed, namely, name of passenger, contact person, contact number and address.
- 9. The authority and conditions contained herein may be reviewed at any time

NOTE: THESE CONDITIONS MUST BE DISPLAYED WITHIN THE VEHICLE AT ALL TIMES.

- 1) AOGPGP0118003 2) MP MOFOKENG 6706285239089
- 4) LGPGP0169355 Amendment of Route

6)

- 3) 11 QWAQWA STREET, SEBOKENG, VANDERBAIJLPARK, 1911 MORNING STAR TAXI ASSOCIATION
- 5) 1 x 14 (Seating)

Gazette Number: GPGWR169 (16 Oct 2015)

- 7.1.) Proposed List of Routes
- 7.1.1.) Minibus taxi-type service
- 7.1.1.1. WESTONARIA MAIN TAXI RANK (DAVIES STREET) (Origin), Maseru Bridge Taxi Rank(Ladybrand) (Destination) GPSDMMSTA1014(1000VO7000VD10153402)FROM WESTONARIA ENGEN GARAGE TEMPORARY ALLOCATED TAXI RANK LOAD, PROCEED INTO DA GAMA STREET, TURN LEFT INTO HARLEM STREET, TURN RIHGT INTO VAN RIEBEECK STREET, TURN LEFT INTO NEPTUNUS STREET, TURN RIGHT INTO R28, TURN RIHGT INTO N12, PROCEED STRAIHGT INTO R500, TURN RIHGT INTO BREE STREET AT PARYS, PROCEED AND JOIN R59 TO TO VREEDEFORD AND JOIN VOORTREKER STREET, PROCEED AND JOIN R721 TO KROONSTART, TURN LEFT INTO N1, OFF RAMP FROM N1 INTO R76 TO STEYNSRUS, PROCEED STRAIHGT AND TURN RIHGT INTO R720, PROCEED AND TURN LEFT INTO R708, PROCEED STRAIHGT AND TURN LEFT IN TO N5, JOIN VOORTREKER STREET IN SENEKAL OFF LOAD, TURN BACK TO N5, PROCEED AND TURN LEFT INTO R707, PROCEED STRAIHGT UNTIL MARQUARD DROP OFF, PROCEED AND TURN LEFT INTO R708 TO CLOCOLAN AND TURN RIHGT INTO EERSTE STRAAT SUID AND PROCEED UNTIL SHELL GARAGE DROP OFF, TURN LEFT TO EESTE STRAAT SUID, TURN RIHGT INTO R708, TURN RIHGT INTO R26, PROCEED STRAIHGT TO LADYBRAND AND TURN RIHGT TO JOUBERT STREET, TURN LEFT INTO PIET RETIEF STREET DROP OFF, PROCEED STRAIHGT INTO R26, PROCEED AND TURN LEFT INTO N8, PROCEED STRAIHGT INTO LADYBRAND RSA BORDER TAXI DROP OFF AND LOAD RETURN BACK THE SAME ROUTE TO WESTONAREA TAXI RANK.
- 7.1.1.2. VEREENIGING TAXIDO JUCTION TAXI RANK (Origin), Maseru Bridge Taxi Rank(Ladybrand) (Destination) GPSDMMSTA1012(1001137000VD10051530)FROM VEREENIGING TAXIDO JUNTION TAXI RANK LOAD, PROCEED STRAIGHT INTO STANLEY STREET, TURN LEFT INTO UNION STREET, LEFT INTO VICTORIA STREET, PROCEED STRAIGHT AND JOIN R82,PROCEED STRAIGHT INTO FOURWAY STOP,TURN LEFT INTO R57,PROCEED STRAIGHT AND TURN LEFT INTO LANGMAK STREET,PROCEED STRAIGHT AND JOIN R57,TURN RIGHT INTO R707,TURN RIGHT INTO LERATSOANA TAXI RANK DROP OFF AND LOAD,PROCEED STRAIGHT AND TURN RIGHT INTO R707,TURN RIGHT INTO N5,PROCEED STRAIGHT INTO VOORTREKKER STREET,TURN LEFT INTO R707,PROCEED STRAIGHT AND TURN LEFT INTO R708,TURN RIGHT INTO EERSTE STRAAT SUID,PROCEED STRAIGHT AND TURN RIGHT INTO SHELL GARAGE DROP OFF,TURN LEFT INTO EERSTE STREET SUID,TURN RIGHT INTO R708,TURN RIGHT INTO R26, TURN LEFT INTO N8,PROCEED STRAIGHT INTO MASERU RSA BORDER POST DROP OFF AND LOAD AND RETURN BACK SAME ROUTE TO VEREENIGING TAXIDO JUNCTION TAXI RANK.
- 7.1.1.3. VEREENIGING TAXIDO JUCTION TAXI RANK (Origin), Ficksburg Bridge Taxi Rank(Ficksburg) (Destination) GPSDMMSTA1011A(1001I37000RB10051531)FROM VEREENIGING TAXIDO JUNTION TAXI RANK LOAD, PROCEED STRAIGHT INTO STANLEY STREET, TURN LEFT INTO UNION STREET, LEFT INTO VICTORIA STREET, PROCEED STRAIGHT AND JOIN R82, PROCEED STRAIGHT INTO FOURWAY STOP, TURN LEFT INTO R57, PROCEED STRAIGHT AND TURN LEFT INTO LANGMAK STREET, PROCEED STRAIGHT AND JOIN R57, TURN RIGHT INTO R26, PROCEED STRAIGHT AND TURN RIGHT INTO KERK STREET, TURN RIGHT INTO COMMISIONER STREET, PROCEED STRAIGHT AND JOIN CAMBRIDGE STREET, PROCEED STRAIGHT INTO R26, TURN LEFT AND RIGHT INTO CARLEDONSPOORT BORDER POST DROP OFF, RETURN BACK AND TURN LEFT INTO R26, TURN LEFT INTO BLOEM STREET, PROCEED STRAIGHT INTO FICKSBURG RSA BORDER POST TAXI RANK DROP OFF AND LOAD AND RETURN ACK SAME ROUTE TO VEREENIGING TAXIDO JUCTION TAXI RANK.
- 7.1.1.4. VEREENIGING TAXIDO JUCTION TAXI RANK (Origin), Senekal Taxi Rank(Senekal) (Destination) GPSDM(MSTA)1003(1001I37000RO10120468)1003 FROM VEREENIGING TAXIDO JUNCTION TAXI RANK LOAD,
  PROCEED STRAIGHT INTO STANLEY STREET, TURN LEFT INTO UNION STREET, LEFT INTO VICTORIA STREET,
  PROCEED STRAIGHT AND JOIN R82, PROCEED STRAIGHT INTO FOURWAY STOP, TURN LEFT INTO
  R57,PROCEED STRAIGHT AND TURN LEFT INTO LANGMAK STREET, PROCEED STRAIGHT AND JOIN R57,
  TURN RIGHT INTO R707, TURN RIGHT INTO LERATSOANA TAXI RANK DROP OFF, PROCEED STRAIGHT AND
  TURN RIGHT INTO R707, TURN RIGHT INTO N5,PROCEED STRAIGHT INTO VOORTREKKER STREET, TURN
  LEFT INTO WARDEN STREET, TURN LEFT INTO SENEKAL TAXI RANK DROP OFF AND LOAD AND RETURN
  BACK SAME ROUTE TO VEREENIGING TAXIDO JUNCTION TAXI RANK.
- 7.1.1.5. VEREENIGING TAXIDO JUCTION TAXI RANK (Origin), Lindley (Lindley) (Destination) GPSDM(MSTA)1004(1001I37204VN10120470)1004 FROM VEREENIGING TAXIDO JUNCTION TAXI RANK LOAD,
  PROCEED STRAIGHT INTO STANLEY STREET, TURN LEFT INTO UNION STREET, TURN LEFT INTO VICTORIA
  STREET, PROCEED STRAIGHT AND JOIN R82, PROCEED STRAIGHT INTO FOURWAY STOP, TURN LEFT INTO
  R57, PROCEED STRAIGHT AND TURN LEFT INTO LANGMAK STREET, PROCEED STRAIGHT AND JOIN R57,
  TURN RIGHT INTO R707, TURN RIGHT INTO NTHA STREET, PROCEED STRAIGHT AND TURN LEFT INTO NTHA
  TAXI RANK DROP OFF AND LOAD AND RETURN BACK SAME ROUTE TO VEREENIGING TAXI RANK.
- 7.1.1.6. VEREENIGING TAXIDO JUCTION TAXI RANK (Origin), Bethlehem (Bethlehem) (Destination) GPSDMMSTA1002(1001I37203BZ10051532)FROM VEREENIGING TAXIDO JUNTION TAXI RANK LOAD, PROCEED
  STRAIGHT INTO STANLEY STREET, TURN LEFT INTO UNION STREET, LEFT INTO VICTORIA STREET,PROCEED
  STRAIGHT AND JOIN R82,PROCEED STRAIGHT INTO FOURWAY STOP,TURN LEFT INTO R57,PROCEED

STRAIGHT AND TURN LEFT INTO LANGMAK STREET, PROCEED STRAIGHT AND JOIN R57, TURN RIGHT INTO R26, PROCEED STRAIGHT AND TURN RIGHT INTO KERK STREET, TURN RIGHT INTO COMMISIONER STREET, PROCEED STRAIGHT INTO BETHLEHEM TAXI RANK DROP OFF AND LOAD, RETURN ROUTE: FROM BETHLEHEM TAXI RANK PROCEED STRAIGHT INTO COMMISIONER STREET, PROCEED STRAIGHT INTO N5, OFF RAMP INTO KESTEL AND LEFT JOIN R57, TURN RIGHT INTO B.P.GARAGE DROP OFF, PROCEED STRAIGHT AND TURN RIGHT INTO MAMPOI STREET DROP OFF AND LOAD, TURN LEFT INTO SETSING TAXI RANK DROP AND LOAD.

#### ALTERNATIVE RETURN ROUTE:

FROM BETHLEHEM TAXI RANK PROCEED STRAIGHT INTO COMMISIONER STREET, PROCEED STRAIGHT INTO N5, OFF RAMP INTO KESTEL AND LEFT JOIN R57, PROCEED STRAIGHTAN TURN LEFT INTO BURGURS STREET, TURN LEFT INTO NEWTON STREET, TURN LEFT INTO ZAMDELA TAXI RANK DROP OFF, RETURN BACK UNTIL 57, TURN LEFT INTO R57, PROCEED STRAIGHT AND TURN LEFT INTO R82, PROCEED STRAIGHT AND JOIN VICTORIA STREET, TURN RIGHT INTO UNION STREET, TURN RIGHT INTO STANLEY STREET. INTO TURN RIGHT INTO B.P.GARAGE DROP OFF, PROCEED STRAIGHT AND TURN RIGHT INTO MAMPOI STREET DROP OFF AND LOAD, TURN LEFT INTO SETSING TAXI RANK DROP AND LOAD.

#### SECOND ALTERNATIVE RETURN ROUTE:

FROM BETHLEHEM TAXI RANK PROCEED STRAIGHT INTO COMMISIONER STREET, PROCEED STRAIGHT INTO N5, OFF RAMP INTO KESTEL AND LEFT JOIN R57, PROCEED STRAIGHTAN TURN LEFT INTO BURGURS STREET, TURN LEFT INTO NEWTON STREET, TURN LEFT INTO ZAMDELA TAXI RANK DROP OFF, RETURN BACK UNTIL 57, TURN LEFT INTO R57, TURN LEFT INTO VEREEINIGING OFF RAMP, PROCEED STRAIGHT AND TURN RIGHT INTO R59, PROCEED STRAIGHT AND OFF RAMP INTO VOORTREKKER STREET, TURN RIGHT INTO LEWIS STREET, PROCEED STRAIGHT INTO UNION STREET, TURN RIGHT INTO STANLEY STREET.

- 7.1.1.7. VEREENIGING TAXIDO JUCTION TAXI RANK (Origin), Setsing Taxi Rank cnr. Mampoi and Motebang Streets(Phuthaditjhaba) (Destination) GPSDMMSTA1001A(1001I37000X010051533)FROM VEREENIGING TAXIDO JUNTION TAXI RANK LOAD, PROCEED STRAIGHT INTO STANLEY STREET, TURN LEFT INTO UNION STREET, LEFT INTO VICTORIA STREET,PROCEED STRAIGHT AND JOIN R82,PROCEED STRAIGHT INTO FOURWAY STOP,TURN LEFT INTO R57,PROCEED STRAIGHT AND TURN LEFT INTO LANGMAK STREET,PROCEED STRAIGHT AND JOIN R57,TURN RIGHT INTO R26,PROCEED STRAIGHT AND TURN RIGHT INTO KERK STREET,TURN RIGHT INTO COMMISIONER STREET,PROCEED STRAIGHT INTO BETHLEHEM TAXI RANK DROP OFF,TURN LEFT INTO COMMISIONER STREET,PROCEED STRAIGHT INTO R26,PROCEED STRAIGHT INTO N5,OFF RAMP INTO KESTEL STREET,TURN RIGHT INTO R57, PROCEED STRAIGHT AND TURN RGHT INTO MAMPOI STREET,PROCEED STRAIGHT AND TURN RGHT INTO MAMPOI STREET,PROCEED STRAIGHT AND TURN LEFT INTO SETSING TAXI RANK AND RETURN BACK SAME ROUTE LOADING AT BETHLEHEM TAXI RANK,AND BACK TO VEREEINGING TAXIDO JUNCTION TAXI RANK.
- 7.1.1.8. VEREENIGING TAXIDO JUCTION TAXI RANK (Origin), Setsing Taxi Rank cnr. Mampoi and Motebang Streets(Phuthaditjhaba) (Destination) GPSDMMSTA1001(1001I37000X010051534)FROM VEREENIGING TAXIDO JUNTION TAXI RANK LOAD, PROCEED STRAIGHT INTO STANLEY STREET, TURN LEFT INTO UNION STREET, LEFT INTO VICTORIA STREET, PROCEED STRAIGHT AND JOIN R82,PROCEED STRAIGHT INTO FOURWAY STOP, TURN LEFT INTO R57,PROCEED STRAIGHT AND TURN LEFT INTO LANGMAK STREET,PROCEED STRAIGHT AND JOIN R57,TURN RIGHT INTO MAMAFUBEDU TAXI RANK IN PETRUS STEYN DROP OFF AND LOAD, RETURN BACK TO R57, PROCEED TO REITS DROP OFF,PROCEED STRAIGHT INTO VOORTREKKER STREET,PROCEED STRAIGHT INTO R57, PROCEED STRAIGHT AND PASS AFRICAN SKOP, PROCEED STRAIGHT AND TURN RIGHT INTO KERSTEL B.P. GARAGE DROP OFF, RETURN BACK TO R57, PROCEED STRAIGHT TURN RIGHT INTO MAMPOI STREET,PROCEED STRAIGHT AND TURN LEFT INTO SETSING TAXI RANK DROP OFF AND LOAD AND RETURN BACK THE SAME ROUTE.
- 7.1.1.9. VEREENIGING TAXIDO JUCTION TAXI RANK (Origin), Thabong (Welkom) (Destination) GPSDM(MSTA)1005(1001137204X010120473)1005 FROM VEREENIGING TAXIDO JUNCTION TAXI RANK LOAD, PROCEED STRAIGHT INTO STANLEY STREET, TURN LEFT INTO UNION STREET, TURN LEFT INTO VICTORIA STREET, PROCEED STRAIGHT AND JOIN R82,PROCEED STRAIGHT AND PASS KOPIES, PROCEED STRAIGHT AND TURN INTO EDENVILLE ROAD, TURN RIGHT AND PASS ROOIVAAL STATION, JORDAN STATION,LESLEY STATION,AMERICA STATION, TURN RIGHT INTO R59, ON RAMP INTO N1 SOUTH, OFF RAMP AND TURN RIGHT INTO R34, PROCEED STRAIGHT AND TURN LEFT INTO MENNIES TAXI RANK DROP OFF, TURN RIGHT INTO R30, TURN LEFT INTO MTHUSI ROAD, PROCEED STRAIGHT AND TURN RIGHT INTO THABONG TAXI RANK DROP OFF AND LOAD AND RETURN BACK SAME ROUTE TO VEREENIGING TAXI RANK.

ALTERNATIVE RETURN ROUTE: FROM VEREENIGING TAXIDO JUNTION TAXI RANK LOAD, PROCEED STRAIGHT INTO STANLEY STREET, TURN LEFT INTO UNION STREET, TURN LEFT INTO VICTORIA STREET, PROCEED STRAIGHT AND JOIN R82, PROCEED STRAIGHT AND PASS KOPIES, PROCEED STRAIGHT AND TURN INTO EDENVILLE ROAD, TURN RIGHT AND PASS ROOIVAAL STATION, JORDAN STATION, LESLEY STATION, AMERICA STATION, TURN RIGHT INTO R59, ON RAMP INTO N1 SOUTH, OFF RAMP AND TURN RIGHT INTO R34, PROCEED STRAIGHT AND TURN LEFT INTO MENNIES

TAXI RANK DROP OFF. TURN RIGHT INTO R30.

- 7.1.1.1 VEREENIGING TAXIDO JUCTION TAXI RANK (Origin), Kroonstad Central (Kroonstad) (Destination) GPSDM(MSTA)1006(1001137204XF10120474)1006 FROM VEREENIGING TAXIDO JUNCTION TAXI RANK LOAD, PROCEED STRAIGHT INTO STANLEY STREET, TURN LEFT INTO UNION STREET, TURN LEFT INTO VICTORIA STREET, PROCEED STRAIGHT AND JOIN R82, PROCEED STRAIGHT AND PASS KOPIES, PROCEED STRAIGHT AND TURN INTO EDENVILLE ROAD, TURN RIGHT AND PASS ROOIVAAL STATION, JORDAN STATION, LESLEY STATION, AMERICA STATION, TURN RIGHT INTO R59, ON RAMP INTO N1 SOUTH, OFF RAMP AND TURN RIGHT INTO RIETS STREET, TURN RIGHT INTO RAILWAY STATION STREET, PROCEED STRAIGHT AND TURN LEFT INTO KROONSTAD RAILWAY STATION TAXI RANK DROP OFF AND LOAD AND RETURN BACK SAME ROUTE TO VEREENIGING TAXIDO JUNCTION TAXI RANK.
- 7.1.1.1 VEREENIGING TAXIDO JUCTION TAXI RANK (Origin), Tumahole (Parys) (Destination) GPSDM(MSTA)1007(1001I37203CP10120476)1007 FROM VEREENIGING TAXIDO JUNCTION TAXI RANK LOAD,
  PROCEED STRAIGHT INTO STANLEY STREET, TURN LEFT INTO UNION STREET, PROCEED STRAIGHT AND
  TURN RIGHT INTO LEWIS STREET, TURN LEFT INTO VOORTREKKER STREET, PROCEED STRAIGHT AND
  TURN LEFT INTO R59, PROCEED STRAIGHT AND PASS VAAL PARK, PROCEED STRAIGHT INTO PARYS,
  PROCEED STRAIGHT INTO LOOP STREET, TURN LEFT INTO WESSELS STREET, TURN RIGHT INTO VAN DER
  MERWE,TURN LEFT INTO SHOCHET STREET, TURN LEFT INTO GIBON STREET, PROCEED STRAIGHT INTO
  RAMPAST STREET, TURN LEFT INTO TUMAHOLE TAXI RANK DROP OFF AND LOAD AND RETURN BACK SAME
  ROUTE TO VEREENIGING TAXIDO JUNCTION TAXI RANK.
- 7.1.1.1 VEREENIGING TAXIDO JUCTION TAXI RANK (Origin), Tumahole (Parys) (Destination) GPSDM(MSTA)1007.A1(1001I37203CP10120477)1007.A1 FROM VEREENIGING TAXIDO JUNCTION TAXI RANK LOAD, PROCEED STRAIGHT INTO STANLEY STREET, TURN LEFT INTO UNION STREET, PROCEED STRAIGHT AND TURN RIGHT INTO LEWIS STREET, TURN LEFT INTO VOORTREKKER STREET, PROCEED STRAIGHT INTO R42, OFF RAMP INTO R42, PROCEED STRAIGHT AND TURN RIGHT INTO R59,PR5OCEEFD STRAIGHT INTO LOOP STREET, TURN LEFT INTO WESSELS STREET,TURN RIGHT INTO VAN DER MERWE,TURN LEFT INTO SHOCHET STREET,TURN LEFT INTO GIBON STREET,PROCEED STRAIGHT INTO RAMPAST STREET,TURN LEFT INTO TUMAHOLE TAXI RANK DROP OFF AND LOAD AND RETURN BACK SAME ROUTE TO VEREENIGING TAXIDO JUNCTION TAXI RANK.
- 7.1.1.1 VEREENIGING TAXIDO JUCTION TAXI RANK (Origin), Koppies (Ngwathe Rural) (Destination) GPSDM(MSTA)1008(1001I37203CQ10120480)1008 FROM VEREENIGING TAXIDO JUNCTION TAXI RANK LOAD,
  PROCEED STRAIGHT INTO STANLEY STREET, TURN LEFT INTO UNION STREET, TURN LEFT INTO VICTORIA
  STREET, PROCEED STRAIGHT AND JOIN R82, PROCEED STRAIGHT AND TURN LEFT INTO STATION STREET,
  TURN LEFT INTO KOPPIES RAILWAY STATION TAXI RANK DROP OFF AND LOAD AND RETRUN BACK SAME
  ROUTE TO VEREENIGING TAXIDO JUCTION TAXI RANK.
- 7.1.1.1 VEREENIGING TAXIDO JUCTION TAXI RANK (Origin), Heilbron (Heilbron) (Destination) GPSDM(MSTA)1009(1001I37204VU10120482)1009 FROM VEREENIGING TAXIDO JUNCTION TAXI RANK LOAD,
  PROCEED STRAIGHT INTO STANLEY STREET, TURN LEFT INTO UNION STREET, LEFT INTO VICTORIA STREET,
  PROCEED STRAIGHT AND JOIN R82, PROCEED STRAIGHT INTO FOURWAY STOP, TURN LEFT INTO R57,
  PROCEED STRAIGHT AND TURN LEFT INTO LANGMAK STREET, TURN LEFT INTO HEIBRON TAXI RANK DROP
  OFF AND LOAD AND RETRUN BACK SAME ROUTE TO VEREENIGING TAXIDO JUNCTION TAXI RANK.
- 7.1.1.1 VEREENIGING TAXIDO JUNCTION TAXI RANK (Origin), Deneysville (Metsimaholo Rural) (Destination) GPSDM(MSTA)1015(1001IW72057310121813)FROM VEREENIGING TAXIDO JUNCTION TAXI RANK LOAD, PROCEED STRAIGHT INTO STANLEY STREET, TURN LEFT INTO UNION STREET, TURN LEFT INTO VICTORIA STREET, PROCEED STRAIGHT AND JOIN R82, PROCEED STRAIGHT TO RICHMOND DROP OFF AND LOAD, PROCEED STRAIGHT TO COUNTRY BUTCHERY DROP OFF LOAD, TURN RIGHT INTO VAAL RACE COURSE DROP OFF AND LOAD, RETURN BACK TO R82, TURN RIGHT INTO R82, TURN LEFT INTO R716, TURN LEFT INTO LETHABO POWER STATION DROP OFF AND LOAD, PROCEED STRAIGHT INTO NEW VAAL VILLAGE DROP OFF AND LOAD, PROCEED STRAIGHT INTO BERTHA VILLAGE DROP OFF AND LOAD, RETURN BACK TO R716, TURN LEFT INTO R716, TURN LEFT INTO HUNTERS FIELD VILLAGE DROP OFF AND LOAD.
  RETURN ROUTE: FROM HUNTERSVILLE TURN RIGHT AND PROCEED STRAIGHT AND TURN RIGHT INTO R82 AND BACK SAME ROUTE TO VEREENIGING TAXIDO JUNCTION TAXI RANK.
- 7.1.1.1 VEREENIGING MAIN TAXI RANK (Origin), Maseru Bridge Taxi Rank(Ladybrand) (Destination) GPSDMMSTA1010(1001GD7000VD10153252)FROM CARLETONVILLE TAXI RANK LOAD, TURN RIGHT INTO ONYX
  DRIVE, TURN RIGHT INTO ANNAN ROAD, PROCEED INTO R500 TURN RIHGT INTO BREE STREET AT PARYS,
  PROCEED AND JOIN R59 TO VREEDEFORD AND JOIN VOORTREKER STREET, PROCEED AND JOIN R721 TO
  KROONSTAD, TURN LEFT INTO N1, OFF RAMP FROM N1 INTO R76 TO STEYNSRUS, PROCEED STRAIHGT AND
  TURN RIGHT INTO R720, PROCEED AND TURN LEFT INTO R708, PROCEED STRAIHGT AND TURN LEFT IN TO

N5, JOIN VOORTREKER STREET IN SENEKAL OFF LOAD, TURN BACK TO N5, PROCEED AND TURN LEFT INTO R707, PROCEED STRAIGHT UNTIL MARQUARD DROP OFF, PROCEED AND TURN LEFT INTO R708 TO CLOCOLAN AND TURN RIGHT INTO EERSTE STRAAT SUID AND PROCEED UNTIL SHELL GARAGE DROP OFF, TURN LEFT TO EESTE STRAAT SUID, TURN RIGHT INTO R708, TURN RIHGT INTO R26, PROCEED STRAIGHT TO MASERU RSA BORDER AND TURN RIGHT TO JOUBERT STREET, TURN LEFT INTO PIET RETIEF STREET DROP OFF, PROCEED STRAIHGT INTO R26, PROCEED AND TURN LEFT INTO N8, PROCEED STRAIHGT INTO MASERU RSA BORDER TAXI DROP OFF AND LOAD RETURN BACK THE SAME ROUTE TO CARLTONVILLE TAXI RANK.

- 7.1.1.1 CARLETONVILLE MAIN TAXI RANK (Origin), Ficksburg Bridge Taxi Rank(Ficksburg) (Destination) GPSDMMSTA1013(10000M7000RB10153251)FROM CARLETONVILLE TAXI RANK LOAD, TURN RIGHT INTO ONYX
  DRIVE, TURN RIGHT INTO ANNAN ROAD, PROCEED INTO R500 TURN RIGHT INTO BREE STREET AT PARYS,
  PROCEED AND JOIN R59 TO VREEDEFORD AND JOIN VOORTREKER STREET, PROCEED AND JOIN R721 TO
  KROONSTAD, TURN LEFT INTO N1, OFF RAMP FROM N1 INTO R76 TO STEYNSRUS, PROCEED STRAIGHT AND
  TURN RIGHT INTO R720, PROCEED AND TURN LEFT INTO R708, PROCEED STRAIGHT AND TURN LEFT IN TO
  N5,TURN RIGHT INTO R70, PROCEED STRAIGHT INTO ROSENDAL DROP OFF, PROCEED STRAIGHT AND TURN
  RIGHT INTO R26, TURN LEFT INTO BLOEM STREET, PROCEED STRAIGHT INTO FICKSBURG RSA BORDER
  POST, DROP OFF AND LOAD AND RETURN BACK SAME ROUTE TO VEREENIGING TAXIDO JUNCTION TAXI
  RANK
- 7.1.1.1 CARLETONVILLE MAIN TAXI RANK (Origin), Maseru Bridge Taxi Rank(Ladybrand) (Destination) GPSDMMSTA1011(10000M7000VD10153401)FROM CARLTONVILLE TAXI RANK TURN RIHGT INTO ONYX DRIVE,
  TURN RIGHT INTO ANNAN ROAD, PROCEED INTO R500, TURN LEFT INTO N12 AND PROCEED STRAIHGT AND
  TURN RIHGT INTO R28 TO POORTJIE, PROCEED STRAIGHT
  AND TURN RIHGT TO N1, PROCEED STRAIHGT AND OFF RAMP TO R57 TO VANDERBIJLPARK, PROCEED TO
  SASOLBURG, PROCEED TO HEILBRON, TURN LEFT INTO LANDMARK STREET, PROCEED AND JOIN R57 TO
  PIETRUS STYN, TURN RIHGT TO R707 TO LINDLEY, PROCEED PASS ARLINGTON, PRCOCEED UNTIL T
  JUNTION AND TURN RIHGT TO N5, PRCOEED STRAIHGT AND JOIN VOORTREKER STREET SENEKAL DROP
  OFF, TURN BACK AND JOIN N5, TURN RIHGT INTO R70, PROCEED TO ROSENDAL DROP OFF, PROCEED AND
  TURN RIHGT INTO R26, PROCEED AND TURN LEFT INTO END STREET, PROCEED STRAIHGT INTO FICKSBURG
  RSA BORDER TAXI RANK DROP OFF AND LOAD, RETURN BACK THE SAME ROUTE TO CARLTONVILLE TAXI
  RANK.
- 7.2.) Current List of Routes
- 7.2.1.) Minibus taxi-type service
- 7.2.1.1. VEREENIGING TAXIDO JUCTION TAXI RANK (Origin), Lindley (Lindley) (Destination) GPSDM(MSTA)1004(1001I37204VN10120470)1004 FROM VEREENIGING TAXIDO JUNCTION TAXI RANK LOAD,
  PROCEED STRAIGHT INTO STANLEY STREET, TURN LEFT INTO UNION STREET, TURN LEFT INTO VICTORIA
  STREET, PROCEED STRAIGHT AND JOIN R82, PROCEED STRAIGHT INTO FOURWAY STOP, TURN LEFT INTO
  R57, PROCEED STRAIGHT AND TURN LEFT INTO LANGMAK STREET, PROCEED STRAIGHT AND JOIN R57,
  TURN RIGHT INTO R707, TURN RIGHT INTO NTHA STREET, PROCEED STRAIGHT AND TURN LEFT INTO NTHA
  TAXI RANK DROP OFF AND LOAD AND RETURN BACK SAME ROUTE TO VEREENIGING TAXI RANK.
- 7.2.1.2. VEREENIGING TAXIDO JUCTION TAXI RANK (Origin), Senekal Taxi Rank(Senekal) (Destination) GPSDM(MSTA)1003(1001I37000RO10120468)1003 FROM VEREENIGING TAXIDO JUNCTION TAXI RANK LOAD, PROCEED STRAIGHT INTO STANLEY STREET, TURN LEFT INTO UNION STREET, LEFT INTO VICTORIA STREET, PROCEED STRAIGHT AND JOIN R82, PROCEED STRAIGHT INTO FOURWAY STOP, TURN LEFT INTO R57,PROCEED STRAIGHT AND TURN LEFT INTO LANGMAK STREET, PROCEED STRAIGHT AND JOIN R57, TURN RIGHT INTO R707, TURN RIGHT INTO LERATSOANA TAXI RANK DROP OFF, PROCEED STRAIGHT AND TURN RIGHT INTO R707, TURN RIGHT INTO N5,PROCEED STRAIGHT INTO VOORTREKKER STREET, TURN LEFT INTO WARDEN STREET, TURN LEFT INTO SENEKAL TAXI RANK DROP OFF AND LOAD AND RETURN BACK SAME ROUTE TO VEREENIGING TAXIDO JUNCTION TAXI RANK.
- 7.2.1.3. VEREENIGING TAXIDO JUCTION TAXI RANK (Origin), Maseru Bridge Taxi Rank(Ladybrand) (Destination) GPSDMMSTA1012(1001137000VD10051530)FROM VEREENIGING TAXIDO JUNTION TAXI RANK LOAD, PROCEED
  STRAIGHT INTO STANLEY STREET, TURN LEFT INTO UNION STREET, LEFT INTO VICTORIA STREET, PROCEED
  STRAIGHT AND JOIN R82,PROCEED STRAIGHT INTO FOURWAY STOP,TURN LEFT INTO R57,PROCEED
  STRAIGHT AND TURN LEFT INTO LANGMAK STREET,PROCEED STRAIGHT AND JOIN R57,TURN RIGHT INTO
  R707,TURN RIGHT INTO LERATSOANA TAXI RANK DROP OFF AND LOAD,PROCEED STRAIGHT AND TURN
  RIGHT INTO R707,TURN RIGHT INTO N5,PROCEED STRAIGHT INTO VOORTREKKER STREET,TURN LEFT INTO
  R707,PROCEED STRAIGHT AND TURN LEFT INTO R708,TURN RIGHT INTO EERSTE STRAAT SUID,PROCEED
  STRAIGHT AND TURN RIGHT INTO SHELL GARAGE DROP OFF,TURN LEFT INTO EERSTE STREET SUID,TURN

RIGHT INTO R708, TURN RIGHT INTO R26, TURN LEFT INTO N8, PROCEED STRAIGHT INTO MASERU RSA BORDER POST DROP OFF AND LOAD AND RETURN BACK SAME ROUTE TO VEREENIGING TAXIDO JUNCTION TAXI RANK.

- 7.2.1.4. VEREENIGING TAXIDO JUCTION TAXI RANK (Origin), Ficksburg Bridge Taxi Rank(Ficksburg) (Destination) GPSDMMSTA1011A(1001I37000RB10051531)FROM VEREENIGING TAXIDO JUNTION TAXI RANK LOAD, PROCEED STRAIGHT INTO STANLEY STREET, TURN LEFT INTO UNION STREET, LEFT INTO VICTORIA STREET, PROCEED STRAIGHT AND JOIN R82, PROCEED STRAIGHT INTO FOURWAY STOP, TURN LEFT INTO R57, PROCEED STRAIGHT AND TURN LEFT INTO LANGMAK STREET, PROCEED STRAIGHT AND JOIN R57, TURN RIGHT INTO R26, PROCEED STRAIGHT AND TURN RIGHT INTO KERK STREET, TURN RIGHT INTO COMMISIONER STREET, PROCEED STRAIGHT AND JOIN CAMBRIDGE STREET, PROCEED STRAIGHT INTO R26, TURN LEFT AND RIGHT INTO CARLEDONSPOORT BORDER POST DROP OFF, RETURN BACK AND TURN LEFT INTO R26, TURN LEFT INTO BLOEM STREET, PROCEED STRAIGHT INTO FICKSBURG RSA BORDER POST TAXI RANK DROP OFF AND LOAD AND RETURN ACK SAME ROUTE TO VEREENIGING TAXIDO JUCTION TAXI RANK.
- 7.2.1.5. CARLETONVILLE MAIN TAXI RANK (Origin), Ficksburg Bridge Taxi Rank(Ficksburg) (Destination) GPSDMMSTA1013(10000M7000RB10153251)FROM CARLETONVILLE TAXI RANK LOAD, TURN RIGHT INTO ONYX DRIVE, TURN RIGHT INTO ANNAN ROAD, PROCEED INTO R500 TURN RIGHT INTO BREE STREET AT PARYS, PROCEED AND JOIN R59 TO VREEDEFORD AND JOIN VOORTREKER STREET, PROCEED AND JOIN R721 TO KROONSTAD, TURN LEFT INTO N1, OFF RAMP FROM N1 INTO R76 TO STEYNSRUS, PROCEED STRAIGHT AND TURN RIGHT INTO R720, PROCEED AND TURN LEFT INTO R708, PROCEED STRAIGHT AND TURN LEFT IN TO N5,TURN RIGHT INTO R720, PROCEED STRAIGHT INTO ROSENDAL DROP OFF, PROCEED STRAIGHT AND TURN RIGHT INTO R26, TURN LEFT INTO BLOEM STREET, PROCEED STRAIGHT INTO FICKSBURG RSA BORDER POST, DROP OFF AND LOAD AND RETURN BACK SAME ROUTE TO VEREENIGING TAXIDO JUNCTION TAXI RANK.
- 1) AOGPGP0118003 2) M.F Mahlatsi 6003195171085
- 1911 MADISA STREET, SHARPEVILLE, VEREENIGING, 1926 Sharpeville Vereeniging Vanderbijlpark Taxi Association

4) not available New OL

5) 1 x 14 (Seating)

6)

Gazette Number: GPGWR169 (16 Oct 2015)

- 7.1.) Proposed List of Routes
- 7.1.1.) Minibus taxi-type service
- 7.1.1.1. SHARPVILLE (VUKA TAXI RANK) (Origin), Vaal Technikon Taxi Rank (Vaal Triangle Technikon) (Destination) GPSDMSVVTA1304(1001l01000X800050945)FROM SHARPEVILLE (VUKA TAXI RANK) LOAD TURN RIGHT INTO DUBULA DRIVE DROP OFF AND LOAD TURN LEFT INTO NHLAPO STREET DROP OFF AND LOAD TURN RIGHT INTO ZWANE STREET DROP OFF AND LOAD TURN LEFT INTO HULWANA STREET ALONG THE ROUTE DROP OFF AND LOAD TURN RIGHT INTO RAMOKHOASE STREET ALONG THE ROUTE DROP OFF AND LOAD TURN RIGHT INTO SEEISO STREET ALONG THE ROUTE DROP OFF AND LOAD TURN LEFT INTO DUBULA DRIVE DROP OFF AND LOAD TURN RIGHT INTO ASCOT ROAD DROP OFF AND LOAD TURN RIGHT INTO BARRAGE ROAD (R42) DROP OFF AND LOAD TURN LEFT INTO ANDRIES POTGIETER STREET TURN RIGHT INTO COLONEL GORDON STREET TURN LEFT INTO VANDERBIJLPARK VAAL UNIVERSITY OF TECHNOLOGY TAXI RANK DROP-OFF AND LOAD RETURN BACK THE SAME ROUTE TO SHARPEVILLE VUKA TAXI RANK.
- 7.1.1.2. SHARPVILLE (VUKA TAXI RANK) (Origin), VEREENIGING TAXIDO JUCTION TAXI RANK (Destination) GPSDMSVVTA1305(1001I01001I300050949)FROM SHARPEVILLE (VUKA TAXI RANK) LOAD TURN RIGHT INTO
  DUBULA DRIVE ALONG THE ROUTE DROP OFF AND LOAD TURN LEFT INTO NHLAPO STREET DROP OFF AND
  LOAD TURN LEFT INTO ZWANE STREET DROP OFF AND LOAD TURN RIGHT PASS CLINIC, POLICE STATION,
  POST OFFICE, PRECINCT, SHOPPING CENTRE AND LIBRARY DROP OFF AND LOAD TURN RIGHT INTO SEEISO
  STREET ALONG THE ROUTE DROP OFF AND LOAD TURN LEFT INTO LAGER STREET TURN RIGHT INTO BOY
  LOUW ROAD PROCEED, AT CORNER BEACONSFIELD AVENUE & VAN RIEBEECK DROP OFF AND LOAD ALONG
  BEACONSFIELD AVENUE DROP OFF AND LOAD AT CORNER BOTHA STREET & LESLEY AVENUE
  VOORTREKKER STREET PROCEED TO TAXIDO JUNCTION TAXI RANK DROP OFF AND LOAD AND RETURN
  BACK BY TURNING RIGHT INTO SENATOR MARKS AVENUE TURN RIGHT INTO BOTHA STREET TURN LEFT
  INTO BEACONSFIELD AVENUE RETURN BACK THE SAME ROUTE UPTO SEEISO STREET TURN RIGHT INTO
  SETLHATLHOLE STREET DROP OFF AND LOAD TURN RIGHT INTO KHABASHEANE STREET DROP OFF AND
  LOAD TURN LEFT INTO HULWANA STREET DROP OFF AND LOAD TURN LEFT INTO NHLAPO STREET DROP
  OFF AND LOAD TURN RIGHT INTO DUBULA DRIVE DROP OFF AND LOAD AND TURN LEFT INTO SHARPEVILLE
  VUKA TAXI RANK DROP OFF AND LOAD.

- 7.1.1.3. SHARPVILLE (VUKA TAXI RANK) (Origin), VEREENIGING TAXIDO JUCTION TAXI RANK (Destination) GPSDMSVVTA1305A(1001I01001I300050951)FROM SHARPEVILLE STADIUM TEMPORARY ALLOCATED TAXI RANK LOAD JOIN MAREKA STREET DROP OFF AND LOAD TURN RIGHT INTO RAMOKHOASE STREET ALONG THE ROUTE DROP OFF AND LOAD TURN LEFT INTO SEEISO STREET DROP OFF AND LOAD TURN LEFT INTO LAGER STREET TURN RIGHT INTO BOY LOUW ROAD PROCEED, AT CORNER BEACONSFIELD AVENUE & VAN RIEBEECK DROP OFF AND LOAD ALONG BEACONSFIELD AVENUE DROP OFF AND LOAD AT CORNER BOTHA STREET & LESLEY AVENUE VOORTREKKER STREET PROCEED TO TAXIDO JUNCTION TAXI RANK DROP OFF AND LOAD AND RETURN BACK BY TURNING RIGHT INTO SENATOR MARKS AVENUE TURN RIGHT INTO BOTHA STREET TURN LEFT INTO BEACONSFIELD AVENUE RETURN BACK THE SAME ROUTE UPTO SHARPEVILLE STADIUM TEMPORARY ALLOCATED TAXI RANK.
- 7.1.1.4. SHARPVILLE (VUKA TAXI RANK) (Origin), VEREENIGING TAXIDO JUCTION TAXI RANK (Destination) GPSDMSVVTA1305A1(1001I01001I300050952)FROM SHARPEVILLE (VUKA TAXI RANK) LOAD TURN LEFT INTO DUBULA DRIVE DROP OFF AND LOAD JOIN SEEISO STREET ALONG THE ROUTE DROP OFF AND LOAD TURN LEFT INTO LAGER STREET TURN RIGHT INTO BOY LOUW ROAD PROCEED, AT CORNER BEACONSFIELD AVENUE & VAN RIEBEECK DROP OFF AND LOAD ALONG BEACONSFIELD AVENUE DROP OFF AND LOAD AT CORNER BOTHA STREET & LESLEY AVENUE VOORTREKKER STREET PROCEED TO TAXIDO JUNCTION TAXI RANK DROP OFF AND LOAD AND RETURN BACK BY TURNING RIGHT INTO SENATOR MARKS AVENUE TURN RIGHT INTO BOTHA STREET TURN LEFT INTO BEACONSFIELD AVENUE RETURN BACK THE SAME ROUTE UPTO SHARPEVILLE VUKA TAXI RANK.
- 7.1.1.5. VEREENIGING TAXIDO JUCTION TAXI RANK (Origin), THREE RIVERS SQUARE TAXI RANK (Destination) GPSDMSVVTA1306(1001131001IQ00050953)FROM VEREENIGING TAXIDO JUNCTION TAXI RANK LOAD TURN
  LEFT INTO UNION STREET TURN LEFT INTO VICTORIA STREET TURN LEFT INTO MARIO MILANI STREET DROP
  OFF AND LOAD PROCEED AND JOIN GENERAL HERTZOG STREET DROP OFF AND LOAD CORNER NILE &
  G.HERTZOG DROP OFF AND LOAD PROCEED TURN RIGHT INTO HAWTHORN DRIVE DROP OFF AND LOAD
  PROCEED AND TURN LEFT INTO FLAMINGO ROAD DROP OFF AND LOAD AT CORNER FLAMINGO ROAD &
  MARIBOU ROAD DROP OFF AND LOAD TURN LEFT INTO MARIBOU ROAD AT FOURWAYS SPAR DROP OFF AND
  LOAD TURN RIGHT INTO BLACK WOOD STREET ALONG THE ROUTE DROP OFF AND LOAD TURN RIGHT INTO
  HEFER STREET DROP OFF AND LOAD TURN LEFT INTO RISI STREET DROP OFF AND LOAD TURN LEFT
  INTO GENERAL HERTZOG DROP OFF AND LOAD TURN RIGHT INTO NILE DRIVE DROP OFF AND LOAD TURN LEFT
  INTO GENERAL HERTZOG DROP OFF AND LOAD TURN RIGHT INTO NILE DRIVE DROP OFF AND LOAD IN
  THREE RIVERS SQUARE TAXI AND RETURN BACK THE SAME ROUTE TO VEREENIGING TAXIDO JUNCTION
  TAXI RANK PLATFORM 45 & 46.
- 7.1.1.6. SHARPVILLE (VUKA TAXI RANK) (Origin), POWERVILLE TONY TAKE AWAYS TEMPORARY ALLOCATED TAXI RANK (Destination) GPSDMSVVTA1307(10011010011700050954)FROM SHARPEVILLE VUKA TAXI RANK LOAD TURN LEFT INTO DUBULA DRIVE DROP OFF AND LOAD JOIN SEEISO STREET ALONG THE ROUTE DROP OFF AND LOAD PROCEED TO COLENSO STREET DROP OFF AND LOAD TURN LEFT INTO KELVIN STREET DROP OFF AND LOAD TURN RIGHT INTO ROSHERVILLE STREET DROP OFF AND LOAD UP TO POWERVILLE TONY TAKE AWAYS TEMPORARY ALLOCATED TAXI RANK DROP-OFF AND LOAD AND RETURN BACK THE SAME ROUTE TO SHARPEVILLE VUKA TAXI RANK.
- 7.1.1.7. POWERVILLE TONY TAKE AWAYS TEMPORARY ALLOCATED TAXI RANK (Origin), VEREENIGING TAXIDO JUCTION TAXI RANK (Destination) GPSDMSVVTA1306A(1001I71001I300050956)FROM POWERVILLE TONY TAKE AWAYS TEMPORARY ALLOCATED TAXI RANK LOAD TURN LEFT INTO KARIBA STREET DROP OFF AND LOAD TURN RIGHT INTO VAN RIEBEECK STREET DROP OFF AND LOAD TURN LEFT INTO LEWIS STREET DROP OFF AND LOAD TURN RIGHT INTO BEACONSFIELD AVENUE DROP OFF AND LOAD PROCEED TO VEREENIGING TAXIDO JUNCTION TAXI RANK DROP OFF AND LOAD RETURN BACK BY TURNING LEFT INTO UNION STREET TURN RIGHT INTO LEWIS STREET AND BACK THE SAME ROUTE TO POWERVILLE TONY TAKE AWAYS TEMPORARY ALLOCATED TAXI RANKH
- 7.1.1.8. VEREENIGING TAXIDO JUCTION TAXI RANK (Origin), VEREENIGING MAIN TAXI RANK (Destination) GPSDMSVVTA1308(1001I31001GD00050959)FROM POWERVILLE TONY TAKE AWAYS TEMPORARY ALLOCATED
  TAXI RANK LOAD TURN LEFT INTO KARIBA STREET DROP OFF AND LOAD TURN RIGHT INTO VAN RIEBEECK
  STREET DROP OFF AND LOAD TURN RIGHT INTO LEWIS STREET DROP OFF AND LOAD TURN LEFT INTO
  VOORTREKKER STREET DROP OFF AND LOAD TURN RIGHT INTO BEACONSFIELD AVENUE DROP OFF AND
  LOAD PROCEED TO VEREENIGING TAXIDO JUNCTION TAXI RANK DROP OFF AND LOAD RETURN BACK BY
  TURNING LEFT INTO UNION STREET TURN RIGHT INTO LEWIS STREET AND BACK THE SAME ROUTE TO
  POWERVILLE TONY TAKE AWAYS TEMPORARY ALLOCATED TAXI RANKH
- 7.1.1.9. VEREENIGING TAXIDO JUCTION TAXI RANK (Origin), THREE RIVERS SQUARE TAXI RANK (Destination) GPSDMSVVTA1309(1001I31001I000050961)FROM VEREENIGING TAXIDO JUNCTION TAXI RANK PLATFORM 45 &
  46 LOAD TURN LEFT INTO UNION STREET TURN LEFT INTO VICTORIA STREET TURN LEFT INTO MARIO

MILANI STREET DROP OFF AND LOAD PROCEED AND JOIN GENERAL HERTZOG STREET DROP OFF AND LOAD CORNER NILE & G.HERTZOG DROP OFF AND LOAD PROCEED TURN RIGHT INTO MARIBOU ROAD DROP OFF AND LOAD JOIN VILLIERS ROAD DROP OFF AND LOAD PROCEED AND TURN RIGHT INTO HEIDELBERG ROAD R54 ALONG THE ROUTE DROP OFF AND LOAD AT THE FOLLOWING FARMS: VELDENVLEI DROP OFF AND LOAD, GROENDENNE DROP OFF AND LOAD KOLFONTEIN DROP OFF AND LOAD RABERSDAL & GOEIEHOEK FARM DROP OFF AND LOAD, BLOEMENDAL DROP OFF AND LOAD, RUSOORD KRUGER DROP OFF AND LOAD & BALTON DROP OFF AND LOAD AND RETURN BACK THE SAME ROUTE TO THREE RIVERS SQUARE TAXI RANK DROP OFF AND LOAD BACK TO VEREENIGING TAXIDO JUNCTION TAXI RANK PLATFORM 45 & 46.

- 7.1.1.1 SHARPVILLE (VUKA TAXI RANK) (Origin), RESIDENSIA TEMPORARY ALLOCATED TAXI RANK (Destination) GPEMMSVVTA1313(1001101001HT00051496)FROM SHARPEVILLE VUKA TAXI RANK LOAD TURN LEFT INTO DUBULA DRIVE DROP OFF AND LOAD JOIN SEEISO STREET ALONG THE ROUTE DROP OFF AND LOAD TURN LEFT INTO RAMOKHOASE STREET JOIN GOVAN MBEKI ROAD DROP OFF AND LOAD TURN RIGHT INTO ANDRIES POTGIETER STREET TURN LEFT INTO R28 PROCEED AND TURN RIGHT INTO FRIKKIE MEYER BLVD. EXTENSION JOIN MOSHOESHOE STREET DROP OFF AND LOAD ALONG THE ROUTE TURN LEFT INTO ZONE 14 SHOPPING COMPLEX ALONG THE ROUTE DROP OFF AND LOAD TURN RIGHT AND TURN LEFT INTO ZONE 13 PROCEED STRAIGHT AND TURN RIGHT INTO LEROTHODI STREET PROCEED AND TURN LEFT INTO MOSHOESHOE ROAD PROCEED AND TURN RIGHT INTO WESSELS MOTA STREET PROCEED STRAIGHT AND TURN LEFT INTO VILAKAZI STREET ALONG THE ROUTE DROP OFF AND LOAD AND TURN RIGHT INTO VAN DER MERWE STREET PROCEED AND TURN LEFT INTO SEBE STREET INTO RESIDENSIA TEMPORARY ALLOCATED TAXI RANK AND BACK THE SAME ROUTE TO SHARPEVILLE VUKA TAXI RANK.
- 7.1.1.1 SHARPVILLE (VUKA TAXI RANK) (Origin), RESIDENSIA TEMPORARY ALLOCATED TAXI RANK (Destination) GPEMMSVVTA1313A1(1001l01001HT00051497)FROM SHARPEVILLE VUKA TAXI RANK LOAD TURN LEFT INTO DUBULA DRIVE DROP OFF AND LOAD JOIN SEEISO STREET ALONG THE ROUTE DROP OFF AND LOAD TURN LEFT INTO RAMOKHOASE STREET JOIN GOVAN MBEKI ROAD DROP OFF AND LOAD TURN RIGHT INTO ANDRIES POTGIETER STREET TURN LEFT INTO R28 PROCEED AND TURN RIGHT INTO FRIKKIE MEYER BLVD. EXTENSION JOIN MOSHOESHOE STREET DROP OFF AND LOAD ALONG THE ROAD TURN RIGHT INTO ADAMS ROAD ALONG THE ROUTE DROP OFF AND LOAD TURN RIGHT INTO UNION ROAD DROP OFF AND LOAD UNTIL TO RESIDENSIA TEMPORARY ALLOCATED TAXI RANK AND BACK THE SAME ROUTE TO SHARPEVILLE VUKA TAXI RANK
- 7.1.1.1 VEREENING TAXIDO JUNCTION TAXI RANK (PLATFORM 47, 48 & 49) (Origin), THREE RIVERS SQUARE TAXI RANK (Destination) GPSDMSVVTA1310(1001I21001IQ00051501)FROM VEREENIGING TAXIDO JUNCTION TAXI RANK PLATFORM 45 & 46 LOAD TURN LEFT INTO UNION STREET TURN LEFT INTO VICTORIA STREET TURN LEFT INTO MARIO MILANI STREET DROP OFF AND LOAD PROCEED AND JOIN GENERAL HERTZOG STREET DROP OFF AND LOAD CORNER NILE & G.HERTZOG DROP OFF AND LOAD PROCEED TURN RIGHT INTO MARIBOU ROAD DROP OFF AND LOAD JOIN VILLIERS ROAD DROP OFF AND LOAD AT UITVLUGT PROCEED JOIN BALFOUR ROAD DROP OFF AND LOAD PROCEED TO BLESBOK SPRUIT DROP OFF AND LOAD, VLAKFONTEIN DROP OFF AND LOAD, PANVLEI DROP OFF AND LOAD & HARTEBEESFONTEIN DROP OFF AND LOAD RETURN BACK THE SAME ROUTE TO THREE RIVERS SQUARE TAXI RANK DROP OFF AND LOAD BACK TO VEREENIGING TAXIDO JUNCTION TAXI RANK PLATFORM 45 & 46.
- 7.1.1.1 VEREENIGING TAXIDO JUCTION TAXI RANK (Origin), THREE RIVERS SQUARE TAXI RANK (Destination) GPSDMSVVTA1311(1001I31001IQ00051503)FROM VEREENIGING TAXIDO JUNCTION TAXI RANK PLATFORM 45 &
  46 LOAD TURN LEFT INTO UNION STREET TURN LEFT INTO VICTORIA STREET TURN LEFT INTO MARIO MILANI
  STREET DROP OFF AND LOAD PROCEED AND JOIN GENERAL HERTZOG STREET DROP OFF AND LOAD
  CORNER NILE & G.HERTZOG DROP OFF AND LOAD PROCEED TURN RIGHT INTO MARIBOU ROAD DROP OFF
  AND LOAD JOIN VILLIERS ROAD DROP OFF AND LOAD PROCEED AND TURN RIGHT INTO HEIDELBERG ROAD
  R54 ALONG THE ROUTE DROP OFF AND LOAD AT THE FOLLOWING FARMS: VELDENVLEI DROP OFF AND
  LOAD, GROENDENNE DROP OFF AND LOAD KOLFONTEIN DROP OFF AND LOAD RABERSDAL & GOEIEHOEK
  FARM DROP OFF AND LOAD, BLOEMENDAL DROP OFF AND LOAD, RUSOORD KRUGER DROP OFF AND LOAD
  & BALTON DROP OFF AND LOAD AND RETURN BACK THE SAME ROUTE TO THREE RIVERS SQUARE TAXI
  RANK DROP OFF AND LOAD BACK TO VEREENIGING TAXIDO JUNCTION TAXI RANK PLATFORM 45 & 46.
- 7.1.1.1 Tshepiso Taxi Rank (Tshepiso) (Origin), POWERVILLE TONY TAKE AWAYS TEMPORARY ALLOCATED TAXI RANK (Destination) GPSDMSVVTA1316(10001010011700051506)FROM TSHEPISO TEMPORARY ALLOCATED TAXI RANK LOAD TURN RIGHT INTO GORVEN MBEKI ROAD ALONG THE ROUTE DROP OFF AND LOAD TURN LEFT INTO MAREKA STREET ALONG THE ROUTE DROP OFF AND LOAD TURN RIGHT INTO BOY LOUW ROAD AT CORNER LAGER STREET AND BOY LOUW ROAD DROP OFF AND LOAD TURN LEFT INTO LAGER STREET TURN LEFT INTO COLENSO STREET DROP OFF AND LOAD TURN LEFT INTO KELVIN STREET DROP OFF AND LOAD TURN RIGHT INTO ROSHERVILLE STREET DROP OFF AND LOAD UP TO POWERVILLE TONY TAKE AWAYS TEMPORARY ALLOCATED TAXI RANK DROP-OFF AND LOAD AND RETURN BACK THE SAME ROUTE TO TSHEPISO TEMPORARY ALLOCATED TAXI RANK.

- 7.1.1.1 Tshepiso Taxi Rank (Tshepiso) (Origin), VEREENIGING TAXIDO JUCTION TAXI RANK (Destination) GPSDMSVVTA1314(10001O1001I300051507)FROM TSHEPISO TEMPORARY ALLOCATED TAXI RANK LOAD TURN
  RIGHT INTO GORVEN MBEKI ROAD ALONG THE ROUTE DROP OFF AND LOAD TURN LEFT INTO MAREKA
  STREET ALONG THE ROUTE DROP OFF AND LOAD TURN RIGHT INTO BOY LOUW ROAD AT CORNER LAGER
  STREET AND BOY LOUW ROAD DROP OFF AND LOAD JOIN BEACONSFIELD AVENUE AT CORNER
  BEACONSFIELD AVENUE & VAN RIEBEECK DROP OFF AND LOAD ALONG BEACONSFIELD AVENUE DROP OFF
  AND LOAD AT CORNER BOTHA STREET & BEACONSFIELD DROP OFF AND LOAD LESLEY AVENUE &
  BEACONSFIELD DROP OFF AND LOAD VOORTREKKER STREET & BEACONSFIELD DROP OFF AND LOAD
  PROCEED TO TAXIDO JUNCTION TAXI RANK DROP OFF AND LOAD AND RETURN BACK BY TURNING RIGHT
  INTO SENATOR MARKS AVENUE TURN RIGHT INTO BOTHA STREET TURN LEFT INTO BEACONSFIELD AVENUE
  RETURN BACK THE SAME ROUTE TO TSHEPISO TEMPORARY ALLOCATED TAXI RANK.
- 7.1.1.1 Tshepiso Taxi Rank (Tshepiso) (Origin), VANDERBIJLPARK CIVIC CENTRE TAXI RANK (Destination) GPSDMSVVTA1315(10001010011T00051508)FROM TSHEPISO TEMPORARY ALLOCATED TAXI RANK LOAD TURN LEFT INTO GORVEN MBEKI ROAD ALONG THE ROUTE DROP OFF AND LOAD TURN RIGHT INTO ANDRIES POTGIETER STREET ALONG THE ROUTE DROP OFF AND LOAD TURN RIGHT INTO BOY LOUW STREET PROCEED TURN LEFT INTO MAREKA STREET ALONG THE ROUTE DROP OFF AND LOAD TURN LEFT INTO ANDRIES POTGIETER STREET TURN RIGHT INTO COLONEL GORDON STREET TURN LEFT INTO VAAL UNIVERSITY OF TECHNOLOGY TAXI RANK DROP-OFF AND LOAD TURN RIGHT INTO COLONEL GORDON STREET TURN LEFT INTO ANDRIES POTGIETER STREET TURN LEFT INTO PLAYFAIR BLVD / EDISON BLVD DROP OFF AND LOAD TURN RIGHT INTO LIVINGSTONE BLVD DROP OFF AND LOAD TURN LEFT INTO HANS STRIJDOM STREET DROP-OFF AND LOAD AT VANDERBIJLPARK CIVIC CENTRE TAXI RANK TURN LEFT INTO GENERAL SMUTS STREET PROCEED TO PLAYFAIR BLVD/EDISON BLVD AND BACK THE SAME ROUTE TO TSHEPISO TEMPORARY ALLOCATED TAXI RANK.
- 7.1.1.1 Tshepiso Taxi Rank (Tshepiso) (Origin), VEREENIGING TAXIDO JUCTION TAXI RANK (Destination) GPSDMSVVTA1314A1(10001010011300051509)FROM TSHEPISO TEMPORARY ALLOCATED TAXI RANK LOAD TURN LEFT INTO GORVEN MBEKI ROAD ALONG THE ROUTE DROP OFF AND LOAD TURN RIGHT INTO ANDRIES POTGIETER STREET ALONG THE ROUTE DROP OFF AND LOAD JOIN GAVENDISH STREET DROP OFF AND LOAD TURN RIGHT INTO BOY LOUW ROAD AT CORNER LAGER STREET AND BOY LOUW ROAD DROP OFF AND LOAD JOIN BEACONSFIELD AVENUE AT CORNER BEACONSFIELD AVENUE & VAN RIEBEECK DROP OFF AND LOAD ALONG BEACONSFIELD AVENUE DROP OFF AND LOAD AT CORNER BOTHA STREET & BEACONSFIELD DROP OFF AND LOAD PROP OFF AND LOAD VOORTREKKER STREET & BEACONSFIELD DROP OFF AND LOAD PROCEED TO TAXIDO JUNCTION TAXI RANK DROP OFF AND LOAD AND RETURN BACK BY TURNING RIGHT INTO SENATOR MARKS AVENUE TURN RIGHT INTO BOTHA STREET TURN LEFT INTO BEACONSFIELD AVENUE RETURN BACK THE SAME ROUTE TO TSHEPISO TEMPORARY ALLOCATED TAXI RANK.
- 7.1.1.1 Tshepiso Taxi Rank (Tshepiso) (Origin), POWERVILLE TONY TAKE AWAYS TEMPORARY ALLOCATED TAXI RANK (Destination) GPSDMSVVTA1316A1(10001O1001I700051510)FROM TSHEPISO TEMPORARY ALLOCATED TAXI RANK LOAD TURN LEFT INTO GORVEN MBEKI ROAD ALONG THE ROUTE DROP OFF AND LOAD TURN RIGHT INTO ANDRIES POTGIETER STREET ALONG THE ROUTE DROP OFF AND LOAD JOIN GAVENDISH STREET DROP OFF AND LOAD TURN RIGHT INTO BOY LOUW ROAD AT CORNER LAGER STREET AND BOY LOUW ROAD DROP OFF TURN RIGHT INTO LAGER STREET TURN LEFT INTO COLENSO STREET DROP OFF AND LOAD TURN LEFT INTO KELVIN STREET DROP OFF AND LOAD TURN RIGHT INTO ROSHERVILLE STREET DROP OFF AND LOAD UP TO POWERVILLE TONY TAKE AWAYS TEMPORARY ALLOCATED TAXI RANK DROP-OFF AND LOAD AND RETURN BACK THE SAME ROUTE TO TSHEPISO TEMPORARY ALLOCATED TAXI RANK.
- 7.1.1.1 SHARPVILLE (VUKA TAXI RANK) (Origin), STEEL (Steelpark) (Destination) GPSDMSVVTA1303(1001l01001l000050944)FROM SHARPEVILLE VUKA TAXI RANK LOAD TURN LEFT INTO
  DUBULA DRIVE JOIN SEEISO STREET ALONG THE ROUTE DROP OFF AND LOAD JOIN LAGER STREET TURN
  RIGHT INTO BOY-LOUW ROAD AT GENERAL SMUTS HIGH SCHOOL DROP OFF AND LOAD TURN LEFT INTO
  VAN RIEBEECK ALONG THE ROUTE DROP OFF AND LOAD TURN RIGHT AT GENERAL SMUTS STREET ALONG
  THE ROUTE DROP OFF AND LOAD CROSS R82 JOHANNESBURG ROAD AND JOIN SCHONLAND STREET DROP
  OFF AND LOAD PROCEED DROP OFF AND LOAD ALONG THE ROUTE TURN LEFT INTO FARRADAY STREET
  DROP OFF AND LOAD TURN RIGHT INTO R82 JOHANNESBURG ROAD AND TURN RIGHT INTO LEEUWENHOEK
  AND TURN LEFT INTO BESSEMER STREET ALONG THE ROUTE DROP OFF AND LOAD RETURN BACK THE
  SAME ROUTE TO R82 JOHANNESBURG ROAD TURN RIGHT PROCEED STRAIGHT TURN RIGHT INTO HOUTKOP
  WEG ALONG THE ROUTE DROP OFF AND LOAD AND TURN RIGHT INTO STEEL ROAD ALONG THE ROUTE
  DROP OFF AND LOAD UP UNTIL USCOR TEMPORARY ALLOCATED TAXI RANK RETURN BACK THE SAME
  ROUTE SHARPEVILLE VUKA TAXI RANK.
- 7.1.1.2 SHARPVILLE (VUKA TAXI RANK) (Origin), Arcon Park Taxi Rank (Arcon Park (Lee & Arum) (3) 14h00) (Destination) GPSDMSVVTA1302A(1001I010002H00050943)FROM SHARPEVILLE VUKA TAXI RANK LOAD TURN LEFT INTO
  DUBULA DRIVE JOIN SEEISO STREET ALONG THE ROUTE DROP OFF AND LOAD JOIN LAGER STREET TURN
  RIGHT INTO BOY-LOUW ROAD AT GENERAL SMUTS HIGH SCHOOL DROP OFF AND LOAD TURN LEFT INTO
  VAN RIEBEECK ALONG THE ROUTE DROP OFF AND LOAD TURN LEFT INTO GENERAL SMUTS ROAD ALONG
  THE ROUTE DROP OFF AND LOAD TURN LEFT INTO EISENHOWER STREET DROP OFF AND LOAD U-TURN

JOIN SPRINGBOK STREET INTO SENATOR ROOD AVENUE DROP OFF AND JOIN CASSIONO STREET AT KOPANONG HOSPITAL DROP OFF AND LOAD PROCEED AND TURN RIGHT INTO LEEUKUIL CROSS R82 JOHANNESBURG ROAD AND JOIN RING ROAD TURN LEFT INTO ARCON PARK CHERCKERS TEMPORARY ALLOCATED TAXI RANK DROP OFF PROCEED TO LEE AVENUE DROP OFF AND LOAD RIGHT INTO ZEA ROAD AND PROCEED TO DAVE NURSE DROP OFF AND LOAD TURN LEFT TO HERBY TAILOR STREET TURN LEFT INTO BENNIE OSLER BACK TO CHERCKERS TEMPORARY ALLOCATED TAXI RANK LOAD AND RETURN BACK THE SAME ROUTE TO SHARPEVILLE VUKA TAXI RANK.

- 7.1.1.2 SHARPVILLE (VUKA TAXI RANK) (Origin), Arcon Park Taxi Rank (Arcon Park (Lee & Arum) (3) 14h00) (Destination) GPSDMSVVTA1302(1001l010002H00050942)FROM SHARPEVILLE VUKA TAXI RANK LOAD TURN LEFT INTO DUBULA DRIVE JOIN SEEISO STREET ALONG THE ROUTE DROP OFF AND LOAD JOIN LAGER STREET TURN RIGHT INTO BOY-LOUW ROAD TURN LEFT INTO R59 PROCEED TO OFF-RAMP ON TO VAN RIEBEECK ROAD TURN RIGHT INTO VAN RIEBEECK STREET PROCEED AND JOIN LEEUKUIL TURN LEFT INTO CASSINO STREET DROP OFF AND LOAD AT KOPANONG HOSPITAL U-TURN AND RETURN BACK TO LEEUKUIL CROSS R82 JOHANNESBURG ROAD AND JOIN RING ROAD TURN LEFT INTO ARCON PARK CHERCKERS TEMPORARY ALLOCATED TAXI RANK DROP OFF AND LOAD AND RETURN BACK THE SAME ROUTE TO SHARPEVILLE VUKA TAXI RANK.
- 7.1.1.2 SHARPVILLE (VUKA TAXI RANK) (Origin), VANDERBIJLPARK CIVIC CENTRE TAXI RANK (Destination) GPSDMSVVTA1301A(1001I01001IT00050941)FROM SHARPEVILLE (VUKA TAXI RANK) LOAD TURN RIGHT INTO DUBULA DRIVE DROP OFF AND LOAD TURN LEFT INTO NHLAPO STREET DROP OFF AND LOAD TURN RIGHT INTO ZWANE STREET DROP OFF AND LOAD TURN LEFT INTO HULWANA STREET ALONG THE ROUTE DROP OFF AND LOAD TURN RIGHT INTO MAREKA STREET DROP OFF AND LOAD TURN RIGHT INTO RAMOKHOASE STREET ALONG THE ROUTE DROP OFF AND LOAD TURN LEFT INTO DUBULA DRIVE DROP OFF AND LOAD TURN RIGHT INTO ASCOT ROAD DROP OFF AND LOAD AT PICK 'N PAY PROCEED TO ASCOT ROAD TURN RIGHT INTO HENDRIK VAN ECK DROP OFF AND LOAD AT NORTH WEST UNIVERSITY VAAL CAMPUS PROCEED ON HENDRIK VAN ECK BLVD. TURN RIGHT INTO FRIKKIE MEYER BLVD DROP OFF AND LOAD TURN RIGHT INTO BARRAGE ROAD (R42) TURN LEFT INTO FRIKKIE MEYER BLVD DROP OFF AND LOAD TURN RIGHT INTO BARRAGE ROAD (R42) TURN LEFT INTO FRIKKIE MEYER BLVD DROP OFF AND LOAD TURN RIGHT INTO JAN VAN RIEBEECK BLVD. TURN LEFT INTO D.F. MALAN STREET DROP OFF AND LOAD TURN RIGHT INTO KLASIE HAVENGA STREET TURN RIGHT INTO HANS STRIJDOM STREET DROP-OFF AND LOAD AT VANDERBIJLPARK CIVIC CENTRE TAXI RANK AND RETURN BACK THE SAME ROUTE TO SHARPEVILLE VUKA TAXI RANK.
- 7.1.1.2 SHARPVILLE (VUKA TAXI RANK) (Origin), VANDERBIJLPARK CIVIC CENTRE TAXI RANK (Destination) GPSDMSVVTA1301(10011010011T00050940)FROM SHARPEVILLE (VUKA TAXI RANK) LOAD TURN RIGHT INTO DUBULA DRIVE DROP OFF AND LOAD TURN LEFT INTO NHLAPO STREET DROP OFF AND LOAD TURN RIGHT INTO ZWANE STREET DROP OFF AND LOAD TURN LEFT INTO HULWANA STREET ALONG THE ROUTE DROP OFF AND LOAD TURN RIGHT INTO MAREKA STREET DROP OFF AND LOAD TURN RIGHT INTO RAMOKHOASE STREET ALONG THE ROUTE DROP OFF AND LOAD TURN RIGHT INTO DUBULA DRIVE DROP OFF AND LOAD TURN RIGHT INTO ASCOT ROAD DROP OFF AND LOAD TURN RIGHT INTO BARRAGE ROAD (R42) DROP OFF AND LOAD TURN LEFT INTO ANDRIES POTGIETER STREET TURN RIGHT INTO COLONEL GORDON STREET TURN LEFT INTO VAAL UNIVERSITY OF TECHNOLOGY TAXI RANK DROP-OFF AND LOAD TURN RIGHT INTO COLONEL GORDON STREET TURN LEFT INTO ANDRIES POTGIETER STREET TURN LEFT INTO PLAYFAIR BLVD / EDISON BLVD DROP OFF AND LOAD TURN RIGHT INTO LIVINGSTONE BLVD DROP OFF AND LOAD TURN LEFT INTO HANS STRIJDOM STREET DROP-OFF AND LOAD AT VANDERBIJLPARK CIVIC CENTRE TAXI RANK TURN LEFT INTO GENERAL SMUTS STREET PROCEED TO PLAYFAIR BLVD/EDISON BLVD AND BACK THE SAME ROUTE TO SHARPEVILLE VUKA TAXI RANK.
- 7.1.1.2 SHARPVILLE (VUKA TAXI RANK) (Origin), BOPHELONG SUPERMAKERT TEMPORARY ALLOCATED TAXI RANK (Destination) GPSDMSVVTA1312(1001I01001J000051495)FROM SHARPEVILLE VUKA TAXI RANK LOAD TURN LEFT INTO DUBULA DRIVE ALONG THE ROUTE DROP OFF AND LOAD JOIN SEEISO ALONG THE ROUTE DROP OFF AND LOAD TURN LEFT INTO RAMOKHOASE JOIN GORVEN MBEKI DRIVE ALONG THE ROUTE DROP OFF AND LOAD TURN LEFT INTO ANDRIES POTGIETER STREET AND TURN RIGHT INTO DELFOS STREET PROCEED STRAIGHT ALONG THE ROUTE DROP OFF AND LOAD TURN LEFT INTO NELSON MANDELA DRIVE TURN LEFT INTO CURRIE STREET INTO BOPHELONG SUPERMARKET TEMPORARY ALLOCATED TAXI RANK DROP OFF AND LOAD RETURN AND RETURN BACK THE SAME ROUTE TO SHARPEVILLE VUKA TAXI RANK.
- 7.1.1.2 SHARPVILLE (VUKA TAXI RANK) (Origin), RESIDENSIA TEMPORARY ALLOCATED TAXI RANK (Destination) GPEMMSVVTA1313A2(1001I01001HT00051494)FROM SHARPEVILLE (VUKA TAXI RANK) LOAD TURN LEFT INTO
  DUBULA DRIVE DROP OFF AND LOAD JOIN SEEISO STREET ALONG THE ROUTE DROP OFF AND LOAD TURN
  LEFT INTO RAMOKHOASE STREET JOIN GOVAN MBEKI ROAD DROP OFF AND LOAD TURN RIGHT INTO
  ANDRIES POTGIETER STREET TURN LEFT INTO R28 PROCEED AND TURN RIGHT INTO FRIKKIE MEYER BLVD.
  EXTENSION JOIN MOSHOESHOE STREET DROP OFF AND LOAD ALONG THE ROUTE TURN RIGHT INTO

HOUTKOP ROAD AND LEFT INTO LEBOHANG MAHATA STREET ALONG THE ROUTE AT THE FOLLOWING POINTS KWAGGASTROOM STATION DROP OFF AND LOAD, EATONSIDE STATION DROP OFF AND LOAD AND JOIN EASTERN BYPASS AT RESIDENSIA STATION DROP OFF AND LOAD ANS JOIN SEBE STREET INTO RESIDENSIA TEMPORARY ALLOCATED TAXI RANK AND BACK THE SAME ROUTE TO SHARPEVILLE VUKA TAXI RANK

1) AOGPGP0118004 2) MP MOFOKENG 6706285239089

3) 11 QWAQWA STREET, SEBOKENG, VANDERBAIJLPARK, 1911 MORNING STAR TAXI ASSOCIATION

4) LGPGP0169220 Amendment of Route

5) 1 x 15 (Seating)

6)

Gazette Number: GPGWR169 (16 Oct 2015)

- 7.1.) Proposed List of Routes
- 7.1.1.) Minibus taxi-type service
- 7.1.1.1. WESTONARIA MAIN TAXI RANK (DAVIES STREET) (Origin), Maseru Bridge Taxi Rank (Ladybrand) (Destination) GPSDMMSTA1014(1000VO7000VD10153402)FROM WESTONARIA ENGEN GARAGE TEMPORARY ALLOCATED TAXI RANK LOAD, PROCEED INTO DA GAMA STREET, TURN LEFT INTO HARLEM STREET, TURN RIHGT INTO VAN RIEBEECK STREET, TURN LEFT INTO NEPTUNUS STREET, TURN RIGHT INTO R28, TURN RIHGT INTO N12, PROCEED STRAIHGT INTO R500, TURN RIHGT INTO BREE STREET AT PARYS, PROCEED AND JOIN R59 TO TO VREEDEFORD AND JOIN VOORTREKER STREET, PROCEED AND JOIN R721 TO KROONSTART, TURN LEFT INTO N1, OFF RAMP FROM N1 INTO R76 TO STEYNSRUS, PROCEED STRAIHGT AND TURN RIHGT INTO R720, PROCEED AND TURN LEFT INTO R708, PROCEED STRAIHGT AND TURN LEFT IN TO N5, JOIN VOORTREKER STREET IN SENEKAL OFF LOAD, TURN BACK TO N5, PROCEED AND TURN LEFT INTO R707, PROCEED STRAIHGT UNTIL MARQUARD DROP OFF, PROCEED AND TURN LEFT INTO R708 TO CLOCOLAN AND TURN RIHGT INTO ERRSTE STRAAT SUID AND PROCEED UNTIL SHELL GARAGE DROP OFF, TURN LEFT TO EESTE STRAAT SUID, TURN RIHGT INTO R708, TURN RIHGT INTO R26, PROCEED STRAIHGT TO LADYBRAND AND TURN RIHGT TO JOUBERT STREET, TURN LEFT INTO PIET RETIEF STREET DROP OFF, PROCEED STRAIHGT INTO R26, PROCEED AND TURN LEFT INTO N8, PROCEED STRAIHGT INTO LADYBRAND RSA BORDER TAXI DROP OFF AND LOAD RETURN BACK THE SAME ROUTE TO WESTONAREA TAXI RANK.
- 7.1.1.2. VEREENIGING MAIN TAXI RANK (Origin), Maseru Bridge Taxi Rank(Ladybrand) (Destination) GPSDMMSTA1010(1001GD7000VD10153252)FROM CARLETONVILLE TAXI RANK LOAD, TURN RIGHT INTO ONYX
  DRIVE, TURN RIGHT INTO ANNAN ROAD, PROCEED INTO R500 TURN RIHGT INTO BREE STREET AT PARYS,
  PROCEED AND JOIN R59 TO VREEDEFORD AND JOIN VOORTREKER STREET, PROCEED AND JOIN R721 TO
  KROONSTAD, TURN LEFT INTO N1, OFF RAMP FROM N1 INTO R76 TO STEYNSRUS, PROCEED STRAIHGT AND
  TURN RIGHT INTO R720, PROCEED AND TURN LEFT INTO R708, PROCEED STRAIHGT AND TURN LEFT IN TO
  N5, JOIN VOORTREKER STREET IN SENEKAL OFF LOAD, TURN BACK TO N5, PROCEED AND TURN LEFT INTO
  R707, PROCEED STRAIGHT UNTIL MARQUARD DROP OFF, PROCEED AND TURN LEFT INTO R708 TO
  CLOCOLAN AND TURN RIGHT INTO EERSTE STRAAT SUID AND PROCEED UNTIL SHELL GARAGE DROP OFF,
  TURN LEFT TO EESTE STRAAT SUID, TURN RIGHT INTO R708, TURN RIHGT INTO R26, PROCEED STRAIGHT TO
  MASERU RSA BORDER AND TURN RIGHT TO JOUBERT STREET, TURN LEFT INTO PIET RETIEF STREET DROP
  OFF, PROCEED STRAIHGT INTO R26, PROCEED AND TURN LEFT INTO N8, PROCEED STRAIHGT INTO MASERU
  RSA BORDER TAXI DROP OFF AND LOAD RETURN BACK THE SAME ROUTE TO CARLTONVILLE TAXI RANK.
- 7.1.1.3. VEREENIGING TAXIDO JUCTION TAXI RANK (Origin), Bethlehem (Bethlehem) (Destination) GPSDMMSTA1002(1001137203BZ10051532)FROM VEREENIGING TAXIDO JUNTION TAXI RANK LOAD, PROCEED
  STRAIGHT INTO STANLEY STREET, TURN LEFT INTO UNION STREET, LEFT INTO VICTORIA STREET,PROCEED
  STRAIGHT AND JOIN R82,PROCEED STRAIGHT INTO FOURWAY STOP,TURN LEFT INTO R57,PROCEED
  STRAIGHT AND TURN LEFT INTO LANGMAK STREET,PROCEED STRAIGHT AND JOIN R57,TURN RIGHT INTO
  R26,PROCEED STRAIGHT AND TURN RIGHT INTO KERK STREET,TURN RIGHT INTO COMMISIONER
  STREET,PROCEED STRAIGHT INTO BETHLEHEM TAXI RANK DROP OFF AND LOAD,
  RETURN ROUTE:FROM BETHLEHEM TAXI RANK PROCEED STRAIGHT INTO COMMISIONER STREET,
  PROCEED STRAIGHT INTO N5,OFF RAMP INTO KESTEL AND LEFT JOIN R57, TURN RIGHT INTO B.P.GARAGE
  DROP OFF, PROCEED STRAIGHT AND TURN RIGHT INTO MAMPOI STREET DROP OFF AND LOAD, TURN LEFT
  INTO SETSING TAXI RANK DROP AND LOAD.

# ALTERNATIVE RETURN ROUTE:

FROM BETHLEHEM TAXI RANK PROCEED STRAIGHT INTO COMMISIONER STREET, PROCEED STRAIGHT INTO N5, OFF RAMP INTO KESTEL AND LEFT JOIN R57, PROCEED STRAIGHTAN TURN LEFT INTO BURGURS STREET, TURN LEFT INTO NEWTON STREET, TURN LEFT INTO ZAMDELA TAXI RANK DROP OFF, RETURN BACK UNTIL 57, TURN LEFT INTO R57, PROCEED STRAIGHT AND TURN LEFT INTO R82, PROCEED STRAIGHT AND JOIN VICTORIA STREET, TURN RIGHT INTO UNION STREET, TURN RIGHT INTO STANLEY STREET. INTO TURN RIGHT INTO B.P.GARAGE DROP OFF, PROCEED STRAIGHT AND TURN RIGHT INTO MAMPOI STREET DROP OFF AND LOAD, TURN LEFT INTO SETSING TAXI RANK DROP AND LOAD.

SECOND ALTERNATIVE RETURN ROUTE:

FROM BETHLEHEM TAXI RANK PROCEED STRAIGHT INTO COMMISIONER STREET, PROCEED STRAIGHT INTO N5, OFF RAMP INTO KESTEL AND LEFT JOIN R57, PROCEED STRAIGHTAN TURN LEFT INTO BURGURS STREET, TURN LEFT INTO NEWTON STREET, TURN LEFT INTO ZAMDELA TAXI RANK DROP OFF, RETURN BACK UNTIL 57, TURN LEFT INTO R57, TURN LEFT INTO VEREEINIGING OFF RAMP, PROCEED STRAIGHT AND TURN RIGHT INTO R59, PROCEED STRAIGHT AND OFF RAMP INTO VOORTREKKER STREET, TURN RIGHT INTO LEWIS STREET, PROCEED STRAIGHT INTO UNION STREET, TURN RIGHT INTO STANLEY STREET.

- 7.1.1.4. VEREENIGING TAXIDO JUCTION TAXI RANK (Origin), Setsing Taxi Rank cnr. Mampoi and Motebang Streets(Phuthaditjhaba) (Destination) GPSDMMSTA1001A(1001I37000X010051533)FROM VEREENIGING TAXIDO JUNTION TAXI RANK LOAD, PROCEED STRAIGHT INTO STANLEY STREET, TURN LEFT INTO UNION STREET, LEFT INTO VICTORIA STREET,PROCEED STRAIGHT AND JOIN R82,PROCEED STRAIGHT INTO FOURWAY STOP, TURN LEFT INTO R57,PROCEED STRAIGHT AND TURN LEFT INTO LANGMAK STREET,PROCEED STRAIGHT AND JOIN R57,TURN RIGHT INTO R26,PROCEED STRAIGHT AND TURN RIGHT INTO KERK STREET,TURN RIGHT INTO COMMISIONER STREET,PROCEED STRAIGHT INTO BETHLEHEM TAXI RANK DROP OFF,TURN LEFT INTO COMMISIONER STREET,PROCEED STRAIGHT INTO R26,PROCEED STRAIGHT INTO N5,OFF RAMP INTO KESTEL STREET,TURN RIGHT INTO R57, PROCEED STRAIGHT AND TURN RGHT INTO MAMPOI STREET,PROCEED STRAIGHT AND TURN RGHT INTO MAMPOI STREET,PROCEED STRAIGHT AND TURN LEFT INTO SETSING TAXI RANK AND RETURN BACK SAME ROUTE LOADING AT BETHLEHEM TAXI RANK,AND BACK TO VEREEINGING TAXIDO JUNCTION TAXI RANK.
- 7.1.1.5. VEREENIGING TAXIDO JUCTION TAXI RANK (Origin), Setsing Taxi Rank cnr. Mampoi and Motebang Streets(Phuthaditjhaba) (Destination) GPSDMMSTA1001(1001I37000X010051534)FROM VEREENIGING TAXIDO JUNTION TAXI RANK LOAD, PROCEED STRAIGHT INTO STANLEY STREET, TURN LEFT INTO UNION STREET, LEFT INTO VICTORIA STREET, PROCEED STRAIGHT AND JOIN R82,PROCEED STRAIGHT INTO FOURWAY STOP,TURN LEFT INTO R57,PROCEED STRAIGHT AND TURN LEFT INTO LANGMAK STREET,PROCEED STRAIGHT AND JOIN R57,TURN RIGHT INTO MAMAFUBEDU TAXI RANK IN PETRUS STEYN DROP OFF AND LOAD, RETURN BACK TO R57, PROCEED TO REITS DROP OFF,PROCEED STRAIGHT INTO VOORTREKKER STREET,PROCEED STRAIGHT INTO R57, PROCEED STRAIGHT AND PASS AFRICAN SKOP, PROCEED STRAIGHT AND TURN RIGHT INTO KERSTEL B.P. GARAGE DROP OFF, RETURN BACK TO R57, PROCEED STRAIGHT TURN RIGHT INTO MAMPOI STREET,PROCEED STRAIGHT AND TURN LEFT INTO SETSING TAXI RANK DROP OFF AND LOAD AND RETURN BACK THE SAME ROUTE.
- 7.1.1.6. VEREENIGING TAXIDO JUCTION TAXI RANK (Origin), Maseru Bridge Taxi Rank(Ladybrand) (Destination) GPSDMMSTA1012(1001137000VD10051530)FROM VEREENIGING TAXIDO JUNTION TAXI RANK LOAD, PROCEED STRAIGHT INTO STANLEY STREET, TURN LEFT INTO UNION STREET, LEFT INTO VICTORIA STREET,PROCEED STRAIGHT AND JOIN R82,PROCEED STRAIGHT INTO FOURWAY STOP,TURN LEFT INTO R57,PROCEED STRAIGHT AND TURN LEFT INTO LANGMAK STREET,PROCEED STRAIGHT AND JOIN R57,TURN RIGHT INTO R707,TURN RIGHT INTO LERATSOANA TAXI RANK DROP OFF AND LOAD ,PROCEED STRAIGHT AND TURN RIGHT INTO R707,TURN RIGHT INTO N5,PROCEED STRAIGHT INTO VOORTREKKER STREET,TURN LEFT INTO R707,PROCEED STRAIGHT AND TURN LEFT INTO R708,TURN RIGHT INTO EERSTE STRAAT SUID,PROCEED STRAIGHT AND TURN RIGHT INTO SHELL GARAGE DROP OFF,TURN LEFT INTO EERSTE STREET SUID,TURN RIGHT INTO R708,TURN RIGHT INTO R26, TURN LEFT INTO N8,PROCEED STRAIGHT INTO MASERU RSA BORDER POST DROP OFF AND LOAD AND RETURN BACK SAME ROUTE TO VEREENIGING TAXIDO JUNCTION TAXI RANK.
- 7.1.1.7. VEREENIGING TAXIDO JUCTION TAXI RANK (Origin), Ficksburg Bridge Taxi Rank(Ficksburg) (Destination) GPSDMMSTA1011A(1001I37000RB10051531)FROM VEREENIGING TAXIDO JUNTION TAXI RANK LOAD, PROCEED STRAIGHT INTO STANLEY STREET, TURN LEFT INTO UNION STREET, LEFT INTO VICTORIA STREET, PROCEED STRAIGHT AND JOIN R82, PROCEED STRAIGHT INTO FOURWAY STOP, TURN LEFT INTO R57, PROCEED STRAIGHT AND TURN LEFT INTO LANGMAK STREET, PROCEED STRAIGHT AND JOIN R57, TURN RIGHT INTO R26, PROCEED STRAIGHT AND TURN RIGHT INTO KERK STREET, TURN RIGHT INTO COMMISIONER STREET, PROCEED STRAIGHT AND JOIN CAMBRIDGE STREET, PROCEED STRAIGHT INTO R26, TURN LEFT AND RIGHT INTO CARLEDONSPOORT BORDER POST DROP OFF, RETURN BACK AND TURN LEFT INTO R26, TURN LEFT INTO BLOEM STREET, PROCEED STRAIGHT INTO FICKSBURG RSA BORDER POST TAXI RANK DROP OFF AND LOAD AND RETURN ACK SAME ROUTE TO VEREENIGING TAXIDO JUCTION TAXI RANK.
- 7.1.1.8. VEREENIGING TAXIDO JUCTION TAXI RANK (Origin), Senekal Taxi Rank(Senekal) (Destination) GPSDM(MSTA)1003(1001I37000RO10120468)1003 FROM VEREENIGING TAXIDO JUNCTION TAXI RANK LOAD,
  PROCEED STRAIGHT INTO STANLEY STREET, TURN LEFT INTO UNION STREET, LEFT INTO VICTORIA STREET,
  PROCEED STRAIGHT AND JOIN R82, PROCEED STRAIGHT INTO FOURWAY STOP, TURN LEFT INTO
  R57,PROCEED STRAIGHT AND TURN LEFT INTO LANGMAK STREET, PROCEED STRAIGHT AND JOIN R57,
  TURN RIGHT INTO R707, TURN RIGHT INTO LERATSOANA TAXI RANK DROP OFF, PROCEED STRAIGHT AND
  TURN RIGHT INTO R707, TURN RIGHT INTO N5,PROCEED STRAIGHT INTO VOORTREKKER STREET, TURN

LEFT INTO WARDEN STREET, TURN LEFT INTO SENEKAL TAXI RANK DROP OFF AND LOAD AND RETURN BACK SAME ROUTE TO VEREENIGING TAXIDO JUNCTION TAXI RANK.

- 7.1.1.9. VEREENIGING TAXIDO JUCTION TAXI RANK (Origin), Lindley (Lindley) (Destination) GPSDM(MSTA)1004(1001I37204VN10120470)1004 FROM VEREENIGING TAXIDO JUNCTION TAXI RANK LOAD,
  PROCEED STRAIGHT INTO STANLEY STREET, TURN LEFT INTO UNION STREET, TURN LEFT INTO VICTORIA
  STREET, PROCEED STRAIGHT AND JOIN R82, PROCEED STRAIGHT INTO FOURWAY STOP, TURN LEFT INTO
  R57, PROCEED STRAIGHT AND TURN LEFT INTO LANGMAK STREET, PROCEED STRAIGHT AND JOIN R57,
  TURN RIGHT INTO R707, TURN RIGHT INTO NTHA STREET, PROCEED STRAIGHT AND TURN LEFT INTO NTHA
  TAXI RANK DROP OFF AND LOAD AND RETURN BACK SAME ROUTE TO VEREENIGING TAXI RANK.
- 7.1.1.1 VEREENIGING TAXIDO JUCTION TAXI RANK (Origin), Tumahole (Parys) (Destination) GPSDM(MSTA)1007(1001I37203CP10120476)1007 FROM VEREENIGING TAXIDO JUNCTION TAXI RANK LOAD,
  PROCEED STRAIGHT INTO STANLEY STREET, TURN LEFT INTO UNION STREET, PROCEED STRAIGHT AND
  TURN RIGHT INTO LEWIS STREET, TURN LEFT INTO VOORTREKKER STREET, PROCEED STRAIGHT AND
  TURN LEFT INTO R59, PROCEED STRAIGHT AND PASS VAAL PARK, PROCEED STRAIGHT INTO PARYS,
  PROCEED STRAIGHT INTO LOOP STREET, TURN LEFT INTO WESSELS STREET, TURN RIGHT INTO VAN DER
  MERWE,TURN LEFT INTO SHOCHET STREET, TURN LEFT INTO GIBON STREET, PROCEED STRAIGHT INTO
  RAMPAST STREET, TURN LEFT INTO TUMAHOLE TAXI RANK DROP OFF AND LOAD AND RETURN BACK SAME
  ROUTE TO VEREENIGING TAXIDO JUNCTION TAXI RANK.
- 7.1.1.1 VEREENIGING TAXIDO JUCTION TAXI RANK (Origin), Tumahole (Parys) (Destination) GPSDM(MSTA)1007.A1(1001I37203CP10120477)1007.A1 FROM VEREENIGING TAXIDO JUNCTION TAXI RANK
  LOAD, PROCEED STRAIGHT INTO STANLEY STREET, TURN LEFT INTO UNION STREET, PROCEED STRAIGHT
  AND TURN RIGHT INTO LEWIS STREET, TURN LEFT INTO VOORTREKKER STREET, PROCEED STRAIGHT INTO
  R42, OFF RAMP INTO R42, PROCEED STRAIGHT AND TURN RIGHT INTO R59,PR5OCEEFD STRAIGHT INTO
  LOOP STREET, TURN LEFT INTO WESSELS STREET,TURN RIGHT INTO VAN DER MERWE,TURN LEFT INTO
  SHOCHET STREET,TURN LEFT INTO GIBON STREET,PROCEED STRAIGHT INTO RAMPAST STREET,TURN LEFT
  INTO TUMAHOLE TAXI RANK DROP OFF AND LOAD AND RETURN BACK SAME ROUTE TO VEREENIGING
  TAXIDO JUNCTION TAXI RANK.
- 7.1.1.1 VEREENIGING TAXIDO JUCTION TAXI RANK (Origin), Thabong (Welkom) (Destination) GPSDM(MSTA)1005(1001I37204X010120473)1005 FROM VEREENIGING TAXIDO JUNCTION TAXI RANK LOAD,
  PROCEED STRAIGHT INTO STANLEY STREET, TURN LEFT INTO UNION STREET, TURN LEFT INTO VICTORIA
  STREET, PROCEED STRAIGHT AND JOIN R82,PROCEED STRAIGHT AND PASS KOPIES, PROCEED STRAIGHT
  AND TURN INTO EDENVILLE ROAD, TURN RIGHT AND PASS ROOIVAAL STATION, JORDAN STATION,LESLEY
  STATION,AMERICA STATION, TURN RIGHT INTO R59, ON RAMP INTO N1 SOUTH, OFF RAMP AND TURN RIGHT
  INTO R34, PROCEED STRAIGHT AND TURN LEFT INTO R30, PROCEED STRAIGHT AND TURN LEFT INTO
  MENNIES TAXI RANK DROP OFF, TURN RIGHT INTO R30, TURN LEFT INTO MTHUSI ROAD, PROCEED
  STRAIGHT AND TURN RIGHT INTO THABONG TAXI RANK DROP OFF AND LOAD AND RETURN BACK SAME
  ROUTE TO VEREENIGING TAXI RANK.

ALTERNATIVE RETURN ROUTE: FROM VEREENIGING TAXIDO JUNTION TAXI RANK LOAD, PROCEED STRAIGHT INTO STANLEY STREET, TURN LEFT INTO UNION STREET, TURN LEFT INTO VICTORIA STREET, PROCEED STRAIGHT AND JOIN R82, PROCEED STRAIGHT AND PASS KOPIES, PROCEED STRAIGHT AND TURN INTO EDENVILLE ROAD, TURN RIGHT AND PASS ROOIVAAL STATION, JORDAN STATION, LESLEY STATION, AMERICA STATION, TURN RIGHT INTO R59, ON RAMP INTO N1 SOUTH, OFF RAMP AND TURN RIGHT INTO R34, PROCEED STRAIGHT AND TURN LEFT INTO MENNIES TAXI RANK DROP OFF, TURN RIGHT INTO R30,

- 7.1.1.1 VEREENIGING TAXIDO JUCTION TAXI RANK (Origin), Kroonstad Central (Kroonstad) (Destination) GPSDM(MSTA)1006(1001137204XF10120474)1006 FROM VEREENIGING TAXIDO JUNCTION TAXI RANK LOAD, PROCEED STRAIGHT INTO STANLEY STREET, TURN LEFT INTO UNION STREET, TURN LEFT INTO VICTORIA STREET, PROCEED STRAIGHT AND JOIN R82, PROCEED STRAIGHT AND PASS KOPIES, PROCEED STRAIGHT AND TURN INTO EDENVILLE ROAD, TURN RIGHT AND PASS ROOIVAAL STATION, JORDAN STATION, LESLEY STATION,AMERICA STATION, TURN RIGHT INTO R59, ON RAMP INTO N1 SOUTH, OFF RAMP AND TURN RIGHT INTO RIETS STREET, TURN RIGHT INTO RAILWAY STATION STREET, PROCEED STRAIGHT AND TURN LEFT INTO KROONSTAD RAILWAY STATION TAXI RANK DROP OFF AND LOAD AND RETURN BACK SAME ROUTE TO VEREENIGING TAXIDO JUNCTION TAXI RANK.
- 7.1.1.1 VEREENIGING TAXIDO JUCTION TAXI RANK (Origin), Koppies (Ngwathe Rural) (Destination) GPSDM(MSTA)1008(1001I37203CQ10120480)1008 FROM VEREENIGING TAXIDO JUNCTION TAXI RANK LOAD,
  PROCEED STRAIGHT INTO STANLEY STREET, TURN LEFT INTO UNION STREET, TURN LEFT INTO VICTORIA

STREET, PROCEED STRAIGHT AND JOIN R82, PROCEED STRAIGHT AND TURN LEFT INTO STATION STREET, TURN LEFT INTO KOPPIES RAILWAY STATION TAXI RANK DROP OFF AND LOAD AND RETRUN BACK SAME ROUTE TO VEREENIGING TAXIDO JUCTION TAXI RANK.

- 7.1.1.1 CARLETONVILLE MAIN TAXI RANK (Origin), Maseru Bridge Taxi Rank(Ladybrand) (Destination) GPSDMMSTA1011(10000M7000VD10153401)FROM CARLTONVILLE TAXI RANK TURN RIHGT INTO ONYX DRIVE, TURN RIGHT INTO ANNAN ROAD, PROCEED INTO R500, TURN LEFT INTO N12 AND PROCEED STRAIHGT AND TURN RIHGT INTO R28 TO POORTJIE, PROCEED STRAIGHT AND TURN RIHGT TO N1, PROCEED STRAIHGT AND OFF RAMP TO R57 TO VANDERBIJLPARK, PROCEED TO SASOLBURG, PROCEED TO HEILBRON, TURN LEFT INTO LANDMARK STREET, PROCEED AND JOIN R57 TO PIETRUS STYN, TURN RIHGT TO R707 TO LINDLEY, PROCEED PASS ARLINGTON, PRCOCEED UNTIL T JUNTION AND TURN RIHGT TO N5, PRCOEED STRAIHGT AND JOIN VOORTREKER STREET SENEKAL DROP OFF, TURN BACK AND JOIN N5, TURN RIHGT INTO R70, PROCEED TO ROSENDAL DROP OFF, PROCEED AND TURN RIHGT INTO R26, PROCEED AND TURN LEFT INTO END STREET, PROCEED STRAIHGT INTO FICKSBURG RSA BORDER TAXI RANK DROP OFF AND LOAD, RETURN BACK THE SAME ROUTE TO CARLTONVILLE TAXI RANK.
- 7.1.1.1 CARLETONVILLE MAIN TAXI RANK (Origin), Ficksburg Bridge Taxi Rank(Ficksburg) (Destination) GPSDMMSTA1013(10000M7000RB10153251)FROM CARLETONVILLE TAXI RANK LOAD, TURN RIGHT INTO ONYX DRIVE, TURN RIGHT INTO ANNAN ROAD, PROCEED INTO R500 TURN RIGHT INTO BREE STREET AT PARYS, PROCEED AND JOIN R59 TO VREEDEFORD AND JOIN VOORTREKER STREET, PROCEED AND JOIN R721 TO KROONSTAD, TURN LEFT INTO N1, OFF RAMP FROM N1 INTO R76 TO STEYNSRUS, PROCEED STRAIGHT AND TURN RIGHT INTO R720, PROCEED AND TURN LEFT INTO R708, PROCEED STRAIGHT AND TURN LEFT IN TO N5,TURN RIGHT INTO R720, PROCEED STRAIGHT INTO ROSENDAL DROP OFF, PROCEED STRAIGHT AND TURN RIGHT INTO R26, TURN LEFT INTO BLOEM STREET, PROCEED STRAIGHT INTO FICKSBURG RSA BORDER POST, DROP OFF AND LOAD AND RETURN BACK SAME ROUTE TO VEREENIGING TAXIDO JUNCTION TAXI RANK.
- 7.1.1.1 VEREENIGING TAXIDO JUCTION TAXI RANK (Origin), Heilbron (Heilbron) (Destination) GPSDM(MSTA)1009(1001I37204VU10120482)1009 FROM VEREENIGING TAXIDO JUNCTION TAXI RANK LOAD,
  PROCEED STRAIGHT INTO STANLEY STREET, TURN LEFT INTO UNION STREET, LEFT INTO VICTORIA STREET,
  PROCEED STRAIGHT AND JOIN R82, PROCEED STRAIGHT INTO FOURWAY STOP, TURN LEFT INTO R57,
  PROCEED STRAIGHT AND TURN LEFT INTO LANGMAK STREET, TURN LEFT INTO HEIBRON TAXI RANK DROP
  OFF AND LOAD AND RETRUN BACK SAME ROUTE TO VEREENIGING TAXIDO JUNCTION TAXI RANK.
- 7.1.1.1 VEREENIGING TAXIDO JUNCTION TAXI RANK (Origin), Deneysville (Metsimaholo Rural) (Destination) GPSDM(MSTA)1015(1001IW72057310121813)FROM VEREENIGING TAXIDO JUNCTION TAXI RANK LOAD, PROCEED STRAIGHT INTO STANLEY STREET, TURN LEFT INTO UNION STREET, TURN LEFT INTO VICTORIA STREET, PROCEED STRAIGHT AND JOIN R82, PROCEED STRAIGHT TO RICHMOND DROP OFF AND LOAD, PROCEED STRAIGHT TO COUNTRY BUTCHERY DROP OFF LOAD, TURN RIGHT INTO VAAL RACE COURSE DROP OFF AND LOAD, RETURN BACK TO R82, TURN RIGHT INTO R82, TURN LEFT INTO R716, TURN LEFT INTO LETHABO POWER STATION DROP OFF AND LOAD, PROCEED STRAIGHT INTO NEW VAAL VILLAGE DROP OFF AND LOAD, PROCEED STRAIGHT INTO BERTHA VILLAGE DROP OFF AND LOAD, RETURN BACK TO R716, TURN LEFT INTO R716, TURN LEFT INTO HUNTERS FIELD VILLAGE DROP OFF AND LOAD.
  RETURN ROUTE: FROM HUNTERSVILLE TURN RIGHT AND PROCEED STRAIGHT AND TURN RIGHT INTO R82 AND BACK SAME ROUTE TO VEREENIGING TAXIDO JUNCTION TAXI RANK.
- 7.2.) Current List of Routes
- 7.2.1.) Minibus taxi-type service
- 7.2.1.1. VEREENIGING TAXIDO JUCTION TAXI RANK (Origin), Lindley (Lindley) (Destination) GPSDM(MSTA)1004(1001I37204VN10120470)1004 FROM VEREENIGING TAXIDO JUNCTION TAXI RANK LOAD, PROCEED STRAIGHT INTO STANLEY STREET, TURN LEFT INTO UNION STREET, TURN LEFT INTO VICTORIA STREET, PROCEED STRAIGHT AND JOIN R82, PROCEED STRAIGHT INTO FOURWAY STOP, TURN LEFT INTO R57, PROCEED STRAIGHT AND TURN LEFT INTO LANGMAK STREET, PROCEED STRAIGHT AND JOIN R57, TURN RIGHT INTO R707, TURN RIGHT INTO NTHA STREET, PROCEED STRAIGHT AND TURN LEFT INTO NTHA TAXI RANK DROP OFF AND LOAD AND RETURN BACK SAME ROUTE TO VEREENIGING TAXI RANK.
- 7.2.1.2. VEREENIGING TAXIDO JUCTION TAXI RANK (Origin), Senekal Taxi Rank(Senekal) (Destination) GPSDM(MSTA)1003(1001I37000RO10120468)1003 FROM VEREENIGING TAXIDO JUNCTION TAXI RANK LOAD,
  PROCEED STRAIGHT INTO STANLEY STREET, TURN LEFT INTO UNION STREET, LEFT INTO VICTORIA STREET,
  PROCEED STRAIGHT AND JOIN R82, PROCEED STRAIGHT INTO FOURWAY STOP, TURN LEFT INTO
  R57,PROCEED STRAIGHT AND TURN LEFT INTO LANGMAK STREET, PROCEED STRAIGHT AND JOIN R57,
  TURN RIGHT INTO R707, TURN RIGHT INTO LERATSOANA TAXI RANK DROP OFF, PROCEED STRAIGHT AND

TURN RIGHT INTO R707, TURN RIGHT INTO N5.PROCEED STRAIGHT INTO VOORTREKKER STREET, TURN LEFT INTO WARDEN STREET, TURN LEFT INTO SENEKAL TAXI RANK DROP OFF AND LOAD AND RETURN BACK SAME ROUTE TO VEREENIGING TAXIDO JUNCTION TAXI RANK.

- 7.2.1.3. CARLETONVILLE MAIN TAXI RANK (Origin), Ficksburg Bridge Taxi Rank(Ficksburg) (Destination) -GPSDMMSTA1013(10000M7000RB10153251)FROM ČARLĚTONVILLE TAXI RANK LOAD, TURN RIGHT INTO ONYX DRIVE, TURN RIGHT INTO ANNAN ROAD, PROCEED INTO R500 TURN RIGHT INTO BREE STREET AT PARYS, PROCEED AND JOIN R59 TO VREEDEFORD AND JOIN VOORTREKER STREET, PROCEED AND JOIN R721 TO KROONSTAD, TURN LEFT INTO N1, OFF RAMP FROM N1 INTO R76 TO STEYNSRUS, PROCEED STRAIGHT AND TURN RIGHT INTO R720, PROCEED AND TURN LEFT INTO R708, PROCEED STRAIGHT AND TURN LEFT IN TO N5, TURN RIGHT INTO R70, PROCEED STRAIGHT INTO ROSENDAL DROP OFF, PROCEED STRAIGHT AND TURN RIGHT INTO R26, TURN LEFT INTO BLOEM STREET, PROCEED STRAIGHT INTO FICKSBURG RSA BORDER POST, DROP OFF AND LOAD AND RETURN BACK SAME ROUTE TO VEREENIGING TAXIDO JUNCTION TAXI RANK.
- 7.2.1.4. VEREENIGING MAIN TAXI RANK (Origin), Maseru Bridge Taxi Rank(Ladybrand) (Destination) -GPSDMMSTA1010(1001GD7000VD10153252)FROM CARLETONVILLE TAXI RANK LOAD, TURN RIGHT INTO ONYX DRIVE, TURN RIGHT INTO ANNAN ROAD, PROCEED INTO R500 TURN RIHGT INTO BREE STREET AT PARYS, PROCEED AND JOIN R59 TO VREEDEFORD AND JOIN VOORTREKER STREET, PROCEED AND JOIN R721 TO KROONSTAD, TURN LEFT INTO N1, OFF RAMP FROM N1 INTO R76 TO STEYNSRUS, PROCEED STRAIHGT AND TURN RIGHT INTO R720, PROCEED AND TURN LEFT INTO R708, PROCEED STRAIHGT AND TURN LEFT IN TO N5, JOIN VOORTREKER STREET IN SENEKAL OFF LOAD, TURN BACK TO N5, PROCEED AND TURN LEFT INTO R707, PROCEED STRAIGHT UNTIL MARQUARD DROP OFF, PROCEED AND TURN LEFT INTO R708 TO CLOCOLAN AND TURN RIGHT INTO EERSTE STRAAT SUID AND PROCEED UNTIL SHELL GARAGE DROP OFF, TURN LEFT TO EESTE STRAAT SUID, TURN RIGHT INTO R708, TURN RIHGT INTO R26, PROCEED STRAIGHT TO MASERU RSA BORDER AND TURN RIGHT TO JOUBERT STREET, TURN LEFT INTO PIET RETIEF STREET DROP OFF, PROCEED STRAIHGT INTO R26, PROCEED AND TURN LEFT INTO N8, PROCEED STRAIHGT INTO MASERU RSA BORDER TAXI DROP OFF AND LOAD RETURN BACK THE SAME ROUTE TO CARLTONVILLE TAXI RANK.
- 7.2.1.5. VEREENIGING TAXIDO JUCTION TAXI RANK (Origin), Ficksburg Bridge Taxi Rank(Ficksburg) (Destination) -GPSDMMSTA1011A(1001I37000RB10051531)FROM VEREENIGING TAXIDO JUNTION TAXI RANK LOAD, PROCEED STRAIGHT INTO STANLEY STREET, TURN LEFT INTO UNION STREET, LEFT INTO VICTORIA STREET, PROCEED STRAIGHT AND JOIN R82, PROCEED STRAIGHT INTO FOURWAY STOP, TURN LEFT INTO R57,PROCEED STRAIGHT AND TURN LEFT INTO LANGMAK STREET,PROCEED STRAIGHT AND JOIN R57,TURN RIGHT INTO R26, PROCEED STRAIGHT AND TURN RIGHT INTO KERK STREET, TURN RIGHT INTO COMMISIONER STREET, PROCEED STRAIGHT AND JOIN CAMBRIDGE STREET, PROCEED STRAIGHT INTO R26,TURN LEFT AND RIGHT INTO CARLEDONSPOORT BORDER POST DROP OFF,RETURN BACK AND TURN LEFT INTO R26,TURN LEFT INTO BLOEM STREET,PROCEED STRAIGHT INTO FICKSBURG RSA BORDER POST TAXI RANK DROP OFF AND LOAD AND RETURN ACK SAME ROUTE TO VEREENIGING TAXIDO JUCTION TAXI RANK.
- 7.2.1.6. VEREENIGING TAXIDO JUCTION TAXI RANK (Origin), Maseru Bridge Taxi Rank(Ladybrand) (Destination) -GPSDMMSTA1012(1001I37000VD10051530)FROM VEREENIGING TAXIDO JUNTION TAXI RANK LOAD, PROCEED STRAIGHT INTO STANLEY STREET, TURN LEFT INTO UNION STREET, LEFT INTO VICTORIA STREET, PROCEED STRAIGHT AND JOIN R82, PROCEED STRAIGHT INTO FOURWAY STOP, TURN LEFT INTO R57, PROCEED STRAIGHT AND TURN LEFT INTO LANGMAK STREET, PROCEED STRAIGHT AND JOIN R57, TURN RIGHT INTO R707, TURN RIGHT INTO LERATSOANA TAXI RANK DROP OFF AND LOAD , PROCEED STRAIGHT AND TURN RIGHT INTO R707, TURN RIGHT INTO N5, PROCEED STRAIGHT INTO VOORTREKKER STREET, TURN LEFT INTO R707,PROCEED STRAIGHT AND TURN LEFT INTO R708,TURN RIGHT INTO EERSTE STRAAT SUID,PROCEED STRAIGHT AND TURN RIGHT INTO SHELL GARAGE DROP OFF, TURN LEFT INTO EERSTE STREET SUID, TURN RIGHT INTO R708, TURN RIGHT INTO R26, TURN LEFT INTO N8, PROCEED STRAIGHT INTO MASERU RSA BORDER POST DROP OFF AND LOAD AND RETURN BACK SAME ROUTE TO VEREENIGING TAXIDO JUNCTION TAXI RANK.

1) AOGPGP0118004 2) GP TYANTINI 5405135723084

6)

4) LGPGP0163073 Amendment of Route

SHARPEVILLE, 1928 MORNING STAR TAXI **ASSOCIATION** 

5) 1 x 16 (Seating)

Gazette Number: GPGWR169 (16 Oct 2015)

3) 291 RAPOROKO STREET, SHARPEVILLE,

7.1.) Proposed List of Routes

#### 7.1.1.) Minibus taxi-type service

- 7.1.1.1. VEREENIGING TAXIDO JUCTION TAXI RANK (Origin), Ficksburg Bridge Taxi Rank(Ficksburg) (Destination) GPSDMMSTA1011A(1001I37000RB10051531)FROM VEREENIGING TAXIDO JUNTION TAXI RANK LOAD, PROCEED STRAIGHT INTO STANLEY STREET, TURN LEFT INTO UNION STREET, LEFT INTO VICTORIA STREET, PROCEED STRAIGHT AND JOIN R82, PROCEED STRAIGHT INTO FOURWAY STOP, TURN LEFT INTO R57, PROCEED STRAIGHT AND TURN LEFT INTO LANGMAK STREET, PROCEED STRAIGHT AND JOIN R57, TURN RIGHT INTO R26, PROCEED STRAIGHT AND TURN RIGHT INTO KERK STREET, TURN RIGHT INTO COMMISIONER STREET, PROCEED STRAIGHT AND JOIN CAMBRIDGE STREET, PROCEED STRAIGHT INTO R26, TURN LEFT AND RIGHT INTO CARLEDONSPOORT BORDER POST DROP OFF, RETURN BACK AND TURN LEFT INTO R26, TURN LEFT INTO BLOEM STREET, PROCEED STRAIGHT INTO FICKSBURG RSA BORDER POST TAXI RANK DROP OFF AND LOAD AND RETURN ACK SAME ROUTE TO VEREENIGING TAXIDO JUCTION TAXI RANK.
- 7.1.1.2. VEREENIGING TAXIDO JUCTION TAXI RANK (Origin), Maseru Bridge Taxi Rank(Ladybrand) (Destination) GPSDMMSTA1012(1001I37000VD10051530)FROM VEREENIGING TAXIDO JUNTION TAXI RANK LOAD, PROCEED
  STRAIGHT INTO STANLEY STREET, TURN LEFT INTO UNION STREET, LEFT INTO VICTORIA STREET,PROCEED
  STRAIGHT AND JOIN R82,PROCEED STRAIGHT INTO FOURWAY STOP,TURN LEFT INTO R57,PROCEED
  STRAIGHT AND TURN LEFT INTO LANGMAK STREET,PROCEED STRAIGHT AND JOIN R57,TURN RIGHT INTO
  R707,TURN RIGHT INTO LERATSOANA TAXI RANK DROP OFF AND LOAD,PROCEED STRAIGHT AND TURN
  RIGHT INTO R707,TURN RIGHT INTO N5,PROCEED STRAIGHT INTO VOORTREKKER STREET,TURN LEFT INTO
  R707,PROCEED STRAIGHT AND TURN LEFT INTO R708,TURN RIGHT INTO EERSTE STRAAT SUID,PROCEED
  STRAIGHT AND TURN RIGHT INTO SHELL GARAGE DROP OFF,TURN LEFT INTO EERSTE STREET SUID,TURN
  RIGHT INTO R708,TURN RIGHT INTO R26, TURN LEFT INTO N8,PROCEED STRAIGHT INTO MASERU RSA
  BORDER POST DROP OFF AND LOAD AND
  RETURN BACK SAME ROUTE TO VEREENIGING TAXIDO JUNCTION TAXI RANK.
- 7.1.1.3. VEREENIGING TAXIDO JUCTION TAXI RANK (Origin), Setsing Taxi Rank cnr. Mampoi and Motebang Streets(Phuthaditjhaba) (Destination) GPSDMMSTA1001(1001I37000X010051534)FROM VEREENIGING TAXIDO JUNTION TAXI RANK LOAD, PROCEED STRAIGHT INTO STANLEY STREET, TURN LEFT INTO UNION STREET, LEFT INTO VICTORIA STREET, PROCEED STRAIGHT AND JOIN R82,PROCEED STRAIGHT INTO FOURWAY STOP, TURN LEFT INTO R57,PROCEED STRAIGHT AND TURN LEFT INTO LANGMAK STREET,PROCEED STRAIGHT AND JOIN R57,TURN RIGHT INTO MAMAFUBEDU TAXI RANK IN PETRUS STEYN DROP OFF AND LOAD, RETURN BACK TO R57, PROCEED TO REITS DROP OFF,PROCEED STRAIGHT INTO VOORTREKKER STREET,PROCEED STRAIGHT INTO R57, PROCEED STRAIGHT AND PASS AFRICAN SKOP, PROCEED STRAIGHT AND TURN RIGHT INTO KERSTEL B.P. GARAGE DROP OFF, RETURN BACK TO R57, PROCEED STRAIGHT TURN RIGHT INTO MAMPOI STREET,PROCEED STRAIGHT AND TURN LEFT INTO SETSING TAXI RANK DROP OFF AND LOAD AND RETURN BACK THE SAME ROUTE.
- 7.1.1.4. VEREENIGING TAXIDO JUCTION TAXI RANK (Origin), Setsing Taxi Rank cnr. Mampoi and Motebang Streets(Phuthaditjhaba) (Destination) GPSDMMSTA1001A(1001I37000X010051533)FROM VEREENIGING TAXIDO JUNTION TAXI RANK LOAD, PROCEED STRAIGHT INTO STANLEY STREET, TURN LEFT INTO UNION STREET, LEFT INTO VICTORIA STREET, PROCEED STRAIGHT AND JOIN R82,PROCEED STRAIGHT INTO FOURWAY STOP, TURN LEFT INTO R57,PROCEED STRAIGHT AND TURN LEFT INTO LANGMAK STREET,PROCEED STRAIGHT AND JOIN R57,TURN RIGHT INTO R26,PROCEED STRAIGHT AND TURN RIGHT INTO KERK STREET,TURN RIGHT INTO COMMISIONER STREET,PROCEED STRAIGHT INTO BETHLEHEM TAXI RANK DROP OFF,TURN LEFT INTO COMMISIONER STREET,PROCEED STRAIGHT INTO R26,PROCEED STRAIGHT INTO N5,OFF RAMP INTO KESTEL STREET,TURN RIGHT INTO R57, PROCEED STRAIGHT AND TURN RGHT INTO MAMPOI STREET,PROCEED STRAIGHT AND TURN LEFT INTO SETSING TAXI RANK AND RETURN BACK SAME ROUTE LOADING AT BETHLEHEM TAXI RANK,AND BACK TO VEREEINGING TAXIDO JUNCTION TAXI RANK.
- 7.1.1.5. VEREENIGING TAXIDO JUCTION TAXI RANK (Origin), Bethlehem (Bethlehem) (Destination) GPSDMMSTA1002(1001137203BZ10051532)FROM VEREENIGING TAXIDO JUNTION TAXI RANK LOAD, PROCEED
  STRAIGHT INTO STANLEY STREET, TURN LEFT INTO UNION STREET, LEFT INTO VICTORIA STREET,PROCEED
  STRAIGHT AND JOIN R82,PROCEED STRAIGHT INTO FOURWAY STOP,TURN LEFT INTO R57,PROCEED
  STRAIGHT AND TURN LEFT INTO LANGMAK STREET,PROCEED STRAIGHT AND JOIN R57,TURN RIGHT INTO
  R26,PROCEED STRAIGHT AND TURN RIGHT INTO KERK STREET,TURN RIGHT INTO COMMISIONER
  STREET,PROCEED STRAIGHT INTO BETHLEHEM TAXI RANK DROP OFF AND LOAD,
  RETURN ROUTE:FROM BETHLEHEM TAXI RANK PROCEED STRAIGHT INTO COMMISIONER STREET,
  PROCEED STRAIGHT INTO N5,OFF RAMP INTO KESTEL AND LEFT JOIN R57, TURN RIGHT INTO B.P.GARAGE
  DROP OFF, PROCEED STRAIGHT AND TURN RIGHT INTO MAMPOI STREET DROP OFF AND LOAD, TURN LEFT
  INTO SETSING TAXI RANK DROP AND LOAD.

### ALTERNATIVE RETURN ROUTE:

FROM BETHLEHEM TAXI RANK PROCEED STRAIGHT INTO COMMISIONER STREET, PROCEED STRAIGHT INTO N5, OFF RAMP INTO KESTEL AND LEFT JOIN R57, PROCEED STRAIGHTAN TURN LEFT INTO BURGURS STREET, TURN LEFT INTO NEWTON STREET, TURN LEFT INTO ZAMDELA TAXI RANK

# **CONTINUES ON PAGE 642 - PART 6**



# Government Gazette Staatskoerant

REPUBLIC OF SOUTH AFRICA REPUBLIEK VAN SUID AFRIKA

Vol. 605

November November 2015

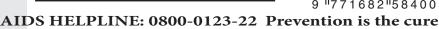
No. 39419

Part 6 of 9

N.B. The Government Printing Works will not be held responsible for the quality of "Hard Copies" or "Electronic Files" submitted for publication purposes ISSN 1682-5843







DROP OFF, RETURN BACK UNTIL 57, TURN LEFT INTO R57, PROCEED STRAIGHT AND TURN LEFT INTO R82, PROCEED STRAIGHT AND JOIN VICTORIA STREET, TURN RIGHT INTO UNION STREET, TURN RIGHT INTO STANLEY STREET. INTO TURN RIGHT INTO B.P.GARAGE DROP OFF, PROCEED STRAIGHT AND TURN RIGHT INTO MAMPOI STREET DROP OFF AND LOAD, TURN LEFT INTO SETSING TAXI RANK DROP AND LOAD.

SECOND ALTERNATIVE RETURN ROUTE:

FROM BETHLEHEM TAXI RANK PROCEED STRAIGHT INTO COMMISIONER STREET, PROCEED STRAIGHT INTO N5, OFF RAMP INTO KESTEL AND LEFT JOIN R57, PROCEED STRAIGHTAN TURN LEFT INTO BURGURS STREET, TURN LEFT INTO NEWTON STREET, TURN LEFT INTO ZAMDELA TAXI RANK DROP OFF, RETURN BACK UNTIL 57, TURN LEFT INTO R57, TURN LEFT INTO VEREEINIGING OFF RAMP, PROCEED STRAIGHT AND TURN RIGHT INTO R59, PROCEED STRAIGHT AND OFF RAMP INTO VOORTREKKER STREET, TURN RIGHT INTO LEWIS STREET, PROCEED STRAIGHT INTO UNION STREET, TURN RIGHT INTO STANLEY STREET.

- 7.1.1.6. VEREENIGING MAIN TAXI RANK (Origin), Maseru Bridge Taxi Rank(Ladybrand) (Destination) GPSDMMSTA1010(1001GD7000VD10153252)FROM CARLETONVILLE TAXI RANK LOAD, TURN RIGHT INTO ONYX
  DRIVE, TURN RIGHT INTO ANNAN ROAD, PROCEED INTO R500 TURN RIHGT INTO BREE STREET AT PARYS,
  PROCEED AND JOIN R59 TO VREEDEFORD AND JOIN VOORTREKER STREET, PROCEED AND JOIN R721 TO
  KROONSTAD, TURN LEFT INTO N1, OFF RAMP FROM N1 INTO R76 TO STEYNSRUS, PROCEED STRAIHGT AND
  TURN RIGHT INTO R720, PROCEED AND TURN LEFT INTO R708, PROCEED STRAIHGT AND TURN LEFT IN TO
  N5, JOIN VOORTREKER STREET IN SENEKAL OFF LOAD, TURN BACK TO N5, PROCEED AND TURN LEFT INTO
  R707, PROCEED STRAIGHT UNTIL MARQUARD DROP OFF, PROCEED AND TURN LEFT INTO R708 TO
  CLOCOLAN AND TURN RIGHT INTO EERSTE STRAAT SUID AND PROCEED UNTIL SHELL GARAGE DROP OFF,
  TURN LEFT TO EESTE STRAAT SUID, TURN RIGHT INTO R708, TURN RIHGT INTO R26, PROCEED STRAIGHT TO
  MASERU RSA BORDER AND TURN RIGHT TO JOUBERT STREET, TURN LEFT INTO PIET RETIEF STREET DROP
  OFF, PROCEED STRAIHGT INTO R26, PROCEED AND TURN LEFT INTO N8, PROCEED STRAIHGT INTO MASERU
  RSA BORDER TAXI DROP OFF AND LOAD RETURN BACK THE SAME ROUTE TO CARLTONVILLE TAXI RANK.
- 7.1.1.7. VEREENIGING TAXIDO JUCTION TAXI RANK (Origin), Heilbron (Heilbron) (Destination) GPSDM(MSTA)1009(1001I37204VU10120482)1009 FROM VEREENIGING TAXIDO JUNCTION TAXI RANK LOAD,
  PROCEED STRAIGHT INTO STANLEY STREET, TURN LEFT INTO UNION STREET, LEFT INTO VICTORIA STREET,
  PROCEED STRAIGHT AND JOIN R82, PROCEED STRAIGHT INTO FOURWAY STOP, TURN LEFT INTO R57,
  PROCEED STRAIGHT AND TURN LEFT INTO LANGMAK STREET, TURN LEFT INTO HEIBRON TAXI RANK DROP
  OFF AND LOAD AND RETRUN BACK SAME ROUTE TO VEREENIGING TAXIDO JUNCTION TAXI RANK.
- 7.1.1.8. VEREENIGING TAXIDO JUCTION TAXI RANK (Origin), Tumahole (Parys) (Destination) GPSDM(MSTA)1007.A1(1001I37203CP10120477)1007.A1 FROM VEREENIGING TAXIDO JUNCTION TAXI RANK
  LOAD, PROCEED STRAIGHT INTO STANLEY STREET, TURN LEFT INTO UNION STREET, PROCEED STRAIGHT
  AND TURN RIGHT INTO LEWIS STREET, TURN LEFT INTO VOORTREKKER STREET, PROCEED STRAIGHT INTO
  R42, OFF RAMP INTO R42, PROCEED STRAIGHT AND TURN RIGHT INTO R59,PR5OCEEFD STRAIGHT INTO
  LOOP STREET, TURN LEFT INTO WESSELS STREET,TURN RIGHT INTO VAN DER MERWE,TURN LEFT INTO
  SHOCHET STREET,TURN LEFT INTO GIBON STREET,PROCEED STRAIGHT INTO RAMPAST STREET,TURN LEFT
  INTO TUMAHOLE TAXI RANK DROP OFF AND LOAD AND RETURN BACK SAME ROUTE TO VEREENIGING
  TAXIDO JUNCTION TAXI RANK.
- 7.1.1.9. VEREENIGING TAXIDO JUCTION TAXI RANK (Origin), Tumahole (Parys) (Destination) GPSDM(MSTA)1007(1001I37203CP10120476)1007 FROM VEREENIGING TAXIDO JUNCTION TAXI RANK LOAD,
  PROCEED STRAIGHT INTO STANLEY STREET, TURN LEFT INTO UNION STREET, PROCEED STRAIGHT AND
  TURN RIGHT INTO LEWIS STREET, TURN LEFT INTO VOORTREKKER STREET, PROCEED STRAIGHT AND
  TURN LEFT INTO R59, PROCEED STRAIGHT AND PASS VAAL PARK, PROCEED STRAIGHT INTO PARYS,
  PROCEED STRAIGHT INTO LOOP STREET, TURN LEFT INTO WESSELS STREET, TURN RIGHT INTO VAN DER
  MERWE,TURN LEFT INTO SHOCHET STREET, TURN LEFT INTO GIBON STREET, PROCEED STRAIGHT INTO
  RAMPAST STREET, TURN LEFT INTO TUMAHOLE TAXI RANK DROP OFF AND LOAD AND RETURN BACK SAME
  ROUTE TO VEREENIGING TAXIDO JUNCTION TAXI RANK.
- 7.1.1.1 VEREENIGING TAXIDO JUCTION TAXI RANK (Origin), Koppies (Ngwathe Rural) (Destination) GPSDM(MSTA)1008(1001I37203CQ10120480)1008 FROM VEREENIGING TAXIDO JUNCTION TAXI RANK LOAD,
  PROCEED STRAIGHT INTO STANLEY STREET, TURN LEFT INTO UNION STREET, TURN LEFT INTO VICTORIA
  STREET, PROCEED STRAIGHT AND JOIN R82, PROCEED STRAIGHT AND TURN LEFT INTO STATION STREET,
  TURN LEFT INTO KOPPIES RAILWAY STATION TAXI RANK DROP OFF AND LOAD AND RETRUN BACK SAME
  ROUTE TO VEREENIGING TAXIDO JUCTION TAXI RANK.
- 7.1.1.1 VEREENIGING TAXIDO JUCTION TAXI RANK (Origin), Kroonstad Central (Kroonstad) (Destination) GPSDM(MSTA)1006(1001I37204XF10120474)1006 FROM VEREENIGING TAXIDO JUNCTION TAXI RANK LOAD,

PROCEED STRAIGHT INTO STANLEY STREET, TURN LEFT INTO UNION STREET, TURN LEFT INTO VICTORIA STREET, PROCEED STRAIGHT AND JOIN R82, PROCEED STRAIGHT AND PASS KOPIES, PROCEED STRAIGHT AND TURN INTO EDENVILLE ROAD, TURN RIGHT AND PASS ROOIVAAL STATION, JORDAN STATION, LESLEY STATION, AMERICA STATION, TURN RIGHT INTO R59, ON RAMP INTO N1 SOUTH, OFF RAMP AND TURN RIGHT INTO RIETS STREET, TURN RIGHT INTO RAILWAY STATION STREET, PROCEED STRAIGHT AND TURN LEFT INTO KROONSTAD RAILWAY STATION TAXI RANK DROP OFF AND LOAD AND RETURN BACK SAME ROUTE TO VEREENIGING TAXIDO JUNCTION TAXI RANK.

7.1.1.1 VEREENIGING TAXIDO JUCTION TAXI RANK (Origin), Thabong (Welkom) (Destination) - GPSDM(MSTA)1005(1001137204X010120473)1005 FROM VEREENIGING TAXIDO JUNCTION TAXI RANK LOAD, PROCEED STRAIGHT INTO STANLEY STREET, TURN LEFT INTO UNION STREET, TURN LEFT INTO VICTORIA STREET, PROCEED STRAIGHT AND JOIN R82,PROCEED STRAIGHT AND PASS KOPIES, PROCEED STRAIGHT AND TURN INTO EDENVILLE ROAD, TURN RIGHT AND PASS ROOIVAAL STATION, JORDAN STATION,LESLEY STATION,AMERICA STATION, TURN RIGHT INTO R59, ON RAMP INTO N1 SOUTH, OFF RAMP AND TURN RIGHT INTO R34, PROCEED STRAIGHT AND TURN LEFT INTO MENNIES TAXI RANK DROP OFF, TURN RIGHT INTO R30, TURN LEFT INTO MTHUSI ROAD, PROCEED STRAIGHT AND TURN RIGHT INTO THABONG TAXI RANK DROP OFF AND LOAD AND RETURN BACK SAME ROUTE TO VEREENIGING TAXI RANK.

ALTERNATIVE RETURN ROUTE: FROM VEREENIGING TAXIDO JUNTION TAXI RANK LOAD, PROCEED STRAIGHT INTO STANLEY STREET, TURN LEFT INTO UNION STREET, TURN LEFT INTO VICTORIA STREET, PROCEED STRAIGHT AND JOIN R82, PROCEED STRAIGHT AND PASS KOPIES, PROCEED STRAIGHT AND TURN INTO EDENVILLE ROAD, TURN RIGHT AND PASS ROOIVAAL STATION, JORDAN STATION, LESLEY STATION, AMERICA STATION, TURN RIGHT INTO R59, ON RAMP INTO N1 SOUTH, OFF RAMP AND TURN RIGHT INTO R34, PROCEED STRAIGHT AND TURN LEFT INTO R30, PROCEED STRAIGHT AND TURN LEFT INTO R30,

- 7.1.1.1 VEREENIGING TAXIDO JUCTION TAXI RANK (Origin), Lindley (Lindley) (Destination) GPSDM(MSTA)1004(1001I37204VN10120470)1004 FROM VEREENIGING TAXIDO JUNCTION TAXI RANK LOAD,
  PROCEED STRAIGHT INTO STANLEY STREET, TURN LEFT INTO UNION STREET, TURN LEFT INTO VICTORIA
  STREET, PROCEED STRAIGHT AND JOIN R82, PROCEED STRAIGHT INTO FOURWAY STOP, TURN LEFT INTO
  R57, PROCEED STRAIGHT AND TURN LEFT INTO LANGMAK STREET, PROCEED STRAIGHT AND JOIN R57,
  TURN RIGHT INTO R707, TURN RIGHT INTO NTHA STREET, PROCEED STRAIGHT AND TURN LEFT INTO NTHA
  TAXI RANK DROP OFF AND LOAD AND RETURN BACK SAME ROUTE TO VEREENIGING TAXI RANK.
- 7.1.1.1 VEREENIGING TAXIDO JUCTION TAXI RANK (Origin), Senekal Taxi Rank(Senekal) (Destination) GPSDM(MSTA)1003(1001I37000RO10120468)1003 FROM VEREENIGING TAXIDO JUNCTION TAXI RANK LOAD,
  PROCEED STRAIGHT INTO STANLEY STREET, TURN LEFT INTO UNION STREET, LEFT INTO VICTORIA STREET,
  PROCEED STRAIGHT AND JOIN R82, PROCEED STRAIGHT INTO FOURWAY STOP, TURN LEFT INTO
  R57,PROCEED STRAIGHT AND TURN LEFT INTO LANGMAK STREET, PROCEED STRAIGHT AND JOIN R57,
  TURN RIGHT INTO R707, TURN RIGHT INTO LERATSOANA TAXI RANK DROP OFF, PROCEED STRAIGHT AND
  TURN RIGHT INTO R707, TURN RIGHT INTO N5,PROCEED STRAIGHT INTO VOORTREKKER STREET, TURN
  LEFT INTO WARDEN STREET, TURN LEFT INTO SENEKAL TAXI RANK DROP OFF AND LOAD AND RETURN
  BACK SAME ROUTE TO VEREENIGING TAXIDO JUNCTION TAXI RANK.
- 7.1.1.1 VEREENIGING TAXIDO JUNCTION TAXI RANK (Origin), Deneysville (Metsimaholo Rural) (Destination) GPSDM(MSTA)1015(1001IW72057310121813)FROM VEREENIGING TAXIDO JUNCTION TAXI RANK LOAD, PROCEED STRAIGHT INTO STANLEY STREET, TURN LEFT INTO UNION STREET, TURN LEFT INTO VICTORIA STREET, PROCEED STRAIGHT AND JOIN R82, PROCEED STRAIGHT TO RICHMOND DROP OFF AND LOAD, PROCEED STRAIGHT TO COUNTRY BUTCHERY DROP OFF LOAD, TURN RIGHT INTO VAAL RACE COURSE DROP OFF AND LOAD, RETURN BACK TO R82, TURN RIGHT INTO R82, TURN LEFT INTO R716, TURN LEFT INTO LETHABO POWER STATION DROP OFF AND LOAD, PROCEED STRAIGHT INTO NEW VAAL VILLAGE DROP OFF AND LOAD, PROCEED STRAIGHT INTO BERTHA VILLAGE DROP OFF AND LOAD. RETURN BACK TO R716, TURN LEFT INTO R716, TURN LEFT INTO HUNTERS FIELD VILLAGE DROP OFF AND LOAD.
  RETURN ROUTE: FROM HUNTERSVILLE TURN RIGHT AND PROCEED STRAIGHT AND TURN RIGHT INTO R82 AND BACK SAME ROUTE TO VEREENIGING TAXIDO JUNCTION TAXI RANK.
- 7.1.1.1 WESTONARIA MAIN TAXI RANK (DAVIES STREET) (Origin), Maseru Bridge Taxi Rank(Ladybrand) (Destination) GPSDMMSTA1014(1000VO7000VD10153402)FROM WESTONARIA ENGEN GARAGE TEMPORARY ALLOCATED TAXI RANK LOAD, PROCEED INTO DA GAMA STREET, TURN LEFT INTO HARLEM STREET, TURN RIHGT INTO VAN RIEBEECK STREET, TURN LEFT INTO NEPTUNUS STREET, TURN RIGHT INTO R28, TURN RIHGT INTO N12, PROCEED STRAIHGT INTO R500, TURN RIHGT INTO BREE STREET AT PARYS, PROCEED AND JOIN R59 TO TO VREEDEFORD AND JOIN VOORTREKER STREET, PROCEED AND JOIN R721 TO KROONSTART, TURN LEFT INTO N1, OFF RAMP FROM N1 INTO R76 TO STEYNSRUS, PROCEED STRAIHGT AND TURN RIHGT INTO R720,

PROCEED AND TURN LEFT INTO R708, PROCEED STRAIHGT AND TURN LEFT IN TO N5, JOIN VOORTREKER STREET IN SENEKAL OFF LOAD, TURN BACK TO N5, PROCEED AND TURN LEFT INTO R707, PROCEED STRAIHGT UNTIL MARQUARD DROP OFF, PROCEED AND TURN LEFT INTO R708 TO CLOCOLAN AND TURN RIHGT INTO EERSTE STRAAT SUID AND PROCEED UNTIL SHELL GARAGE DROP OFF, TURN LEFT TO EESTE STRAAT SUID, TURN RIHGT INTO R708, TURN RIHGT INTO R26, PROCEED STRAIHGT TO LADYBRAND AND TURN RIHGT TO JOUBERT STREET, TURN LEFT INTO PIET RETIEF STREET DROP OFF, PROCEED STRAIHGT INTO R26, PROCEED AND TURN LEFT INTO N8, PROCEED STRAIHGT INTO LADYBRAND RSA BORDER TAXI DROP OFF AND LOAD RETURN BACK THE SAME ROUTE TO WESTONAREA TAXI RANK.

- 7.1.1.1 CARLETONVILLE MAIN TAXI RANK (Origin), Ficksburg Bridge Taxi Rank(Ficksburg) (Destination) GPSDMMSTA1013(10000M7000RB10153251)FROM CARLETONVILLE TAXI RANK LOAD, TURN RIGHT INTO ONYX
  DRIVE, TURN RIGHT INTO ANNAN ROAD, PROCEED INTO R500 TURN RIGHT INTO BREE STREET AT PARYS,
  PROCEED AND JOIN R59 TO VREEDEFORD AND JOIN VOORTREKER STREET, PROCEED AND JOIN R721 TO
  KROONSTAD, TURN LEFT INTO N1, OFF RAMP FROM N1 INTO R76 TO STEYNSRUS, PROCEED STRAIGHT AND
  TURN RIGHT INTO R720, PROCEED AND TURN LEFT INTO R708, PROCEED STRAIGHT AND TURN LEFT IN TO
  N5,TURN RIGHT INTO R70, PROCEED STRAIGHT INTO ROSENDAL DROP OFF, PROCEED STRAIGHT AND TURN
  RIGHT INTO R26, TURN LEFT INTO BLOEM STREET, PROCEED STRAIGHT INTO FICKSBURG RSA BORDER
  POST, DROP OFF AND LOAD AND RETURN BACK SAME ROUTE TO VEREENIGING TAXIDO JUNCTION TAXI
  RANK.
- 7.1.1.1 CARLETONVILLE MAIN TAXI RANK (Origin), Maseru Bridge Taxi Rank(Ladybrand) (Destination) GPSDMMSTA1011(10000M7000VD10153401)FROM CARLTONVILLE TAXI RANK TURN RIHGT INTO ONYX DRIVE , TURN RIGHT INTO ANNAN ROAD, PROCEED INTO R500, TURN LEFT INTO N12 AND PROCEED STRAIHGT AND TURN RIHGT INTO R28 TO POORTJIE, PROCEED STRAIGHT AND TURN RIHGT TO N1, PROCEED STRAIHGT AND OFF RAMP TO R57 TO VANDERBIJLPARK, PROCEED TO SASOLBURG, PROCEED TO HEILBRON, TURN LEFT INTO LANDMARK STREET, PROCEED AND JOIN R57 TO PIETRUS STYN, TURN RIHGT TO R707 TO LINDLEY, PROCEED PASS ARLINGTON, PROCEED UNTIL T JUNTION AND TURN RIHGT TO N5, PROCEED STRAIHGT AND JOIN VOORTREKER STREET SENEKAL DROP OFF, TURN BACK AND JOIN N5, TURN RIHGT INTO R70, PROCEED TO ROSENDAL DROP OFF, PROCEED AND TURN RIHGT INTO R26, PROCEED AND TURN LEFT INTO END STREET, PROCEED STRAIHGT INTO FICKSBURG RSA BORDER TAXI RANK DROP OFF AND LOAD, RETURN BACK THE SAME ROUTE TO CARLTONVILLE TAXI RANK.
- 7.2.) Current List of Routes
- 7.2.1.) Minibus taxi-type service
- 7.2.1.1. VEREENIGING TAXIDO JUCTION TAXI RANK (Origin), Koppies (Ngwathe Rural) (Destination) GPSDM(MSTA)1008(1001I37203CQ10120480)1008 FROM VEREENIGING TAXIDO JUNCTION TAXI RANK LOAD,
  PROCEED STRAIGHT INTO STANLEY STREET, TURN LEFT INTO UNION STREET, TURN LEFT INTO VICTORIA
  STREET, PROCEED STRAIGHT AND JOIN R82, PROCEED STRAIGHT AND TURN LEFT INTO STATION STREET,
  TURN LEFT INTO KOPPIES RAILWAY STATION TAXI RANK DROP OFF AND LOAD AND RETRUN BACK SAME
  ROUTE TO VEREENIGING TAXIDO JUCTION TAXI RANK.
- 7.2.1.2. VEREENIGING TAXIDO JUCTION TAXI RANK (Origin), Kroonstad Central (Kroonstad) (Destination) GPSDM(MSTA)1006(1001I37204XF10120474)1006 FROM VEREENIGING TAXIDO JUNCTION TAXI RANK LOAD, PROCEED STRAIGHT INTO STANLEY STREET, TURN LEFT INTO UNION STREET, TURN LEFT INTO VICTORIA STREET, PROCEED STRAIGHT AND JOIN R82, PROCEED STRAIGHT AND PASS KOPIES, PROCEED STRAIGHT AND TURN INTO EDENVILLE ROAD, TURN RIGHT AND PASS ROOIVAAL STATION, JORDAN STATION, LESLEY STATION, AMERICA STATION, TURN RIGHT INTO R59, ON RAMP INTO N1 SOUTH, OFF RAMP AND TURN RIGHT INTO RIETS STREET, TURN RIGHT INTO RAILWAY STATION STREET, PROCEED STRAIGHT AND TURN LEFT INTO KROONSTAD RAILWAY STATION TAXI RANK DROP OFF AND LOAD AND RETURN BACK SAME ROUTE TO VEREENIGING TAXIDO JUNCTION TAXI RANK.
- 7.2.1.3. VEREENIGING TAXIDO JUCTION TAXI RANK (Origin), Thabong (Welkom) (Destination) GPSDM(MSTA)1005(1001137204X010120473)1005 FROM VEREENIGING TAXIDO JUNCTION TAXI RANK LOAD, PROCEED STRAIGHT INTO STANLEY STREET, TURN LEFT INTO UNION STREET, TURN LEFT INTO VICTORIA STREET, PROCEED STRAIGHT AND JOIN R82,PROCEED STRAIGHT AND PASS KOPIES, PROCEED STRAIGHT AND TURN INTO EDENVILLE ROAD, TURN RIGHT AND PASS ROOIVAAL STATION, JORDAN STATION,LESLEY STATION,AMERICA STATION, TURN RIGHT INTO R59, ON RAMP INTO N1 SOUTH, OFF RAMP AND TURN RIGHT INTO R34, PROCEED STRAIGHT AND TURN LEFT INTO MENNIES TAXI RANK DROP OFF, TURN RIGHT INTO R30, TURN LEFT INTO MTHUSI ROAD, PROCEED STRAIGHT AND TURN RIGHT INTO THABONG TAXI RANK DROP OFF AND LOAD AND RETURN BACK SAME ROUTE TO VEREENIGING TAXI RANK.

ALTERNATIVE RETURN ROUTE: FROM VEREENIGING TAXIDO JUNTION TAXI RANK LOAD. PROCEED STRAIGHT

INTO STANLEY STREET, TURN LEFT INTO UNION STREET, TURN LEFT INTO VICTORIA STREET, PROCEED STRAIGHT AND JOIN R82, PROCEED STRAIGHT AND PASS KOPIES, PROCEED STRAIGHT AND TURN INTO EDENVILLE ROAD, TURN RIGHT AND PASS ROOIVAAL STATION, JORDAN STATION, LESLEY STATION, AMERICA STATION, TURN RIGHT INTO R59, ON RAMP INTO N1 SOUTH, OFF RAMP AND TURN RIGHT INTO R34, PROCEED STRAIGHT AND TURN LEFT INTO MENNIES TAXI RANK DROP OFF, TURN RIGHT INTO R30,

- 7.2.1.4. VEREENIGING TAXIDO JUCTION TAXI RANK (Origin), Setsing Taxi Rank cnr. Mampoi and Motebang Streets(Phuthaditjhaba) (Destination) GPSDMMSTA1001(1001I37000X010051534)FROM VEREENIGING TAXIDO JUNTION TAXI RANK LOAD, PROCEED STRAIGHT INTO STANLEY STREET, TURN LEFT INTO UNION STREET, LEFT INTO VICTORIA STREET, PROCEED STRAIGHT AND JOIN R82,PROCEED STRAIGHT INTO FOURWAY STOP, TURN LEFT INTO R57,PROCEED STRAIGHT AND TURN LEFT INTO LANGMAK STREET,PROCEED STRAIGHT AND JOIN R57,TURN RIGHT INTO MAMAFUBEDU TAXI RANK IN PETRUS STEYN DROP OFF AND LOAD, RETURN BACK TO R57, PROCEED TO REITS DROP OFF,PROCEED STRAIGHT INTO VOORTREKKER STREET,PROCEED STRAIGHT INTO R57, PROCEED STRAIGHT AND PASS AFRICAN SKOP, PROCEED STRAIGHT AND TURN RIGHT INTO KERSTEL B.P. GARAGE DROP OFF, RETURN BACK TO R57, PROCEED STRAIGHT TURN RIGHT INTO MAMPOI STREET,PROCEED STRAIGHT AND TURN LEFT INTO SETSING TAXI RANK DROP OFF AND LOAD AND RETURN BACK THE SAME ROUTE.
- 7.2.1.5. VEREENIGING TAXIDO JUCTION TAXI RANK (Origin), Setsing Taxi Rank cnr. Mampoi and Motebang Streets(Phuthaditjhaba) (Destination) GPSDMMSTA1001A(1001I37000X010051533)FROM VEREENIGING TAXIDO JUNTION TAXI RANK LOAD, PROCEED STRAIGHT INTO STANLEY STREET, TURN LEFT INTO UNION STREET, LEFT INTO VICTORIA STREET, PROCEED STRAIGHT AND JOIN R82,PROCEED STRAIGHT INTO FOURWAY STOP, TURN LEFT INTO R57,PROCEED STRAIGHT AND TURN LEFT INTO LANGMAK STREET,PROCEED STRAIGHT AND JOIN R57,TURN RIGHT INTO R26,PROCEED STRAIGHT AND TURN RIGHT INTO KERK STREET,TURN RIGHT INTO COMMISIONER STREET,PROCEED STRAIGHT INTO BETHLEHEM TAXI RANK DROP OFF,TURN LEFT INTO COMMISIONER STREET,PROCEED STRAIGHT INTO R26,PROCEED STRAIGHT INTO N5,OFF RAMP INTO KESTEL STREET,TURN RIGHT INTO R57, PROCEED STRAIGHT AND TURN RGHT INTO MAMPOI STREET,PROCEED STRAIGHT AND TURN RGHT INTO MAMPOI STREET,PROCEED STRAIGHT AND TURN BACK SAME ROUTE LOADING AT BETHLEHEM TAXI RANK,AND BACK TO VEREEINGING TAXIDO JUNCTION TAXI RANK.
- 7.2.1.6. VEREENIGING TAXIDO JUCTION TAXI RANK (Origin), Bethlehem (Bethlehem) (Destination) GPSDMMSTA1002(1001137203BZ10051532)FROM VEREENIGING TAXIDO JUNTION TAXI RANK LOAD, PROCEED
  STRAIGHT INTO STANLEY STREET, TURN LEFT INTO UNION STREET, LEFT INTO VICTORIA STREET,PROCEED
  STRAIGHT AND JOIN R82,PROCEED STRAIGHT INTO FOURWAY STOP,TURN LEFT INTO R57,PROCEED
  STRAIGHT AND TURN LEFT INTO LANGMAK STREET,PROCEED STRAIGHT AND JOIN R57,TURN RIGHT INTO
  R26,PROCEED STRAIGHT AND TURN RIGHT INTO KERK STREET,TURN RIGHT INTO COMMISIONER
  STREET,PROCEED STRAIGHT INTO BETHLEHEM TAXI RANK DROP OFF AND LOAD,
  RETURN ROUTE:FROM BETHLEHEM TAXI RANK PROCEED STRAIGHT INTO COMMISIONER STREET,
  PROCEED STRAIGHT INTO N5,OFF RAMP INTO KESTEL AND LEFT JOIN R57, TURN RIGHT INTO B.P.GARAGE
  DROP OFF, PROCEED STRAIGHT AND TURN RIGHT INTO MAMPOI STREET DROP OFF AND LOAD, TURN LEFT
  INTO SETSING TAXI RANK DROP AND LOAD.

#### ALTERNATIVE RETURN ROUTE:

FROM BETHLEHEM TAXI RANK PROCEED STRAIGHT INTO COMMISIONER STREET, PROCEED STRAIGHT INTO N5, OFF RAMP INTO KESTEL AND LEFT JOIN R57, PROCEED STRAIGHTAN TURN LEFT INTO BURGURS STREET, TURN LEFT INTO NEWTON STREET, TURN LEFT INTO ZAMDELA TAXI RANK DROP OFF, RETURN BACK UNTIL 57, TURN LEFT INTO R57, PROCEED STRAIGHT AND TURN LEFT INTO R82, PROCEED STRAIGHT AND JOIN VICTORIA STREET, TURN RIGHT INTO UNION STREET, TURN RIGHT INTO STANLEY STREET. INTO TURN RIGHT INTO B.P.GARAGE DROP OFF, PROCEED STRAIGHT AND TURN RIGHT INTO MAMPOI STREET DROP OFF AND LOAD, TURN LEFT INTO SETSING TAXI RANK DROP AND LOAD.

# SECOND ALTERNATIVE RETURN ROUTE:

FROM BETHLEHEM TAXI RANK PROCEED STRAIGHT INTO COMMISIONER STREET, PROCEED STRAIGHT INTO N5, OFF RAMP INTO KESTEL AND LEFT JOIN R57, PROCEED STRAIGHTAN TURN LEFT INTO BURGURS STREET, TURN LEFT INTO NEWTON STREET, TURN LEFT INTO ZAMDELA TAXI RANK DROP OFF, RETURN BACK UNTIL 57, TURN LEFT INTO R57, TURN LEFT INTO VEREEINIGING OFF RAMP, PROCEED STRAIGHT AND TURN RIGHT INTO R59, PROCEED STRAIGHT AND OFF RAMP INTO VOORTREKKER STREET, TURN RIGHT INTO LEWIS STREET, PROCEED STRAIGHT INTO UNION STREET, TURN RIGHT INTO STANLEY STREET.

5) 1 x 15 (Seating)

40

<sup>1)</sup> AOGPGP0118004 2) BA WESI 5001165612089

<sup>3)</sup> Box 419, Wedela, CARLETONVILLE, 2500 WEDELA TAXI ASSOCIATION

<sup>4)</sup> not available New OL

6) Gazette Number: GPGWR169 (16 Oct 2015)

- 7.1.) Proposed List of Routes
- 7.1.1.) Minibus taxi-type service
- 7.1.1.1. ELANDSRAND GOLD MINE TAXI RANK (Origin), FOCHVILLE MAIN TAXI RANK (Destination) GPWRDMWETA1913(1001HC1001HD00050429)FROM ELANDSRAND D MINE TAXI RANK, PROCEED AND TURN
  LEFT INTO BLYVOOR ROAD, PROCEED AND TURN LEFT INTO N12, TURN RIGHT INTO
  ELANDSFONTEIN/FOCHVILLE ROAD, PROCEED AND TURN RIGHT INTO KOKOSI TOWNSHIP, TURN LEFT INTO
  BEN SHIBURU STREET, PROCEED INTO KOKOSI TAXI RANK, DROP OFF AND LOAD, RETURN BACK INTO
  ELANDSFONTEIN/FOCHVILLE ROAD, PROCEED TO ZENEX GARAGE DROP OFF AND LOAD, TURN RIGHT INTO
  STEYN STREET, TURN LEFT INTO SKOOL STREET, PROCEED INTO FOCHVILLE MAIN TAXI RANK, DROP OFF
  AND LOAD AND BACK THE SAME ROUTE.
- 7.1.1.2. ELANDSRAND GOLD MINE TAXI RANK (Origin), KHUTSONG EXTENSION 3 MAIN TAXI RANK (NXUMALO STREET) (Destination) GPWRDMWETA1919(1001HC10000E00050430)FROM ELANDSRAND GOLD MINE MAIN TAXI RANK, LOAD, PROCEED AND TURN LEFT INTO BLYVOOR ROAD, AND TURN RIGHT INTO DEELKRAAL /WELDVERDIEND ROAD, PROCEED AND TURN LEFT INTO DEELKRAAL MAIN ROAD, DROP OFF AT DEELKRAAL VILLAGE, PROCEED TO DEELKRAAL MAIN TAXI RANK, DROP OFF AND LOAD, AND RETURN BACK ONTO DEELKRAL/WELVERDIEND ROAD, PROCEED AND TURN RIGHT INTO WELVERDIEND/CARLETONVILLE ROAD AND TURN LEFT INTO SEVENTEENTH AVENUE, TURN RIGHT INTO 15TH AVENUE, TURN LEFT INTO SOMPANNE DRIVE, TURN LEFT INTO NZWANZWA DRIVE, AND PROCEED UP TO EXT 3 TAXI RANK, DROP OFF, PROCEED TO CARLTONVILLE MAIN TAXI RANK, DROP OFF AND LOAD.

RETURN ROUTE, FROM CARLTONVILLE MAIN TAXI RANK, TURN RIGHT INTO OSMIUM STREET, TURN RIGHT INTO KAOLINE STREET, PROCEED AND TURN LEFT INTO DOLLOMITE STREET, TURN RIGHT INTO R501, TURN LEFT INTO BLYVOOR ROAD, PROCEED TO NEW VILLAGE, DROP OFF AND LOAD, PROCEED TO BLYVOOR SPAR DROP OFF AND LOAD, PROCEDD TO ELLANDSRAND MINE, DROP OFF AND LOAD AT MAIN TAXI RANK, PROCEED TO WEDELA ON WEDELA/ELANDSRAND MINE ROAD. ENTER WEDELA AT SECOND AVENUE, TURN RIGHT INTO THIRD AVENUE, TURN LEFT INTO FIRST AVENUE, ENTER THE WEDELA MAIN TAXI RANK

- 7.1.1.3. ELANDSRAND GOLD MINE TAXI RANK (Origin), CARLETONVILLE MAIN TAXI RANK (Destination) GPWRDMWETA1903(1001HC10000M00050431)FROM ELANDSRAND TAXI RANK, LOAD, PROCEED AND TURN
  RIGHT INTO BLYVOOR ROAD, DROP OFF AND LOAD AT BLYVOOR SPAR, PROCEED TO NEW VILLAGE, DROP
  OFF AND LOAD, PROCEED AND PASS BLYVOOR LAERSKOOL AND POST OFFICE, TURN RIGHT INTO R501
  TURN LEFT INTO DOLOMITE STREET, TURN RIGHT INTO KAOLIN STREET, TURN LEFT AT OLD OK STORE,
  TURN RIGHT INTO ONYX DRIVE, PROCEED AND TURN RIGHT INTO CARLTONVILLE MAIN TAXI RANK, DROP
  OFF AND LOAD AND BACK THE SAME ROUTE.
- 7.1.1.4. WEDELA MAIN TAXI RANK (Origin), CARLETONVILLE MAIN TAXI RANK (Destination) GPWRDMWETA1902(10000B10000M00050432)FROM WEDELA MAIN TAXI RANK, LOAD PROCEED TO
  ELANDSRAND, TURN RIGHT INTO BLYVOOR ROAD, DROP OFF AND LOAD, PROCEED PASS BLYVOOR MINES,
  TURN RIGHT INTO R501 TURN LEFT INTO DOLOMITE STREET, TURN RIGHT INTO KAOLIN STREET, TURN LEFT
  AT OLD OK STORE, TURN RIGHT INTO ONYX DRIVE, TURN RIGHT INTO CARLTONVILLE MAIN TAXI RANK,
  DROP OFF AND LOAD AND BACK THE SAME ROUTE
- 7.1.1.5. WEDELA MAIN TAXI RANK (Origin), FOCHVILLE MAIN TAXI RANK (Destination) GPWRDMWETA1912(10000B1001HD00050433)FROM WEDELA MAIN TAXI RANK, LOAD, PROCEED PASS EXT-3,
  PROCEED AND TURN LEFT INTO BLYVOOR ROAD, TURN LEFT INTO N12, PROCEED AND TURN RIGHT INTO
  ELANDSFONTEIN, FOCHVILLE ROAD, PROCEED AND TURN RIGHT INTO KOKOSI TOWNSHIP, TURN LEFT INTO
  BEN SHIBURU STREET AND PROCEED TO KOKOSI TAXI RANK, DROP OFF, TURN BACK INTO ELANDSFONTEIN
  AND FOCHVILLE ROAD, PROCEED TO ZENEX GARAGE, DROP OFF AND LOAD, TURN RIGHT INTO STEYN
  STREET, TURN LEFT INTO SKOOL STREET, PROCEED INTO FOCHVILLE MAIN TAXI RANK, DROP OFF AND
  LOAD.RETURN THE SAME ROUTE.
- 7.1.1.6. WEDELA MAIN TAXI RANK (Origin), CARLETONVILLE MAIN TAXI RANK (Destination) GPWRDMWETA1914(10000B10000M00050434)FROM WEDELA MAIN TAXI RANK, LOAD, PROCEED TO SAVUKA
  MINE, PASS EKHAYELIHLE RESIDENCE, PROCEED AND TURN LEFT INTO R500, DROP OFF AT LESLEY
  WILLIAMS HOSPITAL, PROCEED INTO ANNAN ROAD, DROP OFF AT 007 SHOPPING COMPLEX, PROCEED TO
  CARLETON JONES HIGH SCHOOL, PROCEED AND TURN LEFT INTO ONYX DRIVE, TURN LEFT INTO
  CARLTONVILLE MAIN TAXI RANK, DROP OFF AND LOAD AND BACK THE SAME ROUTE ALSO ALTERNATIVE TO
  ROUTE: GPWRDMWETA1902
- 7.1.1.7. WEDELA MAIN TAXI RANK (Origin), WESTERN DEEP LEVEL MINE TAXI RANK (Destination) GPWRDMWETA1904(10000B1001HE00050435)FROM WEDELA MAIN TAXI RANK, LOAD, PROCEED TO WESTERN
  DEEP LEVELS; MPONENG MINE AND SAVUKA MINE, DROP OFF AND LOAD, PROCEED TO EKHAYELIHLE
  SETTLEMENT, DROP OFF AND LOAD, PROCEED TO TAUTONA MINE DROP OFF AND LOAD.RETURN THE SAME
  ROUTE.

- 1) AOGPGP0118005 2) ZT MATHIBENI 5811265495080
- 3) 282 LUIPAARD STREET, KRUGERSDORP, KRUGERSDORP, 1739 KRUGERSDORP & DISTRICT TAXI UNION
- 5) 1 x 13 (Seating)

Gazette Number: GPGWR169 (16 Oct 2015)

- 4) not available New OL
- 6)
- 7.1.) Proposed List of Routes
- 7.1.1.) Minibus taxi-type service
- 7.1.1.1. KAGISO EXT. 12 TEMPORARY ALLOCATED TAXI RANK (Origin), MONUMENT ATHOS CENTER TEMPORARY TAXI RANK (Destination) - GPWRDMKRUDITU0815(1001GF1001GL00050261)FROM KAGISO EXT. 12 TEMPORARY ALLOCATED TAXI RANK, TURN RIGHT INTO GEBA STREET, PROCEED AND CROSS MAIN REEF ROAD, LOAD AND PROCEED AND TURN LEFT INTO SEBENZISA DRIVE, PROCEED AND TURN RIGHT INTO KAGISO AVENUE, PROCEED TO KAGISO 1, TURN RIGHT INTO DASTILE STREET, PROCEED AND TURN LEFT INTO AINSLIE AVE, PROCEED AND TURN LEFT INTO MACLEAN STREET, PROCEED AND TURN RIGHT INTO TUDOR ROAD, PROCEED AND TURN LEFT INTO STATION ROAD, PROCEED AND TURN RIGHT INTO WINSOR ROAD, PROCEED AND TURN LEFT MAIN REEF ROAD, PROCEED AND TURN RIGHT INTO BARRAT ROAD, TURN LEFT RESNICK STREET, PROCEED AND TURN LEFT INTO VOORTREKKER ROAD, PROCEED AND TURN RIGHT INTO ATHOS CENTER TEMPORARY ALLOCATED TAXI RANK.RETURN USING SAME ROUTE.
- 7.1.1.2. KAGISO EXT. 12 TEMPORARY ALLOCATED TAXI RANK (Origin), KRUGERSDORP MAIN TAXI RANK (Pretoria Street) (Destination) - GPWRDMKRUDITU0802(1001GF1000CD00050262)FROM KAGISO EXT. 12 TEMPORARY ALLOCATED TAXI RANK, TURN RIGHT INTO GEBA STREET, PROCEED AND PASS MAIN REEF ROAD, LOAD AND OFFLOAD, PROCEED AND TURN LEFT INTO SEBENZISA DRIVE, PROCEED AND TURN RIGHT INTO KAGISO AVENUE, PROCEED TO KAGISO 1, TURN RIGHT INTO DASTILE STREET, PROCEED AND TURN LEFT INTO AINSLIE AVE, PROCEED AND TURN LEFT INTO MACLEAN STREET, PROCEE AND TURN RIGHT INTO TUDOR ROAD, PROCEED AND TURN LEFT INTO STATION ROAD, PROCEED AND TURN LEFT INTO WINSOR ROAD, PROCEED AND TURN RIGHT INTO R28 PAARDEKRAAL ROAD, TURN LEFT INTO COMMISSIONER STREET, TURN RIGHT INTO FOUNTAIN STREET, PROCEED AND TURN RIGHT INTO PRETORIA STREET, PROCEED AND ENTER THE KRUGERSDORP PRETORIA STREET MAIN TAXI RANK.

#### ALTENATIVE ROUTE:

FROM CNR SEBENZISA AND KAGISO DRIVE MINI RANK, TURN LEFT INTO SEBENZISA DRIVE, PROCEED AND PASS KAGISO AVENUE, PROCEED AND TURN LEFT INTO MOOROSI STREET, PROCEED AND TURN LEFT INTO THEMBA DRIVE, PROCEED AND TURN LEFT INTO KAGISO AVENUE, PROCEED AND TURN LEFT INTO OTLEGA DRIVE, PROCEED AND TURN RIGHT INTO K13, PROCEED INTO PAARDEKRAAL DRIVE R28, PROCEED AND TURN LEFT INTO LUIPAARD STREET, PROCEED AND TURN RIGHT INTO MARKET STREET, PROCEED AND TURN LEFT INTO COMMISSIONER STREET PROCEED AND TURN RIGHT INTO FOUNTAIN STREET, PROCEED AND TURN RIGHT INTO PRETORIA STREET, PROCEED AND ENTER THE KRUGERSDORP PRETORIA STREET MAIN TAXI RANK.

7.1.1.3. KAGISO EXT. 12 TEMPORARY ALLOCATED TAXI RANK (Origin), KRUGERSDORP KEY-WEST SHOPPING CENTER MAIN TAXI RANK (Destination) - GPWRDMKRUDITU0809(1001GF1000CG00050263)FROM KAGISO EXT. 12 TEMPORARY ALLOCATED TAXI RANK, TURN RIGHT INTO GEBA STREET, PROCEED AND PASS MAIN REEF ROAD, LOAD AND OFFLOAD, PROCEED AND TURN LEFT INTO SEBENZISA DRIVE, PROCEED AND TURN RIGHT INTO KAGISO AVENUE, PROCEED TO KAGISO 1, TURN RIGHT INTO DASTILE STREET, PROCEED AND TURN LEFT INTO AINSLIE AVE, PROCEED AND TURN LEFT INTO MACLEAN STREET, PROCEED AND TURN RIGHT INTO TUDOR ROAD, PROCEED AND TURN LEFT INTO STATION ROAD, PROCEED AND TURN RIGHT INTO WINSOR ROAD, PROCEED AND TURN LEFT INTO MAIN REEF ROAD, PROCEED AND TURN RIGHT INTO BARRAT ROAD, TURN LEFT RESNICK STREET, PROCEED AND TURN LEFT INTO VOORTREKKER ROAD, PASS MONUMENT MALL, PROCEED AND PASS ATHOS CENTER, PROCEED INTO VILJOEN STREET, TURN RIGHT INTO CECIL KNIGHT STREET, PROCEED AND TURN RIGHT INTO RANT-EN-DAL SHOPPING COMPLEX AT CNR ROBERT BROOM DRIVE AND CECIL KNIGHT STREETS, DROP OFF, TURN LEFT AND RETURN TO CECIL KNIGHT STREET, PASS VILJOEN STREET, PROCEED AND TURN LEFT INTO KEY-WEST SHOPPING CENTER TAXI RANK.

PICK UP AND DROP OFF ALONG THE ROUTE.

7.1.1.4. KAGISO EXT. 12 TEMPORARY ALLOCATED TAXI RANK (Origin), BOLITONIA MILL STREET DROP OFF POINT (Destination) - GPWRDMKRUDITU0811(1001GF1001GJ00050264)FROM KAGISO EXT. 12 TEMPORARY ÀLLOCATEÓ TAXI RANK, TURN RIGHT INTO GEBA STREET, PROCEED AND PASS MAIN REEF ROAD, LOAD AND OFFLOAD, PROCEED AND TURN LEFT INTO SEBENZISA DRIVE, PROCEED AND TURN RIGHT INTO KAGISO AVENUE, PROCEED TO KAGISO 1, TURN RIGHT INTO DASTILE STREET, PROCEED AND TURN LEFT INTO AINSLIE AVE, PROCEED AND TURN LEFT INTO MACLEAN STREET, PROCEED AND TURN RIGHT INTO TUDOR ROAD, PROCEED AND TURN LEFT INTO STATION ROAD, PROCEED AND TURN LEFT INTO WINSOR ROAD, PROCEED AND TURN RIGHT R28 PAARDEKRAAL ROAD, TURN LEFT LUIPAARD STREET, PROCEED AND TURN LEFT INTO MILL STREET DROP OFF POINT,

42

RETURN TO PRETORIA STREET MAIN TAXI RANK: USING THE FOLLOWING ROUTE: FROM MILL STREET TURN RIGHT TURN RIGHT INTO LUIPAARD STREET, PROCEED AND TURN LEFT INTO KRUGER STREET, TURN LEFT INTO PETORIA STREET, RIGHT INTO THE PRETORIA STREET MAIN RANK.

7.1.1.5. KAGISO EXT. 12 TEMPORARY ALLOCATED TAXI RANK (Origin), LUIPAARDSVLEI STATION MAIN TAXI RANK (Destination) - GPWRDMKRUDITU0801(1001GF1000CV00050265)FROM KAGISO EXT.12 TEMPORARY ALLOCATED TAXI RANK, TURN RIGHT INTO GEBA STREET, PROCEED AND PASS MAIN REEF ROAD, LOAD AND OFFLOAD, PROCEED AND TURN LEFT INTO SEBENZISA DRIVE, PROCEED AND TURN RIGHT INTO KAGISO AVENUE, PROCEED TO KAGISO 1, TURN RIGHT INTO DASTILE STREET, PROCEED AND TURN LEFT INTO AINSLIE AVENUE, PROCEED AND TURN LEFT INTO MACLEAN STREET, PROCEE AND TURN RIGHT INTO TUDOR ROAD, PROCEED AND TURN LEFT INTO STATION ROAD, PROCEED AND TURN RIGHT INTO WINSOR ROAD, PROCEED AND TURN MAIN REEF ROAD, PROCEE AND TURN RIGHT INTO BARRAT ROAD, PROCEED AND TURN RIGHT INTO THE LUIPAARDSVLEI STATION MAIN TAXI RANK.

DROP OFF AND PICK UP ALONG THE ROUTE.

RETURN ROUTE THE SAME UNTIL SEBENZISA DRIVE:

TURN RIGHT INTO SEBENZISA DRIVE, PROCEED TO RIVERSIDE, TURN LEFT INTO MOOROSI STREET, PROCEED AND TURN LEFT INTO THEMBA DRIVE, PROCEED AND TURN RIGHT INTO KAGISO AVENUE, PROCEED PASS KAGISO MALL, PROCEED AND PASS OLD RANDFONTEIN ROAD, PROCEED AND PASS KAGISO EXT 9, PROCEED INTO SAN PIPER STREET, PROCEED AND TURN LEFT INTO GEBA STREET, PROCEED AND TURN RIGHT INTO KAGISO EXT. 12 TEMPORARY ALLOCATED TAXI RANK

- 7.1.1.6. KRUGERSDORP MAIN TAXI RANK (Pretoria Street) (Origin), WESTGATE SHOPPING MALL MAIN TAXI RANK (Destination) GPWRDMKRUDITU0813(1000CD1001GC10050266)FROM KRUGERSDORP MAIN TAXI RANK, TURN LEFT INTO PRETORIA STREET, LEFT INTO MARKET STREET, LEFT INTO R28, RIGHT INTO VOORTREKKERS STREET, PROCEED AND PASS ANTHOS CENTRE, DROP OFF AND LOAD, PROCEED TO MONUMENT MALL, DROP OFF AND LOAD, PROCEED TO WITPOORTJIE STATION, DROP OFF AND LOAD, PROCEED TO WILROGATE, DROP OFF, TURN RIGHT INTO RUHAMAH DRIVE, TURN LEFT INTO BONY-DOONE STREET, TURN LEFT INTO WESTGATE TAXI RANK AND BACK SAME ROUTE.
- 7.1.1.7. KRUGERSDORP STATION MAIN TAXI RANK (Origin), RANDFONTEIN STATION MAIN TAXI RANK (Destination) GPWRDMKRUDITU0803(1000CE1001G110050267)FROM KRUGERSDORP STATION TAXI RANK, TURN RIGHT
  INTO GEORGE NORTON STREET, TURN RIGHT INTO KRUGER STREET AND LEFT INTO MONUMENT STREET,
  TURN RIGHT INTO R28, DROP OFF AND LOAD AT LINDELANI, PROCEED TO ROAD HOUSE, DROP OFF AND
  LOAD PROCEED TO DELMAS MILLING COMPANY, DROP OFF AND LOAD, RIGHT INTO CEMETERY
  STREET,TURN LEFT INTO RAILWAY STREET PROCEED TO RANDFONTEIN STATION TAXI RANK AND

BACK THE SAME ROUTE TO KRUGERSDORP STATION TAXI RANK.

7.1.1.8. KRUGERSDORP MAIN TAXI RANK (LUIPAARD STREET) (Origin), MAGALIESBURG MAIN TAXI RANK (Destination) - GPWRDMKRUDITU0806(1000CF1001GK00050268)FROM LUIPAARD STREET MAIN TAXI RANK, TURN LEFT INTO LUIPAARD STREET INTO INDUSTRIA STREET, TURN LEFT INTO R24 PROCEED TO TARLTON, DROP OFF AND LOAD, PROCEED TO ORIENT, DROP OFF AND LOAD, PROCEED TO MAGALIESBURG TAXI RANK.

RETURN SAME ON ROUTE

7.1.1.9. KRUGERSDORP MAIN TAXI RANK (Pretoria Street) (Origin), MULDERSDRIFT KOEDOE CAFE TEMPORARY ALLOCATED TAXI RANK (Destination) - GPWRDMKRUDITU0804(1000CD1001GG00050272)KRUGERSDORP PRETORIA STREET TAXI RANK, TURN LEFT INTO PRETORIA STREET, LEFT INTO MARKET STREET PROCEED ONTO THE R28 KADIMA COUNTRY CLUB, DROP OFF AND LOAD, PROCEED TO CHANCLIFF, DROP OFF, PROCEED TO PINEHAVEN GARAGE, DROP OFF AND LOAD, PROCEED AND OFFRAMP AND TURN RIGHT INTO OLD PRETORIA ROAD TO MULDER'S DRIFT CBD, DROP OFF AND LOAD, PROCEED AND RIGHT INTO BEYERS NAUDE, TURN LEFT INTO OLD PRETORIA ROAD, PROCEED TO LION PARK, DROP OFF AND LOAD, PROCEED TO KUDOE CAFÉ, DROP OFF AND LOAD.

RETURN ON SAME ROUTE.

7.1.1.1 KRUGERSDORP MAIN TAXI RANK (LUIPAARD STREET) (Origin), KOSTER MAIN TAXI RANK (Destination) GPWRDMKRUDITU0808(1000CF1001GH00050273)KRUGERSDORP STATION TAXI RANK, TURN RIGHT INTO
GEORGE NORTON STREET, TURN RIGHT INTO KRUGER STREET, TURN LEFT INTO LUIPAARD STREET,
PROCEED INTO INDUSTRIA STREET, PROCEEDS INTO R24 TO TARLTON PASS MAGALIESBURG, TURN LEFT
INTO THE R509, PROCEED PASS DERBY, PROCEED TO KOSTER, PROCEED AND TURN RIGHT INTO TAXI RANK
AND

RETURN ON SAME ROUTE DROP OFF AND LOAD ALONG THE ROUTE.

7.1.1.1 KRUGERSDORP STATION MAIN TAXI RANK (Origin), PARK CITY MAIN TAXI RANK (Johannesburg) (Destination) - GPWRDMKRUDITU0814(1000CE1000Z710050274)KRUGERSDORP STATION TAXI RANK, TURN RIGHT INTO MARKET STREET, PROCEED AND TURN RIGHT INTO LUIPAARD STREET, PROCEED INTO COMMISSIONER, TURN LEFT INTO BARRATT ROAD, PROCEED PASS LUIPAARDSVLEI STATION, PROCEED AND TURN RIGHT INTO VOORTREKKER ROAD, PROCEED INTO ONDEKKERS ROAD, PROCEED PASS WILROGATE, PROCEED PASS WESTGATE SHOPPING CENTRE, PROCEED DROP OFF AND LOAD AT HORIZON VIEW, PROCEED DROP OFF AND LOAD AT FLORA CENTRE, PROCEED AND PASS HENDRIK POTGIETER INTERSECTION, PROCEED TO NEWLANDS, BRIXTON, OFF-LOAD. PROCEED TO BRAAMFONTEIN INTO SMITH STREET, TURN RIGHT INTO HARRISON STREET, PROCEED AND TURN LEFT INTO DEVILLIERS STREET, PROCEED AND TURN LEFT INTO WANDERERS STREET, TURN LEFT INTO PARK CITY MAIN TAXI RANK.

#### **RETURN ROUTE**

TURN RIGHT INTO WANDERERS STREET, TURN RIGHT INTO DEVILLIERS STREET, RIGHT INTO RISSIK STREET, PROCEED AND TURN LEFT INTO WOLMARANS STREET, PROCEED TO BRAAMFONTEIN, BRIXTON, NEWLANDS, DROP OFF AND LOAD, PROCEED INTO ONDEKKERS ROAD, FLORA CENTRE, DROP OFF AND LOAD, FLORIDA JUNCTION, DROP OFF AND LOAD, HORIZON VIEW, DROP OFF AND LOAD, PROCEED TO WESTGATE SHOPPING CENTRE, DROP OFF, PROCEED TO WILROGATE, DROP OFF, PROCEED TO WITPOORTJIE STATION, DROP OFF, PROCEED AND TURN LEFT INTO BARRATT ROAD, PROCEED TO LUIPAARDSVLEI STATION, DROP OFF, PROCEED AND TURN RIGHT INTO COMMISSIONER STREET, TURN LEFT INTO LUIPAARD STREET, TURN LEFT INTO MARKET STREET AND LEFT INTO KRUGERSDORP STATION MAIN TAXI RANK.

- 7.1.1.1 KRUGERSDORP MAIN TAXI RANK (LUIPAARD STREET) (Origin), MAGALIESBURG MAIN TAXI RANK (Destination) GPWRDMKRUDITU0812(1000CF1001GK00050275)LUIPAARD STREET MAIN TAXI RANK LEFT INTO LUIPAARD STREET INTO INDUSTRIA STREET, LEFT INTO R24, PROCEED TO TARLTON, DROP OFF AND LOAD, PROCEED TO ORIENT, DROP OFF AND LOAD, PROCEED TO MAGALIESBURG MAIN TAXI RANK AND PROCEED AND TURN LEFT TO R509, RIGHT INTO THEMBALETHU STREET, PROCEED INTO BLAAUWBANK (MOGALE TOWNSHIP) DROP OFF ONLY AND LOAD ON RETURN TO THE MAGALIESBURG MAIN RANK AND RETURN THE SAME ROUTE, DROP OFF AND LOAD TO LUIPAARD STREET MAIN TAXI RANK. RETURN SAME ROUTE
- 7.1.1.1 KRUGERSDORP KEY-WEST SHOPPING CENTER MAIN TAXI RANK (Origin), CARLETONVILLE MAIN TAXI RANK (Destination) GPWRDMKRUDITU0830(1000CG10000M10050276)FROM KEY-WEST TAXI RANK, TURN INTO PAARDEKRAAL AVENUE, PROCEED AND TURN RIGHT INTO WINDSOR ROAD, PROCEED INTO MAIN REEF ROAD, PROCEED AND TURN RIGHT INTO R559, PROCEED AND PASS FINSBURY, PROCEED AND PASS THE HIGHWAY SPAR, PROCEED AND PASS VLEIKOP, PROCEED AND TURN RIGHT INTO R501, PROCEED PASS BLYBANK, PROCEED AND PASS RAILWAY STREET, PROCEED AND TURN LEFT INTO ANNAN ROAD, PROCEED AND TURN RIGHT INTO ONYX, PROCEED AND TURN LEFT INTO CARLTONVILLE MAIN TAXI RANK.

RETURN USING THE SAME ROUTE

- 7.1.1.1 KEY-WEST TEMPORARY ALLOCATRED TAXI RANK (KRUGERSDORP) (Origin), BEKKERSDAL MAIN TAXI RANK (WESTONARIA) (Destination) GPWRDMKRUDITU0821(1001GS10001410050277)FROM KRUGERSDORP (KEY-WEST) TEMPORARY ALLOCATED TAXI RANK, TURN RIGHT PAARDEKRAAL DRIVE, TURN RIGHT INTO WINDSOR ROAD, R28, PROCEED INTO MAIN REEF ROAD, PROCEED TO RANDFONTEIN, PROCEED AND TURN LEFT INTO KGOMOYATLHABA, PROCEED TO BEKKERSDAL MAIN TAXI RANK AND BACK ON THE SAME ROUTE TO KRUGERSDORP (KEY-WEST) TEMPORARY ALLOCATED TAXI RANK. RETURN BACK THE SAME ROUTE
- 7.1.1.1 KRUGERSDORP STATION MAIN TAXI RANK (Origin), HEUNINGKLIP TEMPORARY ALLOCATED TAXI RANK (Pineheaven Loading Area) (Destination) GPWRDMKRUDITU0833(1000CE1001GQ00050278)FROM KRUGERSDORP MAIN TAXI RANK, LOAD, TURN LEFT INTO FOUNTAIN STREET PROCEED INTO PRETORIA STREET, TURN LEFT INTO MARKET STREET, PROCEED AND TURN LEFT INTO PAARDEKRAAL ROAD, PROCEED STRAIGHT INTO R28, PROCEED TO PINEHEAVEN, TURN INTO N14, PROCEED TO HEUNINGKLIP, DROP OFF AND LOAD, PROCEED TO KROMDRAAI, MAKE A U-TURN AND RETURN BACK TO PINEHEAVEN TEMPORARY ALLOCATED TAXI RANK.

RETURN BACK USING SAME ROUTE.

- 7.1.1.1 KRUGERSDORP MAIN TAXI RANK (LUIPAARD STREET) (Origin), KROMDRAAI TEMPORARY ALLOCATED TAXI RANK (Destination) GPWRDMKRUDITU0832(1000CF1001GP00050279)FROM KRUGERSDORP MAIN TAXI RANK, LOAD, TURN RIGHT INTO FOUNTAIN STREET, TURN RIGHT INTO FOURTH STREET, TURN LEFT INTO ROBERT BROOM STREET, AND TURN RIGHT INTO R563 TO STERKFONTEIN, DROP OFF AND LOAD, PROCEED AND TURN RIGHT INTO KROMDRAAI ROAD, PROCEED INTO KROMDRAAI TEMPORARY ALLOCATED TAXI RANK. DROP OFF AND LOAD. RETURN BACK USING SAME ROUTE.
- 7.1.1.1 KRUGERSDORP MAIN TAXI RANK (LUIPAARD STREET) (Origin), HEKPOORT TEMPORARY ALLOCATED TAXI RANK (Destination) GPWRDMKRUDITU0834(1000CF1001GR00050280)FROM KRUGERSDORP MAIN TAXI RANK, LOAD, TURN RIGHT INTO FOUNTAIN STREET, TURN RIGHT INTO FOURTH STREET, TURN LEFT INTO ROBERT BROOM STREET, AND TURN RIGHT INTO R563 TO STERKFONTEIN, DROP OFF AND LOAD, PROCEED TO T-JUNCTION TURN RIGHT INTO R560, PROCEED TO SHAMBECK, DROP OFF AND LOAD, MAKE A U-TURN AND PROCEED WITH R560 TO HEKPOORT TEMPORARY ALLOCATED TAXI RANK. DROP OFF AND LOAD
- 7.1.1.1 KRUGERSDORP MAIN TAXI RANK (Pretoria Street) (Origin), TSHEPISONG TEMPORARY ALLOCATED TAXI RANK (Destination) GPWRDMKRUDITU0828(1000CD1001GN00050281)KRUGERSDORP MAIN TAXI RANK, TURN LEFT INTO PRETORIA STREET, PROCEED AND TURN RIGHT INTO PARDEKRAAL DRIVE AND LEFT INTO WINDSOR ROAD PROCEED AND TURN RIGHT INTO STATION ROAD, TURN RIGHT INTO TUDOR ROAD, LEFT INTO MCLEAN STREET PROCEED AND TURN RIGHT INTO ADCOCK (R558), PROCEED AND TURN RIGHT INTO LERATONG MAIN TAXI RANK, DROP OFF AND TURN RIGHT INTO ADCOCK (R558), PROCEED INTO IMPALA ROAD (R558) TURN RIGHT AT THE SECOND TURN OFF INTO TSHEPISONG, DROP OFF AND LOAD, PROCEED TO EBUMNANDINI, DROP OFF AND LOAD, PROCEED AND TURN RIGHT INTO SANDPIPER STREET, LOAD AND OFF-LOAD, PROCEED TO KAGISO AVENUE, LOAD AND OFF-LOAD, TURN LEFT INTO OLD RANDFONTIEN ROAD, TURN RIGHT INTO K13, TURN LEFT INTO LIUPAARD STREET, TURN RIGHT INTO MARKET STREET, DROP OFF AT ACKERMANS, PROCEED AND TURN RIGHT INTO COMMISSIONER STREET, DROP OFF AT ACKERMANS, PROCEED AND TURN RIGHT INTO FOUNTAIN STREET, DROP OFF, TURN RIGHT INTO PRETORIA STREET AND LEFT INTO KRUGERSDORP MAIN TAXI RANK.
- 7.1.1.1 KRUGERSDORP MAIN TAXI RANK (LUIPAARD STREET) (Origin), BRANDVLEI DROP OFF POINT AT RISING SUN STORE (Destination) GPWRDMKRUDITU0831(1000CF1001GO00050282)LUIPAARD STREET MAIN TAXI RANK, TURN LEFT INTO LUIPAARDS STREET, PROCEED INTO INDUSTRIAL ROAD, PROCEED LEFT INTO R24, PROCEED TO TARLTON POST OFFICE, LOAD AND OFF LOAD, TURN LEFT INTO R41, PROCEED TO BRANDVLEI RISING SUN SUPERMARKET, DROP OFF AND LOAD, AND RETURN SAME ROUTE TO LUIPAARD STREET MAIN TAXI RANK.RETURN USING SAME ROUTE
- 7.1.1.2 MAIN REEF (R28) (Krugersdorp) (Origin), R375 (Mareetsane) (Destination) GPWRDM(KRUDITU)0816(135HA8632MQD10132918)FROM LUIPAARDSVLEI (MAIN REEF ROAD) TAXI RANK
  LOAD, TURN RIGHT MAIN REEF ROAD ONTO R28, TURN INTO DUNCAN, TURN RIGHT INTO BOTHA. PROCEED
  TO R47, PASS VENTERSDORP VIA COLIGNY, AND TURN RIGHT INTO R505. PROCEED AND TURN LEFT INTO
  R61 WHICH BECOMES R11. PROCEED AND TURN RIGHT INTO R375. TURN LEFT ONTO GRAVEL ROAD INTO
  KHUNWANA AND RETURN ON THE SAME ROUTE.
- 7.1.1.2 KRUGERSDORP STATION MAIN TAXI RANK (Origin), Burgersfort Taxi Rank (Destination) GPWRDM(KRUDITU)0824(1000CE5000ZA10132917)FROM KAGISO LERATONG MAIN TAXI RANK LOAD, TURN RIGHT INTO ADCOCK STREET, TURN RIGHT INTO MAIN REEF ROAD TO RANDFONTEIN, PROCEED AND TURN RIGHT INTO M13 PROCEED STRAIGHT AND JOIN R28, PROCEED STRAIGHT AND JOIN N1, OFF RAMP INTO ZAMBEZI TURN LEFT INTO MOLOTO ROAD PROCEED AND TURN RIGHT INTO DENNILTON GROBLERSDAL ROAD PROCEED STRAIGHT AND TURN LEFT INTO R25, PROCEED STRAIGHT AND PASS GROBLERSDAL, PASS MOTETEMA, PASS TAFELKOP, PROCEED TO JANE FURSE PROCEED STRAIGHT INTO BURGERSFORT TAXI RANK, DROP OFF AND LOAD RETURN BACK THE SAME ROUTE. FROM KRUGERSDORP MAIN TAXI RANK LOAD, PROCEED STRAIGHT INTO FOUNTAIN STREET, TURN RIGHT

FROM KRUGERSDORP MAIN TAXI RANK LOAD, PROCEED STRAIGHT INTO FOUNTAIN STREET, TURN RIGHT INTO VON BRANDIS STREET, TURN RIGHT INTO FOURTH AVENUE, TURN LEFT INTO ROBERT BROOM STREET, TURN RIGHT INTO R563, PROCEED INTO FOURWAY STOP, PROCEED AND PASS STERKFONTEIN HOSPITAL, PROCEED STRAIGHT INTO MARUPENG, PROCEED STRAIGHT INTO FESTIVE, PROCEED AND TURN LEFT INTO R560 TO BEKKERSKOOL, PROCEED STRAIGHT INTO SCHUMBURG SCHOOL, PROCEED STRAIGHT AND PASS SKEERPOORT DROP OF AND LOAD, PROCEED AND TURN LEFT INTO R511, TURN RIGHT INTO CROCODILE ROAD, PROCEED STRAIGHT INTO BRITS MAIN TAXI RANK DROP OFF AND LOAD, AND RETURN BACK SAME ROUTE TO KRUGERSDORP MAIN TAXI RANK.

7.1.1.2 KAGISO (Kagiso Ext) (Origin), Luipaardsvlei (Krugersdorp) (Destination) GPWRDM(KRUDITU)0802(135EVF1204SM00132916)FROM KAGISO EXT.12 TEMPORARY ALLOCATED TAXI RANK,
LOAD, TURN RIGHT INTO GEBA STREET, PROCEED AND PASS MAIN REEF ROAD, LOAD AND OFFLOAD,
PROCEED AND TURN LEFT INTO SEBENZISA DRIVE, PROCEED AND TURN RIGHT INTO KAGISO AVENUE,
PROCEED TO KAGISO 1, TURN RIGHT INTO DASTILE STREET, PROCEED AND TURN LEFT INTO AINSLIE
AVENUE, PROCEED AND TURN LEFT INTO MACLEAN STREET, PROCEE AND TURN RIGHT INTO TUDOR ROAD,

PROCEED AND TURN LEFT INTO STATION ROAD, PROCEED AND TURN RIGHT INTO WINSOR ROAD, PROCEED AND TURN MAIN REEF ROAD, PROCEE AND TURN RIGHT INTO BARRAT ROAD, PROCEED AND TURN RIGHT INTO THE LUIPAARDSVLEI STATION MAIN TAXI RANK, DROP OFF AND LOAD

DROP OFF AND PICK UP ALONG THE ROUTE.

RETURN ROUTE THE SAME UNTIL SEBENZISA DRIVE:

TURN RIGHT INTO SEBENZISA DRIVE, PROCEED TO RIVERSIDE, TURN LEFT INTO MOOROSI STREET, PROCEED AND TURN LEFT INTO THEMBA DRIVE, PROCEED AND TURN RIGHT INTO KAGISO AVENUE, PROCEED PASS KAGISO MALL, PROCEED AND PASS OLD RANDFONTEIN ROAD, PROCEED AND PASS KAGISO EXT 9, PROCEED INTO SAN PIPER STREET, PROCEED AND TURN LEFT INTO GEBA STREET, PROCEED AND TURN RIGHT INTO KAGISO EXT. 12 TEMPORARY ALLOCATED TAXI RANK, DROP OFF AND LOAD.

1) AOGPGP0118005 2) ZT MATHIBENI 5811265495080 9  282 LUIPAARD STREET, KRUGERSDORP, KRUGERSDORP, 1739 KRUGERSDORP & DISTRICT TAXI UNION

4) not available New OL

5) 1 x 13 (Seating)

6)

Gazette Number: GPGWR169 (16 Oct 2015)

- 7.1.) Proposed List of Routes
- 7.1.1.) Minibus taxi-type service
- 7.1.1.1. KRUGERSDORP MAIN TAXI RANK (LUIPAARD STREET) (Origin), HEKPOORT TEMPORARY ALLOCATED TAXI RANK (Destination) GPWRDMKRUDITU0834(1000CF1001GR00050280)FROM KRUGERSDORP MAIN TAXI RANK, LOAD, TURN RIGHT INTO FOUNTAIN STREET, TURN RIGHT INTO FOURTH STREET, TURN LEFT INTO ROBERT BROOM STREET, AND TURN RIGHT INTO R563 TO STERKFONTEIN, DROP OFF AND LOAD, PROCEED TO T-JUNCTION TURN RIGHT INTO R560, PROCEED TO SHAMBECK, DROP OFF AND LOAD, MAKE A U-TURN AND PROCEED WITH R560 TO HEKPOORT TEMPORARY ALLOCATED TAXI RANK. DROP OFF AND LOAD
- 7.1.1.2. KRUGERSDORP MAIN TAXI RANK (Pretoria Street) (Origin), TSHEPISONG TEMPORARY ALLOCATED TAXI RANK (Destination) GPWRDMKRUDITU0828(1000CD1001GN00050281)KRUGERSDORP MAIN TAXI RANK, TURN LEFT INTO PRETORIA STREET, PROCEED AND TURN RIGHT INTO PARDEKRAAL DRIVE AND LEFT INTO WINDSOR ROAD PROCEED AND TURN RIGHT INTO STATION ROAD, TURN RIGHT INTO TUDOR ROAD, LEFT INTO MCLEAN STREET PROCEED AND TURN RIGHT INTO ADCOCK (R558), PROCEED AND TURN RIGHT INTO LERATONG MAIN TAXI RANK, DROP OFF AND TURN RIGHT INTO ADCOCK (R558), PROCEED INTO IMPALA ROAD (R558) TURN RIGHT AT THE SECOND TURN OFF INTO TSHEPISONG, DROP OFF AND LOAD, PROCEED TO EBUMNANDINI, DROP OFF AND LOAD, PROCEED AND TURN RIGHT INTO SANDPIPER STREET, LOAD AND OFF-LOAD, PROCEED TO KAGISO AVENUE, LOAD AND OFF-LOAD, TURN LEFT INTO OLD RANDFONTIEN ROAD, TURN RIGHT INTO K13, TURN LEFT INTO LIUPAARD STREET, TURN RIGHT INTO MARKET STREET, DROP OFF AT KRUGERSDORP LIBRARY, PROCEED AND TURN LEFT INTO COMMISSIONER STREET, DROP OFF AT ACKERMANS, PROCEED AND TURN RIGHT INTO FOUNTAIN STREET, DROP OFF, TURN RIGHT INTO PRETORIA STREET AND LEFT INTO KRUGERSDORP MAIN TAXI RANK.
- 7.1.1.3. KRUGERSDORP MAIN TAXI RANK (LUIPAARD STREET) (Origin), BRANDVLEI DROP OFF POINT AT RISING SUN STORE (Destination) GPWRDMKRUDITU0831(1000CF1001GO00050282)LUIPAARD STREET MAIN TAXI RANK, TURN LEFT INTO LUIPAARDS STREET, PROCEED INTO INDUSTRIAL ROAD, PROCEED LEFT INTO R24, PROCEED TO TARLTON POST OFFICE, LOAD AND OFF LOAD, TURN LEFT INTO R41, PROCEED TO BRANDVLEI RISING SUN SUPERMARKET, DROP OFF AND LOAD, AND RETURN SAME ROUTE TO LUIPAARD STREET MAIN TAXI RANK.RETURN USING SAME ROUTE
- 7.1.1.4. KAGISO (Kagiso Ext) (Origin), Luipaardsvlei (Krugersdorp) (Destination) GPWRDM(KRUDITU)0802(135EVF1204SM00132916)FROM KAGISO EXT.12 TEMPORARY ALLOCATED TAXI RANK,
  LOAD, TURN RIGHT INTO GEBA STREET, PROCEED AND PASS MAIN REEF ROAD, LOAD AND OFFLOAD,
  PROCEED AND TURN LEFT INTO SEBENZISA DRIVE, PROCEED AND TURN RIGHT INTO KAGISO AVENUE,
  PROCEED TO KAGISO 1, TURN RIGHT INTO DASTILE STREET, PROCEED AND TURN LEFT INTO AINSLIE
  AVENUE, PROCEED AND TURN LEFT INTO MACLEAN STREET, PROCEE AND TURN RIGHT INTO TUDOR ROAD,
  PROCEED AND TURN LEFT INTO STATION ROAD, PROCEED AND TURN RIGHT INTO WINSOR ROAD, PROCEED
  AND TURN MAIN REEF ROAD, PROCEE AND TURN RIGHT INTO BARRAT ROAD, PROCEED AND TURN RIGHT
  INTO THE LUIPAARDSVLEI STATION MAIN TAXI RANK, DROP OFF AND LOAD

DROP OFF AND PICK UP ALONG THE ROUTE.

RETURN ROUTE THE SAME UNTIL SEBENZISA DRIVE:

46

TURN RIGHT INTO SEBENZISA DRIVE, PROCEED TO RIVERSIDE, TURN LEFT INTO MOOROSI STREET, PROCEED AND TURN LEFT INTO THEMBA DRIVE, PROCEED AND TURN RIGHT INTO KAGISO AVENUE, PROCEED PASS KAGISO MALL, PROCEED AND PASS OLD RANDFONTEIN ROAD, PROCEED AND PASS KAGISO EXT 9, PROCEED INTO SAN PIPER STREET, PROCEED AND TURN LEFT INTO GEBA STREET, PROCEED AND TURN RIGHT INTO KAGISO EXT. 12 TEMPORARY ALLOCATED TAXI RANK, DROP OFF AND LOAD.

7.1.1.5. KRUGERSDORP STATION MAIN TAXI RANK (Origin), Burgersfort Taxi Rank (Destination) GPWRDM(KRUDITU)0824(1000CE5000ZA10132917)FROM KAGISO LERATONG MAIN TAXI RANK LOAD, TURN
RIGHT INTO ADCOCK STREET, TURN RIGHT INTO MAIN REEF ROAD TO RANDFONTEIN, PROCEED AND TURN
RIGHT INTO M13 PROCEED STRAIGHT AND JOIN R28, PROCEED STRAIGHT AND JOIN N1, OFF RAMP INTO
ZAMBEZI TURN LEFT INTO MOLOTO ROAD PROCEED AND TURN RIGHT INTO DENNILTON GROBLERSDAL
ROAD PROCEED STRAIGHT AND TURN LEFT INTO R25, PROCEED STRAIGHT AND PASS GROBLERSDAL, PASS
MOTETEMA, PASS TAFELKOP, PROCEED TO JANE FURSE PROCEED STRAIGHT INTO BURGERSFORT TAXI
RANK. DROP OFF AND LOAD

RETURN BACK THE SAME ROUTE.

FROM KRUGERSDORP MAIN TAXI RANK LOAD, PROCEED STRAIGHT INTO FOUNTAIN STREET, TURN RIGHT INTO VON BRANDIS STREET, TURN RIGHT INTO FOURTH AVENUE, TURN LEFT INTO ROBERT BROOM STREET, TURN RIGHT INTO R563, PROCEED INTO FOURWAY STOP, PROCEED AND PASS STERKFONTEIN HOSPITAL, PROCEED STRAIGHT INTO MARUPENG, PROCEED STRAIGHT INTO FESTIVE, PROCEED AND TURN LEFT INTO R560 TO BEKKERSKOOL, PROCEED STRAIGHT INTO SCHUMBURG SCHOOL, PROCEED STRAIGHT AND PASS SKEERPOORT DROP OF AND LOAD, PROCEED AND TURN LEFT INTO R511, TURN RIGHT INTO CROCODILE ROAD, PROCEED STRAIGHT INTO BRITS MAIN TAXI RANK DROP OFF AND LOAD, AND RETURN BACK SAME ROUTE TO KRUGERSDORP MAIN TAXI RANK.

- 7.1.1.6. MAIN REEF (R28) (Krugersdorp) (Origin), R375 (Mareetsane) (Destination) GPWRDM(KRUDITU)0816(135HA8632MQD10132918)FROM LUIPAARDSVLEI (MAIN REEF ROAD) TAXI RANK
  LOAD, TURN RIGHT MAIN REEF ROAD ONTO R28, TURN INTO DUNCAN, TURN RIGHT INTO BOTHA. PROCEED
  TO R47, PASS VENTERSDORP VIA COLIGNY, AND TURN RIGHT INTO R505. PROCEED AND TURN LEFT INTO
  R61 WHICH BECOMES R11. PROCEED AND TURN RIGHT INTO R375. TURN LEFT ONTO GRAVEL ROAD INTO
  KHUNWANA AND RETURN ON THE SAME ROUTE.
- 7.1.1.7. KAGISO EXT. 12 TEMPORARY ALLOCATED TAXI RANK (Origin), MONUMENT ATHOS CENTER TEMPORARY TAXI RANK (Destination) GPWRDMKRUDITU0815(1001GF1001GL00050261)FROM KAGISO EXT. 12 TEMPORARY ALLOCATED TAXI RANK, TURN RIGHT INTO GEBA STREET, PROCEED AND CROSS MAIN REEF ROAD, LOAD AND PROCEED AND TURN LEFT INTO SEBENZISA DRIVE, PROCEED AND TURN RIGHT INTO KAGISO AVENUE, PROCEED TO KAGISO 1, TURN RIGHT INTO DASTILE STREET, PROCEED AND TURN LEFT INTO AINSLIE AVE, PROCEED AND TURN LEFT INTO MACLEAN STREET, PROCEED AND TURN RIGHT INTO TUDOR ROAD, PROCEED AND TURN LEFT INTO STATION ROAD, PROCEED AND TURN RIGHT INTO WINSOR ROAD, PROCEED AND TURN LEFT MAIN REEF ROAD, PROCEED AND TURN RIGHT INTO BARRAT ROAD, TURN LEFT RESNICK STREET, PROCEED AND TURN LEFT INTO VOORTREKKER ROAD, PROCEED AND TURN RIGHT INTO ATHOS CENTER TEMPORARY ALLOCATED TAXI RANK.RETURN USING SAME ROUTE.
- 7.1.1.8. KAGISO EXT. 12 TEMPORARY ALLOCATED TAXI RANK (Origin), KRUGERSDORP MAIN TAXI RANK (Pretoria Street) (Destination) GPWRDMKRUDITU0802(1001GF1000CD00050262)FROM KAGISO EXT. 12 TEMPORARY ALLOCATED TAXI RANK, TURN RIGHT INTO GEBA STREET, PROCEED AND PASS MAIN REEF ROAD, LOAD AND OFFLOAD, PROCEED AND TURN LEFT INTO SEBENZISA DRIVE, PROCEED AND TURN RIGHT INTO KAGISO AVENUE, PROCEED TO KAGISO 1, TURN RIGHT INTO DASTILE STREET, PROCEED AND TURN LEFT INTO AINSLIE AVE, PROCEED AND TURN LEFT INTO MACLEAN STREET, PROCEE AND TURN RIGHT INTO TUDOR ROAD, PROCEED AND TURN LEFT INTO STATION ROAD, PROCEED AND TURN LEFT INTO WINSOR ROAD, PROCEED AND TURN RIGHT INTO R28 PAARDEKRAAL ROAD, TURN LEFT INTO COMMISSIONER STREET, TURN RIGHT INTO FOUNTAIN STREET, PROCEED AND TURN RIGHT INTO PRETORIA STREET, PROCEED AND ENTER THE KRUGERSDORP PRETORIA STREET MAIN TAXI RANK.

### ALTENATIVE ROUTE:

FROM CNR SEBENZISA AND KAGISO DRIVE MINI RANK, TURN LEFT INTO SEBENZISA DRIVE, PROCEED AND PASS KAGISO AVENUE, PROCEED AND TURN LEFT INTO MOOROSI STREET, PROCEED AND TURN LEFT INTO THEMBA DRIVE, PROCEED AND TURN LEFT INTO KAGISO AVENUE, PROCEED AND TURN LEFT INTO OTLEGA DRIVE, PROCEED AND TURN RIGHT INTO K13, PROCEED INTO PAARDEKRAAL DRIVE R28, PROCEED AND TURN LEFT INTO LUIPAARD STREET, PROCEED AND TURN RIGHT INTO MARKET STREET, PROCEED AND TURN LEFT INTO COMMISSIONER STREET, PROCEED AND TURN RIGHT INTO FOUNTAIN STREET, PROCEED AND TURN RIGHT INTO PRETORIA STREET, PROCEED AND ENTER THE KRUGERSDORP PRETORIA STREET MAIN TAXI RANK.

7.1.1.9. KAGISO EXT. 12 TEMPORARY ALLOCATED TAXI RANK (Origin), KRUGERSDORP KEY-WEST SHOPPING CENTER MAIN TAXI RANK (Destination) - GPWRDMKRUDITU0809(1001GF1000CG00050263)FROM KAGISO EXT. 12 TEMPORARY ALLOCATED TAXI RANK, TURN RIGHT INTO GEBA STREET, PROCEED AND PASS MAIN REEF ROAD, LOAD AND OFFLOAD, PROCEED AND TURN LEFT INTO SEBENZISA DRIVE, PROCEED AND TURN RIGHT INTO KAGISO AVENUE, PROCEED TO KAGISO 1, TURN RIGHT INTO DASTILE STREET, PROCEED AND TURN LEFT INTO AINSLIE AVE, PROCEED AND TURN LEFT INTO MACLEAN STREET, PROCEED AND TURN RIGHT

INTO TUDOR ROAD, PROCEED AND TURN LEFT INTO STATION ROAD, PROCEED AND TURN RIGHT INTO WINSOR ROAD, PROCEED AND TURN LEFT INTO MAIN REEF ROAD, PROCEED AND TURN RIGHT INTO BARRAT ROAD, TURN LEFT RESNICK STREET, PROCEED AND TURN LEFT INTO VOORTREKKER ROAD, PASS MONUMENT MALL, PROCEED AND PASS ATHOS CENTER, PROCEED INTO VILJOEN STREET, TURN RIGHT INTO CECIL KNIGHT STREET, PROCEED AND TURN RIGHT INTO RANT-EN-DAL SHOPPING COMPLEX AT CNR ROBERT BROOM DRIVE AND CECIL KNIGHT STREETS, DROP OFF, TURN LEFT AND RETURN TO CECIL KNIGHT STREET, PASS VILJOEN STREET, PROCEED AND TURN LEFT INTO KEY-WEST SHOPPING CENTER TAXI RANK.

PICK UP AND DROP OFF ALONG THE ROUTE.

7.1.1.1 KAGISO EXT. 12 TEMPORARY ALLOCATED TAXI RANK (Origin), BOLITONIA MILL STREET DROP OFF POINT (Destination) - GPWRDMKRUDITU0811(1001GF1001GJ00050264)FROM KAGISO EXT. 12 TEMPORARY ALLOCATED TAXI RANK, TURN RIGHT INTO GEBA STREET, PROCEED AND PASS MAIN REEF ROAD, LOAD AND OFFLOAD, PROCEED AND TURN LEFT INTO SEBENZISA DRIVE, PROCEED AND TURN RIGHT INTO KAGISO AVENUE, PROCEED TO KAGISO 1, TURN RIGHT INTO DASTILE STREET, PROCEED AND TURN LEFT INTO AINSLIE AVE, PROCEED AND TURN LEFT INTO MACLEAN STREET, PROCEED AND TURN RIGHT INTO TUDOR ROAD, PROCEED AND TURN RIGHT R28 PAARDEKRAAL ROAD, TURN LEFT LUIPAARD STREET, PROCEED AND TURN LEFT INTO MILL STREET DROP OFF POINT.

RETURN TO PRETORIA STREET MAIN TAXI RANK: USING THE FOLLOWING ROUTE: FROM MILL STREET TURN RIGHT TURN RIGHT INTO LUIPAARD STREET, PROCEED AND TURN LEFT INTO KRUGER STREET, TURN LEFT INTO PETORIA STREET, RIGHT INTO THE PRETORIA STREET MAIN RANK.

7.1.1.1 KAGISO EXT. 12 TEMPORARY ALLOCATED TAXI RANK (Origin), LUIPAARDSVLEI STATION MAIN TAXI RANK (Destination) - GPWRDMKRUDITU0801(1001GF1000CV00050265)FROM KAGISO EXT.12 TEMPORARY ALLOCATED TAXI RANK, TURN RIGHT INTO GEBA STREET, PROCEED AND PASS MAIN REEF ROAD, LOAD AND OFFLOAD, PROCEED AND TURN LEFT INTO SEBENZISA DRIVE, PROCEED AND TURN RIGHT INTO KAGISO AVENUE, PROCEED TO KAGISO 1, TURN RIGHT INTO DASTILE STREET, PROCEED AND TURN LEFT INTO AINSLIE AVENUE, PROCEED AND TURN LEFT INTO MACLEAN STREET, PROCEE AND TURN RIGHT INTO TUDOR ROAD, PROCEED AND TURN LEFT INTO STATION ROAD, PROCEED AND TURN RIGHT INTO WINSOR ROAD, PROCEED AND TURN MAIN REEF ROAD, PROCEE AND TURN RIGHT INTO BARRAT ROAD, PROCEED AND TURN RIGHT INTO THE LUIPAARDSVLEI STATION MAIN TAXI RANK.

DROP OFF AND PICK UP ALONG THE ROUTE.

RETURN ROUTE THE SAME UNTIL SEBENZISA DRIVE:

TURN RIGHT INTO SEBENZISA DRIVE, PROCEED TO RIVERSIDE, TURN LEFT INTO MOOROSI STREET, PROCEED AND TURN LEFT INTO THEMBA DRIVE, PROCEED AND TURN RIGHT INTO KAGISO AVENUE, PROCEED PASS KAGISO MALL, PROCEED AND PASS OLD RANDFONTEIN ROAD, PROCEED AND PASS KAGISO EXT 9, PROCEED INTO SAN PIPER STREET, PROCEED AND TURN LEFT INTO GEBA STREET, PROCEED AND TURN RIGHT INTO KAGISO EXT. 12 TEMPORARY ALLOCATED TAXI RANK

- 7.1.1.1 KRUGERSDORP MAIN TAXI RANK (Pretoria Street) (Origin), WESTGATE SHOPPING MALL MAIN TAXI RANK (Destination) GPWRDMKRUDITU0813(1000CD1001GC10050266)FROM KRUGERSDORP MAIN TAXI RANK, TURN LEFT INTO PRETORIA STREET, LEFT INTO MARKET STREET, LEFT INTO R28, RIGHT INTO VOORTREKKERS STREET, PROCEED AND PASS ANTHOS CENTRE, DROP OFF AND LOAD, PROCEED TO MONUMENT MALL, DROP OFF AND LOAD, PROCEED TO WILPOORTJIE STATION, DROP OFF AND LOAD, PROCEED TO WILROGATE, DROP OFF, TURN RIGHT INTO RUHAMAH DRIVE, TURN LEFT INTO BONY-DOONE STREET, TURN LEFT INTO WESTGATE TAXI RANK AND BACK SAME ROUTE
- 7.1.1.1 KRUGERSDORP STATION MAIN TAXI RANK (Origin), RANDFONTEIN STATION MAIN TAXI RANK (Destination) GPWRDMKRUDITU0803(1000CE1001G110050267)FROM KRUGERSDORP STATION TAXI RANK, TURN RIGHT
  INTO GEORGE NORTON STREET, TURN RIGHT INTO KRUGER STREET AND LEFT INTO MONUMENT STREET,
  TURN RIGHT INTO R28, DROP OFF AND LOAD AT LINDELANI, PROCEED TO ROAD HOUSE, DROP OFF AND
  LOAD PROCEED TO DELMAS MILLING COMPANY, DROP OFF AND LOAD, RIGHT INTO CEMETERY
  STREET,TURN LEFT INTO RAILWAY STREET PROCEED TO RANDFONTEIN STATION TAXI RANK AND

BACK THE SAME ROUTE TO KRUGERSDORP STATION TAXI RANK.

7.1.1.1 KRUGERSDORP MAIN TAXI RANK (LUIPAARD STREET) (Origin), MAGALIESBURG MAIN TAXI RANK (Destination) - GPWRDMKRUDITU0806(1000CF1001GK00050268)FROM LUIPAARD STREET MAIN TAXI RANK, TURN LEFT INTO LUIPAARD STREET INTO INDUSTRIA STREET, TURN LEFT INTO R24 PROCEED TO TARLTON, DROP OFF AND LOAD, PROCEED TO ORIENT, DROP OFF AND LOAD, PROCEED TO MAGALIESBURG TAXI RANK.

RETURN SAME ON ROUTE

7.1.1.1 KRUGERSDORP MAIN TAXI RANK (Pretoria Street) (Origin), MULDERSDRIFT KOEDOE CAFE TEMPORARY ALLOCATED TAXI RANK (Destination) - GPWRDMKRUDITU0804(1000CD1001GG00050272)KRUGERSDORP PRETORIA STREET TAXI RANK, TURN LEFT INTO PRETORIA STREET, LEFT INTO MARKET STREET PROCEED ONTO THE R28 KADIMA COUNTRY CLUB, DROP OFF AND LOAD, PROCEED TO CHANCLIFF, DROP OFF, PROCEED TO PINEHAVEN GARAGE, DROP OFF AND LOAD, PROCEED AND OFFRAMP AND TURN RIGHT INTO OLD PRETORIA ROAD TO MULDER'S DRIFT CBD, DROP OFF AND LOAD, PROCEED AND RIGHT INTO BEYERS NAUDE, TURN LEFT INTO OLD PRETORIA ROAD, PROCEED TO LION PARK, DROP OFF AND LOAD, PROCEED TO KUDOE CAFÉ, DROP OFF AND LOAD.

RETURN ON SAME ROUTE.

7.1.1.1 KRUGERSDORP MAIN TAXI RANK (LUIPAARD STREET) (Origin), KOSTER MAIN TAXI RANK (Destination) GPWRDMKRUDITU0808(1000CF1001GH00050273)KRUGERSDORP STATION TAXI RANK, TURN RIGHT INTO
GEORGE NORTON STREET, TURN RIGHT INTO KRUGER STREET, TURN LEFT INTO LUIPAARD STREET,
PROCEED INTO INDUSTRIA STREET, PROCEEDS INTO R24 TO TARLTON PASS MAGALIESBURG, TURN LEFT
INTO THE R509, PROCEED PASS DERBY, PROCEED TO KOSTER, PROCEED AND TURN RIGHT INTO TAXI RANK
AND

RETURN ON SAME ROUTE DROP OFF AND LOAD ALONG THE ROUTE.

7.1.1.1 KRUGERSDORP STATION MAIN TAXI RANK (Origin), PARK CITY MAIN TAXI RANK (Johannesburg) (Destination) - GPWRDMKRUDITU0814(1000CE1000Z710050274)KRUGERSDORP STATION TAXI RANK, TURN RIGHT INTO MARKET STREET, PROCEED AND TURN RIGHT INTO LUIPAARD STREET, PROCEED INTO COMMISSIONER, TURN LEFT INTO BARRATT ROAD, PROCEED PASS LUIPAARDSVLEI STATION, PROCEED AND TURN RIGHT INTO VOORTREKKER ROAD, PROCEED INTO ONDEKKERS ROAD, PROCEED PASS WILROGATE, PROCEED PASS WESTGATE SHOPPING CENTRE, PROCEED DROP OFF AND LOAD AT HORIZON VIEW, PROCEED DROP OFF AND LOAD AT FLORA CENTRE, PROCEED AND PASS HENDRIK POTGIETER INTERSECTION, PROCEED TO NEWLANDS, BRIXTON, OFF-LOAD. PROCEED TO BRAAMFONTEIN INTO SMITH STREET, TURN RIGHT INTO HARRISON STREET, PROCEED AND TURN LEFT INTO DEVILLIERS STREET, PROCEED AND TURN LEFT INTO DAKK CITY MAIN TAXI RANK.

# RETURN ROUTE

TURN RIGHT INTO WANDERERS STREET, TURN RIGHT INTO DEVILLIERS STREET, RIGHT INTO RISSIK STREET, PROCEED AND TURN LEFT INTO WOLMARANS STREET, PROCEED TO BRAAMFONTEIN, BRIXTON, NEWLANDS, DROP OFF AND LOAD, PROCEED INTO ONDEKKERS ROAD, FLORA CENTRE, DROP OFF AND LOAD, FLORIDA JUNCTION, DROP OFF AND LOAD, HORIZON VIEW, DROP OFF AND LOAD, PROCEED TO WESTGATE SHOPPING CENTRE, DROP OFF, PROCEED TO WILROGATE, DROP OFF, PROCEED TO WITPOORTJIE STATION, DROP OFF, PROCEED AND TURN LEFT INTO BARRATT ROAD, PROCEED TO LUIPAARDSVLEI STATION, DROP OFF, PROCEED AND TURN RIGHT INTO COMMISSIONER STREET, TURN LEFT INTO LUIPAARD STREET, TURN LEFT INTO MARKET STREET AND LEFT INTO KRUGERSDORP STATION MAIN TAXI RANK.

- 7.1.1.1 KRUGERSDORP MAIN TAXI RANK (LUIPAARD STREET) (Origin), MAGALIESBURG MAIN TAXI RANK (Destination) GPWRDMKRUDITU0812(1000CF1001GK00050275)LUIPAARD STREET MAIN TAXI RANK LEFT INTO LUIPAARD STREET INTO INDUSTRIA STREET, LEFT INTO R24, PROCEED TO TARLTON, DROP OFF AND LOAD, PROCEED TO ORIENT, DROP OFF AND LOAD, PROCEED TO MAGALIESBURG MAIN TAXI RANK AND PROCEED AND TURN LEFT TO R509, RIGHT INTO THEMBALETHU STREET, PROCEED INTO BLAAUWBANK (MOGALE TOWNSHIP) DROP OFF ONLY AND LOAD ON RETURN TO THE MAGALIESBURG MAIN RANK AND RETURN THE SAME ROUTE, DROP OFF AND LOAD TO LUIPAARD STREET MAIN TAXI RANK. RETURN SAME ROUTE
- 7.1.1.1 KRUGERSDORP KEY-WEST SHOPPING CENTER MAIN TAXI RANK (Origin), CARLETONVILLE MAIN TAXI RANK (Destination) GPWRDMKRUDITU0830(1000CG10000M10050276)FROM KEY-WEST TAXI RANK, TURN INTO PAARDEKRAAL AVENUE, PROCEED AND TURN RIGHT INTO WINDSOR ROAD, PROCEED INTO MAIN REEF ROAD, PROCEED AND TURN RIGHT INTO R559, PROCEED AND PASS FINSBURY, PROCEED AND PASS THE HIGHWAY SPAR, PROCEED AND PASS VLEIKOP, PROCEED AND TURN RIGHT INTO R501, PROCEED PASS BLYBANK, PROCEED AND PASS RAILWAY STREET, PROCEED AND TURN LEFT INTO ANNAN ROAD, PROCEED AND TURN RIGHT INTO ONYX, PROCEED AND TURN LEFT INTO CARLTONVILLE MAIN TAXI RANK.

RETURN USING THE SAME ROUTE

- 7.1.1.2 KEY-WEST TEMPORARY ALLOCATRED TAXI RANK (KRUGERSDORP) (Origin), BEKKERSDAL MAIN TAXI RANK (WESTONARIA) (Destination) GPWRDMKRUDITU0821(1001GS10001410050277)FROM KRUGERSDORP (KEY-WEST) TEMPORARY ALLOCATED TAXI RANK, TURN RIGHT PAARDEKRAAL DRIVE, TURN RIGHT INTO WINDSOR ROAD, R28, PROCEED INTO MAIN REEF ROAD, PROCEED TO RANDFONTEIN, PROCEED AND TURN LEFT INTO KGOMOYATLHABA, PROCEED TO BEKKERSDAL MAIN TAXI RANK AND BACK ON THE SAME ROUTE TO KRUGERSDORP (KEY-WEST) TEMPORARY ALLOCATED TAXI RANK. RETURN BACK THE SAME ROUTE
- 7.1.1.2 KRUGERSDORP STATION MAIN TAXI RANK (Origin), HEUNINGKLIP TEMPORARY ALLOCATED TAXI RANK (Pineheaven Loading Area) (Destination) GPWRDMKRUDITU0833(1000CE1001GQ00050278)FROM KRUGERSDORP MAIN TAXI RANK, LOAD, TURN LEFT INTO FOUNTAIN STREET PROCEED INTO PRETORIA STREET, TURN LEFT INTO MARKET STREET, PROCEED AND TURN LEFT INTO PAARDEKRAAL ROAD, PROCEED STRAIGHT INTO R28, PROCEED TO PINEHEAVEN, TURN INTO N14, PROCEED TO HEUNINGKLIP, DROP OFF AND LOAD, PROCEED TO KROMDRAAI, MAKE A U-TURN AND RETURN BACK TO PINEHEAVEN TEMPORARY ALLOCATED TAXI RANK.

RETURN BACK USING SAME ROUTE.

7.1.1.2 KRUGERSDORP MAIN TAXI RANK (LUIPAARD STREET) (Origin), KROMDRAAI TEMPORARY ALLOCATED TAXI RANK (Destination) - GPWRDMKRUDITU0832(1000CF1001GP00050279)FROM KRUGERSDORP MAIN TAXI RANK, LOAD, TURN RIGHT INTO FOUNTAIN STREET, TURN RIGHT INTO FOURTH STREET, TURN LEFT INTO ROBERT BROOM STREET, AND TURN RIGHT INTO R563 TO STERKFONTEIN, DROP OFF AND LOAD, PROCEED AND TURN RIGHT INTO KROMDRAAI ROAD, PROCEED INTO KROMDRAAI TEMPORARY ALLOCATED TAXI RANK. DROP OFF AND LOAD. RETURN BACK USING SAME ROUTE.

1) AOGPGP0118006 2) SM OLIPHANT 5610310725081

 39 PIENAAR STREET, DAN PIENAARVILLE, KRUGERSDORP, 1740 MUNSIEVILLE TAXI ASSOCIATION

4) not available New OL

5) 1 x 13 (Seating)

6)

Gazette Number: GPGWR169 (16 Oct 2015)

- 7.1.) Proposed List of Routes
- 7.1.1.) Minibus taxi-type service
- 7.1.1.1. KRUGERSDORP STATION MAIN TAXI RANK (Origin), WESTGATE SHOPPING MALL MAIN TAXI RANK (Destination)
   GPWRDMMTA1412(1000CE1001GC10050518)FROM KRUGERSDORP STATION MAIN TAXI RANK, LOAD, TURN
  RIGHT INTO GEORGE NORTON STREET, TURN RIGHT INTO MARKET STREET, TURN RIGHT INTO LUIPAARD
  STREET, PROCEED TO COMMISSIONER STREET, TURN LEFT INTO BARRAT ROAD, TURN RIGHT INTO
  ONDEKKERS ROAD, PROCEED AND TURN RIGHT INTO BONNY-DOONE STREET, PROCEED ALONG RAILWAY
  LINE, TURN LEFT INTO THE WESTGATE MALL MAIN TAXI RANK, DROP OFF AND LOAD.

RETURN USING SAME ROUTE BACK TO KRUGERSDORP.

7.1.1.2. KRUGERSDORP STATION MAIN TAXI RANK (Origin), BOSMONT STATION TAXI RANK IN PRETORIA (Destination) - GPWRDMMTS1401(1000CE1001HP00050519)FROM KRUGERSDORP STATION MAIN TAXI RANK, LOAD, TURN RIGHT AND ENTER MARKET STREET, PROCEED AND TURN LEFT INTO PARDEKRAAL ROAD, PROCEED INTO R28, PROCEED AND JOIN N14, PROCEED UNTIL YOU ENTER BEN SCHOEMAN STREET, ENTER PRETORIA AT C-MAXIMUM PRISON ON POTGIETER STREET, TURN RIGHT INTO JACOB MAREE STREET, ENTER BOSMAN STREET MAIN TAXI RANK, DROP OFF AND LOAD.

ALTENATIVELY, FROM POTGIETER STREET, TURN LEFT INTO PROES STREET, TURN LEFT INTO JERUSALEM STREET AND PROCEED TO MARABASTAD TAXI RANK, OFFLOAD ONLY AND RETURN BACK TO BOSMONT STATION MAIN TAXI RANK, LOAD

RETURN BACK THE SAME ROUTE TO KRUGERSDORP STATION MAIN TAXI RANK

7.1.1.3. MUNSIEVILLE POLICE STATION MAIN TAXI RANK (Origin), WITPOORTJIE STATION MAIN TAXI RANK (Destination)
- GPWRDMMTA1408(1001HK1001H000050520)FROM MUNSIEVILLE POLICE STATION MAIN TAXI RANK, LOAD
TURN LEFT INTO MOGOPANE STREET, PROCEED AND TURN LEFT INTO ROBERTBROOM DRIVE, TURN LEFT
INTO CECIL KNIGHT STREET, TURN LEFT AND JOIN VILJOEN STREET, PROCEED TO VOORTREKKER DRIVE,
PASS SILVER FIELD SHOPPING CENTER, TURN LEFT INTO THE WITPOORTJIE STATION. DROP OFF AND LOAD.

RETURN USING THE SAME ROUTE BACK TO MUNSIEVILLE

- 7.1.1.4. MUNSIEVILLE POLICE STATION MAIN TAXI RANK (Origin), DELPORT TRAFFIC DEPARTMENT (Destination) GPWRDMMTA1410(1001HK1001HN00050521)FROM MUNSIEVILLE POLICE STATION MAIN TAXI RANK, LOAD, TURN LEFT INTO MOKGATLE STREET, TURN LEFT INTO GOPANE STREET, TURN RIGHT INTO ROBERTBROOM DRIVE, TURN LEFT INTO MOORKROFT ROAD, TURN RIGHT INTO RUSTERNBURG ROAD, PROCEED AND TURN RIGHT INTO WHEELER STREET, TURN RIGHT TOWARDS DELPORT TRAFFIC DEPARTMENT, MAKE A U-TURN, DROP OFF AND PICK UP AND RETURN USING THE SAME ROUTE.
- 7.1.1.5. MUNSIEVILLE POLICE STATION MAIN TAXI RANK (Origin), MAGALIESBURG BP GARAGE TEMPORARY ALLOCATED TAXI RANK (Destination) GPWRDMMTA1411(1001HK1001HL00050522)FROM MUNSIEVILLE POLICE STATION MAIN TAXI RANK, LOAD, TURN LEFT INTO MOKGATLE STREET, TURN LEFT INTO GOPANE STREET, TURN RIGHT INTO ROBERTBROOM DRIVE, PROCEED TO T-JUNCTION AND TURN RIGHT INTO RUSTERNBURG ROAD, PROCEED INTO MAGALIESBURG BP GARAGE TEMPORARY ALLOCATED TAXI RANK, DROP OFF AND LOAD. RETURN USING THE SAME ROUTE.
- 7.1.1.6. MUNSIEVILLE POLICE STATION MAIN TAXI RANK (Origin), LERATONG HOSPITAL MAIN TAXI RANK (Destination) GPWRDMMTA1405(1001HK1001FB00050523)FROM MUNSIEVILLE POLICE STATION TAXI RANK, LOAD, TURN LEFT INTO MOKGATLE STREET, TURN LEFT INTO GOPANE STREET, TURN LEFT INTO ROBERTBROOM DRIVE, TURN RIGHT INTO STERKFONTEIN ROAD, TURN LEFT INTO PRESIDENT STREET, TURN RIGHT INTO KRUGER STREET, TURN LEFT INTO COMMISSIONER STREET, PROCEED STRAIGHT AND JOIN MAIN REEF ROAD, TURN RIGHT INTO LUISHAM STREET, PROCEED AND JOIN ADCOCK ROAD, PROCEED AND TURN RIGHT INTO LERATONG HOSPITAL MAIN TAXI RANK, DROP OFF AND LOAD.

RETURN THE SAME ROUTE.
NO PICK UPS NO DROP OFFS.

7.1.1.7. MUNSIEVILLE POLICE STATION MAIN TAXI RANK (Origin), KRUGERSDORP STATION MAIN TAXI RANK (Destination) - GPWRDMMTA1409(1001HK1000CE00050524)FROM MUNSINVILLE POLICE STATION MAIN TAXI RANK, TURN LEFT INTO MOKGATLE STREET, TURN LEFT INTO GOPANE STREET, TURN LEFT INTO ROBERTBROOM DRIVE, TURN RIGHT INTO STERKFONTEIN ROAD, TURN LEFT INTO FOUNTEIN STREET, TURN LEFT INTO PRETORIA STREET MAIN RANK, DROP OFF, PROCEED AND TURN RIGHT INTO KRUGER STREET, PROCEED TO KRUGERSDORP STATION TAXI RANK, DROP OFF AND LOAD.

ALTENATIVELY: TURN RIGHT INTO VAN RIEBEEK STREET, TURN LEFT INTO COMMISSIONER STREET, TURN RIGHT INTO MUNSIE AVENUE, TURN LEFT INTO LUIPARD STREET, TURN RIGHT INTO KRUGER STREET AND PROCEED TO KRUGERSDORP STATION MAIN TAXI RANK, DROP OFF AND LOAD

RETURN ON THE SAME ROUTE PICK UP AND DROP OFF ALL THE WAY.

7.1.1.8. KRUGERSDORP STATION MAIN TAXI RANK (Origin), RANDFONTEIN STATION MAIN TAXI RANK (Destination) - GPWRDMMTA1402(1000CE1001G110050515)FROM KRUGERDORP STATION MAIN TAXI RANK, LOAD, TURN LEFT INTO GEORGE NORTON STREET, TURN RIGHT INTO MONUMENT STREET, TURN RIGHT INTO MAIN REEF ROAD, PROCEED AND TURN RIGHT INTO STATION STREET AT HOMELAKE STATION, PROCEED ALONG STATION STREET UNTIL YOU TURN RIGHT INTO SUTHERLAND STREET. PROCEED TO RANDFONTEIN STATION MAIN TAXI RANK, DROP OFF AND LOAD. RETURN THE SAME ROUTE

FIRST PICK UP FROM EXCEL GARAGE ALONG THE R28 ON FORWARD TRIP, ON RETURN TRIP FIRST PICK FROM ROAD HOUSE ON MAIN REEF ROAD.

7.1.1.9. KRUGERSDORP STATION MAIN TAXI RANK (Origin), LENASIA STATION MAIN TAXI RANK (Destination) - GPWRDMMTA1406(1000CE1001HJ10050516)FROM KRUGERSDORP MAIN STATION TAXI RANK, LOAD, TURN RIGHT INTO MARKET STREET, PROCEED AND TURN RIGHT INTO LUIPARD STREET, TURN RIGHT INTO K14, TURN LEFT INTO M14, PROCEED AND TURN RIGHT INTO R558, PROCEED AND TURN RIGHT INTO IMPALA ROAD, PROCEED AND CROSS THE RAILWAY LINE, TURN RIGHT INTO LENASIA DRIVE, TURN LEFT INTO RAIWAY STREET, TURN LEFT INTO ROSE STREET AND ENTER LENASIA STATION MAIN TAXI RANK, DROP OFF AND LOAD.

RETURN THE SAME ROUTE.
NO PICK-UPS AND DROP-OFFS

7.1.1.1 KRUGERSDORP STATION MAIN TAXI RANK (Origin), PARK CITY MAIN TAXI RANK (Johannesburg) (Destination) - GPWRDMMTA1404(1001GA1000Z710050517)FROM KRUGERSDORP STATION MAIN TAXI RANK, LOAD, TURN RIGHT INTO GEORGE NORTON STREET, TURN RIGHT INTO MARKET STREET, TURN RIGHT INTO LUIPAARD

STREET, PROCEED TO COMMISSIONER STREET, TURN LEFT INTO BARRAT ROAD, TURN RIGHT INTO ONDEKKERS ROAD, PROCEED AND JOIN SMITH STREET IN BRAAMFONTEIN, TURN RIGHT INTO HARRISON STREET, TURN LEFT INTO DEVILLIERS STREET PROCEED AND TURN LEFT INTO WANDERERS STREET AND TURN LEFT AGAIN INTO JOHANNESBURG PARK CITY MAIN TAXI RANK, DROP OFF AND LOAD. RETURN:

FROM PARK CITY RANK TURN RIGHT INTO RISSIK, TURN LEFT INTO WOLMARANS, PROCEED AND JOIN ODERKKERS AND FROM THERE JOIN THE SAME ROUTE AS FOLLOWED TO JHB, BACK TO KRUGERSDORP MAIN STATION.

PICK UP ONLY AFTER CROSSING NORTON STREET IN ROODEPOORT. NO PICK-UPS ON FORWARD TRIP.

1) AOGPGP0118007 2) SAMUEL EUGENIO MACAMO 8 7001015858195

3) 2777 JOHNSON STREET, BEKKERSDAL, WESTONARIA, 1779 GREATER WESTONARIA TRANSPORT SERVICES

not available New OL

5) 1 x 14 (Seating)
Gazette Number: GPGWR169 (16 Oct 2015)

6)

- 7.1.) Proposed List of Routes
- 7.1.1.) Minibus taxi-type service
- 7.1.1.1. BEKKERSDAL MAIN TAXI RANK KHOMO-EA-HLABA (Origin), LIBANON MINE TAXI RANK (Destination) GPWRDMGWTS0513(1001H51001GZ00050376)FROM BEKEKRSDAL MAIN RANK, LOAD, TURN LEFT INTO
  KHOMO-EA-HLABA STREET, PROCEED TO R28 ROAD, TURN LEFT INTO R28, TURN RIGHT INTO VANDERBIJL
  STREET, TURN LEFT AND PROCEED OVER THE RAIL-WAY CROSSING, THEN TURN RIGHT AND LEFT THEN
  PROCEED STRAIGHT AND TURN RIGHT INTO BRIDGES STREET, PROCEED STRAIGHT TO LIBANON MINE TAXI
  RANK, DROP OFF AND LOAD
  RETURN USING SAME ROUTE BACK TO BEKKERSDAL
- 7.1.1.2. BEKKERSDAL MAIN TAXI RANK KHOMO-EA-HLABA (Origin), POORTJIE MAIN TAXI RANK (Destination) GWRDMGWTS0539(1001H51001H000050377)FROM BEKKERSDAL KHOMO-EA-HLABA TAXI RANK, LOAD, TURN
  LEFT INTO KHOMO-EA-HLABA STREET, PROCEED AND TURN LEFT INTO R28, PROCEED PASS FOURWAY
  STOP (JHB-POTCH), PROCEED ON R28 AND ENTER POORTJIE MAIN TAXI RANK, DROP OFF AND LOAD AND
  BACK USING SAME ROUTE TO BEKKERSDAL VIA WESTONARIA
- 7.1.1.3. BEKKERSDAL MAIN TAXI RANK KHOMO-EA-HLABA (Origin), KLOOF MINE TAXI RANK (Destination) GPWRDMGWTS0519(1001H51001GX00050378)FROM BEKKERSDAL MAIN RANK INTO KHOMO-EA-HLABA STREET, LOAD, TURN LEFT INTO R28, PROCEED PAST SIMUNYE SETTLEMENT INTO FOURWAY STOP, THEN TURN RIGHT INTO N12, PROCEED TILL PROTEA, DROP OFF AND LOAD ALONG THE ROAD, PROCEED TILL LIBANON PRIVATE ROAD, DROP OFF AND PICK UP ALONG THE ROAD, PROCEED AND TURN LEFT INTO GLENHARVIE PRIVATE ROAD, PROCEED AND TURN LEFT INTO BARNSKLOOF DRIVE, DROP OFF AND PICK UP NEXT TO TOTAL GARAGE, PROCEED AND DROP OFF ALONG THE ROAD TILL STOP SIGN, THEN TURN LEFT INTO WATERSKLOOF STREET, PROCEED PASSING FOUR-WAY STOP, TURN RIGHT INTO BLOMSKLOOF STREET, DROP OFF AND PICK UP AT SPAR, PROCEED AND TURN RIGHT INTO DEVILLIERS KLOOF STREET, DROP OFF AND PICK UP TILL T-JUNCTION, TURN LEFT INTO PROTEA STREET, PROCEED AND DROP OFF/PICK UP TILL PINE STREET AND RETURN THE SAME ROUTE, TURN LEFT INTO GLENHARVIE/KLOOF PRIVATE ROAD, PROCEED PASS KLOOF MINE OFFICES, DROP OFF AND PICK UP ALONG THE ROAD, PROCEED TO THREE WAY STOP AND TURN LEFT INTO KLOOF MINE TAXI RANK, DROP OFF AND LOAD AND BACK THE SAME ROUTE.
- 7.1.1.4. BEKKERSDAL MAIN TAXI RANK KHOMO-EA-HLABA (Origin), ELISBURG MINE TAXI RANK (Destination) GPWRDMGWTS0518(1000141001GW00050379)FROM BEKKERSDAL MAIN RANK INTO KHOMO-EA-HLABA
  STREET, LOAD; PROCEED TO R28 ROAD, TURN LEFT INTO R28, THEN PROCEED STRAIGHT AND CROSS THE
  FOUR WAY STOP, DROP OFF AND PICK UP, THEN TURN RIGHT INTO A ROAD WHICH PASSES HILLSHAVEN,
  THEN TURN LEFT INTO A ROAD LEADING TOWARD THE MINE AND TURN LEFT INTO A PRIVATE MINE ROAD
  LEADING TO ELISBURG MINE RANK
  AND RETURN THE SAME ROUTE
- 7.1.1.5. BEKKERSDAL MAIN TAXI RANK KHOMO-EA-HLABA (Origin), POORTJIE MAIN TAXI RANK (Destination) GPWRDMGWTS0516(1000141001H000050380)FROM BEKKERSDAL MAIN RANK KHOMO-EA-HLABA STREET,
  LOAD, TURN LEFT INTO R28, PROCEED PAST SIMUNYE SETTLEMENT, PROCEED PASS FOUR WAY STOP,
  PROCEED ALONG R28 TO ENGEN GARAGE, DROP OFF AND PICK UP, THEN PROCEED STRAIGHT ALONG A
  ROAD LEADING TO VEREENIGING THEN TURN LEFT INTO A ROAD LEADING TO POORTJIE TAXI RANK, DROP
  OFF AND LOAD AND RETURN THE SAME ROUTE.

- 7.1.1.6. WESTONARIA MAIN TAXI RANK (DAVIES STREET) (Origin), WESTERN AREAS MINE MAIN TAXI RANK (Destination) GPWRDMGWTS0508(1000141001GV00050381)FROM WESTONARIA DAVIES STREET RANK, LOAD, PROCEED INTO PRESIDENT STREET, PROCEED INTO VAN RIEBECK STREET, PROCEED INTO NEPTUNUS STREET, THEN TURN RIGHT INTO R28, PROCEED AND TURN LEFT INTO N12, THEN TURN RIGHT INTO A PRIVATE ROAD LEADING STRAIGHT TO WESTERN AREAS MINE TAXI RANK, DROP OFF AND LOAD AND RETURN THE SAME ROUTE.
- 7.1.1.7. BEKKERSDAL MAIN TAXI RANK KHOMO-EA-HLABA (Origin), LEEUDOORN MINE TAXI RANK (Destination) GPWRDMGWTS0533(1000141001GY00050382)FROM BEKKERSDAL MAIN RANK, LOAD, TURN LEFT INTO
  KHOMO-EA-HLABA STREET, PROCEED AND TURN LEFT INTO R28, THEN TURN RIGHT INTO N12, TURN LEFT
  INTO PRIVATE ROAD PASSING GLENHARVIE, THEN TURN RIGHT INTO LEEUDORN MINE TAXI RANK, DROP
  OFF AND LOAD.
  AND RETURN SAME ROUTE
- 7.1.1.8. BEKKERSDAL MAIN TAXI RANK KHOMO-EA-HLABA (Origin), LIBANON MINE TAXI RANK (Destination) GPWRDMGWTS0534(1000141001GZ00050383)FROM BEKEKRSDAL MAIN RANK, LOAD, TURN LEFT INTO
  KHOMO-EA-HLABA STREET, PROCEED AND TURN LEFT INTO R28, TURN RIGHT INTO VANDERBIJL STREET,
  TURN LEFT AND PROCEED OVER RAILWAY LINE, TURN RIGHT INTO BRIDGES STREET, THEN PROCEED
  STRAIGHT TO LIBANON MINE TAXI RANK, DROP OFF AND LOAD
  RETURN USING SAME ROUTE BACK TO BEKKERSDAL
- 7.1.1.9. BEKKERSDAL MAIN TAXI RANK KHOMO-EA-HLABA (Origin), KLOOF MINE TAXI RANK (Destination) GWRDMGWTS0536(1000141001GX00050384)FROM BEKKERSDAL MAIN RANK, LOAD, TURN LEFT INTO
  KHOMO-EA-HLABA STREET, PROCEED AND TURN LEFT INTO R28, TURN RIGHT INTO N12, THEN TURN LEFT
  INTO ROAD PASSING GLENHARVIE, THEN TURN LEFT INTO PRIVATE ROAD LEADING STRAIGHT TO KLOOF
  MINE TAXI RANK, DROP OFF AND LOAD AND RETURN BACK SAME ROUTE
- 7.1.1.1 BEKKERSDAL MAIN TAXI RANK KHOMO-EA-HLABA (Origin), CARLETONVILLE MAIN TAXI RANK (Destination) GPWRDMGWTS0535(10001410000M10050385)FROM BEKKERSDAL MAIN RANK, LOAD, TURN LEFT INTO
  KHOMO-EA-HLABA STREET, PROCEED AND TURN LEFT INTO R28, PROCEED TILL FOUR-WAY STOP
  (JHB-POTCH), TURN RIGHT INTO N12 WEST, PROCEED AND TURN RIGHT INTO R501, PROCEED UNTIL
  FOUR-WAY STOP, TURN RIGHT INTO ADNEW STREET, PROCEED OVER RAILWAY LINE INTO AGATE STREET,
  PROCEED ACROSS ANNAN ROAD, PROCEED INTO ONXY AVENUE, THEN TURN LEFT INTO CARLETONVILLE
  TAXI RANK, DROP OFF AND LOAD
  AND BACK THE SAME ROUTE
- 7.1.1.1 BEKKERSDAL MAIN TAXI RANK KHOMO-EA-HLABA (Origin), ELISBURG MINE TAXI RANK (Destination) GPWRDMGWTS0537(1000141001GW00050386)FROM BEKKERSDAL MAIN RANK, LOAD, TURN LEFT INTO
  KHOMO-EA-HLABA STREET, PROCEED AND TURN LEFT INTO R28,TURN RIGHT INTO N12, PROCEED STRAIGHT
  UNTIL TURNING RIGHT INTO ROAD PASSING HILLSHAVEN, TURN LEFT INTO ROAD LEADING TO ELISBURG
  MINE TAXI RANK, DROP OFF AND LOAD AND RETURN BACK TO BEKKERSDAL PASS WESTONARIA
- 7.1.1.1 BEKKERSDAL MAIN TAXI RANK KHOMO-EA-HLABA (Origin), VENTERSPOST AND TOWNSHIP PICK UP POINT NEXT TO POST OFFICE (Destination) GPWRDMGWTS0532(1000141001H100050387)FROM BEKKERSDAL MAIN RANK, LOAD, TURN LEFT INTO KHOMO-EA-HLABA STREET, PROCEED STRAIGHT AND PASS THE R28, TURN RIGHT INTO A ROAD LEADING TO VENTERSPOST, PROCEED AND DROP OFF AT STOP SIGN, TURN RIGHT INTO VENTERSPOST PRIVATE ROAD, PROCEED AND ENTER VENTERSPOST TOWNSHIP TEMPORARY TAXI RANK NEXT TO POST OFFICE, DROP OFF AND LOAD. RETURN BACK THE SAME ROUTE
- 7.1.1.1 BEKKERSDAL MAIN TAXI RANK KHOMO-EA-HLABA (Origin), LERATON HOSPITAL TAXI RANK (Destination) GPWRDMGWTS0531(1000141001H910050388)FROM BEKKERSDAL MAIN RANK, LOAD, TURN LEFT INTO
  KHOMO-EA-HLABA STREET, TURN LEFT INTO PANYA-PANYA STREET, PROCEED TO THE NORTH WEST EXIT,
  TURN RIGHT INTO THE ROAD BETWEEN R28 & R558, THEN STRAIGHT AND TURN LEFT INTO R559. THEN
  STRAIGHT AND PASS A FOURWAY STOP, AND LEFT INTO LERATONG HOSPITAL MAIN TAXI RANK, DROP OFF
  AND LOAD.
  AND RETURN SAME ROUTE
- 7.1.1.1 BEKKERSDAL MAIN TAXI RANK KHOMO-EA-HLABA (Origin), COOKE 1, 2,3 & DOORNKOP MINE TAXI RANK (Destination) GPWRDMGWTS0530(1000141001HA10050389)FROM BEKKERSDAL MAIN RANK, LOAD, TURN LEFT INTO KHOMO-EA-HLABA STREET, TURN LEFT INTO PANYA-PANYA STREET, THEN PROCEED TOWARDS THE NORTH-WEST, EXIT INTO THE ROAD BETWEEN R28 & R559, THEN TURN RIGHT INTO COOKE 2 MINE RANK,

DROP OFF AND LOAD, PROCEED TO COOKE 3 MINE RANK, DROP OFF AND LOAD, PROCEED TO COOKE 1 MINE RANK, DROP OFF AND LOAD, RETURN BACK TO R559, PROCEED AND TURN LEFT INTO R558, PROCEED AND RETURN THE SAME ROUTE TO BEKKERSDAL

- 7.1.1.1 BEKKERSDAL MAIN TAXI RANK KHOMO-EA-HLABA (Origin), LENASIA & BARA MAIN TAXI RANK (STATRADE ROUTE MALL) (Destination) GPWRDMGWTS0521(1000141001H200050390)FROM BEKKERSDAL MAIN RANK, RIGHT INTO KHOMO-EA-HLABA STREET, LOAD, THEN TURN LEFT INTO R28, THEN TURN LEFT INTO N12 LEADING TO JOHANNESBURG, THEN TURN RIGHT INTO R558 LEADING TO LENASIA, THEN TURN LEFT AND PROCEED OVER THE RAILWAY CROSSING, PROCEED TO MAIN RANK TRADE ROUTE MALL, DROP OFF, THEN BACK TO N12 LEADING TO JOHANNESBURG, THEN TURN LEFT INTO OLD POTCHEFSTROOM ROAD, STRAIGHT, PASS PROTEA GARDENS MALL, DROP OFF, PROCEED TO MOROKA POLICE STATION, DROP OFF ALONG THE ROAD, PROCEED TO PIMVILLE, DROP OFF, PROCEED TO BARAGWANATH TAXI RANK, DROP OFF AND LOAD AND RETURN THE SAME ROUTE.
- 7.1.1.1 BEKKERSDAL MAIN TAXI RANK KHOMO-EA-HLABA (Origin), WESTERN AREAS MINE MAIN TAXI RANK (Destination) GPWRDMGWTS0517(1000141001GV00050391)FROM BEKKERSDAL MAIN RANK KHOMO-EA-HLABA STREET, LOAD, TURN LEFT INTO R28 PROCEED, PROCEED PAST SIMUNYE SETTLEMENT, PROCEED TO FOUR WAY STOP, DROP OFF AND LOAD THEN TURN LEFT INTO N12, THEN TURN RIGHT INTO A PRIVATE ROAD LEADING STRAIGHT TO WESTERN AREAS MINE TAXI RANK, DROP OFF AND LOAD AND RETURN THE SAME ROUTE
- 7.1.1.1 BEKKERSDAL MAIN TAXI RANK KHOMO-EA-HLABA (Origin), WESTONARIA MAIN TAXI RANK (EDWARD STREET) (Destination) GPWRDMGWTS0505(1000141001GU00050392)FROM BEKKERSDAL MAIN TAXI RANK, LOAD, TURN RIGHT INTO KHOMO-EA-HLABA STREET, PROCEED AND TURN LEFT INTO R28, PROCEED AND TURN RIGHT INTO VAN DER BEIJL STREET. DROP OFF AND PICK UP, PROCEED TO GRINAKER, DROP OFF AND PICK UP, THEN TURN LEFT TO RAILWAY CROSSING, THEN TURN RIGHT INTO INDUSTRIAL AREA INTO DARFCALL STREET, PROCEED AND TURN LEFT INTO EDWARD AVENUE, PROCEED AND TURN RIGHT INTO THE WESTONARIA EDWARD STREET TAXI RANK. DROP OFF AND LOAD.

#### RETURN THE SAM EROUTE

ALTERNATIVELY: FROM R28, DROP OFF AT REAKAGA ROAD, PROCEED AND TURN BACK INTO EDWARD STREET, PROCEED ON EDWARD AND DROP OFF ALONG THE ROAD, PROCEED UNTIL YOU EBTER THE WESTONARION EDWARD STREET TAXI RANK

RETURN: TURN RIGHT INTO FORBES STREET, TURN LEFT INTO BOTHA STREET, TURN RIGHT INTO EDWARD STREET, AND PROCEED THROUGH THE SAME ROUTE TO BEKKERSDAL MAIN TAXI RANK.

- 7.1.1.1 BEKKERSDAL MAIN TAXI RANK KHOMO-EA-HLABA (Origin), CARLETONVILLE MAIN TAXI RANK (Destination) GPWRDMGWTS0529(10001410000M10050393)FROM BEKKERSDAL TAXI RANK ON KHOMO-EA-HLABA STREET, LOAD, TURN LEFT INTO R28, PROCEED PAST SIMUNYE SETTLEMENT UNTIL FOURWAY STOP (JOHANNESBURG-POTCHEFSTROOM). TURN RIGHT INTO N12 WEST, PROCEED AND TURN RIGHT INTO R501, PROCEED TO COROBRICK, DROP OFF, PROCEED TO EAST-DRIEFONTEIN ROAD, DROP OFF, PROCEED TO WEST-DRIEFONTEIN ROAD, DROP OFF, PROCEED TO FOURWAY STOP, TURN RIGHT INTO AGNEW ROAD, PROCEED OVER RAILWAY LINE INTO AGATE STREET, PROCEED PASS ANNAN ROAD, THEN TURN INTO ONXY AVENUE, AND THEN TURN LEFT INTO CARLETONVILLE TAXI RANK, DROP OFF AND LOAD AND BACK THE SAME ROUTE
- 7.1.1.1 BEKKERSDAL MAIN TAXI RANK KHOMO-EA-HLABA (Origin), JOHANNESBURG WANDERES MAIN RANK (Destination) GPWRDMGWTS0524(1000141001H600050394)FROM BEKKERSDAL TAXI RANK, LOAD, PROCEED INTO KHOMO-EA-HLABA STREET, PROCEED PASS BEKKERSDAL WEST CLINIC UNTIL STOP SIGN, TURN RIGHT INTO R28. AT THE FOUR-WAY STOP, TURN LEFT INTO N12, PROCEED PASS ZUURBEKOM GARAGE, DROP OFF AND PICK UP, PROCEED TO LENZ N12 ROBOT, DROP OFF ALONG THE ROAD, PROCEED PASS THE SOWETO TURN-OFF, PROCEED ON N12, TURN LEFT INTO M2 EAST AND THEN TURN INTO RISSIK STREET. TURN RIGHT INTO BREE STREET AND THEN TURN LEFT INTO WANDERERS STREET, PROCEED AND ENTER WANDERES TAXI RANK. DROP OFF AND LOAD AND BACK THE SAME ROUTE.
- 7.1.1.2 BEKKERSDAL MAIN TAXI RANK KHOMO-EA-HLABA (Origin), MACHAENENG TAXI RANK (Destination) GPWRDMGWTS0547(1000141001H800050395)FROM BEKKERSDAL TAXI RANK, LOAD, TURN LEFT INTO
  KHOMO-EA-HLABA STREET, PROCEED AND TURN LEFT INTO R28 TO VEREENIGING, PROCEED AND PASS THE
  JHB-POTCH FOUR-WAY STOP. PROCEED ON R28 AND TURN LEFT INTO GOLDEN HIGHWAY, AND TURN RIGHT
  INTO EVATON. COLLECT HAWKERS FROM THE FOLLOWING ADDRESS 293 AVENDAL RD, 276 BATES ROAD,
  293 WEST ROAD, 380 AVONDAL ROAD, 277 AVONDAL RD BACK THE SAME ROUTE

- 7.1.1.2 WESTONARIA MAIN TAXI RANK (FORGES STREET) (Origin), RANDFONTEIN STATION MAIN TAXI RANK (Destination) GPWRDMGWTS0501(1001GT1001G110050397)FROM WESTONARIA FORBES STREET MAIN TAXI RANK, LOAD, PROCEED INTO FORBES STREET, PROCEED INTO BOTHA STREET, PROCEED TO EDWARD STREET, PROCEED INTO R28, DROP-OFF AND LOAD NEXT TO SEGAETSHO ROAD, PROCEED TO NGQONYELA STREET, DROP -OFF AND PICK UP, PROCEED TO FOUR WAYS STOP, DROP OFF, PROCEED TO RANDFONTEIN MAIN REEF ROAD AND THEN TURN LEFT INTO TWEEDE STREET, TURN RIGHT INTO VILLAGE STREET, DROP OFF, PROCEED TO SUTHERLAND STREET, TURN RIGHT INTO RANDFONTEIN STATION MAIN TAXI RANK, DROP OFF AND LOAD.

  RETURN THE SAME ROUTE
- 7.1.1.2 BEKKERSDAL MAIN TAXI RANK KHOMO-EA-HLABA (Origin), RANDFONTEIN STATION MAIN TAXI RANK (Destination) GPWRDMGWTS0525(1000141001G110050398)FROM KHOMO-EA-HLABA STREET, LOAD, TURN RIGHT INTO R28 TO RANDFONTEIN, PROCEED TO PELZVALLEY ROAD, DROP OFF AND PICK UP ALONG THE ROAD, PROCEED TO SEGAETSHO ROAD, DROP OFF AND PICK UP, PROCEED TO NGQONYELA STREET, DROP OFF AND PICK UP, PROCEED TO FOUR WAY STOP, DROP OFF, PROCEED TO RANDFONTEIN MAIN REEF ROAD, TURN LEFT INTO TWEEDE STREET, AND TURN RIGHT INTO VILLAGE STREET, DROP OFF, PROCEED TO SUTHERLAND STREET, TURN LEFT AND ENTER RANDFONTEIN STATION MAIN TAXI RANK, DROP OFF AND LOAD AND RETURN SAME ROUTE.
- 7.1.1.2 WESTONARIA MAIN TAXI RANK (DAVIES STREET) (Origin), LEEUDOORN MINE TAXI RANK (Destination) GPWRDMGWTS0512(1000VO1001GY00050399)FROM WESTONARIA DAVIES STREET MAIN RANK, LOAD, TURN
  LEFT INTO PRESIDENT STEIN STREET, PROCEED AND TURN RIGHT INTO VAN BIEBEEK STREET, TURN RIGHT
  INTO JAN BLIGNAUT ROAD, PROCEED AND JOIN N12 LEADING TO POTCEFSTROOM, THEN TURN LEFT INTO A
  PRIVATE ROAD, DROP OFF AND LOAD, PROCEED PASS GLENHARVIE, THEN TURN RIGHT INTO A PRIVATE
  ROAD LEADING TO LEEUDORN MINE TAXI RANK, DROP OFF AND LOAD AND RETURN THE SAME ROUTE
- 7.1.1.2 WESTONARIA MAIN TAXI RANK (DAVIES STREET) (Origin), POORTJIE MAIN TAXI RANK (Destination) GPWRDMGWTS0515(1000VO1001H000050400)FROM WESTONARIA DAVIES STREET RANK, LOAD, PROCEED
  INTO PRESIDENT STREET, PROCEED INTO NEPTUNUS STREET, THEN TURN RIGHT INTO R28, PROCEED PASS
  FOUR WAY STOP, ALONG R28 DROP OFF, PROCEED TO ENGEN GARAGE DROP OFF AND PICK UP, PROCEED
  TO JACHFONTEIN, DROP OFF AND PICK UP, PROCEED AND TURN LEFT INTO A ROAD LEADING TO POORTJIE
  MAIN RANK, DROP OFF AND LOAD AND RETURN THE SAME ROUTE
- 7.1.1.2 BEKKERSDAL MAIN TAXI RANK KHOMO-EA-HLABA (Origin), WESTERN AREAS MINE MAIN TAXI RANK (Destination) GPWRDMGWTS0538(1000VO1001GV00050401)FROM BEKKERSDAL MAIN TAXI RANK, LOAD, TURN LEFT INTO KHOMO-EA-HLABA STREET, TURN LEFT INTO R28, PROCEED PAST SIMUNYE SETTLEMENT, TURN LEFT INTO N12, THEN TURN RIGHT INTO PRIVATE ROAD LEADING TO WESTERN AREAS MINE TAXI RANK, DROP OFF AND LOAD.

  AND RETURN THE SAME ROUTE
- 7.1.1.2 WESTONARIA MAIN TAXI RANK (DAVIES STREET) (Origin), ELISBURG MINE TAXI RANK (Destination) GPWRDMGWTS0509(1000VO1001GW00050402)FROM WESTONARIA DAVIES STREET RANK, LOAD, PROCEED
  INTO PRESIDENT STREET, PROCEED INTO VAN RIEBEECK STREET, PROCEED INTO NEPTUNUS STREET,
  THEN TURN RIGHT INTO R28, PROCEED PASS FOUR WAY STOP, DROP OFF AND PICK UP ALONG R28,
  PROCEED INTO R28 ROAD LEADING TO VEREENIGING, THEN TURN RIGHT INTO A PRIVATE ROAD PASSING
  HILLSHAVEN, DROP OFF AND PICK UP, THEN PROCEED INTO D1520 ROAD, TURN LEFT INTO A PRIVATE ROAD
  LEADING TO ELISBURG MINE TAXI RANK. DROP OFF AND LOAD AND RETURN THE SAME ROUTE.
- 7.1.1.2 WESTONARIA MAIN TAXI RANK (DAVIES STREET) (Origin), LENASIA & BARA STATION MAIN TAXI RANK (TRADE ROUTE MALL) (Destination) GPWRDMGWTS0522(1000VO1001H300050403)FROM WESTONARIA DAVIES STREET RANK, LOAD, PROCEED INTO PRESIDENT STREET, PROCEED INTO VAN RIEBEECK STREET, PROCEED INTO NEPUTUNUS STREET, TURN RIGHT INTO R28, THEN LEFT INTO N12, PROCEED TO ZUURBEKOM GARAGE, DROP OFF AND LOAD, PROCEED INTO R558, LEADING TO LENASIA, PROCEED OVER THE RAILWAY CROSSING, PROCEED TO TRADE ROUTE MALL MAIN RANK, DROP OFF BACK, RETURN BACK TO N12 LEADING TO JOHANNESBURG, THEN TURN LEFT INTO OLD POTCHEFSTROOM ROAD, PROCEED TO PROTEA GARDEN MALL, DROP OFF, PROCEED TO MOROKA POLICE STATION, DROP OFF ALONG THE ROAD, PROCEED TO PIMVILLE, DROP OFF ALONG THE ROAD , PROCEED TO BARAGWANATH TAXI RANK, DROP OFF AND LOAD.

  AND RETURN THE SAME ROUTE
- 7.1.1.2 WESTONARIA MAIN TAXI RANK (DAVIES STREET) (Origin), KLOOF MINE TAXI RANK (Destination) GPWRDMGWTS0510(1000VO1001GX00050404)FROM WESTONARIA DAVIES STREET TAXI RANK, LOAD, TURN LEFT INTO PRESIDENT STYN STREET, TURN RIGHT INTO VAN RIEBEECK STREET, TURN RIGHT INTO JAN BLIGNAUT STREET, THEN TURN RIGHT INTO N12 LEADING TO POTCHEFSTROOM, THEN TURN LEFT INTO A

PRIVATE ROAD, DROP OFF AND PICK UP, TURN LEFT INTO BURNSKLOOF DRIVE, DROP OFF NEXT TO TOTAL GARAGE, PROCEED AND TURN LEFT INTO WATERKLOOF STREET, PROCEED PASS FOURWAY STOP, TURN RIGHT INTO BLOMSKLOOF DRIVE, PROCEED AND DROP OFF AND PICK UP AT SPAR, PROCEED AND TURN RIGHT INTO DE VILLIERSKLOOF STREET, DROP OFF, PROCEED AND TURN LEFT INTO PROTEA AVENUE, DROP OFF, TURN BACK AT PINE STREET AND RETURN ALONG PROTEA AVENUE, TURN LEFT INTO GLENHARVIE ROAD, PROCEED PASS KLOOF MINE MAIN OFFICES, PROCEED AND TURN LEFT NEXT TO THE KLOOF OLD POST OFFICES, PROCEED AND TURN RIGHT INTO THE MINE MAIN GATE, PROCEED INTO THE MINE TAXI RANK, DROP OFF AND LOAD.RETURN THE SAME ROUTE

- 7.1.1.2 WESTONARIA MAIN TAXI RANK (EDWARD STREET) (Origin), COOKE 3 MINE TAXI RANK (Destination) GPWRDMGWTS0527(1001GU1001HB10050405)FROM WESTONARIA EDWARD STREET MAIN TAXI RANK, LOAD,
  TURN RIGHT FORBES STREET, PROCEED AND TURN LEFT INTO VAN REEBIEK STREET, TURN LEFT INTO
  NEPTUNUS STREET, TURN RIGHT INTO R28, TURN LEFT INTO N12, PROCEED PASS SIMUNYE EXT 4, TURN
  LEFT INTO COOK SECTION PRIVATE RD, PROCEED ACROSS RAILWAY LINE, PROCEED AND ENTER COOK 3
  MINE TAXI RANK, DROP OFF AND LOAD.
  RETURN THE SAME ROUTE
- 7.1.1.3 WESTONARIA MAIN TAXI RANK (DAVIES STREET) (Origin), VENTERSPOST AND TOWNSHIP PICK UP POINT NEXT TO POST OFFICE (Destination) GPWRDMGWTS0520(1001GU1001H100050406)FROM WESTONARIA FORBES RANK, LOAD, TURN LEFT INTO FORBES STREET, THEN LEFT INTO CONDRINGTON STREET, THEN RIGHT OVER THE RAILWAY CROSSING, PROCEED AND TURN LEFT INTO VANDERBIJL STREET, PROCEED STRAIGHT TO VENTERPOST MINE, DROP OFF AND LOAD, THEN PROCEED TO VENTERPOST TOWNSHIP, DROP OFF AND LOAD.

  AND RETURN THE SAME ROUTE.
- 7.1.1.3 WESTONARIA MAIN TAXI RANK (DAVIES STREET) (Origin), RANDFONTEIN STATION MAIN TAXI RANK (Destination) GPWRDMGWTS0526(1001GT1001G110050407)FROM FORBES STREET TAXI RANK, LOAD, PROCEED INTO FORBES STREET, PROCEED INTO BOTHA STREET, PROCEED UP TO EDWARDS STREET, TURN RIGHT INTO R28, PROCEED TO PEZVALLEY ROAD, DROP OFF, PROCEED TO SEGAETSHO ROAD DROP OFF, PROCEED TO NGQONYELA STREET, DROP OFF, PROCEED TO FOUR-WAY STOP, DROP OFF, PROCEED TO MAIN REEF ROAD IN RANDFONTEIN, TURN LEFT INTO TWEEDE STREET, TURN RIGHT INTO VILLAGE STREET, DROP OFF, PROCEED TO SUTHERLAND STREET, TURN LEFT INTO RANDFONTEIN STATION TAXI RANK, DROP OFF AND LOAD AND RETURN THE SAME ROUTE.
- 7.1.1.3 BEKKERSDAL MAIN TAXI RANK KHOMO-EA-HLABA (Origin), LEEUDOORN MINE TAXI RANK (Destination) GPWRDMGWTS0511(1001H51001GY00051613)FROM BEKKERSDAL MAIN TAXI RANK, LOAD, TURN RIGHT INTO
  KHOMO-EA-HLABA STREET, PROCEED TO R28 ROAD, TURN LEFT INTO R28, THEN TURN RIGHT INTO N12,
  LEADING TO POTCHEFSTROOM, THEN TURN LEFT INTO A PRIVATE ROAD, DROP OFF AND LOAD, PROCEED
  PASS GLENHARVIE, THEN TURN RIGHT INTO A PRIVATE ROAD LEADING TO LEEUDORN MINE TAXI RANK
  DROP OFF AND LOAD AND RETURN THE SAME ROUTE.
- 7.1.1.3 WESTONARIA MAIN TAXI RANK (DAVIES STREET) (Origin), LIBANON MINE TAXI RANK (Destination) GPWRDMGWTS0514(1000VO1001GZ00051614)FROM WESTONARIA DAVIES STREET TAXI RANK, LOAD, TURN LEFT INTO PRESIDENT STYN STREET, TURN RIGHT INTO BOTHA STREET WHICH JOINS BRIDGES STREET, THEN PROCEED STRAIGHT TO LIBANON MINE TAXI RANK. DROP OFF AND LOAD. AND RETURN THE SAME ROUTE
- 7.1.1.3 WESTONARIA MAIN TAXI RANK (DAVIES STREET) (Origin), CARLETONVILLE MAIN TAXI RANK (Destination) GPWRDMGWTS0528(1000VO10000M10051617)FROM DAVIES STREET TAXI RANK, LOAD, PROCEED INTO ALLEN STREET, TURN RIGHT INTO BOTHA STREET, TURN LEFT INTO LIBANON GOLD MINE PRIVATE ROAD, THEN TURN RIGHT INTO N12 (JOHANNESBURG-POTCHEFSTROOM ROAD), THEN TURN RIGHT INTO R501, PROCEED PASS COROBRICK, DROP OFF, PROCEED TO EAST-DRIEFONTEIN ROAD, DROP OFF, PROCEED TO WEST-DRIEFONTEIN ROAD, DROP OFF, PROCEED TO FOUR WAY STOP, TURN INTO AGNEW STREET, PROCEED OVER RAILWAY LINE INTO AGATE STREET, PROCEED PASS ANNAN ROAD, THEN TURN INTO ONYX AVENUE, THEN TURN LEFT INTO CARLETONVILLE TAXI RANK, DROP OFF AND LOAD.
- 1) AOGPGP0118007 2) SAMUEL EUGENIO MACAMO 9 7001015858195
- 4) not available New OL

3)

) Hot available Hew OL

5) 1 x 13 (Seating)
Gazette Number: GPGWR169 (16 Oct 2015)

7.1.) Proposed List of Routes

3) 2777 JOHNSON STREET, BEKKERSDAL, WESTONARIA, 1779 GREATER WESTONARIA TRANSPORT SERVICES

56

- 7.1.1.) Minibus taxi-type service
- 7.1.1.1. WESTONARIA MAIN TAXI RANK (DAVIES STREET) (Origin), ELISBURG MINE TAXI RANK (Destination) GPWRDMGWTS0509(1000VO1001GW00050402)FROM WESTONARIA DAVIES STREET RANK, LOAD, PROCEED INTO PRESIDENT STREET, PROCEED INTO VAN RIEBEECK STREET, PROCEED INTO NEPTUNUS STREET, THEN TURN RIGHT INTO R28, PROCEED PASS FOUR WAY STOP, DROP OFF AND PICK UP ALONG R28, PROCEED INTO R28 ROAD LEADING TO VEREENIGING, THEN TURN RIGHT INTO A PRIVATE ROAD PASSING HILLSHAVEN, DROP OFF AND PICK UP, THEN PROCEED INTO D1520 ROAD, TURN LEFT INTO A PRIVATE ROAD LEADING TO ELISBURG MINE TAXI RANK. DROP OFF AND LOAD AND RETURN THE SAME ROUTE.
- 7.1.1.2. WESTONARIA MAIN TAXI RANK (DAVIES STREET) (Origin), LENASIA & BARA STATION MAIN TAXI RANK (TRADE ROUTE MALL) (Destination) GPWRDMGWTS0522(1000VO1001H300050403)FROM WESTONARIA DAVIES STREET RANK, LOAD, PROCEED INTO PRESIDENT STREET, PROCEED INTO VAN RIEBEECK STREET, PROCEED INTO NEPUTUNUS STREET, TURN RIGHT INTO R28, THEN LEFT INTO N12, PROCEED TO ZUURBEKOM GARAGE, DROP OFF AND LOAD, PROCEED INTO R558, LEADING TO LENASIA, PROCEED OVER THE RAILWAY CROSSING, PROCEED TO TRADE ROUTE MALL MAIN RANK, DROP OFF BACK, RETURN BACK TO N12 LEADING TO JOHANNESBURG, THEN TURN LEFT INTO OLD POTCHEFSTROOM ROAD, PROCEED TO PROTEA GARDEN MALL, DROP OFF, PROCEED TO MOROKA POLICE STATION, DROP OFF ALONG THE ROAD, PROCEED TO PIMVILLE, DROP OFF ALONG THE ROAD, PROCEED TO BARAGWANATH TAXI RANK, DROP OFF AND LOAD.

AND RETURN THE SAME ROUTE

- 7.1.1.3. WESTONARIA MAIN TAXI RANK (DAVIES STREET) (Origin), KLOOF MINE TAXI RANK (Destination) GPWRDMGWTS0510(1000VO1001GX00050404)FROM WESTONARIA DAVIES STREET TAXI RANK, LOAD, TURN LEFT INTO PRESIDENT STYN STREET, TURN RIGHT INTO VAN RIEBEECK STREET, TURN RIGHT INTO JAN BLIGNAUT STREET, THEN TURN RIGHT INTO N12 LEADING TO POTCHEFSTROOM, THEN TURN LEFT INTO A PRIVATE ROAD, DROP OFF AND PICK UP, TURN LEFT INTO BURNSKLOOF DRIVE, DROP OFF NEXT TO TOTAL GARAGE, PROCEED AND TURN LEFT INTO WATERKLOOF STREET, PROCEED PASS FOURWAY STOP, TURN RIGHT INTO BLOMSKLOOF DRIVE, PROCEED AND DROP OFF AND PICK UP AT SPAR, PROCEED AND TURN RIGHT INTO DE VILLIERSKLOOF STREET, DROP OFF, PROCEED AND TURN LEFT INTO PROTEA AVENUE, DROP OFF, TURN BACK AT PINE STREET AND RETURN ALONG PROTEA AVENUE, TURN LEFT INTO GLENHARVIE ROAD, PROCEED PASS KLOOF MINE MAIN OFFICES, PROCEED AND TURN LEFT NEXT TO THE KLOOF OLD POST OFFICES, PROCEED AND TURN RIGHT INTO THE MINE MAIN GATE, PROCEED INTO THE MINE TAXI RANK, DROP OFF AND LOAD.RETURN THE SAME ROUTE
- 7.1.1.4. WESTONARIA MAIN TAXI RANK (EDWARD STREET) (Origin), COOKE 3 MINE TAXI RANK (Destination) GPWRDMGWTS0527(1001GU1001HB10050405)FROM WESTONARIA EDWARD STREET MAIN TAXI RANK, LOAD,
  TURN RIGHT FORBES STREET, PROCEED AND TURN LEFT INTO VAN REEBIEK STREET, TURN LEFT INTO
  NEPTUNUS STREET, TURN RIGHT INTO R28, TURN LEFT INTO N12, PROCEED PASS SIMUNYE EXT 4, TURN
  LEFT INTO COOK SECTION PRIVATE RD, PROCEED ACROSS RAILWAY LINE, PROCEED AND ENTER COOK 3
  MINE TAXI RANK, DROP OFF AND LOAD.
  RETURN THE SAME ROUTE
- 7.1.1.5. WESTONARIA MAIN TAXI RANK (DAVIES STREET) (Origin), VENTERSPOST AND TOWNSHIP PICK UP POINT NEXT TO POST OFFICE (Destination) GPWRDMGWTS0520(1001GU1001H100050406)FROM WESTONARIA FORBES RANK, LOAD, TURN LEFT INTO FORBES STREET, THEN LEFT INTO CONDRINGTON STREET, THEN RIGHT OVER THE RAILWAY CROSSING, PROCEED AND TURN LEFT INTO VANDERBIJL STREET, PROCEED STRAIGHT TO VENTERPOST MINE, DROP OFF AND LOAD, THEN PROCEED TO VENTERPOST TOWNSHIP, DROP OFF AND LOAD.

  AND RETURN THE SAME ROUTE.
- 7.1.1.6. WESTONARIA MAIN TAXI RANK (DAVIES STREET) (Origin), RANDFONTEIN STATION MAIN TAXI RANK (Destination) GPWRDMGWTS0526(1001GT1001G110050407)FROM FORBES STREET TAXI RANK, LOAD, PROCEED INTO FORBES STREET, PROCEED INTO BOTHA STREET, PROCEED UP TO EDWARDS STREET, TURN RIGHT INTO R28, PROCEED TO PEZVALLEY ROAD, DROP OFF, PROCEED TO SEGAETSHO ROAD DROP OFF, PROCEED TO NGQONYELA STREET, DROP OFF, PROCEED TO FOUR-WAY STOP, DROP OFF, PROCEED TO MAIN REEF ROAD IN RANDFONTEIN, TURN LEFT INTO TWEEDE STREET, TURN RIGHT INTO VILLAGE STREET, DROP OFF, PROCEED TO SUTHERLAND STREET, TURN LEFT INTO RANDFONTEIN STATION TAXI RANK, DROP OFF AND LOAD AND RETURN THE SAME ROUTE.
- 7.1.1.7. BEKKERSDAL MAIN TAXI RANK KHOMO-EA-HLABA (Origin), LEEUDOORN MINE TAXI RANK (Destination) GPWRDMGWTS0511(1001H51001GY00051613)FROM BEKKERSDAL MAIN TAXI RANK, LOAD, TURN RIGHT INTO
  KHOMO-EA-HLABA STREET, PROCEED TO R28 ROAD, TURN LEFT INTO R28, THEN TURN RIGHT INTO N12,
  LEADING TO POTCHEFSTROOM, THEN TURN LEFT INTO A PRIVATE ROAD, DROP OFF AND LOAD, PROCEED
  PASS GLENHARVIE, THEN TURN RIGHT INTO A PRIVATE ROAD LEADING TO LEEUDORN MINE TAXI RANK

DROP OFF AND LOAD AND RETURN THE SAME ROUTE.

- 7.1.1.8. WESTONARIA MAIN TAXI RANK (DAVIES STREET) (Origin), LIBANON MINE TAXI RANK (Destination) GPWRDMGWTS0514(1000VO1001GZ00051614)FROM WESTONARIA DAVIES STREET TAXI RANK, LOAD, TURN
  LEFT INTO PRESIDENT STYN STREET, TURN RIGHT INTO BOTHA STREET WHICH JOINS BRIDGES STREET,
  THEN PROCEED STRAIGHT TO LIBANON MINE TAXI RANK. DROP OFF AND LOAD.
  AND RETURN THE SAME ROUTE
- 7.1.1.9. WESTONARIA MAIN TAXI RANK (DAVIES STREET) (Origin), CARLETONVILLE MAIN TAXI RANK (Destination) GPWRDMGWTS0528(1000VO10000M10051617)FROM DAVIES STREET TAXI RANK, LOAD, PROCEED INTO ALLEN STREET, TURN RIGHT INTO BOTHA STREET, TURN LEFT INTO LIBANON GOLD MINE PRIVATE ROAD, THEN TURN RIGHT INTO N12 (JOHANNESBURG-POTCHEFSTROOM ROAD), THEN TURN RIGHT INTO R501, PROCEED PASS COROBRICK, DROP OFF, PROCEED TO EAST-DRIEFONTEIN ROAD, DROP OFF, PROCEED TO WEST-DRIEFONTEIN ROAD, DROP OFF, PROCEED TO FOUR WAY STOP, TURN INTO AGNEW STREET, PROCEED OVER RAILWAY LINE INTO AGATE STREET, PROCEED PASS ANNAN ROAD, THEN TURN INTO ONYX AVENUE, THEN TURN LEFT INTO CARLETONVILLE TAXI RANK, DROP OFF AND LOAD.
  AND BACK SAME ROUTE.
- 7.1.1.1 BEKKERSDAL MAIN TAXI RANK KHOMO-EA-HLABA (Origin), LIBANON MINE TAXI RANK (Destination) GPWRDMGWTS0513(1001H51001GZ00050376)FROM BEKEKRSDAL MAIN RANK, LOAD, TURN LEFT INTO
  KHOMO-EA-HLABA STREET, PROCEED TO R28 ROAD, TURN LEFT INTO R28, TURN RIGHT INTO VANDERBIJL
  STREET, TURN LEFT AND PROCEED OVER THE RAIL-WAY CROSSING, THEN TURN RIGHT AND LEFT THEN
  PROCEED STRAIGHT AND TURN RIGHT INTO BRIDGES STREET, PROCEED STRAIGHT TO LIBANON MINE TAXI
  RANK, DROP OFF AND LOAD
  RETURN USING SAME ROUTE BACK TO BEKKERSDAL
- 7.1.1.1 BEKKERSDAL MAIN TAXI RANK KHOMO-EA-HLABA (Origin), POORTJIE MAIN TAXI RANK (Destination) GWRDMGWTS0539(1001H51001H000050377)FROM BEKKERSDAL KHOMO-EA-HLABA TAXI RANK, LOAD, TURN
  LEFT INTO KHOMO-EA-HLABA STREET, PROCEED AND TURN LEFT INTO R28, PROCEED PASS FOURWAY
  STOP (JHB-POTCH), PROCEED ON R28 AND ENTER POORTJIE MAIN TAXI RANK, DROP OFF AND LOAD AND
  BACK USING SAME ROUTE TO BEKKERSDAL VIA WESTONARIA
- 7.1.1.1 BEKKERSDAL MAIN TAXI RANK KHOMO-EA-HLABA (Origin), KLOOF MINE TAXI RANK (Destination) GPWRDMGWTS0519(1001H51001GX00050378)FROM BEKKERSDAL MAIN RANK INTO KHOMO-EA-HLABA
  STREET, LOAD, TURN LEFT INTO R28, PROCEED PAST SIMUNYE SETTLEMENT INTO FOURWAY STOP, THEN
  TURN RIGHT INTO N12, PROCEED TILL PROTEA, DROP OFF AND LOAD ALONG THE ROAD, PROCEED TILL
  LIBANON PRIVATE ROAD, DROP OFF AND PICK UP ALONG THE ROAD, PROCEED AND TURN LEFT INTO
  GLENHARVIE PRIVATE ROAD, PROCEED AND TURN LEFT INTO BARNSKLOOF DRIVE, DROP OFF AND PICK UP
  NEXT TO TOTAL GARAGE, PROCEED AND DROP OFF ALONG THE ROAD TILL STOP SIGN, THEN TURN LEFT
  INTO WATERSKLOOF STREET, PROCEED PASSING FOUR-WAY STOP, TURN RIGHT INTO BLOMSKLOOF
  STREET, DROP OFF AND PICK UP AT SPAR, PROCEED AND TURN RIGHT INTO DEVILLIERS KLOOF STREET,
  DROP OFF AND PICK UP TILL T-JUNCTION, TURN LEFT INTO PROTEA STREET, PROCEED AND DROP OFF/PICK
  UP TILL PINE STREET AND RETURN THE SAME ROUTE, TURN LEFT INTO GLENHARVIE/KLOOF PRIVATE ROAD,
  PROCEED PASS KLOOF MINE OFFICES, DROP OFF AND PICK UP ALONG THE ROAD, PROCEED TO THREE
  WAY STOP AND TURN LEFT INTO KLOOF MINE TAXI RANK, DROP OFF AND LOAD AND BACK THE SAME
  ROUTE.
- 7.1.1.1 BEKKERSDAL MAIN TAXI RANK KHOMO-EA-HLABA (Origin), ELISBURG MINE TAXI RANK (Destination) GPWRDMGWTS0518(1000141001GW00050379)FROM BEKKERSDAL MAIN RANK INTO KHOMO-EA-HLABA STREET, LOAD; PROCEED TO R28 ROAD, TURN LEFT INTO R28, THEN PROCEED STRAIGHT AND CROSS THE FOUR WAY STOP, DROP OFF AND PICK UP, THEN TURN RIGHT INTO A ROAD WHICH PASSES HILLSHAVEN, THEN TURN LEFT INTO A ROAD LEADING TOWARD THE MINE AND TURN LEFT INTO A PRIVATE MINE ROAD LEADING TO ELISBURG MINE RANK AND RETURN THE SAME ROUTE
- 7.1.1.1 BEKKERSDAL MAIN TAXI RANK KHOMO-EA-HLABA (Origin), POORTJIE MAIN TAXI RANK (Destination) GPWRDMGWTS0516(1000141001H000050380)FROM BEKKERSDAL MAIN RANK KHOMO-EA-HLABA STREET, LOAD, TURN LEFT INTO R28, PROCEED PAST SIMUNYE SETTLEMENT, PROCEED PASS FOUR WAY STOP, PROCEED ALONG R28 TO ENGEN GARAGE, DROP OFF AND PICK UP, THEN PROCEED STRAIGHT ALONG A ROAD LEADING TO VEREENIGING THEN TURN LEFT INTO A ROAD LEADING TO POORTJIE TAXI RANK, DROP OFF AND LOAD AND RETURN THE SAME ROUTE.
- 7.1.1.1 WESTONARIA MAIN TAXI RANK (DAVIES STREET) (Origin), WESTERN AREAS MINE MAIN TAXI RANK (Destination) GPWRDMGWTS0508(1000141001GV00050381)FROM WESTONARIA DAVIES STREET RANK, LOAD, PROCEED

INTO PRESIDENT STREET, PROCEED INTO VAN RIEBECK STREET, PROCEED INTO NEPTUNUS STREET, THEN TURN RIGHT INTO R28, PROCEED AND TURN LEFT INTO N12, THEN TURN RIGHT INTO A PRIVATE ROAD LEADING STRAIGHT TO WESTERN AREAS MINE TAXI RANK, DROP OFF AND LOAD AND RETURN THE SAME ROUTE.

- 7.1.1.1 BEKKERSDAL MAIN TAXI RANK KHOMO-EA-HLABA (Origin), LEEUDOORN MINE TAXI RANK (Destination) GPWRDMGWTS0533(1000141001GY00050382)FROM BEKKERSDAL MAIN RANK, LOAD, TURN LEFT INTO
  KHOMO-EA-HLABA STREET, PROCEED AND TURN LEFT INTO R28, THEN TURN RIGHT INTO N12, TURN LEFT
  INTO PRIVATE ROAD PASSING GLENHARVIE, THEN TURN RIGHT INTO LEEUDORN MINE TAXI RANK, DROP
  OFF AND LOAD.
  AND RETURN SAME ROUTE
- 7.1.1.1 BEKKERSDAL MAIN TAXI RANK KHOMO-EA-HLABA (Origin), LIBANON MINE TAXI RANK (Destination) GPWRDMGWTS0534(1000141001GZ00050383)FROM BEKEKRSDAL MAIN RANK, LOAD, TURN LEFT INTO
  KHOMO-EA-HLABA STREET, PROCEED AND TURN LEFT INTO R28, TURN RIGHT INTO VANDERBIJL STREET,
  TURN LEFT AND PROCEED OVER RAILWAY LINE, TURN RIGHT INTO BRIDGES STREET, THEN PROCEED
  STRAIGHT TO LIBANON MINE TAXI RANK, DROP OFF AND LOAD
  RETURN USING SAME ROUTE BACK TO BEKKERSDAL
- 7.1.1.1 BEKKERSDAL MAIN TAXI RANK KHOMO-EA-HLABA (Origin), KLOOF MINE TAXI RANK (Destination) GWRDMGWTS0536(1000141001GX00050384)FROM BEKKERSDAL MAIN RANK, LOAD, TURN LEFT INTO
  KHOMO-EA-HLABA STREET, PROCEED AND TURN LEFT INTO R28, TURN RIGHT INTO N12, THEN TURN LEFT
  INTO ROAD PASSING GLENHARVIE, THEN TURN LEFT INTO PRIVATE ROAD LEADING STRAIGHT TO KLOOF
  MINE TAXI RANK, DROP OFF AND LOAD AND RETURN BACK SAME ROUTE
- 7.1.1.1 BEKKERSDAL MAIN TAXI RANK KHOMO-EA-HLABA (Origin), CARLETONVILLE MAIN TAXI RANK (Destination) GPWRDMGWTS0535(10001410000M10050385)FROM BEKKERSDAL MAIN RANK, LOAD, TURN LEFT INTO
  KHOMO-EA-HLABA STREET, PROCEED AND TURN LEFT INTO R28, PROCEED TILL FOUR-WAY STOP
  (JHB-POTCH), TURN RIGHT INTO N12 WEST, PROCEED AND TURN RIGHT INTO R501, PROCEED UNTIL
  FOUR-WAY STOP, TURN RIGHT INTO ADNEW STREET, PROCEED OVER RAILWAY LINE INTO AGATE STREET,
  PROCEED ACROSS ANNAN ROAD, PROCEED INTO ONXY AVENUE, THEN TURN LEFT INTO CARLETONVILLE
  TAXI RANK, DROP OFF AND LOAD
  AND BACK THE SAME ROUTE
- 7.1.1.2 BEKKERSDAL MAIN TAXI RANK KHOMO-EA-HLABA (Origin), ELISBURG MINE TAXI RANK (Destination) GPWRDMGWTS0537(1000141001GW00050386)FROM BEKKERSDAL MAIN RANK, LOAD, TURN LEFT INTO
  KHOMO-EA-HLABA STREET, PROCEED AND TURN LEFT INTO R28,TURN RIGHT INTO N12, PROCEED STRAIGHT
  UNTIL TURNING RIGHT INTO ROAD PASSING HILLSHAVEN, TURN LEFT INTO ROAD LEADING TO ELISBURG
  MINE TAXI RANK, DROP OFF AND LOAD AND RETURN BACK TO BEKKERSDAL PASS WESTONARIA
- 7.1.1.2 BEKKERSDAL MAIN TAXI RANK KHOMO-EA-HLABA (Origin), VENTERSPOST AND TOWNSHIP PICK UP POINT NEXT TO POST OFFICE (Destination) GPWRDMGWTS0532(1000141001H100050387)FROM BEKKERSDAL MAIN RANK, LOAD, TURN LEFT INTO KHOMO-EA-HLABA STREET, PROCEED STRAIGHT AND PASS THE R28, TURN RIGHT INTO A ROAD LEADING TO VENTERSPOST, PROCEED AND DROP OFF AT STOP SIGN, TURN RIGHT INTO VENTERSPOST PRIVATE ROAD, PROCEED AND ENTER VENTERSPOST TOWNSHIP TEMPORARY TAXI RANK NEXT TO POST OFFICE, DROP OFF AND LOAD. RETURN BACK THE SAME ROUTE
- 7.1.1.2 BEKKERSDAL MAIN TAXI RANK KHOMO-EA-HLABA (Origin), LERATON HOSPITAL TAXI RANK (Destination) GPWRDMGWTS0531(1000141001H910050388)FROM BEKKERSDAL MAIN RANK, LOAD, TURN LEFT INTO
  KHOMO-EA-HLABA STREET, TURN LEFT INTO PANYA-PANYA STREET, PROCEED TO THE NORTH WEST EXIT,
  TURN RIGHT INTO THE ROAD BETWEEN R28 & R558, THEN STRAIGHT AND TURN LEFT INTO R559. THEN
  STRAIGHT AND PASS A FOURWAY STOP, AND LEFT INTO LERATONG HOSPITAL MAIN TAXI RANK, DROP OFF
  AND LOAD.
  AND RETURN SAME ROUTE
- 7.1.1.2 BEKKERSDAL MAIN TAXI RANK KHOMO-EA-HLABA (Origin), COOKE 1, 2,3 & DOORNKOP MINE TAXI RANK (Destination) GPWRDMGWTS0530(1000141001HA10050389)FROM BEKKERSDAL MAIN RANK, LOAD, TURN LEFT INTO KHOMO-EA-HLABA STREET, TURN LEFT INTO PANYA-PANYA STREET, THEN PROCEED TOWARDS THE NORTH-WEST, EXIT INTO THE ROAD BETWEEN R28 & R559, THEN TURN RIGHT INTO COOKE 2 MINE RANK, DROP OFF AND LOAD, PROCEED TO COOKE 3 MINE RANK, DROP OFF AND LOAD, PROCEED TO COOKE 1 MINE RANK, DROP OFF AND LOAD, RETURN BACK TO R559, PROCEED AND TURN LEFT INTO R558, PROCEED AND RETURN THE SAME ROUTE TO BEKKERSDAL

- 7.1.1.2 BEKKERSDAL MAIN TAXI RANK KHOMO-EA-HLABA (Origin), LENASIA & BARA MAIN TAXI RANK (STATRADE ROUTE MALL) (Destination) GPWRDMGWTS0521(1000141001H200050390)FROM BEKKERSDAL MAIN RANK, RIGHT INTO KHOMO-EA-HLABA STREET, LOAD, THEN TURN LEFT INTO R28, THEN TURN LEFT INTO N12 LEADING TO JOHANNESBURG, THEN TURN RIGHT INTO R558 LEADING TO LENASIA, THEN TURN LEFT AND PROCEED OVER THE RAILWAY CROSSING, PROCEED TO MAIN RANK TRADE ROUTE MALL, DROP OFF, THEN BACK TO N12 LEADING TO JOHANNESBURG, THEN TURN LEFT INTO OLD POTCHEFSTROOM ROAD, STRAIGHT, PASS PROTEA GARDENS MALL, DROP OFF, PROCEED TO MOROKA POLICE STATION, DROP OFF ALONG THE ROAD, PROCEED TO PIMVILLE, DROP OFF, PROCEED TO BARAGWANATH TAXI RANK, DROP OFF AND LOAD AND RETURN THE SAME ROUTE.
- 7.1.1.2 BEKKERSDAL MAIN TAXI RANK KHOMO-EA-HLABA (Origin), WESTERN AREAS MINE MAIN TAXI RANK (Destination) GPWRDMGWTS0517(1000141001GV00050391)FROM BEKKERSDAL MAIN RANK KHOMO-EA-HLABA STREET, LOAD, TURN LEFT INTO R28 PROCEED, PROCEED PAST SIMUNYE SETTLEMENT, PROCEED TO FOUR WAY STOP, DROP OFF AND LOAD THEN TURN LEFT INTO N12, THEN TURN RIGHT INTO A PRIVATE ROAD LEADING STRAIGHT TO WESTERN AREAS MINE TAXI RANK, DROP OFF AND LOAD AND RETURN THE SAME ROUTE
- 7.1.1.2 BEKKERSDAL MAIN TAXI RANK KHOMO-EA-HLABA (Origin), WESTONARIA MAIN TAXI RANK (EDWARD STREET) (Destination) GPWRDMGWTS0505(1000141001GU00050392)FROM BEKKERSDAL MAIN TAXI RANK, LOAD, TURN RIGHT INTO KHOMO-EA-HLABA STREET, PROCEED AND TURN LEFT INTO R28, PROCEED AND TURN RIGHT INTO VAN DER BEIJL STREET. DROP OFF AND PICK UP, PROCEED TO GRINAKER, DROP OFF AND PICK UP, THEN TURN LEFT TO RAILWAY CROSSING, THEN TURN RIGHT INTO INDUSTRIAL AREA INTO DARFCALL STREET, PROCEED AND TURN LEFT INTO EDWARD AVENUE, PROCEED AND TURN RIGHT INTO THE WESTONARIA EDWARD STREET TAXI RANK. DROP OFF AND LOAD.

#### RETURN THE SAM EROUTE

ALTERNATIVELY: FROM R28, DROP OFF AT REAKAGA ROAD, PROCEED AND TURN BACK INTO EDWARD STREET, PROCEED ON EDWARD AND DROP OFF ALONG THE ROAD, PROCEED UNTIL YOU EBTER THE WESTONARION EDWARD STREET TAXI RANK

RETURN: TURN RIGHT INTO FORBES STREET, TURN LEFT INTO BOTHA STREET, TURN RIGHT INTO EDWARD STREET, AND PROCEED THROUGH THE SAME ROUTE TO BEKKERSDAL MAIN TAXI RANK.

- 7.1.1.2 BEKKERSDAL MAIN TAXI RANK KHOMO-EA-HLABA (Origin), CARLETONVILLE MAIN TAXI RANK (Destination) GPWRDMGWTS0529(10001410000M10050393)FROM BEKKERSDAL TAXI RANK ON KHOMO-EA-HLABA STREET, LOAD, TURN LEFT INTO R28, PROCEED PAST SIMUNYE SETTLEMENT UNTIL FOURWAY STOP (JOHANNESBURG-POTCHEFSTROOM). TURN RIGHT INTO N12 WEST, PROCEED AND TURN RIGHT INTO R501, PROCEED TO COROBRICK, DROP OFF, PROCEED TO EAST-DRIEFONTEIN ROAD, DROP OFF, PROCEED TO WEST-DRIEFONTEIN ROAD, DROP OFF, PROCEED TO FOURWAY STOP, TURN RIGHT INTO AGNEW ROAD, PROCEED OVER RAILWAY LINE INTO AGATE STREET, PROCEED PASS ANNAN ROAD, THEN TURN INTO ONXY AVENUE, AND THEN TURN LEFT INTO CARLETONVILLE TAXI RANK, DROP OFF AND LOAD AND BACK THE SAME ROUTE
- 7.1.1.2 BEKKERSDAL MAIN TAXI RANK KHOMO-EA-HLABA (Origin), JOHANNESBURG WANDERES MAIN RANK (Destination) GPWRDMGWTS0524(1000141001H600050394)FROM BEKKERSDAL TAXI RANK, LOAD, PROCEED INTO KHOMO-EA-HLABA STREET, PROCEED PASS BEKKERSDAL WEST CLINIC UNTIL STOP SIGN, TURN RIGHT INTO R28. AT THE FOUR-WAY STOP, TURN LEFT INTO N12, PROCEED PASS ZUURBEKOM GARAGE, DROP OFF AND PICK UP, PROCEED TO LENZ N12 ROBOT, DROP OFF ALONG THE ROAD, PROCEED PASS THE SOWETO TURN-OFF, PROCEED ON N12, TURN LEFT INTO M2 EAST AND THEN TURN INTO RISSIK STREET. TURN RIGHT INTO BREE STREET AND THEN TURN LEFT INTO WANDERERS STREET, PROCEED AND ENTER WANDERES TAXI RANK. DROP OFF AND LOAD AND BACK THE SAME ROUTE.
- 7.1.1.2 BEKKERSDAL MAIN TAXI RANK KHOMO-EA-HLABA (Origin), MACHAENENG TAXI RANK (Destination) GPWRDMGWTS0547(1000141001H800050395)FROM BEKKERSDAL TAXI RANK, LOAD, TURN LEFT INTO
  KHOMO-EA-HLABA STREET, PROCEED AND TURN LEFT INTO R28 TO VEREENIGING, PROCEED AND PASS THE
  JHB-POTCH FOUR-WAY STOP. PROCEED ON R28 AND TURN LEFT INTO GOLDEN HIGHWAY, AND TURN RIGHT
  INTO EVATON. COLLECT HAWKERS FROM THE FOLLOWING ADDRESS 293 AVENDAL RD, 276 BATES ROAD,
  293 WEST ROAD, 380 AVONDAL ROAD, 277 AVONDAL RD BACK THE SAME ROUTE
- 7.1.1.3 WESTONARIA MAIN TAXI RANK (FORGES STREET) (Origin), RANDFONTEIN STATION MAIN TAXI RANK (Destination) GPWRDMGWTS0501(1001GT1001G110050397)FROM WESTONARIA FORBES STREET MAIN TAXI RANK, LOAD, PROCEED INTO FORBES STREET, PROCEED INTO BOTHA STREET, PROCEED TO EDWARD STREET, PROCEED INTO R28, DROP-OFF AND LOAD NEXT TO SEGAETSHO ROAD, PROCEED TO NGQONYELA

60

STREET, DROP -OFF AND PICK UP, PROCEED TO FOUR WAYS STOP, DROP OFF, PROCEED TO RANDFONTEIN MAIN REEF ROAD AND THEN TURN LEFT INTO TWEEDE STREET, TURN RIGHT INTO VILLAGE STREET, DROP OFF, PROCEED TO SUTHERLAND STREET, TURN RIGHT INTO RANDFONTEIN STATION MAIN TAXI RANK, DROP OFF AND LOAD.

RETURN THE SAME ROUTE

- 7.1.1.3 BEKKERSDAL MAIN TAXI RANK KHOMO-EA-HLABA (Origin), RANDFONTEIN STATION MAIN TAXI RANK (Destination) GPWRDMGWTS0525(1000141001G110050398)FROM KHOMO-EA-HLABA STREET, LOAD, TURN RIGHT INTO R28 TO RANDFONTEIN, PROCEED TO PELZVALLEY ROAD, DROP OFF AND PICK UP ALONG THE ROAD, PROCEED TO SEGAETSHO ROAD, DROP OFF AND PICK UP, PROCEED TO NGQONYELA STREET, DROP OFF AND PICK UP, PROCEED TO FOUR WAY STOP, DROP OFF, PROCEED TO RANDFONTEIN MAIN REEF ROAD, TURN LEFT INTO TWEEDE STREET, AND TURN RIGHT INTO VILLAGE STREET, DROP OFF, PROCEED TO SUTHERLAND STREET, TURN LEFT AND ENTER RANDFONTEIN STATION MAIN TAXI RANK, DROP OFF AND LOAD AND RETURN SAME ROUTE.
- 7.1.1.3 WESTONARIA MAIN TAXI RANK (DAVIES STREET) (Origin), LEEUDOORN MINE TAXI RANK (Destination) GPWRDMGWTS0512(1000VO1001GY00050399)FROM WESTONARIA DAVIES STREET MAIN RANK, LOAD, TURN
  LEFT INTO PRESIDENT STEIN STREET, PROCEED AND TURN RIGHT INTO VAN BIEBEEK STREET, TURN RIGHT
  INTO JAN BLIGNAUT ROAD, PROCEED AND JOIN N12 LEADING TO POTCEFSTROOM, THEN TURN LEFT INTO A
  PRIVATE ROAD, DROP OFF AND LOAD, PROCEED PASS GLENHARVIE, THEN TURN RIGHT INTO A PRIVATE
  ROAD LEADING TO LEEUDORN MINE TAXI RANK, DROP OFF AND LOAD AND RETURN THE SAME ROUTE
- 7.1.1.3 WESTONARIA MAIN TAXI RANK (DAVIES STREET) (Origin), POORTJIE MAIN TAXI RANK (Destination) GPWRDMGWTS0515(1000VO1001H000050400)FROM WESTONARIA DAVIES STREET RANK, LOAD, PROCEED
  INTO PRESIDENT STREET, PROCEED INTO NEPTUNUS STREET, THEN TURN RIGHT INTO R28, PROCEED PASS
  FOUR WAY STOP, ALONG R28 DROP OFF, PROCEED TO ENGEN GARAGE DROP OFF AND PICK UP, PROCEED
  TO JACHFONTEIN, DROP OFF AND PICK UP, PROCEED AND TURN LEFT INTO A ROAD LEADING TO POORTJIE
  MAIN RANK, DROP OFF AND LOAD AND RETURN THE SAME ROUTE
- 7.1.1.3 BEKKERSDAL MAIN TAXI RANK KHOMO-EA-HLABA (Origin), WESTERN AREAS MINE MAIN TAXI RANK (Destination) GPWRDMGWTS0538(1000VO1001GV00050401)FROM BEKKERSDAL MAIN TAXI RANK, LOAD, TURN LEFT INTO KHOMO-EA-HLABA STREET, TURN LEFT INTO R28, PROCEED PAST SIMUNYE SETTLEMENT, TURN LEFT INTO N12, THEN TURN RIGHT INTO PRIVATE ROAD LEADING TO WESTERN AREAS MINE TAXI RANK, DROP OFF AND LOAD.

  AND RETURN THE SAME ROUTE

1) AOGPGP0118008 2) SAMUEL EUGENIO MACAMO 2 7001015858195 3) 2777 JOHNSON STREET, BEKKERSDAL, WESTONARIA, 1779 GREATER WESTONARIA TRANSPORT SERVICES

4) not available New OL

5) 1 x 14 (Seating)

6)

Gazette Number: GPGWR169 (16 Oct 2015)

- 7.1.) Proposed List of Routes
- 7.1.1.) Minibus taxi-type service
- 7.1.1.1 BEKKERSDAL MAIN TAXI RANK KHOMO-EA-HLABA (Origin), LIBANON MINE TAXI RANK (Destination) GPWRDMGWTS0513(1001H51001GZ00050376)FROM BEKEKRSDAL MAIN RANK, LOAD, TURN LEFT INTO
  KHOMO-EA-HLABA STREET, PROCEED TO R28 ROAD, TURN LEFT INTO R28, TURN RIGHT INTO VANDERBIJL
  STREET, TURN LEFT AND PROCEED OVER THE RAIL-WAY CROSSING, THEN TURN RIGHT AND LEFT THEN
  PROCEED STRAIGHT AND TURN RIGHT INTO BRIDGES STREET, PROCEED STRAIGHT TO LIBANON MINE TAXI
  RANK, DROP OFF AND LOAD
  RETURN USING SAME ROUTE BACK TO BEKKERSDAL
- 7.1.1.2. BEKKERSDAL MAIN TAXI RANK KHOMO-EA-HLABA (Origin), POORTJIE MAIN TAXI RANK (Destination) GWRDMGWTS0539(1001H51001H000050377)FROM BEKKERSDAL KHOMO-EA-HLABA TAXI RANK, LOAD, TURN
  LEFT INTO KHOMO-EA-HLABA STREET, PROCEED AND TURN LEFT INTO R28, PROCEED PASS FOURWAY
  STOP (JHB-POTCH), PROCEED ON R28 AND ENTER POORTJIE MAIN TAXI RANK, DROP OFF AND LOAD AND
  BACK USING SAME ROUTE TO BEKKERSDAL VIA WESTONARIA
- 7.1.1.3. BEKKERSDAL MAIN TAXI RANK KHOMO-EA-HLABA (Origin), KLOOF MINE TAXI RANK (Destination) GPWRDMGWTS0519(1001H51001GX00050378)FROM BEKKERSDAL MAIN RANK INTO KHOMO-EA-HLABA STREET, LOAD, TURN LEFT INTO R28, PROCEED PAST SIMUNYE SETTLEMENT INTO FOURWAY STOP, THEN

TURN RIGHT INTO N12, PROCEED TILL PROTEA, DROP OFF AND LOAD ALONG THE ROAD, PROCEED TILL LIBANON PRIVATE ROAD, DROP OFF AND PICK UP ALONG THE ROAD, PROCEED AND TURN LEFT INTO GLENHARVIE PRIVATE ROAD, PROCEED AND TURN LEFT INTO BARNSKLOOF DRIVE, DROP OFF AND PICK UP NEXT TO TOTAL GARAGE, PROCEED AND DROP OFF ALONG THE ROAD TILL STOP SIGN, THEN TURN LEFT INTO WATERSKLOOF STREET, PROCEED PASSING FOUR-WAY STOP, TURN RIGHT INTO BLOMSKLOOF STREET, DROP OFF AND PICK UP AT SPAR, PROCEED AND TURN RIGHT INTO DEVILLIERS KLOOF STREET, DROP OFF AND PICK UP TILL T-JUNCTION, TURN LEFT INTO PROTEA STREET, PROCEED AND DROP OFF/PICK UP TILL PINE STREET AND RETURN THE SAME ROUTE, TURN LEFT INTO GLENHARVIE/KLOOF PRIVATE ROAD, PROCEED PASS KLOOF MINE OFFICES, DROP OFF AND PICK UP ALONG THE ROAD, PROCEED TO THREE WAY STOP AND TURN LEFT INTO KLOOF MINE TAXI RANK, DROP OFF AND LOAD AND BACK THE SAME ROUTE.

- 7.1.1.4. BEKKERSDAL MAIN TAXI RANK KHOMO-EA-HLABA (Origin), ELISBURG MINE TAXI RANK (Destination) GPWRDMGWTS0518(1000141001GW00050379)FROM BEKKERSDAL MAIN RANK INTO KHOMO-EA-HLABA
  STREET, LOAD; PROCEED TO R28 ROAD, TURN LEFT INTO R28, THEN PROCEED STRAIGHT AND CROSS THE
  FOUR WAY STOP, DROP OFF AND PICK UP, THEN TURN RIGHT INTO A ROAD WHICH PASSES HILLSHAVEN,
  THEN TURN LEFT INTO A ROAD LEADING TOWARD THE MINE AND TURN LEFT INTO A PRIVATE MINE ROAD
  LEADING TO ELISBURG MINE RANK
  AND RETURN THE SAME ROUTE
- 7.1.1.5. BEKKERSDAL MAIN TAXI RANK KHOMO-EA-HLABA (Origin), POORTJIE MAIN TAXI RANK (Destination) GPWRDMGWTS0516(1000141001H000050380)FROM BEKKERSDAL MAIN RANK KHOMO-EA-HLABA STREET, LOAD, TURN LEFT INTO R28, PROCEED PAST SIMUNYE SETTLEMENT, PROCEED PASS FOUR WAY STOP, PROCEED ALONG R28 TO ENGEN GARAGE, DROP OFF AND PICK UP, THEN PROCEED STRAIGHT ALONG A ROAD LEADING TO VEREENIGING THEN TURN LEFT INTO A ROAD LEADING TO POORTJIE TAXI RANK, DROP OFF AND LOAD AND RETURN THE SAME ROUTE.
- 7.1.1.6. WESTONARIA MAIN TAXI RANK (DAVIES STREET) (Origin), WESTERN AREAS MINE MAIN TAXI RANK (Destination)
   GPWRDMGWTS0508(1000141001GV00050381)FROM WESTONARIA DAVIES STREET RANK, LOAD, PROCEED
  INTO PRESIDENT STREET, PROCEED INTO VAN RIEBECK STREET, PROCEED INTO NEPTUNUS STREET, THEN
  TURN RIGHT INTO R28, PROCEED AND TURN LEFT INTO N12, THEN TURN RIGHT INTO A PRIVATE ROAD
  LEADING STRAIGHT TO WESTERN AREAS MINE TAXI RANK, DROP OFF AND LOAD AND RETURN THE SAME
  ROUTE.
- 7.1.1.7. BEKKERSDAL MAIN TAXI RANK KHOMO-EA-HLABA (Origin), LEEUDOORN MINE TAXI RANK (Destination) GPWRDMGWTS0533(1000141001GY00050382)FROM BEKKERSDAL MAIN RANK, LOAD, TURN LEFT INTO KHOMO-EA-HLABA STREET, PROCEED AND TURN LEFT INTO R28, THEN TURN RIGHT INTO N12, TURN LEFT INTO PRIVATE ROAD PASSING GLENHARVIE, THEN TURN RIGHT INTO LEEUDORN MINE TAXI RANK, DROP OFF AND LOAD.

  AND RETURN SAME ROUTE
- 7.1.1.8. BEKKERSDAL MAIN TAXI RANK KHOMO-EA-HLABA (Origin), LIBANON MINE TAXI RANK (Destination) GPWRDMGWTS0534(1000141001GZ00050383)FROM BEKEKRSDAL MAIN RANK, LOAD, TURN LEFT INTO
  KHOMO-EA-HLABA STREET, PROCEED AND TURN LEFT INTO R28, TURN RIGHT INTO VANDERBIJL STREET,
  TURN LEFT AND PROCEED OVER RAILWAY LINE, TURN RIGHT INTO BRIDGES STREET, THEN PROCEED
  STRAIGHT TO LIBANON MINE TAXI RANK, DROP OFF AND LOAD
  RETURN USING SAME ROUTE BACK TO BEKKERSDAL
- 7.1.1.9. BEKKERSDAL MAIN TAXI RANK KHOMO-EA-HLABA (Origin), KLOOF MINE TAXI RANK (Destination) GWRDMGWTS0536(1000141001GX00050384)FROM BEKKERSDAL MAIN RANK, LOAD, TURN LEFT INTO
  KHOMO-EA-HLABA STREET, PROCEED AND TURN LEFT INTO R28, TURN RIGHT INTO N12, THEN TURN LEFT
  INTO ROAD PASSING GLENHARVIE, THEN TURN LEFT INTO PRIVATE ROAD LEADING STRAIGHT TO KLOOF
  MINE TAXI RANK, DROP OFF AND LOAD AND RETURN BACK SAME ROUTE
- 7.1.1.1 BEKKERSDAL MAIN TAXI RANK KHOMO-EA-HLABA (Origin), CARLETONVILLE MAIN TAXI RANK (Destination) GPWRDMGWTS0535(10001410000M10050385)FROM BEKKERSDAL MAIN RANK, LOAD, TURN LEFT INTO
  KHOMO-EA-HLABA STREET, PROCEED AND TURN LEFT INTO R28, PROCEED TILL FOUR-WAY STOP
  (JHB-POTCH), TURN RIGHT INTO N12 WEST, PROCEED AND TURN RIGHT INTO R501, PROCEED UNTIL
  FOUR-WAY STOP, TURN RIGHT INTO ADNEW STREET, PROCEED OVER RAILWAY LINE INTO AGATE STREET,
  PROCEED ACROSS ANNAN ROAD, PROCEED INTO ONXY AVENUE, THEN TURN LEFT INTO CARLETONVILLE
  TAXI RANK, DROP OFF AND LOAD
  AND BACK THE SAME ROUTE

- 7.1.1.1 BEKKERSDAL MAIN TAXI RANK KHOMO-EA-HLABA (Origin), ELISBURG MINE TAXI RANK (Destination) GPWRDMGWTS0537(1000141001GW00050386)FROM BEKKERSDAL MAIN RANK, LOAD, TURN LEFT INTO
  KHOMO-EA-HLABA STREET, PROCEED AND TURN LEFT INTO R28,TURN RIGHT INTO N12, PROCEED STRAIGHT
  UNTIL TURNING RIGHT INTO ROAD PASSING HILLSHAVEN, TURN LEFT INTO ROAD LEADING TO ELISBURG
  MINE TAXI RANK, DROP OFF AND LOAD AND RETURN BACK TO BEKKERSDAL PASS WESTONARIA
- 7.1.1.1 BEKKERSDAL MAIN TAXI RANK KHOMO-EA-HLABA (Origin), VENTERSPOST AND TOWNSHIP PICK UP POINT NEXT TO POST OFFICE (Destination) GPWRDMGWTS0532(1000141001H100050387)FROM BEKKERSDAL MAIN RANK, LOAD, TURN LEFT INTO KHOMO-EA-HLABA STREET, PROCEED STRAIGHT AND PASS THE R28, TURN RIGHT INTO A ROAD LEADING TO VENTERSPOST, PROCEED AND DROP OFF AT STOP SIGN, TURN RIGHT INTO VENTERSPOST PRIVATE ROAD, PROCEED AND ENTER VENTERSPOST TOWNSHIP TEMPORARY TAXI RANK NEXT TO POST OFFICE, DROP OFF AND LOAD. RETURN BACK THE SAME ROUTE
- 7.1.1.1 BEKKERSDAL MAIN TAXI RANK KHOMO-EA-HLABA (Origin), LERATON HOSPITAL TAXI RANK (Destination) GPWRDMGWTS0531(1000141001H910050388)FROM BEKKERSDAL MAIN RANK, LOAD, TURN LEFT INTO
  KHOMO-EA-HLABA STREET, TURN LEFT INTO PANYA-PANYA STREET, PROCEED TO THE NORTH WEST EXIT,
  TURN RIGHT INTO THE ROAD BETWEEN R28 & R558, THEN STRAIGHT AND TURN LEFT INTO R559. THEN
  STRAIGHT AND PASS A FOURWAY STOP, AND LEFT INTO LERATONG HOSPITAL MAIN TAXI RANK, DROP OFF
  AND LOAD.
  AND RETURN SAME ROUTE
- 7.1.1.1 BEKKERSDAL MAIN TAXI RANK KHOMO-EA-HLABA (Origin), COOKE 1, 2,3 & DOORNKOP MINE TAXI RANK (Destination) GPWRDMGWTS0530(1000141001HA10050389)FROM BEKKERSDAL MAIN RANK, LOAD, TURN LEFT INTO KHOMO-EA-HLABA STREET, TURN LEFT INTO PANYA-PANYA STREET, THEN PROCEED TOWARDS THE NORTH-WEST, EXIT INTO THE ROAD BETWEEN R28 & R559, THEN TURN RIGHT INTO COOKE 2 MINE RANK, DROP OFF AND LOAD, PROCEED TO COOKE 3 MINE RANK, DROP OFF AND LOAD, PROCEED TO COOKE 1 MINE RANK, DROP OFF AND LOAD, RETURN BACK TO R559, PROCEED AND TURN LEFT INTO R558, PROCEED AND RETURN THE SAME ROUTE TO BEKKERSDAL
- 7.1.1.1 BEKKERSDAL MAIN TAXI RANK KHOMO-EA-HLABA (Origin), LENASIA & BARA MAIN TAXI RANK (STATRADE ROUTE MALL) (Destination) GPWRDMGWTS0521(1000141001H200050390)FROM BEKKERSDAL MAIN RANK, RIGHT INTO KHOMO-EA-HLABA STREET, LOAD, THEN TURN LEFT INTO R28, THEN TURN LEFT INTO N12 LEADING TO JOHANNESBURG, THEN TURN RIGHT INTO R558 LEADING TO LENASIA, THEN TURN LEFT AND PROCEED OVER THE RAILWAY CROSSING, PROCEED TO MAIN RANK TRADE ROUTE MALL, DROP OFF, THEN BACK TO N12 LEADING TO JOHANNESBURG, THEN TURN LEFT INTO OLD POTCHEFSTROOM ROAD, STRAIGHT, PASS PROTEA GARDENS MALL, DROP OFF, PROCEED TO MOROKA POLICE STATION, DROP OFF ALONG THE ROAD, PROCEED TO PIMVILLE, DROP OFF, PROCEED TO BARAGWANATH TAXI RANK, DROP OFF AND LOAD AND RETURN THE SAME ROUTE.
- 7.1.1.1 BEKKERSDAL MAIN TAXI RANK KHOMO-EA-HLABA (Origin), WESTERN AREAS MINE MAIN TAXI RANK (Destination) GPWRDMGWTS0517(1000141001GV00050391)FROM BEKKERSDAL MAIN RANK KHOMO-EA-HLABA STREET, LOAD, TURN LEFT INTO R28 PROCEED, PROCEED PAST SIMUNYE SETTLEMENT, PROCEED TO FOUR WAY STOP, DROP OFF AND LOAD THEN TURN LEFT INTO N12, THEN TURN RIGHT INTO A PRIVATE ROAD LEADING STRAIGHT TO WESTERN AREAS MINE TAXI RANK, DROP OFF AND LOAD AND RETURN THE SAME ROUTE
- 7.1.1.1 BEKKERSDAL MAIN TAXI RANK KHOMO-EA-HLABA (Origin), WESTONARIA MAIN TAXI RANK (EDWARD STREET) (Destination) GPWRDMGWTS0505(1000141001GU00050392)FROM BEKKERSDAL MAIN TAXI RANK, LOAD, TURN RIGHT INTO KHOMO-EA-HLABA STREET, PROCEED AND TURN LEFT INTO R28, PROCEED AND TURN RIGHT INTO VAN DER BEIJL STREET. DROP OFF AND PICK UP, PROCEED TO GRINAKER, DROP OFF AND PICK UP, THEN TURN LEFT TO RAILWAY CROSSING, THEN TURN RIGHT INTO INDUSTRIAL AREA INTO DARFCALL STREET, PROCEED AND TURN LEFT INTO EDWARD AVENUE, PROCEED AND TURN RIGHT INTO THE WESTONARIA EDWARD STREET TAXI RANK. DROP OFF AND LOAD.

### RETURN THE SAM EROUTE

ALTERNATIVELY: FROM R28, DROP OFF AT REAKAGA ROAD, PROCEED AND TURN BACK INTO EDWARD STREET, PROCEED ON EDWARD AND DROP OFF ALONG THE ROAD, PROCEED UNTIL YOU EBTER THE WESTONARION EDWARD STREET TAXI RANK

RETURN: TURN RIGHT INTO FORBES STREET, TURN LEFT INTO BOTHA STREET, TURN RIGHT INTO EDWARD STREET, AND PROCEED THROUGH THE SAME ROUTE TO BEKKERSDAL MAIN TAXI RANK.

7.1.1.1 BEKKERSDAL MAIN TAXI RANK KHOMO-EA-HLABA (Origin), CARLETONVILLE MAIN TAXI RANK (Destination) -

GPWRDMGWTS0529(10001410000M10050393)FROM BEKKERSDAL TAXI RANK ON KHOMO-EA-HLABA STREET, LOAD, TURN LEFT INTO R28, PROCEED PAST SIMUNYE SETTLEMENT UNTIL FOURWAY STOP (JOHANNESBURG-POTCHEFSTROOM). TURN RIGHT INTO N12 WEST, PROCEED AND TURN RIGHT INTO R501, PROCEED TO COROBRICK, DROP OFF, PROCEED TO EAST-DRIEFONTEIN ROAD, DROP OFF, PROCEED TO WEST-DRIEFONTEIN ROAD, DROP OFF, PROCEED TO FOURWAY STOP, TURN RIGHT INTO AGNEW ROAD, PROCEED OVER RAILWAY LINE INTO AGATE STREET, PROCEED PASS ANNAN ROAD, THEN TURN INTO ONXY AVENUE, AND THEN TURN LEFT INTO CARLETONVILLE TAXI RANK, DROP OFF AND LOAD AND BACK THE SAME ROUTE

- 7.1.1.1 BEKKERSDAL MAIN TAXI RANK KHOMO-EA-HLABA (Origin), JOHANNESBURG WANDERES MAIN RANK (Destination) GPWRDMGWTS0524(1000141001H600050394)FROM BEKKERSDAL TAXI RANK, LOAD, PROCEED INTO KHOMO-EA-HLABA STREET, PROCEED PASS BEKKERSDAL WEST CLINIC UNTIL STOP SIGN, TURN RIGHT INTO R28. AT THE FOUR-WAY STOP, TURN LEFT INTO N12, PROCEED PASS ZUURBEKOM GARAGE, DROP OFF AND PICK UP, PROCEED TO LENZ N12 ROBOT, DROP OFF ALONG THE ROAD, PROCEED PASS THE SOWETO TURN-OFF, PROCEED ON N12, TURN LEFT INTO M2 EAST AND THEN TURN INTO RISSIK STREET. TURN RIGHT INTO BREE STREET AND THEN TURN LEFT INTO WANDERERS STREET, PROCEED AND ENTER WANDERES TAXI RANK. DROP OFF AND LOAD AND BACK THE SAME ROUTE.
- 7.1.1.2 BEKKERSDAL MAIN TAXI RANK KHOMO-EA-HLABA (Origin), MACHAENENG TAXI RANK (Destination) GPWRDMGWTS0547(1000141001H800050395)FROM BEKKERSDAL TAXI RANK, LOAD, TURN LEFT INTO
  KHOMO-EA-HLABA STREET, PROCEED AND TURN LEFT INTO R28 TO VEREENIGING, PROCEED AND PASS THE
  JHB-POTCH FOUR-WAY STOP. PROCEED ON R28 AND TURN LEFT INTO GOLDEN HIGHWAY, AND TURN RIGHT
  INTO EVATON. COLLECT HAWKERS FROM THE FOLLOWING ADDRESS 293 AVENDAL RD, 276 BATES ROAD,
  293 WEST ROAD, 380 AVONDAL ROAD, 277 AVONDAL RD BACK THE SAME ROUTE
- 7.1.1.2 WESTONARIA MAIN TAXI RANK (FORGES STREET) (Origin), RANDFONTEIN STATION MAIN TAXI RANK (Destination) GPWRDMGWTS0501(1001GT1001G110050397)FROM WESTONARIA FORBES STREET MAIN TAXI RANK, LOAD, PROCEED INTO FORBES STREET, PROCEED INTO BOTHA STREET, PROCEED TO EDWARD STREET, PROCEED INTO R28, DROP-OFF AND LOAD NEXT TO SEGAETSHO ROAD, PROCEED TO NGQONYELA STREET, DROP -OFF AND PICK UP, PROCEED TO FOUR WAYS STOP, DROP OFF, PROCEED TO RANDFONTEIN MAIN REEF ROAD AND THEN TURN LEFT INTO TWEEDE STREET, TURN RIGHT INTO VILLAGE STREET, DROP OFF, PROCEED TO SUTHERLAND STREET, TURN RIGHT INTO RANDFONTEIN STATION MAIN TAXI RANK, DROP OFF AND LOAD.

  RETURN THE SAME ROUTE
- 7.1.1.2 BEKKERSDAL MAIN TAXI RANK KHOMO-EA-HLABA (Origin), RANDFONTEIN STATION MAIN TAXI RANK (Destination) GPWRDMGWTS0525(1000141001G110050398)FROM KHOMO-EA-HLABA STREET, LOAD, TURN RIGHT INTO R28 TO RANDFONTEIN, PROCEED TO PELZVALLEY ROAD, DROP OFF AND PICK UP ALONG THE ROAD, PROCEED TO SEGAETSHO ROAD, DROP OFF AND PICK UP, PROCEED TO NGQONYELA STREET, DROP OFF AND PICK UP, PROCEED TO FOUR WAY STOP, DROP OFF, PROCEED TO RANDFONTEIN MAIN REEF ROAD, TURN LEFT INTO TWEEDE STREET, AND TURN RIGHT INTO VILLAGE STREET, DROP OFF, PROCEED TO SUTHERLAND STREET, TURN LEFT AND ENTER RANDFONTEIN STATION MAIN TAXI RANK, DROP OFF AND LOAD AND RETURN SAME ROUTE.
- 7.1.1.2 WESTONARIA MAIN TAXI RANK (DAVIES STREET) (Origin), LEEUDOORN MINE TAXI RANK (Destination) GPWRDMGWTS0512(1000VO1001GY00050399)FROM WESTONARIA DAVIES STREET MAIN RANK, LOAD, TURN
  LEFT INTO PRESIDENT STEIN STREET, PROCEED AND TURN RIGHT INTO VAN BIEBEEK STREET, TURN RIGHT
  INTO JAN BLIGNAUT ROAD, PROCEED AND JOIN N12 LEADING TO POTCEFSTROOM, THEN TURN LEFT INTO A
  PRIVATE ROAD, DROP OFF AND LOAD, PROCEED PASS GLENHARVIE, THEN TURN RIGHT INTO A PRIVATE
  ROAD LEADING TO LEEUDORN MINE TAXI RANK, DROP OFF AND LOAD AND RETURN THE SAME ROUTE
- 7.1.1.2 WESTONARIA MAIN TAXI RANK (DAVIES STREET) (Origin), POORTJIE MAIN TAXI RANK (Destination) GPWRDMGWTS0515(1000VO1001H000050400)FROM WESTONARIA DAVIES STREET RANK, LOAD, PROCEED
  INTO PRESIDENT STREET, PROCEED INTO NEPTUNUS STREET, THEN TURN RIGHT INTO R28, PROCEED PASS
  FOUR WAY STOP, ALONG R28 DROP OFF, PROCEED TO ENGEN GARAGE DROP OFF AND PICK UP, PROCEED
  TO JACHFONTEIN, DROP OFF AND PICK UP, PROCEED AND TURN LEFT INTO A ROAD LEADING TO POORTJIE
  MAIN RANK, DROP OFF AND LOAD AND RETURN THE SAME ROUTE
- 7.1.1.2 BEKKERSDAL MAIN TAXI RANK KHOMO-EA-HLABA (Origin), WESTERN AREAS MINE MAIN TAXI RANK (Destination) GPWRDMGWTS0538(1000VO1001GV00050401)FROM BEKKERSDAL MAIN TAXI RANK, LOAD, TURN LEFT INTO KHOMO-EA-HLABA STREET, TURN LEFT INTO R28, PROCEED PAST SIMUNYE SETTLEMENT, TURN LEFT INTO N12, THEN TURN RIGHT INTO PRIVATE ROAD LEADING TO WESTERN AREAS MINE TAXI RANK, DROP OFF AND LOAD.

  AND RETURN THE SAME ROUTE

64

- 7.1.1.2 WESTONARIA MAIN TAXI RANK (DAVIES STREET) (Origin), ELISBURG MINE TAXI RANK (Destination) GPWRDMGWTS0509(1000VO1001GW00050402)FROM WESTONARIA DAVIES STREET RANK, LOAD, PROCEED
  INTO PRESIDENT STREET, PROCEED INTO VAN RIEBEECK STREET, PROCEED INTO NEPTUNUS STREET,
  THEN TURN RIGHT INTO R28, PROCEED PASS FOUR WAY STOP, DROP OFF AND PICK UP ALONG R28,
  PROCEED INTO R28 ROAD LEADING TO VEREENIGING, THEN TURN RIGHT INTO A PRIVATE ROAD PASSING
  HILLSHAVEN, DROP OFF AND PICK UP, THEN PROCEED INTO D1520 ROAD, TURN LEFT INTO A PRIVATE ROAD
  LEADING TO ELISBURG MINE TAXI RANK. DROP OFF AND LOAD AND RETURN THE SAME ROUTE.
- 7.1.1.2 WESTONARIA MAIN TAXI RANK (DAVIES STREET) (Origin), LENASIA & BARA STATION MAIN TAXI RANK (TRADE ROUTE MALL) (Destination) GPWRDMGWTS0522(1000VO1001H300050403)FROM WESTONARIA DAVIES STREET RANK, LOAD, PROCEED INTO PRESIDENT STREET, PROCEED INTO VAN RIEBEECK STREET, PROCEED INTO NEPUTUNUS STREET, TURN RIGHT INTO R28, THEN LEFT INTO N12, PROCEED TO ZUURBEKOM GARAGE, DROP OFF AND LOAD, PROCEED INTO R558, LEADING TO LENASIA, PROCEED OVER THE RAILWAY CROSSING, PROCEED TO TRADE ROUTE MALL MAIN RANK, DROP OFF BACK, RETURN BACK TO N12 LEADING TO JOHANNESBURG, THEN TURN LEFT INTO OLD POTCHEFSTROOM ROAD, PROCEED TO PROTEA GARDEN MALL, DROP OFF, PROCEED TO MOROKA POLICE STATION, DROP OFF ALONG THE ROAD, PROCEED TO PIMVILLE, DROP OFF ALONG THE ROAD, PROCEED TO BARAGWANATH TAXI RANK, DROP OFF AND LOAD.

  AND RETURN THE SAME ROUTE
- 7.1.1.2 WESTONARIA MAIN TAXI RANK (DAVIES STREET) (Origin), KLOOF MINE TAXI RANK (Destination) GPWRDMGWTS0510(1000VO1001GX00050404)FROM WESTONARIA DAVIES STREET TAXI RANK, LOAD, TURN
  LEFT INTO PRESIDENT STYN STREET, TURN RIGHT INTO VAN RIEBEECK STREET, TURN RIGHT INTO JAN
  BLIGNAUT STREET, THEN TURN RIGHT INTO N12 LEADING TO POTCHEFSTROOM, THEN TURN LEFT INTO A
  PRIVATE ROAD, DROP OFF AND PICK UP, TURN LEFT INTO BURNSKLOOF DRIVE, DROP OFF NEXT TO TOTAL
  GARAGE, PROCEED AND TURN LEFT INTO WATERKLOOF STREET, PROCEED PASS FOURWAY STOP, TURN
  RIGHT INTO BLOMSKLOOF DRIVE, PROCEED AND DROP OFF AND PICK UP AT SPAR, PROCEED AND TURN
  RIGHT INTO DE VILLIERSKLOOF STREET, DROP OFF, PROCEED AND TURN LEFT INTO PROTEA AVENUE,
  DROP OFF, TURN BACK AT PINE STREET AND RETURN ALONG PROTEA AVENUE, TURN LEFT INTO
  GLENHARVIE ROAD, PROCEED PASS KLOOF MINE MAIN OFFICES, PROCEED AND TURN LEFT NEXT TO THE
  KLOOF OLD POST OFFICES, PROCEED AND TURN RIGHT INTO THE MINE MAIN GATE, PROCEED INTO THE
  MINE TAXI RANK, DROP OFF AND LOAD.RETURN THE SAME ROUTE
- 7.1.1.2 WESTONARIA MAIN TAXI RANK (EDWARD STREET) (Origin), COOKE 3 MINE TAXI RANK (Destination) GPWRDMGWTS0527(1001GU1001HB10050405)FROM WESTONARIA EDWARD STREET MAIN TAXI RANK, LOAD,
  TURN RIGHT FORBES STREET, PROCEED AND TURN LEFT INTO VAN REEBIEK STREET, TURN LEFT INTO
  NEPTUNUS STREET, TURN RIGHT INTO R28, TURN LEFT INTO N12, PROCEED PASS SIMUNYE EXT 4, TURN
  LEFT INTO COOK SECTION PRIVATE RD, PROCEED ACROSS RAILWAY LINE, PROCEED AND ENTER COOK 3
  MINE TAXI RANK, DROP OFF AND LOAD.
  RETURN THE SAME ROUTE
- 7.1.1.3 WESTONARIA MAIN TAXI RANK (DAVIES STREET) (Origin), VENTERSPOST AND TOWNSHIP PICK UP POINT NEXT TO POST OFFICE (Destination) GPWRDMGWTS0520(1001GU1001H100050406)FROM WESTONARIA FORBES RANK, LOAD, TURN LEFT INTO FORBES STREET, THEN LEFT INTO CONDRINGTON STREET, THEN RIGHT OVER THE RAILWAY CROSSING, PROCEED AND TURN LEFT INTO VANDERBIJL STREET, PROCEED STRAIGHT TO VENTERPOST MINE, DROP OFF AND LOAD, THEN PROCEED TO VENTERPOST TOWNSHIP, DROP OFF AND LOAD.

  AND RETURN THE SAME ROUTE.
- 7.1.1.3 WESTONARIA MAIN TAXI RANK (DAVIES STREET) (Origin), RANDFONTEIN STATION MAIN TAXI RANK (Destination) GPWRDMGWTS0526(1001GT1001G110050407)FROM FORBES STREET TAXI RANK, LOAD, PROCEED INTO FORBES STREET, PROCEED INTO BOTHA STREET, PROCEED UP TO EDWARDS STREET, TURN RIGHT INTO R28, PROCEED TO PEZVALLEY ROAD, DROP OFF, PROCEED TO SEGAETSHO ROAD DROP OFF, PROCEED TO NGQONYELA STREET, DROP OFF, PROCEED TO FOUR-WAY STOP, DROP OFF, PROCEED TO MAIN REEF ROAD IN RANDFONTEIN, TURN LEFT INTO TWEEDE STREET, TURN RIGHT INTO VILLAGE STREET, DROP OFF, PROCEED TO SUTHERLAND STREET, TURN LEFT INTO RANDFONTEIN STATION TAXI RANK, DROP OFF AND LOAD AND RETURN THE SAME ROUTE.
- 7.1.1.3 BEKKERSDAL MAIN TAXI RANK KHOMO-EA-HLABA (Origin), LEEUDOORN MINE TAXI RANK (Destination) GPWRDMGWTS0511(1001H51001GY00051613)FROM BEKKERSDAL MAIN TAXI RANK, LOAD, TURN RIGHT INTO
  KHOMO-EA-HLABA STREET, PROCEED TO R28 ROAD, TURN LEFT INTO R28, THEN TURN RIGHT INTO N12,
  LEADING TO POTCHEFSTROOM, THEN TURN LEFT INTO A PRIVATE ROAD, DROP OFF AND LOAD, PROCEED
  PASS GLENHARVIE, THEN TURN RIGHT INTO A PRIVATE ROAD LEADING TO LEEUDORN MINE TAXI RANK

DROP OFF AND LOAD AND RETURN THE SAME ROUTE.

- 7.1.1.3 WESTONARIA MAIN TAXI RANK (DAVIES STREET) (Origin), LIBANON MINE TAXI RANK (Destination) GPWRDMGWTS0514(1000VO1001GZ00051614)FROM WESTONARIA DAVIES STREET TAXI RANK, LOAD, TURN
  LEFT INTO PRESIDENT STYN STREET, TURN RIGHT INTO BOTHA STREET WHICH JOINS BRIDGES STREET,
  THEN PROCEED STRAIGHT TO LIBANON MINE TAXI RANK. DROP OFF AND LOAD.
  AND RETURN THE SAME ROUTE
- 7.1.1.3 WESTONARIA MAIN TAXI RANK (DAVIES STREET) (Origin), CARLETONVILLE MAIN TAXI RANK (Destination) GPWRDMGWTS0528(1000VO10000M10051617)FROM DAVIES STREET TAXI RANK, LOAD, PROCEED INTO ALLEN STREET, TURN RIGHT INTO BOTHA STREET, TURN LEFT INTO LIBANON GOLD MINE PRIVATE ROAD, THEN TURN RIGHT INTO N12 (JOHANNESBURG-POTCHEFSTROOM ROAD), THEN TURN RIGHT INTO R501, PROCEED PASS COROBRICK, DROP OFF, PROCEED TO EAST-DRIEFONTEIN ROAD, DROP OFF, PROCEED TO WEST-DRIEFONTEIN ROAD, DROP OFF, PROCEED TO FOUR WAY STOP, TURN INTO AGNEW STREET, PROCEED OVER RAILWAY LINE INTO AGATE STREET, PROCEED PASS ANNAN ROAD, THEN TURN INTO ONYX AVENUE, THEN TURN LEFT INTO CARLETONVILLE TAXI RANK, DROP OFF AND LOAD.
- 1) AOGPGP0118008 2) FR MOKOENA 6905245377084
- 3) 2875 BOLENG STREET, SIMUNYE EXT2, WESTONARIA, 1779 GREATER WESTONARIA TRANSPORT SERVICES

4) not available New OL

6)

5) 1 x 13 (Seating)
Gazette Number: GPGWR169 (16 Oct 2015)

- 7.1.) Proposed List of Routes
- 7.1.1.) Minibus taxi-type service
- 7.1.1.1. BEKKERSDAL MAIN TAXI RANK KHOMO-EA-HLABA (Origin), LIBANON MINE TAXI RANK (Destination) GPWRDMGWTS0513(1001H51001GZ00050376)FROM BEKEKRSDAL MAIN RANK, LOAD, TURN LEFT INTO
  KHOMO-EA-HLABA STREET, PROCEED TO R28 ROAD, TURN LEFT INTO R28, TURN RIGHT INTO VANDERBIJL
  STREET, TURN LEFT AND PROCEED OVER THE RAIL-WAY CROSSING, THEN TURN RIGHT AND LEFT THEN
  PROCEED STRAIGHT AND TURN RIGHT INTO BRIDGES STREET, PROCEED STRAIGHT TO LIBANON MINE TAXI
  RANK, DROP OFF AND LOAD
  RETURN USING SAME ROUTE BACK TO BEKKERSDAL
- 7.1.1.2. BEKKERSDAL MAIN TAXI RANK KHOMO-EA-HLABA (Origin), POORTJIE MAIN TAXI RANK (Destination) GWRDMGWTS0539(1001H51001H000050377)FROM BEKKERSDAL KHOMO-EA-HLABA TAXI RANK, LOAD, TURN
  LEFT INTO KHOMO-EA-HLABA STREET, PROCEED AND TURN LEFT INTO R28, PROCEED PASS FOURWAY
  STOP (JHB-POTCH), PROCEED ON R28 AND ENTER POORTJIE MAIN TAXI RANK, DROP OFF AND LOAD AND
  BACK USING SAME ROUTE TO BEKKERSDAL VIA WESTONARIA
- 7.1.1.3. BEKKERSDAL MAIN TAXI RANK KHOMO-EA-HLABA (Origin), KLOOF MINE TAXI RANK (Destination) GPWRDMGWTS0519(1001H51001GX00050378)FROM BEKKERSDAL MAIN RANK INTO KHOMO-EA-HLABA STREET, LOAD, TURN LEFT INTO R28, PROCEED PAST SIMUNYE SETTLEMENT INTO FOURWAY STOP, THEN TURN RIGHT INTO N12, PROCEED TILL PROTEA, DROP OFF AND LOAD ALONG THE ROAD, PROCEED TILL LIBANON PRIVATE ROAD, DROP OFF AND PICK UP ALONG THE ROAD, PROCEED AND TURN LEFT INTO GLENHARVIE PRIVATE ROAD, PROCEED AND TURN LEFT INTO BARNSKLOOF DRIVE, DROP OFF AND PICK UP NEXT TO TOTAL GARAGE, PROCEED AND DROP OFF ALONG THE ROAD TILL STOP SIGN, THEN TURN LEFT INTO WATERSKLOOF STREET, PROCEED PASSING FOUR-WAY STOP, TURN RIGHT INTO BLOMSKLOOF STREET, DROP OFF AND PICK UP AT SPAR, PROCEED AND TURN RIGHT INTO DEVILLIERS KLOOF STREET, DROP OFF AND PICK UP TILL T-JUNCTION, TURN LEFT INTO PROTEA STREET, PROCEED AND DROP OFF/PICK UP TILL PINE STREET AND RETURN THE SAME ROUTE, TURN LEFT INTO GLENHARVIE/KLOOF PRIVATE ROAD, PROCEED PASS KLOOF MINE OFFICES, DROP OFF AND PICK UP ALONG THE ROAD, PROCEED TO THREE WAY STOP AND TURN LEFT INTO KLOOF MINE TAXI RANK, DROP OFF AND LOAD AND BACK THE SAME ROUTE.
- 7.1.1.4. BEKKERSDAL MAIN TAXI RANK KHOMO-EA-HLABA (Origin), ELISBURG MINE TAXI RANK (Destination) GPWRDMGWTS0518(1000141001GW00050379)FROM BEKKERSDAL MAIN RANK INTO KHOMO-EA-HLABA STREET, LOAD; PROCEED TO R28 ROAD, TURN LEFT INTO R28, THEN PROCEED STRAIGHT AND CROSS THE FOUR WAY STOP, DROP OFF AND PICK UP, THEN TURN RIGHT INTO A ROAD WHICH PASSES HILLSHAVEN, THEN TURN LEFT INTO A ROAD LEADING TOWARD THE MINE AND TURN LEFT INTO A PRIVATE MINE ROAD LEADING TO ELISBURG MINE RANK AND RETURN THE SAME ROUTE

- 7.1.1.5. BEKKERSDAL MAIN TAXI RANK KHOMO-EA-HLABA (Origin), POORTJIE MAIN TAXI RANK (Destination) GPWRDMGWTS0516(1000141001H000050380)FROM BEKKERSDAL MAIN RANK KHOMO-EA-HLABA STREET,
  LOAD, TURN LEFT INTO R28, PROCEED PAST SIMUNYE SETTLEMENT, PROCEED PASS FOUR WAY STOP,
  PROCEED ALONG R28 TO ENGEN GARAGE, DROP OFF AND PICK UP, THEN PROCEED STRAIGHT ALONG A
  ROAD LEADING TO VEREENIGING THEN TURN LEFT INTO A ROAD LEADING TO POORTJIE TAXI RANK, DROP
  OFF AND LOAD AND RETURN THE SAME ROUTE.
- 7.1.1.6. WESTONARIA MAIN TAXI RANK (DAVIES STREET) (Origin), WESTERN AREAS MINE MAIN TAXI RANK (Destination) GPWRDMGWTS0508(1000141001GV00050381)FROM WESTONARIA DAVIES STREET RANK, LOAD, PROCEED INTO PRESIDENT STREET, PROCEED INTO VAN RIEBECK STREET, PROCEED INTO NEPTUNUS STREET, THEN TURN RIGHT INTO R28, PROCEED AND TURN LEFT INTO N12, THEN TURN RIGHT INTO A PRIVATE ROAD LEADING STRAIGHT TO WESTERN AREAS MINE TAXI RANK, DROP OFF AND LOAD AND RETURN THE SAME ROUTE.
- 7.1.1.7. BEKKERSDAL MAIN TAXI RANK KHOMO-EA-HLABA (Origin), LEEUDOORN MINE TAXI RANK (Destination) GPWRDMGWTS0533(1000141001GY00050382)FROM BEKKERSDAL MAIN RANK, LOAD, TURN LEFT INTO
  KHOMO-EA-HLABA STREET, PROCEED AND TURN LEFT INTO R28, THEN TURN RIGHT INTO N12, TURN LEFT
  INTO PRIVATE ROAD PASSING GLENHARVIE, THEN TURN RIGHT INTO LEEUDORN MINE TAXI RANK, DROP
  OFF AND LOAD.
  AND RETURN SAME ROUTE
- 7.1.1.8. BEKKERSDAL MAIN TAXI RANK KHOMO-EA-HLABA (Origin), LIBANON MINE TAXI RANK (Destination) GPWRDMGWTS0534(1000141001GZ00050383)FROM BEKEKRSDAL MAIN RANK, LOAD, TURN LEFT INTO
  KHOMO-EA-HLABA STREET, PROCEED AND TURN LEFT INTO R28, TURN RIGHT INTO VANDERBIJL STREET,
  TURN LEFT AND PROCEED OVER RAILWAY LINE, TURN RIGHT INTO BRIDGES STREET, THEN PROCEED
  STRAIGHT TO LIBANON MINE TAXI RANK, DROP OFF AND LOAD
  RETURN USING SAME ROUTE BACK TO BEKKERSDAL
- 7.1.1.9. BEKKERSDAL MAIN TAXI RANK KHOMO-EA-HLABA (Origin), KLOOF MINE TAXI RANK (Destination) GWRDMGWTS0536(1000141001GX00050384)FROM BEKKERSDAL MAIN RANK, LOAD, TURN LEFT INTO
  KHOMO-EA-HLABA STREET, PROCEED AND TURN LEFT INTO R28, TURN RIGHT INTO N12, THEN TURN LEFT
  INTO ROAD PASSING GLENHARVIE, THEN TURN LEFT INTO PRIVATE ROAD LEADING STRAIGHT TO KLOOF
  MINE TAXI RANK, DROP OFF AND LOAD AND RETURN BACK SAME ROUTE
- 7.1.1.1 BEKKERSDAL MAIN TAXI RANK KHOMO-EA-HLABA (Origin), CARLETONVILLE MAIN TAXI RANK (Destination) GPWRDMGWTS0535(10001410000M10050385)FROM BEKKERSDAL MAIN RANK, LOAD, TURN LEFT INTO KHOMO-EA-HLABA STREET, PROCEED AND TURN LEFT INTO R28, PROCEED TILL FOUR-WAY STOP (JHB-POTCH), TURN RIGHT INTO N12 WEST, PROCEED AND TURN RIGHT INTO R501, PROCEED UNTIL FOUR-WAY STOP, TURN RIGHT INTO ADNEW STREET, PROCEED OVER RAILWAY LINE INTO AGATE STREET, PROCEED ACROSS ANNAN ROAD, PROCEED INTO ONXY AVENUE, THEN TURN LEFT INTO CARLETONVILLE TAXI RANK, DROP OFF AND LOAD AND BACK THE SAME ROUTE
- 7.1.1.1 BEKKERSDAL MAIN TAXI RANK KHOMO-EA-HLABA (Origin), ELISBURG MINE TAXI RANK (Destination) GPWRDMGWTS0537(1000141001GW00050386)FROM BEKKERSDAL MAIN RANK, LOAD, TURN LEFT INTO
  KHOMO-EA-HLABA STREET, PROCEED AND TURN LEFT INTO R28,TURN RIGHT INTO N12, PROCEED STRAIGHT
  UNTIL TURNING RIGHT INTO ROAD PASSING HILLSHAVEN, TURN LEFT INTO ROAD LEADING TO ELISBURG
  MINE TAXI RANK, DROP OFF AND LOAD AND RETURN BACK TO BEKKERSDAL PASS WESTONARIA
- 7.1.1.1 BEKKERSDAL MAIN TAXI RANK KHOMO-EA-HLABA (Origin), VENTERSPOST AND TOWNSHIP PICK UP POINT NEXT TO POST OFFICE (Destination) GPWRDMGWTS0532(1000141001H100050387)FROM BEKKERSDAL MAIN RANK, LOAD, TURN LEFT INTO KHOMO-EA-HLABA STREET, PROCEED STRAIGHT AND PASS THE R28, TURN RIGHT INTO A ROAD LEADING TO VENTERSPOST, PROCEED AND DROP OFF AT STOP SIGN, TURN RIGHT INTO VENTERSPOST PRIVATE ROAD, PROCEED AND ENTER VENTERSPOST TOWNSHIP TEMPORARY TAXI RANK NEXT TO POST OFFICE, DROP OFF AND LOAD. RETURN BACK THE SAME ROUTE
- 7.1.1.1 BEKKERSDAL MAIN TAXI RANK KHOMO-EA-HLABA (Origin), LERATON HOSPITAL TAXI RANK (Destination) GPWRDMGWTS0531(1000141001H910050388)FROM BEKKERSDAL MAIN RANK, LOAD, TURN LEFT INTO KHOMO-EA-HLABA STREET, TURN LEFT INTO PANYA-PANYA STREET, PROCEED TO THE NORTH WEST EXIT, TURN RIGHT INTO THE ROAD BETWEEN R28 & R558, THEN STRAIGHT AND TURN LEFT INTO R559. THEN STRAIGHT AND PASS A FOURWAY STOP, AND LEFT INTO LERATONG HOSPITAL MAIN TAXI RANK, DROP OFF AND LOAD.

#### AND RETURN SAME ROUTE

- 7.1.1.1 BEKKERSDAL MAIN TAXI RANK KHOMO-EA-HLABA (Origin), COOKE 1, 2,3 & DOORNKOP MINE TAXI RANK (Destination) GPWRDMGWTS0530(1000141001HA10050389)FROM BEKKERSDAL MAIN RANK, LOAD, TURN LEFT INTO KHOMO-EA-HLABA STREET, TURN LEFT INTO PANYA-PANYA STREET, THEN PROCEED TOWARDS THE NORTH-WEST, EXIT INTO THE ROAD BETWEEN R28 & R559, THEN TURN RIGHT INTO COOKE 2 MINE RANK, DROP OFF AND LOAD, PROCEED TO COOKE 3 MINE RANK, DROP OFF AND LOAD, PROCEED TO COOKE 1 MINE RANK, DROP OFF AND LOAD, RETURN BACK TO R559, PROCEED AND TURN LEFT INTO R558, PROCEED AND RETURN THE SAME ROUTE TO BEKKERSDAL
- 7.1.1.1 BEKKERSDAL MAIN TAXI RANK KHOMO-EA-HLABA (Origin), LENASIA & BARA MAIN TAXI RANK (STATRADE ROUTE MALL) (Destination) GPWRDMGWTS0521(1000141001H200050390)FROM BEKKERSDAL MAIN RANK, RIGHT INTO KHOMO-EA-HLABA STREET, LOAD, THEN TURN LEFT INTO R28, THEN TURN LEFT INTO N12 LEADING TO JOHANNESBURG, THEN TURN RIGHT INTO R558 LEADING TO LENASIA, THEN TURN LEFT AND PROCEED OVER THE RAILWAY CROSSING, PROCEED TO MAIN RANK TRADE ROUTE MALL, DROP OFF, THEN BACK TO N12 LEADING TO JOHANNESBURG, THEN TURN LEFT INTO OLD POTCHEFSTROOM ROAD, STRAIGHT, PASS PROTEA GARDENS MALL, DROP OFF, PROCEED TO MOROKA POLICE STATION, DROP OFF ALONG THE ROAD, PROCEED TO PIMVILLE, DROP OFF, PROCEED TO BARAGWANATH TAXI RANK, DROP OFF AND LOAD AND RETURN THE SAME ROUTE.
- 7.1.1.1 BEKKERSDAL MAIN TAXI RANK KHOMO-EA-HLABA (Origin), WESTERN AREAS MINE MAIN TAXI RANK (Destination) GPWRDMGWTS0517(1000141001GV00050391)FROM BEKKERSDAL MAIN RANK KHOMO-EA-HLABA STREET, LOAD, TURN LEFT INTO R28 PROCEED, PROCEED PAST SIMUNYE SETTLEMENT, PROCEED TO FOUR WAY STOP, DROP OFF AND LOAD THEN TURN LEFT INTO N12, THEN TURN RIGHT INTO A PRIVATE ROAD LEADING STRAIGHT TO WESTERN AREAS MINE TAXI RANK, DROP OFF AND LOAD AND RETURN THE SAME ROUTE
- 7.1.1.1 BEKKERSDAL MAIN TAXI RANK KHOMO-EA-HLABA (Origin), WESTONARIA MAIN TAXI RANK (EDWARD STREET) (Destination) GPWRDMGWTS0505(1000141001GU00050392)FROM BEKKERSDAL MAIN TAXI RANK, LOAD, TURN RIGHT INTO KHOMO-EA-HLABA STREET, PROCEED AND TURN LEFT INTO R28, PROCEED AND TURN RIGHT INTO VAN DER BEIJL STREET. DROP OFF AND PICK UP, PROCEED TO GRINAKER, DROP OFF AND PICK UP, THEN TURN LEFT TO RAILWAY CROSSING, THEN TURN RIGHT INTO INDUSTRIAL AREA INTO DARFCALL STREET, PROCEED AND TURN LEFT INTO EDWARD AVENUE, PROCEED AND TURN RIGHT INTO THE WESTONARIA EDWARD STREET TAXI RANK. DROP OFF AND LOAD.

## RETURN THE SAM EROUTE

ALTERNATIVELY: FROM R28, DROP OFF AT REAKAGA ROAD, PROCEED AND TURN BACK INTO EDWARD STREET, PROCEED ON EDWARD AND DROP OFF ALONG THE ROAD, PROCEED UNTIL YOU EBTER THE WESTONARION EDWARD STREET TAXI RANK

RETURN: TURN RIGHT INTO FORBES STREET, TURN LEFT INTO BOTHA STREET, TURN RIGHT INTO EDWARD STREET, AND PROCEED THROUGH THE SAME ROUTE TO BEKKERSDAL MAIN TAXI RANK.

- 7.1.1.1 BEKKERSDAL MAIN TAXI RANK KHOMO-EA-HLABA (Origin), CARLETONVILLE MAIN TAXI RANK (Destination) GPWRDMGWTS0529(10001410000M10050393)FROM BEKKERSDAL TAXI RANK ON KHOMO-EA-HLABA STREET, LOAD, TURN LEFT INTO R28, PROCEED PAST SIMUNYE SETTLEMENT UNTIL FOURWAY STOP (JOHANNESBURG-POTCHEFSTROOM). TURN RIGHT INTO N12 WEST, PROCEED AND TURN RIGHT INTO R501, PROCEED TO COROBRICK, DROP OFF, PROCEED TO EAST-DRIEFONTEIN ROAD, DROP OFF, PROCEED TO WEST-DRIEFONTEIN ROAD, DROP OFF, PROCEED TO FOURWAY STOP, TURN RIGHT INTO AGNEW ROAD, PROCEED OVER RAILWAY LINE INTO AGATE STREET, PROCEED PASS ANNAN ROAD, THEN TURN INTO ONXY AVENUE, AND THEN TURN LEFT INTO CARLETONVILLE TAXI RANK, DROP OFF AND LOAD AND BACK THE SAME ROUTE
- 7.1.1.1 BEKKERSDAL MAIN TAXI RANK KHOMO-EA-HLABA (Origin), JOHANNESBURG WANDERES MAIN RANK (Destination) GPWRDMGWTS0524(1000141001H600050394)FROM BEKKERSDAL TAXI RANK, LOAD, PROCEED INTO KHOMO-EA-HLABA STREET, PROCEED PASS BEKKERSDAL WEST CLINIC UNTIL STOP SIGN, TURN RIGHT INTO R28. AT THE FOUR-WAY STOP, TURN LEFT INTO N12, PROCEED PASS ZUURBEKOM GARAGE, DROP OFF AND PICK UP, PROCEED TO LENZ N12 ROBOT, DROP OFF ALONG THE ROAD, PROCEED PASS THE SOWETO TURN-OFF, PROCEED ON N12, TURN LEFT INTO M2 EAST AND THEN TURN INTO RISSIK STREET. TURN RIGHT INTO BREE STREET AND THEN TURN LEFT INTO WANDERERS STREET, PROCEED AND ENTER WANDERES TAXI RANK. DROP OFF AND LOAD AND BACK THE SAME ROUTE.
- 7.1.1.2 BEKKERSDAL MAIN TAXI RANK KHOMO-EA-HLABA (Origin), MACHAENENG TAXI RANK (Destination) -

GPWRDMGWTS0547(1000141001H800050395)FROM BEKKERSDAL TAXI RANK, LOAD, TURN LEFT INTO KHOMO-EA-HLABA STREET, PROCEED AND TURN LEFT INTO R28 TO VEREENIGING, PROCEED AND PASS THE JHB-POTCH FOUR-WAY STOP. PROCEED ON R28 AND TURN LEFT INTO GOLDEN HIGHWAY, AND TURN RIGHT INTO EVATON. COLLECT HAWKERS FROM THE FOLLOWING ADDRESS – 293 AVENDAL RD, 276 BATES ROAD, 293 WEST ROAD, 380 AVONDAL ROAD, 277 AVONDAL RD BACK THE SAME ROUTE

- 7.1.1.2 WESTONARIA MAIN TAXI RANK (FORGES STREET) (Origin), RANDFONTEIN STATION MAIN TAXI RANK (Destination) GPWRDMGWTS0501(1001GT1001G110050397)FROM WESTONARIA FORBES STREET MAIN TAXI RANK, LOAD, PROCEED INTO FORBES STREET, PROCEED INTO BOTHA STREET, PROCEED TO EDWARD STREET, PROCEED INTO R28, DROP-OFF AND LOAD NEXT TO SEGAETSHO ROAD, PROCEED TO NGQONYELA STREET, DROP -OFF AND PICK UP, PROCEED TO FOUR WAYS STOP, DROP OFF, PROCEED TO RANDFONTEIN MAIN REEF ROAD AND THEN TURN LEFT INTO TWEEDE STREET, TURN RIGHT INTO VILLAGE STREET, DROP OFF, PROCEED TO SUTHERLAND STREET, TURN RIGHT INTO RANDFONTEIN STATION MAIN TAXI RANK, DROP OFF AND LOAD.

  RETURN THE SAME ROUTE
- 7.1.1.2 BEKKERSDAL MAIN TAXI RANK KHOMO-EA-HLABA (Origin), RANDFONTEIN STATION MAIN TAXI RANK (Destination) GPWRDMGWTS0525(1000141001G110050398)FROM KHOMO-EA-HLABA STREET, LOAD, TURN RIGHT INTO R28 TO RANDFONTEIN, PROCEED TO PELZVALLEY ROAD, DROP OFF AND PICK UP ALONG THE ROAD, PROCEED TO SEGAETSHO ROAD, DROP OFF AND PICK UP, PROCEED TO NGQONYELA STREET, DROP OFF AND PICK UP, PROCEED TO FOUR WAY STOP, DROP OFF, PROCEED TO RANDFONTEIN MAIN REEF ROAD, TURN LEFT INTO TWEEDE STREET, AND TURN RIGHT INTO VILLAGE STREET, DROP OFF, PROCEED TO SUTHERLAND STREET, TURN LEFT AND ENTER RANDFONTEIN STATION MAIN TAXI RANK, DROP OFF AND LOAD AND RETURN SAME ROUTE.
- 7.1.1.2 WESTONARIA MAIN TAXI RANK (DAVIES STREET) (Origin), LEEUDOORN MINE TAXI RANK (Destination) GPWRDMGWTS0512(1000VO1001GY00050399)FROM WESTONARIA DAVIES STREET MAIN RANK, LOAD, TURN
  LEFT INTO PRESIDENT STEIN STREET, PROCEED AND TURN RIGHT INTO VAN BIEBEEK STREET, TURN RIGHT
  INTO JAN BLIGNAUT ROAD, PROCEED AND JOIN N12 LEADING TO POTCEFSTROOM, THEN TURN LEFT INTO A
  PRIVATE ROAD, DROP OFF AND LOAD, PROCEED PASS GLENHARVIE, THEN TURN RIGHT INTO A PRIVATE
  ROAD LEADING TO LEEUDORN MINE TAXI RANK, DROP OFF AND LOAD AND RETURN THE SAME ROUTE
- 7.1.1.2 WESTONARIA MAIN TAXI RANK (DAVIES STREET) (Origin), POORTJIE MAIN TAXI RANK (Destination) GPWRDMGWTS0515(1000VO1001H000050400)FROM WESTONARIA DAVIES STREET RANK, LOAD, PROCEED
  INTO PRESIDENT STREET, PROCEED INTO NEPTUNUS STREET, THEN TURN RIGHT INTO R28, PROCEED PASS
  FOUR WAY STOP, ALONG R28 DROP OFF, PROCEED TO ENGEN GARAGE DROP OFF AND PICK UP, PROCEED
  TO JACHFONTEIN, DROP OFF AND PICK UP, PROCEED AND TURN LEFT INTO A ROAD LEADING TO POORTJIE
  MAIN RANK, DROP OFF AND LOAD AND RETURN THE SAME ROUTE
- 7.1.1.2 BEKKERSDAL MAIN TAXI RANK KHOMO-EA-HLABA (Origin), WESTERN AREAS MINE MAIN TAXI RANK (Destination) GPWRDMGWTS0538(1000VO1001GV00050401)FROM BEKKERSDAL MAIN TAXI RANK, LOAD, TURN LEFT INTO KHOMO-EA-HLABA STREET, TURN LEFT INTO R28, PROCEED PAST SIMUNYE SETTLEMENT, TURN LEFT INTO N12, THEN TURN RIGHT INTO PRIVATE ROAD LEADING TO WESTERN AREAS MINE TAXI RANK, DROP OFF AND LOAD.

  AND RETURN THE SAME ROUTE
- 7.1.1.2 WESTONARIA MAIN TAXI RANK (DAVIES STREET) (Origin), ELISBURG MINE TAXI RANK (Destination) GPWRDMGWTS0509(1000VO1001GW00050402)FROM WESTONARIA DAVIES STREET RANK, LOAD, PROCEED
  INTO PRESIDENT STREET, PROCEED INTO VAN RIEBEECK STREET, PROCEED INTO NEPTUNUS STREET,
  THEN TURN RIGHT INTO R28, PROCEED PASS FOUR WAY STOP, DROP OFF AND PICK UP ALONG R28,
  PROCEED INTO R28 ROAD LEADING TO VEREENIGING, THEN TURN RIGHT INTO A PRIVATE ROAD PASSING
  HILLSHAVEN, DROP OFF AND PICK UP, THEN PROCEED INTO D1520 ROAD, TURN LEFT INTO A PRIVATE ROAD
  LEADING TO ELISBURG MINE TAXI RANK. DROP OFF AND LOAD AND RETURN THE SAME ROUTE.
- 7.1.1.2 WESTONARIA MAIN TAXI RANK (DAVIES STREET) (Origin), LENASIA & BARA STATION MAIN TAXI RANK (TRADE ROUTE MALL) (Destination) GPWRDMGWTS0522(1000VO1001H300050403)FROM WESTONARIA DAVIES STREET RANK, LOAD, PROCEED INTO PRESIDENT STREET, PROCEED INTO VAN RIEBEECK STREET, PROCEED INTO NEPUTUNUS STREET, TURN RIGHT INTO R28, THEN LEFT INTO N12, PROCEED TO ZUURBEKOM GARAGE, DROP OFF AND LOAD, PROCEED INTO R558, LEADING TO LENASIA, PROCEED OVER THE RAILWAY CROSSING, PROCEED TO TRADE ROUTE MALL MAIN RANK, DROP OFF BACK, RETURN BACK TO N12 LEADING TO JOHANNESBURG, THEN TURN LEFT INTO OLD POTCHEFSTROOM ROAD, PROCEED TO PROTEA GARDEN MALL, DROP OFF, PROCEED TO MOROKA POLICE STATION, DROP OFF ALONG THE ROAD, PROCEED TO PIMVILLE, DROP OFF ALONG THE ROAD, PROCEED TO BARAGWANATH TAXI RANK, DROP OFF AND LOAD.

#### AND RETURN THE SAME ROUTE

- 7.1.1.2 WESTONARIA MAIN TAXI RANK (DAVIES STREET) (Origin), KLOOF MINE TAXI RANK (Destination) GPWRDMGWTS0510(1000VO1001GX00050404)FROM WESTONARIA DAVIES STREET TAXI RANK, LOAD, TURN LEFT INTO PRESIDENT STYN STREET, TURN RIGHT INTO VAN RIEBEECK STREET, TURN RIGHT INTO JAN BLIGNAUT STREET, THEN TURN RIGHT INTO N12 LEADING TO POTCHEFSTROOM, THEN TURN LEFT INTO A PRIVATE ROAD, DROP OFF AND PICK UP, TURN LEFT INTO BURNSKLOOF DRIVE, DROP OFF NEXT TO TOTAL GARAGE, PROCEED AND TURN LEFT INTO WATERKLOOF STREET, PROCEED PASS FOURWAY STOP, TURN RIGHT INTO BLOMSKLOOF DRIVE, PROCEED AND DROP OFF AND PICK UP AT SPAR, PROCEED AND TURN RIGHT INTO DE VILLIERSKLOOF STREET, DROP OFF, PROCEED AND TURN LEFT INTO PROTEA AVENUE, DROP OFF, TURN BACK AT PINE STREET AND RETURN ALONG PROTEA AVENUE, TURN LEFT INTO GLENHARVIE ROAD, PROCEED PASS KLOOF MINE MAIN OFFICES, PROCEED AND TURN LEFT NEXT TO THE KLOOF OLD POST OFFICES, PROCEED AND TURN RIGHT INTO THE MINE MAIN GATE, PROCEED INTO THE MINE TAXI RANK, DROP OFF AND LOAD.RETURN THE SAME ROUTE
- 7.1.1.2 WESTONARIA MAIN TAXI RANK (EDWARD STREET) (Origin), COOKE 3 MINE TAXI RANK (Destination) GPWRDMGWTS0527(1001GU1001HB10050405)FROM WESTONARIA EDWARD STREET MAIN TAXI RANK, LOAD,
  TURN RIGHT FORBES STREET, PROCEED AND TURN LEFT INTO VAN REEBIEK STREET, TURN LEFT INTO
  NEPTUNUS STREET, TURN RIGHT INTO R28, TURN LEFT INTO N12, PROCEED PASS SIMUNYE EXT 4, TURN
  LEFT INTO COOK SECTION PRIVATE RD, PROCEED ACROSS RAILWAY LINE, PROCEED AND ENTER COOK 3
  MINE TAXI RANK, DROP OFF AND LOAD.
  RETURN THE SAME ROUTE
- 7.1.1.3 WESTONARIA MAIN TAXI RANK (DAVIES STREET) (Origin), VENTERSPOST AND TOWNSHIP PICK UP POINT NEXT TO POST OFFICE (Destination) GPWRDMGWTS0520(1001GU1001H100050406)FROM WESTONARIA FORBES RANK, LOAD, TURN LEFT INTO FORBES STREET, THEN LEFT INTO CONDRINGTON STREET, THEN RIGHT OVER THE RAILWAY CROSSING, PROCEED AND TURN LEFT INTO VANDERBIJL STREET, PROCEED STRAIGHT TO VENTERPOST MINE, DROP OFF AND LOAD, THEN PROCEED TO VENTERPOST TOWNSHIP, DROP OFF AND LOAD.

  AND RETURN THE SAME ROUTE.
- 7.1.1.3 WESTONARIA MAIN TAXI RANK (DAVIES STREET) (Origin), RANDFONTEIN STATION MAIN TAXI RANK (Destination) GPWRDMGWTS0526(1001GT1001G110050407)FROM FORBES STREET TAXI RANK, LOAD, PROCEED INTO FORBES STREET, PROCEED INTO BOTHA STREET, PROCEED UP TO EDWARDS STREET, TURN RIGHT INTO R28, PROCEED TO PEZVALLEY ROAD, DROP OFF, PROCEED TO SEGAETSHO ROAD DROP OFF, PROCEED TO NGQONYELA STREET, DROP OFF, PROCEED TO FOUR-WAY STOP, DROP OFF, PROCEED TO MAIN REEF ROAD IN RANDFONTEIN, TURN LEFT INTO TWEEDE STREET, TURN RIGHT INTO VILLAGE STREET, DROP OFF, PROCEED TO SUTHERLAND STREET, TURN LEFT INTO RANDFONTEIN STATION TAXI RANK, DROP OFF AND LOAD AND RETURN THE SAME ROUTE.
- 7.1.1.3 BEKKERSDAL MAIN TAXI RANK KHOMO-EA-HLABA (Origin), LEEUDOORN MINE TAXI RANK (Destination) GPWRDMGWTS0511(1001H51001GY00051613)FROM BEKKERSDAL MAIN TAXI RANK, LOAD, TURN RIGHT INTO
  KHOMO-EA-HLABA STREET, PROCEED TO R28 ROAD, TURN LEFT INTO R28, THEN TURN RIGHT INTO N12,
  LEADING TO POTCHEFSTROOM, THEN TURN LEFT INTO A PRIVATE ROAD, DROP OFF AND LOAD, PROCEED
  PASS GLENHARVIE, THEN TURN RIGHT INTO A PRIVATE ROAD LEADING TO LEEUDORN MINE TAXI RANK
  DROP OFF AND LOAD AND RETURN THE SAME ROUTE.
- 7.1.1.3 WESTONARIA MAIN TAXI RANK (DAVIES STREET) (Origin), LIBANON MINE TAXI RANK (Destination) GPWRDMGWTS0514(1000VO1001GZ00051614)FROM WESTONARIA DAVIES STREET TAXI RANK, LOAD, TURN
  LEFT INTO PRESIDENT STYN STREET, TURN RIGHT INTO BOTHA STREET WHICH JOINS BRIDGES STREET,
  THEN PROCEED STRAIGHT TO LIBANON MINE TAXI RANK. DROP OFF AND LOAD.
  AND RETURN THE SAME ROUTE
- 7.1.1.3 WESTONARIA MAIN TAXI RANK (DAVIES STREET) (Origin), CARLETONVILLE MAIN TAXI RANK (Destination) GPWRDMGWTS0528(1000VO10000M10051617)FROM DAVIES STREET TAXI RANK, LOAD, PROCEED INTO ALLEN STREET, TURN RIGHT INTO BOTHA STREET, TURN LEFT INTO LIBANON GOLD MINE PRIVATE ROAD, THEN TURN RIGHT INTO N12 (JOHANNESBURG-POTCHEFSTROOM ROAD), THEN TURN RIGHT INTO R501, PROCEED PASS COROBRICK, DROP OFF, PROCEED TO EAST-DRIEFONTEIN ROAD, DROP OFF, PROCEED TO WEST-DRIEFONTEIN ROAD, DROP OFF, PROCEED TO FOUR WAY STOP, TURN INTO AGNEW STREET, PROCEED OVER RAILWAY LINE INTO AGATE STREET, PROCEED PASS ANNAN ROAD, THEN TURN INTO ONYX AVENUE, THEN TURN LEFT INTO CARLETONVILLE TAXI RANK, DROP OFF AND LOAD.

# **JOHANNESBURG**

Address to which representations must be submitted: The Secretary, Local Road Transportation Board, Private Bag X12, Johannesburg, 2000, and the respective applicant.

Adres waarheen vertoë gerig moet word: Die Sekretaris, Plaaslike Padvervoerraad, Privaat Sak X12, Johannesburg, 2000, en die betrokke applikant.

Full particulars in respect of each application are open to inspection at the Local Road Transportation Board's office.

Volle besonderhede ten opsigte van elke aansoek lê ter insae by die Plaaslike Padvervoerraad se kantoor.

2009

5) 1 x 65 (Seating)

# GPGWR171

1) AOGPGP0118011 2) SEASON'S STAR TRADING 96 CC 2002/010780/23

3) P O BOX 32779, BRAAMFONTIEN, JOHANNESBURG,

4) not available New OI 6)

Gazette Number: GPGWR171 (19 Oct 2015)

- 7.1.) Proposed List of Routes
- 7.1.1.) Charter service
- 7.1.1.1. Johannesburg Other (Johannesburg South) (Origin), Johannesburg Other (Johannesburg South) (Destination) -GPBRCCHARTER(12059J12059J00204008)The conveyance: Charter type service.

National Route code:

Board route code:

Destination: To points with a common destination within the boundaries of the Republic of South Africa and back to points within the province of Gauteng.

Origin: From points situated within the Province of Gauteng.

Description: Trips must be between points situated within the Province of Gauteng to points with a common destination within the boundaries of the Republic of South Africa and transporting the same group back to the starting points within the Province of Gauteng.

Time Tables: Pre-arranged trips.

Service conditions imposed by the :

- 1. This operating license is subject to all relevant provisions of the National Land Transport Act 05 of 2009, the National Land Transport Regulations of 2009, the Regulations of Gauteng Public Transport Regulatory Entity of 2011, National Road Traffic Act 93 of 1996, Regulations in terms of the National Road Traffic Act, 1996 and all the by-laws relevant to the local authority within the applicant's area of operation.
- 2. A valid certificate of fitness (COF) must be submitted to the Gauteng Provincial Regulatory Entity on an annual basis, that is, one year from the date of issue.
- 3. The vehicle that was approved for the operations shall not be altered without the approval of the Gauteng Provincial Regulatory Entity.
- 4. The distinguishing mark issued with the operating licence must be displayed on the vehicle at all times in the manner
- 5. This service is for the conveyance of groups of passengers on pre-arranged trips including special events with a chauffer driven vehicle.
- 6. A "special event" means a cultural, marriage, funerals, religious, sporting (supporters or participants), recreational event, or any entertainment, conference, exhibition or show, which is to occur or be held on a specific day or a number of specific consecutive days at a predetermined venue or venues.
- 7. The vehicle must be marked in the prescribed manner.
- 8. In the case of a long distance service the holder must keep in the vehicle a complete passenger list as prescribed, namely, name of passenger, contact person, contact number and address.
- 9. The authority and conditions contained herein may be reviewed at any time.
- NOTE: THESÉ CONDITIONS MUST BE DISPLAYED WITHIN THE VEHICLE AT ALL TIMES.
- 1) AOGPGP0118017 2) M MOGOROSI 7209060634086
- 3) 6858 MPINGA STR, KAGISO, KRUGERSDORP, 1754 GREATER KRUGERSDORP TAXI ASSOCIATION
- 4) LGPGP0117568 Replacement of Vehicle
- 5) 1 x 15 (Seating)

Gazette Number: GPGWR171 (19 Oct 2015)

- 7.1.) Proposed List of Routes
- 7.1.1.) Minibus taxi-type service
- 7.1.1.1. Leratong Hospital Main Taxi Rank (Origin), CHAMDOR DROP OFF AND PICK UP POINT AT FRANSEN STREET (Destination) - GPWRDMGKTA0412(1000CO1001FD00050139)FROM LERATONG HOSPITAL MAIN TAXI RANK, LOAD, TURN LEFT INTO ADCOCK STREET, TURN LEFT INTO MCLEAN STREET, PROCEED AND TURN LEFT INTO FRANSEN STREET, TURN LEFT INTO JACOB STREET AND TURN RIGHT INTO ADCOCK AVENUE, PROCEED AND TURN RIGHT INTO LERATONG HOSPITAL MAIN TAXI RANK DROP OFF AND PICK UP ALONG THE ROUTE
- 7.1.1.2. Kagiso Ext 12 Main Taxi Rank (Origin), Leratong Hospital Main Taxi Rank (Destination) -GPWRDMGKTA0418(1001FC1000CO00050130)FROM KAGISO EXT 12 MAIN TAXI RANK, LOAD, TURN RIGHT INTO GEBA STREET, PROCEED AND TURN RIGHT INTO MAIN REEF ROAD, PROCEED AND TURN LEFT INTO ADCOCK STREET, TURN LEFT INTO THE LERATONG HOSPITAL MAIN TAXI RANK, DROP OFF AND LOAD RETURN BACK **USING SAME ROUTE**
- 7.1.1.3. Kagiso Ext 12 Main Taxi Rank (Origin), CHAMDOR PILLANS STREET DROP OFF AND PICK UP POINT (Destination) -GPWRDMGKTA0419(1001FC1001FE00050131)FROM KAGISO EXT 12 MAIN TAXI RANK, LOAD, TURN RIGHT INTO GEBA STREET, TURN LEFT INTO JACOB STREET, PROCEED AND TURN RIGHT INTO FRANSEN STREET, TURN LEFT INTO MCLEAN STREET AND TURN LEFT INTO PILLANS STREET, DROP OFF AND LOAD. PROCEED AND TURN LEFT INTO JACOB STREET, TURN RIGHT INTO GEBA AND PROCEED TO KAGISO EXT 12 MAIN TAXI RANK.

1

- 7.1.1.4. KAGISO MAIN TAXI RANK (SONOP GARAGE) (Origin), LERATONG HOSPITAL MAIN TAXI RANK (Destination) GPWRDMGKTA0410(1001F91001FB00050140)FROM KAGISO SONOP MAIN TAXI RANK, LOAD, TURN RIGHT INTO SEBENZISA STREET, TURN LEFT INTO MOOROSI, TURN LEFT INTO THEMBA STREET, AND TURN LEFT INTO KAGISO AVENUE, AND TURN RIGHT INTO SEBENZISA STREET, AND TURN LEFT INTO GEBA STREET, AND TURN RIGHT INTO JACOB STREET, AND TURN RIGHT INTO ADCOCK STREET, AND ENTER THE LERATONG HOSPITAL MAIN TAXI RANK, DROP OFF AND LOAD AND RETURN USING SAME ROUTE.
- 7.1.1.5. KAGISO MAIN TAXI RANK (SONOP GARAGE) (Origin), KRUGERSDORP MAIN TAXI RANK (Pretoria Street) (Destination) GPWRDMGKTA0409(1001F91000CD00050142)FROM KAGISO SONOP MAIN TAXI RANK, LOAD, TURN RIGHT INTO KAGISO AVENUE, PROCEED TO KAGISO 1, TURN RIGHT INTO DASTILE STREET, PROCEED AND TURN LEFT INTO MACLEAN STREET, PROCEED AND TURN RIGHT INTO TUDOR ROAD, PROCEED AND TURN LEFT INTO STATION ROAD, PROCEED AND TURN LEFT INTO WINSOR ROAD, PROCEED AND TURN RIGHT INTO R28 PAARDEKRAAL ROAD, TURN LEFT INTO COMMISSIONER STREET, TURN RIGHT INTO FOUNTAIN STREET, PROCEED AND TURN RIGHT INTO PRETORIA STREET, PROCEED AND ENTER THE KRUGERSDORP PRETORIA STREET MAIN TAXI RANK, DROP OF AND LOAD.

ALTERNATIVE ROUTE:

FROM CNR SEBENZISA AND KAGISO DRIVE MINI RANK, TURN LEFT INTO SEBENZISA DRIVE, PROCEED AND PASS KAGISO AVENUE, PROCEED AND TURN LEFT INTO MOOROSI STREET, PROCEED AND TURN LEFT INTO THEMBA DRIVE, PROCEED AND TURN LEFT INTO KAGISO AVENUE, PROCEED AND TURN LEFT INTO OTLEGA DRIVE, PROCEED AND TURN RIGHT INTO K13, PROCEED INTO PAARDEKRAAL DRIVE R28, PROCEED AND TURN LEFT INTO LUIPAARD STREET, PROCEED AND TURN RIGHT INTO MARKET STREET, PROCEED AND TURN LEFT INTO COMMISSIONER STREET, PROCEED AND TURN RIGHT INTO FOUNTAIN STREET, PROCEED AND TURN RIGHT INTO PRETORIA STREET, PROCEED AND ENTER THE KRUGERSDORP PRETORIA STREET MAIN TAXI RANK.

RETURN USING SAME ROUTES

- 7.1.1.6. KAGISO MAIN TAXI RANK (SONOP GARAGE) (Origin), LUIPAARDSVLEI STATION MAIN TAXI RANK (Destination) GPWRDMGKTA0408(1001F91000CV00050143)FROM KAGISO SONOP MAIN TAXI RANK, LOAD, TURN RIGHT INTO KAGISO AVENUE, PROCEED TO KAGISO 1, TURN RIGHT INTO DASTILE STREET, PROCEED AND TURN LEFT INTO AINSLIE AVENUE, PROCEED AND TURN LEFT INTO MACLEAN STREET, PROCEED AND TURN RIGHT INTO TUDOR ROAD, PROCEED AND TURN LEFT INTO STATION ROAD, PROCEED AND TURN RIGHT INTO WINSOR ROAD, PROCEED AND TURN LEFT MAIN REEF ROAD, PROCEED AND TURN RIGHT INTO BARRAT ROAD, PROCEED AND TURN RIGHT INTO THE LUIPAARDSVLEI STATION MAIN TAXI RANK, DROP OFF AND LOAD. RETURN THE SAME ROUTE DROP OFF AND PICK UP ALONG THE ROUTE.
- 7.1.1.7. KAGISO MAIN TAXI RANK (SONOP GARAGE) (Origin), Kagiso Ext 12 Main Taxi Rank (Destination) GPWRDMGKTA0411(1001F91001FC00050146)FROM KAGISO SONOP MAIN RANK, LOAD TURN RIGHT INTO
  SEBENZISA STREET, TURN RIGHT TO GEBA STREET, PROCEED PASS MAIN REEF ROAD UNTIL KAGISO EXT 12
  MAIN TAXI RANK, DROP OFF AND PICK UP, TURN LEFT INTO SANPIPER STREET, PROCEED TO SWANNEVILLE
  AND DROP OFF ALONG THE ROUTE. RETURN TO KAGISO SONOP ON THE SAME ROUTE
- 7.1.1.8. KAGISO EXT 8 TEMPORARY ALLOCATED TAXI RANK (OTLEGA STREET) (Origin), Leratong Hospital Main Taxi Rank (Destination) GPWRDMGKTA0422(1001FG1000C000050149)FROM KAGISO EXT 8 TEMPORARY ALLOCATED TAXI RANK, LOAD, PROCEED INTO OTLEGA STREET, TURN LEFT INTO GEBA STREET, TURN RIGHT INTO JACOB STREET, TURN RIGHT INTO ADCOCK STREET, TURN RIGHT INTO LERATONG HOSPITAL MAIN TAXI RANK, DROP OFF AND LOAD.RETURN USING THE SAME ROUTE
- 7.1.1.9. KAGISO EXT 12, 13, 14 MAIN TAXI RANK AT GEBA STREET (Origin), Monument Shopping Center Taxi Rank (Krugersdorp) (Destination) GPWRDMGKTA0417(1001FF1000CW00050132)FROM KAGISO EXT 12, 13, 14 MAIN TAXI RANK AT GEBA STREET, LOAD, TURN RIGHT INTO GEBA STREET, TURN LEFT INTO JACOB STREET, AND TURN RIGHT FRASEN STREET, TURN RIGHT INTO MCLEAN, TURN LEFT INTO ADCOCK STREET, PROCEED PASS MAIN STREET, TURN RIGHT INTO BARRAT STREET, TURN LEFT INTO VOORTREKKER ROAD, PROCEED AND TURN RIGHT INTO MONUMENT SHOPPING COMPLEX MAIN TAXI RANK, DROP OFF AND LOAD, RETURN USING THE SAME ROUTE BACK TO KAGISO EXT 12, 13 AND 14 TAXI RANK AT GEBA STREET.
- 7.1.1.1 KAGISO EXT 6 TEMPORARY ALLOCATED TAXI RANK (BOMENO STREET) (Origin), LERATONG HOSPITAL MAIN TAXI RANK (Destination) GPWRDMGKTA0421(1001FH1001FB00050133)FROM KAGISO EXT 6 TEMPORARY ALLOCATED TAXI RANK, LOAD, PROCEED INTO BOMENO STREET, TURN LEFT INTO UTHWANONG STREET, PROCEED AND TURN RIGHT INTO GEBA STREET, TURN LEFT INTO MAIN REEF ROAD, TURN LEFT INTO ADCOCK STREET, PROCEED AND TURN LEFT INTO LERATONG HOSPITAL MAIN TAXI RANK, DROP OFF AND LOAD.RETURN USING SAME ROUTE.
- 7.1.1.1 Kagiso Main Taxi Rank (Kagiso) (Origin), Leratong Hospital Main Taxi Rank (Destination) GPWRDMGKTA0423(1000CB1000CO00050135)FROM KAGISO MAIN TAXI RANK, LOAD, TURN LEFT INTO KAGISO
  AVENUE, PROCEED TO KAGISO MALL, DROP OFF, TURN LEFT INTO MAIN REEF AND TURN LEFT NTO ADCOCK
  STREET, PROCEED AND TURN LEFT INTO LERATONG HOSPITAL MAIN TAXI RANK, DROP OFF AND LOAD.

RETURN USING SAME ROUTE.

- 7.1.1.1 Leratong Hospital Main Taxi Rank (Origin), WITPOORTJIE SHOPPING CENTER MAIN TAXI RANK (Destination) GPWRDMGKTA0420(1000CO1001FI00050138)FROM LERATONG HOSPITAL MAIN TAXI RANK, LOAD, TURN LEFT
  INTO ADCOCK STREET, TURN RIGHT INTO SHANNON STREET, TURN LEFT INTO BELL STREET, TURN RIGHT
  INTO DUBLIN STREET AND TURN RIGHT INTO OLIVER STREET, PROCEED UNTIL PICK N' PAY SHOPPING
  CENTRE, DROP OFF AND LOAD. RETURN BACK USING SAME ROUTE
- 1) AOGPGP0118020 2) J HADEBE 6212125720081
- 3) 947 SENAOANE, P O CHIAWELO, SOWETO, 1818 SOWETO TAXI SERVICES
- 4) LGPGP0166095 Replacement of Vehicle
- 5) 1 x 15 (Seating)
- 6)

Gazette Number: GPGWR171 (19 Oct 2015)

- 7.1.) Proposed List of Routes
- 7.1.1.) Minibus taxi-type service
- 7.1.1.1. LENASIA MAIN TAXI RANK (Origin), RANDFONTEIN STATION MAIN TAXI RANK (Destination) GPCOJ(STS)7421(1001SA1001G110121852)FROM STATION PLAZA STREET TURN LEFT INTO GERMSBOK
  STREET TURN RIGHT INTO NIRVANA PROCEED TO LENASIA LINK TURN LEFT TO N12 ON RAMP PROCEED
  STRAIGHT TURN RIGHT ON R558 AND TURN LEFT INTO R559 PROCEED STRAIGHT TOWARDS TOEKOMRUS
  AND MOHLAKENG AND RANDFONTEIN STATION TAXI RANK.
- 7.1.1.2. LENASIA MAIN TAXI RANK (Origin), Westonaria Mines taxi rank(Westonaria) (Destination) GPCOJ(STS)7420(1001SA1000WN10121851)FROM STATION PLAZA STREET TURN RIGHT INTO GERMSBOK
  STREET .TURN RIGHT INTO NIRVANA RD TURN LEFT INTO LENASIA LINK AND TURN LEFT INTO N12 WEST ON
  RAMP PROCEED STRAIGHT TURN RIGHT INTO 17 SHAFT PROCEED STRAIGHT WESTONARIA / BEKKERSDAL
- 7.1.1.3. LENASIA TAXI RANK (Origin), Zuurbekom (Westonaria) (Destination) GPCOJ(STS)7419(10021P12056V10121850)FROM STATION PLAZA STREET TURN RIGHT INTO GEMSBOK
  STREET TURN RIGHT INTO NIRVANA RD TURN LEFT INTO LENASIA LINK TURN LEFT INTO N12 ON RAMP
  PROCEED STRAIGHT AT 2ND AVE AND TURN 2ND AVE .TO MODISE CHURCH FROM MODISE CHURCH CROSS
  N12 TO5TH AVE SHEMBHE CHURCH
- 7.1.1.4. BARAGWANATH HOSPITAL MAIN TAXI RANK (Origin), Protea South (Doornkop / Soweto) (Destination) GPCOJ(STS)7418(1001S312057Q00121849)TURN RIGHT INTO OLD POTCH RD PROCEED STRAIGHT PASS MIDWAY GARAGE AND PROTEA GARDEN MALL INTO PROTEA SOUTH TURN RIGHT INTO EMPIRE ROAD.
- 7.1.1.5. HIGHGATE SHOPPING CENTRE TAXI RANK (Origin), Protea Glen (Doornkop / Soweto) (Destination) GPCOJ(STS)7438(1001XC12057R00122087)FROM HIGHGATE TURN RIGHT INTO COMMANDO RD CROSS MAIN REEF RD ,PROCEED TO NEW CANANDA RD AND TURN RIGHT INTO SOWETO HIGHWAY TURN LEFT INTO KLIPSPRUIT VALLEY RD TURN RIGHT INTO OLD POTCH RD PROCEED TO MOROKA (SAPS ) AND CHIAWELO AND BP MANGALANI GARAGE TURN RIGHT INTO TSHIANDA STREET PROCEED TO TSHITHUTHUNI STREET JOIN KUNENE STREET TURN RIGHT INTO NDABA STREET TURN RIGHT INTO MDLALOSE STREET TURN LEFT INTO RADEBE DR PROCEED TO LETSATSI STREET TURN LEFT AND PROCEED TO TOKOLOGO CENTER AND TURN RIGHT EXT 11,12,13AND PROCEED TO PROTEA GLEN EXT 1,2,3,4,5,6,7 AND 8.
- 7.1.1.6. BARAGWANATH HOSPITAL MAIN TAXI RANK (Origin), CARLETONVILLE MAIN TAXI RANK (Destination) GPCOJ(STS)7414(1001S310000M10119528)FROM BARAGWANATH HOSPITAL TAXI RANK, LOAD, TURN RIGHT
  INTO POTCH AND PROCEED STRAIGHT INTO LENASIA LINK TURN LEFT INTO N12 WEST PROCEED STRAIGHT
  TOWARDS CARLTONVILLE DIRECTION TURN RIGHT INTO CARLTONVILLE RD PROCEED STRAIGHT INTO
  CARTONVILLE TAXI RANK. DROP OFF AND LOAD

RETURN USING SAME ROUTE

- 7.1.1.7. BARAGWANATH HOSPITAL MAIN TAXI RANK (Origin), BEKKERSDAL MAIN TAXI RANK (WESTONARIA) (Destination) GPCOJ(STS)7516(1001S310001410121844)TURN RIGHT INTO POTCH RD AND PROCEED STRAIGHT INTO LENASIA LINK TURN RIGHT INTO N12 WEST PROCEED STRAIGHT PASS CALTEX GARAGE MOROKA BY PASS TURN RIGHT INTO BEKKERSDAL ONR28 WEST RAND A.H. INTO BEKKERSDAL TAXI RANK.
- 7.1.1.8. Naledi Ext 2 (Naledi Ext 2) (Origin), LENASIA TAXI RANK (Destination) GPCOJ(STS)7413(10003V10021P00119527)FROM NALEDI EXTENSION 2 TAXI RANK, PROCEED INTO LETSATSI
  STREET, PROCEED INTO RADEBE DRIVE, TURN RIGHT INTO MDLALOSE TURN LEFT INTO NDABA DR INTO
  ALKHINE STREET .TURN RIGHT INTO OLD POTCH RD TURN LEFT INTO LENASIA LINK TURN RIGHT INTO
  NIVARNA STREET TURN LEFT INTO ROSE AVE TURN RIGHT STATION PLAZA STREET INTO THE TAXI RANK
  .ALTERNATIVELY ROUTE FROM NIVARNA DR TO FLAMINGO STREET TURN RIGHT INTO ROSE AVE TURN

RIGHT INTO STATION PLAZA STREET INTO THE TAXI RANK, DROP OFF AND LOAD

- 7.1.1.9. Zola Office (Bendile) (Origin), LENASIA TAXI RANK (Destination) GPCOJ(STS)7412(10004P10021P00119526)FROM ZOLA OFFICE TAXI RANK, LOAD, TURN RIGHT INTO JABAVU RD JOIN MAPHANGO STREET TURN LEFT INTO BOLANI RD TURN RIGHT INTO KOMA RD .TURN RIGHT INTO KHAMA STREET TURN LEFT INTO MABALANE STREET TURN RIGHT INTO KOMATI STREET TURN RIGHT INTO OLD POTCH RD PROCEED TO LENASIA LINK CROSS N12 HIGH WAY TURN RIGHT INTO NIVARNA RD TURN LEFT INTO ROSE AVE TURN RIGHT INTO STATION PLAZA INTO THE TAXI RANK. DROP OFF AND LOAD
- 7.1.1.1 Merafe Station (Next to Mapetla Bottle Store) (Origin), JOHANNESBURG METRO MALL TAXI RANK (Destination) GPCOJ(STS)7404(10004D1001RW00119505)FROM MERAFE STATION SOUTH INTO MABALANE STREET TURN
  LEFT INTO OLD POTCH RD TO CHRISHANI BARANGWANATH TO N12 EAST HIGHWAY TO M1 NORTH HIGHWAY
  PASS SELBY INTO VILLAGE MAIN INTO SAURER. ALTERNATIVELY BOOYSEN OFF RAMP INTO BOOYSEN RD
  AND JOIN SAUER STREET TURN RIGHT INTO PRESIDENT STREET INTO END STREET. DROP OFF AND LOAD.

## RETURN ROUTE

FROM SAUER STREET TURN RIGHT BREE STREET AND PROCEED TO END STREET CROSS SIEMENT RD TO ERROR STREET TURN INTO STIAB STREET TURN RIGHT INTO VAN BEECK STREET PROCEED TO ERROR STREET TURN LEFT TO SIVERWRIGHT AVE INTO MOSELEY STREET TURN RIGHT INTO JEPPE STREET AND TURN SAUER AND TURN LEFT INTO GWIGWI MRWEBI STREET ,TURN LEFT INTO BREE STREET TAXI MALL RETURN BACK:TURN LEFT INTO GWIGWI MRWEBI STREET TURN RIGHT INTO NTEMI PILISO STREET TURN LEFT INTO CARR STREET TURN RIGHT INTO M1 SOUTH AND INTO N12 OFF RAMP INTO OLD POTCH RD STRAIGHT MERAFI STATION TAXI RANK.

7.1.1.1 JOHANNESBURG VON BRANDIS TEMPORARY ALLOCATED TAXI RANK (Origin), Emdeni (Doornkop / Soweto) (Destination) - GPCOJ(STS)7403(1001LH12057U00119504)FROM JOHANNESBURG VON BRANDIS TEMPORARY ALLOCATED TAXI RANK, LOAD, TURN RIGHT INTO ANDERSON STREET TURN LEFT INTO ELOFF STREET PROCEED TO ELOFF EXT TURN RIGHT INTO STOTT STREET TURN RIGHT INTO M1 WEST ON RAMP TO M2 SOUTH TO N12 HIGHWAY OFF RAMP INTO OLD POTCH TURN RIGHT AND PROCEED TO NALEDI BUS TERMINUS. DROP OFF AND LOAD.

RETURN USING SAME ROUTE

7.1.1.1 JOHANNESBURG (JEPPE & POLLY TAXI RANK) (Origin), Emdeni (Doornkop / Soweto) (Destination) GPCOJ(STS)7402(1001ZL12057U00119503)FROM POLLY STREET TURN LEFT INTO ANDERSON STREET TURN
LEFT INTO VON WEILLIGH STREET RIGHT INTO TURN WEMMER JUBILES RD TO ELOF EXT TURN RIGHT INTO
STOTT STREET TO M2 SOUTH TO N12 HIGHWAY OFF RAMP INTO OLD POTCH RD AND PROCEED TO EMDENI
BUS TERMINUS

### RETURN USING SAME ROUTE

7.1.1.1 Emdeni (Doornkop / Soweto) (Origin), JOHANNESBURG METRO MALL TAXI RANK (Destination) GPCOJ(STS)7401(12057U1001RW00119494)FROM EMDENI BUS TERMINUS INTO LEGWALE STREET PASS
NALEDI DRIE HOEK PASS NALEDI SAPS ZENEX GARAGE TO TLADI LOCATION PASS TLADI CLINIC TO
MOLETSANE PASS ENTOKOZWENI TO JABULANI FLATS TURN RIGHT INTO KOMA ROAD PASS BP GARAGE
AND RAILWAY BRIDGE PASS MOLAPO AND MAPETLA LOCATION PASS ROCKVILLE AND CALTEX GARAGE
PASS MOROKA SAPS TURN LEFT INTO POTCH ROAD PROCEED STRAIGHT TO CHIRIS HANI BARAGWANATH
HOSPITAL TO N12 EAST HIGHWAY TO M1 NORTH HIGHWAY PASS SELBY INTO VILLAGE MAIN INTO SAURER
STREET. ALTERNATIVELY BOOYSEN OFF RAMP INTO BOOYSEN ROAD AND JOIN SAURER STREET.TURN
RIGHT INTO PRESIDENT STREET TO END STREET.

## **RETURN ROUTE**

FROM SAUER STREET TURN RIGHT INTO BREE STREET AND PROCEED TO END STREET TURN RIGHT TO ROKECY STREET CROSS SIEMENT ROAD TO ERROR STREET TURN RIGHT TO STAIB STREET TURN RIGHT INTO VAN BEEK STREET PROCEED TO ERROR STREET TURN LEFT TO SIVERWRIGHT AVE INTO MOSELEY STREET TURN RIGHT INTO JEEPE STREET PROCEED TO SAURER STREET TURN LEFT INTO BREE STREET TAXI MALL. RETURN JOURNEY TURN LEFT INTO GWIGWI MRWEBI STREET TURN RIGHT INTO NTEMI PILISO STREET TURN LEFT INTO CARR STREET TURN RIGHT INTO M1 SOUTH ON RAMP STRAIGHT TO M2 SOUTH AND BACK TO NALEDI BUS TURMINUS.

7.1.1.1 JOHANNESBURG (JEPPE & POLLY TAXI RANK) (Origin), Merafe Station (Next to Mapetla Bottle Store) (Destination) - GPCOJ(STS)7405(1001ZL10004D00119508)FROM JOHANNESBURG POLLY STREET TAXI RANK, LOAD TURN LEFT INTO ANDERSON STREET TURN LEFT INTO VON WELIGH STREETTURN RIGHT INTO WEMMER JUBILEE STREET TO ELLOFF STREET EXT TURN RIGHT INTO STOTT STREET TO M1 WEST ON RAMP TO M2 SOUTH TO N12 HIGHWAY OFF RAMP INTO OLD POTCH TURN RIGHT AND PROCEED TO MERAFI STATION TAXI RANK. DROP OFF AND LOAD

#### RETURN USING SAME ROUTE

- 7.1.1.1 LENASIA TAXI RANK (Origin), Protea (Doornkop / Soweto) (Destination) GPCOJ(STS)7454(10021P12057X00122258)FROM LENASIA TAXI RANK TURN LEFT INTO STATION PLAZA
  STREET TURN LEFT INTO GERMSBOK TURN RIGHT INTO NIRVANA DR PROCEED STRAIGHT TURN LEFT INTO
  LENASIA LINK N12 WEST INTO TURN RIGHT INTO R558 KRUGERSDORP TURN LEFT INTO R558 RANDFONTEIN
  PROCEED STRAIGHT PASS PROTEA GLEN EXT GLEN 12 &13 TURN RIGHT INTO MAIN ENTRANCE.
- 7.1.1.1 Mofolo-Central (Diepkloof / Meadowlands) (Origin), ORANGE FARM TAXI RANK (Destination) GPCOJ(STS)74442(12058O1001YY00122135)FROM CROSS RD INTO RODEPOORT RD TURN RIGHT INTO OLD
  POTCH PROCEED TO MOROKA SAPS PASS BP MANGALANI GARAGE TO PROTEA GARDENS MALL TURN LEFT
  INTO LENASIA LINK TURN LEFT INTO NIVANA RD PROCEED TO FRUIT EN VAGE TURN RIGHT INTO KLIPSPRUIT
  VALLEY PASS LENMED CLINIC TO LENASIA SOUTH TURN ITO R553 GOLDEN HIGHWAY TURN RIGHT AND
  PROCEED STRAIGHT TO ORANGE FARM TAXI RANK, RETURN BACK
- 7.1.1.1 LENASIA TAXI RANK (Origin), LERATONG TAXI RANK (Destination) GPCOJ(STS)7441(10021P1001ZN00122134)FROM LENASIA TAXI RANK INTO STATION PLAZA STREET TURN
  LEFT INTO GEMSOBOK STREET TURN RIGHT INTO NIVANA RD PROCEED TO BP GARAGE AND TURN LEFT
  INTO LENASIA LINK TURN LEFT AND N12 HIGHWAY TURN RIGHT AT WATER WORK AND JOIN IMPALA RD R558
  PASS PROTEA GLEN EXT 11 PASS GREEN VILLAGE PROCEED AND CROSSMAIN REEF RD TURN LEFT INTO
  LERATONG TAXI RANK RETURN JOURNEY SAME ROUTE.
- 7.1.1.1 BARAGWANATH HOSPITAL MAIN TAXI RANK (Origin), Klipspruit Ext 2 (Francis & Adams Ave) (Destination) GPCOJ(STS)7440(1001S310005000122133)FROM BREE STREET MALL TURN LEFT INTO GWIGWI MRWEBI STREET TURN RIGHT NTEMI PILISO STREET TURN LEFT INTO CARR STREET PROCEED TO M1 WEST ON RAMP TURN INTO M2 SOUTH PROCEED TO N12 HIGHWAY OFF RAMP AT OLD POTCH RD ANG TURN RIGHT AND PROCEED TO BARA TAXI RANK PAS ORLAND GARAGE TO KLIPSPRUIT TURN RIGHT INTO MOKOENA STRJOIN MOROKA NANCEFIELD RD PASS NANCEFIELD HOSTEL TURN LEFT INTO KLIPSPRUIT VALLEY RD AND TURN LEFT INTO KLIPSPRUIT EXT 2 (FRED CLARK).
- 7.1.1.1 BARAGWANATH HOSPITAL MAIN TAXI RANK (Origin), Protea Glen (Doornkop / Soweto) (Destination) GPCOJ(STS)7439(1001S312057R00122129)FROM BARA TURN RIGHT INTO OLD POTCH RD PROCEED TO
  CHIAWELO AND PROTEA NORTH PASS PROTEA GLEN INTO IMPALA RD TURN RIGHT INTO R 559 PASS WATER
  WORKS INTO GLEN RIGDE AND EXT 9.RETURN BACK
- 7.1.1.2 Protea Glen (Doornkop / Soweto) (Origin), ORANGE FARM TAXI RANK (Destination) GPCOJ(STS)7450(12057R1001YY00122229)FROM THUBELISHA TO MINI CLINIC INTO R558 KRUGERSDORP
  TURN LEFT PROCEED STRAIGHT INTO N12 EAST OFF RAMP ON KLIPSPRUIT VALLEY CROSS NIRVANA DR
  EAST R554 PASS LENMED CLINIC INTO GRASMERE INTERSECTION FINE TOWN TURN LEFT AND TURN RIGHT
  INTO GOLDEN HIGHWAY R553 PASS MAGSON MANOR PASS MNTANI MINI MARKET TURN LEFT INTO ORANGE
  FARM EXT2 PASS SKHUMBUZO HIGH SCHOOL AND TURN LEFT INTO THE TAXI RANK.
- 7.1.1.2 HIGHGATE SHOPPING CENTRE TAXI RANK (Origin), KLIPTOWN TAXI RANK (Destination) GPCOJ(STS)7437(1001XC10020S00122085)FROM HIGHGATE TURN RIGHT INTO COMMANDORD CROSS MAIN
  REEF RD INTO NEW CANANDA RD TURN RIGHT INTO SOWETO HIGHWAY TURN LEFT INTO KLIPSPRUIT
  VALLEY RD PROCEED AND TURN LEFT INTO MOROKA NANCEFIELD TURN LEFT INTO OLD POTCH RD TURN
  RIGHT INTOMOROLA STREET PROCEED TO MODJADJI STREET, TURN LEFT INTO KLIPSPRUIT VALLEY RD
  TURN AT SISULU SQUARE TURN LEFT INTO KLIPTOWN TAXI RANK.
- 7.1.1.2 HIGHGATE SHOPPING CENTRE TAXI RANK (Origin), Merafe Station (Next to Mapetla Bottle Store) (Destination) GPCOJ(STS)7436(1001XC10004D00122084)FROM HIGHGATE TURN RIGHT INTO COMMANDO DR CROSS MAIN REEF RD INTO NEW CANANDA RD PROCEED TO SOWETO HIGHWAY AND TURN RIGHT TURN LEFT INTO KLIPSPRUIT VALLEY RD PROCEED AND TURN RIGHT INTO OLD POTCH RD PASS MOROKA SAPS TURN RIGHT INTO MABALANE STREET AND PROCEED TO MERAFE STATION TAXI RANK.
- 7.1.1.2 HIGHGATE SHOPPING CENTRE TAXI RANK (Origin), Emdeni (Doornkop / Soweto) (Destination) GPCOJ(STS)7435(1001XC12057U00122083)FROM HIGHGATE TURN RIGHT INTO COMANDO RD CROSS MAIN
  REEF RD INTO NEW CANANDA RD TURN RIGHT INTO SOWETO HIGHWAY TURN LEFT INTO KLIPVALLEY RD
  PASS NANCEFIELD HOSTEL TURN RIGHT INTO OLD POTCH RD TURN RIGHT RODEPOORT RD TURN LEFT
  INTOPHELA STREET JOIN THE BARA –NALEDI –EMDENI TERMINUS ROUTE. ALTERNATIVE ROUTE TURN RIGHT

AT NANCEFIELD HOSTEL INTO MOROKA NANCEFIELD RD JOIN THE MAIN ROUTE IN PHELA STREET AND PROCEED TO EMDENI TERMINUS.

- 7.1.1.2 Mofolo-Central (Diepkloof / Meadowlands) (Origin), Merafe Station (Next to Mapetla Bottle Store) (Destination) GPCOJ(STS)7434(12058O10004D00122082)FROM CROSS RD TURN RIGHT INTO RODEPOORT RD TURN RIGHT INTO OLD POTCH RD PROCEED TO ZENEX GARAGE AND TURN RIGHT INTO MABALANE STREET AND CONTINUE TO MERAFE STATION TAXI RANK.
- 7.1.1.2 KLIPTOWN TAXI RANK (Origin), Emdeni (Doornkop / Soweto) (Destination) GPCOJ(STS)7433(10020S12057U00122081)FROM KLIPTOWN TAXI RANK TURN RIGHT TO KLIPVALLEY RD TURN
  RIGHT INTO MODJADJI STREET PROCEED TO PIMVILLE CLINIK AND TURN LEFT CONTINUE TO KENNY"S
  BRICKS (BLUE FLAME) TURN LEFT INTO OLD POTCH RD PROCEED TO ROODEPORT RD AND TURN RIGHT
  PROCEED TO CROSS RD AND TURN LEFT INTO PHELA STREET JOIN BARAGWANATH TO EMDENI
  TERMINUS.ALTINATIVE ROUTE FROM KLIPTOWN TAXI RANK TURN RIGHT INTO KLIPVALLEY RD PROCEED
  STRAIGHT TO OLD POTCH RD AND TURN LEFT JOIN THE MAIN ROUTE.
- 7.1.1.2 LENASIA TAXI RANK (Origin), Mofolo-Central (Diepkloof / Meadowlands) (Destination) GPCOJ(STS)7432(10021P12058O00122078)STATION PLAA TURN LEFT GERMSBOK TURN RIGHT INTO NIRVANA
  TURN LEFT INTO LENASIA LINK CROSS N12 INTO OLD POTCH RD TURN RIGHT POTCH RD PROCEED
  STRAIGHT INTO ROODEPOORT RD TURN LEFT AND PROCEED STRAIGHT TO PHERA ROADD AT CROSS ROAD
  C.W.J.
- 7.1.1.2 Baragwanath Hospital Main Taxi Rank (old Potchefstroom Road) (Origin), Green Village (Shenza St) (Destination) GPCOJ(STS)7431(10008210003Z00122075)FROM BARA TURN RIGHT INTO OLD POTCH STRAIGHT TO CHIAWELO AND TURN INTO TSIAND STREET TO TSITHUTHUNE STREET INTO KUNENE STREET AND TURN RIGHT NDABA DRIVE TURN RIGHT INTO MDLALOSE DR TURN LEFT INTO RADEBE DR PROCEED STRAIGHT INTO LETSATSI STREET PROCEED STRAIGHT INTO PROTEA STRAIGHT TO NALEDI EXT 2 CROSS THE BRIGE INTO PROTEA GLEN AND TURN RIGHT AT TOKOLOGO DAY CARE CENTER.
- 7.1.1.2 Klipspruit Ext 2 (Francis & Adams Ave) (Origin), JOHANNESBURG METRO MALL TAXI RANK (Destination) GPCOJ(STS)7449(1000501001RW00122228)FROM KLIPSRUIT TURN RIGHT INTO KLIP VALLELY RD TURN LEFT INTO MOROKA NANCEFIELD RD CROO THE RAILWAY LINE INTO PIMVOLLE TURN LEFT INTO MBABISA DR PROCEED STRAIGHT INTO OLD POTCH RD TURN LEFT INTO POTCH RD PASS BARAGWANATH HOSPITAL INTO N12 EAST PASS BOOYSEN OFF RAMP PROCEED STRAIGHT INTO SELBY OFF RAMP INTO VILLAGE MAIN STREET TURN LEFT INTO SAURE STREET AND TURN RIGHT PRESIDENT STREET UP TO END STREET AND TURN LEFT INTO JEPPE STREET PROCEED STRAIGHT INTO SAUER STREET TURN RIGHT INTO SAUER TURN LEFT INTO GWIGWI MRWEBI STREET INTO METRO MALL TAXI RANK AND RETURN BACK TO (FRED CLARK) KLIPSRUIT EXT 2.
- 7.1.1.2 VON BRANDIS STREET TEMPORARY ALLOCATED TAXI RANK (JOHANNESBURG) (Origin), CHIAWELO FANANANI (ESO RANK) (Destination) GPCOJ(STS)7457(1001FU10022I00122262)FROM VON BRANDIS STREET TURN RIGHT ITO ANDRERSON STREET TURN LEFT INTO ELOFF STREET PROCEEDSTRAIGHT TO ELOFF EXT TURN RIGHT INTO STOTT STREET TURN RIGHT INTO M1 WEST ON RAMP TO M2 SOUTH TO N12 HIGHWAY OFF RAMP INTO OLD POTCH PROCEED STRAIGHT TURN RIGHT INTO KLIPSPRUIT VALLEY TURN LEFT INTO MOROLA STREET JOIN MNTAMBO STREET PROCEED TO MHLABA TURN LEFT INTO MBOLEKWA TURN LEFT INTO VIKE STREET TURN RIGHT INTO WISANI JOIN KALINDE STREET TURN LEFT INTO MRETURN BACK TO JOHANNESBURG CBD.
- 7.1.1.3 LENASIA TAXI RANK (Origin), CARLETONVILLE MAIN TAXI RANK (Destination) GPCOJ(STS)7453(10021P60000M10122261)FROM LENASIA TAXI RANK TURN RIGHT INTO STATION PLAZA
  STREET TURN LEFT INTO GERMBOK STREET TURN RIGHT INTO NIRVANA DR PROCEED STRAIGHT TURN
  LEFT LENASIA LINK INTO N12WEST PASS ZUURBEKOM PASS LEBANON TURN RIGHT TURN RIGHT INTO
  CARLTONVILLE TURN RIGHT INTO WEST DREIFONTEIN MINES CROSS RAILWAY LINE CROSS MAIN STREET
  TURN LEFT INTO TAXI RANK.
- 7.1.1.3 POLLY (Johannesburg CBD) (Origin), Chiawelo (Doornkop / Soweto) (Destination) GPCOJ(STS)7456(135KE512058700122260)FROM POLLY STREET TAXI RANK -FARADAY TURN LEFT INTO
  ANDERSON STREET TURN LEFT INTO VON WELLIGHT STREET TURN RIGHT INTO WEMMER JUBILEE RD TO
  ELOFF STREET TURN RIGHT INTO STOTT STREET TO M2 WEST HIGHWAY OFF RAMP INTO OLD POTCH RD
  PROCEED STRAIGHT TURN RIGHT INTO KLIPSPRUIT VALLY TURN LEFT INTO MOROLA STREET JOIN
  MNTAMBO STREET PROCEED TO MHLABA TURN LEFT INTO MBOLEKWA TURN LEFT INTO NEMATSWERANE
  INTO TSHARITSE STREET TURN LEFT INTO MAVISAUKELA STREET INTO VIKE STREET TURN RIGHT INTO
  WISANI JOIN KALINDE STREET INTO OLD POTCH RD RETURN BACK TO J.H.B. C.BA.D AREA

- 7.1.1.3 BARAGWANATH HOSPITAL MAIN TAXI RANK (Origin), Emdeni (Doornkop / Soweto) (Destination) GPCOJ(STS)7426(1001S312057U00121970)BARA TAXI RANK TURN RIGHT INTO OLD POTCH PROCEED AND
  TURN RIGHT INTO ROODEPOORT RD AND TURN LEFT INTO PHERA STREET JOIN SIBIS STREET .MALIZA DR
  TURN LEFT INTO MOFOKENG STREET TURN RIGHT MPHAHLELE STREET TURN LEFT INTO MAISANE STREET
  TURN RIGHT INTO KOMA RD TURN LEFT INTO LEGWALE STREET PROCEED STRAIGHT INTO EMDENI BUS
  TERMINUS .ALTERNATIVELY FROM OLD POTCH TURN INTO SAFA SIMBA STADIUM PROCEED MOROKA
  NANCEFIELD RD JOIN PHERA STREET AT CROSS RD TO EMDENI TERMINUS.
- 7.1.1.3 Chiawelo (Doornkop / Soweto) (Origin), BARAGWANATH HOSPITAL MAIN TAXI RANK (Destination) GPCOJ(STS)7425(1205871001S300121968)FROM ALKHINE STREET TO CHIAWELO EXT 4/5 VIA CHIAWELO POST
  OFFICE INTO MBOLEKWA STREET TURN RIGHT INTO MASHONGOLORO STREET TO KLIPTOWN STATION
  WEST VIA PIMVILLE CIRCLE TO MODJADJI STREET PIMVILLE AND JOIN MOROLA STREET TO OLD POTCH RD
  INTO BARA TAXI RANK.
- 7.1.1.3 KLIPTOWN TAXI RANK (Origin), JOHANNESBURG METRO MALL TAXI RANK (Destination) GPCOJ(STS)7424(10020S1001RW00121958)FROM KLIPTOWN TAXI MALL INTO KLIPVALLEY RD TO TRAFFIC
  CIRCLE INTO MODJADJI RD AND JOIN MOOKA RD TO OLD POCTH .ALTERNATIVELY TURN RIGHT INTO
  MAROBADIPELE STREET PASS DR KHOZA PASS ST PETERS CHURCH INTO MODJADJI STREET TO OLD
  POTCH RD TO CHIRS HANI BARAGWANATH TO N12 HIGHWAY JOIN NALEDI, MERAFE, PROTEA NORTH AND
  SOUTH AND PROTEA GLEN ALL EXT TO VON BRANDIS POLLY STREET AND BREE STREET TAXI MALL AND
  RETURN BACK JOURNEY.
- 7.1.1.3 FANANI temporary allocated Taxi Rank @ c/o/ Potchefstroom Main Rd. and Sibasa Street in Chiawelo) (O, UNCLE TOMS HALL TAXI RANK (Destination) GPCOJ(STS)7423(1001YA10022M00121956)FROM FANANANI GREEN CHURCH TAXI RANK TURN LEFT INTO POTCH RD TURN LEFT INTO NTULI STREET TURN RIGHT INTO VUNDLA DR TURN RIGHT INTO PHERA STREET PROCEED TO CROSS RD TURN LEFT INTO ROODPOORT RD TURN LEFT INTO MACHABA STREET TURN RIGHT INTO MAHALEFELA RD PROCEED TO PELA STREET PASS HECTOR PERTERSON MUSEUM PARK TO HOME AFFAIRS DEPARTMENT.
- 7.1.1.3 LENASIA TAXI RANK (Origin), Protea Glen (Doornkop / Soweto) (Destination) GPCOJ(STS)7448(10021P12057R00122226)FROM STATION PLAZA STREET TURN LEFT INTO GERMSBOK
  STREET TURN RIGHT INTO NIRVANA DR TURN LEFT INTO LENASIA LINK AND TURN LEFT INTO N12 WEST
  PROCEED STRAIGHT AND TURN RIGHT INTO R558 KRUGERSDORP RD TURN RIGHT INTO UBAMBO GLEN EXT
  1-8TURN LEFT INTO WILD CHESTNUT STREET INTO PROTEA BLVD STREET CROSS R558 INTO PROTEA GLEN
  EXT 11, 12, 13 AND 16.RETURN BACK.
- 7.1.1.3 BARAGWANATH HOSPITAL MAIN TAXI RANK (Origin), LERATONG TAXI RANK (Destination) GPCOJ(STS)7447(1001S31001ZN00122150)FROM BARA TURN RIGHT INTO OLD POTCH RD PROCEED
  STRAIGHT TO INTO PROTEA GARDENS AND TURN RIGHT INTO ALKHINE STREET PROCEED STRAIGHT INTO
  MDLALOSE STREET AND TURN LEFT INTO PROTEA GLEN EXT 2 ON PROTEA BLVD STREET INTO R558
  KRUGERSDORP PROCEED STRAIGHT CROSS MAIN REEF RD INTO LERATONG HOSPITAL TAXI RANK AND
  RETURN BACK
- 7.1.1.3 KLIPTOWN TAXI RANK (Origin), Nancefield (Ennerdale / Orange Farm) (Destination) GPCOJ(STS)7446(10020S12058C00122146)FROM KLIPTOWN TURN RIGHT INTO KLIPTOWN RD AND TURN
  RIGHT INTO MDJADJI STREET PROCEED STRAIGHT INTO SOWETO COLLEGE CROSS OLD POTCH RD INTO
  MBAMRISA RD INTO LOEMBE STREET TURN RIGHT INTO TSOLO STREET PROCEED STRAIGHT AND CROSS
  RIVER INTO RAILWAY CROSS AND RETURN BACK TO KLIPTOWN
- 7.1.1.3 KLIPTOWN TAXI RANK (Origin), Protea Glen (Doornkop / Soweto) (Destination) GPCOJ(STS)7445(10020S12057R00122143)TURN RIGHT AT KLIPTOWN AND TURN LEFT TO MDJADJI STREET TO
  MNITAMBO STREET TURN LEFT INTO MBOLEKWA STREET TURN LEFT INTO MAVISAUKELA INTO VIKE STREET
  TURN LEFT INTO MHLABA STREET TURN RIGHT INTO WISANI PROCEED TO KALINDE CROSS POTCH RD INTO
  ALKHINE PROCEED STRAIGHT PASSSAPS PROTEA MDLALOSE STREET TURN RIGHT AND TURN LEFT RADEBE
  STREET PROCEED INTO LETSATSI STREET STRAIGHT INTO NALEDI EXT PASS NALEDI STATION SOUTH
  CROSS THE BRIDGE INTO PROTEA GLEN EXT 1 TURN RIGHT INTO TOKTLOGO DAY CARE PASS THUBELISHA
  INTO MINI CLINIC AT GREEN VILLEGE AND RETURN BACK THE SAME ROUTE TO KLIPTOWN.
- 7.1.1.4 Naledi Station (Nkadimeng st) (Origin), Protea Glen (Doornkop / Soweto) (Destination) GPCOJ(STS)7444(10004612057R00122137)FROM NALEDI STATION TURN RIGHT INTO LETSATSI STREET TURN
  LEFT TO PROTE GLEN AT TOKOLOGO TURN RIGHT TO GREEN VILLAGE .ALTERNATIVELY TURN LEFT TO

PROTEA GLEN EXT 1-2, 3, 4

- 7.1.1.4 LENASIA TAXI RANK (Origin), FOCHVILLE MAIN TAXI RANK (Destination) GPCOJ(STS)7452(10021P1001FX10122256)FROM LENZ TO STATION PLAZA STREET INTO GERMSBOK STREET
  TURN RIGHT TO NIRVANA DRIVE TO LENASIA LINK TURN LEFT INTO N12 WEST PROCEED STRAIGHT INTO
  FOCHVILLE CROSS TURN LEFT PROCEED TO PRESIDENT STREET INTO CIRCLE OPPOSITE ZENEX GARAGE
  AND SHELL GARAGE INTO KOKOSI TAXI RANK AND RETURN BACK TO LENASIA STATION
- 7.1.1.4 BARAGWANATH HOSPITAL MAIN TAXI RANK (Origin), Chiawelo (Doornkop / Soweto) (Destination) GPCOJ(STS)7430(1001S312058700121994)FROM BARA TURN RIGHT INTO OLD POTCH RD PROCEED STRAIGHT TO CHIAWELO TURN RIGHT INTO TSIANDA STREET TSITHUTHUNI STREET INTO KUNENE TO TURN RIGHT INTO NDABA DR TURN INTO MDLALOSE DR TURN LEFT INTO RADEBE DR PROCEED STRAIGHT INTO LETSATSI STREET PROCEED STRAIGHT TO NALEDI EXT 2.
- 7.1.1.4 BARAGWANATH HOSPITAL MAIN TAXI RANK (Origin), Zuurbekom (Westonaria) (Destination) GPCOJ(STS)7415(1001S310001410121843)TURN RIGHT INTO POTCH RD AND PROCEED STRAIGHT INTO
  LENASIA LINK TURN LEFT INTO N12 WEST TURN RIGHT ON N12 WEST PROCEED STRAIGHT TURN RIGHT
  INTO CALTEX GARAGE AT ZUURBERKOM AT 2ND AVE TO MODISE CHURCH, FROM MODISE CHURCH CROSS
  N12 INTO 5TH STREET TO SHEMBHE CHURCH.
- 7.1.1.4 LENASIA MAIN TAXI RANK (Origin), Protea Glen (Doornkop / Soweto) (Destination) GPCOJ(STS)7422(1001SA12057R00121853)FROM STATION PLAZA STREET TURN LEFT INTO GERMSBOK
  STREET TURN RIGHT INTO NIRVANA DR AND TURN LEFT INTO LANASIA LINK TURN LEFT INTO N12 WEST
  ON RAMP PROCEED STRAIGHT TURN RIGHT INTO R558 PROCEED STRAIGHT AND TURN RIGHT INTO EXT 8
  PROTEA GLEN THROUGH ALL EXT 7,6,5,4,3,2 AND 1.CROSS IMPALA RD R558 TO EXT 11,12,13,14,16, PROTEA
  GLEN. RETURN BACK.
- 7.1.1.4 BARAGWANATH HOSPITAL MAIN TAXI RANK (Origin), FOCHVILLE MAIN TAXI RANK (Destination) GPCOJ(STS)7451(1001S36001HD10122237)FROM BARA TURN RIGHT INTO OLD POTCH ROAD PROCEED
  STRAIGHT INTO LENASIA LINK TURN LEFT INTO N12 WEST PASS ZUURBEKOM PASS LEBANON MINES TURN
  LEFT INTO CROSS ROAD FOCHVILLE AND CARLTONVILLE ROAD TURN RIGHT TO PRESIDENT STREET INTO
  CIRCLE OPPOSITE ZENNEX GARAGE AND SHELL GARAGE INTO KOKOSI TAXI RANK. RETURN BACK
- 7.1.1.4 Bree A (Bree Street) (Origin), Chiawelo (Doornkop / Soweto) (Destination) GPCOJ(STS)7455(1000F112058700122259)FROM BREE STREET TAXI RANK TURN LEFT INTO GWIGWI MRWEBI
  STREET TURN RIGHT INTO NTEMI PILISO STREET TURN LEFT INTO CARR STREET TURN RIGHT INTO MIRRAM
  MAKEBA STREET JOIN M2 SOUTH FREEWAY JOIN N12 WEST OFF RAMP INTO DOORNKOP MILITARY CAMP
  TURN RIGHT INTO OLD POTCH RD PROCEED STRAIGHT TURN LEFT INTO KLIPSPRUIT VALLEY TURN RIGHT
  INTO MOROLA STREET JOIN MNTAMBO STREET TURN LEFT PROCEED TO MHLABA TURN LEFT INTO
  MBOLEKWE TURN LEFT INTO NEMATSWERANE INTO TSHARITSE STREET LEFT MAVISAUKELA STREET INTO
  VIKE STREET TURN RIGHT WISANI JOIN KALINDE STREET INTO OLD POTCH RD RETURN BACK TO
  JOHANNESBURG C.B.D AREA.
- 7.1.1.4 KLIPTOWN TAXI RANK (Origin), LENASIA TAXI RANK (Destination) GPCOJ(STS)7411(10020S10021P00119525)FROM KLIPTOWN TAXI RANK TURN RIGHT INTO KLIPVALLEY RD
  TURN LEFT AND CROSS RAILWAY BRIDGE CROSS KLIPRIVER TURN LEFT INTO MNTAMBO STREET .PROCEED
  TO MHLABA TURN LEFT INTO MBOLEKWA TURN LEFT INTO NEMATSWERAME INTO TSHARITSE STREET, TURN
  LEFT MAVISAUKELA STREET INTO VIKE STREET TURN RIGHT MHLABA TURN LEFT INTO WISANI STREET
  PROCEED TO KALINDE STREET AND TURN LEFT INTO OLD POTCH RD PROCEED AND TURN LEFT INTO
  LENASIA LINK TURN RIGHT INTO NIVARNA DR TURN LEFT INTO GEMSBOK STREET TURN RIGHT STATION
  PLAZA INTO THE TAXI RANK. ALTERNATIVELY FROM NIVARNA INTERSESSION INTO FLAMINGO RD TURN
  RIGHT INTO ROSE AVE CROSS GEMSBOK TURN RIGHT INTO STATION PLAZA STREET INTO LENASIA TAXI
  RANK. DROP OFF AND LOAD
- 7.1.1.4 KLIPTOWN TAXI RANK (Origin), Zola Office (Bendile) (Destination) GPCOJ(STS)7410(10020S10004P00119523)FROM KLIPTOWN TAXI RANK TURN RIGHT INTO KLIPVALLEY RD
  TURN LEFT AND CROSS RAILWAY LINE THEN CROSS KLIPRIVER INTO MTAMBO STREET TURN RIGHT
  NGOASE STREET TURN RIGHT INTO MBOLEKWA STREET TO POTCH RD TURN RIGHT INTO MABALANE
  STREET PROCEED UP TO MERAFE STATION. PROCEED INTO KHAMA STREET TURN LEFT INTO KOMA STREET
  PROCEED AND TURN LEFT INTO BOLANI RD TURN RIGHT INTO NTSUNYAMA STREET INTO JABAVU RD UP TO
  MAHOLWANE RD AT ZOLA OFFICE TAXI RANK. DROP OFF AND LOAD.
- 7.1.1.4 KLIPTOWN TAXI RANK (Origin), Merafe Station (Next to Mapetla Bottle Store) (Destination) GPCOJ(STS)7409(10020S10004D00119522)FROM KLIPTOWN TAXI RANK TURN RIGHT INTO KLIPVALLEY RD
  TURN LEFT AND CROSS RAILWAY LINE THEN CROSS KLIPRIVER INTO MTAMBO STREET TURN RIGHT

NGOASE STREET TURN RIGHT INTO MBOLEKWA STREET TO POTCH RD TURN RIGHT INTO MABALANE STREET PROCEED UP TO MERAFE STATION. DROP OFF AND LOAD.

7.1.1.5 BARAGWANATH HOSPITAL MAIN TAXI RANK (Origin), Protea Glen (Doornkop / Soweto) (Destination) GPCOJ(STS)7408(1001S312057R00119521)Start LENASIA DRIVE (c/o LENASIA St and GEMSBOK St), Turn Left
R558 ROAD, Continue ADCOCK (R558) STREET, Continue ADCOCK STREET, End (c/o ADCOCK St and R41 MAIN
Rd)

### **RETURN ROUTE**

Start ADCOCK STREET (c/o ADCOCK St and R41 MAIN Rd), Continue ADCOCK (R558) STREET, Continue R558 ROAD, Turn Right LENASIA DRIVE, End (c/o LENASIA St and GEMSBOK St)

7.1.1.5 Naledi Ext 2 (Naledi Ext 2) (Origin), JOHANNESBURG METRO MALL TAXI RANK (Destination) - GPCOJ(STS)7407(10003V1001RW00119520)FROM NALEDI EXT 2 INTO LETSATSI STREET RADEBE DR TURN RIGHT INTO MDLALOSE STREET TURN LEFT INTO NDABA STREET TURN LEFT INTO KUNENE STREET PROCEED TO TSHITHUTHUNE AVE JOIN TSHIANDA STREET TURN LEFT INTO OLD POTCH RD PROCEED TO CHRIS HANI BARA HOSPITAL INTO N12 HIGHWAY TO M1 NORTH HIGHWAY PASS SELBY INTO VILLAGE MAIN TO SAUER STREET .ALTERNATIVELY OFF RAMP INTO BOOYSEN RD AND JOIN SAUER STREET TURN RIGHT INTO PRESIDENT STREET TO END STREET.

#### RETURN ROUTE

FROM SAUER STREET TURN RIGHT INTO BREE STREET TO END STREET TURN RIGHT INTO ROCKEY STREET CROSS SEIMENT ROAD TO ERROR STREET TURN RIGHT INTO STAIB STREET TURN RIGHT INTO VAN BEECK STREET PROCEED TO ERROR STREET TURN LEFT INTO RIVERWRIGHT AVE INTO MOSELEY STREET TURN RIGHT INTO JEPPE STREET PROCEED TO SAURER STREET AND TURN RIGHT THEN TURN LEFT INTO GWIGWI MRWEBI STREET, TURN LEFT INTO GWIGWI MRWEBI STREET TURN RIGHT INTO NTEMI PILISO STREET TURN LEFT INTO CARR STREET TURN RIGHT INTO M1 SOUTH ON RAMP STRAIGHT TO M2 SOUTH JOIN N12 WEST OFF RAMP TO OLD POTCH RD TURN RIGHT AND PROCEED TO NALEDI EXT 2 TAXI RANK.

- 7.1.1.5 JOHANNESBURG VON BRANDIS TEMPORARY ALLOCATED TAXI RANK (Origin), Merafe Station (Next to Mapetla Bottle Store) (Destination) GPCOJ(STS)7406(1001LH10004D00119519)TURN RIGHT INTO ANDERSON STREET.TURN LEFT INTO ELLOF STREET PROCEED TO ELOFF EXT TURN RIGHT INTO STOTT STREET TURN RIGHT INTO M1 WEST ON RAMP TO M2 SOUTH TO N12 HIGHWAY OFF RAMP INTO OLD POTCH RD TURN RIGHT AND PROCEED TO MERAFI STATION TAXI RANK.
- 7.1.1.5 Protea (Doornkop / Soweto) (Origin), Protea (Doornkop / Soweto) (Destination) GPCOJ(STS)7443(12057X12057X00122136)FROM THE TAXI RANK INTO OLD POTCH RD TURN LEFT INTO
  ALKHINE STREET INTO NDABA DR TURN RIGHT INTO MDLALOSE STREET TURN LEFT INTO RADEBE DR JOIN
  LETSATSI STREET PROCEED TO NALEDI EXT 2RETURN JOURNEY SAME ROUTE .ALTERNATIVELY ROUTE
  FROM MDLALOSE STREET TURN LEFT AND PROCEED TO CASBAN TURN LEFT INTO PROTEA GLEN EXT 1-8
  OR TURN RIGHT TO WILD CHESTNUT CROSS IMPALA RD TO PRETEA GLEN EXT 11, 12, 13 AND GREEN
  VILLAGE VIA IMPALA RD.RETURN BACK.
- 7.1.1.5 BARAGWANATH HOSPITAL MAIN TAXI RANK (Origin), LENASIA MAIN TAXI RANK (Destination) GPCOJ(STS)7429(1001S31001SA00121973)7429 FROM BARA TURN RIGHT INTO OLD POTCH PRCEED
  STRAIGHT INTO PROTEA GARDENS MALL TURN LEFT INTO LENASIA LINK TURN RIGHT NIVARNA DR PROCEED
  GERMSBOK STREET TURN RIGHT INTO STATION PLAZA STREET .ALTERNATIVELY FROM LENASIA LINK
  PROCEED INTO ROSE AVE TURN RIGHT INTO STATION PLAZA STREET TO THE TAXI RANK.RETURN BACK
- 7.1.1.5 BARAGWANATH HOSPITAL MAIN TAXI RANK (Origin), KLIPTOWN TAXI RANK (Destination) GPCOJ(STS)7428(1001S310020S00121972)TURN RIGHT INTO OLD POTCH RD TURN LEFT INTO MOROLA
  STREET PROCEED INTO MODJADJI STREET INTO KLIPTOWN RD INTO KLIPTOWN TAXI MALL .ALTERNATIVELY
  TURN LEFT INTO MAROSADILEPE STREET PASS ROMA CHURCH PASS DR KHOA AND BACK TO MDJADJI
  STREET TO KLIPTOWN TAXI MALL.
- 7.1.1.5 BARAGWANATH HOSPITAL MAIN TAXI RANK (Origin), Merafe Station (Next to Mapetla Bottle Store) (Destination) GPCOJ(STS)7427(1001S310004D00121971)FROM BARA TURN RIGHT INTO OLD POTCH RD PROCEED STRAIGHT TO ZENEX (ESSO) GARAGE TURN RIGHT INTO MABALANE STREET TO MERAFE STATION.RETURN BACK.
- 7.1.1.5 BARAGWANATH HOSPITAL MAIN TAXI RANK (Origin), RANDFONTEIN MAIN TAXI RANK (Destination) GPCOJ(STS)7417(1001S312057Q00121847)FROM BARA TAXI RANK TURN RIGHT INTO POTCH RD PROCEED
  STRAIGHT INTO LENASIA LINK TURN RIGHT INTO N12 WEST TURN RIGHT INTO R558 AND LEFT ONTO R559
  PROCEED STRAIGHT INTO TOEKOMSRUS AND MOHLAKENG INTO MAIN REEF RD TOWARDS RANDFONTEIN
  TAXI RANK.

4) not available

1) AOGPGP0118031 2) TT NGINA 6709105414080

New OL

3) P.O.BOX 1287, PLOT 70 DRIEFONTEIN ROAD, MELESDRIEFT, 1747 KRUGERSDORP & DISTRICT TAXI UNION

5) 1 x 14 (Seating)

Gazette Number: GPGWR171 (19 Oct 2015)

6)

7.1.) Proposed List of Routes7.1.1.) Minibus taxi-type service

7.1.1.1. KRUGERSDORP STATION MAIN TAXI RANK (Origin), RANDFONTEIN STATION MAIN TAXI RANK (Destination) GPWRDMKRUDITU0803(1000CE1001G110050267)FROM KRUGERSDORP STATION TAXI RANK, TURN RIGHT
INTO GEORGE NORTON STREET, TURN RIGHT INTO KRUGER STREET AND LEFT INTO MONUMENT STREET,
TURN RIGHT INTO R28, DROP OFF AND LOAD AT LINDELANI, PROCEED TO ROAD HOUSE, DROP OFF AND
LOAD PROCEED TO DELMAS MILLING COMPANY, DROP OFF AND LOAD, RIGHT INTO CEMETERY
STREET,TURN LEFT INTO RAILWAY STREET PROCEED TO RANDFONTEIN STATION TAXI RANK AND

BACK THE SAME ROUTE TO KRUGERSDORP STATION TAXI RANK.

- 7.1.1.2. KRUGERSDORP MAIN TAXI RANK (LUIPAARD STREET) (Origin), KROMDRAAI TEMPORARY ALLOCATED TAXI RANK (Destination) GPWRDMKRUDITU0832(1000CF1001GP00050279)FROM KRUGERSDORP MAIN TAXI RANK, LOAD, TURN RIGHT INTO FOUNTAIN STREET, TURN RIGHT INTO FOURTH STREET, TURN LEFT INTO ROBERT BROOM STREET, AND TURN RIGHT INTO R563 TO STERKFONTEIN, DROP OFF AND LOAD, PROCEED AND TURN RIGHT INTO KROMDRAAI ROAD, PROCEED INTO KROMDRAAI TEMPORARY ALLOCATED TAXI RANK. DROP OFF AND LOAD. RETURN BACK USING SAME ROUTE.
- 7.1.1.3. KRUGERSDORP STATION MAIN TAXI RANK (Origin), HEUNINGKLIP TEMPORARY ALLOCATED TAXI RANK (Pineheaven Loading Area) (Destination) GPWRDMKRUDITU0833(1000CE1001GQ00050278)FROM KRUGERSDORP MAIN TAXI RANK, LOAD, TURN LEFT INTO FOUNTAIN STREET PROCEED INTO PRETORIA STREET, TURN LEFT INTO MARKET STREET, PROCEED AND TURN LEFT INTO PAARDEKRAAL ROAD, PROCEED STRAIGHT INTO R28, PROCEED TO PINEHEAVEN, TURN INTO N14, PROCEED TO HEUNINGKLIP, DROP OFF AND LOAD, PROCEED TO KROMDRAAI, MAKE A U-TURN AND RETURN BACK TO PINEHEAVEN TEMPORARY ALLOCATED TAXI RANK.

RETURN BACK USING SAME ROUTE.

7.1.1.4. KAGISO EXT. 12 TEMPORARY ALLOCATED TAXI RANK (Origin), BOLITONIA MILL STREET DROP OFF POINT (Destination) - GPWRDMKRUDITU0811(1001GF1001GJ00050264)FROM KAGISO EXT. 12 TEMPORARY ALLOCATED TAXI RANK, TURN RIGHT INTO GEBA STREET, PROCEED AND PASS MAIN REEF ROAD, LOAD AND OFFLOAD, PROCEED AND TURN LEFT INTO SEBENZISA DRIVE, PROCEED AND TURN RIGHT INTO KAGISO AVENUE, PROCEED TO KAGISO 1, TURN RIGHT INTO DASTILE STREET, PROCEED AND TURN LEFT INTO AINSLIE AVE, PROCEED AND TURN LEFT INTO MACLEAN STREET, PROCEED AND TURN RIGHT INTO TUDOR ROAD, PROCEED AND TURN LEFT INTO STATION ROAD, PROCEED AND TURN LEFT INTO WINSOR ROAD, PROCEED AND TURN RIGHT R28 PAARDEKRAAL ROAD, TURN LEFT LUIPAARD STREET, PROCEED AND TURN LEFT INTO MILL STREET DROP OFF POINT,

RETURN TO PRETORIA STREET MAIN TAXI RANK: USING THE FOLLOWING ROUTE: FROM MILL STREET TURN RIGHT INTO LUIPAARD STREET, PROCEED AND TURN LEFT INTO KRUGER STREET, TURN LEFT INTO PETORIA STREET, RIGHT INTO THE PRETORIA STREET MAIN RANK.

7.1.1.5. KAGISO EXT. 12 TEMPORARY ALLOCATED TAXI RANK (Origin), KRUGERSDORP KEY-WEST SHOPPING CENTER MAIN TAXI RANK (Destination) - GPWRDMKRUDITU0809(1001GF1000CG00050263)FROM KAGISO EXT. 12 TEMPORARY ALLOCATED TAXI RANK, TURN RIGHT INTO GEBA STREET, PROCEED AND PASS MAIN REEF ROAD, LOAD AND OFFLOAD, PROCEED AND TURN LEFT INTO SEBENZISA DRIVE, PROCEED AND TURN RIGHT INTO KAGISO AVENUE, PROCEED TO KAGISO 1, TURN RIGHT INTO DASTILE STREET, PROCEED AND TURN RIGHT INTO AINSLIE AVE, PROCEED AND TURN LEFT INTO MACLEAN STREET, PROCEED AND TURN RIGHT INTO TUDOR ROAD, PROCEED AND TURN LEFT INTO STATION ROAD, PROCEED AND TURN RIGHT INTO WINSOR ROAD, PROCEED AND TURN LEFT INTO MAIN REEF ROAD, PROCEED AND TURN RIGHT INTO BARRAT ROAD, TURN LEFT RESNICK STREET, PROCEED AND TURN LEFT INTO VOORTREKKER ROAD, PASS MONUMENT MALL, PROCEED AND PASS ATHOS CENTER, PROCEED INTO VILJOEN STREET, TURN RIGHT INTO CECIL KNIGHT STREET, PROCEED AND TURN RIGHT INTO RANT-EN-DAL SHOPPING COMPLEX AT CNR ROBERT BROOM DRIVE AND CECIL KNIGHT STREETS, DROP OFF, TURN LEFT AND RETURN TO CECIL KNIGHT STREET, PASS VILJOEN STREET, PROCEED AND TURN LEFT INTO KEY-WEST SHOPPING CENTER TAXI RANK.

PICK UP AND DROP OFF ALONG THE ROUTE.

7.1.1.6. KAGISO EXT. 12 TEMPORARY ALLOCATED TAXI RANK (Origin), KRUGERSDORP MAIN TAXI RANK (Pretoria Street) (Destination) - GPWRDMKRUDITU0802(1001GF1000CD00050262)FROM KAGISO EXT. 12 TEMPORARY ALLOCATED TAXI RANK, TURN RIGHT INTO GEBA STREET, PROCEED AND PASS MAIN REEF ROAD, LOAD AND OFFLOAD, PROCEED AND TURN LEFT INTO SEBENZISA DRIVE, PROCEED AND TURN RIGHT INTO KAGISO AVENUE, PROCEED TO KAGISO 1, TURN RIGHT INTO DASTILE STREET, PROCEED AND TURN LEFT INTO AINSLIE AVE, PROCEED AND TURN LEFT INTO MACLEAN STREET, PROCEE AND TURN RIGHT INTO TUDOR ROAD, PROCEED AND TURN LEFT INTO STATION ROAD, PROCEED AND TURN LEFT INTO WINSOR ROAD, PROCEED AND TURN RIGHT INTO R28 PAARDEKRAAL ROAD, TURN LEFT INTO COMMISSIONER STREET, TURN RIGHT INTO FOUNTAIN STREET, PROCEED AND TURN RIGHT INTO PRETORIA STREET, PROCEED AND ENTER THE KRUGERSDORP PRETORIA STREET MAIN TAXI RANK.

#### ALTENATIVE ROUTE:

FROM CNR SEBENZISA AND KAGISO DRIVE MINI RANK, TURN LEFT INTO SEBENZISA DRIVE, PROCEED AND PASS KAGISO AVENUE, PROCEED AND TURN LEFT INTO MOOROSI STREET, PROCEED AND TURN LEFT INTO THEMBA DRIVE, PROCEED AND TURN LEFT INTO KAGISO AVENUE, PROCEED AND TURN LEFT INTO OTLEGA DRIVE, PROCEED AND TURN RIGHT INTO K13, PROCEED INTO PAARDEKRAAL DRIVE R28, PROCEED AND TURN LEFT INTO LUIPAARD STREET, PROCEED AND TURN RIGHT INTO MARKET STREET, PROCEED AND TURN LEFT INTO COMMISSIONER STREET, PROCEED AND TURN RIGHT INTO FOUNTAIN STREET, PROCEED AND TURN RIGHT INTO PRETORIA STREET, PROCEED AND ENTER THE KRUGERSDORP PRETORIA STREET MAIN TAXI RANK.

- 7.1.1.7. KAGISO EXT. 12 TEMPORARY ALLOCATED TAXI RANK (Origin), MONUMENT ATHOS CENTER TEMPORARY TAXI RANK (Destination) GPWRDMKRUDITU0815(1001GF1001GL00050261)FROM KAGISO EXT. 12 TEMPORARY ALLOCATED TAXI RANK, TURN RIGHT INTO GEBA STREET, PROCEED AND CROSS MAIN REEF ROAD, LOAD AND PROCEED AND TURN LEFT INTO SEBENZISA DRIVE, PROCEED AND TURN RIGHT INTO KAGISO AVENUE, PROCEED TO KAGISO 1, TURN RIGHT INTO DASTILE STREET, PROCEED AND TURN LEFT INTO AINSLIE AVE, PROCEED AND TURN LEFT INTO MACLEAN STREET, PROCEED AND TURN RIGHT INTO TUDOR ROAD, PROCEED AND TURN LEFT INTO STATION ROAD, PROCEED AND TURN RIGHT INTO WINSOR ROAD, PROCEED AND TURN LEFT MAIN REEF ROAD, PROCEED AND TURN RIGHT INTO BARRAT ROAD, TURN LEFT RESNICK STREET, PROCEED AND TURN LEFT INTO VOORTREKKER ROAD, PROCEED AND TURN RIGHT INTO ATHOS CENTER TEMPORARY ALLOCATED TAXI RANK.RETURN USING SAME ROUTE.
- 7.1.1.8. KAGISO (Kagiso Ext) (Origin), Luipaardsvlei (Krugersdorp) (Destination) -GPWRDM(KRUDITU)0802(135EVF1204SM00132916)FROM KAGISO EXT.12 TEMPORARY ALLOCATED TAXI RANK, LOAD, TURN RIGHT INTO GEBA STREET, PROCEED AND PASS MAIN REEF ROAD, LOAD AND OFFLOAD, PROCEED AND TURN LEFT INTO SEBENZISA DRIVE, PROCEED AND TURN RIGHT INTO KAGISO AVENUE, PROCEED TO KAGISO 1, TURN RIGHT INTO DASTILE STREET, PROCEED AND TURN LEFT INTO AINSLIE AVENUE, PROCEED AND TURN LEFT INTO MACLEAN STREET, PROCEE AND TURN RIGHT INTO TUDOR ROAD, PROCEED AND TURN LEFT INTO STATION ROAD, PROCEED AND TURN RIGHT INTO WINSOR ROAD, PROCEED AND TURN MAIN REEF ROAD, PROCEE AND TURN RIGHT INTO BARRAT ROAD, PROCEED AND TURN RIGHT INTO THE LUIPAARDSVLEI STATION MAIN TAXI RANK, DROP OFF AND LOAD

DROP OFF AND PICK UP ALONG THE ROUTE.

RETURN ROUTE THE SAME UNTIL SEBENZISA DRIVE:

TURN RIGHT INTO SEBENZISA DRIVE, PROCEED TO RIVERSIDE, TURN LEFT INTO MOOROSI STREET, PROCEED AND TURN LEFT INTO THEMBA DRIVE, PROCEED AND TURN RIGHT INTO KAGISO AVENUE, PROCEED PASS KAGISO MALL, PROCEED AND PASS OLD RANDFONTEIN ROAD, PROCEED AND PASS KAGISO EXT 9, PROCEED INTO SAN PIPER STREET, PROCEED AND TURN LEFT INTO GEBA STREET, PROCEED AND TURN RIGHT INTO KAGISO EXT. 12 TEMPORARY ALLOCATED TAXI RANK, DROP OFF AND LOAD.

7.1.1.9. KRUGERSDORP STATION MAIN TAXI RANK (Origin), Burgersfort Taxi Rank (Destination) GPWRDM(KRUDITU)0824(1000CE5000ZA10132917)FROM KAGISO LERATONG MAIN TAXI RANK LOAD, TURN
RIGHT INTO ADCOCK STREET, TURN RIGHT INTO MAIN REEF ROAD TO RANDFONTEIN, PROCEED AND TURN
RIGHT INTO M13 PROCEED STRAIGHT AND JOIN R28, PROCEED STRAIGHT AND JOIN N1, OFF RAMP INTO
ZAMBEZI TURN LEFT INTO MOLOTO ROAD PROCEED AND TURN RIGHT INTO DENNILTON GROBLERSDAL
ROAD PROCEED STRAIGHT AND TURN LEFT INTO R25, PROCEED STRAIGHT AND PASS GROBLERSDAL, PASS
MOTETEMA, PASS TAFELKOP, PROCEED TO JANE FURSE PROCEED STRAIGHT INTO BURGERSFORT TAXI
RANK, DROP OFF AND LOAD

RETURN BACK THE SAME ROUTE.

FROM KRUGERSDORP MAIN TAXI RANK LOAD, PROCEED STRAIGHT INTO FOUNTAIN STREET, TURN RIGHT INTO VON BRANDIS STREET, TURN RIGHT INTO FOURTH AVENUE, TURN LEFT INTO ROBERT BROOM STREET, TURN RIGHT INTO R563, PROCEED INTO FOURWAY STOP, PROCEED AND PASS STERKFONTEIN HOSPITAL, PROCEED STRAIGHT INTO MARUPENG, PROCEED STRAIGHT INTO FESTIVE, PROCEED AND TURN LEFT INTO R560 TO BEKKERSKOOL, PROCEED STRAIGHT INTO SCHUMBURG SCHOOL, PROCEED STRAIGHT AND PASS SKEERPOORT DROP OF AND LOAD, PROCEED AND TURN LEFT INTO R511, TURN RIGHT INTO CROCODILE ROAD, PROCEED STRAIGHT INTO BRITS MAIN TAXI RANK DROP OFF AND LOAD, AND RETURN

BACK SAME ROUTE TO KRUGERSDORP MAIN TAXI RANK.

- 7.1.1.1 MAIN REEF (R28) (Krugersdorp) (Origin), R375 (Mareetsane) (Destination) GPWRDM(KRUDITU)0816(135HA8632MQD10132918)FROM LUIPAARDSVLEI (MAIN REEF ROAD) TAXI RANK
  LOAD, TURN RIGHT MAIN REEF ROAD ONTO R28, TURN INTO DUNCAN, TURN RIGHT INTO BOTHA. PROCEED
  TO R47, PASS VENTERSDORP VIA COLIGNY, AND TURN RIGHT INTO R505. PROCEED AND TURN LEFT INTO
  R61 WHICH BECOMES R11. PROCEED AND TURN RIGHT INTO R375. TURN LEFT ONTO GRAVEL ROAD INTO
  KHUNWANA AND RETURN ON THE SAME ROUTE.
- 7.1.1.1 KRUGERSDORP MAIN TAXI RANK (LUIPAARD STREET) (Origin), MAGALIESBURG MAIN TAXI RANK (Destination) GPWRDMKRUDITU0806(1000CF1001GK00050268)FROM LUIPAARD STREET MAIN TAXI RANK, TURN LEFT INTO LUIPAARD STREET INTO INDUSTRIA STREET, TURN LEFT INTO R24 PROCEED TO TARLTON, DROP OFF AND LOAD, PROCEED TO ORIENT, DROP OFF AND LOAD, PROCEED TO MAGALIESBURG TAXI RANK.

RETURN SAME ON ROUTE

- 7.1.1.1 KRUGERSDORP MAIN TAXI RANK (Pretoria Street) (Origin), WESTGATE SHOPPING MALL MAIN TAXI RANK (Destination) GPWRDMKRUDITU0813(1000CD1001GC10050266)FROM KRUGERSDORP MAIN TAXI RANK, TURN LEFT INTO PRETORIA STREET, LEFT INTO MARKET STREET, LEFT INTO R28, RIGHT INTO VOORTREKKERS STREET, PROCEED AND PASS ANTHOS CENTRE, DROP OFF AND LOAD, PROCEED TO MONUMENT MALL, DROP OFF AND LOAD, PROCEED TO WITPOORTJIE STATION, DROP OFF AND LOAD, PROCEED TO WILROGATE, DROP OFF, TURN RIGHT INTO RUHAMAH DRIVE, TURN LEFT INTO BONY-DOONE STREET, TURN LEFT INTO WESTGATE TAXI RANK AND BACK SAME ROUTE.
- 7.1.1.1 KAGISO EXT. 12 TEMPORARY ALLOCATED TAXI RANK (Origin), LUIPAARDSVLEI STATION MAIN TAXI RANK (Destination) GPWRDMKRUDITU0801(1001GF1000CV00050265)FROM KAGISO EXT.12 TEMPORARY ALLOCATED TAXI RANK, TURN RIGHT INTO GEBA STREET, PROCEED AND PASS MAIN REEF ROAD, LOAD AND OFFLOAD, PROCEED AND TURN LEFT INTO SEBENZISA DRIVE, PROCEED AND TURN RIGHT INTO KAGISO AVENUE, PROCEED TO KAGISO 1, TURN RIGHT INTO DASTILE STREET, PROCEED AND TURN LEFT INTO AINSLIE AVENUE, PROCEED AND TURN LEFT INTO MACLEAN STREET, PROCEE AND TURN RIGHT INTO TUDOR ROAD, PROCEED AND TURN LEFT INTO STATION ROAD, PROCEED AND TURN RIGHT INTO WINSOR ROAD, PROCEED AND TURN MAIN REEF ROAD, PROCEED AND TURN RIGHT INTO THE LUIPAARDSVLEI STATION MAIN TAXI RANK.

DROP OFF AND PICK UP ALONG THE ROUTE.

RETURN ROUTE THE SAME UNTIL SEBENZISA DRIVE:

TURN RIGHT INTO SEBENZISA DRIVE, PROCEED TO RIVERSIDE, TURN LEFT INTO MOOROSI STREET, PROCEED AND TURN LEFT INTO THEMBA DRIVE, PROCEED AND TURN RIGHT INTO KAGISO AVENUE, PROCEED PASS KAGISO MALL, PROCEED AND PASS OLD RANDFONTEIN ROAD, PROCEED AND PASS KAGISO EXT 9, PROCEED INTO SAN PIPER STREET, PROCEED AND TURN LEFT INTO GEBA STREET, PROCEED AND TURN RIGHT INTO KAGISO EXT. 12 TEMPORARY ALLOCATED TAXI RANK

7.1.1.1 KRUGERSDORP MAIN TAXI RANK (Pretoria Street) (Origin), MULDERSDRIFT KOEDOE CAFE TEMPORARY ALLOCATED TAXI RANK (Destination) - GPWRDMKRUDITU0804(1000CD1001GG00050272)KRUGERSDORP PRETORIA STREET TAXI RANK, TURN LEFT INTO PRETORIA STREET, LEFT INTO MARKET STREET PROCEED ONTO THE R28 KADIMA COUNTRY CLUB, DROP OFF AND LOAD, PROCEED TO CHANCLIFF, DROP OFF, PROCEED TO PINEHAVEN GARAGE, DROP OFF AND LOAD, PROCEED AND OFFRAMP AND TURN RIGHT INTO OLD PRETORIA ROAD TO MULDER'S DRIFT CBD, DROP OFF AND LOAD, PROCEED AND RIGHT INTO BEYERS NAUDE, TURN LEFT INTO OLD PRETORIA ROAD, PROCEED TO LION PARK, DROP OFF AND LOAD, PROCEED TO KUDOE CAFÉ, DROP OFF AND LOAD.

RETURN ON SAME ROUTE.

7.1.1.1 KRUGERSDORP MAIN TAXI RANK (LUIPAARD STREET) (Origin), KOSTER MAIN TAXI RANK (Destination) GPWRDMKRUDITU0808(1000CF1001GH00050273)KRUGERSDORP STATION TAXI RANK, TURN RIGHT INTO
GEORGE NORTON STREET, TURN RIGHT INTO KRUGER STREET, TURN LEFT INTO LUIPAARD STREET,
PROCEED INTO INDUSTRIA STREET, PROCEEDS INTO R24 TO TARLTON PASS MAGALIESBURG, TURN LEFT
INTO THE R509, PROCEED PASS DERBY, PROCEED TO KOSTER, PROCEED AND TURN RIGHT INTO TAXI RANK
AND

RETURN ON SAME ROUTE
DROP OFF AND LOAD ALONG THE ROUTE.

7.1.1.1 KRUGERSDORP STATION MAIN TAXI RANK (Origin), PARK CITY MAIN TAXI RANK (Johannesburg) (Destination) - GPWRDMKRUDITU0814(1000CE1000Z710050274)KRUGERSDORP STATION TAXI RANK, TURN RIGHT INTO MARKET STREET, PROCEED AND TURN RIGHT INTO LUIPAARD STREET, PROCEED INTO COMMISSIONER, TURN LEFT INTO BARRATT ROAD, PROCEED PASS LUIPAARDSVLEI STATION, PROCEED AND TURN RIGHT INTO VOORTREKKER ROAD, PROCEED INTO ONDEKKERS ROAD, PROCEED PASS WILROGATE, PROCEED PASS WESTGATE SHOPPING CENTRE, PROCEED DROP OFF AND LOAD AT HORIZON VIEW, PROCEED DROP OFF AND LOAD AT FLORA CENTRE, PROCEED AND DROP OFF AND LOAD AT FLORA CENTRE, PROCEED AND PASS HENDRIK POTGIETER INTERSECTION, PROCEED TO NEWLANDS, BRIXTON, OFF-LOAD. PROCEED TO BRAAMFONTEIN INTO SMITH STREET, TURN RIGHT INTO HARRISON STREET, PROCEED AND TURN LEFT INTO DEVILLIERS STREET, PROCEED AND TURN LEFT INTO DEVILLIERS STREET, PROCEED AND TURN LEFT INTO PARK CITY MAIN TAXI RANK.

#### **RETURN ROUTE**

TURN RIGHT INTO WANDERERS STREET, TURN RIGHT INTO DEVILLIERS STREET, RIGHT INTO RISSIK STREET, PROCEED AND TURN LEFT INTO WOLMARANS STREET, PROCEED TO BRAAMFONTEIN, BRIXTON, NEWLANDS, DROP OFF AND LOAD, PROCEED INTO ONDEKKERS ROAD, FLORA CENTRE, DROP OFF AND LOAD, FLORIDA JUNCTION, DROP OFF AND LOAD, HORIZON VIEW, DROP OFF AND LOAD, PROCEED TO WESTGATE SHOPPING CENTRE, DROP OFF, PROCEED TO WILROGATE, DROP OFF, PROCEED TO WITPOORTJIE STATION, DROP OFF, PROCEED AND TURN LEFT INTO BARRATT ROAD, PROCEED TO LUIPAARDSVLEI STATION, DROP OFF, PROCEED AND TURN RIGHT INTO COMMISSIONER STREET, TURN LEFT INTO LUIPAARD STREET, TURN LEFT INTO MARKET STREET AND LEFT INTO KRUGERSDORP STATION MAIN TAXI RANK.

- 7.1.1.1 KRUGERSDORP MAIN TAXI RANK (LUIPAARD STREET) (Origin), MAGALIESBURG MAIN TAXI RANK (Destination) GPWRDMKRUDITU0812(1000CF1001GK00050275)LUIPAARD STREET MAIN TAXI RANK LEFT INTO LUIPAARD STREET INTO INDUSTRIA STREET, LEFT INTO R24, PROCEED TO TARLTON, DROP OFF AND LOAD, PROCEED TO ORIENT, DROP OFF AND LOAD, PROCEED TO MAGALIESBURG MAIN TAXI RANK AND PROCEED AND TURN LEFT TO R509, RIGHT INTO THEMBALETHU STREET, PROCEED INTO BLAAUWBANK (MOGALE TOWNSHIP) DROP OFF ONLY AND LOAD ON RETURN TO THE MAGALIESBURG MAIN RANK AND RETURN THE SAME ROUTE, DROP OFF AND LOAD TO LUIPAARD STREET MAIN TAXI RANK. RETURN SAME ROUTE
- 7.1.1.1 KRUGERSDORP KEY-WEST SHOPPING CENTER MAIN TAXI RANK (Origin), CARLETONVILLE MAIN TAXI RANK (Destination) GPWRDMKRUDITU0830(1000CG10000M10050276)FROM KEY-WEST TAXI RANK, TURN INTO PAARDEKRAAL AVENUE, PROCEED AND TURN RIGHT INTO WINDSOR ROAD, PROCEED INTO MAIN REEF ROAD, PROCEED AND TURN RIGHT INTO R559, PROCEED AND PASS FINSBURY, PROCEED AND PASS THE HIGHWAY SPAR, PROCEED AND PASS VLEIKOP, PROCEED AND TURN RIGHT INTO R501, PROCEED PASS BLYBANK, PROCEED AND PASS RAILWAY STREET, PROCEED AND TURN LEFT INTO ANNAN ROAD, PROCEED AND TURN RIGHT INTO ONYX, PROCEED AND TURN LEFT INTO CARLTONVILLE MAIN TAXI RANK.

RETURN USING THE SAME ROUTE

- 7.1.1.1 KEY-WEST TEMPORARY ALLOCATRED TAXI RANK (KRUGERSDORP) (Origin), BEKKERSDAL MAIN TAXI RANK (WESTONARIA) (Destination) GPWRDMKRUDITU0821(1001GS10001410050277)FROM KRUGERSDORP (KEY-WEST) TEMPORARY ALLOCATED TAXI RANK, TURN RIGHT PAARDEKRAAL DRIVE, TURN RIGHT INTO WINDSOR ROAD, R28, PROCEED INTO MAIN REEF ROAD, PROCEED TO RANDFONTEIN, PROCEED AND TURN LEFT INTO KGOMOYATLHABA, PROCEED TO BEKKERSDAL MAIN TAXI RANK AND BACK ON THE SAME ROUTE TO KRUGERSDORP (KEY-WEST) TEMPORARY ALLOCATED TAXI RANK. RETURN BACK THE SAME ROUTE
- 7.1.1.2 KRUGERSDORP MAIN TAXI RANK (LUIPAARD STREET) (Origin), HEKPOORT TEMPORARY ALLOCATED TAXI RANK (Destination) GPWRDMKRUDITU0834(1000CF1001GR00050280)FROM KRUGERSDORP MAIN TAXI RANK, LOAD, TURN RIGHT INTO FOUNTAIN STREET, TURN RIGHT INTO FOURTH STREET, TURN LEFT INTO ROBERT BROOM STREET, AND TURN RIGHT INTO R563 TO STERKFONTEIN, DROP OFF AND LOAD, PROCEED TO T-JUNCTION TURN RIGHT INTO R560, PROCEED TO SHAMBECK, DROP OFF AND LOAD, MAKE A U-TURN AND PROCEED WITH R560 TO HEKPOORT TEMPORARY ALLOCATED TAXI RANK. DROP OFF AND LOAD
- 7.1.1.2 KRUGERSDORP MAIN TAXI RANK (Pretoria Street) (Origin), TSHEPISONG TEMPORARY ALLOCATED TAXI RANK (Destination) GPWRDMKRUDITU0828(1000CD1001GN00050281)KRUGERSDORP MAIN TAXI RANK, TURN LEFT INTO PRETORIA STREET, PROCEED AND TURN RIGHT INTO PARDEKRAAL DRIVE AND LEFT INTO WINDSOR ROAD PROCEED AND TURN RIGHT INTO STATION ROAD, TURN RIGHT INTO TUDOR ROAD, LEFT INTO MCLEAN STREET PROCEED AND TURN RIGHT INTO ADCOCK (R558), PROCEED AND TURN RIGHT INTO LERATONG MAIN TAXI RANK, DROP OFF AND TURN RIGHT INTO ADCOCK (R558), PROCEED INTO IMPALA ROAD (R558) TURN RIGHT AT THE SECOND TURN OFF INTO TSHEPISONG, DROP OFF AND LOAD, PROCEED TO EBUMNANDINI, DROP OFF AND LOAD, PROCEED AND TURN RIGHT INTO SANDPIPER STREET, LOAD AND OFF-LOAD, PROCEED TO KAGISO AVENUE, LOAD AND OFF-LOAD, TURN LEFT INTO OLD RANDFONTIEN ROAD,

TURN RIGHT INTO K13, TURN LEFT INTO LIUPAARD STREET, TURN RIGHT INTO MARKET STREET, DROP OFF AT KRUGERSDORP LIBRARY, PROCEED AND TURN LEFT INTO COMMISSIONER STREET, DROP OFF AT ACKERMANS, PROCEED AND TURN RIGHT INTO FOUNTAIN STREET, DROP OFF, TURN RIGHT INTO PRETORIA STREET AND LEFT INTO KRUGERSDORP MAIN TAXI RANK.

7.1.1.2 KRUGERSDORP MAIN TAXI RANK (LUIPAARD STREET) (Origin), BRANDVLEI DROP OFF POINT AT RISING SUN STORE (Destination) - GPWRDMKRUDITU0831(1000CF1001GO00050282)LUIPAARD STREET MAIN TAXI RANK, TURN LEFT INTO LUIPAARDS STREET, PROCEED INTO INDUSTRIAL ROAD, PROCEED LEFT INTO R24, PROCEED TO TARLTON POST OFFICE, LOAD AND OFF LOAD, TURN LEFT INTO R41, PROCEED TO BRANDVLEI RISING SUN SUPERMARKET, DROP OFF AND LOAD, AND RETURN SAME ROUTE TO LUIPAARD STREET MAIN TAXI RANK.RETURN USING SAME ROUTE

## **JOHANNESBURG**

Address to which representations must be submitted: The Secretary, Local Road Transportation Board, Private Bag X12, Johannesburg, 2000, and the respective applicant.

Adres waarheen vertoë gerig moet word: Die Sekretaris, Plaaslike Padvervoerraad, Privaat Sak X12, Johannesburg, 2000, en die betrokke applikant.

Full particulars in respect of each application are open to inspection at the Local Road Transportation Board's office.

Volle besonderhede ten opsigte van elke aansoek lê ter insae by die Plaaslike Padvervoerraad se kantoor.

# GPGWR172

- 1) AOGPGP0117576 2) PN RAMAUBE 6305275729082 0
- 4) LNWN/A23297 Transfer of OL
- 6)

- 4716 SELOSETJHA SECTION, MAJANENG, PRETORIA, 0402 Stinkwater Eersterus Taxi Association
- 5) 1 x 13 (Seating)

Gazette Number: GPGWR172 (23 Oct 2015)

- 7.1.) Proposed List of Routes
- 7.1.1.) Minibus taxi-type service
- 7.1.1.1. Kopanong Shopping Complex (Origin), Rosslyn(Main Rank) (Piet Pretorius) (Destination) BRCNWSETA02(6001DE1000MV10050877)FROM KOPANONG TAXI RANK IN HAMMANSKRAAL THROUGH
  KANANA DURABILD ROAD,TEMBA MAGISTRATE COURT,TAMBO VILLAGE,SKAMPANENG,UNIT 7,5 SUUR
  AN,DILOPYE,REFENTSE.MOGOGELO,EERSTERUS,F4,TURN LEFT INTO SOUTPAN ROUTE AND PROCEED
  STRAIGHT AND TURN RIGHT INTO ROSSLYN TAXI RANK AND BACK WITH THE SAME ROUTE.
- 7.1.1.2. Kopanong Shopping Complex (Origin), Mabopane (Destination) BRCNWSETA01(6001DE1100CC10046914)From Kopanong through Kanana, Durabuild road, Temba Magistrate court, Sekampaneng, Tambo village, unit 7, unit 5, Suurman, Dilopye, Stinkwater, Refentse, Mogogelo, Eersterus, F4 and Soutpan to Mabopane Railway station and back with the same route
- 1) AOGPGP0117969 2) ME THWALA 6405295535087

U

4) not available New OL

6)

- 3) P O BOX 1083, KEMPTON PARK, KEMPTON PARK, 1619 Johannesburg Tembisa Taxi Association
- 5) 1 x 21 (Seating)

Gazette Number: GPGWR172 (23 Oct 2015)

- 7.1.) Proposed List of Routes
- 7.1.1.) Minibus taxi-type service
- 7.1.1.1. KEMPTON PARK TEMPORARY ALLOCATED TAXI RANK (HOLDING BAY) (Origin), JOHANNESBURG NOORD STREET TEMPORARY ALLOCATED TAXI RANK (Destination) GPEMMJTTA1207A1 (1001K61001M410051817) FROM KEMPTON PARK TEMPORARY ALLOCATED TAXI RANK LOAD (HOLDING AREA) TURN LEFT INTO PRETORIA ROAD, TURN RIGHT INTO CENTRAL ROAD, TURN RIGHT INTO R21, PROCEED STRAIGHT INTOR24 OFF RAMP LEFT INTO N3 PROCEED STRAIGHT INTO M2 WEST OFF RAMP INTO CLEVELAND DROP OFF AND LOAD BACK TO M2 WEST AND OFF RAMP AT DENVER DROP OFF AND LOAD BACK TO M2 WEST INTO HARROW ROAD OFF RAMP, TURN LEFT INTO ANDERSON STREET TURN RIGHT INTO TROYE STREET AND JOIN TWIST STREET ALONG THIS ROUTE FROM ANDERSON STREET UP UNTIL JOHANNESBURG NOORD STREET TEMPORARY ALLOCATED TAXI RANK DROP OFF AND LOAD. TURN RIGHT INTO JOHANNESBURG NOORD STREET TURN RIGHT INTO CLAIM STREET TURN LEFT INTO BREE STREET TURN LEFT INTO END STREET TURN RIGHT INTO CLAIM STREET TURN RIGHT INTO CAMP INTO M2 EAST BACK THE SAME ROUTE TO KEMPTON PARK TEMPORARY ALLOCATED TAXI RANK (HOLDING BAY)
- 7.1.1.2. MEADOWDALE KUSHKES STREET TEMPORARY ALLOCATED TAXI RANK (Origin), JOHANNESBURG NOORD STREET TEMPORARY ALLOCATED TAXI RANK (Destination) GPEMMJTTA1209(1001MT1001M410051818)FROM MEADOWDALE KUSHKES STREET TEMPORARY ALLOCATED TAXI RANK LOAD TURN LEFT INTO HERMAN ROAD PROCEED STRAIGHT TURN RIGHT AND JOIN GERMISTON ROAD DROP OFF AND LOAD AND TURN LEFT AND JOIN R24 OFF RAMP INTO EASTGATE SHOPPING CENTRE DROP OFF AND LOAD AND ON RAMP INTO R24 JOIN BROADWAY DROP OFF ALONG BROADWAY ROAD TURN RIGHT INTO KITCHNER ROAD PROCEED STRAIGHT INTO BEZEIDENHOUT ROAD DROP OFF AND JOIN COMMISSIONER STREET DROP OFF TURN RIGHT INTO VON WIELIGH STREET DROP OFF PROCEED STRAIGHT AND TURN RIGHT INTO BREE STREET DROP OFF PROCEED STRAIGHT AND TURN RIGHT INTO DHANNESBURG NOORD STREET TEMPORARY ALLOCATED TAXI RANK LOAD. IN RETURN TRIP TURN RIGHT INTO CLAIM STREET PROCEED AND JOIN MOOI STREET TURN LEFT INTO MARKET STREET RETURN BACK THE SAME ROUTE TO MEADOWDALE KUSHKES TEMPORARY ALLOCATED TAXI RANK.
- 7.1.1.3. MEADOWDALE KUSHKES STREET TEMPORARY ALLOCATED TAXI RANK (Origin), JOHANNESBURG NOORD STREET TEMPORARY ALLOCATED TAXI RANK (Destination) GPEMMJTTA1208(1001MT1001M410051819)FROM MEADOWDALE KUSHKES STREET TEMPORARY ALLOCATED TAXI RANK LOAD TURN LEFT INTO HERMAN ROAD PROCEED STRAIGHT TURN LEFT AND JOIN GERMISTON ROAD TURN RIGHT AND JOIN N12 (JOHANNESBURG) PROCEED STRAIGHT AND JOIN R24 OFF RAMP INTO EASTGATE SHOPPING CENTRE DROP OFF AND LOAD AND ON RAMP INTO R24 JOIN BROADWAY DROP OFF ALONG BROADWAY ROAD TURN RIGHT INTO KITCHNER ROAD PROCEED STRAIGHT INTO BEZEIDENHOUT ROAD DROP OFF AND JOIN COMMISSIONER STREET DROP OFF TURN RIGHT INTO VON WIELIGH STREET DROP OFF PROCEED STRAIGHT AND TURN RIGHT INTO BREE STREET DROP OFF PROCEED STRAIGHT AND TURN LEFT INTO TWIST STREET DROP OFF PROCEED STRAIGHT AND TURN RIGHT INTO JOHANNESBURG NOORD STREET TEMPORARY ALLOCATED TAXI RANK LOAD. IN RETURN TRIP TURN RIGHT INTO CLAIM STREET PROCEED

AND JOIN MOOI STREET TURN LEFT INTO MARKET STREET RETURN BACK THE SAME ROUTE TO MEADOWDALE KUSHKES TEMPORARY ALLOCATED TAXI RANK.

- 7.1.1.4. EDENVALE TAXI RANK (Origin), JOHANNESBURG NOORD STREET TEMPORARY ALLOCATED TAXI RANK (Destination) GPEMMJTTA1210(1001MI1001M410051820)FROM EDENVALE TAXI RANK LOAD PROCCE STRAIGHT INTO JAN VAN JASVELDT CURVE INTO ANDRIES PRETORIUS ROAD, PROCEED STRAIGHT INTO VAN RIEBECK AVENUE , TURN RIGHT INTO R24, OFF RAMP INTO EDENVALE DROP OFF AND LOAD PROCEED ON R24 OFF RAMP INTO EASTGATE SHOPPING CENTRE DROP OFF AND LOAD AND ON RAMP INTO R24 JOIN BROADWAY DROP OFF ALONG BROADWAY ROAD TURN RIGHT INTO KITCHENER ROAD PROCEED STRAIGHT INTO BEZUIDENHOUT ROAD DROP OFF AND JOIN COMMISSIONER STREET DROP OFF TURN RIGHT INTO VON WIELIGH STREET DROP OFF PROCEED STRAIGHT AND TURN RIGHT INTO BREE STREET DROP OFF PROCEED STRAIGHT AND TURN RIGHT INTO JOHANNESBURG NOORD STREET TEMPORARY ALLOCATED TAXI RANK LOAD.
  RETURN TRIP: TURN RIGHT INTO CLAIM STREET PROCEED AND JOIN MOOI STREET TURN LEFT INTO MARKET STREET RETURN BACK THE SAME ROUTE TO EDENVALE TAXI RANK.
- 7.1.1.5. SWAZI INN TEMPORARY ALLOCATED TAXI RANK (Origin), JOHANNESBURG NOORD STREET TEMPORARY ALLOCATED TAXI RANK (Destination) GPEMMJTTA1201A1(1001MJ1001M410051805)FROM SWAZI INN TEMPORARY ALLOCATED TAXI RANK LOAD TURN LEFT INTO GEORGE NYANGA STREET TURN RIGHT INTO D.M MAROKANE STREET AND JOIN REV. RTJ NAMANE TURN RIGHT INTO ANDREW MAPHETHU ROAD AND JOIN ZUURFONTEIN ROAD PROCEED STRAIGHT AND JOIN S.M SONGO ROAD TURN RIGHT BARBARA ROAD TURN LEFT INTO ISANDO VALLEY ROAD TURN RIGHT INTO R24 OFF RAMP INTO EDENVALE DROP OFF AND LOAD PROCEEDON RAMP INTO R24 JOIN BROADWAY DROP OFF ALONG BROADWAY ROAD TURN RIGHT INTO KITCHNER ROAD PROCEED STRAIGHT INTO BEZEIDENHOUT ROAD DROP OFF AND JOIN COMMISSIONER STREET DROP OFF TURN RIGHT INTO VON WIELIGH STREET DROP OFF PROCEED STRAIGHT AND TURN IGHT INTO TWIST STREET DROP OFF PROCEED STRAIGHT AND TURN RIGHT INTO JOHANNESBURG NOORD STREET TEMPORARY ALLOCATED TAXI RANK LOAD. IN RETURN TRIP TURN RIGHT INTO CLAIM STREET PROCEED AND JOIN MOOI STREET TURN LEFT INTO MARKET STREET RETURN BACK THE SAME ROUTE TO SWAZI INN TEMPORARY ALLOCATED TAXI RANK
- 7.1.1.6. PHOMOLONG TAXI RANK (Origin), JOHANNESBURG NOORD STREET TEMPORARY ALLOCATED TAXI RANK (Destination) GPEMMJTTA1202(1001MS1001M410051806)FROM PHOMOLONG TAXI RANK LOAD TURN LEFT INTO FREEDOM ROAD TURN LEFT INTO MODDERFONTEIN M39 STREET TURN RIGHT INTO ANDREW MAPHETHU STREET AND JOIN ZUURFONTEIN ROAD OFF RAMP, LEFT JOIN MODERFONTEIN ROAD R25 TURN LEFT INTO N3 PROCEED STRAIGHT INTO M2 WEST OFF RAMP INTO CLEVELAND DROP OFF AND LOAD BACK TO M2 WEST AND OFF RAMP AT DENVER DROP OFF AND LOAD BACK TO M2 WEST OFF RAMP AT GEORGECOCH DROP OFF AND LOAD BACK TO M2 WEST INTO HARROW ROAD OFF RAMP, TURN LEFT INTO ANDERSON STREET TURN RIGHT INTO TROYE STREET AND JOIN TWIST STREET ALONG THIS ROUTE FROM ANDERSON STREET UP UNTIL JOHANNESBURG NOORD STREET TEMPORARY ALLOCATED TAXI RANK DROP OFF AND LOAD. TURN RIGHT INTO JOHANNESBURG NOORD STREET TEMPORARY ALLOCATED TAXI RANK DROP OFF AND LOAD RETURN THROUGH NOORD STREET TURN RIGHT INTO CLAIM STREET TURN LEFT INTO BREE STREET TURN RIGHT INTO HARROW ROAD ON RAMP INTO M2 EAST BACK THE SAME ROUTE TO PHOMOLONG TAXI RANK.
- 7.1.1.7. PHOMOLONG TAXI RANK (Origin), JOHANNESBURG NOORD STREET TEMPORARY ALLOCATED TAXI RANK (Destination) GPEMMJTTA1202A1(1001MS1001M410051807)FROM PHOMOLONG TAXI RANK LOAD TURN LEFT INTO TURN LEFT INT FREEDOM ROAD AND TURN LEFT INTO MODDERFONTEIN M39 TURN RIGHT INTO ANDREW MAPHETHU STREET AND JOIN ZUURFONTEIN ROAD PROCEED STRAIGHT AND JOIN S.M SONGO ROAD TURN RIGHT BARBARA ROAD TURN LEFT INTO ISANDO VALLEY ROAD TURN RIGHT INTO R24 OFF RAMP INTO EDENVALE DROP OFF AND LOAD PROCEEDON RAMP INTO R24 JOIN BROADWAY DROP OFF ALONG BROADWAY ROAD TURN RIGHT INTO KITCHNER ROAD PROCEED STRAIGHT INTO BEZEIDENHOUT ROAD DROP OFF AND JOIN COMMISSIONER STREET DROP OFF TURN RIGHT INTO VON WIELIGH STREET DROP OFF PROCEED STRAIGHT AND TURN IGHT INTO TWIST STREET DROP OFF PROCEED STRAIGHT AND TURN RIGHT INTO JOHANNESBURG NOORD STREET TEMPORARY ALLOCATED TAXI RANK LOAD. IN RETURN TRIP TURN RIGHT INTO CLAIM STREET PROCEED AND JOIN MOOI STREET TURN LEFT INTO MARKET STREET RETURN BACK THE SAME ROUTE PHOMOLONG TAXI RANK.
- 7.1.1.8. MODDERFONTEIN/LONG MEADOW/FOUNDER'S VIEW TEMPORARY ALLOCATED TAXI RANK (Origin),
  JOHANNESBURG NOORD STREET TEMPORARY ALLOCATED TAXI RANK (Destination) GPEMMJTTA1203(1001MU1001M410051808)FROM MODDERFONTEIN/LONG MEADOW/ FOUNDER'S VIEW
  TEMPORARY ALLOCATED TAXI RANK LOAD JOIN MODERFONTEIN ROAD R25, ON THE LEFT, OR RIGHT THEY
  LINK ALONG THE WAY TURN LEFT INTO N3 LINKSFIELD ROEDE JOIN R24,B OFF RAMP INTO EASTGATE
  SHOPPING CENTRE DROP OFF AND LOAD AND ON RAMP INTO R24 JOIN BROADWAY DROP OFF ALONG

BROADWAY ROAD TURN RIGHT INTO KITCHNER ROAD PROCEED STRAIGHT INTO BEZEIDENHOUT ROAD DROP OFF AND JOIN COMMISSIONER STREET DROP OFF TURN RIGHT INTO VON WIELIGH STREET DROP OFF PROCEED STRAIGHT AND TURN IGHT INTO BREE STREET DROP OFF PROCEED STRAIGHT AND TURN LEFT INTO TWIST STREET DROP OFF PROCEED STRAIGHT AND TURN RIGHT INTO JOHANNESBURG NOORD STREET TEMPORARY ALLOCATED TAXI RANK LOAD. IN RETURN TRIP TURN RIGHT INTO CLAIM STREET PROCEED AND JOIN MOOI STREET TURN LEFT INTO MARKET STREET RETURN BACK THE SAME ROUTE TO MODDERFONTEIN/LONG MEADOW/FOUNDERS VIEW TEMPORARY ALLOCATED TAXI RANK.

- 7.1.1.9. TEMBISA THITENG TAXI RANK (Origin), JOHANNESBURG NOORD STREET TEMPORARY ALLOCATED TAXI RANK (Destination) GPEMMJTTA1204(1001MK1001M410051809)FROM THITENG TAXI RANK LOAD TURN RIGHT INTO ANDREW MAPHETHU STREET AND JOIN ZUURFONTEIN ROAD PROCEED STRAIGHT AND JOIN S.M SONGO ROAD TURN RIGHT BARBARA ROAD TURN LEFT INTO ISANDO VALLEY ROAD TURN RIGHT INTO R24 OFF RAMP INTO EDENVALE DROP OFF AND LOAD PROCEED ON R24 OFF RAMP INTO EASTGATE SHOPPING CENTRE DROP OFF AND LOAD AND ON RAMP INTO R24 JOIN BROADWAY DROP OFF ALONG BROADWAY ROAD TURN RIGHT INTO KITCHNER ROAD PROCEED STRAIGHT INTO BEZEIDENHOUT ROAD DROP OFF AND JOIN COMMISSIONER STREET DROP OFF TURN RIGHT INTO VON WIELIGH STREET DROP OFF PROCEED STRAIGHT AND TURN RIGHT INTO TWIST STREET DROP OFF PROCEED STRAIGHT AND TURN LEFT INTO TWIST STREET DROP OFF PROCEED STRAIGHT AND TURN RIGHT INTO JOHANNESBURG NOORD STREET TEMPORARY ALLOCATED TAXI RANK LOAD. IN RETURN TRIP TURN RIGHT INTO CLAIM STREET PROCEED AND JOIN MOOI STREET TURN LEFT INTO MARKET STREET RETURN BACK THE SAME ROUTE TO THITENG TAXI RANK.
- 7.1.1.1 TEMBISA THITENG TAXI RANK (Origin), JOHANNESBURG NOORD STREET TEMPORARY ALLOCATED TAXI RANK (Destination) GPEMMJTTA1204A1(1001MK1001M410051810)FROM THITENG TAXI RANK LOAD TURN LEFT INTO ANDREW MAPHETHU ROAD JOIN MODERFONTEIN ROAD R25, ON THE LEFT, OR RIGHT THEY LINK ALONG THE WAY TURN LEFT INTO N3 LINKSFIELD ROAD OFF RAMP M2 WEST OFF RAMP INTO CLEVELAND DROP OFF AND LOAD BACK TO M2 WEST AND OFF RAMP AT DENVER DROP OFF AND LOAD BACK TO M2 WEST OFF RAMP AT GEORGECOCH DROP OFF AND LOAD BACK TO M2 WEST INTO HARROW ROAD OFF RAMP, TURN LEFT INTO ANDERSON STREET TURN RIGHT INTO TROYE STREET AND JOIN TWIST STREET ALONG THIS ROUTE FROM ANDERSON STREET UP UNTIL JOHANNESBURG NOORD STREET TEMPORARY ALLOCATED TAXI RANK DROP OFF AND LOAD. TURN RIGHT INTO JOHANNESBURG NOORD STREET TEMPORARY ALLOCATED TAXI RANK DROP OFF AND LOAD RETURN THROUGH NOORD STREET TURN RIGHT INTO CLAIM STREET TURN LEFT INTO BREE STREET TURN LEFT INTO END STREET TURN RIGHT INTO GREEN STREET TURN RIGHT INTO GREEN STREET TURN RIGHT INTO HARROW ROAD ON RAMP INTO M2 EAST BACK THE SAME ROUTE TO THITENG TAXI RANK.
- 7.1.1.1 SWAZI INN TEMPORARY ALLOCATED TAXI RANK (Origin), JOHANNESBURG NOORD STREET TEMPORARY ALLOCATED TAXI RANK (Destination) GPEMMJTTA1201(1001MJ1001M410051804)FROM SWAZI INN TEMPORARY ALLOCATED TAXI RANK LOAD TURN LEFT INTO GEORGE NYANGA STREET TURN RIGHT INTO D.M MAROKANE STREET AND JOIN REV. RTJ NAMANE TURN RIGHT INTO ANDREW MAPHETHU ROAD AND JOIN ZUURFONTEIN ROAD OFF RAMP, LEFT JOIN MODERFONTEIN ROAD R25 TURN LEFT INTO N3 PROCEED STRAIGHT INTO M2 WEST OFF RAMP INTO CLEVELAND DROP OFF AND LOAD BACK TO M2 WEST AND OFF RAMP AT DENVER DROP OFF AND LOAD BACK TO M2 WEST OFF RAMP, TURN LEFT INTO ANDERSON STREET TURN RIGHT INTO TROYE STREET AND JOIN TWIST STREET ALONG THIS ROUTE FROM ANDERSON STREET TURN RIGHT INTO JOHANNESBURG NOORD STREET TEMPORARY ALLOCATED TAXI RANK DROP OFF AND LOAD. TURN RIGHT INTO JOHANNESBURG NOORD STREET TEMPORARY ALLOCATED TAXI RANK DROP OFF AND LOAD RETURN THROUGH NOORD STREET TURN RIGHT INTO CLAIM STREET TURN LEFT INTO BREE STREET TURN LEFT INTO END STREET TURN RIGHT INTO ROCKEY STREET TURN RIGHT INTO HARROW ROAD ON RAMP INTO M2 EAST BACK THE SAME ROUTE TO SWAZI INN TEMPORARY ALLOCATED TAXI RANK.
- 7.1.1.1 OR TAMBO INTERNATIONAL AIRPORT TEMPORARY ALLOCATED TAXI RANK (Origin), JOHANNESBURG NOORD STREET TEMPORARY ALLOCATED TAXI RANK (Destination) GPEMMJTTA1205(1001K61001M410051811)FROM JOHANNESBURG INTERNATIONAL AIRPORT TEMPORARY ALLOCATED TAXI RANK LOAD JOIN R21 PROCEED STRAIGHT TO R24 OFF RAMP INTO EDENVALE DROP OFF AND LOAD PROCEED ON R24 OFF RAMP INTO EASTGATE SHOPPING CENTRE DROP OFF AND LOAD AND ON RAMP INTO R24 JOIN BROADWAY DROP OFF ALONG BROADWAY ROAD TURN RIGHT INTO KITCHNER ROAD PROCEED STRAIGHT INTO BEZEIDENHOUT ROAD DROP OFF AND JOIN COMMISSIONER STREET DROP OFF TURN RIGHT INTO VON WIELIGH STREET DROP OFF PROCEED STRAIGHT AND TURN IGHT INTO BREE STREET DROP OFF PROCEED STRAIGHT AND TURN IGHT INTO TWIST STREET DROP OFF PROCEED STRAIGHT AND TURN RIGHT INTO JOHANNESBURG NOORD STREET TEMPORARY ALLOCATED TAXI RANK LOAD. IN RETURN TRIP TURN RIGHT INTO CLAIM STREET PROCEED AND JOIN MOOI STREET TURN LEFT INTO MARKET STREET RETURN BACK THE SAME ROUTE TO JOHANNESBURG INTERNATIONAL AIRPORT TAXI RANK.
- 7.1.1.1 OR TAMBO INTERNATIONAL AIRPORT TEMPORARY ALLOCATED TAXI RANK (Origin), JOHANNESBURG NOORD STREET TEMPORARY ALLOCATED TAXI RANK (Destination) GPEMMJTTA1205A1(1001K61001M410051812)FROM JOHANNESBURG INTERNATIONAL AIRPORT TEMPORARY

ALLOCATED TAXI RANK LOAD JOIN R21 PROCEED STRAIGHT TO R24 OFF RAMP INTO EDENVALE DROP OFF AND LOAD PROCEED ON R24 OFF RAMP LEFT INTO N3 PROCEED STRAIGHT INTO M2 WEST OFF RAMP INTO CLEVELAND DROP OFF AND LOAD BACK TO M2 WEST AND OFF RAMP AT DENVER DROP OFF AND LOAD BACK TO M2 WEST OFF RAMP AT GEORGECOCH DROP OFF AND LOAD BACK TO M2 WEST INTO HARROW ROAD OFF RAMP, TURN LEFT INTO ANDERSON STREET TURN RIGHT INTO TROYE STREET AND JOIN TWIST STREET ALONG THIS ROUTE FROM ANDERSON STREET UP UNTIL JOHANNESBURG NOORD STREET TEMPORARY ALLOCATED TAXI RANK DROP OFF AND LOAD RETURN THROUGH NOORD STREET TURN RIGHT INTO CLAIM STREET TURN LEFT INTO BREE STREET TURN LEFT INTO END STREET TURN RIGHT INTO GREEN STREET TURN RIGHT INTO HARROW ROAD ON RAMP INTO M2 EAST BACK THE SAME ROUTE TO JOHANNESBURG INTERNATIONAL AIRPORT TEMPORARY ALLOCATED TAXI RANK.

- 7.1.1.1 ISANDO TEMPORARY ALLOCATED TAXI RANK (Origin), JOHANNESBURG NOORD STREET TEMPORARY ALLOCATED TAXI RANK (Destination) GPEMMJTTA1206(1205KP1001M410051813)FROM ISANDO TEMPORARY ALLOCATED TAXI RANK LOAD TURN LEFT INTO FOUNDRY STREET PROCEED STRAIGHT TURN RIGHT INTO BARBARA ZON ROAD TURN LEFT INTO R24 OFF RAMP INTO EDENVALE DROP OFF AND LOAD PROCEED ON R24 OFF RAMP LEFT INTO N3 PROCEED STRAIGHT INTO M2 WEST OFF RAMP INTO CLEVELAND DROP OFF AND LOAD BACK TO M2 WEST AND OFF RAMP AT DENVER DROP OFF AND LOAD BACK TO M2 WEST OFF RAMP AT GEORGECOCH DROP OFF AND LOAD BACK TO M2 WEST INTO HARROW ROAD OFF RAMP, TURN LEFT INTO ANDERSON STREET TURN RIGHT INTO TROYE STREET AND JOIN TWIST STREET ALONG THIS ROUTE FROM ANDERSON STREET UP UNTIL JOHANNESBURG NOORD STREET TEMPORARY ALLOCATED TAXI RANK DROP OFF AND LOAD. TURN RIGHT INTO JOHANNESBURG NOORD STREET TURN RIGHT INTO CLAIM STREET TURN LEFT INTO BREE STREET TURN LEFT INTO BREE STREET TURN LEFT INTO GREEN STREET TURN RIGHT INTO GREEN STREET TURN RIGHT INTO HARROW ROAD ON RAMP INTO M2 EAST BACK THE SAME ROUTE TO ISANDO TEMPORARY ALLOCATED TAXI RANK.
- 7.1.1.1 ISANDO TEMPORARY ALLOCATED TAXI RANK (Origin), JOHANNESBURG NOORD STREET TEMPORARY ALLOCATED TAXI RANK (Destination) GPEMMJTTA1206A1(1205KP1001M410051814)FROM ISANDO TEMPORARY ALLOCATED TAXI RANK LOAD TURN LEFT INTO FOUNDRY STREET PROCEED STRAIGHT TURN RIGHT BARBARA ZON ROAD TURN LEFT INTO HERMAN ROAD PROCEED STRAIGHT AND TURN LEFT INTO KUSHKES STREET DROP OFF AND LOAD AND BACK TO HERMAN ROAD TURN LEFT INTO GERMISTON ROAD DROP OFF AND LOAD TURN RIGHT AND JOIN N12 (JOHANNESBURG) PROCEED STRAIGHT AND JOIN R24 OFF RAMP INTO EASTGATE SHOPPING CENTRE DROP OFF AND LOAD AND ON RAMP INTO R24 JOIN BROADWAY DROP OFF ALONG BROADWAY ROAD TURN RIGHT INTO KITCHNER ROAD PROCEED STRAIGHT INTO BEZEIDENHOUT ROAD DROP OFF AND JOIN COMMISSIONER STREET DROP OFF TURN RIGHT INTO VON WIELIGH STREET DROP OFF PROCEED STRAIGHT AND TURN RIGHT INTO BREE STREET DROP OFF PROCEED STRAIGHT AND TURN RIGHT INTO JOHANNESBURG NOORD STREET TEMPORARY ALLOCATED TAXI RANK LOAD. IN RETURN TRIP TURN RIGHT INTO CLAIM STREET PROCEED AND JOIN MOOI STREET TURN LEFT INTO MARKET STREET RETURN BACK THE SAME ROUTE TO ISANDO TEMPORARY ALLOCATED TAXI RANK.
- 7.1.1.1 ISANDO TEMPORARY ALLOCATED TAXI RANK (Origin), JOHANNESBURG NOORD STREET TEMPORARY ALLOCATED TAXI RANK (Destination) GPEMMJTTA1206A2(1205KP1001M410051815)FROM ISANDO TEMPORARY ALLOCATED TAXI RANK LOAD TURN LEFT INTO FOUNDRY STREET PROCEED STRAIGHT TURN RIGHT INTO BARBARA ZON ROAD TURN LEFT INTO HERMAN ROAD PROCEED STRAIGHT AND TURN LEFT INTO KUSHKES STREET DROP OFF AND LOAD AND BACK TO HERMAN ROAD TURN RIGHT INTO GERMISTON ROAD DROP OFF AND LOAD TURN LEFT AND JOIN R24 OFF RAMP INTO EASTGATE SHOPPING CENTRE DROP OFF AND LOAD AND ON RAMP INTO R24 JOIN BROADWAY DROP OFF ALONG BROADWAY ROAD TURN RIGHT INTO KITCHNER ROAD PROCEED STRAIGHT INTO BEZEIDENHOUT ROAD DROP OFF AND JOIN COMMISSIONER STREET DROP OFF TURN RIGHT INTO VON WIELIGH STREET DROP OFF PROCEED STRAIGHT AND TURN RIGHT INTO TWIST STREET DROP OFF PROCEED STRAIGHT AND TURN RIGHT INTO TWIST STREET DROP OFF PROCEED STRAIGHT AND TURN RIGHT INTO JOHANNESBURG NOORD STREET TEMPORARY ALLOCATED TAXI RANK LOAD. IN RETURN TRIP TURN RIGHT INTO CLAIM STREET PROCEED AND JOIN MOOI STREET TURN LEFT INTO MARKET STREET RETURN BACK THE SAME ROUTE TO ISANDO TEMPORARY ALLOCATED TAXI RANK.
- 7.1.1.1 KEMPTON PARK TEMPORARY ALLOCATED TAXI RANK(HOLDING BAY) (Origin), JOHANNESBURG NOORD STREET TEMPORARY ALLOCATED TAXI RANK (Destination) GPEMMJTTA1207(1205KP1001M410051816)FROM KEMPTON PARK TEMPORARY ALLOCATED TAXI RANK LOAD (HOLDING AREA) TURN LEFT INTO PRETORIA ROAD ,TURN RIGHT INTO CENTRAL ROAD, TURN RIGHT INTO R21, PROCEED STRAIGHT INTO R24, OFF RAMP INTO EDENVALE DROP OFF AND LOAD PROCEED ON R24 OFF RAMP INTO EASTGATE SHOPPING CENTRE DROP OFF AND LOAD AND ON RAMP INTO R24 JOIN BROADWAY DROP OFF ALONG BROADWAY ROAD TURN RIGHT INTO KITCHNER ROAD PROCEED STRAIGHT INTO BEZEIDENHOUT ROAD DROP OFF AND JOIN COMMISSIONER STREET DROP OFF TURN RIGHT INTO VON WIELIGH STREET DROP OFF PROCEED STRAIGHT AND TURN LEFT INTO TWIST

STREET DROP OFF PROCEED STRAIGHT AND TURN RIGHT INTO JOHANNESBURG NOORD STREET TEMPORARY ALLOCATED TAXI RANK LOAD. IN RETURN TRIP TURN RIGHT INTO CLAIM STREET PROCEED AND JOIN MOOI STREET TURN LEFT INTO MARKET STREET RETURN BACK THE SAME ROUTE TO KEMPTON PARK TEMPORARY ALLOCATED (HOLDING AREA).

1) AOGPGP0118040 2) P LETSIE 6309185696084

3) BOX 1487, M.C.P POWER PARK, LENASIA, 1821 JOHANNESBURG ORANGE FREE STATE LONG DISTANCE TAXI ASSOCIATION

5) 1 x 21 (Seating)

Gazette Number: GPGWR172 (23 Oct 2015)

- 4) not available New OL
- 6)
- 7.1.) Proposed List of Routes
- 7.1.1.) Minibus taxi-type service
- 7.1.1.1. JOHANNESBURG NOORD STREET TEMPORARY ALLOCATED TAXI RANK (Origin), Welkom Central (Welkom) (Destination) GPCOJ(JOFELDTA)3801(1001ND7204W610124866)FROM JOHANNESBURG NUMBER 80 NOORD STREET TEMPORARY ALLOCATED TAXI RANK LOAD, TURN RIGHT INTO CLAIM STREET, PROCEED INTO MOOI STREET, TURN RIGHT INTO M1 SOUTH PROCEED AND ON RAMP INTO N1 SOUTH, PROCEED STRAIGHT AND OFF RAMP AT KROONSTAD ROAD, TURN RIGHT INTO POWER ROAD PROCEED TO ODENDAAL AND DROP OFF, RETURN BACK TO POWER ROAD, TURN LEFT INTO BONGANI HOSPITAL DRIVE, PROCEED TO MENNIES TAXI RANK DROP OFF, TURN LEFT INTO MOTHUSI ROAD, PROCEED STRAIGHT TO WELKOM THABONG TAXI RANK DROP OFF AND LOAD.

RETURN BACK THE SAME ROUTE TO JOHANNESBURG NUMBER 80 NOORD STREET TEMPORARY ALLOCATED TAXI RANK.

7.1.1.2. JOHANNESBURG NOORD STREET TEMPORARY ALLOCATED TAXI RANK (Origin), Kroonstad Central (Kroonstad) (Destination) - GPCOJ(JOFELDTA)3805(1001ND7204XF10124880)FROM JOHANNESBURG NUMBER 80 NOORD STREET TEMPORARY ALLOCATED TAXI RANK LOAD, TURN RIGHT INTO CLAIM STREET, PROCEED INTO MOOI STREET, TURN RIGHT INTO M1 SOUTH PROCEED AND ON RAMP INTO N1 SOUTH, PROCEED STRAIGHT AND OFF RAMP AND TURN RIGHT INTO R59 TO PARYS DROP OFF, PROCEED STRAIGHT INTO VORTREKKER STREET PROCEED STRAIGHT AND PASS VREDEFORD DROP OFF, PROCEED INTO KERK STREET IN KROONSTAD, TURN LEFT INTO RAILWAY STREET PROCEED STRAIGHT INTO KROONSTAD TAXI RANK DROP OFF AND LOAD.

RETURN BACK THE SAME ROUTE TO JOHANNESBURG NUMBER 80 NOORD STREET TEMPORARY ALLOCATED TAXI RANK.

7.1.1.3. JOHANNESBURG NOORD STREET TEMPORARY ALLOCATED TAXI RANK (Origin), Van Rooyensgate Taxi Rank(Wepener) (Destination) - GPCOJ(JOFELDTA)3804(1001ND7000VA10124879)FROM JOHANNESBURG NUMBER 80 NOORD STREET TEMPORARY ALLOCATED TAXI RANK LOAD, TURN LEFT INTO ROCKEY STREET, TURN RIGHT SIVERWRIGHT STREET, PROCEED AND JOIN AND CROSS M2, PROCEED STRAIGHT INTO HEIDELBERG ROAD, PROCEED STRAIGHT, AND TURN RIGHT INTO SOUTH RAND ROAD OR TURN LEFT INTO SOUTH RAND ROAD OR TURN LEFT INTO SOUTH RAND ROAD, PROCEED AND TURN LEFT INTO R59, PROCEED AND OFF RAMP INTO R716 PROCEED AND TURN RIGHT INTO R82, PROCEED AND TURN LEFT INTO R57, PROCEED STRAIGHT AND PASS HEILBRON, PASS PETER STEYN, TURN RIGHT INTO R707 PROCEED AND PASS LENDELY, PASS ARLINGTON, AT THE T-JUNCTION TURN RIGHT INTO N5, PROCEED AND TURN RIGHT INTO R707 IN MAQUARD, PROCEED STRAIGHT AND TURN LEFT INTO R708 CLOCOLAN DROP OFF, TURN RIGHT INTO R26 TO LADYBRAND DROP OFF, PROCEED STRAIGHT AND TURN LEFT INTO R26 PROCEED AND PASS HOP-HOUSE, TURN LEFT INTO R702, PROCEED STRAIGHT AND TURN RIGHT INTO VAN ROOYEN BORDER POST TEMPORARY ALLOCATED TAXI RANK DROP OFF AND LOAD.

RETURN BACK THE SAME ROUTE TO JOHANNESBURG NUMBER 80 TEMPORARY ALLOCATED TAXI RANK.

7.1.1.4. JOHANNESBURG NOORD STREET TEMPORARY ALLOCATED TAXI RANK (Origin), Maseru Bridge Taxi Rank(Ladybrand) (Destination) - GPCOJ(JOFELDTA)3803(1001ND7000VD10124868)FROM JOHANNESBURG NUMBER 80 NOORD STREET TEMPORARY ALLOCATED TAXI RANK LOAD, TURN LEFT INTO ROCKEY STREET, TURN RIGHT SIVERWRIGHT STREET, PROCEED AND JOIN AND CROSS M2, PROCEED STRAIGHT INTO HEIDELBERG ROAD, PROCEED STRAIGHT, AND TURN RIGHT INTO SOUTH RAND ROAD OR TURN LEFT INTO SOUTH RAND ROAD, PROCEED AND TURN LEFT INTO R59, PROCEED AND OFF RAMP INTO R716 PROCEED AND TURN RIGHT INTO R82, PROCEED AND TURN LEFT INTO R57, PROCEED STRAIGHT AND PASS HEILBRON, PASS PETER STEYN, TURN RIGHT INTO R707 PROCEED AND PASS LENDELY, PASS ARLINGTON, AT THE T-JUNCTION TURN RIGHT INTO N5, PROCEED AND TURN RIGHT INTO R707 IN MAQUARD, PROCEED STRAIGHT AND TURN LEFT INTO R708 CLOCOLAN DROP OFF, TURN RIGHT INTO R26 TO LADYBRAND DROP OFF, TURN LEFT INTO N8 PROCEED STRAIGHT INTO MASERU BORDER POST TEMPORARY ALLOCATED TAXI RANK DROP OFF AND LOAD.

RETURN BACK THE SAME ROUTE TO JOHANNESBURG NUMBER 80 NOORD STREET TEMPORARY ALLOCATED

TAXI RANK.

7.1.1.5. JOHANNESBURG NOORD STREET TEMPORARY ALLOCATED TAXI RANK (Origin), Bloemfontein (Bloemfontein) (Destination) - GPCOJ(JOFELDTA)3802(1001ND7201BZ10124867)FROM JOHANNESBURG NUMBER 80 NOORD STREET TEMPORARY ALLOCATED TAXI RANK LOAD, TURN RIGHT INTO CLAIM STREET, PROCEED INTO MOOI STREET, TURN RIGHT INTO M1 SOUTH PROCEED AND ON RAMP INTO N1 SOUTH, PROCEED STRAIGHT AND PASS VENTERSBURG, PASS WINBURG, PROCEED AND TURN LEFT INTO ANDRIES PRETORIUS IN BLOEMFONTEIN, PROCEED AND JOIN PIET AVENUE, PROCEED AND TURN LEFT INTO CHARLES STREET, PROCEED AND TURN LEFT INTO BLOEMFONTEIN TAXI RANK DROP OFF AND LOAD. RETURN BACK THE SAME ROUTE UPTO CHINESE SHOPPING CENTRE IN EVATON AND DROP OFF, AND TURN LEFT INTO R28, TURN RIGHT INTO N1. RETURN BACK THE SAME ROUTE TO JOHANNESBURG NUMBER 80 NOORD STREET TEMPORARY ALLOCATED TAXI RANK.

1) AOGPGP0118047 2) SF NENE 6102225404084

3) 622 MAJOLA STREET, BOIPATONG, BOIPATONG, 1901 Get Ahead Transporters Taxi Association

4) not available New OL 5) 1 x 13 (Seating)

Gazette Number: GPGWR172 (23 Oct 2015)

- 7.1.) Proposed List of Routes
- 7.1.1.) Minibus taxi-type service
- 7.1.1.1. VANDERBIJLPARK CIVIC CENTRE TAXI RANK (Origin), VEREENIGING TAXIDO JUCTION TAXI RANK (Destination) -GPSDMGAT0401(1204UU1001I300050857)FROM VANDERBIJLPARK CIVIC CENTRE TAXI RANK TURN LEFT INTO GENERAL SMUTS AVENUE PROCEED AND JOIN PLAY FAIR BLVD LOAD TURN RIGHT INTO ANDRIES POTGIETER BLVD, TURN RIGHT INTO VAAL TECHNIKON TAXI RANK DROP OFF AND LOAD, TURN RIGHT INTO COLONEL DORDON STREET, TURN LEFT INTO ANDRIES POTGIETER STREET, TURN RIGHT INTO R42 AT PICK 'N PAY ROBOTS (BARRAGE ROAD) DROP OFF AND LOAD, PROCEED STRAIGHT UNTIL VEREENIGING ON VOORTREKKER STREET, AT RAND WATER MINI TAXI RANK DROP OFF AND LOAD PROCEED STRAIGHT UNTIL TURN RIGHT INTO BEACONSFIELD AND DROP OFF PROCEED INTO TAXIDO JUNCTION TAXI RANK PLATFORM 11 AND 12 DROP OFF AND LOAD. RETURN ROUTE:TURN LEFT INTO UNION ROAD RIGHT INTO LIVINGSTONE LEFT INTO VOORTREKKER STREET PROCEED STRAIGHT AND JOIN R42 IN VANDERBIJLPARK, TURN LEFT INTO ANDRIES POTGIETER STREET, TURN RIGHT INTO COLONEL GORDON STREET DROP OFF AND LOAD, TURN LEFT INTO ANDRIES POTGIETER BLVD AND DROP OFF TURN LEFT AND JOIN PLAY FLAIR BLVD DROP OFF TURN RIGHT INTO LIVINGSTONE AND DROP OFF LEFT INTO HANS STRYDOM INTO CIVIC CENTRE TAXI RANK.
- 7.1.1.2. BOIPATONG TAXI RANK (Origin), VEREENIGING TAXIDO JUCTION TAXI RANK (Destination) -GPSDMGAT0402(12057B1001I300050858)FROM BOIPATONG TAXI RANK IN UMZIMVUMBU STREET TURN LEFT LEKOA STREET TURN LEFT INTO SEKATI STREET LOAD, TURN RIGHT INTO ANDRIES POTGIETER STREET, TURN RIGHT INTO R28 PROCEED AND JOIN BEACONSFIELD AVENUE DROP OFF CORNER VOORTREKKER AND BEACONSFIELD PROCEED INTO VEREENIGING TAXIDO JUNCTION TAXI RANK PLATFORM 11 AND 12 DROP OFF AND LOAD AND RETURN THE SAME ROUTE TO BOIPATONG TAXI RANK.
- 7.1.1.3. BOIPATONG TJHABATSATSI TAXI RANK (Origin), VEREENIGING TAXIDO JUNCTION TAXI RANK (Destination) -GPSDMGAT0403(12057B1205S200050861)FROM BOIPATONG TJHABATSATSI TAXI RANK LOAD, TURN RIGHT INTO FRIKKIE MEYER BLVD, TURN RIGHT INTO R54, TURN RIGHT INTO R28, PROCEED AND JOIN BEACONSFIELD AVENUE CORNER VOORTREKKER AND BEACONSFIELD DROP OFF PROCEED INTO VEREEENIGING TAXIDO JUNCTION TAXI RANK PLATFORM 11 AND 12 DROP OFF AND LOAD. RETURN ROUTE: FROM THE RANK TURN RIGHT INTO UNION STREET, TURN LEFT INTO SENATOR MARK STREET, PROCEED STRAIGHT AND RIGHT INTO BOTHA AVENUE TURN LEFT INTO BEACONSFIELD AVENUE RETURN THE SAME ROUTE TO BOIPATONG TJHABATSATSI TAXI RANK. ALTERNATIVE RETURN ROUTE: FROM THE RANK TURN LEFT INTO UNION STREET, TURN LEFT INTO R42, TURN RIGHT INTO ANDRIES POTGIETER STREET, TURN LEFT INTO MAMELODI STREET, TURN RIGHT INTO LEKOA STREET, TURN LEFT INTO UMZIMVUBU STREET, TURN RIGHT INTO LEKOA STREET, PROCEED STRAIGHT INTO BOIPATONG TJHABATSATSI TAXI RANK. SECOND ALTERNATIVE RETURN ROUTE: FROM THE RANK TURN LEFT INTO UNION STREET, TURN LEFT INTO R42,TURN RIGHT INTO ANDRIES POTGIETER STREET,TURN LEFT INTO PLAYFAIR STREET,TURN RIGHT INTO WESTING HOUSE BLVD, TURN RIGHT INTO FRIKKIE MEYER STREET, TURN RIGHT INTO NOBLE BLVD, TURN RIGHT INTO BOIPATONG TJHABATSATSI TAXI RANK.
- 7.1.1.4. Bophelong Taxi Rank (Bophelong (Jabavu & Moroka)) (Origin), VEREENIGING TAXIDO JUCTION TAXI RANK (Destination) - GPSDMGAT0404(10001C1001I300050864)FROM BOPHELONG TAXI RANK ON METHEWS STREET TURN LEFT MOSAKA STREET TURN RIGHT INTO DUBÉ STREET TURN RIGHT INTO GOLDEN HIGHWAY TURN LEFT INTO R42 SANTA MARIA DROP OFF CORNER FRIKKIE MEYER BLVD DROP OFF CORNER LOUIS TRICHARDT CORNER ANDRIES POTGIETER BLVD DROP OFF AT PICK 'N PAY ROBOTS (BARRAGE ROAD)

DROP OFF AND LOAD, PROCEED STRAIGHT UNTIL VEREENIGING ON VOORTREKKER STREET, AT RAND WATER MINI TAXI RANK DROP OFF AND LOAD PROCEED STRAIGHT UNTIL TURN RIGHT INTO BEACONSFIELD AND DROP OFF PROCEED INTO TAXIDO JUNCTION TAXI RANK PLATFORM 11 AND 12 DROP OFF AND LOAD. IN RETURN, TURN LEFT INTO UNION ROAD RIGHT INTO LIVINGSTONE LEFT INTO VOORTREKKER STREET PROCEED STRAIGHT AND JOIN R42 IN VANDERBIJLPARK TURN RIGHT INTO GOLDEN HIGHWAY TURN LEFT INTO DUBE STREET RIGHT INTO MOSAKA STREET INTO METHEWS STREET INTO BOPHELONG TAXI RANK.

- 7.1.1.5. VEREENIGING TAXIDO JUCTION TAXI RANK (Origin), BOPHELONG EXTENSION (MOVHANGO) TEMPORARY ALLOCATED TAXI RANK (Destination) GPSDMGAT0405(1001I310000T00050865)FROM VEREENIGING TAXIDO JUNCTION TAXI RANK LOAD, TURN LEFT INTO UNION ROAD RIGHT INTO LIVINGSTONE LEFT INTO VOORTREKKER STREET PROCEED STRAIGHT AND JOIN R42, PROCEED STRAIGHT ALONG THE ROUTE DROP OFF AND LOAD AT CORNER ESCOURT ROAD, ANDRIES POTGIETER STREET, LOUIS TRICHART, FRIKKIE MEYER STREET, VAAL MALL, TURN RIGHT INTO R57, TURN LEFT INTO RAUTENBACK, PROCEED STRAIGHT AND TURN RIGHT INTO QAMATA DRIVE DROP OFF AND LOAD, PROCEED STRAIGHT INTO BOPHELONG EXTENSION 18 TEMPORARY ALLCATED TAXI RANK DROP OFF AND LOAD...
- 7.1.1.6. VEREENIGING TAXIDO JUCTION TAXI RANK (Origin), Bophelong Taxi Rank (Bophelong (Jabavu & Moroka)) (Destination) GPSDMGAT0405A1(1001I310001C00050868)FROM VEREENIGING TAXIDO JUNCTION TAXI RANK LOAD, TURN LEFT INTO UNION ROAD RIGHT INTO LIVINGSTONE LEFT INTO VOORTREKKER STREET PROCEED STRAIGHT AND JOIN R42, TURN RIGHT INTO ESCOURT ROAD, TURN LEFT INTO PLAYFAIR ROAD ALONG THE ROUTE DROP OFF AND LOAD, TURN RIGHT INTO ANDRIES POTGIETER BLVD, TURN LEFT INTO DELFOS ROAD, TURN LEFT INTO NELSON MANDELA DRIVE ALONG THE ROUTE DROP OFF AND LOAD, PROCED STRAIGHT INTO BOPHELONG EXTENSION 18 TEMPORARY ALLOCATED TAXI RANK (BONANI).
- 7.1.1.7. VEREENIGING TAXIDO JUCTION TAXI RANK (Origin), BOPHELONG EXTENSION (MOVHANGO) TEMPORARY ALLOCATED TAXI RANK (Destination) GPSDMGAT0405A2(1001I310000T00050870)FROM VEREENIGING TAXIDO JUNCTION TAXI RANK LOAD,TURN LEFT INTO UNION ROAD RIGHT INTO LIVINGSTONE LEFT INTO VOORTREKKER STREET PROCEED STRAIGHT AND JOIN R42,TURN RIGHT INTO ESCOURT ROAD,TURN LEFT INTO PLAYFAIR ROAD ALONG THE ROUTE DROP OFF AND LOAD,TURN RIGHT INTO WESTING HOUSE BLVD DROP OFF AND LOAD,PROCEED STRAIGHT INTO FARADAY BLVD,TURN RIGHT INTO GENERAL HERTZ STREET,TURN LEFT INTO STEVENS STREET DROP OFF AND LOAD,TURN LEFT INTO MC COLM BLVD,PROCEED STRAIGHT AND JOIN CURRIE STREET,PROCEED STRAIGHT AND JOIN DUBE STREET,TURN RIGHT INTO LULUM MQAYI, TURN LEFT INTO CURRIE BLVD PROCEED STRAIGHT ALONG THEROUTE DROP OFF AND LOAD,TURN LEFT INTO NELSON MANDELA DRIVE,ALONG THE ROUTE DROP OFF AND LOAD,PROCEED STRAIGHT INTO BOPHELONG EXTENSION 18 TEMPORARY ALLOCATED TAXI RANK (BONANI).
- 7.1.1.8. BOPHELONG TAXI RANK (Origin), THREE RIVERS SQUARE TAXI RANK (Destination) GPSDMGAT0408A1(1001IX1001IQ00181292)ALTERNATIVE ROUTE: FROM BOPHELONG TAXI RANK JOIN
  MATTHEWS STREET TURN LEFT INTO MOSAKA STREET AND TURN
  RIGHT INTO DUBE STREET TURN RIGHT INTO R57 PROCEED STRAIGHT AND TURN LEFT INTO R42 AND JOIN
  R59 PASS: ROSSINI BLVD FRIKKIE MEYER, LOUIS TRICHARDTS, ASCOT ROADS AND ALONG THE SAME ROUTE
  DROP-OFF AND LOAD PROCEED STRAIGHT TO RAND WATER MINI RANK JOIN VOORTREKKER STREET AND
  PROCEED STRAIGHT TURN RIGHT INTO HOUTKOP ROAD PROCEED AND TURN RIGHT INTO KLIPRIVER WEST
  DRIVE TURN RIGHT INTO ASSEGAI STREET AND LEFT INTO GENERAL HERTZOG PROCEED AND TURN RIGHT
  INTO NILE DRIVE AND LEFT INTO THREE RIVERS MALL TAXI RANK.
- 7.1.1.9. BOPHELONG TAXI RANK (Origin), VEREENIGING MAIN TAXI RANK (Destination) GPSDMGAT0402A1(1001IX1001GD00181293)FROM BOPHELONG TAXI RANK LOAD, TURN RIGHT INTO FRIKKIE
  MEYER BLVD PROCEED STRAIGHT, TURN RIGHT INTO R54 PROCEED STRAIGHT, TURN RIGHTINTO R28
  PROCEED STRAIGHT, PASS LAGER STREET PROCEED STRAIGHT AT GENERAL SMUTS HIGH SCHOOL DROP
  OFF AND TURN LEFT INTO VAN RIEBEECK STREET ALONG THE ROUTE DROP OFF AND TURN RIGHT INTO
  GENERAL SMUTS STREET ALONG THE ROUTE DROP OFF AND TURN RIGHT INTO VOORTREKKER STREET
  PROCEED STRAIGHT AND DROP OFF ON THE SAME ROUTE TURN LEFT INTO BEACONSFIELD AND DROP OFF
  AND LOAD PROCEED STRAIGHT INTO VEREENIGING TAXIDO TAXI RANK.

## **RETURN BACK:**

FROM TAXIDO JOIN TURN RIGHT INTO UNION STREET TURN LEFT INTO SENATOR MARK STREET PROCEED STRAIGHT AND TURN RIGHT INTO BOTHA AVENUE TURN LEFT INTO BEACONS FIELD AVENUE AND TURN THE SAME

7.1.1.1 BOPHELONG TAXI RANK (Origin), VEREENIGING MAIN TAXI RANK (Destination) GPSDMGAT0404A2(1001IX1001GD00181294)FROM BOPHELONG TAXIDO TANK JOIN MATTHEWS STEET TURN
RIGHT INTO DUBE STREET PROCEED STRAIGHT AND JOIN CURRIE BLVD TURN LEFT INTO FARADY BLVD
PROCEED STRAIGHT AND JOIN WESTERN HOUSE BLVD PROCEED STRAIGHT AND TURN LEFT INTO PLAY
FAIR BLVD PROCEED STRAIGHT AND PASS BOTH ANDRIES POTGIETER AND ASCOT ROAD JOIN KARIBA
STREET PROCEED STRAIGHT AND ALONG THE ROUTE DROP-OFF TURN LEFT INTO VAN RIEBEECK STREET

ALONG THE ROUTE DROP-OFF TURN RIGHT INTO BEACONSFIELD STREET DROP-OFF PROCEED STRAIGHT UNTIL VEREENIGING TAXIDO TAXI RANK.

**RETURN BACK:** 

FROM TAXIDO TURN LEFT INTO UNION STREET PROCEED STRAIGHT TURN RIGHT INTO LEWIS AVENUE TURN LEFT INTO

VOORTREKKER STREET AND JOIN

R42 PRECEED STRAIGHT PASS ASCOT, ANDRIES POTGIETER, LOUIS TRICHARDTS, FRIKKIE MEYER, ROSSINI ALONG THE ROUTE DROP-OFF AND LOAD TURN RIGHT INTO R57 TURNS LEFT INTO DUBE STEET.

7.1.1.1 BOPHELONG TAXI RANK (Origin), Three Rivers (Three Rivers (Nile & General Hertzog)) (Destination) - GPSDM0408A2(1001IX10002I00181295)FROM BOPHELONG TAXI RANK JOIN MATTHEWS STREET TURN LEFT INTO MOSAKA STREET AND TURN RIGHT INTO DUBE STREET TURN RIGHT INTO R57 PROCEED STRAIGHT AND TURN LEFT INTO R42 PROCEED STRAIGHT AND PASS: ROSSINI FRIKKIE MEYER, LOUIS TRICHARDTS, ASCOT ROAD AND ALONG THE SAME ROUTE DROP-OFF AND LOAD PROCEED STRAIGHT AT RAND WATER MINI RANK DROP OFF AND LOAD PROCEED STRAIGHT TURN RIGHT INTO LEWIS AVENUE TURN LEFT INTO UNION STREET ALONG THE ROUTE DROP OFF AND LOAD, TURN RIGHT INTO R82 TURN LEFT INTO GENERAL HERTZOG PROCEED STRAIGHT ALONG THE ROAD DROP-OFF AND LOAD PROCEED STRAIGHT TURN RIGHT INTO NILE STREET AND LEFT INTO THREE RIVERS TAXI RANK OR THREE RIVERS MALL

RETURN BACK: RETURN BACK THE SAME ROUTE TO BOPHELONG TAXI RANK

- 7.1.1.1 Vaal Technikon Taxi Rank (Vaal Triangle Technikon) (Origin), VEREENIGING MAIN TAXI RANK (Destination) GPSDMGAT0406 A(10001K1001GD00193577)FROM VAAL TECHNIKON TAXI RANK LOAD, TURN RIGHT INTO COLONEL GORDONS STREET, TURN RIGHT INTO ANDRIES POTGIETER BLVD DROP OFF AND LOAD PROCEED STRAIGHT TURN LEFT INTO HENDRICK VAN ECK STREET DROP OFF AND LOAD, PROCEED STRAIGHT INTO NORTH WEST UNIVERSITY, OFF-LOAD AND LOAD, PROCEED AND TURN LEFT INTO ESCOURT STREET, PROCEED STRAIGHT AND TURN RIGHT INTO BARRAGE STREET PROCEED STRAIGHT AND JOIN VOORTREKKER STREET DROP OFF AND LOAD AT RAND WATER MINI TAXI RANK, PROCEED STRAIGHT AND TURN RIGHT INTO BEACONSFIELD AVENUE, PROCEED STRAIGHT INTO VEREENIGING TAXIDO JUNCTION TAXI RANK DROP OFF AND LOAD.

  RETURN ROUTE: TURN LEFT INTO UNION ROAD, TURN RIGHT INTO LIVINGSTONE, TURN LEFT INTO VOORTREKKER STREET PROCEED STRAIGHT AND JOIN R42 IN VANDERBIJLPARK AND RETURN BACK SAME ROUTE TO VAAL TECHNICKON TAXI RANK.
- 7.1.1.1 BOPHELONG TAXI RANK (Origin), MEYERTON TAXI RANK (MEYERTON) (Destination) GPSDMGAT0407(1001IX10002J10181290)ALTERNATIVE ROUTE: FROM BOPHELONG TAXI RANK JOIN
  MATTHEWS STREET TURN LEFT INTO MOSAKA STREET AND TURN RIGHT INTO DUBE STREET PROCEED
  STRAIGHT AND TURN RIGHT INTO R42 PROCEED STRAIGHT AND PASS: ROSSINI
  FRIKKIE MEYER, LOUIS TRICHARDTS, ANDRIES POTGIETER, ASCOT ALONG THE SAME ROUTE DROP-OFF
  AND LOAD JOIN R59 AND PROCEED STRAIGHT, TURN LEFT INTO JOHAN LE ROUX OFF-RAMP PROCEED
  STRAIGHT AND TURN RIGHT INTO JOHAN LE ROUX STREET ALONG THE ROUTE DROP-OFF AND LOAD, TURN
  LEFT INTO MEYER STREET PROCEED STRAIGHT AND TURN RIGHT INTO THE MEYERTON TAXI RANK.
- 7.1.1.1 BOPHELONG TAXI RANK (Origin), Three Rivers (Three Rivers (Nile & General Hertzog)) (Destination) GPSDMGAT0408(1001IX10002I00181291)ALTERNATIVE ROUTE: FROM BOPHELONG TAXI RANK JOIN
  MATTHEWS STREET TURN LEFT INTO MOSAKA STREET AND TURN RIGHT INTO DUBE STREET TURN RIGHT
  INTO R57 PROCEED STRAIGHT AND TURN LEFT INTO R42 PASS: ROSSINI, FRIKKIE MEYER, WESTERNING
  HOUSE/LOUIS TRICHARDT, ANDRIES POTGIETER AND ASCOT ALONG THE SAME ROUTE DROP OFF AND
  LOAD TURN LEFT INTO R59 PROCEED STRAIGHT TURN LEFT IN TO HEIDELBERG OFF RAMP.
- 7.1.1.1 Vaal Technikon Taxi Rank (Vaal Triangle Technikon) (Origin), VEREENIGING TAXIDO JUCTION TAXI RANK (Destination) GPSDMGAT0406(10001K1001I300050871)FROM VAAL TECHNIKON TAXI RANK LOAD,TURN RIGHT INTO COLONEL GORDONS STREET,TURN RIGHT INTO POT GIETER STREET,TURN RIGHT INTO R42,TURN RIGHT INTO ESCOURT STREET DROP OFF AND LOAD,TURN RIGHT INTO CASANDRA STREET,ALONG THE ROUTE DROP OFF AND LOAD,TURN LEFT INTO ZEUS STREET DROP OFF AND LOAD,TURN LEFT INTO PENNELOPE STREET DROP OFF AND LOAD,TURN LEFT INTO CASANDRA STREET,TURN RIGHT INTO ESCOURT STREET, TURN RIGHT INTO BARRAGE ROAD,PROCEED STRAIGHT AND JOIN VOORTREKKER STREET DROP OFF AND LOAD AT RAND WATER MINI TAXI RANK,PROCEED STRAIGHT AND TURN RIGHT INTO BEACONSFIELD AVENUE,PROCEED STRAIGHT INTO VEREENIGING TAXIDO JUNCTION TAXI RANK DROP OFF AND LOAD.

RETURN ROUTE: TURN LEFT INTO UNION ROAD, TURN RIGHT INTO LIVINGSTONE, TURN LEFT INTO VOORTREKKER STREET PROCEED STRAIGHT AND JOIN R42 IN VANDERBIJLPARK AND RETURN BACK SAME ROUTE TO VAAL TECHNICKON TAXI RANK.

7.1.1.1 VEREENIGING TAXIDO JUCTION TAXI RANK (Origin), BOPHELONG EXTENSION (MOVHANGO) TEMPORARY ALLOCATED TAXI RANK (Destination) - GPSDMGAT0405A(1001I310000T00050866)FROM VEREENIGING TAXIDO

JUNCTION TAXI RANK LOAD. TURN LEFT INTO UNION ROAD RIGHT INTO LIVINGSTONE LEFT INTO VOORTREKKER STREET PROCEED STRAIGHT AND JOIN R42, PROCEED STRAIGHT ALONG THE ROUTE DROP OFF AND LOAD AT CORNER ESCOURT ROAD, ANDRIES POTGIETER STREET, LOUIS TRICHART, FRIKKIE MEYER STREET, VAAL MALL, TURN RIGHT INTO R57, PROCEED STRAIGHT AND TURN LEFT INTO DUBE STREET, TURN RIGHT INTO CURRIE BLVD, ALONG THE ROUTE DROP OFF AND LOAD, PROCEED STRAIGHT AND TURN RIGHT INTO MANDELA DRIVE, ALONG THE ROUTE DROP OFF AND LOAD, PROCEED STRAIGHT AND TURN RIGHT INTO DELFOS BLVD.TURN LEFT INTO R57.TURN LEFT INTO R42.TURN LEFT INTO MANDELA DRIVE.TURN RIGHT INTO DAVID MTIMKHULU STREET, PROCEED STRAIGHT AND JOIN MANDELA DRIVE ALONG THE ROUTE DROP OFF AND LOAD, PROCEED STRAIGHT INTO BOPHELONG EXTENSION 18 TEMPORARY ALLCATEDTAXI RANK AND RETURN BACK SAME ROUTE TO VEREENIGING TAXIDO JUNCTION TAXI RANK.

1) AOGPGP0118053 2) GLYNIS MAGGS 6311220065085

6)

4) not available New OL

3) 18 HONEYBALL AVENUE, DISCOVERY,

ROODEPOORT, 1709

5) 1 x 19 (Seating)

Gazette Number: GPGWR172 (23 Oct 2015)

7.1.) Proposed List of Routes

7.1.1.) Charter service

7.1.1.1. Johannesburg Other (Johannesburg South) (Origin), Johannesburg Other (Johannesburg South) (Destination) -GPBRCCHARTER(12059J12059J00204008)The conveyance: Charter type service.

National Route code:

Board route code:

Destination: To points with a common destination within the boundaries of the Republic of South Africa and back to points within the province of Gauteng.

Origin: From points situated within the Province of Gauteng.

Description: Trips must be between points situated within the Province of Gauteng to points with a common destination within the boundaries of the Republic of South Africa and transporting the same group back to the starting points within the Province of Gauteng.

Time Tables: Pre-arranged trips.

Service conditions imposed by the:

- 1. This operating license is subject to all relevant provisions of the National Land Transport Act 05 of 2009, the National Land Transport Regulations of 2009, the Regulations of Gauteng Public Transport Regulatory Entity of 2011, National Road Traffic Act 93 of 1996, Regulations in terms of the National Road Traffic Act, 1996 and all the by-laws relevant to the local authority within the applicant's area of operation.
- 2. A valid certificate of fitness (COF) must be submitted to the Gauteng Provincial Regulatory Entity on an annual basis, that is, one year from the date of issue.
- 3. The vehicle that was approved for the operations shall not be altered without the approval of the Gauteng Provincial Regulatory Entity.
- 4. The distinguishing mark issued with the operating licence must be displayed on the vehicle at all times in the manner prescribed.
- 5. This service is for the conveyance of groups of passengers on pre-arranged trips including special events with a chauffer driven vehicle.
- 6. A "special event" means a cultural, marriage, funerals, religious, sporting (supporters or participants), recreational event, or any entertainment, conference, exhibition or show, which is to occur or be held on a specific day or a number of specific consecutive days at a predetermined venue or venues.
- 7. The vehicle must be marked in the prescribed manner.
- 8. In the case of a long distance service the holder must keep in the vehicle a complete passenger list as prescribed, namely, name of passenger, contact person, contact number and address.
- 9. The authority and conditions contained herein may be reviewed at any time.

NOTE: THESE CONDITIONS MUST BE DISPLAYED WITHIN THE VEHICLE AT ALL TIMES.

1) AOGPGP0118062 2) GAVIN MARKE KIGGEN 6811115016083) 9 BRITS STREET, KRUGERSDORP WEST,

KRUGERSDORP, 1739

4) not available New OI 5) 1 x 4 (Seating) Gazette Number: GPGWR172 (23 Oct 2015) 6)

7.1.) Proposed List of Routes

7.1.1.) Charter service

7.1.1.1. Pretoria (Origin), Pretoria (Destination) - GPBRCCHARTER02(1100HM1100HM00210425)THE CONVEYANCE OF: CHARTER TYPE SERVICES.

NATIONAL ROUTE CODE:

BOARD ROUTE CODE: GPBRCCHARTER02

DESTINATION: To points with a common destination within the boundaries of the Republic of South Africa and back to points within the province of Gauteng.

9

ORIGIN: From points situated within the Province of Gauteng.

DESCRIPTION: Trips must be between points situated within the Province of Gauteng to points with a common destination within the boundaries of the Republic of South Africa and transporting the same group back to the starting points within the Province of Gauteng.

TIME-TABLE: Pre-arranged trips.

SERVICE CONDITIONS IMPOSED BY GAUTENG PROVINCIAL REGULATORY ENTITY:

- 1. This operating license is subject to all relevant provisions of the National Land Transport Act 05 of 2009, the National Land Transport Regulations of 2009, the Regulations of Gauteng Public Transport Regulatory Entity of 2011, National Road Traffic Act 93 of 1996, Regulations in terms of the National Road Traffic Act, 1996 and all the by-laws relevant to the local authority within the applicant's area of operation.
- 2. A valid certificate of fitness (COF) must be submitted to the Gauteng Provincial Regulatory Entity on an annual basis, that is, one year from the date of issue.
- 3. The vehicle that was approved for the operations shall not be altered without the approval of the Gauteng Provincial Regulatory Entity.
- 4. The distinguishing mark issued with the operating licence must be displayed on the vehicle at all times in the manner prescribed.
- 5. This service is for the conveyance of groups of passengers on pre-arranged trips including special events with a chauffer driven vehicle.
- 6. A "special event" means a cultural, marriage, funerals, religious, sporting (supporters or participants), recreational event, or any entertainment, conference, exhibition or show, which is to occur or be held on a specific day or a number of specific consecutive days at a predetermined venue or venues.
- 7. The vehicle must be marked in the prescribed manner.
- 8. In the case of a long distance service the holder must keep in the vehicle a complete passenger list as prescribed, namely, name of passenger, contact person, contact number and address.
- 9. The authority and conditions contained herein may be reviewed at any time.

NOTE: THESE CONDITIONS MUST BE DISPLAYED WITHIN THE VEHICLE AT ALL TIMES.

1) AOGPGP0118064 2) L GOVENDER 7410025258082

3) 9 HILLPARK, SASTRI PARK, PHOENIX, KWA ZULU NATAL. 4068

4) not available New OL

5) 1 x 22 (Seating)
Gazette Number: GPGWR172 (23 Oct 2015)

7.1.) Proposed List of Routes

7.1.1.) Tourist service

6)

7.1.1.1. Area of Operation - The conveyance: Tourist service.

National Route code:

Board route code:

Destination: To all tourist attractions within the Republic of South Africa.

Origin: From points within Gauteng.

Description: Tourists and their personal effects from points within Gauteng to tourist attractions within the Republic of South Africa and return.

Time Tables: On pre-arranged trips.

Service conditions imposed by the Gauteng Provincial Regulatory Entity:

- 1. This operating license is subject to all relevant provisions of the National Land Transport Act 05 of 2009, the National Land Transport Regulations of 2009, the Regulations of Gauteng Public Transport Regulatory Entity of 2011, National Road Traffic Act 93 of 1996, Regulations in terms of the National Road Traffic Act, 1996 and all the by-laws relevant to the local authorities where the operator operates.
- 2. A valid certificate of fitness (COF) must be submitted to the Gauteng Provincial Regulatory Entity on an annual basis, that is, one year from the date of issue.
- 3. The distinguishing mark issued with the operating licence must be displayed on the vehicle at all times in the manner prescribed
- 4. No daily scheduled services operating in accordance with a timetable will be undertaken by the holder of this operating license in terms of this authority from any point referred to in the said authority to any other point referred to herein.
- 5. The same tourist shall embark and disembark at the same point of embarking not withstanding that the point of embarking may differ from the point of disembarking.
- 6. Tourists travel as a group and the tourists. The comprising such a group shall embark and disembark as a group at the same point of embarking not withstanding that the point of embarking may differ from the point of disembarking.
- 7. When tourists are conveyed the driver of the vehicle to which this operating license relates or any other person accompanying the tourists, furnishes such tourists with information or comments with regard to any matter, such a driver or any other person must be registered as a tourist guide for the relevant geographical area in which the conveyance takes place or be registered as a specialist tour guide (section 21 of the Tourism Act) tour guide appropriate to that area or relevant matter.
- 8. In the case of a vehicle transporting less than nine passengers the driver can also act as the tour guide provided that he/she is qualified to do so.
- 9. The vehicle that was approved for the operations shall not be altered without the Gauteng Provincial Regulatory Entity approval
- 10. The authority and conditions contained herein may be reviewed at any time.

NOTE: THESE CONDITIONS MUST BE DISPLAYED WITHIN THE VEHICLE AT ALL TIMES.

- GPBRCTOURIST(12059J12059J00204015)The conveyance: Tourist service.

National Route code:

Board route code:

Destination: To all tourist attractions within the Republic of South Africa.

Origin: From points within Gauteng.

Description: Tourists and their personal effects from points within Gauteng to tourist attractions within the Republic of South Africa and return.

Time Tables: On pre-arranged trips.

Service conditions imposed by the Gauteng Provincial Regulatory Entity:

- 1. This operating license is subject to all relevant provisions of the National Land Transport Act 05 of 2009, the National Land Transport Regulations of 2009, the Regulations of Gauteng Public Transport Regulatory Entity of 2011, National Road Traffic Act 93 of 1996, Regulations in terms of the National Road Traffic Act, 1996 and all the by-laws relevant to the local authorities where the operator operates.
- 2. A valid certificate of fitness (COF) must be submitted to the Gauteng Provincial Regulatory Entity on an annual basis, that is, one year from the date of issue.
- 3. The distinguishing mark issued with the operating licence must be displayed on the vehicle at all times in the manner prescribed.
- 4. No daily scheduled services operating in accordance with a timetable will be undertaken by the holder of this operating license in terms of this authority from any point referred to in the said authority to any other point referred to herein.
- 5. The same tourist shall embark and disembark at the same point of embarking not withstanding that the point of embarking may differ from the point of disembarking.
- 6. Tourists travel as a group and the tourists. The comprising such a group shall embark and disembark as a group at the same point of embarking not withstanding that the point of embarking may differ from the point of disembarking.
- 7. When tourists are conveyed the driver of the vehicle to which this operating license relates or any other person accompanying the tourists, furnishes such tourists with information or comments with regard to any matter, such a driver or any other person must be registered as a tourist guide for the relevant geographical area in which the conveyance takes place or be registered as a specialist tour guide (section 21 of the Tourism Act) tour guide appropriate to that area or relevant matter.
- 8. In the case of a vehicle transporting less than nine passengers the driver can also act as the tour guide provided that he/she is qualified to do so.
- 9. The vehicle that was approved for the operations shall not be altered without the the Gauteng Provincial Regulatory Entity approval
- 10. The authority and conditions contained herein may be reviewed at any time.

NOTE: THESE CONDITIONS MUST BE DISPLAYED WITHIN THE VEHICLE AT ALL TIMES.

## 7.1.2.) Charter service

7.1.2.1. Johannesburg Other (Johannesburg South) (Origin), Johannesburg Other (Johannesburg South) (Destination) - GPBRCCHARTER(12059J12059J00204008)The conveyance : Charter type service.

National Route code:

Board route code:

Destination: To points with a common destination within the boundaries of the Republic of South Africa and back to points within the province of Gauteng.

Origin: From points situated within the Province of Gauteng.

Description: Trips must be between points situated within the Province of Gauteng to points with a common destination within the boundaries of the Republic of South Africa and transporting the same group back to the starting points within the Province of Gauteng.

Time Tables: Pre-arranged trips.

Service conditions imposed by the :

- 1. This operating license is subject to all relevant provisions of the National Land Transport Act 05 of 2009, the National Land Transport Regulations of 2009, the Regulations of Gauteng Public Transport Regulatory Entity of 2011, National Road Traffic Act 93 of 1996, Regulations in terms of the National Road Traffic Act, 1996 and all the by-laws relevant to the local authority within the applicant's area of operation.
- 2. A valid certificate of fitness (COF) must be submitted to the Gauteng Provincial Regulatory Entity on an annual basis, that is, one year from the date of issue.
- 3. The vehicle that was approved for the operations shall not be altered without the approval of the Gauteng Provincial Regulatory Entity.
- 4. The distinguishing mark issued with the operating licence must be displayed on the vehicle at all times in the manner prescribed.
- 5. This service is for the conveyance of groups of passengers on pre-arranged trips including special events with a chauffer driven vehicle.
- 6. A "special event" means a cultural, marriage, funerals, religious, sporting (supporters or participants), recreational event, or any entertainment, conference, exhibition or show, which is to occur or be held on a specific day or a number of specific consecutive days at a predetermined venue or venues.
- 7. The vehicle must be marked in the prescribed manner.
- 8. In the case of a long distance service the holder must keep in the vehicle a complete passenger list as prescribed, namely, name of passenger, contact person, contact number and address.
- 9. The authority and conditions contained herein may be reviewed at any time.

NOTE: THESÉ CONDITIONS MUST BE DISPLAYED WITHIN THE VEHICLE AT ALL TIMES.

1) AOGPGP0118065 2) KENYONA KENYONA TRAVEL&TOURS) 130 MARSHALL STREET, JOHANNESBURG,

201510555707 JOHANNESBURG, 2001

4) not available New OL 5) 1 x 14 (Seating)

6) Gazette Number: GPGWR172 (23 Oct 2015)

### 7.1.) Proposed List of Routes

7.1.1.) Tourist service

7.1.1.1. Area of Operation - The conveyance: Tourist service.

National Route code:

Board route code:

Destination: To all tourist attractions within the Republic of South Africa.

Origin: From points within Gauteng.

Description: Tourists and their personal effects from points within Gauteng to tourist attractions within the Republic of South Africa and return.

Time Tables: On pre-arranged trips.

Service conditions imposed by the Gauteng Provincial Regulatory Entity:

- 1. This operating license is subject to all relevant provisions of the National Land Transport Act 05 of 2009, the National Land Transport Regulations of 2009, the Regulations of Gauteng Public Transport Regulatory Entity of 2011, National Road Traffic Act 93 of 1996, Regulations in terms of the National Road Traffic Act, 1996 and all the by-laws relevant to the local authorities where the operator operates.
- 2. A valid certificate of fitness (COF) must be submitted to the Gauteng Provincial Regulatory Entity on an annual basis, that is, one year from the date of issue.
- 3. The distinguishing mark issued with the operating licence must be displayed on the vehicle at all times in the manner prescribed.
- 4. No daily scheduled services operating in accordance with a timetable will be undertaken by the holder of this operating license in terms of this authority from any point referred to in the said authority to any other point referred to herein.
- 5. The same tourist shall embark and disembark at the same point of embarking not withstanding that the point of embarking may differ from the point of disembarking.
- 6. Tourists travel as a group and the tourists. The comprising such a group shall embark and disembark as a group at the same point of embarking not withstanding that the point of embarking may differ from the point of disembarking.
- 7. When tourists are conveyed the driver of the vehicle to which this operating license relates or any other person accompanying the tourists, furnishes such tourists with information or comments with regard to any matter, such a driver or any other person must be registered as a tourist guide for the relevant geographical area in which the conveyance takes place or be registered as a specialist tour guide (section 21 of the Tourism Act) tour guide appropriate to that area or relevant matter.
- 8. In the case of a vehicle transporting less than nine passengers the driver can also act as the tour guide provided that he/she is qualified to do so.
- 9. The vehicle that was approved for the operations shall not be altered without the the Gauteng Provincial Regulatory Entity approval

10. The authority and conditions contained herein may be reviewed at any time.

NOTE: THESE CONDITIONS MUST BE DISPLAYED WITHIN THE VEHICLE AT ALL TIMES.

- GPBRCTOURIST(12059J12059J00204015)The conveyance: Tourist service.

National Route code:

Board route code:

Destination: To all tourist attractions within the Republic of South Africa.

Origin: From points within Gauteng.

Description: Tourists and their personal effects from points within Gauteng to tourist attractions within the Republic of South Africa and return.

Time Tables: On pre-arranged trips.

Service conditions imposed by the Gauteng Provincial Regulatory Entity:

- 1. This operating license is subject to all relevant provisions of the National Land Transport Act 05 of 2009, the National Land Transport Regulations of 2009, the Regulations of Gauteng Public Transport Regulatory Entity of 2011, National Road Traffic Act 93 of 1996, Regulations in terms of the National Road Traffic Act, 1996 and all the by-laws relevant to the local authorities where the operator operates.
- 2. A valid certificate of fitness (COF) must be submitted to the Gauteng Provincial Regulatory Entity on an annual basis, that is, one year from the date of issue.
- 3. The distinguishing mark issued with the operating licence must be displayed on the vehicle at all times in the manner prescribed.
- 4. No daily scheduled services operating in accordance with a timetable will be undertaken by the holder of this operating license in terms of this authority from any point referred to in the said authority to any other point referred to herein.
- 5. The same tourist shall embark and disembark at the same point of embarking not withstanding that the point of embarking may differ from the point of disembarking.
- 6. Tourists travel as a group and the tourists. The comprising such a group shall embark and disembark as a group at the same point of embarking not withstanding that the point of embarking may differ from the point of disembarking.
- 7. When tourists are conveyed the driver of the vehicle to which this operating license relates or any other person accompanying the tourists, furnishes such tourists with information or comments with regard to any matter, such a driver

or any other person must be registered as a tourist guide for the relevant geographical area in which the conveyance takes place or be registered as a specialist tour guide (section 21 of the Tourism Act) tour guide appropriate to that area or relevant matter.

- 8. In the case of a vehicle transporting less than nine passengers the driver can also act as the tour guide provided that he/she is qualified to do so.
- 9. The vehicle that was approved for the operations shall not be altered without the the Gauteng Provincial Regulatory Entity approval
- 10. The authority and conditions contained herein may be reviewed at any time.

NOTE: THESE CONDITIONS MUST BE DISPLAYED WITHIN THE VEHICLE AT ALL TIMES.

1) AOGPGP0118066 2) M.L. GUBANXA 4801180545086

New OL

- 3) 2106 SANDILE STREET, MOHLAKENG, RANDFONTEIN, 1760 RANDFONTEIN TAXI OWNERS ASSOCIATION
- 5) 1 x 13 (Seating)

Gazette Number: GPGWR172 (23 Oct 2015)

7.1.) Proposed List of Routes

4) not available

6)

- 7.1.1.) Minibus taxi-type service
- 7.1.1.1. RANDFONTEIN STATION MAIN TAXI RANK (Origin), PARK CITY MAIN TAXI RANK (Johannesburg) (Destination) GPWRDMRATOA1604(1001G11000Z710050239)DEPARTURE FROM RANDFONTEIN STATION MAIN TAXI RANK, LOAD, TURN LEFT INTO RAILWAY STREET, PROCEED AND TURN RIGHT INTO NINETH STREET PROCEED AND TURN LEFT INTO R28 (MAIN REEF ROAD) UP TO THE ROBOTS, TURN RIGHT INTO R41, PROCEED AND PASS RIETVALLEI, PROCEED PASS LERATONG FOUR-WAY STOP, PROCEED PASS WITPOORTJIE, PROCEED PASS ROODEPOORT, PROCEED PASS ROBERTVILLE DROP OFF, PROCEED HIGHGATE DROP OFF, PROCEED PASS CRISIS STATION DROP OFF, PROCEED PASS LANGLAAGTE STATION, PROCEED PASS FORDSBURG, DROP OFF, PROCEED INTO MARKET STREET, PROCEED PASS WEST STREET DROP OFF, PROCEED PASS SOUR STREET, PROCEED PASS TO LOVEDAY STREET DROP OFF, PROCEED TO RISSIK STREET, DROP OFF, PROCEED TO KERK STREET DROP OFF, PROCEED AND TURN RIGHT INTO DE VILILERS, TURN LEFT INTO WANDERERS MAIN TAXI RANK, DROP OFF AND LOAD.

RETURN FROM PARK CITY TAXI RANK, TURN LEFT INTO WANDERERS STREET LEFT INTO WOLMARANS, PROCEED AND JOIN SMITH STREET, PROCEED AND JOIN M2 WEST, PROCEED TO MAIN REEF ROAD IN ROODEPOORT, PROCEED TO R41 UP TO RANDFONTEIN MAIN REEF ROAD, TURN LEFT INTO R28, TURN RIGHT INTO 8TH STREET TURN LEFT INTO RAILWAY STREET, TURN RIGHT INTO RANDFONTEIN MAIN TAXI RANK.

7.1.1.2. RANDFONTEIN STATION MAIN TAXI RANK (Origin), RIETVLEI EXT 1 & 2 TAXI RANK (Destination) - GPWRDMRATOA1605(1001G11001G400050237)REITVLEI 1

FROM RANDFONTEIN STATION MAIN TAXI RANK, LOAD, TURN LEFT INTO RAILWAY STREET, TURN RIGHT INTO 9TH STREET, TURN LEFT INTO MAIN REEF ROAD, TURN RIGHT INTO R41 ROAD, PROCEED PASS REITVALLEI EXT 2&3, TURN RIGHT INTO SAN PIPER, PROCEED AND TURN LEFT INTO SWANNEVILL MAIN TAXI RANK, DROP OFF AND LOAD.

RETURN USING THE SAME ROUTE.

RFITVI FI 2

FROM RANDFONTEIN STATION MAIN TAXI RANK, LOAD TURN LEFT INTO RAILWAY STREET, TURN RIGHT INTO 9TH STREET, TURN LEFT INTO MAIN REEF ROAD, TURN RIGHT INTO R41 ROAD, PROCEED AND TURN RIGHT INTO BASHAAD AVENUE, DROP OFF, TURN RIGHT INTO THIRD AVENUE, DROP OFF, PROCEED AND TURN LEFT INTO REITVALEI MAIN TAXI RANK, DROP OFF AND LOAD BACK THE SAME ROUTE.

7.1.1.3. RANDFONTEIN STATION MAIN TAXI RANK (Origin), BARAGWANATH MAIN TAXI RANK (JOHANNESBURG) (Destination) - GPWRDMRATOA1620(1001G11001GE10050260)FROM RANDFONTEIN STATION MAIN TAXI RANK, LOAD, TURN RIGHT INTO STATION STREET, TURN LEFT INTO SUTHERLAND, PROCEED AND TURN RIGHT INTO R28, PROCEED AND TURN LEFT INTO R559, PROCEED AND TURN LEFT INTO ROODEPOORT ROAD, PROCEED UNTIL T-JUNCTION, TURN RIGHT INTO R558, PROCEED TO PROTEA GLEN, DROP OFF, PROCEED AND TURN LEFT INTO REDCURREN STREET, DROP OFF, PROCEED INTO NDABA ROAD, PROCEED TO T-JUNCTION, DROP OFF, TURN LEFT INTO OLD POSCHEFSTROOM ROAD, PROCEED AND TURN LEFT INTO BARAGWANATH MAIN TAXI RANK, DROP OFF AND LOAD.

RETURN BACK USING SAME ROUTE.

7.1.1.4. RANDFONTEIN STATION MAIN TAXI RANK (Origin), CARLETONVILLE MAIN TAXI RANK (Destination) - GPWRDMRATOA1613(1001G110000M10050259)FROM RANDFONTEIN STATION MAIN TAXI RANK, LOAD, TURN

RIGHT INTO STATION STREET, TURN LEFT INTO SUTHERLAND STREET, TURN RIGHT INTO FEDLER, PROCEED AND TURN RIGHT INTO MERCEDES ROAD, PROCEED AND TURN RIGHT INTO R559, PROCEED PASS FINSBURY, PROCEED PASS HIGHWAY SPAR, PROCEED PASS VLEIKOP, PROCEED AND TURN RIGHT INTO R501, PROCEED PASS BLYBANK, PROCEED AND JOIN RAILWAY STREET, PROCEED AND TURN LEFT INTO ANNAN ROAD, PROCEED AND TURN RIGHT AT FOURWAY STOP INTO ONYX DRIVE, TURN LEFT INTO CARLTONVILLE MAIN TAXI RANK, DROP OFF AND LOAD.RETURN USING SAME ROUTE

- 7.1.1.5. RANDFONTEIN STATION MAIN TAXI RANK (Origin), BRANDVLEI MINI TEMPORARY ALLOCATED TAXI RANK (Destination) GPWRDMRATOA1609(1001G11001G600050258)FROM RANDFONTEIN STATION MAIN TAXI RANK, LOAD, TURN RIGHT INTO STATION STREET, TURN LEFT INTO SUTHERLAND STREET, PROCEED TURN LEFT INTO POLLOCK STREET, PROCEED INTO 6TH STREET, PROCEED, TURN RIGHT INTO UNIE STREET IN RANDGATE, DROP OFF AND LOAD, PROCEED TURN LEFT INTO STEGMAN, PROCEED TURN RIGHT INTO BOTHA, PROCEED JOIN R41 PAST MASTER SHOPPING COMPLEX, DROP OFF AND LOAD, PROCEED PAST SUNGATE, DROP OFF AND LOAD, PROCEED PAST ELANDSVLEI DROP OFF AND LOAD, PROCEED PAST RAND RIDGE DROP OFF AND LOAD, PROCEED UP TO FOURWAY STOP, PROCEED PASS BRADVLEI TEMPORARY ALLOCATED TAXI RANK AND TURN LEFT INTO N14, DROP OFF AND LOAD AT SUNRISE SUPERMARKERT, PROCEED WITH N14 PAST DENNY'S MUSHROOM, DROP OFF AND LOAD, PROCEED TURN LEFT TO VOLSTRUISE R41, PROCEED PAST BOTHA FARM DROP OFF AND LOAD, RETURN TO BRANVLEI TEMPORARY ALLOCATED TAXI RANK, DROP OFF AND LOAD AND BACK SAME ROUTE TO RANDFONTEIN STATION MAIN TAXI RANK
- 7.1.1.6. RANDFONTEIN STATION MAIN TAXI RANK (Origin), VEREENIGING MAIN TAXI RANK (Destination) GPWRDMRATOA1611(1001G11001GD10050257)FROM RANDFONTEIN STATION MAIN TAXI RANK, LOAD, TURN
  RIGHT INTO STATION STREET, TURN LEFT INTO SUTHERLAND STREET, PROCEED AND TURN RIGHT INTO
  R28, PROCEED PASS MOHLAKENG TOWNSHIP, PROCEED PASS WESTONARIA, PROCEED PASS POORTJIE,
  PROCEED UNTIL T-JUNCTION, TURN RIGHT INTO GOLDEN HIGHWAY, TURN LEFT INTO MOSHOESHOE
  STREET IMMEDIATELY TURN RIGHT INTO ADAM ROAD, DROP OFF AND LOAD, PROCEED STRAIGHT TO
  SEBOKENG ZONE 14, DROP OFF AND LOAD, PROCEED TO VEREENIGING MAIN TAXI RANK ON BASE 24, DROP
  OFF AND LOAD.RETURN BACK WITH SAME ROUTE.
- 7.1.1.7. RANDFONTEIN MAIN TAXI RANK (Origin), LENASIA MAIN TAXI RANK (JOHANNESBURG) (Destination) GPWRDMRATOA1606(1001G51001FY10050256)FROM RANDFONTEIN STATION MAIN TAXI RANK, LOAD, TURN
  RIGHT INTO STATION STREET, TURN LEFT INTO SUTHERLAND STREET, PROCEED AND TURN RIGHT INTO
  R28, PROCEED AND TURN LEFT INTO R559, PROCEED AND TURN RIGHT INTO R558, PROCEED AND TURN
  LEFT INTO LENASIA ROAD, PROCEED AND CROSS RAILWAY LINE, PROCEED AND TURN RIGHT INTO LENASIA
  DRIVE, DROP OFF, PROCEED AND TURN LEFT INTO ROSE AVENUE, DROP OFF, TURN LEFT INTO LENASIA
  MAIN TAXI RANK. DROP OFF AND LOAD.RETURN SAME ROUTE
- 7.1.1.8. RANDFONTEIN STATION MAIN TAXI RANK (Origin), WESTONARIA MAIN TAXI RANK (DAVIES STREET) (Destination) GPWRDMRATOA1618(1001G11000VO10050255)FROM RANDFONTEIN STATION MAIN TAXI RANK, LOAD, TURN RIGHT INTO STATION STREET, PROCEED AND TURN LEFT INTO SUTHERLAND STREET, PROCEED AND TURN RIGHT INTO MAIN REEF ROAD PROCEED EXITING RANDFONTEIN TOWN, PROCEED PASS MOHLAKENG, PROCEED PASS DONALDSON DAM, PROCEED PASS BEKKERSDAL ROAD, PROCEED AND TURN RIGHT INTO EDWARD STREET, DROP OFF, PROCEED TO FOURWAY STOP, DROP OFF, PROCEED PASS FOURWAY STOP, PROCEED INTO EDWARD STREET AND ENTER WESTONARIA MAIN TAXI RANK, DROP OFF AND LOAD.

### RETURN ROUTE:

TURN RIGHT INTO FORBES STREET, TURN LEFT INTO BOTHA STREET, TURN RIGHT INTO EDWARDS, AND PROCEED ON SAME ROUTE AS ON FORWARD TRIP FROM HERE ONWARDS.

7.1.1.9. RANDFONTEIN STATION MAIN TAXI RANK (Origin), FINSBURY TEMPORARY ALLOCATED TAXI RANK (Destination) - GPWRDMRATOA1612(1001G11001G700050253)FROM RANDFONTEIN STATION MAIN TAXI RANK, LOAD, TURN RIGHT INTO STATION STREET, PROCEED AND TURN LEFT INTO 2ND STREET, PROCEED AND TURN RIGHT INTO FEDLER STREET, PROCEED AND TURN RIGHT INTO MERCEDES ROAD, PROCEED AND TURN RIGHT INTO R559, PROCEED UNTIL FOURWAY-STOP, TURN RIGHT KOPER STREET, TURN LEFT INTO AMATOLA STREET, DROP OFF AND LOAD, PROCEED AND TURN RIGHT INTO BLOUBERG STREET, DROP OFF AND LOAD, PROCEED AND TURN RIGHT INTO DRAKENSBURG STREET, DROP OFF AND LOAD, PROCEED TO MARK STREET PASS FINSBURY TAXI RANK, DROP OFF AND LOAD, PROCEED AND TURN LEFT INTO PEACEHEAVEN TAXI RANK, DROP OFF AND LOAD, TURN RIGHT AND JOIN MARK STREET, PROCEED AND TURN RIGHT INTO STATION STREET, DROP OFF AND LOAD, PROCEED TO VLEIKOP, TROUGH FINSBURY TEMPORARY ALLOCATED TAXI RANK AND BACK TO RANDFONTEIN STATION MAIN TAXI RANK.

- 7.1.1.1 RANDFONTEIN STATION MAIN TAXI RANK (Origin), WESTGATE SHOPPING MALL MAIN TAXI RANK (Destination) GPWRDMRATOA1602(1001G11001GC10050251)FROM RANDFONTEIN STATION MAIN TAXI RANK, LOAD, TURN LEFT INTO RAILWAY STREET, TURN LEFT INTO MAIN REEF ROAD R28 AND PROCEED UNTIL ROBOTS, PROCEED AND JOIN WINDSOR ROAD, PROCEED AND TURN RIGHT INTO MAIN REEF ROAD TO ROODEPOORT, TURN LEFT INTO WILGESPRUIT ROAD, TURN RIGHT INTO WESTGATE SHOPPING COMPLEX AND TURN RIGHT AGAIN INTO THE WESTGATE MALL MAIN TAXI RANK, DROP OFF AND LOAD.RETURN USING SAME ROUTE
- 7.1.1.1 RANDFONTEIN STATION MAIN TAXI RANK (Origin), KRUGERSDORP STATION MAIN TAXI RANK (Destination) GPWRDMRATOA1619(1001G11001GA10050250)FROM RANDFONTEIN STATION MAIN TAXI RANK, LOAD, TURN LEFT INTO RAILWAY STREET, PROCEED TO DELMAS 3-WAY STOP, TURN LEFT INTO R28 PASS UNCLE HARRY'S ROADHOUSE, DROP OFF AND LOAD, PROCEED TO ROBENSON STATION, DROP OFF AND LOAD, PROCEED TO MILLSIDE, DROP OFF AND LOAD, PROCEED TO WESTRAND MINE, DROP OFF AND LOAD, PROCEED AND TURN LEFT INTO MONUMENT STREET, PROCEED AND TURN RIGHT INTO STATION STREET, PROCEED TO KRUGERSDORP STATION RANK, PROCEED AND TURN LEFT INTO MARKET STREET, DROP OFF, PROCEED AND TURN LEFT INTO COMMISSIONER, PROCEED TO ACKERMANS STORE, DROP OFF, PROCEED AND TURN LEFT INTO MONUMENT STREET, PROCEED AND ENTER THE KRUGERSDORP STATION MAIN TAXI RANK, DROP OFF AND LOAD.

  BACK THE SAME ROUTE
- 7.1.1.1 MOHLAKENG MINI TAXI RANK (Origin), LERATONG HOSPITAL MAIN TAXI RANK (Destination) GPWRDMRATOA1603(1001G31001FB10050249)FROM MOHLAKENG MINI RANK AT RALERATA STREET, LOAD,
  PROCEED TO RALERATA STREET, TURN LEFT INTO R559 AND AT 4-WAY STOP TURN RIGHT INTO R28,
  PROCEED TO MAIN REEF ROAD, TURN RIGHT INTO LISTER STREET, DROP OFF AND LOAD AT SIR ALBERT
  HOSPITAL, PROCEED TO BHONGWENI VILLAGE, DROP OFF AND LOAD, PROCEED AND TURN RIGHT INTO OLD
  MAIN REEF ROAD, PROCEED TO AZAADVILLE, DROP OFF AND LOAD, PROCEED PASS POWER STATION, DROP
  OFF AND LOAD AT KAGISO MALL, PROCEED, PROCEED UNTILL T-JUNCTION, TURN RIGHT INTO GEBA ROAD,
  PROCEED TO THE ROBOTS, DROP OFF AND LOAD, TURN LEFT INTO MAIN REEF ROAD. PROCEED AND TURN
  LEFT INTO ADCOCK ROAD, PROCEED AND TURN LEFT INTO LERATONG HOSPITAL MAIN TAXI RANK, DROP
  OFF AND LOAD.
  AND BACK THE SAME ROUTE

ALTERNATIVELY FROM MAIN REEF ROAD, PROCEED PASS LISTER STREET, PROCEED AND TURN RIGHT INTO OLD MAIN REEF ROAD AT UNCLE HARRY'S, PROCEED TO AZAADVILLE, DROP OFF AND LOAD, PROCEED PASS POWER STATION, DROP OFF AND LOAD AT KAGISO MALL, PROCEED, PROCEED UNTILL T-JUNCTION, TURN RIGHT INTO GEBA ROAD, PROCEED TO THE ROBOTS, DROP OFF AND LOAD, TURN LEFT INTO MAIN REEF ROAD. PROCEED AND TURN LEFT INTO ADCOCK ROAD, PROCEED AND TURN LEFT INTO LERATONG HOSPITAL MAIN TAXI RANK, DROP OFF AND LOAD.

AND BACK THE SAME ROUTE

AFTER 8:30 AM: DEPARTURE COMMENSES FROM RANDFONTEIN STATION MAIN TAXI RANK AS FOLLOWS: TURN LEFT INTO RAILWAY STREET, PROCEED AND TURN LEFT INTO MAIN REEF ROAD. PROCEED AND TURN RIGHT INTO OLD MAIN REEF, PROCEED TO AZAADVILLE, DROP OFF AND LOAD, PROCEED PASS POWER STATION, DROP OFF AND LOAD AT KAGISO MALL, PROCEED, PROCEED UNTILL T-JUNCTION, TURN RIGHT INTO GEBA ROAD, PROCEED TO THE ROBOTS, DROP OFF AND LOAD, TURN LEFT INTO MAIN REEF ROAD. PROCEED AND TURN LEFT INTO ADCOCK ROAD, PROCEED AND TURN LEFT INTO LERATONG HOSPITAL MAIN TAXI RANK, DROP OFF AND LOAD AND BACK THE SAME ROUTE

- 7.1.1.1 MOHLAKENG MAIN TAXI RANK (@ Four Square shopping complex) (Origin), COOKE 1,2 & 3 MINE MINI TAXI RANK (Destination) GPWRDMRATOA1622(1001FZ1001G800050248)FROM MOHLAKENG MAIN TAXI RANK AT FOURSQUARE SHOPPING MALL, LOAD, TURN RIGHT INTO RALERATA STREET, PROCEED PASS MUNICIPALITY OFFICES, PROCEED EXITING MOHLAKENG TOWNSHIP, TURN RIGHT INTO ZUURBEKOM ROAD, PROCEED PASS TOEKOMSRUS, PROCEED PASS MOHLAKENG EXTENSION SEVEN, PROCEED TURN RIGHT INTO COOKE 1 MINI TAXI RANK, DROP OFF AND LOAD, AND TURN BACK TO ZUURBEKOM ROAD, TURN RIGHT INTO ZUURBEKOM ROAD, PROCEED TURN RIGHT INTO R28 (WESTONARIA ROAD), PROCEED AND TURN LEFT INTO COOKE 2 MINI TAXI RANK, DROP OFF AND LOAD, PROCEED TO COOKE 3 MINI TAXI RANK, DROP OFF AND LOAD.BACK SAME ROUTE.
- 7.1.1.1 MOHLAKENG MAIN TAXI RANK (@ Four Square shopping complex) (Origin), RANDFONTEIN STATION MAIN TAXI RANK (VIA AUREUS INDUSTRIAL AREA) (Destination) GPWRDMRATOA1623(1001FZ1001GB00050245)FROM MOHLAKENG MAIN TAXI RANK AT FOUR SQUARE SHOPPING MALL, LOAD, TURN LEFT INTO RALERATA STREET, PROCEED PAST MUNICIPALITY OFFICES, PROCEED EXITING MOHLAKENG LOCATION, TURN LEFT INTO R559, PROCEED AND CROSS R28 FOURWAY-STOP, PROCEED TURN LEFT INTO DODGE STREET, PROCEED TURN LEFT INTO STEYER STREET, PROCEED TO AUREUS, PROCEED TO PANELBEATERS, DROP OFF AND LOAD, PROCEED INTO FEDLER STREET, DROP OFF AND LOAD, PROCEED TURN LEFT INTO THE RANDFONTEIN STATION MAIN TAXI RANK, DROP OFF AND LOAD

ALTERNATIVELY: FROM R559; PROCEED WITH R559 PASS DODGE STREET AND TURN RIGHT INTO BUSSING STREET DROP OFF AND LOAD, PROCEED TO AUREUS, PROCEED AND TURN RIGHT INTO MERCEDES STREET, PROCEED TURN LEFT INTO FEDLER, PROCEED AND TURN LEFT INTO RANDFONTEIN MAIN TAXI RANK, DROP OFF AND LOAD.BACK THE SAME ROUTE

- 7.1.1.1 MOHLAKENG MAIN TAXI RANK (@ Four Square shopping complex) (Origin), GREENHILLS/ RANDGATE MAIN TAXI RANK (Destination) GPWRDMRATOA1624(1001FZ1001G900050244)FROM MOHLAKENG MAIN TAXI RANK AT FOURSQUARE SHOPPING MALL, LOAD, TURN LEFT INTO RALERATA STREET, PROCEED AND EXIT MOHLAKENG TOWNSHIP, TURN LEFT INTO R559, PROCEED AND TURN LEFT INTO R28 PROCEED AND JOIN MAIN REEF ROAD, PROCEED AND PASS RANDFONTEIN TOWN, PROCEED TO CENTRAL SHOPPING COMPLEX, DROP OFF AND LOAD, PROCEED TO DELMAS MILLING COMPNY, DROP OFF AND LOAD, TURN LEFT INTO CEMETARY ROAD, PROCEED AND TURN RIGHT INTO NOORD STREET, PROCEED OVER THE BRIDGE, PASS HOMESTEAD AVENUE, PROCEED AND TURN LEFT INTO GREENHILL AVENUE, DROP OFF AND LOAD, PROCEED TO GREENHILLS MAIN TAXI RANK, DROP OFF AND LOAD, PROCEED AND TURN RIGHT INTO STEGMAN STREET, DROP OFF AND LOAD, PROCEED AND TURN LEFT INTO UNIE STREET, PROCEED TO RANGRATE SPAR, DROP OFF AND LOAD, TURN LEFT INTO LAZAAR STREET, PROCEED INTO 6TH STREET, TURN RIGHT INTO TUBBS STREET, PROCEED AND TURN RIGHT INTO SUTHERLAND, PROCEED AND TURN RIGHT INTO TUBBS STREET, TURN LEFT INTO RANDFONTEIN STATION MAIN TAXI RANK. RETURN BACK USING SAME ROUTE
- 7.1.1.1 MOHLAKENG MAIN TAXI RANK (@ Four Square shopping complex) (Origin), KRUGERSDORP STATION MAIN TAXI RANK (Destination) GPWRDMRATOA1627(1001FZ1001GA10050242)FROM MOHLAKENG FOUR SQUARE MAIN TAXI RANK, LOAD, TURN LEFT INTO RALERATA STREET, PROCEED AND TURN LEFT INTO R559, PROCEED TO FOURWAY STOP, TURN RIGHT INTO R28, PROCEED AND TURN LEFT INTO FIRST STREET, PROCEED TO T-JUNCTION, TURN RIGHT INTO FEDLER STREET, PROCEED INTO RAILWAY STREET, PROCEED TO DELMAS 3-WAY STOP, TURN LEFT INTO R28, PROCEED PASS UNCLE HARRY'S ROADHOUSE, PROCEED PASS ROBENSON STATION, PROCEED MILLSIDE STATION, DROP OFF AND LOAD, PROCEED TO WESTRAND MINE, DROP OFF AND LOAD, TURN LEFT INTO MONUMENT STREET, PROCEED AND TURN RIGHT INTO STATION STREET, DROP OFF AND LOAD, PROCEED AND TURN LEFT INTO KRUGERSDORP STATION MAIN TAXI RANK, PROCEED AND TURN LEFT INTO MARKET STREET, PROCEED AND TURN LEFT INTO COMMISSIONER STREET, PROCEED TO ACKERMANS STORE DROP OFF, PROCEED AND TURN LEFT INTO MONUMENT STREET, PROCEED TO KRUGERSDORP STATION MAIN TAXI RANK, DROP OFF AND LOAD.

RETURN ON SAME ROUTE

7.1.1.1 MOHLAKENG MAIN TAXI RANK (@ Four Square shopping complex) (Origin), RANDFONTEIN STATION MAIN TAXI RANK (and Village Street Taxi Rank) (Destination) - GPWRDMRATOA1601(1001FZ1001G000050240)FROM MOHLAKENG FOUR SQUARE MAIN TAXI RANK, LOAD, TURN LEFT INTO RALERATA STREET AND PROCEED THROUGH RALERATA STREET AND TURN LEFT INTO R559, AT 4-WAY STOP TURN RIGHT INTO R28, TURN RIGHT INTO FIRST STREET, PROCEED AND TURN LEFT INTO FEDLER STREET, TURN LEFT INTO RANDFONTEIN STATION MAIN TAXI RANK, DROP OFF AND LOAD.

ALTERNATIVELY AFTER R28, PROCEED AND TURN LEFT INTO SECOND STREET, TURN RIGHT INTO VILLAGE STREET, DROP OFF AND LOAD AT VILLAGE TAXI RANK, PROCEED AND TURN LEFT INTO SUTHERLAND STREET, PROCEED AND TURN RIGHT INTO FEDLER STREET AND TURN LEFT INTO THE RANDFONTEIN STATION MAIN TAXI RANK, DROP OFF AND LOAD.

AND RETURN BACK ON THE SAME ROUTE.

1) AOGPGP0118068 2) T.S NKWANA 7008285566085

3

4) not available New OL

6)

- 3) P.O. BOX 4915, KEMPTON PARK, EKURHULENI, 1619 DE OAKS TAXI ASSOCIATION
- 5) 1 x 21 (Seating)

Gazette Number: GPGWR172 (23 Oct 2015)

- 7.1.) Proposed List of Routes
- 7.1.1.) Minibus taxi-type service
- 7.1.1.1. PARK CITY MAIN TAXI RANK (Johannesburg) (Origin), MAKHUTSWE, NAPHUNO 1 AND NAPHUNO 2, (NAMAKHALE TAXI RANK) (PHALABORWA)\* (Destination) GPGJMC(DOTA)0901(1000Z71001W900056173)FROM PARK CITY TAXI RANK LOAD INTO WANDERERS STREET TURN RIGHT DE VILLIERS STREET TURN RIGHT INTO RISSIK STREET TURN RIGHT INTO SMIT STREET PROCESS STRAIGHT JOIN SARATOGA AVENUE CHARLTON LEFT TO BENZUIDENHOUT KITCHENER BROADWAY AVENUE R22 TO N12 TO N4 BY-PASS WITBANK, MIDDLEBURG, WONDERFONTEIN TURN TO R540 VIA BELFAST AND DUILSTROOM TURN LEFT INTO R36 VIA LYDENBURG, OHRIGSTAD DROP PASSENGERS OFF AT NAPHUNO 1 AND NAPHUNO 2 MAMETJA MAKHUTSWE JOIN R530

DROP OFF PASSENGERS IN PHALABORWA TOWN TO NAMAKHALE TAXI RANK PHALABORWA –RETURN BACK THE SAME ROUTE TO PARK CITY TAXI (JOHANNESBURG).

1) AOGPGP0118080 2) J BAATJIES 6604055131083

3) P.O BOX 950, ELDORADO PARK, JOHANNESBURG, 1813 JOHANNESBURG SOUTHERN SUBURBS TRANSPORT SERVICES

4) not available New OL

5) 1 x 13 (Seating)

6)

Gazette Number: GPGWR172 (23 Oct 2015)

- 7.1.) Proposed List of Routes
- 7.1.1.) Minibus taxi-type service
- 7.1.1.1. KLIPSPRUIT WEST SHOPPING CENTER TAXI RANK (Origin), JOHANNESBURG METRO MALL TAXI RANK (Destination) GPOCJ(JSSTA)4007.A1(10021M1001RW00056764)FROM KLIPSPRUIT WEST SHOPPING CENTER TAXI RANK, LOAD, PROCEED INTO ST. ETIENNE STREET, TURN LEFT INTO KLIPSPRUIT VALLEY ROAD, TURN LEFT INTO FUSCIA ROAD, TURN RIGHT INTO BRIDGE ROAD, TURN LEFT INTO MAIN ROAD, TURN RIGHT INTO UNION AVENUE, PROCEED AND TURN LEFT INTO GOLDEN HIGHWAY, PROCEED AND JOIN N1 NORTH, PROCEED AND JOIN N12 EAST, PROCEED AND JOIN M1 NORTH, PROCEED AND TURN LEFT INTO BOOYSENS ROAD, PROCEED INTO SAUER STREET, PROCEED AND ENTER JOHANNESBURG METRO MALL TAXI RANK, DROP OFF AND LOAD.

RETURN USING SAME ROUTE

7.1.1.2. KLIPSPRUIT WEST SHOPPING CENTER TAXI RANK (Origin), JOHANNESBURG/ NATURENA / DOORNFONTEIN/ SOUTHGATE (Destination) - GPOCJ(JSSTA)4007(10021M10021N00056763)FROM KLIPSPRUIT WEST SHOPPING CENTER TAXI RANK, LOAD, PROCEED INTO ST. ETIENNE STREET, TURN LEFT INTO KLIPSPRUIT VALLEY ROAD, PROCEED INTO MAIN ROAD, PROCEED INTO HOOF ROAD, PROCEED INTO JAN DE NECKER DRIVE, TURN RIGHT INTO ROAD FROM VEREENIGING, TURN RIGHT INTO UNKNOWN STREET, PROCEED INTO HEFER STREET, TURN LEFT INTO NICOL AVENUE, TURN RIGHT INTO HEFER STREET, TURN LEFT INTO MALTER STREET, TURN RIGHT INTO JAN DE NECKER AVENUE, TURN LEFT INTO FLORA STREET, TURN RIGHT INTO MAIN ROAD, PROCEED INTO RIFLE RANGE ROAD, TURN LEFT INTO SHAKESPEARE AVENUE, TURN RIGHT INTO ALWEN WEST ROAD, PROCEED INTO DORADO ROAD, TURN RIGHT INTO NORTHERN PARKWAY ROAD, PROCEED INTO ALAMEIN ROAD, TURN LEFT INTO LANDSBOROUGH STREET, TURN RIGHT INTO BOOYSENS ROAD, PROCEED INTO SUAER STREET, PROCEED AND ENTER JOHANNESBURG METRO MALL TAXI RANK, DROP OFF AND LOAD.

RETURN USING SAME ROUTE

7.1.1.3. KLIPTOWN STATION TAXI RANK (Origin), KLIPTOWN INDUSTRY TAXI RANK (Destination) GPOCJ(JSSTA)4006(10021K10021L00056762)FROM KLIPTOWN STATION TAXI RANK, LOAD, PROCEED INTO
STOCKWELL AVENUE, TURN LEFT INTO EAST ROAD, TURN LEFT INTO KIMBERLEY AVENUE, TURN LEFT INTO
CAVENDISH ROAD, TURN RIGHT INTO STOCKWELL AVENUE, DROP OFF AND LOAD,

RETURN BACK USING SAME ROUTE

7.1.1.4. SOUTHGATE MALL TAXI RANK (Origin), ENNERDALE 1ST AGAAT TAXI RANK (Destination) GPOCJ(JSSTA)4005(1001YK10021J00056760)FROM SOUTHGATE MALL TAXI RANK, LOAD, TURN LEFT INTO
RIFLE RANGE ROAD, PROCEED AND TURN RIGHT INTO COLUMBINE AVENUE, TURN LEFT INTO GOLDEN
HIGHWAY, TURN RIGHT INTO R557, TURN RIGHT INTO JAMES STREET, TURN LEFT INTO CARINA ROAD, TURN
LEFT INTO POSEIDON STREET, PROCEED AND TURN LEFT INTO PERCY STREET, TURN RIGHT INTO SEVENTH
AVENUE, TURN LEFT INTO UNKNOWN STREET, PROCEED INTO OLIVEN STREET, PROCEED INTO GEORGE
STREET, TURN LEFT INTO MIMETIET STREET, PROCEED AND ENTER AGAAT ROAD ENNERDALE TAXI RANK,
DROP OFF AND LOAD.

RETURN USING SAME ROUTE

7.1.1.5. SOUTHGATE MALL TAXI RANK (Origin), ELDORADO PARK EXTENSION 5 TAXI RANK / KLIPTOWN TAXI RANK / NATURENA (Destination) - GPOCJ(JSSTA)4004.A1(1001YK10021I00056757)FROM SOUTHGATE MALL TAXI RANK, LOAD, PROCEED AND TURN RIGHT INTO COLUMBINE AVENUE, PROCEED AND LEFT INTO GOLDEN HIGHWAY, TURN RIGHT INTO HOOF ROAD, PROCEED AND ENTER ELDORADO PARK EXT. 5 TAXI RANK, DROP OFF AND LOAD.

RETURN BACK USING SAME ROUTE

7.1.1.6. SOUTHGATE MALL TAXI RANK (Origin), ELDORADO PARK EXTENSION 5 TAXI RANK / KLIPTOWN TAXI RANK / NATURENA (Destination) - GPCOJ(JSSTA)4004(1001YK10021I00056756)FROM SOUTHGATE MALL TAXI RANK, LOAD, PROCEED AND TURN RIGHT INTO COLUMBINE AVENUE, TURN LEFT INTO MAIN ROAD, TURN LEFT INTO FLORA STREET, TURN RIGHT INTO JAN DE NECKER AVENUE, TURN LEFT INTO MALTA ROAD, TURN RIGHT INTO HEFER STREET, TURN LEFT INTO NICOL AVENUE, TURN RIGHT INTO HEFER STREET, PROCEED AND TURN LEFT INTO ROAD FROM VEREENIGING, TURN LEFT INTO JAN DE NECKER AVENUE, PROCEED INTO HOOF ROAD, PROCEED AND ENTER ELDORADO PARK EXT. 5 TAXI RANK, DROP OFF AND LOAD.

RETURN USING SAME ROUTE

7.1.1.7. KLIPTOWN (WALTER SISULU SQUARE TAXI RANK) / ELDORADO PARK (Origin), LENASIA TAXI RANK (Destination) - GPCOJ(JSSTA)4003(10021G10021P00056754)FROM KLIPTON WALTER SISULU SQUARE TAXI RANK, LOAD, PROCEED INTO MAIN ROAD, TURN RIGHT INTO BRIDGE ROAD, TURN LEFT INTO FUSCIA ROAD, TURN RIGHT INTO KLIPSPRUIT VALLEY ROAD, TURN RIGHT INTO NIRVANA DRIVE, TURN LEFT INTO LENASIA DRIVE, TURN LEFT INTO ROSE AVENUE, TURN RIGHT INTO ELAND STREET, TURN RIGHT INTO ANEMONE AVENUE, PROCEED AND ENTER LENASIA TAXI RANK, (CNR ANEMONE AVENUE AND GEMSBOK STREET), DROP OFF AND LOAD.

RETURN USING SAME ROUTE

7.1.1.8. KLIPTOWN (WALTER SISULU SQUARE TAXI RANK) / ELDORADO PARK (Origin), ORANGE FARM BLUE TAXI RANK (Destination) - GPCOJ(JSSTA)4002(10021G10021H00056753)FROM KLPTOWN WALTER SISULU SQUARE TAXI RANK, LOAD, PROCEED INTO MAIN ROAD, TURN RIGHT INTO BRIDGE ROAD, TURN LEFT INTO FUSCHIA ROAD, TURN RIGHT INTO KLIPSPRUIT VALLEY ROAD, PROCEED INTO R558, TURN LEFT INTO R557, TURN RIGHT INTO GOLDEN HIGHWAY, TURN LEFT INTO UNKNOWN STREET, PROCEED AND ENTER ORANGE FARM BLUE TAXI RANK, DROP OFF AND LOAD.

RETURNING USING SAME ROUTE:

7.1.1.9. ELDORADO PARK EXT 9 TAXI RANK / KLIPTOWN TAXI RANK (Origin), JOHANNESBURG DOORNFONTEIN TAXI RANK (Destination) - GPCOJ(JSSTA)4001(10021E10021F00056752)FROM ELDORADO PARK EXTENSION 9 TAXI RANK, LOAD, PROCEED INTO ST.VINCENT STREET, TURN LET INTO EAST ROAD, PROCEED INTO BOUNDARY ROAD, TURN RIGHT INTO UNION AVENUE, TURN RIGHT INTO BUCKINGHAM AVENUE, TURN LEFT INTO ANYESBURY AVENUE, TURN RIGHT INTO SYD MOLENA STREET, TURN LEFT INTO GEORGE ELLIOT AVENUE, PROCEED AND TURN LEFT INTO CAVENDISH STREET, TURN RIGHT INTO UNION AVENUE, TURN RIGHT INTO MILNERTON STREET, TURN LEFT INTO MAPELABERG ROAD, TUN LEFT INTO WITTEBERG AVENUE, TURN RIGHT INTO UNION AVENUE, TURN LEFT INTO GOLDEN HIGHWAY, TURN RIGHT INTO MAIN ROAD, TURN RIGHT INTO COLUMBINE AVENUE, TURN LEFT INTO M1 NORTH, PROCEED AND RETURN LEFT INTO CROWNWOOD ROAD, TURN RIGHT INTO NORTHERN PARKWAY ROAD, PROCEED INTO ALEMEIN ROAD, TURN LEFT INTO LANDBROUGH STREET, TURN RIGHT INTO BOOYSENS ROAD, PROCEED INTO SAUER STREET, TURN RIGHT INTO BOOYSENS ROAD, PROCEED INTO SAUER STREET, TURN RIGHT INTO BREE STREET, TURN LEFT INTO END STREET, TURN RIGHT INTO BOOKS STREET, TURN RIGHT INTO BOOKS STREET, PROCEED AND ENTER DOORNFONTEIN TAXI RANK, (CNR. STAIB AND ANGLE STREET)

## RETURN ROUTE:

FROM DOORNFONTEIN TAXI RANK, LOAD PROCEED INTO ANGLE STREET, TURN RIGHT INTO VAN BEEK STREET, TURN LEFT INTO ERROR STREET, TURN LEFT INTO HEIDELBERG STREET, PROCEED AND JOIN M2 WEST, PROCEED AND JOIN GOLDEN HIHGWAY, TURN RIGHT INTO UNION AVENUE, TURN LEFT INTO WITTEBERG AVENUE, TURN RIGHT INTO MAPELBERG ROAD, TURN RIGHT INTO MILNERTON STREET, TURN LEFT INTO UNION AVENUE, TURN LEFT INTO BOUNDARY ROAD, PROCEED INTO EAST ROAD, TURN RIGHT INTO ST. VINCENT STREET, PROCEED AND ENTER ELDORADO PARK EXT 9 TAXI RANK, DROP OFF AND LOAD.

7.1.1.1 NATURENA TAXI RANK/ SUNCITY (Origin), DOORNFONTEIN INFORMAL TAXI RANK (Destination) GPCOJ(JSSTA)4024(10022D10022600056784)FROM NATURENA TAXI RANK, LOAD, TURN RIGHT INTO JAN DE
NECKER STREET, RIGHT INTO MAIN RAOD, PROCEED ONTO RIFLE RANGE ROAD, TURN LEFT ONTO
SHAKEPEARE ROAD, PROCEED ONTO NORTHERN PARKWAY ROAD PROCEED PASS GOLD REEF CITY ,
PROCEED ONTO ALEMEIN STREET, TURN LEFT ONTO LANDSBROUGH ROAD, TURN RIGHT ONTO BOOYSENS
ROAD, PROCEED ONTO SAUER STREET, TURN RIGHT ONTO BREE STREET UNTIL DOORNFONTEIN TAXI RANK

RETURN TRIP THE SAME

7.1.1.1 SOUTHGATE SHOPPING CENTER TAXI RANK (Origin), ELDORADO PARK/ KLIPTOWN TAXI RANK (Destination) - GPCOJ(JSSTA)4019(10022710022800056776)FROM SOUTHGATE VIA NATURENA ONTO MAIN ROAD TO 2 ALTERNATIVE TURNS. STRAIGHT WITH MAIN ROAD OR RIGHT INTO COLUMBINE, LEFT ONTO GOLDEN HIGHWAY, DOWN MAIN ROAD, LEFT AT FLORA STREET, INTO NATURENA, THROUGH TO OLD VEREENIGING ROAD, TO FREEDOM PARK ACROSS GOLDEN HIGHWAY, INTO MAIN ROAD, INTO EXTENSION AND KLIPSPRUIT

WEST, GOLDEN HIGHWAY, PAS DEVLAND, TURN RIGHT AT UNION ROAD TO ELDORADO EXTENSION 2, 6, 7, PROCEED TO KLIPTOWN AND KLIPSPRUIT WEST, DROP OFF AND LOAD.

- 7.1.1.1 KLIPSPRUIT WEST TAXI RANK (Origin), SOUTHGATE SHOPPING CENTER TAXI RANK (Destination) GPCOJ(JSSTA)4020(10022410022700056778)FROM KLIPSPRUIT WEST SHOPPING CENTRE VIA UNION ROAD, ST. ETTIENE STREET VIA FUSCHIA ROAD, INTO BRIDGE STREET VIA KLIPTOWN POST OFFICE, UNION ROAD ONTO GOLDEN HIGHWAY TURN LEFT INTO GOLDEN HIGHWAY, PASS DEVELAND, DIEPKLOOF PRISON, PROCEED TO SOUTHGATE MALL, DROP OFF AND LOAD.
- 7.1.1.1 ELDORADO PARK/ KLIPTOWN TAXI RANK (Origin), JOHANNESBURG / DOORNFONTEIN/ BRAAMFONTEIN (Destination) GPCOJ(JSSTA)4021(10022810022900056779)FROM EXTENSION 9 KLIPSPRUIT WEST, EXECTRA INTO MAIN ROAD, CROSSING GOLDEN HIGHWAY INTO FREEDOM PARK ALONG OLD VEREENIGING ROAD. RIGHT INTO NATURENA EXTENSION VIA FLORA STREET, STRIAGHT INTO SUNCITY DIEPKLOOF PRISON, INTO MAIN ROAD TO SOUTHGATE SHOPPING CENTRE, INTO RIFLE RANGE ROAD, LEFT INTO SHAKSPEARE VIA WITSPOS, GOLD REEF CITY INTO SOUTHDALE SHOPPING CENTRE, LEFT INTO LANDSBOROUGH STREET, INTO BOOYSENS ROAD, TO SELBY INTO SAUER STREET, RIGHT INTO BREE STREET, PROCEED TO DOORNFONTEIN.

ALTERNATIVELY FROM BREE STREET, TURN LEFT INTO RISSIK STREET, TURN LEFT INTO DE KORTE STREET, PROCEED TO BRAAMFONTEIN, DROP OFF AND LOAD.

- 7.1.1.1 BUSHKOPPIES ELDORADO PARK (Origin), JOHANNESBURG BRAAMFONTEIN (Destination) GPCOJ(JSSTA)4023(10022B10022C00056782)FROM BUSHKOPPIES TAXI RANK ON THE CORNER OF
  STOCKWELL AND PALMERSTON STREET, PROCEED ON STEVE WEG, THROUGH BUSHKOPPIES ESTATES,
  TURNING LEFT INTO MALBOROUGH STREET, JOINING CONCORDE ROAD, TURNING RIGHT ONTO CONCORDE
  ROAD, JOINING MAIN ROAD, TURN RIGHT, PROCEED UP TO GOLDEN HIGHWAY PROCEED AND JOIN N1
  NORTH, PROCEED AND JOIN N12 EAST, PROCEED AND JOIN M1 NORTH, PROCEED AND TURN LEFT INTO
  BOOYSENS ROAD, PROCEED INTO SAUER STREET, PROCEED AND ENTER JOHANNESBURG METRO MALL
  TAXI RANK, DROP OFF AND LOAD.
- 7.1.1.1 FREEDOM PARK TAXI RANK (Origin), DOORNFONTEIN INFORMAL TAXI RANK (Destination) GPCOJ(JSSTA)4018(10021V10022600056775)FROM FREEDOM PARK OLD VEREENIN\GING ROAD INTO GOLDEN
  HIGHWAY PASS (SUNCITY) DIEPLKOOF PRISON VIA MEREDALE MAIN ROAD INTO SOUTHGATE VIA RIFLE
  RANGE, LEFT INTO SHAKESPEARE, INTO ALWEN WEST PASS WITPOS AND GOLD REEF CITY, SOUTHDALE
  SHOPPING CENTRE, BOOYSENS ROAD VIA SELBY INTO SAUER STREET, RIGHT INTO BREE STREET,
  PROCEED TO DOORNFONTEIN.

ALTERNATIVELY FROM BREE STREET, TURN LEFT INTO RISSIK STREET, TURN LEFT INTO DE KORTE STREET, PROCEED TO BRAAMFONTEIN, DROP OFF AND LOAD.

7.1.1.1 SOUTHGATE SHOPPING CENTER TAXI RANK (Origin), CORRONATIONVILLE TAXI RANK (Destination) - GPCOJ(JSSTA)4022(10022710022A00056780)EXIT SOUTHGATE ONTO RIFLE RANGE ROAD TURNING RIGHT, PROCEED TURNING LEFT ONTO NASREC ROAD, PROCEED PAST FNB STADIUM, PROCEED STRIGHT UP TO MAIN REEF ROAD, TURN LEFT ON MAIN REEF ROAD, TURN RIGHT AT LINK ROAD, PROCEED TO NEWCLARE ROAD, PROCEEDING ON PRICE STREET, TURN RIGHT INTO FUEL ROAD, TURN RIGHT INTO OUDSHORING STREET AT THE TAXI RANK.

RETURN TRIP THE SAME.

7.1.1.1 FREEDOM PARK (SHOPRITE) TAXI RANK (Origin), LENASIA TAXI RANK (Destination) GPOCJ(JSSTA)4008(10021010021P00056765)FREEDOM PARK SHOPRITE TAXI RANK, LOAD, PROCEED INTO
JAN DE NECKER DRIVE, PROCEED INTO HOOF ROAD, TURN LEFT INTO CONCORDE ROAD, PROCEED INTO
CAVENDISH ROAD, TURN RIGHT INTO KIMBERLEY AVENUE, TURN RIGHT INTO EAST ROAD, TURN LEFT INTO
MAIN ROAD, PROCEED INTO KLIPSPRUIT VALLEY ROAD, TIRN RIGHT INTO NIRVANA DRIVE, TURN LEFT INTO
LENASIA DRIVE, TURN LEFT INTO ROSE AVENUE, TURN RIGHT INTO ELAND STREET, TURN LEFT INTO
ANEMONE AVENUE, PROCEED AND ENTER LENASIA TAXI RANK. (CNR ANEMONE AVENUE AND GEMSBOK
STREET)

RETURN USING SAME ROUTE

7.1.1.1 SOUTHGATE MALL TAXI RANK (Origin), JOHANNESBURG DOORNFONTEIN TAXI RANK/ BRAAMFONTEIN/
COMMISSIONER STREET TAXI RANK (Destination) - GPOCJ(JSSTA)4009(1001YK10021T00056766)FROM
SOUTHGATE MALL TAXI RANK, LOAD, TURN RIGHT INTO RIFLE RANGE ROAD, TURN LEFT INTO

SHAKESPEARE AV EVENUE, TURN RIGHT INTO ALWEN WEST ROAD, PROCEED INTO DORADO AVENUE, TURN RIGHT INTO NORTHERN PARK WAY, PROCEED INTO ALAMEIN ROAD, TURN LEFT INTO LANDSBOROUGH STREET, TURN RIGHT INTO BOOYSENS ROAD, PROCEED INTO SAUER STREET, TURN RIGHT INTO BREE STREET, TURN LEFT INTO END STREET, TURN RIGHT INTO ROCKY STREET, PROCEED INTO ERROR STREET, TURN RIGHT INTO STAIB STREET, PROCEED AND ENTER DOORNFONTEIN TAXI RANK, (CNR STAIB STREET AND ANGLE STREET), DROP OFF AND LOAD.

RETURN USING SAME ROUTE

7.1.1.1 ZAKARIA PARK TAXI RANK (Origin), JOHANNESBURG METRO MALL TAXI RANK (Destination) GPOCJ(JSSTA)4010(10021U1001RW00056767)FROM ZAKARIA PARK TAXI RANK, LOAD, PROCEED INTO
TUMERIC AVENUE, PROCEED INTO CHILLE STREET, TURN RIGHT INTO GOLDEN HIGHWAY, TURN RIGHT INTO
JAN DE NECKER DRIVE, PROCEED INTO OLD VEREENIGING ROAD, TURN RIGHT INTO GOLDEN HIGHWAY,
TURN RIGHT INTO COLUMBINE AVENUE, TURN LEFT INTO M1 NORTH, PROCEED AND TURN LEFT INTO
BOOYSENS ROAD, PROCEED INTO SAUER STREET, PROCEED AND ENTER JOHANNESBURG METRO MALL
TAXI RANK, DROP OFF AND LOAD

RETURN USING SAME ROUTE

7.1.1.2 FREEDOM PARK TAXI RANK (Origin), ORANGE FARM BLUE TAXI RANK (Destination) GPOCJ(JSSTA)4011(10021V10021H00056768)FREEDOM PARK SHOPRITE TAXI RANK, LOAD, PROCEED INTO
JAN DE NECKER DRIVE, PROCEED INTO HOOF ROAD, TURN LEFT INTO CONCORDE ROAD, PROCEED INTO
CAVENDISH ROAD, PROCEED AND TURN RIGHT INTO GOLDEN HIGHWAY, TURN LEFT INTO UNKNOWN
STREET, PROCEED AND ENTER ORANGE FARM BLUE TAXI RANK. DROP OFF AND LOAD

#### **RETURN ROUTE**

FROM ORANGE FARM BLUE TAXI RANK, LOAD, TURN RIGHT INTO UNKNOWN STREET, TURN RIGHT INTO GOLDEN HIGHWAY, TURN LEFT INTO UNKNOWN ROAD, PROCEED INTO CAVENDISH ROAD, PROCEED AND TURN RIGHT INTO HOOF ROAD, PROCEED INTO JAN DE NECKER DRIVE, PROCEED AND ENTER FREEDOM PARK TAXI RANK, DROP OFF AND LOAD.

7.1.1.2 VLAKFONTEIN TAXI RANK (Origin), SOUTHGATE MALL TAXI RANK (Destination) GPCOJ(JSSTA)4025(10020R1001YK00058553)FROM VLAKFONTEIN TAXI RANK, LOAD, TURN RIGHT INTO
GOLDEN HIGHWAY, PROCEED AND PASS ELDORADO PARK, DEVLAND, VIKING AND TURN RIGHT INTO
COLUMBINE AVENUE, TURN LEFT INTO SOUTHGATE MALL TAXI RANK, DROP OFF AND LOAD.

## RETURN USING SAME ROUTE

FROM VLAKFONTEIN TURN RIGHT INTO GOLDEN HIGHWAY, PROCEED INTO JAN DE NECKER, TURN RIGHT INTO HEFER ROAD, PROCEED INTO NATURENA, TURN LEFT INTO MALTA ROAD, TURN RIGHT INTO JAN DE NECKER ROAD, TURN LEFT INTO FLORA STREET, TURN RIGHT INTO MAIN ROAD, TURN RIGHT INTO COLUMBINE ROAD, TURN LEFT INTO SOUTHGATE.

7.1.1.2 KLIPTOWN POST OFFICE WALTER SISULU SQUARE TAXI RANK / ELDORADO PARK (Origin), FREEDOM PARK KLIPTOWN TAXI RANK / NATURENA (Destination) - GPOCJ(JSSTA)4012(10021W10021X00056769)FROM KLIPTOWN WALTER SISULU SQUARE TAXI RANK, LOAD, PROCEED INTO UNION AVENUE, TURN RIGHT INTO MILNERTON STREET, TURN LEFT INTO MAPELABERG ROAD, TURN LEFT INTO WITTERBERG AVENUE, TURN RIGHT INTO UNION AVENUE, TURN LEFT INTO GOLDEN HIGHWAY, TURN LEFT INTO JAN DE NECKER DRIVE, TURN LEFT INTO PARKWAY DRIVE, PROCEED INTO CONVENYOR ROAD, TURN RIGHT INTO FURNACE STREET, TURN RIGHT INTO FOUNDRY STREET, TURN RIGHT INTO AAMBEELD STREET, TURN RIGHT INTO FUSIE STREET, TURN RIGHT INTO CONVERYOR ROAD, PROCEED INTO PARKWAY DRIVE, TURN RIGHT INTO JAN DE NECKER DRIVE, PROCEED INTO HOOF ROAD, TURN LEFT INTO CONCORDE ROAD, PROCEED INTO CAVENDISH ROAD, TURN RIGHT INTO KIMBERLEY AVENUE, TURN RIGHT INTO EAST ROAD, PROCEED INTO BOUNDARY ROAD, PROCEED AND ENTER FREEDOM PARK KLIPTOWN TAXI RANK, DROP OFF AND LOAD.

RETURN USING SAME ROUTE

7.1.1.2 SLOVO PARK TAXI RANK / ELDORADO PARK (Origin), JOHANNESBURG METRO MALL TAXI RANK / BRAAMFONTEIN (Destination) - GPCOJ(JSSTA)4013(10021Y10021Z00056770)FROM SLOVO PARK TAXI RANK, LOAD, PROCEED INTO STOCKWELL AVENUE, TURN LEFT INTO CONCORDE TURN RIGHT INTO HOOF ROAD, GOLDEN HIGHWAY, PROCEED AND JOIN M1 NORTH, PROCEED AND TURN LEFT INTO BOOYSENS ROAD, PROCEED STRAIGHT INTO SAUER STREET, PROCEED AND ENTER JOHANNESBURG METRO MALL TAXI RANK, DROP OFF AND LOAD

### RETURN ROUTE

FROM JOHANNESBURG METRO MALL TAXI RANK, LOAD, PROCEED AND TURN RIGHT INTO PIM STREET, TURN

20

RIGHT INTO SIMMONDS STREET, TURN RIGHT INTO ANDERSON STREET, TURN LEFT INTO SAUER STREET, PROCEED INTO BOOYSENS ROAD, PROCEED INTO KIMBERLEY ROAD, PROCEED INTO M1 NORTH, PROCEED INTO GOLDEN HIGHWAY, TURN RIGHT INTO HOOF ROAD, TURN LEFT INTO CONCORDE ROAD, TURN RIGHT INTO STOCKWELL AVENUE, PROCEED AND ENTER SLOVO PARK TAXI RANK, DROP OFF AND LOAD.

7.1.1.2 KLIPTOWN TAXI RANK / ELDORADO PARK (Origin), TO NASREC FNB SOCCER STADIUM/ ORMONDE VIEW / AEROTON (Destination) - GPCOJ(JSSTA)4014(10022010022100056771)FROM KLIPTOWN/ ELDORADO PARK TAXI RANK, LOAD, PROCEED ON TO UNION ROAD. TURN LEFT INTO THE GOLDEN HIGHWAY AND PROCEED ON THE R553 JOINING ADCOCK INGHAM AND TURN RIGHT JOINING NASREC ROAD. PROCEED LEFT DOWN NASREC ROAD PASSING THE EXIBITION CENTRE AND TURN LEFT INTO NASREC.

RETURN ON SAME ROUTE

7.1.1.2 KLIPTOWN TAXI RANK / ELDORADO PARK (Origin), TO EDGARDALE TAXI RANK (Destination) -GPCOJ(JSSTA)4015(10022010022200056772)PROCEED ON THE N1 NORTH TAKE ROODEPOORT TURN OFF LEFT AND JOINS IN TO MAIN REEF ROAD TURN INTO PRESS STREET JOIN UP WITH LOKOMOTIVE STREET TURN LEFT FROM LOKOMOTIVE STREET TURN LEFT INTO HOOP STREET LEADING UP TO EDGARDALE.

RETURN ON SAME ROUTE.

7.1.1.2 KLIPTOWN TAXI RANK / ELDORADO PARK (Origin), TO VLAKFONTEIN TAXI RANK (Destination) -GPCOJ(JSSTA)4016(10022010022300056773)FROM KLIPTOWN TAXI RANK PROCEED TO UNION ROAD AT KLIPTOWN POST OFFICE. AT POST OFFICE TURN RIGHT INTO BOUNDRY ROAD PROCEED DOWN TO NANCEFIELD INDUSTRIAL AREA JOINING THE GOLDEN HIGHWAY. AT GOLDEN HIGHWAY TURN RIGHT AND PROCEED TO EIKENHOF FOURWAY STOP. AT FOURWAY STOP AT EIKENHOF PROCEED ON THE GOLDEN HIGHWAY UP TO ZACHARIA PARK. AT ZACHARIA PARK FILLING STATION (CALTEX) TURN LEFT OFF THE GOLDEN HIGHWAY ONTO TUMARIC DRIVE. DRIVE STRAIGHT AND TURN RIGHT ONTO CLOVE DRIVE PROCEED STRAIGHT AND TURN RIGHT IN BORAGE STREET. DRIVES ALONG THE ROAD UNTIL BY THE T-JUNCTION TURN LEFT INTO VLAKFONTEIN. NEXT TO JUNCTION TURN LEFT INTO THE NEXT INTERSECTION AT THE TERMINAL.

RETURN TRIP THE SAME

7.1.1.2 KLIPSPRUIT WEST TAXI RANK (Origin), BRAAMFONTEIN INFORMAL TAXI RANK (Destination) -GPCOJ(JSSTA)4017(10022410022500056774)FROM KLIPSPRUIT WEST SHOPPING CENTER TAXI RANK, LOAD, PROCEED INTO ST.ETTIENNE STREET, TURN LEFT INTO KLIPSPRUIT VALLEY ROAD, PROCEED INTO MAIN ROAD, PROCEED INTO HOOF ROAD, PROCEED INTO JAN DE NECKER DRIVE, TURN RIGHT INTO ROAD FROM VEREENIGING, TURN RIGHT INTO UNKNOWN STREET, PROCEED INTO HEFER STREET, TURN LEFT INTO NICOL AVENUE, TURN RIGHT INTO HEFER STREET, TURN LEFT INOT MALTA STREET, TURN RIGHT INTO JAN DER NECKER AVENUE, TURN LEFT INTO FLORA STREET, TURN RIGHT INTO MAIN ROAD, PROCEED INTO RIFLE RANGE ROAD, TURN LEFT INTO SHAKESPEARE AVENUE, TURN RIGHT INTO ALWEN WEST STREET, PROCEED INTO DORADO ROAD, TURN RIGHT INTO NORTHERN PARKWAY ROAD, PROCEED INTO ALEMIEN ROAD, TURN RIGHT INTO LANDSBROUGH STREET, TURN RIGHT INTO BOOYSENS ROAD, PROCEED INTO SAUER STREET RIGHT INTO BREE STREET- IN BREE STREET TURN RIGHT INTO BE RISSIK STREET, LEFT TO BRAAMFONTEIN AND LEFT INTO DE KORTE UNTIL STATION ROAD, TURNING LEFT AT STATION ROAD AND RIGHT INTO WOLMARANS AND RIGHT ONTO THE M1 SOUTH ON RAMP RETURN TRIP.

1) AOGPGP0118080 2) DM THAGE 3708050271084

3) 411 MONTSHIWA STREEET, MUNSIEVILLE, KRUGERSDORP, 1739 MUNSIEVILLE TAXI **ASSOCIATION** 

4) not available New OL

6)

5) 1 x 13 (Seating)

7.1.) Proposed List of Routes

Gazette Number: GPGWR172 (23 Oct 2015)

7.1.1.) Minibus taxi-type service

7.1.1.1. KRUGERSDORP STATION MAIN TAXI RANK (Origin), LENASIA STATION MAIN TAXI RANK (Destination) -GPWRDMMTA1406(1000CE1001HJ10050516)FROM KRUGERSDORP MAIN STATION TAXI RANK, LOAD, TURN RIGHT INTO MARKET STREET, PROCEED AND TURN RIGHT INTO LUIPARD STREET, TURN RIGHT INTO K14, TURN LEFT INTO M14, PROCEED AND TURN RIGHT INTO R558, PROCEED AND TURN RIGHT INTO IMPALA ROAD, PROCEED AND CROSS THE RAILWAY LINE, TURN RIGHT INTO LENASIA DRIVE, TURN LEFT INTO RAIWAY STREET, TURN LEFT INTO ROSE STREET AND ENTER LENASIA STATION MAIN TAXI RANK, DROP OFF AND LOAD.

RETURN THE SAME ROUTE.
NO PICK-UPS AND DROP-OFFS

7.1.1.2. KRUGERSDORP STATION MAIN TAXI RANK (Origin), RANDFONTEIN STATION MAIN TAXI RANK (Destination) - GPWRDMMTA1402(1000CE1001G110050515)FROM KRUGERDORP STATION MAIN TAXI RANK, LOAD, TURN LEFT INTO GEORGE NORTON STREET, TURN RIGHT INTO MONUMENT STREET, TURN RIGHT INTO MAIN REEF ROAD, PROCEED AND TURN RIGHT INTO STATION STREET AT HOMELAKE STATION, PROCEED ALONG STATION STREET UNTIL YOU TURN RIGHT INTO SUTHERLAND STREET. PROCEED TO RANDFONTEIN STATION MAIN TAXI RANK, DROP OFF AND LOAD. RETURN THE SAME ROUTE

FIRST PICK UP FROM EXCEL GARAGE ALONG THE R28 ON FORWARD TRIP, ON RETURN TRIP FIRST PICK FROM ROAD HOUSE ON MAIN REEF ROAD.

- 7.1.1.3. MUNSIEVILLE POLICE STATION MAIN TAXI RANK (Origin), DELPORT TRAFFIC DEPARTMENT (Destination) GPWRDMMTA1410(1001HK1001HN00050521)FROM MUNSIEVILLE POLICE STATION MAIN TAXI RANK, LOAD, TURN LEFT INTO MOKGATLE STREET, TURN LEFT INTO GOPANE STREET, TURN RIGHT INTO ROBERTBROOM DRIVE, TURN LEFT INTO MOORKROFT ROAD, TURN RIGHT INTO RUSTERNBURG ROAD, PROCEED AND TURN RIGHT INTO WHEELER STREET, TURN RIGHT TOWARDS DELPORT TRAFFIC DEPARTMENT, MAKE A U-TURN, DROP OFF AND PICK UP AND RETURN USING THE SAME ROUTE.
- 7.1.1.4. MUNSIEVILLE POLICE STATION MAIN TAXI RANK (Origin), WITPOORTJIE STATION MAIN TAXI RANK (Destination)
   GPWRDMMTA1408(1001HK1001HO00050520)FROM MUNSIEVILLE POLICE STATION MAIN TAXI RANK, LOAD
  TURN LEFT INTO MOGOPANE STREET, PROCEED AND TURN LEFT INTO ROBERTBROOM DRIVE, TURN LEFT
  INTO CECIL KNIGHT STREET, TURN LEFT AND JOIN VILJOEN STREET, PROCEED TO VOORTREKKER DRIVE,
  PASS SILVER FIELD SHOPPING CENTER, TURN LEFT INTO THE WITPOORTJIE STATION. DROP OFF AND LOAD.

RETURN USING THE SAME ROUTE BACK TO MUNSIEVILLE

7.1.1.5. KRUGERSDORP STATION MAIN TAXI RANK (Origin), BOSMONT STATION TAXI RANK IN PRETORIA (Destination) - GPWRDMMTS1401(1000CE1001HP00050519)FROM KRUGERSDORP STATION MAIN TAXI RANK, LOAD, TURN RIGHT AND ENTER MARKET STREET, PROCEED AND TURN LEFT INTO PARDEKRAAL ROAD, PROCEED INTO R28, PROCEED AND JOIN N14, PROCEED UNTIL YOU ENTER BEN SCHOEMAN STREET, ENTER PRETORIA AT C-MAXIMUM PRISON ON POTGIETER STREET, TURN RIGHT INTO JACOB MAREE STREET, ENTER BOSMAN STREET MAIN TAXI RANK, DROP OFF AND LOAD.

ALTENATIVELY, FROM POTGIETER STREET, TURN LEFT INTO PROES STREET, TURN LEFT INTO JERUSALEM STREET AND PROCEED TO MARABASTAD TAXI RANK, OFFLOAD ONLY AND RETURN BACK TO BOSMONT STATION MAIN TAXI RANK, LOAD

RETURN BACK THE SAME ROUTE TO KRUGERSDORP STATION MAIN TAXI RANK

7.1.1.6. KRUGERSDORP STATION MAIN TAXI RANK (Origin), WESTGATE SHOPPING MALL MAIN TAXI RANK (Destination)
- GPWRDMMTA1412(1000CE1001GC10050518)FROM KRUGERSDORP STATION MAIN TAXI RANK, LOAD, TURN
RIGHT INTO GEORGE NORTON STREET, TURN RIGHT INTO MARKET STREET, TURN RIGHT INTO LUIPAARD
STREET, PROCEED TO COMMISSIONER STREET, TURN LEFT INTO BARRAT ROAD, TURN RIGHT INTO
ONDEKKERS ROAD, PROCEED AND TURN RIGHT INTO BONNY-DOONE STREET, PROCEED ALONG RAILWAY
LINE, TURN LEFT INTO THE WESTGATE MALL MAIN TAXI RANK, DROP OFF AND LOAD.

RETURN USING SAME ROUTE BACK TO KRUGERSDORP.

7.1.1.7. KRUGERSDORP STATION MAIN TAXI RANK (Origin), PARK CITY MAIN TAXI RANK (Johannesburg) (Destination) - GPWRDMMTA1404(1001GA1000Z710050517)FROM KRUGERSDORP STATION MAIN TAXI RANK, LOAD, TURN RIGHT INTO GEORGE NORTON STREET, TURN RIGHT INTO MARKET STREET, TURN RIGHT INTO LUIPAARD STREET, PROCEED TO COMMISSIONER STREET, TURN LEFT INTO BARRAT ROAD, TURN RIGHT INTO ONDEKKERS ROAD, PROCEED AND JOIN SMITH STREET IN BRAAMFONTEIN, TURN RIGHT INTO HARRISON STREET, TURN LEFT INTO DEVILLIERS STREET PROCEED AND TURN LEFT INTO WANDERERS STREET AND TURN LEFT AGAIN INTO JOHANNESBURG PARK CITY MAIN TAXI RANK, DROP OFF AND LOAD. RETURN:

FROM PARK CITY RANK TURN RIGHT INTO RISSIK, TURN LEFT INTO WOLMARANS, PROCEED AND JOIN ODERKKERS AND FROM THERE JOIN THE SAME ROUTE AS FOLLOWED TO JHB, BACK TO KRUGERSDORP MAIN STATION.

PICK UP ONLY AFTER CROSSING NORTON STREET IN ROODEPOORT. NO PICK-UPS ON FORWARD TRIP.

22

7.1.1.8. MUNSIEVILLE POLICE STATION MAIN TAXI RANK (Origin), LERATONG HOSPITAL MAIN TAXI RANK (Destination) - GPWRDMMTA1405(1001HK1001FB00050523)FROM MUNSIEVILLE POLICE STATION TAXI RANK, LOAD, TURN LEFT INTO MOKGATLE STREET, TURN LEFT INTO GOPANE STREET, TURN LEFT INTO ROBERTBROOM DRIVE, TURN RIGHT INTO STERKFONTEIN ROAD, TURN LEFT INTO PRESIDENT STREET, TURN RIGHT INTO KRUGER STREET, TURN LEFT INTO COMMISSIONER STREET, PROCEED STRAIGHT AND JOIN MAIN REEF ROAD, TURN RIGHT INTO LUISHAM STREET, PROCEED AND JOIN ADCOCK ROAD, PROCEED AND TURN RIGHT INTO LERATONG HOSPITAL MAIN TAXI RANK, DROP OFF AND LOAD.

RETURN THE SAME ROUTE. NO PICK UPS NO DROP OFFS.

7.1.1.9. MUNSIEVILLE POLICE STATION MAIN TAXI RANK (Origin), KRUGERSDORP STATION MAIN TAXI RANK (Destination) - GPWRDMMTA1409(1001HK1000CE00050524)FROM MUNSINVILLE POLICE STATION MAIN TAXI RANK, TURN LEFT INTO MOKGATLE STREET, TURN LEFT INTO GOPANE STREET, TURN LEFT INTO ROBERTBROOM DRIVE, TURN RIGHT INTO STERKFONTEIN ROAD, TURN LEFT INTO FOUNTEIN STREET, TURN LEFT INTO PRETORIA STREET MAIN RANK, DROP OFF, PROCEED AND TURN RIGHT INTO KRUGER STREET, PROCEED TO KRUGERSDORP STATION TAXI RANK, DROP OFF AND LOAD.

ALTENATIVELY: TURN RIGHT INTO VAN RIEBEEK STREET, TURN LEFT INTO COMMISSIONER STREET, TURN RIGHT INTO MUNSIE AVENUE, TURN LEFT INTO LUIPARD STREET, TURN RIGHT INTO KRUGER STREET AND PROCEED TO KRUGERSDORP STATION MAIN TAXI RANK, DROP OFF AND LOAD

RETURN ON THE SAME ROUTE PICK UP AND DROP OFF ALL THE WAY.

7.1.1.1 MUNSIEVILLE POLICE STATION MAIN TAXI RANK (Origin), MAGALIESBURG BP GARAGE TEMPORARY ALLOCATED TAXI RANK (Destination) - GPWRDMMTA1411(1001HK1001HL00050522)FROM MUNSIEVILLE POLICE STATION MAIN TAXI RANK, LOAD, TURN LEFT INTO MOKGATLE STREET, TURN LEFT INTO GOPANE STREET, TURN RIGHT INTO ROBERTBROOM DRIVE, PROCEED TO T-JUNCTION AND TURN RIGHT INTO RUSTERNBURG ROAD, PROCEED INTO MAGALIESBURG BP GARAGE TEMPORARY ALLOCATED TAXI RANK, DROP OFF AND LOAD. RETURN USING THE SAME ROUTE.

1) AOGPGP0118081 2) BERYAMO TRADING ENTERPRISE

3) 1989 NAHOON RIVIER STREET, TOEKOMSRUS, RANDFONTEIN, 1760

201106536423

5) 1 x 22 (Seating)

4) not available New OL6)

Gazette Number: GPGWR172 (23 Oct 2015)

- 7.1.) Proposed List of Routes
- 7.1.1.) Charter service
- 7.1.1.1. Johannesburg Other (Johannesburg South) (Origin), Johannesburg Other (Johannesburg South) (Destination) GPBRCCHARTER(12059J12059J00204008)The conveyance: Charter type service.

National Route code:

Board route code:

Destination: To points with a common destination within the boundaries of the Republic of South Africa and back to points within the province of Gauteng.

Origin: From points situated within the Province of Gauteng.

Description: Trips must be between points situated within the Province of Gauteng to points with a common destination within the boundaries of the Republic of South Africa and transporting the same group back to the starting points within the Province of Gauteng.

Time Tables: Pre-arranged trips.

Service conditions imposed by the :

- 1. This operating license is subject to all relevant provisions of the National Land Transport Act 05 of 2009, the National Land Transport Regulations of 2009, the Regulations of Gauteng Public Transport Regulatory Entity of 2011, National Road Traffic Act 93 of 1996, Regulations in terms of the National Road Traffic Act, 1996 and all the by-laws relevant to the local authority within the applicant's area of operation.
- 2. A valid certificate of fitness (COF) must be submitted to the Gauteng Provincial Regulatory Entity on an annual basis, that is, one year from the date of issue.
- 3. The vehicle that was approved for the operations shall not be altered without the approval of the Gauteng Provincial Regulatory Entity.
- 4. The distinguishing mark issued with the operating licence must be displayed on the vehicle at all times in the manner prescribed.
- 5. This service is for the conveyance of groups of passengers on pre-arranged trips including special events with a

chauffer driven vehicle.

- 6. A "special event" means a cultural, marriage, funerals, religious, sporting (supporters or participants), recreational event, or any entertainment, conference, exhibition or show, which is to occur or be held on a specific day or a number of specific consecutive days at a predetermined venue or venues.
- 7. The vehicle must be marked in the prescribed manner.
- 8. In the case of a long distance service the holder must keep in the vehicle a complete passenger list as prescribed, namely, name of passenger, contact person, contact number and address.
- 9. The authority and conditions contained herein may be reviewed at any time.

NOTE: THESE CONDITIONS MUST BE DISPLAYED WITHIN THE VEHICLE AT ALL TIMES.

1) AOGPGP0118082 2) BERYAMO TRADING ENTERPRISE 3) 1989 NAHOON RIVIER STREET, TOEKOMSRUS,

RANDFONTEIN, 1760

201106536423

5) 1 x 22 (Seating)

4) not available New OL

Gazette Number: GPGWR172 (23 Oct 2015)

## 7.1.) Proposed List of Routes

## 7.1.1.) Charter service

6)

7.1.1.1. Johannesburg Other (Johannesburg South) (Origin), Johannesburg Other (Johannesburg South) (Destination) -GPBRCCHARTER(12059J12059J00204008)The conveyance: Charter type service.

National Route code:

Board route code:

Destination: To points with a common destination within the boundaries of the Republic of South Africa and back to points within the province of Gauteng.

Origin: From points situated within the Province of Gauteng.

Description: Trips must be between points situated within the Province of Gauteng to points with a common destination within the boundaries of the Republic of South Africa and transporting the same group back to the starting points within the Province of Gauteng.

Time Tables: Pre-arranged trips.

Service conditions imposed by the :

- 1. This operating license is subject to all relevant provisions of the National Land Transport Act 05 of 2009, the National Land Transport Regulations of 2009, the Regulations of Gauteng Public Transport Regulatory Entity of 2011, National Road Traffic Act 93 of 1996, Regulations in terms of the National Road Traffic Act, 1996 and all the by-laws relevant to the local authority within the applicant's area of operation.
- 2. A valid certificate of fitness (COF) must be submitted to the Gauteng Provincial Regulatory Entity on an annual basis, that is, one year from the date of issue.
- 3. The vehicle that was approved for the operations shall not be altered without the approval of the Gauteng Provincial Regulatory Entity.
- 4. The distinguishing mark issued with the operating licence must be displayed on the vehicle at all times in the manner prescribed.
- 5. This service is for the conveyance of groups of passengers on pre-arranged trips including special events with a
- 6. A "special event" means a cultural, marriage, funerals, religious, sporting (supporters or participants), recreational event, or any entertainment, conference, exhibition or show, which is to occur or be held on a specific day or a number of specific consecutive days at a predetermined venue or venues.
- 7. The vehicle must be marked in the prescribed manner.
- 8. In the case of a long distance service the holder must keep in the vehicle a complete passenger list as prescribed, namely, name of passenger, contact person, contact number and address.
- 9. The authority and conditions contained herein may be reviewed at any time.

NOTE: THESÉ CONDITIONS MUST BE DISPLAYED WITHIN THE VEHICLE AT ALL TIMES.

1) AOGPGP0118082 2) BERYAMO TRADING ENTERPRISE 3) 1989 NAHOON RIVIER STREET, TOEKOMSRUS,

201106536423

RANDFONTEIN, 1760 5) 1 x 15 (Seating)

4) not available New OL

Gazette Number: GPGWR172 (23 Oct 2015)

# 7.1.) Proposed List of Routes

7.1.1.) Charter service

7.1.1.1. Johannesburg Other (Johannesburg South) (Origin), Johannesburg Other (Johannesburg South) (Destination) -GPBRCCHARTER(12059J12059J00204008)The conveyance: Charter type service.

National Route code:

Board route code:

Destination: To points with a common destination within the boundaries of the Republic of South Africa and back to points within the province of Gauteng.

Origin: From points situated within the Province of Gauteng.

24

Description: Trips must be between points situated within the Province of Gauteng to points with a common destination within the boundaries of the Republic of South Africa and transporting the same group back to the starting points within the Province of Gauteng.

Time Tables: Pre-arranged trips.

Service conditions imposed by the :

- 1. This operating license is subject to all relevant provisions of the National Land Transport Act 05 of 2009, the National Land Transport Regulations of 2009, the Regulations of Gauteng Public Transport Regulatory Entity of 2011, National Road Traffic Act 93 of 1996, Regulations in terms of the National Road Traffic Act, 1996 and all the by-laws relevant to the local authority within the applicant's area of operation.
- 2. A valid certificate of fitness (COF) must be submitted to the Gauteng Provincial Regulatory Entity on an annual basis, that is, one year from the date of issue.
- 3. The vehicle that was approved for the operations shall not be altered without the approval of the Gauteng Provincial Regulatory Entity.
- 4. The distinguishing mark issued with the operating licence must be displayed on the vehicle at all times in the manner prescribed.
- 5. This service is for the conveyance of groups of passengers on pre-arranged trips including special events with a chauffer driven vehicle.
- 6. A "special event" means a cultural, marriage, funerals, religious, sporting (supporters or participants), recreational event, or any entertainment, conference, exhibition or show, which is to occur or be held on a specific day or a number of specific consecutive days at a predetermined venue or venues.
- 7. The vehicle must be marked in the prescribed manner.
- 8. In the case of a long distance service the holder must keep in the vehicle a complete passenger list as prescribed, namely, name of passenger, contact person, contact number and address.
- 9. The authority and conditions contained herein may be reviewed at any time.

NOTE: THESE CONDITIONS MUST BE DISPLAYED WITHIN THE VEHICLE AT ALL TIMES.

- 1) AOGPGP0118082 2) S RADEBE 5804065599086
- 3) 3446 NOKWE STREET, MOHLAKENG, RANDFONTEIN, 1760 RANDFONTEIN TAXI OWNERS ASSOCIATION

4) not available New OL

6)

- 5) 1 x 13 (Seating)
- Gazette Number: GPGWR172 (23 Oct 2015)

- 7.1.) Proposed List of Routes
- 7.1.1.) Minibus taxi-type service
- 7.1.1.1. RANDFONTEIN STATION MAIN TAXI RANK (Origin), CARLETONVILLE MAIN TAXI RANK (Destination) GPWRDMRATOA1613(1001G110000M10050259)FROM RANDFONTEIN STATION MAIN TAXI RANK, LOAD, TURN
  RIGHT INTO STATION STREET, TURN LEFT INTO SUTHERLAND STREET, TURN RIGHT INTO FEDLER, PROCEED
  AND TURN RIGHT INTO MERCEDES ROAD, PROCEED AND TURN RIGHT INTO R559, PROCEED PASS
  FINSBURY, PROCEED PASS HIGHWAY SPAR, PROCEED PASS VLEIKOP, PROCEED AND TURN RIGHT INTO
  R501, PROCEED PASS BLYBANK, PROCEED AND JOIN RAILWAY STREET, PROCEED AND TURN LEFT INTO
  ANNAN ROAD, PROCEED AND TURN RIGHT AT FOURWAY STOP INTO ONYX DRIVE, TURN LEFT INTO
  CARLTONVILLE MAIN TAXI RANK, DROP OFF AND LOAD.RETURN USING SAME ROUTE
- 7.1.1.2. RANDFONTEIN STATION MAIN TAXI RANK (Origin), BRANDVLEI MINI TEMPORARY ALLOCATED TAXI RANK (Destination) GPWRDMRATOA1609(1001G11001G600050258)FROM RANDFONTEIN STATION MAIN TAXI RANK, LOAD, TURN RIGHT INTO STATION STREET, TURN LEFT INTO SUTHERLAND STREET, PROCEED TURN LEFT INTO POLLOCK STREET, PROCEED INTO 6TH STREET, PROCEED, TURN RIGHT INTO UNIE STREET IN RANDGATE, DROP OFF AND LOAD, PROCEED TURN LEFT INTO STEGMAN, PROCEED TURN RIGHT INTO BOTHA, PROCEED JOIN R41 PAST MASTER SHOPPING COMPLEX, DROP OFF AND LOAD, PROCEED PAST SUNGATE, DROP OFF AND LOAD, PROCEED PAST ELANDSVLEI DROP OFF AND LOAD, PROCEED PAST RAND RIDGE DROP OFF AND LOAD, PROCEED UP TO FOURWAY STOP, PROCEED PASS BRADVLEI TEMPORARY ALLOCATED TAXI RANK AND TURN LEFT INTO N14, DROP OFF AND LOAD AT SUNRISE SUPERMARKERT, PROCEED WITH N14 PAST DENNY'S MUSHROOM, DROP OFF AND LOAD, PROCEED TURN LEFT TO VOLSTRUISE R41, PROCEED PAST BOTHA FARM DROP OFF AND LOAD, RETURN TO BRANVLEI TEMPORARY ALLOCATED TAXI RANK, DROP OFF AND LOAD AND BACK SAME ROUTE TO RANDFONTEIN STATION MAIN TAXI RANK
- 7.1.1.3. RANDFONTEIN STATION MAIN TAXI RANK (Origin), VEREENIGING MAIN TAXI RANK (Destination) GPWRDMRATOA1611(1001G11001GD10050257)FROM RANDFONTEIN STATION MAIN TAXI RANK, LOAD, TURN RIGHT INTO STATION STREET, TURN LEFT INTO SUTHERLAND STREET, PROCEED AND TURN RIGHT INTO R28, PROCEED PASS MOHLAKENG TOWNSHIP, PROCEED PASS WESTONARIA, PROCEED PASS POORTJIE, PROCEED UNTIL T-JUNCTION, TURN RIGHT INTO GOLDEN HIGHWAY, TURN LEFT INTO MOSHOESHOE STREET IMMEDIATELY TURN RIGHT INTO ADAM ROAD, DROP OFF AND LOAD, PROCEED STRAIGHT TO SEBOKENG ZONE 14, DROP OFF AND LOAD, PROCEED TO VEREENIGING MAIN TAXI RANK ON BASE 24, DROP OFF AND LOAD.RETURN BACK WITH SAME ROUTE.

- 7.1.1.4. RANDFONTEIN MAIN TAXI RANK (Origin), LENASIA MAIN TAXI RANK (JOHANNESBURG) (Destination) GPWRDMRATOA1606(1001G51001FY10050256)FROM RANDFONTEIN STATION MAIN TAXI RANK, LOAD, TURN
  RIGHT INTO STATION STREET, TURN LEFT INTO SUTHERLAND STREET, PROCEED AND TURN RIGHT INTO
  R28, PROCEED AND TURN LEFT INTO R559, PROCEED AND TURN RIGHT INTO R558, PROCEED AND TURN
  LEFT INTO LENASIA ROAD, PROCEED AND CROSS RAILWAY LINE, PROCEED AND TURN RIGHT INTO LENASIA
  DRIVE, DROP OFF, PROCEED AND TURN LEFT INTO ROSE AVENUE, DROP OFF, TURN LEFT INTO LENASIA
  MAIN TAXI RANK. DROP OFF AND LOAD.RETURN SAME ROUTE
- 7.1.1.5. RANDFONTEIN STATION MAIN TAXI RANK (Origin), WESTONARIA MAIN TAXI RANK (DAVIES STREET) (Destination) GPWRDMRATOA1618(1001G11000VO10050255)FROM RANDFONTEIN STATION MAIN TAXI RANK, LOAD, TURN RIGHT INTO STATION STREET, PROCEED AND TURN LEFT INTO SUTHERLAND STREET, PROCEED AND TURN RIGHT INTO MAIN REEF ROAD PROCEED EXITING RANDFONTEIN TOWN, PROCEED PASS MOHLAKENG, PROCEED PASS DONALDSON DAM, PROCEED PASS BEKKERSDAL ROAD, PROCEED AND TURN RIGHT INTO EDWARD STREET, DROP OFF, PROCEED TO FOURWAY STOP, DROP OFF, PROCEED PASS FOURWAY STOP, PROCEED INTO EDWARD STREET AND ENTER WESTONARIA MAIN TAXI RANK, DROP OFF AND LOAD.

#### **RETURN ROUTE:**

TURN RIGHT INTO FORBES STREET, TURN LEFT INTO BOTHA STREET, TURN RIGHT INTO EDWARDS, AND PROCEED ON SAME ROUTE AS ON FORWARD TRIP FROM HERE ONWARDS.

- 7.1.1.6. RANDFONTEIN STATION MAIN TAXI RANK (Origin), FINSBURY TEMPORARY ALLOCATED TAXI RANK (Destination) GPWRDMRATOA1612(1001G11001G700050253)FROM RANDFONTEIN STATION MAIN TAXI RANK, LOAD, TURN RIGHT INTO STATION STREET, PROCEED AND TURN RIGHT INTO STATION STREET, PROCEED AND TURN RIGHT INTO FEDLER STREET, PROCEED AND TURN RIGHT INTO MERCEDES ROAD, PROCEED AND TURN RIGHT INTO R559, PROCEED UNTIL FOURWAY-STOP, TURN RIGHT KOPER STREET, TURN LEFT INTO AMATOLA STREET, DROP OFF AND LOAD, PROCEED AND TURN RIGHT INTO BLOUBERG STREET, DROP OFF AND LOAD, PROCEED AND TURN RIGHT INTO DRAKENSBURG STREET, DROP OFF AND LOAD, PROCEED TO MARK STREET PASS FINSBURY TAXI RANK, DROP OFF AND LOAD, PROCEED AND TURN LEFT INTO PEACEHEAVEN TAXI RANK, DROP OFF AND LOAD, PROCEED AND TURN RIGHT INTO STATION STREET, DROP OFF AND LOAD, PROCEED AND TURN RIGHT INTO STATION STREET, DROP OFF AND LOAD, PROCEED TO VLEIKOP, DROP OFF AND LOAD, PROCEED TO VLEIKOP, DROP OFF AND LOAD, PROCEED TO VLEIKOP, DROP OFF AND LOAD, PROCEED UNTILL MARTINS FUNERAL PARLOUR. RETURN BACK THE SAME ROUTE, THROUGH FINSBURY TEMPORARY ALLOCATED TAXI RANK AND BACK TO RANDFONTEIN STATION MAIN TAXI RANK.
- 7.1.1.7. RANDFONTEIN STATION MAIN TAXI RANK (Origin), WESTGATE SHOPPING MALL MAIN TAXI RANK (Destination) GPWRDMRATOA1602(1001G11001GC10050251)FROM RANDFONTEIN STATION MAIN TAXI RANK, LOAD, TURN LEFT INTO RAILWAY STREET, TURN LEFT INTO MAIN REEF ROAD R28 AND PROCEED UNTIL ROBOTS, PROCEED AND JOIN WINDSOR ROAD, PROCEED AND TURN RIGHT INTO MAIN REEF ROAD TO ROODEPOORT, TURN LEFT INTO WILGESPRUIT ROAD, TURN RIGHT INTO WESTGATE SHOPPING COMPLEX AND TURN RIGHT AGAIN INTO THE WESTGATE MALL MAIN TAXI RANK, DROP OFF AND LOAD.RETURN USING SAME ROUTE
- 7.1.1.8. RANDFONTEIN STATION MAIN TAXI RANK (Origin), KRUGERSDORP STATION MAIN TAXI RANK (Destination) GPWRDMRATOA1619(1001G11001GA10050250)FROM RANDFONTEIN STATION MAIN TAXI RANK, LOAD, TURN LEFT INTO RAILWAY STREET, PROCEED TO DELMAS 3-WAY STOP, TURN LEFT INTO R28 PASS UNCLE HARRY'S ROADHOUSE, DROP OFF AND LOAD, PROCEED TO ROBENSON STATION, DROP OFF AND LOAD, PROCEED TO MILLSIDE, DROP OFF AND LOAD, PROCEED TO WESTRAND MINE, DROP OFF AND LOAD, PROCEED AND TURN LEFT INTO MONUMENT STREET, PROCEED AND TURN RIGHT INTO STATION STREET, PROCEED TO KRUGERSDORP STATION RANK, PROCEED AND TURN LEFT INTO MONUMENT STREET, PROCEED TO ACKERMANS STORE, DROP OFF, PROCEED AND TURN LEFT INTO MONUMENT STREET, PROCEED AND ENTER THE KRUGERSDORP STATION MAIN TAXI RANK, DROP OFF AND LOAD.

  BACK THE SAME ROUTE
- 7.1.1.9. MOHLAKENG MINI TAXI RANK (Origin), LERATONG HOSPITAL MAIN TAXI RANK (Destination) GPWRDMRATOA1603(1001G31001FB10050249)FROM MOHLAKENG MINI RANK AT RALERATA STREET, LOAD,
  PROCEED TO RALERATA STREET, TURN LEFT INTO R559 AND AT 4-WAY STOP TURN RIGHT INTO R28,
  PROCEED TO MAIN REEF ROAD, TURN RIGHT INTO LISTER STREET, DROP OFF AND LOAD AT SIR ALBERT
  HOSPITAL, PROCEED TO BHONGWENI VILLAGE, DROP OFF AND LOAD, PROCEED AND TURN RIGHT INTO OLD
  MAIN REEF ROAD, PROCEED TO AZAADVILLE, DROP OFF AND LOAD, PROCEED PASS POWER STATION, DROP
  OFF AND LOAD AT KAGISO MALL, PROCEED, PROCEED UNTILL T-JUNCTION, TURN RIGHT INTO GEBA ROAD,
  PROCEED TO THE ROBOTS, DROP OFF AND LOAD, TURN LEFT INTO MAIN REEF ROAD. PROCEED AND TURN
  LEFT INTO ADCOCK ROAD, PROCEED AND TURN LEFT INTO LERATONG HOSPITAL MAIN TAXI RANK, DROP

26

OFF AND LOAD. AND BACK THE SAME ROUTE

ALTERNATIVELY FROM MAIN REEF ROAD, PROCEED PASS LISTER STREET, PROCEED AND TURN RIGHT INTO OLD MAIN REEF ROAD AT UNCLE HARRY'S, PROCEED TO AZAADVILLE, DROP OFF AND LOAD, PROCEED PASS POWER STATION, DROP OFF AND LOAD AT KAGISO MALL, PROCEED, PROCEED UNTILL T-JUNCTION, TURN RIGHT INTO GEBA ROAD, PROCEED TO THE ROBOTS, DROP OFF AND LOAD, TURN LEFT INTO MAIN REEF ROAD. PROCEED AND TURN LEFT INTO ADCOCK ROAD, PROCEED AND TURN LEFT INTO LERATONG HOSPITAL MAIN TAXI RANK, DROP OFF AND LOAD. AND BACK THE SAME ROUTE

AFTER 8:30 AM: DEPARTURE COMMENSES FROM RANDFONTEIN STATION MAIN TAXI RANK AS FOLLOWS: TURN LEFT INTO RAILWAY STREET, PROCEED AND TURN LEFT INTO MAIN REEF ROAD. PROCEED AND TURN RIGHT INTO OLD MAIN REEF, PROCEED TO AZAADVILLE, DROP OFF AND LOAD, PROCEED PASS POWER STATION, DROP OFF AND LOAD AT KAGISO MALL, PROCEED, PROCEED UNTILL T-JUNCTION, TURN RIGHT INTO GEBA ROAD, PROCEED TO THE ROBOTS, DROP OFF AND LOAD, TURN LEFT INTO MAIN REEF ROAD. PROCEED AND TURN LEFT INTO ADCOCK ROAD, PROCEED AND TURN LEFT INTO LERATONG HOSPITAL MAIN TAXI RANK, DROP OFF AND LOAD AND BACK THE SAME ROUTE

- 7.1.1.1 MOHLAKENG MAIN TAXI RANK (@ Four Square shopping complex) (Origin), COOKE 1,2 & 3 MINE MINI TAXI RANK (Destination) GPWRDMRATOA1622(1001FZ1001G800050248)FROM MOHLAKENG MAIN TAXI RANK AT FOURSQUARE SHOPPING MALL, LOAD, TURN RIGHT INTO RALERATA STREET, PROCEED PASS MUNICIPALITY OFFICES, PROCEED EXITING MOHLAKENG TOWNSHIP, TURN RIGHT INTO ZUURBEKOM ROAD, PROCEED PASS TOEKOMSRUS, PROCEED PASS MOHLAKENG EXTENSION SEVEN, PROCEED TURN RIGHT INTO COOKE 1 MINI TAXI RANK, DROP OFF AND LOAD, AND TURN BACK TO ZUURBEKOM ROAD, TURN RIGHT INTO ZUURBEKOM ROAD, PROCEED TURN RIGHT INTO ZUURBEKOM ROAD, PROCEED TURN RIGHT INTO COOKE 2 MINI TAXI RANK, DROP OFF AND LOAD, PROCEED TO COOKE 3 MINI TAXI RANK, DROP OFF AND LOAD, PROCEED TO COOKE 3 MINI TAXI RANK, DROP OFF AND LOAD.BACK SAME ROUTE.
- 7.1.1.1 MOHLAKENG MAIN TAXI RANK (@ Four Square shopping complex) (Origin), RANDFONTEIN STATION MAIN TAXI RANK (VIA AUREUS INDUSTRIAL AREA) (Destination) GPWRDMRATOA1623(1001FZ1001GB00050245)FROM MOHLAKENG MAIN TAXI RANK AT FOUR SQUARE SHOPPING MALL, LOAD, TURN LEFT INTO RALERATA STREET, PROCEED PAST MUNICIPALITY OFFICES, PROCEED EXITING MOHLAKENG LOCATION, TURN LEFT INTO R559, PROCEED AND CROSS R28 FOURWAY-STOP, PROCEED TURN LEFT INTO DODGE STREET, PROCEED TURN LEFT INTO STEYER STREET, PROCEED TO AUREUS, PROCEED TO PANELBEATERS, DROP OFF AND LOAD, PROCEED INTO FEDLER STREET, DROP OFF AND LOAD, PROCEED TURN LEFT INTO THE RANDFONTEIN STATION MAIN TAXI RANK, DROP OFF AND LOAD

ALTERNATIVELY: FROM R559; PROCEED WITH R559 PASS DODGE STREET AND TURN RIGHT INTO BUSSING STREET DROP OFF AND LOAD, PROCEED TO AUREUS, PROCEED AND TURN RIGHT INTO MERCEDES STREET, PROCEED TURN LEFT INTO FEDLER, PROCEED AND TURN LEFT INTO RANDFONTEIN MAIN TAXI RANK, DROP OFF AND LOAD.BACK THE SAME ROUTE

7.1.1.1 RANDFONTEIN STATION MAIN TAXI RANK (Origin), PARK CITY MAIN TAXI RANK (Johannesburg) (Destination) - GPWRDMRATOA1604(1001G11000Z710050239)DEPARTURE FROM RANDFONTEIN STATION MAIN TAXI RANK, LOAD, TURN LEFT INTO RAILWAY STREET, PROCEED AND TURN RIGHT INTO NINETH STREET PROCEED AND TURN LEFT INTO R28 (MAIN REEF ROAD) UP TO THE ROBOTS, TURN RIGHT INTO R41, PROCEED AND PASS RIETVALLEI, PROCEED PASS LERATONG FOUR-WAY STOP, PROCEED PASS WITPOORTJIE, PROCEED PASS ROODEPOORT, PROCEED PASS ROBERTVILLE DROP OFF, PROCEED HIGHGATE DROP OFF, PROCEED PASS CRISIS STATION DROP OFF, PROCEED PASS LANGLAAGTE STATION, PROCEED PASS FORDSBURG, DROP OFF, PROCEED INTO MARKET STREET, PROCEED PASS WEST STREET DROP OFF, PROCEED PASS SOUR STREET, PROCEED PASS TO LOVEDAY STREET DROP OFF, PROCEED TO RISSIK STREET, DROP OFF, PROCEED TO KERK STREET DROP OFF, PROCEED AND TURN RIGHT INTO DE VILILERS, TURN LEFT INTO WANDERERS MAIN TAXI RANK, DROP OFF AND LOAD.

RETURN FROM PARK CITY TAXI RANK, TURN LEFT INTO WANDERERS STREET LEFT INTO WOLMARANS, PROCEED AND JOIN SMITH STREET, PROCEED AND JOIN M2 WEST, PROCEED TO MAIN REEF ROAD IN ROODEPOORT, PROCEED TO R41 UP TO RANDFONTEIN MAIN REEF ROAD, TURN LEFT INTO R28, TURN RIGHT INTO 8TH STREET TURN LEFT INTO RAILWAY STREET, TURN RIGHT INTO RANDFONTEIN MAIN TAXI RANK.

7.1.1.1 MOHLAKENG MAIN TAXI RANK (@ Four Square shopping complex) (Origin), RANDFONTEIN STATION MAIN TAXI RANK (and Village Street Taxi Rank) (Destination) - GPWRDMRATOA1601(1001FZ1001G000050240)FROM MOHLAKENG FOUR SQUARE MAIN TAXI RANK, LOAD, TURN LEFT INTO RALERATA STREET AND PROCEED THROUGH RALERATA STREET AND TURN LEFT INTO R559, AT 4-WAY STOP TURN RIGHT INTO R28, TURN

RIGHT INTO FIRST STREET, PROCEED AND TURN LEFT INTO FEDLER STREET, TURN LEFT INTO RANDFONTEIN STATION MAIN TAXI RANK, DROP OFF AND LOAD.
RETURN SAME ROUTE

ALTERNATIVELY AFTER R28, PROCEED AND TURN LEFT INTO SECOND STREET, TURN RIGHT INTO VILLAGE STREET, DROP OFF AND LOAD AT VILLAGE TAXI RANK, PROCEED AND TURN LEFT INTO SUTHERLAND STREET, PROCEED AND TURN RIGHT INTO FEDLER STREET AND TURN LEFT INTO THE RANDFONTEIN STATION MAIN TAXI RANK, DROP OFF AND LOAD.

AND RETURN BACK ON THE SAME ROUTE.

7.1.1.1 MOHLAKENG MAIN TAXI RANK (@ Four Square shopping complex) (Origin), KRUGERSDORP STATION MAIN TAXI RANK (Destination) - GPWRDMRATOA1627(1001FZ1001GA10050242)FROM MOHLAKENG FOUR SQUARE MAIN TAXI RANK, LOAD, TURN LEFT INTO RALERATA STREET, PROCEED AND TURN LEFT INTO R559, PROCEED TO FOURWAY STOP, TURN RIGHT INTO R28, PROCEED AND TURN LEFT INTO FIRST STREET, PROCEED TO T-JUNCTION, TURN RIGHT INTO FEDLER STREET, PROCEED INTO RAILWAY STREET, PROCEED TO DELMAS 3-WAY STOP, TURN LEFT INTO R28, PROCEED PASS UNCLE HARRY'S ROADHOUSE, PROCEED PASS ROBENSON STATION, PROCEED MILLSIDE STATION, DROP OFF AND LOAD, PROCEED TO WESTRAND MINE, DROP OFF AND LOAD, TURN LEFT INTO MONUMENT STREET, PROCEED AND TURN RIGHT INTO STATION STREET, DROP OFF AND LOAD, PROCEED AND TURN LEFT INTO KRUGERSDORP STATION MAIN TAXI RANK, PROCEED AND TURN LEFT INTO MARKET STREET, PROCEED AND TURN LEFT INTO COMMISSIONER STREET, PROCEED TO ACKERMANS STORE DROP OFF, PROCEED AND TURN LEFT INTO MONUMENT STREET, PROCEED TO KRUGERSDORP STATION MAIN TAXI RANK, DROP OFF AND LOAD.

RETURN ON SAME ROUTE

7.1.1.1 RANDFONTEIN STATION MAIN TAXI RANK (Origin), BARAGWANATH MAIN TAXI RANK (JOHANNESBURG) (Destination) - GPWRDMRATOA1620(1001G11001GE10050260)FROM RANDFONTEIN STATION MAIN TAXI RANK, LOAD, TURN RIGHT INTO STATION STREET, TURN LEFT INTO SUTHERLAND, PROCEED AND TURN RIGHT INTO R28, PROCEED AND TURN LEFT INTO ROODEPOORT ROAD, PROCEED UNTIL T-JUNCTION, TURN RIGHT INTO R558, PROCEED TO PROTEA GLEN, DROP OFF, PROCEED AND TURN LEFT INTO REDCURREN STREET, DROP OFF, PROCEED INTO NDABA ROAD, PROCEED TO T-JUNCTION, DROP OFF, TURN LEFT INTO OLD POSCHEFSTROOM ROAD, PROCEED AND TURN LEFT INTO BARAGWANATH MAIN TAXI RANK, DROP OFF AND LOAD.

RETURN BACK USING SAME ROUTE.

- 7.1.1.1 MOHLAKENG MAIN TAXI RANK (@ Four Square shopping complex) (Origin), GREENHILLS/ RANDGATE MAIN TAXI RANK (Destination) GPWRDMRATOA1624(1001FZ1001G900050244)FROM MOHLAKENG MAIN TAXI RANK AT FOURSQUARE SHOPPING MALL, LOAD, TURN LEFT INTO RALERATA STREET, PROCEED AND EXIT MOHLAKENG TOWNSHIP, TURN LEFT INTO R559, PROCEED AND TURN LEFT INTO R28 PROCEED AND JOIN MAIN REEF ROAD, PROCEED AND PASS RANDFONTEIN TOWN, PROCEED TO CENTRAL SHOPPING COMPLEX, DROP OFF AND LOAD, PROCEED TO DELMAS MILLING COMPNY, DROP OFF AND LOAD, TURN LEFT INTO CEMETARY ROAD, PROCEED AND TURN RIGHT INTO NOORD STREET, PROCEED OVER THE BRIDGE, PASS HOMESTEAD AVENUE, PROCEED AND TURN LEFT INTO GREENHILL AVENUE, DROP OFF AND LOAD, PROCEED TO GREENHILLS MAIN TAXI RANK, DROP OFF AND LOAD, PROCEED AND TURN RIGHT INTO STEGMAN STREET, DROP OFF AND LOAD, PROCEED AND TURN LEFT INTO UNIE STREET, PROCEED TO RANGRATE SPAR, DROP OFF AND LOAD, TURN LEFT INTO LAZAAR STREET, PROCEED INTO 6TH STREET, TURN RIGHT INTO TUBBS STREET, PROCEED AND TURN RIGHT INTO SUTHERLAND, PROCEED AND TURN RIGHT INTO TUBBS STREET, TURN LEFT INTO RANDFONTEIN STATION MAIN TAXI RANK. RETURN BACK USING SAME ROUTE
- 7.1.1.1 RANDFONTEIN STATION MAIN TAXI RANK (Origin), RIETVLEI EXT 1 & 2 TAXI RANK (Destination) GPWRDMRATOA1605(1001G11001G400050237)REITVLEI 1
  FROM RANDFONTEIN STATION MAIN TAXI RANK, LOAD, TURN LEFT INTO RAILWAY STREET, TURN RIGHT INTO
  9TH STREET, TURN LEFT INTO MAIN REEF ROAD, TURN RIGHT INTO R41 ROAD, PROCEED PASS REITVALLEI
  EXT 2&3, TURN RIGHT INTO SAN PIPER, PROCEED AND TURN LEFT INTO SWANNEVILL MAIN TAXI RANK.

RETURN USING THE SAME ROUTE.

**REITVLEI 2** 

DROP OFF AND LOAD.

FROM RANDFONTEIN STATION MAIN TAXI RANK, LOAD TURN LEFT INTO RAILWAY STREET, TURN RIGHT INTO 9TH STREET, TURN LEFT INTO MAIN REEF ROAD, TURN RIGHT INTO R41 ROAD, PROCEED AND TURN RIGHT INTO BASHAAD AVENUE, DROP OFF, TURN RIGHT INTO THIRD AVENUE, DROP OFF, PROCEED AND TURN LEFT INTO REITVALEI MAIN TAXI RANK, DROP OFF AND LOAD BACK THE SAME ROUTE.

1) AOGPGP0118087 2) MS LESESA 6602210658081

3) 2575/17 DIAMOND STREET, TOEKOMSRUS, RANDFONTEIN, 1759 RANDFONTEIN TAXI OWNERS ASSOCIATION

5) 1 x 13 (Seating)

Gazette Number: GPGWR172 (23 Oct 2015)

- 4) LGPGP015969 Amendment of Route 6)
- 7.1.) Proposed List of Routes7.1.1.) Minibus taxi-type service
- 7.1.1.1. RANDFONTEIN MAIN TAXI RANK (Origin), Rustenburg Taxi Rank(Rustenburg) (Destination) GPWRDM(RATOA)1614 INP(1001H76000YJ10193385)FROM RANDFONTEIN MAIN TAXI RANK LOAD, TURN RIGHT INTO STATION STREET, TURN LEFT INTO SUTHERLAND STREET, TURN LEFT INTO POLLOCK STREET, PROCEED STRAIGHT INTO 6TH STREET,PROCEED INTO LAZAAR STREET, PROCEED AND TURN RIGHT INTO POTTER STREET,PROCEED STRAIGHT INTO R41,ELANGSVLEI,PROCEED STRAIGHT UNTIL BRANDVLEI FOURWAY STOP,PROCEED STRAIGHT AND PASS GOLDEN HARVEST,PROCEED AND TURN LEFT TO R24, PROCEED TO TARLTON, PASS MAGALIESBURG VIA MANHARRAND, PROCEED ON R24, TURN LEFT INTO VAN STADEN STREET, PROCEED AND TURN RIGHT INTO PLEIN STREET, PROCEED AND TURN LEFT INTO TO RUSTENBURG MAIN TAXI RANK, DROP OFF AND LOAD AND RETURN BACK SAME ROUTE.
- 7.1.1.2. RANDFONTEIN MAIN TAXI RANK (Origin), Taung Taxi Rank (Destination) GPWRDM(RATOA)1615 INP(1001H76000RK10193384)FROM RANDFONTEIN MAIN TAXI RANK LOAD, TURN RIGHT INTO STATION STREET, PROCEED AND TURN LEFT INTO SECOND STREET, TURN RIGHT INTO FEDLER STREET, TURN RIGHT INTO MERCEDES ROAD, PROCEED AND TURN RIGHT INTO R559,PROCEED AND PASS FINSBURY, PROCEED STRAIGHT AND PASS VLEIKOP,PROCEED STRAIGHT AND PASS CARLETONVILLE,PASS WELFONTEIN,PROCEED STRAIGHT INTO R501, PROCEED AN DPASS BOSKOP,PROCEED AINTO KERK STREET,TURN RIGHT INTO VANDERT WALT STREET, TURN LEFT INTO KRUGER STRREET ,TURN RIGHT INTO POTGIETER STREET, PROCEED INTO N12,PROCEED AND PASS STLLFONTEIN,PROCEED INTO JOE SLOVO, PROCEED STRAIGHT INTO R29 INTO WOLMARANSTAD,PROCEED AINOT BARDEN STREET, PROCEED AND TURN RIGHT INTO KRUGER STREET PROCEED INTO SOCHWEIZERENEK,PPROCEES AND ENTER INTO SSCHWEIZER STREET,TIURN LEFT INTO OLIVIE3R STREET,PROCEED AND TURN RIGHT INTO R506 TO CHRISTIA,PROCEED STRAIGHT AND TUTRN RIGHT INTO MATSHENG ROAD R 372,PROCFEED AND PASS MATSHING, PASS MANTHE,TAUNG COMMUNITY HALL PROCEED STRAIGHT INTO TAUNG MAIN TAXI RANK DROP OFF AND LOAD.

RETURN BACK SAME ROUTE.

- 7.1.1.3. RANDFONTEIN MAIN TAXI RANK (Origin), Vryburg Town Rank(Vryburg) (Destination) GPWRDM(RATOA)1616 INP(1001H76000Z510193383)FROM RANDFONTEIN MAIN TAXI RANK LOAD, TURN RIGHT INTO STATION STREET, TURN LEFT INTO SUTHERLAND STREET, TURN LEFT INTO POLLOCK STREET, PROCEED STRAIGHT INTO 6TH STREET,PROCEED INTO LAZAAR STREET, PROCEED AND TURN RIGHT INTOM POTTER STTREET,PROCEED STRAIGHT INTO R41,ELANGSVLEI,PROCEED STRAIGHT UNTIL BRANDVLEI FOURWAY STOP TURN LEFT INTO N14, PROCEED UNTIL VENTERDORP FOURWAYSTOP, PROCEED STRAIGHT INTO COLLEN . TURN LEFT INTO BESIESVLEI PASS SUNNYSHOF,GENERAL STREET INTO DELAREYVLLE,PROCEED AND TURN RIGHT INTO N14,PROCED AND TURN RIGHT INTO MARKET STREE, TURN LEFT INTO MOLOPO STREET, TURN RIGHT INTO VRYBURG MAIN TAXI RANK DROP OFF AND LOAD. RETURN BACK SAME ROUTE.
- 7.1.1.4. RANDFONTEIN MAIN TAXI RANK (Origin), Delareyville Taxi Rank(Delareyville) (Destination) GPWRDM(RATOA 1617 INP(1001H76000YW10193388)FROM RANDFONTEIN MAIN TAXI RANK LOAD, TURN RIGHT INTO STATION STREET, TURN LEFT INTO SUTHERLAND STREET, TURN LEFT INTO POLLOCK STREET, PROCEED STRAIGHT INTO 6TH STREET, PROCEED INTO LAZAAR STREET, PROCEED AND TURN RIGHT INTOM POTTER STTREET, PROCEED STRAIGHT INTO R41, ELANGSVLEI, PROCEED STRAIGHT UNTIL BRANDVLEI FOURWAY STOP TURN LEFT INTO N14, PROCEED UNTIL VENTERDORP FOURWAYSTOP, PROCEED STRAIGHT INTO COLLEN . TURN LEFT INTO BESIESVLEI PASS SUNNYSHOF, GENERAL STREET INTO DELAREYVLLE, PROCEED AND TURN RIGHT INTO DUTOIT STREET, TURN LEFT INTO VENTER STREET AMND TURN RIGHT INTO DELAREYVILLE TAXI RANKDROP OFF AND LOAD.
- 7.1.1.5. RANDFONTEIN MAIN TAXI RANK (Origin), Mafikeng Taxi Rank (Destination) GPWRDM(RATOA) 1621 INP(1001H76000YX10193387)FROM RANDFONTEIN MAIN TAXI RANK LOAD, TURN RIGHT INTO STATION STREET, TURN LEFT INTO SUTHERLAND STREET, TURN LEFT INTO POLLOCK STREET, PROCEED STRAIGHT INTO 6TH STREET, PROCEED INTO LAZAAR STREET, PROCEED AND TURN RIGHT INTOM POTTER STTREET, PROCEED STRAIGHT INTO R41, ELANGSVLEI, PROCEED STRAIGHT UNTIL BRANDVLEI FOURWAY STOP TURN LEFT INTO N14, PROCEED UNTIL VENTERDORP FOURWAYSTOP PROCEED STRAIGHT INTO VENTERSDORP, PASS COLLIGNY, TURN LEFT INTO DE LANGE, TURN RIGHT INTO BUITE STREET, PROCEED AN DTURN LEFT INTO N14, PROCEED STRAIGHT INTO NELSON MANDEL ADRIVE, TURN LEFT INTO AOCHASRD STREET, PROCEED STRAIGHT INTO MAFIKENG MAIN TAXI RANK.

RETURN BACK SAME ROUTE.

7.1.1.6. RANDFONTEIN MAIN TAXI RANK (Origin), Klerksdorp Taxi Rank(Klerksdorp) (Destination) - GPWRDM(RATOA)1607 INP(1001H76000XZ10193386)FROM RANDFONTEIN MAIN TAXI RANK LOAD, TURN RIGHT INTO STATION STREET, PROCEED AND TURN LEFT INTO SECOND STREET, TURN RIGHT INTO FEDLER STREET, TURN RIGHT INTO MERCEDES ROAD, PROCEED AND TURN RIGHT INTO R559,PROCEED AND PASS FINSBURY, PROCEED STRAIGHT AND PASS VLEIKOP,PROCEED STRAIGHT AND PASS CARLETONVILLE,PASS WELFONTEIN,PROCEED STRAIGHT INTO R501, PROCEED AND PASS BOSKOP,PROCEED INTO KERK STREET,TURN RIGHT INTO VANDER WALT STREET, TURN LEFT INTO KRUGER STRREET ,TURN RIGHT INTO POTGIETER STREET, PROCEED INTO N12,PROCEED AND PASS STLLFONTEIN,PROCEED INTO JOE SLOVO,TURN LEFT INTO DESMOND TUTU DRIVE,AND TURN LEFT INTO KLERKSFORP MAIN TAXI RANK.

RETURN BACK SAME ROUTE.

7.1.1.7. MOHLAKENG MAIN TAXI RANK (@ Four Square shopping complex) (Origin), RANDFONTEIN STATION MAIN TAXI RANK (and Village Street Taxi Rank) (Destination) - GPWRDMRATOA1601(1001FZ1001G000050240)FROM MOHLAKENG FOUR SQUARE MAIN TAXI RANK, LOAD, TURN LEFT INTO RALERATA STREET AND PROCEED THROUGH RALERATA STREET AND TURN LEFT INTO R559, AT 4-WAY STOP TURN RIGHT INTO R28, TURN RIGHT INTO FIRST STREET, PROCEED AND TURN LEFT INTO FEDLER STREET, TURN LEFT INTO RANDFONTEIN STATION MAIN TAXI RANK, DROP OFF AND LOAD.

ALTERNATIVELY AFTER R28, PROCEED AND TURN LEFT INTO SECOND STREET, TURN RIGHT INTO VILLAGE STREET, DROP OFF AND LOAD AT VILLAGE TAXI RANK, PROCEED AND TURN LEFT INTO SUTHERLAND STREET, PROCEED AND TURN RIGHT INTO FEDLER STREET AND TURN LEFT INTO THE RANDFONTEIN STATION MAIN TAXI RANK, DROP OFF AND LOAD.

AND RETURN BACK ON THE SAME ROUTE.

7.1.1.8. MOHLAKENG MAIN TAXI RANK (@ Four Square shopping complex) (Origin), KRUGERSDORP STATION MAIN TAXI RANK (Destination) - GPWRDMRATOA1627(1001FZ1001GA10050242)FROM MOHLAKENG FOUR SQUARE MAIN TAXI RANK, LOAD, TURN LEFT INTO RALERATA STREET, PROCEED AND TURN LEFT INTO R559, PROCEED TO FOURWAY STOP, TURN RIGHT INTO R28, PROCEED AND TURN LEFT INTO FIRST STREET, PROCEED TO T-JUNCTION, TURN RIGHT INTO FEDLER STREET, PROCEED INTO RAILWAY STREET, PROCEED TO DELMAS 3-WAY STOP, TURN LEFT INTO R28, PROCEED PASS UNCLE HARRY'S ROADHOUSE, PROCEED PASS ROBENSON STATION, PROCEED MILLSIDE STATION, DROP OFF AND LOAD, PROCEED TO WESTRAND MINE, DROP OFF AND LOAD, TURN LEFT INTO MONUMENT STREET, PROCEED AND TURN RIGHT INTO STATION STREET, DROP OFF AND LOAD, PROCEED AND TURN LEFT INTO KRUGERSDORP STATION MAIN TAXI RANK, PROCEED AND TURN LEFT INTO MARKET STREET, PROCEED AND TURN LEFT INTO COMMISSIONER STREET, PROCEED TO ACKERMANS STORE DROP OFF, PROCEED AND TURN LEFT INTO MONUMENT STREET, PROCEED TO KRUGERSDORP STATION MAIN TAXI RANK, DROP OFF AND LOAD.

RETURN ON SAME ROUTE

- 7.2.) Current List of Routes
- 7.2.1.) Minibus taxi-type service
- 7.2.1.1. MOHLAKENG MAIN TAXI RANK (@ Four Square shopping complex) (Origin), KRUGERSDORP STATION MAIN TAXI RANK (Destination) GPWRDMRATOA1627(1001FZ1001GA10050242)FROM MOHLAKENG FOUR SQUARE MAIN TAXI RANK, LOAD, TURN LEFT INTO RALERATA STREET, PROCEED AND TURN LEFT INTO R559, PROCEED TO FOURWAY STOP, TURN RIGHT INTO R28, PROCEED AND TURN LEFT INTO FIRST STREET, PROCEED TO T-JUNCTION, TURN RIGHT INTO FEDLER STREET, PROCEED INTO RAILWAY STREET, PROCEED TO DELMAS 3-WAY STOP, TURN LEFT INTO R28, PROCEED PASS ROBENSON STATION, PROCEED MILLSIDE STATION, DROP OFF AND LOAD, PROCEED TO WESTRAND MINE, DROP OFF AND LOAD, TURN LEFT INTO MONUMENT STREET, PROCEED AND TURN RIGHT INTO STATION STREET, DROP OFF AND LOAD, PROCEED AND TURN LEFT INTO KRUGERSDORP STATION MAIN TAXI RANK, PROCEED AND TURN LEFT INTO MARKET STREET, PROCEED AND TURN LEFT INTO MONUMENT STREET, PROCEED TO ACKERMANS STORE DROP OFF, PROCEED AND TURN LEFT INTO MONUMENT STREET, PROCEED TO KRUGERSDORP STATION MAIN TAXI RANK, DROP OFF AND LOAD.

RETURN ON SAME ROUTE

7.2.1.2. MOHLAKENG MAIN TAXI RANK (@ Four Square shopping complex) (Origin), RANDFONTEIN STATION MAIN TAXI RANK (and Village Street Taxi Rank) (Destination) - GPWRDMRATOA1601(1001FZ1001G000050240)FROM MOHLAKENG FOUR SQUARE MAIN TAXI RANK, LOAD, TURN LEFT INTO RALERATA STREET AND PROCEED THROUGH RALERATA STREET AND TURN LEFT INTO R559, AT 4-WAY STOP TURN RIGHT INTO R28, TURN RIGHT INTO FIRST STREET, PROCEED AND TURN LEFT INTO FEDLER STREET, TURN LEFT INTO

RANDFONTEIN STATION MAIN TAXI RANK, DROP OFF AND LOAD. RETURN SAME ROUTE

ALTERNATIVELY AFTER R28, PROCEED AND TURN LEFT INTO SECOND STREET, TURN RIGHT INTO VILLAGE STREET, DROP OFF AND LOAD AT VILLAGE TAXI RANK, PROCEED AND TURN LEFT INTO SUTHERLAND STREET, PROCEED AND TURN RIGHT INTO FEDLER STREET AND TURN LEFT INTO THE RANDFONTEIN STATION MAIN TAXI RANK, DROP OFF AND LOAD.

AND RETURN BACK ON THE SAME ROUTE.

1) AONWN/A92120 2) BUTIKI MARTINS MAMPANE

5203036138084

4) LNWN/A22839 Transfer of OL

6)

- 3) BOX 729, HAMMASKRAAL, PRETORIA, 0400 Stinkwater Eersterus Taxi Association
- 5) 1 x 9 (Seating)

Gazette Number: GPGWR172 (23 Oct 2015)

- 7.1.) Proposed List of Routes
- 7.1.1.) Minibus taxi-type service
- 7.1.1.1. Kopanong Shopping Complex (Origin), Mabopane (Destination) BRCNWSETA01(6001DE1100CC10046914)From Kopanong through Kanana, Durabuild road, Temba Magistrate court, Sekampaneng, Tambo village, unit 7, unit 5, Suurman, Dilopye, Stinkwater, Refentse, Mogogelo, Eersterus, F4 and Soutpan to Mabopane Railway station and back with the same route.
- 7.1.1.2. Kopanong Shopping Complex (Origin), Rosslyn(Main Rank) (Piet Pretorius) (Destination) -BRCNWSETA02(6001DE1000MV10050877)FROM KOPANONG TAXI RANK IN HAMMANSKRAAL THROUGH KANANA DURABILD ROAD, TEMBA MAGISTRATE COURT, TAMBO VILLAGE, SKAMPANENG, UNIT 7,5 SUUR AN, DILOPYE, REFENTSE. MOGOGELO, EERSTERUS, F4, TURN LEFT INTO SOUTPAN ROUTE AND PROCEED STRAIGHT AND TURN RIGHT INTO ROSSLYN TAXI RANK AND BACK WITH THE SAME ROUTE.

# **JOHANNESBURG**

Address to which representations must be submitted: The Secretary, Local Road Transportation Board, Private Bag X12, Johannesburg, 2000, and the respective applicant.

Adres waarheen vertoë gerig moet word: Die Sekretaris, Plaaslike Padvervoerraad, Privaat Sak X12, Johannesburg, 2000, en die betrokke applikant.

Full particulars in respect of each application are open to inspection at the Local Road Transportation Board's office.

Volle besonderhede ten opsigte van elke aansoek lê ter insae by die Plaaslike Padvervoerraad se kantoor.

# **GPGWR175**

- 1) AOGPGP0117342 2) JS MABUZA 5808165866089 2
- 4) LGPGP016007 Amendment of Route
- 6)

- 3) 28 CLEYDESDALE STR, GREENHILLS, RANDFONTEIN, 1760 RANDFONTEIN TAXI OWNERS ASSOCIATION
- 5) 1 x 13 (Seating)

Gazette Number: GPGWR175 (09 Nov 2015)

- 7.1.) Proposed List of Routes
- 7.1.1.) Minibus taxi-type service
- 7.1.1.1. RANDFONTEIN STATION MAIN TAXI RANK (Origin), PARK CITY MAIN TAXI RANK (Johannesburg) (Destination) GPWRDMRATOA1604(1001G11000Z710050239)DEPARTURE FROM RANDFONTEIN STATION MAIN TAXI RANK, LOAD, TURN LEFT INTO RAILWAY STREET, PROCEED AND TURN RIGHT INTO NINETH STREET PROCEED AND TURN LEFT INTO R28 (MAIN REEF ROAD) UP TO THE ROBOTS, TURN RIGHT INTO R41, PROCEED AND PASS RIETVALLEI, PROCEED PASS LERATONG FOUR-WAY STOP, PROCEED PASS WITPOORTJIE, PROCEED PASS ROODEPOORT, PROCEED PASS ROBERTVILLE DROP OFF, PROCEED HIGHGATE DROP OFF, PROCEED PASS CRISIS STATION DROP OFF, PROCEED PASS LANGLAAGTE STATION, PROCEED PASS FORDSBURG, DROP OFF, PROCEED INTO MARKET STREET, PROCEED PASS WEST STREET DROP OFF, PROCEED PASS SOUR STREET, PROCEED PASS TO LOVEDAY STREET DROP OFF, PROCEED TO RISSIK STREET, DROP OFF, PROCEED TO KERK STREET DROP OFF, PROCEED AND TURN RIGHT INTO DE VILILERS, TURN LEFT INTO WANDERERS MAIN TAXI RANK, DROP OFF AND LOAD.

RETURN FROM PARK CITY TAXI RANK, TURN LEFT INTO WANDERERS STREET LEFT INTO WOLMARANS, PROCEED AND JOIN SMITH STREET, PROCEED AND JOIN M2 WEST, PROCEED TO MAIN REEF ROAD IN ROODEPOORT, PROCEED TO R41 UP TO RANDFONTEIN MAIN REEF ROAD, TURN LEFT INTO R28, TURN RIGHT INTO 8TH STREET TURN LEFT INTO RAILWAY STREET, TURN RIGHT INTO RANDFONTEIN MAIN TAXI RANK.

- 7.2.) Current List of Routes
- 7.2.1.) Minibus taxi-type service
- 7.2.1.1. RANDFONTEIN STATION MAIN TAXI RANK (Origin), PARK CITY MAIN TAXI RANK (Johannesburg) (Destination) GPWRDMRATOA1604(1001G11000Z710050239)DEPARTURE FROM RANDFONTEIN STATION MAIN TAXI RANK, LOAD, TURN LEFT INTO RAILWAY STREET, PROCEED AND TURN RIGHT INTO NINETH STREET PROCEED AND TURN LEFT INTO R28 (MAIN REEF ROAD) UP TO THE ROBOTS, TURN RIGHT INTO R41, PROCEED AND PASS RIETVALLEI, PROCEED PASS LERATONG FOUR-WAY STOP, PROCEED PASS WITPOORTJIE, PROCEED PASS ROODEPOORT, PROCEED PASS ROBERTVILLE DROP OFF, PROCEED HIGHGATE DROP OFF, PROCEED PASS CRISIS STATION DROP OFF, PROCEED PASS LANGLAAGTE STATION, PROCEED PASS FORDSBURG, DROP OFF, PROCEED INTO MARKET STREET, PROCEED PASS WEST STREET DROP OFF, PROCEED PASS SOUR STREET, PROCEED PASS TO LOVEDAY STREET DROP OFF, PROCEED TO RISSIK STREET, DROP OFF, PROCEED TO KERK STREET DROP OFF, PROCEED AND TURN RIGHT INTO DE VILILERS, TURN LEFT INTO WANDERERS MAIN TAXI RANK, DROP OFF AND LOAD.

RETURN FROM PARK CITY TAXI RANK, TURN LEFT INTO WANDERERS STREET LEFT INTO WOLMARANS, PROCEED AND JOIN SMITH STREET, PROCEED AND JOIN M2 WEST, PROCEED TO MAIN REEF ROAD IN ROODEPOORT, PROCEED TO R41 UP TO RANDFONTEIN MAIN REEF ROAD, TURN LEFT INTO R28, TURN RIGHT INTO 8TH STREET TURN LEFT INTO RAILWAY STREET, TURN RIGHT INTO RANDFONTEIN MAIN TAXI RANK.

- 1) AOGPGP0117344 2) JS MABUZA 5808165866089
- 4) LGPGP016005 Amendment of Route

6)

- 3) 28 CLEYDESDALE STR, GREENHILLS, RANDFONTEIN, 1760 RANDFONTEIN TAXI OWNERS ASSOCIATION
- 5) 1 x 13 (Seating)

Gazette Number: GPGWR175 (09 Nov 2015)

- 7.1.) Proposed List of Routes
- 7.1.1.) Minibus taxi-type service
- 7.1.1.1. RANDFONTEIN STATION MAIN TAXI RANK (Origin), PARK CITY MAIN TAXI RANK (Johannesburg) (Destination) GPWRDMRATOA1604(1001G11000Z710050239)DEPARTURE FROM RANDFONTEIN STATION MAIN TAXI RANK, LOAD, TURN LEFT INTO RAILWAY STREET, PROCEED AND TURN RIGHT INTO NINETH STREET PROCEED AND TURN LEFT INTO R28 (MAIN REEF ROAD) UP TO THE ROBOTS, TURN RIGHT INTO R41, PROCEED AND PASS RIETVALLEI, PROCEED PASS LERATONG FOUR-WAY STOP, PROCEED PASS WITPOORTJIE, PROCEED PASS ROODEPOORT, PROCEED PASS ROBERTVILLE DROP OFF, PROCEED HIGHGATE DROP OFF, PROCEED PASS

1

CRISIS STATION DROP OFF, PROCEED PASS LANGLAAGTE STATION, PROCEED PASS FORDSBURG, DROP OFF, PROCEED INTO MARKET STREET, PROCEED PASS WEST STREET DROP OFF, PROCEED PASS SOUR STREET, PROCEED PASS TO LOVEDAY STREET DROP OFF, PROCEED TO RISSIK STREET, DROP OFF, PROCEED TO KERK STREET DROP OFF, PROCEED AND TURN RIGHT INTO DE VILILERS, TURN LEFT INTO WANDERERS MAIN TAXI RANK, DROP OFF AND LOAD.

RETURN FROM PARK CITY TAXI RANK, TURN LEFT INTO WANDERERS STREET LEFT INTO WOLMARANS, PROCEED AND JOIN SMITH STREET, PROCEED AND JOIN M2 WEST, PROCEED TO MAIN REEF ROAD IN ROODEPOORT, PROCEED TO R41 UP TO RANDFONTEIN MAIN REEF ROAD, TURN LEFT INTO R28, TURN RIGHT INTO 8TH STREET TURN LEFT INTO RAILWAY STREET, TURN RIGHT INTO RANDFONTEIN MAIN TAXI RANK.

7.1.1.2. MOHLAKENG MAIN TAXI RANK (@ Four Square shopping complex) (Origin), RANDFONTEIN STATION MAIN TAXI RANK (and Village Street Taxi Rank) (Destination) - GPWRDMRATOA1601(1001FZ1001G000050240)FROM MOHLAKENG FOUR SQUARE MAIN TAXI RANK, LOAD, TURN LEFT INTO RALERATA STREET AND PROCEED THROUGH RALERATA STREET AND TURN LEFT INTO R559, AT 4-WAY STOP TURN RIGHT INTO R28, TURN RIGHT INTO FIRST STREET, PROCEED AND TURN LEFT INTO FEDLER STREET, TURN LEFT INTO RANDFONTEIN STATION MAIN TAXI RANK, DROP OFF AND LOAD.

ALTERNATIVELY AFTER R28, PROCEED AND TURN LEFT INTO SECOND STREET, TURN RIGHT INTO VILLAGE STREET, DROP OFF AND LOAD AT VILLAGE TAXI RANK, PROCEED AND TURN LEFT INTO SUTHERLAND STREET, PROCEED AND TURN RIGHT INTO FEDLER STREET AND TURN LEFT INTO THE RANDFONTEIN STATION MAIN TAXI RANK. DROP OFF AND LOAD.

AND RETURN BACK ON THE SAME ROUTE.

7.1.1.3. MOHLAKENG MAIN TAXI RANK (@ Four Square shopping complex) (Origin), KRUGERSDORP STATION MAIN TAXI RANK (Destination) - GPWRDMRATOA1627(1001FZ1001GA10050242)FROM MOHLAKENG FOUR SQUARE MAIN TAXI RANK, LOAD, TURN LEFT INTO RALERATA STREET, PROCEED AND TURN LEFT INTO R559, PROCEED TO FOURWAY STOP, TURN RIGHT INTO R28, PROCEED AND TURN LEFT INTO FIRST STREET, PROCEED TO T-JUNCTION, TURN RIGHT INTO FEDLER STREET, PROCEED INTO RAILWAY STREET, PROCEED TO DELMAS 3-WAY STOP, TURN LEFT INTO R28, PROCEED PASS UNCLE HARRY'S ROADHOUSE, PROCEED PASS ROBENSON STATION, PROCEED MILLSIDE STATION, DROP OFF AND LOAD, PROCEED TO WESTRAND MINE, DROP OFF AND LOAD, TURN LEFT INTO MONUMENT STREET, PROCEED AND TURN RIGHT INTO STATION STREET, DROP OFF AND LOAD, PROCEED AND TURN LEFT INTO KRUGERSDORP STATION MAIN TAXI RANK, PROCEED AND TURN LEFT INTO MARKET STREET, PROCEED AND TURN LEFT INTO COMMISSIONER STREET, PROCEED TO ACKERMANS STORE DROP OFF, PROCEED AND TURN LEFT INTO MONUMENT STREET, PROCEED TO KRUGERSDORP STATION MAIN TAXI RANK, DROP OFF AND LOAD.

# RETURN ON SAME ROUTE

- 7.1.1.4. MOHLAKENG MAIN TAXI RANK (@ Four Square shopping complex) (Origin), GREENHILLS/ RANDGATE MAIN TAXI RANK (Destination) GPWRDMRATOA1624(1001FZ1001G900050244)FROM MOHLAKENG MAIN TAXI RANK AT FOURSQUARE SHOPPING MALL, LOAD, TURN LEFT INTO RALERATA STREET, PROCEED AND EXIT MOHLAKENG TOWNSHIP, TURN LEFT INTO R559, PROCEED AND TURN LEFT INTO R28 PROCEED AND JOIN MAIN REEF ROAD, PROCEED AND PASS RANDFONTEIN TOWN, PROCEED TO CENTRAL SHOPPING COMPLEX, DROP OFF AND LOAD, PROCEED TO DELMAS MILLING COMPNY, DROP OFF AND LOAD, TURN LEFT INTO CEMETARY ROAD, PROCEED AND TURN RIGHT INTO NOORD STREET, PROCEED OVER THE BRIDGE, PASS HOMESTEAD AVENUE, PROCEED AND TURN LEFT INTO GREENHILL AVENUE, DROP OFF AND LOAD, PROCEED TO GREENHILLS MAIN TAXI RANK, DROP OFF AND LOAD, PROCEED AND TURN RIGHT INTO STEGMAN STREET, DROP OFF AND LOAD, PROCEED AND TURN LEFT INTO UNIE STREET, PROCEED TO RANGRATE SPAR, DROP OFF AND LOAD, TURN LEFT INTO LAZAAR STREET, PROCEED INTO 6TH STREET, TURN RIGHT INTO TUBBS STREET, PROCEED AND TURN RIGHT INTO SUTHERLAND, PROCEED AND TURN RIGHT FEDLER STREET, TURN LEFT INTO RANDFONTEIN STATION MAIN TAXI RANK. RETURN BACK USING SAME ROUTE
- 7.1.1.5. RANDFONTEIN STATION MAIN TAXI RANK (Origin), BRANDVLEI MINI TEMPORARY ALLOCATED TAXI RANK (Destination) GPWRDMRATOA1609(1001G11001G600050258)FROM RANDFONTEIN STATION MAIN TAXI RANK, LOAD, TURN RIGHT INTO STATION STREET, TURN LEFT INTO SUTHERLAND STREET, PROCEED TURN LEFT INTO POLLOCK STREET, PROCEED INTO 6TH STREET, PROCEED, TURN RIGHT INTO UNIE STREET IN RANDGATE, DROP OFF AND LOAD, PROCEED TURN LEFT INTO STEGMAN, PROCEED TURN RIGHT INTO BOTHA, PROCEED JOIN R41 PAST MASTER SHOPPING COMPLEX, DROP OFF AND LOAD, PROCEED PAST SUNGATE, DROP OFF AND LOAD, PROCEED PAST ELANDSVLEI DROP OFF AND LOAD, PROCEED PAST RAND RIDGE DROP OFF AND LOAD, PROCEED UP TO FOURWAY STOP, PROCEED PASS BRADVLEI TEMPORARY ALLOCATED TAXI RANK AND TURN LEFT INTO N14, DROP OFF AND LOAD AT SUNRISE SUPERMARKERT, PROCEED WITH N14 PAST DENNY'S MUSHROOM, DROP OFF AND LOAD, PROCEED TURN LEFT TO

VOLSTRUISE R41, PROCEED PAST BOTHA FARM DROP OFF AND LOAD, RETURN TO BRANVLEI TEMPORARY ALLOCATED TAXI RANK, DROP OFF AND LOAD AND BACK SAME ROUTE TO RANDFONTEIN STATION MAIN TAXI RANK

- 7.1.1.6. RANDFONTEIN STATION MAIN TAXI RANK (Origin), CARLETONVILLE MAIN TAXI RANK (Destination) GPWRDMRATOA1613(1001G110000M10050259)FROM RANDFONTEIN STATION MAIN TAXI RANK, LOAD, TURN
  RIGHT INTO STATION STREET, TURN LEFT INTO SUTHERLAND STREET, TURN RIGHT INTO FEDLER, PROCEED
  AND TURN RIGHT INTO MERCEDES ROAD, PROCEED AND TURN RIGHT INTO R559, PROCEED PASS
  FINSBURY, PROCEED PASS HIGHWAY SPAR, PROCEED PASS VLEIKOP, PROCEED AND TURN RIGHT INTO
  R501, PROCEED PASS BLYBANK, PROCEED AND JOIN RAILWAY STREET, PROCEED AND TURN LEFT INTO
  ANNAN ROAD, PROCEED AND TURN RIGHT AT FOURWAY STOP INTO ONYX DRIVE, TURN LEFT INTO
  CARLTONVILLE MAIN TAXI RANK, DROP OFF AND LOAD.RETURN USING SAME ROUTE
- 7.1.1.7. RANDFONTEIN STATION MAIN TAXI RANK (Origin), BARAGWANATH MAIN TAXI RANK (JOHANNESBURG) (Destination) GPWRDMRATOA1620(1001G11001GE10050260)FROM RANDFONTEIN STATION MAIN TAXI RANK, LOAD, TURN RIGHT INTO STATION STREET, TURN LEFT INTO SUTHERLAND, PROCEED AND TURN RIGHT INTO R28, PROCEED AND TURN LEFT INTO R559, PROCEED AND TURN LEFT INTO ROODEPOORT ROAD, PROCEED UNTIL T-JUNCTION, TURN RIGHT INTO R558, PROCEED TO PROTEA GLEN, DROP OFF, PROCEED AND TURN LEFT INTO REDCURREN STREET, DROP OFF, PROCEED INTO NDABA ROAD, PROCEED TO T-JUNCTION, DROP OFF, TURN LEFT INTO OLD POSCHEFSTROOM ROAD, PROCEED AND TURN LEFT INTO BARAGWANATH MAIN TAXI RANK, DROP OFF AND LOAD.

RETURN BACK USING SAME ROUTE.

7.1.1.8. MOHLAKENG MAIN TAXI RANK (@ Four Square shopping complex) (Origin), RANDFONTEIN STATION MAIN TAXI RANK (VIA AUREUS INDUSTRIAL AREA) (Destination) - GPWRDMRATOA1623(1001FZ1001GB00050245)FROM MOHLAKENG MAIN TAXI RANK AT FOUR SQUARE SHOPPING MALL, LOAD, TURN LEFT INTO RALERATA STREET, PROCEED PAST MUNICIPALITY OFFICES, PROCEED EXITING MOHLAKENG LOCATION, TURN LEFT INTO R559, PROCEED AND CROSS R28 FOURWAY-STOP, PROCEED TURN LEFT INTO DODGE STREET, PROCEED TURN LEFT INTO STEYER STREET, PROCEED TO AUREUS, PROCEED TO PANELBEATERS, DROP OFF AND LOAD, PROCEED INTO FEDLER STREET, DROP OFF AND LOAD, PROCEED TURN LEFT INTO THE RANDFONTEIN STATION MAIN TAXI RANK, DROP OFF AND LOAD

ALTERNATIVELY: FROM R559; PROCEED WITH R559 PASS DODGE STREET AND TURN RIGHT INTO BUSSING STREET DROP OFF AND LOAD, PROCEED TO AUREUS, PROCEED AND TURN RIGHT INTO MERCEDES STREET, PROCEED TURN LEFT INTO FEDLER, PROCEED AND TURN LEFT INTO RANDFONTEIN MAIN TAXI RANK, DROP OFF AND LOAD.BACK THE SAME ROUTE

- 7.1.1.9. MOHLAKENG MAIN TAXI RANK (@ Four Square shopping complex) (Origin), COOKE 1,2 & 3 MINE MINI TAXI RANK (Destination) GPWRDMRATOA1622(1001FZ1001G800050248)FROM MOHLAKENG MAIN TAXI RANK AT FOURSQUARE SHOPPING MALL, LOAD, TURN RIGHT INTO RALERATA STREET, PROCEED PASS MUNICIPALITY OFFICES, PROCEED EXITING MOHLAKENG TOWNSHIP, TURN RIGHT INTO ZUURBEKOM ROAD, PROCEED PASS TOEKOMSRUS, PROCEED PASS MOHLAKENG EXTENSION SEVEN, PROCEED TURN RIGHT INTO COOKE 1 MINI TAXI RANK, DROP OFF AND LOAD, AND TURN BACK TO ZUURBEKOM ROAD, TURN RIGHT INTO ZUURBEKOM ROAD, PROCEED TURN RIGHT INTO COOKE 2 MINI TAXI RANK, DROP OFF AND LOAD, PROCEED TO COOKE 3 MINI TAXI RANK, DROP OFF AND LOAD.BACK SAME ROUTE.
- 7.1.1.1 MOHLAKENG MINI TAXI RANK (Origin), LERATONG HOSPITAL MAIN TAXI RANK (Destination) GPWRDMRATOA1603(1001G31001FB10050249)FROM MOHLAKENG MINI RANK AT RALERATA STREET, LOAD, PROCEED TO RALERATA STREET, TURN LEFT INTO R559 AND AT 4-WAY STOP TURN RIGHT INTO R28, PROCEED TO MAIN REEF ROAD, TURN RIGHT INTO LISTER STREET, DROP OFF AND LOAD AT SIR ALBERT HOSPITAL, PROCEED TO BHONGWENI VILLAGE, DROP OFF AND LOAD, PROCEED AND TURN RIGHT INTO OLD MAIN REEF ROAD, PROCEED TO AZAADVILLE, DROP OFF AND LOAD, PROCEED PASS POWER STATION, DROP OFF AND LOAD AT KAGISO MALL, PROCEED, PROCEED UNTILL T-JUNCTION, TURN RIGHT INTO GEBA ROAD, PROCEED TO THE ROBOTS, DROP OFF AND LOAD, TURN LEFT INTO MAIN REEF ROAD. PROCEED AND TURN LEFT INTO ADCOCK ROAD, PROCEED AND TURN LEFT INTO LERATONG HOSPITAL MAIN TAXI RANK, DROP OFF AND LOAD.

AND BACK THE SAME ROUTE

ALTERNATIVELY FROM MAIN REEF ROAD, PROCEED PASS LISTER STREET, PROCEED AND TURN RIGHT INTO OLD MAIN REEF ROAD AT UNCLE HARRY'S, PROCEED TO AZAADVILLE, DROP OFF AND LOAD, PROCEED PASS POWER STATION, DROP OFF AND LOAD AT KAGISO MALL, PROCEED, PROCEED UNTILL T-JUNCTION, TURN RIGHT INTO GEBA ROAD, PROCEED TO THE ROBOTS, DROP OFF AND LOAD, TURN LEFT INTO MAIN REEF ROAD. PROCEED AND TURN LEFT INTO ADCOCK ROAD, PROCEED AND TURN LEFT INTO LERATONG

HOSPITAL MAIN TAXI RANK, DROP OFF AND LOAD. AND BACK THE SAME ROUTE

AFTER 8:30 AM: DEPARTURE COMMENSES FROM RANDFONTEIN STATION MAIN TAXI RANK AS FOLLOWS: TURN LEFT INTO RAILWAY STREET, PROCEED AND TURN LEFT INTO MAIN REEF ROAD. PROCEED AND TURN RIGHT INTO OLD MAIN REEF, PROCEED TO AZAADVILLE, DROP OFF AND LOAD, PROCEED PASS POWER STATION, DROP OFF AND LOAD AT KAGISO MALL, PROCEED, PROCEED UNTILL T-JUNCTION, TURN RIGHT INTO GEBA ROAD, PROCEED TO THE ROBOTS, DROP OFF AND LOAD, TURN LEFT INTO MAIN REEF ROAD. PROCEED AND TURN LEFT INTO ADCOCK ROAD, PROCEED AND TURN LEFT INTO LERATONG HOSPITAL MAIN TAXI RANK, DROP OFF AND LOAD AND BACK THE SAME ROUTE

- 7.1.1.1 RANDFONTEIN STATION MAIN TAXI RANK (Origin), KRUGERSDORP STATION MAIN TAXI RANK (Destination) GPWRDMRATOA1619(1001G11001GA10050250)FROM RANDFONTEIN STATION MAIN TAXI RANK, LOAD, TURN LEFT INTO RAILWAY STREET, PROCEED TO DELMAS 3-WAY STOP, TURN LEFT INTO R28 PASS UNCLE HARRY'S ROADHOUSE, DROP OFF AND LOAD, PROCEED TO ROBENSON STATION, DROP OFF AND LOAD, PROCEED TO MILLSIDE, DROP OFF AND LOAD, PROCEED TO WESTRAND MINE, DROP OFF AND LOAD, PROCEED AND TURN LEFT INTO MONUMENT STREET, PROCEED AND TURN RIGHT INTO STATION STREET, PROCEED TO KRUGERSDORP STATION RANK, PROCEED AND TURN LEFT INTO MARKET STREET, DROP OFF, PROCEED AND TURN LEFT INTO COMMISSIONER, PROCEED TO ACKERMANS STORE, DROP OFF, PROCEED AND TURN LEFT INTO MONUMENT STREET, PROCEED AND ENTER THE KRUGERSDORP STATION MAIN TAXI RANK, DROP OFF AND LOAD.

  BACK THE SAME ROUTE
- 7.1.1.1 RANDFONTEIN STATION MAIN TAXI RANK (Origin), WESTGATE SHOPPING MALL MAIN TAXI RANK (Destination) GPWRDMRATOA1602(1001G11001GC10050251)FROM RANDFONTEIN STATION MAIN TAXI RANK, LOAD, TURN LEFT INTO RAILWAY STREET, TURN LEFT INTO MAIN REEF ROAD R28 AND PROCEED UNTIL ROBOTS, PROCEED AND JOIN WINDSOR ROAD, PROCEED AND TURN RIGHT INTO MAIN REEF ROAD TO ROODEPOORT, TURN LEFT INTO WILGESPRUIT ROAD, TURN RIGHT INTO WESTGATE SHOPPING COMPLEX AND TURN RIGHT AGAIN INTO THE WESTGATE MALL MAIN TAXI RANK, DROP OFF AND LOAD.RETURN USING SAME ROUTE
- 7.1.1.1 RANDFONTEIN STATION MAIN TAXI RANK (Origin), FINSBURY TEMPORARY ALLOCATED TAXI RANK (Destination) GPWRDMRATOA1612(1001G11001G700050253)FROM RANDFONTEIN STATION MAIN TAXI RANK, LOAD, TURN RIGHT INTO STATION STREET, PROCEED AND TURN RIGHT INTO STATION STREET, PROCEED AND TURN RIGHT INTO FEDLER STREET, PROCEED AND TURN RIGHT INTO MERCEDES ROAD, PROCEED AND TURN RIGHT INTO R559, PROCEED UNTIL FOURWAY-STOP, TURN RIGHT KOPER STREET, TURN LEFT INTO AMATOLA STREET, DROP OFF AND LOAD, PROCEED AND TURN RIGHT INTO BLOUBERG STREET, DROP OFF AND LOAD, PROCEED AND TURN RIGHT INTO DRAKENSBURG STREET, DROP OFF AND LOAD, PROCEED AND TURN RIGHT INTO DRAKENSBURG STREET, DROP OFF AND LOAD, PROCEED TO MARK STREET PASS FINSBURY TAXI RANK, DROP OFF AND LOAD, PROCEED AND TURN LEFT INTO PEACEHEAVEN TAXI RANK, DROP OFF AND LOAD, TURN RIGHT AND JOIN MARK STREET, PROCEED AND TURN RIGHT INTO STATION STREET, DROP OFF AND LOAD, PROCEED TO VLEIKOP, DROP OFF AND LOAD, PROCEED TAXI RANK AND BACK TO RANDFONTEIN STATION MAIN TAXI RANK.
- 7.1.1.1 RANDFONTEIN STATION MAIN TAXI RANK (Origin), WESTONARIA MAIN TAXI RANK (DAVIES STREET) (Destination) GPWRDMRATOA1618(1001G11000VO10050255)FROM RANDFONTEIN STATION MAIN TAXI RANK, LOAD, TURN RIGHT INTO STATION STREET, PROCEED AND TURN LEFT INTO SUTHERLAND STREET, PROCEED AND TURN RIGHT INTO MAIN REEF ROAD PROCEED EXITING RANDFONTEIN TOWN, PROCEED PASS MOHLAKENG, PROCEED PASS DONALDSON DAM, PROCEED PASS BEKKERSDAL ROAD, PROCEED AND TURN RIGHT INTO EDWARD STREET, DROP OFF, PROCEED TO FOURWAY STOP, DROP OFF, PROCEED PASS FOURWAY STOP, PROCEED INTO EDWARD STREET AND ENTER WESTONARIA MAIN TAXI RANK, DROP OFF AND LOAD.

## RETURN ROUTE:

TURN RIGHT INTO FORBES STREET, TURN LEFT INTO BOTHA STREET, TURN RIGHT INTO EDWARDS, AND PROCEED ON SAME ROUTE AS ON FORWARD TRIP FROM HERE ONWARDS.

7.1.1.1 RANDFONTEIN STATION MAIN TAXI RANK (Origin), RIETVLEI EXT 1 & 2 TAXI RANK (Destination) GPWRDMRATOA1605(1001G11001G400050237)REITVLEI 1
FROM RANDFONTEIN STATION MAIN TAXI RANK, LOAD, TURN LEFT INTO RAILWAY STREET, TURN RIGHT INTO
9TH STREET, TURN LEFT INTO MAIN REEF ROAD, TURN RIGHT INTO R41 ROAD, PROCEED PASS REITVALLEI
EXT 2&3, TURN RIGHT INTO SAN PIPER, PROCEED AND TURN LEFT INTO SWANNEVILL MAIN TAXI RANK,
DROP OFF AND LOAD.
RETURN USING THE SAME ROUTE.
REITVLEI 2

4

FROM RANDFONTEIN STATION MAIN TAXI RANK, LOAD TURN LEFT INTO RAILWAY STREET, TURN RIGHT INTO 9TH STREET, TURN LEFT INTO MAIN REEF ROAD, TURN RIGHT INTO R41 ROAD, PROCEED AND TURN RIGHT INTO BASHAAD AVENUE, DROP OFF, TURN RIGHT INTO THIRD AVENUE, DROP OFF, PROCEED AND TURN LEFT INTO REITVALEI MAIN TAXI RANK, DROP OFF AND LOAD BACK THE SAME ROUTE.

- 7.1.1.1 RANDFONTEIN STATION MAIN TAXI RANK (Origin), VEREENIGING MAIN TAXI RANK (Destination) GPWRDMRATOA1611(1001G11001GD10050257)FROM RANDFONTEIN STATION MAIN TAXI RANK, LOAD, TURN
  RIGHT INTO STATION STREET, TURN LEFT INTO SUTHERLAND STREET, PROCEED AND TURN RIGHT INTO
  R28, PROCEED PASS MOHLAKENG TOWNSHIP, PROCEED PASS WESTONARIA, PROCEED PASS POORTJIE,
  PROCEED UNTIL T-JUNCTION, TURN RIGHT INTO GOLDEN HIGHWAY, TURN LEFT INTO MOSHOESHOE
  STREET IMMEDIATELY TURN RIGHT INTO ADAM ROAD, DROP OFF AND LOAD, PROCEED STRAIGHT TO
  SEBOKENG ZONE 14, DROP OFF AND LOAD, PROCEED TO VEREENIGING MAIN TAXI RANK ON BASE 24, DROP
  OFF AND LOAD.RETURN BACK WITH SAME ROUTE.
- 7.1.1.1 RANDFONTEIN MAIN TAXI RANK (Origin), LENASIA MAIN TAXI RANK (JOHANNESBURG) (Destination) GPWRDMRATOA1606(1001G51001FY10050256)FROM RANDFONTEIN STATION MAIN TAXI RANK, LOAD, TURN
  RIGHT INTO STATION STREET, TURN LEFT INTO SUTHERLAND STREET, PROCEED AND TURN RIGHT INTO
  R28, PROCEED AND TURN LEFT INTO R559, PROCEED AND TURN RIGHT INTO R558, PROCEED AND TURN
  LEFT INTO LENASIA ROAD, PROCEED AND CROSS RAILWAY LINE, PROCEED AND TURN RIGHT INTO LENASIA
  DRIVE, DROP OFF, PROCEED AND TURN LEFT INTO ROSE AVENUE, DROP OFF, TURN LEFT INTO LENASIA
  MAIN TAXI RANK. DROP OFF AND LOAD.RETURN SAME ROUTE
- 7.1.1.1 RANDFONTEIN MAIN TAXI RANK (Origin), Delareyville Taxi Rank(Delareyville) (Destination) GPWRDM(RATOA 1617 INP(1001H76000YW10193388)FROM RANDFONTEIN MAIN TAXI RANK LOAD, TURN RIGHT INTO STATION STREET, TURN LEFT INTO SUTHERLAND STREET, TURN LEFT INTO POLLOCK STREET, PROCEED STRAIGHT INTO 6TH STREET,PROCEED INTO LAZAAR STREET, PROCEED AND TURN RIGHT INTOM POTTER STTREET,PROCEED STRAIGHT INTO R41,ELANGSVLEI,PROCEED STRAIGHT UNTIL BRANDVLEI FOURWAY STOP TURN LEFT INTO N14, PROCEED UNTIL VENTERDORP FOURWAYSTOP, PROCEED STRAIGHT INTO COLLEN . TURN LEFT INTO BESIESVLEI PASS SUNNYSHOF,GENERAL STREET INTO DELAREYVLLE,PROCEED AND TURN RIGHT INTO DUTOIT STREET, TURN LEFT INTO VENTER STREET AMND TURN RIGHT INTO DELAREYVLLE TAXI RANKDROP OFF AND LOAD.
- 7.1.1.1 RANDFONTEIN MAIN TAXI RANK (Origin), Mafikeng Taxi Rank (Destination) GPWRDM(RATOA) 1621 INP(1001H76000YX10193387)FROM RANDFONTEIN MAIN TAXI RANK LOAD, TURN RIGHT INTO STATION STREET, TURN LEFT INTO SUTHERLAND STREET, TURN LEFT INTO POLLOCK STREET, PROCEED STRAIGHT INTO 6TH STREET, PROCEED INTO LAZAAR STREET, PROCEED AND TURN RIGHT INTOM POTTER STTREET, PROCEED STRAIGHT INTO R41, ELANGSVLEI, PROCEED STRAIGHT UNTIL BRANDVLEI FOURWAY STOP TURN LEFT INTO N14, PROCEED UNTIL VENTERDORP FOURWAYSTOP PROCEED STRAIGHT INTO VENTERSDORP, PASS COLLIGNY, TURN LEFT INTO DE LANGE, TURN RIGHT INTO BUITE STREET, PROCEED AN DTURN LEFT INTO N14, PROCEED STRAIGHT INTO NELSON MANDEL ADRIVE, TURN LEFT INTO AOCHASRD STREET, PROCEED STRAIGHT INTO MAFIKENG MAIN TAXI RANK.

RETURN BACK SAME ROUTE.

7.1.1.2 RANDFONTEIN MAIN TAXI RANK (Origin), Klerksdorp Taxi Rank(Klerksdorp) (Destination) - GPWRDM(RATOA)1607 INP(1001H76000XZ10193386)FROM RANDFONTEIN MAIN TAXI RANK LOAD, TURN RIGHT INTO STATION STREET, PROCEED AND TURN LEFT INTO SECOND STREET, TURN RIGHT INTO FEDLER STREET, TURN RIGHT INTO MERCEDES ROAD, PROCEED AND TURN RIGHT INTO R559,PROCEED AND PASS FINSBURY, PROCEED STRAIGHT AND PASS VLEIKOP,PROCEED STRAIGHT AND PASS CARLETONVILLE,PASS WELFONTEIN,PROCEED STRAIGHT INTO R501, PROCEED AND PASS BOSKOP,PROCEED INTO KERK STREET,TURN RIGHT INTO VANDER WALT STREET, TURN LEFT INTO KRUGER STRREET, TURN RIGHT INTO POTGIETER STREET, PROCEED INTO N12,PROCEED AND PASS STLLFONTEIN,PROCEED INTO JOE SLOVO,TURN LEFT INTO DESMOND TUTU DRIVE,AND TURN LEFT INTO KLERKSFORP MAIN TAXI RANK.

RETURN BACK SAME ROUTE.

7.1.1.2 RANDFONTEIN MAIN TAXI RANK (Origin), Rustenburg Taxi Rank(Rustenburg) (Destination) - GPWRDM(RATOA)1614 INP(1001H76000YJ10193385)FROM RANDFONTEIN MAIN TAXI RANK LOAD, TURN RIGHT INTO STATION STREET, TURN LEFT INTO SUTHERLAND STREET, TURN LEFT INTO POLLOCK STREET, PROCEED STRAIGHT INTO 6TH STREET,PROCEED INTO LAZAAR STREET, PROCEED AND TURN RIGHT INTO POTTER STREET,PROCEED STRAIGHT INTO R41,ELANGSVLEI,PROCEED STRAIGHT UNTIL BRANDVLEI FOURWAY STOP,PROCEED STRAIGHT AND PASS GOLDEN HARVEST,PROCEED AND TURN LEFT TO R24, PROCEED TO TARLTON, PASS MAGALIESBURG VIA MANHARRAND, PROCEED ON R24, TURN LEFT INTO VAN STADEN

STREET, PROCEED AND TURN RIGHT INTO PLEIN STREET, PROCEED AND TURN LEFT INTO TO RUSTENBURG MAIN TAXI RANK, DROP OFF AND LOAD AND RETURN BACK SAME ROUTE.

7.1.1.2 RANDFONTEIN MAIN TAXI RANK (Origin), Taung Taxi Rank (Destination) - GPWRDM(RATOA)1615 INP(1001H76000RK10193384)FROM RANDFONTEIN MAIN TAXI RANK LOAD, TURN RIGHT INTO STATION STREET, PROCEED AND TURN LEFT INTO SECOND STREET, TURN RIGHT INTO FEDLER STREET, TURN RIGHT INTO MERCEDES ROAD, PROCEED AND TURN RIGHT INTO R559, PROCEED AND PASS FINSBURY, PROCEED STRAIGHT AND PASS VLEIKOP, PROCEED STRAIGHT AND PASS CARLETONVILLE, PASS WELFONTEIN, PROCEED STRAIGHT INTO R501, PROCEED AN DPASS BOSKOP, PROCEED AINTO KERK STREET, TURN RIGHT INTO VANDERT WALT STREET, TURN LEFT INTO KRUGER STRREET, TURN RIGHT INTO POTGIETER STREET, PROCEED INTO N12, PROCEED AND PASS STLLFONTEIN, PROCEED INTO JOE SLOVO, PROCEED STRAIGHT INTO R29 INTO WOLMARANSTAD PROCEED AINOT BARDEN STREET, PROCEED AND TURN RIGHT INTO KRUGER STREET PROCEED INTO R504,TO SCHWEIZERENEK,PPROCEES AND ENTER INTO SSCHWEIZER STREET, TIURN LEFT INTO OLIVIE3R STREET, PROCEED AND TURN RIGHT INTO R506 TO CHRISTIA, PROCEED STRAIGHT AND TUTRN RIGHT INTO MATSHENG ROAD R 372, PROCFEED AND PASS MATSHING, PASS MANTHE, TAUNG COMMUNITY HALL PROCEED STRAIGHT INTO TAUNG MAIN TAXI RANK DROP OFF AND LOAD.

#### RETURN BACK SAME ROUTE.

7.1.1.2 RANDFONTEIN MAIN TAXI RANK (Origin), Vryburg Town Rank(Vryburg) (Destination) - GPWRDM(RATOA)1616 INP(1001H76000Z510193383)FROM RANDFONTEIN MAIN TAXI RANK LOAD, TURN RIGHT INTO STATION STREET, TURN LEFT INTO SUTHERLAND STREET, TURN LEFT INTO POLLOCK STREET, PROCEED STRAIGHT INTO 6TH STREET, PROCEED INTO LAZAAR STREET, PROCEED AND TURN RIGHT INTOM POTTER STTREET, PROCEED STRAIGHT INTO R41, ELANGSVLEI, PROCEED STRAIGHT UNTIL BRANDVLEI FOURWAY STOP TURN LEFT INTO N14, PROCEED UNTIL VENTERDORP FOURWAYSTOP, PROCEED STRAIGHT INTO COLLEN . TURN LEFT INTO BESIESVLEI PASS SUNNYSHOF, GENERAL STREET INTO DELAREYVLLE, PROCEED AND TURN RIGHT INTO N14, PROCED AND TURN RIGHT INTO MARKET STREE, TURN LEFT INTO MOLOPO STREET, TURN RIGHT INTO VRYBURG MAIN TAXI RANK DROP OFF AND LOAD. RETURN BACK SAME ROUTE.

# 7.2.) Current List of Routes

- 7.2.1.) Minibus taxi-type service
- 7.2.1.1. RANDFONTEIN STATION MAIN TAXI RANK (Origin), PARK CITY MAIN TAXI RANK (Johannesburg) (Destination) -GPWRDMRATOA1604(1001G11000Z710050239)DEPARTURE FROM RANDFONTEIN STATION MAIN TAXI RANK LOAD, TURN LEFT INTO RAILWAY STREET, PROCEED AND TURN RIGHT INTO NINETH STREET PROCEED AND TURN LEFT INTO R28 (MAIN REEF ROAD) UP TO THE ROBOTS, TURN RIGHT INTO R41, PROCEED AND PASS RIETVALLEI, PROCEED PASS LERATONG FOUR-WAY STOP, PROCEED PASS WITPOORTJIE, PROCEED PASS ROODEPOORT, PROCEED PASS ROBERTVILLE DROP OFF, PROCEED HIGHGATE DROP OFF, PROCEED PASS CRISIS STATION DROP OFF, PROCEED PASS LANGLAAGTE STATION, PROCEED PASS FORDSBURG, DROP OFF, PROCEED INTO MARKET STREET, PROCEED PASS WEST STREET DROP OFF, PROCEED PASS SOUR STREET, PROCEED PASS TO LOVEDAY STREET DROP OFF, PROCEED TO RISSIK STREET, DROP OFF PROCEED TO KERK STREET DROP OFF, PROCEED AND TURN RIGHT INTO DE VILILERS, TURN LEFT INTO WANDERERS MAIN TAXI RANK, DROP OFF AND LOAD.

RETURN FROM PARK CITY TAXI RANK, TURN LEFT INTO WANDERERS STREET LEFT INTO WOLMARANS, PROCEED AND JOIN SMITH STREET, PROCEED AND JOIN M2 WEST, PROCEED TO MAIN REEF ROAD IN ROODEPOORT, PROCEED TO R41 UP TO RANDFONTEIN MAIN REEF ROAD, TURN LEFT INTO R28, TURN RIGHT INTO 8TH STREET TURN LEFT INTO RAILWAY STREET, TURN RIGHT INTO RANDFONTEIN MAIN TAXI RANK.

- 1) AOGPGP0118105 2) BERYAMO TRADING ENTERPRISE 201106536423
  - RANDFONTEIN, 1760

4) not available New OL 5) 1 x 15 (Seating)

7.1.) Proposed List of Routes

Gazette Number: GPGWR175 (09 Nov 2015)

3) 1989 NAHOON RIVIER STREET, TOEKOMSRUS,

7.1.1.) Charter service

6)

7.1.1.1. Johannesburg Other (Johannesburg South) (Origin), Johannesburg Other (Johannesburg South) (Destination) -GPBRCCHARTER(12059J12059J00204008)The conveyance: Charter type service. National Route code: Board route code:

Destination: To points with a common destination within the boundaries of the Republic of South Africa and back to points within the province of Gauteng.

Origin: From points situated within the Province of Gauteng.

Description: Trips must be between points situated within the Province of Gauteng to points with a common destination within the boundaries of the Republic of South Africa and transporting the same group back to the starting points within the Province of Gauteng.

Time Tables: Pre-arranged trips.

Service conditions imposed by the:

- 1. This operating license is subject to all relevant provisions of the National Land Transport Act 05 of 2009, the National Land Transport Regulations of 2009, the Regulations of Gauteng Public Transport Regulatory Entity of 2011, National Road Traffic Act 93 of 1996, Regulations in terms of the National Road Traffic Act, 1996 and all the by-laws relevant to the local authority within the applicant's area of operation.
- 2. A valid certificate of fitness (COF) must be submitted to the Gauteng Provincial Regulatory Entity on an annual basis, that is, one year from the date of issue.
- 3. The vehicle that was approved for the operations shall not be altered without the approval of the Gauteng Provincial Regulatory Entity.
- 4. The distinguishing mark issued with the operating licence must be displayed on the vehicle at all times in the manner prescribed.
- 5. This service is for the conveyance of groups of passengers on pre-arranged trips including special events with a chauffer driven vehicle.
- 6. A "special event" means a cultural, marriage, funerals, religious, sporting (supporters or participants), recreational event, or any entertainment, conference, exhibition or show, which is to occur or be held on a specific day or a number of specific consecutive days at a predetermined venue or venues.
- 7. The vehicle must be marked in the prescribed manner.
- 8. In the case of a long distance service the holder must keep in the vehicle a complete passenger list as prescribed, namely, name of passenger, contact person, contact number and address.
- 9. The authority and conditions contained herein may be reviewed at any time.

NOTE: THESE CONDITIONS MUST BE DISPLAYED WITHIN THE VEHICLE AT ALL TIMES.

7.1.1.2. Pretoria (Origin), Pretoria (Destination) - GPBRCCHARTER02(1100HM1100HM00210425)THE CONVEYANCE OF : CHARTER TYPE SERVICES.

NATIONAL ROUTE CODE:

BOARD ROUTE CODE:GPBRCCHARTER02

DESTINATION: To points with a common destination within the boundaries of the Republic of South Africa and back to points within the province of Gauteng.

ORIGIN: From points situated within the Province of Gauteng.

DESCRIPTION: Trips must be between points situated within the Province of Gauteng to points with a common destination within the boundaries of the Republic of South Africa and transporting the same group back to the starting points within the Province of Gauteng.

. TIME-TABLE: Pre-arranged trips.

SERVICE CONDITIONS IMPOSED BY GAUTENG PROVINCIAL REGULATORY ENTITY:

- 1. This operating license is subject to all relevant provisions of the National Land Transport Act 05 of 2009, the National Land Transport Regulations of 2009, the Regulations of Gauteng Public Transport Regulatory Entity of 2011, National Road Traffic Act 93 of 1996, Regulations in terms of the National Road Traffic Act, 1996 and all the by-laws relevant to the local authority within the applicant's area of operation.
- 2. A valid certificate of fitness (COF) must be submitted to the Gauteng Provincial Regulatory Entity on an annual basis, that is, one year from the date of issue.
- 3. The vehicle that was approved for the operations shall not be altered without the approval of the Gauteng Provincial Regulatory Entity.
- 4. The distinguishing mark issued with the operating licence must be displayed on the vehicle at all times in the manner prescribed.
- 5. This service is for the conveyance of groups of passengers on pre-arranged trips including special events with a chauffer driven vehicle.
- 6. A "special event" means a cultural, marriage, funerals, religious, sporting (supporters or participants), recreational event, or any entertainment, conference, exhibition or show, which is to occur or be held on a specific day or a number of specific consecutive days at a predetermined venue or venues.
- 7. The vehicle must be marked in the prescribed manner.
- 8. In the case of a long distance service the holder must keep in the vehicle a complete passenger list as prescribed, namely, name of passenger, contact person, contact number and address.
- 9. The authority and conditions contained herein may be reviewed at any time.

NOTE: THESE CONDITIONS MUST BE DISPLAYED WITHIN THE VEHICLE AT ALL TIMES.

- 1) AOGPGP0118135 2) NB MOYO 6508070760083 2
- 4) LGPGP0114444 Amendment of Route

6)

- 3) AA74 MANDELA SECTION, BEKKERSDAL, WESTONARIA, 1779 GREATER WESTONARIA TRANSPORT SERVICES
- 5) 1 x 11 (Seating)

Gazette Number: GPGWR175 (09 Nov 2015)

- 7.1.) Proposed List of Routes
- 7.1.1.) Minibus taxi-type service
- 7.1.1.1. BEKKERSDAL MAIN TAXI RANK KHOMO-EA-HLABA (Origin), COOKE 1, 2,3 & DOORNKOP MINE TAXI RANK (Destination) GPWRDMGWTS0530(1000141001HA10050389)FROM BEKKERSDAL MAIN RANK, LOAD, TURN LEFT INTO KHOMO-EA-HLABA STREET, TURN LEFT INTO PANYA-PANYA STREET, THEN PROCEED TOWARDS THE NORTH-WEST, EXIT INTO THE ROAD BETWEEN R28 & R559, THEN TURN RIGHT INTO COOKE 2 MINE RANK, DROP OFF AND LOAD, PROCEED TO COOKE 3 MINE RANK, DROP OFF AND LOAD, PROCEED TO COOKE 1 MINE RANK, DROP OFF AND LOAD, RETURN BACK TO R559, PROCEED AND TURN LEFT INTO R558, PROCEED AND RETURN THE SAME ROUTE TO BEKKERSDAL
- 7.1.1.2. WESTONARIA MAIN TAXI RANK (EDWARD STREET) (Origin), COOKE 3 MINE TAXI RANK (Destination) GPWRDMGWTS0527(1001GU1001HB10050405)FROM WESTONARIA EDWARD STREET MAIN TAXI RANK, LOAD,
  TURN RIGHT FORBES STREET, PROCEED AND TURN LEFT INTO VAN REEBIEK STREET, TURN LEFT INTO
  NEPTUNUS STREET, TURN RIGHT INTO R28, TURN LEFT INTO N12, PROCEED PASS SIMUNYE EXT 4, TURN
  LEFT INTO COOK SECTION PRIVATE RD, PROCEED ACROSS RAILWAY LINE, PROCEED AND ENTER COOK 3
  MINE TAXI RANK, DROP OFF AND LOAD.
  RETURN THE SAME ROUTE
- 7.1.1.3. WESTONARIA MAIN TAXI RANK (DAVIES STREET) (Origin), WESTERN AREAS MINE MAIN TAXI RANK (Destination) GPWRDMGWTS0508(1000141001GV00050381)FROM WESTONARIA DAVIES STREET RANK, LOAD, PROCEED INTO PRESIDENT STREET, PROCEED INTO VAN RIEBECK STREET, PROCEED INTO NEPTUNUS STREET, THEN TURN RIGHT INTO R28, PROCEED AND TURN LEFT INTO N12, THEN TURN RIGHT INTO A PRIVATE ROAD LEADING STRAIGHT TO WESTERN AREAS MINE TAXI RANK, DROP OFF AND LOAD AND RETURN THE SAME ROUTE.
- 7.1.1.4. BEKKERSDAL MAIN TAXI RANK KHOMO-EA-HLABA (Origin), LEEUDOORN MINE TAXI RANK (Destination) GPWRDMGWTS0533(1000141001GY00050382)FROM BEKKERSDAL MAIN RANK, LOAD, TURN LEFT INTO
  KHOMO-EA-HLABA STREET, PROCEED AND TURN LEFT INTO R28, THEN TURN RIGHT INTO N12, TURN LEFT
  INTO PRIVATE ROAD PASSING GLENHARVIE, THEN TURN RIGHT INTO LEEUDORN MINE TAXI RANK, DROP
  OFF AND LOAD.
  AND RETURN SAME ROUTE
- 7.1.1.5. BEKKERSDAL MAIN TAXI RANK KHOMO-EA-HLABA (Origin), LIBANON MINE TAXI RANK (Destination) GPWRDMGWTS0534(1000141001GZ00050383)FROM BEKEKRSDAL MAIN RANK, LOAD, TURN LEFT INTO
  KHOMO-EA-HLABA STREET, PROCEED AND TURN LEFT INTO R28, TURN RIGHT INTO VANDERBIJL STREET,
  TURN LEFT AND PROCEED OVER RAILWAY LINE, TURN RIGHT INTO BRIDGES STREET, THEN PROCEED
  STRAIGHT TO LIBANON MINE TAXI RANK, DROP OFF AND LOAD
  RETURN USING SAME ROUTE BACK TO BEKKERSDAL
- 7.1.1.6. BEKKERSDAL MAIN TAXI RANK KHOMO-EA-HLABA (Origin), KLOOF MINE TAXI RANK (Destination) GWRDMGWTS0536(1000141001GX00050384)FROM BEKKERSDAL MAIN RANK, LOAD, TURN LEFT INTO
  KHOMO-EA-HLABA STREET, PROCEED AND TURN LEFT INTO R28, TURN RIGHT INTO N12, THEN TURN LEFT
  INTO ROAD PASSING GLENHARVIE, THEN TURN LEFT INTO PRIVATE ROAD LEADING STRAIGHT TO KLOOF
  MINE TAXI RANK, DROP OFF AND LOAD AND RETURN BACK SAME ROUTE
- 7.1.1.7. BEKKERSDAL MAIN TAXI RANK KHOMO-EA-HLABA (Origin), CARLETONVILLE MAIN TAXI RANK (Destination) GPWRDMGWTS0535(10001410000M10050385)FROM BEKKERSDAL MAIN RANK, LOAD, TURN LEFT INTO
  KHOMO-EA-HLABA STREET, PROCEED AND TURN LEFT INTO R28, PROCEED TILL FOUR-WAY STOP
  (JHB-POTCH), TURN RIGHT INTO N12 WEST, PROCEED AND TURN RIGHT INTO R501, PROCEED UNTIL
  FOUR-WAY STOP, TURN RIGHT INTO ADNEW STREET, PROCEED OVER RAILWAY LINE INTO AGATE STREET,
  PROCEED ACROSS ANNAN ROAD, PROCEED INTO ONXY AVENUE, THEN TURN LEFT INTO CARLETONVILLE
  TAXI RANK, DROP OFF AND LOAD
  AND BACK THE SAME ROUTE
- 7.1.1.8. BEKKERSDAL MAIN TAXI RANK KHOMO-EA-HLABA (Origin), ELISBURG MINE TAXI RANK (Destination) GPWRDMGWTS0537(1000141001GW00050386)FROM BEKKERSDAL MAIN RANK, LOAD, TURN LEFT INTO
  KHOMO-EA-HLABA STREET, PROCEED AND TURN LEFT INTO R28,TURN RIGHT INTO N12, PROCEED STRAIGHT
  UNTIL TURNING RIGHT INTO ROAD PASSING HILLSHAVEN, TURN LEFT INTO ROAD LEADING TO ELISBURG
  MINE TAXI RANK, DROP OFF AND LOAD AND RETURN BACK TO BEKKERSDAL PASS WESTONARIA
- 7.1.1.9. BEKKERSDAL MAIN TAXI RANK KHOMO-EA-HLABA (Origin), VENTERSPOST AND TOWNSHIP PICK UP POINT NEXT TO POST OFFICE (Destination) GPWRDMGWTS0532(1000141001H100050387)FROM BEKKERSDAL MAIN

RANK, LOAD, TURN LEFT INTO KHOMO-EA-HLABA STREET, PROCEED STRAIGHT AND PASS THE R28, TURN RIGHT INTO A ROAD LEADING TO VENTERSPOST, PROCEED AND DROP OFF AT STOP SIGN, TURN RIGHT INTO VENTERSPOST PRIVATE ROAD, PROCEED AND ENTER VENTERSPOST TOWNSHIP TEMPORARY TAXI RANK NEXT TO POST OFFICE, DROP OFF AND LOAD. RETURN BACK THE SAME ROUTE

- 7.1.1.1 BEKKERSDAL MAIN TAXI RANK KHOMO-EA-HLABA (Origin), LERATON HOSPITAL TAXI RANK (Destination) GPWRDMGWTS0531(1000141001H910050388)FROM BEKKERSDAL MAIN RANK, LOAD, TURN LEFT INTO
  KHOMO-EA-HLABA STREET, TURN LEFT INTO PANYA-PANYA STREET, PROCEED TO THE NORTH WEST EXIT,
  TURN RIGHT INTO THE ROAD BETWEEN R28 & R558, THEN STRAIGHT AND TURN LEFT INTO R559. THEN
  STRAIGHT AND PASS A FOURWAY STOP, AND LEFT INTO LERATONG HOSPITAL MAIN TAXI RANK, DROP OFF
  AND LOAD.
  AND RETURN SAME ROUTE
- 7.1.1.1 BEKKERSDAL MAIN TAXI RANK KHOMO-EA-HLABA (Origin), LENASIA & BARA MAIN TAXI RANK (STATRADE ROUTE MALL) (Destination) GPWRDMGWTS0521(1000141001H200050390)FROM BEKKERSDAL MAIN RANK, RIGHT INTO KHOMO-EA-HLABA STREET, LOAD, THEN TURN LEFT INTO R28, THEN TURN LEFT INTO N12 LEADING TO JOHANNESBURG, THEN TURN RIGHT INTO R558 LEADING TO LENASIA, THEN TURN LEFT AND PROCEED OVER THE RAILWAY CROSSING, PROCEED TO MAIN RANK TRADE ROUTE MALL, DROP OFF, THEN BACK TO N12 LEADING TO JOHANNESBURG, THEN TURN LEFT INTO OLD POTCHEFSTROOM ROAD, STRAIGHT, PASS PROTEA GARDENS MALL, DROP OFF, PROCEED TO MOROKA POLICE STATION, DROP OFF ALONG THE ROAD, PROCEED TO PIMVILLE, DROP OFF, PROCEED TO BARAGWANATH TAXI RANK, DROP OFF AND LOAD AND RETURN THE SAME ROUTE.
- 7.1.1.1 BEKKERSDAL MAIN TAXI RANK KHOMO-EA-HLABA (Origin), WESTERN AREAS MINE MAIN TAXI RANK (Destination) GPWRDMGWTS0517(1000141001GV00050391)FROM BEKKERSDAL MAIN RANK KHOMO-EA-HLABA STREET, LOAD, TURN LEFT INTO R28 PROCEED, PROCEED PAST SIMUNYE SETTLEMENT, PROCEED TO FOUR WAY STOP, DROP OFF AND LOAD THEN TURN LEFT INTO N12, THEN TURN RIGHT INTO A PRIVATE ROAD LEADING STRAIGHT TO WESTERN AREAS MINE TAXI RANK, DROP OFF AND LOAD AND RETURN THE SAME ROUTE
- 7.1.1.1 WESTONARIA MAIN TAXI RANK (DAVIES STREET) (Origin), POORTJIE MAIN TAXI RANK (Destination) GPWRDMGWTS0515(1000VO1001H000050400)FROM WESTONARIA DAVIES STREET RANK, LOAD, PROCEED
  INTO PRESIDENT STREET, PROCEED INTO NEPTUNUS STREET, THEN TURN RIGHT INTO R28, PROCEED PASS
  FOUR WAY STOP, ALONG R28 DROP OFF, PROCEED TO ENGEN GARAGE DROP OFF AND PICK UP, PROCEED
  TO JACHFONTEIN, DROP OFF AND PICK UP, PROCEED AND TURN LEFT INTO A ROAD LEADING TO POORTJIE
  MAIN RANK, DROP OFF AND LOAD AND RETURN THE SAME ROUTE
- 7.1.1.1 BEKKERSDAL MAIN TAXI RANK KHOMO-EA-HLABA (Origin), WESTERN AREAS MINE MAIN TAXI RANK (Destination) GPWRDMGWTS0538(1000VO1001GV00050401)FROM BEKKERSDAL MAIN TAXI RANK, LOAD, TURN LEFT INTO KHOMO-EA-HLABA STREET, TURN LEFT INTO R28, PROCEED PAST SIMUNYE SETTLEMENT, TURN LEFT INTO N12, THEN TURN RIGHT INTO PRIVATE ROAD LEADING TO WESTERN AREAS MINE TAXI RANK, DROP OFF AND LOAD.

  AND RETURN THE SAME ROUTE
- 7.1.1.1 BEKKERSDAL MAIN TAXI RANK KHOMO-EA-HLABA (Origin), MACHAENENG TAXI RANK (Destination) GPWRDMGWTS0547(1000141001H800050395)FROM BEKKERSDAL TAXI RANK, LOAD, TURN LEFT INTO
  KHOMO-EA-HLABA STREET, PROCEED AND TURN LEFT INTO R28 TO VEREENIGING, PROCEED AND PASS THE
  JHB-POTCH FOUR-WAY STOP. PROCEED ON R28 AND TURN LEFT INTO GOLDEN HIGHWAY, AND TURN RIGHT
  INTO EVATON. COLLECT HAWKERS FROM THE FOLLOWING ADDRESS 293 AVENDAL RD, 276 BATES ROAD,
  293 WEST ROAD, 380 AVONDAL ROAD, 277 AVONDAL RD BACK THE SAME ROUTE
- 7.1.1.1 BEKKERSDAL MAIN TAXI RANK KHOMO-EA-HLABA (Origin), JOHANNESBURG WANDERES MAIN RANK (Destination) GPWRDMGWTS0524(1000141001H600050394)FROM BEKKERSDAL TAXI RANK, LOAD, PROCEED INTO KHOMO-EA-HLABA STREET, PROCEED PASS BEKKERSDAL WEST CLINIC UNTIL STOP SIGN, TURN RIGHT INTO R28. AT THE FOUR-WAY STOP, TURN LEFT INTO N12, PROCEED PASS ZUURBEKOM GARAGE, DROP OFF AND PICK UP, PROCEED TO LENZ N12 ROBOT, DROP OFF ALONG THE ROAD, PROCEED PASS THE SOWETO TURN-OFF, PROCEED ON N12, TURN LEFT INTO M2 EAST AND THEN TURN INTO RISSIK STREET. TURN RIGHT INTO BREE STREET AND THEN TURN LEFT INTO WANDERERS STREET, PROCEED AND ENTER WANDERES TAXI RANK. DROP OFF AND LOAD AND BACK THE SAME ROUTE.
- 7.1.1.1 BEKKERSDAL MAIN TAXI RANK KHOMO-EA-HLABA (Origin), CARLETONVILLE MAIN TAXI RANK (Destination) GPWRDMGWTS0529(10001410000M10050393)FROM BEKKERSDAL TAXI RANK ON KHOMO-EA-HLABA STREET,

LOAD, TURN LEFT INTO R28, PROCEED PAST SIMUNYE SETTLEMENT UNTIL FOURWAY STOP (JOHANNESBURG-POTCHEFSTROOM). TURN RIGHT INTO N12 WEST, PROCEED AND TURN RIGHT INTO R501, PROCEED TO COROBRICK, DROP OFF, PROCEED TO EAST-DRIEFONTEIN ROAD, DROP OFF, PROCEED TO WEST-DRIEFONTEIN ROAD, DROP OFF, PROCEED TO FOURWAY STOP, TURN RIGHT INTO AGNEW ROAD, PROCEED OVER RAILWAY LINE INTO AGATE STREET, PROCEED PASS ANNAN ROAD, THEN TURN INTO ONXY AVENUE, AND THEN TURN LEFT INTO CARLETONVILLE TAXI RANK, DROP OFF AND LOAD AND BACK THE SAME ROUTE

7.1.1.1 BEKKERSDAL MAIN TAXI RANK KHOMO-EA-HLABA (Origin), WESTONARIA MAIN TAXI RANK (EDWARD STREET) (Destination) - GPWRDMGWTS0505(1000141001GU00050392)FROM BEKKERSDAL MAIN TAXI RANK, LOAD, TURN RIGHT INTO KHOMO-EA-HLABA STREET, PROCEED AND TURN LEFT INTO R28, PROCEED AND TURN RIGHT INTO VAN DER BEIJL STREET. DROP OFF AND PICK UP, PROCEED TO GRINAKER, DROP OFF AND PICK UP, THEN TURN LEFT TO RAILWAY CROSSING, THEN TURN RIGHT INTO INDUSTRIAL AREA INTO DARFCALL STREET, PROCEED AND TURN LEFT INTO EDWARD AVENUE, PROCEED AND TURN RIGHT INTO THE WESTONARIA EDWARD STREET TAXI RANK. DROP OFF AND LOAD.

#### RETURN THE SAM EROUTE

ALTERNATIVELY: FROM R28, DROP OFF AT REAKAGA ROAD, PROCEED AND TURN BACK INTO EDWARD STREET, PROCEED ON EDWARD AND DROP OFF ALONG THE ROAD, PROCEED UNTIL YOU EBTER THE WESTONARION EDWARD STREET TAXI RANK

RETURN: TURN RIGHT INTO FORBES STREET, TURN LEFT INTO BOTHA STREET, TURN RIGHT INTO EDWARD STREET, AND PROCEED THROUGH THE SAME ROUTE TO BEKKERSDAL MAIN TAXI RANK.

- 7.1.1.1 BEKKERSDAL MAIN TAXI RANK KHOMO-EA-HLABA (Origin), POORTJIE MAIN TAXI RANK (Destination) GPWRDMGWTS0516(1000141001H000050380)FROM BEKKERSDAL MAIN RANK KHOMO-EA-HLABA STREET,
  LOAD, TURN LEFT INTO R28, PROCEED PAST SIMUNYE SETTLEMENT, PROCEED PASS FOUR WAY STOP,
  PROCEED ALONG R28 TO ENGEN GARAGE, DROP OFF AND PICK UP, THEN PROCEED STRAIGHT ALONG A
  ROAD LEADING TO VEREENIGING THEN TURN LEFT INTO A ROAD LEADING TO POORTJIE TAXI RANK, DROP
  OFF AND LOAD AND RETURN THE SAME ROUTE.
- 7.1.1.2 BEKKERSDAL MAIN TAXI RANK KHOMO-EA-HLABA (Origin), ELISBURG MINE TAXI RANK (Destination) GPWRDMGWTS0518(1000141001GW00050379)FROM BEKKERSDAL MAIN RANK INTO KHOMO-EA-HLABA
  STREET, LOAD; PROCEED TO R28 ROAD, TURN LEFT INTO R28, THEN PROCEED STRAIGHT AND CROSS THE
  FOUR WAY STOP, DROP OFF AND PICK UP, THEN TURN RIGHT INTO A ROAD WHICH PASSES HILLSHAVEN,
  THEN TURN LEFT INTO A ROAD LEADING TOWARD THE MINE AND TURN LEFT INTO A PRIVATE MINE ROAD
  LEADING TO ELISBURG MINE RANK
  AND RETURN THE SAME ROUTE
- 7.1.1.2 BEKKERSDAL MAIN TAXI RANK KHOMO-EA-HLABA (Origin), KLOOF MINE TAXI RANK (Destination) GPWRDMGWTS0519(1001H51001GX00050378)FROM BEKKERSDAL MAIN RANK INTO KHOMO-EA-HLABA STREET, LOAD, TURN LEFT INTO R28, PROCEED PAST SIMUNYE SETTLEMENT INTO FOURWAY STOP, THEN TURN RIGHT INTO N12, PROCEED TILL PROTEA, DROP OFF AND LOAD ALONG THE ROAD, PROCEED TILL LIBANON PRIVATE ROAD, DROP OFF AND PICK UP ALONG THE ROAD, PROCEED AND TURN LEFT INTO GLENHARVIE PRIVATE ROAD, PROCEED AND TURN LEFT INTO BARNSKLOOF DRIVE, DROP OFF AND PICK UP NEXT TO TOTAL GARAGE, PROCEED AND DROP OFF ALONG THE ROAD TILL STOP SIGN, THEN TURN LEFT INTO WATERSKLOOF STREET, PROCEED PASSING FOUR-WAY STOP, TURN RIGHT INTO BLOMSKLOOF STREET, DROP OFF AND PICK UP AT SPAR, PROCEED AND TURN RIGHT INTO DEVILLIERS KLOOF STREET, DROP OFF AND PICK UP TILL T-JUNCTION, TURN LEFT INTO PROTEA STREET, PROCEED AND DROP OFF/PICK UP TILL PINE STREET AND RETURN THE SAME ROUTE, TURN LEFT INTO GLENHARVIE/KLOOF PRIVATE ROAD, PROCEED PASS KLOOF MINE OFFICES, DROP OFF AND PICK UP ALONG THE ROAD, PROCEED TO THREE WAY STOP AND TURN LEFT INTO KLOOF MINE TAXI RANK, DROP OFF AND LOAD AND BACK THE SAME ROUTE.
- 7.1.1.2 BEKKERSDAL MAIN TAXI RANK KHOMO-EA-HLABA (Origin), POORTJIE MAIN TAXI RANK (Destination) GWRDMGWTS0539(1001H51001H000050377)FROM BEKKERSDAL KHOMO-EA-HLABA TAXI RANK, LOAD, TURN
  LEFT INTO KHOMO-EA-HLABA STREET, PROCEED AND TURN LEFT INTO R28, PROCEED PASS FOURWAY
  STOP (JHB-POTCH), PROCEED ON R28 AND ENTER POORTJIE MAIN TAXI RANK, DROP OFF AND LOAD AND
  BACK USING SAME ROUTE TO BEKKERSDAL VIA WESTONARIA
- 7.1.1.2 BEKKERSDAL MAIN TAXI RANK KHOMO-EA-HLABA (Origin), LIBANON MINE TAXI RANK (Destination) GPWRDMGWTS0513(1001H51001GZ00050376)FROM BEKEKRSDAL MAIN RANK, LOAD, TURN LEFT INTO
  KHOMO-EA-HLABA STREET, PROCEED TO R28 ROAD, TURN LEFT INTO R28, TURN RIGHT INTO VANDERBIJL
  STREET, TURN LEFT AND PROCEED OVER THE RAIL-WAY CROSSING, THEN TURN RIGHT AND LEFT THEN

PROCEED STRAIGHT AND TURN RIGHT INTO BRIDGES STREET, PROCEED STRAIGHT TO LIBANON MINE TAXI RANK, DROP OFF AND LOAD RETURN USING SAME ROUTE BACK TO BEKKERSDAL

- 7.1.1.2 WESTONARIA MAIN TAXI RANK (DAVIES STREET) (Origin), ELISBURG MINE TAXI RANK (Destination) GPWRDMGWTS0509(1000VO1001GW00050402)FROM WESTONARIA DAVIES STREET RANK, LOAD, PROCEED
  INTO PRESIDENT STREET, PROCEED INTO VAN RIEBEECK STREET, PROCEED INTO NEPTUNUS STREET,
  THEN TURN RIGHT INTO R28, PROCEED PASS FOUR WAY STOP, DROP OFF AND PICK UP ALONG R28,
  PROCEED INTO R28 ROAD LEADING TO VEREENIGING, THEN TURN RIGHT INTO A PRIVATE ROAD PASSING
  HILLSHAVEN, DROP OFF AND PICK UP, THEN PROCEED INTO D1520 ROAD, TURN LEFT INTO A PRIVATE ROAD
  LEADING TO ELISBURG MINE TAXI RANK. DROP OFF AND LOAD AND RETURN THE SAME ROUTE.
- 7.1.1.2 WESTONARIA MAIN TAXI RANK (DAVIES STREET) (Origin), LENASIA & BARA STATION MAIN TAXI RANK (TRADE ROUTE MALL) (Destination) GPWRDMGWTS0522(1000VO1001H300050403)FROM WESTONARIA DAVIES STREET RANK, LOAD, PROCEED INTO PRESIDENT STREET, PROCEED INTO VAN RIEBEECK STREET, PROCEED INTO NEPUTUNUS STREET, TURN RIGHT INTO R28, THEN LEFT INTO N12, PROCEED TO ZUURBEKOM GARAGE, DROP OFF AND LOAD, PROCEED INTO R558, LEADING TO LENASIA, PROCEED OVER THE RAILWAY CROSSING, PROCEED TO TRADE ROUTE MALL MAIN RANK, DROP OFF BACK, RETURN BACK TO N12 LEADING TO JOHANNESBURG, THEN TURN LEFT INTO OLD POTCHEFSTROOM ROAD, PROCEED TO PROTEA GARDEN MALL, DROP OFF, PROCEED TO MOROKA POLICE STATION, DROP OFF ALONG THE ROAD, PROCEED TO PIMVILLE, DROP OFF ALONG THE ROAD , PROCEED TO BARAGWANATH TAXI RANK, DROP OFF AND LOAD.

  AND RETURN THE SAME ROUTE
- 7.1.1.2 WESTONARIA MAIN TAXI RANK (DAVIES STREET) (Origin), KLOOF MINE TAXI RANK (Destination) GPWRDMGWTS0510(1000VO1001GX00050404)FROM WESTONARIA DAVIES STREET TAXI RANK, LOAD, TURN
  LEFT INTO PRESIDENT STYN STREET, TURN RIGHT INTO VAN RIEBEECK STREET, TURN RIGHT INTO JAN
  BLIGNAUT STREET, THEN TURN RIGHT INTO N12 LEADING TO POTCHEFSTROOM, THEN TURN LEFT INTO A
  PRIVATE ROAD, DROP OFF AND PICK UP, TURN LEFT INTO BURNSKLOOF DRIVE, DROP OFF NEXT TO TOTAL
  GARAGE, PROCEED AND TURN LEFT INTO WATERKLOOF STREET, PROCEED PASS FOURWAY STOP, TURN
  RIGHT INTO BLOMSKLOOF DRIVE, PROCEED AND DROP OFF AND PICK UP AT SPAR, PROCEED AND TURN
  RIGHT INTO DE VILLIERSKLOOF STREET, DROP OFF, PROCEED AND TURN LEFT INTO PROTEA AVENUE,
  DROP OFF, TURN BACK AT PINE STREET AND RETURN ALONG PROTEA AVENUE, TURN LEFT INTO
  GLENHARVIE ROAD, PROCEED PASS KLOOF MINE MAIN OFFICES, PROCEED AND TURN LEFT NEXT TO THE
  KLOOF OLD POST OFFICES, PROCEED AND TURN RIGHT INTO THE MINE MAIN GATE, PROCEED INTO THE
  MINE TAXI RANK, DROP OFF AND LOAD.RETURN THE SAME ROUTE
- 7.1.1.2 WESTONARIA MAIN TAXI RANK (DAVIES STREET) (Origin), VENTERSPOST AND TOWNSHIP PICK UP POINT NEXT TO POST OFFICE (Destination) GPWRDMGWTS0520(1001GU1001H100050406)FROM WESTONARIA FORBES RANK, LOAD, TURN LEFT INTO FORBES STREET, THEN LEFT INTO CONDRINGTON STREET, THEN RIGHT OVER THE RAILWAY CROSSING, PROCEED AND TURN LEFT INTO VANDERBIJL STREET, PROCEED STRAIGHT TO VENTERPOST MINE, DROP OFF AND LOAD, THEN PROCEED TO VENTERPOST TOWNSHIP, DROP OFF AND LOAD.

  AND RETURN THE SAME ROUTE.
- 7.1.1.2 WESTONARIA MAIN TAXI RANK (DAVIES STREET) (Origin), RANDFONTEIN STATION MAIN TAXI RANK (Destination) GPWRDMGWTS0526(1001GT1001G110050407)FROM FORBES STREET TAXI RANK, LOAD, PROCEED INTO FORBES STREET, PROCEED INTO BOTHA STREET, PROCEED UP TO EDWARDS STREET, TURN RIGHT INTO R28, PROCEED TO PEZVALLEY ROAD, DROP OFF, PROCEED TO SEGAETSHO ROAD DROP OFF, PROCEED TO NGQONYELA STREET, DROP OFF, PROCEED TO FOUR-WAY STOP, DROP OFF, PROCEED TO MAIN REEF ROAD IN RANDFONTEIN, TURN LEFT INTO TWEEDE STREET, TURN RIGHT INTO VILLAGE STREET, DROP OFF, PROCEED TO SUTHERLAND STREET, TURN LEFT INTO RANDFONTEIN STATION TAXI RANK, DROP OFF AND LOAD AND RETURN THE SAME ROUTE.
- 7.1.1.2 WESTONARIA MAIN TAXI RANK (DAVIES STREET) (Origin), CARLETONVILLE MAIN TAXI RANK (Destination) GPWRDMGWTS0528(1000VO10000M10051617)FROM DAVIES STREET TAXI RANK, LOAD, PROCEED INTO
  ALLEN STREET, TURN RIGHT INTO BOTHA STREET, TURN LEFT INTO LIBANON GOLD MINE PRIVATE ROAD,
  THEN TURN RIGHT INTO N12 (JOHANNESBURG-POTCHEFSTROOM ROAD), THEN TURN RIGHT INTO R501,
  PROCEED PASS COROBRICK, DROP OFF, PROCEED TO EAST-DRIEFONTEIN ROAD, DROP OFF, PROCEED TO
  WEST-DRIEFONTEIN ROAD, DROP OFF, PROCEED TO FOUR WAY STOP, TURN INTO AGNEW STREET,
  PROCEED OVER RAILWAY LINE INTO AGATE STREET,PROCEED PASS ANNAN ROAD, THEN TURN INTO ONYX
  AVENUE, THEN TURN LEFT INTO CARLETONVILLE TAXI RANK, DROP OFF AND LOAD.
  AND BACK SAME ROUTE.

- 7.1.1.3 WESTONARIA MAIN TAXI RANK (DAVIES STREET) (Origin), LIBANON MINE TAXI RANK (Destination) GPWRDMGWTS0514(1000VO1001GZ00051614)FROM WESTONARIA DAVIES STREET TAXI RANK, LOAD, TURN
  LEFT INTO PRESIDENT STYN STREET, TURN RIGHT INTO BOTHA STREET WHICH JOINS BRIDGES STREET,
  THEN PROCEED STRAIGHT TO LIBANON MINE TAXI RANK. DROP OFF AND LOAD.
  AND RETURN THE SAME ROUTE
- 7.1.1.3 BEKKERSDAL MAIN TAXI RANK KHOMO-EA-HLABA (Origin), LEEUDOORN MINE TAXI RANK (Destination) GPWRDMGWTS0511(1001H51001GY00051613)FROM BEKKERSDAL MAIN TAXI RANK, LOAD, TURN RIGHT INTO
  KHOMO-EA-HLABA STREET, PROCEED TO R28 ROAD, TURN LEFT INTO R28, THEN TURN RIGHT INTO N12,
  LEADING TO POTCHEFSTROOM, THEN TURN LEFT INTO A PRIVATE ROAD, DROP OFF AND LOAD, PROCEED
  PASS GLENHARVIE, THEN TURN RIGHT INTO A PRIVATE ROAD LEADING TO LEEUDORN MINE TAXI RANK
  DROP OFF AND LOAD AND RETURN THE SAME ROUTE.
- 7.1.1.3 WESTONARIA MAIN TAXI RANK (DAVIES STREET) (Origin), LEEUDOORN MINE TAXI RANK (Destination) GPWRDMGWTS0512(1000VO1001GY00050399)FROM WESTONARIA DAVIES STREET MAIN RANK, LOAD, TURN
  LEFT INTO PRESIDENT STEIN STREET, PROCEED AND TURN RIGHT INTO VAN BIEBEEK STREET, TURN RIGHT
  INTO JAN BLIGNAUT ROAD, PROCEED AND JOIN N12 LEADING TO POTCEFSTROOM, THEN TURN LEFT INTO A
  PRIVATE ROAD, DROP OFF AND LOAD, PROCEED PASS GLENHARVIE, THEN TURN RIGHT INTO A PRIVATE
  ROAD LEADING TO LEEUDORN MINE TAXI RANK, DROP OFF AND LOAD AND RETURN THE SAME ROUTE
- 7.1.1.3 BEKKERSDAL MAIN TAXI RANK KHOMO-EA-HLABA (Origin), RANDFONTEIN STATION MAIN TAXI RANK (Destination) GPWRDMGWTS0525(1000141001G110050398)FROM KHOMO-EA-HLABA STREET, LOAD, TURN RIGHT INTO R28 TO RANDFONTEIN, PROCEED TO PELZVALLEY ROAD, DROP OFF AND PICK UP ALONG THE ROAD, PROCEED TO SEGAETSHO ROAD, DROP OFF AND PICK UP, PROCEED TO NGQONYELA STREET, DROP OFF AND PICK UP, PROCEED TO FOUR WAY STOP, DROP OFF, PROCEED TO RANDFONTEIN MAIN REEF ROAD, TURN LEFT INTO TWEEDE STREET, AND TURN RIGHT INTO VILLAGE STREET, DROP OFF, PROCEED TO SUTHERLAND STREET, TURN LEFT AND ENTER RANDFONTEIN STATION MAIN TAXI RANK, DROP OFF AND LOAD AND RETURN SAME ROUTE.
- 7.1.1.3 WESTONARIA MAIN TAXI RANK (FORGES STREET) (Origin), RANDFONTEIN STATION MAIN TAXI RANK (Destination) GPWRDMGWTS0501(1001GT1001G110050397)FROM WESTONARIA FORBES STREET MAIN TAXI RANK, LOAD, PROCEED INTO FORBES STREET, PROCEED INTO BOTHA STREET, PROCEED TO EDWARD STREET, PROCEED INTO R28, DROP-OFF AND LOAD NEXT TO SEGAETSHO ROAD, PROCEED TO NGQONYELA STREET, DROP -OFF AND PICK UP, PROCEED TO FOUR WAYS STOP, DROP OFF, PROCEED TO RANDFONTEIN MAIN REEF ROAD AND THEN TURN LEFT INTO TWEEDE STREET, TURN RIGHT INTO VILLAGE STREET, DROP OFF, PROCEED TO SUTHERLAND STREET, TURN RIGHT INTO RANDFONTEIN STATION MAIN TAXI RANK, DROP OFF AND LOAD.

  RETURN THE SAME ROUTE
- 7.2.) Current List of Routes
- 7.2.1.) Minibus taxi-type service
- 7.2.1.1. WESTONARIA MAIN TAXI RANK (EDWARD STREET) (Origin), COOKE 3 MINE TAXI RANK (Destination) GPWRDMGWTS0527(1001GU1001HB10050405)FROM WESTONARIA EDWARD STREET MAIN TAXI RANK, LOAD,
  TURN RIGHT FORBES STREET, PROCEED AND TURN LEFT INTO VAN REEBIEK STREET, TURN LEFT INTO
  NEPTUNUS STREET, TURN RIGHT INTO R28, TURN LEFT INTO N12, PROCEED PASS SIMUNYE EXT 4, TURN
  LEFT INTO COOK SECTION PRIVATE RD, PROCEED ACROSS RAILWAY LINE, PROCEED AND ENTER COOK 3
  MINE TAXI RANK, DROP OFF AND LOAD.
  RETURN THE SAME ROUTE
- 7.2.1.2. BEKKERSDAL MAIN TAXI RANK KHOMO-EA-HLABA (Origin), COOKE 1, 2,3 & DOORNKOP MINE TAXI RANK (Destination) GPWRDMGWTS0530(1000141001HA10050389)FROM BEKKERSDAL MAIN RANK, LOAD, TURN LEFT INTO KHOMO-EA-HLABA STREET, TURN LEFT INTO PANYA-PANYA STREET, THEN PROCEED TOWARDS THE NORTH-WEST, EXIT INTO THE ROAD BETWEEN R28 & R559, THEN TURN RIGHT INTO COOKE 2 MINE RANK, DROP OFF AND LOAD, PROCEED TO COOKE 3 MINE RANK, DROP OFF AND LOAD, PROCEED TO COOKE 1 MINE RANK, DROP OFF AND LOAD, RETURN BACK TO R559, PROCEED AND TURN LEFT INTO R558, PROCEED AND RETURN THE SAME ROUTE TO BEKKERSDAL

1) AOGPGP0118164 2) SF MAZIBUKO 7410010646085

3) 1123/146 THUTHUKANI STREET, DEVLAND ELDORADO PARK, JOHANNESBURG, 1811 JOHANNESBURG SOUTHERN SUBURBS TRANSPORT SERVICES

4) LGPGP0120103 Transfer of OL

5) 1 x 14 (Seating)

12

Gazette Number: GPGWR175 (09 Nov 2015)

- 7.1.) Proposed List of Routes
- 7.1.1.) Minibus taxi-type service
- 7.1.1.1. KLIPSPRUIT WEST SHOPPING CENTER TAXI RANK (Origin), JOHANNESBURG/ NATURENA / DOORNFONTEIN/ SOUTHGATE (Destination) GPOCJ(JSSTA)4007(10021M10021N00056763)FROM KLIPSPRUIT WEST SHOPPING CENTER TAXI RANK, LOAD, PROCEED INTO ST. ETIENNE STREET, TURN LEFT INTO KLIPSPRUIT VALLEY ROAD, PROCEED INTO MAIN ROAD, PROCEED INTO HOOF ROAD, PROCEED INTO JAN DE NECKER DRIVE, TURN RIGHT INTO ROAD FROM VEREENIGING, TURN RIGHT INTO UNKNOWN STREET, PROCEED INTO HEFER STREET, TURN LEFT INTO NICOL AVENUE, TURN RIGHT INTO HEFER STREET, TURN LEFT INTO MALTER STREET, TURN RIGHT INTO JAN DE NECKER AVENUE, TURN LEFT INTO FLORA STREET, TURN RIGHT INTO MAIN ROAD, PROCEED INTO RIFLE RANGE ROAD, TURN LEFT INTO SHAKESPEARE AVENUE, TURN RIGHT INTO ALWEN WEST ROAD, PROCEED INTO DORADO ROAD, TURN RIGHT INTO NORTHERN PARKWAY ROAD, PROCEED INTO ALAMEIN ROAD, TURN LEFT INTO LANDSBOROUGH STREET, TURN RIGHT INTO BOOYSENS ROAD, PROCEED INTO SUAER STREET, PROCEED AND ENTER JOHANNESBURG METRO MALL TAXI RANK, DROP OFF AND LOAD.

RETURN USING SAME ROUTE

7.1.1.2. KLIPTOWN STATION TAXI RANK (Origin), KLIPTOWN INDUSTRY TAXI RANK (Destination) GPOCJ(JSSTA)4006(10021K10021L00056762)FROM KLIPTOWN STATION TAXI RANK, LOAD, PROCEED INTO
STOCKWELL AVENUE, TURN LEFT INTO EAST ROAD, TURN LEFT INTO KIMBERLEY AVENUE, TURN LEFT INTO
CAVENDISH ROAD, TURN RIGHT INTO STOCKWELL AVENUE, DROP OFF AND LOAD,

RETURN BACK USING SAME ROUTE

7.1.1.3. SOUTHGATE MALL TAXI RANK (Origin), ENNERDALE 1ST AGAAT TAXI RANK (Destination) GPOCJ(JSSTA)4005(1001YK10021J00056760)FROM SOUTHGATE MALL TAXI RANK, LOAD,TURN LEFT INTO
RIFLE RANGE ROAD, PROCEED AND TURN RIGHT INTO COLUMBINE AVENUE, TURN LEFT INTO GOLDEN
HIGHWAY, TURN RIGHT INTO R557, TURN RIGHT INTO JAMES STREET, TURN LEFT INTO CARINA ROAD, TURN
LEFT INTO POSEIDON STREET, PROCEED AND TURN LEFT INTO PERCY STREET, TURN RIGHT INTO SEVENTH
AVENUE, TURN LEFT INTO UNKNOWN STREET, PROCEED INTO OLIVEN STREET, PROCEED INTO GEORGE
STREET, TURN LEFT INTO MIMETIET STREET, PROCEED AND ENTER AGAAT ROAD ENNERDALE TAXI RANK,
DROP OFF AND LOAD.

RETURN USING SAME ROUTE

7.1.1.4. SOUTHGATE MALL TAXI RANK (Origin), ELDORADO PARK EXTENSION 5 TAXI RANK / KLIPTOWN TAXI RANK / NATURENA (Destination) - GPOCJ(JSSTA)4004.A1(1001YK10021I00056757)FROM SOUTHGATE MALL TAXI RANK, LOAD, PROCEED AND TURN RIGHT INTO COLUMBINE AVENUE, PROCEED AND LEFT INTO GOLDEN HIGHWAY, TURN RIGHT INTO HOOF ROAD, PROCEED AND ENTER ELDORADO PARK EXT. 5 TAXI RANK, DROP OFF AND LOAD.

RETURN BACK USING SAME ROUTE

7.1.1.5. SOUTHGATE MALL TAXI RANK (Origin), ELDORADO PARK EXTENSION 5 TAXI RANK / KLIPTOWN TAXI RANK / NATURENA (Destination) - GPCOJ(JSSTA)4004(1001YK10021I00056756)FROM SOUTHGATE MALL TAXI RANK, LOAD, PROCEED AND TURN RIGHT INTO COLUMBINE AVENUE, TURN LEFT INTO MAIN ROAD, TURN LEFT INTO FLORA STREET, TURN RIGHT INTO JAN DE NECKER AVENUE, TURN LEFT INTO MALTA ROAD, TURN RIGHT INTO HEFER STREET, TURN LEFT INTO NICOL AVENUE, TURN RIGHT INTO HEFER STREET, PROCEED AND TURN LEFT INTO ROAD FROM VEREENIGING, TURN LEFT INTO JAN DE NECKER AVENUE, PROCEED INTO HOOF ROAD, PROCEED AND ENTER ELDORADO PARK EXT. 5 TAXI RANK, DROP OFF AND LOAD.

RETURN USING SAME ROUTE

7.1.1.6. KLIPTOWN (WALTER SISULU SQUARE TAXI RANK) / ELDORADO PARK (Origin), LENASIA TAXI RANK (Destination) - GPCOJ(JSSTA)4003(10021G10021P00056754)FROM KLIPTON WALTER SISULU SQUARE TAXI RANK, LOAD, PROCEED INTO MAIN ROAD, TURN RIGHT INTO BRIDGE ROAD, TURN LEFT INTO FUSCIA ROAD, TURN RIGHT INTO KLIPSPRUIT VALLEY ROAD, TURN RIGHT INTO NIRVANA DRIVE, TURN LEFT INTO LENASIA DRIVE, TURN LEFT INTO ROSE AVENUE, TURN RIGHT INTO ELAND STREET, TURN RIGHT INTO ANEMONE AVENUE, PROCEED AND ENTER LENASIA TAXI RANK, (CNR ANEMONE AVENUE AND GEMSBOK STREET), DROP OFF AND LOAD.

RETURN USING SAME ROUTE

7.1.1.7. KLIPTOWN (WALTER SISULU SQUARE TAXI RANK) / ELDORADO PARK (Origin), ORANGE FARM BLUE TAXI RANK (Destination) - GPCOJ(JSSTA)4002(10021G10021H00056753)FROM KLPTOWN WALTER SISULU SQUARE TAXI RANK, LOAD, PROCEED INTO MAIN ROAD, TURN RIGHT INTO BRIDGE ROAD, TURN LEFT INTO FUSCHIA ROAD, TURN RIGHT INTO KLIPSPRUIT VALLEY ROAD, PROCEED INTO R558, TURN LEFT INTO R557, TURN RIGHT INTO GOLDEN HIGHWAY, TURN LEFT INTO UNKNOWN STREET, PROCEED AND ENTER ORANGE FARM BLUE TAXI RANK, DROP OFF AND LOAD.

#### RETURNING USING SAME ROUTE:

7.1.1.8. ELDORADO PARK EXT 9 TAXI RANK / KLIPTOWN TAXI RANK (Origin), JOHANNESBURG DOORNFONTEIN TAXI RANK (Destination) - GPCOJ(JSSTA)4001(10021E10021F00056752)FROM ELDORADO PARK EXTENSION 9 TAXI RANK, LOAD, PROCEED INTO ST.VINCENT STREET, TURN LET INTO EAST ROAD, PROCEED INTO BOUNDARY ROAD, TURN RIGHT INTO UNION AVENUE, TURN RIGHT INTO BUCKINGHAM AVENUE, TURN LEFT INTO ANYESBURY AVENUE, TURN RIGHT INTO SYD MOLENA STREET, TURN LEFT INTO GEORGE ELLIOT AVENUE, PROCEED AND TURN LEFT INTO CAVENDISH STREET, TURN RIGHT INTO UNION AVENUE, TURN RIGHT INTO MILNERTON STREET, TURN LEFT INTO MAPELABERG ROAD, TUN LEFT INTO WITTEBERG AVENUE, TURN RIGHT INTO UNION AVENUE, TURN LEFT INTO GOLDEN HIGHWAY, TURN RIGHT INTO MAIN ROAD, TURN RIGHT INTO COLUMBINE AVENUE, TURN LEFT INTO M1 NORTH, PROCEED AND RETURN LEFT INTO CROWNWOOD ROAD, TURN RIGHT INTO NORTHERN PARKWAY ROAD, PROCEED INTO ALEMEIN ROAD, TURN LEFT INTO LANDBROUGH STREET, TURN RIGHT INTO BOOYSENS ROAD, PROCEED INTO SAUER STREET, TURN RIGHT INTO BREE STREET, TURN LEFT INTO END STREET, TURN RIGHT INTO ROCKY STREET, PROCEED INTO ERROR STREET, TURN RIGHT INTO STAIB STREET, PROCEED AND ENTER DOORNFONTEIN TAXI RANK, (CNR. STAIB AND ANGLE STREET)

### **RETURN ROUTE:**

FROM DOORNFONTEIN TAXI RANK, LOAD PROCEED INTO ANGLE STREET, TURN RIGHT INTO VAN BEEK STREET, TURN LEFT INTO ERROR STREET, TURN LEFT INTO HEIDELBERG STREET, PROCEED AND JOIN M2 WEST, PROCEED AND JOIN GOLDEN HIHGWAY, TURN RIGHT INTO UNION AVENUE, TURN LEFT INTO WITTEBERG AVENUE, TURN RIGHT INTO MAPELBERG ROAD, TURN RIGHT INTO MILNERTON STREET, TURN LEFT INTO UNION AVENUE, TURN LEFT INTO BOUNDARY ROAD, PROCEED INTO EAST ROAD, TURN RIGHT INTO ST. VINCENT STREET, PROCEED AND ENTER ELDORADO PARK EXT 9 TAXI RANK, DROP OFF AND LOAD.

7.1.1.9. ELDORADO PARK/ KLIPTOWN TAXI RANK (Origin), JOHANNESBURG / DOORNFONTEIN/ BRAAMFONTEIN (Destination) - GPCOJ(JSSTA)4021(10022810022900056779)FROM EXTENSION 9 KLIPSPRUIT WEST, EXECTRA INTO MAIN ROAD, CROSSING GOLDEN HIGHWAY INTO FREEDOM PARK ALONG OLD VEREENIGING ROAD. RIGHT INTO NATURENA EXTENSION VIA FLORA STREET, STRIAGHT INTO SUNCITY DIEPKLOOF PRISON, INTO MAIN ROAD TO SOUTHGATE SHOPPING CENTRE, INTO RIFLE RANGE ROAD, LEFT INTO SHAKSPEARE VIA WITSPOS, GOLD REEF CITY INTO SOUTHDALE SHOPPING CENTRE, LEFT INTO LANDSBOROUGH STREET, INTO BOOYSENS ROAD, TO SELBY INTO SAUER STREET, RIGHT INTO BREE STREET, PROCEED TO DOORNFONTEIN.

ALTERNATIVELY FROM BREE STREET, TURN LEFT INTO RISSIK STREET, TURN LEFT INTO DE KORTE STREET, PROCEED TO BRAAMFONTEIN, DROP OFF AND LOAD.

7.1.1.1 SOUTHGATE SHOPPING CENTER TAXI RANK (Origin), CORRONATIONVILLE TAXI RANK (Destination) - GPCOJ(JSSTA)4022(10022710022A00056780)EXIT SOUTHGATE ONTO RIFLE RANGE ROAD TURNING RIGHT, PROCEED TURNING LEFT ONTO NASREC ROAD, PROCEED PAST FNB STADIUM, PROCEED STRIGHT UP TO MAIN REEF ROAD, TURN LEFT ON MAIN REEF ROAD, TURN RIGHT AT LINK ROAD, PROCEED TO NEWCLARE ROAD, PROCEEDING ON PRICE STREET, TURN RIGHT INTO FUEL ROAD, TURN RIGHT INTO OUDSHORING STREET AT THE TAXI RANK.

RETURN TRIP THE SAME.

- 7.1.1.1 BUSHKOPPIES ELDORADO PARK (Origin), JOHANNESBURG BRAAMFONTEIN (Destination) GPCOJ(JSSTA)4023(10022B10022C00056782)FROM BUSHKOPPIES TAXI RANK ON THE CORNER OF
  STOCKWELL AND PALMERSTON STREET, PROCEED ON STEVE WEG, THROUGH BUSHKOPPIES ESTATES,
  TURNING LEFT INTO MALBOROUGH STREET, JOINING CONCORDE ROAD, TURNING RIGHT ONTO CONCORDE
  ROAD, JOINING MAIN ROAD, TURN RIGHT, PROCEED UP TO GOLDEN HIGHWAY PROCEED AND JOIN N1
  NORTH, PROCEED AND JOIN N12 EAST, PROCEED AND JOIN M1 NORTH, PROCEED AND TURN LEFT INTO
  BOOYSENS ROAD, PROCEED INTO SAUER STREET, PROCEED AND ENTER JOHANNESBURG METRO MALL
  TAXI RANK, DROP OFF AND LOAD.
- 7.1.1.1 NATURENA TAXI RANK/ SUNCITY (Origin), DOORNFONTEIN INFORMAL TAXI RANK (Destination) GPCOJ(JSSTA)4024(10022D10022600056784)FROM NATURENA TAXI RANK, LOAD, TURN RIGHT INTO JAN DE
  NECKER STREET, RIGHT INTO MAIN RAOD, PROCEED ONTO RIFLE RANGE ROAD, TURN LEFT ONTO
  SHAKEPEARE ROAD, PROCEED ONTO NORTHERN PARKWAY ROAD PROCEED PASS GOLD REEF CITY,

PROCEED ONTO ALEMEIN STREET, TURN LEFT ONTO LANDSBROUGH ROAD, TURN RIGHT ONTO BOOYSENS ROAD, PROCEED ONTO SAUER STREET, TURN RIGHT ONTO BREE STREET UNTIL DOORNFONTEIN TAXI RANK

RETURN TRIP THE SAME

7.1.1.1 VLAKFONTEIN TAXI RANK (Origin), SOUTHGATE MALL TAXI RANK (Destination) GPCOJ(JSSTA)4025(10020R1001YK00058553)FROM VLAKFONTEIN TAXI RANK, LOAD, TURN RIGHT INTO
GOLDEN HIGHWAY, PROCEED AND PASS ELDORADO PARK, DEVLAND, VIKING AND TURN RIGHT INTO
COLUMBINE AVENUE, TURN LEFT INTO SOUTHGATE MALL TAXI RANK, DROP OFF AND LOAD.

RETURN USING SAME ROUTE

FROM VLAKFONTEIN TURN RIGHT INTO GOLDEN HIGHWAY, PROCEED INTO JAN DE NECKER, TURN RIGHT INTO HEFER ROAD, PROCEED INTO NATURENA, TURN LEFT INTO MALTA ROAD, TURN RIGHT INTO JAN DE NECKER ROAD, TURN LEFT INTO FLORA STREET, TURN RIGHT INTO MAIN ROAD, TURN RIGHT INTO COLUMBINE ROAD, TURN LEFT INTO SOUTHGATE.

- 7.1.1.1 SOUTHGATE SHOPPING CENTER TAXI RANK (Origin), ELDORADO PARK/ KLIPTOWN TAXI RANK (Destination) GPCOJ(JSSTA)4019(10022710022800056776)FROM SOUTHGATE VIA NATURENA ONTO MAIN ROAD TO 2 ALTERNATIVE TURNS. STRAIGHT WITH MAIN ROAD OR RIGHT INTO COLUMBINE, LEFT ONTO GOLDEN HIGHWAY, DOWN MAIN ROAD, LEFT AT FLORA STREET, INTO NATURENA, THROUGH TO OLD VEREENIGING ROAD, TO FREEDOM PARK ACROSS GOLDEN HIGHWAY, INTO MAIN ROAD, INTO EXTENSION AND KLIPSPRUIT WEST, GOLDEN HIGHWAY, PAS DEVLAND, TURN RIGHT AT UNION ROAD TO ELDORADO EXTENSION 2, 6, 7, PROCEED TO KLIPTOWN AND KLIPSPRUIT WEST, DROP OFF AND LOAD.
- 7.1.1.1 FREEDOM PARK TAXI RANK (Origin), DOORNFONTEIN INFORMAL TAXI RANK (Destination) GPCOJ(JSSTA)4018(10021V10022600056775)FROM FREEDOM PARK OLD VEREENIN\GING ROAD INTO GOLDEN
  HIGHWAY PASS (SUNCITY) DIEPLKOOF PRISON VIA MEREDALE MAIN ROAD INTO SOUTHGATE VIA RIFLE
  RANGE, LEFT INTO SHAKESPEARE, INTO ALWEN WEST PASS WITPOS AND GOLD REEF CITY, SOUTHDALE
  SHOPPING CENTRE, BOOYSENS ROAD VIA SELBY INTO SAUER STREET, RIGHT INTO BREE STREET,
  PROCEED TO DOORNFONTEIN.

ALTERNATIVELY FROM BREE STREET, TURN LEFT INTO RISSIK STREET, TURN LEFT INTO DE KORTE STREET, PROCEED TO BRAAMFONTEIN, DROP OFF AND LOAD.

- 7.1.1.1 KLIPSPRUIT WEST TAXI RANK (Origin), BRAAMFONTEIN INFORMAL TAXI RANK (Destination) GPCOJ(JSSTA)4017(10022410022500056774)FROM KLIPSPRUIT WEST SHOPPING CENTER TAXI RANK, LOAD,
  PROCEED INTO ST.ETTIENNE STREET, TURN LEFT INTO KLIPSPRUIT VALLEY ROAD, PROCEED INTO MAIN
  ROAD, PROCEED INTO HOOF ROAD, PROCEED INTO JAN DE NECKER DRIVE, TURN RIGHT INTO ROAD FROM
  VEREENIGING, TURN RIGHT INTO UNKNOWN STREET, PROCEED INTO HEFER STREET, TURN LEFT INTO
  NICOL AVENUE, TURN RIGHT INTO HEFER STREET, TURN LEFT INOT MALTA STREET, TURN RIGHT INTO JAN
  DER NECKER AVENUE, TURN LEFT INTO FLORA STREET, TURN RIGHT INTO MAIN ROAD, PROCEED INTO
  RIFLE RANGE ROAD, TURN LEFT INTO SHAKESPEARE AVENUE, TURN RIGHT INTO ALWEN WEST STREET,
  PROCEED INTO DORADO ROAD, TURN RIGHT INTO NORTHERN PARKWAY ROAD, PROCEED INTO ALEMIEN
  ROAD, TURN RIGHT INTO LANDSBROUGH STREET, TURN RIGHT INTO BOOYSENS ROAD, PROCEED INTO
  SAUER STREET RIGHT INTO BREE STREET IN BREE STREET TURN RIGHT INTO BE RISSIK STREET, LEFT TO
  BRAAMFONTEIN AND LEFT INTO DE KORTE UNTIL STATION ROAD, TURNING LEFT AT STATION ROAD AND
  RIGHT INTO WOLMARANS AND RIGHT ONTO THE M1 SOUTH ON RAMP RETURN TRIP.
- 7.1.1.1 KLIPTOWN TAXI RANK / ELDORADO PARK (Origin), TO VLAKFONTEIN TAXI RANK (Destination) GPCOJ(JSSTA)4016(10022010022300056773)FROM KLIPTOWN TAXI RANK PROCEED TO UNION ROAD AT KLIPTOWN POST OFFICE. AT POST OFFICE TURN RIGHT INTO BOUNDRY ROAD PROCEED DOWN TO NANCEFIELD INDUSTRIAL AREA JOINING THE GOLDEN HIGHWAY. AT GOLDEN HIGHWAY TURN RIGHT AND PROCEED TO EIKENHOF FOURWAY STOP. AT FOURWAY STOP AT EIKENHOF PROCEED ON THE GOLDEN HIGHWAY UP TO ZACHARIA PARK. AT ZACHARIA PARK FILLING STATION (CALTEX) TURN LEFT OFF THE GOLDEN HIGHWAY ONTO TUMARIC DRIVE. DRIVE STRAIGHT AND TURN RIGHT ONTO CLOVE DRIVE PROCEED STRAIGHT AND TURN RIGHT IN BORAGE STREET. DRIVES ALONG THE ROAD UNTIL BY THE T-JUNCTION TURN LEFT INTO VLAKFONTEIN. NEXT TO JUNCTION TURN LEFT INTO THE NEXT INTERSECTION AT THE TERMINAL.

RETURN TRIP THE SAME

7.1.1.1 KLIPTOWN TAXI RANK / ELDORADO PARK (Origin), TO EDGARDALE TAXI RANK (Destination) GPCOJ(JSSTA)4015(10022010022200056772)PROCEED ON THE N1 NORTH TAKE ROODEPOORT TURN OFF
LEFT AND JOINS IN TO MAIN REEF ROAD TURN INTO PRESS STREET JOIN UP WITH LOKOMOTIVE STREET

TURN LEFT FROM LOKOMOTIVE STREET TURN LEFT INTO HOOP STREET LEADING UP TO EDGARDALE.

RETURN ON SAME ROUTE.

7.1.1.1 KLIPTOWN TAXI RANK / ELDORADO PARK (Origin), TO NASREC FNB SOCCER STADIUM/ ORMONDE VIEW / AEROTON (Destination) - GPCOJ(JSSTA)4014(10022010022100056771)FROM KLIPTOWN/ ELDORADO PARK TAXI RANK, LOAD, PROCEED ON TO UNION ROAD. TURN LEFT INTO THE GOLDEN HIGHWAY AND PROCEED ON THE R553 JOINING ADCOCK INGHAM AND TURN RIGHT JOINING NASREC ROAD. PROCEED LEFT DOWN NASREC ROAD PASSING THE EXIBITION CENTRE AND TURN LEFT INTO NASREC.

RETURN ON SAME ROUTE

7.1.1.2 SLOVO PARK TAXI RANK / ELDORADO PARK (Origin), JOHANNESBURG METRO MALL TAXI RANK / BRAAMFONTEIN (Destination) - GPCOJ(JSSTA)4013(10021Y10021Z00056770)FROM SLOVO PARK TAXI RANK, LOAD, PROCEED INTO STOCKWELL AVENUE, TURN LEFT INTO CONCORDE TURN RIGHT INTO HOOF ROAD, GOLDEN HIGHWAY, PROCEED AND JOIN M1 NORTH, PROCEED AND TURN LEFT INTO BOOYSENS ROAD, PROCEED STRAIGHT INTO SAUER STREET, PROCEED AND ENTER JOHANNESBURG METRO MALL TAXI RANK, DROP OFF AND LOAD

#### RETURN ROUTE

FROM JOHANNESBURG METRO MALL TAXI RANK, LOAD, PROCEED AND TURN RIGHT INTO PIM STREET, TURN RIGHT INTO SIMMONDS STREET, TURN RIGHT INTO ANDERSON STREET, TURN LEFT INTO SAUER STREET, PROCEED INTO BOOYSENS ROAD, PROCEED INTO KIMBERLEY ROAD, PROCEED INTO M1 NORTH, PROCEED INTO GOLDEN HIGHWAY, TURN RIGHT INTO HOOF ROAD, TURN LEFT INTO CONCORDE ROAD, TURN RIGHT INTO STOCKWELL AVENUE, PROCEED AND ENTER SLOVO PARK TAXI RANK, DROP OFF AND LOAD.

7.1.1.2 KLIPTOWN POST OFFICE WALTER SISULU SQUARE TAXI RANK / ELDORADO PARK (Origin), FREEDOM PARK KLIPTOWN TAXI RANK / NATURENA (Destination) - GPOCJ(JSSTA)4012(10021W10021X00056769)FROM KLIPTOWN WALTER SISULU SQUARE TAXI RANK, LOAD, PROCEED INTO UNION AVENUE, TURN RIGHT INTO MILNERTON STREET, TURN LEFT INTO MAPELABERG ROAD, TURN LEFT INTO WITTERBERG AVENUE, TURN RIGHT INTO UNION AVENUE, TURN LEFT INTO GOLDEN HIGHWAY, TURN LEFT INTO JAN DE NECKER DRIVE, TURN LEFT INTO PARKWAY DRIVE, PROCEED INTO CONVENYOR ROAD, TURN RIGHT INTO FURNACE STREET, TURN RIGHT INTO FOUNDRY STREET, TURN RIGHT INTO AMBEELD STREET, TURN RIGHT INTO FUSIE STREET, TURN RIGHT INTO CONVERYOR ROAD, PROCEED INTO PARKWAY DRIVE, TURN RIGHT INTO JAN DE NECKER DRIVE, PROCEED INTO HOOF ROAD, TURN LEFT INTO CONCORDE ROAD, PROCEED INTO CAVENDISH ROAD, TURN RIGHT INTO KIMBERLEY AVENUE, TURN RIGHT INTO EAST ROAD, PROCEED INTO BOUNDARY ROAD, PROCEED AND ENTER FREEDOM PARK KLIPTOWN TAXI RANK, DROP OFF AND LOAD.

RETURN USING SAME ROUTE

- 7.1.1.2 KLIPSPRUIT WEST TAXI RANK (Origin), SOUTHGATE SHOPPING CENTER TAXI RANK (Destination) GPCOJ(JSSTA)4020(10022410022700056778)FROM KLIPSPRUIT WEST SHOPPING CENTRE VIA UNION ROAD, ST. ETTIENE STREET VIA FUSCHIA ROAD, INTO BRIDGE STREET VIA KLIPTOWN POST OFFICE, UNION ROAD ONTO GOLDEN HIGHWAY TURN LEFT INTO GOLDEN HIGHWAY, PASS DEVELAND, DIEPKLOOF PRISON, PROCEED TO SOUTHGATE MALL, DROP OFF AND LOAD.
- 7.1.1.2 FREEDOM PARK TAXI RANK (Origin), ORANGE FARM BLUE TAXI RANK (Destination) GPOCJ(JSSTA)4011(10021V10021H00056768)FREEDOM PARK SHOPRITE TAXI RANK, LOAD, PROCEED INTO
  JAN DE NECKER DRIVE, PROCEED INTO HOOF ROAD, TURN LEFT INTO CONCORDE ROAD, PROCEED INTO
  CAVENDISH ROAD, PROCEED AND TURN RIGHT INTO GOLDEN HIGHWAY, TURN LEFT INTO UNKNOWN
  STREET, PROCEED AND ENTER ORANGE FARM BLUE TAXI RANK. DROP OFF AND LOAD

### RETURN ROUTE

FROM ORANGE FARM BLUE TAXI RANK, LOAD, TURN RIGHT INTO UNKNOWN STREET, TURN RIGHT INTO GOLDEN HIGHWAY, TURN LEFT INTO UNKNOWN ROAD, PROCEED INTO CAVENDISH ROAD, PROCEED AND TURN RIGHT INTO HOOF ROAD, PROCEED INTO JAN DE NECKER DRIVE, PROCEED AND ENTER FREEDOM PARK TAXI RANK, DROP OFF AND LOAD.

7.1.1.2 ZAKARIA PARK TAXI RANK (Origin), JOHANNESBURG METRO MALL TAXI RANK (Destination) -GPOCJ(JSSTA)4010(10021U1001RW00056767)FROM ZAKARIA PARK TAXI RANK, LOAD, PROCEED INTO TUMERIC AVENUE, PROCEED INTO CHILLE STREET, TURN RIGHT INTO GOLDEN HIGHWAY, TURN RIGHT INTO JAN DE NECKER DRIVE, PROCEED INTO OLD VEREENIGING ROAD, TURN RIGHT INTO GOLDEN HIGHWAY, TURN RIGHT INTO COLUMBINE AVENUE, TURN LEFT INTO M1 NORTH, PROCEED AND TURN LEFT INTO BOOYSENS ROAD, PROCEED INTO SAUER STREET, PROCEED AND ENTER JOHANNESBURG METRO MALL TAXI RANK, DROP OFF AND LOAD

RETURN USING SAME ROUTE

7.1.1.2 SOUTHGATE MALL TAXI RANK (Origin), JOHANNESBURG DOORNFONTEIN TAXI RANK/ BRAAMFONTEIN/
COMMISSIONER STREET TAXI RANK (Destination) - GPOCJ(JSSTA)4009(1001YK10021T00056766)FROM
SOUTHGATE MALL TAXI RANK, LOAD, TURN RIGHT INTO RIFLE RANGE ROAD, TURN LEFT INTO
SHAKESPEARE AV EVENUE, TURN RIGHT INTO ALWEN WEST ROAD, PROCEED INTO DORADO AVENUE, TURN
RIGHT INTO NORTHERN PARK WAY, PROCEED INTO ALAMEIN ROAD, TURN LEFT INTO LANDSBOROUGH
STREET, TURN RIGHT INTO BOOYSENS ROAD, PROCEED INTO SAUER STREET, TURN RIGHT INTO BREE
STREET, TURN LEFT INTO END STREET, TURN RIGHT INTO ROCKY STREET, PROCEED INTO ERROR STREET,
TURN RIGHT INTO STAIB STREET, PROCEED AND ENTER DOORNFONTEIN TAXI RANK, (CNR STAIB STREET
AND ANGLE STREET), DROP OFF AND LOAD.

RETURN USING SAME ROUTE

7.1.1.2 FREEDOM PARK (SHOPRITE) TAXI RANK (Origin), LENASIA TAXI RANK (Destination) GPOCJ(JSSTA)4008(10021010021P00056765)FREEDOM PARK SHOPRITE TAXI RANK, LOAD, PROCEED INTO
JAN DE NECKER DRIVE, PROCEED INTO HOOF ROAD, TURN LEFT INTO CONCORDE ROAD, PROCEED INTO
CAVENDISH ROAD, TURN RIGHT INTO KIMBERLEY AVENUE, TURN RIGHT INTO EAST ROAD, TURN LEFT INTO
MAIN ROAD, PROCEED INTO KLIPSPRUIT VALLEY ROAD, TIRN RIGHT INTO NIRVANA DRIVE, TURN LEFT INTO
LENASIA DRIVE, TURN LEFT INTO ROSE AVENUE, TURN RIGHT INTO ELAND STREET, TURN LEFT INTO
ANEMONE AVENUE, PROCEED AND ENTER LENASIA TAXI RANK. (CNR ANEMONE AVENUE AND GEMSBOK
STREET)

RETURN USING SAME ROUTE

7.1.1.2 KLIPSPRUIT WEST SHOPPING CENTER TAXI RANK (Origin), JOHANNESBURG METRO MALL TAXI RANK (Destination) - GPOCJ(JSSTA)4007.A1(10021M1001RW00056764)FROM KLIPSPRUIT WEST SHOPPING CENTER TAXI RANK, LOAD, PROCEED INTO ST. ETIENNE STREET, TURN LEFT INTO KLIPSPRUIT VALLEY ROAD, TURN LEFT INTO FUSCIA ROAD, TURN RIGHT INTO BRIDGE ROAD, TURN LEFT INTO MAIN ROAD, TURN RIGHT INTO UNION AVENUE, PROCEED AND TURN LEFT INTO GOLDEN HIGHWAY, PROCEED AND JOIN N1 NORTH, PROCEED AND JOIN N12 EAST, PROCEED AND JOIN M1 NORTH, PROCEED AND TURN LEFT INTO BOOYSENS ROAD, PROCEED INTO SAUER STREET, PROCEED AND ENTER JOHANNESBURG METRO MALL TAXI RANK, DROP OFF AND LOAD.

RETURN USING SAME ROUTE

1) AOGPGP0118165 2) D.H VAN DER WESTHUIZEN 6 6512095061089

3) 24 KINGS RD, BUSHKOPPIES, ELDORADO PARK, 1813 JOHANNESBURG SOUTHERN SUBURBS TRANSPORT SERVICES

Gazette Number: GPGWR175 (09 Nov 2015)

4) not available New OL

5) 1 x 13 (Seating)

7.1.) Proposed List of Routes

7.1.1.) Minibus taxi-type service

7.1.1.1 SOUTHGATE MALL TAXI RANK (Origin), JOHANNESBURG DOORNFONTEIN TAXI RANK/ BRAAMFONTEIN/ COMMISSIONER STREET TAXI RANK (Destination) - GPOCJ(JSSTA)4009(1001YK10021T00056766)FROM SOUTHGATE MALL TAXI RANK, LOAD, TURN RIGHT INTO RIFLE RANGE ROAD, TURN LEFT INTO SHAKESPEARE AV EVENUE, TURN RIGHT INTO ALWEN WEST ROAD, PROCEED INTO DORADO AVENUE, TURN RIGHT INTO NORTHERN PARK WAY, PROCEED INTO ALAMEIN ROAD, TURN LEFT INTO LANDSBOROUGH STREET, TURN RIGHT INTO BOOYSENS ROAD, PROCEED INTO SAUER STREET, TURN RIGHT INTO BREE STREET, TURN LEFT INTO END STREET, TURN RIGHT INTO ROCKY STREET, PROCEED INTO ERROR STREET, TURN RIGHT INTO STAIB STREET, PROCEED AND ENTER DOORNFONTEIN TAXI RANK, (CNR STAIB STREET AND ANGLE STREET), DROP OFF AND LOAD.

RETURN USING SAME ROUTE

7.1.1.2. ZAKARIA PARK TAXI RANK (Origin), JOHANNESBURG METRO MALL TAXI RANK (Destination) GPOCJ(JSSTA)4010(10021U1001RW00056767)FROM ZAKARIA PARK TAXI RANK, LOAD, PROCEED INTO
TUMERIC AVENUE, PROCEED INTO CHILLE STREET, TURN RIGHT INTO GOLDEN HIGHWAY, TURN RIGHT INTO

17

JAN DE NECKER DRIVE, PROCEED INTO OLD VEREENIGING ROAD, TURN RIGHT INTO GOLDEN HIGHWAY, TURN RIGHT INTO COLUMBINE AVENUE, TURN LEFT INTO M1 NORTH, PROCEED AND TURN LEFT INTO BOOYSENS ROAD, PROCEED INTO SAUER STREET, PROCEED AND ENTER JOHANNESBURG METRO MALL TAXI RANK, DROP OFF AND LOAD

RETURN USING SAME ROUTE

7.1.1.3. FREEDOM PARK TAXI RANK (Origin), ORANGE FARM BLUE TAXI RANK (Destination) GPOCJ(JSSTA)4011(10021V10021H00056768)FREEDOM PARK SHOPRITE TAXI RANK, LOAD, PROCEED INTO
JAN DE NECKER DRIVE, PROCEED INTO HOOF ROAD, TURN LEFT INTO CONCORDE ROAD, PROCEED INTO
CAVENDISH ROAD, PROCEED AND TURN RIGHT INTO GOLDEN HIGHWAY, TURN LEFT INTO UNKNOWN
STREET, PROCEED AND ENTER ORANGE FARM BLUE TAXI RANK. DROP OFF AND LOAD

#### **RETURN ROUTE**

FROM ORANGE FARM BLUE TAXI RANK, LOAD, TURN RIGHT INTO UNKNOWN STREET, TURN RIGHT INTO GOLDEN HIGHWAY, TURN LEFT INTO UNKNOWN ROAD, PROCEED INTO CAVENDISH ROAD, PROCEED AND TURN RIGHT INTO HOOF ROAD, PROCEED INTO JAN DE NECKER DRIVE, PROCEED AND ENTER FREEDOM PARK TAXI RANK, DROP OFF AND LOAD.

7.1.1.4. KLIPTOWN POST OFFICE WALTER SISULU SQUARE TAXI RANK / ELDORADO PARK (Origin), FREEDOM PARK KLIPTOWN TAXI RANK / NATURENA (Destination) - GPOCJ(JSSTA)4012(10021W10021X00056769)FROM KLIPTOWN WALTER SISULU SQUARE TAXI RANK, LOAD, PROCEED INTO UNION AVENUE, TURN RIGHT INTO MILNERTON STREET, TURN LEFT INTO MAPELABERG ROAD, TURN LEFT INTO WITTERBERG AVENUE, TURN RIGHT INTO UNION AVENUE, TURN LEFT INTO GOLDEN HIGHWAY, TURN LEFT INTO JAN DE NECKER DRIVE, TURN LEFT INTO PARKWAY DRIVE, PROCEED INTO CONVENYOR ROAD, TURN RIGHT INTO FURNACE STREET, TURN RIGHT INTO FOUNDRY STREET, TURN RIGHT INTO AAMBEELD STREET, TURN RIGHT INTO FUSIE STREET, TURN RIGHT INTO CONVERYOR ROAD, PROCEED INTO PARKWAY DRIVE, TURN RIGHT INTO JAN DE NECKER DRIVE, PROCEED INTO HOOF ROAD, TURN LEFT INTO CONCORDE ROAD, PROCEED INTO CAVENDISH ROAD, TURN RIGHT INTO KIMBERLEY AVENUE, TURN RIGHT INTO EAST ROAD, PROCEED INTO BOUNDARY ROAD, PROCEED AND ENTER FREEDOM PARK KLIPTOWN TAXI RANK, DROP OFF AND LOAD.

RETURN USING SAME ROUTE

7.1.1.5. SLOVO PARK TAXI RANK / ELDORADO PARK (Origin), JOHANNESBURG METRO MALL TAXI RANK / BRAAMFONTEIN (Destination) - GPCOJ(JSSTA)4013(10021Y10021Z00056770)FROM SLOVO PARK TAXI RANK, LOAD, PROCEED INTO STOCKWELL AVENUE, TURN LEFT INTO CONCORDE TURN RIGHT INTO HOOF ROAD, GOLDEN HIGHWAY, PROCEED AND JOIN M1 NORTH, PROCEED AND TURN LEFT INTO BOOYSENS ROAD, PROCEED STRAIGHT INTO SAUER STREET, PROCEED AND ENTER JOHANNESBURG METRO MALL TAXI RANK, DROP OFF AND LOAD

# RETURN ROUTE

FROM JOHANNESBURG METRO MALL TAXI RANK, LOAD, PROCEED AND TURN RIGHT INTO PIM STREET, TURN RIGHT INTO SIMMONDS STREET, TURN RIGHT INTO ANDERSON STREET, TURN LEFT INTO SAUER STREET, PROCEED INTO BOOYSENS ROAD, PROCEED INTO KIMBERLEY ROAD, PROCEED INTO M1 NORTH, PROCEED INTO GOLDEN HIGHWAY, TURN RIGHT INTO HOOF ROAD, TURN LEFT INTO CONCORDE ROAD, TURN RIGHT INTO STOCKWELL AVENUE, PROCEED AND ENTER SLOVO PARK TAXI RANK, DROP OFF AND LOAD.

7.1.1.6. KLIPTOWN TAXI RANK / ELDORADO PARK (Origin), TO NASREC FNB SOCCER STADIUM/ ORMONDE VIEW / AEROTON (Destination) - GPCOJ(JSSTA)4014(10022010022100056771)FROM KLIPTOWN/ ELDORADO PARK TAXI RANK, LOAD, PROCEED ON TO UNION ROAD. TURN LEFT INTO THE GOLDEN HIGHWAY AND PROCEED ON THE R553 JOINING ADCOCK INGHAM AND TURN RIGHT JOINING NASREC ROAD. PROCEED LEFT DOWN NASREC ROAD PASSING THE EXIBITION CENTRE AND TURN LEFT INTO NASREC.

RETURN ON SAME ROUTE

7.1.1.7. KLIPTOWN TAXI RANK / ELDORADO PARK (Origin), TO EDGARDALE TAXI RANK (Destination) GPCOJ(JSSTA)4015(10022010022200056772)PROCEED ON THE N1 NORTH TAKE ROODEPOORT TURN OFF
LEFT AND JOINS IN TO MAIN REEF ROAD TURN INTO PRESS STREET JOIN UP WITH LOKOMOTIVE STREET
TURN LEFT FROM LOKOMOTIVE STREET TURN LEFT INTO HOOP STREET LEADING UP TO EDGARDALE.

RETURN ON SAME ROUTE.

7.1.1.8. KLIPTOWN TAXI RANK / ELDORADO PARK (Origin), TO VLAKFONTEIN TAXI RANK (Destination) -

GPCOJ(JSSTA)4016(10022010022300056773)FROM KLIPTOWN TAXI RANK PROCEED TO UNION ROAD AT KLIPTOWN POST OFFICE. AT POST OFFICE TURN RIGHT INTO BOUNDRY ROAD PROCEED DOWN TO NANCEFIELD INDUSTRIAL AREA JOINING THE GOLDEN HIGHWAY. AT GOLDEN HIGHWAY TURN RIGHT AND PROCEED TO EIKENHOF FOURWAY STOP. AT FOURWAY STOP AT EIKENHOF PROCEED ON THE GOLDEN HIGHWAY UP TO ZACHARIA PARK. AT ZACHARIA PARK FILLING STATION (CALTEX) TURN LEFT OFF THE GOLDEN HIGHWAY ONTO TUMARIC DRIVE. DRIVE STRAIGHT AND TURN RIGHT ONTO CLOVE DRIVE PROCEED STRAIGHT AND TURN RIGHT IN BORAGE STREET. DRIVES ALONG THE ROAD UNTIL BY THE T-JUNCTION TURN LEFT INTO VLAKFONTEIN. NEXT TO JUNCTION TURN LEFT INTO THE NEXT INTERSECTION AT THE TERMINAL.

RETURN TRIP THE SAME

- 7.1.1.9. KLIPSPRUIT WEST TAXI RANK (Origin), BRAAMFONTEIN INFORMAL TAXI RANK (Destination) GPCOJ(JSSTA)4017(10022410022500056774)FROM KLIPSPRUIT WEST SHOPPING CENTER TAXI RANK, LOAD,
  PROCEED INTO ST.ETTIENNE STREET, TURN LEFT INTO KLIPSPRUIT VALLEY ROAD, PROCEED INTO MAIN
  ROAD, PROCEED INTO HOOF ROAD, PROCEED INTO JAN DE NECKER DRIVE, TURN RIGHT INTO ROAD FROM
  VEREENIGING, TURN RIGHT INTO UNKNOWN STREET, PROCEED INTO HEFER STREET, TURN LEFT INTO
  NICOL AVENUE, TURN RIGHT INTO HEFER STREET, TURN LEFT INOT MALTA STREET, TURN RIGHT INTO JAN
  DER NECKER AVENUE, TURN LEFT INTO FLORA STREET, TURN RIGHT INTO MAIN ROAD, PROCEED INTO
  RIFLE RANGE ROAD, TURN LEFT INTO SHAKESPEARE AVENUE, TURN RIGHT INTO ALWEN WEST STREET,
  PROCEED INTO DORADO ROAD, TURN RIGHT INTO NORTHERN PARKWAY ROAD, PROCEED INTO ALEMIEN
  ROAD, TURN RIGHT INTO LANDSBROUGH STREET, TURN RIGHT INTO BOOYSENS ROAD, PROCEED INTO
  SAUER STREET RIGHT INTO BREE STREET—IN BREE STREET TURN RIGHT INTO BE RISSIK STREET, LEFT TO
  BRAAMFONTEIN AND LEFT INTO DE KORTE UNTIL STATION ROAD, TURNING LEFT AT STATION ROAD AND
  RIGHT INTO WOLMARANS AND RIGHT ONTO THE M1 SOUTH ON RAMP RETURN TRIP.
- 7.1.1.1 FREEDOM PARK TAXI RANK (Origin), DOORNFONTEIN INFORMAL TAXI RANK (Destination) GPCOJ(JSSTA)4018(10021V10022600056775)FROM FREEDOM PARK OLD VEREENIN\GING ROAD INTO GOLDEN
  HIGHWAY PASS (SUNCITY) DIEPLKOOF PRISON VIA MEREDALE MAIN ROAD INTO SOUTHGATE VIA RIFLE
  RANGE, LEFT INTO SHAKESPEARE, INTO ALWEN WEST PASS WITPOS AND GOLD REEF CITY, SOUTHDALE
  SHOPPING CENTRE, BOOYSENS ROAD VIA SELBY INTO SAUER STREET, RIGHT INTO BREE STREET,
  PROCEED TO DOORNFONTEIN.

ALTERNATIVELY FROM BREE STREET, TURN LEFT INTO RISSIK STREET, TURN LEFT INTO DE KORTE STREET, PROCEED TO BRAAMFONTEIN, DROP OFF AND LOAD.

- 7.1.1.1 SOUTHGATE SHOPPING CENTER TAXI RANK (Origin), ELDORADO PARK/ KLIPTOWN TAXI RANK (Destination) GPCOJ(JSSTA)4019(10022710022800056776)FROM SOUTHGATE VIA NATURENA ONTO MAIN ROAD TO 2 ALTERNATIVE TURNS. STRAIGHT WITH MAIN ROAD OR RIGHT INTO COLUMBINE, LEFT ONTO GOLDEN HIGHWAY, DOWN MAIN ROAD, LEFT AT FLORA STREET, INTO NATURENA, THROUGH TO OLD VEREENIGING ROAD, TO FREEDOM PARK ACROSS GOLDEN HIGHWAY, INTO MAIN ROAD, INTO EXTENSION AND KLIPSPRUIT WEST, GOLDEN HIGHWAY, PAS DEVLAND, TURN RIGHT AT UNION ROAD TO ELDORADO EXTENSION 2, 6, 7, PROCEED TO KLIPTOWN AND KLIPSPRUIT WEST, DROP OFF AND LOAD.
- 7.1.1.1 KLIPSPRUIT WEST TAXI RANK (Origin), SOUTHGATE SHOPPING CENTER TAXI RANK (Destination) GPCOJ(JSSTA)4020(10022410022700056778)FROM KLIPSPRUIT WEST SHOPPING CENTRE VIA UNION ROAD, ST. ETTIENE STREET VIA FUSCHIA ROAD, INTO BRIDGE STREET VIA KLIPTOWN POST OFFICE, UNION ROAD ONTO GOLDEN HIGHWAY TURN LEFT INTO GOLDEN HIGHWAY, PASS DEVELAND, DIEPKLOOF PRISON, PROCEED TO SOUTHGATE MALL, DROP OFF AND LOAD.
- 7.1.1.1 ELDORADO PARK/ KLIPTOWN TAXI RANK (Origin), JOHANNESBURG / DOORNFONTEIN/ BRAAMFONTEIN (Destination) GPCOJ(JSSTA)4021(10022810022900056779)FROM EXTENSION 9 KLIPSPRUIT WEST, EXECTRA INTO MAIN ROAD, CROSSING GOLDEN HIGHWAY INTO FREEDOM PARK ALONG OLD VEREENIGING ROAD. RIGHT INTO NATURENA EXTENSION VIA FLORA STREET, STRIAGHT INTO SUNCITY DIEPKLOOF PRISON, INTO MAIN ROAD TO SOUTHGATE SHOPPING CENTRE, INTO RIFLE RANGE ROAD, LEFT INTO SHAKSPEARE VIA WITSPOS, GOLD REEF CITY INTO SOUTHDALE SHOPPING CENTRE, LEFT INTO LANDSBOROUGH STREET, INTO BOOYSENS ROAD, TO SELBY INTO SAUER STREET, RIGHT INTO BREE STREET, PROCEED TO DOORNFONTEIN.

ALTERNATIVELY FROM BREE STREET, TURN LEFT INTO RISSIK STREET, TURN LEFT INTO DE KORTE STREET, PROCEED TO BRAAMFONTEIN, DROP OFF AND LOAD.

7.1.1.1 SOUTHGATE SHOPPING CENTER TAXI RANK (Origin), CORRONATIONVILLE TAXI RANK (Destination) - GPCOJ(JSSTA)4022(10022710022A00056780)EXIT SOUTHGATE ONTO RIFLE RANGE ROAD TURNING RIGHT,

PROCEED TURNING LEFT ONTO NASREC ROAD, PROCEED PAST FNB STADIUM, PROCEED STRIGHT UP TO MAIN REEF ROAD, TURN LEFT ON MAIN REEF ROAD, TURN RIGHT AT LINK ROAD, PROCEED TO NEWCLARE ROAD, PROCEEDING ON PRICE STREET, TURN RIGHT INTO FUEL ROAD, TURN RIGHT INTO OUDSHORING STREET AT THE TAXI RANK.

#### RETURN TRIP THE SAME.

- 7.1.1.1 BUSHKOPPIES ELDORADO PARK (Origin), JOHANNESBURG BRAAMFONTEIN (Destination) -GPCOJ(JSSTA)4023(10022B10022C00056782)FROM BUSHKOPPIES TAXI RANK ON THE CORNER OF STOCKWELL AND PALMERSTON STREET, PROCEED ON STEVE WEG, THROUGH BUSHKOPPIES ESTATES, TURNING LEFT INTO MALBOROUGH STREET, JOINING CONCORDE ROAD, TURNING RIGHT ONTO CONCORDE ROAD, JOINING MAIN ROAD, TURN RIGHT, PROCEED UP TO GOLDEN HIGHWAY PROCEED AND JOIN N1 NORTH, PROCEED AND JOIN N12 EAST, PROCEED AND JOIN M1 NORTH, PROCEED AND TURN LEFT INTO BOOYSENS ROAD, PROCEED INTO SAUER STREET, PROCEED AND ENTER JOHANNESBURG METRO MALL TAXI RANK, DROP OFF AND LOAD.
- 7.1.1.1 NATURENA TAXI RANK/ SUNCITY (Origin), DOORNFONTEIN INFORMAL TAXI RANK (Destination) GPCOJ(JSSTA)4024(10022D10022600056784)FROM NATURENA TAXI RANK, LOAD, TURN RIGHT INTO JAN DE
  NECKER STREET, RIGHT INTO MAIN RAOD, PROCEED ONTO RIFLE RANGE ROAD, TURN LEFT ONTO
  SHAKEPEARE ROAD, PROCEED ONTO NORTHERN PARKWAY ROAD PROCEED PASS GOLD REEF CITY ,
  PROCEED ONTO ALEMEIN STREET, TURN LEFT ONTO LANDSBROUGH ROAD, TURN RIGHT ONTO BOOYSENS
  ROAD, PROCEED ONTO SAUER STREET, TURN RIGHT ONTO BREE STREET UNTIL DOORNFONTEIN TAXI RANK

#### RETURN TRIP THE SAME

7.1.1.1 VLAKFONTEIN TAXI RANK (Origin), SOUTHGATE MALL TAXI RANK (Destination) GPCOJ(JSSTA)4025(10020R1001YK00058553)FROM VLAKFONTEIN TAXI RANK, LOAD, TURN RIGHT INTO
GOLDEN HIGHWAY, PROCEED AND PASS ELDORADO PARK, DEVLAND, VIKING AND TURN RIGHT INTO
COLUMBINE AVENUE, TURN LEFT INTO SOUTHGATE MALL TAXI RANK, DROP OFF AND LOAD.

#### RETURN USING SAME ROUTE

FROM VLAKFONTEIN TURN RIGHT INTO GOLDEN HIGHWAY, PROCEED INTO JAN DE NECKER, TURN RIGHT INTO HEFER ROAD, PROCEED INTO NATURENA, TURN LEFT INTO MALTA ROAD, TURN RIGHT INTO JAN DE NECKER ROAD, TURN LEFT INTO FLORA STREET, TURN RIGHT INTO MAIN ROAD, TURN RIGHT INTO COLUMBINE ROAD, TURN LEFT INTO SOUTHGATE.

7.1.1.1 ELDORADO PARK EXT 9 TAXI RANK / KLIPTOWN TAXI RANK (Origin), JOHANNESBURG DOORNFONTEIN TAXI RANK (Destination) - GPCOJ(JSSTA)4001(10021E10021F00056752)FROM ELDORADO PARK EXTENSION 9 TAXI RANK, LOAD, PROCEED INTO ST.VINCENT STREET, TURN LET INTO EAST ROAD, PROCEED INTO BOUNDARY ROAD, TURN RIGHT INTO UNION AVENUE, TURN RIGHT INTO BUCKINGHAM AVENUE, TURN LEFT INTO ANYESBURY AVENUE, TURN RIGHT INTO SYD MOLENA STREET, TURN LEFT INTO GEORGE ELLIOT AVENUE, PROCEED AND TURN LEFT INTO CAVENDISH STREET, TURN RIGHT INTO UNION AVENUE, TURN RIGHT INTO MILNERTON STREET, TURN LEFT INTO MAPELABERG ROAD, TUN LEFT INTO WITTEBERG AVENUE, TURN RIGHT INTO UNION AVENUE, TURN LEFT INTO GOLDEN HIGHWAY, TURN RIGHT INTO MAIN ROAD, TURN RIGHT INTO COLUMBINE AVENUE, TURN LEFT INTO M1 NORTH, PROCEED AND RETURN LEFT INTO CROWNWOOD ROAD, TURN RIGHT INTO NORTHERN PARKWAY ROAD, PROCEED INTO ALEMEIN ROAD, TURN LEFT INTO LANDBROUGH STREET, TURN RIGHT INTO BOOYSENS ROAD, PROCEED INTO SAUER STREET, TURN RIGHT INTO BREE STREET, TURN LEFT INTO END STREET, TURN RIGHT INTO ROCKY STREET, PROCEED INTO ERROR STREET, TURN RIGHT INTO STAIB STREET, PROCEED AND ENTER DOORNFONTEIN TAXI RANK, (CNR. STAIB AND ANGLE STREET)

### **RETURN ROUTE:**

FROM DOORNFONTEIN TAXI RANK, LOAD PROCEED INTO ANGLE STREET, TURN RIGHT INTO VAN BEEK STREET, TURN LEFT INTO ERROR STREET, TURN LEFT INTO HEIDELBERG STREET, PROCEED AND JOIN M2 WEST, PROCEED AND JOIN GOLDEN HIHGWAY, TURN RIGHT INTO UNION AVENUE, TURN LEFT INTO WITTEBERG AVENUE, TURN RIGHT INTO MAPELBERG ROAD, TURN RIGHT INTO MILNERTON STREET, TURN LEFT INTO UNION AVENUE, TURN LEFT INTO BOUNDARY ROAD, PROCEED INTO EAST ROAD, TURN RIGHT INTO ST. VINCENT STREET, PROCEED AND ENTER ELDORADO PARK EXT 9 TAXI RANK, DROP OFF AND LOAD.

7.1.1.1 KLIPTOWN (WALTER SISULU SQUARE TAXI RANK) / ELDORADO PARK (Origin), ORANGE FARM BLUE TAXI RANK (Destination) - GPCOJ(JSSTA)4002(10021G10021H00056753)FROM KLPTOWN WALTER SISULU SQUARE TAXI RANK, LOAD, PROCEED INTO MAIN ROAD, TURN RIGHT INTO BRIDGE ROAD, TURN LEFT INTO FUSCHIA ROAD, TURN RIGHT INTO KLIPSPRUIT VALLEY ROAD, PROCEED INTO R558, TURN LEFT INTO R557, TURN RIGHT INTO GOLDEN HIGHWAY, TURN LEFT INTO UNKNOWN STREET, PROCEED AND ENTER ORANGE FARM BLUE TAXI RANK, DROP OFF AND LOAD.

RETURNING USING SAME ROUTE:

7.1.1.2 KLIPTOWN (WALTER SISULU SQUARE TAXI RANK) / ELDORADO PARK (Origin), LENASIA TAXI RANK (Destination) - GPCOJ(JSSTA)4003(10021G10021P00056754)FROM KLIPTON WALTER SISULU SQUARE TAXI RANK, LOAD, PROCEED INTO MAIN ROAD, TURN RIGHT INTO BRIDGE ROAD, TURN LEFT INTO FUSCIA ROAD, TURN RIGHT INTO KLIPSPRUIT VALLEY ROAD, TURN RIGHT INTO NIRVANA DRIVE, TURN LEFT INTO LENASIA DRIVE, TURN LEFT INTO ROSE AVENUE, TURN RIGHT INTO ELAND STREET, TURN RIGHT INTO ANEMONE AVENUE, PROCEED AND ENTER LENASIA TAXI RANK, (CNR ANEMONE AVENUE AND GEMSBOK STREET), DROP OFF AND LOAD.

RETURN USING SAME ROUTE

7.1.1.2 SOUTHGATE MALL TAXI RANK (Origin), ELDORADO PARK EXTENSION 5 TAXI RANK / KLIPTOWN TAXI RANK / NATURENA (Destination) - GPCOJ(JSSTA)4004(1001YK10021I00056756)FROM SOUTHGATE MALL TAXI RANK, LOAD, PROCEED AND TURN RIGHT INTO COLUMBINE AVENUE, TURN LEFT INTO MAIN ROAD, TURN LEFT INTO FLORA STREET, TURN RIGHT INTO JAN DE NECKER AVENUE, TURN LEFT INTO MALTA ROAD, TURN RIGHT INTO HEFER STREET, TURN LEFT INTO NICOL AVENUE, TURN RIGHT INTO HEFER STREET, PROCEED AND TURN LEFT INTO ROAD FROM VEREENIGING, TURN LEFT INTO JAN DE NECKER AVENUE, PROCEED INTO HOOF ROAD, PROCEED AND ENTER ELDORADO PARK EXT. 5 TAXI RANK, DROP OFF AND LOAD.

RETURN USING SAME ROUTE

7.1.1.2 SOUTHGATE MALL TAXI RANK (Origin), ELDORADO PARK EXTENSION 5 TAXI RANK / KLIPTOWN TAXI RANK / NATURENA (Destination) - GPOCJ(JSSTA)4004.A1(1001YK10021I00056757)FROM SOUTHGATE MALL TAXI RANK, LOAD, PROCEED AND TURN RIGHT INTO COLUMBINE AVENUE, PROCEED AND LEFT INTO GOLDEN HIGHWAY, TURN RIGHT INTO HOOF ROAD, PROCEED AND ENTER ELDORADO PARK EXT. 5 TAXI RANK, DROP OFF AND LOAD.

RETURN BACK USING SAME ROUTE

7.1.1.2 SOUTHGATE MALL TAXI RANK (Origin), ENNERDALE 1ST AGAAT TAXI RANK (Destination) GPOCJ(JSSTA)4005(1001YK10021J00056760)FROM SOUTHGATE MALL TAXI RANK, LOAD, TURN LEFT INTO
RIFLE RANGE ROAD, PROCEED AND TURN RIGHT INTO COLUMBINE AVENUE, TURN LEFT INTO GOLDEN
HIGHWAY, TURN RIGHT INTO R557, TURN RIGHT INTO JAMES STREET, TURN LEFT INTO CARINA ROAD, TURN
LEFT INTO POSEIDON STREET, PROCEED AND TURN LEFT INTO PERCY STREET, TURN RIGHT INTO SEVENTH
AVENUE, TURN LEFT INTO UNKNOWN STREET, PROCEED INTO OLIVEN STREET, PROCEED INTO GEORGE
STREET, TURN LEFT INTO MIMETIET STREET, PROCEED AND ENTER AGAAT ROAD ENNERDALE TAXI RANK,
DROP OFF AND LOAD.

RETURN USING SAME ROUTE

7.1.1.2 KLIPTOWN STATION TAXI RANK (Origin), KLIPTOWN INDUSTRY TAXI RANK (Destination) GPOCJ(JSSTA)4006(10021K10021L00056762)FROM KLIPTOWN STATION TAXI RANK, LOAD, PROCEED INTO
STOCKWELL AVENUE, TURN LEFT INTO EAST ROAD, TURN LEFT INTO KIMBERLEY AVENUE, TURN LEFT INTO
CAVENDISH ROAD, TURN RIGHT INTO STOCKWELL AVENUE, DROP OFF AND LOAD,

RETURN BACK USING SAME ROUTE

7.1.1.2 KLIPSPRUIT WEST SHOPPING CENTER TAXI RANK (Origin), JOHANNESBURG/ NATURENA / DOORNFONTEIN/ SOUTHGATE (Destination) - GPOCJ(JSSTA)4007(10021M10021N00056763)FROM KLIPSPRUIT WEST SHOPPING CENTER TAXI RANK, LOAD, PROCEED INTO ST. ETIENNE STREET, TURN LEFT INTO KLIPSPRUIT VALLEY ROAD, PROCEED INTO MAIN ROAD, PROCEED INTO HOOF ROAD, PROCEED INTO JAN DE NECKER DRIVE, TURN RIGHT INTO ROAD FROM VEREENIGING, TURN RIGHT INTO UNKNOWN STREET, PROCEED INTO HEFER STREET, TURN LEFT INTO NICOL AVENUE, TURN RIGHT INTO HEFER STREET, TURN LEFT INTO MALTER STREET, TURN RIGHT INTO JAN DE NECKER AVENUE, TURN LEFT INTO FLORA STREET, TURN RIGHT INTO MAIN ROAD, PROCEED INTO RIFLE RANGE ROAD, TURN LEFT INTO SHAKESPEARE AVENUE, TURN RIGHT INTO ALWEN WEST ROAD, PROCEED INTO DORADO ROAD, TURN RIGHT INTO NORTHERN PARKWAY ROAD, PROCEED INTO ALAMEIN ROAD, TURN LEFT INTO LANDSBOROUGH STREET, TURN RIGHT INTO BOOYSENS ROAD, PROCEED INTO SUAER STREET, PROCEED AND ENTER JOHANNESBURG METRO MALL TAXI RANK, DROP OFF AND LOAD.

RETURN USING SAME ROUTE

7.1.1.2 KLIPSPRUIT WEST SHOPPING CENTER TAXI RANK (Origin), JOHANNESBURG METRO MALL TAXI RANK (Destination) - GPOCJ(JSSTA)4007.A1(10021M1001RW00056764)FROM KLIPSPRUIT WEST SHOPPING CENTER

TAXI RANK, LOAD, PROCEED INTO ST. ETIENNE STREET, TURN LEFT INTO KLIPSPRUIT VALLEY ROAD, TURN LEFT INTO FUSCIA ROAD, TURN RIGHT INTO BRIDGE ROAD, TURN LEFT INTO MAIN ROAD, TURN RIGHT INTO UNION AVENUE, PROCEED AND TURN LEFT INTO GOLDEN HIGHWAY, PROCEED AND JOIN N1 NORTH, PROCEED AND JOIN N12 EAST, PROCEED AND JOIN M1 NORTH, PROCEED AND TURN LEFT INTO BOOYSENS ROAD, PROCEED INTO SAUER STREET, PROCEED AND ENTER JOHANNESBURG METRO MALL TAXI RANK, DROP OFF AND LOAD.

RETURN USING SAME ROUTE

7.1.1.2 FREEDOM PARK (SHOPRITE) TAXI RANK (Origin), LENASIA TAXI RANK (Destination) -GPOCJ(JSSTA)4008(10021010021P00056765)FREEDOM PARK SHOPRITE TAXI RANK, LOAD, PROCEED INTO JAN DE NECKER DRIVE, PROCEED INTO HOOF ROAD, TURN LEFT INTO CONCORDE ROAD, PROCEED INTO CAVENDISH ROAD, TURN RIGHT INTO KIMBERLEY AVENUE, TURN RIGHT INTO EAST ROAD, TURN LEFT INTO MAIN ROAD, PROCEED INTO KLIPSPRUIT VALLEY ROAD, TIRN RIGHT INTO NIRVANA DRIVE, TURN LEFT INTO LENASIA DRIVE, TURN LEFT INTO ROSE AVENUE, TURN RIGHT INTO ELAND STREET, TURN LEFT INTO ANEMONE AVENUE, PROCEED AND ENTER LENASIA TAXI RANK. (CNR ANEMONE AVENUE AND GEMSBOK STREET)

RETURN USING SAME ROUTE

1) AOGPGP0118172 2) MS LESESA 6602210658081

- 3) 2575/17 DIAMOND STREET, TOEKOMSRUS, RANDFONTEIN, 1759 RANDFONTEIN TAXI OWNERS ASSOCIATION
- 4) LGPGP016330 Amendment of Route

6)

5) 1 x 15 (Seating)
Gazette Number: GPGWR175 (09 Nov 2015)

- 7.1.) Proposed List of Routes
- 7.1.1.) Minibus taxi-type service
- 7.1.1.1. MOHLAKENG MAIN TAXI RANK (@ Four Square shopping complex) (Origin), RANDFONTEIN STATION MAIN TAXI RANK (and Village Street Taxi Rank) (Destination) GPWRDMRATOA1601(1001FZ1001G000050240)FROM MOHLAKENG FOUR SQUARE MAIN TAXI RANK, LOAD, TURN LEFT INTO RALERATA STREET AND PROCEED THROUGH RALERATA STREET AND TURN LEFT INTO R559, AT 4-WAY STOP TURN RIGHT INTO R28, TURN RIGHT INTO FIRST STREET, PROCEED AND TURN LEFT INTO FEDLER STREET, TURN LEFT INTO RANDFONTEIN STATION MAIN TAXI RANK, DROP OFF AND LOAD.

ALTERNATIVELY AFTER R28, PROCEED AND TURN LEFT INTO SECOND STREET, TURN RIGHT INTO VILLAGE STREET, DROP OFF AND LOAD AT VILLAGE TAXI RANK, PROCEED AND TURN LEFT INTO SUTHERLAND STREET, PROCEED AND TURN RIGHT INTO FEDLER STREET AND TURN LEFT INTO THE RANDFONTEIN STATION MAIN TAXI RANK, DROP OFF AND LOAD.

AND RETURN BACK ON THE SAME ROUTE.

7.1.1.2. MOHLAKENG MAIN TAXI RANK (@ Four Square shopping complex) (Origin), KRUGERSDORP STATION MAIN TAXI RANK (Destination) - GPWRDMRATOA1627(1001FZ1001GA10050242)FROM MOHLAKENG FOUR SQUARE MAIN TAXI RANK, LOAD, TURN LEFT INTO RALERATA STREET, PROCEED AND TURN LEFT INTO R559, PROCEED TO FOURWAY STOP, TURN RIGHT INTO R28, PROCEED AND TURN LEFT INTO FIRST STREET, PROCEED TO T-JUNCTION, TURN RIGHT INTO FEDLER STREET, PROCEED INTO RAILWAY STREET, PROCEED TO DELMAS 3-WAY STOP, TURN LEFT INTO R28, PROCEED PASS UNCLE HARRY'S ROADHOUSE, PROCEED PASS ROBENSON STATION, PROCEED MILLSIDE STATION, DROP OFF AND LOAD, PROCEED TO WESTRAND MINE, DROP OFF AND LOAD, TURN LEFT INTO MONUMENT STREET, PROCEED AND TURN RIGHT INTO STATION STREET, DROP OFF AND LOAD, PROCEED AND TURN LEFT INTO KRUGERSDORP STATION MAIN TAXI RANK, PROCEED AND TURN LEFT INTO MARKET STREET, PROCEED AND TURN LEFT INTO COMMISSIONER STREET, PROCEED TO ACKERMANS STORE DROP OFF, PROCEED AND TURN LEFT INTO MONUMENT STREET, PROCEED TO KRUGERSDORP STATION MAIN TAXI RANK, DROP OFF AND LOAD.

RETURN ON SAME ROUTE

7.1.1.3. RANDFONTEIN MAIN TAXI RANK (Origin), Vryburg Town Rank(Vryburg) (Destination) - GPWRDM(RATOA)1616 INP(1001H76000Z510193383)FROM RANDFONTEIN MAIN TAXI RANK LOAD, TURN RIGHT INTO STATION STREET, TURN LEFT INTO SUTHERLAND STREET, TURN LEFT INTO POLLOCK STREET, PROCEED STRAIGHT INTO 6TH STREET,PROCEED INTO LAZAAR STREET, PROCEED AND TURN RIGHT INTOM POTTER STTREET,PROCEED STRAIGHT INTO R41,ELANGSVLEI,PROCEED STRAIGHT UNTIL BRANDVLEI FOURWAY STOP TURN LEFT INTO N14, PROCEED UNTIL VENTERDORP FOURWAYSTOP, PROCEED STRAIGHT INTO COLLEN . TURN LEFT INTO BESIESVLEI PASS SUNNYSHOF,GENERAL STREET INTO DELAREYVLLE,PROCEED

AND TURN RIGHT INTO N14,PROCED AND TURN RIGHT INTO MARKET STREE, TURN LEFT INTO MOLOPO STREET, TURN RIGHT INTO VRYBURG MAIN TAXI RANK DROP OFF AND LOAD. RETURN BACK SAME ROUTE.

7.1.1.4. RANDFONTEIN MAIN TAXI RANK (Origin), Taung Taxi Rank (Destination) - GPWRDM(RATOA)1615 INP(1001H76000RK10193384)FROM RANDFONTEIN MAIN TAXI RANK LOAD, TURN RIGHT INTO STATION STREET, PROCEED AND TURN LEFT INTO SECOND STREET, TURN RIGHT INTO FEDLER STREET, TURN RIGHT INTO MERCEDES ROAD, PROCEED AND TURN RIGHT INTO R559,PROCEED AND PASS FINSBURY, PROCEED STRAIGHT AND PASS VLEIKOP,PROCEED STRAIGHT AND PASS CARLETONVILLE,PASS WELFONTEIN,PROCEED STRAIGHT INTO R501, PROCEED AN DPASS BOSKOP,PROCEED AINTO KERK STREET,TURN RIGHT INTO VANDERT WALT STREET, TURN LEFT INTO KRUGER STRREET, TURN RIGHT INTO POTGIETER STREET, PROCEED INTO N12,PROCEED AND PASS STLLFONTEIN,PROCEED INTO JOE SLOVO, PROCEED STRAIGHT INTO R29 INTO WOLMARANSTAD,PROCEED AINOT BARDEN STREET, PROCEED AND TURN RIGHT INTO KRUGER STREET PROCEED INTO R504,TO SCHWEIZERENEK,PPROCEES AND ENTER INTO SSCHWEIZER STREET,TIURN LEFT INTO OLIVIE3R STREET,PROCEED AND TURN RIGHT INTO R506 TO CHRISTIA,PROCEED STRAIGHT AND TUTRN RIGHT INTO MATSHENG ROAD R 372,PROCFEED AND PASS MATSHING, PASS MANTHE,TAUNG COMMUNITY HALL PROCEED STRAIGHT INTO TAUNG MAIN TAXI RANK DROP OFF AND LOAD.

#### RETURN BACK SAME ROUTE.

- 7.1.1.5. RANDFONTEIN MAIN TAXI RANK (Origin), Rustenburg Taxi Rank(Rustenburg) (Destination) GPWRDM(RATOA)1614 INP(1001H76000YJ10193385)FROM RANDFONTEIN MAIN TAXI RANK LOAD, TURN RIGHT INTO STATION STREET, TURN LEFT INTO SUTHERLAND STREET, TURN LEFT INTO POLLOCK STREET, PROCEED STRAIGHT INTO 61H STREET,PROCEED INTO LAZAAR STREET, PROCEED AND TURN RIGHT INTO POTTER STREET,PROCEED STRAIGHT INTO R41,ELANGSVLEI,PROCEED STRAIGHT UNTIL BRANDVLEI FOURWAY STOP,PROCEED STRAIGHT AND PASS GOLDEN HARVEST,PROCEED AND TURN LEFT TO R24, PROCEED TO TARLTON, PASS MAGALIESBURG VIA MANHARRAND, PROCEED ON R24, TURN LEFT INTO VAN STADEN STREET, PROCEED AND TURN RIGHT INTO PLEIN STREET, PROCEED AND TURN LEFT INTO TO RUSTENBURG MAIN TAXI RANK, DROP OFF AND LOAD AND RETURN BACK SAME ROUTE.
- 7.1.1.6. RANDFONTEIN MAIN TAXI RANK (Origin), Klerksdorp Taxi Rank(Klerksdorp) (Destination) GPWRDM(RATOA)1607 INP(1001H76000XZ10193386)FROM RANDFONTEIN MAIN TAXI RANK LOAD, TURN RIGHT INTO STATION STREET, PROCEED AND TURN LEFT INTO SECOND STREET, TURN RIGHT INTO FEDLER STREET, TURN RIGHT INTO MERCEDES ROAD, PROCEED AND TURN RIGHT INTO R559,PROCEED AND PASS FINSBURY, PROCEED STRAIGHT AND PASS VLEIKOP,PROCEED STRAIGHT AND PASS CARLETONVILLE,PASS WELFONTEIN,PROCEED STRAIGHT INTO R501, PROCEED AND PASS BOSKOP,PROCEED INTO KERK STREET,TURN RIGHT INTO VANDER WALT STREET, TURN LEFT INTO KRUGER STRREET,TURN RIGHT INTO POTGIETER STREET, PROCEED INTO N12,PROCEED AND PASS STLLFONTEIN,PROCEED INTO JOE SLOVO,TURN LEFT INTO DESMOND TUTU DRIVE,AND TURN LEFT INTO KLERKSFORP MAIN TAXI RANK.

RETURN BACK SAME ROUTE.

7.1.1.7. RANDFONTEIN MAIN TAXI RANK (Origin), Mafikeng Taxi Rank (Destination) - GPWRDM(RATOA) 1621 INP(1001H76000YX10193387)FROM RANDFONTEIN MAIN TAXI RANK LOAD, TURN RIGHT INTO STATION STREET, TURN LEFT INTO SUTHERLAND STREET, TURN LEFT INTO POLLOCK STREET, PROCEED STRAIGHT INTO 6TH STREET, PROCEED INTO LAZAAR STREET, PROCEED AND TURN RIGHT INTOM POTTER STREET, PROCEED STRAIGHT INTO R41, ELANGSVLEI, PROCEED STRAIGHT UNTIL BRANDVLEI FOURWAY STOP TURN LEFT INTO N14, PROCEED UNTIL VENTERDORP FOURWAYSTOP PROCEED STRAIGHT INTO VENTERSDORP, PASS COLLIGNY, TURN LEFT INTO DE LANGE, TURN RIGHT INTO BUITE STREET, PROCEED AN DTURN LEFT INTO N14, PROCEED STRAIGHT INTO NELSON MANDEL ADRIVE, TURN LEFT INTO AOCHASRD STREET, PROCEED STRAIGHT INTO MAFIKENG MAIN TAXI RANK.

RETURN BACK SAME ROUTE.

7.1.1.8. RANDFONTEIN MAIN TAXI RANK (Origin), Delareyville Taxi Rank(Delareyville) (Destination) - GPWRDM(RATOA 1617 INP(1001H76000YW10193388)FROM RANDFONTEIN MAIN TAXI RANK LOAD, TURN RIGHT INTO STATION STREET, TURN LEFT INTO SUTHERLAND STREET, TURN LEFT INTO POLLOCK STREET, PROCEED STRAIGHT INTO 6TH STREET,PROCEED INTO LAZAAR STREET, PROCEED AND TURN RIGHT INTOM POTTER STREET,PROCEED STRAIGHT INTO R41,ELANGSVLEI,PROCEED STRAIGHT UNTIL BRANDVLEI FOURWAY STOP TURN LEFT INTO N14, PROCEED UNTIL VENTERDORP FOURWAYSTOP, PROCEED STRAIGHT INTO COLLEN. TURN LEFT INTO BESIESVLEI PASS SUNNYSHOF,GENERAL STREET INTO DELAREYVLLE,PROCEED AND TURN RIGHT INTO DUTOIT STREET, TURN LEFT INTO VENTER STREET AMND TURN RIGHT INTO DELAREYVILLE TAXI RANKDROP OFF AND LOAD.

- 7.2.) Current List of Routes
- 7.2.1.) Minibus taxi-type service
- 7.2.1.1. MOHLAKENG MAIN TAXI RANK (@ Four Square shopping complex) (Origin), RANDFONTEIN STATION MAIN TAXI RANK (and Village Street Taxi Rank) (Destination) GPWRDMRATOA1601(1001FZ1001G000050240)FROM MOHLAKENG FOUR SQUARE MAIN TAXI RANK, LOAD, TURN LEFT INTO RALERATA STREET AND PROCEED THROUGH RALERATA STREET AND TURN LEFT INTO R559, AT 4-WAY STOP TURN RIGHT INTO R28, TURN RIGHT INTO FIRST STREET, PROCEED AND TURN LEFT INTO FEDLER STREET, TURN LEFT INTO RANDFONTEIN STATION MAIN TAXI RANK, DROP OFF AND LOAD.

ALTERNATIVELY AFTER R28, PROCEED AND TURN LEFT INTO SECOND STREET, TURN RIGHT INTO VILLAGE STREET, DROP OFF AND LOAD AT VILLAGE TAXI RANK, PROCEED AND TURN LEFT INTO SUTHERLAND STREET, PROCEED AND TURN RIGHT INTO FEDLER STREET AND TURN LEFT INTO THE RANDFONTEIN STATION MAIN TAXI RANK, DROP OFF AND LOAD.

AND RETURN BACK ON THE SAME ROUTE.

7.2.1.2. MOHLAKENG MAIN TAXI RANK (@ Four Square shopping complex) (Origin), KRUGERSDORP STATION MAIN TAXI RANK (Destination) - GPWRDMRATOA1627(1001FZ1001GA10050242)FROM MOHLAKENG FOUR SQUARE MAIN TAXI RANK, LOAD, TURN LEFT INTO RALERATA STREET, PROCEED AND TURN LEFT INTO R559, PROCEED TO FOURWAY STOP, TURN RIGHT INTO R28, PROCEED AND TURN LEFT INTO FIRST STREET, PROCEED TO T-JUNCTION, TURN RIGHT INTO FEDLER STREET, PROCEED INTO RAILWAY STREET, PROCEED TO DELMAS 3-WAY STOP, TURN LEFT INTO R28, PROCEED PASS ROBENSON STATION, PROCEED MILLSIDE STATION, DROP OFF AND LOAD, PROCEED TO WESTRAND MINE, DROP OFF AND LOAD, TURN LEFT INTO MONUMENT STREET, PROCEED AND TURN RIGHT INTO STATION STREET, DROP OFF AND LOAD, PROCEED AND TURN LEFT INTO KRUGERSDORP STATION MAIN TAXI RANK, PROCEED AND TURN LEFT INTO MARKET STREET, PROCEED AND TURN LEFT INTO COMMISSIONER STREET, PROCEED TO ACKERMANS STORE DROP OFF, PROCEED AND TURN LEFT INTO MONUMENT STREET, PROCEED TO KRUGERSDORP STATION MAIN TAXI RANK, DROP OFF AND LOAD.

RETURN ON SAME ROUTE

1) AOGPGP0118173 2) RS LEKITLANE 5006015635081

3) 2314 KHUTSONG LOCATION, CARLETONVILLE, CARLETONVILLE, 2499 CARLETONVILLE UNITED TAXI ASSOCIATION

Gazette Number: GPGWR175 (09 Nov 2015)

4) not available New OL

5) 1 x 15 (Seating)

7.1.) Proposed List of Routes

6)

7.1.1.) Minibus taxi-type service

7.1.1.1. CARLETONVILLE MAIN TAXI RANK (Origin), NEW INDUSTRIAL (HAWLAGE STREET TAXI RANK) (Destination) - GPWRDMCUTA0333(10000M1001EX00049952)FROM CARLTONVILLE MAIN TAXI RANK, TURN RIGHT INTO ONYX DRIVE, PROCEED INTO ARGATE STREET, TURN RIGHT INTO AGNEW ROAD, PROCEED ACROSS RAILWAY LINE, TURN LEFT INTO HAWLAGE STREET, PROCEED AND ENTER INTO INDUSTRIA AREA HAWLAGE STREET TAXI RANK.

RETURN THE SAME ROUTE

7.1.1.2. CARLETONVILLE MAIN TAXI RANK (Origin), COROBRICKOR MAIN TAXI RANK (Destination) GPWRDMCUTA0328(10000M1001F000049944)FROM CARLETONVILLE MAIN TAXI RANK, TURN RIGHT INTO
ONYX DRIVE, PROCEED INTO AGATE STREET. TURN RIGHT INTO AGNEW ROAD, TURN LEFT INTO N12,
PROCEED TO CEMENTATION, DROP OFF ONLY, PROCEED AND TURN RIGHT INTO LEEUWPOORT DRIVE,
PROCEED TO LEEUWPOORT SQUATERS CAMP, PROCEED TO LEEUWPOORT MAIN TAXI RANK, DROP-PICKUP,
AND REJOIN LEEUWPOORT DR. TURN RIGHT INTO N12, TURN LEFT INTO COROBRICKOR MAIN TAXI RANK

AND BACK THE SAME ROUTE

7.1.1.3. CARLETONVILLE MAIN TAXI RANK (Origin), WELVERDIEND MAIN TAXI RANK (on 10th Avenue) (Destination) GPWRDMCUTA0304(10000M10000100049945)FROM CARLETONVILLE MAIN TAXI RANK, TURN RIGHT INTO
ONYX DRIVE, TURN LEFT INTO ANNAN ROAD, AND TURN LEFT INTO STATION STREET. PROCEED INTO
OBERHOLZER MAIN TAXI RANK PICKUP ONLY, AND PROCEED PASS FRIENDLY SUPERMARKET, PROCEED
INTO R501, PROCEED PASS WELVERDIEND POLICE STATION, OFFLOAD AND PICK UP, MAKE A U-TURN AT
POLICE STATION AND REJOIN R501, TURN LEFT AND CROSS RAIL-LINE INTO 17TH AVENUE, TURN LEFT INTO
10TH AVENUE, TURN RIGHT INTO WELVERDIEND MAIN TAXI RANK AND

#### RETURN USING SAME ROUTE

7.1.1.4. CARLETONVILLE MAIN TAXI RANK (Origin), EAST DRIEFONTEIN MINE TAXI RANK (Driefontein) (Destination) GPWRDMCUTA0321(10000M10000P00049946)FROM CARLETONVILLE MAIN TAXI RANK,TURN RIGHT INTO ONYX
DRIVE, PROCEED INTO AGATE STREET, TURN RIGHT INTO AGNEW ROAD, TURN LEFT INTO N12, PROCEED TO
CEMENTATION, DROP OFF, PROCEED AND TURN RIGHT INTO LEEUWPOORT DRIVE, TURN RIGHT INTO EAST
DRIEFONTEIN MINE TAXI RANK AND

BACK THE SAME ROUTE.

- 7.1.1.5. CARLETONVILLE MAIN TAXI RANK (Origin), WESTDRIEFONTEIN MINE TAXI RANK (Westdriefontein) (Destination) GPWRDMCUTA0322(10000M10000Q00049947)FROM CARLETONVILLE MAIN TAXI RANK, TURN RIGHT INTO ONYX DRIVE, PROCEED INTO AGATE STREET, TURN RIGHT INTO AGNEW ROAD, TURN LEFT INTO N12, TURN RIGHT INTO PRIVATE ROAD, DROP OFF AT MARRIED COUTERS, PROCEED TO NO. 4 MINE TAXI RANK, DROP OFF AND PICK UP, RETURN THE SAME ROUTE
- 7.1.1.6. CARLETONVILLE MAIN TAXI RANK (Origin), KHUTSONG EXTENSION 3 MAIN TAXI RANK (NXUMALO STREET) (Destination) GPWRDMCUTA0331(10000M10000E00049948)FROM CARLTONVILLE MAIN TAXI RANK, LOAD, TURN RIGHT INTO ONYX DRIVE, TURN LEFT ANNAN ROAD, TURN LEFT INTO SOUTH STREET, TURN RIGHT INTO ADA STREET, PROCEED AND TURN LEFT INTO WELVERDIEND ROAD, TURN LEFT INTO KHUTSONG SOUTH MAIN TAXI RANK. DROP AND PICK UP, TURN RIGHT INTO SOMPANO STREET, PROCEED AND TURN LEFT INTO MOFOBE STREET, TURN LEFT INTO NXUMALO DRIVE, PROCEED AND TURN RIGHT INTO NZWANZWA DRIVE, TURN LEFT INTO NXUMALO DRIVE, PROCEED INTO KHUTSONG MAIN TAXI RANK ON NXUMALO STREET, DROP OFF AND LOAD,

RETURN THE SAME ROUTE

- 7.1.1.7. CARLETONVILLE MAIN TAXI RANK (Origin), Khutsong South Taxi Rank (Khutsong South) (Destination) GPWRDMCUTA0303A(10000M10000800049949)FROM CARLTONVILLE MAIN TAXI RANK, LOAD, TURN RIGHT
  INTO ONYX DRIVE, TURN LEFT INTO ANNAN ROAD, PROCEED AND TURN LEFT INTO SOUTH STREET, TURN
  RIGHT INTO ADA STREET, PROCEED AND TURN RIGHT INTO OBERHOLZER MAIN TAXI RANK, LOAD AND
  PROCEED PASS TRAFFIC DEPARTMENT AND JOIN R500, TURN LEFT INTO WELVERDIEND ROAD AND
  PROCEED TO WATERSEDGE GARAGE, DROP OFF, PROCEED TO LIVING GOLD, DROP OFF AND LOAD,
  PROCEED AND TURN LEFT INTO KHUTSONG SOUTH MAIN TAXI RANK, DROP OFF AND LOAD
  ALTERNATE TO ROUTE GPWRDMCUTA0303
- 7.1.1.8. CARLETONVILLE MAIN TAXI RANK (Origin), MPONENG MINE TAXI RANK (Western Deep levels South) (Destination) GPWRDMCUTA0324(10000M1001EZ00049950)FROM CARLTONVILLE MAIN TAXI RANK, TURN RIGHT INTO ONYX DRIVE, TURN RIGHT INTO ANNAN ROAD, PROCEED INTO R500, PROCEED TO WALMASERU SETTLEMENT, DROP OFF AND PICK UP, TURN RIGHT INTO PRIVATE ROAD AND PROCEED TO MPONENG MINE TAXI RANK AND

RETURN THE SAME ROUTE

- 7.1.1.9. CARLETONVILLE MAIN TAXI RANK (Origin), DEPAN FARMS AND BRANDVLEI FARMS (Destination) GPWRDMCUTA0329(10000M1001F100049951)FROM CARLTONVILLE MAIN TAXI RANK, TURN RIGHT ONXY
  DRIVE, TURN RIGHT INTO ANNAN ROAD, PROCEED INTO STATION STREET, TURN LEFT INTO VAN ZYL
  STREET, LOAD, TURN LEFT INTO ADA ROAD, PROCEED INTO R500, PROCEED TO DEPAN FARMS, DROP OFF
  AND LOAD, PROCEED PASS FOURWAY STOP, TURN RIGHT INTO KRUGERSDORP ROAD, PROCEED TO
  BRANDTVLEI, DROP OFF AND PICK UP AT BRANDTVLEI GARAGE, MAKE A U-TURN AND RETURN BACK THE
  SAME ROUTE
- 7.1.1.1 KHUTSONG EXTENSION 3 MAIN TAXI RANK (NXUMALO STREET) (Origin), WELVERDIEND MAIN TAXI RANK (ON 10th Avenue) (Destination) GPWRDMCUTA0336(10000E10000100049953)FROM KHUTSONG MAIN TAXI RANK ON NXUMALO STREET, TURN LEFT INTO NZWANZWA DRIVE, PROCEED AND TURN RIGHT INTO SOMPANE DRIVE, PROCEED AND TURN RIGHT INTO WEVERDIEND ROAD, DROP OFF AND LOAD, PROCEED AND TURN LEFT INTO SEVENTEETH AVENUE, TURN RIGHT INTO TENTH AVENUE, PROCEED AND ENTER THE WELVERDIEND MAIN TAXI RANK ON 10TH AVENUE,

RETURN BACK THE SAME ROUTE

7.1.1.1 KHUTSONG EXTENSION 3 MAIN TAXI RANK (NXUMALO STREET) (Origin), Carletonville Taxi Rank (EXT 7& 9) (Destination) - GPWRDMCUTA0334(10000E1001EW00049954)FROM KHUTSONG MAIN TAXI RANK ON NXUMALO STREET, TURN LEFT INTO NZWANZWA DRIVE, PROCEED AND TURN RIGHT INTO SOMPANE DRIVE, TURN LEFT INTO WELVERDIEND ROAD, PROCEED AND TURN RIGHT INTO R500, PROCEED AND TURN LEFT AFTER THE BRIDGE INTO STATION STREET, PROCEED AND TURN LEFT INTO PAUL KRUGER STREET, TURN RIGHT INTO ONYX DRIVE, TURN RIGHT INTO CORRONATION STREET, TURN LEFT INTO BLOUBERG STREET, DROP OFF AND PICK UP ALL THE WAY

#### AND RETURN ALONG THE SAME ROUTE

7.1.1.1 KHUTSONG EXTENSION 3 MAIN TAXI RANK (NXUMALO STREET) (Origin), Carletonville Taxi Rank (EXT 7& 9) (Destination) - GPWRDMCUTA0335(10000E1001EW00049955)FROM KHUTSONG MAIN TAXI RANK ON NXUMALO STREET, TURN LEFT INTO NZWANZWA DRIVE, PROCEED AND TURN RIGHT INTO SOMPANE DRIVE, TURN LEFT INTO WELVERDIEND ROAD, PROCEED AND TURN RIGHT INTO R500, PROCEED AND TURN LEFT AFTER THE BRIDGE INTO STATION STREET, PROCEED AND TURN LEFT INTO PAUL KRUGER STREET, TURN RIGHT INTO ONYX DRIVE, TURN RIGHT INTO CORRONATION STREET, TURN LEFT INTO BLOUBERG STREET, DROP OFF, PICK UP ALL THE WAY

ON RETURN DROP OFF AND PICK UP AT CHECKER'S STORE

AND RETURN ALONG THE SAME ROUTE

7.1.1.1 CARLETONVILLE MAIN TAXI RANK (Origin), HARMONY GOLD MINE TAXI RANK (Destination) GPWRDMCUTA0337(10000M1001EY00049956)FROM THE CARLETONVILLE MAIN TAXI RANK, TURN LEFT INTO
ONYX DRIVE. PROCEED TO CHECKERS, DROP OFF AND LOAD, PROCEED AND TURN RIGHT INTO N12 / R29,
PROCEED AND TURN LEFT INTO HARMONEY DRIVE, PROCEED INTO HARMONY MINE NO.1 TAXI RANK, DROP
OFF AND PICK UP, RETURN TO HARMONY DRIVE AND PROCEED TO HARMONY MINE NO. 3 TAXI RANK DROP
AND PICK UP

RETURN THE SAME ROUTE

7.1.1.1 CARLETONVILLE MAIN TAXI RANK (Origin), JOHANNESBURG PARK CITY MAIN TAXI RANK (Destination) - GPWRDM(CUTA)0313(10000M1001S010119737)FROM CARLETONVILLE MAIN TAXI RANK)TURN RIGHT INTO ONYX DRIVE, PROCEED INTO AGATE STR, TURN RIGHT INTO AGNEW ROAD, TURN LEFT INTO N12 TO JOHANNESBURG, TURN RIGHT INTO R558, TURN LEFT AND PROCEED ACROSS RAILWAY LINE INTO LENASIA DRIVE, ENTER LENASIA MAIN TAXI RANK DROP OFF AND PROCEED INTO NERVANE DRIVE, TURN RIGHT INTO N12, TURN LEFT INTO SOUTH GATE SHOPPING MALL MAIN TAXI RANK, DROP OFF ONLY, RETURN TO N12, PROCEED AND TURN LEFT INTO RISSIK STREET, PROCEED AND TURN RIGHT INTO DE VILLIERS STR... PROCEED AND TURN LEFT INTO WANDERES STREET, PROCEED AND TURN LEFT INTO PARK CITY MAIN TAXI RANK DROP OFF LOAD

AND BACK SAME ROUTE.

7.1.1.1 CARLETONVILLE MAIN TAXI RANK (Origin), WESTONARIA MAIN TAXI RANK (DAVIES STREET) (Destination) GPWRDMCUTA0338(10000M1000VO10049942)FROM CARLETONVILLE MAIN TAXI RANK, TURN RIGHT INTO
ONYX DRIVE, PROCEED INTO AGATE STREET. TURN RIGHT INTO AGNEW ROAD, TURN LEFT INTO N12,
PROCEED AND TURN RIGHT INTO BLIGNAUT LAAN, PROCEED INTO VAN REEBECK STREET, TURN LEFT INTO
DAVIE STREET, PROCEED AND ENTER THE WESTONARIA MAIN TAXI RANK,

RETURN THE SAME ROUTE

7.1.1.1 CARLETONVILLE MAIN TAXI RANK (Origin), Leratong Hospital Main Taxi Rank (Destination) GPWRDMCUTA0315(10000M1000CO10049941)FROM CARLETONVILLE MAIN TAXI RANK, TURN RIGHT INTO
ONYX DRIVE. PROCEED INTO AGATE STREET. TURN RIGHT INTO AGNEW ROAD, TURN LEFT INTO N12 TO
JOHANNESBURG, TURN LEFT INTO R28, PROCEED PASS RANDFONTEIN INTO MAIN REEF ROAD TO
KRUGERSDORP, TURN LEFT INTO MONUMENT ROAD, PROCEED INTO KRUGER STREET, TURN LEFT INTO
LUIPAARD MAIN TAXI RANK DROP OFF ONLY AND PROCEED LEFT INTO PRETORIA STREET, PROCEED INTO
KRUGERSDORP MAIN TAXI RANK, DROP OFF ONLY, PROCEED AND TURN RIGHT INTO R558, PROCEED INTO
ADCOCK ROAD, PROCEED INTO LERATONG HOSPITAL MAIN TAXI RANK DROP AND LOAD,

BACK THE SAME ROUTE

7.1.1.1 CARLETONVILLE MAIN TAXI RANK (Origin), Baragwanath Hospital Main Taxi Rank (old Potchefstroom Road) (Destination) - GPWRDMCUTA0312(10000M10008210049939)FROM CARLETONVILLE MAIN TAXI RANK, TURN RIGHT INTO ONYX DRIVE, PROCEED INTO AGATE STREET, TURN RIGHT INTO AGNEW ROAD, TURN LEFT INTO N12 TO JOHANNESBURG, TURN LEFT INTO R68, TURN RIGHT INTO OLD POTCH RD (SOWETO), PROCEED PASS MOROKA POLICE STATION INTO BARAGWANATH HOSPITAL MAIN TAXI RANK, DROP OFF AND LOAD

AND BACK SAME ROUTE.

7.1.1.1 CARLETONVILLE MAIN TAXI RANK (Origin), Tshwane Main Taxi Rank (Bloed Street) (Destination) GPWRDMCUTA0345(10000M1001EV10049938)FROM CARLETONVILLE MAIN TAXI RANK, TURN RIGHT
INTO ONYX DRIVE, TURN LEFT INTO ANNAN ROAD, TURN LEFT INTO STATION STREET, TURN LEFT INTO
TARLTON, PROCEED INTO R500 PASS TRAFFIC DEPARTMENT, PASS DE PAN SETTLEMENT, TURN RIGHT INTO
N14, TURN RIGHT AT THE T-JUNCTION INTO HEKPOORT/KRUGERSDORP ROAD, TURN LEFT TO REJOIN N14,

26

TURN LEFT AT 4 WAY- STOP AT MULDERSDRIFT GARAGE, DROP OFF ONLY PROCEED AND TURN LEFT INTO CENTURION MAIN TAXI RANK, DROP OFF ONLY, PROCEED INTO R28 AND ENTER BOSMAN STREET TURN RIGHT INTO SOUTHPANSBERG STREET AND ENTER BLOED STREET MAIN TAXI RANK DROP OFF,

RETURN: TURN LEFT INTO SCHUBBAT STREET, PROCEED TO R28, PROCEED AND RETURN BACK THE SAME ROUTE

7.1.1.1 CARLETONVILLE MAIN TAXI RANK (Origin), Blyvoor Mine Taxi Rank (Blyvoor Rank) (Destination) GPWRDMCUTA0305(10000M10000C00049937)FROM CARLETONVILLE MAIN TAXI RANK, TURN LEFT, INTO ONYX
DRIVE, PROCEED, TURN LEFT INTO DOLOMITE DRIVE, PROCEED AND TURN RIGHT INTO N12 / R 29, TURN
LEFT INTO BLYVOOR DRIVE, TURN LEFT INTO BLYVOOR VILLAGE MAIN TAXI RANK, DROP OFF AND PICKUP,
PROCEED TO NEW VILLAGE SETTLEMENT, TURN RIGHT INTO VALHALLA STREET DROP OFF AND PICK UP,
PROCEED INTO 40TH AVE, PROCEED AND CURVE INTO 35TH AVENUE, PROCEED INTO NO. 2 AND NO. 3 MINE
TAXI RANK DROP OFF PICKUP

AND BACK SAME ROUTE.

7.1.1.2 CARLETONVILLE MAIN TAXI RANK (Origin), Deelkraal Mine Taxi Rank (Deelkraal) (Destination) GPWRDMCUTA0319(10000M10000700049935)FROM CARLETONVILLE MAIN TAXI RANK, TURN LEFT INTO ONYX
DRIVE. PROCEED AND TURN RIGHT INTO N12/ R29, TURN LEFT INTO WELVERDIEND / EANDSRAND
DRIVE, PROCEED AND TURN RIGHT INTO DEELKRAAL DRIVE, PROCEED AND TURN LEFT INTO DEELKRAAL
VILLAGE, DROP OFF AND PICK UP AND PROCEED INTO DEELKRAAL MINE MAIN TAXI RANK DROP PICKUP

AND BACK SAME ROUTE.

7.1.1.2 CARLETONVILLE MAIN TAXI RANK (Origin), KHUTSONG EXTENSION 3 MAIN TAXI RANK (NXUMALO STREET) (Destination) - GPWRDMCUTA0303(10000M10000E00049932)FROM CARLETONVILLE MAIN TAXI RANK)TURN RIGHT INTO ONYX DRIVE, PROCEED INTO AGATE STR, TURN RIGHT INTO AGNEW ROAD, TURN LEFT INTO N12 TO JOHANNESBURG, TURN RIGHT INTO R558, TURN LEFT AND PROCEED ACROSS RAILWAY LINE INTO LENASIA DRIVE, ENTER LENASIA MAIN TAXI RANK DROP OFF AND PROCEED INTO NERVANE DRIVE, TURN RIGHT INTO N12, TURN LEFT INTO SOUTH GATE SHOPPING MALL MAIN TAXI RANK, DROP OFF ONLY, RETURN TO N12, PROCEED AND TURN LEFT INTO RISSIK STREET, PROCEED AND TURN RIGHT INTO DE VILLIERS STR.. PROCEED AND TURN LEFT INTO WANDERES STREET, PROCEED AND TURN LEFT INTO PARK CITY MAIN TAXI RANK DROP OFF LOAD

AND BACK SAME ROUTE.

- 1) AOGPGP0118179 2) FIKILE DEBRA MABASA 82091704050837) P.O. BOX 794, OBERHOLZER, CARLETONVILLE, 2
  2499 CARLETONVILLE UNITED TAXI ASSOCIATION
- 4) LGPGP015558 Transfer of OL 5) 1 x 14 (Seating)

6) Gazette Number: GPGWR175 (09 Nov 2015)

- 7.1.) Proposed List of Routes
- 7.1.1.) Minibus taxi-type service
- 7.1.1.1. CARLETONVILLE MAIN TAXI RANK (Origin), Tshwane Main Taxi Rank (Bloed Street) (Destination) GPWRDMCUTA0345(10000M1001EV10049938)FROM CARLETONVILLE MAIN TAXI RANK, TURN RIGHT
  INTO ONYX DRIVE, TURN LEFT INTO ANNAN ROAD, TURN LEFT INTO STATION STREET, TURN LEFT INTO
  TARLTON, PROCEED INTO R500 PASS TRAFFIC DEPARTMENT, PASS DE PAN SETTLEMENT, TURN RIGHT INTO
  N14, TURN RIGHT AT THE T-JUNCTION INTO HEKPOORT/KRUGERSDORP ROAD, TURN LEFT TO REJOIN N14,
  TURN LEFT AT 4 WAY- STOP AT MULDERSDRIFT GARAGE, DROP OFF ONLY PROCEED AND TURN LEFT INTO
  CENTURION MAIN TAXI RANK, DROP OFF ONLY, PROCEED INTO R28 AND ENTER BOSMAN STREET TURN
  RIGHT INTO SOUTHPANSBERG STREET AND ENTER BLOED STREET MAIN TAXI RANK DROP OFF,

RETURN: TURN LEFT INTO SCHUBBAT STREET, PROCEED TO R28, PROCEED AND RETURN BACK THE SAME ROUTE

7.1.1.2. CARLETONVILLE MAIN TAXI RANK (Origin), Baragwanath Hospital Main Taxi Rank (old Potchefstroom Road) (Destination) - GPWRDMCUTA0312(10000M10008210049939)FROM CARLETONVILLE MAIN TAXI RANK, TURN RIGHT INTO ONYX DRIVE, PROCEED INTO AGATE STREET, TURN RIGHT INTO AGNEW ROAD, TURN LEFT INTO N12 TO JOHANNESBURG, TURN LEFT INTO R68, TURN RIGHT INTO OLD POTCH RD (SOWETO), PROCEED PASS MOROKA POLICE STATION INTO BARAGWANATH HOSPITAL MAIN TAXI RANK, DROP OFF AND LOAD

AND BACK SAME ROUTE.

7.1.1.3. CARLETONVILLE MAIN TAXI RANK (Origin), Leratong Hospital Main Taxi Rank (Destination) -

GPWRDMCUTA0315(10000M1000CO10049941)FROM CARLETONVILLE MAIN TAXI RANK, TURN RIGHT INTO ONYX DRIVE. PROCEED INTO AGATE STREET. TURN RIGHT INTO AGNEW ROAD, TURN LEFT INTO N12 TO JOHANNESBURG, TURN LEFT INTO R28, PROCEED PASS RANDFONTEIN INTO MAIN REEF ROAD TO KRUGERSDORP, TURN LEFT INTO MONUMENT ROAD, PROCEED INTO KRUGER STREET, TURN LEFT INTO LUIPAARD MAIN TAXI RANK DROP OFF ONLY AND PROCEED LEFT INTO PRETORIA STREET, PROCEED INTO KRUGERSDORP MAIN TAXI RANK, DROP OFF ONLY, PROCEED AND TURN RIGHT INTO R558, PROCEED INTO ADCOCK ROAD, PROCEED INTO LERATONG HOSPITAL MAIN TAXI RANK DROP AND LOAD.

BACK THE SAME ROUTE

7.1.1.4. CARLETONVILLE MAIN TAXI RANK (Origin), WESTONARIA MAIN TAXI RANK (DAVIES STREET) (Destination) GPWRDMCUTA0338(10000M1000VO10049942)FROM CARLETONVILLE MAIN TAXI RANK, TURN RIGHT INTO
ONYX DRIVE, PROCEED INTO AGATE STREET. TURN RIGHT INTO AGNEW ROAD, TURN LEFT INTO N12,
PROCEED AND TURN RIGHT INTO BLIGNAUT LAAN, PROCEED INTO VAN REEBECK STREET, TURN LEFT INTO
DAVIE STREET, PROCEED AND ENTER THE WESTONARIA MAIN TAXI RANK,

RETURN THE SAME ROUTE

- 1) AOGPGP0118181 2) MS KGASWANE 5710065751082
- 3) 4843MEAGONG DRIVE, KAGISO 2, KRUGERSDORP, 1754 GREATER KRUGERSDORP TAXI ASSOCIATION
- 4) not available New OL

6)

Gazette Number: GPGWR175 (09 Nov 2015)

5) 1 x 13 (Seating)

- 7.1.) Proposed List of Routes
- 7.1.1.) Minibus taxi-type service
- 7.1.1.1. Kagiso Ext 12 Main Taxi Rank (Origin), LUIPAARDSVLEI STATION MAIN TAXI RANK (Destination) GPWRDMGKTA0416(1001FC1000CV00050134)FROM KAGISO EXT.12 MAIN TAXI RANK, LOAD, TURN RIGHT INTO
  GEBA STREET, PROCEED AND TURN LEFT INTO JACOB STREET, PROCEED AND TURN RIGHT INTO FRANSEN
  STREET, PROCEED AND TURN RIGHT INTO MACLEAN STREET, PROCEED AND TURN LEFT INTO ADCOCK
  STREET, PROCEED PASS MAIN REEF ROAD, TURN LEFT INTO BARRAT ROAD, TURN LEFT INTO THE
  LUIPAARDSVLEI STATION MAIN TAXI RANK, DROP OFF AND LOAD.
  RETURN USING THE SAME ROUTE BACK TO KAGISO MAIN TAXI RANK
- 7.1.1.2. Leratong Hospital Main Taxi Rank (Origin), WITPOORTJIE SHOPPING CENTER MAIN TAXI RANK (Destination) GPWRDMGKTA0420(1000CO1001FI00050138)FROM LERATONG HOSPITAL MAIN TAXI RANK, LOAD, TURN LEFT
  INTO ADCOCK STREET, TURN RIGHT INTO SHANNON STREET, TURN LEFT INTO BELL STREET, TURN RIGHT
  INTO DUBLIN STREET AND TURN RIGHT INTO OLIVER STREET, PROCEED UNTIL PICK N' PAY SHOPPING
  CENTRE, DROP OFF AND LOAD. RETURN BACK USING SAME ROUTE
- 7.1.1.3. Leratong Hospital Main Taxi Rank (Origin), CHAMDOR DROP OFF AND PICK UP POINT AT FRANSEN STREET (Destination) GPWRDMGKTA0412(1000CO1001FD00050139)FROM LERATONG HOSPITAL MAIN TAXI RANK, LOAD, TURN LEFT INTO ADCOCK STREET, TURN LEFT INTO MCLEAN STREET, PROCEED AND TURN LEFT INTO FRANSEN STREET, TURN LEFT INTO JACOB STREET AND TURN RIGHT INTO ADCOCK AVENUE, PROCEED AND TURN RIGHT INTO LERATONG HOSPITAL MAIN TAXI RANK.DROP OFF AND PICK UP ALONG THE ROUTE
- 7.1.1.4. KAGISO MAIN TAXI RANK (SONOP GARAGE) (Origin), LERATONG HOSPITAL MAIN TAXI RANK (Destination) GPWRDMGKTA0410(1001F91001FB00050140)FROM KAGISO SONOP MAIN TAXI RANK, LOAD, TURN RIGHT INTO SEBENZISA STREET, TURN LEFT INTO MOOROSI, TURN LEFT INTO THEMBA STREET, AND TURN LEFT INTO KAGISO AVENUE, AND TURN RIGHT INTO SEBENZISA STREET, AND TURN LEFT INTO GEBA STREET, AND TURN RIGHT INTO JACOB STREET, AND TURN RIGHT INTO ADCOCK STREET, AND ENTER THE LERATONG HOSPITAL MAIN TAXI RANK, DROP OFF AND LOAD AND RETURN USING SAME ROUTE.
- 7.1.1.5. KAGISO MAIN TAXI RANK (SONOP GARAGE) (Origin), PRETORIA STATION MAIN TAXI RANK (BOSMAN STREET) (Destination) GPWRDMGKTA0407(1001F91001FJ10050141)FROM KAGISO SONOP MAIN TAXI RANK, LOAD, TURN RIGHT INTO KAGISO AVENUE, TURN LEFT INTO STATION ROAD, TURN LEFT INTO WINDSOR STREET, TURN RIGHT INTO PARDEKRAAL ROAD, TURN LEFT INTO LUIPAARD STREET, TURN RIGHT INTO MARKET, PROCEED INTO R28, PROCEED AND JOIN N14, PROCEED UNTIL YOU ENTER BEN SCHOEMAN ROAD, PROCEED AND ENTER PRETORIA AT C-MAXIMUM PRISON ON POTGIETER STREET, TURN RIGHT INTO JACOB MAREE STREET, PROCEED AND ENTER BOSMAN STREET MAIN TAXI RANK, DROP OFF AND LOAD,

ALTENATIVELY,

FROM POTGIETER STREET, TURN LEFT INTO PROES STREET, TURN LEFT INTO JERUSALEM STREET AND PROCEED TO MARABASTAD TAXI RANK, OFFLOAD ONLY AND RETURN BACK TO BOSMAN STATION MAIN TAXI

28

RANK.RETURN BACK THE SAME ROUTE TO KAGISO SONOP MAIN TAXI RANK

7.1.1.6. KAGISO MAIN TAXI RANK (SONOP GARAGE) (Origin), KRUGERSDORP MAIN TAXI RANK (Pretoria Street) (Destination) - GPWRDMGKTA0409(1001F91000CD00050142)FROM KAGISO SONOP MAIN TAXI RANK, LOAD, TURN RIGHT INTO KAGISO AVENUE, PROCEED TO KAGISO 1, TURN RIGHT INTO DASTILE STREET, PROCEED AND TURN LEFT INTO AINSLIE AVENUE, PROCEED AND TURN LEFT INTO MACLEAN STREET, PROCEED AND TURN RIGHT INTO TUDOR ROAD, PROCEED AND TURN LEFT INTO STATION ROAD, PROCEED AND TURN LEFT INTO WINSOR ROAD, PROCEED AND TURN RIGHT INTO R28 PAARDEKRAAL ROAD, TURN LEFT INTO COMMISSIONER STREET, TURN RIGHT INTO FOUNTAIN STREET, PROCEED AND TURN RIGHT INTO PRETORIA STREET, PROCEED AND ENTER THE KRUGERSDORP PRETORIA STREET MAIN TAXI RANK, DROP OF AND LOAD.

ALTERNATIVE ROUTE:

FROM CNR SEBENZISA AND KAGISO DRIVE MINI RANK, TURN LEFT INTO SEBENZISA DRIVE, PROCEED AND PASS KAGISO AVENUE, PROCEED AND TURN LEFT INTO MOOROSI STREET, PROCEED AND TURN LEFT INTO THEMBA DRIVE, PROCEED AND TURN LEFT INTO KAGISO AVENUE, PROCEED AND TURN LEFT INTO OTLEGA DRIVE, PROCEED AND TURN RIGHT INTO K13, PROCEED INTO PAARDEKRAAL DRIVE R28, PROCEED AND TURN LEFT INTO LUIPAARD STREET, PROCEED AND TURN RIGHT INTO MARKET STREET, PROCEED AND TURN LEFT INTO COMMISSIONER STREET, PROCEED AND TURN RIGHT INTO FOUNTAIN STREET, PROCEED AND TURN RIGHT INTO PRETORIA STREET, PROCEED AND ENTER THE KRUGERSDORP PRETORIA STREET MAIN TAXI RANK

RETURN USING SAME ROUTES

- 7.1.1.7. KAGISO MAIN TAXI RANK (SONOP GARAGE) (Origin), LUIPAARDSVLEI STATION MAIN TAXI RANK (Destination) GPWRDMGKTA0408(1001F91000CV00050143)FROM KAGISO SONOP MAIN TAXI RANK, LOAD, TURN RIGHT INTO KAGISO AVENUE, PROCEED TO KAGISO 1, TURN RIGHT INTO DASTILE STREET, PROCEED AND TURN LEFT INTO AINSLIE AVENUE, PROCEED AND TURN LEFT INTO MACLEAN STREET, PROCEED AND TURN RIGHT INTO TUDOR ROAD, PROCEED AND TURN LEFT INTO STATION ROAD, PROCEED AND TURN RIGHT INTO WINSOR ROAD, PROCEED AND TURN LEFT MAIN REEF ROAD, PROCEED AND TURN RIGHT INTO BARRAT ROAD, PROCEED AND TURN RIGHT INTO THE LUIPAARDSVLEI STATION MAIN TAXI RANK, DROP OFF AND LOAD. RETURN THE SAME ROUTE DROP OFF AND PICK UP ALONG THE ROUTE.
- 7.1.1.8. KAGISO MAIN TAXI RANK (SONOP GARAGE) (Origin), Monument Shopping Center Taxi Rank (Krugersdorp) (Destination) GPWRDMGKTA0405(1001F91000CW00050144)FROM KAGISO SONOP MAIN TAXI RANK, LOAD, TURN RIGHT INTO KAGISO AVENUE, PROCEED TO KAGISO 1, TURN RIGHT INTO DASTILE STREET, PROCEED AND TURN LEFT INTO AINSLIE AVE, PROCEED AND TURN LEFT INTO MACLEAN STREET, PROCEED AND TURN RIGHT INTO TUDOR ROAD, PROCEED AND TURN LEFT INTO STATION ROAD, PROCEED AND TURN RIGHT INTO WINSOR ROAD, PROCEED AND TURN LEFT MAIN REEF ROAD, PROCEED AND TURN RIGHT INTO BARRAT ROAD, TURN LEFT RESNICK STREET, PROCEED AND TURN LEFT INTO VOORTREKKER ROAD, PROCEED AND TURN RIGHT INTO ATHOS CENTER TEMPORARY ALLOCATED TAXI RANK DROP OFF AND LOAD AND RETURN BACK USING SAME ROUTE.
- 7.1.1.9. KAGISO MAIN TAXI RANK (SONOP GARAGE) (Origin), Westgate Main Taxi Rank (Roodepoort) (Destination) GPWRDMGKTA0406(1001F91001F810050145)FROM KAGISO SONOP MAIN TAXI RANK, LOAD, TURN RIGHT INTO KAGISO AVENUE, PROCEED INTO TUDOR ROAD, PROCEED AND TURN LEFT INTO STATION STREET, TURN LEFT INTO WINDSOR ROAD, AND TURN LEFT INTO LUIPAARD ROAD, PROCEED AND TURN RIGHT INTO BARRAT ROAD, TURN RIGHT INTO ONTDEKKERS ROAD, PROCEED AND TURN RIGHT INTO BOONEY-DOONE STREET, TURN RIGHT INTO WEST GATE SHOPPING CENTRE MAIN TAXI RANK. DROP OFF AND LOAD.RETURN BACK USING SAME ROUTE DROP OFF AND LOAD AT WILRO GATE AND PRINCESS CROSSING ON FORWARD AND RETURN TRIPS.
- 7.1.1.1 KAGISO MAIN TAXI RANK (SONOP GARAGE) (Origin), Kagiso Ext 12 Main Taxi Rank (Destination) GPWRDMGKTA0411(1001F91001FC00050146)FROM KAGISO SONOP MAIN RANK, LOAD TURN RIGHT INTO
  SEBENZISA STREET, TURN RIGHT TO GEBA STREET, PROCEED PASS MAIN REEF ROAD UNTIL KAGISO EXT 12
  MAIN TAXI RANK, DROP OFF AND PICK UP, TURN LEFT INTO SANPIPER STREET, PROCEED TO SWANNEVILLE
  AND DROP OFF ALONG THE ROUTE. RETURN TO KAGISO SONOP ON THE SAME ROUTE
- 7.1.1.1 Kagiso Main Taxi Rank (Kagiso) (Origin), Witpoortjie Shopping Center Temporary allocated Taxi Rank (Destination) GPWRDMGKTA0402(1000CB1001F500050147)FROM KAGISO MAIN TAXI RANK, LOAD, TURN RIGHT INTO SEBENZISA DRIVE, TURN LEFT INTO GEBA STREET, TURN RIGHT INTO ADCOCK STREET, TURN RIGHT INTO SHANON STREET, TURN LEFT INTO BELL STREET, PROCEED AND TURN RIGHT INTO DUBLIN STREET, PROCEED AND TURN RIGHT INTO OLIVER STREET, TURN RIGHT INTO WITPOORTJIE SHOPPING CENTER TEMPORARY ALLOCATED TAXI RANK. DROP OFF AND LOAD AND RETURN BACK USING SAME ROUTE.
- 7.1.1.1 Kagiso Main Taxi Rank (Kagiso) (Origin), Vlakfontein Temporary Allocated Taxi Rank (Destination) -GPWRDMGKTA0401(1000CB1001F310050148)FROM KAGISO MAIN TAXI RANK, LOAD, TURN RIGHT INTO SEBENZISA DRIVE, TURN LEFT INTO GEBA STREET, PROCEED AND TURN RIGHT INTO JACOB STREET, TURN

RIGHT INTO ADCOCK STREET, PROCEED INTO IMPALA ROAD, PROCEED TO VLAKFONTEIN TEMPORARY ALLOCATED TAXI RANK, DROP OFF AND LOAD AND RETURN USING SAME ROUTE

- 7.1.1.1 KAGISO EXT 8 TEMPORARY ALLOCATED TAXI RANK (OTLEGA STREET) (Origin), Leratong Hospital Main Taxi Rank (Destination) GPWRDMGKTA0422(1001FG1000CO00050149)FROM KAGISO EXT 8 TEMPORARY ALLOCATED TAXI RANK, LOAD, PROCEED INTO OTLEGA STREET, TURN LEFT INTO GEBA STREET, TURN RIGHT INTO JACOB STREET, TURN RIGHT INTO ADCOCK STREET, TURN RIGHT INTO LERATONG HOSPITAL MAIN TAXI RANK, DROP OFF AND LOAD.RETURN USING THE SAME ROUTE
- 7.1.1.1 Kagiso Main Taxi Rank (Kagiso) (Origin), Leratong Hospital Main Taxi Rank (Destination) GPWRDMGKTA0423(1000CB1000CO00050135)FROM KAGISO MAIN TAXI RANK, LOAD, TURN LEFT INTO KAGISO
  AVENUE, PROCEED TO KAGISO MALL, DROP OFF, TURN LEFT INTO MAIN REEF AND TURN LEFT NTO ADCOCK
  STREET, PROCEED AND TURN LEFT INTO LERATONG HOSPITAL MAIN TAXI RANK, DROP OFF AND LOAD.
  RETURN USING SAME ROUTE.
- 7.1.1.1 KAGISO MAIN TAXI RANK (SONOP GARAGE) (Origin), Johannesburg Temporary allocated Taxi Rank (C/o Plein and King George Street) (Destination) GPWRDMGKTA0404(1001F91001F710050136)FROM KAGISO MAIN TAXI RANK, LOAD, TURN RIGHT INTO KAGISO AVENUE, PROCEED AND JOIN TUDOR ROAD. TURN LEFT INTO STATION STREET AND TURN RIGHT INTO WINDSOR ROAD, PROCEED AND TURN LEFT INTO LUIPAARD STREET, TURN RIGHT INTO BARRAT ROAD, PROCEED INTO ONTDEKKERS ROAD, PROCEED INTO SMITH STREET, TURN RIGHT INTO KING GEORGE STREET, TURN RIGHT INTO NOORD STREET, DROP OFF AND LOAD.
- 7.1.1.1 Kagiso Ext 12 Main Taxi Rank (Origin), Leratong Hospital Main Taxi Rank (Destination) GPWRDMGKTA0418(1001FC1000CO00050130)FROM KAGISO EXT 12 MAIN TAXI RANK, LOAD, TURN RIGHT INTO
  GEBA STREET, PROCEED AND TURN RIGHT INTO MAIN REEF ROAD, PROCEED AND TURN LEFT INTO ADCOCK
  STREET, TURN LEFT INTO THE LERATONG HOSPITAL MAIN TAXI RANK, DROP OFF AND LOAD.RETURN BACK
  USING SAME ROUTE
- 7.1.1.1 Kagiso Ext 12 Main Taxi Rank (Origin), CHAMDOR PILLANS STREET DROP OFF AND PICK UP POINT (Destination) GPWRDMGKTA0419(1001FC1001FE00050131)FROM KAGISO EXT 12 MAIN TAXI RANK, LOAD, TURN RIGHT INTO GEBA STREET, TURN LEFT INTO JACOB STREET, PROCEED AND TURN RIGHT INTO FRANSEN STREET, TURN LEFT INTO MCLEAN STREET AND TURN LEFT INTO PILLANS STREET, DROP OFF AND LOAD, PROCEED AND TURN LEFT INTO JACOB STREET, TURN RIGHT INTO GEBA AND PROCEED TO KAGISO EXT 12 MAIN TAXI RANK.
- 7.1.1.1 KAGISO EXT 12, 13, 14 MAIN TAXI RANK AT GEBA STREET (Origin), Monument Shopping Center Taxi Rank (Krugersdorp) (Destination) GPWRDMGKTA0417(1001FF1000CW00050132)FROM KAGISO EXT 12, 13, 14 MAIN TAXI RANK AT GEBA STREET, LOAD, TURN RIGHT INTO GEBA STREET, TURN LEFT INTO JACOB STREET, AND TURN RIGHT FRASEN STREET, TURN RIGHT INTO MCLEAN, TURN LEFT INTO ADCOCK STREET, PROCEED PASS MAIN STREET, TURN RIGHT INTO BARRAT STREET, TURN LEFT INTO VOORTREKKER ROAD, PROCEED AND TURN RIGHT INTO MONUMENT SHOPPING COMPLEX MAIN TAXI RANK, DROP OFF AND LOAD, RETURN USING THE SAME ROUTE BACK TO KAGISO EXT 12, 13 AND 14 TAXI RANK AT GEBA STREET.
- 7.1.1.1 KAGISO EXT 6 TEMPORARY ALLOCATED TAXI RANK (BOMENO STREET) (Origin), LERATONG HOSPITAL MAIN TAXI RANK (Destination) GPWRDMGKTA0421(1001FH1001FB00050133)FROM KAGISO EXT 6 TEMPORARY ALLOCATED TAXI RANK, LOAD, PROCEED INTO BOMENO STREET, TURN LEFT INTO UTHWANONG STREET, PROCEED AND TURN RIGHT INTO GEBA STREET, TURN LEFT INTO MAIN REEF ROAD, TURN LEFT INTO ADCOCK STREET, PROCEED AND TURN LEFT INTO LERATONG HOSPITAL MAIN TAXI RANK, DROP OFF AND LOAD.RETURN USING SAME ROUTE.
- 7.1.1.2 Kagiso Main Taxi Rank (Kagiso) (Origin), Chamdor Industrial area (\* Round route back to origin) (Destination) GPWRDMGKTA0403(1000CB1001F600050137)FROM KAGISO MAIN TAXI RANK, LOAD, TURN RIGHT INTO KAGISO AVENUE, TURN RIGHT INTO JACOB STREET, PROCEED AND TURN LEFT INTO FRANSEN STREET, PROCEED AND TURN RIGHT INTO MACLEAN STREET, TURN RIGHT INTO ADCOCK STREET IN CHAMDOR, DROP OFF AND LOAD, TURN BACK AND RETURN BACK USING SAME ROUTE TO KAGISO MAIN TAXI RANK.

1) AOGPGP0118185 2) ND RAMATLO 4312030327089

1

3) 1470 KAMAGORO STREET, KAGISO 2, KRUGERSDORP, 1754 KRUGERSDORP & DISTRICT TAXI UNION

4) not available New OL

6)

5) 1 x 13 (Seating)

Gazette Number: GPGWR175 (09 Nov 2015)

- 7.1.) Proposed List of Routes
- 7.1.1.) Minibus taxi-type service
- 7.1.1.1. KAGISO EXT. 12 TEMPORARY ALLOCATED TAXI RANK (Origin), KRUGERSDORP MAIN TAXI RANK (Pretoria Street) (Destination) GPWRDMKRUDITU0802(1001GF1000CD00050262)FROM KAGISO EXT. 12 TEMPORARY

ALLOCATED TAXI RANK, TURN RIGHT INTO GEBA STREET, PROCEED AND PASS MAIN REEF ROAD, LOAD AND OFFLOAD, PROCEED AND TURN LEFT INTO SEBENZISA DRIVE, PROCEED AND TURN RIGHT INTO KAGISO AVENUE, PROCEED TO KAGISO 1, TURN RIGHT INTO DASTILE STREET, PROCEED AND TURN LEFT INTO AINSLIE AVE, PROCEED AND TURN LEFT INTO MACLEAN STREET, PROCEE AND TURN RIGHT INTO TUDOR ROAD, PROCEED AND TURN LEFT INTO STATION ROAD, PROCEED AND TURN LEFT INTO WINSOR ROAD, PROCEED AND TURN RIGHT INTO R28 PAARDEKRAAL ROAD, TURN LEFT INTO COMMISSIONER STREET, TURN RIGHT INTO FOUNTAIN STREET, PROCEED AND TURN RIGHT INTO PRETORIA STREET, PROCEED AND ENTER THE KRUGERSDORP PRETORIA STREET MAIN TAXI RANK.

### **ALTENATIVE ROUTE:**

FROM CNR SEBENZISA AND KAGISO DRIVE MINI RANK, TURN LEFT INTO SEBENZISA DRIVE, PROCEED AND PASS KAGISO AVENUE, PROCEED AND TURN LEFT INTO MOOROSI STREET, PROCEED AND TURN LEFT INTO THEMBA DRIVE, PROCEED AND TURN LEFT INTO KAGISO AVENUE, PROCEED AND TURN LEFT INTO OTLEGA DRIVE, PROCEED AND TURN RIGHT INTO K13, PROCEED INTO PAARDEKRAAL DRIVE R28, PROCEED AND TURN LEFT INTO LUIPAARD STREET, PROCEED AND TURN RIGHT INTO MARKET STREET, PROCEED AND TURN LEFT INTO COMMISSIONER STREET, PROCEED AND TURN RIGHT INTO FOUNTAIN STREET, PROCEED AND TURN RIGHT INTO PRETORIA STREET, PROCEED AND ENTER THE KRUGERSDORP PRETORIA STREET MAIN TAXI RANK.

7.1.1.2. KAGISO EXT. 12 TEMPORARY ALLOCATED TAXI RANK (Origin), KRUGERSDORP KEY-WEST SHOPPING CENTER MAIN TAXI RANK (Destination) - GPWRDMKRUDITU0809(1001GF1000CG00050263)FROM KAGISO EXT. 12 TEMPORARY ALLOCATED TAXI RANK, TURN RIGHT INTO GEBA STREET, PROCEED AND PASS MAIN REEF ROAD, LOAD AND OFFLOAD, PROCEED AND TURN LEFT INTO SEBENZISA DRIVE, PROCEED AND TURN RIGHT INTO KAGISO AVENUE, PROCEED TO KAGISO 1, TURN RIGHT INTO DASTILE STREET, PROCEED AND TURN RIGHT INTO TUDOR ROAD, PROCEED AND TURN LEFT INTO MACLEAN STREET, PROCEED AND TURN RIGHT INTO TUDOR ROAD, PROCEED AND TURN LEFT INTO STATION ROAD, PROCEED AND TURN RIGHT INTO WINSOR ROAD, PROCEED AND TURN LEFT INTO MAIN REEF ROAD, PROCEED AND TURN RIGHT INTO BARRAT ROAD, TURN LEFT RESNICK STREET, PROCEED AND TURN LEFT INTO VOORTREKKER ROAD, PASS MONUMENT MALL, PROCEED AND PASS ATHOS CENTER, PROCEED INTO VILJOEN STREET, TURN RIGHT INTO CECIL KNIGHT STREET, PROCEED AND TURN RIGHT INTO RANT-EN-DAL SHOPPING COMPLEX AT CNR ROBERT BROOM DRIVE AND CECIL KNIGHT STREETS, DROP OFF, TURN LEFT AND RETURN TO CECIL KNIGHT STREET, PROCEED AND TURN LEFT INTO KEY-WEST SHOPPING CENTER TAXI RANK.

PICK UP AND DROP OFF ALONG THE ROUTE.

7.1.1.3. KAGISO EXT. 12 TEMPORARY ALLOCATED TAXI RANK (Origin), BOLITONIA MILL STREET DROP OFF POINT (Destination) - GPWRDMKRUDITU0811(1001GF1001GJ00050264)FROM KAGISO EXT. 12 TEMPORARY ALLOCATED TAXI RANK, TURN RIGHT INTO GEBA STREET, PROCEED AND PASS MAIN REEF ROAD, LOAD AND OFFLOAD, PROCEED AND TURN LEFT INTO SEBENZISA DRIVE, PROCEED AND TURN RIGHT INTO KAGISO AVENUE, PROCEED TO KAGISO 1, TURN RIGHT INTO DASTILE STREET, PROCEED AND TURN LEFT INTO AINSLIE AVE, PROCEED AND TURN LEFT INTO MACLEAN STREET, PROCEED AND TURN RIGHT INTO TUDOR ROAD, PROCEED AND TURN LEFT INTO STATION ROAD, PROCEED AND TURN LEFT INTO WINSOR ROAD, PROCEED AND TURN RIGHT R28 PAARDEKRAAL ROAD, TURN LEFT LUIPAARD STREET, PROCEED AND TURN LEFT INTO MILL STREET DROP OFF POINT,

RETURN TO PRETORIA STREET MAIN TAXI RANK: USING THE FOLLOWING ROUTE: FROM MILL STREET TURN RIGHT TURN RIGHT INTO LUIPAARD STREET, PROCEED AND TURN LEFT INTO KRUGER STREET, TURN LEFT INTO PETORIA STREET, RIGHT INTO THE PRETORIA STREET MAIN RANK.

7.1.1.4. KAGISO EXT. 12 TEMPORARY ALLOCATED TAXI RANK (Origin), LUIPAARDSVLEI STATION MAIN TAXI RANK (Destination) - GPWRDMKRUDITU0801(1001GF1000CV00050265)FROM KAGISO EXT.12 TEMPORARY ALLOCATED TAXI RANK, TURN RIGHT INTO GEBA STREET, PROCEED AND PASS MAIN REEF ROAD, LOAD AND OFFLOAD, PROCEED AND TURN LEFT INTO SEBENZISA DRIVE, PROCEED AND TURN RIGHT INTO KAGISO AVENUE, PROCEED TO KAGISO 1, TURN RIGHT INTO DASTILE STREET, PROCEED AND TURN LEFT INTO AINSLIE AVENUE, PROCEED AND TURN LEFT INTO MACLEAN STREET, PROCEE AND TURN RIGHT INTO TUDOR ROAD, PROCEED AND TURN LEFT INTO STATION ROAD, PROCEED AND TURN RIGHT INTO WINSOR ROAD, PROCEED AND TURN MAIN REEF ROAD, PROCEED AND TURN RIGHT INTO THE LUIPAARDSVLEI STATION MAIN TAXI RANK.

DROP OFF AND PICK UP ALONG THE ROUTE.

RETURN ROUTE THE SAME UNTIL SEBENZISA DRIVE:

TURN RIGHT INTO SEBENZISA DRIVE, PROCEED TO RIVERSIDE, TURN LEFT INTO MOOROSI STREET, PROCEED AND TURN LEFT INTO THEMBA DRIVE, PROCEED AND TURN RIGHT INTO KAGISO AVENUE, PROCEED PASS KAGISO MALL, PROCEED AND PASS OLD RANDFONTEIN ROAD, PROCEED AND PASS KAGISO EXT 9, PROCEED INTO SAN PIPER STREET, PROCEED AND TURN LEFT INTO GEBA STREET, PROCEED AND TURN RIGHT INTO KAGISO EXT. 12 TEMPORARY ALLOCATED TAXI RANK

- 7.1.1.5. KRUGERSDORP MAIN TAXI RANK (Pretoria Street) (Origin), WESTGATE SHOPPING MALL MAIN TAXI RANK (Destination) GPWRDMKRUDITU0813(1000CD1001GC10050266)FROM KRUGERSDORP MAIN TAXI RANK, TURN LEFT INTO PRETORIA STREET, LEFT INTO MARKET STREET, LEFT INTO R28, RIGHT INTO VOORTREKKERS STREET, PROCEED AND PASS ANTHOS CENTRE, DROP OFF AND LOAD, PROCEED TO MONUMENT MALL, DROP OFF AND LOAD, PROCEED TO WITPOORTJIE STATION, DROP OFF AND LOAD, PROCEED TO WILROGATE, DROP OFF, TURN RIGHT INTO RUHAMAH DRIVE, TURN LEFT INTO BONY-DOONE STREET, TURN LEFT INTO WESTGATE TAXI RANK AND BACK SAME ROUTE.
- 7.1.1.6. KRUGERSDORP STATION MAIN TAXI RANK (Origin), RANDFONTEIN STATION MAIN TAXI RANK (Destination) GPWRDMKRUDITU0803(1000CE1001G110050267)FROM KRUGERSDORP STATION TAXI RANK, TURN RIGHT
  INTO GEORGE NORTON STREET, TURN RIGHT INTO KRUGER STREET AND LEFT INTO MONUMENT STREET,
  TURN RIGHT INTO R28, DROP OFF AND LOAD AT LINDELANI, PROCEED TO ROAD HOUSE, DROP OFF AND
  LOAD PROCEED TO DELMAS MILLING COMPANY, DROP OFF AND LOAD, RIGHT INTO CEMETERY
  STREET,TURN LEFT INTO RAILWAY STREET PROCEED TO RANDFONTEIN STATION TAXI RANK AND

BACK THE SAME ROUTE TO KRUGERSDORP STATION TAXI RANK.

7.1.1.7. KRUGERSDORP MAIN TAXI RANK (LUIPAARD STREET) (Origin), MAGALIESBURG MAIN TAXI RANK (Destination) - GPWRDMKRUDITU0806(1000CF1001GK00050268)FROM LUIPAARD STREET MAIN TAXI RANK, TURN LEFT INTO LUIPAARD STREET INTO INDUSTRIA STREET, TURN LEFT INTO R24 PROCEED TO TARLTON, DROP OFF AND LOAD, PROCEED TO ORIENT, DROP OFF AND LOAD, PROCEED TO MAGALIESBURG TAXI RANK.

RETURN SAME ON ROUTE

- 7.1.1.8. KRUGERSDORP MAIN TAXI RANK (LUIPAARD STREET) (Origin), KROMDRAAI TEMPORARY ALLOCATED TAXI RANK (Destination) GPWRDMKRUDITU0832(1000CF1001GP00050279)FROM KRUGERSDORP MAIN TAXI RANK, LOAD, TURN RIGHT INTO FOUNTAIN STREET, TURN RIGHT INTO FOURTH STREET, TURN LEFT INTO ROBERT BROOM STREET, AND TURN RIGHT INTO R563 TO STERKFONTEIN, DROP OFF AND LOAD, PROCEED AND TURN RIGHT INTO KROMDRAAI ROAD, PROCEED INTO KROMDRAAI TEMPORARY ALLOCATED TAXI RANK. DROP OFF AND LOAD. RETURN BACK USING SAME ROUTE.
- 7.1.1.9. KRUGERSDORP MAIN TAXI RANK (Pretoria Street) (Origin), TSHEPISONG TEMPORARY ALLOCATED TAXI RANK (Destination) GPWRDMKRUDITU0828(1000CD1001GN00050281)KRUGERSDORP MAIN TAXI RANK, TURN LEFT INTO PRETORIA STREET, PROCEED AND TURN RIGHT INTO PARDEKRAAL DRIVE AND LEFT INTO WINDSOR ROAD PROCEED AND TURN RIGHT INTO STATION ROAD, TURN RIGHT INTO TUDOR ROAD, LEFT INTO MCLEAN STREET PROCEED AND TURN RIGHT INTO ADCOCK (R558), PROCEED AND TURN RIGHT INTO LERATONG MAIN TAXI RANK, DROP OFF AND TURN RIGHT INTO ADCOCK (R558), PROCEED INTO IMPALA ROAD (R558) TURN RIGHT AT THE SECOND TURN OFF INTO TSHEPISONG, DROP OFF AND LOAD, PROCEED TO EBUMNANDINI, DROP OFF AND LOAD, PROCEED AND TURN RIGHT INTO SANDPIPER STREET, LOAD AND OFF-LOAD, PROCEED TO KAGISO AVENUE, LOAD AND OFF-LOAD, TURN LEFT INTO OLD RANDFONTIEN ROAD, TURN RIGHT INTO K13, TURN LEFT INTO LIUPAARD STREET, TURN RIGHT INTO MARKET STREET, DROP OFF AT ACKERMANS, PROCEED AND TURN RIGHT INTO COMMISSIONER STREET, DROP OFF AT ACKERMANS, PROCEED AND TURN RIGHT INTO FOUNTAIN STREET, DROP OFF, TURN RIGHT INTO PRETORIA STREET AND LEFT INTO KRUGERSDORP MAIN TAXI RANK.
- 7.1.1.1 KRUGERSDORP MAIN TAXI RANK (LUIPAARD STREET) (Origin), BRANDVLEI DROP OFF POINT AT RISING SUN STORE (Destination) GPWRDMKRUDITU0831(1000CF1001GO00050282)LUIPAARD STREET MAIN TAXI RANK, TURN LEFT INTO LUIPAARDS STREET, PROCEED INTO INDUSTRIAL ROAD, PROCEED LEFT INTO R24, PROCEED TO TARLTON POST OFFICE, LOAD AND OFF LOAD, TURN LEFT INTO R41, PROCEED TO BRANDVLEI RISING SUN SUPERMARKET, DROP OFF AND LOAD, AND RETURN SAME ROUTE TO LUIPAARD STREET MAIN TAXI RANK.RETURN USING SAME ROUTE
- 7.1.1.1 KAGISO (Kagiso Ext) (Origin), Luipaardsvlei (Krugersdorp) (Destination) GPWRDM(KRUDITU)0802(135EVF1204SM00132916)FROM KAGISO EXT.12 TEMPORARY ALLOCATED TAXI RANK,
  LOAD, TURN RIGHT INTO GEBA STREET, PROCEED AND PASS MAIN REEF ROAD, LOAD AND OFFLOAD,
  PROCEED AND TURN LEFT INTO SEBENZISA DRIVE, PROCEED AND TURN RIGHT INTO KAGISO AVENUE,
  PROCEED TO KAGISO 1, TURN RIGHT INTO DASTILE STREET, PROCEED AND TURN LEFT INTO AINSLIE
  AVENUE, PROCEED AND TURN LEFT INTO MACLEAN STREET, PROCEE AND TURN RIGHT INTO TUDOR ROAD,
  PROCEED AND TURN LEFT INTO STATION ROAD, PROCEED AND TURN RIGHT INTO WINSOR ROAD, PROCEED
  AND TURN MAIN REEF ROAD, PROCEE AND TURN RIGHT INTO BARRAT ROAD, PROCEED AND TURN RIGHT
  INTO THE LUIPAARDSVLEI STATION MAIN TAXI RANK, DROP OFF AND LOAD

DROP OFF AND PICK UP ALONG THE ROUTE.

RETURN ROUTE THE SAME UNTIL SEBENZISA DRIVE:

TURN RIGHT INTO SEBENZISA DRIVE, PROCEED TO RIVERSIDE, TURN LEFT INTO MOOROSI STREET, PROCEED AND TURN LEFT INTO THEMBA DRIVE, PROCEED AND TURN RIGHT INTO KAGISO AVENUE, PROCEED PASS KAGISO MALL, PROCEED AND PASS OLD RANDFONTEIN ROAD, PROCEED AND PASS KAGISO EXT 9, PROCEED INTO SAN PIPER STREET, PROCEED AND TURN LEFT INTO GEBA STREET, PROCEED AND TURN RIGHT INTO KAGISO EXT. 12 TEMPORARY ALLOCATED TAXI RANK, DROP OFF AND LOAD.

- 7.1.1.1 KAGISO EXT. 12 TEMPORARY ALLOCATED TAXI RANK (Origin), MONUMENT ATHOS CENTER TEMPORARY TAXI RANK (Destination) GPWRDMKRUDITU0815(1001GF1001GL00050261)FROM KAGISO EXT. 12 TEMPORARY ALLOCATED TAXI RANK, TURN RIGHT INTO GEBA STREET, PROCEED AND CROSS MAIN REEF ROAD, LOAD AND PROCEED AND TURN LEFT INTO SEBENZISA DRIVE, PROCEED AND TURN RIGHT INTO KAGISO AVENUE, PROCEED TO KAGISO 1, TURN RIGHT INTO DASTILE STREET, PROCEED AND TURN LEFT INTO AINSLIE AVE, PROCEED AND TURN LEFT INTO MACLEAN STREET, PROCEED AND TURN RIGHT INTO TUDOR ROAD, PROCEED AND TURN LEFT INTO STATION ROAD, PROCEED AND TURN RIGHT INTO WINSOR ROAD, PROCEED AND TURN LEFT MAIN REEF ROAD, PROCEED AND TURN RIGHT INTO BARRAT ROAD, TURN LEFT RESNICK STREET, PROCEED AND TURN LEFT INTO VOORTREKKER ROAD, PROCEED AND TURN RIGHT INTO ATHOS CENTER TEMPORARY ALLOCATED TAXI RANK.RETURN USING SAME ROUTE.
- 7.1.1.1 KRUGERSDORP STATION MAIN TAXI RANK (Origin), Burgersfort Taxi Rank (Destination) GPWRDM(KRUDITU)0824(1000CE5000ZA10132917)FROM KAGISO LERATONG MAIN TAXI RANK LOAD, TURN
  RIGHT INTO ADCOCK STREET, TURN RIGHT INTO MAIN REEF ROAD TO RANDFONTEIN, PROCEED AND TURN
  RIGHT INTO M13 PROCEED STRAIGHT AND JOIN R28, PROCEED STRAIGHT AND JOIN N1, OFF RAMP INTO
  ZAMBEZI TURN LEFT INTO MOLOTO ROAD PROCEED AND TURN RIGHT INTO DENNILTON GROBLERSDAL
  ROAD PROCEED STRAIGHT AND TURN LEFT INTO R25, PROCEED STRAIGHT AND PASS GROBLERSDAL, PASS
  MOTETEMA, PASS TAFELKOP, PROCEED TO JANE FURSE PROCEED STRAIGHT INTO BURGERSFORT TAXI
  RANK, DROP OFF AND LOAD
  RETURN BACK THE SAME ROUTE.

FROM KRUGERSDORP MAIN TAXI RANK LOAD, PROCEED STRAIGHT INTO FOUNTAIN STREET, TURN RIGHT INTO VON BRANDIS STREET, TURN RIGHT INTO FOURTH AVENUE, TURN LEFT INTO ROBERT BROOM STREET, TURN RIGHT INTO R563, PROCEED INTO FOURWAY STOP, PROCEED AND PASS STERKFONTEIN HOSPITAL, PROCEED STRAIGHT INTO MARUPENG, PROCEED STRAIGHT INTO FESTIVE, PROCEED AND TURN LEFT INTO R560 TO BEKKERSKOOL, PROCEED STRAIGHT INTO SCHUMBURG SCHOOL, PROCEED STRAIGHT AND PASS SKEERPOORT DROP OF AND LOAD, PROCEED AND TURN LEFT INTO R511, TURN RIGHT INTO CROCODILE ROAD, PROCEED STRAIGHT INTO BRITS MAIN TAXI RANK DROP OFF AND LOAD, AND RETURN BACK SAME ROUTE TO KRUGERSDORP MAIN TAXI RANK.

- 7.1.1.1 MAIN REEF (R28) (Krugersdorp) (Origin), R375 (Mareetsane) (Destination) GPWRDM(KRUDITU)0816(135HA8632MQD10132918)FROM LUIPAARDSVLEI (MAIN REEF ROAD) TAXI RANK
  LOAD, TURN RIGHT MAIN REEF ROAD ONTO R28, TURN INTO DUNCAN, TURN RIGHT INTO BOTHA. PROCEED
  TO R47, PASS VENTERSDORP VIA COLIGNY, AND TURN RIGHT INTO R505. PROCEED AND TURN LEFT INTO
  R61 WHICH BECOMES R11. PROCEED AND TURN RIGHT INTO R375. TURN LEFT ONTO GRAVEL ROAD INTO
  KHUNWANA AND RETURN ON THE SAME ROUTE.
- 7.1.1.1 KRUGERSDORP MAIN TAXI RANK (Pretoria Street) (Origin), MULDERSDRIFT KOEDOE CAFE TEMPORARY ALLOCATED TAXI RANK (Destination) GPWRDMKRUDITU0804(1000CD1001GG00050272)KRUGERSDORP PRETORIA STREET TAXI RANK, TURN LEFT INTO PRETORIA STREET, LEFT INTO MARKET STREET PROCEED ONTO THE R28 KADIMA COUNTRY CLUB, DROP OFF AND LOAD, PROCEED TO CHANCLIFF, DROP OFF, PROCEED TO PINEHAVEN GARAGE, DROP OFF AND LOAD, PROCEED AND OFFRAMP AND TURN RIGHT INTO OLD PRETORIA ROAD TO MULDER'S DRIFT CBD, DROP OFF AND LOAD, PROCEED AND RIGHT INTO BEYERS NAUDE, TURN LEFT INTO OLD PRETORIA ROAD, PROCEED TO LION PARK, DROP OFF AND LOAD, PROCEED TO KUDOE CAFÉ, DROP OFF AND LOAD.

RETURN ON SAME ROUTE.

7.1.1.1 KRUGERSDORP MAIN TAXI RANK (LUIPAARD STREET) (Origin), KOSTER MAIN TAXI RANK (Destination) GPWRDMKRUDITU0808(1000CF1001GH00050273)KRUGERSDORP STATION TAXI RANK, TURN RIGHT INTO
GEORGE NORTON STREET, TURN RIGHT INTO KRUGER STREET, TURN LEFT INTO LUIPAARD STREET,
PROCEED INTO INDUSTRIA STREET, PROCEEDS INTO R24 TO TARLTON PASS MAGALIESBURG, TURN LEFT
INTO THE R509, PROCEED PASS DERBY, PROCEED TO KOSTER, PROCEED AND TURN RIGHT INTO TAXI RANK
AND

RETURN ON SAME ROUTE DROP OFF AND LOAD ALONG THE ROUTE.

7.1.1.1 KRUGERSDORP STATION MAIN TAXI RANK (Origin), PARK CITY MAIN TAXI RANK (Johannesburg) (Destination) - GPWRDMKRUDITU0814(1000CE1000Z710050274)KRUGERSDORP STATION TAXI RANK, TURN RIGHT INTO

MARKET STREET, PROCEED AND TURN RIGHT INTO LUIPAARD STREET, PROCEED INTO COMMISSIONER, TURN LEFT INTO BARRATT ROAD, PROCEED PASS LUIPAARDSVLEI STATION, PROCEED AND TURN RIGHT INTO VOORTREKKER ROAD, PROCEED INTO ONDEKKERS ROAD, PROCEED PASS WILROGATE, PROCEED PASS WESTGATE SHOPPING CENTRE, PROCEED DROP OFF AND LOAD AT HORIZON VIEW, PROCEED DROP OFF AND LOAD AT FLORIDA JUNCTION, PROCEED AND DROP OFF AND LOAD AT FLORA CENTRE, PROCEED AND PASS HENDRIK POTGIETER INTERSECTION, PROCEED TO NEWLANDS, BRIXTON, OFF-LOAD. PROCEED TO BRAAMFONTEIN INTO SMITH STREET, TURN RIGHT INTO HARRISON STREET, PROCEED AND TURN LEFT INTO DEVILLIERS STREET, PROCEED AND TURN LEFT INTO WANDERERS STREET, TURN LEFT INTO PARK CITY MAIN TAXI RANK.

#### RETURN ROUTE

TURN RIGHT INTO WANDERERS STREET, TURN RIGHT INTO DEVILLIERS STREET, RIGHT INTO RISSIK STREET, PROCEED AND TURN LEFT INTO WOLMARANS STREET, PROCEED TO BRAAMFONTEIN, BRIXTON, NEWLANDS, DROP OFF AND LOAD, PROCEED INTO ONDEKKERS ROAD, FLORA CENTRE, DROP OFF AND LOAD, FLORIDA JUNCTION, DROP OFF AND LOAD, HORIZON VIEW, DROP OFF AND LOAD, PROCEED TO WESTGATE SHOPPING CENTRE, DROP OFF, PROCEED TO WILROGATE, DROP OFF, PROCEED AND TURN LEFT INTO BARRATT ROAD, PROCEED TO LUIPAARDSVLEI STATION, DROP OFF, PROCEED AND TURN RIGHT INTO COMMISSIONER STREET, TURN LEFT INTO LUIPAARD STREET, TURN LEFT INTO MARKET STREET AND LEFT INTO KRUGERSDORP STATION MAIN TAXI RANK.

- 7.1.1.1 KRUGERSDORP MAIN TAXI RANK (LUIPAARD STREET) (Origin), MAGALIESBURG MAIN TAXI RANK (Destination) GPWRDMKRUDITU0812(1000CF1001GK00050275)LUIPAARD STREET MAIN TAXI RANK LEFT INTO LUIPAARD STREET INTO INDUSTRIA STREET, LEFT INTO R24, PROCEED TO TARLTON, DROP OFF AND LOAD, PROCEED TO ORIENT, DROP OFF AND LOAD, PROCEED TO MAGALIESBURG MAIN TAXI RANK AND PROCEED AND TURN LEFT TO R509, RIGHT INTO THEMBALETHU STREET, PROCEED INTO BLAAUWBANK (MOGALE TOWNSHIP) DROP OFF ONLY AND LOAD ON RETURN TO THE MAGALIESBURG MAIN RANK AND RETURN THE SAME ROUTE, DROP OFF AND LOAD TO LUIPAARD STREET MAIN TAXI RANK. RETURN SAME ROUTE
- 7.1.1.1 KRUGERSDORP KEY-WEST SHOPPING CENTER MAIN TAXI RANK (Origin), CARLETONVILLE MAIN TAXI RANK (Destination) GPWRDMKRUDITU0830(1000CG10000M10050276)FROM KEY-WEST TAXI RANK, TURN INTO PAARDEKRAAL AVENUE, PROCEED AND TURN RIGHT INTO WINDSOR ROAD, PROCEED INTO MAIN REEF ROAD, PROCEED AND TURN RIGHT INTO R559, PROCEED AND PASS FINSBURY, PROCEED AND PASS THE HIGHWAY SPAR, PROCEED AND PASS VLEIKOP, PROCEED AND TURN RIGHT INTO R501, PROCEED PASS BLYBANK, PROCEED AND PASS RAILWAY STREET, PROCEED AND TURN LEFT INTO ANNAN ROAD, PROCEED AND TURN RIGHT INTO ONYX, PROCEED AND TURN LEFT INTO CARLTONVILLE MAIN TAXI RANK.

RETURN USING THE SAME ROUTE

- 7.1.1.2 KEY-WEST TEMPORARY ALLOCATRED TAXI RANK (KRUGERSDORP) (Origin), BEKKERSDAL MAIN TAXI RANK (WESTONARIA) (Destination) GPWRDMKRUDITU0821(1001GS10001410050277)FROM KRUGERSDORP (KEY-WEST) TEMPORARY ALLOCATED TAXI RANK, TURN RIGHT PAARDEKRAAL DRIVE, TURN RIGHT INTO WINDSOR ROAD, R28, PROCEED INTO MAIN REEF ROAD, PROCEED TO RANDFONTEIN, PROCEED AND TURN LEFT INTO KGOMOYATLHABA, PROCEED TO BEKKERSDAL MAIN TAXI RANK AND BACK ON THE SAME ROUTE TO KRUGERSDORP (KEY-WEST) TEMPORARY ALLOCATED TAXI RANK. RETURN BACK THE SAME ROUTE
- 7.1.1.2 KRUGERSDORP STATION MAIN TAXI RANK (Origin), HEUNINGKLIP TEMPORARY ALLOCATED TAXI RANK (Pineheaven Loading Area) (Destination) GPWRDMKRUDITU0833(1000CE1001GQ00050278)FROM KRUGERSDORP MAIN TAXI RANK, LOAD, TURN LEFT INTO FOUNTAIN STREET PROCEED INTO PRETORIA STREET, TURN LEFT INTO MARKET STREET, PROCEED AND TURN LEFT INTO PAARDEKRAAL ROAD, PROCEED STRAIGHT INTO R28, PROCEED TO PINEHEAVEN, TURN INTO N14, PROCEED TO HEUNINGKLIP, DROP OFF AND LOAD, PROCEED TO KROMDRAAI, MAKE A U-TURN AND RETURN BACK TO PINEHEAVEN TEMPORARY ALLOCATED TAXI RANK.

RETURN BACK USING SAME ROUTE.

7.1.1.2 KRUGERSDORP MAIN TAXI RANK (LUIPAARD STREET) (Origin), HEKPOORT TEMPORARY ALLOCATED TAXI RANK (Destination) - GPWRDMKRUDITU0834(1000CF1001GR00050280)FROM KRUGERSDORP MAIN TAXI RANK, LOAD, TURN RIGHT INTO FOUNTAIN STREET, TURN RIGHT INTO FOURTH STREET, TURN LEFT INTO ROBERT BROOM STREET, AND TURN RIGHT INTO R563 TO STERKFONTEIN, DROP OFF AND LOAD, PROCEED TO T-JUNCTION TURN RIGHT INTO R560, PROCEED TO SHAMBECK, DROP OFF AND LOAD, MAKE A U-TURN AND PROCEED WITH R560 TO HEKPOORT TEMPORARY ALLOCATED TAXI RANK. DROP OFF AND LOAD

1) AOGPGP0118188 2) S RAMPHORE 6307215261085

3) 632 GODLO STREET, BEKKERSDAL LOCATION, WESTONARIA, 1779 GREATER WESTONARIA TRANSPORT SERVICES

5) 1 x 22 (Seating)

Gazette Number: GPGWR175 (09 Nov 2015)

4) not available New OL

6)

- 7.1.) Proposed List of Routes
- 7.1.1.) Minibus taxi-type service
- 7.1.1.1. BEKKERSDAL MAIN TAXI RANK KHOMO-EA-HLABA (Origin), LIBANON MINE TAXI RANK (Destination) GPWRDMGWTS0513(1001H51001GZ00050376)FROM BEKEKRSDAL MAIN RANK, LOAD, TURN LEFT INTO
  KHOMO-EA-HLABA STREET, PROCEED TO R28 ROAD, TURN LEFT INTO R28, TURN RIGHT INTO VANDERBIJL
  STREET, TURN LEFT AND PROCEED OVER THE RAIL-WAY CROSSING, THEN TURN RIGHT AND LEFT THEN
  PROCEED STRAIGHT AND TURN RIGHT INTO BRIDGES STREET, PROCEED STRAIGHT TO LIBANON MINE TAXI
  RANK, DROP OFF AND LOAD
  RETURN USING SAME ROUTE BACK TO BEKKERSDAL
- 7.1.1.2. BEKKERSDAL MAIN TAXI RANK KHOMO-EA-HLABA (Origin), POORTJIE MAIN TAXI RANK (Destination) GWRDMGWTS0539(1001H51001H000050377)FROM BEKKERSDAL KHOMO-EA-HLABA TAXI RANK, LOAD, TURN
  LEFT INTO KHOMO-EA-HLABA STREET, PROCEED AND TURN LEFT INTO R28, PROCEED PASS FOURWAY
  STOP (JHB-POTCH), PROCEED ON R28 AND ENTER POORTJIE MAIN TAXI RANK, DROP OFF AND LOAD AND
  BACK USING SAME ROUTE TO BEKKERSDAL VIA WESTONARIA
- 7.1.1.3. BEKKERSDAL MAIN TAXI RANK KHOMO-EA-HLABA (Origin), KLOOF MINE TAXI RANK (Destination) GPWRDMGWTS0519(1001H51001GX00050378)FROM BEKKERSDAL MAIN RANK INTO KHOMO-EA-HLABA STREET, LOAD, TURN LEFT INTO R28, PROCEED PAST SIMUNYE SETTLEMENT INTO FOURWAY STOP, THEN TURN RIGHT INTO N12, PROCEED TILL PROTEA, DROP OFF AND LOAD ALONG THE ROAD, PROCEED TILL LIBANON PRIVATE ROAD, DROP OFF AND PICK UP ALONG THE ROAD, PROCEED AND TURN LEFT INTO GLENHARVIE PRIVATE ROAD, PROCEED AND TURN LEFT INTO BARNSKLOOF DRIVE, DROP OFF AND PICK UP NEXT TO TOTAL GARAGE, PROCEED AND DROP OFF ALONG THE ROAD TILL STOP SIGN, THEN TURN LEFT INTO WATERSKLOOF STREET, PROCEED PASSING FOUR-WAY STOP, TURN RIGHT INTO BLOMSKLOOF STREET, DROP OFF AND PICK UP AT SPAR, PROCEED AND TURN RIGHT INTO DEVILLIERS KLOOF STREET, DROP OFF AND PICK UP TILL T-JUNCTION, TURN LEFT INTO PROTEA STREET, PROCEED AND DROP OFF/PICK UP TILL PINE STREET AND RETURN THE SAME ROUTE, TURN LEFT INTO GLENHARVIE/KLOOF PRIVATE ROAD, PROCEED PASS KLOOF MINE OFFICES, DROP OFF AND PICK UP ALONG THE ROAD, PROCEED TO THREE WAY STOP AND TURN LEFT INTO KLOOF MINE TAXI RANK, DROP OFF AND LOAD AND BACK THE SAME ROUTE.
- 7.1.1.4. BEKKERSDAL MAIN TAXI RANK KHOMO-EA-HLABA (Origin), ELISBURG MINE TAXI RANK (Destination) GPWRDMGWTS0518(1000141001GW00050379)FROM BEKKERSDAL MAIN RANK INTO KHOMO-EA-HLABA
  STREET, LOAD; PROCEED TO R28 ROAD, TURN LEFT INTO R28, THEN PROCEED STRAIGHT AND CROSS THE
  FOUR WAY STOP, DROP OFF AND PICK UP, THEN TURN RIGHT INTO A ROAD WHICH PASSES HILLSHAVEN,
  THEN TURN LEFT INTO A ROAD LEADING TOWARD THE MINE AND TURN LEFT INTO A PRIVATE MINE ROAD
  LEADING TO ELISBURG MINE RANK
  AND RETURN THE SAME ROUTE
- 7.1.1.5. BEKKERSDAL MAIN TAXI RANK KHOMO-EA-HLABA (Origin), POORTJIE MAIN TAXI RANK (Destination) GPWRDMGWTS0516(1000141001H000050380)FROM BEKKERSDAL MAIN RANK KHOMO-EA-HLABA STREET, LOAD, TURN LEFT INTO R28, PROCEED PAST SIMUNYE SETTLEMENT, PROCEED PASS FOUR WAY STOP, PROCEED ALONG R28 TO ENGEN GARAGE, DROP OFF AND PICK UP, THEN PROCEED STRAIGHT ALONG A ROAD LEADING TO VEREENIGING THEN TURN LEFT INTO A ROAD LEADING TO POORTJIE TAXI RANK, DROP OFF AND LOAD AND RETURN THE SAME ROUTE.
- 7.1.1.6. WESTONARIA MAIN TAXI RANK (DAVIES STREET) (Origin), WESTERN AREAS MINE MAIN TAXI RANK (Destination) GPWRDMGWTS0508(1000141001GV00050381)FROM WESTONARIA DAVIES STREET RANK, LOAD, PROCEED INTO PRESIDENT STREET, PROCEED INTO VAN RIEBECK STREET, PROCEED INTO NEPTUNUS STREET, THEN TURN RIGHT INTO R28, PROCEED AND TURN LEFT INTO N12, THEN TURN RIGHT INTO A PRIVATE ROAD LEADING STRAIGHT TO WESTERN AREAS MINE TAXI RANK, DROP OFF AND LOAD AND RETURN THE SAME ROUTE.
- 7.1.1.7. BEKKERSDAL MAIN TAXI RANK KHOMO-EA-HLABA (Origin), LEEUDOORN MINE TAXI RANK (Destination) GPWRDMGWTS0533(1000141001GY00050382)FROM BEKKERSDAL MAIN RANK, LOAD, TURN LEFT INTO

KHOMO-EA-HLABA STREET, PROCEED AND TURN LEFT INTO R28, THEN TURN RIGHT INTO N12, TURN LEFT INTO PRIVATE ROAD PASSING GLENHARVIE, THEN TURN RIGHT INTO LEEUDORN MINE TAXI RANK, DROP OFF AND LOAD.
AND RETURN SAME ROUTE

- 7.1.1.8. BEKKERSDAL MAIN TAXI RANK KHOMO-EA-HLABA (Origin), LIBANON MINE TAXI RANK (Destination) GPWRDMGWTS0534(1000141001GZ00050383)FROM BEKEKRSDAL MAIN RANK, LOAD, TURN LEFT INTO
  KHOMO-EA-HLABA STREET, PROCEED AND TURN LEFT INTO R28, TURN RIGHT INTO VANDERBIJL STREET,
  TURN LEFT AND PROCEED OVER RAILWAY LINE, TURN RIGHT INTO BRIDGES STREET, THEN PROCEED
  STRAIGHT TO LIBANON MINE TAXI RANK, DROP OFF AND LOAD
  RETURN USING SAME ROUTE BACK TO BEKKERSDAL
- 7.1.1.9. BEKKERSDAL MAIN TAXI RANK KHOMO-EA-HLABA (Origin), KLOOF MINE TAXI RANK (Destination) GWRDMGWTS0536(1000141001GX00050384)FROM BEKKERSDAL MAIN RANK, LOAD, TURN LEFT INTO
  KHOMO-EA-HLABA STREET, PROCEED AND TURN LEFT INTO R28, TURN RIGHT INTO N12, THEN TURN LEFT
  INTO ROAD PASSING GLENHARVIE, THEN TURN LEFT INTO PRIVATE ROAD LEADING STRAIGHT TO KLOOF
  MINE TAXI RANK, DROP OFF AND LOAD AND RETURN BACK SAME ROUTE
- 7.1.1.1 BEKKERSDAL MAIN TAXI RANK KHOMO-EA-HLABA (Origin), CARLETONVILLE MAIN TAXI RANK (Destination) GPWRDMGWTS0535(10001410000M10050385)FROM BEKKERSDAL MAIN RANK, LOAD, TURN LEFT INTO
  KHOMO-EA-HLABA STREET, PROCEED AND TURN LEFT INTO R28, PROCEED TILL FOUR-WAY STOP
  (JHB-POTCH), TURN RIGHT INTO N12 WEST, PROCEED AND TURN RIGHT INTO R501, PROCEED UNTIL
  FOUR-WAY STOP, TURN RIGHT INTO ADNEW STREET, PROCEED OVER RAILWAY LINE INTO AGATE STREET,
  PROCEED ACROSS ANNAN ROAD, PROCEED INTO ONXY AVENUE, THEN TURN LEFT INTO CARLETONVILLE
  TAXI RANK, DROP OFF AND LOAD
  AND BACK THE SAME ROUTE
- 7.1.1.1 BEKKERSDAL MAIN TAXI RANK KHOMO-EA-HLABA (Origin), ELISBURG MINE TAXI RANK (Destination) GPWRDMGWTS0537(1000141001GW00050386)FROM BEKKERSDAL MAIN RANK, LOAD, TURN LEFT INTO
  KHOMO-EA-HLABA STREET, PROCEED AND TURN LEFT INTO R28,TURN RIGHT INTO N12, PROCEED STRAIGHT
  UNTIL TURNING RIGHT INTO ROAD PASSING HILLSHAVEN, TURN LEFT INTO ROAD LEADING TO ELISBURG
  MINE TAXI RANK, DROP OFF AND LOAD AND RETURN BACK TO BEKKERSDAL PASS WESTONARIA
- 7.1.1.1 BEKKERSDAL MAIN TAXI RANK KHOMO-EA-HLABA (Origin), VENTERSPOST AND TOWNSHIP PICK UP POINT NEXT TO POST OFFICE (Destination) GPWRDMGWTS0532(1000141001H100050387)FROM BEKKERSDAL MAIN RANK, LOAD, TURN LEFT INTO KHOMO-EA-HLABA STREET, PROCEED STRAIGHT AND PASS THE R28, TURN RIGHT INTO A ROAD LEADING TO VENTERSPOST, PROCEED AND DROP OFF AT STOP SIGN, TURN RIGHT INTO VENTERSPOST PRIVATE ROAD, PROCEED AND ENTER VENTERSPOST TOWNSHIP TEMPORARY TAXI RANK NEXT TO POST OFFICE, DROP OFF AND LOAD. RETURN BACK THE SAME ROUTE
- 7.1.1.1 BEKKERSDAL MAIN TAXI RANK KHOMO-EA-HLABA (Origin), LERATON HOSPITAL TAXI RANK (Destination) GPWRDMGWTS0531(1000141001H910050388)FROM BEKKERSDAL MAIN RANK, LOAD, TURN LEFT INTO
  KHOMO-EA-HLABA STREET, TURN LEFT INTO PANYA-PANYA STREET, PROCEED TO THE NORTH WEST EXIT,
  TURN RIGHT INTO THE ROAD BETWEEN R28 & R558, THEN STRAIGHT AND TURN LEFT INTO R559. THEN
  STRAIGHT AND PASS A FOURWAY STOP, AND LEFT INTO LERATONG HOSPITAL MAIN TAXI RANK, DROP OFF
  AND LOAD.
  AND RETURN SAME ROUTE
- 7.1.1.1 BEKKERSDAL MAIN TAXI RANK KHOMO-EA-HLABA (Origin), COOKE 1, 2,3 & DOORNKOP MINE TAXI RANK (Destination) GPWRDMGWTS0530(1000141001HA10050389)FROM BEKKERSDAL MAIN RANK, LOAD, TURN LEFT INTO KHOMO-EA-HLABA STREET, TURN LEFT INTO PANYA-PANYA STREET, THEN PROCEED TOWARDS THE NORTH-WEST, EXIT INTO THE ROAD BETWEEN R28 & R559, THEN TURN RIGHT INTO COOKE 2 MINE RANK, DROP OFF AND LOAD, PROCEED TO COOKE 3 MINE RANK, DROP OFF AND LOAD, PROCEED TO COOKE 1 MINE RANK, DROP OFF AND LOAD, RETURN BACK TO R559, PROCEED AND TURN LEFT INTO R558, PROCEED AND RETURN THE SAME ROUTE TO BEKKERSDAL
- 7.1.1.1 BEKKERSDAL MAIN TAXI RANK KHOMO-EA-HLABA (Origin), LENASIA & BARA MAIN TAXI RANK (STATRADE ROUTE MALL) (Destination) GPWRDMGWTS0521(1000141001H200050390)FROM BEKKERSDAL MAIN RANK, RIGHT INTO KHOMO-EA-HLABA STREET, LOAD, THEN TURN LEFT INTO R28, THEN TURN LEFT INTO N12 LEADING TO JOHANNESBURG, THEN TURN RIGHT INTO R558 LEADING TO LENASIA, THEN TURN LEFT AND PROCEED OVER THE RAILWAY CROSSING, PROCEED TO MAIN RANK TRADE ROUTE MALL, DROP OFF, THEN BACK TO N12 LEADING TO JOHANNESBURG, THEN TURN LEFT INTO OLD POTCHEFSTROOM ROAD,

36

STRAIGHT, PASS PROTEA GARDENS MALL, DROP OFF, PROCEED TO MOROKA POLICE STATION, DROP OFF ALONG THE ROAD, PROCEED TO PIMVILLE, DROP OFF, PROCEED TO BARAGWANATH TAXI RANK, DROP OFF AND LOAD AND RETURN THE SAME ROUTE.

- 7.1.1.1 BEKKERSDAL MAIN TAXI RANK KHOMO-EA-HLABA (Origin), WESTERN AREAS MINE MAIN TAXI RANK (Destination) GPWRDMGWTS0517(1000141001GV00050391)FROM BEKKERSDAL MAIN RANK KHOMO-EA-HLABA STREET, LOAD, TURN LEFT INTO R28 PROCEED, PROCEED PAST SIMUNYE SETTLEMENT, PROCEED TO FOUR WAY STOP, DROP OFF AND LOAD THEN TURN LEFT INTO N12, THEN TURN RIGHT INTO A PRIVATE ROAD LEADING STRAIGHT TO WESTERN AREAS MINE TAXI RANK, DROP OFF AND LOAD AND RETURN THE SAME ROUTE
- 7.1.1.1 BEKKERSDAL MAIN TAXI RANK KHOMO-EA-HLABA (Origin), WESTONARIA MAIN TAXI RANK (EDWARD STREET) (Destination) GPWRDMGWTS0505(1000141001GU00050392)FROM BEKKERSDAL MAIN TAXI RANK, LOAD, TURN RIGHT INTO KHOMO-EA-HLABA STREET, PROCEED AND TURN LEFT INTO R28, PROCEED AND TURN RIGHT INTO VAN DER BEIJL STREET. DROP OFF AND PICK UP, PROCEED TO GRINAKER, DROP OFF AND PICK UP, THEN TURN LEFT TO RAILWAY CROSSING, THEN TURN RIGHT INTO INDUSTRIAL AREA INTO DARFCALL STREET, PROCEED AND TURN LEFT INTO EDWARD AVENUE, PROCEED AND TURN RIGHT INTO THE WESTONARIA EDWARD STREET TAXI RANK. DROP OFF AND LOAD.

RETURN THE SAM EROUTE

ALTERNATIVELY: FROM R28, DROP OFF AT REAKAGA ROAD, PROCEED AND TURN BACK INTO EDWARD STREET, PROCEED ON EDWARD AND DROP OFF ALONG THE ROAD, PROCEED UNTIL YOU EBTER THE WESTONARION EDWARD STREET TAXI RANK

RETURN: TURN RIGHT INTO FORBES STREET, TURN LEFT INTO BOTHA STREET, TURN RIGHT INTO EDWARD STREET, AND PROCEED THROUGH THE SAME ROUTE TO BEKKERSDAL MAIN TAXI RANK.

- 7.1.1.1 BEKKERSDAL MAIN TAXI RANK KHOMO-EA-HLABA (Origin), CARLETONVILLE MAIN TAXI RANK (Destination) GPWRDMGWTS0529(10001410000M10050393)FROM BEKKERSDAL TAXI RANK ON KHOMO-EA-HLABA STREET, LOAD, TURN LEFT INTO R28, PROCEED PAST SIMUNYE SETTLEMENT UNTIL FOURWAY STOP (JOHANNESBURG-POTCHEFSTROOM). TURN RIGHT INTO N12 WEST, PROCEED AND TURN RIGHT INTO R501, PROCEED TO COROBRICK, DROP OFF, PROCEED TO EAST-DRIEFONTEIN ROAD, DROP OFF, PROCEED TO WEST-DRIEFONTEIN ROAD, DROP OFF, PROCEED TO FOURWAY STOP, TURN RIGHT INTO AGNEW ROAD, PROCEED OVER RAILWAY LINE INTO AGATE STREET, PROCEED PASS ANNAN ROAD, THEN TURN INTO ONXY AVENUE, AND THEN TURN LEFT INTO CARLETONVILLE TAXI RANK, DROP OFF AND LOAD AND BACK THE SAME ROUTE
- 7.1.1.1 BEKKERSDAL MAIN TAXI RANK KHOMO-EA-HLABA (Origin), JOHANNESBURG WANDERES MAIN RANK (Destination) GPWRDMGWTS0524(1000141001H600050394)FROM BEKKERSDAL TAXI RANK, LOAD, PROCEED INTO KHOMO-EA-HLABA STREET, PROCEED PASS BEKKERSDAL WEST CLINIC UNTIL STOP SIGN, TURN RIGHT INTO R28. AT THE FOUR-WAY STOP, TURN LEFT INTO N12, PROCEED PASS ZUURBEKOM GARAGE, DROP OFF AND PICK UP, PROCEED TO LENZ N12 ROBOT, DROP OFF ALONG THE ROAD, PROCEED PASS THE SOWETO TURN-OFF, PROCEED ON N12, TURN LEFT INTO M2 EAST AND THEN TURN INTO RISSIK STREET. TURN RIGHT INTO BREE STREET AND THEN TURN LEFT INTO WANDERERS STREET, PROCEED AND ENTER WANDERES TAXI RANK. DROP OFF AND LOAD AND BACK THE SAME ROUTE.
- 7.1.1.2 BEKKERSDAL MAIN TAXI RANK KHOMO-EA-HLABA (Origin), MACHAENENG TAXI RANK (Destination) GPWRDMGWTS0547(1000141001H800050395)FROM BEKKERSDAL TAXI RANK, LOAD, TURN LEFT INTO
  KHOMO-EA-HLABA STREET, PROCEED AND TURN LEFT INTO R28 TO VEREENIGING, PROCEED AND PASS THE
  JHB-POTCH FOUR-WAY STOP. PROCEED ON R28 AND TURN LEFT INTO GOLDEN HIGHWAY, AND TURN RIGHT
  INTO EVATON. COLLECT HAWKERS FROM THE FOLLOWING ADDRESS 293 AVENDAL RD, 276 BATES ROAD,
  293 WEST ROAD, 380 AVONDAL ROAD, 277 AVONDAL RD BACK THE SAME ROUTE
- 7.1.1.2 WESTONARIA MAIN TAXI RANK (FORGES STREET) (Origin), RANDFONTEIN STATION MAIN TAXI RANK (Destination) GPWRDMGWTS0501(1001GT1001G110050397)FROM WESTONARIA FORBES STREET MAIN TAXI RANK, LOAD, PROCEED INTO FORBES STREET, PROCEED INTO BOTHA STREET, PROCEED TO EDWARD STREET, PROCEED INTO R28, DROP-OFF AND LOAD NEXT TO SEGAETSHO ROAD, PROCEED TO NGQONYELA STREET, DROP -OFF AND PICK UP, PROCEED TO FOUR WAYS STOP, DROP OFF, PROCEED TO RANDFONTEIN MAIN REEF ROAD AND THEN TURN LEFT INTO TWEEDE STREET, TURN RIGHT INTO VILLAGE STREET, DROP OFF, PROCEED TO SUTHERLAND STREET, TURN RIGHT INTO RANDFONTEIN STATION MAIN TAXI RANK, DROP OFF AND LOAD.

  RETURN THE SAME ROUTE
- 7.1.1.2 BEKKERSDAL MAIN TAXI RANK KHOMO-EA-HLABA (Origin), RANDFONTEIN STATION MAIN TAXI RANK

(Destination) - GPWRDMGWTS0525(1000141001G110050398)FROM KHOMO-EA-HLABA STREET, LOAD, TURN RIGHT INTO R28 TO RANDFONTEIN, PROCEED TO PELZVALLEY ROAD, DROP OFF AND PICK UP ALONG THE ROAD, PROCEED TO SEGAETSHO ROAD, DROP OFF AND PICK UP, PROCEED TO NGQONYELA STREET, DROP OFF AND PICK UP, PROCEED TO FOUR WAY STOP, DROP OFF, PROCEED TO RANDFONTEIN MAIN REEF ROAD, TURN LEFT INTO TWEEDE STREET, AND TURN RIGHT INTO VILLAGE STREET, DROP OFF, PROCEED TO SUTHERLAND STREET, TURN LEFT AND ENTER RANDFONTEIN STATION MAIN TAXI RANK, DROP OFF AND LOAD AND RETURN SAME ROUTE.

- 7.1.1.2 WESTONARIA MAIN TAXI RANK (DAVIES STREET) (Origin), LEEUDOORN MINE TAXI RANK (Destination) GPWRDMGWTS0512(1000VO1001GY00050399)FROM WESTONARIA DAVIES STREET MAIN RANK, LOAD, TURN
  LEFT INTO PRESIDENT STEIN STREET, PROCEED AND TURN RIGHT INTO VAN BIEBEEK STREET, TURN RIGHT
  INTO JAN BLIGNAUT ROAD, PROCEED AND JOIN N12 LEADING TO POTCEFSTROOM, THEN TURN LEFT INTO A
  PRIVATE ROAD, DROP OFF AND LOAD, PROCEED PASS GLENHARVIE, THEN TURN RIGHT INTO A PRIVATE
  ROAD LEADING TO LEEUDORN MINE TAXI RANK, DROP OFF AND LOAD AND RETURN THE SAME ROUTE
- 7.1.1.2 WESTONARIA MAIN TAXI RANK (DAVIES STREET) (Origin), POORTJIE MAIN TAXI RANK (Destination) GPWRDMGWTS0515(1000VO1001H000050400)FROM WESTONARIA DAVIES STREET RANK, LOAD, PROCEED
  INTO PRESIDENT STREET, PROCEED INTO NEPTUNUS STREET, THEN TURN RIGHT INTO R28, PROCEED PASS
  FOUR WAY STOP, ALONG R28 DROP OFF, PROCEED TO ENGEN GARAGE DROP OFF AND PICK UP, PROCEED
  TO JACHFONTEIN, DROP OFF AND PICK UP, PROCEED AND TURN LEFT INTO A ROAD LEADING TO POORTJIE
  MAIN RANK, DROP OFF AND LOAD AND RETURN THE SAME ROUTE
- 7.1.1.2 BEKKERSDAL MAIN TAXI RANK KHOMO-EA-HLABA (Origin), WESTERN AREAS MINE MAIN TAXI RANK (Destination) GPWRDMGWTS0538(1000VO1001GV00050401)FROM BEKKERSDAL MAIN TAXI RANK, LOAD, TURN LEFT INTO KHOMO-EA-HLABA STREET, TURN LEFT INTO R28, PROCEED PAST SIMUNYE SETTLEMENT, TURN LEFT INTO N12, THEN TURN RIGHT INTO PRIVATE ROAD LEADING TO WESTERN AREAS MINE TAXI RANK, DROP OFF AND LOAD.

  AND RETURN THE SAME ROUTE
- 7.1.1.2 WESTONARIA MAIN TAXI RANK (DAVIES STREET) (Origin), ELISBURG MINE TAXI RANK (Destination) GPWRDMGWTS0509(1000VO1001GW00050402)FROM WESTONARIA DAVIES STREET RANK, LOAD, PROCEED INTO PRESIDENT STREET, PROCEED INTO VAN RIEBEECK STREET, PROCEED INTO NEPTUNUS STREET, THEN TURN RIGHT INTO R28, PROCEED PASS FOUR WAY STOP, DROP OFF AND PICK UP ALONG R28, PROCEED INTO R28 ROAD LEADING TO VEREENIGING, THEN TURN RIGHT INTO A PRIVATE ROAD PASSING HILLSHAVEN, DROP OFF AND PICK UP, THEN PROCEED INTO D1520 ROAD, TURN LEFT INTO A PRIVATE ROAD LEADING TO ELISBURG MINE TAXI RANK. DROP OFF AND LOAD AND RETURN THE SAME ROUTE.
- 7.1.1.2 WESTONARIA MAIN TAXI RANK (DAVIES STREET) (Origin), LENASIA & BARA STATION MAIN TAXI RANK (TRADE ROUTE MALL) (Destination) GPWRDMGWTS0522(1000VO1001H300050403)FROM WESTONARIA DAVIES STREET RANK, LOAD, PROCEED INTO PRESIDENT STREET, PROCEED INTO VAN RIEBEECK STREET, PROCEED INTO NEPUTUNUS STREET, TURN RIGHT INTO R28, THEN LEFT INTO N12, PROCEED TO ZUURBEKOM GARAGE, DROP OFF AND LOAD, PROCEED INTO R558, LEADING TO LENASIA, PROCEED OVER THE RAILWAY CROSSING, PROCEED TO TRADE ROUTE MALL MAIN RANK, DROP OFF BACK, RETURN BACK TO N12 LEADING TO JOHANNESBURG, THEN TURN LEFT INTO OLD POTCHEFSTROOM ROAD, PROCEED TO PROTEA GARDEN MALL, DROP OFF, PROCEED TO MOROKA POLICE STATION, DROP OFF ALONG THE ROAD, PROCEED TO PIMVILLE, DROP OFF ALONG THE ROAD, PROCEED TO BARAGWANATH TAXI RANK, DROP OFF AND LOAD.

  AND RETURN THE SAME ROUTE
- 7.1.1.2 WESTONARIA MAIN TAXI RANK (DAVIES STREET) (Origin), KLOOF MINE TAXI RANK (Destination) GPWRDMGWTS0510(1000VO1001GX00050404)FROM WESTONARIA DAVIES STREET TAXI RANK, LOAD, TURN LEFT INTO PRESIDENT STYN STREET, TURN RIGHT INTO VAN RIEBEECK STREET, TURN RIGHT INTO JAN BLIGNAUT STREET, THEN TURN RIGHT INTO N12 LEADING TO POTCHEFSTROOM, THEN TURN LEFT INTO A PRIVATE ROAD, DROP OFF AND PICK UP, TURN LEFT INTO BURNSKLOOF DRIVE, DROP OFF NEXT TO TOTAL GARAGE, PROCEED AND TURN LEFT INTO WATERKLOOF STREET, PROCEED PASS FOURWAY STOP, TURN RIGHT INTO BLOMSKLOOF DRIVE, PROCEED AND DROP OFF AND PICK UP AT SPAR, PROCEED AND TURN RIGHT INTO DE VILLIERSKLOOF STREET, DROP OFF, PROCEED AND TURN LEFT INTO PROTEA AVENUE, DROP OFF, TURN BACK AT PINE STREET AND RETURN ALONG PROTEA AVENUE, TURN LEFT INTO GLENHARVIE ROAD, PROCEED PASS KLOOF MINE MAIN OFFICES, PROCEED AND TURN LEFT NEXT TO THE KLOOF OLD POST OFFICES, PROCEED AND TURN RIGHT INTO THE MINE MAIN GATE, PROCEED INTO THE MINE TAXI RANK, DROP OFF AND LOAD.RETURN THE SAME ROUTE
- 7.1.1.2 WESTONARIA MAIN TAXI RANK (EDWARD STREET) (Origin), COOKE 3 MINE TAXI RANK (Destination) -

GPWRDMGWTS0527(1001GU1001HB10050405)FROM WESTONARIA EDWARD STREET MAIN TAXI RANK, LOAD, TURN RIGHT FORBES STREET, PROCEED AND TURN LEFT INTO VAN REEBIEK STREET, TURN LEFT INTO NEPTUNUS STREET, TURN RIGHT INTO R28, TURN LEFT INTO N12, PROCEED PASS SIMUNYE EXT 4, TURN LEFT INTO COOK SECTION PRIVATE RD, PROCEED ACROSS RAILWAY LINE, PROCEED AND ENTER COOK 3 MINE TAXI RANK, DROP OFF AND LOAD. RETURN THE SAME ROUTE

- 7.1.1.3 WESTONARIA MAIN TAXI RANK (DAVIES STREET) (Origin), VENTERSPOST AND TOWNSHIP PICK UP POINT NEXT TO POST OFFICE (Destination) GPWRDMGWTS0520(1001GU1001H100050406)FROM WESTONARIA FORBES RANK, LOAD, TURN LEFT INTO FORBES STREET, THEN LEFT INTO CONDRINGTON STREET, THEN RIGHT OVER THE RAILWAY CROSSING, PROCEED AND TURN LEFT INTO VANDERBIJL STREET, PROCEED STRAIGHT TO VENTERPOST MINE, DROP OFF AND LOAD, THEN PROCEED TO VENTERPOST TOWNSHIP, DROP OFF AND LOAD.

  AND RETURN THE SAME ROUTE.
- 7.1.1.3 WESTONARIA MAIN TAXI RANK (DAVIES STREET) (Origin), RANDFONTEIN STATION MAIN TAXI RANK (Destination) GPWRDMGWTS0526(1001GT1001G110050407)FROM FORBES STREET TAXI RANK, LOAD, PROCEED INTO FORBES STREET, PROCEED INTO BOTHA STREET, PROCEED UP TO EDWARDS STREET, TURN RIGHT INTO R28, PROCEED TO PEZVALLEY ROAD, DROP OFF, PROCEED TO SEGAETSHO ROAD DROP OFF, PROCEED TO NGQONYELA STREET, DROP OFF, PROCEED TO FOUR-WAY STOP, DROP OFF, PROCEED TO MAIN REEF ROAD IN RANDFONTEIN, TURN LEFT INTO TWEEDE STREET, TURN RIGHT INTO VILLAGE STREET, DROP OFF, PROCEED TO SUTHERLAND STREET, TURN LEFT INTO RANDFONTEIN STATION TAXI RANK, DROP OFF AND LOAD AND RETURN THE SAME ROUTE.
- 7.1.1.3 BEKKERSDAL MAIN TAXI RANK KHOMO-EA-HLABA (Origin), LEEUDOORN MINE TAXI RANK (Destination) GPWRDMGWTS0511(1001H51001GY00051613)FROM BEKKERSDAL MAIN TAXI RANK, LOAD, TURN RIGHT INTO
  KHOMO-EA-HLABA STREET, PROCEED TO R28 ROAD, TURN LEFT INTO R28, THEN TURN RIGHT INTO N12,
  LEADING TO POTCHEFSTROOM, THEN TURN LEFT INTO A PRIVATE ROAD, DROP OFF AND LOAD, PROCEED
  PASS GLENHARVIE, THEN TURN RIGHT INTO A PRIVATE ROAD LEADING TO LEEUDORN MINE TAXI RANK
  DROP OFF AND LOAD AND RETURN THE SAME ROUTE.
- 7.1.1.3 WESTONARIA MAIN TAXI RANK (DAVIES STREET) (Origin), LIBANON MINE TAXI RANK (Destination) GPWRDMGWTS0514(1000VO1001GZ00051614)FROM WESTONARIA DAVIES STREET TAXI RANK, LOAD, TURN
  LEFT INTO PRESIDENT STYN STREET, TURN RIGHT INTO BOTHA STREET WHICH JOINS BRIDGES STREET,
  THEN PROCEED STRAIGHT TO LIBANON MINE TAXI RANK. DROP OFF AND LOAD.
  AND RETURN THE SAME ROUTE
- 7.1.1.3 WESTONARIA MAIN TAXI RANK (DAVIES STREET) (Origin), CARLETONVILLE MAIN TAXI RANK (Destination) GPWRDMGWTS0528(1000VO10000M10051617)FROM DAVIES STREET TAXI RANK, LOAD, PROCEED INTO ALLEN STREET, TURN RIGHT INTO BOTHA STREET, TURN LEFT INTO LIBANON GOLD MINE PRIVATE ROAD, THEN TURN RIGHT INTO N12 (JOHANNESBURG-POTCHEFSTROOM ROAD), THEN TURN RIGHT INTO R501, PROCEED PASS COROBRICK, DROP OFF, PROCEED TO EAST-DRIEFONTEIN ROAD, DROP OFF, PROCEED TO WEST-DRIEFONTEIN ROAD, DROP OFF, PROCEED TO FOUR WAY STOP, TURN INTO AGNEW STREET, PROCEED OVER RAILWAY LINE INTO AGATE STREET, PROCEED PASS ANNAN ROAD, THEN TURN INTO ONYX AVENUE, THEN TURN LEFT INTO CARLETONVILLE TAXI RANK, DROP OFF AND LOAD.

1) AOGPGP0118192 2) D.E MOKOENA 5706090723088

3) 69283 ZONE 20, SEBOKENG, SEBOKENG, 1983 Civic Centre Taxi Association

4) not available New OL

6)

5) 1 x 13 (Seating)

Gazette Number: GPGWR175 (09 Nov 2015)

- 7.1.) Proposed List of Routes
- 7.1.1.) Minibus taxi-type service
- 7.1.1.1 EXTENSION 15 TEMPORARY ALLOCATED TAXI RANK (Origin), PARK SQUARE TEMPORARY ALLOCATED TAXI RANK (Destination) GPSDMCCTA0107(10001V1001IJ00051611)FROM EXTENSION 15 TEMPORARY ALLOCATED TAXI RANK LOAD, TURN RIGHT INTO R28, PROCEED STRAIGHT AND TURN RIGHT INTO GOLDEN HIGHWAY DROP OFF AND LOAD, PROCEED STRAIGHT INTO BOITUMELO FOURWAY STOP DROP OFF AND LOAD, PROCEED STRAIGHT INTO WESTSIDE PARK DROP OFF AND LOAD, PROCEED STRAIGHT INTO POLOKONG DROP OFF AND LOAD, TURN LEFT INTO POTCHEFSTROOM ROAD, R26, TURN RIGHT INTO FRIKKIE MEYER BOULEVARD DROP OFF AND LOAD, PASS THE FIRST ROBOT DROP OFF AND LOAD, PROCEED STRAIGHT AND PASS TRAFFIC TESTING GROUND CORNER DELFOS & FRIKKIE MEYER DROP OFF AND LOAD, AT LICENCE DEPARTMENT DROP OFF AND LOAD TURN LEFT INTO KLASSIE HAVENGALIVING STONE STREET AT LIBRARY BUS STOP DROP OFF AND LOAD TURN RIGHT INTO HANS STRYDOM, TURN RIGHT INTO ERIC

LOUW, TURN RIGHT INTO PARK SQUARE TEMPORARY ALLOCATED TAXI RANK DROP OFF AND LOAD AND RETURN BACK THE SAME ROUTE TO EXTENSION 11 TEMPORARY ALLOCATED TAXI RANK.

- 7.1.1.2. EXTENSION 15 TEMPORARY ALLOCATED TAXI RANK (Origin), BOIPATONG TEMPORARY ALLOCATED TAXI RANK (Destination) GPSDMCCTA0105(10001V1001IU00051610)FROM EXTENSION 15 TEMPORARY ALLOCATED TAXI RANK LOAD, TURN RIGHT INTO R28, PROCEED STRAIGHT AND TURN RIGHT INTO GOLDEN HIGHWAY DROP OFF AND LOAD, PROCEED STRAIGHT INTO BOITUMELO FOURWAY STOP DROP OFF AND LOAD, PROCEED STRAIGHT INTO POLOKONG DROP OFF AND LOAD, PROCEED STRAIGHT INTO POLOKONG DROP OFF AND LOAD, PROCEED STRAIGHT INTO FRIKKIE MEYER BOULEVARD DROP OFF AND LOAD, PASSING THE FIRST ROBOT DROP OFF AND LOAD, TURN RIGHT INTO YSCOR DROP OFF AND LOAD, RETURN BACK TO FRIKKIE MEYER, TURN LEFT ON THE SECOND ROBOT TO NOBLE BOULEVARD DROP OFF AND LOAD, PROCEED STRAIGHT INTO TJHABATSATSI TAXI RANK DROP OFF AND LOAD, PROCEED STREAIGHT INTO BOIPATONG TEMPORARY ALLOCATED TAXI RANK DROP OFF AND LOAD AND RETURN BACK SAME ROUTE TO EXTENSION 15 TEMPORARY ALLOCATED TAXI RANK.
- 7.1.1.3. PALM SPRINGS TEMPORARY ALLOCATED TAXI RANK (Origin), PARK SQUARE TEMPORARY ALLOCATED TAXI RANK (Destination) GPSDMCCTA0106(1001J81001IJ00051609)FROM PALM SPRINGS TEMPORARY ALLOCATED TAXI RANK LOAD, TURN RIGHT INTO WELGEVONDEN ROAD, PROCEED STRAIGHT AND TURN RIGHT INTO LEBOHANG MAHATA DRIVE, PROCEED STRAIGHT INTO RESIDENSIA TEMPORARY ALLOCATED TAXI RANK DROP OFF AND LOAD, PROCEED STRAIGHT AND PASS EATONSIDE RAILWAY STATION DROP OFF AND LOAD, PROCEED STRAIGHT INTO KWAGGASTROOM DROP OFF AND LOAD, PROCEED STRAIGHT AND TURN RIGHT INTO FOURWAY STOP, TURN LEFT INTO MOSHOESHOE STREET, DROP OFF AND LOAD, PROCEED STRAIGHT INTO PARK SQUARE TEMPORARY ALLOCATED TAXI RANK DROP OFF AND LOAD AND RETURN BACK SAME ROUTE TO PALM SPRINGS TEMPORARY ALLOCATED TAXI RANK.
- 7.1.1.4. EXTENSION 11 TEMPORARY ALLOCATED TAXI RANK (Origin), BOPHELONG EXTENSION TEMPORARY ALLOCATED TAXI RANK (Destination) GPSDMCCTA0108(10001V1001IZ00051608)FROM EXTENSION 11 TEMPORARY ALLOCATED TAXI RANK LOAD, TURN RIGHT INTO GOLDEN HIGHWAY(R553),PROCEED STRAIGHT AND PASS BEVERLEY HILLS DROP OFF AND LOAD,PROCEED STRAIGHT INTO BOITUMELO FOURWAY STOP DROP OFF AND LOAD,PROCEED STRAIGHT INTO WESTSIDE PARK DROP OFF AND LOAD, PROCEED STRAIGHT INTO POLOKONG DROP OFF AND LOAD,PROCEED STRAIGHT INTO R26,PROCEED STRAIGHT INTO BOPHELONG FACTORIES DROP OFF AND LOAD,PROCEED STRAIGHT INTO BOPHELONG EXTENSION TEMPORARY ALLOCATE DTAXI RANK DROP OFF AND LOAD AND RETURN BACK SAME ROUTE TO EXTENSION 11 TEMPORARY ALLOCATED TAXI RANK.
- 7.1.1.5. EXTENSION 15 TEMPORARY ALLOCATED TAXI RANK (Origin), BOPHELONG TEMPORARY ALLOCATED TAXI RANK (Destination) GPSDMCCTA0109(10001V1001IZ00051607)FROM EXTENSION 15 TEMPORARY ALLOCATED TAXI RANK LOAD, TURN RIGHT INTO R28, PROCEED STRAIGHT AND TURN RIGHT INTO GOLDEN HIGHWAY DROP OFF AND LOAD, PROCEED STRAIGHT INTO BOITUMELO FOURWAY STOP DROP OFF AND LOAD, PROCEED STRAIGHT INTO WESTSIDE PARK DROP OFF AND LOAD, PROCEED STRAIGHT INTO POLOKONG DROP OFF AND LOAD, PROCEED STRAIGHT INTO BOPHELONG EXTENSION TEMPORARY ALLOCATED TAXI RANK DROP OFF AND LOAD AND RETURN BACK SAME ROUTE TO EXTENSION 15 TEMPORARY ALLOCATED TAXI RANK.
- 7.1.1.6. EXTENSION 11 TEMPORARY ALLOCATED TAXI RANK (Origin), BOIPATONG TEMPORARY ALLOCATED TAXI RANK (Destination) GPSDMCCTA0104(10001V1001IU00051606)FROM EXTENSION 11 TEMPORARY ALLOCATED TAXI RANK LOAD, TURN RIGHT INTO GOLDEN HIGHWAY(R553),PROCEED STRAIGHT AND PASS BEVERLEY HILLS DROP OFF AND LOAD,PROCEED STRAIGHT INTO BOITUMELO FOURWAY STOP DROP OFF AND LOAD,PROCEED STRAIGHT INTO POLOKONG DROP OFF AND LOAD,PROCEED STRAIGHT INTO POLOKONG DROP OFF AND LOAD,PROCEED STRAIGHT INTO POTCHEFSTROOM ROAD,R26,TURN RIGHT INTO FRIKKIE MEYER BOULEVARD DROP OFF AND LOAD, PASSING THE FIRST ROBOT DROP OFF AND LOAD,TURN RIGHT INTO YSCOR DROP OFF AND LOAD,RETURN BACK TO FRIKKIE MEYER,TURN LEFT ON THE SECOND ROBOT TO NOBLE BOULEVARD DROP OFF AND LOAD,PROCEED STRAIGHT INTO TJHABATSATSI TAXI RANK DROP OFF AND LOAD,PROCEED STREAIGHT INTO BOIPATONG TEMPORARY ALLOCATED TAXI RANK DROP OFF AND LOAD AND RETURN BACK SAME ROUTE TO EXTENSION 11 TEMPORARY ALLOCATED TAXI RANK.
- 7.1.1.7. PALM SPRINGS TEMPORARY ALLOCATED TAXI RANK (Origin), VANDERBIJLPARK BOIPATONG TJHABATSATSI TAXI RANK (Destination) GPSDMCCTA0102A1(1001J81001IT00051605)FROM PALM SPRINGS TEMPORARY ALLOCATED TAXI RANK LOAD TURN LEFT INTO WOLGEVONDEN STREET TURN LEFT INTO R553 GOLDEN HIGHWAY ALONG THE ROUTE DROP OFF AND LOAD CORNER R553 & EASTERN ROAD DROP OFF AND LOAD CORNER SABELO PHAMA & R553 DROP OFF AND LOAD CORNER FOCHVILLE ROAD & R553 DROP OFF AND LOAD PROCEED STRAIGHT TO CORNER MAKHULUNG & R553 DROP OFF AND LOAD PROCEED CORNER R28 & R553 TURN LEFT PROCEED AND TURN RIGHT INTO FRIKKIE MEYER BLVD ALONG THE ROUTE DROP OFF AND LOAD UNTIL BOIPATONG FACTORIES DROP OFF AND LOAD TURN LEFT INTO NOBLE BLVD DROP OFF AND

40

LOAD AND PROCEED STRAIGHT TO BOIPATONG TJHABATSATSI TAXI RANK DROP OFF AND LOAD PICKING UP AT ZONE 4 PICKING UP AND FEEDING TJHABATSATSI TAXI RANK AND RETURN BACK THE SAME ROUTE TO PALM SPRINGS TEMPORARY ALLOCATED TAXI RANK.

- 7.1.1.8. RESIDENSIA TEMPORARY ALLOCATED TAXI RANK (Origin), VANDERBIJLPARK BOIPATONG TJHABATSATSI TAXI RANK (Destination) GPSDMCCTA0101A6(1001HT1001IT00051593)FROM RESIDENSIA TEMPORARY ALLOCATED TAXI RANK LOAD TURN RIGHT INTO UNION ROAD PROCEED AND TURN RIGHT INTO UNION ROAD DROP OFF AND LOAD TURN LEFT INTO ADAMS ROAD DROP OFF AND LOAD ALONG THE ROUTE DROP OFF AND LOAD TURN LEFT INTO MOSHOESHOE ROAD DROP OFF AND LOAD AT KENANA PROCEEDING ALONG THIS ROUTE DROP OFF AND LOAD AT FOLLOWING POINTS: ZONE 12, 11, 10, MASOHENG POST OFFICE, SEBOKENG HOSTEL, SEBOKENG HOSPITAL, HOUTHEUWEL SOCIAL WELFARE DEPARTMENT AND AT CLINIX PROCEED STRAIGHT ON FRIKKIE MEYER EXTENSION JOIN FRIKKIE MEYER BLVD ALONG THE ROUTE DROP OFF AND LOAD UNTIL BOIPATONG FACTORIES DROP OFF AND LOAD PROCEED PASS TRAFFIC TESTING GROUND CORNER DELFOS & FRIKKIE MEYER DROP OFF AND LOAD AT LICENCE DEPARTMENT DROP OFF AND LOAD TURN LEFT INTO KLASSIE HAVENGA/LIVING STONE STREET AT LIBRARY BUS STOP DROP OFF AND LOAD TURN RIGHT INTO HANS STRYDOM AND TURN RIGHT INTO ERIC LOUW TURN RIGHT INTO VANDERBIJLPARK PARK SQUARE CIVIC CENTRE TAXI RANK DROP OFF AND LOAD RETURN BACK THE SAME ROUTE TO RESIDENSIA TEMPORARY ALLOCATED TAXI RANK.
- 7.1.1.9. RESIDENSIA TEMPORARY ALLOCATED TAXI RANK (Origin), VANDERBIJLPARK BOIPATONG TJHABATSATSI TAXI RANK (Destination) GPSDMCCTA0101(1001HT1001IT00051594)FROM RESIDENSIA TEMPORARY ALLOCATED TAXI RANK LOAD TURN RIGHT INTO UNION ROAD PROCEED AND TURN RIGHT INTO UNION ROAD DROP OFF AND LOAD TURN LEFT INTO ADAMS ROAD DROP OFF AND LOAD ALONG THE ROUTE DROP OFF AND LOAD TURN LEFT INTO MOSHOESHOE ROAD DROP OFF AND LOAD AT KANANA PROCEEDING ALONG THIS ROUTE DROP OFF AND LOAD AT FOLLOWING POINTS: ZONE 12, 11, 10, MASOHENG POST OFFICE, SEBOKENG HOSTEL, SEBOKENG HOSPITAL, HOUTHEUWEL SOCIAL WELFARE DEPARTMENT AND AT CLINIX PROCEED STRAIGHT ON FRIKKIE MEYER EXTENSION JOIN FRIKKIE MEYER BLVD ALONG THE ROUTE DROP OFF AND LOAD UNTIL BOIPATONG FACTORIES DROP OFF AND LOAD TURN LEFT INTO NOBLE BLVD DROP OFF AND LOAD AND PROCEED STRAIGHT TO BOIPATONG TJHABATSATSI TAXI RANK DROP OFF AND LOAD PICKING UP AT ZONE 4 PICKING UP AND FEEDING TJHABATSATSI TAXI RANK AND RETURN BACK THE SAME ROUTE TO RESIDESIA TEMPORARY ALLOCATED TAXI RANK.
- 7.1.1.1 RESIDENSIA TEMPORARY ALLOCATED TAXI RANK (Origin), VANDERBIJLPARK PARK SQUARE CIVIC CENTRE TAXI RANK (Destination) - GPSDMCCTA0103A4(1001HT1001IT00051595)FROM RESIDENSIA TEMPORARY ALLOCATED TAXI RANK LOAD JOIN SEBE STREET TURN RIGHT INTO JOHAN VAN DER MERWE STREET TURN LEFT INTO VILAKAZI STREET AND LOADING ALONG THE FOLLOWING ZONES: 6, 7, 8 JOIN WESSILS MMOTA STREET AND LOAD ALONG ZONE 10,11 AND 12 DROP OFF AND LOAD TURN LEFT INTO MOSHOESHOE ROAD DROP OFF AND LOAD. TURN RIGHT INTO LEROTHODI STREET AT THE CLINIC TURN LEFT INTO ZONE 13 AND JOIN MONNAFELA STREET PROCEED STRAIGHT AND TURN RIGHT AND LEFT INTO ZONE 14 TURN RIGHT PASS BOTEBOTSEBO HIGH SCHOOL ALONG THE ROUTE DROP OFF AND LOAD AT THE FOURWAYS STOP TURN LEFT AND PROCEED TURN LEFT AND PROCEED STRAIGHT DROP OFF AND LOAD AT ZONE 16 AND 17 PROCEED PASS COMMUNITY HALL UNTIL MOSHOESHOE ROAD FOURWAYS STOP AT MASOHENG POST OFFICE TURN RIGHT, SEBOKENG HOSTEL, SEBOKENG HOSPITAL, HOUTHEUWEL SOCIAL WELFARE DEPARTMENT AND AT CLINIX PROCEED STRAIGHT ON FRIKKIE MEYER EXTENSION JOIN FRIKKIE MEYER BLVD ALONG THE ROUTE DROP OFF AND LOAD UNTIL BOIPATONG FACTORIES DROP OFF AND LOAD PROCEED PASS TRAFFIC TESTING GROUND CORNER DELFOS & FRIKKIE MEYER DROP OFF AND LOAD AT LICENCE DEPARTMENT DROP OFF AND LOAD TURN LEFT INTO KLASSIE HAVENGA/LIVING STONE STREET AT LIBRARY BUS STOP DROP OFF AND LOAD TURN RIGHT INTO HANS STRYDOM AND TURN RIGHT INTO ERIC LOUW TURN RIGHT INTO VANDERBIJLPARK PARK SQUARE CIVIC CENTRE TAXI RANK DROP OFF AND LOAD RETURN BACK THE SAME ROUTE TO RESIDENSIA TEMPORARY ALLOCATED TAXI RANK.
- 7.1.1.1 RESIDENSIA TEMPORARY ALLOCATED TAXI RANK (Origin), VANDERBIJLPARK PARK SQUARE CIVIC CENTRE TAXI RANK (Destination) - GPSDMCCTA0103A2(1001HT1001IT00051596)FROM RESIDENSIA TEMPORARY ALLOCATED TAXI RANK LOAD JOIN SEBE STREET TURN RIGHT INTO JOHAN VAN DER MERWE STREET TURN LEFT INTO VILAKAZI STREET AND LOADING ALONG THE FOLLOWING ZONES: 6, 7, 8 JOIN WESSILS MMOTA STREET AND LOAD ALONG ZONE 10,11 AND 12 DROP OFF AND LOAD TURN LEFT INTO MOSHOESHOE ROAD DROP OFF AND LOAD TURN RIGHT INTO LEROTHODI STREET AT THE CLINIC TURN LEFT INTO ZONE 13 PROCEED STRAIGHT AND TURN RIGHT AND LEFT INTO ZONE 14 TURN LEFT AT ZONE 14 SHOPPING COMPLEX ALONG THE ROUTE DROP OFF AND LOAD TURN RIGHT INTO MOSHOESHOE ROAD DROP OFF AND LOAD AT MASOHENG POST OFFICE, SEBOKENG HOSTEL, SEBOKENG HOSPITAL, HOUTHEUWEL SOCIAL WELFARE DEPARTMENT AND AT CLINIX PROCEED STRAIGHT ON FRIKKIE MEYER EXTENSION JOIN FRIKKIE MEYER BLVD ALONG THE ROUTE DROP OFF AND LOAD UNTIL BOIPATONG FACTORIES DROP OFF AND LOAD PROCEED PASS TRAFFIC TESTING GROUND CORNER DELFOS & FRIKKIE MEYER DROP OFF AND LOAD AT LICENCE DEPARTMENT DROP OFF AND LOAD TURN LEFT INTO KLASSIE HAVENGA/LIVING STONE STREET AT LIBRARY BUS STOP DROP OFF AND LOAD TURN RIGHT INTO HANS STRYDOM AND TURN RIGHT INTO ERIC LOUW TURN RIGHT INTO VANDERBIJLPARK PARK SQUARE CIVIC CENTRE TAXI RANK DROP OFF AND LOAD RETURN BACK THE SAME ROUTE TO RESIDENSIA TEMPORARY ALLOCATED TAXI RANK.

- 7.1.1.1 RESIDENSIA TEMPORARY ALLOCATED TAXI RANK (Origin), VANDERBIJLPARK PARK SQUARE CIVIC CENTRE TAXI RANK (Destination) GPSDMCCTA0103(1001HT1001IT00051597)FROM RESIDENSIA TEMPORARY ALLOCATED TAXI RANK LOAD JOIN SEBE STREET TURN RIGHT INTO JOHAN VAN DER MERWE STREET TURN LEFT INTO VILAKAZI STREET AND LOADING ALONG THE FOLLOWING ZONES: 6, 7, 8 JOIN WESSILS MMOTA STREET AND LOAD ALONG ZONE 10,11 AND 12 DROP OFF AND LOAD TURN LEFT INTO MOSHOESHOE ROAD DROP OFF AND LOAD PROCEEDING ALONG THIS ROUTE DROP OFF AND LOAD AT FOLLOWING POINTS: ZONE 11, 10, MASOHENG POST OFFICE, SEBOKENG HOSTEL, SEBOKENG HOSPITAL, HOUTHEUWEL SOCIAL WELFARE DEPARTMENT AND AT CLINIX PROCEED STRAIGHT ON FRIKKIE MEYER EXTENSION JOIN FRIKKIE MEYER BLVD ALONG THE ROUTE DROP OFF AND LOAD UNTIL BOIPATONG FACTORIES DROP OFF AND LOAD PROCEED PASS TRAFFIC TESTING GROUND CORNER DELFOS & FRIKKIE MEYER DROP OFF AND LOAD AT LICENCE DEPARTMENT DROP OFF AND LOAD TURN LEFT INTO KLASSIE HAVENGA/LIVING STONE STREET AT LIBRARY BUS STOP DROP OFF AND LOAD TURN RIGHT INTO HANS STRYDOM AND TURN RIGHT INTO ERIC LOUW TURN RIGHT INTO VANDERBIJLPARK PARK SQUARE CIVIC CENTRE TAXI RANK DROP OFF AND LOAD RETURN BACK THE SAME ROUTE TO RESIDENSIA TEMPORARY ALLOCATED TAXI RANK.
- 7.1.1.1 RESIDENSIA TEMPORARY ALLOCATED TAXI RANK (Origin), VANDERBIJLPARK BOIPATONG TJHABATSATSI TAXI RANK (Destination) GPSDMCCTA0101A5(1001HT1001IT00051598)FROM RESIDENSIA TEMPORARY ALLOCATED TAXI RANK LOAD JOIN SEBE STREET TURN RIGHT INTO JOHAN VAN DER MERWE STREET TURN LEFT INTO VILAKAZI STREET AND LOADING ALONG THE FOLLOWING ZONES: 6, 7, 8 JOIN WESSILS MMOTA STREET AND LOAD ALONG ZONE 10,11 AND 12 DROP OFF AND LOAD TURN LEFT INTO MOSHOESHOE ROAD DROP OFF AND LOAD TURN RIGHT INTO LEROTHODI STREET AT THE CLINIC TURN LEFT INTO ZONE 13 AND JOIN MONNAFELA STREET PROCEED STRAIGHT AND TURN RIGHT AND LEFT INTO ZONE 14 TURN RIGHT PASS BOTEBOTSEBO HIGH SCHOOL ALONG THE ROUTE DROP OFF AND LOAD AT THE FOURWAYS STOP TURN LEFT AND PROCEED TURN LEFT AND PROCEED STRAIGHT DROP OFF AND LOAD AT ZONE 16 AND 17 PROCEED PASS COMMUNITY HALL UNTIL MOSHOESHOE ROAD FOURWAYS STOP AT MASOHENG POST OFFICE TURN RIGHT, SEBOKENG HOSTEL, SEBOKENG HOSPITAL, HOUTHEUWEL SOCIAL WELFARE DEPARTMENT AND AT CLINIX PROCEED STRAIGHT ON FRIKKIE MEYER EXTENSION JOIN FRIKKIE MEYER BLVD ALONG THE ROUTE DROP OFF AND LOAD UNTIL BOIPATONG FACTORIES DROP OFF AND LOAD TURN LEFT INTO NOBLE BLVD DROP OFF AND LOAD AND PROCEED STRAIGHT TO VANDERBIJLPARK BOIPATONG TJHABATSATSI TAXI RANK DROP OFF AND LOAD PICKING UP AT ZONE 4 PICKING UP AND FEEDING TJHABATSATSI TAXI RANK AND RETURN BACK THE SAME ROUTE TO RESIDESIA TEMPORARY ALLOCATED TAXI RANK
- 7.1.1.1 RESIDENSIA TEMPORARY ALLOCATED TAXI RANK (Origin), VANDERBIJLPARK PARK SQUARE CIVIC CENTRE TAXI RANK (Destination) GPSDMCCTA0103A3(1001HT1001IT00051599)FROM RESIDENSIA TEMPORARY ALLOCATED TAXI RANK LOAD JOIN SEBE STREET PROCEED STRAIGHT SELBOURNE ROAD ALONG THE ROUTE DROP OFF AND LOAD PASS ZONE 7 CLINIC INTO SMALL FARM EVATON (ZONE 8) PROCEED STRAIGHT AND TURN LEFT INTO BOUNDARY ROAD PASS MAKGALEMELE SHOPPING CENTRE TILL JOIN MOSHOESHOE ROAD TURN LEFT INTO MOSHOESHOE ROAD DROP OFF AND LOAD PROCEEDING ALONG THIS ROUTE DROP OFF AND LOAD AT FOLLOWING POINTS: ZONE 12, 11, 10, MASOHENG POST OFFICE, SEBOKENG HOSTEL, SEBOKENG HOSPITAL, HOUTHEUWEL SOCIAL WELFARE DEPARTMENT AND AT CLINIX PROCEED STRAIGHT ON FRIKKIE MEYER EXTENSION JOIN FRIKKIE MEYER BLVD ALONG THE ROUTE DROP OFF AND LOAD UNTIL BOIPATONG FACTORIES DROP OFF AND LOAD PROCEED PASS TRAFFIC TESTING GROUND CORNER DELFOS & FRIKKIE MEYER DROP OFF AND LOAD AT LICENCE DEPARTMENT DROP OFF AND LOAD TURN LEFT INTO KLASSIE HAVENGA/LIVING STONE STREET AT LIBRARY BUS STOP DROP OFF AND LOAD TURN RIGHT INTO HANS STRYDOM AND TURN RIGHT INTO ERIC LOUW TURN RIGHT INTO VANDERBIJLPARK PARK SQUARE CIVIC CENTRE TAXI RANK DROP OFF AND LOAD RETURN BACK THE SAME ROUTE TO RESIDENSIA TEMPORARY ALLOCATED TAXI RANK.
- 7.1.1.1 RESIDENSIA TEMPORARY ALLOCATED TAXI RANK (Origin), VANDERBIJLPARK BOIPATONG TJHABATSATSI TAXI RANK (Destination) GPSDMCCTA0101A1(1001HT1001HT00051600)FROM RESIDENSIA TEMPORARY ALLOCATED TAXI RANK LOAD JOIN SEBE STREET TURN RIGHT INTO JOHAN VAN DER MERWE STREET TURN LEFT INTO VILAKAZI STREET AND LOADING ALONG THE FOLLOWING ZONES: 6, 7, 8 JOIN WESSILS MMOTA STREET AND LOAD ALONG ZONE 10,11 AND 12 DROP OFF AND LOAD TURN LEFT INTO MOSHOESHOE ROAD DROP OFF AND LOAD PROCEEDING ALONG THIS ROUTE DROP OFF AND LOAD AT FOLLOWING POINTS: ZONE 11, 10, MASOHENG POST OFFICE, SEBOKENG HOSTEL, SEBOKENG HOSPITAL, HOUTHEUWEL SOCIAL WELFARE DEPARTMENT AND AT CLINIX PROCEED STRAIGHT ON FRIKKIE MEYER EXTENSION JOIN FRIKKIE MEYER BLVD ALONG THE ROUTE DROP OFF AND LOAD UNTIL BOIPATONG FACTORIES DROP OFF AND LOAD TURN LEFT INTO NOBLE BLVD DROP OFF AND LOAD AND PROCEED STRAIGHT TO BOIPATONG TJHABATSATSI TAXI RANK DROP OFF AND LOAD PICKING UP AT ZONE 4 PICKING UP AND FEEDING TJHABATSATSI TAXI RANK AND RETURN BACK THE SAME ROUTE TO RESIDESIA TEMPORARY ALLOCATED TAXI RANK.
- 7.1.1.1 RESIDENSIA TEMPORARY ALLOCATED TAXI RANK (Origin), VANDERBIJLPARK BOIPATONG TJHABATSATSI

TAXI RANK (Destination) - GPSDMCCTA0101A4(1001HT1001IT00051601)FROM RESIDENSIA TEMPORARY ALLOCATED TAXI RANK LOAD JOIN SEBE STREET PROCEED STRAIGHT SELBOURNE ROAD ALONG THE ROUTE DROP OFF AND LOAD PASS ZONE 7 CLINIC INTO SMALL FARM EVATON (ZONE 8) PROCEED STRAIGHT AND TURN LEFT INTO BOUNDARY ROAD PASS MAKGALEMELE SHOPPING CENTRE TILL JOIN MOSHOESHOE ROAD TURN LEFT INTO MOSHOESHOE ROAD DROP OFF AND LOAD PROCEEDING ALONG THIS ROUTE DROP OFF AND LOAD AT FOLLOWING POINTS: ZONE 12, 11, 10, MASOHENG POST OFFICE, SEBOKENG HOSTEL, SEBOKENG HOSPITAL, HOUTHEUWEL SOCIAL WELFARE DEPARTMENT AND AT CLINIX PROCEED STRAIGHT ON FRIKKIE MEYER EXTENSION JOIN FRIKKIE MEYER BLVD ALONG THE ROUTE DROP OFF AND LOAD UNTIL BOIPATONG FACTORIES DROP OFF AND LOAD TURN LEFT INTO NOBLE BLVD DROP OFF AND LOAD AND PROCEED STRAIGHT TO BOIPATONG TJHABATSATSI TAXI RANK DROP OFF AND LOAD PICKING UP AT ZONE 4 PICKING UP AND FEEDING TJHABATSATSI TAXI RANK AND RETURN BACK THE SAME ROUTE TO RESIDESIA TEMPORARY ALLOCATED TAXI RANK.

- 7.1.1.1 RESIDENSIA TEMPORARY ALLOCATED TAXI RANK (Origin), VANDERBIJLPARK PARK SQUARE CIVIC CENTRE TAXI RANK (Destination) GPSDMCCTA0103A1(1001HT1001IT00051602)FROM RESIDENSIA TEMPORARY ALLOCATED TAXI LOAD RANK JOIN SEBE STREET PROCEED STRIAGHT INTO EASTERN BY-PASS LOADING ALONG THE ROUTE JOIN LEBOHANG MAHATA STREET PASS EARTONSIDE STATION PROCEED TO KWAGASTROOM STATION PROCEED TO CORNER LEBOHANG MAHATA AND HOUTKOP WEG TURN LEFT INTO HOUTKOP WEG TURN RIGHT INTO HOUTKOP WEG AND TURN LEFT INTO MOSHOESHOE ROAD ALONG THE ROUTE DROP OFF AND LOAD AT MASOHENG POST OFFICE, SEBOKENG HOSTEL, SEBOKENG HOSPITAL, HOUTHEUWEL SOCIAL WELFARE DEPARTMENT AND AT CLINIX PROCEED STRAIGHT ON FRIKKIE MEYER EXTENSION JOIN FRIKKIE MEYER BLVD ALONG THE ROUTE DROP OFF AND LOAD UNTIL BOIPATONG FACTORIES DROP OFF AND LOAD AT LICENCE DEPARTMENT DROP OFF AND LOAD TURN LEFT INTO KLASSIE HAVENGA/LIVING STONE STREET AT LIBRARY BUS STOP DROP OFF AND LOAD TURN RIGHT INTO HANS STRYDOM AND TURN RIGHT INTO ERIC LOUW TURN RIGHT INTO VANDERBIJLPARK PARK SQUARE CIVIC CENTRE TAXI RANK DROP OFF AND LOAD RETURN BACK THE SAME ROUTE TO RESIDENSIA TEMPORARY ALLOCATED TAXI RANK.
- 7.1.1.1 RESIDENSIA TEMPORARY ALLOCATED TAXI RANK (Origin), VANDERBIJLPARK CIVIC CENTRE TAXI RANK (Destination) GPSDMCCTA0101A2(1001HT1001IT00051603)FROM RESIDENSIA TEMPORARY ALLOCATED TAXI LOAD RANK JOIN SEBE STREET PROCEED STRIAGHT INTO EASTERN BY-PASS LOADING ALONG THE ROUTE JOIN LEBOHANG MAHATA STREET PASS EARTONSIDE STATION PROCEED TO KWAGASTROOM STATION PROCEED TO CORNER LEBOHANG MAHATA AND HOUTKOP WEG TURN LEFT INTO HOUTKOP WEG TURN RIGHT INTO HOUTKOP WEG AND TURN LEFT INTO MOSHOESHOE ROAD ALONG THE ROUTE DROP OFF AND LOAD AT MASOHENG POST OFFICE, SEBOKENG HOSTEL, SEBOKENG HOSPITAL, HOUTHEUWEL SOCIAL WELFARE DEPARTMENT AND AT CLINIX PROCEED STRAIGHT ON FRIKKIE MEYER EXTENSION JOIN FRIKKIE MEYER BLVD ALONG THE ROUTE DROP OFF AND LOAD UNTIL BOIPATONG FACTORIES DROP OFF AND LOAD TURN LEFT INTO NOBLE BLVD DROP OFF AND LOAD AND PROCEED STRAIGHT TO BOIPATONG TJHABATSATSI TAXI RANK DROP OFF AND LOAD PICKING UP AT ZONE 4 PICKING UP AND FEEDING TJHABATSATSI TAXI RANK AND RETURN BACK THE SAME ROUTE TO RESIDESIA TEMPORARY ALLOCATED TAXI RANK.
- 7.1.1.1 PALM SPRINGS TEMPORARY ALLOCATED TAXI RANK (Origin), VANDERBIJLPARK BOIPATONG TJHABATSATSI TAXI RANK (Destination) GPSDMCCTA0102(1001J81001IT00051604)FROM PALM SPRINGS TEMPORARY ALLOCATED TAXI RANK LOAD TURN RIGHT INTO WELGEVONDEN ROAD DROP OFF AND LOAD AT LAKESIDE ESTATE DROP OFF AND LOAD TURN RIGHT INTO 53RD ROAD DROP OFF AND LOAD JOIN SEBE STREET PROCEED STRIAGHT INTO EASTERN BY-PASS LOADING ALONG THE ROUTE JOIN LEBOHANG MAHATA STREET PASS EARTONSIDE STATION PROCEED TO KWAGASTROOM STATION PROCEED TO CORNER LEBOHANG MAHATA AND HOUTKOP WEG TURN LEFT INTO HOUTKOP WEG AND TURN LEFT INTO MOSHOESHOE ROAD ALONG THE ROUTE DROP OFF AND LOAD AT MASOHENG POST OFFICE, SEBOKENG HOSTEL, SEBOKENG HOSPITAL, HOUTHEUWEL SOCIAL WELFARE DEPARTMENT AND AT CLINIX PROCEED STRAIGHT ON FRIKKIE MEYER EXTENSION JOIN FRIKKIE MEYER BLVD ALONG THE ROUTE DROP OFF AND LOAD UNTIL BOIPATONG FACTORIES DROP OFF AND LOAD TURN LEFT INTO NOBLE BLVD DROP OFF AND LOAD AND PROCEED STRAIGHT TO BOIPATONG TJHABATSATSI TAXI RANK DROP OFF AND LOAD PICKING UP AT ZONE 4 PICKING UP AND FEEDING TJHABATSATSI TAXI RANK AND RETURN BACK THE SAME ROUTE TO PALM SPRINGS TEMPORARY ALLOCATED TAXI RANK.
- 7.1.1.2 RESIDENSIA TEMPORARY ALLOCATED TAXI RANK (Origin), VANDERBIJLPARK BOIPATONG TJHABATSATSI TAXI RANK (Destination) GPSDMCCTA0101A3(1001HT1001IT00051612)FROM RESIDENSIA TEMPORARY ALLOCATED TAXI RANK LOAD JOIN SEBE STREET TURN RIGHT INTO JOHAN VAN DER MERWE STREET TURN LEFT INTO VILAKAZI STREET AND LOADING ALONG THE FOLLOWING ZONES: 6, 7, 8 JOIN WESSILS MMOTA STREET AND LOAD ALONG ZONE 10,11 AND 12 DROP OFF AND LOAD TURN LEFT INTO MOSHOESHOE ROAD DROP OFF AND LOAD TURN RIGHT INTO LEROTHODI STREET AT THE CLINIC TURN LEFT INTO ZONE 13 PROCEED STRAIGHT AND TURN RIGHT AND LEFT INTO ZONE 14 TURN LEFT AT ZONE 14 SHOPPING COMPLEX ALONG THE ROUTE DROP OFF AND LOAD TURN RIGHT INTO MOSHOESHOE ROAD DROP OFF AND

LOAD AT MASOHENG POST OFFICE, SEBOKENG HOSTEL, SEBOKENG HOSPITAL, HOUTHEUWEL SOCIAL WELFARE DEPARTMENT AND AT CLINIX PROCEED STRAIGHT ON FRIKKIE MEYER EXTENSION JOIN FRIKKIE MEYER BLVD ALONG THE ROUTE DROP OFF AND LOAD UNTIL BOIPATONG FACTORIES DROP OFF AND LOAD TURN LEFT INTO NOBLE BLVD DROP OFF AND LOAD AND PROCEED STRAIGHT TO BOIPATONG TJHABATSATSI TAXI RANK DROP OFF AND LOAD PICKING UP AT ZONE 4 PICKING UP AND FEEDING TJHABATSATSI TAXI RANK AND RETURN BACK THE SAME ROUTE TO RESIDESIA TEMPORARY ALLOCATED TAXI RANK.

- 1) AOGPGP0118193 2) RC HADEBE 7406260742087
- 3) 182 CHURCH STREET, JHB, JHB, 2190 KAGISO JHB BARA TRANSPORT SERVICES

4) LGPGP0111425 Transfer of OL

5) 1 x 15 (Seating)

6)

Gazette Number: GPGWR175 (09 Nov 2015)

- 7.1.) Proposed List of Routes
- 7.1.1.) Minibus taxi-type service
- 7.1.1.1. TSEPISONG LOCATION EXT 1 MAIN TAXI RANK (Origin), BARAGWANATH MAIN TAXI RANK (JOHANNESBURG) (Destination) GPWRDMKJBTS0615(1001HI1001GE00053962)FROM TSEPISONG LOCATION EXT 1 MAIN TAXI RANK, PROCEED TO EXT 2 MAIN RANK PICK UP POINT,

PROCEED INTO IMPALA ROAD RIGHT THROUGH UP TO PROTEA GLEN, TURN LEFT INTO BOULEVARD ROAD, PROCEED TO MDLALOSE ROAD, TURN RIGHT INTO NDABA STREET, TURN LEFT INTO M68, PROCEED RIGHT THROUGH UP TO BARAGWANATH HOSPTAL MAIN TAXI RANK.

RETURN USING SAME ROUTE

DURING THE TRIPS TO BARAGWANATH HOSPITAL MAIN TAXI RANK THERE IS ONLY OFFLOADING AND PICK-UPS ON RETURN TRIPS ONLY.

7.1.1.2. TSEPISONG LOCATION EXT 1 MAIN TAXI RANK (Origin), JOHANNESBURG (FRAZER STREET) TEMPORARY ALLOCATED STREET (Destination) - GPWRDMKJBTS0616(1001HI1001RY00053963)FROM TSIPISONG LOCATION EXT 1 MAIN TAXI RANK, PROCEED TO EXT 2 MAIN RANK PICK UP POINT, PROCEED AND TURN LEFT INTO TO IMPALA RD, TURN RIGHT INTO MAIN REEF RD, PROCEED PASS ROODEPOORT, PASS ROBERTSVILLE, PASS STORMHILL, PASS HIGH GATE SHOPPING CENTER, PROCEED WITH R41 PASS CRISIS, PAS FORDSBURG, PROCEDD PASS JHB CENTRAL POLICE STATION INTO MARKET STREET, TURN LEFT INTO SOUR STREET, PROCEED AND TURN RIGHT INTO BREE STREET, TURN RIGHT INTO FRAZER STREET, ENTER TEMPORARY ALLOCATED TAXI RANK.

RETURN TRIP, TURN RIGHT INTO JEPPE, TURN RIGHT INTO SAUER STREET, STRAIGHT ALONG QUEEN ELIZABERTH BRIDGE, PROCEED AND TURN LEFT INTO WOLMARANS STREET, PROCEED AND TURN RIGHT INTO MI SOUTH, TURN RIGHT INTO M2 WEST ROODEPORT, PROCEED INTO MAIN REEF ROAD. TURN LEFT INTO IMPALA AND RIGHT INTO TSEPISONG LOCATION EXT 2 PICK UP POINT AND PROCEED TO EXT 1 MAIN TAXI RANK.

ON BACKWARD TRIP PICK UP FROM HIGHGATE, FORWARD TRIP ONLY OFFLOAD FROM HIGHGATE TO JHB

7.1.1.3. TSEPISONG LOCATION EXT 1 MAIN TAXI RANK (Origin), LENASIA MAIN TAXI RANK (Destination) GPWRDMKJBTS0617(1001HI1001HJ00053964)FROM TSEPISONG LOCATION EXT 1 MAIN TAXI RANK, PROCEED
TO EXT 2 MAIN RANK PICK UP POINT, ENTER INTO IMPALA ROAD, PROCEED INTO R558, PASS GREEN VILLAGE
AND PROTEA GLEN T-JUCTION, TURN LEFT INTO R559, CROSS POTCH ROAD. TURN LEFT INTO R558 TO
LENZ/SYFERFONTEIN. PROCEED ON R558 LENS ROAD, CROSS OVER RAIL LINE AND TURN RIGHT INTO
LENASIA DRIVE - INTO THE LENASIA STATION MAIN RANK ON THE LEFT.
RETURN BACK THE SAME ROUTE

VARIOUS PICK-UPS AND DROP-OFFS ALONG THE ROAD TO AND FROM

7.1.1.4. SWANEVILLE (LUSAKA) TEMPORARY ALLOCATED TAXI RANK AT THE BEGINNING OF SAN PIPER STREET (Origin), JOHANNESBURG PARK CITY MAIN TAXI RANK (Destination) - GPWRDMKJBTS0604(1001HF1001KS10053950)DEPART FROM SWANEVILLE(LUSAKA) TEMPORARY ALLOCATED TAXI RANK AT THE BEGINNING OF SAN PIPER STREET,PROCEED AND TURN RIGHT INTO GEBA STREET, PROCEED AND TURN RIGHT INTO MAIN REEF ROAD RIGHT THROUGH TO JHB, PROCEED INTO MARKET STREET AND TURN LEFT INTO SAUER STREET, TURN RIGHT INTO BREE STREET AND TURN LEFT INTO RISSIK, TURN RIGHT INTO DE VILLIERS AND LEFT INTO WANDERES, TURN LEFT INTO THE PARK CITY MAIN TAXI RANK

RETURN TRIP:

44

# **CONTINUES ON PAGE 770 - PART 7**



# Government Gazette Staatskoerant

REPUBLIC OF SOUTH AFRICA REPUBLIEK VAN SUID AFRIKA

Vol. 605

November November 2015

No. 39419

**PART 7 OF 9** 

N.B. The Government Printing Works will not be held responsible for the quality of "Hard Copies" or "Electronic Files" submitted for publication purposes ISSN 1682-5843





AIDS HELPLINE: 0800-0123-22 Prevention is the cure

FROM JHB PARK CITY MAIN TAXI RANK, TURN RIGHT INTO WANDERERS STREET, TURN RIGHT INTO DE VILIERS, TURN RIGHT INTO RISSIK STREET, PROCEED AND TURN LEFT INTO WOLMARANS STREET, PROCEED AND TURN RIGHT INTO M1 SOUTH, PROCEED AND TURN RIGHT INTO M2 WEST, PROCEED AND TURN LEFT INTO MAIN REEF ROAD STRAIGHT RIGHT THROUGH UNTILL YOU TURN LEFT INTO GEBA STREET, TURN LEFT INTO SAN PIPER STREET, PROCEED TO SWANEVILLE (LUSAKA) TEMPORARY ALLOCATED TAXI RANK AT THE BEGINNING OF SAN PIPER STREET.

DURING THE TRIPS, BOTH TO AND FROM THERE ARE DROP OFFS AND PICK-UPS, UP-TO HIGHGATE AND AFTER HIGHGATE ON RETURN TRIPS.

- 7.1.1.5. LERATONG HOSPITAL MAIN TAXI RANK (Origin), BARAGWANATH MAIN TAXI RANK (JOHANNESBURG) (Destination) GPWRDMKJBTS0605(1001FB1001GE10053951)DEPART FROM LERATONG HOSPITAL MAIN TAXI RANK, TURN RIGHT INTO ADCOCK ROAD, PROCEED INTO IMPALA ROAD RIGHT THROUGH UP TO PROTEA GLEN, TURN LEFT BOULEVARD ROAD, PROCEED TO MDLALOSE ROAD, TURN RIGHT INTO NDABA STREET, TURN LEFT INTO M68, PROCEED RIGHT THROUGH UP TO BARAGWANATH HOSPTAL MAIN TAXI RANK. RETURN USING SAME ROUTE DURING THE TRIPS TO BARAGWANATH HOSPITAL MAIN TAXI RANK THERE IS ONLY OFFLOADING AND PICK-UPS ON RETURN TRIPS ONLY.
- 7.1.1.6. LERATONG HOSPITAL MAIN TAXI RANK (Origin), JOHANNESBURG PARK CITY MAIN TAXI RANK (Destination) GPWRDMKJBTS0601(1001H91001KS10053947)DEPART FROM LERATONG HOSPITAL MAIN TAXI RANK, TURN RIGHT INTO ADCOCK STREET, PROCEED TO THE INTERCECTION AND TURN LEFT INTO MAIN REEF ROAD, PROCEED PASS ROODEPOORT, PASS ROBERTSVILLE, PASS STORMHILL, PASS HIGH GATE SHOPPING CENTER, PROCEED WITH R41 PASS CRISIS, PAS FORDSBURG, PROCEDD PASS JHB CENTRAL POLICE STATION INTO MARKET STREET, TURN LEFT INTO SOUR STREET, PROCEED AND TURN RIGHT INTO BREE STREE, PROCEED AND TURN LEFT INTO RISSIK STREET, TURN RIGHT INTO DE VILLIERS STREET, TURN LEFT INTO WANDERES STREET, PROCEED INTO JHB PARK CITY MAIN TAXI RANK.

RETURN TRIP: TURN RIGHT INTO WONDERES STREET, TURN RIGHT INTO DE VILLIERS, TURN RIGHT INTO RISSKIK, PROCEED AND TURN LEFT INTO WOLMARANS STREET, PROCEED AND TURN RIGHT INTO MI SOUTH, TURN RIGHT INTO M2 WEST ROODEPORT, PROCEED INTO MAIN REEF ROAD AND TURN RIGHT INTO ADCOCK STREET AND TURN LEFT INTO LERATONG HOSPITAL MAIN TAXI RANK DURING THE TRIPS, BOTH TO AND FROM THERE ARE DROP OFFS AND LOADS.

7.1.1.7. KRUGERSDORP STATION MAIN TAXI RANK (Origin), JOHANNESBURG PARK CENTRAL TAXI RANK/JACK MINCER (Destination) - GPWRDMKJBTS0602(1000CE1001KS10053948)DEPART FROM KRUGERSDORP STATION MAIN TAXI RANK, TURN RIGHT INTO MARKET STREET, PROCEED AND TURN RIGHT INTO LUIPARD STREET, PROCEED INTO MAIN ROAD, PROCEED AND PASS LUIPARDSVLEI STATION, PROCEED AND TURN RIGHT INTO ONDERKKERS ROAD, PROCEED RIGHT UP TO BRAAMFONTEIN, PROCEED INTO SMITH STREET, TURN RIGHT INTO HARRISON, TURN LEFT INTO DEVILLIERS, TURN LEFT INTO WONDERES AND LEFT INTO JHB PARK CITY MAIN TAXI RANK. BACK THE SAME ROUTE

DURING THE TRIPS, BOTH TO AND FROM THERE ARE DROP OFFS AND PICK-UPS, UP-TO AND AFTER HENDRIEK POTGIETER.

7.1.1.8. SWANNEVILLE (LUSAKA) EXT 2&3 MAIN TAXI RANK (Origin), JOHANNESBURG PARK CITY MAIN TAXI RANK (Destination) - GPWRDMKJBTS0603(1001HF1001KS10053949)DEPART FROM SWANNEVILLE (LUSAKA) EXT 2 AND 3, TURN RIGHT INTO THIRD AVENUE, PROCEED AND TURN LEFT INTO FIRST AVENUE, PROCEED AND TURN RIGHT INTO MAIN REEF ROAD RIGHT THROUGH TO JHB, PROCEED INTO MARKET STREET AND TURN LEFT INTO SOUR STREET, TURN RIGHT INTO BREE STREET AND TURN LEFT INTO RISSIK AND LEFT INTO WANDERES, TURN LEFT INTO THE PARK CITY MAIN TAXI RANK

#### RETURN TRIP

FROM JHB PARK CITY MAIN TAXI RANK, TURN RIGHT INTO WANDERERS STREET, TURN RIGHT INTO DE VILIERS, TURN RIGHT INTO RISSIK STREET, PROCEED AND TURN LEFT INTO WOLMARANS STREET, PROCEED AND TURN RIGHT INTO M1 SOUTH, PROCEED AND TURN RIGHT INTO M2 WEST, PROCEED AND TURN LEFT INTO MAIN REEF ROAD STRAIGHT RIGHT THROUGH UNTILL YOU TURN LEFT INTO FIRST AVENUE, TURN RIGHT INTO THIRD AVENUE, TURN LEFT INTO THE SWANNEVILLE (LUSAKA) MAIN TAXI RANK EXT 2 AND

DURING THE TRIPS, BOTH TO AND FROM THERE ARE DROP OFFS AND PICK-UPS, UP-TO AND AFTER HIGH GATE SHOPPNG CENTER.

7.1.1.9. SWANNEVILLE (LUSAKA) EXT 2&3 MAIN TAXI RANK (Origin), KRUGERSDORP PRETORIA STREET MAIN TAXI RANK (Destination) - GPWRDMKJBTS0610(1001HF1001GA00053956)FROM SWANNEVILLE (LUSAKA) MAIN TAXI

RANK EXT 2 & 3, TURN RIGHT INTO FIRST AVENUE, PROCEED TO THE T-JUNCTION AND TURN RIGHT INTO R41, TURN LEFT INTO M13, PROCEED TO R28 AND TURN LEFT, TURN RIGHT INTO MONUMENT STREET, TURN RIGHT INTO KRUGER STREET, TURN LEFT INTO COMMISSIONER STREET, TURN RIGHT INTO FOUNTAIN STREET AND ENTER THE KRUGERSDORP PRETORIA STREET MAIN TAXI RANK.

RETURN TRIP

FROM KRUGERSDORP PRETORIA STREET MAIN TAXI RANK, TURN LEFT INTO PRETOIA STREET, TURN RIGHT INTO PARDEKRAAL AVENUE, PROCEED TO M13, TURN RIGHT INTO MAIN REEF RD R41, TURN LEFT INTO FIRST AVE, TURN RIGHT INTO THIRD AVE LEADING TO THE SWANNEVILLE (LUSAKA) MAIN TAXI RANK EXT 2 AND 3

FORWAD PICK UP ALONG THE ROUTE TO KRUGERSDORP, ON RETURN TRIP START PICK UP FROM M13.

7.1.1.1 SWANEVILLE (LUSAKA) TEMPORARY ALLOCATED TAXI RANK AT THE BEGINNING OF SAN PIPER STREET (Origin), BARAGWANATH MAIN TAXI RANK (JOHANNESBURG) (Destination) - GPWRDMKJBTS0606(1001HF1001GE10053952)DEPART FROM SWANNEVILLE (LUSAKA) TEMPORARY ALLOCATED TAXI RANK AT THE BEGINNING OF SAN PIPER STREET, PROCEED AND TURN RIGHT INTO MAIN REEF ROAD, PRCEED AND TURN LEFT INTO IMPALA ROAD RIGHT THROUGH UP TO PROTEA GLEN, TURN LEFT INTO BOULEVARD ROAD, PROCEED TO MDLALOSE ROAD, TURN RIGHT INTO INDABA DRIVE, TURN LEFT INTO M68, PROCEED RIGHT THROUGH UP TO BARAGWANATH HOSPTAL MAIN TAXI RANK. RETURN USING SAME ROUTE

DURING THE TRIPS TO BARAGWANATH HOSPITAL MAIN TAXI RANK THERE IS ONLY OFFLOADING AND PICK-UPS ON RETURN TRIPS ONLY.

- 7.1.1.1 LERATONG HOSPITAL MAIN TAXI RANK (Origin), LENASIA STATION MAIN TAXI RANK (Destination) GPWRDMKJBTS0607(1001FB1001HJ10053953)DEPART FROM LERATONG MAIN TAXI RANK, TURN RIGHT INTO
  ADCOCK ROAD, ENTER INTO IMPALA ROAD, PROCEED INTO R558, PASS GREEN VILLAGE AND PROTEA GLEN
  T-JUCTION, TURN LEFT INTO R559, CROSS POTCH ROAD. TURN LEFT INTO R558 TO LENZ/SYFERFONTEIN.
  PROCEED ON R558 LENS ROAD, CROSS OVER RAIL LINE AND TURN RIGHT INTO LENASIA DRIVE INTO THE
  LENASIA STATION MAIN RANK ON THE LEFT.
  VARIOUS PICK-UPS AND DROP-OFFS ALONG THE ROAD TO AND FROM
- 7.1.1.1 SWANEVILLE (LUSAKA) TEMPORARY ALLOCATED TAXI RANK AT THE BEGINNING OF SAN PIPER STREET (Origin), RANDFONTEIN MAIN TAXI RANK (Destination) GPWRDMKJBTS0608(1001HF1001G510053954)FROM SWANEVILLE MAIN TAXI RANK ROAD PASS EXT 12, ENTER GEBA STREET INTO KAGISO AVENUE, TURN LEFT INTO MAIN REEF ROAD, R41, PROCEED AND TURN RIGHT INTO M13, ALTERNATIVELY STRAIGHT THROUGHT R41 UNTIL YOU ENTER OLD MAIN REEF ROAD, ENTER AZAADVILLE, TURN LEFT INTO TAJ MAHAL, TURN RIGHT INTO AZAADVILE AVE, TURN RIGHT INTO OLD MAIN REEF ROAD, PASS PONGWENI, TURN LEFT INTO MAIN REEF R28, TURN INTO CEMETRY RD, LEFT INTO RAILWAY STREET, TURN RIGHT INTO SUTHERLAND, TURN RIGHT INTO THE STATION MAIN TAXI RANK.
  RETURN BACK THE SAME ROUTE.

DROP OFF IN AZAADVILLE ON FORWARD TRIP AND PICK UP ON RETURN TRIP.

7.1.1.1 SWANNEVILLE (LUSAKA) EXT 2&3 MAIN TAXI RANK (Origin), RANDFONTEIN STATION MAIN TAXI RANK (Destination) - GPWRDMKJBTS0609(1001HF1001G110053955)FORM SWANNEVILLE (LUSAKA) EXT2 & 3 MAIN TAXI RANK, TURN RIGHT INTO THIRD AVE, TURN LEFT INTO FIRST AVE, TURN LEFT INTO MAIN FEEF RD R41, PROCEED AND TURN LEFT INTO MALGHUM RD, PASS RANDFONTEIN POLICE STATION INTO SUTHERLAND AVE, TURN RIGHT INTO STATION RD INTO MAIN RANK

RETURN ROUTE: FROM THE STATION MAIN RANK TURN LEFT INTPO STATION MAIN RD, ENTER RAILWAY STREET, TURN RIGHT INTO 9TH STREET TURN LEFT INTO MAIN REEF RD R28, TURN RIGHT INTO MAIN REEF RD R41, TURN RIGHT INTO FIRST AVE, TURN RIGHT INTO THIRD AVE AND ENTER THE MAIN RANK

FROM MALGHUM RD DROP OFF ONLY ALONG THE RD ON THE FOWARD TRI, BACK TRIPS PICK-UPS ONLY AS FROM R41  $\,$ 

- 1) AOGPGP0118193 2) RC HADEBE 7406260742087
- 4) LGPGP0111428 Transfer of OL
- 6)

- 3) 182 CHURCH STREET, JHB, JHB, 2190 KAGISO JHB BARA TRANSPORT SERVICES
- 5) 1 x 15 (Seating)

Gazette Number: GPGWR175 (09 Nov 2015)

#### 7.1.) Proposed List of Routes

#### 7.1.1.) Minibus taxi-type service

7.1.1.1. SWANNEVILLE (LUSAKA) EXT 2&3 MAIN TAXI RANK (Origin), JOHANNESBURG PARK CITY MAIN TAXI RANK (Destination) - GPWRDMKJBTS0603(1001HF1001KS10053949)DEPART FROM SWANNEVILLE (LUSAKA) EXT 2 AND 3, TURN RIGHT INTO THIRD AVENUE, PROCEED AND TURN LEFT INTO FIRST AVENUE, PROCEED AND TURN RIGHT INTO MAIN REEF ROAD RIGHT THROUGH TO JHB, PROCEED INTO MARKET STREET AND TURN LEFT INTO SOUR STREET, TURN RIGHT INTO BREE STREET AND TURN LEFT INTO RISSIK AND LEFT INTO WANDERES, TURN LEFT INTO THE PARK CITY MAIN TAXI RANK

#### **RETURN TRIP:**

FROM JHB PARK CITY MAIN TAXI RANK, TURN RIGHT INTO WANDERERS STREET, TURN RIGHT INTO DE VILIERS, TURN RIGHT INTO RISSIK STREET, PROCEED AND TURN LEFT INTO WOLMARANS STREET, PROCEED AND TURN RIGHT INTO M1 SOUTH, PROCEED AND TURN RIGHT INTO M2 WEST, PROCEED AND TURN LEFT INTO MAIN REEF ROAD STRAIGHT RIGHT THROUGH UNTILL YOU TURN LEFT INTO FIRST AVENUE, TURN RIGHT INTO THIRD AVENUE, TURN LEFT INTO THE SWANNEVILLE (LUSAKA) MAIN TAXI RANK EXT 2 AND

DURING THE TRIPS, BOTH TO AND FROM THERE ARE DROP OFFS AND PICK-UPS, UP-TO AND AFTER HIGH GATE SHOPPING CENTER.

7.1.1.2. SWANEVILLE (LUSAKA) TEMPORARY ALLOCATED TAXI RANK AT THE BEGINNING OF SAN PIPER STREET (Origin), JOHANNESBURG PARK CITY MAIN TAXI RANK (Destination) - GPWRDMKJBTS0604(1001HF1001KS10053950)DEPART FROM SWANEVILLE(LUSAKA) TEMPORARY ALLOCATED TAXI RANK AT THE BEGINNING OF SAN PIPER STREET, PROCEED AND TURN RIGHT INTO GEBA STREET, PROCEED AND TURN RIGHT INTO MAIN REEF ROAD RIGHT THROUGH TO JHB, PROCEED INTO MARKET STREET AND TURN LEFT INTO SAUER STREET, TURN RIGHT INTO BREE STREET AND TURN LEFT INTO RISSIK, TURN RIGHT INTO DE VILLIERS AND LEFT INTO WANDERES, TURN LEFT INTO THE PARK CITY MAIN TAXI RANK

#### **RETURN TRIP:**

PICK-UPS ON RETURN TRIPS ONLY.

FROM JHB PARK CITY MAIN TAXI RANK, TURN RIGHT INTO WANDERERS STREET, TURN RIGHT INTO DE VILIERS, TURN RIGHT INTO RISSIK STREET, PROCEED AND TURN LEFT INTO WOLMARANS STREET, PROCEED AND TURN RIGHT INTO M1 SOUTH, PROCEED AND TURN RIGHT INTO M2 WEST, PROCEED AND TURN LEFT INTO MAIN REEF ROAD STRAIGHT RIGHT THROUGH UNTILL YOU TURN LEFT INTO GEBA STREET, TURN LEFT INTO SAN PIPER STREET, PROCEED TO SWANEVILLE (LUSAKA) TEMPORARY ALLOCATED TAXI RANK AT THE BEGINNING OF SAN PIPER STREET.

DURING THE TRIPS, BOTH TO AND FROM THERE ARE DROP OFFS AND PICK-UPS, UP-TO HIGHGATE AND AFTER HIGHGATE ON RETURN TRIPS.

7.1.1.3. LERATONG HOSPITAL MAIN TAXI RANK (Origin), BARAGWANATH MAIN TAXI RANK (JOHANNESBURG) (Destination) - GPWRDMKJBTS0605(1001FB1001GE10053951)DEPART FROM LERATONG HOSPITAL MAIN TAXI RANK, TURN RIGHT INTO ADCOCK ROAD, PROCEED INTO IMPALA ROAD RIGHT THROUGH UP TO PROTEA GLEN, TURN LEFT BOULEVARD ROAD, PROCEED TO MDLALOSE ROAD, TURN RIGHT INTO NDABA STREET, TURN LEFT INTO M68, PROCEED RIGHT THROUGH UP TO BARAGWANATH HOSPTAL MAIN TAXI RANK. RETURN USING SAME ROUTE DURING THE TRIPS TO BARAGWANATH HOSPITAL MAIN TAXI RANK THERE IS ONLY OFFLOADING AND

7.1.1.4. SWANEVILLE (LUSAKA) TEMPORARY ALLOCATED TAXI RANK AT THE BEGINNING OF SAN PIPER STREET (Origin), BARAGWANATH MAIN TAXI RANK (JOHANNESBURG) (Destination) -

GPWRDMKJBTS0606(1001HF1001GE10053952)DEPART FROM SWANNEVILLE (LUSAKA) TEMPORARY ALLOCATED TAXI RANK AT THE BEGINNING OF SAN PIPER STREET, PROCEED AND TURN RIGHT INTO MAIN REEF ROAD, PRCEED AND TURN LEFT INTO IMPALA ROAD RIGHT THROUGH UP TO PROTEA GLEN, TURN LEFT INTO BOULEVARD ROAD, PROCEED TO MDLALOSE ROAD, TURN RIGHT INTO INDABA DRIVE, TURN LEFT INTO M68, PROCEED RIGHT THROUGH UP TO BARAGWANATH HOSPTAL MAIN TAXI RANK. RETURN USING SAME ROUTE

DURING THE TRIPS TO BARAGWANATH HOSPITAL MAIN TAXI RANK THERE IS ONLY OFFLOADING AND PICK-UPS ON RETURN TRIPS ONLY.

7.1.1.5. LERATONG HOSPITAL MAIN TAXI RANK (Origin), LENASIA STATION MAIN TAXI RANK (Destination) - GPWRDMKJBTS0607(1001FB1001HJ10053953)DEPART FROM LERATONG MAIN TAXI RANK, TURN RIGHT INTO

ADCOCK ROAD, ENTER INTO IMPALA ROAD, PROCEED INTO R558, PASS GREEN VILLAGE AND PROTEA GLEN T-JUCTION, TURN LEFT INTO R559, CROSS POTCH ROAD. TURN LEFT INTO R558 TO LENZ/SYFERFONTEIN. PROCEED ON R558 LENS ROAD, CROSS OVER RAIL LINE AND TURN RIGHT INTO LENASIA DRIVE - INTO THE LENASIA STATION MAIN RANK ON THE LEFT.

VARIOUS PICK-UPS AND DROP-OFFS ALONG THE ROAD TO AND FROM

7.1.1.6. SWANEVILLE (LUSAKA) TEMPORARY ALLOCATED TAXI RANK AT THE BEGINNING OF SAN PIPER STREET (Origin), RANDFONTEIN MAIN TAXI RANK (Destination) - GPWRDMKJBTS0608(1001HF1001G510053954)FROM SWANEVILLE MAIN TAXI RANK ROAD PASS EXT 12, ENTER GEBA STREET INTO KAGISO AVENUE, TURN LEFT INTO MAIN REEF ROAD, R41, PROCEED AND TURN RIGHT INTO M13, ALTERNATIVELY STRAIGHT THROUGHT R41 UNTIL YOU ENTER OLD MAIN REEF ROAD, ENTER AZAADVILLE, TURN LEFT INTO TAJ MAHAL, TURN RIGHT INTO AZAADVILE AVE, TURN RIGHT INTO OLD MAIN REEF ROAD, PASS PONGWENI, TURN LEFT INTO MAIN REEF R28, TURN INTO CEMETRY RD, LEFT INTO RAILWAY STREET, TURN RIGHT INTO SUTHERLAND, TURN RIGHT INTO THE STATION MAIN TAXI RANK.
RETURN BACK THE SAME ROUTE.

DROP OFF IN AZAADVILLE ON FORWARD TRIP AND PICK UP ON RETURN TRIP.

7.1.1.7. SWANNEVILLE (LUSAKA) EXT 2&3 MAIN TAXI RANK (Origin), RANDFONTEIN STATION MAIN TAXI RANK (Destination) - GPWRDMKJBTS0609(1001HF1001G110053955)FORM SWANNEVILLE (LUSAKA) EXT2 & 3 MAIN TAXI RANK, TURN RIGHT INTO THIRD AVE, TURN LEFT INTO FIRST AVE, TURN LEFT INTO MAIN FEEF RD R41, PROCEED AND TURN LEFT INTO MALGHUM RD, PASS RANDFONTEIN POLICE STATION INTO SUTHERLAND AVE, TURN RIGHT INTO STATION RD INTO MAIN RANK

RETURN ROUTE: FROM THE STATION MAIN RANK TURN LEFT INTPO STATION MAIN RD, ENTER RAILWAY STREET, TURN RIGHT INTO 9TH STREET TURN LEFT INTO MAIN REEF RD R28, TURN RIGHT INTO MAIN REEF RD R41, TURN RIGHT INTO FIRST AVE, TURN RIGHT INTO THIRD AVE AND ENTER THE MAIN RANK

FROM MALGHUM RD DROP OFF ONLY ALONG THE RD ON THE FOWARD TRI, BACK TRIPS PICK-UPS ONLY AS FROM R41

7.1.1.8. SWANNEVILLE (LUSAKA) EXT 2&3 MAIN TAXI RANK (Origin), KRUGERSDORP PRETORIA STREET MAIN TAXI RANK (Destination) - GPWRDMKJBTS0610(1001HF1001GA00053956)FROM SWANNEVILLE (LUSAKA) MAIN TAXI RANK EXT 2 & 3, TURN RIGHT INTO FIRST AVENUE, PROCEED TO THE T-JUNCTION AND TURN RIGHT INTO R41, TURN LEFT INTO M13, PROCEED TO R28 AND TURN LEFT, TURN RIGHT INTO MONUMENT STREET, TURN RIGHT INTO KRUGER STREET, TURN LEFT INTO COMMISSIONER STREET, TURN RIGHT INTO FOUNTAIN STREET AND ENTER THE KRUGERSDORP PRETORIA STREET MAIN TAXI RANK.

#### **RETURN TRIP**

FROM KRUGERSDORP PRETORIA STREET MAIN TAXI RANK, TURN LEFT INTO PRETOIA STREET, TURN RIGHT INTO PARDEKRAAL AVENUE, PROCEED TO M13, TURN RIGHT INTO MAIN REEF RD R41, TURN LEFT INTO FIRST AVE, TURN RIGHT INTO THIRD AVE LEADING TO THE SWANNEVILLE (LUSAKA) MAIN TAXI RANK EXT 2 AND 3

FORWAD PICK UP ALONG THE ROUTE TO KRUGERSDORP, ON RETURN TRIP START PICK UP FROM M13.

7.1.1.9. LERATONG HOSPITAL MAIN TAXI RANK (Origin), JOHANNESBURG PARK CITY MAIN TAXI RANK (Destination) - GPWRDMKJBTS0601(1001H91001KS10053947)DEPART FROM LERATONG HOSPITAL MAIN TAXI RANK, TURN RIGHT INTO ADCOCK STREET, PROCEED TO THE INTERCECTION AND TURN LEFT INTO MAIN REEF ROAD, PROCEED PASS ROODEPOORT, PASS ROBERTSVILLE, PASS STORMHILL, PASS HIGH GATE SHOPPING CENTER, PROCEED WITH R41 PASS CRISIS, PAS FORDSBURG, PROCEDD PASS JHB CENTRAL POLICE STATION INTO MARKET STREET, TURN LEFT INTO SOUR STREET, PROCEED AND TURN RIGHT INTO BREE STREE, PROCEED AND TURN LEFT INTO RISSIK STREET, TURN RIGHT INTO DE VILLIERS STREET, TURN LEFT INTO WANDERES STREET, PROCEED INTO JHB PARK CITY MAIN TAXI RANK.

RETURN TRIP: TURN RIGHT INTO WONDERES STREET, TURN RIGHT INTO DE VILLIERS, TURN RIGHT INTO RISSKIK, PROCEED AND TURN LEFT INTO WOLMARANS STREET, PROCEED AND TURN RIGHT INTO MI SOUTH, TURN RIGHT INTO M2 WEST ROODEPORT, PROCEED INTO MAIN REEF ROAD AND TURN RIGHT INTO ADCOCK STREET AND TURN LEFT INTO LERATONG HOSPITAL MAIN TAXI RANK DURING THE TRIPS, BOTH TO AND FROM THERE ARE DROP OFFS AND LOADS.

7.1.1.1 KRUGERSDORP STATION MAIN TAXI RANK (Origin), JOHANNESBURG PARK CENTRAL TAXI RANK/JACK MINCER (Destination) - GPWRDMKJBTS0602(1000CE1001KS10053948)DEPART FROM KRUGERSDORP STATION MAIN TAXI RANK,TURN RIGHT INTO MARKET STREET, PROCEED AND TURN RIGHT INTO LUIPARD STREET, PROCEED INTO MAIN ROAD, PROCEED AND PASS LUIPARDSVLEI STATION, PROCEED AND TURN RIGHT INTO ONDERKKERS ROAD, PROCEED RIGHT UP TO BRAAMFONTEIN, PROCEED INTO SMITH STREET, TURN RIGHT

INTO HARRISON, TURN LEFT INTO DEVILLIERS, TURN LEFT INTO WONDERES AND LEFT INTO JHB PARK CITY MAIN TAXI RANK. BACK THE SAME ROUTE

DURING THE TRIPS, BOTH TO AND FROM THERE ARE DROP OFFS AND PICK-UPS, UP-TO AND AFTER HENDRIEK POTGIETER.

7.1.1.1 TSEPISONG LOCATION EXT 1 MAIN TAXI RANK (Origin), BARAGWANATH MAIN TAXI RANK (JOHANNESBURG) (Destination) - GPWRDMKJBTS0615(1001HI1001GE00053962)FROM TSEPISONG LOCATION EXT 1 MAIN TAXI RANK, PROCEED TO EXT 2 MAIN RANK PICK UP POINT,

PROCEED INTO IMPALA ROAD RIGHT THROUGH UP TO PROTEA GLEN, TURN LEFT INTO BOULEVARD ROAD, PROCEED TO MDLALOSE ROAD, TURN RIGHT INTO NDABA STREET, TURN LEFT INTO M68, PROCEED RIGHT THROUGH UP TO BARAGWANATH HOSPTAL MAIN TAXI RANK.

RETURN USING SAME ROUTE

DURING THE TRIPS TO BARAGWANATH HOSPITAL MAIN TAXI RANK THERE IS ONLY OFFLOADING AND PICK-UPS ON RETURN TRIPS ONLY.

7.1.1.1 TSEPISONG LOCATION EXT 1 MAIN TAXI RANK (Origin), JOHANNESBURG (FRAZER STREET) TEMPORARY ALLOCATED STREET (Destination) - GPWRDMKJBTS0616(1001HI1001RY00053963)FROM TSIPISONG LOCATION EXT 1 MAIN TAXI RANK, PROCEED TO EXT 2 MAIN RANK PICK UP POINT, PROCEED AND TURN LEFT INTO TO IMPALA RD, TURN RIGHT INTO MAIN REEF RD, PROCEED PASS ROODEPOORT, PASS ROBERTSVILLE, PASS STORMHILL, PASS HIGH GATE SHOPPING CENTER, PROCEED WITH R41 PASS CRISIS, PAS FORDSBURG, PROCEDD PASS JHB CENTRAL POLICE STATION INTO MARKET STREET, TURN LEFT INTO SOUR STREET, PROCEED AND TURN RIGHT INTO BREE STREET, TURN RIGHT INTO FRAZER STREET, ENTER TEMPORARY ALLOCATED TAXI RANK.

RETURN TRIP, TURN RIGHT INTO JEPPE, TURN RIGHT INTO SAUER STREET, STRAIGHT ALONG QUEEN ELIZABERTH BRIDGE, PROCEED AND TURN LEFT INTO WOLMARANS STREET, PROCEED AND TURN RIGHT INTO MI SOUTH, TURN RIGHT INTO M2 WEST ROODEPORT, PROCEED INTO MAIN REEF ROAD. TURN LEFT INTO IMPALA AND RIGHT INTO TSEPISONG LOCATION EXT 2 PICK UP POINT AND PROCEED TO EXT 1 MAIN TAXI RANK

ON BACKWARD TRIP PICK UP FROM HIGHGATE, FORWARD TRIP ONLY OFFLOAD FROM HIGHGATE TO JHB

7.1.1.1 TSEPISONG LOCATION EXT 1 MAIN TAXI RANK (Origin), LENASIA MAIN TAXI RANK (Destination) GPWRDMKJBTS0617(1001HI1001HJ00053964)FROM TSEPISONG LOCATION EXT 1 MAIN TAXI RANK, PROCEED
TO EXT 2 MAIN RANK PICK UP POINT, ENTER INTO IMPALA ROAD, PROCEED INTO R558, PASS GREEN VILLAGE
AND PROTEA GLEN T-JUCTION, TURN LEFT INTO R559, CROSS POTCH ROAD. TURN LEFT INTO R558 TO
LENZ/SYFERFONTEIN. PROCEED ON R558 LENS ROAD, CROSS OVER RAIL LINE AND TURN RIGHT INTO
LENASIA DRIVE - INTO THE LENASIA STATION MAIN RANK ON THE LEFT.
RETURN BACK THE SAME ROUTE

VARIOUS PICK-UPS AND DROP-OFFS ALONG THE ROAD TO AND FROM

1) AOGPGP0118193 2) AZWIANEWI FREDDY TSHIGABE

3) 114 KEURBOOM ST, SANDOWNER, SANDOWNER, 2165

7607295424084

4) not available New OL
 5) 1 x 15 (Seating)
 Gazette Number: GPGWR175 (09 Nov 2015)

7.1.) Proposed List of Routes

7.1.1.) Charter service

7.1.1.1. Johannesburg Other (Johannesburg South) (Origin), Johannesburg Other (Johannesburg South) (Destination) - GPBRCCHARTER(12059J12059J00204008)The conveyance: Charter type service.

National Route code:

Board route code:

Destination: To points with a common destination within the boundaries of the Republic of South Africa and back to points within the province of Gauteng.

Origin: From points situated within the Province of Gauteng.

Description: Trips must be between points situated within the Province of Gauteng to points with a common destination within the boundaries of the Republic of South Africa and transporting the same group back to the starting points within the Province of Gauteng.

Time Tables: Pre-arranged trips.

Service conditions imposed by the :

1. This operating license is subject to all relevant provisions of the National Land Transport Act 05 of 2009, the National

49

Land Transport Regulations of 2009, the Regulations of Gauteng Public Transport Regulatory Entity of 2011, National Road Traffic Act 93 of 1996, Regulations in terms of the National Road Traffic Act, 1996 and all the by-laws relevant to the local authority within the applicant's area of operation.

- 2. A valid certificate of fitness (COF) must be submitted to the Gauteng Provincial Regulatory Entity on an annual basis, that is, one year from the date of issue.
- 3. The vehicle that was approved for the operations shall not be altered without the approval of the Gauteng Provincial Regulatory Entity.
- 4. The distinguishing mark issued with the operating licence must be displayed on the vehicle at all times in the manner
- 5. This service is for the conveyance of groups of passengers on pre-arranged trips including special events with a chauffer driven vehicle.
- 6. A "special event" means a cultural, marriage, funerals, religious, sporting (supporters or participants), recreational event, or any entertainment, conference, exhibition or show, which is to occur or be held on a specific day or a number of specific consecutive days at a predetermined venue or venues.
- 7. The vehicle must be marked in the prescribed manner.
- 8. In the case of a long distance service the holder must keep in the vehicle a complete passenger list as prescribed, namely, name of passenger, contact person, contact number and address.
- 9. The authority and conditions contained herein may be reviewed at any time.

NOTE: THESE CONDITIONS MUST BE DISPLAYED WITHIN THE VEHICLE AT ALL TIMES.

- 1) AOGPGP0118193 2) AZWIANEWI FREDDY TSHIGABE 9 7607295424084
- 4) not available New OL
- 6)

3) 114 KEURBOOM ST, SANDOWNER, SANDOWNER, 2165

5) 1 x 15 (Seating)

Gazette Number: GPGWR175 (09 Nov 2015)

- 7.1.) Proposed List of Routes
- 7.1.1.) Charter service
- 7.1.1.1. Johannesburg Other (Johannesburg South) (Origin), Johannesburg Other (Johannesburg South) (Destination) -GPBRCCHARTER(12059J12059J00204008)The conveyance: Charter type service.

National Route code:

Board route code:

Destination: To points with a common destination within the boundaries of the Republic of South Africa and back to points within the province of Gauteng.

Origin: From points situated within the Province of Gauteng.

Description: Trips must be between points situated within the Province of Gauteng to points with a common destination within the boundaries of the Republic of South Africa and transporting the same group back to the starting points within the Province of Gauteng.

Time Tables: Pre-arranged trips.

Service conditions imposed by the :

- 1. This operating license is subject to all relevant provisions of the National Land Transport Act 05 of 2009, the National Land Transport Regulations of 2009, the Regulations of Gauteng Public Transport Regulatory Entity of 2011, National Road Traffic Act 93 of 1996, Regulations in terms of the National Road Traffic Act, 1996 and all the by-laws relevant to the local authority within the applicant's area of operation.
- 2. A valid certificate of fitness (COF) must be submitted to the Gauteng Provincial Regulatory Entity on an annual basis, that is, one year from the date of issue.
- 3. The vehicle that was approved for the operations shall not be altered without the approval of the Gauteng Provincial Regulatory Entity.
- 4. The distinguishing mark issued with the operating licence must be displayed on the vehicle at all times in the manner prescribed
- 5. This service is for the conveyance of groups of passengers on pre-arranged trips including special events with a chauffer driven vehicle.
- 6. A "special event" means a cultural, marriage, funerals, religious, sporting (supporters or participants), recreational event, or any entertainment, conference, exhibition or show, which is to occur or be held on a specific day or a number of specific consecutive days at a predetermined venue or venues.
- 7. The vehicle must be marked in the prescribed manner.
- 8. In the case of a long distance service the holder must keep in the vehicle a complete passenger list as prescribed, namely, name of passenger, contact person, contact number and address.
- 9 The authority and conditions contained herein may be reviewed at any time

NOTE: THESE CONDITIONS MUST BE DISPLAYED WITHIN THE VEHICLE AT ALL TIMES.

- 1) AOGPGP0118194 2) AZWIANEWI FREDDY TSHIGABE 0 7607295424084
- New OI 4) not available

6)

- 3) 114 KEURBOOM ST, SANDOWNER, SANDOWNER, 2165
- 5) 1 x 14 (Seating)

Gazette Number: GPGWR175 (09 Nov 2015)

50

#### 7.1.) Proposed List of Routes

#### 7.1.1.) Charter service

7.1.1.1. Johannesburg Other (Johannesburg South) (Origin), Johannesburg Other (Johannesburg South) (Destination) -GPBRCCHARTER(12059J12059J00204008)The conveyance: Charter type service.

National Route code:

Board route code:

Destination: To points with a common destination within the boundaries of the Republic of South Africa and back to points within the province of Gauteng.

Origin: From points situated within the Province of Gauteng.

Description: Trips must be between points situated within the Province of Gauteng to points with a common destination within the boundaries of the Republic of South Africa and transporting the same group back to the starting points within the Province of Gauteng.

Time Tables: Pre-arranged trips.

Service conditions imposed by the :

- 1. This operating license is subject to all relevant provisions of the National Land Transport Act 05 of 2009, the National Land Transport Regulations of 2009, the Regulations of Gauteng Public Transport Regulatory Entity of 2011, National Road Traffic Act 93 of 1996, Regulations in terms of the National Road Traffic Act, 1996 and all the by-laws relevant to the local authority within the applicant's area of operation.
- 2. A valid certificate of fitness (COF) must be submitted to the Gauteng Provincial Regulatory Entity on an annual basis, that is, one year from the date of issue.
- 3. The vehicle that was approved for the operations shall not be altered without the approval of the Gauteng Provincial Regulatory Entity.
- 4. The distinguishing mark issued with the operating licence must be displayed on the vehicle at all times in the manner prescribed
- 5. This service is for the conveyance of groups of passengers on pre-arranged trips including special events with a chauffer driven vehicle.
- 6. A "special event" means a cultural, marriage, funerals, religious, sporting (supporters or participants), recreational event, or any entertainment, conference, exhibition or show, which is to occur or be held on a specific day or a number of specific consecutive days at a predetermined venue or venues.
- 7. The vehicle must be marked in the prescribed manner.
- 8. In the case of a long distance service the holder must keep in the vehicle a complete passenger list as prescribed, namely, name of passenger, contact person, contact number and address.
- 9. The authority and conditions contained herein may be reviewed at any time.

NOTE: THESÉ CONDITIONS MUST BE DISPLAYED WITHIN THE VEHICLE AT ALL TIMES.

1) AOGPGP0118194 2) AZWIANEWI FREDDY TSHIGABE

7607295424084

3) 114 KEURBOOM ST, SANDOWNER, SANDOWNER,

2165

New OL 4) not available

5) 1 x 15 (Seating) Gazette Number: GPGWR175 (09 Nov 2015)

## 7.1.) Proposed List of Routes

### 7.1.1.) Charter service

6)

7.1.1.1. Johannesburg Other (Johannesburg South) (Origin), Johannesburg Other (Johannesburg South) (Destination) -GPBRCCHARTER(12059J12059J00204008)The conveyance: Charter type service.

National Route code:

Board route code:

Destination: To points with a common destination within the boundaries of the Republic of South Africa and back to points within the province of Gauteng.

Origin: From points situated within the Province of Gauteng.

Description: Trips must be between points situated within the Province of Gauteng to points with a common destination within the boundaries of the Republic of South Africa and transporting the same group back to the starting points within the Province of Gauteng.

Time Tables: Pre-arranged trips.

Service conditions imposed by the :

- 1. This operating license is subject to all relevant provisions of the National Land Transport Act 05 of 2009, the National Land Transport Regulations of 2009, the Regulations of Gauteng Public Transport Regulatory Entity of 2011, National Road Traffic Act 93 of 1996, Regulations in terms of the National Road Traffic Act, 1996 and all the by-laws relevant to the local authority within the applicant's area of operation.
- 2. A valid certificate of fitness (COF) must be submitted to the Gauteng Provincial Regulatory Entity on an annual basis, that is, one year from the date of issue.
- 3. The vehicle that was approved for the operations shall not be altered without the approval of the Gauteng Provincial Regulatory Entity.
- 4. The distinguishing mark issued with the operating licence must be displayed on the vehicle at all times in the manner
- 5. This service is for the conveyance of groups of passengers on pre-arranged trips including special events with a chauffer driven vehicle.

- 6. A "special event" means a cultural, marriage, funerals, religious, sporting (supporters or participants), recreational event, or any entertainment, conference, exhibition or show, which is to occur or be held on a specific day or a number of specific consecutive days at a predetermined venue or venues.
- 7. The vehicle must be marked in the prescribed manner.
- 8. In the case of a long distance service the holder must keep in the vehicle a complete passenger list as prescribed, namely, name of passenger, contact person, contact number and address.
- 9. The authority and conditions contained herein may be reviewed at any time.

NOTE: THESÉ CONDITIONS MUST BE DISPLAYED WITHIN THE VEHICLE AT ALL TIMES.

- 1) AOGPGP0118194 2) M.N Moeketsi 4805035655081
- 785 SHARPEVILLE, SHARPEVILLE, VEREENIGING, 1939 Sharpeville Vereeniging Vanderbijlpark Taxi Association
- 4) LGPGP0112363 Amendment of Route
- 6)
- 5) 1 x 14 (Seating)

Gazette Number: GPGWR175 (09 Nov 2015)

- 7.1.) Proposed List of Routes
- 7.1.1.) Minibus taxi-type service
- 7.1.1.1. SHARPVILLE (VUKA TAXI RANK) (Origin), STEEL (Steelpark) (Destination) GPSDMSVVTA1303(10011010011000050944)FROM SHARPEVILLE VUKA TAXI RANK LOAD TURN LEFT INTO
  DUBULA DRIVE JOIN SEEISO STREET ALONG THE ROUTE DROP OFF AND LOAD JOIN LAGER STREET TURN
  RIGHT INTO BOY-LOUW ROAD AT GENERAL SMUTS HIGH SCHOOL DROP OFF AND LOAD TURN LEFT INTO
  VAN RIEBEECK ALONG THE ROUTE DROP OFF AND LOAD TURN RIGHT AT GENERAL SMUTS STREET ALONG
  THE ROUTE DROP OFF AND LOAD CROSS R82 JOHANNESBURG ROAD AND JOIN SCHONLAND STREET DROP
  OFF AND LOAD PROCEED DROP OFF AND LOAD ALONG THE ROUTE TURN LEFT INTO FARRADAY STREET
  DROP OFF AND LOAD TURN RIGHT INTO R82 JOHANNESBURG ROAD AND TURN RIGHT INTO LEEUWENHOEK
  AND TURN LEFT INTO BESSEMER STREET ALONG THE ROUTE DROP OFF AND LOAD RETURN BACK THE
  SAME ROUTE TO R82 JOHANNESBURG ROAD TURN RIGHT PROCEED STRAIGHT TURN RIGHT INTO HOUTKOP
  WEG ALONG THE ROUTE DROP OFF AND LOAD AND TURN RIGHT INTO STEEL ROAD ALONG THE ROUTE
  DROP OFF AND LOAD UP UNTIL USCOR TEMPORARY ALLOCATED TAXI RANK RETURN BACK THE SAME
  ROUTE SHARPEVILLE VUKA TAXI RANK.
- 7.1.1.2. SHARPVILLE (VUKA TAXI RANK) (Origin), VEREENIGING TAXIDO JUCTION TAXI RANK (Destination) GPSDMSVVTA1305(10011010011300050949)FROM SHARPEVILLE (VUKA TAXI RANK) LOAD TURN RIGHT INTO DUBULA DRIVE ALONG THE ROUTE DROP OFF AND LOAD TURN LEFT INTO NHLAPO STREET DROP OFF AND LOAD TURN LEFT INTO ZWANE STREET DROP OFF AND LOAD TURN RIGHT PASS CLINIC, POLICE STATION, POST OFFICE, PRECINCT, SHOPPING CENTRE AND LIBRARY DROP OFF AND LOAD TURN RIGHT INTO SEEISO STREET ALONG THE ROUTE DROP OFF AND LOAD TURN LEFT INTO LAGER STREET TURN RIGHT INTO BOY LOUW ROAD PROCEED, AT CORNER BEACONSFIELD AVENUE & VAN RIEBEECK DROP OFF AND LOAD ALONG BEACONSFIELD AVENUE DROP OFF AND LOAD AT CORNER BOTHA STREET & LESLEY AVENUE VOORTREKKER STREET PROCEED TO TAXIDO JUNCTION TAXI RANK DROP OFF AND LOAD AND RETURN BACK BY TURNING RIGHT INTO SENATOR MARKS AVENUE TURN RIGHT INTO BOTHA STREET TURN LEFT INTO BEACONSFIELD AVENUE RETURN BACK THE SAME ROUTE UPTO SEEISO STREET TURN RIGHT INTO SETLHATLHOLE STREET DROP OFF AND LOAD TURN RIGHT INTO KHABASHEANE STREET DROP OFF AND LOAD TURN LEFT INTO HULWANA STREET DROP OFF AND LOAD TURN LEFT INTO NHLAPO STREET DROP OFF AND LOAD TURN RIGHT INTO DUBULA DRIVE DROP OFF AND LOAD TURN LEFT INTO SHARPEVILLE VUKA TAXI RANK DROP OFF AND LOAD.
- 7.1.1.3. SHARPVILLE (VUKA TAXI RANK) (Origin), VEREENIGING TAXIDO JUCTION TAXI RANK (Destination) GPSDMSVVTA1305A(1001I0101300050951)FROM SHARPEVILLE STADIUM TEMPORARY ALLOCATED TAXI RANK LOAD JOIN MAREKA STREET DROP OFF AND LOAD TURN RIGHT INTO RAMOKHOASE STREET ALONG THE ROUTE DROP OFF AND LOAD TURN LEFT INTO SEEISO STREET DROP OFF AND LOAD TURN LEFT INTO LAGER STREET TURN RIGHT INTO BOY LOUW ROAD PROCEED, AT CORNER BEACONSFIELD AVENUE & VAN RIEBEECK DROP OFF AND LOAD ALONG BEACONSFIELD AVENUE DROP OFF AND LOAD AT CORNER BOTHA STREET & LESLEY AVENUE VOORTREKKER STREET PROCEED TO TAXIDO JUNCTION TAXI RANK DROP OFF AND LOAD AND RETURN BACK BY TURNING RIGHT INTO SENATOR MARKS AVENUE TURN RIGHT INTO BOTHA STREET TURN LEFT INTO BEACONSFIELD AVENUE RETURN BACK THE SAME ROUTE UPTO SHARPEVILLE STADIUM TEMPORARY ALLOCATED TAXI RANK.
- 7.1.1.4. SHARPVILLE (VUKA TAXI RANK) (Origin), VEREENIGING TAXIDO JUCTION TAXI RANK (Destination) GPSDMSVVTA1305A1(1001I01001I300050952)FROM SHARPEVILLE (VUKA TAXI RANK) LOAD TURN LEFT INTO
  DUBULA DRIVE DROP OFF AND LOAD JOIN SEEISO STREET ALONG THE ROUTE DROP OFF AND LOAD TURN
  LEFT INTO LAGER STREET TURN RIGHT INTO BOY LOUW ROAD PROCEED, AT CORNER BEACONSFIELD
  AVENUE & VAN RIEBEECK DROP OFF AND LOAD ALONG BEACONSFIELD AVENUE DROP OFF AND LOAD AT
  CORNER BOTHA STREET & LESLEY AVENUE VOORTREKKER STREET PROCEED TO TAXIDO JUNCTION TAXI

RANK DROP OFF AND LOAD AND RETURN BACK BY TURNING RIGHT INTO SENATOR MARKS AVENUE TURN RIGHT INTO BOTHA STREET TURN LEFT INTO BEACONSFIELD AVENUE RETURN BACK THE SAME ROUTE UPTO SHARPEVILLE VUKA TAXI RANK.

- 7.1.1.5. VEREENIGING TAXIDO JUCTION TAXI RANK (Origin), THREE RIVERS SQUARE TAXI RANK (Destination) GPSDMSVVTA1306(1001I31001IQ00050953)FROM VEREENIGING TAXIDO JUNCTION TAXI RANK LOAD TURN
  LEFT INTO UNION STREET TURN LEFT INTO VICTORIA STREET TURN LEFT INTO MARIO MILANI STREET DROP
  OFF AND LOAD PROCEED AND JOIN GENERAL HERTZOG STREET DROP OFF AND LOAD CORNER NILE &
  G.HERTZOG DROP OFF AND LOAD PROCEED TURN RIGHT INTO HAWTHORN DRIVE DROP OFF AND LOAD
  PROCEED AND TURN LEFT INTO FLAMINGO ROAD DROP OFF AND LOAD AT CORNER FLAMINGO ROAD &
  MARIBOU ROAD DROP OFF AND LOAD TURN LEFT INTO MARIBOU ROAD AT FOURWAYS SPAR DROP OFF AND
  LOAD TURN RIGHT INTO BLACK WOOD STREET ALONG THE ROUTE DROP OFF AND LOAD TURN RIGHT INTO
  HEFER STREET DROP OFF AND LOAD TURN LEFT INTO RISI STREET DROP OFF AND LOAD TURN LEFT INTO
  BROCKETT STREET DROP OFF AND LOAD PROCEED TO LIMPOPO STREET DROP OFF AND LOAD TURN LEFT
  INTO GENERAL HERTZOG DROP OFF AND LOAD TURN RIGHT INTO NILE DRIVE DROP OFF AND LOAD IN
  THREE RIVERS SQUARE TAXI AND RETURN BACK THE SAME ROUTE TO VEREENIGING TAXIDO JUNCTION
  TAXI RANK PLATFORM 45 & 46.
- 7.1.1.6. SHARPVILLE (VUKA TAXI RANK) (Origin), POWERVILLE TONY TAKE AWAYS TEMPORARY ALLOCATED TAXI RANK (Destination) GPSDMSVVTA1307(10011010011700050954)FROM SHARPEVILLE VUKA TAXI RANK LOAD TURN LEFT INTO DUBULA DRIVE DROP OFF AND LOAD JOIN SEEISO STREET ALONG THE ROUTE DROP OFF AND LOAD PROCEED TO COLENSO STREET DROP OFF AND LOAD TURN LEFT INTO KELVIN STREET DROP OFF AND LOAD TURN RIGHT INTO ROSHERVILLE STREET DROP OFF AND LOAD UP TO POWERVILLE TONY TAKE AWAYS TEMPORARY ALLOCATED TAXI RANK DROP-OFF AND LOAD AND RETURN BACK THE SAME ROUTE TO SHARPEVILLE VUKA TAXI RANK.
- 7.1.1.7. POWERVILLE TONY TAKE AWAYS TEMPORARY ALLOCATED TAXI RANK (Origin), VEREENIGING TAXIDO JUCTION TAXI RANK (Destination) GPSDMSVVTA1306A(1001I71001I300050956)FROM POWERVILLE TONY TAKE AWAYS TEMPORARY ALLOCATED TAXI RANK LOAD TURN LEFT INTO KARIBA STREET DROP OFF AND LOAD TURN RIGHT INTO VAN RIEBEECK STREET DROP OFF AND LOAD TURN LEFT INTO LEWIS STREET DROP OFF AND LOAD TURN LEFT INTO VOORTREKKER STREET DROP OFF AND LOAD TURN RIGHT INTO BEACONSFIELD AVENUE DROP OFF AND LOAD PROCEED TO VEREENIGING TAXIDO JUNCTION TAXI RANK DROP OFF AND LOAD RETURN BACK BY TURNING LEFT INTO UNION STREET TURN RIGHT INTO LEWIS STREET AND BACK THE SAME ROUTE TO POWERVILLE TONY TAKE AWAYS TEMPORARY ALLOCATED TAXI RANKH
- 7.1.1.8. VEREENIGING TAXIDO JUCTION TAXI RANK (Origin), VEREENIGING MAIN TAXI RANK (Destination) GPSDMSVVTA1308(1001I31001GD00050959)FROM POWERVILLE TONY TAKE AWAYS TEMPORARY ALLOCATED
  TAXI RANK LOAD TURN LEFT INTO KARIBA STREET DROP OFF AND LOAD TURN RIGHT INTO VAN RIEBEECK
  STREET DROP OFF AND LOAD TURN RIGHT INTO LEWIS STREET DROP OFF AND LOAD TURN LEFT INTO
  VOORTREKKER STREET DROP OFF AND LOAD TURN RIGHT INTO BEACONSFIELD AVENUE DROP OFF AND
  LOAD PROCEED TO VEREENIGING TAXIDO JUNCTION TAXI RANK DROP OFF AND LOAD RETURN BACK BY
  TURNING LEFT INTO UNION STREET TURN RIGHT INTO LEWIS STREET AND BACK THE SAME ROUTE TO
  POWERVILLE TONY TAKE AWAYS TEMPORARY ALLOCATED TAXI RANKH
- 7.1.1.9. SHARPVILLE (VUKA TAXI RANK) (Origin), BOPHELONG SUPERMAKERT TEMPORARY ALLOCATED TAXI RANK (Destination) GPSDMSVVTA1312(1001l01001J000051495)FROM SHARPEVILLE VUKA TAXI RANK LOAD TURN LEFT INTO DUBULA DRIVE ALONG THE ROUTE DROP OFF AND LOAD JOIN SEEISO ALONG THE ROUTE DROP OFF AND LOAD TURN LEFT INTO RAMOKHOASE JOIN GORVEN MBEKI DRIVE ALONG THE ROUTE DROP OFF AND LOAD TURN LEFT INTO ANDRIES POTGIETER STREET AND TURN RIGHT INTO DELFOS STREET PROCEED STRAIGHT ALONG THE ROUTE DROP OFF AND LOAD TURN LEFT INTO NELSON MANDELA DRIVE TURN LEFT INTO CURRIE STREET INTO BOPHELONG SUPERMARKET TEMPORARY ALLOCATED TAXI RANK DROP OFF AND LOAD RETURN AND RETURN BACK THE SAME ROUTE TO SHARPEVILLE VUKA TAXI RANK.
- 7.1.1.1 VEREENING TAXIDO JUNCTION TAXI RANK (PLATFORM 47, 48 & 49) (Origin), THREE RIVERS SQUARE TAXI RANK (Destination) GPSDMSVVTA1310(1001I21001IQ00051501)FROM VEREENIGING TAXIDO JUNCTION TAXI RANK PLATFORM 45 & 46 LOAD TURN LEFT INTO UNION STREET TURN LEFT INTO VICTORIA STREET TURN LEFT INTO MARIO MILANI STREET DROP OFF AND LOAD PROCEED AND JOIN GENERAL HERTZOG STREET DROP OFF AND LOAD CORNER NILE & G.HERTZOG DROP OFF AND LOAD PROCEED TURN RIGHT INTO MARIBOU ROAD DROP OFF AND LOAD JOIN VILLIERS ROAD DROP OFF AND LOAD AT UITVLUGT PROCEED JOIN BALFOUR ROAD DROP OFF AND LOAD PROCEED TO BLESBOK SPRUIT DROP OFF AND LOAD, VLAKFONTEIN DROP OFF AND LOAD, PANVLEI DROP OFF AND LOAD & HARTEBEESFONTEIN DROP OFF AND LOAD RETURN BACK THE SAME ROUTE TO THREE RIVERS SQUARE TAXI RANK DROP OFF AND LOAD BACK TO VEREENIGING TAXIDO JUNCTION TAXI RANK PLATFORM 45 & 46.

- 7.1.1.1 VEREENIGING TAXIDO JUCTION TAXI RANK (Origin), THREE RIVERS SQUARE TAXI RANK (Destination) GPSDMSVVTA1311(10011310011Q00051503)FROM VEREENIGING TAXIDO JUNCTION TAXI RANK PLATFORM 45 &
  46 LOAD TURN LEFT INTO UNION STREET TURN LEFT INTO VICTORIA STREET TURN LEFT INTO MARIO MILANI
  STREET DROP OFF AND LOAD PROCEED AND JOIN GENERAL HERTZOG STREET DROP OFF AND LOAD
  CORNER NILE & G.HERTZOG DROP OFF AND LOAD PROCEED TURN RIGHT INTO MARIBOU ROAD DROP OFF
  AND LOAD JOIN VILLIERS ROAD DROP OFF AND LOAD PROCEED AND TURN RIGHT INTO HEIDELBERG ROAD
  R54 ALONG THE ROUTE DROP OFF AND LOAD AT THE FOLLOWING FARMS: VELDENVLEI DROP OFF AND
  LOAD, GROENDENNE DROP OFF AND LOAD KOLFONTEIN DROP OFF AND LOAD RABERSDAL & GOEIEHOEK
  FARM DROP OFF AND LOAD, BLOEMENDAL DROP OFF AND LOAD, RUSOORD KRUGER DROP OFF AND LOAD
  & BALTON DROP OFF AND LOAD AND RETURN BACK THE SAME ROUTE TO THREE RIVERS SQUARE TAXI
  RANK DROP OFF AND LOAD BACK TO VEREENIGING TAXIDO JUNCTION TAXI RANK PLATFORM 45 & 46.
- 7.1.1.1 Tshepiso Taxi Rank (Tshepiso) (Origin), POWERVILLE TONY TAKE AWAYS TEMPORARY ALLOCATED TAXI RANK (Destination) GPSDMSVVTA1316(10001010011700051506)FROM TSHEPISO TEMPORARY ALLOCATED TAXI RANK LOAD TURN RIGHT INTO GORVEN MBEKI ROAD ALONG THE ROUTE DROP OFF AND LOAD TURN LEFT INTO MAREKA STREET ALONG THE ROUTE DROP OFF AND LOAD TURN RIGHT INTO BOY LOUW ROAD AT CORNER LAGER STREET AND BOY LOUW ROAD DROP OFF AND LOAD TURN LEFT INTO LAGER STREET TURN LEFT INTO COLENSO STREET DROP OFF AND LOAD TURN LEFT INTO KELVIN STREET DROP OFF AND LOAD TURN RIGHT INTO ROSHERVILLE STREET DROP OFF AND LOAD UP TO POWERVILLE TONY TAKE AWAYS TEMPORARY ALLOCATED TAXI RANK DROP-OFF AND LOAD AND RETURN BACK THE SAME ROUTE TO TSHEPISO TEMPORARY ALLOCATED TAXI RANK.
- 7.1.1.1 Tshepiso Taxi Rank (Tshepiso) (Origin), VEREENIGING TAXIDO JUCTION TAXI RANK (Destination) GPSDMSVVTA1314(10001010011300051507)FROM TSHEPISO TEMPORARY ALLOCATED TAXI RANK LOAD TURN RIGHT INTO GORVEN MBEKI ROAD ALONG THE ROUTE DROP OFF AND LOAD TURN LEFT INTO MAREKA STREET ALONG THE ROUTE DROP OFF AND LOAD TURN RIGHT INTO BOY LOUW ROAD AT CORNER LAGER STREET AND BOY LOUW ROAD DROP OFF AND LOAD JOIN BEACONSFIELD AVENUE AT CORNER BEACONSFIELD AVENUE & VAN RIEBEECK DROP OFF AND LOAD ALONG BEACONSFIELD AVENUE DROP OFF AND LOAD AT CORNER BOTHA STREET & BEACONSFIELD DROP OFF AND LOAD PROCEED TO TAXIDO JUNCTION TAXI RANK DROP OFF AND LOAD AND RETURN BACK BY TURNING RIGHT INTO SENATOR MARKS AVENUE TURN RIGHT INTO BOTHA STREET TURN LEFT INTO BEACONSFIELD AVENUE RETURN BACK THE SAME ROUTE TO TSHEPISO TEMPORARY ALLOCATED TAXI RANK.
- 7.1.1.1 Tshepiso Taxi Rank (Tshepiso) (Origin), VANDERBIJLPARK CIVIC CENTRE TAXI RANK (Destination) GPSDMSVVTA1315(10001010011T00051508)FROM TSHEPISO TEMPORARY ALLOCATED TAXI RANK LOAD TURN LEFT INTO GORVEN MBEKI ROAD ALONG THE ROUTE DROP OFF AND LOAD TURN RIGHT INTO ANDRIES POTGIETER STREET ALONG THE ROUTE DROP OFF AND LOAD TURN RIGHT INTO BOY LOUW STREET PROCEED TURN LEFT INTO MAREKA STREET ALONG THE ROUTE DROP OFF AND LOAD TURN LEFT INTO ANDRIES POTGIETER STREET TURN RIGHT INTO COLONEL GORDON STREET TURN LEFT INTO VAAL UNIVERSITY OF TECHNOLOGY TAXI RANK DROP-OFF AND LOAD TURN RIGHT INTO COLONEL GORDON STREET TURN LEFT INTO ANDRIES POTGIETER STREET TURN LEFT INTO LIVINGSTONE BLVD DROP OFF AND LOAD TURN RIGHT INTO LIVINGSTONE BLVD DROP OFF AND LOAD TURN LEFT INTO HANS STRIJDOM STREET DROP-OFF AND LOAD AT VANDERBIJLPARK CIVIC CENTRE TAXI RANK TURN LEFT INTO GENERAL SMUTS STREET PROCEED TO PLAYFAIR BLVD/EDISON BLVD AND BACK THE SAME ROUTE TO TSHEPISO TEMPORARY ALLOCATED TAXI RANK.
- 7.1.1.1 Tshepiso Taxi Rank (Tshepiso) (Origin), VEREENIGING TAXIDO JUCTION TAXI RANK (Destination) GPSDMSVVTA1314A1(10001010011300051509)FROM TSHEPISO TEMPORARY ALLOCATED TAXI RANK LOAD TURN LEFT INTO GORVEN MBEKI ROAD ALONG THE ROUTE DROP OFF AND LOAD TURN RIGHT INTO ANDRIES POTGIETER STREET ALONG THE ROUTE DROP OFF AND LOAD JOIN GAVENDISH STREET DROP OFF AND LOAD TURN RIGHT INTO BOY LOUW ROAD AT CORNER LAGER STREET AND BOY LOUW ROAD DROP OFF AND LOAD JOIN BEACONSFIELD AVENUE AT CORNER BEACONSFIELD AVENUE & VAN RIEBEECK DROP OFF AND LOAD ALONG BEACONSFIELD AVENUE DROP OFF AND LOAD AT CORNER BOTHA STREET & BEACONSFIELD DROP OFF AND LOAD ADD LOAD VOORTREKKER STREET & BEACONSFIELD DROP OFF AND LOAD PROCEED TO TAXIDO JUNCTION TAXI RANK DROP OFF AND LOAD AND RETURN BACK BY TURNING RIGHT INTO SENATOR MARKS AVENUE TURN RIGHT INTO BOTHA STREET TURN LEFT INTO BEACONSFIELD AVENUE RETURN BACK THE SAME ROUTE TO TSHEPISO TEMPORARY ALLOCATED TAXI RANK.
- 7.1.1.1 Tshepiso Taxi Rank (Tshepiso) (Origin), POWERVILLE TONY TAKE AWAYS TEMPORARY ALLOCATED TAXI RANK (Destination) GPSDMSVVTA1316A1(10001010011700051510)FROM TSHEPISO TEMPORARY ALLOCATED TAXI RANK LOAD TURN LEFT INTO GORVEN MBEKI ROAD ALONG THE ROUTE DROP OFF AND LOAD TURN RIGHT INTO ANDRIES POTGIETER STREET ALONG THE ROUTE DROP OFF AND LOAD JOIN GAVENDISH STREET DROP OFF AND LOAD TURN RIGHT INTO BOY LOUW ROAD AT CORNER LAGER STREET AND BOY LOUW ROAD DROP OFF TURN RIGHT INTO LAGER STREET TURN LEFT INTO COLENSO STREET DROP OFF AND LOAD TURN LEFT INTO KELVIN STREET DROP OFF AND LOAD TURN RIGHT INTO ROSHERVILLE STREET DROP OFF AND LOAD UP TO POWERVILLE TONY TAKE AWAYS TEMPORARY ALLOCATED TAXI RANK DROP-OFF AND

LOAD AND RETURN BACK THE SAME ROUTE TO TSHEPISO TEMPORARY ALLOCATED TAXI RANK.

- 7.1.1.1 VEREENIGING TAXIDO JUCTION TAXI RANK (Origin), THREE RIVERS SQUARE TAXI RANK (Destination) GPSDMSVVTA1309(1001I31001I000050961)FROM VEREENIGING TAXIDO JUNCTION TAXI RANK PLATFORM 45 &
  46 LOAD TURN LEFT INTO UNION STREET TURN LEFT INTO VICTORIA STREET TURN LEFT INTO MARIO
  MILANI STREET DROP OFF AND LOAD PROCEED AND JOIN GENERAL HERTZOG STREET DROP OFF AND
  LOAD CORNER NILE & G.HERTZOG DROP OFF AND LOAD PROCEED TURN RIGHT INTO MARIBOU ROAD DROP
  OFF AND LOAD JOIN VILLIERS ROAD DROP OFF AND LOAD PROCEED AND TURN RIGHT INTO HEIDELBERG
  ROAD R54 ALONG THE ROUTE DROP OFF AND LOAD AT THE FOLLOWING FARMS: VELDENVLEI DROP OFF
  AND LOAD, GROENDENNE DROP OFF AND LOAD KOLFONTEIN DROP OFF AND LOAD RABERSDAL &
  GOEIEHOEK FARM DROP OFF AND LOAD, BLOEMENDAL DROP OFF AND LOAD, RUSOORD KRUGER DROP
  OFF AND LOAD & BALTON DROP OFF AND LOAD AND RETURN BACK THE SAME ROUTE TO THREE RIVERS
  SQUARE TAXI RANK DROP OFF AND LOAD BACK TO VEREENIGING TAXIDO JUNCTION TAXI RANK PLATFORM
  45 & 46
- 7.1.1.1 SHARPVILLE (VUKA TAXI RANK) (Origin), Arcon Park Taxi Rank (Arcon Park (Lee & Arum) (3) 14h00) (Destination) GPSDMSVVTA1302(1001l010002H00050942)FROM SHARPEVILLE VUKA TAXI RANK LOAD TURN LEFT INTO DUBULA DRIVE JOIN SEEISO STREET ALONG THE ROUTE DROP OFF AND LOAD JOIN LAGER STREET TURN RIGHT INTO BOY-LOUW ROAD TURN LEFT INTO R59 PROCEED TO OFF-RAMP ON TO VAN RIEBEECK ROAD TURN RIGHT INTO VAN RIEBEECK STREET PROCEED AND JOIN LEEUKUIL TURN LEFT INTO CASSINO STREET DROP OFF AND LOAD AT KOPANONG HOSPITAL U-TURN AND RETURN BACK TO LEEUKUIL CROSS R82 JOHANNESBURG ROAD AND JOIN RING ROAD TURN LEFT INTO ARCON PARK CHERCKERS TEMPORARY ALLOCATED TAXI RANK DROP OFF AND LOAD AND RETURN BACK THE SAME ROUTE TO SHARPEVILLE VUKA TAXI RANK.
- 7.1.1.1 SHARPVILLE (VUKA TAXI RANK) (Origin), VANDERBIJLPARK CIVIC CENTRE TAXI RANK (Destination) GPSDMSVVTA1301A(1001I01001IT00050941)FROM SHARPEVILLE (VUKA TAXI RANK) LOAD TURN RIGHT INTO DUBULA DRIVE DROP OFF AND LOAD TURN LEFT INTO NHLAPO STREET DROP OFF AND LOAD TURN RIGHT INTO ZWANE STREET DROP OFF AND LOAD TURN LEFT INTO HULWANA STREET ALONG THE ROUTE DROP OFF AND LOAD TURN RIGHT INTO MAREKA STREET DROP OFF AND LOAD TURN RIGHT INTO RAMOKHOASE STREET ALONG THE ROUTE DROP OFF AND LOAD TURN LEFT INTO DUBULA DRIVE DROP OFF AND LOAD TURN RIGHT INTO ASCOT ROAD DROP OFF AND LOAD AT PICK 'N PAY PROCEED TO ASCOT ROAD TURN RIGHT INTO HENDRIK VAN ECK DROP OFF AND LOAD AT NORTH WEST UNIVERSITY VAAL CAMPUS PROCEED ON HENDRIK VAN ECK BLVD. TURN RIGHT INTO FRIKKIE MEYER BLVD DROP OFF AND LOAD TURN RIGHT INTO FRIKKIE MEYER BLVD DROP OFF AND LOAD TURN RIGHT INTO BARRAGE ROAD (R42) TURN LEFT INTO FRIKKIE MEYER BLVD DROP OFF AND LOAD TURN RIGHT INTO JAN VAN RIEBEECK BLVD.TURN LEFT INTO D.F.MALAN STREET DROP OFF AND LOAD TURN RIGHT INTO JAN VAN RIEBEECK BLVD.TURN LEFT INTO HANS STRIJDOM STREET DROP-OFF AND LOAD AT VANDERBIJLPARK CIVIC CENTRE TAXI RANK AND RETURN BACK THE SAME ROUTE TO SHARPEVILLE VUKA TAXI RANK.
- 7.1.1.2 SHARPVILLE (VUKA TAXI RANK) (Origin), VANDERBIJLPARK CIVIC CENTRE TAXI RANK (Destination) GPSDMSVVTA1301(10011010011T00050940)FROM SHARPEVILLE (VUKA TAXI RANK) LOAD TURN RIGHT INTO DUBULA DRIVE DROP OFF AND LOAD TURN LEFT INTO NHLAPO STREET DROP OFF AND LOAD TURN RIGHT INTO ZWANE STREET DROP OFF AND LOAD TURN LEFT INTO HULWANA STREET ALONG THE ROUTE DROP OFF AND LOAD TURN RIGHT INTO MAREKA STREET DROP OFF AND LOAD TURN RIGHT INTO RAMOKHOASE STREET ALONG THE ROUTE DROP OFF AND LOAD TURN LEFT INTO DUBULA DRIVE DROP OFF AND LOAD TURN RIGHT INTO ASCOT ROAD DROP OFF AND LOAD TURN RIGHT INTO BARRAGE ROAD (R42) DROP OFF AND LOAD TURN LEFT INTO ANDRIES POTGIETER STREET TURN RIGHT INTO COLONEL GORDON STREET TURN LEFT INTO VAAL UNIVERSITY OF TECHNOLOGY TAXI RANK DROP-OFF AND LOAD TURN RIGHT INTO COLONEL GORDON STREET TURN LEFT INTO ANDRIES POTGIETER STREET TURN LEFT INTO PLAYFAIR BLVD / EDISON BLVD DROP OFF AND LOAD TURN RIGHT INTO LIVINGSTONE BLVD DROP OFF AND LOAD TURN LEFT INTO HANS STRIJDOM STREET DROP-OFF AND LOAD AT VANDERBIJLPARK CIVIC CENTRE TAXI RANK TURN LEFT INTO GENERAL SMUTS STREET PROCEED TO PLAYFAIR BLVD/EDISON BLVD AND BACK THE SAME ROUTE TO SHARPEVILLE VUKA TAXI RANK.
- 7.1.1.2 SHARPVILLE (VUKA TAXI RANK) (Origin), RESIDENSIA TEMPORARY ALLOCATED TAXI RANK (Destination) GPEMMSVVTA1313A1(1001I01001HT00051497)FROM SHARPEVILLE VUKA TAXI RANK LOAD TURN LEFT INTO DUBULA DRIVE DROP OFF AND LOAD JOIN SEEISO STREET ALONG THE ROUTE DROP OFF AND LOAD TURN LEFT INTO RAMOKHOASE STREET JOIN GOVAN MBEKI ROAD DROP OFF AND LOAD TURN RIGHT INTO ANDRIES POTGIETER STREET TURN LEFT INTO R28 PROCEED AND TURN RIGHT INTO FRIKKIE MEYER BLVD. EXTENSION JOIN MOSHOESHOE STREET DROP OFF AND LOAD ALONG THE ROAD TURN RIGHT INTO ADAMS ROAD ALONG THE ROUTE DROP OFF AND LOAD TURN RIGHT INTO UNION ROAD DROP OFF AND LOAD UNTIL TO RESIDENSIA TEMPORARY ALLOCATED TAXI RANK AND BACK THE SAME ROUTE TO SHARPEVILLE VUKA TAXI RANK.

- 7.1.1.2 SHARPVILLE (VUKA TAXI RANK) (Origin), RESIDENSIA TEMPORARY ALLOCATED TAXI RANK (Destination) GPEMMSVVTA1313(1001101001HT00051496)FROM SHARPEVILLE VUKA TAXI RANK LOAD TURN LEFT INTO DUBULA DRIVE DROP OFF AND LOAD JOIN SEEISO STREET ALONG THE ROUTE DROP OFF AND LOAD TURN LEFT INTO RAMOKHOASE STREET JOIN GOVAN MBEKI ROAD DROP OFF AND LOAD TURN RIGHT INTO ANDRIES POTGIETER STREET TURN LEFT INTO R28 PROCEED AND TURN RIGHT INTO FRIKKIE MEYER BLVD. EXTENSION JOIN MOSHOESHOE STREET DROP OFF AND LOAD ALONG THE ROUTE TURN LEFT INTO ZONE 14 SHOPPING COMPLEX ALONG THE ROUTE DROP OFF AND LOAD TURN RIGHT AND TURN LEFT INTO ZONE 13 PROCEED STRAIGHT AND TURN RIGHT INTO LEROTHODI STREET PROCEED AND TURN LEFT INTO MOSHOESHOE ROAD PROCEED AND TURN RIGHT INTO WESSELS MOTA STREET PROCEED STRAIGHT AND TURN LEFT INTO VILAKAZI STREET ALONG THE ROUTE DROP OFF AND LOAD AND TURN RIGHT INTO VAN DER MERWE STREET PROCEED AND TURN LEFT INTO SEBE STREET INTO RESIDENSIA TEMPORARY ALLOCATED TAXI RANK AND BACK THE SAME ROUTE TO SHARPEVILLE VUKA TAXI RANK.
- 7.1.1.2 SHARPVILLE (VUKA TAXI RANK) (Origin), RESIDENSIA TEMPORARY ALLOCATED TAXI RANK (Destination) GPEMMSVVTA1313A2(1001I01001HT00051494)FROM SHARPEVILLE (VUKA TAXI RANK) LOAD TURN LEFT INTO DUBULA DRIVE DROP OFF AND LOAD JOIN SEEISO STREET ALONG THE ROUTE DROP OFF AND LOAD TURN LEFT INTO RAMOKHOASE STREET JOIN GOVAN MBEKI ROAD DROP OFF AND LOAD TURN RIGHT INTO ANDRIES POTGIETER STREET TURN LEFT INTO R28 PROCEED AND TURN RIGHT INTO FRIKKIE MEYER BLVD. EXTENSION JOIN MOSHOESHOE STREET DROP OFF AND LOAD ALONG THE ROUTE TURN RIGHT INTO HOUTKOP ROAD AND LEFT INTO LEBOHANG MAHATA STREET ALONG THE ROUTE AT THE FOLLOWING POINTS KWAGGASTROOM STATION DROP OFF AND LOAD, EATONSIDE STATION DROP OFF AND LOAD AND JOIN EASTERN BYPASS AT RESIDENSIA STATION DROP OFF AND LOAD ANS JOIN SEBE STREET INTO RESIDENSIA TEMPORARY ALLOCATED TAXI RANK AND BACK THE SAME ROUTE TO SHARPEVILLE VUKA TAXI RANK
- 7.1.1.2 SHARPVILLE (VUKA TAXI RANK) (Origin), Vaal Technikon Taxi Rank (Vaal Triangle Technikon) (Destination) GPSDMSVVTA1304(1001l01000X800050945)FROM SHARPEVILLE (VUKA TAXI RANK) LOAD TURN RIGHT INTO DUBULA DRIVE DROP OFF AND LOAD TURN LEFT INTO NHLAPO STREET DROP OFF AND LOAD TURN RIGHT INTO ZWANE STREET DROP OFF AND LOAD TURN LEFT INTO HULWANA STREET ALONG THE ROUTE DROP OFF AND LOAD TURN RIGHT INTO RAMOKHOASE STREET ALONG THE ROUTE DROP OFF AND LOAD TURN RIGHT INTO SEEISO STREET ALONG THE ROUTE DROP OFF AND LOAD TURN LEFT INTO DUBULA DRIVE DROP OFF AND LOAD TURN RIGHT INTO ASCOT ROAD DROP OFF AND LOAD TURN RIGHT INTO BARRAGE ROAD (R42) DROP OFF AND LOAD TURN LEFT INTO ANDRIES POTGIETER STREET TURN RIGHT INTO COLONEL GORDON STREET TURN LEFT INTO VANDERBIJLPARK VAAL UNIVERSITY OF TECHNOLOGY TAXI RANK DROP-OFF AND LOAD RETURN BACK THE SAME ROUTE TO SHARPEVILLE VUKA TAXI RANK.
- 7.2.) Current List of Routes
- 7.2.1.) Minibus taxi-type service
- 7.2.1.1. SHARPVILLE (VUKA TAXI RANK) (Origin), RESIDENSIA TEMPORARY ALLOCATED TAXI RANK (Destination) GPEMMSVVTA1313A1(1001l01001HT00051497)FROM SHARPEVILLE VUKA TAXI RANK LOAD TURN LEFT INTO DUBULA DRIVE DROP OFF AND LOAD JOIN SEEISO STREET ALONG THE ROUTE DROP OFF AND LOAD TURN LEFT INTO RAMOKHOASE STREET JOIN GOVAN MBEKI ROAD DROP OFF AND LOAD TURN RIGHT INTO ANDRIES POTGIETER STREET TURN LEFT INTO R28 PROCEED AND TURN RIGHT INTO FRIKKIE MEYER BLVD. EXTENSION JOIN MOSHOESHOE STREET DROP OFF AND LOAD ALONG THE ROAD TURN RIGHT INTO ADAMS ROAD ALONG THE ROUTE DROP OFF AND LOAD TURN RIGHT INTO UNION ROAD DROP OFF AND LOAD UNTIL TO RESIDENSIA TEMPORARY ALLOCATED TAXI RANK AND BACK THE SAME ROUTE TO SHARPEVILLE VUKA TAXI RANK.
- 7.2.1.2. SHARPVILLE (VUKA TAXI RANK) (Origin), Vaal Technikon Taxi Rank (Vaal Triangle Technikon) (Destination) GPSDMSVVTA1304(1001l01000X800050945)FROM SHARPEVILLE (VUKA TAXI RANK) LOAD TURN RIGHT INTO DUBULA DRIVE DROP OFF AND LOAD TURN LEFT INTO NHLAPO STREET DROP OFF AND LOAD TURN RIGHT INTO ZWANE STREET DROP OFF AND LOAD TURN LEFT INTO HULWANA STREET ALONG THE ROUTE DROP OFF AND LOAD TURN RIGHT INTO MAREKA STREET DROP OFF AND LOAD TURN RIGHT INTO RAMOKHOASE STREET ALONG THE ROUTE DROP OFF AND LOAD TURN LEFT INTO DUBULA DRIVE DROP OFF AND LOAD TURN RIGHT INTO ASCOT ROAD DROP OFF AND LOAD TURN RIGHT INTO BARRAGE ROAD (R42) DROP OFF AND LOAD TURN LEFT INTO ANDRIES POTGIETER STREET TURN RIGHT INTO COLONEL GORDON STREET TURN LEFT INTO VANDERBIJLPARK VAAL UNIVERSITY OF TECHNOLOGY TAXI RANK DROP-OFF AND LOAD RETURN BACK THE SAME ROUTE TO SHARPEVILLE VUKA TAXI RANK.

- 7.2.1.3. SHARPVILLE (VUKA TAXI RANK) (Origin), RESIDENSIA TEMPORARY ALLOCATED TAXI RANK (Destination) GPEMMSVVTA1313(1001l01001HT00051496)FROM SHARPEVILLE VUKA TAXI RANK LOAD TURN LEFT INTO DUBULA DRIVE DROP OFF AND LOAD JOIN SEEISO STREET ALONG THE ROUTE DROP OFF AND LOAD TURN LEFT INTO RAMOKHOASE STREET JOIN GOVAN MBEKI ROAD DROP OFF AND LOAD TURN RIGHT INTO ANDRIES POTGIETER STREET TURN LEFT INTO R28 PROCEED AND TURN RIGHT INTO FRIKKIE MEYER BLVD. EXTENSION JOIN MOSHOESHOE STREET DROP OFF AND LOAD ALONG THE ROUTE TURN LEFT INTO ZONE 14 SHOPPING COMPLEX ALONG THE ROUTE DROP OFF AND LOAD TURN RIGHT AND TURN LEFT INTO ZONE 13 PROCEED STRAIGHT AND TURN RIGHT INTO LEROTHODI STREET PROCEED AND TURN LEFT INTO MOSHOESHOE ROAD PROCEED AND TURN RIGHT INTO WESSELS MOTA STREET PROCEED STRAIGHT AND TURN LEFT INTO VILAKAZI STREET ALONG THE ROUTE DROP OFF AND LOAD AND TURN RIGHT INTO VAN DER MERWE STREET PROCEED AND TURN LEFT INTO SEBE STREET INTO RESIDENSIA TEMPORARY ALLOCATED TAXI RANK AND BACK THE SAME ROUTE TO SHARPEVILLE VUKA TAXI RANK.
- 7.2.1.4. SHARPVILLE (VUKA TAXI RANK) (Origin), RESIDENSIA TEMPORARY ALLOCATED TAXI RANK (Destination) GPEMMSVVTA1313A2(1001I01001HT00051494)FROM SHARPEVILLE (VUKA TAXI RANK) LOAD TURN LEFT INTO DUBULA DRIVE DROP OFF AND LOAD JOIN SEEISO STREET ALONG THE ROUTE DROP OFF AND LOAD TURN LEFT INTO RAMOKHOASE STREET JOIN GOVAN MBEKI ROAD DROP OFF AND LOAD TURN RIGHT INTO ANDRIES POTGIETER STREET TURN LEFT INTO R28 PROCEED AND TURN RIGHT INTO FRIKKIE MEYER BLVD. EXTENSION JOIN MOSHOESHOE STREET DROP OFF AND LOAD ALONG THE ROUTE TURN RIGHT INTO HOUTKOP ROAD AND LEFT INTO LEBOHANG MAHATA STREET ALONG THE ROUTE AT THE FOLLOWING POINTS KWAGGASTROOM STATION DROP OFF AND LOAD, EATONSIDE STATION DROP OFF AND LOAD AND JOIN EASTERN BYPASS AT RESIDENSIA STATION DROP OFF AND LOAD ANS JOIN SEBE STREET INTO RESIDENSIA TEMPORARY ALLOCATED TAXI RANK AND BACK THE SAME ROUTE TO SHARPEVILLE VUKA TAXI RANK
- 1) AOGPGP0118195 2) F.E MPEMBE 5203285730086
- 4) LGPGP0119447 Amendment of Route

6)

- S.1557 DUBULA DRIVE, P.O SHARPEVILLE, SHARPEVILLE, 1928 Sharpeville Vereeniging Vanderbijlpark Taxi Association
- 5) 1 x 14 (Seating)

Gazette Number: GPGWR175 (09 Nov 2015)

- 7.1.) Proposed List of Routes
- 7.1.1.) Minibus taxi-type service
- 7.1.1.1. Tshepiso Taxi Rank (Tshepiso) (Origin), VEREENIGING TAXIDO JUCTION TAXI RANK (Destination) GPSDMSVVTA1314A1(1000101010300051509)FROM TSHEPISO TEMPORARY ALLOCATED TAXI RANK LOAD TURN LEFT INTO GORVEN MBEKI ROAD ALONG THE ROUTE DROP OFF AND LOAD TURN RIGHT INTO ANDRIES POTGIETER STREET ALONG THE ROUTE DROP OFF AND LOAD JOIN GAVENDISH STREET DROP OFF AND LOAD TURN RIGHT INTO BOY LOUW ROAD AT CORNER LAGER STREET AND BOY LOUW ROAD DROP OFF AND LOAD JOIN BEACONSFIELD AVENUE AT CORNER BEACONSFIELD AVENUE & VAN RIEBEECK DROP OFF AND LOAD ALONG BEACONSFIELD AVENUE DROP OFF AND LOAD AT CORNER BOTHA STREET & BEACONSFIELD DROP OFF AND LOAD AT CORNER BOTHA STREET & BEACONSFIELD DROP OFF AND LOAD PROCEED TO TAXIDO JUNCTION TAXI RANK DROP OFF AND LOAD AND RETURN BACK BY TURNING RIGHT INTO SENATOR MARKS AVENUE TURN RIGHT INTO BOTHA STREET TURN LEFT INTO BEACONSFIELD AVENUE RETURN BACK THE SAME ROUTE TO TSHEPISO TEMPORARY ALLOCATED TAXI RANK.
- 7.1.1.2. Tshepiso Taxi Rank (Tshepiso) (Origin), POWERVILLE TONY TAKE AWAYS TEMPORARY ALLOCATED TAXI RANK (Destination) GPSDMSVVTA1316A1(10001010011700051510)FROM TSHEPISO TEMPORARY ALLOCATED TAXI RANK LOAD TURN LEFT INTO GORVEN MBEKI ROAD ALONG THE ROUTE DROP OFF AND LOAD TURN RIGHT INTO ANDRIES POTGIETER STREET ALONG THE ROUTE DROP OFF AND LOAD JOIN GAVENDISH STREET DROP OFF AND LOAD TURN RIGHT INTO BOY LOUW ROAD AT CORNER LAGER STREET AND BOY LOUW ROAD DROP OFF TURN RIGHT INTO LAGER STREET TURN LEFT INTO COLENSO STREET DROP OFF AND LOAD TURN LEFT INTO KELVIN STREET DROP OFF AND LOAD TURN RIGHT INTO ROSHERVILLE STREET DROP OFF AND LOAD UP TO POWERVILLE TONY TAKE AWAYS TEMPORARY ALLOCATED TAXI RANK DROP-OFF AND LOAD AND RETURN BACK THE SAME ROUTE TO TSHEPISO TEMPORARY ALLOCATED TAXI RANK.
- 7.1.1.3. SHARPVILLE (VUKA TAXI RANK) (Origin), VANDERBIJLPARK CIVIC CENTRE TAXI RANK (Destination) GPSDMSVVTA1301(1001I01001IT00050940)FROM SHARPEVILLE (VUKA TAXI RANK) LOAD TURN RIGHT INTO DUBULA DRIVE DROP OFF AND LOAD TURN LEFT INTO NHLAPO STREET DROP OFF AND LOAD TURN RIGHT INTO ZWANE STREET DROP OFF AND LOAD TURN LEFT INTO HULWANA STREET ALONG THE ROUTE DROP OFF AND LOAD TURN RIGHT INTO MAREKA STREET DROP OFF AND LOAD TURN RIGHT INTO RAMOKHOASE STREET ALONG THE ROUTE DROP OFF AND LOAD TURN RIGHT INTO ASCOT ROAD DROP OFF AND LOAD TURN RIGHT INTO DUBULA DRIVE DROP OFF AND LOAD TURN RIGHT INTO ASCOT ROAD DROP OFF AND LOAD TURN RIGHT INTO BARRAGE ROAD (R42) DROP OFF AND LOAD TURN LEFT INTO ANDRIES POTGIETER STREET TURN RIGHT INTO COLONEL GORDON STREET TURN LEFT INTO VAAL

UNIVERSITY OF TECHNOLOGY TAXI RANK DROP-OFF AND LOAD TURN RIGHT INTO COLONEL GORDON STREET TURN LEFT INTO ANDRIES POTGIETER STREET TURN LEFT INTO PLAYFAIR BLVD / EDISON BLVD DROP OFF AND LOAD TURN RIGHT INTO LIVINGSTONE BLVD DROP OFF AND LOAD TURN LEFT INTO HANS STRIJDOM STREET DROP-OFF AND LOAD AT VANDERBIJLPARK CIVIC CENTRE TAXI RANK TURN LEFT INTO GENERAL SMUTS STREET PROCEED TO PLAYFAIR BLVD/EDISON BLVD AND BACK THE SAME ROUTE TO SHARPEVILLE VUKA TAXI RANK.

- 7.1.1.4. SHARPVILLE (VUKA TAXI RANK) (Origin), VANDERBIJLPARK CIVIC CENTRE TAXI RANK (Destination) GPSDMSVVTA1301A(1001I01001IT00050941)FROM SHARPEVILLE (VUKA TAXI RANK) LOAD TURN RIGHT INTO DUBULA DRIVE DROP OFF AND LOAD TURN LEFT INTO NHLAPO STREET DROP OFF AND LOAD TURN RIGHT INTO ZWANE STREET DROP OFF AND LOAD TURN LEFT INTO HULWANA STREET ALONG THE ROUTE DROP OFF AND LOAD TURN RIGHT INTO MAREKA STREET DROP OFF AND LOAD TURN RIGHT INTO RAMOKHOASE STREET ALONG THE ROUTE DROP OFF AND LOAD TURN LEFT INTO DUBULA DRIVE DROP OFF AND LOAD TURN RIGHT INTO ASCOT ROAD DROP OFF AND LOAD AT PICK 'N PAY PROCEED TO ASCOT ROAD TURN RIGHT INTO HENDRIK VAN ECK DROP OFF AND LOAD AT NORTH WEST UNIVERSITY VAAL CAMPUS PROCEED ON HENDRIK VAN ECK BLVD. TURN RIGHT INTO FRIKKIE MEYER BLVD DROP OFF AND LOAD TURN RIGHT INTO ROSSINI BLVD CORNER ROSSINI & R42 DROP OFF AND LOAD TURN RIGHT INTO BARRAGE ROAD (R42) TURN LEFT INTO D.F.MALAN STREET DROP OFF AND LOAD TURN RIGHT INTO JAN VAN RIEBEECK BLVD.TURN LEFT INTO D.F.MALAN STREET DROP OFF AND LOAD TURN RIGHT INTO KLASIE HAVENGA STREET TURN RIGHT INTO HANS STRIJDOM STREET DROP-OFF AND LOAD AT VANDERBIJLPARK CIVIC CENTRE TAXI RANK AND RETURN BACK THE SAME ROUTE TO SHARPEVILLE VUKA TAXI RANK.
- 7.1.1.5. SHARPVILLE (VUKA TAXI RANK) (Origin), Arcon Park Taxi Rank (Arcon Park (Lee & Arum) (3) 14h00) (Destination) GPSDMSVVTA1302(1001l010002H00050942)FROM SHARPEVILLE VUKA TAXI RANK LOAD TURN LEFT INTO DUBULA DRIVE JOIN SEEISO STREET ALONG THE ROUTE DROP OFF AND LOAD JOIN LAGER STREET TURN RIGHT INTO BOY-LOUW ROAD TURN LEFT INTO R59 PROCEED TO OFF-RAMP ON TO VAN RIEBEECK ROAD TURN RIGHT INTO VAN RIEBEECK STREET PROCEED AND JOIN LEEUKUIL TURN LEFT INTO CASSINO STREET DROP OFF AND LOAD AT KOPANONG HOSPITAL U-TURN AND RETURN BACK TO LEEUKUIL CROSS R82 JOHANNESBURG ROAD AND JOIN RING ROAD TURN LEFT INTO ARCON PARK CHERCKERS TEMPORARY ALLOCATED TAXI RANK DROP OFF AND LOAD AND RETURN BACK THE SAME ROUTE TO SHARPEVILLE VUKA TAXI RANK.
- 7.1.1.6. SHARPVILLE (VUKA TAXI RANK) (Origin), STEEL (Steelpark) (Destination) GPSDMSVVTA1303(10011010011000050944)FROM SHARPEVILLE VUKA TAXI RANK LOAD TURN LEFT INTO DUBULA DRIVE JOIN SEEISO STREET ALONG THE ROUTE DROP OFF AND LOAD JOIN LAGER STREET TURN RIGHT INTO BOY-LOUW ROAD AT GENERAL SMUTS HIGH SCHOOL DROP OFF AND LOAD TURN LEFT INTO VAN RIEBEECK ALONG THE ROUTE DROP OFF AND LOAD CROSS R82 JOHANNESBURG ROAD AND JOIN SCHONLAND STREET DROP OFF AND LOAD PROCEED DROP OFF AND LOAD ALONG THE ROUTE TURN LEFT INTO FARRADAY STREET DROP OFF AND LOAD TURN RIGHT INTO R82 JOHANNESBURG ROAD AND TURN RIGHT INTO LEEUWENHOEK AND TURN LEFT INTO BESSEMER STREET ALONG THE ROUTE DROP OFF AND LOAD RETURN BACK THE SAME ROUTE TO R82 JOHANNESBURG ROAD TURN RIGHT TURN RIGHT INTO HOUTKOP WEG ALONG THE ROUTE DROP OFF AND LOAD UP UNTIL USCOR TEMPORARY ALLOCATED TAXI RANK RETURN BACK THE SAME ROUTE SHARPEVILLE VUKA TAXI RANK.
- 7.1.1.7. SHARPVILLE (VUKA TAXI RANK) (Origin), Vaal Technikon Taxi Rank (Vaal Triangle Technikon) (Destination) GPSDMSVVTA1304(1001l01000X800050945)FROM SHARPEVILLE (VUKA TAXI RANK) LOAD TURN RIGHT INTO DUBULA DRIVE DROP OFF AND LOAD TURN LEFT INTO NHLAPO STREET DROP OFF AND LOAD TURN RIGHT INTO ZWANE STREET DROP OFF AND LOAD TURN LEFT INTO HULWANA STREET ALONG THE ROUTE DROP OFF AND LOAD TURN RIGHT INTO RAMOKHOASE STREET ALONG THE ROUTE DROP OFF AND LOAD TURN RIGHT INTO SEEISO STREET ALONG THE ROUTE DROP OFF AND LOAD TURN LEFT INTO DUBULA DRIVE DROP OFF AND LOAD TURN RIGHT INTO ASCOT ROAD DROP OFF AND LOAD TURN RIGHT INTO BARRAGE ROAD (R42) DROP OFF AND LOAD TURN LEFT INTO ANDRIES POTGIETER STREET TURN RIGHT INTO COLONEL GORDON STREET TURN LEFT INTO VANDERBIJLPARK VAAL UNIVERSITY OF TECHNOLOGY TAXI RANK DROP-OFF AND LOAD RETURN BACK THE SAME ROUTE TO SHARPEVILLE VUKA TAXI RANK.
- 7.1.1.8. SHARPVILLE (VUKA TAXI RANK) (Origin), VEREENIGING TAXIDO JUCTION TAXI RANK (Destination) GPSDMSVVTA1305(1001I01001I300050949)FROM SHARPEVILLE (VUKA TAXI RANK) LOAD TURN RIGHT INTO
  DUBULA DRIVE ALONG THE ROUTE DROP OFF AND LOAD TURN LEFT INTO NHLAPO STREET DROP OFF AND
  LOAD TURN LEFT INTO ZWANE STREET DROP OFF AND LOAD TURN RIGHT PASS CLINIC, POLICE STATION,
  POST OFFICE, PRECINCT, SHOPPING CENTRE AND LIBRARY DROP OFF AND LOAD TURN RIGHT INTO SEEISO
  STREET ALONG THE ROUTE DROP OFF AND LOAD TURN LEFT INTO LAGER STREET TURN RIGHT INTO BOY

LOUW ROAD PROCEED, AT CORNER BEACONSFIELD AVENUE & VAN RIEBEECK DROP OFF AND LOAD ALONG BEACONSFIELD AVENUE DROP OFF AND LOAD AT CORNER BOTHA STREET & LESLEY AVENUE VOORTREKKER STREET PROCEED TO TAXIDO JUNCTION TAXI RANK DROP OFF AND LOAD AND RETURN BACK BY TURNING RIGHT INTO SENATOR MARKS AVENUE TURN RIGHT INTO BOTHA STREET TURN LEFT INTO BEACONSFIELD AVENUE RETURN BACK THE SAME ROUTE UPTO SEEISO STREET TURN RIGHT INTO SETLHATLHOLE STREET DROP OFF AND LOAD TURN RIGHT INTO KHABASHEANE STREET DROP OFF AND LOAD TURN LEFT INTO HULWANA STREET DROP OFF AND LOAD TURN LEFT INTO NHLAPO STREET DROP OFF AND LOAD TURN RIGHT INTO DUBULA DRIVE DROP OFF AND LOAD AND TURN LEFT INTO SHARPEVILLE VUKA TAXI RANK DROP OFF AND LOAD.

- 7.1.1.9. SHARPVILLE (VUKA TAXI RANK) (Origin), VEREENIGING TAXIDO JUCTION TAXI RANK (Destination) GPSDMSVVTA1305A(1001I0101I300050951)FROM SHARPEVILLE STADIUM TEMPORARY ALLOCATED TAXI RANK LOAD JOIN MAREKA STREET DROP OFF AND LOAD TURN RIGHT INTO RAMOKHOASE STREET ALONG THE ROUTE DROP OFF AND LOAD TURN LEFT INTO SEEISO STREET DROP OFF AND LOAD TURN LEFT INTO LAGER STREET TURN RIGHT INTO BOY LOUW ROAD PROCEED, AT CORNER BEACONSFIELD AVENUE & VAN RIEBEECK DROP OFF AND LOAD ALONG BEACONSFIELD AVENUE DROP OFF AND LOAD AT CORNER BOTHA STREET & LESLEY AVENUE VOORTREKKER STREET PROCEED TO TAXIDO JUNCTION TAXI RANK DROP OFF AND LOAD AND RETURN BACK BY TURNING RIGHT INTO SENATOR MARKS AVENUE TURN RIGHT INTO BOTHA STREET TURN LEFT INTO BEACONSFIELD AVENUE RETURN BACK THE SAME ROUTE UPTO SHARPEVILLE STADIUM TEMPORARY ALLOCATED TAXI RANK.
- 7.1.1.1 SHARPVILLE (VUKA TAXI RANK) (Origin), VEREENIGING TAXIDO JUCTION TAXI RANK (Destination) GPSDMSVVTA1305A1(1001I01001I300050952)FROM SHARPEVILLE (VUKA TAXI RANK) LOAD TURN LEFT INTO DUBULA DRIVE DROP OFF AND LOAD JOIN SEEISO STREET ALONG THE ROUTE DROP OFF AND LOAD TURN LEFT INTO LAGER STREET TURN RIGHT INTO BOY LOUW ROAD PROCEED, AT CORNER BEACONSFIELD AVENUE & VAN RIEBEECK DROP OFF AND LOAD ALONG BEACONSFIELD AVENUE DROP OFF AND LOAD AT CORNER BOTHA STREET & LESLEY AVENUE VOORTREKKER STREET PROCEED TO TAXIDO JUNCTION TAXI RANK DROP OFF AND LOAD AND RETURN BACK BY TURNING RIGHT INTO SENATOR MARKS AVENUE TURN RIGHT INTO BOTHA STREET TURN LEFT INTO BEACONSFIELD AVENUE RETURN BACK THE SAME ROUTE UPTO SHARPEVILLE VUKA TAXI RANK.
- 7.1.1.1 VEREENIGING TAXIDO JUCTION TAXI RANK (Origin), THREE RIVERS SQUARE TAXI RANK (Destination) GPSDMSVVTA1306(10011310011Q00050953)FROM VEREENIGING TAXIDO JUNCTION TAXI RANK LOAD TURN
  LEFT INTO UNION STREET TURN LEFT INTO VICTORIA STREET TURN LEFT INTO MARIO MILANI STREET DROP
  OFF AND LOAD PROCEED AND JOIN GENERAL HERTZOG STREET DROP OFF AND LOAD CORNER NILE &
  G.HERTZOG DROP OFF AND LOAD PROCEED TURN RIGHT INTO HAWTHORN DRIVE DROP OFF AND LOAD
  PROCEED AND TURN LEFT INTO FLAMINGO ROAD DROP OFF AND LOAD AT CORNER FLAMINGO ROAD &
  MARIBOU ROAD DROP OFF AND LOAD TURN LEFT INTO MARIBOU ROAD AT FOURWAYS SPAR DROP OFF AND
  LOAD TURN RIGHT INTO BLACK WOOD STREET ALONG THE ROUTE DROP OFF AND LOAD TURN RIGHT INTO
  HEFER STREET DROP OFF AND LOAD TURN LEFT INTO RISI STREET DROP OFF AND LOAD TURN LEFT
  INTO GENERAL HERTZOG DROP OFF AND LOAD TURN RIGHT INTO NILE DRIVE DROP OFF AND LOAD TURN LEFT
  INTO GENERAL HERTZOG DROP OFF AND LOAD TURN RIGHT INTO NILE DRIVE DROP OFF AND LOAD IN
  THREE RIVERS SQUARE TAXI AND RETURN BACK THE SAME ROUTE TO VEREENIGING TAXIDO JUNCTION
  TAXI RANK PLATFORM 45 & 46.
- 7.1.1.1 SHARPVILLE (VUKA TAXI RANK) (Origin), POWERVILLE TONY TAKE AWAYS TEMPORARY ALLOCATED TAXI RANK (Destination) GPSDMSVVTA1307(10011010011700050954)FROM SHARPEVILLE VUKA TAXI RANK LOAD TURN LEFT INTO DUBULA DRIVE DROP OFF AND LOAD JOIN SEEISO STREET ALONG THE ROUTE DROP OFF AND LOAD PROCEED TO COLENSO STREET DROP OFF AND LOAD TURN LEFT INTO KELVIN STREET DROP OFF AND LOAD TURN RIGHT INTO ROSHERVILLE STREET DROP OFF AND LOAD UP TO POWERVILLE TONY TAKE AWAYS TEMPORARY ALLOCATED TAXI RANK DROP-OFF AND LOAD AND RETURN BACK THE SAME ROUTE TO SHARPEVILLE VUKA TAXI RANK.
- 7.1.1.1 POWERVILLE TONY TAKE AWAYS TEMPORARY ALLOCATED TAXI RANK (Origin), VEREENIGING TAXIDO JUCTION TAXI RANK (Destination) GPSDMSVVTA1306A(1001I71001I300050956)FROM POWERVILLE TONY TAKE AWAYS TEMPORARY ALLOCATED TAXI RANK LOAD TURN LEFT INTO KARIBA STREET DROP OFF AND LOAD TURN RIGHT INTO VAN RIEBEECK STREET DROP OFF AND LOAD TURN LEFT INTO LEWIS STREET DROP OFF AND LOAD TURN LEFT INTO VOORTREKKER STREET DROP OFF AND LOAD TURN RIGHT INTO BEACONSFIELD AVENUE DROP OFF AND LOAD PROCEED TO VEREENIGING TAXIDO JUNCTION TAXI RANK DROP OFF AND LOAD RETURN BACK BY TURNING LEFT INTO UNION STREET TURN RIGHT INTO LEWIS STREET AND BACK THE SAME ROUTE TO POWERVILLE TONY TAKE AWAYS TEMPORARY ALLOCATED TAXI RANKH
- 7.1.1.1 VEREENIGING TAXIDO JUCTION TAXI RANK (Origin), VEREENIGING MAIN TAXI RANK (Destination) GPSDMSVVTA1308(1001I31001GD00050959)FROM POWERVILLE TONY TAKE AWAYS TEMPORARY ALLOCATED

TAXI RANK LOAD TURN LEFT INTO KARIBA STREET DROP OFF AND LOAD TURN RIGHT INTO VAN RIEBEECK STREET DROP OFF AND LOAD TURN RIGHT INTO LEWIS STREET DROP OFF AND LOAD TURN LEFT INTO VOORTREKKER STREET DROP OFF AND LOAD TURN RIGHT INTO BEACONSFIELD AVENUE DROP OFF AND LOAD PROCEED TO VEREENIGING TAXIDO JUNCTION TAXI RANK DROP OFF AND LOAD RETURN BACK BY TURNING LEFT INTO UNION STREET TURN RIGHT INTO LEWIS STREET AND BACK THE SAME ROUTE TO POWERVILLE TONY TAKE AWAYS TEMPORARY ALLOCATED TAXI RANKH

- 7.1.1.1 VEREENIGING TAXIDO JUCTION TAXI RANK (Origin), THREE RIVERS SQUARE TAXI RANK (Destination) GPSDMSVVTA1309(1001I31001I000050961)FROM VEREENIGING TAXIDO JUNCTION TAXI RANK PLATFORM 45 & 46 LOAD TURN LEFT INTO UNION STREET TURN LEFT INTO VICTORIA STREET TURN LEFT INTO MARIO MILANI STREET DROP OFF AND LOAD PROCEED AND JOIN GENERAL HERTZOG STREET DROP OFF AND LOAD CORNER NILE & G.HERTZOG DROP OFF AND LOAD PROCEED TURN RIGHT INTO MARIBOU ROAD DROP OFF AND LOAD JOIN VILLIERS ROAD DROP OFF AND LOAD PROCEED AND TURN RIGHT INTO HEIDELBERG ROAD R54 ALONG THE ROUTE DROP OFF AND LOAD AT THE FOLLOWING FARMS: VELDENVLEI DROP OFF AND LOAD, GROENDENNE DROP OFF AND LOAD KOLFONTEIN DROP OFF AND LOAD RABERSDAL & GOEIEHOEK FARM DROP OFF AND LOAD, BLOEMENDAL DROP OFF AND LOAD, RUSOORD KRUGER DROP OFF AND LOAD & BALTON DROP OFF AND LOAD AND RETURN BACK THE SAME ROUTE TO THREE RIVERS SQUARE TAXI RANK DROP OFF AND LOAD BACK TO VEREENIGING TAXIDO JUNCTION TAXI RANK PLATFORM 45 & 46
- 7.1.1.1 SHARPVILLE (VUKA TAXI RANK) (Origin), RESIDENSIA TEMPORARY ALLOCATED TAXI RANK (Destination) GPEMMSVVTA1313A2(1001I01001HT00051494)FROM SHARPEVILLE (VUKA TAXI RANK) LOAD TURN LEFT INTO DUBULA DRIVE DROP OFF AND LOAD JOIN SEEISO STREET ALONG THE ROUTE DROP OFF AND LOAD TURN LEFT INTO RAMOKHOASE STREET JOIN GOVAN MBEKI ROAD DROP OFF AND LOAD TURN RIGHT INTO ANDRIES POTGIETER STREET TURN LEFT INTO R28 PROCEED AND TURN RIGHT INTO FRIKKIE MEYER BLVD. EXTENSION JOIN MOSHOESHOE STREET DROP OFF AND LOAD ALONG THE ROUTE TURN RIGHT INTO HOUTKOP ROAD AND LEFT INTO LEBOHANG MAHATA STREET ALONG THE ROUTE AT THE FOLLOWING POINTS KWAGGASTROOM STATION DROP OFF AND LOAD, EATONSIDE STATION DROP OFF AND LOAD AND JOIN EASTERN BYPASS AT RESIDENSIA STATION DROP OFF AND LOAD ANS JOIN SEBE STREET INTO RESIDENSIA TEMPORARY ALLOCATED TAXI RANK AND BACK THE SAME ROUTE TO SHARPEVILLE VUKA TAXI RANK
- 7.1.1.1 SHARPVILLE (VUKA TAXI RANK) (Origin), BOPHELONG SUPERMAKERT TEMPORARY ALLOCATED TAXI RANK (Destination) GPSDMSVVTA1312(1001I01001J000051495)FROM SHARPEVILLE VUKA TAXI RANK LOAD TURN LEFT INTO DUBULA DRIVE ALONG THE ROUTE DROP OFF AND LOAD TURN LEFT INTO RAMOKHOASE JOIN GORVEN MBEKI DRIVE ALONG THE ROUTE DROP OFF AND LOAD TURN LEFT INTO ANDRIES POTGIETER STREET AND TURN RIGHT INTO DELFOS STREET PROCEED STRAIGHT ALONG THE ROUTE DROP OFF AND LOAD TURN LEFT INTO NELSON MANDELA DRIVE TURN LEFT INTO CURRIE STREET INTO BOPHELONG SUPERMARKET TEMPORARY ALLOCATED TAXI RANK DROP OFF AND LOAD RETURN AND RETURN BACK THE SAME ROUTE TO SHARPEVILLE VUKA TAXI RANK.
- 7.1.1.1 SHARPVILLE (VUKA TAXI RANK) (Origin), RESIDENSIA TEMPORARY ALLOCATED TAXI RANK (Destination) GPEMMSVVTA1313(1001101001HT00051496)FROM SHARPEVILLE VUKA TAXI RANK LOAD TURN LEFT INTO DUBULA DRIVE DROP OFF AND LOAD JOIN SEEISO STREET ALONG THE ROUTE DROP OFF AND LOAD TURN LEFT INTO RAMOKHOASE STREET JOIN GOVAN MBEKI ROAD DROP OFF AND LOAD TURN RIGHT INTO ANDRIES POTGIETER STREET TURN LEFT INTO R28 PROCEED AND TURN RIGHT INTO FRIKKIE MEYER BLVD. EXTENSION JOIN MOSHOESHOE STREET DROP OFF AND LOAD ALONG THE ROUTE TURN LEFT INTO ZONE 14 SHOPPING COMPLEX ALONG THE ROUTE DROP OFF AND LOAD TURN RIGHT AND TURN LEFT INTO ZONE 13 PROCEED STRAIGHT AND TURN RIGHT INTO LEROTHODI STREET PROCEED AND TURN LEFT INTO MOSHOESHOE ROAD PROCEED AND TURN RIGHT INTO WESSELS MOTA STREET PROCEED STRAIGHT AND TURN LEFT INTO VILAKAZI STREET ALONG THE ROUTE DROP OFF AND LOAD AND TURN RIGHT INTO VAN DER MERWE STREET PROCEED AND TURN LEFT INTO SEBE STREET INTO RESIDENSIA TEMPORARY ALLOCATED TAXI RANK AND BACK THE SAME ROUTE TO SHARPEVILLE VUKA TAXI RANK.
- 7.1.1.1 SHARPVILLE (VUKA TAXI RANK) (Origin), RESIDENSIA TEMPORARY ALLOCATED TAXI RANK (Destination) GPEMMSVVTA1313A1(1001I01001HT00051497)FROM SHARPEVILLE VUKA TAXI RANK LOAD TURN LEFT INTO DUBULA DRIVE DROP OFF AND LOAD JOIN SEEISO STREET ALONG THE ROUTE DROP OFF AND LOAD TURN LEFT INTO RAMOKHOASE STREET JOIN GOVAN MBEKI ROAD DROP OFF AND LOAD TURN RIGHT INTO ANDRIES POTGIETER STREET TURN LEFT INTO R28 PROCEED AND TURN RIGHT INTO FRIKKIE MEYER BLVD. EXTENSION JOIN MOSHOESHOE STREET DROP OFF AND LOAD ALONG THE ROAD TURN RIGHT INTO ADAMS ROAD ALONG THE ROUTE DROP OFF AND LOAD TURN RIGHT INTO UNION ROAD DROP OFF AND LOAD UNTIL TO RESIDENSIA TEMPORARY ALLOCATED TAXI RANK AND BACK THE SAME ROUTE TO SHARPEVILLE VUKA TAXI RANK.

- 7.1.1.2 VEREENING TAXIDO JUNCTION TAXI RANK (PLATFORM 47, 48 & 49) (Origin), THREE RIVERS SQUARE TAXI RANK (Destination) GPSDMSVVTA1310(1001I21001IQ00051501)FROM VEREENIGING TAXIDO JUNCTION TAXI RANK PLATFORM 45 & 46 LOAD TURN LEFT INTO UNION STREET TURN LEFT INTO VICTORIA STREET TURN LEFT INTO MARIO MILANI STREET DROP OFF AND LOAD PROCEED AND JOIN GENERAL HERTZOG STREET DROP OFF AND LOAD CORNER NILE & G.HERTZOG DROP OFF AND LOAD PROCEED TURN RIGHT INTO MARIBOU ROAD DROP OFF AND LOAD JOIN VILLIERS ROAD DROP OFF AND LOAD AT UITVLUGT PROCEED JOIN BALFOUR ROAD DROP OFF AND LOAD PROCEED TO BLESBOK SPRUIT DROP OFF AND LOAD, VLAKFONTEIN DROP OFF AND LOAD, PANVLEI DROP OFF AND LOAD & HARTEBEESFONTEIN DROP OFF AND LOAD RETURN BACK THE SAME ROUTE TO THREE RIVERS SQUARE TAXI RANK DROP OFF AND LOAD BACK TO VEREENIGING TAXIDO JUNCTION TAXI RANK PLATFORM 45 & 46.
- 7.1.1.2 VEREENIGING TAXIDO JUCTION TAXI RANK (Origin), THREE RIVERS SQUARE TAXI RANK (Destination) GPSDMSVVTA1311(1001I31001IQ00051503)FROM VEREENIGING TAXIDO JUNCTION TAXI RANK PLATFORM 45 &
  46 LOAD TURN LEFT INTO UNION STREET TURN LEFT INTO VICTORIA STREET TURN LEFT INTO MARIO MILANI
  STREET DROP OFF AND LOAD PROCEED AND JOIN GENERAL HERTZOG STREET DROP OFF AND LOAD
  CORNER NILE & G.HERTZOG DROP OFF AND LOAD PROCEED TURN RIGHT INTO MARIBOU ROAD DROP OFF
  AND LOAD JOIN VILLIERS ROAD DROP OFF AND LOAD PROCEED AND TURN RIGHT INTO HEIDELBERG ROAD
  R54 ALONG THE ROUTE DROP OFF AND LOAD AT THE FOLLOWING FARMS: VELDENVLEI DROP OFF AND
  LOAD, GROENDENNE DROP OFF AND LOAD KOLFONTEIN DROP OFF AND LOAD RABERSDAL & GOEIEHOEK
  FARM DROP OFF AND LOAD, BLOEMENDAL DROP OFF AND LOAD, RUSOORD KRUGER DROP OFF AND LOAD
  & BALTON DROP OFF AND LOAD AND RETURN BACK THE SAME ROUTE TO THREE RIVERS SQUARE TAXI
  RANK DROP OFF AND LOAD BACK TO VEREENIGING TAXIDO JUNCTION TAXI RANK PLATFORM 45 & 46.
- 7.1.1.2 Tshepiso Taxi Rank (Tshepiso) (Origin), POWERVILLE TONY TAKE AWAYS TEMPORARY ALLOCATED TAXI RANK (Destination) GPSDMSVVTA1316(10001010011700051506)FROM TSHEPISO TEMPORARY ALLOCATED TAXI RANK LOAD TURN RIGHT INTO GORVEN MBEKI ROAD ALONG THE ROUTE DROP OFF AND LOAD TURN LEFT INTO MAREKA STREET ALONG THE ROUTE DROP OFF AND LOAD TURN RIGHT INTO BOY LOUW ROAD AT CORNER LAGER STREET AND BOY LOUW ROAD DROP OFF AND LOAD TURN LEFT INTO LAGER STREET TURN LEFT INTO COLENSO STREET DROP OFF AND LOAD TURN LEFT INTO KELVIN STREET DROP OFF AND LOAD TURN RIGHT INTO ROSHERVILLE STREET DROP OFF AND LOAD UP TO POWERVILLE TONY TAKE AWAYS TEMPORARY ALLOCATED TAXI RANK DROP-OFF AND LOAD AND RETURN BACK THE SAME ROUTE TO TSHEPISO TEMPORARY ALLOCATED TAXI RANK.
- 7.1.1.2 Tshepiso Taxi Rank (Tshepiso) (Origin), VEREENIGING TAXIDO JUCTION TAXI RANK (Destination) GPSDMSVVTA1314(10001O1001I300051507)FROM TSHEPISO TEMPORARY ALLOCATED TAXI RANK LOAD TURN
  RIGHT INTO GORVEN MBEKI ROAD ALONG THE ROUTE DROP OFF AND LOAD TURN LEFT INTO MAREKA
  STREET ALONG THE ROUTE DROP OFF AND LOAD TURN RIGHT INTO BOY LOUW ROAD AT CORNER LAGER
  STREET AND BOY LOUW ROAD DROP OFF AND LOAD JOIN BEACONSFIELD AVENUE AT CORNER
  BEACONSFIELD AVENUE & VAN RIEBEECK DROP OFF AND LOAD ALONG BEACONSFIELD AVENUE DROP OFF
  AND LOAD AT CORNER BOTHA STREET & BEACONSFIELD DROP OFF AND LOAD LESLEY AVENUE &
  BEACONSFIELD DROP OFF AND LOAD VOORTREKKER STREET & BEACONSFIELD DROP OFF AND LOAD
  PROCEED TO TAXIDO JUNCTION TAXI RANK DROP OFF AND LOAD AND RETURN BACK BY TURNING RIGHT
  INTO SENATOR MARKS AVENUE TURN RIGHT INTO BOTHA STREET TURN LEFT INTO BEACONSFIELD AVENUE
  RETURN BACK THE SAME ROUTE TO TSHEPISO TEMPORARY ALLOCATED TAXI RANK.
- 7.1.1.2 Tshepiso Taxi Rank (Tshepiso) (Origin), VANDERBIJLPARK CIVIC CENTRE TAXI RANK (Destination) GPSDMSVVTA1315(10001010011T00051508)FROM TSHEPISO TEMPORARY ALLOCATED TAXI RANK LOAD TURN
  LEFT INTO GORVEN MBEKI ROAD ALONG THE ROUTE DROP OFF AND LOAD TURN RIGHT INTO ANDRIES
  POTGIETER STREET ALONG THE ROUTE DROP OFF AND LOAD JOIN GAVENDISH STREET ALONG THE ROUTE
  DROP OFF AND LOAD TURN RIGHT INTO BOY LOUW STREET PROCEED TURN LEFT INTO MAREKA STREET
  ALONG THE ROUTE DROP OFF AND LOAD TURN LEFT INTO ANDRIES POTGIETER STREET TURN RIGHT INTO
  COLONEL GORDON STREET TURN LEFT INTO VAAL UNIVERSITY OF TECHNOLOGY TAXI RANK DROP-OFF AND
  LOAD TURN RIGHT INTO COLONEL GORDON STREET TURN LEFT INTO ANDRIES POTGIETER STREET TURN
  LEFT INTO PLAYFAIR BLVD / EDISON BLVD DROP OFF AND LOAD TURN RIGHT INTO LIVINGSTONE BLVD
  DROP OFF AND LOAD TURN LEFT INTO HANS STRIJDOM STREET DROP-OFF AND LOAD AT VANDERBIJLPARK
  CIVIC CENTRE TAXI RANK TURN LEFT INTO GENERAL SMUTS STREET PROCEED TO PLAYFAIR BLVD/EDISON
  BLVD AND BACK THE SAME ROUTE TO TSHEPISO TEMPORARY ALLOCATED TAXI RANK.
- 7.2.) Current List of Routes
- 7.2.1.) Minibus taxi-type service
- 7.2.1.1. Tshepiso Taxi Rank (Tshepiso) (Origin), POWERVILLE TONY TAKE AWAYS TEMPORARY ALLOCATED TAXI RANK (Destination) GPSDMSVVTA1316A1(10001010011700051510)FROM TSHEPISO TEMPORARY ALLOCATED TAXI RANK LOAD TURN LEFT INTO GORVEN MBEKI ROAD ALONG THE ROUTE DROP OFF AND LOAD TURN RIGHT INTO ANDRIES POTGIETER STREET ALONG THE ROUTE DROP OFF AND LOAD JOIN GAVENDISH STREET DROP OFF AND LOAD TURN RIGHT INTO BOY LOUW ROAD AT CORNER LAGER STREET AND BOY LOUW ROAD

DROP OFF TURN RIGHT INTO LAGER STREET TURN LEFT INTO COLENSO STREET DROP OFF AND LOAD TURN LEFT INTO KELVIN STREET DROP OFF AND LOAD TURN RIGHT INTO ROSHERVILLE STREET DROP OFF AND LOAD UP TO POWERVILLE TONY TAKE AWAYS TEMPORARY ALLOCATED TAXI RANK DROP-OFF AND LOAD AND RETURN BACK THE SAME ROUTE TO TSHEPISO TEMPORARY ALLOCATED TAXI RANK.

- 7.2.1.2. Tshepiso Taxi Rank (Tshepiso) (Origin), VEREENIGING TAXIDO JUCTION TAXI RANK (Destination) -GPSDMSVVTA1314A1(10001O1001I300051509)FROM TSHEPISO TEMPORARY ALLOCATED TAXI RANK LOAD TURN LEFT INTO GORVEN MBEKI ROAD ALONG THE ROUTE DROP OFF AND LOAD TURN RIGHT INTO ANDRIES POTGIETER STREET ALONG THE ROUTE DROP OFF AND LOAD JOIN GAVENDISH STREET DROP OFF AND LOAD TURN RIGHT INTO BOY LOUW ROAD AT CORNER LAGER STREET AND BOY LOUW ROAD DROP OFF AND LOAD JOIN BEACONSFIELD AVENUE AT CORNER BEACONSFIELD AVENUE & VAN RIEBEECK DROP OFF AND LOAD ALONG BEACONSFIELD AVENUE DROP OFF AND LOAD AT CORNER BOTHA STREET & BEACONSFIELD DROP OFF AND LOAD LESLEY AVENUE & BEACONSFIELD DROP OFF AND LOAD VOORTREKKER STREET & BEACONSFIELD DROP OFF AND LOAD PROCEED TO TAXIDO JUNCTION TAXI RANK DROP OFF AND LOAD AND RETURN BACK BY TURNING RIGHT INTO SENATOR MARKS AVENUE TURN RIGHT INTO BOTHA STREET TURN LEFT INTO BEACONSFIELD AVENUE RETURN BACK THE SAME ROUTE TO TSHEPISO TEMPORARY ALLOCATED TAXI RANK.
- 7.2.1.3. Tshepiso Taxi Rank (Tshepiso) (Origin), VANDERBIJLPARK CIVIC CENTRE TAXI RANK (Destination) -GPSDMSVVTA1315(10001010011T00051508)FROM TSHEPISO TEMPORARY ALLOCATED TAXI RANK LOAD TURN LEFT INTO GORVEN MBEKI ROAD ALONG THE ROUTE DROP OFF AND LOAD TURN RIGHT INTO ANDRIES POTGIETER STREET ALONG THE ROUTE DROP OFF AND LOAD JOIN GAVENDISH STREET ALONG THE ROUTE DROP OFF AND LOAD TURN RIGHT INTO BOY LOUW STREET PROCEED TURN LEFT INTO MAREKA STREET ALONG THE ROUTE DROP OFF AND LOAD TURN LEFT INTO ANDRIES POTGIETER STREET TURN RIGHT INTO COLONEL GORDON STREET TURN LEFT INTO VAAL UNIVERSITY OF TECHNOLOGY TAXI RANK DROP-OFF AND LOAD TURN RIGHT INTO COLONEL GORDON STREET TURN LEFT INTO ANDRIES POTGIETER STREET TURN LEFT INTO PLAYFAIR BLVD / EDISON BLVD DROP OFF AND LOAD TURN RIGHT INTO LIVINGSTONE BLVD DROP OFF AND LOAD TURN LEFT INTO HANS STRIJDOM STREET DROP-OFF AND LOAD AT VANDERBIJLPARK CIVIC CENTRE TAXI RANK TURN LEFT INTO GENERAL SMUTS STREET PROCEED TO PLAYFAIR BLVD/EDISON BLVD AND BACK THE SAME ROUTE TO TSHEPISO TEMPORARY ALLOCATED TAXI RANK.
- 7.2.1.4. Tshepiso Taxi Rank (Tshepiso) (Origin), VEREENIGING TAXIDO JUCTION TAXI RANK (Destination) -GPSDMSVVTA1314(10001O1001I300051507)FROM TSHEPISO TEMPORARY ALLOCATED TAXI RANK LOAD TURN RIGHT INTO GORVEN MBEKI ROAD ALONG THE ROUTE DROP OFF AND LOAD TURN LEFT INTO MAREKA STREET ALONG THE ROUTE DROP OFF AND LOAD TURN RIGHT INTO BOY LOUW ROAD AT CORNER LAGER STREET AND BOY LOUW ROAD DROP OFF AND LOAD JOIN BEACONSFIELD AVENUE AT CORNER BEACONSFIELD AVENUE & VAN RIEBEECK DROP OFF AND LOAD ALONG BEACONSFIELD AVENUE DROP OFF AND LOAD AT CORNER BOTHA STREET & BEACONSFIELD DROP OFF AND LOAD LESLEY AVENUE & BEACONSFIELD DROP OFF AND LOAD VOORTREKKER STREET & BEACONSFIELD DROP OFF AND LOAD PROCEED TO TAXIDO JUNCTION TAXI RANK DROP OFF AND LOAD AND RETURN BACK BY TURNING RIGHT INTO SENATOR MARKS AVENUE TURN RIGHT INTO BOTHA STREET TURN LEFT INTO BEACONSFIELD AVENUE RETURN BACK THE SAME ROUTE TO TSHEPISO TEMPORARY ALLOCATED TAXI RANK.
- 7.2.1.5. Tshepiso Taxi Rank (Tshepiso) (Origin), POWERVILLE TONY TAKE AWAYS TEMPORARY ALLOCATED TAXI RANK (Destination) - GPSDMSVVTA1316(10001O1001I700051506)FROM TSHEPISO TEMPORARY ALLOCATED TAXI RANK LOAD TURN RIGHT INTO GORVEN MBEKI ROAD ALONG THE ROUTE DROP OFF AND LOAD TURN LEFT INTO MAREKA STREET ALONG THE ROUTE DROP OFF AND LOAD TURN RIGHT INTO BOY LOUW ROAD AT CORNER LAGER STREET AND BOY LOUW ROAD DROP OFF AND LOAD TURN LEFT INTO LAGER STREET TURN LEFT INTO COLENSO STREET DROP OFF AND LOAD TURN LEFT INTO KELVIN STREET DROP OFF AND LOAD TURN RIGHT INTO ROSHERVILLE STREET DROP OFF AND LOAD UP TO POWERVILLE TONY TAKE AWAYS TEMPORARY ALLOCATED TAXI RANK DROP-OFF AND LOAD AND RETURN BACK THE SAME ROUTE TO TSHEPISO TEMPORARY ALLOCATED TAXI RANK.
- 1) AOGPGP0118195 2) F.E MPEMBE 5203285730086
- 3) S.1557 DUBULA DRIVE, P.O SHARPEVILLE, SHARPEVILLE, 1928 Sharpeville Vereeniging Vanderbijlpark Taxi Association
- 4) LGPGP018304 Amendment of Route

5) 1 x 15 (Seating)

7.1.) Proposed List of Routes

Gazette Number: GPGWR175 (09 Nov 2015)

- 7.1.1.) Minibus taxi-type service
- 7.1.1.1. SHARPVILLE (VUKA TAXI RANK) (Origin), Arcon Park Taxi Rank (Arcon Park (Lee & Arum) (3) 14h00) (Destination) -GPSDMSVVTA1302(1001l010002H00050942)FROM SHARPEVILLE VUKA TAXI RANK LOAD TURN LEFT INTO DUBULA DRIVE JOIN SEEISO STREET ALONG THE ROUTE DROP OFF AND LOAD JOIN LAGER STREET TURN RIGHT INTO BOY-LOUW ROAD TURN LEFT INTO R59 PROCEED TO OFF-RAMP ON TO VAN RIEBEECK ROAD TURN RIGHT INTO VAN RIEBEECK STREET PROCEED AND JOIN LEEUKUIL TURN LEFT INTO CASSINO STREET DROP OFF AND LOAD AT KOPANONG HOSPITAL U-TURN AND RETURN BACK TO LEEUKUIL CROSS R82

JOHANNESBURG ROAD AND JOIN RING ROAD TURN LEFT INTO ARCON PARK CHERCKERS TEMPORARY ALLOCATED TAXI RANK DROP OFF AND LOAD AND RETURN BACK THE SAME ROUTE TO SHARPEVILLE VUKA TAXI RANK.

- 7.1.1.2. SHARPVILLE (VUKA TAXI RANK) (Origin), Arcon Park Taxi Rank (Arcon Park (Lee & Arum) (3) 14h00) (Destination) GPSDMSVVTA1302A(1001I010002H00050943)FROM SHARPEVILLE VUKA TAXI RANK LOAD TURN LEFT INTO DUBULA DRIVE JOIN SEEISO STREET ALONG THE ROUTE DROP OFF AND LOAD JOIN LAGER STREET TURN RIGHT INTO BOY-LOUW ROAD AT GENERAL SMUTS HIGH SCHOOL DROP OFF AND LOAD TURN LEFT INTO VAN RIEBEECK ALONG THE ROUTE DROP OFF AND LOAD TURN LEFT INTO GENERAL SMUTS ROAD ALONG THE ROUTE DROP OFF AND LOAD TURN LEFT INTO EISENHOWER STREET DROP OFF AND LOAD U-TURN JOIN SPRINGBOK STREET INTO SENATOR ROOD AVENUE DROP OFF AND JOIN CASSIONO STREET AT KOPANONG HOSPITAL DROP OFF AND LOAD PROCEED AND TURN RIGHT INTO LEEUKUIL CROSS R82 JOHANNESBURG ROAD AND JOIN RING ROAD TURN LEFT INTO ARCON PARK CHERCKERS TEMPORARY ALLOCATED TAXI RANK DROP OFF PROCEED TO LEE AVENUE DROP OFF AND LOAD RIGHT INTO ZEA ROAD AND PROCEED TO DAVE NURSE DROP OFF AND LOAD TURN LEFT TO HERBY TAILOR STREET TURN LEFT INTO BENNIE OSLER BACK TO CHERCKERS TEMPORARY ALLOCATED TAXI RANK LOAD AND RETURN BACK THE SAME ROUTE TO SHARPEVILLE VUKA TAXI RANK.
- 7.1.1.3. SHARPVILLE (VUKA TAXI RANK) (Origin), STEEL (Steelpark) (Destination) GPSDMSVVTA1303(10011010011000050944)FROM SHARPEVILLE VUKA TAXI RANK LOAD TURN LEFT INTO
  DUBULA DRIVE JOIN SEEISO STREET ALONG THE ROUTE DROP OFF AND LOAD JOIN LAGER STREET TURN
  RIGHT INTO BOY-LOUW ROAD AT GENERAL SMUTS HIGH SCHOOL DROP OFF AND LOAD TURN LEFT INTO
  VAN RIEBEECK ALONG THE ROUTE DROP OFF AND LOAD TURN RIGHT AT GENERAL SMUTS STREET ALONG
  THE ROUTE DROP OFF AND LOAD CROSS R82 JOHANNESBURG ROAD AND JOIN SCHONLAND STREET DROP
  OFF AND LOAD PROCEED DROP OFF AND LOAD ALONG THE ROUTE TURN LEFT INTO FARRADAY STREET
  DROP OFF AND LOAD TURN RIGHT INTO R82 JOHANNESBURG ROAD AND TURN RIGHT INTO LEEUWENHOEK
  AND TURN LEFT INTO BESSEMER STREET ALONG THE ROUTE DROP OFF AND LOAD RETURN BACK THE
  SAME ROUTE TO R82 JOHANNESBURG ROAD TURN RIGHT PROCEED STRAIGHT TURN RIGHT INTO HOUTKOP
  WEG ALONG THE ROUTE DROP OFF AND LOAD AND TURN RIGHT INTO STEEL ROAD ALONG THE ROUTE
  DROP OFF AND LOAD UP UNTIL USCOR TEMPORARY ALLOCATED TAXI RANK RETURN BACK THE SAME
  ROUTE SHARPEVILLE VUKA TAXI RANK.
- 7.1.1.4. SHARPVILLE (VUKA TAXI RANK) (Origin), VEREENIGING TAXIDO JUCTION TAXI RANK (Destination) GPSDMSVVTA1305(1001l01001l300050949)FROM SHARPEVILLE (VUKA TAXI RANK) LOAD TURN RIGHT INTO
  DUBULA DRIVE ALONG THE ROUTE DROP OFF AND LOAD TURN LEFT INTO NHLAPO STREET DROP OFF AND
  LOAD TURN LEFT INTO ZWANE STREET DROP OFF AND LOAD TURN RIGHT PASS CLINIC, POLICE STATION,
  POST OFFICE, PRECINCT, SHOPPING CENTRE AND LIBRARY DROP OFF AND LOAD TURN RIGHT INTO SEEISO
  STREET ALONG THE ROUTE DROP OFF AND LOAD TURN LEFT INTO LAGER STREET TURN RIGHT INTO BOY
  LOUW ROAD PROCEED, AT CORNER BEACONSFIELD AVENUE & VAN RIEBEECK DROP OFF AND LOAD ALONG
  BEACONSFIELD AVENUE DROP OFF AND LOAD AT CORNER BOTHA STREET & LESLEY AVENUE
  VOORTREKKER STREET PROCEED TO TAXIDO JUNCTION TAXI RANK DROP OFF AND LOAD AND RETURN
  BACK BY TURNING RIGHT INTO SENATOR MARKS AVENUE TURN RIGHT INTO BOTHA STREET TURN LEFT
  INTO BEACONSFIELD AVENUE RETURN BACK THE SAME ROUTE UPTO SEEISO STREET TURN RIGHT INTO
  SETLHATLHOLE STREET DROP OFF AND LOAD TURN RIGHT INTO KHABASHEANE STREET DROP OFF AND
  LOAD TURN LEFT INTO HULWANA STREET DROP OFF AND LOAD TURN LEFT INTO NHLAPO STREET DROP
  OFF AND LOAD TURN RIGHT INTO DUBULA DRIVE DROP OFF AND LOAD AND TURN LEFT INTO SHARPEVILLE
  VUKA TAXI RANK DROP OFF AND LOAD.
- 7.1.1.5. SHARPVILLE (VUKA TAXI RANK) (Origin), VEREENIGING TAXIDO JUCTION TAXI RANK (Destination) GPSDMSVVTA1305A(1001I01001I300050951)FROM SHARPEVILLE STADIUM TEMPORARY ALLOCATED TAXI RANK LOAD JOIN MAREKA STREET DROP OFF AND LOAD TURN RIGHT INTO RAMOKHOASE STREET ALONG THE ROUTE DROP OFF AND LOAD TURN LEFT INTO SEEISO STREET DROP OFF AND LOAD TURN LEFT INTO LAGER STREET TURN RIGHT INTO BOY LOUW ROAD PROCEED, AT CORNER BEACONSFIELD AVENUE & VAN RIEBEECK DROP OFF AND LOAD ALONG BEACONSFIELD AVENUE DROP OFF AND LOAD AT CORNER BOTHA STREET & LESLEY AVENUE VOORTREKKER STREET PROCEED TO TAXIDO JUNCTION TAXI RANK DROP OFF AND LOAD AND RETURN BACK BY TURNING RIGHT INTO SENATOR MARKS AVENUE TURN RIGHT INTO BOTHA STREET TURN LEFT INTO BEACONSFIELD AVENUE RETURN BACK THE SAME ROUTE UPTO SHARPEVILLE STADIUM TEMPORARY ALLOCATED TAXI RANK.
- 7.1.1.6. SHARPVILLE (VUKA TAXI RANK) (Origin), VEREENIGING TAXIDO JUCTION TAXI RANK (Destination) GPSDMSVVTA1305A1(1001I01001I300050952)FROM SHARPEVILLE (VUKA TAXI RANK) LOAD TURN LEFT INTO
  DUBULA DRIVE DROP OFF AND LOAD JOIN SEEISO STREET ALONG THE ROUTE DROP OFF AND LOAD TURN
  LEFT INTO LAGER STREET TURN RIGHT INTO BOY LOUW ROAD PROCEED, AT CORNER BEACONSFIELD
  AVENUE & VAN RIEBEECK DROP OFF AND LOAD ALONG BEACONSFIELD AVENUE DROP OFF AND LOAD AT
  CORNER BOTHA STREET & LESLEY AVENUE VOORTREKKER STREET PROCEED TO TAXIDO JUNCTION TAXI

RANK DROP OFF AND LOAD AND RETURN BACK BY TURNING RIGHT INTO SENATOR MARKS AVENUE TURN RIGHT INTO BOTHA STREET TURN LEFT INTO BEACONSFIELD AVENUE RETURN BACK THE SAME ROUTE UPTO SHARPEVILLE VUKA TAXI RANK.

- 7.1.1.7. SHARPVILLE (VUKA TAXI RANK) (Origin), POWERVILLE TONY TAKE AWAYS TEMPORARY ALLOCATED TAXI RANK (Destination) GPSDMSVVTA1307(10011010011700050954)FROM SHARPEVILLE VUKA TAXI RANK LOAD TURN LEFT INTO DUBULA DRIVE DROP OFF AND LOAD JOIN SEEISO STREET ALONG THE ROUTE DROP OFF AND LOAD PROCEED TO COLENSO STREET DROP OFF AND LOAD TURN LEFT INTO KELVIN STREET DROP OFF AND LOAD TURN RIGHT INTO ROSHERVILLE STREET DROP OFF AND LOAD UP TO POWERVILLE TONY TAKE AWAYS TEMPORARY ALLOCATED TAXI RANK DROP-OFF AND LOAD AND RETURN BACK THE SAME ROUTE TO SHARPEVILLE VUKA TAXI RANK.
- 7.1.1.8. VEREENIGING TAXIDO JUCTION TAXI RANK (Origin), VEREENIGING MAIN TAXI RANK (Destination) GPSDMSVVTA1308(1001131001GD00050959)FROM POWERVILLE TONY TAKE AWAYS TEMPORARY ALLOCATED
  TAXI RANK LOAD TURN LEFT INTO KARIBA STREET DROP OFF AND LOAD TURN RIGHT INTO VAN RIEBEECK
  STREET DROP OFF AND LOAD TURN RIGHT INTO LEWIS STREET DROP OFF AND LOAD TURN LEFT INTO
  VOORTREKKER STREET DROP OFF AND LOAD TURN RIGHT INTO BEACONSFIELD AVENUE DROP OFF AND
  LOAD PROCEED TO VEREENIGING TAXIDO JUNCTION TAXI RANK DROP OFF AND LOAD RETURN BACK BY
  TURNING LEFT INTO UNION STREET TURN RIGHT INTO LEWIS STREET AND BACK THE SAME ROUTE TO
  POWERVILLE TONY TAKE AWAYS TEMPORARY ALLOCATED TAXI RANKH
- 7.1.1.9. SHARPVILLE (VUKA TAXI RANK) (Origin), VANDERBIJLPARK CIVIC CENTRE TAXI RANK (Destination) GPSDMSVVTA1301(10011010011T00050940)FROM SHARPEVILLE (VUKA TAXI RANK) LOAD TURN RIGHT INTO DUBULA DRIVE DROP OFF AND LOAD TURN LEFT INTO NHLAPO STREET DROP OFF AND LOAD TURN RIGHT INTO ZWANE STREET DROP OFF AND LOAD TURN LEFT INTO HULWANA STREET ALONG THE ROUTE DROP OFF AND LOAD TURN RIGHT INTO MAREKA STREET DROP OFF AND LOAD TURN RIGHT INTO RAMOKHOASE STREET ALONG THE ROUTE DROP OFF AND LOAD TURN LEFT INTO DUBULA DRIVE DROP OFF AND LOAD TURN RIGHT INTO ASCOT ROAD DROP OFF AND LOAD TURN RIGHT INTO BARRAGE ROAD (R42) DROP OFF AND LOAD TURN LEFT INTO ANDRIES POTGIETER STREET TURN RIGHT INTO COLONEL GORDON STREET TURN LEFT INTO VAAL UNIVERSITY OF TECHNOLOGY TAXI RANK DROP-OFF AND LOAD TURN RIGHT INTO COLONEL GORDON STREET TURN LEFT INTO ANDRIES POTGIETER STREET TURN LEFT INTO PLAYFAIR BLVD / EDISON BLVD DROP OFF AND LOAD TURN RIGHT INTO LIVINGSTONE BLVD DROP OFF AND LOAD TURN LEFT INTO HANS STRIJDOM STREET DROP-OFF AND LOAD AT VANDERBIJLPARK CIVIC CENTRE TAXI RANK TURN LEFT INTO GENERAL SMUTS STREET PROCEED TO PLAYFAIR BLVD/EDISON BLVD AND BACK THE SAME ROUTE TO SHARPEVILLE VUKA TAXI RANK.
- 7.1.1.1 SHARPVILLE (VUKA TAXI RANK) (Origin), VANDERBIJLPARK CIVIC CENTRE TAXI RANK (Destination) GPSDMSVVTA1301A(1001I01001IT00050941)FROM SHARPEVILLE (VUKA TAXI RANK) LOAD TURN RIGHT INTO
  DUBULA DRIVE DROP OFF AND LOAD TURN LEFT INTO NHLAPO STREET DROP OFF AND LOAD TURN RIGHT
  INTO ZWANE STREET DROP OFF AND LOAD TURN LEFT INTO HULWANA STREET ALONG THE ROUTE DROP
  OFF AND LOAD TURN RIGHT INTO MAREKA STREET DROP OFF AND LOAD TURN RIGHT INTO RAMOKHOASE
  STREET ALONG THE ROUTE DROP OFF AND LOAD TURN RIGHT INTO SEEISO STREET ALONG THE ROUTE
  DROP OFF AND LOAD TURN LEFT INTO DUBULA DRIVE DROP OFF AND LOAD TURN RIGHT INTO ASCOT ROAD
  DROP OFF AND LOAD AT PICK 'N PAY PROCEED TO ASCOT ROAD TURN RIGHT INTO HENDRIK VAN ECK DROP
  OFF AND LOAD AT NORTH WEST UNIVERSITY VAAL CAMPUS PROCEED ON HENDRIK VAN ECK BLVD. TURN
  RIGHT INTO FRIKKIE MEYER BLVD DROP OFF AND LOAD TURN LEFT INTO ROSSINI BLVD CORNER ROSSINI &
  R42 DROP OFF AND LOAD TURN RIGHT INTO BARRAGE ROAD (R42) TURN LEFT INTO FRIKKIE MEYER BLVD
  DROP OFF AND LOAD TURN RIGHT INTO JAN VAN RIEBEECK BLVD. TURN LEFT INTO D.F. MALAN STREET
  DROP OFF AND LOAD TURN RIGHT INTO KLASIE HAVENGA STREET TURN RIGHT INTO HANS STRIJDOM
  STREET DROP-OFF AND LOAD AT VANDERBIJLPARK CIVIC CENTRE TAXI RANK AND RETURN BACK THE SAME
  ROUTE TO SHARPEVILLE VUKA TAXI RANK.
- 7.1.1.1 SHARPVILLE (VUKA TAXI RANK) (Origin), Vaal Technikon Taxi Rank (Vaal Triangle Technikon) (Destination) GPSDMSVVTA1304(1001l01000X800050945)FROM SHARPEVILLE (VUKA TAXI RANK) LOAD TURN RIGHT INTO DUBULA DRIVE DROP OFF AND LOAD TURN LEFT INTO NHLAPO STREET DROP OFF AND LOAD TURN RIGHT INTO ZWANE STREET DROP OFF AND LOAD TURN LEFT INTO HULWANA STREET ALONG THE ROUTE DROP OFF AND LOAD TURN RIGHT INTO RAMOKHOASE STREET ALONG THE ROUTE DROP OFF AND LOAD TURN RIGHT INTO SEEISO STREET ALONG THE ROUTE DROP OFF AND LOAD TURN LEFT INTO DUBULA DRIVE DROP OFF AND LOAD TURN RIGHT INTO ASCOT ROAD DROP OFF AND LOAD TURN RIGHT INTO BARRAGE ROAD (R42) DROP OFF AND LOAD TURN LEFT INTO ANDRIES POTGIETER STREET TURN RIGHT INTO COLONEL GORDON STREET TURN LEFT INTO VANDERBIJLPARK VAAL UNIVERSITY OF TECHNOLOGY TAXI RANK DROP-OFF AND LOAD RETURN BACK THE SAME ROUTE TO SHARPEVILLE VUKA TAXI RANK.

- 7.1.1.1 VEREENIGING TAXIDO JUCTION TAXI RANK (Origin), THREE RIVERS SQUARE TAXI RANK (Destination) GPSDMSVVTA1306(10011310011Q00050953)FROM VEREENIGING TAXIDO JUNCTION TAXI RANK LOAD TURN
  LEFT INTO UNION STREET TURN LEFT INTO VICTORIA STREET TURN LEFT INTO MARIO MILANI STREET DROP
  OFF AND LOAD PROCEED AND JOIN GENERAL HERTZOG STREET DROP OFF AND LOAD CORNER NILE &
  G.HERTZOG DROP OFF AND LOAD PROCEED TURN RIGHT INTO HAWTHORN DRIVE DROP OFF AND LOAD
  PROCEED AND TURN LEFT INTO FLAMINGO ROAD DROP OFF AND LOAD AT CORNER FLAMINGO ROAD &
  MARIBOU ROAD DROP OFF AND LOAD TURN LEFT INTO MARIBOU ROAD AT FOURWAYS SPAR DROP OFF AND
  LOAD TURN RIGHT INTO BLACK WOOD STREET ALONG THE ROUTE DROP OFF AND LOAD TURN RIGHT INTO
  HEFER STREET DROP OFF AND LOAD TURN LEFT INTO RISI STREET DROP OFF AND LOAD TURN LEFT
  INTO GENERAL HERTZOG DROP OFF AND LOAD TURN RIGHT INTO NILE DRIVE DROP OFF AND LOAD TURN LEFT
  INTO GENERAL HERTZOG DROP OFF AND LOAD TURN RIGHT INTO NILE DRIVE DROP OFF AND LOAD IN
  THREE RIVERS SQUARE TAXI AND RETURN BACK THE SAME ROUTE TO VEREENIGING TAXIDO JUNCTION
  TAXI RANK PLATFORM 45 & 46.
- 7.1.1.1 POWERVILLE TONY TAKE AWAYS TEMPORARY ALLOCATED TAXI RANK (Origin), VEREENIGING TAXIDO JUCTION TAXI RANK (Destination) GPSDMSVVTA1306A(1001I71001I300050956)FROM POWERVILLE TONY TAKE AWAYS TEMPORARY ALLOCATED TAXI RANK LOAD TURN LEFT INTO KARIBA STREET DROP OFF AND LOAD TURN RIGHT INTO VAN RIEBEECK STREET DROP OFF AND LOAD TURN LEFT INTO LEWIS STREET DROP OFF AND LOAD TURN LEFT INTO VOORTREKKER STREET DROP OFF AND LOAD TURN RIGHT INTO BEACONSFIELD AVENUE DROP OFF AND LOAD PROCEED TO VEREENIGING TAXIDO JUNCTION TAXI RANK DROP OFF AND LOAD RETURN BACK BY TURNING LEFT INTO UNION STREET TURN RIGHT INTO LEWIS STREET AND BACK THE SAME ROUTE TO POWERVILLE TONY TAKE AWAYS TEMPORARY ALLOCATED TAXI RANKH
- 7.1.1.1 VEREENIGING TAXIDO JUCTION TAXI RANK (Origin), THREE RIVERS SQUARE TAXI RANK (Destination) GPSDMSVVTA1309(1001I31001I000050961)FROM VEREENIGING TAXIDO JUNCTION TAXI RANK PLATFORM 45 & 46 LOAD TURN LEFT INTO UNION STREET TURN LEFT INTO VICTORIA STREET TURN LEFT INTO MARIO MILANI STREET DROP OFF AND LOAD PROCEED AND JOIN GENERAL HERTZOG STREET DROP OFF AND LOAD CORNER NILE & G.HERTZOG DROP OFF AND LOAD PROCEED TURN RIGHT INTO MARIBOU ROAD DROP OFF AND LOAD JOIN VILLIERS ROAD DROP OFF AND LOAD PROCEED AND TURN RIGHT INTO HEIDELBERG ROAD R54 ALONG THE ROUTE DROP OFF AND LOAD AT THE FOLLOWING FARMS: VELDENVLEI DROP OFF AND LOAD, GROENDENNE DROP OFF AND LOAD KOLFONTEIN DROP OFF AND LOAD RABERSDAL & GOEIEHOEK FARM DROP OFF AND LOAD, BLOEMENDAL DROP OFF AND LOAD, RUSOORD KRUGER DROP OFF AND LOAD & BALTON DROP OFF AND LOAD AND RETURN BACK THE SAME ROUTE TO THREE RIVERS SQUARE TAXI RANK DROP OFF AND LOAD BACK TO VEREENIGING TAXIDO JUNCTION TAXI RANK PLATFORM 45 & 46.
- 7.1.1.1 SHARPVILLE (VUKA TAXI RANK) (Origin), RESIDENSIA TEMPORARY ALLOCATED TAXI RANK (Destination) GPEMMSVVTA1313A2(1001I01001HT00051494)FROM SHARPEVILLE (VUKA TAXI RANK) LOAD TURN LEFT INTO DUBULA DRIVE DROP OFF AND LOAD JOIN SEEISO STREET ALONG THE ROUTE DROP OFF AND LOAD TURN LEFT INTO RAMOKHOASE STREET JOIN GOVAN MBEKI ROAD DROP OFF AND LOAD TURN RIGHT INTO ANDRIES POTGIETER STREET TURN LEFT INTO R28 PROCEED AND TURN RIGHT INTO FRIKKIE MEYER BLVD. EXTENSION JOIN MOSHOESHOE STREET DROP OFF AND LOAD ALONG THE ROUTE TURN RIGHT INTO HOUTKOP ROAD AND LEFT INTO LEBOHANG MAHATA STREET ALONG THE ROUTE AT THE FOLLOWING POINTS KWAGGASTROOM STATION DROP OFF AND LOAD, EATONSIDE STATION DROP OFF AND LOAD AND JOIN EASTERN BYPASS AT RESIDENSIA STATION DROP OFF AND LOAD ANS JOIN SEBE STREET INTO RESIDENSIA TEMPORARY ALLOCATED TAXI RANK AND BACK THE SAME ROUTE TO SHARPEVILLE VUKA TAXI RANK
- 7.1.1.1 SHARPVILLE (VUKA TAXI RANK) (Origin), BOPHELONG SUPERMAKERT TEMPORARY ALLOCATED TAXI RANK (Destination) GPSDMSVVTA1312(1001I01001J000051495)FROM SHARPEVILLE VUKA TAXI RANK LOAD TURN LEFT INTO DUBULA DRIVE ALONG THE ROUTE DROP OFF AND LOAD TURN LEFT INTO RAMOKHOASE JOIN GORVEN MBEKI DRIVE ALONG THE ROUTE DROP OFF AND LOAD TURN LEFT INTO ANDRIES POTGIETER STREET AND TURN RIGHT INTO DELFOS STREET PROCEED STRAIGHT ALONG THE ROUTE DROP OFF AND LOAD TURN LEFT INTO NELSON MANDELA DRIVE TURN LEFT INTO CURRIE STREET INTO BOPHELONG SUPERMARKET TEMPORARY ALLOCATED TAXI RANK DROP OFF AND LOAD RETURN AND RETURN BACK THE SAME ROUTE TO SHARPEVILLE VUKA TAXI RANK.
- 7.1.1.1 SHARPVILLE (VUKA TAXI RANK) (Origin), RESIDENSIA TEMPORARY ALLOCATED TAXI RANK (Destination) GPEMMSVVTA1313(1001I01001HT00051496)FROM SHARPEVILLE VUKA TAXI RANK LOAD TURN LEFT INTO
  DUBULA DRIVE DROP OFF AND LOAD JOIN SEEISO STREET ALONG THE ROUTE DROP OFF AND LOAD TURN
  LEFT INTO RAMOKHOASE STREET JOIN GOVAN MBEKI ROAD DROP OFF AND LOAD TURN RIGHT INTO
  ANDRIES POTGIETER STREET TURN LEFT INTO R28 PROCEED AND TURN RIGHT INTO FRIKKIE MEYER BLVD.
  EXTENSION JOIN MOSHOESHOE STREET DROP OFF AND LOAD ALONG THE ROUTE TURN LEFT INTO ZONE 14
  SHOPPING COMPLEX ALONG THE ROUTE DROP OFF AND LOAD TURN RIGHT AND TURN LEFT INTO ZONE 13

PROCEED STRAIGHT AND TURN RIGHT INTO LEROTHODI STREET PROCEED AND TURN LEFT INTO MOSHOESHOE ROAD PROCEED AND TURN RIGHT INTO WESSELS MOTA STREET PROCEED STRAIGHT AND TURN LEFT INTO VILAKAZI STREET ALONG THE ROUTE DROP OFF AND LOAD AND TURN RIGHT INTO VAN DER MERWE STREET PROCEED AND TURN LEFT INTO SEBE STREET INTO RESIDENSIA TEMPORARY ALLOCATED TAXI RANK AND BACK THE SAME ROUTE TO SHARPEVILLE VUKA TAXI RANK.

- 7.1.1.1 SHARPVILLE (VUKA TAXI RANK) (Origin), RESIDENSIA TEMPORARY ALLOCATED TAXI RANK (Destination) GPEMMSVVTA1313A1(1001101001HT00051497)FROM SHARPEVILLE VUKA TAXI RANK LOAD TURN LEFT INTO DUBULA DRIVE DROP OFF AND LOAD JOIN SEEISO STREET ALONG THE ROUTE DROP OFF AND LOAD TURN LEFT INTO RAMOKHOASE STREET JOIN GOVAN MBEKI ROAD DROP OFF AND LOAD TURN RIGHT INTO ANDRIES POTGIETER STREET TURN LEFT INTO R28 PROCEED AND TURN RIGHT INTO FRIKKIE MEYER BLVD. EXTENSION JOIN MOSHOESHOE STREET DROP OFF AND LOAD ALONG THE ROAD TURN RIGHT INTO ADAMS ROAD ALONG THE ROUTE DROP OFF AND LOAD TURN RIGHT INTO UNION ROAD DROP OFF AND LOAD UNTIL TO RESIDENSIA TEMPORARY ALLOCATED TAXI RANK AND BACK THE SAME ROUTE TO SHARPEVILLE VUKA TAXI RANK.
- 7.1.1.1 VEREENING TAXIDO JUNCTION TAXI RANK (PLATFORM 47, 48 & 49) (Origin), THREE RIVERS SQUARE TAXI RANK (Destination) GPSDMSVVTA1310(1001I21001IQ00051501)FROM VEREENIGING TAXIDO JUNCTION TAXI RANK PLATFORM 45 & 46 LOAD TURN LEFT INTO UNION STREET TURN LEFT INTO VICTORIA STREET TURN LEFT INTO MARIO MILANI STREET DROP OFF AND LOAD PROCEED AND JOIN GENERAL HERTZOG STREET DROP OFF AND LOAD CORNER NILE & G.HERTZOG DROP OFF AND LOAD PROCEED TURN RIGHT INTO MARIBOU ROAD DROP OFF AND LOAD JOIN VILLIERS ROAD DROP OFF AND LOAD AT UITVLUGT PROCEED JOIN BALFOUR ROAD DROP OFF AND LOAD PROCEED TO BLESBOK SPRUIT DROP OFF AND LOAD, VLAKFONTEIN DROP OFF AND LOAD, PANVLEI DROP OFF AND LOAD & HARTEBEESFONTEIN DROP OFF AND LOAD RETURN BACK THE SAME ROUTE TO THREE RIVERS SQUARE TAXI RANK DROP OFF AND LOAD BACK TO VEREENIGING TAXIDO JUNCTION TAXI RANK PLATFORM 45 & 46.
- 7.1.1.2 VEREENIGING TAXIDO JUCTION TAXI RANK (Origin), THREE RIVERS SQUARE TAXI RANK (Destination) GPSDMSVVTA1311(1001I31001IQ00051503)FROM VEREENIGING TAXIDO JUNCTION TAXI RANK PLATFORM 45 & 46 LOAD TURN LEFT INTO UNION STREET TURN LEFT INTO VICTORIA STREET TURN LEFT INTO MARIO MILANI STREET DROP OFF AND LOAD PROCEED AND JOIN GENERAL HERTZOG STREET DROP OFF AND LOAD CORNER NILE & G.HERTZOG DROP OFF AND LOAD PROCEED TURN RIGHT INTO MARIBOU ROAD DROP OFF AND LOAD JOIN VILLIERS ROAD DROP OFF AND LOAD PROCEED AND TURN RIGHT INTO HEIDELBERG ROAD R54 ALONG THE ROUTE DROP OFF AND LOAD AT THE FOLLOWING FARMS: VELDENVLEI DROP OFF AND LOAD, GROENDENNE DROP OFF AND LOAD KOLFONTEIN DROP OFF AND LOAD RABERSDAL & GOEIEHOEK FARM DROP OFF AND LOAD, BLOEMENDAL DROP OFF AND LOAD, RUSOORD KRUGER DROP OFF AND LOAD & BALTON DROP OFF AND LOAD AND RETURN BACK THE SAME ROUTE TO THREE RIVERS SQUARE TAXI RANK DROP OFF AND LOAD BACK TO VEREENIGING TAXIDO JUNCTION TAXI RANK PLATFORM 45 & 46.
- 7.1.1.2 Tshepiso Taxi Rank (Tshepiso) (Origin), POWERVILLE TONY TAKE AWAYS TEMPORARY ALLOCATED TAXI RANK (Destination) GPSDMSVVTA1316(10001010011700051506)FROM TSHEPISO TEMPORARY ALLOCATED TAXI RANK LOAD TURN RIGHT INTO GORVEN MBEKI ROAD ALONG THE ROUTE DROP OFF AND LOAD TURN LEFT INTO MAREKA STREET ALONG THE ROUTE DROP OFF AND LOAD TURN RIGHT INTO BOY LOUW ROAD AT CORNER LAGER STREET AND BOY LOUW ROAD DROP OFF AND LOAD TURN LEFT INTO LAGER STREET TURN LEFT INTO COLENSO STREET DROP OFF AND LOAD TURN LEFT INTO KELVIN STREET DROP OFF AND LOAD TURN RIGHT INTO ROSHERVILLE STREET DROP OFF AND LOAD UP TO POWERVILLE TONY TAKE AWAYS TEMPORARY ALLOCATED TAXI RANK DROP-OFF AND LOAD AND RETURN BACK THE SAME ROUTE TO TSHEPISO TEMPORARY ALLOCATED TAXI RANK.
- 7.1.1.2 Tshepiso Taxi Rank (Tshepiso) (Origin), VEREENIGING TAXIDO JUCTION TAXI RANK (Destination) GPSDMSVVTA1314(10001O1001I300051507)FROM TSHEPISO TEMPORARY ALLOCATED TAXI RANK LOAD TURN
  RIGHT INTO GORVEN MBEKI ROAD ALONG THE ROUTE DROP OFF AND LOAD TURN LEFT INTO MAREKA
  STREET ALONG THE ROUTE DROP OFF AND LOAD TURN RIGHT INTO BOY LOUW ROAD AT CORNER LAGER
  STREET AND BOY LOUW ROAD DROP OFF AND LOAD JOIN BEACONSFIELD AVENUE AT CORNER
  BEACONSFIELD AVENUE & VAN RIEBEECK DROP OFF AND LOAD ALONG BEACONSFIELD AVENUE DROP OFF
  AND LOAD AT CORNER BOTHA STREET & BEACONSFIELD DROP OFF AND LOAD LESLEY AVENUE &
  BEACONSFIELD DROP OFF AND LOAD VOORTREKKER STREET & BEACONSFIELD DROP OFF AND LOAD
  PROCEED TO TAXIDO JUNCTION TAXI RANK DROP OFF AND LOAD AND RETURN BACK BY TURNING RIGHT
  INTO SENATOR MARKS AVENUE TURN RIGHT INTO BOTHA STREET TURN LEFT INTO BEACONSFIELD AVENUE
  RETURN BACK THE SAME ROUTE TO TSHEPISO TEMPORARY ALLOCATED TAXI RANK.
- 7.1.1.2 Tshepiso Taxi Rank (Tshepiso) (Origin), VANDERBIJLPARK CIVIC CENTRE TAXI RANK (Destination) GPSDMSVVTA1315(10001010011T00051508)FROM TSHEPISO TEMPORARY ALLOCATED TAXI RANK LOAD TURN
  LEFT INTO GORVEN MBEKI ROAD ALONG THE ROUTE DROP OFF AND LOAD TURN RIGHT INTO ANDRIES
  POTGIETER STREET ALONG THE ROUTE DROP OFF AND LOAD JOIN GAVENDISH STREET ALONG THE ROUTE
  DROP OFF AND LOAD TURN RIGHT INTO BOY LOUW STREET PROCEED TURN LEFT INTO MAREKA STREET

ALONG THE ROUTE DROP OFF AND LOAD TURN LEFT INTO ANDRIES POTGIETER STREET TURN RIGHT INTO COLONEL GORDON STREET TURN LEFT INTO VAAL UNIVERSITY OF TECHNOLOGY TAXI RANK DROP-OFF AND LOAD TURN RIGHT INTO COLONEL GORDON STREET TURN LEFT INTO ANDRIES POTGIETER STREET TURN LEFT INTO PLAYFAIR BLVD / EDISON BLVD DROP OFF AND LOAD TURN RIGHT INTO LIVINGSTONE BLVD DROP OFF AND LOAD TURN LEFT INTO HANS STRIJDOM STREET DROP-OFF AND LOAD AT VANDERBIJLPARK CIVIC CENTRE TAXI RANK TURN LEFT INTO GENERAL SMUTS STREET PROCEED TO PLAYFAIR BLVD/EDISON BLVD AND BACK THE SAME ROUTE TO TSHEPISO TEMPORARY ALLOCATED TAXI RANK.

- 7.1.1.2 Tshepiso Taxi Rank (Tshepiso) (Origin), VEREENIGING TAXIDO JUCTION TAXI RANK (Destination) GPSDMSVVTA1314A1(10001010011300051509)FROM TSHEPISO TEMPORARY ALLOCATED TAXI RANK LOAD TURN LEFT INTO GORVEN MBEKI ROAD ALONG THE ROUTE DROP OFF AND LOAD TURN RIGHT INTO ANDRIES POTGIETER STREET ALONG THE ROUTE DROP OFF AND LOAD JOIN GAVENDISH STREET DROP OFF AND LOAD TURN RIGHT INTO BOY LOUW ROAD AT CORNER LAGER STREET AND BOY LOUW ROAD DROP OFF AND LOAD JOIN BEACONSFIELD AVENUE AT CORNER BEACONSFIELD AVENUE & VAN RIEBEECK DROP OFF AND LOAD ALONG BEACONSFIELD AVENUE DROP OFF AND LOAD AT CORNER BOTHA STREET & BEACONSFIELD DROP OFF AND LOAD PROCEED TO TAXIDO JUNCTION TAXI RANK DROP OFF AND LOAD AND RETURN BACK BY TURNING RIGHT INTO SENATOR MARKS AVENUE TURN RIGHT INTO BOTHA STREET TURN LEFT INTO BEACONSFIELD AVENUE RETURN BACK THE SAME ROUTE TO TSHEPISO TEMPORARY ALLOCATED TAXI RANK.
- 7.1.1.2 Tshepiso Taxi Rank (Tshepiso) (Origin), POWERVILLE TONY TAKE AWAYS TEMPORARY ALLOCATED TAXI RANK (Destination) GPSDMSVVTA1316A1(10001010011700051510)FROM TSHEPISO TEMPORARY ALLOCATED TAXI RANK LOAD TURN LEFT INTO GORVEN MBEKI ROAD ALONG THE ROUTE DROP OFF AND LOAD TURN RIGHT INTO ANDRIES POTGIETER STREET ALONG THE ROUTE DROP OFF AND LOAD JOIN GAVENDISH STREET DROP OFF AND LOAD TURN RIGHT INTO BOY LOUW ROAD AT CORNER LAGER STREET AND BOY LOUW ROAD DROP OFF TURN RIGHT INTO LAGER STREET TURN LEFT INTO COLENSO STREET DROP OFF AND LOAD TURN LEFT INTO KELVIN STREET DROP OFF AND LOAD TURN RIGHT INTO ROSHERVILLE STREET DROP OFF AND LOAD UP TO POWERVILLE TONY TAKE AWAYS TEMPORARY ALLOCATED TAXI RANK DROP-OFF AND LOAD AND RETURN BACK THE SAME ROUTE TO TSHEPISO TEMPORARY ALLOCATED TAXI RANK.
- 7.2.) Current List of Routes
- 7.2.1.) Minibus taxi-type service
- 7.2.1.1. VEREENIGING TAXIDO JUCTION TAXI RANK (Origin), VEREENIGING MAIN TAXI RANK (Destination) GPSDMSVVTA1308(1001I31001GD00050959)FROM POWERVILLE TONY TAKE AWAYS TEMPORARY ALLOCATED
  TAXI RANK LOAD TURN LEFT INTO KARIBA STREET DROP OFF AND LOAD TURN RIGHT INTO VAN RIEBEECK
  STREET DROP OFF AND LOAD TURN RIGHT INTO LEWIS STREET DROP OFF AND LOAD TURN LEFT INTO
  VOORTREKKER STREET DROP OFF AND LOAD TURN RIGHT INTO BEACONSFIELD AVENUE DROP OFF AND
  LOAD PROCEED TO VEREENIGING TAXIDO JUNCTION TAXI RANK DROP OFF AND LOAD RETURN BACK BY
  TURNING LEFT INTO UNION STREET TURN RIGHT INTO LEWIS STREET AND BACK THE SAME ROUTE TO
  POWERVILLE TONY TAKE AWAYS TEMPORARY ALLOCATED TAXI RANKH
- 7.2.1.2. SHARPVILLE (VUKA TAXI RANK) (Origin), POWERVILLE TONY TAKE AWAYS TEMPORARY ALLOCATED TAXI RANK (Destination) GPSDMSVVTA1307(10011010011700050954)FROM SHARPEVILLE VUKA TAXI RANK LOAD TURN LEFT INTO DUBULA DRIVE DROP OFF AND LOAD JOIN SEEISO STREET ALONG THE ROUTE DROP OFF AND LOAD PROCEED TO COLENSO STREET DROP OFF AND LOAD TURN LEFT INTO KELVIN STREET DROP OFF AND LOAD TURN RIGHT INTO ROSHERVILLE STREET DROP OFF AND LOAD UP TO POWERVILLE TONY TAKE AWAYS TEMPORARY ALLOCATED TAXI RANK DROP-OFF AND LOAD AND RETURN BACK THE SAME ROUTE TO SHARPEVILLE VUKA TAXI RANK.
- 7.2.1.3. SHARPVILLE (VUKA TAXI RANK) (Origin), VEREENIGING TAXIDO JUCTION TAXI RANK (Destination) GPSDMSVVTA1305A1(1001I01001I300050952)FROM SHARPEVILLE (VUKA TAXI RANK) LOAD TURN LEFT INTO DUBULA DRIVE DROP OFF AND LOAD JOIN SEEISO STREET ALONG THE ROUTE DROP OFF AND LOAD TURN LEFT INTO LAGER STREET TURN RIGHT INTO BOY LOUW ROAD PROCEED, AT CORNER BEACONSFIELD AVENUE & VAN RIEBEECK DROP OFF AND LOAD ALONG BEACONSFIELD AVENUE DROP OFF AND LOAD AT CORNER BOTHA STREET & LESLEY AVENUE VOORTREKKER STREET PROCEED TO TAXIDO JUNCTION TAXI RANK DROP OFF AND LOAD AND RETURN BACK BY TURNING RIGHT INTO SENATOR MARKS AVENUE TURN RIGHT INTO BOTHA STREET TURN LEFT INTO BEACONSFIELD AVENUE RETURN BACK THE SAME ROUTE UPTO SHARPEVILLE VUKA TAXI RANK.
- 7.2.1.4. SHARPVILLE (VUKA TAXI RANK) (Origin), VEREENIGING TAXIDO JUCTION TAXI RANK (Destination) GPSDMSVVTA1305A(1001I01001I300050951)FROM SHARPEVILLE STADIUM TEMPORARY ALLOCATED TAXI
  RANK LOAD JOIN MAREKA STREET DROP OFF AND LOAD TURN RIGHT INTO RAMOKHOASE STREET ALONG
  THE ROUTE DROP OFF AND LOAD TURN LEFT INTO SEEISO STREET DROP OFF AND LOAD TURN LEFT INTO

LAGER STREET TURN RIGHT INTO BOY LOUW ROAD PROCEED, AT CORNER BEACONSFIELD AVENUE & VAN RIEBEECK DROP OFF AND LOAD ALONG BEACONSFIELD AVENUE DROP OFF AND LOAD AT CORNER BOTHA STREET & LESLEY AVENUE VOORTREKKER STREET PROCEED TO TAXIDO JUNCTION TAXI RANK DROP OFF AND LOAD AND RETURN BACK BY TURNING RIGHT INTO SENATOR MARKS AVENUE TURN RIGHT INTO BOTHA STREET TURN LEFT INTO BEACONSFIELD AVENUE RETURN BACK THE SAME ROUTE UPTO SHARPEVILLE STADIUM TEMPORARY ALLOCATED TAXI RANK.

- 7.2.1.5. SHARPVILLE (VUKA TAXI RANK) (Origin), VEREENIGING TAXIDO JUCTION TAXI RANK (Destination) GPSDMSVVTA1305(10011010011300050949)FROM SHARPEVILLE (VUKA TAXI RANK) LOAD TURN RIGHT INTO DUBULA DRIVE ALONG THE ROUTE DROP OFF AND LOAD TURN LEFT INTO NHLAPO STREET DROP OFF AND LOAD TURN LEFT INTO ZWANE STREET DROP OFF AND LOAD TURN RIGHT PASS CLINIC, POLICE STATION, POST OFFICE, PRECINCT, SHOPPING CENTRE AND LIBRARY DROP OFF AND LOAD TURN RIGHT INTO SEEISO STREET ALONG THE ROUTE DROP OFF AND LOAD TURN LEFT INTO LAGER STREET TURN RIGHT INTO BOY LOUW ROAD PROCEED, AT CORNER BEACONSFIELD AVENUE & VAN RIEBEECK DROP OFF AND LOAD ALONG BEACONSFIELD AVENUE DROP OFF AND LOAD AT CORNER BOTHA STREET & LESLEY AVENUE VOORTREKKER STREET PROCEED TO TAXIDO JUNCTION TAXI RANK DROP OFF AND LOAD AND RETURN BACK BY TURNING RIGHT INTO SENATOR MARKS AVENUE TURN RIGHT INTO BOTHA STREET TURN LEFT INTO BEACONSFIELD AVENUE RETURN BACK THE SAME ROUTE UPTO SEEISO STREET TURN RIGHT INTO SETLHATLHOLE STREET DROP OFF AND LOAD TURN RIGHT INTO HULWANA STREET DROP OFF AND LOAD TURN LEFT INTO NHLAPO STREET DROP OFF AND LOAD TURN RIGHT INTO NHLAPO STREET DROP OFF AND LOAD TURN RIGHT INTO DUBULA DRIVE DROP OFF AND LOAD TURN LEFT INTO SHARPEVILLE VUKA TAXI RANK DROP OFF AND LOAD.
- 7.2.1.6. SHARPVILLE (VUKA TAXI RANK) (Origin), STEEL (Steelpark) (Destination) GPSDMSVVTA1303(1001l01001l000050944)FROM SHARPEVILLE VUKA TAXI RANK LOAD TURN LEFT INTO
  DUBULA DRIVE JOIN SEEISO STREET ALONG THE ROUTE DROP OFF AND LOAD JOIN LAGER STREET TURN
  RIGHT INTO BOY-LOUW ROAD AT GENERAL SMUTS HIGH SCHOOL DROP OFF AND LOAD TURN LEFT INTO
  VAN RIEBEECK ALONG THE ROUTE DROP OFF AND LOAD TURN RIGHT AT GENERAL SMUTS STREET ALONG
  THE ROUTE DROP OFF AND LOAD CROSS R82 JOHANNESBURG ROAD AND JOIN SCHONLAND STREET DROP
  OFF AND LOAD PROCEED DROP OFF AND LOAD ALONG THE ROUTE TURN LEFT INTO FARRADAY STREET
  DROP OFF AND LOAD TURN RIGHT INTO R82 JOHANNESBURG ROAD AND TURN RIGHT INTO LEEUWENHOEK
  AND TURN LEFT INTO BESSEMER STREET ALONG THE ROUTE DROP OFF AND LOAD RETURN BACK THE
  SAME ROUTE TO R82 JOHANNESBURG ROAD TURN RIGHT PROCEED STRAIGHT TURN RIGHT INTO HOUTKOP
  WEG ALONG THE ROUTE DROP OFF AND LOAD AND TURN RIGHT INTO STEEL ROAD ALONG THE ROUTE
  DROP OFF AND LOAD UP UNTIL USCOR TEMPORARY ALLOCATED TAXI RANK RETURN BACK THE SAME
  ROUTE SHARPEVILLE VUKA TAXI RANK.
- 7.2.1.7. SHARPVILLE (VUKA TAXI RANK) (Origin), Arcon Park Taxi Rank (Arcon Park (Lee & Arum) (3) 14h00) (Destination) GPSDMSVVTA1302A(1001I010002H00050943)FROM SHARPEVILLE VUKA TAXI RANK LOAD TURN LEFT INTO DUBULA DRIVE JOIN SEEISO STREET ALONG THE ROUTE DROP OFF AND LOAD JOIN LAGER STREET TURN RIGHT INTO BOY-LOUW ROAD AT GENERAL SMUTS HIGH SCHOOL DROP OFF AND LOAD TURN LEFT INTO VAN RIEBEECK ALONG THE ROUTE DROP OFF AND LOAD TURN LEFT INTO GENERAL SMUTS ROAD ALONG THE ROUTE DROP OFF AND LOAD TURN LEFT INTO EISENHOWER STREET DROP OFF AND LOAD U-TURN JOIN SPRINGBOK STREET INTO SENATOR ROOD AVENUE DROP OFF AND JOIN CASSIONO STREET AT KOPANONG HOSPITAL DROP OFF AND LOAD PROCEED AND TURN RIGHT INTO LEEUKUIL CROSS R82 JOHANNESBURG ROAD AND JOIN RING ROAD TURN LEFT INTO ARCON PARK CHERCKERS TEMPORARY ALLOCATED TAXI RANK DROP OFF PROCEED TO LEE AVENUE DROP OFF AND LOAD RIGHT INTO ZEA ROAD AND PROCEED TO DAVE NURSE DROP OFF AND LOAD TURN LEFT TO HERBY TAILOR STREET TURN LEFT INTO BENNIE OSLER BACK TO CHERCKERS TEMPORARY ALLOCATED TAXI RANK LOAD AND RETURN BACK THE SAME ROUTE TO SHARPEVILLE VUKA TAXI RANK.
- 7.2.1.8. SHARPVILLE (VUKA TAXI RANK) (Origin), Arcon Park Taxi Rank (Arcon Park (Lee & Arum) (3) 14h00) (Destination) GPSDMSVVTA1302(1001l010002H00050942)FROM SHARPEVILLE VUKA TAXI RANK LOAD TURN LEFT INTO DUBULA DRIVE JOIN SEEISO STREET ALONG THE ROUTE DROP OFF AND LOAD JOIN LAGER STREET TURN RIGHT INTO BOY-LOUW ROAD TURN LEFT INTO R59 PROCEED TO OFF-RAMP ON TO VAN RIEBEECK ROAD TURN RIGHT INTO VAN RIEBEECK STREET PROCEED AND JOIN LEEUKUIL TURN LEFT INTO CASSINO STREET DROP OFF AND LOAD AT KOPANONG HOSPITAL U-TURN AND RETURN BACK TO LEEUKUIL CROSS R82 JOHANNESBURG ROAD AND JOIN RING ROAD TURN LEFT INTO ARCON PARK CHERCKERS TEMPORARY ALLOCATED TAXI RANK DROP OFF AND LOAD AND RETURN BACK THE SAME ROUTE TO SHARPEVILLE VUKA TAXI RANK.

Vanderbiilpark Taxi Association

4) LGPGP019258 Amendment of Route 5) 1 x 15 (Seating)

Gazette Number: GPGWR175 (09 Nov 2015)

- 7.1.) Proposed List of Routes
- 7.1.1.) Minibus taxi-type service
- 7.1.1.1. SHARPVILLE (VUKA TAXI RANK) (Origin), Arcon Park Taxi Rank (Arcon Park (Lee & Arum) (3) 14h00) (Destination) GPSDMSVVTA1302(1001I010002H00050942)FROM SHARPEVILLE VUKA TAXI RANK LOAD TURN LEFT INTO DUBULA DRIVE JOIN SEEISO STREET ALONG THE ROUTE DROP OFF AND LOAD JOIN LAGER STREET TURN RIGHT INTO BOY-LOUW ROAD TURN LEFT INTO R59 PROCEED TO OFF-RAMP ON TO VAN RIEBEECK ROAD TURN RIGHT INTO VAN RIEBEECK STREET PROCEED AND JOIN LEEUKUIL TURN LEFT INTO CASSINO STREET DROP OFF AND LOAD AT KOPANONG HOSPITAL U-TURN AND RETURN BACK TO LEEUKUIL CROSS R82 JOHANNESBURG ROAD AND JOIN RING ROAD TURN LEFT INTO ARCON PARK CHERCKERS TEMPORARY ALLOCATED TAXI RANK DROP OFF AND LOAD AND RETURN BACK THE SAME ROUTE TO SHARPEVILLE VUKA TAXI RANK.
- 7.1.1.2. SHARPVILLE (VUKA TAXI RANK) (Origin), STEEL (Steelpark) (Destination) GPSDMSVVTA1303(10011010011000050944)FROM SHARPEVILLE VUKA TAXI RANK LOAD TURN LEFT INTO DUBULA DRIVE JOIN SEEISO STREET ALONG THE ROUTE DROP OFF AND LOAD JOIN LAGER STREET TURN RIGHT INTO BOY-LOUW ROAD AT GENERAL SMUTS HIGH SCHOOL DROP OFF AND LOAD TURN LEFT INTO VAN RIEBEECK ALONG THE ROUTE DROP OFF AND LOAD CROSS R82 JOHANNESBURG ROAD AND JOIN SCHONLAND STREET DROP OFF AND LOAD PROCEED DROP OFF AND LOAD ALONG THE ROUTE TURN LEFT INTO FARRADAY STREET DROP OFF AND LOAD TURN RIGHT INTO R82 JOHANNESBURG ROAD AND TURN RIGHT INTO LEEUWENHOEK AND TURN LEFT INTO BESSEMER STREET ALONG THE ROUTE DROP OFF AND LOAD RETURN BACK THE SAME ROUTE TO R82 JOHANNESBURG ROAD TURN RIGHT PROCEED STRAIGHT TURN RIGHT INTO HOUTKOP WEG ALONG THE ROUTE DROP OFF AND LOAD UP UNTIL USCOR TEMPORARY ALLOCATED TAXI RANK RETURN BACK THE SAME ROUTE SHARPEVILLE VUKA TAXI RANK.
- 7.1.1.3. SHARPVILLE (VUKA TAXI RANK) (Origin), VEREENIGING TAXIDO JUCTION TAXI RANK (Destination) GPSDMSVVTA1305(10011010011300050949)FROM SHARPEVILLE (VUKA TAXI RANK) LOAD TURN RIGHT INTO DUBULA DRIVE ALONG THE ROUTE DROP OFF AND LOAD TURN LEFT INTO NHLAPO STREET DROP OFF AND LOAD TURN LEFT INTO ZWANE STREET DROP OFF AND LOAD TURN RIGHT PASS CLINIC, POLICE STATION, POST OFFICE, PRECINCT, SHOPPING CENTRE AND LIBRARY DROP OFF AND LOAD TURN RIGHT INTO SEEISO STREET ALONG THE ROUTE DROP OFF AND LOAD TURN LEFT INTO LAGER STREET TURN RIGHT INTO BOY LOUW ROAD PROCEED, AT CORNER BEACONSFIELD AVENUE & VAN RIEBEECK DROP OFF AND LOAD ALONG BEACONSFIELD AVENUE DROP OFF AND LOAD AT CORNER BOTHA STREET & LESLEY AVENUE VOORTREKKER STREET PROCEED TO TAXIDO JUNCTION TAXI RANK DROP OFF AND LOAD AND RETURN BACK BY TURNING RIGHT INTO SENATOR MARKS AVENUE TURN RIGHT INTO BOTHA STREET TURN LEFT INTO BEACONSFIELD AVENUE RETURN BACK THE SAME ROUTE UPTO SEEISO STREET TURN RIGHT INTO SETLHATLHOLE STREET DROP OFF AND LOAD TURN RIGHT INTO KHABASHEANE STREET DROP OFF AND LOAD TURN LEFT INTO HILAPO STREET DROP OFF AND LOAD TURN RIGHT INTO DUBULA DRIVE DROP OFF AND LOAD TURN LEFT INTO SHARPEVILLE VUKA TAXI RANK DROP OFF AND LOAD.
- 7.1.1.4. SHARPVILLE (VUKA TAXI RANK) (Origin), VEREENIGING TAXIDO JUCTION TAXI RANK (Destination) GPSDMSVVTA1305A(1001I01001I300050951)FROM SHARPEVILLE STADIUM TEMPORARY ALLOCATED TAXI RANK LOAD JOIN MAREKA STREET DROP OFF AND LOAD TURN RIGHT INTO RAMOKHOASE STREET ALONG THE ROUTE DROP OFF AND LOAD TURN LEFT INTO SEEISO STREET DROP OFF AND LOAD TURN LEFT INTO LAGER STREET TURN RIGHT INTO BOY LOUW ROAD PROCEED, AT CORNER BEACONSFIELD AVENUE & VAN RIEBEECK DROP OFF AND LOAD ALONG BEACONSFIELD AVENUE DROP OFF AND LOAD AT CORNER BOTHA STREET & LESLEY AVENUE VOORTREKKER STREET PROCEED TO TAXIDO JUNCTION TAXI RANK DROP OFF AND LOAD AND RETURN BACK BY TURNING RIGHT INTO SENATOR MARKS AVENUE TURN RIGHT INTO BOTHA STREET TURN LEFT INTO BEACONSFIELD AVENUE RETURN BACK THE SAME ROUTE UPTO SHARPEVILLE STADIUM TEMPORARY ALLOCATED TAXI RANK.
- 7.1.1.5. SHARPVILLE (VUKA TAXI RANK) (Origin), VEREENIGING TAXIDO JUCTION TAXI RANK (Destination) GPSDMSVVTA1305A1(1001I01001I300050952)FROM SHARPEVILLE (VUKA TAXI RANK) LOAD TURN LEFT INTO
  DUBULA DRIVE DROP OFF AND LOAD JOIN SEEISO STREET ALONG THE ROUTE DROP OFF AND LOAD TURN
  LEFT INTO LAGER STREET TURN RIGHT INTO BOY LOUW ROAD PROCEED, AT CORNER BEACONSFIELD
  AVENUE & VAN RIEBEECK DROP OFF AND LOAD ALONG BEACONSFIELD AVENUE DROP OFF AND LOAD AT
  CORNER BOTHA STREET & LESLEY AVENUE VOORTREKKER STREET PROCEED TO TAXIDO JUNCTION TAXI
  RANK DROP OFF AND LOAD AND RETURN BACK BY TURNING RIGHT INTO SENATOR MARKS AVENUE TURN
  RIGHT INTO BOTHA STREET TURN LEFT INTO BEACONSFIELD AVENUE RETURN BACK THE SAME ROUTE

UPTO SHARPEVILLE VUKA TAXI RANK.

- 7.1.1.6. VEREENIGING TAXIDO JUCTION TAXI RANK (Origin), THREE RIVERS SQUARE TAXI RANK (Destination) GPSDMSVVTA1306(1001I31001IQ00050953)FROM VEREENIGING TAXIDO JUNCTION TAXI RANK LOAD TURN
  LEFT INTO UNION STREET TURN LEFT INTO VICTORIA STREET TURN LEFT INTO MARIO MILANI STREET DROP
  OFF AND LOAD PROCEED AND JOIN GENERAL HERTZOG STREET DROP OFF AND LOAD CORNER NILE &
  G.HERTZOG DROP OFF AND LOAD PROCEED TURN RIGHT INTO HAWTHORN DRIVE DROP OFF AND LOAD
  PROCEED AND TURN LEFT INTO FLAMINGO ROAD DROP OFF AND LOAD AT CORNER FLAMINGO ROAD &
  MARIBOU ROAD DROP OFF AND LOAD TURN LEFT INTO MARIBOU ROAD AT FOURWAYS SPAR DROP OFF AND
  LOAD TURN RIGHT INTO BLACK WOOD STREET ALONG THE ROUTE DROP OFF AND LOAD TURN RIGHT INTO
  HEFER STREET DROP OFF AND LOAD TURN LEFT INTO RISI STREET DROP OFF AND LOAD TURN LEFT INTO
  BROCKETT STREET DROP OFF AND LOAD PROCEED TO LIMPOPO STREET DROP OFF AND LOAD TURN LEFT
  INTO GENERAL HERTZOG DROP OFF AND LOAD TURN RIGHT INTO NILE DRIVE DROP OFF AND LOAD IN
  THREE RIVERS SQUARE TAXI AND RETURN BACK THE SAME ROUTE TO VEREENIGING TAXIDO JUNCTION
  TAXI RANK PLATFORM 45 & 46.
- 7.1.1.7. SHARPVILLE (VUKA TAXI RANK) (Origin), POWERVILLE TONY TAKE AWAYS TEMPORARY ALLOCATED TAXI RANK (Destination) GPSDMSVVTA1307(10011010011700050954)FROM SHARPEVILLE VUKA TAXI RANK LOAD TURN LEFT INTO DUBULA DRIVE DROP OFF AND LOAD JOIN SEEISO STREET ALONG THE ROUTE DROP OFF AND LOAD PROCEED TO COLENSO STREET DROP OFF AND LOAD TURN LEFT INTO KELVIN STREET DROP OFF AND LOAD TURN RIGHT INTO ROSHERVILLE STREET DROP OFF AND LOAD UP TO POWERVILLE TONY TAKE AWAYS TEMPORARY ALLOCATED TAXI RANK DROP-OFF AND LOAD AND RETURN BACK THE SAME ROUTE TO SHARPEVILLE VUKA TAXI RANK.
- 7.1.1.8. POWERVILLE TONY TAKE AWAYS TEMPORARY ALLOCATED TAXI RANK (Origin), VEREENIGING TAXIDO JUCTION TAXI RANK (Destination) GPSDMSVVTA1306A(1001I71001I300050956)FROM POWERVILLE TONY TAKE AWAYS TEMPORARY ALLOCATED TAXI RANK LOAD TURN LEFT INTO KARIBA STREET DROP OFF AND LOAD TURN RIGHT INTO VAN RIEBEECK STREET DROP OFF AND LOAD TURN LEFT INTO LEWIS STREET DROP OFF AND LOAD TURN RIGHT INTO VOORTREKKER STREET DROP OFF AND LOAD TURN RIGHT INTO BEACONSFIELD AVENUE DROP OFF AND LOAD PROCEED TO VEREENIGING TAXIDO JUNCTION TAXI RANK DROP OFF AND LOAD RETURN BACK BY TURNING LEFT INTO UNION STREET TURN RIGHT INTO LEWIS STREET AND BACK THE SAME ROUTE TO POWERVILLE TONY TAKE AWAYS TEMPORARY ALLOCATED TAXI RANKH
- 7.1.1.9. VEREENIGING TAXIDO JUCTION TAXI RANK (Origin), VEREENIGING MAIN TAXI RANK (Destination) GPSDMSVVTA1308(1001I31001GD00050959)FROM POWERVILLE TONY TAKE AWAYS TEMPORARY ALLOCATED
  TAXI RANK LOAD TURN LEFT INTO KARIBA STREET DROP OFF AND LOAD TURN RIGHT INTO VAN RIEBEECK
  STREET DROP OFF AND LOAD TURN RIGHT INTO LEWIS STREET DROP OFF AND LOAD TURN LEFT INTO
  VOORTREKKER STREET DROP OFF AND LOAD TURN RIGHT INTO BEACONSFIELD AVENUE DROP OFF AND
  LOAD PROCEED TO VEREENIGING TAXIDO JUNCTION TAXI RANK DROP OFF AND LOAD RETURN BACK BY
  TURNING LEFT INTO UNION STREET TURN RIGHT INTO LEWIS STREET AND BACK THE SAME ROUTE TO
  POWERVILLE TONY TAKE AWAYS TEMPORARY ALLOCATED TAXI RANKH
- 7.1.1.1 VEREENIGING TAXIDO JUCTION TAXI RANK (Origin), THREE RIVERS SQUARE TAXI RANK (Destination) GPSDMSVVTA1309(10011310011000050961)FROM VEREENIGING TAXIDO JUNCTION TAXI RANK PLATFORM 45 & 46 LOAD TURN LEFT INTO UNION STREET TURN LEFT INTO VICTORIA STREET TURN LEFT INTO MARIO MILANI STREET DROP OFF AND LOAD PROCEED AND JOIN GENERAL HERTZOG STREET DROP OFF AND LOAD CORNER NILE & G.HERTZOG DROP OFF AND LOAD PROCEED TURN RIGHT INTO MARIBOU ROAD DROP OFF AND LOAD JOIN VILLIERS ROAD DROP OFF AND LOAD PROCEED AND TURN RIGHT INTO HEIDELBERG ROAD R54 ALONG THE ROUTE DROP OFF AND LOAD AT THE FOLLOWING FARMS: VELDENVLEI DROP OFF AND LOAD, GROENDENNE DROP OFF AND LOAD KOLFONTEIN DROP OFF AND LOAD RABERSDAL & GOEIEHOEK FARM DROP OFF AND LOAD, BLOEMENDAL DROP OFF AND LOAD, RUSOORD KRUGER DROP OFF AND LOAD & BALTON DROP OFF AND LOAD AND RETURN BACK THE SAME ROUTE TO THREE RIVERS SQUARE TAXI RANK DROP OFF AND LOAD BACK TO VEREENIGING TAXIDO JUNCTION TAXI RANK PLATFORM 45 & 46.
- 7.1.1.1 SHARPVILLE (VUKA TAXI RANK) (Origin), RESIDENSIA TEMPORARY ALLOCATED TAXI RANK (Destination) GPEMMSVVTA1313A2(1001I01001HT00051494)FROM SHARPEVILLE (VUKA TAXI RANK) LOAD TURN LEFT INTO
  DUBULA DRIVE DROP OFF AND LOAD JOIN SEEISO STREET ALONG THE ROUTE DROP OFF AND LOAD TURN
  LEFT INTO RAMOKHOASE STREET JOIN GOVAN MBEKI ROAD DROP OFF AND LOAD TURN RIGHT INTO
  ANDRIES POTGIETER STREET TURN LEFT INTO R28 PROCEED AND TURN RIGHT INTO FRIKKIE MEYER BLVD.
  EXTENSION JOIN MOSHOESHOE STREET DROP OFF AND LOAD ALONG THE ROUTE TURN RIGHT INTO
  HOUTKOP ROAD AND LEFT INTO LEBOHANG MAHATA STREET ALONG THE ROUTE AT THE FOLLOWING
  POINTS KWAGGASTROOM STATION DROP OFF AND LOAD, EATONSIDE STATION DROP OFF AND LOAD AND
  JOIN EASTERN BYPASS AT RESIDENSIA STATION DROP OFF AND LOAD ANS JOIN SEBE STREET INTO

70

RESIDENSIA TEMPORARY ALLOCATED TAXI RANK AND BACK THE SAME ROUTE TO SHARPEVILLE VUKA TAXI RANK

- 7.1.1.1 SHARPVILLE (VUKA TAXI RANK) (Origin), BOPHELONG SUPERMAKERT TEMPORARY ALLOCATED TAXI RANK (Destination) GPSDMSVVTA1312(1001101001J000051495)FROM SHARPEVILLE VUKA TAXI RANK LOAD TURN LEFT INTO DUBULA DRIVE ALONG THE ROUTE DROP OFF AND LOAD TURN LEFT INTO RAMOKHOASE JOIN GORVEN MBEKI DRIVE ALONG THE ROUTE DROP OFF AND LOAD TURN LEFT INTO ANDRIES POTGIETER STREET AND TURN RIGHT INTO DELFOS STREET PROCEED STRAIGHT ALONG THE ROUTE DROP OFF AND LOAD TURN LEFT INTO NELSON MANDELA DRIVE TURN LEFT INTO CURRIE STREET INTO BOPHELONG SUPERMARKET TEMPORARY ALLOCATED TAXI RANK DROP OFF AND LOAD RETURN AND RETURN BACK THE SAME ROUTE TO SHARPEVILLE VUKA TAXI RANK.
- 7.1.1.1 SHARPVILLE (VUKA TAXI RANK) (Origin), RESIDENSIA TEMPORARY ALLOCATED TAXI RANK (Destination) GPEMMSVVTA1313(1001l01001HT00051496)FROM SHARPEVILLE VUKA TAXI RANK LOAD TURN LEFT INTO DUBULA DRIVE DROP OFF AND LOAD JOIN SEEISO STREET ALONG THE ROUTE DROP OFF AND LOAD TURN LEFT INTO RAMOKHOASE STREET JOIN GOVAN MBEKI ROAD DROP OFF AND LOAD TURN RIGHT INTO ANDRIES POTGIETER STREET TURN LEFT INTO R28 PROCEED AND TURN RIGHT INTO FRIKKIE MEYER BLVD. EXTENSION JOIN MOSHOESHOE STREET DROP OFF AND LOAD ALONG THE ROUTE TURN LEFT INTO ZONE 14 SHOPPING COMPLEX ALONG THE ROUTE DROP OFF AND LOAD TURN RIGHT AND TURN LEFT INTO ZONE 13 PROCEED STRAIGHT AND TURN RIGHT INTO LEROTHODI STREET PROCEED AND TURN LEFT INTO MOSHOESHOE ROAD PROCEED AND TURN RIGHT INTO WESSELS MOTA STREET PROCEED STRAIGHT AND TURN LEFT INTO VILAKAZI STREET ALONG THE ROUTE DROP OFF AND LOAD AND TURN RIGHT INTO VAN DER MERWE STREET PROCEED AND TURN LEFT INTO SEBE STREET INTO RESIDENSIA TEMPORARY ALLOCATED TAXI RANK AND BACK THE SAME ROUTE TO SHARPEVILLE VUKA TAXI RANK.
- 7.1.1.1 SHARPVILLE (VUKA TAXI RANK) (Origin), RESIDENSIA TEMPORARY ALLOCATED TAXI RANK (Destination) GPEMMSVVTA1313A1(1001I01001HT00051497)FROM SHARPEVILLE VUKA TAXI RANK LOAD TURN LEFT INTO DUBULA DRIVE DROP OFF AND LOAD JOIN SEEISO STREET ALONG THE ROUTE DROP OFF AND LOAD TURN LEFT INTO RAMOKHOASE STREET JOIN GOVAN MBEKI ROAD DROP OFF AND LOAD TURN RIGHT INTO ANDRIES POTGIETER STREET TURN LEFT INTO R28 PROCEED AND TURN RIGHT INTO FRIKKIE MEYER BLVD. EXTENSION JOIN MOSHOESHOE STREET DROP OFF AND LOAD ALONG THE ROAD TURN RIGHT INTO ADAMS ROAD ALONG THE ROUTE DROP OFF AND LOAD TURN RIGHT INTO UNION ROAD DROP OFF AND LOAD UNTIL TO RESIDENSIA TEMPORARY ALLOCATED TAXI RANK AND BACK THE SAME ROUTE TO SHARPEVILLE VUKA TAXI RANK.
- 7.1.1.1 VEREENING TAXIDO JUNCTION TAXI RANK (PLATFORM 47, 48 & 49) (Origin), THREE RIVERS SQUARE TAXI RANK (Destination) GPSDMSVVTA1310(1001I21001IQ00051501)FROM VEREENIGING TAXIDO JUNCTION TAXI RANK PLATFORM 45 & 46 LOAD TURN LEFT INTO UNION STREET TURN LEFT INTO VICTORIA STREET TURN LEFT INTO MARIO MILANI STREET DROP OFF AND LOAD PROCEED AND JOIN GENERAL HERTZOG STREET DROP OFF AND LOAD CORNER NILE & G.HERTZOG DROP OFF AND LOAD PROCEED TURN RIGHT INTO MARIBOU ROAD DROP OFF AND LOAD JOIN VILLIERS ROAD DROP OFF AND LOAD AT UITVLUGT PROCEED JOIN BALFOUR ROAD DROP OFF AND LOAD PROCEED TO BLESBOK SPRUIT DROP OFF AND LOAD, VLAKFONTEIN DROP OFF AND LOAD, PANVLEI DROP OFF AND LOAD & HARTEBEESFONTEIN DROP OFF AND LOAD RETURN BACK THE SAME ROUTE TO THREE RIVERS SQUARE TAXI RANK DROP OFF AND LOAD BACK TO VEREENIGING TAXIDO JUNCTION TAXI RANK PLATFORM 45 & 46.
- 7.1.1.1 VEREENIGING TAXIDO JUCTION TAXI RANK (Origin), THREE RIVERS SQUARE TAXI RANK (Destination) GPSDMSVVTA1311(1001I31001IQ00051503)FROM VEREENIGING TAXIDO JUNCTION TAXI RANK PLATFORM 45 &
  46 LOAD TURN LEFT INTO UNION STREET TURN LEFT INTO VICTORIA STREET TURN LEFT INTO MARIO MILANI
  STREET DROP OFF AND LOAD PROCEED AND JOIN GENERAL HERTZOG STREET DROP OFF AND LOAD
  CORNER NILE & G.HERTZOG DROP OFF AND LOAD PROCEED TURN RIGHT INTO MARIBOU ROAD DROP OFF
  AND LOAD JOIN VILLIERS ROAD DROP OFF AND LOAD PROCEED AND TURN RIGHT INTO HEIDELBERG ROAD
  R54 ALONG THE ROUTE DROP OFF AND LOAD AT THE FOLLOWING FARMS: VELDENVLEI DROP OFF AND
  LOAD, GROENDENNE DROP OFF AND LOAD KOLFONTEIN DROP OFF AND LOAD RABERSDAL & GOEIEHOEK
  FARM DROP OFF AND LOAD, BLOEMENDAL DROP OFF AND LOAD, RUSOORD KRUGER DROP OFF AND LOAD
  & BALTON DROP OFF AND LOAD AND RETURN BACK THE SAME ROUTE TO THREE RIVERS SQUARE TAXI
  RANK DROP OFF AND LOAD BACK TO VEREENIGING TAXIDO JUNCTION TAXI RANK PLATFORM 45 & 46.
- 7.1.1.1 Tshepiso Taxi Rank (Tshepiso) (Origin), POWERVILLE TONY TAKE AWAYS TEMPORARY ALLOCATED TAXI RANK (Destination) GPSDMSVVTA1316(10001010011700051506)FROM TSHEPISO TEMPORARY ALLOCATED TAXI RANK LOAD TURN RIGHT INTO GORVEN MBEKI ROAD ALONG THE ROUTE DROP OFF AND LOAD TURN LEFT INTO MAREKA STREET ALONG THE ROUTE DROP OFF AND LOAD TURN RIGHT INTO BOY LOUW ROAD AT CORNER LAGER STREET AND BOY LOUW ROAD DROP OFF AND LOAD TURN LEFT INTO LAGER STREET TURN LEFT INTO COLENSO STREET DROP OFF AND LOAD TURN LEFT INTO KELVIN STREET DROP OFF AND LOAD

TURN RIGHT INTO ROSHERVILLE STREET DROP OFF AND LOAD UP TO POWERVILLE TONY TAKE AWAYS TEMPORARY ALLOCATED TAXI RANK DROP-OFF AND LOAD AND RETURN BACK THE SAME ROUTE TO TSHEPISO TEMPORARY ALLOCATED TAXI RANK.

- 7.1.1.1 SHARPVILLE (VUKA TAXI RANK) (Origin), VANDERBIJLPARK CIVIC CENTRE TAXI RANK (Destination) GPSDMSVVTA1301(10011010011T00050940)FROM SHARPEVILLE (VUKA TAXI RANK) LOAD TURN RIGHT INTO DUBULA DRIVE DROP OFF AND LOAD TURN LEFT INTO NHLAPO STREET DROP OFF AND LOAD TURN RIGHT INTO ZWANE STREET DROP OFF AND LOAD TURN LEFT INTO HULWANA STREET ALONG THE ROUTE DROP OFF AND LOAD TURN RIGHT INTO MAREKA STREET DROP OFF AND LOAD TURN RIGHT INTO RAMOKHOASE STREET ALONG THE ROUTE DROP OFF AND LOAD TURN LEFT INTO DUBULA DRIVE DROP OFF AND LOAD TURN RIGHT INTO ASCOT ROAD DROP OFF AND LOAD TURN RIGHT INTO BARRAGE ROAD (R42) DROP OFF AND LOAD TURN LEFT INTO ANDRIES POTGIETER STREET TURN RIGHT INTO COLONEL GORDON STREET TURN LEFT INTO VAAL UNIVERSITY OF TECHNOLOGY TAXI RANK DROP-OFF AND LOAD TURN RIGHT INTO COLONEL GORDON STREET TURN LEFT INTO ANDRIES POTGIETER STREET TURN LEFT INTO PLAYFAIR BLVD / EDISON BLVD DROP OFF AND LOAD TURN RIGHT INTO LIVINGSTONE BLVD DROP OFF AND LOAD TURN LEFT INTO HANS STRIJDOM STREET DROP-OFF AND LOAD AT VANDERBIJLPARK CIVIC CENTRE TAXI RANK TURN LEFT INTO GENERAL SMUTS STREET PROCEED TO PLAYFAIR BLVD/EDISON BLVD AND BACK THE SAME ROUTE TO SHARPEVILLE VUKA TAXI RANK.
- 7.1.1.1 SHARPVILLE (VUKA TAXI RANK) (Origin), VANDERBIJLPARK CIVIC CENTRE TAXI RANK (Destination) GPSDMSVVTA1301A(1001I01001IT00050941)FROM SHARPEVILLE (VUKA TAXI RANK) LOAD TURN RIGHT INTO DUBULA DRIVE DROP OFF AND LOAD TURN LEFT INTO NHLAPO STREET DROP OFF AND LOAD TURN RIGHT INTO ZWANE STREET DROP OFF AND LOAD TURN LEFT INTO HULWANA STREET ALONG THE ROUTE DROP OFF AND LOAD TURN RIGHT INTO MAREKA STREET DROP OFF AND LOAD TURN RIGHT INTO RAMOKHOASE STREET ALONG THE ROUTE DROP OFF AND LOAD TURN LEFT INTO DUBULA DRIVE DROP OFF AND LOAD TURN RIGHT INTO ASCOT ROAD DROP OFF AND LOAD AT PICK 'N PAY PROCEED TO ASCOT ROAD TURN RIGHT INTO HENDRIK VAN ECK DROP OFF AND LOAD AT NORTH WEST UNIVERSITY VAAL CAMPUS PROCEED ON HENDRIK VAN ECK BLVD. TURN RIGHT INTO FRIKKIE MEYER BLVD DROP OFF AND LOAD TURN RIGHT INTO BARRAGE ROAD (R42) TURN LEFT INTO FRIKKIE MEYER BLVD DROP OFF AND LOAD TURN RIGHT INTO BARRAGE ROAD (R42) TURN LEFT INTO D.F.MALAN STREET DROP OFF AND LOAD TURN RIGHT INTO JAN VAN RIEBEECK BLVD.TURN LEFT INTO D.F.MALAN STREET DROP OFF AND LOAD TURN RIGHT INTO KLASIE HAVENGA STREET TURN RIGHT INTO HANS STRIJDOM STREET DROP-OFF AND LOAD AT VANDERBIJLPARK CIVIC CENTRE TAXI RANK AND RETURN BACK THE SAME ROUTE TO SHARPEVILLE VUKA TAXI RANK.
- 7.1.1.2 SHARPVILLE (VUKA TAXI RANK) (Origin), Vaal Technikon Taxi Rank (Vaal Triangle Technikon) (Destination) GPSDMSVVTA1304(1001l01000X800050945)FROM SHARPEVILLE (VUKA TAXI RANK) LOAD TURN RIGHT INTO DUBULA DRIVE DROP OFF AND LOAD TURN LEFT INTO NHLAPO STREET DROP OFF AND LOAD TURN RIGHT INTO ZWANE STREET DROP OFF AND LOAD TURN LEFT INTO HULWANA STREET ALONG THE ROUTE DROP OFF AND LOAD TURN RIGHT INTO RAMOKHOASE STREET ALONG THE ROUTE DROP OFF AND LOAD TURN RIGHT INTO SEEISO STREET ALONG THE ROUTE DROP OFF AND LOAD TURN LEFT INTO DUBULA DRIVE DROP OFF AND LOAD TURN RIGHT INTO ASCOT ROAD DROP OFF AND LOAD TURN RIGHT INTO BARRAGE ROAD (R42) DROP OFF AND LOAD TURN LEFT INTO ANDRIES POTGIETER STREET TURN RIGHT INTO COLONEL GORDON STREET TURN LEFT INTO VANDERBIJLPARK VAAL UNIVERSITY OF TECHNOLOGY TAXI RANK DROP-OFF AND LOAD RETURN BACK THE SAME ROUTE TO SHARPEVILLE VUKA TAXI RANK.
- 7.1.1.2 Tshepiso Taxi Rank (Tshepiso) (Origin), VEREENIGING TAXIDO JUCTION TAXI RANK (Destination) GPSDMSVVTA1314(10001010011300051507)FROM TSHEPISO TEMPORARY ALLOCATED TAXI RANK LOAD TURN
  RIGHT INTO GORVEN MBEKI ROAD ALONG THE ROUTE DROP OFF AND LOAD TURN LEFT INTO MAREKA
  STREET ALONG THE ROUTE DROP OFF AND LOAD TURN RIGHT INTO BOY LOUW ROAD AT CORNER LAGER
  STREET AND BOY LOUW ROAD DROP OFF AND LOAD JOIN BEACONSFIELD AVENUE AT CORNER
  BEACONSFIELD AVENUE & VAN RIEBEECK DROP OFF AND LOAD ALONG BEACONSFIELD AVENUE DROP OFF
  AND LOAD AT CORNER BOTHA STREET & BEACONSFIELD DROP OFF AND LOAD LESLEY AVENUE &
  BEACONSFIELD DROP OFF AND LOAD VOORTREKKER STREET & BEACONSFIELD DROP OFF AND LOAD
  PROCEED TO TAXIDO JUNCTION TAXI RANK DROP OFF AND LOAD AND RETURN BACK BY TURNING RIGHT
  INTO SENATOR MARKS AVENUE TURN RIGHT INTO BOTHA STREET TURN LEFT INTO BEACONSFIELD AVENUE
  RETURN BACK THE SAME ROUTE TO TSHEPISO TEMPORARY ALLOCATED TAXI RANK.
- 7.1.1.2 Tshepiso Taxi Rank (Tshepiso) (Origin), VANDERBIJLPARK CIVIC CENTRE TAXI RANK (Destination) GPSDMSVVTA1315(10001010011T00051508)FROM TSHEPISO TEMPORARY ALLOCATED TAXI RANK LOAD TURN
  LEFT INTO GORVEN MBEKI ROAD ALONG THE ROUTE DROP OFF AND LOAD TURN RIGHT INTO ANDRIES
  POTGIETER STREET ALONG THE ROUTE DROP OFF AND LOAD JOIN GAVENDISH STREET ALONG THE ROUTE
  DROP OFF AND LOAD TURN RIGHT INTO BOY LOUW STREET PROCEED TURN LEFT INTO MAREKA STREET
  ALONG THE ROUTE DROP OFF AND LOAD TURN LEFT INTO ANDRIES POTGIETER STREET TURN RIGHT INTO
  COLONEL GORDON STREET TURN LEFT INTO VAAL UNIVERSITY OF TECHNOLOGY TAXI RANK DROP-OFF AND

LOAD TURN RIGHT INTO COLONEL GORDON STREET TURN LEFT INTO ANDRIES POTGIETER STREET TURN LEFT INTO PLAYFAIR BLVD / EDISON BLVD DROP OFF AND LOAD TURN RIGHT INTO LIVINGSTONE BLVD DROP OFF AND LOAD TURN LEFT INTO HANS STRIJDOM STREET DROP-OFF AND LOAD AT VANDERBIJLPARK CIVIC CENTRE TAXI RANK TURN LEFT INTO GENERAL SMUTS STREET PROCEED TO PLAYFAIR BLVD/EDISON BLVD AND BACK THE SAME ROUTE TO TSHEPISO TEMPORARY ALLOCATED TAXI RANK.

- 7.1.1.2 Tshepiso Taxi Rank (Tshepiso) (Origin), VEREENIGING TAXIDO JUCTION TAXI RANK (Destination) GPSDMSVVTA1314A1(10001010011300051509)FROM TSHEPISO TEMPORARY ALLOCATED TAXI RANK LOAD TURN LEFT INTO GORVEN MBEKI ROAD ALONG THE ROUTE DROP OFF AND LOAD TURN RIGHT INTO ANDRIES POTGIETER STREET ALONG THE ROUTE DROP OFF AND LOAD JOIN GAVENDISH STREET DROP OFF AND LOAD TURN RIGHT INTO BOY LOUW ROAD AT CORNER LAGER STREET AND BOY LOUW ROAD DROP OFF AND LOAD JOIN BEACONSFIELD AVENUE AT CORNER BEACONSFIELD AVENUE & VAN RIEBEECK DROP OFF AND LOAD ALONG BEACONSFIELD AVENUE DROP OFF AND LOAD AT CORNER BOTHA STREET & BEACONSFIELD DROP OFF AND LOAD AT CORNER BOTHA STREET & BEACONSFIELD DROP OFF AND LOAD PROCEED TO TAXIDO JUNCTION TAXI RANK DROP OFF AND LOAD AND RETURN BACK BY TURNING RIGHT INTO SENATOR MARKS AVENUE TURN RIGHT INTO BOTHA STREET TURN LEFT INTO BEACONSFIELD AVENUE RETURN BACK THE SAME ROUTE TO TSHEPISO TEMPORARY ALLOCATED TAXI RANK.
- 7.1.1.2 Tshepiso Taxi Rank (Tshepiso) (Origin), POWERVILLE TONY TAKE AWAYS TEMPORARY ALLOCATED TAXI RANK (Destination) GPSDMSVVTA1316A1(10001O1001I700051510)FROM TSHEPISO TEMPORARY ALLOCATED TAXI RANK LOAD TURN LEFT INTO GORVEN MBEKI ROAD ALONG THE ROUTE DROP OFF AND LOAD TURN RIGHT INTO ANDRIES POTGIETER STREET ALONG THE ROUTE DROP OFF AND LOAD JOIN GAVENDISH STREET DROP OFF AND LOAD TURN RIGHT INTO BOY LOUW ROAD AT CORNER LAGER STREET AND BOY LOUW ROAD DROP OFF TURN RIGHT INTO LAGER STREET TURN LEFT INTO COLENSO STREET DROP OFF AND LOAD TURN LEFT INTO KELVIN STREET DROP OFF AND LOAD TURN RIGHT INTO ROSHERVILLE STREET DROP OFF AND LOAD UP TO POWERVILLE TONY TAKE AWAYS TEMPORARY ALLOCATED TAXI RANK DROP-OFF AND LOAD AND RETURN BACK THE SAME ROUTE TO TSHEPISO TEMPORARY ALLOCATED TAXI RANK.
- 7.2.) Current List of Routes
- 7.2.1.) Minibus taxi-type service
- 7.2.1.1. SHARPVILLE (VUKA TAXI RANK) (Origin), VANDERBIJLPARK CIVIC CENTRE TAXI RANK (Destination) GPSDMSVVTA1301(10011010011T00050940)FROM SHARPEVILLE (VUKA TAXI RANK) LOAD TURN RIGHT INTO DUBULA DRIVE DROP OFF AND LOAD TURN LEFT INTO NHLAPO STREET DROP OFF AND LOAD TURN RIGHT INTO ZWANE STREET DROP OFF AND LOAD TURN LEFT INTO HULWANA STREET ALONG THE ROUTE DROP OFF AND LOAD TURN RIGHT INTO MAREKA STREET DROP OFF AND LOAD TURN RIGHT INTO RAMOKHOASE STREET ALONG THE ROUTE DROP OFF AND LOAD TURN LEFT INTO DUBULA DRIVE DROP OFF AND LOAD TURN RIGHT INTO ASCOT ROAD DROP OFF AND LOAD TURN RIGHT INTO BARRAGE ROAD (R42) DROP OFF AND LOAD TURN LEFT INTO ANDRIES POTGIETER STREET TURN RIGHT INTO COLONEL GORDON STREET TURN LEFT INTO VAAL UNIVERSITY OF TECHNOLOGY TAXI RANK DROP-OFF AND LOAD TURN RIGHT INTO COLONEL GORDON STREET TURN LEFT INTO ANDRIES POTGIETER STREET TURN LEFT INTO DLAYFAIR BLVD / EDISON BLVD DROP OFF AND LOAD TURN RIGHT INTO LIVINGSTONE BLVD DROP OFF AND LOAD TURN LEFT INTO HANS STRIJDOM STREET DROP-OFF AND LOAD AT VANDERBIJLPARK CIVIC CENTRE TAXI RANK TURN LEFT INTO GENERAL SMUTS STREET PROCEED TO PLAYFAIR BLVD/EDISON BLVD AND BACK THE SAME ROUTE TO SHARPEVILLE VUKA TAXI RANK.
- 7.2.1.2. SHARPVILLE (VUKA TAXI RANK) (Origin), VANDERBIJLPARK CIVIC CENTRE TAXI RANK (Destination) GPSDMSVVTA1301A(1001I01001IT00050941)FROM SHARPEVILLE (VUKA TAXI RANK) LOAD TURN RIGHT INTO DUBULA DRIVE DROP OFF AND LOAD TURN LEFT INTO NHLAPO STREET DROP OFF AND LOAD TURN RIGHT INTO ZWANE STREET DROP OFF AND LOAD TURN LEFT INTO HULWANA STREET ALONG THE ROUTE DROP OFF AND LOAD TURN RIGHT INTO MAREKA STREET DROP OFF AND LOAD TURN RIGHT INTO RAMOKHOASE STREET ALONG THE ROUTE DROP OFF AND LOAD TURN LEFT INTO DUBULA DRIVE DROP OFF AND LOAD TURN RIGHT INTO ASCOT ROAD DROP OFF AND LOAD AT PICK 'N PAY PROCEED TO ASCOT ROAD TURN RIGHT INTO HENDRIK VAN ECK DROP OFF AND LOAD AT NORTH WEST UNIVERSITY VAAL CAMPUS PROCEED ON HENDRIK VAN ECK BLVD. TURN RIGHT INTO FRIKKIE MEYER BLVD DROP OFF AND LOAD TURN RIGHT INTO BARRAGE ROAD (R42) TURN LEFT INTO RRIKKIE MEYER BLVD DROP OFF AND LOAD TURN RIGHT INTO JAN VAN RIEBEECK BLVD.TURN LEFT INTO D.F.MALAN STREET DROP OFF AND LOAD TURN RIGHT INTO KLASIE HAVENGA STREET TURN RIGHT INTO HANS STRIJDOM STREET DROP-OFF AND LOAD AT VANDERBIJLPARK CIVIC CENTRE TAXI RANK AND RETURN BACK THE SAME ROUTE TO SHARPEVILLE VUKA TAXI RANK.
- 7.2.1.3. SHARPVILLE (VUKA TAXI RANK) (Origin), Vaal Technikon Taxi Rank (Vaal Triangle Technikon) (Destination) GPSDMSVVTA1304(1001I01000X800050945)FROM SHARPEVILLE (VUKA TAXI RANK) LOAD TURN RIGHT INTO

DUBULA DRIVE DROP OFF AND LOAD TURN LEFT INTO NHLAPO STREET DROP OFF AND LOAD TURN RIGHT INTO ZWANE STREET DROP OFF AND LOAD TURN LEFT INTO HULWANA STREET ALONG THE ROUTE DROP OFF AND LOAD TURN RIGHT INTO RAMOKHOASE STREET ALONG THE ROUTE DROP OFF AND LOAD TURN RIGHT INTO SEEISO STREET ALONG THE ROUTE DROP OFF AND LOAD TURN LEFT INTO DUBULA DRIVE DROP OFF AND LOAD TURN RIGHT INTO ASCOT ROAD DROP OFF AND LOAD TURN RIGHT INTO BARRAGE ROAD (R42) DROP OFF AND LOAD TURN LEFT INTO ANDRIES POTGIETER STREET TURN RIGHT INTO COLONEL GORDON STREET TURN LEFT INTO VANDERBIJLPARK VAAL UNIVERSITY OF TECHNOLOGY TAXI RANK DROP-OFF AND LOAD RETURN BACK THE SAME ROUTE TO SHARPEVILLE VUKA TAXI RANK.

1) AOGPGP0118199 2) BK BOKA 6009165452082

2

3) 12420 ROBERT SELEPE STR, KAGISO EXT.3, KAGISO, 1754 KRUGERSDORP & DISTRICT TAXI UNION

4) LGPGP0186585 Transfer of OL

6)

5) 1 x 13 (Seating)

Gazette Number: GPGWR175 (09 Nov 2015)

- 7.1.) Proposed List of Routes
- 7.1.1.) Minibus taxi-type service
- 7.1.1.1. KAGISO EXT. 12 TEMPORARY ALLOCATED TAXI RANK (Origin), LUIPAARDSVLEI STATION MAIN TAXI RANK (Destination) GPWRDMKRUDITU0801(1001GF1000CV00050265)FROM KAGISO EXT.12 TEMPORARY ALLOCATED TAXI RANK, TURN RIGHT INTO GEBA STREET, PROCEED AND PASS MAIN REEF ROAD, LOAD AND OFFLOAD, PROCEED AND TURN LEFT INTO SEBENZISA DRIVE, PROCEED AND TURN RIGHT INTO KAGISO AVENUE, PROCEED TO KAGISO 1, TURN RIGHT INTO DASTILE STREET, PROCEED AND TURN LEFT INTO AINSLIE AVENUE, PROCEED AND TURN LEFT INTO MACLEAN STREET, PROCEE AND TURN RIGHT INTO TUDOR ROAD, PROCEED AND TURN LEFT INTO STATION ROAD, PROCEED AND TURN RIGHT INTO WINSOR ROAD, PROCEED AND TURN MAIN REEF ROAD, PROCEE AND TURN RIGHT INTO BARRAT ROAD, PROCEED AND TURN RIGHT INTO THE LUIPAARDSVLEI STATION MAIN TAXI RANK.

DROP OFF AND PICK UP ALONG THE ROUTE.

RETURN ROUTE THE SAME UNTIL SEBENZISA DRIVE:

TURN RIGHT INTO SEBENZISA DRIVE, PROCEED TO RIVERSIDE, TURN LEFT INTO MOOROSI STREET, PROCEED AND TURN LEFT INTO THEMBA DRIVE, PROCEED AND TURN RIGHT INTO KAGISO AVENUE, PROCEED PASS KAGISO MALL, PROCEED AND PASS OLD RANDFONTEIN ROAD, PROCEED AND PASS KAGISO EXT 9, PROCEED INTO SAN PIPER STREET, PROCEED AND TURN LEFT INTO GEBA STREET, PROCEED AND TURN RIGHT INTO KAGISO EXT. 12 TEMPORARY ALLOCATED TAXI RANK

- 7.1.1.2. KRUGERSDORP MAIN TAXI RANK (Pretoria Street) (Origin), WESTGATE SHOPPING MALL MAIN TAXI RANK (Destination) GPWRDMKRUDITU0813(1000CD1001GC10050266)FROM KRUGERSDORP MAIN TAXI RANK, TURN LEFT INTO PRETORIA STREET, LEFT INTO MARKET STREET, LEFT INTO R28, RIGHT INTO VOORTREKKERS STREET, PROCEED AND PASS ANTHOS CENTRE, DROP OFF AND LOAD, PROCEED TO MONUMENT MALL, DROP OFF AND LOAD, PROCEED TO WITPOORTJIE STATION, DROP OFF AND LOAD, PROCEED TO WILROGATE, DROP OFF, TURN RIGHT INTO RUHAMAH DRIVE, TURN LEFT INTO BONY-DOONE STREET, TURN LEFT INTO WESTGATE TAXI RANK AND BACK SAME ROUTE.
- 7.1.1.3. KRUGERSDORP STATION MAIN TAXI RANK (Origin), RANDFONTEIN STATION MAIN TAXI RANK (Destination) GPWRDMKRUDITU0803(1000CE1001G110050267)FROM KRUGERSDORP STATION TAXI RANK, TURN RIGHT
  INTO GEORGE NORTON STREET, TURN RIGHT INTO KRUGER STREET AND LEFT INTO MONUMENT STREET,
  TURN RIGHT INTO R28, DROP OFF AND LOAD AT LINDELANI, PROCEED TO ROAD HOUSE, DROP OFF AND
  LOAD PROCEED TO DELMAS MILLING COMPANY, DROP OFF AND LOAD, RIGHT INTO CEMETERY
  STREET,TURN LEFT INTO RAILWAY STREET PROCEED TO RANDFONTEIN STATION TAXI RANK AND

BACK THE SAME ROUTE TO KRUGERSDORP STATION TAXI RANK.

7.1.1.4. KRUGERSDORP MAIN TAXI RANK (LUIPAARD STREET) (Origin), MAGALIESBURG MAIN TAXI RANK (Destination) -GPWRDMKRUDITU0806(1000CF1001GK00050268)FROM LUIPAARD STREET MAIN TAXI RANK, TURN LEFT INTO LUIPAARD STREET INTO INDUSTRIA STREET, TURN LEFT INTO R24 PROCEED TO TARLTON, DROP OFF AND LOAD, PROCEED TO ORIENT, DROP OFF AND LOAD, PROCEED TO MAGALIESBURG TAXI RANK.

RETURN SAME ON ROUTE

7.1.1.5. KRUGERSDORP MAIN TAXI RANK (Pretoria Street) (Origin), MULDERSDRIFT KOEDOE CAFE TEMPORARY

74

ALLOCATED TAXI RANK (Destination) - GPWRDMKRUDITU0804(1000CD1001GG00050272)KRUGERSDORP PRETORIA STREET TAXI RANK, TURN LEFT INTO PRETORIA STREET, LEFT INTO MARKET STREET PROCEED ONTO THE R28 KADIMA COUNTRY CLUB, DROP OFF AND LOAD, PROCEED TO CHANCLIFF, DROP OFF, PROCEED TO PINEHAVEN GARAGE, DROP OFF AND LOAD, PROCEED AND OFFRAMP AND TURN RIGHT INTO OLD PRETORIA ROAD TO MULDER'S DRIFT CBD, DROP OFF AND LOAD, PROCEED AND RIGHT INTO BEYERS NAUDE, TURN LEFT INTO OLD PRETORIA ROAD, PROCEED TO LION PARK, DROP OFF AND LOAD, PROCEED TO KUDOE CAFÉ, DROP OFF AND LOAD.

RETURN ON SAME ROUTE.

7.1.1.6. KRUGERSDORP MAIN TAXI RANK (LUIPAARD STREET) (Origin), KOSTER MAIN TAXI RANK (Destination) GPWRDMKRUDITU0808(1000CF1001GH00050273)KRUGERSDORP STATION TAXI RANK, TURN RIGHT INTO
GEORGE NORTON STREET, TURN RIGHT INTO KRUGER STREET, TURN LEFT INTO LUIPAARD STREET,
PROCEED INTO INDUSTRIA STREET, PROCEEDS INTO R24 TO TARLTON PASS MAGALIESBURG, TURN LEFT
INTO THE R509, PROCEED PASS DERBY, PROCEED TO KOSTER, PROCEED AND TURN RIGHT INTO TAXI RANK
AND

RETURN ON SAME ROUTE DROP OFF AND LOAD ALONG THE ROUTE.

7.1.1.7. KRUGERSDORP STATION MAIN TAXI RANK (Origin), PARK CITY MAIN TAXI RANK (Johannesburg) (Destination) - GPWRDMKRUDITU0814(1000CE1000Z710050274)KRUGERSDORP STATION TAXI RANK, TURN RIGHT INTO MARKET STREET, PROCEED AND TURN RIGHT INTO LUIPAARD STREET, PROCEED INTO COMMISSIONER, TURN LEFT INTO BARRATT ROAD, PROCEED PASS LUIPAARDSVLEI STATION, PROCEED AND TURN RIGHT INTO VOORTREKKER ROAD, PROCEED INTO ONDEKKERS ROAD, PROCEED PASS WILROGATE, PROCEED PASS WESTGATE SHOPPING CENTRE, PROCEED DROP OFF AND LOAD AT HORIZON VIEW, PROCEED DROP OFF AND LOAD AT FLORA CENTRE, PROCEED AND PASS HENDRIK POTGIETER INTERSECTION, PROCEED TO NEWLANDS, BRIXTON, OFF-LOAD. PROCEED TO BRAAMFONTEIN INTO SMITH STREET, TURN RIGHT INTO HARRISON STREET, PROCEED AND TURN LEFT INTO DEVILLIERS STREET, PROCEED AND TURN LEFT INTO WANDERERS STREET, TURN LEFT INTO PARK CITY MAIN TAXI RANK.

#### **RETURN ROUTE**

TURN RIGHT INTO WANDERERS STREET, TURN RIGHT INTO DEVILLIERS STREET, RIGHT INTO RISSIK STREET, PROCEED AND TURN LEFT INTO WOLMARANS STREET, PROCEED TO BRAAMFONTEIN, BRIXTON, NEWLANDS, DROP OFF AND LOAD, PROCEED INTO ONDEKKERS ROAD, FLORA CENTRE, DROP OFF AND LOAD, FLORIDA JUNCTION, DROP OFF AND LOAD, HORIZON VIEW, DROP OFF AND LOAD, PROCEED TO WESTGATE SHOPPING CENTRE, DROP OFF, PROCEED TO WILROGATE, DROP OFF, PROCEED TO WITPOORTJIE STATION, DROP OFF, PROCEED AND TURN LEFT INTO BARRATT ROAD, PROCEED TO LUIPAARDSVLEI STATION, DROP OFF, PROCEED AND TURN RIGHT INTO COMMISSIONER STREET, TURN LEFT INTO LUIPAARD STREET, TURN LEFT INTO MARKET STREET AND LEFT INTO KRUGERSDORP STATION MAIN TAXI RANK.

- 7.1.1.8. KRUGERSDORP MAIN TAXI RANK (LUIPAARD STREET) (Origin), MAGALIESBURG MAIN TAXI RANK (Destination) GPWRDMKRUDITU0812(1000CF1001GK00050275)LUIPAARD STREET MAIN TAXI RANK LEFT INTO LUIPAARD STREET INTO INDUSTRIA STREET, LEFT INTO R24, PROCEED TO TARLTON, DROP OFF AND LOAD, PROCEED TO ORIENT, DROP OFF AND LOAD, PROCEED TO MAGALIESBURG MAIN TAXI RANK AND PROCEED AND TURN LEFT TO R509, RIGHT INTO THEMBALETHU STREET, PROCEED INTO BLAAUWBANK (MOGALE TOWNSHIP) DROP OFF ONLY AND LOAD ON RETURN TO THE MAGALIESBURG MAIN RANK AND RETURN THE SAME ROUTE, DROP OFF AND LOAD TO LUIPAARD STREET MAIN TAXI RANK. RETURN SAME ROUTE
- 7.1.1.9. KRUGERSDORP KEY-WEST SHOPPING CENTER MAIN TAXI RANK (Origin), CARLETONVILLE MAIN TAXI RANK (Destination) GPWRDMKRUDITU0830(1000CG10000M10050276)FROM KEY-WEST TAXI RANK, TURN INTO PAARDEKRAAL AVENUE, PROCEED AND TURN RIGHT INTO WINDSOR ROAD, PROCEED INTO MAIN REEF ROAD, PROCEED AND TURN RIGHT INTO R559, PROCEED AND PASS FINSBURY, PROCEED AND PASS THE HIGHWAY SPAR, PROCEED AND PASS VLEIKOP, PROCEED AND TURN RIGHT INTO R501, PROCEED PASS BLYBANK, PROCEED AND PASS RAILWAY STREET, PROCEED AND TURN LEFT INTO ANNAN ROAD, PROCEED AND TURN RIGHT INTO ONYX, PROCEED AND TURN LEFT INTO CARLTONVILLE MAIN TAXI RANK.

RETURN USING THE SAME ROUTE

7.1.1.1 KEY-WEST TEMPORARY ALLOCATRED TAXI RANK (KRUGERSDORP) (Origin), BEKKERSDAL MAIN TAXI RANK (WESTONARIA) (Destination) - GPWRDMKRUDITU0821(1001GS10001410050277)FROM KRUGERSDORP (KEY-WEST) TEMPORARY ALLOCATED TAXI RANK, TURN RIGHT PAARDEKRAAL DRIVE, TURN RIGHT INTO

WINDSOR ROAD, R28, PROCEED INTO MAIN REEF ROAD, PROCEED TO RANDFONTEIN, PROCEED AND TURN LEFT INTO KGOMOYATLHABA, PROCEED TO BEKKERSDAL MAIN TAXI RANK AND BACK ON THE SAME ROUTE TO KRUGERSDORP (KEY-WEST) TEMPORARY ALLOCATED TAXI RANK. RETURN BACK THE SAME ROUTE

7.1.1.1 KRUGERSDORP STATION MAIN TAXI RANK (Origin), HEUNINGKLIP TEMPORARY ALLOCATED TAXI RANK (Pineheaven Loading Area) (Destination) - GPWRDMKRUDITU0833(1000CE1001GQ00050278)FROM KRUGERSDORP MAIN TAXI RANK, LOAD, TURN LEFT INTO FOUNTAIN STREET PROCEED INTO PRETORIA STREET, TURN LEFT INTO MARKET STREET, PROCEED AND TURN LEFT INTO PAARDEKRAAL ROAD, PROCEED STRAIGHT INTO R28, PROCEED TO PINEHEAVEN, TURN INTO N14, PROCEED TO HEUNINGKLIP, DROP OFF AND LOAD, PROCEED TO KROMDRAAI, MAKE A U-TURN AND RETURN BACK TO PINEHEAVEN TEMPORARY ALLOCATED TAXI RANK.

RETURN BACK USING SAME ROUTE

- 7.1.1.1 KRUGERSDORP MAIN TAXI RANK (LUIPAARD STREET) (Origin), KROMDRAAI TEMPORARY ALLOCATED TAXI RANK (Destination) GPWRDMKRUDITU0832(1000CF1001GP00050279)FROM KRUGERSDORP MAIN TAXI RANK, LOAD, TURN RIGHT INTO FOUNTAIN STREET, TURN RIGHT INTO FOURTH STREET, TURN LEFT INTO ROBERT BROOM STREET, AND TURN RIGHT INTO R563 TO STERKFONTEIN, DROP OFF AND LOAD, PROCEED AND TURN RIGHT INTO KROMDRAAI ROAD, PROCEED INTO KROMDRAAI TEMPORARY ALLOCATED TAXI RANK. DROP OFF AND LOAD. RETURN BACK USING SAME ROUTE.
- 7.1.1.1 KRUGERSDORP MAIN TAXI RANK (LUIPAARD STREET) (Origin), HEKPOORT TEMPORARY ALLOCATED TAXI RANK (Destination) GPWRDMKRUDITU0834(1000CF1001GR00050280)FROM KRUGERSDORP MAIN TAXI RANK, LOAD, TURN RIGHT INTO FOUNTAIN STREET, TURN RIGHT INTO FOURTH STREET, TURN LEFT INTO ROBERT BROOM STREET, AND TURN RIGHT INTO R563 TO STERKFONTEIN, DROP OFF AND LOAD, PROCEED TO T-JUNCTION TURN RIGHT INTO R560, PROCEED TO SHAMBECK, DROP OFF AND LOAD, MAKE A U-TURN AND PROCEED WITH R560 TO HEKPOORT TEMPORARY ALLOCATED TAXI RANK. DROP OFF AND LOAD
- 7.1.1.1 KRUGERSDORP MAIN TAXI RANK (Pretoria Street) (Origin), TSHEPISONG TEMPORARY ALLOCATED TAXI RANK (Destination) GPWRDMKRUDITU0828(1000CD1001GN00050281)KRUGERSDORP MAIN TAXI RANK, TURN LEFT INTO PRETORIA STREET, PROCEED AND TURN RIGHT INTO PARDEKRAAL DRIVE AND LEFT INTO WINDSOR ROAD PROCEED AND TURN RIGHT INTO STATION ROAD, TURN RIGHT INTO TUDOR ROAD, LEFT INTO MCLEAN STREET PROCEED AND TURN RIGHT INTO ADCOCK (R558), PROCEED AND TURN RIGHT INTO LERATONG MAIN TAXI RANK, DROP OFF AND TURN RIGHT INTO ADCOCK (R558), PROCEED INTO IMPALA ROAD (R558) TURN RIGHT AT THE SECOND TURN OFF INTO TSHEPISONG, DROP OFF AND LOAD, PROCEED TO EBUMNANDINI, DROP OFF AND LOAD, PROCEED AND TURN RIGHT INTO SANDPIPER STREET, LOAD AND OFF-LOAD, PROCEED TO KAGISO AVENUE, LOAD AND OFF-LOAD, TURN LEFT INTO OLD RANDFONTIEN ROAD, TURN RIGHT INTO K13, TURN LEFT INTO LIUPAARD STREET, TURN RIGHT INTO MARKET STREET, DROP OFF AT KRUGERSDORP LIBRARY, PROCEED AND TURN LEFT INTO COMMISSIONER STREET, DROP OFF AT ACKERMANS, PROCEED AND TURN RIGHT INTO FOUNTAIN STREET, DROP OFF, TURN RIGHT INTO PRETORIA STREET AND LEFT INTO KRUGERSDORP MAIN TAXI RANK.
- 7.1.1.1 KRUGERSDORP MAIN TAXI RANK (LUIPAARD STREET) (Origin), BRANDVLEI DROP OFF POINT AT RISING SUN STORE (Destination) GPWRDMKRUDITU0831(1000CF1001GO00050282)LUIPAARD STREET MAIN TAXI RANK, TURN LEFT INTO LUIPAARDS STREET, PROCEED INTO INDUSTRIAL ROAD, PROCEED LEFT INTO R24, PROCEED TO TARLTON POST OFFICE, LOAD AND OFF LOAD, TURN LEFT INTO R41, PROCEED TO BRANDVLEI RISING SUN SUPERMARKET, DROP OFF AND LOAD, AND RETURN SAME ROUTE TO LUIPAARD STREET MAIN TAXI RANK.RETURN USING SAME ROUTE
- 7.1.1.1 KAGISO (Kagiso Ext) (Origin), Luipaardsvlei (Krugersdorp) (Destination) GPWRDM(KRUDITU)0802(135EVF1204SM00132916)FROM KAGISO EXT.12 TEMPORARY ALLOCATED TAXI RANK,
  LOAD, TURN RIGHT INTO GEBA STREET, PROCEED AND PASS MAIN REEF ROAD, LOAD AND OFFLOAD,
  PROCEED AND TURN LEFT INTO SEBENZISA DRIVE, PROCEED AND TURN RIGHT INTO KAGISO AVENUE,
  PROCEED TO KAGISO 1, TURN RIGHT INTO DASTILE STREET, PROCEED AND TURN LEFT INTO AINSLIE
  AVENUE, PROCEED AND TURN LEFT INTO MACLEAN STREET, PROCEE AND TURN RIGHT INTO TUDOR ROAD,
  PROCEED AND TURN LEFT INTO STATION ROAD, PROCEED AND TURN RIGHT INTO WINSOR ROAD, PROCEED
  AND TURN MAIN REEF ROAD, PROCEE AND TURN RIGHT INTO BARRAT ROAD, PROCEED AND TURN RIGHT
  INTO THE LUIPAARDSVLEI STATION MAIN TAXI RANK, DROP OFF AND LOAD

DROP OFF AND PICK UP ALONG THE ROUTE.

RETURN ROUTE THE SAME UNTIL SEBENZISA DRIVE:

TURN RIGHT INTO SEBENZISA DRIVE, PROCEED TO RIVERSIDE, TURN LEFT INTO MOOROSI STREET, PROCEED AND TURN LEFT INTO THEMBA DRIVE, PROCEED AND TURN RIGHT INTO KAGISO AVENUE, PROCEED PASS KAGISO MALL, PROCEED AND PASS OLD RANDFONTEIN ROAD, PROCEED AND PASS KAGISO EXT 9, PROCEED INTO SAN PIPER STREET, PROCEED AND TURN LEFT INTO GEBA STREET, PROCEED AND TURN RIGHT INTO KAGISO EXT. 12 TEMPORARY ALLOCATED TAXI RANK, DROP OFF AND LOAD.

- 7.1.1.1 KRUGERSDORP STATION MAIN TAXI RANK (Origin), Burgersfort Taxi Rank (Destination) GPWRDM(KRUDITU)0824(1000CE5000ZA10132917)FROM KAGISO LERATONG MAIN TAXI RANK LOAD, TURN
  RIGHT INTO ADCOCK STREET, TURN RIGHT INTO MAIN REEF ROAD TO RANDFONTEIN, PROCEED AND TURN
  RIGHT INTO M13 PROCEED STRAIGHT AND JOIN R28, PROCEED STRAIGHT AND JOIN N1, OFF RAMP INTO
  ZAMBEZI TURN LEFT INTO MOLOTO ROAD PROCEED AND TURN RIGHT INTO DENNILTON GROBLERSDAL
  ROAD PROCEED STRAIGHT AND TURN LEFT INTO R25, PROCEED STRAIGHT AND PASS GROBLERSDAL, PASS
  MOTETEMA, PASS TAFELKOP, PROCEED TO JANE FURSE PROCEED STRAIGHT INTO BURGERSFORT TAXI
  RANK, DROP OFF AND LOAD
  RETURN BACK THE SAME ROUTE.
  - FROM KRUGERSDORP MAIN TAXI RANK LOAD, PROCEED STRAIGHT INTO FOUNTAIN STREET, TURN RIGHT INTO VON BRANDIS STREET, TURN RIGHT INTO FOURTH AVENUE, TURN LEFT INTO ROBERT BROOM STREET, TURN RIGHT INTO R563, PROCEED INTO FOURWAY STOP, PROCEED AND PASS STERKFONTEIN HOSPITAL, PROCEED STRAIGHT INTO MARUPENG, PROCEED STRAIGHT INTO FESTIVE, PROCEED AND TURN LEFT INTO R560 TO BEKKERSKOOL, PROCEED STRAIGHT INTO SCHUMBURG SCHOOL, PROCEED STRAIGHT AND PASS SKEERPOORT DROP OF AND LOAD, PROCEED AND TURN LEFT INTO R511, TURN RIGHT INTO CROCODILE ROAD, PROCEED STRAIGHT INTO BRITS MAIN TAXI RANK DROP OFF AND LOAD, AND RETURN
- 7.1.1.1 MAIN REEF (R28) (Krugersdorp) (Origin), R375 (Mareetsane) (Destination) GPWRDM(KRUDITU)0816(135HA8632MQD10132918)FROM LUIPAARDSVLEI (MAIN REEF ROAD) TAXI RANK
  LOAD, TURN RIGHT MAIN REEF ROAD ONTO R28, TURN INTO DUNCAN, TURN RIGHT INTO BOTHA. PROCEED
  TO R47, PASS VENTERSDORP VIA COLIGNY, AND TURN RIGHT INTO R505. PROCEED AND TURN LEFT INTO
  R61 WHICH BECOMES R11. PROCEED AND TURN RIGHT INTO R375. TURN LEFT ONTO GRAVEL ROAD INTO
  KHUNWANA AND RETURN ON THE SAME ROUTE.

BACK SAME ROUTE TO KRUGERSDORP MAIN TAXI RANK.

- 7.1.1.1 KAGISO EXT. 12 TEMPORARY ALLOCATED TAXI RANK (Origin), BOLITONIA MILL STREET DROP OFF POINT (Destination) GPWRDMKRUDITU0811(1001GF1001GJ00050264)FROM KAGISO EXT. 12 TEMPORARY ALLOCATED TAXI RANK, TURN RIGHT INTO GEBA STREET, PROCEED AND PASS MAIN REEF ROAD, LOAD AND OFFLOAD, PROCEED AND TURN LEFT INTO SEBENZISA DRIVE, PROCEED AND TURN RIGHT INTO KAGISO AVENUE, PROCEED TO KAGISO 1, TURN RIGHT INTO DASTILE STREET, PROCEED AND TURN LEFT INTO AINSLIE AVE, PROCEED AND TURN LEFT INTO MACLEAN STREET, PROCEED AND TURN RIGHT INTO TUDOR ROAD, PROCEED AND TURN LEFT INTO STATION ROAD, PROCEED AND TURN RIGHT R28 PAARDEKRAAL ROAD, TURN LEFT LUIPAARD STREET, PROCEED AND TURN LEFT INTO MILL STREET DROP OFF POINT,
  - RETURN TO PRETORIA STREET MAIN TAXI RANK: USING THE FOLLOWING ROUTE: FROM MILL STREET TURN RIGHT INTO LUIPAARD STREET, PROCEED AND TURN LEFT INTO KRUGER STREET, TURN LEFT INTO PETORIA STREET, RIGHT INTO THE PRETORIA STREET MAIN RANK.
- 7.1.1.2 KAGISO EXT. 12 TEMPORARY ALLOCATED TAXI RANK (Origin), KRUGERSDORP KEY-WEST SHOPPING CENTER MAIN TAXI RANK (Destination) GPWRDMKRUDITU0809(1001GF1000CG00050263)FROM KAGISO EXT. 12 TEMPORARY ALLOCATED TAXI RANK, TURN RIGHT INTO GEBA STREET, PROCEED AND PASS MAIN REEF ROAD, LOAD AND OFFLOAD, PROCEED AND TURN LEFT INTO SEBENZISA DRIVE, PROCEED AND TURN RIGHT INTO KAGISO AVENUE, PROCEED TO KAGISO 1, TURN RIGHT INTO DASTILE STREET, PROCEED AND TURN RIGHT INTO TUDOR ROAD, PROCEED AND TURN LEFT INTO MACLEAN STREET, PROCEED AND TURN RIGHT INTO TUDOR ROAD, PROCEED AND TURN LEFT INTO STATION ROAD, PROCEED AND TURN RIGHT INTO WINSOR ROAD, PROCEED AND TURN LEFT INTO MAIN REEF ROAD, PROCEED AND TURN RIGHT INTO BARRAT ROAD, TURN LEFT RESNICK STREET, PROCEED AND TURN LEFT INTO VOORTREKKER ROAD, PASS MONUMENT MALL, PROCEED AND PASS ATHOS CENTER, PROCEED INTO VILJOEN STREET, TURN RIGHT INTO CECIL KNIGHT STREET, PROCEED AND TURN RIGHT INTO RANT-EN-DAL SHOPPING COMPLEX AT CNR ROBERT BROOM DRIVE AND CECIL KNIGHT STREETS, DROP OFF, TURN LEFT AND RETURN TO CECIL KNIGHT STREET, PROCEED AND TURN LEFT INTO KEY-WEST SHOPPING CENTER TAXI RANK.

PICK UP AND DROP OFF ALONG THE ROUTE.

7.1.1.2 KAGISO EXT. 12 TEMPORARY ALLOCATED TAXI RANK (Origin), KRUGERSDORP MAIN TAXI RANK (Pretoria Street) (Destination) - GPWRDMKRUDITU0802(1001GF1000CD00050262)FROM KAGISO EXT. 12 TEMPORARY ALLOCATED TAXI RANK, TURN RIGHT INTO GEBA STREET, PROCEED AND PASS MAIN REEF ROAD, LOAD AND OFFLOAD, PROCEED AND TURN LEFT INTO SEBENZISA DRIVE, PROCEED AND TURN RIGHT INTO KAGISO AVENUE, PROCEED TO KAGISO 1, TURN RIGHT INTO DASTILE STREET, PROCEED AND TURN LEFT INTO AINSLIE AVE, PROCEED AND TURN LEFT INTO MACLEAN STREET, PROCEE AND TURN RIGHT INTO TUDOR ROAD, PROCEED AND TURN LEFT INTO STATION ROAD, PROCEED AND TURN RIGHT INTO R28 PAARDEKRAAL ROAD, TURN LEFT INTO COMMISSIONER STREET,

TURN RIGHT INTO FOUNTAIN STREET, PROCEED AND TURN RIGHT INTO PRETORIA STREET, PROCEED AND ENTER THE KRUGERSDORP PRETORIA STREET MAIN TAXI RANK.

#### ALTENATIVE ROUTE:

FROM CNR SEBENZISA AND KAGISO DRIVE MINI RANK, TURN LEFT INTO SEBENZISA DRIVE, PROCEED AND PASS KAGISO AVENUE, PROCEED AND TURN LEFT INTO MOOROSI STREET, PROCEED AND TURN LEFT INTO THEMBA DRIVE, PROCEED AND TURN LEFT INTO KAGISO AVENUE, PROCEED AND TURN LEFT INTO OTLEGA DRIVE, PROCEED AND TURN RIGHT INTO K13, PROCEED INTO PAARDEKRAAL DRIVE R28, PROCEED AND TURN LEFT INTO LUIPAARD STREET, PROCEED AND TURN RIGHT INTO MARKET STREET, PROCEED AND TURN LEFT INTO COMMISSIONER STREET, PROCEED AND TURN RIGHT INTO FOUNTAIN STREET, PROCEED AND TURN RIGHT INTO PRETORIA STREET, PROCEED AND ENTER THE KRUGERSDORP PRETORIA STREET MAIN TAXI RANK.

7.1.1.2 KAGISO EXT. 12 TEMPORARY ALLOCATED TAXI RANK (Origin), MONUMENT ATHOS CENTER TEMPORARY TAXI RANK (Destination) - GPWRDMKRUDITU0815(1001GF1001GL00050261)FROM KAGISO EXT. 12 TEMPORARY ALLOCATED TAXI RANK, TURN RIGHT INTO GEBA STREET, PROCEED AND CROSS MAIN REEF ROAD, LOAD AND PROCEED AND TURN LEFT INTO SEBENZISA DRIVE, PROCEED AND TURN RIGHT INTO KAGISO AVENUE, PROCEED TO KAGISO 1, TURN RIGHT INTO DASTILE STREET, PROCEED AND TURN LEFT INTO AINSLIE AVE, PROCEED AND TURN LEFT INTO MACLEAN STREET, PROCEED AND TURN RIGHT INTO TUDOR ROAD, PROCEED AND TURN LEFT INTO STATION ROAD, PROCEED AND TURN RIGHT INTO WINSOR ROAD, PROCEED AND TURN LEFT MAIN REEF ROAD, PROCEED AND TURN RIGHT INTO BARRAT ROAD, TURN LEFT RESNICK STREET, PROCEED AND TURN LEFT INTO VOORTREKKER ROAD, PROCEED AND TURN RIGHT INTO ATHOS CENTER TEMPORARY ALLOCATED TAXI RANK.RETURN USING SAME ROUTE.

1) AOGPGP0118199 2) BK BOKA 6009165452082

6)

3) 12420 ROBERT SELEPE STR, KAGISO EXT.3, KAGISO, 1754 KRUGERSDORP & DISTRICT TAXI UNION

4) LGPGP016511 Transfer of OL

5) 1 x 13 (Seating)

Gazette Number: GPGWR175 (09 Nov 2015)

- 7.1.) Proposed List of Routes
- 7.1.1.) Minibus taxi-type service
- 7.1.1.1. KAGISO EXT. 12 TEMPORARY ALLOCATED TAXI RANK (Origin), KRUGERSDORP MAIN TAXI RANK (Pretoria Street) (Destination) - GPWRDMKRUDITU0802(1001GF1000CD00050262)FROM KAGISO EXT. 12 TEMPORARY ALLOCATED TAXI RANK, TURN RIGHT INTO GEBA STREET, PROCEED AND PASS MAIN REEF ROAD, LOAD AND OFFLOAD, PROCEED AND TURN LEFT INTO SEBENZISA DRIVE, PROCEED AND TURN RIGHT INTO KAGISO AVENUE, PROCEED TO KAGISO 1, TURN RIGHT INTO DASTILE STREET, PROCEED AND TURN LEFT INTO AINSLIE AVE, PROCEED AND TURN LEFT INTO MACLEAN STREET, PROCEE AND TURN RIGHT INTO TUDOR ROAD, PROCEED AND TURN LEFT INTO STATION ROAD, PROCEED AND TURN LEFT INTO WINSOR ROAD, PROCEED AND TURN RIGHT INTO R28 PAARDEKRAAL ROAD, TURN LEFT INTO COMMISSIONER STREET, TURN RIGHT INTO FOUNTAIN STREET, PROCEED AND TURN RIGHT INTO PRETORIA STREET, PROCEED AND ENTER THE KRUGERSDORP PRETORIA STREET MAIN TAXI RANK.

## ALTENATIVE ROUTE:

FROM CNR SEBENZISA AND KAGISO DRIVE MINI RANK, TURN LEFT INTO SEBENZISA DRIVE, PROCEED AND PASS KAGISO AVENUE, PROCEED AND TURN LEFT INTO MOOROSI STREET, PROCEED AND TURN LEFT INTO THEMBA DRIVE, PROCEED AND TURN LEFT INTO KAGISO AVENUE, PROCEED AND TURN LEFT INTO OTLEGA DRIVE, PROCEED AND TURN RIGHT INTO K13, PROCEED INTO PAARDEKRAAL DRIVE R28, PROCEED AND TURN LEFT INTO LUIPAARD STREET, PROCEED AND TURN RIGHT INTO MARKET STREET, PROCEED AND TURN LEFT INTO COMMISSIONER STREET, PROCEED AND TURN RIGHT INTO FOUNTAIN STREET, PROCEED AND TURN RIGHT INTO PRETORIA STREET, PROCEED AND ENTER THE KRUGERSDORP PRETORIA STREET MAIN TAXI RANK.

7.1.1.2. KAGISO EXT. 12 TEMPORARY ALLOCATED TAXI RANK (Origin), BOLITONIA MILL STREET DROP OFF POINT (Destination) - GPWRDMKRUDITU0811(1001GF1001GJ00050264)FROM KAGISO EXT. 12 TEMPORARY ALLOCATED TAXI RANK, TURN RIGHT INTO GEBA STREET, PROCEED AND PASS MAIN REEF ROAD, LOAD AND OFFLOAD, PROCEED AND TURN LEFT INTO SEBENZISA DRIVE, PROCEED AND TURN RIGHT INTO KAGISO AVENUE, PROCEED TO KAGISO 1, TURN RIGHT INTO DASTILE STREET, PROCEED AND TURN LEFT INTO AINSLIE AVE, PROCEED AND TURN LEFT INTO MACLEAN STREET, PROCEED AND TURN RIGHT INTO TUDOR ROAD, PROCEED AND TURN LEFT INTO STATION ROAD, PROCEED AND TURN LEFT INTO WINSOR ROAD, PROCEED AND TURN RIGHT R28 PAARDEKRAAL ROAD, TURN LEFT LUIPAARD STREET, PROCEED AND TURN LEFT INTO MILL STREET DROP OFF POINT.

RETURN TO PRETORIA STREET MAIN TAXI RANK: USING THE FOLLOWING ROUTE: FROM MILL STREET TURN RIGHT TURN RIGHT INTO LUIPAARD STREET, PROCEED AND TURN LEFT INTO KRUGER STREET, TURN LEFT

INTO PETORIA STREET, RIGHT INTO THE PRETORIA STREET MAIN RANK.

7.1.1.3. KRUGERSDORP MAIN TAXI RANK (LUIPAARD STREET) (Origin), MAGALIESBURG MAIN TAXI RANK (Destination) - GPWRDMKRUDITU0806(1000CF1001GK00050268)FROM LUIPAARD STREET MAIN TAXI RANK, TURN LEFT INTO LUIPAARD STREET INTO INDUSTRIA STREET, TURN LEFT INTO R24 PROCEED TO TARLTON, DROP OFF AND LOAD, PROCEED TO ORIENT, DROP OFF AND LOAD, PROCEED TO MAGALIESBURG TAXI RANK.

RETURN SAME ON ROUTE

7.1.1.4. KRUGERSDORP MAIN TAXI RANK (LUIPAARD STREET) (Origin), KOSTER MAIN TAXI RANK (Destination) GPWRDMKRUDITU0808(1000CF1001GH00050273)KRUGERSDORP STATION TAXI RANK, TURN RIGHT INTO
GEORGE NORTON STREET, TURN RIGHT INTO KRUGER STREET, TURN LEFT INTO LUIPAARD STREET,
PROCEED INTO INDUSTRIA STREET, PROCEEDS INTO R24 TO TARLTON PASS MAGALIESBURG, TURN LEFT
INTO THE R509, PROCEED PASS DERBY, PROCEED TO KOSTER, PROCEED AND TURN RIGHT INTO TAXI RANK
AND

RETURN ON SAME ROUTE DROP OFF AND LOAD ALONG THE ROUTE.

- 7.1.1.5. KRUGERSDORP MAIN TAXI RANK (LUIPAARD STREET) (Origin), MAGALIESBURG MAIN TAXI RANK (Destination) GPWRDMKRUDITU0812(1000CF1001GK00050275)LUIPAARD STREET MAIN TAXI RANK LEFT INTO LUIPAARD STREET INTO INDUSTRIA STREET, LEFT INTO R24, PROCEED TO TARLTON, DROP OFF AND LOAD, PROCEED TO ORIENT, DROP OFF AND LOAD, PROCEED TO MAGALIESBURG MAIN TAXI RANK AND PROCEED AND TURN LEFT TO R509, RIGHT INTO THEMBALETHU STREET, PROCEED INTO BLAAUWBANK (MOGALE TOWNSHIP) DROP OFF ONLY AND LOAD ON RETURN TO THE MAGALIESBURG MAIN RANK AND RETURN THE SAME ROUTE, DROP OFF AND LOAD TO LUIPAARD STREET MAIN TAXI RANK. RETURN SAME ROUTE
- 7.1.1.6. KAGISO EXT. 12 TEMPORARY ALLOCATED TAXI RANK (Origin), MONUMENT ATHOS CENTER TEMPORARY TAXI RANK (Destination) GPWRDMKRUDITU0815(1001GF1001GL00050261)FROM KAGISO EXT. 12 TEMPORARY ALLOCATED TAXI RANK, TURN RIGHT INTO GEBA STREET, PROCEED AND CROSS MAIN REEF ROAD, LOAD AND PROCEED AND TURN LEFT INTO SEBENZISA DRIVE, PROCEED AND TURN RIGHT INTO KAGISO AVENUE, PROCEED TO KAGISO 1, TURN RIGHT INTO DASTILE STREET, PROCEED AND TURN LEFT INTO AINSLIE AVE, PROCEED AND TURN LEFT INTO MACLEAN STREET, PROCEED AND TURN RIGHT INTO TUDOR ROAD, PROCEED AND TURN LEFT INTO STATION ROAD, PROCEED AND TURN RIGHT INTO WINSOR ROAD, PROCEED AND TURN LEFT MAIN REEF ROAD, PROCEED AND TURN RIGHT INTO BARRAT ROAD, TURN LEFT RESNICK STREET, PROCEED AND TURN LEFT INTO VOORTREKKER ROAD, PROCEED AND TURN RIGHT INTO ATHOS CENTER TEMPORARY ALLOCATED TAXI RANK.RETURN USING SAME ROUTE.
- 7.1.1.7. KAGISO EXT. 12 TEMPORARY ALLOCATED TAXI RANK (Origin), KRUGERSDORP KEY-WEST SHOPPING CENTER MAIN TAXI RANK (Destination) GPWRDMKRUDITU0809(1001GF1000CG00050263)FROM KAGISO EXT. 12 TEMPORARY ALLOCATED TAXI RANK, TURN RIGHT INTO GEBA STREET, PROCEED AND PASS MAIN REEF ROAD, LOAD AND OFFLOAD, PROCEED AND TURN LEFT INTO SEBENZISA DRIVE, PROCEED AND TURN RIGHT INTO KAGISO AVENUE, PROCEED TO KAGISO 1, TURN RIGHT INTO DASTILE STREET, PROCEED AND TURN RIGHT INTO TUDOR ROAD, PROCEED AND TURN LEFT INTO MACLEAN STREET, PROCEED AND TURN RIGHT INTO TUDOR ROAD, PROCEED AND TURN LEFT INTO STATION ROAD, PROCEED AND TURN RIGHT INTO WINSOR ROAD, PROCEED AND TURN LEFT INTO MAIN REEF ROAD, PROCEED AND TURN RIGHT INTO BARRAT ROAD, TURN LEFT RESNICK STREET, PROCEED AND TURN LEFT INTO VOORTREKKER ROAD, PASS MONUMENT MALL, PROCEED AND PASS ATHOS CENTER, PROCEED INTO VILJOEN STREET, TURN RIGHT INTO CECIL KNIGHT STREET, PROCEED AND TURN RIGHT INTO RANT-EN-DAL SHOPPING COMPLEX AT CNR ROBERT BROOM DRIVE AND CECIL KNIGHT STREETS, DROP OFF, TURN LEFT AND RETURN TO CECIL KNIGHT STREET, PROCEED AND TURN LEFT INTO KEY-WEST SHOPPING CENTER TAXI RANK.

PICK UP AND DROP OFF ALONG THE ROUTE.

7.1.1.8. KAGISO EXT. 12 TEMPORARY ALLOCATED TAXI RANK (Origin), LUIPAARDSVLEI STATION MAIN TAXI RANK (Destination) - GPWRDMKRUDITU0801(1001GF1000CV00050265)FROM KAGISO EXT.12 TEMPORARY ALLOCATED TAXI RANK, TURN RIGHT INTO GEBA STREET, PROCEED AND PASS MAIN REEF ROAD, LOAD AND OFFLOAD, PROCEED AND TURN LEFT INTO SEBENZISA DRIVE, PROCEED AND TURN RIGHT INTO KAGISO AVENUE, PROCEED TO KAGISO 1, TURN RIGHT INTO DASTILE STREET, PROCEED AND TURN LEFT INTO AINSLIE AVENUE, PROCEED AND TURN LEFT INTO MACLEAN STREET, PROCEE AND TURN RIGHT INTO TUDOR ROAD, PROCEED AND TURN LEFT INTO STATION ROAD, PROCEED AND TURN RIGHT INTO WINSOR ROAD, PROCEED AND TURN MAIN REEF ROAD, PROCEED AND TURN RIGHT INTO THE LUIPAARDSVLEI STATION MAIN TAXI RANK.

DROP OFF AND PICK UP ALONG THE ROUTE.

RETURN ROUTE THE SAME UNTIL SEBENZISA DRIVE:

TURN RIGHT INTO SEBENZISA DRIVE, PROCEED TO RIVERSIDE, TURN LEFT INTO MOOROSI STREET, PROCEED AND TURN LEFT INTO THEMBA DRIVE, PROCEED AND TURN RIGHT INTO KAGISO AVENUE, PROCEED PASS KAGISO MALL, PROCEED AND PASS OLD RANDFONTEIN ROAD, PROCEED AND PASS KAGISO EXT 9, PROCEED INTO SAN PIPER STREET, PROCEED AND TURN LEFT INTO GEBA STREET, PROCEED AND TURN RIGHT INTO KAGISO EXT. 12 TEMPORARY ALLOCATED TAXI RANK

- 7.1.1.9. KRUGERSDORP MAIN TAXI RANK (Pretoria Street) (Origin), WESTGATE SHOPPING MALL MAIN TAXI RANK (Destination) GPWRDMKRUDITU0813(1000CD1001GC10050266)FROM KRUGERSDORP MAIN TAXI RANK, TURN LEFT INTO PRETORIA STREET, LEFT INTO MARKET STREET, LEFT INTO R28, RIGHT INTO VOORTREKKERS STREET, PROCEED AND PASS ANTHOS CENTRE, DROP OFF AND LOAD, PROCEED TO MONUMENT MALL, DROP OFF AND LOAD, PROCEED TO WITPOORTJIE STATION, DROP OFF AND LOAD, PROCEED TO WILROGATE, DROP OFF, TURN RIGHT INTO RUHAMAH DRIVE, TURN LEFT INTO BONY-DOONE STREET, TURN LEFT INTO WESTGATE TAXI RANK AND BACK SAME ROUTE.
- 7.1.1.1 KRUGERSDORP STATION MAIN TAXI RANK (Origin), RANDFONTEIN STATION MAIN TAXI RANK (Destination) GPWRDMKRUDITU0803(1000CE1001G110050267)FROM KRUGERSDORP STATION TAXI RANK, TURN RIGHT
  INTO GEORGE NORTON STREET, TURN RIGHT INTO KRUGER STREET AND LEFT INTO MONUMENT STREET,
  TURN RIGHT INTO R28, DROP OFF AND LOAD AT LINDELANI, PROCEED TO ROAD HOUSE, DROP OFF AND
  LOAD PROCEED TO DELMAS MILLING COMPANY, DROP OFF AND LOAD, RIGHT INTO CEMETERY
  STREET,TURN LEFT INTO RAILWAY STREET PROCEED TO RANDFONTEIN STATION TAXI RANK AND

BACK THE SAME ROUTE TO KRUGERSDORP STATION TAXI RANK.

7.1.1.1 KRUGERSDORP MAIN TAXI RANK (Pretoria Street) (Origin), MULDERSDRIFT KOEDOE CAFE TEMPORARY ALLOCATED TAXI RANK (Destination) - GPWRDMKRUDITU0804(1000CD1001GG00050272)KRUGERSDORP PRETORIA STREET TAXI RANK, TURN LEFT INTO PRETORIA STREET, LEFT INTO MARKET STREET PROCEED ONTO THE R28 KADIMA COUNTRY CLUB, DROP OFF AND LOAD, PROCEED TO CHANCLIFF, DROP OFF, PROCEED TO PINEHAVEN GARAGE, DROP OFF AND LOAD, PROCEED AND OFFRAMP AND TURN RIGHT INTO OLD PRETORIA ROAD TO MULDER'S DRIFT CBD, DROP OFF AND LOAD, PROCEED AND RIGHT INTO BEYERS NAUDE, TURN LEFT INTO OLD PRETORIA ROAD, PROCEED TO LION PARK, DROP OFF AND LOAD, PROCEED TO KUDOE CAFÉ, DROP OFF AND LOAD.

RETURN ON SAME ROUTE

7.1.1.1 KRUGERSDORP STATION MAIN TAXI RANK (Origin), PARK CITY MAIN TAXI RANK (Johannesburg) (Destination) - GPWRDMKRUDITU0814(1000CE1000Z710050274)KRUGERSDORP STATION TAXI RANK, TURN RIGHT INTO MARKET STREET, PROCEED AND TURN RIGHT INTO LUIPAARD STREET, PROCEED INTO COMMISSIONER, TURN LEFT INTO BARRATT ROAD, PROCEED PASS LUIPAARDSVLEI STATION, PROCEED AND TURN RIGHT INTO VOORTREKKER ROAD, PROCEED INTO ONDEKKERS ROAD, PROCEED PASS WILROGATE, PROCEED PASS WESTGATE SHOPPING CENTRE, PROCEED DROP OFF AND LOAD AT HORIZON VIEW, PROCEED DROP OFF AND LOAD AT FLORA CENTRE, PROCEED AND PASS HENDRIK POTGIETER INTERSECTION, PROCEED TO NEWLANDS, BRIXTON, OFF-LOAD. PROCEED TO BRAAMFONTEIN INTO SMITH STREET, TURN RIGHT INTO HARRISON STREET, PROCEED AND TURN LEFT INTO DEVILLIERS STREET, PROCEED AND TURN LEFT INTO WANDERERS STREET, TURN LEFT INTO PARK CITY MAIN TAXI RANK.

### RETURN ROUTE

TURN RIGHT INTO WANDERERS STREET, TURN RIGHT INTO DEVILLIERS STREET, RIGHT INTO RISSIK STREET, PROCEED AND TURN LEFT INTO WOLMARANS STREET, PROCEED TO BRAAMFONTEIN, BRIXTON, NEWLANDS, DROP OFF AND LOAD, PROCEED INTO ONDEKKERS ROAD, FLORA CENTRE, DROP OFF AND LOAD, FLORIDA JUNCTION, DROP OFF AND LOAD, HORIZON VIEW, DROP OFF AND LOAD, PROCEED TO WESTGATE SHOPPING CENTRE, DROP OFF, PROCEED TO WILROGATE, DROP OFF, PROCEED TO WITPOORTJIE STATION, DROP OFF, PROCEED AND TURN LEFT INTO BARRATT ROAD, PROCEED TO LUIPAARDSVLEI STATION, DROP OFF, PROCEED AND TURN RIGHT INTO COMMISSIONER STREET, TURN LEFT INTO LUIPAARD STREET, TURN LEFT INTO MARKET STREET AND LEFT INTO KRUGERSDORP STATION MAIN TAXI RANK.

7.1.1.1 KRUGERSDORP KEY-WEST SHOPPING CENTER MAIN TAXI RANK (Origin), CARLETONVILLE MAIN TAXI RANK (Destination) - GPWRDMKRUDITU0830(1000CG10000M10050276)FROM KEY-WEST TAXI RANK, TURN INTO PAARDEKRAAL AVENUE, PROCEED AND TURN RIGHT INTO WINDSOR ROAD, PROCEED INTO MAIN REEF ROAD, PROCEED AND TURN RIGHT INTO R559, PROCEED AND PASS FINSBURY, PROCEED AND PASS THE HIGHWAY SPAR, PROCEED AND PASS VLEIKOP, PROCEED AND TURN RIGHT INTO R501, PROCEED PASS BLYBANK, PROCEED AND PASS RAILWAY STREET, PROCEED AND TURN LEFT INTO ANNAN ROAD, PROCEED AND TURN RIGHT INTO ONYX, PROCEED AND TURN LEFT INTO CARLTONVILLE MAIN TAXI RANK.

80

RETURN USING THE SAME ROUTE

- 7.1.1.1 KEY-WEST TEMPORARY ALLOCATRED TAXI RANK (KRUGERSDORP) (Origin), BEKKERSDAL MAIN TAXI RANK (WESTONARIA) (Destination) GPWRDMKRUDITU0821(1001GS10001410050277)FROM KRUGERSDORP (KEY-WEST) TEMPORARY ALLOCATED TAXI RANK, TURN RIGHT PAARDEKRAAL DRIVE, TURN RIGHT INTO WINDSOR ROAD, R28, PROCEED INTO MAIN REEF ROAD, PROCEED TO RANDFONTEIN, PROCEED AND TURN LEFT INTO KGOMOYATLHABA, PROCEED TO BEKKERSDAL MAIN TAXI RANK AND BACK ON THE SAME ROUTE TO KRUGERSDORP (KEY-WEST) TEMPORARY ALLOCATED TAXI RANK. RETURN BACK THE SAME ROUTE
- 7.1.1.1 KRUGERSDORP STATION MAIN TAXI RANK (Origin), HEUNINGKLIP TEMPORARY ALLOCATED TAXI RANK (Pineheaven Loading Area) (Destination) GPWRDMKRUDITU0833(1000CE1001GQ00050278)FROM KRUGERSDORP MAIN TAXI RANK, LOAD, TURN LEFT INTO FOUNTAIN STREET PROCEED INTO PRETORIA STREET, TURN LEFT INTO MARKET STREET, PROCEED AND TURN LEFT INTO PAARDEKRAAL ROAD, PROCEED STRAIGHT INTO R28, PROCEED TO PINEHEAVEN, TURN INTO N14, PROCEED TO HEUNINGKLIP, DROP OFF AND LOAD, PROCEED TO KROMDRAAI, MAKE A U-TURN AND RETURN BACK TO PINEHEAVEN TEMPORARY ALLOCATED TAXI RANK

RETURN BACK USING SAME ROUTE.

- 7.1.1.1 KRUGERSDORP MAIN TAXI RANK (LUIPAARD STREET) (Origin), KROMDRAAI TEMPORARY ALLOCATED TAXI RANK (Destination) GPWRDMKRUDITU0832(1000CF1001GP00050279)FROM KRUGERSDORP MAIN TAXI RANK, LOAD, TURN RIGHT INTO FOUNTAIN STREET, TURN RIGHT INTO FOURTH STREET, TURN LEFT INTO ROBERT BROOM STREET, AND TURN RIGHT INTO R563 TO STERKFONTEIN, DROP OFF AND LOAD, PROCEED AND TURN RIGHT INTO KROMDRAAI ROAD, PROCEED INTO KROMDRAAI TEMPORARY ALLOCATED TAXI RANK. DROP OFF AND LOAD. RETURN BACK USING SAME ROUTE.
- 7.1.1.1 KRUGERSDORP MAIN TAXI RANK (LUIPAARD STREET) (Origin), HEKPOORT TEMPORARY ALLOCATED TAXI RANK (Destination) GPWRDMKRUDITU0834(1000CF1001GR00050280)FROM KRUGERSDORP MAIN TAXI RANK, LOAD, TURN RIGHT INTO FOUNTAIN STREET, TURN RIGHT INTO FOURTH STREET, TURN LEFT INTO ROBERT BROOM STREET, AND TURN RIGHT INTO R563 TO STERKFONTEIN, DROP OFF AND LOAD, PROCEED TO T-JUNCTION TURN RIGHT INTO R560, PROCEED TO SHAMBECK, DROP OFF AND LOAD, MAKE A U-TURN AND PROCEED WITH R560 TO HEKPOORT TEMPORARY ALLOCATED TAXI RANK. DROP OFF AND LOAD
- 7.1.1.1 KRUGERSDORP MAIN TAXI RANK (Pretoria Street) (Origin), TSHEPISONG TEMPORARY ALLOCATED TAXI RANK (Destination) GPWRDMKRUDITU0828(1000CD1001GN00050281)KRUGERSDORP MAIN TAXI RANK, TURN LEFT INTO PRETORIA STREET, PROCEED AND TURN RIGHT INTO PARDEKRAAL DRIVE AND LEFT INTO WINDSOR ROAD PROCEED AND TURN RIGHT INTO STATION ROAD, TURN RIGHT INTO TUDOR ROAD, LEFT INTO MCLEAN STREET PROCEED AND TURN RIGHT INTO ADCOCK (R558), PROCEED AND TURN RIGHT INTO LERATONG MAIN TAXI RANK, DROP OFF AND TURN RIGHT INTO ADCOCK (R558), PROCEED INTO IMPALA ROAD (R558) TURN RIGHT AT THE SECOND TURN OFF INTO TSHEPISONG, DROP OFF AND LOAD, PROCEED TO EBUMNANDINI, DROP OFF AND LOAD, PROCEED AND TURN RIGHT INTO SANDPIPER STREET, LOAD AND OFF-LOAD, PROCEED TO KAGISO AVENUE, LOAD AND OFF-LOAD, TURN LEFT INTO OLD RANDFONTIEN ROAD, TURN RIGHT INTO K13, TURN LEFT INTO LIUPAARD STREET, TURN RIGHT INTO MARKET STREET, DROP OFF AT KRUGERSDORP LIBRARY, PROCEED AND TURN LEFT INTO COMMISSIONER STREET, DROP OFF AT ACKERMANS, PROCEED AND TURN RIGHT INTO FOUNTAIN STREET, DROP OFF, TURN RIGHT INTO PRETORIA STREET AND LEFT INTO KRUGERSDORP MAIN TAXI RANK.
- 7.1.1.1 KRUGERSDORP MAIN TAXI RANK (LUIPAARD STREET) (Origin), BRANDVLEI DROP OFF POINT AT RISING SUN STORE (Destination) GPWRDMKRUDITU0831(1000CF1001GO00050282)LUIPAARD STREET MAIN TAXI RANK, TURN LEFT INTO LUIPAARDS STREET, PROCEED INTO INDUSTRIAL ROAD, PROCEED LEFT INTO R24, PROCEED TO TARLTON POST OFFICE, LOAD AND OFF LOAD, TURN LEFT INTO R41, PROCEED TO BRANDVLEI RISING SUN SUPERMARKET, DROP OFF AND LOAD, AND RETURN SAME ROUTE TO LUIPAARD STREET MAIN TAXI RANK.RETURN USING SAME ROUTE
- 7.1.1.2 KAGISO (Kagiso Ext) (Origin), Luipaardsvlei (Krugersdorp) (Destination) GPWRDM(KRUDITU)0802(135EVF1204SM00132916)FROM KAGISO EXT.12 TEMPORARY ALLOCATED TAXI RANK,
  LOAD, TURN RIGHT INTO GEBA STREET, PROCEED AND PASS MAIN REEF ROAD, LOAD AND OFFLOAD,
  PROCEED AND TURN LEFT INTO SEBENZISA DRIVE, PROCEED AND TURN RIGHT INTO KAGISO AVENUE,
  PROCEED TO KAGISO 1, TURN RIGHT INTO DASTILE STREET, PROCEED AND TURN LEFT INTO AINSLIE
  AVENUE, PROCEED AND TURN LEFT INTO MACLEAN STREET, PROCEE AND TURN RIGHT INTO TUDOR ROAD,

PROCEED AND TURN LEFT INTO STATION ROAD, PROCEED AND TURN RIGHT INTO WINSOR ROAD, PROCEED AND TURN MAIN REEF ROAD, PROCEE AND TURN RIGHT INTO BARRAT ROAD, PROCEED AND TURN RIGHT INTO THE LUIPAARDSVLEI STATION MAIN TAXI RANK, DROP OFF AND LOAD

DROP OFF AND PICK UP ALONG THE ROUTE.

RETURN ROUTE THE SAME UNTIL SEBENZISA DRIVE:

TURN RIGHT INTO SEBENZISA DRIVE, PROCEED TO RIVERSIDE, TURN LEFT INTO MOOROSI STREET, PROCEED AND TURN LEFT INTO THEMBA DRIVE, PROCEED AND TURN RIGHT INTO KAGISO AVENUE, PROCEED PASS KAGISO MALL, PROCEED AND PASS OLD RANDFONTEIN ROAD, PROCEED AND PASS KAGISO EXT 9, PROCEED INTO SAN PIPER STREET, PROCEED AND TURN LEFT INTO GEBA STREET, PROCEED AND TURN RIGHT INTO KAGISO EXT. 12 TEMPORARY ALLOCATED TAXI RANK, DROP OFF AND LOAD.

7.1.1.2 KRUGERSDORP STATION MAIN TAXI RANK (Origin), Burgersfort Taxi Rank (Destination) - GPWRDM(KRUDITU)0824(1000CE5000ZA10132917)FROM KAGISO LERATONG MAIN TAXI RANK LOAD, TURN RIGHT INTO ADCOCK STREET, TURN RIGHT INTO MAIN REEF ROAD TO RANDFONTEIN, PROCEED AND TURN RIGHT INTO M13 PROCEED STRAIGHT AND JOIN R28, PROCEED STRAIGHT AND JOIN N1, OFF RAMP INTO ZAMBEZI TURN LEFT INTO MOLOTO ROAD PROCEED AND TURN RIGHT INTO DENNILTON GROBLERSDAL ROAD PROCEED STRAIGHT AND TURN LEFT INTO R25, PROCEED STRAIGHT AND PASS GROBLERSDAL, PASS MOTETEMA, PASS TAFELKOP, PROCEED TO JANE FURSE PROCEED STRAIGHT INTO BURGERSFORT TAXI RANK, DROP OFF AND LOAD

RETURN BACK THE SAME ROUTE.

FROM KRUGERSDORP MAIN TAXI RANK LOAD, PROCEED STRAIGHT INTO FOUNTAIN STREET, TURN RIGHT INTO VON BRANDIS STREET, TURN RIGHT INTO FOURTH AVENUE, TURN LEFT INTO ROBERT BROOM STREET, TURN RIGHT INTO R563, PROCEED INTO FOURWAY STOP, PROCEED AND PASS STERKFONTEIN HOSPITAL, PROCEED STRAIGHT INTO MARUPENG, PROCEED STRAIGHT INTO FESTIVE, PROCEED AND TURN LEFT INTO R560 TO BEKKERSKOOL, PROCEED STRAIGHT INTO SCHUMBURG SCHOOL, PROCEED STRAIGHT AND PASS SKEERPOORT DROP OF AND LOAD, PROCEED AND TURN LEFT INTO R511, TURN RIGHT INTO CROCODILE ROAD, PROCEED STRAIGHT INTO BRITS MAIN TAXI RANK DROP OFF AND LOAD, AND RETURN BACK SAME ROUTE TO KRUGERSDORP MAIN TAXI RANK.

7.1.1.2 MAIN REEF (R28) (Krugersdorp) (Origin), R375 (Mareetsane) (Destination) GPWRDM(KRUDITU)0816(135HA8632MQD10132918)FROM LUIPAARDSVLEI (MAIN REEF ROAD) TAXI RANK
LOAD, TURN RIGHT MAIN REEF ROAD ONTO R28, TURN INTO DUNCAN, TURN RIGHT INTO BOTHA. PROCEED
TO R47, PASS VENTERSDORP VIA COLIGNY, AND TURN RIGHT INTO R505. PROCEED AND TURN LEFT INTO
R61 WHICH BECOMES R11. PROCEED AND TURN RIGHT INTO R375. TURN LEFT ONTO GRAVEL ROAD INTO
KHUNWANA AND RETURN ON THE SAME ROUTE.

1) AOGPGP0118201 2) BT NGQAIMBANA 5603155772086 3

3) P.O BOX 106, KAGISO 2, KRUGERSDORP, 1754 KRUGERSDORP & DISTRICT TAXI UNION

4) not available New OL

5) 1 x 13 (Seating)

6)

Gazette Number: GPGWR175 (09 Nov 2015)

- 7.1.) Proposed List of Routes
- 7.1.1.) Minibus taxi-type service
- 7.1.1.1. KAGISO EXT. 12 TEMPORARY ALLOCATED TAXI RANK (Origin), KRUGERSDORP MAIN TAXI RANK (Pretoria Street) (Destination) GPWRDMKRUDITU0802(1001GF1000CD00050262)FROM KAGISO EXT. 12 TEMPORARY ALLOCATED TAXI RANK, TURN RIGHT INTO GEBA STREET, PROCEED AND PASS MAIN REEF ROAD, LOAD AND OFFLOAD, PROCEED AND TURN LEFT INTO SEBENZISA DRIVE, PROCEED AND TURN RIGHT INTO KAGISO AVENUE, PROCEED TO KAGISO 1, TURN RIGHT INTO DASTILE STREET, PROCEED AND TURN LEFT INTO AINSLIE AVE, PROCEED AND TURN LEFT INTO MACLEAN STREET, PROCEE AND TURN RIGHT INTO TUDOR ROAD, PROCEED AND TURN LEFT INTO STATION ROAD, PROCEED AND TURN LEFT INTO WINSOR ROAD, PROCEED AND TURN RIGHT INTO R28 PAARDEKRAAL ROAD, TURN LEFT INTO COMMISSIONER STREET, TURN RIGHT INTO FOUNTAIN STREET, PROCEED AND TURN RIGHT INTO PRETORIA STREET, PROCEED AND ENTER THE KRUGERSDORP PRETORIA STREET MAIN TAXI RANK.

### ALTENATIVE ROUTE:

FROM CNR SEBENZISA AND KAGISO DRIVE MINI RANK, TURN LEFT INTO SEBENZISA DRIVE, PROCEED AND PASS KAGISO AVENUE, PROCEED AND TURN LEFT INTO MOOROSI STREET, PROCEED AND TURN LEFT INTO THEMBA DRIVE, PROCEED AND TURN LEFT INTO KAGISO AVENUE, PROCEED AND TURN LEFT INTO OTLEGA DRIVE, PROCEED AND TURN RIGHT INTO K13, PROCEED INTO PAARDEKRAAL DRIVE R28, PROCEED AND TURN LEFT INTO LUIPAARD STREET, PROCEED AND TURN RIGHT INTO MARKET STREET, PROCEED AND TURN LEFT INTO COMMISSIONER STREET, PROCEED AND TURN RIGHT INTO FOUNTAIN STREET, PROCEED AND TURN RIGHT INTO PRETORIA STREET, PROCEED AND ENTER THE KRUGERSDORP PRETORIA STREET MAIN TAXI RANK.

7.1.1.2. KAGISO EXT. 12 TEMPORARY ALLOCATED TAXI RANK (Origin), KRUGERSDORP KEY-WEST SHOPPING CENTER MAIN TAXI RANK (Destination) - GPWRDMKRUDITU0809(1001GF1000CG00050263)FROM KAGISO EXT. 12 TEMPORARY ALLOCATED TAXI RANK, TURN RIGHT INTO GEBA STREET, PROCEED AND PASS MAIN REEF ROAD, LOAD AND OFFLOAD, PROCEED AND TURN LEFT INTO SEBENZISA DRIVE, PROCEED AND TURN RIGHT INTO KAGISO AVENUE, PROCEED TO KAGISO 1, TURN RIGHT INTO DASTILE STREET, PROCEED AND TURN RIGHT INTO TUDOR ROAD, PROCEED AND TURN LEFT INTO MACLEAN STREET, PROCEED AND TURN RIGHT INTO TUDOR ROAD, PROCEED AND TURN LEFT INTO STATION ROAD, PROCEED AND TURN RIGHT INTO WINSOR ROAD, PROCEED AND TURN LEFT INTO MAIN REEF ROAD, PROCEED AND TURN RIGHT INTO BARRAT ROAD, TURN LEFT RESNICK STREET, PROCEED AND TURN LEFT INTO VOORTREKKER ROAD, PASS MONUMENT MALL, PROCEED AND PASS ATHOS CENTER, PROCEED INTO VILJOEN STREET, TURN RIGHT INTO CECIL KNIGHT STREET, PROCEED AND TURN RIGHT INTO RANT-EN-DAL SHOPPING COMPLEX AT CNR ROBERT BROOM DRIVE AND CECIL KNIGHT STREETS, DROP OFF, TURN LEFT AND RETURN TO CECIL KNIGHT STREET, PROCEED AND TURN LEFT INTO KEY-WEST SHOPPING CENTER TAXI RANK.

PICK UP AND DROP OFF ALONG THE ROUTE.

7.1.1.3. KAGISO EXT. 12 TEMPORARY ALLOCATED TAXI RANK (Origin), BOLITONIA MILL STREET DROP OFF POINT (Destination) - GPWRDMKRUDITU0811(1001GF1001GJ00050264)FROM KAGISO EXT. 12 TEMPORARY ALLOCATED TAXI RANK, TURN RIGHT INTO GEBA STREET, PROCEED AND PASS MAIN REEF ROAD, LOAD AND OFFLOAD, PROCEED AND TURN LEFT INTO SEBENZISA DRIVE, PROCEED AND TURN RIGHT INTO KAGISO AVENUE, PROCEED TO KAGISO 1, TURN RIGHT INTO DASTILE STREET, PROCEED AND TURN LEFT INTO AINSLIE AVE, PROCEED AND TURN LEFT INTO MACLEAN STREET, PROCEED AND TURN RIGHT INTO TUDOR ROAD, PROCEED AND TURN RIGHT R28 PAARDEKRAAL ROAD, TURN LEFT LUIPAARD STREET, PROCEED AND TURN LEFT INTO MILL STREET DROP OFF POINT,

RETURN TO PRETORIA STREET MAIN TAXI RANK: USING THE FOLLOWING ROUTE: FROM MILL STREET TURN RIGHT TURN RIGHT INTO LUIPAARD STREET, PROCEED AND TURN LEFT INTO KRUGER STREET, TURN LEFT INTO PETORIA STREET, RIGHT INTO THE PRETORIA STREET MAIN RANK.

7.1.1.4. KAGISO EXT. 12 TEMPORARY ALLOCATED TAXI RANK (Origin), LUIPAARDSVLEI STATION MAIN TAXI RANK (Destination) - GPWRDMKRUDITU0801(1001GF1000CV00050265)FROM KAGISO EXT.12 TEMPORARY ALLOCATED TAXI RANK, TURN RIGHT INTO GEBA STREET, PROCEED AND PASS MAIN REEF ROAD, LOAD AND OFFLOAD, PROCEED AND TURN LEFT INTO SEBENZISA DRIVE, PROCEED AND TURN RIGHT INTO KAGISO AVENUE, PROCEED TO KAGISO 1, TURN RIGHT INTO DASTILE STREET, PROCEED AND TURN LEFT INTO AINSLIE AVENUE, PROCEED AND TURN LEFT INTO MACLEAN STREET, PROCEE AND TURN RIGHT INTO TUDOR ROAD, PROCEED AND TURN LEFT INTO STATION ROAD, PROCEED AND TURN RIGHT INTO WINSOR ROAD, PROCEED AND TURN MAIN REEF ROAD, PROCEED AND TURN RIGHT INTO BARRAT ROAD, PROCEED AND TURN RIGHT INTO THE LUIPAARDSVLEI STATION MAIN TAXI RANK.

DROP OFF AND PICK UP ALONG THE ROUTE.

RETURN ROUTE THE SAME UNTIL SEBENZISA DRIVE:

TURN RIGHT INTO SEBENZISA DRIVE, PROCEED TO RIVERSIDE, TURN LEFT INTO MOOROSI STREET, PROCEED AND TURN LEFT INTO THEMBA DRIVE, PROCEED AND TURN RIGHT INTO KAGISO AVENUE, PROCEED PASS KAGISO MALL, PROCEED AND PASS OLD RANDFONTEIN ROAD, PROCEED AND PASS KAGISO EXT 9, PROCEED INTO SAN PIPER STREET, PROCEED AND TURN LEFT INTO GEBA STREET, PROCEED AND TURN RIGHT INTO KAGISO EXT. 12 TEMPORARY ALLOCATED TAXI RANK

- 7.1.1.5. KRUGERSDORP MAIN TAXI RANK (Pretoria Street) (Origin), WESTGATE SHOPPING MALL MAIN TAXI RANK (Destination) GPWRDMKRUDITU0813(1000CD1001GC10050266)FROM KRUGERSDORP MAIN TAXI RANK, TURN LEFT INTO PRETORIA STREET, LEFT INTO MARKET STREET, LEFT INTO R28, RIGHT INTO VOORTREKKERS STREET, PROCEED AND PASS ANTHOS CENTRE, DROP OFF AND LOAD, PROCEED TO MONUMENT MALL, DROP OFF AND LOAD, PROCEED TO WITPOORTJIE STATION, DROP OFF AND LOAD, PROCEED TO WILROGATE, DROP OFF, TURN RIGHT INTO RUHAMAH DRIVE, TURN LEFT INTO BONY-DOONE STREET, TURN LEFT INTO WESTGATE TAXI RANK AND BACK SAME ROUTE.
- 7.1.1.6. KRUGERSDORP STATION MAIN TAXI RANK (Origin), RANDFONTEIN STATION MAIN TAXI RANK (Destination) GPWRDMKRUDITU0803(1000CE1001G110050267)FROM KRUGERSDORP STATION TAXI RANK, TURN RIGHT
  INTO GEORGE NORTON STREET, TURN RIGHT INTO KRUGER STREET AND LEFT INTO MONUMENT STREET,
  TURN RIGHT INTO R28, DROP OFF AND LOAD AT LINDELANI, PROCEED TO ROAD HOUSE, DROP OFF AND
  LOAD PROCEED TO DELMAS MILLING COMPANY, DROP OFF AND LOAD, RIGHT INTO CEMETERY
  STREET,TURN LEFT INTO RAILWAY STREET PROCEED TO RANDFONTEIN STATION TAXI RANK AND

BACK THE SAME ROUTE TO KRUGERSDORP STATION TAXI RANK.

7.1.1.7. KRUGERSDORP MAIN TAXI RANK (LUIPAARD STREET) (Origin), MAGALIESBURG MAIN TAXI RANK (Destination) - GPWRDMKRUDITU0806(1000CF1001GK00050268)FROM LUIPAARD STREET MAIN TAXI RANK, TURN LEFT INTO LUIPAARD STREET INTO INDUSTRIA STREET, TURN LEFT INTO R24 PROCEED TO TARLTON, DROP OFF AND LOAD, PROCEED TO ORIENT, DROP OFF AND LOAD, PROCEED TO MAGALIESBURG TAXI RANK.

RETURN SAME ON ROUTE

7.1.1.8. KRUGERSDORP MAIN TAXI RANK (Pretoria Street) (Origin), MULDERSDRIFT KOEDOE CAFE TEMPORARY ALLOCATED TAXI RANK (Destination) - GPWRDMKRUDITU0804(1000CD1001GG00050272)KRUGERSDORP PRETORIA STREET TAXI RANK, TURN LEFT INTO PRETORIA STREET, LEFT INTO MARKET STREET PROCEED ONTO THE R28 KADIMA COUNTRY CLUB, DROP OFF AND LOAD, PROCEED TO CHANCLIFF, DROP OFF, PROCEED TO PINEHAVEN GARAGE, DROP OFF AND LOAD, PROCEED AND OFFRAMP AND TURN RIGHT INTO OLD PRETORIA ROAD TO MULDER'S DRIFT CBD, DROP OFF AND LOAD, PROCEED AND RIGHT INTO BEYERS NAUDE, TURN LEFT INTO OLD PRETORIA ROAD, PROCEED TO LION PARK, DROP OFF AND LOAD, PROCEED TO KUDOE CAFÉ, DROP OFF AND LOAD.

RETURN ON SAME ROUTE.

7.1.1.9. KRUGERSDORP MAIN TAXI RANK (LUIPAARD STREET) (Origin), KOSTER MAIN TAXI RANK (Destination) GPWRDMKRUDITU0808(1000CF1001GH00050273)KRUGERSDORP STATION TAXI RANK, TURN RIGHT INTO
GEORGE NORTON STREET, TURN RIGHT INTO KRUGER STREET, TURN LEFT INTO LUIPAARD STREET,
PROCEED INTO INDUSTRIA STREET, PROCEEDS INTO R24 TO TARLTON PASS MAGALIESBURG, TURN LEFT
INTO THE R509, PROCEED PASS DERBY, PROCEED TO KOSTER, PROCEED AND TURN RIGHT INTO TAXI RANK
AND

RETURN ON SAME ROUTE DROP OFF AND LOAD ALONG THE ROUTE.

7.1.1.1 KRUGERSDORP STATION MAIN TAXI RANK (Origin), PARK CITY MAIN TAXI RANK (Johannesburg) (Destination) - GPWRDMKRUDITU0814(1000CE1000Z710050274)KRUGERSDORP STATION TAXI RANK, TURN RIGHT INTO MARKET STREET, PROCEED AND TURN RIGHT INTO LUIPAARD STREET, PROCEED INTO COMMISSIONER, TURN LEFT INTO BARRATT ROAD, PROCEED PASS LUIPAARDSVLEI STATION, PROCEED AND TURN RIGHT INTO VOORTREKKER ROAD, PROCEED INTO ONDEKKERS ROAD, PROCEED PASS WILROGATE, PROCEED PASS WESTGATE SHOPPING CENTRE, PROCEED DROP OFF AND LOAD AT HORIZON VIEW, PROCEED DROP OFF AND LOAD AT FLORA CENTRE, PROCEED AND DROP OFF AND LOAD AT FLORA CENTRE, PROCEED AND PASS HENDRIK POTGIETER INTERSECTION, PROCEED TO NEWLANDS, BRIXTON, OFF-LOAD. PROCEED TO BRAAMFONTEIN INTO SMITH STREET, TURN RIGHT INTO HARRISON STREET, PROCEED AND TURN LEFT INTO DEVILLIERS STREET, PROCEED AND TURN LEFT INTO DEVILLIERS STREET, PROCEED AND TURN LEFT INTO PARK CITY MAIN TAXI RANK.

### **RETURN ROUTE**

TURN RIGHT INTO WANDERERS STREET, TURN RIGHT INTO DEVILLIERS STREET, RIGHT INTO RISSIK STREET, PROCEED AND TURN LEFT INTO WOLMARANS STREET, PROCEED TO BRAAMFONTEIN, BRIXTON, NEWLANDS, DROP OFF AND LOAD, PROCEED INTO ONDEKKERS ROAD, FLORA CENTRE, DROP OFF AND LOAD, FLORIDA JUNCTION, DROP OFF AND LOAD, HORIZON VIEW, DROP OFF AND LOAD, PROCEED TO WESTGATE SHOPPING CENTRE, DROP OFF, PROCEED TO WILROGATE, DROP OFF, PROCEED TO WITPOORTJIE STATION, DROP OFF, PROCEED AND TURN LEFT INTO BARRATT ROAD, PROCEED TO LUIPAARDSVLEI STATION, DROP OFF, PROCEED AND TURN RIGHT INTO COMMISSIONER STREET, TURN LEFT INTO LUIPAARD STREET, TURN LEFT INTO MARKET STREET AND LEFT INTO KRUGERSDORP STATION MAIN TAXI RANK.

- 7.1.1.1 KRUGERSDORP MAIN TAXI RANK (LUIPAARD STREET) (Origin), MAGALIESBURG MAIN TAXI RANK (Destination) GPWRDMKRUDITU0812(1000CF1001GK00050275)LUIPAARD STREET MAIN TAXI RANK LEFT INTO LUIPAARD STREET INTO INDUSTRIA STREET, LEFT INTO R24, PROCEED TO TARLTON, DROP OFF AND LOAD, PROCEED TO ORIENT, DROP OFF AND LOAD, PROCEED TO MAGALIESBURG MAIN TAXI RANK AND PROCEED AND TURN LEFT TO R509, RIGHT INTO THEMBALETHU STREET, PROCEED INTO BLAAUWBANK (MOGALE TOWNSHIP) DROP OFF ONLY AND LOAD ON RETURN TO THE MAGALIESBURG MAIN RANK AND RETURN THE SAME ROUTE, DROP OFF AND LOAD TO LUIPAARD STREET MAIN TAXI RANK. RETURN SAME ROUTE
- 7.1.1.1 KRUGERSDORP KEY-WEST SHOPPING CENTER MAIN TAXI RANK (Origin), CARLETONVILLE MAIN TAXI RANK (Destination) GPWRDMKRUDITU0830(1000CG10000M10050276)FROM KEY-WEST TAXI RANK, TURN INTO PAARDEKRAAL AVENUE, PROCEED AND TURN RIGHT INTO WINDSOR ROAD, PROCEED INTO MAIN REEF ROAD, PROCEED AND TURN RIGHT INTO R559, PROCEED AND PASS FINSBURY, PROCEED AND PASS THE HIGHWAY SPAR, PROCEED AND PASS VLEIKOP, PROCEED AND TURN RIGHT INTO R501, PROCEED PASS

BLYBANK, PROCEED AND PASS RAILWAY STREET, PROCEED AND TURN LEFT INTO ANNAN ROAD, PROCEED AND TURN RIGHT INTO ONYX, PROCEED AND TURN LEFT INTO CARLTONVILLE MAIN TAXI RANK.

RETURN USING THE SAME ROUTE

- 7.1.1.1 KEY-WEST TEMPORARY ALLOCATRED TAXI RANK (KRUGERSDORP) (Origin), BEKKERSDAL MAIN TAXI RANK (WESTONARIA) (Destination) GPWRDMKRUDITU0821(1001GS10001410050277)FROM KRUGERSDORP (KEY-WEST) TEMPORARY ALLOCATED TAXI RANK, TURN RIGHT PAARDEKRAAL DRIVE, TURN RIGHT INTO WINDSOR ROAD, R28, PROCEED INTO MAIN REEF ROAD, PROCEED TO RANDFONTEIN, PROCEED AND TURN LEFT INTO KGOMOYATLHABA, PROCEED TO BEKKERSDAL MAIN TAXI RANK AND BACK ON THE SAME ROUTE TO KRUGERSDORP (KEY-WEST) TEMPORARY ALLOCATED TAXI RANK. RETURN BACK THE SAME ROUTE
- 7.1.1.1 KRUGERSDORP STATION MAIN TAXI RANK (Origin), HEUNINGKLIP TEMPORARY ALLOCATED TAXI RANK (Pineheaven Loading Area) (Destination) GPWRDMKRUDITU0833(1000CE1001GQ00050278)FROM KRUGERSDORP MAIN TAXI RANK, LOAD, TURN LEFT INTO FOUNTAIN STREET PROCEED INTO PRETORIA STREET, TURN LEFT INTO MARKET STREET, PROCEED AND TURN LEFT INTO PAARDEKRAAL ROAD, PROCEED STRAIGHT INTO R28, PROCEED TO PINEHEAVEN, TURN INTO N14, PROCEED TO HEUNINGKLIP, DROP OFF AND LOAD, PROCEED TO KROMDRAAI, MAKE A U-TURN AND RETURN BACK TO PINEHEAVEN TEMPORARY ALLOCATED TAXI RANK.

RETURN BACK USING SAME ROUTE.

- 7.1.1.1 KRUGERSDORP MAIN TAXI RANK (LUIPAARD STREET) (Origin), KROMDRAAI TEMPORARY ALLOCATED TAXI RANK (Destination) GPWRDMKRUDITU0832(1000CF1001GP00050279)FROM KRUGERSDORP MAIN TAXI RANK, LOAD, TURN RIGHT INTO FOUNTAIN STREET, TURN RIGHT INTO FOURTH STREET, TURN LEFT INTO ROBERT BROOM STREET, AND TURN RIGHT INTO R563 TO STERKFONTEIN, DROP OFF AND LOAD, PROCEED AND TURN RIGHT INTO KROMDRAAI ROAD, PROCEED INTO KROMDRAAI TEMPORARY ALLOCATED TAXI RANK. DROP OFF AND LOAD. RETURN BACK USING SAME ROUTE.
- 7.1.1.1 KRUGERSDORP MAIN TAXI RANK (LUIPAARD STREET) (Origin), HEKPOORT TEMPORARY ALLOCATED TAXI RANK (Destination) GPWRDMKRUDITU0834(1000CF1001GR00050280)FROM KRUGERSDORP MAIN TAXI RANK, LOAD, TURN RIGHT INTO FOUNTAIN STREET, TURN RIGHT INTO FOURTH STREET, TURN LEFT INTO ROBERT BROOM STREET, AND TURN RIGHT INTO R563 TO STERKFONTEIN, DROP OFF AND LOAD, PROCEED TO T-JUNCTION TURN RIGHT INTO R560, PROCEED TO SHAMBECK, DROP OFF AND LOAD, MAKE A U-TURN AND PROCEED WITH R560 TO HEKPOORT TEMPORARY ALLOCATED TAXI RANK. DROP OFF AND LOAD
- 7.1.1.1 KRUGERSDORP MAIN TAXI RANK (Pretoria Street) (Origin), TSHEPISONG TEMPORARY ALLOCATED TAXI RANK (Destination) GPWRDMKRUDITU0828(1000CD1001GN00050281)KRUGERSDORP MAIN TAXI RANK, TURN LEFT INTO PRETORIA STREET, PROCEED AND TURN RIGHT INTO PARDEKRAAL DRIVE AND LEFT INTO WINDSOR ROAD PROCEED AND TURN RIGHT INTO STATION ROAD, TURN RIGHT INTO TUDOR ROAD, LEFT INTO MCLEAN STREET PROCEED AND TURN RIGHT INTO ADCOCK (R558), PROCEED AND TURN RIGHT INTO LERATONG MAIN TAXI RANK, DROP OFF AND TURN RIGHT INTO ADCOCK (R558), PROCEED INTO IMPALA ROAD (R558) TURN RIGHT AT THE SECOND TURN OFF INTO TSHEPISONG, DROP OFF AND LOAD, PROCEED TO EBUMNANDINI, DROP OFF AND LOAD, PROCEED AND TURN RIGHT INTO SANDPIPER STREET, LOAD AND OFF-LOAD, PROCEED TO KAGISO AVENUE, LOAD AND OFF-LOAD, TURN LEFT INTO OLD RANDFONTIEN ROAD, TURN RIGHT INTO K13, TURN LEFT INTO LIUPAARD STREET, TURN RIGHT INTO MARKET STREET, DROP OFF AT ACKERMANS, PROCEED AND TURN RIGHT INTO COMMISSIONER STREET, DROP OFF AT ACKERMANS, PROCEED AND TURN RIGHT INTO FOUNTAIN STREET, DROP OFF, TURN RIGHT INTO PRETORIA STREET AND LEFT INTO KRUGERSDORP MAIN TAXI RANK.
- 7.1.1.1 KRUGERSDORP MAIN TAXI RANK (LUIPAARD STREET) (Origin), BRANDVLEI DROP OFF POINT AT RISING SUN STORE (Destination) GPWRDMKRUDITU0831(1000CF1001GO00050282)LUIPAARD STREET MAIN TAXI RANK, TURN LEFT INTO LUIPAARDS STREET, PROCEED INTO INDUSTRIAL ROAD, PROCEED LEFT INTO R24, PROCEED TO TARLTON POST OFFICE, LOAD AND OFF LOAD, TURN LEFT INTO R41, PROCEED TO BRANDVLEI RISING SUN SUPERMARKET, DROP OFF AND LOAD, AND RETURN SAME ROUTE TO LUIPAARD STREET MAIN TAXI RANK.RETURN USING SAME ROUTE
- 7.1.1.1 KAGISO (Kagiso Ext) (Origin), Luipaardsvlei (Krugersdorp) (Destination) GPWRDM(KRUDITU)0802(135EVF1204SM00132916)FROM KAGISO EXT.12 TEMPORARY ALLOCATED TAXI RANK,
  LOAD, TURN RIGHT INTO GEBA STREET, PROCEED AND PASS MAIN REEF ROAD, LOAD AND OFFLOAD,
  PROCEED AND TURN LEFT INTO SEBENZISA DRIVE, PROCEED AND TURN RIGHT INTO KAGISO AVENUE,

PROCEED TO KAGISO 1, TURN RIGHT INTO DASTILE STREET, PROCEED AND TURN LEFT INTO AINSLIE AVENUE, PROCEED AND TURN LEFT INTO MACLEAN STREET, PROCEE AND TURN RIGHT INTO TUDOR ROAD, PROCEED AND TURN LEFT INTO STATION ROAD, PROCEED AND TURN RIGHT INTO WINSOR ROAD, PROCEED AND TURN MAIN REEF ROAD, PROCEE AND TURN RIGHT INTO BARRAT ROAD, PROCEED AND TURN RIGHT INTO THE LUIPAARDSVLEI STATION MAIN TAXI RANK, DROP OFF AND LOAD

DROP OFF AND PICK UP ALONG THE ROUTE.

RETURN ROUTE THE SAME UNTIL SEBENZISA DRIVE:

TURN RIGHT INTO SEBENZISA DRIVE, PROCEED TO RIVERSIDE, TURN LEFT INTO MOOROSI STREET, PROCEED AND TURN LEFT INTO THEMBA DRIVE, PROCEED AND TURN RIGHT INTO KAGISO AVENUE, PROCEED PASS KAGISO MALL, PROCEED AND PASS OLD RANDFONTEIN ROAD, PROCEED AND PASS KAGISO EXT 9, PROCEED INTO SAN PIPER STREET, PROCEED AND TURN LEFT INTO GEBA STREET, PROCEED AND TURN RIGHT INTO KAGISO EXT. 12 TEMPORARY ALLOCATED TAXI RANK, DROP OFF AND LOAD.

- 7.1.1.2 KRUGERSDORP STATION MAIN TAXI RANK (Origin), Burgersfort Taxi Rank (Destination) GPWRDM(KRUDITU)0824(1000CE5000ZA10132917)FROM KAGISO LERATONG MAIN TAXI RANK LOAD, TURN
  RIGHT INTO ADCOCK STREET, TURN RIGHT INTO MAIN REEF ROAD TO RANDFONTEIN, PROCEED AND TURN
  RIGHT INTO M13 PROCEED STRAIGHT AND JOIN R28, PROCEED STRAIGHT AND JOIN N1, OFF RAMP INTO
  ZAMBEZI TURN LEFT INTO MOLOTO ROAD PROCEED AND TURN RIGHT INTO DENNILTON GROBLERSDAL
  ROAD PROCEED STRAIGHT AND TURN LEFT INTO R25, PROCEED STRAIGHT AND PASS GROBLERSDAL, PASS
  MOTETEMA, PASS TAFELKOP, PROCEED TO JANE FURSE PROCEED STRAIGHT INTO BURGERSFORT TAXI
  RANK, DROP OFF AND LOAD
  RETURN BACK THE SAME ROUTE.
  - FROM KRUGERSDORP MAIN TAXI RANK LOAD, PROCEED STRAIGHT INTO FOUNTAIN STREET, TURN RIGHT INTO VON BRANDIS STREET, TURN RIGHT INTO FOURTH AVENUE, TURN LEFT INTO ROBERT BROOM STREET, TURN RIGHT INTO R563, PROCEED INTO FOURWAY STOP, PROCEED AND PASS STERKFONTEIN HOSPITAL, PROCEED STRAIGHT INTO MARUPENG, PROCEED STRAIGHT INTO FESTIVE, PROCEED AND TURN LEFT INTO R560 TO BEKKERSKOOL, PROCEED STRAIGHT INTO SCHUMBURG SCHOOL, PROCEED STRAIGHT AND PASS SKEERPOORT DROP OF AND LOAD, PROCEED AND TURN LEFT INTO R511, TURN RIGHT INTO CROCODILE ROAD, PROCEED STRAIGHT INTO BRITS MAIN TAXI RANK DROP OFF AND LOAD, AND RETURN BACK SAME ROUTE TO KRUGERSDORP MAIN TAXI RANK.
- 7.1.1.2 MAIN REEF (R28) (Krugersdorp) (Origin), R375 (Mareetsane) (Destination) GPWRDM(KRUDITU)0816(135HA8632MQD10132918)FROM LUIPAARDSVLEI (MAIN REEF ROAD) TAXI RANK
  LOAD, TURN RIGHT MAIN REEF ROAD ONTO R28, TURN INTO DUNCAN, TURN RIGHT INTO BOTHA. PROCEED
  TO R47, PASS VENTERSDORP VIA COLIGNY, AND TURN RIGHT INTO R505. PROCEED AND TURN LEFT INTO
  R61 WHICH BECOMES R11. PROCEED AND TURN RIGHT INTO R375. TURN LEFT ONTO GRAVEL ROAD INTO
  KHUNWANA AND RETURN ON THE SAME ROUTE.
- 7.1.1.2 KAGISO EXT. 12 TEMPORARY ALLOCATED TAXI RANK (Origin), MONUMENT ATHOS CENTER TEMPORARY TAXI RANK (Destination) GPWRDMKRUDITU0815(1001GF1001GL00050261)FROM KAGISO EXT. 12 TEMPORARY ALLOCATED TAXI RANK, TURN RIGHT INTO GEBA STREET, PROCEED AND CROSS MAIN REEF ROAD, LOAD AND PROCEED AND TURN LEFT INTO SEBENZISA DRIVE, PROCEED AND TURN RIGHT INTO KAGISO AVENUE, PROCEED TO KAGISO 1, TURN RIGHT INTO DASTILE STREET, PROCEED AND TURN LEFT INTO AINSLIE AVE, PROCEED AND TURN LEFT INTO MACLEAN STREET, PROCEED AND TURN RIGHT INTO TUDOR ROAD, PROCEED AND TURN LEFT INTO STATION ROAD, PROCEED AND TURN RIGHT INTO WINSOR ROAD, PROCEED AND TURN LEFT MAIN REEF ROAD, PROCEED AND TURN RIGHT INTO BARRAT ROAD, TURN LEFT RESNICK STREET, PROCEED AND TURN LEFT INTO VOORTREKKER ROAD, PROCEED AND TURN RIGHT INTO ATHOS CENTER TEMPORARY ALLOCATED TAXI RANK.RETURN USING SAME ROUTE.

# **JOHANNESBURG**

Address to which representations must be submitted: The Secretary, Local Road Transportation Board, Private Bag X12, Johannesburg, 2000, and the respective applicant.

Adres waarheen vertoë gerig moet word: Die Sekretaris, Plaaslike Padvervoerraad, Privaat Sak X12, Johannesburg, 2000, en die betrokke applikant.

Full particulars in respect of each application are open to inspection at the Local Road Transportation Board's office.

Volle besonderhede ten opsigte van elke aansoek lê ter insae by die Plaaslike Padvervoerraad se kantoor.

# NMBTSHW47

1) AOGPGP0118202 2) MLAHLEGI TITUS MAILA 69031256120**8** P.O BOX 673, EKANGALA, BRONKHORSPRUIT, 1028 8

4) not available New OL 5) 1 x 21 (Seating)

6) Gazette Number: NMBTSHW47 (11 Nov 2015)

## 7.1.) Proposed List of Routes

#### 7.1.1.) Charter service

7.1.1.1. Pretoria (Origin), Pretoria (Destination) - GPBRCCHARTER02(1100HM1100HM00210425)THE CONVEYANCE OF : CHARTER TYPE SERVICES.

NATIONAL ROUTE CODE:

BOARD ROUTE CODE: GPBRCCHARTER02

DESTINATION: To points with a common destination within the boundaries of the Republic of South Africa and back to points within the province of Gauteng.

ORIGIN: From points situated within the Province of Gauteng.

DESCRIPTION: Trips must be between points situated within the Province of Gauteng to points with a common destination within the boundaries of the Republic of South Africa and transporting the same group back to the starting points within the Province of Gauteng.

TIME-TABLE: Pre-arranged trips.

SERVICE CONDITIONS IMPOSED BY GAUTENG PROVINCIAL REGULATORY ENTITY:

- 1. This operating license is subject to all relevant provisions of the National Land Transport Act 05 of 2009, the National Land Transport Regulations of 2009, the Regulations of Gauteng Public Transport Regulatory Entity of 2011, National Road Traffic Act 93 of 1996, Regulations in terms of the National Road Traffic Act, 1996 and all the by-laws relevant to the local authority within the applicant's area of operation.
- 2. A valid certificate of fitness (COF) must be submitted to the Gauteng Provincial Regulatory Entity on an annual basis, that is, one year from the date of issue.
- 3. The vehicle that was approved for the operations shall not be altered without the approval of the Gauteng Provincial Regulatory Entity.
- 4. The distinguishing mark issued with the operating licence must be displayed on the vehicle at all times in the manner prescribed.
- 5. This service is for the conveyance of groups of passengers on pre-arranged trips including special events with a chauffer driven vehicle.
- 6. A "special event" means a cultural, marriage, funerals, religious, sporting (supporters or participants), recreational event, or any entertainment, conference, exhibition or show, which is to occur or be held on a specific day or a number of specific consecutive days at a predetermined venue or venues.
- 7. The vehicle must be marked in the prescribed manner.
- 8. In the case of a long distance service the holder must keep in the vehicle a complete passenger list as prescribed, namely, name of passenger, contact person, contact number and address.
- 9. The authority and conditions contained herein may be reviewed at any time.

NOTE: THESE CONDITIONS MUST BE DISPLAYED WITHIN THE VEHICLE AT ALL TIMES.

1) AOGPGP0118204 2) NKAMA WILFRED SEREPA

RED SEREPA 3) 3678 BLOCK L, SOSHANGUVE, TSHWANE, 0152

8 5707235221087

4) not available New OL 5) 1 x 15 (Seating)

6) Gazette Number: NMBTSHW47 (11 Nov 2015)

# 7.1.) Proposed List of Routes

### 7.1.1.) Charter service

7.1.1.1. Pretoria (Origin), Pretoria (Destination) - GPBRCCHARTER02(1100HM1100HM00210425)THE CONVEYANCE OF : CHARTER TYPE SERVICES.

NATIONAL ROUTE CODE:

**BOARD ROUTE CODE: GPBRCCHARTER02** 

DESTINATION: To points with a common destination within the boundaries of the Republic of South Africa and back to points within the province of Gauteng.

ORIGIN: From points situated within the Province of Gauteng.

DESCRIPTION: Trips must be between points situated within the Province of Gauteng to points with a common destination within the boundaries of the Republic of South Africa and transporting the same group back to the starting points within the Province of Gauteng.

TIME-TABLE: Pre-arranged trips.

SERVICE CONDITIONS IMPOSED BY GAUTENG PROVINCIAL REGULATORY ENTITY:

- 1. This operating license is subject to all relevant provisions of the National Land Transport Act 05 of 2009, the National Land Transport Regulations of 2009, the Regulations of Gauteng Public Transport Regulatory Entity of 2011, National Road Traffic Act 93 of 1996, Regulations in terms of the National Road Traffic Act, 1996 and all the by-laws relevant to the local authority within the applicant's area of operation.
- 2. A valid certificate of fitness (COF) must be submitted to the Gauteng Provincial Regulatory Entity on an annual basis, that is, one year from the date of issue.
- 3. The vehicle that was approved for the operations shall not be altered without the approval of the Gauteng Provincial

1

Regulatory Entity.

- 4. The distinguishing mark issued with the operating licence must be displayed on the vehicle at all times in the manner prescribed.
- 5. This service is for the conveyance of groups of passengers on pre-arranged trips including special events with a chauffer driven vehicle.
- 6. A "special event" means a cultural, marriage, funerals, religious, sporting (supporters or participants), recreational event, or any entertainment, conference, exhibition or show, which is to occur or be held on a specific day or a number of specific consecutive days at a predetermined venue or venues.
- 7. The vehicle must be marked in the prescribed manner.
- 8. In the case of a long distance service the holder must keep in the vehicle a complete passenger list as prescribed, namely, name of passenger, contact person, contact number and address.
- 9. The authority and conditions contained herein may be reviewed at any time.

NOTE: THESE CONDITIONS MUST BE DISPLAYED WITHIN THE VEHICLE AT ALL TIMES.

## **JOHANNESBURG**

Address to which representations must be submitted: The Secretary, Local Road Transportation Board, Private Bag X12, Johannesburg, 2000, and the respective applicant.

Adres waarheen vertoë gerig moet word: Die Sekretaris, Plaaslike Padvervoerraad, Privaat Sak X12, Johannesburg, 2000, en die betrokke applikant.

Full particulars in respect of each application are open to inspection at the Local Road Transportation Board's office.

Volle besonderhede ten opsigte van elke aansoek lê ter insae by die Plaaslike Padvervoerraad se kantoor.

6)

# GPGWR174

- 1) AOGPGP0117916 2) E MOGOLE 5403075336082
- 4) not available New OL

- 3) 3339 RAMALETSA CRESCENT, BEKKERSDAL, WESTONARIA, 1779 GREATER WESTONARIA TRANSPORT SERVICES
- 5) 1 x 14 (Seating)

Gazette Number: GPGWR174 (04 Nov 2015)

- 7.1.) Proposed List of Routes
- 7.1.1.) Minibus taxi-type service
- 7.1.1.1. WESTONARIA MAIN TAXI RANK (DAVIES STREET) (Origin), WESTERN AREAS MINE MAIN TAXI RANK (Destination) - GPWRDMGWTS0508(1000141001GV00050381)FROM WESTONARIA DAVIES STREET RANK, LOAD, PROCEED INTO PRESIDENT STREET, PROCEED INTO VAN RIEBECK STREET, PROCEED INTO NEPTUNUS STREET, THEN TURN RIGHT INTO R28, PROCEED AND TURN LEFT INTO N12, THEN TURN RIGHT INTO A PRIVATE ROAD LEADING STRAIGHT TO WESTERN AREAS MINE TAXI RANK, DROP OFF AND LOAD AND RETURN THE SAME ROUTE.
- 7.1.1.2. WESTONARIA MAIN TAXI RANK (DAVIES STREET) (Origin), KLOOF MINE TAXI RANK (Destination) -GPWRDMGWTS0510(1000VO1001GX00050404)FROM WESTONARIA DAVIES STREET TAXI RANK, LOAD, TURN LEFT INTO PRESIDENT STYN STREET, TURN RIGHT INTO VAN RIEBEECK STREET, TURN RIGHT INTO JAN BLIGNAUT STREET, THEN TURN RIGHT INTO N12 LEADING TO POTCHEFSTROOM, THEN TURN LEFT INTO A PRIVATE ROAD, DROP OFF AND PICK UP, TURN LEFT INTO BURNSKLOOF DRIVE, DROP OFF NEXT TO TOTAL GARAGE, PROCEED AND TURN LEFT INTO WATERKLOOF STREET, PROCEED PASS FOURWAY STOP, TURN RIGHT INTO BLOMSKLOOF DRIVE, PROCEED AND DROP OFF AND PICK UP AT SPAR, PROCEED AND TURN RIGHT INTO DE VILLIERSKLOOF STREET, DROP OFF, PROCEED AND TURN LEFT INTO PROTEA AVENUE, DROP OFF, TURN BACK AT PINE STREET AND RETURN ALONG PROTEA AVENUE, TURN LEFT INTO GLENHARVIE ROAD, PROCEED PASS KLOOF MINE MAIN OFFICES, PROCEED AND TURN LEFT NEXT TO THE KLOOF OLD POST OFFICES, PROCEED AND TURN RIGHT INTO THE MINE MAIN GATE, PROCEED INTO THE MINE TAXI RANK, DROP OFF AND LOAD.RETURN THE SAME ROUTE
- 7.1.1.3. BEKKERSDAL MAIN TAXI RANK KHOMO-EA-HLABA (Origin), POORTJIE MAIN TAXI RANK (Destination) -GPWRDMGWTS0516(1000141001H000050380)FROM BEKKERSDAL MAIN RANK KHOMO-ÈA-HLABA ŚTREET. LOAD, TURN LEFT INTO R28, PROCEED PAST SIMUNYE SETTLEMENT, PROCEED PASS FOUR WAY STOP, PROCEED ALONG R28 TO ENGEN GARAGE, DROP OFF AND PICK UP, THEN PROCEED STRAIGHT ALONG A ROAD LEADING TO VEREENIGING THEN TURN LEFT INTO A ROAD LEADING TO POORTJIE TAXI RANK, DROP OFF AND LOAD AND RETURN THE SAME ROUTE.
- 7.1.1.4. BEKKERSDAL MAIN TAXI RANK KHOMO-EA-HLABA (Origin), ELISBURG MINE TAXI RANK (Destination) -GPWRDMGWTS0518(1000141001GW00050379)FROM BEKKERSDAL MAIN RANK INTO KHOMO-EA-HLABA STREET, LOAD; PROCEED TO R28 ROAD, TURN LEFT INTO R28, THEN PROCEED STRAIGHT AND CROSS THE FOUR WAY STOP, DROP OFF AND PICK UP, THEN TURN RIGHT INTO A ROAD WHICH PASSES HILLSHAVEN, THEN TURN LEFT INTO A ROAD LEADING TOWARD THE MINE AND TURN LEFT INTO A PRIVATE MINE ROAD LEADING TO ELISBURG MINE RANK AND RETURN THE SAME ROUTE
- 7.1.1.5. BEKKERSDAL MAIN TAXI RANK KHOMO-EA-HLABA (Origin), KLOOF MINE TAXI RANK (Destination) -GPWRDMGWTS0519(1001H51001GX00050378)FROM BEKKERSDAL MAIN RANK INTO KHOMO-EÁ-HLABA STREET, LOAD, TURN LEFT INTO R28, PROCÉED PAST SIMUNYE SETTLEMENT INTO FOURWAY STOP, THEN TURN RIGHT INTO N12, PROCEED TILL PROTEA, DROP OFF AND LOAD ALONG THE ROAD, PROCEED TILL LIBANON PRIVATE ROAD, DROP OFF AND PICK UP ALONG THE ROAD, PROCEED AND TURN LEFT INTO GLENHARVIE PRIVATE ROAD, PROCEED AND TURN LEFT INTO BARNSKLOOF DRIVE, DROP OFF AND PICK UP NEXT TO TOTAL GARAGE, PROCEED AND DROP OFF ALONG THE ROAD TILL STOP SIGN, THEN TURN LEFT INTO WATERSKLOOF STREET, PROCEED PASSING FOUR-WAY STOP, TURN RIGHT INTO BLOMSKLOOF STREET, DROP OFF AND PICK UP AT SPAR, PROCEED AND TURN RIGHT INTO DEVILLIERS KLOOF STREET, DROP OFF AND PICK UP TILL T-JUNCTION, TURN LEFT INTO PROTEA STREET, PROCEED AND DROP OFF/PICK UP TILL PINE STREET AND RETURN THE SAME ROUTE, TURN LEFT INTO GLENHARVIE/KLOOF PRIVATE ROAD, PROCEED PASS KLOOF MINE OFFICES, DROP OFF AND PICK UP ALONG THE ROAD, PROCEED TO THREE WAY STOP AND TURN LEFT INTO KLOOF MINE TAXI RANK, DROP OFF AND LOAD AND BACK THE SAME ROUTE.
- 7.1.1.6. BEKKERSDAL MAIN TAXI RANK KHOMO-EA-HLABA (Origin), POORTJIE MAIN TAXI RANK (Destination) -GWRDMGWTS0539(1001H51001H000050377)FROM BEKKERSDAL KHOMO-EA-HLABA TAXI RANK, LOAD, TURN LEFT INTO KHOMO-EA-HLABA STREET, PROCEED AND TURN LEFT INTO R28, PROCEED PASS FOURWAY STOP (JHB-POTCH), PROCEED ON R28 AND ENTER POORTJIE MAIN TAXI RANK, DROP OFF AND LOAD AND BACK USING SAME ROUTE TO BEKKERSDAL VIA WESTONARIA

- 7.1.1.7. BEKKERSDAL MAIN TAXI RANK KHOMO-EA-HLABA (Origin), LIBANON MINE TAXI RANK (Destination) GPWRDMGWTS0513(1001H51001GZ00050376)FROM BEKEKRSDAL MAIN RANK, LOAD, TURN LEFT INTO
  KHOMO-EA-HLABA STREET, PROCEED TO R28 ROAD, TURN LEFT INTO R28, TURN RIGHT INTO VANDERBIJL
  STREET, TURN LEFT AND PROCEED OVER THE RAIL-WAY CROSSING, THEN TURN RIGHT AND LEFT THEN
  PROCEED STRAIGHT AND TURN RIGHT INTO BRIDGES STREET, PROCEED STRAIGHT TO LIBANON MINE TAXI
  RANK, DROP OFF AND LOAD
  RETURN USING SAME ROUTE BACK TO BEKKERSDAL
- 7.1.1.8. WESTONARIA MAIN TAXI RANK (DAVIES STREET) (Origin), POORTJIE MAIN TAXI RANK (Destination) GPWRDMGWTS0515(1000VO1001H000050400)FROM WESTONARIA DAVIES STREET RANK, LOAD, PROCEED
  INTO PRESIDENT STREET, PROCEED INTO NEPTUNUS STREET, THEN TURN RIGHT INTO R28, PROCEED PASS
  FOUR WAY STOP, ALONG R28 DROP OFF, PROCEED TO ENGEN GARAGE DROP OFF AND PICK UP, PROCEED
  TO JACHFONTEIN, DROP OFF AND PICK UP, PROCEED AND TURN LEFT INTO A ROAD LEADING TO POORTJIE
  MAIN RANK, DROP OFF AND LOAD AND RETURN THE SAME ROUTE
- 7.1.1.9. WESTONARIA MAIN TAXI RANK (DAVIES STREET) (Origin), LEEUDOORN MINE TAXI RANK (Destination) GPWRDMGWTS0512(1000VO1001GY00050399)FROM WESTONARIA DAVIES STREET MAIN RANK, LOAD, TURN
  LEFT INTO PRESIDENT STEIN STREET, PROCEED AND TURN RIGHT INTO VAN BIEBEEK STREET, TURN RIGHT
  INTO JAN BLIGNAUT ROAD, PROCEED AND JOIN N12 LEADING TO POTCEFSTROOM, THEN TURN LEFT INTO A
  PRIVATE ROAD, DROP OFF AND LOAD, PROCEED PASS GLENHARVIE, THEN TURN RIGHT INTO A PRIVATE
  ROAD LEADING TO LEEUDORN MINE TAXI RANK, DROP OFF AND LOAD AND RETURN THE SAME ROUTE
- 7.1.1.1 BEKKERSDAL MAIN TAXI RANK KHOMO-EA-HLABA (Origin), RANDFONTEIN STATION MAIN TAXI RANK (Destination) GPWRDMGWTS0525(1000141001G110050398)FROM KHOMO-EA-HLABA STREET, LOAD, TURN RIGHT INTO R28 TO RANDFONTEIN, PROCEED TO PELZVALLEY ROAD, DROP OFF AND PICK UP ALONG THE ROAD, PROCEED TO SEGAETSHO ROAD, DROP OFF AND PICK UP, PROCEED TO NGQONYELA STREET, DROP OFF AND PICK UP, PROCEED TO FOUR WAY STOP, DROP OFF, PROCEED TO RANDFONTEIN MAIN REEF ROAD, TURN LEFT INTO TWEEDE STREET, AND TURN RIGHT INTO VILLAGE STREET, DROP OFF, PROCEED TO SUTHERLAND STREET, TURN LEFT AND ENTER RANDFONTEIN STATION MAIN TAXI RANK, DROP OFF AND LOAD AND RETURN SAME ROUTE.
- 7.1.1.1 WESTONARIA MAIN TAXI RANK (DAVIES STREET) (Origin), RANDFONTEIN STATION MAIN TAXI RANK (Destination) GPWRDMGWTS0526(1001GT1001G110050407)FROM FORBES STREET TAXI RANK, LOAD, PROCEED INTO FORBES STREET, PROCEED INTO BOTHA STREET, PROCEED UP TO EDWARDS STREET, TURN RIGHT INTO R28, PROCEED TO PEZVALLEY ROAD, DROP OFF, PROCEED TO SEGAETSHO ROAD DROP OFF, PROCEED TO NGQONYELA STREET, DROP OFF, PROCEED TO FOUR-WAY STOP, DROP OFF, PROCEED TO MAIN REEF ROAD IN RANDFONTEIN, TURN LEFT INTO TWEEDE STREET, TURN RIGHT INTO VILLAGE STREET, DROP OFF, PROCEED TO SUTHERLAND STREET, TURN LEFT INTO RANDFONTEIN STATION TAXI RANK, DROP OFF AND LOAD AND RETURN THE SAME ROUTE.
- 7.1.1.1 BEKKERSDAL MAIN TAXI RANK KHOMO-EA-HLABA (Origin), MACHAENENG TAXI RANK (Destination) GPWRDMGWTS0547(1000141001H800050395)FROM BEKKERSDAL TAXI RANK, LOAD, TURN LEFT INTO
  KHOMO-EA-HLABA STREET, PROCEED AND TURN LEFT INTO R28 TO VEREENIGING, PROCEED AND PASS THE
  JHB-POTCH FOUR-WAY STOP. PROCEED ON R28 AND TURN LEFT INTO GOLDEN HIGHWAY, AND TURN RIGHT
  INTO EVATON. COLLECT HAWKERS FROM THE FOLLOWING ADDRESS 293 AVENDAL RD, 276 BATES ROAD,
  293 WEST ROAD, 380 AVONDAL ROAD, 277 AVONDAL RD BACK THE SAME ROUTE
- 7.1.1.1 BEKKERSDAL MAIN TAXI RANK KHOMO-EA-HLABA (Origin), JOHANNESBURG WANDERES MAIN RANK (Destination) GPWRDMGWTS0524(1000141001H600050394)FROM BEKKERSDAL TAXI RANK, LOAD, PROCEED INTO KHOMO-EA-HLABA STREET, PROCEED PASS BEKKERSDAL WEST CLINIC UNTIL STOP SIGN, TURN RIGHT INTO R28. AT THE FOUR-WAY STOP, TURN LEFT INTO N12, PROCEED PASS ZUURBEKOM GARAGE, DROP OFF AND PICK UP, PROCEED TO LENZ N12 ROBOT, DROP OFF ALONG THE ROAD, PROCEED PASS THE SOWETO TURN-OFF, PROCEED ON N12, TURN LEFT INTO M2 EAST AND THEN TURN INTO RISSIK STREET. TURN RIGHT INTO BREE STREET AND THEN TURN LEFT INTO WANDERERS STREET, PROCEED AND ENTER WANDERES TAXI RANK. DROP OFF AND LOAD AND BACK THE SAME ROUTE.
- 7.1.1.1 BEKKERSDAL MAIN TAXI RANK KHOMO-EA-HLABA (Origin), CARLETONVILLE MAIN TAXI RANK (Destination) GPWRDMGWTS0529(10001410000M10050393)FROM BEKKERSDAL TAXI RANK ON KHOMO-EA-HLABA STREET, LOAD, TURN LEFT INTO R28, PROCEED PAST SIMUNYE SETTLEMENT UNTIL FOURWAY STOP (JOHANNESBURG-POTCHEFSTROOM). TURN RIGHT INTO N12 WEST, PROCEED AND TURN RIGHT INTO R501, PROCEED TO COROBRICK, DROP OFF, PROCEED TO EAST-DRIEFONTEIN ROAD, DROP OFF, PROCEED TO WEST-DRIEFONTEIN ROAD, DROP OFF, PROCEED TO FOURWAY STOP, TURN RIGHT INTO AGNEW ROAD, PROCEED OVER RAILWAY LINE INTO AGATE STREET, PROCEED PASS ANNAN ROAD, THEN TURN INTO ONXY AVENUE, AND THEN TURN LEFT INTO CARLETONVILLE TAXI RANK, DROP OFF AND LOAD AND BACK THE

SAME ROUTE

7.1.1.1 BEKKERSDAL MAIN TAXI RANK KHOMO-EA-HLABA (Origin), WESTONARIA MAIN TAXI RANK (EDWARD STREET) (Destination) - GPWRDMGWTS0505(1000141001GU00050392)FROM BEKKERSDAL MAIN TAXI RANK, LOAD, TURN RIGHT INTO KHOMO-EA-HLABA STREET, PROCEED AND TURN LEFT INTO R28, PROCEED AND TURN RIGHT INTO VAN DER BEIJL STREET. DROP OFF AND PICK UP, PROCEED TO GRINAKER, DROP OFF AND PICK UP, THEN TURN LEFT TO RAILWAY CROSSING, THEN TURN RIGHT INTO INDUSTRIAL AREA INTO DARFCALL STREET, PROCEED AND TURN LEFT INTO EDWARD AVENUE, PROCEED AND TURN RIGHT INTO THE WESTONARIA EDWARD STREET TAXI RANK. DROP OFF AND LOAD.

RETURN THE SAM EROUTE

ALTERNATIVELY: FROM R28, DROP OFF AT REAKAGA ROAD, PROCEED AND TURN BACK INTO EDWARD STREET, PROCEED ON EDWARD AND DROP OFF ALONG THE ROAD, PROCEED UNTIL YOU EBTER THE WESTONARION EDWARD STREET TAXI RANK

RETURN: TURN RIGHT INTO FORBES STREET, TURN LEFT INTO BOTHA STREET, TURN RIGHT INTO EDWARD STREET, AND PROCEED THROUGH THE SAME ROUTE TO BEKKERSDAL MAIN TAXI RANK.

- 7.1.1.1 BEKKERSDAL MAIN TAXI RANK KHOMO-EA-HLABA (Origin), WESTERN AREAS MINE MAIN TAXI RANK (Destination) GPWRDMGWTS0517(1000141001GV00050391)FROM BEKKERSDAL MAIN RANK KHOMO-EA-HLABA STREET, LOAD, TURN LEFT INTO R28 PROCEED, PROCEED PAST SIMUNYE SETTLEMENT, PROCEED TO FOUR WAY STOP, DROP OFF AND LOAD THEN TURN LEFT INTO N12, THEN TURN RIGHT INTO A PRIVATE ROAD LEADING STRAIGHT TO WESTERN AREAS MINE TAXI RANK, DROP OFF AND LOAD AND RETURN THE SAME ROUTE
- 7.1.1.1 BEKKERSDAL MAIN TAXI RANK KHOMO-EA-HLABA (Origin), LENASIA & BARA MAIN TAXI RANK (STATRADE ROUTE MALL) (Destination) GPWRDMGWTS0521(1000141001H200050390)FROM BEKKERSDAL MAIN RANK, RIGHT INTO KHOMO-EA-HLABA STREET, LOAD, THEN TURN LEFT INTO R28, THEN TURN LEFT INTO N12 LEADING TO JOHANNESBURG, THEN TURN RIGHT INTO R558 LEADING TO LENASIA, THEN TURN LEFT AND PROCEED OVER THE RAILWAY CROSSING, PROCEED TO MAIN RANK TRADE ROUTE MALL, DROP OFF, THEN BACK TO N12 LEADING TO JOHANNESBURG, THEN TURN LEFT INTO OLD POTCHEFSTROOM ROAD, STRAIGHT, PASS PROTEA GARDENS MALL, DROP OFF, PROCEED TO MOROKA POLICE STATION, DROP OFF ALONG THE ROAD, PROCEED TO PIMVILLE, DROP OFF, PROCEED TO BARAGWANATH TAXI RANK, DROP OFF AND LOAD AND RETURN THE SAME ROUTE.
- 7.1.1.1 BEKKERSDAL MAIN TAXI RANK KHOMO-EA-HLABA (Origin), COOKE 1, 2,3 & DOORNKOP MINE TAXI RANK (Destination) GPWRDMGWTS0530(1000141001HA10050389)FROM BEKKERSDAL MAIN RANK, LOAD, TURN LEFT INTO KHOMO-EA-HLABA STREET, TURN LEFT INTO PANYA-PANYA STREET, THEN PROCEED TOWARDS THE NORTH-WEST, EXIT INTO THE ROAD BETWEEN R28 & R559, THEN TURN RIGHT INTO COOKE 2 MINE RANK, DROP OFF AND LOAD, PROCEED TO COOKE 3 MINE RANK, DROP OFF AND LOAD, PROCEED TO COOKE 1 MINE RANK, DROP OFF AND LOAD, RETURN BACK TO R559, PROCEED AND TURN LEFT INTO R558, PROCEED AND RETURN THE SAME ROUTE TO BEKKERSDAL
- 7.1.1.1 BEKKERSDAL MAIN TAXI RANK KHOMO-EA-HLABA (Origin), LERATON HOSPITAL TAXI RANK (Destination) GPWRDMGWTS0531(1000141001H910050388)FROM BEKKERSDAL MAIN RANK, LOAD, TURN LEFT INTO KHOMO-EA-HLABA STREET, TURN LEFT INTO PANYA-PANYA STREET, PROCEED TO THE NORTH WEST EXIT, TURN RIGHT INTO THE ROAD BETWEEN R28 & R558, THEN STRAIGHT AND TURN LEFT INTO R559. THEN STRAIGHT AND PASS A FOURWAY STOP, AND LEFT INTO LERATONG HOSPITAL MAIN TAXI RANK, DROP OFF AND LOAD.

AND RETURN SAME ROUTE

- 7.1.1.2 BEKKERSDAL MAIN TAXI RANK KHOMO-EA-HLABA (Origin), VENTERSPOST AND TOWNSHIP PICK UP POINT NEXT TO POST OFFICE (Destination) GPWRDMGWTS0532(1000141001H100050387)FROM BEKKERSDAL MAIN RANK, LOAD, TURN LEFT INTO KHOMO-EA-HLABA STREET, PROCEED STRAIGHT AND PASS THE R28, TURN RIGHT INTO A ROAD LEADING TO VENTERSPOST, PROCEED AND DROP OFF AT STOP SIGN, TURN RIGHT INTO VENTERSPOST PRIVATE ROAD, PROCEED AND ENTER VENTERSPOST TOWNSHIP TEMPORARY TAXI RANK NEXT TO POST OFFICE, DROP OFF AND LOAD. RETURN BACK THE SAME ROUTE
- 7.1.1.2 BEKKERSDAL MAIN TAXI RANK KHOMO-EA-HLABA (Origin), ELISBURG MINE TAXI RANK (Destination) GPWRDMGWTS0537(1000141001GW00050386)FROM BEKKERSDAL MAIN RANK, LOAD, TURN LEFT INTO
  KHOMO-EA-HLABA STREET, PROCEED AND TURN LEFT INTO R28,TURN RIGHT INTO N12, PROCEED STRAIGHT
  UNTIL TURNING RIGHT INTO ROAD PASSING HILLSHAVEN, TURN LEFT INTO ROAD LEADING TO ELISBURG
  MINE TAXI RANK, DROP OFF AND LOAD AND RETURN BACK TO BEKKERSDAL PASS WESTONARIA

- 7.1.1.2 BEKKERSDAL MAIN TAXI RANK KHOMO-EA-HLABA (Origin), CARLETONVILLE MAIN TAXI RANK (Destination) GPWRDMGWTS0535(10001410000M10050385)FROM BEKKERSDAL MAIN RANK, LOAD, TURN LEFT INTO KHOMO-EA-HLABA STREET, PROCEED AND TURN LEFT INTO R28, PROCEED TILL FOUR-WAY STOP (JHB-POTCH), TURN RIGHT INTO N12 WEST, PROCEED AND TURN RIGHT INTO R501, PROCEED UNTIL FOUR-WAY STOP, TURN RIGHT INTO ADNEW STREET, PROCEED OVER RAILWAY LINE INTO AGATE STREET, PROCEED ACROSS ANNAN ROAD, PROCEED INTO ONXY AVENUE, THEN TURN LEFT INTO CARLETONVILLE TAXI RANK, DROP OFF AND LOAD AND BACK THE SAME ROUTE
- 7.1.1.2 BEKKERSDAL MAIN TAXI RANK KHOMO-EA-HLABA (Origin), KLOOF MINE TAXI RANK (Destination) GWRDMGWTS0536(1000141001GX00050384)FROM BEKKERSDAL MAIN RANK, LOAD, TURN LEFT INTO
  KHOMO-EA-HLABA STREET, PROCEED AND TURN LEFT INTO R28, TURN RIGHT INTO N12, THEN TURN LEFT
  INTO ROAD PASSING GLENHARVIE, THEN TURN LEFT INTO PRIVATE ROAD LEADING STRAIGHT TO KLOOF
  MINE TAXI RANK, DROP OFF AND LOAD AND RETURN BACK SAME ROUTE
- 7.1.1.2 BEKKERSDAL MAIN TAXI RANK KHOMO-EA-HLABA (Origin), LIBANON MINE TAXI RANK (Destination) GPWRDMGWTS0534(1000141001GZ00050383)FROM BEKEKRSDAL MAIN RANK, LOAD, TURN LEFT INTO
  KHOMO-EA-HLABA STREET, PROCEED AND TURN LEFT INTO R28, TURN RIGHT INTO VANDERBIJL STREET,
  TURN LEFT AND PROCEED OVER RAILWAY LINE, TURN RIGHT INTO BRIDGES STREET, THEN PROCEED
  STRAIGHT TO LIBANON MINE TAXI RANK, DROP OFF AND LOAD
  RETURN USING SAME ROUTE BACK TO BEKKERSDAL
- 7.1.1.2 BEKKERSDAL MAIN TAXI RANK KHOMO-EA-HLABA (Origin), LEEUDOORN MINE TAXI RANK (Destination) GPWRDMGWTS0511(1001H51001GY00051613)FROM BEKKERSDAL MAIN TAXI RANK, LOAD, TURN RIGHT INTO
  KHOMO-EA-HLABA STREET, PROCEED TO R28 ROAD, TURN LEFT INTO R28, THEN TURN RIGHT INTO N12,
  LEADING TO POTCHEFSTROOM, THEN TURN LEFT INTO A PRIVATE ROAD, DROP OFF AND LOAD, PROCEED
  PASS GLENHARVIE, THEN TURN RIGHT INTO A PRIVATE ROAD LEADING TO LEEUDORN MINE TAXI RANK
  DROP OFF AND LOAD AND RETURN THE SAME ROUTE.
- 7.1.1.2 WESTONARIA MAIN TAXI RANK (DAVIES STREET) (Origin), LIBANON MINE TAXI RANK (Destination) GPWRDMGWTS0514(1000VO1001GZ00051614)FROM WESTONARIA DAVIES STREET TAXI RANK, LOAD, TURN
  LEFT INTO PRESIDENT STYN STREET, TURN RIGHT INTO BOTHA STREET WHICH JOINS BRIDGES STREET,
  THEN PROCEED STRAIGHT TO LIBANON MINE TAXI RANK. DROP OFF AND LOAD.
  AND RETURN THE SAME ROUTE
- 7.1.1.2 WESTONARIA MAIN TAXI RANK (DAVIES STREET) (Origin), CARLETONVILLE MAIN TAXI RANK (Destination) GPWRDMGWTS0528(1000VO10000M10051617)FROM DAVIES STREET TAXI RANK, LOAD, PROCEED INTO ALLEN STREET, TURN RIGHT INTO BOTHA STREET, TURN LEFT INTO LIBANON GOLD MINE PRIVATE ROAD, THEN TURN RIGHT INTO N12 (JOHANNESBURG-POTCHEFSTROOM ROAD), THEN TURN RIGHT INTO R501, PROCEED PASS COROBRICK, DROP OFF, PROCEED TO EAST-DRIEFONTEIN ROAD, DROP OFF, PROCEED TO WEST-DRIEFONTEIN ROAD, DROP OFF, PROCEED TO FOUR WAY STOP, TURN INTO AGNEW STREET, PROCEED OVER RAILWAY LINE INTO AGATE STREET, PROCEED PASS ANNAN ROAD, THEN TURN INTO ONYX AVENUE, THEN TURN LEFT INTO CARLETONVILLE TAXI RANK, DROP OFF AND LOAD.
- 7.1.1.2 WESTONARIA MAIN TAXI RANK (DAVIES STREET) (Origin), LENASIA & BARA STATION MAIN TAXI RANK (TRADE ROUTE MALL) (Destination) GPWRDMGWTS0522(1000VO1001H300050403)FROM WESTONARIA DAVIES STREET RANK, LOAD, PROCEED INTO PRESIDENT STREET, PROCEED INTO VAN RIEBEECK STREET, PROCEED INTO NEPUTUNUS STREET, TURN RIGHT INTO R28, THEN LEFT INTO N12, PROCEED TO ZUURBEKOM GARAGE, DROP OFF AND LOAD, PROCEED INTO R558, LEADING TO LENASIA, PROCEED OVER THE RAILWAY CROSSING, PROCEED TO TRADE ROUTE MALL MAIN RANK, DROP OFF BACK, RETURN BACK TO N12 LEADING TO JOHANNESBURG, THEN TURN LEFT INTO OLD POTCHEFSTROOM ROAD, PROCEED TO PROTEA GARDEN MALL, DROP OFF, PROCEED TO MOROKA POLICE STATION, DROP OFF ALONG THE ROAD, PROCEED TO PIMVILLE, DROP OFF ALONG THE ROAD, PROCEED TO BARAGWANATH TAXI RANK, DROP OFF AND LOAD.

  AND RETURN THE SAME ROUTE
- 7.1.1.2 WESTONARIA MAIN TAXI RANK (DAVIES STREET) (Origin), ELISBURG MINE TAXI RANK (Destination) GPWRDMGWTS0509(1000VO1001GW00050402)FROM WESTONARIA DAVIES STREET RANK, LOAD, PROCEED
  INTO PRESIDENT STREET, PROCEED INTO VAN RIEBEECK STREET, PROCEED INTO NEPTUNUS STREET,
  THEN TURN RIGHT INTO R28, PROCEED PASS FOUR WAY STOP, DROP OFF AND PICK UP ALONG R28,
  PROCEED INTO R28 ROAD LEADING TO VEREENIGING, THEN TURN RIGHT INTO A PRIVATE ROAD PASSING
  HILLSHAVEN, DROP OFF AND PICK UP, THEN PROCEED INTO D1520 ROAD, TURN LEFT INTO A PRIVATE ROAD

4

LEADING TO ELISBURG MINE TAXI RANK, DROP OFF AND LOAD AND RETURN THE SAME ROUTE.

7.1.1.3 BEKKERSDAL MAIN TAXI RANK KHOMO-EA-HLABA (Origin), WESTERN AREAS MINE MAIN TAXI RANK (Destination) - GPWRDMGWTS0538(1000VO1001GV00050401)FROM BEKKERSDAL MAIN TAXI RANK, LOAD, TURN LEFT INTO KHOMO-EA-HLABA STREET, TURN LEFT INTO R28, PROCEED PAST SIMUNYE SETTLEMENT, TURN LEFT INTO N12, THEN TURN RIGHT INTO PRIVATE ROAD LEADING TO WESTERN AREAS MINE TAXI RANK, DROP OFF AND LOAD.

AND RETURN THE SAME ROUTE

- 7.1.1.3 WESTONARIA MAIN TAXI RANK (DAVIES STREET) (Origin), VENTERSPOST AND TOWNSHIP PICK UP POINT NEXT TO POST OFFICE (Destination) GPWRDMGWTS0520(1001GU1001H100050406)FROM WESTONARIA FORBES RANK, LOAD, TURN LEFT INTO FORBES STREET, THEN LEFT INTO CONDRINGTON STREET, THEN RIGHT OVER THE RAILWAY CROSSING, PROCEED AND TURN LEFT INTO VANDERBIJL STREET, PROCEED STRAIGHT TO VENTERPOST MINE, DROP OFF AND LOAD, THEN PROCEED TO VENTERPOST TOWNSHIP, DROP OFF AND LOAD.

  AND RETURN THE SAME ROUTE.
- 7.1.1.3 WESTONARIA MAIN TAXI RANK (EDWARD STREET) (Origin), COOKE 3 MINE TAXI RANK (Destination) GPWRDMGWTS0527(1001GU1001HB10050405)FROM WESTONARIA EDWARD STREET MAIN TAXI RANK, LOAD,
  TURN RIGHT FORBES STREET, PROCEED AND TURN LEFT INTO VAN REEBIEK STREET, TURN LEFT INTO
  NEPTUNUS STREET, TURN RIGHT INTO R28, TURN LEFT INTO N12, PROCEED PASS SIMUNYE EXT 4, TURN
  LEFT INTO COOK SECTION PRIVATE RD, PROCEED ACROSS RAILWAY LINE, PROCEED AND ENTER COOK 3
  MINE TAXI RANK, DROP OFF AND LOAD.
  RETURN THE SAME ROUTE
- 7.1.1.3 BEKKERSDAL MAIN TAXI RANK KHOMO-EA-HLABA (Origin), LEEUDOORN MINE TAXI RANK (Destination) GPWRDMGWTS0533(1000141001GY00050382)FROM BEKKERSDAL MAIN RANK, LOAD, TURN LEFT INTO KHOMO-EA-HLABA STREET, PROCEED AND TURN LEFT INTO R28, THEN TURN RIGHT INTO N12, TURN LEFT INTO PRIVATE ROAD PASSING GLENHARVIE, THEN TURN RIGHT INTO LEEUDORN MINE TAXI RANK, DROP OFF AND LOAD.

  AND RETURN SAME ROUTE
- 7.1.1.3 WESTONARIA MAIN TAXI RANK (FORGES STREET) (Origin), RANDFONTEIN STATION MAIN TAXI RANK (Destination) GPWRDMGWTS0501(1001GT1001G110050397)FROM WESTONARIA FORBES STREET MAIN TAXI RANK, LOAD, PROCEED INTO FORBES STREET, PROCEED INTO BOTHA STREET, PROCEED TO EDWARD STREET, PROCEED INTO R28, DROP-OFF AND LOAD NEXT TO SEGAETSHO ROAD, PROCEED TO NGQONYELA STREET, DROP -OFF AND PICK UP, PROCEED TO FOUR WAYS STOP, DROP OFF, PROCEED TO RANDFONTEIN MAIN REEF ROAD AND THEN TURN LEFT INTO TWEEDE STREET, TURN RIGHT INTO VILLAGE STREET, DROP OFF, PROCEED TO SUTHERLAND STREET, TURN RIGHT INTO RANDFONTEIN STATION MAIN TAXI RANK, DROP OFF AND LOAD.

  RETURN THE SAME ROUTE

1) AOGPGP0118107 2) AM XABA 6702065283082

0

3) PO BOX 689, EMONDLO, KWAZULU-NATAL, 3100 MEADOWLANDS DUBE NOORD TAXI OWNERS ASSOCIATION

4) LGPGP0118383 Transfer of OL

5) 1 x 12 (Seating)

6)

Gazette Number: GPGWR174 (04 Nov 2015)

- 7.1.) Proposed List of Routes
- 7.1.1.) Minibus taxi-type service
- 7.1.1.1. DUBE STATION (Origin), VAN ONSELEN (Meadowlands (Zone1-10)) (Destination) GPCOJ(MDN)5601.A1(1001YE133N8000058511)5602 FROM DUBE STATION TEMPORARY ALLOCATED TAXI RANK
  LOAD, TURN RIGHT INTO MKHUZE STREET, TURN LEFT INTO FORBES STREET, PROCEED STRAIGHT AND
  TURN RIGHT INTO HEALD STREET DROP OFF AND LOAD, PROCEED STRAIGHT AND TURN LEFT INTO MASERU
  STREET, PROCEED AND TURN LEFT AT THE WHITE CHURCH DROP OFF AND LOAD, TURN RIGHT INTO VAN
  ONSELEN ROAD TO MEZODO TAXI RANK DROP OFF AND LOAD.

RETURN ROUTE:RETURN BACK THE SAME UNTIL CORNER FORBES STREET AND ODENDAAL ROAD, TURN RIGHT INTO ODENDAAL ROAD OR PROCEED STRAIGHT INTO CORNER BICKLEY AND NDLOVU ROAD,

7.1.1.2. Meadowlands (Zone1-10) (Diepkloof / Meadowlands) (Origin), RANDBURG TAXI RANK (Destination) - GPCOJ(MDN)5608(12058T1001NU00058522)FROM BEER HALL TEMPORARY ALLOCATED TAXI

RANK(MEADOWLANDS) LOAD, TURN RIGHT INTO VAN ONSELEN STREET, PROCEED STRAIGHT INTO VINCENT STREET, PROCEED STRAIGHT AND JOIN MODISE STREET, PROCEED STRAIGHT AND JOIN SOWETO HIGHWAY , PROCEED STRAIGHT AND JOIN N1 SOUTH, OFF RAMP INTO NASREC , AND TURN RIGHT INTO RAND SHOW ROAD, TURN RIGHT INTO N1 NORTH PROCEED AND OFF RAMP AND TURN RIGHT INTO HANS STRYDOM DRIVE DROP OFF AND LOAD, PROCEED AND TURN LEFT INTO HILL STREET AND TURN RIGHT INTO KENT STREET, TURN LEFT INTO HARLEY STREET, PROCEED STRAIGHT INTO SELKIRK STREET , TURN LEFT INTO JAN SMUTS STREET, TURN LEFT INTO RANDBURG TAXI RANK DROP OFF AND LOAD AND RETURN BACK SAME ROUTE TO BEER HALL TEMPORARY ALLOCATED TAXI RANK ,

- 7.1.1.3. Ndingilizi B (Matlala Drive) (Origin), JOHANNESBURG METRO MALL TAXI RANK (Destination) -GPCOJ(MDN)5607(10006I1001RW00058521)FROM DOROTHY NYEMBE PARK (NDINGILIZA) TEMPORARY ALLOCATED TAXI RANK LOAD, TURN LEFT INTO MNISI STREET, TURN LEFT INTO VINCENT STREET, TURN RIGHT INTO FORBES ROAD, TURN LEFT INTO SAUNDERS ROAD DROP OFF AND LOAD, TURN RIGHT INTO HEKROODT CIRCLE, PROCEED STRAIGHT AND JOIN SAUNDERS ROAD, TURN RIGHT INTO MODISE STREET, PROCEED STRAIGHT AND JOIN SOWETO FREEWAY, PROCEED STRAIGHT AND JOIN OPHIR BOYSEEN STREET, TURN LEFT INTO OPHIR STREET, PROCEED STRAIGHT INTO EARP STREET, PROCEED STRAIGHT AND JOIN WERBER, PROCEED STRAIGHT AND JOIN WESTEX STREET, PROCEED STRAIGHT AND JOIN NTEMI PILISO STREET, TURN RIGHT INTO BREE STREET INTO METRO MALL TAXI RANK DROP OFF AND LOAD. RETURN ROUTE: FROM METRO MALL TAXI RANK TURN LEFT INTO PIM STREET, TURN LEFT INTO NTEMI PILISO STREET, TURN RIGHT INTO ANDERSON STREET, TURN LEFT INTO PAT MBATHA STREET TURN LEFT INTO FRASER STREET, TURN RIGHT INTO SOWETO HIGHWAY, PROCEED STRAIGHT AND TURN LEFT INTO KLIPSPRUIT VALLEY TURN RIGHT INTO MARTHA LOUW TURN RIGHT INTO NKWANCA STREET TURN RIGHT INTO ARMITAGE STREET, PROCEED STRAIGHT AND JOIN MOKHELE STREET, TURN LEFT INTO MNGOMEZULU STREET, TURN RIGHT INTO NTOMBELA STREET, TURN LEFT INTO NKWANCA STREET, TURN RIGHT INTO MOPHIRING STREET, TURN RIGHT INTO OLIVER STREET, PROCEED STRAIGHT INTO RAMU STREET TEMPORARY ALLOCATED TAXI RANK DROP OFF AND LOAD.
- 7.1.1.4. Meadowlands (Zone1-10) (Diepkloof / Meadowlands) (Origin), Fordsburg (Central Region) (Destination) GPCOJ(MDN)5615(12058T1205G600058530)FROM MEADOWLANDS GAS HOUSE LOAD, TURN LEFT INTO VINCENT ROAD, PROCEED STRAIGHT INTO MODISE STREET, PROCEED STRAIGHT INTO SOWETO HIGHWAY, TURN LEFT INTO MAIN ROAD DROP OFF AND LOAD, PROCEED STRAIGHT INTO NEW CANADA ROAD, TURN RIGHT INTO MAIN REEF ROAD, TURN LEFT INTO PRODUCTION STREET, OR CHURCH STREET, TURN RIGHT INTO INDUSTRIAL STREET, TURN LEFT INTO CHURCH STREET, TURN RIGHT INTO CENTRAL ROAD, PROCEED STRAIGHT INTO MAIN STREET DROP OFF AND LOAD AND RETURN BACK SAME ROUTE TO GAS HOUSE TEMPORARY ALLOCATED TAXI RANK.
- 7.1.1.5. HEKROODT (Meadowlands (Zone1-10)) (Origin), JEPPE STATION TAXI RANK @ c/o John Page Drive and Main Street) (Destination) GPCOJ(MDN)5610(134TST1001Y500058525)FROM HEKROODT CIRCLE TEMPORARY ALLOCATED TAXI RANK LOAD, TURN RIGHT INTO HEKROODT ROAD, TURN RIGHT INTO MARSH ROAD, TURN LEFT INTO KENANG STREET, PROCEED STRAIGHT AND JOIN HLONGWANE STREET, TURN RIGHT INTO HENNESSY STREET, TURN LEFT INTO RAMU STREET, TURN RIGHT INTO POKA STREET, TURN LEFT INTO CARR STREET, TURN RIGHT INTO MODISE ROAD, PROCEED STRAIGHT INTO SOWETO HIGHWAY, PROCEED STRAIGHT AND JOIN OPHIR BOYSENS STREET, TURN LEFT INTO OPHIR STREET, PROCEED STRAIGHT AND JOIN WEMMER JUBILLE STREET, TURN RIGHT INTO VILLAGE STREET, PROCEED STRAIGHT AND JOIN WEMMER JUBILLE STREET, TURN LEFT INTO END STREET, TURN RIGHT INTO MAIN STREET, PROCEED STRAIGHT AND TURN LEFT INTO JEPPE STATION TAXI RANK DROP OFF AND LOAD.

RETURN ROUTE:FROM THE TAXI RANK TURN LEFT INTO COMMISSIONER STREET, TURN LEFT INTO BETTY STREET, TURN RIGHT INTO PARK STREET, TURN LEFT INTO M2 WEST, OFF RAMP INTO SELBY /RISSIK STREET, PROCEED STRAIGHT INTO TRUMP STREET, TURN LEFT INTO BOOYSENS ROAD, TURN RIGHT INTO MERTZ STREET, TURN LEFT INTO SOWETO HIGHWAY, PROCEED STRAIGHT INTO MODISE STREET, PROCEED STRAIGHT INTO SAUNDERS ROAD, PROCEED STRAIGHT AND TURN LEFT INTO HEKROODT CIRCLE, TURN LEFT INTO SAUNDERS ROAD, TURN RIGHT INTO FORBES STREET, TURN LEFT INTO VINCENT STREET, TURN RIGHT INTO MNISI STREET, TURN RIGHT INTO MATLALA STREET, TURN LEFT INTO SIBEKO STREET, TURN RIGHT INTO VUZANI STREET INTO MEZODO TECHNICAL COLLEGE TEMPORARY ALLOCATED TAXI RANK.

- 7.1.1.6. Meadowlands (Zone1-10) (Diepkloof / Meadowlands) (Origin), RANDBURG TAXI RANK (Destination) GPCOJ(MDN)5608.A1(12058T1001NU00058523)FROM BEER HALL TEMPORARY ALLOCATED TAXI RANK(MEADOWLANDS) LOAD, TURN RIGHT INTO VAN ONSELEN STREET, PROCEED STRAIGHT INTO VINCENT STREET, PROCEED STRAIGHT AND JOIN MODISE STREET, PROCEED STRAIGHT AND JOIN SOWETO HIGHWAY, TURN LEFT INTO MAIN ROAD, PROCEED STRAIGHT I NTO NEW CANADA STREET, PROCEED STRAIGHT INTO COMMANDO STREET DROP OFF AND LOAD, TURN LEFT INTO MARAISBURG ROAD DROP OFF AND LOAD, ON RAMP INTO N 1 NORTH, AND OFF RAMP INTO HANS STRYDOM DRIVE DROP OFF AND LOAD, PROCEED STRAIGHT AND TURN LEFT INTO HILL STREET AND TURN RIGHT INTO KENT STREET DROP OFF AND LOAD, TURN LEFT INTO HARLEY STREET, PROCEED STRAIGHT INTO SELKIRK STREET, TURN LEFT INTO JAN SMUTS STREET, TURN LEFT INTO RANDBURG TAXI RANK DROP OFF AND LOAD AND RETURN BACK SAME ROUTE TO BEER HALL TEMPORARY ALLOCATED TAXI RANK,
- 7.1.1.7. Meadowlands (Zone1-10) (Diepkloof / Meadowlands) (Origin), Johannesburg Taxi Rank (Destination) GPCOJ(MDN)5616(12058T1000Z300058531)FROM MARKET TEMPORARY ALLOCATED TAXI RANK, TURN RIGHT

INTO SHINKHOVA STREET AND TURN LEFT INTO VINCENT STREET, TURN RIGHT INTO FORBES ROAD, TURN LEFT INTO SAUNDERS ROAD DROP OFF AND LOAD, TURN RIGHT INTO HEKROODT CIRCLE, PROCEED STRAIGHT AND JOIN SAUNDERS ROAD, TURN RIGHT INTO MODISE STREET, PROCEED STRAIGHT AND JOIN SOWETO FREEWAY, PROCEED STRAIGHT AND JOIN OPHIR BOYSEEN STREET, TURN LEFT INTO OPHIR STREET, PROCEED STRAIGHT INTO EARP STREET, PROCEED STRAIGHT AND JOIN WERBER, PROCEED STRAIGHT AND JOIN WESTEX STREET, PROCEED STRAIGHT AND JOIN NTEMI PILISO STREET, TURN RIGHT INTO BREE STREET, PROCEED AND TURN LEFT INTO KLEIN STREET DROP OFF LOAD AT THE BRIDGE TAXI RANK

RETURN ROUTE: FROM THE BRIDGE TAXI RANK, TURN LEFT INTO KING GEORGE STREET, TURN LEFT INTO WOLMARANS STREET, TURN LEFT INTO BICCARD STREET, PROCEED STRAIGHT AND JOIN SIMMONDS STREET, TURN LEFT INTO BOOYENS ROAD, TURN RIGHT INTO HILLIARD STREET, TURN LEFT INTO EARP STREET, TURN RIGHT INTO OPHIR BOOYSENS ROAD, PROCEED STRAIGHT AND JOIN SOWETO HIGHWAY, PROCEED STRAIGHT INTO MODISE STREET, PROCEED STRAIGHT INTO SAUNDERS ROAD, TURN RIGHT INTO HEKROODT CICLE, TURN RIGHT VAN ONSELEN STREET AND LEFT INTO SHINKOVA STREET AND TURN RIGHT INTO FORBES, LEFT INTO MKHARI, LEFT INTO ZONE 10 COMMUNITY HALL, RIGHT INTO SINKHOVA INTO TEMPORARY ALLOCATED MARKET TAXI RANK AND DROP OFF AND LOAD.

7.1.1.8. Meadowlands (Zone1-10) (Diepkloof / Meadowlands) (Origin), BICCARD (Johannesburg CBD) (Destination) - GPCOJ(MDN)5617(12058T1360LE00058532)FROM MEADOWLANDS SAUNDERS TEMPORARY ALLOCATED TAXI RANK(MANXUMALO) LOAD, PROCEED STRAIGHT INTO SAUNDERS STREET DROP OFF AND LOAD, TURN RIGHT INTO HEKROODT CIRCLE, TURN RIGHT AND JOIN SAUNDERS STREET DROP OFF AND LOAD, TURN RIGHT INTO MODISE STREET DROP OFF AND LOAD, PROCEED STRAIGHT INTO SOWETO HIGHWAY, TURN LEFT INTO MAIN ROAD, DROP OFF AND LOAD, PROCEED STRAIGHT INTO NEW CANADA ROAD DROP OFF AND LOAD, TURN RIGHT INTO MAIN REEF ROAD DROP OFF AND LOAD, PROCEED STRAIGHT INTO COMMISSIONER STREET, PROCEED STRAIGHT INTO MARKET STREET, TURN LEFT INTO SAUER STREET, PROCEED STRAIGHT INTO QUEEN ELIZABETH STREET, TURN RIGHT INTO LEYDS STREET, TURN LEFT INTO BICAARD STREET TEMPORARY ALLOCATED TAXI RANK DROP OFF AND LOAD.

RETURN ROUTE: FROM TAXI RANK TURN LEFT INTO LEYDS STREET, TURN RIGHT INTO HARRISON STREET, TURN RIGHT INTO ANDERSON STREET, TURN LEFT INTO SIMMONDS STREET, TURN LEFT INTO BOOYENS ROAD, TURN RIGHT INTO HILLIARD STREET, TURN LEFT INTO EARP STREET, TURN RIGHT INTO OPHIR BOOYSENS ROAD, PROCEED STRAIGHT AND JOIN SOWETO HIGHWAY, PROCEED STRAIGHT INTO MODISE STREET, PROCEED STRAIGHT INTO VINCENT ROAD, TURN RIGHT INTO HEALD STREET, TURN LEFT INTO MASERU STREET, TURN RIGHT INTO FORBES STREET, PROCEED STRAIGHT INTO SOTEBA ZONE 9 TEMPORARY ALLOCATED TAXI RANK DROP OFF AND LOAD,

7.1.1.9. ROODEPOORT - VAN ONSELEN (Origin), Johannesburg Taxi Rank (Destination) - GPCOJ(MDN)5606(1A2S2D1000Z300058520)FROM MEZODO TECHNICAL COLLEGE TEMPORARY ALLOCATED TAXI RANK (DOBSONVILLE) LOAD, TURN RIGHT INTO VAN ONSELEN STREET, TURN LEFT INTO VAN ONSELEN CIRCLE DROP OFF AND LOAD, PROCEED STRAIGHT AND JOIN VAN ONSELEN STREET TURN LEFT INTO VINCENT STREET DROP OFF AND LOAD, PROCEED STRAIGHT INTO MODISE STREET, PROCEED STRAIGHT AND JOIN SOWETO HIGHWAY, TURN LEFT INTO MAIN ROAD, PROCEED STRAIGHT AND JOIN NEW CANADA ROAD, TURN RIGHT INTO MAIN REEF ROAD DROP OFF AND LOAD, TURN LEFT INTO LINK ROAD, TURN RIGHT INTO NEW CLARE ROAD, PROCEED STRAIGHT AND JOIN DEVILLE ROAD, PROCEED STRAIGHT AND JOIN PAARLSHOOP ROAD DROP OFF AND LOAD, PROCEED STRAIGHT AND JOIN MAIN ROAD DROP OFF AND LOAD, PROCEED STRAIGHT AND JOIN MARKET STREET DROP OFF AND LOAD, TURN LEFT INTO NTEMI PILISO STREET DROP OFF AND LOAD, TURN RIGHT IN TO BREE STREET DROP OFF AND LOAD, TURN LEFT INTO WANDERERS STREET DROP OFF AND LOAD, TURN LEFT INTO WANDERERS STREET DROP OFF AND LOAD, TURN LEFT INTO KLEIN STREET DROP OFF, TURN LEFT INTO THE BRIDGE TAXI RANK DROP OFF AND LOAD.

RETURN ROUTE: FROM TAXI RANK TURN LEFT INTO WANDERERS STREET, TURN RIGHT INTO DE VILIERS STREET, TURN LEFT INTO LOVEDAY STREET OR HARRISON STREET, TURN RIGHT INTO JEPPE STREET, TURN LEFT INTO MIRRIAM MAKEBA STREET, TURN RIGHT INTO PRESIDENT STREET, TURN LEFT INTO GOCH STREET, TURN RIGHT INTO MAIN STREET AND RETURN BACK SAME ROUTE TO MEZODO TECHNICAL COLLEGE TEMPORARY ALLOCATED TAXI RANK (DOBSONVILLE).

ALTERNATIVE RETURN ROUTE: FROM THE BRIDGE TAXI RANK, TURN LEFT INTO KING GEORGE STREET, TURN LEFT INTO WOLMARANS STREET, TURN LEFT INTO BICCARD STREET, PROCEED STRAIGHT AND JOIN SIMMONDS STREET, TURN RIGHT INTO COMMISSIONER STREET, PROCEED STRAIGHT AND JOIN MAIN REEF ROAD, TURN LEFT INTO NEW CANADA STREET, TURN RIGHT INTO SOWETO HIGHWAY, TURN LEFT INTO MPINGA STREET, TURN LEFT INTO HENNIS STREET, TURN RIGHT INTO RAMU STREET, PROCEED STRAIGHT AND JOIN MLAMBO STREET, TURN LEFT INTO MABITSELA STREET, TURN RIGHT INTO BICKLEY STREET AND NDLOVU STREET INTO THE TAXI RANK,

SECOND ALTERNATIVE RETURN ROUTE: FROM THE BRIDGE TAXI RANK, TURN LEFT INTO KING GEORGE STREET, TURN LEFT INTO WOLMARANS STREET, PROCEED STRAIGHT INTO M1 SOUTH, PROCEED STRAIGHT INTO M2 WEST, TURN LEFT INTO MAIN REEF ROAD DROP OFF AND LOAD, PROCEED STRAIGHT AND TURN

LEFT INTO ROODEPOORT ROAD DROP OFF AND LOAD. TURN LEFT INTO MASERU STREET DROP OFF.

- 7.1.1.1 PHEFENI TAXI RANK (Origin), Croesus B (Edison & Kelvin) (Destination) GPCOJ(MDN)5605(1001VK1000E100058519)FROM PHEFENI TAXI RANK CORNER NDLOVU AND BICKLEY ROAD LOAD, TURN LEFT INTO NDLOVU ROAD,PROCEED STRAIGHT AND TURN RIGHT INTO ODENDAAL ROAD DROP OFF AND LOAD,PROCEED STRAIGHT AND TURN RIGHT INTO MODISE ROAD DROP OFF AND LOAD, PROCEED STRAIGHT INTO MODISE ROAD DROP OFF AND LOAD, PROCEED STRAIGHT INTO SOWETO HIGHWAY, TURN LEFT INTO MAIN ROAD, PROCEED STRAIGHT INTO NEW CANADA ROAD DROP OFF AND LOAD, PROCEED STRAIGHT INTO COMMANDO ROAD DROP OFF AND LOAD,TURN RIGHT MARAISBURG ROAD DROP OFF AND LOAD, TURN RIGHT INTO CORNER KELVIN STREET KELVIN AND EDISON ROAD AT CROESUS TEMPORARY ALLOCATED TAXI RANK DROP OFF AND LOAD AND RETURN BACK SAME ROUTE UNTIL SOWETO HIGHWAY AND JOIN VINCENT ROAD,TURN LEFT INTO ODENDAAL ROAD,PROCEED STRAIGHT AND TURN LEFT INTO HEKROODT CIRCLE,TURN LEFT INTO ODENDAAL ROAD,TURN LEFT INTO NDLOVU ROAD INTO TAXI RANK.
- 7.1.1.1 PHEFENI TAXI RANK (Origin), HIGHGATE SHOPPING CENTRE TAXI RANK (Destination) GPCOJ(MDN)5604(1001VK1001XC00058518)FROM PHEFENI TAXI RANK CORNER NDLOVU AND BICKLEY ROAD
  LOAD, TURN LEFT INTO NDLOVU ROAD,PROCEED STRAIGHT AND TURN RIGHT INTO ODENDAAL ROAD DROP
  OFF AND LOAD,PROCEED STRAIGHT AND TURN RIGHT INTO HEKROODT CIRCLE DROP OFF AND LOAD, TURN
  RIGHT SAUNDERS ROAD DROP OFF AND LOAD, PROCEED STRAIGHT INTO MODISE ROAD DROP OFF AND
  LOAD, PROCEED STRAIGHT INTO SOWETO HIGHWAY, TURN LEFT INTO MAIN ROAD, PROCEED STRAIGHT
  INTO NEW CANADA ROAD DROP OFF AND LOAD, PROCEED STRAIGHT INTO COMMANDO ROAD,TURN LEFT
  INTO HIGHGATE TAXI RANK DROP OFF AND LOAD AND RETURN BACK SAME ROUTE TO PHEFENI TAXI RANK
  CORNER NDLOVU AND BICKLEY ROAD.
- 7.1.1.1 ROODEPOORT VAN ONSELEN (Origin), BARAGWANATH HOSPITAL MAIN TAXI RANK (Destination) GPCOJ(MDN)5603(1A2S2D1001S300058517)FROM MEZODO TECHNICAL COLLEGE TEMPORARY ALLOCATED TAXI RANK CORNER VAN ONSELEN AND ROODEPOORT ROAD LOAD, ONSELEN STREET PROCEED STRAIGHT INTO VAN ONSELEN ROAD DROP OFF AND LOAD, TURN LEFT INTO VINCENT ROAD DROP OFF AND LOAD, TURN RIGHT INTO ODENDAAL ROAD DROP OFF AND LOAD, TURN LEFT INTO HEKROODT CIRCLE DROP OFF AND LOAD, TURN LEFT INTO MARSH STREET DROP OFF AND LOAD, TURN LEFT INTO KENANG STREET, PROCEED STRAIGHT INTO HLONGWANE STREET, TURN RIGHT INOT HENNESSY STREET DROP OFF AND LOAD, TURN LEFT INTO OLIVER STREET DROP OFF AND LOAD, TURN LEFT INTO MOPHIRING STREET DROP OFF AND LOAD, TURN RIGHT INTO NKWANCA STREET DROP OFF AND LOAD, TURN LEFT INTO ARMITAGE STREET DROP OFF AND LOAD, TURN RIGHT NKWANCA STREET, TURN LEFT INTO MARTHA LOUW STREET, TURN RIGHT MOOKI STREET DROP OFF AND LOAD, TURN LEFT INTO MASUPHA STREET DROP OFF , TURN RIGHT INTO IMMINK DRIVE DROP OFF AND LOAD, PROCEED STRAIGHT AND TURN LEFT INTO "BARAGWANATH ROAD", TURN RIGHT INTO MOHLALA STREET, TURN LEFT INTO "KENTUCKY" TURN LEFT INTO CHRIS HANI BARAGWANATH HOSPITALTAXI RANK DROP OFF AND LOAD.

RETURN ROUTE: FROM TAXI RANK TURN LEFT INTO :BARAGWANATH ROAD"TURN RIGHT INTO IMMINK ROAD, PROCEED STRAIGHT INTO IMMINK DRIVE, TURN LEFT INTO EBEN CUYLER AND PROCEED INTO JACK KLIPIN PROCEED INTO MASUPHA STREET AND TURN RIGHT INTO MOOKI STREET, TURN LEFT INTO MARTHA LOUW, TURN RIGHT INTO NKWANCA STREET, TURN LEFT INTO MOPHIRING STREET, TURN RIGHT INTO OLIVER STREET, TURN RIGHT INTO HENNESSY STREET, TURN LEFT INTO HLONGWANE STREET AND PROCEED INTO KENANG STREET AND TURN RIGHT INTO MASH STREET, TURN RIGHT INTO HEKROODT CIRCLE AND TURN RIGHT ODENDAAL STREET, TURN LEFT INTO VINCENT ROAD, TURN RIGHT INTO HEALD ROAD, TURN LEFT INTO MASERU STREET, PROCEED AND TURN LEFT AT THE WHITE CHURCH, TURN RIGHT INTO VAN ONSELEN ROAD TO MEZODO TAXI RANK.

ALTENATIVE RETURN ROUTE: FROM TAXI RANK ,TURN LEFT INTO "BARAGWANATH ROAD",TURN RIGHT INTO IMMINK DRIVE, TURN LEFT INTO EBEN CUYLER PROCEED AND TURN LEFT INTO SOWETO HIGHWAY PROCEED STRAIGHT INTO VINCENT ROAD AND TURN RIGHT INTO HEALD ROAD ,TURN LEFT INTO MASERU STREET ,PROCEED AND TURN LEFT AT THE WHITE CHURCH ,TURN RIGHT INTO VAN ONSELEN ROAD TO MEZODO TAXI RANK .

SECOND ALTENATIVE RETURN ROUTE: FROM TAXI RANK TURN LEFT INTO :BARAGWANATH ROAD"TURN RIGHT INTO IMMINK ROAD, PROCEED STRAIGHT INTO IMMINK DRIVE, TURN LEFT INTO BEN NAUDE DRIVE, INTO JACK KLIPIN PROCEED INTO MASUPHA STREET AND TURN RIGHT INTO MOOKI STREET, TURN LEFT INTO MARTHA LOUW, TURN RIGHT INTO NKWANCA STREET, TURN LEFT INTO MOPHIRING STREET, TURN RIGHT INTO OLIVER STREET, TURN RIGHT INTO HENNESSY STREET PROCEED INTO VINCENT ROAD UNTIL MEZODO TAXI RANK.

7.1.1.1 Mzimhlophe Hostel (Modise & Fox Lake str) (Origin), VAN ONSELEN (Dobsonville) (Destination) - GPCOJ(MDN)5602.A1(10007H133Q0Y00058516)FROM MZIMHLOPHE HOSTEL TEMPORARY ALLOCATED TAXI RANK LOAD, TURN RIGHT INTO MODISE STREET, TURN LEFT INTO SAUNDERS ROAD, TURN LEFT INTO HEKROODT CIRCLE, TURN LEFT INTO SAUNDERS ROAD DROP OFF AND LOAD, TURN RIGHT INTO FORBES ROAD DROP OFF AND LOAD, PROCEED STRAIGHT INTO VAN ONSELEN ROAD, INTO MEZODO TECHNICAL COLLEGE TEMPORARY ALLOCATED TAXI RANK DOBSONVILLE DROP OFF AND LOAD.

RETURN ROUTE: FROM MEZODO TAXI RANK,PROCEED STRAIGHT INTO VAN ONSELEN STREET,TURN LEFT INTO VINCENT ROAD,PROCEED STRAIGHT AND JOIN MODISE STREET,TURN LEFT INTO MZIMHLOPHE HOSTEL.

7.1.1.1 Mzimhlophe Hostel (Modise & Fox Lake str) (Origin), VAN ONSELEN (Dobsonville) (Destination) - GPCOJ(MDN)5602(10007H133Q0Y00058515)FROM MZIMHLOPHE HOSTEL TEMPORARY ALLOCATED TAXI RANK LOAD, TURN RIGHT INTO MODISE STREET, TURN LEFT INTO SAUNDERS ROAD, TURN LEFT INTO HEKROODT CIRCLE, TURN LEFT INTO SAUNDERS ROAD DROP OFF AND LOAD, TURN RIGHT INTO FORBES ROAD DROP OFF AND LOAD, TURN LEFT INTO VINCENT ROAD, TURN RIGHT INTO MNISI STREET DROP OFF AND LOAD, TURN RIGHT INTO MATLALA STREET, TURN LEFT INTO SIBEKO STREET, TURN RIGHT INTO VUZANE STREET, PROCEED STRAIGHT INTO MEZODO TECHNICAL COLLEGE TEMPORARY ALLOCATED TAXI RANK (DOBSONVILLE) DROP OFF AND LOAD.

RETURN ROUTE: FROM MEZODO TAXI RANK,PROCEED STRAIGHT INTO VAN ONSELEN STREET,TURN LEFT INTO VINCENT ROAD,PROCEED STRAIGHT AND JOIN MODISE STREET,TURN LEFT INTO MZIMHLOPHE HOSTEL.

- 7.1.1.1 DUBE STATION TAXI RANK @ c/o Kumalo Main Rd. and Xorile Street) (Origin), VAN ONSELEN (Meadowlands (Zone1-10)) (Destination) GPCOJ(MDN)5601.A2(1001YD133N8000058514)5602.A1 FROM DUBE STATION TEMPORARY ALLOCATED TAXI RANK LOAD, TURN RIGHT INTO MKHUZE STREET, TURN LEFT INTO FORBES STREET, PROCEED STRAIGHT AND TURN LEFT INTO VAN ONSELEN ROAD, PROCEED STRAIGHT INTO MEZODO TECHNICAL COLLEGE TEMPORARY ALLOCATED TAXI RANK(DOBSONVILLE) DROP OFF AND LOAD AND RETURN BACK SAME ROUTE TO DUBE STATION TEMPORARY ALLOCATED TAXI RANK.
- 7.1.1.1 CARR (Orlando West) (Origin), Nugget & Commissioner (Nugget & Commissioner) (Destination) GPCOJ(MDN)5611(134IEQ1000H300058526)FROM CARR TEMPORARY ALLOCATED TAXI RANK LOAD, TURN
  RIGHT INTO VINCENT ROAD, PROCEED STRAIGHT INTO SOWETO HIGHWAY, PROCEED STRAIGHT AND JOIN
  OPHIR BOYSENS STREET, TURN LEFT INTO OPHIR STREET, PROCEED STRAIGHT AND JOIN EARP
  STREET, PROCEED STRAIGHT AND JOIN WESTEX STREET, PROCEED STRAIGHT INTO NTEMI PILISO STREET,
  TURN RIGHT INTO MARKET STREET, TURN RIGHT INTO NUGGET STREET TEMPORARY ALLOCATED TAXI
  RANK DROP OFF AND LOAD.

RETURN ROUTE: FROM TEMPORARY ALLOCATED TAXI RANK, TURN LEFT INTO COMMISSIONER STREET, TURN LEFT INTO SIMMONDS STREET, TURN LEFT INTO BOOYENS ROAD, TURN RIGHT INTO HILLIARD STREET, TURN LEFT INTO EARP STREET, TURN RIGHT INTO OPHIR BOOYSENS ROAD, PROCEED STRAIGHT AND JOIN SOWETO HIGHWAY, TURN LEFT INTO CARR STREET TEMPORARY ALLOCATED TAXI RANK.

7.1.1.1 DUBE STATION (Origin), VAN ONSELEN (Meadowlands (Zone1-10)) (Destination) GPCOJ(MDN)5601(1001YE133N8000058475)FROM DUBE STATION TEMPORARY ALLOCATED TAXI RANK
LOAD,TURN RIGHT INTO UMKUZE STREET (CNR UMKHUZE AND BICKLEY STR), TURN LEFT FORBES
STREET,PROCEED STRAIGHT AND TURN LEFT INTOVAN ONSELEN ROAD,PROCEED STRAIGHT INTO MEZODO
TEMPORARY ALLOCATED TAXI RANK DROP OFF AND LOAD.

RETURN ROUTE: FROM TAXI RANK, TURN LEFT INTO VAN ONSELEN STREET CORNER VAN ONSELEN AND ROODEPOORT RD, TURN LEFT INTO BEER HALL, TURN RIGHT INTOI MASEU STREET DROP OFF AND LOAD, TURN RIGHT INTO FORBES STREET, PROCEED STRAIGHT AND JOIN VAN ONSELEN STREET, TURN LEFT INTO FORBES STREET, TURN RIGHT OINTO ODENDAAL ROAD DROP OFF AND LOAD, INTO DUBE STATION TEMPORARY ALLOCATED TAXI RANK.

7.1.1.1 Fordsburg (Central Region) (Origin), Johannesburg Taxi Rank (Destination) GPCOJ(MDN)5609(1205G61000Z300058524)FROM ORIENTAL PLAZA TEMPORARY ALLOCATED TAXI RANK AT
MAIN STREET LOAD, TURN LEFT INTO GOCH STREET, TURN RIGHT INTO BREE STREET, PROCEED STRAIGHT
AND TURN LEFT INTO WANDERERS STREET, TURN RIGHT INTO PLEIN STREET, TURN LEFT INTO KLEIN
STREET, TURN LEFT INTO NOORD STREET AT THE BRIDGE DROP OFF AND LOAD AND RETURN BACK SAME
ROUTE TO PLAZA TEMPORARY ALLOCATED TAXI RANK..

RETURN ROUTE: FROM THE BRIDGE TAXI RANK, TURN LEFT INTO KING GEORGE STREET, TURN LEFT INTO WOLMARANS STREET, PROCEED STRAIGHT INTO M1 SOUTH, PROCEED STRAIGHT INTO M2 WEST, TURN LEFT INTO MAIN REEF ROAD DROP OFF AND LOAD AT LEA GLEN, PROCEED STRAIGHT AND TURN LEFT INTO ROODEPOORT ROAD DROP OFF AND LOAD, TURN LEFT INTO MASERU STREET DROP OFF.

7.1.1.1 Meadowlands (Zone1-10) (Diepkloof / Meadowlands) (Origin), END - JEPPE (Destination) - GPCOJ(MDN)5614(12058T1A4P8W00058529)FROM ZONE 5 SHOPS IN NDLOVU ROAD,TURN RIGHT INTO ODENDAAL TURN RIGHT INTO HEKROODT CIRCLE,TURN RIGHT AND JOIN SAUNDERS STREET DROP OFF AND LOAD,TURN RIGHT INTO MODISE STREET DROP OFF AND LOAD,PROCEED STRAIGHT INTO SOWETO HIGHWAY,TURN LEFT INTO MAIN ROAD,DROP OFF AND LOAD, PROCEED STRAIGHT INTO NEW CANADA ROAD DROP OFF AND LOAD,TURN RIGHT INTO MAIN REEF ROAD DROP OFF AND LOAD, PROCEED STRAIGHT INTO COMMISSIONER STREET,PROCEED STRAIGHT INTO MARKET STREET,DROP OFF AND LOAD AND

PROCEED AND TURN LEFT INTO END STREET AND TURN LEFT INTO JEPPE STREET DROP OFF AND LOAD TEMPORARY ALLOCATED TAXI RANK.

RETURN ROUTE: FROM JEPPE AND END TEMPORARY ALLOCATED TAXI RANK PROCEED INTO JEPPE STREET AND TURN LEFT INTO MOOI STREET AND ON RAMP INTO M2 WEST ,OFF RAMP INTO RISSIK /SELBY ,PROCEED STRAIGHT INTO TRUMP STREET, TURN LEFT INTO BOOYSENS ROAD, TURN RIGHT INTO MERTZ STREET, TURN LEFT INTO SOWETO HIGHWAY, PROCEED AND TURN LEFT INTO MABASOTHO, PROCEED INTO MPINGA AND TURN LEFT INTO HENNESSY STREET TURN RIGHT INTO RAMU STREET .PROCEED INTO MLAMBO STREET AND TURN LEFT INTO MABITSELA STREET AND TURN RIGHT INTO BICKLEY STREET, TURN RIGHT INTO NDLOVU DROP OFF LOAD AT ROAD TEMPORARY ALLOCATED TAXI RANK.

- 7.1.1.2 Meadowlands (Zone1-10) (Diepkloof / Meadowlands) (Origin), Booysens C (Booysens & Menz) (Destination) -GPCOJ(MDN)š613(12058Ť10009C00058528)FROM MAŇXÚMALÓ TEMPÒRARY ALLOCATÉD TAXI RANK LOAD. PROCEED STRAIGHT AND JOIN HEKROODT CIRCLE DROP OF AND LOAD, TURN RIGHT INTO SAUNDERS ROAD DROP OFF AND LOAD, TURN RIGHT INTO MODISE ROAD DROP OFF AND LOAD, PROCEED STRAIGHT AND JOIN SOWETO HIGHWAY, TURN RIGHT INTO MERTZ STREET DROP OFF AND LOAD, TURN RIGHT INTO BOOYSENS TEMPORARY ALLOCATED TAXI RANK DROP OFF AND LOAD AND RETURN BACK SAME ROUTE TO MANXUMALO TEMPORARY ALLOCATED TAXI RANK.
- 7.1.1.2 PHEFENI TAXI RANK (Origin), JOHANNESBURG METRO MALL TAXI RANK (Destination) -GPCOJ(MDN)5612(1001VK1001RW00058527)5614 FROM PHEFENI TAXI RANK CORNER NDLOVU AND BICKLEY ROAD LOAD. TURN LEFT INTO NDLOVU ROAD PROCEED STRAIGHT AND TURN RIGHT INTO ODENDAAL ROAD. DROP OFF AND LOAD, PROCEED STRAIGHT AND TURN RIGHT INTO HEKROODT CIRCLE DROP OFF AND LOAD, TURN RIGHT SANDERS ROAD DROP OFF AND LOAD, PROCEED STRAIGHT INTO MODISE ROAD DROP OFF AND LOAD, PROCEED STRAIGHT AND JOIN SOWETO FREEWAY, PROCEED STRAIGHT AND JOIN OPHIR BOYSEEN STREET, TURN LEFT INTO OPHIR STREET, PROCEED STRAIGHT INTO EARP STREET, PROCEED STRAIGHT AND JOIN WERBER, PROCEED STRAIGHT A ND JOIN WESTEX STREET, PROCEED STRAIGHT AND JOIN NTEMI PILISO STREET TURN RIGHT INTO BREE STREET INTO METRO MALL TAXI RANK DROP OFF AND LOAD

RETURN ROUTE: FROM METRO MALL TAXI RANK TURN LEFT INTO PIM STREET, TURN LEFT INTO NTEMI PILISO STREET, TURN RIGHT INTO ANDERSON STREET, TURN LEFT INTO PAT MBATHA STREET TURN LEFT INTO FRASER STREET, TURN RIGHT INTO SOWETO HIGHWAY, TURN LEFT INTO MPINGA STREET, TURN LEFT INTO HENNIS STREET, TURN RIGHT INTO RAMU STREET, PROCEED STRAIGHT AND JOIN MLAMBO STREET, TURN LEFT INTO MABITSELA STREET, TURN RIGHT INTO BICKLEY STREET AND NDLOVU STREET INTO THE TAXI RANK,

1) AOGPGP0118115 2) MJ TSEISI 5303225468084

4) not available

New OL

3) 46 KORHAAN STREET, FALCON RIDGE, FALCON RIDGE, 1929 Civic Centre Taxi Association

5) 1 x 13 (Seating)

Gazette Number: GPGWR174 (04 Nov 2015)

- 7.1.) Proposed List of Routes
- 7.1.1.) Minibus taxi-type service
- 7.1.1.1. EXTENSION 15 TEMPORARY ALLOCATED TAXI RANK (Origin), PARK SQUARE TEMPORARY ALLOCATED TAXI RANK (Destination) - GPSDMCCTA0107(10001V1001IJ00051611)FROM EXTENSION 15 TEMPORARY ALLOCATED TAXI RANK LOAD, TURN RIGHT INTO R28, PROCEED STRAIGHT AND TURN RIGHT INTO GOLDEN HIGHWAY DROP OFF AND LOAD, PROCEED STRAIGHT INTO BOITUMELO FOURWAY STOP DROP OFF AND LOAD, PROCEED STRAIGHT INTO WESTSIDE PARK DROP OFF AND LOAD, PROCEED STRAIGHT INTO POLOKONG DROP OFF AND LOAD TURN LEFT INTO POTCHEFSTROOM ROAD R26 TURN RIGHT INTO FRIKKIE. MEYER BOULEVARD DROP OFF AND LOAD, PASS THE FIRST ROBOT DROP OFF AND LOAD, PROCEED STRAIGHT AND PASS TRAFFIC TESTING GROUND CORNER DELFOS & FRIKKIE MEYER DROP OFF AND LOAD AT LICENCE DEPARTMENT DROP OFF AND LOAD TURN LEFT INTO KLASSIE HAVENGA/LIVING STONE STREET AT LIBRARY BUS STOP DROP OFF AND LOAD TURN RIGHT INTO HANS STRYDOM, TURN RIGHT INTO ERIC LOUW, TURN RIGHT INTO PARK SQUARE TEMPORARY ALLOCATED TAXI RANK DROP OFF AND LOAD AND RETURN BACK THE SAME ROUTE TO EXTENSION 11 TEMPORARY ALLOCATED TAXI RANK.
- 7.1.1.2. EXTENSION 15 TEMPORARY ALLOCATED TAXI RANK (Origin), BOIPATONG TEMPORARY ALLOCATED TAXI RANK (Destination) - GPSDMCCTA0105(10001V1001IU00051610)FROM EXTENSION 15 TEMPORARY ALLOCATED TAXI RANK LOAD, TURN RIGHT INTO R28, PROCEED STRAIGHT AND TURN RIGHT INTO GOLDEN HIGHWAY DROP OFF AND LOAD, PROCEED STRAIGHT INTO BOITUMELO FOURWAY STOP DROP OFF AND LOAD, PROCEED STRAIGHT INTO WESTSIDE PARK DROP OFF AND LOAD, PROCEED STRAIGHT INTO POLOKONG DROP OFF AND LOAD, PROCEED STRAIGHT INTO POTCHEFSTROOM ROAD, R26, TURN RIGHT INTO FRIKKIE MEYER BOULEVARD DROP OFF AND LOAD, PASSING THE FIRST ROBOT DROP OFF AND LOAD TURN RIGHT INTO YSCOR DROP OFF AND LOAD, RETURN BACK TO FRIKKIE MEYER, TURN LEFT ON THE SECOND

ROBOT TO NOBLE BOULEVARD DROP OFF AND LOAD, PROCEED STRAIGHT INTO TJHABATSATSI TAXI RANK DROP OFF AND LOAD, PROCEED STREAIGHT INTO BOIPATONG TEMPORARY ALLOCATED TAXI RANK DROP OFF AND LOAD AND RETURN BACK SAME ROUTE TO EXTENSION 15 TEMPORARY ALLOCATED TAXI RANK.

- 7.1.1.3. PALM SPRINGS TEMPORARY ALLOCATED TAXI RANK (Origin), PARK SQUARE TEMPORARY ALLOCATED TAXI RANK (Destination) GPSDMCCTA0106(1001J81001IJ00051609)FROM PALM SPRINGS TEMPORARY ALLOCATED TAXI RANK LOAD, TURN RIGHT INTO WELGEVONDEN ROAD, PROCEED STRAIGHT AND TURN RIGHT INTO LEBOHANG MAHATA DRIVE, PROCEED STRAIGHT INTO RESIDENSIA TEMPORARY ALLOCATED TAXI RANK DROP OFF AND LOAD, PROCEED STRAIGHT AND PASS EATONSIDE RAILWAY STATION DROP OFF AND LOAD, PROCEED STRAIGHT INTO KWAGGASTROOM DROP OFF AND LOAD, PROCEED STRAIGHT AND TURN RIGHT INTO FOURWAY STOP, TURN LEFT INTO MOSHOESHOE STREET, DROP OFF AND LOAD, PROCEED STRAIGHT INTO PARK SQUARE TEMPORARY ALLOCATED TAXI RANK DROP OFF AND LOAD AND RETURN BACK SAME ROUTE TO PALM SPRINGS TEMPORARY ALLOCATED TAXI RANK I
- 7.1.1.4. EXTENSION 11 TEMPORARY ALLOCATED TAXI RANK (Origin), BOPHELONG EXTENSION TEMPORARY ALLOCATED TAXI RANK (Destination) GPSDMCCTA0108(10001V1001IZ00051608)FROM EXTENSION 11 TEMPORARY ALLOCATED TAXI RANK LOAD, TURN RIGHT INTO GOLDEN HIGHWAY(R553),PROCEED STRAIGHT AND PASS BEVERLEY HILLS DROP OFF AND LOAD,PROCEED STRAIGHT INTO BOITUMELO FOURWAY STOP DROP OFF AND LOAD,PROCEED STRAIGHT INTO WESTSIDE PARK DROP OFF AND LOAD, PROCEED STRAIGHT INTO POLOKONG DROP OFF AND LOAD,PROCEED STRAIGHT INTO R26,PROCEED STRAIGHT INTO BOPHELONG FACTORIES DROP OFF AND LOAD,PROCEED STRAIGHT INTO BOPHELONG EXTENSION TEMPORARY ALLOCATE DTAXI RANK DROP OFF AND LOAD AND RETURN BACK SAME ROUTE TO EXTENSION 11 TEMPORARY ALLOCATED TAXI RANK.
- 7.1.1.5. EXTENSION 15 TEMPORARY ALLOCATED TAXI RANK (Origin), BOPHELONG TEMPORARY ALLOCATED TAXI RANK (Destination) GPSDMCCTA0109(10001V1001IZ00051607)FROM EXTENSION 15 TEMPORARY ALLOCATED TAXI RANK LOAD, TURN RIGHT INTO R28, PROCEED STRAIGHT AND TURN RIGHT INTO GOLDEN HIGHWAY DROP OFF AND LOAD, PROCEED STRAIGHT INTO BOITUMELO FOURWAY STOP DROP OFF AND LOAD, PROCEED STRAIGHT INTO WESTSIDE PARK DROP OFF AND LOAD, PROCEED STRAIGHT INTO POLOKONG DROP OFF AND LOAD, PROCEED STRAIGHT INTO BOPHELONG EXTENSION TEMPORARY ALLOCATED TAXI RANK DROP OFF AND LOAD AND RETURN BACK SAME ROUTE TO EXTENSION 15 TEMPORARY ALLOCATED TAXI RANK.
- 7.1.1.6. EXTENSION 11 TEMPORARY ALLOCATED TAXI RANK (Origin), BOIPATONG TEMPORARY ALLOCATED TAXI RANK (Destination) GPSDMCCTA0104(10001V1001IU00051606)FROM EXTENSION 11 TEMPORARY ALLOCATED TAXI RANK LOAD, TURN RIGHT INTO GOLDEN HIGHWAY(R553),PROCEED STRAIGHT AND PASS BEVERLEY HILLS DROP OFF AND LOAD,PROCEED STRAIGHT INTO BOITUMELO FOURWAY STOP DROP OFF AND LOAD,PROCEED STRAIGHT INTO POLOKONG DROP OFF AND LOAD,PROCEED STRAIGHT INTO POLOKONG DROP OFF AND LOAD,PROCEED STRAIGHT INTO POTCHEFSTROOM ROAD,R26,TURN RIGHT INTO FRIKKIE MEYER BOULEVARD DROP OFF AND LOAD, PASSING THE FIRST ROBOT DROP OFF AND LOAD,TURN RIGHT INTO YSCOR DROP OFF AND LOAD,RETURN BACK TO FRIKKIE MEYER,TURN LEFT ON THE SECOND ROBOT TO NOBLE BOULEVARD DROP OFF AND LOAD,PROCEED STRAIGHT INTO TJHABATSATSI TAXI RANK DROP OFF AND LOAD,PROCEED STREAIGHT INTO BOIPATONG TEMPORARY ALLOCATED TAXI RANK DROP OFF AND LOAD AND RETURN BACK SAME ROUTE TO EXTENSION 11 TEMPORARY ALLOCATED TAXI RANK.
- 7.1.1.7. PALM SPRINGS TEMPORARY ALLOCATED TAXI RANK (Origin), VANDERBIJLPARK BOIPATONG TJHABATSATSI TAXI RANK (Destination) GPSDMCCTA0102A1(1001J81001IT00051605)FROM PALM SPRINGS TEMPORARY ALLOCATED TAXI RANK LOAD TURN LEFT INTO WOLGEVONDEN STREET TURN LEFT INTO R553 GOLDEN HIGHWAY ALONG THE ROUTE DROP OFF AND LOAD CORNER R553 & EASTERN ROAD DROP OFF AND LOAD CORNER SABELO PHAMA & R553 DROP OFF AND LOAD CORNER FOCHVILLE ROAD & R553 DROP OFF AND LOAD PROCEED STRAIGHT TO CORNER MAKHULUNG & R553 DROP OFF AND LOAD PROCEED CORNER R28 & R553 TURN LEFT PROCEED AND TURN RIGHT INTO FRIKKIE MEYER BLVD ALONG THE ROUTE DROP OFF AND LOAD UNTIL BOIPATONG FACTORIES DROP OFF AND LOAD TURN LEFT INTO NOBLE BLVD DROP OFF AND LOAD AND PROCEED STRAIGHT TO BOIPATONG TJHABATSATSI TAXI RANK DROP OFF AND LOAD PICKING UP AT ZONE 4 PICKING UP AND FEEDING TJHABATSATSI TAXI RANK AND RETURN BACK THE SAME ROUTE TO PALM SPRINGS TEMPORARY ALLOCATED TAXI RANK.
- 7.1.1.8. RESIDENSIA TEMPORARY ALLOCATED TAXI RANK (Origin), VANDERBIJLPARK BOIPATONG TJHABATSATSI TAXI RANK (Destination) GPSDMCCTA0101A6(1001HT1001IT00051593)FROM RESIDENSIA TEMPORARY ALLOCATED TAXI RANK LOAD TURN RIGHT INTO UNION ROAD PROCEED AND TURN RIGHT INTO UNION ROAD DROP OFF AND LOAD TURN LEFT INTO ADAMS ROAD DROP OFF AND LOAD ALONG THE ROUTE DROP OFF AND LOAD TURN LEFT INTO MOSHOESHOE ROAD DROP OFF AND LOAD AT KENANA PROCEEDING ALONG THIS ROUTE DROP OFF AND LOAD AT FOLLOWING POINTS: ZONE 12, 11, 10, MASOHENG POST OFFICE, SEBOKENG HOSTEL, SEBOKENG HOSPITAL, HOUTHEUWEL SOCIAL WELFARE DEPARTMENT AND AT CLINIX

PROCEED STRAIGHT ON FRIKKIE MEYER EXTENSION JOIN FRIKKIE MEYER BLVD ALONG THE ROUTE DROP OFF AND LOAD UNTIL BOIPATONG FACTORIES DROP OFF AND LOAD PROCEED PASS TRAFFIC TESTING GROUND CORNER DELFOS & FRIKKIE MEYER DROP OFF AND LOAD AT LICENCE DEPARTMENT DROP OFF AND LOAD TURN LEFT INTO KLASSIE HAVENGA/LIVING STONE STREET AT LIBRARY BUS STOP DROP OFF AND LOAD TURN RIGHT INTO HANS STRYDOM AND TURN RIGHT INTO ERIC LOUW TURN RIGHT INTO VANDERBIJLPARK PARK SQUARE CIVIC CENTRE TAXI RANK DROP OFF AND LOAD RETURN BACK THE SAME ROUTE TO RESIDENSIA TEMPORARY ALLOCATED TAXI RANK.

- 7.1.1.9. RESIDENSIA TEMPORARY ALLOCATED TAXI RANK (Origin), VANDERBIJLPARK PARK SQUARE CIVIC CENTRE TAXI RANK (Destination) GPSDMCCTA0103A1(1001HT1001IT00051602)FROM RESIDENSIA TEMPORARY ALLOCATED TAXI LOAD RANK JOIN SEBE STREET PROCEED STRIAGHT INTO EASTERN BY-PASS LOADING ALONG THE ROUTE JOIN LEBOHANG MAHATA STREET PASS EARTONSIDE STATION PROCEED TO KWAGASTROOM STATION PROCEED TO CORNER LEBOHANG MAHATA AND HOUTKOP WEG TURN LEFT INTO HOUTKOP WEG TURN RIGHT INTO HOUTKOP WEG AND TURN LEFT INTO MOSHOESHOE ROAD ALONG THE ROUTE DROP OFF AND LOAD AT MASOHENG POST OFFICE, SEBOKENG HOSTEL, SEBOKENG HOSPITAL, HOUTHEUWEL SOCIAL WELFARE DEPARTMENT AND AT CLINIX PROCEED STRAIGHT ON FRIKKIE MEYER EXTENSION JOIN FRIKKIE MEYER BLVD ALONG THE ROUTE DROP OFF AND LOAD UNTIL BOIPATONG FACTORIES DROP OFF AND LOAD PROCEED PASS TRAFFIC TESTING GROUND CORNER DELFOS & FRIKKIE MEYER DROP OFF AND LOAD AT LICENCE DEPARTMENT DROP OFF AND LOAD TURN LEFT INTO KLASSIE HAVENGA/LIVING STONE STREET AT LIBRARY BUS STOP DROP OFF AND LOAD TURN RIGHT INTO HANS STRYDOM AND TURN RIGHT INTO ERIC LOUW TURN RIGHT INTO VANDERBIJLPARK PARK SQUARE CIVIC CENTRE TAXI RANK DROP OFF AND LOAD RETURN BACK THE SAME ROUTE TO RESIDENSIA TEMPORARY ALLOCATED TAXI RANK.
- 7.1.1.1 RESIDENSIA TEMPORARY ALLOCATED TAXI RANK (Origin), VANDERBIJLPARK CIVIC CENTRE TAXI RANK (Destination) GPSDMCCTA0101A2(1001HT1001IT00051603)FROM RESIDENSIA TEMPORARY ALLOCATED TAXI LOAD RANK JOIN SEBE STREET PROCEED STRIAGHT INTO EASTERN BY-PASS LOADING ALONG THE ROUTE JOIN LEBOHANG MAHATA STREET PASS EARTONSIDE STATION PROCEED TO KWAGASTROOM STATION PROCEED TO CORNER LEBOHANG MAHATA AND HOUTKOP WEG TURN LEFT INTO HOUTKOP WEG TURN RIGHT INTO HOUTKOP WEG AND TURN LEFT INTO MOSHOESHOE ROAD ALONG THE ROUTE DROP OFF AND LOAD AT MASOHENG POST OFFICE, SEBOKENG HOSTEL, SEBOKENG HOSPITAL, HOUTHEUWEL SOCIAL WELFARE DEPARTMENT AND AT CLINIX PROCEED STRAIGHT ON FRIKKIE MEYER EXTENSION JOIN FRIKKIE MEYER BLVD ALONG THE ROUTE DROP OFF AND LOAD UNTIL BOIPATONG FACTORIES DROP OFF AND LOAD TURN LEFT INTO NOBLE BLVD DROP OFF AND LOAD AND PROCEED STRAIGHT TO BOIPATONG TJHABATSATSI TAXI RANK DROP OFF AND LOAD PICKING UP AT ZONE 4 PICKING UP AND FEEDING TJHABATSATSI TAXI RANK AND RETURN BACK THE SAME ROUTE TO RESIDESIA TEMPORARY ALLOCATED TAXI RANK
- 7.1.1.1 PALM SPRINGS TEMPORARY ALLOCATED TAXI RANK (Origin), VANDERBIJLPARK BOIPATONG TJHABATSATSI TAXI RANK (Destination) GPSDMCCTA0102(1001J81001IT00051604)FROM PALM SPRINGS TEMPORARY ALLOCATED TAXI RANK LOAD TURN RIGHT INTO WELGEVONDEN ROAD DROP OFF AND LOAD AT LAKESIDE ESTATE DROP OFF AND LOAD TURN RIGHT INTO 53RD ROAD DROP OFF AND LOAD JOIN SEBE STREET PROCEED STRIAGHT INTO EASTERN BY-PASS LOADING ALONG THE ROUTE JOIN LEBOHANG MAHATA STREET PASS EARTONSIDE STATION PROCEED TO KWAGASTROOM STATION PROCEED TO CORNER LEBOHANG MAHATA AND HOUTKOP WEG TURN LEFT INTO HOUTKOP WEG AND TURN LEFT INTO MOSHOESHOE ROAD ALONG THE ROUTE DROP OFF AND LOAD AT MASOHENG POST OFFICE, SEBOKENG HOSTEL, SEBOKENG HOSPITAL, HOUTHEUWEL SOCIAL WELFARE DEPARTMENT AND AT CLINIX PROCEED STRAIGHT ON FRIKKIE MEYER EXTENSION JOIN FRIKKIE MEYER BLVD ALONG THE ROUTE DROP OFF AND LOAD UNTIL BOIPATONG FACTORIES DROP OFF AND LOAD TURN LEFT INTO NOBLE BLVD DROP OFF AND LOAD AND PROCEED STRAIGHT TO BOIPATONG TJHABATSATSI TAXI RANK DROP OFF AND LOAD PICKING UP AT ZONE 4 PICKING UP AND FEEDING TJHABATSATSI TAXI RANK AND RETURN BACK THE SAME ROUTE TO PALM SPRINGS TEMPORARY ALLOCATED TAXI RANK.
- 7.1.1.1 RESIDENSIA TEMPORARY ALLOCATED TAXI RANK (Origin), VANDERBIJLPARK BOIPATONG TJHABATSATSI TAXI RANK (Destination) GPSDMCCTA0101A4(1001HT1001IT00051601)FROM RESIDENSIA TEMPORARY ALLOCATED TAXI RANK LOAD JOIN SEBE STREET PROCEED STRAIGHT SELBOURNE ROAD ALONG THE ROUTE DROP OFF AND LOAD PASS ZONE 7 CLINIC INTO SMALL FARM EVATON (ZONE 8) PROCEED STRAIGHT AND TURN LEFT INTO BOUNDARY ROAD PASS MAKGALEMELE SHOPPING CENTRE TILL JOIN MOSHOESHOE ROAD TURN LEFT INTO MOSHOESHOE ROAD DROP OFF AND LOAD PROCEEDING ALONG THIS ROUTE DROP OFF AND LOAD AT FOLLOWING POINTS: ZONE 12, 11, 10, MASOHENG POST OFFICE, SEBOKENG HOSTEL, SEBOKENG HOSPITAL, HOUTHEUWEL SOCIAL WELFARE DEPARTMENT AND AT CLINIX PROCEED STRAIGHT ON FRIKKIE MEYER EXTENSION JOIN FRIKKIE MEYER BLVD ALONG THE ROUTE DROP OFF AND LOAD UNTIL BOIPATONG FACTORIES DROP OFF AND LOAD TURN LEFT INTO NOBLE BLVD DROP OFF AND LOAD AND PROCEED STRAIGHT TO BOIPATONG TJHABATSATSI TAXI RANK DROP OFF AND LOAD PICKING UP AT ZONE 4 PICKING UP AND FEEDING TJHABATSATSI TAXI RANK AND RETURN BACK THE SAME ROUTE TO RESIDESIA TEMPORARY ALLOCATED TAXI RANK.

- 7.1.1.1 RESIDENSIA TEMPORARY ALLOCATED TAXI RANK (Origin), VANDERBIJLPARK BOIPATONG TJHABATSATSI TAXI RANK (Destination) GPSDMCCTA0101A1(1001HT1001IT00051600)FROM RESIDENSIA TEMPORARY ALLOCATED TAXI RANK LOAD JOIN SEBE STREET TURN RIGHT INTO JOHAN VAN DER MERWE STREET TURN LEFT INTO VILAKAZI STREET AND LOADING ALONG THE FOLLOWING ZONES: 6, 7, 8 JOIN WESSILS MMOTA STREET AND LOAD ALONG ZONE 10,11 AND 12 DROP OFF AND LOAD TURN LEFT INTO MOSHOESHOE ROAD DROP OFF AND LOAD PROCEEDING ALONG THIS ROUTE DROP OFF AND LOAD AT FOLLOWING POINTS: ZONE 11, 10, MASOHENG POST OFFICE, SEBOKENG HOSTEL, SEBOKENG HOSPITAL, HOUTHEUWEL SOCIAL WELFARE DEPARTMENT AND AT CLINIX PROCEED STRAIGHT ON FRIKKIE MEYER EXTENSION JOIN FRIKKIE MEYER BLVD ALONG THE ROUTE DROP OFF AND LOAD UNTIL BOIPATONG FACTORIES DROP OFF AND LOAD TURN LEFT INTO NOBLE BLVD DROP OFF AND LOAD AND PROCEED STRAIGHT TO BOIPATONG TJHABATSATSI TAXI RANK DROP OFF AND LOAD PICKING UP AT ZONE 4 PICKING UP AND FEEDING TJHABATSATSI TAXI RANK AND RETURN BACK THE SAME ROUTE TO RESIDESIA TEMPORARY ALLOCATED TAXI RANK.
- 7.1.1.1 RESIDENSIA TEMPORARY ALLOCATED TAXI RANK (Origin), VANDERBIJLPARK PARK SQUARE CIVIC CENTRE TAXI RANK (Destination) GPSDMCCTA0103A3(1001HT1001IT00051599)FROM RESIDENSIA TEMPORARY ALLOCATED TAXI RANK LOAD JOIN SEBE STREET PROCEED STRAIGHT SELBOURNE ROAD ALONG THE ROUTE DROP OFF AND LOAD PASS ZONE 7 CLINIC INTO SMALL FARM EVATON (ZONE 8) PROCEED STRAIGHT AND TURN LEFT INTO BOUNDARY ROAD PASS MAKGALEMELE SHOPPING CENTRE TILL JOIN MOSHOESHOE ROAD TURN LEFT INTO MOSHOESHOE ROAD DROP OFF AND LOAD PROCEEDING ALONG THIS ROUTE DROP OFF AND LOAD AT FOLLOWING POINTS: ZONE 12, 11, 10, MASOHENG POST OFFICE, SEBOKENG HOSTEL, SEBOKENG HOSPITAL, HOUTHEUWEL SOCIAL WELFARE DEPARTMENT AND AT CLINIX PROCEED STRAIGHT ON FRIKKIE MEYER EXTENSION JOIN FRIKKIE MEYER BLVD ALONG THE ROUTE DROP OFF AND LOAD UNTIL BOIPATONG FACTORIES DROP OFF AND LOAD PROCEED PASS TRAFFIC TESTING GROUND CORNER DELFOS & FRIKKIE MEYER DROP OFF AND LOAD AT LICENCE DEPARTMENT DROP OFF AND LOAD TURN LEFT INTO KLASSIE HAVENGA/LIVING STONE STREET AT LIBRARY BUS STOP DROP OFF AND LOAD TURN RIGHT INTO HANS STRYDOM AND TURN RIGHT INTO ERIC LOUW TURN RIGHT INTO VANDERBIJLPARK PARK SQUARE CIVIC CENTRE TAXI RANK DROP OFF AND LOAD RETURN BACK THE SAME ROUTE TO RESIDENSIA TEMPORARY ALLOCATED TAXI RANK.
- 7.1.1.1 RESIDENSIA TEMPORARY ALLOCATED TAXI RANK (Origin), VANDERBIJLPARK BOIPATONG TJHABATSATSI TAXI RANK (Destination) GPSDMCCTA0101A3(1001HT1001IT00051612)FROM RESIDENSIA TEMPORARY ALLOCATED TAXI RANK LOAD JOIN SEBE STREET TURN RIGHT INTO JOHAN VAN DER MERWE STREET TURN LEFT INTO VILAKAZI STREET AND LOADING ALONG THE FOLLOWING ZONES: 6, 7, 8 JOIN WESSILS MMOTA STREET AND LOAD ALONG ZONE 10,11 AND 12 DROP OFF AND LOAD TURN LEFT INTO MOSHOESHOE ROAD DROP OFF AND LOAD TURN RIGHT INTO LEROTHODI STREET AT THE CLINIC TURN LEFT INTO ZONE 13 PROCEED STRAIGHT AND TURN RIGHT AND LEFT INTO ZONE 14 TURN LEFT AT ZONE 14 SHOPPING COMPLEX ALONG THE ROUTE DROP OFF AND LOAD TURN RIGHT INTO MOSHOESHOE ROAD DROP OFF AND LOAD AT MASOHENG POST OFFICE, SEBOKENG HOSTEL, SEBOKENG HOSPITAL, HOUTHEUWEL SOCIAL WELFARE DEPARTMENT AND AT CLINIX PROCEED STRAIGHT ON FRIKKIE MEYER EXTENSION JOIN FRIKKIE MEYER BLVD ALONG THE ROUTE DROP OFF AND LOAD UNTIL BOIPATONG FACTORIES DROP OFF AND LOAD TURN LEFT INTO NOBLE BLVD DROP OFF AND LOAD AND PROCEED STRAIGHT TO BOIPATONG TJHABATSATSI TAXI RANK DROP OFF AND LOAD PICKING UP AT ZONE 4 PICKING UP AND FEEDING TJHABATSATSI TAXI RANK AND RETURN BACK THE SAME ROUTE TO RESIDESIA TEMPORARY ALLOCATED TAXI RANK.
- RESIDENSIA TEMPORARY ALLOCATED TAXI RANK (Origin), VANDERBIJLPARK BOIPATONG TJHABATSATSI TAXI RANK (Destination) - GPSDMCCTA0101A5(1001HT1001IT00051598)FROM RESIDENSIA TEMPORARY ALLOCATED TAXI RANK LOAD JOIN SEBE STREET TURN RIGHT INTO JOHAN VAN DER MERWE STREET TURN LEFT INTO VILAKAZI STREET AND LOADING ALONG THE FOLLOWING ZONES: 6, 7, 8 JOIN WESSILS MMOTA STREET AND LOAD ALONG ZONE 10,11 AND 12 DROP OFF AND LOAD TURN LEFT INTO MOSHOESHOE ROAD DROP OFF AND LOAD TURN RIGHT INTO LEROTHODI STREET AT THE CLINIC TURN LEFT INTO ZONE 13 AND JOIN MONNAFELA STREET PROCEED STRAIGHT AND TURN RIGHT AND LEFT INTO ZONE 14 TURN RIGHT PASS BOTEBOTSEBO HIGH SCHOOL ALONG THE ROUTE DROP OFF AND LOAD AT THE FOURWAYS STOP TURN LEFT AND PROCEED TURN LEFT AND PROCEED STRAIGHT DROP OFF AND LOAD AT ZONE 16 AND 17 PROCEED PASS COMMUNITY HALL UNTIL MOSHOESHOE ROAD FOURWAYS STOP AT MASOHENG POST OFFICE TURN RIGHT, SEBOKENG HOSTEL, SEBOKENG HOSPITAL, HOUTHEUWEL SOCIAL WELFARE DEPARTMENT AND AT CLINIX PROCEED STRAIGHT ON FRIKKIE MEYER EXTENSION JOIN FRIKKIE MEYER BLVD ALONG THE ROUTE DROP OFF AND LOAD UNTIL BOIPATONG FACTORIES DROP OFF AND LOAD TURN LEFT INTO NOBLE BLVD DROP OFF AND LOAD AND PROCEED STRAIGHT TO VANDERBIJLPARK BOIPATONG TJHABATSATSI TAXI RANK DROP OFF AND LOAD PICKING UP AT ZONE 4 PICKING UP AND FEEDING TJHABATSATSI TAXI RANK AND RETURN BACK THE SAME ROUTE TO RESIDESIA TEMPORARY ALLOCATED TAXI RANK.

- 7.1.1.1 RESIDENSIA TEMPORARY ALLOCATED TAXI RANK (Origin), VANDERBIJLPARK PARK SQUARE CIVIC CENTRE TAXI RANK (Destination) GPSDMCCTA0103(1001HT1001IT00051597)FROM RESIDENSIA TEMPORARY ALLOCATED TAXI RANK LOAD JOIN SEBE STREET TURN RIGHT INTO JOHAN VAN DER MERWE STREET TURN LEFT INTO VILAKAZI STREET AND LOADING ALONG THE FOLLOWING ZONES: 6, 7, 8 JOIN WESSILS MMOTA STREET AND LOAD ALONG ZONE 10,11 AND 12 DROP OFF AND LOAD TURN LEFT INTO MOSHOESHOE ROAD DROP OFF AND LOAD PROCEEDING ALONG THIS ROUTE DROP OFF AND LOAD AT FOLLOWING POINTS: ZONE 11, 10, MASOHENG POST OFFICE, SEBOKENG HOSTEL, SEBOKENG HOSPITAL, HOUTHEUWEL SOCIAL WELFARE DEPARTMENT AND AT CLINIX PROCEED STRAIGHT ON FRIKKIE MEYER EXTENSION JOIN FRIKKIE MEYER BLVD ALONG THE ROUTE DROP OFF AND LOAD UNTIL BOIPATONG FACTORIES DROP OFF AND LOAD PROCEED PASS TRAFFIC TESTING GROUND CORNER DELFOS & FRIKKIE MEYER DROP OFF AND LOAD AT LICENCE DEPARTMENT DROP OFF AND LOAD TURN LEFT INTO KLASSIE HAVENGA/LIVING STONE STREET AT LIBRARY BUS STOP DROP OFF AND LOAD TURN RIGHT INTO HANS STRYDOM AND TURN RIGHT INTO ERIC LOUW TURN RIGHT INTO VANDERBIJLPARK PARK SQUARE CIVIC CENTRE TAXI RANK DROP OFF AND LOAD RETURN BACK THE SAME ROUTE TO RESIDENSIA TEMPORARY ALLOCATED TAXI RANK.
- 7.1.1.1 RESIDENSIA TEMPORARY ALLOCATED TAXI RANK (Origin), VANDERBIJLPARK PARK SQUARE CIVIC CENTRE TAXI RANK (Destination) - GPSDMCCTA0103A2(1001HT1001IT00051596)FROM RESIDENSIA TEMPORARY ALLOCATED TAXI RANK LOAD JOIN SEBE STREET TURN RIGHT INTO JOHAN VAN DER MERWE STREET TURN LEFT INTO VILAKAZI STREET AND LOADING ALONG THE FOLLOWING ZONES: 6, 7, 8 JOIN WESSILS MMOTA STREET AND LOAD ALONG ZONE 10,11 AND 12 DROP OFF AND LOAD TURN LEFT INTO MOSHOESHOE ROAD DROP OFF AND LOAD TURN RIGHT INTO LEROTHODI STREET AT THE CLINIC TURN LEFT INTO ZONE 13 PROCEED STRAIGHT AND TURN RIGHT AND LEFT INTO ZONE 14 TURN LEFT AT ZONE 14 SHOPPING COMPLEX ALONG THE ROUTE DROP OFF AND LOAD TURN RIGHT INTO MOSHOESHOE ROAD DROP OFF AND LOAD AT MASOHENG POST OFFICE, SEBOKENG HOSTEL, SEBOKENG HOSPITAL, HOUTHEUWEL SOCIAL WELFARE DEPARTMENT AND AT CLINIX PROCEED STRAIGHT ON FRIKKIE MEYER EXTENSION JOIN FRIKKIE MEYER BLVD ALONG THE ROUTE DROP OFF AND LOAD UNTIL BOIPATONG FACTORIES DROP OFF AND LOAD PROCEED PASS TRAFFIC TESTING GROUND CORNER DELFOS & FRIKKIE MEYER DROP OFF AND LOAD AT LICENCE DEPARTMENT DROP OFF AND LOAD TURN LEFT INTO KLASSIE HAVENGA/LIVING STONE STREET AT LIBRARY BUS STOP DROP OFF AND LOAD TURN RIGHT INTO HANS STRYDOM AND TURN RIGHT INTO ERIC LOUW TURN RIGHT INTO VANDERBIJLPARK PARK SQUARE CIVIC CENTRE TAXI RANK DROP OFF AND LOAD RETURN BACK THE SAME ROUTE TO RESIDENSIA TEMPORARY ALLOCATED TAXI RANK.
- 7.1.1.1 RESIDENSIA TEMPORARY ALLOCATED TAXI RANK (Origin), VANDERBIJLPARK PARK SQUARE CIVIC CENTRE TAXI RANK (Destination) - GPSDMCCTA0103A4(1001HT1001IT00051595)FROM RESIDENSIA TEMPORARY ALLOCATED TAXI RANK LOAD JOIN SEBE STREET TURN RIGHT INTO JOHAN VAN DER MERWE STREET TURN LEFT INTO VILAKAZI STREET AND LOADING ALONG THE FOLLOWING ZONES: 6, 7, 8 JOIN WESSILS MMOTA STREET AND LOAD ALONG ZONE 10,11 AND 12 DROP OFF AND LOAD TURN LEFT INTO MOSHOESHOE ROAD DROP OFF AND LOAD TURN RIGHT INTO LEROTHODI STREET AT THE CLINIC TURN LEFT INTO ZONE 13 AND JOIN MONNAFELA STREET PROCEED STRAIGHT AND TURN RIGHT AND LEFT INTO ZONE 14 TURN RIGHT PASS BOTEBOTSEBO HIGH SCHOOL ALONG THE ROUTE DROP OFF AND LOAD AT THE FOURWAYS STOP TURN LEFT AND PROCEED TURN LEFT AND PROCEED STRAIGHT DROP OFF AND LOAD AT ZONE 16 AND 17 PROCEED PASS COMMUNITY HALL UNTIL MOSHOESHOE ROAD FOURWAYS STOP AT MASOHENG POST OFFICE TURN RIGHT, SEBOKENG HOSTEL, SEBOKENG HOSPITAL, HOUTHEUWEL SOCIAL WELFARE DEPARTMENT AND AT CLINIX PROCEED STRAIGHT ON FRIKKIE MEYER EXTENSION JOIN FRIKKIE MEYER BLVD ALONG THE ROUTE DROP OFF AND LOAD UNTIL BOIPATONG FACTORIES DROP OFF AND LOAD PROCEED PASS TRAFFIC TESTING GROUND CORNER DELFOS & FRIKKIE MEYER DROP OFF AND LOAD AT LICENCE DEPARTMENT DROP OFF AND LOAD TURN LEFT INTO KLASSIE HAVENGA/LIVING STONE STREET AT LIBRARY BUS STOP DROP OFF AND LOAD TURN RIGHT INTO HANS STRYDOM AND TURN RIGHT INTO ERIC LOUW TURN RIGHT INTO VANDERBIJLPARK PARK SQUARE CIVIC CENTRE TAXI RANK DROP OFF AND LOAD RETURN BACK THE SAME ROUTE TO RESIDENSIA TEMPORARY ALLOCATED TAXI RANK.
- 7.1.1.2 RESIDENSIA TEMPORARY ALLOCATED TAXI RANK (Origin), VANDERBIJLPARK BOIPATONG TJHABATSATSI TAXI RANK (Destination) GPSDMCCTA0101(1001HT1001IT00051594)FROM RESIDENSIA TEMPORARY ALLOCATED TAXI RANK LOAD TURN RIGHT INTO UNION ROAD PROCEED AND TURN RIGHT INTO UNION ROAD DROP OFF AND LOAD TURN LEFT INTO ADAMS ROAD DROP OFF AND LOAD ALONG THE ROUTE DROP OFF AND LOAD TURN LEFT INTO MOSHOESHOE ROAD DROP OFF AND LOAD AT KANANA PROCEEDING ALONG THIS ROUTE DROP OFF AND LOAD AT FOLLOWING POINTS: ZONE 12, 11, 10, MASOHENG POST OFFICE, SEBOKENG HOSTEL, SEBOKENG HOSPITAL, HOUTHEUWEL SOCIAL WELFARE DEPARTMENT AND AT CLINIX PROCEED STRAIGHT ON FRIKKIE MEYER EXTENSION JOIN FRIKKIE MEYER BLVD ALONG THE ROUTE DROP OFF AND LOAD UNTIL BOIPATONG FACTORIES DROP OFF AND LOAD TURN LEFT INTO NOBLE BLVD DROP OFF AND LOAD AND PROCEED STRAIGHT TO BOIPATONG TJHABATSATSI TAXI RANK DROP OFF AND LOAD PICKING UP AT ZONE 4 PICKING UP AND FEEDING TJHABATSATSI TAXI RANK AND RETURN BACK THE SAME ROUTE TO RESIDESIA TEMPORARY ALLOCATED TAXI RANK.

7

RANDFONTEIN, 1759 Randfontein Toekomsrus Taxi Association

4) not available New OL 5) 1 x 12 (Seating)

6) Gazette Number: GPGWR174 (04 Nov 2015)

- 7.1.) Proposed List of Routes
- 7.1.1.) Minibus taxi-type service
- 7.1.1.1 MOHLAKENG MAIN TAXI RANK (@ Four Square shopping complex) (Origin), HARMONY GOLD MINE TAXI RANK (Destination) GPWRDMRTTA1705(1001FZ135GO000051209)FROM MOHLAKENG MAIN TAXI RANK AT FOURSQUARE SHOPPING MALL, LOAD, TURN RIGHT INTO RALERATO STREET, PROCEED PASS MUNICIPALITY OFFICES, PROCEED AND EXIT MOHLAKENG TOWNSHIP, TURN RIGHT INTO ZUURBEKOM ROAD, PROCEED PASS TOEKOMSRUS, PROCEED PASS MOHLAKENG EXTENSION SEVEN, PROCEED AND TURN RIGHT INTO COOKE 1 MINE TAXI RANK, DROP OFF AND LOAD, AND TURN BACK TO ZUURBEKOM ROAD, TURN RIGHT INTO ZUURBEKOM ROAD, PROCEED AND TURN RIGHT INTO R28 (WESTONARIA ROAD), PROCEED AND TURN LEFT INTO COOKE 2 MINE TAXI RANK, DROP OFF AND LOAD, PROCEED TO COOKE 3 MINE TAXI RANK, DROP OFF AND LOAD. RETURN BACK ON SAME ROUTE.
- 7.1.1.2. TOEKOMSRUS TEMPORARY ALLOCATED TAXI RANK (DIAMANT STREET) (Origin), RANDFONTEIN STATION MAIN TAXI RANK (Destination) GPWRDMRTTA1701(1001HQ1001G100050572)FROM TOEKOMSRUS DIAMANT STREET TAXI RANK, LOAD, TURN RIGHT INTO RETIEF SRTEET, TURN RIGHT INTO MAIN REEF ROAD, TURN LEFT INTO SECOND STREET, TURN RIGHT INTO VILLAGE STREET, DROP OFF, PROCEED AND TURN LEFT INTO SUTHERLAND AVENUE, DROP OFF AT STUBB STREET, TURN LEFT INTO RAILWAY STREET, ENTER INTO THE RANDFONTEIN STATION MAIN TAXI RANK, DROP OFF AND LOAD.

  RETURN. AS FOLLOWS: ENTER RAILWAY STREET, TURN LEFT INTO SECOND STREET, TURN RIGHT INTO FEDLER STREET, TURN LEFT INTO FIRST STREET, TURN RIGHT INTO MAIN REEF ROAD, TURN LEFT INTO RETIEF STREET, TURN LEFT INTO TOEKOMSRUS DIAMANT STREET TAXI RANK.

ALTERNATE ROUTE: FROM DAIMANT STREET, TURN RIGHT INTO RETIEF STREET, PROCEED INTO MAIN REEF ROAD, TURN RIGHT AND PROCEED TO CBD VILLAGE STREET TAXI RANK, DROP OFF AND LOAD. RETURN THE SAME ROUTE

- 7.1.1.3. TOEKOMSRUS TEMPORARY ALLOCATED TAXI RANK (DIAMANT STREET) (Origin), KRUGERSDORP TEMPORARY ALLOCATED TAXI RANK (COMMISSIONER STREET) (Destination) GPWRDMRTTA1703(1001HQ1001HS10050574)FROM TOEKOMSRUS DIAMANT STREET TAXI RANK, LOAD, TURN RIGHT INTO RETIEF STREET, TURN RIGHT INTO MAIN REEF ROAD, PROCEED ONTO THE R28, TURN LEFT INTO MILLS STREET, PROCEED AND TURN LEFT INTO KRUGER STREET, DROP OFF, PROCEED ACROSS LUIPAARD STREET. DROP OFF, PROCEED ACROSS OCKER STREET, DROP OFF, PROCEED AND TURN RIGHT INTO KRUGERSDORP COMMISSIONER STREET TEMPORARY ALLOCATED TAXI RANK, DROP OFF AND LOAD. AND RETURN SAME ROUTE.
- 7.1.1.4. TOEKOMSRUS TEMPORARY ALLOCATED TAXI RANK (DIAMANT STREET) (Origin), RANDFONTEIN STATION MAIN TAXI RANK (VIA AUREUS INDUSTRIAL AREA) (Destination) GPWRDMRTTA1702(1001HQ1001GB00051207)FROM TOEKOMSRUS DIAMANT STREET TAXI RANK, LOAD, TURN RIGHT INTO RETIEF STREET, PROCEED INTO AUREUS INDUSTRIAL AREA ON VOLVO STREET. PROCEED TO CHRYSLER STREET, TURN RIGHT INTO FIAT STREET, TURN LEFT INTO HONDA STREET TURN RIGHT INTO FEDLER STREET, AND TURN LEFT INTO SECOND STREET, TURN RIGHT INTO RAILWAY STREET AND ENTER RANDFONTEIN STATION TAXI RANK, DROP OFF AND LOAD.

# RETURN:

PROCEED INTO STATION STREET, TURN RIGHT INTO SEVENTH STREET, PROCEED TO VILLAGE SQUARE, TURN RIGHT INTO PARK STREET, TURN LEFT INTO FEDLER STREET, TURN RIGHT INTO MAIN REEF ROAD, TURN LEFT INTO RETIEF STREET, TURN LEFT INTO TOEKOMSRUS DIAMANT STREET TAXI RANK, DROP OFF AND LOAD.

- 7.1.1.5. RANDFONTEIN STATION MAIN TAXI RANK (Origin), CARLETONVILLE MAIN TAXI RANK (Destination) GPWRDMRTTA1711(1001G110000M10051214)FROM RANDFONTEIN STATION MAIN TAXI RANK, LOAD, TURN
  RIGHT INTO STATION STREET, TURN LEFT INTO SUTHERLAND STREET, TURN RIGHT INTO FEDLER STREET,
  PROCEED AND TURN RIGHT INTO MERCEDES ROAD, PROCEED AND TURN RIGHT INTO R559, PROCEED PASS
  FINSBURY, PROCEED PASS HIGHWAY SPAR, PROCEED PASS VLEIKOP, PROCEED AND TURN RIGHT INTO
  R501, PROCEED PASS BLYBANK, PROCEED AND JOIN RAILWAY STREET, PROCEED AND TURN LEFT INTO
  ANNAN ROAD, PROCEED AND TURN RIGHT AT FOURWAY STOP INTO ONYX DRIVE, TURN LEFT INTO
  CARLTONVILLE MAIN TAXI RANK, DROP OFF AND LOAD.
  RETURN USING SAME ROUTE
- 7.1.1.6. TOEKOMSRUS TEMPORARY ALLOCATED TAXI RANK (DIAMANT STREET) (Origin), DEVLAND INDUSTRIAL AREA

@ METRO SHOPPING MALL (Destination) - GPWRDMRTTA1707(1001HQ1001HR00051212)FROM TOEKOMSRUS TEMPORARY ALLOCATED TAXI RANK AT DIAMONT STREET, LOAD, TURN LEFT INTO GOLD STREET, PROCEED AND TURN LEFT INTO R559, TURN RIGHT INTO R558, TURN LEFT INTO N12, PROCEED ONTO MAIN ROAD, DROP OFF, TURN LEFT INTO GOLDEN HIGHWAY, TURN LEFT INTO THE DEVLAND INDUSTRIAL AREA AT METRO SHOPPING CENTER, DROP OFF AND LOAD. RETURN USING SAME ROUTE

7.1.1.7. RANDFONTEIN STATION MAIN TAXI RANK (Origin), LERATON HOSPITAL TAXI RANK (Destination) GPWRDMRTTA1706(1001G11001G500051210)FROM RANDFONTEIN STATION MAIN TAXI RANK, LOAD, TURN
LEFT INTO RAILWAY STREET, PROCEED AND TURN LEFT INTO MAIN REEF ROAD. PROCEED AND TURN RIGHT
INTO OLD MAIN REEF, PROCEED TO AZAADVILLE, DROP OFF AND LOAD, PROCEED PASS POWER STATION,
DROP OFF AND LOAD AT KAGISO MALL, PROCEED, PROCEED UNTILL T-JUNCTION, TURN RIGHT INTO GEBA
ROAD, PROCEED TO THE ROBOTS, DROP OFF AND LOAD, TURN LEFT INTO MAIN REEF ROAD. PROCEED AND
TURN LEFT INTO ADCOCK ROAD, PROCEED AND TURN LEFT INTO LERATONG HOSPITAL MAIN TAXI RANK,
DROP OFF AND LOAD
BACK THE SAME ROUTE

1) AOGPGP0118126 2) JS DLAMINI 5504110402084

3) 609 RAMOKONOPI EAST, KATLEHONG, EKURHULENI, 1431 KATLEHONG PEOPLES TAXI ASSOCIATION

4) not available New OL

5) 1 x 13 (Seating)

6)

Gazette Number: GPGWR174 (04 Nov 2015)

- 7.1.) Proposed List of Routes
- 7.1.1.) Minibus taxi-type service
- 7.1.1.1. Zonkesizwe (Zonkesizwe) (Origin), Natalspruit Station (Natalspruit Station) (Destination) GPEMM(KAPTA)1332A1(1000A21000AL00138833)FROM ZONKIZIZWE EXTENSION 1, 2 AND 3 TAXI RANKS INTO
  FIRST AVENUE, JOIN CHAT STREET, TURRN RIGHT INTO MERCURY STREET, TURN LEFT INTO VENUS
  STREET, TURN RIGHT INTO SONTONGA ROAD, TURN RIGHT INTO HOSPITAL STREET TO NATALSPRUIT TAXI
  RANK DROP AND/ OR PROCEED WITH KGOTSO STREET, TURN LEFT INTO
  TSHABALALA STREET THROUGH MANDELA SECTION TO A TEMPORALY ALLOCATED TAXI RANK AT
  NATALSPRUIT STATION WITH INTERMEDIATE PICK UPS AND DROP OFFS AND RETURN SAME ROUTE.
- 7.1.1.2. Palmridge (Celtis Street & Palmridge Road) (Origin), JOHANNESBURG METRO MALL TAXI RANK (Destination) GPEMM(KAPTA)1338(10009X1001RX10138836)FROM PALMRIDGE EXTENTION 6/7 (EMABHODINI) AT CORNER ESONTWENI STREETAND NAMHLANJE STREET, JOIN NAMHLANJE STREET, JOIN CELTIS STREET, TURN RIGHT INTO SONTONGA ROAD, TURN RIGHT INTO M7(K146) TO JOIN N12 NORTH TO STEELDALE. JOIN OLD HEIDELBURG ROAD VIA MARKET INTO M2 WEST. OFF INTO RISSIK ROAD, TURN LEFT INTO JEPPE STREET, TURN RIGHT AT WEST STREET INTO METRO MALL TAXI RANK DROP OFF AND LOAD. (JOINT VENTURE BETWEEN K.A.P.T.A. AND FARADAY TAXI ASSOCIATION). Operated by gata
- 7.1.1.3. PALMRIDGE TEMPORARY ALLOCATED TAXI RANK (Origin), NATALSPRUIT HOSPITAL TAXI RANK IN KATLEHONG (Destination) GPEMM(KAPTA)1331A1(1001P21001L500138838)FROM PALMRIDGE EXTENTION 6 AT CORNER UMQANDANE AND SONTONGA TAXI RANK TURN LEFT INTO UMQANDANE STREET, TURN LEFT INTO UDENGE STREET, TURN LEFT INTO UMBULUZI STREET, TURN RIGHT INTO SEFOKOBELEA STREET, TURN LEFT INTO CELTIS STREET, TURN RIGHT INTO COMPRETUM DRIVE, TURN RIGHT INTO CELTIS STREET, TURN LEFT INTO PALMRIDGE ROAD, JOIN MASAKHANE ROAD, TURN LEFT INTO VENUS STREET, TURN RIGHT INTO KGOTSO STREET DROP/LOAD, TURN LEFT INTO NATALSPRUIT HOSPITAL TAXI RANK DROP AND LOAD RETURN SAME ROUTE.
- 7.1.1.4. Natalspruit hospital (Kgotso Street) (Origin), ALEXANDRA PAN AFRICA TAXI RANK (Destination) -GPEMM(KAPTA)1330(1000AH1001NM10138883)FROM NATALSPRUIT TAXI RANK LOAD, INTO KGOTSO STREET, JOIN MASAKHANE STREET, JOIN BLACK REEF ROAD, TURN LEFT INTO HEIDELBERG ROAD, TURN RIGHT INTO N3 FREEWAY, TURN LEFT INTO MOODERFONTEIN OFF RAMP, TURN RIGHT INTO WORDS ROAD DROP LOAD NEAR EDENVALE HOSPITAL TURN LEFT INTO MAIN ROAD INTO CANNING ROAD JOIN NINTH AVENUE, TURN RIGHT INTO LOUIS BOTHA DRIVE DROP LOAD, TURN RIGHT INTO SECOND AVENUE INTO PAN AFRICAN TAXI RANK AND RETURN SAME ROUTE. (JOINT VENTURE - ATA)
- 7.1.1.5. NATALSPRUIT HOSPITAL TAXI RANK IN KATLEHONG (Origin), LEONDALE (Spruitview) (Destination) GPEMM(KAPTA)1328A7(1001L51350ZG00138830)FROM NATALSPRUIT HOSPITAL TAXI RANK LOAD, TURN LEFT
  INTO HOSPITAL STREET, TURN RIGHT INTO SONTONGA ROAD DROP LOAD THROUGH THE FOLLOWING

SECTIONS; MOTSAMAI, MOPEDI, PHAKE, PHOKO, PHADIMA, TURN LEFT INTO VLAKPLAAS ROAD, TURN LEFT INTO BRICKFIELD ROAD, TURN LEFT INTO TSAKA STREET, TURN RIGHT INTO O.A.D. MAGAGULA STREET, PROCEED STRAIGHT WITH MAGAGULA DROP OFF AND LOAD TO SPRUITVIEW GARDENS U-TURN AND TURN LEFT INTO O.P.J. SILUMA DRIVE PROCEED AND JOIN MOAGI STREET, PROCEED STRAIGHT INTO LEONDALE SHOPPING COMPLEX DROP OFF AND LOAD, TURN RIGHT NTO BRICKFIELD ROAD, JOIN LEONDALE ROAD, DROP OFF AND LOAD, TURN RIGHT INTO NOLUTANDO STREET, DROP AND LOAD, PROCEED TO MARBLETON INTO A TEMPORARY ALLOCATED TAXI RANK DROP OFF AND LOAD AND RETURN BACK SAME ROUTE TO KATLEHONG HOSPITAL TAXI RANK.

- 7.1.1.6. NATALSPRUIT HOSPITAL TAXI RANK IN KATLEHONG (Origin), NGUZA (Vosloorus) (Destination) GPEMM(KAPTA)1328A1(1001L51351CF00138831)FROM NATALSPRUIT HOSPITAL TAXI RANK LOAD, TURN LEFT
  INTO HOSPITAL STREET, TURN RIGHT INTO SONTONGA STREET, TURN LEFT INTO VLAKPLAAS ROAD DROP
  OFF AND LOAD, PROCEED STRAIGHT AND JOIN BARRY MARAIS ROAD, TURN LEFT INTO MOKGAKO
  STREET, TURN LEFT INTO HATTINGH DRIVE, TURN LEFT INTO M.C. BOTHA DRIVE DROP OFF AND LOAD, TURN
  LEFT INTO SAM SEKOATI STREET DROP OFF AND LOAD, PROCEED STRAIGHT AND TURN LEFT INTO
  SITHOHIMELA STREET DEROP OFF AND LOAD, TURN RIGHT INTO NGUZA STREET TEMPORARY ALLOCATED
  TAXI RANK DROP OFF AND LOAD AND RETURN BACK SAME ROUTE TO KATHLEHONG HOSPITAL TAXI RANK.
- 7.1.1.7. PALMRIDGE TEMPORARY ALLOCATED TAXI RANK (Origin), HENNIE ALBERTS (Meyersdal) (Destination) GPEMM(KAPTA)1335(1001P21355GH00138839)FROM PALMRIDGE EXTENSION 1, 2,3,4,5,6,7,8. AND TAXI RANK
  INTO UMQANDANE STREET, NAMHLANJE STREET, UMBULUZI STREET, CELTIS STREET, COBRETOM STREET,
  PALMRIDGE ROAD, TURN LEFT INTO M7. JOIN KLIPRIVIER ROAD, TURN RIGHT INTO ANDRIES ROAD, TURN
  LEFT INTO DEVAAL STREET, JOIN MATHILDA STREET, PROCEED TO HENNIE ALBERTS STREET, CONTINUE TO
  MEYERSDAL TEMPORARY ALLOCATED TAXI RANK DROP OFF AND LOAD AND RETURN BACK SAME ROUTE.
- 7.1.1.8. PALMRIDGE TEMPORARY ALLOCATED TAXI RANK (Origin), ALBERTON DU PLESSIS TAXI RANK (Destination) GPEMM(KAPTA)1334(1001P21001OQ00138840)FROM PALMRIDGE EXTENSION 1, 2, 3, 4, 5, 6, 7, AND 8 ANY OTHER NEW DEVELOPMENTS INTO THE FOLLOWING STREETS: UMQANDANE STREET, NAMHLANJE STREET, UMBULUZI STREET, CELTIS STREET, COMBRETUM STREET, PALMRIDGE ROAD, SONTONGA ROAD, TURN LEFT INTO M7 JOIN OLD VEREENIGING ROAD INTO OLD HEIDELBURG ROAD TURN RIGHT INTO RING ROAD WEST, PROCEED AND JOIN RING ROAD EAST, TURN RIGHT INTO DU PLESSIS STREET, TURN LEFT INTO DU PLESSIS TAXI RANK DROP OFF AND LOAD AND RETURN.

(THE OPERATION IS A JOINT VENTURE BETWEEN G.A.T.A. AND KAPTA).

- 7.1.1.9. GERMISTON STATION MAIN TAXI RANK (Origin), Spruitview (Germiston) (Destination) GPEMM(KAPTA)1305(1001N31205C300137292)FROM GERMISTON PARK RANK LOAD AND PROCEED TO JACK STREET, KAHAN ROAD INTO M2, TURN LEFT INTO N3 SOUTH, TURN LEFT INTO LEONDALE ROAD TO PHUMULA DROP AND LOAD AT A TEMPORALY ALLOCATED RANK AND COME BACK WITH SAME ROAD TO SPRUITVIEW JOIN BRIECKFIELD ROAD, TURN RIGHT INTO O.P.J.SILUMA STREET, RIGHT INTO O.A.D. MAGAGULA CRESENT, U-TURNAND PROCEED WITH MAGAGULA, TURN LEFT INTO MOAGI STREET INTO SPRUITVIEW RETURN TO SPRUITVIEW SHOPPING CENTRE TAXI RANK DROP AND LOAD AND RETURN BACK SAME ROUTE TO GEMISTON PARK TAXI RANK.
- 7.1.1.1 GERMISTON STATION MAIN TAXI RANK (Origin), Rondebult (Germiston) (Destination) GPEMM(KAPTA)1310(1001N31205CT00137316)FROM GERMISTON STATION TAXI RANK LOAD, TURN LEFT INTO
  RAILWAY STREET, TURN RIGHT IMNO LINTON JONES STREET, TURN LEFT INTO VICTORIA ROAD, PROCEED
  STRAIGHT INTO ELSBURG ROAD DROP OFF AND LOAD, TURN LEFT INTO VOORTREKKER ROAD DROP OFF
  AND LOAD, TURN LEFT INTO DRUG STREET DROP OFF AND LOAD, TURN RIGHT INTO HEIDELBURG ROAD
  DROP OFF AND LOAD, PROCEED STRAIGHT INTO VEGIELAND DROP OFF AND LOAD, TURN RIGHT INTO SOUTH
  BOUNDARY, TURN LEFT INTO KAOKAO STREET, PROCEED STRAIGHT AND CROSS A LEVEL CROSSING INTO
  RONDEBULT TEMPORARY ALLOCATED TAXI RANK DROP OFF AND LOAD AND RETURN BACK SAME ROUTE TO
  GERMISTON STATION TAXI RANK.
- 7.1.1.1 KGOTSO TEMPORARY ALLOCATED TAXI RANK (KATLEHONG) (Origin), GERMISTON STATION MAIN TAXI RANK (Destination) GPEMM(KAPTA)1301A3(1351SE1001N300137441)FROM KGOTSO TEMPORARY ALLOCATED TAXI RANK LOAD, PROCEED STRAIGHT INTO MASAKHANE STREET DROP OFF AND LOAD, PROCEED STRAIGHT INTO BLACK REEF ROAD, PROCEED STRAIGHT INTO WITS RIFLES DRIVE DROP OFF AND LOAD, PROCEED STRAGHT INTO RUSSEL ROAD DROP OFF AND LOAD, PROCEED STRAIGHT INTO LAKE ROAD DROP OFF AND LOAD, PROCEED STRAIGHT INTO JOUBERT STREET DROP OFF AND LOAD, TURN LEFT INTO MEYER STREET DROP OFF AND LOAD, TURN RIGHT INTO PARK STREET DROP OFF AND LOAD, TURN RIGHT INTO PARK STREET DROP OFF INTO GERMISTON STATION TAXI RANK DROP OFF AND LOAD.

RETURN ROUTE: FROM THE TAXI RANK TURN RIGHT INTO PLANTATION ROAD, TURN RIGHT INTO RAND ROAD, TURN LEFT INTO PARK ROAD, TURN LEFT INTO VICTORIA STREET, TURN RIGHT INTO GEORGE

STREET, TURN LEFT INTO JOUBERT STREET AND RETURN BACK SAME ROUTE TO NATALSPRUIT HOSPITAL TAXI RANK.

ALTERNATIVE RETURN ROUTE: FROM THE TAXI RANK TURN RIGHT INTO PLANTATION ROAD, TURN LEFT INTO RAILWAY STREET, TURN RIGHT INTO OOSTHUIZEN STREET OR LINTON JONES STREET, PROCEED STRAIGHT AND JOIN POWER STREET, TURN LEFT INTO JOUBERT STREET AND RETURN BACK SAME ROUTE TO NATALSPRUIT HOSPITAL TAXI RANK.

7.1.1.1 KGOTSO TEMPORARY ALLOCATED TAXI RANK (KATLEHONG) (Origin), GERMISTON STATION MAIN TAXI RANK (Destination) - GPEMM(KAPTA)1301A2(1352C11001N300137447)FROM KWESINI TEMPORARY ALLOCATED TAXI RANK LOAD, PROCEED STRAIGHT INTO MASAKHANE STREET DROP OFF AND LOAD, PROCEED STRAIGHT INTO BLACK REEF ROAD, PROCEED STRAIGHT INTO WITS RIFLES DRIVE DROP OFF AND LOAD, PROCEED STRAGHT INTO RUSSEL ROAD DROP OFF AND LOAD, PROCEED STRAIGHT INTO LAKE ROAD DROP OFF AND LOAD, PROCEED STRAIGHT INTO JOUBERT STREET DROP OFF AND LOAD, TURN LEFT INTO MEYER STREET DROP OFF AND LOAD, TURN RIGHT INTO PARK STREET DROP OFF AND LOAD, TURN RIGHT INTO PARK STREET DROP OFF INTO GERMISTON STATION TAXI RANK DROP OFF AND LOAD.

RETURN ROUTE: FROM THE TAXI RANK TURN RIGHT INTO PLANTATION ROAD, TURN RIGHT INTO RAND ROAD, TURN LEFT INTO PARK ROAD, TURN LEFT INTO VICTORIA STREET, TURN RIGHT INTO GEORGE STREET, TURN LEFT INTO JOUBERT STREET AND RETURN BACK SAME ROUTE TO NATALSPRUIT HOSPITAL TAXI RANK

ALTERNATIVE RETURN ROUTE: FROM THE TAXI RANK TURN RIGHT INTO PLANTATION ROAD, TURN LEFT INTO RAILWAY STREET, TURN RIGHT INTO OOSTHUIZEN STREET OR LINTON JONES STREET, PROCEED STRAIGHT AND JOIN POWER STREET, TURN LEFT INTO JOUBERT STREET AND RETURN BACK SAME ROUTE TO NATALSPRUIT HOSPITAL TAXI RANK.

- 7.1.1.1 Katlehong & Tokoza (Germiston) (Origin), KATLEHONG KAPTA TAXI RANK (Destination) GPEMM(KAPTA)1333(1205B01001OF00137453)FROM MAGAGULA HEIGHTS TAXI RANK INTO S. RINGANE
  STREET, TURN LEFT INTO M7(K146), TURN RIGHT INTO PALMRIDGE AVENUE THROUGH KWANELE TOWNSHIP,
  TURN LEFT INTO VENUS STREET, TURN RIGHT INTO KGOTSO STREET DROP/LOAD, TURN LEFT INTO
  NATALSPRUIT TAXI RANK DROP OFF AND LOAD AND RETURN BACK SAME ROUTE.
- 7.1.1.1 KATLEHONG KAPTA TAXI RANK (Origin), R543 (Piet Retief) (Destination) GPEMM(KAPTA)1324(10010F1001N300137283)FROM NATALSPRUIT TAXI RANK INTO KGOTSO STREET JOIN
  BLACK REEF ROAD, TURN RIGHT INTO DEKEMA ROAD, TURN LEFT INTO OSBORN ROAD, TURN RIGHT INTO
  SOUTH RAND FREEWAY N17 EAST PROCEED STRAIGHT TO LEANDRA, KINROSS, TRICHARD, BETHAL,
  ERMELO, TURN RIGHT INTO N2, SHEEPMOOR, PUANBULT, DRIEFONTEIN, ISWEPE DROP AND LOAD, TO PIET
  RETIEF DROP AND LOAD, TURN LEFT INTO R543 TO MAHAMBA BOARDER INTO A TEMPORALY ALLOCATED
  RANK AND RETURN THE SAME ROUE COME BACK SAME ROUTE.
- 7.1.1.1 MOLELEKI EXTENTION 2 TEMPORARY ALLOCATED TAXI RANK (Origin), GERMISTON STATION MAIN TAXI RANK (Destination) GPEMM(KAPTA)1304(1359QL1001N300137461)FROM MOLELEKI EXTENTION 2 TAXI RANK LOAD, TURN LEFT INTO KGOTSO STREET, TURN LEFT INTO MERCURY AND VERNUS STREET DROP OFF AND LOAD, PROCEED STRAIGHT INTO BIERMAN STREET, PROCEED STRAIGHT AND JOIN BRICKFIELD STREET DROP OFF AND LOAD, PROCEED STRAIGHT AND JOIN LEONDALE ROAD DROP OFF AND LOAD, TURN LEFT INTO NEDERVEEN ROAD, TURN RIGHT IN TO BLACK REEF ROAD DROP OFF LOAD, TURN RIGHT INTO DEKEMA ROAD DROP OFF AND LOAD, TURN LEFT INTO GUTHRIE STREET, TURN RIGHT INTO DRUG STREET DROP OFF AND LOAD, TURN LEFT INTO VOORTREKKER STREET, TURN RIGHT INTO ELSBURG ROAD, PROCEED STRAIGHT INTO SIMON BEKKER STREET DROP OFF AND LOAD, TURN LEFT INTO WOORTREKKER STREET, TURN LEFT INTO COLINWADE STREET DROP OFF AND LOAD ALONG THE ROUTE, TURN LEFT INTO LINTON JONES ROAD DROP OFF AND LOAD, TURN LEFT INTO RAILWAY STREET INTO GERMISTON STATION TAXI RANK DROP OFF AND LOAD.

RETURN ROUTE: FROM THE TAXI RANK, TURN LEFT INTO RAILWAY STREET, TURN RIGHT INTO LINTON JONES, TURN RIGHT INTO COLLINWADE STREET, AND RETURN BACK SAME ROUTE TO MOLELEKI EXTENSION 2 TEMPORARY ALLOCATED TAXI RANK.

7.1.1.1 GERMISTON STATION MAIN TAXI RANK (Origin), Rondebult (Germiston) (Destination) GPEMM(KAPTA)1310A1(1001N31205CT00137320)FROM GERMISTON STATION TAXI RANK LOAD, TURN LEFT
INTO RAILWAY STREET, TURN RIGHT INTO LINTON JONES STREET, TURN LEFT INTO VICTORIA ROAD
,PROCEED STRAIGHT INTO ELSBURG ROAD DROP OFF AND LOAD, TURN LEFT INTO VOORTREKKER ROAD
DROP OFF AND LOAD, TURN LEFT INTO DRUG STREET DROP OFF AND LOAD, TURN RIGHT INTO HEIDELBURG
ROAD DROP OFF AND LOAD, TURN RIGHT INTO VAN DYK ROAD DROP OFF AND LOAD, TURN LEFT INTO
LEONDALE ROAD DROP OFF AND LOAD, OR TURN LEFT INTO HEIDELBURG ROAD DROP OFF AND LOAD
,PROCEED STRAIGHT INTO RONDEBULT, TURN LET INTO GRAPEFRUIT STREET, PROCEED STRAIGHT INTO

PHELINDABA STREET, TURN RIGHT INTO HIBISCUS STREET INTO RONDEBULT TEMPORARY ALLOCATED TAXI RANK DROP OFF AND LOAD, AND RETURN BACK SAME ROUTE TO GERMISTON STATION TAXI RANK.

7.1.1.1 KATLEHONG KAPTA TAXI RANK (Origin), EDENVALE EASTLEIGH COMMUTERS TAXI RANK (Destination) - GPEMM(KAPTA)1314(10010F1001MD00137463)FROM NATALSPRUIT HOSPITAL TAXI RANK LOAD, TURN LEFT INTO HOSPITAL STREET, TURN LEFT INTO KGOTSO STREET, PROCEED STRAIGHT INTO MASAKHANE STREET, PROCEED STRAIGHT INTO BLACK REEF ROAD, TURN LEFT INTO OLD HEIDELBURG ROAD, TURN RIGHT INTO N3 NORTH, PROCEED STRAIGHT AND OFF RAMP INTO VAN BUREN STREET, PROCEED STRAIGHT AND TURN LEFT INTO NORTH REEF ROAD DROP OFF AND LOAD, PROCEED STRAIGHT AND TURN LEFT INTO A.G.DE WITT STREET, PROCEED STRAIGHT INTO VAN RIEBEECK STREET DROP OFF AND LOAD, TURN RIGHT INTO 9TH STREET, TURN RIGHT INTO ANDRIES POT GIETER STREET DROP OFF AND LOAD, PROCEED STRAIGHT AND TURN LEFT INTO EDENVALE ROAD, INTO EDENVALE EATLEIGH COMMUTERS TAXI RANK DROP OFF AND LOAD

RETURN ROUTE:FROM TAXI RANK,TURN LEFT INTO MAIN ROAD,TURN RIGHT INTO HORWOOD STREET,TURN LEFT INTO 9TH STREET,TURN RIGHT INTO R24,PROCEED STRAIGHT INTO N3,OFF RAMP INTO OLD HEIDELBURG ROAD,TURN RIGHT INTO BLACK REEF ROAD,PROCEED STRAIGHT AND JOIN MASAKHANE STREET,PROCEED STRAIGHT INTO KGOTSO STREET,INTO NATALSPRUIT HOSPITAL TAXI RANK.

- 7.1.1.1 JOUBERT (Germiston) (Origin), Eastrand Station (Commissioner Street) (Destination) GPEMM(Kapta)1308(134ZOK1000BU00137305)FROM GERMISTON JOUBERT STREET TEMPORARY ALLOCATED
  TAXI RANK LOAD, TURN RIGHT INTO PARK ROAD, TURN LEFT INTO VICTORIA STREET AND PROCEED TO
  ELSBURG ROAD, TURN LEFT INTO VOORTREKKER ROAD, TURN LEFT INTO BRUG STREET PROCEED TO
  BOKSBURG ROAD, ENTER RAMAPHOSA STREET DROP OFF, TURN LEFT INTO ST. ANTHONY'S STREET, TURN
  LEFT INTO LEON FERREIRA TO EAST RAND STATION DROP OFF AND LOAD AND RETURN BACK SAME ROUTE
  TO GERMISTON JOUBERT STREET TEMPORARY ALLOCATED TAXI RANK.
- 7.1.1.1 SPRUITVIEW SHOPPING CENTRE (Origin), Eastgate Mall Rank (Bradford Weg) (Destination) GPEMM(KAPTA)1315A1(1001US1000HQ00138104)FROM SPRUITVIEW SHOPPING MALL TAXI RANK LOAD, TURN
  RIGHT INTO MOAGI STREET, TURN RIGHT INTO BRICKFIELD ROAD, PROCEED STRAIGHT INTO LEONDALE
  ROAD, TURN RIGHT INTO N3 NORTH, PROCEED STRAIGHT AND OFF RAMP INTO VAN BUREN
  STREET, PROCEED STRAIGHT INTO VAN DE LINDEN ROAD, TURN LEFT INTO SMITH ROAD DROP OFF AND
  LOAD, TURN RIGHT INTO ANGUS STREET OR TURN LEFT INTO BRADFORD STREET, PROCEED STRAIGHT INTO
  EAST GATE MALL SHOPPING TAXI RANK DROP OFF AND LOAD RETURN SAME ROUTE UNTIL N3, OFF RAMP
  INTO LEONDALE ROAD, PROCEED STRAIGHT INTO BRICKFIELD, TURN RIGHT INTO O... J. SILUMA STREET, TURN
  RIGHT INTO O... D. MAGAGULA CRESCENT, U-TURN AND PROCEED TO MAGAGULA, TURN LEFT INTO
  BRICKFIELD STREET, TURN RIGHT INTO MOAGI STREET INTO SPRUITVIEW SHOPPING MALL TAXI RANK DROP
  OFF AND LOAD.
- 7.1.1.2 NATALSPRUIT HOSPITAL TAXI RANK IN KATLEHONG (Origin), ROETS (Vosloorus) (Destination) GPEMM(KAPTA)1328A3(1001L51350X100139172)FROM NATALSPRUIT HOSPITAL TAXI RANK LOAD, TURN LEFT
  INTO HOSPITAL STREET, TURN RIGHT INTO SONTONGA STREET, TURN LEFT INTO VLAKPLAAS ROAD DROP
  OFF AND LOAD, PROCEED STRAIGHT INTO BARRY MARAIS DRIVE DROP OFF AND LOAD, TURN LEFT INTO
  MOKGAKWE STREET, TURN RIGHT INTO M.C BOTHA DRIVE, TURN LEFT INTO ROETS DRIVE DROP OFF AND
  LOAD, TURN LEF TINTO NGUZA STREET TEMPORARY ALLOCATED TAXI RANK DROP OFF AND LOAD AND
  RETURN BACK SAME ROUTE TO KATHLEHONG HOSPITAL TAXI RANK.
- 7.1.1.2 SONTONGA TEMPORARY TAXI RANK (KATLEHONG) CNR. M7 & SONTONGA STR. (Origin), ELS PARK TEMP. ALLOCATEDTAXI RANK (Destination) GPEMM(KAPTA)1309A1(13502710022U00138108)FROM SONTONGA STREET TEMPORARY ALLOCATED TAXI RANK CORNER M7 AND SONTONGA STREET LOAD, TURN LEFT INTO HOSPITAL STREET, TURN LEFT INTO KGOTSO STREET, PROCEED STRAIGHT INTO MASAKHANE STREET WITH DROP OFFS AND PICK UPS , PROCEED STRAIGHT AND JOIN BLACK REEF ROADTURN LEFT AT NEDERVEEN ROAD DROP OFF AND PICK UP , PROCEED STRAIGHT INTO VAN DYK ROAD , DROP OFF AND PICK UP, TURN LEFT INTO HIEDELBURG ROAD, TURN RIGHT INTO KING FISHER ROAD, TURN RIGHT INTO SUNWARD PARK PICK N' PAY DROP OFF AND LOAD AND RETURN THE SAME ROUTETO NATAL SPRUIT HOSPITAL TAXI RANK.
- 7.1.1.2 GERMISTON STATION MAIN TAXI RANK (Origin), Palmridge (Germiston) (Destination) GPEMM(KAPTA)1318A1(1001N31205AW00137421)FROM GERMISTON STATION TAXI RANK, INTO PLANTATION
  STREET TURN RIGHT INTO RAND ROAD TURN LEFT INTO PARK ROAD JOIN JACK STREET, PROCEED
  STRAIGHT INTO KAHAN ROAD INTO M2 FREEWAY, TURN LEFT INTO N3 SOUTH JOIN N12 WEST, TURN LEFT
  INTO R26 TO VEREENIGING.TURN LEFT INTO M7 ROAD, TURN RIGHT INTO SONTONGA ROAD, TURN LEFT
  INTO CELTIS STREET, PROCEED STRAIGHT AND JOIN NAMHLANJE STREET, INTO SONWABO TEMPORARY
  ALLOCATED TAXI RANK.

7.1.1.2 ZONKIZIZWE EXTENTION 2 (SUNRISE) TEMPORARY ALLOCATED TAXI RANK (Origin), GERMISTON STATION MAIN TAXI RANK (Destination) - GPEMM\*KAPTA)1303A1(1000B31001N300138079)FROM ZONKIZIZWE EXTENSION 2(SUNRISE) TEMPORARY ALLOCATED TAXI RANK LOAD,PROCEED STRAIGHT INTO KHOTSO STREET,TURN LEFT INTO MERCURY STREET AND VERNUS STREET DROP OFF AND LOAD,PROCEED STRAIGHT INTO BIERMAN STREET,PROCEED STRAIGHT AND JOIN BRICKFIELD ROAD,PROCEED STRAIGHT AND JOIN LEONDALE ROAD DROP OFF AND LOAD,PROCEED STRAIGHT AND JOIN OSBORN ROAD DROP OFF AND LOAD,TURN RIGHT INTO OLIVIER ROAD,PROCEED STRAIGHT INTO VOORTREKKER STREET,TURN LEFT INTO ELSBURG ROAD DROP OFF AND LOAD,PROCEED STRAIGHT INTO MEYER STREET DROP OFF AND LOAD,TURN RIGHT INTO JACK STREET DROP OFF AND LOAD,PROCEED STRAIGHT AND JOIN PARK,TURN RIGHT INTO RAILWAY STREET TURN LEFT INTO GERMISTON STATION TAXI RANK DROP OFF AND LOAD.

RETURN ROUTE: FROM THE TAXI RANK TURN RIGHT INTO PLANTATION ROAD, TURN LEFT INTO RAILWAY STREET, TURN RIGHT INTO LINTON JONES, TURN LEFT INTO VICTORIA STREET, TURN LEFT INTO ELSBURG AND RETURN BACK THE SAME ROUTE TO KATLEHONG HOSPITAL TAXI RANK.

7.1.1.2 ZONKIZIZWE EXTENTION 2 (SUNRISE) TEMPORARY ALLOCATED TAXI RANK (Origin), GERMISTON STATION MAIN TAXI RANK (Destination) - GPEMM(KAPTA)1307(1000B31001N300138081)FROM ZONKIZIZWE EXTENSION 2 (SUNRISE) KATLEHONG SOUTH LOAD, TURN RIGHT INTO MERCURY STREET DROP OFF AND LOAD CORNER OF VERNUS STREET AND MERCURY STREET, PROCEED STRAIGHT INTO BRICKFIELD STREET, TURN LEFT INTO N3,0FF RAMP INTO M2 EAST, TURN LEFT INTO REFINERY STREET, TURN LEFT INTO SHALAND STREET DROP OFF AND LOAD,RETURN BACK TO REFINERY STREET, TURN LEFT INTO JACK STREET, PROCEED STRAIGHT INTO PARK STREET, TURN RIGHT INTO RAILWAY STREET, TURN RIGHT INTO PLANTATION STREET INTO GERMISTON STATION TAXI RANK DROP OFF AND LOAD.

RETURN ROUTE: FROM THE TAXI RANK TURN RIGHT INTO PLANTATION ROAD, TURN RIGHT INTO RAND ROAD, TURN LEFT INTO PARK ROAD, PROCEED STRAIGHT INTO JACK STREET, PROCEED STRAIGHT INTO M2 WEST, PROCED STRAIGHT INTO N3 SOUTH AND RETURN BACK SAME ROUTE TO ZONKIZIZWE EXTENSION 2 (SUNRISE)KATLEHONG SOUTH.

- 7.1.1.2 Zonkesizwe (Zonkesizwe) (Origin), Natalspruit Station (Natalspruit Station) (Destination) GPEMM(KAPTA)1332(1000A21000AL00138085)FROM ZONKIZIZWE EXTENSION 1, 2 AND 3 TAXI RANKS INTO FIRST AVENUE, JOIN CHAT STREET, TURRN RIGHT INTO MERCURY STREET, TURN LEFT INTO VENUS STREET, TURN RIGHT INTO SONTONGA ROAD, TURN RIGHT INTO HOSPITAL STREET TO NATALSPRUIT TAXI RANK DROP AND/ OR PROCEED WITH KGOTSO STREET, TURN LEFT INTO TSHABALALA STREET THROUGH MANDELA SECTION TO A TEMPORALY ALLOCATED TAXI RANK AT NATALSPRUIT STATION WITH INTERMEDIATE PICK UPS AND DROP OFFS AND RETURN SAME ROUTE.
- 7.1.1.2 KATLEHONG KAPTA TAXI RANK (Origin), Nqutu Taxi Rank (Destination) GPEMM(KAPTA)1325(10010F2001A010137432)FROM KATLEHONG HOSPITAL TAXI RANK LOAD, INTO KGOTSO
  STREET JOIN BLACK REEF ROAD, TURN LEFT INTO HEIDELBERG ROAD PICK UP POINTS AT MORENA BRIDGE
  RETURN WITH SAME ROAD (HEIDELBERG ROAD) ONTO N3 SOUTH FREEWAY ROAD, TURN LEFT INTO R23
  BALFOUR ROAD, GREYLINGSTAD, STANDERTON, VOLKSRUST, TURN RIGHT INTO N11, TURN LEFT R34
  UTRECHT ROAD PROCEED TO BLOOD RIVER, THROUGH NTABEBOMVU DROP AT KWA-GRACE PROCEED TO
  NQUTU TAXI RANK RETURN LOADING.
- 7.1.1.2 MOLELEKI EXTENTION 2 TEMPORARY ALLOCATED TAXI RANK (Origin), GERMISTON STATION MAIN TAXI RANK (Destination) GPEMM(KAPTA)1303(1359QL1001N300137458)FROM MOLELEKI EXTENSION 2 TAXI RANK LOAD, TURN LEFT INTO KGOTSO STREET, TURN LEFT INTO MERCURY AND VERNUS STREET DROP OFF AND LOAD, PROCEED STRAIGHT INTO BIERMAN STREET, PROCEED STRAIGHT AND JOIN BRICKFIELD STREET DROP OFF AND LOAD, PROCEED STRAIGHT AND JOIN CORDED STRAIGHT AND JOIN WERBER ROAD DROP OFF AND LOAD, PROCEED STRAIGHT IN TO PRESIDENT STREET DROP OFF AND LOAD, TURN RIGHT INTO JACK STREET DROP OFF AND LOAD, PROCEED STRAIGHT AND JOIN PARK ROAD DROP OFF AND LOAD, TURN RIGHT INTO RAILWAY STREET, TURN LEFT INTO GERMISTON STATION TAXI RANK DROP OFF AND LOAD.

RETURN ROUTE: FROM THE TAXI RANK TURN RIGHT INTO PLANTATION ROAD, TURN LEFT INTO RAILWAY STREET, TURN RIGHT INTO LINTON JONES, TURN LEFT INTO WERBER STREET, TURN RIGHT INTO OSBORN STREET, PROCEED STRAIGHT AND JOIN LEONDALE ROAD, PROCEED STRAIGHT AND JOIN BRICKFIELD STREET, STREET, TURN RIGHT INTO VERNUS STREET, TURN LEFT INTO MAMPAI STREET INTO MOLELEKI EXTENSION 2 TEMPORARY ALLOCATED TAXI RANK.

7.1.1.2 GERMISTON STATION MAIN TAXI RANK (Origin), TSAKA TAXI RANK (Destination) GPEMM(KAPTA)1321(1001N31001MP00137429)FROM GERMISTON TAXI RANK INTO PLANTATION ROAD, TURN
RIGHT INTO RAND STREET, TURN LEFT INTO PARK ROAD JOIN JACK STREET, TURN RIGHT INTO MEYER
STREET JOIN JOHAN RISSIK ROAD, TURN LEFT INTO SHAMROCK ROAD, TURN RIGHT INTO CHURCHILL ROAD

JOIN MAIN ROAD, TURN RIGHT INTO GERMISTON ROAD, TURN RIGHT INTO HERMAN STREET R24 INDUSTRIAL AREA IN MEADOWDALE DROP AND LOAD, TURN LEFT INTO SHELTON AVENUE JOIN HARRIS ROAD, TURN RIGHT INTO VENDA ROAD, DROP OFF ALONG THE ROAD IN SEBENZA INDUSTRIES, TURN LEFT BUWBES STREET, TURN LEFT INTO TERRACE ROAD AND RIGHT INTO TSAKA TAXI RANK AND RETURN SAME ROUTF

- 7.1.1.2 Natalspruit hospital (Kgotso Street) (Origin), OAKMORE STATION TAXI RANK (Destination) GPEMM(KAPTA)1327(1000AH1001K400138832)FROM NATALSPRUIT TAXI RANK INTO KGOTSO STREET JOIN BLACK REEF ROAD, TURN LEFT HEIDELBERG ROAD, TUN RIGHT INTO N3 NORTH FREEWAY, TURN RIGHT INTO N12 FREEWAY, AND TURN LEFT INTO R24 FREEWAY. TURN LEFT INTO BARBARA ROAD, TURN RIGHT INTO BARBAZON ROAD JOIN ANDRE GREYVENSTEIN ROAD, TURN LEFT INTO PREATORIA ROAD PROCEED THROUGH KEMPTON PARK ALONG PRETORIA ROAD M57, TURN LEFT INTO SAM MOLELE DRIVE SOUTH, TURN RIGHT INTO SAM MOLELE DRIVE EAST, TURN RIGHT INTO BRIAN MAZIBUKO DRIVE EAST AND TURN RIGHT INTO OAKMOOR STATION AND RETURN.
- 7.1.1.3 PALMRIDGE TEMPORARY ALLOCATED TAXI RANK (Origin), NATALSPRUIT HOSPITAL TAXI RANK IN KATLEHONG (Destination) GPEMM(KAPTA)1331(10009X1000AH00138837)FROM PALMRIDGE EXTENTION 6/7 (EMABHODINI) AT CORNER ESONTWENI STREETAND NAMHLANJE STREET, JOIN NAMHLANJE STREET, JOIN CELTIS STREET, TURN RIGHT INTO SONTONGA ROAD, TURN LEFT INTO M7 ROAD, TURN RIGHT INTO MPHIKE STREET DROP AND LOAD, VIA RAMOKONOPI WEST POLICE STATION THROUGH THE FOLLOWING SECTIONS: MONISE, MOKOENA, NDLANZI, HLONGWANE, TSOLO AND HLAHATSI DROP AND LOAD, TURN RIGHT INTO KGOTSO STREET, TURN LEFT INTO NATALSPRUIT HOSPITAL TAXI RANK DROP OFFF AND LOAD AND RETURN BACK SAME ROUTE.
- 7.1.1.3 SONTONGA TEMPORARY TAXI RANK (KATLEHONG) CNR. M7 & SONTONGA STR. (Origin), GERMISTON STATION MAIN TAXI RANK (Destination) GPEMM(KAPTA)1301A1(134ZRN1001N300138881)FROM SONTONGA TEMPORARY ALLOCATED TAXI RANK CORNER M7 AND SONTONGA STREET,LOAD,PROCEED STRAIGHT INTO SONTONGA SHOPPING MALL LOAD,PROCEED STRAIGHT INTO KATLEHONG RECREATION CENTRE LOAD ALONG THE ROUTE,PROCEED STRAIGHT INTO MASAKHANE STREET,DROP OFF AND LOAD,PROCEED STRAIGHT INTO BLACK REEF ROAD,PROCEED STRAIGHT INTO WITS RIFLES DRIVE DROP OFF AND LOAD,PROCEED STRAIGHT INTO LAKE ROAD DROP OFF AND LOAD,PROCEED STRAIGHT INTO JOUBERT STREET DROP OFF AND LOAD,TURN LEFT INTO MEYER STREET DROP OFF AND LOAD,TURN RIGHT INTO PARK STREET DROP OFF AND LOAD,TURN RIGHT INTO RAILWAY STREET DROP OFF AND LOAD,TURN LEFT INTO GERMISTON STATION TAXI RANK DROP OFF AND LOAD.

RETURN ROUTE: FROM THE TAXI RANK TURN RIGHT INTO PLANTATION ROAD, TURN RIGHT INTO RAND ROAD, TURN LEFT INTO PARK ROAD, TURN LEFT INTO VICTORIA STREET, TURN RIGHT INTO GEORGE STREET, TURN LEFT INTO JOUBERT STREET AND RETURN BACK SAME ROUTE TO NATALSPRUIT HOSPITAL TAXI RANK.

ALTERNATIVE RETURN ROUTE: FROM THE TAXI RANK TURN RIGHT INTO PLANTATION ROAD, TURN LEFT INTO RAILWAY STREET, TURN RIGHT INTO OOSTHUIZEN STREET OR LINTON JONES STREET, PROCEED STRAIGHT AND JOIN POWER STREET, TURN LEFT INTO JOUBERT STREET AND RETURN BACK SAME ROUTE TO NATALSPRUIT HOSPITAL TAXI RANK.

7.1.1.3 PALMRIDGE TEMPORARY ALLOCATED TAXI RANK (Origin), VEREENIGING MAIN TAXI RANK (Destination) - GPEMM(KAPTA)1337(1001P21001GD10138882)FROM PALMRIDGE EXTENSION 1,2,3,4,5,6,7, AND 8 TAXI RANKS INTO MQANDANE STREET, JOIN NAMHLANJE STREET, JOIN CELTIS STREET, TURN RIGHT INTO SONTONGA ROAD,TURN LEFT INTO M7,TURN RIGHT INTO OLD VEREENIGING ROAD,TURN RIGHT INTO N12 FREEWAY, TURN LEF INTO MEYERTON OFF RAMP, DROP OFF,RETURN BACK TO N12 FREWAY,OFF RAMP INTO VOORTREKKER ROAD, INTO VEREENIGING MAIN TAXI RANK DROP OFF AND LOAD AND RETURN BACK SAME ROUTE.

(THE OPERATION IS A JOINT VENTURE WITH MEYERTON AFRICAN TAXI ASSOCIATION).

7.1.1.3 Natalspruit hospital (Kgotso Street) (Origin), GERMISTON STATION MAIN TAXI RANK (Destination) GPEMM(KAPTA)1302(1000AH1001N300138893)FROM NATALSPRUIT HOSPITAL TAXI RANK LOAD, TURN LEFT
INTO HOSPITAL STREET, TURN LEFT INTO KGOTSO STREET DROP OFF AND LOAD, PROCEED STRAIGHT INTO
MASAKHANE STREET DROP OFF AND LOAD, PROCEED STRAIGHT INTO BLACK REEF ROAD, PROCEED
STRAIGHT INTO WITS RIFLES DRIVE DROP OFF AND LOAD, PROCEED STRAGHT INTO RUSSEL ROAD DROP
OFF AND LOAD, PROCEED STRAIGHT INTO
JOUBERT STREET DROP OFF AND LOAD, TURN LEFT INTO MEYER STREET DROP OFF AND LOAD, TURN RIGHT
INTO JACK STREET DROP OFF AND LOAD, TURN RIGHT INTO RAILWAY STREET DROP OFF AND LOAD, TURN
LEFT INTO PLANTATION ROAD DROP OFF INTO GERMISTON STATION TAXI RANK DROP OFF AND LOAD.

RETURN ROUTE: FROM THE TAXI RANK TURN RIGHT INTO PLANTATION ROAD, TURN RIGHT INTO RAND ROAD, TURN LEFT INTO PARK ROAD, TURN LEFT INTO VICTORIA STREET, TURN RIGHT INTO GEORGE STREET, TURN LEFT INTO JOUBERT STREET AND RETURN BACK SAME ROUTE TO NATALSPRUIT HOSPITAL TAXI RANK.

- 7.1.1.3 GERMISTON STATION MAIN TAXI RANK (Origin), THITENG TAXI RANK (Destination) GPEMM(KAPTA)1323(1001N31001SD00137312)FROM GERMISTON STATION TAXI RANK INTO PLANTATION
  STREET, TURN RIGHT INTO RAND ROAD, TURN LEFT INTO PARK ROAD JOIN JACK STREET, TURN RIGHT INTO
  MEYER STREET PROCEED STRAIGHT JOIN JOHAN RISSIK ROAD, TURN LEFT INTO SHAMROCK ROAD, TURN
  LEFT INTO CHURCHILL STREET JOIN MAIN STREET, TURN RIGHT INTO MAIN STREET JOIN GERMISTON/
  EDENVALE STREET, TURN RIGHT INTO HERMAN STREET, TURN LEFT INTO SHALTON STREET, TURN RIGHT
  INTO SANDVALE JOIN BRABAZON ROAD, TURN LEFT TO ISANDO ROAD INTO ZUURFONTEIN ROAD PROCEED
  STRAIHGT TO TEMBISA SANGWENI TAXI AND RETURN.
- 7.1.1.3 GERMISTON STATION MAIN TAXI RANK (Origin), Palmridge (Germiston) (Destination) GPEMM(KAPTA)1318(1001N31205AW00137326)FROM GERMISTON STATION TAXI RANK, INTO PLANTATION STREET TURN RIGHT INTO RAND ROAD TURN LEFT INTO PARK ROAD JOIN JACK STREET, PROCEED STRAIGHT INTO KAHAN ROAD INTO M2 FREEWAY, TURN LEFT INTO N3 SOUTH JOIN N12 WEST, TURN LEFT INTO R26 TO VEREENIGING. TURN LEFT INTO M7 ROAD.PROVINCIAL ROAD, TURN RIGHT INTO OLD RIETFONTEIN ROAD TURN RIGHT INTO PALMRIDGE ROAD TURN LEFT INTO CELTIS ROAD,TURN RIGHT INTO MQANDANE STREET AND TURN LEFT INTO A TEMPORALY ALLOCATED TAXI RANK AT EMAGANDAGANDENI.RETURN SAME ROUTE WITH PICK UP AND DROP OFFS BACK TO GERMISTON STATION TAXI RANK.
- 7.1.1.3 Katlehong & Tokoza (Germiston) (Origin), ALBERTON DU PLESSIS TAXI RANK (Destination) GPEMM(KAPTA)1306(1205B010010Q00137288)FROM CORNER VERNUS AND MERCURY STREET TEMPORARY
  ALLOCATED TAXI RANK(KATLEHONG SOUTH) LOAD,TURN LEFT INTO MERCURY STREET,PROCEED
  STRAIGHT INTO BRICKFIELD STREET DROP OFF AND LOAD,PROCEED STRAIGHT INTO LEONDALE
  ROAD,TURN LEFT INTO N3 NORTH,OFF RAMP INTO GRAY AVENUE,TURN LEFT INTO KRITZINGER ROAD,TURN
  LEFT INTO PIETER UYS STREET,TURN RIGHT INTO DU PLESSIS STREET,INTO ALBERTON DU PLESSIS TAXI
  RANK DROP OFF AND LOAD AND RETURN BACK SAME ROUTE TO CORNER VERNUS AND MERCURY STREET
  TEMPORARY ALLOCATED TAXI RANK(KATLEHONG SOUTH)
- 7.1.1.3 KATLEHONG KAPTA TAXI RANK (Origin), NGUZA (Vosloorus) (Stopping Point 1), NGUZA (Vosloorus) (Destination) GPEMM(KAPTA)1328A2(10010F1351CF00137297)FROM ENOCH SONTONGA TAXI RANK LOAD, TURN LEFT INTO SONTONGA ROAD, TURN LEFT INTO M7, TURN LEFT INTO KAUNDA ROAD, PROCEED STRAIGHT INTO MERCURY STREET, TURN RIGHT INTO MAHOADISA STREET DROP OFF AND LOAD, PROCEED TO NGANU ROAD DROP OFF AND LOAD, TURN LEFT INTO MAGODISA STREET, PROCEED TO NGUZA STREET TEMPORARY ALLOCATED TAXI RANK DROP OFF AND LOAD AND RETURN BACK SAME ROUTE TO KATHLEHONG HOSPITAL T AXI RANK.
- 7.1.1.3 NATALSPRUIT HOSPITAL TAXI RANK IN KATLEHONG (Origin), SUNWARD PARK PICK' PAY TEMPORARY ALLOCATED TAXI RANK (Destination) GPEMM(KAPTA)1309(1001L510022U00139166)FROM NATALSPRUIT HOSPITAL TAXI RANK LOAD, TURN LEFT INTO HOSPITAL STREET, TURN LEFT INTO KGOTSO STREET, PROCEED STRAIGHT INTO MASAKHANE STREET DROP OFF AND LOAD, PROCEED STRAIGHT AND JOIN BLACK REEF ROAD DROP OFF AND LOAD, TURN LEFT INTO NEDERVEEN ROAD DROP OFF AND LOAD, PROCEED STRAIGHT INTO VAN DYK ROAD, DROP OFF AND LOAD, TURN LEFT INTO HEIDELBURG ROAD, TURN RIGHT INTO KINGFISHER ROAD, TURN RIGHT INTO SUNWARD PARK PICK N' PAY DROP OFF AND LOAD AND RETRUN BACK SAME ROUTE TO NATALSPRUIT HOSPITAL TAXI RANK.
- 7.1.1.3 Sunrise(Katlehong) (Sunrise(Katlehong)) (Origin), JOHANNESBURG METRO MALL TAXI RANK (Destination) GPEMM(KAPTA)1313A1(1000B31001RW10138093)FROM ZONKIZIZWE EXT.2 TEMPORARY ALLOCATED TAXI RANK(SUNRISE) LOAD, PROCEED STRAIGHT AND JOIN KGOTSO STREET, TURN RIGHT INTO MERCURY STREET DROP OFF AND LOAD CORNER MERCURY AND VERNUS STREET, PROCEED STRAIGHT AND JOIN BRICKFIELD STREET, PROCEED STRAIGHT INTO LEONDALE ROAD, PROCEED STRAIGHT INTO M2 EAST, OFF RAMP INTO RISSIK STREET DROP OFF, TURN LEFT INTO JEPPE STREET, PROCEED STRAIGHT INTO SAUER STREET DROP OFF, TURN LEFT INTO PIM STREET, INTO BREE TAXI RANK DROP OFF AND LOAD.

RETURN ROUTE:FROM BREE TAXI RANK,PROCEED STRAIGHT INTO PIM STREET,TURN LEFT INTO WEST STREET,TURN LEFT INTO BREE STREET,PROCEED STRAIGHT AND TURN LEFT INTO END ,TURN RIGHT INTO ROCKEY STREET,TURN RIGHT INTO SIVE WRIGHT STREET,PROCEED STRAIGHT INTO M2 EAST AND RETURN BACK SAME ROUTE TO SONTONGA MALL TAXI RANK.

7.1.1.4 KATLEHONG KAPTA TAXI RANK (Origin), MASAKHANE (Katlehong & Tokoza) (Destination) -

GPEMM(KAPTA)1328(10010F1352C100137887)FROM NATALSPRUIT HOSPITAL TAXI RANK LOAD, TURN LEFT INTO HOSPITAL STREET, TURN RIGHT INTO MASAKHANE ROAD DROP AND LOAD THROUGH THE FOLLOWING SECTIONS; THWALA, NGEMA, GOBA, NCALA, MAVIMBELA, ZUMA, RADEBE, SALI AND MNGADI AND PROCEED TO KWESINE TEMPORALY ALLOCATED RANK AND RETURN SAME ROUTE

- 7.1.1.4 NATALSPRUIT HOSPITAL TAXI RANK IN KATLEHONG (Origin), ZONE 7 / SILUMA TEMP. ALLOCATED TAXI RANK (Destination) GPEMM(KAPTA)1328A6(10010F134ZRN00137889)FROM NATALSPRUIT HOSPITAL TAXI RANK LOAD, TURN LEFT INTO HOSPITAL STREET, TURN RIGHT INTO SONTONGA ROAD DROP LOAD THROUGH THE FOLLOWING SECTIONS; MOTSAMAI, MOPEDI, PHAKE, PHOKO, PHADIMA, MOSELIKI, MOFOKENG, MOKOENA, MONISE, RAMOKOPI EAST, RAMOKONOPI WEST, DIKOLE, MOLELEKI, AP KHUMALO, SILUMA, KATLEHONG GARDENS, DROP AND LOAD INTO A TEMPORARY ALLOCATED TAXI RANK AND RETURN SAME ROUTE.
- 7.1.1.4 ZONKIZIZWE EXTENTION 2 (SUNRISE) TEMPORARY ALLOCATED TAXI RANK (Origin), GERMISTON STATION MAIN TAXI RANK (Destination) GPEMM(KAPTA)1304A1(1000B31001N300138073)FROM ZONKIZIZWE EXTENSION 2(SUNRISE) TEMPORARY ALLOCATED TAXI RANK LOAD, PROCEED STRAIGHT INTO KHOTSO STREET, TURN RIGHT INTO MERCURY STREET AND VERNUS STREET DROP OFF AND LOAD, PROCEED STRAIGHT INTO BIERMAN STREET, PROCEED STRAIGHT AND JOIN BRICKFIELD STREET DROP OFF AND LOAD, PROCEED STRAIGHT AND JOIN LEONDALE ROAD DROP OFF AND LOAD, TURN LEFT INTO HEIDELBURG ROAD, TURN LEFT INTO NEDERVEEN ROAD, TURN RIGHT IN TO BLACK REEF ROAD DROP OFF LOAD, TURN RIGHT INTO DEKEMA ROAD DROP OFF AND LOAD, TURN LEFT INTO SHEFFIELD STREET DROP OFF AND LOAD, TURN LEFT INTO GUTHRIE STREET, TURN RIGHT INTO DRUG STREET DROP OFF AND LOAD, TURN LEFT INTO VOORTREKKER STREET, TURN RIGHT INTO ELSBURG ROAD, PROCEED STRAIGHT INTO SIMON BEKKER STREET DROP OFF AND LOAD, TURN LEFT INTO LINTON JONES ROAD DROP OFF AND LOAD, TURN LEFT INTO LINTON JONES ROAD DROP OFF AND LOAD, TURN LEFT INTO GERMISTON STATION TAXI RANK DROP OFF AND LOAD.

RETURN ROUTE: FROM THE TAXI RANK, TURN LEFT INTO RAILWAY STREET, TURN RIGHT INTO LINTON JONES, TURN RIGHT INTO COLLINWADE STREET, AND RETURN BACK SAME ROUTE TO MOLELEKI EXTENSION 2 TEMPORARY ALLOCATED TAXI RANK.

- 7.1.1.4 NATALSPRUIT HOSPITAL TAXI RANK IN KATLEHONG (Origin), Natalspruit Station (Natalspruit Station) (Destination) GPEMM(KAPTA)1328A8(1001L51000AL00147788)KATLEHONG/ NATALSPRUIT HOSPITAL TAXI RANK (LOCAL OPERATIONS) FROM NATALSPRUIT TAXI RANK LOAD, TURN LEFT INTO HOSPITAL STREET, TURN LEFT INTO KGOTSO STREET DROP AND LOAD THROUGH THE FOLLOWING SECTIONS; SKHOSANA, MAPHANGA, CREDI,AND NHLAPHO, TURN LEFT INTO TSHABALALA STREET THROUGH MANDELA SECTION TO A TEMPORALY ALLOCATED TAXI RANK AT NATALSPRUIT STATION
- 7.1.1.4 KATLEHONG KAPTA TAXI RANK (Origin), KEMPTON PARK MAIN TAXI RANK (Destination) GPEMM(KAPTA)1326 (10010F1001N700147790)KATLEHONG HOSPITAL TAXI RANK KEMPTON PARK TAXI RANK FROM NATALSPRUIT TAXI RANK LOAD, TO KGOTSO STREET JOIN BLACKREEF ROAD, TURN LEFT INTO HEIDELBERG ROAD AND RIGHT INTO N3 FREE WAY NORTH. TURN RIGHT INTO N12,TAKE R24 FREE WAY, TURN LEFT INTO BARBARA, TURN RIGHT INTO BARBAZON ROAD JOIN ANDRE GREYVENSTEIN ROAD THROUGH SPARTAN DROP, TURN LEFT INTO PRETORIA ROAD AND TURN LEFT INTO KEMPTON PARK TAXI RANK DROP AND LOAD AND RETURN SAME ROUTE.
- 7.1.1.4 Sunriseview (Germiston) (Origin), JOHANNESBURG METRO MALL TAXI RANK (Destination) GPEMM(KAPTA)1313A2(1205CM1001RX10137471)FROM MOLELEKI EXTENSION 2 TEMPORARY ALLOCATED
  TAXI RANK(KATLEHONG SOUTH)LOAD, TURN LEFT INTO KGOTSO STREET,TURN LEFT INTO MERCURY
  STREET,DROP OFF AND LOAD AT CORNER VERNUS STREET, PROCEED STRAIGHT AND JOIN BRICKFIELD
  STREET,PROCEED STRAIGHT INTO LEONDALE ROAD,PROCEED STRAIGHT INTO M2 EAST,OFF RAMP INTO
  RISSIK STREET DROP OFF,TURN LEFT INTO JEPPE STREET,PROCEED STRAIGHT INTO SAUER STREET DROP
  OFF,TURN LEFT INTO PIM STREET,INTO BREE TAXI RANK DROP OFF AND LOAD.

RETURN ROUTE:FROM BREE TAXI RANK,PROCEED STRAIGHT INTO PIM STREET,TURN LEFT INTO WEST STREET,TURN LEFT INTO BREE STREET,PROCEED STRAIGHT AND TURN LEFT INTO END ,TURN RIGHT INTO ROCKEY STREET,TURN RIGHT INTO SIVE WRIGHT STREET,PROCEED STRAIGHT INTO M2 EAST AND RETURN BACK SAME ROUTE TO SONTONGA MALL TAXI RANK. (Once operated)

7.1.1.4 KATLEHONG KAPTA TAXI RANK (Origin), SPRINGS MAIN TAXI RANK (Destination) GPEMM(KAPTA)1312(10010F10010G00137832)FROM NATALSPRUIT HOSPITAL TAXI RANK LOAD, TURN INTO
KGOTSO STREET PROCEED STRAIGHT INTO MASAKHANE STREET, PROCEED STRAIGHT INTO BLACK REEF
ROAD, TURN LEFT INTO NEDERVEEN ROAD, TURN LEFT INTO HEIDELBERG ROAD, TURN LEFT INTO VAN DYK

ROAD DROP OFF AND LOAD, PROCEED STRAIGHT INTO NORTH BOUNDARY ROAD DROP OFF AND LOAD, PROCEED STRAIGHT INTO BRAKPAN ROAD DROP OFF AND LOAD, PROCEED STRAIGHT INTO CARNIVAL CITY TAXI RANK DROP OFF AND LOAD, PROCEED STRAIGHT AND JOIN SPRINGS ROAD, TURN LEFT INTO INDUSTRIA STREET, TURN RIGHT INTO SOUTH MAIN REEF ROAD, TURN LEFT INTO 1ST STREET, INTO SPRINGS MAIN TAXI RANK DROP OFF AND LOAD AND RETURN BACK SAME ROUTE TO NATALSPRUIT HOSPITAL TAXI RANK.

- 7.1.1.4 KATLEHONG KAPTA TAXI RANK (Origin), MAJOLA TAXI RANK(KWA THEMA) (Destination) GPEMM(KAPTA)1312A1(10010F1000OL00137837)FROM NATALSPRUIT HOSPITAL TAXI RANK LOAD, TURN INTO
  KGOTSO STREET PROCEED STRAIGHT INTO MASAKHANE STREET, PROCEED STRAIGHT INTO BLACK REEF
  ROAD, TURN LEFT INTO NEDERVEEN ROAD, TURN LEFT INTO HEIDELBERG ROAD, TURN LEFT INTO VAN DYK
  ROAD DROP OFF AND LOAD, PROCEED STRAIGHT INTO NORTH BOUNDARY ROAD DROP OFF AND
  LOAD, PROCEED STRAIGHT INTO BRAKPAN ROAD DROP OFF AND LOAD, PROCEED STRAIGHT AND JOIN
  SPRINGS ROAD, TURN RIGHT INTO KWA THEMA ROAD, PROCEED STRAIGHT INTO MAJOLA TAXI RANK DROP
  OFF AND LOAD AND RETURN BACK SAME ROUTE TO NATALSPRUIT HOSPITAL TAXI RANK.
- 7.1.1.4 NATALSPRUIT HOSPITAL TAXI RANK IN KATLEHONG (Origin), MAIN REEF (Primrose) (Destination) GPEMM(KAPTA)1311(10010F136FX700137842)FROM NATALSPRUIT HOSPITAL TAXI RANK LOAD, TURN LEFT INTO KGOTSO STREET, PROCEED STRAIGHT INTO MASAKHANE STREET PROCEED STRAIGHT INTO BLACK REEF ROAD,PROCEED STRAIGHT INTO WITS RIFLES DRIVE,PROCEED STRAIGHT INTO RUSSEL ROAD,TURN LEFT INTO RAND AIRPORT ROAD DROP OFF AND LOAD,TURN RIGHT INTO POWER STREET DROP OFF AND LOAD,TURN LEFT INTO LAKE ROAD DROP OFF AND LOAD,PROCEED STRAIGHT INTO REFINERY ROAD,TURN LEFT INTO BARLOW STREET,DROP OFF AND LOAD,PROCEED STRAIGHT INTO LOWER GERMISTON ROAD DROP OFF AND LOAD,TURN LEFT INTO MAIN REEF ROAD DROP OFF AND LOAD,TURN RIGHT INTO CLEVELAND ROAD DRO OFF ADN LOAD,TURN RIGHT INTO CLEVELAND ROAD DROP OFF ADN LOAD,TURN RIGHT INTO CYDONIA ROAD DROP OFF AND LOAD,RETURN BACK SAME ROUTE UNTIL MAIN REEF ROAD TEMPORARY ALLOCATED TAXI RANK DROP OFF AND LOAD AND RETURN BACK SAME ROUTE TO NATALSPSRUIT HOSPITAL TAXI RANK.
- 7.1.1.4 NATALSPRUIT HOSPITAL TAXI RANK IN KATLEHONG (Origin), ZONE 4 KATLEHONG GARDENS (Destination) GPEMM(KAPTA)1328A5(10010F134ZYQ00137848)FROM NATALSPRUIT HOSPITAL TAXI RANK LOAD TURN LEFT INTO HOSPITAL STREET, TURN RIGHT INTO MPHIKE STREET THROUGH THE FOLLOWING SECTIONS; HLAHATSI, PHAKE, TSOLO, AROUND KATLEHONG HIGH SCHOOL CIRCLE, DROP AND LOAD, HLONGWANE, MOSELIKI,NDLANZI, MOKOENA. MONISI, RAMOKONOPI WEST, POLICE STATION DROP LOAD, DIKOLE, SILUMAVIEW AND KATLEHONG GARDENS INTO A TEMPORALY ALLOCATED RANK AND RETURN THE SAME ROUTE.
- 7.1.1.5 NATALSPRUIT HOSPITAL TAXI RANK IN KATLEHONG (Origin), ELANDSFONTEIN STATION TAXI RANK (Destination) GPEMM(KAPTA)1316(10010F1000IP00137856)FROM NATALSPRUIT HOSPITAL TAXI RANK LOAD, IO KGOTSO STREET, BLACK REEF ROAD, PROCEED THROUGH DINWIDDLE INTO WITS RIFLES DRIVE INTO RUSSEL ROAD INTO LAKE ROAD, PROCEED INTO JOUBERT STREET, TURN LEFT AT PRESIDENT STREET, TURN LEFT INTO JOHAN RISSIK ROAD DROP AND LOAD, JOIN MAY DEE STREET, JOIN SHAMROCK TURN RIGHT INTO PRETORIA ROAD JOIN KRAFT STREET AND TURN LEFRT INTO ELANDSFONTEIN TAXI RANK DROP AND LOAD RETURN THE SAME ROUTE.
- 7.1.1.5 KATLEHONG KAPTA TAXI RANK (Origin), EAST RAND STATION TAXI RANK (Destination) GPEMM(KAPTA)1319(10010F10010100137858)FROM NATALSPRUIT HOSPITAL TAXI RANK LOAD, JOIN KGOTSO
  STREET, JOIN MASAKHANE STREET, PROCEED WITH BLACK REEF ROAD, TURN RIGHT INTO DEKEMA ROAD,
  JOIN SAREL HATTING DROP AND LOAD, TURN LEFT INTO HIEDELBERG ROAD, TURN LEFT INTO BOKSBURG
  ROAD, TURN RIGHT INRO BUTCH JANTJIES STREET DROP AND LOAD, TURN LEFT INTO ELSBURG STREET,
  TURN LEFT INTO LEON FERREIRA STREET AND TURN LEFT INTO EAST RAND TAXI RANK AND RETURN THE
  SAME ROUTE.
- 7.1.1.5 NATALSPRUIT HOSPITAL TAXI RANK IN KATLEHONG (Origin), PALMRIDGE TEMPORARY ALLOCATED TAXI RANK (Destination) GPEMM(KAPTA)1328A4(10010F10009X00137862)FROM NATALSPRUIT HOSPITAL TAXI RANK LOAD, TURN LEFT INTO HOSPITAL STREET, TURN RIGHT INTO KGOTSO STREET DROP AND LOAD THROUGH THE FOLLOWING SECTIONS THWALA, NCALA, MAVIMBELA, RADEBE, MNGADI AND BUYAFUTHI HOSTEL, TURN LEFT INTO VENUS STREET, TURN RIGHT INTO MASAKHANE ROAD, JOIN PALMRIDGE ROAD, TURN RIGHT INTO CELTIS STREET AND TURN RIGHT INTO PALMRIDGE TAXI RANK DROP AND LOAD AND RETURN THE SAME ROUTE.
- 7.1.1.5 NATALSPRUIT HOSPITAL TAXI RANK IN KATLEHONG (Origin), GERMISTON STATION MAIN TAXI RANK (Destination) GPEMM(KAPTA)1301(10010F1001N300137880)FROM NATALSPRUIT HOSPITAL TAXI RANK LOAD, TURN LEFT INTO HOSPITAL STREET, TURN LEFT INTO KGOTSO STREET DROP OFF AND LOAD, PROCEED

STRAIGHT INTO MASAKHANE STREET DROP OFF AND LOAD, PROCEED STRAIGHT INTO BLACK REEF ROAD, PROCEED STRAIGHT INTO WITS RIFLES DRIVE DROP OFF AND LOAD, PROCEED STRAGHT INTO RUSSEL ROAD DROP OFF AND LOAD, PROCEED STRAIGHT INTO LAKE ROAD DROP OFF AND LOAD, PROCEED STRAIGHT INTO JOUBERT STREET DROP OFF AND LOAD, TURN LEFT INTO MEYER STREET DROP OFF AND LOAD, TURN RIGHT INTO JACK STREET DROP OFF AND LOAD, TURN RIGHT INTO RAILWAY STREET DROP OFF AND LOAD, TURN LEFT INTO PLANTATION ROAD DROP OFF INTO GERMISTON STATION TAXI RANK DROP OFF AND LOAD.

RETURN ROUTE: FROM THE TAXI RANK TURN RIGHT INTO PLANTATION ROAD, TURN RIGHT INTO RAND ROAD, TURN LEFT INTO PARK ROAD, TURN LEFT INTO VICTORIA STREET, TURN RIGHT INTO GEORGE STREET, TURN LEFT INTO JOUBERT STREET AND RETURN BACK SAME ROUTE TO NATALSPRUIT HOSPITAL TAXI RANK.

ALTERNATIVE RETURN ROUTE: FROM THE TAXI RANK TURN RIGHT INTO PLANTATION ROAD, TURN LEFT INTO RAILWAY STREET, TURN RIGHT INTO OOSTHUIZEN STREET OR LINTON JONES STREET, PROCEED STRAIGHT AND JOIN POWER STREET, TURN LEFT INTO JOUBERT STREET AND RETURN BACK SAME ROUTE TO NATALSPRUIT HOSPITAL TAXI RANK.

7.1.1.5 SONTONGA TEMPORARY TAXI RANK (KATLEHONG) CNR. M7 & SONTONGA STR. (Origin), JOHANNESBURG METRO MALL TAXI RANK (Destination) - GPEMM(KAPTA)1313(1002331001RW10147703)FROM SONTONGA MALL TAXI RANK LOAD, TURN RIGHT INTO SONTONGA ROAD, TURN RIGHT INTO VENUS STREET, PROCEED STRAIGHT AND TURN LEFT INTO MERCURY STREET, PROCEED STRAIGHT INTO BRICKFIELD ROAD, PROCEED STRAIGHT INTO LEONDALE ROAD, TURN LEFT INTO N3 NORTH, TURN LEFT INTO M2 WEST, TURN LEFT INTO JOE SLOVO DRIVE, TURN LEFT INTO MOSELEY STREET DROP OFF, TURN RIGHT INTO END STREET DROP OFF, TURN LEFT INTO JEPPE STREET DROP OFF, PROCEED STRAIGHT INTO SAUER STREET DROP OFF, TURN LEFT INTO PIM STREET, INTO BREE TAXI RANK DROP OFF AND LOAD.

RETURN ROUTE:FROM BREE TAXI RANK,PROCEED STRAIGHT INTO PIM STREET,TURN LEFT INTO WEST STREET,TURN LEFT INTO BREE STREET,PROCEED STRAIGHT AND TURN LEFT INTO END ,TURN RIGHT INTO ROCKEY STREET,TURN RIGHT INTO SIVE WRIGHT STREET,PROCEED STRAIGHT INTO M2 EAST ANDN RETURN BACK SAME ROUTE TO SONTONGA MALL TAXI RANK.

7.1.1.5 NATALSPRUIT HOSPITAL TAXI RANK IN KATLEHONG (Origin), EAST-WEST CBD LOOP BRT STATION (NEWTOWN CIRCLE) (Destination) - GPEMM(KAPTA)3115(1001L510024310147704)FROM NATALSPRUIT HOSPITAL TAXI RANK LOAD, TURN LEFT INTO HOSPITAL STREET,TURN LEFT INTO KGOTSO STREET,PROCEED STRAIGHT INTO MASAKHANE STREET,PROCEED STRAIGHT INTO BLACK REEF ROAD,TURN LEFT INTO OLD HEIDELBURG ROAD,TURN RIGHT INTO N3 NORTH,PROCEED STRAIGHT AND OFF RAMP INTO VAN BUREN STREET,PROCEED STRAIGHT INTO VAN DE LINDEN ROAD,TURN LEFT INTO SMITH ROAD DROP OFF AND LOAD,TURN RIGHT INTO ANGUS STREET OR TURN LEFT INTO BRADFORD STREET,PROCEED STRAIGHT INTO EAST GATE MALL SHOPPING TAXI RANK DROP OFF AND LOAD,

RETURN ROUTE:FROM TAXI RANK TURN LEFT INTO BRADFORD STREET,PROCEED STRAIGHT INTO R24,PROCEED STRAIGHT INTO N12,ON RAMP INTO N3 SOUTH, OFF RAMP INTO OLD HEIDELBURG ROAD,TURN RIGHT INTO BLACK REEF ROAD,PROCEED STRAIGHT AND JOIN MASAKHANE STREET,PROCEED STRAIGHT INTO KGOTSO STREET,INTO NATALSPRUIT HOSPITAL TAXI RANK.

- 7.1.1.5 NATALSPRUIT HOSPITAL TAXI RANK IN KATLEHONG (Origin), DUDUZA BLUEGUM VIEW TEMPORARY ALLOCATED TAXI RANK (Destination) GPEMM(KAPTA)1317(10010F10010800137829)FROM NATALSPRUIT HOSPITAL TAXI RANK LOAD, TURN LEFT INTO HOSPITAL ROAD, AND TURN RIGHT INTO SONTONGA ROAD, TURN LEFT INTO THUTONG STREET, TURN LEFT INTO BIERMAN ROAD, PROCEED STRAIGHT AND JOIN SEFOLO STREET, AND PROCEED STRAIGHT AND RIGHT INTO MOKGAKO STREET, TURN LEFT INTO M.C. BOTHA STREET DROP OFF AND LOAD AT LESEDI SHOPPING CENTRE AND TURN RIGHT INTO BARRY MARAIS ROAD, TURN RIGHT INTO GOLD SPOT TEMPORARY ALLOCATED TAXI RANK DROP OFF AND LOAD, TURN LEFT INTO BARRY MARAIS ROAD, TURN RIGHT INTO R103 PROCEED STRAIGHT AND TURN RIGHT INTO DIANA ROAD, PROCEED AND TURN RIGHT INTO R550 ALBERTON ROAD, TURN LEFT INTO SONNERSTRAAL STREET, INTO DUDUZA BLUE GUM VIEW TEMPORARY ALLOCATED TAXI RANK DROP OFF AND LOAD AND RETURN BACK SAME ROUTE TO NATALSPRUIT HOSPITAL TAXI RANK.
- 7.1.1.5 DONDONALD TAXI RANK (Origin), Wadeville North (Osborn Road) (Destination) GPEMM(KAPTA)1308A1(1000HU1000B200139158)FROM GERMISTON JOURBET STREET TEMPORALY
  ALLOCATED TAXI RANK LOAD, TURN RIGHT INTO PARK ROAD, TURN LEFT INTO VICTORIA ROAD AND
  PROCEED TO ELSBURG ROAD, TURN LEFT INTO VOORTREKKER ROAD, TURN LEFT INTO BRUG STREET,
  TURN RIGHT INTO GERMISTON HEIDELBERG ROAD, TURN RIGHT INTO GRACELAND VILLAGE AND
  WADEVILLE INDUSTRIAL SITE INT A TEMPORALY ALLOCATED RANK
- 7.1.1.5 ZONKIZIZWE TAXI RANK (Origin), GERMISTON STATION MAIN TAXI RANK (Destination) -

GPEMM(KAPTA)1336(1001OT1001N300138101)FROM ZONKEZIZWE EXTENSION 1,2,3 TAXI RANKS THROUGH THE FOLLOWING STREETS:CHAT STREET, FIRST AVENUE STREET INTO M7(K146), TURN RIGHT INTO MERCURY STREET. PROCEED STRAIGHT TO BRICKFIELD ROAD, LEONDALE ROAD, INTO MEYER STREET AND TURN RIGHT INTO PARK ROAD, TURN RIGHT INTO RAILWAY STREET INTO GERMISTON STATION TAXI RANK DROP OFF AND LOAD AND RETURN BACK SAME ROUTE.

- 7.1.1.5 GERMISTON MAIN TAXI RANK (Origin), SPRUITVIEW SHOPPING CENTRE (Destination) GPEMM(KAPTA)1320 (1001MM1001US00147797)FROM GERMISTON PARK RANK LOAD, PROCEED TO JACK STREET, KAHAN ROAD INTO M2, TURN LEFT INTO N3 SOUTH, TURN LEFT INTO LEONDALE ROAD TO PHUMULA DROP AND LOAD AT A TEMPORALY ALLOCATED RANK AND COME BACK WITH SAME ROAD TO SPRUITVIEW JOIN BRIECKFIELD ROAD, TURN RIGHT INTO O.P.J.SILUMA STREET, RIGHT INTO O.A.D. MAGAGULA CRESENT, U-TURNAND PROCEED WITH MAGAGULA, TURN LEFT INTO MOAGI STREET INTO SPRUITVIEW RETURN TO SPRUITVIEW SHOPPING CENTRE TAXI RANK DROP AND LOAD AND RETURN BACK SAME ROUTE TO GEMISTON PARK TAXI RANK.
- 7.1.1.6 NATALSPRUIT HOSPITAL TAXI RANK (Origin), GERMISTON STATION MAIN TAXI RANK (Destination) GPEMM(KAPTA)1302A(1002451001N300147804)
  FROM NATALSPRUIT HOSPITAL TAXI RANK LOAD, TURN LEFT INTO HOSPITAL STREET, TURN LEFT INTO KGOTSO STREET DROP OFF AND LOAD, PROCEED STRAIGHT INTO BLACK REEF ROAD, TURN RIGHT INTO JUNCTION HILL INTO DEKEMA ROAD DROP OFF AND LOAD, TURN LEFT INTO OSBORN ROAD, DROP OFF AND LOAD, PROCEED STRAIGHT INTO WERBER ROAD, PROCEED STRAIGHT IN TO PRESIDENT STREET DROP OFF AND LOAD, TURN RIGHT INTO JACK STREET DROP OFF AND LOAD, PROCEED STRAIGHT AND JOIN PARK ROAD DROP OFF AND LOAD, TURN RIGHT INTO RAILWAY STREET, TURN LEFT INTO GERMISTON STATION TAXI RANK DROP OFF AND LOAD. RETURN ROUTE: FROM THE TAXI RANK TURN RIGHT INTO PLANTATION ROAD, TURN LEFT INTO RAILWAY STREET, TURN RIGHT INTO LINTON JONES, TURN LEFT INTO WERBER STREET AND RETURN BACK SAME ROUTE TO KATLEHONG HOSPITAL TAXI RANK.
- 7.1.1.6 MPHIKE STREET TEMPORARY TAXI RANK (KATLEHONG) (Origin), GERMISTON STATION MAIN TAXI RANK (Destination) GPEMM(KAPTA)1301.A4(1352C11001N300139601)FROM MPHIKE TEMPORARY ALLOCATED TAXI RANK LOAD,TURN LEFT INTO SONTONGA STREET LOAD,TURN RIGHT INTO MASAKHANE STREET,DROP OFF AND LOAD,PROCEED STRAIGHT INTO BLACK REEF ROAD,PROCEED STRAIGHT INTO WITS RIFLES DRIVE DROP OFF AND LOAD,PROCEED STRAIGHT INTO RUSSEL ROAD DROP OFF AND LOAD,PROCEED STRAIGHT INTO LAKE ROAD DROP OFF AND LOAD DROP OFF AND LOAD, PROCEED STRAIGHT INTO JOUBERT STREET DROP OFF AND LOAD,TURN LEFT INTO MEYER STREET DROP OFF AND LOAD,TURN RIGHT INTO PARK STREET DROP OFF AND LOAD,TURN RIGHT INTO PARK STREET DROP OFF AND LOAD,TURN RIGHT INTO PLANTATION ROAD DROP OFF INTO GERMISTON STATION TAXI RANK DROP OFF AND LOAD.

RETURN ROUTE: FROM THE TAXI RANK TURN RIGHT INTO PLANTATION ROAD, TURN RIGHT INTO RAND ROAD, TURN LEFT INTO PARK ROAD, TURN LEFT INTO VICTORIA STREET, TURN RIGHT INTO GEORGE STREET, TURN LEFT INTO JOUBERT STREET AND RETURN BACK SAME ROUTE TO NATALSPRUIT HOSPITAL TAXI RANK.

ALTERNATIVE RETURN ROUTE: FROM THE TAXI RANK TURN RIGHT INTO PLANTATION ROAD, TURN LEFT INTO RAILWAY STREET, TURN RIGHT INTO OOSTHUIZEN STREET OR LINTON JONES STREET, PROCEED STRAIGHT AND JOIN POWER STREET, TURN LEFT INTO JOUBERT STREET AND RETURN BACK SAME ROUTE TO NATALSPRUIT HOSPITAL TAXI RANK.

7.1.1.6 Natalspruit hospital (Kgotso Street) (Origin), Piet Retief (Piet Retief) (Destination) GPEMM(KAPTA)1324A1(1000AH8201I410139170)FROM NATALSPRUIT TAXI RANK INTO KGOTSO STREET JOIN
BLACK REEF ROAD, TURN RIGHT INTO DEKEMA ROAD, TURN LEFT INTO OSBORN ROAD, TURN RIGHT INTO
SOUTH RAND FREEWAY N17 EAST PROCEED STRAIGHT TO LEANDRA, KINROSS, TRICHARD, BETHAL,
ERMELO, TURN RIGHT INTO R65 TO AMSTERDAM DROP AND LOAD, TURN RIGHT INTO R33 TURN LEFT INTO
N2 TO PIET RETIEF DROP AND LOAD, AND RETURN SAME ROUTE TO KATHLEHONG HOSPITAL TAXI RANK.

- 1) AOGPGP0118146 2) SR DE BRUIN 8007300150080
- 4) LGPGP0195025 Transfer of OL

7.1.) Proposed List of Routes

7.1.1.) Minibus taxi-type service

- 3) 14 SWARTKOPS ROAD, ELDORADO PARK, EXT 2, 1811 JOHANNESBURG SOUTHERN SUBURBS TRANSPORT SERVICES
- 5) 1 x 13 (Seating)

Gazette Number: GPGWR174 (04 Nov 2015)

7.1.1.1. KLIPTOWN (WALTER SISULU SQUARE TAXI RANK) / ELDORADO PARK (Origin), LENASIA TAXI RANK (Destination) - GPCOJ(JSSTA)4003(10021G10021P00056754)FROM KLIPTON WALTER SISULU SQUARE TAXI RANK, LOAD, PROCEED INTO MAIN ROAD, TURN RIGHT INTO BRIDGE ROAD, TURN LEFT INTO FUSCIA ROAD, TURN RIGHT INTO KLIPSPRUIT VALLEY ROAD, TURN RIGHT INTO NIRVANA DRIVE, TURN LEFT INTO LENASIA DRIVE, TURN LEFT INTO ROSE AVENUE, TURN RIGHT INTO ELAND STREET, TURN RIGHT INTO ANEMONE AVENUE, PROCEED AND ENTER LENASIA TAXI RANK, (CNR ANEMONE AVENUE AND GEMSBOK STREET), DROP OFF AND LOAD.

RETURN USING SAME ROUTE

7.1.1.2. ELDORADO PARK EXT 9 TAXI RANK / KLIPTOWN TAXI RANK (Origin), JOHANNESBURG DOORNFONTEIN TAXI RANK (Destination) - GPCOJ(JSSTA)4001(10021E10021F00056752)FROM ELDORADO PARK EXTENSION 9 TAXI RANK, LOAD, PROCEED INTO ST.VINCENT STREET, TURN LET INTO EAST ROAD, PROCEED INTO BOUNDARY ROAD, TURN RIGHT INTO UNION AVENUE, TURN RIGHT INTO BUCKINGHAM AVENUE, TURN LEFT INTO ANYESBURY AVENUE, TURN RIGHT INTO SYD MOLENA STREET, TURN LEFT INTO GEORGE ELLIOT AVENUE, PROCEED AND TURN LEFT INTO CAVENDISH STREET, TURN RIGHT INTO UNION AVENUE, TURN RIGHT INTO MILNERTON STREET, TURN LEFT INTO MAPELABERG ROAD, TUN LEFT INTO WITTEBERG AVENUE, TURN RIGHT INTO UNION AVENUE, TURN LEFT INTO GOLDEN HIGHWAY, TURN RIGHT INTO MAIN ROAD, TURN RIGHT INTO COLUMBINE AVENUE, TURN LEFT INTO M1 NORTH, PROCEED AND RETURN LEFT INTO CROWNWOOD ROAD, TURN RIGHT INTO NORTHERN PARKWAY ROAD, PROCEED INTO ALEMEIN ROAD, TURN LEFT INTO LANDBROUGH STREET, TURN RIGHT INTO BOOYSENS ROAD, PROCEED INTO SAUER STREET, TURN RIGHT INTO BREE STREET, TURN LEFT INTO END STREET, TURN RIGHT INTO ROCKY STREET, PROCEED INTO ERROR STREET, TURN RIGHT INTO STAIB STREET, PROCEED AND ENTER DOORNFONTEIN TAXI RANK, (CNR. STAIB AND ANGLE STREET)

### **RETURN ROUTE:**

FROM DOORNFONTEIN TAXI RANK, LOAD PROCEED INTO ANGLE STREET, TURN RIGHT INTO VAN BEEK STREET, TURN LEFT INTO ERROR STREET, TURN LEFT INTO HEIDELBERG STREET, PROCEED AND JOIN M2 WEST, PROCEED AND JOIN GOLDEN HIHGWAY, TURN RIGHT INTO UNION AVENUE, TURN LEFT INTO WITTEBERG AVENUE, TURN RIGHT INTO MAPELBERG ROAD, TURN RIGHT INTO MILNERTON STREET, TURN LEFT INTO UNION AVENUE, TURN LEFT INTO BOUNDARY ROAD, PROCEED INTO EAST ROAD, TURN RIGHT INTO ST. VINCENT STREET, PROCEED AND ENTER ELDORADO PARK EXT 9 TAXI RANK, DROP OFF AND LOAD.

7.1.1.3. KLIPTOWN (WALTER SISULU SQUARE TAXI RANK) / ELDORADO PARK (Origin), ORANGE FARM BLUE TAXI RANK (Destination) - GPCOJ(JSSTA)4002(10021G10021H00056753)FROM KLPTOWN WALTER SISULU SQUARE TAXI RANK, LOAD, PROCEED INTO MAIN ROAD, TURN RIGHT INTO BRIDGE ROAD, TURN LEFT INTO FUSCHIA ROAD, TURN RIGHT INTO KLIPSPRUIT VALLEY ROAD, PROCEED INTO R558, TURN LEFT INTO R557, TURN RIGHT INTO GOLDEN HIGHWAY, TURN LEFT INTO UNKNOWN STREET, PROCEED AND ENTER ORANGE FARM BLUE TAXI RANK, DROP OFF AND LOAD.

## RETURNING USING SAME ROUTE:

7.1.1.4. FREEDOM PARK (SHOPRITE) TAXI RANK (Origin), LENASIA TAXI RANK (Destination) GPOCJ(JSSTA)4008(10021010021P00056765)FREEDOM PARK SHOPRITE TAXI RANK, LOAD, PROCEED INTO
JAN DE NECKER DRIVE, PROCEED INTO HOOF ROAD, TURN LEFT INTO CONCORDE ROAD, PROCEED INTO
CAVENDISH ROAD, TURN RIGHT INTO KIMBERLEY AVENUE, TURN RIGHT INTO EAST ROAD, TURN LEFT INTO
MAIN ROAD, PROCEED INTO KLIPSPRUIT VALLEY ROAD, TIRN RIGHT INTO NIRVANA DRIVE, TURN LEFT INTO
LENASIA DRIVE, TURN LEFT INTO ROSE AVENUE, TURN RIGHT INTO ELAND STREET, TURN LEFT INTO
ANEMONE AVENUE, PROCEED AND ENTER LENASIA TAXI RANK. (CNR ANEMONE AVENUE AND GEMSBOK
STREET)

RETURN USING SAME ROUTE

7.1.1.5. SOUTHGATE MALL TAXI RANK (Origin), JOHANNESBURG DOORNFONTEIN TAXI RANK/ BRAAMFONTEIN/ COMMISSIONER STREET TAXI RANK (Destination) - GPOCJ(JSSTA)4009(1001YK10021T00056766)FROM SOUTHGATE MALL TAXI RANK, LOAD, TURN RIGHT INTO RIFLE RANGE ROAD, TURN LEFT INTO SHAKESPEARE AV EVENUE, TURN RIGHT INTO ALWEN WEST ROAD, PROCEED INTO DORADO AVENUE, TURN RIGHT INTO NORTHERN PARK WAY, PROCEED INTO ALAMEIN ROAD, TURN LEFT INTO LANDSBOROUGH STREET, TURN RIGHT INTO BOOYSENS ROAD, PROCEED INTO SAUER STREET, TURN RIGHT INTO BREE STREET, TURN LEFT INTO END STREET, TURN RIGHT INTO ROCKY STREET, PROCEED INTO ERROR STREET, TURN RIGHT INTO STAIB STREET, PROCEED AND ENTER DOORNFONTEIN TAXI RANK, (CNR STAIB STREET AND ANGLE STREET), DROP OFF AND LOAD.

RETURN USING SAME ROUTE

7.1.1.6. BUSHKOPPIES ELDORADO PARK (Origin), JOHANNESBURG BRAAMFONTEIN (Destination) - GPCOJ(JSSTA)4023(10022B10022C00056782)FROM BUSHKOPPIES TAXI RANK ON THE CORNER OF

STOCKWELL AND PALMERSTON STREET, PROCEED ON STEVE WEG, THROUGH BUSHKOPPIES ESTATES, TURNING LEFT INTO MALBOROUGH STREET, JOINING CONCORDE ROAD, TURNING RIGHT ONTO CONCORDE ROAD, JOINING MAIN ROAD, TURN RIGHT, PROCEED UP TO GOLDEN HIGHWAY PROCEED AND JOIN N1 NORTH, PROCEED AND JOIN N12 EAST, PROCEED AND JOIN M1 NORTH, PROCEED AND TURN LEFT INTO BOOYSENS ROAD, PROCEED INTO SAUER STREET, PROCEED AND ENTER JOHANNESBURG METRO MALL TAXI RANK, DROP OFF AND LOAD.

7.1.1.7. NATURENA TAXI RANK/ SUNCITY (Origin), DOORNFONTEIN INFORMAL TAXI RANK (Destination) GPCOJ(JSSTA)4024(10022D10022600056784)FROM NATURENA TAXI RANK, LOAD, TURN RIGHT INTO JAN DE
NECKER STREET, RIGHT INTO MAIN RAOD, PROCEED ONTO RIFLE RANGE ROAD, TURN LEFT ONTO
SHAKEPEARE ROAD, PROCEED ONTO NORTHERN PARKWAY ROAD PROCEED PASS GOLD REEF CITY ,
PROCEED ONTO ALEMEIN STREET, TURN LEFT ONTO LANDSBROUGH ROAD, TURN RIGHT ONTO BOOYSENS
ROAD, PROCEED ONTO SAUER STREET, TURN RIGHT ONTO BREE STREET UNTIL DOORNFONTEIN TAXI RANK

RETURN TRIP THE SAME

7.1.1.8. KLIPTOWN TAXI RANK / ELDORADO PARK (Origin), TO VLAKFONTEIN TAXI RANK (Destination) - GPCOJ(JSSTA)4016(10022010022300056773)FROM KLIPTOWN TAXI RANK PROCEED TO UNION ROAD AT KLIPTOWN POST OFFICE. AT POST OFFICE TURN RIGHT INTO BOUNDRY ROAD PROCEED DOWN TO NANCEFIELD INDUSTRIAL AREA JOINING THE GOLDEN HIGHWAY. AT GOLDEN HIGHWAY TURN RIGHT AND PROCEED TO EIKENHOF FOURWAY STOP. AT FOURWAY STOP AT EIKENHOF PROCEED ON THE GOLDEN HIGHWAY UP TO ZACHARIA PARK. AT ZACHARIA PARK FILLING STATION (CALTEX) TURN LEFT OFF THE GOLDEN HIGHWAY ONTO TUMARIC DRIVE. DRIVE STRAIGHT AND TURN RIGHT ONTO CLOVE DRIVE PROCEED STRAIGHT AND TURN RIGHT IN BORAGE STREET. DRIVES ALONG THE ROAD UNTIL BY THE T-JUNCTION TURN LEFT INTO VLAKFONTEIN. NEXT TO JUNCTION TURN LEFT INTO THE NEXT INTERSECTION AT THE TERMINAI

RETURN TRIP THE SAME

- 7.1.1.9. KLIPSPRUIT WEST TAXI RANK (Origin), BRAAMFONTEIN INFORMAL TAXI RANK (Destination) GPCOJ(JSSTA)4017(10022410022500056774)FROM KLIPSPRUIT WEST SHOPPING CENTER TAXI RANK, LOAD,
  PROCEED INTO ST.ETTIENNE STREET, TURN LEFT INTO KLIPSPRUIT VALLEY ROAD, PROCEED INTO MAIN
  ROAD, PROCEED INTO HOOF ROAD, PROCEED INTO JAN DE NECKER DRIVE, TURN RIGHT INTO ROAD FROM
  VEREENIGING, TURN RIGHT INTO UNKNOWN STREET, PROCEED INTO HEFER STREET, TURN LEFT INTO
  NICOL AVENUE, TURN RIGHT INTO HEFER STREET, TURN LEFT INOT MALTA STREET, TURN RIGHT INTO JAN
  DER NECKER AVENUE, TURN LEFT INTO FLORA STREET, TURN RIGHT INTO MAIN ROAD, PROCEED INTO
  RIFLE RANGE ROAD, TURN LEFT INTO SHAKESPEARE AVENUE, TURN RIGHT INTO ALWEN WEST STREET,
  PROCEED INTO DORADO ROAD, TURN RIGHT INTO NORTHERN PARKWAY ROAD, PROCEED INTO ALEMIEN
  ROAD, TURN RIGHT INTO LANDSBROUGH STREET, TURN RIGHT INTO BOOYSENS ROAD, PROCEED INTO
  SAUER STREET RIGHT INTO BREE STREET IN BREE STREET TURN RIGHT INTO BE RISSIK STREET, LEFT TO
  BRAAMFONTEIN AND LEFT INTO DE KORTE UNTIL STATION ROAD, TURNING LEFT AT STATION ROAD AND
  RIGHT INTO WOLMARANS AND RIGHT ONTO THE M1 SOUTH ON RAMP RETURN TRIP.
- 7.1.1.1 ZAKARIA PARK TAXI RANK (Origin), JOHANNESBURG METRO MALL TAXI RANK (Destination) GPOCJ(JSSTA)4010(10021U1001RW00056767)FROM ZAKARIA PARK TAXI RANK, LOAD, PROCEED INTO
  TUMERIC AVENUE, PROCEED INTO CHILLE STREET, TURN RIGHT INTO GOLDEN HIGHWAY, TURN RIGHT INTO
  JAN DE NECKER DRIVE, PROCEED INTO OLD VEREENIGING ROAD, TURN RIGHT INTO GOLDEN HIGHWAY,
  TURN RIGHT INTO COLUMBINE AVENUE, TURN LEFT INTO M1 NORTH, PROCEED AND TURN LEFT INTO
  BOOYSENS ROAD, PROCEED INTO SAUER STREET, PROCEED AND ENTER JOHANNESBURG METRO MALL
  TAXI RANK, DROP OFF AND LOAD

RETURN USING SAME ROUTE

7.1.1.1 FREEDOM PARK TAXI RANK (Origin), ORANGE FARM BLUE TAXI RANK (Destination) GPOCJ(JSSTA)4011(10021V10021H00056768)FREEDOM PARK SHOPRITE TAXI RANK, LOAD, PROCEED INTO
JAN DE NECKER DRIVE, PROCEED INTO HOOF ROAD, TURN LEFT INTO CONCORDE ROAD, PROCEED INTO
CAVENDISH ROAD, PROCEED AND TURN RIGHT INTO GOLDEN HIGHWAY, TURN LEFT INTO UNKNOWN
STREET, PROCEED AND ENTER ORANGE FARM BLUE TAXI RANK. DROP OFF AND LOAD

## RETURN ROUTE

FROM ORANGE FARM BLUE TAXI RANK, LOAD, TURN RIGHT INTO UNKNOWN STREET, TURN RIGHT INTO GOLDEN HIGHWAY, TURN LEFT INTO UNKNOWN ROAD, PROCEED INTO CAVENDISH ROAD, PROCEED AND TURN RIGHT INTO HOOF ROAD, PROCEED INTO JAN DE NECKER DRIVE, PROCEED AND ENTER FREEDOM PARK TAXI RANK, DROP OFF AND LOAD.

7.1.1.1 KLIPTOWN POST OFFICE WALTER SISULU SQUARE TAXI RANK / ELDORADO PARK (Origin), FREEDOM PARK KLIPTOWN TAXI RANK / NATURENA (Destination) - GPOCJ(JSSTA)4012(10021W10021X00056769)FROM KLIPTOWN WALTER SISULU SQUARE TAXI RANK, LOAD, PROCEED INTO UNION AVENUE, TURN RIGHT INTO MILNERTON STREET, TURN LEFT INTO MAPELABERG ROAD, TURN LEFT INTO WITTERBERG AVENUE, TURN RIGHT INTO UNION AVENUE, TURN LEFT INTO GOLDEN HIGHWAY, TURN LEFT INTO JAN DE NECKER DRIVE, TURN LEFT INTO PARKWAY DRIVE, PROCEED INTO CONVENYOR ROAD, TURN RIGHT INTO FURNACE STREET, TURN RIGHT INTO FOUNDRY STREET, TURN RIGHT INTO AMBEELD STREET, TURN RIGHT INTO FUSIE STREET, TURN RIGHT INTO CONVERYOR ROAD, PROCEED INTO PARKWAY DRIVE, TURN RIGHT INTO JAN DE NECKER DRIVE, PROCEED INTO HOOF ROAD, TURN LEFT INTO CONCORDE ROAD, PROCEED INTO CAVENDISH ROAD, TURN RIGHT INTO KIMBERLEY AVENUE, TURN RIGHT INTO EAST ROAD, PROCEED INTO BOUNDARY ROAD, PROCEED AND ENTER FREEDOM PARK KLIPTOWN TAXI RANK, DROP OFF AND LOAD.

RETURN USING SAME ROUTE

7.1.1.1 SLOVO PARK TAXI RANK / ELDORADO PARK (Origin), JOHANNESBURG METRO MALL TAXI RANK / BRAAMFONTEIN (Destination) - GPCOJ(JSSTA)4013(10021Y10021Z00056770)FROM SLOVO PARK TAXI RANK, LOAD, PROCEED INTO STOCKWELL AVENUE, TURN LEFT INTO CONCORDE TURN RIGHT INTO HOOF ROAD, GOLDEN HIGHWAY, PROCEED AND JOIN M1 NORTH, PROCEED AND TURN LEFT INTO BOOYSENS ROAD, PROCEED STRAIGHT INTO SAUER STREET, PROCEED AND ENTER JOHANNESBURG METRO MALL TAXI RANK, DROP OFF AND LOAD

#### **RETURN ROUTE**

FROM JOHANNESBURG METRO MALL TAXI RANK, LOAD, PROCEED AND TURN RIGHT INTO PIM STREET, TURN RIGHT INTO SIMMONDS STREET, TURN RIGHT INTO ANDERSON STREET, TURN LEFT INTO SAUER STREET, PROCEED INTO BOOYSENS ROAD, PROCEED INTO KIMBERLEY ROAD, PROCEED INTO M1 NORTH, PROCEED INTO GOLDEN HIGHWAY, TURN RIGHT INTO HOOF ROAD, TURN LEFT INTO CONCORDE ROAD, TURN RIGHT INTO STOCKWELL AVENUE, PROCEED AND ENTER SLOVO PARK TAXI RANK, DROP OFF AND LOAD.

7.1.1.1 KLIPTOWN TAXI RANK / ELDORADO PARK (Origin), TO NASREC FNB SOCCER STADIUM/ ORMONDE VIEW / AEROTON (Destination) - GPCOJ(JSSTA)4014(10022010022100056771)FROM KLIPTOWN/ ELDORADO PARK TAXI RANK, LOAD, PROCEED ON TO UNION ROAD. TURN LEFT INTO THE GOLDEN HIGHWAY AND PROCEED ON THE R553 JOINING ADCOCK INGHAM AND TURN RIGHT JOINING NASREC ROAD. PROCEED LEFT DOWN NASREC ROAD PASSING THE EXIBITION CENTRE AND TURN LEFT INTO NASREC.

RETURN ON SAME ROUTE

7.1.1.1 SOUTHGATE SHOPPING CENTER TAXI RANK (Origin), CORRONATIONVILLE TAXI RANK (Destination) - GPCOJ(JSSTA)4022(10022710022A00056780)EXIT SOUTHGATE ONTO RIFLE RANGE ROAD TURNING RIGHT, PROCEED TURNING LEFT ONTO NASREC ROAD, PROCEED PAST FNB STADIUM, PROCEED STRIGHT UP TO MAIN REEF ROAD, TURN LEFT ON MAIN REEF ROAD, TURN RIGHT AT LINK ROAD, PROCEED TO NEWCLARE ROAD, PROCEEDING ON PRICE STREET, TURN RIGHT INTO FUEL ROAD, TURN RIGHT INTO OUDSHORING STREET AT THE TAXI RANK.

RETURN TRIP THE SAME.

7.1.1.1 VLAKFONTEIN TAXI RANK (Origin), SOUTHGATE MALL TAXI RANK (Destination) GPCOJ(JSSTA)4025(10020R1001YK00058553)FROM VLAKFONTEIN TAXI RANK, LOAD, TURN RIGHT INTO
GOLDEN HIGHWAY, PROCEED AND PASS ELDORADO PARK, DEVLAND, VIKING AND TURN RIGHT INTO
COLUMBINE AVENUE, TURN LEFT INTO SOUTHGATE MALL TAXI RANK, DROP OFF AND LOAD.

## RETURN USING SAME ROUTE

FROM VLAKFONTEIN TURN RIGHT INTO GOLDEN HIGHWAY, PROCEED INTO JAN DE NECKER, TURN RIGHT INTO HEFER ROAD, PROCEED INTO NATURENA, TURN LEFT INTO MALTA ROAD, TURN RIGHT INTO JAN DE NECKER ROAD, TURN LEFT INTO FLORA STREET, TURN RIGHT INTO MAIN ROAD, TURN RIGHT INTO COLUMBINE ROAD, TURN LEFT INTO SOUTHGATE.

7.1.1.1 SOUTHGATE MALL TAXI RANK (Origin), ELDORADO PARK EXTENSION 5 TAXI RANK / KLIPTOWN TAXI RANK / NATURENA (Destination) - GPCOJ(JSSTA)4004(1001YK10021I00056756)FROM SOUTHGATE MALL TAXI RANK, LOAD, PROCEED AND TURN RIGHT INTO COLUMBINE AVENUE, TURN LEFT INTO MAIN ROAD, TURN LEFT INTO FLORA STREET, TURN RIGHT INTO JAN DE NECKER AVENUE, TURN LEFT INTO MALTA ROAD, TURN RIGHT INTO HEFER STREET, TURN LEFT INTO NICOL AVENUE, TURN RIGHT INTO HEFER STREET, PROCEED AND TURN LEFT INTO ROAD FROM VEREENIGING, TURN LEFT INTO JAN DE NECKER AVENUE, PROCEED INTO HOOF ROAD, PROCEED AND ENTER ELDORADO PARK EXT. 5 TAXI RANK, DROP OFF AND LOAD.

RETURN USING SAME ROUTE

7.1.1.1 SOUTHGATE MALL TAXI RANK (Origin), ELDORADO PARK EXTENSION 5 TAXI RANK / KLIPTOWN TAXI RANK / NATURENA (Destination) - GPOCJ(JSSTA)4004.A1(1001YK10021I00056757)FROM SOUTHGATE MALL TAXI RANK, LOAD, PROCEED AND TURN RIGHT INTO COLUMBINE AVENUE, PROCEED AND LEFT INTO GOLDEN HIGHWAY, TURN RIGHT INTO HOOF ROAD, PROCEED AND ENTER ELDORADO PARK EXT. 5 TAXI RANK, DROP OFF AND LOAD.

RETURN BACK USING SAME ROUTE

7.1.1.1 SOUTHGATE MALL TAXI RANK (Origin), ENNERDALE 1ST AGAAT TAXI RANK (Destination) - GPOCJ(JSSTA)4005(1001YK10021J00056760)FROM SOUTHGATE MALL TAXI RANK, LOAD, TURN LEFT INTO RIFLE RANGE ROAD, PROCEED AND TURN RIGHT INTO COLUMBINE AVENUE, TURN LEFT INTO GOLDEN HIGHWAY, TURN RIGHT INTO R557, TURN RIGHT INTO JAMES STREET, TURN LEFT INTO CARINA ROAD, TURN LEFT INTO POSEIDON STREET, PROCEED AND TURN LEFT INTO PERCY STREET, TURN RIGHT INTO SEVENTH AVENUE, TURN LEFT INTO UNKNOWN STREET, PROCEED INTO OLIVEN STREET, PROCEED INTO GEORGE STREET, TURN LEFT INTO MIMETIET STREET, PROCEED AND ENTER AGAAT ROAD ENNERDALE TAXI RANK, DROP OFF AND LOAD.

RETURN USING SAME ROUTE

7.1.1.2 KLIPTOWN STATION TAXI RANK (Origin), KLIPTOWN INDUSTRY TAXI RANK (Destination) GPOCJ(JSSTA)4006(10021K10021L00056762)FROM KLIPTOWN STATION TAXI RANK, LOAD, PROCEED INTO
STOCKWELL AVENUE, TURN LEFT INTO EAST ROAD, TURN LEFT INTO KIMBERLEY AVENUE, TURN LEFT INTO
CAVENDISH ROAD, TURN RIGHT INTO STOCKWELL AVENUE, DROP OFF AND LOAD,

RETURN BACK USING SAME ROUTE

7.1.1.2 KLIPSPRUIT WEST SHOPPING CENTER TAXI RANK (Origin), JOHANNESBURG/ NATURENA / DOORNFONTEIN/ SOUTHGATE (Destination) - GPOCJ(JSSTA)4007(10021M10021N00056763)FROM KLIPSPRUIT WEST SHOPPING CENTER TAXI RANK, LOAD, PROCEED INTO ST. ETIENNE STREET, TURN LEFT INTO KLIPSPRUIT VALLEY ROAD, PROCEED INTO MAIN ROAD, PROCEED INTO HOOF ROAD, PROCEED INTO JAN DE NECKER DRIVE, TURN RIGHT INTO ROAD FROM VEREENIGING, TURN RIGHT INTO UNKNOWN STREET, PROCEED INTO HEFER STREET, TURN LEFT INTO NICOL AVENUE, TURN RIGHT INTO HEFER STREET, TURN LEFT INTO MALTER STREET, TURN RIGHT INTO JAN DE NECKER AVENUE, TURN LEFT INTO FLORA STREET, TURN RIGHT INTO MAIN ROAD, PROCEED INTO RIFLE RANGE ROAD, TURN LEFT INTO SHAKESPEARE AVENUE, TURN RIGHT INTO ALWEN WEST ROAD, PROCEED INTO DORADO ROAD, TURN RIGHT INTO NORTHERN PARKWAY ROAD, PROCEED INTO ALAMEIN ROAD, TURN LEFT INTO LANDSBOROUGH STREET, TURN RIGHT INTO BOOYSENS ROAD, PROCEED INTO SUAER STREET, PROCEED AND ENTER JOHANNESBURG METRO MALL TAXI RANK, DROP OFF AND LOAD.

RETURN USING SAME ROUTE

7.1.1.2 KLIPSPRUIT WEST SHOPPING CENTER TAXI RANK (Origin), JOHANNESBURG METRO MALL TAXI RANK (Destination) - GPOCJ(JSSTA)4007.A1(10021M1001RW00056764)FROM KLIPSPRUIT WEST SHOPPING CENTER TAXI RANK, LOAD, PROCEED INTO ST. ETIENNE STREET, TURN LEFT INTO KLIPSPRUIT VALLEY ROAD, TURN LEFT INTO FUSCIA ROAD, TURN RIGHT INTO BRIDGE ROAD, TURN LEFT INTO MAIN ROAD, TURN RIGHT INTO UNION AVENUE, PROCEED AND TURN LEFT INTO GOLDEN HIGHWAY, PROCEED AND JOIN N1 NORTH, PROCEED AND JOIN N12 EAST, PROCEED AND JOIN M1 NORTH, PROCEED AND TURN LEFT INTO BOOYSENS ROAD, PROCEED INTO SAUER STREET, PROCEED AND ENTER JOHANNESBURG METRO MALL TAXI RANK, DROP OFF AND LOAD.

RETURN USING SAME ROUTE

7.1.1.2 KLIPTOWN TAXI RANK / ELDORADO PARK (Origin), TO EDGARDALE TAXI RANK (Destination) GPCOJ(JSSTA)4015(10022010022200056772)PROCEED ON THE N1 NORTH TAKE ROODEPOORT TURN OFF
LEFT AND JOINS IN TO MAIN REEF ROAD TURN INTO PRESS STREET JOIN UP WITH LOKOMOTIVE STREET
TURN LEFT FROM LOKOMOTIVE STREET TURN LEFT INTO HOOP STREET LEADING UP TO EDGARDALE.

RETURN ON SAME ROUTE.

7.1.1.2 FREEDOM PARK TAXI RANK (Origin), DOORNFONTEIN INFORMAL TAXI RANK (Destination) - GPCOJ(JSSTA)4018(10021V10022600056775)FROM FREEDOM PARK OLD VEREENIN\GING ROAD INTO GOLDEN

HIGHWAY PASS (SUNCITY) DIEPLKOOF PRISON VIA MEREDALE MAIN ROAD INTO SOUTHGATE VIA RIFLE RANGE, LEFT INTO SHAKESPEARE, INTO ALWEN WEST PASS WITPOS AND GOLD REEF CITY, SOUTHDALE SHOPPING CENTRE, BOOYSENS ROAD VIA SELBY INTO SAUER STREET, RIGHT INTO BREE STREET, PROCEED TO DOORNFONTEIN.

ALTERNATIVELY FROM BREE STREET, TURN LEFT INTO RISSIK STREET, TURN LEFT INTO DE KORTE STREET, PROCEED TO BRAAMFONTEIN, DROP OFF AND LOAD.

- 7.1.1.2 SOUTHGATE SHOPPING CENTER TAXI RANK (Origin), ELDORADO PARK/ KLIPTOWN TAXI RANK (Destination) GPCOJ(JSSTA)4019(10022710022800056776)FROM SOUTHGATE VIA NATURENA ONTO MAIN ROAD TO 2 ALTERNATIVE TURNS. STRAIGHT WITH MAIN ROAD OR RIGHT INTO COLUMBINE, LEFT ONTO GOLDEN HIGHWAY, DOWN MAIN ROAD, LEFT AT FLORA STREET, INTO NATURENA, THROUGH TO OLD VEREENIGING ROAD, TO FREEDOM PARK ACROSS GOLDEN HIGHWAY, INTO MAIN ROAD, INTO EXTENSION AND KLIPSPRUIT WEST, GOLDEN HIGHWAY, PAS DEVLAND, TURN RIGHT AT UNION ROAD TO ELDORADO EXTENSION 2, 6, 7, PROCEED TO KLIPTOWN AND KLIPSPRUIT WEST, DROP OFF AND LOAD.
- 7.1.1.2 KLIPSPRUIT WEST TAXI RANK (Origin), SOUTHGATE SHOPPING CENTER TAXI RANK (Destination) GPCOJ(JSSTA)4020(10022410022700056778)FROM KLIPSPRUIT WEST SHOPPING CENTRE VIA UNION ROAD, ST. ETTIENE STREET VIA FUSCHIA ROAD, INTO BRIDGE STREET VIA KLIPTOWN POST OFFICE, UNION ROAD ONTO GOLDEN HIGHWAY TURN LEFT INTO GOLDEN HIGHWAY, PASS DEVELAND, DIEPKLOOF PRISON, PROCEED TO SOUTHGATE MALL, DROP OFF AND LOAD.
- 7.1.1.2 ELDORADO PARK/ KLIPTOWN TAXI RANK (Origin), JOHANNESBURG / DOORNFONTEIN/ BRAAMFONTEIN (Destination) GPCOJ(JSSTA)4021(10022810022900056779)FROM EXTENSION 9 KLIPSPRUIT WEST, EXECTRA INTO MAIN ROAD, CROSSING GOLDEN HIGHWAY INTO FREEDOM PARK ALONG OLD VEREENIGING ROAD. RIGHT INTO NATURENA EXTENSION VIA FLORA STREET, STRIAGHT INTO SUNCITY DIEPKLOOF PRISON, INTO MAIN ROAD TO SOUTHGATE SHOPPING CENTRE, INTO RIFLE RANGE ROAD, LEFT INTO SHAKSPEARE VIA WITSPOS, GOLD REEF CITY INTO SOUTHDALE SHOPPING CENTRE, LEFT INTO LANDSBOROUGH STREET, INTO BOOYSENS ROAD, TO SELBY INTO SAUER STREET, RIGHT INTO BREE STREET, PROCEED TO DOORNFONTEIN.

ALTERNATIVELY FROM BREE STREET, TURN LEFT INTO RISSIK STREET, TURN LEFT INTO DE KORTE STREET, PROCEED TO BRAAMFONTEIN, DROP OFF AND LOAD.

1) AOGPGP0118149 2) MA MOLELE 5305155813080

3) 2100 RALERATA STREET, MOHLAKENG, RANDFONTEIN, 1760 RANDFONTEIN TAXI OWNERS ASSOCIATION

4) not available New OL

5) 1 x 14 (Seating)

6)

Gazette Number: GPGWR174 (04 Nov 2015)

- 7.1.) Proposed List of Routes
- 7.1.1.) Minibus taxi-type service
- 7.1.1.1 MOHLAKENG MAIN TAXI RANK (@ Four Square shopping complex) (Origin), COOKE 1,2 & 3 MINE MINI TAXI RANK (Destination) GPWRDMRATOA1622(1001FZ1001G800050248)FROM MOHLAKENG MAIN TAXI RANK AT FOURSQUARE SHOPPING MALL, LOAD, TURN RIGHT INTO RALERATA STREET, PROCEED PASS MUNICIPALITY OFFICES, PROCEED EXITING MOHLAKENG TOWNSHIP, TURN RIGHT INTO ZUURBEKOM ROAD, PROCEED PASS MOHLAKENG EXTENSION SEVEN, PROCEED TURN RIGHT INTO COOKE 1 MINI TAXI RANK, DROP OFF AND LOAD, AND TURN BACK TO ZUURBEKOM ROAD, TURN RIGHT INTO ZUURBEKOM ROAD, PROCEED TURN RIGHT INTO ZUURBEKOM ROAD, PROCEED TURN RIGHT INTO COOKE 2 MINI TAXI RANK, DROP OFF AND LOAD, PROCEED TO COOKE 3 MINI TAXI RANK, DROP OFF AND LOAD.BACK SAME ROUTE.
- 7.1.1.2. RANDFONTEIN STATION MAIN TAXI RANK (Origin), BRANDVLEI MINI TEMPORARY ALLOCATED TAXI RANK (Destination) GPWRDMRATOA1609(1001G11001G600050258)FROM RANDFONTEIN STATION MAIN TAXI RANK, LOAD, TURN RIGHT INTO STATION STREET, TURN LEFT INTO SUTHERLAND STREET, PROCEED TURN LEFT INTO POLLOCK STREET, PROCEED INTO 6TH STREET, PROCEED, TURN RIGHT INTO UNIE STREET IN RANDGATE, DROP OFF AND LOAD, PROCEED TURN LEFT INTO STEGMAN, PROCEED TURN RIGHT INTO BOTHA, PROCEED JOIN R41 PAST MASTER SHOPPING COMPLEX, DROP OFF AND LOAD, PROCEED PAST SUNGATE, DROP OFF AND LOAD, PROCEED PAST ELANDSVLEI DROP OFF AND LOAD, PROCEED PAST RAND RIDGE DROP OFF AND LOAD, PROCEED UP TO FOURWAY STOP, PROCEED PASS BRADVLEI TEMPORARY ALLOCATED TAXI RANK AND TURN LEFT INTO N14, DROP OFF AND LOAD AT SUNRISE SUPERMARKERT, PROCEED WITH N14 PAST DENNY'S MUSHROOM, DROP OFF AND LOAD, PROCEED TURN LEFT TO

VOLSTRUISE R41, PROCEED PAST BOTHA FARM DROP OFF AND LOAD, RETURN TO BRANVLEI TEMPORARY ALLOCATED TAXI RANK, DROP OFF AND LOAD AND BACK SAME ROUTE TO RANDFONTEIN STATION MAIN TAXI RANK

- 7.1.1.3. RANDFONTEIN STATION MAIN TAXI RANK (Origin), CARLETONVILLE MAIN TAXI RANK (Destination) GPWRDMRATOA1613(1001G110000M10050259)FROM RANDFONTEIN STATION MAIN TAXI RANK, LOAD, TURN
  RIGHT INTO STATION STREET, TURN LEFT INTO SUTHERLAND STREET, TURN RIGHT INTO FEDLER, PROCEED
  AND TURN RIGHT INTO MERCEDES ROAD, PROCEED AND TURN RIGHT INTO R559, PROCEED PASS
  FINSBURY, PROCEED PASS HIGHWAY SPAR, PROCEED PASS VLEIKOP, PROCEED AND TURN RIGHT INTO
  R501, PROCEED PASS BLYBANK, PROCEED AND JOIN RAILWAY STREET, PROCEED AND TURN LEFT INTO
  ANNAN ROAD, PROCEED AND TURN RIGHT AT FOURWAY STOP INTO ONYX DRIVE, TURN LEFT INTO
  CARLTONVILLE MAIN TAXI RANK, DROP OFF AND LOAD.RETURN USING SAME ROUTE
- 7.1.1.4. RANDFONTEIN STATION MAIN TAXI RANK (Origin), BARAGWANATH MAIN TAXI RANK (JOHANNESBURG) (Destination) GPWRDMRATOA1620(1001G11001GE10050260)FROM RANDFONTEIN STATION MAIN TAXI RANK, LOAD, TURN RIGHT INTO STATION STREET, TURN LEFT INTO SUTHERLAND, PROCEED AND TURN RIGHT INTO R28, PROCEED AND TURN LEFT INTO R559, PROCEED AND TURN LEFT INTO ROODEPOORT ROAD, PROCEED UNTIL T-JUNCTION, TURN RIGHT INTO R558, PROCEED TO PROTEA GLEN, DROP OFF, PROCEED AND TURN LEFT INTO REDCURREN STREET, DROP OFF, PROCEED INTO NDABA ROAD, PROCEED TO T-JUNCTION, DROP OFF, TURN LEFT INTO OLD POSCHEFSTROOM ROAD, PROCEED AND TURN LEFT INTO BARAGWANATH MAIN TAXI RANK, DROP OFF AND LOAD.

RETURN BACK USING SAME ROUTE.

- 7.1.1.5. MOHLAKENG MAIN TAXI RANK (@ Four Square shopping complex) (Origin), GREENHILLS/ RANDGATE MAIN TAXI RANK (Destination) GPWRDMRATOA1624(1001FZ1001G900050244)FROM MOHLAKENG MAIN TAXI RANK AT FOURSQUARE SHOPPING MALL, LOAD, TURN LEFT INTO RALERATA STREET, PROCEED AND EXIT MOHLAKENG TOWNSHIP, TURN LEFT INTO R559, PROCEED AND TURN LEFT INTO R28 PROCEED AND JOIN MAIN REEF ROAD, PROCEED AND PASS RANDFONTEIN TOWN, PROCEED TO CENTRAL SHOPPING COMPLEX, DROP OFF AND LOAD, PROCEED TO DELMAS MILLING COMPNY, DROP OFF AND LOAD, TURN LEFT INTO CEMETARY ROAD, PROCEED AND TURN RIGHT INTO NOORD STREET, PROCEED OVER THE BRIDGE, PASS HOMESTEAD AVENUE, PROCEED AND TURN LEFT INTO GREENHILL AVENUE, DROP OFF AND LOAD, PROCEED TO GREENHILLS MAIN TAXI RANK, DROP OFF AND LOAD, PROCEED AND TURN RIGHT INTO STEGMAN STREET, DROP OFF AND LOAD, PROCEED AND TURN LEFT INTO UNIE STREET, PROCEED TO RANGRATE SPAR, DROP OFF AND LOAD, TURN LEFT INTO LAZAAR STREET, PROCEED INTO 6TH STREET, TURN RIGHT INTO TUBBS STREET, PROCEED AND TURN RIGHT INTO SUTHERLAND, PROCEED AND TURN RIGHT INTO TUBBS STREET, TURN LEFT INTO RANDFONTEIN STATION MAIN TAXI RANK. RETURN BACK USING SAME ROUTE
- 7.1.1.6. RANDFONTEIN STATION MAIN TAXI RANK (Origin), VEREENIGING MAIN TAXI RANK (Destination) GPWRDMRATOA1611(1001G11001GD10050257)FROM RANDFONTEIN STATION MAIN TAXI RANK, LOAD, TURN
  RIGHT INTO STATION STREET, TURN LEFT INTO SUTHERLAND STREET, PROCEED AND TURN RIGHT INTO
  R28, PROCEED PASS MOHLAKENG TOWNSHIP, PROCEED PASS WESTONARIA, PROCEED PASS POORTJIE,
  PROCEED UNTIL T-JUNCTION, TURN RIGHT INTO GOLDEN HIGHWAY, TURN LEFT INTO MOSHOESHOE
  STREET IMMEDIATELY TURN RIGHT INTO ADAM ROAD, DROP OFF AND LOAD, PROCEED STRAIGHT TO
  SEBOKENG ZONE 14, DROP OFF AND LOAD, PROCEED TO VEREENIGING MAIN TAXI RANK ON BASE 24, DROP
  OFF AND LOAD.RETURN BACK WITH SAME ROUTE.
- 7.1.1.7. RANDFONTEIN STATION MAIN TAXI RANK (Origin), RIETVLEI EXT 1 & 2 TAXI RANK (Destination) GPWRDMRATOA1605(1001G11001G400050237)REITVLEI 1

FROM RANDFONTEIN STATION MAIN TAXI RANK, LOAD, TURN LEFT INTO RAILWAY STREET, TURN RIGHT INTO 9TH STREET, TURN LEFT INTO MAIN REEF ROAD, TURN RIGHT INTO R41 ROAD, PROCEED PASS REITVALLEI EXT 2&3, TURN RIGHT INTO SAN PIPER, PROCEED AND TURN LEFT INTO SWANNEVILL MAIN TAXI RANK, DROP OFF AND LOAD.

RETURN USING THE SAME ROUTE.

**REITVLEI 2** 

FROM RANDFONTEIN STATION MAIN TAXI RANK, LOAD TURN LEFT INTO RAILWAY STREET, TURN RIGHT INTO 9TH STREET, TURN LEFT INTO MAIN REEF ROAD, TURN RIGHT INTO R41 ROAD, PROCEED AND TURN RIGHT INTO BASHAAD AVENUE, DROP OFF, TURN RIGHT INTO THIRD AVENUE, DROP OFF, PROCEED AND TURN LEFT INTO REITVALEI MAIN TAXI RANK, DROP OFF AND LOAD BACK THE SAME ROUTE.

7.1.1.8. RANDFONTEIN STATION MAIN TAXI RANK (Origin), PARK CITY MAIN TAXI RANK (Johannesburg) (Destination) - GPWRDMRATOA1604(1001G11000Z710050239)DEPARTURE FROM RANDFONTEIN STATION MAIN TAXI RANK,

LOAD, TURN LEFT INTO RAILWAY STREET, PROCEED AND TURN RIGHT INTO NINETH STREET PROCEED AND TURN LEFT INTO R28 (MAIN REEF ROAD) UP TO THE ROBOTS, TURN RIGHT INTO R41, PROCEED AND PASS RIETVALLEI, PROCEED PASS LERATONG FOUR-WAY STOP, PROCEED PASS WITPOORTJIE, PROCEED PASS ROODEPOORT, PROCEED PASS ROBERTVILLE DROP OFF, PROCEED HIGHGATE DROP OFF, PROCEED PASS CRISIS STATION DROP OFF, PROCEED PASS LANGLAAGTE STATION, PROCEED PASS FORDSBURG, DROP OFF, PROCEED INTO MARKET STREET, PROCEED PASS WEST STREET DROP OFF, PROCEED PASS SOUR STREET, PROCEED PASS TO LOVEDAY STREET DROP OFF, PROCEED TO RISSIK STREET, DROP OFF, PROCEED TO KERK STREET DROP OFF, PROCEED AND TURN RIGHT INTO DE VILILERS, TURN LEFT INTO WANDERERS MAIN TAXI RANK, DROP OFF AND LOAD.

RETURN FROM PARK CITY TAXI RANK, TURN LEFT INTO WANDERERS STREET LEFT INTO WOLMARANS, PROCEED AND JOIN SMITH STREET, PROCEED AND JOIN M2 WEST, PROCEED TO MAIN REEF ROAD IN ROODEPOORT, PROCEED TO R41 UP TO RANDFONTEIN MAIN REEF ROAD, TURN LEFT INTO R28, TURN RIGHT INTO 8TH STREET TURN LEFT INTO RAILWAY STREET, TURN RIGHT INTO RANDFONTEIN MAIN TAXI RANK.

7.1.1.9. MOHLAKENG MAIN TAXI RANK (@ Four Square shopping complex) (Origin), RANDFONTEIN STATION MAIN TAXI RANK (and Village Street Taxi Rank) (Destination) - GPWRDMRATOA1601(1001FZ1001G000050240)FROM MOHLAKENG FOUR SQUARE MAIN TAXI RANK, LOAD, TURN LEFT INTO RALERATA STREET AND PROCEED THROUGH RALERATA STREET AND TURN LEFT INTO R559, AT 4-WAY STOP TURN RIGHT INTO R28, TURN RIGHT INTO FIRST STREET, PROCEED AND TURN LEFT INTO FEDLER STREET, TURN LEFT INTO RANDFONTEIN STATION MAIN TAXI RANK, DROP OFF AND LOAD.

ALTERNATIVELY AFTER R28, PROCEED AND TURN LEFT INTO SECOND STREET, TURN RIGHT INTO VILLAGE STREET, DROP OFF AND LOAD AT VILLAGE TAXI RANK, PROCEED AND TURN LEFT INTO SUTHERLAND STREET, PROCEED AND TURN RIGHT INTO FEDLER STREET AND TURN LEFT INTO THE RANDFONTEIN STATION MAIN TAXI RANK, DROP OFF AND LOAD.

AND RETURN BACK ON THE SAME ROUTE.

7.1.1.1 MOHLAKENG MAIN TAXI RANK (@ Four Square shopping complex) (Origin), KRUGERSDORP STATION MAIN TAXI RANK (Destination) - GPWRDMRATOA1627(1001FZ1001GA10050242)FROM MOHLAKENG FOUR SQUARE MAIN TAXI RANK, LOAD, TURN LEFT INTO RALERATA STREET, PROCEED AND TURN LEFT INTO R559, PROCEED TO FOURWAY STOP, TURN RIGHT INTO R28, PROCEED AND TURN LEFT INTO FIRST STREET, PROCEED TO T-JUNCTION, TURN RIGHT INTO FEDLER STREET, PROCEED INTO RAILWAY STREET, PROCEED TO DELMAS 3-WAY STOP, TURN LEFT INTO R28, PROCEED PASS ROBENSON STATION, PROCEED MILLSIDE STATION, DROP OFF AND LOAD, PROCEED TO WESTRAND MINE, DROP OFF AND LOAD, TURN LEFT INTO MONUMENT STREET, PROCEED AND TURN RIGHT INTO STATION STREET, DROP OFF AND LOAD, PROCEED AND TURN LEFT INTO KRUGERSDORP STATION MAIN TAXI RANK, PROCEED AND TURN LEFT INTO MARKET STREET, PROCEED AND TURN LEFT INTO MONUMENT STREET, PROCEED TO ACKERMANS STORE DROP OFF, PROCEED AND TURN LEFT INTO MONUMENT STREET, PROCEED TO KRUGERSDORP STATION MAIN TAXI RANK, DROP OFF AND LOAD.

## RETURN ON SAME ROUTE

7.1.1.1 MOHLAKENG MAIN TAXI RANK (@ Four Square shopping complex) (Origin), RANDFONTEIN STATION MAIN TAXI RANK (VIA AUREUS INDUSTRIAL AREA) (Destination) - GPWRDMRATOA1623(1001FZ1001GB00050245)FROM MOHLAKENG MAIN TAXI RANK AT FOUR SQUARE SHOPPING MALL, LOAD, TURN LEFT INTO RALERATA STREET, PROCEED PAST MUNICIPALITY OFFICES, PROCEED EXITING MOHLAKENG LOCATION, TURN LEFT INTO R559, PROCEED AND CROSS R28 FOURWAY-STOP, PROCEED TURN LEFT INTO DODGE STREET, PROCEED TURN LEFT INTO STEYER STREET, PROCEED TO AUREUS, PROCEED TO PANELBEATERS, DROP OFF AND LOAD, PROCEED INTO FEDLER STREET, DROP OFF AND LOAD, PROCEED TURN LEFT INTO THE RANDFONTEIN STATION MAIN TAXI RANK, DROP OFF AND LOAD

ALTERNATIVELY: FROM R559; PROCEED WITH R559 PASS DODGE STREET AND TURN RIGHT INTO BUSSING STREET DROP OFF AND LOAD, PROCEED TO AUREUS, PROCEED AND TURN RIGHT INTO MERCEDES STREET, PROCEED TURN LEFT INTO FEDLER, PROCEED AND TURN LEFT INTO RANDFONTEIN MAIN TAXI RANK, DROP OFF AND LOAD.BACK THE SAME ROUTE

7.1.1.1 RANDFONTEIN STATION MAIN TAXI RANK (Origin), KRUGERSDORP STATION MAIN TAXI RANK (Destination) GPWRDMRATOA1619(1001G11001GA10050250)FROM RANDFONTEIN STATION MAIN TAXI RANK, LOAD, TURN
LEFT INTO RAILWAY STREET, PROCEED TO DELMAS 3-WAY STOP, TURN LEFT INTO R28 PASS UNCLE
HARRY'S ROADHOUSE, DROP OFF AND LOAD, PROCEED TO ROBENSON STATION, DROP OFF AND LOAD,
PROCEED TO MILLSIDE, DROP OFF AND LOAD, PROCEED TO WESTRAND MINE, DROP OFF AND LOAD,
PROCEED AND TURN LEFT INTO MONUMENT STREET, PROCEED AND TURN RIGHT INTO STATION STREET,
PROCEED TO KRUGERSDORP STATION RANK, PROCEED AND TURN LEFT INTO MARKET STREET, DROP OFF,

PROCEED AND TURN LEFT INTO COMMISSIONER, PROCEED TO ACKERMANS STORE, DROP OFF, PROCEED AND TURN LEFT INTO MONUMENT STREET, PROCEED AND ENTER THE KRUGERSDORP STATION MAIN TAXI RANK, DROP OFF AND LOAD.

BACK THE SAME ROUTE

- 7.1.1.1 RANDFONTEIN STATION MAIN TAXI RANK (Origin), WESTGATE SHOPPING MALL MAIN TAXI RANK (Destination) GPWRDMRATOA1602(1001G11001GC10050251)FROM RANDFONTEIN STATION MAIN TAXI RANK, LOAD, TURN LEFT INTO RAILWAY STREET, TURN LEFT INTO MAIN REEF ROAD R28 AND PROCEED UNTIL ROBOTS, PROCEED AND JOIN WINDSOR ROAD, PROCEED AND TURN RIGHT INTO MAIN REEF ROAD TO ROODEPOORT, TURN LEFT INTO WILGESPRUIT ROAD, TURN RIGHT INTO WESTGATE SHOPPING COMPLEX AND TURN RIGHT AGAIN INTO THE WESTGATE MALL MAIN TAXI RANK, DROP OFF AND LOAD.RETURN USING SAME ROUTE
- 7.1.1.1 MOHLAKENG MINI TAXI RANK (Origin), LERATONG HOSPITAL MAIN TAXI RANK (Destination) GPWRDMRATOA1603(1001G31001FB10050249)FROM MOHLAKENG MINI RANK AT RALERATA STREET, LOAD,
  PROCEED TO RALERATA STREET, TURN LEFT INTO R559 AND AT 4-WAY STOP TURN RIGHT INTO R28,
  PROCEED TO MAIN REEF ROAD, TURN RIGHT INTO LISTER STREET, DROP OFF AND LOAD AT SIR ALBERT
  HOSPITAL, PROCEED TO BHONGWENI VILLAGE, DROP OFF AND LOAD, PROCEED AND TURN RIGHT INTO OLD
  MAIN REEF ROAD, PROCEED TO AZAADVILLE, DROP OFF AND LOAD, PROCEED PASS POWER STATION, DROP
  OFF AND LOAD AT KAGISO MALL, PROCEED, PROCEED UNTILL T-JUNCTION, TURN RIGHT INTO GEBA ROAD,
  PROCEED TO THE ROBOTS, DROP OFF AND LOAD, TURN LEFT INTO MAIN REEF ROAD. PROCEED AND TURN
  LEFT INTO ADCOCK ROAD, PROCEED AND TURN LEFT INTO LERATONG HOSPITAL MAIN TAXI RANK, DROP
  OFF AND LOAD.
  AND BACK THE SAME ROUTE

ALTERNATIVELY FROM MAIN REEF ROAD, PROCEED PASS LISTER STREET, PROCEED AND TURN RIGHT INTO OLD MAIN REEF ROAD AT UNCLE HARRY'S, PROCEED TO AZAADVILLE, DROP OFF AND LOAD, PROCEED PASS POWER STATION, DROP OFF AND LOAD AT KAGISO MALL, PROCEED, PROCEED UNTILL T-JUNCTION, TURN RIGHT INTO GEBA ROAD, PROCEED TO THE ROBOTS, DROP OFF AND LOAD, TURN LEFT INTO MAIN REEF ROAD. PROCEED AND TURN LEFT INTO ADCOCK ROAD, PROCEED AND TURN LEFT INTO LERATONG HOSPITAL MAIN TAXI RANK, DROP OFF AND LOAD.

AND BACK THE SAME ROUTE

AFTER 8:30 AM: DEPARTURE COMMENSES FROM RANDFONTEIN STATION MAIN TAXI RANK AS FOLLOWS: TURN LEFT INTO RAILWAY STREET, PROCEED AND TURN LEFT INTO MAIN REEF ROAD. PROCEED AND TURN RIGHT INTO OLD MAIN REEF, PROCEED TO AZAADVILLE, DROP OFF AND LOAD, PROCEED PASS POWER STATION, DROP OFF AND LOAD AT KAGISO MALL, PROCEED, PROCEED UNTILL T-JUNCTION, TURN RIGHT INTO GEBA ROAD, PROCEED TO THE ROBOTS, DROP OFF AND LOAD, TURN LEFT INTO MAIN REEF ROAD. PROCEED AND TURN LEFT INTO ADCOCK ROAD, PROCEED AND TURN LEFT INTO LERATONG HOSPITAL MAIN TAXI RANK, DROP OFF AND LOAD AND BACK THE SAME ROUTE

- 7.1.1.1 RANDFONTEIN STATION MAIN TAXI RANK (Origin), FINSBURY TEMPORARY ALLOCATED TAXI RANK (Destination) GPWRDMRATOA1612(1001G11001G700050253)FROM RANDFONTEIN STATION MAIN TAXI RANK, LOAD, TURN RIGHT INTO STATION STREET, PROCEED AND TURN LEFT INTO 2ND STREET, PROCEED AND TURN RIGHT INTO FEDLER STREET, PROCEED AND TURN RIGHT INTO MERCEDES ROAD, PROCEED AND TURN RIGHT INTO R559, PROCEED UNTIL FOURWAY-STOP, TURN RIGHT KOPER STREET, TURN LEFT INTO AMATOLA STREET, DROP OFF AND LOAD, PROCEED AND TURN RIGHT INTO BLOUBERG STREET, DROP OFF AND LOAD, PROCEED AND TURN RIGHT INTO DRAKENSBURG STREET, DROP OFF AND LOAD, PROCEED TO MARK STREET PASS FINSBURY TAXI RANK, DROP OFF AND LOAD, PROCEED AND TURN LEFT INTO PEACEHEAVEN TAXI RANK, DROP OFF AND LOAD, TURN RIGHT AND JOIN MARK STREET, PROCEED AND TURN RIGHT INTO STATION STREET, DROP OFF AND LOAD, PROCEED TO VLEIKOP, DROP OFF AND LOAD, PROCEED TAXI RANK AND BACK TO RANDFONTEIN STATION MAIN TAXI RANK.
- 7.1.1.1 RANDFONTEIN STATION MAIN TAXI RANK (Origin), WESTONARIA MAIN TAXI RANK (DAVIES STREET) (Destination) GPWRDMRATOA1618(1001G11000VO10050255)FROM RANDFONTEIN STATION MAIN TAXI RANK, LOAD, TURN RIGHT INTO STATION STREET, PROCEED AND TURN LEFT INTO SUTHERLAND STREET, PROCEED AND TURN RIGHT INTO MAIN REEF ROAD PROCEED EXITING RANDFONTEIN TOWN, PROCEED PASS MOHLAKENG, PROCEED PASS DONALDSON DAM, PROCEED PASS BEKKERSDAL ROAD, PROCEED AND TURN RIGHT INTO EDWARD STREET, DROP OFF, PROCEED TO FOURWAY STOP, DROP OFF, PROCEED PASS FOURWAY STOP, PROCEED INTO EDWARD STREET AND ENTER WESTONARIA MAIN TAXI RANK, DROP OFF AND LOAD.

# RETURN ROUTE:

TURN RIGHT INTO FORBES STREET, TURN LEFT INTO BOTHA STREET, TURN RIGHT INTO EDWARDS, AND

PROCEED ON SAME ROUTE AS ON FORWARD TRIP FROM HERE ONWARDS.

7.1.1.1 RANDFONTEIN MAIN TAXI RANK (Origin), LENASIA MAIN TAXI RANK (JOHANNESBURG) (Destination) -GPWRDMRATOA1606(1001G51001FY10050256)FROM RANDFONTEIN STATION MAIN TAXI RANK, LOAD, TURN RIGHT INTO STATION STREET, TURN LEFT INTO SUTHERLAND STREET, PROCEED AND TURN RIGHT INTO R28, PROCEED AND TURN LEFT INTO R559, PROCEED AND TURN RIGHT INTO R558, PROCEED AND TURN LEFT INTO LENASIA ROAD, PROCEED AND CROSS RAILWAY LINE, PROCEED AND TURN RIGHT INTO LENASIA DRIVE, DROP OFF, PROCEED AND TURN LEFT INTO ROSE AVENUE, DROP OFF, TURN LEFT INTO LENASIA MAIN TAXI RANK. DROP OFF AND LOAD.RETURN SAME ROUTE

1) AOGPGP0118153 2) W P MAKHUNGA 6009155786085

4) not available 6)

New OL

- 3) 6486 RARE STREET, KAGISO 2, KRUGERSDORP, 1754 MUNSIEVILLE TAXI ASSOCIATION
- 5) 1 x 13 (Seating)

Gazette Number: GPGWR174 (04 Nov 2015)

- 7.1.) Proposed List of Routes
- 7.1.1.) Minibus taxi-type service
- 7.1.1.1. KRUGERSDORP STATION MAIN TAXI RANK (Origin), LENASIA STATION MAIN TAXI RANK (Destination) GPWRDMMTA1406(1000CE1001HJ10050516)FROM KRUGERSDORP MAIN STATION TAXI RANK, LOAD, TURN RIGHT INTO MARKET STREET, PROCEED AND TURN RIGHT INTO LUIPARD STREET, TURN RIGHT INTO K14, TURN LEFT INTO M14, PROCEED AND TURN RIGHT INTO R558, PROCEED AND TURN RIGHT INTO IMPALA ROAD, PROCEED AND CROSS THE RAILWAY LINE, TURN RIGHT INTO LENASIA DRIVE, TURN LEFT INTO RAIWAY STREET, TURN LEFT INTO ROSE STREET AND ENTER LENASIA STATION MAIN TAXI RANK, DROP OFF AND LOAD.

RETURN THE SAME ROUTE. NO PICK-UPS AND DROP-OFFS

7.1.1.2. KRUGERSDORP STATION MAIN TAXI RANK (Origin), RANDFONTEIN STATION MAIN TAXI RANK (Destination) -GPWRDMMTA1402(1000CE1001G110050515)FROM KRUGERDORP STATION MAIN TAXI RANK, LOAD, TURN LEFT INTO GEORGE NORTON STREET, TURN RIGHT INTO MONUMENT STREET, TURN RIGHT INTO MAIN REEF ROAD, PROCEED AND TURN RIGHT INTO STATION STREET AT HOMELAKE STATION, PROCEED ALONG STATION STREET UNTIL YOU TURN RIGHT INTO SUTHERLAND STREET. PROCEED TO RANDFONTEIN STATION MAIN TAXI RANK, DROP OFF AND LOAD.

RETURN THE SAME ROUTE

FIRST PICK UP FROM EXCEL GARAGE ALONG THE R28 ON FORWARD TRIP. ON RETURN TRIP FIRST PICK FROM ROAD HOUSE ON MAIN REEF ROAD.

7.1.1.3. KRUGERSDORP STATION MAIN TAXI RANK (Origin), PARK CITY MAIN TAXI RANK (Johannesburg) (Destination) -GPWRDMMTA1404(1001GA1000Z710050517)FROM KRUGERSDORP STATION MAIN TAXI RANK, LOAD, TURN RIGHT INTO GEORGE NORTON STREET, TURN RIGHT INTO MARKET STREET, TURN RIGHT INTO LUIPAARD STREET, PROCEED TO COMMISSIONER STREET, TURN LEFT INTO BARRAT ROAD, TURN RIGHT INTO ONDEKKERS ROAD, PROCEED AND JOIN SMITH STREET IN BRAAMFONTEIN, TURN RIGHT INTO HARRISON STREET, TURN LEFT INTO DEVILLIERS STREET PROCEED AND TURN LEFT INTO WANDERERS STREET AND TURN LEFT AGAIN INTO JOHANNESBURG PARK CITY MAIN TAXI RANK, DROP OFF AND LOAD. RETURN:

FROM PARK CITY RANK TURN RIGHT INTO RISSIK, TURN LEFT INTO WOLMARANS, PROCEED AND JOIN ODERKKERS AND FROM THERE JOIN THE SAME ROUTE AS FOLLOWED TO JHB, BACK TO KRUGERSDORP MAIN STATION.

PICK UP ONLY AFTER CROSSING NORTON STREET IN ROODEPOORT. NO PICK-UPS ON FORWARD TRIP.

7.1.1.4. KRUGERSDORP STATION MAIN TAXI RANK (Origin), WESTGATE SHOPPING MALL MAIN TAXI RANK (Destination) - GPWRDMMTA1412(1000CE1001GC10050518)FROM KRUGERSDORP STATION MAIN TAXI RANK, LOAD, TURN RIGHT INTO GEORGE NORTON STREET, TURN RIGHT INTO MARKET STREET, TURN RIGHT INTO LUIPAARD STREET, PROCEED TO COMMISSIONER STREET, TURN LEFT INTO BARRAT ROAD, TURN RIGHT INTO ONDEKKERS ROAD, PROCEED AND TURN RIGHT INTO BONNY-DOONE STREET, PROCEED ALONG RAILWAY LINE, TURN LEFT INTO THE WESTGATE MALL MAIN TAXI RANK, DROP OFF AND LOAD.

RETURN USING SAME ROUTE BACK TO KRUGERSDORP.

7.1.1.5. KRUGERSDORP STATION MAIN TAXI RANK (Origin), BOSMONT STATION TAXI RANK IN PRETORIA (Destination) -GPWRDMMTS1401(1000CE1001HP00050519)FROM KRUGERSDORP STATION MAIN TAXI RANK, LOAD, TURN

RIGHT AND ENTER MARKET STREET. PROCEED AND TURN LEFT INTO PARDEKRAAL ROAD. PROCEED INTO R28, PROCEED AND JOIN N14, PROCEED UNTIL YOU ENTER BEN SCHOEMAN STREET, ENTER PRETORIA AT C-MAXIMUM PRISON ON POTGIETER STREET, TURN RIGHT INTO JACOB MAREE STREET, ENTER BOSMAN STREET MAIN TAXI RANK, DROP OFF AND LOAD.

ALTENATIVELY, FROM POTGIETER STREET, TURN LEFT INTO PROES STREET, TURN LEFT INTO JERUSALEM STREET AND PROCEED TO MARABASTAD TAXI RANK, OFFLOAD ONLY AND RETURN BACK TO BOSMONT STATION MAIN TAXI RANK, LOAD

RETURN BACK THE SAME ROUTE TO KRUGERSDORP STATION MAIN TAXI RANK

7.1.1.6. MUNSIEVILLE POLICE STATION MAIN TAXI RANK (Origin), WITPOORTJIE STATION MAIN TAXI RANK (Destination) - GPWRDMMTA1408(1001HK1001HO00050520)FROM MUNSIEVILLE POLICE STATION MAIN TAXI RANK, LOAD TURN LEFT INTO MOGOPANE STREET, PROCEED AND TURN LEFT INTO ROBERTBROOM DRIVE, TURN LEFT INTO CECIL KNIGHT STREET, TURN LEFT AND JOIN VILJOEN STREET, PROCEED TO VOORTREKKER DRIVE, PASS SILVER FIELD SHOPPING CENTER, TURN LEFT INTO THE WITPOORTJIE STATION. DROP OFF AND LOAD.

RETURN USING THE SAME ROUTE BACK TO MUNSIEVILLE

- 7.1.1.7. MUNSIEVILLE POLICE STATION MAIN TAXI RANK (Origin), DELPORT TRAFFIC DEPARTMENT (Destination) -GPWRDMMTA1410(1001HK1001HN00050521)FROM MUNSIEVILLE POLICE STATION MAIN TAXI RANK, LÓAD, TURN LEFT INTO MOKGATLE STREET, TURN LEFT INTO GOPANE STREET, TURN RIGHT INTO ROBERTBROOM DRIVE, TURN LEFT INTO MOORKROFT ROAD, TURN RIGHT INTO RUSTERNBURG ROAD, PROCEED AND TURN RIGHT INTO WHEELER STREET, TURN RIGHT TOWARDS DELPORT TRAFFIC DEPARTMENT, MAKE A U-TURN, DROP OFF AND PICK UP AND RETURN USING THE SAME ROUTE.
- 7.1.1.8. MUNSIEVILLE POLICE STATION MAIN TAXI RANK (Origin), MAGALIESBURG BP GARAGE TEMPORARY ALLOCATED TAXI RANK (Destination) - GPWRDMMTA1411(1001HK1001HL00050522)FROM MUNSIEVILLE POLICE STATION MAIN TAXI RANK, LOAD, TURN LEFT INTO MOKGATLE STREET, TURN LEFT INTO GOPANE STREET, TURN RIGHT INTO ROBERTBROOM DRIVE, PROCEED TO T-JUNCTION AND TURN RIGHT INTO RUSTERNBURG ROAD, PROCEED INTO MAGALIESBURG BP GARAGE TEMPORARY ALLOCATED TAXI RANK, DROP OFF AND LOAD, RETURN USING THE SAME ROUTE.
- 7.1.1.9. MUNSIEVILLE POLICE STATION MAIN TAXI RANK (Origin), LERATONG HOSPITAL MAIN TAXI RANK (Destination) -GPWRDMMTA1405(1001HK1001FB00050523)FROM MUNSIEVILLE POLICE STATION TAXI RANK, LOAD, TURN LEFT INTO MOKGATLE STREET, TURN LEFT INTO GOPANE STREET, TURN LEFT INTO ROBERTBROOM DRIVE, TURN RIGHT INTO STERKFONTEIN ROAD, TURN LEFT INTO PRESIDENT STREET, TURN RIGHT INTO KRUGER STREET, TURN LEFT INTO COMMISSIONER STREET, PROCEED STRAIGHT AND JOIN MAIN REEF ROAD, TURN RIGHT INTO LUISHAM STREET, PROCEED AND JOIN ADCOCK ROAD, PROCEED AND TURN RIGHT INTO LERATONG HOSPITAL MAIN TAXI RANK, DROP OFF AND LOAD.

RETURN THE SAME ROUTE. NO PICK UPS NO DROP OFFS.

7.1.1.1 MUNSIEVILLE POLICE STATION MAIN TAXI RANK (Origin), KRUGERSDORP STATION MAIN TAXI RANK (Destination) - GPWRDMMTA1409(1001HK1000CE00050524)FROM MUNSINVILLE POLICE STATION MAIN TAXI RANK, TURN LEFT INTO MOKGATLE STREET, TURN LEFT INTO GOPANE STREET, TURN LEFT INTO ROBERTBROOM DRIVE, TURN RIGHT INTO STERKFONTEIN ROAD, TURN LEFT INTO FOUNTEIN STREET, TURN LEFT INTO PRETORIA STREET MAIN RANK, DROP OFF, PROCEED AND TURN RIGHT INTO KRUGER STREET, PROCEED TO KRUGERSDORP STATION TAXI RANK, DROP OFF AND LOAD.

ALTENATIVELY: TURN RIGHT INTO VAN RIEBEEK STREET, TURN LEFT INTO COMMISSIONER STREET, TURN RIGHT INTO MUNSIE AVENUE, TURN LEFT INTO LUIPARD STREET, TURN RIGHT INTO KRUGER STREET AND PROCEED TO KRUGERSDORP STATION MAIN TAXI RANK, DROP OFF AND LOAD

RETURN ON THE SAME ROUTE PICK UP AND DROP OFF ALL THE WAY.

1) AOGPGP0118155 2) MJ ZONDO 6404215642081

4) not available

6)

New OI

3) 22 ELIZABETH STREET, HOMER, STEELPARK, 1930 FEDERATED TAXI ASSOCIATION

5) 1 x 15 (Seating)

Gazette Number: GPGWR174 (04 Nov 2015)

y Substitution of Street, (Critical Editor)

#### 7.1.) Proposed List of Routes

- 7.1.1.) Minibus taxi-type service
- 7.1.1.1. RESIDENSIA TEMPORARY ALLOCATED TAXI RANK (Origin), POWERVILLE TONY TAKE AWAYS TEMPORARY ALLOCATED TAXI RANK (Destination) GPSDMFTA0304(1001HT13479S00050867)FROM RESIDENSIA TEMPORARY ALLOCATED TAXI RANK LOAD JOIN SEBE STREET TURN RIGHT INTO JOHAN VAN DER MERWE STREET TURN LEFT INTO VILAKAZI STREET AND LOADING ALONG THE FOLLOWING ZONES: ZONE 6, 7, 8, 10,11 AND 12 DROP OFF AND LOAD TURN LEFT INTO MOSHOESHOE ROAD TURN RIGHT INTO LEROTHODI STREET AT THE CLINIC TURN LEFT INTO ZONE 13 PROCEED STRAIGHT AND TURN RIGHT AND LEFT INTO ZONE 14 TURN LEFT AT ZONE 14 SHOPPING COMPLEX ALONG THE ROUTE DROP OFF AND LOAD TURN RIGHT INTO MOSHOESHOE ROAD, LOADING AT MASOHENG POST OFFICE, SEBOKENG HOSTEL, SEBOKENG HOSPITAL, HOUTHEUWEL SOCIAL WELFARE DEPARTMENT AND AT CLINIX PROCEED STRAIGHT ON FRIKKIE MEYER EXTENSION PROCEED STRAIGHT AND TURN LEFT INTO R28 JOIN BOY LOUW ROAD TURN RIGHT INTO LAGER STREET TURN LEFT INTO COLENZO STREET TURN LEFT INTO KELVIN STREET AND TURN RIGHT INTO ROSHERVILLE ROAD UP TO POWERVILLE TONY TAKE AWAYS TEMPORARY ALLOCATED TAXI RANK DROP OFF AND LOAD AND RETURN BACK THE SAME ROUTE TO RESINDESIA TEMPORARY ALLOCATED TAXI RANK.
- 7.1.1.2. RESIDENSIA TEMPORARY ALLOCATED TAXI RANK (Origin), SHARPVILLE (VUKA TAXI RANK) (Destination) GPSDMFTA0302(1001HT1001I000050863)FROM RESIDENSIA TEMPORARY ALLOCATED TAXI RANK LOAD TURN RIGHT INTO UNION ROAD DROP OFF AND LOAD TURN LEFT INTO ADAMS ROAD DROP OFF AND LOAD ALONG THE ROUTE DROP OFF AND LOAD TURN LEFT INTO MOSHOESHOE ROAD DROP OFF AND LOAD AT KANANA PROCEEDING ALONG THIS ROUTE DROP OFF AND LOAD AT FOLLOWING POINTS: ZONE 12, 11, 10, MASOHENG POST OFFICE, SEBOKENG HOSTEL, SEBOKENG HOSPITAL, HOUTHEUWEL SOCIAL WELFARE DEPARTMENT AND AT CLINIX PROCEED STRAIGHT ON FRIKKIE MEYER EXTENSION PROCEED STRAIGHT AND TURN LEFT INTO R28 JOIN BOY LOUW ROAD TURN RIGHT INTO GAVENDISH ROAD TURN LEFT INTO GORVEN MBEKI DROP OFF AND LOAD JOIN RAMOKGOASE STREET TURN LEFT INTO SEISO STREET DROP OFF JOIN DUBULA DRIVE DROP OFF PROCEED STRAIGHT TO SHARPVILLE VUKA TAXI RANK DROP OFF AND LOAD RETURN BACK THE SAME ROUTE TO RESIDENSIA TEMPORARY ALLOCATED TAXI RANK.
- 7.1.1.3. RESIDENSIA TEMPORARY ALLOCATED TAXI RANK (Origin), DUNCANVILLE TEMPORARY ALLOCATED TAXI RANK (Destination) GPSDMFTA0305A2(1001HT10002G00050874)FROM RESIDENSIA TEMPORARY ALLOCATED TAXI RANK LOAD JOIN SEBE STREET TURN RIGHT INTO JOHAN VAN DER MERWE STREET TURN LEFT INTO VILAKAZI STREET AND LOADING ALONG THE FOLLOWING ZONES: ZONE 6, 7, 8, 10,11 AND 12 DROP OFF AND LOAD PROCEED ALONG JOIN WESSELS MOTA PROCEED AND TURN LEFT INTO MOSHOESHOE ROAD TURN RIGHT INTO LEROTHODI STREET, AT THE CLINIC TURN LEFT INTO ZONE 13, PROCEED STRAIGHT AND TURN RIGHT AND LEFT INTO ZONE 14 TURN LEFT AT ZONE 14 SHOPPING COMPLEX ALONG THE ROUTE DROP OFF AND LOAD TURN RIGHT INTO MOSHOESHOE ROAD, LOADING AT MASOHENG POST OFFICE TURN LEFT TURN LEFT INTO HOUTKOP WEG TURN LEFT INTO HOUTKOP WEG PROCEED AND TURN LEFT INTO SENATOR ROOD AVENUE DROP OFF AND LOAD AT KOPANONG HOSPITAL PROCEED AND TURN RIGHT JOIN RING ROAD LEFT INTO CHECKERS SHOPPING COMPLEX DUNCANVILLE TEMPORARY ALLOCATED TAXI RANK DROP OFF AND LOAD AND RETURN BACK THE SAME ROUTE TO RESIDENSIA TEMPORARY ALLOCATED TAXI RANK.
- 7.1.1.4. EVATON TEMPORARY ALLOCATED TAXI RANK (Origin), THREE RIVERS SQUARE TAXI RANK (Destination) GPSDMFTA0303(1001ID10002I00050852)FROM EVATON WEST EXTENSION 11 TEMPORARY ALLOCATED TAXI RANK LOAD TURN LEFT INTO KING MOSHOESHOE ROAD TURN RIGHT INTO GOLDEN HIGHWAY R553 PROCEED THROUGH POLOKONG TURN LEFT INTO SABELO PHAMA STREET PROCEED AND TURN RIGHT INTO MOSHOESHOE ROAD TURN LEFT INTO HOUTKOP WEG TURN LEFT INTO HOUTKOP WEG ALONG THE ROUTE DROP OFF AND LOAD TURN RIGHT INTO KLIP RIVER DRIVE WEST TURN LEFT INTO UMTATA STREET RIGHT INTO ASSEGAAI STREET TURN LEFT INTO GENERAL HERTZOG DROP OFF AND LOAD ALONG THE ROUTE, TURN RIGHT INTO NILE STREET TURN LEFT INTO THREE RIVERS SQUARE TAXI RANK DROP OFF AND LOAD AND RETURN THE SAME ROUTE TO EVATON WEST EXT 11 TEMPORARY TAXI RANK. DROP OFF ONLY IN VEREENIGING AND PROCEED TO THREE RIVERS TO LOAD.
- 7.1.1.5. RESIDENSIA TEMPORARY ALLOCATED TAXI RANK (Origin), VEREENIGING TAXIDO JUNCTION TAXI RANK (PLATFORM 26, 27, 28 &29) (Destination) GPSDMFTA0301A3(1001HT133VI100050855)FROM RESIDENSIA TEMPORARY ALLOCATED TAXI RANK LOAD JOIN SEBE STREET PROCEED STRAIGHT TURN RIGHT AND JOIN JOHAN VAN DER MERWE STREET JOIN SELBORN ROAD ALONG THE ROUTE DROP OFF AND LOAD PASS ZONE 7 CLINIC INTO SMALL FARM EVATON (ZONE 8) PROCEED STRAIGHT AND TURN LEFT INTO BOUNDARY ROAD PASS MAKGALEMELE SHOPPING CENTRE TILL JOIN MOSHOESHOE ROAD TURN LEFT INTO MOSHOESHOE ROAD DROP OFF AND LOAD PROCEEDING ALONG THIS ROUTE DROP OFF AND LOAD AT FOLLOWING POINTS: ZONE 12, 11, 10, MASOHENG POST OFFICE, SEBOKENG HOSTEL, SEBOKENG HOSPITAL, HOUTKOPHEUWEL SOCIAL WELFARE DEPARTMENT AND AT CLINIX PROCEED STRAIGHT ON FRIKKIE MEYER EXTENSION TURN LEFT INTO R28 JOIN BOY LOUW ROAD JOIN BEACONSFIELD AVENUE AT CORNER VAN RIEBECK AND BEACONSFIELD AVENUE DROP OFF PROCEED CORNER JOUBERT STREET AND BEACONSFIELD DROP OFF PROCEED CORNER LESLIE AND BEACONSDFIELD DROP OFF IN VEREENIGING DROP OFF AT CORNER BEACONSFIELD AND VOORTREKKER PROCEED STRAIGHT UP TO VEREENIGING

TAXIDO JUNCTION PLATFORM 16, 17 & 18 TAXI RANK DROP OFF AND LOAD TURN LEFT INTO UNION ROAD TURN RIGHT INTO SENATOR MARKS AVENUE TURN RIGHT INTO BOTHA AVENUE TURN LEFT INTO BEACONSFIELD AVENUE RETURN BACK THE SAME ROUTE TO RESIDENSIA TEMPORARY ALLOCATED TAXI RANK. DROP OFF ONLY AT THREE RIVERS AND PROCEED BACK TO VEREENIGING TO LOAD.

- 7.1.1.6. RESIDENSIA TEMPORARY ALLOCATED TAXI RANK (Origin), VEREENIGING TAXIDO JUNCTION TAXI RANK (PLATFORM 26, 27, 28 &29) (Destination) GPSDMFTA0301A1(1001HT13476M00050860)FROM RESIDENSIA TEMPORARY ALLOCATED TAXI RANK LOAD JOIN SEBE STREET PROCEED STRIAGHT INTO EASTERN BY-PASS LOADING ALONG THE ROUTE, JOIN LEBOHANG MAHATA STREET DROP OFF AND LOAD AT EATONSIDE STATION, PROCEED TO KWAGGASTROOM STATION DROP OFF AND LOAD, PROCEED TO CORNER LEBOHANG MAHATA AND HOUTKOP WEG TURN LEFT DROP OFF AND LOAD PROCEED INTO HOUTKOP WEG ALONG THE ROUTE DROP OFF AND LOAD TURN RIGHT INTO VAN RIEBECK STREET ALONG THE ROUTE DROP OFF AND LOAD AND TURN LEFT INTO DE VILLIERS AVENUE DROP OFF AND LOAD AND TURN RIGHT INTO LESLIE STREET DROP OFF AND LOAD TURN LEFT INTO BEACONSFIELD AVENUE DROP OFF AND LOAD CORNER BEACONSFIELD AND VOORTREKKER DROP OFF AND LOAD TURN RIGHT INTO VEREENIGING TAXIDO JUNCTION TAXI RANK PLATFORM 26, 27, 28 & 29 DROP OFF AND LOAD TURN RIGHT INTO UNION ROAD LEFT INTO DE VILLIERS RIGHT INTO VOORTREKKER STREET LEFT INTO JAN SMUTS AVENUE RIGHT INTO VAN RIEBECK AVENUE RIGHT INTO HOUTKOP WEG AND RETURN BACK THE SAME ROUTE TO RESIDENSIA TEMPORARY ALLOCATED TAXI RANK
- 7.1.1.7. RESIDENSIA TEMPORARY ALLOCATED TAXI RANK (Origin), VEREENIGING TAXIDO JUNCTION TAXI RANK (PLATFORM 26, 27, 28 &29) (Destination) - GPSDMFTÀ0301(1001HT13476Q00050862)FROM RESIDENSIA TEMPORARY ALLOCATED TAXI RANK LOAD, TURN RIGHT INTO UNION ROAD PROCEED AND TURN RIGHT INTO UNION ROAD DROP OFF AND LOAD TURN LEFT INTO ADAMS ROAD DROP OFF AND LOAD ALONG THE ROUTE DROP OFF AND LOAD TURN LEFT INTO MOSHOESHOE ROAD DROP OFF AND LOAD AT KENANA PROCEEDING ALONG THIS ROUTE DROP OFF AND LOAD AT FOLLOWING POINTS: ZONE 12, 11, 10, MASOHENG POST OFFICE, SEBOKENG HOSTEL, SEBOKENG HOSPITAL, HOUTHEUWEL SOCIAL WELFARE DEPARTMENT AND AT CLINIX PROCEED STRAIGHT ON FRIKKIE MEYER EXTENSION PROCEED STRAIGHT AND TURN LEFT INTO R28 JOIN BOY LOUW ROAD JOIN BEACONSFIELD AVENUE AT CORNER VAN RIEBECK AND BEACONSFIELD AVENUE DROP OFF PROCEED CORNER JOUBERT STREET AND BEACONSFIELD DROP OFF PROCEED CORNER LESLIE AND BEACONSDFIELD DROP OFF IN VEREENIGING DROP OFF AT CORNER BEACONSFIELD AND VOORTREKKER PROCEED STRAIGHT UP TO VEREENIGING TAXIDO JUNCTION TAXI RANK PLATFORM 26, 27,28 & 29 DROP OFF AND LOAD TURN LEFT INTO UNION ROAD TURN RIGHT INTO SENATOR MARKS AVENUE TURN RIGHT INTO BOTHA AVENUE TURN LEFT INTO BEACONSFIELD AVENUE RETURN THE SAME ROUTE TO RESIDENSIA TEMPORARY ALLOCATED TAXI RANK. DROP OFF ONLY AT THREE RIVERS AND PROCEED BACK TO VEREENIGING TO LOAD.
- 7.1.1.8. RESIDENSIA TEMPORARY ALLOCATED TAXI RANK (Origin), DUNCANVILLE TEMPORARY ALLOCATED TAXI RANK (Destination) GPSDMFTA0305(1001HT10002G00050869)FROM RESIDENSIA TEMPORARY ALLOCATED TAXI RANK LOAD TURN RIGHT INTO UNION ROAD PROCEED AND TURN RIGHT INTO UNION ROAD DROP OFF AND LOAD TURN LEFT INTO ADAMS ROAD DROP OFF AND LOAD ALONG THE ROUTE DROP OFF AND LOAD TURN LEFT INTO MOSHOESHOE ROAD DROP OFF AND LOAD AT KENANA PROCEEDING ALONG THIS ROUTE DROP OFF AND LOAD AT FOLLOWING POINTS: ZONE 12, 11, 10, MASOHENG POST OFFICE TURN LEFT INTO HOUTKOP WEG TURN LEFT INTO HOUTKOP WEG PROCEED AND TURN LEFT INTO SENATOR ROOD AVENUE DROP OFF AND LOAD AT KOPANONG HOSPITAL PROCEED AND TURN RIGHT JOIN RING ROAD LEFT INTO CHECKERS SHOPPING COMPLEX DUNCANVILLE TEMPORARY ALLOCATED TAXI RANK DROP OFF AND LOAD AND RETURN BACKTHE SAME ROUTE TO RESIDENSIA TEMPORARY ALLOCATED TAXI RANK.
- 7.1.1.9. RESIDENSIA TEMPORARY ALLOCATED TAXI RANK (Origin), SHARPVILLE (VUKA TAXI RANK) (Destination) GPSDMFTA0302A1(1001HT1001I000050873)FROM RESIDENSIA TEMPORARY ALLOCATED TAXI RANK LOAD JOIN SEBE STREET TURN RIGHT INTO JOHAN VAN DER MERWE STREET TURN LEFT INTO VILAKAZI STREET AND LOADING ALONG THE FOLLOWING ZONES: ZONE 6, 7, 8, 10,11 AND 12 DROP OFF AND LOAD PROCEED ALONG JOIN WESSELS MOTA PROCEED AND TURN LEFT INTO MOSHOESHOE ROAD TURN RIGHT INTO LEROTHODI STREET, AT THE CLINIC TURN LEFT INTO ZONE 13, PROCEED STRAIGHT AND TURN RIGHT AND LEFT INTO ZONE 14 TURN LEFT AT ZONE 14 SHOPPING COMPLEX ALONG THE ROUTE DROP OFF AND LOAD TURN RIGHT INTO MOSHOESHOE ROAD, LOADING AT MASOHENG POST OFFICE, SEBOKENG HOSTEL, SEBOKENG HOSPITAL, HOUTHEUWEL SOCIAL WELFARE DEPARTMENT AND AT CLINIX PROCEED STRAIGHT ON FRIKKIE MEYER EXTENSION PROCEED STRAIGHT AND TURN LEFT INTO R28 JOIN BOY LOUW ROAD TURN RIGHT INTO GAVENDISH ROAD TURN LEFT INTO GORVEN MBEKI DROP OFF AND LOAD JOIN RAMOKGOASE STREET TURN LEFT INTO SEISO STREET DROP OFF JOIN DUBULA DRIVE DROP OFF PROCEED STRAIGHT TO SHARPVILLE VUKA TAXI RANK RETURN BACK THE SAME ROUTE TO RESIDENSIA TEMPORARY ALLOCATED TAXI RANK. RESIDENSIA TEMPORARY TAXI RANK.
- 7.1.1.1 Chilli Bite (Sebokeng Zone 11(Moshoeshoe Road)) (Origin), DUNCANVILLE TEMPORARY ALLOCATED TAXI RANK (Destination) GPSDMFTA0306(134BQA1100AP00050878)FROM ZONE10 CHILLIBITE TEMPORARY ALLOCATED TAXI RANK LOAD TURN RIGHT INTO MOSHOESHOE ROAD PROCEED STRAIGHT AND LOAD TURN RIGHT INTO

ADAMS ROAD DROP OFF AND LOAD TURN RIGHT INTO UNION ROAD DROP OFF AND LOAD AT RESIDENSIA TEMPORARY ALLOCATED TAXI RANK PROCEED AND JOIN ROSE AVENUE PROCEED TURN RIGHT INTO JOHANNESBURG ROAD (R82) DROP OFF AT IQBAL STREET PROCEED AND DROP OFF AT SONNERBLOM STREET DROP OFF AT DAMFONTEIN FRUIT MARKET PROCEED TO WALDRIFT DROP OFF AT BERIL ROAD AND R82 PROCEED DROP OFF AT CORNER ZEA AVENUE AND R82 PROCEED AND DROP OFF AT CORNER PHEONIX AND R82 DROP OFF PROCEED AT CORNER RING ROAD AND R82 PROCEED AT CORNER HOUTKOP AND R82 DROP OFF PROCEED AND TURN LEFT INTO FARRADAY STREET TURN LEFT INTO GENERAL SMUTS ROAD TURN LEFT INTO EISENHOWER STREET U-TURN JOIN SPRINGBOK STREET INTO SENATOR ROOD AVENUE DROP OFF AT KOPANONG HOSPITAL PROCEED AND TURN RIGHT JOIN RING ROAD LEFT INTO CHECKERS SHOPPING COMPLEX DUNCANVILLE TEMPORARY ALLOCATED TAXI RANK DROP OFF AND LOAD AND RETURN BACK THE SAME ROUTE TO ZONE10 CHILLIBITE TEMPORARY ALLOCATED TAXI RANK.

- 7.1.1.1 RESIDENSIA TEMPORARY ALLOCATED TAXI RANK (Origin), POWERVILLE TONY TAKE AWAYS TEMPORARY ALLOCATED TAXI RANK (Destination) GPSDMFTA0304A1(1001HT1001I700050880)FROM RESIDENSIA TEMPORARY ALLOCATED TAXI RANK LOAD JOIN SEBE STREET TURN RIGHT INTO JOHAN VAN DER MERWE STREET TURN LEFT INTO VILAKAZI STREET AND LOADING ALONG THE FOLLOWING ZONES: ZONE 6, 7, 8, 10,11 AND 12 DROP OFF AND LOAD TURN LEFT INTO MOSHOESHOE ROAD TURN RIGHT INTO LEROTHODI STREET AT THE CLINIC TURN LEFT INTO ZONE 13 PROCEED STRAIGHT AND TURN RIGHT AND LEFT INTO ZONE 14 TURN LEFT AT ZONE 14 SHOPPING COMPLEX ALONG THE ROUTE DROP OFF AND LOAD TURN RIGHT INTO MOSHOESHOE ROAD, LOADING AT MASOHENG POST OFFICE, SEBOKENG HOSTEL, SEBOKENG HOSPITAL, HOUTHEUWEL SOCIAL WELFARE DEPARTMENT AND AT CLINIX PROCEED STRAIGHT ON FRIKKIE MEYER EXTENSION PROCEED STRAIGHT AND TURN LEFT INTO R28 JOIN BOY LOUW ROAD TURN RIGHT INTO LAGER STREET TURN LEFT INTO COLENZO STREET TURN LEFT INTO KELVIN STREET AND TURN RIGHT INTO ROSHERVILLE ROAD UP TO POWERVILLE TONY TAKE AWAYS TEMPORARY ALLOCATED TAXI RANK DROP OFF AND LOAD AND RETURN BACK THE SAME ROUTE TO RESINDESIA TEMPORARY ALLOCATED TAXI RANK.
- 7.1.1.1 RESIDENSIA TEMPORARY ALLOCATED TAXI RANK (Origin), VEREENIGING TAXIDO JUNCTION TAXI RANK (PLATFORM 26, 27, 28 &29) (Destination) - GPSDMFTA0301A2(1001HT1001I700050881)FROM RESIDENSIA TEMPORARY ALLOCATED TAXI RANK LOAD JOIN SEBE STREET TURN RIGHT INTO JOHAN VAN DER MERWE STREET TURN LEFT INTO VILAKAZI STREET AND LOADING ALONG THE FOLLOWING ZONES: ZONE 6, 7, 8, 10,11 AND 12 DROP OFF AND LOAD PROCEED ALONG JOIN WESSELS MOTA PROCEED AND TURN LEFT INTO MOSHOESHOE ROAD TURN RIGHT INTO LEROTHODI STREET, AT THE CLINIC TURN LEFT INTO ZONE 13, PROCEED STRAIGHT AND TURN RIGHT AND LEFT INTO ZONE 14 TURN LEFT AT ZONE 14 SHOPPING COMPLEX ALONG THE ROUTE DROP OFF AND LOAD TURN RIGHT INTO MOSHOESHOE ROAD, LOADING AT MASOHENG POST OFFICE, SEBOKENG HOSTEL, SEBOKENG HOSPITAL, HOUTHEUWEL SOCIAL WELFARE DEPARTMENT AND AT CLINIX PROCEED STRAIGHT ON FRIKKIE MEYER EXTENSION PROCEED STRAIGHT AND TURN LEFT INTO R28 JOIN BOY LOUW ROAD JOIN BEACONSFIELD AVENUE AT CORNER VAN RIEBECK AND BEACONSFIELD AVENUE DROP OFF PROCEED CORNER JOUBERT STREET AND BEACONSFIELD DROP OFF PROCEED CORNER LESLIE AND BEACONSDFIELD DROP OFF IN VEREENIGING DROP OFF AT CORNER BEACONSFIELD AND VOORTREKKER PROCEED STRAIGHT UP TO VEREENIGING TAXIDO JUNCTION PLATFORM TAXI RANK 26, 27,28 & 29 OR 16, 17 & 18 DROP OFF AND LOAD TURN LEFT INTO UNION ROAD TURN RIGHT INTO SENATOR MARKS AVENUE TURN RIGHT INTO BOTHA AVENUE TURN LEFT INTO BEACONSFIELD AVENUE RETURN BACK THE SAME ROUTE TO RESIDENSIA TEMPORARY ALLOCATED TAXI RANK. DROP OFF ONLY AT THREE RIVERS AND PROCEED BACK TO VEREENIGING TO LOAD.
- 7.1.1.1 SEBOKENG ZONE 14 TEMPORARY ALLOCATED TAXI RANK (Origin), VEREENIGING TAXIDO JUCTION TAXI RANK (PLATFORM 19, 20 & 21) (Destination) GPSDMFTA0307(1001HX1001HU00051498)FROM SEBOKENG COMMUNITY CENTRE ZONE 16 TEMPORARY ALLOCATED TAXI RANK LOAD, TURN RIGHT INTO MOSHOESHOE ROAD LOAD AT MASOHENG POST OFFICE, SEBOKENG HOSTEL, SEBOKENG HOSPITAL, HOUTHEUWEL SOCIAL WELFARE DEPARTMENT AND AT CLINIX PROCEED STRAIGHT ON FRIKKIE MEYER EXTENSION PROCEED STRAIGHT AND TURN LEFT INTO R28 JOIN BOY LOUW ROAD JOIN BEACONSFIELD AVENUE AT CORNER VAN RIEBECK AND BEACONSFIELD AVENUE DROP OFF PROCEED CORNER JOUBERT STREET AND BEACONSFIELD DROP OFF PROCEED CORNER LESLIE AND BEACONSDFIELD DROP OFF IN VEREENIGING DROP OFF AT CORNER BEACONSFIELD AND VOORTREKKER PROCEED STRAIGHT UP TO VEREENIGING TAXIDO JUNCTION PLATFORM 16, 17 & 18 TAXI RANK DROP OFF AND LOAD TURN LEFT INTO UNION ROAD TURN RIGHT INTO SENATOR MARKS AVENUE TURN RIGHT INTO BOTHA AVENUE TURN LEFT INTO BEACONSFIELD AVENUE RETURN BACK THE SAME ROUTE TO SEBOKENG COMMUNITY CENTRE ZONE 16 TEMPORARY ALLOCATED TAXI RANK.
- 1) AOGPGP0118159 2) BA MNCWANGO 6802225457087
- 4) LGPGP0184899 Transfer of OL

6)

- 3) ROOM 130 BLOCK 6, KAGISO, KATLEHONG, 1754 KRUGERSDORP & DISTRICT TAXI UNION
- 5) 1 x 12 (Seating)

Gazette Number: GPGWR174 (04 Nov 2015)

- 7.1.) Proposed List of Routes
- 7.1.1.) Minibus taxi-type service
- 7.1.1.1. KAGISO EXT. 12 TEMPORARY ALLOCATED TAXI RANK (Origin), MONUMENT ATHOS CENTER TEMPORARY TAXI

RANK (Destination) - GPWRDMKRUDITU0815(1001GF1001GL00050261)FROM KAGISO EXT. 12 TEMPORARY ALLOCATED TAXI RANK, TURN RIGHT INTO GEBA STREET, PROCEED AND CROSS MAIN REEF ROAD, LOAD AND PROCEED AND TURN LEFT INTO SEBENZISA DRIVE, PROCEED AND TURN RIGHT INTO KAGISO AVENUE, PROCEED TO KAGISO 1, TURN RIGHT INTO DASTILE STREET, PROCEED AND TURN LEFT INTO AINSLIE AVE, PROCEED AND TURN LEFT INTO MACLEAN STREET, PROCEED AND TURN RIGHT INTO TUDOR ROAD, PROCEED AND TURN LEFT INTO STATION ROAD, PROCEED AND TURN RIGHT INTO WINSOR ROAD, PROCEED AND TURN LEFT MAIN REEF ROAD, PROCEED AND TURN RIGHT INTO BARRAT ROAD, TURN LEFT RESNICK STREET, PROCEED AND TURN LEFT INTO VOORTREKKER ROAD, PROCEED AND TURN RIGHT INTO ATHOS CENTER TEMPORARY ALLOCATED TAXI RANK.RETURN USING SAME ROUTE.

7.1.1.2. KAGISO EXT. 12 TEMPORARY ALLOCATED TAXI RANK (Origin), KRUGERSDORP MAIN TAXI RANK (Pretoria Street) (Destination) - GPWRDMKRUDITU0802(1001GF1000CD00050262)FROM KAGISO EXT. 12 TEMPORARY ALLOCATED TAXI RANK, TURN RIGHT INTO GEBA STREET, PROCEED AND PASS MAIN REEF ROAD, LOAD AND OFFLOAD, PROCEED AND TURN LEFT INTO SEBENZISA DRIVE, PROCEED AND TURN RIGHT INTO KAGISO AVENUE, PROCEED TO KAGISO 1, TURN RIGHT INTO DASTILE STREET, PROCEED AND TURN LEFT INTO AINSLIE AVE, PROCEED AND TURN LEFT INTO MACLEAN STREET, PROCEE AND TURN RIGHT INTO TUDOR ROAD, PROCEED AND TURN LEFT INTO STATION ROAD, PROCEED AND TURN LEFT INTO WINSOR ROAD, PROCEED AND TURN RIGHT INTO R28 PAARDEKRAAL ROAD, TURN LEFT INTO COMMISSIONER STREET, TURN RIGHT INTO FOUNTAIN STREET, PROCEED AND TURN RIGHT INTO PRETORIA STREET, PROCEED AND ENTER THE KRUGERSDORP PRETORIA STREET MAIN TAXI RANK.

#### ALTENATIVE ROUTE:

FROM CNR SEBENZISA AND KAGISO DRIVE MINI RANK, TURN LEFT INTO SEBENZISA DRIVE, PROCEED AND PASS KAGISO AVENUE, PROCEED AND TURN LEFT INTO MOOROSI STREET, PROCEED AND TURN LEFT INTO THEMBA DRIVE, PROCEED AND TURN LEFT INTO KAGISO AVENUE, PROCEED AND TURN LEFT INTO OTLEGA DRIVE, PROCEED AND TURN RIGHT INTO K13, PROCEED INTO PAARDEKRAAL DRIVE R28, PROCEED AND TURN LEFT INTO LUIPAARD STREET, PROCEED AND TURN RIGHT INTO MARKET STREET, PROCEED AND TURN LEFT INTO COMMISSIONER STREET, PROCEED AND TURN RIGHT INTO FOUNTAIN STREET, PROCEED AND TURN RIGHT INTO PRETORIA STREET, PROCEED AND ENTER THE KRUGERSDORP PRETORIA STREET MAIN TAXI RANK.

7.1.1.3. KAGISO EXT. 12 TEMPORARY ALLOCATED TAXI RANK (Origin), KRUGERSDORP KEY-WEST SHOPPING CENTER MAIN TAXI RANK (Destination) - GPWRDMKRUDITU0809(1001GF1000CG00050263)FROM KAGISO EXT. 12 TEMPORARY ALLOCATED TAXI RANK, TURN RIGHT INTO GEBA STREET, PROCEED AND PASS MAIN REEF ROAD, LOAD AND OFFLOAD, PROCEED AND TURN LEFT INTO SEBENZISA DRIVE, PROCEED AND TURN RIGHT INTO KAGISO AVENUE, PROCEED TO KAGISO 1, TURN RIGHT INTO DASTILE STREET, PROCEED AND TURN RIGHT INTO TUDOR ROAD, PROCEED AND TURN LEFT INTO MACLEAN STREET, PROCEED AND TURN RIGHT INTO TUDOR ROAD, PROCEED AND TURN LEFT INTO STATION ROAD, PROCEED AND TURN RIGHT INTO WINSOR ROAD, PROCEED AND TURN LEFT INTO MAIN REEF ROAD, PROCEED AND TURN RIGHT INTO BARRAT ROAD, TURN LEFT RESNICK STREET, PROCEED AND TURN LEFT INTO VOORTREKKER ROAD, PASS MONUMENT MALL, PROCEED AND PASS ATHOS CENTER, PROCEED INTO VILJOEN STREET, TURN RIGHT INTO CECIL KNIGHT STREET, PROCEED AND TURN RIGHT INTO RANT-EN-DAL SHOPPING COMPLEX AT CNR ROBERT BROOM DRIVE AND CECIL KNIGHT STREETS, DROP OFF, TURN LEFT AND RETURN TO CECIL KNIGHT STREET, PASS VILJOEN STREET, PROCEED AND TURN LEFT INTO KEY-WEST SHOPPING CENTER TAXI RANK.

PICK UP AND DROP OFF ALONG THE ROUTE.

- 7.1.1.4. KRUGERSDORP MAIN TAXI RANK (Pretoria Street) (Origin), WESTGATE SHOPPING MALL MAIN TAXI RANK (Destination) GPWRDMKRUDITU0813(1000CD1001GC10050266)FROM KRUGERSDORP MAIN TAXI RANK, TURN LEFT INTO PRETORIA STREET, LEFT INTO MARKET STREET, LEFT INTO R28, RIGHT INTO VOORTREKKERS STREET, PROCEED AND PASS ANTHOS CENTRE, DROP OFF AND LOAD, PROCEED TO MONUMENT MALL, DROP OFF AND LOAD, PROCEED TO WILPOORTJIE STATION, DROP OFF AND LOAD, PROCEED TO WILROGATE, DROP OFF, TURN RIGHT INTO RUHAMAH DRIVE, TURN LEFT INTO BONY-DOONE STREET, TURN LEFT INTO WESTGATE TAXI RANK AND BACK SAME ROUTE.
- 7.1.1.5. KRUGERSDORP STATION MAIN TAXI RANK (Origin), RANDFONTEIN STATION MAIN TAXI RANK (Destination) GPWRDMKRUDITU0803(1000CE1001G110050267)FROM KRUGERSDORP STATION TAXI RANK, TURN RIGHT INTO GEORGE NORTON STREET, TURN RIGHT INTO KRUGER STREET AND LEFT INTO MONUMENT STREET, TURN RIGHT INTO R28, DROP OFF AND LOAD AT LINDELANI, PROCEED TO ROAD HOUSE, DROP OFF AND LOAD PROCEED TO DELMAS MILLING COMPANY, DROP OFF AND LOAD, RIGHT INTO CEMETERY STREET, TURN LEFT INTO RAILWAY STREET PROCEED TO RANDFONTEIN STATION TAXI RANK AND

BACK THE SAME ROUTE TO KRUGERSDORP STATION TAXI RANK.

7.1.1.6. KRUGERSDORP MAIN TAXI RANK (LUIPAARD STREET) (Origin), MAGALIESBURG MAIN TAXI RANK (Destination) - GPWRDMKRUDITU0806(1000CF1001GK00050268)FROM LUIPAARD STREET MAIN TAXI RANK, TURN LEFT INTO LUIPAARD STREET INTO INDUSTRIA STREET, TURN LEFT INTO R24 PROCEED TO TARLTON, DROP OFF AND

LOAD, PROCEED TO ORIENT, DROP OFF AND LOAD, PROCEED TO MAGALIESBURG TAXI RANK.

RETURN SAME ON ROUTE

7.1.1.7. KRUGERSDORP STATION MAIN TAXI RANK (Origin), Burgersfort Taxi Rank (Destination) GPWRDM(KRUDITU)0824(1000CE5000ZA10132917)FROM KAGISO LERATONG MAIN TAXI RANK LOAD, TURN
RIGHT INTO ADCOCK STREET, TURN RIGHT INTO MAIN REEF ROAD TO RANDFONTEIN, PROCEED AND TURN
RIGHT INTO M13 PROCEED STRAIGHT AND JOIN R28, PROCEED STRAIGHT AND JOIN N1, OFF RAMP INTO
ZAMBEZI TURN LEFT INTO MOLOTO ROAD PROCEED AND TURN RIGHT INTO DENNILTON GROBLERSDAL
ROAD PROCEED STRAIGHT AND TURN LEFT INTO R25, PROCEED STRAIGHT AND PASS GROBLERSDAL, PASS
MOTETEMA, PASS TAFELKOP, PROCEED TO JANE FURSE PROCEED STRAIGHT INTO BURGERSFORT TAXI
RANK, DROP OFF AND LOAD

RETURN BACK THE SAME ROUTE.

FROM KRUGERSDORP MAIN TAXI RANK LOAD, PROCEED STRAIGHT INTO FOUNTAIN STREET, TURN RIGHT INTO VON BRANDIS STREET, TURN RIGHT INTO FOURTH AVENUE, TURN LEFT INTO ROBERT BROOM STREET, TURN RIGHT INTO R563, PROCEED INTO FOURWAY STOP, PROCEED AND PASS STERKFONTEIN HOSPITAL, PROCEED STRAIGHT INTO MARUPENG, PROCEED STRAIGHT INTO FESTIVE, PROCEED AND TURN LEFT INTO R560 TO BEKKERSKOOL, PROCEED STRAIGHT INTO SCHUMBURG SCHOOL, PROCEED STRAIGHT AND PASS SKEERPOORT DROP OF AND LOAD, PROCEED AND TURN LEFT INTO R511, TURN RIGHT INTO CROCODILE ROAD, PROCEED STRAIGHT INTO BRITS MAIN TAXI RANK DROP OFF AND LOAD, AND RETURN BACK SAME ROUTE TO KRUGERSDORP MAIN TAXI RANK.

7.1.1.8. KAGISO (Kagiso Ext) (Origin), Luipaardsvlei (Krugersdorp) (Destination) -GPWRDM(KRUDITU)0802(135EVF1204SM00132916)FROM KAGISO EXT.12 TEMPORARY ALLOCATED TAXI RANK, LOAD, TURN RIGHT INTO GEBA STREET, PROCEED AND PASS MAIN REEF ROAD, LOAD AND OFFLOAD, PROCEED AND TURN LEFT INTO SEBENZISA DRIVE, PROCEED AND TURN RIGHT INTO KAGISO AVENUE, PROCEED TO KAGISO 1, TURN RIGHT INTO DASTILE STREET, PROCEED AND TURN LEFT INTO AINSLIE AVENUE, PROCEED AND TURN LEFT INTO MACLEAN STREET, PROCEE AND TURN RIGHT INTO TUDOR ROAD, PROCEED AND TURN LEFT INTO STATION ROAD, PROCEED AND TURN RIGHT INTO WINSOR ROAD, PROCEED AND TURN MAIN REEF ROAD, PROCEE AND TURN RIGHT INTO BARRAT ROAD, PROCEED AND TURN RIGHT INTO THE LUIPAARDSVLEI STATION MAIN TAXI RANK, DROP OFF AND LOAD

DROP OFF AND PICK UP ALONG THE ROUTE.

RETURN ROUTE THE SAME UNTIL SEBENZISA DRIVE:

TURN RIGHT INTO SEBENZISA DRIVE, PROCEED TO RIVERSIDE, TURN LEFT INTO MOOROSI STREET, PROCEED AND TURN LEFT INTO THEMBA DRIVE, PROCEED AND TURN RIGHT INTO KAGISO AVENUE, PROCEED PASS KAGISO MALL, PROCEED AND PASS OLD RANDFONTEIN ROAD, PROCEED AND PASS KAGISO EXT 9, PROCEED INTO SAN PIPER STREET, PROCEED AND TURN LEFT INTO GEBA STREET, PROCEED AND TURN RIGHT INTO KAGISO EXT. 12 TEMPORARY ALLOCATED TAXI RANK, DROP OFF AND LOAD.

- 7.1.1.9. MAIN REEF (R28) (Krugersdorp) (Origin), R375 (Mareetsane) (Destination) GPWRDM(KRUDITU)0816(135HA8632MQD10132918)FROM LUIPAARDSVLEI (MAIN REEF ROAD) TAXI RANK
  LOAD, TURN RIGHT MAIN REEF ROAD ONTO R28, TURN INTO DUNCAN, TURN RIGHT INTO BOTHA. PROCEED
  TO R47, PASS VENTERSDORP VIA COLIGNY, AND TURN RIGHT INTO R505. PROCEED AND TURN LEFT INTO
  R61 WHICH BECOMES R11. PROCEED AND TURN RIGHT INTO R375. TURN LEFT ONTO GRAVEL ROAD INTO
  KHUNWANA AND RETURN ON THE SAME ROUTE.
- 7.1.1.1 KAGISO EXT. 12 TEMPORARY ALLOCATED TAXI RANK (Origin), BOLITONIA MILL STREET DROP OFF POINT (Destination) GPWRDMKRUDITU0811(1001GF1001GJ00050264)FROM KAGISO EXT. 12 TEMPORARY ALLOCATED TAXI RANK, TURN RIGHT INTO GEBA STREET, PROCEED AND PASS MAIN REEF ROAD, LOAD AND OFFLOAD, PROCEED AND TURN LEFT INTO SEBENZISA DRIVE, PROCEED AND TURN RIGHT INTO KAGISO AVENUE, PROCEED TO KAGISO 1, TURN RIGHT INTO DASTILE STREET, PROCEED AND TURN LEFT INTO AINSLIE AVE, PROCEED AND TURN LEFT INTO MACLEAN STREET, PROCEED AND TURN RIGHT INTO TUDOR ROAD, PROCEED AND TURN LEFT INTO STATION ROAD, PROCEED AND TURN LEFT INTO WINSOR ROAD, PROCEED AND TURN RIGHT R28 PAARDEKRAAL ROAD, TURN LEFT LUIPAARD STREET, PROCEED AND TURN LEFT INTO MILL STREET DROP OFF POINT.

RETURN TO PRETORIA STREET MAIN TAXI RANK: USING THE FOLLOWING ROUTE: FROM MILL STREET TURN RIGHT TURN RIGHT INTO LUIPAARD STREET, PROCEED AND TURN LEFT INTO KRUGER STREET, TURN LEFT INTO PETORIA STREET, RIGHT INTO THE PRETORIA STREET MAIN RANK.

7.1.1.1 KAGISO EXT. 12 TEMPORARY ALLOCATED TAXI RANK (Origin), LUIPAARDSVLEI STATION MAIN TAXI RANK (Destination) - GPWRDMKRUDITU0801(1001GF1000CV00050265)FROM KAGISO EXT.12 TEMPORARY ALLOCATED TAXI RANK, TURN RIGHT INTO GEBA STREET, PROCEED AND PASS MAIN REEF ROAD, LOAD AND OFFLOAD, PROCEED AND TURN LEFT INTO SEBENZISA DRIVE, PROCEED AND TURN RIGHT INTO KAGISO AVENUE, PROCEED TO KAGISO 1, TURN RIGHT INTO DASTILE STREET, PROCEED AND TURN LEFT INTO AINSLIE AVENUE, PROCEED AND TURN LEFT INTO MACLEAN STREET, PROCEE AND TURN RIGHT INTO TUDOR ROAD,

PROCEED AND TURN LEFT INTO STATION ROAD, PROCEED AND TURN RIGHT INTO WINSOR ROAD, PROCEED AND TURN MAIN REEF ROAD, PROCEE AND TURN RIGHT INTO BARRAT ROAD, PROCEED AND TURN RIGHT INTO THE LUIPAARDSVLEI STATION MAIN TAXI RANK.

DROP OFF AND PICK UP ALONG THE ROUTE.

RETURN ROUTE THE SAME UNTIL SEBENZISA DRIVE:

TURN RIGHT INTO SEBENZISA DRIVE, PROCEED TO RIVERSIDE, TURN LEFT INTO MOOROSI STREET, PROCEED AND TURN LEFT INTO THEMBA DRIVE, PROCEED AND TURN RIGHT INTO KAGISO AVENUE, PROCEED PASS KAGISO MALL, PROCEED AND PASS OLD RANDFONTEIN ROAD, PROCEED AND PASS KAGISO EXT 9, PROCEED INTO SAN PIPER STREET, PROCEED AND TURN LEFT INTO GEBA STREET, PROCEED AND TURN RIGHT INTO KAGISO EXT. 12 TEMPORARY ALLOCATED TAXI RANK

7.1.1.1 KRUGERSDORP MAIN TAXI RANK (Pretoria Street) (Origin), MULDERSDRIFT KOEDOE CAFE TEMPORARY ALLOCATED TAXI RANK (Destination) - GPWRDMKRUDITU0804(1000CD1001GG00050272)KRUGERSDORP PRETORIA STREET TAXI RANK, TURN LEFT INTO PRETORIA STREET, LEFT INTO MARKET STREET PROCEED ONTO THE R28 KADIMA COUNTRY CLUB, DROP OFF AND LOAD, PROCEED TO CHANCLIFF, DROP OFF, PROCEED TO PINEHAVEN GARAGE, DROP OFF AND LOAD, PROCEED AND OFFRAMP AND TURN RIGHT INTO OLD PRETORIA ROAD TO MULDER'S DRIFT CBD, DROP OFF AND LOAD, PROCEED AND RIGHT INTO BEYERS NAUDE, TURN LEFT INTO OLD PRETORIA ROAD, PROCEED TO LION PARK, DROP OFF AND LOAD, PROCEED TO KUDOE CAFÉ, DROP OFF AND LOAD.

RETURN ON SAME ROUTE.

7.1.1.1 KRUGERSDORP MAIN TAXI RANK (LUIPAARD STREET) (Origin), KOSTER MAIN TAXI RANK (Destination) GPWRDMKRUDITU0808(1000CF1001GH00050273)KRUGERSDORP STATION TAXI RANK, TURN RIGHT INTO
GEORGE NORTON STREET, TURN RIGHT INTO KRUGER STREET, TURN LEFT INTO LUIPAARD STREET,
PROCEED INTO INDUSTRIA STREET, PROCEEDS INTO R24 TO TARLTON PASS MAGALIESBURG, TURN LEFT
INTO THE R509, PROCEED PASS DERBY, PROCEED TO KOSTER, PROCEED AND TURN RIGHT INTO TAXI RANK
AND

RETURN ON SAME ROUTE DROP OFF AND LOAD ALONG THE ROUTE.

7.1.1.1 KRUGERSDORP STATION MAIN TAXI RANK (Origin), PARK CITY MAIN TAXI RANK (Johannesburg) (Destination) - GPWRDMKRUDITU0814(1000CE1000Z710050274)KRUGERSDORP STATION TAXI RANK, TURN RIGHT INTO MARKET STREET, PROCEED AND TURN RIGHT INTO LUIPAARD STREET, PROCEED INTO COMMISSIONER, TURN LEFT INTO BARRATT ROAD, PROCEED PASS LUIPAARDSVLEI STATION, PROCEED AND TURN RIGHT INTO VOORTREKKER ROAD, PROCEED INTO ONDEKKERS ROAD, PROCEED PASS WILROGATE, PROCEED PASS WESTGATE SHOPPING CENTRE, PROCEED DROP OFF AND LOAD AT HORIZON VIEW, PROCEED DROP OFF AND LOAD AT FLORA CENTRE, PROCEED AND PASS HENDRIK POTGIETER INTERSECTION, PROCEED TO NEWLANDS, BRIXTON, OFF-LOAD. PROCEED TO BRAAMFONTEIN INTO SMITH STREET, TURN RIGHT INTO HARRISON STREET, PROCEED AND TURN LEFT INTO DEVILLIERS STREET, PROCEED AND TURN LEFT INTO WANDERERS STREET, TURN LEFT INTO PARK CITY MAIN TAXI RANK.

## RETURN ROUTE

TURN RIGHT INTO WANDERERS STREET, TURN RIGHT INTO DEVILLIERS STREET, RIGHT INTO RISSIK STREET, PROCEED AND TURN LEFT INTO WOLMARANS STREET, PROCEED TO BRAAMFONTEIN, BRIXTON, NEWLANDS, DROP OFF AND LOAD, PROCEED INTO ONDEKKERS ROAD, FLORA CENTRE, DROP OFF AND LOAD, FLORIDA JUNCTION, DROP OFF AND LOAD, HORIZON VIEW, DROP OFF AND LOAD, PROCEED TO WESTGATE SHOPPING CENTRE, DROP OFF, PROCEED TO WILROGATE, DROP OFF, PROCEED TO WITPOORTJIE STATION, DROP OFF, PROCEED AND TURN LEFT INTO BARRATT ROAD, PROCEED TO LUIPAARDSVLEI STATION, DROP OFF, PROCEED AND TURN RIGHT INTO COMMISSIONER STREET, TURN LEFT INTO LUIPAARD STREET, TURN LEFT INTO MARKET STREET AND LEFT INTO KRUGERSDORP STATION MAIN TAXI RANK.

7.1.1.1 KRUGERSDORP MAIN TAXI RANK (LUIPAARD STREET) (Origin), MAGALIESBURG MAIN TAXI RANK (Destination) - GPWRDMKRUDITU0812(1000CF1001GK00050275)LUIPAARD STREET MAIN TAXI RANK LEFT INTO LUIPAARD STREET INTO INDUSTRIA STREET, LEFT INTO R24, PROCEED TO TARLTON, DROP OFF AND LOAD, PROCEED TO ORIENT, DROP OFF AND LOAD, PROCEED TO MAGALIESBURG MAIN TAXI RANK AND PROCEED AND TURN LEFT TO R509, RIGHT INTO THEMBALETHU STREET, PROCEED INTO BLAAUWBANK (MOGALE TOWNSHIP) DROP OFF ONLY AND LOAD ON RETURN TO THE MAGALIESBURG MAIN RANK AND RETURN THE SAME ROUTE, DROP OFF AND LOAD TO LUIPAARD STREET MAIN TAXI RANK. RETURN SAME ROUTE

7.1.1.1 KRUGERSDORP KEY-WEST SHOPPING CENTER MAIN TAXI RANK (Origin), CARLETONVILLE MAIN TAXI RANK (Destination) - GPWRDMKRUDITU0830(1000CG10000M10050276)FROM KEY-WEST TAXI RANK, TURN INTO PAARDEKRAAL AVENUE, PROCEED AND TURN RIGHT INTO WINDSOR ROAD, PROCEED INTO MAIN REEF ROAD, PROCEED AND TURN RIGHT INTO R559, PROCEED AND PASS FINSBURY, PROCEED AND PASS THE HIGHWAY SPAR, PROCEED AND PASS VLEIKOP, PROCEED AND TURN RIGHT INTO R501, PROCEED PASS BLYBANK, PROCEED AND PASS RAILWAY STREET, PROCEED AND TURN LEFT INTO ANNAN ROAD, PROCEED AND TURN RIGHT INTO ONYX, PROCEED AND TURN LEFT INTO CARLTONVILLE MAIN TAXI RANK.

RETURN USING THE SAME ROUTE

- 7.1.1.1 KEY-WEST TEMPORARY ALLOCATRED TAXI RANK (KRUGERSDORP) (Origin), BEKKERSDAL MAIN TAXI RANK (WESTONARIA) (Destination) GPWRDMKRUDITU0821(1001GS10001410050277)FROM KRUGERSDORP (KEY-WEST) TEMPORARY ALLOCATED TAXI RANK, TURN RIGHT PAARDEKRAAL DRIVE, TURN RIGHT INTO WINDSOR ROAD, R28, PROCEED INTO MAIN REEF ROAD, PROCEED TO RANDFONTEIN, PROCEED AND TURN LEFT INTO KGOMOYATLHABA, PROCEED TO BEKKERSDAL MAIN TAXI RANK AND BACK ON THE SAME ROUTE TO KRUGERSDORP (KEY-WEST) TEMPORARY ALLOCATED TAXI RANK. RETURN BACK THE SAME ROUTE
- 7.1.1.1 KRUGERSDORP STATION MAIN TAXI RANK (Origin), HEUNINGKLIP TEMPORARY ALLOCATED TAXI RANK (Pineheaven Loading Area) (Destination) GPWRDMKRUDITU0833(1000CE1001GQ00050278)FROM KRUGERSDORP MAIN TAXI RANK, LOAD, TURN LEFT INTO FOUNTAIN STREET PROCEED INTO PRETORIA STREET, TURN LEFT INTO MARKET STREET, PROCEED AND TURN LEFT INTO PAARDEKRAAL ROAD, PROCEED STRAIGHT INTO R28, PROCEED TO PINEHEAVEN, TURN INTO N14, PROCEED TO HEUNINGKLIP, DROP OFF AND LOAD, PROCEED TO KROMDRAAI, MAKE A U-TURN AND RETURN BACK TO PINEHEAVEN TEMPORARY ALLOCATED TAXI RANK.

RETURN BACK USING SAME ROUTE.

- 7.1.1.1 KRUGERSDORP MAIN TAXI RANK (LUIPAARD STREET) (Origin), KROMDRAAI TEMPORARY ALLOCATED TAXI RANK (Destination) GPWRDMKRUDITU0832(1000CF1001GP00050279)FROM KRUGERSDORP MAIN TAXI RANK, LOAD, TURN RIGHT INTO FOUNTAIN STREET, TURN RIGHT INTO FOURTH STREET, TURN LEFT INTO ROBERT BROOM STREET, AND TURN RIGHT INTO R563 TO STERKFONTEIN, DROP OFF AND LOAD, PROCEED AND TURN RIGHT INTO KROMDRAAI ROAD, PROCEED INTO KROMDRAAI TEMPORARY ALLOCATED TAXI RANK. DROP OFF AND LOAD. RETURN BACK USING SAME ROUTE.
- 7.1.1.2 KRUGERSDORP MAIN TAXI RANK (LUIPAARD STREET) (Origin), HEKPOORT TEMPORARY ALLOCATED TAXI RANK (Destination) GPWRDMKRUDITU0834(1000CF1001GR00050280)FROM KRUGERSDORP MAIN TAXI RANK, LOAD, TURN RIGHT INTO FOUNTAIN STREET, TURN RIGHT INTO FOURTH STREET, TURN LEFT INTO ROBERT BROOM STREET, AND TURN RIGHT INTO R563 TO STERKFONTEIN, DROP OFF AND LOAD, PROCEED TO T-JUNCTION TURN RIGHT INTO R560, PROCEED TO SHAMBECK, DROP OFF AND LOAD, MAKE A U-TURN AND PROCEED WITH R560 TO HEKPOORT TEMPORARY ALLOCATED TAXI RANK. DROP OFF AND LOAD
- 7.1.1.2 KRUGERSDORP MAIN TAXI RANK (Pretoria Street) (Origin), TSHEPISONG TEMPORARY ALLOCATED TAXI RANK (Destination) GPWRDMKRUDITU0828(1000CD1001GN00050281)KRUGERSDORP MAIN TAXI RANK, TURN LEFT INTO PRETORIA STREET, PROCEED AND TURN RIGHT INTO PARDEKRAAL DRIVE AND LEFT INTO WINDSOR ROAD PROCEED AND TURN RIGHT INTO STATION ROAD, TURN RIGHT INTO TUDOR ROAD, LEFT INTO MCLEAN STREET PROCEED AND TURN RIGHT INTO ADCOCK (R558), PROCEED AND TURN RIGHT INTO LERATONG MAIN TAXI RANK, DROP OFF AND TURN RIGHT INTO ADCOCK (R558), PROCEED INTO IMPALA ROAD (R558) TURN RIGHT AT THE SECOND TURN OFF INTO TSHEPISONG, DROP OFF AND LOAD, PROCEED TO EBUMNANDINI, DROP OFF AND LOAD, PROCEED AND TURN RIGHT INTO SANDPIPER STREET, LOAD AND OFF-LOAD, PROCEED TO KAGISO AVENUE, LOAD AND OFF-LOAD, TURN LEFT INTO OLD RANDFONTIEN ROAD, TURN RIGHT INTO K13, TURN LEFT INTO LIUPAARD STREET, TURN RIGHT INTO MARKET STREET, DROP OFF AT KRUGERSDORP LIBRARY, PROCEED AND TURN LEFT INTO COMMISSIONER STREET, DROP OFF AT ACKERMANS, PROCEED AND TURN RIGHT INTO FOUNTAIN STREET, DROP OFF, TURN RIGHT INTO PRETORIA STREET AND LEFT INTO KRUGERSDORP MAIN TAXI RANK.
- 7.1.1.2 KRUGERSDORP MAIN TAXI RANK (LUIPAARD STREET) (Origin), BRANDVLEI DROP OFF POINT AT RISING SUN STORE (Destination) GPWRDMKRUDITU0831(1000CF1001GO00050282)LUIPAARD STREET MAIN TAXI RANK, TURN LEFT INTO LUIPAARDS STREET, PROCEED INTO INDUSTRIAL ROAD, PROCEED LEFT INTO R24, PROCEED TO TARLTON POST OFFICE, LOAD AND OFF LOAD, TURN LEFT INTO R41, PROCEED TO BRANDVLEI RISING SUN SUPERMARKET, DROP OFF AND LOAD, AND RETURN SAME ROUTE TO LUIPAARD STREET MAIN TAXI RANK.RETURN USING SAME ROUTE

# **MMABATHO**

Address to which representations must be submitted: The Secretary, Local Road Transportation Board, Private Bag X2080, Mmabatho, 2735, and the respective applicant.

Adres waarheen vertoë gerig moet word: Die Sekretaris, Plaaslike Padvervoerraad, Privaat Sak X2080, Mmabatho, 2735, en die betrokke applikant.

Full particulars in respect of each application are open to inspection at the Operating Licensing Board's Offices in Mmabatho.

Volle besonderhede ten opsigte van elke aansoek lê ter insae by die Plaaslike Padvervoerraad se Kantore in Mmabatho.

# **GNWMAHN4**

- 1) AONWN/A129942 2) KT Mogwe 6312126456089
- , , ,

4) not available

6)

New OL

3) P.O.BOX 783, Lerato, Lerato, 2880 Kopanang Bahurutshe Taxi Association

5) 1 x 13 (Seating)

Gazette Number: GNWMAHN4 (11 Nov 2015)

- 7.1.) Proposed List of Routes
- 7.1.1.) Minibus taxi-type service
- 7.1.1.1. Zeerust (Zeerust) (Origin), Johannesburg South (Destination) BRCNWKOBATA 12(62016T11008Z10042791)From Zeerrust taxi rank, Groot Marico, Swaartruggens, Koster, Derby, Magaliesburg, Krugersdorp, Roodepoort, to Johannesburg taxi rank and back with the same route.

1) AONWN/A129945 2) Basimane Bushy Nkgothoe 4710035526086

3) P.O.Box 397, Lerato, Lerato, 2880 Kopanang Bahurutshe Taxi Association

4) not available New OL

5) 1 x 13 (Seating)

6)

Gazette Number: GNWMAHN4 (11 Nov 2015)

- 7.1.) Proposed List of Routes
- 7.1.1.) Minibus taxi-type service
- 7.1.1.1. Zeerust (Zeerust) (Origin), Johannesburg South (Destination) BRCNWKOBATA 12(62016T11008Z10042791)From Zeerrust taxi rank, Groot Marico, Swaartruggens, Koster, Derby, Magaliesburg, Krugersdorp, Roodepoort, to Johannesburg taxi rank and back with the same route.

1) AONWN/A129947 2) KT Mogwe 6312126456089

 P.O.BOX 783, Lerato, Lerato, 2880 Kopanang Bahurutshe Taxi Association

4) not available New OL

5) 1 x 14 (Seating)

6)

Gazette Number: GNWMAHN4 (11 Nov 2015)

- 7.1.) Proposed List of Routes
- 7.1.1.) Minibus taxi-type service
- 7.1.1.1. Zeerust (Zeerust) (Origin), Johannesburg South (Destination) BRCNWKOBATA 12(62016T11008Z10042791)From Zeerrust taxi rank, Groot Marico, Swaartruggens, Koster, Derby, Magaliesburg, Krugersdorp, Roodepoort, to Johannesburg taxi rank and back with the same route.
- 1) AONWN/A129958 2) Tshamisa Sandra Sebolao 5906300861088

 P.O.Box 1201, Mahikeng, Mahikeng, 2745 Kopanang Bahurutshe Taxi Association

4) not available New OL

5) 1 x 13 (Seating)

6)

Gazette Number: GNWMAHN4 (11 Nov 2015)

- 7.1.) Proposed List of Routes
- 7.1.1.) Minibus taxi-type service
- 7.1.1.1. Zeerust (Zeerust) (Origin), Johannesburg South (Destination) BRCNWKOBATA 12(62016T11008Z10042791)From Zeerrust taxi rank, Groot Marico, Swaartruggens, Koster, Derby, Magaliesburg, Krugersdorp, Roodepoort, to Johannesburg taxi rank and back with the same route.
- 1) AONWN/A129960 2) Tshepo Andrew Nkontlha 8601195448086) P.O.Box 158, Dinokana, Dinokana, 2868 Kopanang Bahurutshe Taxi Association

4) not available

New OL

5) 1 x 13 (Seating)

6)

Gazette Number: GNWMAHN4 (11 Nov 2015)

- 7.1.) Proposed List of Routes
- 7.1.1.) Minibus taxi-type service
- 7.1.1.1. Zeerust (Zeerust) (Origin), Johannesburg South (Destination) BRCNWKOBATA 12(62016T11008Z10042791)From Zeerrust taxi rank, Groot Marico, Swaartruggens, Koster, Derby, Magaliesburg, Krugersdorp, Roodepoort, to Johannesburg taxi rank and back with the same route.

1) AONWN/A129963 2) KT Mogwe 6312126456089

 P.O.BOX 783, Lerato, Lerato, 2880 Kopanang Bahurutshe Taxi Association

4) not available New OL

5) 1 x 13 (Seating)

6)

) Gazette Number: GNWMAHN4 (11 Nov 2015)

- 7.1.) Proposed List of Routes
- 7.1.1.) Minibus taxi-type service
- 7.1.1.1. Zeerust (Zeerust) (Origin), Johannesburg South (Destination) BRCNWKOBATA 12(62016T11008Z10042791)From Zeerrust taxi rank, Groot Marico, Swaartruggens, Koster, Derby, Magaliesburg, Krugersdorp, Roodepoort, to Johannesburg taxi rank and back with the same route.
- 1) AONWN/A130956 2) Abel Motlhanka Modise 53111257480833) P/Box 23, Zeerust, Zeerust, 2865 Kopanang Bahurutshe Taxi Association

4) LNWN/A44095 Additional Authority 5) 1 x 16 (Seating)

Gazette Number: GNWMAHN4 (11 Nov 2015)

- 7.1.) Proposed List of Routes
- 7.1.1.) Minibus taxi-type service
- 7.1.1.1. Zeerust (Zeerust) (Origin), Johannesburg South (Destination) BRCNWKOBATA 12(62016T11008Z10042791)From Zeerrust taxi rank, Groot Marico, Swaartruggens, Koster, Derby, Magaliesburg, Krugersdorp, Roodepoort, to Johannesburg taxi rank and back with the same route.
- 7.1.1.2. Leeufontein (Zeerust Rural) (Origin), Zeerust (Destination) BRCNWKOBATA07(62016Z6100N500042789)From Leeuwfontein through Braaklaagte to Zeerust and back.
- 7.2.) Current List of Routes
- 7.2.1.) Minibus taxi-type service
- 7.2.1.1. Leeufontein (Zeerust Rural) (Origin), Zeerust (Destination) BRCNWKOBATA07(62016Z6100N500042789)From Leeuwfontein through Braaklaagte to Zeerust and back.
- 1) AONWN/A130957 2) Gaofengoe Aubrey Letlole 7703156045082 Box 2, Motswedi, ZEERUST, 2870 Kopanang

Bahurutshe Taxi Association

4) not available New OL 5) 1 x 15 (Seating)

6) Gazette Number: GNWMAHN4 (11 Nov 2015)

- 7.1.) Proposed List of Routes
- 7.1.1.) Minibus taxi-type service
- 7.1.1.1. Zeerust (Zeerust) (Origin), Johannesburg South (Destination) BRCNWKOBATA 12(62016T11008Z10042791)From Zeerrust taxi rank, Groot Marico, Swaartruggens, Koster, Derby, Magaliesburg, Krugersdorp, Roodepoort, to Johannesburg taxi rank and back with the same route.
- 1) AONWN/A139982 2) Mmamasisi Maria Mabokela

3) 4118ZONE3, ITSOSENG, ITSOSENG, 2744 Itsoseng

5710110919080

Taxi Association
5) 1 x 13 (Seating)

4) not available New OL

6)

Gazette Number: GNWMAHN4 (11 Nov 2015)

- 7.1.) Proposed List of Routes
- 7.1.1.) Minibus taxi-type service
- 7.1.1.1. Itsoseng (Lichtenburg) (Origin), Randfontein (Destination) BRCNWITSOTA13(6205311100HV10053031)Route discription: From Itsoseng taxi rank proceed along Maokeng street and turn left on President Mangope drive and turn right on Bodibe-Thusong main road proceed untill you reach Thusong Hospital and turn right on R503 to Lichtenburg, proceed along R503 unit at Lichtenburg. Turn right into Buiten street R505 proceed along R505 untill you reach T-Junction of Bisiesvlei coligny along with R47 until at Coligny through with R47 through Bodenstein.proceed along with R47 until reach Ventersdorp town and turn right into Hedrick Potgiter street left into R47 again.ventersdorp-Krugersdorp road,proceed along untill at Brandvlei garage,turn right into Randfontein road up to Aandgate join Botha sreet and turn left into Bazar Evenue through into Tambotie Avenue and reach fourway stop and to van Stebbek road until turn right into Southerblaan Avenue and join station road and turn right into Randfontein taxi rank and back

 AONWN/A140421 2) Roney James Nambela 70102061930803) 1023 Robert Sobukwe Rd, Montshiwa, MAFIKENG, 2745 Bophirima Long and Local Distance Taxi

Association

4) not available New OL 5) 1 x 15 (Seating)

6) Gazette Number: GNWMAHN4 (11 Nov 2015)

7.1.) Proposed List of Routes

7.1.1.) Minibus taxi-type service

7.1.1.1. Mafikeng (Mmabatho) (Origin), Johannesburg South (Destination) -BRCNWBOLLDTA053(62053U11008Z10042862)From Mafikeng taxi rank through Thusong, Lichtenburg and Coligny vendersdorp, Cartonville through Ranfontein to Johannesburg taxi rank and back.

1) AONWN/A140694 2) Basimane Bushy Nkgothoe 4710035526086

3) P.O.Box 397, Lerato, Lerato, 2880 Kopanang Bahurutshe Taxi Association

4) not available New OL

5) 1 x 15 (Seating)

6)

Gazette Number: GNWMAHN4 (11 Nov 2015)

7.1.) Proposed List of Routes

7.1.1.) Minibus taxi-type service

7.1.1.1. Zeerust (Zeerust) (Origin), Johannesburg South (Destination) - BRCNWKOBATA 12(62016T11008Z10042791)From Zeerrust taxi rank, Groot Marico, Swaartruggens, Koster, Derby, Magaliesburg, Krugersdorp, Roodepoort, to Johannesburg taxi rank and back with the same route.

1) AONWN/A143457 2) Isaac Junic Mafora 5905055937085

 P.o Box 584, Zeerust, Zeerust, 2865 Kopanang Bahurutshe Taxi Association

4) not available New OL 5) 1 x 22

5) 1 x 22 (Seating)

6)

Gazette Number: GNWMAHN4 (11 Nov 2015)

7.1.) Proposed List of Routes

7.1.1.) Minibus taxi-type service

7.1.1.1. Zeerust (Zeerust) (Origin), Johannesburg South (Destination) - BRCNWKOBATA 12(62016T11008Z10042791)From Zeerrust taxi rank, Groot Marico, Swaartruggens, Koster, Derby, Magaliesburg, Krugersdorp, Roodepoort, to Johannesburg taxi rank and back with the same route.

1) AONWN/A143460 2) Charles Wilson 6107275199088

 P.O.BOX 959, Zeerust, Zeerust, 2865 Kopanang Bahurutshe Taxi Association

Gazette Number: GNWMAHN4 (11 Nov 2015)

4) not available New OL6)

5) 1 x 22 (Seating)

7.1.) Proposed List of Routes

7.1.1.) Minibus taxi-type service

7.1.1.1. Zeerust (Zeerust) (Origin), Johannesburg South (Destination) - BRCNWKOBATA 12(62016T11008Z10042791)From Zeerrust taxi rank, Groot Marico, Swaartruggens, Koster, Derby, Magaliesburg, Krugersdorp, Roodepoort, to Johannesburg taxi rank and back with the same route.

1) AONWN/A143833 2) Seatile Johannes Batantse 6101185660081

 P.O BOX359, Itsoseng, ITSOSENG, 2744 Bophirima Long and Local Distance Taxi Association

4) not available New OL

6)

5) 1 x 14 (Seating)
Gazette Number: GNWMAHN4 (11 Nov 2015)

7.1.) Proposed List of Routes7.1.1.) Minibus taxi-type service

Proposed List of Routes

7.1.1.1. Bradford park taxi rank (Origin), Durban Metro (Destination) - BRCNWBOLLDTA89(60024Y21004R10207393)From Mahikeng Bradford Park taxi rank in Mahikeng, proceed to R503 Lichtenburg through Coligny, via Klerksdorp, proceed to

R76 Kroonstad through Bethlehem, N3 Harrismith, Pietermaritzburg to Durban and back.

1) AONWN/A143835 2) AG Teme 7204176066083

3) 3210 Zone 1, Itsoseng, ITSOSENG, 2744 Bophirima Long and Local Distance Taxi Association

5) 1 x 21 (Seating)

Gazette Number: GNWMAHN4 (11 Nov 2015)

4) LNWN/A9140 Additional Authority 6)

7.1.) Proposed List of Routes 7.1.1.) Minibus taxi-type service

- 7.1.1.1. Mafikeng Taxi Rank (Origin), Langa Taxi Rank (Destination) BRCNWBOLLDTA92(6000YX40013910207396)From Mahikeng taxi rank near Spar Market, turn left into Main Street, proceed into R27 via Madibe, Setlagole, Stella and Vruburg and proceed into R47 via Taung, Hartswater, Jan Kempdorp, Warrenton, proceed into N12 to Victoria West and Three Sisters, proceed into N1 to Beaufort West, Lainsburg, Touws River, Worcester, Paarl, Bellville into Cape Town, Langa taxi rank and back.
- 7.1.1.2. Bradford park taxi rank (Origin), Durban Metro (Destination) BRCNWBOLLDTA89(60024Y21004R10207393)From Mahikeng Bradford Park taxi rank in Mahikeng, proceed to R503 Lichtenburg through Coligny, via Klerksdorp, proceed to R76 Kroonstad through Bethlehem, N3 Harrismith, Pietermaritzburg to Durban and back.
- 7.1.1.3. Bodibe (Lichtenburg Rural) (Origin), Carletonville (Destination) BRCNWBOLLDTA050(62017N11002P10042853)From Bodibe proceed to Itsoseng taxi rank through Thusong hospital turn right into R52 proceed and turn right into Buiten street turn left Transvaal street right into Burger street to Lichtenburg taxi rank to Coligny- Ventersdorp till you reach Carletonville and back
- 7.2.) Current List of Routes
- 7.2.1.) Minibus taxi-type service
- 7.2.1.1. Bodibe (Lichtenburg Rural) (Origin), Carletonville (Destination) BRCNWBOLLDTA050(62017N11002P10042853)From Bodibe proceed to Itsoseng taxi rank through Thusong hospital turn right into R52 proceed and turn right into Buiten street turn left Transvaal street right into Burger street to Lichtenburg taxi rank to Coligny- Ventersdorp till you reach Carletonville and back.
- 1) AONWN/A144195 2) Motsikwe Isaac Mabepa 56060558150873) P O Box 163, Sannieshof, Sannieshof, 2760 Bophirima Long and Local Distance Taxi Association

4) not available New OL 5) 1 x 14 (Seating) Gazette Number: GNWMAHN4 (11 Nov 2015)

- 7.1.) Proposed List of Routes
- 7.1.1.) Minibus taxi-type service
- 7.1.1.1. Bradford park taxi rank (Origin), Durban Metro (Destination) BRCNWBOLLDTA89(60024Y21004R10207393)From Mahikeng Bradford Park taxi rank in Mahikeng, proceed to R503 Lichtenburg through Coligny, via Klerksdorp, proceed to R76 Kroonstad through Bethlehem, N3 Harrismith, Pietermaritzburg to Durban and back.
- 1) AONWN/A144196 2) Dikeledi Virginia Cindi 6002250910080 3) Box 567, Mafikeng, Mafikeng, 2745 Bophirima Long and Local Distance Taxi Association

4) not available New OI 5) 1 x 14 (Seating)

6)

6)

6)

Gazette Number: GNWMAHN4 (11 Nov 2015)

- 7.1.) Proposed List of Routes
- 7.1.1.) Minibus taxi-type service
- 7.1.1.1. Bradford park taxi rank (Origin), Durban Metro (Destination) BRCNWBOLLDTA89(60024Y21004R10207393)From Mahikeng Bradford Park taxi rank in Mahikeng, proceed to R503 Lichtenburg through Coligny, via Klerksdorp, proceed to R76 Kroonstad through Bethlehem, N3 Harrismith, Pietermaritzburg to Durban and back.
- 1) AONWN/A144197 2) Simon Ramokobisane Tlharesengwe 7811125327083

New OI 4) not available

- 3) P.o.Box 228, Biesiesvlei, Biesiesvlei, 2755 Bophirima Long and Local Distance Taxi Association
- 5) 1 x 14 (Seating)

Gazette Number: GNWMAHN4 (11 Nov 2015)

- 7.1.) Proposed List of Routes
- 7.1.1.) Minibus taxi-type service
- 7.1.1.1. Mafikeng Taxi Rank (Origin), Langa Taxi Rank (Destination) BRCNWBOLLDTA92(6000YX40013910207396)From Mahikeng taxi rank near Spar Market, turn left into Main Street, proceed into R27 via Madibe, Setlagole, Stella and Vruburg and proceed into R47 via Taung, Hartswater, Jan Kempdorp, Warrenton, proceed into N12 to Victoria West and Three Sisters, proceed into N1 to Beaufort West, Lainsburg, Touws River, Worcester, Paarl, Bellville into Cape Town, Langa taxi rank and back.
- 1) AONWN/A144198 2) Staff Ditsamma Monnawabokone 6403065714081

3) House No. 144, Radithuso, Radithuso, 2738 Bophirima Long and Local Distance Taxi Association

6403065714081

5) 1 x 14 (Seating)

4) not available New6)

Gazette Number: GNWMAHN4 (11 Nov 2015)

7.1.) Proposed List of Routes

7.1.1.) Minibus taxi-type service

- 7.1.1.1. Bradford park taxi rank (Origin), polokwane (Destination) BRCNWBOLLDTA91(60024Y5100P710207395)From Mahikeng Bradford Park Taxi rank into Mandela Drive, turn left into R49, oTTOSHOOP, join N4 through Zeerust, proceed through Swartruggens through Rustenburg, proceed to R566 through Rosslyn to Warmbad or Modimolle, Mokgopong, Mokopane, Polokwane (Moria) and back with the same route.
- 1) AONWN/A144199 2) Mamoabi Kedisaletsi Maria Kgakgamatsa) P.O. BOX 2884, MAFIKENG, MAFIKENG, 2745 6303010989087 Bophirima Long and Local Distance Taxi Association

4) LNWN/A57250 Additional Authority 5) 1 x 15 (Seating)

6) Gazette Number: GNWMAHN4 (11 Nov 2015)

- 7.1.) Proposed List of Routes
- 7.1.1.) Minibus taxi-type service
- 7.1.1.1. Bradford park taxi rank (Origin), Durban Metro (Destination) BRCNWBOLLDTA89(60024Y21004R10207393)From Mahikeng Bradford Park taxi rank in Mahikeng, proceed to R503 Lichtenburg through Coligny, via Klerksdorp, proceed to R76 Kroonstad through Bethlehem, N3 Harrismith, Pietermaritzburg to Durban and back.
- 7.1.1.2. Bradford park taxi rank (Origin), polokwane (Destination) BRCNWBOLLDTA91(60024Y5100P710207395)From Mahikeng Bradford Park Taxi rank into Mandela Drive, turn left into R49, oTTOSHOOP, join N4 through Zeerust, proceed through Swartruggens through Rustenburg, proceed to R566 through Rosslyn to Warmbad or Modimolle, Mokgopong, Mokopane, Polokwane (Moria) and back with the same route.
- 7.1.1.3. Mafikeng (Mmabatho) (Origin), Kimberley Station (Kimberley) (Destination) -BRCBOLDTA63(62053U920AHH10047047)From Mafikeng taxi rank near Spar Supermarket turn left into main street then right into station road and left into main street proceed into R27 via Madibe, Setlagole, Stella and Vryburg proceed into R47 via Taung, Hartswater, Jan Kempdorp and Warrenton proceed until R29 to Kimberly.
- 7.2.) Current List of Routes
- 7.2.1.) Minibus taxi-type service
- 7.2.1.1. Mafikeng (Mmabatho) (Origin), Kimberley Station (Kimberley) (Destination) -BRCBOLDTA63(62053U920AHH10047047)From Mafikeng taxi rank near Spar Supermarket turn left into main street then right into station road and left into main street proceed into R27 via Madibe, Setlagole, Stella and Vryburg proceed into R47 via Taung, Hartswater, Jan Kempdorp and Warrenton proceed until R29 to Kimberly.
- 1) AONWN/A144201 2) Thapelo Simon Seanyane 6511015911084 Box 212, Magogoe Village, MAFIKENG, 2745

Bophirima Long and Local Distance Taxi Association

4) not available New OL 5) 1 x 14 (Seating)

6) Gazette Number: GNWMAHN4 (11 Nov 2015)

- 7.1.) Proposed List of Routes
- 7.1.1.) Minibus taxi-type service
- 7.1.1.1. Bradford park taxi rank (Origin), polokwane (Destination) BRCNWBOLLDTA91(60024Y5100P710207395)From Mahikeng Bradford Park Taxi rank into Mandela Drive, turn left into R49, oTTOSHOOP, join N4 through Zeerust, proceed

۰, ح through Swartruggens through Rustenburg, proceed to R566 through Rosslyn to Warmbad or Modimolle, Mokgopong, Mokopane, Polokwane (Moria) and back with the same route.

1) AONWN/A144384 2) Mbuti Phineas Makutle 6703037031088 3) Box 5533, MMABATHO, MMABATHO, 2735 Bophirima Long and Local Distance Taxi Association

4) not available New OI 5) 1 x 14 (Seating)

Gazette Number: GNWMAHN4 (11 Nov 2015) 6)

- 7.1.) Proposed List of Routes
- 7.1.1.) Minibus taxi-type service
- 7.1.1.1. Bradford park taxi rank (Origin), polokwane (Destination) BRCNWBOLLDTA91(60024Y5100P710207395)From Mahikeng Bradford Park Taxi rank into Mandela Drive, turn left into R49, oTTOSHOOP, join N4 through Zeerust, proceed through Swartruggens through Rustenburg, proceed to R566 through Rosslyn to Warmbad or Modimolle, Mokgopong, Mokopane, Polokwane (Moria) and back with the same route.
- 1) AONWN/A144415 2) Otukile Simon Molefakgotla 5210106545080
- 4) not available New OL

6)

- 3) P.O.Box 174, Radithuso, Radithuso, 2738 Bophirima Long and Local Distance Taxi Association
- 5) 1 x 14 (Seating)

Gazette Number: GNWMAHN4 (11 Nov 2015)

- 7.1.) Proposed List of Routes
- 7.1.1.) Minibus taxi-type service
- 7.1.1.1. Bradford park taxi rank (Origin), polokwane (Destination) BRCNWBOLLDTA91(60024Y5100P710207395)From Mahikeng Bradford Park Taxi rank into Mandela Drive, turn left into R49, oTTOSHOOP, join N4 through Zeerust, proceed through Swartruggens through Rustenburg, proceed to R566 through Rosslyn to Warmbad or Modimolle, Mokgopong, Mokopane, Polokwane (Moria) and back with the same route.
- 1) AONWN/A144417 2) Otukile Simon Molefakgotla

5210106545080

4) not available New OL 3) P.O.Box 174, Radithuso, Radithuso, 2738 Bophirima Long and Local Distance Taxi Association

5) 1 x 14 (Seating)

Gazette Number: GNWMAHN4 (11 Nov 2015)

- 7.1.) Proposed List of Routes
- 7.1.1.) Minibus taxi-type service
- 7.1.1.1. Mafikeng Taxi Rank (Origin), Langa Taxi Rank (Destination) BRCNWBOLLDTA92(6000YX40013910207396)From Mahikeng taxi rank near Spar Market, turn left into Main Street, proceed into R27 via Madibe, Setlagole, Stella and Vruburg and proceed into R47 via Taung, Hartswater, Jan Kempdorp, Warrenton, proceed into N12 to Victoria West and Three Sisters, proceed into N1 to Beaufort West, Lainsburg, Touws River, Worcester, Paarl, Bellville into Cape Town, Langa taxi rank and back.
- 1) AONWN/A144580 2) Seatile Johannes Batantse 6101185660081
- 4) LNWN/A15011 Additional Authority

6)

6)

- 3) P.O BOX359, Itsoseng, ITSOSENG, 2744 Bophirima Long and Local Distance Taxi Association
- 5) 1 x 15 (Seating)

Gazette Number: GNWMAHN4 (11 Nov 2015)

- 7.1.) Proposed List of Routes
- 7.1.1.) Minibus taxi-type service
- 7.1.1.1. Mafikeng Taxi Rank (Origin), Langa Taxi Rank (Destination) BRCNWBOLLDTA92(6000YX40013910207396)From Mahikeng taxi rank near Spar Market, turn left into Main Street, proceed into R27 via Madibe, Setlagole, Stella and Vruburg and proceed into R47 via Taung, Hartswater, Jan Kempdorp, Warrenton, proceed into N12 to Victoria West and Three Sisters, proceed into N1 to Beaufort West, Lainsburg, Touws River, Worcester, Paarl, Bellville into Cape Town, Langa taxi rank and back.
- 7.1.1.2. Bradford park taxi rank (Origin), Durban Metro (Destination) BRCNWBOLLDTA89(60024Y21004R10207393)From Mahikeng Bradford Park taxi rank in Mahikeng, proceed to R503 Lichtenburg through Coligny, via Klerksdorp, proceed to R76 Kroonstad through Bethlehem, N3 Harrismith, Pietermaritzburg to Durban and back.
- 7.1.1.3. Itsoseng (Lichtenburg) (Origin), Lichtenburg (Destination) BRCNWBOLLDTA019(6205316100BX00042472)From

Itsoseng Taxi Rank through thusong turn right into R52 proceed and turn right into buiten street turn left transvaal str, then turn right into burger street to Lichtenburg taxi Rank and back

- 7.2.) Current List of Routes
- 7.2.1.) Minibus taxi-type service
- 7.2.1.1. Itsoseng (Lichtenburg) (Origin), Lichtenburg (Destination) BRCNWBOLLDTA019(6205316100BX00042472)From Itsoseng Taxi Rank through thusong turn right into R52 proceed and turn right into buiten street turn left transvaal str, then turn right into burger street to Lichtenburg taxi Rank and back
- 1) AONWN/A145460 2) Lawrence Tshepo Manyadi 8107195624080

4) not available New OL

6)

- 3) P.O.Box 78, Mareetsane, Mareetsane, 2715 Southern Almalgamated Taxi Association
- 5) 1 x 13 (Seating)

Gazette Number: GNWMAHN4 (11 Nov 2015)

- 7.1.) Proposed List of Routes
- 7.1.1.) Minibus taxi-type service
- 7.1.1.1. Mareetsane (Mafikeng Rural) (Origin), Randburg Taxi Rank (Destination) -BRCNWSATA09(62051F1000ZB10200049)Mareetsane via Goedgevonden, Enelsrust, Deelpaan, Sannieshof, Biesisvlei, Coligny, Botonstyl, Vendersdorp, Klerkskraal, branvlei, Toronton, Pineheaven, Littleforce, Harnedue, Vedyl to Randburg Taxi Rank and back
- 1) AONWN/A145471 2) Pule Michael Mosoeu 6811115652087

3) House No. 20313, Bathobatho Village, Mareetsane, 2715 Southern Almalgamated Taxi Association

4) not available New OL 5) 1 x 13 (Seating)

6)

Gazette Number: GNWMAHN4 (11 Nov 2015)

- 7.1.) Proposed List of Routes
- 7.1.1.) Minibus taxi-type service
- 7.1.1.1. Mareetsane (Mafikeng Rural) (Origin), Randburg Taxi Rank (Destination) -BRCNWSATA09(62051F1000ZB10200049)Mareetsane via Goedgevonden, Enelsrust, Deelpaan, Sannieshof, Biesisvlei, Coligny, Botonstyl, Vendersdorp, Klerkskraal, branvlei, Toronton, Pineheaven, Littleforce, Harnedue, Vedyl to Randburg Taxi Rank and back
- 1) AONWN/A145895 2) Morgan Mofokeng 7503056173087
- 3) P O BOX 6249, MMABATHO, MMABATHO, 2735 Bophirima Long and Local Distance Taxi Association

- 4) not available New OL
- 6)

Gazette Number: GNWMAHN4 (11 Nov 2015)

3) PO BOX 558, MAFIKENG, MAFIKENG, 2745

- 7.1.) Proposed List of Routes
- 7.1.1.) Minibus taxi-type service
- Mafikeng (Mmabatho) (Origin), Kuruman (Destination) BRCNWBOLLDTA57(62053U9100B710043035)From Mafikeng taxi rank through Lekoko, Setlagole, Madibogo, Stell, Vruburg, Taung to Kuruman taxi rank.
- 1) AONWN/A146725 2) Teto Matthews Mothoagae 5909145878085

Bophirima Long and Local Distance Taxi Association 5) 1 x 15 (Seating)

4) not available New OL 6)

Gazette Number: GNWMAHN4 (11 Nov 2015)

5) 1 x 15 (Seating)

7.1.) Proposed List of Routes

- 7.1.1.) Minibus taxi-type service
- 7.1.1.1. Mafikeng (Mmabatho) (Origin), Kuruman-Mothibistad Rural (Destination) -BRCNWBOLLDTA028(62053U9100B810042516)From Mafikeng taxi rank through Lekoko village, Setlagole village Stella through Vryburg town to Kuruman and back

1) AONWN/A146858 2) Oupa Raymond Wilson 7709285622089 3) P O BOX 1066, LICHTENBURG, LICHTENBURG, 2740

4) not available 5) 1 x 22 (Seating)

Gazette Number: GNWMAHN4 (11 Nov 2015)

7.1.) Proposed List of Routes

7.1.1.) Charter service

7.1.1.1. Lichtenburg (Origin), Lichtenburg (Destination) - BRCNWCHARTERLIC(6100BX6100BX00200223)From Lichtenburg to all provinces situated within the republic of South Africa.

The conveyance of such party may undertake for the purpose of foward and return journey as a unit attending one or more of the following weddings ,funerals ,religious gathering ,sports or any similar kind of organised entertainment or recration.

1) AONWN/A146880 2) LASHKA 60 2008/014580/07

3) 219 CUL 8, UNIT 8, MMABATHO, 2735

4) not available

New OL

5) 1 x 16 (Seating)

Gazette Number: GNWMAHN4 (11 Nov 2015)

7.1.) Proposed List of Routes

7.1.1.) Charter service

7.1.1.1. Mafikeng (Mmabatho) (Origin), Mafikeng (Mmabatho) (Destination) -

BRCNWCHARTERM(62053U62053U00208892)From Mahikeng to all provinces of RSA. The conveyance of such a party may be undertaken if the undertakers forward and return journey as a unit with the sole mutual purpose of attending one or more of the following ,Weddings,Funerals,Religious gathering ,Sports ,Picnics orany similar kind of organised entertainment or recration

1) AONWN/A146972 2) Bushy David Botlhole 5404185793089 3) PO BOX 1882, Lichtenburg, Lichtenburg, 2740

4) not available

6)

New OL

5) 1 x 22 (Seating)

Gazette Number: GNWMAHN4 (11 Nov 2015)

7.1.) Proposed List of Routes

7.1.1.) Charter service

7.1.1.1. Lichtenburg (Origin), Lichtenburg (Destination) - BRCNWCHARTERLIC(6100BX6100BX00200223)From Lichtenburg to all provinces situated within the republic of South Africa.

The conveyance of such party may undertake for the purpose of foward and return journey as a unit attending one or more of the following:weddings ,funerals ,religious gathering ,sports or any similar kind of organised entertainment or recration.

1) AONWN/A146974 2) Bushy David Botlhole 5404185793089

3) PO BOX 1882, Lichtenburg, Lichtenburg, 2740

4) not available

6)

New OL

5) 1 x 21 (Seating) Gazette Number:

GNWMAHN4 (11 Nov 2015)

7.1.) Proposed List of Routes

7.1.1.) Charter service

7.1.1.1. Lichtenburg (Origin), Lichtenburg (Destination) - BRCNWCHARTERLIC(6100BX6100BX00200223)From Lichtenburg to all provinces situated within the republic of South Africa.

The conveyance of such party may undertake for the purpose of foward and return journey as a unit attending one or more of the following:weddings, funerals, religious gathering, sports or any similar kind of organised entertainment or recration.

1) AONWN/A146992 2) Kelebogile Joyce Khumalo 7412231023086

3) Box 1614, Mafikeng, MAFIKENG, 2745 Bophirima Long and Local Distance Taxi Association

4) not available 6)

New OL

5) 1 x 15 (Seating) Gazette Number: GNWMAHN4 (11 Nov 2015)

7.1.) Proposed List of Routes

7.1.1.) Minibus taxi-type service

7.1.1.1. Bradford park taxi rank (Origin), Durban Metro (Destination) - BRCNWBOLLDTA89(60024Y21004R10207393)From Mahikeng Bradford Park taxi rank in Mahikeng, proceed to R503 Lichtenburg through Coligny, via Klerksdorp, proceed to

R76 Kroonstad through Bethlehem, N3 Harrismith, Pietermaritzburg to Durban and back.

1) AONWN/A147165 2) Segomotso Dan Gopane 6007205195083) Box 10870, Tlhabologo, Mahikeng, 2745

4) not available New OL 5) 1 x 15 (Seating)

6) Gazette Number: GNWMAHN4 (11 Nov 2015)

7.1.) Proposed List of Routes

7.1.1.) Charter service

7.1.1.1. Itsoseng (Lichtenburg) (Origin), Itsoseng (Lichtenburg) (Destination) BRCNWCHARTERITSOSENG(62053162053100215229)FROM ITSOSENG TO ALL PROVINCES OF RSA. THE
CONVEYANCE OF SUCH A PARTY MAY BE UNDERTAKEN FORWARD AND RETURN JOURNEY AS A UNIT WITH
THE SOLE MUTUAL PURPOSE OF ATTENDING ONE OR MORE OF THE FOLLOWING: WEDDINGS, FUNERALS,
RELIGIOUS GATHERING, SPORTS, PICNICKS AND ANY SIMILAR KIND OF ORGANISED ENTERTAINMENT OR
RECRATION

1) AONWN/A147186 2) Ben Benjamin Semele 5307055647089 3) 3254 RIETPAN, LEHURUTSHE, ZEERUST, 2887

4) not available New OL

5) 1 x 22 (Seating)

6) Gazette Number: GNWMAHN4 (11 Nov 2015)

7.1.) Proposed List of Routes

7.1.1.) Charter service

7.1.1.1. Zeerust (Zeerust) (Origin), Zeerust (Zeerust) (Destination) BRCNWCHARTERZEERUST(62016T62016T00215230)FROM ZEERUST TO ALL PROVICES OF RSA ,THE
CONVEYANCE OF SUCH A PARTY MAY BE UNDERTAKEN FORWARD AND RETURN JOURNEY AS A UNIT WITH
THE SOLE MUTUAL PURPOSES OF ATTENDING ONE OR MORE OF THE FOLLOWING: WEDDINGS , FUNERALS
,RELIGIOUS GATHERING ,SPORTS , PICNICS OR ANY SIMILAR KIND OF ORGANISED ENTERTAINMEMNT OR
RECRATION

1) AONWN/A147187 2) Ben Benjamin Semele 5307055647089 3) 3254 RIETPAN, LEHURUTSHE, ZEERUST, 2887

4) not available New OL

5) 1 x 22 (Seating)

6) Gazette Number: GNWMAHN4 (11 Nov 2015)

7.1.) Proposed List of Routes

7.1.1.) Charter service

7.1.1.1. Zeerust (Zeerust) (Origin), Zeerust (Zeerust) (Destination) BRCNWCHARTERZEERUST2(62016T62016T00215231)FROM ZEERUST TO ALL PROVICES OF RSA ,THE
CONVEYANCE OF SUCH A PARTY MAY BE UNDERTAKEN FORWARD AND RETURN JOURNEY AS A UNIT WITH
THE SOLE MUTUAL PURPOSES OF ATTENDING ONE OR MORE OF THE FOLLOWING: WEDDINGS , FUNERALS
,RELIGIOUS GATHERING ,SPORTS , PICNICS OR ANY SIMILAR KIND OF ORGANISED ENTERTAINMEMNT OR
RECRATION.

1) AONWN/A147200 2) Reginald Ehasitse Motshabi 7407185698081

3) P.O. BOX 1352, DINOKANA, DINOKANA, 2868

4) not available New OL

New OL 5) 1 x 22 (Seating)

6) Gazette Number: GNWMAHN4 (11 Nov 2015)

7.1.) Proposed List of Routes

7.1.1.) Charter service

7.1.1.1. Zeerust (Zeerust) (Origin), Zeerust (Zeerust) (Destination) -

BRCNWCHARTERZEERUST (62016T62016T00215230) FROM ZEERUST TO ALL PROVICES OF RSA ,THE CONVEYANCE OF SUCH A PARTY MAY BE UNDERTAKEN FORWARD AND RETURN JOURNEY AS A UNIT WITH THE SOLE MUTUAL PURPOSES OF ATTENDING ONE OR MORE OF THE FOLLOWING: WEDDINGS , FUNERALS ,RELIGIOUS GATHERING ,SPORTS , PICNICS OR ANY SIMILAR KIND OF ORGANISED ENTERTAINMEMNT OR RECRATION.

1) AONWN/A59325 2) Kealeboga Page Makau 70102955590843) P.o Box 6146, Witkleigat, Zeerust, 2888 Kopanang

Bahurutshe Taxi Association

4) LNWN/A31507 Additional Authority 5) 1 x 14 (Seating)

Gazette Number: GNWMAHN4 (11 Nov 2015)

- 7.1.) Proposed List of Routes
- 7.1.1.) Minibus taxi-type service
- 7.1.1.1. Zeerust (Zeerust) (Origin), Rustenburg (Destination) BRCNWKOBATA 17(62016T6100IN10042824)From Zeerust taxi rank Groot Marico, Swaartruggens to Rustenburg taxi rank and back with the same route.
- 7.1.1.2. Zeerust (Zeerust) (Origin), Roodepoort (Destination) BRCNWKOBATA24(62016T1100IL10042840)From Zeerust taxi rank, through Rustenburg to Roodepoort rank and back.
- 7.1.1.3. Zeerust (Zeerust) (Origin), Johannesburg South (Destination) BRCNWKOBATA 12(62016T11008Z10042791)From Zeerrust taxi rank, Groot Marico, Swaartruggens, Koster, Derby, Magaliesburg, Krugersdorp, Roodepoort, to Johannesburg taxi rank and back with the same route.
- 7.2.) Current List of Routes
- 7.2.1.) Minibus taxi-type service
- 7.2.1.1. Zeerust (Zeerust) (Origin), Roodepoort (Destination) BRCNWKOBATA24(62016T1100IL10042840)From Zeerust taxi rank, through Rustenburg to Roodepoort rank and back.

# REQUESTED ROUTE BY BOPHIRIMA LONG AND LOCAL

# **DISTANCE TAXI ASSOSATION { BOLLDTA}**

# 1. Kraaipan to Krugersdorp

From Kraaipan / Khunwana, Sione, Weltenvrede turn right to R375 Deelpan, turn left to Lichtenburg, right to Ventersdorp, Krugersdorp and back with the same route

#### **BRITS**

1) AONWN/A140791 2) LIZZY MAKALE ZWANE 6304010543083) 4323 ZONE 4, MOKGETHI STR, GARANKUWA, 0208 Mothutlung Hoekfontein And Dist Taxi Association

4) not available New OL 5) 1 x 21 (Seating)

Gazette Number: BRITS NATIONAL 0001 (25 Aug

2015)

- 7.1.) Proposed List of Routes
- 7.1.1.) Minibus taxi-type service
- 7.1.1.1. Mothutlung Taxi Rank(Brits) (Origin), Pretoria (Destination) BRCNWMOHDTA03(60010C1100HM10051615)From Mothotlung through Hoekfontein,Kgwara road,De Wildt Bridge,Rosslyn road,Pretoria North,Park Town,Capital Park,Wonderboom,DF Malan,Boom str,Schubart str,Paul Kruger str,Andries str,Vermeulen str,Du Toit,Beatrix into Bloed street taxi rank and back.

ALTERNATIVE:

From Mothotlung through Hoekfontein, Kgwara road, De Wildt Bridge, Rosslyn road, Mabopane Highway, DF Malan dr, Boom str, Schubart str, Paul Kruger str, Andries str, Vermeulen str, Du Toit str, Beatrix into Bloed stree taxi rank and back.

From Mothotlung through Hoekfontein, Kgwara str, De Wildt Bridge, Rosslyn road, Hornsneck road, Van der Hoff, Hercules, DF Malan dr, Boom str, Schubart str, Paul Kruger str, Andries str, Vermeulen str, Du Toit str, Beatrix str into Bloed street taxi rank and back.

ALTERNATIVE:

From Mothotlung through Hoekfontein, Kgwara road, De Wildt Bridge, Rosslyn road, Onderstepoort, Wonderboom, Paul Kruger str, Andries str, Schubart str, Paul Kruger str, Andries str, Paul str, Vermeulen str, Du toit, Beatrix str into Bloed street taxi rank and back.

1) AONWN/A140794 2) LIZZY MAKALE ZWANE 630401054308**3**) 4323 ZONE 4, MOKGETHI STR, GARANKUWA, 0208 Mothutlung Hoekfontein And Dist Taxi Association

4) not available New OL 5) 1 x 15 (Seating)

6) Gazette Number: BRITS NATIONAL 0001 (25 Aug

2015)

- 7.1.) Proposed List of Routes
- 7.1.1.) Minibus taxi-type service
- 7.1.1.1. Mothutlung Taxi Rank(Brits) (Origin), Pretoria (Destination) BRCNWMOHDTA03(60010C1100HM10051615)From Mothotlung through Hoekfontein,Kgwara road,De Wildt Bridge,Rosslyn road,Pretoria North,Park Town,Capital Park,Wonderboom,DF Malan,Boom str,Schubart str,Paul Kruger str,Andries str,Vermeulen str,Du Toit,Beatrix into Bloed street taxi rank and back.

ALTERNATIVE:

From Mothotlung through Hoekfontein, Kgwara road, De Wildt Bridge, Rosslyn road, Mabopane Highway, DF Malan dr, Boom str, Schubart str, Paul Kruger str, Andries str, Vermeulen str, Du Toit str, Beatrix into Bloed stree taxi rank and back.

From Mothotlung through Hoekfontein, Kgwara str, De Wildt Bridge, Rosslyn road, Hornsneck road, Van der Hoff, Hercules, DF Malan dr, Boom str, Schubart str, Paul Kruger str, Andries str, Vermeulen str, Du Toit str, Beatrix str into Bloed street taxi rank and back.

ALTERNATIVE:

From Mothotlung through Hoekfontein, Kgwara road, De Wildt Bridge, Rosslyn road, Onderstepoort, Wonderboom, Paul Kruger str, Andries str, Schubart str, Paul Kruger str, Andries str, Paul str, Vermeulen str, Du toit, Beatrix str into Bloed street taxi rank and back.

5) 1 x 15 (Seating)

1) AONWN/A141066 2) Frans Kebaabetswe Letsebe 9005126061084

3) p.o.box 184, Bedwang, Bedwang, 0408 Ngobi-Cyferskuil Taxi Association

4) not available New OL

Gazette Number: BRITS NATIONAL 0001 (25 Aug

2015)

7.1.) Proposed List of Routes

6)

7.1.1.) Minibus taxi-type service

7.1.1.1. Ngobi (Moretele Rural) (Origin), Kopanong Shopping Complex (Destination) -BRCNWNGOBI02(6201K46001DE00047801)From Ngobi taxi rank through Transactie, Swartboom, Dipetloane, Voiteen, Olverton Cyferskuil, Valman, Tloonane, Pienarsrivier, Radium, R101, Carousel, Babelegi, to Kopanong taxi rank and back.

1) AONWN/A142606 2) Herman Ronney Tlagadi 62021260290873) 907 Block C, Letlhabile, Letlhabile, 0264 Hebron Taxi

Association
5) 1 x 15 (Seating)

4) not available New OL

Gazette Number: BRITS NATIONAL 0001 (25 Aug

2015)

7.1.) Proposed List of Routes

7.1.1.) Minibus taxi-type service

7.1.1.1. Oskraal (Brits Rural) (Origin), Bloed Street Taxi Rank(Pretoria) (Destination) -

BRCNWHEBTA05(62061T10010O10175188)From Oskraal, Rabokala, Kgabalatsane, RDP Industrial township, Mangope highway, Hebron Road M20, Rosslyn, Doreen Road, Brits Road PWV9, DF Malan Drive, Boom Street, Schubart street, Vermeulen Street, Du Toit street, Blood Street into taxi rank.

Alternative

From Oskraal through Rosslyn, Doreen Road, Gert Maritz street, Pretoria-North, Rachel Debeer street, Paul Kruger street, Andries street, Vermeulen street, Beatrix street, Soutpansberg Road, into Blood street, Potgieter street into Belle Ombre taxi rank and back.

1) AONWN/A142903 2) S olomon Ledi Maepa 6106295636087 3) 3914 Unit D, Extension 6, TEMBA, 0407

Ngobi-Cyferskuil Taxi Association

4) not available New OL 5) 1 x 15 (Seating)

6) Gazette Number: BRITS NATIONAL 0001 (25 Aug

2015)

7.1.) Proposed List of Routes

7.1.1.) Minibus taxi-type service

7.1.1.1. Ngobi (Moretele Rural) (Origin), Kopanong Shopping Complex (Destination) -BRCNWNGOBI02(6201K46001DE00047801)From Ngobi taxi rank through Transactie, Swartboom, Dipetloane, Voiteen, Olverton Cyferskuil, Valman, Tloonane, Pienarsrivier, Radium, R101, Carousel, Babelegi, to Kopanong taxi rank and back.

1) AONWN/A142991 2) Themba James Maseko 69101652860833) P.o.Box2991, Mothotlung, Mothotlung, 0268 Brits Local

& Long Distance Taxi Operators

4) not available New OL 5) 1 x 22 (Seating)

6) Gazette Number: BRITS NATIONAL 0001 (25 Aug

2015)

7.1.) Proposed List of Routes

7.1.1.) Minibus taxi-type service

7.1.1.1. Brits (Brits) (Origin), Pietersburg Central (Pietersburg) (Destination) -

BRCNWBLADTO01(6205P752090G10046586)From Brits taxi rank district Brits to Louis Trichardt via Pietersburg and back to Brits with the same route.

1) AONWN/A143216 2) Germina Maropeng Ramotsho

6201011234083

 P.O BOX 103, MAJANENG, MAJANENG, 0407 Makapanstad United Taxi Association

5) 1 x 15 (Seating)

4) not available New OL

6)

Gazette Number: BRITS NATIONAL 0001 (25 Aug

2015)

7.1.) Proposed List of Routes

7.1.1.) Minibus taxi-type service

7.1.1.1. Makapanstad (Moretele Rural) (Origin), Temba NU (Moretele Rural) (Destination) -

BRCNWMAUTA06(62056O6201GD00046582)From Makapanstad taxi rank through Mathibestadt, Dertig, Den house, Bosplaas, Majaneng, Temba city, Jubilee road to Kopanong taxi rank and back.

1) AONWN/A143529 2) Shirilela Samuel Khoza 58060259300873) P.O Box 650, Makapanstad, Makapanstad, 0404

Makapanstad United Taxi Association

4) LNWN/A20310 Additional Authority 5) 1 x 15 (Seating)
6) Gazette Number: BRITS NATIONAL 0001 (25 Aug

2015)

\_\_ . . . ,

- 7.1.) Proposed List of Routes
- 7.1.1.) Minibus taxi-type service
- 7.1.1.1. Dertig (Moretele Rural) (Origin), Mabopane (Pretoria Rural) (Destination) -BRCNWMAUT03(6204RB12062J10046497)From Dertig Taxi Rank through Mathibestad, Makapanstad, Swartdam, Moeka, Montle & Soutpan, Soshanguve to Mabopane Taxi Rank and back.
- 7.1.1.2. Moretele (Moretele Rural) (Origin), Mabopane (Pretoria Rural) (Destination) -BRCNWMAUTA07(6201JT12062J10046584)From Moretele taxi rank through Dikebu, Lekgolo, Moema, Mmatlhoale, Mmoroki, Swartdam, Moeka, Motla, Soutpan to Mabopane station taxi rank and back.
- 7.2.) Current List of Routes
- 7.2.1.) Minibus taxi-type service
- 7.2.1.1. Dertig (Moretele Rural) (Origin), Mabopane (Pretoria Rural) (Destination) -BRCNWMAUT03(6204RB12062J10046497)From Dertig Taxi Rank through Mathibestad, Makapanstad, Swartdam, Moeka, Montle & Soutpan, Soshanguve to Mabopane Taxi Rank and back.
- 1) AONWN/A143744 2) Nono Mary Matome 4509070516089

3) p.o.box 272, Makapanstad, MAKAPANSTAD, 0404

Makapanstad United Taxi Association

4) not available

6)

New OL

5) 1 x 15 (Seating) Gazette Number:

BRITS NATIONAL 0001 (25 Aug

2015)

- 7.1.) Proposed List of Routes
- 7.1.1.) Minibus taxi-type service
- 7.1.1.1. Makapanstad (Moretele Rural) (Origin), Hammanskraal (Destination) brcnwmauta14(62056O11007210047751)From Makapanstad taxi rank through Mathibastad, Dertig, Dan House, Bosplaas, Majaneng, Themba City, Jubilee Hospital, Kopanong to Hammanskraal taxi rank and back.
- 1) AONWN/A143799 2) Johannes Ghimane Mashigo 6303036107086

3) L 223 Swartdam, Legaganeng Section, Makapanstad, 0404 Makapanstad United Taxi Association

4) not available New OL

5) 1 x 15 (Seating)

6)

Gazette Number: BRITS NATIONAL 0001 (25 Aug 2015)

- 7.1.) Proposed List of Routes
- 7.1.1.) Minibus taxi-type service
- 7.1.1.1. Dertig (Moretele Rural) (Origin), Mabopane (Pretoria Rural) (Destination) -BRCNWMAUT03(6204RB12062J10046497)From Dertig Taxi Rank through Mathibestad, Makapanstad, Swartdam, Moeka, Montle & Soutpan, Soshanguve to Mabopane Taxi Rank and back.
- 1) AONWN/A143817 2) Seputlane Gilbert Ramela 7302125783037 3078 Zone 15, Letlhabile, Letlhabile, 0264 Hebron Taxi Association

4) not available New OL

5) 1 x 15 (Seating)

6)

Gazette Number: BRITS NATIONAL 0001 (25 Aug

2015)

- 7.1.) Proposed List of Routes
- 7.1.1.) Minibus taxi-type service
- 7.1.1.1. Oskraal (Brits Rural) (Origin), Bloed Street Taxi Rank(Pretoria) (Destination) -BRCNWHEBTA05(62061T10010O10175188)From Oskraal, Rabokala, Kgabalatsane, RDP Industrial township, Mangope highway, Hebron Road M20, Rosslyn, Doreen Road, Brits Road PWV9, DF Malan Drive, Boom Street, Schubart street, Vermeulen Street, Du Toit street, Blood Street into taxi rank.

Alternative

From Oskraal through Rosslyn, Doreen Road, Gert Maritz street, Pretoria-North, Rachel Debeer street, Paul Kruger street, Andries street, Vermeulen street, Beatrix street, Soutpansberg Road, into Blood street, Potgieter street into Belle Ombre taxi rank and back.

- 1) AONWN/A143872 2) Daniel Tihoriso Thema 5203245272088 3) P.O Box 2198, Letthabile, Letthabile, 0264 Letthabile Brits United Local & Long Distance Taxi Association
- 4) LNWN/A21202 Additional Authority 5) 1 x 21 (Seating)

6) Gazette Number: BRITS NATIONAL 0001 (25 Aug 2015)

- 7.1.) Proposed List of Routes
- 7.1.1.) Minibus taxi-type service
- 7.1.1.1. Brits Taxi Rank (Origin), Burgersfort Taxi Rank (Destination) BRCNWLEB12(6000Z88000ZA10058100)From Brits taxi rank through Kwena Platium, N4, Bronkshortspriut, Grobersdal, Middleburg to Burgerfort taxi rank and back.
- 7.1.1.2. Letlhabile (Brits) (Origin), Brits (Destination) BRCNWLTA01(6205PB61002600046525)From Letlhabile Taxi rank through Mamogaleskraal, Landbou KleinfonteinSchool, Kleinfontein, Rashoop, Beestekraal New Road, joins Damonsville and R566 to Brits Industrial site until Brits taxi rank and back.
- 7.2.) Current List of Routes
- 7.2.1.) Minibus taxi-type service
- 7.2.1.1. Letlhabile (Brits) (Origin), Brits (Destination) BRCNWLTA01(6205PB61002600046525)From Letlhabile Taxi rank through Mamogaleskraal, Landbou KleinfonteinSchool,Kleinfontein, Rashoop, Beestekraal New Road, joins Damonsville and R566 to Brits Industrial site until Brits taxi rank and back.

1) AONWN/A143911 2) Johannes Nanana Tumanyane 6105055589080

 409 BLOCK B, Letlhabile`, Letlhabile, 0264 Letlhabile Brits United Local & Long Distance Taxi Association

4) LNWN/A103949 Additional Authority

5) 1 x 13 (Seating)

6)

Gazette Number: BRITS NATIONAL 0001 (25 Aug

2015)

- 7.1.) Proposed List of Routes
- 7.1.1.) Minibus taxi-type service
- 7.1.1.1. Letlhabile taxi Rank (Origin), Meerhof (Hartebeespoort) (Destination) BRCNWLE11(6000Z96205HY00058065)From letlhabile Taxi rank through Mamogaleskraal, Landbouskool or New road, R566, R511, Silkaatsnek, Hernic mine, Crocodile River mine Schomasville, Ifafi, Damdoryn, Zanadu till Meerhof taxi rank and back.
- 7.1.1.2. Brits (Brits) (Origin), Mabopane (Pretoria Rural) (Destination) BRCNWBULLDTA05(6205P712062J10046653)From Brits bus taxi rank to Mabopane station rank through R566, De Wildt, Ramogodi, Zone 4,16,Leah Mangope highway, Hebron, Morula sun, Block B,C, Lebanon and Beirut to Mabopane station taxi rank and back using the same route.
- 7.2.) Current List of Routes
- 7.2.1.) Minibus taxi-type service
- 7.2.1.1. Letihabile taxi Rank (Origin), Meerhof (Hartebeespoort) (Destination) BRCNWLE11(6000Z96205HY00058065)From letihabile Taxi rank through Mamogaleskraal, Landbouskool or New road, R566, R511, Silkaatsnek, Hernic mine, Crocodile River mine Schomasville, Ifafi, Damdoryn, Zanadu till Meerhof taxi rank and back.

1) AONWN/A143913 2) Modjadji Carroline Khumalo 6007090432088

 P.O.Box 42, Brits, Brits, 0250 Letlhabile Brits United Local & Long Distance Taxi Association

4) LNWN/A27047 Additional Authority

5) 1 x 12 (Seating)

Gazette Number: BRITS NATIO

BRITS NATIONAL 0001 (25 Aug 2015)

- 7.1.) Proposed List of Routes
- 7.1.1.) Minibus taxi-type service
- 7.1.1.1. Lethabile (Brits) (Origin), Rustenburg Taxi Rank(Rustenburg) (Destination) BRCNWBULLDTA04(6205P76100IN10046650)From Lethabile taxi rank through Mamogaleskraal,Landbou skool,New Road,Damonsville,R566,through industrial site,Mooinooi,Kroondal,Van Staden str,to Rustenburg Taxi Rank and back.
- 7.1.1.2. Brits (Brits) (Origin), Mabopane (Pretoria Rural) (Destination) BRCNWBULLDTA05(6205P712062J10046653)From Brits bus taxi rank to Mabopane station rank through R566, De Wildt, Ramogodi, Zone 4,16,Leah Mangope highway, Hebron, Morula sun, Block B,C, Lebanon and Beirut to Mabopane station taxi rank and back using the same route.

#### 7.2.) Current List of Routes

7.2.1.) Minibus taxi-type service

7.2.1.1. Letlhabile (Brits) (Origin), Rustenburg Taxi Rank(Rustenburg) (Destination) BRCNWBULLDTA04(6205P76100IN10046650)From Letlhabile taxi rank through Mamogaleskraal,Landbou skool,New
Road,Damonsville,R566,through industrial site,Mooinooi,Kroondal,Van Staden str,to Rustenburg Taxi Rank and back.

1) AONWN/A144051 2) T.E NGOMANI 7904295550087

3) P O BOX 4652, HEBRON, HEBRON, 0193 Hebron Taxi

Association

4) not available New OL

5) 1 x 15 (Seating)

6)

Gazette Number: BRITS NATIONAL 0001 (25 Aug

2015)

#### 7.1.) Proposed List of Routes

7.1.1.) Minibus taxi-type service

7.1.1.1. Oskraal (Brits Rural) (Origin), Bloed Street Taxi Rank(Pretoria) (Destination) -

BRCNWHEBTA05(62061T10010O10175188)From Oskraal, Rabokala, Kgabalatsane, RDP Industrial township, Mangope highway, Hebron Road M20, Rosslyn, Doreen Road, Brits Road PWV9, DF Malan Drive, Boom Street, Schubart street, Vermeulen Street, Du Toit street, Blood Street into taxi rank.

#### Alternative

From Oskraal through Rosslyn, Doreen Road, Gert Maritz street, Pretoria-North, Rachel Debeer street, Paul Kruger street, Andries street, Vermeulen street, Beatrix street, Soutpansberg Road, into Blood street, Potgieter street into Belle Ombre taxi rank and back.

1) AONWN/A144079 2) SM Mongalo 5710120713085

 Box 2684, Brits, BRITS, 0250 Brits Local & Long Distance Taxi Operators

4) LNWN/A26043 Additional Authority

5) 1 x 15 (Seating)

6)

Gazette Number: BRITS NATIONAL 0001 (25 Aug 2015)

7.1.) Proposed List of Routes

7.1.1.) Minibus taxi-type service

- 7.1.1.1. Brits (Brits) (Origin), Brits (Brits) (Destination) BRCNWBLADTO08(6205P76205P700046604)From Brits Main taxi rank through Hendrick verwoord, R511, R514 Ifafi,Meerhof,Pelindaba,four way stop, De-Wildt,Cheetah park,Snake park,Multi plant,Hendrick Verwoerd street,Pienaar street,Kooperasie Laan,Behrens garage taxi rank and back to Brits taxi rank.
- 7.1.1.2. Brits (Brits) (Origin), Krugersdorp (Destination) BRCNWBLADTO04(6205P71100B410046600)From Brits Main taxi rank to Krugersdorp through Crocodile street, Hendrick Verwoerd, R566,R11,Silkaatsnek, Mount Amanzi, Damdoryn, Cosmos, Sangiro, Magaliespark, Skeerpoort, Hartebeeshoek, Gamajamela, Shumburg, Steyns Chicken farm, Skotipola, Hekpoort, De-Box, Cyara, Hekpoort West, Hadeco flowers, Mogalegate, Festive, Halfway, Kromdraai, Oaktree, Sterkfontein, Munseville, Robert Broom, Fountain street, Krugersdorp station, Krugersdorp taxi rank and back.
- 7.1.1.3. Brits (Origin), Pretoria (Destination) BRCNWBLALDTO012(6100251100HM10049708)From Brits main taxi rank or Hyper Drank through R511,R514,Van der Hoff road,Boom street,Prinsloo streeet,Bloed street proceed to Bazaar taxi rank and back.

ALTERNATIVE:

From Brits main taxi rank or Hyper Drank taxi rank through R511,proceed to street to Pelindaba,R104,Bosman street,Vermeulen street,Van der Waldt street,Bloed street to Bazzar taxi rank and back.

Through R511, turn left into N4,Pelindaba plaza,Struben street,Rebecca street,Staat Aritilery road,M1,Asiatic Bazaar street into Bazaar taxi rank and back.

ALTERNATIVE:

Through Hendrik Verwoerd,R511,R513,into M17,R80,Dr DF Malan into Bazaar street to Bazzar taxi rank and back. ALTERNATIVE:

Through R511, Dekroon, R566, M17, into Van Der Hof street, Bazaar taxi rank, to Boom Street, Prinsloo street, Bloed street, to Bazaar taxi rank and back.

7.2.) Current List of Routes

- 7.2.1.) Minibus taxi-type service
- 7.2.1.1. Brits (Brits) (Origin), Brits (Brits) (Destination) BRCNWBLADTO08(6205P76205P700046604)From Brits Main taxi rank through Hendrick verwoord, R511, R514 Ifafi,Meerhof,Pelindaba,four way stop, De-Wildt,Cheetah park,Snake park,Multi plant,Hendrick Verwoerd street,Pienaar street,Kooperasie Laan,Behrens garage taxi rank and back to Brits taxi rank.
- 7.2.1.2. Brits (Origin), Pretoria (Destination) BRCNWBLALDTO012(6100251100HM10049708)From Brits main taxi rank or Hyper Drank through R511,R514,Van der Hoff road,Boom street,Prinsloo streeet,Bloed street proceed to Bazaar taxi rank and back.

ALTERNATIVE:

From Brits main taxi rank or Hyper Drank taxi rank through R511,proceed to street to Pelindaba,R104,Bosman street,Vermeulen street,Van der Waldt street,Bloed street to Bazzar taxi rank and back.

Through R511, turn left into N4,Pelindaba plaza,Struben street,Rebecca street,Staat Aritilery road,M1,Asiatic Bazaar street into Bazaar taxi rank and back.

**ALTERNATIVE** 

Through Hendrik Verwoerd,R511,R513,into M17,R80,Dr DF Malan into Bazaar street to Bazzar taxi rank and back. ALTERNATIVE:

Through R511, Dekroon, R566, M17, into Van Der Hof street, Bazaar taxi rank, to Boom Street, Prinsloo street, Bloed street, to Bazaar taxi rank and back.

1) AONWN/A144348 2) Johannes Malefo 8803285693080

3) P..O BOX 297, Radium, 0483, 0250 Ngobi-Cyferskuil

Taxi Association

4) not available

6)

6)

6)

New OL

5) 1 x 15 (Seating)

Gazette Number: BRITS NATIONAL 0001 (25 Aug

2015)

- 7.1.) Proposed List of Routes
- 7.1.1.) Minibus taxi-type service
- 7.1.1.1. Ngobi (Moretele Rural) (Origin), Kopanong Shopping Complex (Destination) -BRCNWNGOBI02(6201K46001DE00047801)From Ngobi taxi rank through Transactie, Swartboom, Dipetloane, Voiteen, Olverton Cyferskuil, Valman, Tloonane, Pienarsrivier, Radium, R101, Carousel, Babelegi, to Kopanong taxi rank and back

1) AONWN/A144350 2) Johannes Malefo 8803285693080

3) P..O BOX 297, Radium, 0483, 0250 Ngobi-Cyferskuil

Taxi Association

4) not available New OL

5) 1 x 15 (Seating)
Gazette Number: BRITS NATIONAL 0001 (25 Aug

2015)

- 7.1.) Proposed List of Routes
- 7.1.1.) Minibus taxi-type service
- 7.1.1.1. Ngobi Taxi Rank (Origin), Bela-Bela (Moretele Rural) (Destination) BRCNWNGOBI01(6000ZH620AJU00047702)From Ngobi taxi rank through Swartboom, Dipetlwane, Tlounane, Voyenteen, Olverton, Cyferskuil, Radium R101 Transactie, Slaagboom, Lebotlwane, Mmukubyane, Tlholwe Bollatlokwe, Jambo, R516, Bham Bazaar to Bela Bela taxi rank and back.
- 1) AONWN/A144748 2) Solane Solomon Sotlhane 530103527708 P.o.box135, Makapanstad, Makapanstad, 0404 Makapanstad United Taxi Association

4) LNWN/A104625 Additional Authority

5) 1 x 15 (Seating)

Gazette Number: BRITS NATIONAL 0001 (25 Aug

2015)

- 7.1.) Proposed List of Routes
- 7.1.1.) Minibus taxi-type service
- 7.1.1.1. Makapanstad Taxi Rank (Origin), Mafikeng Taxi Rank (Destination) BRCNWMAUTA20(60011H6000YX10195462)From Makapanstad taxi rank through Swartdam, Moeka, Ratjiepan, Motla, Soutpan, Soshanguve turn right at Enkeldebos shop turn left into Mabopane High way turn right at Orchards into N4, Rustenburg, swartruggens, Groot Marico, Zeerust to Mafikeng taxi rank and back.
- 7.1.1.2. Moretele Taxi Rank (Origin), Blood Street Taxi Rank(Pretoria) (Destination) BRCNWMAUTA15(60012210012C10195426)From Moretele Taxi Rank through Ga-Habedi, Dikebu,Lekgolo,Moema, Mmatlhoale, Norikie,swartdam, Moeka,Ratiepan,Motla, Soutpan, Soshanguve, Onderstepoort, Wonderboom into Paul

Kruger street, Boommstreet, Andries street, vermeulen str, du Toits str, into Bloed taxi rank and back.

- 7.2.) Current List of Routes
- 7.2.1.) Minibus taxi-type service
- 7.2.1.1. Makapanstad Taxi Rank (Origin), Mafikeng Taxi Rank (Destination) BRCNWMAUTA20(60011H6000YX10195462)From Makapanstad taxi rank through Swartdam, Moeka, Ratjiepan, Motla, Soutpan, Soshanguve turn right at Enkeldebos shop turn left into Mabopane High way turn right at Orchards into N4, Rustenburg, swartruggens, Groot Marico, Zeerust to Mafikeng taxi rank and back.
- 1) AONWN/A145083 2) Moses Khulula Ngezimana Mdaka 5004035533089
- 4) LNWN/A24336 Additional Authority

6)

- 3) P.o. Box 472, Letlhabile, BRITS, 0264 Letlhabile Brits United Local & Long Distance Taxi Association
- 5) 1 x 22 (Seating)

Gazette Number: BRITS NATIONAL 0001 (25 Aug

2015)

- 7.1.) Proposed List of Routes
- 7.1.1.) Minibus taxi-type service
- 7.1.1.1. Brits (Origin), Pretoria (Destination) BRCNWLTA08(6100251100HM10046909)From Brits taxi rank to Burgersford through Pretoria, Groblestaal, Jane Furse till Burgersford and back taxi rank and back.
- 7.1.1.2. Letlhabile (Brits) (Origin), Brits (Destination) BRCNWLTA01(6205PB61002600046525)From Letlhabile Taxi rank through Mamogaleskraal, Landbou KleinfonteinSchool, Kleinfontein, Rashoop, Beestekraal New Road, joins Damonsville and R566 to Brits Industrial site until Brits taxi rank and back.
- 7.2.) Current List of Routes
- 7.2.1.) Minibus taxi-type service
- 7.2.1.1. Letlhabile (Brits) (Origin), Brits (Destination) BRCNWLTA01(6205PB61002600046525)From Letlhabile Taxi rank through Mamogaleskraal, Landbou KleinfonteinSchool, Kleinfontein, Rashoop, Beestekraal New Road, joins Damonsville and R566 to Brits Industrial site until Brits taxi rank and back.
- 1) AONWN/A145092 2) Moses Khulula Ngezimana Mdaka 5004035533089
- 4) LNWN/A10778 Additional Authority

6)

6)

- 3) P.o. Box 472, Letlhabile, BRITS, 0264 Letlhabile Brits United Local & Long Distance Taxi Association
- 5) 1 x 14 (Seating)

Gazette Number: BRITS NATIONAL 0001 (25 Aug

2015)

- 7.1.) Proposed List of Routes
- 7.1.1.) Minibus taxi-type service
- 7.1.1.1. Letlhabile (Brits) (Origin), Brits (Destination) BRCNWLTA01(6205PB61002600046525)From Letlhabile Taxi rank through Mamogaleskraal, Landbou KleinfonteinSchool, Kleinfontein, Rashoop, Beestekraal New Road, joins Damonsville and R566 to Brits Industrial site until Brits taxi rank and back.
- 7.1.1.2. Brits (Brits) (Origin), Mabopane (Pretoria Rural) (Destination) BRCNWBULLDTA05(6205P712062J10046653)From Brits bus taxi rank to Mabopane station rank through R566, De Wildt, Ramogodi, Zone 4,16,Leah Mangope highway, Hebron, Morula sun, Block B,C, Lebanon and Beirut to Mabopane station taxi rank and back using the same route.
- 7.2.) Current List of Routes
- 7.2.1.) Minibus taxi-type service
- 7.2.1.1. Letlhabile (Brits) (Origin), Brits (Destination) BRCNWLTA01(6205PB61002600046525)From Letlhabile Taxi rank through Mamogaleskraal, Landbou KleinfonteinSchool,Kleinfontein, Rashoop, Beestekraal New Road, joins Damonsville and R566 to Brits Industrial site until Brits taxi rank and back.
- 1) AONWN/A145272 2) Motsepe William Peete 7011135626083 3) P.O.BOX666, Ngobi, Ngobi, 0408 Ngobi-Cyferskuil Taxi Association
- 4) not available New OI

5) 1 x 15 (Seating)

Gazette Number: BRITS NATIONAL 0001 (25 Aug

2015)

- 7.1.) Proposed List of Routes
- 7.1.1.) Minibus taxi-type service
- 7.1.1.1. Ngobi (Moretele Rural) (Origin), Kopanong Shopping Complex (Destination) -BRCNWNGOBI02(6201K46001DE00047801)From Ngobi taxi rank through Transactie, Swartboom, Dipetloane, Voiteen, Olverton Cyferskuil, Valman, Tloonane, Pienarsrivier, Radium, R101, Carousel, Babelegi, to Kopanong taxi rank and back.
- 1) AONWN/A145287 2) Motsepe William Peete 7011135626083 3) P.O.BOX666, Ngobi, Ngobi, 0408 Ngobi-Cyferskuil Taxi Association

4) not available New OL 5) 1 x 15 (Seating)

6) Gazette Number: BRITS NATIONAL 0001 (25 Aug

2015)

- 7.1.) Proposed List of Routes
- 7.1.1.) Minibus taxi-type service
- 7.1.1.1. Ngobi Taxi Rank (Origin), Bela-Bela (Moretele Rural) (Destination) BRCNWNGOBI01(6000ZH620AJU00047702)From Ngobi taxi rank through Swartboom, Dipetlwane, Tlounane, Voyenteen, Olverton, Cyferskuil, Radium R101 Transactie, Slaagboom, Lebotlwane, Mmukubyane, Tlholwe Bollatlokwe, Jambo, R516, Bham Bazaar to Bela Bela taxi rank and back.
- AONWN/A145505 2) Meshack Lodi Kobue 8404125696084
   P.O.BOX736, Ngobi, Ngobi, 0408 Ngobi-Cyferskuil Taxi Association

ASSOCIATION F) 1 v 15 (Contin

4) not available New OL 5) 1 x 15 (Seating)

Gazette Number: BRITS NATIONAL 0001 (25 Aug

2015)

- 7.1.) Proposed List of Routes
- 7.1.1.) Minibus taxi-type service
- 7.1.1.1. Ngobi Taxi Rank (Origin), Bela-Bela (Moretele Rural) (Destination) BRCNWNGOBI01(6000ZH620AJU00047702)From Ngobi taxi rank through Swartboom, Dipetlwane, Tlounane, Voyenteen, Olverton, Cyferskuil, Radium R101 Transactie, Slaagboom, Lebotlwane, Mmukubyane, Tlholwe Bollatlokwe, Jambo, R516, Bham Bazaar to Bela Bela taxi rank and back.
- 1) AONWN/A145507 2) Tlhagalemoko Oupa William Lehobye 3) 8508305443081

 P.O.BOX4, Ngobi, NGOBI, 0408 Ngobi-Cyferskuil Taxi Association

4) not available New OL

5) 1 x 15 (Seating)

Gazette Number: BRITS NATIONAL 0001 (25 Aug

2015)

- 7.1.) Proposed List of Routes
- 7.1.1.) Minibus taxi-type service
- 7.1.1.1. Ngobi Taxi Rank (Origin), Bela-Bela (Moretele Rural) (Destination) BRCNWNGOBI01(6000ZH620AJU00047702)From Ngobi taxi rank through Swartboom, Dipetlwane, Tlounane, Voyenteen, Olverton, Cyferskuil, Radium R101 Transactie, Slaagboom, Lebotlwane, Mmukubyane, Tlholwe Bollatlokwe, Jambo, R516, Bham Bazaar to Bela Bela taxi rank and back.
- 1) AONWN/A145510 2) Tlhagalemoko Oupa William Lehobye 8508305443081

New OL

3) P.O.BOX4, Ngobi, NGOBI, 0408 Ngobi-Cyferskuil Taxi

Association
5) 1 x 15 (Seating)

Gazette Number: BRITS NATIONAL 0001 (25 Aug

2015)

7.1.) Proposed List of Routes

4) not available

- 7.1.1.) Minibus taxi-type service
- 7.1.1.1. Ngobi (Moretele Rural) (Origin), Kopanong Shopping Complex (Destination) -BRCNWNGOBI02(6201K46001DE00047801)From Ngobi taxi rank through Transactie, Swartboom, Dipetloane, Voiteen, Olverton Cyferskuil, Valman, Tloonane, Pienarsrivier, Radium, R101, Carousel, Babelegi, to Kopanong taxi rank and

back.

1) AONWN/A145512 2) Freddy Ntikwe Aphane 8506255644088 3) P.O.BOX 04, Ngobi, Ngobi, 0483 Ngobi-Cyferskuil Taxi Association

5) 1 x 15 (Seating) 4) not available New OL

Gazette Number: BRITS NATIONAL 0001 (25 Aug 6)

2015)

7.1.) Proposed List of Routes

7.1.1.) Minibus taxi-type service

7.1.1.1. Ngobi Taxi Rank (Origin), Bela-Bela (Moretele Rural) (Destination) - BRCNWNGOBI01(6000ZH620AJU00047702)From Ngobi taxi rank through Swartboom, Dipetlwane, Tlounane, Voyenteen, Olverton, Cyferskuil, Radium R101 Transactie, Slaagboom, Lebotlwane, Mmukubyane, Tlholwe Bollatlokwe, Jambo, R516, Bham Bazaar to Bela - Bela taxi rank and back.

1) AONWN/A145516 2) Paulos Sello Mosaka 8504105657087

3) P.Box 04, Ngobi, Ngobi, 0483 Ngobi-Cyferskuil Taxi

Association

4) not available New OL

6)

5) 1 x 15 (Seating)

BRITS NATIONAL 0001 (25 Aug Gazette Number:

2015)

7.1.) Proposed List of Routes

7.1.1.) Minibus taxi-type service

7.1.1.1. Ngobi (Moretele Rural) (Origin), Kopanong Shopping Complex (Destination) -BRCNWNGOBI02(6201K46001DE00047801)From Ngobi taxi rank through Transactie, Swartboom, Dipetloane, Voiteen, Olverton Cyferskuil, Valman, Tloonane, Pienarsrivier, Radium, R101, Carousel, Babelegi, to Kopanong taxi rank and back.

1) AONWN/A145520 2) Paulos Sello Mosaka 8504105657087

3) P.Box 04, Ngobi, Ngobi, 0483 Ngobi-Cyferskuil Taxi

Association

4) not available

New OL 5) 1 x 15 (Seating)

Gazette Number: BRITS NATIONAL 0001 (25 Aug 6)

2015)

7.1.) Proposed List of Routes

7.1.1.) Minibus taxi-type service

7.1.1.1. Ngobi Taxi Rank (Origin), Bela-Bela (Moretele Rural) (Destination) - BRCNWNGOBI01(6000ZH620AJU00047702)From Ngobi taxi rank through Swartboom, Dipetlwane, Tlounane, Voyenteen, Olverton, Cyferskuil, Radium R101 Transactie, Slaagboom, Lebotlwane, Mmukubyane, Tlholwe Bollatlokwe, Jambo, R516, Bham Bazaar to Bela - Bela taxi rank and back.

1) AONWN/A145521 2) Freddy Ntikwe Aphane 8506255644088 3) P.O.BOX 04, Ngobi, Ngobi, 0483 Ngobi-Cyferskuil Taxi Association

4) not available

New OL

5) 1 x 15 (Seating)

6)

6)

Gazette Number: BRITS NATIONAL 0001 (25 Aug

2015)

7.1.) Proposed List of Routes

7.1.1.) Minibus taxi-type service

7.1.1.1. Ngobi (Moretele Rural) (Origin), Kopanong Shopping Complex (Destination) -BRCNWNGOBI02(6201K46001DE00047801)From Ngobi taxi rank through Transactie, Swartboom, Dipetloane, Voiteen, Olverton Cyferskuil, Valman, Tloonane, Pienarsrivier, Radium, R101, Carousel, Babelegi, to Kopanong taxi rank and

1) AONWN/A145522 2) Meshack Lodi Kobue 8404125696084

3) P.O.BOX736, Ngobi, Ngobi, 0408 Ngobi-Cyferskuil Taxi

Association

4) not available New OL 5) 1 x 15 (Seating)

Gazette Number: BRITS NATIONAL 0001 (25 Aug

2015)

- 7.1.) Proposed List of Routes
- 7.1.1.) Minibus taxi-type service
- 7.1.1.1. Ngobi (Moretele Rural) (Origin), Kopanong Shopping Complex (Destination) -BRCNWNGOBI02(6201K46001DE00047801)From Ngobi taxi rank through Transactie, Swartboom, Dipetloane, Voiteen, Olverton Cyferskuil, Valman, Tloonane, Pienarsrivier, Radium, R101, Carousel, Babelegi, to Kopanong taxi rank and back.
- 1) AONWN/A145534 2) Msindo John Mabuza 6603145372087 3) P.O.Box 2295, LETLHABILE, LETLHABILE, 0264

3) P.O.Box 2295, LETLHABILE, LETLHABILE, 0264 Letlhabile Brits United Local & Long Distance Taxi Association

4) LNWN/A42696 Additional Authority 5) 1 x 14 (Seating)

6) Gazette Number: BRITS NATIONAL 0001 (25 Aug

2015)

- 7.1.) Proposed List of Routes
- 7.1.1.) Minibus taxi-type service
- 7.1.1.1. Brits (Brits) (Origin), Mabopane (Pretoria Rural) (Destination) BRCNWBULLDTA05(6205P712062J10046653)From Brits bus taxi rank to Mabopane station rank through R566, De Wildt, Ramogodi, Zone 4,16,Leah Mangope highway, Hebron, Morula sun, Block B,C, Lebanon and Beirut to Mabopane station taxi rank and back using the same route.
- 7.1.1.2. Letlhabile (Brits) (Origin), Rustenburg Taxi Rank(Rustenburg) (Destination) -BRCNWBULLDTA04(6205P76100IN10046650)From Letlhabile taxi rank through Mamogaleskraal,Landbou skool,New Road,Damonsville,R566,through industrial site,Mooinooi,Kroondal,Van Staden str,to Rustenburg Taxi Rank and back.
- 7.2.) Current List of Routes
- 7.2.1.) Minibus taxi-type service
- 7.2.1.1. Letlhabile (Brits) (Origin), Rustenburg Taxi Rank(Rustenburg) (Destination) -BRCNWBULLDTA04(6205P76100IN10046650)From Letlhabile taxi rank through Mamogaleskraal,Landbou skool,New Road,Damonsville,R566,through industrial site,Mooinooi,Kroondal,Van Staden str,to Rustenburg Taxi Rank and back.
- 1) AONWN/A145539 2) Abram Ramalwetsi Naake 720104571508 p.o.box399, Makapanstsd, Makapanstad, 0404 Makapanstad United Taxi Association

4) LNWN/A8027 Transfer of OL 5) 1 x 15 (Seating)

Gazette Number: BRITS NATIONAL 0001 (25 Aug

2015)

- 7.1.) Proposed List of Routes
- 7.1.1.) Minibus taxi-type service
- 7.1.1.1. Dertig (Moretele Rural) (Origin), Mabopane (Pretoria Rural) (Destination) -BRCNWMAUT03(6204RB12062J10046497)From Dertig Taxi Rank through Mathibestad, Makapanstad, Swartdam, Moeka, Montle & Soutpan, Soshanguve to Mabopane Taxi Rank and back.
- 1) AONWN/A145639 2) norah Manku Swele 7712040466081

3) P.O.Box 87, Tlounane, Ngobi, 0408 Ngobi-Cyferskuil

Taxi Association

4) not available New OL 5) 1 x 15 (Seating)

Gazette Number: BRITS NATIONAL 0001 (25 Aug

2015)

- 7.1.) Proposed List of Routes
- 7.1.1.) Minibus taxi-type service
- 7.1.1.1. Ngobi (Moretele Rural) (Origin), Kopanong Shopping Complex (Destination) -BRCNWNGOBI02(6201K46001DE00047801)From Ngobi taxi rank through Transactie, Swartboom, Dipetloane, Voiteen, Olverton Cyferskuil, Valman, Tloonane, Pienarsrivier, Radium, R101, Carousel, Babelegi, to Kopanong taxi rank and back.
- 1) AONWN/A145640 2) norah Manku Swele 7712040466081 3) P.O.Box 87, Tlounane, Ngobi, 0408 Ngobi-Cyferskuil

Taxi Association
5) 1 x 15 (Seating)

4) not available New OL 5) 1 x 15 (Seating)
6) Gazette Number: BRI

BRITS NATIONAL 0001 (25 Aug

2015)

7.1.) Proposed List of Routes

7.1.1.) Minibus taxi-type service

7.1.1.1. Ngobi Taxi Rank (Origin), Bela-Bela (Moretele Rural) (Destination) - BRCNWNGOBI01(6000ZH620AJU00047702)From Ngobi taxi rank through Swartboom, Dipetlwane, Tlounane, Voyenteen, Olverton, Cyferskuil, Radium R101 Transactie, Slaagboom, Lebotlwane, Mmukubyane, Tlholwe Bollatlokwe, Jambo, R516, Bham Bazaar to Bela - Bela taxi rank and back

1) AONWN/A145812 2) Tiisetso Hendrick Tshepe 8907135466082) P.O.Box533, Modikwe, Modikwe, 0275 Letlhabile Brits United Local & Long Distance Taxi Association

4) LNWN/A97739 Additional Authority 5) 1 x 13 (Seating)

6) Gazette Number: BRITS NATIONAL 0001 (25 Aug

2015)

7.1.) Proposed List of Routes

7.1.1.) Minibus taxi-type service

- 7.1.1.1. Brits (Brits) (Origin), Brits (Brits) (Destination) BRCNWBULLDTA03(6205P76205P700046628)From Brits taxi rank via Lospenfontein, Geluk, Bethanie, Modikoe and Barseba taxi rank and back to Brits.
- 7.1.1.2. Brits (Brits) (Origin), Ga-Rankuwa Zone16 (Ga Rankuwa) (Destination) BRCNWBULLDTA07(6205P712061Z10046906)From Brits taxi rank through Mmakau, Jealous down and Kgware road
  and turn left through Ramogodi (Hoekfontein)to Ga-rankuwa Hospital and back through Zone 5, Ok shopping complex
  and

Ga-rankuwa Zone 16 back to Brits using the same route.

- 7.2.) Current List of Routes
- 7.2.1.) Minibus taxi-type service
- 7.2.1.1. Brits (Brits) (Origin), Brits (Brits) (Destination) BRCNWBULLDTA03(6205P76205P700046628)From Brits taxi rank via Lospenfontein, Geluk, Bethanie, Modikoe and Barseba taxi rank and back to Brits.

1) AONWN/A145886 2) David Mkhonza 5903165469081

 P.O.BOX 493, Broederstroom, Broederstroom, 0240 Brits Johannesburg United Long Distance Taxi Operators

5) 1 v 12 (Soction)

4) not available New OL 5) 1 x 13 (Seating)

6) Gazette Number: BRITS NATIONAL 0001 (25 Aug

2015)

7.1.) Proposed List of Routes

7.1.1.) Minibus taxi-type service

7.1.1.1. Brits (Brits) (Origin), Johannesburg South (Destination) - BRCNWBJULDTO01(6205P711008Z10046610)From Brits taxi rank turn left into R511 road through Dorinrantjie into Diersloot taxi rank, Big ben taxi rank, main road Bryanston, Randburg mall taxi rank, Jan smuts ave, turn left empire road, claim street, Quarts street return and pick up the same route.

1) AONWN/A145996 2) Onthabisitse Sharon Rauwane 8107170266089

New OL

3) P.O Box 4581, Brits, Brits, 0250 Brits Johannesburg United Long Distance Taxi Operators

5) 1 x 22 (Seating)

Gazette Number: BRITS NATIONAL 0001 (25 Aug

2015)

7.1.) Proposed List of Routes

4) not available

7.1.1.) Minibus taxi-type service

7.1.1.1. Brits (Brits) (Origin), Johannesburg South (Destination) - BRCNWBJULDTO01(6205P711008Z10046610)From Brits taxi rank turn left into R511 road through Dorinrantjie into Diersloot taxi rank, Big ben taxi rank, main road Bryanston, Randburg mall taxi rank, Jan smuts ave, turn left empire road, claim street, Quarts street return and pick up the same route.

AONWN/A146003 2) Paul Kolofane Ramotse 84102157340813) 731 church strret, Olverton, Radium, 0483

Ngobi-Cyferskuil Taxi Association

4) not available New OL 5) 1 x 15 (Seating)

6) Gazette Number: BRITS NATIONAL 0001 (25 Aug

7.1.) Proposed List of Routes

7.1.1.) Minibus taxi-type service

7.1.1.1. Ngobi Taxi Rank (Origin), Bela-Bela (Moretele Rural) (Destination) - BRCNWNGOBI01(6000ZH620AJU00047702)From Ngobi taxi rank through Swartboom, Dipetlwane, Tlounane, Voyenteen, Olverton, Cyferskuil, Radium R101 Transactie, Slaagboom, Lebotlwane, Mmukubyane, Tlholwe Bollatlokwe, Jambo, R516, Bham Bazaar to Bela - Bela taxi rank and back.

1) AONWN/A146007 2) Paul Kolofane Ramotse 84102157340813) 731 church strret, Olverton, Radium, 0483

Ngobi-Cyferskuil Taxi Association

5) 1 x 15 (Seating) 4) not available New OL

6) Gazette Number: BRITS NATIONAL 0001 (25 Aug

2015)

7.1.) Proposed List of Routes

7.1.1.) Minibus taxi-type service

7.1.1.1. Ngobi (Moretele Rural) (Origin), Kopanong Shopping Complex (Destination) -BRCNWNGOBI02(6201K46001DE00047801)From Ngobi taxi rank through Transactie, Swartboom, Dipetloane, Voiteen, Olverton Cyferskuil, Valman, Tloonane, Pienarsrivier, Radium, R101, Carousel, Babelegi, to Kopanong taxi rank and back.

1) AONWN/A146008 2) Dikeledi Johannah Ramotse 5204020907088

3) P.O.Box 161, Radium, Radium, 0483 Ngobi-Cyferskuil

Taxi Association 5) 1 x 15 (Seating)

4) not available New OL

6)

6)

6)

Gazette Number: BRITS NATIONAL 0001 (25 Aug

2015)

7.1.) Proposed List of Routes

7.1.1.) Minibus taxi-type service

7.1.1.1. Ngobi Taxi Rank (Origin), Bela-Bela (Moretele Rural) (Destination) - BRCNWNGOBI01(6000ZH620AJU00047702)From Ngobi taxi rank through Swartboom, Dipetlwane, Tlounane, Voyenteen, Olverton, Cyferskuil, Radium R101 Transactie, Slaagboom, Lebotlwane, Mmukubyane, Tlholwe Bollatlokwe, Jambo, R516, Bham Bazaar to Bela - Bela taxi rank and back.

1) AONWN/A146013 2) Dikeledi Johannah Ramotse

5204020907088

3) P.O.Box 161, Radium, Radium, 0483 Ngobi-Cyferskuil

2015)

BRITS NATIONAL 0001 (25 Aug

Taxi Association

4) not available New OL 5) 1 x 15 (Seating) Gazette Number:

7.1.) Proposed List of Routes

7.1.1.) Minibus taxi-type service

7.1.1.1. Ngobi Taxi Rank (Origin), Bela-Bela (Moretele Rural) (Destination) - BRCNWNGOBI01(6000ZH620AJU00047702)From Ngobi taxi rank through Swartboom, Dipetlwane, Tlounane, Voyenteen, Olverton, Cyferskuil, Radium R101 Transactie, Slaagboom, Lebotlwane, Mmukubyane, Tlholwe Bollatlokwe, Jambo, R516, Bham Bazaar to Bela - Bela taxi rank and back.

1) AONWN/A146060 2) Frans Nare Monaheng 8811015860085 3) 165 Monaheng street, Mamakeng, Walman, 0483

Ngobi-Cyferskuil Taxi Association

4) not available New OI 5) 1 x 15 (Seating)

Gazette Number: BRITS NATIONAL 0001 (25 Aug

2015)

\_\_ . . . ,

- 7.1.) Proposed List of Routes
- 7.1.1.) Minibus taxi-type service
- 7.1.1.1. Ngobi Taxi Rank (Origin), Bela-Bela (Moretele Rural) (Destination) BRCNWNGOBI01(6000ZH620AJU00047702)From Ngobi taxi rank through Swartboom, Dipetlwane, Tlounane, Voyenteen, Olverton, Cyferskuil, Radium R101 Transactie, Slaagboom, Lebotlwane, Mmukubyane, Tlholwe Bollatlokwe, Jambo, R516, Bham Bazaar to Bela - Bela taxi rank and
- 1) AONWN/A146061 2) Frans Nare Monaheng 8811015860085 3) 165 Monaheng street, Mamakeng, Walman, 0483 Ngobi-Cyferskuil Taxi Association

4) not available

New OL

5) 1 x 15 (Seating)

6)

6)

6)

Gazette Number: BRITS NATIONAL 0001 (25 Aug

2015)

- 7.1.) Proposed List of Routes
- 7.1.1.) Minibus taxi-type service
- 7.1.1.1. Ngobi (Moretele Rural) (Origin), Kopanong Shopping Complex (Destination) -BRCNWNGOBI02(6201K46001DE00047801)From Ngobi taxi rank through Transactie, Swartboom, Dipetloane, Voiteen, Olverton Cyferskuil, Valman, Tloonane, Pienarsrivier, Radium, R101, Carousel, Babelegi, to Kopanong taxi rank and back.

1) AONWN/A146063 2) Patric Kale 8403046076087

3) P.O.BOX 571, MAKEKENG, RADIUM, 0489 Ngobi-Cyferskuil Taxi Association

5) 1 x 15 (Seating)

4) not available New OL

BRITS NATIONAL 0001 (25 Aug Gazette Number:

2015)

- 7.1.) Proposed List of Routes
- 7.1.1.) Minibus taxi-type service
- 7.1.1.1. Ngobi (Moretele Rural) (Origin), Kopanong Shopping Complex (Destination) -BRCNWNGOBI02(6201K46001DE00047801)From Ngobi taxi rank through Transactie, Swartboom, Dipetloane, Voiteen, Olverton Cyferskuil, Valman, Tloonane, Pienarsrivier, Radium, R101, Carousel, Babelegi, to Kopanong taxi rank and

1) AONWN/A146064 2) Patric Kale 8403046076087

3) P.O.BOX 571, MAKEKENG, RADIUM, 0489

2015)

Ngobi-Cyferskuil Taxi Association

4) not available New OL 5) 1 x 15 (Seating)

7.1.) Proposed List of Routes

Gazette Number:

7.1.1.) Minibus taxi-type service

- 7.1.1.1. Ngobi Taxi Rank (Origin), Bela-Bela (Moretele Rural) (Destination) BRCNWNGOBI01(6000ZH620AJU00047702)From Ngobi taxi rank through Swartboom, Dipetlwane, Tlounane, Voyenteen, Olverton, Cyferskuil, Radium R101 Transactie, Slaagboom, Lebotlwane, Mmukubyane, Tlholwe Bollatlokwe, Jambo, R516, Bham Bazaar to Bela - Bela taxi rank and back
- 1) AONWN/A146143 2) Mmalebusha Solomon Mahlo

7305195497082

3) p.o.box 182, Temba, Temba, 0407 Makapanstad United Taxi Association

BRITS NATIONAL 0001 (25 Aug

5) 1 x 15 (Seating)

4) not available New OL 6)

Gazette Number: BRITS NATIONAL 0001 (25 Aug

2015)

7.1.) Proposed List of Routes

- 7.1.1.) Minibus taxi-type service
- 7.1.1.1. Marcusville Taxi Rank (Origin), KOPANONG TAXI RANK (Destination) -BRCNWMAUTA18(60024I1001T810195453)From Marcusville taxi rank through mathibestad, Dertig, Danhouse, Temba City to Hammanskraal Kopanong taxi rank and back.

1) AONWN/A146150 2) JR Makhubela 6304255629081

3) P.O. Box 562, Makapanstad, Makapanstad, 0404 Makapanstad United Taxi Association

5) 1 x 15 (Seating)

4) not available New OL 6)

BRITS NATIONAL 0001 (25 Aug Gazette Number:

7.1.) Proposed List of Routes

7.1.1.) Minibus taxi-type service

7.1.1.1. Dertig (Moretele Rural) (Origin), Mabopane (Pretoria Rural) (Destination) -BRCNWMAUTA11(6204RB12062J10047359)From Dertig through Mathibestad, Makapanstad, Swartdam, Moeka, Motla, Soutpan to Mabopane Station Taxi Rank and return.

1) AONWN/A146335 2) William Molefe Bokaba 7605105708084 3) P.O.Box 19, Ngobi, Ngobi, 0408 Ngobi-Cyferskuil Taxi

Association

4) not available New OL 5) 1 x 22 (Seating)

Gazette Number: BRITS NATIONAL 0001 (25 Aug 6) 2015)

7.1.) Proposed List of Routes

7.1.1.) Minibus taxi-type service

7.1.1.1. Ngobi Taxi Rank (Origin), Bela-Bela (Moretele Rural) (Destination) - BRCNWNGOBI01(6000ZH620AJU00047702)From Ngobi taxi rank through Swartboom, Dipetlwane, Tlounane, Voyenteen, Olverton, Cyferskuil, Radium R101 Transactie, Slaagboom, Lebotlwane, Mmukubyane, Tlholwe Bollatlokwe, Jambo, R516, Bham Bazaar to Bela - Bela taxi rank and back.

1) AONWN/A146375 2) Vusi Abednego Mbokane 7308305572083) p.o.box 1006, Makapanstad, MAKAPANSTDAD, 0404 Makapanstad United Taxi Association

4) not available New OL 5) 1 x 15 (Seating)

6) Gazette Number: BRITS NATIONAL 0001 (25 Aug

2015)

7.1.) Proposed List of Routes

7.1.1.) Minibus taxi-type service

7.1.1.1. Makapanstad (Moretele Rural) (Origin), Hammanskraal (Destination) - brcnwmauta14(62056O11007210047751)From Makapanstad taxi rank through Mathibastad, Dertig, Dan House, Bosplaas, Majaneng, Themba City, Jubilee Hospital, Kopanong to Hammanskraal taxi rank and back.

1) AONWN/A146421 2) Mputana Johannes Malete

3) 674 Sofasonke, Klipgat, Klipgat, 0202 Klipgat Taxi 7007225721081 Association 5) 1 x 14 (Seating)

4) not available New OL 6) Gazette Number: BRITS NATIONAL 0001 (25 Aug

2015)

7.1.) Proposed List of Routes

7.1.1.) Minibus taxi-type service

7.1.1.1. Brits Rural (Origin), Mabopane (Destination) - BRCNWKGTA07(6100261100CC10192222)KLIPGAT - MABOPANE From Klipgat taxi rank through Bheki, Tsebe, turn left towards Odi Prison, Block U Lebanon, Beirut into Mabopane Station taxi rank and back.

**ALTERNATIVE** 

From Klipgat taxi rank through Bheki Tsebe, Odi Hospital turn left into Mangope Highway, Morula Sun, Morula View, Block D, Sun Valley turn left M17 into Mabopane Station taxi rank and back

1) AONWN/A146540 2) Richard Sidney Moja 5505305698089

3) P O Box 911920, ROSSLYN, ROSSLYN, 0200 Madidi

Shakung Taxi Association

4) not available New OL

6)

5) 1 x 14 (Seating)

Gazette Number: BRITS NATIONAL 0001 (25 Aug

2015)

#### 7.1.) Proposed List of Routes

- 7.1.1.) Minibus taxi-type service
- 7.1.1.1. Madidi (Brits Rural) (Origin), Mabopane (Pretoria Rural) (Destination) -BRCNWMASHATA02(62062A12062J10046488)From Madidi, Lekgama, Mashigo, Nooitgedacht to Mabopane railway station and back.
- 1) AONWN/A87351 2) Mosedi Abel Mogotlane 55082953760883) Box 316, Brits, Brits, 0250 Lethabile Brits United Local

& Long Distance Taxi Association
4) LNWN/A7083 Additional Authority 5) 1 x 13 (Seating)

6) Gazette Number: BRITS NATIONAL 0001 (25 Aug 2015)

- 7.1.) Proposed List of Routes
- 7.1.1.) Minibus taxi-type service
- 7.1.1.1. Brits (Brits) (Origin), Ga-Rankuwa Zone16 (Ga Rankuwa) (Destination) BRCNWBULLDTA07(6205P712061Z10046906)From Brits taxi rank through Mmakau, Jealous down and Kgware road and turn left through Ramogodi (Hoekfontein)to Ga-rankuwa Hospital and back through Zone 5, Ok shopping complex and

Ga-rankuwa Zone 16 back to Brits using the same route.

- 7.1.1.2. Brits (Origin), Pretoria (Destination) BRCNWLTA08(6100251100HM10046909)From Brits taxi rank to Burgersford through Pretoria, Groblestaal, Jane Furse till Burgersford and back taxi rank and back.
- 7.2.) Current List of Routes
- 7.2.1.) Minibus taxi-type service
- 7.2.1.1. Brits (Brits) (Origin), Ga-Rankuwa Zone16 (Ga Rankuwa) (Destination) BRCNWBULLDTA07(6205P712061Z10046906)From Brits taxi rank through Mmakau, Jealous down and Kgware road
  and turn left through Ramogodi (Hoekfontein)to Ga-rankuwa Hospital and back through Zone 5, Ok shopping complex
  and

Ga-rankuwa Zone 16 back to Brits using the same route.

# **MTHATHA**

Address to which representations must be submitted: The Secretary: Local Road Transportation Board, Private Bag X5036, Mthatha, 5099, and the respective applicant.

Adres waarheen vertoë gerig moet word: Die Sekretaris, Plaaslike Padvervoerraad, Privaat Sak X5036, Mthatha, 5099, en die betrokke applikant.

The detailed route description is available at the Transportation Board Offices in Mthatha.

### ORT104NAT

- 1) AOECORTL10663 2) NKOKHELO SARILE 8610245837081 3) P.O. BOX 190, LUSIKISIKI, LUSIKISIKI, 4820 Lusikisiki 7 Taxi Owners Association
- 4) not available New OL 5) 1 x 15 (Seating)
- 6) Gazette Number: ORT104NAT (19 Nov 2015)
- 7.1.) Proposed List of Routes
- 7.1.1.) Minibus taxi-type service
- 7.1.1.1. Lusikisiki (Origin), Lusikisiki (Destination) ecbrcortd154(3100C93100C900046881)From Lusikisiki taxi rank to any point within Lusikisiki and return.
- 7.1.1.2. Lusikisiki (Origin), Lusikisiki (Destination) ecbrcortd155(3100C93100C900046882)From Lusikisiki to locations aloing R61 to Mrudu, Mzintlava, Luqhoqhweni, Ntongwana, Ntafufu, Nomvalo, Gemvale and return.
- 7.1.1.3. Lusikisiki (Origin), Lusikisiki (Destination) ecbrcortd156(3100C93100C900046883)From Lusikisiki to Ntsimbini and turn right to Mcwabantsasa, Jambeni, Sihlito to Bambisada hospital and return.
- 7.1.1.4. Lusikisiki (Origin), Mantlaneni AA (Ingquza Rural) (Destination) ecbrcortd157(3100C932033C00046884)From Lusikisiki taxi rank to Tshandatshe location and turn left to Mthinmde, Lutshaya, Mantlaneni, Tembukazi and return.
- 7.1.1.5. Lusikisiki (Origin), Lusikisiki (Destination) ecbrcortd158(3100C93100C900046885)From Lusikisiki taxi rank to Tahandatshi kwa Dick Bemera (Ingquza Rural) (Destination) ecbrcortd160(3100C93203JH00046887)From Lusikisiki to Nkunzimbini kwaRhole to Msikaba, turn right to Luphathana and return
- 7.1.1.7. Lusikisiki (Origin), Mbotyi AA (Ingquza Rural) (Destination) ecbrcortd161(3100C93203HE00046888)From Lusikisiki taxi rank to Hombe location, Magwa, Ntsubane to Mbotyi Location.
- 7.1.1.8. Lusikisiki (Origin), Flagstaff (Destination) ecbrcortd162(3100C931005O00046889)From Lusikisiki taxi rank along R61 to Flagstaff and return. (No passengers to be picked up enroute.)
- 7.1.1.9. Lusikisiki (Origin), Stanger Taxi Rank (Destination) ecbrcortd163(3100C931001F10046890)From Lusikisiki taxi rank to Stanger via Siphaqeni junction join N2 via Kokstad,Port Shepstone,Isipingo,Durban,Tongaat (Dop-off and No picking-up of passengers on via areas) to Stanger and return.
- 7.1.1.1 Lusikisiki (Origin), Kokstad (Destination) ecbrcortd164(3100C921009Z10046891)From Lusikisiki taxi rank along R61 and join N2 to Kokstad and return.
- 7.1.1.1 Lusikisiki (Origin), Port St Johns (Destination) ecbrcortd165(3100C93100HF10046892)From Lusikisiki taxi rank along R61 to Port St Johns and return (No passengers to be picked up enroute.)
- 7.1.1.1 Lusikisiki (Origin), Umtata (Destination) ecbrcortd166(3100C93100Ll10046893)From Lusikisiki taxi rank along R61 to Umtata and return.
- 7.1.1.1 Lusikisiki (Origin), Port Shepstone (Destination) ecbrcortd167(3100C92100HE10046894)From Lusikisiki taxi rank along R61, join N2 to Port Shepstone and return.
- 7.1.1.1 Lusikisiki (Origin), Margate (Destination) ecbrcortd168(3100C92100CY10046895)From Lusikisiki taxi rank along R61, join N2 to Margate and return.
- 7.1.1.1 Lusikisiki (Origin), Durban Metro (Destination) ecbrcortd169(3100C921004R10046896)From Lusikisiki taxi rank along R61, join N2 to Durban and return.
- 7.1.1.1 Lusikisiki (Origin), Pinetown (Durban Metro) (Destination) ecbrcortd170(3100C92206RK10046897)From Lusikisiki taxi rank along R61, join N2 to Pinetown and return.
- 7.1.1.1 Lusikisiki (Origin), Pietermaritzburg (PMB/Msunduzi) (Destination) ecbrcortd171(3100C922068T10046898)From Lusikisiki taxi rank along R61, join N2 to Pietermaritzburg and return.
- 7.1.1.1 Lusikisiki (Origin), Isipingo (Durban Metro) (Destination) ecbrcortd172(3100C92209WC10046899)From Lusikisiki taxi rank along R61, join N2 to Durban, Isipingo and return.
- 7.1.1.1 Lusikisiki (Origin), Johannesburg Other (Johannesburg South) (Destination) ecbrcortd173(3100C912059J10046900)From Lusikisiki taxi rank along R61, join N2 and N3 to Johannesburg and return.
- 7.1.1.2 Lusikisiki (Origin), Rustenburg (Destination) ecbrcortd174(3100C96100IN10046901)From Lusikisiki taxi rank along R61, join N2 and N3 to Rustenburg and return.

- 7.1.1.2 Lusikisiki (Origin), Rustenburg (Destination) ecbrcortd175(3100C911002P10046902)From Lusikisiki taxi rank to Mkambati (Drop-off and Pick-up passengers) to Rustenburg taking R61, join N2 take R58 via Umzimkulu, Ixopo, Richmond, Pietermaritzburg, join N3 via Secunda, Daveyton, Johannesburg, Carletonville to Rustenburg (Drop-off but No picking up of passengers on via areas) and return.
- 7.1.1.2 Lusikisiki (Origin), Bloemfontein (Destination) ecbrcortd176(3100C971001G10046903)From Lusikisiki taxi rank along R61, join N2 and N3 to Welkom and Bloemfontein and return.
- 7.1.1.2 Lusikisiki (Origin), Cape Town CBD (City of Cape Town) (Destination) ecbrcortd177(3100C94209SS10046904)From Lusikisiki taxi rank along R61, join N2 to King William's Town, Peddie, Port ELizabeth Mosselbay to Cape Town and return.

1) AOECORTL11196 2) ZILINDILE, WILLIAM XHOTYANA

3) P.O BOX 14, ELLIOTDALE, ELLIOTDALE, 5080 Elliotdale Taxi Association

7103037218083

5) 1 x 15 (Seating)

4) not available New OL 6)

Gazette Number: ORT104NAT (19 Nov 2015)

- 7.1.) Proposed List of Routes
- 7.1.1.) Minibus taxi-type service
- 7.1.1.1. Elliotdale (Origin), Pretorius & Van Der Waldt (Pretorius & Van Der Waldt) (Destination) ecbrcad133(3100551000L810044905)From Elliotdale Rank, along unmarked road to N2, along N2 to Butterworth, join R409 via Ngamakwe Road, along R61, along N6 to Bloemfontein, along N1 via Kroonstad and Johannesburg to authorized Pretoria Rank and return.
- 7.1.1.2. Elliotdale AA (Mbhashe Rural) (Origin), Mbhashe Rural (Destination) ecbrcad123a(3202VS3100DA00162780)From Elliotdale Rank to Locations within the Mbashe/King Sabata Dalindyebo Municipal area and return.
- 7.1.1.3. Elliotdale AA (Mbhashe Rural) (Origin), Idutywa (Destination) ecbrcad124(3202VS31008B00044890)From Elliotdale Rank, along unmarked road to N2, along N2 to Idutywa Rank and return.
- 7.1.1.4. Elliotdale AA (Mbhashe Rural) (Origin), Siwalala Taxi Rank (Destination) ecbrcad125(3202VS30014I10044891)From Elliotdale Rank, along unmarked road to N2, along N2 to authorized Umtata Rank and return.
- 7.1.1.5. Elliotdale AA (Mbhashe Rural) (Origin), Cape Town Taxi Rank(Cape Town) (Destination) ecbrcad126(3202VS4000WB10044892)From Elliotdale Rank, along unmarked road to N2, along N2 to Komga, along R63 to King Williams Town, along N2 via Port Elizabeth and Somerset West to authorized Cape Town Rank and return.
- 7.1.1.6. Elliotdale AA (Mbhashe Rural) (Origin), Cape Town Taxi Rank(Cape Town) (Destination) ecbrcad127(3202VS4000WB10044893)From Elliotdale Rank, along unmarked road to N2, along N2 to Butterworth, join R409 via Nqamakwe, join R61, along N6 to Queenstown, join R61 via Cradock, join N9 to Aberdeen, join R61 to Beaufort West, along N1 through Laingsburg and Paarl to authorized Cape Town Rank and return.
- 7.1.1.7. Elliotdale AA (Mbhashe Rural) (Origin), Villiers (Destination) ecbrcad128(3202VS7100AX10044894)From Elliotdale Rank, along unmarked road to N2, along N2 via Idutywa to Butterworth, along Nqamakwe Road, right along R61 to Engcobo, along road via Cala Pass to Elliot, along R58 via Barkly East and Lady Grey, along R392 via Sterkspruit, along R726 via Zastron, along R26 via Wepener, Hobhouse, Lady Brand to Clocolan, along R708 to Marquard, along R707 to Senekal, along R720 via Steynsrus, along R34 to Heilbron, along R26 via Frankfort to Villiers Rank and return.
- 7.1.1.8. Elliotdale AA (Mbhashe Rural) (Origin), Welkom (Destination) ecbrcad129(3202VS7100MF10044896)From Elliotdale Rank, along unmarked road to N2, along N2 via Idutywa to Butterworth, join R409 via Nqamakwe, along R61, along N6 to Bloemfontein, along R30 to authorized Welkom Rank and return.
- 7.1.1.9. Elliotdale AA (Mbhashe Rural) (Origin), Rustenburg (Destination) ecbrcad130(3202VS6100IN10044898)From Elliotdale Rank, along unmarked road to N2, along N2 via Idutywa to Butterworth, join R409 via Ngamakwe, along R61, along N6 to Bloemfontein, along R30 via Klerksdorp to authorized Rustenburg Rank and return.
- Elliotdale AA (Mbhashe Rural) (Origin), Johannesburg Taxi Rank (Destination) ecbrcad131(3202VS1000Z310044899)From Elliotdale Rank, along unmarked road to N2, along N2 via Idutywa to Butterworth, join R409 via Nqamakwe, along R61, along N6 to Bloemfontein, along N1 via Kroonstad to authorized Johannesburg Rank and return.
- 7.1.1.1 Elliotdale AA (Mbhashe Rural) (Origin), Johannesburg Taxi Rank (Destination) ecbrcad132(3202VS1000Z310044901)From Elliotdale Rank, along unmarked road to N2, along N2 via Idutywa to Butterworth, along Nqamakwe Road, right along R61 to Engcobo, along road via Cala Pass to Elliot, along R58 via Barkly East and Lady Grey, along R392 via Sterkspruit, along R726 via Zastron, along R26 via Wepener, Hobhouse, Lady Brand to Clocolan, along R708 to Marquard, along R707 to Senekal, along R720 via Steynsrus, along R34 to Heilbron,

along R26 via Frankfort to N3, along N3 to authorized Johannesburg Rank and return.

- 7.1.1.1 Elliotdale (Origin), Cape Town Taxi Rank(Cape Town) (Destination) ecbrcad1231(3100554000WB10201524)From Elliotdale Taxi Rank along unmarked road join N2 via Idutywa, Butterworth, East London, join R72 via Port Alfred, Alexandria, or take R63 via Komga, Bisho, King William's Town, Peddie, Grahamstown, Port Elizabeth, Humansdortp, Plettenbergbay, Knysna, Wilderness, George, Mosselbay, Albertina, Riversdale, Heidelberg, Swellendam, Riversonderend, Caledon, Botrivier, Grabouw, Strand, Somerset West, Khayelitsha, or via Hermanus along R320 or along N2 join R60 via Ashton, Robertson, Worcester, or along R43 via Villersdorp, or towards Alice, Fort Beaufort, Adelaide, Bedford, Cookhouse, Somerset East, Pearston, Graaff-Reinet, join N9 via Aberdeen, join R61 via Beaufort West, Laingsburg, Touws River, Worcester, Paarl, Bellville, or towards Ndabakazi Junction, join R409 via Nggamakwe, Tsomo, join R61 via Queenstown, Tarkastad, Cradock, join N10 take R61 and join N9 towards Graaff-Reinet to Cape Town and return either way on the same route.
- 7.1.1.1 Elliotdale (Origin), Johannesburg Taxi Rank (Destination) ecbrcad1232(3100551000Z310201525)From Elliotdale Taxi Rank along unmarked road, join N2 via Umtata, Mount Frere, Kokstad, join R617 via Franklin, Underberg, Bulwer, join N3 via Howick, Mooi River, Escourt, Van Renen, Harrismith, Warden, Villiers, or join R393 towards Elliot via Barkly East, along R58 turn off R392 towards Sterkspruit, join R726 towards N1 join N5 via Winburg, Senekal or join R61 via Cofimvaba, Queenstown, join N6 via Jamestown, Aliwal North, Rouxville, Smithfield, Redersburg, Bloemfontein, join N1 via Kroonstad, or join R30 via Bradford, Theunissen, Virginia, Welkom, Odendaalsrus, Bothaville, Orkney, Klerksdorp, Ventersdorp, Derby, Rustenburg, join R510 towards Northam, join N12 or via Potchefstroom, join R26 via Zastron, Wepener, Hobhouse, join N8 towards Lady Brand, via Bethlehem, join R714 towards Warden along N3 join R103 towards Vrede join R546 via Standerton, Secunda to Johannesburg Taxi Rank and return either way.

1) AOECORTL11204 2) J GEBUZA 4810035559085

3) PO BOX 62, PORT ST JOHNS, PORT ST JOHNS, 5120 PORT ST JOHNS TAXI OWNERS ASSOCIATION

5) 1 x 14 (Seating)

4) not available New OL Gazette Number: ORT104NAT (19 Nov 2015) 6)

7.1.) Proposed List of Routes

- 7.1.1.) Minibus taxi-type service
- 7.1.1.1. Port St Johns (Origin), Johannesburg Other (Johannesburg South) (Destination) ecbrcortd295(3100HF12059J10047854)From Port St Johns join R61 to Engcobo, Queenstown, Aliwal North, via Bloemfontein, join N1 to Johannesburg and return (Drop off and pick up)
- 7.1.1.2. Port St Johns (Origin), Johannesburg Other (Johannesburg South) (Destination) ecbrcortd296(3100HF12059J10047855)From Port St Johns join R61 to Engcobo, join route to Elliot, Barkley East, Aliwal North via Bloemfontein, join N1 to Johannesburg and return (Drop off and pick up)
- 7.1.1.3. Port St Johns (Origin), Johannesburg Other (Johannesburg South) (Destination) ecbrcortd297(3100HF12059J10047856)From Port St Johns join R61 to Umtata, join N2 route to Umzimkulu, Wesa junction via Pietermaritzburg to Johannesburg and return (Drop off and pick up)
- 7.1.1.4. Port St Johns (Origin), Rustenburg (Destination) ecbrcortd298(3100HF6100IN10047857)From Port St Johns join R61 to Queenstown to join N1 and R30 to Rustenburg and return. (Drop off and pick up)
- 7.1.1.5. Port St Johns (Origin), Johannesburg Other (Johannesburg South) (Destination) ecbrcortd299(3100HF12059J10047858)From Port St Johns join R61 to Lusikisiki, Flagstaff, Bizana, Port Edward, Durban, join N3 to Johannesburg and return. (Drop off and pick up)
- 7.1.1.6. Port St Johns (Origin), Pietermaritzburg (PMB/Msunduzi) (Destination) ecbrcortd300(3100HF22068T10047859)From Port St Johns join R61 to Lusikisiki, Flagstaff, Bizana, Port Edward, along N2 to Durban (Wild Coast Route) join N3 to Pietermaritzburg and return. (Drop off and pick up)
- 7.1.1.7. Port St Johns (Origin), Durban Metro (Destination) ecbrcortd301(3100HF21004R10047860)From Port St Johns join R61 to to Lusikisiki, Flagstaff, Bizana, Port Edward along N2 to Durban (Wild Coast Route) and return. (Drop off and pick up)
- 7.1.1.8. Port St Johns (Origin), East London (Via Point 1), King Williams Town (Via Point 2), Grahamstown (Via Point 3), Port Elizabeth (Via Point 4), Cape Town CBD (City of Cape Town) (Destination) ecbrcortd302(3100HF4209SS10047861)From Port St Johns taxi rank join R61 to Umtata, join N2 to Idutywa, Butterworth, East London, King William's Town, Grahamstown, Port Elizabeth, Cape Town and return. (Drop off and pick up)
- 7.1.1.9. Port St Johns (Origin), Umtata (Via Point 1), Queenstown (Via Point 2), Graaff-Reinet (Via Point 3), Cape Town CBD (City of Cape Town) (Destination) - ecbrcortd303(3100HF4209SS10047862)From Port St Johns taxi rank join R61 to Umtata to Queenstown, Graaff Reinet, join N1 to Beaufort West, Laingsburg, Worcester, Cape Town and return. (Drop off and pick up)

- 7.1.1.1 Port St Johns (Origin), Siwalala Taxi Rank (Destination) ecbrcortd304(3100HF30014I10047863)From Port St Johns Taxi Rank join R61 to Umtata (Drop off and Pick up)and return via the same route.
- 7.1.1.1 Port St Johns (Origin), Libode (Destination) ecbrcortd305(3100HF3100BW10047864)From Port St Johns taxi rank join R61 via Ntlaza to Libode (Drop off and pick up)return via the same route.
- 7.1.1.1 Port St Johns (Origin), Lusikisiki (Destination) ecbrcortd306(3100HF3100C910047865)From Port St Johns taxi rank join R61 turn right to Lusikisiki taxi rank (Drop off and pick up)return via the same route
- 7.1.1.1 Port St Johns (Origin), Lujazo (Port St. Johns Rural) (Destination) ecbrcortd307(3100HF3203H900047866)From Port St Johns taxi rank join R61 turn right to Mswakazi, Gemvale, Mtambalala, Luphoko, Lujazo (Drop off and pick up)return via the same route.
- 7.1.1.1 Port St Johns (Origin), Dedeni (Port St. Johns Rural) (Destination) ecbrcortd308(3100HF320AKE00047867)From Port St Johns taxi rank join R61 turn right to Agate, Terres, Noqhekwana, Dedeni (Drop off and pick up)return via the same route.
- 7.1.1.1 Port St Johns (Origin), Gqubeni AA (Port St. Johns Rural) (Destination) ecbrcortd309(3100HF3203GB00047868)From Port St Johns taxi rank join R61 turn right to Nomvalo, Ntafufu, Gqubeni (Drop off and pick up)return via the same route.
- 7.1.1.1 Port St Johns (Origin), Mateku (Port St. Johns Rural) (Destination) ecbrcortd310(3100HF3203HB00047869)From Port St Johns taxi rank join R61 turn right to Sandlulube, Ntongwana, Manteku. (Drop off and pick up)return via the same route.
- 7.1.1.1 Port St Johns (Origin), Kwanyathi (Port St. Johns Rural) (Destination) ecbrcortd311(3100HF320AKF00047870)From Port St Johns Taxi Rank join R61 turn right to Mzintlava, Bambisani, Luzupu, Lutshaya, Kwanyathi (Drop off and Pick up)and return via the same route
- 7.1.1.1 Port St Johns (Origin), Dingindawo (Port St. Johns Rural) (Destination) ecbrcortd312(3100HF3203H600047871)From Port St Johns Taxi Rank join R61 turn right to Mthimde, Kwangcoya, Kwadlelengana, Ntshamathe, Dingindawo (Drop off and Pick up)and return via the same route
- 7.1.1.1 Port St Johns (Origin), Mgwenyane (Port St. Johns Rural) (Destination) ecbrcortd313(3100HF320AKG00047872)From Port St Johns Taxi Rank join R61 turn right to Mkhanzini, Swazini, Khohlo, Luphaphasi, Ngxongweni, Tyityana, Qhukuswayo, Mbabalane, Machibi, Majola, Buje, Sipu-sipu, Mevana, Cibini Mgwenyane (Drop off and Pick up)and return via the same route
- 7.1.1.2 Port St Johns (Origin), Vukandlule (Port St. Johns Rural) (Destination) ecbrcortd314(3100HF320AKH00047873)From Port St Johns Taxi Rank join R61 turn left to Caguba, Sicambeni, Vukandlule (Drop off and Pick up)and return via the same route
- 7.1.1.2 Port St Johns (Origin), Bomsi (Port St. Johns Rural) (Destination) ecbrcortd315(3100HF320AKI00047874)From Port St Johns Taxi Rank join R61 to Dumasi, Mfahla, Mgxabakazi, Tombo. Ntsimbini, Buthulo, Dangwana, Bomsi (Drop off and Pick up)and return via the same route
- 7.1.1.2 Port St Johns (Origin), Cwebeni (Port St. Johns Rural) (Destination) ecbrcortd316(3100HF320AKJ00047875)From Port St Johns Taxi Rank join R61 to Bolani, Cwebeni (Drop off and Pick up)and return via the same route.
- 7.1.1.2 Port St Johns (Origin), Kwa-Gingqi (Port St. Johns Rural) (Destination) ecbrcortd317(3100HF3203H100047876)From Port St Johns Taxi Rank join R61 to Mthalala, Nkwilini, Gomolo, Qandu, Kwagingqi (Drop off and Pick up)and return via the same route.
- 7.1.1.2 Port St Johns (Origin), Mfadaleni (Port St. Johns Rural) (Destination) ecbrcortd318(3100HF320AKK00047877)From Port St Johns Taxi Rank join R61 to Buto, Mahlathini, Kwanyana, Ndimakude, Mfadeleni (Drop off and Pick up)and return via the same route.
- 7.1.1.2 Port St Johns (Origin), Mvume (Port St. Johns Rural) (Destination) ecbrcortd319(3100HF320AKL00047878)From Port St Johns Taxi Rank join R61 to Sikhalweni, Mantusini, Mvume (Drop off and Pick up)and return via the same route.
- 7.1.1.2 Port St Johns (Origin), Flagstaff (Destination) ecbrcortd320(3100HF31005O10047879)From Port St Johns Taxi Rank join R61 to Flagstaff (Drop off and Pick up)and return via the same route.
- 7.1.1.2 Port St Johns (Origin), Lusikisiki (Destination) ecbrcortd321(3100HF3100C910047880)From Port St Johns Taxi Rank join R61 to Lusikisiki (Drop off and Pick up)and return via the same route.
- 7.1.1.2 Port St Johns (Origin), Bizana (Destination) ecbrcortd322(3100HF31001F10047881)From Port St Johns Taxi Rank join R61 to Bizana(Drop off and Pick up)and return via the same route.
- 7.1.1.2 Port St Johns (Origin), Siwalala Taxi Rank (Destination) ecbrcortd323(3100HF30014l10047882)From Port St Johns taxi

rank join R61 to Umtata Taxi rank (Drop off and pick up)return via the same route

7.1.1.3 Port St Johns (Origin), Kokstad (Destination) - ecbrcortd324(3100HF21009Z10047883)From Port St Johns Taxi Rank join R61 to Bizana turn left at Magusheni junction, follow the route untill Phakade junction, turn right to Kokstad. (Drop off and Pick up)and return via the same route.

1) AOECORTL11205 2) LEONARD MZAMO MHLONITSHWA 3) Upper Tabase, Private Bag x 1085, Umtata, 5100 5005065146080

UMTATA TAXI OWNERS ASSOCIATION

4) not available New OL

5) 1 x 9 (Seating)

6)

Gazette Number: ORT104NAT (19 Nov 2015)

- 7.1.) Proposed List of Routes
- 7.1.1.) Minibus taxi-type service
- 7.1.1.1. Siwalala Taxi Rank (Origin), Johannesburg Other (Johannesburg South) (Destination) ecbrcortd034(30014I12059J10046723)From Umtata main taxi rank along R61 to Engcobo, Queenstown, Aliwal North, via Bloemfontein, join N1 to Johannesburg. (no passengers to be picked up en route)
- 7.1.1.2. Siwalala Taxi Rank (Origin), Rustenburg (Destination) ecbrcortd035(30014I12059J10046724)From Umtata main taxi rank along R61 to Engcobo join the route to Elliot, Barkley East, Aliwal North bypass Bloemfontein join N1 and later R30 to Rustenburg (no passengers to be picked up en route)
- 7.1.1.3. Siwalala Taxi Rank (Origin), Johannesburg Other (Johannesburg South) (Destination) ecbrcortd036(30014l12059J10046726)From Umtata main taxi rank along N2 and join route to Umzimkhulu at Weza junction via Pietermaritzburg to Johannesburg and return (no passengers to be picked up en route)
- 7.1.1.4. Siwalala Taxi Rank (Origin), Rustenburg (Destination) ecbrcortd037(30014l6100IN10046727)From Umtata main taxi rank along N2 and join route to Kokstad and pass through Kokstad and Bulwa to join N3 and go via Johannesburg to Rustenburg and return (no passengers to be picked up en route)
- 7.1.1.5. Siwalala Taxi Rank (Origin), Durban CBD (Durban Metro) (Destination) ecbrcortd038(30014I2206LS10046728)From Umtata main taxi rank along N2 to Durban (South Coast route) and return
- 7.1.1.6. Siwalala Taxi Rank (Origin), Durban Metro (Destination) ecbrcortd039(30014l21004R10046729)From Umtata main taxi rank along N2 to join a route to Pietermaritzburg at Weza junction to Durban via Pietermaritzburg and return
- 7.1.1.7. Umtata (Origin), Umtata (Destination) ecbrcortd343(3100Ll3100Ll00048024)From Mamela Taxi Rank join R61 to Police Camp, Central, Fort Gale, Nelson Mandela Hospital and pick up and drop passengers back to town.
- 7.1.1.8. Umtata (Origin), Umtata (Destination) ecbrcortd344(3100Ll3100Ll00048025)From Mamela Taxi Rank join R61 to to Mandela Park, start to drop to the following stops: Ezinkunini, Ezigusheni, turn left to Mandela, JJ stop, Funda stop, Paraffin, Emaggirheni stop, Fix Stop, Datyana Stop, Circle and back to town (pick up passengers)
- 7.1.1.9. Umtata (Origin), Umtata (Destination) ecbrcortd345(3100Ll3100Ll00048026)From Mamela Taxi Rank join R61 to Slovo Park drop: Ematyeni stop, Slovo Gate, Mtheleli stop, Koyana stop, Mjulwa stop, Maqondana stop, Circle stop back to town (pick up passengers)
- 7.1.1.1 Umtata (Origin), Umtata (Destination) ecbrcortd346(3100Ll3100Ll00048027)From Mamela Taxi Rank join R61 to Chris Hani stop at No 6 turn up to Ultra City junction stop, Zibaya, Lusanda, Lindile back to join R61 turn left to Bedford Hospital, pick Drop passengers and back to town with passengers
- Umtata (Origin), Umtata (Destination) ecbrcortd372(3100Ll3100Ll00048028)From Circus Triangle Taxi rank, join R61 to Buntingville and turn right to join T30 and start drop off and pick up to the following stops: Two Trees, Mhlana, MaMpondo, Ndamase S.S.S. and return back at Nimhi stop via the same route.
- 7.1.1.1 Umtata (Origin), Umtata (Destination) ecbrcortd370(3100Ll3100Ll00048029)From Circus Triangle Taxi rank, join R61 to Corana and start to drop off and pick up to the following stops: Ntloko, Joyce, Vuma, Ngebulana, Ntongana, Ndlelembini and return back to Ngqeleni junction via the same route.
- 7.1.1.1 Umtata (Origin), Umtata (Destination) ecbrcortd371(3100Ll3100Ll00048030)From Circus Triangle Taxi rank, join R61 to Misty Mount and start to drop off and pick up to the following stops: Lubobeni, Morrisson, St Patricks, Nkawukazi, Mazetsheni, Songgengga, Nkosazan, Wholesale and return back via the same route.
- Umtata (Origin), Umtata (Destination) ecbrcortd373(3100Ll3100Ll00048031)From Circus Triangle Taxi rank, join R61 to Ngobozi and turn right across the bridge and pick up to the following stops: Tankini, Makalini, Mbulelo and Ntaphane via the same route.

- 7.1.1.1 Umtata (Origin), Umtata (Destination) ecbrcortd374(3100Ll3100Ll00048032)From Circus Triangle Taxi rank, join R61 to Ngqeleni and then turn right to T30 before Buntingville bridge, turn right to Mandlovini and start to drop off and pick up the following: Ndindimeni, Mandlovini and turn back to town in kwaNtsaka via the same route.
- 7.1.1.1 Umtata (Origin), Umtata (Destination) ecbrcortd381(3100Ll3100Ll3100Ll00048033)From Golden Egg Taxi rank join N2 proceed straight, turn left to Ngweni, Sakhela to Madondile, turn left to Joko, to Mvezo, drop off and pick up via the same route.
- 7.1.1.1 Umtata (Origin), Umtata (Destination) ecbrcortd382(3100Ll3100Ll00048034)From Golden Egg Taxi rank join N2 proceed to Bityi, Mqekezweni, to Julukuqu to Tyelebana, turn left to Malindi, drop off and pick up return via same route.
- 7.1.1.1 Umtata (Origin), Umtata (Destination) ecbrcortd384(3100Ll3100Ll00048035)From Golden Egg Taxi rank join N2 proceed to Mthentu, turn right to Ndibela, Krune, drop off and pick up via the same route.
- 7.1.1.1 Umtata (Origin), Umtata (Destination) ecbrcortd375(3100Ll3100Ll00048036)From Golden Egg Taxi rank join N2 to Holiday Inn, Enkulukweni, Ultra City, South Ridge (Turn left to South ridge), Sidwadwa, College, Amendu, Manpower, turn right to Upper Zimbane, Mpukwedlada, Bam Ekoneni, Eskolweni, turn right to Dalubuhle, Tip Top, Eskolweni, Eposini, Tripple Six, Emangcwabeni, turn right to Cash Build, ZamaZama to Capital, Enkontyweni, drop off and pick up, return via same route.
- 7.1.1.2 Umtata (Origin), Umtata (Destination) ecbrcortd386(3100Ll3100Ll00048037)From Golden Egg Taxi rank join N2 to Maweleni, turn left to Mandlovini, to Emaholweni, drop off and pick up via the same route.
- 7.1.1.2 Umtata (Origin), Umtata (Destination) ecbrcortd380(3100LI3100LI00048038)From Golden Egg Taxi rank join N2 to Qweqwe, Payne, proceed to Maweleni, New Town to Upper Qweqwe, proceed to Centuli, turn back to Mthentu, Mzinya, Mbashe drop off and pick up via the same route.
- 7.1.1.2 Umtata (Origin), Umtata (Destination) ecbrcortd385(3100Ll3100Ll00048039)From Golden Egg Taxi rank join N2 to Xugxwala, turn right to Mqekezweni, turn left to Julukuqu, Mpikwana, Gxwalubomvu, turn left to Msana, drop off and pick up via the same route.
- 7.1.1.2 Umtata (Origin), Umtata (Destination) ecbrcortd383(3100Ll3100Ll00048040)From Golden Egg Taxi rank join N2, proceed to Ematyeni Engqina to Lukhwethu, China, Mkhweza to Daligugu, drop off and pick up via same route.
- 7.1.1.2 Siwalala Taxi Rank (Origin), Pietermaritzburg (PMB/Msunduzi) (Destination) ecbrcortd016(30014I22068T10046672)From Umtata Taxi Rank along N2 to join Umzimkhulu route at Weza Junction to Pietermaritzburg and return
- 7.1.1.2 Siwalala Taxi Rank (Origin), Cape Town CBD (City of Cape Town) (Destination) ecbrcortd017(30014I4209SS10046673)From Umtata Taxi Rank along N2 join R63 Komga, King William's Town, join N2
  Peddie, Grahamstown to Port Elizabeth, Humansdorp, Plettenberg Bay, Knysna, George, Mossel Bay, Riversdale,
  Swellendam, Strank to Cape Town and return
- 7.1.1.2 Siwalala Taxi Rank (Origin), Cape Town CBD (City of Cape Town) (Destination) ecbrcortd018(30014I4209SS10046674)From Umtata Taxi Rank join R61 to Engcobo, Cofimvaba, Queenstown turn left join R61 to Tarkastad, Cradock, Graaff Reinet, via Aberdeen, Beaufort West turn left join in Lower Ramra, Laingsburg, Touws River, Worcester, Paarl to Cape Town and return
- 7.1.1.2 Siwalala Taxi Rank (Origin), Siwalala Taxi Rank (Destination) ecbrcortd022(30014l30014l00046705)From Umtata Main Taxi Rank to any point within Umtata and return back to main rank
- 7.1.1.2 Siwalala Taxi Rank (Origin), Umtata NU (King Sabata Dalindyebo Rural) (Destination) ecbrcortd023(30014l3202US00046706)From Umtata main Taxi Rank to locations along N2 to Sibangweni, Maqanyeni, Gotyibeni, Lurasini, Bafazi, Mhlakulo, Tankini and Jojweni and back to Umtata main Taxi Rank
- 7.1.1.2 Siwalala Taxi Rank (Origin), Mqanduli (Destination) ecbrcortd024(30014I3100EK00046708)From Umtata main taxi rank along N2 to Idutywa and turn left at Viedgesville to Mqanduli and return
- 7.1.1.3 Umtata (Origin), Libode (Destination) ecbrcortd025(3100Ll3100BW10046709)From Umtata Circus Triangle rank along R61 to Libode and Ntlaza Hospital and return
- 7.1.1.3 Umtata (Origin), Port St Johns (Destination) ecbrcortd026(3100Ll3100HF10046714)From Umtata Circus Triangle Rank along R61 to Port St. Johns and return
- 7.1.1.3 Siwalala Taxi Rank (Origin), Idutywa (Destination) ecbrcortd027(30014I31008B10046715)From Umtata Main Taxi Rank along N2 to Idutywa and return. (no passengers to be picked up en route)
- 7.1.1.3 Siwalala Taxi Rank (Origin), Butterworth (Destination) ecbrcortd028(30014l31002F10046716)From Umtata Main Taxi Rank along N2 to Butterworth and return (no passengers to be picked up en route)

- 7.1.1.3 Siwalala Taxi Rank (Origin), Engcobo (Destination) ecbrcortd029(30014l31005D10046718)From Umtata Main Taxi Rank to Engcobo Taxi Rank and return (no passengers to be picked up en route)
- 7.1.1.3 Siwalala Taxi Rank (Origin), Mount Frere (Destination) ecbrcortd030(30014I3100O310046719)From Umtata main taxi rank along Nr to Mount Frere and return (no passengers to be picked up en route)
- 7.1.1.3 Siwalala Taxi Rank (Origin), Bizana (Destination) ecbrcortd031(30014l31001F10046720)From Umtata main taxi rank along N2 turn right at Phakade Junction towards Magusheni and turn left at Magusheni to Bizana and return (no passengers to be picked up en route)
- 7.1.1.3 Siwalala Taxi Rank (Origin), Matatiele (Destination) ecbrcortd032(30014I2100D510046721)From Umtata main taxi rank along N2 and turn left to join R56 to Matatiele and return (no passengers to be picked up en route)
- 7.1.1.3 Siwalala Taxi Rank (Origin), Umzimkulu (Destination) ecbrcortd033(30014I3100LL10046722)From Umtata main taxi rank along N2 and turn left at Weza to Umzimkhulu and return (no passengers to be picked up en route)
- 7.1.1.3 Umtata (Origin), Umtata (Destination) ecbrcortd379(3100Ll3100Ll00048041)From Golden Egg Taxi rank join N2, turn left at first robots to Southern wood, proceed to Weirs Cash and Carry junction to Metro, turn to Ostrich, proceed to Kuyasa, turn left to Vulindlela Heights, Pick and Pay, Falcon Street, Distillers to King Fish, turn to Flamingo drive, to Ntsasa, drop off and pick up via same route.
- 7.1.1.4 Umtata (Origin), Umtata (Destination) ecbrcortd377(3100Ll3100Ll00048042)From Golden Egg Taxi rank join N2, turn left to Southern Wood, proceed to Ezintsimbini to main circle, drop off and pickk up via the same route.
- 7.1.1.4 Umtata (Origin), Umtata (Destination) ecbrcortd378(3100Ll3100Ll00048043)From Golden Egg Taxi rank join Nto Mthatha General Hospital, proceed to Fort Gale, straight to Sissons Street to Nelson Mandela Hospital back to Myezo and Unitra, drop off and pick up via same route.
- 7.1.1.4 Umtata (Origin), Umtata (Destination) ecbrcortd376(3100Ll3100Ll00048044)From Golden Egg Taxi rank join Qokolweni road, turn right to Tesco drive in Emasoka, turn to Emergency via Sun City proceed to Jam Alley, Jejane, Elityeni, turn right to Sopia, drop off and pick up via the same route.
- 7.1.1.4 Umtata (Origin), Umtata (Destination) ecbrcortd353(3100Ll3100Ll00048045)From Mamela Taxi Rank join R61 Efata start to drop to following stops: Cicira, KwaSimango, Noluthando, KwaDosi, Emajonini, Ross, Erangeni, Ngcenganestop, Gqabata and back to town (pick the passengers)
- 7.1.1.4 Umtata (Origin), Umtata (Destination) ecbrcortd352(3100Ll3100Ll00048046)From Mamela Taxi Rank join R61 to Baziya start to drop to the following stops: Ngqunge stop, Mampingeni, Sigubudu, Makaula, Biziya Mission, Jungqe, Choghlan and back to town (pick passengers)
- 7.1.1.4 Umtata (Origin), Umtata (Destination) ecbrcortd355(3100Ll3100Ll00048047)From Mamela Taxi Rank join R61 to Kambi start to drop to the following stops: Ezihagwini, Lusaka, Noluthando, Matshongwe stop, and back to town (pick the passengers)
- 7.1.1.4 Umtata (Origin), Umtata (Destination) ecbrcortd350(3100Ll3100Ll00048048)From Mamela Taxi Rank join R61 to Kwarini, Xongora, Ntilini, Tungwana, Makamba, Dwaleni, Kongeni, Sabe stop and pick and drop passengers to town.
- 7.1.1.4 Umtata (Origin), Umtata (Destination) ecbrcortd351(3100Ll3100Ll00048049)From Mamela Taxi Rank join R61 to Langeni start to drop to the following stops Tabase, Venkileni, Nombewu, Skrobeni, Lwandlana stop, Gqogqorha, Mpafane and back to town (pick the passengers)
- 7.1.1.4 Umtata (Origin), Umtata (Destination) ecbrcortd347(3100Ll3100Ll00048050)From Mamela Taxi Rank join R61 to Maranisini Clinic, Radebe stop, Mavis, Komkhulu, Joyi, Mangisa, Matankini, Passage, Emangcwabeni, Siphambuka, and pick and drop passengers back to town.
- 7.1.1.4 Umtata (Origin), Umtata (Destination) ecbrcortd356(3100Ll3100Ll00048051)From Mamela Taxi Rank join R61 to Mbozisa start to drop to the following stops: Ntlanzi, Sigangeni, kwaNdungwana, Baziya forest and Mbozisa and back to town (pick the passengers).
- 7.1.1.5 Umtata (Origin), Umtata (Destination) ecbrcortd354(3100Ll3100Ll00048052)From Mamela Taxi Rank join R61 to Mpeko start to drop the following stops: Kaplan, Tshemese, KwaNcokazi, kwaMadosini, eClinic, kuGontyo, eBuntu, Centuli and back to town (pick the passengers)
- 7.1.1.5 Umtata (Origin), Umtata (Destination) ecbrcortd348(3100Ll3100Ll00048053)From Mamela Taxi Rank join R61 to Ntshangase, Nkotana stop and pick and drop passengers back to town.
- 7.1.1.5 Umtata (Origin), Umtata (Destination) ecbrcortd349(3100Ll3100Ll00048054)From Mamela Taxi Rank join R61 to Sgubudu stop, KwaLufefeni, Ezimeyileni, Xaba, Mcothi, Cimela, Pumalishwa, KwaMajezi, Ntsebebacile, kuG, Emajola, Mpandela and pick and drop passengers to town.

- 7.1.1.5 Umtata (Origin), Umtata (Destination) ecbrcortd366(3100LI3100LI00048055)From Mthatha CBD area, turn left into N2, proceed straight by N2 road, left turn by the N2 traffic lights, join John Beer drive, proceed until you reach Gladys King Junior Secondary School, come back with the same route back to the traffic lights and join N2 back to Mthatha.
- 7.1.1.5 Umtata (Origin), Umtata (Destination) ecbrcortd367(3100LI3100LI00048056)From Mthatha CBD area, turn left into N2, proceed straight by N2 road, right turn by the N2 traffic lights, join Gerald Hawke's street, go straight and pass Hill Crest, join Mnyamanzi Street at Hillcrest Extenion, proceed straight to Maydene Farm and come back using the same route, join N2 to Mthatha.
- 7.1.1.5 Umtata (Origin), Umtata (Destination) ecbrcortd368(3100Ll3100Ll00048057)From Mthatha CBD area, turn left into N2, proceed straight by N2 road, turn left after bridge mtors, proceed straight to Fifth Avenue and you join N2 from Durban coming back to Umthatha
- 7.1.1.5 Umtata (Origin), Umtata (Destination) ecbrcortd369(3100Ll3100Ll00048058)From Mthatha North Crest rank, turn left at the Kentucky robots, join N2 from Durban pass robots on the N2, turn left after robots join Nqadu road, go straight to Phase 1, Phase 2, Phase 3 and come back again to join the John Beer Drive to the robots, join N2 from Durban back to
- 7.1.1.5 Umtata (Origin), Umtata (Destination) ecbrcortd357(3100Ll3100Ll00048059)From Ngangelizwe, Ikwezi, Waterfall taxi sub-rank with passengers to any point within Umtata dropping down and picking passengers, dropping down and picking up passengers on the way back.
- 7.1.1.5 Siwalala Taxi Rank (Origin), Siwalala Taxi Rank (Destination) ecbrcortd359(30014l30014l00048061)From Umtata main rank up to York Road, turn right Nelson Mandela Drive, Pass Umtata General Hospital, Myezo, Holiday Inn, Old Nkululekwani and drive through Ultra City to Lindile area and back to Umtata Taxi Rank (dropping off and picking up the
- 7.1.1.5 Siwalala Taxi Rank (Origin), Umtata (Destination) ecbrcortd361(30014l3100Ll00048062)From Umtata main rank up to York Road, turn right Nelson Mandela Drive, Pass Umtata General Hospital, Myezo, Holiday Inn, Old Nkululekwani and drive through Ultra City and turn to Old Payne (drop off and pick up)
- Siwalala Taxi Rank (Origin), Umtata (Destination) ecbrcortd364(30014I3100LI00048063)From Umtata main rank up to York Road, turn right Nelson Mandelà Drive, Pass Umtata General Hospital, Myezo, Holiday Inn, Old Nkululekwani, pass Ultra City, Payne to Qwegwe, turn right to Luthuthu and return with the same route (drop off and pick up)
- 7.1.1.6 Siwalala Taxi Rank (Origin), Umtata (Destination) ecbrcortd363(30014I3100LI00048064)From Umtata main rank up to York Road, turn right Nelson Mandela Drive, Pass Umtata General Hospital, Myezo, Holiday Inn, Old Nkululekwani. Pass Umtata city and turn right to Old Payne (drop off and return with the same route)
- Siwalala Taxi Rank (Origin), Umtata (Destination) ecbrcortd365(30014l3100Ll00048065)From Umtata main rank up to York Road, turn right Nelson Mandela Drive, Pass Umtata General Hospital, Myezo, Holiday Inn, Qewqwe and turn left at Maweleni bus stop to Ntshele Location and turn back o the same route (drop off and pick up).
- Siwalala Taxi Rank (Origin), Umtata (Destination) ecbrcortd362(30014l3100Ll00048066)From Umtata main rank up to York Road, turn right Nelson Mandela Drive, Pass Umtata General Hospital, through Myezo, Holiday Inn, new Payne, Ngxubevange, (drop off and pick up) turn back on the same route.
- 7.1.1.6 Siwalala Taxi Rank (Origin), Umtata (Destination) ecbrcortd360(30014l3100Ll00048067)From Umtata main rank up to York Road, turn right Nelson Mandela Drive, to Ultra City, turn left, pass Eastern Cape Technikon after facility turn right to New Payne (drop off and pick up)

1) AOECORTL11205 2) S. THUSI 7210065377085

4) not available

New OL

3) 42 2ND AVENUE, NORWOOD, UMTATA, 5100 UMTATA TAXI OWNERS ASSOCIATION

5) 1 x 15 (Seating)

Gazette Number: ORT104NAT (19 Nov 2015)

- 7.1.) Proposed List of Routes
- 7.1.1.) Minibus taxi-type service
- 7.1.1.1. Siwalala Taxi Rank (Origin), Pietermaritzburg (PMB/Msunduzi) (Destination) ecbrcortd016(30014)22068T10046672)From Umtata Taxi Rank along N2 to join Umzimkhulu route at Weza Junction to Pietermaritzburg and return
- 7.1.1.2. Siwalala Taxi Rank (Origin), Cape Town CBD (City of Cape Town) (Destination) ecbrcortd017(30014I4209SS10046673)From Umtata Taxi Rank along N2 join R63 Komga, King William's Town, join N2 Peddie, Grahamstown to Port Elizabeth, Humansdorp, Plettenberg Bay, Knysna, George, Mossel Bay, Riversdale, Swellendam, Strank to Cape Town and return

# **CONTINUES ON PAGE 898 - PART 8**



# Government Gazette Staatskoerant

REPUBLIC OF SOUTH AFRICA REPUBLIEK VAN SUID AFRIKA

Vol. 605

20 November November 2015

No. 39419

**PART 8 OF 9** 

N.B. The Government Printing Works will not be held responsible for the quality of "Hard Copies" or "Electronic Files" submitted for publication purposes ISSN 1682-5843







AIDS HELPLINE: 0800-0123-22 Prevention is the cure

- 7.1.1.3. Siwalala Taxi Rank (Origin), Cape Town CBD (City of Cape Town) (Destination) ecbrcortd018(30014l4209SS10046674)From Umtata Taxi Rank join R61 to Engcobo, Cofimvaba, Queenstown turn left join R61 to Tarkastad, Cradock, Graaff Reinet, via Aberdeen, Beaufort West turn left join in Lower Ramra, Laingsburg, Touws River, Worcester, Paarl to Cape Town and return
- 7.1.1.4. Siwalala Taxi Rank (Origin), Siwalala Taxi Rank (Destination) ecbrcortd022(30014I30014I00046705)From Umtata Main Taxi Rank to any point within Umtata and return back to main rank
- 7.1.1.5. Siwalala Taxi Rank (Origin), Umtata NU (King Sabata Dalindyebo Rural) (Destination) ecbrcortd023(30014l3202US00046706)From Umtata main Taxi Rank to locations along N2 to Sibangweni, Maqanyeni, Gotyibeni, Lurasini, Bafazi, Mhlakulo, Tankini and Jojweni and back to Umtata main Taxi Rank
- 7.1.1.6. Siwalala Taxi Rank (Origin), Mqanduli (Destination) ecbrcortd024(30014I3100EK00046708)From Umtata main taxi rank along N2 to Idutywa and turn left at Viedgesville to Mqanduli and return
- 7.1.1.7. Umtata (Origin), Libode (Destination) ecbrcortd025(3100Ll3100BW10046709)From Umtata Circus Triangle rank along R61 to Libode and Ntlaza Hospital and return
- 7.1.1.8. Umtata (Origin), Port St Johns (Destination) ecbrcortd026(3100Ll3100HF10046714)From Umtata Circus Triangle Rank along R61 to Port St. Johns and return
- 7.1.1.9. Siwalala Taxi Rank (Origin), Idutywa (Destination) ecbrcortd027(30014I31008B10046715)From Umtata Main Taxi Rank along N2 to Idutywa and return. (no passengers to be picked up en route)
- 7.1.1.1 Siwalala Taxi Rank (Origin), Butterworth (Destination) ecbrcortd028(30014l31002F10046716)From Umtata Main Taxi Rank along N2 to Butterworth and return (no passengers to be picked up en route)
- 7.1.1.1 Siwalala Taxi Rank (Origin), Engcobo (Destination) ecbrcortd029(30014l31005D10046718)From Umtata Main Taxi Rank to Engcobo Taxi Rank and return (no passengers to be picked up en route)
- 7.1.1.1 Siwalala Taxi Rank (Origin), Mount Frere (Destination) ecbrcortd030(30014l3100O310046719)From Umtata main taxi rank along Nr to Mount Frere and return (no passengers to be picked up en route)
- 7.1.1.1 Siwalala Taxi Rank (Origin), Bizana (Destination) ecbrcortd031(30014l31001F10046720)From Umtata main taxi rank along N2 turn right at Phakade Junction towards Magusheni and turn left at Magusheni to Bizana and return (no passengers to be picked up en route)
- 7.1.1.1 Siwalala Taxi Rank (Origin), Matatiele (Destination) ecbrcortd032(30014I2100D510046721)From Umtata main taxi rank along N2 and turn left to join R56 to Matatiele and return (no passengers to be picked up en route)
- 7.1.1.1 Siwalala Taxi Rank (Origin), Umzimkulu (Destination) ecbrcortd033(30014I3100LL10046722)From Umtata main taxi rank along N2 and turn left at Weza to Umzimkhulu and return (no passengers to be picked up en route)
- 7.1.1.1 Siwalala Taxi Rank (Origin), Rustenburg (Destination) ecbrcortd035(30014I12059J10046724)From Umtata main taxi rank along R61 to Engcobo join the route to Elliot, Barkley East, Aliwal North bypass Bloemfontein join N1 and later R30 to Rustenburg (no passengers to be picked up en route)
- 7.1.1.1 Siwalala Taxi Rank (Origin), Johannesburg Other (Johannesburg South) (Destination) ecbrcortd036(30014l12059J10046726)From Umtata main taxi rank along N2 and join route to Umzimkhulu at Weza junction via Pietermaritzburg to Johannesburg and return (no passengers to be picked up en route)
- 7.1.1.1 Siwalala Taxi Rank (Origin), Rustenburg (Destination) ecbrcortd037(30014l6100IN10046727)From Umtata main taxi rank along N2 and join route to Kokstad and pass through Kokstad and Bulwa to join N3 and go via Johannesburg to Rustenburg and return (no passengers to be picked up en route)
- 7.1.1.1 Siwalala Taxi Rank (Origin), Durban CBD (Durban Metro) (Destination) ecbrcortd038(30014I2206LS10046728)From Umtata main taxi rank along N2 to Durban (South Coast route) and return
- 7.1.1.2 Siwalala Taxi Rank (Origin), Durban Metro (Destination) ecbrcortd039(30014l21004R10046729)From Umtata main taxi rank along N2 to join a route to Pietermaritzburg at Weza junction to Durban via Pietermaritzburg and return
- 7.1.1.2 Umtata (Origin), Umtata (Destination) ecbrcortd343(3100Ll3100Ll00048024)From Mamela Taxi Rank join R61 to Police Camp, Central, Fort Gale, Nelson Mandela Hospital and pick up and drop passengers back to town.
- 7.1.1.2 Umtata (Origin), Umtata (Destination) ecbrcortd344(3100Ll3100Ll00048025)From Mamela Taxi Rank join R61 to to Mandela Park, start to drop to the following stops: Ezinkunini, Ezigusheni, turn left to Mandela, JJ stop, Funda stop, Paraffin, Emagqirheni stop, Fix Stop, Datyana Stop, Circle and back to town (pick up passengers)

- 7.1.1.2 Umtata (Origin), Umtata (Destination) ecbrcortd345(3100Ll3100Ll00048026)From Mamela Taxi Rank join R61 to Slovo Park drop: Ematyeni stop, Slovo Gate, Mtheleli stop, Koyana stop, Mjulwa stop, Maqondana stop, Circle stop back to town (pick up passengers)
- 7.1.1.2 Umtata (Origin), Umtata (Destination) ecbrcortd346(3100Ll3100Ll00048027)From Mamela Taxi Rank join R61 to Chris Hani stop at No 6 turn up to Ultra City junction stop, Zibaya, Lusanda, Lindile back to join R61 turn left to Bedford Hospital, pick Drop passengers and back to town with passengers
- 7.1.1.2 Umtata (Origin), Umtata (Destination) ecbrcortd372(3100Ll3100Ll00048028)From Circus Triangle Taxi rank, join R61 to Buntingville and turn right to join T30 and start drop off and pick up to the following stops: Two Trees, Mhlana, MaMpondo, Ndamase S.S.S. and return back at Nimhi stop via the same route.
- 7.1.1.2 Umtata (Origin), Umtata (Destination) ecbrcortd370(3100Ll3100Ll00048029)From Circus Triangle Taxi rank, join R61 to Corana and start to drop off and pick up to the following stops: Ntloko, Joyce, Vuma, Ngebulana, Ntongana, Ndlelembini and return back to Nggeleni junction via the same route.
- 7.1.1.2 Umtata (Origin), Umtata (Destination) ecbrcortd371(3100Ll3100Ll00048030)From Circus Triangle Taxi rank, join R61 to Misty Mount and start to drop off and pick up to the following stops: Lubobeni, Morrisson, St Patricks, Nkawukazi, Mazetsheni, Songqengqa, Nkosazan, Wholesale and return back via the same route.
- 7.1.1.2 Umtata (Origin), Umtata (Destination) ecbrcortd373(3100Ll3100Ll00048031)From Circus Triangle Taxi rank, join R61 to Ngobozi and turn right across the bridge and pick up to the following stops: Tankini, Makalini, Mbulelo and Ntaphane via the same route.
- 7.1.1.2 Umtata (Origin), Umtata (Destination) ecbrcortd374(3100Ll3100Ll00048032)From Circus Triangle Taxi rank, join R61 to Ngqeleni and then turn right to T30 before Buntingville bridge, turn right to Mandlovini and start to drop off and pick up the following: Ndindimeni, Mandlovini and turn back to town in kwaNtsaka via the same route.
- 7.1.1.3 Umtata (Origin), Umtata (Destination) ecbrcortd381(3100Ll3100Ll3100Ll00048033)From Golden Egg Taxi rank join N2 proceed straight, turn left to Ngweni, Sakhela to Madondile, turn left to Joko, to Mvezo, drop off and pick up via the same route.
- 7.1.1.3 Umtata (Origin), Umtata (Destination) ecbrcortd382(3100Ll3100Ll00048034)From Golden Egg Taxi rank join N2 proceed to Bityi, Mqekezweni, to Julukuqu to Tyelebana, turn left to Malindi, drop off and pick up return via same route.
- 7.1.1.3 Umtata (Origin), Umtata (Destination) ecbrcortd384(3100Ll3100Ll00048035)From Golden Egg Taxi rank join N2 proceed to Mthentu, turn right to Ndibela, Krune, drop off and pick up via the same route.
- 7.1.1.3 Umtata (Origin), Umtata (Destination) ecbrcortd375(3100Ll3100Ll00048036)From Golden Egg Taxi rank join N2 to Holiday Inn, Enkulukweni, Ultra City, South Ridge (Turn left to South ridge), Sidwadwa, College, Amendu, Manpower, turn right to Upper Zimbane, Mpukwedlada, Bam Ekoneni, Eskolweni, turn right to Dalubuhle, Tip Top, Eskolweni, Eposini, Tripple Six, Emangcwabeni, turn right to Cash Build, ZamaZama to Capital, Enkontyweni, drop off and pick up, return via same route.
- 7.1.1.3 Umtata (Origin), Umtata (Destination) ecbrcortd386(3100Ll3100Ll00048037)From Golden Egg Taxi rank join N2 to Maweleni, turn left to Mandlovini, to Emaholweni, drop off and pick up via the same route.
- 7.1.1.3 Umtata (Origin), Umtata (Destination) ecbrcortd380(3100Ll3100Ll00048038)From Golden Egg Taxi rank join N2 to Qweqwe, Payne, proceed to Maweleni, New Town to Upper Qweqwe, proceed to Centuli, turn back to Mthentu, Mzinya, Mbashe drop off and pick up via the same route.
- 7.1.1.3 Umtata (Origin), Umtata (Destination) ecbrcortd385(3100Ll3100Ll00048039)From Golden Egg Taxi rank join N2 to Xugxwala, turn right to Mqekezweni, turn left to Julukuqu, Mpikwana, Gxwalubomvu, turn left to Msana, drop off and pick up via the same route.
- 7.1.1.3 Umtata (Origin), Umtata (Destination) ecbrcortd383(3100Ll3100Ll00048040)From Golden Egg Taxi rank join N2, proceed to Ematyeni Engqina to Lukhwethu, China, Mkhweza to Daligugu, drop off and pick up via same route.
- 7.1.1.3 Umtata (Origin), Umtata (Destination) ecbrcortd379(3100Ll3100Ll00048041)From Golden Egg Taxi rank join N2, turn left at first robots to Southern wood, proceed to Weirs Cash and Carry junction to Metro, turn to Ostrich, proceed to Kuyasa, turn left to Vulindlela Heights, Pick and Pay, Falcon Street, Distillers to King Fish, turn to Flamingo drive, to Ntsasa, drop off and pick up via same route.
- 7.1.1.3 Umtata (Origin), Umtata (Destination) ecbrcortd377(3100Ll3100Ll00048042)From Golden Egg Taxi rank join N2, turn left to Southern Wood, proceed to Ezintsimbini to main circle, drop off and pickk up via the same route.
- 7.1.1.4 Umtata (Origin), Umtata (Destination) ecbrcortd378(3100Ll3100Ll00048043)From Golden Egg Taxi rank join Nto Mthatha General Hospital, proceed to Fort Gale, straight to Sissons Street to Nelson Mandela Hospital back to Myezo and Unitra, drop off and pick up via same route.

- 7.1.1.4 Umtata (Origin), Umtata (Destination) ecbrcortd376(3100Ll3100Ll00048044)From Golden Egg Taxi rank join Qokolweni road, turn right to Tesco drive in Emasoka, turn to Emergency via Sun City proceed to Jam Alley, Jejane, Elityeni, turn right to Sopia, drop off and pick up via the same route.
- 7.1.1.4 Umtata (Origin), Umtata (Destination) ecbrcortd353(3100Ll3100Ll00048045)From Mamela Taxi Rank join R61 Efata start to drop to following stops: Cicira, KwaSimango, Noluthando, KwaDosi, Emajonini, Ross, Erangeni, Ngcenganestop, Gqabata and back to town (pick the passengers)
- 7.1.1.4 Umtata (Origin), Umtata (Destination) ecbrcortd352(3100Ll3100Ll00048046)From Mamela Taxi Rank join R61 to Baziya start to drop to the following stops: Ngqunge stop, Mampingeni, Sigubudu, Makaula, Biziya Mission, Jungqe, Choqhlan and back to town (pick passengers)
- 7.1.1.4 Umtata (Origin), Umtata (Destination) ecbrcortd355(3100Ll3100Ll00048047)From Mamela Taxi Rank join R61 to Kambi start to drop to the following stops: Ezihagwini, Lusaka, Noluthando, Matshongwe stop, and back to town (pick the passengers)
- 7.1.1.4 Umtata (Origin), Umtata (Destination) ecbrcortd350(3100Ll3100Ll00048048)From Mamela Taxi Rank join R61 to Kwarini, Xongora, Ntilini, Tungwana, Makamba, Dwaleni, Konqeni, Sabe stop and pick and drop passengers to town.
- 7.1.1.4 Umtata (Origin), Umtata (Destination) ecbrcortd351(3100Ll3100Ll00048049)From Mamela Taxi Rank join R61 to Langeni start to drop to the following stops Tabase, Venkileni, Nombewu, Skrobeni, Lwandlana stop, Gqogqorha, Mpafane and back to town (pick the passengers)
- 7.1.1.4 Umtata (Origin), Umtata (Destination) ecbrcortd347(3100Ll3100Ll00048050)From Mamela Taxi Rank join R61 to Maranisini Clinic, Radebe stop, Mavis, Komkhulu, Joyi, Mangisa, Matankini, Passage, Emangcwabeni, Siphambuka, and pick and drop passengers back to town.
- 7.1.1.4 Umtata (Origin), Umtata (Destination) ecbrcortd356(3100Ll3100Ll00048051)From Mamela Taxi Rank join R61 to Mbozisa start to drop to the following stops: Ntlanzi, Sigangeni, kwaNdungwana, Baziya forest and Mbozisa and back to town (pick the passengers).
- 7.1.1.4 Umtata (Origin), Umtata (Destination) ecbrcortd354(3100Ll3100Ll00048052)From Mamela Taxi Rank join R61 to Mpeko start to drop the following stops: Kaplan, Tshemese, KwaNcokazi, kwaMadosini, eClinic, kuGontyo, eBuntu, Centuli and back to town (pick the passengers)
- 7.1.1.5 Umtata (Origin), Umtata (Destination) ecbrcortd348(3100Ll3100Ll00048053)From Mamela Taxi Rank join R61 to Ntshangase, Nkotana stop and pick and drop passengers back to town.
- 7.1.1.5 Umtata (Origin), Umtata (Destination) ecbrcortd349(3100Ll3100Ll00048054)From Mamela Taxi Rank join R61 to Sgubudu stop, KwaLufefeni, Ezimeyileni, Xaba, Mcothi, Cimela, Pumalishwa, KwaMajezi, Ntsebebacile, kuG, Emajola, Mpandela and pick and drop passengers to town.
- 7.1.1.5 Umtata (Origin), Umtata (Destination) ecbrcortd366(3100LI3100LI00048055)From Mthatha CBD area, turn left into N2, proceed straight by N2 road, left turn by the N2 traffic lights, join John Beer drive, proceed until you reach Gladys King Junior Secondary School, come back with the same route back to the traffic lights and join N2 back to Mthatha.
- 7.1.1.5 Umtata (Origin), Umtata (Destination) ecbrcortd367(3100Ll3100Ll00048056)From Mthatha CBD area, turn left into N2, proceed straight by N2 road, right turn by the N2 traffic lights, join Gerald Hawke's street, go straight and pass Hill Crest, join Mnyamanzi Street at Hillcrest Extenion, proceed straight to Maydene Farm and come back using the same route, join N2 to Mthatha.
- 7.1.1.5 Umtata (Origin), Umtata (Destination) ecbrcortd368(3100LI3100LI00048057)From Mthatha CBD area, turn left into N2, proceed straight by N2 road, turn left after bridge mtors, proceed straight to Fifth Avenue and you join N2 from Durban coming back to Umthatha
- 7.1.1.5 Umtata (Origin), Umtata (Destination) ecbrcortd369(3100Ll3100Ll00048058)From Mthatha North Crest rank, turn left at the Kentucky robots, join N2 from Durban pass robots on the N2, turn left after robots join Nqadu road, go straight to Phase 1, Phase 2, Phase 3 and come back again to join the John Beer Drive to the robots, join N2 from Durban back to town.
- 7.1.1.5 Umtata (Origin), Umtata (Destination) ecbrcortd357(3100Ll3100Ll00048059)From Ngangelizwe, Ikwezi, Waterfall taxi sub-rank with passengers to any point within Umtata dropping down and picking passengers, dropping down and picking up passengers on the way back.
- 7.1.1.5 Umtata (Origin), Umtata (Destination) ecbrcortd358(3100Ll3100Ll00048060)From Ngangelizwe, Ikwezi, Waterfall taxi sub-rank with passengers to locations along N2, dropping down and picking up passengers at Southernwood, Zimbane Valley, Eskom, Unitra, Hospital and Transkei college and return back with passengers, dropping down and picking up passengers on the way to the sub-rank.

- 7.1.1.5 Siwalala Taxi Rank (Origin), Siwalala Taxi Rank (Destination) ecbrcortd359(30014I30014I00048061)From Umtata main rank up to York Road, turn right Nelson Mandela Drive, Pass Umtata General Hospital, Myezo, Holiday Inn, Old Nkululekwani and drive through Ultra City to Lindile area and back to Umtata Taxi Rank (dropping off and picking up the same route).
- 7.1.1.5 Siwalala Taxi Rank (Origin), Umtata (Destination) ecbrcortd361(30014l3100Ll00048062)From Umtata main rank up to York Road, turn right Nelson Mandela Drive, Pass Umtata General Hospital, Myezo, Holiday Inn, Old Nkululekwani and drive through Ultra City and turn to Old Payne (drop off and pick up)
- 7.1.1.6 Siwalala Taxi Rank (Origin), Umtata (Destination) ecbrcortd364(30014I3100LI00048063)From Umtata main rank up to York Road, turn right Nelson Mandela Drive, Pass Umtata General Hospital, Myezo, Holiday Inn, Old Nkululekwani, pass Ultra City, Payne to Qweqwe, turn right to Luthuthu and return with the same route (drop off and pick up)
- 7.1.1.6 Siwalala Taxi Rank (Origin), Umtata (Destination) ecbrcortd363(30014I3100Ll00048064)From Umtata main rank up to York Road, turn right Nelson Mandela Drive, Pass Umtata General Hospital, Myezo, Holiday Inn, Old Nkululekwani. Pass Umtata city and turn right to Old Payne (drop off and return with the same route)
- 7.1.1.6 Siwalala Taxi Rank (Origin), Umtata (Destination) ecbrcortd365(30014l3100Ll00048065)From Umtata main rank up to York Road, turn right Nelson Mandela Drive, Pass Umtata General Hospital, Myezo, Holiday Inn, Qewqwe and turn left at Maweleni bus stop to Ntshele Location and turn back o the same route (drop off and pick up).
- 7.1.1.6 Siwalala Taxi Rank (Origin), Umtata (Destination) ecbrcortd362(30014l3100Ll00048066)From Umtata main rank up to York Road, turn right Nelson Mandela Drive, Pass Umtata General Hospital, through Myezo, Holiday Inn, new Payne, Ngxubevange, (drop off and pick up) turn back on the same route.
- 7.1.1.6 Siwalala Taxi Rank (Origin), Umtata (Destination) ecbrcortd360(30014l3100Ll00048067)From Umtata main rank up to York Road, turn right Nelson Mandela Drive, to Ultra City, turn left, pass Eastern Cape Technikon after facility turn right to New Payne (drop off and pick up)

1) AOECORTL11205 2) S Maqokolo 8406295836085

3) 35 Zamukulungisa street, Ikwezi T/Ship, Mthatha, 5100 UMTATA TAXI OWNERS ASSOCIATION

not available New OL

6)

5) 1 x 15 (Seating)
Gazette Number: ORT104NAT (19 Nov 2015)

- 7.1.) Proposed List of Routes
- 7.1.1.) Minibus taxi-type service
- 7.1.1.1. Siwalala Taxi Rank (Origin), Pietermaritzburg (PMB/Msunduzi) (Destination) ecbrcortd016(30014l22068T10046672)From Umtata Taxi Rank along N2 to join Umzimkhulu route at Weza Junction to Pietermaritzburg and return
- 7.1.1.2. Siwalala Taxi Rank (Origin), Cape Town CBD (City of Cape Town) (Destination) ecbrcortd017(30014l4209SS10046673)From Umtata Taxi Rank along N2 join R63 Komga, King William's Town, join N2 Peddie, Grahamstown to Port Elizabeth, Humansdorp, Plettenberg Bay, Knysna, George, Mossel Bay, Riversdale, Swellendam, Strank to Cape Town and return
- 7.1.1.3. Siwalala Taxi Rank (Origin), Cape Town CBD (City of Cape Town) (Destination) ecbrcortd018(30014l4209SS10046674)From Umtata Taxi Rank join R61 to Engcobo, Cofimvaba, Queenstown turn left join R61 to Tarkastad, Cradock, Graaff Reinet, via Aberdeen, Beaufort West turn left join in Lower Ramra, Laingsburg, Touws River, Worcester, Paarl to Cape Town and return
- 7.1.1.4. Siwalala Taxi Rank (Origin), Siwalala Taxi Rank (Destination) ecbrcortd022(30014l30014l00046705)From Umtata Main Taxi Rank to any point within Umtata and return back to main rank
- 7.1.1.5. Siwalala Taxi Rank (Origin), Umtata NU (King Sabata Dalindyebo Rural) (Destination) ecbrcortd023(30014l3202US00046706)From Umtata main Taxi Rank to locations along N2 to Sibangweni, Maqanyeni, Gotyibeni, Lurasini, Bafazi, Mhlakulo, Tankini and Jojweni and back to Umtata main Taxi Rank
- 7.1.1.6. Siwalala Taxi Rank (Origin), Mqanduli (Destination) ecbrcortd024(30014I3100EK00046708)From Umtata main taxi rank along N2 to Idutywa and turn left at Viedgesville to Mqanduli and return
- 7.1.1.7. Umtata (Origin), Libode (Destination) ecbrcortd025(3100Ll3100BW10046709)From Umtata Circus Triangle rank along R61 to Libode and Ntlaza Hospital and return
- 7.1.1.8. Umtata (Origin), Port St Johns (Destination) ecbrcortd026(3100Ll3100HF10046714)From Umtata Circus Triangle Rank along R61 to Port St. Johns and return

- 7.1.1.9. Siwalala Taxi Rank (Origin), Idutywa (Destination) ecbrcortd027(30014I31008B10046715)From Umtata Main Taxi Rank along N2 to Idutywa and return. (no passengers to be picked up en route)
- 7.1.1.1 Siwalala Taxi Rank (Origin), Butterworth (Destination) ecbrcortd028(30014l31002F10046716)From Umtata Main Taxi Rank along N2 to Butterworth and return (no passengers to be picked up en route)
- 7.1.1.1 Siwalala Taxi Rank (Origin), Engcobo (Destination) ecbrcortd029(30014l31005D10046718)From Umtata Main Taxi Rank to Engcobo Taxi Rank and return (no passengers to be picked up en route)
- 7.1.1.1 Siwalala Taxi Rank (Origin), Mount Frere (Destination) ecbrcortd030(30014I3100O310046719)From Umtata main taxi rank along Nr to Mount Frere and return (no passengers to be picked up en route)
- 7.1.1.1 Siwalala Taxi Rank (Origin), Bizana (Destination) ecbrcortd031(30014l31001F10046720)From Umtata main taxi rank along N2 turn right at Phakade Junction towards Magusheni and turn left at Magusheni to Bizana and return (no passengers to be picked up en route)
- 7.1.1.1 Siwalala Taxi Rank (Origin), Matatiele (Destination) ecbrcortd032(30014I2100D510046721)From Umtata main taxi rank along N2 and turn left to join R56 to Matatiele and return (no passengers to be picked up en route)
- 7.1.1.1 Siwalala Taxi Rank (Origin), Umzimkulu (Destination) ecbrcortd033(30014I3100LL10046722)From Umtata main taxi rank along N2 and turn left at Weza to Umzimkhulu and return (no passengers to be picked up en route)
- 7.1.1.1 Siwalala Taxi Rank (Origin), Johannesburg Other (Johannesburg South) (Destination) ecbrcortd034(30014l12059J10046723)From Umtata main taxi rank along R61 to Engcobo, Queenstown, Aliwal North, via Bloemfontein, join N1 to Johannesburg. (no passengers to be picked up en route)
- 7.1.1.1 Siwalala Taxi Rank (Origin), Rustenburg (Destination) ecbrcortd035(30014I12059J10046724)From Umtata main taxi rank along R61 to Engcobo join the route to Elliot, Barkley East, Aliwal North bypass Bloemfontein join N1 and later R30 to Rustenburg (no passengers to be picked up en route)
- 7.1.1.1 Siwalala Taxi Rank (Origin), Johannesburg Other (Johannesburg South) (Destination) ecbrcortd036(30014l12059J10046726)From Umtata main taxi rank along N2 and join route to Umzimkhulu at Weza junction via Pietermaritzburg to Johannesburg and return (no passengers to be picked up en route)
- 7.1.1.1 Siwalala Taxi Rank (Origin), Rustenburg (Destination) ecbrcortd037(30014I6100IN10046727)From Umtata main taxi rank along N2 and join route to Kokstad and pass through Kokstad and Bulwa to join N3 and go via Johannesburg to Rustenburg and return (no passengers to be picked up en route)
- 7.1.1.2 Siwalala Taxi Rank (Origin), Durban CBD (Durban Metro) (Destination) ecbrcortd038(30014I2206LS10046728)From Umtata main taxi rank along N2 to Durban (South Coast route) and return
- 7.1.1.2 Siwalala Taxi Rank (Origin), Durban Metro (Destination) ecbrcortd039(30014l21004R10046729)From Umtata main taxi rank along N2 to join a route to Pietermaritzburg at Weza junction to Durban via Pietermaritzburg and return
- 7.1.1.2 Umtata (Origin), Umtata (Destination) ecbrcortd343(3100Ll3100Ll00048024)From Mamela Taxi Rank join R61 to Police Camp, Central, Fort Gale, Nelson Mandela Hospital and pick up and drop passengers back to town.
- 7.1.1.2 Umtata (Origin), Umtata (Destination) ecbrcortd344(3100Ll3100Ll00048025)From Mamela Taxi Rank join R61 to to Mandela Park, start to drop to the following stops: Ezinkunini, Ezigusheni, turn left to Mandela, JJ stop, Funda stop, Paraffin, Emagqirheni stop, Fix Stop, Datyana Stop, Circle and back to town (pick up passengers)
- 7.1.1.2 Umtata (Origin), Umtata (Destination) ecbrcortd345(3100Ll3100Ll00048026)From Mamela Taxi Rank join R61 to Slovo Park drop: Ematyeni stop, Slovo Gate, Mtheleli stop, Koyana stop, Mjulwa stop, Maqondana stop, Circle stop back to town (pick up passengers)
- 7.1.1.2 Umtata (Origin), Umtata (Destination) ecbrcortd346(3100Ll3100Ll00048027)From Mamela Taxi Rank join R61 to Chris Hani stop at No 6 turn up to Ultra City junction stop, Zibaya, Lusanda, Lindile back to join R61 turn left to Bedford Hospital, pick Drop passengers and back to town with passengers
- 7.1.1.2 Umtata (Origin), Umtata (Destination) ecbrcortd372(3100Ll3100Ll00048028)From Circus Triangle Taxi rank, join R61 to Buntingville and turn right to join T30 and start drop off and pick up to the following stops: Two Trees, Mhlana, MaMpondo, Ndamase S.S.S. and return back at Nimhi stop via the same route.
- 7.1.1.2 Umtata (Origin), Umtata (Destination) ecbrcortd370(3100Ll3100Ll00048029)From Circus Triangle Taxi rank, join R61 to Corana and start to drop off and pick up to the following stops: Ntloko, Joyce, Vuma, Ngebulana, Ntongana, Ndlelembini and return back to Ngqeleni junction via the same route.
- 7.1.1.2 Umtata (Origin), Umtata (Destination) ecbrcortd371(3100Ll3100Ll00048030)From Circus Triangle Taxi rank, join R61 to Misty Mount and start to drop off and pick up to the following stops: Lubobeni, Morrisson, St Patricks, Nkawukazi,

- Mazetsheni, Songgengga, Nkosazan, Wholesale and return back via the same route.
- 7.1.1.2 Umtata (Origin), Umtata (Destination) ecbrcortd373(3100Ll3100Ll00048031)From Circus Triangle Taxi rank, join R61 to Ngobozi and turn right across the bridge and pick up to the following stops: Tankini, Makalini, Mbulelo and Ntaphane via the same route.
- 7.1.1.3 Umtata (Origin), Umtata (Destination) ecbrcortd374(3100Ll3100Ll00048032)From Circus Triangle Taxi rank, join R61 to Ngqeleni and then turn right to T30 before Buntingville bridge, turn right to Mandlovini and start to drop off and pick up the following: Ndindimeni, Mandlovini and turn back to town in kwaNtsaka via the same route.
- 7.1.1.3 Umtata (Origin), Umtata (Destination) ecbrcortd381(3100Ll3100Ll3100Ll00048033)From Golden Egg Taxi rank join N2 proceed straight, turn left to Ngweni, Sakhela to Madondile, turn left to Joko, to Mvezo, drop off and pick up via the same route.
- 7.1.1.3 Umtata (Origin), Umtata (Destination) ecbrcortd382(3100Ll3100Ll00048034)From Golden Egg Taxi rank join N2 proceed to Bityi, Mqekezweni, to Julukuqu to Tyelebana, turn left to Malindi, drop off and pick up return via same route.
- 7.1.1.3 Umtata (Origin), Umtata (Destination) ecbrcortd384(3100Ll3100Ll00048035)From Golden Egg Taxi rank join N2 proceed to Mthentu, turn right to Ndibela, Krune, drop off and pick up via the same route.
- 7.1.1.3 Umtata (Origin), Umtata (Destination) ecbrcortd375(3100Ll3100Ll00048036)From Golden Egg Taxi rank join N2 to Holiday Inn, Enkulukweni, Ultra City, South Ridge (Turn left to South ridge), Sidwadwa, College, Amendu, Manpower, turn right to Upper Zimbane, Mpukwedlada, Bam Ekoneni, Eskolweni, turn right to Dalubuhle, Tip Top, Eskolweni, Eposini, Tripple Six, Emangcwabeni, turn right to Cash Build, ZamaZama to Capital, Enkontyweni, drop off and pick up, return via same route.
- 7.1.1.3 Umtata (Origin), Umtata (Destination) ecbrcortd386(3100Ll3100Ll00048037)From Golden Egg Taxi rank join N2 to Maweleni, turn left to Mandlovini, to Emaholweni, drop off and pick up via the same route.
- 7.1.1.3 Umtata (Origin), Umtata (Destination) ecbrcortd380(3100Ll3100Ll00048038)From Golden Egg Taxi rank join N2 to Qweqwe, Payne, proceed to Maweleni, New Town to Upper Qweqwe, proceed to Centuli, turn back to Mthentu, Mzinya, Mbashe drop off and pick up via the same route.
- 7.1.1.3 Umtata (Origin), Umtata (Destination) ecbrcortd385(3100Ll3100Ll00048039)From Golden Egg Taxi rank join N2 to Xugxwala, turn right to Mqekezweni, turn left to Julukuqu, Mpikwana, Gxwalubomvu, turn left to Msana, drop off and pick up via the same route.
- 7.1.1.3 Umtata (Origin), Umtata (Destination) ecbrcortd383(3100Ll3100Ll00048040)From Golden Egg Taxi rank join N2, proceed to Ematyeni Engqina to Lukhwethu, China, Mkhweza to Daligugu, drop off and pick up via same route.
- 7.1.1.3 Umtata (Origin), Umtata (Destination) ecbrcortd379(3100Ll3100Ll00048041)From Golden Egg Taxi rank join N2, turn left at first robots to Southern wood, proceed to Weirs Cash and Carry junction to Metro, turn to Ostrich, proceed to Kuyasa, turn left to Vulindlela Heights, Pick and Pay, Falcon Street, Distillers to King Fish, turn to Flamingo drive, to Ntsasa, drop off and pick up via same route.
- 7.1.1.4 Umtata (Origin), Umtata (Destination) ecbrcortd377(3100Ll3100Ll00048042)From Golden Egg Taxi rank join N2, turn left to Southern Wood, proceed to Ezintsimbini to main circle, drop off and pickk up via the same route.
- 7.1.1.4 Umtata (Origin), Umtata (Destination) ecbrcortd378(3100Ll3100Ll00048043)From Golden Egg Taxi rank join Nto Mthatha General Hospital, proceed to Fort Gale, straight to Sissons Street to Nelson Mandela Hospital back to Myezo and Unitra, drop off and pick up via same route.
- 7.1.1.4 Umtata (Origin), Umtata (Destination) ecbrcortd376(3100Ll3100Ll00048044)From Golden Egg Taxi rank join Qokolweni road, turn right to Tesco drive in Emasoka, turn to Emergency via Sun City proceed to Jam Alley, Jejane, Elityeni, turn right to Sopia, drop off and pick up via the same route.
- 7.1.1.4 Umtata (Origin), Umtata (Destination) ecbrcortd353(3100Ll3100Ll00048045)From Mamela Taxi Rank join R61 Efata start to drop to following stops: Cicira, KwaSimango, Noluthando, KwaDosi, Emajonini, Ross, Erangeni, Ngcenganestop, Gqabata and back to town (pick the passengers)
- 7.1.1.4 Umtata (Origin), Umtata (Destination) ecbrcortd352(3100LI3100LI00048046)From Mamela Taxi Rank join R61 to Baziya start to drop to the following stops: Ngqunge stop, Mampingeni, Sigubudu, Makaula, Biziya Mission, Jungqe, Choghlan and back to town (pick passengers)
- 7.1.1.4 Umtata (Origin), Umtata (Destination) ecbrcortd355(3100Ll3100Ll00048047)From Mamela Taxi Rank join R61 to Kambi start to drop to the following stops: Ezihagwini, Lusaka, Noluthando, Matshongwe stop, and back to town (pick the passengers)
- 7.1.1.4 Umtata (Origin), Umtata (Destination) ecbrcortd350(3100Ll3100Ll00048048)From Mamela Taxi Rank join R61 to

- Kwarini, Xongora, Ntilini, Tungwana, Makamba, Dwaleni, Kongeni, Sabe stop and pick and drop passengers to town.
- 7.1.1.4 Umtata (Origin), Umtata (Destination) ecbrcortd351(3100LI3100LI00048049)From Mamela Taxi Rank join R61 to Langeni start to drop to the following stops Tabase, Venkileni, Nombewu, Skrobeni, Lwandlana stop, Gqogqorha, Mpafane and back to town (pick the passengers)
- 7.1.1.4 Umtata (Origin), Umtata (Destination) ecbrcortd347(3100Ll3100Ll3100Ll00048050)From Mamela Taxi Rank join R61 to Maranisini Clinic, Radebe stop, Mavis, Komkhulu, Joyi, Mangisa, Matankini, Passage, Emangcwabeni, Siphambuka, and pick and drop passengers back to town.
- 7.1.1.4 Umtata (Origin), Umtata (Destination) ecbrcortd356(3100Ll3100Ll00048051)From Mamela Taxi Rank join R61 to Mbozisa start to drop to the following stops: Ntlanzi, Sigangeni, kwaNdungwana, Baziya forest and Mbozisa and back to town (pick the passengers).
- 7.1.1.5 Umtata (Origin), Umtata (Destination) ecbrcortd354(3100Ll3100Ll00048052)From Mamela Taxi Rank join R61 to Mpeko start to drop the following stops: Kaplan, Tshemese, KwaNcokazi, kwaMadosini, eClinic, kuGontyo, eBuntu, Centuli and back to town (pick the passengers)
- 7.1.1.5 Umtata (Origin), Umtata (Destination) ecbrcortd348(3100Ll3100Ll00048053)From Mamela Taxi Rank join R61 to Ntshangase, Nkotana stop and pick and drop passengers back to town.
- 7.1.1.5 Umtata (Origin), Umtata (Destination) ecbrcortd349(3100Ll3100Ll00048054)From Mamela Taxi Rank join R61 to Sgubudu stop, KwaLufefeni, Ezimeyileni, Xaba, Mcothi, Cimela, Pumalishwa, KwaMajezi, Ntsebebacile, kuG, Emajola, Mpandela and pick and drop passengers to town.
- 7.1.1.5 Umtata (Origin), Umtata (Destination) ecbrcortd366(3100LI3100LI00048055)From Mthatha CBD area, turn left into N2, proceed straight by N2 road, left turn by the N2 traffic lights, join John Beer drive, proceed until you reach Gladys King Junior Secondary School, come back with the same route back to the traffic lights and join N2 back to Mthatha.
- 7.1.1.5 Umtata (Origin), Umtata (Destination) ecbrcortd367(3100Ll3100Ll00048056)From Mthatha CBD area, turn left into N2, proceed straight by N2 road, right turn by the N2 traffic lights, join Gerald Hawke's street, go straight and pass Hill Crest, join Mnyamanzi Street at Hillcrest Extenion, proceed straight to Maydene Farm and come back using the same route, join N2 to Mthatha
- 7.1.1.5 Umtata (Origin), Umtata (Destination) ecbrcortd368(3100Ll3100Ll00048057)From Mthatha CBD area, turn left into N2, proceed straight by N2 road, turn left after bridge mtors, proceed straight to Fifth Avenue and you join N2 from Durban coming back to Umthatha
- 7.1.1.5 Umtata (Origin), Umtata (Destination) ecbrcortd369(3100Ll3100Ll00048058)From Mthatha North Crest rank, turn left at the Kentucky robots, join N2 from Durban pass robots on the N2, turn left after robots join Nqadu road, go straight to Phase 1, Phase 2, Phase 3 and come back again to join the John Beer Drive to the robots, join N2 from Durban back to town
- 7.1.1.5 Umtata (Origin), Umtata (Destination) ecbrcortd357(3100Ll3100Ll00048059)From Ngangelizwe, Ikwezi, Waterfall taxi sub-rank with passengers to any point within Umtata dropping down and picking passengers, dropping down and picking up passengers on the way back.
- 7.1.1.5 Umtata (Origin), Umtata (Destination) ecbrcortd358(3100Ll3100Ll00048060)From Ngangelizwe, Ikwezi, Waterfall taxi sub-rank with passengers to locations along N2, dropping down and picking up passengers at Southernwood, Zimbane Valley, Eskom, Unitra, Hospital and Transkei college and return back with passengers, dropping down and picking up passengers on the way to the sub-rank.
- 7.1.1.5 Siwalala Taxi Rank (Origin), Siwalala Taxi Rank (Destination) ecbrcortd359(30014I30014I00048061)From Umtata main rank up to York Road, turn right Nelson Mandela Drive, Pass Umtata General Hospital, Myezo, Holiday Inn, Old Nkululekwani and drive through Ultra City to Lindile area and back to Umtata Taxi Rank (dropping off and picking up the same route).
- 7.1.1.6 Siwalala Taxi Rank (Origin), Umtata (Destination) ecbrcortd361(30014I3100LI00048062)From Umtata main rank up to York Road, turn right Nelson Mandela Drive, Pass Umtata General Hospital, Myezo, Holiday Inn, Old Nkululekwani and drive through Ultra City and turn to Old Payne (drop off and pick up)
- 7.1.1.6 Siwalala Taxi Rank (Origin), Umtata (Destination) ecbrcortd364(30014I3100L100048063)From Umtata main rank up to York Road, turn right Nelson Mandela Drive, Pass Umtata General Hospital, Myezo, Holiday Inn, Old Nkululekwani, pass Ultra City, Payne to Qweqwe, turn right to Luthuthu and return with the same route (drop off and pick up)
- 7.1.1.6 Siwalala Taxi Rank (Origin), Umtata (Destination) ecbrcortd363(30014I3100Ll00048064)From Umtata main rank up to York Road, turn right Nelson Mandela Drive, Pass Umtata General Hospital, Myezo, Holiday Inn, Old Nkululekwani. Pass Umtata city and turn right to Old Payne (drop off and return with the same route)

- 7.1.1.6 Siwalala Taxi Rank (Origin), Umtata (Destination) ecbrcortd365(30014l3100Ll00048065)From Umtata main rank up to York Road, turn right Nelson Mandela Drive, Pass Umtata General Hospital, Myezo, Holiday Inn, Qewqwe and turn left at Maweleni bus stop to Ntshele Location and turn back o the same route (drop off and pick up).
- 7.1.1.6 Siwalala Taxi Rank (Origin), Umtata (Destination) ecbrcortd362(30014l3100Ll00048066)From Umtata main rank up to York Road, turn right Nelson Mandela Drive, Pass Umtata General Hospital, through Myezo, Holiday Inn, new Payne, Ngxubevange, (drop off and pick up) turn back on the same route.
- 7.1.1.6 Siwalala Taxi Rank (Origin), Umtata (Destination) ecbrcortd360(30014l3100Ll00048067)From Umtata main rank up to York Road, turn right Nelson Mandela Drive, to Ultra City, turn left, pass Eastern Cape Technikon after facility turn right to New Payne (drop off and pick up)
- 1) AOECORTL112062) SN DLAMINI 8304295613085
- 3) P.O.BOX 965, ZIMBANE ENGINEERING COMPLEX, MTHATHA, 5100 UMTATA UNCEDO SERVICE TAXI ASSOCIATION

- 4) not available New OL
- Gazette Number: ORT104NAT (19 Nov 2015)

5) 1 x 15 (Seating)

7.1.) Proposed List of Routes

6)

- 7.1.1.) Minibus taxi-type service
- 7.1.1.1. Umtata (Origin), Umtata (Destination) ecbrcortd006(3100Ll3100Ll00046660)From Siwalala Taxi rank to any point within Umtata and return to Siwalala taxi rank
- 7.1.1.2. Siwalala Taxi Rank (Origin), Kambi AA (King Sabata Dalindyebo Rural) (Destination) ecbrcortd009(30014l3202WH00046663)From Umtata Taxi rank join R61 to Matshongwe, Kambi and return
- 7.1.1.3. Siwalala Taxi Rank (Origin), Port Elizabeth (Destination) ecbrcortd010(30014I3100NP10046664)From Umtata Taxi rank join N2 to Mqanduli, Xhora, Idutywa, Butterworth, via East London, join R63 Komga, Bisho, King William's Town, join N2 Peddie, Grahamstown to Port Elizabeth and return
- 7.1.1.4. Siwalala Taxi Rank (Origin), Zastron (Destination) ecbrcortd011(30014I7100N410046666)From Umtata Taxi Rank join R61 to Engcobo, Cofimvaba, Queenstown, join R50 to Elliot, Barkly East, Sterkspruit, Zastron and return
- 7.1.1.5. Siwalala Taxi Rank (Origin), Port Edward (Umtamvuma/Port Edward) (Destination) ecbrcortd012(30014I2206FG10046667)From Umtata taxi Rank join R61 to Libode, Ngqeleni, Port St Johns, Lusikisiki, Flagstaff, Bizana, Mzamba, Port Edward and return
- 7.1.1.6. Umtata (Origin), Ixopo (Destination) ecbrcortd013(3100LI21008Q10046668)From Umtata join N2 to Qumbu, Mt Frere, Mt Ayliff via Kokstad to Umzimkulu, Ixopo and return
- 7.1.1.7. Umtata (Origin), Kokstad (Destination) ecbrcortd014(3100Ll21009Z10046670)From Umtata join Nr to Tsolo, Maclear, via Ugie, Mt. Fletcher, Matatiele, Kokstad and return
- 7.1.1.8. Siwalala Taxi Rank (Origin), Durban Metro (Destination) ecbrcortd015(30014I21004R10046671)From Umtata Taxi Rank join N2 via Kokstad, Harding, Margate, Port Shepstone, Hibberdene to Durban and return
- 7.1.1.9. Siwalala Taxi Rank (Origin), Pietermaritzburg (PMB/Msunduzi) (Destination) ecbrcortd016(30014I22068T10046672)From Umtata Taxi Rank along N2 to join Umzimkhulu route at Weza Junction to Pietermaritzburg and return
- 7.1.1.1 Siwalala Taxi Rank (Origin), Cape Town CBD (City of Cape Town) (Destination) ecbrcortd017(30014I4209SS10046673)From Umtata Taxi Rank along N2 join R63 Komga, King William's Town, join N2 Peddie, Grahamstown to Port Elizabeth, Humansdorp, Plettenberg Bay, Knysna, George, Mossel Bay, Riversdale, Swellendam, Strank to Cape Town and return
- 7.1.1.1 Siwalala Taxi Rank (Origin), Cape Town CBD (City of Cape Town) (Destination) ecbrcortd018(30014I4209SS10046674)From Umtata Taxi Rank join R61 to Engcobo, Cofimvaba, Queenstown turn left join R61 to Tarkastad, Cradock, Graaff Reinet, via Aberdeen, Beaufort West turn left join in Lower Ramra, Laingsburg, Touws River, Worcester, Paarl to Cape Town and return
- 7.1.1.1 Siwalala Taxi Rank (Origin), Johannesburg Other (Johannesburg South) (Destination) ecbrcortd019(30014l12059J10046675)From Umtata Taxi Rank join R61 to Engcobo, Cofimvaba, Queenstown, join N6 to
  Jamestown, Aliwal North, Rouxville, Smithfield, Redersburg, Bloemfontein, join N1 Ventersburg, Winburg, Kroonstad,
  Vereeniging to Johannesburg and return
- 7.1.1.1 Siwalala Taxi Rank (Origin), Rustenburg (Destination) ecbrcortd020(30014l6100IN10046676)From Umtata Taxi Rank

join R61 to Engcobo join R50 to Elliot, Barkley East, Sterkspruit, Zastron, Wepenar, Dewetsdorp, Bloemfontein,Bramfort, Theunissen, Welkom, Odendaalsrus, Bothaville, Orkney, Klerksdorp, Ventersdorp, Derby, Rustenburg and return

- 7.1.1.1 Siwalala Taxi Rank (Origin), Johannesburg Other (Johannesburg South) (Destination) ecbrcortd021(30014l12059J10046677)From Umtata Taxi Rank join N2 to Qumbu, Mr Frere, Mt Ayliff, via Kokstad to
  Umzimkhulu, Ixopo, Richmond, Pietermaritzburg, join N3 to Mooirivier, Escort, Ladysmith, Harrismith, Warden, Villiers,
  Heidelburg, Boksburg to Johannesburg and return
- 7.1.1.1 Siwalala Taxi Rank (Origin), Umtata NU (King Sabata Dalindyebo Rural) (Destination) ecbrcortd023(30014l3202US00046706)From Umtata main Taxi Rank to locations along N2 to Sibangweni, Maqanyeni, Gotyibeni, Lurasini, Bafazi, Mhlakulo, Tankini and Jojweni and back to Umtata main Taxi Rank
- 7.1.1.1 Siwalala Taxi Rank (Origin), Johannesburg Other (Johannesburg South) (Destination) ecbrcortd247(30014l12059J10047353)From Umtata taxi rank, join N2 to Qumbu, Mount Frere, Mount Ayliff, Kokstad,
  Swartberg, Underberg, Bouloa, Join N3, Mooirivier, Escort, Ladysmith, Harrismith, Warden, Villiers, Heidelburg, Boksburg
  to Johannesburg (drop off and pick up) and return via the same route.
- 7.1.1.1 Umtata (Origin), Qokolweni AA (King Sabata Dalindyebo Rural) (Destination) ecbrcortd267(3100Ll3202WL00047725)From Siwalala Taxi rank along locations to Qokolweni (drop off and pick up) and return via same route.
- 1) AOECORTL11222 2) M.A. SILINDA 7208235949080
- 3) 307 B CITY CENTRE COMPLEX, YORK ROAD, UMTATA, 5100 UMTATA UNCEDO SERVICE TAXI ASSOCIATION

4) not available New OL

6)

- 5) 1 x 13 (Seating)
- Gazette Number: ORT104NAT (19 Nov 2015)

- 7.1.) Proposed List of Routes
- 7.1.1.) Minibus taxi-type service
- 7.1.1.1. Umtata (Origin), Umtata (Destination) ecbrcortd006(3100Ll3100Ll00046660)From Siwalala Taxi rank to any point within Umtata and return to Siwalala taxi rank
- 7.1.1.2. Siwalala Taxi Rank (Origin), Kambi AA (King Sabata Dalindyebo Rural) (Destination) ecbrcortd009(30014l3202WH00046663)From Umtata Taxi rank join R61 to Matshongwe, Kambi and return
- 7.1.1.3. Siwalala Taxi Rank (Origin), Port Elizabeth (Destination) ecbrcortd010(30014l3100NP10046664)From Umtata Taxi rank join N2 to Mqanduli, Xhora, Idutywa, Butterworth, via East London, join R63 Komga, Bisho, King William's Town, join N2 Peddie, Grahamstown to Port Elizabeth and return
- 7.1.1.4. Siwalala Taxi Rank (Origin), Zastron (Destination) ecbrcortd011(30014l7100N410046666)From Umtata Taxi Rank join R61 to Engcobo, Cofimvaba, Queenstown, join R50 to Elliot, Barkly East, Sterkspruit, Zastron and return
- 7.1.1.5. Siwalala Taxi Rank (Origin), Port Edward (Umtamvuma/Port Edward) (Destination) ecbrcortd012(30014l2206FG10046667)From Umtata taxi Rank join R61 to Libode, Ngqeleni, Port St Johns, Lusikisiki, Flagstaff, Bizana, Mzamba, Port Edward and return
- 7.1.1.6. Umtata (Origin), Ixopo (Destination) ecbrcortd013(3100LI21008Q10046668)From Umtata join N2 to Qumbu, Mt Frere, Mt Ayliff via Kokstad to Umzimkulu, Ixopo and return
- 7.1.1.7. Umtata (Origin), Kokstad (Destination) ecbrcortd014(3100Ll21009Z10046670)From Umtata join Nr to Tsolo, Maclear, via Ugie, Mt. Fletcher, Matatiele, Kokstad and return
- 7.1.1.8. Siwalala Taxi Rank (Origin), Durban Metro (Destination) ecbrcortd015(30014I21004R10046671)From Umtata Taxi Rank join N2 via Kokstad, Harding, Margate, Port Shepstone, Hibberdene to Durban and return
- 7.1.1.9. Siwalala Taxi Rank (Origin), Pietermaritzburg (PMB/Msunduzi) (Destination) ecbrcortd016(30014I22068T10046672)From Umtata Taxi Rank along N2 to join Umzimkhulu route at Weza Junction to Pietermaritzburg and return
- 7.1.1.1 Siwalala Taxi Rank (Origin), Cape Town CBD (City of Cape Town) (Destination) ecbrcortd017(30014I4209SS10046673)From Umtata Taxi Rank along N2 join R63 Komga, King William's Town, join N2 Peddie, Grahamstown to Port Elizabeth, Humansdorp, Plettenberg Bay, Knysna, George, Mossel Bay, Riversdale, Swellendam, Strank to Cape Town and return
- 7.1.1.1 Siwalala Taxi Rank (Origin), Cape Town CBD (City of Cape Town) (Destination) ecbrcortd018(30014l4209SS10046674)From Umtata Taxi Rank join R61 to Engcobo, Cofimvaba, Queenstown turn left

join R61 to Tarkastad, Cradock, Graaff Reinet, via Aberdeen, Beaufort West turn left join in Lower Ramra, Laingsburg, Touws River, Worcester, Paarl to Cape Town and return

- 7.1.1.1 Siwalala Taxi Rank (Origin), Johannesburg Other (Johannesburg South) (Destination) ecbrcortd019(30014I12059J10046675)From Umtata Taxi Rank join R61 to Engcobo, Cofimvaba, Queenstown, join N6 to Jamestown, Aliwal North, Rouxville, Smithfield, Redersburg, Bloemfontein, join N1 Ventersburg, Winburg, Kroonstad, Vereeniging to Johannesburg and return
- 7.1.1.1 Siwalala Taxi Rank (Origin), Rustenburg (Destination) ecbrcortd020(30014l6100IN10046676)From Umtata Taxi Rank join R61 to Engcobo join R50 to Elliot, Barkley East, Sterkspruit, Zastron, Wepenar, Dewetsdorp, Bloemfontein, Bramfort, Theunissen, Welkom, Odendaalsrus, Bothaville, Orkney, Klerksdorp, Ventersdorp, Derby, Rustenburg and return
- 7.1.1.1 Siwalala Taxi Rank (Origin), Johannesburg Other (Johannesburg South) (Destination) ecbrcortd021(30014I12059J10046677)From Umtata Taxi Rank join N2 to Qumbu, Mr Frere, Mt Ayliff, via Kokstad to Umzimkhulu, Ixopo, Richmond, Pietermaritzburg, join N3 to Mooirivier, Escort, Ladysmith, Harrismith, Warden, Villiers, Heidelburg, Boksburg to Johannesburg and return
- Siwalala Taxi Rank (Origin), Umtata NU (King Sabata Dalindyebo Rural) (Destination) ecbrcortd023(30014)3202US00046706)From Umtata main Taxi Rank to locations along N2 to Sibangweni, Maqanyeni, Gotyibeni, Lurasini, Bafazi, Mhlakulo, Tankini and Jojweni and back to Umtata main Taxi Rank
- 7.1.1.1 Siwalala Taxi Rank (Origin), Johannesburg Other (Johannesburg South) (Destination) ecbrcortd247(30014I12059J10047353)From Umtata taxi rank, join N2 to Qumbu, Mount Frere, Mount Ayliff, Kokstad, Swartberg, Underberg, Bouloa, Join N3, Mooirivier, Escort, Ladysmith, Harrismith, Warden, Villiers, Heidelburg, Boksburg to Johannesburg (drop off and pick up) and return via the same route.
- 7.1.1.1 Umtata (Origin), Qokolweni AA (King Sabata Dalindyebo Rural) (Destination) ecbrcortd267(3100Ll3202WL00047725)From Siwalala Taxi rank along locations to Qokolweni (drop off and pick up) and return via same route.

1) AOECORTL11225 2) S Twalikulu 7812065495088

3) Cezu Loc, Mganduli, Mganduli, 5070 Mganduli Taxi Association

4) not available New OL 5) 1 x 15 (Seating)

- 7.1.) Proposed List of Routes
- 7.1.1.) Minibus taxi-type service
- 7.1.1.1. Mqanduli Taxi Rank (Origin), Johannesburg Taxi Rank (Destination) ecbrcortd0658(3001EM1000Z310207997)From Mqanduli taxi rank join N2 towards Tsolo, Qumbu, Mt. Frere, Mt.Ayliff, Kokstad. Umzikhulu, Xopo, Richmond, Maritzburg, Mooi River, towards Harding, Ezingolweni, PortSherpston, Durban taxi rank drop and pickup to N3 to Pinetown. drop and pickup proceed to Escort, LadySmith, Vandrenan, Harrismith, Warden, Villiers, Boksburg, proceed to Johannesburg drop and pickup and return on the same route
- 7.1.1.2. Mqanduli (Origin), Northam Platinum Mine/Amandebuilt Mines (Destination) ecbrcortd06560(3100EK5100S210216135)From Mganduli taxi association join R311 towards Umtata join R61 towards Engcobo, Cala join R56 towards Elliot then join R58 towards Barkly East, Lady Grey, Aliwal North, Rouxvile Smithfield, Reddensburg, bypass Bloemfontein the join N1 towards Kroonstad, Parys, Sasolburg, Van Derby drop and pickup proceed to Vereninging, Foscherville, Caltonville, Evaton, or take off ramp towards, Brandford, Theunneson, Virginia, Welkom, drop and pickup Orkney, Ventersdorp, Derby, towards Sterkspruit, Zastron, join R28 towards Wepenaar, Hobhouse, LadyBrand, Ficksburg, Fouriesburg, Cloklaan, Senekal, Bethlehem, Wadeville, Vrede, Standerton, taxi rank, drop and pickup, Secunda taxi rank drop and pickup, to Devon or Johannesburg drop and pickup, proceed to Krugersdorp drop and pickup, Rustenburg drop and pickup, Swartklep mines drop and pickup to Amabuit mines drop and pickup via Thabazimbi to Northam drop and pickup and return on the same route.
- 7.1.1.3. Mqanduli (Origin), Johannesburg Other (Johannesburg South) (Destination) ecbrcortd294(3100EK12059J10047853)From Mqanduli Taxi rank, join N2 to Umzimkhulu via Pietermaritzburg to Johannesburg and return.
- 7.1.1.4. Mganduli Taxi Rank (Origin), Nyanga (City of Cape Town) (Destination) ecbrcortd0657(3001EM4209SX10207996)From Mqanduli taxi rank join N1 to Idutywa,Gcuwa,KeiRiver,East Londol join Port Alfred R72,proceed to Grahamstown join N2 Swartkops, Njoli drop and pickup, proceed to Port Elizabeth, drop and pickup procees to Jeffreysbay, Humansdorp, Plettenburgbay, Knysna, drop and pickup, George, Mosselbay, Riversdale, Heidernberg, Swellendam, Riversondered, Caledon, Botherville, Grabou, drop and pickup, Strand, Stellenbosch, drop and pickup, Khayelitsha drop and pickup, Nyanga drop and pickuup, Mfuleni taxi rank drop and pickup on the same route Or join N2 to Umtata, join R61 to Ngcobo, Cofimvaba, Queenstown taxi rank drop and pickup, join N1 to Tarkastad, Cradock, drop and pickup, Graaf Reinet, Beaufort West, drop and

pickup,Lainsburg,Towsriver,Worcester,Paarl,Claremont,drop and pickup,Woodstock,Mamelsbury,drop and pickup,Ceres,CapeTown taxi rank,drop and pickup,Sardine taxi rank dropo and pickup and return on the same route. Or join N1 to Umtata,Idutywa,Gcuwa,Kei River,join Komga,to KingWilliamstown,join Peddie,Grahamstown,Port Elizabeth,drop nd pickup,proceed to Humansdorp, Tsitsikama,Jeffreysbay,drop and pickup,Knysna,Plettenburgbay, drop and pickup,George,Rippersville, Swellendam,Riversonderd,Graansbaai,Harmusus or towards Caledon, Grabou, Stellenbosch,Kayelitsha,drop and pickup,Nyanga taxi rank drop and pickup and reurn on the same rank

- 7.1.1.5. Mqanduli Taxi Rank (Origin), Rustenburg Taxi Rank(Rustenburg) (Destination) ecbrcortd0656(3001EM6000YJ10192924)From Mqanduli taxi rank to Rustenburg, along R311 towards Mthatha join R61 towards Ngcobo, Cala join R56 towards Elliot, join R58 towards Barkley East, Lady Grey, Alwal North, Rouxville, Smithfield, Reddersburg, Bloemfontein, join N1 towards Kroonstad, Koppies, Heilbron, Vredefort, Parys, Sasolberg, Vanderbijlpark, Vereeniging, Foscherville, Carltonville, Evaton or take off-ramp towards Brandfort, Theunneyson, Virginia, Welkom, Oddendalsrus, Bergersdal, Bothaville, Orkney, Klerksdorp, or towards Sterkspruit, Zastron join R28 towards Wepenaar, Hobhouse, Ladybrandt, Ficksburg, Fouriesburg, Clokolan, Senekal, Bethlehem, Waden, Villiers, Vrede, Standerton, Secunda, Devon or Nigel, Heilbron, Koppies, Springs, Germiston, Johannesburg, Krugersdorp, Rustenburg mines to Rustenburg taxi rank and return either way.
- 7.1.1.6. Mqanduli (Origin), Klerksdorp Taxi Rank(Klerksdorp) (Destination) ecbrcortd610(3100EK6000XZ10143105)From Mqanduli taxi rank to Rustenburg taking N2 towards Mthatha turn left near Ultra City join R61 towards Ngcobo, turn right towards Cala join R56 towards Elliot, join R58 towards Barkley East pass Lady Grey turn right join R392 towards Sterkspruit join R726 towards Zastron join R26 towards Weppenaar, Dewetsdorp, Winburg, Tenneyson, Welkom, Oddendal, Beggersdal, Carlton ville, Bothaville, Orkney, Klerksdorp, Derby ONLY off-loading WITHOUT loading passengers on designated areas or taxi/bus stops and return the same route backwards.
- 7.1.1.7. Mqanduli (Origin), Rustenburg (Rustenburg) (Destination) ecbrcortd656(3100EK6204YI10148140)From authorized Mqanduli Taxi Rank to Rustenburg, along R311 join N2 towards Mthatha, join R61 towards Ngcobo, turn right towards Cala join R56 towards Elliot, turn left join R58 towards Barkley East, Lady Grey, Alwal North, join N6 towards Rouxville, Smthfield, Reddersburg, towards Bloemfontein, join N1 take off-ramp towards Brandfort, Theunneyson, Viginia, Welkom, Oddendal, Bergersdal,Bothaville, Orkney, Klerksdorp, Derby, Swartklip to Rustenburg and return the same route (dropping without loading en-route, both directions)
- 7.1.1.8. Mqanduli (Origin), Coffee Bay (King Sabata Dalindyebo Rural) (Destination) ecbrcortd049(3100EK320AHS00046740)From Mqanduli Taxi Rank to Coffee Bay
- 7.1.1.9. Mqanduli (Origin), Hole in the Wall (King Sabata Dalindyebo Rural) (Destination) ecbrcortd050(3100EK320AHV00046744)From Mqanduli taxi rank to Hole in the Wall
- 7.1.1.1 Mqanduli (Origin), Mqanduli AA (Mqanduli) (Destination) ecbrcortd051(3100EK3202W700046745)From Mqanduli taxi rank to Zitulele Hospital
- 7.1.1.1 Mqanduli (Origin), Elliotdale AA (Mbhashe Rural) (Destination) ecbrcortd052(3100EK3202VS10046746)From Mqanduli Taxi rank to Elliotdale
- 7.1.1.1 Mganduli (Origin), Umtata (Destination) ecbrcortd053(3100EK3100Ll00046748)From Mganduli taxi rank to Mthatha
- 7.1.1.1 Mqanduli (Origin), Madondile (Mbhashe Rural) (Destination) ecbrcortd054(3100EK320AHW10046750)From Mqanduli taxi rank to Darabe and Madondile
- 7.1.1.1 Mqanduli (Origin), Mkhathazo AA (Mbhashe Rural) (Destination) ecbrcortd055(3100EK3204OE10046752)From Mqanduli taxi rank to Mpame and Mkathazo
- 7.1.1.1 Mqanduli (Origin), Umtata (Destination) ecbrcortd056(3100EK3100Ll00046753)From Mqanduli taxi rank to Mthatha via Qokolweni
- 7.1.1.1 Mqanduli (Origin), Empindweni (King Sabata Dalindyebo Rural) (Destination) ecbrcortd057(3100EK320AHX00046756)From Mqanduli taxi rank to Empindweni
- 7.1.1.1 Umtata (Origin), Mxambule (King Sabata Dalindyebo Rural) (Destination) ecbrcortd058(3100Ll320AHY00046759)From Mqanduli taxi rank to Mxambule
- 7.1.1.1 Mqanduli (Origin), Mqanduli (Destination) ecbrcortd059(3100EK3100EK00046760)From Mqanduli Taxi rank to Macosa Location
- 7.1.1.1 Mqanduli (Origin), Johannesburg Other (Johannesburg South) (Destination) ecbrcortd060(3100EK12059J10046761)From Mqanduli taxi rank, join N2 towards Mthatha turn left near Ultra City join
  R61 towards Engcobo, pass Cofimvaba towards Queenstown, Jamestown, Aliwal North, Rouxville, Smithfield,
  Reddersburg,Bloemfontein join N1 towards Kroonstad take off-ramp towards Brandford, Tennyson, Virginia, Welkom,
  Oddendaal, Beggersdal, Bothaville, Orkney, Klerksdorp, Derby, Carltonville to Johannesburg taxi rank ONLY off-loading
  WITHOUT loading enroute to destination and return the same route backwards.

- 7.1.1.2 Mqanduli (Origin), Durban CBD (Durban Metro) (Destination) ecbrcortd061(3100EK2206LS10046762)From Mqanduli taxi rank to Umtata, join N2 towards Umtata, Qumbu, Mt. Frere, Kokstad join R56 towards Mzimkhulu, pass Ixopo, Richmond,towards Pietermaritzburg, join N3 to Durban ONLY off-loading WITHOUT loading on designated areas or taxi/bus stops and return the same route backwards.
- 7.1.1.2 Mqanduli (Origin), Cape Town CBD (City of Cape Town) (Destination) ecbrcortd062(3100EK4209SS10046763)From Mqanduli taxi rank, join N2 towards Dutywa, Butterworth, join R63 towards Komga, Bisho, King William's Town, join N2 towards Peddie, Grahamstown, Port Elizabeth, Plattenberg Bay, Knaysna, George, Mossel Bay, Caledon, Grabow, Hermans to authorized rank in Cape Town ONLY dropping WITHOUT loading passengers on designated areas enrote to the destination and return the same route.
- 7.1.1.2 Mqanduli (Origin), Nyanga Junction (City of Cape Town) (Stopping Point 1), Nyanga Junction rank (Destination) ecbrcortd063(3100EK4000QU10046765)From Mqanduli taxi rank,join N2 towards Mthatha turn left near Ultra City garage join R61 towards Ngcobo, pass Cofimvaba towards Queenstown, Tarkastad, Cradock, Graaff Reinet, Beaufort West, Lainsburg, Tousrivier, pass Worcester, towards the tunnel, Paarl to Cape Town Nyanga Junction Rank, ONLY dropping on designated areas or taxi/bus stops WITHOUT loading.passengers enrote and return the same route backwards.
- 1) AOECORTL11225 2) TP Mgidi 6007076140085
- 3) PO Box Tombo, Port St Johns, Port St Johns, 5120 PORT ST JOHNS TAXI OWNERS ASSOCIATION

4) not available New OL

5) 1 x 15 (Seating)

6)

- 7.1.) Proposed List of Routes
- 7.1.1.) Minibus taxi-type service
- 7.1.1.1. Port St Johns (Origin), Johannesburg Other (Johannesburg South) (Destination) ecbrcortd295(3100HF12059J10047854)From Port St Johns join R61 to Engcobo, Queenstown, Aliwal North, via Bloemfontein, join N1 to Johannesburg and return (Drop off and pick up)
- 7.1.1.2. Port St Johns (Origin), Johannesburg Other (Johannesburg South) (Destination) ecbrcortd296(3100HF12059J10047855)From Port St Johns join R61 to Engcobo, join route to Elliot, Barkley East, Aliwal North via Bloemfontein, join N1 to Johannesburg and return (Drop off and pick up)
- 7.1.1.3. Port St Johns (Origin), Johannesburg Other (Johannesburg South) (Destination) ecbrcortd297(3100HF12059J10047856)From Port St Johns join R61 to Umtata, join N2 route to Umzimkulu, Wesa junction via Pietermaritzburg to Johannesburg and return (Drop off and pick up)
- 7.1.1.4. Port St Johns (Origin), Rustenburg (Destination) ecbrcortd298(3100HF6100IN10047857)From Port St Johns join R61 to Queenstown to join N1 and R30 to Rustenburg and return. (Drop off and pick up)
- 7.1.1.5. Port St Johns (Origin), Johannesburg Other (Johannesburg South) (Destination) ecbrcortd299(3100HF12059J10047858)From Port St Johns join R61 to Lusikisiki, Flagstaff, Bizana, Port Edward, Durban, join N3 to Johannesburg and return. (Drop off and pick up)
- 7.1.1.6. Port St Johns (Origin), Pietermaritzburg (PMB/Msunduzi) (Destination) ecbrcortd300(3100HF22068T10047859)From Port St Johns join R61 to Lusikisiki, Flagstaff, Bizana, Port Edward, along N2 to Durban (Wild Coast Route) join N3 to Pietermaritzburg and return. (Drop off and pick up)
- 7.1.1.7. Port St Johns (Origin), Durban Metro (Destination) ecbrcortd301(3100HF21004R10047860)From Port St Johns join R61 to to Lusikisiki, Flagstaff, Bizana, Port Edward along N2 to Durban (Wild Coast Route) and return. (Drop off and pick up)
- 7.1.1.8. Port St Johns (Origin), East London (Via Point 1), King Williams Town (Via Point 2), Grahamstown (Via Point 3), Port Elizabeth (Via Point 4), Cape Town CBD (City of Cape Town) (Destination) ecbrcortd302(3100HF4209SS10047861)From Port St Johns taxi rank join R61 to Umtata, join N2 to Idutywa, Butterworth, East London, King William's Town, Grahamstown, Port Elizabeth, Cape Town and return. (Drop off and pick up)
- 7.1.1.9. Port St Johns (Origin), Umtata (Via Point 1), Queenstown (Via Point 2), Graaff-Reinet (Via Point 3), Cape Town CBD (City of Cape Town) (Destination) ecbrcortd303(3100HF4209SS10047862)From Port St Johns taxi rank join R61 to Umtata to Queenstown, Graaff Reinet, join N1 to Beaufort West, Laingsburg, Worcester, Cape Town and return. (Drop off and pick up)
- 7.1.1.1 Port St Johns (Origin), Siwalala Taxi Rank (Destination) ecbrcortd304(3100HF30014I10047863)From Port St Johns Taxi Rank join R61 to Umtata (Drop off and Pick up)and return via the same route.
- 7.1.1.1 Port St Johns (Origin), Libode (Destination) ecbrcortd305(3100HF3100BW10047864)From Port St Johns taxi rank join R61 via Ntlaza to Libode (Drop off and pick up)return via the same route.

- 7.1.1.1 Port St Johns (Origin), Lusikisiki (Destination) ecbrcortd306(3100HF3100C910047865)From Port St Johns taxi rank join R61 turn right to Lusikisiki taxi rank (Drop off and pick up)return via the same route
- 7.1.1.1 Port St Johns (Origin), Lujazo (Port St. Johns Rural) (Destination) ecbrcortd307(3100HF3203H900047866)From Port St Johns taxi rank join R61 turn right to Mswakazi, Gemvale, Mtambalala, Luphoko, Lujazo (Drop off and pick up)return via the same route
- 7.1.1.1 Port St Johns (Origin), Dedeni (Port St. Johns Rural) (Destination) ecbrcortd308(3100HF320AKE00047867)From Port St Johns taxi rank join R61 turn right to Agate, Terres, Noqhekwana, Dedeni (Drop off and pick up)return via the same route
- 7.1.1.1 Port St Johns (Origin), Gqubeni AA (Port St. Johns Rural) (Destination) ecbrcortd309(3100HF3203GB00047868)From Port St Johns taxi rank join R61 turn right to Nomvalo, Ntafufu, Gqubeni (Drop off and pick up)return via the same route.
- 7.1.1.1 Port St Johns (Origin), Mateku (Port St. Johns Rural) (Destination) ecbrcortd310(3100HF3203HB00047869)From Port St Johns taxi rank join R61 turn right to Sandlulube, Ntongwana, Manteku. (Drop off and pick up)return via the same route.
- 7.1.1.1 Port St Johns (Origin), Kwanyathi (Port St. Johns Rural) (Destination) ecbrcortd311(3100HF320AKF00047870)From Port St Johns Taxi Rank join R61 turn right to Mzintlava, Bambisani, Luzupu, Lutshaya, Kwanyathi (Drop off and Pick up)and return via the same route
- 7.1.1.1 Port St Johns (Origin), Dingindawo (Port St. Johns Rural) (Destination) ecbrcortd312(3100HF3203H600047871)From Port St Johns Taxi Rank join R61 turn right to Mthimde, Kwangcoya, Kwadlelengana, Ntshamathe, Dingindawo (Drop off and Pick up)and return via the same route
- 7.1.1.1 Port St Johns (Origin), Mgwenyane (Port St. Johns Rural) (Destination) ecbrcortd313(3100HF320AKG00047872)From Port St Johns Taxi Rank join R61 turn right to Mkhanzini, Swazini, Khohlo, Luphaphasi, Ngxongweni, Tyityana, Qhukuswayo, Mbabalane, Machibi, Majola, Buje, Sipu-sipu, Mevana, Cibini Mgwenyane (Drop off and Pick up)and return via the same route.
- 7.1.1.2 Port St Johns (Origin), Vukandlule (Port St. Johns Rural) (Destination) ecbrcortd314(3100HF320AKH00047873)From Port St Johns Taxi Rank join R61 turn left to Caguba, Sicambeni, Vukandlule (Drop off and Pick up)and return via the same route
- 7.1.1.2 Port St Johns (Origin), Bomsi (Port St. Johns Rural) (Destination) ecbrcortd315(3100HF320AKI00047874)From Port St Johns Taxi Rank join R61 to Dumasi, Mfahla, Mgxabakazi, Tombo. Ntsimbini, Buthulo, Dangwana, Bomsi (Drop off and Pick up)and return via the same route
- 7.1.1.2 Port St Johns (Origin), Cwebeni (Port St. Johns Rural) (Destination) ecbrcortd316(3100HF320AKJ00047875)From Port St Johns Taxi Rank join R61 to Bolani, Cwebeni (Drop off and Pick up)and return via the same route.
- 7.1.1.2 Port St Johns (Origin), Kwa-Gingqi (Port St. Johns Rural) (Destination) ecbrcortd317(3100HF3203H100047876)From Port St Johns Taxi Rank join R61 to Mthalala, Nkwilini, Gomolo, Qandu, Kwagingqi (Drop off and Pick up)and return via the same route.
- 7.1.1.2 Port St Johns (Origin), Mfadaleni (Port St. Johns Rural) (Destination) ecbrcortd318(3100HF320AKK00047877)From Port St Johns Taxi Rank join R61 to Buto, Mahlathini, Kwanyana, Ndimakude, Mfadeleni (Drop off and Pick up)and return via the same route.
- 7.1.1.2 Port St Johns (Origin), Mvume (Port St. Johns Rural) (Destination) ecbrcortd319(3100HF320AKL00047878)From Port St Johns Taxi Rank join R61 to Sikhalweni, Mantusini, Mvume (Drop off and Pick up)and return via the same route.
- 7.1.1.2 Port St Johns (Origin), Flagstaff (Destination) ecbrcortd320(3100HF31005O10047879)From Port St Johns Taxi Rank join R61 to Flagstaff (Drop off and Pick up)and return via the same route.
- 7.1.1.2 Port St Johns (Origin), Lusikisiki (Destination) ecbrcortd321(3100HF3100C910047880)From Port St Johns Taxi Rank join R61 to Lusikisiki (Drop off and Pick up)and return via the same route.
- 7.1.1.2 Port St Johns (Origin), Bizana (Destination) ecbrcortd322(3100HF31001F10047881)From Port St Johns Taxi Rank join R61 to Bizana(Drop off and Pick up)and return via the same route.
- 7.1.1.2 Port St Johns (Origin), Siwalala Taxi Rank (Destination) ecbrcortd323(3100HF30014I10047882)From Port St Johns taxi rank join R61 to Umtata Taxi rank (Drop off and pick up)return via the same route
- 7.1.1.3 Port St Johns (Origin), Kokstad (Destination) ecbrcortd324(3100HF21009Z10047883)From Port St Johns Taxi Rank join R61 to Bizana turn left at Magusheni junction, follow the route untill Phakade junction, turn right to Kokstad. (Drop off and Pick up)and return via the same route.

- 1) AOECORTL11225 2) LINDELA TAFENI 7003037852081
- 4) LECORTL11910 Replacement of Vehicle
- 6)

- 3) 3 LUWACA STREET, IKWEZI T/SHIP, UMTATA, 5100 UMTATA TAXI OWNERS ASSOCIATION
- 5) 1 x 21 (Seating)

- 7.1.) Proposed List of Routes
- 7.1.1.) Minibus taxi-type service
- 7.1.1.1. Siwalala Taxi Rank (Origin), Umtata (Destination) ecbrcortd361(30014l3100Ll00048062)From Umtata main rank up to York Road, turn right Nelson Mandela Drive, Pass Umtata General Hospital, Myezo, Holiday Inn, Old Nkululekwani and drive through Ultra City and turn to Old Payne (drop off and pick up)
- 7.1.1.2. Siwalala Taxi Rank (Origin), Umtata (Destination) ecbrcortd364(30014I3100Ll00048063)From Umtata main rank up to York Road, turn right Nelson Mandela Drive, Pass Umtata General Hospital, Myezo, Holiday Inn, Old Nkululekwani, pass Ultra City, Payne to Qweqwe, turn right to Luthuthu and return with the same route (drop off and pick up)
- 7.1.1.3. Siwalala Taxi Rank (Origin), Umtata (Destination) ecbrcortd363(30014l3100Ll00048064)From Umtata main rank up to York Road, turn right Nelson Mandela Drive, Pass Umtata General Hospital, Myezo, Holiday Inn, Old Nkululekwani. Pass Umtata city and turn right to Old Payne (drop off and return with the same route)
- 7.1.1.4. Siwalala Taxi Rank (Origin), Umtata (Destination) ecbrcortd365(30014l3100Ll00048065)From Umtata main rank up to York Road, turn right Nelson Mandela Drive, Pass Umtata General Hospital, Myezo, Holiday Inn, Qewqwe and turn left at Maweleni bus stop to Ntshele Location and turn back o the same route (drop off and pick up).
- 7.1.1.5. Siwalala Taxi Rank (Origin), Umtata (Destination) ecbrcortd362(30014l3100Ll00048066)From Umtata main rank up to York Road, turn right Nelson Mandela Drive, Pass Umtata General Hospital, through Myezo, Holiday Inn, new Payne, Ngxubevange, (drop off and pick up) turn back on the same route.
- 7.1.1.6. Siwalala Taxi Rank (Origin), Engcobo (Destination) ecbrcortd029(30014l31005D10046718)From Umtata Main Taxi Rank to Engcobo Taxi Rank and return (no passengers to be picked up en route)
- 7.1.1.7. Umtata (Origin), Umtata (Destination) ecbrcortd343(3100Ll3100Ll00048024)From Mamela Taxi Rank join R61 to Police Camp, Central, Fort Gale, Nelson Mandela Hospital and pick up and drop passengers back to town.
- 7.1.1.8. Umtata (Origin), Umtata (Destination) ecbrcortd344(3100LI3100LI00048025)From Mamela Taxi Rank join R61 to to Mandela Park, start to drop to the following stops: Ezinkunini, Ezigusheni, turn left to Mandela, JJ stop, Funda stop, Paraffin, Emaggirheni stop, Fix Stop, Datyana Stop, Circle and back to town (pick up passengers)
- 7.1.1.9. Umtata (Origin), Umtata (Destination) ecbrcortd345(3100Ll3100Ll00048026)From Mamela Taxi Rank join R61 to Slovo Park drop: Ematyeni stop, Slovo Gate, Mtheleli stop, Koyana stop, Mjulwa stop, Maqondana stop, Circle stop back to town (pick up passengers)
- 7.1.1.1 Umtata (Origin), Umtata (Destination) ecbrcortd346(3100Ll3100Ll00048027)From Mamela Taxi Rank join R61 to Chris Hani stop at No 6 turn up to Ultra City junction stop, Zibaya, Lusanda, Lindile back to join R61 turn left to Bedford Hospital, pick Drop passengers and back to town with passengers
- 7.1.1.1 Umtata (Origin), Umtata (Destination) ecbrcortd372(3100LI3100LI00048028)From Circus Triangle Taxi rank, join R61 to Buntingville and turn right to join T30 and start drop off and pick up to the following stops: Two Trees, Mhlana, MaMpondo, Ndamase S.S.S. and return back at Nimhi stop via the same route.
- 7.1.1.1 Umtata (Origin), Umtata (Destination) ecbrcortd370(3100Ll3100Ll00048029)From Circus Triangle Taxi rank, join R61 to Corana and start to drop off and pick up to the following stops: Ntloko, Joyce, Vuma, Ngebulana, Ntongana, Ndlelembini and return back to Ngqeleni junction via the same route.
- 7.1.1.1 Umtata (Origin), Umtata (Destination) ecbrcortd371(3100Ll3100Ll00048030)From Circus Triangle Taxi rank, join R61 to Misty Mount and start to drop off and pick up to the following stops: Lubobeni, Morrisson, St Patricks, Nkawukazi, Mazetsheni, Songqengqa, Nkosazan, Wholesale and return back via the same route.
- 7.1.1.1 Umtata (Origin), Umtata (Destination) ecbrcortd373(3100Ll3100Ll00048031)From Circus Triangle Taxi rank, join R61 to Ngobozi and turn right across the bridge and pick up to the following stops: Tankini, Makalini, Mbulelo and Ntaphane via the same route.
- 7.1.1.1 Umtata (Origin), Umtata (Destination) ecbrcortd374(3100Ll3100Ll00048032)From Circus Triangle Taxi rank, join R61 to Ngqeleni and then turn right to T30 before Buntingville bridge, turn right to Mandlovini and start to drop off and pick up the following: Ndindimeni, Mandlovini and turn back to town in kwaNtsaka via the same route.
- 7.1.1.1 Umtata (Origin), Umtata (Destination) ecbrcortd381(3100Ll3100Ll3100Ll00048033)From Golden Egg Taxi rank join N2 proceed straight, turn left to Ngweni, Sakhela to Madondile, turn left to Joko, to Mvezo, drop off and pick up via the same

route

- 7.1.1.1 Umtata (Origin), Umtata (Destination) ecbrcortd382(3100Ll3100Ll00048034)From Golden Egg Taxi rank join N2 proceed to Bityi, Mqekezweni, to Julukuqu to Tyelebana, turn left to Malindi, drop off and pick up return via same route.
- 7.1.1.1 Umtata (Origin), Umtata (Destination) ecbrcortd352(3100Ll3100Ll00048046)From Mamela Taxi Rank join R61 to Baziya start to drop to the following stops: Ngqunge stop, Mampingeni, Sigubudu, Makaula, Biziya Mission, Jungqe, Choghlan and back to town (pick passengers)
- 7.1.1.1 Umtata (Origin), Umtata (Destination) ecbrcortd355(3100Ll3100Ll00048047)From Mamela Taxi Rank join R61 to Kambi start to drop to the following stops: Ezihagwini, Lusaka, Noluthando, Matshongwe stop, and back to town (pick the passengers)
- 7.1.1.2 Umtata (Origin), Umtata (Destination) ecbrcortd350(3100Ll3100Ll00048048)From Mamela Taxi Rank join R61 to Kwarini, Xongora, Ntilini, Tungwana, Makamba, Dwaleni, Kongeni, Sabe stop and pick and drop passengers to town.
- 7.1.1.2 Umtata (Origin), Umtata (Destination) ecbrcortd351(3100Ll3100Ll00048049)From Mamela Taxi Rank join R61 to Langeni start to drop to the following stops Tabase, Venkileni, Nombewu, Skrobeni, Lwandlana stop, Gqogqorha, Mpafane and back to town (pick the passengers)
- 7.1.1.2 Umtata (Origin), Umtata (Destination) ecbrcortd347(3100Ll3100Ll3100Ll00048050)From Mamela Taxi Rank join R61 to Maranisini Clinic, Radebe stop, Mavis, Komkhulu, Joyi, Mangisa, Matankini, Passage, Emangcwabeni, Siphambuka, and pick and drop passengers back to town.
- 7.1.1.2 Umtata (Origin), Umtata (Destination) ecbrcortd356(3100Ll3100Ll00048051)From Mamela Taxi Rank join R61 to Mbozisa start to drop to the following stops: Ntlanzi, Sigangeni, kwaNdungwana, Baziya forest and Mbozisa and back to town (pick the passengers).
- 7.1.1.2 Umtata (Origin), Umtata (Destination) ecbrcortd354(3100Ll3100Ll00048052)From Mamela Taxi Rank join R61 to Mpeko start to drop the following stops: Kaplan, Tshemese, KwaNcokazi, kwaMadosini, eClinic, kuGontyo, eBuntu, Centuli and back to town (pick the passengers)
- 7.1.1.2 Umtata (Origin), Umtata (Destination) ecbrcortd348(3100Ll3100Ll00048053)From Mamela Taxi Rank join R61 to Ntshangase, Nkotana stop and pick and drop passengers back to town.
- 7.1.1.2 Umtata (Origin), Umtata (Destination) ecbrcortd349(3100Ll3100Ll00048054)From Mamela Taxi Rank join R61 to Sgubudu stop, KwaLufefeni, Ezimeyileni, Xaba, Mcothi, Cimela, Pumalishwa, KwaMajezi, Ntsebebacile, kuG, Emajola, Mpandela and pick and drop passengers to town.
- 7.1.1.2 Siwalala Taxi Rank (Origin), Umtata (Destination) ecbrcortd360(30014l3100Ll00048067)From Umtata main rank up to York Road, turn right Nelson Mandela Drive, to Ultra City, turn left, pass Eastern Cape Technikon after facility turn right to New Payne (drop off and pick up)
- 7.1.1.2 Siwalala Taxi Rank (Origin), Durban Metro (Destination) ecbrcortd039(30014l21004R10046729)From Umtata main taxi rank along N2 to join a route to Pietermaritzburg at Weza junction to Durban via Pietermaritzburg and return
- 7.1.1.2 Umtata (Origin), Umtata (Destination) ecbrcortd384(3100Ll3100Ll00048035)From Golden Egg Taxi rank join N2 proceed to Mthentu, turn right to Ndibela, Krune, drop off and pick up via the same route.
- 7.1.1.3 Umtata (Origin), Umtata (Destination) ecbrcortd375(3100Ll3100Ll00048036)From Golden Egg Taxi rank join N2 to Holiday Inn, Enkulukweni, Ultra City, South Ridge (Turn left to South ridge), Sidwadwa, College, Amendu, Manpower, turn right to Upper Zimbane, Mpukwedlada, Bam Ekoneni, Eskolweni, turn right to Dalubuhle, Tip Top, Eskolweni, Eposini, Tripple Six, Emangcwabeni, turn right to Cash Build, ZamaZama to Capital, Enkontyweni, drop off and pick up, return via same route.
- 7.1.1.3 Umtata (Origin), Umtata (Destination) ecbrcortd386(3100Ll3100Ll00048037)From Golden Egg Taxi rank join N2 to Maweleni, turn left to Mandlovini, to Emaholweni, drop off and pick up via the same route.
- 7.1.1.3 Umtata (Origin), Umtata (Destination) ecbrcortd380(3100Ll3100Ll00048038)From Golden Egg Taxi rank join N2 to Qweqwe, Payne, proceed to Maweleni, New Town to Upper Qweqwe, proceed to Centuli, turn back to Mthentu, Mzinya, Mbashe drop off and pick up via the same route.
- 7.1.1.3 Umtata (Origin), Umtata (Destination) ecbrcortd385(3100Ll3100Ll00048039)From Golden Egg Taxi rank join N2 to Xugxwala, turn right to Mqekezweni, turn left to Julukuqu, Mpikwana, Gxwalubomvu, turn left to Msana, drop off and pick up via the same route.
- 7.1.1.3 Umtata (Origin), Umtata (Destination) ecbrcortd383(3100Ll3100Ll00048040)From Golden Egg Taxi rank join N2, proceed to Ematyeni Engqina to Lukhwethu, China, Mkhweza to Daligugu, drop off and pick up via same route.

- 7.1.1.3 Umtata (Origin), Umtata (Destination) ecbrcortd379(3100Ll3100Ll00048041)From Golden Egg Taxi rank join N2, turn left at first robots to Southern wood, proceed to Weirs Cash and Carry junction to Metro, turn to Ostrich, proceed to Kuyasa, turn left to Vulindlela Heights, Pick and Pay, Falcon Street, Distillers to King Fish, turn to Flamingo drive, to Ntsasa, drop off and pick up via same route.
- 7.1.1.3 Umtata (Origin), Umtata (Destination) ecbrcortd377(3100Ll3100Ll00048042)From Golden Egg Taxi rank join N2, turn left to Southern Wood, proceed to Ezintsimbini to main circle, drop off and pickk up via the same route.
- 7.1.1.3 Umtata (Origin), Umtata (Destination) ecbrcortd378(3100Ll3100Ll00048043)From Golden Egg Taxi rank join Nto Mthatha General Hospital, proceed to Fort Gale, straight to Sissons Street to Nelson Mandela Hospital back to Myezo and Unitra, drop off and pick up via same route.
- 7.1.1.3 Umtata (Origin), Umtata (Destination) ecbrcortd376(3100Ll3100Ll00048044)From Golden Egg Taxi rank join Qokolweni road, turn right to Tesco drive in Emasoka, turn to Emergency via Sun City proceed to Jam Alley, Jejane, Elityeni, turn right to Sopia, drop off and pick up via the same route.
- 7.1.1.3 Umtata (Origin), Umtata (Destination) ecbrcortd366(3100LI3100LI00048055)From Mthatha CBD area, turn left into N2, proceed straight by N2 road, left turn by the N2 traffic lights, join John Beer drive, proceed until you reach Gladys King Junior Secondary School, come back with the same route back to the traffic lights and join N2 back to Mthatha.
- 7.1.1.4 Siwalala Taxi Rank (Origin), Pietermaritzburg (PMB/Msunduzi) (Destination) ecbrcortd016(30014I22068T10046672)From Umtata Taxi Rank along N2 to join Umzimkhulu route at Weza Junction to Pietermaritzburg and return
- 7.1.1.4 Siwalala Taxi Rank (Origin), Cape Town CBD (City of Cape Town) (Destination) ecbrcortd017(30014I4209SS10046673)From Umtata Taxi Rank along N2 join R63 Komga, King William's Town, join N2
  Peddie, Grahamstown to Port Elizabeth, Humansdorp, Plettenberg Bay, Knysna, George, Mossel Bay, Riversdale,
  Swellendam, Strank to Cape Town and return
- 7.1.1.4 Siwalala Taxi Rank (Origin), Cape Town CBD (City of Cape Town) (Destination) ecbrcortd018(30014I4209SS10046674)From Umtata Taxi Rank join R61 to Engcobo, Cofimvaba, Queenstown turn left join R61 to Tarkastad, Cradock, Graaff Reinet, via Aberdeen, Beaufort West turn left join in Lower Ramra, Laingsburg, Touws River, Worcester, Paarl to Cape Town and return
- 7.1.1.4 Siwalala Taxi Rank (Origin), Siwalala Taxi Rank (Destination) ecbrcortd022(30014l30014l00046705)From Umtata Main Taxi Rank to any point within Umtata and return back to main rank
- 7.1.1.4 Siwalala Taxi Rank (Origin), Umtata NU (King Sabata Dalindyebo Rural) (Destination) ecbrcortd023(30014I3202US00046706)From Umtata main Taxi Rank to locations along N2 to Sibangweni, Maqanyeni, Gotyibeni, Lurasini, Bafazi, Mhlakulo, Tankini and Jojweni and back to Umtata main Taxi Rank
- 7.1.1.4 Siwalala Taxi Rank (Origin), Mqanduli (Destination) ecbrcortd024(30014l3100EK00046708)From Umtata main taxi rank along N2 to Idutywa and turn left at Viedgesville to Mqanduli and return
- 7.1.1.4 Umtata (Origin), Libode (Destination) ecbrcortd025(3100Ll3100BW10046709)From Umtata Circus Triangle rank along R61 to Libode and Ntlaza Hospital and return
- 7.1.1.4 Umtata (Origin), Port St Johns (Destination) ecbrcortd026(3100Ll3100HF10046714)From Umtata Circus Triangle Rank along R61 to Port St. Johns and return
- 7.1.1.4 Siwalala Taxi Rank (Origin), Idutywa (Destination) ecbrcortd027(30014I31008B10046715)From Umtata Main Taxi Rank along N2 to Idutywa and return. (no passengers to be picked up en route)
- 7.1.1.4 Siwalala Taxi Rank (Origin), Butterworth (Destination) ecbrcortd028(30014l31002F10046716)From Umtata Main Taxi Rank along N2 to Butterworth and return (no passengers to be picked up en route)
- 7.1.1.5 Siwalala Taxi Rank (Origin), Mount Frere (Destination) ecbrcortd030(30014I3100O310046719)From Umtata main taxi rank along Nr to Mount Frere and return (no passengers to be picked up en route)
- 7.1.1.5 Siwalala Taxi Rank (Origin), Bizana (Destination) ecbrcortd031(30014l31001F10046720)From Umtata main taxi rank along N2 turn right at Phakade Junction towards Magusheni and turn left at Magusheni to Bizana and return (no passengers to be picked up en route)
- 7.1.1.5 Siwalala Taxi Rank (Origin), Matatiele (Destination) ecbrcortd032(30014I2100D510046721)From Umtata main taxi rank along N2 and turn left to join R56 to Matatiele and return (no passengers to be picked up en route)
- 7.1.1.5 Siwalala Taxi Rank (Origin), Umzimkulu (Destination) ecbrcortd033(30014I3100LL10046722)From Umtata main taxi rank along N2 and turn left at Weza to Umzimkhulu and return (no passengers to be picked up en route)

- 7.1.1.5 Siwalala Taxi Rank (Origin), Johannesburg Other (Johannesburg South) (Destination) ecbrcortd034(30014l12059J10046723)From Umtata main taxi rank along R61 to Engcobo, Queenstown, Aliwal North, via Bloemfontein, join N1 to Johannesburg. (no passengers to be picked up en route)
- 7.1.1.5 Siwalala Taxi Rank (Origin), Rustenburg (Destination) ecbrcortd035(30014I12059J10046724)From Umtata main taxi rank along R61 to Engcobo join the route to Elliot, Barkley East, Aliwal North bypass Bloemfontein join N1 and later R30 to Rustenburg (no passengers to be picked up en route)
- 7.1.1.5 Siwalala Taxi Rank (Origin), Johannesburg Other (Johannesburg South) (Destination) ecbrcortd036(30014l12059J10046726)From Umtata main taxi rank along N2 and join route to Umzimkhulu at Weza junction via Pietermaritzburg to Johannesburg and return (no passengers to be picked up en route)
- 7.1.1.5 Siwalala Taxi Rank (Origin), Rustenburg (Destination) ecbrcortd037(30014l6100lN10046727)From Umtata main taxi rank along N2 and join route to Kokstad and pass through Kokstad and Bulwa to join N3 and go via Johannesburg to Rustenburg and return (no passengers to be picked up en route)
- 7.1.1.5 Siwalala Taxi Rank (Origin), Durban CBD (Durban Metro) (Destination) ecbrcortd038(30014I2206LS10046728)From Umtata main taxi rank along N2 to Durban (South Coast route) and return
- 7.1.1.5 Umtata (Origin), Umtata (Destination) ecbrcortd353(3100Ll3100Ll00048045)From Mamela Taxi Rank join R61 Efata start to drop to following stops: Cicira, KwaSimango, Noluthando, KwaDosi, Emajonini, Ross, Erangeni, Ngcenganestop, Gqabata and back to town (pick the passengers)
- 7.1.1.6 Umtata (Origin), Umtata (Destination) ecbrcortd367(3100Ll3100Ll00048056)From Mthatha CBD area, turn left into N2, proceed straight by N2 road, right turn by the N2 traffic lights, join Gerald Hawke's street, go straight and pass Hill Crest, join Mnyamanzi Street at Hillcrest Extenion, proceed straight to Maydene Farm and come back using the same route, join N2 to Mthatha
- 7.1.1.6 Umtata (Origin), Umtata (Destination) ecbrcortd368(3100LI3100LI00048057)From Mthatha CBD area, turn left into N2, proceed straight by N2 road, turn left after bridge mtors, proceed straight to Fifth Avenue and you join N2 from Durban coming back to Umthatha
- 7.1.1.6 Umtata (Origin), Umtata (Destination) ecbrcortd369(3100Ll3100Ll00048058)From Mthatha North Crest rank, turn left at the Kentucky robots, join N2 from Durban pass robots on the N2, turn left after robots join Nqadu road, go straight to Phase 1, Phase 2, Phase 3 and come back again to join the John Beer Drive to the robots, join N2 from Durban back to town.
- 7.1.1.6 Umtata (Origin), Umtata (Destination) ecbrcortd357(3100Ll3100Ll00048059)From Ngangelizwe, Ikwezi, Waterfall taxi sub-rank with passengers to any point within Umtata dropping down and picking passengers, dropping down and picking up passengers on the way back.
- 7.1.1.6 Umtata (Origin), Umtata (Destination) ecbrcortd358(3100Ll3100Ll00048060)From Ngangelizwe, Ikwezi, Waterfall taxi sub-rank with passengers to locations along N2, dropping down and picking up passengers at Southernwood, Zimbane Valley, Eskom, Unitra, Hospital and Transkei college and return back with passengers, dropping down and picking up passengers on the way to the sub-rank.
- 7.1.1.6 Siwalala Taxi Rank (Origin), Siwalala Taxi Rank (Destination) ecbrcortd359(30014I30014I00048061)From Umtata main rank up to York Road, turn right Nelson Mandela Drive, Pass Umtata General Hospital, Myezo, Holiday Inn, Old Nkululekwani and drive through Ultra City to Lindile area and back to Umtata Taxi Rank (dropping off and picking up the same route).

1) AOECORTL11233 2) AM Moshani 5701115873083

4

4) not available New OL

6)

3) PO.Box 1011, Umtata, Umtata, 5100 UMTATA TAXI OWNERS ASSOCIATION

5) 1 x 15 (Seating)

- 7.1.) Proposed List of Routes
- 7.1.1.) Minibus taxi-type service
- 7.1.1.1. Siwalala Taxi Rank (Origin), Pietermaritzburg (PMB/Msunduzi) (Destination) ecbrcortd016(30014I22068T10046672)From Umtata Taxi Rank along N2 to join Umzimkhulu route at Weza Junction to Pietermaritzburg and return
- 7.1.1.2. Siwalala Taxi Rank (Origin), Cape Town CBD (City of Cape Town) (Destination) ecbrcortd017(30014l4209SS10046673)From Umtata Taxi Rank along N2 join R63 Komga, King William's Town, join N2
  Peddie, Grahamstown to Port Elizabeth, Humansdorp, Plettenberg Bay, Knysna, George, Mossel Bay, Riversdale,
  Swellendam, Strank to Cape Town and return

- 7.1.1.3. Siwalala Taxi Rank (Origin), Cape Town CBD (City of Cape Town) (Destination) ecbrcortd018(30014l4209SS10046674)From Umtata Taxi Rank join R61 to Engcobo, Cofimvaba, Queenstown turn left join R61 to Tarkastad, Cradock, Graaff Reinet, via Aberdeen, Beaufort West turn left join in Lower Ramra, Laingsburg, Touws River, Worcester, Paarl to Cape Town and return
- 7.1.1.4. Siwalala Taxi Rank (Origin), Siwalala Taxi Rank (Destination) ecbrcortd022(30014I30014I00046705)From Umtata Main Taxi Rank to any point within Umtata and return back to main rank
- 7.1.1.5. Siwalala Taxi Rank (Origin), Umtata NU (King Sabata Dalindyebo Rural) (Destination) ecbrcortd023(30014I3202US00046706)From Umtata main Taxi Rank to locations along N2 to Sibangweni, Maqanyeni, Gotyibeni, Lurasini, Bafazi, Mhlakulo, Tankini and Jojweni and back to Umtata main Taxi Rank
- 7.1.1.6. Siwalala Taxi Rank (Origin), Mqanduli (Destination) ecbrcortd024(30014l3100EK00046708)From Umtata main taxi rank along N2 to Idutywa and turn left at Viedgesville to Mqanduli and return
- 7.1.1.7. Umtata (Origin), Libode (Destination) ecbrcortd025(3100Ll3100BW10046709)From Umtata Circus Triangle rank along R61 to Libode and Ntlaza Hospital and return
- 7.1.1.8. Umtata (Origin), Port St Johns (Destination) ecbrcortd026(3100Ll3100HF10046714)From Umtata Circus Triangle Rank along R61 to Port St. Johns and return
- 7.1.1.9. Siwalala Taxi Rank (Origin), Idutywa (Destination) ecbrcortd027(30014I31008B10046715)From Umtata Main Taxi Rank along N2 to Idutywa and return. (no passengers to be picked up en route)
- 7.1.1.1 Siwalala Taxi Rank (Origin), Butterworth (Destination) ecbrcortd028(30014l31002F10046716)From Umtata Main Taxi Rank along N2 to Butterworth and return (no passengers to be picked up en route)
- 7.1.1.1 Siwalala Taxi Rank (Origin), Engcobo (Destination) ecbrcortd029(30014l31005D10046718)From Umtata Main Taxi Rank to Engcobo Taxi Rank and return (no passengers to be picked up en route)
- 7.1.1.1 Siwalala Taxi Rank (Origin), Mount Frere (Destination) ecbrcortd030(30014I3100O310046719)From Umtata main taxi rank along Nr to Mount Frere and return (no passengers to be picked up en route)
- 7.1.1.1 Siwalala Taxi Rank (Origin), Bizana (Destination) ecbrcortd031(30014l31001F10046720)From Umtata main taxi rank along N2 turn right at Phakade Junction towards Magusheni and turn left at Magusheni to Bizana and return (no passengers to be picked up en route)
- 7.1.1.1 Siwalala Taxi Rank (Origin), Matatiele (Destination) ecbrcortd032(30014I2100D510046721)From Umtata main taxi rank along N2 and turn left to join R56 to Matatiele and return (no passengers to be picked up en route)
- 7.1.1.1 Siwalala Taxi Rank (Origin), Umzimkulu (Destination) ecbrcortd033(30014I3100LL10046722)From Umtata main taxi rank along N2 and turn left at Weza to Umzimkhulu and return (no passengers to be picked up en route)
- 7.1.1.1 Siwalala Taxi Rank (Origin), Rustenburg (Destination) ecbrcortd035(30014I12059J10046724)From Umtata main taxi rank along R61 to Engcobo join the route to Elliot, Barkley East, Aliwal North bypass Bloemfontein join N1 and later R30 to Rustenburg (no passengers to be picked up en route)
- 7.1.1.1 Siwalala Taxi Rank (Origin), Johannesburg Other (Johannesburg South) (Destination) ecbrcortd036(30014l12059J10046726)From Umtata main taxi rank along N2 and join route to Umzimkhulu at Weza junction via Pietermaritzburg to Johannesburg and return (no passengers to be picked up en route)
- 7.1.1.1 Siwalala Taxi Rank (Origin), Rustenburg (Destination) ecbrcortd037(30014l6100IN10046727)From Umtata main taxi rank along N2 and join route to Kokstad and pass through Kokstad and Bulwa to join N3 and go via Johannesburg to Rustenburg and return (no passengers to be picked up en route)
- 7.1.1.1 Siwalala Taxi Rank (Origin), Durban CBD (Durban Metro) (Destination) ecbrcortd038(30014I2206LS10046728)From Umtata main taxi rank along N2 to Durban (South Coast route) and return
- 7.1.1.2 Siwalala Taxi Rank (Origin), Durban Metro (Destination) ecbrcortd039(30014l21004R10046729)From Umtata main taxi rank along N2 to join a route to Pietermaritzburg at Weza junction to Durban via Pietermaritzburg and return
- 7.1.1.2 Umtata (Origin), Umtata (Destination) ecbrcortd343(3100Ll3100Ll00048024)From Mamela Taxi Rank join R61 to Police Camp, Central, Fort Gale, Nelson Mandela Hospital and pick up and drop passengers back to town.
- 7.1.1.2 Umtata (Origin), Umtata (Destination) ecbrcortd344(3100Ll3100Ll00048025)From Mamela Taxi Rank join R61 to to Mandela Park, start to drop to the following stops: Ezinkunini, Ezigusheni, turn left to Mandela, JJ stop, Funda stop, Paraffin, Emagqirheni stop, Fix Stop, Datyana Stop, Circle and back to town (pick up passengers)
- 7.1.1.2 Umtata (Origin), Umtata (Destination) ecbrcortd345(3100Ll3100Ll00048026)From Mamela Taxi Rank join R61 to Slovo

- Park drop: Ematyeni stop, Slovo Gate, Mtheleli stop, Koyana stop, Mjulwa stop, Maqondana stop, Circle stop back to town (pick up passengers)
- 7.1.1.2 Umtata (Origin), Umtata (Destination) ecbrcortd346(3100Ll3100Ll00048027)From Mamela Taxi Rank join R61 to Chris Hani stop at No 6 turn up to Ultra City junction stop, Zibaya, Lusanda, Lindile back to join R61 turn left to Bedford Hospital, pick Drop passengers and back to town with passengers
- 7.1.1.2 Umtata (Origin), Umtata (Destination) ecbrcortd372(3100Ll3100Ll00048028)From Circus Triangle Taxi rank, join R61 to Buntingville and turn right to join T30 and start drop off and pick up to the following stops: Two Trees, Mhlana, MaMpondo, Ndamase S.S.S. and return back at Nimhi stop via the same route.
- 7.1.1.2 Umtata (Origin), Umtata (Destination) ecbrcortd370(3100Ll3100Ll00048029)From Circus Triangle Taxi rank, join R61 to Corana and start to drop off and pick up to the following stops: Ntloko, Joyce, Vuma, Ngebulana, Ntongana, Ndlelembini and return back to Ngqeleni junction via the same route.
- 7.1.1.2 Umtata (Origin), Umtata (Destination) ecbrcortd371(3100Ll3100Ll00048030)From Circus Triangle Taxi rank, join R61 to Misty Mount and start to drop off and pick up to the following stops: Lubobeni, Morrisson, St Patricks, Nkawukazi, Mazetsheni, Songgengga, Nkosazan, Wholesale and return back via the same route.
- 7.1.1.2 Umtata (Origin), Umtata (Destination) ecbrcortd373(3100Ll3100Ll00048031)From Circus Triangle Taxi rank, join R61 to Ngobozi and turn right across the bridge and pick up to the following stops: Tankini, Makalini, Mbulelo and Ntaphane via the same route.
- 7.1.1.2 Umtata (Origin), Umtata (Destination) ecbrcortd374(3100Ll3100Ll00048032)From Circus Triangle Taxi rank, join R61 to Ngqeleni and then turn right to T30 before Buntingville bridge, turn right to Mandlovini and start to drop off and pick up the following: Ndindimeni, Mandlovini and turn back to town in kwaNtsaka via the same route.
- 7.1.1.3 Umtata (Origin), Umtata (Destination) ecbrcortd381(3100Ll3100Ll00048033)From Golden Egg Taxi rank join N2 proceed straight, turn left to Ngweni, Sakhela to Madondile, turn left to Joko, to Mvezo, drop off and pick up via the same route.
- 7.1.1.3 Umtata (Origin), Umtata (Destination) ecbrcortd382(3100Ll3100Ll00048034)From Golden Egg Taxi rank join N2 proceed to Bityi, Mqekezweni, to Julukuqu to Tyelebana, turn left to Malindi, drop off and pick up return via same route.
- 7.1.1.3 Umtata (Origin), Umtata (Destination) ecbrcortd384(3100Ll3100Ll00048035)From Golden Egg Taxi rank join N2 proceed to Mthentu, turn right to Ndibela, Krune, drop off and pick up via the same route.
- 7.1.1.3 Umtata (Origin), Umtata (Destination) ecbrcortd375(3100Ll3100Ll00048036)From Golden Egg Taxi rank join N2 to Holiday Inn, Enkulukweni, Ultra City, South Ridge (Turn left to South ridge), Sidwadwa, College, Amendu, Manpower, turn right to Upper Zimbane, Mpukwedlada, Bam Ekoneni, Eskolweni, turn right to Dalubuhle, Tip Top, Eskolweni, Eposini, Tripple Six, Emangcwabeni, turn right to Cash Build, ZamaZama to Capital, Enkontyweni, drop off and pick up, return via same route.
- 7.1.1.3 Umtata (Origin), Umtata (Destination) ecbrcortd386(3100Ll3100Ll00048037)From Golden Egg Taxi rank join N2 to Maweleni, turn left to Mandlovini, to Emaholweni, drop off and pick up via the same route.
- 7.1.1.3 Umtata (Origin), Umtata (Destination) ecbrcortd380(3100Ll3100Ll00048038)From Golden Egg Taxi rank join N2 to Qweqwe, Payne, proceed to Maweleni, New Town to Upper Qweqwe, proceed to Centuli, turn back to Mthentu, Mzinya, Mbashe drop off and pick up via the same route.
- 7.1.1.3 Umtata (Origin), Umtata (Destination) ecbrcortd385(3100Ll3100Ll00048039)From Golden Egg Taxi rank join N2 to Xugxwala, turn right to Mqekezweni, turn left to Julukuqu, Mpikwana, Gxwalubomvu, turn left to Msana, drop off and pick up via the same route.
- 7.1.1.3 Umtata (Origin), Umtata (Destination) ecbrcortd383(3100Ll3100Ll00048040)From Golden Egg Taxi rank join N2, proceed to Ematyeni Engqina to Lukhwethu, China, Mkhweza to Daligugu, drop off and pick up via same route.
- 7.1.1.3 Umtata (Origin), Umtata (Destination) ecbrcortd379(3100Ll3100Ll00048041)From Golden Egg Taxi rank join N2, turn left at first robots to Southern wood, proceed to Weirs Cash and Carry junction to Metro, turn to Ostrich, proceed to Kuyasa, turn left to Vulindlela Heights, Pick and Pay, Falcon Street, Distillers to King Fish, turn to Flamingo drive, to Ntsasa, drop off and pick up via same route.
- 7.1.1.3 Umtata (Origin), Umtata (Destination) ecbrcortd377(3100Ll3100Ll00048042)From Golden Egg Taxi rank join N2, turn left to Southern Wood, proceed to Ezintsimbini to main circle, drop off and pickk up via the same route.
- 7.1.1.4 Umtata (Origin), Umtata (Destination) ecbrcortd378(3100Ll3100Ll00048043)From Golden Egg Taxi rank join Nto Mthatha General Hospital, proceed to Fort Gale, straight to Sissons Street to Nelson Mandela Hospital back to Myezo and Unitra, drop off and pick up via same route.

- 7.1.1.4 Umtata (Origin), Umtata (Destination) ecbrcortd376(3100Ll3100Ll00048044)From Golden Egg Taxi rank join Qokolweni road, turn right to Tesco drive in Emasoka, turn to Emergency via Sun City proceed to Jam Alley, Jejane, Elityeni, turn right to Sopia, drop off and pick up via the same route.
- 7.1.1.4 Umtata (Origin), Umtata (Destination) ecbrcortd353(3100Ll3100Ll00048045)From Mamela Taxi Rank join R61 Efata start to drop to following stops: Cicira, KwaSimango, Noluthando, KwaDosi, Emajonini, Ross, Erangeni, Ngcenganestop, Gqabata and back to town (pick the passengers)
- 7.1.1.4 Umtata (Origin), Umtata (Destination) ecbrcortd352(3100Ll3100Ll00048046)From Mamela Taxi Rank join R61 to Baziya start to drop to the following stops: Ngqunge stop, Mampingeni, Sigubudu, Makaula, Biziya Mission, Jungqe, Choghlan and back to town (pick passengers)
- 7.1.1.4 Umtata (Origin), Umtata (Destination) ecbrcortd350(3100Ll3100Ll00048048)From Mamela Taxi Rank join R61 to Kwarini, Xongora, Ntilini, Tungwana, Makamba, Dwaleni, Konqeni, Sabe stop and pick and drop passengers to town.
- 7.1.1.4 Umtata (Origin), Umtata (Destination) ecbrcortd355(3100Ll3100Ll00048047)From Mamela Taxi Rank join R61 to Kambi start to drop to the following stops: Ezihagwini, Lusaka, Noluthando, Matshongwe stop, and back to town (pick the passengers)
- 7.1.1.4 Umtata (Origin), Umtata (Destination) ecbrcortd347(3100Ll3100Ll00048050)From Mamela Taxi Rank join R61 to Maranisini Clinic, Radebe stop, Mavis, Komkhulu, Joyi, Mangisa, Matankini, Passage, Emangcwabeni, Siphambuka, and pick and drop passengers back to town.
- 7.1.1.4 Umtata (Origin), Umtata (Destination) ecbrcortd351(3100Ll3100Ll00048049)From Mamela Taxi Rank join R61 to Langeni start to drop to the following stops Tabase, Venkileni, Nombewu, Skrobeni, Lwandlana stop, Gqogqorha, Mpafane and back to town (pick the passengers)
- 7.1.1.4 Umtata (Origin), Umtata (Destination) ecbrcortd354(3100Ll3100Ll00048052)From Mamela Taxi Rank join R61 to Mpeko start to drop the following stops: Kaplan, Tshemese, KwaNcokazi, kwaMadosini, eClinic, kuGontyo, eBuntu, Centuli and back to town (pick the passengers)
- 7.1.1.4 Umtata (Origin), Umtata (Destination) ecbrcortd356(3100Ll3100Ll00048051)From Mamela Taxi Rank join R61 to Mbozisa start to drop to the following stops: Ntlanzi, Sigangeni, kwaNdungwana, Baziya forest and Mbozisa and back to town (pick the passengers).
- 7.1.1.5 Umtata (Origin), Umtata (Destination) ecbrcortd349(3100Ll3100Ll00048054)From Mamela Taxi Rank join R61 to Sgubudu stop, KwaLufefeni, Ezimeyileni, Xaba, Mcothi, Cimela, Pumalishwa, KwaMajezi, Ntsebebacile, kuG, Emajola, Mpandela and pick and drop passengers to town.
- 7.1.1.5 Umtata (Origin), Umtata (Destination) ecbrcortd348(3100Ll3100Ll00048053)From Mamela Taxi Rank join R61 to Ntshangase, Nkotana stop and pick and drop passengers back to town.
- 7.1.1.5 Umtata (Origin), Umtata (Destination) ecbrcortd367(3100Ll3100Ll00048056)From Mthatha CBD area, turn left into N2, proceed straight by N2 road, right turn by the N2 traffic lights, join Gerald Hawke's street, go straight and pass Hill Crest, join Mnyamanzi Street at Hillcrest Extenion, proceed straight to Maydene Farm and come back using the same route, join N2 to Mthatha.
- 7.1.1.5 Umtata (Origin), Umtata (Destination) ecbrcortd366(3100Ll3100Ll00048055)From Mthatha CBD area, turn left into N2, proceed straight by N2 road, left turn by the N2 traffic lights, join John Beer drive, proceed until you reach Gladys King Junior Secondary School, come back with the same route back to the traffic lights and join N2 back to Mthatha.
- 7.1.1.5 Umtata (Origin), Umtata (Destination) ecbrcortd369(3100Ll3100Ll00048058)From Mthatha North Crest rank, turn left at the Kentucky robots, join N2 from Durban pass robots on the N2, turn left after robots join Nqadu road, go straight to Phase 1, Phase 2, Phase 3 and come back again to join the John Beer Drive to the robots, join N2 from Durban back to town.
- 7.1.1.5 Umtata (Origin), Umtata (Destination) ecbrcortd368(3100LI3100LI00048057)From Mthatha CBD area, turn left into N2, proceed straight by N2 road, turn left after bridge mtors, proceed straight to Fifth Avenue and you join N2 from Durban coming back to Umthatha
- 7.1.1.5 Umtata (Origin), Umtata (Destination) ecbrcortd358(3100Ll3100Ll00048060)From Ngangelizwe, Ikwezi, Waterfall taxi sub-rank with passengers to locations along N2, dropping down and picking up passengers at Southernwood, Zimbane Valley, Eskom, Unitra, Hospital and Transkei college and return back with passengers, dropping down and picking up passengers on the way to the sub-rank.
- 7.1.1.5 Umtata (Origin), Umtata (Destination) ecbrcortd357(3100Ll3100Ll00048059)From Ngangelizwe, Ikwezi, Waterfall taxi sub-rank with passengers to any point within Umtata dropping down and picking passengers, dropping down and picking up passengers on the way back.

- 7.1.1.5 Siwalala Taxi Rank (Origin), Umtata (Destination) ecbrcortd361(30014l3100Ll00048062)From Umtata main rank up to York Road, turn right Nelson Mandela Drive, Pass Umtata General Hospital, Myezo, Holiday Inn, Old Nkululekwani and drive through Ultra City and turn to Old Payne (drop off and pick up)
- 7.1.1.5 Siwalala Taxi Rank (Origin), Siwalala Taxi Rank (Destination) ecbrcortd359(30014I30014I00048061)From Umtata main rank up to York Road, turn right Nelson Mandela Drive, Pass Umtata General Hospital, Myezo, Holiday Inn, Old Nkululekwani and drive through Ultra City to Lindile area and back to Umtata Taxi Rank (dropping off and picking up the same route).
- 7.1.1.6 Siwalala Taxi Rank (Origin), Umtata (Destination) ecbrcortd363(30014l3100Ll00048064)From Umtata main rank up to York Road, turn right Nelson Mandela Drive, Pass Umtata General Hospital, Myezo, Holiday Inn, Old Nkululekwani. Pass Umtata city and turn right to Old Payne (drop off and return with the same route)
- 7.1.1.6 Siwalala Taxi Rank (Origin), Umtata (Destination) ecbrcortd364(30014l3100Ll00048063)From Umtata main rank up to York Road, turn right Nelson Mandela Drive, Pass Umtata General Hospital, Myezo, Holiday Inn, Old Nkululekwani, pass Ultra City, Payne to Qweqwe, turn right to Luthuthu and return with the same route (drop off and pick up)
- Siwalala Taxi Rank (Origin), Umtata (Destination) ecbrcortd362(30014l3100Ll00048066)From Umtata main rank up to York Road, turn right Nelson Mandela Drive, Pass Umtata General Hospital, through Myezo, Holiday Inn, new Payne, Ngxubevange, (drop off and pick up) turn back on the same route.
- 7.1.1.6 Siwalala Taxi Rank (Origin), Umtata (Destination) ecbrcortd365(30014l3100Ll00048065)From Umtata main rank up to York Road, turn right Nelson Mandela Drive, Pass Umtata General Hospital, Myezo, Holiday Inn, Qewqwe and turn left at Maweleni bus stop to Ntshele Location and turn back o the same route (drop off and pick up).
- 7.1.1.6 Siwalala Taxi Rank (Origin), Umtata (Destination) ecbrcortd360(30014l3100Ll00048067)From Umtata main rank up to York Road, turn right Nelson Mandela Drive, to Ultra City, turn left, pass Eastern Cape Technikon after facility turn right to New Payne (drop off and pick up)
- 1) AOECORTL11233 2) Upington M Gqetywa 5703245183086 3) Lukhuni loc, Libode, Libode, 5160 Libode Taxi Owner

Owners Association

4) not available New OL

Gazette Number: ORT104NAT (19 Nov 2015)

5) 1 x 15 (Seating)

7.1.) Proposed List of Routes

6)

- 7.1.1.) Minibus taxi-type service
- 7.1.1.1. Libode (Origin), Johannesburg Other (Johannesburg South) (Destination) ecbrcortd268(3100BW12059J10047821)From Libode Taxi Rank join R61 to Engcobo, Queenstown, Aliwal North, via Bloemfontein, join N1 to Johannesburg and return. (Drop off and pick up)
- 7.1.1.2. Libode (Origin), Johannesburg Other (Johannesburg South) (Destination) ecbrcortd269(3100BW12059J10047822)From Libode Taxi Rank join R61 to Engcobo, join route to Elliot, Barkley East, Aliwal North via Bloemfontein, join N1 to Johannesburg and return (Drop off and pick up)
- 7.1.1.3. Libode (Origin), Johannesburg Other (Johannesburg South) (Destination) ecbrcortd270(3100BW12059J10047823)From Libode Taxi Rank join R61 to Umtata along N2 and join route to Umzimkhulu Weza junction via Pietermaritzburg to Johannesburg and return (Drop off and pick up)
- 7.1.1.4. Libode (Origin), Rustenburg (Destination) ecbrcortd271(3100BW6100IN10047824)From Libode Taxi Rank join R61 to Queenstown to join N1 and R30 to Rustenberg and return to Libode Taxi rank (Drop off and pick up)
- 7.1.1.5. Libode (Origin), Durban Metro (Destination) ecbrcortd272(3100BW21004R10047825)From Libode Taxi Rank join R61 to Umtata along N2 to Durban (Wild Coast Route) and return. (Drop off and pick up)
- 7.1.1.6. Libode (Origin), Pietermaritzburg (PMB/Msunduzi) (Destination) ecbrcortd273(3100BW22068T10047826)From Libode Taxi Rank join R61 to Umtata to join N2 to Pietermaritzburg and return (Drop off and pick up)
- 7.1.1.7. Libode (Origin), King Williams Town (Via Point 1), Port Elizabeth (Via Point 2), Cape Town CBD (City of Cape Town) (Destination) - ecbroortd274(3100BW4209SS10047827)From Libode Taxi Rank join R61 to Umtata, join N2 to King William's Town, Peddie, Port Elizabeth, Mossel Bay, Cape Town and return (Drop off and pick up)
- 7.1.1.8. Libode (Origin), Queenstown (Via Point 1), Graaff-Reinet (Via Point 2), Cape Town CBD (City of Cape Town) (Destination) - ecbrcortd275(3100BW4209SS10047829)From Libode Taxi Rank join R61 to Umtata to Queenstown, Graaff Reinet, Laingsburg, Cape Town and return (Drop off and pick up)
- 7.1.1.9. Libode (Origin), Siwalala Taxi Rank (Destination) ecbrcortd276(3100BW30014I10047830)From Libode Taxi Rank join

R61 to Umtata taxi rank (Drop off and pick up) return via the same route.

- 7.1.1.1 Libode (Origin), Lusikisiki (Destination) ecbrcortd277(3100BW3100C910047834)From Libode Taxi Rank via Ntlaza to Port St Johns, Lusikisiki (Drop off and pick up) return via the same route.
- 7.1.1.1 Libode (Origin), Magingeni AA (Nyandeni Rural) (Destination) ecbrcortd278(3100BW3202YT00047835)From Libode Taxi Rank to Mkhunjazi, turn left to Maqhingeni (drop of and pick up) return via the same route.
- 7.1.1.1 Libode (Origin), Mkhankatho (Nyandeni Rural) (Destination) ecbrcortd279(3100BW320AKD00047836)From Libode taxi rank via Goshill to Mkhankatho (drop off and pick up) return via the same route.
- 7.1.1.1 Libode (Origin), Mevana AA (Nyandeni Rural) (Destination) ecbrcortd280(3100BW3202Z400047837)From Libode taxi rank join R61 to Mgwenyabe, Cibeni, Rautini and Mevana(drop off and pick up) return via the same route.
- 7.1.1.1 Libode (Origin), Mangcwanguleni (Nyandeni Rural) (Destination) ecbrcortd281(3100BW320AKA00047838)From Libode taxi rank to Tyara, Marubeni, Mtombe, Mangcwanguleni (drop off and pick up) return via the same route.
- 7.1.1.1 Libode (Origin), Lukhulu (Nyandeni Rural) (Destination) ecbrcortd282(3100BW320AKB00047839)From Libode taxi rank to Mbobeleni, Nkanga, Zibungu, Lukhulu via Zele (drop off and pick up) return via the same route.
- 7.1.1.1 Libode (Origin), Luthubeni (Nyandeni Rural) (Destination) ecbrcortd283(3100BW320AKC00047840)From Libode taxi rank via Makhotyana to Mhlanganisweni, Dokodela, Ngavungavu, Coza, Mjobeni, Sqikini, Zandukwana, Luthubeni (drop off and pick up) return via the same route.
- 7.1.1.1 Libode (Origin), Sibangweni AA (Nyandeni Rural) (Destination) ecbrcortd284(3100BW3202WU00047841)From Libode taxi rank Nyandeni, Rainy, Ntabantezi, Sibangweni (drop off and pick up) return via the same route.
- 7.1.1.1 Libode (Origin), Nogaya AA (Nyandeni Rural) (Destination) ecbrcortd285(3100BW32031Y00047842)From Libode taxi rank to Mbalisweni join N2 and cross Tsitsa Bridge, turn right via Shawbarry to Mbalisweni / Nogaya (drop off and pick up) return via the same route.
- 7.1.1.1 Libode (Origin), Masameni AA (Nyandeni Rural) (Destination) ecbrcortd286(3100BW3202Y500047843)From Libode taxi rank to Mngamnye, Mfabantu, Mchonco, Masameni and return. (drop off and pick up)
- 7.1.1.2 Libode (Origin), Corana AA (Nyandeni Rural) (Destination) ecbrcortd287(3100BW3202XT00047844)From Libode taxi rank to Lutshini, Misty mount, Dininkosi, Mdlankomo, Gxulu, Corana (drop off and pick up) return via the same route.
- 7.1.1.2 Libode (Origin), Idutywa (Destination) ecbrcortd288(3100BW31008B10047845)From Libode taxi rank join R61 to Umtata, join N2 to Dutywa and return (Drop off and pick up)
- 7.1.1.2 Libode (Origin), Butterworth (Destination) ecbrcortd289(3100BW31002F10047846)From Libode taxi rank along N2 to Butterworth (Drop off and pick up) Return via the same route.
- 7.1.1.2 Libode (Origin), Engcobo (Destination) ecbrcortd290(3100BW31005D10047847)From Libode taxi rank join R61 to Engcobo and return. (Drop off and pick up)
- 7.1.1.2 Libode (Origin), Bizana (Destination) ecbrcortd291(3100BW31001F10047848)From Libode taxi rank join R61 to Umtata along N2 to Mount Frere, Mount Ayliff, turn right at Phakade junction towards Magusheni and turn left at Magusheni to Bhizana and return.(Drop off and pick up)
- 7.1.1.2 Libode (Origin), Matatiele (Destination) ecbroortd292(3100BW2100D510047849) From Libode taxi rank to Umtata along N2 and turn left to join R51 to Matatiele and return. (Drop off and pick up)
- Libode (Origin), Umzimkulu (Destination) ecbrcortd293(3100BW3100LL10047850)From Libode taxi rank join R61 to Umtata along N2 and turn left at Weza to Umzimkhulu and return. (Drop off and pick up)

1) AOECORTL11233 2) NDODOMZI MTIRARA 7902275606085 3) TYALANA LOCATION, P.O. BOX 14, UMTATA, 5100

UMTATA TAXI OWNERS ASSOCIATION 5) 1 x 16 (Seating)

4) not available Gazette Number: ORT104NAT (19 Nov 2015)

- 7.1.) Proposed List of Routes
- 7.1.1.) Minibus taxi-type service

New OL

7.1.1.1. Siwalala Taxi Rank (Origin), Umtata (Destination) - ecbrcortd360(30014l3100Ll00048067)From Umtata main rank up to York Road, turn right Nelson Mandela Drive, to Ultra City, turn left, pass Eastern Cape Technikon after facility turn right to New Payne (drop off and pick up)

- 7.1.1.2. Siwalala Taxi Rank (Origin), Mqanduli (Destination) ecbrcortd024(30014l3100EK00046708)From Umtata main taxi rank along N2 to Idutywa and turn left at Viedgesville to Mqanduli and return
- 7.1.1.3. Umtata (Origin), Libode (Destination) ecbrcortd025(3100Ll3100BW10046709)From Umtata Circus Triangle rank along R61 to Libode and Ntlaza Hospital and return
- 7.1.1.4. Siwalala Taxi Rank (Origin), Umtata (Destination) ecbrcortd365(30014l3100Ll00048065)From Umtata main rank up to York Road, turn right Nelson Mandela Drive, Pass Umtata General Hospital, Myezo, Holiday Inn, Qewqwe and turn left at Maweleni bus stop to Ntshele Location and turn back o the same route (drop off and pick up).
- 7.1.1.5. Siwalala Taxi Rank (Origin), Umtata (Destination) ecbrcortd362(30014l3100Ll00048066)From Umtata main rank up to York Road, turn right Nelson Mandela Drive, Pass Umtata General Hospital, through Myezo, Holiday Inn, new Payne, Ngxubevange, (drop off and pick up) turn back on the same route.
- 7.1.1.6. Siwalala Taxi Rank (Origin), Umtata (Destination) ecbrcortd364(30014I3100Ll00048063)From Umtata main rank up to York Road, turn right Nelson Mandela Drive, Pass Umtata General Hospital, Myezo, Holiday Inn, Old Nkululekwani, pass Ultra City, Payne to Qweqwe, turn right to Luthuthu and return with the same route (drop off and pick up)
- 7.1.1.7. Siwalala Taxi Rank (Origin), Umtata (Destination) ecbrcortd363(30014I3100Ll00048064)From Umtata main rank up to York Road, turn right Nelson Mandela Drive, Pass Umtata General Hospital, Myezo, Holiday Inn, Old Nkululekwani. Pass Umtata city and turn right to Old Payne (drop off and return with the same route)
- 7.1.1.8. Siwalala Taxi Rank (Origin), Siwalala Taxi Rank (Destination) ecbrcortd359(30014I30014I00048061)From Umtata main rank up to York Road, turn right Nelson Mandela Drive, Pass Umtata General Hospital, Myezo, Holiday Inn, Old Nkululekwani and drive through Ultra City to Lindile area and back to Umtata Taxi Rank (dropping off and picking up the same route).
- 7.1.1.9. Siwalala Taxi Rank (Origin), Umtata (Destination) ecbrcortd361(30014l3100Ll00048062)From Umtata main rank up to York Road, turn right Nelson Mandela Drive, Pass Umtata General Hospital, Myezo, Holiday Inn, Old Nkululekwani and drive through Ultra City and turn to Old Payne (drop off and pick up)
- 7.1.1.1 Umtata (Origin), Umtata (Destination) ecbrcortd357(3100Ll3100Ll00048059)From Ngangelizwe, Ikwezi, Waterfall taxi sub-rank with passengers to any point within Umtata dropping down and picking passengers, dropping down and picking up passengers on the way back.
- 7.1.1.1 Umtata (Origin), Umtata (Destination) ecbrcortd358(3100Ll3100Ll00048060)From Ngangelizwe, Ikwezi, Waterfall taxi sub-rank with passengers to locations along N2, dropping down and picking up passengers at Southernwood, Zimbane Valley, Eskom, Unitra, Hospital and Transkei college and return back with passengers, dropping down and picking up passengers on the way to the sub-rank.
- 7.1.1.1 Umtata (Origin), Umtata (Destination) ecbrcortd368(3100Ll3100Ll00048057)From Mthatha CBD area, turn left into N2, proceed straight by N2 road, turn left after bridge mtors, proceed straight to Fifth Avenue and you join N2 from Durban coming back to Umthatha
- 7.1.1.1 Umtata (Origin), Umtata (Destination) ecbrcortd369(3100Ll3100Ll00048058)From Mthatha North Crest rank, turn left at the Kentucky robots, join N2 from Durban pass robots on the N2, turn left after robots join Nqadu road, go straight to Phase 1, Phase 2, Phase 3 and come back again to join the John Beer Drive to the robots, join N2 from Durban back to town
- 7.1.1.1 Umtata (Origin), Umtata (Destination) ecbrcortd366(3100LI3100LI00048055)From Mthatha CBD area, turn left into N2, proceed straight by N2 road, left turn by the N2 traffic lights, join John Beer drive, proceed until you reach Gladys King Junior Secondary School, come back with the same route back to the traffic lights and join N2 back to Mthatha.
- 7.1.1.1 Umtata (Origin), Umtata (Destination) ecbrcortd367(3100Ll3100Ll00048056)From Mthatha CBD area, turn left into N2, proceed straight by N2 road, right turn by the N2 traffic lights, join Gerald Hawke's street, go straight and pass Hill Crest, join Mnyamanzi Street at Hillcrest Extenion, proceed straight to Maydene Farm and come back using the same route, join N2 to Mthatha.
- 7.1.1.1 Umtata (Origin), Umtata (Destination) ecbrcortd348(3100Ll3100Ll00048053)From Mamela Taxi Rank join R61 to Ntshangase, Nkotana stop and pick and drop passengers back to town.
- 7.1.1.1 Umtata (Origin), Umtata (Destination) ecbrcortd349(3100Ll3100Ll00048054)From Mamela Taxi Rank join R61 to Sgubudu stop, KwaLufefeni, Ezimeyileni, Xaba, Mcothi, Cimela, Pumalishwa, KwaMajezi, Ntsebebacile, kuG, Emajola, Mpandela and pick and drop passengers to town.
- 7.1.1.1 Umtata (Origin), Umtata (Destination) ecbrcortd356(3100Ll3100Ll00048051)From Mamela Taxi Rank join R61 to Mbozisa start to drop to the following stops: Ntlanzi, Sigangeni, kwaNdungwana, Baziya forest and Mbozisa and back to town (pick the passengers).

- 7.1.1.1 Umtata (Origin), Umtata (Destination) ecbrcortd354(3100Ll3100Ll00048052)From Mamela Taxi Rank join R61 to Mpeko start to drop the following stops: Kaplan, Tshemese, KwaNcokazi, kwaMadosini, eClinic, kuGontyo, eBuntu, Centuli and back to town (pick the passengers)
- 7.1.1.2 Umtata (Origin), Umtata (Destination) ecbrcortd351(3100Ll3100Ll00048049)From Mamela Taxi Rank join R61 to Langeni start to drop to the following stops Tabase, Venkileni, Nombewu, Skrobeni, Lwandlana stop, Gqogqorha, Mpafane and back to town (pick the passengers)
- 7.1.1.2 Umtata (Origin), Umtata (Destination) ecbrcortd347(3100Ll3100Ll3100Ll00048050)From Mamela Taxi Rank join R61 to Maranisini Clinic, Radebe stop, Mavis, Komkhulu, Joyi, Mangisa, Matankini, Passage, Emangcwabeni, Siphambuka, and pick and drop passengers back to town.
- 7.1.1.2 Umtata (Origin), Umtata (Destination) ecbrcortd355(3100Ll3100Ll00048047)From Mamela Taxi Rank join R61 to Kambi start to drop to the following stops: Ezihagwini, Lusaka, Noluthando, Matshongwe stop, and back to town (pick the passengers)
- 7.1.1.2 Umtata (Origin), Umtata (Destination) ecbrcortd350(3100Ll3100Ll00048048)From Mamela Taxi Rank join R61 to Kwarini, Xongora, Ntilini, Tungwana, Makamba, Dwaleni, Konqeni, Sabe stop and pick and drop passengers to town.
- 7.1.1.2 Umtata (Origin), Umtata (Destination) ecbrcortd353(3100Ll3100Ll00048045)From Mamela Taxi Rank join R61 Efata start to drop to following stops: Cicira, KwaSimango, Noluthando, KwaDosi, Emajonini, Ross, Erangeni, Ngcenganestop, Gqabata and back to town (pick the passengers)
- 7.1.1.2 Umtata (Origin), Umtata (Destination) ecbrcortd352(3100Ll3100Ll00048046)From Mamela Taxi Rank join R61 to Baziya start to drop to the following stops: Ngqunge stop, Mampingeni, Sigubudu, Makaula, Biziya Mission, Jungqe, Choghlan and back to town (pick passengers)
- 7.1.1.2 Umtata (Origin), Umtata (Destination) ecbrcortd376(3100Ll3100Ll00048044)From Golden Egg Taxi rank join Qokolweni road, turn right to Tesco drive in Emasoka, turn to Emergency via Sun City proceed to Jam Alley, Jejane, Elityeni, turn right to Sopia, drop off and pick up via the same route.
- 7.1.1.2 Umtata (Origin), Umtata (Destination) ecbrcortd378(3100Ll3100Ll00048043)From Golden Egg Taxi rank join Nto Mthatha General Hospital, proceed to Fort Gale, straight to Sissons Street to Nelson Mandela Hospital back to Myezo and Unitra, drop off and pick up via same route.
- 7.1.1.2 Umtata (Origin), Umtata (Destination) ecbrcortd377(3100Ll3100Ll00048042)From Golden Egg Taxi rank join N2, turn left to Southern Wood, proceed to Ezintsimbini to main circle, drop off and pickk up via the same route.
- 7.1.1.2 Umtata (Origin), Umtata (Destination) ecbrcortd385(3100Ll3100Ll00048039)From Golden Egg Taxi rank join N2 to Xugxwala, turn right to Mqekezweni, turn left to Julukuqu, Mpikwana, Gxwalubomvu, turn left to Msana, drop off and pick up via the same route.
- 7.1.1.3 Umtata (Origin), Umtata (Destination) ecbrcortd383(3100Ll3100Ll00048040)From Golden Egg Taxi rank join N2, proceed to Ematyeni Engqina to Lukhwethu, China, Mkhweza to Daligugu, drop off and pick up via same route.
- 7.1.1.3 Umtata (Origin), Umtata (Destination) ecbrcortd379(3100Ll3100Ll00048041)From Golden Egg Taxi rank join N2, turn left at first robots to Southern wood, proceed to Weirs Cash and Carry junction to Metro, turn to Ostrich, proceed to Kuyasa, turn left to Vulindlela Heights, Pick and Pay, Falcon Street, Distillers to King Fish, turn to Flamingo drive, to Ntsasa, drop off and pick up via same route.
- 7.1.1.3 Umtata (Origin), Umtata (Destination) ecbrcortd370(3100Ll3100Ll00048029)From Circus Triangle Taxi rank, join R61 to Corana and start to drop off and pick up to the following stops: Ntloko, Joyce, Vuma, Ngebulana, Ntongana, Ndlelembini and return back to Ngqeleni junction via the same route.
- 7.1.1.3 Umtata (Origin), Umtata (Destination) ecbrcortd371(3100Ll3100Ll00048030)From Circus Triangle Taxi rank, join R61 to Misty Mount and start to drop off and pick up to the following stops: Lubobeni, Morrisson, St Patricks, Nkawukazi, Mazetsheni, Songqengqa, Nkosazan, Wholesale and return back via the same route.
- 7.1.1.3 Umtata (Origin), Umtata (Destination) ecbrcortd373(3100Ll3100Ll00048031)From Circus Triangle Taxi rank, join R61 to Ngobozi and turn right across the bridge and pick up to the following stops: Tankini, Makalini, Mbulelo and Ntaphane via the same route.
- 7.1.1.3 Umtata (Origin), Umtata (Destination) ecbrcortd374(3100Ll3100Ll00048032)From Circus Triangle Taxi rank, join R61 to Ngqeleni and then turn right to T30 before Buntingville bridge, turn right to Mandlovini and start to drop off and pick up the following: Ndindimeni, Mandlovini and turn back to town in kwaNtsaka via the same route.
- 7.1.1.3 Umtata (Origin), Umtata (Destination) ecbrcortd381(3100Ll3100Ll00048033)From Golden Egg Taxi rank join N2 proceed straight, turn left to Ngweni, Sakhela to Madondile, turn left to Joko, to Mvezo, drop off and pick up via the same route.

- 7.1.1.3 Umtata (Origin), Umtata (Destination) ecbrcortd382(3100Ll3100Ll00048034)From Golden Egg Taxi rank join N2 proceed to Bityi, Mqekezweni, to Julukuqu to Tyelebana, turn left to Malindi, drop off and pick up return via same route.
- 7.1.1.3 Umtata (Origin), Umtata (Destination) ecbrcortd384(3100Ll3100Ll00048035)From Golden Egg Taxi rank join N2 proceed to Mthentu, turn right to Ndibela, Krune, drop off and pick up via the same route.
- 7.1.1.3 Umtata (Origin), Umtata (Destination) ecbrcortd375(3100Ll3100Ll00048036)From Golden Egg Taxi rank join N2 to Holiday Inn, Enkulukweni, Ultra City, South Ridge (Turn left to South ridge), Sidwadwa, College, Amendu, Manpower, turn right to Upper Zimbane, Mpukwedlada, Bam Ekoneni, Eskolweni, turn right to Dalubuhle, Tip Top, Eskolweni, Eposini, Tripple Six, Emangcwabeni, turn right to Cash Build, ZamaZama to Capital, Enkontyweni, drop off and pick up, return via same route.
- 7.1.1.4 Umtata (Origin), Umtata (Destination) ecbrcortd386(3100Ll3100Ll00048037)From Golden Egg Taxi rank join N2 to Maweleni, turn left to Mandlovini, to Emaholweni, drop off and pick up via the same route.
- 7.1.1.4 Umtata (Origin), Umtata (Destination) ecbrcortd380(3100Ll3100Ll00048038)From Golden Egg Taxi rank join N2 to Qweqwe, Payne, proceed to Maweleni, New Town to Upper Qweqwe, proceed to Centuli, turn back to Mthentu, Mzinya, Mbashe drop off and pick up via the same route.
- 7.1.1.4 Siwalala Taxi Rank (Origin), Pietermaritzburg (PMB/Msunduzi) (Destination) ecbrcortd016(30014I22068T10046672)From Umtata Taxi Rank along N2 to join Umzimkhulu route at Weza Junction to Pietermaritzburg and return
- 7.1.1.4 Siwalala Taxi Rank (Origin), Cape Town CBD (City of Cape Town) (Destination) ecbrcortd017(30014I4209SS10046673)From Umtata Taxi Rank along N2 join R63 Komga, King William's Town, join N2 Peddie, Grahamstown to Port Elizabeth, Humansdorp, Plettenberg Bay, Knysna, George, Mossel Bay, Riversdale, Swellendam, Strank to Cape Town and return
- 7.1.1.4 Umtata (Origin), Umtata (Destination) ecbrcortd343(3100Ll3100Ll00048024)From Mamela Taxi Rank join R61 to Police Camp, Central, Fort Gale, Nelson Mandela Hospital and pick up and drop passengers back to town.
- 7.1.1.4 Siwalala Taxi Rank (Origin), Cape Town CBD (City of Cape Town) (Destination) ecbrcortd018(30014I4209SS10046674)From Umtata Taxi Rank join R61 to Engcobo, Cofimvaba, Queenstown turn left join R61 to Tarkastad, Cradock, Graaff Reinet, via Aberdeen, Beaufort West turn left join in Lower Ramra, Laingsburg, Touws River, Worcester, Paarl to Cape Town and return
- 7.1.1.4 Umtata (Origin), Umtata (Destination) ecbrcortd344(3100Ll3100Ll00048025)From Mamela Taxi Rank join R61 to to Mandela Park, start to drop to the following stops: Ezinkunini, Ezigusheni, turn left to Mandela, JJ stop, Funda stop, Paraffin, Emaggirheni stop, Fix Stop, Datyana Stop, Circle and back to town (pick up passengers)
- 7.1.1.4 Umtata (Origin), Umtata (Destination) ecbrcortd345(3100Ll3100Ll00048026)From Mamela Taxi Rank join R61 to Slovo Park drop: Ematyeni stop, Slovo Gate, Mtheleli stop, Koyana stop, Mjulwa stop, Maqondana stop, Circle stop back to town (pick up passengers)
- 7.1.1.4 Umtata (Origin), Umtata (Destination) ecbrcortd346(3100Ll3100Ll00048027)From Mamela Taxi Rank join R61 to Chris Hani stop at No 6 turn up to Ultra City junction stop, Zibaya, Lusanda, Lindile back to join R61 turn left to Bedford Hospital, pick Drop passengers and back to town with passengers
- 7.1.1.4 Umtata (Origin), Umtata (Destination) ecbrcortd372(3100Ll3100Ll00048028)From Circus Triangle Taxi rank, join R61 to Buntingville and turn right to join T30 and start drop off and pick up to the following stops: Two Trees, Mhlana, MaMpondo, Ndamase S.S.S. and return back at Nimhi stop via the same route.
- 7.1.1.5 Umtata (Origin), Port St Johns (Destination) ecbrcortd026(3100Ll3100HF10046714)From Umtata Circus Triangle Rank along R61 to Port St. Johns and return
- 7.1.1.5 Siwalala Taxi Rank (Origin), Idutywa (Destination) ecbrcortd027(30014I31008B10046715)From Umtata Main Taxi Rank along N2 to Idutywa and return. (no passengers to be picked up en route)
- 7.1.1.5 Siwalala Taxi Rank (Origin), Butterworth (Destination) ecbrcortd028(30014l31002F10046716)From Umtata Main Taxi Rank along N2 to Butterworth and return (no passengers to be picked up en route)
- 7.1.1.5 Siwalala Taxi Rank (Origin), Engcobo (Destination) ecbrcortd029(30014I31005D10046718)From Umtata Main Taxi Rank to Engcobo Taxi Rank and return (no passengers to be picked up en route)
- 7.1.1.5 Siwalala Taxi Rank (Origin), Mount Frere (Destination) ecbrcortd030(30014I3100O310046719)From Umtata main taxi rank along Nr to Mount Frere and return (no passengers to be picked up en route)
- 7.1.1.5 Siwalala Taxi Rank (Origin), Bizana (Destination) ecbrcortd031(30014l31001F10046720)From Umtata main taxi rank along N2 turn right at Phakade Junction towards Magusheni and turn left at Magusheni to Bizana and return (no

passengers to be picked up en route)

- 7.1.1.5 Siwalala Taxi Rank (Origin), Matatiele (Destination) ecbrcortd032(30014I2100D510046721)From Umtata main taxi rank along N2 and turn left to join R56 to Matatiele and return (no passengers to be picked up en route)
- 7.1.1.5 Siwalala Taxi Rank (Origin), Umzimkulu (Destination) ecbrcortd033(30014l3100LL10046722)From Umtata main taxi rank along N2 and turn left at Weza to Umzimkhulu and return (no passengers to be picked up en route)
- 7.1.1.5 Siwalala Taxi Rank (Origin), Rustenburg (Destination) ecbrcortd035(30014I12059J10046724)From Umtata main taxi rank along R61 to Engcobo join the route to Elliot, Barkley East, Aliwal North bypass Bloemfontein join N1 and later R30 to Rustenburg (no passengers to be picked up en route)
- 7.1.1.5 Siwalala Taxi Rank (Origin), Johannesburg Other (Johannesburg South) (Destination) ecbrcortd036(30014l12059J10046726)From Umtata main taxi rank along N2 and join route to Umzimkhulu at Weza junction via Pietermaritzburg to Johannesburg and return (no passengers to be picked up en route)
- Siwalala Taxi Rank (Origin), Rustenburg (Destination) ecbrcortd037(30014l6100IN10046727)From Umtata main taxi rank along N2 and join route to Kokstad and pass through Kokstad and Bulwa to join N3 and go via Johannesburg to Rustenburg and return (no passengers to be picked up en route)
- 7.1.1.6 Siwalala Taxi Rank (Origin), Durban CBD (Durban Metro) (Destination) ecbrcortd038(30014I2206LS10046728)From Umtata main taxi rank along N2 to Durban (South Coast route) and return
- 7.1.1.6 Siwalala Taxi Rank (Origin), Durban Metro (Destination) ecbrcortd039(30014l21004R10046729)From Umtata main taxi rank along N2 to join a route to Pietermaritzburg at Weza junction to Durban via Pietermaritzburg and return
- 7.1.1.6 Siwalala Taxi Rank (Origin), Siwalala Taxi Rank (Destination) ecbrcortd022(30014l30014l00046705)From Umtata Main Taxi Rank to any point within Umtata and return back to main rank
- Siwalala Taxi Rank (Origin), Umtata NU (King Sabata Dalindyebo Rural) (Destination) ecbrcortd023(30014l3202US00046706)From Umtata main Taxi Rank to locations along N2 to Sibangweni, Maganyeni, Gotyibeni, Lurasini, Bafazi, Mhlakulo, Tankini and Jojweni and back to Umtata main Taxi Rank
- 1) AOECORTL11233 2) M Mzola 4406125475082

4) not available

New OL

- 3) Tandani Store, Private bag X 540, Mganduli, 5080 Mganduli Taxi Association
- 5) 1 x 15 (Seating)

- 7.1.) Proposed List of Routes
- 7.1.1.) Minibus taxi-type service
- 7.1.1.1. Mqanduli (Origin), Klerksdorp Taxi Rank(Klerksdorp) (Destination) ecbrcortd610(3100EK6000XZ10143105)From Mqanduli taxi rank to Rustenburg taking N2 towards Mthatha turn left near Ultra City join R61 towards Ngcobo, turn right towards Cala join R56 towards Elliot, join R58 towards Barkley East pass Lady Grey turn right join R392 towards Sterkspruit join R726 towards Zastron join R26 towards Weppenaar, Dewetsdorp, Winburg, Tenneyson, Welkom, Oddendal, Beggersdal, Carlton ville, Bothaville, Orkney, Klerksdorp, Derby ONLY off-loading WITHOUT loading passengers on designated areas or taxi/bus stops and return the same route backwards.
- 7.1.1.2. Mganduli (Origin), Johannesburg Other (Johannesburg South) (Destination) ecbrcortd294(3100EK12059J10047853)From Mqanduli Taxi rank, join N2 to Umzimkhulu via Pietermaritzburg to Johannesburg and return.
- 7.1.1.3. Mqanduli Taxi Rank (Origin), Nyanga (City of Cape Town) (Destination) ecbrcortd0657(3001EM4209SX10207996)From Mqanduli taxi rank join N1 to Idutywa,Gcuwa,KeiRiver,East Londol join Port Alfred R72,proceed to Grahamstown join N2 Swartkops, Njoli drop and pickup, proceed to Port Elizabeth, drop and pickup procees to Jeffreysbay, Humansdorp, Plettenburgbay, Knysna, drop and pickup, George, Mosselbay, Riversdale, Heidernberg, Swellendam, Riversondered, Caledon, Botherville, Grabou, drop and pickup, Strand, Stellenbosch, drop and pickup, Khayelitsha drop and pickup, Nyanga drop and pickuup, Mfuleni taxi rank drop and pickup on the same route Or join N2 to Umtata, join R61 to Ngcobo, Cofimvaba, Queenstown taxi rank drop and pickup,join N1 to Tarkastad,Cradock,drop and pickup,Graaf Reinet,Beaufort West,drop and pickup, Lainsburg, Towsriver, Worcester, Paarl, Claremont, drop and pickup, Woodstock, Mamelsbury, drop and pickup, Ceres, CapeTown taxi rank, drop and pickup, Sardine taxi rank dropo and pickup and return on the same route. Or join N1 to Umtata, Idutywa, Gcuwa, Kei River, join Komga, to King Williamstown, join Peddie, Grahamstown, Port Elizabeth drop nd pickup proceed to Humansdorp, Tsitsikama, Jeffreysbay drop and pickup, Knysna, Plettenburgbay, drop and pickup, George, Rippersville, Swellendam, Riversonderd, Graansbaai, Harmusus or towards Caledon, Grabou, Stellenbosch, Kayelitsha, drop and pickup, Nyanga taxi rank drop and pickup and reurn on the same rank

- 7.1.1.4. Mqanduli (Origin), Northam Platinum Mine/Amandebuilt Mines (Destination) ecbrcortd06560(3100EK5100S210216135)From Mqanduli taxi association join R311 towards Umtata join R61 towards Engcobo, Cala join R56 towards Elliot then join R58 towards Barkly East, Lady Grey, Aliwal North, Rouxvile Smithfield, Reddensburg, bypass Bloemfontein the join N1 towards Kroonstad,Parys, Sasolburg, Van Derby drop and pickup proceed to Vereninging, Foscherville,Caltonville,Evaton, or take off ramp towards,Brandford,Theunneson,Virginia,Welkom,drop and pickup Orkney,Ventersdorp,Derby,towards Sterkspruit,Zastron, join R28 towards Wepenaar, Hobhouse, LadyBrand, Ficksburg,Fouriesburg, Cloklaan,Senekal,Bethlehem,Wadeville, Vrede, Standerton, taxi rank, drop and pickup, Secunda taxi rank drop and pickup, to Devon or Johannesburg drop and pickup, proceed to Krugersdorp drop and pickup, Rustenburg drop and pickup, Swartklep mines drop and pickup to Amabuit mines drop and pickkup via Thabazimbi to Northam drop and pickup and return on the same route.
- 7.1.1.5. Mqanduli Taxi Rank (Origin), Johannesburg Taxi Rank (Destination) ecbrcortd0658(3001EM1000Z310207997)From Mqanduli taxi rank join N2 towards Tsolo, Qumbu, Mt. Frere, Mt.Ayliff, Kokstad. Umzikhulu,Xopo, Richmond, Maritzburg,Mooi River,towards Harding,Ezingolweni,PortSherpston,Durban taxi rank drop and pickup to N3 to Pinetown, drop and pickup proceed to Escort, LadySmith, Vandrenan,Harrismith,Warden,Villiers,Boksburg,proceed to Johannesburg drop and pickup and return on the same route
- 7.1.1.6. Mqanduli (Origin), Nyanga Junction (City of Cape Town) (Stopping Point 1), Nyanga Junction rank (Destination) ecbrcortd063(3100EK4000QU10046765)From Mqanduli taxi rank,join N2 towards Mthatha turn left near Ultra City garage join R61 towards Ngcobo, pass Cofimvaba towards Queenstown, Tarkastad, Cradock, Graaff Reinet, Beaufort West, Lainsburg, Tousrivier, pass Worcester, towards the tunnel, Paarl to Cape Town Nyanga Junction Rank, ONLY dropping on designated areas or taxi/bus stops WITHOUT loading,passengers enrote and return the same route backwards.
- 7.1.1.7. Mqanduli (Origin), Durban CBD (Durban Metro) (Destination) ecbrcortd061(3100EK2206LS10046762)From Mqanduli taxi rank to Umtata, join N2 towards Umtata, Qumbu, Mt. Frere, Kokstad join R56 towards Mzimkhulu, pass Ixopo, Richmond,towards Pietermaritzburg, join N3 to Durban ONLY off-loading WITHOUT loading on designated areas or taxi/bus stops and return the same route backwards.
- 7.1.1.8. Mqanduli (Origin), Johannesburg Other (Johannesburg South) (Destination) ecbrcortd060(3100EK12059J10046761)From Mqanduli taxi rank, join N2 towards Mthatha turn left near Ultra City join
  R61 towards Engcobo, pass Cofimvaba towards Queenstown, Jamestown, Aliwal North, Rouxville, Smithfield,
  Reddersburg,Bloemfontein join N1 towards Kroonstad take off-ramp towards Brandford, Tennyson, Virginia, Welkom,
  Oddendaal, Beggersdal, Bothaville, Orkney, Klerksdorp, Derby, Carltonville to Johannesburg taxi rank ONLY off-loading
  WITHOUT loading enroute to destination and return the same route backwards.
- 7.1.1.9. Mqanduli (Origin), Cape Town CBD (City of Cape Town) (Destination) ecbrcortd062(3100EK4209SS10046763)From Mqanduli taxi rank, join N2 towards Dutywa, Butterworth, join R63 towards Komga, Bisho, King William's Town, join N2 towards Peddie, Grahamstown, Port Elizabeth, Plattenberg Bay, Knaysna, George, Mossel Bay, Caledon, Grabow, Hermans to authorized rank in Cape Town ONLY dropping WITHOUT loading passengers on designated areas enrote to the destination and return the same route.
- 7.1.1.1 Umtata (Origin), Mxambule (King Sabata Dalindyebo Rural) (Destination) ecbrcortd058(3100Ll320AHY00046759)From Mqanduli taxi rank to Mxambule
- 7.1.1.1 Mqanduli (Origin), Mqanduli (Destination) ecbrcortd059(3100EK3100EK00046760)From Mqanduli Taxi rank to Macosa Location
- 7.1.1.1 Mqanduli (Origin), Empindweni (King Sabata Dalindyebo Rural) (Destination) ecbrcortd057(3100EK320AHX00046756)From Mqanduli taxi rank to Empindweni
- 7.1.1.1 Mqanduli (Origin), Umtata (Destination) ecbrcortd056(3100EK3100LI00046753)From Mqanduli taxi rank to Mthatha via Qokolweni
- 7.1.1.1 Mqanduli (Origin), Mkhathazo AA (Mbhashe Rural) (Destination) ecbrcortd055(3100EK3204OE10046752)From Mqanduli taxi rank to Mpame and Mkathazo
- 7.1.1.1 Mqanduli (Origin), Madondile (Mbhashe Rural) (Destination) ecbrcortd054(3100EK320AHW10046750)From Mqanduli taxi rank to Darabe and Madondile
- 7.1.1.1 Mqanduli (Origin), Umtata (Destination) ecbrcortd053(3100EK3100Ll00046748)From Mqanduli taxi rank to Mthatha
- 7.1.1.1 Mqanduli (Origin), Elliotdale AA (Mbhashe Rural) (Destination) ecbrcortd052(3100EK3202VS10046746)From Mqanduli Taxi rank to Elliotdale
- 7.1.1.1 Mqanduli (Origin), Mqanduli AA (Mqanduli) (Destination) ecbrcortd051(3100EK3202W700046745)From Mqanduli taxi rank to Zitulele Hospital
- 7.1.1.1 Mqanduli (Origin), Hole in the Wall (King Sabata Dalindyebo Rural) (Destination) -

ecbrcortd050(3100EK320AHV00046744)From Mganduli taxi rank to Hole in the Wall

- 7.1.1.2 Mganduli (Origin), Coffee Bay (King Sabata Dalindyebo Rural) (Destination) ecbrcortd049(3100EK320AHS00046740)From Mqanduli Taxi Rank to Coffee Bay
- 7.1.1.2 Mganduli Taxi Rank (Origin), Rustenburg Taxi Rank (Rustenburg) (Destination) ecbrcortd0656(3001EM6000YJ10192924)From Mqanduli taxi rank to Rustenburg, along R311 towards Mthatha join R61 towards Ngcobo, Cala join R56 towards Elliot, join R58 towards Barkley East, Lady Grey, Alwal North, Rouxville, Smithfield, Reddersburg, Bloemfontein, join N1 towards Kroonstad, Koppies, Heilbron, Vredefort, Parys, Sasolberg, Vanderbijlpark, Vereeniging, Foscherville, Carltonville, Evaton or take off-ramp towards Brandfort, Theunneyson, Virginia, Welkom, Oddendalsrus, Bergersdal, Bothaville, Orkney, Klerksdorp, or towards Sterkspruit, Zastron join R28 towards Wepenaar, Hobhouse, Ladybrandt, Ficksburg, Fouriesburg, Clokolan, Senekal, Bethlehem, Waden, Villiers, Vrede, Standerton, Secunda, Devon or Nigel, Heilbron, Koppies, Springs, Germiston, Johannesburg, Krugersdorp, Rustenburg mines to Rustenburg taxi rank and return either way.
- 7.1.1.2 Mqanduli (Origin), Rustenburg (Rustenburg) (Destination) ecbrcortd656(3100EK6204YI10148140)From authorized Mqanduli Taxi Rank to Rustenburg, along R311 join N2 towards Mthatha, join R61 towards Ngcobo, turn right towards Cala join R56 towards Elliot, turn left join R58 towards Barkley East, Lady Grey, Alwal North, join N6 towards Rouxville, Smthfield, Reddersburg, towards Bloemfontein, join N1 take off-ramp towards Brandfort, Theunneyson, Viginia, Welkom, Oddendal, Bergersdal, Bothaville, Orkney, Klerksdorp, Derby, Swartklip to Rustenburg and return the same route (dropping without loading en-route, both directions)

1) AOECORTL11234 2) ZG Tyopho 5303275152083

2

Association 5) 1 x 9 (Seating)

6)

4) not available New OL

Gazette Number: ORT104NAT (19 Nov 2015)

3) P.O. BOX 62, Elliotdale, 5070 Elliotdale Taxi

- 7.1.) Proposed List of Routes
- 7.1.1.) Minibus taxi-type service
- 7.1.1.1. Elliotdale (Origin), Cape Town Taxi Rank(Cape Town) (Destination) ecbrcad1231(3100554000WB10201524)From Elliotdale Taxi Rank along unmarked road join N2 via Idutywa, Butterworth, East London, join R72 via Port Alfred, Alexandria, or take R63 via Komga, Bisho, King William's Town, Peddie, Grahamstown, Port Elizabeth, Humansdortp, Plettenbergbay, Knysna, Wilderness, George, Mosselbay, Albertina, Riversdale, Heidelberg, Swellendam, Riversonderend, Caledon, Botrivier, Grabouw, Strand, Somerset West, Khayelitsha, or via Hermanus along R320 or along N2 join R60 via Ashton, Robertson, Worcester, or along R43 via Villersdorp, or towards Alice, Fort Beaufort, Adelaide, Bedford, Cookhouse, Somerset East, Pearston, Graaff-Reinet, join N9 via Aberdeen, join R61 via Beaufort West, Laingsburg, Touws River, Worcester, Paarl, Bellville, or towards Ndabakazi Junction, join R409 via Ngqamakwe, Tsomo, join R61 via Queenstown, Tarkastad, Cradock, join N10 take R61 and join N9 towards Graaff-Reinet to Cape Town and return either way on the same route.
- 7.1.1.2. Elliotdale (Origin), Johannesburg Taxi Rank (Destination) ecbrcad1232(3100551000Z310201525)From Elliotdale Taxi Rank along unmarked road, join N2 via Umtata, Mount Frere, Kokstad, join R617 via Franklin, Underberg, Bulwer, join N3 via Howick, Mooi River, Escourt, Van Renen, Harrismith, Warden, Villiers, or join R393 towards Elliot via Barkly East, along R58 turn off R392 towards Sterkspruit, join R726 towards N1 join N5 via Winburg, Senekal or join R61 via Cofimvaba, Queenstown, join N6 via Jamestown, Aliwal North, Rouxville, Smithfield, Redersburg, Bloemfontein, join N1 via Kroonstad, or join R30 via Bradford, Theunissen, Virginia, Welkom, Odendaalsrus, Bothaville, Orkney, Klerksdorp, Ventersdorp, Derby, Rustenburg, join R510 towards Northam, join N12 or via Potchefstroom, join R26 via Zastron, Wepener, Hobhouse, join N8 towards Lady Brand, via Bethlehem, join R714 towards Warden along N3 join R103 towards Vrede join R546 via Standerton, Secunda to Johannesburg Taxi Rank and return either way.
- 7.1.1.3. Elliotdale AA (Mbhashe Rural) (Origin), Mbhashe Rural (Destination) ecbrcad123a(3202VS3100DA00162780)From Elliotdale Rank to Locations within the Mbashe/King Sabata Dalindyebo Municipal area and return.
- 7.1.1.4. Elliotdale (Origin), Pretorius & Van Der Waldt (Pretorius & Van Der Waldt) (Destination) ecbrcad133(3100551000L810044905)From Elliotdale Rank, along unmarked road to N2, along N2 to Butterworth, join R409 via Ngamakwe Road, along R61, along N6 to Bloemfontein, along N1 via Kroonstad and Johannesburg to authorized Pretoria Rank and return.
- 7.1.1.5. Elliotdale AA (Mbhashe Rural) (Origin), Johannesburg Taxi Rank (Destination) ecbrcad131(3202VS1000Z310044899)From Elliotdale Rank, along unmarked road to N2, along N2 via Idutywa to Butterworth, join R409 via Ngamakwe, along R61, along N6 to Bloemfontein, along N1 via Kroonstad to authorized Johannesburg Rank and return.
- 7.1.1.6. Elliotdale AA (Mbhashe Rural) (Origin), Johannesburg Taxi Rank (Destination) ecbrcad132(3202VS1000Z310044901)From Elliotdale Rank, along unmarked road to N2, along N2 via Idutywa to Butterworth, along Nqamakwe Road, right along R61 to Engcobo, along road via Cala Pass to Elliot, along R58 via Barkly East and Lady Grey, along R392 via Sterkspruit, along R726 via Zastron, along R26 via Wepener, Hobhouse, Lady

- Brand to Clocolan, along R708 to Marquard, along R707 to Senekal, along R720 via Steynsrus, along R34 to Heilbron, along R26 via Frankfort to N3, along N3 to authorized Johannesburg Rank and return.
- 7.1.1.7. Elliotdale AA (Mbhashe Rural) (Origin), Welkom (Destination) ecbrcad129(3202VS7100MF10044896)From Elliotdale Rank, along unmarked road to N2, along N2 via Idutywa to Butterworth, join R409 via Nqamakwe, along R61, along N6 to Bloemfontein, along R30 to authorized Welkom Rank and return.
- 7.1.1.8. Elliotdale AA (Mbhashe Rural) (Origin), Rustenburg (Destination) ecbrcad130(3202VS6100IN10044898)From Elliotdale Rank, along unmarked road to N2, along N2 via Idutywa to Butterworth, join R409 via Ngamakwe, along R61, along N6 to Bloemfontein, along R30 via Klerksdorp to authorized Rustenburg Rank and return.
- 7.1.1.9. Elliotdale AA (Mbhashe Rural) (Origin), Idutywa (Destination) ecbrcad124(3202VS31008B00044890)From Elliotdale Rank, along unmarked road to N2, along N2 to Idutywa Rank and return.
- 7.1.1.1 Elliotdale AA (Mbhashe Rural) (Origin), Cape Town Taxi Rank(Cape Town) (Destination) ecbrcad127(3202VS4000WB10044893)From Elliotdale Rank, along unmarked road to N2, along N2 to Butterworth, join R409 via Nqamakwe, join R61, along N6 to Queenstown, join R61 via Cradock, join N9 to Aberdeen, join R61 to Beaufort West, along N1 through Laingsburg and Paarl to authorized Cape Town Rank and return.
- 7.1.1.1 Elliotdale AA (Mbhashe Rural) (Origin), Villiers (Destination) ecbrcad128(3202VS7100AX10044894)From Elliotdale Rank, along unmarked road to N2, along N2 via Idutywa to Butterworth, along Nqamakwe Road, right along R61 to Engcobo, along road via Cala Pass to Elliot, along R58 via Barkly East and Lady Grey, along R392 via Sterkspruit, along R726 via Zastron, along R26 via Wepener, Hobhouse, Lady Brand to Clocolan, along R708 to Marquard, along R707 to Senekal, along R720 via Steynsrus, along R34 to Heilbron, along R26 via Frankfort to Villiers Rank and return.
- 7.1.1.1 Elliotdale AA (Mbhashe Rural) (Origin), Siwalala Taxi Rank (Destination) ecbrcad125(3202VS30014I10044891)From Elliotdale Rank, along unmarked road to N2, along N2 to authorized Umtata Rank and return.
- 7.1.1.1 Elliotdale AA (Mbhashe Rural) (Origin), Cape Town Taxi Rank(Cape Town) (Destination) ecbrcad126(3202VS4000WB10044892)From Elliotdale Rank, along unmarked road to N2, along N2 to Komga, along R63 to King Williams Town, along N2 via Port Elizabeth and Somerset West to authorized Cape Town Rank and return.

1) AOECORTL11234 2) TP Mgidi 6007076140085

New OL

4) not available 6)

3) PO Box Tombo, Port St Johns, Port St Johns, 5120 PORT ST JOHNS TAXI OWNERS ASSOCIATION

5) 1 x 15 (Seating)

- 7.1.) Proposed List of Routes
- 7.1.1.) Minibus taxi-type service
- 7.1.1.1. Port St Johns (Origin), Libode (Destination) ecbrcortd305(3100HF3100BW10047864)From Port St Johns taxi rank join R61 via Ntlaza to Libode (Drop off and pick up)return via the same route.
- 7.1.1.2. Port St Johns (Origin), Lusikisiki (Destination) ecbrcortd306(3100HF3100C910047865)From Port St Johns taxi rank join R61 turn right to Lusikisiki taxi rank (Drop off and pick up)return via the same route
- 7.1.1.3. Port St Johns (Origin), Lujazo (Port St. Johns Rural) (Destination) ecbrcortd307(3100HF3203H900047866)From Port St Johns taxi rank join R61 turn right to Mswakazi, Gemvale, Mtambalala, Luphoko, Lujazo (Drop off and pick up)return via the same route.
- 7.1.1.4. Port St Johns (Origin), Dedeni (Port St. Johns Rural) (Destination) ecbrcortd308(3100HF320AKE00047867)From Port St Johns taxi rank join R61 turn right to Agate, Terres, Noqhekwana, Dedeni (Drop off and pick up)return via the same
- 7.1.1.5. Port St Johns (Origin), Gaubeni AA (Port St. Johns Rural) (Destination) ecbrcortd309(3100HF3203GB00047868)From Port St Johns taxi rank join R61 turn right to Nomvalo, Ntafufu, Gqubeni (Drop off and pick up)return via the same route.
- 7.1.1.6. Port St Johns (Origin), Mateku (Port St. Johns Rural) (Destination) ecbrcortd310(3100HF3203HB00047869)From Port St Johns taxi rank join R61 turn right to Sandlulube, Ntongwana, Manteku. (Drop off and pick up)return via the same
- 7.1.1.7. Port St Johns (Origin), Kwanyathi (Port St. Johns Rural) (Destination) ecbrcortd311(3100HF320AKF00047870)From Port St Johns Taxi Rank join R61 turn right to Mzintlava, Bambisani, Luzupu, Lutshaya, Kwanyathi (Drop off and Pick up)and return via the same route
- 7.1.1.8. Port St Johns (Origin), Dingindawo (Port St. Johns Rural) (Destination) ecbrcortd312(3100HF3203H600047871)From Port St Johns Taxi Rank join R61 turn right to Mthimde, Kwangcoya, Kwadlelengana, Ntshamathe, Dingindawo (Drop off

- and Pick up)and return via the same route
- 7.1.1.9. Port St Johns (Origin), Mgwenyane (Port St. Johns Rural) (Destination) ecbrcortd313(3100HF320AKG00047872)From Port St Johns Taxi Rank join R61 turn right to Mkhanzini, Swazini, Khohlo, Luphaphasi, Ngxongweni, Tyityana, Qhukuswayo, Mbabalane, Machibi, Majola, Buje, Sipu-sipu, Mevana, Cibini Mgwenyane (Drop off and Pick up)and return via the same route.
- 7.1.1.1 Port St Johns (Origin), Vukandlule (Port St. Johns Rural) (Destination) ecbrcortd314(3100HF320AKH00047873)From Port St Johns Taxi Rank join R61 turn left to Caguba, Sicambeni, Vukandlule (Drop off and Pick up)and return via the same route
- 7.1.1.1 Port St Johns (Origin), Bomsi (Port St. Johns Rural) (Destination) ecbrcortd315(3100HF320AKI00047874)From Port St Johns Taxi Rank join R61 to Dumasi, Mfahla, Mgxabakazi, Tombo. Ntsimbini, Buthulo, Dangwana, Bomsi (Drop off and Pick up)and return via the same route
- 7.1.1.1 Port St Johns (Origin), Cwebeni (Port St. Johns Rural) (Destination) ecbrcortd316(3100HF320AKJ00047875)From Port St Johns Taxi Rank join R61 to Bolani, Cwebeni (Drop off and Pick up)and return via the same route.
- 7.1.1.1 Port St Johns (Origin), Kwa-Gingqi (Port St. Johns Rural) (Destination) ecbrcortd317(3100HF3203H100047876)From Port St Johns Taxi Rank join R61 to Mthalala, Nkwilini, Gomolo, Qandu, Kwagingqi (Drop off and Pick up)and return via the same route.
- 7.1.1.1 Port St Johns (Origin), Mfadaleni (Port St. Johns Rural) (Destination) ecbrcortd318(3100HF320AKK00047877)From Port St Johns Taxi Rank join R61 to Buto, Mahlathini, Kwanyana, Ndimakude, Mfadeleni (Drop off and Pick up)and return via the same route.
- 7.1.1.1 Port St Johns (Origin), Mvume (Port St. Johns Rural) (Destination) ecbrcortd319(3100HF320AKL00047878)From Port St Johns Taxi Rank join R61 to Sikhalweni, Mantusini, Mvume (Drop off and Pick up)and return via the same route.
- 7.1.1.1 Port St Johns (Origin), Flagstaff (Destination) ecbrcortd320(3100HF31005O10047879)From Port St Johns Taxi Rank join R61 to Flagstaff (Drop off and Pick up)and return via the same route.
- 7.1.1.1 Port St Johns (Origin), Lusikisiki (Destination) ecbrcortd321(3100HF3100C910047880)From Port St Johns Taxi Rank join R61 to Lusikisiki (Drop off and Pick up)and return via the same route.
- 7.1.1.1 Port St Johns (Origin), Bizana (Destination) ecbrcortd322(3100HF31001F10047881)From Port St Johns Taxi Rank join R61 to Bizana(Drop off and Pick up)and return via the same route.
- 7.1.1.1 Port St Johns (Origin), Siwalala Taxi Rank (Destination) ecbrcortd323(3100HF30014I10047882)From Port St Johns taxi rank join R61 to Umtata Taxi rank (Drop off and pick up)return via the same route
- 7.1.1.2 Port St Johns (Origin), Kokstad (Destination) ecbrcortd324(3100HF21009Z10047883)From Port St Johns Taxi Rank join R61 to Bizana turn left at Magusheni junction, follow the route untill Phakade junction, turn right to Kokstad. (Drop off and Pick up)and return via the same route.
- 7.1.1.2 Port St Johns (Origin), Johannesburg Other (Johannesburg South) (Destination) ecbrcortd295(3100HF12059J10047854)From Port St Johns join R61 to Engcobo, Queenstown, Aliwal North, via Bloemfontein, join N1 to Johannesburg and return (Drop off and pick up)
- 7.1.1.2 Port St Johns (Origin), Johannesburg Other (Johannesburg South) (Destination) ecbrcortd296(3100HF12059J10047855)From Port St Johns join R61 to Engcobo, join route to Elliot, Barkley East, Aliwal North via Bloemfontein, join N1 to Johannesburg and return (Drop off and pick up)
- 7.1.1.2 Port St Johns (Origin), Johannesburg Other (Johannesburg South) (Destination) ecbrcortd297(3100HF12059J10047856)From Port St Johns join R61 to Umtata, join N2 route to Umzimkulu, Wesa junction via Pietermaritzburg to Johannesburg and return (Drop off and pick up)
- 7.1.1.2 Port St Johns (Origin), Rustenburg (Destination) ecbrcortd298(3100HF6100IN10047857)From Port St Johns join R61 to Queenstown to join N1 and R30 to Rustenburg and return. (Drop off and pick up)
- 7.1.1.2 Port St Johns (Origin), Johannesburg Other (Johannesburg South) (Destination) ecbrcortd299(3100HF12059J10047858)From Port St Johns join R61 to Lusikisiki, Flagstaff, Bizana, Port Edward, Durban, join N3 to Johannesburg and return. (Drop off and pick up)
- 7.1.1.2 Port St Johns (Origin), Pietermaritzburg (PMB/Msunduzi) (Destination) ecbrcortd300(3100HF22068T10047859)From Port St Johns join R61 to Lusikisiki, Flagstaff, Bizana, Port Edward, along N2 to Durban (Wild Coast Route) join N3 to Pietermaritzburg and return. (Drop off and pick up)
- 7.1.1.2 Port St Johns (Origin), Durban Metro (Destination) ecbrcortd301(3100HF21004R10047860)From Port St Johns join R61

to to Lusikisiki, Flagstaff, Bizana, Port Edward along N2 to Durban (Wild Coast Route) and return. (Drop off and pick up)

- 7.1.1.2 Port St Johns (Origin), East London (Via Point 1), King Williams Town (Via Point 2), Grahamstown (Via Point 3), Port Elizabeth (Via Point 4), Cape Town CBD (City of Cape Town) (Destination) ecbrcortd302(3100HF4209SS10047861)From Port St Johns taxi rank join R61 to Umtata, join N2 to Idutywa, Butterworth, East London, King William's Town, Grahamstown, Port Elizabeth, Cape Town and return. (Drop off and pick up)
- 7.1.1.2 Port St Johns (Origin), Umtata (Via Point 1), Queenstown (Via Point 2), Graaff-Reinet (Via Point 3), Cape Town CBD (City of Cape Town) (Destination) ecbrcortd303(3100HF4209SS10047862)From Port St Johns taxi rank join R61 to Umtata to Queenstown, Graaff Reinet, join N1 to Beaufort West, Laingsburg, Worcester, Cape Town and return. (Drop off and pick up)

3) 61 JUBILEE STREET, UMTATA, UMTATA, 5100

7.1.1.3 Port St Johns (Origin), Siwalala Taxi Rank (Destination) - ecbrcortd304(3100HF30014I10047863)From Port St Johns Taxi Rank join R61 to Umtata (Drop off and Pick up)and return via the same route.

1) AOECORTL11234 2) MLUNGU NOMBENGULA 5 8601026284080

3601026284080 UMTATA TAXI OWNERS ASSOCIATION v OL 5) 1 x 15 (Seating)

4) not available New OL

- 7.1.) Proposed List of Routes
- 7.1.1.) Minibus taxi-type service
- 7.1.1.1. Siwalala Taxi Rank (Origin), Siwalala Taxi Rank (Destination) ecbrcortd022(30014I30014I00046705)From Umtata Main Taxi Rank to any point within Umtata and return back to main rank
- 7.1.1.2. Siwalala Taxi Rank (Origin), Umtata NU (King Sabata Dalindyebo Rural) (Destination) ecbrcortd023(30014l3202US00046706)From Umtata main Taxi Rank to locations along N2 to Sibangweni, Maqanyeni, Gotyibeni, Lurasini, Bafazi, Mhlakulo, Tankini and Jojweni and back to Umtata main Taxi Rank
- 7.1.1.3. Siwalala Taxi Rank (Origin), Rustenburg (Destination) ecbrcortd037(30014l6100lN10046727)From Umtata main taxi rank along N2 and join route to Kokstad and pass through Kokstad and Bulwa to join N3 and go via Johannesburg to Rustenburg and return (no passengers to be picked up en route)
- 7.1.1.4. Siwalala Taxi Rank (Origin), Durban CBD (Durban Metro) (Destination) ecbrcortd038(30014I2206LS10046728)From Umtata main taxi rank along N2 to Durban (South Coast route) and return
- 7.1.1.5. Siwalala Taxi Rank (Origin), Durban Metro (Destination) ecbrcortd039(30014l21004R10046729)From Umtata main taxi rank along N2 to join a route to Pietermaritzburg at Weza junction to Durban via Pietermaritzburg and return
- 7.1.1.6. Siwalala Taxi Rank (Origin), Rustenburg (Destination) ecbrcortd035(30014I12059J10046724)From Umtata main taxi rank along R61 to Engcobo join the route to Elliot, Barkley East, Aliwal North bypass Bloemfontein join N1 and later R30 to Rustenburg (no passengers to be picked up en route)
- 7.1.1.7. Siwalala Taxi Rank (Origin), Johannesburg Other (Johannesburg South) (Destination) ecbrcortd036(30014l12059J10046726)From Umtata main taxi rank along N2 and join route to Umzimkhulu at Weza junction via Pietermaritzburg to Johannesburg and return (no passengers to be picked up en route)
- 7.1.1.8. Siwalala Taxi Rank (Origin), Johannesburg Other (Johannesburg South) (Destination) ecbrcortd034(30014l12059J10046723)From Umtata main taxi rank along R61 to Engcobo, Queenstown, Aliwal North, via Bloemfontein, join N1 to Johannesburg. (no passengers to be picked up en route)
- 7.1.1.9. Siwalala Taxi Rank (Origin), Umzimkulu (Destination) ecbrcortd033(30014I3100LL10046722)From Umtata main taxi rank along N2 and turn left at Weza to Umzimkhulu and return (no passengers to be picked up en route)
- 7.1.1.1 Siwalala Taxi Rank (Origin), Matatiele (Destination) ecbrcortd032(30014I2100D510046721)From Umtata main taxi rank along N2 and turn left to join R56 to Matatiele and return (no passengers to be picked up en route)
- 7.1.1.1 Siwalala Taxi Rank (Origin), Bizana (Destination) ecbrcortd031(30014l31001F10046720)From Umtata main taxi rank along N2 turn right at Phakade Junction towards Magusheni and turn left at Magusheni to Bizana and return (no passengers to be picked up en route)
- 7.1.1.1 Siwalala Taxi Rank (Origin), Mount Frere (Destination) ecbrcortd030(30014I3100O310046719)From Umtata main taxi rank along Nr to Mount Frere and return (no passengers to be picked up en route)
- 7.1.1.1 Siwalala Taxi Rank (Origin), Engcobo (Destination) ecbrcortd029(30014l31005D10046718)From Umtata Main Taxi Rank to Engcobo Taxi Rank and return (no passengers to be picked up en route)

- 7.1.1.1 Siwalala Taxi Rank (Origin), Butterworth (Destination) ecbrcortd028(30014l31002F10046716)From Umtata Main Taxi Rank along N2 to Butterworth and return (no passengers to be picked up en route)
- 7.1.1.1 Siwalala Taxi Rank (Origin), Idutywa (Destination) ecbrcortd027(30014I31008B10046715)From Umtata Main Taxi Rank along N2 to Idutywa and return. (no passengers to be picked up en route)
- 7.1.1.1 Umtata (Origin), Port St Johns (Destination) ecbrcortd026(3100Ll3100HF10046714)From Umtata Circus Triangle Rank along R61 to Port St. Johns and return
- 7.1.1.1 Umtata (Origin), Libode (Destination) ecbrcortd025(3100Ll3100BW10046709)From Umtata Circus Triangle rank along R61 to Libode and Ntlaza Hospital and return
- 7.1.1.1 Umtata (Origin), Umtata (Destination) ecbrcortd372(3100Ll3100Ll00048028)From Circus Triangle Taxi rank, join R61 to Buntingville and turn right to join T30 and start drop off and pick up to the following stops: Two Trees, Mhlana, MaMpondo, Ndamase S.S.S. and return back at Nimhi stop via the same route.
- 7.1.1.1 Umtata (Origin), Umtata (Destination) ecbrcortd344(3100Ll3100Ll00048025)From Mamela Taxi Rank join R61 to to Mandela Park, start to drop to the following stops: Ezinkunini, Ezigusheni, turn left to Mandela, JJ stop, Funda stop, Paraffin, Emaggirheni stop, Fix Stop, Datyana Stop, Circle and back to town (pick up passengers)
- 7.1.1.2 Umtata (Origin), Umtata (Destination) ecbrcortd346(3100Ll3100Ll00048027)From Mamela Taxi Rank join R61 to Chris Hani stop at No 6 turn up to Ultra City junction stop, Zibaya, Lusanda, Lindile back to join R61 turn left to Bedford Hospital, pick Drop passengers and back to town with passengers
- 7.1.1.2 Umtata (Origin), Umtata (Destination) ecbrcortd345(3100Ll3100Ll00048026)From Mamela Taxi Rank join R61 to Slovo Park drop: Ematyeni stop, Slovo Gate, Mtheleli stop, Koyana stop, Mjulwa stop, Maqondana stop, Circle stop back to town (pick up passengers)
- 7.1.1.2 Umtata (Origin), Umtata (Destination) ecbrcortd343(3100Ll3100Ll00048024)From Mamela Taxi Rank join R61 to Police Camp, Central, Fort Gale, Nelson Mandela Hospital and pick up and drop passengers back to town.
- 7.1.1.2 Siwalala Taxi Rank (Origin), Cape Town CBD (City of Cape Town) (Destination) ecbrcortd018(30014I4209SS10046674)From Umtata Taxi Rank join R61 to Engcobo, Cofimvaba, Queenstown turn left join R61 to Tarkastad, Cradock, Graaff Reinet, via Aberdeen, Beaufort West turn left join in Lower Ramra, Laingsburg, Touws River, Worcester, Paarl to Cape Town and return
- 7.1.1.2 Siwalala Taxi Rank (Origin), Pietermaritzburg (PMB/Msunduzi) (Destination) ecbrcortd016(30014I22068T10046672)From Umtata Taxi Rank along N2 to join Umzimkhulu route at Weza Junction to Pietermaritzburg and return
- 7.1.1.2 Siwalala Taxi Rank (Origin), Cape Town CBD (City of Cape Town) (Destination) ecbrcortd017(30014l4209SS10046673)From Umtata Taxi Rank along N2 join R63 Komga, King William's Town, join N2 Peddie, Grahamstown to Port Elizabeth, Humansdorp, Plettenberg Bay, Knysna, George, Mossel Bay, Riversdale, Swellendam, Strank to Cape Town and return
- 7.1.1.2 Umtata (Origin), Umtata (Destination) ecbrcortd380(3100LI3100LI00048038)From Golden Egg Taxi rank join N2 to Qweqwe, Payne, proceed to Maweleni, New Town to Upper Qweqwe, proceed to Centuli, turn back to Mthentu, Mzinya, Mbashe drop off and pick up via the same route.
- 7.1.1.2 Umtata (Origin), Umtata (Destination) ecbrcortd386(3100Ll3100Ll00048037)From Golden Egg Taxi rank join N2 to Maweleni, turn left to Mandlovini, to Emaholweni, drop off and pick up via the same route.
- 7.1.1.2 Umtata (Origin), Umtata (Destination) ecbrcortd375(3100Ll3100Ll00048036)From Golden Egg Taxi rank join N2 to Holiday Inn, Enkulukweni, Ultra City, South Ridge (Turn left to South ridge), Sidwadwa, College, Amendu, Manpower, turn right to Upper Zimbane, Mpukwedlada, Bam Ekoneni, Eskolweni, turn right to Dalubuhle, Tip Top, Eskolweni, Eposini, Tripple Six, Emangcwabeni, turn right to Cash Build, ZamaZama to Capital, Enkontyweni, drop off and pick up, return via same route.
- 7.1.1.2 Umtata (Origin), Umtata (Destination) ecbrcortd381(3100Ll3100Ll3100Ll00048033)From Golden Egg Taxi rank join N2 proceed straight, turn left to Ngweni, Sakhela to Madondile, turn left to Joko, to Mvezo, drop off and pick up via the same route.
- 7.1.1.3 Umtata (Origin), Umtata (Destination) ecbrcortd384(3100Ll3100Ll00048035)From Golden Egg Taxi rank join N2 proceed to Mthentu, turn right to Ndibela, Krune, drop off and pick up via the same route.
- 7.1.1.3 Umtata (Origin), Umtata (Destination) ecbrcortd382(3100Ll3100Ll00048034)From Golden Egg Taxi rank join N2 proceed to Bityi, Mqekezweni, to Julukuqu to Tyelebana, turn left to Malindi, drop off and pick up return via same route.
- 7.1.1.3 Umtata (Origin), Umtata (Destination) ecbrcortd374(3100Ll3100Ll00048032)From Circus Triangle Taxi rank, join R61 to

- Ngqeleni and then turn right to T30 before Buntingville bridge, turn right to Mandlovini and start to drop off and pick up the following: Ndindimeni, Mandlovini and turn back to town in kwaNtsaka via the same route.
- 7.1.1.3 Umtata (Origin), Umtata (Destination) ecbrcortd373(3100Ll3100Ll00048031)From Circus Triangle Taxi rank, join R61 to Ngobozi and turn right across the bridge and pick up to the following stops: Tankini, Makalini, Mbulelo and Ntaphane via the same route.
- 7.1.1.3 Umtata (Origin), Umtata (Destination) ecbrcortd370(3100Ll3100Ll00048029)From Circus Triangle Taxi rank, join R61 to Corana and start to drop off and pick up to the following stops: Ntloko, Joyce, Vuma, Ngebulana, Ntongana, Ndlelembini and return back to Ngqeleni junction via the same route.
- 7.1.1.3 Umtata (Origin), Umtata (Destination) ecbrcortd371(3100Ll3100Ll00048030)From Circus Triangle Taxi rank, join R61 to Misty Mount and start to drop off and pick up to the following stops: Lubobeni, Morrisson, St Patricks, Nkawukazi, Mazetsheni, Songqengqa, Nkosazan, Wholesale and return back via the same route.
- 7.1.1.3 Umtata (Origin), Umtata (Destination) ecbrcortd383(3100Ll3100Ll00048040)From Golden Egg Taxi rank join N2, proceed to Ematyeni Engqina to Lukhwethu, China, Mkhweza to Daligugu, drop off and pick up via same route.
- 7.1.1.3 Umtata (Origin), Umtata (Destination) ecbrcortd385(3100Ll3100Ll00048039)From Golden Egg Taxi rank join N2 to Xugxwala, turn right to Mqekezweni, turn left to Julukuqu, Mpikwana, Gxwalubomvu, turn left to Msana, drop off and pick up via the same route.
- 7.1.1.3 Umtata (Origin), Umtata (Destination) ecbrcortd377(3100Ll3100Ll00048042)From Golden Egg Taxi rank join N2, turn left to Southern Wood, proceed to Ezintsimbini to main circle, drop off and pickk up via the same route.
- 7.1.1.3 Umtata (Origin), Umtata (Destination) ecbrcortd379(3100Ll3100Ll00048041)From Golden Egg Taxi rank join N2, turn left at first robots to Southern wood, proceed to Weirs Cash and Carry junction to Metro, turn to Ostrich, proceed to Kuyasa, turn left to Vulindlela Heights, Pick and Pay, Falcon Street, Distillers to King Fish, turn to Flamingo drive, to Ntsasa, drop off and pick up via same route.
- 7.1.1.4 Umtata (Origin), Umtata (Destination) ecbrcortd378(3100Ll3100Ll00048043)From Golden Egg Taxi rank join Nto Mthatha General Hospital, proceed to Fort Gale, straight to Sissons Street to Nelson Mandela Hospital back to Myezo and Unitra, drop off and pick up via same route.
- 7.1.1.4 Umtata (Origin), Umtata (Destination) ecbrcortd376(3100Ll3100Ll00048044)From Golden Egg Taxi rank join Qokolweni road, turn right to Tesco drive in Emasoka, turn to Emergency via Sun City proceed to Jam Alley, Jejane, Elityeni, turn right to Sopia, drop off and pick up via the same route.
- 7.1.1.4 Umtata (Origin), Umtata (Destination) ecbrcortd352(3100Ll3100Ll00048046)From Mamela Taxi Rank join R61 to Baziya start to drop to the following stops: Ngqunge stop, Mampingeni, Sigubudu, Makaula, Biziya Mission, Jungqe, Choghlan and back to town (pick passengers)
- 7.1.1.4 Umtata (Origin), Umtata (Destination) ecbrcortd353(3100Ll3100Ll00048045)From Mamela Taxi Rank join R61 Efata start to drop to following stops: Cicira, KwaSimango, Noluthando, KwaDosi, Emajonini, Ross, Erangeni, Ngcenganestop, Gqabata and back to town (pick the passengers)
- 7.1.1.4 Umtata (Origin), Umtata (Destination) ecbrcortd355(3100Ll3100Ll00048047)From Mamela Taxi Rank join R61 to Kambi start to drop to the following stops: Ezihagwini, Lusaka, Noluthando, Matshongwe stop, and back to town (pick the passengers)
- 7.1.1.4 Umtata (Origin), Umtata (Destination) ecbrcortd350(3100Ll3100Ll00048048)From Mamela Taxi Rank join R61 to Kwarini, Xongora, Ntilini, Tungwana, Makamba, Dwaleni, Konqeni, Sabe stop and pick and drop passengers to town.
- 7.1.1.4 Umtata (Origin), Umtata (Destination) ecbrcortd351(3100Ll3100Ll00048049)From Mamela Taxi Rank join R61 to Langeni start to drop to the following stops Tabase, Venkileni, Nombewu, Skrobeni, Lwandlana stop, Gqogqorha, Mpafane and back to town (pick the passengers)
- 7.1.1.4 Umtata (Origin), Umtata (Destination) ecbrcortd347(3100Ll3100Ll3100Ll00048050)From Mamela Taxi Rank join R61 to Maranisini Clinic, Radebe stop, Mavis, Komkhulu, Joyi, Mangisa, Matankini, Passage, Emangcwabeni, Siphambuka, and pick and drop passengers back to town.
- 7.1.1.4 Umtata (Origin), Umtata (Destination) ecbrcortd356(3100Ll3100Ll00048051)From Mamela Taxi Rank join R61 to Mbozisa start to drop to the following stops: Ntlanzi, Sigangeni, kwaNdungwana, Baziya forest and Mbozisa and back to town (pick the passengers).
- 7.1.1.4 Umtata (Origin), Umtata (Destination) ecbrcortd354(3100Ll3100Ll00048052)From Mamela Taxi Rank join R61 to Mpeko start to drop the following stops: Kaplan, Tshemese, KwaNcokazi, kwaMadosini, eClinic, kuGontyo, eBuntu, Centuli and back to town (pick the passengers)

- 7.1.1.5 Umtata (Origin), Umtata (Destination) ecbrcortd348(3100Ll3100Ll00048053)From Mamela Taxi Rank join R61 to Ntshangase, Nkotana stop and pick and drop passengers back to town.
- 7.1.1.5 Umtata (Origin), Umtata (Destination) ecbrcortd349(3100Ll3100Ll00048054)From Mamela Taxi Rank join R61 to Sgubudu stop, KwaLufefeni, Ezimeyileni, Xaba, Mcothi, Cimela, Pumalishwa, KwaMajezi, Ntsebebacile, kuG, Emajola, Mpandela and pick and drop passengers to town.
- 7.1.1.5 Umtata (Origin), Umtata (Destination) ecbrcortd366(3100Ll3100Ll00048055)From Mthatha CBD area, turn left into N2, proceed straight by N2 road, left turn by the N2 traffic lights, join John Beer drive, proceed until you reach Gladys King Junior Secondary School, come back with the same route back to the traffic lights and join N2 back to Mthatha.
- 7.1.1.5 Umtata (Origin), Umtata (Destination) ecbrcortd367(3100Ll3100Ll00048056)From Mthatha CBD area, turn left into N2, proceed straight by N2 road, right turn by the N2 traffic lights, join Gerald Hawke's street, go straight and pass Hill Crest, join Mnyamanzi Street at Hillcrest Extenion, proceed straight to Maydene Farm and come back using the same route, join N2 to Mthatha
- 7.1.1.5 Umtata (Origin), Umtata (Destination) ecbrcortd368(3100Ll3100Ll00048057)From Mthatha CBD area, turn left into N2, proceed straight by N2 road, turn left after bridge mtors, proceed straight to Fifth Avenue and you join N2 from Durban coming back to Umthatha
- 7.1.1.5 Umtata (Origin), Umtata (Destination) ecbrcortd369(3100Ll3100Ll00048058)From Mthatha North Crest rank, turn left at the Kentucky robots, join N2 from Durban pass robots on the N2, turn left after robots join Nqadu road, go straight to Phase 1, Phase 2, Phase 3 and come back again to join the John Beer Drive to the robots, join N2 from Durban back to town.
- 7.1.1.5 Umtata (Origin), Umtata (Destination) ecbrcortd357(3100Ll3100Ll00048059)From Ngangelizwe, Ikwezi, Waterfall taxi sub-rank with passengers to any point within Umtata dropping down and picking passengers, dropping down and picking up passengers on the way back.
- 7.1.1.5 Umtata (Origin), Umtata (Destination) ecbrcortd358(3100Ll3100Ll00048060)From Ngangelizwe, Ikwezi, Waterfall taxi sub-rank with passengers to locations along N2, dropping down and picking up passengers at Southernwood, Zimbane Valley, Eskom, Unitra, Hospital and Transkei college and return back with passengers, dropping down and picking up passengers on the way to the sub-rank.
- 7.1.1.5 Siwalala Taxi Rank (Origin), Siwalala Taxi Rank (Destination) ecbrcortd359(30014I30014I00048061)From Umtata main rank up to York Road, turn right Nelson Mandela Drive, Pass Umtata General Hospital, Myezo, Holiday Inn, Old Nkululekwani and drive through Ultra City to Lindile area and back to Umtata Taxi Rank (dropping off and picking up the same route).
- 7.1.1.5 Siwalala Taxi Rank (Origin), Umtata (Destination) ecbrcortd361(30014l3100Ll00048062)From Umtata main rank up to York Road, turn right Nelson Mandela Drive, Pass Umtata General Hospital, Myezo, Holiday Inn, Old Nkululekwani and drive through Ultra City and turn to Old Payne (drop off and pick up)
- 7.1.1.6 Siwalala Taxi Rank (Origin), Umtata (Destination) ecbrcortd364(30014I3100Ll00048063)From Umtata main rank up to York Road, turn right Nelson Mandela Drive, Pass Umtata General Hospital, Myezo, Holiday Inn, Old Nkululekwani, pass Ultra City, Payne to Qweqwe, turn right to Luthuthu and return with the same route (drop off and pick up)
- 7.1.1.6 Siwalala Taxi Rank (Origin), Umtata (Destination) ecbrcortd363(30014l3100Ll00048064)From Umtata main rank up to York Road, turn right Nelson Mandela Drive, Pass Umtata General Hospital, Myezo, Holiday Inn, Old Nkululekwani. Pass Umtata city and turn right to Old Payne (drop off and return with the same route)
- 7.1.1.6 Siwalala Taxi Rank (Origin), Umtata (Destination) ecbrcortd365(30014l3100Ll00048065)From Umtata main rank up to York Road, turn right Nelson Mandela Drive, Pass Umtata General Hospital, Myezo, Holiday Inn, Qewqwe and turn left at Maweleni bus stop to Ntshele Location and turn back o the same route (drop off and pick up).
- 7.1.1.6 Siwalala Taxi Rank (Origin), Umtata (Destination) ecbrcortd362(30014l3100Ll00048066)From Umtata main rank up to York Road, turn right Nelson Mandela Drive, Pass Umtata General Hospital, through Myezo, Holiday Inn, new Payne, Ngxubevange, (drop off and pick up) turn back on the same route.
- 7.1.1.6 Siwalala Taxi Rank (Origin), Umtata (Destination) ecbrcortd360(30014l3100Ll00048067)From Umtata main rank up to York Road, turn right Nelson Mandela Drive, to Ultra City, turn left, pass Eastern Cape Technikon after facility turn right to New Payne (drop off and pick up)
- 7.1.1.6 Siwalala Taxi Rank (Origin), Mqanduli (Destination) ecbrcortd024(30014l3100EK00046708)From Umtata main taxi rank along N2 to Idutywa and turn left at Viedgesville to Mqanduli and return

6 8601026284080 UMTATA TAXI OWNERS ASSOCIATION

4) not available New OL 5) 1 x 13 (Seating)

- 7.1.) Proposed List of Routes
- 7.1.1.) Minibus taxi-type service
- 7.1.1.1. Siwalala Taxi Rank (Origin), Umtata NU (King Sabata Dalindyebo Rural) (Destination) ecbrcortd023(30014I3202US00046706)From Umtata main Taxi Rank to locations along N2 to Sibangweni, Maqanyeni, Gotyibeni, Lurasini, Bafazi, Mhlakulo, Tankini and Jojweni and back to Umtata main Taxi Rank
- 7.1.1.2. Umtata (Origin), Umtata (Destination) ecbrcortd343(3100Ll3100Ll00048024)From Mamela Taxi Rank join R61 to Police Camp, Central, Fort Gale, Nelson Mandela Hospital and pick up and drop passengers back to town.
- 7.1.1.3. Siwalala Taxi Rank (Origin), Pietermaritzburg (PMB/Msunduzi) (Destination) ecbrcortd016(30014I22068T10046672)From Umtata Taxi Rank along N2 to join Umzimkhulu route at Weza Junction to Pietermaritzburg and return
- 7.1.1.4. Siwalala Taxi Rank (Origin), Cape Town CBD (City of Cape Town) (Destination) ecbrcortd017(30014I4209SS10046673)From Umtata Taxi Rank along N2 join R63 Komga, King William's Town, join N2 Peddie, Grahamstown to Port Elizabeth, Humansdorp, Plettenberg Bay, Knysna, George, Mossel Bay, Riversdale, Swellendam, Strank to Cape Town and return
- 7.1.1.5. Siwalala Taxi Rank (Origin), Cape Town CBD (City of Cape Town) (Destination) ecbrcortd018(30014I4209SS10046674)From Umtata Taxi Rank join R61 to Engcobo, Cofimvaba, Queenstown turn left join R61 to Tarkastad, Cradock, Graaff Reinet, via Aberdeen, Beaufort West turn left join in Lower Ramra, Laingsburg, Touws River, Worcester, Paarl to Cape Town and return
- 7.1.1.6. Siwalala Taxi Rank (Origin), Siwalala Taxi Rank (Destination) ecbrcortd022(30014l30014l00046705)From Umtata Main Taxi Rank to any point within Umtata and return back to main rank
- 7.1.1.7. Siwalala Taxi Rank (Origin), Umtata (Destination) ecbrcortd362(30014l3100Ll00048066)From Umtata main rank up to York Road, turn right Nelson Mandela Drive, Pass Umtata General Hospital, through Myezo, Holiday Inn, new Payne, Ngxubevange, (drop off and pick up) turn back on the same route.
- 7.1.1.8. Siwalala Taxi Rank (Origin), Umtata (Destination) ecbrcortd360(30014l3100Ll00048067)From Umtata main rank up to York Road, turn right Nelson Mandela Drive, to Ultra City, turn left, pass Eastern Cape Technikon after facility turn right to New Payne (drop off and pick up)
- 7.1.1.9. Siwalala Taxi Rank (Origin), Umtata (Destination) ecbrcortd361(30014l3100Ll00048062)From Umtata main rank up to York Road, turn right Nelson Mandela Drive, Pass Umtata General Hospital, Myezo, Holiday Inn, Old Nkululekwani and drive through Ultra City and turn to Old Payne (drop off and pick up)
- 7.1.1.1 Siwalala Taxi Rank (Origin), Umtata (Destination) ecbrcortd364(30014I3100Ll00048063)From Umtata main rank up to York Road, turn right Nelson Mandela Drive, Pass Umtata General Hospital, Myezo, Holiday Inn, Old Nkululekwani, pass Ultra City, Payne to Qweqwe, turn right to Luthuthu and return with the same route (drop off and pick up)
- 7.1.1.1 Siwalala Taxi Rank (Origin), Umtata (Destination) ecbrcortd363(30014l3100Ll00048064)From Umtata main rank up to York Road, turn right Nelson Mandela Drive, Pass Umtata General Hospital, Myezo, Holiday Inn, Old Nkululekwani. Pass Umtata city and turn right to Old Payne (drop off and return with the same route)
- 7.1.1.1 Siwalala Taxi Rank (Origin), Umtata (Destination) ecbrcortd365(30014l3100Ll00048065)From Umtata main rank up to York Road, turn right Nelson Mandela Drive, Pass Umtata General Hospital, Myezo, Holiday Inn, Qewqwe and turn left at Maweleni bus stop to Ntshele Location and turn back o the same route (drop off and pick up).
- 7.1.1.1 Siwalala Taxi Rank (Origin), Mqanduli (Destination) ecbrcortd024(30014I3100EK00046708)From Umtata main taxi rank along N2 to Idutywa and turn left at Viedgesville to Mqanduli and return
- 7.1.1.1 Umtata (Origin), Libode (Destination) ecbrcortd025(3100Ll3100BW10046709)From Umtata Circus Triangle rank along R61 to Libode and Ntlaza Hospital and return
- 7.1.1.1 Umtata (Origin), Port St Johns (Destination) ecbrcortd026(3100Ll3100HF10046714)From Umtata Circus Triangle Rank along R61 to Port St. Johns and return
- 7.1.1.1 Siwalala Taxi Rank (Origin), Idutywa (Destination) ecbrcortd027(30014I31008B10046715)From Umtata Main Taxi Rank along N2 to Idutywa and return. (no passengers to be picked up en route)
- 7.1.1.1 Siwalala Taxi Rank (Origin), Butterworth (Destination) ecbrcortd028(30014l31002F10046716)From Umtata Main Taxi Rank along N2 to Butterworth and return (no passengers to be picked up en route)

- 7.1.1.1 Siwalala Taxi Rank (Origin), Engcobo (Destination) ecbrcortd029(30014l31005D10046718)From Umtata Main Taxi Rank to Engcobo Taxi Rank and return (no passengers to be picked up en route)
- 7.1.1.1 Siwalala Taxi Rank (Origin), Mount Frere (Destination) ecbrcortd030(30014l3100O310046719)From Umtata main taxi rank along Nr to Mount Frere and return (no passengers to be picked up en route)
- 7.1.1.2 Siwalala Taxi Rank (Origin), Bizana (Destination) ecbrcortd031(30014l31001F10046720)From Umtata main taxi rank along N2 turn right at Phakade Junction towards Magusheni and turn left at Magusheni to Bizana and return (no passengers to be picked up en route)
- 7.1.1.2 Siwalala Taxi Rank (Origin), Matatiele (Destination) ecbrcortd032(30014I2100D510046721)From Umtata main taxi rank along N2 and turn left to join R56 to Matatiele and return (no passengers to be picked up en route)
- 7.1.1.2 Siwalala Taxi Rank (Origin), Umzimkulu (Destination) ecbrcortd033(30014I3100LL10046722)From Umtata main taxi rank along N2 and turn left at Weza to Umzimkhulu and return (no passengers to be picked up en route)
- 7.1.1.2 Siwalala Taxi Rank (Origin), Johannesburg Other (Johannesburg South) (Destination) ecbrcortd034(30014l12059J10046723)From Umtata main taxi rank along R61 to Engcobo, Queenstown, Aliwal North, via Bloemfontein, join N1 to Johannesburg. (no passengers to be picked up en route)
- 7.1.1.2 Siwalala Taxi Rank (Origin), Rustenburg (Destination) ecbrcortd035(30014I12059J10046724)From Umtata main taxi rank along R61 to Engcobo join the route to Elliot, Barkley East, Aliwal North bypass Bloemfontein join N1 and later R30 to Rustenburg (no passengers to be picked up en route)
- 7.1.1.2 Siwalala Taxi Rank (Origin), Johannesburg Other (Johannesburg South) (Destination) ecbrcortd036(30014l12059J10046726)From Umtata main taxi rank along N2 and join route to Umzimkhulu at Weza junction via Pietermaritzburg to Johannesburg and return (no passengers to be picked up en route)
- 7.1.1.2 Siwalala Taxi Rank (Origin), Rustenburg (Destination) ecbrcortd037(30014l6100IN10046727)From Umtata main taxi rank along N2 and join route to Kokstad and pass through Kokstad and Bulwa to join N3 and go via Johannesburg to Rustenburg and return (no passengers to be picked up en route)
- 7.1.1.2 Siwalala Taxi Rank (Origin), Durban CBD (Durban Metro) (Destination) ecbrcortd038(30014I2206LS10046728)From Umtata main taxi rank along N2 to Durban (South Coast route) and return
- 7.1.1.2 Siwalala Taxi Rank (Origin), Durban Metro (Destination) ecbrcortd039(30014l21004R10046729)From Umtata main taxi rank along N2 to join a route to Pietermaritzburg at Weza junction to Durban via Pietermaritzburg and return
- 7.1.1.2 Umtata (Origin), Umtata (Destination) ecbrcortd344(3100LI3100LI00048025)From Mamela Taxi Rank join R61 to to Mandela Park, start to drop to the following stops: Ezinkunini, Ezigusheni, turn left to Mandela, JJ stop, Funda stop, Paraffin, Emagqirheni stop, Fix Stop, Datyana Stop, Circle and back to town (pick up passengers)
- 7.1.1.3 Umtata (Origin), Umtata (Destination) ecbrcortd345(3100Ll3100Ll00048026)From Mamela Taxi Rank join R61 to Slovo Park drop: Ematyeni stop, Slovo Gate, Mtheleli stop, Koyana stop, Mjulwa stop, Maqondana stop, Circle stop back to town (pick up passengers)
- 7.1.1.3 Umtata (Origin), Umtata (Destination) ecbrcortd346(3100Ll3100Ll00048027)From Mamela Taxi Rank join R61 to Chris Hani stop at No 6 turn up to Ultra City junction stop, Zibaya, Lusanda, Lindile back to join R61 turn left to Bedford Hospital, pick Drop passengers and back to town with passengers
- 7.1.1.3 Umtata (Origin), Umtata (Destination) ecbrcortd372(3100LI3100LI00048028)From Circus Triangle Taxi rank, join R61 to Buntingville and turn right to join T30 and start drop off and pick up to the following stops: Two Trees, Mhlana, MaMpondo, Ndamase S.S.S. and return back at Nimhi stop via the same route.
- 7.1.1.3 Umtata (Origin), Umtata (Destination) ecbrcortd370(3100Ll3100Ll00048029)From Circus Triangle Taxi rank, join R61 to Corana and start to drop off and pick up to the following stops: Ntloko, Joyce, Vuma, Ngebulana, Ntongana, Ndlelembini and return back to Ngqeleni junction via the same route.
- 7.1.1.3 Umtata (Origin), Umtata (Destination) ecbrcortd371(3100Ll3100Ll00048030)From Circus Triangle Taxi rank, join R61 to Misty Mount and start to drop off and pick up to the following stops: Lubobeni, Morrisson, St Patricks, Nkawukazi, Mazetsheni, Songqengqa, Nkosazan, Wholesale and return back via the same route.
- 7.1.1.3 Umtata (Origin), Umtata (Destination) ecbrcortd373(3100Ll3100Ll00048031)From Circus Triangle Taxi rank, join R61 to Ngobozi and turn right across the bridge and pick up to the following stops: Tankini, Makalini, Mbulelo and Ntaphane via the same route.
- 7.1.1.3 Umtata (Origin), Umtata (Destination) ecbrcortd374(3100Ll3100Ll00048032)From Circus Triangle Taxi rank, join R61 to Ngqeleni and then turn right to T30 before Buntingville bridge, turn right to Mandlovini and start to drop off and pick up the following: Ndindimeni, Mandlovini and turn back to town in kwaNtsaka via the same route.

- 7.1.1.3 Umtata (Origin), Umtata (Destination) ecbrcortd381(3100Ll3100Ll00048033)From Golden Egg Taxi rank join N2 proceed straight, turn left to Ngweni, Sakhela to Madondile, turn left to Joko, to Mvezo, drop off and pick up via the same route.
- 7.1.1.3 Umtata (Origin), Umtata (Destination) ecbrcortd382(3100Ll3100Ll00048034)From Golden Egg Taxi rank join N2 proceed to Bityi, Mgekezweni, to Julukugu to Tyelebana, turn left to Malindi, drop off and pick up return via same route.
- 7.1.1.3 Umtata (Origin), Umtata (Destination) ecbrcortd384(3100Ll3100Ll00048035)From Golden Egg Taxi rank join N2 proceed to Mthentu, turn right to Ndibela, Krune, drop off and pick up via the same route.
- 7.1.1.4 Umtata (Origin), Umtata (Destination) ecbrcortd375(3100Ll3100Ll00048036)From Golden Egg Taxi rank join N2 to Holiday Inn, Enkulukweni, Ultra City, South Ridge (Turn left to South ridge), Sidwadwa, College, Amendu, Manpower, turn right to Upper Zimbane, Mpukwedlada, Bam Ekoneni, Eskolweni, turn right to Dalubuhle, Tip Top, Eskolweni, Eposini, Tripple Six, Emangcwabeni, turn right to Cash Build, ZamaZama to Capital, Enkontyweni, drop off and pick up, return via same route.
- 7.1.1.4 Umtata (Origin), Umtata (Destination) ecbrcortd386(3100Ll3100Ll00048037)From Golden Egg Taxi rank join N2 to Maweleni, turn left to Mandlovini, to Emaholweni, drop off and pick up via the same route.
- 7.1.1.4 Umtata (Origin), Umtata (Destination) ecbrcortd380(3100Ll3100Ll00048038)From Golden Egg Taxi rank join N2 to Qweqwe, Payne, proceed to Maweleni, New Town to Upper Qweqwe, proceed to Centuli, turn back to Mthentu, Mzinya, Mbashe drop off and pick up via the same route.
- 7.1.1.4 Umtata (Origin), Umtata (Destination) ecbrcortd385(3100Ll3100Ll00048039)From Golden Egg Taxi rank join N2 to Xugxwala, turn right to Mqekezweni, turn left to Julukuqu, Mpikwana, Gxwalubomvu, turn left to Msana, drop off and pick up via the same route.
- 7.1.1.4 Umtata (Origin), Umtata (Destination) ecbrcortd383(3100Ll3100Ll00048040)From Golden Egg Taxi rank join N2, proceed to Ematyeni Engqina to Lukhwethu, China, Mkhweza to Daligugu, drop off and pick up via same route.
- 7.1.1.4 Umtata (Origin), Umtata (Destination) ecbrcortd379(3100Ll3100Ll00048041)From Golden Egg Taxi rank join N2, turn left at first robots to Southern wood, proceed to Weirs Cash and Carry junction to Metro, turn to Ostrich, proceed to Kuyasa, turn left to Vulindlela Heights, Pick and Pay, Falcon Street, Distillers to King Fish, turn to Flamingo drive, to Ntsasa, drop off and pick up via same route.
- 7.1.1.4 Umtata (Origin), Umtata (Destination) ecbrcortd377(3100Ll3100Ll00048042)From Golden Egg Taxi rank join N2, turn left to Southern Wood, proceed to Ezintsimbini to main circle, drop off and pickk up via the same route.
- 7.1.1.4 Umtata (Origin), Umtata (Destination) ecbrcortd378(3100Ll3100Ll00048043)From Golden Egg Taxi rank join Nto Mthatha General Hospital, proceed to Fort Gale, straight to Sissons Street to Nelson Mandela Hospital back to Myezo and Unitra, drop off and pick up via same route.
- 7.1.1.4 Umtata (Origin), Umtata (Destination) ecbrcortd376(3100Ll3100Ll00048044)From Golden Egg Taxi rank join Qokolweni road, turn right to Tesco drive in Emasoka, turn to Emergency via Sun City proceed to Jam Alley, Jejane, Elityeni, turn right to Sopia, drop off and pick up via the same route.
- 7.1.1.4 Umtata (Origin), Umtata (Destination) ecbrcortd353(3100Ll3100Ll00048045)From Mamela Taxi Rank join R61 Efata start to drop to following stops: Cicira, KwaSimango, Noluthando, KwaDosi, Emajonini, Ross, Erangeni, Ngcenganestop, Gqabata and back to town (pick the passengers)
- 7.1.1.5 Umtata (Origin), Umtata (Destination) ecbrcortd352(3100Ll3100Ll00048046)From Mamela Taxi Rank join R61 to Baziya start to drop to the following stops: Ngqunge stop, Mampingeni, Sigubudu, Makaula, Biziya Mission, Jungqe, Choghlan and back to town (pick passengers)
- 7.1.1.5 Umtata (Origin), Umtata (Destination) ecbrcortd355(3100Ll3100Ll00048047)From Mamela Taxi Rank join R61 to Kambi start to drop to the following stops: Ezihagwini, Lusaka, Noluthando, Matshongwe stop, and back to town (pick the passengers)
- 7.1.1.5 Umtata (Origin), Umtata (Destination) ecbrcortd350(3100Ll3100Ll00048048)From Mamela Taxi Rank join R61 to Kwarini, Xongora, Ntilini, Tungwana, Makamba, Dwaleni, Kongeni, Sabe stop and pick and drop passengers to town.
- 7.1.1.5 Umtata (Origin), Umtata (Destination) ecbrcortd351(3100Ll3100Ll00048049)From Mamela Taxi Rank join R61 to Langeni start to drop to the following stops Tabase, Venkileni, Nombewu, Skrobeni, Lwandlana stop, Gqogqorha, Mpafane and back to town (pick the passengers)
- 7.1.1.5 Umtata (Origin), Umtata (Destination) ecbrcortd347(3100Ll3100Ll3100Ll00048050)From Mamela Taxi Rank join R61 to Maranisini Clinic, Radebe stop, Mavis, Komkhulu, Joyi, Mangisa, Matankini, Passage, Emangcwabeni, Siphambuka, and pick and drop passengers back to town.

- 7.1.1.5 Umtata (Origin), Umtata (Destination) ecbrcortd356(3100LI3100LI00048051)From Mamela Taxi Rank join R61 to Mbozisa start to drop to the following stops: Ntlanzi, Sigangeni, kwaNdungwana, Baziya forest and Mbozisa and back to town (pick the passengers).
- 7.1.1.5 Umtata (Origin), Umtata (Destination) ecbrcortd354(3100Ll3100Ll00048052)From Mamela Taxi Rank join R61 to Mpeko start to drop the following stops: Kaplan, Tshemese, KwaNcokazi, kwaMadosini, eClinic, kuGontyo, eBuntu, Centuli and back to town (pick the passengers)
- 7.1.1.5 Umtata (Origin), Umtata (Destination) ecbrcortd348(3100Ll3100Ll00048053)From Mamela Taxi Rank join R61 to Ntshangase, Nkotana stop and pick and drop passengers back to town.
- 7.1.1.5 Umtata (Origin), Umtata (Destination) ecbrcortd349(3100Ll3100Ll00048054)From Mamela Taxi Rank join R61 to Sgubudu stop, KwaLufefeni, Ezimeyileni, Xaba, Mcothi, Cimela, Pumalishwa, KwaMajezi, Ntsebebacile, kuG, Emajola, Mpandela and pick and drop passengers to town.
- 7.1.1.5 Umtata (Origin), Umtata (Destination) ecbrcortd366(3100Ll3100Ll00048055)From Mthatha CBD area, turn left into N2, proceed straight by N2 road, left turn by the N2 traffic lights, join John Beer drive, proceed until you reach Gladys King Junior Secondary School, come back with the same route back to the traffic lights and join N2 back to Mthatha.
- 7.1.1.6 Umtata (Origin), Umtata (Destination) ecbrcortd367(3100LI3100LI00048056)From Mthatha CBD area, turn left into N2, proceed straight by N2 road, right turn by the N2 traffic lights, join Gerald Hawke's street, go straight and pass Hill Crest, join Mnyamanzi Street at Hillcrest Extenion, proceed straight to Maydene Farm and come back using the same route, join N2 to Mthatha.
- 7.1.1.6 Umtata (Origin), Umtata (Destination) ecbrcortd368(3100Ll3100Ll00048057)From Mthatha CBD area, turn left into N2, proceed straight by N2 road, turn left after bridge mtors, proceed straight to Fifth Avenue and you join N2 from Durban coming back to Umthatha
- 7.1.1.6 Umtata (Origin), Umtata (Destination) ecbrcortd369(3100Ll3100Ll00048058)From Mthatha North Crest rank, turn left at the Kentucky robots, join N2 from Durban pass robots on the N2, turn left after robots join Nqadu road, go straight to Phase 1, Phase 2, Phase 3 and come back again to join the John Beer Drive to the robots, join N2 from Durban back to town.
- 7.1.1.6 Umtata (Origin), Umtata (Destination) ecbrcortd357(3100Ll3100Ll00048059)From Ngangelizwe, Ikwezi, Waterfall taxi sub-rank with passengers to any point within Umtata dropping down and picking passengers, dropping down and picking up passengers on the way back.
- 7.1.1.6 Umtata (Origin), Umtata (Destination) ecbrcortd358(3100Ll3100Ll00048060)From Ngangelizwe, Ikwezi, Waterfall taxi sub-rank with passengers to locations along N2, dropping down and picking up passengers at Southernwood, Zimbane Valley, Eskom, Unitra, Hospital and Transkei college and return back with passengers, dropping down and picking up passengers on the way to the sub-rank.
- 7.1.1.6 Siwalala Taxi Rank (Origin), Siwalala Taxi Rank (Destination) ecbrcortd359(30014I30014I00048061)From Umtata main rank up to York Road, turn right Nelson Mandela Drive, Pass Umtata General Hospital, Myezo, Holiday Inn, Old Nkululekwani and drive through Ultra City to Lindile area and back to Umtata Taxi Rank (dropping off and picking up the same route).
- 1) AOECORTL11235 2) Mandlenkosi Ndawana 5704145804086 3) Private Bag X5072, Umtata, Umtata, 5100 UMTATA

2 TAXI OWNERS ASSOCIATION

4) not available New OL 5) 1 x 15 (Seating)

- 7.1.) Proposed List of Routes
- 7.1.1.) Minibus taxi-type service
- 7.1.1.1. Siwalala Taxi Rank (Origin), Umtata NU (King Sabata Dalindyebo Rural) (Destination) ecbrcortd023(30014l3202US00046706)From Umtata main Taxi Rank to locations along N2 to Sibangweni, Maqanyeni, Gotyibeni, Lurasini, Bafazi, Mhlakulo, Tankini and Jojweni and back to Umtata main Taxi Rank
- 7.1.1.2. Siwalala Taxi Rank (Origin), Siwalala Taxi Rank (Destination) ecbrcortd022(30014l30014l00046705)From Umtata Main Taxi Rank to any point within Umtata and return back to main rank
- 7.1.1.3. Siwalala Taxi Rank (Origin), Cape Town CBD (City of Cape Town) (Destination) ecbrcortd017(30014I4209SS10046673)From Umtata Taxi Rank along N2 join R63 Komga, King William's Town, join N2 Peddie, Grahamstown to Port Elizabeth, Humansdorp, Plettenberg Bay, Knysna, George, Mossel Bay, Riversdale, Swellendam, Strank to Cape Town and return

- 7.1.1.4. Siwalala Taxi Rank (Origin), Pietermaritzburg (PMB/Msunduzi) (Destination) ecbrcortd016(30014I22068T10046672)From Umtata Taxi Rank along N2 to join Umzimkhulu route at Weza Junction to Pietermaritzburg and return
- 7.1.1.5. Siwalala Taxi Rank (Origin), Cape Town CBD (City of Cape Town) (Destination) ecbrcortd018(30014I4209SS10046674)From Umtata Taxi Rank join R61 to Engcobo, Cofimvaba, Queenstown turn left join R61 to Tarkastad, Cradock, Graaff Reinet, via Aberdeen, Beaufort West turn left join in Lower Ramra, Laingsburg, Touws River, Worcester, Paarl to Cape Town and return
- 7.1.1.6. Umtata (Origin), Umtata (Destination) ecbrcortd343(3100Ll3100Ll00048024)From Mamela Taxi Rank join R61 to Police Camp, Central, Fort Gale, Nelson Mandela Hospital and pick up and drop passengers back to town.
- 7.1.1.7. Umtata (Origin), Umtata (Destination) ecbrcortd345(3100Ll3100Ll00048026)From Mamela Taxi Rank join R61 to Slovo Park drop: Ematyeni stop, Slovo Gate, Mtheleli stop, Koyana stop, Mjulwa stop, Maqondana stop, Circle stop back to town (pick up passengers)
- 7.1.1.8. Umtata (Origin), Umtata (Destination) ecbrcortd344(3100Ll3100Ll00048025)From Mamela Taxi Rank join R61 to to Mandela Park, start to drop to the following stops: Ezinkunini, Ezigusheni, turn left to Mandela, JJ stop, Funda stop, Paraffin, Emagqirheni stop, Fix Stop, Datyana Stop, Circle and back to town (pick up passengers)
- 7.1.1.9. Umtata (Origin), Umtata (Destination) ecbrcortd346(3100Ll3100Ll00048027)From Mamela Taxi Rank join R61 to Chris Hani stop at No 6 turn up to Ultra City junction stop, Zibaya, Lusanda, Lindile back to join R61 turn left to Bedford Hospital, pick Drop passengers and back to town with passengers
- 7.1.1.1 Umtata (Origin), Umtata (Destination) ecbrcortd372(3100Ll3100Ll00048028)From Circus Triangle Taxi rank, join R61 to Buntingville and turn right to join T30 and start drop off and pick up to the following stops: Two Trees, Mhlana, MaMpondo, Ndamase S.S.S. and return back at Nimhi stop via the same route.
- 7.1.1.1 Umtata (Origin), Umtata (Destination) ecbrcortd370(3100Ll3100Ll00048029)From Circus Triangle Taxi rank, join R61 to Corana and start to drop off and pick up to the following stops: Ntloko, Joyce, Vuma, Ngebulana, Ntongana, Ndlelembini and return back to Ngqeleni junction via the same route.
- 7.1.1.1 Siwalala Taxi Rank (Origin), Mqanduli (Destination) ecbrcortd024(30014l3100EK00046708)From Umtata main taxi rank along N2 to Idutywa and turn left at Viedgesville to Mqanduli and return
- 7.1.1.1 Siwalala Taxi Rank (Origin), Umtata (Destination) ecbrcortd360(30014l3100Ll00048067)From Umtata main rank up to York Road, turn right Nelson Mandela Drive, to Ultra City, turn left, pass Eastern Cape Technikon after facility turn right to New Payne (drop off and pick up)
- 7.1.1.1 Siwalala Taxi Rank (Origin), Umtata (Destination) ecbrcortd362(30014l3100Ll00048066)From Umtata main rank up to York Road, turn right Nelson Mandela Drive, Pass Umtata General Hospital, through Myezo, Holiday Inn, new Payne, Ngxubevange, (drop off and pick up) turn back on the same route.
- 7.1.1.1 Siwalala Taxi Rank (Origin), Umtata (Destination) ecbrcortd365(30014l3100Ll00048065)From Umtata main rank up to York Road, turn right Nelson Mandela Drive, Pass Umtata General Hospital, Myezo, Holiday Inn, Qewqwe and turn left at Maweleni bus stop to Ntshele Location and turn back o the same route (drop off and pick up).
- 7.1.1.1 Siwalala Taxi Rank (Origin), Umtata (Destination) ecbrcortd363(30014l3100Ll00048064)From Umtata main rank up to York Road, turn right Nelson Mandela Drive, Pass Umtata General Hospital, Myezo, Holiday Inn, Old Nkululekwani. Pass Umtata city and turn right to Old Payne (drop off and return with the same route)
- 7.1.1.1 Siwalala Taxi Rank (Origin), Umtata (Destination) ecbrcortd364(30014I3100Ll00048063)From Umtata main rank up to York Road, turn right Nelson Mandela Drive, Pass Umtata General Hospital, Myezo, Holiday Inn, Old Nkululekwani, pass Ultra City, Payne to Qweqwe, turn right to Luthuthu and return with the same route (drop off and pick up)
- 7.1.1.1 Siwalala Taxi Rank (Origin), Umtata (Destination) ecbrcortd361(30014l3100Ll00048062)From Umtata main rank up to York Road, turn right Nelson Mandela Drive, Pass Umtata General Hospital, Myezo, Holiday Inn, Old Nkululekwani and drive through Ultra City and turn to Old Payne (drop off and pick up)
- 7.1.1.1 Siwalala Taxi Rank (Origin), Siwalala Taxi Rank (Destination) ecbrcortd359(30014I30014I00048061)From Umtata main rank up to York Road, turn right Nelson Mandela Drive, Pass Umtata General Hospital, Myezo, Holiday Inn, Old Nkululekwani and drive through Ultra City to Lindile area and back to Umtata Taxi Rank (dropping off and picking up the same route).
- 7.1.1.2 Umtata (Origin), Umtata (Destination) ecbrcortd358(3100Ll3100Ll00048060)From Ngangelizwe, Ikwezi, Waterfall taxi sub-rank with passengers to locations along N2, dropping down and picking up passengers at Southernwood, Zimbane Valley, Eskom, Unitra, Hospital and Transkei college and return back with passengers, dropping down and picking up passengers on the way to the sub-rank.

- 7.1.1.2 Umtata (Origin), Umtata (Destination) ecbrcortd357(3100Ll3100Ll00048059)From Ngangelizwe, Ikwezi, Waterfall taxi sub-rank with passengers to any point within Umtata dropping down and picking passengers, dropping down and picking up passengers on the way back.
- 7.1.1.2 Umtata (Origin), Umtata (Destination) ecbrcortd369(3100Ll3100Ll00048058)From Mthatha North Crest rank, turn left at the Kentucky robots, join N2 from Durban pass robots on the N2, turn left after robots join Nqadu road, go straight to Phase 1, Phase 2, Phase 3 and come back again to join the John Beer Drive to the robots, join N2 from Durban back to town
- 7.1.1.2 Umtata (Origin), Umtata (Destination) ecbrcortd368(3100Ll3100Ll00048057)From Mthatha CBD area, turn left into N2, proceed straight by N2 road, turn left after bridge mtors, proceed straight to Fifth Avenue and you join N2 from Durban coming back to Umthatha
- 7.1.1.2 Umtata (Origin), Umtata (Destination) ecbrcortd367(3100Ll3100Ll00048056)From Mthatha CBD area, turn left into N2, proceed straight by N2 road, right turn by the N2 traffic lights, join Gerald Hawke's street, go straight and pass Hill Crest, join Mnyamanzi Street at Hillcrest Extenion, proceed straight to Maydene Farm and come back using the same route, join N2 to Mthatha.
- 7.1.1.2 Umtata (Origin), Umtata (Destination) ecbrcortd366(3100Ll3100Ll00048055)From Mthatha CBD area, turn left into N2, proceed straight by N2 road, left turn by the N2 traffic lights, join John Beer drive, proceed until you reach Gladys King Junior Secondary School, come back with the same route back to the traffic lights and join N2 back to Mthatha.
- 7.1.1.2 Umtata (Origin), Umtata (Destination) ecbrcortd349(3100Ll3100Ll00048054)From Mamela Taxi Rank join R61 to Sgubudu stop, KwaLufefeni, Ezimeyileni, Xaba, Mcothi, Cimela, Pumalishwa, KwaMajezi, Ntsebebacile, kuG, Emajola, Mpandela and pick and drop passengers to town.
- 7.1.1.2 Umtata (Origin), Umtata (Destination) ecbrcortd348(3100Ll3100Ll00048053)From Mamela Taxi Rank join R61 to Ntshangase, Nkotana stop and pick and drop passengers back to town.
- 7.1.1.2 Umtata (Origin), Umtata (Destination) ecbrcortd354(3100Ll3100Ll00048052)From Mamela Taxi Rank join R61 to Mpeko start to drop the following stops: Kaplan, Tshemese, KwaNcokazi, kwaMadosini, eClinic, kuGontyo, eBuntu, Centuli and back to town (pick the passengers)
- 7.1.1.2 Umtata (Origin), Umtata (Destination) ecbrcortd356(3100Ll3100Ll00048051)From Mamela Taxi Rank join R61 to Mbozisa start to drop to the following stops: Ntlanzi, Sigangeni, kwaNdungwana, Baziya forest and Mbozisa and back to town (pick the passengers).
- 7.1.1.3 Umtata (Origin), Umtata (Destination) ecbrcortd347(3100Ll3100Ll00048050)From Mamela Taxi Rank join R61 to Maranisini Clinic, Radebe stop, Mavis, Komkhulu, Joyi, Mangisa, Matankini, Passage, Emangcwabeni, Siphambuka, and pick and drop passengers back to town.
- 7.1.1.3 Umtata (Origin), Umtata (Destination) ecbrcortd351(3100Ll3100Ll00048049)From Mamela Taxi Rank join R61 to Langeni start to drop to the following stops Tabase, Venkileni, Nombewu, Skrobeni, Lwandlana stop, Gqogqorha, Mpafane and back to town (pick the passengers)
- 7.1.1.3 Umtata (Origin), Umtata (Destination) ecbrcortd350(3100Ll3100Ll00048048)From Mamela Taxi Rank join R61 to Kwarini, Xongora, Ntilini, Tungwana, Makamba, Dwaleni, Konqeni, Sabe stop and pick and drop passengers to town.
- 7.1.1.3 Umtata (Origin), Umtata (Destination) ecbrcortd355(3100Ll3100Ll00048047)From Mamela Taxi Rank join R61 to Kambi start to drop to the following stops: Ezihagwini, Lusaka, Noluthando, Matshongwe stop, and back to town (pick the passengers)
- 7.1.1.3 Umtata (Origin), Umtata (Destination) ecbrcortd353(3100Ll3100Ll00048045)From Mamela Taxi Rank join R61 Efata start to drop to following stops: Cicira, KwaSimango, Noluthando, KwaDosi, Emajonini, Ross, Erangeni, Ngcenganestop, Gqabata and back to town (pick the passengers)
- 7.1.1.3 Umtata (Origin), Umtata (Destination) ecbrcortd352(3100Ll3100Ll00048046)From Mamela Taxi Rank join R61 to Baziya start to drop to the following stops: Ngqunge stop, Mampingeni, Sigubudu, Makaula, Biziya Mission, Jungqe, Choghlan and back to town (pick passengers)
- 7.1.1.3 Umtata (Origin), Umtata (Destination) ecbrcortd376(3100Ll3100Ll00048044)From Golden Egg Taxi rank join Qokolweni road, turn right to Tesco drive in Emasoka, turn to Emergency via Sun City proceed to Jam Alley, Jejane, Elityeni, turn right to Sopia, drop off and pick up via the same route.
- 7.1.1.3 Umtata (Origin), Umtata (Destination) ecbrcortd378(3100Ll3100Ll30048043)From Golden Egg Taxi rank join Nto Mthatha General Hospital, proceed to Fort Gale, straight to Sissons Street to Nelson Mandela Hospital back to Myezo and Unitra, drop off and pick up via same route.
- 7.1.1.3 Umtata (Origin), Umtata (Destination) ecbrcortd377(3100Ll3100Ll00048042)From Golden Egg Taxi rank join N2, turn

- left to Southern Wood, proceed to Ezintsimbini to main circle, drop off and pickk up via the same route.
- 7.1.1.3 Umtata (Origin), Umtata (Destination) ecbrcortd385(3100Ll3100Ll00048039)From Golden Egg Taxi rank join N2 to Xugxwala, turn right to Mqekezweni, turn left to Julukuqu, Mpikwana, Gxwalubomvu, turn left to Msana, drop off and pick up via the same route.
- 7.1.1.4 Umtata (Origin), Umtata (Destination) ecbrcortd383(3100Ll3100Ll00048040)From Golden Egg Taxi rank join N2, proceed to Ematyeni Engqina to Lukhwethu, China, Mkhweza to Daligugu, drop off and pick up via same route.
- 7.1.1.4 Umtata (Origin), Umtata (Destination) ecbrcortd379(3100Ll3100Ll00048041)From Golden Egg Taxi rank join N2, turn left at first robots to Southern wood, proceed to Weirs Cash and Carry junction to Metro, turn to Ostrich, proceed to Kuyasa, turn left to Vulindlela Heights, Pick and Pay, Falcon Street, Distillers to King Fish, turn to Flamingo drive, to Ntsasa, drop off and pick up via same route.
- 7.1.1.4 Umtata (Origin), Umtata (Destination) ecbrcortd371(3100LI3100LI00048030)From Circus Triangle Taxi rank, join R61 to Misty Mount and start to drop off and pick up to the following stops: Lubobeni, Morrisson, St Patricks, Nkawukazi, Mazetsheni, Songqengqa, Nkosazan, Wholesale and return back via the same route.
- 7.1.1.4 Umtata (Origin), Umtata (Destination) ecbrcortd373(3100Ll3100Ll00048031)From Circus Triangle Taxi rank, join R61 to Ngobozi and turn right across the bridge and pick up to the following stops: Tankini, Makalini, Mbulelo and Ntaphane via the same route
- 7.1.1.4 Umtata (Origin), Umtata (Destination) ecbrcortd374(3100Ll3100Ll00048032)From Circus Triangle Taxi rank, join R61 to Ngqeleni and then turn right to T30 before Buntingville bridge, turn right to Mandlovini and start to drop off and pick up the following: Ndindimeni, Mandlovini and turn back to town in kwaNtsaka via the same route.
- 7.1.1.4 Umtata (Origin), Umtata (Destination) ecbrcortd382(3100Ll3100Ll00048034)From Golden Egg Taxi rank join N2 proceed to Bityi, Mqekezweni, to Julukuqu to Tyelebana, turn left to Malindi, drop off and pick up return via same route.
- 7.1.1.4 Umtata (Origin), Umtata (Destination) ecbrcortd381(3100Ll3100Ll00048033)From Golden Egg Taxi rank join N2 proceed straight, turn left to Ngweni, Sakhela to Madondile, turn left to Joko, to Mvezo, drop off and pick up via the same route.
- 7.1.1.4 Umtata (Origin), Umtata (Destination) ecbrcortd384(3100Ll3100Ll00048035)From Golden Egg Taxi rank join N2 proceed to Mthentu, turn right to Ndibela, Krune, drop off and pick up via the same route.
- 7.1.1.4 Umtata (Origin), Umtata (Destination) ecbrcortd375(3100Ll3100Ll00048036)From Golden Egg Taxi rank join N2 to Holiday Inn, Enkulukweni, Ultra City, South Ridge (Turn left to South ridge), Sidwadwa, College, Amendu, Manpower, turn right to Upper Zimbane, Mpukwedlada, Bam Ekoneni, Eskolweni, turn right to Dalubuhle, Tip Top, Eskolweni, Eposini, Tripple Six, Emangcwabeni, turn right to Cash Build, ZamaZama to Capital, Enkontyweni, drop off and pick up, return via same route.
- 7.1.1.4 Umtata (Origin), Umtata (Destination) ecbrcortd380(3100Ll3100Ll00048038)From Golden Egg Taxi rank join N2 to Qweqwe, Payne, proceed to Maweleni, New Town to Upper Qweqwe, proceed to Centuli, turn back to Mthentu, Mzinya, Mbashe drop off and pick up via the same route.
- 7.1.1.5 Umtata (Origin), Umtata (Destination) ecbrcortd386(3100Ll3100Ll00048037)From Golden Egg Taxi rank join N2 to Maweleni, turn left to Mandlovini, to Emaholweni, drop off and pick up via the same route.
- 7.1.1.5 Umtata (Origin), Libode (Destination) ecbrcortd025(3100Ll3100BW10046709)From Umtata Circus Triangle rank along R61 to Libode and Ntlaza Hospital and return
- 7.1.1.5 Umtata (Origin), Port St Johns (Destination) ecbrcortd026(3100Ll3100HF10046714)From Umtata Circus Triangle Rank along R61 to Port St. Johns and return
- 7.1.1.5 Siwalala Taxi Rank (Origin), Idutywa (Destination) ecbrcortd027(30014I31008B10046715)From Umtata Main Taxi Rank along N2 to Idutywa and return. (no passengers to be picked up en route)
- 7.1.1.5 Siwalala Taxi Rank (Origin), Butterworth (Destination) ecbrcortd028(30014l31002F10046716)From Umtata Main Taxi Rank along N2 to Butterworth and return (no passengers to be picked up en route)
- 7.1.1.5 Siwalala Taxi Rank (Origin), Engcobo (Destination) ecbrcortd029(30014l31005D10046718)From Umtata Main Taxi Rank to Engcobo Taxi Rank and return (no passengers to be picked up en route)
- 7.1.1.5 Siwalala Taxi Rank (Origin), Mount Frere (Destination) ecbrcortd030(30014I3100O310046719)From Umtata main taxi rank along Nr to Mount Frere and return (no passengers to be picked up en route)
- 7.1.1.5 Siwalala Taxi Rank (Origin), Bizana (Destination) ecbrcortd031(30014l31001F10046720)From Umtata main taxi rank along N2 turn right at Phakade Junction towards Magusheni and turn left at Magusheni to Bizana and return (no

passengers to be picked up en route)

- Siwalala Taxi Rank (Origin), Matatiele (Destination) ecbrcortd032(30014l2100D510046721)From Umtata main taxi rank along N2 and turn left to join R56 to Matatiele and return (no passengers to be picked up en route)
- Siwalala Taxi Rank (Origin), Umzimkulu (Destination) ecbrcortd033(30014I3100LL10046722)From Umtata main taxi 7.1.1.5 rank along N2 and turn left at Weza to Umzimkhulu and return (no passengers to be picked up en route)
- 7.1.1.6 Siwalala Taxi Rank (Origin), Johannesburg Other (Johannesburg South) (Destination) ecbrcortd034(30014I12059J10046723)From Umtata main taxi rank along R61 to Engcobo, Queenstown, Aliwal North, via Bloemfontein, join N1 to Johannesburg. (no passengers to be picked up en route)
- 7.1.1.6 Siwalala Taxi Rank (Origin), Rustenburg (Destination) ecbrcortd035(30014I12059J10046724)From Umtata main taxi rank along R61 to Engcobo join the route to Elliot, Barkley East, Aliwal North bypass Bloemfontein join N1 and later R30 to Rustenburg (no passengers to be picked up en route)
- Siwalala Taxi Rank (Origin), Johannesburg Other (Johannesburg South) (Destination) ecbrcortd036(30014l12059J10046726)From Umtata main taxi rank along N2 and join route to Umzimkhulu at Weza junction via Pietermaritzburg to Johannesburg and return (no passengers to be picked up en route)
- 7.1.1.6 Siwalala Taxi Rank (Origin), Rustenburg (Destination) ecbrcortd037(30014I6100IN10046727)From Umtata main taxi rank along N2 and join route to Kokstad and pass through Kokstad and Bulwa to join N3 and go via Johannesburg to Rustenburg and return (no passengers to be picked up en route)
- 7.1.1.6 Siwalala Taxi Rank (Origin), Durban CBD (Durban Metro) (Destination) ecbrcortd038(30014I2206LS10046728)From Umtata main taxi rank along N2 to Durban (South Coast route) and return
- 7.1.1.6 Siwalala Taxi Rank (Origin), Durban Metro (Destination) ecbrcortd039(30014l21004R10046729)From Umtata main taxi rank along N2 to join a route to Pietermaritzburg at Weza junction to Durban via Pietermaritzburg and return

1) AOECORTL112422) E. MKIZE 6201030779084

4) not available New OL

6)

3) MAIN STREET, NGQELENI, NGQELENI, 5100 NGQELENI TAXI ASSOCIATION

5) 1 x 14 (Seating)

Gazette Number: ORT104NAT (19 Nov 2015)

- 7.1.) Proposed List of Routes
- 7.1.1.) Minibus taxi-type service
- 7.1.1.1. Ngqeleni (Origin), Umtata (Destination) ecbrcortd085(3100F73100Ll10046808)From Ngqeleni join R61 at Corona junction to Umtata taxi rank and return
- 7.1.1.2. Ntlaza (Ngqeleni) (Origin), Umtata (Destination) ecbrcortd086(320Al63100Ll10046809)From Ntlaza rank to Umtata and return.
- Ngqeleni (Origin), Mthatha Mouth (King Sabata Dalindyebo Rural) (Destination) ecbrcortd087(3100F7320Al710046811)From Ngqeleni turn left at Coffee shop to Mqwangqweni, Msintsini, Lujizweni, Canzibe, Zixambuzi, Ntshilini, Mthatha Mouth and return.
- 7.1.1.4. Ngqeleni (Origin), Ngqeleni (Destination) ecbrcortd089(3100F73100F700046813)From Ngqeleni to Mketo, Lutsheko, Dlanjwa, Ntlaza hospital and return.
- 7.1.1.5. Ntlaza (Ngqeleni) (Origin), Ntlaza (Ngqeleni) (Destination) ecbrcortd090(320Al6320Al600046814)From Ntlaza to Mampondomiseni, Mdumazulu, Old Bunting, Nothintsila, Hluleka and return.
- 7.1.1.6. Ngqeleni (Origin), Port St Johns (Destination) ecbrcortd091(3100F73100HF10046815)From Ngqeleni to Port St. Johns
- 7.1.1.7. Ngqeleni (Origin), Idutywa (Destination) ecbrcortd092(3100F731008B10046816)From Ngqeleni rank turn left at Corona junction to Umtata and take N2 to Idutywa and return.
- 7.1.1.8. Ngqeleni (Origin), Butterworth (Destination) ecbrcortd093(3100F731002F10046817)From Ngqeleni taxi rank along N2 to Butterworth and return.
- 7.1.1.9. Ngqeleni (Origin), Engcobo (Destination) ecbrcortd094(3100F731005D10046818)From Ngqeleni taxi rank join R61 to Engcobo and return.
- 7.1.1.1 Ngqeleni (Origin), Bizana (Destination) ecbrcortd095(3100F731001F10046819)From Ngqeleni taxi rank join R61 to Umtata along N2 to Mount Frere, Mount Ayliff, turn right at Phakade junction towards Magusheni and turn left at

50

Magusheni to Bizana and return

- 7.1.1.1 Nggeleni (Origin), Matatiele (Destination) ecbrcortd096(3100F72100D510046820)From Nggeleni to Umtata along N2 and turn left to join R56 to Matatiele and return.
- 7.1.1.1 Nggeleni (Origin), Umzimkulu (Destination) ecbrcortd097(3100F73100LL10046821)From Nggeleni join R61 to Umtata along N2 and turn left at Weza ot Umzimkhulu and return.
- 7.1.1.1 Nggeleni (Origin), Johannesburg Other (Johannesburg South) (Destination) ecbrcortd098(3100F712059J10046822)From Ngqeleni taxi rank join R61 to Engcobo, Queenstown, Aliwal North via Bloemfontein, join N1 to Johannesburg and return
- 7.1.1.1 Ngqeleni (Origin), Johannesburg Other (Johannesburg South) (Destination) ecbrcortd099(3100F712059J10046823)From Ngqeleni taxi rank join R61 to Engcobo join route to Elliot, Barkly East, Aliwal North via Bloemfontein join N1 to Johannesburg and return.
- Ngqeleni (Origin), Johannesburg Other (Johannesburg South) (Destination) ecbrcortd100(3100F712059J10046824)From Ngqeleni taxi rank join R61 to Umtata along N2 and join foute to Umzimkhulu to Weza junction via Pietermaritzburg to Johannesburg and return.
- 7.1.1.1 Ngqeleni (Origin), Rustenburg (Destination) ecbrcortd101(3100F76100IN10046825)From Ngqeleni taxi rank join R61 to Queenstown to join N1 and R30 to Rustenburg and return.
- 7.1.1.1 Ngqeleni (Origin), Durban CBD (Durban Metro) (Destination) ecbrcortd102(3100F72206LS10046826)From Ngqeleni Taxi rank join R61 to Umtata along N2 to Durban (South Coast route) and return.
- 7.1.1.1 Ngqeleni (Origin), Pietermaritzburg (PMB/Msunduzi) (Destination) ecbrcortd103(3100F722068T10046827)From Ngqeleni taxi rank join R61 to Umtata to join N2 to Pietermaritzburg and return.
- Ngqeleni (Origin), Cape Town CBD (City of Cape Town) (Destination) ecbrcortd104(3100F74209SS10046828)From Nggeleni taxi rank join R61 to Umtata to join N2 to King William's Town, Peddie, Port Elizabeth, Mossel Bay to Cape Town and return.
- 7.1.1.2 Ngqeleni (Origin), Cape Town CBD (City of Cape Town) (Destination) ecbrcortd105(3100F74209SS10046829)From Nggeleni taxi rank join R61 to Umtata to Queenstown, Graaff Reintet, Laingsburg, Cape Town and return.

1) AOECORTL11242 2) ZJ HERMANUS 5903295177083

New OL

4) not available 6)

3) P.O. Box 55, ELLIOTDALE, ELLIOTDALE, 5070

Elliotdale Taxi Association

5) 1 x 12 (Seating) Gazette Number: ORT104NAT (19 Nov 2015)

- 7.1.) Proposed List of Routes
- 7.1.1.) Minibus taxi-type service
- 7.1.1.1. Elliotdale AA (Mbhashe Rural) (Origin), Cape Town Taxi Rank(Cape Town) (Destination) ecbrcad126(3202VS4000WB10044892)From Elliotdale Rank, along unmarked road to N2, along N2 to Komga, along R63 to King Williams Town, along N2 via Port Elizabeth and Somerset West to authorized Cape Town Rank and return.
- 7.1.1.2. Elliotdale AA (Mbhashe Rural) (Origin), Cape Town Taxi Rank(Cape Town) (Destination) ecbrcad127(3202VS4000WB10044893)From Elliotdale Rank, along unmarked road to N2, along N2 to Butterworth, join R409 via Ngamakwe, join R61, along N6 to Queenstown, join R61 via Cradock, join N9 to Aberdeen, join R61 to Beaufort West, along N1 through Laingsburg and Paarl to authorized Cape Town Rank and return.
- 7.1.1.3. Elliotdale AA (Mbhashe Rural) (Origin), Idutywa (Destination) ecbrcad124(3202VS31008B00044890)From Elliotdale Rank, along unmarked road to N2, along N2 to Idutywa Rank and return.
- 7.1.1.4. Elliotdale AA (Mbhashe Rural) (Origin), Siwalala Taxi Rank (Destination) ecbrcad125(3202VS30014I10044891)From Elliotdale Rank, along unmarked road to N2, along N2 to authorized Umtata Rank and return.
- 7.1.1.5. Elliotdale AA (Mbhashe Rural) (Origin), Villiers (Destination) ecbrcad128(3202VS7100AX10044894)From Elliotdale Rank, along unmarked road to N2, along N2 via Idutywa to Butterworth, along Nqamakwe Road, right along R61 to Engcobo, along road via Cala Pass to Elliot, along R58 via Barkly East and Lady Grey, along R392 via Sterkspruit, along R726 via Zastron, along R26 via Wepener, Hobhouse, Lady Brand to Clocolan, along R708 to Marquard, along R707 to Senekal, along R720 via Steynsrus, along R34 to Heilbron, along R26 via Frankfort to Villiers Rank and return.
- 7.1.1.6. Elliotdale AA (Mbhashe Rural) (Origin), Welkom (Destination) ecbrcad129(3202VS7100MF10044896)From Elliotdale Rank, along unmarked road to N2, along N2 via Idutywa to Butterworth, join R409 via Nqamakwe, along R61, along N6 to

Bloemfontein, along R30 to authorized Welkom Rank and return.

- 7.1.1.7. Elliotdale AA (Mbhashe Rural) (Origin), Rustenburg (Destination) ecbrcad130(3202VS6100IN10044898)From Elliotdale Rank, along unmarked road to N2, along N2 via Idutywa to Butterworth, join R409 via Nqamakwe, along R61, along N6 to Bloemfontein, along R30 via Klerksdorp to authorized Rustenburg Rank and return.
- 7.1.1.8. Elliotdale AA (Mbhashe Rural) (Origin), Johannesburg Taxi Rank (Destination) ecbrcad131(3202VS1000Z310044899)From Elliotdale Rank, along unmarked road to N2, along N2 via Idutywa to Butterworth, join R409 via Ngamakwe, along R61, along N6 to Bloemfontein, along N1 via Kroonstad to authorized Johannesburg Rank and return.
- 7.1.1.9. Elliotdale AA (Mbhashe Rural) (Origin), Johannesburg Taxi Rank (Destination) ecbrcad132(3202VS1000Z310044901)From Elliotdale Rank, along unmarked road to N2, along N2 via Idutywa to Butterworth, along Nqamakwe Road, right along R61 to Engcobo, along road via Cala Pass to Elliot, along R58 via Barkly East and Lady Grey, along R392 via Sterkspruit, along R726 via Zastron, along R26 via Wepener, Hobhouse, Lady Brand to Clocolan, along R708 to Marquard, along R707 to Senekal, along R720 via Steynsrus, along R34 to Heilbron, along R26 via Frankfort to N3, along N3 to authorized Johannesburg Rank and return.
- 7.1.1.1 Elliotdale (Origin), Pretorius & Van Der Waldt (Pretorius & Van Der Waldt) (Destination) ecbrcad133(3100551000L810044905)From Elliotdale Rank, along unmarked road to N2, along N2 to Butterworth, join R409 via Ngamakwe Road, along R61, along N6 to Bloemfontein, along N1 via Kroonstad and Johannesburg to authorized Pretoria Rank and return.
- 7.1.1.1 Elliotdale AA (Mbhashe Rural) (Origin), Mbhashe Rural (Destination) ecbrcad123a(3202VS3100DA00162780)From Elliotdale Rank to Locations within the Mbashe/King Sabata Dalindyebo Municipal area and return.
- 7.1.1.1 Elliotdale (Origin), Cape Town Taxi Rank(Cape Town) (Destination) ecbrcad1231(3100554000WB10201524)From Elliotdale Taxi Rank along unmarked road join N2 via Idutywa, Butterworth, East London, join R72 via Port Alfred, Alexandria, or take R63 via Komga, Bisho, King William's Town, Peddie, Grahamstown, Port Elizabeth, Humansdortp, Plettenbergbay, Knysna, Wilderness, George, Mosselbay, Albertina, Riversdale, Heidelberg, Swellendam, Riversonderend, Caledon, Botrivier, Grabouw, Strand, Somerset West, Khayelitsha, or via Hermanus along R320 or along N2 join R60 via Ashton, Robertson, Worcester, or along R43 via Villersdorp, or towards Alice, Fort Beaufort, Adelaide, Bedford, Cookhouse, Somerset East, Pearston, Graaff-Reinet, join N9 via Aberdeen, join R61 via Beaufort West, Laingsburg, Touws River, Worcester, Paarl, Bellville, or towards Ndabakazi Junction, join R409 via Ngqamakwe, Tsomo, join R61 via Queenstown, Tarkastad, Cradock, join N10 take R61 and join N9 towards Graaff-Reinet to Cape Town and return either way on the same route.
- 7.1.1.1 Elliotdale (Origin), Johannesburg Taxi Rank (Destination) ecbrcad1232(3100551000Z310201525)From Elliotdale Taxi Rank along unmarked road, join N2 via Umtata, Mount Frere, Kokstad, join R617 via Franklin, Underberg, Bulwer, join N3 via Howick, Mooi River, Escourt, Van Renen, Harrismith, Warden, Villiers, or join R393 towards Elliot via Barkly East, along R58 turn off R392 towards Sterkspruit, join R726 towards N1 join N5 via Winburg, Senekal or join R61 via Cofimvaba, Queenstown, join N6 via Jamestown, Aliwal North, Rouxville, Smithfield, Redersburg, Bloemfontein, join N1 via Kroonstad, or join R30 via Bradford, Theunissen, Virginia, Welkom, Odendaalsrus, Bothaville, Orkney, Klerksdorp, Ventersdorp, Derby, Rustenburg, join R510 towards Northam, join N12 or via Potchefstroom, join R26 via Zastron, Wepener, Hobhouse, join N8 towards Lady Brand, via Bethlehem, join R714 towards Warden along N3 join R103 towards Vrede join R546 via Standerton, Secunda to Johannesburg Taxi Rank and return either way.

1) AOECORTL11242 2) S MAKAPELA 8305045842080

6)

New OL

4) not available

3) P.O. BOX 62, ELLIOTDALE, ELLIODALE, 5070 Elliotdale Taxi Association

5) 1 x 15 (Seating)

- 7.1.) Proposed List of Routes
- 7.1.1.) Minibus taxi-type service
- 7.1.1.1. Elliotdale (Origin), Johannesburg Taxi Rank (Destination) ecbrcad1232(3100551000Z310201525)From Elliotdale Taxi Rank along unmarked road, join N2 via Umtata, Mount Frere, Kokstad, join R617 via Franklin, Underberg, Bulwer, join N3 via Howick, Mooi River, Escourt, Van Renen, Harrismith, Warden, Villiers, or join R393 towards Elliot via Barkly East, along R58 turn off R392 towards Sterkspruit, join R726 towards N1 join N5 via Winburg, Senekal or join R61 via Cofimvaba, Queenstown, join N6 via Jamestown, Aliwal North, Rouxville, Smithfield, Redersburg, Bloemfontein, join N1 via Kroonstad, or join R30 via Bradford, Theunissen, Virginia, Welkom, Odendaalsrus, Bothaville, Orkney, Klerksdorp, Ventersdorp, Derby, Rustenburg, join R510 towards Northam, join N12 or via Potchefstroom, join R26 via Zastron, Wepener, Hobhouse, join N8 towards Lady Brand, via Bethlehem, join R714 towards Warden along N3 join R103 towards Vrede join R546 via Standerton, Secunda to Johannesburg Taxi Rank and return either way.
- 7.1.1.2. Elliotdale (Origin), Cape Town Taxi Rank(Cape Town) (Destination) ecbrcad1231(3100554000WB10201524)From Elliotdale Taxi Rank along unmarked road join N2 via Idutywa, Butterworth, East London, join R72 via Port Alfred, Alexandria, or take R63 via Komga, Bisho, King William's Town, Peddie, Grahamstown, Port Elizabeth, Humansdortp,

Plettenbergbay, Knysna, Wilderness, George, Mosselbay, Albertina, Riversdale, Heidelberg, Swellendam, Riversonderend, Caledon, Botrivier, Grabouw, Strand, Somerset West, Khayelitsha, or via Hermanus along R320 or along N2 join R60 via Ashton, Robertson, Worcester, or along R43 via Villersdorp, or towards Alice, Fort Beaufort, Adelaide, Bedford, Cookhouse, Somerset East, Pearston, Graaff-Reinet, join N9 via Aberdeen, join R61 via Beaufort West, Laingsburg, Touws River, Worcester, Paarl, Bellville, or towards Ndabakazi Junction, join R409 via Ngqamakwe, Tsomo, join R61 via Queenstown, Tarkastad, Cradock, join N10 take R61 and join N9 towards Graaff-Reinet to Cape Town and return either way on the same route.

- 7.1.1.3. Elliotdale AA (Mbhashe Rural) (Origin), Mbhashe Rural (Destination) ecbrcad123a(3202VS3100DA00162780)From Elliotdale Rank to Locations within the Mbashe/King Sabata Dalindyebo Municipal area and return.
- 7.1.1.4. Elliotdale AA (Mbhashe Rural) (Origin), Johannesburg Taxi Rank (Destination) ecbrcad132(3202VS1000Z310044901)From Elliotdale Rank, along unmarked road to N2, along N2 via Idutywa to
  Butterworth, along Nqamakwe Road, right along R61 to Engcobo, along road via Cala Pass to Elliot, along R58 via Barkly
  East and Lady Grey, along R392 via Sterkspruit, along R726 via Zastron, along R26 via Wepener, Hobhouse, Lady
  Brand to Clocolan, along R708 to Marquard, along R707 to Senekal, along R720 via Steynsrus, along R34 to Heilbron,
  along R26 via Frankfort to N3, along N3 to authorized Johannesburg Rank and return.
- 7.1.1.5. Elliotdale (Origin), Pretorius & Van Der Waldt (Pretorius & Van Der Waldt) (Destination) ecbrcad133(3100551000L810044905)From Elliotdale Rank, along unmarked road to N2, along N2 to Butterworth, join R409 via Nqamakwe Road, along R61, along N6 to Bloemfontein, along N1 via Kroonstad and Johannesburg to authorized Pretoria Rank and return.
- 7.1.1.6. Elliotdale AA (Mbhashe Rural) (Origin), Johannesburg Taxi Rank (Destination) ecbrcad131(3202VS1000Z310044899)From Elliotdale Rank, along unmarked road to N2, along N2 via Idutywa to Butterworth, join R409 via Nqamakwe, along R61, along N6 to Bloemfontein, along N1 via Kroonstad to authorized Johannesburg Rank and return.
- 7.1.1.7. Elliotdale AA (Mbhashe Rural) (Origin), Rustenburg (Destination) ecbrcad130(3202VS6100IN10044898)From Elliotdale Rank, along unmarked road to N2, along N2 via Idutywa to Butterworth, join R409 via Nqamakwe, along R61, along N6 to Bloemfontein, along R30 via Klerksdorp to authorized Rustenburg Rank and return.
- 7.1.1.8. Elliotdale AA (Mbhashe Rural) (Origin), Idutywa (Destination) ecbrcad124(3202VS31008B00044890)From Elliotdale Rank, along unmarked road to N2, along N2 to Idutywa Rank and return.
- 7.1.1.9. Elliotdale AA (Mbhashe Rural) (Origin), Welkom (Destination) ecbrcad129(3202VS7100MF10044896)From Elliotdale Rank, along unmarked road to N2, along N2 via Idutywa to Butterworth, join R409 via Nqamakwe, along R61, along N6 to Bloemfontein, along R30 to authorized Welkom Rank and return.
- 7.1.1.1 Elliotdale AA (Mbhashe Rural) (Origin), Cape Town Taxi Rank(Cape Town) (Destination) ecbrcad126(3202VS4000WB10044892)From Elliotdale Rank, along unmarked road to N2, along N2 to Komga, along R63 to King Williams Town, along N2 via Port Elizabeth and Somerset West to authorized Cape Town Rank and return.
- 7.1.1.1 Elliotdale AA (Mbhashe Rural) (Origin), Villiers (Destination) ecbrcad128(3202VS7100AX10044894)From Elliotdale Rank, along unmarked road to N2, along N2 via Idutywa to Butterworth, along Nqamakwe Road, right along R61 to Engcobo, along road via Cala Pass to Elliot, along R58 via Barkly East and Lady Grey, along R392 via Sterkspruit, along R726 via Zastron, along R26 via Wepener, Hobhouse, Lady Brand to Clocolan, along R708 to Marquard, along R707 to Senekal, along R720 via Steynsrus, along R34 to Heilbron, along R26 via Frankfort to Villiers Rank and return.
- 7.1.1.1 Elliotdale AA (Mbhashe Rural) (Origin), Siwalala Taxi Rank (Destination) ecbrcad125(3202VS30014I10044891)From Elliotdale Rank, along unmarked road to N2, along N2 to authorized Umtata Rank and return.
- 7.1.1.1 Elliotdale AA (Mbhashe Rural) (Origin), Cape Town Taxi Rank(Cape Town) (Destination) ecbrcad127(3202VS4000WB10044893)From Elliotdale Rank, along unmarked road to N2, along N2 to Butterworth, join R409 via Nqamakwe, join R61, along N6 to Queenstown, join R61 via Cradock, join N9 to Aberdeen, join R61 to Beaufort West, along N1 through Laingsburg and Paarl to authorized Cape Town Rank and return.

1) AOECORTL11242 2) SIBONELELO MBAMBENI 9 8512276286081 3) P.O BOX 676, MQANDULI, MQANDULI, 5080 Mqanduli Taxi Association

4) not available New OL

5) 1 x 22 (Seating)

- 7.1.) Proposed List of Routes
- 7.1.1.) Minibus taxi-type service
- 7.1.1.1. Mqanduli Taxi Rank (Origin), Johannesburg Taxi Rank (Destination) ecbrcortd0658(3001EM1000Z310207997)From Mqanduli taxi rank join N2 towards Tsolo, Qumbu, Mt. Frere, Mt.Ayliff, Kokstad. Umzikhulu,Xopo, Richmond, Maritzburg,Mooi River,towards Harding,Ezingolweni,PortSherpston,Durban taxi rank drop and pickup to N3 to Pinetown,

drop and pickup proceed to Escort, LadySmith, Vandrenan,Harrismith,Warden,Villiers,Boksburg,proceed to Johannesburg drop and pickup and return on the same route

- 7.1.1.2. Mqanduli (Origin), Northam Platinum Mine/Amandebuilt Mines (Destination) ecbrcortd06560(3100EK5100S210216135)From Mqanduli taxi association join R311 towards Umtata join R61 towards Engcobo, Cala join R56 towards Elliot then join R58 towards Barkly East, Lady Grey, Aliwal North, Rouxvile Smithfield, Reddensburg, bypass Bloemfontein the join N1 towards Kroonstad,Parys, Sasolburg, Van Derby drop and pickup proceed to Vereninging, Foscherville,Caltonville,Evaton, or take off ramp towards,Brandford,Theunneson,Virginia,Welkom,drop and pickup,Ventersdorp,Derby,towards Sterkspruit,Zastron, join R28 towards Wepenaar, Hobhouse, LadyBrand, Ficksburg,Fouriesburg, Cloklaan,Senekal,Bethlehem,Wadeville, Vrede, Standerton, taxi rank, drop and pickup, Secunda taxi rank drop and pickup, to Devon or Johannesburg drop and pickup, proceed to Krugersdorp drop and pickup, Rustenburg drop and pickup, Swartklep mines drop and pickup to Amabuit mines drop and pickup via Thabazimbi to Northam drop and pickup and return on the same route.
- 7.1.1.3. Mqanduli Taxi Rank (Origin), Nyanga (City of Cape Town) (Destination) ecbrcortd0657(3001EM4209SX10207996)From Mqanduli taxi rank join N1 to Idutywa,Gcuwa,KeiRiver,East Londol join Port Alfred R72,proceed to Grahamstown join N2 Swartkops,Njoli drop and pickup,proceed to Port Elizabeth, drop and pickup procees to Jeffreysbay, Humansdorp,Plettenburgbay,Knysna,drop and pickup,George,Mosselbay,Riversdale,Heidernberg,Swellendam,Riversondered,Caledon,Botherville,Grabou,drop and pickup,Strand, Stellenbosch,drop and pickup,Khayelitsha drop and pickup,Nyanga drop and pickuup,Mfuleni taxi rank drop and pickup,join N1 to Tarkastad,Cradock,drop and pickup,Graaf Reinet,Beaufort West,drop and pickup,Lainsburg,Towsriver,Worcester,Paarl,Claremont,drop and pickup,Woodstock,Mamelsbury,drop and pickup,Ceres,CapeTown taxi rank,drop and pickup,Sardine taxi rank dropo and pickup and return on the same route. Or join N1 to Umtata,Idutywa,Gcuwa,Kei River,join Komga,to KingWilliamstown,join Peddie,Grahamstown,Port Elizabeth,drop nd pickup,proceed to Humansdorp, Tsitsikama,Jeffreysbay,drop and pickup,Knysna,Plettenburgbay, drop and pickup,George,Rippersville, Swellendam,Riversonderd,Graansbaai,Harmusus or towards Caledon, Grabou, Stellenbosch,Kayelitsha,drop and pickup,Nyanga taxi rank drop and pickup and reurn on the same rank
- 7.1.1.4. Mqanduli (Origin), Johannesburg Other (Johannesburg South) (Destination) ecbrcortd294(3100EK12059J10047853)From Mqanduli Taxi rank, join N2 to Umzimkhulu via Pietermaritzburg to Johannesburg and return.
- 7.1.1.5. Mqanduli Taxi Rank (Origin), Rustenburg Taxi Rank(Rustenburg) (Destination) ecbrcortd0656(3001EM6000YJ10192924)From Mqanduli taxi rank to Rustenburg, along R311 towards Mthatha join R61 towards Ngcobo, Cala join R56 towards Elliot, join R58 towards Barkley East, Lady Grey, Alwal North, Rouxville, Smithfield, Reddersburg, Bloemfontein, join N1 towards Kroonstad, Koppies, Heilbron, Vredefort, Parys, Sasolberg, Vanderbijlpark, Vereeniging, Foscherville, Carltonville, Evaton or take off-ramp towards Brandfort, Theunneyson, Virginia, Welkom, Oddendalsrus, Bergersdal, Bothaville, Orkney, Klerksdorp, or towards Sterkspruit, Zastron join R28 towards Wepenaar, Hobhouse, Ladybrandt, Ficksburg, Fouriesburg, Clokolan, Senekal, Bethlehem, Waden, Villiers, Vrede, Standerton, Secunda, Devon or Nigel, Heilbron, Koppies, Springs, Germiston, Johannesburg, Krugersdorp, Rustenburg mines to Rustenburg taxi rank and return either way.
- 7.1.1.6. Mqanduli (Origin), Klerksdorp Taxi Rank(Klerksdorp) (Destination) ecbrcortd610(3100EK6000XZ10143105)From Mqanduli taxi rank to Rustenburg taking N2 towards Mthatha turn left near Ultra City join R61 towards Ngcobo, turn right towards Cala join R56 towards Elliot, join R58 towards Barkley East pass Lady Grey turn right join R392 towards Sterkspruit join R726 towards Zastron join R26 towards Weppenaar, Dewetsdorp, Winburg, Tenneyson, Welkom, Oddendal, Beggersdal, Carlton ville, Bothaville, Orkney, Klerksdorp, Derby ONLY off-loading WITHOUT loading passengers on designated areas or taxi/bus stops and return the same route backwards.
- 7.1.1.7. Mqanduli (Origin), Rustenburg (Rustenburg) (Destination) ecbrcortd656(3100EK6204YI10148140)From authorized Mqanduli Taxi Rank to Rustenburg, along R311 join N2 towards Mthatha, join R61 towards Ngcobo, turn right towards Cala join R56 towards Elliot, turn left join R58 towards Barkley East, Lady Grey, Alwal North, join N6 towards Rouxville, Smthfield, Reddersburg, towards Bloemfontein, join N1 take off-ramp towards Brandfort, Theunneyson, Viginia, Welkom, Oddendal, Bergersdal,Bothaville, Orkney, Klerksdorp, Derby, Swartklip to Rustenburg and return the same route (dropping without loading en-route, both directions)
- 7.1.1.8. Mqanduli (Origin), Coffee Bay (King Sabata Dalindyebo Rural) (Destination) ecbrcortd049(3100EK320AHS00046740)From Mqanduli Taxi Rank to Coffee Bay
- 7.1.1.9. Mqanduli (Origin), Hole in the Wall (King Sabata Dalindyebo Rural) (Destination) ecbrcortd050(3100EK320AHV00046744)From Mqanduli taxi rank to Hole in the Wall
- 7.1.1.1 Mqanduli (Origin), Mqanduli AA (Mqanduli) (Destination) ecbrcortd051(3100EK3202W700046745)From Mqanduli taxi rank to Zitulele Hospital
- 7.1.1.1 Mqanduli (Origin), Elliotdale AA (Mbhashe Rural) (Destination) ecbrcortd052(3100EK3202VS10046746)From Mqanduli Taxi rank to Elliotdale

- 7.1.1.1 Mqanduli (Origin), Umtata (Destination) ecbrcortd053(3100EK3100Ll00046748)From Mqanduli taxi rank to Mthatha
- 7.1.1.1 Mqanduli (Origin), Madondile (Mbhashe Rural) (Destination) ecbrcortd054(3100EK320AHW10046750)From Mqanduli taxi rank to Darabe and Madondile
- 7.1.1.1 Mqanduli (Origin), Mkhathazo AA (Mbhashe Rural) (Destination) ecbrcortd055(3100EK3204OE10046752)From Mqanduli taxi rank to Mpame and Mkathazo
- 7.1.1.1 Mqanduli (Origin), Umtata (Destination) ecbrcortd056(3100EK3100Ll00046753)From Mqanduli taxi rank to Mthatha via Qokolweni
- 7.1.1.1 Mqanduli (Origin), Empindweni (King Sabata Dalindyebo Rural) (Destination) ecbrcortd057(3100EK320AHX00046756)From Mqanduli taxi rank to Empindweni
- 7.1.1.1 Mqanduli (Origin), Mqanduli (Destination) ecbrcortd059(3100EK3100EK00046760)From Mqanduli Taxi rank to Macosa Location
- 7.1.1.1 Mqanduli (Origin), Johannesburg Other (Johannesburg South) (Destination) ecbrcortd060(3100EK12059J10046761)From Mqanduli taxi rank, join N2 towards Mthatha turn left near Ultra City join
  R61 towards Engcobo, pass Cofimvaba towards Queenstown, Jamestown, Aliwal North, Rouxville, Smithfield,
  Reddersburg,Bloemfontein join N1 towards Kroonstad take off-ramp towards Brandford, Tennyson, Virginia, Welkom,
  Oddendaal, Beggersdal, Bothaville, Orkney, Klerksdorp, Derby, Carltonville to Johannesburg taxi rank ONLY off-loading
  WITHOUT loading enroute to destination and return the same route backwards.
- 7.1.1.1 Umtata (Origin), Mxambule (King Sabata Dalindyebo Rural) (Destination) ecbrcortd058(3100Ll320AHY00046759)From Mqanduli taxi rank to Mxambule
- 7.1.1.2 Mqanduli (Origin), Durban CBD (Durban Metro) (Destination) ecbrcortd061(3100EK2206LS10046762)From Mqanduli taxi rank to Umtata, join N2 towards Umtata, Qumbu, Mt. Frere, Kokstad join R56 towards Mzimkhulu, pass Ixopo, Richmond,towards Pietermaritzburg, join N3 to Durban ONLY off-loading WITHOUT loading on designated areas or taxi/bus stops and return the same route backwards.
- 7.1.1.2 Mqanduli (Origin), Cape Town CBD (City of Cape Town) (Destination) ecbrcortd062(3100EK4209SS10046763)From Mqanduli taxi rank, join N2 towards Dutywa, Butterworth, join R63 towards Komga, Bisho, King William's Town, join N2 towards Peddie, Grahamstown, Port Elizabeth, Plattenberg Bay, Knaysna, George, Mossel Bay, Caledon, Grabow, Hermans to authorized rank in Cape Town ONLY dropping WITHOUT loading passengers on designated areas enrote to the destination and return the same route.
- 7.1.1.2 Mqanduli (Origin), Nyanga Junction (City of Cape Town) (Stopping Point 1), Nyanga Junction rank (Destination) ecbrcortd063(3100EK4000QU10046765)From Mqanduli taxi rank,join N2 towards Mthatha turn left near Ultra City garage join R61 towards Ngcobo, pass Cofimvaba towards Queenstown, Tarkastad, Cradock, Graaff Reinet, Beaufort West, Lainsburg, Tousrivier, pass Worcester, towards the tunnel, Paarl to Cape Town Nyanga Junction Rank, ONLY dropping on designated areas or taxi/bus stops WITHOUT loading,passengers enrote and return the same route backwards.

1) AOECORTL11243 2) L FINCA 6604255075080

TAXI OWNERS ASSOCIATION

4) not available New OL

5) 1 x 15 (Seating)

6)

Gazette Number: ORT104NAT (19 Nov 2015)

3) PO BOX 502, PO UMTATA, UMTATA, 5100 UMTATA

- 7.1.) Proposed List of Routes
- 7.1.1.) Minibus taxi-type service
- 7.1.1.1. Siwalala Taxi Rank (Origin), Durban CBD (Durban Metro) (Destination) ecbrcortd038(30014I2206LS10046728)From Umtata main taxi rank along N2 to Durban (South Coast route) and return
- 7.1.1.2. Siwalala Taxi Rank (Origin), Durban Metro (Destination) ecbrcortd039(30014l21004R10046729)From Umtata main taxi rank along N2 to join a route to Pietermaritzburg at Weza junction to Durban via Pietermaritzburg and return
- 7.1.1.3. Siwalala Taxi Rank (Origin), Johannesburg Other (Johannesburg South) (Destination) ecbrcortd036(30014l12059J10046726)From Umtata main taxi rank along N2 and join route to Umzimkhulu at Weza junction via Pietermaritzburg to Johannesburg and return (no passengers to be picked up en route)
- 7.1.1.4. Siwalala Taxi Rank (Origin), Rustenburg (Destination) ecbrcortd037(30014l6100IN10046727)From Umtata main taxi rank along N2 and join route to Kokstad and pass through Kokstad and Bulwa to join N3 and go via Johannesburg to Rustenburg and return (no passengers to be picked up en route)
- 7.1.1.5. Siwalala Taxi Rank (Origin), Johannesburg Other (Johannesburg South) (Destination) -

- ecbrcortd034(30014I12059J10046723)From Umtata main taxi rank along R61 to Engcobo, Queenstown, Aliwal North, via Bloemfontein, join N1 to Johannesburg. (no passengers to be picked up en route)
- 7.1.1.6. Siwalala Taxi Rank (Origin), Rustenburg (Destination) ecbrcortd035(30014I12059J10046724)From Umtata main taxi rank along R61 to Engcobo join the route to Elliot, Barkley East, Aliwal North bypass Bloemfontein join N1 and later R30 to Rustenburg (no passengers to be picked up en route)
- 7.1.1.7. Siwalala Taxi Rank (Origin), Matatiele (Destination) ecbrcortd032(30014I2100D510046721)From Umtata main taxi rank along N2 and turn left to join R56 to Matatiele and return (no passengers to be picked up en route)
- 7.1.1.8. Siwalala Taxi Rank (Origin), Umzimkulu (Destination) ecbrcortd033(30014I3100LL10046722)From Umtata main taxi rank along N2 and turn left at Weza to Umzimkhulu and return (no passengers to be picked up en route)
- 7.1.1.9. Siwalala Taxi Rank (Origin), Mount Frere (Destination) ecbrcortd030(30014I3100O310046719)From Umtata main taxi rank along Nr to Mount Frere and return (no passengers to be picked up en route)
- 7.1.1.1 Siwalala Taxi Rank (Origin), Bizana (Destination) ecbrcortd031(30014l31001F10046720)From Umtata main taxi rank along N2 turn right at Phakade Junction towards Magusheni and turn left at Magusheni to Bizana and return (no passengers to be picked up en route)
- 7.1.1.1 Siwalala Taxi Rank (Origin), Butterworth (Destination) ecbrcortd028(30014l31002F10046716)From Umtata Main Taxi Rank along N2 to Butterworth and return (no passengers to be picked up en route)
- 7.1.1.1 Siwalala Taxi Rank (Origin), Engcobo (Destination) ecbrcortd029(30014l31005D10046718)From Umtata Main Taxi Rank to Engcobo Taxi Rank and return (no passengers to be picked up en route)
- 7.1.1.1 Umtata (Origin), Port St Johns (Destination) ecbrcortd026(3100Ll3100HF10046714)From Umtata Circus Triangle Rank along R61 to Port St. Johns and return
- 7.1.1.1 Siwalala Taxi Rank (Origin), Idutywa (Destination) ecbrcortd027(30014I31008B10046715)From Umtata Main Taxi Rank along N2 to Idutywa and return. (no passengers to be picked up en route)
- 7.1.1.1 Umtata (Origin), Umtata (Destination) ecbrcortd386(3100Ll3100Ll00048037)From Golden Egg Taxi rank join N2 to Maweleni, turn left to Mandlovini, to Emaholweni, drop off and pick up via the same route.
- 7.1.1.1 Umtata (Origin), Umtata (Destination) ecbrcortd380(3100Ll3100Ll00048038)From Golden Egg Taxi rank join N2 to Qweqwe, Payne, proceed to Maweleni, New Town to Upper Qweqwe, proceed to Centuli, turn back to Mthentu, Mzinya, Mbashe drop off and pick up via the same route.
- 7.1.1.1 Umtata (Origin), Umtata (Destination) ecbrcortd385(3100Ll3100Ll00048039)From Golden Egg Taxi rank join N2 to Xugxwala, turn right to Mqekezweni, turn left to Julukuqu, Mpikwana, Gxwalubomvu, turn left to Msana, drop off and pick up via the same route.
- 7.1.1.1 Umtata (Origin), Umtata (Destination) ecbrcortd375(3100Ll3100Ll00048036)From Golden Egg Taxi rank join N2 to Holiday Inn, Enkulukweni, Ultra City, South Ridge (Turn left to South ridge), Sidwadwa, College, Amendu, Manpower, turn right to Upper Zimbane, Mpukwedlada, Bam Ekoneni, Eskolweni, turn right to Dalubuhle, Tip Top, Eskolweni, Eposini, Tripple Six, Emangcwabeni, turn right to Cash Build, ZamaZama to Capital, Enkontyweni, drop off and pick up, return via same route.
- 7.1.1.1 Umtata (Origin), Umtata (Destination) ecbrcortd384(3100Ll3100Ll00048035)From Golden Egg Taxi rank join N2 proceed to Mthentu, turn right to Ndibela, Krune, drop off and pick up via the same route.
- 7.1.1.2 Umtata (Origin), Umtata (Destination) ecbrcortd381(3100Ll3100Ll00048033)From Golden Egg Taxi rank join N2 proceed straight, turn left to Ngweni, Sakhela to Madondile, turn left to Joko, to Mvezo, drop off and pick up via the same route
- 7.1.1.2 Umtata (Origin), Umtata (Destination) ecbrcortd382(3100Ll3100Ll00048034)From Golden Egg Taxi rank join N2 proceed to Bityi, Mqekezweni, to Julukuqu to Tyelebana, turn left to Malindi, drop off and pick up return via same route.
- 7.1.1.2 Umtata (Origin), Umtata (Destination) ecbrcortd374(3100Ll3100Ll00048032)From Circus Triangle Taxi rank, join R61 to Ngqeleni and then turn right to T30 before Buntingville bridge, turn right to Mandlovini and start to drop off and pick up the following: Ndindimeni, Mandlovini and turn back to town in kwaNtsaka via the same route.
- 7.1.1.2 Umtata (Origin), Umtata (Destination) ecbrcortd373(3100Ll3100Ll00048031)From Circus Triangle Taxi rank, join R61 to Ngobozi and turn right across the bridge and pick up to the following stops: Tankini, Makalini, Mbulelo and Ntaphane via the same route.
- 7.1.1.2 Umtata (Origin), Umtata (Destination) ecbrcortd371(3100Ll3100Ll00048030)From Circus Triangle Taxi rank, join R61 to Misty Mount and start to drop off and pick up to the following stops: Lubobeni, Morrisson, St Patricks, Nkawukazi,

Mazetsheni, Songgengga, Nkosazan, Wholesale and return back via the same route.

- 7.1.1.2 Umtata (Origin), Umtata (Destination) ecbrcortd379(3100Ll3100Ll00048041)From Golden Egg Taxi rank join N2, turn left at first robots to Southern wood, proceed to Weirs Cash and Carry junction to Metro, turn to Ostrich, proceed to Kuyasa, turn left to Vulindlela Heights, Pick and Pay, Falcon Street, Distillers to King Fish, turn to Flamingo drive, to Ntsasa, drop off and pick up via same route.
- 7.1.1.2 Umtata (Origin), Umtata (Destination) ecbrcortd383(3100Ll3100Ll00048040)From Golden Egg Taxi rank join N2, proceed to Ematyeni Engqina to Lukhwethu, China, Mkhweza to Daligugu, drop off and pick up via same route.
- 7.1.1.2 Umtata (Origin), Umtata (Destination) ecbrcortd377(3100Ll3100Ll00048042)From Golden Egg Taxi rank join N2, turn left to Southern Wood, proceed to Ezintsimbini to main circle, drop off and pickk up via the same route.
- 7.1.1.2 Umtata (Origin), Umtata (Destination) ecbrcortd378(3100Ll3100Ll00048043)From Golden Egg Taxi rank join Nto Mthatha General Hospital, proceed to Fort Gale, straight to Sissons Street to Nelson Mandela Hospital back to Myezo and Unitra, drop off and pick up via same route.
- 7.1.1.2 Umtata (Origin), Umtata (Destination) ecbrcortd376(3100Ll3100Ll00048044)From Golden Egg Taxi rank join Qokolweni road, turn right to Tesco drive in Emasoka, turn to Emergency via Sun City proceed to Jam Alley, Jejane, Elityeni, turn right to Sopia, drop off and pick up via the same route.
- 7.1.1.3 Umtata (Origin), Umtata (Destination) ecbrcortd353(3100Ll3100Ll00048045)From Mamela Taxi Rank join R61 Efata start to drop to following stops: Cicira, KwaSimango, Noluthando, KwaDosi, Emajonini, Ross, Erangeni, Ngcenganestop, Gqabata and back to town (pick the passengers)
- 7.1.1.3 Umtata (Origin), Umtata (Destination) ecbrcortd352(3100Ll3100Ll00048046)From Mamela Taxi Rank join R61 to Baziya start to drop to the following stops: Ngqunge stop, Mampingeni, Sigubudu, Makaula, Biziya Mission, Jungqe, Choghlan and back to town (pick passengers)
- 7.1.1.3 Umtata (Origin), Umtata (Destination) ecbrcortd355(3100Ll3100Ll00048047)From Mamela Taxi Rank join R61 to Kambi start to drop to the following stops: Ezihagwini, Lusaka, Noluthando, Matshongwe stop, and back to town (pick the passengers)
- 7.1.1.3 Umtata (Origin), Umtata (Destination) ecbrcortd350(3100Ll3100Ll00048048)From Mamela Taxi Rank join R61 to Kwarini, Xongora, Ntilini, Tungwana, Makamba, Dwaleni, Konqeni, Sabe stop and pick and drop passengers to town.
- 7.1.1.3 Umtata (Origin), Umtata (Destination) ecbrcortd351(3100Ll3100Ll00048049)From Mamela Taxi Rank join R61 to Langeni start to drop to the following stops Tabase, Venkileni, Nombewu, Skrobeni, Lwandlana stop, Gqogqorha, Mpafane and back to town (pick the passengers)
- 7.1.1.3 Umtata (Origin), Umtata (Destination) ecbrcortd347(3100Ll3100Ll00048050)From Mamela Taxi Rank join R61 to Maranisini Clinic, Radebe stop, Mavis, Komkhulu, Joyi, Mangisa, Matankini, Passage, Emangcwabeni, Siphambuka, and pick and drop passengers back to town.
- 7.1.1.3 Umtata (Origin), Umtata (Destination) ecbrcortd356(3100Ll3100Ll00048051)From Mamela Taxi Rank join R61 to Mbozisa start to drop to the following stops: Ntlanzi, Sigangeni, kwaNdungwana, Baziya forest and Mbozisa and back to town (pick the passengers).
- 7.1.1.3 Umtata (Origin), Umtata (Destination) ecbrcortd354(3100Ll3100Ll00048052)From Mamela Taxi Rank join R61 to Mpeko start to drop the following stops: Kaplan, Tshemese, KwaNcokazi, kwaMadosini, eClinic, kuGontyo, eBuntu, Centuli and back to town (pick the passengers)
- 7.1.1.3 Umtata (Origin), Umtata (Destination) ecbrcortd348(3100Ll3100Ll00048053)From Mamela Taxi Rank join R61 to Ntshangase, Nkotana stop and pick and drop passengers back to town.
- 7.1.1.3 Umtata (Origin), Umtata (Destination) ecbrcortd349(3100Ll3100Ll00048054)From Mamela Taxi Rank join R61 to Sgubudu stop, KwaLufefeni, Ezimeyileni, Xaba, Mcothi, Cimela, Pumalishwa, KwaMajezi, Ntsebebacile, kuG, Emajola, Mpandela and pick and drop passengers to town.
- 7.1.1.4 Umtata (Origin), Umtata (Destination) ecbrcortd366(3100Ll3100Ll00048055)From Mthatha CBD area, turn left into N2, proceed straight by N2 road, left turn by the N2 traffic lights, join John Beer drive, proceed until you reach Gladys King Junior Secondary School, come back with the same route back to the traffic lights and join N2 back to Mthatha.
- 7.1.1.4 Umtata (Origin), Umtata (Destination) ecbrcortd367(3100Ll3100Ll00048056)From Mthatha CBD area, turn left into N2, proceed straight by N2 road, right turn by the N2 traffic lights, join Gerald Hawke's street, go straight and pass Hill Crest, join Mnyamanzi Street at Hillcrest Extenion, proceed straight to Maydene Farm and come back using the same route, join N2 to Mthatha.
- 7.1.1.4 Umtata (Origin), Umtata (Destination) ecbrcortd368(3100Ll3100Ll00048057)From Mthatha CBD area, turn left into N2,

- proceed straight by N2 road, turn left after bridge mtors, proceed straight to Fifth Avenue and you join N2 from Durban coming back to Umthatha
- 7.1.1.4 Umtata (Origin), Umtata (Destination) ecbrcortd369(3100Ll3100Ll00048058)From Mthatha North Crest rank, turn left at the Kentucky robots, join N2 from Durban pass robots on the N2, turn left after robots join Nqadu road, go straight to Phase 1, Phase 2, Phase 3 and come back again to join the John Beer Drive to the robots, join N2 from Durban back to town
- 7.1.1.4 Umtata (Origin), Umtata (Destination) ecbrcortd357(3100Ll3100Ll00048059)From Ngangelizwe, Ikwezi, Waterfall taxi sub-rank with passengers to any point within Umtata dropping down and picking passengers, dropping down and picking up passengers on the way back.
- 7.1.1.4 Umtata (Origin), Umtata (Destination) ecbrcortd358(3100Ll3100Ll00048060)From Ngangelizwe, Ikwezi, Waterfall taxi sub-rank with passengers to locations along N2, dropping down and picking up passengers at Southernwood, Zimbane Valley, Eskom, Unitra, Hospital and Transkei college and return back with passengers, dropping down and picking up passengers on the way to the sub-rank.
- 7.1.1.4 Siwalala Taxi Rank (Origin), Siwalala Taxi Rank (Destination) ecbrcortd359(30014I30014I00048061)From Umtata main rank up to York Road, turn right Nelson Mandela Drive, Pass Umtata General Hospital, Myezo, Holiday Inn, Old Nkululekwani and drive through Ultra City to Lindile area and back to Umtata Taxi Rank (dropping off and picking up the same route).
- 7.1.1.4 Siwalala Taxi Rank (Origin), Umtata (Destination) ecbrcortd361(30014l3100Ll00048062)From Umtata main rank up to York Road, turn right Nelson Mandela Drive, Pass Umtata General Hospital, Myezo, Holiday Inn, Old Nkululekwani and drive through Ultra City and turn to Old Payne (drop off and pick up)
- 7.1.1.4 Siwalala Taxi Rank (Origin), Umtata (Destination) ecbrcortd364(30014I3100Ll00048063)From Umtata main rank up to York Road, turn right Nelson Mandela Drive, Pass Umtata General Hospital, Myezo, Holiday Inn, Old Nkululekwani, pass Ultra City, Payne to Qweqwe, turn right to Luthuthu and return with the same route (drop off and pick up)
- 7.1.1.4 Siwalala Taxi Rank (Origin), Umtata (Destination) ecbrcortd363(30014l3100Ll00048064)From Umtata main rank up to York Road, turn right Nelson Mandela Drive, Pass Umtata General Hospital, Myezo, Holiday Inn, Old Nkululekwani. Pass Umtata city and turn right to Old Payne (drop off and return with the same route)
- 7.1.1.5 Siwalala Taxi Rank (Origin), Umtata (Destination) ecbrcortd365(30014l3100Ll00048065)From Umtata main rank up to York Road, turn right Nelson Mandela Drive, Pass Umtata General Hospital, Myezo, Holiday Inn, Qewqwe and turn left at Maweleni bus stop to Ntshele Location and turn back o the same route (drop off and pick up).
- 7.1.1.5 Siwalala Taxi Rank (Origin), Umtata (Destination) ecbrcortd362(30014l3100Ll00048066)From Umtata main rank up to York Road, turn right Nelson Mandela Drive, Pass Umtata General Hospital, through Myezo, Holiday Inn, new Payne, Ngxubevange, (drop off and pick up) turn back on the same route.
- 7.1.1.5 Siwalala Taxi Rank (Origin), Umtata (Destination) ecbrcortd360(30014l3100Ll00048067)From Umtata main rank up to York Road, turn right Nelson Mandela Drive, to Ultra City, turn left, pass Eastern Cape Technikon after facility turn right to New Payne (drop off and pick up)
- 7.1.1.5 Siwalala Taxi Rank (Origin), Mqanduli (Destination) ecbrcortd024(30014I3100EK00046708)From Umtata main taxi rank along N2 to Idutywa and turn left at Viedgesville to Mqanduli and return
- 7.1.1.5 Umtata (Origin), Libode (Destination) ecbrcortd025(3100Ll3100BW10046709)From Umtata Circus Triangle rank along R61 to Libode and Ntlaza Hospital and return
- 7.1.1.5 Umtata (Origin), Umtata (Destination) ecbrcortd370(3100Ll3100Ll00048029)From Circus Triangle Taxi rank, join R61 to Corana and start to drop off and pick up to the following stops: Ntloko, Joyce, Vuma, Ngebulana, Ntongana, Ndlelembini and return back to Ngqeleni junction via the same route.
- 7.1.1.5 Umtata (Origin), Umtata (Destination) ecbrcortd372(3100Ll3100Ll00048028)From Circus Triangle Taxi rank, join R61 to Buntingville and turn right to join T30 and start drop off and pick up to the following stops: Two Trees, Mhlana, MaMpondo, Ndamase S.S.S. and return back at Nimhi stop via the same route.
- 7.1.1.5 Umtata (Origin), Umtata (Destination) ecbrcortd346(3100Ll3100Ll00048027)From Mamela Taxi Rank join R61 to Chris Hani stop at No 6 turn up to Ultra City junction stop, Zibaya, Lusanda, Lindile back to join R61 turn left to Bedford Hospital, pick Drop passengers and back to town with passengers
- 7.1.1.5 Umtata (Origin), Umtata (Destination) ecbrcortd344(3100Ll3100Ll00048025)From Mamela Taxi Rank join R61 to to Mandela Park, start to drop to the following stops: Ezinkunini, Ezigusheni, turn left to Mandela, JJ stop, Funda stop, Paraffin, Emagqirheni stop, Fix Stop, Datyana Stop, Circle and back to town (pick up passengers)
- 7.1.1.5 Umtata (Origin), Umtata (Destination) ecbrcortd345(3100Ll3100Ll00048026)From Mamela Taxi Rank join R61 to Slovo

- Park drop: Ematyeni stop, Slovo Gate, Mtheleli stop, Koyana stop, Mjulwa stop, Maqondana stop, Circle stop back to town (pick up passengers)
- 7.1.1.6 Umtata (Origin), Umtata (Destination) ecbrcortd343(3100Ll3100Ll00048024)From Mamela Taxi Rank join R61 to Police Camp, Central, Fort Gale, Nelson Mandela Hospital and pick up and drop passengers back to town.
- 7.1.1.6 Siwalala Taxi Rank (Origin), Cape Town CBD (City of Cape Town) (Destination) ecbrcortd018(30014I4209SS10046674)From Umtata Taxi Rank join R61 to Engcobo, Cofimvaba, Queenstown turn left join R61 to Tarkastad, Cradock, Graaff Reinet, via Aberdeen, Beaufort West turn left join in Lower Ramra, Laingsburg, Touws River, Worcester, Paarl to Cape Town and return
- 7.1.1.6 Siwalala Taxi Rank (Origin), Cape Town CBD (City of Cape Town) (Destination) ecbrcortd017(30014I4209SS10046673)From Umtata Taxi Rank along N2 join R63 Komga, King William's Town, join N2
  Peddie, Grahamstown to Port Elizabeth, Humansdorp, Plettenberg Bay, Knysna, George, Mossel Bay, Riversdale,
  Swellendam, Strank to Cape Town and return
- 7.1.1.6 Siwalala Taxi Rank (Origin), Pietermaritzburg (PMB/Msunduzi) (Destination) ecbrcortd016(30014I22068T10046672)From Umtata Taxi Rank along N2 to join Umzimkhulu route at Weza Junction to Pietermaritzburg and return
- 7.1.1.6 Siwalala Taxi Rank (Origin), Siwalala Taxi Rank (Destination) ecbrcortd022(30014I30014I00046705)From Umtata Main Taxi Rank to any point within Umtata and return back to main rank
- 7.1.1.6 Siwalala Taxi Rank (Origin), Umtata NU (King Sabata Dalindyebo Rural) (Destination) ecbrcortd023(30014l3202US00046706)From Umtata main Taxi Rank to locations along N2 to Sibangweni, Maqanyeni, Gotyibeni, Lurasini, Bafazi, Mhlakulo, Tankini and Jojweni and back to Umtata main Taxi Rank

1) AOECORTL11243 2) SIMON BUTSHELE 6111285668082 2

3) P.O.BOX 62, ELLIOTDALE, ELLIOTDALE, 5080 Elliotdale Taxi Association

4) not available New OL

5) 1 x 15 (Seating)

6)

- 7.1.) Proposed List of Routes
- 7.1.1.) Minibus taxi-type service
- 7.1.1.1. Elliotdale AA (Mbhashe Rural) (Origin), Cape Town Taxi Rank(Cape Town) (Destination) ecbrcad126(3202VS4000WB10044892)From Elliotdale Rank, along unmarked road to N2, along N2 to Komga, along R63 to King Williams Town, along N2 via Port Elizabeth and Somerset West to authorized Cape Town Rank and return.
- 7.1.1.2. Elliotdale AA (Mbhashe Rural) (Origin), Siwalala Taxi Rank (Destination) ecbrcad125(3202VS30014I10044891)From Elliotdale Rank, along unmarked road to N2, along N2 to authorized Umtata Rank and return.
- 7.1.1.3. Elliotdale AA (Mbhashe Rural) (Origin), Villiers (Destination) ecbrcad128(3202VS7100AX10044894)From Elliotdale Rank, along unmarked road to N2, along N2 via Idutywa to Butterworth, along Nqamakwe Road, right along R61 to Engcobo, along road via Cala Pass to Elliot, along R58 via Barkly East and Lady Grey, along R392 via Sterkspruit, along R726 via Zastron, along R26 via Wepener, Hobhouse, Lady Brand to Clocolan, along R708 to Marquard, along R707 to Senekal, along R720 via Steynsrus, along R34 to Heilbron, along R26 via Frankfort to Villiers Rank and return.
- 7.1.1.4. Elliotdale AA (Mbhashe Rural) (Origin), Cape Town Taxi Rank(Cape Town) (Destination) ecbrcad127(3202VS4000WB10044893)From Elliotdale Rank, along unmarked road to N2, along N2 to Butterworth, join R409 via Nqamakwe, join R61, along N6 to Queenstown, join R61 via Cradock, join N9 to Aberdeen, join R61 to Beaufort West, along N1 through Laingsburg and Paarl to authorized Cape Town Rank and return.
- 7.1.1.5. Elliotdale AA (Mbhashe Rural) (Origin), Johannesburg Taxi Rank (Destination) ecbrcad131(3202VS1000Z310044899)From Elliotdale Rank, along unmarked road to N2, along N2 via Idutywa to Butterworth, join R409 via Nqamakwe, along R61, along N6 to Bloemfontein, along N1 via Kroonstad to authorized Johannesburg Rank and return.
- 7.1.1.6. Elliotdale AA (Mbhashe Rural) (Origin), Rustenburg (Destination) ecbrcad130(3202VS6100IN10044898)From Elliotdale Rank, along unmarked road to N2, along N2 via Idutywa to Butterworth, join R409 via Nqamakwe, along R61, along N6 to Bloemfontein, along R30 via Klerksdorp to authorized Rustenburg Rank and return.
- 7.1.1.7. Elliotdale AA (Mbhashe Rural) (Origin), Idutywa (Destination) ecbrcad124(3202VS31008B00044890)From Elliotdale Rank, along unmarked road to N2, along N2 to Idutywa Rank and return.
- 7.1.1.8. Elliotdale AA (Mbhashe Rural) (Origin), Welkom (Destination) ecbrcad129(3202VS7100MF10044896)From Elliotdale Rank, along unmarked road to N2, along N2 via Idutywa to Butterworth, join R409 via Nqamakwe, along R61, along N6 to

Bloemfontein, along R30 to authorized Welkom Rank and return.

- 7.1.1.9. Elliotdale AA (Mbhashe Rural) (Origin), Johannesburg Taxi Rank (Destination) ecbrcad132(3202VS1000Z310044901)From Elliotdale Rank, along unmarked road to N2, along N2 via Idutywa to Butterworth, along Nqamakwe Road, right along R61 to Engcobo, along road via Cala Pass to Elliot, along R58 via Barkly East and Lady Grey, along R392 via Sterkspruit, along R726 via Zastron, along R26 via Wepener, Hobhouse, Lady Brand to Clocolan, along R708 to Marquard, along R707 to Senekal, along R720 via Steynsrus, along R34 to Heilbron, along R26 via Frankfort to N3, along N3 to authorized Johannesburg Rank and return.
- 7.1.1.1 Elliotdale (Origin), Pretorius & Van Der Waldt (Pretorius & Van Der Waldt) (Destination) ecbrcad133(3100551000L810044905)From Elliotdale Rank, along unmarked road to N2, along N2 to Butterworth, join R409 via Nqamakwe Road, along R61, along N6 to Bloemfontein, along N1 via Kroonstad and Johannesburg to authorized Pretoria Rank and return.
- 7.1.1.1 Elliotdale AA (Mbhashe Rural) (Origin), Mbhashe Rural (Destination) ecbrcad123a(3202VS3100DA00162780)From Elliotdale Rank to Locations within the Mbashe/King Sabata Dalindyebo Municipal area and return.
- 7.1.1.1 Elliotdale (Origin), Johannesburg Taxi Rank (Destination) ecbrcad1232(3100551000Z310201525)From Elliotdale Taxi Rank along unmarked road, join N2 via Umtata, Mount Frere, Kokstad, join R617 via Franklin, Underberg, Bulwer, join N3 via Howick, Mooi River, Escourt, Van Renen, Harrismith, Warden, Villiers, or join R393 towards Elliot via Barkly East, along R58 turn off R392 towards Sterkspruit, join R726 towards N1 join N5 via Winburg, Senekal or join R61 via Cofimvaba, Queenstown, join N6 via Jamestown, Aliwal North, Rouxville, Smithfield, Redersburg, Bloemfontein, join N1 via Kroonstad, or join R30 via Bradford, Theunissen, Virginia, Welkom, Odendaalsrus, Bothaville, Orkney, Klerksdorp, Ventersdorp, Derby, Rustenburg, join R510 towards Northam, join N12 or via Potchefstroom, join R26 via Zastron, Wepener, Hobhouse, join N8 towards Lady Brand, via Bethlehem, join R714 towards Warden along N3 join R103 towards Vrede join R546 via Standerton, Secunda to Johannesburg Taxi Rank and return either way.
- 7.1.1.1 Elliotdale (Origin), Cape Town Taxi Rank(Cape Town) (Destination) ecbrcad1231(3100554000WB10201524)From Elliotdale Taxi Rank along unmarked road join N2 via Idutywa, Butterworth, East London, join R72 via Port Alfred, Alexandria, or take R63 via Komga, Bisho, King William's Town, Peddie, Grahamstown, Port Elizabeth, Humansdortp, Plettenbergbay, Knysna, Wilderness, George, Mosselbay, Albertina, Riversdale, Heidelberg, Swellendam, Riversonderend, Caledon, Botrivier, Grabouw, Strand, Somerset West, Khayelitsha, or via Hermanus along R320 or along N2 join R60 via Ashton, Robertson, Worcester, or along R43 via Villersdorp, or towards Alice, Fort Beaufort, Adelaide, Bedford, Cookhouse, Somerset East, Pearston, Graaff-Reinet, join N9 via Aberdeen, join R61 via Beaufort West, Laingsburg, Touws River, Worcester, Paarl, Bellville, or towards Ndabakazi Junction, join R409 via Ngqamakwe, Tsomo, join R61 via Queenstown, Tarkastad, Cradock, join N10 take R61 and join N9 towards Graaff-Reinet to Cape Town and return either way on the same route.
- 1) AOECORTL11243 2) Yoliswa, Primrose Mavela 7604290679085 307 B City Centre Complex, York Road, Umtata, 5100 UMTATA UNCEDO SERVICE TAXI ASSOCIATION
- 4) not available New OL 5) 1 x 13 (Seating)

6) Gazette Number: ORT104NAT (19 Nov 2015)

- 7.1.) Proposed List of Routes
- 7.1.1.) Minibus taxi-type service
- 7.1.1.1. Siwalala Taxi Rank (Origin), Johannesburg Other (Johannesburg South) (Destination) ecbrcortd247(30014I12059J10047353)From Umtata taxi rank, join N2 to Qumbu, Mount Frere, Mount Ayliff, Kokstad, Swartberg, Underberg, Bouloa, Join N3, Mooirivier, Escort, Ladysmith, Harrismith, Warden, Villiers, Heidelburg, Boksburg to Johannesburg (drop off and pick up) and return via the same route.
- 7.1.1.2. Umtata (Origin), Qokolweni AA (King Sabata Dalindyebo Rural) (Destination) ecbrcortd267(3100Ll3202WL00047725)From Siwalala Taxi rank along locations to Qokolweni (drop off and pick up) and return via same route.
- 7.1.1.3. Umtata (Origin), Umtata (Destination) ecbrcortd006(3100Ll3100Ll00046660)From Siwalala Taxi rank to any point within Umtata and return to Siwalala taxi rank
- 7.1.1.4. Siwalala Taxi Rank (Origin), Kambi AA (King Sabata Dalindyebo Rural) (Destination) ecbrcortd009(30014I3202WH0004663)From Umtata Taxi rank join R61 to Matshongwe, Kambi and return
- 7.1.1.5. Siwalala Taxi Rank (Origin), Port Elizabeth (Destination) ecbrcortd010(30014I3100NP10046664)From Umtata Taxi rank join N2 to Mqanduli, Xhora, Idutywa, Butterworth, via East London, join R63 Komga, Bisho, King William's Town, join N2 Peddie, Grahamstown to Port Elizabeth and return
- 7.1.1.6. Siwalala Taxi Rank (Origin), Zastron (Destination) ecbrcortd011(30014l7100N410046666)From Umtata Taxi Rank join R61 to Engcobo, Cofimvaba, Queenstown, join R50 to Elliot, Barkly East, Sterkspruit, Zastron and return

60

- 7.1.1.7. Siwalala Taxi Rank (Origin), Port Edward (Umtamvuma/Port Edward) (Destination) ecbrcortd012(30014l2206FG10046667)From Umtata taxi Rank join R61 to Libode, Ngqeleni, Port St Johns, Lusikisiki, Flagstaff, Bizana, Mzamba, Port Edward and return
- 7.1.1.8. Umtata (Origin), Ixopo (Destination) ecbrcortd013(3100LI21008Q10046668)From Umtata join N2 to Qumbu, Mt Frere, Mt Ayliff via Kokstad to Umzimkulu, Ixopo and return
- 7.1.1.9. Umtata (Origin), Kokstad (Destination) ecbrcortd014(3100Ll21009Z10046670)From Umtata join Nr to Tsolo, Maclear, via Ugie, Mt. Fletcher, Matatiele, Kokstad and return
- 7.1.1.1 Siwalala Taxi Rank (Origin), Durban Metro (Destination) ecbrcortd015(30014l21004R10046671)From Umtata Taxi Rank join N2 via Kokstad, Harding, Margate, Port Shepstone, Hibberdene to Durban and return
- 7.1.1.1 Siwalala Taxi Rank (Origin), Pietermaritzburg (PMB/Msunduzi) (Destination) ecbrcortd016(30014I22068T10046672)From Umtata Taxi Rank along N2 to join Umzimkhulu route at Weza Junction to Pietermaritzburg and return
- 7.1.1.1 Siwalala Taxi Rank (Origin), Johannesburg Other (Johannesburg South) (Destination) ecbrcortd019(30014l12059J10046675)From Umtata Taxi Rank join R61 to Engcobo, Cofimvaba, Queenstown, join N6 to Jamestown, Aliwal North, Rouxville, Smithfield, Redersburg, Bloemfontein, join N1 Ventersburg, Winburg, Kroonstad, Vereeniging to Johannesburg and return
- 7.1.1.1 Siwalala Taxi Rank (Origin), Rustenburg (Destination) ecbrcortd020(30014l6100IN10046676)From Umtata Taxi Rank join R61 to Engcobo join R50 to Elliot, Barkley East, Sterkspruit, Zastron, Wepenar, Dewetsdorp, Bloemfontein,Bramfort, Theunissen, Welkom, Odendaalsrus, Bothaville, Orkney, Klerksdorp, Ventersdorp, Derby, Rustenburg and return
- 7.1.1.1 Siwalala Taxi Rank (Origin), Johannesburg Other (Johannesburg South) (Destination) ecbrcortd021(30014l12059J10046677)From Umtata Taxi Rank join N2 to Qumbu, Mr Frere, Mt Ayliff, via Kokstad to
  Umzimkhulu, Ixopo, Richmond, Pietermaritzburg, join N3 to Mooirivier, Escort, Ladysmith, Harrismith, Warden, Villiers,
  Heidelburg, Boksburg to Johannesburg and return
- 7.1.1.1 Siwalala Taxi Rank (Origin), Cape Town CBD (City of Cape Town) (Destination) ecbrcortd017(30014I4209SS10046673)From Umtata Taxi Rank along N2 join R63 Komga, King William's Town, join N2
  Peddie, Grahamstown to Port Elizabeth, Humansdorp, Plettenberg Bay, Knysna, George, Mossel Bay, Riversdale,
  Swellendam, Strank to Cape Town and return
- 7.1.1.1 Siwalala Taxi Rank (Origin), Cape Town CBD (City of Cape Town) (Destination) ecbrcortd018(30014I4209SS10046674)From Umtata Taxi Rank join R61 to Engcobo, Cofimvaba, Queenstown turn left
  join R61 to Tarkastad, Cradock, Graaff Reinet, via Aberdeen, Beaufort West turn left join in Lower Ramra, Laingsburg,
  Touws River, Worcester, Paarl to Cape Town and return
- 7.1.1.1 Siwalala Taxi Rank (Origin), Umtata NU (King Sabata Dalindyebo Rural) (Destination) ecbrcortd023(30014l3202US00046706)From Umtata main Taxi Rank to locations along N2 to Sibangweni, Maqanyeni, Gotyibeni, Lurasini, Bafazi, Mhlakulo, Tankini and Jojweni and back to Umtata main Taxi Rank

1) AOECORTL11243 2) Leonard Ndamase 6203206042081

3) P.O.Box 309, Ngqeleni, Ngqeleni, 5140 NGQELENI

TA

TAXI ASSOCIATION
5) 1 x 15 (Seating)

4) not available New OL

- 7.1.) Proposed List of Routes
- 7.1.1.) Minibus taxi-type service
- 7.1.1.1. Ngqeleni (Origin), Umtata (Destination) ecbrcortd085(3100F73100LI10046808)From Ngqeleni join R61 at Corona junction to Umtata taxi rank and return
- 7.1.1.2. Ntlaza (Ngqeleni) (Origin), Umtata (Destination) ecbrcortd086(320Al63100Ll10046809)From Ntlaza rank to Umtata and return
- 7.1.1.3. Ngqeleni (Origin), Mthatha Mouth (King Sabata Dalindyebo Rural) (Destination) ecbrcortd087(3100F7320Al710046811)From Ngqeleni turn left at Coffee shop to Mqwangqweni, Msintsini, Lujizweni, Canzibe, Zixambuzi, Ntshilini, Mthatha Mouth and return.
- 7.1.1.4. Ngqeleni (Origin), Ngqeleni (Destination) ecbrcortd089(3100F73100F700046813)From Ngqeleni to Mketo, Lutsheko, Dlanjwa, Ntlaza hospital and return.
- 7.1.1.5. Ntlaza (Ngqeleni) (Origin), Ntlaza (Ngqeleni) (Destination) ecbrcortd090(320Al6320Al600046814)From Ntlaza to

- Mampondomiseni, Mdumazulu, Old Bunting, Nothintsila, Hluleka and return.
- 7.1.1.6. Ngqeleni (Origin), Port St Johns (Destination) ecbrcortd091(3100F73100HF10046815)From Ngqeleni to Port St. Johns
- 7.1.1.7. Ngqeleni (Origin), Idutywa (Destination) ecbrcortd092(3100F731008B10046816)From Ngqeleni rank turn left at Corona junction to Umtata and take N2 to Idutywa and return.
- 7.1.1.8. Ngqeleni (Origin), Butterworth (Destination) ecbrcortd093(3100F731002F10046817)From Ngqeleni taxi rank along N2 to Butterworth and return.
- 7.1.1.9. Ngqeleni (Origin), Engcobo (Destination) ecbrcortd094(3100F731005D10046818)From Ngqeleni taxi rank join R61 to Engcobo and return.
- 7.1.1.1 Ngqeleni (Origin), Bizana (Destination) ecbrcortd095(3100F731001F10046819)From Ngqeleni taxi rank join R61 to Umtata along N2 to Mount Frere, Mount Ayliff, turn right at Phakade junction towards Magusheni and turn left at Magusheni to Bizana and return.
- 7.1.1.1 Ngqeleni (Origin), Matatiele (Destination) ecbrcortd096(3100F72100D510046820)From Ngqeleni to Umtata along N2 and turn left to join R56 to Matatiele and return.
- 7.1.1.1 Ngqeleni (Origin), Umzimkulu (Destination) ecbrcortd097(3100F73100LL10046821)From Ngqeleni join R61 to Umtata along N2 and turn left at Weza ot Umzimkhulu and return.
- 7.1.1.1 Ngqeleni (Origin), Johannesburg Other (Johannesburg South) (Destination) ecbrcortd098(3100F712059J10046822)From Ngqeleni taxi rank join R61 to Engcobo, Queenstown, Aliwal North via Bloemfontein, join N1 to Johannesburg and return
- 7.1.1.1 Ngqeleni (Origin), Johannesburg Other (Johannesburg South) (Destination) ecbrcortd099(3100F712059J10046823)From Ngqeleni taxi rank join R61 to Engcobo join route to Elliot, Barkly East, Aliwal North via Bloemfontein join N1 to Johannesburg and return.
- 7.1.1.1 Ngqeleni (Origin), Johannesburg Other (Johannesburg South) (Destination) ecbrcortd100(3100F712059J10046824)From Ngqeleni taxi rank join R61 to Umtata along N2 and join foute to Umzimkhulu to Weza junction via Pietermaritzburg to Johannesburg and return.
- 7.1.1.1 Ngqeleni (Origin), Rustenburg (Destination) ecbrcortd101(3100F76100IN10046825)From Ngqeleni taxi rank join R61 to Queenstown to join N1 and R30 to Rustenburg and return.
- 7.1.1.1 Ngqeleni (Origin), Durban CBD (Durban Metro) (Destination) ecbrcortd102(3100F72206LS10046826)From Ngqeleni Taxi rank join R61 to Umtata along N2 to Durban (South Coast route) and return.
- 7.1.1.1 Ngqeleni (Origin), Pietermaritzburg (PMB/Msunduzi) (Destination) ecbrcortd103(3100F722068T10046827)From Ngqeleni taxi rank join R61 to Umtata to join N2 to Pietermaritzburg and return.
- 7.1.1.1 Ngqeleni (Origin), Cape Town CBD (City of Cape Town) (Destination) ecbrcortd104(3100F74209SS10046828)From Ngqeleni taxi rank join R61 to Umtata to join N2 to King William's Town, Peddie, Port Elizabeth, Mossel Bay to Cape Town and return.
- 7.1.1.2 Ngqeleni (Origin), Cape Town CBD (City of Cape Town) (Destination) ecbrcortd105(3100F74209SS10046829)From Ngqeleni taxi rank join R61 to Umtata to Queenstown, Graaff Reintet, Laingsburg, Cape Town and return.

1) AOECORTL11243 2) S. Makongwana 7312065786081

3) P.O. Box 125, Libode, Libode, 5160 Libode Taxi Owner Owners Association

4) not available New OL

6)

Gazette Number: ORT104NAT (19 Nov 2015)

5) 1 x 22 (Seating)

- 7.1.) Proposed List of Routes
- 7.1.1.) Minibus taxi-type service
- 7.1.1.1. Libode (Origin), Johannesburg Other (Johannesburg South) (Destination) ecbrcortd268(3100BW12059J10047821)From Libode Taxi Rank join R61 to Engcobo, Queenstown, Aliwal North, via Bloemfontein, join N1 to Johannesburg and return. (Drop off and pick up)
- 7.1.1.2. Libode (Origin), Johannesburg Other (Johannesburg South) (Destination) ecbrcortd269(3100BW12059J10047822)From Libode Taxi Rank join R61 to Engcobo, join route to Elliot, Barkley East, Aliwal North via Bloemfontein, join N1 to Johannesburg and return (Drop off and pick up)

- 7.1.1.3. Libode (Origin), Johannesburg Other (Johannesburg South) (Destination) ecbrcortd270(3100BW12059J10047823)From Libode Taxi Rank join R61 to Umtata along N2 and join route to Umzimkhulu Weza junction via Pietermaritzburg to Johannesburg and return (Drop off and pick up)
- 7.1.1.4. Libode (Origin), Rustenburg (Destination) ecbrcortd271(3100BW6100IN10047824)From Libode Taxi Rank join R61 to Queenstown to join N1 and R30 to Rustenberg and return to Libode Taxi rank (Drop off and pick up)
- 7.1.1.5. Libode (Origin), Durban Metro (Destination) ecbrcortd272(3100BW21004R10047825)From Libode Taxi Rank join R61 to Umtata along N2 to Durban (Wild Coast Route) and return. (Drop off and pick up)
- 7.1.1.6. Libode (Origin), Pietermaritzburg (PMB/Msunduzi) (Destination) ecbrcortd273(3100BW22068T10047826)From Libode Taxi Rank join R61 to Umtata to join N2 to Pietermaritzburg and return (Drop off and pick up)
- 7.1.1.7. Libode (Origin), King Williams Town (Via Point 1), Port Elizabeth (Via Point 2), Cape Town CBD (City of Cape Town) (Destination) ecbrcortd274(3100BW4209SS10047827)From Libode Taxi Rank join R61 to Umtata, join N2 to King William's Town, Peddie, Port Elizabeth, Mossel Bay, Cape Town and return (Drop off and pick up)
- 7.1.1.8. Libode (Origin), Queenstown (Via Point 1), Graaff-Reinet (Via Point 2), Cape Town CBD (City of Cape Town) (Destination) ecbrcortd275(3100BW4209SS10047829)From Libode Taxi Rank join R61 to Umtata to Queenstown, Graaff Reinet, Laingsburg, Cape Town and return (Drop off and pick up)
- 7.1.1.9. Libode (Origin), Siwalala Taxi Rank (Destination) ecbrcortd276(3100BW30014I10047830)From Libode Taxi Rank join R61 to Umtata taxi rank (Drop off and pick up) return via the same route.
- 7.1.1.1 Libode (Origin), Lusikisiki (Destination) ecbrcortd277(3100BW3100C910047834)From Libode Taxi Rank via Ntlaza to Port St Johns, Lusikisiki (Drop off and pick up) return via the same route.
- 7.1.1.1 Libode (Origin), Maqingeni AA (Nyandeni Rural) (Destination) ecbrcortd278(3100BW3202YT00047835)From Libode Taxi Rank to Mkhunjazi, turn left to Maqhingeni (drop of and pick up) return via the same route.
- 7.1.1.1 Libode (Origin), Mkhankatho (Nyandeni Rural) (Destination) ecbrcortd279(3100BW320AKD00047836)From Libode taxi rank via Goshill to Mkhankatho (drop off and pick up) return via the same route.
- 7.1.1.1 Libode (Origin), Mevana AA (Nyandeni Rural) (Destination) ecbrcortd280(3100BW3202Z400047837)From Libode taxi rank join R61 to Mgwenyabe, Cibeni, Rautini and Mevana(drop off and pick up) return via the same route.
- 7.1.1.1 Libode (Origin), Mangcwanguleni (Nyandeni Rural) (Destination) ecbrcortd281(3100BW320AKA00047838)From Libode taxi rank to Tyara, Marubeni, Mtombe, Mangcwanguleni (drop off and pick up) return via the same route.
- 7.1.1.1 Libode (Origin), Lukhulu (Nyandeni Rural) (Destination) ecbrcortd282(3100BW320AKB00047839)From Libode taxi rank to Mbobeleni, Nkanga, Zibungu, Lukhulu via Zele (drop off and pick up) return via the same route.
- 7.1.1.1 Libode (Origin), Luthubeni (Nyandeni Rural) (Destination) ecbrcortd283(3100BW320AKC00047840)From Libode taxi rank via Makhotyana to Mhlanganisweni, Dokodela, Ngavungavu, Coza, Mjobeni, Sqikini, Zandukwana, Luthubeni (drop off and pick up) return via the same route.
- 7.1.1.1 Libode (Origin), Sibangweni AA (Nyandeni Rural) (Destination) ecbrcortd284(3100BW3202WU00047841)From Libode taxi rank Nyandeni, Rainy, Ntabantezi, Sibangweni (drop off and pick up) return via the same route.
- 7.1.1.1 Libode (Origin), Nogaya AA (Nyandeni Rural) (Destination) ecbrcortd285(3100BW32031Y00047842)From Libode taxi rank to Mbalisweni join N2 and cross Tsitsa Bridge, turn right via Shawbarry to Mbalisweni / Nogaya (drop off and pick up) return via the same route.
- 7.1.1.1 Libode (Origin), Masameni AA (Nyandeni Rural) (Destination) ecbrcortd286(3100BW3202Y500047843)From Libode taxi rank to Mngamnye, Mfabantu, Mchonco, Masameni and return. (drop off and pick up)
- 7.1.1.2 Libode (Origin), Corana AA (Nyandeni Rural) (Destination) ecbrcortd287(3100BW3202XT00047844)From Libode taxi rank to Lutshini, Misty mount, Dininkosi, Mdlankomo, Gxulu, Corana (drop off and pick up) return via the same route.
- 7.1.1.2 Libode (Origin), Idutywa (Destination) ecbrcortd288(3100BW31008B10047845)From Libode taxi rank join R61 to Umtata, join N2 to Dutywa and return (Drop off and pick up)
- 7.1.1.2 Libode (Origin), Butterworth (Destination) ecbrcortd289(3100BW31002F10047846)From Libode taxi rank along N2 to Butterworth (Drop off and pick up) Return via the same route.
- 7.1.1.2 Libode (Origin), Engcobo (Destination) ecbrcortd290(3100BW31005D10047847)From Libode taxi rank join R61 to Engcobo and return. (Drop off and pick up)
- 7.1.1.2 Libode (Origin), Bizana (Destination) ecbrcortd291(3100BW31001F10047848)From Libode taxi rank join R61 to Umtata

- along N2 to Mount Frere, Mount Ayliff, turn right at Phakade junction towards Magusheni and turn left at Magusheni to Bhizana and return.(Drop off and pick up)
- 7.1.1.2 Libode (Origin), Matatiele (Destination) ecbrcortd292(3100BW2100D510047849)From Libode taxi rank to Umtata along N2 and turn left to join R51 to Matatiele and return. (Drop off and pick up)
- 7.1.1.2 Libode (Origin), Umzimkulu (Destination) ecbrcortd293(3100BW3100LL10047850)From Libode taxi rank join R61 to Umtata along N2 and turn left at Weza to Umzimkhulu and return. (Drop off and pick up)

1) AOECORTL11244 2) M JWARA 5811025783080

3) ST CUTBHERTS, TSOLO, TSOLO, 5170 TSOLO UNCEDO SERVICE TAXI ASSOCIATION

4) not available New OL

6)

5) 1 x 13 (Seating) Gazette Number: ORT104NAT (19 Nov 2015)

- 7.1.) Proposed List of Routes
- 7.1.1.) Minibus taxi-type service
- 7.1.1.1. Tsolo (Origin), Tsolo (Destination) ecbrcortd064(3100L03100L000046766)From Tsolo taxi rank to point within Tsolo and return
- 7.1.1.2. Tsolo (Origin), Tsolo (Destination) ecbrcortd065(3100L03100L000046767)From Tsolo taxi rank to loacations along N2 to Jokweni, Tankini, Mhlakulo, Bafazi, Lurasini, Gotyibeni, Maqatyeni, Sibangweni and return.
- 7.1.1.3. Tsolo (Origin), Port St Johns (Destination) ecbrcortd066(3100L03100HF10046768)From Tsolo taxk rank join N2 to Umtata along R61 to Libode, Ntlaza, Port St. Johns and return.
- 7.1.1.4. Tsolo (Origin), Matyeba AA (Mhlontlo Rural) (Destination) ecbrcortd067(3100L03203V300046769)From Tsolo taxi rank to Tyeni, Xabane, Lower Mjika, Matyeba, Lucingweni, Mpindweni, Ncambedlana and return.
- 7.1.1.5. Tsolo (Origin), Umtata (Destination) ecbrcortd068(3100L03100L110046770)From Tsolo Taxi rank to Nqambane, Nomhala, Lujecweni, Majaba, Mpoza, Ncembu, Langeni to Umtata and return.
- 7.1.1.6. Tsolo (Origin), Maclear (Destination) ecbrcortd069(3100L03100CE10046771)From Tsolo taxi rank to Bijolo, Manka, Nqambane, Bhobho, Somerville, St Augustines, Ntywenka, Junction Mthembu, Ladini, Ntlangeni, Adons, Mtshemla, Dlokweni, Malinge, Khwatsha, Emtini, Caweni, Nobuntu, Hopedale, Potjies, Mbidlana, Chebenca location, Maclear and return.
- 7.1.1.7. Tsolo (Origin), St Cathberts AA (Mhlontlo Rural) (Destination) ecbrcortd070(3100L03203US00046772)From Tsolo taxi rank to Bijolo, Gotsi, Mayaluleni, Beledale, Nomadolo, St Cuthbert's and return.
- 7.1.1.8. Tsolo (Origin), Kokstad (Destination) ecbrcortd071(3100L021009Z10046773)From Tsolo taxi rank join N2 to Qumba, Mount Frere, Mount Ayliff, Kokstad and return
- 7.1.1.9. Tsolo (Origin), Qumbu (Destination) ecbrcortd072(3100L03100NG00046774)From Tsolo taxi rank join N2 to Qanda, Haltini, Mbokothwana, Tsitsa, Ncalukeni, Mvumelwano, Qumbu and return.
- 7.1.1.1 Tsolo (Origin), Matatiele (Destination) ecbrcortd073(3100L02100D510046775)From Tsolo taxi rank, Maclear, Mount Fletcher, Matatiele and return.
- 7.1.1.1 Tsolo (Origin), East London (East London) (Destination) ecbrcortd074(3100L0320AEU10046776)From Tsolo taxi rank join N2 to Umtata, Idutywa, Butterworth, Nciba to East London and return.
- 7.1.1.1 Tsolo (Origin), Sterkspruit (Destination) ecbrcortd075(3100L03100K110046777)From Tsolo taxi rank to Maclear, Ugie, Elliot, Barkly East, Sterkspruit and return.
- 7.1.1.1 Tsolo (Origin), Johannesburg Other (Johannesburg South) (Destination) ecbrcortd076(3100L012059J10046778)From Tsolo taxi rank to Maclear, Barkly East, Aliwal North via Bloemfontein, join N1 to Johannesburg and return.
- 7.1.1.1 Tsolo (Origin), Johannesburg Other (Johannesburg South) (Destination) ecbrcortd077(3100L012059J10046779)From Tsolo taxi rank join N2 to Umzimkhulu at Weza junction via Pietermaritzburg to Johannesburg and return.
- 7.1.1.1 Tsolo (Origin), Rustenburg (Destination) ecbrcortd078(3100L06100IN10046780)From Tsolo taxi rank to join N1 and later R30 to Rustenburg and return
- 7.1.1.1 Tsolo (Origin), Durban Metro (Destination) ecbrcortd079(3100L021004R10046802)Ftom Tsolo taxi rank join N2 to Durban (South Coast Route) and return.

- 7.1.1.1 Tsolo (Origin), Pietermaritzburg (PMB/Msunduzi) (Destination) ecbrcortd080(3100L022068T10046803)From Tsolo taxi rank join N2 to Umzimkhulu route at Weza junction to Pietermaritzburg and return.
- 7.1.1.1 Tsolo (Origin), Cape Town CBD (City of Cape Town) (Destination) ecbrcortd081(3100L04209SS10046804)From Tsolo taxi rank, join N2 pass King William's Town, Peddie, Port Elizabeth, Mosselbay, Cape Town and return.
- 7.1.1.1 Tsolo (Origin), Cape Town CBD (City of Cape Town) (Destination) ecbrcortd082(3100L04209SS10046805)From Tsolo taxi rank along R61 to Queenstown, Graaff Reinet, Laingsburg, Cape Town and return.
- 7.1.1.2 Tsolo (Origin), Cape Town CBD (City of Cape Town) (Destination) ecbrcortd083(3100L04209SS10046806)From Tsolo taxi rank to Elliot, Indwe, Dordrecht, Molteno, Steynsburg, Middleburg Cape, Hanover, Three Sisters, Beaufort West to Cape Town and return.
- 7.1.1.2 Tsolo (Origin), Johannesburg Other (Johannesburg South) (Destination) ecbrcortd084(3100L012059J10046807)From Tsolo taxi rank to Sterkspruit, Wepenaar, Lady Brand, Senegal, Vereeniging to Johannesburg and return.

1) AOECORTL11247 2) SIMLINDILE KOLI 7703036984088 6

3) P.O. BOX 62, ELLIOTDALE, ELLIOTDALE, 5070 Elliotdale Taxi Association

4) not available New OL

5) 1 x 15 (Seating)

6)

- 7.1.) Proposed List of Routes
- 7.1.1.) Minibus taxi-type service
- 7.1.1.1. Elliotdale (Origin), Johannesburg Taxi Rank (Destination) ecbrcad1232(3100551000Z310201525)From Elliotdale Taxi Rank along unmarked road, join N2 via Umtata, Mount Frere, Kokstad, join R617 via Franklin, Underberg, Bulwer, join N3 via Howick, Mooi River, Escourt, Van Renen, Harrismith, Warden, Villiers, or join R393 towards Elliot via Barkly East, along R58 turn off R392 towards Sterkspruit, join R726 towards N1 join N5 via Winburg, Senekal or join R61 via Cofimvaba, Queenstown, join N6 via Jamestown, Aliwal North, Rouxville, Smithfield, Redersburg, Bloemfontein, join N1 via Kroonstad, or join R30 via Bradford, Theunissen, Virginia, Welkom, Odendaalsrus, Bothaville, Orkney, Klerksdorp, Ventersdorp, Derby, Rustenburg, join R510 towards Northam, join N12 or via Potchefstroom, join R26 via Zastron, Wepener, Hobhouse, join N8 towards Lady Brand, via Bethlehem, join R714 towards Warden along N3 join R103 towards Vrede join R546 via Standerton, Secunda to Johannesburg Taxi Rank and return either way.
- 7.1.1.2. Elliotdale (Origin), Cape Town Taxi Rank(Cape Town) (Destination) ecbrcad1231(3100554000WB10201524)From Elliotdale Taxi Rank along unmarked road join N2 via Idutywa, Butterworth, East London, join R72 via Port Alfred, Alexandria, or take R63 via Komga, Bisho, King William's Town, Peddie, Grahamstown, Port Elizabeth, Humansdortp, Plettenbergbay, Knysna, Wilderness, George, Mosselbay, Albertina, Riversdale, Heidelberg, Swellendam, Riversonderend, Caledon, Botrivier, Grabouw, Strand, Somerset West, Khayelitsha, or via Hermanus along R320 or along N2 join R60 via Ashton, Robertson, Worcester, or along R43 via Villersdorp, or towards Alice, Fort Beaufort, Adelaide, Bedford, Cookhouse, Somerset East, Pearston, Graaff-Reinet, join N9 via Aberdeen, join R61 via Beaufort West, Laingsburg, Touws River, Worcester, Paarl, Bellville, or towards Ndabakazi Junction, join R409 via Ngqamakwe, Tsomo, join R61 via Queenstown, Tarkastad, Cradock, join N10 take R61 and join N9 towards Graaff-Reinet to Cape Town and return either way on the same route.
- 7.1.1.3. Elliotdale AA (Mbhashe Rural) (Origin), Mbhashe Rural (Destination) ecbrcad123a(3202VS3100DA00162780)From Elliotdale Rank to Locations within the Mbashe/King Sabata Dalindyebo Municipal area and return.
- 7.1.1.4. Elliotdale AA (Mbhashe Rural) (Origin), Johannesburg Taxi Rank (Destination) ecbrcad132(3202VS1000Z310044901)From Elliotdale Rank, along unmarked road to N2, along N2 via Idutywa to Butterworth, along Nqamakwe Road, right along R61 to Engcobo, along road via Cala Pass to Elliot, along R58 via Barkly East and Lady Grey, along R392 via Sterkspruit, along R726 via Zastron, along R26 via Wepener, Hobhouse, Lady Brand to Clocolan, along R708 to Marquard, along R707 to Senekal, along R720 via Steynsrus, along R34 to Heilbron, along R26 via Frankfort to N3, along N3 to authorized Johannesburg Rank and return.
- 7.1.1.5. Elliotdale (Origin), Pretorius & Van Der Waldt (Pretorius & Van Der Waldt) (Destination) ecbrcad133(3100551000L810044905)From Elliotdale Rank, along unmarked road to N2, along N2 to Butterworth, join R409 via Nqamakwe Road, along R61, along N6 to Bloemfontein, along N1 via Kroonstad and Johannesburg to authorized Pretoria Rank and return.
- 7.1.1.6. Elliotdale AA (Mbhashe Rural) (Origin), Rustenburg (Destination) ecbrcad130(3202VS6100IN10044898)From Elliotdale Rank, along unmarked road to N2, along N2 via Idutywa to Butterworth, join R409 via Nqamakwe, along R61, along N6 to Bloemfontein, along R30 via Klerksdorp to authorized Rustenburg Rank and return.
- 7.1.1.7. Elliotdale AA (Mbhashe Rural) (Origin), Johannesburg Taxi Rank (Destination) ecbrcad131(3202VS1000Z310044899)From Elliotdale Rank, along unmarked road to N2, along N2 via Idutywa to Butterworth, join R409 via Nqamakwe, along R61, along N6 to Bloemfontein, along N1 via Kroonstad to authorized Johannesburg Rank and return.

- 7.1.1.8. Elliotdale AA (Mbhashe Rural) (Origin), Villiers (Destination) ecbrcad128(3202VS7100AX10044894)From Elliotdale Rank, along unmarked road to N2, along N2 via Idutywa to Butterworth, along Nqamakwe Road, right along R61 to Engcobo, along road via Cala Pass to Elliot, along R58 via Barkly East and Lady Grey, along R392 via Sterkspruit, along R726 via Zastron, along R26 via Wepener, Hobhouse, Lady Brand to Clocolan, along R708 to Marquard, along R707 to Senekal, along R720 via Steynsrus, along R34 to Heilbron, along R26 via Frankfort to Villiers Rank and return.
- 7.1.1.9. Elliotdale AA (Mbhashe Rural) (Origin), Welkom (Destination) ecbrcad129(3202VS7100MF10044896)From Elliotdale Rank, along unmarked road to N2, along N2 via Idutywa to Butterworth, join R409 via Nqamakwe, along R61, along N6 to Bloemfontein, along R30 to authorized Welkom Rank and return.
- 7.1.1.1 Elliotdale AA (Mbhashe Rural) (Origin), Idutywa (Destination) ecbrcad124(3202VS31008B00044890)From Elliotdale Rank, along unmarked road to N2, along N2 to Idutywa Rank and return.
- 7.1.1.1 Elliotdale AA (Mbhashe Rural) (Origin), Siwalala Taxi Rank (Destination) ecbrcad125(3202VS30014I10044891)From Elliotdale Rank, along unmarked road to N2, along N2 to authorized Umtata Rank and return.
- 7.1.1.1 Elliotdale AA (Mbhashe Rural) (Origin), Cape Town Taxi Rank(Cape Town) (Destination) ecbrcad126(3202VS4000WB10044892)From Elliotdale Rank, along unmarked road to N2, along N2 to Komga, along R63 to King Williams Town, along N2 via Port Elizabeth and Somerset West to authorized Cape Town Rank and return.
- 7.1.1.1 Elliotdale AA (Mbhashe Rural) (Origin), Cape Town Taxi Rank(Cape Town) (Destination) ecbrcad127(3202VS4000WB10044893)From Elliotdale Rank, along unmarked road to N2, along N2 to Butterworth, join R409 via Nqamakwe, join R61, along N6 to Queenstown, join R61 via Cradock, join N9 to Aberdeen, join R61 to Beaufort West, along N1 through Laingsburg and Paarl to authorized Cape Town Rank and return.

1) AOECORTL11247 2) S Malau 6605015449085

3) 4 R Lucingo Road, Mbuge Ext, Umtata, 5100 UMTATA TAXI OWNERS ASSOCIATION

4) not available New OL

5) 1 x 15 (Seating)

6)

Gazette Number: ORT104NAT (19 Nov 2015)

- 7.1.) Proposed List of Routes
- 7.1.1.) Minibus taxi-type service
- 7.1.1.1. Siwalala Taxi Rank (Origin), Umtata NU (King Sabata Dalindyebo Rural) (Destination) ecbrcortd023(30014I3202US00046706)From Umtata main Taxi Rank to locations along N2 to Sibangweni, Maqanyeni, Gotyibeni, Lurasini, Bafazi, Mhlakulo, Tankini and Jojweni and back to Umtata main Taxi Rank
- 7.1.1.2. Siwalala Taxi Rank (Origin), Siwalala Taxi Rank (Destination) ecbrcortd022(30014l30014l00046705)From Umtata Main Taxi Rank to any point within Umtata and return back to main rank
- 7.1.1.3. Siwalala Taxi Rank (Origin), Pietermaritzburg (PMB/Msunduzi) (Destination) ecbrcortd016(30014l22068T10046672)From Umtata Taxi Rank along N2 to join Umzimkhulu route at Weza Junction to Pietermaritzburg and return
- 7.1.1.4. Siwalala Taxi Rank (Origin), Cape Town CBD (City of Cape Town) (Destination) ecbrcortd017(30014l4209SS10046673)From Umtata Taxi Rank along N2 join R63 Komga, King William's Town, join N2
  Peddie, Grahamstown to Port Elizabeth, Humansdorp, Plettenberg Bay, Knysna, George, Mossel Bay, Riversdale,
  Swellendam, Strank to Cape Town and return
- 7.1.1.5. Siwalala Taxi Rank (Origin), Cape Town CBD (City of Cape Town) (Destination) ecbrcortd018(30014I4209SS10046674)From Umtata Taxi Rank join R61 to Engcobo, Cofimvaba, Queenstown turn left join R61 to Tarkastad, Cradock, Graaff Reinet, via Aberdeen, Beaufort West turn left join in Lower Ramra, Laingsburg, Touws River, Worcester, Paarl to Cape Town and return
- 7.1.1.6. Umtata (Origin), Umtata (Destination) ecbrcortd345(3100Ll3100Ll00048026)From Mamela Taxi Rank join R61 to Slovo Park drop: Ematyeni stop, Slovo Gate, Mtheleli stop, Koyana stop, Mjulwa stop, Maqondana stop, Circle stop back to town (pick up passengers)
- 7.1.1.7. Umtata (Origin), Umtata (Destination) ecbrcortd346(3100Ll3100Ll00048027)From Mamela Taxi Rank join R61 to Chris Hani stop at No 6 turn up to Ultra City junction stop, Zibaya, Lusanda, Lindile back to join R61 turn left to Bedford Hospital, pick Drop passengers and back to town with passengers
- 7.1.1.8. Umtata (Origin), Umtata (Destination) ecbrcortd343(3100Ll3100Ll00048024)From Mamela Taxi Rank join R61 to Police Camp, Central, Fort Gale, Nelson Mandela Hospital and pick up and drop passengers back to town.
- 7.1.1.9. Umtata (Origin), Umtata (Destination) ecbrcortd344(3100Ll3100Ll00048025)From Mamela Taxi Rank join R61 to to

66

- Mandela Park, start to drop to the following stops: Ezinkunini, Ezigusheni, turn left to Mandela, JJ stop, Funda stop, Paraffin, Emaggirheni stop, Fix Stop, Datyana Stop, Circle and back to town (pick up passengers)
- 7.1.1.1 Umtata (Origin), Umtata (Destination) ecbrcortd372(3100Ll3100Ll00048028)From Circus Triangle Taxi rank, join R61 to Buntingville and turn right to join T30 and start drop off and pick up to the following stops: Two Trees, Mhlana, MaMpondo, Ndamase S.S.S. and return back at Nimhi stop via the same route.
- 7.1.1.1 Umtata (Origin), Umtata (Destination) ecbrcortd370(3100Ll3100Ll00048029)From Circus Triangle Taxi rank, join R61 to Corana and start to drop off and pick up to the following stops: Ntloko, Joyce, Vuma, Ngebulana, Ntongana, Ndlelembini and return back to Ngqeleni junction via the same route.
- 7.1.1.1 Umtata (Origin), Libode (Destination) ecbrcortd025(3100Ll3100BW10046709)From Umtata Circus Triangle rank along R61 to Libode and Ntlaza Hospital and return
- 7.1.1.1 Siwalala Taxi Rank (Origin), Umtata (Destination) ecbrcortd362(30014l3100Ll00048066)From Umtata main rank up to York Road, turn right Nelson Mandela Drive, Pass Umtata General Hospital, through Myezo, Holiday Inn, new Payne, Ngxubevange, (drop off and pick up) turn back on the same route.
- 7.1.1.1 Siwalala Taxi Rank (Origin), Umtata (Destination) ecbrcortd360(30014l3100Ll00048067)From Umtata main rank up to York Road, turn right Nelson Mandela Drive, to Ultra City, turn left, pass Eastern Cape Technikon after facility turn right to New Payne (drop off and pick up)
- 7.1.1.1 Siwalala Taxi Rank (Origin), Umtata (Destination) ecbrcortd363(30014l3100Ll00048064)From Umtata main rank up to York Road, turn right Nelson Mandela Drive, Pass Umtata General Hospital, Myezo, Holiday Inn, Old Nkululekwani. Pass Umtata city and turn right to Old Payne (drop off and return with the same route)
- 7.1.1.1 Siwalala Taxi Rank (Origin), Umtata (Destination) ecbrcortd365(30014l3100Ll00048065)From Umtata main rank up to York Road, turn right Nelson Mandela Drive, Pass Umtata General Hospital, Myezo, Holiday Inn, Qewqwe and turn left at Maweleni bus stop to Ntshele Location and turn back o the same route (drop off and pick up).
- 7.1.1.1 Siwalala Taxi Rank (Origin), Umtata (Destination) ecbrcortd361(30014l3100Ll00048062)From Umtata main rank up to York Road, turn right Nelson Mandela Drive, Pass Umtata General Hospital, Myezo, Holiday Inn, Old Nkululekwani and drive through Ultra City and turn to Old Payne (drop off and pick up)
- 7.1.1.1 Siwalala Taxi Rank (Origin), Umtata (Destination) ecbrcortd364(30014I3100Ll00048063)From Umtata main rank up to York Road, turn right Nelson Mandela Drive, Pass Umtata General Hospital, Myezo, Holiday Inn, Old Nkululekwani, pass Ultra City, Payne to Qweqwe, turn right to Luthuthu and return with the same route (drop off and pick up)
- 7.1.1.1 Umtata (Origin), Umtata (Destination) ecbrcortd358(3100Ll3100Ll00048060)From Ngangelizwe, Ikwezi, Waterfall taxi sub-rank with passengers to locations along N2, dropping down and picking up passengers at Southernwood, Zimbane Valley, Eskom, Unitra, Hospital and Transkei college and return back with passengers, dropping down and picking up passengers on the way to the sub-rank.
- 7.1.1.2 Siwalala Taxi Rank (Origin), Siwalala Taxi Rank (Destination) ecbrcortd359(30014I30014I00048061)From Umtata main rank up to York Road, turn right Nelson Mandela Drive, Pass Umtata General Hospital, Myezo, Holiday Inn, Old Nkululekwani and drive through Ultra City to Lindile area and back to Umtata Taxi Rank (dropping off and picking up the same route).
- 7.1.1.2 Umtata (Origin), Umtata (Destination) ecbrcortd369(3100Ll3100Ll00048058)From Mthatha North Crest rank, turn left at the Kentucky robots, join N2 from Durban pass robots on the N2, turn left after robots join Nqadu road, go straight to Phase 1, Phase 2, Phase 3 and come back again to join the John Beer Drive to the robots, join N2 from Durban back to town.
- 7.1.1.2 Umtata (Origin), Umtata (Destination) ecbrcortd357(3100Ll3100Ll00048059)From Ngangelizwe, Ikwezi, Waterfall taxi sub-rank with passengers to any point within Umtata dropping down and picking passengers, dropping down and picking up passengers on the way back.
- 7.1.1.2 Umtata (Origin), Umtata (Destination) ecbrcortd367(3100Ll3100Ll00048056)From Mthatha CBD area, turn left into N2, proceed straight by N2 road, right turn by the N2 traffic lights, join Gerald Hawke's street, go straight and pass Hill Crest, join Mnyamanzi Street at Hillcrest Extenion, proceed straight to Maydene Farm and come back using the same route, join N2 to Mthatha.
- 7.1.1.2 Umtata (Origin), Umtata (Destination) ecbrcortd368(3100LI3100LI00048057)From Mthatha CBD area, turn left into N2, proceed straight by N2 road, turn left after bridge mtors, proceed straight to Fifth Avenue and you join N2 from Durban coming back to Umthatha
- 7.1.1.2 Umtata (Origin), Umtata (Destination) ecbrcortd349(3100Ll3100Ll00048054)From Mamela Taxi Rank join R61 to Sgubudu stop, KwaLufefeni, Ezimeyileni, Xaba, Mcothi, Cimela, Pumalishwa, KwaMajezi, Ntsebebacile, kuG, Emajola, Mpandela and pick and drop passengers to town.

- 7.1.1.2 Umtata (Origin), Umtata (Destination) ecbrcortd366(3100Ll3100Ll00048055)From Mthatha CBD area, turn left into N2, proceed straight by N2 road, left turn by the N2 traffic lights, join John Beer drive, proceed until you reach Gladys King Junior Secondary School, come back with the same route back to the traffic lights and join N2 back to Mthatha.
- 7.1.1.2 Umtata (Origin), Umtata (Destination) ecbrcortd354(3100Ll3100Ll00048052)From Mamela Taxi Rank join R61 to Mpeko start to drop the following stops: Kaplan, Tshemese, KwaNcokazi, kwaMadosini, eClinic, kuGontyo, eBuntu, Centuli and back to town (pick the passengers)
- 7.1.1.2 Umtata (Origin), Umtata (Destination) ecbrcortd348(3100Ll3100Ll00048053)From Mamela Taxi Rank join R61 to Ntshangase, Nkotana stop and pick and drop passengers back to town.
- 7.1.1.2 Umtata (Origin), Umtata (Destination) ecbrcortd347(3100Ll3100Ll00048050)From Mamela Taxi Rank join R61 to Maranisini Clinic, Radebe stop, Mavis, Komkhulu, Joyi, Mangisa, Matankini, Passage, Emangcwabeni, Siphambuka, and pick and drop passengers back to town.
- 7.1.1.3 Umtata (Origin), Umtata (Destination) ecbrcortd356(3100Ll3100Ll00048051)From Mamela Taxi Rank join R61 to Mbozisa start to drop to the following stops: Ntlanzi, Sigangeni, kwaNdungwana, Baziya forest and Mbozisa and back to town (pick the passengers).
- 7.1.1.3 Umtata (Origin), Umtata (Destination) ecbrcortd350(3100Ll3100Ll00048048)From Mamela Taxi Rank join R61 to Kwarini, Xongora, Ntilini, Tungwana, Makamba, Dwaleni, Kongeni, Sabe stop and pick and drop passengers to town.
- 7.1.1.3 Umtata (Origin), Umtata (Destination) ecbrcortd351(3100Ll3100Ll00048049)From Mamela Taxi Rank join R61 to Langeni start to drop to the following stops Tabase, Venkileni, Nombewu, Skrobeni, Lwandlana stop, Gqogqorha, Mpafane and back to town (pick the passengers)
- 7.1.1.3 Umtata (Origin), Umtata (Destination) ecbrcortd352(3100Ll3100Ll00048046)From Mamela Taxi Rank join R61 to Baziya start to drop to the following stops: Ngqunge stop, Mampingeni, Sigubudu, Makaula, Biziya Mission, Jungqe, Choghlan and back to town (pick passengers)
- 7.1.1.3 Umtata (Origin), Umtata (Destination) ecbrcortd355(3100Ll3100Ll00048047)From Mamela Taxi Rank join R61 to Kambi start to drop to the following stops: Ezihagwini, Lusaka, Noluthando, Matshongwe stop, and back to town (pick the passengers)
- 7.1.1.3 Umtata (Origin), Umtata (Destination) ecbrcortd376(3100Ll3100Ll00048044)From Golden Egg Taxi rank join Qokolweni road, turn right to Tesco drive in Emasoka, turn to Emergency via Sun City proceed to Jam Alley, Jejane, Elityeni, turn right to Sopia, drop off and pick up via the same route.
- 7.1.1.3 Umtata (Origin), Umtata (Destination) ecbrcortd353(3100Ll3100Ll00048045)From Mamela Taxi Rank join R61 Efata start to drop to following stops: Cicira, KwaSimango, Noluthando, KwaDosi, Emajonini, Ross, Erangeni, Ngcenganestop, Gqabata and back to town (pick the passengers)
- 7.1.1.3 Umtata (Origin), Umtata (Destination) ecbrcortd377(3100Ll3100Ll00048042)From Golden Egg Taxi rank join N2, turn left to Southern Wood, proceed to Ezintsimbini to main circle, drop off and pickk up via the same route.
- 7.1.1.3 Umtata (Origin), Umtata (Destination) ecbrcortd378(3100Ll3100Ll00048043)From Golden Egg Taxi rank join Nto Mthatha General Hospital, proceed to Fort Gale, straight to Sissons Street to Nelson Mandela Hospital back to Myezo and Unitra, drop off and pick up via same route.
- 7.1.1.3 Umtata (Origin), Umtata (Destination) ecbrcortd383(3100Ll3100Ll00048040)From Golden Egg Taxi rank join N2, proceed to Ematyeni Engqina to Lukhwethu, China, Mkhweza to Daligugu, drop off and pick up via same route.
- 7.1.1.4 Umtata (Origin), Umtata (Destination) ecbrcortd379(3100Ll3100Ll00048041)From Golden Egg Taxi rank join N2, turn left at first robots to Southern wood, proceed to Weirs Cash and Carry junction to Metro, turn to Ostrich, proceed to Kuyasa, turn left to Vulindlela Heights, Pick and Pay, Falcon Street, Distillers to King Fish, turn to Flamingo drive, to Ntsasa, drop off and pick up via same route.
- 7.1.1.4 Umtata (Origin), Umtata (Destination) ecbrcortd371(3100Ll3100Ll00048030)From Circus Triangle Taxi rank, join R61 to Misty Mount and start to drop off and pick up to the following stops: Lubobeni, Morrisson, St Patricks, Nkawukazi, Mazetsheni, Songqengqa, Nkosazan, Wholesale and return back via the same route.
- 7.1.1.4 Umtata (Origin), Umtata (Destination) ecbrcortd373(3100Ll3100Ll00048031)From Circus Triangle Taxi rank, join R61 to Ngobozi and turn right across the bridge and pick up to the following stops: Tankini, Makalini, Mbulelo and Ntaphane via the same route.
- 7.1.1.4 Umtata (Origin), Umtata (Destination) ecbrcortd374(3100Ll3100Ll00048032)From Circus Triangle Taxi rank, join R61 to Ngqeleni and then turn right to T30 before Buntingville bridge, turn right to Mandlovini and start to drop off and pick up the following: Ndindimeni, Mandlovini and turn back to town in kwaNtsaka via the same route.

- 7.1.1.4 Umtata (Origin), Umtata (Destination) ecbrcortd381(3100Ll3100Ll00048033)From Golden Egg Taxi rank join N2 proceed straight, turn left to Ngweni, Sakhela to Madondile, turn left to Joko, to Mvezo, drop off and pick up via the same route.
- 7.1.1.4 Umtata (Origin), Umtata (Destination) ecbrcortd382(3100Ll3100Ll00048034)From Golden Egg Taxi rank join N2 proceed to Bityi, Mqekezweni, to Julukuqu to Tyelebana, turn left to Malindi, drop off and pick up return via same route.
- 7.1.1.4 Umtata (Origin), Umtata (Destination) ecbrcortd384(3100Ll3100Ll00048035)From Golden Egg Taxi rank join N2 proceed to Mthentu, turn right to Ndibela, Krune, drop off and pick up via the same route.
- 7.1.1.4 Umtata (Origin), Umtata (Destination) ecbrcortd380(3100Ll3100Ll00048038)From Golden Egg Taxi rank join N2 to Qweqwe, Payne, proceed to Maweleni, New Town to Upper Qweqwe, proceed to Centuli, turn back to Mthentu, Mzinya, Mbashe drop off and pick up via the same route.
- 7.1.1.4 Umtata (Origin), Umtata (Destination) ecbrcortd385(3100Ll3100Ll00048039)From Golden Egg Taxi rank join N2 to Xugxwala, turn right to Mqekezweni, turn left to Julukuqu, Mpikwana, Gxwalubomvu, turn left to Msana, drop off and pick up via the same route.
- 7.1.1.4 Umtata (Origin), Umtata (Destination) ecbrcortd375(3100Ll3100Ll00048036)From Golden Egg Taxi rank join N2 to Holiday Inn, Enkulukweni, Ultra City, South Ridge (Turn left to South ridge), Sidwadwa, College, Amendu, Manpower, turn right to Upper Zimbane, Mpukwedlada, Bam Ekoneni, Eskolweni, turn right to Dalubuhle, Tip Top, Eskolweni, Eposini, Tripple Six, Emangcwabeni, turn right to Cash Build, ZamaZama to Capital, Enkontyweni, drop off and pick up, return via same route.
- 7.1.1.5 Umtata (Origin), Umtata (Destination) ecbrcortd386(3100Ll3100Ll00048037)From Golden Egg Taxi rank join N2 to Maweleni, turn left to Mandlovini, to Emaholweni, drop off and pick up via the same route.
- 7.1.1.5 Siwalala Taxi Rank (Origin), Idutywa (Destination) ecbrcortd027(30014I31008B10046715)From Umtata Main Taxi Rank along N2 to Idutywa and return. (no passengers to be picked up en route)
- 7.1.1.5 Siwalala Taxi Rank (Origin), Mqanduli (Destination) ecbrcortd024(30014I3100EK00046708)From Umtata main taxi rank along N2 to Idutywa and turn left at Viedgesville to Mqanduli and return
- 7.1.1.5 Siwalala Taxi Rank (Origin), Engcobo (Destination) ecbrcortd029(30014l31005D10046718)From Umtata Main Taxi Rank to Engcobo Taxi Rank and return (no passengers to be picked up en route)
- 7.1.1.5 Umtata (Origin), Port St Johns (Destination) ecbrcortd026(3100Ll3100HF10046714)From Umtata Circus Triangle Rank along R61 to Port St. Johns and return
- 7.1.1.5 Siwalala Taxi Rank (Origin), Bizana (Destination) ecbrcortd031(30014l31001F10046720)From Umtata main taxi rank along N2 turn right at Phakade Junction towards Magusheni and turn left at Magusheni to Bizana and return (no passengers to be picked up en route)
- 7.1.1.5 Siwalala Taxi Rank (Origin), Butterworth (Destination) ecbrcortd028(30014l31002F10046716)From Umtata Main Taxi Rank along N2 to Butterworth and return (no passengers to be picked up en route)
- 7.1.1.5 Siwalala Taxi Rank (Origin), Umzimkulu (Destination) ecbrcortd033(30014l3100LL10046722)From Umtata main taxi rank along N2 and turn left at Weza to Umzimkhulu and return (no passengers to be picked up en route)
- 7.1.1.5 Siwalala Taxi Rank (Origin), Mount Frere (Destination) ecbrcortd030(30014I3100O310046719)From Umtata main taxi rank along Nr to Mount Frere and return (no passengers to be picked up en route)
- 7.1.1.5 Siwalala Taxi Rank (Origin), Rustenburg (Destination) ecbrcortd035(30014I12059J10046724)From Umtata main taxi rank along R61 to Engcobo join the route to Elliot, Barkley East, Aliwal North bypass Bloemfontein join N1 and later R30 to Rustenburg (no passengers to be picked up en route)
- 7.1.1.6 Siwalala Taxi Rank (Origin), Matatiele (Destination) ecbrcortd032(30014I2100D510046721)From Umtata main taxi rank along N2 and turn left to join R56 to Matatiele and return (no passengers to be picked up en route)
- 7.1.1.6 Siwalala Taxi Rank (Origin), Johannesburg Other (Johannesburg South) (Destination) ecbrcortd034(30014I12059J10046723)From Umtata main taxi rank along R61 to Engcobo, Queenstown, Aliwal North, via Bloemfontein, join N1 to Johannesburg. (no passengers to be picked up en route)
- 7.1.1.6 Siwalala Taxi Rank (Origin), Rustenburg (Destination) ecbrcortd037(30014I6100IN10046727)From Umtata main taxi rank along N2 and join route to Kokstad and pass through Kokstad and Bulwa to join N3 and go via Johannesburg to Rustenburg and return (no passengers to be picked up en route)
- 7.1.1.6 Siwalala Taxi Rank (Origin), Johannesburg Other (Johannesburg South) (Destination) ecbrcortd036(30014l12059J10046726)From Umtata main taxi rank along N2 and join route to Umzimkhulu at Weza

junction via Pietermaritzburg to Johannesburg and return (no passengers to be picked up en route)

- 7.1.1.6 Siwalala Taxi Rank (Origin), Durban Metro (Destination) ecbrcortd039(30014l21004R10046729)From Umtata main taxi rank along N2 to join a route to Pietermaritzburg at Weza junction to Durban via Pietermaritzburg and return
- 7.1.1.6 Siwalala Taxi Rank (Origin), Durban CBD (Durban Metro) (Destination) ecbrcortd038(30014I2206LS10046728)From Umtata main taxi rank along N2 to Durban (South Coast route) and return
- 1) AOECORTL11248 2) M GONTSHI 5608295768084
- 3) LUJECWENI A/A, NGQELENI, NGQELENI, 5100 UMTATA TAXI OWNERS ASSOCIATION

4) not available New OL

5) 1 x 13 (Seating)

6)

- 7.1.) Proposed List of Routes
- 7.1.1.) Minibus taxi-type service
- 7.1.1.1. Siwalala Taxi Rank (Origin), Durban Metro (Destination) ecbrcortd039(30014I21004R10046729)From Umtata main taxi rank along N2 to join a route to Pietermaritzburg at Weza junction to Durban via Pietermaritzburg and return
- 7.1.1.2. Siwalala Taxi Rank (Origin), Durban CBD (Durban Metro) (Destination) ecbrcortd038(30014I2206LS10046728)From Umtata main taxi rank along N2 to Durban (South Coast route) and return
- 7.1.1.3. Siwalala Taxi Rank (Origin), Rustenburg (Destination) ecbrcortd037(30014l6100lN10046727)From Umtata main taxi rank along N2 and join route to Kokstad and pass through Kokstad and Bulwa to join N3 and go via Johannesburg to Rustenburg and return (no passengers to be picked up en route)
- 7.1.1.4. Siwalala Taxi Rank (Origin), Johannesburg Other (Johannesburg South) (Destination) ecbrcortd036(30014l12059J10046726)From Umtata main taxi rank along N2 and join route to Umzimkhulu at Weza junction via Pietermaritzburg to Johannesburg and return (no passengers to be picked up en route)
- 7.1.1.5. Siwalala Taxi Rank (Origin), Johannesburg Other (Johannesburg South) (Destination) ecbrcortd034(30014l12059J10046723)From Umtata main taxi rank along R61 to Engcobo, Queenstown, Aliwal North, via Bloemfontein, join N1 to Johannesburg. (no passengers to be picked up en route)
- 7.1.1.6. Siwalala Taxi Rank (Origin), Rustenburg (Destination) ecbrcortd035(30014I12059J10046724)From Umtata main taxi rank along R61 to Engcobo join the route to Elliot, Barkley East, Aliwal North bypass Bloemfontein join N1 and later R30 to Rustenburg (no passengers to be picked up en route)
- 7.1.1.7. Siwalala Taxi Rank (Origin), Matatiele (Destination) ecbrcortd032(30014I2100D510046721)From Umtata main taxi rank along N2 and turn left to join R56 to Matatiele and return (no passengers to be picked up en route)
- 7.1.1.8. Siwalala Taxi Rank (Origin), Umzimkulu (Destination) ecbrcortd033(30014I3100LL10046722)From Umtata main taxi rank along N2 and turn left at Weza to Umzimkhulu and return (no passengers to be picked up en route)
- 7.1.1.9. Siwalala Taxi Rank (Origin), Mount Frere (Destination) ecbrcortd030(30014I3100O310046719)From Umtata main taxi rank along Nr to Mount Frere and return (no passengers to be picked up en route)
- 7.1.1.1 Siwalala Taxi Rank (Origin), Bizana (Destination) ecbrcortd031(30014l31001F10046720)From Umtata main taxi rank along N2 turn right at Phakade Junction towards Magusheni and turn left at Magusheni to Bizana and return (no passengers to be picked up en route)
- 7.1.1.1 Siwalala Taxi Rank (Origin), Butterworth (Destination) ecbrcortd028(30014l31002F10046716)From Umtata Main Taxi Rank along N2 to Butterworth and return (no passengers to be picked up en route)
- 7.1.1.1 Siwalala Taxi Rank (Origin), Engcobo (Destination) ecbrcortd029(30014l31005D10046718)From Umtata Main Taxi Rank to Engcobo Taxi Rank and return (no passengers to be picked up en route)
- 7.1.1.1 Umtata (Origin), Port St Johns (Destination) ecbrcortd026(3100Ll3100HF10046714)From Umtata Circus Triangle Rank along R61 to Port St. Johns and return
- 7.1.1.1 Siwalala Taxi Rank (Origin), Idutywa (Destination) ecbrcortd027(30014I31008B10046715)From Umtata Main Taxi Rank along N2 to Idutywa and return. (no passengers to be picked up en route)
- 7.1.1.1 Umtata (Origin), Umtata (Destination) ecbrcortd386(3100Ll3100Ll00048037)From Golden Egg Taxi rank join N2 to Maweleni, turn left to Mandlovini, to Emaholweni, drop off and pick up via the same route.
- 7.1.1.1 Umtata (Origin), Umtata (Destination) ecbrcortd385(3100Ll3100Ll00048039)From Golden Egg Taxi rank join N2 to

- Xugxwala, turn right to Mqekezweni, turn left to Julukuqu, Mpikwana, Gxwalubomvu, turn left to Msana, drop off and pick up via the same route.
- 7.1.1.1 Umtata (Origin), Umtata (Destination) ecbrcortd380(3100Ll3100Ll00048038)From Golden Egg Taxi rank join N2 to Qweqwe, Payne, proceed to Maweleni, New Town to Upper Qweqwe, proceed to Centuli, turn back to Mthentu, Mzinya, Mbashe drop off and pick up via the same route.
- 7.1.1.1 Umtata (Origin), Umtata (Destination) ecbrcortd384(3100Ll3100Ll00048035)From Golden Egg Taxi rank join N2 proceed to Mthentu, turn right to Ndibela, Krune, drop off and pick up via the same route.
- 7.1.1.1 Umtata (Origin), Umtata (Destination) ecbrcortd375(3100Ll3100Ll00048036)From Golden Egg Taxi rank join N2 to Holiday Inn, Enkulukweni, Ultra City, South Ridge (Turn left to South ridge), Sidwadwa, College, Amendu, Manpower, turn right to Upper Zimbane, Mpukwedlada, Bam Ekoneni, Eskolweni, turn right to Dalubuhle, Tip Top, Eskolweni, Eposini, Tripple Six, Emangcwabeni, turn right to Cash Build, ZamaZama to Capital, Enkontyweni, drop off and pick up, return via same route.
- 7.1.1.2 Umtata (Origin), Umtata (Destination) ecbrcortd381(3100Ll3100Ll3100Ll00048033)From Golden Egg Taxi rank join N2 proceed straight, turn left to Ngweni, Sakhela to Madondile, turn left to Joko, to Mvezo, drop off and pick up via the same route.
- 7.1.1.2 Umtata (Origin), Umtata (Destination) ecbrcortd374(3100Ll3100Ll00048032)From Circus Triangle Taxi rank, join R61 to Ngqeleni and then turn right to T30 before Buntingville bridge, turn right to Mandlovini and start to drop off and pick up the following: Ndindimeni, Mandlovini and turn back to town in kwaNtsaka via the same route.
- 7.1.1.2 Umtata (Origin), Umtata (Destination) ecbrcortd382(3100Ll3100Ll00048034)From Golden Egg Taxi rank join N2 proceed to Bityi, Mqekezweni, to Julukuqu to Tyelebana, turn left to Malindi, drop off and pick up return via same route.
- 7.1.1.2 Umtata (Origin), Umtata (Destination) ecbrcortd373(3100Ll3100Ll00048031)From Circus Triangle Taxi rank, join R61 to Ngobozi and turn right across the bridge and pick up to the following stops: Tankini, Makalini, Mbulelo and Ntaphane via the same route.
- 7.1.1.2 Umtata (Origin), Umtata (Destination) ecbrcortd371(3100Ll3100Ll00048030)From Circus Triangle Taxi rank, join R61 to Misty Mount and start to drop off and pick up to the following stops: Lubobeni, Morrisson, St Patricks, Nkawukazi, Mazetsheni, Songqengqa, Nkosazan, Wholesale and return back via the same route.
- 7.1.1.2 Umtata (Origin), Umtata (Destination) ecbrcortd379(3100Ll3100Ll00048041)From Golden Egg Taxi rank join N2, turn left at first robots to Southern wood, proceed to Weirs Cash and Carry junction to Metro, turn to Ostrich, proceed to Kuyasa, turn left to Vulindlela Heights, Pick and Pay, Falcon Street, Distillers to King Fish, turn to Flamingo drive, to Ntsasa, drop off and pick up via same route.
- 7.1.1.2 Umtata (Origin), Umtata (Destination) ecbrcortd383(3100Ll3100Ll00048040)From Golden Egg Taxi rank join N2, proceed to Ematyeni Engqina to Lukhwethu, China, Mkhweza to Daligugu, drop off and pick up via same route.
- 7.1.1.2 Umtata (Origin), Umtata (Destination) ecbrcortd378(3100Ll3100Ll00048043)From Golden Egg Taxi rank join Nto Mthatha General Hospital, proceed to Fort Gale, straight to Sissons Street to Nelson Mandela Hospital back to Myezo and Unitra, drop off and pick up via same route.
- 7.1.1.2 Umtata (Origin), Umtata (Destination) ecbrcortd377(3100Ll3100Ll00048042)From Golden Egg Taxi rank join N2, turn left to Southern Wood, proceed to Ezintsimbini to main circle, drop off and pickk up via the same route.
- 7.1.1.2 Umtata (Origin), Umtata (Destination) ecbrcortd353(3100Ll3100Ll00048045)From Mamela Taxi Rank join R61 Efata start to drop to following stops: Cicira, KwaSimango, Noluthando, KwaDosi, Emajonini, Ross, Erangeni, Ngcenganestop, Gqabata and back to town (pick the passengers)
- 7.1.1.3 Umtata (Origin), Umtata (Destination) ecbrcortd376(3100Ll3100Ll00048044)From Golden Egg Taxi rank join Qokolweni road, turn right to Tesco drive in Emasoka, turn to Emergency via Sun City proceed to Jam Alley, Jejane, Elityeni, turn right to Sopia, drop off and pick up via the same route.
- 7.1.1.3 Umtata (Origin), Umtata (Destination) ecbrcortd352(3100Ll3100Ll00048046)From Mamela Taxi Rank join R61 to Baziya start to drop to the following stops: Ngqunge stop, Mampingeni, Sigubudu, Makaula, Biziya Mission, Jungqe, Choghlan and back to town (pick passengers)
- 7.1.1.3 Umtata (Origin), Umtata (Destination) ecbrcortd355(3100Ll3100Ll00048047)From Mamela Taxi Rank join R61 to Kambi start to drop to the following stops: Ezihagwini, Lusaka, Noluthando, Matshongwe stop, and back to town (pick the passengers)
- 7.1.1.3 Umtata (Origin), Umtata (Destination) ecbrcortd351(3100Ll3100Ll00048049)From Mamela Taxi Rank join R61 to Langeni start to drop to the following stops Tabase, Venkileni, Nombewu, Skrobeni, Lwandlana stop, Gqogqorha, Mpafane and back to town (pick the passengers)

- 7.1.1.3 Umtata (Origin), Umtata (Destination) ecbrcortd350(3100Ll3100Ll00048048)From Mamela Taxi Rank join R61 to Kwarini, Xongora, Ntilini, Tungwana, Makamba, Dwaleni, Konqeni, Sabe stop and pick and drop passengers to town.
- 7.1.1.3 Umtata (Origin), Umtata (Destination) ecbrcortd356(3100Ll3100Ll00048051)From Mamela Taxi Rank join R61 to Mbozisa start to drop to the following stops: Ntlanzi, Sigangeni, kwaNdungwana, Baziya forest and Mbozisa and back to town (pick the passengers).
- 7.1.1.3 Umtata (Origin), Umtata (Destination) ecbrcortd347(3100Ll3100Ll00048050)From Mamela Taxi Rank join R61 to Maranisini Clinic, Radebe stop, Mavis, Komkhulu, Joyi, Mangisa, Matankini, Passage, Emangcwabeni, Siphambuka, and pick and drop passengers back to town.
- 7.1.1.3 Umtata (Origin), Umtata (Destination) ecbrcortd348(3100Ll3100Ll00048053)From Mamela Taxi Rank join R61 to Ntshangase, Nkotana stop and pick and drop passengers back to town.
- 7.1.1.3 Umtata (Origin), Umtata (Destination) ecbrcortd354(3100Ll3100Ll00048052)From Mamela Taxi Rank join R61 to Mpeko start to drop the following stops: Kaplan, Tshemese, KwaNcokazi, kwaMadosini, eClinic, kuGontyo, eBuntu, Centuli and back to town (pick the passengers)
- 7.1.1.3 Umtata (Origin), Umtata (Destination) ecbrcortd349(3100Ll3100Ll00048054)From Mamela Taxi Rank join R61 to Sgubudu stop, KwaLufefeni, Ezimeyileni, Xaba, Mcothi, Cimela, Pumalishwa, KwaMajezi, Ntsebebacile, kuG, Emajola, Mpandela and pick and drop passengers to town.
- 7.1.1.4 Umtata (Origin), Umtata (Destination) ecbrcortd366(3100Ll3100Ll00048055)From Mthatha CBD area, turn left into N2, proceed straight by N2 road, left turn by the N2 traffic lights, join John Beer drive, proceed until you reach Gladys King Junior Secondary School, come back with the same route back to the traffic lights and join N2 back to Mthatha.
- 7.1.1.4 Umtata (Origin), Umtata (Destination) ecbrcortd368(3100LI3100LI00048057)From Mthatha CBD area, turn left into N2, proceed straight by N2 road, turn left after bridge mtors, proceed straight to Fifth Avenue and you join N2 from Durban coming back to Umthatha
- 7.1.1.4 Umtata (Origin), Umtata (Destination) ecbrcortd367(3100Ll3100Ll00048056)From Mthatha CBD area, turn left into N2, proceed straight by N2 road, right turn by the N2 traffic lights, join Gerald Hawke's street, go straight and pass Hill Crest, join Mnyamanzi Street at Hillcrest Extenion, proceed straight to Maydene Farm and come back using the same route, join N2 to Mthatha.
- 7.1.1.4 Umtata (Origin), Umtata (Destination) ecbrcortd357(3100Ll3100Ll00048059)From Ngangelizwe, Ikwezi, Waterfall taxi sub-rank with passengers to any point within Umtata dropping down and picking passengers, dropping down and picking up passengers on the way back.
- 7.1.1.4 Umtata (Origin), Umtata (Destination) ecbrcortd369(3100Ll3100Ll00048058)From Mthatha North Crest rank, turn left at the Kentucky robots, join N2 from Durban pass robots on the N2, turn left after robots join Nqadu road, go straight to Phase 1, Phase 2, Phase 3 and come back again to join the John Beer Drive to the robots, join N2 from Durban back to town
- 7.1.1.4 Siwalala Taxi Rank (Origin), Siwalala Taxi Rank (Destination) ecbrcortd359(30014I30014I00048061)From Umtata main rank up to York Road, turn right Nelson Mandela Drive, Pass Umtata General Hospital, Myezo, Holiday Inn, Old Nkululekwani and drive through Ultra City to Lindile area and back to Umtata Taxi Rank (dropping off and picking up the same route).
- 7.1.1.4 Umtata (Origin), Umtata (Destination) ecbrcortd358(3100Ll3100Ll00048060)From Ngangelizwe, Ikwezi, Waterfall taxi sub-rank with passengers to locations along N2, dropping down and picking up passengers at Southernwood, Zimbane Valley, Eskom, Unitra, Hospital and Transkei college and return back with passengers, dropping down and picking up passengers on the way to the sub-rank.
- 7.1.1.4 Siwalala Taxi Rank (Origin), Umtata (Destination) ecbrcortd361(30014l3100Ll00048062)From Umtata main rank up to York Road, turn right Nelson Mandela Drive, Pass Umtata General Hospital, Myezo, Holiday Inn, Old Nkululekwani and drive through Ultra City and turn to Old Payne (drop off and pick up)
- 7.1.1.4 Siwalala Taxi Rank (Origin), Umtata (Destination) ecbrcortd364(30014I3100Ll00048063)From Umtata main rank up to York Road, turn right Nelson Mandela Drive, Pass Umtata General Hospital, Myezo, Holiday Inn, Old Nkululekwani, pass Ultra City, Payne to Qweqwe, turn right to Luthuthu and return with the same route (drop off and pick up)
- 7.1.1.4 Siwalala Taxi Rank (Origin), Umtata (Destination) ecbrcortd365(30014l3100Ll00048065)From Umtata main rank up to York Road, turn right Nelson Mandela Drive, Pass Umtata General Hospital, Myezo, Holiday Inn, Qewqwe and turn left at Maweleni bus stop to Ntshele Location and turn back o the same route (drop off and pick up).
- 7.1.1.5 Siwalala Taxi Rank (Origin), Umtata (Destination) ecbrcortd363(30014l3100Ll00048064)From Umtata main rank up to York Road, turn right Nelson Mandela Drive, Pass Umtata General Hospital, Myezo, Holiday Inn, Old Nkululekwani. Pass Umtata city and turn right to Old Payne (drop off and return with the same route)

- Siwalala Taxi Rank (Origin), Umtata (Destination) ecbrcortd360(30014l3100Ll00048067)From Umtata main rank up to York Road, turn right Nelson Mandela Drive, to Ultra City, turn left, pass Eastern Cape Technikon after facility turn right to New Payne (drop off and pick up)
- 7.1.1.5 Siwalala Taxi Rank (Origin), Umtata (Destination) ecbrcortd362(30014l3100Ll00048066)From Umtata main rank up to York Road, turn right Nelson Mandela Drive, Pass Umtata General Hospital, through Myezo, Holiday Inn, new Payne, Ngxubevange, (drop off and pick up) turn back on the same route.
- 7.1.1.5 Umtata (Origin), Libode (Destination) ecbrcortd025(3100Ll3100BW10046709)From Umtata Circus Triangle rank along R61 to Libode and Ntlaza Hospital and return
- 7.1.1.5 Siwalala Taxi Rank (Origin), Mganduli (Destination) ecbrcortd024(30014I3100EK00046708)From Umtata main taxi rank along N2 to Idutywa and turn left at Viedgesville to Mqanduli and return
- 7.1.1.5 Umtata (Origin), Umtata (Destination) ecbrcortd370(3100LI3100LI00048029)From Circus Triangle Taxi rank, join R61 to Corana and start to drop off and pick up to the following stops: Ntloko, Joyce, Vuma, Ngebulana, Ntongana, Ndlelembini and return back to Ngqeleni junction via the same route.
- Umtata (Origin), Umtata (Destination) ecbrcortd372(3100Ll3100Ll00048028)From Circus Triangle Taxi rank, join R61 to Buntingville and turn right to join T30 and start drop off and pick up to the following stops: Two Trees, Mhlana, MaMpondo, Ndamase S.S.S. and return back at Nimhi stop via the same route.
- 7.1.1.5 Umtata (Origin), Umtata (Destination) ecbrcortd344(3100Ll3100Ll00048025)From Mamela Taxi Rank join R61 to to Mandela Park, start to drop to the following stops: Ezinkunini, Ezigusheni, turn left to Mandela, JJ stop, Funda stop, Paraffin, Emaggirheni stop, Fix Stop, Datyana Stop, Circle and back to town (pick up passengers)
- 7.1.1.5 Umtata (Origin), Umtata (Destination) ecbrcortd346(3100Ll3100Ll00048027)From Mamela Taxi Rank join R61 to Chris Hani stop at No 6 turn up to Ultra City junction stop, Zibaya, Lusanda, Lindile back to join R61 turn left to Bedford Hospital, pick Drop passengers and back to town with passengers
- 7.1.1.5 Umtata (Origin), Umtata (Destination) ecbrcortd345(3100Ll3100Ll00048026)From Mamela Taxi Rank join R61 to Slovo Park drop: Ematyeni stop, Slovo Gate, Mtheleli stop, Koyana stop, Mjulwa stop, Maqondana stop, Circle stop back to town (pick up passengers)
- 7.1.1.6 Siwalala Taxi Rank (Origin), Cape Town CBD (City of Cape Town) (Destination) ecbrcortd018(30014I4209SS10046674)From Umtata Taxi Rank join R61 to Engcobo, Cofimvaba, Queenstown turn left join R61 to Tarkastad, Cradock, Graaff Reinet, via Aberdeen, Beaufort West turn left join in Lower Ramra, Laingsburg, Touws River, Worcester, Paarl to Cape Town and return
- 7.1.1.6 Umtata (Origin), Umtata (Destination) ecbrcortd343(3100Ll3100Ll00048024)From Mamela Taxi Rank join R61 to Police Camp, Central, Fort Gale, Nelson Mandela Hospital and pick up and drop passengers back to town.
- 7.1.1.6 Siwalala Taxi Rank (Origin), Pietermaritzburg (PMB/Msunduzi) (Destination) ecbrcortd016(30014I22068T10046672)From Umtata Taxi Rank along N2 to join Umzimkhulu route at Weza Junction to Pietermaritzburg and return
- 7.1.1.6 Siwalala Taxi Rank (Origin), Cape Town CBD (City of Cape Town) (Destination) ecbrcortd017(30014)4209SS10046673)From Umtata Taxi Rank along N2 join R63 Komga, King William's Town, join N2 Peddie, Grahamstown to Port Elizabeth, Humansdorp, Plettenberg Bay, Knysna, George, Mossel Bay, Riversdale, Swellendam, Strank to Cape Town and return
- 7.1.1.6 Siwalala Taxi Rank (Origin), Siwalala Taxi Rank (Destination) ecbrcortd022(30014l30014l00046705)From Umtata Main Taxi Rank to any point within Umtata and return back to main rank
- 7.1.1.6 Siwalala Taxi Rank (Origin), Umtata NU (King Sabata Dalindyebo Rural) (Destination) ecbrcortd023(30014)3202US00046706)From Umtata main Taxi Rank to locations along N2 to Sibangweni, Maganyeni, Gotyibeni, Lurasini, Bafazi, Mhlakulo, Tankini and Jojweni and back to Umtata main Taxi Rank

1) AOECORTL11251 2) NOWA THULANA 5504125877080

3) P.O. BOX 62, ELLIOTDALE, ELLIOTDALE, 5070 Elliotdale Taxi Association

4) not available New OL 5) 1 x 15 (Seating)

- 7.1.) Proposed List of Routes
- 7.1.1.) Minibus taxi-type service
- 7.1.1.1. Elliotdale AA (Mbhashe Rural) (Origin), Cape Town Taxi Rank(Cape Town) (Destination) -

- ecbrcad126(3202VS4000WB10044892)From Elliotdale Rank, along unmarked road to N2, along N2 to Komga, along R63 to King Williams Town, along N2 via Port Elizabeth and Somerset West to authorized Cape Town Rank and return.
- 7.1.1.2. Elliotdale AA (Mbhashe Rural) (Origin), Siwalala Taxi Rank (Destination) ecbrcad125(3202VS30014I10044891)From Elliotdale Rank, along unmarked road to N2, along N2 to authorized Umtata Rank and return.
- 7.1.1.3. Elliotdale AA (Mbhashe Rural) (Origin), Cape Town Taxi Rank(Cape Town) (Destination) ecbrcad127(3202VS4000WB10044893)From Elliotdale Rank, along unmarked road to N2, along N2 to Butterworth, join R409 via Nqamakwe, join R61, along N6 to Queenstown, join R61 via Cradock, join N9 to Aberdeen, join R61 to Beaufort West, along N1 through Laingsburg and Paarl to authorized Cape Town Rank and return.
- 7.1.1.4. Elliotdale AA (Mbhashe Rural) (Origin), Villiers (Destination) ecbrcad128(3202VS7100AX10044894)From Elliotdale Rank, along unmarked road to N2, along N2 via Idutywa to Butterworth, along Nqamakwe Road, right along R61 to Engcobo, along road via Cala Pass to Elliot, along R58 via Barkly East and Lady Grey, along R392 via Sterkspruit, along R726 via Zastron, along R26 via Wepener, Hobhouse, Lady Brand to Clocolan, along R708 to Marquard, along R707 to Senekal, along R720 via Steynsrus, along R34 to Heilbron, along R26 via Frankfort to Villiers Rank and return.
- 7.1.1.5. Elliotdale AA (Mbhashe Rural) (Origin), Johannesburg Taxi Rank (Destination) ecbrcad131(3202VS1000Z310044899)From Elliotdale Rank, along unmarked road to N2, along N2 via Idutywa to Butterworth, join R409 via Nqamakwe, along R61, along N6 to Bloemfontein, along N1 via Kroonstad to authorized Johannesburg Rank and return.
- 7.1.1.6. Elliotdale AA (Mbhashe Rural) (Origin), Rustenburg (Destination) ecbrcad130(3202VS6100IN10044898)From Elliotdale Rank, along unmarked road to N2, along N2 via Idutywa to Butterworth, join R409 via Nqamakwe, along R61, along N6 to Bloemfontein, along R30 via Klerksdorp to authorized Rustenburg Rank and return.
- 7.1.1.7. Elliotdale AA (Mbhashe Rural) (Origin), Welkom (Destination) ecbrcad129(3202VS7100MF10044896)From Elliotdale Rank, along unmarked road to N2, along N2 via Idutywa to Butterworth, join R409 via Nqamakwe, along R61, along N6 to Bloemfontein, along R30 to authorized Welkom Rank and return.
- 7.1.1.8. Elliotdale AA (Mbhashe Rural) (Origin), Idutywa (Destination) ecbrcad124(3202VS31008B00044890)From Elliotdale Rank, along unmarked road to N2, along N2 to Idutywa Rank and return.
- 7.1.1.9. Elliotdale AA (Mbhashe Rural) (Origin), Johannesburg Taxi Rank (Destination) ecbrcad132(3202VS1000Z310044901)From Elliotdale Rank, along unmarked road to N2, along N2 via Idutywa to Butterworth, along Nqamakwe Road, right along R61 to Engcobo, along road via Cala Pass to Elliot, along R58 via Barkly East and Lady Grey, along R392 via Sterkspruit, along R726 via Zastron, along R26 via Wepener, Hobhouse, Lady Brand to Clocolan, along R708 to Marquard, along R707 to Senekal, along R720 via Steynsrus, along R34 to Heilbron, along R26 via Frankfort to N3, along N3 to authorized Johannesburg Rank and return.
- 7.1.1.1 Elliotdale (Origin), Pretorius & Van Der Waldt (Pretorius & Van Der Waldt) (Destination) ecbrcad133(3100551000L810044905)From Elliotdale Rank, along unmarked road to N2, along N2 to Butterworth, join R409 via Nqamakwe Road, along R61, along N6 to Bloemfontein, along N1 via Kroonstad and Johannesburg to authorized Pretoria Rank and return.
- 7.1.1.1 Elliotdale AA (Mbhashe Rural) (Origin), Mbhashe Rural (Destination) ecbrcad123a(3202VS3100DA00162780)From Elliotdale Rank to Locations within the Mbashe/King Sabata Dalindyebo Municipal area and return.
- 7.1.1.1 Elliotdale (Origin), Cape Town Taxi Rank(Cape Town) (Destination) ecbrcad1231(3100554000WB10201524)From Elliotdale Taxi Rank along unmarked road join N2 via Idutywa, Butterworth, East London, join R72 via Port Alfred, Alexandria, or take R63 via Komga, Bisho, King William's Town, Peddie, Grahamstown, Port Elizabeth, Humansdortp, Plettenbergbay, Knysna, Wilderness, George, Mosselbay, Albertina, Riversdale, Heidelberg, Swellendam, Riversonderend, Caledon, Botrivier, Grabouw, Strand, Somerset West, Khayelitsha, or via Hermanus along R320 or along N2 join R60 via Ashton, Robertson, Worcester, or along R43 via Villersdorp, or towards Alice, Fort Beaufort, Adelaide, Bedford, Cookhouse, Somerset East, Pearston, Graaff-Reinet, join N9 via Aberdeen, join R61 via Beaufort West, Laingsburg, Touws River, Worcester, Paarl, Bellville, or towards Ndabakazi Junction, join R409 via Ngqamakwe, Tsomo, join R61 via Queenstown, Tarkastad, Cradock, join N10 take R61 and join N9 towards Graaff-Reinet to Cape Town and return either way on the same route.
- 7.1.1.1 Elliotdale (Origin), Johannesburg Taxi Rank (Destination) ecbrcad1232(3100551000Z310201525)From Elliotdale Taxi Rank along unmarked road, join N2 via Umtata, Mount Frere, Kokstad, join R617 via Franklin, Underberg, Bulwer, join N3 via Howick, Mooi River, Escourt, Van Renen, Harrismith, Warden, Villiers, or join R393 towards Elliot via Barkly East, along R58 turn off R392 towards Sterkspruit, join R726 towards N1 join N5 via Winburg, Senekal or join R61 via Cofimvaba, Queenstown, join N6 via Jamestown, Aliwal North, Rouxville, Smithfield, Redersburg, Bloemfontein, join N1 via Kroonstad, or join R30 via Bradford, Theunissen, Virginia, Welkom, Odendaalsrus, Bothaville, Orkney, Klerksdorp, Ventersdorp, Derby, Rustenburg, join R510 towards Northam, join N12 or via Potchefstroom, join R26 via Zastron, Wepener, Hobhouse, join N8 towards Lady Brand, via Bethlehem, join R714 towards Warden along N3 join R103 towards Vrede join R546 via Standerton, Secunda to Johannesburg Taxi Rank and return either way.

- 1) AOECORTL11271 2) Lizo Manitshana 8305305608080
- 4) not available

New OI

6)

- 776 Kapayi Street, Ngangelizwe Location, Mthatha, 5099 UMTATA TAXI OWNERS ASSOCIATION
- 5) 1 x 15 (Seating)

- 7.1.) Proposed List of Routes
- 7.1.1.) Minibus taxi-type service
- 7.1.1.1. Umtata (Origin), Port St Johns (Destination) ecbrcortd026(3100Ll3100HF10046714)From Umtata Circus Triangle Rank along R61 to Port St. Johns and return
- 7.1.1.2. Siwalala Taxi Rank (Origin), Idutywa (Destination) ecbrcortd027(30014I31008B10046715)From Umtata Main Taxi Rank along N2 to Idutywa and return. (no passengers to be picked up en route)
- 7.1.1.3. Siwalala Taxi Rank (Origin), Mqanduli (Destination) ecbrcortd024(30014l3100EK00046708)From Umtata main taxi rank along N2 to Idutywa and turn left at Viedgesville to Mqanduli and return
- 7.1.1.4. Umtata (Origin), Libode (Destination) ecbrcortd025(3100Ll3100BW10046709)From Umtata Circus Triangle rank along R61 to Libode and Ntlaza Hospital and return
- 7.1.1.5. Siwalala Taxi Rank (Origin), Mount Frere (Destination) ecbrcortd030(30014l3100O310046719)From Umtata main taxi rank along Nr to Mount Frere and return (no passengers to be picked up en route)
- 7.1.1.6. Siwalala Taxi Rank (Origin), Bizana (Destination) ecbrcortd031(30014l31001F10046720)From Umtata main taxi rank along N2 turn right at Phakade Junction towards Magusheni and turn left at Magusheni to Bizana and return (no passengers to be picked up en route)
- 7.1.1.7. Siwalala Taxi Rank (Origin), Butterworth (Destination) ecbrcortd028(30014l31002F10046716)From Umtata Main Taxi Rank along N2 to Butterworth and return (no passengers to be picked up en route)
- 7.1.1.8. Siwalala Taxi Rank (Origin), Engcobo (Destination) ecbrcortd029(30014l31005D10046718)From Umtata Main Taxi Rank to Engcobo Taxi Rank and return (no passengers to be picked up en route)
- 7.1.1.9. Umtata (Origin), Umtata (Destination) ecbrcortd344(3100Ll3100Ll00048025)From Mamela Taxi Rank join R61 to to Mandela Park, start to drop to the following stops: Ezinkunini, Ezigusheni, turn left to Mandela, JJ stop, Funda stop, Paraffin, Emaggirheni stop, Fix Stop, Datyana Stop, Circle and back to town (pick up passengers)
- 7.1.1.1 Siwalala Taxi Rank (Origin), Durban CBD (Durban Metro) (Destination) ecbrcortd038(30014I2206LS10046728)From Umtata main taxi rank along N2 to Durban (South Coast route) and return
- 7.1.1.1 Siwalala Taxi Rank (Origin), Durban Metro (Destination) ecbrcortd039(30014l21004R10046729)From Umtata main taxi rank along N2 to join a route to Pietermaritzburg at Weza junction to Durban via Pietermaritzburg and return
- 7.1.1.1 Siwalala Taxi Rank (Origin), Johannesburg Other (Johannesburg South) (Destination) ecbrcortd036(30014l12059J10046726)From Umtata main taxi rank along N2 and join route to Umzimkhulu at Weza junction via Pietermaritzburg to Johannesburg and return (no passengers to be picked up en route)
- 7.1.1.1 Siwalala Taxi Rank (Origin), Rustenburg (Destination) ecbrcortd037(30014I6100IN10046727)From Umtata main taxi rank along N2 and join route to Kokstad and pass through Kokstad and Bulwa to join N3 and go via Johannesburg to Rustenburg and return (no passengers to be picked up en route)
- 7.1.1.1 Siwalala Taxi Rank (Origin), Johannesburg Other (Johannesburg South) (Destination) ecbrcortd034(30014l12059J10046723)From Umtata main taxi rank along R61 to Engcobo, Queenstown, Aliwal North, via Bloemfontein, join N1 to Johannesburg. (no passengers to be picked up en route)
- 7.1.1.1 Siwalala Taxi Rank (Origin), Rustenburg (Destination) ecbrcortd035(30014I12059J10046724)From Umtata main taxi rank along R61 to Engcobo join the route to Elliot, Barkley East, Aliwal North bypass Bloemfontein join N1 and later R30 to Rustenburg (no passengers to be picked up en route)
- 7.1.1.1 Siwalala Taxi Rank (Origin), Matatiele (Destination) ecbrcortd032(30014I2100D510046721)From Umtata main taxi rank along N2 and turn left to join R56 to Matatiele and return (no passengers to be picked up en route)
- 7.1.1.1 Siwalala Taxi Rank (Origin), Umzimkulu (Destination) ecbrcortd033(30014I3100LL10046722)From Umtata main taxi rank along N2 and turn left at Weza to Umzimkhulu and return (no passengers to be picked up en route)
- 7.1.1.1 Siwalala Taxi Rank (Origin), Siwalala Taxi Rank (Destination) ecbrcortd359(30014I30014I00048061)From Umtata main rank up to York Road, turn right Nelson Mandela Drive, Pass Umtata General Hospital, Myezo, Holiday Inn, Old Nkululekwani and drive through Ultra City to Lindile area and back to Umtata Taxi Rank (dropping off and picking up the

same route).

- 7.1.1.1 Umtata (Origin), Umtata (Destination) ecbrcortd358(3100Ll3100Ll00048060)From Ngangelizwe, Ikwezi, Waterfall taxi sub-rank with passengers to locations along N2, dropping down and picking up passengers at Southernwood, Zimbane Valley, Eskom, Unitra, Hospital and Transkei college and return back with passengers, dropping down and picking up passengers on the way to the sub-rank.
- 7.1.1.2 Umtata (Origin), Umtata (Destination) ecbrcortd357(3100Ll3100Ll00048059)From Ngangelizwe, Ikwezi, Waterfall taxi sub-rank with passengers to any point within Umtata dropping down and picking passengers, dropping down and picking up passengers on the way back.
- 7.1.1.2 Umtata (Origin), Umtata (Destination) ecbrcortd369(3100Ll3100Ll00048058)From Mthatha North Crest rank, turn left at the Kentucky robots, join N2 from Durban pass robots on the N2, turn left after robots join Nqadu road, go straight to Phase 1, Phase 2, Phase 3 and come back again to join the John Beer Drive to the robots, join N2 from Durban back to town
- 7.1.1.2 Umtata (Origin), Umtata (Destination) ecbrcortd368(3100LI3100LI00048057)From Mthatha CBD area, turn left into N2, proceed straight by N2 road, turn left after bridge mtors, proceed straight to Fifth Avenue and you join N2 from Durban coming back to Umthatha
- 7.1.1.2 Umtata (Origin), Umtata (Destination) ecbrcortd367(3100Ll3100Ll00048056)From Mthatha CBD area, turn left into N2, proceed straight by N2 road, right turn by the N2 traffic lights, join Gerald Hawke's street, go straight and pass Hill Crest, join Mnyamanzi Street at Hillcrest Extenion, proceed straight to Maydene Farm and come back using the same route, join N2 to Mthatha.
- 7.1.1.2 Umtata (Origin), Umtata (Destination) ecbrcortd366(3100Ll3100Ll00048055)From Mthatha CBD area, turn left into N2, proceed straight by N2 road, left turn by the N2 traffic lights, join John Beer drive, proceed until you reach Gladys King Junior Secondary School, come back with the same route back to the traffic lights and join N2 back to Mthatha.
- 7.1.1.2 Umtata (Origin), Umtata (Destination) ecbrcortd349(3100Ll3100Ll00048054)From Mamela Taxi Rank join R61 to Sgubudu stop, KwaLufefeni, Ezimeyileni, Xaba, Mcothi, Cimela, Pumalishwa, KwaMajezi, Ntsebebacile, kuG, Emajola, Mpandela and pick and drop passengers to town.
- 7.1.1.2 Umtata (Origin), Umtata (Destination) ecbrcortd348(3100Ll3100Ll00048053)From Mamela Taxi Rank join R61 to Ntshangase, Nkotana stop and pick and drop passengers back to town.
- 7.1.1.2 Umtata (Origin), Umtata (Destination) ecbrcortd354(3100Ll3100Ll00048052)From Mamela Taxi Rank join R61 to Mpeko start to drop the following stops: Kaplan, Tshemese, KwaNcokazi, kwaMadosini, eClinic, kuGontyo, eBuntu, Centuli and back to town (pick the passengers)
- 7.1.1.2 Umtata (Origin), Umtata (Destination) ecbrcortd356(3100Ll3100Ll00048051)From Mamela Taxi Rank join R61 to Mbozisa start to drop to the following stops: Ntlanzi, Sigangeni, kwaNdungwana, Baziya forest and Mbozisa and back to town (pick the passengers).
- 7.1.1.2 Umtata (Origin), Umtata (Destination) ecbrcortd347(3100Ll3100Ll3100Ll00048050)From Mamela Taxi Rank join R61 to Maranisini Clinic, Radebe stop, Mavis, Komkhulu, Joyi, Mangisa, Matankini, Passage, Emangcwabeni, Siphambuka, and pick and drop passengers back to town.
- 7.1.1.3 Umtata (Origin), Umtata (Destination) ecbrcortd351(3100Ll3100Ll00048049)From Mamela Taxi Rank join R61 to Langeni start to drop to the following stops Tabase, Venkileni, Nombewu, Skrobeni, Lwandlana stop, Gqogqorha, Mpafane and back to town (pick the passengers)
- 7.1.1.3 Umtata (Origin), Umtata (Destination) ecbrcortd350(3100Ll3100Ll00048048)From Mamela Taxi Rank join R61 to Kwarini, Xongora, Ntilini, Tungwana, Makamba, Dwaleni, Konqeni, Sabe stop and pick and drop passengers to town.
- 7.1.1.3 Umtata (Origin), Umtata (Destination) ecbrcortd355(3100Ll3100Ll00048047)From Mamela Taxi Rank join R61 to Kambi start to drop to the following stops: Ezihagwini, Lusaka, Noluthando, Matshongwe stop, and back to town (pick the passengers)
- 7.1.1.3 Umtata (Origin), Umtata (Destination) ecbrcortd352(3100Ll3100Ll00048046)From Mamela Taxi Rank join R61 to Baziya start to drop to the following stops: Ngqunge stop, Mampingeni, Sigubudu, Makaula, Biziya Mission, Jungqe, Choghlan and back to town (pick passengers)
- 7.1.1.3 Umtata (Origin), Umtata (Destination) ecbrcortd376(3100Ll3100Ll00048044)From Golden Egg Taxi rank join Qokolweni road, turn right to Tesco drive in Emasoka, turn to Emergency via Sun City proceed to Jam Alley, Jejane, Elityeni, turn right to Sopia, drop off and pick up via the same route.
- 7.1.1.3 Umtata (Origin), Umtata (Destination) ecbrcortd353(3100Ll3100Ll00048045)From Mamela Taxi Rank join R61 Efata start to drop to following stops: Cicira, KwaSimango, Noluthando, KwaDosi, Emajonini, Ross, Erangeni, Ngcenganestop,

Ggabata and back to town (pick the passengers)

- 7.1.1.3 Umtata (Origin), Umtata (Destination) ecbrcortd378(3100Ll3100Ll00048043)From Golden Egg Taxi rank join Nto Mthatha General Hospital, proceed to Fort Gale, straight to Sissons Street to Nelson Mandela Hospital back to Myezo and Unitra, drop off and pick up via same route.
- 7.1.1.3 Umtata (Origin), Umtata (Destination) ecbrcortd377(3100Ll3100Ll00048042)From Golden Egg Taxi rank join N2, turn left to Southern Wood, proceed to Ezintsimbini to main circle, drop off and pickk up via the same route.
- 7.1.1.3 Umtata (Origin), Umtata (Destination) ecbrcortd379(3100Ll3100Ll00048041)From Golden Egg Taxi rank join N2, turn left at first robots to Southern wood, proceed to Weirs Cash and Carry junction to Metro, turn to Ostrich, proceed to Kuyasa, turn left to Vulindlela Heights, Pick and Pay, Falcon Street, Distillers to King Fish, turn to Flamingo drive, to Ntsasa, drop off and pick up via same route.
- 7.1.1.3 Umtata (Origin), Umtata (Destination) ecbrcortd383(3100Ll3100Ll00048040)From Golden Egg Taxi rank join N2, proceed to Ematyeni Engqina to Lukhwethu, China, Mkhweza to Daligugu, drop off and pick up via same route.
- 7.1.1.4 Umtata (Origin), Umtata (Destination) ecbrcortd385(3100Ll3100Ll00048039)From Golden Egg Taxi rank join N2 to Xugxwala, turn right to Mqekezweni, turn left to Julukuqu, Mpikwana, Gxwalubomvu, turn left to Msana, drop off and pick up via the same route.
- 7.1.1.4 Umtata (Origin), Umtata (Destination) ecbrcortd380(3100Ll3100Ll00048038)From Golden Egg Taxi rank join N2 to Qweqwe, Payne, proceed to Maweleni, New Town to Upper Qweqwe, proceed to Centuli, turn back to Mthentu, Mzinya, Mbashe drop off and pick up via the same route.
- 7.1.1.4 Umtata (Origin), Umtata (Destination) ecbrcortd386(3100Ll3100Ll00048037)From Golden Egg Taxi rank join N2 to Maweleni, turn left to Mandlovini, to Emaholweni, drop off and pick up via the same route.
- 7.1.1.4 Umtata (Origin), Umtata (Destination) ecbrcortd375(3100Ll3100Ll00048036)From Golden Egg Taxi rank join N2 to Holiday Inn, Enkulukweni, Ultra City, South Ridge (Turn left to South ridge), Sidwadwa, College, Amendu, Manpower, turn right to Upper Zimbane, Mpukwedlada, Bam Ekoneni, Eskolweni, turn right to Dalubuhle, Tip Top, Eskolweni, Eposini, Tripple Six, Emangcwabeni, turn right to Cash Build, ZamaZama to Capital, Enkontyweni, drop off and pick up, return via same route.
- 7.1.1.4 Umtata (Origin), Umtata (Destination) ecbrcortd384(3100Ll3100Ll00048035)From Golden Egg Taxi rank join N2 proceed to Mthentu, turn right to Ndibela, Krune, drop off and pick up via the same route.
- 7.1.1.4 Umtata (Origin), Umtata (Destination) ecbrcortd382(3100Ll3100Ll00048034)From Golden Egg Taxi rank join N2 proceed to Bityi, Mqekezweni, to Julukuqu to Tyelebana, turn left to Malindi, drop off and pick up return via same route.
- 7.1.1.4 Umtata (Origin), Umtata (Destination) ecbrcortd381(3100Ll3100Ll00048033)From Golden Egg Taxi rank join N2 proceed straight, turn left to Ngweni, Sakhela to Madondile, turn left to Joko, to Mvezo, drop off and pick up via the same route.
- 7.1.1.4 Umtata (Origin), Umtata (Destination) ecbrcortd374(3100Ll3100Ll00048032)From Circus Triangle Taxi rank, join R61 to Ngqeleni and then turn right to T30 before Buntingville bridge, turn right to Mandlovini and start to drop off and pick up the following: Ndindimeni, Mandlovini and turn back to town in kwaNtsaka via the same route.
- 7.1.1.4 Umtata (Origin), Umtata (Destination) ecbrcortd373(3100Ll3100Ll00048031)From Circus Triangle Taxi rank, join R61 to Ngobozi and turn right across the bridge and pick up to the following stops: Tankini, Makalini, Mbulelo and Ntaphane via the same route.
- 7.1.1.4 Umtata (Origin), Umtata (Destination) ecbrcortd371(3100Ll3100Ll00048030)From Circus Triangle Taxi rank, join R61 to Misty Mount and start to drop off and pick up to the following stops: Lubobeni, Morrisson, St Patricks, Nkawukazi, Mazetsheni, Songgengga, Nkosazan, Wholesale and return back via the same route.
- 7.1.1.5 Umtata (Origin), Umtata (Destination) ecbrcortd370(3100Ll3100Ll00048029)From Circus Triangle Taxi rank, join R61 to Corana and start to drop off and pick up to the following stops: Ntloko, Joyce, Vuma, Ngebulana, Ntongana, Ndlelembini and return back to Ngqeleni junction via the same route.
- 7.1.1.5 Umtata (Origin), Umtata (Destination) ecbrcortd372(3100Ll3100Ll00048028)From Circus Triangle Taxi rank, join R61 to Buntingville and turn right to join T30 and start drop off and pick up to the following stops: Two Trees, Mhlana, MaMpondo, Ndamase S.S.S. and return back at Nimhi stop via the same route.
- 7.1.1.5 Umtata (Origin), Umtata (Destination) ecbrcortd346(3100Ll3100Ll00048027)From Mamela Taxi Rank join R61 to Chris Hani stop at No 6 turn up to Ultra City junction stop, Zibaya, Lusanda, Lindile back to join R61 turn left to Bedford Hospital, pick Drop passengers and back to town with passengers
- 7.1.1.5 Umtata (Origin), Umtata (Destination) ecbrcortd345(3100Ll3100Ll00048026)From Mamela Taxi Rank join R61 to Slovo

- Park drop: Ematyeni stop, Slovo Gate, Mtheleli stop, Koyana stop, Mjulwa stop, Maqondana stop, Circle stop back to town (pick up passengers)
- 7.1.1.5 Siwalala Taxi Rank (Origin), Siwalala Taxi Rank (Destination) ecbrcortd022(30014l30014l00046705)From Umtata Main Taxi Rank to any point within Umtata and return back to main rank
- 7.1.1.5 Siwalala Taxi Rank (Origin), Umtata NU (King Sabata Dalindyebo Rural) (Destination) ecbrcortd023(30014l3202US00046706)From Umtata main Taxi Rank to locations along N2 to Sibangweni, Maqanyeni, Gotyibeni, Lurasini, Bafazi, Mhlakulo, Tankini and Jojweni and back to Umtata main Taxi Rank
- 7.1.1.5 Siwalala Taxi Rank (Origin), Cape Town CBD (City of Cape Town) (Destination) ecbrcortd018(30014I4209SS10046674)From Umtata Taxi Rank join R61 to Engcobo, Cofimvaba, Queenstown turn left join R61 to Tarkastad, Cradock, Graaff Reinet, via Aberdeen, Beaufort West turn left join in Lower Ramra, Laingsburg, Touws River, Worcester, Paarl to Cape Town and return
- 7.1.1.5 Siwalala Taxi Rank (Origin), Cape Town CBD (City of Cape Town) (Destination) ecbrcortd017(30014l4209SS10046673)From Umtata Taxi Rank along N2 join R63 Komga, King William's Town, join N2 Peddie, Grahamstown to Port Elizabeth, Humansdorp, Plettenberg Bay, Knysna, George, Mossel Bay, Riversdale, Swellendam, Strank to Cape Town and return
- 7.1.1.5 Siwalala Taxi Rank (Origin), Pietermaritzburg (PMB/Msunduzi) (Destination) ecbrcortd016(30014I22068T10046672)From Umtata Taxi Rank along N2 to join Umzimkhulu route at Weza Junction to Pietermaritzburg and return
- 7.1.1.5 Umtata (Origin), Umtata (Destination) ecbrcortd343(3100Ll3100Ll00048024)From Mamela Taxi Rank join R61 to Police Camp, Central, Fort Gale, Nelson Mandela Hospital and pick up and drop passengers back to town.
- 7.1.1.6 Siwalala Taxi Rank (Origin), Umtata (Destination) ecbrcortd365(30014l3100Ll00048065)From Umtata main rank up to York Road, turn right Nelson Mandela Drive, Pass Umtata General Hospital, Myezo, Holiday Inn, Qewqwe and turn left at Maweleni bus stop to Ntshele Location and turn back o the same route (drop off and pick up).
- 7.1.1.6 Siwalala Taxi Rank (Origin), Umtata (Destination) ecbrcortd363(30014l3100Ll00048064)From Umtata main rank up to York Road, turn right Nelson Mandela Drive, Pass Umtata General Hospital, Myezo, Holiday Inn, Old Nkululekwani. Pass Umtata city and turn right to Old Payne (drop off and return with the same route)
- 7.1.1.6 Siwalala Taxi Rank (Origin), Umtata (Destination) ecbrcortd364(30014I3100Ll00048063)From Umtata main rank up to York Road, turn right Nelson Mandela Drive, Pass Umtata General Hospital, Myezo, Holiday Inn, Old Nkululekwani, pass Ultra City, Payne to Qweqwe, turn right to Luthuthu and return with the same route (drop off and pick up)
- 7.1.1.6 Siwalala Taxi Rank (Origin), Umtata (Destination) ecbrcortd361(30014I3100LI00048062)From Umtata main rank up to York Road, turn right Nelson Mandela Drive, Pass Umtata General Hospital, Myezo, Holiday Inn, Old Nkululekwani and drive through Ultra City and turn to Old Payne (drop off and pick up)
- 7.1.1.6 Siwalala Taxi Rank (Origin), Umtata (Destination) ecbrcortd360(30014l3100Ll00048067)From Umtata main rank up to York Road, turn right Nelson Mandela Drive, to Ultra City, turn left, pass Eastern Cape Technikon after facility turn right to New Payne (drop off and pick up)
- 7.1.1.6 Siwalala Taxi Rank (Origin), Umtata (Destination) ecbrcortd362(30014l3100Ll00048066)From Umtata main rank up to York Road, turn right Nelson Mandela Drive, Pass Umtata General Hospital, through Myezo, Holiday Inn, new Payne, Ngxubevange, (drop off and pick up) turn back on the same route.

1) AOECORTL11271 2) Lizo Manitshana 8305305608080 5

3) 776 Kapayi Street, Ngangelizwe Location, Mthatha, 5099 UMTATA TAXI OWNERS ASSOCIATION

4) not available New OL

5) 1 x 15 (Seating)
Gazette Number: ORT104NAT (19 Nov 2015)

7.1.) Proposed List of Routes

- 7.1.1.) Minibus taxi-type service
- 7.1.1.1. Siwalala Taxi Rank (Origin), Umtata (Destination) ecbrcortd362(30014l3100Ll00048066)From Umtata main rank up to York Road, turn right Nelson Mandela Drive, Pass Umtata General Hospital, through Myezo, Holiday Inn, new Payne, Ngxubevange, (drop off and pick up) turn back on the same route.
- 7.1.1.2. Siwalala Taxi Rank (Origin), Umtata (Destination) ecbrcortd360(30014l3100Ll00048067)From Umtata main rank up to York Road, turn right Nelson Mandela Drive, to Ultra City, turn left, pass Eastern Cape Technikon after facility turn right to New Payne (drop off and pick up)

- 7.1.1.3. Siwalala Taxi Rank (Origin), Umtata (Destination) ecbrcortd364(30014I3100L100048063)From Umtata main rank up to York Road, turn right Nelson Mandela Drive, Pass Umtata General Hospital, Myezo, Holiday Inn, Old Nkululekwani, pass Ultra City, Payne to Qweqwe, turn right to Luthuthu and return with the same route (drop off and pick up)
- 7.1.1.4. Siwalala Taxi Rank (Origin), Umtata (Destination) ecbrcortd361(30014l3100Ll00048062)From Umtata main rank up to York Road, turn right Nelson Mandela Drive, Pass Umtata General Hospital, Myezo, Holiday Inn, Old Nkululekwani and drive through Ultra City and turn to Old Payne (drop off and pick up)
- 7.1.1.5. Siwalala Taxi Rank (Origin), Umtata (Destination) ecbrcortd363(30014l3100Ll00048064)From Umtata main rank up to York Road, turn right Nelson Mandela Drive, Pass Umtata General Hospital, Myezo, Holiday Inn, Old Nkululekwani. Pass Umtata city and turn right to Old Payne (drop off and return with the same route)
- 7.1.1.6. Siwalala Taxi Rank (Origin), Umtata (Destination) ecbrcortd365(30014l3100Ll00048065)From Umtata main rank up to York Road, turn right Nelson Mandela Drive, Pass Umtata General Hospital, Myezo, Holiday Inn, Qewqwe and turn left at Maweleni bus stop to Ntshele Location and turn back o the same route (drop off and pick up).
- 7.1.1.7. Siwalala Taxi Rank (Origin), Pietermaritzburg (PMB/Msunduzi) (Destination) ecbrcortd016(30014I22068T10046672)From Umtata Taxi Rank along N2 to join Umzimkhulu route at Weza Junction to Pietermaritzburg and return
- 7.1.1.8. Siwalala Taxi Rank (Origin), Cape Town CBD (City of Cape Town) (Destination) ecbrcortd018(30014I4209SS10046674)From Umtata Taxi Rank join R61 to Engcobo, Cofimvaba, Queenstown turn left join R61 to Tarkastad, Cradock, Graaff Reinet, via Aberdeen, Beaufort West turn left join in Lower Ramra, Laingsburg, Touws River, Worcester, Paarl to Cape Town and return
- 7.1.1.9. Siwalala Taxi Rank (Origin), Cape Town CBD (City of Cape Town) (Destination) ecbrcortd017(30014I4209SS10046673)From Umtata Taxi Rank along N2 join R63 Komga, King William's Town, join N2 Peddie, Grahamstown to Port Elizabeth, Humansdorp, Plettenberg Bay, Knysna, George, Mossel Bay, Riversdale, Swellendam, Strank to Cape Town and return
- 7.1.1.1 Umtata (Origin), Umtata (Destination) ecbrcortd344(3100Ll3100Ll00048025)From Mamela Taxi Rank join R61 to to Mandela Park, start to drop to the following stops: Ezinkunini, Ezigusheni, turn left to Mandela, JJ stop, Funda stop, Paraffin, Emaggirheni stop, Fix Stop, Datyana Stop, Circle and back to town (pick up passengers)
- 7.1.1.1 Umtata (Origin), Umtata (Destination) ecbrcortd345(3100Ll3100Ll00048026)From Mamela Taxi Rank join R61 to Slovo Park drop: Ematyeni stop, Slovo Gate, Mtheleli stop, Koyana stop, Mjulwa stop, Maqondana stop, Circle stop back to town (pick up passengers)
- 7.1.1.1 Umtata (Origin), Umtata (Destination) ecbrcortd343(3100Ll3100Ll00048024)From Mamela Taxi Rank join R61 to Police Camp, Central, Fort Gale, Nelson Mandela Hospital and pick up and drop passengers back to town.
- 7.1.1.1 Umtata (Origin), Umtata (Destination) ecbrcortd346(3100Ll3100Ll00048027)From Mamela Taxi Rank join R61 to Chris Hani stop at No 6 turn up to Ultra City junction stop, Zibaya, Lusanda, Lindile back to join R61 turn left to Bedford Hospital, pick Drop passengers and back to town with passengers
- 7.1.1.1 Umtata (Origin), Umtata (Destination) ecbrcortd372(3100Ll3100Ll00048028)From Circus Triangle Taxi rank, join R61 to Buntingville and turn right to join T30 and start drop off and pick up to the following stops: Two Trees, Mhlana, MaMpondo, Ndamase S.S.S. and return back at Nimhi stop via the same route.
- 7.1.1.1 Siwalala Taxi Rank (Origin), Mqanduli (Destination) ecbrcortd024(30014l3100EK00046708)From Umtata main taxi rank along N2 to Idutywa and turn left at Viedgesville to Mqanduli and return
- 7.1.1.1 Umtata (Origin), Libode (Destination) ecbrcortd025(3100Ll3100BW10046709)From Umtata Circus Triangle rank along R61 to Libode and Ntlaza Hospital and return
- 7.1.1.1 Umtata (Origin), Umtata (Destination) ecbrcortd353(3100Ll3100Ll00048045)From Mamela Taxi Rank join R61 Efata start to drop to following stops: Cicira, KwaSimango, Noluthando, KwaDosi, Emajonini, Ross, Erangeni, Ngcenganestop, Gqabata and back to town (pick the passengers)
- 7.1.1.1 Umtata (Origin), Umtata (Destination) ecbrcortd352(3100Ll3100Ll00048046)From Mamela Taxi Rank join R61 to Baziya start to drop to the following stops: Ngqunge stop, Mampingeni, Sigubudu, Makaula, Biziya Mission, Jungqe, Choghlan and back to town (pick passengers)
- 7.1.1.1 Umtata (Origin), Umtata (Destination) ecbrcortd379(3100Ll3100Ll00048041)From Golden Egg Taxi rank join N2, turn left at first robots to Southern wood, proceed to Weirs Cash and Carry junction to Metro, turn to Ostrich, proceed to Kuyasa, turn left to Vulindlela Heights, Pick and Pay, Falcon Street, Distillers to King Fish, turn to Flamingo drive, to Ntsasa, drop off and pick up via same route.
- 7.1.1.2 Umtata (Origin), Umtata (Destination) ecbrcortd377(3100Ll3100Ll00048042)From Golden Egg Taxi rank join N2, turn

- left to Southern Wood, proceed to Ezintsimbini to main circle, drop off and pickk up via the same route.
- 7.1.1.2 Umtata (Origin), Umtata (Destination) ecbrcortd378(3100Ll3100Ll00048043)From Golden Egg Taxi rank join Nto Mthatha General Hospital, proceed to Fort Gale, straight to Sissons Street to Nelson Mandela Hospital back to Myezo and Unitra, drop off and pick up via same route.
- 7.1.1.2 Umtata (Origin), Umtata (Destination) ecbrcortd376(3100Ll3100Ll00048044)From Golden Egg Taxi rank join Qokolweni road, turn right to Tesco drive in Emasoka, turn to Emergency via Sun City proceed to Jam Alley, Jejane, Elityeni, turn right to Sopia, drop off and pick up via the same route.
- 7.1.1.2 Umtata (Origin), Umtata (Destination) ecbrcortd385(3100Ll3100Ll00048039)From Golden Egg Taxi rank join N2 to Xugxwala, turn right to Mqekezweni, turn left to Julukuqu, Mpikwana, Gxwalubomvu, turn left to Msana, drop off and pick up via the same route.
- 7.1.1.2 Umtata (Origin), Umtata (Destination) ecbrcortd383(3100Ll3100Ll00048040)From Golden Egg Taxi rank join N2, proceed to Ematyeni Engqina to Lukhwethu, China, Mkhweza to Daligugu, drop off and pick up via same route.
- 7.1.1.2 Umtata (Origin), Umtata (Destination) ecbrcortd370(3100Ll3100Ll00048029)From Circus Triangle Taxi rank, join R61 to Corana and start to drop off and pick up to the following stops: Ntloko, Joyce, Vuma, Ngebulana, Ntongana, Ndlelembini and return back to Ngqeleni junction via the same route.
- 7.1.1.2 Umtata (Origin), Umtata (Destination) ecbrcortd371(3100Ll3100Ll00048030)From Circus Triangle Taxi rank, join R61 to Misty Mount and start to drop off and pick up to the following stops: Lubobeni, Morrisson, St Patricks, Nkawukazi, Mazetsheni, Songqengqa, Nkosazan, Wholesale and return back via the same route.
- 7.1.1.2 Umtata (Origin), Umtata (Destination) ecbrcortd373(3100Ll3100Ll00048031)From Circus Triangle Taxi rank, join R61 to Ngobozi and turn right across the bridge and pick up to the following stops: Tankini, Makalini, Mbulelo and Ntaphane via the same route.
- 7.1.1.2 Umtata (Origin), Umtata (Destination) ecbrcortd374(3100Ll3100Ll00048032)From Circus Triangle Taxi rank, join R61 to Ngqeleni and then turn right to T30 before Buntingville bridge, turn right to Mandlovini and start to drop off and pick up the following: Ndindimeni, Mandlovini and turn back to town in kwaNtsaka via the same route.
- 7.1.1.2 Umtata (Origin), Umtata (Destination) ecbrcortd384(3100Ll3100Ll00048035)From Golden Egg Taxi rank join N2 proceed to Mthentu, turn right to Ndibela, Krune, drop off and pick up via the same route.
- 7.1.1.3 Umtata (Origin), Umtata (Destination) ecbrcortd375(3100Ll3100Ll00048036)From Golden Egg Taxi rank join N2 to Holiday Inn, Enkulukweni, Ultra City, South Ridge (Turn left to South ridge), Sidwadwa, College, Amendu, Manpower, turn right to Upper Zimbane, Mpukwedlada, Bam Ekoneni, Eskolweni, turn right to Dalubuhle, Tip Top, Eskolweni, Eposini, Tripple Six, Emangcwabeni, turn right to Cash Build, ZamaZama to Capital, Enkontyweni, drop off and pick up, return via same route.
- 7.1.1.3 Umtata (Origin), Umtata (Destination) ecbrcortd381(3100Ll3100Ll00048033)From Golden Egg Taxi rank join N2 proceed straight, turn left to Ngweni, Sakhela to Madondile, turn left to Joko, to Mvezo, drop off and pick up via the same route.
- 7.1.1.3 Umtata (Origin), Umtata (Destination) ecbrcortd382(3100Ll3100Ll00048034)From Golden Egg Taxi rank join N2 proceed to Bityi, Mqekezweni, to Julukuqu to Tyelebana, turn left to Malindi, drop off and pick up return via same route.
- 7.1.1.3 Umtata (Origin), Umtata (Destination) ecbrcortd386(3100Ll3100Ll00048037)From Golden Egg Taxi rank join N2 to Maweleni, turn left to Mandlovini, to Emaholweni, drop off and pick up via the same route.
- 7.1.1.3 Umtata (Origin), Umtata (Destination) ecbrcortd380(3100Ll3100Ll00048038)From Golden Egg Taxi rank join N2 to Qweqwe, Payne, proceed to Maweleni, New Town to Upper Qweqwe, proceed to Centuli, turn back to Mthentu, Mzinya, Mbashe drop off and pick up via the same route.
- 7.1.1.3 Siwalala Taxi Rank (Origin), Idutywa (Destination) ecbrcortd027(30014I31008B10046715)From Umtata Main Taxi Rank along N2 to Idutywa and return. (no passengers to be picked up en route)
- 7.1.1.3 Umtata (Origin), Port St Johns (Destination) ecbrcortd026(3100Ll3100HF10046714)From Umtata Circus Triangle Rank along R61 to Port St. Johns and return
- 7.1.1.3 Siwalala Taxi Rank (Origin), Engcobo (Destination) ecbrcortd029(30014l31005D10046718)From Umtata Main Taxi Rank to Engcobo Taxi Rank and return (no passengers to be picked up en route)
- 7.1.1.3 Siwalala Taxi Rank (Origin), Butterworth (Destination) ecbrcortd028(30014l31002F10046716)From Umtata Main Taxi Rank along N2 to Butterworth and return (no passengers to be picked up en route)
- 7.1.1.3 Siwalala Taxi Rank (Origin), Bizana (Destination) ecbrcortd031(30014l31001F10046720)From Umtata main taxi rank

- along N2 turn right at Phakade Junction towards Magusheni and turn left at Magusheni to Bizana and return (no passengers to be picked up en route)
- 7.1.1.4 Siwalala Taxi Rank (Origin), Mount Frere (Destination) ecbrcortd030(30014I3100O310046719)From Umtata main taxi rank along Nr to Mount Frere and return (no passengers to be picked up en route)
- 7.1.1.4 Siwalala Taxi Rank (Origin), Umzimkulu (Destination) ecbrcortd033(30014l3100LL10046722)From Umtata main taxi rank along N2 and turn left at Weza to Umzimkhulu and return (no passengers to be picked up en route)
- 7.1.1.4 Siwalala Taxi Rank (Origin), Matatiele (Destination) ecbrcortd032(30014I2100D510046721)From Umtata main taxi rank along N2 and turn left to join R56 to Matatiele and return (no passengers to be picked up en route)
- 7.1.1.4 Siwalala Taxi Rank (Origin), Johannesburg Other (Johannesburg South) (Destination) ecbrcortd034(30014l12059J10046723)From Umtata main taxi rank along R61 to Engcobo, Queenstown, Aliwal North, via Bloemfontein, join N1 to Johannesburg. (no passengers to be picked up en route)
- 7.1.1.4 Siwalala Taxi Rank (Origin), Rustenburg (Destination) ecbrcortd035(30014I12059J10046724)From Umtata main taxi rank along R61 to Engcobo join the route to Elliot, Barkley East, Aliwal North bypass Bloemfontein join N1 and later R30 to Rustenburg (no passengers to be picked up en route)
- 7.1.1.4 Siwalala Taxi Rank (Origin), Johannesburg Other (Johannesburg South) (Destination) ecbrcortd036(30014l12059J10046726)From Umtata main taxi rank along N2 and join route to Umzimkhulu at Weza junction via Pietermaritzburg to Johannesburg and return (no passengers to be picked up en route)
- 7.1.1.4 Siwalala Taxi Rank (Origin), Rustenburg (Destination) ecbrcortd037(30014l6100IN10046727)From Umtata main taxi rank along N2 and join route to Kokstad and pass through Kokstad and Bulwa to join N3 and go via Johannesburg to Rustenburg and return (no passengers to be picked up en route)
- 7.1.1.4 Siwalala Taxi Rank (Origin), Durban CBD (Durban Metro) (Destination) ecbrcortd038(30014I2206LS10046728)From Umtata main taxi rank along N2 to Durban (South Coast route) and return
- 7.1.1.4 Siwalala Taxi Rank (Origin), Durban Metro (Destination) ecbrcortd039(30014l21004R10046729)From Umtata main taxi rank along N2 to join a route to Pietermaritzburg at Weza junction to Durban via Pietermaritzburg and return
- 7.1.1.4 Umtata (Origin), Umtata (Destination) ecbrcortd355(3100Ll3100Ll00048047)From Mamela Taxi Rank join R61 to Kambi start to drop to the following stops: Ezihagwini, Lusaka, Noluthando, Matshongwe stop, and back to town (pick the passengers)
- 7.1.1.5 Umtata (Origin), Umtata (Destination) ecbrcortd350(3100Ll3100Ll00048048)From Mamela Taxi Rank join R61 to Kwarini, Xongora, Ntilini, Tungwana, Makamba, Dwaleni, Konqeni, Sabe stop and pick and drop passengers to town.
- 7.1.1.5 Umtata (Origin), Umtata (Destination) ecbrcortd351(3100Ll3100Ll00048049)From Mamela Taxi Rank join R61 to Langeni start to drop to the following stops Tabase, Venkileni, Nombewu, Skrobeni, Lwandlana stop, Gqogqorha, Mpafane and back to town (pick the passengers)
- 7.1.1.5 Umtata (Origin), Umtata (Destination) ecbrcortd356(3100Ll3100Ll00048051)From Mamela Taxi Rank join R61 to Mbozisa start to drop to the following stops: Ntlanzi, Sigangeni, kwaNdungwana, Baziya forest and Mbozisa and back to town (pick the passengers).
- 7.1.1.5 Umtata (Origin), Umtata (Destination) ecbrcortd347(3100Ll3100Ll3100Ll00048050)From Mamela Taxi Rank join R61 to Maranisini Clinic, Radebe stop, Mavis, Komkhulu, Joyi, Mangisa, Matankini, Passage, Emangcwabeni, Siphambuka, and pick and drop passengers back to town.
- 7.1.1.5 Umtata (Origin), Umtata (Destination) ecbrcortd354(3100Ll3100Ll00048052)From Mamela Taxi Rank join R61 to Mpeko start to drop the following stops: Kaplan, Tshemese, KwaNcokazi, kwaMadosini, eClinic, kuGontyo, eBuntu, Centuli and back to town (pick the passengers)
- 7.1.1.5 Umtata (Origin), Umtata (Destination) ecbrcortd348(3100Ll3100Ll00048053)From Mamela Taxi Rank join R61 to Ntshangase, Nkotana stop and pick and drop passengers back to town.
- 7.1.1.5 Umtata (Origin), Umtata (Destination) ecbrcortd349(3100Ll3100Ll00048054)From Mamela Taxi Rank join R61 to Sgubudu stop, KwaLufefeni, Ezimeyileni, Xaba, Mcothi, Cimela, Pumalishwa, KwaMajezi, Ntsebebacile, kuG, Emajola, Mpandela and pick and drop passengers to town.
- 7.1.1.5 Umtata (Origin), Umtata (Destination) ecbrcortd366(3100Ll3100Ll00048055)From Mthatha CBD area, turn left into N2, proceed straight by N2 road, left turn by the N2 traffic lights, join John Beer drive, proceed until you reach Gladys King Junior Secondary School, come back with the same route back to the traffic lights and join N2 back to Mthatha.
- 7.1.1.5 Umtata (Origin), Umtata (Destination) ecbrcortd367(3100LI3100LI00048056)From Mthatha CBD area, turn left into N2,

proceed straight by N2 road, right turn by the N2 traffic lights, join Gerald Hawke's street, go straight and pass Hill Crest, join Mnyamanzi Street at Hillcrest Extenion, proceed straight to Maydene Farm and come back using the same route, join N2 to Mthatha.

- 7.1.1.5 Umtata (Origin), Umtata (Destination) ecbrcortd368(3100LI3100LI00048057)From Mthatha CBD area, turn left into N2, proceed straight by N2 road, turn left after bridge mtors, proceed straight to Fifth Avenue and you join N2 from Durban coming back to Umthatha
- 7.1.1.6 Umtata (Origin), Umtata (Destination) ecbrcortd369(3100Ll3100Ll00048058)From Mthatha North Crest rank, turn left at the Kentucky robots, join N2 from Durban pass robots on the N2, turn left after robots join Nqadu road, go straight to Phase 1, Phase 2, Phase 3 and come back again to join the John Beer Drive to the robots, join N2 from Durban back to town
- 7.1.1.6 Umtata (Origin), Umtata (Destination) ecbrcortd357(3100Ll3100Ll00048059)From Ngangelizwe, Ikwezi, Waterfall taxi sub-rank with passengers to any point within Umtata dropping down and picking passengers, dropping down and picking up passengers on the way back.
- 7.1.1.6 Umtata (Origin), Umtata (Destination) ecbrcortd358(3100Ll3100Ll00048060)From Ngangelizwe, Ikwezi, Waterfall taxi sub-rank with passengers to locations along N2, dropping down and picking up passengers at Southernwood, Zimbane Valley, Eskom, Unitra, Hospital and Transkei college and return back with passengers, dropping down and picking up passengers on the way to the sub-rank.
- 7.1.1.6 Siwalala Taxi Rank (Origin), Siwalala Taxi Rank (Destination) ecbrcortd359(30014I30014I00048061)From Umtata main rank up to York Road, turn right Nelson Mandela Drive, Pass Umtata General Hospital, Myezo, Holiday Inn, Old Nkululekwani and drive through Ultra City to Lindile area and back to Umtata Taxi Rank (dropping off and picking up the same route).
- 7.1.1.6 Siwalala Taxi Rank (Origin), Umtata NU (King Sabata Dalindyebo Rural) (Destination) ecbrcortd023(30014l3202US00046706)From Umtata main Taxi Rank to locations along N2 to Sibangweni, Maqanyeni, Gotyibeni, Lurasini, Bafazi, Mhlakulo, Tankini and Jojweni and back to Umtata main Taxi Rank
- 7.1.1.6 Siwalala Taxi Rank (Origin), Siwalala Taxi Rank (Destination) ecbrcortd022(30014l30014l00046705)From Umtata Main Taxi Rank to any point within Umtata and return back to main rank

1) AOECORTL11272 2) Mkholisi Mtirara 6901026827082

3) Mpheko loc, Mpheko, Umtata, 5100 UMTATA TAXI OWNERS ASSOCIATION

Gazette Number: ORT104NAT (19 Nov 2015)

4) not available New OL

5) 1 x 9 (Seating)

7.1.) Proposed List of Routes

6)

7.1.1.) Minibus taxi-type service

- 7.1.1.1. Siwalala Taxi Rank (Origin), Siwalala Taxi Rank (Destination) ecbrcortd022(30014I30014I00046705)From Umtata Main Taxi Rank to any point within Umtata and return back to main rank
- 7.1.1.2. Siwalala Taxi Rank (Origin), Umtata NU (King Sabata Dalindyebo Rural) (Destination) ecbrcortd023(30014I3202US00046706)From Umtata main Taxi Rank to locations along N2 to Sibangweni, Maqanyeni, Gotyibeni, Lurasini, Bafazi, Mhlakulo, Tankini and Jojweni and back to Umtata main Taxi Rank
- 7.1.1.3. Siwalala Taxi Rank (Origin), Durban Metro (Destination) ecbrcortd039(30014l21004R10046729)From Umtata main taxi rank along N2 to join a route to Pietermaritzburg at Weza junction to Durban via Pietermaritzburg and return
- 7.1.1.4. Siwalala Taxi Rank (Origin), Rustenburg (Destination) ecbrcortd037(30014l6100lN10046727)From Umtata main taxi rank along N2 and join route to Kokstad and pass through Kokstad and Bulwa to join N3 and go via Johannesburg to Rustenburg and return (no passengers to be picked up en route)
- 7.1.1.5. Siwalala Taxi Rank (Origin), Durban CBD (Durban Metro) (Destination) ecbrcortd038(30014I2206LS10046728)From Umtata main taxi rank along N2 to Durban (South Coast route) and return
- 7.1.1.6. Siwalala Taxi Rank (Origin), Rustenburg (Destination) ecbrcortd035(30014I12059J10046724)From Umtata main taxi rank along R61 to Engcobo join the route to Elliot, Barkley East, Aliwal North bypass Bloemfontein join N1 and later R30 to Rustenburg (no passengers to be picked up en route)
- 7.1.1.7. Siwalala Taxi Rank (Origin), Johannesburg Other (Johannesburg South) (Destination) ecbrcortd036(30014l12059J10046726)From Umtata main taxi rank along N2 and join route to Umzimkhulu at Weza junction via Pietermaritzburg to Johannesburg and return (no passengers to be picked up en route)

- 7.1.1.8. Siwalala Taxi Rank (Origin), Umzimkulu (Destination) ecbrcortd033(30014I3100LL10046722)From Umtata main taxi rank along N2 and turn left at Weza to Umzimkhulu and return (no passengers to be picked up en route)
- 7.1.1.9. Siwalala Taxi Rank (Origin), Johannesburg Other (Johannesburg South) (Destination) ecbrcortd034(30014l12059J10046723)From Umtata main taxi rank along R61 to Engcobo, Queenstown, Aliwal North, via Bloemfontein, join N1 to Johannesburg. (no passengers to be picked up en route)
- 7.1.1.1 Siwalala Taxi Rank (Origin), Bizana (Destination) ecbrcortd031(30014l31001F10046720)From Umtata main taxi rank along N2 turn right at Phakade Junction towards Magusheni and turn left at Magusheni to Bizana and return (no passengers to be picked up en route)
- 7.1.1.1 Siwalala Taxi Rank (Origin), Matatiele (Destination) ecbrcortd032(30014I2100D510046721)From Umtata main taxi rank along N2 and turn left to join R56 to Matatiele and return (no passengers to be picked up en route)
- 7.1.1.1 Siwalala Taxi Rank (Origin), Engcobo (Destination) ecbrcortd029(30014l31005D10046718)From Umtata Main Taxi Rank to Engcobo Taxi Rank and return (no passengers to be picked up en route)
- 7.1.1.1 Siwalala Taxi Rank (Origin), Mount Frere (Destination) ecbrcortd030(30014I3100O310046719)From Umtata main taxi rank along Nr to Mount Frere and return (no passengers to be picked up en route)
- 7.1.1.1 Siwalala Taxi Rank (Origin), Idutywa (Destination) ecbrcortd027(30014I31008B10046715)From Umtata Main Taxi Rank along N2 to Idutywa and return. (no passengers to be picked up en route)
- 7.1.1.1 Siwalala Taxi Rank (Origin), Butterworth (Destination) ecbrcortd028(30014l31002F10046716)From Umtata Main Taxi Rank along N2 to Butterworth and return (no passengers to be picked up en route)
- 7.1.1.1 Umtata (Origin), Umtata (Destination) ecbrcortd380(3100Ll3100Ll00048038)From Golden Egg Taxi rank join N2 to Qweqwe, Payne, proceed to Maweleni, New Town to Upper Qweqwe, proceed to Centuli, turn back to Mthentu, Mzinya, Mbashe drop off and pick up via the same route.
- 7.1.1.1 Umtata (Origin), Umtata (Destination) ecbrcortd386(3100Ll3100Ll00048037)From Golden Egg Taxi rank join N2 to Maweleni, turn left to Mandlovini, to Emaholweni, drop off and pick up via the same route.
- 7.1.1.1 Umtata (Origin), Umtata (Destination) ecbrcortd382(3100Ll3100Ll00048034)From Golden Egg Taxi rank join N2 proceed to Bityi, Mgekezweni, to Julukugu to Tyelebana, turn left to Malindi, drop off and pick up return via same route.
- 7.1.1.1 Umtata (Origin), Umtata (Destination) ecbrcortd375(3100Ll3100Ll00048036)From Golden Egg Taxi rank join N2 to Holiday Inn, Enkulukweni, Ultra City, South Ridge (Turn left to South ridge), Sidwadwa, College, Amendu, Manpower, turn right to Upper Zimbane, Mpukwedlada, Bam Ekoneni, Eskolweni, turn right to Dalubuhle, Tip Top, Eskolweni, Eposini, Tripple Six, Emangcwabeni, turn right to Cash Build, ZamaZama to Capital, Enkontyweni, drop off and pick up, return via same route.
- 7.1.1.2 Umtata (Origin), Umtata (Destination) ecbrcortd384(3100Ll3100Ll00048035)From Golden Egg Taxi rank join N2 proceed to Mthentu, turn right to Ndibela, Krune, drop off and pick up via the same route.
- 7.1.1.2 Umtata (Origin), Umtata (Destination) ecbrcortd374(3100Ll3100Ll00048032)From Circus Triangle Taxi rank, join R61 to Ngqeleni and then turn right to T30 before Buntingville bridge, turn right to Mandlovini and start to drop off and pick up the following: Ndindimeni, Mandlovini and turn back to town in kwaNtsaka via the same route.
- 7.1.1.2 Umtata (Origin), Umtata (Destination) ecbrcortd381(3100Ll3100Ll00048033)From Golden Egg Taxi rank join N2 proceed straight, turn left to Ngweni, Sakhela to Madondile, turn left to Joko, to Mvezo, drop off and pick up via the same route.
- 7.1.1.2 Umtata (Origin), Umtata (Destination) ecbrcortd371(3100Ll3100Ll00048030)From Circus Triangle Taxi rank, join R61 to Misty Mount and start to drop off and pick up to the following stops: Lubobeni, Morrisson, St Patricks, Nkawukazi, Mazetsheni, Songqengqa, Nkosazan, Wholesale and return back via the same route.
- 7.1.1.2 Umtata (Origin), Umtata (Destination) ecbrcortd370(3100Ll3100Ll00048029)From Circus Triangle Taxi rank, join R61 to Corana and start to drop off and pick up to the following stops: Ntloko, Joyce, Vuma, Ngebulana, Ntongana, Ndlelembini and return back to Ngqeleni junction via the same route.
- 7.1.1.2 Umtata (Origin), Umtata (Destination) ecbrcortd373(3100Ll3100Ll00048031)From Circus Triangle Taxi rank, join R61 to Ngobozi and turn right across the bridge and pick up to the following stops: Tankini, Makalini, Mbulelo and Ntaphane via the same route.
- 7.1.1.2 Umtata (Origin), Umtata (Destination) ecbrcortd383(3100Ll3100Ll00048040)From Golden Egg Taxi rank join N2, proceed to Ematyeni Engqina to Lukhwethu, China, Mkhweza to Daligugu, drop off and pick up via same route.
- $7.1.1.2 \quad Umtata \ (Origin), \ Umtata \ (Destination) ecbrcortd 379 (3100 Ll3100 Ll00048041) From \ Golden \ Egg \ Taxi \ rank \ join \ N2, \ turn \ Autor \ Autor$

- left at first robots to Southern wood, proceed to Weirs Cash and Carry junction to Metro, turn to Ostrich, proceed to Kuyasa, turn left to Vulindlela Heights, Pick and Pay, Falcon Street, Distillers to King Fish, turn to Flamingo drive, to Ntsasa, drop off and pick up via same route.
- 7.1.1.2 Umtata (Origin), Umtata (Destination) ecbrcortd385(3100Ll3100Ll00048039)From Golden Egg Taxi rank join N2 to Xugxwala, turn right to Mqekezweni, turn left to Julukuqu, Mpikwana, Gxwalubomvu, turn left to Msana, drop off and pick up via the same route.
- 7.1.1.2 Umtata (Origin), Umtata (Destination) ecbrcortd376(3100Ll3100Ll00048044)From Golden Egg Taxi rank join Qokolweni road, turn right to Tesco drive in Emasoka, turn to Emergency via Sun City proceed to Jam Alley, Jejane, Elityeni, turn right to Sopia, drop off and pick up via the same route.
- 7.1.1.3 Umtata (Origin), Umtata (Destination) ecbrcortd378(3100Ll3100Ll00048043)From Golden Egg Taxi rank join Nto Mthatha General Hospital, proceed to Fort Gale, straight to Sissons Street to Nelson Mandela Hospital back to Myezo and Unitra, drop off and pick up via same route.
- 7.1.1.3 Umtata (Origin), Umtata (Destination) ecbrcortd377(3100Ll3100Ll00048042)From Golden Egg Taxi rank join N2, turn left to Southern Wood, proceed to Ezintsimbini to main circle, drop off and pickk up via the same route.
- 7.1.1.3 Umtata (Origin), Umtata (Destination) ecbrcortd352(3100Ll3100Ll00048046)From Mamela Taxi Rank join R61 to Baziya start to drop to the following stops: Ngqunge stop, Mampingeni, Sigubudu, Makaula, Biziya Mission, Jungqe, Choghlan and back to town (pick passengers)
- 7.1.1.3 Umtata (Origin), Umtata (Destination) ecbrcortd355(3100Ll3100Ll00048047)From Mamela Taxi Rank join R61 to Kambi start to drop to the following stops: Ezihagwini, Lusaka, Noluthando, Matshongwe stop, and back to town (pick the passengers)
- 7.1.1.3 Umtata (Origin), Umtata (Destination) ecbrcortd350(3100Ll3100Ll00048048)From Mamela Taxi Rank join R61 to Kwarini, Xongora, Ntilini, Tungwana, Makamba, Dwaleni, Konqeni, Sabe stop and pick and drop passengers to town.
- 7.1.1.3 Umtata (Origin), Umtata (Destination) ecbrcortd353(3100Ll3100Ll00048045)From Mamela Taxi Rank join R61 Efata start to drop to following stops: Cicira, KwaSimango, Noluthando, KwaDosi, Emajonini, Ross, Erangeni, Ngcenganestop, Gqabata and back to town (pick the passengers)
- 7.1.1.3 Umtata (Origin), Libode (Destination) ecbrcortd025(3100Ll3100BW10046709)From Umtata Circus Triangle rank along R61 to Libode and Ntlaza Hospital and return
- 7.1.1.3 Umtata (Origin), Port St Johns (Destination) ecbrcortd026(3100Ll3100HF10046714)From Umtata Circus Triangle Rank along R61 to Port St. Johns and return
- 7.1.1.3 Siwalala Taxi Rank (Origin), Umtata (Destination) ecbrcortd360(30014l3100Ll00048067)From Umtata main rank up to York Road, turn right Nelson Mandela Drive, to Ultra City, turn left, pass Eastern Cape Technikon after facility turn right to New Payne (drop off and pick up)
- 7.1.1.3 Siwalala Taxi Rank (Origin), Mqanduli (Destination) ecbrcortd024(30014I3100EK00046708)From Umtata main taxi rank along N2 to Idutywa and turn left at Viedgesville to Mqanduli and return
- 7.1.1.4 Siwalala Taxi Rank (Origin), Umtata (Destination) ecbrcortd365(30014l3100Ll00048065)From Umtata main rank up to York Road, turn right Nelson Mandela Drive, Pass Umtata General Hospital, Myezo, Holiday Inn, Qewqwe and turn left at Maweleni bus stop to Ntshele Location and turn back o the same route (drop off and pick up).
- 7.1.1.4 Siwalala Taxi Rank (Origin), Umtata (Destination) ecbrcortd362(30014l3100Ll00048066)From Umtata main rank up to York Road, turn right Nelson Mandela Drive, Pass Umtata General Hospital, through Myezo, Holiday Inn, new Payne, Ngxubevange, (drop off and pick up) turn back on the same route.
- 7.1.1.4 Siwalala Taxi Rank (Origin), Umtata (Destination) ecbrcortd364(30014I3100LI00048063)From Umtata main rank up to York Road, turn right Nelson Mandela Drive, Pass Umtata General Hospital, Myezo, Holiday Inn, Old Nkululekwani, pass Ultra City, Payne to Qwegwe, turn right to Luthuthu and return with the same route (drop off and pick up)
- 7.1.1.4 Siwalala Taxi Rank (Origin), Umtata (Destination) ecbrcortd363(30014l3100Ll00048064)From Umtata main rank up to York Road, turn right Nelson Mandela Drive, Pass Umtata General Hospital, Myezo, Holiday Inn, Old Nkululekwani. Pass Umtata city and turn right to Old Payne (drop off and return with the same route)
- 7.1.1.4 Siwalala Taxi Rank (Origin), Siwalala Taxi Rank (Destination) ecbrcortd359(30014I30014I00048061)From Umtata main rank up to York Road, turn right Nelson Mandela Drive, Pass Umtata General Hospital, Myezo, Holiday Inn, Old Nkululekwani and drive through Ultra City to Lindile area and back to Umtata Taxi Rank (dropping off and picking up the same route).
- 7.1.1.4 Siwalala Taxi Rank (Origin), Umtata (Destination) ecbrcortd361(30014l3100Ll00048062)From Umtata main rank up to

- York Road, turn right Nelson Mandela Drive, Pass Umtata General Hospital, Myezo, Holiday Inn, Old Nkululekwani and drive through Ultra City and turn to Old Payne (drop off and pick up)
- 7.1.1.4 Umtata (Origin), Umtata (Destination) ecbrcortd357(3100Ll3100Ll00048059)From Ngangelizwe, Ikwezi, Waterfall taxi sub-rank with passengers to any point within Umtata dropping down and picking passengers, dropping down and picking up passengers on the way back.
- 7.1.1.4 Umtata (Origin), Umtata (Destination) ecbrcortd358(3100Ll3100Ll00048060)From Ngangelizwe, Ikwezi, Waterfall taxi sub-rank with passengers to locations along N2, dropping down and picking up passengers at Southernwood, Zimbane Valley, Eskom, Unitra, Hospital and Transkei college and return back with passengers, dropping down and picking up passengers on the way to the sub-rank.
- 7.1.1.4 Umtata (Origin), Umtata (Destination) ecbrcortd368(3100Ll3100Ll00048057)From Mthatha CBD area, turn left into N2, proceed straight by N2 road, turn left after bridge mtors, proceed straight to Fifth Avenue and you join N2 from Durban coming back to Umthatha
- 7.1.1.4 Umtata (Origin), Umtata (Destination) ecbrcortd369(3100Ll3100Ll00048058)From Mthatha North Crest rank, turn left at the Kentucky robots, join N2 from Durban pass robots on the N2, turn left after robots join Nqadu road, go straight to Phase 1, Phase 2, Phase 3 and come back again to join the John Beer Drive to the robots, join N2 from Durban back to town
- 7.1.1.5 Umtata (Origin), Umtata (Destination) ecbrcortd366(3100Ll3100Ll00048055)From Mthatha CBD area, turn left into N2, proceed straight by N2 road, left turn by the N2 traffic lights, join John Beer drive, proceed until you reach Gladys King Junior Secondary School, come back with the same route back to the traffic lights and join N2 back to Mthatha.
- 7.1.1.5 Umtata (Origin), Umtata (Destination) ecbrcortd367(3100Ll3100Ll00048056)From Mthatha CBD area, turn left into N2, proceed straight by N2 road, right turn by the N2 traffic lights, join Gerald Hawke's street, go straight and pass Hill Crest, join Mnyamanzi Street at Hillcrest Extenion, proceed straight to Maydene Farm and come back using the same route, join N2 to Mthatha.
- 7.1.1.5 Umtata (Origin), Umtata (Destination) ecbrcortd348(3100Ll3100Ll00048053)From Mamela Taxi Rank join R61 to Ntshangase, Nkotana stop and pick and drop passengers back to town.
- 7.1.1.5 Umtata (Origin), Umtata (Destination) ecbrcortd349(3100Ll3100Ll00048054)From Mamela Taxi Rank join R61 to Sgubudu stop, KwaLufefeni, Ezimeyileni, Xaba, Mcothi, Cimela, Pumalishwa, KwaMajezi, Ntsebebacile, kuG, Emajola, Mpandela and pick and drop passengers to town.
- 7.1.1.5 Umtata (Origin), Umtata (Destination) ecbrcortd356(3100Ll3100Ll00048051)From Mamela Taxi Rank join R61 to Mbozisa start to drop to the following stops: Ntlanzi, Sigangeni, kwaNdungwana, Baziya forest and Mbozisa and back to town (pick the passengers).
- 7.1.1.5 Umtata (Origin), Umtata (Destination) ecbrcortd354(3100Ll3100Ll00048052)From Mamela Taxi Rank join R61 to Mpeko start to drop the following stops: Kaplan, Tshemese, KwaNcokazi, kwaMadosini, eClinic, kuGontyo, eBuntu, Centuli and back to town (pick the passengers)
- 7.1.1.5 Umtata (Origin), Umtata (Destination) ecbrcortd351(3100Ll3100Ll30048049)From Mamela Taxi Rank join R61 to Langeni start to drop to the following stops Tabase, Venkileni, Nombewu, Skrobeni, Lwandlana stop, Gqogqorha, Mpafane and back to town (pick the passengers)
- 7.1.1.5 Umtata (Origin), Umtata (Destination) ecbrcortd347(3100Ll3100Ll00048050)From Mamela Taxi Rank join R61 to Maranisini Clinic, Radebe stop, Mavis, Komkhulu, Joyi, Mangisa, Matankini, Passage, Emangcwabeni, Siphambuka, and pick and drop passengers back to town.
- 7.1.1.5 Umtata (Origin), Umtata (Destination) ecbrcortd372(3100Ll3100Ll00048028)From Circus Triangle Taxi rank, join R61 to Buntingville and turn right to join T30 and start drop off and pick up to the following stops: Two Trees, Mhlana, MaMpondo, Ndamase S.S.S. and return back at Nimhi stop via the same route.
- 7.1.1.5 Umtata (Origin), Umtata (Destination) ecbrcortd346(3100Ll3100Ll00048027)From Mamela Taxi Rank join R61 to Chris Hani stop at No 6 turn up to Ultra City junction stop, Zibaya, Lusanda, Lindile back to join R61 turn left to Bedford Hospital, pick Drop passengers and back to town with passengers
- 7.1.1.6 Umtata (Origin), Umtata (Destination) ecbrcortd343(3100Ll3100Ll00048024)From Mamela Taxi Rank join R61 to Police Camp, Central, Fort Gale, Nelson Mandela Hospital and pick up and drop passengers back to town.
- 7.1.1.6 Umtata (Origin), Umtata (Destination) ecbrcortd344(3100Ll3100Ll00048025)From Mamela Taxi Rank join R61 to to Mandela Park, start to drop to the following stops: Ezinkunini, Ezigusheni, turn left to Mandela, JJ stop, Funda stop, Paraffin, Emagqirheni stop, Fix Stop, Datyana Stop, Circle and back to town (pick up passengers)
- 7.1.1.6 Umtata (Origin), Umtata (Destination) ecbrcortd345(3100Ll3100Ll00048026)From Mamela Taxi Rank join R61 to Slovo

Park drop: Ematyeni stop, Slovo Gate, Mtheleli stop, Koyana stop, Mjulwa stop, Maqondana stop, Circle stop back to town (pick up passengers)

- 7.1.1.6 Siwalala Taxi Rank (Origin), Cape Town CBD (City of Cape Town) (Destination) ecbrcortd017(30014I4209SS10046673)From Umtata Taxi Rank along N2 join R63 Komga, King William's Town, join N2
  Peddie, Grahamstown to Port Elizabeth, Humansdorp, Plettenberg Bay, Knysna, George, Mossel Bay, Riversdale,
  Swellendam, Strank to Cape Town and return
- 7.1.1.6 Siwalala Taxi Rank (Origin), Cape Town CBD (City of Cape Town) (Destination) ecbrcortd018(30014I4209SS10046674)From Umtata Taxi Rank join R61 to Engcobo, Cofimvaba, Queenstown turn left join R61 to Tarkastad, Cradock, Graaff Reinet, via Aberdeen, Beaufort West turn left join in Lower Ramra, Laingsburg, Touws River, Worcester, Paarl to Cape Town and return
- 7.1.1.6 Siwalala Taxi Rank (Origin), Pietermaritzburg (PMB/Msunduzi) (Destination) ecbrcortd016(30014I22068T10046672)From Umtata Taxi Rank along N2 to join Umzimkhulu route at Weza Junction to Pietermaritzburg and return
- 1) AOECORTL11272 2) TOMAS MNCANYELWA 6707045248089) P.O. BOX 56940, QUNU, MTHATHA, 5100 Elliotdale 3

4) not available New OL 5) 1 x 15 (Seating)

- 7.1.) Proposed List of Routes
- 7.1.1.) Minibus taxi-type service
- 7.1.1.1. Elliotdale (Origin), Johannesburg Taxi Rank (Destination) ecbrcad1232(3100551000Z310201525)From Elliotdale Taxi Rank along unmarked road, join N2 via Umtata, Mount Frere, Kokstad, join R617 via Franklin, Underberg, Bulwer, join N3 via Howick, Mooi River, Escourt, Van Renen, Harrismith, Warden, Villiers, or join R393 towards Elliot via Barkly East, along R58 turn off R392 towards Sterkspruit, join R726 towards N1 join N5 via Winburg, Senekal or join R61 via Cofimvaba, Queenstown, join N6 via Jamestown, Aliwal North, Rouxville, Smithfield, Redersburg, Bloemfontein, join N1 via Kroonstad, or join R30 via Bradford, Theunissen, Virginia, Welkom, Odendaalsrus, Bothaville, Orkney, Klerksdorp, Ventersdorp, Derby, Rustenburg, join R510 towards Northam, join N12 or via Potchefstroom, join R26 via Zastron, Wepener, Hobhouse, join N8 towards Lady Brand, via Bethlehem, join R714 towards Warden along N3 join R103 towards Vrede join R546 via Standerton, Secunda to Johannesburg Taxi Rank and return either way.
- 7.1.1.2. Elliotdale AA (Mbhashe Rural) (Origin), Mbhashe Rural (Destination) ecbrcad123a(3202VS3100DA00162780)From Elliotdale Rank to Locations within the Mbashe/King Sabata Dalindyebo Municipal area and return.
- 7.1.1.3. Elliotdale (Origin), Cape Town Taxi Rank(Cape Town) (Destination) ecbrcad1231(3100554000WB10201524)From Elliotdale Taxi Rank along unmarked road join N2 via Idutywa, Butterworth, East London, join R72 via Port Alfred, Alexandria, or take R63 via Komga, Bisho, King William's Town, Peddie, Grahamstown, Port Elizabeth, Humansdortp, Plettenbergbay, Knysna, Wilderness, George, Mosselbay, Albertina, Riversdale, Heidelberg, Swellendam, Riversonderend, Caledon, Botrivier, Grabouw, Strand, Somerset West, Khayelitsha, or via Hermanus along R320 or along N2 join R60 via Ashton, Robertson, Worcester, or along R43 via Villersdorp, or towards Alice, Fort Beaufort, Adelaide, Bedford, Cookhouse, Somerset East, Pearston, Graaff-Reinet, join N9 via Aberdeen, join R61 via Beaufort West, Laingsburg, Touws River, Worcester, Paarl, Bellville, or towards Ndabakazi Junction, join R409 via Ngqamakwe, Tsomo, join R61 via Queenstown, Tarkastad, Cradock, join N10 take R61 and join N9 towards Graaff-Reinet to Cape Town and return either way on the same route.
- 7.1.1.4. Elliotdale AA (Mbhashe Rural) (Origin), Johannesburg Taxi Rank (Destination) ecbrcad132(3202VS1000Z310044901)From Elliotdale Rank, along unmarked road to N2, along N2 via Idutywa to Butterworth, along Nqamakwe Road, right along R61 to Engcobo, along road via Cala Pass to Elliot, along R58 via Barkly East and Lady Grey, along R392 via Sterkspruit, along R726 via Zastron, along R26 via Wepener, Hobhouse, Lady Brand to Clocolan, along R708 to Marquard, along R707 to Senekal, along R720 via Steynsrus, along R34 to Heilbron, along R26 via Frankfort to N3, along N3 to authorized Johannesburg Rank and return.
- 7.1.1.5. Elliotdale (Origin), Pretorius & Van Der Waldt (Pretorius & Van Der Waldt) (Destination) ecbrcad133(3100551000L810044905)From Elliotdale Rank, along unmarked road to N2, along N2 to Butterworth, join R409 via Nqamakwe Road, along R61, along N6 to Bloemfontein, along N1 via Kroonstad and Johannesburg to authorized Pretoria Rank and return.
- 7.1.1.6. Elliotdale AA (Mbhashe Rural) (Origin), Rustenburg (Destination) ecbrcad130(3202VS6100IN10044898)From Elliotdale Rank, along unmarked road to N2, along N2 via Idutywa to Butterworth, join R409 via Nqamakwe, along R61, along N6 to Bloemfontein, along R30 via Klerksdorp to authorized Rustenburg Rank and return.
- 7.1.1.7. Elliotdale AA (Mbhashe Rural) (Origin), Johannesburg Taxi Rank (Destination) ecbrcad131(3202VS1000Z310044899)From Elliotdale Rank, along unmarked road to N2, along N2 via Idutywa to Butterworth, join R409 via Nqamakwe, along R61, along N6 to Bloemfontein, along N1 via Kroonstad to authorized

Johannesburg Rank and return.

- 7.1.1.8. Elliotdale AA (Mbhashe Rural) (Origin), Villiers (Destination) ecbrcad128(3202VS7100AX10044894)From Elliotdale Rank, along unmarked road to N2, along N2 via Idutywa to Butterworth, along Nqamakwe Road, right along R61 to Engcobo, along road via Cala Pass to Elliot, along R58 via Barkly East and Lady Grey, along R392 via Sterkspruit, along R726 via Zastron, along R26 via Wepener, Hobhouse, Lady Brand to Clocolan, along R708 to Marquard, along R707 to Senekal, along R720 via Steynsrus, along R34 to Heilbron, along R26 via Frankfort to Villiers Rank and return.
- 7.1.1.9. Elliotdale AA (Mbhashe Rural) (Origin), Welkom (Destination) ecbrcad129(3202VS7100MF10044896)From Elliotdale Rank, along unmarked road to N2, along N2 via Idutywa to Butterworth, join R409 via Nqamakwe, along R61, along N6 to Bloemfontein, along R30 to authorized Welkom Rank and return.
- 7.1.1.1 Elliotdale AA (Mbhashe Rural) (Origin), Idutywa (Destination) ecbrcad124(3202VS31008B00044890)From Elliotdale Rank, along unmarked road to N2, along N2 to Idutywa Rank and return.
- 7.1.1.1 Elliotdale AA (Mbhashe Rural) (Origin), Siwalala Taxi Rank (Destination) ecbrcad125(3202VS30014I10044891)From Elliotdale Rank, along unmarked road to N2, along N2 to authorized Umtata Rank and return.
- 7.1.1.1 Elliotdale AA (Mbhashe Rural) (Origin), Cape Town Taxi Rank(Cape Town) (Destination) ecbrcad126(3202VS4000WB10044892)From Elliotdale Rank, along unmarked road to N2, along N2 to Komga, along R63 to King Williams Town, along N2 via Port Elizabeth and Somerset West to authorized Cape Town Rank and return.
- 7.1.1.1 Elliotdale AA (Mbhashe Rural) (Origin), Cape Town Taxi Rank(Cape Town) (Destination) ecbrcad127(3202VS4000WB10044893)From Elliotdale Rank, along unmarked road to N2, along N2 to Butterworth, join R409 via Nqamakwe, join R61, along N6 to Queenstown, join R61 via Cradock, join N9 to Aberdeen, join R61 to Beaufort West, along N1 through Laingsburg and Paarl to authorized Cape Town Rank and return.
- 1) AOECORTL11272 2) XOLISILE MNGQOLO 8305045640088 3) 182806 TOMBO, TOMBO A/A, PORT ST JOHNS, 5120 PORT ST JOHNS TAXI OWNERS ASSOCIATION
- 4) not available New OL 5) 1 x 15 (Seating)

6) Gazette Number: ORT104NAT (19 Nov 2015)

- 7.1.) Proposed List of Routes
- 7.1.1.) Minibus taxi-type service
- 7.1.1.1. Port St Johns (Origin), Kokstad (Destination) ecbrcortd324(3100HF21009Z10047883)From Port St Johns Taxi Rank join R61 to Bizana turn left at Magusheni junction, follow the route untill Phakade junction, turn right to Kokstad. (Drop off and Pick up)and return via the same route.
- 7.1.1.2. Port St Johns (Origin), Siwalala Taxi Rank (Destination) ecbrcortd304(3100HF30014I10047863)From Port St Johns Taxi Rank join R61 to Umtata (Drop off and Pick up)and return via the same route.
- 7.1.1.3. Port St Johns (Origin), Libode (Destination) ecbrcortd305(3100HF3100BW10047864)From Port St Johns taxi rank join R61 via Ntlaza to Libode (Drop off and pick up)return via the same route.
- 7.1.1.4. Port St Johns (Origin), East London (Via Point 1), King Williams Town (Via Point 2), Grahamstown (Via Point 3), Port Elizabeth (Via Point 4), Cape Town CBD (City of Cape Town) (Destination) ecbrcortd302(3100HF4209SS10047861)From Port St Johns taxi rank join R61 to Umtata, join N2 to Idutywa, Butterworth, East London, King William's Town, Grahamstown, Port Elizabeth, Cape Town and return. (Drop off and pick up)
- 7.1.1.5. Port St Johns (Origin), Umtata (Via Point 1), Queenstown (Via Point 2), Graaff-Reinet (Via Point 3), Cape Town CBD (City of Cape Town) (Destination) ecbrcortd303(3100HF4209SS10047862)From Port St Johns taxi rank join R61 to Umtata to Queenstown, Graaff Reinet, join N1 to Beaufort West, Laingsburg, Worcester, Cape Town and return. (Drop off and pick up)
- 7.1.1.6. Port St Johns (Origin), Pietermaritzburg (PMB/Msunduzi) (Destination) ecbrcortd300(3100HF22068T10047859)From Port St Johns join R61 to Lusikisiki, Flagstaff, Bizana, Port Edward, along N2 to Durban (Wild Coast Route) join N3 to Pietermaritzburg and return. (Drop off and pick up)
- 7.1.1.7. Port St Johns (Origin), Durban Metro (Destination) ecbrcortd301(3100HF21004R10047860)From Port St Johns join R61 to to Lusikisiki, Flagstaff, Bizana, Port Edward along N2 to Durban (Wild Coast Route) and return. (Drop off and pick up)
- 7.1.1.8. Port St Johns (Origin), Rustenburg (Destination) ecbrcortd298(3100HF6100IN10047857)From Port St Johns join R61 to Queenstown to join N1 and R30 to Rustenburg and return. (Drop off and pick up)
- 7.1.1.9. Port St Johns (Origin), Johannesburg Other (Johannesburg South) (Destination) ecbrcortd299(3100HF12059J10047858)From Port St Johns join R61 to Lusikisiki, Flagstaff, Bizana, Port Edward,

- Durban, join N3 to Johannesburg and return. (Drop off and pick up)
- 7.1.1.1 Port St Johns (Origin), Johannesburg Other (Johannesburg South) (Destination) ecbrcortd296(3100HF12059J10047855)From Port St Johns join R61 to Engcobo, join route to Elliot, Barkley East, Aliwal North via Bloemfontein, join N1 to Johannesburg and return (Drop off and pick up)
- 7.1.1.1 Port St Johns (Origin), Johannesburg Other (Johannesburg South) (Destination) ecbrcortd297(3100HF12059J10047856)From Port St Johns join R61 to Umtata, join N2 route to Umzimkulu, Wesa junction via Pietermaritzburg to Johannesburg and return (Drop off and pick up)
- 7.1.1.1 Port St Johns (Origin), Bizana (Destination) ecbrcortd322(3100HF31001F10047881)From Port St Johns Taxi Rank join R61 to Bizana(Drop off and Pick up)and return via the same route.
- 7.1.1.1 Port St Johns (Origin), Siwalala Taxi Rank (Destination) ecbrcortd323(3100HF30014I10047882)From Port St Johns taxi rank join R61 to Umtata Taxi rank (Drop off and pick up)return via the same route
- 7.1.1.1 Port St Johns (Origin), Flagstaff (Destination) ecbrcortd320(3100HF31005O10047879)From Port St Johns Taxi Rank join R61 to Flagstaff (Drop off and Pick up)and return via the same route.
- 7.1.1.1 Port St Johns (Origin), Lusikisiki (Destination) ecbrcortd321(3100HF3100C910047880)From Port St Johns Taxi Rank join R61 to Lusikisiki (Drop off and Pick up)and return via the same route.
- 7.1.1.1 Port St Johns (Origin), Mfadaleni (Port St. Johns Rural) (Destination) ecbrcortd318(3100HF320AKK00047877)From Port St Johns Taxi Rank join R61 to Buto, Mahlathini, Kwanyana, Ndimakude, Mfadeleni (Drop off and Pick up)and return via the same route.
- 7.1.1.1 Port St Johns (Origin), Mvume (Port St. Johns Rural) (Destination) ecbrcortd319(3100HF320AKL00047878)From Port St Johns Taxi Rank join R61 to Sikhalweni, Mantusini, Mvume (Drop off and Pick up)and return via the same route.
- 7.1.1.1 Port St Johns (Origin), Cwebeni (Port St. Johns Rural) (Destination) ecbrcortd316(3100HF320AKJ00047875)From Port St Johns Taxi Rank join R61 to Bolani, Cwebeni (Drop off and Pick up)and return via the same route.
- 7.1.1.1 Port St Johns (Origin), Kwa-Gingqi (Port St. Johns Rural) (Destination) ecbrcortd317(3100HF3203H100047876)From Port St Johns Taxi Rank join R61 to Mthalala, Nkwilini, Gomolo, Qandu, Kwagingqi (Drop off and Pick up)and return via the same route
- 7.1.1.2 Port St Johns (Origin), Vukandlule (Port St. Johns Rural) (Destination) ecbrcortd314(3100HF320AKH00047873)From Port St Johns Taxi Rank join R61 turn left to Caguba, Sicambeni, Vukandlule (Drop off and Pick up)and return via the same route
- 7.1.1.2 Port St Johns (Origin), Bomsi (Port St. Johns Rural) (Destination) ecbrcortd315(3100HF320AKl00047874)From Port St Johns Taxi Rank join R61 to Dumasi, Mfahla, Mgxabakazi, Tombo. Ntsimbini, Buthulo, Dangwana, Bomsi (Drop off and Pick up)and return via the same route
- 7.1.1.2 Port St Johns (Origin), Dingindawo (Port St. Johns Rural) (Destination) ecbrcortd312(3100HF3203H600047871)From Port St Johns Taxi Rank join R61 turn right to Mthimde, Kwangcoya, Kwadlelengana, Ntshamathe, Dingindawo (Drop off and Pick up)and return via the same route
- 7.1.1.2 Port St Johns (Origin), Mgwenyane (Port St. Johns Rural) (Destination) ecbrcortd313(3100HF320AKG00047872)From Port St Johns Taxi Rank join R61 turn right to Mkhanzini, Swazini, Khohlo, Luphaphasi, Ngxongweni, Tyityana, Qhukuswayo, Mbabalane, Machibi, Majola, Buje, Sipu-sipu, Mevana, Cibini Mgwenyane (Drop off and Pick up)and return via the same route.
- 7.1.1.2 Port St Johns (Origin), Mateku (Port St. Johns Rural) (Destination) ecbrcortd310(3100HF3203HB00047869)From Port St Johns taxi rank join R61 turn right to Sandlulube, Ntongwana, Manteku. (Drop off and pick up)return via the same route.
- 7.1.1.2 Port St Johns (Origin), Kwanyathi (Port St. Johns Rural) (Destination) ecbrcortd311(3100HF320AKF00047870)From Port St Johns Taxi Rank join R61 turn right to Mzintlava, Bambisani, Luzupu, Lutshaya, Kwanyathi (Drop off and Pick up)and return via the same route
- 7.1.1.2 Port St Johns (Origin), Dedeni (Port St. Johns Rural) (Destination) ecbrcortd308(3100HF320AKE00047867)From Port St Johns taxi rank join R61 turn right to Agate, Terres, Noqhekwana, Dedeni (Drop off and pick up)return via the same route.
- 7.1.1.2 Port St Johns (Origin), Gqubeni AA (Port St. Johns Rural) (Destination) ecbrcortd309(3100HF3203GB00047868)From Port St Johns taxi rank join R61 turn right to Nomvalo, Ntafufu, Gqubeni (Drop off and pick up)return via the same route.
- 7.1.1.2 Port St Johns (Origin), Lusikisiki (Destination) ecbrcortd306(3100HF3100C910047865)From Port St Johns taxi rank join

R61 turn right to Lusikisiki taxi rank (Drop off and pick up)return via the same route

7.1.1.2 Port St Johns (Origin), Lujazo (Port St. Johns Rural) (Destination) - ecbrcortd307(3100HF3203H900047866)From Port St Johns taxi rank join R61 turn right to Mswakazi, Gemvale, Mtambalala, Luphoko, Lujazo (Drop off and pick up)return via the same route.

1) AOECORTL11272 2) MNCEDI, HOWARD GEBUZA 5 6102106049081

3) P.O BOX 75, VUKANDLULE LOCATION, PORT ST JOHNS, 5120 PORT ST JOHNS TAXI OWNERS ASSOCIATION

4) not available New OL

5) 1 x 15 (Seating)

6)

- 7.1.) Proposed List of Routes
- 7.1.1.) Minibus taxi-type service
- 7.1.1.1. Port St Johns (Origin), Lujazo (Port St. Johns Rural) (Destination) ecbrcortd307(3100HF3203H900047866)From Port St Johns taxi rank join R61 turn right to Mswakazi, Gemvale, Mtambalala, Luphoko, Lujazo (Drop off and pick up)return via the same route.
- 7.1.1.2. Port St Johns (Origin), Lusikisiki (Destination) ecbrcortd306(3100HF3100C910047865)From Port St Johns taxi rank join R61 turn right to Lusikisiki taxi rank (Drop off and pick up)return via the same route
- 7.1.1.3. Port St Johns (Origin), Gqubeni AA (Port St. Johns Rural) (Destination) ecbrcortd309(3100HF3203GB00047868)From Port St Johns taxi rank join R61 turn right to Nomvalo, Ntafufu, Gqubeni (Drop off and pick up)return via the same route.
- 7.1.1.4. Port St Johns (Origin), Dedeni (Port St. Johns Rural) (Destination) ecbrcortd308(3100HF320AKE00047867)From Port St Johns taxi rank join R61 turn right to Agate, Terres, Noqhekwana, Dedeni (Drop off and pick up)return via the same route
- 7.1.1.5. Port St Johns (Origin), Kwanyathi (Port St. Johns Rural) (Destination) ecbrcortd311(3100HF320AKF00047870)From Port St Johns Taxi Rank join R61 turn right to Mzintlava, Bambisani, Luzupu, Lutshaya, Kwanyathi (Drop off and Pick up)and return via the same route
- 7.1.1.6. Port St Johns (Origin), Mateku (Port St. Johns Rural) (Destination) ecbrcortd310(3100HF3203HB00047869)From Port St Johns taxi rank join R61 turn right to Sandlulube, Ntongwana, Manteku. (Drop off and pick up)return via the same route.
- 7.1.1.7. Port St Johns (Origin), Mgwenyane (Port St. Johns Rural) (Destination) ecbrcortd313(3100HF320AKG00047872)From Port St Johns Taxi Rank join R61 turn right to Mkhanzini, Swazini, Khohlo, Luphaphasi, Ngxongweni, Tyityana, Qhukuswayo, Mbabalane, Machibi, Majola, Buje, Sipu-sipu, Mevana, Cibini Mgwenyane (Drop off and Pick up)and return via the same route.
- 7.1.1.8. Port St Johns (Origin), Dingindawo (Port St. Johns Rural) (Destination) ecbrcortd312(3100HF3203H600047871)From Port St Johns Taxi Rank join R61 turn right to Mthimde, Kwangcoya, Kwadlelengana, Ntshamathe, Dingindawo (Drop off and Pick up)and return via the same route
- 7.1.1.9. Port St Johns (Origin), Bomsi (Port St. Johns Rural) (Destination) ecbrcortd315(3100HF320AKI00047874)From Port St Johns Taxi Rank join R61 to Dumasi, Mfahla, Mgxabakazi, Tombo. Ntsimbini, Buthulo, Dangwana, Bomsi (Drop off and Pick up)and return via the same route
- 7.1.1.1 Port St Johns (Origin), Vukandlule (Port St. Johns Rural) (Destination) ecbrcortd314(3100HF320AKH00047873)From Port St Johns Taxi Rank join R61 turn left to Caguba, Sicambeni, Vukandlule (Drop off and Pick up)and return via the same route
- 7.1.1.1 Port St Johns (Origin), Kwa-Gingqi (Port St. Johns Rural) (Destination) ecbrcortd317(3100HF3203H100047876)From Port St Johns Taxi Rank join R61 to Mthalala, Nkwilini, Gomolo, Qandu, Kwagingqi (Drop off and Pick up)and return via the same route.
- 7.1.1.1 Port St Johns (Origin), Cwebeni (Port St. Johns Rural) (Destination) ecbrcortd316(3100HF320AKJ00047875)From Port St Johns Taxi Rank join R61 to Bolani, Cwebeni (Drop off and Pick up)and return via the same route.
- 7.1.1.1 Port St Johns (Origin), Mvume (Port St. Johns Rural) (Destination) ecbrcortd319(3100HF320AKL00047878)From Port St Johns Taxi Rank join R61 to Sikhalweni, Mantusini, Mvume (Drop off and Pick up)and return via the same route.
- 7.1.1.1 Port St Johns (Origin), Mfadaleni (Port St. Johns Rural) (Destination) ecbrcortd318(3100HF320AKK00047877)From Port St Johns Taxi Rank join R61 to Buto, Mahlathini, Kwanyana, Ndimakude, Mfadeleni (Drop off and Pick up)and return via the same route.

- 7.1.1.1 Port St Johns (Origin), Lusikisiki (Destination) ecbrcortd321(3100HF3100C910047880)From Port St Johns Taxi Rank join R61 to Lusikisiki (Drop off and Pick up)and return via the same route.
- 7.1.1.1 Port St Johns (Origin), Flagstaff (Destination) ecbrcortd320(3100HF31005O10047879)From Port St Johns Taxi Rank join R61 to Flagstaff (Drop off and Pick up)and return via the same route.
- 7.1.1.1 Port St Johns (Origin), Siwalala Taxi Rank (Destination) ecbrcortd323(3100HF30014I10047882)From Port St Johns taxi rank join R61 to Umtata Taxi rank (Drop off and pick up)return via the same route
- 7.1.1.1 Port St Johns (Origin), Bizana (Destination) ecbrcortd322(3100HF31001F10047881)From Port St Johns Taxi Rank join R61 to Bizana(Drop off and Pick up)and return via the same route.
- 7.1.1.1 Port St Johns (Origin), Kokstad (Destination) ecbrcortd324(3100HF21009Z10047883)From Port St Johns Taxi Rank join R61 to Bizana turn left at Magusheni junction, follow the route untill Phakade junction, turn right to Kokstad. (Drop off and Pick up)and return via the same route.
- 7.1.1.2 Port St Johns (Origin), Johannesburg Other (Johannesburg South) (Destination) ecbrcortd297(3100HF12059J10047856)From Port St Johns join R61 to Umtata, join N2 route to Umzimkulu, Wesa junction via Pietermaritzburg to Johannesburg and return (Drop off and pick up)
- 7.1.1.2 Port St Johns (Origin), Johannesburg Other (Johannesburg South) (Destination) ecbrcortd299(3100HF12059J10047858)From Port St Johns join R61 to Lusikisiki, Flagstaff, Bizana, Port Edward, Durban, join N3 to Johannesburg and return. (Drop off and pick up)
- 7.1.1.2 Port St Johns (Origin), Rustenburg (Destination) ecbrcortd298(3100HF6100IN10047857)From Port St Johns join R61 to Queenstown to join N1 and R30 to Rustenburg and return. (Drop off and pick up)
- 7.1.1.2 Port St Johns (Origin), Durban Metro (Destination) ecbrcortd301(3100HF21004R10047860)From Port St Johns join R61 to to Lusikisiki, Flagstaff, Bizana, Port Edward along N2 to Durban (Wild Coast Route) and return. (Drop off and pick up)
- 7.1.1.2 Port St Johns (Origin), Pietermaritzburg (PMB/Msunduzi) (Destination) ecbrcortd300(3100HF22068T10047859)From Port St Johns join R61 to Lusikisiki, Flagstaff, Bizana, Port Edward, along N2 to Durban (Wild Coast Route) join N3 to Pietermaritzburg and return. (Drop off and pick up)
- 7.1.1.2 Port St Johns (Origin), Umtata (Via Point 1), Queenstown (Via Point 2), Graaff-Reinet (Via Point 3), Cape Town CBD (City of Cape Town) (Destination) ecbrcortd303(3100HF4209SS10047862)From Port St Johns taxi rank join R61 to Umtata to Queenstown, Graaff Reinet, join N1 to Beaufort West, Laingsburg, Worcester, Cape Town and return. (Drop off and pick up)
- 7.1.1.2 Port St Johns (Origin), East London (Via Point 1), King Williams Town (Via Point 2), Grahamstown (Via Point 3), Port Elizabeth (Via Point 4), Cape Town CBD (City of Cape Town) (Destination) ecbrcortd302(3100HF4209SS10047861)From Port St Johns taxi rank join R61 to Umtata, join N2 to Idutywa, Butterworth, East London, King William's Town, Grahamstown, Port Elizabeth, Cape Town and return. (Drop off and pick up)
- 7.1.1.2 Port St Johns (Origin), Libode (Destination) ecbrcortd305(3100HF3100BW10047864)From Port St Johns taxi rank join R61 via Ntlaza to Libode (Drop off and pick up)return via the same route.
- 7.1.1.2 Port St Johns (Origin), Siwalala Taxi Rank (Destination) ecbrcortd304(3100HF30014I10047863)From Port St Johns Taxi Rank join R61 to Umtata (Drop off and Pick up)and return via the same route.

1) AOECORTL11272 2) MSHIYENI MILTON SANDLANA 9 5302285868084

Elliotdale Taxi Association

3) P.O. BOX 62, ELLIOTDALE, ELLIOTDALE, 5670

4) not available New OL

5) 1 x 15 (Seating)

6) Gazette Number: ORT104NAT (19 Nov 2015)

- 7.1.) Proposed List of Routes
- 7.1.1.) Minibus taxi-type service
- 7.1.1.1. Elliotdale AA (Mbhashe Rural) (Origin), Idutywa (Destination) ecbrcad124(3202VS31008B00044890)From Elliotdale Rank, along unmarked road to N2, along N2 to Idutywa Rank and return.
- 7.1.1.2. Elliotdale AA (Mbhashe Rural) (Origin), Siwalala Taxi Rank (Destination) ecbrcad125(3202VS30014I10044891)From Elliotdale Rank, along unmarked road to N2, along N2 to authorized Umtata Rank and return.
- 7.1.1.3. Elliotdale AA (Mbhashe Rural) (Origin), Cape Town Taxi Rank(Cape Town) (Destination) ecbrcad126(3202VS4000WB10044892)From Elliotdale Rank, along unmarked road to N2, along N2 to Komga, along R63 to King Williams Town, along N2 via Port Elizabeth and Somerset West to authorized Cape Town Rank and return.

- 7.1.1.4. Elliotdale AA (Mbhashe Rural) (Origin), Rustenburg (Destination) ecbrcad130(3202VS6100IN10044898)From Elliotdale Rank, along unmarked road to N2, along N2 via Idutywa to Butterworth, join R409 via Nqamakwe, along R61, along N6 to Bloemfontein, along R30 via Klerksdorp to authorized Rustenburg Rank and return.
- 7.1.1.5. Elliotdale AA (Mbhashe Rural) (Origin), Johannesburg Taxi Rank (Destination) ecbrcad131(3202VS1000Z310044899)From Elliotdale Rank, along unmarked road to N2, along N2 via Idutywa to Butterworth, join R409 via Nqamakwe, along R61, along N6 to Bloemfontein, along N1 via Kroonstad to authorized Johannesburg Rank and return.
- 7.1.1.6. Elliotdale AA (Mbhashe Rural) (Origin), Welkom (Destination) ecbrcad129(3202VS7100MF10044896)From Elliotdale Rank, along unmarked road to N2, along N2 via Idutywa to Butterworth, join R409 via Nqamakwe, along R61, along N6 to Bloemfontein, along R30 to authorized Welkom Rank and return.
- 7.1.1.7. Elliotdale AA (Mbhashe Rural) (Origin), Cape Town Taxi Rank(Cape Town) (Destination) ecbrcad127(3202VS4000WB10044893)From Elliotdale Rank, along unmarked road to N2, along N2 to Butterworth, join R409 via Nqamakwe, join R61, along N6 to Queenstown, join R61 via Cradock, join N9 to Aberdeen, join R61 to Beaufort West, along N1 through Laingsburg and Paarl to authorized Cape Town Rank and return.
- 7.1.1.8. Elliotdale AA (Mbhashe Rural) (Origin), Villiers (Destination) ecbrcad128(3202VS7100AX10044894)From Elliotdale Rank, along unmarked road to N2, along N2 via Idutywa to Butterworth, along Nqamakwe Road, right along R61 to Engcobo, along road via Cala Pass to Elliot, along R58 via Barkly East and Lady Grey, along R392 via Sterkspruit, along R726 via Zastron, along R26 via Wepener, Hobhouse, Lady Brand to Clocolan, along R708 to Marquard, along R707 to Senekal, along R720 via Steynsrus, along R34 to Heilbron, along R26 via Frankfort to Villiers Rank and return.
- 7.1.1.9. Elliotdale AA (Mbhashe Rural) (Origin), Johannesburg Taxi Rank (Destination) ecbrcad132(3202VS1000Z310044901)From Elliotdale Rank, along unmarked road to N2, along N2 via Idutywa to Butterworth, along Nqamakwe Road, right along R61 to Engcobo, along road via Cala Pass to Elliot, along R58 via Barkly East and Lady Grey, along R392 via Sterkspruit, along R726 via Zastron, along R26 via Wepener, Hobhouse, Lady Brand to Clocolan, along R708 to Marquard, along R707 to Senekal, along R720 via Steynsrus, along R34 to Heilbron, along R26 via Frankfort to N3, along N3 to authorized Johannesburg Rank and return.
- 7.1.1.1 Elliotdale (Origin), Pretorius & Van Der Waldt (Pretorius & Van Der Waldt) (Destination) ecbrcad133(3100551000L810044905)From Elliotdale Rank, along unmarked road to N2, along N2 to Butterworth, join R409 via Nqamakwe Road, along R61, along N6 to Bloemfontein, along N1 via Kroonstad and Johannesburg to authorized Pretoria Rank and return.
- 7.1.1.1 Elliotdale AA (Mbhashe Rural) (Origin), Mbhashe Rural (Destination) ecbrcad123a(3202VS3100DA00162780)From Elliotdale Rank to Locations within the Mbashe/King Sabata Dalindyebo Municipal area and return.
- 7.1.1.1 Elliotdale (Origin), Cape Town Taxi Rank(Cape Town) (Destination) ecbrcad1231(3100554000WB10201524)From Elliotdale Taxi Rank along unmarked road join N2 via Idutywa, Butterworth, East London, join R72 via Port Alfred, Alexandria, or take R63 via Komga, Bisho, King William's Town, Peddie, Grahamstown, Port Elizabeth, Humansdortp, Plettenbergbay, Knysna, Wilderness, George, Mosselbay, Albertina, Riversdale, Heidelberg, Swellendam, Riversonderend, Caledon, Botrivier, Grabouw, Strand, Somerset West, Khayelitsha, or via Hermanus along R320 or along N2 join R60 via Ashton, Robertson, Worcester, or along R43 via Villersdorp, or towards Alice, Fort Beaufort, Adelaide, Bedford, Cookhouse, Somerset East, Pearston, Graaff-Reinet, join N9 via Aberdeen, join R61 via Beaufort West, Laingsburg, Touws River, Worcester, Paarl, Bellville, or towards Ndabakazi Junction, join R409 via Ngqamakwe, Tsomo, join R61 via Queenstown, Tarkastad, Cradock, join N10 take R61 and join N9 towards Graaff-Reinet to Cape Town and return either way on the same route.
- 7.1.1.1 Elliotdale (Origin), Johannesburg Taxi Rank (Destination) ecbrcad1232(3100551000Z310201525)From Elliotdale Taxi Rank along unmarked road, join N2 via Umtata, Mount Frere, Kokstad, join R617 via Franklin, Underberg, Bulwer, join N3 via Howick, Mooi River, Escourt, Van Renen, Harrismith, Warden, Villiers, or join R393 towards Elliot via Barkly East, along R58 turn off R392 towards Sterkspruit, join R726 towards N1 join N5 via Winburg, Senekal or join R61 via Cofimvaba, Queenstown, join N6 via Jamestown, Aliwal North, Rouxville, Smithfield, Redersburg, Bloemfontein, join N1 via Kroonstad, or join R30 via Bradford, Theunissen, Virginia, Welkom, Odendaalsrus, Bothaville, Orkney, Klerksdorp, Ventersdorp, Derby, Rustenburg, join R510 towards Northam, join N12 or via Potchefstroom, join R26 via Zastron, Wepener, Hobhouse, join N8 towards Lady Brand, via Bethlehem, join R714 towards Warden along N3 join R103 towards Vrede join R546 via Standerton, Secunda to Johannesburg Taxi Rank and return either way.

1) AOECORTL11273 2) D.N. NDZUNGU 6006015985089

4

not available New OL

6)

3) 61 JUBILEE SQUARE, UMTATA, UMTATA, 5100 UMTATA TAXI OWNERS ASSOCIATION

5) 1 x 15 (Seating)

Gazette Number: ORT104NAT (19 Nov 2015)

7.1.) Proposed List of Routes

7.1.1.) Minibus taxi-type service

- 7.1.1.1. Umtata (Origin), Libode (Destination) ecbrcortd025(3100Ll3100BW10046709)From Umtata Circus Triangle rank along R61 to Libode and Ntlaza Hospital and return
- 7.1.1.2. Siwalala Taxi Rank (Origin), Mqanduli (Destination) ecbrcortd024(30014I3100EK00046708)From Umtata main taxi rank along N2 to Idutywa and turn left at Viedgesville to Mqanduli and return
- 7.1.1.3. Siwalala Taxi Rank (Origin), Idutywa (Destination) ecbrcortd027(30014I31008B10046715)From Umtata Main Taxi Rank along N2 to Idutywa and return. (no passengers to be picked up en route)
- 7.1.1.4. Umtata (Origin), Port St Johns (Destination) ecbrcortd026(3100Ll3100HF10046714)From Umtata Circus Triangle Rank along R61 to Port St. Johns and return
- 7.1.1.5. Siwalala Taxi Rank (Origin), Engcobo (Destination) ecbrcortd029(30014l31005D10046718)From Umtata Main Taxi Rank to Engcobo Taxi Rank and return (no passengers to be picked up en route)
- 7.1.1.6. Siwalala Taxi Rank (Origin), Butterworth (Destination) ecbrcortd028(30014l31002F10046716)From Umtata Main Taxi Rank along N2 to Butterworth and return (no passengers to be picked up en route)
- 7.1.1.7. Siwalala Taxi Rank (Origin), Bizana (Destination) ecbrcortd031(30014l31001F10046720)From Umtata main taxi rank along N2 turn right at Phakade Junction towards Magusheni and turn left at Magusheni to Bizana and return (no passengers to be picked up en route)
- 7.1.1.8. Siwalala Taxi Rank (Origin), Mount Frere (Destination) ecbrcortd030(30014I3100O310046719)From Umtata main taxi rank along Nr to Mount Frere and return (no passengers to be picked up en route)
- 7.1.1.9. Siwalala Taxi Rank (Origin), Umzimkulu (Destination) ecbrcortd033(30014l3100LL10046722)From Umtata main taxi rank along N2 and turn left at Weza to Umzimkhulu and return (no passengers to be picked up en route)
- 7.1.1.1 Siwalala Taxi Rank (Origin), Matatiele (Destination) ecbrcortd032(30014I2100D510046721)From Umtata main taxi rank along N2 and turn left to join R56 to Matatiele and return (no passengers to be picked up en route)
- 7.1.1.1 Siwalala Taxi Rank (Origin), Rustenburg (Destination) ecbrcortd035(30014I12059J10046724)From Umtata main taxi rank along R61 to Engcobo join the route to Elliot, Barkley East, Aliwal North bypass Bloemfontein join N1 and later R30 to Rustenburg (no passengers to be picked up en route)
- 7.1.1.1 Siwalala Taxi Rank (Origin), Johannesburg Other (Johannesburg South) (Destination) ecbrcortd034(30014I12059J10046723)From Umtata main taxi rank along R61 to Engcobo, Queenstown, Aliwal North, via Bloemfontein, join N1 to Johannesburg. (no passengers to be picked up en route)
- 7.1.1.1 Siwalala Taxi Rank (Origin), Rustenburg (Destination) ecbrcortd037(30014l6100IN10046727)From Umtata main taxi rank along N2 and join route to Kokstad and pass through Kokstad and Bulwa to join N3 and go via Johannesburg to Rustenburg and return (no passengers to be picked up en route)
- 7.1.1.1 Siwalala Taxi Rank (Origin), Johannesburg Other (Johannesburg South) (Destination) ecbrcortd036(30014I12059J10046726)From Umtata main taxi rank along N2 and join route to Umzimkhulu at Weza junction via Pietermaritzburg to Johannesburg and return (no passengers to be picked up en route)
- 7.1.1.1 Siwalala Taxi Rank (Origin), Durban Metro (Destination) ecbrcortd039(30014l21004R10046729)From Umtata main taxi rank along N2 to join a route to Pietermaritzburg at Weza junction to Durban via Pietermaritzburg and return
- 7.1.1.1 Siwalala Taxi Rank (Origin), Durban CBD (Durban Metro) (Destination) ecbrcortd038(30014I2206LS10046728)From Umtata main taxi rank along N2 to Durban (South Coast route) and return
- 7.1.1.1 Umtata (Origin), Umtata (Destination) ecbrcortd344(3100Ll3100Ll00048025)From Mamela Taxi Rank join R61 to to Mandela Park, start to drop to the following stops: Ezinkunini, Ezigusheni, turn left to Mandela, JJ stop, Funda stop, Paraffin, Emaggirheni stop, Fix Stop, Datyana Stop, Circle and back to town (pick up passengers)
- 7.1.1.1 Siwalala Taxi Rank (Origin), Siwalala Taxi Rank (Destination) ecbrcortd359(30014I30014I00048061)From Umtata main rank up to York Road, turn right Nelson Mandela Drive, Pass Umtata General Hospital, Myezo, Holiday Inn, Old Nkululekwani and drive through Ultra City to Lindile area and back to Umtata Taxi Rank (dropping off and picking up the same route).
- 7.1.1.1 Umtata (Origin), Umtata (Destination) ecbrcortd358(3100LI3100LI00048060)From Ngangelizwe, Ikwezi, Waterfall taxi sub-rank with passengers to locations along N2, dropping down and picking up passengers at Southernwood, Zimbane Valley, Eskom, Unitra, Hospital and Transkei college and return back with passengers, dropping down and picking up passengers on the way to the sub-rank.
- 7.1.1.2 Umtata (Origin), Umtata (Destination) ecbrcortd357(3100Ll3100Ll00048059)From Ngangelizwe, Ikwezi, Waterfall taxi sub-rank with passengers to any point within Umtata dropping down and picking passengers, dropping down and picking

up passengers on the way back.

- 7.1.1.2 Umtata (Origin), Umtata (Destination) ecbrcortd369(3100Ll3100Ll00048058)From Mthatha North Crest rank, turn left at the Kentucky robots, join N2 from Durban pass robots on the N2, turn left after robots join Nqadu road, go straight to Phase 1, Phase 2, Phase 3 and come back again to join the John Beer Drive to the robots, join N2 from Durban back to town.
- 7.1.1.2 Umtata (Origin), Umtata (Destination) ecbrcortd368(3100LI3100LI00048057)From Mthatha CBD area, turn left into N2, proceed straight by N2 road, turn left after bridge mtors, proceed straight to Fifth Avenue and you join N2 from Durban coming back to Umthatha
- 7.1.1.2 Umtata (Origin), Umtata (Destination) ecbrcortd367(3100Ll3100Ll00048056)From Mthatha CBD area, turn left into N2, proceed straight by N2 road, right turn by the N2 traffic lights, join Gerald Hawke's street, go straight and pass Hill Crest, join Mnyamanzi Street at Hillcrest Extenion, proceed straight to Maydene Farm and come back using the same route, join N2 to Mthatha.
- 7.1.1.2 Umtata (Origin), Umtata (Destination) ecbrcortd366(3100LI3100LI00048055)From Mthatha CBD area, turn left into N2, proceed straight by N2 road, left turn by the N2 traffic lights, join John Beer drive, proceed until you reach Gladys King Junior Secondary School, come back with the same route back to the traffic lights and join N2 back to Mthatha.
- 7.1.1.2 Umtata (Origin), Umtata (Destination) ecbrcortd349(3100Ll3100Ll00048054)From Mamela Taxi Rank join R61 to Sgubudu stop, KwaLufefeni, Ezimeyileni, Xaba, Mcothi, Cimela, Pumalishwa, KwaMajezi, Ntsebebacile, kuG, Emajola, Mpandela and pick and drop passengers to town.
- 7.1.1.2 Umtata (Origin), Umtata (Destination) ecbrcortd348(3100Ll3100Ll00048053)From Mamela Taxi Rank join R61 to Ntshangase, Nkotana stop and pick and drop passengers back to town.
- 7.1.1.2 Umtata (Origin), Umtata (Destination) ecbrcortd354(3100Ll3100Ll00048052)From Mamela Taxi Rank join R61 to Mpeko start to drop the following stops: Kaplan, Tshemese, KwaNcokazi, kwaMadosini, eClinic, kuGontyo, eBuntu, Centuli and back to town (pick the passengers)
- 7.1.1.2 Umtata (Origin), Umtata (Destination) ecbrcortd356(3100Ll3100Ll00048051)From Mamela Taxi Rank join R61 to Mbozisa start to drop to the following stops: Ntlanzi, Sigangeni, kwaNdungwana, Baziya forest and Mbozisa and back to town (pick the passengers).
- 7.1.1.2 Umtata (Origin), Umtata (Destination) ecbrcortd351(3100Ll3100Ll00048049)From Mamela Taxi Rank join R61 to Langeni start to drop to the following stops Tabase, Venkileni, Nombewu, Skrobeni, Lwandlana stop, Gqogqorha, Mpafane and back to town (pick the passengers)
- 7.1.1.3 Umtata (Origin), Umtata (Destination) ecbrcortd347(3100Ll3100Ll00048050)From Mamela Taxi Rank join R61 to Maranisini Clinic, Radebe stop, Mavis, Komkhulu, Joyi, Mangisa, Matankini, Passage, Emangcwabeni, Siphambuka, and pick and drop passengers back to town.
- 7.1.1.3 Umtata (Origin), Umtata (Destination) ecbrcortd355(3100Ll3100Ll00048047)From Mamela Taxi Rank join R61 to Kambi start to drop to the following stops: Ezihagwini, Lusaka, Noluthando, Matshongwe stop, and back to town (pick the passengers)
- 7.1.1.3 Umtata (Origin), Umtata (Destination) ecbrcortd352(3100Ll3100Ll00048046)From Mamela Taxi Rank join R61 to Baziya start to drop to the following stops: Ngqunge stop, Mampingeni, Sigubudu, Makaula, Biziya Mission, Jungqe, Choghlan and back to town (pick passengers)
- 7.1.1.3 Umtata (Origin), Umtata (Destination) ecbrcortd350(3100Ll3100Ll00048048)From Mamela Taxi Rank join R61 to Kwarini, Xongora, Ntilini, Tungwana, Makamba, Dwaleni, Konqeni, Sabe stop and pick and drop passengers to town.
- 7.1.1.3 Umtata (Origin), Umtata (Destination) ecbrcortd353(3100Ll3100Ll00048045)From Mamela Taxi Rank join R61 Efata start to drop to following stops: Cicira, KwaSimango, Noluthando, KwaDosi, Emajonini, Ross, Erangeni, Ngcenganestop, Gqabata and back to town (pick the passengers)
- 7.1.1.3 Umtata (Origin), Umtata (Destination) ecbrcortd376(3100Ll3100Ll00048044)From Golden Egg Taxi rank join Qokolweni road, turn right to Tesco drive in Emasoka, turn to Emergency via Sun City proceed to Jam Alley, Jejane, Elityeni, turn right to Sopia, drop off and pick up via the same route.
- 7.1.1.3 Umtata (Origin), Umtata (Destination) ecbrcortd345(3100Ll3100Ll00048026)From Mamela Taxi Rank join R61 to Slovo Park drop: Ematyeni stop, Slovo Gate, Mtheleli stop, Koyana stop, Mjulwa stop, Maqondana stop, Circle stop back to town (pick up passengers)
- 7.1.1.3 Umtata (Origin), Umtata (Destination) ecbrcortd346(3100Ll3100Ll00048027)From Mamela Taxi Rank join R61 to Chris Hani stop at No 6 turn up to Ultra City junction stop, Zibaya, Lusanda, Lindile back to join R61 turn left to Bedford Hospital, pick Drop passengers and back to town with passengers

- 7.1.1.3 Umtata (Origin), Umtata (Destination) ecbrcortd372(3100LI3100LI00048028)From Circus Triangle Taxi rank, join R61 to Buntingville and turn right to join T30 and start drop off and pick up to the following stops: Two Trees, Mhlana, MaMpondo, Ndamase S.S.S. and return back at Nimhi stop via the same route.
- 7.1.1.3 Umtata (Origin), Umtata (Destination) ecbrcortd370(3100Ll3100Ll00048029)From Circus Triangle Taxi rank, join R61 to Corana and start to drop off and pick up to the following stops: Ntloko, Joyce, Vuma, Ngebulana, Ntongana, Ndlelembini and return back to Ngqeleni junction via the same route.
- 7.1.1.4 Umtata (Origin), Umtata (Destination) ecbrcortd371(3100Ll3100Ll00048030)From Circus Triangle Taxi rank, join R61 to Misty Mount and start to drop off and pick up to the following stops: Lubobeni, Morrisson, St Patricks, Nkawukazi, Mazetsheni, Songqengqa, Nkosazan, Wholesale and return back via the same route.
- 7.1.1.4 Umtata (Origin), Umtata (Destination) ecbrcortd373(3100Ll3100Ll00048031)From Circus Triangle Taxi rank, join R61 to Ngobozi and turn right across the bridge and pick up to the following stops: Tankini, Makalini, Mbulelo and Ntaphane via the same route.
- 7.1.1.4 Umtata (Origin), Umtata (Destination) ecbrcortd374(3100Ll3100Ll00048032)From Circus Triangle Taxi rank, join R61 to Ngqeleni and then turn right to T30 before Buntingville bridge, turn right to Mandlovini and start to drop off and pick up the following: Ndindimeni, Mandlovini and turn back to town in kwaNtsaka via the same route.
- 7.1.1.4 Umtata (Origin), Umtata (Destination) ecbrcortd381(3100Ll3100Ll3100Ll00048033)From Golden Egg Taxi rank join N2 proceed straight, turn left to Ngweni, Sakhela to Madondile, turn left to Joko, to Mvezo, drop off and pick up via the same route.
- 7.1.1.4 Umtata (Origin), Umtata (Destination) ecbrcortd382(3100Ll3100Ll00048034)From Golden Egg Taxi rank join N2 proceed to Bityi, Mqekezweni, to Julukuqu to Tyelebana, turn left to Malindi, drop off and pick up return via same route.
- 7.1.1.4 Umtata (Origin), Umtata (Destination) ecbrcortd384(3100Ll3100Ll00048035)From Golden Egg Taxi rank join N2 proceed to Mthentu, turn right to Ndibela, Krune, drop off and pick up via the same route.
- 7.1.1.4 Umtata (Origin), Umtata (Destination) ecbrcortd375(3100Ll3100Ll00048036)From Golden Egg Taxi rank join N2 to Holiday Inn, Enkulukweni, Ultra City, South Ridge (Turn left to South ridge), Sidwadwa, College, Amendu, Manpower, turn right to Upper Zimbane, Mpukwedlada, Bam Ekoneni, Eskolweni, turn right to Dalubuhle, Tip Top, Eskolweni, Eposini, Tripple Six, Emangcwabeni, turn right to Cash Build, ZamaZama to Capital, Enkontyweni, drop off and pick up, return via same route.
- 7.1.1.4 Umtata (Origin), Umtata (Destination) ecbrcortd386(3100Ll3100Ll00048037)From Golden Egg Taxi rank join N2 to Maweleni, turn left to Mandlovini, to Emaholweni, drop off and pick up via the same route.
- 7.1.1.4 Umtata (Origin), Umtata (Destination) ecbrcortd380(3100Ll3100Ll00048038)From Golden Egg Taxi rank join N2 to Qweqwe, Payne, proceed to Maweleni, New Town to Upper Qweqwe, proceed to Centuli, turn back to Mthentu, Mzinya, Mbashe drop off and pick up via the same route.
- 7.1.1.4 Umtata (Origin), Umtata (Destination) ecbrcortd385(3100Ll3100Ll00048039)From Golden Egg Taxi rank join N2 to Xugxwala, turn right to Mqekezweni, turn left to Julukuqu, Mpikwana, Gxwalubomvu, turn left to Msana, drop off and pick up via the same route.
- 7.1.1.5 Umtata (Origin), Umtata (Destination) ecbrcortd383(3100Ll3100Ll00048040)From Golden Egg Taxi rank join N2, proceed to Ematyeni Engqina to Lukhwethu, China, Mkhweza to Daligugu, drop off and pick up via same route.
- 7.1.1.5 Umtata (Origin), Umtata (Destination) ecbrcortd379(3100Ll3100Ll00048041)From Golden Egg Taxi rank join N2, turn left at first robots to Southern wood, proceed to Weirs Cash and Carry junction to Metro, turn to Ostrich, proceed to Kuyasa, turn left to Vulindlela Heights, Pick and Pay, Falcon Street, Distillers to King Fish, turn to Flamingo drive, to Ntsasa, drop off and pick up via same route.
- 7.1.1.5 Umtata (Origin), Umtata (Destination) ecbrcortd377(3100Ll3100Ll00048042)From Golden Egg Taxi rank join N2, turn left to Southern Wood, proceed to Ezintsimbini to main circle, drop off and pickk up via the same route.
- 7.1.1.5 Umtata (Origin), Umtata (Destination) ecbrcortd378(3100Ll3100Ll00048043)From Golden Egg Taxi rank join Nto Mthatha General Hospital, proceed to Fort Gale, straight to Sissons Street to Nelson Mandela Hospital back to Myezo and Unitra, drop off and pick up via same route.
- 7.1.1.5 Siwalala Taxi Rank (Origin), Umtata NU (King Sabata Dalindyebo Rural) (Destination) ecbrcortd023(30014l3202US00046706)From Umtata main Taxi Rank to locations along N2 to Sibangweni, Maqanyeni, Gotyibeni, Lurasini, Bafazi, Mhlakulo, Tankini and Jojweni and back to Umtata main Taxi Rank
- 7.1.1.5 Umtata (Origin), Umtata (Destination) ecbrcortd343(3100Ll3100Ll00048024)From Mamela Taxi Rank join R61 to Police Camp, Central, Fort Gale, Nelson Mandela Hospital and pick up and drop passengers back to town.

- 7.1.1.5 Siwalala Taxi Rank (Origin), Pietermaritzburg (PMB/Msunduzi) (Destination) ecbrcortd016(30014I22068T10046672)From Umtata Taxi Rank along N2 to join Umzimkhulu route at Weza Junction to Pietermaritzburg and return
- 7.1.1.5 Siwalala Taxi Rank (Origin), Cape Town CBD (City of Cape Town) (Destination) ecbrcortd017(30014I4209SS10046673)From Umtata Taxi Rank along N2 join R63 Komga, King William's Town, join N2 Peddie, Grahamstown to Port Elizabeth, Humansdorp, Plettenberg Bay, Knysna, George, Mossel Bay, Riversdale, Swellendam, Strank to Cape Town and return
- 7.1.1.5 Siwalala Taxi Rank (Origin), Cape Town CBD (City of Cape Town) (Destination) ecbrcortd018(30014l4209SS10046674)From Umtata Taxi Rank join R61 to Engcobo, Cofimvaba, Queenstown turn left join R61 to Tarkastad, Cradock, Graaff Reinet, via Aberdeen, Beaufort West turn left join in Lower Ramra, Laingsburg, Touws River, Worcester, Paarl to Cape Town and return
- 7.1.1.5 Siwalala Taxi Rank (Origin), Siwalala Taxi Rank (Destination) ecbrcortd022(30014I30014I00046705)From Umtata Main Taxi Rank to any point within Umtata and return back to main rank
- 7.1.1.6 Siwalala Taxi Rank (Origin), Umtata (Destination) ecbrcortd365(30014l3100Ll00048065)From Umtata main rank up to York Road, turn right Nelson Mandela Drive, Pass Umtata General Hospital, Myezo, Holiday Inn, Qewqwe and turn left at Maweleni bus stop to Ntshele Location and turn back o the same route (drop off and pick up).
- 7.1.1.6 Siwalala Taxi Rank (Origin), Umtata (Destination) ecbrcortd363(30014I3100LI00048064)From Umtata main rank up to York Road, turn right Nelson Mandela Drive, Pass Umtata General Hospital, Myezo, Holiday Inn, Old Nkululekwani. Pass Umtata city and turn right to Old Payne (drop off and return with the same route)
- 7.1.1.6 Siwalala Taxi Rank (Origin), Umtata (Destination) ecbrcortd361(30014I3100LI00048062)From Umtata main rank up to York Road, turn right Nelson Mandela Drive, Pass Umtata General Hospital, Myezo, Holiday Inn, Old Nkululekwani and drive through Ultra City and turn to Old Payne (drop off and pick up)
- 7.1.1.6 Siwalala Taxi Rank (Origin), Umtata (Destination) ecbrcortd364(30014I3100Ll00048063)From Umtata main rank up to York Road, turn right Nelson Mandela Drive, Pass Umtata General Hospital, Myezo, Holiday Inn, Old Nkululekwani, pass Ultra City, Payne to Qweqwe, turn right to Luthuthu and return with the same route (drop off and pick up)
- 7.1.1.6 Siwalala Taxi Rank (Origin), Umtata (Destination) ecbrcortd360(30014l3100Ll00048067)From Umtata main rank up to York Road, turn right Nelson Mandela Drive, to Ultra City, turn left, pass Eastern Cape Technikon after facility turn right to New Payne (drop off and pick up)
- 7.1.1.6 Siwalala Taxi Rank (Origin), Umtata (Destination) ecbrcortd362(30014l3100Ll00048066)From Umtata main rank up to York Road, turn right Nelson Mandela Drive, Pass Umtata General Hospital, through Myezo, Holiday Inn, new Payne, Ngxubevange, (drop off and pick up) turn back on the same route.

1) AOECORTL11277 2) ANDILE DYANTI 5508145693088

4) not available New OL

6)

3) MAIN STREET, TSOLO, TSOLO, 5170 TSOLO UNCEDO SERVICE TAXI ASSOCIATION

5) 1 x 9 (Seating)

- 7.1.) Proposed List of Routes
- 7.1.1.) Minibus taxi-type service
- 7.1.1.1. Tsolo (Origin), Tsolo (Destination) ecbrcortd064(3100L03100L000046766)From Tsolo taxi rank to point within Tsolo and return
- 7.1.1.2. Tsolo (Origin), Tsolo (Destination) ecbrcortd065(3100L03100L000046767)From Tsolo taxi rank to loacations along N2 to Jokweni, Tankini, Mhlakulo, Bafazi, Lurasini, Gotyibeni, Maqatyeni, Sibangweni and return.
- 7.1.1.3. Tsolo (Origin), Port St Johns (Destination) ecbrcortd066(3100L03100HF10046768)From Tsolo taxk rank join N2 to Umtata along R61 to Libode, Ntlaza, Port St. Johns and return.
- 7.1.1.4. Tsolo (Origin), Matyeba AA (Mhlontlo Rural) (Destination) ecbrcortd067(3100L03203V300046769)From Tsolo taxi rank to Tyeni, Xabane, Lower Mjika, Matyeba, Lucingweni, Mpindweni, Ncambedlana and return.
- 7.1.1.5. Tsolo (Origin), Umtata (Destination) ecbrcortd068(3100L03100L110046770)From Tsolo Taxi rank to Nqambane, Nomhala, Lujecweni, Majaba, Mpoza, Ncembu, Langeni to Umtata and return.
- 7.1.1.6. Tsolo (Origin), Maclear (Destination) ecbrcortd069(3100L03100CE10046771)From Tsolo taxi rank to Bijolo, Manka, Nqambane, Bhobho, Somerville, St Augustines, Ntywenka, Junction Mthembu, Ladini, Ntlangeni, Adons, Mtshemla, Dlokweni, Malinge, Khwatsha, Emtini, Caweni, Nobuntu, Hopedale, Potjies, Mbidlana, Chebenca location, Maclear and

return

- 7.1.1.7. Tsolo (Origin), St Cathberts AA (Mhlontlo Rural) (Destination) ecbrcortd070(3100L03203US00046772)From Tsolo taxi rank to Bijolo, Gotsi, Mayaluleni, Beledale, Nomadolo, St Cuthbert's and return.
- 7.1.1.8. Tsolo (Origin), Kokstad (Destination) ecbrcortd071(3100L021009Z10046773)From Tsolo taxi rank join N2 to Qumba, Mount Frere, Mount Ayliff, Kokstad and return
- 7.1.1.9. Tsolo (Origin), Qumbu (Destination) ecbrcortd072(3100L03100NG00046774)From Tsolo taxi rank join N2 to Qanda, Haltini, Mbokothwana, Tsitsa, Ncalukeni, Mvumelwano, Qumbu and return.
- 7.1.1.1 Tsolo (Origin), Matatiele (Destination) ecbrcortd073(3100L02100D510046775)From Tsolo taxi rank, Maclear, Mount Fletcher, Matatiele and return.
- 7.1.1.1 Tsolo (Origin), East London (East London) (Destination) ecbrcortd074(3100L0320AEU10046776)From Tsolo taxi rank join N2 to Umtata, Idutywa, Butterworth, Nciba to East London and return.
- 7.1.1.1 Tsolo (Origin), Sterkspruit (Destination) ecbrcortd075(3100L03100K110046777)From Tsolo taxi rank to Maclear, Ugie, Elliot, Barkly East, Sterkspruit and return.
- 7.1.1.1 Tsolo (Origin), Johannesburg Other (Johannesburg South) (Destination) ecbrcortd076(3100L012059J10046778)From Tsolo taxi rank to Maclear, Barkly East, Aliwal North via Bloemfontein, join N1 to Johannesburg and return.
- 7.1.1.1 Tsolo (Origin), Johannesburg Other (Johannesburg South) (Destination) ecbrcortd077(3100L012059J10046779)From Tsolo taxi rank join N2 to Umzimkhulu at Weza junction via Pietermaritzburg to Johannesburg and return.
- 7.1.1.1 Tsolo (Origin), Rustenburg (Destination) ecbrcortd078(3100L06100IN10046780)From Tsolo taxi rank to join N1 and later R30 to Rustenburg and return
- 7.1.1.1 Tsolo (Origin), Durban Metro (Destination) ecbrcortd079(3100L021004R10046802)Ftom Tsolo taxi rank join N2 to Durban (South Coast Route) and return.
- 7.1.1.1 Tsolo (Origin), Pietermaritzburg (PMB/Msunduzi) (Destination) ecbrcortd080(3100L022068T10046803)From Tsolo taxi rank join N2 to Umzimkhulu route at Weza junction to Pietermaritzburg and return.
- 7.1.1.1 Tsolo (Origin), Cape Town CBD (City of Cape Town) (Destination) ecbrcortd081(3100L04209SS10046804)From Tsolo taxi rank, join N2 pass King William's Town, Peddie, Port Elizabeth, Mosselbay, Cape Town and return.
- 7.1.1.1 Tsolo (Origin), Cape Town CBD (City of Cape Town) (Destination) ecbrcortd082(3100L04209SS10046805)From Tsolo taxi rank along R61 to Queenstown, Graaff Reinet, Laingsburg, Cape Town and return.
- 7.1.1.2 Tsolo (Origin), Cape Town CBD (City of Cape Town) (Destination) ecbrcortd083(3100L04209SS10046806)From Tsolo taxi rank to Elliot, Indwe, Dordrecht, Molteno, Steynsburg, Middleburg Cape, Hanover, Three Sisters, Beaufort West to Cape Town and return.
- 7.1.1.2 Tsolo (Origin), Johannesburg Other (Johannesburg South) (Destination) ecbrcortd084(3100L012059J10046807)From Tsolo taxi rank to Sterkspruit, Wepenaar, Lady Brand, Senegal, Vereeniging to Johannesburg and return.
- 1) AOECORTL11278 2) M GWADISO 5906125974082

2

not available New OL

6)

- 3) SIQIKINI LOCATION, LIBODE, LIBODE, 5160 UMTATA TAXI OWNERS ASSOCIATION
- 5) 1 x 14 (Seating)

- 7.1.) Proposed List of Routes
- 7.1.1.) Minibus taxi-type service
- 7.1.1.1. Siwalala Taxi Rank (Origin), Umtata (Destination) ecbrcortd362(30014l3100Ll00048066)From Umtata main rank up to York Road, turn right Nelson Mandela Drive, Pass Umtata General Hospital, through Myezo, Holiday Inn, new Payne, Ngxubevange, (drop off and pick up) turn back on the same route.
- 7.1.1.2. Siwalala Taxi Rank (Origin), Umtata (Destination) ecbrcortd360(30014l3100Ll00048067)From Umtata main rank up to York Road, turn right Nelson Mandela Drive, to Ultra City, turn left, pass Eastern Cape Technikon after facility turn right to New Payne (drop off and pick up)
- 7.1.1.3. Umtata (Origin), Umtata (Destination) ecbrcortd343(3100Ll3100Ll00048024)From Mamela Taxi Rank join R61 to Police Camp, Central, Fort Gale, Nelson Mandela Hospital and pick up and drop passengers back to town.

- 7.1.1.4. Siwalala Taxi Rank (Origin), Umtata (Destination) ecbrcortd364(30014I3100L100048063)From Umtata main rank up to York Road, turn right Nelson Mandela Drive, Pass Umtata General Hospital, Myezo, Holiday Inn, Old Nkululekwani, pass Ultra City, Payne to Qweqwe, turn right to Luthuthu and return with the same route (drop off and pick up)
- 7.1.1.5. Siwalala Taxi Rank (Origin), Umtata (Destination) ecbrcortd361(30014l3100Ll00048062)From Umtata main rank up to York Road, turn right Nelson Mandela Drive, Pass Umtata General Hospital, Myezo, Holiday Inn, Old Nkululekwani and drive through Ultra City and turn to Old Payne (drop off and pick up)
- 7.1.1.6. Siwalala Taxi Rank (Origin), Siwalala Taxi Rank (Destination) ecbrcortd359(30014I30014I00048061)From Umtata main rank up to York Road, turn right Nelson Mandela Drive, Pass Umtata General Hospital, Myezo, Holiday Inn, Old Nkululekwani and drive through Ultra City to Lindile area and back to Umtata Taxi Rank (dropping off and picking up the same route).
- 7.1.1.7. Siwalala Taxi Rank (Origin), Umtata (Destination) ecbrcortd363(30014I3100Ll00048064)From Umtata main rank up to York Road, turn right Nelson Mandela Drive, Pass Umtata General Hospital, Myezo, Holiday Inn, Old Nkululekwani. Pass Umtata city and turn right to Old Payne (drop off and return with the same route)
- 7.1.1.8. Siwalala Taxi Rank (Origin), Umtata (Destination) ecbrcortd365(30014l3100Ll00048065)From Umtata main rank up to York Road, turn right Nelson Mandela Drive, Pass Umtata General Hospital, Myezo, Holiday Inn, Qewqwe and turn left at Maweleni bus stop to Ntshele Location and turn back o the same route (drop off and pick up).
- 7.1.1.9. Siwalala Taxi Rank (Origin), Cape Town CBD (City of Cape Town) (Destination) ecbrcortd018(30014I4209SS10046674)From Umtata Taxi Rank join R61 to Engcobo, Cofimvaba, Queenstown turn left join R61 to Tarkastad, Cradock, Graaff Reinet, via Aberdeen, Beaufort West turn left join in Lower Ramra, Laingsburg, Touws River, Worcester, Paarl to Cape Town and return
- 7.1.1.1 Siwalala Taxi Rank (Origin), Cape Town CBD (City of Cape Town) (Destination) ecbrcortd017(30014I4209SS10046673)From Umtata Taxi Rank along N2 join R63 Komga, King William's Town, join N2
  Peddie, Grahamstown to Port Elizabeth, Humansdorp, Plettenberg Bay, Knysna, George, Mossel Bay, Riversdale,
  Swellendam, Strank to Cape Town and return
- 7.1.1.1 Siwalala Taxi Rank (Origin), Pietermaritzburg (PMB/Msunduzi) (Destination) ecbrcortd016(30014I22068T10046672)From Umtata Taxi Rank along N2 to join Umzimkhulu route at Weza Junction to Pietermaritzburg and return
- 7.1.1.1 Siwalala Taxi Rank (Origin), Siwalala Taxi Rank (Destination) ecbrcortd022(30014l30014l00046705)From Umtata Main Taxi Rank to any point within Umtata and return back to main rank
- 7.1.1.1 Siwalala Taxi Rank (Origin), Umtata NU (King Sabata Dalindyebo Rural) (Destination) ecbrcortd023(30014l3202US00046706)From Umtata main Taxi Rank to locations along N2 to Sibangweni, Maqanyeni, Gotyibeni, Lurasini, Bafazi, Mhlakulo, Tankini and Jojweni and back to Umtata main Taxi Rank
- 7.1.1.1 Umtata (Origin), Umtata (Destination) ecbrcortd378(3100Ll3100Ll00048043)From Golden Egg Taxi rank join Nto Mthatha General Hospital, proceed to Fort Gale, straight to Sissons Street to Nelson Mandela Hospital back to Myezo and Unitra, drop off and pick up via same route.
- 7.1.1.1 Umtata (Origin), Umtata (Destination) ecbrcortd377(3100Ll3100Ll00048042)From Golden Egg Taxi rank join N2, turn left to Southern Wood, proceed to Ezintsimbini to main circle, drop off and pickk up via the same route.
- 7.1.1.1 Umtata (Origin), Umtata (Destination) ecbrcortd379(3100Ll3100Ll00048041)From Golden Egg Taxi rank join N2, turn left at first robots to Southern wood, proceed to Weirs Cash and Carry junction to Metro, turn to Ostrich, proceed to Kuyasa, turn left to Vulindlela Heights, Pick and Pay, Falcon Street, Distillers to King Fish, turn to Flamingo drive, to Ntsasa, drop off and pick up via same route.
- 7.1.1.1 Umtata (Origin), Umtata (Destination) ecbrcortd383(3100Ll3100Ll00048040)From Golden Egg Taxi rank join N2, proceed to Ematyeni Engqina to Lukhwethu, China, Mkhweza to Daligugu, drop off and pick up via same route.
- 7.1.1.1 Umtata (Origin), Umtata (Destination) ecbrcortd385(3100Ll3100Ll00048039)From Golden Egg Taxi rank join N2 to Xugxwala, turn right to Mqekezweni, turn left to Julukuqu, Mpikwana, Gxwalubomvu, turn left to Msana, drop off and pick up via the same route.
- 7.1.1.1 Umtata (Origin), Umtata (Destination) ecbrcortd386(3100Ll3100Ll00048037)From Golden Egg Taxi rank join N2 to Maweleni, turn left to Mandlovini, to Emaholweni, drop off and pick up via the same route.
- 7.1.1.2 Umtata (Origin), Umtata (Destination) ecbrcortd380(3100LI3100LI00048038)From Golden Egg Taxi rank join N2 to Qweqwe, Payne, proceed to Maweleni, New Town to Upper Qweqwe, proceed to Centuli, turn back to Mthentu, Mzinya, Mbashe drop off and pick up via the same route.
- 7.1.1.2 Umtata (Origin), Umtata (Destination) ecbrcortd375(3100Ll3100Ll00048036)From Golden Egg Taxi rank join N2 to

Holiday Inn, Enkulukweni, Ultra City, South Ridge (Turn left to South ridge), Sidwadwa, College, Amendu, Manpower, turn right to Upper Zimbane, Mpukwedlada, Bam Ekoneni, Eskolweni, turn right to Dalubuhle, Tip Top, Eskolweni, Eposini, Tripple Six, Emangcwabeni, turn right to Cash Build, ZamaZama to Capital, Enkontyweni, drop off and pick up, return via same route.

- 7.1.1.2 Umtata (Origin), Umtata (Destination) ecbrcortd384(3100Ll3100Ll00048035)From Golden Egg Taxi rank join N2 proceed to Mthentu, turn right to Ndibela, Krune, drop off and pick up via the same route.
- 7.1.1.2 Umtata (Origin), Umtata (Destination) ecbrcortd382(3100Ll3100Ll00048034)From Golden Egg Taxi rank join N2 proceed to Bityi, Mqekezweni, to Julukuqu to Tyelebana, turn left to Malindi, drop off and pick up return via same route.
- 7.1.1.2 Umtata (Origin), Umtata (Destination) ecbrcortd381(3100Ll3100Ll00048033)From Golden Egg Taxi rank join N2 proceed straight, turn left to Ngweni, Sakhela to Madondile, turn left to Joko, to Mvezo, drop off and pick up via the same route
- 7.1.1.2 Umtata (Origin), Umtata (Destination) ecbrcortd374(3100Ll3100Ll00048032)From Circus Triangle Taxi rank, join R61 to Ngqeleni and then turn right to T30 before Buntingville bridge, turn right to Mandlovini and start to drop off and pick up the following: Ndindimeni, Mandlovini and turn back to town in kwaNtsaka via the same route.
- 7.1.1.2 Umtata (Origin), Umtata (Destination) ecbrcortd373(3100Ll3100Ll00048031)From Circus Triangle Taxi rank, join R61 to Ngobozi and turn right across the bridge and pick up to the following stops: Tankini, Makalini, Mbulelo and Ntaphane via the same route.
- 7.1.1.2 Umtata (Origin), Umtata (Destination) ecbrcortd370(3100Ll3100Ll00048029)From Circus Triangle Taxi rank, join R61 to Corana and start to drop off and pick up to the following stops: Ntloko, Joyce, Vuma, Ngebulana, Ntongana, Ndlelembini and return back to Ngqeleni junction via the same route.
- 7.1.1.2 Umtata (Origin), Umtata (Destination) ecbrcortd371(3100Ll3100Ll00048030)From Circus Triangle Taxi rank, join R61 to Misty Mount and start to drop off and pick up to the following stops: Lubobeni, Morrisson, St Patricks, Nkawukazi, Mazetsheni, Songqengqa, Nkosazan, Wholesale and return back via the same route.
- 7.1.1.2 Umtata (Origin), Umtata (Destination) ecbrcortd346(3100Ll3100Ll00048027)From Mamela Taxi Rank join R61 to Chris Hani stop at No 6 turn up to Ultra City junction stop, Zibaya, Lusanda, Lindile back to join R61 turn left to Bedford Hospital, pick Drop passengers and back to town with passengers
- 7.1.1.3 Umtata (Origin), Umtata (Destination) ecbrcortd372(3100Ll3100Ll00048028)From Circus Triangle Taxi rank, join R61 to Buntingville and turn right to join T30 and start drop off and pick up to the following stops: Two Trees, Mhlana, MaMpondo, Ndamase S.S.S. and return back at Nimhi stop via the same route.
- 7.1.1.3 Umtata (Origin), Umtata (Destination) ecbrcortd345(3100Ll3100Ll00048026)From Mamela Taxi Rank join R61 to Slovo Park drop: Ematyeni stop, Slovo Gate, Mtheleli stop, Koyana stop, Mjulwa stop, Maqondana stop, Circle stop back to town (pick up passengers)
- 7.1.1.3 Umtata (Origin), Umtata (Destination) ecbrcortd376(3100Ll3100Ll00048044)From Golden Egg Taxi rank join Qokolweni road, turn right to Tesco drive in Emasoka, turn to Emergency via Sun City proceed to Jam Alley, Jejane, Elityeni, turn right to Sopia, drop off and pick up via the same route.
- 7.1.1.3 Umtata (Origin), Umtata (Destination) ecbrcortd353(3100Ll3100Ll00048045)From Mamela Taxi Rank join R61 Efata start to drop to following stops: Cicira, KwaSimango, Noluthando, KwaDosi, Emajonini, Ross, Erangeni, Ngcenganestop, Gqabata and back to town (pick the passengers)
- 7.1.1.3 Umtata (Origin), Umtata (Destination) ecbrcortd352(3100Ll3100Ll00048046)From Mamela Taxi Rank join R61 to Baziya start to drop to the following stops: Ngqunge stop, Mampingeni, Sigubudu, Makaula, Biziya Mission, Jungqe, Choghlan and back to town (pick passengers)
- 7.1.1.3 Umtata (Origin), Umtata (Destination) ecbrcortd350(3100Ll3100Ll00048048)From Mamela Taxi Rank join R61 to Kwarini, Xongora, Ntilini, Tungwana, Makamba, Dwaleni, Konqeni, Sabe stop and pick and drop passengers to town.
- 7.1.1.3 Umtata (Origin), Umtata (Destination) ecbrcortd355(3100Ll3100Ll00048047)From Mamela Taxi Rank join R61 to Kambi start to drop to the following stops: Ezihagwini, Lusaka, Noluthando, Matshongwe stop, and back to town (pick the passengers)
- 7.1.1.3 Umtata (Origin), Umtata (Destination) ecbrcortd347(3100Ll3100Ll3100Ll00048050)From Mamela Taxi Rank join R61 to Maranisini Clinic, Radebe stop, Mavis, Komkhulu, Joyi, Mangisa, Matankini, Passage, Emangcwabeni, Siphambuka, and pick and drop passengers back to town.
- 7.1.1.3 Umtata (Origin), Umtata (Destination) ecbrcortd351(3100Ll3100Ll00048049)From Mamela Taxi Rank join R61 to Langeni start to drop to the following stops Tabase, Venkileni, Nombewu, Skrobeni, Lwandlana stop, Gqogqorha, Mpafane and back to town (pick the passengers)

- 7.1.1.3 Umtata (Origin), Umtata (Destination) ecbrcortd356(3100Ll3100Ll00048051)From Mamela Taxi Rank join R61 to Mbozisa start to drop to the following stops: Ntlanzi, Sigangeni, kwaNdungwana, Baziya forest and Mbozisa and back to town (pick the passengers).
- 7.1.1.4 Umtata (Origin), Umtata (Destination) ecbrcortd354(3100Ll3100Ll00048052)From Mamela Taxi Rank join R61 to Mpeko start to drop the following stops: Kaplan, Tshemese, KwaNcokazi, kwaMadosini, eClinic, kuGontyo, eBuntu, Centuli and back to town (pick the passengers)
- 7.1.1.4 Umtata (Origin), Umtata (Destination) ecbrcortd348(3100Ll3100Ll00048053)From Mamela Taxi Rank join R61 to Ntshangase, Nkotana stop and pick and drop passengers back to town.
- 7.1.1.4 Umtata (Origin), Umtata (Destination) ecbrcortd349(3100Ll3100Ll00048054)From Mamela Taxi Rank join R61 to Sgubudu stop, KwaLufefeni, Ezimeyileni, Xaba, Mcothi, Cimela, Pumalishwa, KwaMajezi, Ntsebebacile, kuG, Emajola, Mpandela and pick and drop passengers to town.
- 7.1.1.4 Umtata (Origin), Umtata (Destination) ecbrcortd366(3100Ll3100Ll00048055)From Mthatha CBD area, turn left into N2, proceed straight by N2 road, left turn by the N2 traffic lights, join John Beer drive, proceed until you reach Gladys King Junior Secondary School, come back with the same route back to the traffic lights and join N2 back to Mthatha.
- 7.1.1.4 Umtata (Origin), Umtata (Destination) ecbrcortd367(3100Ll3100Ll00048056)From Mthatha CBD area, turn left into N2, proceed straight by N2 road, right turn by the N2 traffic lights, join Gerald Hawke's street, go straight and pass Hill Crest, join Mnyamanzi Street at Hillcrest Extenion, proceed straight to Maydene Farm and come back using the same route, join N2 to Mthatha.
- 7.1.1.4 Umtata (Origin), Umtata (Destination) ecbrcortd368(3100Ll3100Ll00048057)From Mthatha CBD area, turn left into N2, proceed straight by N2 road, turn left after bridge mtors, proceed straight to Fifth Avenue and you join N2 from Durban coming back to Umthatha
- 7.1.1.4 Umtata (Origin), Umtata (Destination) ecbrcortd369(3100Ll3100Ll00048058)From Mthatha North Crest rank, turn left at the Kentucky robots, join N2 from Durban pass robots on the N2, turn left after robots join Nqadu road, go straight to Phase 1, Phase 2, Phase 3 and come back again to join the John Beer Drive to the robots, join N2 from Durban back to town
- 7.1.1.4 Umtata (Origin), Umtata (Destination) ecbrcortd357(3100Ll3100Ll00048059)From Ngangelizwe, Ikwezi, Waterfall taxi sub-rank with passengers to any point within Umtata dropping down and picking passengers, dropping down and picking up passengers on the way back.
- 7.1.1.4 Umtata (Origin), Umtata (Destination) ecbrcortd358(3100Ll3100Ll00048060)From Ngangelizwe, Ikwezi, Waterfall taxi sub-rank with passengers to locations along N2, dropping down and picking up passengers at Southernwood, Zimbane Valley, Eskom, Unitra, Hospital and Transkei college and return back with passengers, dropping down and picking up passengers on the way to the sub-rank.
- 7.1.1.4 Umtata (Origin), Umtata (Destination) ecbrcortd344(3100Ll3100Ll00048025)From Mamela Taxi Rank join R61 to to Mandela Park, start to drop to the following stops: Ezinkunini, Ezigusheni, turn left to Mandela, JJ stop, Funda stop, Paraffin, Emagqirheni stop, Fix Stop, Datyana Stop, Circle and back to town (pick up passengers)
- 7.1.1.5 Siwalala Taxi Rank (Origin), Durban CBD (Durban Metro) (Destination) ecbrcortd038(30014I2206LS10046728)From Umtata main taxi rank along N2 to Durban (South Coast route) and return
- 7.1.1.5 Siwalala Taxi Rank (Origin), Durban Metro (Destination) ecbrcortd039(30014l21004R10046729)From Umtata main taxi rank along N2 to join a route to Pietermaritzburg at Weza junction to Durban via Pietermaritzburg and return
- 7.1.1.5 Siwalala Taxi Rank (Origin), Johannesburg Other (Johannesburg South) (Destination) ecbrcortd036(30014l12059J10046726)From Umtata main taxi rank along N2 and join route to Umzimkhulu at Weza junction via Pietermaritzburg to Johannesburg and return (no passengers to be picked up en route)
- 7.1.1.5 Siwalala Taxi Rank (Origin), Rustenburg (Destination) ecbrcortd037(30014l6100lN10046727)From Umtata main taxi rank along N2 and join route to Kokstad and pass through Kokstad and Bulwa to join N3 and go via Johannesburg to Rustenburg and return (no passengers to be picked up en route)
- 7.1.1.5 Siwalala Taxi Rank (Origin), Johannesburg Other (Johannesburg South) (Destination) ecbrcortd034(30014l12059J10046723)From Umtata main taxi rank along R61 to Engcobo, Queenstown, Aliwal North, via Bloemfontein, join N1 to Johannesburg. (no passengers to be picked up en route)
- 7.1.1.5 Siwalala Taxi Rank (Origin), Rustenburg (Destination) ecbrcortd035(30014I12059J10046724)From Umtata main taxi rank along R61 to Engcobo join the route to Elliot, Barkley East, Aliwal North bypass Bloemfontein join N1 and later R30 to Rustenburg (no passengers to be picked up en route)
- 7.1.1.5 Siwalala Taxi Rank (Origin), Umzimkulu (Destination) ecbrcortd033(30014I3100LL10046722)From Umtata main taxi

- rank along N2 and turn left at Weza to Umzimkhulu and return (no passengers to be picked up en route)
- 7.1.1.5 Siwalala Taxi Rank (Origin), Bizana (Destination) ecbrcortd031(30014l31001F10046720)From Umtata main taxi rank along N2 turn right at Phakade Junction towards Magusheni and turn left at Magusheni to Bizana and return (no passengers to be picked up en route)
- 7.1.1.5 Siwalala Taxi Rank (Origin), Matatiele (Destination) ecbrcortd032(30014I2100D510046721)From Umtata main taxi rank along N2 and turn left to join R56 to Matatiele and return (no passengers to be picked up en route)
- 7.1.1.5 Siwalala Taxi Rank (Origin), Mount Frere (Destination) ecbrcortd030(30014l3100O310046719)From Umtata main taxi rank along Nr to Mount Frere and return (no passengers to be picked up en route)
- 7.1.1.6 Siwalala Taxi Rank (Origin), Engcobo (Destination) ecbrcortd029(30014l31005D10046718)From Umtata Main Taxi Rank to Engcobo Taxi Rank and return (no passengers to be picked up en route)
- 7.1.1.6 Siwalala Taxi Rank (Origin), Butterworth (Destination) ecbrcortd028(30014l31002F10046716)From Umtata Main Taxi Rank along N2 to Butterworth and return (no passengers to be picked up en route)
- 7.1.1.6 Siwalala Taxi Rank (Origin), Idutywa (Destination) ecbrcortd027(30014I31008B10046715)From Umtata Main Taxi Rank along N2 to Idutywa and return. (no passengers to be picked up en route)
- 7.1.1.6 Umtata (Origin), Port St Johns (Destination) ecbrcortd026(3100Ll3100HF10046714)From Umtata Circus Triangle Rank along R61 to Port St. Johns and return
- 7.1.1.6 Umtata (Origin), Libode (Destination) ecbrcortd025(3100Ll3100BW10046709)From Umtata Circus Triangle rank along R61 to Libode and Ntlaza Hospital and return
- 7.1.1.6 Siwalala Taxi Rank (Origin), Mqanduli (Destination) ecbrcortd024(30014l3100EK00046708)From Umtata main taxi rank along N2 to Idutywa and turn left at Viedgesville to Mqanduli and return
- 1) AOECORTL11279 2) M MTHENJANA 6604105804085
- 4) LECORTL63237 Amendment of Route
- 6)

- 3) NYANISWENI STORE, QUMBU, QUMBU, 5180 QUMBU UNCEDO SERVICE TAXI ASSOCIATION
- 5) 1 x 13 (Seating)

- 7.1.) Proposed List of Routes
- 7.1.1.) Minibus taxi-type service
- 7.1.1.1. Qumbu (Origin), Qumbu (Destination) ecbrcortd248(3100NG3100NG00047354)From Qumbu Taxi rank to any point within Qumbu and return back to Qumbu rank
- 7.1.1.2. Qumbu (Origin), Umtata (Destination) ecbrcortd249(3100NG3100LI10047355)From Qumbu rank to Mvumelwano, Lower Roza, Tsitsa, Lotana, Mbokotwana, Tsolo junction, via Tsolo back to N2 to Sidwadweni to Mthatha drop off and pick up and return back to Qumbu rank.
- 7.1.1.3. Qumbu (Origin), Mount Fletcher (Destination) ecbrcortd250(3100NG3100EH10047356)From Qumbu rank join Caba road to Ntywenka via Balasi Chulunca Gabhele, join Maclear road to Mount Fletcher, drop off and pick up and back to Qumbu rank
- 7.1.1.4. Qumbu (Origin), Tshikitsha (Mhlontlo Rural) (Destination) ecbrcortd251(3100NG320AJS00047357)From Qumbu rank to Katkop via Marambeni, Mahlungulu, Qanqu, Ntaboduli, Ngxaxha, Maladini, Sofonia, Kotlopong, Khubusi, Gqwesa, Mjikelweni, Mdabukweni, Etwa, Qutira, Ndakeni, Tshikitsha, drop off and pick up and back to Qumbu rank.
- 7.1.1.5. Qumbu (Origin), Cape Town CBD (City of Cape Town) (Destination) ecbrcortd265(3100NG4209SS10047376)From Qumbu join N2 to Mthatha, Idutywa, Komga, Butterworth, East London via King William's Town, Peddie, Grahamstown, Port Elizabeth, Knysna, Mossel Bay, George, Grabou, Sommerset East to Cape Town, drop off and pick up and return back to Qumbu rank
- 7.1.1.6. Qumbu (Origin), Kimberley (Destination) ecbrcortd266(3100NG91009M10047377)From Qumbu to rank join N2 to Mthatha, Engcobo, Cofimvaba, Queenstown, Tarkastad, Cradock, Graaff Reinet, Aberdeen, join Beaufort West, Cape Town, Malmesbury, Black Mountain, Springbok, Upington, Kimberley, drop off and pick up and return back to Qumbu rank.
- 7.1.1.7. Qumbu (Origin), Rustenburg (Destination) ecbrcortd263(3100NG6100IN10047374)From Qumbu rank join N2 to Tembisa, Mount Frere, Mount Ayliff via Ntabankulu to Kokstad, R56 to Umzimkulu, Ixopo, Richmond, Pietermaritzburg and join N3 to Boksburg, Benoni, Voslorus, Thema, Germiston, Kempton Park, Midrand, Rustenburg, drop off and pick up and return to Qumbu rank.

- 7.1.1.8. Qumbu (Origin), Cape Town CBD (City of Cape Town) (Destination) ecbrcortd264(3100NG4209SS10047375)From Qumbu rank join N2 to Tsolo, Maclear, Elliot, Indwe, Dordrecht, Molteno, Middleburg, Hanover, Three Sisters, Beaufort West, Laingsburg, Worcester, Paarl, Belville to Cape Town, Drop off and pick up and return back to Qumbu rank.
- 7.1.1.9. Qumbu (Origin), Buwa AA (Mhlontlo Rural) (Destination) ecbrcortd252(3100NG32035L00047360)From Qumbu rank to Nogaya via Shawbury road Tsita junction, Zimbileni, Shawbury, Tina Falls, Godini, Emampingeni, Ngwemnyama, Khwam, Mabaleni, Mdeni, Buhlungwana, Gabazi, Newstead, Skobeni, Dungu, Mjilana, Ngxakolo, Ngcolokini, Gqunu, Mangwaneni, Nqongo Buwa, drop off and pick up and back to Qumbu rank.
- 7.1.1.1 Qumbu (Origin), Port Elizabeth (Destination) ecbrcortd253(3100NG3100NP10047362)From Qumbu to Port Elizabeth, via Mvumelwano, Ndwane, Lower Roza, Tsitsa, Mbokotwana, Laleni, Lotana, Tsolo junction via Tsolo back to N2 to Mthatha via Sidwadweni, Mthatha join N2 to Idutywa, Butterworth via East London, Komga, Bhisho, King William's Town, Grahamstown, Peddie to Port Elizabeth, drop off and pick up and return to Qumbu rank.
- 7.1.1.1 Qumbu (Origin), Lusikisiki (Destination) ecbrcortd254(3100NG3100C910047364)From Qumbu rank to Lusikisiki via Mthatha, Ngqeleni, Libode, Port St Johns to Lusikisiki, drop off and pick up and return back to Qumbu rank.
- 7.1.1.1 Qumbu (Origin), Port Edward (Umtamvuma/Port Edward) (Destination) ecbrcortd255(3100NG2206FG10047366)From Qumbu rank to Port Edward via Bizana,Mount Frere via Ntabankulu to Mount Ayliff, Pakade, Flagstaff, Magusheni to Mzamba, drop off and ppick up and return back to Qumbu rank.
- 7.1.1.1 Qumbu (Origin), Pietermaritzburg (PMB/Msunduzi) (Destination) ecbrcortd256(3100NG22068T10047367)From Qumbu rank to Matatiele / Mzimkulu via Kokstad to Mount Fletcher and return back to Kokstad, join R56 Umzimkulu road via Weza to Ixopo, Richmond to Pietermaritzburg, drop off and pick up and return back to Qumbu rank.
- 7.1.1.1 Qumbu (Origin), Cala (Destination) ecbrcortd257(3100NG31002G10047368)From Qumbu rank to Mthatha via Engcobo to Cala, drop off and pick up and return back to Qumbu rank.
- 7.1.1.1 Qumbu (Origin), Carletonville (Destination) ecbrcortd258(3100NG11002P10047369)From Qumbu rank join N2 to Mthatha via Engcobo, Queenstown, Aliwal North, Bloemfontein, Welkom to Carltonville, drop off and pick up and return back to Qumbu rank.
- 7.1.1.1 Qumbu (Origin), Johannesburg Other (Johannesburg South) (Destination) ecbrcortd259(3100NG12059J10047370)Frm Qumbu rank join N2 to Tsolo, Maclear, Elliot, Barkley East, Lady Grey, Sterkspruit, Zastron, Hope House, Maseru, Clocolan to Johannesburg, drop off and pick up and return back to Qumbu rank.
- 7.1.1.1 Qumbu (Origin), Johannesburg Other (Johannesburg South) (Destination) ecbrcortd260(3100NG12059J10047371)From Qumbu rank join N2 to Kokstad, Franklin, Swartberg, Underberg, Bulwer, Howick join N3 via Springs, Secunda, Witbank back to N3 to Johannesburg, drop off and pick up and return back to Qumbu rank.
- 7.1.1.1 Qumbu (Origin), Pretoria (Destination) ecbrcortd261(3100NG1100HM10047372)From Qumbu rank join N2 to Durban via Harding, Port Shepstone via R56 to Umzimkulu, Ixopo, Richmond to Pietermaritzburg and join N3 to Pretoria via Rustenburg, drop off and pick up and return back to Qumbu rank.
- 7.1.1.1 Qumbu (Origin), Pretoria (Destination) ecbrcortd262(3100NG1100HM10047373)From Qumbu rank join N2 to Pretoria via Rustenburg, drop off and pick up and return back to Qumbu rank.
- 7.2.) Current List of Routes
- 7.2.1.) Minibus taxi-type service
- 7.2.1.1. Qumbu (Origin), Port Edward (Umtamvuma/Port Edward) (Destination) ecbrcortd255(3100NG2206FG10047366)From Qumbu rank to Port Edward via Bizana,Mount Frere via Ntabankulu to Mount Ayliff, Pakade, Flagstaff, Magusheni to Mzamba, drop off and ppick up and return back to Qumbu rank.
- 7.2.1.2. Qumbu (Origin), Lusikisiki (Destination) ecbrcortd254(3100NG3100C910047364)From Qumbu rank to Lusikisiki via Mthatha, Ngqeleni, Libode, Port St Johns to Lusikisiki, drop off and pick up and return back to Qumbu rank.
- 7.2.1.3. Qumbu (Origin), Port Elizabeth (Destination) ecbrcortd253(3100NG3100NP10047362)From Qumbu to Port Elizabeth, via Mvumelwano, Ndwane, Lower Roza, Tsitsa, Mbokotwana, Laleni, Lotana, Tsolo junction via Tsolo back to N2 to Mthatha via Sidwadweni, Mthatha join N2 to Idutywa, Butterworth via East London, Komga, Bhisho, King William's Town, Grahamstown, Peddie to Port Elizabeth, drop off and pick up and return to Qumbu rank.
- 7.2.1.4. Qumbu (Origin), Tshikitsha (Mhlontlo Rural) (Destination) ecbrcortd251(3100NG320AJS00047357)From Qumbu rank to Katkop via Marambeni, Mahlungulu, Qanqu, Ntaboduli, Ngxaxha, Maladini, Sofonia, Kotlopong, Khubusi, Gqwesa, Mjikelweni, Mdabukweni, Etwa, Qutira, Ndakeni, Tshikitsha, drop off and pick up and back to Qumbu rank.
- 7.2.1.5. Qumbu (Origin), Umtata (Destination) ecbrcortd249(3100NG3100LI10047355)From Qumbu rank to Mvumelwano,

- Lower Roza, Tsitsa, Lotana, Mbokotwana, Tsolo junction, via Tsolo back to N2 to Sidwadweni to Mthatha drop off and pick up and return back to Qumbu rank.
- 7.2.1.6. Qumbu (Origin), Qumbu (Destination) ecbrcortd248(3100NG3100NG00047354)From Qumbu Taxi rank to any point within Qumbu and return back to Qumbu rank
- 7.2.1.7. Qumbu (Origin), Cape Town CBD (City of Cape Town) (Destination) ecbrcortd264(3100NG4209SS10047375)From Qumbu rank join N2 to Tsolo, Maclear, Elliot, Indwe, Dordrecht, Molteno, Middleburg, Hanover, Three Sisters, Beaufort West, Laingsburg, Worcester, Paarl, Belville to Cape Town, Drop off and pick up and return back to Qumbu rank.
- 7.2.1.8. Qumbu (Origin), Carletonville (Destination) ecbrcortd258(3100NG11002P10047369)From Qumbu rank join N2 to Mthatha via Engcobo, Queenstown, Aliwal North, Bloemfontein, Welkom to Carltonville, drop off and pick up and return back to Qumbu rank.

1) AOECORTL11280 2) B.C. GUZA 7311170820082

3) MANDELA PARK, P.O. BOX 58398, UMTATA, 5099 UMTATA TAXI OWNERS ASSOCIATION

4) not available New OL

5) 1 x 9 (Seating) Gazette Number: ORT104NAT (19 Nov 2015)

6)

7.1.) Proposed List of Routes

- 7.1.1.) Minibus taxi-type service
- 7.1.1.1. Siwalala Taxi Rank (Origin), Umtata NU (King Sabata Dalindyebo Rural) (Destination) ecbrcortd023(30014l3202US00046706)From Umtata main Taxi Rank to locations along N2 to Sibangweni, Maqanyeni, Gotyibeni, Lurasini, Bafazi, Mhlakulo, Tankini and Jojweni and back to Umtata main Taxi Rank
- 7.1.1.2. Siwalala Taxi Rank (Origin), Pietermaritzburg (PMB/Msunduzi) (Destination) ecbrcortd016(30014l22068T10046672)From Umtata Taxi Rank along N2 to join Umzimkhulu route at Weza Junction to Pietermaritzburg and return
- 7.1.1.3. Siwalala Taxi Rank (Origin), Cape Town CBD (City of Cape Town) (Destination) ecbrcortd017(30014l4209SS10046673)From Umtata Taxi Rank along N2 join R63 Komga, King William's Town, join N2 Peddie, Grahamstown to Port Elizabeth, Humansdorp, Plettenberg Bay, Knysna, George, Mossel Bay, Riversdale, Swellendam, Strank to Cape Town and return
- 7.1.1.4. Siwalala Taxi Rank (Origin), Cape Town CBD (City of Cape Town) (Destination) ecbrcortd018(30014l4209SS10046674)From Umtata Taxi Rank join R61 to Engcobo, Cofimvaba, Queenstown turn left join R61 to Tarkastad, Cradock, Graaff Reinet, via Aberdeen, Beaufort West turn left join in Lower Ramra, Laingsburg, Touws River, Worcester, Paarl to Cape Town and return
- 7.1.1.5. Siwalala Taxi Rank (Origin), Siwalala Taxi Rank (Destination) ecbrcortd022(30014l30014l00046705)From Umtata Main Taxi Rank to any point within Umtata and return back to main rank
- 7.1.1.6. Siwalala Taxi Rank (Origin), Umtata (Destination) ecbrcortd365(30014l3100Ll00048065)From Umtata main rank up to York Road, turn right Nelson Mandela Drive, Pass Umtata General Hospital, Myezo, Holiday Inn, Qewqwe and turn left at Maweleni bus stop to Ntshele Location and turn back o the same route (drop off and pick up).
- 7.1.1.7. Siwalala Taxi Rank (Origin), Umtata (Destination) ecbrcortd363(30014l3100Ll00048064)From Umtata main rank up to York Road, turn right Nelson Mandela Drive, Pass Umtata General Hospital, Myezo, Holiday Inn, Old Nkululekwani. Pass Umtata city and turn right to Old Payne (drop off and return with the same route)
- 7.1.1.8. Siwalala Taxi Rank (Origin), Siwalala Taxi Rank (Destination) ecbrcortd359(30014I30014I00048061)From Umtata main rank up to York Road, turn right Nelson Mandela Drive, Pass Umtata General Hospital, Myezo, Holiday Inn, Old Nkululekwani and drive through Ultra City to Lindile area and back to Umtata Taxi Rank (dropping off and picking up the same route).
- 7.1.1.9. Siwalala Taxi Rank (Origin), Umtata (Destination) ecbrcortd361(30014I3100LI00048062)From Umtata main rank up to York Road, turn right Nelson Mandela Drive, Pass Umtata General Hospital, Myezo, Holiday Inn, Old Nkululekwani and drive through Ultra City and turn to Old Payne (drop off and pick up)
- 7.1.1.1 Siwalala Taxi Rank (Origin), Umtata (Destination) ecbrcortd364(30014I3100Ll00048063)From Umtata main rank up to York Road, turn right Nelson Mandela Drive, Pass Umtata General Hospital, Myezo, Holiday Inn, Old Nkululekwani, pass Ultra City, Payne to Qweqwe, turn right to Luthuthu and return with the same route (drop off and pick up)
- 7.1.1.1 Umtata (Origin), Umtata (Destination) ecbrcortd343(3100Ll3100Ll00048024)From Mamela Taxi Rank join R61 to Police Camp, Central, Fort Gale, Nelson Mandela Hospital and pick up and drop passengers back to town.

- 7.1.1.1 Siwalala Taxi Rank (Origin), Umtata (Destination) ecbrcortd360(30014l3100Ll00048067)From Umtata main rank up to York Road, turn right Nelson Mandela Drive, to Ultra City, turn left, pass Eastern Cape Technikon after facility turn right to New Payne (drop off and pick up)
- 7.1.1.1 Siwalala Taxi Rank (Origin), Umtata (Destination) ecbrcortd362(30014l3100Ll00048066)From Umtata main rank up to York Road, turn right Nelson Mandela Drive, Pass Umtata General Hospital, through Myezo, Holiday Inn, new Payne, Ngxubevange, (drop off and pick up) turn back on the same route.
- 7.1.1.1 Siwalala Taxi Rank (Origin), Mqanduli (Destination) ecbrcortd024(30014I3100EK00046708)From Umtata main taxi rank along N2 to Idutywa and turn left at Viedgesville to Mqanduli and return
- 7.1.1.1 Umtata (Origin), Libode (Destination) ecbrcortd025(3100Ll3100BW10046709)From Umtata Circus Triangle rank along R61 to Libode and Ntlaza Hospital and return
- 7.1.1.1 Umtata (Origin), Port St Johns (Destination) ecbrcortd026(3100Ll3100HF10046714)From Umtata Circus Triangle Rank along R61 to Port St. Johns and return
- 7.1.1.1 Siwalala Taxi Rank (Origin), Idutywa (Destination) ecbrcortd027(30014I31008B10046715)From Umtata Main Taxi Rank along N2 to Idutywa and return. (no passengers to be picked up en route)
- 7.1.1.1 Siwalala Taxi Rank (Origin), Butterworth (Destination) ecbrcortd028(30014l31002F10046716)From Umtata Main Taxi Rank along N2 to Butterworth and return (no passengers to be picked up en route)
- 7.1.1.1 Siwalala Taxi Rank (Origin), Engcobo (Destination) ecbrcortd029(30014l31005D10046718)From Umtata Main Taxi Rank to Engcobo Taxi Rank and return (no passengers to be picked up en route)
- 7.1.1.2 Siwalala Taxi Rank (Origin), Mount Frere (Destination) ecbrcortd030(30014l3100O310046719)From Umtata main taxi rank along Nr to Mount Frere and return (no passengers to be picked up en route)
- 7.1.1.2 Siwalala Taxi Rank (Origin), Matatiele (Destination) ecbrcortd032(30014I2100D510046721)From Umtata main taxi rank along N2 and turn left to join R56 to Matatiele and return (no passengers to be picked up en route)
- 7.1.1.2 Siwalala Taxi Rank (Origin), Bizana (Destination) ecbrcortd031(30014l31001F10046720)From Umtata main taxi rank along N2 turn right at Phakade Junction towards Magusheni and turn left at Magusheni to Bizana and return (no passengers to be picked up en route)
- 7.1.1.2 Siwalala Taxi Rank (Origin), Umzimkulu (Destination) ecbrcortd033(30014l3100LL10046722)From Umtata main taxi rank along N2 and turn left at Weza to Umzimkhulu and return (no passengers to be picked up en route)
- 7.1.1.2 Siwalala Taxi Rank (Origin), Rustenburg (Destination) ecbrcortd035(30014I12059J10046724)From Umtata main taxi rank along R61 to Engcobo join the route to Elliot, Barkley East, Aliwal North bypass Bloemfontein join N1 and later R30 to Rustenburg (no passengers to be picked up en route)
- 7.1.1.2 Siwalala Taxi Rank (Origin), Johannesburg Other (Johannesburg South) (Destination) ecbrcortd034(30014l12059J10046723)From Umtata main taxi rank along R61 to Engcobo, Queenstown, Aliwal North, via Bloemfontein, join N1 to Johannesburg. (no passengers to be picked up en route)
- 7.1.1.2 Siwalala Taxi Rank (Origin), Rustenburg (Destination) ecbrcortd037(30014I6100IN10046727)From Umtata main taxi rank along N2 and join route to Kokstad and pass through Kokstad and Bulwa to join N3 and go via Johannesburg to Rustenburg and return (no passengers to be picked up en route)
- 7.1.1.2 Siwalala Taxi Rank (Origin), Johannesburg Other (Johannesburg South) (Destination) ecbrcortd036(30014l12059J10046726)From Umtata main taxi rank along N2 and join route to Umzimkhulu at Weza junction via Pietermaritzburg to Johannesburg and return (no passengers to be picked up en route)
- 7.1.1.2 Siwalala Taxi Rank (Origin), Durban CBD (Durban Metro) (Destination) ecbrcortd038(30014I2206LS10046728)From Umtata main taxi rank along N2 to Durban (South Coast route) and return
- 7.1.1.2 Siwalala Taxi Rank (Origin), Durban Metro (Destination) ecbrcortd039(30014l21004R10046729)From Umtata main taxi rank along N2 to join a route to Pietermaritzburg at Weza junction to Durban via Pietermaritzburg and return
- 7.1.1.3 Umtata (Origin), Umtata (Destination) ecbrcortd357(3100Ll3100Ll00048059)From Ngangelizwe, Ikwezi, Waterfall taxi sub-rank with passengers to any point within Umtata dropping down and picking passengers, dropping down and picking up passengers on the way back.
- 7.1.1.3 Umtata (Origin), Umtata (Destination) ecbrcortd358(3100Ll3100Ll00048060)From Ngangelizwe, Ikwezi, Waterfall taxi sub-rank with passengers to locations along N2, dropping down and picking up passengers at Southernwood, Zimbane Valley, Eskom, Unitra, Hospital and Transkei college and return back with passengers, dropping down and picking up passengers on the way to the sub-rank.

- 7.1.1.3 Umtata (Origin), Umtata (Destination) ecbrcortd369(3100Ll3100Ll00048058)From Mthatha North Crest rank, turn left at the Kentucky robots, join N2 from Durban pass robots on the N2, turn left after robots join Nqadu road, go straight to Phase 1, Phase 2, Phase 3 and come back again to join the John Beer Drive to the robots, join N2 from Durban back to town
- 7.1.1.3 Umtata (Origin), Umtata (Destination) ecbrcortd368(3100Ll3100Ll00048057)From Mthatha CBD area, turn left into N2, proceed straight by N2 road, turn left after bridge mtors, proceed straight to Fifth Avenue and you join N2 from Durban coming back to Umthatha
- 7.1.1.3 Umtata (Origin), Umtata (Destination) ecbrcortd367(3100Ll3100Ll00048056)From Mthatha CBD area, turn left into N2, proceed straight by N2 road, right turn by the N2 traffic lights, join Gerald Hawke's street, go straight and pass Hill Crest, join Mnyamanzi Street at Hillcrest Extenion, proceed straight to Maydene Farm and come back using the same route, join N2 to Mthatha.
- 7.1.1.3 Umtata (Origin), Umtata (Destination) ecbrcortd366(3100Ll3100Ll00048055)From Mthatha CBD area, turn left into N2, proceed straight by N2 road, left turn by the N2 traffic lights, join John Beer drive, proceed until you reach Gladys King Junior Secondary School, come back with the same route back to the traffic lights and join N2 back to Mthatha.
- 7.1.1.3 Umtata (Origin), Umtata (Destination) ecbrcortd349(3100Ll3100Ll00048054)From Mamela Taxi Rank join R61 to Sgubudu stop, KwaLufefeni, Ezimeyileni, Xaba, Mcothi, Cimela, Pumalishwa, KwaMajezi, Ntsebebacile, kuG, Emajola, Mpandela and pick and drop passengers to town.
- 7.1.1.3 Umtata (Origin), Umtata (Destination) ecbrcortd348(3100Ll3100Ll00048053)From Mamela Taxi Rank join R61 to Ntshangase, Nkotana stop and pick and drop passengers back to town.
- 7.1.1.3 Umtata (Origin), Umtata (Destination) ecbrcortd354(3100Ll3100Ll00048052)From Mamela Taxi Rank join R61 to Mpeko start to drop the following stops: Kaplan, Tshemese, KwaNcokazi, kwaMadosini, eClinic, kuGontyo, eBuntu, Centuli and back to town (pick the passengers)
- 7.1.1.3 Umtata (Origin), Umtata (Destination) ecbrcortd356(3100Ll3100Ll00048051)From Mamela Taxi Rank join R61 to Mbozisa start to drop to the following stops: Ntlanzi, Sigangeni, kwaNdungwana, Baziya forest and Mbozisa and back to town (pick the passengers).
- 7.1.1.4 Umtata (Origin), Umtata (Destination) ecbrcortd347(3100Ll3100Ll00048050)From Mamela Taxi Rank join R61 to Maranisini Clinic, Radebe stop, Mavis, Komkhulu, Joyi, Mangisa, Matankini, Passage, Emangcwabeni, Siphambuka, and pick and drop passengers back to town.
- 7.1.1.4 Umtata (Origin), Umtata (Destination) ecbrcortd351(3100LI3100LI00048049)From Mamela Taxi Rank join R61 to Langeni start to drop to the following stops Tabase, Venkileni, Nombewu, Skrobeni, Lwandlana stop, Gqogqorha, Mpafane and back to town (pick the passengers)
- 7.1.1.4 Umtata (Origin), Umtata (Destination) ecbrcortd355(3100Ll3100Ll00048047)From Mamela Taxi Rank join R61 to Kambi start to drop to the following stops: Ezihagwini, Lusaka, Noluthando, Matshongwe stop, and back to town (pick the passengers)
- 7.1.1.4 Umtata (Origin), Umtata (Destination) ecbrcortd350(3100Ll3100Ll00048048)From Mamela Taxi Rank join R61 to Kwarini, Xongora, Ntilini, Tungwana, Makamba, Dwaleni, Konqeni, Sabe stop and pick and drop passengers to town.
- 7.1.1.4 Umtata (Origin), Umtata (Destination) ecbrcortd353(3100Ll3100Ll00048045)From Mamela Taxi Rank join R61 Efata start to drop to following stops: Cicira, KwaSimango, Noluthando, KwaDosi, Emajonini, Ross, Erangeni, Ngcenganestop, Gqabata and back to town (pick the passengers)
- 7.1.1.4 Umtata (Origin), Umtata (Destination) ecbrcortd352(3100Ll3100Ll00048046)From Mamela Taxi Rank join R61 to Baziya start to drop to the following stops: Ngqunge stop, Mampingeni, Sigubudu, Makaula, Biziya Mission, Jungqe, Choghlan and back to town (pick passengers)
- 7.1.1.4 Umtata (Origin), Umtata (Destination) ecbrcortd376(3100Ll3100Ll00048044)From Golden Egg Taxi rank join Qokolweni road, turn right to Tesco drive in Emasoka, turn to Emergency via Sun City proceed to Jam Alley, Jejane, Elityeni, turn right to Sopia, drop off and pick up via the same route.
- 7.1.1.4 Umtata (Origin), Umtata (Destination) ecbrcortd345(3100Ll3100Ll00048026)From Mamela Taxi Rank join R61 to Slovo Park drop: Ematyeni stop, Slovo Gate, Mtheleli stop, Koyana stop, Mjulwa stop, Maqondana stop, Circle stop back to town (pick up passengers)
- 7.1.1.4 Umtata (Origin), Umtata (Destination) ecbrcortd344(3100LI3100LI00048025)From Mamela Taxi Rank join R61 to to Mandela Park, start to drop to the following stops: Ezinkunini, Ezigusheni, turn left to Mandela, JJ stop, Funda stop, Paraffin, Emaggirheni stop, Fix Stop, Datyana Stop, Circle and back to town (pick up passengers)
- 7.1.1.4 Umtata (Origin), Umtata (Destination) ecbrcortd372(3100Ll3100Ll00048028)From Circus Triangle Taxi rank, join R61 to

- Buntingville and turn right to join T30 and start drop off and pick up to the following stops: Two Trees, Mhlana, MaMpondo, Ndamase S.S.S. and return back at Nimhi stop via the same route.
- 7.1.1.5 Umtata (Origin), Umtata (Destination) ecbrcortd371(3100Ll3100Ll00048030)From Circus Triangle Taxi rank, join R61 to Misty Mount and start to drop off and pick up to the following stops: Lubobeni, Morrisson, St Patricks, Nkawukazi, Mazetsheni, Songqengqa, Nkosazan, Wholesale and return back via the same route.
- 7.1.1.5 Umtata (Origin), Umtata (Destination) ecbrcortd346(3100Ll3100Ll00048027)From Mamela Taxi Rank join R61 to Chris Hani stop at No 6 turn up to Ultra City junction stop, Zibaya, Lusanda, Lindile back to join R61 turn left to Bedford Hospital, pick Drop passengers and back to town with passengers
- 7.1.1.5 Umtata (Origin), Umtata (Destination) ecbrcortd370(3100Ll3100Ll00048029)From Circus Triangle Taxi rank, join R61 to Corana and start to drop off and pick up to the following stops: Ntloko, Joyce, Vuma, Ngebulana, Ntongana, Ndlelembini and return back to Ngqeleni junction via the same route.
- 7.1.1.5 Umtata (Origin), Umtata (Destination) ecbrcortd374(3100Ll3100Ll00048032)From Circus Triangle Taxi rank, join R61 to Ngqeleni and then turn right to T30 before Buntingville bridge, turn right to Mandlovini and start to drop off and pick up the following: Ndindimeni, Mandlovini and turn back to town in kwaNtsaka via the same route.
- 7.1.1.5 Umtata (Origin), Umtata (Destination) ecbrcortd373(3100Ll3100Ll00048031)From Circus Triangle Taxi rank, join R61 to Ngobozi and turn right across the bridge and pick up to the following stops: Tankini, Makalini, Mbulelo and Ntaphane via the same route.
- 7.1.1.5 Umtata (Origin), Umtata (Destination) ecbrcortd381(3100Ll3100Ll00048033)From Golden Egg Taxi rank join N2 proceed straight, turn left to Ngweni, Sakhela to Madondile, turn left to Joko, to Mvezo, drop off and pick up via the same route.
- 7.1.1.5 Umtata (Origin), Umtata (Destination) ecbrcortd382(3100Ll3100Ll00048034)From Golden Egg Taxi rank join N2 proceed to Bityi, Mqekezweni, to Julukuqu to Tyelebana, turn left to Malindi, drop off and pick up return via same route.
- 7.1.1.5 Umtata (Origin), Umtata (Destination) ecbrcortd384(3100Ll3100Ll00048035)From Golden Egg Taxi rank join N2 proceed to Mthentu, turn right to Ndibela, Krune, drop off and pick up via the same route.
- 7.1.1.5 Umtata (Origin), Umtata (Destination) ecbrcortd375(3100Ll3100Ll00048036)From Golden Egg Taxi rank join N2 to Holiday Inn, Enkulukweni, Ultra City, South Ridge (Turn left to South ridge), Sidwadwa, College, Amendu, Manpower, turn right to Upper Zimbane, Mpukwedlada, Bam Ekoneni, Eskolweni, turn right to Dalubuhle, Tip Top, Eskolweni, Eposini, Tripple Six, Emangcwabeni, turn right to Cash Build, ZamaZama to Capital, Enkontyweni, drop off and pick up, return via same route.
- 7.1.1.5 Umtata (Origin), Umtata (Destination) ecbrcortd380(3100Ll3100Ll00048038)From Golden Egg Taxi rank join N2 to Qweqwe, Payne, proceed to Maweleni, New Town to Upper Qweqwe, proceed to Centuli, turn back to Mthentu, Mzinya, Mbashe drop off and pick up via the same route.
- 7.1.1.6 Umtata (Origin), Umtata (Destination) ecbrcortd386(3100Ll3100Ll00048037)From Golden Egg Taxi rank join N2 to Maweleni, turn left to Mandlovini, to Emaholweni, drop off and pick up via the same route.
- 7.1.1.6 Umtata (Origin), Umtata (Destination) ecbrcortd385(3100Ll3100Ll00048039)From Golden Egg Taxi rank join N2 to Xugxwala, turn right to Mqekezweni, turn left to Julukuqu, Mpikwana, Gxwalubomvu, turn left to Msana, drop off and pick up via the same route.
- 7.1.1.6 Umtata (Origin), Umtata (Destination) ecbrcortd383(3100Ll3100Ll00048040)From Golden Egg Taxi rank join N2, proceed to Ematyeni Engqina to Lukhwethu, China, Mkhweza to Daligugu, drop off and pick up via same route.
- 7.1.1.6 Umtata (Origin), Umtata (Destination) ecbrcortd379(3100Ll3100Ll00048041)From Golden Egg Taxi rank join N2, turn left at first robots to Southern wood, proceed to Weirs Cash and Carry junction to Metro, turn to Ostrich, proceed to Kuyasa, turn left to Vulindlela Heights, Pick and Pay, Falcon Street, Distillers to King Fish, turn to Flamingo drive, to Ntsasa, drop off and pick up via same route.
- 7.1.1.6 Umtata (Origin), Umtata (Destination) ecbrcortd377(3100Ll3100Ll00048042)From Golden Egg Taxi rank join N2, turn left to Southern Wood, proceed to Ezintsimbini to main circle, drop off and pickk up via the same route.
- 7.1.1.6 Umtata (Origin), Umtata (Destination) ecbrcortd378(3100Ll3100Ll00048043)From Golden Egg Taxi rank join Nto Mthatha General Hospital, proceed to Fort Gale, straight to Sissons Street to Nelson Mandela Hospital back to Myezo and Unitra, drop off and pick up via same route.

1) AOECORTL11280 2) NCAMILE MAGUNGQA 64112758280883) PO Box 54, Port St Johns, Port St Johns, 5120 PORT 5 ST JOHNS TAXI OWNERS ASSOCIATION

4) not available New OL 5) 1 x 15 (Seating)

- 7.1.) Proposed List of Routes
- 7.1.1.) Minibus taxi-type service
- 7.1.1.1. Port St Johns (Origin), Siwalala Taxi Rank (Destination) ecbrcortd323(3100HF30014I10047882)From Port St Johns taxi rank join R61 to Umtata Taxi rank (Drop off and pick up)return via the same route
- 7.1.1.2. Port St Johns (Origin), Kokstad (Destination) ecbrcortd324(3100HF21009Z10047883)From Port St Johns Taxi Rank join R61 to Bizana turn left at Magusheni junction, follow the route untill Phakade junction, turn right to Kokstad. (Drop off and Pick up)and return via the same route.
- 7.1.1.3. Port St Johns (Origin), Lusikisiki (Destination) ecbrcortd321(3100HF3100C910047880)From Port St Johns Taxi Rank join R61 to Lusikisiki (Drop off and Pick up)and return via the same route.
- 7.1.1.4. Port St Johns (Origin), Bizana (Destination) ecbrcortd322(3100HF31001F10047881)From Port St Johns Taxi Rank join R61 to Bizana(Drop off and Pick up)and return via the same route.
- 7.1.1.5. Port St Johns (Origin), Kwa-Gingqi (Port St. Johns Rural) (Destination) ecbrcortd317(3100HF3203H100047876)From Port St Johns Taxi Rank join R61 to Mthalala, Nkwilini, Gomolo, Qandu, Kwagingqi (Drop off and Pick up)and return via the same route.
- 7.1.1.6. Port St Johns (Origin), Mfadaleni (Port St. Johns Rural) (Destination) ecbrcortd318(3100HF320AKK00047877)From Port St Johns Taxi Rank join R61 to Buto, Mahlathini, Kwanyana, Ndimakude, Mfadeleni (Drop off and Pick up)and return via the same route.
- 7.1.1.7. Port St Johns (Origin), Mvume (Port St. Johns Rural) (Destination) ecbrcortd319(3100HF320AKL00047878)From Port St Johns Taxi Rank join R61 to Sikhalweni, Mantusini, Mvume (Drop off and Pick up)and return via the same route.
- 7.1.1.8. Port St Johns (Origin), Flagstaff (Destination) ecbrcortd320(3100HF31005O10047879)From Port St Johns Taxi Rank join R61 to Flagstaff (Drop off and Pick up)and return via the same route.
- 7.1.1.9. Port St Johns (Origin), Gqubeni AA (Port St. Johns Rural) (Destination) ecbrcortd309(3100HF3203GB00047868)From Port St Johns taxi rank join R61 turn right to Nomvalo, Ntafufu, Gqubeni (Drop off and pick up)return via the same route.
- 7.1.1.1 Port St Johns (Origin), Mateku (Port St. Johns Rural) (Destination) ecbrcortd310(3100HF3203HB00047869)From Port St Johns taxi rank join R61 turn right to Sandlulube, Ntongwana, Manteku. (Drop off and pick up)return via the same route.
- 7.1.1.1 Port St Johns (Origin), Kwanyathi (Port St. Johns Rural) (Destination) ecbrcortd311(3100HF320AKF00047870)From Port St Johns Taxi Rank join R61 turn right to Mzintlava, Bambisani, Luzupu, Lutshaya, Kwanyathi (Drop off and Pick up)and return via the same route
- 7.1.1.1 Port St Johns (Origin), Dingindawo (Port St. Johns Rural) (Destination) ecbrcortd312(3100HF3203H600047871)From Port St Johns Taxi Rank join R61 turn right to Mthimde, Kwangcoya, Kwadlelengana, Ntshamathe, Dingindawo (Drop off and Pick up)and return via the same route
- 7.1.1.1 Port St Johns (Origin), Mgwenyane (Port St. Johns Rural) (Destination) ecbrcortd313(3100HF320AKG00047872)From Port St Johns Taxi Rank join R61 turn right to Mkhanzini, Swazini, Khohlo, Luphaphasi, Ngxongweni, Tyityana, Qhukuswayo, Mbabalane, Machibi, Majola, Buje, Sipu-sipu, Mevana, Cibini Mgwenyane (Drop off and Pick up)and return via the same route.
- 7.1.1.1 Port St Johns (Origin), Vukandlule (Port St. Johns Rural) (Destination) ecbrcortd314(3100HF320AKH00047873)From Port St Johns Taxi Rank join R61 turn left to Caguba, Sicambeni, Vukandlule (Drop off and Pick up)and return via the same route
- 7.1.1.1 Port St Johns (Origin), Bomsi (Port St. Johns Rural) (Destination) ecbrcortd315(3100HF320AKI00047874)From Port St Johns Taxi Rank join R61 to Dumasi, Mfahla, Mgxabakazi, Tombo. Ntsimbini, Buthulo, Dangwana, Bomsi (Drop off and Pick up)and return via the same route
- 7.1.1.1 Port St Johns (Origin), Cwebeni (Port St. Johns Rural) (Destination) ecbrcortd316(3100HF320AKJ00047875)From Port St Johns Taxi Rank join R61 to Bolani, Cwebeni (Drop off and Pick up)and return via the same route.
- 7.1.1.1 Port St Johns (Origin), Johannesburg Other (Johannesburg South) (Destination) ecbrcortd295(3100HF12059J10047854)From Port St Johns join R61 to Engcobo, Queenstown, Aliwal North, via Bloemfontein, join N1 to Johannesburg and return (Drop off and pick up)
- 7.1.1.1 Port St Johns (Origin), Johannesburg Other (Johannesburg South) (Destination) -

- ecbrcortd296(3100HF12059J10047855)From Port St Johns join R61 to Engcobo, join route to Elliot, Barkley East, Aliwal North via Bloemfontein, join N1 to Johannesburg and return (Drop off and pick up)
- 7.1.1.1 Port St Johns (Origin), Johannesburg Other (Johannesburg South) (Destination) ecbrcortd297(3100HF12059J10047856)From Port St Johns join R61 to Umtata, join N2 route to Umzimkulu, Wesa junction via Pietermaritzburg to Johannesburg and return (Drop off and pick up)
- 7.1.1.2 Port St Johns (Origin), Rustenburg (Destination) ecbrcortd298(3100HF6100IN10047857)From Port St Johns join R61 to Queenstown to join N1 and R30 to Rustenburg and return. (Drop off and pick up)
- 7.1.1.2 Port St Johns (Origin), Johannesburg Other (Johannesburg South) (Destination) ecbrcortd299(3100HF12059J10047858)From Port St Johns join R61 to Lusikisiki, Flagstaff, Bizana, Port Edward, Durban, join N3 to Johannesburg and return. (Drop off and pick up)
- 7.1.1.2 Port St Johns (Origin), Pietermaritzburg (PMB/Msunduzi) (Destination) ecbrcortd300(3100HF22068T10047859)From Port St Johns join R61 to Lusikisiki, Flagstaff, Bizana, Port Edward, along N2 to Durban (Wild Coast Route) join N3 to Pietermaritzburg and return. (Drop off and pick up)
- 7.1.1.2 Port St Johns (Origin), Durban Metro (Destination) ecbrcortd301(3100HF21004R10047860)From Port St Johns join R61 to to Lusikisiki, Flagstaff, Bizana, Port Edward along N2 to Durban (Wild Coast Route) and return. (Drop off and pick up)
- 7.1.1.2 Port St Johns (Origin), East London (Via Point 1), King Williams Town (Via Point 2), Grahamstown (Via Point 3), Port Elizabeth (Via Point 4), Cape Town CBD (City of Cape Town) (Destination) ecbrcortd302(3100HF4209SS10047861)From Port St Johns taxi rank join R61 to Umtata, join N2 to Idutywa, Butterworth, East London, King William's Town, Grahamstown, Port Elizabeth, Cape Town and return. (Drop off and pick up)
- 7.1.1.2 Port St Johns (Origin), Umtata (Via Point 1), Queenstown (Via Point 2), Graaff-Reinet (Via Point 3), Cape Town CBD (City of Cape Town) (Destination) ecbrcortd303(3100HF4209SS10047862)From Port St Johns taxi rank join R61 to Umtata to Queenstown, Graaff Reinet, join N1 to Beaufort West, Laingsburg, Worcester, Cape Town and return. (Drop off and pick up)
- 7.1.1.2 Port St Johns (Origin), Siwalala Taxi Rank (Destination) ecbrcortd304(3100HF30014I10047863)From Port St Johns Taxi Rank join R61 to Umtata (Drop off and Pick up)and return via the same route.
- 7.1.1.2 Port St Johns (Origin), Libode (Destination) ecbrcortd305(3100HF3100BW10047864)From Port St Johns taxi rank join R61 via Ntlaza to Libode (Drop off and pick up)return via the same route.
- 7.1.1.2 Port St Johns (Origin), Lusikisiki (Destination) ecbrcortd306(3100HF3100C910047865)From Port St Johns taxi rank join R61 turn right to Lusikisiki taxi rank (Drop off and pick up)return via the same route
- 7.1.1.2 Port St Johns (Origin), Lujazo (Port St. Johns Rural) (Destination) ecbrcortd307(3100HF3203H900047866)From Port St Johns taxi rank join R61 turn right to Mswakazi, Gemvale, Mtambalala, Luphoko, Lujazo (Drop off and pick up)return via the same route.
- 7.1.1.3 Port St Johns (Origin), Dedeni (Port St. Johns Rural) (Destination) ecbrcortd308(3100HF320AKE00047867)From Port St Johns taxi rank join R61 turn right to Agate, Terres, Noqhekwana, Dedeni (Drop off and pick up)return via the same route.

1) AOECORTL11286 2) WL KESI 4903095158086

3

4) not available New OL6)

3) NO 1 JIZANA PLACE, NORTH CREST, UMTATA, 5100 UMTATA TAXI OWNERS ASSOCIATION

5) 1 x 15 (Seating)

- 7.1.) Proposed List of Routes
- 7.1.1.) Minibus taxi-type service
- 7.1.1.1. Siwalala Taxi Rank (Origin), Durban Metro (Destination) ecbrcortd039(30014l21004R10046729)From Umtata main taxi rank along N2 to join a route to Pietermaritzburg at Weza junction to Durban via Pietermaritzburg and return
- 7.1.1.2. Umtata (Origin), Umtata (Destination) ecbrcortd344(3100Ll3100Ll00048025)From Mamela Taxi Rank join R61 to to Mandela Park, start to drop to the following stops: Ezinkunini, Ezigusheni, turn left to Mandela, JJ stop, Funda stop, Paraffin, Emagqirheni stop, Fix Stop, Datyana Stop, Circle and back to town (pick up passengers)
- 7.1.1.3. Siwalala Taxi Rank (Origin), Johannesburg Other (Johannesburg South) (Destination) ecbrcortd036(30014l12059J10046726)From Umtata main taxi rank along N2 and join route to Umzimkhulu at Weza junction via Pietermaritzburg to Johannesburg and return (no passengers to be picked up en route)

- 7.1.1.4. Siwalala Taxi Rank (Origin), Rustenburg (Destination) ecbrcortd037(30014l6100IN10046727)From Umtata main taxi rank along N2 and join route to Kokstad and pass through Kokstad and Bulwa to join N3 and go via Johannesburg to Rustenburg and return (no passengers to be picked up en route)
- 7.1.1.5. Siwalala Taxi Rank (Origin), Durban CBD (Durban Metro) (Destination) ecbrcortd038(30014I2206LS10046728)From Umtata main taxi rank along N2 to Durban (South Coast route) and return
- 7.1.1.6. Siwalala Taxi Rank (Origin), Johannesburg Other (Johannesburg South) (Destination) ecbrcortd034(30014I12059J10046723)From Umtata main taxi rank along R61 to Engcobo, Queenstown, Aliwal North, via Bloemfontein, join N1 to Johannesburg. (no passengers to be picked up en route)
- 7.1.1.7. Siwalala Taxi Rank (Origin), Rustenburg (Destination) ecbrcortd035(30014I12059J10046724)From Umtata main taxi rank along R61 to Engcobo join the route to Elliot, Barkley East, Aliwal North bypass Bloemfontein join N1 and later R30 to Rustenburg (no passengers to be picked up en route)
- 7.1.1.8. Siwalala Taxi Rank (Origin), Umzimkulu (Destination) ecbrcortd033(30014l3100LL10046722)From Umtata main taxi rank along N2 and turn left at Weza to Umzimkhulu and return (no passengers to be picked up en route)
- 7.1.1.9. Siwalala Taxi Rank (Origin), Bizana (Destination) ecbrcortd031(30014l31001F10046720)From Umtata main taxi rank along N2 turn right at Phakade Junction towards Magusheni and turn left at Magusheni to Bizana and return (no passengers to be picked up en route)
- 7.1.1.1 Siwalala Taxi Rank (Origin), Matatiele (Destination) ecbrcortd032(30014I2100D510046721)From Umtata main taxi rank along N2 and turn left to join R56 to Matatiele and return (no passengers to be picked up en route)
- 7.1.1.1 Siwalala Taxi Rank (Origin), Mount Frere (Destination) ecbrcortd030(30014l3100O310046719)From Umtata main taxi rank along Nr to Mount Frere and return (no passengers to be picked up en route)
- 7.1.1.1 Siwalala Taxi Rank (Origin), Engcobo (Destination) ecbrcortd029(30014l31005D10046718)From Umtata Main Taxi Rank to Engcobo Taxi Rank and return (no passengers to be picked up en route)
- 7.1.1.1 Siwalala Taxi Rank (Origin), Butterworth (Destination) ecbrcortd028(30014l31002F10046716)From Umtata Main Taxi Rank along N2 to Butterworth and return (no passengers to be picked up en route)
- 7.1.1.1 Siwalala Taxi Rank (Origin), Idutywa (Destination) ecbrcortd027(30014I31008B10046715)From Umtata Main Taxi Rank along N2 to Idutywa and return. (no passengers to be picked up en route)
- 7.1.1.1 Umtata (Origin), Port St Johns (Destination) ecbrcortd026(3100Ll3100HF10046714)From Umtata Circus Triangle Rank along R61 to Port St. Johns and return
- 7.1.1.1 Umtata (Origin), Libode (Destination) ecbrcortd025(3100Ll3100BW10046709)From Umtata Circus Triangle rank along R61 to Libode and Ntlaza Hospital and return
- 7.1.1.1 Siwalala Taxi Rank (Origin), Mqanduli (Destination) ecbrcortd024(30014l3100EK00046708)From Umtata main taxi rank along N2 to Idutywa and turn left at Viedgesville to Mqanduli and return
- 7.1.1.1 Umtata (Origin), Umtata (Destination) ecbrcortd378(3100Ll3100Ll00048043)From Golden Egg Taxi rank join Nto Mthatha General Hospital, proceed to Fort Gale, straight to Sissons Street to Nelson Mandela Hospital back to Myezo and Unitra, drop off and pick up via same route.
- 7.1.1.1 Umtata (Origin), Umtata (Destination) ecbrcortd377(3100Ll3100Ll00048042)From Golden Egg Taxi rank join N2, turn left to Southern Wood, proceed to Ezintsimbini to main circle, drop off and pickk up via the same route.
- 7.1.1.2 Umtata (Origin), Umtata (Destination) ecbrcortd379(3100Ll3100Ll00048041)From Golden Egg Taxi rank join N2, turn left at first robots to Southern wood, proceed to Weirs Cash and Carry junction to Metro, turn to Ostrich, proceed to Kuyasa, turn left to Vulindlela Heights, Pick and Pay, Falcon Street, Distillers to King Fish, turn to Flamingo drive, to Ntsasa, drop off and pick up via same route.
- 7.1.1.2 Umtata (Origin), Umtata (Destination) ecbrcortd383(3100Ll3100Ll00048040)From Golden Egg Taxi rank join N2, proceed to Ematyeni Engqina to Lukhwethu, China, Mkhweza to Daligugu, drop off and pick up via same route.
- 7.1.1.2 Umtata (Origin), Umtata (Destination) ecbrcortd385(3100Ll3100Ll00048039)From Golden Egg Taxi rank join N2 to Xugxwala, turn right to Mqekezweni, turn left to Julukuqu, Mpikwana, Gxwalubomvu, turn left to Msana, drop off and pick up via the same route.
- 7.1.1.2 Umtata (Origin), Umtata (Destination) ecbrcortd386(3100Ll3100Ll00048037)From Golden Egg Taxi rank join N2 to Maweleni, turn left to Mandlovini, to Emaholweni, drop off and pick up via the same route.
- 7.1.1.2 Umtata (Origin), Umtata (Destination) ecbrcortd380(3100Ll3100Ll00048038)From Golden Egg Taxi rank join N2 to

- Qweqwe, Payne, proceed to Maweleni, New Town to Upper Qweqwe, proceed to Centuli, turn back to Mthentu, Mzinya, Mbashe drop off and pick up via the same route.
- 7.1.1.2 Umtata (Origin), Umtata (Destination) ecbrcortd375(3100Ll3100Ll00048036)From Golden Egg Taxi rank join N2 to Holiday Inn, Enkulukweni, Ultra City, South Ridge (Turn left to South ridge), Sidwadwa, College, Amendu, Manpower, turn right to Upper Zimbane, Mpukwedlada, Bam Ekoneni, Eskolweni, turn right to Dalubuhle, Tip Top, Eskolweni, Eposini, Tripple Six, Emangcwabeni, turn right to Cash Build, ZamaZama to Capital, Enkontyweni, drop off and pick up, return via same route.
- 7.1.1.2 Umtata (Origin), Umtata (Destination) ecbrcortd384(3100Ll3100Ll00048035)From Golden Egg Taxi rank join N2 proceed to Mthentu, turn right to Ndibela, Krune, drop off and pick up via the same route.
- 7.1.1.2 Umtata (Origin), Umtata (Destination) ecbrcortd382(3100Ll3100Ll00048034)From Golden Egg Taxi rank join N2 proceed to Bityi, Mqekezweni, to Julukuqu to Tyelebana, turn left to Malindi, drop off and pick up return via same route.
- 7.1.1.2 Umtata (Origin), Umtata (Destination) ecbrcortd381(3100Ll3100Ll00048033)From Golden Egg Taxi rank join N2 proceed straight, turn left to Ngweni, Sakhela to Madondile, turn left to Joko, to Mvezo, drop off and pick up via the same route
- 7.1.1.2 Umtata (Origin), Umtata (Destination) ecbrcortd373(3100Ll3100Ll00048031)From Circus Triangle Taxi rank, join R61 to Ngobozi and turn right across the bridge and pick up to the following stops: Tankini, Makalini, Mbulelo and Ntaphane via the same route.
- 7.1.1.3 Umtata (Origin), Umtata (Destination) ecbrcortd374(3100Ll3100Ll00048032)From Circus Triangle Taxi rank, join R61 to Ngqeleni and then turn right to T30 before Buntingville bridge, turn right to Mandlovini and start to drop off and pick up the following: Ndindimeni, Mandlovini and turn back to town in kwaNtsaka via the same route.
- 7.1.1.3 Umtata (Origin), Umtata (Destination) ecbrcortd370(3100Ll3100Ll00048029)From Circus Triangle Taxi rank, join R61 to Corana and start to drop off and pick up to the following stops: Ntloko, Joyce, Vuma, Ngebulana, Ntongana, Ndlelembini and return back to Ngqeleni junction via the same route.
- 7.1.1.3 Umtata (Origin), Umtata (Destination) ecbrcortd371(3100Ll3100Ll00048030)From Circus Triangle Taxi rank, join R61 to Misty Mount and start to drop off and pick up to the following stops: Lubobeni, Morrisson, St Patricks, Nkawukazi, Mazetsheni, Songqengqa, Nkosazan, Wholesale and return back via the same route.
- 7.1.1.3 Umtata (Origin), Umtata (Destination) ecbrcortd372(3100Ll3100Ll00048028)From Circus Triangle Taxi rank, join R61 to Buntingville and turn right to join T30 and start drop off and pick up to the following stops: Two Trees, Mhlana, MaMpondo, Ndamase S.S.S. and return back at Nimhi stop via the same route.
- 7.1.1.3 Umtata (Origin), Umtata (Destination) ecbrcortd346(3100Ll3100Ll00048027)From Mamela Taxi Rank join R61 to Chris Hani stop at No 6 turn up to Ultra City junction stop, Zibaya, Lusanda, Lindile back to join R61 turn left to Bedford Hospital, pick Drop passengers and back to town with passengers
- 7.1.1.3 Umtata (Origin), Umtata (Destination) ecbrcortd345(3100Ll3100Ll00048026)From Mamela Taxi Rank join R61 to Slovo Park drop: Ematyeni stop, Slovo Gate, Mtheleli stop, Koyana stop, Mjulwa stop, Maqondana stop, Circle stop back to town (pick up passengers)
- 7.1.1.3 Umtata (Origin), Umtata (Destination) ecbrcortd376(3100Ll3100Ll00048044)From Golden Egg Taxi rank join Qokolweni road, turn right to Tesco drive in Emasoka, turn to Emergency via Sun City proceed to Jam Alley, Jejane, Elityeni, turn right to Sopia, drop off and pick up via the same route.
- 7.1.1.3 Umtata (Origin), Umtata (Destination) ecbrcortd352(3100Ll3100Ll00048046)From Mamela Taxi Rank join R61 to Baziya start to drop to the following stops: Ngqunge stop, Mampingeni, Sigubudu, Makaula, Biziya Mission, Jungqe, Choghlan and back to town (pick passengers)
- 7.1.1.3 Umtata (Origin), Umtata (Destination) ecbrcortd353(3100Ll3100Ll00048045)From Mamela Taxi Rank join R61 Efata start to drop to following stops: Cicira, KwaSimango, Noluthando, KwaDosi, Emajonini, Ross, Erangeni, Ngcenganestop, Gqabata and back to town (pick the passengers)
- 7.1.1.3 Umtata (Origin), Umtata (Destination) ecbrcortd350(3100Ll3100Ll00048048)From Mamela Taxi Rank join R61 to Kwarini, Xongora, Ntilini, Tungwana, Makamba, Dwaleni, Konqeni, Sabe stop and pick and drop passengers to town.
- 7.1.1.4 Umtata (Origin), Umtata (Destination) ecbrcortd355(3100Ll3100Ll00048047)From Mamela Taxi Rank join R61 to Kambi start to drop to the following stops: Ezihagwini, Lusaka, Noluthando, Matshongwe stop, and back to town (pick the passengers)
- 7.1.1.4 Umtata (Origin), Umtata (Destination) ecbrcortd351(3100Ll3100Ll00048049)From Mamela Taxi Rank join R61 to Langeni start to drop to the following stops Tabase, Venkileni, Nombewu, Skrobeni, Lwandlana stop, Gqogqorha, Mpafane and back to town (pick the passengers)

- 7.1.1.4 Umtata (Origin), Umtata (Destination) ecbrcortd347(3100Ll3100Ll3100Ll00048050)From Mamela Taxi Rank join R61 to Maranisini Clinic, Radebe stop, Mavis, Komkhulu, Joyi, Mangisa, Matankini, Passage, Emangcwabeni, Siphambuka, and pick and drop passengers back to town.
- 7.1.1.4 Umtata (Origin), Umtata (Destination) ecbrcortd356(3100Ll3100Ll00048051)From Mamela Taxi Rank join R61 to Mbozisa start to drop to the following stops: Ntlanzi, Sigangeni, kwaNdungwana, Baziya forest and Mbozisa and back to town (pick the passengers).
- 7.1.1.4 Umtata (Origin), Umtata (Destination) ecbrcortd354(3100Ll3100Ll00048052)From Mamela Taxi Rank join R61 to Mpeko start to drop the following stops: Kaplan, Tshemese, KwaNcokazi, kwaMadosini, eClinic, kuGontyo, eBuntu, Centuli and back to town (pick the passengers)
- 7.1.1.4 Umtata (Origin), Umtata (Destination) ecbrcortd348(3100Ll3100Ll00048053)From Mamela Taxi Rank join R61 to Ntshangase, Nkotana stop and pick and drop passengers back to town.
- 7.1.1.4 Umtata (Origin), Umtata (Destination) ecbrcortd349(3100Ll3100Ll00048054)From Mamela Taxi Rank join R61 to Sgubudu stop, KwaLufefeni, Ezimeyileni, Xaba, Mcothi, Cimela, Pumalishwa, KwaMajezi, Ntsebebacile, kuG, Emajola, Mpandela and pick and drop passengers to town.
- 7.1.1.4 Umtata (Origin), Umtata (Destination) ecbrcortd366(3100Ll3100Ll00048055)From Mthatha CBD area, turn left into N2, proceed straight by N2 road, left turn by the N2 traffic lights, join John Beer drive, proceed until you reach Gladys King Junior Secondary School, come back with the same route back to the traffic lights and join N2 back to Mthatha.
- 7.1.1.4 Umtata (Origin), Umtata (Destination) ecbrcortd367(3100Ll3100Ll00048056)From Mthatha CBD area, turn left into N2, proceed straight by N2 road, right turn by the N2 traffic lights, join Gerald Hawke's street, go straight and pass Hill Crest, join Mnyamanzi Street at Hillcrest Extenion, proceed straight to Maydene Farm and come back using the same route, join N2 to Mthatha.
- 7.1.1.4 Umtata (Origin), Umtata (Destination) ecbrcortd369(3100Ll3100Ll00048058)From Mthatha North Crest rank, turn left at the Kentucky robots, join N2 from Durban pass robots on the N2, turn left after robots join Nqadu road, go straight to Phase 1, Phase 2, Phase 3 and come back again to join the John Beer Drive to the robots, join N2 from Durban back to town
- 7.1.1.5 Umtata (Origin), Umtata (Destination) ecbrcortd368(3100Ll3100Ll00048057)From Mthatha CBD area, turn left into N2, proceed straight by N2 road, turn left after bridge mtors, proceed straight to Fifth Avenue and you join N2 from Durban coming back to Umthatha
- 7.1.1.5 Umtata (Origin), Umtata (Destination) ecbrcortd357(3100Ll3100Ll00048059)From Ngangelizwe, Ikwezi, Waterfall taxi sub-rank with passengers to any point within Umtata dropping down and picking passengers, dropping down and picking up passengers on the way back.
- 7.1.1.5 Umtata (Origin), Umtata (Destination) ecbrcortd358(3100Ll3100Ll00048060)From Ngangelizwe, Ikwezi, Waterfall taxi sub-rank with passengers to locations along N2, dropping down and picking up passengers at Southernwood, Zimbane Valley, Eskom, Unitra, Hospital and Transkei college and return back with passengers, dropping down and picking up passengers on the way to the sub-rank.
- 7.1.1.5 Siwalala Taxi Rank (Origin), Umtata (Destination) ecbrcortd362(30014l3100Ll00048066)From Umtata main rank up to York Road, turn right Nelson Mandela Drive, Pass Umtata General Hospital, through Myezo, Holiday Inn, new Payne, Ngxubevange, (drop off and pick up) turn back on the same route.
- 7.1.1.5 Siwalala Taxi Rank (Origin), Umtata (Destination) ecbrcortd360(30014l3100Ll00048067)From Umtata main rank up to York Road, turn right Nelson Mandela Drive, to Ultra City, turn left, pass Eastern Cape Technikon after facility turn right to New Payne (drop off and pick up)
- 7.1.1.5 Umtata (Origin), Umtata (Destination) ecbrcortd343(3100Ll3100Ll00048024)From Mamela Taxi Rank join R61 to Police Camp, Central, Fort Gale, Nelson Mandela Hospital and pick up and drop passengers back to town.
- 7.1.1.5 Siwalala Taxi Rank (Origin), Umtata (Destination) ecbrcortd364(30014I3100Ll00048063)From Umtata main rank up to York Road, turn right Nelson Mandela Drive, Pass Umtata General Hospital, Myezo, Holiday Inn, Old Nkululekwani, pass Ultra City, Payne to Qweqwe, turn right to Luthuthu and return with the same route (drop off and pick up)
- 7.1.1.5 Siwalala Taxi Rank (Origin), Umtata (Destination) ecbrcortd361(30014l3100Ll00048062)From Umtata main rank up to York Road, turn right Nelson Mandela Drive, Pass Umtata General Hospital, Myezo, Holiday Inn, Old Nkululekwani and drive through Ultra City and turn to Old Payne (drop off and pick up)
- 7.1.1.5 Siwalala Taxi Rank (Origin), Siwalala Taxi Rank (Destination) ecbrcortd359(30014l30014l00048061)From Umtata main rank up to York Road, turn right Nelson Mandela Drive, Pass Umtata General Hospital, Myezo, Holiday Inn, Old Nkululekwani and drive through Ultra City to Lindile area and back to Umtata Taxi Rank (dropping off and picking up the same route).

- 7.1.1.5 Siwalala Taxi Rank (Origin), Umtata (Destination) ecbrcortd363(30014l3100Ll00048064)From Umtata main rank up to York Road, turn right Nelson Mandela Drive, Pass Umtata General Hospital, Myezo, Holiday Inn, Old Nkululekwani. Pass Umtata city and turn right to Old Payne (drop off and return with the same route)
- 7.1.1.6 Siwalala Taxi Rank (Origin), Umtata (Destination) ecbrcortd365(30014l3100Ll00048065)From Umtata main rank up to York Road, turn right Nelson Mandela Drive, Pass Umtata General Hospital, Myezo, Holiday Inn, Qewqwe and turn left at Maweleni bus stop to Ntshele Location and turn back o the same route (drop off and pick up).
- 7.1.1.6 Siwalala Taxi Rank (Origin), Siwalala Taxi Rank (Destination) ecbrcortd022(30014l30014l00046705)From Umtata Main Taxi Rank to any point within Umtata and return back to main rank
- 7.1.1.6 Siwalala Taxi Rank (Origin), Cape Town CBD (City of Cape Town) (Destination) ecbrcortd018(30014I4209SS10046674)From Umtata Taxi Rank join R61 to Engcobo, Cofimvaba, Queenstown turn left join R61 to Tarkastad, Cradock, Graaff Reinet, via Aberdeen, Beaufort West turn left join in Lower Ramra, Laingsburg, Touws River, Worcester, Paarl to Cape Town and return
- 7.1.1.6 Siwalala Taxi Rank (Origin), Cape Town CBD (City of Cape Town) (Destination) ecbrcortd017(30014I4209SS10046673)From Umtata Taxi Rank along N2 join R63 Komga, King William's Town, join N2
  Peddie, Grahamstown to Port Elizabeth, Humansdorp, Plettenberg Bay, Knysna, George, Mossel Bay, Riversdale,
  Swellendam, Strank to Cape Town and return
- 7.1.1.6 Siwalala Taxi Rank (Origin), Pietermaritzburg (PMB/Msunduzi) (Destination) ecbrcortd016(30014I22068T10046672)From Umtata Taxi Rank along N2 to join Umzimkhulu route at Weza Junction to Pietermaritzburg and return
- 7.1.1.6 Siwalala Taxi Rank (Origin), Umtata NU (King Sabata Dalindyebo Rural) (Destination) ecbrcortd023(30014l3202US00046706)From Umtata main Taxi Rank to locations along N2 to Sibangweni, Maqanyeni, Gotyibeni, Lurasini, Bafazi, Mhlakulo, Tankini and Jojweni and back to Umtata main Taxi Rank

1) AOECORTL11286 2) MZIWENCEBA SOBHUYE 4 8511055910085 3) P.O. BOX 15, KHOHLO STORE, PORT ST JOHNS, 5120 PORT ST JOHNS TAXI OWNERS ASSOCIATION

4) not available New OL 5) 1 x 15 (Seating)

6) Gazette Number: ORT104NAT (19 Nov 2015)

- 7.1.) Proposed List of Routes
- 7.1.1.) Minibus taxi-type service
- 7.1.1.1. Port St Johns (Origin), Dedeni (Port St. Johns Rural) (Destination) ecbrcortd308(3100HF320AKE00047867)From Port St Johns taxi rank join R61 turn right to Agate, Terres, Noqhekwana, Dedeni (Drop off and pick up)return via the same route.
- 7.1.1.2. Port St Johns (Origin), Gqubeni AA (Port St. Johns Rural) (Destination) ecbrcortd309(3100HF3203GB00047868)From Port St Johns taxi rank join R61 turn right to Nomvalo, Ntafufu, Gqubeni (Drop off and pick up)return via the same route.
- 7.1.1.3. Port St Johns (Origin), Lusikisiki (Destination) ecbrcortd306(3100HF3100C910047865)From Port St Johns taxi rank join R61 turn right to Lusikisiki taxi rank (Drop off and pick up)return via the same route
- 7.1.1.4. Port St Johns (Origin), Lujazo (Port St. Johns Rural) (Destination) ecbrcortd307(3100HF3203H900047866)From Port St Johns taxi rank join R61 turn right to Mswakazi, Gemvale, Mtambalala, Luphoko, Lujazo (Drop off and pick up)return via the same route
- 7.1.1.5. Port St Johns (Origin), Siwalala Taxi Rank (Destination) ecbrcortd304(3100HF30014I10047863)From Port St Johns Taxi Rank join R61 to Umtata (Drop off and Pick up)and return via the same route.
- 7.1.1.6. Port St Johns (Origin), Libode (Destination) ecbrcortd305(3100HF3100BW10047864)From Port St Johns taxi rank join R61 via Ntlaza to Libode (Drop off and pick up)return via the same route.
- 7.1.1.7. Port St Johns (Origin), East London (Via Point 1), King Williams Town (Via Point 2), Grahamstown (Via Point 3), Port Elizabeth (Via Point 4), Cape Town CBD (City of Cape Town) (Destination) ecbrcortd302(3100HF4209SS10047861)From Port St Johns taxi rank join R61 to Umtata, join N2 to Idutywa, Butterworth, East London, King William's Town, Grahamstown, Port Elizabeth, Cape Town and return. (Drop off and pick up)
- 7.1.1.8. Port St Johns (Origin), Umtata (Via Point 1), Queenstown (Via Point 2), Graaff-Reinet (Via Point 3), Cape Town CBD (City of Cape Town) (Destination) ecbrcortd303(3100HF4209SS10047862)From Port St Johns taxi rank join R61 to Umtata to Queenstown, Graaff Reinet, join N1 to Beaufort West, Laingsburg, Worcester, Cape Town and return. (Drop off and pick up)

- 7.1.1.9. Port St Johns (Origin), Pietermaritzburg (PMB/Msunduzi) (Destination) ecbrcortd300(3100HF22068T10047859)From Port St Johns join R61 to Lusikisiki, Flagstaff, Bizana, Port Edward, along N2 to Durban (Wild Coast Route) join N3 to Pietermaritzburg and return. (Drop off and pick up)
- 7.1.1.1 Port St Johns (Origin), Durban Metro (Destination) ecbrcortd301(3100HF21004R10047860)From Port St Johns join R61 to to Lusikisiki, Flagstaff, Bizana, Port Edward along N2 to Durban (Wild Coast Route) and return. (Drop off and pick up)
- 7.1.1.1 Port St Johns (Origin), Rustenburg (Destination) ecbrcortd298(3100HF6100IN10047857)From Port St Johns join R61 to Queenstown to join N1 and R30 to Rustenburg and return. (Drop off and pick up)
- 7.1.1.1 Port St Johns (Origin), Johannesburg Other (Johannesburg South) (Destination) ecbrcortd299(3100HF12059J10047858)From Port St Johns join R61 to Lusikisiki, Flagstaff, Bizana, Port Edward, Durban, join N3 to Johannesburg and return. (Drop off and pick up)
- 7.1.1.1 Port St Johns (Origin), Johannesburg Other (Johannesburg South) (Destination) ecbrcortd296(3100HF12059J10047855)From Port St Johns join R61 to Engcobo, join route to Elliot, Barkley East, Aliwal North via Bloemfontein, join N1 to Johannesburg and return (Drop off and pick up)
- 7.1.1.1 Port St Johns (Origin), Johannesburg Other (Johannesburg South) (Destination) ecbrcortd297(3100HF12059J10047856)From Port St Johns join R61 to Umtata, join N2 route to Umzimkulu, Wesa junction via Pietermaritzburg to Johannesburg and return (Drop off and pick up)
- 7.1.1.1 Port St Johns (Origin), Cwebeni (Port St. Johns Rural) (Destination) ecbrcortd316(3100HF320AKJ00047875)From Port St Johns Taxi Rank join R61 to Bolani, Cwebeni (Drop off and Pick up)and return via the same route.
- 7.1.1.1 Port St Johns (Origin), Kwa-Gingqi (Port St. Johns Rural) (Destination) ecbrcortd317(3100HF3203H100047876)From Port St Johns Taxi Rank join R61 to Mthalala, Nkwilini, Gomolo, Qandu, Kwagingqi (Drop off and Pick up)and return via the same route.
- 7.1.1.1 Port St Johns (Origin), Vukandlule (Port St. Johns Rural) (Destination) ecbrcortd314(3100HF320AKH00047873)From Port St Johns Taxi Rank join R61 turn left to Caguba, Sicambeni, Vukandlule (Drop off and Pick up)and return via the same route
- 7.1.1.1 Port St Johns (Origin), Bomsi (Port St. Johns Rural) (Destination) ecbrcortd315(3100HF320AKl00047874)From Port St Johns Taxi Rank join R61 to Dumasi, Mfahla, Mgxabakazi, Tombo. Ntsimbini, Buthulo, Dangwana, Bomsi (Drop off and Pick up)and return via the same route
- 7.1.1.1 Port St Johns (Origin), Dingindawo (Port St. Johns Rural) (Destination) ecbrcortd312(3100HF3203H600047871)From Port St Johns Taxi Rank join R61 turn right to Mthimde, Kwangcoya, Kwadlelengana, Ntshamathe, Dingindawo (Drop off and Pick up)and return via the same route
- 7.1.1.2 Port St Johns (Origin), Mgwenyane (Port St. Johns Rural) (Destination) ecbrcortd313(3100HF320AKG00047872)From Port St Johns Taxi Rank join R61 turn right to Mkhanzini, Swazini, Khohlo, Luphaphasi, Ngxongweni, Tyityana, Qhukuswayo, Mbabalane, Machibi, Majola, Buje, Sipu-sipu, Mevana, Cibini Mgwenyane (Drop off and Pick up)and return via the same route.
- 7.1.1.2 Port St Johns (Origin), Mateku (Port St. Johns Rural) (Destination) ecbrcortd310(3100HF3203HB00047869)From Port St Johns taxi rank join R61 turn right to Sandlulube, Ntongwana, Manteku. (Drop off and pick up)return via the same route.
- 7.1.1.2 Port St Johns (Origin), Kwanyathi (Port St. Johns Rural) (Destination) ecbrcortd311(3100HF320AKF00047870)From Port St Johns Taxi Rank join R61 turn right to Mzintlava, Bambisani, Luzupu, Lutshaya, Kwanyathi (Drop off and Pick up)and return via the same route
- 7.1.1.2 Port St Johns (Origin), Flagstaff (Destination) ecbrcortd320(3100HF31005O10047879)From Port St Johns Taxi Rank join R61 to Flagstaff (Drop off and Pick up)and return via the same route.
- 7.1.1.2 Port St Johns (Origin), Lusikisiki (Destination) ecbrcortd321(3100HF3100C910047880)From Port St Johns Taxi Rank join R61 to Lusikisiki (Drop off and Pick up)and return via the same route.
- 7.1.1.2 Port St Johns (Origin), Mfadaleni (Port St. Johns Rural) (Destination) ecbrcortd318(3100HF320AKK00047877)From Port St Johns Taxi Rank join R61 to Buto, Mahlathini, Kwanyana, Ndimakude, Mfadeleni (Drop off and Pick up)and return via the same route.
- 7.1.1.2 Port St Johns (Origin), Mvume (Port St. Johns Rural) (Destination) ecbrcortd319(3100HF320AKL00047878)From Port St Johns Taxi Rank join R61 to Sikhalweni, Mantusini, Mvume (Drop off and Pick up)and return via the same route.
- 7.1.1.2 Port St Johns (Origin), Bizana (Destination) ecbrcortd322(3100HF31001F10047881)From Port St Johns Taxi Rank join R61 to Bizana(Drop off and Pick up)and return via the same route.

- 7.1.1.2 Port St Johns (Origin), Siwalala Taxi Rank (Destination) ecbrcortd323(3100HF30014I10047882)From Port St Johns taxi rank join R61 to Umtata Taxi rank (Drop off and pick up)return via the same route
- 7.1.1.2 Port St Johns (Origin), Kokstad (Destination) ecbrcortd324(3100HF21009Z10047883)From Port St Johns Taxi Rank join R61 to Bizana turn left at Magusheni junction, follow the route untill Phakade junction, turn right to Kokstad. (Drop off and Pick up)and return via the same route.
- 7.1.1.3 Port St Johns (Origin), Johannesburg Other (Johannesburg South) (Destination) ecbrcortd295(3100HF12059J10047854)From Port St Johns join R61 to Engcobo, Queenstown, Aliwal North, via Bloemfontein, join N1 to Johannesburg and return (Drop off and pick up)

1) AOECORTL11287 2) Siphesonke Blaai 6408205867087

New OL

3) Ncethule Locality, Box 438, Umtata, 5100 UMTATA TAXI OWNERS ASSOCIATION

5) 1 x 9 (Seating)

4) not available

- Gazette Number: ORT104NAT (19 Nov 2015)
- 7.1.) Proposed List of Routes
- 7.1.1.) Minibus taxi-type service
- 7.1.1.1. Siwalala Taxi Rank (Origin), Mqanduli (Destination) ecbrcortd024(30014I3100EK00046708)From Umtata main taxi rank along N2 to Idutywa and turn left at Viedgesville to Mqanduli and return
- 7.1.1.2. Umtata (Origin), Libode (Destination) ecbrcortd025(3100Ll3100BW10046709)From Umtata Circus Triangle rank along R61 to Libode and Ntlaza Hospital and return
- 7.1.1.3. Umtata (Origin), Port St Johns (Destination) ecbrcortd026(3100Ll3100HF10046714)From Umtata Circus Triangle Rank along R61 to Port St. Johns and return
- 7.1.1.4. Siwalala Taxi Rank (Origin), Idutywa (Destination) ecbrcortd027(30014I31008B10046715)From Umtata Main Taxi Rank along N2 to Idutywa and return. (no passengers to be picked up en route)
- 7.1.1.5. Siwalala Taxi Rank (Origin), Butterworth (Destination) ecbrcortd028(30014l31002F10046716)From Umtata Main Taxi Rank along N2 to Butterworth and return (no passengers to be picked up en route)
- 7.1.1.6. Siwalala Taxi Rank (Origin), Engcobo (Destination) ecbrcortd029(30014l31005D10046718)From Umtata Main Taxi Rank to Engcobo Taxi Rank and return (no passengers to be picked up en route)
- 7.1.1.7. Siwalala Taxi Rank (Origin), Mount Frere (Destination) ecbrcortd030(30014I3100O310046719)From Umtata main taxi rank along Nr to Mount Frere and return (no passengers to be picked up en route)
- 7.1.1.8. Siwalala Taxi Rank (Origin), Matatiele (Destination) ecbrcortd032(30014I2100D510046721)From Umtata main taxi rank along N2 and turn left to join R56 to Matatiele and return (no passengers to be picked up en route)
- 7.1.1.9. Siwalala Taxi Rank (Origin), Bizana (Destination) ecbrcortd031(30014l31001F10046720)From Umtata main taxi rank along N2 turn right at Phakade Junction towards Magusheni and turn left at Magusheni to Bizana and return (no passengers to be picked up en route)
- 7.1.1.1 Siwalala Taxi Rank (Origin), Umzimkulu (Destination) ecbrcortd033(30014I3100LL10046722)From Umtata main taxi rank along N2 and turn left at Weza to Umzimkhulu and return (no passengers to be picked up en route)
- Siwalala Taxi Rank (Origin), Rustenburg (Destination) ecbrcortd035(30014I12059J10046724)From Umtata main taxi rank along R61 to Engcobo join the route to Elliot, Barkley East, Aliwal North bypass Bloemfontein join N1 and later R30 to Rustenburg (no passengers to be picked up en route)
- 7.1.1.1 Siwalala Taxi Rank (Origin), Johannesburg Other (Johannesburg South) (Destination) ecbrcortd034(30014)12059J10046723)From Umtata main taxi rank along R61 to Engcobo, Queenstown, Aliwal North, via Bloemfontein, join N1 to Johannesburg. (no passengers to be picked up en route)
- Siwalala Taxi Rank (Origin), Durban CBD (Durban Metro) (Destination) ecbrcortd038(30014I2206LS10046728)From Umtata main taxi rank along N2 to Durban (South Coast route) and return
- Siwalala Taxi Rank (Origin), Rustenburg (Destination) ecbrcortd037(30014I6100IN10046727)From Umtata main taxi rank along N2 and join route to Kokstad and pass through Kokstad and Bulwa to join N3 and go via Johannesburg to Rustenburg and return (no passengers to be picked up en route)
- 7.1.1.1 Siwalala Taxi Rank (Origin), Johannesburg Other (Johannesburg South) (Destination) -

- ecbrcortd036(30014I12059J10046726)From Umtata main taxi rank along N2 and join route to Umzimkhulu at Weza junction via Pietermaritzburg to Johannesburg and return (no passengers to be picked up en route)
- 7.1.1.1 Umtata (Origin), Umtata (Destination) ecbrcortd344(3100LI3100LI00048025)From Mamela Taxi Rank join R61 to to Mandela Park, start to drop to the following stops: Ezinkunini, Ezigusheni, turn left to Mandela, JJ stop, Funda stop, Paraffin, Emagqirheni stop, Fix Stop, Datyana Stop, Circle and back to town (pick up passengers)
- 7.1.1.1 Siwalala Taxi Rank (Origin), Durban Metro (Destination) ecbrcortd039(30014l21004R10046729)From Umtata main taxi rank along N2 to join a route to Pietermaritzburg at Weza junction to Durban via Pietermaritzburg and return
- 7.1.1.1 Umtata (Origin), Umtata (Destination) ecbrcortd358(3100LI3100LI00048060)From Ngangelizwe, Ikwezi, Waterfall taxi sub-rank with passengers to locations along N2, dropping down and picking up passengers at Southernwood, Zimbane Valley, Eskom, Unitra, Hospital and Transkei college and return back with passengers, dropping down and picking up passengers on the way to the sub-rank.
- 7.1.1.1 Umtata (Origin), Umtata (Destination) ecbrcortd357(3100Ll3100Ll00048059)From Ngangelizwe, Ikwezi, Waterfall taxi sub-rank with passengers to any point within Umtata dropping down and picking passengers, dropping down and picking up passengers on the way back.
- 7.1.1.2 Siwalala Taxi Rank (Origin), Siwalala Taxi Rank (Destination) ecbrcortd359(30014I30014I00048061)From Umtata main rank up to York Road, turn right Nelson Mandela Drive, Pass Umtata General Hospital, Myezo, Holiday Inn, Old Nkululekwani and drive through Ultra City to Lindile area and back to Umtata Taxi Rank (dropping off and picking up the same route).
- 7.1.1.2 Umtata (Origin), Umtata (Destination) ecbrcortd368(3100Ll3100Ll00048057)From Mthatha CBD area, turn left into N2, proceed straight by N2 road, turn left after bridge mtors, proceed straight to Fifth Avenue and you join N2 from Durban coming back to Umthatha
- 7.1.1.2 Umtata (Origin), Umtata (Destination) ecbrcortd369(3100Ll3100Ll00048058)From Mthatha North Crest rank, turn left at the Kentucky robots, join N2 from Durban pass robots on the N2, turn left after robots join Nqadu road, go straight to Phase 1, Phase 2, Phase 3 and come back again to join the John Beer Drive to the robots, join N2 from Durban back to town.
- 7.1.1.2 Umtata (Origin), Umtata (Destination) ecbrcortd367(3100Ll3100Ll00048056)From Mthatha CBD area, turn left into N2, proceed straight by N2 road, right turn by the N2 traffic lights, join Gerald Hawke's street, go straight and pass Hill Crest, join Mnyamanzi Street at Hillcrest Extenion, proceed straight to Maydene Farm and come back using the same route, join N2 to Mthatha.
- 7.1.1.2 Umtata (Origin), Umtata (Destination) ecbrcortd366(3100Ll3100Ll00048055)From Mthatha CBD area, turn left into N2, proceed straight by N2 road, left turn by the N2 traffic lights, join John Beer drive, proceed until you reach Gladys King Junior Secondary School, come back with the same route back to the traffic lights and join N2 back to Mthatha.
- 7.1.1.2 Umtata (Origin), Umtata (Destination) ecbrcortd349(3100Ll3100Ll00048054)From Mamela Taxi Rank join R61 to Sgubudu stop, KwaLufefeni, Ezimeyileni, Xaba, Mcothi, Cimela, Pumalishwa, KwaMajezi, Ntsebebacile, kuG, Emajola, Mpandela and pick and drop passengers to town.
- 7.1.1.2 Umtata (Origin), Umtata (Destination) ecbrcortd348(3100Ll3100Ll00048053)From Mamela Taxi Rank join R61 to Ntshangase, Nkotana stop and pick and drop passengers back to town.
- 7.1.1.2 Umtata (Origin), Umtata (Destination) ecbrcortd354(3100Ll3100Ll00048052)From Mamela Taxi Rank join R61 to Mpeko start to drop the following stops: Kaplan, Tshemese, KwaNcokazi, kwaMadosini, eClinic, kuGontyo, eBuntu, Centuli and back to town (pick the passengers)
- 7.1.1.2 Umtata (Origin), Umtata (Destination) ecbrcortd356(3100Ll3100Ll00048051)From Mamela Taxi Rank join R61 to Mbozisa start to drop to the following stops: Ntlanzi, Sigangeni, kwaNdungwana, Baziya forest and Mbozisa and back to town (pick the passengers).
- 7.1.1.2 Umtata (Origin), Umtata (Destination) ecbrcortd347(3100Ll3100Ll00048050)From Mamela Taxi Rank join R61 to Maranisini Clinic, Radebe stop, Mavis, Komkhulu, Joyi, Mangisa, Matankini, Passage, Emangcwabeni, Siphambuka, and pick and drop passengers back to town.
- 7.1.1.3 Umtata (Origin), Umtata (Destination) ecbrcortd351(3100Ll3100Ll00048049)From Mamela Taxi Rank join R61 to Langeni start to drop to the following stops Tabase, Venkileni, Nombewu, Skrobeni, Lwandlana stop, Gqogqorha, Mpafane and back to town (pick the passengers)
- 7.1.1.3 Umtata (Origin), Umtata (Destination) ecbrcortd350(3100Ll3100Ll00048048)From Mamela Taxi Rank join R61 to Kwarini, Xongora, Ntilini, Tungwana, Makamba, Dwaleni, Konqeni, Sabe stop and pick and drop passengers to town.
- 7.1.1.3 Umtata (Origin), Umtata (Destination) ecbrcortd355(3100Ll3100Ll00048047)From Mamela Taxi Rank join R61 to Kambi

- start to drop to the following stops: Ezihagwini, Lusaka, Noluthando, Matshongwe stop, and back to town (pick the passengers)
- 7.1.1.3 Umtata (Origin), Umtata (Destination) ecbrcortd353(3100Ll3100Ll00048045)From Mamela Taxi Rank join R61 Efata start to drop to following stops: Cicira, KwaSimango, Noluthando, KwaDosi, Emajonini, Ross, Erangeni, Ngcenganestop, Gqabata and back to town (pick the passengers)
- 7.1.1.3 Umtata (Origin), Umtata (Destination) ecbrcortd352(3100Ll3100Ll00048046)From Mamela Taxi Rank join R61 to Baziya start to drop to the following stops: Ngqunge stop, Mampingeni, Sigubudu, Makaula, Biziya Mission, Jungqe, Choghlan and back to town (pick passengers)
- 7.1.1.3 Umtata (Origin), Umtata (Destination) ecbrcortd376(3100Ll3100Ll00048044)From Golden Egg Taxi rank join Qokolweni road, turn right to Tesco drive in Emasoka, turn to Emergency via Sun City proceed to Jam Alley, Jejane, Elityeni, turn right to Sopia, drop off and pick up via the same route.
- 7.1.1.3 Umtata (Origin), Umtata (Destination) ecbrcortd345(3100Ll3100Ll00048026)From Mamela Taxi Rank join R61 to Slovo Park drop: Ematyeni stop, Slovo Gate, Mtheleli stop, Koyana stop, Mjulwa stop, Maqondana stop, Circle stop back to town (pick up passengers)
- 7.1.1.3 Umtata (Origin), Umtata (Destination) ecbrcortd346(3100Ll3100Ll00048027)From Mamela Taxi Rank join R61 to Chris Hani stop at No 6 turn up to Ultra City junction stop, Zibaya, Lusanda, Lindile back to join R61 turn left to Bedford Hospital, pick Drop passengers and back to town with passengers
- 7.1.1.3 Umtata (Origin), Umtata (Destination) ecbrcortd372(3100Ll3100Ll00048028)From Circus Triangle Taxi rank, join R61 to Buntingville and turn right to join T30 and start drop off and pick up to the following stops: Two Trees, Mhlana, MaMpondo, Ndamase S.S.S. and return back at Nimhi stop via the same route.
- 7.1.1.3 Umtata (Origin), Umtata (Destination) ecbrcortd371(3100Ll3100Ll00048030)From Circus Triangle Taxi rank, join R61 to Misty Mount and start to drop off and pick up to the following stops: Lubobeni, Morrisson, St Patricks, Nkawukazi, Mazetsheni, Songqengqa, Nkosazan, Wholesale and return back via the same route.
- 7.1.1.4 Umtata (Origin), Umtata (Destination) ecbrcortd370(3100Ll3100Ll00048029)From Circus Triangle Taxi rank, join R61 to Corana and start to drop off and pick up to the following stops: Ntloko, Joyce, Vuma, Ngebulana, Ntongana, Ndlelembini and return back to Ngqeleni junction via the same route.
- 7.1.1.4 Umtata (Origin), Umtata (Destination) ecbrcortd374(3100Ll3100Ll00048032)From Circus Triangle Taxi rank, join R61 to Ngqeleni and then turn right to T30 before Buntingville bridge, turn right to Mandlovini and start to drop off and pick up the following: Ndindimeni, Mandlovini and turn back to town in kwaNtsaka via the same route.
- 7.1.1.4 Umtata (Origin), Umtata (Destination) ecbrcortd373(3100Ll3100Ll00048031)From Circus Triangle Taxi rank, join R61 to Ngobozi and turn right across the bridge and pick up to the following stops: Tankini, Makalini, Mbulelo and Ntaphane via the same route.
- 7.1.1.4 Umtata (Origin), Umtata (Destination) ecbrcortd381(3100Ll3100Ll00048033)From Golden Egg Taxi rank join N2 proceed straight, turn left to Ngweni, Sakhela to Madondile, turn left to Joko, to Mvezo, drop off and pick up via the same route
- 7.1.1.4 Umtata (Origin), Umtata (Destination) ecbrcortd382(3100Ll3100Ll00048034)From Golden Egg Taxi rank join N2 proceed to Bityi, Mqekezweni, to Julukuqu to Tyelebana, turn left to Malindi, drop off and pick up return via same route.
- 7.1.1.4 Umtata (Origin), Umtata (Destination) ecbrcortd384(3100Ll3100Ll00048035)From Golden Egg Taxi rank join N2 proceed to Mthentu, turn right to Ndibela, Krune, drop off and pick up via the same route.
- 7.1.1.4 Umtata (Origin), Umtata (Destination) ecbrcortd375(3100Ll3100Ll00048036)From Golden Egg Taxi rank join N2 to Holiday Inn, Enkulukweni, Ultra City, South Ridge (Turn left to South ridge), Sidwadwa, College, Amendu, Manpower, turn right to Upper Zimbane, Mpukwedlada, Bam Ekoneni, Eskolweni, turn right to Dalubuhle, Tip Top, Eskolweni, Eposini, Tripple Six, Emangcwabeni, turn right to Cash Build, ZamaZama to Capital, Enkontyweni, drop off and pick up, return via same route.
- 7.1.1.4 Umtata (Origin), Umtata (Destination) ecbrcortd386(3100Ll3100Ll00048037)From Golden Egg Taxi rank join N2 to Maweleni, turn left to Mandlovini, to Emaholweni, drop off and pick up via the same route.
- 7.1.1.4 Umtata (Origin), Umtata (Destination) ecbrcortd380(3100Ll3100Ll00048038)From Golden Egg Taxi rank join N2 to Qweqwe, Payne, proceed to Maweleni, New Town to Upper Qweqwe, proceed to Centuli, turn back to Mthentu, Mzinya, Mbashe drop off and pick up via the same route.
- 7.1.1.4 Umtata (Origin), Umtata (Destination) ecbrcortd385(3100Ll3100Ll00048039)From Golden Egg Taxi rank join N2 to Xugxwala, turn right to Mqekezweni, turn left to Julukuqu, Mpikwana, Gxwalubomvu, turn left to Msana, drop off and pick up via the same route.

- 7.1.1.5 Umtata (Origin), Umtata (Destination) ecbrcortd383(3100Ll3100Ll00048040)From Golden Egg Taxi rank join N2, proceed to Ematyeni Engqina to Lukhwethu, China, Mkhweza to Daligugu, drop off and pick up via same route.
- 7.1.1.5 Umtata (Origin), Umtata (Destination) ecbrcortd379(3100Ll3100Ll00048041)From Golden Egg Taxi rank join N2, turn left at first robots to Southern wood, proceed to Weirs Cash and Carry junction to Metro, turn to Ostrich, proceed to Kuyasa, turn left to Vulindlela Heights, Pick and Pay, Falcon Street, Distillers to King Fish, turn to Flamingo drive, to Ntsasa, drop off and pick up via same route.
- 7.1.1.5 Umtata (Origin), Umtata (Destination) ecbrcortd377(3100Ll3100Ll00048042)From Golden Egg Taxi rank join N2, turn left to Southern Wood, proceed to Ezintsimbini to main circle, drop off and pickk up via the same route.
- 7.1.1.5 Umtata (Origin), Umtata (Destination) ecbrcortd378(3100Ll3100Ll00048043)From Golden Egg Taxi rank join Nto Mthatha General Hospital, proceed to Fort Gale, straight to Sissons Street to Nelson Mandela Hospital back to Myezo and Unitra, drop off and pick up via same route.
- 7.1.1.5 Siwalala Taxi Rank (Origin), Umtata NU (King Sabata Dalindyebo Rural) (Destination) ecbrcortd023(30014l3202US00046706)From Umtata main Taxi Rank to locations along N2 to Sibangweni, Maqanyeni, Gotyibeni, Lurasini, Bafazi, Mhlakulo, Tankini and Jojweni and back to Umtata main Taxi Rank
- 7.1.1.5 Siwalala Taxi Rank (Origin), Pietermaritzburg (PMB/Msunduzi) (Destination) ecbrcortd016(30014l22068T10046672)From Umtata Taxi Rank along N2 to join Umzimkhulu route at Weza Junction to Pietermaritzburg and return
- 7.1.1.5 Siwalala Taxi Rank (Origin), Cape Town CBD (City of Cape Town) (Destination) ecbrcortd017(30014I4209SS10046673)From Umtata Taxi Rank along N2 join R63 Komga, King William's Town, join N2 Peddie, Grahamstown to Port Elizabeth, Humansdorp, Plettenberg Bay, Knysna, George, Mossel Bay, Riversdale, Swellendam, Strank to Cape Town and return
- 7.1.1.5 Siwalala Taxi Rank (Origin), Cape Town CBD (City of Cape Town) (Destination) ecbrcortd018(30014I4209SS10046674)From Umtata Taxi Rank join R61 to Engcobo, Cofimvaba, Queenstown turn left join R61 to Tarkastad, Cradock, Graaff Reinet, via Aberdeen, Beaufort West turn left join in Lower Ramra, Laingsburg, Touws River, Worcester, Paarl to Cape Town and return
- 7.1.1.5 Siwalala Taxi Rank (Origin), Siwalala Taxi Rank (Destination) ecbrcortd022(30014I30014I00046705)From Umtata Main Taxi Rank to any point within Umtata and return back to main rank
- 7.1.1.5 Siwalala Taxi Rank (Origin), Umtata (Destination) ecbrcortd365(30014l3100Ll00048065)From Umtata main rank up to York Road, turn right Nelson Mandela Drive, Pass Umtata General Hospital, Myezo, Holiday Inn, Qewqwe and turn left at Maweleni bus stop to Ntshele Location and turn back o the same route (drop off and pick up).
- 7.1.1.6 Siwalala Taxi Rank (Origin), Umtata (Destination) ecbrcortd363(30014l3100Ll00048064)From Umtata main rank up to York Road, turn right Nelson Mandela Drive, Pass Umtata General Hospital, Myezo, Holiday Inn, Old Nkululekwani. Pass Umtata city and turn right to Old Payne (drop off and return with the same route)
- 7.1.1.6 Siwalala Taxi Rank (Origin), Umtata (Destination) ecbrcortd361(30014l3100Ll00048062)From Umtata main rank up to York Road, turn right Nelson Mandela Drive, Pass Umtata General Hospital, Myezo, Holiday Inn, Old Nkululekwani and drive through Ultra City and turn to Old Payne (drop off and pick up)
- 7.1.1.6 Siwalala Taxi Rank (Origin), Umtata (Destination) ecbrcortd364(30014I3100Ll00048063)From Umtata main rank up to York Road, turn right Nelson Mandela Drive, Pass Umtata General Hospital, Myezo, Holiday Inn, Old Nkululekwani, pass Ultra City, Payne to Qweqwe, turn right to Luthuthu and return with the same route (drop off and pick up)
- 7.1.1.6 Umtata (Origin), Umtata (Destination) ecbrcortd343(3100Ll3100Ll00048024)From Mamela Taxi Rank join R61 to Police Camp, Central, Fort Gale, Nelson Mandela Hospital and pick up and drop passengers back to town.
- 7.1.1.6 Siwalala Taxi Rank (Origin), Umtata (Destination) ecbrcortd360(30014l3100Ll00048067)From Umtata main rank up to York Road, turn right Nelson Mandela Drive, to Ultra City, turn left, pass Eastern Cape Technikon after facility turn right to New Payne (drop off and pick up)
- 7.1.1.6 Siwalala Taxi Rank (Origin), Umtata (Destination) ecbrcortd362(30014l3100Ll00048066)From Umtata main rank up to York Road, turn right Nelson Mandela Drive, Pass Umtata General Hospital, through Myezo, Holiday Inn, new Payne, Ngxubevange, (drop off and pick up) turn back on the same route.

1)	AOECORTL11290 2)	MNONELELI	NOBADLA	78010168690873)	BOX 52,	QUMBU,	QUMBU,	5170 QUMBU	J UNCEDO
	3				SFRVIC	F TAXI AS	SSOCIAT	ION	

4) not available New OL 5) 1 x 21 (Seating)

Gazette Number: ORT104NAT (19 Nov 2015)

- 7.1.) Proposed List of Routes
- 7.1.1.) Minibus taxi-type service
- 7.1.1.1. Qumbu (Origin), Umtata (Destination) ecbrcortd249(3100NG3100LI10047355)From Qumbu rank to Mvumelwano, Lower Roza, Tsitsa, Lotana, Mbokotwana, Tsolo junction, via Tsolo back to N2 to Sidwadweni to Mthatha drop off and pick up and return back to Qumbu rank.
- 7.1.1.2. Qumbu (Origin), Qumbu (Destination) ecbrcortd248(3100NG3100NG00047354)From Qumbu Taxi rank to any point within Qumbu and return back to Qumbu rank
- 7.1.1.3. Qumbu (Origin), Mount Fletcher (Destination) ecbrcortd250(3100NG3100EH10047356)From Qumbu rank join Caba road to Ntywenka via Balasi Chulunca Gabhele, join Maclear road to Mount Fletcher, drop off and pick up and back to Qumbu rank.
- 7.1.1.4. Qumbu (Origin), Buwa AA (Mhlontlo Rural) (Destination) ecbrcortd252(3100NG32035L00047360)From Qumbu rank to Nogaya via Shawbury road Tsita junction, Zimbileni, Shawbury, Tina Falls, Godini, Emampingeni, Ngwemnyama, Khwam, Mabaleni, Mdeni, Buhlungwana, Gabazi, Newstead, Skobeni, Dungu, Mjilana, Ngxakolo, Ngcolokini, Gqunu, Mangwaneni, Nqongo Buwa, drop off and pick up and back to Qumbu rank.
- 7.1.1.5. Qumbu (Origin), Tshikitsha (Mhlontlo Rural) (Destination) ecbrcortd251(3100NG320AJS00047357)From Qumbu rank to Katkop via Marambeni, Mahlungulu, Qanqu, Ntaboduli, Ngxaxha, Maladini, Sofonia, Kotlopong, Khubusi, Gqwesa, Mijkelweni, Mdabukweni, Etwa, Qutira, Ndakeni, Tshikitsha, drop off and pick up and back to Qumbu rank.
- 7.1.1.6. Qumbu (Origin), Carletonville (Destination) ecbrcortd258(3100NG11002P10047369)From Qumbu rank join N2 to Mthatha via Engcobo, Queenstown, Aliwal North, Bloemfontein, Welkom to Carltonville, drop off and pick up and return back to Qumbu rank.
- 7.1.1.7. Qumbu (Origin), Lusikisiki (Destination) ecbrcortd254(3100NG3100C910047364)From Qumbu rank to Lusikisiki via Mthatha, Ngqeleni, Libode, Port St Johns to Lusikisiki, drop off and pick up and return back to Qumbu rank.
- 7.1.1.8. Qumbu (Origin), Port Edward (Umtamvuma/Port Edward) (Destination) ecbrcortd255(3100NG2206FG10047366)From Qumbu rank to Port Edward via Bizana,Mount Frere via Ntabankulu to Mount Ayliff, Pakade, Flagstaff, Magusheni to Mzamba, drop off and ppick up and return back to Qumbu rank.
- 7.1.1.9. Qumbu (Origin), Port Elizabeth (Destination) ecbrcortd253(3100NG3100NP10047362)From Qumbu to Port Elizabeth, via Mvumelwano, Ndwane, Lower Roza, Tsitsa, Mbokotwana, Laleni, Lotana, Tsolo junction via Tsolo back to N2 to Mthatha via Sidwadweni, Mthatha join N2 to Idutywa, Butterworth via East London, Komga, Bhisho, King William's Town, Grahamstown, Peddie to Port Elizabeth, drop off and pick up and return to Qumbu rank.
- 7.1.1.1 Qumbu (Origin), Pretoria (Destination) ecbrcortd262(3100NG1100HM10047373)From Qumbu rank join N2 to Pretoria via Rustenburg, drop off and pick up and return back to Qumbu rank.
- 7.1.1.1 Qumbu (Origin), Johannesburg Other (Johannesburg South) (Destination) ecbrcortd260(3100NG12059J10047371)From Qumbu rank join N2 to Kokstad, Franklin, Swartberg, Underberg, Bulwer,
  Howick join N3 via Springs, Secunda, Witbank back to N3 to Johannesburg, drop off and pick up and return back to
  Qumbu rank.
- 7.1.1.1 Qumbu (Origin), Pretoria (Destination) ecbrcortd261(3100NG1100HM10047372)From Qumbu rank join N2 to Durban via Harding, Port Shepstone via R56 to Umzimkulu, Ixopo, Richmond to Pietermaritzburg and join N3 to Pretoria via Rustenburg, drop off and pick up and return back to Qumbu rank.
- 7.1.1.1 Qumbu (Origin), Johannesburg Other (Johannesburg South) (Destination) ecbrcortd259(3100NG12059J10047370)Frm Qumbu rank join N2 to Tsolo, Maclear, Elliot, Barkley East, Lady Grey, Sterkspruit, Zastron, Hope House, Maseru, Clocolan to Johannesburg, drop off and pick up and return back to Qumbu rank.
- 7.1.1.1 Qumbu (Origin), Cala (Destination) ecbrcortd257(3100NG31002G10047368)From Qumbu rank to Mthatha via Engcobo to Cala, drop off and pick up and return back to Qumbu rank.
- 7.1.1.1 Qumbu (Origin), Pietermaritzburg (PMB/Msunduzi) (Destination) ecbrcortd256(3100NG22068T10047367)From Qumbu rank to Matatiele / Mzimkulu via Kokstad to Mount Fletcher and return back to Kokstad, join R56 Umzimkulu road via Weza to Ixopo, Richmond to Pietermaritzburg, drop off and pick up and return back to Qumbu rank.
- 7.1.1.1 Qumbu (Origin), Cape Town CBD (City of Cape Town) (Destination) ecbrcortd264(3100NG4209SS10047375)From Qumbu rank join N2 to Tsolo, Maclear, Elliot, Indwe, Dordrecht, Molteno, Middleburg, Hanover, Three Sisters, Beaufort West, Laingsburg, Worcester, Paarl, Belville to Cape Town, Drop off and pick up and return back to Qumbu rank.
- 7.1.1.1 Qumbu (Origin), Rustenburg (Destination) ecbrcortd263(3100NG6100IN10047374)From Qumbu rank join N2 to Tembisa, Mount Frere, Mount Ayliff via Ntabankulu to Kokstad, R56 to Umzimkulu, Ixopo, Richmond, Pietermaritzburg

- and join N3 to Boksburg, Benoni, Voslorus, Thema, Germiston, Kempton Park, Midrand, Rustenburg, drop off and pick up and return to Qumbu rank.
- 7.1.1.1 Qumbu (Origin), Kimberley (Destination) ecbrcortd266(3100NG91009M10047377)From Qumbu to rank join N2 to Mthatha, Engcobo, Cofimvaba, Queenstown, Tarkastad, Cradock, Graaff Reinet, Aberdeen, join Beaufort West, Cape Town, Malmesbury, Black Mountain, Springbok, Upington, Kimberley, drop off and pick up and return back to Qumbu rank
- 7.1.1.1 Qumbu (Origin), Cape Town CBD (City of Cape Town) (Destination) ecbrcortd265(3100NG4209SS10047376)From Qumbu join N2 to Mthatha, Idutywa, Komga, Butterworth, East London via King William's Town, Peddie, Grahamstown, Port Elizabeth, Knysna, Mossel Bay, George, Grabou, Sommerset East to Cape Town, drop off and pick up and return back to Qumbu rank
- 1) AOECORTL11294 2) SM HALAM 5209075179087
- UMTATA TAXI OWNERS ASSOCIATION
- 4) LECORTL70160 Amendment of Route
- 5) 1 x 15 (Seating)

4) LECORTL/0100 Amendment of Route

Gazette Number: ORT104NAT (19 Nov 2015)

3) ZIZAMELE STORE, PO BOX 6011, UMTATA, 5100

- 7.1.) Proposed List of Routes
- 7.1.1.) Minibus taxi-type service
- 7.1.1.1. Siwalala Taxi Rank (Origin), Umtata (Destination) ecbrcortd362(30014l3100Ll00048066)From Umtata main rank up to York Road, turn right Nelson Mandela Drive, Pass Umtata General Hospital, through Myezo, Holiday Inn, new Payne, Ngxubevange, (drop off and pick up) turn back on the same route.
- 7.1.1.2. Siwalala Taxi Rank (Origin), Umtata (Destination) ecbrcortd360(30014l3100Ll00048067)From Umtata main rank up to York Road, turn right Nelson Mandela Drive, to Ultra City, turn left, pass Eastern Cape Technikon after facility turn right to New Payne (drop off and pick up)
- 7.1.1.3. Siwalala Taxi Rank (Origin), Umtata (Destination) ecbrcortd361(30014l3100Ll00048062)From Umtata main rank up to York Road, turn right Nelson Mandela Drive, Pass Umtata General Hospital, Myezo, Holiday Inn, Old Nkululekwani and drive through Ultra City and turn to Old Payne (drop off and pick up)
- 7.1.1.4. Siwalala Taxi Rank (Origin), Umtata (Destination) ecbrcortd364(30014I3100Ll00048063)From Umtata main rank up to York Road, turn right Nelson Mandela Drive, Pass Umtata General Hospital, Myezo, Holiday Inn, Old Nkululekwani, pass Ultra City, Payne to Qweqwe, turn right to Luthuthu and return with the same route (drop off and pick up)
- 7.1.1.5. Siwalala Taxi Rank (Origin), Umtata (Destination) ecbrcortd363(30014l3100Ll00048064)From Umtata main rank up to York Road, turn right Nelson Mandela Drive, Pass Umtata General Hospital, Myezo, Holiday Inn, Old Nkululekwani. Pass Umtata city and turn right to Old Payne (drop off and return with the same route)
- 7.1.1.6. Siwalala Taxi Rank (Origin), Umtata (Destination) ecbrcortd365(30014l3100Ll00048065)From Umtata main rank up to York Road, turn right Nelson Mandela Drive, Pass Umtata General Hospital, Myezo, Holiday Inn, Qewqwe and turn left at Maweleni bus stop to Ntshele Location and turn back o the same route (drop off and pick up).
- 7.1.1.7. Siwalala Taxi Rank (Origin), Siwalala Taxi Rank (Destination) ecbrcortd022(30014l30014l00046705)From Umtata Main Taxi Rank to any point within Umtata and return back to main rank
- 7.1.1.8. Siwalala Taxi Rank (Origin), Cape Town CBD (City of Cape Town) (Destination) ecbrcortd018(30014I4209SS10046674)From Umtata Taxi Rank join R61 to Engcobo, Cofimvaba, Queenstown turn left join R61 to Tarkastad, Cradock, Graaff Reinet, via Aberdeen, Beaufort West turn left join in Lower Ramra, Laingsburg, Touws River, Worcester, Paarl to Cape Town and return
- 7.1.1.9. Siwalala Taxi Rank (Origin), Cape Town CBD (City of Cape Town) (Destination) ecbrcortd017(30014I4209SS10046673)From Umtata Taxi Rank along N2 join R63 Komga, King William's Town, join N2 Peddie, Grahamstown to Port Elizabeth, Humansdorp, Plettenberg Bay, Knysna, George, Mossel Bay, Riversdale, Swellendam, Strank to Cape Town and return
- 7.1.1.1 Umtata (Origin), Umtata (Destination) ecbrcortd343(3100Ll3100Ll00048024)From Mamela Taxi Rank join R61 to Police Camp, Central, Fort Gale, Nelson Mandela Hospital and pick up and drop passengers back to town.
- 7.1.1.1 Siwalala Taxi Rank (Origin), Pietermaritzburg (PMB/Msunduzi) (Destination) ecbrcortd016(30014l22068T10046672)From Umtata Taxi Rank along N2 to join Umzimkhulu route at Weza Junction to Pietermaritzburg and return
- 7.1.1.1 Siwalala Taxi Rank (Origin), Umtata NU (King Sabata Dalindyebo Rural) (Destination) ecbrcortd023(30014I3202US00046706)From Umtata main Taxi Rank to locations along N2 to Sibangweni, Maqanyeni,

Gotyibeni, Lurasini, Bafazi, Mhlakulo, Tankini and Jojweni and back to Umtata main Taxi Rank

- 7.1.1.1 Umtata (Origin), Umtata (Destination) ecbrcortd378(3100Ll3100Ll00048043)From Golden Egg Taxi rank join Nto Mthatha General Hospital, proceed to Fort Gale, straight to Sissons Street to Nelson Mandela Hospital back to Myezo and Unitra, drop off and pick up via same route.
- 7.1.1.1 Umtata (Origin), Umtata (Destination) ecbrcortd377(3100Ll3100Ll00048042)From Golden Egg Taxi rank join N2, turn left to Southern Wood, proceed to Ezintsimbini to main circle, drop off and pickk up via the same route.
- 7.1.1.1 Umtata (Origin), Umtata (Destination) ecbrcortd379(3100Ll3100Ll00048041)From Golden Egg Taxi rank join N2, turn left at first robots to Southern wood, proceed to Weirs Cash and Carry junction to Metro, turn to Ostrich, proceed to Kuyasa, turn left to Vulindlela Heights, Pick and Pay, Falcon Street, Distillers to King Fish, turn to Flamingo drive, to Ntsasa, drop off and pick up via same route.
- 7.1.1.1 Umtata (Origin), Umtata (Destination) ecbrcortd383(3100Ll3100Ll00048040)From Golden Egg Taxi rank join N2, proceed to Ematyeni Engqina to Lukhwethu, China, Mkhweza to Daligugu, drop off and pick up via same route.
- 7.1.1.1 Umtata (Origin), Umtata (Destination) ecbrcortd385(3100Ll3100Ll00048039)From Golden Egg Taxi rank join N2 to Xugxwala, turn right to Mqekezweni, turn left to Julukuqu, Mpikwana, Gxwalubomvu, turn left to Msana, drop off and pick up via the same route.
- 7.1.1.1 Umtata (Origin), Umtata (Destination) ecbrcortd380(3100Ll3100Ll00048038)From Golden Egg Taxi rank join N2 to Qweqwe, Payne, proceed to Maweleni, New Town to Upper Qweqwe, proceed to Centuli, turn back to Mthentu, Mzinya, Mbashe drop off and pick up via the same route.
- 7.1.1.1 Umtata (Origin), Umtata (Destination) ecbrcortd386(3100Ll3100Ll00048037)From Golden Egg Taxi rank join N2 to Maweleni, turn left to Mandlovini, to Emaholweni, drop off and pick up via the same route.
- 7.1.1.2 Umtata (Origin), Umtata (Destination) ecbrcortd375(3100Ll3100Ll00048036)From Golden Egg Taxi rank join N2 to Holiday Inn, Enkulukweni, Ultra City, South Ridge (Turn left to South ridge), Sidwadwa, College, Amendu, Manpower, turn right to Upper Zimbane, Mpukwedlada, Bam Ekoneni, Eskolweni, turn right to Dalubuhle, Tip Top, Eskolweni, Eposini, Tripple Six, Emangcwabeni, turn right to Cash Build, ZamaZama to Capital, Enkontyweni, drop off and pick up, return via same route.
- 7.1.1.2 Umtata (Origin), Umtata (Destination) ecbrcortd384(3100Ll3100Ll00048035)From Golden Egg Taxi rank join N2 proceed to Mthentu, turn right to Ndibela, Krune, drop off and pick up via the same route.
- 7.1.1.2 Umtata (Origin), Umtata (Destination) ecbrcortd382(3100Ll3100Ll00048034)From Golden Egg Taxi rank join N2 proceed to Bityi, Mqekezweni, to Julukuqu to Tyelebana, turn left to Malindi, drop off and pick up return via same route.
- 7.1.1.2 Umtata (Origin), Umtata (Destination) ecbrcortd381(3100Ll3100Ll00048033)From Golden Egg Taxi rank join N2 proceed straight, turn left to Ngweni, Sakhela to Madondile, turn left to Joko, to Mvezo, drop off and pick up via the same route.
- 7.1.1.2 Umtata (Origin), Umtata (Destination) ecbrcortd373(3100Ll3100Ll00048031)From Circus Triangle Taxi rank, join R61 to Ngobozi and turn right across the bridge and pick up to the following stops: Tankini, Makalini, Mbulelo and Ntaphane via the same route.
- 7.1.1.2 Umtata (Origin), Umtata (Destination) ecbrcortd374(3100Ll3100Ll00048032)From Circus Triangle Taxi rank, join R61 to Ngqeleni and then turn right to T30 before Buntingville bridge, turn right to Mandlovini and start to drop off and pick up the following: Ndindimeni, Mandlovini and turn back to town in kwaNtsaka via the same route.
- 7.1.1.2 Umtata (Origin), Umtata (Destination) ecbrcortd372(3100Ll3100Ll00048028)From Circus Triangle Taxi rank, join R61 to Buntingville and turn right to join T30 and start drop off and pick up to the following stops: Two Trees, Mhlana, MaMpondo, Ndamase S.S.S. and return back at Nimhi stop via the same route.
- 7.1.1.2 Umtata (Origin), Umtata (Destination) ecbrcortd371(3100Ll3100Ll00048030)From Circus Triangle Taxi rank, join R61 to Misty Mount and start to drop off and pick up to the following stops: Lubobeni, Morrisson, St Patricks, Nkawukazi, Mazetsheni, Songqengqa, Nkosazan, Wholesale and return back via the same route.
- 7.1.1.2 Umtata (Origin), Umtata (Destination) ecbrcortd370(3100Ll3100Ll00048029)From Circus Triangle Taxi rank, join R61 to Corana and start to drop off and pick up to the following stops: Ntloko, Joyce, Vuma, Ngebulana, Ntongana, Ndlelembini and return back to Ngqeleni junction via the same route.
- 7.1.1.2 Umtata (Origin), Umtata (Destination) ecbrcortd346(3100Ll3100Ll00048027)From Mamela Taxi Rank join R61 to Chris Hani stop at No 6 turn up to Ultra City junction stop, Zibaya, Lusanda, Lindile back to join R61 turn left to Bedford Hospital, pick Drop passengers and back to town with passengers
- 7.1.1.3 Umtata (Origin), Umtata (Destination) ecbrcortd345(3100Ll3100Ll00048026)From Mamela Taxi Rank join R61 to Slovo

- Park drop: Ematyeni stop, Slovo Gate, Mtheleli stop, Koyana stop, Mjulwa stop, Maqondana stop, Circle stop back to town (pick up passengers)
- 7.1.1.3 Umtata (Origin), Umtata (Destination) ecbrcortd376(3100Ll3100Ll00048044)From Golden Egg Taxi rank join Qokolweni road, turn right to Tesco drive in Emasoka, turn to Emergency via Sun City proceed to Jam Alley, Jejane, Elityeni, turn right to Sopia, drop off and pick up via the same route.
- 7.1.1.3 Umtata (Origin), Umtata (Destination) ecbrcortd353(3100Ll3100Ll00048045)From Mamela Taxi Rank join R61 Efata start to drop to following stops: Cicira, KwaSimango, Noluthando, KwaDosi, Emajonini, Ross, Erangeni, Ngcenganestop, Gqabata and back to town (pick the passengers)
- 7.1.1.3 Umtata (Origin), Umtata (Destination) ecbrcortd352(3100Ll3100Ll00048046)From Mamela Taxi Rank join R61 to Baziya start to drop to the following stops: Ngqunge stop, Mampingeni, Sigubudu, Makaula, Biziya Mission, Jungqe, Choghlan and back to town (pick passengers)
- 7.1.1.3 Umtata (Origin), Umtata (Destination) ecbrcortd355(3100Ll3100Ll00048047)From Mamela Taxi Rank join R61 to Kambi start to drop to the following stops: Ezihagwini, Lusaka, Noluthando, Matshongwe stop, and back to town (pick the passengers)
- 7.1.1.3 Umtata (Origin), Umtata (Destination) ecbrcortd350(3100Ll3100Ll00048048)From Mamela Taxi Rank join R61 to Kwarini, Xongora, Ntilini, Tungwana, Makamba, Dwaleni, Konqeni, Sabe stop and pick and drop passengers to town.
- 7.1.1.3 Umtata (Origin), Umtata (Destination) ecbrcortd351(3100Ll3100Ll00048049)From Mamela Taxi Rank join R61 to Langeni start to drop to the following stops Tabase, Venkileni, Nombewu, Skrobeni, Lwandlana stop, Gqogqorha, Mpafane and back to town (pick the passengers)
- 7.1.1.3 Umtata (Origin), Umtata (Destination) ecbrcortd347(3100Ll3100Ll00048050)From Mamela Taxi Rank join R61 to Maranisini Clinic, Radebe stop, Mavis, Komkhulu, Joyi, Mangisa, Matankini, Passage, Emangcwabeni, Siphambuka, and pick and drop passengers back to town.
- 7.1.1.3 Umtata (Origin), Umtata (Destination) ecbrcortd356(3100Ll3100Ll00048051)From Mamela Taxi Rank join R61 to Mbozisa start to drop to the following stops: Ntlanzi, Sigangeni, kwaNdungwana, Baziya forest and Mbozisa and back to town (pick the passengers).
- 7.1.1.3 Umtata (Origin), Umtata (Destination) ecbrcortd354(3100Ll3100Ll00048052)From Mamela Taxi Rank join R61 to Mpeko start to drop the following stops: Kaplan, Tshemese, KwaNcokazi, kwaMadosini, eClinic, kuGontyo, eBuntu, Centuli and back to town (pick the passengers)
- 7.1.1.4 Umtata (Origin), Umtata (Destination) ecbrcortd348(3100Ll3100Ll00048053)From Mamela Taxi Rank join R61 to Ntshangase, Nkotana stop and pick and drop passengers back to town.
- 7.1.1.4 Umtata (Origin), Umtata (Destination) ecbrcortd349(3100Ll3100Ll00048054)From Mamela Taxi Rank join R61 to Sgubudu stop, KwaLufefeni, Ezimeyileni, Xaba, Mcothi, Cimela, Pumalishwa, KwaMajezi, Ntsebebacile, kuG, Emajola, Mpandela and pick and drop passengers to town.
- 7.1.1.4 Umtata (Origin), Umtata (Destination) ecbrcortd366(3100Ll3100Ll00048055)From Mthatha CBD area, turn left into N2, proceed straight by N2 road, left turn by the N2 traffic lights, join John Beer drive, proceed until you reach Gladys King Junior Secondary School, come back with the same route back to the traffic lights and join N2 back to Mthatha.
- 7.1.1.4 Umtata (Origin), Umtata (Destination) ecbrcortd367(3100Ll3100Ll00048056)From Mthatha CBD area, turn left into N2, proceed straight by N2 road, right turn by the N2 traffic lights, join Gerald Hawke's street, go straight and pass Hill Crest, join Mnyamanzi Street at Hillcrest Extenion, proceed straight to Maydene Farm and come back using the same route, join N2 to Mthatha.
- 7.1.1.4 Umtata (Origin), Umtata (Destination) ecbrcortd368(3100LI3100LI00048057)From Mthatha CBD area, turn left into N2, proceed straight by N2 road, turn left after bridge mtors, proceed straight to Fifth Avenue and you join N2 from Durban coming back to Umthatha
- 7.1.1.4 Umtata (Origin), Umtata (Destination) ecbrcortd369(3100Ll3100Ll00048058)From Mthatha North Crest rank, turn left at the Kentucky robots, join N2 from Durban pass robots on the N2, turn left after robots join Nqadu road, go straight to Phase 1, Phase 2, Phase 3 and come back again to join the John Beer Drive to the robots, join N2 from Durban back to
- 7.1.1.4 Umtata (Origin), Umtata (Destination) ecbrcortd357(3100Ll3100Ll00048059)From Ngangelizwe, Ikwezi, Waterfall taxi sub-rank with passengers to any point within Umtata dropping down and picking passengers, dropping down and picking up passengers on the way back.
- 7.1.1.4 Umtata (Origin), Umtata (Destination) ecbrcortd358(3100Ll3100Ll00048060)From Ngangelizwe, Ikwezi, Waterfall taxi sub-rank with passengers to locations along N2, dropping down and picking up passengers at Southernwood, Zimbane

- Valley, Eskom, Unitra, Hospital and Transkei college and return back with passengers, dropping down and picking up passengers on the way to the sub-rank.
- 7.1.1.4 Siwalala Taxi Rank (Origin), Siwalala Taxi Rank (Destination) ecbrcortd359(30014I30014I00048061)From Umtata main rank up to York Road, turn right Nelson Mandela Drive, Pass Umtata General Hospital, Myezo, Holiday Inn, Old Nkululekwani and drive through Ultra City to Lindile area and back to Umtata Taxi Rank (dropping off and picking up the same route).
- 7.1.1.4 Siwalala Taxi Rank (Origin), Durban Metro (Destination) ecbrcortd039(30014l21004R10046729)From Umtata main taxi rank along N2 to join a route to Pietermaritzburg at Weza junction to Durban via Pietermaritzburg and return
- 7.1.1.5 Umtata (Origin), Umtata (Destination) ecbrcortd344(3100Ll3100Ll00048025)From Mamela Taxi Rank join R61 to to Mandela Park, start to drop to the following stops: Ezinkunini, Ezigusheni, turn left to Mandela, JJ stop, Funda stop, Paraffin, Emagqirheni stop, Fix Stop, Datyana Stop, Circle and back to town (pick up passengers)
- 7.1.1.5 Siwalala Taxi Rank (Origin), Johannesburg Other (Johannesburg South) (Destination) ecbrcortd036(30014l12059J10046726)From Umtata main taxi rank along N2 and join route to Umzimkhulu at Weza junction via Pietermaritzburg to Johannesburg and return (no passengers to be picked up en route)
- 7.1.1.5 Siwalala Taxi Rank (Origin), Durban CBD (Durban Metro) (Destination) ecbrcortd038(30014I2206LS10046728)From Umtata main taxi rank along N2 to Durban (South Coast route) and return
- 7.1.1.5 Siwalala Taxi Rank (Origin), Rustenburg (Destination) ecbrcortd037(30014l6100IN10046727)From Umtata main taxi rank along N2 and join route to Kokstad and pass through Kokstad and Bulwa to join N3 and go via Johannesburg to Rustenburg and return (no passengers to be picked up en route)
- 7.1.1.5 Siwalala Taxi Rank (Origin), Johannesburg Other (Johannesburg South) (Destination) ecbrcortd034(30014l12059J10046723)From Umtata main taxi rank along R61 to Engcobo, Queenstown, Aliwal North, via Bloemfontein, join N1 to Johannesburg. (no passengers to be picked up en route)
- 7.1.1.5 Siwalala Taxi Rank (Origin), Rustenburg (Destination) ecbrcortd035(30014I12059J10046724)From Umtata main taxi rank along R61 to Engcobo join the route to Elliot, Barkley East, Aliwal North bypass Bloemfontein join N1 and later R30 to Rustenburg (no passengers to be picked up en route)
- 7.1.1.5 Siwalala Taxi Rank (Origin), Umzimkulu (Destination) ecbrcortd033(30014l3100LL10046722)From Umtata main taxi rank along N2 and turn left at Weza to Umzimkhulu and return (no passengers to be picked up en route)
- 7.1.1.5 Siwalala Taxi Rank (Origin), Matatiele (Destination) ecbrcortd032(30014I2100D510046721)From Umtata main taxi rank along N2 and turn left to join R56 to Matatiele and return (no passengers to be picked up en route)
- 7.1.1.5 Siwalala Taxi Rank (Origin), Bizana (Destination) ecbrcortd031(30014l31001F10046720)From Umtata main taxi rank along N2 turn right at Phakade Junction towards Magusheni and turn left at Magusheni to Bizana and return (no passengers to be picked up en route)
- 7.1.1.5 Siwalala Taxi Rank (Origin), Engcobo (Destination) ecbrcortd029(30014l31005D10046718)From Umtata Main Taxi Rank to Engcobo Taxi Rank and return (no passengers to be picked up en route)
- 7.1.1.6 Siwalala Taxi Rank (Origin), Mount Frere (Destination) ecbrcortd030(30014l3100O310046719)From Umtata main taxi rank along Nr to Mount Frere and return (no passengers to be picked up en route)
- 7.1.1.6 Siwalala Taxi Rank (Origin), Butterworth (Destination) ecbrcortd028(30014l31002F10046716)From Umtata Main Taxi Rank along N2 to Butterworth and return (no passengers to be picked up en route)
- 7.1.1.6 Siwalala Taxi Rank (Origin), Idutywa (Destination) ecbrcortd027(30014I31008B10046715)From Umtata Main Taxi Rank along N2 to Idutywa and return. (no passengers to be picked up en route)
- 7.1.1.6 Umtata (Origin), Port St Johns (Destination) ecbrcortd026(3100Ll3100HF10046714)From Umtata Circus Triangle Rank along R61 to Port St. Johns and return
- 7.1.1.6 Umtata (Origin), Libode (Destination) ecbrcortd025(3100Ll3100BW10046709)From Umtata Circus Triangle rank along R61 to Libode and Ntlaza Hospital and return
- 7.1.1.6 Siwalala Taxi Rank (Origin), Mqanduli (Destination) ecbrcortd024(30014I3100EK00046708)From Umtata main taxi rank along N2 to Idutywa and turn left at Viedgesville to Mqanduli and return
- 7.2.) Current List of Routes
- 7.2.1.) Minibus taxi-type service

- 7.2.1.1. Siwalala Taxi Rank (Origin), Bizana (Destination) ecbrcortd031(30014l31001F10046720)From Umtata main taxi rank along N2 turn right at Phakade Junction towards Magusheni and turn left at Magusheni to Bizana and return (no passengers to be picked up en route)
- 7.2.1.2. Siwalala Taxi Rank (Origin), Rustenburg (Destination) ecbrcortd037(30014I6100IN10046727)From Umtata main taxi rank along N2 and join route to Kokstad and pass through Kokstad and Bulwa to join N3 and go via Johannesburg to Rustenburg and return (no passengers to be picked up en route)
- 7.2.1.3. Umtata (Origin), Umtata (Destination) ecbrcortd372(3100Ll3100Ll00048028)From Circus Triangle Taxi rank, join R61 to Buntingville and turn right to join T30 and start drop off and pick up to the following stops: Two Trees, Mhlana, MaMpondo, Ndamase S.S.S. and return back at Nimhi stop via the same route.
- 7.2.1.4. Siwalala Taxi Rank (Origin), Siwalala Taxi Rank (Destination) ecbrcortd022(30014l30014l00046705)From Umtata Main Taxi Rank to any point within Umtata and return back to main rank
- 7.2.1.5. Siwalala Taxi Rank (Origin), Mqanduli (Destination) ecbrcortd024(30014I3100EK00046708)From Umtata main taxi rank along N2 to Idutywa and turn left at Viedgesville to Mqanduli and return
- 7.2.1.6. Umtata (Origin), Port St Johns (Destination) ecbrcortd026(3100Ll3100HF10046714)From Umtata Circus Triangle Rank along R61 to Port St. Johns and return
- 7.2.1.7. Siwalala Taxi Rank (Origin), Rustenburg (Destination) ecbrcortd035(30014I12059J10046724)From Umtata main taxi rank along R61 to Engcobo join the route to Elliot, Barkley East, Aliwal North bypass Bloemfontein join N1 and later R30 to Rustenburg (no passengers to be picked up en route)
- 7.2.1.8. Siwalala Taxi Rank (Origin), Cape Town CBD (City of Cape Town) (Destination) ecbrcortd017(30014)4209SS10046673)From Umtata Taxi Rank along N2 join R63 Komga, King William's Town, join N2 Peddie, Grahamstown to Port Elizabeth, Humansdorp, Plettenberg Bay, Knysna, George, Mossel Bay, Riversdale, Swellendam, Strank to Cape Town and return

1) AOECORTL112982) THOBELI MICHAEL GCALEKA 7908085738083

3) P.O. BOX 392, LUSIKISIKI, LUSIKISIKI, 4820 Lusikisiki Taxi Owners Association

4) not available New OL 5) 1 x 13 (Seating)

- 7.1.) Proposed List of Routes
- 7.1.1.) Minibus taxi-type service
- 7.1.1.1. Lusikisiki (Origin), Cape Town CBD (City of Cape Town) (Destination) ecbrcortd177(3100C94209SS10046904)From Lusikisiki taxi rank along R61, join N2 to King William's Town, Peddie, Port ELizabeth Mosselbay to Cape Town and
- 7.1.1.2. Lusikisiki (Origin), Bloemfontein (Destination) ecbrcortd176(3100C971001G10046903)From Lusikisiki taxi rank along R61, join N2 and N3 to Welkom and Bloemfontein and return.
- 7.1.1.3. Lusikisiki (Origin), Rustenburg (Destination) ecbrcortd175(3100C911002P10046902)From Lusikisiki taxi rank to Mkambati (Drop-off and Pick-up passengers) to Rustenburg taking R61, join N2 take R58 via Umzimkulu, Ixopo, Richmond, Pietermaritzburg, join N3 via Secunda, Daveyton, Johannesburg, Carletonville to Rustenburg (Drop-off but No picking up of passengers on via areas) and return.
- 7.1.1.4. Lusikisiki (Origin), Rustenburg (Destination) ecbrcortd174(3100C96100IN10046901)From Lusikisiki taxi rank along R61, join N2 and N3 to Rustenburg and return.
- 7.1.1.5. Lusikisiki (Origin), Johannesburg Other (Johannesburg South) (Destination) ecbrcortd173(3100C912059J10046900)From Lusikisiki taxi rank along R61, join N2 and N3 to Johannesburg and return.
- 7.1.1.6. Lusikisiki (Origin), Isipingo (Durban Metro) (Destination) ecbrcortd172(3100C92209WC10046899)From Lusikisiki taxi rank along R61, join N2 to Durban, Isipingo and return.
- 7.1.1.7. Lusikisiki (Origin), Pietermaritzburg (PMB/Msunduzi) (Destination) ecbrcortd171(3100C922068T10046898)From Lusikisiki taxi rank along R61, join N2 to Pietermaritzburg and return.
- 7.1.1.8. Lusikisiki (Origin), Pinetown (Durban Metro) (Destination) ecbrcortd170(3100C92206RK10046897)From Lusikisiki taxi rank along R61, join N2 to Pinetown and return.
- 7.1.1.9. Lusikisiki (Origin), Durban Metro (Destination) ecbrcortd169(3100C921004R10046896)From Lusikisiki taxi rank along R61, join N2 to Durban and return.

- 7.1.1.1 Lusikisiki (Origin), Margate (Destination) ecbrcortd168(3100C92100CY10046895)From Lusikisiki taxi rank along R61, join N2 to Margate and return.
- 7.1.1.1 Lusikisiki (Origin), Port Shepstone (Destination) ecbrcortd167(3100C92100HE10046894)From Lusikisiki taxi rank along R61, join N2 to Port Shepstone and return.
- 7.1.1.1 Lusikisiki (Origin), Umtata (Destination) ecbrcortd166(3100C93100LI10046893)From Lusikisiki taxi rank along R61 to Umtata and return.
- 7.1.1.1 Lusikisiki (Origin), Port St Johns (Destination) ecbroortd165(3100C93100HF10046892)From Lusikisiki taxi rank along R61 to Port St Johns and return (No passengers to be picked up enroute.)
- 7.1.1.1 Lusikisiki (Origin), Kokstad (Destination) ecbrcortd164(3100C921009Z10046891)From Lusikisiki taxi rank along R61 and join N2 to Kokstad and return.
- 7.1.1.1 Lusikisiki (Origin), Stanger Taxi Rank (Destination) ecbrcortd163(3100C931001F10046890)From Lusikisiki taxi rank to Stanger via Siphaqeni junction join N2 via Kokstad, Port Shepstone, Isipingo, Durban, Tongaat (Dop-off and No picking-up of passengers on via areas) to Stanger and return.
- 7.1.1.1 Lusikisiki (Origin), Flagstaff (Destination) ecbrcortd162(3100C931005O00046889)From Lusikisiki taxi rank along R61 to Flagstaff and return. (No passengers to be picked up enroute.)
- 7.1.1.1 Lusikisiki (Origin), Mbotyi AA (Ingquza Rural) (Destination) ecbrcortd161(3100C93203HE00046888)From Lusikisiki taxi rank to Hombe location, Magwa, Ntsubane to Mbotyi Location.
- 7.1.1.1 Lusikisiki (Origin), Msikaba AA (Ingquza Rural) (Destination) ecbrcortd160(3100C93203JH00046887)From Lusikisiki to Nkunzimbini kwaRhole to Msikaba, turn right to Luphathana and return
- 7.1.1.1 Lusikisiki (Origin), Lusikisiki (Destination) ecbrcortd158(3100C93100C900046885)From Lusikisiki taxi rank to Tshandatshi, kwaDick, Pemerton, Qebedu, Nkozo, Bukazi, Nkozo to Plangeni and return.
- 7.1.1.2 Lusikisiki (Origin), Mantlaneni AA (Ingquza Rural) (Destination) ecbrcortd157(3100C932033C00046884)From Lusikisiki taxi rank to Tshandatshe location and turn left to Mthinmde, Lutshaya, Mantlaneni, Tembukazi and return.
- 7.1.1.2 Lusikisiki (Origin), Lusikisiki (Destination) ecbrcortd155(3100C93100C900046882)From Lusikisiki to locations aloing R61 to Mrudu, Mzintlava, Lughoghweni, Ntongwana, Ntafufu, Nomvalo, Gemvale and return.
- 7.1.1.2 Lusikisiki (Origin), Lusikisiki (Destination) ecbrcortd156(3100C93100C900046883)From Lusikisiki to Ntsimbini and turn right to Mcwabantsasa, Jambeni, Sihlito to Bambisada hospital and return.
- 7.1.1.2 Lusikisiki (Origin), Lusikisiki (Destination) ecbrcortd154(3100C93100C900046881)From Lusikisiki taxi rank to any point within Lusikisiki and return.
- 1) AOECORTL11298 2) WAKHE LUGALO 7004026423082 3

4) not available New OL

6)

3) MQANDULI TAXI ASSOCIATION, PO BOX 676, MQANDULI, 5080 Mqanduli Taxi Association

5) 1 x 9 (Seating)

- 7.1.) Proposed List of Routes
- 7.1.1.) Minibus taxi-type service
- 7.1.1.1. Mganduli (Origin), Klerksdorp Taxi Rank(Klerksdorp) (Destination) ecbrcortd610(3100EK6000XZ10143105)From Mqanduli taxi rank to Rustenburg taking N2 towards Mthatha turn left near Ultra City join R61 towards Ngcobo, turn right towards Cala join R56 towards Elliot, join R58 towards Barkley East pass Lady Grey turn right join R392 towards Sterkspruit join R726 towards Zastron join R26 towards Weppenaar, Dewetsdorp, Winburg, Tenneyson, Welkom, Oddendal, Beggersdal, Carlton ville, Bothaville, Orkney, Klerksdorp, Derby ONLY off-loading WITHOUT loading passengers on designated areas or taxi/bus stops and return the same route backwards.
- 7.1.1.2. Mqanduli (Origin), Rustenburg (Rustenburg) (Destination) ecbrcortd656(3100EK6204YI10148140)From authorized Mqanduli Taxi Rank to Rustenburg, along R311 join N2 towards Mthatha, join R61 towards Ngcobo, turn right towards Cala join R56 towards Elliot, turn left join R58 towards Barkley East, Lady Grey, Alwal North, join N6 towards Rouxville, Smthfield, Reddersburg, towards Bloemfontein, join N1 take off-ramp towards Brandfort, Theunneyson, Viginia, Welkom, Oddendal, Bergersdal, Bothaville, Orkney, Klerksdorp, Derby, Swartklip to Rustenburg and return the same route (dropping without loading en-route, both directions)
- 7.1.1.3. Mqanduli (Origin), Coffee Bay (King Sabata Dalindyebo Rural) (Destination) ecbrcortd049(3100EK320AHS00046740)From Mqanduli Taxi Rank to Coffee Bay

- 7.1.1.4. Mqanduli (Origin), Hole in the Wall (King Sabata Dalindyebo Rural) (Destination) ecbrcortd050(3100EK320AHV00046744)From Mqanduli taxi rank to Hole in the Wall
- 7.1.1.5. Mqanduli (Origin), Mqanduli AA (Mqanduli) (Destination) ecbrcortd051(3100EK3202W700046745)From Mqanduli taxi rank to Zitulele Hospital
- 7.1.1.6. Mqanduli (Origin), Elliotdale AA (Mbhashe Rural) (Destination) ecbrcortd052(3100EK3202VS10046746)From Mqanduli Taxi rank to Elliotdale
- 7.1.1.7. Mqanduli (Origin), Umtata (Destination) ecbrcortd053(3100EK3100LI00046748)From Mqanduli taxi rank to Mthatha
- 7.1.1.8. Mqanduli (Origin), Madondile (Mbhashe Rural) (Destination) ecbrcortd054(3100EK320AHW10046750)From Mqanduli taxi rank to Darabe and Madondile
- 7.1.1.9. Mqanduli (Origin), Mkhathazo AA (Mbhashe Rural) (Destination) ecbrcortd055(3100EK3204OE10046752)From Mqanduli taxi rank to Mpame and Mkathazo
- 7.1.1.1 Mqanduli (Origin), Umtata (Destination) ecbrcortd056(3100EK3100LI00046753)From Mqanduli taxi rank to Mthatha via Qokolweni
- 7.1.1.1 Mqanduli (Origin), Empindweni (King Sabata Dalindyebo Rural) (Destination) ecbrcortd057(3100EK320AHX00046756)From Mqanduli taxi rank to Empindweni
- 7.1.1.1 Umtata (Origin), Mxambule (King Sabata Dalindyebo Rural) (Destination) ecbrcortd058(3100Ll320AHY00046759)From Mganduli taxi rank to Mxambule
- 7.1.1.1 Mqanduli (Origin), Mqanduli (Destination) ecbrcortd059(3100EK3100EK00046760)From Mqanduli Taxi rank to Macosa Location
- 7.1.1.1 Mqanduli (Origin), Johannesburg Other (Johannesburg South) (Destination) ecbrcortd060(3100EK12059J10046761)From Mqanduli taxi rank, join N2 towards Mthatha turn left near Ultra City join
  R61 towards Engcobo, pass Cofimvaba towards Queenstown, Jamestown, Aliwal North, Rouxville, Smithfield,
  Reddersburg,Bloemfontein join N1 towards Kroonstad take off-ramp towards Brandford, Tennyson, Virginia, Welkom,
  Oddendaal, Beggersdal, Bothaville, Orkney, Klerksdorp, Derby, Carltonville to Johannesburg taxi rank ONLY off-loading
  WITHOUT loading enroute to destination and return the same route backwards.
- 7.1.1.1 Mqanduli (Origin), Durban CBD (Durban Metro) (Destination) ecbrcortd061(3100EK2206LS10046762)From Mqanduli taxi rank to Umtata, join N2 towards Umtata, Qumbu, Mt. Frere, Kokstad join R56 towards Mzimkhulu, pass Ixopo, Richmond,towards Pietermaritzburg, join N3 to Durban ONLY off-loading WITHOUT loading on designated areas or taxi/bus stops and return the same route backwards.
- 7.1.1.1 Mqanduli (Origin), Cape Town CBD (City of Cape Town) (Destination) ecbrcortd062(3100EK4209SS10046763)From Mqanduli taxi rank, join N2 towards Dutywa, Butterworth, join R63 towards Komga, Bisho, King William's Town, join N2 towards Peddie, Grahamstown, Port Elizabeth, Plattenberg Bay, Knaysna, George, Mossel Bay, Caledon, Grabow, Hermans to authorized rank in Cape Town ONLY dropping WITHOUT loading passengers on designated areas enrote to the destination and return the same route.
- 7.1.1.1 Mqanduli (Origin), Nyanga Junction (City of Cape Town) (Stopping Point 1), Nyanga Junction rank (Destination) ecbrcortd063(3100EK4000QU10046765)From Mqanduli taxi rank,join N2 towards Mthatha turn left near Ultra City garage join R61 towards Ngcobo, pass Cofimvaba towards Queenstown, Tarkastad, Cradock, Graaff Reinet, Beaufort West, Lainsburg, Tousrivier, pass Worcester, towards the tunnel, Paarl to Cape Town Nyanga Junction Rank, ONLY dropping on designated areas or taxi/bus stops WITHOUT loading,passengers enrote and return the same route backwards.
- 7.1.1.1 Mqanduli Taxi Rank (Origin), Rustenburg Taxi Rank(Rustenburg) (Destination) ecbrcortd0656(3001EM6000YJ10192924)From Mqanduli taxi rank to Rustenburg, along R311 towards Mthatha join R61 towards Ngcobo, Cala join R56 towards Elliot, join R58 towards Barkley East, Lady Grey, Alwal North, Rouxville, Smithfield, Reddersburg, Bloemfontein, join N1 towards Kroonstad, Koppies, Heilbron, Vredefort, Parys, Sasolberg, Vanderbijlpark, Vereeniging, Foscherville, Carltonville, Evaton or take off-ramp towards Brandfort, Theunneyson, Virginia, Welkom, Oddendalsrus, Bergersdal, Bothaville, Orkney, Klerksdorp, or towards Sterkspruit, Zastron join R28 towards Wepenaar, Hobhouse, Ladybrandt, Ficksburg, Fouriesburg, Clokolan, Senekal, Bethlehem, Waden, Villiers, Vrede, Standerton, Secunda, Devon or Nigel, Heilbron, Koppies, Springs, Germiston, Johannesburg, Krugersdorp, Rustenburg mines to Rustenburg taxi rank and return either way.
- 7.1.1.1 Mqanduli Taxi Rank (Origin), Nyanga (City of Cape Town) (Destination) ecbrcortd0657(3001EM4209SX10207996)From Mqanduli taxi rank join N1 to Idutywa,Gcuwa,KeiRiver,East Londol join Port Alfred R72,proceed to Grahamstown join N2 Swartkops,Njoli drop and pickup,proceed to Port Elizabeth, drop and pickup procees to Jeffreysbay, Humansdorp,Plettenburgbay,Knysna,drop and pickup,George,Mosselbay,Riversdale,Heidernberg,Swellendam,Riversondered,Caledon,Botherville,Grabou,drop and pickup,Strand, Stellenbosch,drop and pickup,Khayelitsha drop and pickup,Nyanga drop and pickuup,Mfuleni taxi rank

drop and pickup on the same route Or join N2 to Umtata, join R61 to Ngcobo, Cofimvaba, Queenstown taxi rank drop and pickup, join N1 to Tarkastad, Cradock, drop and pickup, Graaf Reinet, Beaufort West, drop and pickup, Towsriver, Worcester, Paarl, Claremont, drop and pickup, Woodstock, Mamelsbury, drop and pickup, Ceres, Cape Town taxi rank, drop and pickup, Sardine taxi rank dropo and pickup and return on the same route. Or join N1 to Umtata, Idutywa, Gcuwa, Kei River, join Komga, to King Williamstown, join Peddie, Grahamstown, Port Elizabeth, drop nd pickup, proceed to Humansdorp, Tsitsikama, Jeffreysbay, drop and pickup, Knysna, Plettenburgbay, drop and pickup, George, Rippersville, Swellendam, Riversonderd, Graansbaai, Harmusus or towards Caledon, Grabou, Stellenbosch, Kayelitsha, drop and pickup, Nyanga taxi rank drop and pickup and reurn on the same rank

- 7.1.1.2 Mqanduli (Origin), Johannesburg Other (Johannesburg South) (Destination) ecbrcortd294(3100EK12059J10047853)From Mqanduli Taxi rank, join N2 to Umzimkhulu via Pietermaritzburg to Johannesburg and return.
- 7.1.1.2 Mqanduli Taxi Rank (Origin), Johannesburg Taxi Rank (Destination) ecbrcortd0658(3001EM1000Z310207997)From Mqanduli taxi rank join N2 towards Tsolo, Qumbu, Mt. Frere, Mt.Ayliff, Kokstad. Umzikhulu,Xopo, Richmond, Maritzburg,Mooi River,towards Harding,Ezingolweni,PortSherpston,Durban taxi rank drop and pickup to N3 to Pinetown, drop and pickup proceed to Escort, LadySmith, Vandrenan,Harrismith,Warden,Villiers,Boksburg,proceed to Johannesburg drop and pickup and return on the same route
- 7.1.1.2 Mqanduli (Origin), Northam Platinum Mine/Amandebuilt Mines (Destination) ecbrcortd06560(3100EK5100S210216135)From Mqanduli taxi association join R311 towards Umtata join R61 towards Engcobo, Cala join R56 towards Elliot then join R58 towards Barkly East, Lady Grey, Aliwal North, Rouxvile Smithfield, Reddensburg, bypass Bloemfontein the join N1 towards Kroonstad,Parys, Sasolburg, Van Derby drop and pickup proceed to Vereninging, Foscherville,Caltonville,Evaton, or take off ramp towards,Brandford,Theunneson,Virginia,Welkom,drop and pickup Orkney,Ventersdorp,Derby,towards Sterkspruit,Zastron, join R28 towards Wepenaar, Hobhouse, LadyBrand, Ficksburg,Fouriesburg, Cloklaan,Senekal,Bethlehem,Wadeville, Vrede, Standerton, taxi rank, drop and pickup, Secunda taxi rank drop and pickup, to Devon or Johannesburg drop and pickup, proceed to Krugersdorp drop and pickup, Rustenburg drop and pickup, Swartklep mines drop and pickup to Amabuit mines drop and pickup via Thabazimbi to Northam drop and pickup and return on the same route.

1) AOECORTL11298 2) VG Mahamba 7503037011083

Now OI

4) not available6)

New OL

3) P.O.Box 52672, Mthatha, Mthatha, 5100 UMTATA UNCEDO SERVICE TAXI ASSOCIATION

5) 1 x 15 (Seating)

- 7.1.) Proposed List of Routes
- 7.1.1.) Minibus taxi-type service
- 7.1.1.1. Umtata (Origin), Umtata (Destination) ecbrcortd006(3100Ll3100Ll00046660)From Siwalala Taxi rank to any point within Umtata and return to Siwalala taxi rank
- 7.1.1.2. Siwalala Taxi Rank (Origin), Port Elizabeth (Destination) ecbrcortd010(30014I3100NP10046664)From Umtata Taxi rank join N2 to Mqanduli, Xhora, Idutywa, Butterworth, via East London, join R63 Komga, Bisho, King William's Town, join N2 Peddie. Grahamstown to Port Elizabeth and return
- 7.1.1.3. Siwalala Taxi Rank (Origin), Kambi AA (King Sabata Dalindyebo Rural) (Destination) ecbrcortd009(30014I3202WH00046663)From Umtata Taxi rank join R61 to Matshongwe, Kambi and return
- 7.1.1.4. Siwalala Taxi Rank (Origin), Port Edward (Umtamvuma/Port Edward) (Destination) ecbrcortd012(30014)2206FG10046667)From Umtata taxi Rank join R61 to Libode, Ngqeleni, Port St Johns, Lusikisiki, Flagstaff, Bizana, Mzamba, Port Edward and return
- 7.1.1.5. Siwalala Taxi Rank (Origin), Zastron (Destination) ecbrcortd011(30014l7100N410046666)From Umtata Taxi Rank join R61 to Engcobo, Cofimvaba, Queenstown, join R50 to Elliot, Barkly East, Sterkspruit, Zastron and return
- 7.1.1.6. Umtata (Origin), Ixopo (Destination) ecbrcortd013(3100LI21008Q10046668)From Umtata join N2 to Qumbu, Mt Frere, Mt Ayliff via Kokstad to Umzimkulu, Ixopo and return
- 7.1.1.7. Umtata (Origin), Kokstad (Destination) ecbrcortd014(3100Ll21009Z10046670)From Umtata join Nr to Tsolo, Maclear, via Ugie, Mt. Fletcher, Matatiele, Kokstad and return
- 7.1.1.8. Siwalala Taxi Rank (Origin), Umtata NU (King Sabata Dalindyebo Rural) (Destination) ecbrcortd023(30014l3202US00046706)From Umtata main Taxi Rank to locations along N2 to Sibangweni, Maqanyeni, Gotyibeni, Lurasini, Bafazi, Mhlakulo, Tankini and Jojweni and back to Umtata main Taxi Rank
- 7.1.1.9. Siwalala Taxi Rank (Origin), Cape Town CBD (City of Cape Town) (Destination) ecbrcortd017(30014I4209SS10046673)From Umtata Taxi Rank along N2 join R63 Komga, King William's Town, join N2

Peddie, Grahamstown to Port Elizabeth, Humansdorp, Plettenberg Bay, Knysna, George, Mossel Bay, Riversdale, Swellendam, Strank to Cape Town and return

- 7.1.1.1 Siwalala Taxi Rank (Origin), Cape Town CBD (City of Cape Town) (Destination) ecbrcortd018(30014l4209SS10046674)From Umtata Taxi Rank join R61 to Engcobo, Cofimvaba, Queenstown turn left join R61 to Tarkastad, Cradock, Graaff Reinet, via Aberdeen, Beaufort West turn left join in Lower Ramra, Laingsburg, Touws River, Worcester, Paarl to Cape Town and return
- 7.1.1.1 Siwalala Taxi Rank (Origin), Pietermaritzburg (PMB/Msunduzi) (Destination) ecbrcortd016(30014l22068T10046672)From Umtata Taxi Rank along N2 to join Umzimkhulu route at Weza Junction to Pietermaritzburg and return
- 7.1.1.1 Siwalala Taxi Rank (Origin), Durban Metro (Destination) ecbrcortd015(30014I21004R10046671)From Umtata Taxi Rank join N2 via Kokstad, Harding, Margate, Port Shepstone, Hibberdene to Durban and return
- 7.1.1.1 Siwalala Taxi Rank (Origin), Johannesburg Other (Johannesburg South) (Destination) ecbrcortd247(30014l12059J10047353)From Umtata taxi rank, join N2 to Qumbu, Mount Frere, Mount Ayliff, Kokstad, Swartberg, Underberg, Bouloa, Join N3, Mooirivier, Escort, Ladysmith, Harrismith, Warden, Villiers, Heidelburg, Boksburg to Johannesburg (drop off and pick up) and return via the same route.
- 7.1.1.1 Siwalala Taxi Rank (Origin), Johannesburg Other (Johannesburg South) (Destination) ecbrcortd019(30014l12059J10046675)From Umtata Taxi Rank join R61 to Engcobo, Cofimvaba, Queenstown, join N6 to
  Jamestown, Aliwal North, Rouxville, Smithfield, Redersburg, Bloemfontein, join N1 Ventersburg, Winburg, Kroonstad,
  Vereeniging to Johannesburg and return
- 7.1.1.1 Siwalala Taxi Rank (Origin), Rustenburg (Destination) ecbrcortd020(30014l6100IN10046676)From Umtata Taxi Rank join R61 to Engcobo join R50 to Elliot, Barkley East, Sterkspruit, Zastron, Wepenar, Dewetsdorp, Bloemfontein,Bramfort, Theunissen, Welkom, Odendaalsrus, Bothaville, Orkney, Klerksdorp, Ventersdorp, Derby, Rustenburg and return
- 7.1.1.1 Umtata (Origin), Qokolweni AA (King Sabata Dalindyebo Rural) (Destination) ecbrcortd267(3100Ll3202WL00047725)From Siwalala Taxi rank along locations to Qokolweni (drop off and pick up) and return via same route.
- 7.1.1.1 Siwalala Taxi Rank (Origin), Johannesburg Other (Johannesburg South) (Destination) ecbrcortd021(30014l12059J10046677)From Umtata Taxi Rank join N2 to Qumbu, Mr Frere, Mt Ayliff, via Kokstad to Umzimkhulu, Ixopo, Richmond, Pietermaritzburg, join N3 to Mooirivier, Escort, Ladysmith, Harrismith, Warden, Villiers, Heidelburg, Boksburg to Johannesburg and return
- 1) AOECORTL11301 2) NOKWEZI, OULIVE MBALI 3 5501030044087
- 4) LECORTL71649 Amendment of Route
- 6)
- MBOZISA STORE, WARD 27, MQANDULI, MQANDULI, 5080 Mqanduli Taxi Association
- 5) 1 x 14 (Seating)

- 7.1.) Proposed List of Routes
- 7.1.1.) Minibus taxi-type service
- 7.1.1.1. Mqanduli (Origin), Northam Platinum Mine/Amandebuilt Mines (Destination) ecbrcortd06560(3100EK5100S210216135)From Mqanduli taxi association join R311 towards Umtata join R61 towards Engcobo, Cala join R56 towards Elliot then join R58 towards Barkly East, Lady Grey, Aliwal North, Rouxvile Smithfield, Reddensburg, bypass Bloemfontein the join N1 towards Kroonstad,Parys, Sasolburg, Van Derby drop and pickup proceed to Vereninging, Foscherville,Caltonville,Evaton, or take off ramp towards,Brandford,Theunneson,Virginia,Welkom,drop and pickup Orkney,Ventersdorp,Derby,towards Sterkspruit,Zastron, join R28 towards Wepenaar, Hobhouse, LadyBrand, Ficksburg,Fouriesburg, Cloklaan,Senekal,Bethlehem,Wadeville, Vrede, Standerton, taxi rank, drop and pickup, Secunda taxi rank drop and pickup, to Devon or Johannesburg drop and pickup, proceed to Krugersdorp drop and pickup, Rustenburg drop and pickup, Swartklep mines drop and pickup to Amabuit mines drop and pickup via Thabazimbi to Northam drop and pickup and return on the same route.
- 7.1.1.2. Mqanduli Taxi Rank (Origin), Johannesburg Taxi Rank (Destination) ecbrcortd0658(3001EM1000Z310207997)From Mqanduli taxi rank join N2 towards Tsolo, Qumbu, Mt. Frere, Mt.Ayliff, Kokstad. Umzikhulu,Xopo, Richmond, Maritzburg,Mooi River,towards Harding,Ezingolweni,PortSherpston,Durban taxi rank drop and pickup to N3 to Pinetown, drop and pickup proceed to Escort, LadySmith, Vandrenan,Harrismith,Warden,Villiers,Boksburg,proceed to Johannesburg drop and pickup and return on the same route
- 7.1.1.3. Mqanduli (Origin), Johannesburg Other (Johannesburg South) (Destination) ecbrcortd294(3100EK12059J10047853)From Mqanduli Taxi rank, join N2 to Umzimkhulu via Pietermaritzburg to Johannesburg and return.

- 7.1.1.4. Mqanduli Taxi Rank (Origin), Nyanga (City of Cape Town) (Destination) ecbrcortd0657(3001EM4209SX10207996)From Mqanduli taxi rank join N1 to Idutywa,Gcuwa,KeiRiver,East Londol join Port Alfred R72,proceed to Grahamstown join N2 Swartkops,Njoli drop and pickup,proceed to Port Elizabeth, drop and pickup procees to Jeffreysbay, Humansdorp,Plettenburgbay,Knysna,drop and pickup,George,Mosselbay,Riversdale,Heidernberg,Swellendam,Riversondered,Caledon,Botherville,Grabou,drop and pickup,Strand, Stellenbosch,drop and pickup,Khayelitsha drop and pickup,Nyanga drop and pickuup,Mfuleni taxi rank drop and pickup on the same route Or join N2 to Umtata,join R61 to Ngcobo,Cofimvaba,Queenstown taxi rank drop and pickup,join N1 to Tarkastad,Cradock,drop and pickup,Graaf Reinet,Beaufort West,drop and pickup,Lainsburg,Towsriver,Worcester,Paarl,Claremont,drop and pickup,Woodstock,Mamelsbury,drop and pickup,Ceres,CapeTown taxi rank,drop and pickup,Sardine taxi rank dropo and pickup and return on the same route. Or join N1 to Umtata,Idutywa,Gcuwa,Kei River,join Komga,to KingWilliamstown,join Peddie,Grahamstown,Port Elizabeth,drop nd pickup,proceed to Humansdorp, Tsitsikama,Jeffreysbay,drop and pickup,Knysna,Plettenburgbay, drop and pickup,George,Rippersville, Swellendam,Riversonderd,Graansbaai,Harmusus or towards Caledon, Grabou, Stellenbosch,Kayelitsha,drop and pickup,Nyanga taxi rank drop and pickup and reurn on the same rank
- 7.1.1.5. Mqanduli (Origin), Nyanga Junction (City of Cape Town) (Stopping Point 1), Nyanga Junction rank (Destination) ecbrcortd063(3100EK4000QU10046765)From Mqanduli taxi rank,join N2 towards Mthatha turn left near Ultra City garage join R61 towards Ngcobo, pass Cofimvaba towards Queenstown, Tarkastad, Cradock, Graaff Reinet, Beaufort West, Lainsburg, Tousrivier, pass Worcester, towards the tunnel, Paarl to Cape Town Nyanga Junction Rank, ONLY dropping on designated areas or taxi/bus stops WITHOUT loading,passengers enrote and return the same route backwards.
- 7.1.1.6. Mqanduli Taxi Rank (Origin), Rustenburg Taxi Rank(Rustenburg) (Destination) ecbrcortd0656(3001EM6000YJ10192924)From Mqanduli taxi rank to Rustenburg, along R311 towards Mthatha join R61 towards Ngcobo, Cala join R56 towards Elliot, join R58 towards Barkley East, Lady Grey, Alwal North, Rouxville, Smithfield, Reddersburg, Bloemfontein, join N1 towards Kroonstad, Koppies, Heilbron, Vredefort, Parys, Sasolberg,Vanderbijlpark,Vereeniging, Foscherville, Carltonville, Evaton or take off-ramp towards Brandfort, Theunneyson, Virginia, Welkom, Oddendalsrus, Bergersdal, Bothaville, Orkney, Klerksdorp, or towards Sterkspruit, Zastron join R28 towards Wepenaar, Hobhouse, Ladybrandt, Ficksburg, Fouriesburg, Clokolan, Senekal, Bethlehem, Waden, Villiers, Vrede, Standerton, Secunda, Devon or Nigel, Heilbron, Koppies, Springs, Germiston, Johannesburg, Krugersdorp, Rustenburg mines to Rustenburg taxi rank and return either way.
- 7.1.1.7. Mqanduli (Origin), Cape Town CBD (City of Cape Town) (Destination) ecbrcortd062(3100EK4209SS10046763)From Mqanduli taxi rank, join N2 towards Dutywa, Butterworth, join R63 towards Komga, Bisho, King William's Town,join N2 towards Peddie, Grahamstown, Port Elizabeth,Plattenberg Bay,Knaysna, George, Mossel Bay, Caledon, Grabow, Hermans to authorized rank in Cape Town ONLY dropping WITHOUT loading passengers on designated areas enrote to the destination and return the same route.
- 7.1.1.8. Mqanduli (Origin), Mqanduli (Destination) ecbrcortd059(3100EK3100EK00046760)From Mqanduli Taxi rank to Macosa Location
- 7.1.1.9. Mqanduli (Origin), Durban CBD (Durban Metro) (Destination) ecbrcortd061(3100EK2206LS10046762)From Mqanduli taxi rank to Umtata, join N2 towards Umtata, Qumbu, Mt. Frere, Kokstad join R56 towards Mzimkhulu, pass Ixopo, Richmond,towards Pietermaritzburg, join N3 to Durban ONLY off-loading WITHOUT loading on designated areas or taxi/bus stops and return the same route backwards.
- 7.1.1.1 Mqanduli (Origin), Johannesburg Other (Johannesburg South) (Destination) ecbrcortd060(3100EK12059J10046761)From Mqanduli taxi rank, join N2 towards Mthatha turn left near Ultra City join
  R61 towards Engcobo, pass Cofimvaba towards Queenstown, Jamestown, Aliwal North, Rouxville, Smithfield,
  Reddersburg,Bloemfontein join N1 towards Kroonstad take off-ramp towards Brandford, Tennyson, Virginia, Welkom,
  Oddendaal, Beggersdal, Bothaville, Orkney, Klerksdorp, Derby, Carltonville to Johannesburg taxi rank ONLY off-loading
  WITHOUT loading enroute to destination and return the same route backwards.
- 7.1.1.1 Mqanduli (Origin), Mkhathazo AA (Mbhashe Rural) (Destination) ecbrcortd055(3100EK3204OE10046752)From Mqanduli taxi rank to Mpame and Mkathazo
- 7.1.1.1 Mqanduli (Origin), Empindweni (King Sabata Dalindyebo Rural) (Destination) ecbrcortd057(3100EK320AHX00046756)From Mqanduli taxi rank to Empindweni
- 7.1.1.1 Umtata (Origin), Mxambule (King Sabata Dalindyebo Rural) (Destination) ecbrcortd058(3100Ll320AHY00046759)From Mqanduli taxi rank to Mxambule
- 7.1.1.1 Mqanduli (Origin), Umtata (Destination) ecbrcortd056(3100EK3100Ll00046753)From Mqanduli taxi rank to Mthatha via Qokolweni
- 7.1.1.1 Mqanduli (Origin), Madondile (Mbhashe Rural) (Destination) ecbrcortd054(3100EK320AHW10046750)From Mqanduli taxi rank to Darabe and Madondile
- 7.1.1.1 Mqanduli (Origin), Mqanduli AA (Mqanduli) (Destination) ecbrcortd051(3100EK3202W700046745)From Mqanduli taxi rank to Zitulele Hospital

- 7.1.1.1 Mqanduli (Origin), Umtata (Destination) ecbrcortd053(3100EK3100Ll00046748)From Mqanduli taxi rank to Mthatha
- 7.1.1.1 Mqanduli (Origin), Elliotdale AA (Mbhashe Rural) (Destination) ecbrcortd052(3100EK3202VS10046746)From Mqanduli Taxi rank to Elliotdale
- 7.1.1.1 Mqanduli (Origin), Klerksdorp Taxi Rank(Klerksdorp) (Destination) ecbrcortd610(3100EK6000XZ10143105)From Mqanduli taxi rank to Rustenburg taking N2 towards Mthatha turn left near Ultra City join R61 towards Ngcobo, turn right towards Cala join R56 towards Elliot, join R58 towards Barkley East pass Lady Grey turn right join R392 towards Sterkspruit join R726 towards Zastron join R26 towards Weppenaar, Dewetsdorp, Winburg, Tenneyson, Welkom, Oddendal, Beggersdal, Carlton ville, Bothaville, Orkney, Klerksdorp, Derby ONLY off-loading WITHOUT loading passengers on designated areas or taxi/bus stops and return the same route backwards.
- 7.1.1.2 Mqanduli (Origin), Coffee Bay (King Sabata Dalindyebo Rural) (Destination) ecbrcortd049(3100EK320AHS00046740)From Mqanduli Taxi Rank to Coffee Bay
- 7.1.1.2 Mqanduli (Origin), Hole in the Wall (King Sabata Dalindyebo Rural) (Destination) ecbrcortd050(3100EK320AHV00046744)From Mqanduli taxi rank to Hole in the Wall
- 7.1.1.2 Mqanduli (Origin), Rustenburg (Rustenburg) (Destination) ecbrcortd656(3100EK6204YI10148140)From authorized Mqanduli Taxi Rank to Rustenburg, along R311 join N2 towards Mthatha, join R61 towards Ngcobo, turn right towards Cala join R56 towards Elliot, turn left join R58 towards Barkley East, Lady Grey, Alwal North, join N6 towards Rouxville, Smthfield, Reddersburg, towards Bloemfontein, join N1 take off-ramp towards Brandfort, Theunneyson, Viginia, Welkom, Oddendal, Bergersdal,Bothaville, Orkney, Klerksdorp, Derby, Swartklip to Rustenburg and return the same route (dropping without loading en-route, both directions)
- 7.2.) Current List of Routes
- 7.2.1.) Minibus taxi-type service
- 7.2.1.1. Mqanduli (Origin), Cape Town CBD (City of Cape Town) (Destination) ecbrcortd062(3100EK4209SS10046763)From Mqanduli taxi rank, join N2 towards Dutywa, Butterworth, join R63 towards Komga, Bisho, King William's Town, join N2 towards Peddie, Grahamstown, Port Elizabeth, Plattenberg Bay, Knaysna, George, Mossel Bay, Caledon, Grabow, Hermans to authorized rank in Cape Town ONLY dropping WITHOUT loading passengers on designated areas enrote to the destination and return the same route.
- 7.2.1.2. Mqanduli (Origin), Nyanga Junction (City of Cape Town) (Stopping Point 1), Nyanga Junction rank (Destination) ecbrcortd063(3100EK4000QU10046765)From Mqanduli taxi rank,join N2 towards Mthatha turn left near Ultra City garage join R61 towards Ngcobo, pass Cofimvaba towards Queenstown, Tarkastad, Cradock, Graaff Reinet, Beaufort West, Lainsburg, Tousrivier, pass Worcester, towards the tunnel, Paarl to Cape Town Nyanga Junction Rank, ONLY dropping on designated areas or taxi/bus stops WITHOUT loading,passengers enrote and return the same route backwards.
- 7.2.1.3. Mqanduli (Origin), Coffee Bay (King Sabata Dalindyebo Rural) (Destination) ecbrcortd049(3100EK320AHS00046740)From Mqanduli Taxi Rank to Coffee Bay
- 7.2.1.4. Mqanduli (Origin), Rustenburg (Rustenburg) (Destination) ecbrcortd656(3100EK6204YI10148140)From authorized Mqanduli Taxi Rank to Rustenburg, along R311 join N2 towards Mthatha, join R61 towards Ngcobo, turn right towards Cala join R56 towards Elliot, turn left join R58 towards Barkley East, Lady Grey, Alwal North, join N6 towards Rouxville, Smthfield, Reddersburg, towards Bloemfontein, join N1 take off-ramp towards Brandfort, Theunneyson, Viginia, Welkom, Oddendal, Bergersdal,Bothaville, Orkney, Klerksdorp, Derby, Swartklip to Rustenburg and return the same route (dropping without loading en-route, both directions)
- 7.2.1.5. Mqanduli (Origin), Hole in the Wall (King Sabata Dalindyebo Rural) (Destination) ecbrcortd050(3100EK320AHV00046744)From Mqanduli taxi rank to Hole in the Wall
- 7.2.1.6. Mqanduli (Origin), Mqanduli AA (Mqanduli) (Destination) ecbrcortd051(3100EK3202W700046745)From Mqanduli taxi rank to Zitulele Hospital
- 7.2.1.7. Mqanduli (Origin), Madondile (Mbhashe Rural) (Destination) ecbrcortd054(3100EK320AHW10046750)From Mqanduli taxi rank to Darabe and Madondile
- 7.2.1.8. Mqanduli (Origin), Mkhathazo AA (Mbhashe Rural) (Destination) ecbrcortd055(3100EK3204OE10046752)From Mqanduli taxi rank to Mpame and Mkathazo
- 7.2.1.9. Mqanduli (Origin), Elliotdale AA (Mbhashe Rural) (Destination) ecbrcortd052(3100EK3202VS10046746)From Mqanduli Taxi rank to Elliotdale
- 7.2.1.1 Mqanduli (Origin), Umtata (Destination) ecbrcortd053(3100EK3100Ll00046748)From Mqanduli taxi rank to Mthatha
- 7.2.1.1 Mqanduli (Origin), Johannesburg Other (Johannesburg South) (Destination) -

ecbrcortd060(3100EK12059J10046761)From Mqanduli taxi rank, join N2 towards Mthatha turn left near Ultra City join R61 towards Engcobo, pass Cofimvaba towards Queenstown, Jamestown, Aliwal North, Rouxville, Smithfield, Reddersburg, Bloemfontein join N1 towards Kroonstad take off-ramp towards Brandford, Tennyson, Virginia, Welkom, Oddendaal, Beggersdal, Bothaville, Orkney, Klerksdorp, Derby, Carltonville to Johannesburg taxi rank ONLY off-loading WITHOUT loading enroute to destination and return the same route backwards.

- 7.2.1.1 Mqanduli (Origin), Durban CBD (Durban Metro) (Destination) ecbrcortd061(3100EK2206LS10046762)From Mqanduli taxi rank to Umtata, join N2 towards Umtata, Qumbu, Mt. Frere, Kokstad join R56 towards Mzimkhulu, pass Ixopo, Richmond,towards Pietermaritzburg, join N3 to Durban ONLY off-loading WITHOUT loading on designated areas or taxi/bus stops and return the same route backwards.
- 7.2.1.1 Umtata (Origin), Mxambule (King Sabata Dalindyebo Rural) (Destination) ecbrcortd058(3100Ll320AHY00046759)From Mqanduli taxi rank to Mxambule
- 7.2.1.1 Mqanduli (Origin), Mqanduli (Destination) ecbrcortd059(3100EK3100EK00046760)From Mqanduli Taxi rank to Macosa Location
- 7.2.1.1 Mqanduli (Origin), Umtata (Destination) ecbrcortd056(3100EK3100Ll00046753)From Mqanduli taxi rank to Mthatha via Qokolweni
- 7.2.1.1 Mqanduli (Origin), Empindweni (King Sabata Dalindyebo Rural) (Destination) ecbrcortd057(3100EK320AHX00046756)From Mqanduli taxi rank to Empindweni
- 7.2.1.1 Mqanduli (Origin), Johannesburg Other (Johannesburg South) (Destination) ecbrcortd294(3100EK12059J10047853)From Mqanduli Taxi rank, join N2 to Umzimkhulu via Pietermaritzburg to Johannesburg and return.
- 7.2.1.1 Mqanduli Taxi Rank (Origin), Rustenburg Taxi Rank(Rustenburg) (Destination) ecbrcortd0656(3001EM6000YJ10192924)From Mqanduli taxi rank to Rustenburg, along R311 towards Mthatha join R61 towards Ngcobo, Cala join R56 towards Elliot, join R58 towards Barkley East, Lady Grey, Alwal North, Rouxville, Smithfield, Reddersburg, Bloemfontein, join N1 towards Kroonstad, Koppies, Heilbron, Vredefort, Parys, Sasolberg, Vanderbijlpark, Vereeniging, Foscherville, Carltonville, Evaton or take off-ramp towards Brandfort, Theunneyson, Virginia, Welkom, Oddendalsrus, Bergersdal, Bothaville, Orkney, Klerksdorp, or towards Sterkspruit, Zastron join R28 towards Wepenaar, Hobhouse, Ladybrandt, Ficksburg, Fouriesburg, Clokolan, Senekal, Bethlehem, Waden, Villiers, Vrede, Standerton, Secunda, Devon or Nigel, Heilbron, Koppies, Springs, Germiston, Johannesburg, Krugersdorp, Rustenburg mines to Rustenburg taxi rank and return either way.
- 7.2.1.1 Mqanduli (Origin), Klerksdorp Taxi Rank(Klerksdorp) (Destination) ecbrcortd610(3100EK6000XZ10143105)From Mqanduli taxi rank to Rustenburg taking N2 towards Mthatha turn left near Ultra City join R61 towards Ngcobo, turn right towards Cala join R56 towards Elliot, join R58 towards Barkley East pass Lady Grey turn right join R392 towards Sterkspruit join R726 towards Zastron join R26 towards Weppenaar, Dewetsdorp, Winburg, Tenneyson, Welkom, Oddendal, Beggersdal, Carlton ville, Bothaville, Orkney, Klerksdorp, Derby ONLY off-loading WITHOUT loading passengers on designated areas or taxi/bus stops and return the same route backwards.
- 1) AOECORTL11307 2) S. NDLUNGWANE 8210045717086 4
- 3) 1ST FLOOR BMX BUILDING, NO.47 EAGLE STREET, UMTATA, 5099 UMTATA UNCEDO SERVICE TAXI ASSOCIATION
- 4) not available New OL 5) 1 x 15 (Seating)

- 7.1.) Proposed List of Routes
- 7.1.1.) Minibus taxi-type service
- 7.1.1.1. Siwalala Taxi Rank (Origin), Rustenburg (Destination) ecbrcortd020(30014l6100IN10046676)From Umtata Taxi Rank join R61 to Engcobo join R50 to Elliot, Barkley East, Sterkspruit, Zastron, Wepenar, Dewetsdorp, Bloemfontein,Bramfort, Theunissen, Welkom, Odendaalsrus, Bothaville, Orkney, Klerksdorp, Ventersdorp, Derby, Rustenburg and return
- 7.1.1.2. Siwalala Taxi Rank (Origin), Johannesburg Other (Johannesburg South) (Destination) ecbrcortd247(30014I12059J10047353)From Umtata taxi rank, join N2 to Qumbu, Mount Frere, Mount Ayliff, Kokstad, Swartberg, Underberg, Bouloa, Join N3, Mooirivier, Escort, Ladysmith, Harrismith, Warden, Villiers, Heidelburg, Boksburg to Johannesburg (drop off and pick up) and return via the same route.
- 7.1.1.3. Siwalala Taxi Rank (Origin), Durban Metro (Destination) ecbrcortd015(30014I21004R10046671)From Umtata Taxi Rank join N2 via Kokstad, Harding, Margate, Port Shepstone, Hibberdene to Durban and return
- 7.1.1.4. Siwalala Taxi Rank (Origin), Cape Town CBD (City of Cape Town) (Destination) ecbrcortd018(30014I4209SS10046674)From Umtata Taxi Rank join R61 to Engcobo, Cofimvaba, Queenstown turn left join R61 to Tarkastad, Cradock, Graaff Reinet, via Aberdeen, Beaufort West turn left join in Lower Ramra, Laingsburg, 129

Touws River, Worcester, Paarl to Cape Town and return

- 7.1.1.5. Siwalala Taxi Rank (Origin), Pietermaritzburg (PMB/Msunduzi) (Destination) ecbrcortd016(30014l22068T10046672)From Umtata Taxi Rank along N2 to join Umzimkhulu route at Weza Junction to Pietermaritzburg and return
- 7.1.1.6. Siwalala Taxi Rank (Origin), Umtata NU (King Sabata Dalindyebo Rural) (Destination) ecbrcortd023(30014I3202US00046706)From Umtata main Taxi Rank to locations along N2 to Sibangweni, Maganyeni, Gotyibeni, Lurasini, Bafazi, Mhlakulo, Tankini and Jojweni and back to Umtata main Taxi Rank
- 7.1.1.7. Umtata (Origin), Kokstad (Destination) ecbrcortd014(3100LI21009Z10046670)From Umtata join Nr to Tsolo, Maclear, via Ugie, Mt. Fletcher, Matatiele, Kokstad and return
- 7.1.1.8. Umtata (Origin), Ixopo (Destination) ecbrcortd013(3100LI21008Q10046668)From Umtata join N2 to Qumbu, Mt Frere, Mt Ayliff via Kokstad to Umzimkulu, Ixopo and return
- 7.1.1.9. Siwalala Taxi Rank (Origin), Zastron (Destination) ecbrcortd011(30014l7100N410046666)From Umtata Taxi Rank join R61 to Engcobo, Cofimvaba, Queenstown, join R50 to Elliot, Barkly East, Sterkspruit, Zastron and return
- 7.1.1.1 Siwalala Taxi Rank (Origin), Port Edward (Umtamvuma/Port Edward) (Destination) ecbrcortd012(30014I2206FG10046667)From Umtata taxi Rank join R61 to Libode, Ngqeleni, Port St Johns, Lusikisiki, Flagstaff, Bizana, Mzamba, Port Edward and return
- 7.1.1.1 Siwalala Taxi Rank (Origin), Port Elizabeth (Destination) ecbrcortd010(30014I3100NP10046664)From Umtata Taxi rank join N2 to Mqanduli, Xhora, Idutywa, Butterworth, via East London, join R63 Komga, Bisho, King William's Town, join N2 Peddie, Grahamstown to Port Elizabeth and return
- 7.1.1.1 Umtata (Origin), Umtata (Destination) ecbrcortd006(3100Ll3100Ll00046660)From Siwalala Taxi rank to any point within Umtata and return to Siwalala taxi rank
- 7.1.1.1 Siwalala Taxi Rank (Origin), Kambi AA (King Sabata Dalindyebo Rural) (Destination) ecbrcortd009(30014)3202WH00046663)From Umtata Taxi rank join R61 to Matshongwe, Kambi and return
- 7.1.1.1 Siwalala Taxi Rank (Origin), Johannesburg Other (Johannesburg South) (Destination) ecbrcortd019(30014l12059J10046675)From Umtata Taxi Rank join R61 to Engcobo, Cofimvaba, Queenstown, join N6 to Jamestown, Aliwal North, Rouxville, Smithfield, Redersburg, Bloemfontein, join N1 Ventersburg, Winburg, Kroonstad, Vereeniging to Johannesburg and return
- 7.1.1.1 Siwalala Taxi Rank (Origin), Johannesburg Other (Johannesburg South) (Destination) ecbrcortd021(30014I12059J10046677)From Umtata Taxi Rank join N2 to Qumbu, Mr Frere, Mt Ayliff, via Kokstad to Umzimkhulu, Ixopo, Richmond, Pietermaritzburg, join N3 to Mooirivier, Escort, Ladysmith, Harrismith, Warden, Villiers, Heidelburg, Boksburg to Johannesburg and return
- 7.1.1.1 Umtata (Origin), Qokolweni AA (King Sabata Dalindyebo Rural) (Destination) ecbrcortd267(3100Ll3202WL00047725)From Siwalala Taxi rank along locations to Qokolweni (drop off and pick up) and return via same route.
- 7.1.1.1 Siwalala Taxi Rank (Origin), Cape Town CBD (City of Cape Town) (Destination) ecbrcortd017(30014)4209SS10046673)From Umtata Taxi Rank along N2 join R63 Komga, King William's Town, join N2 Peddie, Grahamstown to Port Elizabeth, Humansdorp, Plettenberg Bay, Knysna, George, Mossel Bay, Riversdale, Swellendam, Strank to Cape Town and return
- 1) AOECORTL11307 2) NOLUFEFE NKEHLENI 85092515400863) 111 MABOVULA STREET, NGANGELIZWE, MTHATHA, 5099 UMTATA TAXI OWNERS ASSOCIATION

5) 1 x 15 (Seating)

4) not available New OL

Gazette Number: ORT104NAT (19 Nov 2015) 6)

- 7.1.) Proposed List of Routes
- 7.1.1.) Minibus taxi-type service
- 7.1.1.1. Siwalala Taxi Rank (Origin), Umtata (Destination) ecbrcortd360(30014l3100Ll00048067)From Umtata main rank up to York Road, turn right Nelson Mandela Drive, to Ultra City, turn left, pass Eastern Cape Technikon after facility turn right to New Payne (drop off and pick up)
- 7.1.1.2. Siwalala Taxi Rank (Origin), Umtata (Destination) ecbrcortd362(30014l3100Ll00048066)From Umtata main rank up to York Road, turn right Nelson Mandela Drive, Pass Umtata General Hospital, through Myezo, Holiday Inn, new Payne,

- Ngxubevange, (drop off and pick up) turn back on the same route.
- 7.1.1.3. Siwalala Taxi Rank (Origin), Umtata (Destination) ecbrcortd365(30014l3100Ll00048065)From Umtata main rank up to York Road, turn right Nelson Mandela Drive, Pass Umtata General Hospital, Myezo, Holiday Inn, Qewqwe and turn left at Maweleni bus stop to Ntshele Location and turn back o the same route (drop off and pick up).
- 7.1.1.4. Siwalala Taxi Rank (Origin), Umtata (Destination) ecbrcortd363(30014l3100Ll00048064)From Umtata main rank up to York Road, turn right Nelson Mandela Drive, Pass Umtata General Hospital, Myezo, Holiday Inn, Old Nkululekwani. Pass Umtata city and turn right to Old Payne (drop off and return with the same route)
- 7.1.1.5. Siwalala Taxi Rank (Origin), Umtata (Destination) ecbrcortd364(30014I3100Ll00048063)From Umtata main rank up to York Road, turn right Nelson Mandela Drive, Pass Umtata General Hospital, Myezo, Holiday Inn, Old Nkululekwani, pass Ultra City, Payne to Qweqwe, turn right to Luthuthu and return with the same route (drop off and pick up)
- 7.1.1.6. Siwalala Taxi Rank (Origin), Umtata (Destination) ecbrcortd361(30014l3100Ll00048062)From Umtata main rank up to York Road, turn right Nelson Mandela Drive, Pass Umtata General Hospital, Myezo, Holiday Inn, Old Nkululekwani and drive through Ultra City and turn to Old Payne (drop off and pick up)
- 7.1.1.7. Siwalala Taxi Rank (Origin), Umtata NU (King Sabata Dalindyebo Rural) (Destination) ecbrcortd023(30014I3202US00046706)From Umtata main Taxi Rank to locations along N2 to Sibangweni, Maqanyeni, Gotyibeni, Lurasini, Bafazi, Mhlakulo, Tankini and Jojweni and back to Umtata main Taxi Rank
- 7.1.1.8. Siwalala Taxi Rank (Origin), Cape Town CBD (City of Cape Town) (Destination) ecbrcortd017(30014I4209SS10046673)From Umtata Taxi Rank along N2 join R63 Komga, King William's Town, join N2 Peddie, Grahamstown to Port Elizabeth, Humansdorp, Plettenberg Bay, Knysna, George, Mossel Bay, Riversdale, Swellendam, Strank to Cape Town and return
- 7.1.1.9. Siwalala Taxi Rank (Origin), Pietermaritzburg (PMB/Msunduzi) (Destination) ecbrcortd016(30014)22068T10046672)From Umtata Taxi Rank along N2 to join Umzimkhulu route at Weza Junction to Pietermaritzburg and return
- 7.1.1.1 Umtata (Origin), Umtata (Destination) ecbrcortd343(3100Ll3100Ll00048024)From Mamela Taxi Rank join R61 to Police Camp, Central, Fort Gale, Nelson Mandela Hospital and pick up and drop passengers back to town.
- 7.1.1.1 Siwalala Taxi Rank (Origin), Cape Town CBD (City of Cape Town) (Destination) ecbrcortd018(30014I4209SS10046674)From Umtata Taxi Rank join R61 to Engcobo, Cofimvaba, Queenstown turn left join R61 to Tarkastad, Cradock, Graaff Reinet, via Aberdeen, Beaufort West turn left join in Lower Ramra, Laingsburg, Touws River, Worcester, Paarl to Cape Town and return
- 7.1.1.1 Siwalala Taxi Rank (Origin), Siwalala Taxi Rank (Destination) ecbrcortd022(30014l30014l00046705)From Umtata Main Taxi Rank to any point within Umtata and return back to main rank
- 7.1.1.1 Siwalala Taxi Rank (Origin), Mqanduli (Destination) ecbrcortd024(30014l3100EK00046708)From Umtata main taxi rank along N2 to Idutywa and turn left at Viedgesville to Mqanduli and return
- 7.1.1.1 Umtata (Origin), Libode (Destination) ecbrcortd025(3100Ll3100BW10046709)From Umtata Circus Triangle rank along R61 to Libode and Ntlaza Hospital and return
- 7.1.1.1 Umtata (Origin), Port St Johns (Destination) ecbrcortd026(3100Ll3100HF10046714)From Umtata Circus Triangle Rank along R61 to Port St. Johns and return
- 7.1.1.1 Siwalala Taxi Rank (Origin), Idutywa (Destination) ecbrcortd027(30014I31008B10046715)From Umtata Main Taxi Rank along N2 to Idutywa and return. (no passengers to be picked up en route)
- 7.1.1.1 Siwalala Taxi Rank (Origin), Butterworth (Destination) ecbrcortd028(30014l31002F10046716)From Umtata Main Taxi Rank along N2 to Butterworth and return (no passengers to be picked up en route)
- 7.1.1.1 Siwalala Taxi Rank (Origin), Mount Frere (Destination) ecbrcortd030(30014I3100O310046719)From Umtata main taxi rank along Nr to Mount Frere and return (no passengers to be picked up en route)
- 7.1.1.1 Siwalala Taxi Rank (Origin), Engcobo (Destination) ecbrcortd029(30014l31005D10046718)From Umtata Main Taxi Rank to Engcobo Taxi Rank and return (no passengers to be picked up en route)
- 7.1.1.2 Siwalala Taxi Rank (Origin), Bizana (Destination) ecbrcortd031(30014l31001F10046720)From Umtata main taxi rank along N2 turn right at Phakade Junction towards Magusheni and turn left at Magusheni to Bizana and return (no passengers to be picked up en route)
- 7.1.1.2 Siwalala Taxi Rank (Origin), Matatiele (Destination) ecbrcortd032(30014I2100D510046721)From Umtata main taxi rank along N2 and turn left to join R56 to Matatiele and return (no passengers to be picked up en route)

- 7.1.1.2 Siwalala Taxi Rank (Origin), Umzimkulu (Destination) ecbrcortd033(30014l3100LL10046722)From Umtata main taxi rank along N2 and turn left at Weza to Umzimkhulu and return (no passengers to be picked up en route)
- 7.1.1.2 Siwalala Taxi Rank (Origin), Rustenburg (Destination) ecbrcortd035(30014I12059J10046724)From Umtata main taxi rank along R61 to Engcobo join the route to Elliot, Barkley East, Aliwal North bypass Bloemfontein join N1 and later R30 to Rustenburg (no passengers to be picked up en route)
- 7.1.1.2 Siwalala Taxi Rank (Origin), Johannesburg Other (Johannesburg South) (Destination) ecbrcortd036(30014l12059J10046726)From Umtata main taxi rank along N2 and join route to Umzimkhulu at Weza junction via Pietermaritzburg to Johannesburg and return (no passengers to be picked up en route)
- 7.1.1.2 Siwalala Taxi Rank (Origin), Johannesburg Other (Johannesburg South) (Destination) ecbrcortd034(30014l12059J10046723)From Umtata main taxi rank along R61 to Engcobo, Queenstown, Aliwal North, via Bloemfontein, join N1 to Johannesburg. (no passengers to be picked up en route)
- 7.1.1.2 Siwalala Taxi Rank (Origin), Rustenburg (Destination) ecbrcortd037(30014l6100lN10046727)From Umtata main taxi rank along N2 and join route to Kokstad and pass through Kokstad and Bulwa to join N3 and go via Johannesburg to Rustenburg and return (no passengers to be picked up en route)
- 7.1.1.2 Siwalala Taxi Rank (Origin), Durban CBD (Durban Metro) (Destination) ecbrcortd038(30014I2206LS10046728)From Umtata main taxi rank along N2 to Durban (South Coast route) and return
- 7.1.1.2 Umtata (Origin), Umtata (Destination) ecbrcortd344(3100Ll3100Ll00048025)From Mamela Taxi Rank join R61 to to Mandela Park, start to drop to the following stops: Ezinkunini, Ezigusheni, turn left to Mandela, JJ stop, Funda stop, Paraffin, Emaggirheni stop, Fix Stop, Datyana Stop, Circle and back to town (pick up passengers)
- 7.1.1.2 Siwalala Taxi Rank (Origin), Durban Metro (Destination) ecbrcortd039(30014l21004R10046729)From Umtata main taxi rank along N2 to join a route to Pietermaritzburg at Weza junction to Durban via Pietermaritzburg and return
- 7.1.1.3 Siwalala Taxi Rank (Origin), Siwalala Taxi Rank (Destination) ecbrcortd359(30014I30014I00048061)From Umtata main rank up to York Road, turn right Nelson Mandela Drive, Pass Umtata General Hospital, Myezo, Holiday Inn, Old Nkululekwani and drive through Ultra City to Lindile area and back to Umtata Taxi Rank (dropping off and picking up the same route).
- 7.1.1.3 Umtata (Origin), Umtata (Destination) ecbrcortd358(3100Ll3100Ll00048060)From Ngangelizwe, Ikwezi, Waterfall taxi sub-rank with passengers to locations along N2, dropping down and picking up passengers at Southernwood, Zimbane Valley, Eskom, Unitra, Hospital and Transkei college and return back with passengers, dropping down and picking up passengers on the way to the sub-rank.
- 7.1.1.3 Umtata (Origin), Umtata (Destination) ecbrcortd357(3100Ll3100Ll00048059)From Ngangelizwe, Ikwezi, Waterfall taxi sub-rank with passengers to any point within Umtata dropping down and picking passengers, dropping down and picking up passengers on the way back.
- 7.1.1.3 Umtata (Origin), Umtata (Destination) ecbrcortd369(3100Ll3100Ll00048058)From Mthatha North Crest rank, turn left at the Kentucky robots, join N2 from Durban pass robots on the N2, turn left after robots join Nqadu road, go straight to Phase 1, Phase 2, Phase 3 and come back again to join the John Beer Drive to the robots, join N2 from Durban back to town.
- 7.1.1.3 Umtata (Origin), Umtata (Destination) ecbrcortd368(3100Ll3100Ll00048057)From Mthatha CBD area, turn left into N2, proceed straight by N2 road, turn left after bridge mtors, proceed straight to Fifth Avenue and you join N2 from Durban coming back to Umthatha
- 7.1.1.3 Umtata (Origin), Umtata (Destination) ecbrcortd367(3100Ll3100Ll00048056)From Mthatha CBD area, turn left into N2, proceed straight by N2 road, right turn by the N2 traffic lights, join Gerald Hawke's street, go straight and pass Hill Crest, join Mnyamanzi Street at Hillcrest Extenion, proceed straight to Maydene Farm and come back using the same route, join N2 to Mthatha.
- 7.1.1.3 Umtata (Origin), Umtata (Destination) ecbrcortd366(3100Ll3100Ll00048055)From Mthatha CBD area, turn left into N2, proceed straight by N2 road, left turn by the N2 traffic lights, join John Beer drive, proceed until you reach Gladys King Junior Secondary School, come back with the same route back to the traffic lights and join N2 back to Mthatha.
- 7.1.1.3 Umtata (Origin), Umtata (Destination) ecbrcortd354(3100Ll3100Ll00048052)From Mamela Taxi Rank join R61 to Mpeko start to drop the following stops: Kaplan, Tshemese, KwaNcokazi, kwaMadosini, eClinic, kuGontyo, eBuntu, Centuli and back to town (pick the passengers)
- 7.1.1.3 Umtata (Origin), Umtata (Destination) ecbrcortd348(3100Ll3100Ll00048053)From Mamela Taxi Rank join R61 to Ntshangase, Nkotana stop and pick and drop passengers back to town.
- 7.1.1.3 Umtata (Origin), Umtata (Destination) ecbrcortd349(3100Ll3100Ll00048054)From Mamela Taxi Rank join R61 to

- Sgubudu stop, KwaLufefeni, Ezimeyileni, Xaba, Mcothi, Cimela, Pumalishwa, KwaMajezi, Ntsebebacile, kuG, Emajola, Mpandela and pick and drop passengers to town.
- 7.1.1.4 Umtata (Origin), Umtata (Destination) ecbrcortd356(3100Ll3100Ll00048051)From Mamela Taxi Rank join R61 to Mbozisa start to drop to the following stops: Ntlanzi, Sigangeni, kwaNdungwana, Baziya forest and Mbozisa and back to town (pick the passengers).
- 7.1.1.4 Umtata (Origin), Umtata (Destination) ecbrcortd347(3100Ll3100Ll00048050)From Mamela Taxi Rank join R61 to Maranisini Clinic, Radebe stop, Mavis, Komkhulu, Joyi, Mangisa, Matankini, Passage, Emangcwabeni, Siphambuka, and pick and drop passengers back to town.
- 7.1.1.4 Umtata (Origin), Umtata (Destination) ecbrcortd350(3100Ll3100Ll00048048)From Mamela Taxi Rank join R61 to Kwarini, Xongora, Ntilini, Tungwana, Makamba, Dwaleni, Konqeni, Sabe stop and pick and drop passengers to town.
- 7.1.1.4 Umtata (Origin), Umtata (Destination) ecbrcortd351(3100Ll3100Ll00048049)From Mamela Taxi Rank join R61 to Langeni start to drop to the following stops Tabase, Venkileni, Nombewu, Skrobeni, Lwandlana stop, Gqogqorha, Mpafane and back to town (pick the passengers)
- 7.1.1.4 Umtata (Origin), Umtata (Destination) ecbrcortd355(3100Ll3100Ll00048047)From Mamela Taxi Rank join R61 to Kambi start to drop to the following stops: Ezihagwini, Lusaka, Noluthando, Matshongwe stop, and back to town (pick the passengers)
- 7.1.1.4 Umtata (Origin), Umtata (Destination) ecbrcortd352(3100Ll3100Ll00048046)From Mamela Taxi Rank join R61 to Baziya start to drop to the following stops: Ngqunge stop, Mampingeni, Sigubudu, Makaula, Biziya Mission, Jungqe, Choghlan and back to town (pick passengers)
- 7.1.1.4 Umtata (Origin), Umtata (Destination) ecbrcortd376(3100Ll3100Ll00048044)From Golden Egg Taxi rank join Qokolweni road, turn right to Tesco drive in Emasoka, turn to Emergency via Sun City proceed to Jam Alley, Jejane, Elityeni, turn right to Sopia, drop off and pick up via the same route.
- 7.1.1.4 Umtata (Origin), Umtata (Destination) ecbrcortd353(3100Ll3100Ll00048045)From Mamela Taxi Rank join R61 Efata start to drop to following stops: Cicira, KwaSimango, Noluthando, KwaDosi, Emajonini, Ross, Erangeni, Ngcenganestop, Gqabata and back to town (pick the passengers)
- 7.1.1.4 Umtata (Origin), Umtata (Destination) ecbrcortd345(3100Ll3100Ll00048026)From Mamela Taxi Rank join R61 to Slovo Park drop: Ematyeni stop, Slovo Gate, Mtheleli stop, Koyana stop, Mjulwa stop, Maqondana stop, Circle stop back to town (pick up passengers)
- 7.1.1.4 Umtata (Origin), Umtata (Destination) ecbrcortd346(3100Ll3100Ll00048027)From Mamela Taxi Rank join R61 to Chris Hani stop at No 6 turn up to Ultra City junction stop, Zibaya, Lusanda, Lindile back to join R61 turn left to Bedford Hospital, pick Drop passengers and back to town with passengers
- 7.1.1.5 Umtata (Origin), Umtata (Destination) ecbrcortd372(3100Ll3100Ll00048028)From Circus Triangle Taxi rank, join R61 to Buntingville and turn right to join T30 and start drop off and pick up to the following stops: Two Trees, Mhlana, MaMpondo, Ndamase S.S.S. and return back at Nimhi stop via the same route.
- 7.1.1.5 Umtata (Origin), Umtata (Destination) ecbrcortd370(3100Ll3100Ll00048029)From Circus Triangle Taxi rank, join R61 to Corana and start to drop off and pick up to the following stops: Ntloko, Joyce, Vuma, Ngebulana, Ntongana, Ndlelembini and return back to Ngqeleni junction via the same route.
- 7.1.1.5 Umtata (Origin), Umtata (Destination) ecbrcortd371(3100Ll3100Ll00048030)From Circus Triangle Taxi rank, join R61 to Misty Mount and start to drop off and pick up to the following stops: Lubobeni, Morrisson, St Patricks, Nkawukazi, Mazetsheni, Songqengqa, Nkosazan, Wholesale and return back via the same route.
- 7.1.1.5 Umtata (Origin), Umtata (Destination) ecbrcortd373(3100Ll3100Ll00048031)From Circus Triangle Taxi rank, join R61 to Ngobozi and turn right across the bridge and pick up to the following stops: Tankini, Makalini, Mbulelo and Ntaphane via the same route.
- 7.1.1.5 Umtata (Origin), Umtata (Destination) ecbrcortd374(3100Ll3100Ll00048032)From Circus Triangle Taxi rank, join R61 to Ngqeleni and then turn right to T30 before Buntingville bridge, turn right to Mandlovini and start to drop off and pick up the following: Ndindimeni, Mandlovini and turn back to town in kwaNtsaka via the same route.
- 7.1.1.5 Umtata (Origin), Umtata (Destination) ecbrcortd381(3100Ll3100Ll00048033)From Golden Egg Taxi rank join N2 proceed straight, turn left to Ngweni, Sakhela to Madondile, turn left to Joko, to Mvezo, drop off and pick up via the same route.
- 7.1.1.5 Umtata (Origin), Umtata (Destination) ecbrcortd382(3100Ll3100Ll00048034)From Golden Egg Taxi rank join N2 proceed to Bityi, Mqekezweni, to Julukuqu to Tyelebana, turn left to Malindi, drop off and pick up return via same route.

- 7.1.1.5 Umtata (Origin), Umtata (Destination) ecbrcortd384(3100Ll3100Ll00048035)From Golden Egg Taxi rank join N2 proceed to Mthentu, turn right to Ndibela, Krune, drop off and pick up via the same route.
- 7.1.1.5 Umtata (Origin), Umtata (Destination) ecbrcortd375(3100Ll3100Ll00048036)From Golden Egg Taxi rank join N2 to Holiday Inn, Enkulukweni, Ultra City, South Ridge (Turn left to South ridge), Sidwadwa, College, Amendu, Manpower, turn right to Upper Zimbane, Mpukwedlada, Bam Ekoneni, Eskolweni, turn right to Dalubuhle, Tip Top, Eskolweni, Eposini, Tripple Six, Emangcwabeni, turn right to Cash Build, ZamaZama to Capital, Enkontyweni, drop off and pick up, return via same route.
- 7.1.1.5 Umtata (Origin), Umtata (Destination) ecbrcortd386(3100Ll3100Ll00048037)From Golden Egg Taxi rank join N2 to Maweleni, turn left to Mandlovini, to Emaholweni, drop off and pick up via the same route.
- 7.1.1.6 Umtata (Origin), Umtata (Destination) ecbrcortd380(3100Ll3100Ll00048038)From Golden Egg Taxi rank join N2 to Qweqwe, Payne, proceed to Maweleni, New Town to Upper Qweqwe, proceed to Centuli, turn back to Mthentu, Mzinya, Mbashe drop off and pick up via the same route.
- 7.1.1.6 Umtata (Origin), Umtata (Destination) ecbrcortd385(3100Ll3100Ll00048039)From Golden Egg Taxi rank join N2 to Xugxwala, turn right to Mqekezweni, turn left to Julukuqu, Mpikwana, Gxwalubomvu, turn left to Msana, drop off and pick up via the same route.
- 7.1.1.6 Umtata (Origin), Umtata (Destination) ecbrcortd383(3100Ll3100Ll00048040)From Golden Egg Taxi rank join N2, proceed to Ematyeni Engqina to Lukhwethu, China, Mkhweza to Daligugu, drop off and pick up via same route.
- 7.1.1.6 Umtata (Origin), Umtata (Destination) ecbrcortd379(3100Ll3100Ll00048041)From Golden Egg Taxi rank join N2, turn left at first robots to Southern wood, proceed to Weirs Cash and Carry junction to Metro, turn to Ostrich, proceed to Kuyasa, turn left to Vulindlela Heights, Pick and Pay, Falcon Street, Distillers to King Fish, turn to Flamingo drive, to Ntsasa, drop off and pick up via same route.
- 7.1.1.6 Umtata (Origin), Umtata (Destination) ecbrcortd377(3100Ll3100Ll00048042)From Golden Egg Taxi rank join N2, turn left to Southern Wood, proceed to Ezintsimbini to main circle, drop off and pickk up via the same route.
- 7.1.1.6 Umtata (Origin), Umtata (Destination) ecbrcortd378(3100Ll3100Ll00048043)From Golden Egg Taxi rank join Nto Mthatha General Hospital, proceed to Fort Gale, straight to Sissons Street to Nelson Mandela Hospital back to Myezo and Unitra, drop off and pick up via same route.
- 1) AOECORTL11322 2) ZONGEZILE MATOLA 7706065992088 3) P.O. Box 5051, MTHATHA, MTHATHA, 5099 UMTATA 9 TAXI OWNERS ASSOCIATION
- 4) not available New OL

6)

5) 1 x 15 (Seating)

- 7.1.) Proposed List of Routes
- 7.1.1.) Minibus taxi-type service
- 7.1.1.1. Umtata (Origin), Umtata (Destination) ecbrcortd378(3100Ll3100Ll30048043)From Golden Egg Taxi rank join Nto Mthatha General Hospital, proceed to Fort Gale, straight to Sissons Street to Nelson Mandela Hospital back to Myezo and Unitra, drop off and pick up via same route.
- 7.1.1.2. Umtata (Origin), Umtata (Destination) ecbrcortd377(3100Ll3100Ll00048042)From Golden Egg Taxi rank join N2, turn left to Southern Wood, proceed to Ezintsimbini to main circle, drop off and pickk up via the same route.
- 7.1.1.3. Umtata (Origin), Umtata (Destination) ecbrcortd379(3100LI3100LI00048041)From Golden Egg Taxi rank join N2, turn left at first robots to Southern wood, proceed to Weirs Cash and Carry junction to Metro, turn to Ostrich, proceed to Kuyasa, turn left to Vulindlela Heights, Pick and Pay, Falcon Street, Distillers to King Fish, turn to Flamingo drive, to Ntsasa, drop off and pick up via same route.
- 7.1.1.4. Umtata (Origin), Umtata (Destination) ecbrcortd383(3100Ll3100Ll00048040)From Golden Egg Taxi rank join N2, proceed to Ematyeni Engqina to Lukhwethu, China, Mkhweza to Daligugu, drop off and pick up via same route.
- 7.1.1.5. Umtata (Origin), Umtata (Destination) ecbrcortd385(3100Ll3100Ll00048039)From Golden Egg Taxi rank join N2 to Xugxwala, turn right to Mqekezweni, turn left to Julukuqu, Mpikwana, Gxwalubomvu, turn left to Msana, drop off and pick up via the same route.
- 7.1.1.6. Umtata (Origin), Umtata (Destination) ecbrcortd380(3100LI3100LI00048038)From Golden Egg Taxi rank join N2 to Qweqwe, Payne, proceed to Maweleni, New Town to Upper Qweqwe, proceed to Centuli, turn back to Mthentu, Mzinya, Mbashe drop off and pick up via the same route.
- 7.1.1.7. Umtata (Origin), Umtata (Destination) ecbrcortd375(3100Ll3100Ll00048036)From Golden Egg Taxi rank join N2 to

## **CONTINUES ON PAGE 1026 - PART 9**



## Government Gazette

Vol. 605

November 2015 November

No. 39419

**PART 9 OF 9** 

N.B. The Government Printing Works will not be held responsible for the quality of "Hard Copies" or "Electronic Files" submitted for publication purposes

ISSN 1682-5843







Holiday Inn, Enkulukweni, Ultra City, South Ridge (Turn left to South ridge), Sidwadwa, College, Amendu, Manpower, turn right to Upper Zimbane, Mpukwedlada, Bam Ekoneni, Eskolweni, turn right to Dalubuhle, Tip Top, Eskolweni, Eposini, Tripple Six, Emangcwabeni, turn right to Cash Build, ZamaZama to Capital, Enkontyweni, drop off and pick up, return via same route.

- 7.1.1.8. Umtata (Origin), Umtata (Destination) ecbrcortd386(3100Ll3100Ll00048037)From Golden Egg Taxi rank join N2 to Maweleni, turn left to Mandlovini, to Emaholweni, drop off and pick up via the same route.
- 7.1.1.9. Umtata (Origin), Umtata (Destination) ecbrcortd382(3100Ll3100Ll00048034)From Golden Egg Taxi rank join N2 proceed to Bityi, Mqekezweni, to Julukuqu to Tyelebana, turn left to Malindi, drop off and pick up return via same route.
- 7.1.1.1 Umtata (Origin), Umtata (Destination) ecbrcortd384(3100Ll3100Ll00048035)From Golden Egg Taxi rank join N2 proceed to Mthentu, turn right to Ndibela, Krune, drop off and pick up via the same route.
- 7.1.1.1 Umtata (Origin), Umtata (Destination) ecbrcortd381(3100Ll3100Ll00048033)From Golden Egg Taxi rank join N2 proceed straight, turn left to Ngweni, Sakhela to Madondile, turn left to Joko, to Mvezo, drop off and pick up via the same route.
- 7.1.1.1 Umtata (Origin), Umtata (Destination) ecbrcortd374(3100Ll3100Ll00048032)From Circus Triangle Taxi rank, join R61 to Ngqeleni and then turn right to T30 before Buntingville bridge, turn right to Mandlovini and start to drop off and pick up the following: Ndindimeni, Mandlovini and turn back to town in kwaNtsaka via the same route.
- 7.1.1.1 Umtata (Origin), Umtata (Destination) ecbrcortd373(3100Ll3100Ll00048031)From Circus Triangle Taxi rank, join R61 to Ngobozi and turn right across the bridge and pick up to the following stops: Tankini, Makalini, Mbulelo and Ntaphane via the same route.
- 7.1.1.1 Umtata (Origin), Umtata (Destination) ecbrcortd371(3100Ll3100Ll00048030)From Circus Triangle Taxi rank, join R61 to Misty Mount and start to drop off and pick up to the following stops: Lubobeni, Morrisson, St Patricks, Nkawukazi, Mazetsheni, Songgengga, Nkosazan, Wholesale and return back via the same route.
- 7.1.1.1 Umtata (Origin), Umtata (Destination) ecbrcortd370(3100Ll3100Ll00048029)From Circus Triangle Taxi rank, join R61 to Corana and start to drop off and pick up to the following stops: Ntloko, Joyce, Vuma, Ngebulana, Ntongana, Ndlelembini and return back to Ngqeleni junction via the same route.
- 7.1.1.1 Umtata (Origin), Umtata (Destination) ecbrcortd372(3100Ll3100Ll00048028)From Circus Triangle Taxi rank, join R61 to Buntingville and turn right to join T30 and start drop off and pick up to the following stops: Two Trees, Mhlana, MaMpondo, Ndamase S.S.S. and return back at Nimhi stop via the same route.
- 7.1.1.1 Umtata (Origin), Umtata (Destination) ecbrcortd346(3100Ll3100Ll00048027)From Mamela Taxi Rank join R61 to Chris Hani stop at No 6 turn up to Ultra City junction stop, Zibaya, Lusanda, Lindile back to join R61 turn left to Bedford Hospital, pick Drop passengers and back to town with passengers
- 7.1.1.1 Umtata (Origin), Umtata (Destination) ecbrcortd345(3100Ll3100Ll00048026)From Mamela Taxi Rank join R61 to Slovo Park drop: Ematyeni stop, Slovo Gate, Mtheleli stop, Koyana stop, Mjulwa stop, Maqondana stop, Circle stop back to town (pick up passengers)
- 7.1.1.1 Umtata (Origin), Umtata (Destination) ecbrcortd353(3100Ll3100Ll00048045)From Mamela Taxi Rank join R61 Efata start to drop to following stops: Cicira, KwaSimango, Noluthando, KwaDosi, Emajonini, Ross, Erangeni, Ngcenganestop, Gqabata and back to town (pick the passengers)
- 7.1.1.2 Umtata (Origin), Umtata (Destination) ecbrcortd376(3100Ll3100Ll00048044)From Golden Egg Taxi rank join Qokolweni road, turn right to Tesco drive in Emasoka, turn to Emergency via Sun City proceed to Jam Alley, Jejane, Elityeni, turn right to Sopia, drop off and pick up via the same route.
- 7.1.1.2 Umtata (Origin), Umtata (Destination) ecbrcortd352(3100Ll3100Ll00048046)From Mamela Taxi Rank join R61 to Baziya start to drop to the following stops: Ngqunge stop, Mampingeni, Sigubudu, Makaula, Biziya Mission, Jungqe, Choghlan and back to town (pick passengers)
- 7.1.1.2 Umtata (Origin), Umtata (Destination) ecbrcortd355(3100Ll3100Ll00048047)From Mamela Taxi Rank join R61 to Kambi start to drop to the following stops: Ezihagwini, Lusaka, Noluthando, Matshongwe stop, and back to town (pick the passengers)
- 7.1.1.2 Umtata (Origin), Umtata (Destination) ecbrcortd351(3100Ll3100Ll00048049)From Mamela Taxi Rank join R61 to Langeni start to drop to the following stops Tabase, Venkileni, Nombewu, Skrobeni, Lwandlana stop, Gqogqorha, Mpafane and back to town (pick the passengers)
- 7.1.1.2 Umtata (Origin), Umtata (Destination) ecbrcortd350(3100Ll3100Ll00048048)From Mamela Taxi Rank join R61 to Kwarini, Xongora, Ntilini, Tungwana, Makamba, Dwaleni, Konqeni, Sabe stop and pick and drop passengers to town.

- 7.1.1.2 Umtata (Origin), Umtata (Destination) ecbrcortd347(3100Ll3100Ll00048050)From Mamela Taxi Rank join R61 to Maranisini Clinic, Radebe stop, Mavis, Komkhulu, Joyi, Mangisa, Matankini, Passage, Emangcwabeni, Siphambuka, and pick and drop passengers back to town.
- 7.1.1.2 Umtata (Origin), Umtata (Destination) ecbrcortd356(3100Ll3100Ll00048051)From Mamela Taxi Rank join R61 to Mbozisa start to drop to the following stops: Ntlanzi, Sigangeni, kwaNdungwana, Baziya forest and Mbozisa and back to town (pick the passengers).
- 7.1.1.2 Umtata (Origin), Umtata (Destination) ecbrcortd354(3100Ll3100Ll00048052)From Mamela Taxi Rank join R61 to Mpeko start to drop the following stops: Kaplan, Tshemese, KwaNcokazi, kwaMadosini, eClinic, kuGontyo, eBuntu, Centuli and back to town (pick the passengers)
- 7.1.1.2 Umtata (Origin), Umtata (Destination) ecbrcortd349(3100Ll3100Ll00048054)From Mamela Taxi Rank join R61 to Sgubudu stop, KwaLufefeni, Ezimeyileni, Xaba, Mcothi, Cimela, Pumalishwa, KwaMajezi, Ntsebebacile, kuG, Emajola, Mpandela and pick and drop passengers to town.
- 7.1.1.2 Umtata (Origin), Umtata (Destination) ecbrcortd348(3100Ll3100Ll00048053)From Mamela Taxi Rank join R61 to Ntshangase, Nkotana stop and pick and drop passengers back to town.
- 7.1.1.3 Umtata (Origin), Umtata (Destination) ecbrcortd366(3100Ll3100Ll00048055)From Mthatha CBD area, turn left into N2, proceed straight by N2 road, left turn by the N2 traffic lights, join John Beer drive, proceed until you reach Gladys King Junior Secondary School, come back with the same route back to the traffic lights and join N2 back to Mthatha.
- 7.1.1.3 Umtata (Origin), Umtata (Destination) ecbrcortd367(3100Ll3100Ll00048056)From Mthatha CBD area, turn left into N2, proceed straight by N2 road, right turn by the N2 traffic lights, join Gerald Hawke's street, go straight and pass Hill Crest, join Mnyamanzi Street at Hillcrest Extenion, proceed straight to Maydene Farm and come back using the same route, join N2 to Mthatha.
- 7.1.1.3 Umtata (Origin), Umtata (Destination) ecbrcortd368(3100LI3100LI00048057)From Mthatha CBD area, turn left into N2, proceed straight by N2 road, turn left after bridge mtors, proceed straight to Fifth Avenue and you join N2 from Durban coming back to Umthatha
- 7.1.1.3 Umtata (Origin), Umtata (Destination) ecbrcortd369(3100Ll3100Ll00048058)From Mthatha North Crest rank, turn left at the Kentucky robots, join N2 from Durban pass robots on the N2, turn left after robots join Nqadu road, go straight to Phase 1, Phase 2, Phase 3 and come back again to join the John Beer Drive to the robots, join N2 from Durban back to town
- 7.1.1.3 Umtata (Origin), Umtata (Destination) ecbrcortd357(3100Ll3100Ll00048059)From Ngangelizwe, Ikwezi, Waterfall taxi sub-rank with passengers to any point within Umtata dropping down and picking passengers, dropping down and picking up passengers on the way back.
- 7.1.1.3 Umtata (Origin), Umtata (Destination) ecbrcortd358(3100Ll3100Ll00048060)From Ngangelizwe, Ikwezi, Waterfall taxi sub-rank with passengers to locations along N2, dropping down and picking up passengers at Southernwood, Zimbane Valley, Eskom, Unitra, Hospital and Transkei college and return back with passengers, dropping down and picking up passengers on the way to the sub-rank.
- 7.1.1.3 Siwalala Taxi Rank (Origin), Siwalala Taxi Rank (Destination) ecbrcortd359(30014I30014I00048061)From Umtata main rank up to York Road, turn right Nelson Mandela Drive, Pass Umtata General Hospital, Myezo, Holiday Inn, Old Nkululekwani and drive through Ultra City to Lindile area and back to Umtata Taxi Rank (dropping off and picking up the same route).
- 7.1.1.3 Siwalala Taxi Rank (Origin), Durban Metro (Destination) ecbrcortd039(30014l21004R10046729)From Umtata main taxi rank along N2 to join a route to Pietermaritzburg at Weza junction to Durban via Pietermaritzburg and return
- 7.1.1.3 Umtata (Origin), Umtata (Destination) ecbrcortd344(3100Ll3100Ll00048025)From Mamela Taxi Rank join R61 to to Mandela Park, start to drop to the following stops: Ezinkunini, Ezigusheni, turn left to Mandela, JJ stop, Funda stop, Paraffin, Emaggirheni stop, Fix Stop, Datyana Stop, Circle and back to town (pick up passengers)
- 7.1.1.3 Siwalala Taxi Rank (Origin), Durban CBD (Durban Metro) (Destination) ecbrcortd038(30014I2206LS10046728)From Umtata main taxi rank along N2 to Durban (South Coast route) and return
- 7.1.1.4 Siwalala Taxi Rank (Origin), Rustenburg (Destination) ecbrcortd037(30014I6100IN10046727)From Umtata main taxi rank along N2 and join route to Kokstad and pass through Kokstad and Bulwa to join N3 and go via Johannesburg to Rustenburg and return (no passengers to be picked up en route)
- 7.1.1.4 Siwalala Taxi Rank (Origin), Johannesburg Other (Johannesburg South) (Destination) ecbrcortd036(30014l12059J10046726)From Umtata main taxi rank along N2 and join route to Umzimkhulu at Weza junction via Pietermaritzburg to Johannesburg and return (no passengers to be picked up en route)

- 7.1.1.4 Siwalala Taxi Rank (Origin), Johannesburg Other (Johannesburg South) (Destination) ecbrcortd034(30014l12059J10046723)From Umtata main taxi rank along R61 to Engcobo, Queenstown, Aliwal North, via Bloemfontein, join N1 to Johannesburg. (no passengers to be picked up en route)
- 7.1.1.4 Siwalala Taxi Rank (Origin), Rustenburg (Destination) ecbrcortd035(30014I12059J10046724)From Umtata main taxi rank along R61 to Engcobo join the route to Elliot, Barkley East, Aliwal North bypass Bloemfontein join N1 and later R30 to Rustenburg (no passengers to be picked up en route)
- 7.1.1.4 Siwalala Taxi Rank (Origin), Umzimkulu (Destination) ecbrcortd033(30014I3100LL10046722)From Umtata main taxi rank along N2 and turn left at Weza to Umzimkhulu and return (no passengers to be picked up en route)
- 7.1.1.4 Siwalala Taxi Rank (Origin), Matatiele (Destination) ecbrcortd032(30014I2100D510046721)From Umtata main taxi rank along N2 and turn left to join R56 to Matatiele and return (no passengers to be picked up en route)
- 7.1.1.4 Siwalala Taxi Rank (Origin), Bizana (Destination) ecbrcortd031(30014l31001F10046720)From Umtata main taxi rank along N2 turn right at Phakade Junction towards Magusheni and turn left at Magusheni to Bizana and return (no passengers to be picked up en route)
- 7.1.1.4 Siwalala Taxi Rank (Origin), Engcobo (Destination) ecbrcortd029(30014l31005D10046718)From Umtata Main Taxi Rank to Engcobo Taxi Rank and return (no passengers to be picked up en route)
- 7.1.1.4 Siwalala Taxi Rank (Origin), Mount Frere (Destination) ecbrcortd030(30014I3100O310046719)From Umtata main taxi rank along Nr to Mount Frere and return (no passengers to be picked up en route)
- 7.1.1.4 Siwalala Taxi Rank (Origin), Butterworth (Destination) ecbrcortd028(30014l31002F10046716)From Umtata Main Taxi Rank along N2 to Butterworth and return (no passengers to be picked up en route)
- 7.1.1.5 Siwalala Taxi Rank (Origin), Idutywa (Destination) ecbrcortd027(30014I31008B10046715)From Umtata Main Taxi Rank along N2 to Idutywa and return. (no passengers to be picked up en route)
- 7.1.1.5 Umtata (Origin), Port St Johns (Destination) ecbrcortd026(3100Ll3100HF10046714)From Umtata Circus Triangle Rank along R61 to Port St. Johns and return
- 7.1.1.5 Umtata (Origin), Libode (Destination) ecbrcortd025(3100Ll3100BW10046709)From Umtata Circus Triangle rank along R61 to Libode and Ntlaza Hospital and return
- 7.1.1.5 Siwalala Taxi Rank (Origin), Mqanduli (Destination) ecbrcortd024(30014l3100EK00046708)From Umtata main taxi rank along N2 to Idutywa and turn left at Viedgesville to Mqanduli and return
- 7.1.1.5 Siwalala Taxi Rank (Origin), Siwalala Taxi Rank (Destination) ecbrcortd022(30014I30014I00046705)From Umtata Main Taxi Rank to any point within Umtata and return back to main rank
- 7.1.1.5 Siwalala Taxi Rank (Origin), Cape Town CBD (City of Cape Town) (Destination) ecbrcortd018(30014I4209SS10046674)From Umtata Taxi Rank join R61 to Engcobo, Cofimvaba, Queenstown turn left join R61 to Tarkastad, Cradock, Graaff Reinet, via Aberdeen, Beaufort West turn left join in Lower Ramra, Laingsburg, Touws River, Worcester, Paarl to Cape Town and return
- 7.1.1.5 Siwalala Taxi Rank (Origin), Cape Town CBD (City of Cape Town) (Destination) ecbrcortd017(30014l4209SS10046673)From Umtata Taxi Rank along N2 join R63 Komga, King William's Town, join N2 Peddie, Grahamstown to Port Elizabeth, Humansdorp, Plettenberg Bay, Knysna, George, Mossel Bay, Riversdale, Swellendam, Strank to Cape Town and return
- 7.1.1.5 Umtata (Origin), Umtata (Destination) ecbrcortd343(3100Ll3100Ll00048024)From Mamela Taxi Rank join R61 to Police Camp, Central, Fort Gale, Nelson Mandela Hospital and pick up and drop passengers back to town.
- 7.1.1.5 Siwalala Taxi Rank (Origin), Pietermaritzburg (PMB/Msunduzi) (Destination) ecbrcortd016(30014I22068T10046672)From Umtata Taxi Rank along N2 to join Umzimkhulu route at Weza Junction to Pietermaritzburg and return
- 7.1.1.5 Siwalala Taxi Rank (Origin), Umtata NU (King Sabata Dalindyebo Rural) (Destination) ecbrcortd023(30014I3202US00046706)From Umtata main Taxi Rank to locations along N2 to Sibangweni, Maqanyeni, Gotyibeni, Lurasini, Bafazi, Mhlakulo, Tankini and Jojweni and back to Umtata main Taxi Rank
- 7.1.1.6 Siwalala Taxi Rank (Origin), Umtata (Destination) ecbrcortd361(30014l3100Ll00048062)From Umtata main rank up to York Road, turn right Nelson Mandela Drive, Pass Umtata General Hospital, Myezo, Holiday Inn, Old Nkululekwani and drive through Ultra City and turn to Old Payne (drop off and pick up)
- 7.1.1.6 Siwalala Taxi Rank (Origin), Umtata (Destination) ecbrcortd364(30014I3100Ll00048063)From Umtata main rank up to York Road, turn right Nelson Mandela Drive, Pass Umtata General Hospital, Myezo, Holiday Inn, Old Nkululekwani, pass

- Ultra City, Payne to Qwegwe, turn right to Luthuthu and return with the same route (drop off and pick up)
- 7.1.1.6 Siwalala Taxi Rank (Origin), Umtata (Destination) ecbrcortd363(30014I3100Ll00048064)From Umtata main rank up to York Road, turn right Nelson Mandela Drive, Pass Umtata General Hospital, Myezo, Holiday Inn, Old Nkululekwani. Pass Umtata city and turn right to Old Payne (drop off and return with the same route)
- 7.1.1.6 Siwalala Taxi Rank (Origin), Umtata (Destination) ecbrcortd365(30014l3100Ll00048065)From Umtata main rank up to York Road, turn right Nelson Mandela Drive, Pass Umtata General Hospital, Myezo, Holiday Inn, Qewqwe and turn left at Maweleni bus stop to Ntshele Location and turn back o the same route (drop off and pick up).
- 7.1.1.6 Siwalala Taxi Rank (Origin), Umtata (Destination) ecbrcortd362(30014l3100Ll00048066)From Umtata main rank up to York Road, turn right Nelson Mandela Drive, Pass Umtata General Hospital, through Myezo, Holiday Inn, new Payne, Ngxubevange, (drop off and pick up) turn back on the same route.
- 7.1.1.6 Siwalala Taxi Rank (Origin), Umtata (Destination) ecbrcortd360(30014l3100Ll00048067)From Umtata main rank up to York Road, turn right Nelson Mandela Drive, to Ultra City, turn left, pass Eastern Cape Technikon after facility turn right to New Payne (drop off and pick up)

1) AOECORTL11323 2) B Mpangeva 7106015229089

4
4) not available

New OL

6)

- P.O.Box 1065, Lusikisiki, Lusikisiki, 4820 Lusikisiki Taxi Owners Association
- 5) 1 x 13 (Seating)

Gazette Number: ORT104NAT (19 Nov 2015)

- 7.1.) Proposed List of Routes
- 7.1.1.) Minibus taxi-type service
- 7.1.1.1. Lusikisiki (Origin), Lusikisiki (Destination) ecbrcortd155(3100C93100C900046882)From Lusikisiki to locations aloing R61 to Mrudu, Mzintlava, Luqhoqhweni, Ntongwana, Ntafufu, Nomvalo, Gemvale and return.
- 7.1.1.2. Lusikisiki (Origin), Mantlaneni AA (Ingquza Rural) (Destination) ecbrcortd157(3100C932033C00046884)From Lusikisiki taxi rank to Tshandatshe location and turn left to Mthinmde, Lutshaya, Mantlaneni, Tembukazi and return.
- 7.1.1.3. Lusikisiki (Origin), Lusikisiki (Destination) ecbrcortd154(3100C93100C900046881)From Lusikisiki taxi rank to any point within Lusikisiki and return.
- 7.1.1.4. Lusikisiki (Origin), Lusikisiki (Destination) ecbrcortd156(3100C93100C900046883)From Lusikisiki to Ntsimbini and turn right to Mcwabantsasa, Jambeni, Sihlito to Bambisada hospital and return.
- 7.1.1.5. Lusikisiki (Origin), Lusikisiki (Destination) ecbrcortd158(3100C93100C900046885)From Lusikisiki taxi rank to Tshandatshi, kwaDick, Pemerton, Qebedu, Nkozo, Bukazi, Nkozo to Plangeni and return.
- 7.1.1.6. Lusikisiki (Origin), Msikaba AA (Ingquza Rural) (Destination) ecbrcortd160(3100C93203JH00046887)From Lusikisiki to Nkunzimbini kwaRhole to Msikaba, turn right to Luphathana and return
- 7.1.1.7. Lusikisiki (Origin), Mbotyi AA (Ingquza Rural) (Destination) ecbrcortd161(3100C93203HE00046888)From Lusikisiki taxi rank to Hombe location, Magwa, Ntsubane to Mbotyi Location.
- 7.1.1.8. Lusikisiki (Origin), Flagstaff (Destination) ecbrcortd162(3100C931005O00046889)From Lusikisiki taxi rank along R61 to Flagstaff and return. (No passengers to be picked up enroute.)
- 7.1.1.9. Lusikisiki (Origin), Stanger Taxi Rank (Destination) ecbrcortd163(3100C931001F10046890)From Lusikisiki taxi rank to Stanger via Siphaqeni junction join N2 via Kokstad,Port Shepstone,Isipingo,Durban,Tongaat (Dop-off and No picking-up of passengers on via areas) to Stanger and return.
- 7.1.1.1 Lusikisiki (Origin), Kokstad (Destination) ecbrcortd164(3100C921009Z10046891)From Lusikisiki taxi rank along R61 and join N2 to Kokstad and return.
- 7.1.1.1 Lusikisiki (Origin), Port St Johns (Destination) ecbrcortd165(3100C93100HF10046892)From Lusikisiki taxi rank along R61 to Port St Johns and return (No passengers to be picked up enroute.)
- 7.1.1.1 Lusikisiki (Origin), Umtata (Destination) ecbrcortd166(3100C93100Ll10046893)From Lusikisiki taxi rank along R61 to Umtata and return.
- 7.1.1.1 Lusikisiki (Origin), Port Shepstone (Destination) ecbrcortd167(3100C92100HE10046894)From Lusikisiki taxi rank along R61, join N2 to Port Shepstone and return.
- 7.1.1.1 Lusikisiki (Origin), Margate (Destination) ecbrcortd168(3100C92100CY10046895)From Lusikisiki taxi rank along R61,

join N2 to Margate and return.

- 7.1.1.1 Lusikisiki (Origin), Durban Metro (Destination) ecbrcortd169(3100C921004R10046896)From Lusikisiki taxi rank along R61, join N2 to Durban and return.
- 7.1.1.1 Lusikisiki (Origin), Pinetown (Durban Metro) (Destination) ecbrcortd170(3100C92206RK10046897)From Lusikisiki taxi rank along R61, join N2 to Pinetown and return.
- 7.1.1.1 Lusikisiki (Origin), Pietermaritzburg (PMB/Msunduzi) (Destination) ecbrcortd171(3100C922068T10046898)From Lusikisiki taxi rank along R61, join N2 to Pietermaritzburg and return.
- 7.1.1.1 Lusikisiki (Origin), Isipingo (Durban Metro) (Destination) ecbrcortd172(3100C92209WC10046899)From Lusikisiki taxi rank along R61, join N2 to Durban, Isipingo and return.
- 7.1.1.1 Lusikisiki (Origin), Johannesburg Other (Johannesburg South) (Destination) ecbrcortd173(3100C912059J10046900)From Lusikisiki taxi rank along R61, join N2 and N3 to Johannesburg and return.
- 7.1.1.2 Lusikisiki (Origin), Rustenburg (Destination) ecbrcortd174(3100C96100IN10046901)From Lusikisiki taxi rank along R61, join N2 and N3 to Rustenburg and return.
- 7.1.1.2 Lusikisiki (Origin), Rustenburg (Destination) ecbrcortd175(3100C911002P10046902)From Lusikisiki taxi rank to Mkambati (Drop-off and Pick-up passengers) to Rustenburg taking R61, join N2 take R58 via Umzimkulu,Ixopo,Richmond, Pietermaritzburg,join N3 via Secunda, Daveyton,Johannesburg,Carletonville to Rustenburg (Drop-off but No picking up of passengers on via areas) and return.
- 7.1.1.2 Lusikisiki (Origin), Bloemfontein (Destination) ecbrcortd176(3100C971001G10046903)From Lusikisiki taxi rank along R61, join N2 and N3 to Welkom and Bloemfontein and return.
- 7.1.1.2 Lusikisiki (Origin), Cape Town CBD (City of Cape Town) (Destination) ecbrcortd177(3100C94209SS10046904)From Lusikisiki taxi rank along R61, join N2 to King William's Town, Peddie, Port ELizabeth Mosselbay to Cape Town and return
- 1) AOECORTL11324 2) TC SHANGASE 6906165930084
- 4) not available New OL
- 6)

- 3) 307 B City Centre Complex, York Road, Umtata, 5100 UMTATA UNCEDO SERVICE TAXI ASSOCIATION
- 5) 1 x 14 (Seating)

Gazette Number: ORT104NAT (19 Nov 2015)

- 7.1.) Proposed List of Routes
- 7.1.1.) Minibus taxi-type service
- 7.1.1.1. Siwalala Taxi Rank (Origin), Johannesburg Other (Johannesburg South) (Destination) ecbrcortd021(30014I12059J10046677)From Umtata Taxi Rank join N2 to Qumbu, Mr Frere, Mt Ayliff, via Kokstad to Umzimkhulu, Ixopo, Richmond, Pietermaritzburg, join N3 to Mooirivier, Escort, Ladysmith, Harrismith, Warden, Villiers, Heidelburg, Boksburg to Johannesburg and return
- 7.1.1.2. Umtata (Origin), Qokolweni AA (King Sabata Dalindyebo Rural) (Destination) ecbrcortd267(3100Ll3202WL00047725)From Siwalala Taxi rank along locations to Qokolweni (drop off and pick up) and return via same route.
- 7.1.1.3. Siwalala Taxi Rank (Origin), Kambi AA (King Sabata Dalindyebo Rural) (Destination) ecbrcortd009(30014I3202WH0004663)From Umtata Taxi rank join R61 to Matshongwe, Kambi and return
- 7.1.1.4. Umtata (Origin), Umtata (Destination) ecbrcortd006(3100Ll3100Ll00046660)From Siwalala Taxi rank to any point within Umtata and return to Siwalala taxi rank
- 7.1.1.5. Siwalala Taxi Rank (Origin), Port Elizabeth (Destination) ecbrcortd010(30014l3100NP10046664)From Umtata Taxi rank join N2 to Mqanduli, Xhora, Idutywa, Butterworth, via East London, join R63 Komga, Bisho, King William's Town, join N2 Peddie, Grahamstown to Port Elizabeth and return
- 7.1.1.6. Siwalala Taxi Rank (Origin), Zastron (Destination) ecbrcortd011(30014I7100N410046666)From Umtata Taxi Rank join R61 to Engcobo, Cofimvaba, Queenstown, join R50 to Elliot, Barkly East, Sterkspruit, Zastron and return
- 7.1.1.7. Siwalala Taxi Rank (Origin), Port Edward (Umtamvuma/Port Edward) (Destination) ecbrcortd012(30014l2206FG10046667)From Umtata taxi Rank join R61 to Libode, Ngqeleni, Port St Johns, Lusikisiki, Flagstaff, Bizana, Mzamba, Port Edward and return
- 7.1.1.8. Umtata (Origin), Ixopo (Destination) ecbrcortd013(3100Ll21008Q10046668)From Umtata join N2 to Qumbu, Mt Frere,

- Mt Ayliff via Kokstad to Umzimkulu, Ixopo and return
- 7.1.1.9. Umtata (Origin), Kokstad (Destination) ecbrcortd014(3100Ll21009Z10046670)From Umtata join Nr to Tsolo, Maclear, via Ugie, Mt. Fletcher, Matatiele, Kokstad and return
- 7.1.1.1 Siwalala Taxi Rank (Origin), Umtata NU (King Sabata Dalindyebo Rural) (Destination) ecbrcortd023(30014I3202US00046706)From Umtata main Taxi Rank to locations along N2 to Sibangweni, Maqanyeni, Gotyibeni, Lurasini, Bafazi, Mhlakulo, Tankini and Jojweni and back to Umtata main Taxi Rank
- 7.1.1.1 Siwalala Taxi Rank (Origin), Pietermaritzburg (PMB/Msunduzi) (Destination) ecbrcortd016(30014l22068T10046672)From Umtata Taxi Rank along N2 to join Umzimkhulu route at Weza Junction to Pietermaritzburg and return
- 7.1.1.1 Siwalala Taxi Rank (Origin), Johannesburg Other (Johannesburg South) (Destination) ecbrcortd247(30014I12059J10047353)From Umtata taxi rank, join N2 to Qumbu, Mount Frere, Mount Ayliff, Kokstad, Swartberg, Underberg, Bouloa, Join N3, Mooirivier, Escort, Ladysmith, Harrismith, Warden, Villiers, Heidelburg, Boksburg to Johannesburg (drop off and pick up) and return via the same route.
- 7.1.1.1 Siwalala Taxi Rank (Origin), Cape Town CBD (City of Cape Town) (Destination) ecbrcortd017(30014I4209SS10046673)From Umtata Taxi Rank along N2 join R63 Komga, King William's Town, join N2 Peddie, Grahamstown to Port Elizabeth, Humansdorp, Plettenberg Bay, Knysna, George, Mossel Bay, Riversdale, Swellendam, Strank to Cape Town and return
- 7.1.1.1 Siwalala Taxi Rank (Origin), Cape Town CBD (City of Cape Town) (Destination) ecbrcortd018(30014I4209SS10046674)From Umtata Taxi Rank join R61 to Engcobo, Cofimvaba, Queenstown turn left join R61 to Tarkastad, Cradock, Graaff Reinet, via Aberdeen, Beaufort West turn left join in Lower Ramra, Laingsburg, Touws River, Worcester, Paarl to Cape Town and return
- 7.1.1.1 Siwalala Taxi Rank (Origin), Durban Metro (Destination) ecbrcortd015(30014I21004R10046671)From Umtata Taxi Rank join N2 via Kokstad, Harding, Margate, Port Shepstone, Hibberdene to Durban and return
- 7.1.1.1 Siwalala Taxi Rank (Origin), Rustenburg (Destination) ecbrcortd020(30014l6100IN10046676)From Umtata Taxi Rank join R61 to Engcobo join R50 to Elliot, Barkley East, Sterkspruit, Zastron, Wepenar, Dewetsdorp, Bloemfontein,Bramfort, Theunissen, Welkom, Odendaalsrus, Bothaville, Orkney, Klerksdorp, Ventersdorp, Derby, Rustenburg and return
- 7.1.1.1 Siwalala Taxi Rank (Origin), Johannesburg Other (Johannesburg South) (Destination) ecbrcortd019(30014l12059J10046675)From Umtata Taxi Rank join R61 to Engcobo, Cofimvaba, Queenstown, join N6 to
  Jamestown, Aliwal North, Rouxville, Smithfield, Redersburg, Bloemfontein, join N1 Ventersburg, Winburg, Kroonstad,
  Vereeniging to Johannesburg and return

1) AOECORTL11324 2) P. MAWABA 8206185340085

3) 307B CITY CENTRE COMPLEX, YORK ROAD, UMTATA, 5100 UMTATA UNCEDO SERVICE TAXI ASSOCIATION

4) not available New OL

6)

5) 1 x 14 (Seating)
Gazette Number: ORT104NAT (19 Nov 2015)

7.1.) Proposed List of Routes

7.1.1.) Minibus taxi-type service

- 7.1.1.1. Siwalala Taxi Rank (Origin), Johannesburg Other (Johannesburg South) (Destination) ecbrcortd019(30014l12059J10046675)From Umtata Taxi Rank join R61 to Engcobo, Cofimvaba, Queenstown, join N6 to Jamestown, Aliwal North, Rouxville, Smithfield, Redersburg, Bloemfontein, join N1 Ventersburg, Winburg, Kroonstad, Vereeniging to Johannesburg and return
- 7.1.1.2. Siwalala Taxi Rank (Origin), Rustenburg (Destination) ecbrcortd020(30014I6100IN10046676)From Umtata Taxi Rank join R61 to Engcobo join R50 to Elliot, Barkley East, Sterkspruit, Zastron, Wepenar, Dewetsdorp, Bloemfontein,Bramfort, Theunissen, Welkom, Odendaalsrus, Bothaville, Orkney, Klerksdorp, Ventersdorp, Derby, Rustenburg and return
- 7.1.1.3. Siwalala Taxi Rank (Origin), Durban Metro (Destination) ecbrcortd015(30014I21004R10046671)From Umtata Taxi Rank join N2 via Kokstad, Harding, Margate, Port Shepstone, Hibberdene to Durban and return
- 7.1.1.4. Siwalala Taxi Rank (Origin), Johannesburg Other (Johannesburg South) (Destination) ecbrcortd247(30014l12059J10047353)From Umtata taxi rank, join N2 to Qumbu, Mount Frere, Mount Ayliff, Kokstad, Swartberg, Underberg, Bouloa, Join N3, Mooirivier, Escort, Ladysmith, Harrismith, Warden, Villiers, Heidelburg, Boksburg to Johannesburg (drop off and pick up) and return via the same route.
- 7.1.1.5. Siwalala Taxi Rank (Origin), Cape Town CBD (City of Cape Town) (Destination) -

ecbrcortd018(30014I4209SS10046674)From Umtata Taxi Rank join R61 to Engcobo, Cofimvaba, Queenstown turn left join R61 to Tarkastad, Cradock, Graaff Reinet, via Aberdeen, Beaufort West turn left join in Lower Ramra, Laingsburg, Touws River, Worcester, Paarl to Cape Town and return

- 7.1.1.6. Siwalala Taxi Rank (Origin), Cape Town CBD (City of Cape Town) (Destination) ecbrcortd017(30014I4209SS10046673)From Umtata Taxi Rank along N2 join R63 Komga, King William's Town, join N2 Peddie, Grahamstown to Port Elizabeth, Humansdorp, Plettenberg Bay, Knysna, George, Mossel Bay, Riversdale, Swellendam, Strank to Cape Town and return
- 7.1.1.7. Siwalala Taxi Rank (Origin), Pietermaritzburg (PMB/Msunduzi) (Destination) ecbrcortd016(30014I22068T10046672)From Umtata Taxi Rank along N2 to join Umzimkhulu route at Weza Junction to Pietermaritzburg and return
- 7.1.1.8. Siwalala Taxi Rank (Origin), Umtata NU (King Sabata Dalindyebo Rural) (Destination) ecbrcortd023(30014I3202US00046706)From Umtata main Taxi Rank to locations along N2 to Sibangweni, Maqanyeni, Gotyibeni, Lurasini, Bafazi, Mhlakulo, Tankini and Jojweni and back to Umtata main Taxi Rank
- 7.1.1.9. Umtata (Origin), Kokstad (Destination) ecbrcortd014(3100Ll21009Z10046670)From Umtata join Nr to Tsolo, Maclear, via Ugie, Mt. Fletcher, Matatiele, Kokstad and return
- 7.1.1.1 Siwalala Taxi Rank (Origin), Port Edward (Umtamvuma/Port Edward) (Destination) ecbrcortd012(30014l2206FG10046667)From Umtata taxi Rank join R61 to Libode, Ngqeleni, Port St Johns, Lusikisiki, Flagstaff, Bizana, Mzamba, Port Edward and return
- 7.1.1.1 Umtata (Origin), Ixopo (Destination) ecbrcortd013(3100LI21008Q10046668)From Umtata join N2 to Qumbu, Mt Frere, Mt Ayliff via Kokstad to Umzimkulu, Ixopo and return
- 7.1.1.1 Siwalala Taxi Rank (Origin), Zastron (Destination) ecbrcortd011(30014l7100N410046666)From Umtata Taxi Rank join R61 to Engcobo, Cofimvaba, Queenstown, join R50 to Elliot, Barkly East, Sterkspruit, Zastron and return
- 7.1.1.1 Siwalala Taxi Rank (Origin), Port Elizabeth (Destination) ecbrcortd010(30014I3100NP10046664)From Umtata Taxi rank join N2 to Mqanduli, Xhora, Idutywa, Butterworth, via East London, join R63 Komga, Bisho, King William's Town, join N2 Peddie, Grahamstown to Port Elizabeth and return
- 7.1.1.1 Umtata (Origin), Umtata (Destination) ecbrcortd006(3100Ll3100Ll00046660)From Siwalala Taxi rank to any point within Umtata and return to Siwalala taxi rank
- 7.1.1.1 Siwalala Taxi Rank (Origin), Kambi AA (King Sabata Dalindyebo Rural) (Destination) ecbrcortd009(30014I3202WH0004663)From Umtata Taxi rank join R61 to Matshongwe, Kambi and return
- 7.1.1.1 Umtata (Origin), Qokolweni AA (King Sabata Dalindyebo Rural) (Destination) ecbrcortd267(3100Ll3202WL00047725)From Siwalala Taxi rank along locations to Qokolweni (drop off and pick up) and return via same route.
- 7.1.1.1 Siwalala Taxi Rank (Origin), Johannesburg Other (Johannesburg South) (Destination) ecbrcortd021(30014l12059J10046677)From Umtata Taxi Rank join N2 to Qumbu, Mr Frere, Mt Ayliff, via Kokstad to
  Umzimkhulu, Ixopo, Richmond, Pietermaritzburg, join N3 to Mooirivier, Escort, Ladysmith, Harrismith, Warden, Villiers,
  Heidelburg, Boksburg to Johannesburg and return
- 1) AOECORTL11324 2) Bangikhaya Melvin Puza 6706115055085) Sibangweni Location, PO Box 568, Umtata, 5100 9 UMTATA TAXI OWNERS ASSOCIATION

4) not available New OL 5) 1 x 15 (Seating)

6) Gazette Number: ORT104NAT (19 Nov 2015)

- 7.1.) Proposed List of Routes
- 7.1.1.) Minibus taxi-type service
- 7.1.1.1. Siwalala Taxi Rank (Origin), Mqanduli (Destination) ecbrcortd024(30014l3100EK00046708)From Umtata main taxi rank along N2 to Idutywa and turn left at Viedgesville to Mqanduli and return
- 7.1.1.2. Umtata (Origin), Libode (Destination) ecbrcortd025(3100Ll3100BW10046709)From Umtata Circus Triangle rank along R61 to Libode and Ntlaza Hospital and return
- 7.1.1.3. Umtata (Origin), Port St Johns (Destination) ecbrcortd026(3100Ll3100HF10046714)From Umtata Circus Triangle Rank along R61 to Port St. Johns and return
- 7.1.1.4. Siwalala Taxi Rank (Origin), Idutywa (Destination) ecbrcortd027(30014I31008B10046715)From Umtata Main Taxi Rank

- along N2 to Idutywa and return. (no passengers to be picked up en route)
- 7.1.1.5. Siwalala Taxi Rank (Origin), Butterworth (Destination) ecbrcortd028(30014l31002F10046716)From Umtata Main Taxi Rank along N2 to Butterworth and return (no passengers to be picked up en route)
- 7.1.1.6. Siwalala Taxi Rank (Origin), Mount Frere (Destination) ecbrcortd030(30014I3100O310046719)From Umtata main taxi rank along Nr to Mount Frere and return (no passengers to be picked up en route)
- 7.1.1.7. Siwalala Taxi Rank (Origin), Engcobo (Destination) ecbrcortd029(30014l31005D10046718)From Umtata Main Taxi Rank to Engcobo Taxi Rank and return (no passengers to be picked up en route)
- 7.1.1.8. Siwalala Taxi Rank (Origin), Bizana (Destination) ecbrcortd031(30014l31001F10046720)From Umtata main taxi rank along N2 turn right at Phakade Junction towards Magusheni and turn left at Magusheni to Bizana and return (no passengers to be picked up en route)
- 7.1.1.9. Siwalala Taxi Rank (Origin), Matatiele (Destination) ecbrcortd032(30014I2100D510046721)From Umtata main taxi rank along N2 and turn left to join R56 to Matatiele and return (no passengers to be picked up en route)
- 7.1.1.1 Siwalala Taxi Rank (Origin), Umzimkulu (Destination) ecbrcortd033(30014l3100LL10046722)From Umtata main taxi rank along N2 and turn left at Weza to Umzimkhulu and return (no passengers to be picked up en route)
- 7.1.1.1 Siwalala Taxi Rank (Origin), Rustenburg (Destination) ecbrcortd035(30014I12059J10046724)From Umtata main taxi rank along R61 to Engcobo join the route to Elliot, Barkley East, Aliwal North bypass Bloemfontein join N1 and later R30 to Rustenburg (no passengers to be picked up en route)
- 7.1.1.1 Siwalala Taxi Rank (Origin), Johannesburg Other (Johannesburg South) (Destination) ecbrcortd036(30014l12059J10046726)From Umtata main taxi rank along N2 and join route to Umzimkhulu at Weza junction via Pietermaritzburg to Johannesburg and return (no passengers to be picked up en route)
- 7.1.1.1 Siwalala Taxi Rank (Origin), Johannesburg Other (Johannesburg South) (Destination) ecbrcortd034(30014I12059J10046723)From Umtata main taxi rank along R61 to Engcobo, Queenstown, Aliwal North, via Bloemfontein, join N1 to Johannesburg. (no passengers to be picked up en route)
- 7.1.1.1 Siwalala Taxi Rank (Origin), Rustenburg (Destination) ecbrcortd037(30014l6100IN10046727)From Umtata main taxi rank along N2 and join route to Kokstad and pass through Kokstad and Bulwa to join N3 and go via Johannesburg to Rustenburg and return (no passengers to be picked up en route)
- 7.1.1.1 Siwalala Taxi Rank (Origin), Durban CBD (Durban Metro) (Destination) ecbrcortd038(30014I2206LS10046728)From Umtata main taxi rank along N2 to Durban (South Coast route) and return
- 7.1.1.1 Umtata (Origin), Umtata (Destination) ecbrcortd344(3100Ll3100Ll00048025)From Mamela Taxi Rank join R61 to to Mandela Park, start to drop to the following stops: Ezinkunini, Ezigusheni, turn left to Mandela, JJ stop, Funda stop, Paraffin, Emaggirheni stop, Fix Stop, Datyana Stop, Circle and back to town (pick up passengers)
- 7.1.1.1 Siwalala Taxi Rank (Origin), Durban Metro (Destination) ecbrcortd039(30014l21004R10046729)From Umtata main taxi rank along N2 to join a route to Pietermaritzburg at Weza junction to Durban via Pietermaritzburg and return
- 7.1.1.1 Umtata (Origin), Umtata (Destination) ecbrcortd358(3100Ll3100Ll00048060)From Ngangelizwe, Ikwezi, Waterfall taxi sub-rank with passengers to locations along N2, dropping down and picking up passengers at Southernwood, Zimbane Valley, Eskom, Unitra, Hospital and Transkei college and return back with passengers, dropping down and picking up passengers on the way to the sub-rank.
- 7.1.1.1 Umtata (Origin), Umtata (Destination) ecbrcortd357(3100Ll3100Ll00048059)From Ngangelizwe, Ikwezi, Waterfall taxi sub-rank with passengers to any point within Umtata dropping down and picking passengers, dropping down and picking up passengers on the way back.
- 7.1.1.2 Umtata (Origin), Umtata (Destination) ecbrcortd369(3100Ll3100Ll00048058)From Mthatha North Crest rank, turn left at the Kentucky robots, join N2 from Durban pass robots on the N2, turn left after robots join Nqadu road, go straight to Phase 1, Phase 2, Phase 3 and come back again to join the John Beer Drive to the robots, join N2 from Durban back to town
- 7.1.1.2 Umtata (Origin), Umtata (Destination) ecbrcortd368(3100LI3100LI00048057)From Mthatha CBD area, turn left into N2, proceed straight by N2 road, turn left after bridge mtors, proceed straight to Fifth Avenue and you join N2 from Durban coming back to Umthatha
- 7.1.1.2 Umtata (Origin), Umtata (Destination) ecbrcortd367(3100Ll3100Ll00048056)From Mthatha CBD area, turn left into N2, proceed straight by N2 road, right turn by the N2 traffic lights, join Gerald Hawke's street, go straight and pass Hill Crest, join Mnyamanzi Street at Hillcrest Extenion, proceed straight to Maydene Farm and come back using the same route, join N2 to Mthatha.

- 7.1.1.2 Umtata (Origin), Umtata (Destination) ecbrcortd366(3100LI3100LI00048055)From Mthatha CBD area, turn left into N2, proceed straight by N2 road, left turn by the N2 traffic lights, join John Beer drive, proceed until you reach Gladys King Junior Secondary School, come back with the same route back to the traffic lights and join N2 back to Mthatha.
- 7.1.1.2 Umtata (Origin), Umtata (Destination) ecbrcortd348(3100Ll3100Ll00048053)From Mamela Taxi Rank join R61 to Ntshangase, Nkotana stop and pick and drop passengers back to town.
- 7.1.1.2 Umtata (Origin), Umtata (Destination) ecbrcortd349(3100Ll3100Ll00048054)From Mamela Taxi Rank join R61 to Sgubudu stop, KwaLufefeni, Ezimeyileni, Xaba, Mcothi, Cimela, Pumalishwa, KwaMajezi, Ntsebebacile, kuG, Emajola, Mpandela and pick and drop passengers to town.
- 7.1.1.2 Umtata (Origin), Umtata (Destination) ecbrcortd354(3100Ll3100Ll00048052)From Mamela Taxi Rank join R61 to Mpeko start to drop the following stops: Kaplan, Tshemese, KwaNcokazi, kwaMadosini, eClinic, kuGontyo, eBuntu, Centuli and back to town (pick the passengers)
- 7.1.1.2 Umtata (Origin), Umtata (Destination) ecbrcortd356(3100Ll3100Ll00048051)From Mamela Taxi Rank join R61 to Mbozisa start to drop to the following stops: Ntlanzi, Sigangeni, kwaNdungwana, Baziya forest and Mbozisa and back to town (pick the passengers).
- 7.1.1.2 Umtata (Origin), Umtata (Destination) ecbrcortd350(3100Ll3100Ll00048048)From Mamela Taxi Rank join R61 to Kwarini, Xongora, Ntilini, Tungwana, Makamba, Dwaleni, Konqeni, Sabe stop and pick and drop passengers to town.
- 7.1.1.2 Umtata (Origin), Umtata (Destination) ecbrcortd351(3100Ll3100Ll00048049)From Mamela Taxi Rank join R61 to Langeni start to drop to the following stops Tabase, Venkileni, Nombewu, Skrobeni, Lwandlana stop, Gqogqorha, Mpafane and back to town (pick the passengers)
- 7.1.1.3 Umtata (Origin), Umtata (Destination) ecbrcortd347(3100Ll3100Ll3100Ll00048050)From Mamela Taxi Rank join R61 to Maranisini Clinic, Radebe stop, Mavis, Komkhulu, Joyi, Mangisa, Matankini, Passage, Emangcwabeni, Siphambuka, and pick and drop passengers back to town.
- 7.1.1.3 Umtata (Origin), Umtata (Destination) ecbrcortd355(3100Ll3100Ll00048047)From Mamela Taxi Rank join R61 to Kambi start to drop to the following stops: Ezihagwini, Lusaka, Noluthando, Matshongwe stop, and back to town (pick the passengers)
- 7.1.1.3 Umtata (Origin), Umtata (Destination) ecbrcortd352(3100Ll3100Ll00048046)From Mamela Taxi Rank join R61 to Baziya start to drop to the following stops: Ngqunge stop, Mampingeni, Sigubudu, Makaula, Biziya Mission, Jungqe, Choghlan and back to town (pick passengers)
- 7.1.1.3 Umtata (Origin), Umtata (Destination) ecbrcortd353(3100Ll3100Ll00048045)From Mamela Taxi Rank join R61 Efata start to drop to following stops: Cicira, KwaSimango, Noluthando, KwaDosi, Emajonini, Ross, Erangeni, Ngcenganestop, Gqabata and back to town (pick the passengers)
- 7.1.1.3 Umtata (Origin), Umtata (Destination) ecbrcortd376(3100Ll3100Ll00048044)From Golden Egg Taxi rank join Qokolweni road, turn right to Tesco drive in Emasoka, turn to Emergency via Sun City proceed to Jam Alley, Jejane, Elityeni, turn right to Sopia, drop off and pick up via the same route.
- 7.1.1.3 Umtata (Origin), Umtata (Destination) ecbrcortd346(3100Ll3100Ll00048027)From Mamela Taxi Rank join R61 to Chris Hani stop at No 6 turn up to Ultra City junction stop, Zibaya, Lusanda, Lindile back to join R61 turn left to Bedford Hospital, pick Drop passengers and back to town with passengers
- 7.1.1.3 Umtata (Origin), Umtata (Destination) ecbrcortd345(3100Ll3100Ll00048026)From Mamela Taxi Rank join R61 to Slovo Park drop: Ematyeni stop, Slovo Gate, Mtheleli stop, Koyana stop, Mjulwa stop, Maqondana stop, Circle stop back to town (pick up passengers)
- 7.1.1.3 Umtata (Origin), Umtata (Destination) ecbrcortd372(3100Ll3100Ll00048028)From Circus Triangle Taxi rank, join R61 to Buntingville and turn right to join T30 and start drop off and pick up to the following stops: Two Trees, Mhlana, MaMpondo, Ndamase S.S.S. and return back at Nimhi stop via the same route.
- 7.1.1.3 Umtata (Origin), Umtata (Destination) ecbrcortd370(3100Ll3100Ll00048029)From Circus Triangle Taxi rank, join R61 to Corana and start to drop off and pick up to the following stops: Ntloko, Joyce, Vuma, Ngebulana, Ntongana, Ndlelembini and return back to Ngqeleni junction via the same route.
- 7.1.1.3 Umtata (Origin), Umtata (Destination) ecbrcortd373(3100Ll3100Ll00048031)From Circus Triangle Taxi rank, join R61 to Ngobozi and turn right across the bridge and pick up to the following stops: Tankini, Makalini, Mbulelo and Ntaphane via the same route.
- 7.1.1.4 Umtata (Origin), Umtata (Destination) ecbrcortd371(3100Ll3100Ll00048030)From Circus Triangle Taxi rank, join R61 to Misty Mount and start to drop off and pick up to the following stops: Lubobeni, Morrisson, St Patricks, Nkawukazi, Mazetsheni, Songqengqa, Nkosazan, Wholesale and return back via the same route.

- 7.1.1.4 Umtata (Origin), Umtata (Destination) ecbrcortd374(3100Ll3100Ll00048032)From Circus Triangle Taxi rank, join R61 to Ngqeleni and then turn right to T30 before Buntingville bridge, turn right to Mandlovini and start to drop off and pick up the following: Ndindimeni, Mandlovini and turn back to town in kwaNtsaka via the same route.
- 7.1.1.4 Umtata (Origin), Umtata (Destination) ecbrcortd381(3100Ll3100Ll00048033)From Golden Egg Taxi rank join N2 proceed straight, turn left to Ngweni, Sakhela to Madondile, turn left to Joko, to Mvezo, drop off and pick up via the same route.
- 7.1.1.4 Umtata (Origin), Umtata (Destination) ecbrcortd384(3100Ll3100Ll00048035)From Golden Egg Taxi rank join N2 proceed to Mthentu, turn right to Ndibela, Krune, drop off and pick up via the same route.
- 7.1.1.4 Umtata (Origin), Umtata (Destination) ecbrcortd382(3100Ll3100Ll00048034)From Golden Egg Taxi rank join N2 proceed to Bityi, Mqekezweni, to Julukuqu to Tyelebana, turn left to Malindi, drop off and pick up return via same route.
- 7.1.1.4 Umtata (Origin), Umtata (Destination) ecbrcortd386(3100Ll3100Ll00048037)From Golden Egg Taxi rank join N2 to Maweleni, turn left to Mandlovini, to Emaholweni, drop off and pick up via the same route.
- 7.1.1.4 Umtata (Origin), Umtata (Destination) ecbrcortd375(3100Ll3100Ll00048036)From Golden Egg Taxi rank join N2 to Holiday Inn, Enkulukweni, Ultra City, South Ridge (Turn left to South ridge), Sidwadwa, College, Amendu, Manpower, turn right to Upper Zimbane, Mpukwedlada, Bam Ekoneni, Eskolweni, turn right to Dalubuhle, Tip Top, Eskolweni, Eposini, Tripple Six, Emangcwabeni, turn right to Cash Build, ZamaZama to Capital, Enkontyweni, drop off and pick up, return via same route.
- 7.1.1.4 Umtata (Origin), Umtata (Destination) ecbrcortd385(3100Ll3100Ll00048039)From Golden Egg Taxi rank join N2 to Xugxwala, turn right to Mqekezweni, turn left to Julukuqu, Mpikwana, Gxwalubomvu, turn left to Msana, drop off and pick up via the same route.
- 7.1.1.4 Umtata (Origin), Umtata (Destination) ecbrcortd380(3100Ll3100Ll00048038)From Golden Egg Taxi rank join N2 to Qweqwe, Payne, proceed to Maweleni, New Town to Upper Qweqwe, proceed to Centuli, turn back to Mthentu, Mzinya, Mbashe drop off and pick up via the same route.
- 7.1.1.4 Umtata (Origin), Umtata (Destination) ecbrcortd379(3100Ll3100Ll00048041)From Golden Egg Taxi rank join N2, turn left at first robots to Southern wood, proceed to Weirs Cash and Carry junction to Metro, turn to Ostrich, proceed to Kuyasa, turn left to Vulindlela Heights, Pick and Pay, Falcon Street, Distillers to King Fish, turn to Flamingo drive, to Ntsasa, drop off and pick up via same route.
- 7.1.1.5 Umtata (Origin), Umtata (Destination) ecbrcortd383(3100Ll3100Ll00048040)From Golden Egg Taxi rank join N2, proceed to Ematyeni Engqina to Lukhwethu, China, Mkhweza to Daligugu, drop off and pick up via same route.
- 7.1.1.5 Umtata (Origin), Umtata (Destination) ecbrcortd378(3100Ll3100Ll00048043)From Golden Egg Taxi rank join Nto Mthatha General Hospital, proceed to Fort Gale, straight to Sissons Street to Nelson Mandela Hospital back to Myezo and Unitra, drop off and pick up via same route.
- 7.1.1.5 Umtata (Origin), Umtata (Destination) ecbrcortd377(3100Ll3100Ll00048042)From Golden Egg Taxi rank join N2, turn left to Southern Wood, proceed to Ezintsimbini to main circle, drop off and pickk up via the same route.
- 7.1.1.5 Siwalala Taxi Rank (Origin), Umtata (Destination) ecbrcortd362(30014l3100Ll00048066)From Umtata main rank up to York Road, turn right Nelson Mandela Drive, Pass Umtata General Hospital, through Myezo, Holiday Inn, new Payne, Ngxubevange, (drop off and pick up) turn back on the same route.
- 7.1.1.5 Siwalala Taxi Rank (Origin), Umtata (Destination) ecbrcortd360(30014l3100Ll00048067)From Umtata main rank up to York Road, turn right Nelson Mandela Drive, to Ultra City, turn left, pass Eastern Cape Technikon after facility turn right to New Payne (drop off and pick up)
- 7.1.1.5 Siwalala Taxi Rank (Origin), Umtata (Destination) ecbrcortd365(30014l3100Ll00048065)From Umtata main rank up to York Road, turn right Nelson Mandela Drive, Pass Umtata General Hospital, Myezo, Holiday Inn, Qewqwe and turn left at Maweleni bus stop to Ntshele Location and turn back o the same route (drop off and pick up).
- 7.1.1.5 Siwalala Taxi Rank (Origin), Umtata (Destination) ecbrcortd363(30014I3100L100048064)From Umtata main rank up to York Road, turn right Nelson Mandela Drive, Pass Umtata General Hospital, Myezo, Holiday Inn, Old Nkululekwani. Pass Umtata city and turn right to Old Payne (drop off and return with the same route)
- 7.1.1.5 Siwalala Taxi Rank (Origin), Umtata (Destination) ecbrcortd361(30014I3100LI00048062)From Umtata main rank up to York Road, turn right Nelson Mandela Drive, Pass Umtata General Hospital, Myezo, Holiday Inn, Old Nkululekwani and drive through Ultra City and turn to Old Payne (drop off and pick up)
- 7.1.1.5 Siwalala Taxi Rank (Origin), Umtata (Destination) ecbrcortd364(30014l3100Ll00048063)From Umtata main rank up to York Road, turn right Nelson Mandela Drive, Pass Umtata General Hospital, Myezo, Holiday Inn, Old Nkululekwani, pass Ultra City, Payne to Qweqwe, turn right to Luthuthu and return with the same route (drop off and pick up)

- 7.1.1.5 Siwalala Taxi Rank (Origin), Siwalala Taxi Rank (Destination) ecbrcortd359(30014I30014I00048061)From Umtata main rank up to York Road, turn right Nelson Mandela Drive, Pass Umtata General Hospital, Myezo, Holiday Inn, Old Nkululekwani and drive through Ultra City to Lindile area and back to Umtata Taxi Rank (dropping off and picking up the same route).
- 7.1.1.6 Siwalala Taxi Rank (Origin), Umtata NU (King Sabata Dalindyebo Rural) (Destination) ecbrcortd023(30014I3202US00046706)From Umtata main Taxi Rank to locations along N2 to Sibangweni, Maqanyeni, Gotyibeni, Lurasini, Bafazi, Mhlakulo, Tankini and Jojweni and back to Umtata main Taxi Rank
- 7.1.1.6 Siwalala Taxi Rank (Origin), Pietermaritzburg (PMB/Msunduzi) (Destination) ecbrcortd016(30014I22068T10046672)From Umtata Taxi Rank along N2 to join Umzimkhulu route at Weza Junction to Pietermaritzburg and return
- 7.1.1.6 Siwalala Taxi Rank (Origin), Cape Town CBD (City of Cape Town) (Destination) ecbrcortd017(30014I4209SS10046673)From Umtata Taxi Rank along N2 join R63 Komga, King William's Town, join N2
  Peddie, Grahamstown to Port Elizabeth, Humansdorp, Plettenberg Bay, Knysna, George, Mossel Bay, Riversdale,
  Swellendam, Strank to Cape Town and return
- 7.1.1.6 Umtata (Origin), Umtata (Destination) ecbrcortd343(3100Ll3100Ll00048024)From Mamela Taxi Rank join R61 to Police Camp, Central, Fort Gale, Nelson Mandela Hospital and pick up and drop passengers back to town.
- 7.1.1.6 Siwalala Taxi Rank (Origin), Cape Town CBD (City of Cape Town) (Destination) ecbrcortd018(30014I4209SS10046674)From Umtata Taxi Rank join R61 to Engcobo, Cofimvaba, Queenstown turn left
  join R61 to Tarkastad, Cradock, Graaff Reinet, via Aberdeen, Beaufort West turn left join in Lower Ramra, Laingsburg,
  Touws River, Worcester, Paarl to Cape Town and return
- 7.1.1.6 Siwalala Taxi Rank (Origin), Siwalala Taxi Rank (Destination) ecbrcortd022(30014l30014l00046705)From Umtata Main Taxi Rank to any point within Umtata and return back to main rank

1) AOECORTL11325 2) S. NGQUKUMBA 7911075487083

3) PHELANI STORE, P.O. BOX 81, UMTATA, 5099 UMTATA TAXI OWNERS ASSOCIATION

4) not available New OL

5) 1 x 14 (Seating)

6)

Gazette Number: ORT104NAT (19 Nov 2015)

- 7.1.) Proposed List of Routes
- 7.1.1.) Minibus taxi-type service
- 7.1.1.1. Siwalala Taxi Rank (Origin), Siwalala Taxi Rank (Destination) ecbrcortd022(30014l30014l00046705)From Umtata Main Taxi Rank to any point within Umtata and return back to main rank
- 7.1.1.2. Siwalala Taxi Rank (Origin), Cape Town CBD (City of Cape Town) (Destination) ecbrcortd018(30014I4209SS10046674)From Umtata Taxi Rank join R61 to Engcobo, Cofimvaba, Queenstown turn left join R61 to Tarkastad, Cradock, Graaff Reinet, via Aberdeen, Beaufort West turn left join in Lower Ramra, Laingsburg, Touws River, Worcester, Paarl to Cape Town and return
- 7.1.1.3. Umtata (Origin), Umtata (Destination) ecbrcortd343(3100Ll3100Ll00048024)From Mamela Taxi Rank join R61 to Police Camp, Central, Fort Gale, Nelson Mandela Hospital and pick up and drop passengers back to town.
- 7.1.1.4. Siwalala Taxi Rank (Origin), Pietermaritzburg (PMB/Msunduzi) (Destination) ecbrcortd016(30014I22068T10046672)From Umtata Taxi Rank along N2 to join Umzimkhulu route at Weza Junction to Pietermaritzburg and return
- 7.1.1.5. Siwalala Taxi Rank (Origin), Umtata NU (King Sabata Dalindyebo Rural) (Destination) ecbrcortd023(30014l3202US00046706)From Umtata main Taxi Rank to locations along N2 to Sibangweni, Maqanyeni, Gotyibeni, Lurasini, Bafazi, Mhlakulo, Tankini and Jojweni and back to Umtata main Taxi Rank
- 7.1.1.6. Siwalala Taxi Rank (Origin), Umtata (Destination) ecbrcortd361(30014I3100LI00048062)From Umtata main rank up to York Road, turn right Nelson Mandela Drive, Pass Umtata General Hospital, Myezo, Holiday Inn, Old Nkululekwani and drive through Ultra City and turn to Old Payne (drop off and pick up)
- 7.1.1.7. Siwalala Taxi Rank (Origin), Umtata (Destination) ecbrcortd364(30014I3100Ll00048063)From Umtata main rank up to York Road, turn right Nelson Mandela Drive, Pass Umtata General Hospital, Myezo, Holiday Inn, Old Nkululekwani, pass Ultra City, Payne to Qweqwe, turn right to Luthuthu and return with the same route (drop off and pick up)
- 7.1.1.8. Siwalala Taxi Rank (Origin), Umtata (Destination) ecbrcortd363(30014l3100Ll00048064)From Umtata main rank up to York Road, turn right Nelson Mandela Drive, Pass Umtata General Hospital, Myezo, Holiday Inn, Old Nkululekwani. Pass Umtata city and turn right to Old Payne (drop off and return with the same route)

- 7.1.1.9. Siwalala Taxi Rank (Origin), Umtata (Destination) ecbrcortd365(30014l3100Ll00048065)From Umtata main rank up to York Road, turn right Nelson Mandela Drive, Pass Umtata General Hospital, Myezo, Holiday Inn, Qewqwe and turn left at Maweleni bus stop to Ntshele Location and turn back o the same route (drop off and pick up).
- 7.1.1.1 Siwalala Taxi Rank (Origin), Umtata (Destination) ecbrcortd362(30014l3100Ll00048066)From Umtata main rank up to York Road, turn right Nelson Mandela Drive, Pass Umtata General Hospital, through Myezo, Holiday Inn, new Payne, Ngxubevange, (drop off and pick up) turn back on the same route.
- 7.1.1.1 Siwalala Taxi Rank (Origin), Umtata (Destination) ecbrcortd360(30014l3100Ll00048067)From Umtata main rank up to York Road, turn right Nelson Mandela Drive, to Ultra City, turn left, pass Eastern Cape Technikon after facility turn right to New Payne (drop off and pick up)
- 7.1.1.1 Umtata (Origin), Umtata (Destination) ecbrcortd377(3100Ll3100Ll00048042)From Golden Egg Taxi rank join N2, turn left to Southern Wood, proceed to Ezintsimbini to main circle, drop off and pickk up via the same route.
- 7.1.1.1 Umtata (Origin), Umtata (Destination) ecbrcortd378(3100Ll3100Ll00048043)From Golden Egg Taxi rank join Nto Mthatha General Hospital, proceed to Fort Gale, straight to Sissons Street to Nelson Mandela Hospital back to Myezo and Unitra, drop off and pick up via same route.
- 7.1.1.1 Umtata (Origin), Umtata (Destination) ecbrcortd383(3100Ll3100Ll00048040)From Golden Egg Taxi rank join N2, proceed to Ematyeni Engqina to Lukhwethu, China, Mkhweza to Daligugu, drop off and pick up via same route.
- 7.1.1.1 Umtata (Origin), Umtata (Destination) ecbrcortd379(3100Ll3100Ll00048041)From Golden Egg Taxi rank join N2, turn left at first robots to Southern wood, proceed to Weirs Cash and Carry junction to Metro, turn to Ostrich, proceed to Kuyasa, turn left to Vulindlela Heights, Pick and Pay, Falcon Street, Distillers to King Fish, turn to Flamingo drive, to Ntsasa, drop off and pick up via same route.
- 7.1.1.1 Umtata (Origin), Umtata (Destination) ecbrcortd380(3100LI3100LI00048038)From Golden Egg Taxi rank join N2 to Qweqwe, Payne, proceed to Maweleni, New Town to Upper Qweqwe, proceed to Centuli, turn back to Mthentu, Mzinya, Mbashe drop off and pick up via the same route.
- 7.1.1.1 Umtata (Origin), Umtata (Destination) ecbrcortd385(3100Ll3100Ll00048039)From Golden Egg Taxi rank join N2 to Xugxwala, turn right to Mqekezweni, turn left to Julukuqu, Mpikwana, Gxwalubomvu, turn left to Msana, drop off and pick up via the same route.
- 7.1.1.1 Umtata (Origin), Umtata (Destination) ecbrcortd375(3100LI3100LI00048036)From Golden Egg Taxi rank join N2 to Holiday Inn, Enkulukweni, Ultra City, South Ridge (Turn left to South ridge), Sidwadwa, College, Amendu, Manpower, turn right to Upper Zimbane, Mpukwedlada, Bam Ekoneni, Eskolweni, turn right to Dalubuhle, Tip Top, Eskolweni, Eposini, Tripple Six, Emangcwabeni, turn right to Cash Build, ZamaZama to Capital, Enkontyweni, drop off and pick up, return via same route.
- 7.1.1.1 Umtata (Origin), Umtata (Destination) ecbrcortd386(3100Ll3100Ll00048037)From Golden Egg Taxi rank join N2 to Maweleni, turn left to Mandlovini, to Emaholweni, drop off and pick up via the same route.
- 7.1.1.2 Umtata (Origin), Umtata (Destination) ecbrcortd382(3100Ll3100Ll00048034)From Golden Egg Taxi rank join N2 proceed to Bityi, Mqekezweni, to Julukuqu to Tyelebana, turn left to Malindi, drop off and pick up return via same route.
- 7.1.1.2 Umtata (Origin), Umtata (Destination) ecbrcortd384(3100Ll3100Ll00048035)From Golden Egg Taxi rank join N2 proceed to Mthentu, turn right to Ndibela, Krune, drop off and pick up via the same route.
- 7.1.1.2 Umtata (Origin), Umtata (Destination) ecbrcortd374(3100Ll3100Ll00048032)From Circus Triangle Taxi rank, join R61 to Ngqeleni and then turn right to T30 before Buntingville bridge, turn right to Mandlovini and start to drop off and pick up the following: Ndindimeni, Mandlovini and turn back to town in kwaNtsaka via the same route.
- 7.1.1.2 Umtata (Origin), Umtata (Destination) ecbrcortd381(3100Ll3100Ll30048033)From Golden Egg Taxi rank join N2 proceed straight, turn left to Ngweni, Sakhela to Madondile, turn left to Joko, to Mvezo, drop off and pick up via the same route.
- 7.1.1.2 Umtata (Origin), Umtata (Destination) ecbrcortd371(3100Ll3100Ll00048030)From Circus Triangle Taxi rank, join R61 to Misty Mount and start to drop off and pick up to the following stops: Lubobeni, Morrisson, St Patricks, Nkawukazi, Mazetsheni, Songqengqa, Nkosazan, Wholesale and return back via the same route.
- 7.1.1.2 Umtata (Origin), Umtata (Destination) ecbrcortd373(3100Ll3100Ll00048031)From Circus Triangle Taxi rank, join R61 to Ngobozi and turn right across the bridge and pick up to the following stops: Tankini, Makalini, Mbulelo and Ntaphane via the same route.
- 7.1.1.2 Umtata (Origin), Umtata (Destination) ecbrcortd372(3100Ll3100Ll00048028)From Circus Triangle Taxi rank, join R61 to Buntingville and turn right to join T30 and start drop off and pick up to the following stops: Two Trees, Mhlana,

- MaMpondo. Ndamase S.S.S. and return back at Nimhi stop via the same route.
- 7.1.1.2 Umtata (Origin), Umtata (Destination) ecbrcortd370(3100Ll3100Ll00048029)From Circus Triangle Taxi rank, join R61 to Corana and start to drop off and pick up to the following stops: Ntloko, Joyce, Vuma, Ngebulana, Ntongana, Ndlelembini and return back to Nggeleni junction via the same route.
- 7.1.1.2 Umtata (Origin), Umtata (Destination) ecbrcortd345(3100Ll3100Ll00048026)From Mamela Taxi Rank join R61 to Slovo Park drop: Ematyeni stop, Slovo Gate, Mtheleli stop, Koyana stop, Mjulwa stop, Maqondana stop, Circle stop back to town (pick up passengers)
- 7.1.1.2 Umtata (Origin), Umtata (Destination) ecbrcortd346(3100Ll3100Ll00048027)From Mamela Taxi Rank join R61 to Chris Hani stop at No 6 turn up to Ultra City junction stop, Zibaya, Lusanda, Lindile back to join R61 turn left to Bedford Hospital, pick Drop passengers and back to town with passengers
- 7.1.1.3 Umtata (Origin), Umtata (Destination) ecbrcortd376(3100Ll3100Ll00048044)From Golden Egg Taxi rank join Qokolweni road, turn right to Tesco drive in Emasoka, turn to Emergency via Sun City proceed to Jam Alley, Jejane, Elityeni, turn right to Sopia, drop off and pick up via the same route.
- 7.1.1.3 Umtata (Origin), Umtata (Destination) ecbrcortd353(3100Ll3100Ll00048045)From Mamela Taxi Rank join R61 Efata start to drop to following stops: Cicira, KwaSimango, Noluthando, KwaDosi, Emajonini, Ross, Erangeni, Ngcenganestop, Gqabata and back to town (pick the passengers)
- 7.1.1.3 Umtata (Origin), Umtata (Destination) ecbrcortd352(3100Ll3100Ll00048046)From Mamela Taxi Rank join R61 to Baziya start to drop to the following stops: Ngqunge stop, Mampingeni, Sigubudu, Makaula, Biziya Mission, Jungqe, Choghlan and back to town (pick passengers)
- 7.1.1.3 Umtata (Origin), Umtata (Destination) ecbrcortd355(3100Ll3100Ll00048047)From Mamela Taxi Rank join R61 to Kambi start to drop to the following stops: Ezihagwini, Lusaka, Noluthando, Matshongwe stop, and back to town (pick the passengers)
- 7.1.1.3 Umtata (Origin), Umtata (Destination) ecbrcortd350(3100Ll3100Ll00048048)From Mamela Taxi Rank join R61 to Kwarini, Xongora, Ntilini, Tungwana, Makamba, Dwaleni, Konqeni, Sabe stop and pick and drop passengers to town.
- 7.1.1.3 Umtata (Origin), Umtata (Destination) ecbrcortd351(3100Ll3100Ll300d48049)From Mamela Taxi Rank join R61 to Langeni start to drop to the following stops Tabase, Venkileni, Nombewu, Skrobeni, Lwandlana stop, Gqogqorha, Mpafane and back to town (pick the passengers)
- 7.1.1.3 Umtata (Origin), Umtata (Destination) ecbrcortd356(3100Ll3100Ll00048051)From Mamela Taxi Rank join R61 to Mbozisa start to drop to the following stops: Ntlanzi, Sigangeni, kwaNdungwana, Baziya forest and Mbozisa and back to town (pick the passengers).
- 7.1.1.3 Umtata (Origin), Umtata (Destination) ecbrcortd347(3100Ll3100Ll00048050)From Mamela Taxi Rank join R61 to Maranisini Clinic, Radebe stop, Mavis, Komkhulu, Joyi, Mangisa, Matankini, Passage, Emangcwabeni, Siphambuka, and pick and drop passengers back to town.
- 7.1.1.3 Umtata (Origin), Umtata (Destination) ecbrcortd349(3100Ll3100Ll00048054)From Mamela Taxi Rank join R61 to Sgubudu stop, KwaLufefeni, Ezimeyileni, Xaba, Mcothi, Cimela, Pumalishwa, KwaMajezi, Ntsebebacile, kuG, Emajola, Mpandela and pick and drop passengers to town.
- 7.1.1.3 Umtata (Origin), Umtata (Destination) ecbrcortd354(3100Ll3100Ll00048052)From Mamela Taxi Rank join R61 to Mpeko start to drop the following stops: Kaplan, Tshemese, KwaNcokazi, kwaMadosini, eClinic, kuGontyo, eBuntu, Centuli and back to town (pick the passengers)
- 7.1.1.4 Umtata (Origin), Umtata (Destination) ecbrcortd348(3100Ll3100Ll00048053)From Mamela Taxi Rank join R61 to Ntshangase, Nkotana stop and pick and drop passengers back to town.
- 7.1.1.4 Umtata (Origin), Umtata (Destination) ecbrcortd366(3100Ll3100Ll00048055)From Mthatha CBD area, turn left into N2, proceed straight by N2 road, left turn by the N2 traffic lights, join John Beer drive, proceed until you reach Gladys King Junior Secondary School, come back with the same route back to the traffic lights and join N2 back to Mthatha.
- 7.1.1.4 Umtata (Origin), Umtata (Destination) ecbrcortd367(3100LI3100LI00048056)From Mthatha CBD area, turn left into N2, proceed straight by N2 road, right turn by the N2 traffic lights, join Gerald Hawke's street, go straight and pass Hill Crest, join Mnyamanzi Street at Hillcrest Extenion, proceed straight to Maydene Farm and come back using the same route, join N2 to Mthatha.
- 7.1.1.4 Umtata (Origin), Umtata (Destination) ecbrcortd368(3100Ll3100Ll00048057)From Mthatha CBD area, turn left into N2, proceed straight by N2 road, turn left after bridge mtors, proceed straight to Fifth Avenue and you join N2 from Durban coming back to Umthatha

- 7.1.1.4 Umtata (Origin), Umtata (Destination) ecbrcortd369(3100Ll3100Ll00048058)From Mthatha North Crest rank, turn left at the Kentucky robots, join N2 from Durban pass robots on the N2, turn left after robots join Nqadu road, go straight to Phase 1, Phase 2, Phase 3 and come back again to join the John Beer Drive to the robots, join N2 from Durban back to town.
- 7.1.1.4 Umtata (Origin), Umtata (Destination) ecbrcortd357(3100Ll3100Ll00048059)From Ngangelizwe, Ikwezi, Waterfall taxi sub-rank with passengers to any point within Umtata dropping down and picking passengers, dropping down and picking up passengers on the way back.
- 7.1.1.4 Umtata (Origin), Umtata (Destination) ecbrcortd358(3100Ll3100Ll00048060)From Ngangelizwe, Ikwezi, Waterfall taxi sub-rank with passengers to locations along N2, dropping down and picking up passengers at Southernwood, Zimbane Valley, Eskom, Unitra, Hospital and Transkei college and return back with passengers, dropping down and picking up passengers on the way to the sub-rank.
- 7.1.1.4 Siwalala Taxi Rank (Origin), Siwalala Taxi Rank (Destination) ecbrcortd359(30014I30014I00048061)From Umtata main rank up to York Road, turn right Nelson Mandela Drive, Pass Umtata General Hospital, Myezo, Holiday Inn, Old Nkululekwani and drive through Ultra City to Lindile area and back to Umtata Taxi Rank (dropping off and picking up the same route).
- 7.1.1.4 Siwalala Taxi Rank (Origin), Durban Metro (Destination) ecbrcortd039(30014I21004R10046729)From Umtata main taxi rank along N2 to join a route to Pietermaritzburg at Weza junction to Durban via Pietermaritzburg and return
- 7.1.1.4 Umtata (Origin), Umtata (Destination) ecbrcortd344(3100Ll3100Ll00048025)From Mamela Taxi Rank join R61 to to Mandela Park, start to drop to the following stops: Ezinkunini, Ezigusheni, turn left to Mandela, JJ stop, Funda stop, Paraffin, Emagqirheni stop, Fix Stop, Datyana Stop, Circle and back to town (pick up passengers)
- 7.1.1.5 Siwalala Taxi Rank (Origin), Durban CBD (Durban Metro) (Destination) ecbrcortd038(30014I2206LS10046728)From Umtata main taxi rank along N2 to Durban (South Coast route) and return
- 7.1.1.5 Siwalala Taxi Rank (Origin), Rustenburg (Destination) ecbrcortd037(30014l6100IN10046727)From Umtata main taxi rank along N2 and join route to Kokstad and pass through Kokstad and Bulwa to join N3 and go via Johannesburg to Rustenburg and return (no passengers to be picked up en route)
- 7.1.1.5 Siwalala Taxi Rank (Origin), Johannesburg Other (Johannesburg South) (Destination) ecbrcortd034(30014l12059J10046723)From Umtata main taxi rank along R61 to Engcobo, Queenstown, Aliwal North, via Bloemfontein, join N1 to Johannesburg. (no passengers to be picked up en route)
- 7.1.1.5 Siwalala Taxi Rank (Origin), Johannesburg Other (Johannesburg South) (Destination) ecbrcortd036(30014l12059J10046726)From Umtata main taxi rank along N2 and join route to Umzimkhulu at Weza junction via Pietermaritzburg to Johannesburg and return (no passengers to be picked up en route)
- 7.1.1.5 Siwalala Taxi Rank (Origin), Rustenburg (Destination) ecbrcortd035(30014I12059J10046724)From Umtata main taxi rank along R61 to Engcobo join the route to Elliot, Barkley East, Aliwal North bypass Bloemfontein join N1 and later R30 to Rustenburg (no passengers to be picked up en route)
- 7.1.1.5 Siwalala Taxi Rank (Origin), Umzimkulu (Destination) ecbrcortd033(30014l3100LL10046722)From Umtata main taxi rank along N2 and turn left at Weza to Umzimkhulu and return (no passengers to be picked up en route)
- 7.1.1.5 Siwalala Taxi Rank (Origin), Bizana (Destination) ecbrcortd031(30014l31001F10046720)From Umtata main taxi rank along N2 turn right at Phakade Junction towards Magusheni and turn left at Magusheni to Bizana and return (no passengers to be picked up en route)
- 7.1.1.5 Siwalala Taxi Rank (Origin), Matatiele (Destination) ecbrcortd032(30014I2100D510046721)From Umtata main taxi rank along N2 and turn left to join R56 to Matatiele and return (no passengers to be picked up en route)
- 7.1.1.5 Siwalala Taxi Rank (Origin), Mount Frere (Destination) ecbrcortd030(30014I3100O310046719)From Umtata main taxi rank along Nr to Mount Frere and return (no passengers to be picked up en route)
- 7.1.1.5 Siwalala Taxi Rank (Origin), Idutywa (Destination) ecbrcortd027(30014I31008B10046715)From Umtata Main Taxi Rank along N2 to Idutywa and return. (no passengers to be picked up en route)
- 7.1.1.6 Siwalala Taxi Rank (Origin), Butterworth (Destination) ecbrcortd028(30014I31002F10046716)From Umtata Main Taxi Rank along N2 to Butterworth and return (no passengers to be picked up en route)
- 7.1.1.6 Siwalala Taxi Rank (Origin), Engcobo (Destination) ecbrcortd029(30014l31005D10046718)From Umtata Main Taxi Rank to Engcobo Taxi Rank and return (no passengers to be picked up en route)
- 7.1.1.6 Umtata (Origin), Port St Johns (Destination) ecbrcortd026(3100Ll3100HF10046714)From Umtata Circus Triangle Rank along R61 to Port St. Johns and return

- 7.1.1.6 Umtata (Origin), Libode (Destination) ecbrcortd025(3100Ll3100BW10046709)From Umtata Circus Triangle rank along R61 to Libode and Ntlaza Hospital and return
- 7.1.1.6 Siwalala Taxi Rank (Origin), Cape Town CBD (City of Cape Town) (Destination) ecbrcortd017(30014I4209SS10046673)From Umtata Taxi Rank along N2 join R63 Komga, King William's Town, join N2 Peddie, Grahamstown to Port Elizabeth, Humansdorp, Plettenberg Bay, Knysna, George, Mossel Bay, Riversdale, Swellendam, Strank to Cape Town and return
- 7.1.1.6 Siwalala Taxi Rank (Origin), Mganduli (Destination) ecbrcortd024(30014l3100EK00046708)From Umtata main taxi rank along N2 to Idutywa and turn left at Viedgesville to Mqanduli and return
- 1) AOECORTL11325 2) S. GILIKIDLA 7405115782082

New OI

3) P.O. BOX105, NGQELENI, NGQELENI, 5100 NGQELENI TAXI ASSOCIATION

4) not available

5) 1 x 15 (Seating)

6)

- 7.1.) Proposed List of Routes
- 7.1.1.) Minibus taxi-type service
- 7.1.1.1. Nggeleni (Origin), Umtata (Destination) ecbrcortd085(3100F73100Ll10046808)From Nggeleni join R61 at Corona junction to Umtata taxi rank and return
- 7.1.1.2. Nggeleni (Origin), Johannesburg Other (Johannesburg South) (Destination) ecbrcortd098(3100F712059J10046822)From Ngqeleni taxi rank join R61 to Engcobo, Queenstown, Aliwal North via Bloemfontein, join N1 to Johannesburg and return
- 7.1.1.3. Ngqeleni (Origin), Bizana (Destination) ecbrcortd095(3100F731001F10046819)From Ngqeleni taxi rank join R61 to Umtata along N2 to Mount Frere, Mount Ayliff, turn right at Phakade junction towards Magusheni and turn left at Magusheni to Bizana and return.
- 7.1.1.4. Ngqeleni (Origin), Matatiele (Destination) ecbrcortd096(3100F72100D510046820)From Ngqeleni to Umtata along N2 and turn left to join R56 to Matatiele and return.
- 7.1.1.5. Nggeleni (Origin), Engcobo (Destination) ecbrcortd094(3100F731005D10046818)From Nggeleni taxi rank join R61 to Engcobo and return.
- 7.1.1.6. Ngqeleni (Origin), Port St Johns (Destination) ecbrcortd091(3100F73100HF10046815)From Ngqeleni to Port St. Johns
- 7.1.1.7. Ngqeleni (Origin), Butterworth (Destination) ecbrcortd093(3100F731002F10046817)From Ngqeleni taxi rank along N2 to Butterworth and return.
- 7.1.1.8. Ngqeleni (Origin), Idutywa (Destination) ecbrcortd092(3100F731008B10046816)From Ngqeleni rank turn left at Corona junction to Umtata and take N2 to Idutywa and return.
- 7.1.1.9. Nggeleni (Origin), Nggeleni (Destination) ecbrcortd089(3100F73100F700046813)From Nggeleni to Mketo, Lutsheko, Dlanjwa, Ntlaza hospital and return.
- Ntlaza (Ngqeleni) (Origin), Ntlaza (Ngqeleni) (Destination) ecbrcortd090(320Al6320Al600046814)From Ntlaza to Mampondomiseni, Mdumazulu, Old Bunting, Nothintsila, Hluleka and return.
- 7.1.1.1 Ngqeleni (Origin), Mthatha Mouth (King Sabata Dalindyebo Rural) (Destination) ecbrcortd087(3100F7320AI710046811)From Ngqeleni turn left at Coffee shop to Mqwangqweni, Msintsini, Lujizweni, Canzibe, Zixambuzi, Ntshilini, Mthatha Mouth and return.
- 7.1.1.1 Ntlaza (Ngqeleni) (Origin), Umtata (Destination) ecbrcortd086(320Al63100Ll10046809)From Ntlaza rank to Umtata and
- 7.1.1.1 Nggeleni (Origin), Cape Town CBD (City of Cape Town) (Destination) ecbrcortd104(3100F74209SS10046828)From Ngqeleni taxi rank join R61 to Umtata to join N2 to King William's Town, Peddie, Port Elizabeth, Mossel Bay to Cape Town and return.
- Nggeleni (Origin), Pietermaritzburg (PMB/Msunduzi) (Destination) ecbrcortd103(3100F722068T10046827)From 7.1.1.1 Ngqeleni taxi rank join R61 to Umtata to join N2 to Pietermaritzburg and return.
- Nggeleni (Origin), Durban CBD (Durban Metro) (Destination) ecbrcortd102(3100F72206LS10046826)From Nggeleni Taxi rank join R61 to Umtata along N2 to Durban (South Coast route) and return.

- 7.1.1.1 Ngqeleni (Origin), Johannesburg Other (Johannesburg South) (Destination) ecbrcortd100(3100F712059J10046824)From Ngqeleni taxi rank join R61 to Umtata along N2 and join foute to Umzimkhulu to Weza junction via Pietermaritzburg to Johannesburg and return.
- 7.1.1.1 Ngqeleni (Origin), Umzimkulu (Destination) ecbrcortd097(3100F73100LL10046821)From Ngqeleni join R61 to Umtata along N2 and turn left at Weza ot Umzimkhulu and return.
- 7.1.1.1 Ngqeleni (Origin), Johannesburg Other (Johannesburg South) (Destination) ecbrcortd099(3100F712059J10046823)From Ngqeleni taxi rank join R61 to Engcobo join route to Elliot, Barkly East, Aliwal North via Bloemfontein join N1 to Johannesburg and return.
- 7.1.1.1 Ngqeleni (Origin), Rustenburg (Destination) ecbrcortd101(3100F76100IN10046825)From Ngqeleni taxi rank join R61 to Queenstown to join N1 and R30 to Rustenburg and return.
- 7.1.1.2 Ngqeleni (Origin), Cape Town CBD (City of Cape Town) (Destination) ecbrcortd105(3100F74209SS10046829)From Ngqeleni taxi rank join R61 to Umtata to Queenstown, Graaff Reintet, Laingsburg, Cape Town and return.
- 1) AOECORTL11326 2) SIBUSISO BHUTANA GOSO 8 7908086312086
- 4) LECORTL65664 Amendment of Route
- 6)
- 3) P.O. BOX 227, QUMBU, QUMBU, 5180 QUMBU UNCEDO SERVICE TAXI ASSOCIATION
- 5) 1 x 15 (Seating)

- 7.1.) Proposed List of Routes
- 7.1.1.) Minibus taxi-type service
- 7.1.1.1. Qumbu (Origin), Kimberley (Destination) ecbrcortd266(3100NG91009M10047377)From Qumbu to rank join N2 to Mthatha, Engcobo, Cofimvaba, Queenstown, Tarkastad, Cradock, Graaff Reinet, Aberdeen, join Beaufort West, Cape Town, Malmesbury, Black Mountain, Springbok, Upington, Kimberley, drop off and pick up and return back to Qumbu rank.
- 7.1.1.2. Qumbu (Origin), Cape Town CBD (City of Cape Town) (Destination) ecbrcortd265(3100NG4209SS10047376)From Qumbu join N2 to Mthatha, Idutywa, Komga, Butterworth, East London via King William's Town, Peddie, Grahamstown, Port Elizabeth, Knysna, Mossel Bay, George, Grabou, Sommerset East to Cape Town, drop off and pick up and return back to Qumbu rank
- 7.1.1.3. Qumbu (Origin), Cape Town CBD (City of Cape Town) (Destination) ecbrcortd264(3100NG4209SS10047375)From Qumbu rank join N2 to Tsolo, Maclear, Elliot, Indwe, Dordrecht, Molteno, Middleburg, Hanover, Three Sisters, Beaufort West, Laingsburg, Worcester, Paarl, Belville to Cape Town, Drop off and pick up and return back to Qumbu rank.
- 7.1.1.4. Qumbu (Origin), Port Edward (Umtamvuma/Port Edward) (Destination) ecbrcortd255(3100NG2206FG10047366)From Qumbu rank to Port Edward via Bizana,Mount Frere via Ntabankulu to Mount Ayliff, Pakade, Flagstaff, Magusheni to Mzamba, drop off and ppick up and return back to Qumbu rank.
- 7.1.1.5. Qumbu (Origin), Pretoria (Destination) ecbrcortd262(3100NG1100HM10047373)From Qumbu rank join N2 to Pretoria via Rustenburg, drop off and pick up and return back to Qumbu rank.
- 7.1.1.6. Qumbu (Origin), Port Elizabeth (Destination) ecbrcortd253(3100NG3100NP10047362)From Qumbu to Port Elizabeth, via Mvumelwano, Ndwane, Lower Roza, Tsitsa, Mbokotwana, Laleni, Lotana, Tsolo junction via Tsolo back to N2 to Mthatha via Sidwadweni, Mthatha join N2 to Idutywa, Butterworth via East London, Komga, Bhisho, King William's Town, Grahamstown, Peddie to Port Elizabeth, drop off and pick up and return to Qumbu rank.
- 7.1.1.7. Qumbu (Origin), Lusikisiki (Destination) ecbrcortd254(3100NG3100C910047364)From Qumbu rank to Lusikisiki via Mthatha, Ngqeleni, Libode, Port St Johns to Lusikisiki, drop off and pick up and return back to Qumbu rank.
- 7.1.1.8. Qumbu (Origin), Tshikitsha (Mhlontlo Rural) (Destination) ecbrcortd251(3100NG320AJS00047357)From Qumbu rank to Katkop via Marambeni, Mahlungulu, Qanqu, Ntaboduli, Ngxaxha, Maladini, Sofonia, Kotlopong, Khubusi, Gqwesa, Mjikelweni, Mdabukweni, Etwa, Qutira, Ndakeni, Tshikitsha, drop off and pick up and back to Qumbu rank.
- 7.1.1.9. Qumbu (Origin), Qumbu (Destination) ecbrcortd248(3100NG3100NG00047354)From Qumbu Taxi rank to any point within Qumbu and return back to Qumbu rank
- 7.1.1.1 Qumbu (Origin), Umtata (Destination) ecbrcortd249(3100NG3100LI10047355)From Qumbu rank to Mvumelwano, Lower Roza, Tsitsa, Lotana, Mbokotwana, Tsolo junction, via Tsolo back to N2 to Sidwadweni to Mthatha drop off and pick up and return back to Qumbu rank.
- 7.2.) Current List of Routes

- 7.2.1.) Minibus taxi-type service
- 7.2.1.1. Qumbu (Origin), Qumbu (Destination) ecbrcortd248(3100NG3100NG00047354)From Qumbu Taxi rank to any point within Qumbu and return back to Qumbu rank
- 7.2.1.2. Qumbu (Origin), Tshikitsha (Mhlontlo Rural) (Destination) ecbrcortd251(3100NG320AJS00047357)From Qumbu rank to Katkop via Marambeni, Mahlungulu, Qanqu, Ntaboduli, Ngxaxha, Maladini, Sofonia, Kotlopong, Khubusi, Gqwesa, Mjikelweni, Mdabukweni, Etwa, Qutira, Ndakeni, Tshikitsha, drop off and pick up and back to Qumbu rank.
- 7.2.1.3. Qumbu (Origin), Umtata (Destination) ecbrcortd249(3100NG3100L110047355)From Qumbu rank to Mvumelwano, Lower Roza, Tsitsa, Lotana, Mbokotwana, Tsolo junction, via Tsolo back to N2 to Sidwadweni to Mthatha drop off and pick up and return back to Qumbu rank.
- 7.2.1.4. Qumbu (Origin), Lusikisiki (Destination) ecbrcortd254(3100NG3100C910047364)From Qumbu rank to Lusikisiki via Mthatha, Ngqeleni, Libode, Port St Johns to Lusikisiki, drop off and pick up and return back to Qumbu rank.
- 7.2.1.5. Qumbu (Origin), Port Elizabeth (Destination) ecbrcortd253(3100NG3100NP10047362)From Qumbu to Port Elizabeth, via Mvumelwano, Ndwane, Lower Roza, Tsitsa, Mbokotwana, Laleni, Lotana, Tsolo junction via Tsolo back to N2 to Mthatha via Sidwadweni, Mthatha join N2 to Idutywa, Butterworth via East London, Komga, Bhisho, King William's Town, Grahamstown, Peddie to Port Elizabeth, drop off and pick up and return to Qumbu rank.
- 7.2.1.6. Qumbu (Origin), Pretoria (Destination) ecbrcortd262(3100NG1100HM10047373)From Qumbu rank join N2 to Pretoria via Rustenburg, drop off and pick up and return back to Qumbu rank.
- 7.2.1.7. Qumbu (Origin), Port Edward (Umtamvuma/Port Edward) (Destination) ecbrcortd255(3100NG2206FG10047366)From Qumbu rank to Port Edward via Bizana,Mount Frere via Ntabankulu to Mount Ayliff, Pakade, Flagstaff, Magusheni to Mzamba, drop off and ppick up and return back to Qumbu rank.
- 7.2.1.8. Qumbu (Origin), Cape Town CBD (City of Cape Town) (Destination) ecbrcortd265(3100NG4209SS10047376)From Qumbu join N2 to Mthatha, Idutywa, Komga, Butterworth, East London via King William's Town, Peddie, Grahamstown, Port Elizabeth, Knysna, Mossel Bay, George, Grabou, Sommerset East to Cape Town, drop off and pick up and return back to Qumbu rank
- 7.2.1.9. Qumbu (Origin), Cape Town CBD (City of Cape Town) (Destination) ecbrcortd264(3100NG4209SS10047375)From Qumbu rank join N2 to Tsolo, Maclear, Elliot, Indwe, Dordrecht, Molteno, Middleburg, Hanover, Three Sisters, Beaufort West, Laingsburg, Worcester, Paarl, Belville to Cape Town, Drop off and pick up and return back to Qumbu rank.
- 7.2.1.1 Qumbu (Origin), Kimberley (Destination) ecbrcortd266(3100NG91009M10047377)From Qumbu to rank join N2 to Mthatha, Engcobo, Cofimvaba, Queenstown, Tarkastad, Cradock, Graaff Reinet, Aberdeen, join Beaufort West, Cape Town, Malmesbury, Black Mountain, Springbok, Upington, Kimberley, drop off and pick up and return back to Qumbu rank.

1) AOECORTL11328 2) X. NJIVA 8012095545080

4

4) not available New OL

6)

3) BOX 461, FLAGSTAFF, FLAGSTAFF, 4810 Flagstaff Taxi Owners Association

5) 1 x 15 (Seating)

- 7.1.) Proposed List of Routes
- 7.1.1.) Minibus taxi-type service
- 7.1.1.1. Flagstaff (Origin), Port St Johns (Destination) ecbrcortd332(31005O3100HF10047917)From Flagstaff taxi rank along R61 and pass Lusikisiki to Port St Johns taxi rank. Drop off and pick up and return via the same route.
- 7.1.1.2. Flagstaff (Origin), Cape Town CBD (City of Cape Town) (Destination) ecbrcortd333(31005O4209SS10047918)From Flagstaff taxi rank along R61 and join R56 to Brooksnek and join N2 to Mount Ayliff, Mount Frere, Qumbu, Umtata, Gcuwa, East London, King William's Town, Grahamstown, Port Elizabeth, Mossel Bay to Cape Town taxi rank and return.
- 7.1.1.3. Flagstaff (Origin), Cape Town CBD (City of Cape Town) (Destination) ecbrcortd334(31005O4209SS10047919)From Flagstaff taxi rank along R61 via Lusikisiki, Port St Johns, Umtata, Ngcobo, Cofimvaba, Queenstown, Beaufort West and join N1 to Cape Town. Drop off and pick up and return via the same route.
- 7.1.1.4. Flagstaff (Origin), Orkney (Destination) ecbrcortd335(31005O6100G710047920)From Flagstaff along R61, join N2 at Pakade to Kokstad, Umzimkulu, Ixopo, Richmond, join N3 to Howick, Escourt, van Reenen, Harrismith, Warden, Villiers, Messina. Join R17 to Boksburg, Watville, Springs, Nigel, Delmas, Delville to Lesley. Join N3 to Johannesburg and R511 to Rustenberg, Brends, Northern Taxi Rank and proceed to Tabazimbi and join R76 to Wings, Carletonville and join MR 409 to Vereeniging, N2 to Potchestroom, Klerksdorp and join R30 to Orkney taxi rank, turn back at Orkney taxi rank to Flagstaff rank.

- 7.1.1.5. Flagstaff (Origin), Springs (Springs) (Destination) ecbrcortd336(31005O1203D510047921)From Flagstaff rank along R61 join N2 to Kokstad, Umzimkulu, Pietermaritzburg and join N3 to Escourt, Johannesburg, Rustenburg, Standton, Secunda, Witbank, Middelburg, Springs Taxi rank, drop off and pick up and return via the same route.
- 7.1.1.6. Flagstaff (Origin), Stanger (KwaDukuza/Stanger) (Destination) ecbrcortd337(31005O22027Q10047922)From Flagstaff taxi rank along R61 to Port Shepstone (South Coast Route) join N2 to Durban, Tongaat, Stanger taxi rank, drop off and pick up and return via the same route.
- 7.1.1.7. Flagstaff (Origin), Lusikisiki (Destination) ecbrcortd331(31005O3100C900047916)From Flagstaff taxi rank along R61 to Lusikisiki, drop off and pick up and return via the same route. No passengers to be picked up en route.
- 7.1.1.8. Flagstaff (Origin), Bizana (Destination) ecbrcortd330(31005O31001F10047915)From Flagstaff along R61, turn right at Magusheni and join N2 to Bizana taxi rank, drop off and pick up and return via the same route. No passengers to be picked up en route.
- 7.1.1.9. Flagstaff (Origin), Kokstad (Destination) ecbrcortd329(31005O21009Z10047914)From Flagstaff along R61, turn left at Magusheni and join R56 at Pakade to Kokstad taxi rank, drop off and pick up and return via the same route.
- 7.1.1.1 Flagstaff (Origin), Sikitini (Ingquza Rural) (Destination) ecbrcortd328(31005O320AKN00047913)From Flagstaff taxi rank along R61 to Plangeni, Nkozo and turn right at Nkozo to Mcelu, Mneketshe, Sikitini and return. Drop off and pick up and return via the same route.
- 7.1.1.1 Flagstaff (Origin), Kimbili (Ingquza Rural) (Destination) ecbrcortd327(31005O320AKM00047886)From Flagstaff Taxi rank to locations along T21 and turn right at JB to Mangquza, Sicwenza and Kimbili, drop off and pick up and return via the same route.
- 7.1.1.1 Flagstaff (Origin), Mkambathi AA (Ingquza Rural) (Destination) ecbrcortd326(31005O3206F700047885)From Flagstaff taxi rank to locations along T21 to Holy Cross hospital and Mkambati.
- 7.1.1.1 Flagstaff (Origin), Flagstaff (Destination) ecbrcortd325(31005O31005O00047884)From Flagstaff Taxi rank to any point within Flagstaff and drop off and pock up and back to flagstaff taxi rank.

1) AOECORTL11328 2) NOBANGILE MATSHONA

4906210113084

4) not available New OL

6)

3) P.O BOX 466, MPHEKO LOCATION, MTHATHA, 5099 UMTATA TAXI OWNERS ASSOCIATION

5) 1 x 9 (Seating)

Gazette Number: ORT104NAT (19 Nov 2015)

- 7.1.) Proposed List of Routes
- 7.1.1.) Minibus taxi-type service
- 7.1.1.1. Siwalala Taxi Rank (Origin), Mqanduli (Destination) ecbrcortd024(30014I3100EK00046708)From Umtata main taxi rank along N2 to Idutywa and turn left at Viedgesville to Mqanduli and return
- 7.1.1.2. Siwalala Taxi Rank (Origin), Umtata NU (King Sabata Dalindyebo Rural) (Destination) ecbrcortd023(30014I3202US00046706)From Umtata main Taxi Rank to locations along N2 to Sibangweni, Maqanyeni, Gotyibeni, Lurasini, Bafazi, Mhlakulo, Tankini and Jojweni and back to Umtata main Taxi Rank
- 7.1.1.3. Umtata (Origin), Libode (Destination) ecbrcortd025(3100Ll3100BW10046709)From Umtata Circus Triangle rank along R61 to Libode and Ntlaza Hospital and return
- 7.1.1.4. Umtata (Origin), Port St Johns (Destination) ecbrcortd026(3100Ll3100HF10046714)From Umtata Circus Triangle Rank along R61 to Port St. Johns and return
- 7.1.1.5. Siwalala Taxi Rank (Origin), Butterworth (Destination) ecbrcortd028(30014l31002F10046716)From Umtata Main Taxi Rank along N2 to Butterworth and return (no passengers to be picked up en route)
- 7.1.1.6. Siwalala Taxi Rank (Origin), Idutywa (Destination) ecbrcortd027(30014I31008B10046715)From Umtata Main Taxi Rank along N2 to Idutywa and return. (no passengers to be picked up en route)
- 7.1.1.7. Siwalala Taxi Rank (Origin), Mount Frere (Destination) ecbrcortd030(30014I3100O310046719)From Umtata main taxi rank along Nr to Mount Frere and return (no passengers to be picked up en route)
- 7.1.1.8. Siwalala Taxi Rank (Origin), Engcobo (Destination) ecbrcortd029(30014l31005D10046718)From Umtata Main Taxi Rank to Engcobo Taxi Rank and return (no passengers to be picked up en route)
- 7.1.1.9. Siwalala Taxi Rank (Origin), Bizana (Destination) ecbrcortd031(30014l31001F10046720)From Umtata main taxi rank along N2 turn right at Phakade Junction towards Magusheni and turn left at Magusheni to Bizana and return (no

passengers to be picked up en route)

- 7.1.1.1 Siwalala Taxi Rank (Origin), Matatiele (Destination) ecbrcortd032(30014I2100D510046721)From Umtata main taxi rank along N2 and turn left to join R56 to Matatiele and return (no passengers to be picked up en route)
- 7.1.1.1 Siwalala Taxi Rank (Origin), Umzimkulu (Destination) ecbrcortd033(30014l3100LL10046722)From Umtata main taxi rank along N2 and turn left at Weza to Umzimkhulu and return (no passengers to be picked up en route)
- 7.1.1.1 Siwalala Taxi Rank (Origin), Rustenburg (Destination) ecbrcortd035(30014I12059J10046724)From Umtata main taxi rank along R61 to Engcobo join the route to Elliot, Barkley East, Aliwal North bypass Bloemfontein join N1 and later R30 to Rustenburg (no passengers to be picked up en route)
- 7.1.1.1 Siwalala Taxi Rank (Origin), Johannesburg Other (Johannesburg South) (Destination) ecbrcortd036(30014l12059J10046726)From Umtata main taxi rank along N2 and join route to Umzimkhulu at Weza junction via Pietermaritzburg to Johannesburg and return (no passengers to be picked up en route)
- 7.1.1.1 Siwalala Taxi Rank (Origin), Johannesburg Other (Johannesburg South) (Destination) ecbrcortd034(30014l12059J10046723)From Umtata main taxi rank along R61 to Engcobo, Queenstown, Aliwal North, via Bloemfontein, join N1 to Johannesburg. (no passengers to be picked up en route)
- 7.1.1.1 Siwalala Taxi Rank (Origin), Durban CBD (Durban Metro) (Destination) ecbrcortd038(30014I2206LS10046728)From Umtata main taxi rank along N2 to Durban (South Coast route) and return
- 7.1.1.1 Siwalala Taxi Rank (Origin), Rustenburg (Destination) ecbrcortd037(30014l6100IN10046727)From Umtata main taxi rank along N2 and join route to Kokstad and pass through Kokstad and Bulwa to join N3 and go via Johannesburg to Rustenburg and return (no passengers to be picked up en route)
- 7.1.1.1 Umtata (Origin), Umtata (Destination) ecbrcortd344(3100Ll3100Ll00048025)From Mamela Taxi Rank join R61 to to Mandela Park, start to drop to the following stops: Ezinkunini, Ezigusheni, turn left to Mandela, JJ stop, Funda stop, Paraffin, Emaggirheni stop, Fix Stop, Datyana Stop, Circle and back to town (pick up passengers)
- 7.1.1.1 Umtata (Origin), Umtata (Destination) ecbrcortd345(3100Ll3100Ll00048026)From Mamela Taxi Rank join R61 to Slovo Park drop: Ematyeni stop, Slovo Gate, Mtheleli stop, Koyana stop, Mjulwa stop, Maqondana stop, Circle stop back to town (pick up passengers)
- 7.1.1.1 Siwalala Taxi Rank (Origin), Durban Metro (Destination) ecbrcortd039(30014l21004R10046729)From Umtata main taxi rank along N2 to join a route to Pietermaritzburg at Weza junction to Durban via Pietermaritzburg and return
- 7.1.1.2 Umtata (Origin), Umtata (Destination) ecbrcortd357(3100Ll3100Ll00048059)From Ngangelizwe, Ikwezi, Waterfall taxi sub-rank with passengers to any point within Umtata dropping down and picking passengers, dropping down and picking up passengers on the way back.
- 7.1.1.2 Umtata (Origin), Umtata (Destination) ecbrcortd358(3100Ll3100Ll00048060)From Ngangelizwe, Ikwezi, Waterfall taxi sub-rank with passengers to locations along N2, dropping down and picking up passengers at Southernwood, Zimbane Valley, Eskom, Unitra, Hospital and Transkei college and return back with passengers, dropping down and picking up passengers on the way to the sub-rank.
- 7.1.1.2 Umtata (Origin), Umtata (Destination) ecbrcortd368(3100LI3100LI00048057)From Mthatha CBD area, turn left into N2, proceed straight by N2 road, turn left after bridge mtors, proceed straight to Fifth Avenue and you join N2 from Durban coming back to Umthatha
- 7.1.1.2 Umtata (Origin), Umtata (Destination) ecbrcortd369(3100Ll3100Ll00048058)From Mthatha North Crest rank, turn left at the Kentucky robots, join N2 from Durban pass robots on the N2, turn left after robots join Nqadu road, go straight to Phase 1, Phase 2, Phase 3 and come back again to join the John Beer Drive to the robots, join N2 from Durban back to town.
- 7.1.1.2 Umtata (Origin), Umtata (Destination) ecbrcortd366(3100LI3100LI00048055)From Mthatha CBD area, turn left into N2, proceed straight by N2 road, left turn by the N2 traffic lights, join John Beer drive, proceed until you reach Gladys King Junior Secondary School, come back with the same route back to the traffic lights and join N2 back to Mthatha.
- 7.1.1.2 Umtata (Origin), Umtata (Destination) ecbrcortd367(3100Ll3100Ll00048056)From Mthatha CBD area, turn left into N2, proceed straight by N2 road, right turn by the N2 traffic lights, join Gerald Hawke's street, go straight and pass Hill Crest, join Mnyamanzi Street at Hillcrest Extenion, proceed straight to Maydene Farm and come back using the same route, join N2 to Mthatha.
- 7.1.1.2 Umtata (Origin), Umtata (Destination) ecbrcortd348(3100Ll3100Ll00048053)From Mamela Taxi Rank join R61 to Ntshangase, Nkotana stop and pick and drop passengers back to town.
- 7.1.1.2 Umtata (Origin), Umtata (Destination) ecbrcortd349(3100Ll3100Ll00048054)From Mamela Taxi Rank join R61 to

- Sgubudu stop, KwaLufefeni, Ezimeyileni, Xaba, Mcothi, Cimela, Pumalishwa, KwaMajezi, Ntsebebacile, kuG, Emajola, Mpandela and pick and drop passengers to town.
- 7.1.1.2 Umtata (Origin), Umtata (Destination) ecbrcortd356(3100Ll3100Ll00048051)From Mamela Taxi Rank join R61 to Mbozisa start to drop to the following stops: Ntlanzi, Sigangeni, kwaNdungwana, Baziya forest and Mbozisa and back to town (pick the passengers).
- 7.1.1.2 Umtata (Origin), Umtata (Destination) ecbrcortd354(3100Ll3100Ll00048052)From Mamela Taxi Rank join R61 to Mpeko start to drop the following stops: Kaplan, Tshemese, KwaNcokazi, kwaMadosini, eClinic, kuGontyo, eBuntu, Centuli and back to town (pick the passengers)
- 7.1.1.3 Umtata (Origin), Umtata (Destination) ecbrcortd351(3100LI3100LI00048049)From Mamela Taxi Rank join R61 to Langeni start to drop to the following stops Tabase, Venkileni, Nombewu, Skrobeni, Lwandlana stop, Gqogqorha, Mpafane and back to town (pick the passengers)
- 7.1.1.3 Umtata (Origin), Umtata (Destination) ecbrcortd347(3100Ll3100Ll3100Ll00048050)From Mamela Taxi Rank join R61 to Maranisini Clinic, Radebe stop, Mavis, Komkhulu, Joyi, Mangisa, Matankini, Passage, Emangcwabeni, Siphambuka, and pick and drop passengers back to town.
- 7.1.1.3 Umtata (Origin), Umtata (Destination) ecbrcortd355(3100Ll3100Ll00048047)From Mamela Taxi Rank join R61 to Kambi start to drop to the following stops: Ezihagwini, Lusaka, Noluthando, Matshongwe stop, and back to town (pick the passengers)
- 7.1.1.3 Umtata (Origin), Umtata (Destination) ecbrcortd350(3100Ll3100Ll00048048)From Mamela Taxi Rank join R61 to Kwarini, Xongora, Ntilini, Tungwana, Makamba, Dwaleni, Konqeni, Sabe stop and pick and drop passengers to town.
- 7.1.1.3 Umtata (Origin), Umtata (Destination) ecbrcortd353(3100Ll3100Ll00048045)From Mamela Taxi Rank join R61 Efata start to drop to following stops: Cicira, KwaSimango, Noluthando, KwaDosi, Emajonini, Ross, Erangeni, Ngcenganestop, Gqabata and back to town (pick the passengers)
- 7.1.1.3 Umtata (Origin), Umtata (Destination) ecbrcortd352(3100Ll3100Ll00048046)From Mamela Taxi Rank join R61 to Baziya start to drop to the following stops: Ngqunge stop, Mampingeni, Sigubudu, Makaula, Biziya Mission, Jungqe, Choghlan and back to town (pick passengers)
- 7.1.1.3 Umtata (Origin), Umtata (Destination) ecbrcortd346(3100Ll3100Ll00048027)From Mamela Taxi Rank join R61 to Chris Hani stop at No 6 turn up to Ultra City junction stop, Zibaya, Lusanda, Lindile back to join R61 turn left to Bedford Hospital, pick Drop passengers and back to town with passengers
- 7.1.1.3 Umtata (Origin), Umtata (Destination) ecbrcortd372(3100Ll3100Ll00048028)From Circus Triangle Taxi rank, join R61 to Buntingville and turn right to join T30 and start drop off and pick up to the following stops: Two Trees, Mhlana, MaMpondo, Ndamase S.S.S. and return back at Nimhi stop via the same route.
- 7.1.1.3 Umtata (Origin), Umtata (Destination) ecbrcortd370(3100Ll3100Ll00048029)From Circus Triangle Taxi rank, join R61 to Corana and start to drop off and pick up to the following stops: Ntloko, Joyce, Vuma, Ngebulana, Ntongana, Ndlelembini and return back to Ngqeleni junction via the same route.
- 7.1.1.3 Umtata (Origin), Umtata (Destination) ecbrcortd371(3100Ll3100Ll00048030)From Circus Triangle Taxi rank, join R61 to Misty Mount and start to drop off and pick up to the following stops: Lubobeni, Morrisson, St Patricks, Nkawukazi, Mazetsheni, Songqengqa, Nkosazan, Wholesale and return back via the same route.
- 7.1.1.4 Umtata (Origin), Umtata (Destination) ecbrcortd373(3100Ll3100Ll00048031)From Circus Triangle Taxi rank, join R61 to Ngobozi and turn right across the bridge and pick up to the following stops: Tankini, Makalini, Mbulelo and Ntaphane via the same route.
- 7.1.1.4 Umtata (Origin), Umtata (Destination) ecbrcortd374(3100Ll3100Ll00048032)From Circus Triangle Taxi rank, join R61 to Ngqeleni and then turn right to T30 before Buntingville bridge, turn right to Mandlovini and start to drop off and pick up the following: Ndindimeni, Mandlovini and turn back to town in kwaNtsaka via the same route.
- 7.1.1.4 Umtata (Origin), Umtata (Destination) ecbrcortd381(3100Ll3100Ll3100Ll00048033)From Golden Egg Taxi rank join N2 proceed straight, turn left to Ngweni, Sakhela to Madondile, turn left to Joko, to Mvezo, drop off and pick up via the same route.
- 7.1.1.4 Umtata (Origin), Umtata (Destination) ecbrcortd382(3100Ll3100Ll00048034)From Golden Egg Taxi rank join N2 proceed to Bityi, Mqekezweni, to Julukuqu to Tyelebana, turn left to Malindi, drop off and pick up return via same route.
- 7.1.1.4 Umtata (Origin), Umtata (Destination) ecbrcortd384(3100Ll3100Ll00048035)From Golden Egg Taxi rank join N2 proceed to Mthentu, turn right to Ndibela, Krune, drop off and pick up via the same route.
- 7.1.1.4 Umtata (Origin), Umtata (Destination) ecbrcortd375(3100Ll3100Ll00048036)From Golden Egg Taxi rank join N2 to

Holiday Inn, Enkulukweni, Ultra City, South Ridge (Turn left to South ridge), Sidwadwa, College, Amendu, Manpower, turn right to Upper Zimbane, Mpukwedlada, Bam Ekoneni, Eskolweni, turn right to Dalubuhle, Tip Top, Eskolweni, Eposini, Tripple Six, Emangcwabeni, turn right to Cash Build, ZamaZama to Capital, Enkontyweni, drop off and pick up, return via same route.

- 7.1.1.4 Umtata (Origin), Umtata (Destination) ecbrcortd386(3100Ll3100Ll00048037)From Golden Egg Taxi rank join N2 to Maweleni, turn left to Mandlovini, to Emaholweni, drop off and pick up via the same route.
- 7.1.1.4 Umtata (Origin), Umtata (Destination) ecbrcortd380(3100Ll3100Ll00048038)From Golden Egg Taxi rank join N2 to Qweqwe, Payne, proceed to Maweleni, New Town to Upper Qweqwe, proceed to Centuli, turn back to Mthentu, Mzinya, Mbashe drop off and pick up via the same route.
- 7.1.1.4 Umtata (Origin), Umtata (Destination) ecbrcortd385(3100Ll3100Ll00048039)From Golden Egg Taxi rank join N2 to Xugxwala, turn right to Mqekezweni, turn left to Julukuqu, Mpikwana, Gxwalubomvu, turn left to Msana, drop off and pick up via the same route.
- 7.1.1.4 Umtata (Origin), Umtata (Destination) ecbrcortd383(3100Ll3100Ll00048040)From Golden Egg Taxi rank join N2, proceed to Ematyeni Engqina to Lukhwethu, China, Mkhweza to Daligugu, drop off and pick up via same route.
- 7.1.1.5 Umtata (Origin), Umtata (Destination) ecbrcortd379(3100Ll3100Ll00048041)From Golden Egg Taxi rank join N2, turn left at first robots to Southern wood, proceed to Weirs Cash and Carry junction to Metro, turn to Ostrich, proceed to Kuyasa, turn left to Vulindlela Heights, Pick and Pay, Falcon Street, Distillers to King Fish, turn to Flamingo drive, to Ntsasa, drop off and pick up via same route.
- 7.1.1.5 Umtata (Origin), Umtata (Destination) ecbrcortd377(3100Ll3100Ll00048042)From Golden Egg Taxi rank join N2, turn left to Southern Wood, proceed to Ezintsimbini to main circle, drop off and pickk up via the same route.
- 7.1.1.5 Umtata (Origin), Umtata (Destination) ecbrcortd378(3100Ll3100Ll00048043)From Golden Egg Taxi rank join Nto Mthatha General Hospital, proceed to Fort Gale, straight to Sissons Street to Nelson Mandela Hospital back to Myezo and Unitra, drop off and pick up via same route.
- 7.1.1.5 Umtata (Origin), Umtata (Destination) ecbrcortd376(3100Ll3100Ll00048044)From Golden Egg Taxi rank join Qokolweni road, turn right to Tesco drive in Emasoka, turn to Emergency via Sun City proceed to Jam Alley, Jejane, Elityeni, turn right to Sopia, drop off and pick up via the same route.
- 7.1.1.5 Siwalala Taxi Rank (Origin), Umtata (Destination) ecbrcortd360(30014l3100Ll00048067)From Umtata main rank up to York Road, turn right Nelson Mandela Drive, to Ultra City, turn left, pass Eastern Cape Technikon after facility turn right to New Payne (drop off and pick up)
- 7.1.1.5 Umtata (Origin), Umtata (Destination) ecbrcortd343(3100Ll3100Ll00048024)From Mamela Taxi Rank join R61 to Police Camp, Central, Fort Gale, Nelson Mandela Hospital and pick up and drop passengers back to town.
- 7.1.1.5 Siwalala Taxi Rank (Origin), Umtata (Destination) ecbrcortd365(30014l3100Ll00048065)From Umtata main rank up to York Road, turn right Nelson Mandela Drive, Pass Umtata General Hospital, Myezo, Holiday Inn, Qewqwe and turn left at Maweleni bus stop to Ntshele Location and turn back o the same route (drop off and pick up).
- 7.1.1.5 Siwalala Taxi Rank (Origin), Umtata (Destination) ecbrcortd362(30014l3100Ll00048066)From Umtata main rank up to York Road, turn right Nelson Mandela Drive, Pass Umtata General Hospital, through Myezo, Holiday Inn, new Payne, Ngxubevange, (drop off and pick up) turn back on the same route.
- 7.1.1.5 Siwalala Taxi Rank (Origin), Umtata (Destination) ecbrcortd364(30014I3100Ll00048063)From Umtata main rank up to York Road, turn right Nelson Mandela Drive, Pass Umtata General Hospital, Myezo, Holiday Inn, Old Nkululekwani, pass Ultra City, Payne to Qweqwe, turn right to Luthuthu and return with the same route (drop off and pick up)
- 7.1.1.5 Siwalala Taxi Rank (Origin), Umtata (Destination) ecbrcortd363(30014l3100Ll00048064)From Umtata main rank up to York Road, turn right Nelson Mandela Drive, Pass Umtata General Hospital, Myezo, Holiday Inn, Old Nkululekwani. Pass Umtata city and turn right to Old Payne (drop off and return with the same route)
- 7.1.1.6 Siwalala Taxi Rank (Origin), Siwalala Taxi Rank (Destination) ecbrcortd359(30014I30014I00048061)From Umtata main rank up to York Road, turn right Nelson Mandela Drive, Pass Umtata General Hospital, Myezo, Holiday Inn, Old Nkululekwani and drive through Ultra City to Lindile area and back to Umtata Taxi Rank (dropping off and picking up the same route).
- 7.1.1.6 Siwalala Taxi Rank (Origin), Umtata (Destination) ecbrcortd361(30014l3100Ll00048062)From Umtata main rank up to York Road, turn right Nelson Mandela Drive, Pass Umtata General Hospital, Myezo, Holiday Inn, Old Nkululekwani and drive through Ultra City and turn to Old Payne (drop off and pick up)
- 7.1.1.6 Siwalala Taxi Rank (Origin), Pietermaritzburg (PMB/Msunduzi) (Destination) ecbrcortd016(30014I22068T10046672)From Umtata Taxi Rank along N2 to join Umzimkhulu route at Weza Junction to

Pietermaritzburg and return

- 7.1.1.6 Siwalala Taxi Rank (Origin), Cape Town CBD (City of Cape Town) (Destination) ecbrcortd017(30014l4209SS10046673)From Umtata Taxi Rank along N2 join R63 Komga, King William's Town, join N2 Peddie, Grahamstown to Port Elizabeth, Humansdorp, Plettenberg Bay, Knysna, George, Mossel Bay, Riversdale, Swellendam, Strank to Cape Town and return
- 7.1.1.6 Siwalala Taxi Rank (Origin), Cape Town CBD (City of Cape Town) (Destination) ecbrcortd018(30014)4209SS10046674)From Umtata Taxi Rank join R61 to Engcobo, Cofimvaba, Queenstown turn left join R61 to Tarkastad, Cradock, Graaff Reinet, via Aberdeen, Beaufort West turn left join in Lower Ramra, Laingsburg, Touws River, Worcester, Paarl to Cape Town and return
- Siwalala Taxi Rank (Origin), Siwalala Taxi Rank (Destination) ecbrcortd022(30014l30014l00046705)From Umtata Main 7.1.1.6 Taxi Rank to any point within Umtata and return back to main rank
- 1) AOECORTL11331 2) ANELE NOTUNUNU 8605075853083 3) 11 NJIZANE STREET, NORTHCREST, MTHATHA, 3

5099 UMTATA TAXI OWNERS ASSOCIATION

5) 1 x 15 (Seating)

4) not available New OL

6)

Gazette Number: ORT104NAT (19 Nov 2015)

7.1.) Proposed List of Routes

- 7.1.1.) Minibus taxi-type service
- 7.1.1.1. Siwalala Taxi Rank (Origin), Siwalala Taxi Rank (Destination) ecbrcortd022(30014I30014I00046705)From Umtata Main Taxi Rank to any point within Umtata and return back to main rank
- 7.1.1.2. Siwalala Taxi Rank (Origin), Cape Town CBD (City of Cape Town) (Destination) ecbrcortd018(30014l4209SS10046674)From Umtata Taxi Rank join R61 to Engcobo, Cofimvaba, Queenstown turn left join R61 to Tarkastad, Cradock, Graaff Reinet, via Aberdeen, Beaufort West turn left join in Lower Ramra, Laingsburg, Touws River, Worcester, Paarl to Cape Town and return
- 7.1.1.3. Siwalala Taxi Rank (Origin), Cape Town CBD (City of Cape Town) (Destination) ecbrcortd017(30014l4209SS10046673)From Umtata Taxi Rank along N2 join R63 Komga, King William's Town, join N2 Peddie, Grahamstown to Port Elizabeth, Humansdorp, Plettenberg Bay, Knysna, George, Mossel Bay, Riversdale, Swellendam, Strank to Cape Town and return
- 7.1.1.4. Siwalala Taxi Rank (Origin), Pietermaritzburg (PMB/Msunduzi) (Destination) ecbrcortd016(30014)22068T10046672)From Umtata Taxi Rank along N2 to join Umzimkhulu route at Weza Junction to Pietermaritzburg and return
- 7.1.1.5. Umtata (Origin), Umtata (Destination) ecbrcortd343(3100Ll3100Ll00048024)From Mamela Taxi Rank join R61 to Police Camp, Central, Fort Gale, Nelson Mandela Hospital and pick up and drop passengers back to town.
- 7.1.1.6. Siwalala Taxi Rank (Origin), Siwalala Taxi Rank (Destination) ecbrcortd359(30014l30014l00048061)From Umtata main rank up to York Road, turn right Nelson Mandela Drive, Pass Umtata General Hospital, Myezo, Holiday Inn, Old Nkululekwani and drive through Ultra City to Lindile area and back to Umtata Taxi Rank (dropping off and picking up the same route).
- 7.1.1.7. Siwalala Taxi Rank (Origin), Umtata (Destination) ecbrcortd361(30014l3100Ll00048062)From Umtata main rank up to York Road, turn right Nelson Mandela Drive, Pass Umtata General Hospital, Myezo, Holiday Inn, Old Nkululekwani and drive through Ultra City and turn to Old Payne (drop off and pick up)
- 7.1.1.8. Siwalala Taxi Rank (Origin), Umtata (Destination) ecbrcortd364(30014l3100Ll00048063)From Umtata main rank up to York Road, turn right Nelson Mandela Drive, Pass Umtata General Hospital, Myezo, Holiday Inn, Old Nkululekwani, pass Ultra City, Payne to Qwegwe, turn right to Luthuthu and return with the same route (drop off and pick up)
- 7.1.1.9. Siwalala Taxi Rank (Origin), Umtata (Destination) ecbrcortd363(30014l3100Ll00048064)From Umtata main rank up to York Road, turn right Nelson Mandela Drive, Pass Umtata General Hospital, Myezo, Holiday Inn, Old Nkululekwani. Pass Umtata city and turn right to Old Payne (drop off and return with the same route)
- Siwalala Taxi Rank (Origin), Umtata (Destination) ecbrcortd365(30014l3100Ll00048065)From Umtata main rank up to York Road, turn right Nelson Mandela Drive, Pass Umtata General Hospital, Myezo, Holiday Inn, Qewqwe and turn left at Maweleni bus stop to Ntshele Location and turn back o the same route (drop off and pick up).
- 7.1.1.1 Siwalala Taxi Rank (Origin), Umtata (Destination) ecbrcortd360(30014l3100Ll00048067)From Umtata main rank up to York Road, turn right Nelson Mandela Drive, to Ultra City, turn left, pass Eastern Cape Technikon after facility turn right to New Payne (drop off and pick up)

- 7.1.1.1 Siwalala Taxi Rank (Origin), Umtata (Destination) ecbrcortd362(30014l3100Ll00048066)From Umtata main rank up to York Road, turn right Nelson Mandela Drive, Pass Umtata General Hospital, through Myezo, Holiday Inn, new Payne, Ngxubevange, (drop off and pick up) turn back on the same route.
- 7.1.1.1 Umtata (Origin), Umtata (Destination) ecbrcortd376(3100Ll3100Ll00048044)From Golden Egg Taxi rank join Qokolweni road, turn right to Tesco drive in Emasoka, turn to Emergency via Sun City proceed to Jam Alley, Jejane, Elityeni, turn right to Sopia, drop off and pick up via the same route.
- 7.1.1.1 Umtata (Origin), Umtata (Destination) ecbrcortd378(3100Ll3100Ll00048043)From Golden Egg Taxi rank join Nto Mthatha General Hospital, proceed to Fort Gale, straight to Sissons Street to Nelson Mandela Hospital back to Myezo and Unitra, drop off and pick up via same route.
- 7.1.1.1 Umtata (Origin), Umtata (Destination) ecbrcortd377(3100Ll3100Ll00048042)From Golden Egg Taxi rank join N2, turn left to Southern Wood, proceed to Ezintsimbini to main circle, drop off and pickk up via the same route.
- 7.1.1.1 Umtata (Origin), Umtata (Destination) ecbrcortd383(3100Ll3100Ll00048040)From Golden Egg Taxi rank join N2, proceed to Ematyeni Engqina to Lukhwethu, China, Mkhweza to Daligugu, drop off and pick up via same route.
- 7.1.1.1 Umtata (Origin), Umtata (Destination) ecbrcortd385(3100Ll3100Ll00048039)From Golden Egg Taxi rank join N2 to Xugxwala, turn right to Mqekezweni, turn left to Julukuqu, Mpikwana, Gxwalubomvu, turn left to Msana, drop off and pick up via the same route.
- 7.1.1.1 Umtata (Origin), Umtata (Destination) ecbrcortd379(3100Ll3100Ll00048041)From Golden Egg Taxi rank join N2, turn left at first robots to Southern wood, proceed to Weirs Cash and Carry junction to Metro, turn to Ostrich, proceed to Kuyasa, turn left to Vulindlela Heights, Pick and Pay, Falcon Street, Distillers to King Fish, turn to Flamingo drive, to Ntsasa, drop off and pick up via same route.
- 7.1.1.1 Umtata (Origin), Umtata (Destination) ecbrcortd380(3100Ll3100Ll00048038)From Golden Egg Taxi rank join N2 to Qweqwe, Payne, proceed to Maweleni, New Town to Upper Qweqwe, proceed to Centuli, turn back to Mthentu, Mzinya, Mbashe drop off and pick up via the same route.
- 7.1.1.2 Umtata (Origin), Umtata (Destination) ecbrcortd386(3100Ll3100Ll00048037)From Golden Egg Taxi rank join N2 to Maweleni, turn left to Mandlovini, to Emaholweni, drop off and pick up via the same route.
- 7.1.1.2 Umtata (Origin), Umtata (Destination) ecbrcortd375(3100LI3100LI00048036)From Golden Egg Taxi rank join N2 to Holiday Inn, Enkulukweni, Ultra City, South Ridge (Turn left to South ridge), Sidwadwa, College, Amendu, Manpower, turn right to Upper Zimbane, Mpukwedlada, Bam Ekoneni, Eskolweni, turn right to Dalubuhle, Tip Top, Eskolweni, Eposini, Tripple Six, Emangcwabeni, turn right to Cash Build, ZamaZama to Capital, Enkontyweni, drop off and pick up, return via same route.
- 7.1.1.2 Umtata (Origin), Umtata (Destination) ecbrcortd384(3100Ll3100Ll00048035)From Golden Egg Taxi rank join N2 proceed to Mthentu, turn right to Ndibela, Krune, drop off and pick up via the same route.
- 7.1.1.2 Umtata (Origin), Umtata (Destination) ecbrcortd382(3100Ll3100Ll00048034)From Golden Egg Taxi rank join N2 proceed to Bityi, Mgekezweni, to Julukugu to Tyelebana, turn left to Malindi, drop off and pick up return via same route.
- 7.1.1.2 Umtata (Origin), Umtata (Destination) ecbrcortd381(3100Ll3100Ll00048033)From Golden Egg Taxi rank join N2 proceed straight, turn left to Ngweni, Sakhela to Madondile, turn left to Joko, to Mvezo, drop off and pick up via the same route
- 7.1.1.2 Umtata (Origin), Umtata (Destination) ecbrcortd374(3100Ll3100Ll00048032)From Circus Triangle Taxi rank, join R61 to Ngqeleni and then turn right to T30 before Buntingville bridge, turn right to Mandlovini and start to drop off and pick up the following: Ndindimeni, Mandlovini and turn back to town in kwaNtsaka via the same route.
- 7.1.1.2 Umtata (Origin), Umtata (Destination) ecbrcortd373(3100Ll3100Ll00048031)From Circus Triangle Taxi rank, join R61 to Ngobozi and turn right across the bridge and pick up to the following stops: Tankini, Makalini, Mbulelo and Ntaphane via the same route.
- 7.1.1.2 Umtata (Origin), Umtata (Destination) ecbrcortd371(3100Ll3100Ll00048030)From Circus Triangle Taxi rank, join R61 to Misty Mount and start to drop off and pick up to the following stops: Lubobeni, Morrisson, St Patricks, Nkawukazi, Mazetsheni, Songqengqa, Nkosazan, Wholesale and return back via the same route.
- 7.1.1.2 Umtata (Origin), Umtata (Destination) ecbrcortd370(3100Ll3100Ll00048029)From Circus Triangle Taxi rank, join R61 to Corana and start to drop off and pick up to the following stops: Ntloko, Joyce, Vuma, Ngebulana, Ntongana, Ndlelembini and return back to Ngqeleni junction via the same route.
- 7.1.1.2 Umtata (Origin), Umtata (Destination) ecbrcortd372(3100Ll3100Ll00048028)From Circus Triangle Taxi rank, join R61 to Buntingville and turn right to join T30 and start drop off and pick up to the following stops: Two Trees, Mhlana, MaMpondo, Ndamase S.S.S. and return back at Nimhi stop via the same route.

- 7.1.1.3 Umtata (Origin), Umtata (Destination) ecbrcortd346(3100Ll3100Ll00048027)From Mamela Taxi Rank join R61 to Chris Hani stop at No 6 turn up to Ultra City junction stop, Zibaya, Lusanda, Lindile back to join R61 turn left to Bedford Hospital, pick Drop passengers and back to town with passengers
- 7.1.1.3 Umtata (Origin), Umtata (Destination) ecbrcortd345(3100Ll3100Ll00048026)From Mamela Taxi Rank join R61 to Slovo Park drop: Ematyeni stop, Slovo Gate, Mtheleli stop, Koyana stop, Mjulwa stop, Maqondana stop, Circle stop back to town (pick up passengers)
- 7.1.1.3 Umtata (Origin), Umtata (Destination) ecbrcortd352(3100Ll3100Ll00048046)From Mamela Taxi Rank join R61 to Baziya start to drop to the following stops: Ngqunge stop, Mampingeni, Sigubudu, Makaula, Biziya Mission, Jungqe, Choghlan and back to town (pick passengers)
- 7.1.1.3 Umtata (Origin), Umtata (Destination) ecbrcortd353(3100Ll3100Ll00048045)From Mamela Taxi Rank join R61 Efata start to drop to following stops: Cicira, KwaSimango, Noluthando, KwaDosi, Emajonini, Ross, Erangeni, Ngcenganestop, Gqabata and back to town (pick the passengers)
- 7.1.1.3 Umtata (Origin), Umtata (Destination) ecbrcortd355(3100Ll3100Ll00048047)From Mamela Taxi Rank join R61 to Kambi start to drop to the following stops: Ezihagwini, Lusaka, Noluthando, Matshongwe stop, and back to town (pick the passengers)
- 7.1.1.3 Umtata (Origin), Umtata (Destination) ecbrcortd350(3100Ll3100Ll00048048)From Mamela Taxi Rank join R61 to Kwarini, Xongora, Ntilini, Tungwana, Makamba, Dwaleni, Konqeni, Sabe stop and pick and drop passengers to town.
- 7.1.1.3 Umtata (Origin), Umtata (Destination) ecbrcortd347(3100Ll3100Ll00048050)From Mamela Taxi Rank join R61 to Maranisini Clinic, Radebe stop, Mavis, Komkhulu, Joyi, Mangisa, Matankini, Passage, Emangcwabeni, Siphambuka, and pick and drop passengers back to town.
- 7.1.1.3 Umtata (Origin), Umtata (Destination) ecbrcortd351(3100Ll3100Ll00048049)From Mamela Taxi Rank join R61 to Langeni start to drop to the following stops Tabase, Venkileni, Nombewu, Skrobeni, Lwandlana stop, Gqogqorha, Mpafane and back to town (pick the passengers)
- 7.1.1.3 Umtata (Origin), Umtata (Destination) ecbrcortd356(3100Ll3100Ll00048051)From Mamela Taxi Rank join R61 to Mbozisa start to drop to the following stops: Ntlanzi, Sigangeni, kwaNdungwana, Baziya forest and Mbozisa and back to town (pick the passengers).
- 7.1.1.3 Umtata (Origin), Umtata (Destination) ecbrcortd354(3100Ll3100Ll00048052)From Mamela Taxi Rank join R61 to Mpeko start to drop the following stops: Kaplan, Tshemese, KwaNcokazi, kwaMadosini, eClinic, kuGontyo, eBuntu, Centuli and back to town (pick the passengers)
- 7.1.1.4 Umtata (Origin), Umtata (Destination) ecbrcortd349(3100Ll3100Ll00048054)From Mamela Taxi Rank join R61 to Sgubudu stop, KwaLufefeni, Ezimeyileni, Xaba, Mcothi, Cimela, Pumalishwa, KwaMajezi, Ntsebebacile, kuG, Emajola, Mpandela and pick and drop passengers to town.
- 7.1.1.4 Umtata (Origin), Umtata (Destination) ecbrcortd348(3100Ll3100Ll00048053)From Mamela Taxi Rank join R61 to Ntshangase, Nkotana stop and pick and drop passengers back to town.
- 7.1.1.4 Umtata (Origin), Umtata (Destination) ecbrcortd366(3100Ll3100Ll00048055)From Mthatha CBD area, turn left into N2, proceed straight by N2 road, left turn by the N2 traffic lights, join John Beer drive, proceed until you reach Gladys King Junior Secondary School, come back with the same route back to the traffic lights and join N2 back to Mthatha.
- 7.1.1.4 Umtata (Origin), Umtata (Destination) ecbrcortd367(3100Ll3100Ll00048056)From Mthatha CBD area, turn left into N2, proceed straight by N2 road, right turn by the N2 traffic lights, join Gerald Hawke's street, go straight and pass Hill Crest, join Mnyamanzi Street at Hillcrest Extenion, proceed straight to Maydene Farm and come back using the same route, join N2 to Mthatha.
- 7.1.1.4 Umtata (Origin), Umtata (Destination) ecbrcortd369(3100Ll3100Ll00048058)From Mthatha North Crest rank, turn left at the Kentucky robots, join N2 from Durban pass robots on the N2, turn left after robots join Nqadu road, go straight to Phase 1, Phase 2, Phase 3 and come back again to join the John Beer Drive to the robots, join N2 from Durban back to town.
- 7.1.1.4 Umtata (Origin), Umtata (Destination) ecbrcortd368(3100Ll3100Ll00048057)From Mthatha CBD area, turn left into N2, proceed straight by N2 road, turn left after bridge mtors, proceed straight to Fifth Avenue and you join N2 from Durban coming back to Umthatha
- 7.1.1.4 Umtata (Origin), Umtata (Destination) ecbrcortd357(3100Ll3100Ll00048059)From Ngangelizwe, Ikwezi, Waterfall taxi sub-rank with passengers to any point within Umtata dropping down and picking passengers, dropping down and picking up passengers on the way back.
- 7.1.1.4 Umtata (Origin), Umtata (Destination) ecbrcortd358(3100Ll3100Ll00048060)From Ngangelizwe, Ikwezi, Waterfall taxi

- sub-rank with passengers to locations along N2, dropping down and picking up passengers at Southernwood, Zimbane Valley, Eskom, Unitra, Hospital and Transkei college and return back with passengers, dropping down and picking up passengers on the way to the sub-rank.
- 7.1.1.4 Siwalala Taxi Rank (Origin), Durban Metro (Destination) ecbrcortd039(30014l21004R10046729)From Umtata main taxi rank along N2 to join a route to Pietermaritzburg at Weza junction to Durban via Pietermaritzburg and return
- 7.1.1.4 Umtata (Origin), Umtata (Destination) ecbrcortd344(3100Ll3100Ll00048025)From Mamela Taxi Rank join R61 to to Mandela Park, start to drop to the following stops: Ezinkunini, Ezigusheni, turn left to Mandela, JJ stop, Funda stop, Paraffin, Emagqirheni stop, Fix Stop, Datyana Stop, Circle and back to town (pick up passengers)
- 7.1.1.5 Siwalala Taxi Rank (Origin), Rustenburg (Destination) ecbrcortd037(30014l6100lN10046727)From Umtata main taxi rank along N2 and join route to Kokstad and pass through Kokstad and Bulwa to join N3 and go via Johannesburg to Rustenburg and return (no passengers to be picked up en route)
- 7.1.1.5 Siwalala Taxi Rank (Origin), Durban CBD (Durban Metro) (Destination) ecbrcortd038(30014I2206LS10046728)From Umtata main taxi rank along N2 to Durban (South Coast route) and return
- 7.1.1.5 Siwalala Taxi Rank (Origin), Johannesburg Other (Johannesburg South) (Destination) ecbrcortd034(30014l12059J10046723)From Umtata main taxi rank along R61 to Engcobo, Queenstown, Aliwal North, via Bloemfontein, join N1 to Johannesburg. (no passengers to be picked up en route)
- 7.1.1.5 Siwalala Taxi Rank (Origin), Johannesburg Other (Johannesburg South) (Destination) ecbrcortd036(30014l12059J10046726)From Umtata main taxi rank along N2 and join route to Umzimkhulu at Weza junction via Pietermaritzburg to Johannesburg and return (no passengers to be picked up en route)
- 7.1.1.5 Siwalala Taxi Rank (Origin), Rustenburg (Destination) ecbrcortd035(30014I12059J10046724)From Umtata main taxi rank along R61 to Engcobo join the route to Elliot, Barkley East, Aliwal North bypass Bloemfontein join N1 and later R30 to Rustenburg (no passengers to be picked up en route)
- 7.1.1.5 Siwalala Taxi Rank (Origin), Umzimkulu (Destination) ecbrcortd033(30014l3100LL10046722)From Umtata main taxi rank along N2 and turn left at Weza to Umzimkhulu and return (no passengers to be picked up en route)
- 7.1.1.5 Siwalala Taxi Rank (Origin), Matatiele (Destination) ecbrcortd032(30014l2100D510046721)From Umtata main taxi rank along N2 and turn left to join R56 to Matatiele and return (no passengers to be picked up en route)
- 7.1.1.5 Siwalala Taxi Rank (Origin), Bizana (Destination) ecbrcortd031(30014l31001F10046720)From Umtata main taxi rank along N2 turn right at Phakade Junction towards Magusheni and turn left at Magusheni to Bizana and return (no passengers to be picked up en route)
- 7.1.1.5 Siwalala Taxi Rank (Origin), Engcobo (Destination) ecbrcortd029(30014l31005D10046718)From Umtata Main Taxi Rank to Engcobo Taxi Rank and return (no passengers to be picked up en route)
- 7.1.1.5 Siwalala Taxi Rank (Origin), Mount Frere (Destination) ecbrcortd030(30014l3100O310046719)From Umtata main taxi rank along Nr to Mount Frere and return (no passengers to be picked up en route)
- 7.1.1.6 Siwalala Taxi Rank (Origin), Idutywa (Destination) ecbrcortd027(30014I31008B10046715)From Umtata Main Taxi Rank along N2 to Idutywa and return. (no passengers to be picked up en route)
- 7.1.1.6 Siwalala Taxi Rank (Origin), Butterworth (Destination) ecbrcortd028(30014l31002F10046716)From Umtata Main Taxi Rank along N2 to Butterworth and return (no passengers to be picked up en route)
- 7.1.1.6 Umtata (Origin), Port St Johns (Destination) ecbrcortd026(3100Ll3100HF10046714)From Umtata Circus Triangle Rank along R61 to Port St. Johns and return
- 7.1.1.6 Umtata (Origin), Libode (Destination) ecbrcortd025(3100Ll3100BW10046709)From Umtata Circus Triangle rank along R61 to Libode and Ntlaza Hospital and return
- 7.1.1.6 Siwalala Taxi Rank (Origin), Umtata NU (King Sabata Dalindyebo Rural) (Destination) ecbrcortd023(30014l3202US00046706)From Umtata main Taxi Rank to locations along N2 to Sibangweni, Maqanyeni, Gotyibeni, Lurasini, Bafazi, Mhlakulo, Tankini and Jojweni and back to Umtata main Taxi Rank
- 7.1.1.6 Siwalala Taxi Rank (Origin), Mqanduli (Destination) ecbrcortd024(30014I3100EK00046708)From Umtata main taxi rank along N2 to Idutywa and turn left at Viedgesville to Mqanduli and return
- 1) AOECORTL11332 2) MW SHUMAYELE 6305085853080
- 3) P.O. Box 62, Elliotdale, Elliotdale, 5070 Elliotdale Taxi Association

4) not available New OL 5) 1 x 20 (Seating)

- 7.1.) Proposed List of Routes
- 7.1.1.) Minibus taxi-type service
- 7.1.1.1. Elliotdale (Origin), Cape Town Taxi Rank(Cape Town) (Destination) ecbrcad1231(3100554000WB10201524)From Elliotdale Taxi Rank along unmarked road join N2 via Idutywa, Butterworth, East London, join R72 via Port Alfred, Alexandria, or take R63 via Komga, Bisho, King William's Town, Peddie, Grahamstown, Port Elizabeth, Humansdortp, Plettenbergbay, Knysna, Wilderness, George, Mosselbay, Albertina, Riversdale, Heidelberg, Swellendam, Riversonderend, Caledon, Botrivier, Grabouw, Strand, Somerset West, Khayelitsha, or via Hermanus along R320 or along N2 join R60 via Ashton, Robertson, Worcester, or along R43 via Villersdorp, or towards Alice, Fort Beaufort, Adelaide, Bedford, Cookhouse, Somerset East, Pearston, Graaff-Reinet, join N9 via Aberdeen, join R61 via Beaufort West, Laingsburg, Touws River, Worcester, Paarl, Bellville, or towards Ndabakazi Junction, join R409 via Ngqamakwe, Tsomo, join R61 via Queenstown, Tarkastad, Cradock, join N10 take R61 and join N9 towards Graaff-Reinet to Cape Town and return either way on the same route.
- 7.1.1.2. Elliotdale (Origin), Johannesburg Taxi Rank (Destination) ecbrcad1232(3100551000Z310201525)From Elliotdale Taxi Rank along unmarked road, join N2 via Umtata, Mount Frere, Kokstad, join R617 via Franklin, Underberg, Bulwer, join N3 via Howick, Mooi River, Escourt, Van Renen, Harrismith, Warden, Villiers, or join R393 towards Elliot via Barkly East, along R58 turn off R392 towards Sterkspruit, join R726 towards N1 join N5 via Winburg, Senekal or join R61 via Cofimvaba, Queenstown, join N6 via Jamestown, Aliwal North, Rouxville, Smithfield, Redersburg, Bloemfontein, join N1 via Kroonstad, or join R30 via Bradford, Theunissen, Virginia, Welkom, Odendaalsrus, Bothaville, Orkney, Klerksdorp, Ventersdorp, Derby, Rustenburg, join R510 towards Northam, join N12 or via Potchefstroom, join R26 via Zastron, Wepener, Hobhouse, join N8 towards Lady Brand, via Bethlehem, join R714 towards Warden along N3 join R103 towards Vrede join R546 via Standerton, Secunda to Johannesburg Taxi Rank and return either way.
- 7.1.1.3. Elliotdale AA (Mbhashe Rural) (Origin), Mbhashe Rural (Destination) ecbrcad123a(3202VS3100DA00162780)From Elliotdale Rank to Locations within the Mbashe/King Sabata Dalindyebo Municipal area and return.
- 7.1.1.4. Elliotdale (Origin), Pretorius & Van Der Waldt (Pretorius & Van Der Waldt) (Destination) ecbrcad133(3100551000L810044905)From Elliotdale Rank, along unmarked road to N2, along N2 to Butterworth, join R409 via Nqamakwe Road, along R61, along N6 to Bloemfontein, along N1 via Kroonstad and Johannesburg to authorized Pretoria Rank and return.
- 7.1.1.5. Elliotdale AA (Mbhashe Rural) (Origin), Idutywa (Destination) ecbrcad124(3202VS31008B00044890)From Elliotdale Rank, along unmarked road to N2, along N2 to Idutywa Rank and return.
- 7.1.1.6. Elliotdale AA (Mbhashe Rural) (Origin), Siwalala Taxi Rank (Destination) ecbrcad125(3202VS30014I10044891)From Elliotdale Rank, along unmarked road to N2, along N2 to authorized Umtata Rank and return.
- 7.1.1.7. Elliotdale AA (Mbhashe Rural) (Origin), Cape Town Taxi Rank(Cape Town) (Destination) ecbrcad126(3202VS4000WB10044892)From Elliotdale Rank, along unmarked road to N2, along N2 to Komga, along R63 to King Williams Town, along N2 via Port Elizabeth and Somerset West to authorized Cape Town Rank and return.
- 7.1.1.8. Elliotdale AA (Mbhashe Rural) (Origin), Cape Town Taxi Rank(Cape Town) (Destination) ecbrcad127(3202VS4000WB10044893)From Elliotdale Rank, along unmarked road to N2, along N2 to Butterworth, join R409 via Nqamakwe, join R61, along N6 to Queenstown, join R61 via Cradock, join N9 to Aberdeen, join R61 to Beaufort West, along N1 through Laingsburg and Paarl to authorized Cape Town Rank and return.
- 7.1.1.9. Elliotdale AA (Mbhashe Rural) (Origin), Villiers (Destination) ecbrcad128(3202VS7100AX10044894)From Elliotdale Rank, along unmarked road to N2, along N2 via Idutywa to Butterworth, along Nqamakwe Road, right along R61 to Engcobo, along road via Cala Pass to Elliot, along R58 via Barkly East and Lady Grey, along R392 via Sterkspruit, along R726 via Zastron, along R26 via Wepener, Hobhouse, Lady Brand to Clocolan, along R708 to Marquard, along R707 to Senekal, along R720 via Steynsrus, along R34 to Heilbron, along R26 via Frankfort to Villiers Rank and return.
- 7.1.1.1 Elliotdale AA (Mbhashe Rural) (Origin), Welkom (Destination) ecbrcad129(3202VS7100MF10044896)From Elliotdale Rank, along unmarked road to N2, along N2 via Idutywa to Butterworth, join R409 via Nqamakwe, along R61, along N6 to Bloemfontein, along R30 to authorized Welkom Rank and return.
- 7.1.1.1 Elliotdale AA (Mbhashe Rural) (Origin), Rustenburg (Destination) ecbrcad130(3202VS6100IN10044898)From Elliotdale Rank, along unmarked road to N2, along N2 via Idutywa to Butterworth, join R409 via Nqamakwe, along R61, along N6 to Bloemfontein, along R30 via Klerksdorp to authorized Rustenburg Rank and return.
- 7.1.1.1 Elliotdale AA (Mbhashe Rural) (Origin), Johannesburg Taxi Rank (Destination) ecbrcad131(3202VS1000Z310044899)From Elliotdale Rank, along unmarked road to N2, along N2 via Idutywa to Butterworth, join R409 via Nqamakwe, along R61, along N6 to Bloemfontein, along N1 via Kroonstad to authorized Johannesburg Rank and return.

7.1.1.1 Elliotdale AA (Mbhashe Rural) (Origin), Johannesburg Taxi Rank (Destination) ecbrcad132(3202VS1000Z310044901)From Elliotdale Rank, along unmarked road to N2, along N2 via Idutywa to
Butterworth, along Nqamakwe Road, right along R61 to Engcobo, along road via Cala Pass to Elliot, along R58 via Barkly
East and Lady Grey, along R392 via Sterkspruit, along R726 via Zastron, along R26 via Wepener, Hobhouse, Lady
Brand to Clocolan, along R708 to Marquard, along R707 to Senekal, along R720 via Steynsrus, along R34 to Heilbron,
along R26 via Frankfort to N3, along N3 to authorized Johannesburg Rank and return.

1) AOECORTL11332 2) BHEDESHANE KAVE 7301156248085 3) TEMBALETHU CAFE, P.O BOX 570, FLAGSTAFF, 4810 FLAGSTAFF UNCEDO SERVICE TAXI ASSOCIATION

4) not available New OL 5) 1 x 15 (Seating)

- 7.1.) Proposed List of Routes
- 7.1.1.) Minibus taxi-type service
- 7.1.1.1. Flagstaff (Origin), Bukuveni (Ingquza Rural) (Destination) ecbrcortd338(31005O320AKO00047924)From Flagstaff main Taxi Rank join R61 to Nomyayi, Mngeyani, Thell, Quate, Mnyamezeli, Sigcau, Ngcungeni, Marahsu, Xopozo, Bayi, Nonkonyana, Mafadobo, Ntlenzi, Via Mfundisweni, Bukuveni and return.
- 7.1.1.2. Flagstaff (Origin), Noncedile (Ingquza Rural) (Destination) ecbrcortd340(31005O320AKP00047929)From Flagstaff taxi rank along R61 and turn right at Sipaqeni, Thwazi, J.B., Mkhumle, Roscruge, Qubula, Nxanxade, via Holy Cross Hospital, Doseni, Vlei, Noncedile and return.
- 7.1.1.3. Flagstaff (Origin), Nkozo (Ingquza Rural) (Destination) ecbrcortd339(31005O320AKQ00047931)From Flagstaff taxi rank to Msikaba, Mpuku, Mamjoli, Ngozi, Mavuka, Maflethini, Plangeni, Clondon, Bukazi, Boundary, Nkozo and return.
- 7.1.1.4. Flagstaff (Origin), Umtata (Destination) ecbrcortd341(31005O3100LI10047936)From Flagstaff main taxi rank to Umtata and return. (No passengers to be picked up en route.)
- 7.1.1.5. Flagstaff (Origin), Durban CBD (Durban Metro) (Destination) ecbrcortd342(31005O2206LS10047937)From Flagstaff main taxi rank join R61 to Kokstad, Umzimkulu, Port Edward via Margate to Port Shepstone, Durban, Tongaat, Stanger and return on the same route to Pietermaritzburg, at Weza junction proceed to Durban. No passengers to be picked up en route.
- 7.1.1.6. Flagstaff Taxi Rank (Origin), Cape Town Taxi Rank(Cape Town) (Destination) ecbrcan0325(3001E94000WB10186179)From Flagstaff Taxi Rank along R61 via Lusikisiki, Port St. Johns, Libode, Mthatha, Ngcobo, Cofimvaba, Queenstown, Tarkastad, Cradock, Graaff-Reinet, Beaufort West, Laingsburg, Wocerter, Touwsriver, Paarl, Belville or via Dutywa, Butterworth, Komga, King William's Town, Alice, Fort Beautfort, Adelaide, Bedford, Somerset East, Aberdeen or via East London, Port Alfred or via Peddie, Grahamstown, Port Elizabeth, Jeffreys Bay, Storms River, Plattenberg Bay, Knysna, George, Mossel Bay, Riversdale, Swellendam, Somerset West, Strand, Khayelitsha, Phillipi, or via Kokstad, Cedarville, Matatiele, Mount Fletcher, Maclear, Ugie, Elliot, Dordrecht, Molteno, Stynsburg, Hoffmeyer, Nyanga, Langa to Cape Town and return either way on the same routes.
- 7.1.1.7. Flagstaff Taxi Rank (Origin), Durban Taxi Rank (Warwick Avenue) (Destination) ecbrcan(3001E920019810186180)From Flagstaff taxi rank along R61 via Magusheni, Bizana, mzamba, Margate, Port Edward or via Kokstad, Harding, Port Shepstone, Amanzimtoti, Scottsburough, Tongaat, Stanger to Durban Wemmer taxi rank and return either way on the same routes.
- 7.1.1.8. Flagstaff Taxi Rank (Origin), Rustenburg Taxi Rank(Rustenburg) (Destination) ecbrcan0327(3001E96000YJ10186181)From Flagstaff taxi rank along R61 via Phakade, along N2 via Mount Ayliff, Mount Frere, Qumbu, Mthatha, join R61 via Ngcobo, Cala, Elliot, Barkley East, Aliwal North, Rouxville, Weppenaar, Hobhouse, Ladybrandt, Fouriesburg, Clocholan, Bethlehem or via Smithfield, Redersburg, Bloemfontein, Brandfort, Theunnesen, Virginia, Welkom, Kleksdorp, Heinnemann, Vredefort, Parys or along N1 via Kroonstad, Sasolburg, Vereeniging, Carltonville, Potchefstroom, Johannesburg, Boksburg, Watville, Springs, Orkney, Nigel, Delmas, De Villiers, Lesly, along R39 via Ventersdorp or along N2 via Kokstad, Mzimkulu, Ixopo, Richmond, Pietermaritzburg, join N3 via Hiddelburg, Standerton, Secunda Nigel, Pietersburg, Brits, Northern, Tabazimbi to Rustenburg and return either way on the same routes.
- 7.1.1.9. Flagstaff (Origin), Flagstaff (Destination) ecbrcortd325(31005O31005O00047884)From Flagstaff Taxi rank to any point within Flagstaff and drop off and pock up and back to flagstaff taxi rank.
- 7.1.1.1 Flagstaff (Origin), Kokstad (Destination) ecbrcortd329(31005O21009Z10047914)From Flagstaff along R61, turn left at Magusheni and join R56 at Pakade to Kokstad taxi rank, drop off and pick up and return via the same route.
- 7.1.1.1 Flagstaff (Origin), Bizana (Destination) ecbrcortd330(31005O31001F10047915)From Flagstaff along R61, turn right at Magusheni and join N2 to Bizana taxi rank, drop off and pick up and return via the same route. No passengers to be picked up en route.

- 7.1.1.1 Flagstaff (Origin), Lusikisiki (Destination) ecbrcortd331(31005O3100C900047916)From Flagstaff taxi rank along R61 to Lusikisiki, drop off and pick up and return via the same route. No passengers to be picked up en route.
- 1) AOECORTL11332 2) S S Mpapela 6602195757080
- 4) LECORTL19402 Amendment of Route 5)
- 6)

- 3) Kwaiman Store, P.O. Old Morley, Mqanduli, 5080 Mqanduli Taxi Association
- 5) 1 x 14 (Seating)

- 7.1.) Proposed List of Routes
- 7.1.1.) Minibus taxi-type service
- 7.1.1.1. Mqanduli (Origin), Johannesburg Other (Johannesburg South) (Destination) ecbrcortd294(3100EK12059J10047853)From Mqanduli Taxi rank, join N2 to Umzimkhulu via Pietermaritzburg to Johannesburg and return.
- 7.1.1.2. Mqanduli (Origin), Hole in the Wall (King Sabata Dalindyebo Rural) (Destination) ecbrcortd050(3100EK320AHV00046744)From Mqanduli taxi rank to Hole in the Wall
- 7.1.1.3. Mqanduli (Origin), Mqanduli AA (Mqanduli) (Destination) ecbrcortd051(3100EK3202W700046745)From Mqanduli taxi rank to Zitulele Hospital
- 7.1.1.4. Mqanduli (Origin), Coffee Bay (King Sabata Dalindyebo Rural) (Destination) ecbrcortd049(3100EK320AHS00046740)From Mqanduli Taxi Rank to Coffee Bay
- 7.1.1.5. Mqanduli (Origin), Elliotdale AA (Mbhashe Rural) (Destination) ecbrcortd052(3100EK3202VS10046746)From Mqanduli Taxi rank to Elliotdale
- 7.1.1.6. Mqanduli (Origin), Mkhathazo AA (Mbhashe Rural) (Destination) ecbrcortd055(3100EK3204OE10046752)From Mqanduli taxi rank to Mpame and Mkathazo
- 7.1.1.7. Mganduli (Origin), Umtata (Destination) ecbrcortd053(3100EK3100Ll00046748)From Mganduli taxi rank to Mthatha
- 7.1.1.8. Mqanduli (Origin), Madondile (Mbhashe Rural) (Destination) ecbrcortd054(3100EK320AHW10046750)From Mqanduli taxi rank to Darabe and Madondile
- 7.1.1.9. Mqanduli (Origin), Umtata (Destination) ecbrcortd056(3100EK3100Ll00046753)From Mqanduli taxi rank to Mthatha via Qokolweni
- 7.1.1.1 Umtata (Origin), Mxambule (King Sabata Dalindyebo Rural) (Destination) ecbrcortd058(3100Ll320AHY00046759)From Mqanduli taxi rank to Mxambule
- 7.1.1.1 Mqanduli (Origin), Mqanduli (Destination) ecbrcortd059(3100EK3100EK00046760)From Mqanduli Taxi rank to Macosa Location
- 7.1.1.1 Mqanduli (Origin), Empindweni (King Sabata Dalindyebo Rural) (Destination) ecbrcortd057(3100EK320AHX00046756)From Mqanduli taxi rank to Empindweni
- 7.1.1.1 Mqanduli (Origin), Johannesburg Other (Johannesburg South) (Destination) ecbrcortd060(3100EK12059J10046761)From Mqanduli taxi rank, join N2 towards Mthatha turn left near Ultra City join
  R61 towards Engcobo, pass Cofimvaba towards Queenstown, Jamestown, Aliwal North, Rouxville, Smithfield,
  Reddersburg,Bloemfontein join N1 towards Kroonstad take off-ramp towards Brandford, Tennyson, Virginia, Welkom,
  Oddendaal, Beggersdal, Bothaville, Orkney, Klerksdorp, Derby, Carltonville to Johannesburg taxi rank ONLY off-loading
  WITHOUT loading enroute to destination and return the same route backwards.
- 7.1.1.1 Mqanduli (Origin), Nyanga Junction (City of Cape Town) (Stopping Point 1), Nyanga Junction rank (Destination) ecbrcortd063(3100EK4000QU10046765)From Mqanduli taxi rank,join N2 towards Mthatha turn left near Ultra City garage join R61 towards Ngcobo, pass Cofimvaba towards Queenstown, Tarkastad, Cradock, Graaff Reinet, Beaufort West, Lainsburg, Tousrivier, pass Worcester, towards the tunnel, Paarl to Cape Town Nyanga Junction Rank, ONLY dropping on designated areas or taxi/bus stops WITHOUT loading,passengers enrote and return the same route backwards.
- 7.1.1.1 Mqanduli (Origin), Durban CBD (Durban Metro) (Destination) ecbrcortd061(3100EK2206LS10046762)From Mqanduli taxi rank to Umtata, join N2 towards Umtata, Qumbu, Mt. Frere, Kokstad join R56 towards Mzimkhulu, pass Ixopo, Richmond,towards Pietermaritzburg, join N3 to Durban ONLY off-loading WITHOUT loading on designated areas or taxi/bus stops and return the same route backwards.
- 7.1.1.1 Mqanduli (Origin), Cape Town CBD (City of Cape Town) (Destination) ecbrcortd062(3100EK4209SS10046763)From

Mqanduli taxi rank, join N2 towards Dutywa, Butterworth, join R63 towards Komga, Bisho, King William's Town, join N2 towards Peddie, Grahamstown, Port Elizabeth, Plattenberg Bay, Knaysna, George, Mossel Bay, Caledon, Grabow, Hermans to authorized rank in Cape Town ONLY dropping WITHOUT loading passengers on designated areas enrote to the destination and return the same route.

- 7.2.) Current List of Routes
- 7.2.1.) Minibus taxi-type service
- 7.2.1.1. Mqanduli (Origin), Nyanga Junction (City of Cape Town) (Stopping Point 1), Nyanga Junction rank (Destination) ecbrcortd063(3100EK4000QU10046765)From Mqanduli taxi rank,join N2 towards Mthatha turn left near Ultra City garage join R61 towards Ngcobo, pass Cofimvaba towards Queenstown, Tarkastad, Cradock, Graaff Reinet, Beaufort West, Lainsburg, Tousrivier, pass Worcester, towards the tunnel, Paarl to Cape Town Nyanga Junction Rank, ONLY dropping on designated areas or taxi/bus stops WITHOUT loading,passengers enrote and return the same route backwards.
- 7.2.1.2. Mqanduli (Origin), Cape Town CBD (City of Cape Town) (Destination) ecbrcortd062(3100EK4209SS10046763)From Mqanduli taxi rank, join N2 towards Dutywa, Butterworth, join R63 towards Komga, Bisho, King William's Town,join N2 towards Peddie, Grahamstown, Port Elizabeth,Plattenberg Bay,Knaysna, George, Mossel Bay, Caledon, Grabow, Hermans to authorized rank in Cape Town ONLY dropping WITHOUT loading passengers on designated areas enrote to the destination and return the same route.
- 7.2.1.3. Mqanduli (Origin), Coffee Bay (King Sabata Dalindyebo Rural) (Destination) ecbrcortd049(3100EK320AHS00046740)From Mqanduli Taxi Rank to Coffee Bay
- 7.2.1.4. Mqanduli (Origin), Hole in the Wall (King Sabata Dalindyebo Rural) (Destination) ecbrcortd050(3100EK320AHV00046744)From Mqanduli taxi rank to Hole in the Wall
- 7.2.1.5. Mqanduli (Origin), Mqanduli AA (Mqanduli) (Destination) ecbrcortd051(3100EK3202W700046745)From Mqanduli taxi rank to Zitulele Hospital
- 7.2.1.6. Mqanduli (Origin), Elliotdale AA (Mbhashe Rural) (Destination) ecbrcortd052(3100EK3202VS10046746)From Mqanduli Taxi rank to Elliotdale
- 7.2.1.7. Mganduli (Origin), Umtata (Destination) ecbrcortd053(3100EK3100Ll00046748)From Mganduli taxi rank to Mthatha
- 7.2.1.8. Mqanduli (Origin), Madondile (Mbhashe Rural) (Destination) ecbrcortd054(3100EK320AHW10046750)From Mqanduli taxi rank to Darabe and Madondile
- 7.2.1.9. Mqanduli (Origin), Mkhathazo AA (Mbhashe Rural) (Destination) ecbrcortd055(3100EK3204OE10046752)From Mqanduli taxi rank to Mpame and Mkathazo
- 7.2.1.1 Mqanduli (Origin), Umtata (Destination) ecbrcortd056(3100EK3100LI00046753)From Mqanduli taxi rank to Mthatha via Qokolweni
- 7.2.1.1 Mqanduli (Origin), Mqanduli (Destination) ecbrcortd059(3100EK3100EK00046760)From Mqanduli Taxi rank to Macosa Location
- 7.2.1.1 Mqanduli (Origin), Empindweni (King Sabata Dalindyebo Rural) (Destination) ecbrcortd057(3100EK320AHX00046756)From Mqanduli taxi rank to Empindweni
- 7.2.1.1 Umtata (Origin), Mxambule (King Sabata Dalindyebo Rural) (Destination) ecbrcortd058(3100Ll320AHY00046759)From Mqanduli taxi rank to Mxambule
- 7.2.1.1 Mqanduli (Origin), Durban CBD (Durban Metro) (Destination) ecbrcortd061(3100EK2206LS10046762)From Mqanduli taxi rank to Umtata, join N2 towards Umtata, Qumbu, Mt. Frere, Kokstad join R56 towards Mzimkhulu, pass Ixopo, Richmond,towards Pietermaritzburg, join N3 to Durban ONLY off-loading WITHOUT loading on designated areas or taxi/bus stops and return the same route backwards.
- 7.2.1.1 Mqanduli (Origin), Johannesburg Other (Johannesburg South) (Destination) ecbrcortd060(3100EK12059J10046761)From Mqanduli taxi rank, join N2 towards Mthatha turn left near Ultra City join
  R61 towards Engcobo, pass Cofimvaba towards Queenstown, Jamestown, Aliwal North, Rouxville, Smithfield,
  Reddersburg,Bloemfontein join N1 towards Kroonstad take off-ramp towards Brandford, Tennyson, Virginia, Welkom,
  Oddendaal, Beggersdal, Bothaville, Orkney, Klerksdorp, Derby, Carltonville to Johannesburg taxi rank ONLY off-loading
  WITHOUT loading enroute to destination and return the same route backwards.
- 7.2.1.1 Mqanduli (Origin), Johannesburg Other (Johannesburg South) (Destination) ecbrcortd294(3100EK12059J10047853)From Mqanduli Taxi rank, join N2 to Umzimkhulu via Pietermaritzburg to Johannesburg and return.

- 1) AOECORTL11332 2) N. NKABI 8612110952086 9
- 4) not available New OL
- 6)

- MARUBENI A/A, MARUBENI MISSION, LIBODE, 5160 Libode Taxi Owner Owners Association
- 5) 1 x 14 (Seating)

Gazette Number: ORT104NAT (19 Nov 2015)

- 7.1.) Proposed List of Routes
- 7.1.1.) Minibus taxi-type service
- 7.1.1.1. Libode (Origin), Johannesburg Other (Johannesburg South) (Destination) ecbrcortd268(3100BW12059J10047821)From Libode Taxi Rank join R61 to Engcobo, Queenstown, Aliwal North, via Bloemfontein, join N1 to Johannesburg and return. (Drop off and pick up)
- 7.1.1.2. Libode (Origin), Johannesburg Other (Johannesburg South) (Destination) ecbrcortd269(3100BW12059J10047822)From Libode Taxi Rank join R61 to Engcobo, join route to Elliot, Barkley East, Aliwal North via Bloemfontein, join N1 to Johannesburg and return (Drop off and pick up)
- 7.1.1.3. Libode (Origin), Johannesburg Other (Johannesburg South) (Destination) ecbrcortd270(3100BW12059J10047823)From Libode Taxi Rank join R61 to Umtata along N2 and join route to Umzimkhulu Weza junction via Pietermaritzburg to Johannesburg and return (Drop off and pick up)
- 7.1.1.4. Libode (Origin), Rustenburg (Destination) ecbrcortd271(3100BW6100IN10047824)From Libode Taxi Rank join R61 to Queenstown to join N1 and R30 to Rustenberg and return to Libode Taxi rank (Drop off and pick up)
- 7.1.1.5. Libode (Origin), Durban Metro (Destination) ecbrcortd272(3100BW21004R10047825)From Libode Taxi Rank join R61 to Umtata along N2 to Durban (Wild Coast Route) and return. (Drop off and pick up)
- 7.1.1.6. Libode (Origin), Pietermaritzburg (PMB/Msunduzi) (Destination) ecbrcortd273(3100BW22068T10047826)From Libode Taxi Rank join R61 to Umtata to join N2 to Pietermaritzburg and return (Drop off and pick up)
- 7.1.1.7. Libode (Origin), King Williams Town (Via Point 1), Port Elizabeth (Via Point 2), Cape Town CBD (City of Cape Town) (Destination) ecbrcortd274(3100BW4209SS10047827)From Libode Taxi Rank join R61 to Umtata, join N2 to King William's Town, Peddie, Port Elizabeth, Mossel Bay, Cape Town and return (Drop off and pick up)
- 7.1.1.8. Libode (Origin), Queenstown (Via Point 1), Graaff-Reinet (Via Point 2), Cape Town CBD (City of Cape Town) (Destination) ecbrcortd275(3100BW4209SS10047829)From Libode Taxi Rank join R61 to Umtata to Queenstown, Graaff Reinet, Laingsburg, Cape Town and return (Drop off and pick up)
- 7.1.1.9. Libode (Origin), Siwalala Taxi Rank (Destination) ecbrcortd276(3100BW30014I10047830)From Libode Taxi Rank join R61 to Umtata taxi rank (Drop off and pick up) return via the same route.
- 7.1.1.1 Libode (Origin), Lusikisiki (Destination) ecbrcortd277(3100BW3100C910047834)From Libode Taxi Rank via Ntlaza to Port St Johns, Lusikisiki (Drop off and pick up) return via the same route.
- 7.1.1.1 Libode (Origin), Maqingeni AA (Nyandeni Rural) (Destination) ecbrcortd278(3100BW3202YT00047835)From Libode Taxi Rank to Mkhunjazi, turn left to Maqhingeni (drop of and pick up) return via the same route.
- 7.1.1.1 Libode (Origin), Mkhankatho (Nyandeni Rural) (Destination) ecbrcortd279(3100BW320AKD00047836)From Libode taxi rank via Goshill to Mkhankatho (drop off and pick up) return via the same route.
- 7.1.1.1 Libode (Origin), Mevana AA (Nyandeni Rural) (Destination) ecbrcortd280(3100BW3202Z400047837)From Libode taxi rank join R61 to Mgwenyabe, Cibeni, Rautini and Mevana(drop off and pick up) return via the same route.
- 7.1.1.1 Libode (Origin), Mangcwanguleni (Nyandeni Rural) (Destination) ecbrcortd281(3100BW320AKA00047838)From Libode taxi rank to Tyara, Marubeni, Mtombe, Mangcwanguleni (drop off and pick up) return via the same route.
- 7.1.1.1 Libode (Origin), Lukhulu (Nyandeni Rural) (Destination) ecbrcortd282(3100BW320AKB00047839)From Libode taxi rank to Mbobeleni, Nkanga, Zibungu, Lukhulu via Zele (drop off and pick up) return via the same route.
- 7.1.1.1 Libode (Origin), Luthubeni (Nyandeni Rural) (Destination) ecbrcortd283(3100BW320AKC00047840)From Libode taxi rank via Makhotyana to Mhlanganisweni, Dokodela, Ngavungavu, Coza, Mjobeni, Sqikini, Zandukwana, Luthubeni (drop off and pick up) return via the same route.
- 7.1.1.1 Libode (Origin), Sibangweni AA (Nyandeni Rural) (Destination) ecbrcortd284(3100BW3202WU00047841)From Libode taxi rank Nyandeni, Rainy, Ntabantezi, Sibangweni (drop off and pick up) return via the same route.
- 7.1.1.1 Libode (Origin), Nogaya AA (Nyandeni Rural) (Destination) ecbrcortd285(3100BW32031Y00047842)From Libode taxi rank to Mbalisweni join N2 and cross Tsitsa Bridge, turn right via Shawbarry to Mbalisweni / Nogaya (drop off and pick up) return via the same route.

- 7.1.1.1 Libode (Origin), Masameni AA (Nyandeni Rural) (Destination) ecbrcortd286(3100BW3202Y500047843)From Libode taxi rank to Mngamnye, Mfabantu, Mchonco, Masameni and return. (drop off and pick up)
- 7.1.1.2 Libode (Origin), Corana AA (Nyandeni Rural) (Destination) ecbrcortd287(3100BW3202XT00047844)From Libode taxi rank to Lutshini, Misty mount, Dininkosi, Mdlankomo, Gxulu, Corana (drop off and pick up) return via the same route.
- 7.1.1.2 Libode (Origin), Idutywa (Destination) ecbrcortd288(3100BW31008B10047845)From Libode taxi rank join R61 to Umtata, join N2 to Dutywa and return (Drop off and pick up)
- 7.1.1.2 Libode (Origin), Butterworth (Destination) ecbrcortd289(3100BW31002F10047846)From Libode taxi rank along N2 to Butterworth (Drop off and pick up) Return via the same route.
- 7.1.1.2 Libode (Origin), Engcobo (Destination) ecbrcortd290(3100BW31005D10047847)From Libode taxi rank join R61 to Engcobo and return. (Drop off and pick up)
- 7.1.1.2 Libode (Origin), Bizana (Destination) ecbrcortd291(3100BW31001F10047848)From Libode taxi rank join R61 to Umtata along N2 to Mount Frere, Mount Ayliff, turn right at Phakade junction towards Magusheni and turn left at Magusheni to Bhizana and return.(Drop off and pick up)
- 7.1.1.2 Libode (Origin), Matatiele (Destination) ecbrcortd292(3100BW2100D510047849)From Libode taxi rank to Umtata along N2 and turn left to join R51 to Matatiele and return. (Drop off and pick up)
- 7.1.1.2 Libode (Origin), Umzimkulu (Destination) ecbrcortd293(3100BW3100LL10047850)From Libode taxi rank join R61 to Umtata along N2 and turn left at Weza to Umzimkhulu and return. (Drop off and pick up)
- 1) AOECORTL11333 2) MW KOZANA 6712256641089
- 3) 3 Mapipa Str, Ikwezi, Umtata, 5100 UMTATA UNCEDO SERVICE TAXI ASSOCIATION

4) not available New OL

5) 1 x 13 (Seating)

6)

- 7.1.) Proposed List of Routes
- 7.1.1.) Minibus taxi-type service
- 7.1.1.1. Umtata (Origin), Qokolweni AA (King Sabata Dalindyebo Rural) (Destination) ecbrcortd267(3100Ll3202WL00047725)From Siwalala Taxi rank along locations to Qokolweni (drop off and pick up) and return via same route.
- 7.1.1.2. Umtata (Origin), Umtata (Destination) ecbrcortd006(3100Ll3100Ll00046660)From Siwalala Taxi rank to any point within Umtata and return to Siwalala taxi rank
- 7.1.1.3. Siwalala Taxi Rank (Origin), Kambi AA (King Sabata Dalindyebo Rural) (Destination) ecbrcortd009(30014l3202WH00046663)From Umtata Taxi rank join R61 to Matshongwe, Kambi and return
- 7.1.1.4. Siwalala Taxi Rank (Origin), Port Elizabeth (Destination) ecbrcortd010(30014l3100NP10046664)From Umtata Taxi rank join N2 to Mqanduli, Xhora, Idutywa, Butterworth, via East London, join R63 Komga, Bisho, King William's Town, join N2 Peddie, Grahamstown to Port Elizabeth and return
- 7.1.1.5. Siwalala Taxi Rank (Origin), Zastron (Destination) ecbrcortd011(30014l7100N410046666)From Umtata Taxi Rank join R61 to Engcobo, Cofimvaba, Queenstown, join R50 to Elliot, Barkly East, Sterkspruit, Zastron and return
- 7.1.1.6. Siwalala Taxi Rank (Origin), Port Edward (Umtamvuma/Port Edward) (Destination) ecbrcortd012(30014l2206FG10046667)From Umtata taxi Rank join R61 to Libode, Ngqeleni, Port St Johns, Lusikisiki, Flagstaff, Bizana, Mzamba, Port Edward and return
- 7.1.1.7. Umtata (Origin), Ixopo (Destination) ecbrcortd013(3100LI21008Q10046668)From Umtata join N2 to Qumbu, Mt Frere, Mt Ayliff via Kokstad to Umzimkulu, Ixopo and return
- 7.1.1.8. Umtata (Origin), Kokstad (Destination) ecbrcortd014(3100Ll21009Z10046670)From Umtata join Nr to Tsolo, Maclear, via Ugie, Mt. Fletcher, Matatiele, Kokstad and return
- 7.1.1.9. Siwalala Taxi Rank (Origin), Durban Metro (Destination) ecbrcortd015(30014I21004R10046671)From Umtata Taxi Rank join N2 via Kokstad, Harding, Margate, Port Shepstone, Hibberdene to Durban and return
- 7.1.1.1 Siwalala Taxi Rank (Origin), Umtata NU (King Sabata Dalindyebo Rural) (Destination) ecbrcortd023(30014l3202US00046706)From Umtata main Taxi Rank to locations along N2 to Sibangweni, Maqanyeni, Gotyibeni, Lurasini, Bafazi, Mhlakulo, Tankini and Jojweni and back to Umtata main Taxi Rank

- 7.1.1.1 Siwalala Taxi Rank (Origin), Johannesburg Other (Johannesburg South) (Destination) ecbrcortd019(30014l12059J10046675)From Umtata Taxi Rank join R61 to Engcobo, Cofimvaba, Queenstown, join N6 to Jamestown, Aliwal North, Rouxville, Smithfield, Redersburg, Bloemfontein, join N1 Ventersburg, Winburg, Kroonstad, Vereeniging to Johannesburg and return
- 7.1.1.1 Siwalala Taxi Rank (Origin), Pietermaritzburg (PMB/Msunduzi) (Destination) ecbrcortd016(30014l22068T10046672)From Umtata Taxi Rank along N2 to join Umzimkhulu route at Weza Junction to Pietermaritzburg and return
- 7.1.1.1 Siwalala Taxi Rank (Origin), Cape Town CBD (City of Cape Town) (Destination) ecbrcortd017(30014l4209SS10046673)From Umtata Taxi Rank along N2 join R63 Komga, King William's Town, join N2 Peddie, Grahamstown to Port Elizabeth, Humansdorp, Plettenberg Bay, Knysna, George, Mossel Bay, Riversdale, Swellendam, Strank to Cape Town and return
- 7.1.1.1 Siwalala Taxi Rank (Origin), Cape Town CBD (City of Cape Town) (Destination) ecbrcortd018(30014I4209SS10046674)From Umtata Taxi Rank join R61 to Engcobo, Cofimvaba, Queenstown turn left join R61 to Tarkastad, Cradock, Graaff Reinet, via Aberdeen, Beaufort West turn left join in Lower Ramra, Laingsburg, Touws River, Worcester, Paarl to Cape Town and return
- 7.1.1.1 Siwalala Taxi Rank (Origin), Johannesburg Other (Johannesburg South) (Destination) ecbrcortd247(30014I12059J10047353)From Umtata taxi rank, join N2 to Qumbu, Mount Frere, Mount Ayliff, Kokstad, Swartberg, Underberg, Bouloa, Join N3, Mooirivier, Escort, Ladysmith, Harrismith, Warden, Villiers, Heidelburg, Boksburg to Johannesburg (drop off and pick up) and return via the same route.
- 7.1.1.1 Siwalala Taxi Rank (Origin), Rustenburg (Destination) ecbrcortd020(30014l6100IN10046676)From Umtata Taxi Rank join R61 to Engcobo join R50 to Elliot, Barkley East, Sterkspruit, Zastron, Wepenar, Dewetsdorp, Bloemfontein,Bramfort, Theunissen, Welkom, Odendaalsrus, Bothaville, Orkney, Klerksdorp, Ventersdorp, Derby, Rustenburg and return
- 7.1.1.1 Siwalala Taxi Rank (Origin), Johannesburg Other (Johannesburg South) (Destination) ecbrcortd021(30014l12059J10046677)From Umtata Taxi Rank join N2 to Qumbu, Mr Frere, Mt Ayliff, via Kokstad to Umzimkhulu, Ixopo, Richmond, Pietermaritzburg, join N3 to Mooirivier, Escort, Ladysmith, Harrismith, Warden, Villiers, Heidelburg, Boksburg to Johannesburg and return

1) AOECORTL11333 2) Z. SIKOTHA 7711085016082

4

4) not available New OL

6)

3) P.O. BOX 1146, GOSO FOREST, LUSIKISIKI. JSS, 4820 Lusikisiki Taxi Owners Association

5) 1 x 15 (Seating)

Gazette Number: ORT104NAT (19 Nov 2015)

- 7.1.) Proposed List of Routes
- 7.1.1.) Minibus taxi-type service
- 7.1.1.1. Lusikisiki (Origin), Lusikisiki (Destination) ecbrcortd156(3100C93100C900046883)From Lusikisiki to Ntsimbini and turn right to Mcwabantsasa, Jambeni, Sihlito to Bambisada hospital and return.
- 7.1.1.2. Lusikisiki (Origin), Mantlaneni AA (Ingquza Rural) (Destination) ecbrcortd157(3100C932033C00046884)From Lusikisiki taxi rank to Tshandatshe location and turn left to Mthinmde, Lutshaya, Mantlaneni, Tembukazi and return.
- 7.1.1.3. Lusikisiki (Origin), Lusikisiki (Destination) ecbrcortd154(3100C93100C900046881)From Lusikisiki taxi rank to any point within Lusikisiki and return.
- 7.1.1.4. Lusikisiki (Origin), Lusikisiki (Destination) ecbrcortd155(3100C93100C900046882)From Lusikisiki to locations aloing R61 to Mrudu, Mzintlava, Luqhoqhweni, Ntongwana, Ntafufu, Nomvalo, Gemvale and return.
- 7.1.1.5. Lusikisiki (Origin), Port St Johns (Destination) ecbrcortd165(3100C93100HF10046892)From Lusikisiki taxi rank along R61 to Port St Johns and return (No passengers to be picked up enroute.)
- 7.1.1.6. Lusikisiki (Origin), Umtata (Destination) ecbrcortd166(3100C93100LI10046893)From Lusikisiki taxi rank along R61 to Umtata and return.
- 7.1.1.7. Lusikisiki (Origin), Stanger Taxi Rank (Destination) ecbrcortd163(3100C931001F10046890)From Lusikisiki taxi rank to Stanger via Siphaqeni junction join N2 via Kokstad,Port Shepstone,Isipingo,Durban,Tongaat (Dop-off and No picking-up of passengers on via areas) to Stanger and return.
- 7.1.1.8. Lusikisiki (Origin), Kokstad (Destination) ecbrcortd164(3100C921009Z10046891)From Lusikisiki taxi rank along R61 and join N2 to Kokstad and return.
- 7.1.1.9. Lusikisiki (Origin), Mbotyi AA (Ingquza Rural) (Destination) ecbrcortd161(3100C93203HE00046888)From Lusikisiki taxi

rank to Hombe location, Magwa, Ntsubane to Mbotyi Location.

- 7.1.1.1 Lusikisiki (Origin), Flagstaff (Destination) ecbrcortd162(3100C931005O00046889)From Lusikisiki taxi rank along R61 to Flagstaff and return. (No passengers to be picked up enroute.)
- 7.1.1.1 Lusikisiki (Origin), Lusikisiki (Destination) ecbrcortd158(3100C93100C900046885)From Lusikisiki taxi rank to Tshandatshi, kwaDick, Pemerton, Qebedu, Nkozo, Bukazi, Nkozo to Plangeni and return.
- 7.1.1.1 Lusikisiki (Origin), Msikaba AA (Ingquza Rural) (Destination) ecbrcortd160(3100C93203JH00046887)From Lusikisiki to Nkunzimbini kwaRhole to Msikaba, turn right to Luphathana and return
- 7.1.1.1 Lusikisiki (Origin), Cape Town CBD (City of Cape Town) (Destination) ecbrcortd177(3100C94209SS10046904)From Lusikisiki taxi rank along R61, join N2 to King William's Town, Peddie, Port ELizabeth Mosselbay to Cape Town and return.
- 7.1.1.1 Lusikisiki (Origin), Rustenburg (Destination) ecbrcortd175(3100C911002P10046902)From Lusikisiki taxi rank to Mkambati (Drop-off and Pick-up passengers) to Rustenburg taking R61, join N2 take R58 via Umzimkulu,Ixopo,Richmond, Pietermaritzburg,join N3 via Secunda, Daveyton,Johannesburg,Carletonville to Rustenburg (Drop-off but No picking up of passengers on via areas) and return.
- 7.1.1.1 Lusikisiki (Origin), Bloemfontein (Destination) ecbrcortd176(3100C971001G10046903)From Lusikisiki taxi rank along R61, join N2 and N3 to Welkom and Bloemfontein and return.
- 7.1.1.1 Lusikisiki (Origin), Johannesburg Other (Johannesburg South) (Destination) ecbrcortd173(3100C912059J10046900)From Lusikisiki taxi rank along R61, join N2 and N3 to Johannesburg and return.
- 7.1.1.1 Lusikisiki (Origin), Rustenburg (Destination) ecbrcortd174(3100C96100IN10046901)From Lusikisiki taxi rank along R61, join N2 and N3 to Rustenburg and return.
- 7.1.1.1 Lusikisiki (Origin), Pietermaritzburg (PMB/Msunduzi) (Destination) ecbrcortd171(3100C922068T10046898)From Lusikisiki taxi rank along R61, join N2 to Pietermaritzburg and return.
- 7.1.1.1 Lusikisiki (Origin), Isipingo (Durban Metro) (Destination) ecbrcortd172(3100C92209WC10046899)From Lusikisiki taxi rank along R61, join N2 to Durban, Isipingo and return.
- 7.1.1.2 Lusikisiki (Origin), Durban Metro (Destination) ecbrcortd169(3100C921004R10046896)From Lusikisiki taxi rank along R61, join N2 to Durban and return.
- 7.1.1.2 Lusikisiki (Origin), Pinetown (Durban Metro) (Destination) ecbrcortd170(3100C92206RK10046897)From Lusikisiki taxi rank along R61, join N2 to Pinetown and return.
- 7.1.1.2 Lusikisiki (Origin), Port Shepstone (Destination) ecbrcortd167(3100C92100HE10046894)From Lusikisiki taxi rank along R61, join N2 to Port Shepstone and return.
- 7.1.1.2 Lusikisiki (Origin), Margate (Destination) ecbrcortd168(3100C92100CY10046895)From Lusikisiki taxi rank along R61, join N2 to Margate and return.
- 1) AOECORTL11333 2) Z. SIKOTHA 7711085016082

9
4) not available New OL

3) P.O. BOX 1146, GOSO FOREST, LUSIKISIKI. JSS, 4820 Lusikisiki Taxi Owners Association

5) 1 x 14 (Seating)

- 7.1.) Proposed List of Routes
- 7.1.1.) Minibus taxi-type service
- 7.1.1.1. Lusikisiki (Origin), Margate (Destination) ecbrcortd168(3100C92100CY10046895)From Lusikisiki taxi rank along R61, join N2 to Margate and return.
- 7.1.1.2. Lusikisiki (Origin), Durban Metro (Destination) ecbrcortd169(3100C921004R10046896)From Lusikisiki taxi rank along R61, join N2 to Durban and return.
- 7.1.1.3. Lusikisiki (Origin), Pinetown (Durban Metro) (Destination) ecbrcortd170(3100C92206RK10046897)From Lusikisiki taxi rank along R61, join N2 to Pinetown and return.
- 7.1.1.4. Lusikisiki (Origin), Pietermaritzburg (PMB/Msunduzi) (Destination) ecbrcortd171(3100C922068T10046898)From Lusikisiki taxi rank along R61, join N2 to Pietermaritzburg and return.

- 7.1.1.5. Lusikisiki (Origin), Isipingo (Durban Metro) (Destination) ecbrcortd172(3100C92209WC10046899)From Lusikisiki taxi rank along R61, join N2 to Durban, Isipingo and return.
- 7.1.1.6. Lusikisiki (Origin), Johannesburg Other (Johannesburg South) (Destination) ecbrcortd173(3100C912059J10046900)From Lusikisiki taxi rank along R61, join N2 and N3 to Johannesburg and return.
- 7.1.1.7. Lusikisiki (Origin), Rustenburg (Destination) ecbrcortd174(3100C96100IN10046901)From Lusikisiki taxi rank along R61, join N2 and N3 to Rustenburg and return.
- 7.1.1.8. Lusikisiki (Origin), Rustenburg (Destination) ecbrcortd175(3100C911002P10046902)From Lusikisiki taxi rank to Mkambati (Drop-off and Pick-up passengers) to Rustenburg taking R61, join N2 take R58 via Umzimkulu, Ixopo, Richmond, Pietermaritzburg, join N3 via Secunda, Daveyton, Johannesburg, Carleton ville to Rustenburg (Drop-off but No picking up of passengers on via areas) and return.
- 7.1.1.9. Lusikisiki (Origin), Bloemfontein (Destination) ecbrcortd176(3100C971001G10046903)From Lusikisiki taxi rank along R61, join N2 and N3 to Welkom and Bloemfontein and return.
- 7.1.1.1 Lusikisiki (Origin), Cape Town CBD (City of Cape Town) (Destination) ecbrcortd177(3100C94209SS10046904)From Lusikisiki taxi rank along R61, join N2 to King William's Town, Peddie, Port ELizabeth Mosselbay to Cape Town and
- 7.1.1.1 Lusikisiki (Origin), Msikaba AA (Ingquza Rural) (Destination) ecbrcortd160(3100C93203JH00046887)From Lusikisiki to Nkunzimbini kwaRhole to Msikaba, turn right to Luphathana and return
- 7.1.1.1 Lusikisiki (Origin), Mbotyi AA (Ingquza Rural) (Destination) ecbrcortd161(3100C93203HE00046888)From Lusikisiki taxi rank to Hombe location, Magwa, Ntsubane to Mbotyi Location.
- 7.1.1.1 Lusikisiki (Origin), Flagstaff (Destination) ecbrcortd162(3100C931005O00046889)From Lusikisiki taxi rank along R61 to Flagstaff and return. (No passengers to be picked up enroute.)
- 7.1.1.1 Lusikisiki (Origin), Stanger Taxi Rank (Destination) ecbrcortd163(3100C931001F10046890)From Lusikisiki taxi rank to Stanger via Siphaqeni junction join N2 via Kokstad,Port Shepstone,Isipingo,Durban,Tongaat (Dop-off and No picking-up of passengers on via areas) to Stanger and return.
- 7.1.1.1 Lusikisiki (Origin), Kokstad (Destination) ecbrcortd164(3100C921009Z10046891)From Lusikisiki taxi rank along R61 and join N2 to Kokstad and return.
- 7.1.1.1 Lusikisiki (Origin), Port St Johns (Destination) ecbrcortd165(3100C93100HF10046892)From Lusikisiki taxi rank along R61 to Port St Johns and return (No passengers to be picked up enroute.)
- 7.1.1.1 Lusikisiki (Origin), Umtata (Destination) ecbrcortd166(3100C93100LI10046893)From Lusikisiki taxi rank along R61 to Umtata and return.
- 7.1.1.1 Lusikisiki (Origin), Port Shepstone (Destination) ecbrcortd167(3100C92100HE10046894)From Lusikisiki taxi rank along R61, join N2 to Port Shepstone and return.
- 7.1.1.1 Lusikisiki (Origin), Lusikisiki (Destination) ecbrcortd154(3100C93100C900046881)From Lusikisiki taxi rank to any point within Lusikisiki and return.
- 7.1.1.2 Lusikisiki (Origin), Lusikisiki (Destination) ecbrcortd155(3100C93100C900046882)From Lusikisiki to locations aloing R61 to Mrudu, Mzintlava, Lughoghweni, Ntongwana, Ntafufu, Nomvalo, Gemvale and return.
- 7.1.1.2 Lusikisiki (Origin), Lusikisiki (Destination) ecbrcortd156(3100C93100C900046883)From Lusikisiki to Ntsimbini and turn right to Mcwabantsasa, Jambeni, Sihlito to Bambisada hospital and return.
- 7.1.1.2 Lusikisiki (Origin), Mantlaneni AA (Ingquza Rural) (Destination) ecbrcortd157(3100C932033C00046884)From Lusikisiki taxi rank to Tshandatshe location and turn left to Mthinmde, Lutshaya, Mantlaneni, Tembukazi and return.
- 7.1.1.2 Lusikisiki (Origin), Lusikisiki (Destination) ecbrcortd158(3100C93100C900046885)From Lusikisiki taxi rank to Tshandatshi, kwaDick, Pemerton, Qebedu, Nkozo, Bukazi, Nkozo to Plangeni and return.

1) AOECORTL11334 2) LUNGISA MPELANE 8609166189084 3) P.O. BOX 105, NGQELENI, NGQELENI, 5100

NGQELENI TAXI ASSOCIATION

4) not available New OL 5) 1 x 13 (Seating)

Gazette Number: ORT104NAT (19 Nov 2015)

7.1.) Proposed List of Routes

- 7.1.1.) Minibus taxi-type service
- 7.1.1.1. Ngqeleni (Origin), Umtata (Destination) ecbrcortd085(3100F73100Ll10046808)From Ngqeleni join R61 at Corona junction to Umtata taxi rank and return
- 7.1.1.2. Ntlaza (Ngqeleni) (Origin), Umtata (Destination) ecbrcortd086(320Al63100Ll10046809)From Ntlaza rank to Umtata and return
- 7.1.1.3. Ngqeleni (Origin), Mthatha Mouth (King Sabata Dalindyebo Rural) (Destination) ecbrcortd087(3100F7320Al710046811)From Ngqeleni turn left at Coffee shop to Mqwangqweni, Msintsini, Lujizweni, Canzibe, Zixambuzi, Ntshilini, Mthatha Mouth and return.
- 7.1.1.4. Ntlaza (Ngqeleni) (Origin), Ntlaza (Ngqeleni) (Destination) ecbrcortd090(320Al6320Al600046814)From Ntlaza to Mampondomiseni, Mdumazulu, Old Bunting, Nothintsila, Hluleka and return.
- 7.1.1.5. Ngqeleni (Origin), Ngqeleni (Destination) ecbrcortd089(3100F73100F700046813)From Ngqeleni to Mketo, Lutsheko, Dlanjwa, Ntlaza hospital and return.
- 7.1.1.6. Ngqeleni (Origin), Port St Johns (Destination) ecbrcortd091(3100F73100HF10046815)From Ngqeleni to Port St. Johns
- 7.1.1.7. Ngqeleni (Origin), Idutywa (Destination) ecbrcortd092(3100F731008B10046816)From Ngqeleni rank turn left at Corona junction to Umtata and take N2 to Idutywa and return.
- 7.1.1.8. Ngqeleni (Origin), Butterworth (Destination) ecbrcortd093(3100F731002F10046817)From Ngqeleni taxi rank along N2 to Butterworth and return.
- 7.1.1.9. Ngqeleni (Origin), Engcobo (Destination) ecbrcortd094(3100F731005D10046818)From Ngqeleni taxi rank join R61 to Engcobo and return.
- 7.1.1.1 Ngqeleni (Origin), Matatiele (Destination) ecbrcortd096(3100F72100D510046820)From Ngqeleni to Umtata along N2 and turn left to join R56 to Matatiele and return.
- 7.1.1.1 Ngqeleni (Origin), Bizana (Destination) ecbrcortd095(3100F731001F10046819)From Ngqeleni taxi rank join R61 to Umtata along N2 to Mount Frere, Mount Ayliff, turn right at Phakade junction towards Magusheni and turn left at Magusheni to Bizana and return.
- 7.1.1.1 Ngqeleni (Origin), Johannesburg Other (Johannesburg South) (Destination) ecbrcortd098(3100F712059J10046822)From Ngqeleni taxi rank join R61 to Engcobo, Queenstown, Aliwal North via Bloemfontein, join N1 to Johannesburg and return
- 7.1.1.1 Ngqeleni (Origin), Cape Town CBD (City of Cape Town) (Destination) ecbrcortd105(3100F74209SS10046829)From Ngqeleni taxi rank join R61 to Umtata to Queenstown, Graaff Reintet, Laingsburg, Cape Town and return.
- 7.1.1.1 Ngqeleni (Origin), Rustenburg (Destination) ecbrcortd101(3100F76100IN10046825)From Ngqeleni taxi rank join R61 to Queenstown to join N1 and R30 to Rustenburg and return.
- 7.1.1.1 Ngqeleni (Origin), Umzimkulu (Destination) ecbrcortd097(3100F73100LL10046821)From Ngqeleni join R61 to Umtata along N2 and turn left at Weza ot Umzimkhulu and return.
- 7.1.1.1 Ngqeleni (Origin), Johannesburg Other (Johannesburg South) (Destination) ecbrcortd099(3100F712059J10046823)From Ngqeleni taxi rank join R61 to Engcobo join route to Elliot, Barkly East, Aliwal North via Bloemfontein join N1 to Johannesburg and return.
- 7.1.1.1 Ngqeleni (Origin), Johannesburg Other (Johannesburg South) (Destination) ecbrcortd100(3100F712059J10046824)From Ngqeleni taxi rank join R61 to Umtata along N2 and join foute to Umzimkhulu to Weza junction via Pietermaritzburg to Johannesburg and return.
- 7.1.1.1 Ngqeleni (Origin), Durban CBD (Durban Metro) (Destination) ecbrcortd102(3100F72206LS10046826)From Ngqeleni Taxi rank join R61 to Umtata along N2 to Durban (South Coast route) and return.
- 7.1.1.1 Ngqeleni (Origin), Pietermaritzburg (PMB/Msunduzi) (Destination) ecbrcortd103(3100F722068T10046827)From Ngqeleni taxi rank join R61 to Umtata to join N2 to Pietermaritzburg and return.
- 7.1.1.2 Ngqeleni (Origin), Cape Town CBD (City of Cape Town) (Destination) ecbrcortd104(3100F74209SS10046828)From Ngqeleni taxi rank join R61 to Umtata to join N2 to King William's Town, Peddie, Port Elizabeth, Mossel Bay to Cape Town and return.

4

NGQELENI TAXI ASSOCIATION

4) not available New OL 5) 1 x 14 (Seating)

Gazette Number: ORT104NAT (19 Nov 2015)

- 7.1.) Proposed List of Routes
- 7.1.1.) Minibus taxi-type service
- 7.1.1.1. Ngqeleni (Origin), Durban CBD (Durban Metro) (Destination) ecbrcortd102(3100F72206LS10046826)From Ngqeleni Taxi rank join R61 to Umtata along N2 to Durban (South Coast route) and return.
- 7.1.1.2. Ngqeleni (Origin), Pietermaritzburg (PMB/Msunduzi) (Destination) ecbrcortd103(3100F722068T10046827)From Ngqeleni taxi rank join R61 to Umtata to join N2 to Pietermaritzburg and return.
- 7.1.1.3. Ngqeleni (Origin), Johannesburg Other (Johannesburg South) (Destination) ecbrcortd100(3100F712059J10046824)From Ngqeleni taxi rank join R61 to Umtata along N2 and join foute to Umzimkhulu to Weza junction via Pietermaritzburg to Johannesburg and return.
- 7.1.1.4. Ngqeleni (Origin), Rustenburg (Destination) ecbrcortd101(3100F76100IN10046825)From Ngqeleni taxi rank join R61 to Queenstown to join N1 and R30 to Rustenburg and return.
- 7.1.1.5. Ngqeleni (Origin), Cape Town CBD (City of Cape Town) (Destination) ecbrcortd104(3100F74209SS10046828)From Ngqeleni taxi rank join R61 to Umtata to join N2 to King William's Town, Peddie, Port Elizabeth, Mossel Bay to Cape Town and return.
- 7.1.1.6. Ngqeleni (Origin), Cape Town CBD (City of Cape Town) (Destination) ecbrcortd105(3100F74209SS10046829)From Ngqeleni taxi rank join R61 to Umtata to Queenstown, Graaff Reintet, Laingsburg, Cape Town and return.
- 7.1.1.7. Ngqeleni (Origin), Johannesburg Other (Johannesburg South) (Destination) ecbrcortd098(3100F712059J10046822)From Ngqeleni taxi rank join R61 to Engcobo, Queenstown, Aliwal North via Bloemfontein, join N1 to Johannesburg and return
- 7.1.1.8. Ngqeleni (Origin), Johannesburg Other (Johannesburg South) (Destination) ecbrcortd099(3100F712059J10046823)From Ngqeleni taxi rank join R61 to Engcobo join route to Elliot, Barkly East, Aliwal North via Bloemfontein join N1 to Johannesburg and return.
- 7.1.1.9. Ngqeleni (Origin), Matatiele (Destination) ecbrcortd096(3100F72100D510046820)From Ngqeleni to Umtata along N2 and turn left to join R56 to Matatiele and return.
- 7.1.1.1 Ngqeleni (Origin), Umzimkulu (Destination) ecbrcortd097(3100F73100LL10046821)From Ngqeleni join R61 to Umtata along N2 and turn left at Weza ot Umzimkhulu and return.
- 7.1.1.1 Ngqeleni (Origin), Engcobo (Destination) ecbrcortd094(3100F731005D10046818)From Ngqeleni taxi rank join R61 to Engcobo and return.
- 7.1.1.1 Ngqeleni (Origin), Bizana (Destination) ecbrcortd095(3100F731001F10046819)From Ngqeleni taxi rank join R61 to Umtata along N2 to Mount Frere, Mount Ayliff, turn right at Phakade junction towards Magusheni and turn left at Magusheni to Bizana and return.
- 7.1.1.1 Ngqeleni (Origin), Idutywa (Destination) ecbrcortd092(3100F731008B10046816)From Ngqeleni rank turn left at Corona junction to Umtata and take N2 to Idutywa and return.
- 7.1.1.1 Ngqeleni (Origin), Butterworth (Destination) ecbrcortd093(3100F731002F10046817)From Ngqeleni taxi rank along N2 to Butterworth and return.
- 7.1.1.1 Ntlaza (Ngqeleni) (Origin), Ntlaza (Ngqeleni) (Destination) ecbrcortd090(320Al6320Al600046814)From Ntlaza to Mampondomiseni, Mdumazulu, Old Bunting, Nothintsila, Hluleka and return.
- 7.1.1.1 Ngqeleni (Origin), Port St Johns (Destination) ecbrcortd091(3100F73100HF10046815)From Ngqeleni to Port St. Johns
- 7.1.1.1 Ngqeleni (Origin), Mthatha Mouth (King Sabata Dalindyebo Rural) (Destination) ecbrcortd087(3100F7320Al710046811)From Ngqeleni turn left at Coffee shop to Mqwangqweni, Msintsini, Lujizweni, Canzibe, Zixambuzi, Ntshilini, Mthatha Mouth and return.
- 7.1.1.1 Ngqeleni (Origin), Ngqeleni (Destination) ecbrcortd089(3100F73100F700046813)From Ngqeleni to Mketo, Lutsheko, Dlanjwa, Ntlaza hospital and return.
- 7.1.1.1 Ngqeleni (Origin), Umtata (Destination) ecbrcortd085(3100F73100LI10046808)From Ngqeleni join R61 at Corona junction to Umtata taxi rank and return

7.1.1.2 Ntlaza (Ngqeleni) (Origin), Umtata (Destination) - ecbrcortd086(320Al63100Ll10046809)From Ntlaza rank to Umtata and return.

1) AOECORTL11334 2) K.C. SIKOSANA 8211080753085

3) 61 JUBILEE SQUARE, UMTATA, UMTATA, 5100 UMTATA TAXI OWNERS ASSOCIATION

4) not available New OL

5) 1 x 15 (Seating)

6)

- 7.1.) Proposed List of Routes
- 7.1.1.) Minibus taxi-type service
- 7.1.1.1. Siwalala Taxi Rank (Origin), Mqanduli (Destination) ecbrcortd024(30014l3100EK00046708)From Umtata main taxi rank along N2 to Idutywa and turn left at Viedgesville to Mqanduli and return
- 7.1.1.2. Siwalala Taxi Rank (Origin), Umtata NU (King Sabata Dalindyebo Rural) (Destination) ecbrcortd023(30014l3202US00046706)From Umtata main Taxi Rank to locations along N2 to Sibangweni, Maqanyeni, Gotyibeni, Lurasini, Bafazi, Mhlakulo, Tankini and Jojweni and back to Umtata main Taxi Rank
- 7.1.1.3. Umtata (Origin), Libode (Destination) ecbrcortd025(3100Ll3100BW10046709)From Umtata Circus Triangle rank along R61 to Libode and Ntlaza Hospital and return
- 7.1.1.4. Umtata (Origin), Port St Johns (Destination) ecbrcortd026(3100Ll3100HF10046714)From Umtata Circus Triangle Rank along R61 to Port St. Johns and return
- 7.1.1.5. Siwalala Taxi Rank (Origin), Butterworth (Destination) ecbrcortd028(30014l31002F10046716)From Umtata Main Taxi Rank along N2 to Butterworth and return (no passengers to be picked up en route)
- 7.1.1.6. Siwalala Taxi Rank (Origin), Idutywa (Destination) ecbrcortd027(30014I31008B10046715)From Umtata Main Taxi Rank along N2 to Idutywa and return. (no passengers to be picked up en route)
- 7.1.1.7. Siwalala Taxi Rank (Origin), Mount Frere (Destination) ecbrcortd030(30014I3100O310046719)From Umtata main taxi rank along Nr to Mount Frere and return (no passengers to be picked up en route)
- 7.1.1.8. Siwalala Taxi Rank (Origin), Engcobo (Destination) ecbrcortd029(30014l31005D10046718)From Umtata Main Taxi Rank to Engcobo Taxi Rank and return (no passengers to be picked up en route)
- 7.1.1.9. Siwalala Taxi Rank (Origin), Bizana (Destination) ecbrcortd031(30014l31001F10046720)From Umtata main taxi rank along N2 turn right at Phakade Junction towards Magusheni and turn left at Magusheni to Bizana and return (no passengers to be picked up en route)
- 7.1.1.1 Siwalala Taxi Rank (Origin), Matatiele (Destination) ecbrcortd032(30014I2100D510046721)From Umtata main taxi rank along N2 and turn left to join R56 to Matatiele and return (no passengers to be picked up en route)
- 7.1.1.1 Siwalala Taxi Rank (Origin), Umzimkulu (Destination) ecbrcortd033(30014I3100LL10046722)From Umtata main taxi rank along N2 and turn left at Weza to Umzimkhulu and return (no passengers to be picked up en route)
- 7.1.1.1 Siwalala Taxi Rank (Origin), Rustenburg (Destination) ecbrcortd035(30014I12059J10046724)From Umtata main taxi rank along R61 to Engcobo join the route to Elliot, Barkley East, Aliwal North bypass Bloemfontein join N1 and later R30 to Rustenburg (no passengers to be picked up en route)
- 7.1.1.1 Siwalala Taxi Rank (Origin), Johannesburg Other (Johannesburg South) (Destination) ecbrcortd036(30014l12059J10046726)From Umtata main taxi rank along N2 and join route to Umzimkhulu at Weza junction via Pietermaritzburg to Johannesburg and return (no passengers to be picked up en route)
- 7.1.1.1 Siwalala Taxi Rank (Origin), Johannesburg Other (Johannesburg South) (Destination) ecbrcortd034(30014l12059J10046723)From Umtata main taxi rank along R61 to Engcobo, Queenstown, Aliwal North, via Bloemfontein, join N1 to Johannesburg. (no passengers to be picked up en route)
- 7.1.1.1 Siwalala Taxi Rank (Origin), Durban CBD (Durban Metro) (Destination) ecbrcortd038(30014I2206LS10046728)From Umtata main taxi rank along N2 to Durban (South Coast route) and return
- 7.1.1.1 Siwalala Taxi Rank (Origin), Rustenburg (Destination) ecbrcortd037(30014l6100IN10046727)From Umtata main taxi rank along N2 and join route to Kokstad and pass through Kokstad and Bulwa to join N3 and go via Johannesburg to Rustenburg and return (no passengers to be picked up en route)
- 7.1.1.1 Umtata (Origin), Umtata (Destination) ecbrcortd344(3100Ll3100Ll00048025)From Mamela Taxi Rank join R61 to to Mandela Park, start to drop to the following stops: Ezinkunini, Ezigusheni, turn left to Mandela, JJ stop, Funda stop,

- Paraffin, Emaggirheni stop, Fix Stop, Datyana Stop, Circle and back to town (pick up passengers)
- 7.1.1.1 Umtata (Origin), Umtata (Destination) ecbrcortd345(3100Ll3100Ll00048026)From Mamela Taxi Rank join R61 to Slovo Park drop: Ematyeni stop, Slovo Gate, Mtheleli stop, Koyana stop, Mjulwa stop, Maqondana stop, Circle stop back to town (pick up passengers)
- 7.1.1.1 Siwalala Taxi Rank (Origin), Durban Metro (Destination) ecbrcortd039(30014l21004R10046729)From Umtata main taxi rank along N2 to join a route to Pietermaritzburg at Weza junction to Durban via Pietermaritzburg and return
- 7.1.1.2 Umtata (Origin), Umtata (Destination) ecbrcortd357(3100Ll3100Ll00048059)From Ngangelizwe, Ikwezi, Waterfall taxi sub-rank with passengers to any point within Umtata dropping down and picking passengers, dropping down and picking up passengers on the way back.
- 7.1.1.2 Umtata (Origin), Umtata (Destination) ecbrcortd358(3100Ll3100Ll00048060)From Ngangelizwe, Ikwezi, Waterfall taxi sub-rank with passengers to locations along N2, dropping down and picking up passengers at Southernwood, Zimbane Valley, Eskom, Unitra, Hospital and Transkei college and return back with passengers, dropping down and picking up passengers on the way to the sub-rank.
- 7.1.1.2 Umtata (Origin), Umtata (Destination) ecbrcortd368(3100Ll3100Ll00048057)From Mthatha CBD area, turn left into N2, proceed straight by N2 road, turn left after bridge mtors, proceed straight to Fifth Avenue and you join N2 from Durban coming back to Umthatha
- 7.1.1.2 Umtata (Origin), Umtata (Destination) ecbrcortd369(3100Ll3100Ll00048058)From Mthatha North Crest rank, turn left at the Kentucky robots, join N2 from Durban pass robots on the N2, turn left after robots join Nqadu road, go straight to Phase 1, Phase 2, Phase 3 and come back again to join the John Beer Drive to the robots, join N2 from Durban back to town
- 7.1.1.2 Umtata (Origin), Umtata (Destination) ecbrcortd366(3100Ll3100Ll00048055)From Mthatha CBD area, turn left into N2, proceed straight by N2 road, left turn by the N2 traffic lights, join John Beer drive, proceed until you reach Gladys King Junior Secondary School, come back with the same route back to the traffic lights and join N2 back to Mthatha.
- 7.1.1.2 Umtata (Origin), Umtata (Destination) ecbrcortd367(3100Ll3100Ll00048056)From Mthatha CBD area, turn left into N2, proceed straight by N2 road, right turn by the N2 traffic lights, join Gerald Hawke's street, go straight and pass Hill Crest, join Mnyamanzi Street at Hillcrest Extenion, proceed straight to Maydene Farm and come back using the same route, join N2 to Mthatha.
- 7.1.1.2 Umtata (Origin), Umtata (Destination) ecbrcortd348(3100Ll3100Ll00048053)From Mamela Taxi Rank join R61 to Ntshangase, Nkotana stop and pick and drop passengers back to town.
- 7.1.1.2 Umtata (Origin), Umtata (Destination) ecbrcortd349(3100Ll3100Ll00048054)From Mamela Taxi Rank join R61 to Sgubudu stop, KwaLufefeni, Ezimeyileni, Xaba, Mcothi, Cimela, Pumalishwa, KwaMajezi, Ntsebebacile, kuG, Emajola, Mpandela and pick and drop passengers to town.
- 7.1.1.2 Umtata (Origin), Umtata (Destination) ecbrcortd356(3100Ll3100Ll00048051)From Mamela Taxi Rank join R61 to Mbozisa start to drop to the following stops: Ntlanzi, Sigangeni, kwaNdungwana, Baziya forest and Mbozisa and back to town (pick the passengers).
- 7.1.1.2 Umtata (Origin), Umtata (Destination) ecbrcortd354(3100Ll3100Ll00048052)From Mamela Taxi Rank join R61 to Mpeko start to drop the following stops: Kaplan, Tshemese, KwaNcokazi, kwaMadosini, eClinic, kuGontyo, eBuntu, Centuli and back to town (pick the passengers)
- 7.1.1.3 Umtata (Origin), Umtata (Destination) ecbrcortd351(3100Ll3100Ll00048049)From Mamela Taxi Rank join R61 to Langeni start to drop to the following stops Tabase, Venkileni, Nombewu, Skrobeni, Lwandlana stop, Gqogqorha, Mpafane and back to town (pick the passengers)
- 7.1.1.3 Umtata (Origin), Umtata (Destination) ecbrcortd347(3100Ll3100Ll00048050)From Mamela Taxi Rank join R61 to Maranisini Clinic, Radebe stop, Mavis, Komkhulu, Joyi, Mangisa, Matankini, Passage, Emangcwabeni, Siphambuka, and pick and drop passengers back to town.
- 7.1.1.3 Umtata (Origin), Umtata (Destination) ecbrcortd355(3100Ll3100Ll00048047)From Mamela Taxi Rank join R61 to Kambi start to drop to the following stops: Ezihagwini, Lusaka, Noluthando, Matshongwe stop, and back to town (pick the passengers)
- 7.1.1.3 Umtata (Origin), Umtata (Destination) ecbrcortd350(3100Ll3100Ll00048048)From Mamela Taxi Rank join R61 to Kwarini, Xongora, Ntilini, Tungwana, Makamba, Dwaleni, Konqeni, Sabe stop and pick and drop passengers to town.
- 7.1.1.3 Umtata (Origin), Umtata (Destination) ecbrcortd353(3100Ll3100Ll00048045)From Mamela Taxi Rank join R61 Efata start to drop to following stops: Cicira, KwaSimango, Noluthando, KwaDosi, Emajonini, Ross, Erangeni, Ngcenganestop, Gqabata and back to town (pick the passengers)

- 7.1.1.3 Umtata (Origin), Umtata (Destination) ecbrcortd352(3100Ll3100Ll00048046)From Mamela Taxi Rank join R61 to Baziya start to drop to the following stops: Ngqunge stop, Mampingeni, Sigubudu, Makaula, Biziya Mission, Jungqe, Choghlan and back to town (pick passengers)
- 7.1.1.3 Umtata (Origin), Umtata (Destination) ecbrcortd346(3100Ll3100Ll00048027)From Mamela Taxi Rank join R61 to Chris Hani stop at No 6 turn up to Ultra City junction stop, Zibaya, Lusanda, Lindile back to join R61 turn left to Bedford Hospital, pick Drop passengers and back to town with passengers
- 7.1.1.3 Umtata (Origin), Umtata (Destination) ecbrcortd372(3100Ll3100Ll00048028)From Circus Triangle Taxi rank, join R61 to Buntingville and turn right to join T30 and start drop off and pick up to the following stops: Two Trees, Mhlana, MaMpondo, Ndamase S.S.S. and return back at Nimhi stop via the same route.
- 7.1.1.3 Umtata (Origin), Umtata (Destination) ecbrcortd370(3100Ll3100Ll00048029)From Circus Triangle Taxi rank, join R61 to Corana and start to drop off and pick up to the following stops: Ntloko, Joyce, Vuma, Ngebulana, Ntongana, Ndlelembini and return back to Ngqeleni junction via the same route.
- 7.1.1.3 Umtata (Origin), Umtata (Destination) ecbrcortd371(3100Ll3100Ll00048030)From Circus Triangle Taxi rank, join R61 to Misty Mount and start to drop off and pick up to the following stops: Lubobeni, Morrisson, St Patricks, Nkawukazi, Mazetsheni, Songqengqa, Nkosazan, Wholesale and return back via the same route.
- 7.1.1.4 Umtata (Origin), Umtata (Destination) ecbrcortd373(3100Ll3100Ll00048031)From Circus Triangle Taxi rank, join R61 to Ngobozi and turn right across the bridge and pick up to the following stops: Tankini, Makalini, Mbulelo and Ntaphane via the same route.
- 7.1.1.4 Umtata (Origin), Umtata (Destination) ecbrcortd374(3100Ll3100Ll00048032)From Circus Triangle Taxi rank, join R61 to Ngqeleni and then turn right to T30 before Buntingville bridge, turn right to Mandlovini and start to drop off and pick up the following: Ndindimeni, Mandlovini and turn back to town in kwaNtsaka via the same route.
- 7.1.1.4 Umtata (Origin), Umtata (Destination) ecbrcortd381(3100Ll3100Ll00048033)From Golden Egg Taxi rank join N2 proceed straight, turn left to Ngweni, Sakhela to Madondile, turn left to Joko, to Mvezo, drop off and pick up via the same route
- 7.1.1.4 Umtata (Origin), Umtata (Destination) ecbrcortd382(3100Ll3100Ll00048034)From Golden Egg Taxi rank join N2 proceed to Bityi, Mqekezweni, to Julukuqu to Tyelebana, turn left to Malindi, drop off and pick up return via same route.
- 7.1.1.4 Umtata (Origin), Umtata (Destination) ecbrcortd384(3100Ll3100Ll00048035)From Golden Egg Taxi rank join N2 proceed to Mthentu, turn right to Ndibela, Krune, drop off and pick up via the same route.
- 7.1.1.4 Umtata (Origin), Umtata (Destination) ecbrcortd375(3100Ll3100Ll00048036)From Golden Egg Taxi rank join N2 to Holiday Inn, Enkulukweni, Ultra City, South Ridge (Turn left to South ridge), Sidwadwa, College, Amendu, Manpower, turn right to Upper Zimbane, Mpukwedlada, Bam Ekoneni, Eskolweni, turn right to Dalubuhle, Tip Top, Eskolweni, Eposini, Tripple Six, Emangcwabeni, turn right to Cash Build, ZamaZama to Capital, Enkontyweni, drop off and pick up, return via same route.
- 7.1.1.4 Umtata (Origin), Umtata (Destination) ecbrcortd386(3100Ll3100Ll00048037)From Golden Egg Taxi rank join N2 to Maweleni, turn left to Mandlovini, to Emaholweni, drop off and pick up via the same route.
- 7.1.1.4 Umtata (Origin), Umtata (Destination) ecbrcortd380(3100LI3100LI00048038)From Golden Egg Taxi rank join N2 to Qweqwe, Payne, proceed to Maweleni, New Town to Upper Qweqwe, proceed to Centuli, turn back to Mthentu, Mzinya, Mbashe drop off and pick up via the same route.
- 7.1.1.4 Umtata (Origin), Umtata (Destination) ecbrcortd379(3100Ll3100Ll00048041)From Golden Egg Taxi rank join N2, turn left at first robots to Southern wood, proceed to Weirs Cash and Carry junction to Metro, turn to Ostrich, proceed to Kuyasa, turn left to Vulindlela Heights, Pick and Pay, Falcon Street, Distillers to King Fish, turn to Flamingo drive, to Ntsasa, drop off and pick up via same route.
- 7.1.1.4 Umtata (Origin), Umtata (Destination) ecbrcortd385(3100Ll3100Ll00048039)From Golden Egg Taxi rank join N2 to Xugxwala, turn right to Mqekezweni, turn left to Julukuqu, Mpikwana, Gxwalubomvu, turn left to Msana, drop off and pick up via the same route.
- 7.1.1.5 Umtata (Origin), Umtata (Destination) ecbrcortd383(3100Ll3100Ll00048040)From Golden Egg Taxi rank join N2, proceed to Ematyeni Engqina to Lukhwethu, China, Mkhweza to Daligugu, drop off and pick up via same route.
- 7.1.1.5 Umtata (Origin), Umtata (Destination) ecbrcortd377(3100Ll3100Ll00048042)From Golden Egg Taxi rank join N2, turn left to Southern Wood, proceed to Ezintsimbini to main circle, drop off and pickk up via the same route.
- 7.1.1.5 Umtata (Origin), Umtata (Destination) ecbrcortd378(3100Ll3100Ll00048043)From Golden Egg Taxi rank join Nto Mthatha General Hospital, proceed to Fort Gale, straight to Sissons Street to Nelson Mandela Hospital back to Myezo and Unitra, drop off and pick up via same route.

- 7.1.1.5 Umtata (Origin), Umtata (Destination) ecbrcortd376(3100Ll3100Ll00048044)From Golden Egg Taxi rank join Qokolweni road, turn right to Tesco drive in Emasoka, turn to Emergency via Sun City proceed to Jam Alley, Jejane, Elityeni, turn right to Sopia, drop off and pick up via the same route.
- 7.1.1.5 Siwalala Taxi Rank (Origin), Umtata (Destination) ecbrcortd360(30014l3100Ll00048067)From Umtata main rank up to York Road, turn right Nelson Mandela Drive, to Ultra City, turn left, pass Eastern Cape Technikon after facility turn right to New Payne (drop off and pick up)
- 7.1.1.5 Umtata (Origin), Umtata (Destination) ecbrcortd343(3100Ll3100Ll00048024)From Mamela Taxi Rank join R61 to Police Camp, Central, Fort Gale, Nelson Mandela Hospital and pick up and drop passengers back to town.
- 7.1.1.5 Siwalala Taxi Rank (Origin), Umtata (Destination) ecbrcortd365(30014l3100Ll00048065)From Umtata main rank up to York Road, turn right Nelson Mandela Drive, Pass Umtata General Hospital, Myezo, Holiday Inn, Qewqwe and turn left at Maweleni bus stop to Ntshele Location and turn back o the same route (drop off and pick up).
- 7.1.1.5 Siwalala Taxi Rank (Origin), Umtata (Destination) ecbrcortd362(30014l3100Ll00048066)From Umtata main rank up to York Road, turn right Nelson Mandela Drive, Pass Umtata General Hospital, through Myezo, Holiday Inn, new Payne, Ngxubevange, (drop off and pick up) turn back on the same route.
- 7.1.1.5 Siwalala Taxi Rank (Origin), Umtata (Destination) ecbrcortd364(30014l3100Ll00048063)From Umtata main rank up to York Road, turn right Nelson Mandela Drive, Pass Umtata General Hospital, Myezo, Holiday Inn, Old Nkululekwani, pass Ultra City, Payne to Qweqwe, turn right to Luthuthu and return with the same route (drop off and pick up)
- 7.1.1.5 Siwalala Taxi Rank (Origin), Umtata (Destination) ecbrcortd363(30014l3100Ll00048064)From Umtata main rank up to York Road, turn right Nelson Mandela Drive, Pass Umtata General Hospital, Myezo, Holiday Inn, Old Nkululekwani. Pass Umtata city and turn right to Old Payne (drop off and return with the same route)
- 7.1.1.6 Siwalala Taxi Rank (Origin), Siwalala Taxi Rank (Destination) ecbrcortd359(30014I30014I00048061)From Umtata main rank up to York Road, turn right Nelson Mandela Drive, Pass Umtata General Hospital, Myezo, Holiday Inn, Old Nkululekwani and drive through Ultra City to Lindile area and back to Umtata Taxi Rank (dropping off and picking up the same route).
- 7.1.1.6 Siwalala Taxi Rank (Origin), Umtata (Destination) ecbrcortd361(30014l3100Ll00048062)From Umtata main rank up to York Road, turn right Nelson Mandela Drive, Pass Umtata General Hospital, Myezo, Holiday Inn, Old Nkululekwani and drive through Ultra City and turn to Old Payne (drop off and pick up)
- 7.1.1.6 Siwalala Taxi Rank (Origin), Pietermaritzburg (PMB/Msunduzi) (Destination) ecbrcortd016(30014l22068T10046672)From Umtata Taxi Rank along N2 to join Umzimkhulu route at Weza Junction to Pietermaritzburg and return
- 7.1.1.6 Siwalala Taxi Rank (Origin), Cape Town CBD (City of Cape Town) (Destination) ecbrcortd017(30014I4209SS10046673)From Umtata Taxi Rank along N2 join R63 Komga, King William's Town, join N2
  Peddie, Grahamstown to Port Elizabeth, Humansdorp, Plettenberg Bay, Knysna, George, Mossel Bay, Riversdale,
  Swellendam, Strank to Cape Town and return
- 7.1.1.6 Siwalala Taxi Rank (Origin), Cape Town CBD (City of Cape Town) (Destination) ecbrcortd018(30014I4209SS10046674)From Umtata Taxi Rank join R61 to Engcobo, Cofimvaba, Queenstown turn left join R61 to Tarkastad, Cradock, Graaff Reinet, via Aberdeen, Beaufort West turn left join in Lower Ramra, Laingsburg, Touws River, Worcester, Paarl to Cape Town and return
- 7.1.1.6 Siwalala Taxi Rank (Origin), Siwalala Taxi Rank (Destination) ecbrcortd022(30014l30014l00046705)From Umtata Main Taxi Rank to any point within Umtata and return back to main rank
- 1) AOECORTL11334 2) LUNGISA MPELANE 8609166189084 3) P.O. BOX 105, NGQELENI, NGQELENI, 5100 NGQELENI TAXI ASSOCIATION

4) not available New OL 5) 1 x 14 (Seating)

6) Gazette Number: ORT104NAT (19 Nov 2015)

- 7.1.) Proposed List of Routes
- 7.1.1.) Minibus taxi-type service
- 7.1.1.1. Ntlaza (Ngqeleni) (Origin), Umtata (Destination) ecbrcortd086(320Al63100Ll10046809)From Ntlaza rank to Umtata and return
- 7.1.1.2. Ngqeleni (Origin), Ngqeleni (Destination) ecbrcortd089(3100F73100F700046813)From Ngqeleni to Mketo, Lutsheko, Dlanjwa, Ntlaza hospital and return.

- 7.1.1.3. Ngqeleni (Origin), Umtata (Destination) ecbrcortd085(3100F73100Ll10046808)From Ngqeleni join R61 at Corona junction to Umtata taxi rank and return
- 7.1.1.4. Ngqeleni (Origin), Mthatha Mouth (King Sabata Dalindyebo Rural) (Destination) ecbrcortd087(3100F7320Al710046811)From Ngqeleni turn left at Coffee shop to Mqwangqweni, Msintsini, Lujizweni, Canzibe, Zixambuzi, Ntshilini, Mthatha Mouth and return.
- 7.1.1.5. Nggeleni (Origin), Port St Johns (Destination) ecbroortd091(3100F73100HF10046815)From Nggeleni to Port St. Johns
- 7.1.1.6. Ntlaza (Ngqeleni) (Origin), Ntlaza (Ngqeleni) (Destination) ecbrcortd090(320Al6320Al600046814)From Ntlaza to Mampondomiseni, Mdumazulu, Old Bunting, Nothintsila, Hluleka and return.
- 7.1.1.7. Ngqeleni (Origin), Butterworth (Destination) ecbrcortd093(3100F731002F10046817)From Ngqeleni taxi rank along N2 to Butterworth and return.
- 7.1.1.8. Ngqeleni (Origin), Bizana (Destination) ecbrcortd095(3100F731001F10046819)From Ngqeleni taxi rank join R61 to Umtata along N2 to Mount Frere, Mount Ayliff, turn right at Phakade junction towards Magusheni and turn left at Magusheni to Bizana and return.
- 7.1.1.9. Ngqeleni (Origin), Idutywa (Destination) ecbrcortd092(3100F731008B10046816)From Ngqeleni rank turn left at Corona junction to Umtata and take N2 to Idutywa and return.
- 7.1.1.1 Ngqeleni (Origin), Umzimkulu (Destination) ecbrcortd097(3100F73100LL10046821)From Ngqeleni join R61 to Umtata along N2 and turn left at Weza ot Umzimkhulu and return.
- 7.1.1.1 Ngqeleni (Origin), Engcobo (Destination) ecbrcortd094(3100F731005D10046818)From Ngqeleni taxi rank join R61 to Engcobo and return.
- 7.1.1.1 Ngqeleni (Origin), Matatiele (Destination) ecbrcortd096(3100F72100D510046820)From Ngqeleni to Umtata along N2 and turn left to join R56 to Matatiele and return.
- 7.1.1.1 Ngqeleni (Origin), Johannesburg Other (Johannesburg South) (Destination) ecbrcortd099(3100F712059J10046823)From Ngqeleni taxi rank join R61 to Engcobo join route to Elliot, Barkly East, Aliwal North via Bloemfontein join N1 to Johannesburg and return.
- 7.1.1.1 Ngqeleni (Origin), Cape Town CBD (City of Cape Town) (Destination) ecbrcortd105(3100F74209SS10046829)From Ngqeleni taxi rank join R61 to Umtata to Queenstown, Graaff Reintet, Laingsburg, Cape Town and return.
- 7.1.1.1 Ngqeleni (Origin), Rustenburg (Destination) ecbrcortd101(3100F76100IN10046825)From Ngqeleni taxi rank join R61 to Queenstown to join N1 and R30 to Rustenburg and return.
- 7.1.1.1 Ngqeleni (Origin), Johannesburg Other (Johannesburg South) (Destination) ecbrcortd100(3100F712059J10046824)From Ngqeleni taxi rank join R61 to Umtata along N2 and join foute to Umzimkhulu to Weza junction via Pietermaritzburg to Johannesburg and return.
- 7.1.1.1 Ngqeleni (Origin), Johannesburg Other (Johannesburg South) (Destination) ecbrcortd098(3100F712059J10046822)From Ngqeleni taxi rank join R61 to Engcobo, Queenstown, Aliwal North via Bloemfontein, join N1 to Johannesburg and return
- 7.1.1.1 Ngqeleni (Origin), Pietermaritzburg (PMB/Msunduzi) (Destination) ecbrcortd103(3100F722068T10046827)From Ngqeleni taxi rank join R61 to Umtata to join N2 to Pietermaritzburg and return.
- 7.1.1.1 Ngqeleni (Origin), Durban CBD (Durban Metro) (Destination) ecbrcortd102(3100F72206LS10046826)From Ngqeleni Taxi rank join R61 to Umtata along N2 to Durban (South Coast route) and return.
- 7.1.1.2 Ngqeleni (Origin), Cape Town CBD (City of Cape Town) (Destination) ecbrcortd104(3100F74209SS10046828)From Ngqeleni taxi rank join R61 to Umtata to join N2 to King William's Town, Peddie, Port Elizabeth, Mossel Bay to Cape Town and return.
- 1) AOECORTL11334 2) P.M. Gebashe 6504135866080

9

4) not available New OL

6)

lew OL

7.1.) Proposed List of Routes7.1.1.) Minibus taxi-type service

- 307 B City Centre Complex, York Road, Umtata, 5100 UMTATA UNCEDO SERVICE TAXI ASSOCIATION
- 5) 1 x 14 (Seating)

Gazette Number: ORT104NAT (19 Nov 2015)

- 7.1.1.1. Siwalala Taxi Rank (Origin), Umtata NU (King Sabata Dalindyebo Rural) (Destination) ecbrcortd023(30014l3202US00046706)From Umtata main Taxi Rank to locations along N2 to Sibangweni, Maqanyeni, Gotyibeni, Lurasini, Bafazi, Mhlakulo, Tankini and Jojweni and back to Umtata main Taxi Rank
- 7.1.1.2. Siwalala Taxi Rank (Origin), Johannesburg Other (Johannesburg South) (Destination) ecbrcortd021(30014I12059J10046677)From Umtata Taxi Rank join N2 to Qumbu, Mr Frere, Mt Ayliff, via Kokstad to Umzimkhulu, Ixopo, Richmond, Pietermaritzburg, join N3 to Mooirivier, Escort, Ladysmith, Harrismith, Warden, Villiers, Heidelburg, Boksburg to Johannesburg and return
- 7.1.1.3. Siwalala Taxi Rank (Origin), Johannesburg Other (Johannesburg South) (Destination) ecbrcortd019(30014l12059J10046675)From Umtata Taxi Rank join R61 to Engcobo, Cofimvaba, Queenstown, join N6 to Jamestown, Aliwal North, Rouxville, Smithfield, Redersburg, Bloemfontein, join N1 Ventersburg, Winburg, Kroonstad, Vereeniging to Johannesburg and return
- 7.1.1.4. Siwalala Taxi Rank (Origin), Rustenburg (Destination) ecbrcortd020(30014l6100IN10046676)From Umtata Taxi Rank join R61 to Engcobo join R50 to Elliot, Barkley East, Sterkspruit, Zastron, Wepenar, Dewetsdorp, Bloemfontein,Bramfort, Theunissen, Welkom, Odendaalsrus, Bothaville, Orkney, Klerksdorp, Ventersdorp, Derby, Rustenburg and return
- 7.1.1.5. Umtata (Origin), Qokolweni AA (King Sabata Dalindyebo Rural) (Destination) ecbrcortd267(3100Ll3202WL00047725)From Siwalala Taxi rank along locations to Qokolweni (drop off and pick up) and return via same route.
- 7.1.1.6. Siwalala Taxi Rank (Origin), Durban Metro (Destination) ecbrcortd015(30014I21004R10046671)From Umtata Taxi Rank join N2 via Kokstad, Harding, Margate, Port Shepstone, Hibberdene to Durban and return
- 7.1.1.7. Siwalala Taxi Rank (Origin), Pietermaritzburg (PMB/Msunduzi) (Destination) ecbrcortd016(30014I22068T10046672)From Umtata Taxi Rank along N2 to join Umzimkhulu route at Weza Junction to Pietermaritzburg and return
- 7.1.1.8. Siwalala Taxi Rank (Origin), Cape Town CBD (City of Cape Town) (Destination) ecbrcortd017(30014I4209SS10046673)From Umtata Taxi Rank along N2 join R63 Komga, King William's Town, join N2 Peddie, Grahamstown to Port Elizabeth, Humansdorp, Plettenberg Bay, Knysna, George, Mossel Bay, Riversdale, Swellendam, Strank to Cape Town and return
- 7.1.1.9. Siwalala Taxi Rank (Origin), Cape Town CBD (City of Cape Town) (Destination) ecbrcortd018(30014I4209SS10046674)From Umtata Taxi Rank join R61 to Engcobo, Cofimvaba, Queenstown turn left join R61 to Tarkastad, Cradock, Graaff Reinet, via Aberdeen, Beaufort West turn left join in Lower Ramra, Laingsburg, Touws River, Worcester, Paarl to Cape Town and return
- 7.1.1.1 Umtata (Origin), Ixopo (Destination) ecbrcortd013(3100LI21008Q10046668)From Umtata join N2 to Qumbu, Mt Frere, Mt Ayliff via Kokstad to Umzimkulu, Ixopo and return
- 7.1.1.1 Umtata (Origin), Kokstad (Destination) ecbrcortd014(3100Ll21009Z10046670)From Umtata join Nr to Tsolo, Maclear, via Ugie, Mt. Fletcher, Matatiele, Kokstad and return
- 7.1.1.1 Siwalala Taxi Rank (Origin), Zastron (Destination) ecbrcortd011(30014l7100N410046666)From Umtata Taxi Rank join R61 to Engcobo, Cofimvaba, Queenstown, join R50 to Elliot, Barkly East, Sterkspruit, Zastron and return
- 7.1.1.1 Siwalala Taxi Rank (Origin), Port Edward (Umtamvuma/Port Edward) (Destination) ecbrcortd012(30014I2206FG10046667)From Umtata taxi Rank join R61 to Libode, Ngqeleni, Port St Johns, Lusikisiki, Flagstaff, Bizana, Mzamba, Port Edward and return
- 7.1.1.1 Siwalala Taxi Rank (Origin), Johannesburg Other (Johannesburg South) (Destination) ecbrcortd247(30014l12059J10047353)From Umtata taxi rank, join N2 to Qumbu, Mount Frere, Mount Ayliff, Kokstad, Swartberg, Underberg, Bouloa, Join N3, Mooirivier, Escort, Ladysmith, Harrismith, Warden, Villiers, Heidelburg, Boksburg to Johannesburg (drop off and pick up) and return via the same route.
- 7.1.1.1 Siwalala Taxi Rank (Origin), Kambi AA (King Sabata Dalindyebo Rural) (Destination) ecbroortd009(30014l3202WH00046663)From Umtata Taxi rank join R61 to Matshongwe, Kambi and return
- 7.1.1.1 Siwalala Taxi Rank (Origin), Port Elizabeth (Destination) ecbrcortd010(30014l3100NP10046664)From Umtata Taxi rank join N2 to Mqanduli, Xhora, Idutywa, Butterworth, via East London, join R63 Komga, Bisho, King William's Town, join N2 Peddie, Grahamstown to Port Elizabeth and return
- 7.1.1.1 Umtata (Origin), Umtata (Destination) ecbrcortd006(3100Ll3100Ll00046660)From Siwalala Taxi rank to any point within Umtata and return to Siwalala taxi rank

1) AOECORTL11335 2) J. JARA 5703275962086

4) not available New OL

6)

 P.O. BOX 106, MQANDULI, MQANDULI, 5080 Mqanduli Taxi Association

5) 1 x 14 (Seating)

- 7.1.) Proposed List of Routes
- 7.1.1.) Minibus taxi-type service
- 7.1.1.1. Mqanduli (Origin), Northam Platinum Mine/Amandebuilt Mines (Destination) ecbrcortd06560(3100EK5100S210216135)From Mqanduli taxi association join R311 towards Umtata join R61 towards Engcobo, Cala join R56 towards Elliot then join R58 towards Barkly East, Lady Grey, Aliwal North, Rouxvile Smithfield, Reddensburg, bypass Bloemfontein the join N1 towards Kroonstad,Parys, Sasolburg, Van Derby drop and pickup proceed to Vereninging, Foscherville,Caltonville,Evaton, or take off ramp towards,Brandford,Theunneson,Virginia,Welkom,drop and pickup Orkney,Ventersdorp,Derby,towards Sterkspruit,Zastron, join R28 towards Wepenaar, Hobhouse, LadyBrand, Ficksburg,Fouriesburg, Cloklaan,Senekal,Bethlehem,Wadeville, Vrede, Standerton, taxi rank, drop and pickup, Secunda taxi rank drop and pickup, to Devon or Johannesburg drop and pickup, proceed to Krugersdorp drop and pickup, Rustenburg drop and pickup, Swartklep mines drop and pickup to Amabuit mines drop and pickup via Thabazimbi to Northam drop and pickup and return on the same route.
- 7.1.1.2. Mqanduli (Origin), Johannesburg Other (Johannesburg South) (Destination) ecbrcortd294(3100EK12059J10047853)From Mqanduli Taxi rank, join N2 to Umzimkhulu via Pietermaritzburg to Johannesburg and return.
- 7.1.1.3. Mqanduli (Origin), Klerksdorp Taxi Rank(Klerksdorp) (Destination) ecbrcortd610(3100EK6000XZ10143105)From Mqanduli taxi rank to Rustenburg taking N2 towards Mthatha turn left near Ultra City join R61 towards Ngcobo, turn right towards Cala join R56 towards Elliot, join R58 towards Barkley East pass Lady Grey turn right join R392 towards Sterkspruit join R726 towards Zastron join R26 towards Weppenaar, Dewetsdorp, Winburg, Tenneyson, Welkom, Oddendal, Beggersdal, Carlton ville, Bothaville, Orkney, Klerksdorp, Derby ONLY off-loading WITHOUT loading passengers on designated areas or taxi/bus stops and return the same route backwards.
- 7.1.1.4. Mqanduli (Origin), Hole in the Wall (King Sabata Dalindyebo Rural) (Destination) ecbrcortd050(3100EK320AHV00046744)From Mqanduli taxi rank to Hole in the Wall
- 7.1.1.5. Mqanduli (Origin), Mqanduli AA (Mqanduli) (Destination) ecbrcortd051(3100EK3202W700046745)From Mqanduli taxi rank to Zitulele Hospital
- 7.1.1.6. Mqanduli (Origin), Rustenburg (Rustenburg) (Destination) ecbrcortd656(3100EK6204YI10148140)From authorized Mqanduli Taxi Rank to Rustenburg, along R311 join N2 towards Mthatha, join R61 towards Ngcobo, turn right towards Cala join R56 towards Elliot, turn left join R58 towards Barkley East, Lady Grey, Alwal North, join N6 towards Rouxville, Smthfield, Reddersburg, towards Bloemfontein, join N1 take off-ramp towards Brandfort, Theunneyson, Viginia, Welkom, Oddendal, Bergersdal,Bothaville, Orkney, Klerksdorp, Derby, Swartklip to Rustenburg and return the same route (dropping without loading en-route, both directions)
- 7.1.1.7. Mqanduli (Origin), Coffee Bay (King Sabata Dalindyebo Rural) (Destination) ecbrcortd049(3100EK320AHS00046740)From Mqanduli Taxi Rank to Coffee Bay
- 7.1.1.8. Mqanduli (Origin), Madondile (Mbhashe Rural) (Destination) ecbrcortd054(3100EK320AHW10046750)From Mqanduli taxi rank to Darabe and Madondile
- 7.1.1.9. Mqanduli (Origin), Mkhathazo AA (Mbhashe Rural) (Destination) ecbrcortd055(3100EK3204OE10046752)From Mqanduli taxi rank to Mpame and Mkathazo
- 7.1.1.1 Mqanduli (Origin), Elliotdale AA (Mbhashe Rural) (Destination) ecbrcortd052(3100EK3202VS10046746)From Mqanduli Taxi rank to Elliotdale
- 7.1.1.1 Mqanduli (Origin), Umtata (Destination) ecbrcortd053(3100EK3100Ll00046748)From Mqanduli taxi rank to Mthatha
- 7.1.1.1 Mqanduli (Origin), Cape Town CBD (City of Cape Town) (Destination) ecbrcortd062(3100EK4209SS10046763)From Mqanduli taxi rank, join N2 towards Dutywa, Butterworth, join R63 towards Komga, Bisho, King William's Town, join N2 towards Peddie, Grahamstown, Port Elizabeth, Plattenberg Bay, Knaysna, George, Mossel Bay, Caledon, Grabow, Hermans to authorized rank in Cape Town ONLY dropping WITHOUT loading passengers on designated areas enrote to the destination and return the same route.
- 7.1.1.1 Mqanduli (Origin), Nyanga Junction (City of Cape Town) (Stopping Point 1), Nyanga Junction rank (Destination) ecbrcortd063(3100EK4000QU10046765)From Mqanduli taxi rank,join N2 towards Mthatha turn left near Ultra City garage join R61 towards Ngcobo, pass Cofimvaba towards Queenstown, Tarkastad, Cradock, Graaff Reinet, Beaufort West, Lainsburg, Tousrivier, pass Worcester, towards the tunnel, Paarl to Cape Town Nyanga Junction Rank, ONLY dropping on designated areas or taxi/bus stops WITHOUT loading,passengers enrote and return the same route backwards.

- 7.1.1.1 Mqanduli Taxi Rank (Origin), Rustenburg Taxi Rank(Rustenburg) (Destination) ecbrcortd0656(3001EM6000YJ10192924)From Mqanduli taxi rank to Rustenburg, along R311 towards Mthatha join R61 towards Ngcobo, Cala join R56 towards Elliot, join R58 towards Barkley East, Lady Grey, Alwal North, Rouxville, Smithfield, Reddersburg, Bloemfontein, join N1 towards Kroonstad, Koppies, Heilbron, Vredefort, Parys, Sasolberg, Vanderbijlpark, Vereeniging, Foscherville, Carltonville, Evaton or take off-ramp towards Brandfort, Theunneyson, Virginia, Welkom, Oddendalsrus, Bergersdal, Bothaville, Orkney, Klerksdorp, or towards Sterkspruit, Zastron join R28 towards Wepenaar, Hobhouse, Ladybrandt, Ficksburg, Fouriesburg, Clokolan, Senekal, Bethlehem, Waden, Villiers, Vrede, Standerton, Secunda, Devon or Nigel, Heilbron, Koppies, Springs, Germiston, Johannesburg, Krugersdorp, Rustenburg mines to Rustenburg taxi rank and return either way.
- 7.1.1.1 Mqanduli Taxi Rank (Origin), Nyanga (City of Cape Town) (Destination) ecbrcortd0657(3001EM4209SX10207996)From Mqanduli taxi rank join N1 to Idutywa,Gcuwa,KeiRiver,East Londol join Port Alfred R72,proceed to Grahamstown join N2 Swartkops,Njoli drop and pickup,proceed to Port Elizabeth, drop and pickup procees to Jeffreysbay, Humansdorp,Plettenburgbay,Knysna,drop and pickup,George,Mosselbay,Riversdale,Heidernberg,Swellendam,Riversondered,Caledon,Botherville,Grabou,drop and pickup,Strand, Stellenbosch,drop and pickup,Khayelitsha drop and pickup,Nyanga drop and pickuup,Mfuleni taxi rank drop and pickup on the same route Or join N2 to Umtata,join R61 to Ngcobo,Cofimvaba,Queenstown taxi rank drop and pickup,Join N1 to Tarkastad,Cradock,drop and pickup,Graaf Reinet,Beaufort West,drop and pickup,Lainsburg,Towsriver,Worcester,Paarl,Claremont,drop and pickup,Woodstock,Mamelsbury,drop and pickup,Ceres,CapeTown taxi rank,drop and pickup,Sardine taxi rank dropo and pickup and return on the same route. Or join N1 to Umtata,Idutywa,Gcuwa,Kei River,join Komga,to KingWilliamstown,join Peddie,Grahamstown,Port Elizabeth,drop nd pickup,proceed to Humansdorp, Tsitsikama,Jeffreysbay,drop and pickup,Knysna,Plettenburgbay, drop and pickup,George,Rippersville, Swellendam,Riversonderd,Graansbaai,Harmusus or towards Caledon, Grabou, Stellenbosch,Kayelitsha,drop and pickup,Nyanga taxi rank drop and pickup and reurn on the same rank
- 7.1.1.1 Mqanduli Taxi Rank (Origin), Johannesburg Taxi Rank (Destination) ecbrcortd0658(3001EM1000Z310207997)From Mqanduli taxi rank join N2 towards Tsolo, Qumbu, Mt. Frere, Mt.Ayliff, Kokstad. Umzikhulu,Xopo, Richmond, Maritzburg,Mooi River,towards Harding,Ezingolweni,PortSherpston,Durban taxi rank drop and pickup to N3 to Pinetown, drop and pickup proceed to Escort, LadySmith, Vandrenan,Harrismith,Warden,Villiers,Boksburg,proceed to Johannesburg drop and pickup and return on the same route
- 7.1.1.1 Mqanduli (Origin), Johannesburg Other (Johannesburg South) (Destination) ecbrcortd060(3100EK12059J10046761)From Mqanduli taxi rank, join N2 towards Mthatha turn left near Ultra City join
  R61 towards Engcobo, pass Cofimvaba towards Queenstown, Jamestown, Aliwal North, Rouxville, Smithfield,
  Reddersburg,Bloemfontein join N1 towards Kroonstad take off-ramp towards Brandford, Tennyson, Virginia, Welkom,
  Oddendaal, Beggersdal, Bothaville, Orkney, Klerksdorp, Derby, Carltonville to Johannesburg taxi rank ONLY off-loading
  WITHOUT loading enroute to destination and return the same route backwards.
- 7.1.1.1 Mqanduli (Origin), Durban CBD (Durban Metro) (Destination) ecbrcortd061(3100EK2206LS10046762)From Mqanduli taxi rank to Umtata, join N2 towards Umtata, Qumbu, Mt. Frere, Kokstad join R56 towards Mzimkhulu, pass Ixopo, Richmond,towards Pietermaritzburg, join N3 to Durban ONLY off-loading WITHOUT loading on designated areas or taxi/bus stops and return the same route backwards.
- 7.1.1.1 Umtata (Origin), Mxambule (King Sabata Dalindyebo Rural) (Destination) ecbrcortd058(3100Ll320AHY00046759)From Mganduli taxi rank to Mxambule
- 7.1.1.2 Mqanduli (Origin), Mqanduli (Destination) ecbrcortd059(3100EK3100EK00046760)From Mqanduli Taxi rank to Macosa Location
- 7.1.1.2 Mqanduli (Origin), Umtata (Destination) ecbrcortd056(3100EK3100Ll00046753)From Mqanduli taxi rank to Mthatha via Qokolweni
- 7.1.1.2 Mqanduli (Origin), Empindweni (King Sabata Dalindyebo Rural) (Destination) ecbrcortd057(3100EK320AHX00046756)From Mqanduli taxi rank to Empindweni

1) AOECORTL11343 2) SINETHEMBA MANYENYE 9 8606175985080

not available New Ol

4) not available New OL

3) P.O. BOX 392, LUSIKISIKI, LUSIKISIKI, 4820 Lusikisiki Uncedo taxi service association

5) 1 x 13 (Seating)

- 7.1.) Proposed List of Routes
- 7.1.1.) Minibus taxi-type service
- 7.1.1.1. Lusikisiki (Origin), Bambisana (Ingquza Rural) (Destination) ecbrcortd198(3100C9320AJ700047294)From Lusikisiki uNcedo main taxi rank with passengers along R61 to Port St Johns and turn right at Ezimtakeni location along T54, dropping and picking passengers at Ngobozana, Mcwabantsasa, Jambeni, Sihiltho, Mabheleni, Bambisana,Nyazi, Mbokazi, and Nyathi, and return back with passengers, dropping and picking passengers on the way to the uNcedo main

taxi rank.

- 7.1.1.2. Lusikisiki (Origin), Flagstaff (Destination) ecbrcortd199(3100C931005O00047295)From Lusikisiki uNcedo main Taxi Rank with passengers along R61 to Flagstaff passing to Holy Cross Taxi Rank and dropping and picking up passengers on the way back to Lusikisiki main taxi rank with passengers.
- 7.1.1.3. Lusikisiki (Origin), Bizana (Destination) ecbrcortd200(3100C931001F10047296)From Lusikisiki uNcedo with passangers along R61 to Bizana and turn right, join T61 to Mzamba and return back with passengers to Lusikisiki uNcedo main taxi rank with passengers.
- 7.1.1.4. Lusikisiki (Origin), Umtata (Destination) ecbrcortd201(3100C93100L110047297)From Lusikisiki uNcedo Main Taxi rank with passengers to Umthatha uNcedo Taxi Rank and return back with passengers. (NB Passengers can be dropped en route but not picked up)
- 7.1.1.5. Lusikisiki (Origin), Umtata (Destination) ecbrcortd203(3100C93100LI10047299)From Lusikisiki uNcedo main Taxi Rank with passengers along R61 to Port St Johns and across the Umzimvubu river and turn right to Umthatha via Ntlaza, pass Libode. Straight to Umthatha and return back with passengers to Lusikisiki uNcedo main taxi rank. (NB Passengers can be dropped en route but not picked up)
- 7.1.1.6. Lusikisiki (Origin), Rustenburg (Destination) ecbrcortd204(3100C96100IN10047300)From Lusikisiki uNcedo main taxi rank with passengers along R61 to Kokstad and turn right on R62 to Umzimkhulu and join route to Pietermaritzburg to Johannesburg and join N3 to Secunda, Daveton,and Cartonville to Rustenburg and return back with passengers to uNcedo main taxi rank.
- 7.1.1.7. Lusikisiki (Origin), Durban Metro (Destination) ecbrcortd205(3100C921004R10047301)From Lusikisiki uNcedo main taxi rank with passengers along R61 to Durban and turn right at Magusheni junction to Bizana straight to Mzamba and across Tugela an route at N2 straight to Durban and return back with passengers.
- 7.1.1.8. Lusikisiki (Origin), Durban Metro (Destination) ecbrcortd206(3100C921004R10047302)From Lusikisiki uNcedo main taxi rank with passengers along R61 to Bizana,join the route to Port Edward, Margate, Port Shepstone, straight to Durban and return back to Lusikisiki uNcedo main taxi rank
- 7.1.1.9. Lusikisiki (Origin), Port Shepstone (Destination) ecbrcortd207(3100C92100HE10047303)From Lusikisiki uNcedo taxi rank with passengers along R61 and turn right at Magusheni join R61 route to Bizana and join route to Port Edward at Margate junction via Margate, straight to Port Shepstone and return back to Lusikisiki uNcedo taxi rank.
- 7.1.1.1 Lusikisiki (Origin), Stanger (KwaDukuza/Stanger) (Destination) ecbrcortd208(3100C922027Q10047304)From Lusikisiki uNcedo main taxi rank with passengers along R61 to Tongaat and Stanger and turn right at Magusheni junction to pass Bisana straight to Mzamba across Tugela join N2 to Durban, Tongaat, Stanger and return back to Lusikisiki Uncedo main taxi rank with passengers. (NB Passengers can be dropped en route but have not to be picked up)
- 7.1.1.1 Lusikisiki (Origin), Lusikisiki (Lusikisiki) (Destination) ecbrcortd196(3100C93203IY00047711)From Lusikisiki uNcedo main taxi rank with passengers to Location aloing R61 dropping and picking at Ngobozana, Tshandatshe College, Mbila, Khoso, Mavovana, Ekhwezi, Dick, Maflethini, Mpungutye, Palmerton, Flagstaff 30, Six Trees, Egeyithini, Hill Side, NtabazeZalu, Zi Hagwini, Qebedu, Magwanbu, eCaweni, Thafalibanzi, Three Poles, Nkosini/Flagstaff 20, Maqanda, Nkozo, Gxelesha, Gusini, Boundary, Bukazi, eKhondayile, ePlanangeni, eMaflethiini and Bisi and return back with passengers, dropping and picking up passengers on the way back to the uNcedo main rank
- 7.1.1.1 Lusikisiki (Origin), Port St. Johns Rural (Destination) ecbrcortd195(3100C93100HG10047712)From Lusikisiki uNcedo main Taxi Rank with passengers to location along the R61 to Port St Johns, dropping and picking passenders and Lusikisiki Uncedo taxi rank with passengers along the R61 to Port St Johns and turn left at Egoso Location and straight to Msikaba Area, dropping and picking passengers on the way and return back to Lusikisiki uNcedo main taxi rank with passengers, dropping and picking up passengers on the way back.
- 7.1.1.1 Lusikisiki (Origin), Holy Cross (Ingquza Rural) (Destination) ecbrcortd197(3100C932021400047713)From Lusikisiki uNcedo taxi main rank with passengers aloing T52 to Holy Cross, turn right next to St Elizabeth Hospital and join route to Qaukeni Palace straight to Holy Cross, dropping and picking passengers on way back.
- 7.1.1.1 Lusikisiki (Origin), Lusikisiki (Destination) ecbrcortd194(3100C93100C900047714)From Lusikisiki uNcendo Taxi rank with passengers to any point within Lusikisiki dropping and picking up passengers and return back to the main Rank with passengers, dropping and picking up passengers on the way back
- 7.1.1.1 Lusikisiki (Origin), Kokstad (Destination) ecbrcortd202(3100C921009Z10047715)From Lusikisiki uNcedo main taxi rank with passengers along R61 and turn right to join N2 to Kokstad and return with passengers to Lusikisiki uNcedo main taxi rank

1) AOECORTL11344 2) MANDISA MBEKENI 7812231019085 3) P.O. BOX 392, LUSIKISIKI, LUSIKISIKI, 4820 Lusikisiki

0

4) not available

New OL

Uncedo taxi service association

5) 1 x 13 (Seating)

Gazette Number: ORT104NAT (19 Nov 2015)

- 7.1.) Proposed List of Routes
- 7.1.1.) Minibus taxi-type service
- 7.1.1.1. Lusikisiki (Origin), Lusikisiki (Destination) ecbrcortd194(3100C93100C900047714)From Lusikisiki uNcendo Taxi rank with passengers to any point within Lusikisiki dropping and picking up passengers and return back to the main Rank with passengers, dropping and picking up passengers on the way back
- 7.1.1.2. Lusikisiki (Origin), Kokstad (Destination) ecbrcortd202(3100C921009Z10047715)From Lusikisiki uNcedo main taxi rank with passengers along R61 and turn right to join N2 to Kokstad and return with passengers to Lusikisiki uNcedo main taxi rank
- 7.1.1.3. Lusikisiki (Origin), Port St. Johns Rural (Destination) ecbrcortd195(3100C93100HG10047712)From Lusikisiki uNcedo main Taxi Rank with passengers to location along the R61 to Port St Johns, dropping and picking passenders and Lusikisiki Uncedo taxi rank with passengers along the R61 to Port St Johns and turn left at Egoso Location and straight to Msikaba Area, dropping and picking passengers on the way and return back to Lusikisiki uNcedo main taxi rank with passengers, dropping and picking up passengers on the way back.
- 7.1.1.4. Lusikisiki (Origin), Holy Cross (Ingquza Rural) (Destination) ecbrcortd197(3100C932021400047713)From Lusikisiki uNcedo taxi main rank with passengers aloing T52 to Holy Cross, turn right next to St Elizabeth Hospital and join route to Qaukeni Palace straight to Holy Cross, dropping and picking passengers on way back.
- 7.1.1.5. Lusikisiki (Origin), Stanger (KwaDukuza/Stanger) (Destination) ecbrcortd208(3100C922027Q10047304)From Lusikisiki uNcedo main taxi rank with passengers along R61 to Tongaat and Stanger and turn right at Magusheni junction to pass Bisana straight to Mzamba across Tugela join N2 to Durban, Tongaat, Stanger and return back to Lusikisiki Uncedo main taxi rank with passengers. (NB Passengers can be dropped en route but have not to be picked up)
- 7.1.1.6. Lusikisiki (Origin), Lusikisiki (Lusikisiki) (Destination) ecbrcortd196(3100C93203IY00047711)From Lusikisiki uNcedo main taxi rank with passengers to Location aloing R61 dropping and picking at Ngobozana, Tshandatshe College, Mbila, Khoso, Mavovana, Ekhwezi, Dick, Maflethini, Mpungutye, Palmerton, Flagstaff 30, Six Trees, Egeyithini, Hill Side, NtabazeZalu, Zi Hagwini, Qebedu, Magwanbu, eCaweni, Thafalibanzi, Three Poles, Nkosini/Flagstaff 20, Maqanda, Nkozo, Gxelesha, Gusini, Boundary, Bukazi, eKhondayile, ePlanangeni, eMaflethiini and Bisi and return back with passengers, dropping and picking up passengers on the way back to the uNcedo main rank
- 7.1.1.7. Lusikisiki (Origin), Durban Metro (Destination) ecbrcortd206(3100C921004R10047302)From Lusikisiki uNcedo main taxi rank with passengers along R61 to Bizana,join the route to Port Edward, Margate, Port Shepstone, straight to Durban and return back to Lusikisiki uNcedo main taxi rank
- 7.1.1.8. Lusikisiki (Origin), Port Shepstone (Destination) ecbrcortd207(3100C92100HE10047303)From Lusikisiki uNcedo taxi rank with passengers along R61 and turn right at Magusheni join R61 route to Bizana and join route to Port Edward at Margate junction via Margate, straight to Port Shepstone and return back to Lusikisiki uNcedo taxi rank.
- 7.1.1.9. Lusikisiki (Origin), Rustenburg (Destination) ecbrcortd204(3100C96100IN10047300)From Lusikisiki uNcedo main taxi rank with passengers along R61 to Kokstad and turn right on R62 to Umzimkhulu and join route to Pietermaritzburg to Johannesburg and join N3 to Secunda, Daveton,and Cartonville to Rustenburg and return back with passengers to uNcedo main taxi rank.
- 7.1.1.1 Lusikisiki (Origin), Durban Metro (Destination) ecbrcortd205(3100C921004R10047301)From Lusikisiki uNcedo main taxi rank with passengers along R61 to Durban and turn right at Magusheni junction to Bizana straight to Mzamba and across Tugela an route at N2 straight to Durban and return back with passengers.
- 7.1.1.1 Lusikisiki (Origin), Umtata (Destination) ecbrcortd201(3100C93100L110047297)From Lusikisiki uNcedo Main Taxi rank with passengers to Umthatha uNcedo Taxi Rank and return back with passengers. (NB Passengers can be dropped en route but not picked up)
- 7.1.1.1 Lusikisiki (Origin), Umtata (Destination) ecbrcortd203(3100C93100LI10047299)From Lusikisiki uNcedo main Taxi Rank with passengers along R61 to Port St Johns and across the Umzimvubu river and turn right to Umthatha via Ntlaza, pass Libode. Straight to Umthatha and return back with passengers to Lusikisiki uNcedo main taxi rank. (NB Passengers can be dropped en route but not picked up)
- 7.1.1.1 Lusikisiki (Origin), Flagstaff (Destination) ecbrcortd199(3100C931005O00047295)From Lusikisiki uNcedo main Taxi Rank with passengers along R61 to Flagstaff passing to Holy Cross Taxi Rank and dropping and picking up passengers on the way back to Lusikisiki main taxi rank with passengers.
- 7.1.1.1 Lusikisiki (Origin), Bizana (Destination) ecbrcortd200(3100C931001F10047296)From Lusikisiki uNcedo with passangers along R61 to Bizana and turn right, join T61 to Mzamba and return back with passengers to Lusikisiki uNcedo main taxi

rank with passengers.

7.1.1.1 Lusikisiki (Origin), Bambisana (Ingquza Rural) (Destination) - ecbrcortd198(3100C9320AJ700047294)From Lusikisiki uNcedo main taxi rank with passengers along R61 to Port St Johns and turn right at Ezimtakeni location along T54, dropping and picking passengers at Ngobozana, Mcwabantsasa, Jambeni, Sihiltho, Mabheleni, Bambisana,Nyazi, Mbokazi, and Nyathi, and return back with passengers, dropping and picking passengers on the way to the uNcedo main taxi rank.

1) AOECORTL11344 2) M MBOTYINI 7103076066088

3) ZINDUNENI LOCATION, NGQELENI, NGQELENI, 5140 NGQELENI TAXI ASSOCIATION

4) not available New OL

5) 1 x 15 (Seating)

6)

- 7.1.) Proposed List of Routes
- 7.1.1.) Minibus taxi-type service
- 7.1.1.1. Ntlaza (Ngqeleni) (Origin), Umtata (Destination) ecbrcortd086(320Al63100Ll10046809)From Ntlaza rank to Umtata and return.
- 7.1.1.2. Ngqeleni (Origin), Umtata (Destination) ecbrcortd085(3100F73100LI10046808)From Ngqeleni join R61 at Corona junction to Umtata taxi rank and return
- 7.1.1.3. Ngqeleni (Origin), Johannesburg Other (Johannesburg South) (Destination) ecbrcortd099(3100F712059J10046823)From Ngqeleni taxi rank join R61 to Engcobo join route to Elliot, Barkly East, Aliwal North via Bloemfontein join N1 to Johannesburg and return.
- 7.1.1.4. Ngqeleni (Origin), Johannesburg Other (Johannesburg South) (Destination) ecbrcortd098(3100F712059J10046822)From Ngqeleni taxi rank join R61 to Engcobo, Queenstown, Aliwal North via Bloemfontein, join N1 to Johannesburg and return
- 7.1.1.5. Ngqeleni (Origin), Umzimkulu (Destination) ecbrcortd097(3100F73100LL10046821)From Ngqeleni join R61 to Umtata along N2 and turn left at Weza ot Umzimkhulu and return.
- 7.1.1.6. Ngqeleni (Origin), Engcobo (Destination) ecbrcortd094(3100F731005D10046818)From Ngqeleni taxi rank join R61 to Engcobo and return.
- 7.1.1.7. Ngqeleni (Origin), Bizana (Destination) ecbrcortd095(3100F731001F10046819)From Ngqeleni taxi rank join R61 to Umtata along N2 to Mount Frere, Mount Ayliff, turn right at Phakade junction towards Magusheni and turn left at Magusheni to Bizana and return.
- 7.1.1.8. Ngqeleni (Origin), Matatiele (Destination) ecbrcortd096(3100F72100D510046820)From Ngqeleni to Umtata along N2 and turn left to join R56 to Matatiele and return.
- 7.1.1.9. Ngqeleni (Origin), Butterworth (Destination) ecbrcortd093(3100F731002F10046817)From Ngqeleni taxi rank along N2 to Butterworth and return.
- 7.1.1.1 Ngqeleni (Origin), Idutywa (Destination) ecbrcortd092(3100F731008B10046816)From Ngqeleni rank turn left at Corona junction to Umtata and take N2 to Idutywa and return.
- 7.1.1.1 Ngqeleni (Origin), Port St Johns (Destination) ecbrcortd091(3100F73100HF10046815)From Ngqeleni to Port St. Johns
- 7.1.1.1 Ngqeleni (Origin), Mthatha Mouth (King Sabata Dalindyebo Rural) (Destination) ecbrcortd087(3100F7320Al710046811)From Ngqeleni turn left at Coffee shop to Mqwangqweni, Msintsini, Lujizweni, Canzibe, Zixambuzi, Ntshilini, Mthatha Mouth and return.
- 7.1.1.1 Ngqeleni (Origin), Ngqeleni (Destination) ecbrcortd089(3100F73100F700046813)From Ngqeleni to Mketo, Lutsheko, Dlanjwa, Ntlaza hospital and return.
- 7.1.1.1 Ntlaza (Ngqeleni) (Origin), Ntlaza (Ngqeleni) (Destination) ecbrcortd090(320Al6320Al600046814)From Ntlaza to Mampondomiseni, Mdumazulu, Old Bunting, Nothintsila, Hluleka and return.
- 7.1.1.1 Ngqeleni (Origin), Cape Town CBD (City of Cape Town) (Destination) ecbrcortd104(3100F74209SS10046828)From Ngqeleni taxi rank join R61 to Umtata to join N2 to King William's Town, Peddie, Port Elizabeth, Mossel Bay to Cape Town and return.
- 7.1.1.1 Ngqeleni (Origin), Pietermaritzburg (PMB/Msunduzi) (Destination) ecbrcortd103(3100F722068T10046827)From Ngqeleni taxi rank join R61 to Umtata to join N2 to Pietermaritzburg and return.

- 7.1.1.1 Ngqeleni (Origin), Durban CBD (Durban Metro) (Destination) ecbrcortd102(3100F72206LS10046826)From Ngqeleni Taxi rank join R61 to Umtata along N2 to Durban (South Coast route) and return.
- 7.1.1.1 Ngqeleni (Origin), Johannesburg Other (Johannesburg South) (Destination) ecbrcortd100(3100F712059J10046824)From Ngqeleni taxi rank join R61 to Umtata along N2 and join foute to Umzimkhulu to Weza junction via Pietermaritzburg to Johannesburg and return.
- 7.1.1.1 Ngqeleni (Origin), Rustenburg (Destination) ecbrcortd101(3100F76100IN10046825)From Ngqeleni taxi rank join R61 to Queenstown to join N1 and R30 to Rustenburg and return.
- 7.1.1.2 Ngqeleni (Origin), Cape Town CBD (City of Cape Town) (Destination) ecbrcortd105(3100F74209SS10046829)From Ngqeleni taxi rank join R61 to Umtata to Queenstown, Graaff Reintet, Laingsburg, Cape Town and return.

1) AOECORTL11344 2) L.S. MNYUNGULA 6910145716084

3) 61 JUBILEE SQUARE, UMTATA, UMTATA, 5100 UMTATA TAXI OWNERS ASSOCIATION

4) not available New OL

5) 1 x 9 (Seating)
Gazette Number: ORT104NAT (19 Nov 2015)

7.1.) Proposed List of Routes

- 7.1.1.) Minibus taxi-type service
- 7.1.1.1. Siwalala Taxi Rank (Origin), Cape Town CBD (City of Cape Town) (Destination) ecbrcortd017(30014I4209SS10046673)From Umtata Taxi Rank along N2 join R63 Komga, King William's Town, join N2 Peddie, Grahamstown to Port Elizabeth, Humansdorp, Plettenberg Bay, Knysna, George, Mossel Bay, Riversdale, Swellendam, Strank to Cape Town and return
- 7.1.1.2. Siwalala Taxi Rank (Origin), Cape Town CBD (City of Cape Town) (Destination) ecbrcortd018(30014I4209SS10046674)From Umtata Taxi Rank join R61 to Engcobo, Cofimvaba, Queenstown turn left join R61 to Tarkastad, Cradock, Graaff Reinet, via Aberdeen, Beaufort West turn left join in Lower Ramra, Laingsburg, Touws River, Worcester, Paarl to Cape Town and return
- 7.1.1.3. Siwalala Taxi Rank (Origin), Siwalala Taxi Rank (Destination) ecbrcortd022(30014l30014l00046705)From Umtata Main Taxi Rank to any point within Umtata and return back to main rank
- 7.1.1.4. Siwalala Taxi Rank (Origin), Pietermaritzburg (PMB/Msunduzi) (Destination) ecbrcortd016(30014I22068T10046672)From Umtata Taxi Rank along N2 to join Umzimkhulu route at Weza Junction to Pietermaritzburg and return
- 7.1.1.5. Umtata (Origin), Umtata (Destination) ecbrcortd343(3100Ll3100Ll00048024)From Mamela Taxi Rank join R61 to Police Camp, Central, Fort Gale, Nelson Mandela Hospital and pick up and drop passengers back to town.
- 7.1.1.6. Siwalala Taxi Rank (Origin), Siwalala Taxi Rank (Destination) ecbrcortd359(30014I30014I00048061)From Umtata main rank up to York Road, turn right Nelson Mandela Drive, Pass Umtata General Hospital, Myezo, Holiday Inn, Old Nkululekwani and drive through Ultra City to Lindile area and back to Umtata Taxi Rank (dropping off and picking up the same route).
- 7.1.1.7. Siwalala Taxi Rank (Origin), Umtata (Destination) ecbrcortd361(30014l3100Ll00048062)From Umtata main rank up to York Road, turn right Nelson Mandela Drive, Pass Umtata General Hospital, Myezo, Holiday Inn, Old Nkululekwani and drive through Ultra City and turn to Old Payne (drop off and pick up)
- 7.1.1.8. Siwalala Taxi Rank (Origin), Umtata (Destination) ecbrcortd364(30014I3100Ll00048063)From Umtata main rank up to York Road, turn right Nelson Mandela Drive, Pass Umtata General Hospital, Myezo, Holiday Inn, Old Nkululekwani, pass Ultra City, Payne to Qweqwe, turn right to Luthuthu and return with the same route (drop off and pick up)
- 7.1.1.9. Siwalala Taxi Rank (Origin), Umtata (Destination) ecbrcortd363(30014l3100Ll00048064)From Umtata main rank up to York Road, turn right Nelson Mandela Drive, Pass Umtata General Hospital, Myezo, Holiday Inn, Old Nkululekwani. Pass Umtata city and turn right to Old Payne (drop off and return with the same route)
- 7.1.1.1 Siwalala Taxi Rank (Origin), Umtata (Destination) ecbrcortd365(30014l3100Ll00048065)From Umtata main rank up to York Road, turn right Nelson Mandela Drive, Pass Umtata General Hospital, Myezo, Holiday Inn, Qewqwe and turn left at Maweleni bus stop to Ntshele Location and turn back o the same route (drop off and pick up).
- 7.1.1.1 Siwalala Taxi Rank (Origin), Umtata (Destination) ecbrcortd360(30014l3100Ll00048067)From Umtata main rank up to York Road, turn right Nelson Mandela Drive, to Ultra City, turn left, pass Eastern Cape Technikon after facility turn right to New Payne (drop off and pick up)
- 7.1.1.1 Siwalala Taxi Rank (Origin), Umtata (Destination) ecbrcortd362(30014l3100Ll00048066)From Umtata main rank up to

- York Road, turn right Nelson Mandela Drive, Pass Umtata General Hospital, through Myezo, Holiday Inn, new Payne, Ngxubevange, (drop off and pick up) turn back on the same route.
- 7.1.1.1 Umtata (Origin), Umtata (Destination) ecbrcortd376(3100Ll3100Ll00048044)From Golden Egg Taxi rank join Qokolweni road, turn right to Tesco drive in Emasoka, turn to Emergency via Sun City proceed to Jam Alley, Jejane, Elityeni, turn right to Sopia, drop off and pick up via the same route.
- 7.1.1.1 Umtata (Origin), Umtata (Destination) ecbrcortd378(3100Ll3100Ll00048043)From Golden Egg Taxi rank join Nto Mthatha General Hospital, proceed to Fort Gale, straight to Sissons Street to Nelson Mandela Hospital back to Myezo and Unitra, drop off and pick up via same route.
- 7.1.1.1 Umtata (Origin), Umtata (Destination) ecbrcortd377(3100Ll3100Ll00048042)From Golden Egg Taxi rank join N2, turn left to Southern Wood, proceed to Ezintsimbini to main circle, drop off and pickk up via the same route.
- 7.1.1.1 Umtata (Origin), Umtata (Destination) ecbrcortd383(3100Ll3100Ll00048040)From Golden Egg Taxi rank join N2, proceed to Ematyeni Engqina to Lukhwethu, China, Mkhweza to Daligugu, drop off and pick up via same route.
- 7.1.1.1 Umtata (Origin), Umtata (Destination) ecbrcortd385(3100Ll3100Ll00048039)From Golden Egg Taxi rank join N2 to Xugxwala, turn right to Mqekezweni, turn left to Julukuqu, Mpikwana, Gxwalubomvu, turn left to Msana, drop off and pick up via the same route.
- 7.1.1.1 Umtata (Origin), Umtata (Destination) ecbrcortd379(3100Ll3100Ll00048041)From Golden Egg Taxi rank join N2, turn left at first robots to Southern wood, proceed to Weirs Cash and Carry junction to Metro, turn to Ostrich, proceed to Kuyasa, turn left to Vulindlela Heights, Pick and Pay, Falcon Street, Distillers to King Fish, turn to Flamingo drive, to Ntsasa, drop off and pick up via same route.
- 7.1.1.1 Umtata (Origin), Umtata (Destination) ecbrcortd380(3100LI3100LI00048038)From Golden Egg Taxi rank join N2 to Qweqwe, Payne, proceed to Maweleni, New Town to Upper Qweqwe, proceed to Centuli, turn back to Mthentu, Mzinya, Mbashe drop off and pick up via the same route.
- 7.1.1.2 Umtata (Origin), Umtata (Destination) ecbrcortd386(3100Ll3100Ll00048037)From Golden Egg Taxi rank join N2 to Maweleni, turn left to Mandlovini, to Emaholweni, drop off and pick up via the same route.
- 7.1.1.2 Umtata (Origin), Umtata (Destination) ecbrcortd375(3100Ll3100Ll00048036)From Golden Egg Taxi rank join N2 to Holiday Inn, Enkulukweni, Ultra City, South Ridge (Turn left to South ridge), Sidwadwa, College, Amendu, Manpower, turn right to Upper Zimbane, Mpukwedlada, Bam Ekoneni, Eskolweni, turn right to Dalubuhle, Tip Top, Eskolweni, Eposini, Tripple Six, Emangcwabeni, turn right to Cash Build, ZamaZama to Capital, Enkontyweni, drop off and pick up, return via same route.
- 7.1.1.2 Umtata (Origin), Umtata (Destination) ecbrcortd384(3100Ll3100Ll00048035)From Golden Egg Taxi rank join N2 proceed to Mthentu, turn right to Ndibela, Krune, drop off and pick up via the same route.
- 7.1.1.2 Umtata (Origin), Umtata (Destination) ecbrcortd382(3100Ll3100Ll00048034)From Golden Egg Taxi rank join N2 proceed to Bityi, Mgekezweni, to Julukugu to Tyelebana, turn left to Malindi, drop off and pick up return via same route.
- 7.1.1.2 Umtata (Origin), Umtata (Destination) ecbrcortd381(3100Ll3100Ll00048033)From Golden Egg Taxi rank join N2 proceed straight, turn left to Ngweni, Sakhela to Madondile, turn left to Joko, to Mvezo, drop off and pick up via the same route
- 7.1.1.2 Umtata (Origin), Umtata (Destination) ecbrcortd374(3100Ll3100Ll00048032)From Circus Triangle Taxi rank, join R61 to Ngqeleni and then turn right to T30 before Buntingville bridge, turn right to Mandlovini and start to drop off and pick up the following: Ndindimeni, Mandlovini and turn back to town in kwaNtsaka via the same route.
- 7.1.1.2 Umtata (Origin), Umtata (Destination) ecbrcortd373(3100Ll3100Ll00048031)From Circus Triangle Taxi rank, join R61 to Ngobozi and turn right across the bridge and pick up to the following stops: Tankini, Makalini, Mbulelo and Ntaphane via the same route.
- 7.1.1.2 Umtata (Origin), Umtata (Destination) ecbrcortd371(3100Ll3100Ll00048030)From Circus Triangle Taxi rank, join R61 to Misty Mount and start to drop off and pick up to the following stops: Lubobeni, Morrisson, St Patricks, Nkawukazi, Mazetsheni, Songqengqa, Nkosazan, Wholesale and return back via the same route.
- 7.1.1.2 Umtata (Origin), Umtata (Destination) ecbrcortd370(3100Ll3100Ll00048029)From Circus Triangle Taxi rank, join R61 to Corana and start to drop off and pick up to the following stops: Ntloko, Joyce, Vuma, Ngebulana, Ntongana, Ndlelembini and return back to Ngqeleni junction via the same route.
- 7.1.1.2 Umtata (Origin), Umtata (Destination) ecbrcortd372(3100Ll3100Ll00048028)From Circus Triangle Taxi rank, join R61 to Buntingville and turn right to join T30 and start drop off and pick up to the following stops: Two Trees, Mhlana, MaMpondo, Ndamase S.S.S. and return back at Nimhi stop via the same route.

- 7.1.1.3 Umtata (Origin), Umtata (Destination) ecbrcortd346(3100Ll3100Ll00048027)From Mamela Taxi Rank join R61 to Chris Hani stop at No 6 turn up to Ultra City junction stop, Zibaya, Lusanda, Lindile back to join R61 turn left to Bedford Hospital, pick Drop passengers and back to town with passengers
- 7.1.1.3 Umtata (Origin), Umtata (Destination) ecbrcortd345(3100Ll3100Ll00048026)From Mamela Taxi Rank join R61 to Slovo Park drop: Ematyeni stop, Slovo Gate, Mtheleli stop, Koyana stop, Mjulwa stop, Maqondana stop, Circle stop back to town (pick up passengers)
- 7.1.1.3 Umtata (Origin), Umtata (Destination) ecbrcortd352(3100Ll3100Ll00048046)From Mamela Taxi Rank join R61 to Baziya start to drop to the following stops: Ngqunge stop, Mampingeni, Sigubudu, Makaula, Biziya Mission, Jungqe, Choghlan and back to town (pick passengers)
- 7.1.1.3 Umtata (Origin), Umtata (Destination) ecbrcortd353(3100Ll3100Ll00048045)From Mamela Taxi Rank join R61 Efata start to drop to following stops: Cicira, KwaSimango, Noluthando, KwaDosi, Emajonini, Ross, Erangeni, Ngcenganestop, Gqabata and back to town (pick the passengers)
- 7.1.1.3 Umtata (Origin), Umtata (Destination) ecbrcortd355(3100Ll3100Ll00048047)From Mamela Taxi Rank join R61 to Kambi start to drop to the following stops: Ezihagwini, Lusaka, Noluthando, Matshongwe stop, and back to town (pick the passengers)
- 7.1.1.3 Umtata (Origin), Umtata (Destination) ecbrcortd350(3100Ll3100Ll00048048)From Mamela Taxi Rank join R61 to Kwarini, Xongora, Ntilini, Tungwana, Makamba, Dwaleni, Konqeni, Sabe stop and pick and drop passengers to town.
- 7.1.1.3 Umtata (Origin), Umtata (Destination) ecbrcortd347(3100Ll3100Ll00048050)From Mamela Taxi Rank join R61 to Maranisini Clinic, Radebe stop, Mavis, Komkhulu, Joyi, Mangisa, Matankini, Passage, Emangcwabeni, Siphambuka, and pick and drop passengers back to town.
- 7.1.1.3 Umtata (Origin), Umtata (Destination) ecbrcortd351(3100Ll3100Ll00048049)From Mamela Taxi Rank join R61 to Langeni start to drop to the following stops Tabase, Venkileni, Nombewu, Skrobeni, Lwandlana stop, Gqogqorha, Mpafane and back to town (pick the passengers)
- 7.1.1.3 Umtata (Origin), Umtata (Destination) ecbrcortd354(3100Ll3100Ll00048052)From Mamela Taxi Rank join R61 to Mpeko start to drop the following stops: Kaplan, Tshemese, KwaNcokazi, kwaMadosini, eClinic, kuGontyo, eBuntu, Centuli and back to town (pick the passengers)
- 7.1.1.3 Umtata (Origin), Umtata (Destination) ecbrcortd356(3100Ll3100Ll00048051)From Mamela Taxi Rank join R61 to Mbozisa start to drop to the following stops: Ntlanzi, Sigangeni, kwaNdungwana, Baziya forest and Mbozisa and back to town (pick the passengers).
- 7.1.1.4 Umtata (Origin), Umtata (Destination) ecbrcortd349(3100Ll3100Ll00048054)From Mamela Taxi Rank join R61 to Sgubudu stop, KwaLufefeni, Ezimeyileni, Xaba, Mcothi, Cimela, Pumalishwa, KwaMajezi, Ntsebebacile, kuG, Emajola, Mpandela and pick and drop passengers to town.
- 7.1.1.4 Umtata (Origin), Umtata (Destination) ecbrcortd348(3100Ll3100Ll00048053)From Mamela Taxi Rank join R61 to Ntshangase, Nkotana stop and pick and drop passengers back to town.
- 7.1.1.4 Umtata (Origin), Umtata (Destination) ecbrcortd366(3100Ll3100Ll00048055)From Mthatha CBD area, turn left into N2, proceed straight by N2 road, left turn by the N2 traffic lights, join John Beer drive, proceed until you reach Gladys King Junior Secondary School, come back with the same route back to the traffic lights and join N2 back to Mthatha.
- 7.1.1.4 Umtata (Origin), Umtata (Destination) ecbrcortd367(3100Ll3100Ll00048056)From Mthatha CBD area, turn left into N2, proceed straight by N2 road, right turn by the N2 traffic lights, join Gerald Hawke's street, go straight and pass Hill Crest, join Mnyamanzi Street at Hillcrest Extenion, proceed straight to Maydene Farm and come back using the same route, join N2 to Mthatha.
- 7.1.1.4 Umtata (Origin), Umtata (Destination) ecbrcortd369(3100Ll3100Ll00048058)From Mthatha North Crest rank, turn left at the Kentucky robots, join N2 from Durban pass robots on the N2, turn left after robots join Nqadu road, go straight to Phase 1, Phase 2, Phase 3 and come back again to join the John Beer Drive to the robots, join N2 from Durban back to town.
- 7.1.1.4 Umtata (Origin), Umtata (Destination) ecbrcortd368(3100LI3100LI00048057)From Mthatha CBD area, turn left into N2, proceed straight by N2 road, turn left after bridge mtors, proceed straight to Fifth Avenue and you join N2 from Durban coming back to Umthatha
- 7.1.1.4 Umtata (Origin), Umtata (Destination) ecbrcortd358(3100Ll3100Ll00048060)From Ngangelizwe, Ikwezi, Waterfall taxi sub-rank with passengers to locations along N2, dropping down and picking up passengers at Southernwood, Zimbane Valley, Eskom, Unitra, Hospital and Transkei college and return back with passengers, dropping down and picking up passengers on the way to the sub-rank.

- 7.1.1.4 Umtata (Origin), Umtata (Destination) ecbrcortd357(3100Ll3100Ll00048059)From Ngangelizwe, Ikwezi, Waterfall taxi sub-rank with passengers to any point within Umtata dropping down and picking passengers, dropping down and picking up passengers on the way back.
- 7.1.1.4 Siwalala Taxi Rank (Origin), Durban Metro (Destination) ecbrcortd039(30014I21004R10046729)From Umtata main taxi rank along N2 to join a route to Pietermaritzburg at Weza junction to Durban via Pietermaritzburg and return
- 7.1.1.4 Umtata (Origin), Umtata (Destination) ecbrcortd344(3100Ll3100Ll00048025)From Mamela Taxi Rank join R61 to to Mandela Park, start to drop to the following stops: Ezinkunini, Ezigusheni, turn left to Mandela, JJ stop, Funda stop, Paraffin, Emagqirheni stop, Fix Stop, Datyana Stop, Circle and back to town (pick up passengers)
- 7.1.1.5 Siwalala Taxi Rank (Origin), Rustenburg (Destination) ecbrcortd037(30014l6100lN10046727)From Umtata main taxi rank along N2 and join route to Kokstad and pass through Kokstad and Bulwa to join N3 and go via Johannesburg to Rustenburg and return (no passengers to be picked up en route)
- 7.1.1.5 Siwalala Taxi Rank (Origin), Durban CBD (Durban Metro) (Destination) ecbrcortd038(30014I2206LS10046728)From Umtata main taxi rank along N2 to Durban (South Coast route) and return
- 7.1.1.5 Siwalala Taxi Rank (Origin), Rustenburg (Destination) ecbrcortd035(30014I12059J10046724)From Umtata main taxi rank along R61 to Engcobo join the route to Elliot, Barkley East, Aliwal North bypass Bloemfontein join N1 and later R30 to Rustenburg (no passengers to be picked up en route)
- 7.1.1.5 Siwalala Taxi Rank (Origin), Johannesburg Other (Johannesburg South) (Destination) ecbrcortd036(30014l12059J10046726)From Umtata main taxi rank along N2 and join route to Umzimkhulu at Weza junction via Pietermaritzburg to Johannesburg and return (no passengers to be picked up en route)
- 7.1.1.5 Siwalala Taxi Rank (Origin), Umzimkulu (Destination) ecbrcortd033(30014I3100LL10046722)From Umtata main taxi rank along N2 and turn left at Weza to Umzimkhulu and return (no passengers to be picked up en route)
- 7.1.1.5 Siwalala Taxi Rank (Origin), Johannesburg Other (Johannesburg South) (Destination) ecbrcortd034(30014l12059J10046723)From Umtata main taxi rank along R61 to Engcobo, Queenstown, Aliwal North, via Bloemfontein, join N1 to Johannesburg. (no passengers to be picked up en route)
- 7.1.1.5 Siwalala Taxi Rank (Origin), Bizana (Destination) ecbrcortd031(30014l31001F10046720)From Umtata main taxi rank along N2 turn right at Phakade Junction towards Magusheni and turn left at Magusheni to Bizana and return (no passengers to be picked up en route)
- 7.1.1.5 Siwalala Taxi Rank (Origin), Matatiele (Destination) ecbrcortd032(30014I2100D510046721)From Umtata main taxi rank along N2 and turn left to join R56 to Matatiele and return (no passengers to be picked up en route)
- 7.1.1.5 Siwalala Taxi Rank (Origin), Engcobo (Destination) ecbrcortd029(30014l31005D10046718)From Umtata Main Taxi Rank to Engcobo Taxi Rank and return (no passengers to be picked up en route)
- 7.1.1.5 Siwalala Taxi Rank (Origin), Mount Frere (Destination) ecbrcortd030(30014I3100O310046719)From Umtata main taxi rank along Nr to Mount Frere and return (no passengers to be picked up en route)
- 7.1.1.6 Siwalala Taxi Rank (Origin), Idutywa (Destination) ecbrcortd027(30014I31008B10046715)From Umtata Main Taxi Rank along N2 to Idutywa and return. (no passengers to be picked up en route)
- 7.1.1.6 Siwalala Taxi Rank (Origin), Butterworth (Destination) ecbrcortd028(30014l31002F10046716)From Umtata Main Taxi Rank along N2 to Butterworth and return (no passengers to be picked up en route)
- 7.1.1.6 Umtata (Origin), Libode (Destination) ecbrcortd025(3100Ll3100BW10046709)From Umtata Circus Triangle rank along R61 to Libode and Ntlaza Hospital and return
- 7.1.1.6 Umtata (Origin), Port St Johns (Destination) ecbrcortd026(3100Ll3100HF10046714)From Umtata Circus Triangle Rank along R61 to Port St. Johns and return
- 7.1.1.6 Siwalala Taxi Rank (Origin), Umtata NU (King Sabata Dalindyebo Rural) (Destination) ecbrcortd023(30014l3202US00046706)From Umtata main Taxi Rank to locations along N2 to Sibangweni, Maqanyeni, Gotyibeni, Lurasini, Bafazi, Mhlakulo, Tankini and Jojweni and back to Umtata main Taxi Rank
- 7.1.1.6 Siwalala Taxi Rank (Origin), Mqanduli (Destination) ecbrcortd024(30014I3100EK00046708)From Umtata main taxi rank along N2 to Idutywa and turn left at Viedgesville to Mqanduli and return

# **RUSTENBURG**

Address to which representations must be submitted: Transport, Roads & Community Safety, Private Bag X82063, Rustenburg, 0300, and the respective applicant.

Adres waarheen vertoë gerig moet word: Vervoer, Paaie & Gemeenskaapsveiligheid, Privaat Sak X82063, Rustenburg, 0300, en die betrokke applikant.

Full particulars in respect of each application are open to inspection at the Local Road Transportation Board's office.

Volle besonderhede ten opsigte van elke aansoek lê ter insae by die Plaaslike Padvervoerraad se kantoor.

#### **RUSTNW560**

1) AONWN/A144389 2) VUYANI.SYDWELL DOLOKWANA

6709205450083

4) not available

6)

6)

New OL

3) P.O BOX3607, RUSTERNBURG, RUSTENBURG, 0300 Borolelo Transfreestate Taxi Association

5) 1 x 22 (Seating)

Gazette Number: RUSTNW560 (07 Jul 2015)

7.1.) Proposed List of Routes

7.1.1.) Minibus taxi-type service

7.1.1.1. Rustenburg Taxi Rank(Rustenburg) (Origin), Ladybrand (Destination) -BRCNWBOTRANS05(6000YJ7100BE10206832)From Rustenburg taxi rank to Qwa-Qwa, Fouriesburg, Ficksburg, Ladybrand, to RSA/Lesotho bridge and back.

1) AONWN/A144917 2) Baken Nelson Moela 7804105654089

3) House No. 16 Boitekong, Boitekong, Rustenburg, 0308 Greater Rustenburg Long Distance Taxi Association

4) not available

New OL

5) 1 x 15 (Seating)

Gazette Number: RUSTNW560 (07 Jul 2015)

7.1.) Proposed List of Routes

7.1.1.) Minibus taxi-type service

7.1.1.1. Rustenburg (Rustenburg) (Origin), Rustenburg (Rustenburg) (Destination) -

BRCNWGRULDTA01(6204YI11008Z10045628)From Rustenburg Taxi Rank R24, Magaliesburg, Krugersdorp, Roodepoort to Johannesburg Park Station and back with the same route.

**ROUTE 1** 

From Rustenburg Taxi Rank R24 Magaliesburg, Randfontein, Vereeniging Taxi Rank and back.

**ROUTE 2** 

From Rustenburg Taxi Rank N4 Brits, Pretoria, Bosman Station and back.

**ROUTE 3** 

From Rustenburg Taxi Rank N4 turn to N1 Pietersburg, Giyani Taxi Rank and back.

Route 4

From Rustenburg Taxi Rank N4 to Nelspruit Taxi Rank and back.

1) AONWN/A144918 2) Baken Nelson Moela 7804105654089

3) House No. 16 Boitekong, Boitekong, Rustenburg, 0308 Greater Rustenburg Long Distance Taxi Association

4) not available

6)

New OL

5) 1 x 15 (Seating)

Gazette Number: RUSTNW560 (07 Jul 2015)

7.1.) Proposed List of Routes

7.1.1.) Minibus taxi-type service

7.1.1.1. Rustenburg (Rustenburg) (Origin), Rustenburg (Rustenburg) (Destination) -

BRCNWGRULDTA01(6204YI11008Z10045628)From Rustenburg Taxi Rank R24, Magaliesburg, Krugersdorp, Roodepoort to Johannesburg Park Station and back with the same route.

**ROUTE 1** 

From Rustenburg Taxi Rank R24 Magaliesburg, Randfontein, Vereeniging Taxi Rank and back.

**ROUTE 2** 

From Rustenburg Taxi Rank N4 Brits, Pretoria, Bosman Station and back.

**ROUTE 3** 

From Rustenburg Taxi Rank N4 turn to N1 Pietersburg, Giyani Taxi Rank and back.

Route 4

From Rustenburg Taxi Rank N4 to Nelspruit Taxi Rank and back.

1) AONWN/A144921 2) John Ananias Mathebula 6401135635088) Box 36, Monakato, RUSTENBURG, 0300 Greater

Rustenburg Long Distance Taxi Association

4) not available New OL 5) 1 x 15 (Seating)

6) Gazette Number: RUSTNW560 (07 Jul 2015)

## 7.1.) Proposed List of Routes

## 7.1.1.) Minibus taxi-type service

7.1.1.1. Rustenburg (Rustenburg) (Origin), Rustenburg (Rustenburg) (Destination) -BRCNWGRULDTA01(6204YI11008Z10045628)From Rustenburg Taxi Rank R24, Magaliesburg, Krugersdorp, Roodepoort to Johannesburg Park Station and back with the same route.

#### **ROUTE 1**

From Rustenburg Taxi Rank R24 Magaliesburg, Randfontein, Vereeniging Taxi Rank and back.

#### **ROUTE 2**

From Rustenburg Taxi Rank N4 Brits, Pretoria, Bosman Station and back.

#### **ROUTE 3**

From Rustenburg Taxi Rank N4 turn to N1 Pietersburg, Giyani Taxi Rank and back.

Route 4

From Rustenburg Taxi Rank N4 to Nelspruit Taxi Rank and back.

1) AONWN/A145865 2) P. B Makhubu 8105265689082

 House No. 889, Lenyeng Sec., Bapong, 0337 Bojanala Kopano Taxi Association

4) not available New OL 5)

5) 1 x 15 (Seating)

6)

Gazette Number: RUSTNW560 (07 Jul 2015)

# 7.1.) Proposed List of Routes

## 7.1.1.) Minibus taxi-type service

7.1.1.1. Rustenburg (Rustenburg) (Origin), Rustenburg (Rustenburg) (Destination) -BRCNWBOJAKO01(6204YI1205HG10046324)1. From Rustenburg Taxi Rank to Vryburg Taxi Rank through Koster, Lichtenburg and Delareyville or through Mafikeng and back with the same route.

## ALTERNATIVE

- From Rustenburg Taxi Rank to Mafikeng through Swartruggens, Zeerust or through Koster, Lichtenburg and back.
- 2. From Rustenburg Taxi Rank to Klerksdorp through Derby, Ventersdorp and back with the same route.
- From Rustenburg Taxi Rank to Carletonville through Derby, Welverdiend and back with the same route.
- 4. From Rustenburg Taxi Rank to Mabopane through De- Wilde, Garankuwa and back with the same route.

1) AONWN/A146219 2) John Ananias Mathebula 6401135635088) Box 36, Monakato, RUSTENBURG, 0300 Borolelo Transfreestate Taxi Association

4) not available New OL 5) 1 x 22 (Seating)

6) Gazette Number: RUSTNW560 (07 Jul 2015)

- 7.1.) Proposed List of Routes
- 7.1.1.) Minibus taxi-type service
- 7.1.1.1. Rustenburg Taxi Rank(Rustenburg) (Origin), Ladybrand (Destination) BRCNWBOTRANS05(6000YJ7100BE10206832)From Rustenburg taxi rank to Qwa-Qwa, Fouriesburg, Ficksburg, Ladybrand, to RSA/Lesotho bridge and back.

1) AONWN/A142618 2) Aubrey Mbatha 7410105675080

New OL

- 3) 1458 Street, Tlhabane, Rustenburg, 0330 Greater Rustenburg Long Distance Taxi Association
- 5) 1 x 21 (Seating)

6)

4) not available

Gazette Number: RUSTNW558 (05 May 2015)

- 7.1.) Proposed List of Routes
- 7.1.1.) Minibus taxi-type service
- 7.1.1.1. Rustenburg (Rustenburg) (Origin), Rustenburg (Rustenburg) (Destination) -BRCNWGRULDTA01(6204YI11008Z10045628)From Rustenburg Taxi Rank R24, Magaliesburg, Krugersdorp, Roodepoort to Johannesburg Park Station and back with the same route.

**ROUTE 1** 

From Rustenburg Taxi Rank R24 Magaliesburg, Randfontein, Vereeniging Taxi Rank and back.

**ROUTE 2** 

From Rustenburg Taxi Rank N4 Brits, Pretoria, Bosman Station and back.

**ROUTE 3** 

From Rustenburg Taxi Rank N4 turn to N1 Pietersburg, Giyani Taxi Rank and back.

Route 4

From Rustenburg Taxi Rank N4 to Nelspruit Taxi Rank and back.

1) AONWN/A142665 2) Fannie Rapula Motsoadi 620312552708\$) P.O. Box 4055, Brits, Brits, 0250 Bapong Modderspruit

Taxi Association

4) LNWN/A106364 Amendment of Route

5) 1 x 21 (Seating) Gazette Number: RUSTNW558 (05 May 2015)

7.1.) Proposed List of Routes

6)

- 7.1.1.) Minibus taxi-type service
- 7.1.1.1. Bapong-Legalaopeng (Brits Rural) (Origin), Brits (Brits) (Destination) -

BRCNWBAMOTA03(62013J6205P710046448)From Bapong Taxi Rank through Modderspruit, Majakaneng, Oudstad,Segwaelane,Wonderkop,Mooinooi,Karee Mines and Eastern Platinum Mines,Sonop on route D1263 and N4 to Brits Taxi rank and back.

Bapong trough Majakaneg,Bokfontein to Hartebeespoordam Area (Damdoryn,Schoemansville,Peacanwood,Saniro,Ifafi and back.

- 7.2.) Current List of Routes
- 7.2.1.) Minibus taxi-type service
- 7.2.1.1. Bapong-Legalaopeng (Brits Rural) (Origin), Majakaneng (Brits Rural) (Destination) -BRCNWBAMOTA02(62013J6204T010046445)Fom Bapong Taxi Rank to Majakaneng, Segwaelane, New Town. No. 1 Skoolplaas, Oudstad, Modderspruit, Eastern Platinum Mine and Wonderkop to join Route No. D3343 through Sonop on route D1263 to Brits Taxi Rank and back on the same route.

1) AONWN/A142847 2) Itumeleng .Joyce Langeni 7301160289083 487 Phala Street, Extension 1, Paardekraal, 0300 Greater Rustenburg Long Distance Taxi Association

4) not available New OL 5) 1 x 15 (Seating)

6) Gazette Number: RUSTNW558 (05 May 2015)

- 7.1.) Proposed List of Routes
- 7.1.1.) Minibus taxi-type service
- 7.1.1.1. Rustenburg (Rustenburg) (Origin), Rustenburg (Rustenburg) (Destination) -BRCNWGRULDTA01(6204YI11008Z10045628)From Rustenburg Taxi Rank R24, Magaliesburg, Krugersdorp, Roodepoort to Johannesburg Park Station and back with the same route.

**ROUTE 1** 

From Rustenburg Taxi Rank R24 Magaliesburg, Randfontein, Vereeniging Taxi Rank and back.

**ROUTE 2** 

From Rustenburg Taxi Rank N4 Brits, Pretoria, Bosman Station and back.

**ROUTE 3** 

From Rustenburg Taxi Rank N4 turn to N1 Pietersburg, Giyani Taxi Rank and back.

Route 4

From Rustenburg Taxi Rank N4 to Nelspruit Taxi Rank and back.

1) AONWN/A142848 2) Itumeleng .Joyce Langeni 7301160289083 487 Phala Street, Extension 1, Paardekraal, 0300 Greater Rustenburg Long Distance Taxi Association

4) not available New OL 5) 1 x 15 (Seating)

Gazette Number: RUSTNW558 (05 May 2015)

# 7.1.) Proposed List of Routes

7.1.1.) Minibus taxi-type service

7.1.1.1. Rustenburg (Rustenburg) (Origin), Rustenburg (Rustenburg) (Destination) -BRCNWGRULDTA01(6204YI11008Z10045628)From Rustenburg Taxi Rank R24, Magaliesburg, Krugersdorp, Roodepoort to Johannesburg Park Station and back with the same route.

**ROUTE 1** 

From Rustenburg Taxi Rank R24 Magaliesburg, Randfontein, Vereeniging Taxi Rank and back.

**ROUTE 2** 

From Rustenburg Taxi Rank N4 Brits, Pretoria, Bosman Station and back.

ROUTE 3

From Rustenburg Taxi Rank N4 turn to N1 Pietersburg, Giyani Taxi Rank and back.

Route 4

From Rustenburg Taxi Rank N4 to Nelspruit Taxi Rank and back.

- 1) AONWN/A143598 2) Phiwe Mngomezulu 8105305841081
- 3) 5755 Ext 5, Boitekong, Rustenburg, 0300 Greater Rustenburg Long Distance Taxi Association
- 4) not available New OL 5) 1 x 15 (Seating)

6) Gazette Number: RUSTNW558 (05 May 2015)

- 7.1.) Proposed List of Routes
- 7.1.1.) Minibus taxi-type service
- 7.1.1.1. Rustenburg (Rustenburg) (Origin), Rustenburg (Rustenburg) (Destination) -BRCNWGRULDTA01(6204YI11008Z10045628)From Rustenburg Taxi Rank R24, Magaliesburg, Krugersdorp, Roodepoort to Johannesburg Park Station and back with the same route.

**ROUTE 1** 

From Rustenburg Taxi Rank R24 Magaliesburg, Randfontein, Vereeniging Taxi Rank and back.

**ROUTE 2** 

From Rustenburg Taxi Rank N4 Brits, Pretoria, Bosman Station and back.

**ROUTE 3** 

From Rustenburg Taxi Rank N4 turn to N1 Pietersburg, Giyani Taxi Rank and back.

Route 4

From Rustenburg Taxi Rank N4 to Nelspruit Taxi Rank and back.

1) AONWN/A143794 2) Christopher Lucky Tembe 6604015556080 275 Skomplas, Wonderkop, RTB, 0284 Bleskop Taxi Association

4) not available New OL 5) 1 x 15 (Seating)

6) Gazette Number: RUSTNW559 (02 Jun 2015)

- 7.1.) Proposed List of Routes
- 7.1.1.) Minibus taxi-type service
- 7.1.1.1. Wonderkop Taxi Rank (Origin), Ladybrand (Destination) RCNWBLESTA10(60024L7100BE10207496)From Wonderkop/Marikana taxi rank through new main shaft, Bop Mine, Karee Mine, Middleskraal hostel, Samancor, Mooinooi, Potchefstroom, Viljoenskroon, Kroonstad, Steynsrus, Senegal, Clocolan to Ladybrand taxi rank and back
- 7.1.1.2. Wonderkop Taxi Rank (Origin), Park Station Taxi Rank(Johannesburg) (Destination) RCNWBLESTA09(60024L10010Z10207495)From Wonderkop/Marikana taxi rank through Middleskraal hostel, Bop mine
  via Bapong village into N4,off ramp into Hartebeespoort dam, turn into R511 to Diepsloot, turn into Olifantsfontein to
  Moorwyk, turn left into N11, proceed straight through N1 to Johannesburg Park Station and back.
- 7.1.1.3. Wonderkop Taxi Rank (Origin), Idutywa (Destination) RCNWBLESTA08(60024L31008B10207494)From Wonderkop/Marikana taxi rank through Lonmin mines turn right into N4, turn left at Kroondal left on old Pretoria main road, right towards left on R24 to R30 through Ventersdorp, Klerksdorp, Orkney, Bothaville, Welkom, Bloemfontein, Umthata, Mganduli, Ellitdale and Idutywa to Lebode taxi rank and back
- 1) AONWN/A143824 2) Ofentse Zacharia Kwapeng 9012075660080
- 4) not available New OL

6)

 2324 Lekwadi Section, Ledig Village, Rustenburg, 0300 Greater Rustenburg Long Distance Taxi Association

5) 1 x 22 (Seating)

Gazette Number: RUSTNW559 (02 Jun 2015)

- 7.1.) Proposed List of Routes
- 7.1.1.) Minibus taxi-type service
- 7.1.1.1. Rustenburg (Rustenburg) (Origin), Rustenburg (Rustenburg) (Destination) -BRCNWGRULDTA01(6204YI11008Z10045628)From Rustenburg Taxi Rank R24, Magaliesburg, Krugersdorp, Roodepoort to Johannesburg Park Station and back with the same route.

**ROUTE 1** 

From Rustenburg Taxi Rank R24 Magaliesburg, Randfontein, Vereeniging Taxi Rank and back.

ROUTE 2

From Rustenburg Taxi Rank N4 Brits, Pretoria, Bosman Station and back.

**ROUTE 3** 

From Rustenburg Taxi Rank N4 turn to N1 Pietersburg, Giyani Taxi Rank and back.

Route 4

From Rustenburg Taxi Rank N4 to Nelspruit Taxi Rank and back.

- 1) AONWN/A143826 2) Abel Themba Dlamini 6801175849087 3) 1067 Ledig, Rustenburg, Rustenburg, 0300 Greater
  - 1067 Ledig, Rustenburg, Rustenburg, 0300 Greate Rustenburg Long Distance Taxi Association

4) not available New OL

5) 1 x 15 (Seating)

6) Gazette Number: RUSTNW559 (02 Jun 2015)

- 7.1.) Proposed List of Routes
- 7.1.1.) Minibus taxi-type service
- 7.1.1.1. Rustenburg (Rustenburg) (Origin), Rustenburg (Rustenburg) (Destination) -BRCNWGRULDTA01(6204YI11008Z10045628)From Rustenburg Taxi Rank R24, Magaliesburg, Krugersdorp, Roodepoort to Johannesburg Park Station and back with the same route.

**ROUTE 1** 

From Rustenburg Taxi Rank R24 Magaliesburg, Randfontein, Vereeniging Taxi Rank and back.

# **ROUTE 2**

From Rustenburg Taxi Rank N4 Brits, Pretoria, Bosman Station and back.

# **ROUTE 3**

From Rustenburg Taxi Rank N4 turn to N1 Pietersburg, Giyani Taxi Rank and back.

Route 4

From Rustenburg Taxi Rank N4 to Nelspruit Taxi Rank and back.

1) AONWN/A143828 2) Abel Themba Dlamini 6801175849087 3) 1067 Ledig, Rustenburg, Rustenburg, 0300 Greater

Rustenburg Long Distance Taxi Association

4) not available

6)

New OL

5) 1 x 15 (Seating)

Gazette Number: RUSTNW559 (02 Jun 2015)

# 7.1.) Proposed List of Routes

# 7.1.1.) Minibus taxi-type service

7.1.1.1. Rustenburg (Rustenburg) (Origin), Rustenburg (Rustenburg) (Destination) -

BRCNWGRULDTA01(6204YI11008Z10045628)From Rustenburg Taxi Rank R24, Magaliesburg, Krugersdorp, Roodepoort to Johannesburg Park Station and back with the same route.

**ROUTE 1** 

From Rustenburg Taxi Rank R24 Magaliesburg, Randfontein, Vereeniging Taxi Rank and back.

**ROUTE 2** 

From Rustenburg Taxi Rank N4 Brits, Pretoria, Bosman Station and back.

**ROUTE 3** 

From Rustenburg Taxi Rank N4 turn to N1 Pietersburg, Giyani Taxi Rank and back.

Route 4

From Rustenburg Taxi Rank N4 to Nelspruit Taxi Rank and back.

- 1) AONWN/A144018 2) Joseph Pududu Magano 62031563810833) P.O.Box 1445, PHokeng, RTB, 0335 Greater Rustenburg Long Distance Taxi Association
- 4) not available New OL

5) 1 x 22 (Seating)

6)

Gazette Number: RUSTNW559 (02 Jun 2015)

# 7.1.) Proposed List of Routes

7.1.1.) Minibus taxi-type service

7.1.1.1. Rustenburg (Rustenburg) (Origin), Rustenburg (Rustenburg) (Destination) -BRCNWGRULDTA01(6204YI11008Z10045628)From Rustenburg Taxi Rank R24, Magaliesburg, Krugersdorp,

Roodepoort to Johannesburg Park Station and back with the same route.

**ROUTE 1** 

From Rustenburg Taxi Rank R24 Magaliesburg, Randfontein, Vereeniging Taxi Rank and back.

From Rustenburg Taxi Rank N4 Brits, Pretoria, Bosman Station and back.

**ROUTE 3** 

From Rustenburg Taxi Rank N4 turn to N1 Pietersburg, Giyani Taxi Rank and back.

Route 4

From Rustenburg Taxi Rank N4 to Nelspruit Taxi Rank and back.

1) AONWN/A144019 2) Joseph Pududu Magano 62031563810833) P.O.Box 1445, PHokeng, RTB, 0335 Greater Rustenburg Long Distance Taxi Association

4) not available New OL 5) 1 x 22 (Seating)

6) Gazette Number: RUSTNW559 (02 Jun 2015)

# 7.1.) Proposed List of Routes

7.1.1.) Minibus taxi-type service

7.1.1.1. Rustenburg (Rustenburg) (Origin), Rustenburg (Rustenburg) (Destination) -BRCNWGRULDTA01(6204YI11008Z10045628)From Rustenburg Taxi Rank R24, Magaliesburg, Krugersdorp, Roodepoort to Johannesburg Park Station and back with the same route.

**ROUTE 1** 

From Rustenburg Taxi Rank R24 Magaliesburg, Randfontein, Vereeniging Taxi Rank and back.

**ROUTE 2** 

From Rustenburg Taxi Rank N4 Brits, Pretoria, Bosman Station and back.

**ROUTE 3** 

From Rustenburg Taxi Rank N4 turn to N1 Pietersburg, Giyani Taxi Rank and back.

Route 4

From Rustenburg Taxi Rank N4 to Nelspruit Taxi Rank and back.

1) AONWN/A144148 2) Peter Boy Mbele 6812205464086

3) Box 50330, Rustenburg, Rustenburg, 0300 Bleskop

Taxi Association

4) not available New OL

5) 1 x 15 (Seating)

Gazette Number: RUSTNW559 (02 Jun 2015)

7.1.) Proposed List of Routes

7.1.1.) Minibus taxi-type service

- 7.1.1.1. Wonderkop Taxi Rank (Origin), Ladybrand (Destination) RCNWBLESTA10(60024L7100BE10207496)From Wonderkop/Marikana taxi rank through new main shaft, Bop Mine, Karee Mine, Middleskraal hostel, Samancor, Mooinooi, Potchefstroom, Viljoenskroon, Kroonstad, Steynsrus, Senegal, Clocolan to Ladybrand taxi rank and back
- 7.1.1.2. Wonderkop Taxi Rank (Origin), Idutywa (Destination) RCNWBLESTA08(60024L31008B10207494)From Wonderkop/Marikana taxi rank through Lonmin mines turn right into N4, turn left at Kroondal left on old Pretoria main road, right towards left on R24 to R30 through Ventersdorp, Klerksdorp, Orkney, Bothaville, Welkom, Bloemfontein, Umthata, Mqanduli, Ellitdale and Idutywa to Lebode taxi rank and back
- 7.1.1.3. Wonderkop Taxi Rank (Origin), Park Station Taxi Rank(Johannesburg) (Destination) RCNWBLESTA09(60024L10010Z10207495)From Wonderkop/Marikana taxi rank through Middleskraal hostel, Bop mine
  via Bapong village into N4,off ramp into Hartebeespoort dam, turn into R511 to Diepsloot, turn into Olifantsfontein to
  Moorwyk, turn left into N11, proceed straight through N1 to Johannesburg Park Station and back.

1) AONWN/A144149 2) Peter Boy Mbele 6812205464086

New OI

3) Box 50330, Rustenburg, Rustenburg, 0300 Bleskop

Taxi Association

5) 1 x 15 (Seating)

6) Gazette Number: RUSTNW559 (02 Jun 2015)

7.1.) Proposed List of Routes

4) not available

- 7.1.1.) Minibus taxi-type service
- 7.1.1.1. Wonderkop Taxi Rank (Origin), Ladybrand (Destination) RCNWBLESTA10(60024L7100BE10207496)From Wonderkop/Marikana taxi rank through new main shaft, Bop Mine, Karee Mine, Middleskraal hostel, Samancor, Mooinooi, Potchefstroom, Viljoenskroon, Kroonstad, Steynsrus, Senegal, Clocolan to Ladybrand taxi rank and back

- 7.1.1.2. Wonderkop Taxi Rank (Origin), Idutywa (Destination) RCNWBLESTA08(60024L31008B10207494)From Wonderkop/Marikana taxi rank through Lonmin mines turn right into N4, turn left at Kroondal left on old Pretoria main road, right towards left on R24 to R30 through Ventersdorp, Klerksdorp, Orkney, Bothaville, Welkom, Bloemfontein, Umthata, Mqanduli, Ellitdale and Idutywa to Lebode taxi rank and back
- 7.1.1.3. Wonderkop Taxi Rank (Origin), Park Station Taxi Rank(Johannesburg) (Destination) RCNWBLESTA09(60024L10010Z10207495)From Wonderkop/Marikana taxi rank through Middleskraal hostel, Bop mine
  via Bapong village into N4,off ramp into Hartebeespoort dam, turn into R511 to Diepsloot, turn into Olifantsfontein to
  Moorwyk, turn left into N11, proceed straight through N1 to Johannesburg Park Station and back.
- 1) AONWN/A144488 2) Harold Lebogang Leseyane 6507195775083
- 4) not available New OL

6)

- P.O.BOX 726, Saulspoort, Saulsport, 0318 Greater Rustenburg Long Distance Taxi Association
- 5) 1 x 22 (Seating)

Gazette Number: RUSTNW559 (02 Jun 2015)

- 7.1.) Proposed List of Routes
- 7.1.1.) Minibus taxi-type service
- 7.1.1.1. Rustenburg (Rustenburg) (Origin), Rustenburg (Rustenburg) (Destination) -BRCNWGRULDTA01(6204YI11008Z10045628)From Rustenburg Taxi Rank R24, Magaliesburg, Krugersdorp, Roodepoort to Johannesburg Park Station and back with the same route.

**ROUTE 1** 

From Rustenburg Taxi Rank R24 Magaliesburg, Randfontein, Vereeniging Taxi Rank and back.

**ROUTE 2** 

From Rustenburg Taxi Rank N4 Brits, Pretoria, Bosman Station and back.

**ROUTE 3** 

From Rustenburg Taxi Rank N4 turn to N1 Pietersburg, Giyani Taxi Rank and back.

Route 4

From Rustenburg Taxi Rank N4 to Nelspruit Taxi Rank and back.

1) AONWN/A144503 2) Vusi Fofi Nzimakwe 6304225480086

3) P.O.Box 502, Wonderkop Section, Marikana, 0284 Bleskop Taxi Association5) 1 x 15 (Seating)

4) not available New OL

6)

Gazette Number: RUSTNW559 (02 Jun 2015)

- 7.1.) Proposed List of Routes
- 7.1.1.) Minibus taxi-type service
- 7.1.1.1. Wonderkop Taxi Rank (Origin), Ladybrand (Destination) RCNWBLESTA10(60024L7100BE10207496)From Wonderkop/Marikana taxi rank through new main shaft, Bop Mine, Karee Mine, Middleskraal hostel, Samancor, Mooinooi, Potchefstroom, Viljoenskroon, Kroonstad, Steynsrus, Senegal, Clocolan to Ladybrand taxi rank and back
- 7.1.1.2. Wonderkop Taxi Rank (Origin), Idutywa (Destination) RCNWBLESTA08(60024L31008B10207494)From Wonderkop/Marikana taxi rank through Lonmin mines turn right into N4, turn left at Kroondal left on old Pretoria main road, right towards left on R24 to R30 through Ventersdorp, Klerksdorp, Orkney, Bothaville, Welkom, Bloemfontein, Umthata, Mqanduli, Ellitdale and Idutywa to Lebode taxi rank and back
- 7.1.1.3. Wonderkop Taxi Rank (Origin), Park Station Taxi Rank(Johannesburg) (Destination) -RCNWBLESTA09(60024L10010Z10207495)From Wonderkop/Marikana taxi rank through Middleskraal hostel, Bop mine via Bapong village into N4,off ramp into Hartebeespoort dam, turn into R511 to Diepsloot, turn into Olifantsfontein to Moorwyk, turn left into N11, proceed straight through N1 to Johannesburg Park Station and back.

1) AONWN/A144504 2) Mashao William Ramapuputla 6908145561088

4) not available New OL

- 3) 34th Avenue, Tlhabane West, RUSTENBURG, 0299 Bojanala Kopano Taxi Association
- 5) 1 x 15 (Seating)

Gazette Number: RUSTNW559 (02 Jun 2015)

Outono (100 11111000 (01 0411 1010)

# 7.1.) Proposed List of Routes

# 7.1.1.) Minibus taxi-type service

7.1.1.1. Rustenburg (Rustenburg) (Origin), Rustenburg (Rustenburg) (Destination) - BRCNWBOJAKO01(6204YI1205HG10046324)1. From Rustenburg Taxi Rank to Vryburg Taxi Rank through Koster, Lichtenburg and Delareyville or through Mafikeng and back with the same route.

# ALTERNATIVE

- 1. From Rustenburg Taxi Rank to Mafikeng through Swartruggens, Zeerust or through Koster, Lichtenburg and back.
- 2. From Rustenburg Taxi Rank to Klerksdorp through Derby, Ventersdorp and back with the same route.
- 3. From Rustenburg Taxi Rank to Carletonville through Derby, Welverdiend and back with the same route.
- 4. From Rustenburg Taxi Rank to Mabopane through De- Wilde, Garankuwa and back with the same route.

1) AONWN/A146284 2) Thomas Khohla Dhlamini 7205195566086) D2 Botibelelo, Tlhabane, Rustenburg, 0335 Greater

Rustenburg Long Distance Taxi Association

4) not available New OL 5) 1 x 15 (Seating)

6) Gazette Number: RUSTNW 567 (24 Aug 2015)

# 7.1.) Proposed List of Routes

7.1.1.) Minibus taxi-type service

7.1.1.1. Rustenburg (Rustenburg) (Origin), Rustenburg (Rustenburg) (Destination) -BRCNWGRULDTA01(6204YI11008Z10045628)From Rustenburg Taxi Rank R24, Magaliesburg, Krugersdorp, Roodepoort to Johannesburg Park Station and back with the same route.

#### **ROUTE 1**

From Rustenburg Taxi Rank R24 Magaliesburg, Randfontein, Vereeniging Taxi Rank and back.

# **ROUTE 2**

From Rustenburg Taxi Rank N4 Brits, Pretoria, Bosman Station and back.

#### **ROUTE 3**

From Rustenburg Taxi Rank N4 turn to N1 Pietersburg, Giyani Taxi Rank and back.

Route 4

From Rustenburg Taxi Rank N4 to Nelspruit Taxi Rank and back.

1) AONWN/A146285 2) Thomas Khohla Dhlamini 7205195566086) D2 Botibelelo, Tlhabane, Rustenburg, 0335 Greater

Rustenburg Long Distance Taxi Association

4) not available New OL 5) 1 x 15 (Seating)

6) Gazette Number: RUSTNW 567 (24 Aug 2015)

# 7.1.) Proposed List of Routes

# 7.1.1.) Minibus taxi-type service

7.1.1.1. Rustenburg (Rustenburg) (Origin), Rustenburg (Rustenburg) (Destination) -BRCNWGRULDTA01(6204YI11008Z10045628)From Rustenburg Taxi Rank R24, Magaliesburg, Krugersdorp,

Roodepoort to Johannesburg Park Station and back with the same route.

# **ROUTE 1**

From Rustenburg Taxi Rank R24 Magaliesburg, Randfontein, Vereeniging Taxi Rank and back.

# **ROUTE 2**

From Rustenburg Taxi Rank N4 Brits, Pretoria, Bosman Station and back.

# **ROUTE 3**

From Rustenburg Taxi Rank N4 turn to N1 Pietersburg, Giyani Taxi Rank and back.

Route 4

From Rustenburg Taxi Rank N4 to Nelspruit Taxi Rank and back.

1) AONWN/A146484 2) Shima Moses Kwapeng 87062052350823) 2121 Lekwadi Section, Ledig, Rustenburg, 0335 Greater Rustenburg Long Distance Taxi Association

4) not available New OL 5) 1 x 22 (Seating)

6) Gazette Number: RUSTNW 567 (24 Aug 2015)

# 7.1.) Proposed List of Routes

7.1.1.) Minibus taxi-type service

7.1.1.1. Rustenburg (Rustenburg) (Origin), Rustenburg (Rustenburg) (Destination) - BRCNWGRULDTA01(6204YI11008Z10045628)From Rustenburg Taxi Rank R24, Magaliesburg, Krugersdorp,

Roodepoort to Johannesburg Park Station and back with the same route.

**ROUTE 1** 

From Rustenburg Taxi Rank R24 Magaliesburg, Randfontein, Vereeniging Taxi Rank and back.

**ROUTE 2** 

From Rustenburg Taxi Rank N4 Brits, Pretoria, Bosman Station and back.

**ROUTE 3** 

From Rustenburg Taxi Rank N4 turn to N1 Pietersburg, Giyani Taxi Rank and back.

Route 4

From Rustenburg Taxi Rank N4 to Nelspruit Taxi Rank and back.

1) AONWN/A146485 2) Shima Moses Kwapeng 87062052350823) 2121 Lekwadi Section, Ledig, Rustenburg, 0335 Greater Rustenburg Long Distance Taxi Association

5) 1 x 15 (Seating)

4) not available New OL

6)

Gazette Number: RUSTNW 567 (24 Aug 2015)

- 7.1.) Proposed List of Routes
- 7.1.1.) Minibus taxi-type service
- 7.1.1.1. Rustenburg (Rustenburg) (Origin), Rustenburg (Rustenburg) (Destination) -BRCNWGRULDTA01(6204YI11008Z10045628)From Rustenburg Taxi Rank R24, Magaliesburg, Krugersdorp, Roodepoort to Johannesburg Park Station and back with the same route.

**ROUTE 1** 

From Rustenburg Taxi Rank R24 Magaliesburg, Randfontein, Vereeniging Taxi Rank and back.

**ROUTE 2** 

From Rustenburg Taxi Rank N4 Brits, Pretoria, Bosman Station and back.

**ROUTE 3** 

From Rustenburg Taxi Rank N4 turn to N1 Pietersburg, Giyani Taxi Rank and back.

Route 4

From Rustenburg Taxi Rank N4 to Nelspruit Taxi Rank and back.

- 1) AONWN/A146494 2) VS Mkhonza 7801275411084
- 3) Box 464, Rustenburg, Rustenburg, 0305 Greater Rustenburg Long Distance Taxi Association
- 4) not available New OL 5) 1 x 22 (Seating)

6)

Gazette Number: RUSTNW 567 (24 Aug 2015)

- 7.1.) Proposed List of Routes
- 7.1.1.) Minibus taxi-type service
- 7.1.1.1. Rustenburg (Rustenburg) (Origin), Rustenburg (Rustenburg) (Destination) -BRCNWGRULDTA01(6204YI11008Z10045628)From Rustenburg Taxi Rank R24, Magaliesburg, Krugersdorp, Roodepoort to Johannesburg Park Station and back with the same route.

**ROUTE 1** 

From Rustenburg Taxi Rank R24 Magaliesburg, Randfontein, Vereeniging Taxi Rank and back.

**ROUTE 2** 

From Rustenburg Taxi Rank N4 Brits, Pretoria, Bosman Station and back.

# **ROUTE 3**

From Rustenburg Taxi Rank N4 turn to N1 Pietersburg, Giyani Taxi Rank and back.

Route 4

From Rustenburg Taxi Rank N4 to Nelspruit Taxi Rank and back.

- 1) AONWN/A146810 2) Vincent Mukungila 6411065191184
- 3) 941 Marikana West, Rustenburg, Rustenburg, 0300 Bleskop Taxi Association
- 5) 1 x 15 (Seating)

Gazette Number: RUSTNW 567 (24 Aug 2015)

- 4) not available New OL
- 6)

6)

6)

- 7.1.) Proposed List of Routes
- 7.1.1.) Minibus taxi-type service
- 7.1.1.1. Wonderkop Taxi Rank (Origin), Idutywa (Destination) RCNWBLESTA08(60024L31008B10207494)From Wonderkop/Marikana taxi rank through Lonmin mines turn right into N4, turn left at Kroondal left on old Pretoria main road, right towards left on R24 to R30 through Ventersdorp, Klerksdorp, Orkney, Bothaville, Welkom, Bloemfontein, Umthata, Mganduli, Ellitdale and Idutywa to Lebode taxi rank and back
- 7.1.1.2. Wonderkop Taxi Rank (Origin), Ladybrand (Destination) RCNWBLESTA10(60024L7100BE10207496)From Wonderkop/Marikana taxi rank through new main shaft, Bop Mine, Karee Mine, Middleskraal hostel, Samancor, Mooinooi, Potchefstroom, Viljoenskroon, Kroonstad, Steynsrus, Senegal, Clocolan to Ladybrand taxi rank and back
- 7.1.1.3. Wonderkop Taxi Rank (Origin), Park Station Taxi Rank(Johannesburg) (Destination) -RCNWBLESTA09(60024L10010Z10207495)From Wonderkop/Marikana taxi rank through Middleskraal hostel, Bop mine via Bapong village into N4,off ramp into Hartebeespoort dam, turn into R511 to Diepsloot, turn into Olifantsfontein to Moorwyk, turn left into N11, proceed straight through N1 to Johannesburg Park Station and back.
- 1) AONWN/A146874 2) Marinette Viljoen 4601250007086
- 3) 16 Essenhout, Protea Park, RTB, 0305 Borolelo Transfreestate Taxi Association

Gazette Number: RUSTNW 567 (24 Aug 2015)

4) not available New OL 5) 1 x 21 (Seating)

- 7.1.) Proposed List of Routes
- 7.1.1.) Minibus taxi-type service
- 7.1.1.1. Rustenburg (Origin), Thaba Nchu (Thaba Nchu) (Destination) BRCNWBOTRANS03(6100IN72051A10046475)From Rustenburg taxi rank to Welkom, Bloemfontein, Botshabelo, to Thaba-nchu, Van Rooyen and back.
- 7.1.1.2. Rustenburg Taxi Rank(Rustenburg) (Origin), Ladybrand (Destination) -BRCNWBOTRANS05(6000YJ7100BE10206832)From Rustenburg taxi rank to Qwa-Qwa, Fouriesburg, Ficksburg, Ladybrand, to RSA/Lesotho bridge and back.
- 1) AONWN/A146875 2) Marinette Viljoen 4601250007086
- 3) 16 Essenhout, Protea Park, RTB, 0305 Borolelo Transfreestate Taxi Association

4) not available New OI 5) 1 x 21 (Seating)

Gazette Number: RUSTNW 567 (24 Aug 2015)

- 7.1.) Proposed List of Routes
- 7.1.1.) Minibus taxi-type service
- 7.1.1.1. Rustenburg Taxi Rank(Rustenburg) (Origin), Ladybrand (Destination) -BRCNWBOTRANS05(6000YJ7100BE10206832)From Rustenburg taxi rank to Qwa-Qwa, Fouriesburg, Ficksburg, Ladybrand, to RSA/Lesotho bridge and back.
- 7.1.1.2. Rustenburg (Origin), Thaba Nchu (Thaba Nchu) (Destination) BRCNWBOTRANS03(6100IN72051A10046475)From Rustenburg taxi rank to Welkom, Bloemfontein, Botshabelo, to Thaba-nchu, Van Rooyen and back.

- 1) AONWN/A146876 2) Marinette Viljoen 4601250007086
- 4) not available

New OL

6)

- 3) 16 Essenhout, Protea Park, RTB, 0305 Borolelo Transfreestate Taxi Association
- 5) 1 x 21 (Seating)

Gazette Number: RUSTNW 567 (24 Aug 2015)

- 7.1.) Proposed List of Routes
- 7.1.1.) Minibus taxi-type service
- 7.1.1.1. Rustenburg Taxi Rank(Rustenburg) (Origin), Ladybrand (Destination) -BRCNWBOTRANS05(6000YJ7100BE10206832)From Rustenburg taxi rank to Qwa-Qwa, Fouriesburg, Ficksburg, Ladybrand, to RSA/Lesotho bridge and back.
- 7.1.1.2. Rustenburg (Origin), Thaba Nchu (Thaba Nchu) (Destination) BRCNWBOTRANS03(6100IN72051A10046475)From Rustenburg taxi rank to Welkom, Bloemfontein, Botshabelo, to Thaba-nchu, Van Rooyen and back.

1) AONWN/A147004 2) KAU TOURS AND TRANSFERS (PTY)LTD 2015/166303/07

3) P.O.BOX 1395, MOGWASE, RUSTENBURG, 0300

4) not available

New OL

5) 1 x 4 (Seating)

5) 1 x 22 (Seating)

Gazette Number: RUSTNW 567 (24 Aug 2015)

- 7.1.) Proposed List of Routes
- 7.1.1.) Tourist service
- 7.1.1.1. Mogwase (Mankwe-Madikwe Rural) (Origin), Mogwase (Mankwe-Madikwe Rural) (Destination) -BRCNWTOURS004(62012L62012L00215403)CONVEYANCE OF TOURIST FROM SUN-CITY TO ALL PROVINCES OF THE REPUBLIC OF SOUTH AFRICA AND BACK.
- 1) AONWN/A147021 2) Olebogeng Andrew Makgale 9007025640083
- 3) P O Box 70081, President Thabo Mbeki, Rustenburg, 0303 Greater Rustenburg Long Distance Taxi Association

4) not available New OL

6)

6)

Gazette Number: RUSTNW 567 (24 Aug 2015)

- 7.1.) Proposed List of Routes
- 7.1.1.) Minibus taxi-type service
- 7.1.1.1. Rustenburg (Rustenburg) (Origin), Rustenburg (Rustenburg) (Destination) -BRCNWGRULDTA01(6204YI11008Z10045628)From Rustenburg Taxi Rank R24, Magaliesburg, Krugersdorp, Roodepoort to Johannesburg Park Station and back with the same route.

**ROUTE 1** 

From Rustenburg Taxi Rank R24 Magaliesburg, Randfontein, Vereeniging Taxi Rank and back.

**ROUTE 2** 

From Rustenburg Taxi Rank N4 Brits, Pretoria, Bosman Station and back.

From Rustenburg Taxi Rank N4 turn to N1 Pietersburg, Giyani Taxi Rank and back.

Route 4

From Rustenburg Taxi Rank N4 to Nelspruit Taxi Rank and back.

1) AONWN/A147023 2) Olebogeng Andrew Makgale 9007025640083

3) P O Box 70081, President Thabo Mbeki, Rustenburg, 0303 Greater Rustenburg Long Distance Taxi Association

New OL 4) not available

6)

5) 1 x 22 (Seating)

- Gazette Number: RUSTNW 567 (24 Aug 2015)

7.1.) Proposed List of Routes

#### 7.1.1.) Minibus taxi-type service

7.1.1.1. Rustenburg (Rustenburg) (Origin), Rustenburg (Rustenburg) (Destination) -BRCNWGRULDTA01(6204YI11008Z10045628)From Rustenburg Taxi Rank R24, Magaliesburg, Krugersdorp, Roodepoort to Johannesburg Park Station and back with the same route.

**ROUTE 1** 

From Rustenburg Taxi Rank R24 Magaliesburg, Randfontein, Vereeniging Taxi Rank and back.

**ROUTE 2** 

From Rustenburg Taxi Rank N4 Brits, Pretoria, Bosman Station and back.

**ROUTE 3** 

From Rustenburg Taxi Rank N4 turn to N1 Pietersburg, Giyani Taxi Rank and back.

Route 4

From Rustenburg Taxi Rank N4 to Nelspruit Taxi Rank and back.

1) AONWN/A147024 2) Olebogeng Andrew Makgale 9007025640083

 P O Box 70081, President Thabo Mbeki, Rustenburg, 0303 Greater Rustenburg Long Distance Taxi Association

4) not available New OL

5) 1 x 15 (Seating)

6)

Gazette Number: RUSTNW 567 (24 Aug 2015)

- 7.1.) Proposed List of Routes
- 7.1.1.) Minibus taxi-type service
- 7.1.1.1. Rustenburg (Rustenburg) (Origin), Rustenburg (Rustenburg) (Destination) -BRCNWGRULDTA01(6204YI11008Z10045628)From Rustenburg Taxi Rank R24, Magaliesburg, Krugersdorp, Roodepoort to Johannesburg Park Station and back with the same route.

**ROUTE 1** 

From Rustenburg Taxi Rank R24 Magaliesburg, Randfontein, Vereeniging Taxi Rank and back.

**ROUTE 2** 

From Rustenburg Taxi Rank N4 Brits, Pretoria, Bosman Station and back.

**ROUTE 3** 

From Rustenburg Taxi Rank N4 turn to N1 Pietersburg, Giyani Taxi Rank and back.

Route 4

From Rustenburg Taxi Rank N4 to Nelspruit Taxi Rank and back.

1) AONWN/A147025 2) Olebogeng Andrew Makgale 9007025640083

 P O Box 70081, President Thabo Mbeki, Rustenburg, 0303 Greater Rustenburg Long Distance Taxi Association

4) not available New OL 5) 1 x 15 (Seating)

6) Gazette Number: RUSTNW 567 (24 Aug 2015)

- 7.1.) Proposed List of Routes
- 7.1.1.) Minibus taxi-type service
- 7.1.1.1. Rustenburg (Rustenburg) (Origin), Rustenburg (Rustenburg) (Destination) -BRCNWGRULDTA01(6204YI11008Z10045628)From Rustenburg Taxi Rank R24, Magaliesburg, Krugersdorp, Roodepoort to Johannesburg Park Station and back with the same route.

**ROUTE 1** 

From Rustenburg Taxi Rank R24 Magaliesburg, Randfontein, Vereeniging Taxi Rank and back.

**ROUTE 2** 

From Rustenburg Taxi Rank N4 Brits, Pretoria, Bosman Station and back.

**ROUTE 3** 

From Rustenburg Taxi Rank N4 turn to N1 Pietersburg, Giyani Taxi Rank and back.

Route 4

From Rustenburg Taxi Rank N4 to Nelspruit Taxi Rank and back.

1) AONWN/A147113 2) Tshokolo James Setlhare 5303255677083) Box 394, Boshoek, RUSTENBURG, 0301 Bontle Taxi

Association

4) not available

New OL

5) 1 x 22 (Seating)

Gazette Number: RUSTNW 567 (24 Aug 2015)

- 7.1.) Proposed List of Routes
- 7.1.1.) Minibus taxi-type service
- 7.1.1.1. Koster (Koster) (Origin), Johannesburg North (Roodepoort) (Destination) -BRCNWBONTLE01(62013812060P10045839)From Koster, Derby, Boons, Syferbert, Flakdrift, Magaliesburg, Tarton,Krugersdorp, Roodepoort to Johannesburg and back.
- 1) AONWN/A147205 2) Refiloe Lydia Thoboke 8009300425082 3) P.O.Box 7664, RTB, RTB, 0300 Greater Rustenburg Long Distance Taxi Association

4) not available

New OL

5) 1 x 22 (Seating)

6)

Gazette Number: RUSTNW 567 (24 Aug 2015)

- 7.1.) Proposed List of Routes
- 7.1.1.) Minibus taxi-type service
- 7.1.1.1. Rustenburg (Rustenburg) (Origin), Rustenburg (Rustenburg) (Destination) -BRCNWGRULDTA01(6204YI11008Z10045628)From Rustenburg Taxi Rank R24, Magaliesburg, Krugersdorp, Roodepoort to Johannesburg Park Station and back with the same route.

**ROUTE 1** 

From Rustenburg Taxi Rank R24 Magaliesburg, Randfontein, Vereeniging Taxi Rank and back.

**ROUTE 2** 

From Rustenburg Taxi Rank N4 Brits, Pretoria, Bosman Station and back.

**ROUTE 3** 

From Rustenburg Taxi Rank N4 turn to N1 Pietersburg, Giyani Taxi Rank and back.

Route 4

From Rustenburg Taxi Rank N4 to Nelspruit Taxi Rank and back.

1) AONWN/A147208 2) Tshepo Victor Thoboke 83100554910833) P.O.Box 7664, RTB, RTB, 0300 Greater Rustenburg

Long Distance Taxi Association

4) not available New OL 5) 1 x 22 (Seating)

Gazette Number: RUSTNW 567 (24 Aug 2015)

- 7.1.) Proposed List of Routes
- 7.1.1.) Minibus taxi-type service
- 7.1.1.1. Rustenburg (Rustenburg) (Origin), Rustenburg (Rustenburg) (Destination) -BRCNWGRULDTA01(6204YI11008Z10045628)From Rustenburg Taxi Rank R24, Magaliesburg, Krugersdorp,

Roodepoort to Johannesburg Park Station and back with the same route.

**ROUTE 1** 

From Rustenburg Taxi Rank R24 Magaliesburg, Randfontein, Vereeniging Taxi Rank and back.

**ROUTE 2** 

From Rustenburg Taxi Rank N4 Brits, Pretoria, Bosman Station and back.

**ROUTE 3** 

From Rustenburg Taxi Rank N4 turn to N1 Pietersburg, Giyani Taxi Rank and back.

Route 4

From Rustenburg Taxi Rank N4 to Nelspruit Taxi Rank and back.

1) AONWN/A147211 2) Tshepo Victor Thoboke 83100554910833) P.O.Box 7664, RTB, RTB, 0300 Greater Rustenburg

Long Distance Taxi Association

5) 1 x 22 (Seating)

4) not available New OL

6)

Gazette Number: RUSTNW 567 (24 Aug 2015)

- 7.1.) Proposed List of Routes
- 7.1.1.) Minibus taxi-type service
- 7.1.1.1. Rustenburg (Rustenburg) (Origin), Rustenburg (Rustenburg) (Destination) -BRCNWGRULDTA01(6204YI11008Z10045628)From Rustenburg Taxi Rank R24, Magaliesburg, Krugersdorp, Roodepoort to Johannesburg Park Station and back with the same route.

**ROUTE 1** 

From Rustenburg Taxi Rank R24 Magaliesburg, Randfontein, Vereeniging Taxi Rank and back.

**ROUTE 2** 

From Rustenburg Taxi Rank N4 Brits, Pretoria, Bosman Station and back.

**ROUTE 3** 

From Rustenburg Taxi Rank N4 turn to N1 Pietersburg, Giyani Taxi Rank and back.

Route 4

From Rustenburg Taxi Rank N4 to Nelspruit Taxi Rank and back.

- 1) AONWN/A147216 2) LB MAZIBUKO 7009285442087
- Box 2898, Rustenburg, RUSTENBURG, 0300 Greater Rustenburg Long Distance Taxi Association
- 4) not available New OL 5) 1 x 22 (Seating)
- 6) Gazette Number: RUSTNW 567 (24 Aug 2015)
- 7.1.) Proposed List of Routes
- 7.1.1.) Minibus taxi-type service
- 7.1.1.1. Rustenburg (Rustenburg) (Origin), Rustenburg (Rustenburg) (Destination) -BRCNWGRULDTA01(6204YI11008Z10045628)From Rustenburg Taxi Rank R24, Magaliesburg, Krugersdorp, Roodepoort to Johannesburg Park Station and back with the same route.

**ROUTE 1** 

From Rustenburg Taxi Rank R24 Magaliesburg, Randfontein, Vereeniging Taxi Rank and back.

ROUTE 2

From Rustenburg Taxi Rank N4 Brits, Pretoria, Bosman Station and back.

**ROUTE 3** 

From Rustenburg Taxi Rank N4 turn to N1 Pietersburg, Giyani Taxi Rank and back.

Route 4

From Rustenburg Taxi Rank N4 to Nelspruit Taxi Rank and back.

- 1) AONWN/A147217 2) LB MAZIBUKO 7009285442087
- Box 2898, Rustenburg, RUSTENBURG, 0300 Greater Rustenburg Long Distance Taxi Association
- 5) 1 x 22 (Seating)

4) not available New OL 5) 1 x 2

6)

Gazette Number: RUSTNW 567 (24 Aug 2015)

- 7.1.) Proposed List of Routes
- 7.1.1.) Minibus taxi-type service
- 7.1.1.1. Rustenburg (Rustenburg) (Origin), Rustenburg (Rustenburg) (Destination) -BRCNWGRULDTA01(6204YI11008Z10045628)From Rustenburg Taxi Rank R24, Magaliesburg, Krugersdorp, Roodepoort to Johannesburg Park Station and back with the same route.

**ROUTE 1** 

From Rustenburg Taxi Rank R24 Magaliesburg, Randfontein, Vereeniging Taxi Rank and back.

**ROUTE 2** 

From Rustenburg Taxi Rank N4 Brits, Pretoria, Bosman Station and back.

**ROUTE 3** 

From Rustenburg Taxi Rank N4 turn to N1 Pietersburg, Giyani Taxi Rank and back.

Route 4

From Rustenburg Taxi Rank N4 to Nelspruit Taxi Rank and back.

- 1) AONWN/A147218 2) LB MAZIBUKO 7009285442087
- 3) Box 2898, Rustenburg, RUSTENBURG, 0300 Greater Rustenburg Long Distance Taxi Association
- 4) not available New OL 5) 1 x 22 (Seating)

6)

Gazette Number: RUSTNW 567 (24 Aug 2015)

- 7.1.) Proposed List of Routes
- 7.1.1.) Minibus taxi-type service
- 7.1.1.1. Rustenburg (Rustenburg) (Origin), Rustenburg (Rustenburg) (Destination) -BRCNWGRULDTA01(6204YI11008Z10045628)From Rustenburg Taxi Rank R24, Magaliesburg, Krugersdorp, Roodepoort to Johannesburg Park Station and back with the same route.

**ROUTE 1** 

From Rustenburg Taxi Rank R24 Magaliesburg, Randfontein, Vereeniging Taxi Rank and back.

**ROUTE 2** 

From Rustenburg Taxi Rank N4 Brits, Pretoria, Bosman Station and back.

**ROUTE 3** 

From Rustenburg Taxi Rank N4 turn to N1 Pietersburg, Giyani Taxi Rank and back.

Route 4

From Rustenburg Taxi Rank N4 to Nelspruit Taxi Rank and back.

No. 39419 1097

1) AONWN/A147219 2) Rapula Frans Mogaki 7503225429089 3) 146 President Mbeki Str, Boekenhout Building,

) 146 President Mbeki Str, Boekenhout Building, Rustenburg, 0299 Greater Rustenburg Long Distance

Taxi Association

4) not available New OL

5) 1 x 22 (Seating)

6)

Gazette Number: RUSTNW 567 (24 Aug 2015)

#### 7.1.) Proposed List of Routes

7.1.1.) Minibus taxi-type service

7.1.1.1. Rustenburg (Rustenburg) (Origin), Rustenburg (Rustenburg) (Destination) -BRCNWGRULDTA01(6204YI11008Z10045628)From Rustenburg Taxi Rank R24, Magaliesburg, Krugersdorp, Roodepoort to Johannesburg Park Station and back with the same route.

**ROUTE 1** 

From Rustenburg Taxi Rank R24 Magaliesburg, Randfontein, Vereeniging Taxi Rank and back.

**ROUTE 2** 

From Rustenburg Taxi Rank N4 Brits, Pretoria, Bosman Station and back.

**ROUTE 3** 

From Rustenburg Taxi Rank N4 turn to N1 Pietersburg, Giyani Taxi Rank and back.

Route 4

From Rustenburg Taxi Rank N4 to Nelspruit Taxi Rank and back.

1) AONWN/A147220 2) Rapula Frans Mogaki 7503225429089 3) 146 President Mbeki Str, Boekenhout Building,

Rustenburg, 0299 Greater Rustenburg Long Distance
Taxi Association

4) not available New OL 5) 1 x 22 (Seating)

6) Gazette Number: RUSTNW 567 (24 Aug 2015)

# 7.1.) Proposed List of Routes

7.1.1.) Minibus taxi-type service

7.1.1.1. Rustenburg (Rustenburg) (Origin), Rustenburg (Rustenburg) (Destination) -BRCNWGRULDTA01(6204YI11008Z10045628)From Rustenburg Taxi Rank R24, Magaliesburg, Krugersdorp, Roodepoort to Johannesburg Park Station and back with the same route.

**ROUTE 1** 

From Rustenburg Taxi Rank R24 Magaliesburg, Randfontein, Vereeniging Taxi Rank and back.

ROUTE 2

From Rustenburg Taxi Rank N4 Brits, Pretoria, Bosman Station and back.

**ROUTE 3** 

From Rustenburg Taxi Rank N4 turn to N1 Pietersburg, Giyani Taxi Rank and back.

Route 4

From Rustenburg Taxi Rank N4 to Nelspruit Taxi Rank and back.

1) AONWN/A147221 2) Rapula Frans Mogaki 7503225429089

 146 President Mbeki Str, Boekenhout Building, Rustenburg, 0299 Greater Rustenburg Long Distance

Taxi Association

4) not available New OL 5) 1 x 22 (Seating)

6) Gazette Number: RUSTNW 567 (24 Aug 2015)

7.1.) Proposed List of Routes

# 7.1.1.) Minibus taxi-type service

7.1.1.1. Rustenburg (Rustenburg) (Origin), Rustenburg (Rustenburg) (Destination) -BRCNWGRULDTA01(6204YI11008Z10045628)From Rustenburg Taxi Rank R24, Magaliesburg, Krugersdorp, Roodepoort to Johannesburg Park Station and back with the same route.

**ROUTE 1** 

From Rustenburg Taxi Rank R24 Magaliesburg, Randfontein, Vereeniging Taxi Rank and back.

ROUTE 2

From Rustenburg Taxi Rank N4 Brits, Pretoria, Bosman Station and back.

**ROUTE 3** 

From Rustenburg Taxi Rank N4 turn to N1 Pietersburg, Giyani Taxi Rank and back.

Route 4

From Rustenburg Taxi Rank N4 to Nelspruit Taxi Rank and back.

1) AONWN/A147222 2) Refiloe Lydia Thoboke 8009300425082 3) P.O.Box 7664, RTB, RTB, 0300 Greater Rustenburg Long Distance Taxi Association

4) not available New OL 5) 1 x 22 (Seating)

6) Gazette Number: RUSTNW 567 (24 Aug 2015)

- 7.1.) Proposed List of Routes
- 7.1.1.) Minibus taxi-type service
- 7.1.1.1. Rustenburg (Rustenburg) (Origin), Rustenburg (Rustenburg) (Destination) -BRCNWGRULDTA01(6204YI11008Z10045628)From Rustenburg Taxi Rank R24, Magaliesburg, Krugersdorp, Roodepoort to Johannesburg Park Station and back with the same route.

**ROUTE 1** 

From Rustenburg Taxi Rank R24 Magaliesburg, Randfontein, Vereeniging Taxi Rank and back.

**ROUTE 2** 

From Rustenburg Taxi Rank N4 Brits, Pretoria, Bosman Station and back.

**ROUTE 3** 

From Rustenburg Taxi Rank N4 turn to N1 Pietersburg, Giyani Taxi Rank and back.

Route 4

From Rustenburg Taxi Rank N4 to Nelspruit Taxi Rank and back.

1) AONWN/A147231 2) Kgomotso George Molefe 8205055392085 146 President Mbeki Street, Boekenhoutfontein,

Rustenburg, 0299 Greater Rustenburg Long Distance

Taxi Association

4) not available New OL 5) 1 x 22 (Seating)

6) Gazette Number: RUSTNW 567 (24 Aug 2015)

- 7.1.) Proposed List of Routes
- 7.1.1.) Minibus taxi-type service
- 7.1.1.1. Rustenburg (Rustenburg) (Origin), Rustenburg (Rustenburg) (Destination) -BRCNWGRULDTA01(6204YI11008Z10045628)From Rustenburg Taxi Rank R24, Magaliesburg, Krugersdorp, Roodepoort to Johannesburg Park Station and back with the same route.

**ROUTE 1** 

From Rustenburg Taxi Rank R24 Magaliesburg, Randfontein, Vereeniging Taxi Rank and back.

**ROUTE 2** 

From Rustenburg Taxi Rank N4 Brits, Pretoria, Bosman Station and back.

From Rustenburg Taxi Rank N4 turn to N1 Pietersburg, Giyani Taxi Rank and back.

Route 4

From Rustenburg Taxi Rank N4 to Nelspruit Taxi Rank and back.

1) AONWN/A147232 2) Kgomotso George Molefe 8205055392085 146 President Mbeki Street, Boekenhoutfontein,

Rustenburg, 0299 Greater Rustenburg Long Distance

Taxi Association

4) not available New OL 5) 1 x 22 (Seating)

Gazette Number: RUSTNW 567 (24 Aug 2015) 6)

7.1.) Proposed List of Routes

7.1.1.) Minibus taxi-type service

7.1.1.1. Rustenburg (Rustenburg) (Origin), Rustenburg (Rustenburg) (Destination) -

BRCNWGRULDTA01(6204YI11008Z10045628)From Rustenburg Taxi Rank R24, Magaliesburg, Krugersdorp,

Roodepoort to Johannesburg Park Station and back with the same route.

**ROUTE 1** 

From Rustenburg Taxi Rank R24 Magaliesburg, Randfontein, Vereeniging Taxi Rank and back.

**ROUTE 2** 

From Rustenburg Taxi Rank N4 Brits, Pretoria, Bosman Station and back.

**ROUTE 3** 

From Rustenburg Taxi Rank N4 turn to N1 Pietersburg, Giyani Taxi Rank and back.

Route 4

From Rustenburg Taxi Rank N4 to Nelspruit Taxi Rank and back.

# **VRYBURG**

Address to which representations must be submitted: Local Operating Licensing Office, Private Bag x13, Vryburg, 8600.

Adres waarheen vertoë gerig moet word: Plaaslike Bedryfslisensies Kantoor, Privaatsak x13, Vryburg, 8600.

Full particulars in respect of each application are open to inspection at the Local Operating Licensing Office.

Volle besonderhede ten opsigte van elke aansoek lê ter insae by die Plaaslike Bedryfslisensies Kantoor.

# NW000VRY

1) AONWN/A142912 2) Serame Alfred NOBULA 680731562108&) P O BOX 533, Taung, Taung, 8580 Greater Taung

United Taxi association

4) LNWN/A6250 Additional Authority 5) 1 x 14 (Seating)

Gazette Number: NW000VRY (29 Jul 2015)

- 7.1.) Proposed List of Routes
- 7.1.1.) Minibus taxi-type service
- 7.1.1.1. Taung (Greater Taung Rural) (Origin), Rustenburg (Destination) BRCNWTALLDTA016(6201RE6100IN10045575)From Taung Taxi Rank through Delareyville, Lichtenburg, and Koster to Rustenburg Taxi Rank and back.
- 7.2.) Current List of Routes
- 7.2.1.) Minibus taxi-type service
- 7.2.1.1. Taung (Greater Taung Rural) (Origin), Rustenburg (Destination) BRCNWTALLDTA016(6201RE6100IN10045575)From Taung Taxi Rank through Delareyville, Lichtenburg, and Koster to Rustenburg Taxi Rank and back.
- 1) AONWN/A144341 2) Abram Meleko Modisane 6104135700088) Posbus 702, CHRISTIANA, CHRISTIANA, 2680

Lekwatemane Taxi Association

4) not available New OL 5) 1 x 15 (Seating)

6) Gazette Number: NW000VRY (29 Jul 2015)

- 7.1.) Proposed List of Routes
- 7.1.1.) Minibus taxi-type service
- 7.1.1.1. Boitumelong (Christiana/Bloemhof Rural) (Origin), Bloemhof (Destination) -BRCNWLETETA06(620AHI61001H00052699)1. From Boitumelong to Bloemhof Taxi Rank and back. 2. From Bleomhof, Wolmaranstad, Klerksdorp Taxi Rank and back. 3. From Bloemhof, Wolmaranstad, Klerksdorp, Stilfontein, Potchefstroom to Johannesburg Taxi Rank and back. 4. From Bloemhof Taxi Rank to Kimberly via Christiana, Warrenton and back with the same route.
- 1) AONWN/A144343 2) John Duiker 6003145232086

3) 645 Kwena str, Bloemhof, Bloemhof, 2660 Lekwatemane Taxi Association

4) not available New OL

4) not available New OL 6)

Gazette Number: NW000VRY (29 Jul 2015)

- 7.1.) Proposed List of Routes
- 7.1.1.) Minibus taxi-type service
- 7.1.1.1. Boitumelong (Christiana/Bloemhof Rural) (Origin), Bloemhof (Destination) BRCNWLETETA06(620AHI61001H00052699)1. From Boitumelong to Bloemhof Taxi Rank and back. 2. From
  Bleomhof, Wolmaranstad, Klerksdorp Taxi Rank and back. 3. From Bloemhof, Wolmaranstad, Klerksdorp, Stilfontein,
  Potchefstroom to Johannesburg Taxi Rank and back. 4. From Bloemhof Taxi Rank to Kimberly via Christiana, Warrenton
  and back with the same route.

1) AONWN/A145882 2) Gaonakgosi Edwin Motsage

8109155667083

 P O Box 882, Taung Station, Taung, 9700 Greater Taung United Taxi association

4) LNWN/A96174 Additional Authority

5) 1 x 14 (Seating)

5) 1 x 15 (Seating)

6) Gazette Number: NW000VRY (29 Jul 2015)

- 7.1.) Proposed List of Routes
- 7.1.1.) Minibus taxi-type service
- 7.1.1.1. Taung Taxi Rank (Origin), Pampierstad Taxi Rank (Destination) BRCNWGUTA013(6000RK90011U10166965)From Taung taxi rank turn left to N18 via Magogong station and turn right to DF Malan street, to Hartswater taxi rank to Phokwane taxi rank, to Pampierstad taxi rank and back with the same route.
- 7.1.1.2. Taung Taxi Rank (Origin), Kimberley Taxi Rank (Destination) BRCNWGTUTA35(6000RK90011V10166962)From Taung taxi rank,via Hartswater, Jankempsdorp,Warrenton to Kimberly taxi rank and back.
- 7.1.1.3. Taung Taxi Rank (Origin), Bloemfontein (Destination) BRCNWGTUTA110(6000RK71001G10191731)From Taung taxi rank through Hartswater, Jankemp dorp, Christiana, Hertzogville, Dealsville to Bloemfontein taxi rank and back.

- 7.2.) Current List of Routes
- 7.2.1.) Minibus taxi-type service
- 7.2.1.1. Taung Taxi Rank (Origin), Kimberley Taxi Rank (Destination) BRCNWGTUTA35(6000RK90011V10166962)From Taung taxi rank,via Hartswater, Jankempsdorp,Warrenton to Kimberly taxi rank and back.
- 1) AONWN/A146308 2) Matlala David Lenkopane 54042953530889 P.O.Box 2439, Vryburg, Vryburg, 8600 RAS NUMBER

4) LNWN/A105610 Additional Authority

5) 1 x 15 (Seating)

6) Gazette Number: NW000VRY (29 Jul 2015)

- 7.1.) Proposed List of Routes
- 7.1.1.) Minibus taxi-type service
- 7.1.1.1. Vryburg Town Rank(Vryburg) (Origin), Pretoria (Destination) BRCNVTA019(6000Z51100HM10154880)From Vryburg taxi rank to Pretoria and back
- 7.1.1.2. Vryburg (Origin), Vryburg (Destination) BRCNWNAMTA129(6100M06100M000193548)From Vryburg taxi rank turn into Vry street, left into De kok street till military base, turn right and left between old military base and provincial hospital to Extension 25 and 28 and back.
- 7.1.1.3. Vryburg (Vryburg) (Origin), Kuruman (Destination) BRCNWVTA012(62015Y9100B710045960)From Vryburg taxi rank vry street, Maffat street turn left to Market street tyurn left Delareyville (N14) to Kuruman taxi rank and back.
- 7.2.) Current List of Routes
- 7.2.1.) Minibus taxi-type service
- 7.2.1.1. Vryburg Town Rank(Vryburg) (Origin), Pretoria (Destination) BRCNVTA019(6000Z51100HM10154880)From Vryburg taxi rank to Pretoria and back
- 1) AONWN/A146727 2) Mosimanyane Teis Motswane 5611115212085

3) 108 Mckensie, Vryburg, Vryburg, 8600 RAS NUMBER

4) not available New OL

5) 1 x 16 (Seating)

6) Gazette Number: NW000VRY (29 Jul 2015)

- 7.1.) Proposed List of Routes
- 7.1.1.) Minibus taxi-type service
- 7.1.1.1. Vryburg Town Rank(Vryburg) (Origin), Tlakgameng (Kagisano Rural) (Destination) -BRCNWVTA018(6000Z562015U10155025)From Vryburg taxi rank to Tlaakgameng and back.
- 7.1.1.2. Vryburg (Vryburg) (Origin), Kuruman (Destination) BRCNWVTA012(62015Y9100B710045960)From Vryburg taxi rank vry street, Maffat street turn left to Market street tyurn left Delareyville (N14) to Kuruman taxi rank and back.
- 7.1.1.3. Vryburg (Origin), Klerksdorp (Destination) BRCNWVTA03(6100M061009S10045006)From Vryburg Taxi Rank through R47, Delareyville, R507 through Ottosdal, Hartebeesfontein, R29 to Klerksdorp Taxi Rank and back.
- 1) AONWN/A146756 2) IsaakNKULULEKO Mkencele 7012125446086

3) PO Box 36, Boitumelong, Bloemhof, 2660 Lekwatemane Taxi Association

4) not available New OL

5) 1 x 22 (Seating)

Gazette Number: NW000VRY (29 Jul 2015)

- 7.1.) Proposed List of Routes
- 7.1.1.) Minibus taxi-type service
- 7.1.1.1. Boitumelong (Christiana/Bloemhof Rural) (Origin), Bloemhof (Destination) BRCNWLETETA06(620AHI61001H00052699)1. From Boitumelong to Bloemhof Taxi Rank and back. 2. From
  Bleomhof, Wolmaranstad, Klerksdorp Taxi Rank and back. 3. From Bloemhof, Wolmaranstad, Klerksdorp, Stilfontein,
  Potchefstroom to Johannesburg Taxi Rank and back. 4. From Bloemhof Taxi Rank to Kimberly via Christiana, Warrenton
  and back with the same route.

- 1) AONWN/A144344 2) Gaboitsiwe Samuel Moatlhodi 6205065785080
- 4) LNWN/A48974 Additional Authority

6)

3) P O Box 655, Utlwanang, Christiana, 2680 Lekwatemane Taxi Association

5) 1 x 13 (Seating)

Gazette Number: NW000VRY (29 Jul 2015)

- 7.1.) Proposed List of Routes
- 7.1.1.) Minibus taxi-type service
- 7.1.1.1. Christiana (Origin), Christiana NU (Christiana/Bloemhof Rural) (Destination) -BRCNWLETETA04(6100326201BA00046975)From Christiana to Utlwanang and back.
- 7.1.1.2. Boitumelong (Christiana/Bloemhof Rural) (Origin), Bloemhof (Destination) -BRCNWLETETA06(620AHI61001H00052699)1. From Boitumelong to Bloemhof Taxi Rank and back. 2. From Bleomhof, Wolmaranstad, Klerksdorp, Taxi Rank and back. 3. From Bloemhof, Wolmaranstad, Klerksdorp, Stilfontein, Potchefstroom to Johannesburg Taxi Rank and back. 4. From Bloemhof Taxi Rank to Kimberly via Christiana, Warrenton and back with the same route.
- 7.2.) Current List of Routes
- 7.2.1.) Minibus taxi-type service
- 7.2.1.1. Christiana (Origin), Christiana NU (Christiana/Bloemhof Rural) (Destination) -BRCNWLETETA04(6100326201BA00046975)From Christiana to Utlwanang and back.
- 1) AONWN/A145880 2) Keobakile Johannes Modisaojang 7607315235080
- 4) LNWN/A96336 Additional Authority

6)

3) Box 325, Tlakgameng, TLAKGAMENG, 8613 Kagisano Taxi Association

5) 1 x 14 (Seating)

Gazette Number: NW000VRY (29 Jul 2015)

- 7.1.) Proposed List of Routes
- 7.1.1.) Minibus taxi-type service
- 7.1.1.1. Tlakgameng (Kagisano Rural) (Origin), Vryburg (Vryburg) (Destination) -BRCNWKAGISANO8(62015U62015Y10049156)From Tlakgameng - Ganyesa taxi rank to Vryburg taxi rank and back with the same route.
- 7.1.1.2. Ganyesa (Kagisano Rural) (Origin), Johannesburg South (Destination) -BRCNWKAGISANO7(62015Q11008Z10044983)From Ganyesa to Johannesburg taxi rank and back.
- 7.1.1.3. Ganyesa (Kagisano Rural) (Origin), PRETORIA BOSMAN STATION MAIN TAXI RANK (Destination) -BRCNWKAG028(62015Q1001SX10191306)From Ganyesa taxi rank through Vryburg, Delareyville, Sanieshof, Lichtenburg, Koster, Rustenburg, Brits to Pretoria taxi rank and back.
- 7.2.) Current List of Routes
- 7.2.1.) Minibus taxi-type service
- 7.2.1.1. Tlakgameng (Kagisano Rural) (Origin), Vryburg (Vryburg) (Destination) -BRCNWKAGISANO8(62015U62015Y10049156)From Tlakgameng - Ganyesa taxi rank to Vryburg taxi rank and back with the same route.
- 1) AONWN/A145881 2) Keobakile Johannes Modisaojang 7607315235080

4) LNWN/A96273 Additional Authority 3) Box 325, Tlakgameng, TLAKGAMENG, 8613 Kagisano Taxi Association

5) 1 x 15 (Seating)

Gazette Number: NW000VRY (29 Jul 2015)

7.1.) Proposed List of Routes

6)

- 7.1.1.) Minibus taxi-type service
- 7.1.1.1. Ganyesa (Kagisano Rural) (Origin), Mafikeng (Destination) BRCNWKAGISANO016(62015Q6100OI10170268)From Ganyesa taxi rank via Vryburg to Mafikeng taxi rank and back.
- 7.1.1.2. Tlakgameng (Kagisano Rural) (Origin), Kimberley (Destination) -BRCNWKAGISANO021(62015U91009M10170609)From Tlakgameng taxi rank via Vryburg, Warrenton to Kimberly taxi rank and back.

7.1.1.3. Tlakgameng (Kagisano Rural) (Origin), Vryburg (Vryburg) (Destination) -BRCNWKAGISANO8(62015U62015Y10049156)From Tlakgameng - Ganyesa taxi rank to Vryburg taxi rank and back with the same route.

# 7.2.) Current List of Routes

- 7.2.1.) Minibus taxi-type service
- 7.2.1.1. Tlakgameng (Kagisano Rural) (Origin), Vryburg (Vryburg) (Destination) -BRCNWKAGISANO8(62015U62015Y10049156)From Tlakgameng - Ganyesa taxi rank to Vryburg taxi rank and back with the same route.
- 1) AONWN/A145955 2) NOTLOGELWA ABE KGATLHANE

4) LNWN/A94449 Additional Authority

6)

7007135863080

3) P.O.BOX 294, SOUTHEY, DISTRICT, 8484 Kagisano Taxi Association

5) 1 x 15 (Seating)

Gazette Number: NW000VRY (29 Jul 2015)

- 7.1.) Proposed List of Routes
- 7.1.1.) Minibus taxi-type service
- 7.1.1.1. Madinonyane (Kagisano Rural) (Origin), Rustenburg (Destination) -BRCNWKAGISANO6(6201UE6100IN10044980)From Madinonyana village (Ganyesa)taxi rank via R379 to Rustenburg via Vryburg along R47 Delareyville, Sannieshof via R47, Lichtenburg via R52, Koster and R52 to Rustenburg and back.
- 7.1.1.2. Ganyesa (Kagisano Rural) (Origin), Johannesburg South (Destination) -BRCNWKAGISANO01(62015Q11008Z10044969)From Ganyesa taxi rank along R379 Vryburg via R55 Delareyville via R55 Ottosdal via R29 Klerksdorp via R29 Johannesburg taxi rank.
- 7.1.1.3. Southey (Kagisano Rural) (Origin), Vryburg (Destination) BRCNWKAGISANO9(6201T96100M010050161)From Southey via Ganyesa to Vryburg taxi rank and back.
- 7.2.) Current List of Routes
- 7.2.1.) Minibus taxi-type service
- 7.2.1.1. Madinonyane (Kagisano Rural) (Origin), Rustenburg (Destination) -BRCNWKAGISANO6(6201UE6100IN10044980)From Madinonyana village (Ganyesa)taxi rank via R379 to Rustenburg via Vryburg along R47 Delareyville, Sannieshof via R47, Lichtenburg via R52, Koster and R52 to Rustenburg and back.

1) AONWN/A146729 2) Mosimanyane Teis Motswane 5611115212085

3) 108 Mckensie, Vryburg, Vryburg, 8600 RAS NUMBER

4) LNWN/A6177

5) 1 x 13 (Seating)

6)

Amendment of Route

Gazette Number: NW000VRY (29 Jul 2015)

- 7.1.) Proposed List of Routes
- 7.1.1.) Minibus taxi-type service
- 7.1.1.1. Vryburg (Origin), Rustenburg (Destination) BRCNWVRYBRGTA01(6100M06100IN10041829)From Vryburg Taxi Rank, Moffat street turn left to Market street, Delaryville, Sannieshof,- Beesvlei- Lichtenburg, Koster to Rustenburg Taxi Rank and back
- 7.1.1.2. Vryburg (Vryburg) (Origin), Kuruman (Destination) BRCNWVTA012(62015Y9100B710045960)From Vryburg taxi rank vry street, Maffat street turn left to Market street tyurn left Delareyville (N14) to Kuruman taxi rank and back.
- 7.1.1.3. Vryburg Town Rank(Vryburg) (Origin), Tlakgameng (Kagisano Rural) (Destination) -BRCNWVTA018(6000Z562015U10155025)From Vryburg taxi rank to Tlaakgameng and back.
- 7.2.) Current List of Routes
- 7.2.1.) Minibus taxi-type service
- 7.2.1.1. Vryburg Town Rank(Vryburg) (Origin), Colridge (Vryburg) (Destination) BRCNWVTA017(6000Z562016000154874)From Vryburg to Colridge and Kismed park.
- 7.2.1.2. Vryburg Town Rank(Vryburg) (Origin), Tlakgameng (Kagisano Rural) (Destination) -

BRCNWVTA018(6000Z562015U10155025)From Vryburg taxi rank to Tlaakgameng and back.

7.2.1.3. Vryburg (Vryburg) (Origin), Kuruman (Destination) - BRCNWVTA012(62015Y9100B710045960)From Vryburg taxi rank vry street, Maffat street turn left to Market street tyurn left Delareyville (N14) to Kuruman taxi rank and back.

1) AONWN/A146730 2) Mosimanyane Teis Motswane 5611115212085

3) 108 Mckensie, Vryburg, Vryburg, 8600 RAS NUMBER

4) LNWN/A106289 Amendment of Route

5) 1 x 18 (Seating)

6)

Gazette Number: NW000VRY (29 Jul 2015)

- 7.1.) Proposed List of Routes
- 7.1.1.) Minibus taxi-type service
- 7.1.1.1. Vryburg (Origin), Klerksdorp (Destination) BRCNWVTA03(6100M061009S10045006)From Vryburg Taxi Rank through R47, Delareyville, R507 through Ottosdal, Hartebeesfontein, R29 to Klerksdorp Taxi Rank and back.
- 7.1.1.2. Vryburg Town Rank(Vryburg) (Origin), Pretoria (Destination) BRCNVTA019(6000Z51100HM10154880)From Vryburg taxi rank to Pretoria and back
- 7.1.1.3. Vryburg Town Rank(Vryburg) (Origin), Tlakgameng (Kagisano Rural) (Destination) BRCNWVTA018(6000Z562015U10155025)From Vryburg taxi rank to Tlaakgameng and back.
- 7.2.) Current List of Routes
- 7.2.1.) Minibus taxi-type service
- 7.2.1.1. Vryburg (Vryburg) (Origin), Kuruman (Destination) BRCNWVTA012(62015Y9100B710045960)From Vryburg taxi rank vry street, Maffat street turn left to Market street tyurn left Delareyville (N14) to Kuruman taxi rank and back.
- 7.2.1.2. Vryburg Town Rank(Vryburg) (Origin), Tlakgameng (Kagisano Rural) (Destination) -BRCNWVTA018(6000Z562015U10155025)From Vryburg taxi rank to Tlaakgameng and back.
- 7.2.1.3. Vryburg Town Rank(Vryburg) (Origin), RANDFONTEIN MAIN TAXI RANK (Destination) BRCNW NAMTA001(6000Z51001G510191292)From Vryburg taxi rank through Delareyville, Sannieshof, Biesiesvlei, Coligny, Ventersdorp, Brandvlei to Randfontein taxi rank and back.

- 1) AONWN/A145879 2) Keobakile Johannes Modisaojang 7607315235080
- 4) LNWN/A96272 Additional Authority

6)

3) Box 325, Tlakgameng, TLAKGAMENG, 8613 Kagisano Taxi Association

5) 1 x 13 (Seating)

Gazette Number: NW000VRY (29 Jul 2015)

- 7.1.) Proposed List of Routes
- 7.1.1.) Minibus taxi-type service
- 7.1.1.1. Ganyesa (Kagisano Rural) (Origin), Upington (Upington) (Destination) BRCNWKAG029(62015Q92010510191307)From Ganyesa taxi rank through Vryburg, Kuruman, Olifantshoek to Upington taxi rank and back.
- 7.1.1.2. Ganyesa (Kagisano Rural) (Origin), Johannesburg South (Destination) BRCNWKAGISANO7(62015Q11008Z10044983)From Ganyesa to Johannesburg taxi rank and back.
- 7.1.1.3. Tlakgameng (Kagisano Rural) (Origin), Vryburg (Vryburg) (Destination) -BRCNWKAGISANO8(62015U62015Y10049156)From Tlakgameng - Ganyesa taxi rank to Vryburg taxi rank and back with the same route.
- 7.2.) Current List of Routes
- 7.2.1.) Minibus taxi-type service
- 7.2.1.1. Tlakgameng (Kagisano Rural) (Origin), Vryburg (Vryburg) (Destination) -BRCNWKAGISANO8(62015U62015Y10049156)From Tlakgameng - Ganyesa taxi rank to Vryburg taxi rank and back with the same route.

1) AONWN/A145883 2) Gaonakgosi Edwin Motsage 8109155667083

 P O Box 882, Taung Station, Taung, 9700 Greater Taung United Taxi association

4) LNWN/A30779 Addition

Additional Authority

5) 1 x 15 (Seating)

6)

Gazette Number: NW000VRY (29 Jul 2015)

- 7.1.) Proposed List of Routes
- 7.1.1.) Minibus taxi-type service
- 7.1.1.1. Taung Taxi Rank (Origin), Bloemfontein (Destination) BRCNWGTUTA110(6000RK71001G10191731)From Taung taxi rank through Hartswater, Jankemp dorp, Christiana, Hertzogville, Dealsville to Bloemfontein taxi rank and back.
- 7.1.1.2. Taung Station (Greater Taung Rural) (Origin), Kimberley Taxi Rank (Destination) BRCNWCOMATHATA028(6209T090011V10136155)From Taung taxi rank, via Hartswater, Jankempsdorp, Warrenton to Kimberley taxi rank and back
- 7.1.1.3. Taung (Greater Taung Rural) (Origin), Pampierstad (Greater Taung Rural) (Destination) BRCNWCOMATHATA026(6201RE6209T200051745)From Taung Taxi Rank turn left to N18 via Magogong station and
  turn right to D.F Malan street, to Hartswater Taxi Rank to Pokwane Taxi Rank, to Pampierstad Taxi Rank and back with
  the same route.
- 7.2.) Current List of Routes
- 7.2.1.) Minibus taxi-type service
- 7.2.1.1. Taung (Greater Taung Rural) (Origin), Pampierstad (Greater Taung Rural) (Destination) BRCNWCOMATHATA026(6201RE6209T200051745)From Taung Taxi Rank turn left to N18 via Magogong station and
  turn right to D.F Malan street, to Hartswater Taxi Rank to Pokwane Taxi Rank, to Pampierstad Taxi Rank and back with
  the same route.
- 7.2.1.2. Taung Station (Greater Taung Rural) (Origin), Kimberley Taxi Rank (Destination) -BRCNWCOMATHATA028(6209T090011V10136155)From Taung taxi rank, via Hartswater, Jankempsdorp, Warrenton to Kimberley taxi rank and back

1) AONWN/A146088 2) Pogisho Samuel Mokgele 7905085628083 P O Box 297, Hartswater, Hartswater, 8570 Greater Taung United Taxi association

4) not available New OL

5) 1 x 15 (Seating)

6)

Gazette Number: NW000VRY (29 Jul 2015)

7.1.) Proposed List of Routes

- 7.1.1.) Minibus taxi-type service
- 7.1.1.1. Reivilo (Reiveilo) (Origin), Taung Taxi Rank (Destination) BRCNWGTUTA108(6201SI6000RK00191730)From Reivilo taxi rank Taung taxi rank and back
- 7.1.1.2. Taung Taxi Rank (Origin), Kuruman Taxi Rank (Destination) BRCNWGTUTA113(6000RK90012310191733)From Taung taxi rank through Reivilo, turn to Lykso to Kuruman taxi rank and back.

- 1) AONWN/A144887 2) Molatlhegi John Hebe 6010215712087 3) Keitebetse Street, 3577, Vryburg, 8600 RAS NUMBER
- 4) not available New OL 5) 1 x 15 (Seating)
- Gazette Number: NW000VRY (29 Jul 2015) 6)
- 7.1.) Proposed List of Routes
- 7.1.1.) Minibus taxi-type service
- 7.1.1.1. Vryburg (Vryburg) (Origin), Kuruman (Destination) BRCNWVTA012(62015Y9100B710045960)From Vryburg taxi rank vry street, Maffat street turn left to Market street tyurn left Delareyville (N14) to Kuruman taxi rank and back.
- 7.1.1.2. Vryburg (Origin), Vryburg (Destination) BRCNWVTA01(6100M06100M000041818)From Huhudi Township Segawana street Hoofman Galeng street, Mosiapoa street, Oliva-Tambo street, Chris Naidoo street, Mandela Drive, voortreeker, Nelson street, Market street, Warrenweg street, Edwin - Frylinck street Spring bok street, Gemsbok street, proceed Ganyesa road street Molopo street Noord Street Moffat street to Vryburg taxi rank.
- 7.1.1.3. Vryburg (Origin), Rustenburg (Destination) BRCNWVRYBRGTA01(6100M06100IN10041829)From Vryburg Taxi Rank, Moffat street turn left to Market street, Delaryville, Sannieshof,- Beesvlei- Lichtenburg, Koster to Rustenburg Taxi Rank and back
- 1) AONWN/A145616 2) Ntetlang Bessel Mosimanewapula 4810015287087
- 4) not available
- 6)

New OL

- 3) PO Box 22, Morokweng, Morokweng, 8614 Kagisano Taxi Association
- 5) 1 x 15 (Seating)

Gazette Number: NW000VRY (29 Jul 2015)

- 7.1.) Proposed List of Routes
- 7.1.1.) Minibus taxi-type service
- 7.1.1.1. Ganyesa (Kagisano Rural) (Origin), Kimberley (Destination) BRCNWKAGISANO018(62015Q91009M10170273)From Ganyesa taxi rank via Vryburg, Warrenton to Kimberly taxi rank and back.
- 1) AONWN/A146801 2) A.E Mogase 6306156233087
- 3) P.O.Box 4652, Kgabalatsane, Kgabalatsane, 0193 Hebron Taxi Association
- 5) 1 x 15 (Seating) 4) not available New OL
- 6)

Gazette Number: NW000VRY (29 Jul 2015)

- 7.1.) Proposed List of Routes
- 7.1.1.) Minibus taxi-type service
- 7.1.1.1. Erasmus (Brits Rural) (Origin), Brits Taxi Rank (Destination) BRCNWHEBTA06(62062F6000Z800193954)From Erasmus taxi rank in Hebron, M20 Hebron Rd, R580 Kgabalatsane, Rabokala, Oskraal (newtown) through Centreville, Letlhabile, turn left into R566, Mamogaleskraal, left into Van Deventer Str, left into Hendrik Verwoerd Avenue, R511, right into Kerk Str. left into Maclean Str, De Wits Avenue, left into Behrens str, into Taxi Rank (Behrens)in Brits and back.

# AI TERNATIVE:

From Erasmus taxi rank in Hebron, M20, right into LM Mangope Drive, Kgware road, right into R566, right into R511, Hendrik Verwoerd Drive, right into Marthinus Ras Avenue, left into Theuns Mulder Str, right intp Piet Rautenbach Str, Bus and taxi rank, into Krokodil Str, Tom str, Railway str, Behrens str in Brits and back.

1) AONWN/A144116 2) Thintelo Zephaniah Mndi 4710205487089) P.O.BOX 2682, Taung, Taung, 8580 Greater Taung United Taxi association

4) not available New OL 5) 1 x 15 (Seating)

6) Gazette Number: NW000VRY (29 Jul 2015)

- 7.1.) Proposed List of Routes
- 7.1.1.) Minibus taxi-type service
- 7.1.1.1. Taung Taxi Rank (Origin), Randfontein (Destination) BRCNWGTUTA06(6000RK1100HV10166571)Route 1: From Taung taxi rank via Manthestad proceed to Matshneg to road R506 to Schweizer Reneke, turn right to R504 to Wolmaranstad turn left to N12 to Klerksdorp.

Route 2. From Taung taxi rank via Manthestad proceed to Matsheng to road R506 to Schweizer Reneke, turn rigght to R504 to Wolmaranstad turn left N12 Klerksdorp, Potchefstroom, Carletonville, Finsburg to Randfontein and back

7.1.1.2. Taung Taxi Rank (Origin), Johannesburg Taxi Rank (Destination) - BRCNWGTUTA088(6000RK1000Z310179695)From Taung taxi rankset down Potchefstroom taxi rank western area taxi rank Randfontein taxi rank,Roodepoort taxi rank,Krugersdorp taxi rank,Lenasia taxi rank to Johannesburg taxi rank and back

1) AONWN/A144118 2) Thintelo Zephaniah Mndi 4710205487085) P.O.BOX 2682, Taung, Taung, 8580 Greater Taung

United Taxi association

5) 1 x 15 (Seating)

4) LNWN/A98789 Additional Authority

Gazette Number: NW000VRY (29 Jul 2015)

7.1.) Proposed List of Routes

6)

6)

- 7.1.1.) Minibus taxi-type service
- 7.1.1.1. Taung Taxi Rank (Origin), Johannesburg Taxi Rank (Destination) BRCNWGTUTA087(6000RK1000Z310179694)From Taung taxi rank,Potchefstroom,Western area taxi rank,Roodepoort taxi rank,Krugersdorp taxi rank.Lenasia taxi rank to Johannesburg taxi rank and back.
- 7.1.1.2. Taung Taxi Rank (Origin), Randfontein (Destination) BRCNWGTUTA06(6000RK1100HV10166571)Route 1: From Taung taxi rank via Manthestad proceed to Matshneg to road R506 to Schweizer Reneke, turn right to R504 to Wolmaranstad turn left to N12 to Klerksdorp.

Route 2. From Taung taxi rank via Manthestad proceed to Matsheng to road R506 to Schweizer Reneke, turn rigght to R504 to Wolmaranstad turn left N12 Klerksdorp, Potchefstroom, Carletonville, Finsburg to Randfontein and back

- 7.2.) Current List of Routes
- 7.2.1.) Minibus taxi-type service
- 7.2.1.1. Taung Taxi Rank (Origin), Johannesburg Taxi Rank (Destination) BRCNWGTUTA087(6000RK1000Z310179694)From Taung taxi rank,Potchefstroom,Western area taxi rank,Roodepoort taxi rank,Krugersdorp taxi rank.Lenasia taxi rank to Johannesburg taxi rank and back.

1) AONWN/A145878 2) Tshepiso Donald Mathethe

3) P. O Box 237, Morokweng, Morokweng, 8614 Kagisano

8011195487086

Taxi Association
5) 1 x 15 (Seating)

4) LNWN/A99154 Additional Authority

Gazette Number: NW000VRY (29 Jul 2015)

- 7.1.) Proposed List of Routes
- 7.1.1.) Minibus taxi-type service
- 7.1.1.1. Pomfret (Molopo Rural) (Origin), Vryburg (Vryburg) (Destination) BRCNWKAGISAN012(62015962015Y10166437)From Pomfret to Vryburg taxi rank and back.
- 7.1.1.2. Morokweng (Kagisano Rural) (Origin), Johannesburg South (Destination) -BRCKAGISANOTASS08(62015K11008Z10047046)From Morokweng Taxi Rank to Johannesburg Taxi Rank route from Morokweng Taxi Rank along R379, R378, Ganyesa Taxi Rank, Vryburg into N14 through Delareyville turn right into R507 through Ottosdal into R507 through Hartebeesfontein right into Klerksdorp R29 into Potchefstroom and R29 to Johannesburg Taxi Rank and back with the same route. Route number R379, R378 - N14, R507 and R29.
- 7.1.1.3. Morokweng (Kagisano Rural) (Origin), Rustenburg (Destination) BRCNWKAGISANO4(62015K6100IN10044974)From Morokweng taxi rank along R378 379 to Vryburg R55 Delareyville, Sannieshof via R47 Lichtenburg R52 Koster R52 Rustenburg taxi rank and back with the same route.

- 7.2.) Current List of Routes
- 7.2.1.) Minibus taxi-type service
- 7.2.1.1. Pomfret (Molopo Rural) (Origin), Vryburg (Vryburg) (Destination) BRCNWKAGISAN012(62015962015Y10166437)From Pomfret to Vryburg taxi rank and back.
- 1) AONWN/A146985 2) KJ MOKGOSI 04/z061750360019
- 3) P O BOX 668, SCHWEIZER RENEKE, SCHWEIZER
- RENEKE, 2780
- 4) not available New OL 5) 1 x 13 (Seating)
- Gazette Number: NW000VRY (29 Jul 2015)
- 7.1.) Proposed List of Routes
- 7.1.1.) Tourist service
- 7.1.1.1. Schweizer Reneke (Origin), Schweizer-Reneke Rural (Destination) BRCNWTOURS0018(6100J06100J100181988)Conveyance of Tourist, From Schweizer-Reneke to all the places situated within the boundries of south africa and back

1) AONWN/A147276 2) Lebogang David Mahatlhe 7309135992087

4) LNWN/A96343 Additional Authority

6)

3) P.O.BOX 256, GANYESA, GANYESA, 8613 Kagisano Taxi Association

3) PO BOX 2457, TAUNG, TAUNG, 8580 Greater Taung

5) 1 x 15 (Seating)

Gazette Number: NW001VRY (18 Aug 2015)

7.1.) Proposed List of Routes

7.1.1.) Minibus taxi-type service

7.1.1.1. Madinonyane (Kagisano Rural) (Origin), Rustenburg (Destination) - BRCNWKAGISANO6(6201UE6100IN10044980)From Madinonyana village (Ganyesa)taxi rank via R379 to Rustenburg via Vryburg along R47 Delareyville, Sannieshof via R47, Lichtenburg via R52, Koster and R52 to Rustenburg and back.

7.2.) Current List of Routes

7.2.1.) Minibus taxi-type service

7.2.1.1. Madinonyane (Kagisano Rural) (Origin), Rustenburg (Destination) - BRCNWKAGISANO6(6201UE6100IN10044980)From Madinonyana village (Ganyesa)taxi rank via R379 to Rustenburg via Vryburg along R47 Delareyville, Sannieshof via R47, Lichtenburg via R52, Koster and R52 to Rustenburg and back.

1) AONWN/A147956 2) BUTINYANA SIMON MOEPANG 4710095206082

United Taxi association
5) 1 x 21 (Seating)

4) not available New OL

Gazette Number: NW001VRY (18 Aug 2015)

7.1.) Proposed List of Routes

7.1.1.) Minibus taxi-type service

7.1.1.1. Taung Taxi Rank (Origin), Randfontein (Destination) - BRCNWGTUTA06(6000RK1100HV10166571)Route 1: From Taung taxi rank via Manthestad proceed to Matshneg to road R506 to Schweizer Reneke, turn right to R504 to Wolmaranstad turn left to N12 to Klerksdorp.

Route 2. From Taung taxi rank via Manthestad proceed to Matsheng to road R506 to Schweizer Reneke, turn rigght to R504 to Wolmaranstad turn left N12 Klerksdorp, Potchefstroom, Carletonville, Finsburg to Randfontein and back

7.1.1.2. Taung Taxi Rank (Origin), Klerksdorp Taxi Rank(Klerksdorp) (Destination) -BRCNWGTUTA081(6000RK6000XZ10179690)From Taung taxi rank through Taung hospital, Matsheng, Schweizer-Reneke, Wolmaranstad to Klerksdorp taxi rank.

# **IMPORTANT**

# Information

# from Government Printing Works

Dear Valued Customers,

Government Printing Works has implemented rules for completing and submitting the electronic Adobe Forms when you, the customer, submits your notice request.

Please take note of these guidelines when completing your form.

# **GPW Business Rules**

- No hand written notices will be accepted for processing, this includes Adobe forms which have been completed by hand.
- 2. Notices can only be submitted in Adobe electronic form format to the email submission address <a href="mailto:submit.egazette@gpw.gov.za">submit.egazette@gpw.gov.za</a>. This means that any notice submissions not on an Adobe electronic form that are submitted to this mailbox will be <a href="mailto:rejected">rejected</a>. National or Provincial gazette notices, where the Z95 or Z95Prov must be an Adobe form but the notice content (body) will be an attachment.
- 3. Notices brought into GPW by "walk-in" customers on electronic media can only be submitted in Adobe electronic form format. This means that any notice submissions not on an Adobe electronic form that are submitted by the customer on electronic media will be <u>rejected</u>. National or Provincial gazette notices, where the Z95 or Z95Prov must be an Adobe form but the notice content (body) will be an attachment.
- 4. All customers who walk in to GPW that wish to submit a notice that is not on an electronic Adobe form will be routed to the Contact Centre where the customer will be taken through the completion of the form by a GPW representative. Where a customer walks into GPW with a stack of hard copy notices delivered by a messenger on behalf of a newspaper the messenger must be referred back to the sender as the submission does not adhere to the submission rules.
- 5. All notice submissions that do not comply with point 2 will be charged full price for the notice submission.
- 6. The current cut-off of all Gazette's remains unchanged for all channels. (Refer to the GPW website for submission deadlines www.gpwonline.co.za)
- 7. Incorrectly completed forms and notices submitted in the wrong format will be rejected to the customer to be corrected and resubmitted. Assistance will be available through the Contact Centre should help be required when completing the forms. (012-748 6200 or email <a href="info.egazette@gpw.gov.za">info.egazette@gpw.gov.za</a>)
- 8. All re-submissions by customers will be subject to the above cut-off times.
- 9. All submissions and re-submissions that miss the cut-off will be rejected to the customer to be submitted with a new publication date.
- 10. Information on forms will be taken as the primary source of the notice to be published. Any instructions that are on the email body or covering letter that contradicts the notice form content will be ignored.

You are therefore advised that effective from **Monday**, **18 May 2015** should you not comply with our new rules of engagement, all notice requests will be rejected by our new system.

Furthermore, the fax number **012-748 6030** will also be <u>discontinued</u> from this date and customers will only be able to submit notice requests through the email address <u>submit.egazette@gpw.gov.za</u>.







Printed by and obtainable from the Government Printer, Bosman Street, Private Bag X85, Pretoria, 0001 Contact Centre Tel: 012-748 6200. eMail: info.egazette@gpw.gov.za