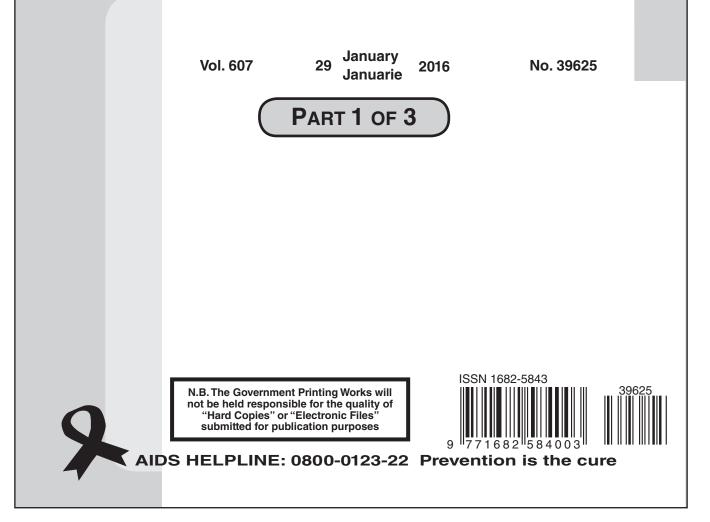


overnment Gazette -R FPI B 0 T Δ 9 0



A message from Government Printing Works

Notice Submissions Rule: Single notice, single email

Dear Valued Customer,

Over the last six months, GPW has been experiencing problems with many customers that are still not complying with GPW's rule of **single notice**, **single email** (with proof of payment or purchase order).

You are advise that effective from **<u>18 January 2016</u>**, all notice submissions received that do no comply with this rule will be failed by our system and your notice will not be processed.

In the case where a Z95, Z95Prov or TForm3 Adobe form is submitted with content, there should be a separate Adobe form completed for each notice content which must adhere to the single notice, single email rule.

A reminder that documents must be attached separately in your email to GPW. (In other words, your email should have an electronic Adobe Form plus proof of payment/purchase order – 2 separate attachments – where notice content is applicable, it should also be a 3rd separate attachment).

To those customers who are complying with this rule, we say Thank you!

Regards,

Government Printing Works

government



Department: Government Printing Works REPUBLIC OF SOUTH AFRICA

eGazette ...



Government Printing Works Notice submission deadlines

Government Printing Works has over the last few months implemented rules for completing and submitting the electronic Adobe Forms when you, the customer, submit your notice request.

In line with these business rules, GPW has revised the notice submission deadlines for all gazettes. Please refer to the below table to familiarise yourself with the new deadlines.

ORDINARY GAZETTES

Government Gazette Type	Publishing Frequency	Publication Date	Submission Deadline	Cancellations Deadline
National Gazette	Weekly	Friday	Friday 15h00 for next Friday	Tuesday, 12h00 - 3 days prior to publication
Regulation Gazette	Weekly	Friday	Friday 15h00, to be published the following Friday	Tuesday, 12h00 - 3 days prior to publication
Petrol Price Gazette	As required	First Wednesday of the month	One week before publication	3 days prior to publication
Road Carrier Permits	Weekly	Friday	Thursday 15h00, to be published the following Friday	3 days prior to publication
Unclaimed Monies (justice, labour or lawyers)	January / As required 2 per year	Any	15 January / As required	3 days prior to publication
Parliament (acts, white paper, green paper)	As required	Any		3 days prior to publication
Manuals	As required	Any	None	None
Legal Gazettes A, B and C	Weekly	Friday	One week before publication	Tuesday, 12h00 - 3 days prior to publication
Tender Bulletin	Weekly	Friday	Friday 15h00 for next Friday	Tuesday, 12h00 - 3 days prior to publication
Gauteng	Weekly	Wednesday	Two weeks before publication	3 days after submission deadline
Eastern Cape	Weekly	Monday	One week before publication	3 days prior to publication
Northern Cape	Weekly	Monday	One week before publication	3 days prior to publication
North West	Weekly	Tuesday	One week before publication	3 days prior to publication
KwaZulu-Natal	Weekly	Thursday	One week before publication	3 days prior to publication
Limpopo	Weekly	Friday	One week before publication	3 days prior to publication
Mpumalanga	Weekly	Friday	One week before publication	3 days prior to publication
Gauteng Liquor License Gazette	Monthly	Wednesday before the First Friday of the month	Two weeks before publication	3 days after submission deadline
Northern Cape Liquor License Gazette	Monthly	First Friday of the month	Two weeks before publication	3 days after submission deadline
National Liquor License Gazette	Monthly	First Friday of the month	Two weeks before publication	3 days after submission deadline
Mpumalanga Liquor License Gazette	2 per month	Second & Fourth Friday	One week before	3 days prior to publication

CANCELLATIONS

Cancellation of notice submissions are accepted by GPW according to the deadlines stated in the table above. Non-compliance to these deadlines will result in your request being failed. **Please pay special attention to the different deadlines for each gazette**.

Please note that any notices cancelled after the cancellation deadline will be published and charged at full cost. Your request for cancellation must be accompanied by the relevant notice reference number (N-).



government printing Department: Government Printing Works REPUBLIC OF SOUTH AFRICA





AMENDMENTS TO NOTICES note

With effect <u>from 01 October</u>, GPW will not longer accept amendments to notices. The cancellation process will need to be followed and a new notice submitted thereafter for the next available publication date.

Until then, amendments to notices must be received before the submission deadline.

CUSTOMER INQUIRIES

Many of our customers request immediate feedback/confirmation of notice placement in the gazette from our Contact Centre once they have submitted their notice – While GPW deems it one of their highest priorities and responsibilities to provide customers with this requested feedback and the best service at all times, we are only able to do so once we have started processing your notice submission.

GPW has a **<u>2-working day turnaround time for processing notices</u> received according to the business rules and deadline submissions.**

Please keep this in mind when making inquiries about your notice submission at the Contact Centre.

PROOF OF PAYMENTS REMINDER

GPW reminds you that all notice submissions **MUST** be submitted with an accompanying proof of payment (PoP) or purchase order (PO). If any PoP's or PO's are received without a notice submission, it will be failed and your notice will not be processed.

When submitting your notice request to <u>submit.egazette@gpw.gov.za</u>, please ensure that a purchase order (GPW Account customer) or proof of payment (non-GPW Account customer) is included with your notice submission. All documentation relating to the notice submission must be in a single email.

A reminder that documents must be attached separately in your email to GPW. (In other words, your email should have an Adobe Form plus proof of payment/purchase order – 2 separate attachments – where notice content is applicable, it should also be a 3rd separate attachment).

FORMS AND GAZETTES

The electronic Adobe Forms and published gazettes can be found on our website: <u>www.gpwonline.co.za</u>

Should you require assistance with downloading forms or gazettes, please contact the eGazette Contact Centre who will gladly assist you.

PDF

Adobe

eGazette Contact Centre

Email: <u>info.egazette@gpw.gov.za</u> Telephone: 012-748 6200





- □ Single notice, single email with proof of payment or purchase order.
- All documents must be attached separately in your email to GPW.
- 1 notice = 1 form, i.e. each notice must be on a separate form
- Please submit your notice ONLY ONCE.
- Requests for information, quotations and inquiries must be sent to the Contact Centre ONLY.
- The notice information that you send us on the form is what we publish. Please do not put any instructions in the email body.



government printing Department: Government Printing Works REPUBLIC OF SOUTH AFRICA





This gazette is also available free online at www.gpwonline.co.za

Pana

DISCLAIMER:

Government Printing Works reserves the right to apply the 25% discount to all Legal and Liquor notices that comply with the business rules for notice submissions for publication in gazettes.

National, Provincial, Road Carrier Permits and Tender notices will pay the price as published in the Government Gazettes.

For any information, please contact the eGazette Contact Centre on 012-748 6200 or email *info.egazette@gpw.gov.za*

Contents

	ruge
	No.
Transport, Department of	
Cross Border Road Transport Agency: Applications for Permits	
Menlyn	6
Applications Concerning Operating Licences	
Goodwood	
Johannesburg – GPGTSHW 703	43
Johannesburg – NMBTSHW 47	
Mthatha—ORT106NAT	121
Port Elizabeth – GGECWD241	163

CROSS-BORDER ROAD TRANSPORT AGENCY

APPLICATIONS FOR PERMITS

Particulars in respect of applications for permits as submitted to the Cross-Border Road Transport Agency, indicating, firstly, the reference number, and then-

- (i) the name of the applicant and the name of the applicant's representative, if applicable;
- (ii) the country of departure, destination and, where applicable, transit;
- (iii) the applicant's postal address or, in the case of a representative applying on behalf of the applicant, the representative's postal address;
- (iv) the number and type of vehicles, including the carrying capacity of each vehicle; and
- (v) a full route description

Particulars concerning any existing authorization of the applicant must be available for scrutiny at the offices of the Agency.

In terms of the regulation 3 of the Cross-Border Road Transport Regulations, 1998, if any interested party wants to object to an application being granted, he or she has to do so by putting the reasons therefor in writing and handing over five copies thereof personally, or by posting them by registered post, to the Regulatory Committee, and so handing over or posting one copy thereof to the applicant or his or her representative, within 21 days of the publication in the Gazette.

MENLYN

Address to which representations must be submitted:

The Chief Executive Officer, PO Box 560, Menlyn, 0063 and the respective applicant.

Full particulars in respect of each applicant are open to inspection at the Regulatory Committee, Glen Manor Office Block, Building No 3, Frikkie de Beer Street, Menlyn, Pretoria, 0063.

O.P. 788183(2) MANGE A A I.N. 7302135956186(3) Regions: Republic of South Africa/Mozambique (4) C/O BOKSBURG CROSS BORDER TAXI ASSOCIATION KIMAX BUILDING 69 MARKET STREET 1ST FLOOR 2 BOKSBURG 1460(5) **New Permit** (6) 1 x 16 passenger Micro bus (7) Taxi Passengers and their personal effects from the Market Street Taxi Rank in Boksburg, onto the R21, onto the N4 pass Benoni, Springs Delmas, Ogies, Witbank, Middelburg, Hectorspruit and Komatipoort to the RSA/Mozambique Border at Lebombo/ Ressano Garcia Border Post, onto the EN4 pass Moamba Tollgate, Matola Tollgate and Maputo, onto EN1 pass Macia to Xai-Xai Taxi Rank. Return via the same route in reverse. Subject to the condition that on the forward journey passengers will be picked up from Market Street Taxi Rank in Boksburg and set down at Xai-Xai Taxi Rank and that on the return journey passengers will be picked up from Xai-Xai Taxi Rank and set down at Market Street Taxi Rank, Boksburg. No intermediate passengers may be conveyed on the route.

O.P. 788293(2) NCUBE PS I.N. 7102016053081(3) Regions: Republic of South Africa/Mozambique (4) C/O RUSTENBURG-SWAZILAND-MOZAMBIQUE TAXI ASSOCIATION PO BOX 979 RUSTENBURG 0300(5) New Permit (6) 1 x 16 passenger Micro bus (7) Taxi passengers and their personal effects from Rustenburg Taxi Rank, into Bethlehem Drive, into Oliver Tambo Drive, into Bosch Street and onto R104 pass Kroondal, onto N4 pass Marikana, Mooinooi, Brits and Pretoria, onto N1, onto N4 pass Bronkhorstspruit, Witbank, Middelburg, Belfast, Machadodorp, Waterval Boven, Ngodwana, Nelspruit, Malelane and Komatipoort to the RSA/Mozambique Border at Lebombo/Ressano Garcia Border Post, onto the EN4 pass Moamba Tollgate, Matola Tollgate and Maputo, onto EN1 pass Macia, Xai-Xai, Inharrime and Maxixe to Massinga Taxi Rank. Return via the same route in reverse. Subject to the condition that on the forward journey passengers will only be picked up from Massinga Taxi Rank and set down at Rustenburg Taxi Rank. No intermediate passengers may be conveyed on the route.

O.P. 788313(2) THWALA T I.N. 5309035189083(3) Regions: Republic of South Africa/Mozambique (4) C/O RUSTENBURG-SWAZILAND-MOZAMBIQUE TAXI ASSOCIATION PO BOX 979 RUSTENBURG 0300(5) **New Permit** (6) 1 x 22 passenger Midi-Bus (7) Taxi passengers and their personal effects from Rustenburg Taxi Rank, into Bethlehem Drive, into Oliver Tambo Drive, into Bosch Street, Onto the R104 pass Kroondal, Marikana, Mooinooi, Brits and Pretoria, onto N1 onto N4 pass Bronkhorstspruit, Witbank, Middelburg, Belfast, Machadodorp, Waterval Boven, Ngodwana, Nelspruit, Malelane and Komatipoort to the RSA/Mozambique Border at Lebombo/ Ressano Garcia Border Post, onto the EN4 pass Moamba Tollgate, Matola Tollgate and Maputo, onto EN1 pass Macia, Xai-Xai, Inharrime, and Maxixe to Massinga Taxi Rank. Return via the same route in reverse. Subject to the condition that on the forward journey passengers will be picked up from Rustenburg Taxi Rank and set down at Massinga Taxi Rank in Mozambique and that on the return journey passengers will be picked up from Massinga Taxi Rank in Mozambique and set down at Rustenburg Taxi Rank. No intermediate passengers may be conveyed on the route.

O.P. 788365(2) MDHLALOSE J I.N. 6909106310085(3) Regions: Republic of South Africa/Mozambique (4) C/O VAAL MAPUTO TAXI ASSOCIATION P O BOX 357 ZONE 11 SEBOKENG 1982(5) **New Permit** (6) 1 x 16 passenger Micro bus (7) Taxi passengers and their personal effects from Sebokeng Taxi City Rank, into Moshoeshoe Road, into Vereeniging Road, into the Golden Highway, pass Evaton, Palmsprings, Orange Farm, Fine Town, Ennerdale, Lenasia, Zakariya Park and Kliprivier Bridge, onto the N12 East pass Germiston, Boksburg and Benoni, onto the N4 pass Witbank, Middelburg, Belfast, Machadodorp, Nelspruit, Kaapmuiden, Malelane, Hectorspruit and Komatipoort to the RSA/Mozambique border post at Lebombo/Ressano Garcia border post onto the EN4 pass Maputo, Macia, Xai-Xai and Chokwe to Massinga Taxi Rank. Return via the same route in reverse. Subject to the condition that on the forward journey passengers may only be picked up from Sebokeng Taxi Rank and set down at Sebokeng City Taxi Rank. No intermediate passengers may be conveyed on the route.

O.P. 788367(2) NGWENYA J I.N. 6902030595087(3) Regions: Republic of South Africa/Mozambique (4) C/O VAAL MAPUTO TAXI ASSOCIATION P O BOX 357 ZONE 11 SEBOKENG 1982(5) **New Permit** (6) 1 x 15 passenger Micro bus (7) Taxi passengers and their personal effects from Sebokeng Taxi City Rank, into Moshoeshoe Road, into Vereeniging Road, onto the Golden Highway, pass Evaton, Palm Springs, Orange Farm, Fine Town, Ennerdale, Lenasia, Zakariya Park and Kliprivier Bridge, onto the N12 East pass Germiston, Boksburg, Benoni onto the N4 pass Witbank, Middelburg, Belfast, Machadodorp, Nelspruit, Kaapmuiden, Malelane, Hectorspruit and Komatipoort to the RSA/Mozambique border at Lebombo/Ressano Garcia border post onto the EN4 pass Macia and Xai-Xai to Massinga Taxi Rank. Return via the same route in reverse. Subject to the condition that on the forward journey passengers will be picked up from Sebokeng Taxi City Rank and set down at Sebokeng Taxi City Taxi Rank. No intermediate passengers may be conveyed on the route.

O.P. 788403(2) KD DUBE TRANSPORT I.N. 200915718723(3) Regions: Republic of South Africa/Zimbabwe (4) C/O BOKSBURG CROSS BORDER TAXI ASSOCIATION KIMAX BUILDING 69 MARKET STREET 1ST FLOOR 2 BOKSBURG 1460 (5) **New Permit** (6) 2 x 23 passenger Midi-Bus(7) Taxi Passengers and their personal effects from Market Street Taxi Rank in Boksburg onto R21, onto N1 pass Pretoria, Hammanskraal, Modimolle, Mookgophong and Polokwane, onto N1 pass Makhado and Musina through the RSA/Zimbabwe Border at Beit Bridge border post pass West Nicholson, Bawu, Gwanda, Esigodini to Bulawayo Taxi Rank in Zimbabwe. Return via the same route in reverse. Subject to the condition that on the forward journey passengers will only be picked up from Market Street Taxi Rank in Boksburg and set down at Bulawayo Taxi Rank and that on the return journey

passengers will only be picked up from Bulawayo Taxi Rank and set down at Market Street Taxi Rank in Boksburg. No intermediate passengers may be conveyed on route.

O.P. 788566(2) BUSCOR (PTY) LTD T/A BUSCOR I.N. 200001887807 (3) Regions: Republic of South Africa - Tourism (4) P O BOX 1319 NELSPRUIT 1200(5) New Permit (6) 1 x 71 passenger Bus (Single Deck) (7) SOUTH AFRICA-SWAZILAND: Tourists and their personal effects from points within South Africa to points within Swaziland through the RSA/Swaziland border at (see list below); and/or tourists from points within Swaziland to points within South Africa through the Swaziland/RSA border at (see border post list below): South Africa/Swaziland: Mananga Border Gate; Jeppe's Reef/Matsamo; Josefsdal/Bulembu; Oshoek/Ngwenya; Waverley/Lunatsi; Nerston/Sandlane; Houtkop; Bothashoop/Gege; Onverwacht/Salitje; Mahamba; Emahlathini/Sicunusa; Golela/Lavumisa. SWAZILAND - MOZAMBIQUE: Tourists and their personal effects from points within Swaziland to points within Mozambique through the Swaziland/Mozambique border at border (see list below); and/or tourists and their personal effects from points within post Mozambique to points within Swaziland through the Mozambique/Swaziland border at (see border post list below): Swaziland/Mozambique: Lomahasha/Namaacha; Mhlumeni/Goba Fronteira. MOZAMBIQUE-MALAWI: Tourists and their personal effects from points within Mozambique to points within Malawi through the Mozambique/Malawi border at (see border post list below); and/or tourists and their personal effects from points within Malawi to points within Mozambique through the Malawi/Mozambique border at (see border post list below): Mozambique/Malawi: Ulongwe/Dedza; Zobue/Mwanza; Milange/Mulanje; Mandimba/Chiponde. MOZAMBIQUE-ZIMBABWE: Tourists and their personal effects from points within Mozambique to points within Zimbabwe through the Mozambique/Zimbabwe border at (see border post list below); and/or tourists and their personal Mozambique/Zimbabwe border at: (see border post list below): Mozambique/Zimbabwe through the Mozambique/Zimbabwe border at: (see border post list below): Mozambique/Zimbabwe: Chicualacuala/Sango; Espungabera/Mount Selinda; Machipanda/Forbes-Mutare; Rotanda/Cashel; Cochemane/Nyamapanda; Mukumbura/Mukumbura; Zomba/Kanyemba. SOUTH AFRICA-MOZAMBIQUE: Tourists and their personal effects from points within South Africa to points within Mozambique through the RSA/Mozambique border at (see border post list below); and/or tourists and their personal effects from points within Mozambique to points within South Africa through the Mozambique/RSA border at (see border post list below): South Africa/Mozambique: Lebombo/Ressano Garcia; Kosi Bay (Tourist use only); Giriyondo (Tourist use only); Pafuri (Tourist use only). SOUTH AFRICA-ZIMBABWE: Tourists and their personal effects from points within South Africa to points within Zimbabwe through the RSA/Zimbabwe border at (see border post list below); and/or tourists and their personal effects from points within Zimbabwe to points within South Africa through the Zimbabwe/RSA border at (see border post list below): South Africa/Zimbabwe: Beit Bridge/Beit Bridge. ZIMBABWE-ZAMBIA: Tourists and their personal effects from points within Zimbabwe to points within Zambia through the Zimbabwe/Zambia border at (see border post list below); and/or tourists and their personal effects from points within Zambia to points within Zimbabwe through the Zambia/Zimbabwe border at (see border post list below): Zimbabwe/Zambia: Victoria Falls/Livingstone; Kariba; Chirundu. ZAMBIA-MALAWI: Tourists and their personal effects from points within Zambia to points within Malawi through the Zambia/Malawi border at (see border post list below); and/or tourists and their personal effects from points within Malawi to points within Zambia through the Malawi/Zambia border at (see border post list below): Zambia/Malawi: Chipata/Mchinga: Chitipa/Nyika Plateau. ZIMBABWE-BOTSWANA: Tourists and their personal effects from points within Zimbabwe to points within Botswana through the Zimbabwe/Botswana border at (see border post list below); and/or tourists and their personal effects from points within Botswana to points within Zimbabwe through the Botswana/Zimbabwe border at (see border post list below): Zimbabwe/Botswana: Kazungula/Kazungula Road; Pandamatenga; Plumtree/Ramokawebana. **SOUTH AFRICA-BOTSWANA**: Tourists and their personal effects from points within South Africa to points within Botswana through the RSA/Botswana border at (see border post list below); and/or tourists and their personal effects from points within Botswana to points within South Africa through the Botswana/RSA border at (see border post list below): South Africa/Botswana: Boshoek; Bray; Derdepoort/Sikwane; Gemsbok; Groblersbrug/Martin's Drift; Kopfontein/Tlokweng; Makgobistad; McCarthysrust; Middelputs; Makopong; Platjan/Baine's Drift; Pontdrift/Mashatu; Ramatlabama; Skilpadshek/Pioneer Gate; Stockpoort/Parr's Halt; Swartkoppiesfontein/Ramotswa; Zanzibar. BOTSWANA-ZAMBIA: Tourists and their personal effects from points within Botswana to points within Zambia through the Botswana/Zambia border at (see border post list below); and/or tourists and their personal effects from points within Zambia to points within Botswana through the Zambia/Botswana border at (see border post list below): Botswana/ Zambia: Kazungula Ferry/Kazungula Ferry; Ferry/Kazungula Ferry. BOTSWANA-NAMIBIA: Tourists and their personal effects from points within Botswana to points within Namibia through the Botswana/Namibia border at (see border post list below); and/or tourists and their personal effects from points within Namibia to points within Botswana through the Namibia/Botswana border at (see border post list below): Botswana/Namibia: Ngoma Bridge/Ngoma; Shakawe/Muhembo; Buitepos/Mamuno. NAMIBIA-ZAMBIA: Tourists and their personal effects from points within Namibia to points within Zambia through the Namibia/Zambia border at (see border post list below); and/or tourists and their personal effects from points within Zambia to points within Namibia through the Zambia/Namibia border at (see border post list below): Namibia/Zambia: Katima Mulilo/Sesheke. SOUTH AFRICA-NAMIBIA: Tourists and their personal effects from points within South Africa to points within Namibia through the RSA/Namibia border at: (see border post list below); and/or tourists and their personal effects from points within Namibia to points within South Africa through the Namibia/RSA border at (see border post list below): South Africa/Namibia: Klein Nakop/Ariamsvlei; Menasse/Rietfontein; Noenieput; Onseepkans/Velloorsdrift; Vioolsdrift/Noordoewer; Mata-Mata (Tourist use only); Welverdiend; Sendelingsdrif (Tourist use only). SOUTH AFRICA-LESOTHO: Tourists and their personal effects from points within South Africa to points within Lesotho through the RSA/Lesotho border at: (see border post list below); and/or tourists and their personal effects from points within Lesotho to points within South Africa through the Lesotho/RSA border at (see border post list below): South Africa/Lesotho: Caledonspoort; Ficksburg Bridge/Maputsoe; Makhaleen Bridge; Maseru Bridge; Monantsa's Pass; Ongeluksnek; Peka Bridge; Qacha's Nek; Ramatseliso's Gate; Sani Pass; Sepapu's Gate; Bushman's Nek/Nkonkoana; Tele Bridge; Van Rooyen's Gate/Mafeteng. General Condition: Any tour conducted in terms of this permit and route description must start and/or end within the Republic of South Africa.

O.P. 789062(2) HLABANE M I.N. 7203035610081(3) Regions: Republic of South Africa/Mozambique (4) C/O TSHWANE CROSS-BORDER TAXI ASSOCIATION PO BOX 576 DENNEBOOM 0160(5) **New Permit** (6) 1 x 16 passenger Micro bus(7) Taxi Passengers and their personal effects from 7th Avenue & Baber Street in Marabastad, into Schubart Street, into Schoeman Street, onto the N4 Highway pass Bronkhorstspruit, Witbank, Middelburg, Belfast, Machadodorp, Nelspruit, Kaapmuiden, Malelane, Hectorspruit and Komatipoort to the RSA/Mozambique border at Lebombo/Ressano Garcia border post onto the EN4 pass Moamba Tollgate, Matola Tollgate and Maputo, onto EN1 pass Macia, Xai-Xai, Inharrime Maxixe and Massinga to Beira Taxi Tank in Mozambique. Return via the same route in reverse. Subject to the condition that on the forward journey passengers will only be picked up from 7th Avenue & Baber Street in Marabastad and set down at Beira Taxi Rank and set down at 7th Avenue & Baber Street in Marabastad. No intermediate passengers may be conveyed on the route.

O.P. 789139(2) 1ST PEBA PTY LTD T/A 1ST PEBA I.N. 201321096507 (3) Regions: Republic of South Africa - Tourism (4) 700 PANBULT STR FAERIE GLEN PRETORIA EAST 0081(5) New Permit (6) 1 x 10 passenger Micro bus (7) SOUTH AFRICA-SWAZILAND: Tourists and their personal effects from points within South Africa to points within Swaziland through the RSA/Swaziland border at (see list below); and/or tourists from points within Swaziland to points within South Africa through the Swaziland/RSA border at (see border post list below): South Africa/Swaziland: Mananga Border Gate; Jeppe's Reef/Matsamo; Josefsdal/Bulembu; Oshoek/Ngwenya; Waverley/Lunatsi; Nerston/Sandlane; Houtkop; Bothashoop/Gege; Onverwacht/Salitje; Mahamba; Emahlathini/Sicunusa; Golela/Lavumisa. SWAZILAND - MOZAMBIQUE: Tourists and their personal effects from points within Swaziland to points within Mozambique through the Swaziland/Mozambique border at border post (see list below); and/or tourists and their personal effects from points within Mozambique to points within Swaziland through the Mozambique/Swaziland border at (see border post list below): Swaziland/Mozambique: Lomahasha/Namaacha; Mhlumeni/Goba Fronteira. MOZAMBIQUE-MALAWI: Tourists and their personal effects from points within Mozambique to points within Malawi through the Mozambique/Malawi border at (see border post list below); and/or tourists and their personal effects from points within Malawi to points within Mozambique through the Malawi/Mozambique border at (see border list below): Mozambique/Malawi: Ulongwe/Dedza; Zobue/Mwanza; Milange/Mulanje; post Mandimba/Chiponde. MOZAMBIQUE-ZIMBABWE: Tourists and their personal effects from points within Mozambique to points within Zimbabwe through the Mozambique/Zimbabwe border at (see border post list below); and/or tourists and their personal effects from points within Zimbabwe to points within Mozambique through the Mozambique/Zimbabwe border at: (see border post list Mozambique/Zimbabwe: Chicualacuala/Sango; below): Espungabera/Mount Selinda; Machipanda/Forbes-Mutare; Rotanda/Cashel; Cochemane/Nyamapanda; Mukumbura/Mukumbura; Zomba/Kanyemba. SOUTH AFRICA-MOZAMBIQUE: Tourists and their personal effects from points within South Africa to points within Mozambique through the RSA/Mozambique border at (see border post list below); and/or tourists and their personal effects from points within Mozambique to points within South Africa through the Mozambique/RSA border at (see border post list below): South Africa/Mozambique: Lebombo/Ressano Garcia; Kosi Bay (Tourist use only); Giriyondo (Tourist use only); Pafuri (Tourist use only). SOUTH AFRICA-ZIMBABWE: Tourists and their personal effects from points within South Africa to points within Zimbabwe through the RSA/Zimbabwe border at (see border post list below); and/or tourists and their personal effects from points within Zimbabwe to points within South Africa through the Zimbabwe/RSA border at (see border post list below): South Africa/Zimbabwe: Beit Bridge/Beit Bridge. ZIMBABWE-ZAMBIA: Tourists and their personal effects from points within Zimbabwe to points within Zambia through the Zimbabwe/Zambia border at (see border post list below); and/or tourists and their personal effects from points within Zambia to points within Zimbabwe through the Zambia/Zimbabwe border at (see border post list below): Zimbabwe/Zambia: Victoria Falls/Livingstone; Kariba; Chirundu. ZAMBIA-MALAWI: Tourists and their personal effects from points within Zambia to points within Malawi through the Zambia/Malawi border at (see border post list below); and/or tourists and their personal effects from points within Malawi to points within Zambia through the Malawi/Zambia border at (see border post list below): Zambia/Malawi: Chipata/Mchinga: Chitipa/Nyika Plateau. **ZIMBABWE-BOTSWANA**: Tourists and their personal effects from points within Zimbabwe to points within Botswana through the Zimbabwe/Botswana border at (see border post list below); and/or tourists and their personal effects from points within Botswana to points within Zimbabwe through the Botswana/Zimbabwe border at (see border post list below): Zimbabwe/Botswana: Kazungula/Kazungula Road; Pandamatenga; Plumtree/Ramokawebana. SOUTH AFRICA-BOTSWANA: Tourists and their personal effects from points within South Africa to points within Botswana through the RSA/Botswana border at (see border post list below); and/or tourists and their personal effects from points within Botswana to points within South Africa through the Botswana/RSA border at (see border post list below): South Africa/Botswana: Boshoek; Bray; Derdepoort/Sikwane; Gemsbok; Groblersbrug/Martin's Drift; Kopfontein/Tlokweng; Makgobistad; McCarthysrust; Middelputs; Makopong; Platjan/Baine's Drift; Pontdrift/Mashatu; Ramatlabama; Skilpadshek/Pioneer Gate;

Stockpoort/Parr's Halt; Swartkoppiesfontein/Ramotswa; Zanzibar. BOTSWANA-ZAMBIA: Tourists and their personal effects from points within Botswana to points within Zambia through the Botswana/Zambia border at (see border post list below); and/or tourists and their personal effects from points within Zambia to points within Botswana through the Zambia/Botswana border at (see border post list below): Botswana/ Zambia: Kazungula Ferry/Kazungula Ferry; Ferry/Kazungula Ferry. BOTSWANA-NAMIBIA: Tourists and their personal effects from points within Botswana to points within Namibia through the Botswana/Namibia border at (see border post list below); and/or tourists and their personal effects from points within Namibia to points within Botswana through the Namibia/Botswana border at (see border post list below): Botswana/Namibia: Ngoma Bridge/Ngoma; Shakawe/Muhembo; Buitepos/Mamuno. NAMIBIA-ZAMBIA: Tourists and their personal effects from points within Namibia to points within Zambia through the Namibia/Zambia border at (see border post list below); and/or tourists and their personal effects from points within Zambia to points within Namibia through the Zambia/Namibia border at (see border post list below): Namibia/Zambia: Katima Mulilo/Sesheke. SOUTH AFRICA-NAMIBIA: Tourists and their personal effects from points within South Africa to points within Namibia through the RSA/Namibia border at: (see border post list below); and/or tourists and their personal effects from points within Namibia to points within South Africa through the Namibia/RSA border at (see border post list below): South Africa/Namibia: Klein Menasse/Rietfontein; Nakop/Ariamsvlei; Noenieput; Onseepkans/Velloorsdrift; Vioolsdrift/Noordoewer; Mata-Mata (Tourist use only); Welverdiend; Sendelingsdrif (Tourist use only). SOUTH AFRICA-LESOTHO: Tourists and their personal effects from points within South Africa to points within Lesotho through the RSA/Lesotho border at: (see border post list below); and/or tourists and their personal effects from points within Lesotho to points within South Africa through the Lesotho/RSA border at (see border post list below): South Africa/Lesotho: Caledonspoort; Ficksburg Bridge/Maputsoe; Makhaleen Bridge; Maseru Bridge; Monantsa's Pass; Ongeluksnek; Peka Bridge; Qacha's Nek; Ramatseliso's Gate; Sani Pass; Sepapu's Gate; Bushman's Nek/Nkonkoana; Tele Bridge; Van Rooyen's Gate/Mafeteng. General Condition: Any tour conducted in terms of this permit and route description must start and/or end within the Republic of South Africa.

O.P. 789246(2) KHUMALO E I.N. 7309235401088(3) Regions: Republic of South Africa/Zimbabwe (4) C/O MOGALE CITY CROSS BORDER TRANSPORT P O BOX 9481 TOEKOMRUS 1739(5) **New Permit** (6) 1 x 14 passenger Micro bus (7) Taxi Passengers and their personal effects from Mogale City Krugersdorp Station Taxi Rank, into Market Street, into Luipaard Street, Onto the R28, onto the N14, pass Muldersdrift, onto the N1, pass Pretoria, Naboomspruit, Potgietersrus, Pietersburg, Louis Trichardt and Musina to the RSA/Zimbabwe Border at Beit Bridge Border Post, onto the A4, pass Bubi, Mwenezi, Ngundu, Masvingo, Chivu and Beatrice to Harare. Return via the same route in reverse. Subject to the condition that on the forward journey passengers may be picked up from Mogale City Krugersdorp Station Taxi Rank and set down at Harare Taxi Rank in Zimbabwe and set down at Mogale City Krugersdorp Station Taxi Rank. No intermediate passengers may be conveyed on the route.

O.P. 789336(2) MTHEMBU N P I.N. 8107090955084(3) Regions: Republic of South Africa/Zimbabwe (4) C/O MOGALE CITY CROSS BORDER TRANSPORT P O BOX 9481 TOEKOMRUS 1739(5) **New Permit** (6) 1 x 14 passenger Micro bus (7) Taxi Passengers and their personal effects from Mogale City Krugersdorp Station Taxi Rank, into Market Street, into Luipaard Street, Onto the R28, onto the N14, pass Muldersdrift, onto the N1, pass Pretoria, Naboomspruit, Potgietersrus, Pietersburg, Louis Trichardt and Musina to the RSA/Zimbabwe Border at Beit Bridge Border Post, onto the A4, pass Bubi, Mwenezi, Ngundu, Masvingo, Chivu and Beatrice to Harare. Return via the same route in reverse. Subject to the condition that on the forward journey passengers may be picked up from Mogale City Krugersdorp Station Taxi Rank and set down at Harare Taxi Rank in Zimbabwe and set down at Mogale City Krugersdorp Station Taxi Rank. No intermediate passengers may be conveyed on the route.

No. 39625 11

APPLICATIONS CONCERNING OPERATING LICENCES

Particulars in respect of applications concerning operating licences and permits (as submitted to the respective Provincial Regulatory Entities/Operating Licensing Boards or the National Public Transport Regulator) indicating, firstly, the reference number, and then—

- (a) the name of the applicant;
- (b) the place where the applicant conducts his/her/its business or wishes to conduct such business, as well as his/her/its postal address;
- (c) the nature of the application, that is whether it is an application for-
 - (i) the granting of an operating licence;
 - (ii) the granting of additional authority;
 - (iii) the amendment of a route;
 - (iv) the amendment of a time-table;
 - (v) the amendment of tariffs;
 - (vi) the transfer of an operating licence or permit;
 - (vii) the change of the name of the undertaking concerned;
 - (viii) an additional vehicle with existing authorisation; or,
 - (ix) the conversion of a permit to an operating licence (conversion from radius/area based permit to route specific operating licence in case of a minibus taxi-type or scheduled service);

as well as, in the case of an application contemplated in (ii) to (ix)-

- (x) the number of the operating licence or permit concerned.
- (d) the number and type of the vehicle or vehicles, including the passenger carrying capacity of the vehicle or vehicles involved in the application;
- (e) the nature of the public transport or proposed public transport; and
- (f) the points between or the route or routes along or the area or areas within which the public transport is conducted or the proposed public transport is to be conducted,

where any of (a) to (f) above are applicable, are published below in terms of section 59 of the National Land Transport Act, 2009 (Act No. 5 of 2009).

In terms of regulation 17 (4) of the National Land Transport Regulations, 2009, written representations supporting or opposing these applications must be lodged by hand with, or sent by registered post, electronic mail (e-mail) or fax to, the Provincial Regulatory Entity/Operating Licensing Board concerned/Public Transport Regulatory Entity, in quadruplicate and lodged by hand with, or sent by registered post, e-mail or fax to, the applicant at his/her/its advertised address [see (b) above], in single copy, within 21 (twenty-one) days from the date of this publication.

AANSOEKE AANGAANDE BEDRYFSLISENSIES

Besonderhede ten opsigte van aansoeke om bedryfslisensies en permitte (soos by die onderskeie Provinsiale Reguleringsentiteite/Bedryfslisensierade of die Nasionale Openbare Vervoerreguleerder), met aanduiding van, eerstens die verwysingsnommer, en dan-

- (a) die naam van die aansoeker;
- (b) die plek waar die aansoeker sy/haar besigheid dryf of wil dryf, asook sy/haar posadres;
- (c) die aard van die aansoek, dit wil sê of dit 'n aansoek is om-
 - (i) die toestaan van 'n bedryfslisensie;
 - (ii) die toestaan van bykomende magtiging;
 - (iii) die wysiging van 'n roete;

- (iv) die wysiging van 'n tydtafel;
- (v) die wysiging van tariewe;
- (vi) die oordrag van 'n bedryfslisensie of permit;
- (vii) die verandering van die naam van die betrokke onderneming;
- (viii) 'n bykomende voertuig met bestaande magtiging; of
- (ix) die omskakeling van 'n permit in 'n bedryfslisensie (omskakeling van radius/gebiedgebaseerde permit na roetespesifieke bedryfslisensie in die geval van 'n minibus taxitipe of geskeduleerde diens);

asook in die geval van 'n aansoek in (ii) tot (ix) bedoel-

- (x) die nommer van die betrokke bedryfslisensie of permit;
- (d) die getal en tipe voertuig of voertuie, met inbegrip van die passasierdravermoë van die voertuig of voertuie wat by die aansoek betrokke is;
- (e) die aard van die openbare vervoer of voorgenome openbare vervoer; en,
- (f) die punte waartussen, die roete of roetes waaroor, of die gebied of geiede waarbinne die openbare vervoer of voorgestelde openbare vervoer onderneem word of staan te word,

waar enige van (a) tot (f) hierbo van toepassing is, word ingevolge artikel 59 van die Wet op Nasionale Landvervoer, 2009 (Wet No. 5 van 2009), hieronder gepubliseer.

Ingevolge regulasie 17 (4) van die Nasionale Landvervoerregulasies, 2009, moet skriftelike vertoë ter ondersteuning of bestryding van hierdie aansoeke, binne 21 (een-en-twintig) dae vanaf die datum van hierdie publikasie, in viervoud, óf per hand ingedien word by, óf per geregistreerde pos gestuur word aan, die betrokke Provinsiale Reguleringsentiteit/Bedryfslisensieraad of die Nasionale Openbare Vervoerreguleerder en in enkelvoud óf per hand ingedien word óf per geregistreerde pos gestuur word aan die aansoeker by sy gepubliseerde adres [kyk (b) hierbo].

GOODWOOD

Address to which representations must be submitted: The Secretary, Local Road Transportation Board, Private Bag X8, Goodwood, 7460, and the respective applicant.

Adres waarheen vertoë gerig moet word: Die Sekretaris, Plaaslike Padvervoerraad, Privaat Sak X8, Goodwood, 7460, en die betrokke applikant.

Full particulars in respect of each application are open to inspection at the Local Road Transportation Board's Office, 5 Magnolia, Valencia Park, 1201.

Volle besonderhede ten opsigte van elke aansoek lê ter insae by die Plaaslike Padvervoerraad se Kantoor, Magnolia 5, Valencia Park, 1201.

FROM/VAN: 2016/01/29 FROM/VAN: 2016/01/29 TO/TOT: 2016/01/29 TO/TOT: 2016/01/29

OP.8325370. (2) WILLIAMS MUSTAPHA M ID NO 7009265304083. (3) DISTRICT: WYNBERG. POSTAL ADDRESS: 21 PINEWOOD ROAD, BONTEHEUWEL, 7764. (4) NEW APPLICATION. (5) 1 X 7 PASSENGERS. (6) THE CONVEYANCE OF OTHER. (7) AUTHORITY: METERED TAXI SERVICE ------FROM PLACE OF BUSINESS SITUATED AT 21 PINEWOOD ROAD, BONTEHEUWEL TO POINTS WITHIN A RADIUS OF 50 KILOMETRES AND RETURN. TARIFFS _____ FLAG FALL R2.00 RATE PER KILOMETRE R10.00 WAITING TIME PER HOUR R48.00 OP.8327103. (2) NDZONGO DOUGLAS VUKILE DV ID NO 6008255796085. (3) DISTRICT: CAPE TOWN. POSTAL ADDRESS: 6380 SKOSANA STREET, KWANONKUTHULA, PLETTENBERG BAY, 6600. (4) ADDITIONAL AUTHORITY, PERMIT NO. 1831380/1 FROM NDZONGO DOUGLAS VUKILE DV (15 X PASSENGERS, DISTRICT: CAPE TOWN). (5) 1 X 15 PASSENGERS. (6) THE CONVEYANCE OF TAXI PASSENGERS. (7) AUTHORITY: Permit No. 1831380/1 MINIBUS TAXI SERVICES _____ 777 KWANONKUTHULA - PLETTENBERG BAY _____ 826 PLETTENBERG BAY - KNYSNA ______ ADDITIONAL AUTHORITY ------LONG DISTANCE _____ KWANOKUTHULA TO KHAYELITSHA (CAPE TOWN) ------FROM KWANOKUTHULA TAXI RANK TURN LEFT INTO SKOSANA STREET THEN RIGHT INTO SISHUBA STREET. PROCEED TO THE N2 AND TURN LEFT AT THE N2. PROCEED ON N2 VIA KNYSNA, THEMBALETHU, MOSSELBAY, RIVERSDALE, SWELLENDAM, RIVIERSONDEREND, GRABOUW, SOMERSET WEST, PROCEED TO KHAYELITSHA RANK, DROP OFF AND PICK UP AND RETURN VIA SAME ROUTE. KWANOKUTHULA TO EAST LONDON _____ FROM KWANOKUTHULA TAXI RANK TURN LEFT INTO SKOSANA STREET THEN RIGHT INTO SISHUBA STREE. PROCEED TO THE N2 AND TURN RIGHT AT THE N2. PROCEED ON N2 VIA HUMANSDORP, NJOLI SQUARE, THROUGH GRAHAMSTOWN VIA PEDDIE, THROUGH KING WILLIAMS TOWN. PROCEED PAST BERLIN AND PROCEED TO EMTHINI TAXI RANK IN EAST LONDON AND RETURN VIA SAME ROUTE. KWANOKUTHULA TO UMTHATHA _____ FROM KWANOKUTHULA TAXI RANK TURN LEFT INTO SKOSANA STREET THEN RIGHT INTO SISHUBA STREE. PROCEED TO THE N2 AND TURN RIGHT AT THE N2. PROCEED ON N2 VIA HUMANSDORP, NJOLI SQUARE, THROUGH GRAHAMSTOWN VIA PEDDIE, THROUGH KING WILLIAMS TOWN THROUGH KOMGA, VIA BUTTERWORTH TAXI RANK, VIA IDUTYWA, PROCEED TO UMTHATHA TAXI RANK AND RETURN VIA THE SAME ROUTE. KWANOKUTHULA TO QUEENSTOWN -------FROM KWANOKUTHULA TAXI RANK TURN LEFT INTO SKOSANA STREET THEN RIGHT INTO SISHUBA STREE. PROCEED TO THE N2 AND TURN RIGHT AT THE N2. PROCEED ON N2

VIA HUMANSDORP, NJOLI SQUARE, THROUGH GRAHAMSTOWN VIA FORT BEAUFORT, VIA

PICK UP AND RETURN VIA THE SAME ROUTE. KWANOKUTHULA TO MIDDELBURG (CAPE) _____ FROM KWANOKUTHULA TAXI RANK TURN LEFT INTO SKOSANA STREET THEN RIGHT INTO SISHUBA STREET. LEFT AT THE N2 PASS KNYSNA, VIA GEORGE, PASS WILLOWMORE, PASS ABERDEEN, PASS GRAAF REINET AND PROCEED TO MIDDELBURG CAPE TAXI RANK AND RETURN VIA THE SAME ROUTE. KWANOKUTHULA TO LADY FRERE _____ FROM KWANOKUTHULA TAXI RANK TURN LEFT INTO SKOSANA STREET THEN RIGHT INTO SISHUBA STREE. PROCEED TO THE N2 AND TURN RIGHT AT THE N2. PROCEED ON N2 VIA HUMANSDORP, NJOLI SQUARE, THROUGH GRAHAMSTOWN VIA FORT BEAUFORT, VIA SADA/ WHITTLESEA, VIA QUEENSTOWN, PROCEED TO LADY FRERE AND RETURN VIA THE SAME ROUTE. KWANOKUTHULA TO LUSIKISIKI ------FROM KWANOKUTHULA TAXI RANK TURN LEFT INTO SKOSANA STREET THEN RIGHT INTO SISHUBA STREE. PROCEED TO THE N2 AND TURN RIGHT AT THE N2. PROCEED ON N2 VIA HUMANSDORP, NJOLI SQUARE, THROUGH GRAHAMSTOWN VIA PEDDIE, THROUGH KING WILLIAMS TOWN THROUGH KOMGA, VIA BUTTERWORTH TAXI RANK, VIA IDUTYWA, PASS THROUGH UMTHATHA, LIBODE AND PORT ST JOHNS, PROCEED TO LUSIKISIKI TAXI RANK AND RETURN VIA THE SAME ROUTE. PLETTENBERG BAY TO OUDTSHOORN FROM PLETTENBERG BAYTAXI RANK VIA KNYSNA, VIA GEORGE, VIA MOSSELBAY, PROCEED TO OUDTSHOORN TAXI RANK AND RETURN VIA THE SAME ROUTE. KWANOKUTHULA TO EAST LONDON FROM KWANOKUTHULA TAXI RANK TURN LEFT INTO SKOSANA STREET THEN RIGHT INTO SISHUBA STREE. PROCEED TO THE N2 AND TURN RIGHT AT THE N2. PROCEED ON N2 VIA HUMANSDORP, NJOLI SQUARE, PROCEED TO ALEXANDRIA, PASS THROUGH ALEXANDRIA, PROCEED TOWARDS PORT ALFRED, PROCEED TO EAST LONDON, TURN LEFT AT BUFFALO STREET AND AGAIN LEFT TO EMTHINI TAXI RANK IN EAST LONDON. KWANOKUTHULA TO MDANTSANE _____ FROM KWANOKUTHULA TAXI RANK TURN LEFT INTO SKOSANA STREET THEN RIGHT INTO SISHUBA STREE. PROCEED TO THE N2 AND TURN RIGHT AT THE N2. PROCEED ON N2 VIA HUMANSDORP, NJOLI SQUARE, THROUGH GRAHAMSTOWN VIA PEDDIE, THROUGH KING WILLIAMS TOWN, PASS BERLIN, PROCEED TO MDANTSANE TAXI RANK. KWANOKUTHULA TO PLETTENBERG BAY _____ FROM THE TAXI RANK AT CORNER OF SKOSANA AND SISHUBA STREET KWANOKUTHULA, INTO SISHUBA STREET, RIGHT ONTO N2, ALONG N2, RIGHT INTO MARINE DRIVE, LEFT INTO SEAWICH AVENUE TO TAXI RANK IN PLETTEMBERG BAY AND RETURN ALONG THE SAME ROUTE. PLETTENBERG BAY TO KNYSNA _____ FROM TAXI RANK IN PLETTENBERG BAY IN HIGH STREET, RIGHT INTO MARINE DRIVE, LEFT ONTO N2 TO MAIN STREET IN KNYSNA, LEFT INTO GREY STREET, LEFT INTO NELSON STREET TO TAXI RANK IN KNYSNA AND RETURN ALONG THE SAME ROUTE. KWANOKUTHULA TO DEYNA _____ FROM KWANOKUTHULA TAXI RANK INTO SISHUBA STREET, RIGHT ONTO N2, LEFT INTO

FROM KWANOKUTHULA TAXI RANK INTO SISHUBA STREET, RIGHT ONTO N2, LEFT INTO PIESANG ROAD, RIGHT TO ROBBERG ROAD, LONGSHIPS DRIVE AND BACK SAME ROUTE. KWANOKUTHULA TO KEURBOOMS

FROM KWANOKUTHULA TAXI RANK INTO SISHUBA STREET, RIGHT ONTO N2, RIGHT TO KEURBOOMS STAND AND BACK THE SAME ROUTE. KWANOKUTHULA TO WITTEDRIFT _____ FROM KWANOKUTHULA TAXI RANK INTO SISHUBA STREET, RIGHT ONTO N2, LEFT INTO WITTEDRIFT ROAD TO WITTEDRIFT AND BACK THE SAME ROUTE. KWANOKUTHULA TO THE CRAGS _____ FROM KWANOKUTHULA TAXI RANK IN SISHUBA STREET, RIGHT INTO N2 TO PORT ELIZABETH, RIGHT INTO THE CRAGS AND RETURN THE SAME ROUTE. KWANOKUTHULA TO KRANSHOOK _____ FROM KWANOKUTHULA TAXI RANK INTO SISHUBA STREET, RIGHT ONTO N2, LEFT INTO PIESANG ROAD, RIGHT TO ROBBERG ROAD, THROUGH AIRPORT ROAD, LEFT INTO KRAANSHOEK AND RETURN THE SAME ROUTE. PLETTENBERG BAY TO MARKET SQUARE ------FROM TAXI RANK IN PLETTENBERG BAY IN HIGH STREET, LEFT TO BEACON WAY, THROUGH INTO MARKET SQUARE AND RETURN ALONG THE SAME ROUTE. PLETTENBERG BAY TO BOSSIESGIF AND QOLWENI _____ FROM TAXI RANK IN PLETTENBERG BAY IN HIGH STREET, RIGHT IN MARINE DRIVE, CROSS THE N2 CIRCLE INTO PLETTENBERG BAY INDUSTRIAL TO QOLWENI AND BOSSIESGIF AND BACK THE SAME ROUTE. OP.8327873. (2) MOLEWITZ NICO N ID NO 6604095127083. (3) DISTRICT: BEAUFORT WEST. POSTAL ADDRESS: P O BOX 134, NELSPOORT, NELSPOORT, 6973. (4) NEW APPLICATION. (5) 1 X 15 PASSENGERS. (6) THE CONVEYANCE OF TAXI PASSENGERS. (7) AUTHORITY: CHARTER SERVICE _____ FROM PICK-UP POINTS SITUATED WITHIN A RADIUS OF 35 KILOMETERS FROM PLACE OF BUSINESS SITUATED AT 112 MIDDELSTRAAT, NELSPOORT TO POINTS SITUATED WITHIN THE REPUBLIC OF SOUTH AFRICA AND RETURN. OP.8329399. (2) MAQANDA FEZILE F ID NO 4510295227080. (3) DISTRICT: WORCESTER. POSTAL ADDRESS: 475 TUSHA AVENUE, ZWELETEMBA, WORCESTER, 6850 C/O WORCESTER UNITED TAXI ASSO P.O. BOX 545, WORCESTER, 6849. (4) NEW APPLICATION. (5) 1 X 22 PASSENGERS. (6) THE CONVEYANCE OF TAXI PASSENGERS. (7) AUTHORITY: MINIBUS TAXI SERVICE C39 WORCESTER - QUEENSTOWN _____ FROM TAXI RANK IN TULBAGH STREET WORCESTER, RIGHT INTO TULBAGH STREET, LEFT INTO BARING STREET, LEFT INTO KERK STREET, LEFT INTO RIEBEECK STREET, RIGHT ONTO N1, ALONG N1 TO BEAUFORT WEST, IN DONKIN STREET, RIGHT INTO VOORTEKKER STREET, INTO R61, ALONG R61 TO ABERDEEN, LEFT ONTO R57 TO GRAAFF REINET, INTO KOLLEGE STREET TO CHURCH STREET GRAAFF REINET, RIGHT TO CALEDON STREET, ALONG R57, THEN ALONG THE R61 TO CRADOCK, INTO MORTIMER STREET CRADOCK, ALONG R32 TO COOKHOUSE, BACK ALONG R32 TO CRADOCK, THEN ALONG R61 TO QUEENSTOWN, RIGHT INTO ROBERTSON ROAD, RIGHT INTO CALDERWOOD STREET TO TAXI RANK IN CALDERWOOD STREET QUEENSTOWN AND RETURN ALONG THE SAME ROUTE. C46 WORCESTER - KING WILLIAMSTOWN

FROM TAXI RANK IN TULBAGH STREET WORCESTER, RIGHT INTO TULBAGH STREET,

No. 39625 17

ONTO R60 THROUGH ROBERTSON AND ASHTON, RIGHT TO SWELLENDAM, LEFT ONTO N2, ALONG N2 TO TAXI RANK IN KING WILLIAMSTOWN AND RETURN ALONG THE SAME ROUTE.

C47 WORCESTER - BUTTERWORTH

FROM TAXI RANK IN TULBAGH STREET WORCESTER, RIGHT INTO TULBAGH STREET, LEFT INTO BARING STREET, LEFT INTO KERK STREET, LEFT INTO RIEBEECK STREET, RIGHT ONTO N1, ALONG N1 TO BEAUFORT WEST, IN DONKIN STREET, RIGHT INTO VOORTEKKER STREET, INTO R61, ALONG R61 TO ABERDEEN, LEFT ONTO R57 TO GRAAFF-REINET, ALONG R57 TO TAXI RANK IN WELLOW VALLEY STREET BUTTERWORTH AND RETURN ALONG THE SAME ROUTE.

C48 WORCESTER - STERKSPRUIT

FROM TAXI RANK IN TULBAGH STREET WORCESTER, RIGHT INTO TULBAGH STREET, LEFT INTO BARING STREET, LEFT INTO KERK STREET, LEFT INTO RIEBEECK STREET, RIGHT ONTO N1, ALONG N1 TO COLESBERG, RIGHT ONTO R58, ALONG R58 TO LADY GREY,INTO R605 TO TAXI RANK IN STERKSPRUIT AND RETURN ALONG THE SAME ROUTE.

E82 WORCESTER - UMTATA

FROM TAXI RANK IN TULBAGH STREET WORCESTER, LEFT INTO TULBAGH STREET, RIGHT INTO BARING STREET, LEFT INTO KERK STREET, LEFT INTO RIEBEECK STREET, RIGHT ONTO N1, ALONG N1 TO BEAUFORT WEST, IN DONKIN STREET, RIGHT INTO VOORTEKKER STREET, INTO R61, ALONG R61 TO ABERDEEN, LEFT ONTO R57 TO GRAAFF REINET, INTO KOLLEGE STREET TO CHURCH STREET GRAAFF REINET, RIGHT TO CALEDON STREET, ALONG R57, THEN ALONG THE R61 TO CRADOCK, INTO MORTIMER STREET CRADOCK, ALONG R32 TO COOKHOUSE, BACK ALONG R32 TO CRADOCK, THEN ALONG R61 TO QUEENSTOWN, RIGHT INTO ROBERTSON ROAD, RIGHT INTO CALDERWOOD STREET TO TAXI RANK IN CALDERWOOD STREET QUEENSTOWN, RIGHT INTO CATHCART ROAD, ALONG R61 TO TAXI RANK IN UMTATA AND RETURN ALONG THE SAME ROUTE.

629 WORCESTER - WORCESTER

FROM TAXI RANK IN MUNNIKS ENGINE CENTRE AT GREY STREET WORCESTER TO POINTS WITHIN THE MUNICIPALITY OF WORCESTER AND RETURN TO MUNNIKS ENGINE CENTRE WORCESTER.

992 ZWELENTEMBA - WORCESTER

FROM TAXI RANK AT ZWELENTEMBA, INTO POLLET DRIVE, LEFT INTO HIGH STREET, LEFT INTO GREY STREET, RIGHT INTO RUSSELL STREET, LEFT INTO PORTER STREET, LEFT INTO DURBAN STREET, RIGHT INTO GREY STREET TO TAXI RANK AT MUNNIKS ENGINE CENTRE WORCESTER AND RETURN VIA DURBAN STREET, LEFT INTO VAN RIEBEECK STREET, RIGHT INTO HIGH STREET, RIGHT INTO POLLET DRIVE, LEFT INTO MAYINJANA AVENUE, RIGHT INTO NDZITSHE ROAD, RIGHT INTO FULANG STREET, RIGHT INTO MAKOALA ROAD, RIGHT INTO THEOHA AVENUE TO RANK AT ZWELENTEMBA.

H65 RAWSONVILLE - SLANGHOEK

FROM RAWSONVILLE POST OFFICE INTO RIEBEECK STREET LEFT ONTO THE DR1398 ROUTE CROSS THE OLD N1 TO SLANGHOEK AND RETURN. H66 RAWSONVILLE - VOORSORG - LOUWSHOEK

FROM RAWSONVILLE POST OFFICE CROSS INTO RIEBEECK STREET ONTO THE R43 WORCESTER ROAD, RIGHT WITH DR1389 TO VOORSORG AND LOUWSHOEK AND RETURN. H67 RAWSONVILLE - GOUDINI

FROM RAWSONVILLE POST OFFICE CROSS INTO RIEBEECK STREET CROSS INTO OLD N1

H68 RAWSONVILLE - WORCESTER

FROM RAWSONVILLE POST OFFICE INTO RIEBEECK STREET TO WORCESTER WITH R43 WHICH BECOMES DURBAN STREET RIGHT INTO GREY STREET TO TAXI RANK AT MUNNIKS ENGIN CENTRE, WORCESTER AND RETURN. S10 WORCESTER - RAWSONVILLE

FROM WORCESTER MUNNIKS ENGIN CENTRE TAXI RANK RIGHT INTO GREY STREET RIGHT INTO DURBAN STREET ONTO R43 TO TAXI RANK IN RIEBEECK STREET, RAWSONVILLE POST OFFICE AND RETURN ALONG THE SAME ROUTE. R86 WORCESTER - BRANDWACHT

FROM TAXI RANK AT MUNNIK ENGIN CENTRE AT GREY STREET LEFT INTO HOOG STREET RIGHT INTO TRAPPER STREET TILL N1 INTERSECTION CROSS N1 TO BRANDWACHT TILL BRANDWACHT AND RETURN. R87 WORCESTER - BREERIVIER

FROM TAXI RANK AT MUNNIK ENGIN CENTRE AT GREY STREET LEFT INTO RUSSEL STREET RIGHT INTO NAPIER STREET LEFT INTO HOOG STREET RIGHT INTO TRAPPER STREET TILL N1 INTERSECTION LEFT ONTO N1 RIGHT ONTO R43 TO OLIFANTSBERG GOUDINI BOTHASHAL BREERIVER AND RETURN. R88 WORCESTER - DE WET

FROM TAXI RANK AT MUNNIK ENGIN CENTRE AT GREY STREET WORCESTER INTO ADDERLEY STREET RIGHT INTO HOOG STREET LEFT INTO N1 TILL DE WET AND RETURN LEFT CROSS N1 TURN LEFT CROSS THE BRIDGE AND SERVICE THE SURROUNDED FARMS OVERHEK FARMS AND RETURN ALONG THE SAME ROUTE TO MUNNIK ENGIN CENTRE AT GREY STREET WORCESTER. R90 WORCESTER - BOSSIESVELD

FROM TAXI RANK AT MUNNIK ENGIN CENTRE AT GREY STREET WORCESTER LEFT INTO DURBAN STREET LEFT ONTO R43 VILLIERSDORP PAN AANDEDOONS, KWAGGASKLOOF, MODDERGATE STETEIN TILL BOSSIESVELD FARMS AND RETURN WITH SAME ROUTE. R91 WORCESTER - HAMANSHOF SHOP

FROM TAXI RANK AT MUNNIK ENGIN CENTRE AT GREY STREET WORCESTER LEFT INTO GREY STREET INTO AANDEDOORNS ROAD LEFT ONTO R43 TO VILLIERSDORP LEFT ONTO THE P1349 ROAD TILL HAMANSHOF SHOP AND RETURN ALONG THE SAME ROUTE RIGHT ONTO THE 01357 ROAD TO ALFALFA FARMS, HOUMOET FARMS AND RETURN ALONG THE SAME ROUTE.

A87 WORCESTER - BELLVILLE

FROM TAXI RANK AT TULBACH STREET WORCESTER INTO TRAPPE STREET RIGHT INTO TRAPPE STREET TILL N1 INTERSECTION LEFT ONTO N1 ALONG N1 THROUGH THE TUNNEL TILL BELLVILLE/DURBANVILLE TURN OFF LEFT INTO INTO DURBAN ROAD ALONG DURBAN ROAD LEFT INTO STASIE ROAD TILL TAXI RANK AT BELLVILLE AND RETURN ALONG THE SAME ROUTE. F5 WORCESTER - MDANTSANE

FROM TAXI RANK IN TULBAGH STREET WORCESTER, LEFT INTO TULBAGH STREET, RIGHT INTO BARING STREET, LEFT INTO KERK STREET, LEFT INTO RIEBEECK STREET, RIGHT ONTO N1, ALONG N1 TO BEAUFORT WEST, RIGHT INTO R61, ALONG R61 TOWARDS GRAAFF REINETTE, TURN RIGHT TO PPORT ELIZABETH, THROUGH JANSENVILLE, SOMERSET EAST, ADELAIDE, FORT BEAUFORT, MADALA, ALICE, KING WILLIAMS TOWN TO MDANTSANE AND RETURN ALONG THE SAME ROUTE. C40 WORCESTER - COFFEE BAY

No. 39625 19

FROM TAXI RANK IN TULBAGH STREET WORCESTER, RIGHT INTO TULBAGH STREET, LEFT INTO BARING STREET, LEFT INTO KERK STREET, LEFT INTO RIEBEECK STREET, RIGHT ONTO N1, ALONG N1 TO BEAUFORT WEST, IN DONKIN STREET, RIGHT INTO VOORTEKKER STREET, INTO R61, ALONG R61 TO ABERDEEN, LEFT ONTO R57 TO GRAAFF REINET, INTO KOLLEGE STREET TO CHURCH STREET GRAAFF REINET, RIGHT TO CALEDON STREET, ALONG R57, THEN ALONG THE R61 TO CRADOCK, INTO MORTIMER STREET CRADOCK, ALONG R32 TO COOKHOUSE, BACK ALONG R32 TO CRADOCK, THEN ALONG R61 TO QUEENSTOWN, RIGHT INTO ROBERTSON ROAD, RIGHT INTO CALDERWOOD STREET TO TAXI RANK IN CALDERWOOD STREET QUEENSTOWN, RIGHT INTO CATHCART ROAD, ALONG R61 THROUGH COFIMVABA, ENCOBO, UMTATA TO COFFEE BAY AND RETURN ALONG THE SAME ROUTE. C41 WORCESTER - CALA

FROM TAXI RANK IN TULBAGH STREET WORCESTER, RIGHT INTO TULBAGH STREET, LEFT INTO BARING STREET, LEFT INTO KERK STREET, LEFT INTO RIEBEECK STREET, RIGHT ONTO N1, ALONG N1 TO BEAUFORT WEST, IN DONKIN STREET, RIGHT INTO VOORTEKKER STREET, INTO R61, ALONG R61 TO GRAAFF REINETT, ALONG R63 TO DIMBAZA, ONTO N2 TO KING WILLIAM'S TOWN, ALONG R30 TO QUEENSTOWN, ALONG R393 TO CALA AND RETURN ALONG THE SAME ROUTE. C42 WORCESTER - MOUNT FLETCHER

FROM TAXI RANK IN TULBAGH STREET WORCESTER, RIGHT INTO TULBAGH STREET, LEFT INTO BARING STREET, LEFT INTO KERK STREET, LEFT INTO RIEBEECK STREET, RIGHT ONTO N1, ALONG N1 TO HANOVER, RIGHT INTO R32 TO MIDDLEBURG, ALONG THE R56 TO MACLEAR, RIGHT ON R396 TO TSOLO, LEFT ONTO N2 TO HARDING, RETURN ONTO N2 TO KOKSTAD, ONTO R56 TO MOUNT FLETCHER AND RETURN ALONG THE SAME ROUTE.

C43 WORCESTER - IDUTYWA

FROM TAXI RANK IN TULBAGH STREET WORCESTER, RIGHT INTO TULBAGH STREET, LEFT INTO BARING STREET, OVER KERK STREET, LEFT INTO HIGH STREET, RIGHT ONTO R60 THROUGH ROBERTSON AND ASHTON, RIGHT TO SWELLENDAM, LEFT ONTO N2, ALONG N2 TO COLCHESTER, RIGHT INTO R72 TO EAST LONDON, LEFT ONTO N2 TO IDUTYWA AND RETURN ALONG THE SAME ROUTE. C44 WORCESTER - DORDRECHT

FROM TAXI RANK IN TULBAGH STREET WORCESTER, RIGHT INTO TULBAGH STREET, LEFT INTO BARING STREET, LEFT INTO KERK STREET, LEFT INTO RIEBEECK STREET, RIGHT ONTO N1, ALONG N1 TO BEAUFORT WEST, IN DONKIN STREET, RIGHT INTO VOORTEKKER STREET, INTO R61, ALONG R61 TO ABERDEEN, LEFT ONTO R57 TO GRAAFF REINET, INTO KOLLEGE STREET TO CHURCH STREET GRAAFF REINET, RIGHT TO CALEDON STREET, ALONG R57, THEN ALONG THE R61 TO CRADOCK, INTO MORTIMER STREET CRADOCK, ALONG R32 TO COOKHOUSE, LEFT ONTO R61 THROUGH TARKASTAD, LEFT INTO CATHCART ROAD, LEFT TO DORDRECHT TO TAXI RANK AT DORDRECHT AND RETURN ALONG THE SAME ROUTE. C45 WORCESTER - INDWE

C45 WORCESIER - INDWE

FROM TAXI RANK IN TULBAGH STREET WORCESTER, RIGHT INTO TULBAGH STREET, LEFT INTO BARING STREET, LEFT INTO KERK STREET, LEFT INTO RIEBEECK STREET, RIGHT ONTO N1, ALONG N1 TO HANOVER, RIGHT INTO R32 TO MIDDELBURG, INTO R56 TO LADY FRERE, INTO R396 TO TAXI RANK IN INDWE AND RETURN ALONG THE SAME ROUTE. WORCESTER NA CERES

VANAF HOU AREA TULBAGHSTRAAT WORCESTER NA BINNELAND SE SAKE NA TULBAGHSTRAAT RANK, VOORT MET TULBAGHSTRAAT, REGS IN RABIEWEG, LINKS IN N1, REGS OP R43, REGS MITCHELLSPAS NE VOORTREKKERSTRAAT, LINKS IN VOOSTDAAT TE STAANDIEK IN GEDES EN TEDUC MET DIESELEDE DOETE WORCESTER NA ASHTON

VANAF HOU AREA TULBAGHSTRAAT WORCESTER, VOORT MET TULBAGHSTRAAT, REGS IN FAIRBANKSTRAAR, LINKS IN HOOGSTRAAT, REGS IN R60 ROBERTSON PAD, VERBY ROBERTSON TOT BY HOOFSTRAAT IN ASHTON POSKANTOOR EN TERUG OP DIESELFDE ROETE.

WORCESTER NA ROBERTSON

VANAF HOU AREA TULBAGHSTRAAT WORCESTER, VOORT MET TULBAGHSTRAAT, REGS IN FAIRBANKSTRAAR, LINKS IN HOOGSTRAAT, REGS IN R60 ROBERTSON PAD TOT BY ROTAR RANK IN ROBERTSON EN TERUG OP DIESELFDE ROETE. WORCESTER NA VILLIERSDORP

VANAF TAXI STAANPLEK IN GREYSTRAAT REGOP IN DIE RIGTING VAN VILLIERSDORP TOT IN BUITERKANTSTRAAT BY DIE TAXI STAANPLEK IN VILLIERSDORP EN TERUG OP DIE SELFDE ROETE.

WORCESTER NA LADY FRERE

VANAF MUNIK HOU AREA WORCESTER, REGS IN DURBANSTRAAT, LINKS IN RIEBEECKSTRAAT, REGS IN HOOGSTRAAT TOT BY N1 VERBY DE DOORNS, TOUSRIVIER, LAINGSBURG, BEAUFORT WEST MET N1 VIA COLESBURG, MIDDELBERG KAAP, STEYNBURG, DORDRECHT, INDWE TOT BY LADY FRERE EN TERUG OP DIESELFDE ROETE.

WORCESTER NA PORT ELIZABETH

VANAF HOU AREA TULBAGHSTRAAT WORCESTER, REGS IN FAIRBANKSTRAAR, LINKS IN HOOGSTRAAT, REGS R60 ROBERTSON PAD TOT BY ROBERTSON, ASHTON, SWELLENDAM, HEIDELBERG (CAPE), RIVERSDALE, MOSSELBAY, GEORGE, WILDERNESS, SEDGEFIELD, KNYSNA, PLETTENBERG BAY, STORMSRIVER, HUMANSDORP, PORT ELIZABETH EN TERUG OP DIESELFDE ROETE. WORCESTER NA EAST LONDON

VANAF HOU AREA TULBAGHSTRAAT WORCESTER VIA ROBERTSON, ASHTON, SWELLENDAM, HEIDELBERG (CAPE), RIVERSDALE, MOSSELBAY, GEORGE, WILDERNESS, SEDGEFIELD, KNYSNA, PLETTENBERG BAY, STORMSRIVER, HUMANSDORP, PORT ELIZABETH, GRAHAMSTOWN, PEDDIE, KING WILLIAMS TOWN TOT BY EAST LONDON EN TERUG OP DIESELFDE ROETE.

WORCESTER NA DURBAN

VANAF HOU AREA TULBAGHSTRAAT WORCESTER VIA DE DOORNS, TOUSRIVIER, LAINGSBURG, BEAUFORT WEST, COLESBURG, TROMPSBURG, BLOEMFONTEIN, WELKOM, SENEKAL, PAUL ROUX, BETHLEHEM, HARRISMITH, SWIMBURNE, N3 ENGINE 1-STOP, ESCORT, PIETERMARITZBURG TOT BY DURBAN EN OP DIESELFDE ROETE TERUG. WORCESTER NA KIMBERLEY

VANAF HOU AREA TULBAGHSTRAAT WORCESTER VIA DE DOORNS, TOUSRIVIER, LAINGSBURG, BEAUFORT WEST, THREE SISTERS, VICTORIA WEST, BRITSTOWN, HOPETOWN TOT BY KIMBERLEY EN OP DIESELFDE ROETE TERUG. WORCESTER NA JOHANNESBURG

VANAF HOU AREA TULBAGHSTRAAT WORCESTER VIA DE DOORNS, TOUSRIVIER, LAINGSBURG, BEAUFORT WEST, THREE SISTERS, VICTORIA WEST, BRITSTOWN, HOPETOWN, KIMBERLEY, WARRENTON, BLOEMHOF, WOLMARANSTAD, KLERKSDORP, STILFONTEIN, POTCHEFSTROOM TOT BY JOHANNESBURG EN OP DIESELFDE ROETE TERUG.

WORCESTER NA BETHLEHEM

סשדנידססווחת סואסרוח שה גדני סשייסטראי שגגמייטרגם ווויה גשטג נוחט שגואגני

No. 39625 21

LAINGSBURG, BEAUFORT WEST, RICHMOND, HANOVER, COLESBURG, BLOEMFONTEIN, MASERU, LADYBRAND, FICKSBURG TOT BY BETHLEHEM EN OP DIESELFDE ROETE TERUG. WORCESTER NA BLOEMFONTEIN VANAF HOU AREA TULBAGHSTRAAT WORCESTER VIA DE DOORNS, TOUSRIVIER, LAINGSBURG, BEAUFORT WEST, RICHMOND, HANOVER, COLESBURG TOT BY BLOEMFONTEIN EN OP DIESELFDE ROETE TERUG. WORCETSER NA UPINGTON _____ VANAF WORCESTER VIA N1, VIA TUNNEL, VIA BELLVILLE, VIA GOODWOOD, VIA EPPING, VIA MITCHELLS PLAIN, VIA R300, VIA MALMESBURY, VIA N7, CLANWILLIAM, VIA KLAWER, VIA VANRHYNSDORP, LUTSVILLE, CALVINIA, BRANDVLEI, KENGARD VIA KEIMOES TOT BY UPINGTON EN OP DIESELFDE ROETE TERUG. OP.8330410. (2) M KOLOYI M ID NO 7201026391083. (3) DISTRIK: CERES. POSADRES: CRISPY FARMING, VREELAND P.O BOX 236, CERES, 6835. (4) NUWE AANSOEK. (5) 1 X 15 PASSASIERS. (6) DIE VERVOER VAN ANDER. (7) MAGTIGING: CHARTER SERVICE -----FROM PICK UP POINTS SITUATED WITHIN A RADIUS OF 50 KILOMETRES FROM PLACE OF BUSINESS SITUATED IN CERES TO POINTS WITHIN THE REPUBLIC OF SOUTH AFRICA AND RETURN. STAFF SERVICE _____ THE CONVEYANCE OF STAFF IN THE EMPLOY OF 'CRISPY FARMING' BETWEEN COSHLA, MFULENI, EUREKA AND LA ROCEHELLE FARMS IN PRINS ALFRED HAMLET AND VREELAND, KLEIN PRUISE AND NUWELAND FARMS IN CERES AND RETURN. TIMETABLE _____ DAILY: 05H00 TO 18H30 OP.8331574. (2) BIDI BONGINKOSI BENJAMIN BB ID NO 7408045519087. (3) DISTRICT: CALEDON. POSTAL ADDRESS: P.O.BOX 291, GRABOUW, 7160 C/O MR P MLOTYWA P O BOX 12, MAIN ROAD, MFULENI, 7100. (4) ADDITIONAL AUTHORITY, PERMIT NO. 1843189/2 FROM BIDI BONGINKOSI BENJAMIN BB (15 X PASSENGERS, DISTRICT: CALEDON). (5) 1 X 15 PASSENGERS. (6) THE CONVEYANCE OF TAXI PASSENGERS. (7) AUTHORITY: Permit No. 1843189/2 700 GRABOUW - VILJOENSHOOP ROAD _____ 981 GRABOUW - KLEINMOND 949 GRABOUW - VILLIERSDORP _____ F8 GRABOUW - SOMERSET WEST _____ 964 GRABOUW - KHAYELITSHA _____ E92 MOLTENO FARM GRABOUW - GRABOUW _____ F31 GRABOUW - GRABOUW _____ F32 GRABOUW - GRABOUW _____

V25 GRABOUW - RIVIERSONDEREND _____ V24 GRABOUW - SWELLENDAM _____ V23 GRABOUW - CLANWILLIAM _____ V45 GRABOUW - VYEBOOM ------800 GRABOUW - HOUW HOEK _____ 698 GRABOUW - HERMANUS _____ G32 GRABOUW - MATATIELE _____ _____ V26 GRABOUW - TSOLO _____ 850 GRABOUW - MATATIELE _____ G32 GRABOUW - MATATIELE _____ H71 GRABOUW - MQANDULI N57 GRABOUW - UMTATA ------T22 GRABOUW - QUMBU _____ T52 GRABOUW - ELLIOTDALE -------627 GRABOUW - MOUNT FLETCHER ADDITIONAL AUTHORITY ------V24 GRABOUW - SWELLENDAM

FROM TAXI RANK IN GRABOUW INTO MAIN ROAD ALONG MAIN ROAD ONTO THE N2 PROCEED TO CALEDON, RIVERSONDEREND, TO SWELLENDAM THEN RIGHT TO THE MALL AND RETURN ALONG THE SAME ROUTE. GRABOUW - STERKSPRUIT

FROM GRABOUW PROCEED TO VILLIERSDORP LEFT ONTO R321 THROUGH VILLIERSDORP ALONG R43 RIGHT ONTO N1, R61 LAINGSBURG, BEAUFORT WEST THROUGH TO N1 TO THREE SISTERS ALONG TO RICHMOND THROUGH HANOVER ALONG COLESBURG AND TURN RIGHT TO JOIN R58 ALONG VENTERSTAD TO ALIWAL NORTH THROUGH TO LADY GREY TURN LEFT TO JOIN R392 TO HERSCHEL TO BLUEGUMS TO STERKSPRUIT AND RETURN SAME ROUTE ONLY DROP OFF. GRABOUW - WILLOWVALE

FROM GRABOUW THROUGH R43 TO VILLIERSDORP TO OVER HEX TURN RIGHT TO ROBERTSON R60 TO ASHTON TO TURN LEFT TO MONTAGU ALONG R62 TO BERRYDALE ALONG LADISMITH TO OUDTSHOORN THROUGH WILLOWMORE ALONG N9 TO ABERDEEN THROUGH GRAAFF REINET ALONG N9 TURN RIGHT TO CRADOCK, QUEENSTOWN, COFIMVABA TO R409 TO TSOMO THROUGH NGQAMAKHWE TURN LEFT TO N2 TO BUTTERWORTH ALONG TO DUTYWA AND TURN RIGHT TO WILLOWVALE AND RETURN ON THE SAME ROUTE ONLY DROP OFF. SCHOLARS SERVICES

THE CONTREVANCE OF TEADNEDE EDOM THETO DIACES OF DESTREMATE IN CONDITIN TO

THEIR RESPECTIVE SCHOOL NAMELY CALEDON BOLAND COLLEGE AND RETURN. TIMETABLE _____ MORNING TO FRIDAY: 07H00 TO 16H00 CONTRACT VALID FROM 01 JANUARY 2016 UNTIL 31 DECEMBER 2016. CHARTER SERVICES _____ FROM PICK UP POINTS IN GRABOUW TO POINTS WITHIN THE REPUBLIC OF SOUTH AFRICA AND RETURN. OP.8331575. (2) NGEWU ZUKILE Z ID NO 6505106013081. (3) DISTRICT: CALEDON. POSTAL ADDRESS: P.O. BOX 1038, GRABOUW, 7160 C/O MR P MLOTYWA P O BOX 12, MAIN ROAD, MFULENI, 7100. (4) ADDITIONAL AUTHORITY, PERMIT NO. 1853791/0 FROM NGEWU ZUKILE Z (11 X PASSENGERS, DISTRICT: CALEDON). (5) 1 X 11 PASSENGERS. (6) THE CONVEYANCE OF TAXI PASSENGERS. (7) AUTHORITY: Permit No. 1853791/0 847 ROOIDAKKE CAMP GRABOUW - GRABOUW _____ ADDITIONAL AUTHORITY _____ V23 GRABOUW - CLANWILLIAM FROM TAXI RANK AT THE PLAIN TO WORCESTER STREET INTO MAIN ROAD TO THE N2 PROCEED ALONG THE N2 TO SOMERSET WEST THEN TURN LEFT ONTO THE R44 TO STELLENBOSCH ALONG THE R44 TO WELLINGTON, MALAN, SOETENDAL, HERMON, HALE, MANSHOF, PORTERVILLE PROCEED ALONG THE R44 TO THE N7 THEN RIGHT TO CITRUSDAL TO CLAINWILLIAM AND RETURN SAME ALONG THE ROUTE. 843 LAASTE UITWEG CAMP GRABOUW - GRABOUW _____ FROM PARK STREET INTO OU KAAPSE ROAD INTO MAIN STREET INTO WORCESTER TO THE PLAIN IN GRABOUW AND RETURN ALONG THE SAME ROUTE. 844 BEVERLEY HILL CAMP GRABOUW - GRABOUW _____ FROM MARINUS STREET GRABOUW INTO GAFFLEY STREET INTO OU KAAPSE ROAD INTO MAIN STREET INTO WORCESTER TO THE PLAIN IN GRABOUW AND RETURN ALONG THE SAME ROUTE. 845 RUSSEL STREET CAMP GRABOUW - GRABOUW _____ FROM RUSSEL STREET GRABOUW INTO GAFFLEY STREET INTO OU KAAPSE ROAD INTO MAIN STREET INTO WORCESTER TO THE PLAIN IN GRABOUW AND RETURN ALONG THE SAME ROUTE. 846 WATERWERKERS CAMP GRABOUW - GRABOUW _____ FROM GAFFLEY STREET GRABOUW INTO OU KAAPSE ROAD INTO MAIN STREET INTO WORCESTER TO THE PLAIN IN GRABOUW AND RETURN ALONG THE SAME ROUTE. 847 ROOIDAKKE CAMP GRABOUW - GRABOUW _____ FROM PARK STREET ROOIDAKKE CAMP GRABOUW INTO OU KAAPSE ROAD INTO MAIN STREET INTO WORCESTER STREET TO THE PLAIN IN GRABOUW AND RETURN ALONG THE SAME ROUTE. 848 ROOIDAKKE CAMP GRABOUW - GRABOUW _____ FROM INDUSTRIAL STREET ROOIDAKKE CAMP GRABOUW INTO OU KAAPSE ROAD INTO MAIN STREET INTO WORCESTER TO THE PLAIN IN GRABOUW AND RETURN ALONG THE SAME ROUTE. 700 GRABOUW - VILJOENSHOOP ROAD רסאש שאעד סאווע איי פטרססדיים רסאסרווא דבייי דאוירה אאדא פייססייס דרטיי דאוייה

PALMIETRIVIER FARM LEFT INTO N2 RIGHT INTO VILJOENSHOOP ROAD RIGHT INTO LORRAINE FARM LEFT INTO SHERWOOD FARM RIGHT INTO MARDALE FARM LEFT INTO WENKEM FARM LEFT INTO FRUIT DESPATCH LEFT INTO NORHAM FARM LEFT INTO VALLEY GREEN FARM RIGHT INTO MORESON FARM LEFT INTO MERRYELS FARM LEFT INTO ERICA FARM RIGHT INTO SONOP FARM LEFT INTO HELPMEKAAR FARM LEFT INTO FINE FARM LEFT INTO REST-ON-WOLD FARM RIGHT INTO BEA BURN FARM AUKDEARN FARM LEFT INTO WATERBLOM FARM LEFT INTO ROSENHOF FARM, CULEMBORG AND BERG EN DAL FARMS RETURN TO ROSENHOF LEFT INTO SPIOENKOP FARM LEFT INTO CANNINGCROFT FARM LEFT INTO SUNRIDGE FARM LEFT INTO WITERSET FARM RIGHT INTO BREEVLEI FARM RIGHT INTO TEXEL FARM RETURN TO BREEVLEI FARM RIGHT INTO BOERANG FARM RETURN TO SPIOENKOP FARM LEFT INTO LORRAINE FARM AND WAPADSKLOOF FARM RETURN TO SPIOENKOP FARM LEFT TO NIEMANSDRIVIER FARM AND PROTEA FARM RETURN TO SPIOENKOP FARM LEFT TO MATSI MAJURI FARM LEFT TO KRABBEFONTEIN FARM LEFT TO MONTEITH FARM RIGHT TO GEELBEKSVLEI FARM AND RETURN TO MORESON FARM LEFT TO PENTLANDS AND ARIESKRAAL FARMS RIGHT TO JUTLAND FARM LEFT TO ARUMDALE FARM LEFT TO KENTUCKY FARM RETURN TO LORRAINE FARM (HUXTER) LEFT TO DENNEGEUR FARM LEFT TO FLIGHT FARM LEFT TO DENNEGEURSKOOL RIGHT TO APPLEHWAITE FARM LEFT TO REMHOOGTE FARM LEFT TO EBENNAESER FARM RIGHT TO ELDORADO FARM RIGHT TO ONDER MISPAH FARM LEFT TO MON DESIR FARM LEFT TO OCEANIC FARM AND PANORAMA LEFT TO BO-MISPAH FARM LEFT TO GELUKSWAARTS FARM VILJOENSHOOP ROAD AND RETURN ALONG THE SAME ROUTE.

800 GRABOUW - HOUW HOEK

FROM TAXI RANK ON THE LEFT SIDE OF MAIN STREET GRABOUW, ALONG MAIN ROAD, LEFT AT THE ROBOT TO THE N2, LEFT ONTO N2, ALONG N2 TO THE TURN-OFF TO GLEN FRUIN, RIGHT TO GLEN FRUIN, TURN AROUND AT GLEN FRUIN AND RETURN TO N2, RIGHT ONTO N2, ALONG N2 TO PATRYSLAAGTE TURN-OFF, LEFT AT PATRYSLAAGTE, TO PATRYSLAAGTE AND RETURN TO N2, LEFT ONTO N2, ALONG N2 TO TURN-OFF TO THE VALLEY, RIGHT TO THE VALLEY AND RETURN TO N2, RIGHT INTO N2 TO HOUW HOEK FARM STALL HOUW HOEK AND RETURN ALONG THE SAME ROUTE. T52 GRABOUW - ELLIOTDALE

FROM GRABOUW PROCEED TO VILLIERSDORP LEFT ONTO R321 ALONG R321 THROUGH VILLIERSDOPR ALONG R43 RIGHT ONTO N1, R61, LIANGSBURG, BEAUFORT WEST, GRAAF REINET, PEARSTON, SOMERSET EAST, BEDFORT, ADELAIDE, FORT BEAUFORT, ALICE, QONCE, QUMRHA, BUTTERWORTH, IDUTYWA, UMTATA, MQAUNDULI, ELLIOTDALE AND RETURN VIA THE SAME ROUTE.

F32 GRABOUW - GRABOUW

FROM SITE VIEW GRABOUW RIGHT INTO TEN BRINK STREET LEFT INTO STANLEY SHUMA STREET RIGHT INTO BOS STREET LEFT INTO GAFFLEY STREET RIGHT INTO OU KAAPSE ROAD LEFT INTO MAIN ROAD LEFT INTO WORCESTER STREET RIGHT TILL THE SQUARE GRABOUW AND RETURN ALONG THE SAME ROUTE. E92 MOLTENO FARM GRABOUW - GRABOUW

FROM MOLTENO FARM GRABOUW , LEFT ONTO R321, RIGHT INTO MAIN ROAD, GRABOUW, RIGHT INTO WORCESTER STREET, RIGHT INTO TAXI RANK AT AND RETURN ALONG THE SAME ROUTE. 850 GRABOUW - MATATIELE

FROM TAXI RANK IN GRABOUW, INTO MAIN ROAD, LEFT INTO R321, ALONG R321 THROUGH VILLIERSDORP, ALONG R43, RIGHT INTO N1, ALONG N1 TO BEAUFORT WEST, RIGHT INTO R61 THROUGH GRAAFF REINETTE, ALONG N9 TO MIDDLEBURG, ALONG R56 THROUGH STEYNSBURG, MOLTENO, DORDRECHT, INDWE, ELLIOT, UGIE, MACLEAR, MOUNT FLETCHER TO MATATIELE AND RETURN ALONG THE SAME ROUTE. D92 GRABOUW - CALEDON

FROM TAXI RANK ON THE PLAIN GRABOUW, LEFT INTO WORCESTER STREET, LEFT INTO MAIN ROAD, ALONG MAIN ROAD, LEFT ONTO N2, ALONG N2 TO CALEDON, RIGHT INTO HOOP STREET TURN-OFF, ALONG HOOP STREET TO POST OFFICE IN HOOP STREET CALEDON AND RETURN ALONG THE SAME ROUTE. F66 ROOIDAKKE GRABOUW - GRABOUW FROM GRAVEL ROAD ROOIDAKKE SQUATTER CAMP GRABOUW, INTO STEENBRAS ROAD, RIGHT INTO OLD CAPE ROAD, INTO HILLSIDE MAIN ROAD, INTO MELROSE PLACE, RIGHT INTO BOS STREET, LEFT INTO GAFFLEY STREET, RIGHT INTO OLD CAPE ROAD, LEFT INTO WORCESTER STREET TO TAXI RANK AT THE PLAIN GRABOUW AND RETURN ALONG THE SAME ROUTE. 698 GRABOUW - HERMANUS _____ FROM TAXI RANK AT SHOPRITE GRABOUW LEFT INTO MAIN ROAD RIGHT ONTO N2 RIGHT TO HELDERFONTEIN RIGHT TO GLEM FRUIN FARM LEFT TO KROMCO FACTORY AND DE RUST FARM RETURN TO N2 LEFT INTO LEBANON RETURN TO N2 LEFT TO HOUWHOEK RETRUN TO N2 LEFT TO BOTRIVER RETURN TO N2 LEFT TO HERMANUS ROAD ALONG HERMANUS ROAD TILL HERMANUS AND RETURN ALONG THE SAME ROUTE. T22 GRABOUW - QUMBU _____ FROM GRABOUW, VILLIERSDORP ALONG WORCESTER TO N1, TOUSRIVER ALONG BEAUFORT WEST TO GRAAF REINET, CRADOCK, QUEENSTOWN, NGCOBO, UMTATA, N2 QUMBU AND RETURN. G32 GRABOUW - MATATIELE -------FROM TAXI RANK IN GRABOUW, INTO MAIN ROAD, ALONG MAIN ROAD, LEFT ONTO N2, ALONG N2 TO KOKSTAD, LEFT INTO R56 TO TAXI RANK IN MATATIELE AND RETURN ALONG THE SAME ROUTE. H71 GRABOUW - MQANDULI _____ FROM GRABOUW TAXI RANK, TURN LEFT TO MAIN ROAD AND THEN TURN LEFT TO N2 TO CALEDON, SWELLENDAM, RIVERSDAL, MOSSEL BAY, GEORGE, KNYSNA, PORT ELIZABETH, GRAHAMSTOWN, KING WILLIAMSTOWN TO R63 KOMGA, TURN LEFT TO N2 TO BUTTERWORTH, INDUTYWA THEN TURN RIGHT VIEDGESVILLE, ALONG UNKNOWN ROAD TO MQANDULI AT TAXI RANK AND RETURN. 981 GRABOUW - KLEINMOND -------FROM TAXI RANK IN GRABOUW, LEFT INTO WORCESTER STREET, LEFT INTO MAIN ROAD, ONTO N2, LEFT AT GRAVEL ROAD AT BOTRIVER (R43), RIGHT ONTO R44, ALONG R44 TO MAIN ROAD KLEINMOND, RIGHT INTO FYNBOS STREET TO SQUATTER CAMP AT KLEINMOND AND RETURN ALONG THE SAME ROUTE. N57 GRABOUW - UMTATA _____ FROM GRABOUW TAXI RANK TO WORCESTER STREET, LEFT TO MAIN ROAD, LEFT TO R321 TO VILLIERSDORP TO WORCESTER AND RIGHT ON N1 TO BEAUFORT WEST TURN RIGHT ON R61 TO ABEDEEN LEFT ON N10 TO GRAAFF-REINET, THROUGH TO CRADOCK TO TARKASTAD TO QUEENSTOWN TO COFIMVABA TO NGCOBO TO UMTATA AND RETURN ON THE SAME ROUTE. D51 GRABOUW - BEVERLEY-HILLS INFORMAL SETTLEMENT _____ FROM TAXI RANK AT GRABOUW LEFT INTO WORCESTER STREET RIGHT INTO MAIN STREET RIGHT INTO OU KAAPSE ROAD LEFT INTO GAFFLEY STREET LEFT INTO MARINUS STREET TILL BEVERLY-HILLS INFORMAL SETTLEMENT GRABOUW AND RETURN ALONG THE SAME ROUTE. 981 GRABOUW - KLEINMOND _____ FROM TAXI RANK IN GRABOUW, LEFT INTO WORCESTER STREET, LEFT INTO MAIN

ALONG R44 TO MAIN ROAD KLEINMOND, RIGHT INTO FYNBOS STREET TO SQUATTER CAMP AT KLEINMOND AND RETURN ALONG THE SAME ROUTE. D49 GRABOUW - SLANGPARK INFORMAL SETTLEMENT _____ FROM TAXI RANK AT GRABOUW LEFT INTO WORCESTER STREET RIGHT INTO MAIN STREET RIGHT INTO OU KAAPSE ROAD LEFT INTO GAFFLEY STREET RIGHT INTO BOS STREET LEFT INTO JAN VAN ECK STREET TILL SLANGPARK INFORMAL SETTLEMENT GRABOUW AND RETURN ALONG THE SAME ROUTE. D52 GRABOUW - RUSSELSTRAAT INFORMAL SETTLEMENT _____ FROM TAXI RANK AT GRABOUW LEFT INTO WORCESTER STREET RIGHT INTO MAIN STREET RIGHT INTO OU KAAPSE ROAD LEFT INTO GAFFLEY STREET RIGHT INTO BOS STREET TILL RUSSEL STREET INFORMAL SETTLEMENT GRABOUW AND RETURN ALONG THE SAME ROUTE. D53 GRABOUW - WATERWORKS INFORMAL SETTLEMENT FROM TAXI RANK AT GRABOUW LEFT INTO WORCESTER STREET RIGHT INTO MAIN STREET RIGHT INTO OU KAAPSE ROAD LEFT INTO GAFFLEY STREET TILL WATERWORKS INFORMAL SETTLEMENT GRABOUW AND RETURN ALONG THE SAME ROUTE. D54 GRABOUW - ROOIDAKKE INFORMAL SETTLEMENT FROM TAXI RANK AT GRABOUW LEFT INTO WORCESTER STREET RIGHT INTO MAIN STREET RIGHT INTO OU KAAPSE ROAD RIGHT INTO PARK STREET TILL ROOIDAKKE INFORMAL SETTLEMENT GRABOUW AND RETURN ALONG THE SAME ROUTE. D55 GRABOUW - ROOIDAKKE INFORMAL SETTLEMENT _____ FROM TAXI RANK AT GRABOUW LEFT INTO WORCESTER STREET RIGHT INTO MAIN STREET RIGHT INTO OU KAAPSE ROAD RIGHT INTO INDUSTRIAL ROAD TILL ROOIDAKKE INFORMAL SETTLEMENT GRABOUW AND RETURN ALONG THE SAME ROUTE. D92 GRABOUW - CALEDON _____ FROM TAXI RANK ON THE PLAIN GRABOUW, LEFT INTO WORCESTER STREET, LEFT INTO MAIN ROAD, ALONG MAIN ROAD, LEFT ONTO N2, ALONG N2 TO CALEDON, RIGHT INTO HOOP STREET TURN-OFF, ALONG HOOP STREET TO POST OFFICE IN HOOP STREET CALEDON AND RETURN ALONG THE SAME ROUTE. E92 MOLTENO FARM GRABOUW - GRABOUW FROM MOLTENO FARM GRABOUW , LEFT ONTO R321, RIGHT INTO MAIN ROAD, GRABOUW, RIGHT INTO WORCESTER STREET, RIGHT INTO TAXI RANK AT AND RETURN ALONG THE SAME ROUTE. F8 GRABOUW - SOMERSET WEST _____ FROM TAXI RANK IN GRABOUW, LEFT INTO WORCESTER STREET, INTO MAIN ROAD, RIGHT INTO OLD CAPE ROAD, LEFT INTO GAFFLEY ROAD, RIGHT INTO BOS STREET, LEFT INTO OLD CAPE ROAD, RIGHT ONTO N2, ALONG N2 TOWARDS SOMERSET WEST, RIGHT INTO VICTORIA STREET, LEFT INTO SARGEANT STREET, RIGHT INTO OAK STREET, LEFT INTO SPYKER STREET, RIGHT INTO DE BEERS LANE TO SOMERSET WEST RAILWAY STATION, INTO VICTORIA STREET, RIGHT INTO MAIN ROAD TO SHOPRITE SOMERSET WEST AND RETURN ALONG THE SAME ROUTE SUBJECT TO THE CONDITION THAT PASSENGERS ARE ONLY DROPPED-OFF IN SOMERSET WEST AND NOT PICKED-UP. F31 GRABOUW - GRABOUW _____ FROM MBEKI STREET GRABOUW RIGHT INTO DZUVHUHO STREET RIGHT INTO JAN VAN ECK STREET RIGHT INTO OU KAAPSE ROAD LEFT INTO MAIN ROAD LEFT INTO

ECK STREET RIGHT INTO OU KAAPSE ROAD LEFT INTO MAIN ROAD LEFT INTO WORCESTER STREET RIGHT TILL THE SQUARE GRABOUW AND RETURN ALONG THE SAME ROUTE.

FROM SITE VIEW GRABOUW RIGHT INTO TEN BRINK STREET LEFT INTO STANLEY SHUMA STREET RIGHT INTO BOS STREET LEFT INTO GAFFLEY STREET RIGHT INTO OU KAAPSE ROAD LEFT INTO MAIN ROAD LEFT INTO WORCESTER STREET RIGHT TILL THE SQUARE GRABOUW AND RETURN ALONG THE SAME ROUTE. F46 GRABOUW - BOTRIVER

FROM TAXI RANK ON THE PLAIN GRABOUW, LEFT INTO WORCESTER STREET, LEFT INTO MAIN ROAD, ALONG MAIN ROAD, LEFT ONTO N2, ALONG N2, LEFT AT TURN-OFF TO BOTRIVER INTO GRAVENUEL ROAD (R43), INTO PLANTATION ROAD, INTO RANKING FACILITY AT BOTRIVER AND RETURN ALONG THE SAME ROUTE.

F66 ROOIDAKKE GRABOUW - GRABOUW

FROM GRAVEL ROAD ROOIDAKKE SQUATTER CAMP GRABOUW, INTO STEENBRAS ROAD, RIGHT INTO OLD CAPE ROAD, INTO HILLSIDE MAIN ROAD, INTO MELROSE PLACE, RIGHT INTO BOS STREET, LEFT INTO GAFFLEY STREET, RIGHT INTO OLD CAPE ROAD, LEFT INTO WORCESTER STREET TO TAXI RANK AT THE PLAIN GRABOUW AND RETURN ALONG THE SAME ROUTE.

V24 GRABOUW - SWELLENDAM

FROM TAXI RANK IN GRABOUW INTO MAIN ROAD ALONG MAIN ROAD ONTO THE N2 PROCEED TO CALEDON, RIVERSONDEREND, TO SWELLENDAM THEN RIGHT TO THE MALL AND RETURN ALONG THE SAME ROUTE.

V25 GRABOUW - RIVERSONDEREND

FROM TAXI RANK IN GRABOUW INTO MAIN ROAD LEFT ONTO THE N2 ALONG THE N2 TO CALEDON PROCEED TO THE MAIN ROAD IN RIVIERSONDEREND AND RETURN ALONG THE SAME ROUTE.

V44 GRABOUW - SOMERSET MALL

FROM GRABOUW TAXI RANK INTO MAIN ROAD ALONG MAIN ROAD TO N2 THEN RIGHT TO THE N2 PROCEED TO SOMERSET THEN LEFT R44 THEN LEFT TO SOMERSET MALL AND NO PICKING UP ALONG THE SAME ROUTE.

V45 GRABOUW - VYEBOM

FROM TAXI RANK AT SHOPRITE GRABOUW, TURN RIGHT INTO MAIN ROAD, TURN LEFT ONTO R321 INTO NUWEBERG ROAD TO R321. ALONG R321 TO DROSTERSNES, OUTOLL FARM, RETIEF FARM AND PIERRE FARM THEN TURN LEFT TO DIE ERF FARM, MORESON FARM, ALAFONTANA FARM, BOESMANSRUG FARM, OUWERF FARM, GREYMEAD FARM AND VYEBOOM CO-OPERATION THEN TURN RIGHT ONTO THE R321 TO RUSTFONTEIN FARM, HOUTVELD FARM, STILLEHOOP FARM, TWAALFFONTEIN FARM AND ROOIDAKKE FARM THEN TURN RIGHT TO QUEEN-ANNE FARM, LEFT TO VYEBOOM WINKEL ON R321 AND RETURN ALONG THE SAME ROUTE.

GRABOUW - STERKSPRUIT

ROM GRABOUW PROCEED TO VILLIERSDORP LEFT ONTO R321 THROUGH VILLIERSDORP ALONG R43 RIGHT ONTO N1, R61 LAINGSBURG, BEAUFORT WEST THROUGH TO N1 TO THREE SISTERS ALONG TO RICHMOND THROUGH HANOVER ALONG COLESBURG AND TURN RIGHT TO JOIN R58 ALONG VENTERSTAD TO ALIWAL NORTH THROUGH TO LADY GREY TURN LEFT TO JOIN R392 TO HERSCHEL TO BLUEGUMS TO STERKSPRUIT AND RETURN SAME ROUTE ONLY DROP OFF.

GRABOUW - WILLOWVALE

FROM GRABOUW THROUGH R43 TO VILLIERSDORP TO OVER HEX TURN RIGHT TO ROBERTSON R60 TO ASHTON TO TURN LEFT TO MONTAGU ALONG R62 TO BERRYDALE ALONG LADISMITH TO OUDTSHOORN THROUGH WILLOWMORE ALONG N9 TO ABERDEEN THROUGH GRAAFF REINET ALONG N9 TURN RIGHT TO CRADOCK, QUEENSTOWN,

DDOTEN ENDM DETIIDN

BUTTERWORTH ALONG TO DUTYWA AND TURN RIGHT TO WILLOWVALE AND RETURN ON THE SAME ROUTE ONLY DROP OFF.

OP.8331576. (2) SIYAKHULA OVERBERG BUS SERVICES (PTY)LTD ID NO 201410032607. (3) DISTRICT: CALEDON. POSTAL ADDRESS: P O BOX 291, GRABOUW, 7160 C/O MR P MLOTYWA P O BOX 12, MAIN ROAD, MFULENI, 7100. (4) ADDITIONAL AUTHORITY, PERMIT NO. 521596/1 FROM SIYAKHULA OVERBERG BUS SERVICES (PTY)LTD (13 X PASSENGERS, DISTRICT: CALEDON). (5) 1 X 13 PASSENGERS. (6) THE CONVEYANCE OF TAXI PASSENGERS. (7) AUTHORITY: Permit No. 521596/1 949 GRABOUW - VILLIERSDORP _____ ADDITIONAL AUTHORITY 843 LAASTE UITWEG CAMP GRABOUW - GRABOUW ------FROM PARK STREET INTO OU KAAPSE ROAD INTO MAIN STREET INTO WORCESTER TO THE PLAIN IN GRABOUW AND RETURN ALONG THE SAME ROUTE. 844 BEVERLEY HILL CAMP GRABOUW - GRABOUW _____ FROM MARINUS STREET GRABOUW INTO GAFFLEY STREET INTO OU KAAPSE ROAD INTO MAIN STREET INTO WORCESTER TO THE PLAIN IN GRABOUW AND RETURN ALONG THE SAME ROUTE. 845 RUSSEL STREET CAMP GRABOUW - GRABOUW _____ FROM RUSSEL STREET GRABOUW INTO GAFFLEY STREET INTO OU KAAPSE ROAD INTO MAIN STREET INTO WORCESTER TO THE PLAIN IN GRABOUW AND RETURN ALONG THE SAME ROUTE. 846 WATERWERKERS CAMP GRABOUW - GRABOUW _____ FROM GAFFLEY STREET GRABOUW INTO OU KAAPSE ROAD INTO MAIN STREET INTO WORCESTER TO THE PLAIN IN GRABOUW AND RETURN ALONG THE SAME ROUTE. 847 ROOIDAKKE CAMP GRABOUW - GRABOUW ------FROM PARK STREET ROOIDAKKE CAMP GRABOUW INTO OU KAAPSE ROAD INTO MAIN STREET INTO WORCESTER STREET TO THE PLAIN IN GRABOUW AND RETURN ALONG THE SAME ROUTE. 848 ROOIDAKKE CAMP GRABOUW - GRABOUW _____ FROM INDUSTRIAL STREET ROOIDAKKE CAMP GRABOUW INTO OU KAAPSE ROAD INTO MAIN STREET INTO WORCESTER TO THE PLAIN IN GRABOUW AND RETURN ALONG THE SAME ROUTE. 700 GRABOUW - VILJOENSHOOP ROAD _____ FROM TAXI RANK AT SHOPRITE GRABOUW LEFT INTO MAIN STREET RIGHT INTO PALMIETRIVIER FARM LEFT INTO N2 RIGHT INTO VILJOENSHOOP ROAD RIGHT INTO LORRAINE FARM LEFT INTO SHERWOOD FARM RIGHT INTO MARDALE FARM LEFT INTO WENKEM FARM LEFT INTO FRUIT DESPATCH LEFT INTO NORHAM FARM LEFT INTO VALLEY GREEN FARM RIGHT INTO MORESON FARM LEFT INTO MERRYELS FARM LEFT INTO ERICA FARM RIGHT INTO SONOP FARM LEFT INTO HELPMEKAAR FARM LEFT INTO FINE FARM LEFT INTO REST-ON-WOLD FARM RIGHT INTO BEA BURN FARM AUKDEARN FARM LEFT INTO WATERBLOM FARM LEFT INTO ROSENHOF FARM, CULEMBORG AND BERG EN DAL FARMS RETURN TO ROSENHOF LEFT INTO SPIOENKOP FARM LEFT INTO CANNINGCROFT FARM LEFT INTO SUNRIDGE FARM LEFT INTO WITERSET FARM RIGHT INTO BREEVLEI FARM RIGHT INTO TEXEL FARM RETURN TO BREEVLEI FARM RIGHT INTO BOERANG FARM RETURN TO SPIOENKOP FARM LEFT INTO LORRAINE FARM AND WAPADSKLOOF FARM RETURN TO SPIOENKOP FARM LEFT TO NIEMANSDRIVIER FARM AND TO SPIOENKOP FARM LEFT TO MATSI MAJURI FARM LEFT TO KRABBEFONTEIN FARM LEFT TO MONTEITH FARM RIGHT TO GEELBEKSVLEI FARM AND RETURN TO MORESON FARM LEFT TO PENTLANDS AND ARIESKRAAL FARMS RIGHT TO JUTLAND FARM LEFT TO ARUMDALE FARM LEFT TO KENTUCKY FARM RETURN TO LORRAINE FARM (HUXTER) LEFT TO DENNEGEUR FARM LEFT TO FLIGHT FARM LEFT TO DENNEGEURSKOOL RIGHT TO APPLEHWAITE FARM LEFT TO REMHOOGTE FARM LEFT TO EBENNAESER FARM RIGHT TO ELDORADO FARM RIGHT TO ONDER MISPAH FARM LEFT TO MON DESIR FARM LEFT TO OCEANIC FARM AND PANORAMA LEFT TO BO-MISPAH FARM LEFT TO GELUKSWAARTS FARM VILJOENSHOOP ROAD AND RETURN ALONG THE SAME ROUTE. 800 GRABOUW - HOUW HOEK

FROM TAXI RANK ON THE LEFT SIDE OF MAIN STREET GRABOUW, ALONG MAIN ROAD, LEFT AT THE ROBOT TO THE N2, LEFT ONTO N2, ALONG N2 TO THE TURN-OFF TO GLEN FRUIN, RIGHT TO GLEN FRUIN, TURN AROUND AT GLEN FRUIN AND RETURN TO N2, RIGHT ONTO N2, ALONG N2 TO PATRYSLAAGTE TURN-OFF, LEFT AT PATRYSLAAGTE, TO PATRYSLAAGTE AND RETURN TO N2, LEFT ONTO N2, ALONG N2 TO TURN-OFF TO THE VALLEY, RIGHT TO THE VALLEY AND RETURN TO N2, RIGHT INTO N2 TO HOUW HOEK FARM STALL HOUW HOEK AND RETURN ALONG THE SAME ROUTE. T52 GRABOUW - ELLIOTDALE

FROM GRABOUW PROCEED TO VILLIERSDORP LEFT ONTO R321 ALONG R321 THROUGH VILLIERSDOPR ALONG R43 RIGHT ONTO N1, R61, LIANGSBURG, BEAUFORT WEST, GRAAF REINET, PEARSTON, SOMERSET EAST, BEDFORT, ADELAIDE, FORT BEAUFORT, ALICE, QONCE, QUMRHA, BUTTERWORTH, IDUTYWA, UMTATA, MQAUNDULI, ELLIOTDALE AND RETURN VIA THE SAME ROUTE.

F32 GRABOUW - GRABOUW

FROM SITE VIEW GRABOUW RIGHT INTO TEN BRINK STREET LEFT INTO STANLEY SHUMA STREET RIGHT INTO BOS STREET LEFT INTO GAFFLEY STREET RIGHT INTO OU KAAPSE ROAD LEFT INTO MAIN ROAD LEFT INTO WORCESTER STREET RIGHT TILL THE SQUARE GRABOUW AND RETURN ALONG THE SAME ROUTE. E92 MOLTENO FARM GRABOUW - GRABOUW

FROM MOLTENO FARM GRABOUW , LEFT ONTO R321, RIGHT INTO MAIN ROAD, GRABOUW, RIGHT INTO WORCESTER STREET, RIGHT INTO TAXI RANK AT AND RETURN ALONG THE SAME ROUTE. 850 GRABOUW - MATATIELE

FROM TAXI RANK IN GRABOUW, INTO MAIN ROAD, LEFT INTO R321, ALONG R321 THROUGH VILLIERSDORP, ALONG R43, RIGHT INTO N1, ALONG N1 TO BEAUFORT WEST, RIGHT INTO R61 THROUGH GRAAFF REINETTE, ALONG N9 TO MIDDLEBURG, ALONG R56 THROUGH STEYNSBURG, MOLTENO, DORDRECHT, INDWE, ELLIOT, UGIE, MACLEAR, MOUNT FLETCHER TO MATATIELE AND RETURN ALONG THE SAME ROUTE. D92 GRABOUW - CALEDON

FROM TAXI RANK ON THE PLAIN GRABOUW, LEFT INTO WORCESTER STREET, LEFT INTO MAIN ROAD, ALONG MAIN ROAD, LEFT ONTO N2, ALONG N2 TO CALEDON, RIGHT INTO HOOP STREET TURN-OFF, ALONG HOOP STREET TO POST OFFICE IN HOOP STREET CALEDON AND RETURN ALONG THE SAME ROUTE. F66 ROOIDAKKE GRABOUW - GRABOUW

FROM GRAVEL ROAD ROOIDAKKE SQUATTER CAMP GRABOUW, INTO STEENBRAS ROAD, RIGHT INTO OLD CAPE ROAD, INTO HILLSIDE MAIN ROAD, INTO MELROSE PLACE, RIGHT INTO BOS STREET, LEFT INTO GAFFLEY STREET, RIGHT INTO OLD CAPE ROAD, LEFT INTO WORCESTER STREET TO TAXI RANK AT THE PLAIN GRABOUW AND RETURN ALONG THE SAME ROUTE. 698 GRABOUW - HERMANUS

FROM TAXI RANK AT SHOPRITE GRABOUW LEFT INTO MAIN ROAD RIGHT ONTO N2 RIGHT TO HELDERFONTEIN RIGHT TO GLEM FRUIN FARM LEFT TO KROMCO FACTORY AND DE RUST FARM RETURN TO N2 LEFT INTO LEBANON RETURN TO N2 LEFT TO HOUWHOEK RETRUN TO N2 LEFT TO BOTRIVER RETURN TO N2 LEFT TO HERMANUS ROAD ALONG HERMANUS ROAD TILL HERMANUS AND RETURN ALONG THE SAME ROUTE. T22 GRABOUW - QUMBU ------FROM GRABOUW, VILLIERSDORP ALONG WORCESTER TO N1, TOUSRIVER ALONG BEAUFORT WEST TO GRAAF REINET, CRADOCK, QUEENSTOWN, NGCOBO, UMTATA, N2 QUMBU AND RETURN. G32 GRABOUW - MATATIELE _____ FROM TAXI RANK IN GRABOUW, INTO MAIN ROAD, ALONG MAIN ROAD, LEFT ONTO N2, ALONG N2 TO KOKSTAD, LEFT INTO R56 TO TAXI RANK IN MATATIELE AND RETURN ALONG THE SAME ROUTE. H71 GRABOUW - MQANDULI _____ FROM GRABOUW TAXI RANK, TURN LEFT TO MAIN ROAD AND THEN TURN LEFT TO N2 TO CALEDON, SWELLENDAM, RIVERSDAL, MOSSEL BAY, GEORGE, KNYSNA, PORT ELIZABETH, GRAHAMSTOWN, KING WILLIAMSTOWN TO R63 KOMGA, TURN LEFT TO N2 TO BUTTERWORTH, INDUTYWA THEN TURN RIGHT VIEDGESVILLE, ALONG UNKNOWN ROAD TO MQANDULI AT TAXI RANK AND RETURN. 981 GRABOUW - KLEINMOND ------FROM TAXI RANK IN GRABOUW, LEFT INTO WORCESTER STREET, LEFT INTO MAIN ROAD, ONTO N2, LEFT AT GRAVEL ROAD AT BOTRIVER (R43), RIGHT ONTO R44, ALONG R44 TO MAIN ROAD KLEINMOND, RIGHT INTO FYNBOS STREET TO SQUATTER CAMP AT KLEINMOND AND RETURN ALONG THE SAME ROUTE. N57 GRABOUW - UMTATA _____ FROM GRABOUW TAXI RANK TO WORCESTER STREET, LEFT TO MAIN ROAD, LEFT TO R321 TO VILLIERSDORP TO WORCESTER AND RIGHT ON N1 TO BEAUFORT WEST TURN RIGHT ON R61 TO ABEDEEN LEFT ON N10 TO GRAAFF-REINET, THROUGH TO CRADOCK TO TARKASTAD TO QUEENSTOWN TO COFIMVABA TO NGCOBO TO UMTATA AND RETURN ON THE SAME ROUTE. D51 GRABOUW - BEVERLEY-HILLS INFORMAL SETTLEMENT _____ FROM TAXI RANK AT GRABOUW LEFT INTO WORCESTER STREET RIGHT INTO MAIN STREET RIGHT INTO OU KAAPSE ROAD LEFT INTO GAFFLEY STREET LEFT INTO MARINUS STREET TILL BEVERLY-HILLS INFORMAL SETTLEMENT GRABOUW AND RETURN ALONG THE SAME ROUTE. D49 GRABOUW - SLANGPARK INFORMAL SETTLEMENT _____ FROM TAXI RANK AT GRABOUW LEFT INTO WORCESTER STREET RIGHT INTO MAIN STREET RIGHT INTO OU KAAPSE ROAD LEFT INTO GAFFLEY STREET RIGHT INTO BOS STREET LEFT INTO JAN VAN ECK STREET TILL SLANGPARK INFORMAL SETTLEMENT GRABOUW AND RETURN ALONG THE SAME ROUTE. D52 GRABOUW - RUSSELSTRAAT INFORMAL SETTLEMENT _____ FROM TAXI RANK AT GRABOUW LEFT INTO WORCESTER STREET RIGHT INTO MAIN STREET RIGHT INTO OU KAAPSE ROAD LEFT INTO GAFFLEY STREET RIGHT INTO BOS STREET TILL RUSSEL STREET INFORMAL SETTLEMENT GRABOUW AND RETURN ALONG THE SAME ROUTE. D53 GRABOUW - WATERWORKS INFORMAL SETTLEMENT _____ FROM TAXI RANK AT GRABOUW LEFT INTO WORCESTER STREET RIGHT INTO MAIN STREET RIGHT INTO OU KAAPSE ROAD LEFT INTO GAFFLEY STREET TILL WATERWORKS TNEODMAT CEMPTEMENT COADOLIN AND DEVILON ATOMO THE CAME DOLIVE

D54 GRABOUW - ROOIDAKKE INFORMAL SETTLEMENT

FROM TAXI RANK AT GRABOUW LEFT INTO WORCESTER STREET RIGHT INTO MAIN STREET RIGHT INTO OU KAAPSE ROAD RIGHT INTO PARK STREET TILL ROOIDAKKE INFORMAL SETTLEMENT GRABOUW AND RETURN ALONG THE SAME ROUTE. D55 GRABOUW - ROOIDAKKE INFORMAL SETTLEMENT

FROM TAXI RANK AT GRABOUW LEFT INTO WORCESTER STREET RIGHT INTO MAIN STREET RIGHT INTO OU KAAPSE ROAD RIGHT INTO INDUSTRIAL ROAD TILL ROOIDAKKE INFORMAL SETTLEMENT GRABOUW AND RETURN ALONG THE SAME ROUTE. D92 GRABOUW - CALEDON

FROM TAXI RANK ON THE PLAIN GRABOUW, LEFT INTO WORCESTER STREET, LEFT INTO MAIN ROAD, ALONG MAIN ROAD, LEFT ONTO N2, ALONG N2 TO CALEDON, RIGHT INTO HOOP STREET TURN-OFF, ALONG HOOP STREET TO POST OFFICE IN HOOP STREET CALEDON AND RETURN ALONG THE SAME ROUTE. E92 MOLTENO FARM GRABOUW - GRABOUW

FROM MOLTENO FARM GRABOUW , LEFT ONTO R321, RIGHT INTO MAIN ROAD, GRABOUW, RIGHT INTO WORCESTER STREET, RIGHT INTO TAXI RANK AT AND RETURN ALONG THE SAME ROUTE. F8 GRABOUW - SOMERSET WEST

FROM TAXI RANK IN GRABOUW, LEFT INTO WORCESTER STREET, INTO MAIN ROAD, RIGHT INTO OLD CAPE ROAD, LEFT INTO GAFFLEY ROAD, RIGHT INTO BOS STREET, LEFT INTO OLD CAPE ROAD, RIGHT ONTO N2, ALONG N2 TOWARDS SOMERSET WEST, RIGHT INTO VICTORIA STREET, LEFT INTO SARGEANT STREET, RIGHT INTO OAK STREET, LEFT INTO SPYKER STREET, RIGHT INTO DE BEERS LANE TO SOMERSET WEST RAILWAY STATION, INTO VICTORIA STREET, RIGHT INTO MAIN ROAD TO SHOPRITE SOMERSET WEST AND RETURN ALONG THE SAME ROUTE SUBJECT TO THE CONDITION THAT PASSENGERS ARE ONLY DROPPED-OFF IN SOMERSET WEST AND NOT PICKED-UP.

GRABOUW - STERKSPRUIT

FROM GRABOUW PROCEED TO VILLIERSDORP LEFT ONTO R321 THROUGH VILLIERSDORP ALONG R43 RIGHT ONTO N1, R61 LAINGSBURG, BEAUFORT WEST THROUGH TO N1 TO THREE SISTERS ALONG TO RICHMOND THROUGH HANOVER ALONG COLESBURG AND TURN RIGHT TO JOIN R58 ALONG VENTERSTAD TO ALIWAL NORTH THROUGH TO LADY GREY TURN LEFT TO JOIN R392 TO HERSCHEL TO BLUEGUMS TO STERKSPRUIT AND RETURN SAME ROUTE ONLY DROP OFF.

GRABOUW - WILLOWVALE

FROM GRABOUW THROUGH R43 TO VILLIERSDORP TO OVER HEX TURN RIGHT TO ROBERTSON R60 TO ASHTON TO TURN LEFT TO MONTAGU ALONG R62 TO BERRYDALE ALONG LADISMITH TO OUDTSHOORN THROUGH WILLOWMORE ALONG N9 TO ABERDEEN THROUGH GRAAFF REINET ALONG N9 TURN RIGHT TO CRADOCK, QUEENSTOWN, COFIMVABA TO R409 TO TSOMO THROUGH NGQAMAKHWE TURN LEFT TO N2 TO BUTTERWORTH ALONG TO DUTYWA AND TURN RIGHT TO WILLOWVALE AND RETURN ON THE SAME ROUTE ONLY DROP OFF.

F31 GRABOUW - GRABOUW

FROM MBEKI STREET GRABOUW RIGHT INTO DZUVHUHO STREET RIGHT INTO JAN VAN ECK STREET RIGHT INTO OU KAAPSE ROAD LEFT INTO MAIN ROAD LEFT INTO WORCESTER STREET RIGHT TILL THE SQUARE GRABOUW AND RETURN ALONG THE SAME ROUTE.

F32 GRABOUW - GRABOUW

FROM SITE VIEW GRABOUW RIGHT INTO TEN BRINK STREET LEFT INTO STANLEY SHUMA STREET RIGHT INTO BOS STREET LEFT INTO GAFFLEY STREET RIGHT INTO OU KAAPSE ROAD LEFT INTO MAIN ROAD LEFT INTO WORCESTER STREET RIGHT TILL THE SQUARE GRABOUW AND RETURN ALONG THE SAME ROUTE. F46 GRABOUW - BOTRIVER

FROM TAXI RANK ON THE PLAIN GRABOUW, LEFT INTO WORCESTER STREET, LEFT INTO MAIN ROAD, ALONG MAIN ROAD, LEFT ONTO N2, ALONG N2, LEFT AT TURN-OFF TO BOTRIVER INTO GRAVENUEL ROAD (R43), INTO PLANTATION ROAD, INTO RANKING FACILITY AT BOTRIVER AND RETURN ALONG THE SAME ROUTE. F66 ROOIDAKKE GRABOUW - GRABOUW

FROM GRAVEL ROAD ROOIDAKKE SQUATTER CAMP GRABOUW, INTO STEENBRAS ROAD, RIGHT INTO OLD CAPE ROAD, INTO HILLSIDE MAIN ROAD, INTO MELROSE PLACE, RIGHT INTO BOS STREET, LEFT INTO GAFFLEY STREET, RIGHT INTO OLD CAPE ROAD, LEFT INTO WORCESTER STREET TO TAXI RANK AT THE PLAIN GRABOUW AND RETURN ALONG THE SAME ROUTE.

V23 GRABOUW - CLANWILLIAM

FROM TAXI RANK AT THE PLAIN TO WORCESTER STREET INTO MAIN ROAD TO THE N2 PROCEED ALONG THE N2 TO SOMERSET WEST THEN TURN LEFT ONTO THE R44 TO STELLENBOSCH ALONG THE R44 TO WELLINGTON, MALAN, SOETENDAL, HERMON, HALE, MANSHOF, PORTERVILLE PROCEED ALONG THE R44 TO THE N7 THEN RIGHT TO CITRUSDAL TO CLAINWILLIAM AND RETURN SAME ALONG THE ROUTE. V24 GRABOUW - SWELLENDAM

FROM TAXI RANK IN GRABOUW INTO MAIN ROAD ALONG MAIN ROAD ONTO THE N2 PROCEED TO CALEDON, RIVERSONDEREND, TO SWELLENDAM THEN RIGHT TO THE MALL AND RETURN ALONG THE SAME ROUTE.

V25 GRABOUW - RIVERSONDEREND

FROM TAXI RANK IN GRABOUW INTO MAIN ROAD LEFT ONTO THE N2 ALONG THE N2 TO CALEDON PROCEED TO THE MAIN ROAD IN RIVIERSONDEREND AND RETURN ALONG THE SAME ROUTE.

V44 GRABOUW - SOMERSET MALL

FROM GRABOUW TAXI RANK INTO MAIN ROAD ALONG MAIN ROAD TO N2 THEN RIGHT TO THE N2 PROCEED TO SOMERSET THEN LEFT R44 THEN LEFT TO SOMERSET MALL AND NO PICKING UP ALONG THE SAME ROUTE.

V45 GRABOUW - VYEBOM

FROM TAXI RANK AT SHOPRITE GRABOUW, TURN RIGHT INTO MAIN ROAD, TURN LEFT ONTO R321 INTO NUWEBERG ROAD TO R321. ALONG R321 TO DROSTERSNES, OUTOLL FARM, RETIEF FARM AND PIERRE FARM THEN TURN LEFT TO DIE ERF FARM, MORESON FARM, ALAFONTANA FARM, BOESMANSRUG FARM, OUWERF FARM, GREYMEAD FARM AND VYEBOOM CO-OPERATION THEN TURN RIGHT ONTO THE R321 TO RUSTFONTEIN FARM, HOUTVELD FARM, STILLEHOOP FARM, TWAALFFONTEIN FARM AND ROOIDAKKE FARM THEN TURN RIGHT TO QUEEN-ANNE FARM, LEFT TO VYEBOOM WINKEL ON R321 AND RETURN ALONG THE SAME ROUTE.

OP.8331577. (2) BIDI AMOS A ID NO 4702085630082. (3) DISTRICT: CALEDON. POSTAL ADDRESS: P O BOX 291, GRABOUW, 7160 C/O MR P MLOTYWA P O BOX 12, MAIN ROAD, MFULENI, 7100. (4) ADDITIONAL AUTHORITY, PERMIT NO. 1623767/14 FROM BIDI AMOS A (15 X PASSENGERS, DISTRICT: CALEDON). (5) 1 X 15 PASSENGERS. (6) THE CONVEYANCE OF TAXI PASSENGERS. (7) AUTHORITY: Permit No. 1623767/14

697 GRABOUW - PINEVIEW

This gazette is also available free online at www.gpwonline.co.za

699 GRABOUW - VILLIERSDORP 700 GRABOUW - VILJOENSHOOP ROAD _____ 847 ROOIDAKKE CAMP GRABOUW - GRABOUW _____ 964 GRABOUW - KHAYELITSHA _____ 981 GRABOUW - KLEINMOND _____ D49 GRABOUW - SLANGPARK INFORMAL SETTLEMENT _____ D50 GRABOUW - LAASTE UITWEG INFORMAL SETTLEMENT _ _ _ _ _ _ _ _ _ _ _____ D51 GRABOUW - BEVERLEY-HILLS INFORMAL SETTLEMENT _____ D52 GRABOUW - RUSSELSTRAAT INFORMAL SETTLEMENT _____ D53 GRABOUW - WATERWORKS INFORMAL SETTLEMENT _____ D54 GRABOUW - ROOIDAKKE INFORMAL SETTLEMENT _____ D55 GRABOUW - ROOIDAKKE INFORMAL SETTLEMENT ----------_____ D92 GRABOUW - CALEDON _____ E92 MOLTENO FARM GRABOUW - GRABOUW _____ F8 GRABOUW - SOMERSET WEST F31 GRABOUW - GRABOUW ------F32 GRABOUW - GRABOUW _____ F46 GRABOUW - BOTRIVER _____ F66 ROOIDAKKE GRABOUW - GRABOUW ______ V23 GRABOUW - CLANWILLIAM V24 GRABOUW - SWELLENDAM V25 GRABOUW - RIVERSONDEREND _____ V44 GRABOUW - SOMERSET MALL _____ V45 GRABOUW - VYEBOOM _____ 698 GRABOUW - HERMANUS _____ T22 GRABOUW - QUMBU ------627 GRABOUW - MOUNT FLETCHER ------850 GRABOUW - MATATIELE _____ G32 GRABOUW - MATATIELE _____

H71 GRABOUW - MQANDULI N57 GRABOUW - UMTATA _____ T52 GRABOUW - ELLIOTDALE _____ V26 GRABOUW - TSOLO _____ SCHOLAR SERVICE _____ CHARTER SERVICE (RSA) -----ADDITIONAL AUTHORITY GRABOUW - STERKSPRUIT ------

FROM GRABOUW PROCEED TO VILLIERSDORP LEFT ONTO R321 THROUGH VILLIERSDORP ALONG R43 RIGHT ONTO N1, R61 LAINGSBURG, BEAUFORT WEST THROUGH TO N1 TO THREE SISTERS ALONG TO RICHMOND THROUGH HANOVER ALONG COLESBURG AND TURN RIGHT TO JOIN R58 ALONG VENTERSTAD TO ALIWAL NORTH THROUGH TO LADY GREY TURN LEFT TO JOIN R392 TO HERSCHEL TO BLUEGUMS TO STERKSPRUIT AND RETURN SAME ROUTE ONLY DROP OFF. GRABOUW - WILLOWVALE

FROM GRABOUW THROUGH R43 TO VILLIERSDORP TO OVER HEX TURN RIGHT TO ROBERTSON R60 TO ASHTON TO TURN LEFT TO MONTAGU ALONG R62 TO BERRYDALE ALONG LADISMITH TO OUDTSHOORN THROUGH WILLOWMORE ALONG N9 TO ABERDEEN THROUGH GRAAFF REINET ALONG N9 TURN RIGHT TO CRADOCK, QUEENSTOWN, COFIMVABA TO R409 TO TSOMO THROUGH NGQAMAKHWE TURN LEFT TO N2 TO BUTTERWORTH ALONG TO DUTYWA AND TURN RIGHT TO WILLOWVALE AND RETURN ON THE SAME ROUTE ONLY DROP OFF.

OP.8331616. (2) DVK'S KIDDIES PLANET CC ID NO 200718213023. (3) DISTRICT: KUILSRIVIER. POSTAL ADDRESS: 5 HIBISKUS ROAD, RUSTDAL, BLACKHEATH, 7580. (4) NEW APPLICATION. (5) 1 X 23 PASSENGERS. (6) THE CONVEYANCE OF OTHER. (7) AUTHORITY: CHARTER SERVICE

FROM PICK UP POINTS WITHIN A RADIUS OF 35 KILOMETRES FROM PLACE OF BUSINESS SITUATED AT 5 HIBUSCUS ROAD, RUSTDAL, BLACKHEATH TO POINTS WITHIN THE REPUBLIC OF SOUTH AFRICA AND RETURN. SCHOLAR SERVICE

THE CONVEYANCE OF LEARNERS FROM THEIR PLACES OF RESIDENCE SITUATED IN EERSTE RIVER, BLACKHEATH AND KUILSRIVER TO THEIR RESPECTIVE SCHOOLS NAMELY BOSTON PRIMARY SCHOOL, SAREPTA PRIMARY SCHOOL, KUILSRIVER PRIMARY SCHOOL, EXCELSIOR PRIMARY SCHOOL, HEBRON CHRISTIAN ACADEMY, ROUXVILLE PRIMARY SCHOOL, DE KUILEN PRIMARY SCHOOL AND LABIANCE PRIMARY SCHOOL AND RETURN.

TIMETABLE

MORNING 05H00 - 09H00 AFTERNOON 12H00 - 17H00

OP.8331617. (2) DVK'S KIDDIES PLANET CC ID NO 200718213023. (3) DISTRICT: KUILSRIVIER. POSTAL ADDRESS: 5 HIBISKUS ROAD, RUSTDAL, BLACKHEATH, 7580. (4) NEW APPLICATION. (5) 1 X 23 PASSENGERS. (6) THE CONVEYANCE OF OTHER. (7) AUTHODITY.

No. 39625 35

CHARTER SERVICE _____ FROM PICK UP POINTS WITHIN A RADIUS OF 35 KILOMETRES FROM PLACE OF BUSINESS SITUATED AT 5 HIBUSCUS ROAD, RUSTDAL, BLACKHEATH TO POINTS WITHIN THE REPUBLIC OF SOUTH AFRICA AND RETURN. SCHOLAR SERVICE -----THE CONVEYANCE OF LEARNERS FROM THEIR PLACES OF RESIDENCE SITUATED IN EERSTE RIVER, BLACKHEATH AND KUILSRIVER TO THEIR RESPECTIVE SCHOOLS NAMELY BOSTON PRIMARY SCHOOL, SAREPTA PRIMARY SCHOOL, KUILSRIVER PRIMARY SCHOOL, EXCELSIOR PRIMARY SCHOOL, HEBRON CHRISTIAN ACADEMY, ROUXVILLE PRIMARY SCHOOL, DE KUILEN PRIMARY SCHOOL AND LABIANCE PRIMARY SCHOOL AND RETURN. TIMETABLE _ _ _ _ _ _ _ _ MORNING 05H00 - 09H00 AFTERNOON 12H00 - 17H00 OP.8331618. (2) DVK'S KIDDIES PLANET CC ID NO 200718213023. (3) DISTRICT: KUILSRIVIER. POSTAL ADDRESS: 5 HIBISKUS ROAD, RUSTDAL, BLACKHEATH, 7580. (4) ADDITIONAL AUTHORITY, PERMIT NO. 1826930/0 FROM DVK'S KIDDIES PLANET CC (15 X PASSENGERS, DISTRICT: KUILSRIVIER). (5) 1 X 15 PASSENGERS. (6) THE CONVEYANCE OF OTHER. (7) AUTHORITY: Permit No. 1826930/0 SCHOLAR SERVICE _____ THE CONVEYANCE OF LEARNERS FROM THEIR PLACE OF RESIDENCE SITUATED IN BLACKHEATH TO THEIR RESPECTIVE SCHOOLS NAMELY BOSTON PRIMARY SCHOOL, YOUNG EAGLES CHRISTIAN ACADEMY, EXCESIOR PRIMARY SCHOOL, LABIANCE PRIMARY SCHOOL, KUILSRIVER PRIMARY SCHOOL, HEBRON CHRISTIAN ACADEMY AND ROUXVILLE PRIMARY SCHOOL AND RETURN ALONG THE SAME ROUTE TIME TABLE -----05:00 - 09;00 MORNING AFTERNOON 12:00 - 17:00 ADDITIONAL AUTHORITY CHARTER SERVICE _____ FROM PICK UP POINTS WITHIN A RADIUS OF 35 KILOMETRES FROM PLACE OF BUSINESS SITUATED AT 5 HIBUSCUS ROAD, RUSTDAL, BLACKHEATH TO POINTS WITHIN THE REPUBLIC OF SOUTH AFRICA AND RETURN. OP.8331619. (2) RHODE FRANKLIN DERRICK FD ID NO 6905265002083. (3) DISTRICT: MALMESBURY. POSTAL ADDRESS: 27 DEERLODGE STREET, SHERWOOD PARK, ATLANTIS, 7349. (4) NEW APPLICATION. (5) 1 X 12 PASSENGERS. (6) THE CONVEYANCE OF OTHER. (7) AUTHORITY: SCHOLAR SERVICE _____ THE CONVEYANCE OF LEARNERS FROM THEIR PLACES OF RESIDENCE SITUATED IN EXT 12, SHERWOOD PARK AND HUNGER TOWN TO THEIR RESPECTIVE SCHOOLS NAMELY SAXONSEA PRE-PRIMARY, GROSVENOR PRIMARY SCHOOL AND SAXONSEA PRIMARY SCHOOL AND RETURN ALONG THE SAME ROUTE. TIMETABLE _____ MORNING 06H30 - 08H00 AFTERNOON 12H30 - 16H00

OP.8331631. (2) MAPATIYANE KHOLEKA BEATRIX KB ID NO 4603190549086. (3) DISTRICT: WYNBERG. POSTAL ADDRESS: 1361 SATLA CLOSE, NEW CROSS ROAD, NYANGA, 7755. (4) NEW APPLICATION. (5) 1 X 16 PASSENGERS. (6) THE CONVEYANCE OF TAXI PASSENGERS. (7) AUTHORITY: E79 - KUWAIT - HARARE

FROM TAXI RANK IN SITE C KUWAIT, LEFT INTO SOLOMON TSHUKU STREET, LEFT INTO MAPHONGWANA AVENUE, RIGHT INTO LANSDOWNE ROAD, INTO LUZUKO AND DRIFTSAND, INTO OLD FAURE ROAD, BACK INTO LANSDOWNE ROAD, RIGHT INTO MEW WAY, LEFT INTO PAMA ROAD, RIGHT INTO KUSANA ROAD, RIGHT INTO MAKABENI ROAD, LEFT INTO SPINE ROAD, LEFT INTO NTLAZANE ROAD, RIGHT INTO STEVE BIKO ROAD, LEFT INTO BUKWAYO ROAD, RIGHT INTO NCUMO ROAD, RIGHT INTO FUNZA STREET, INTO KUYASA, INTO WALTER SISULU ROAD, INTO MAKAYA OSCAR MPETHA, INTO TAMBO ROAD, INTO BATANDWA NDONDO ROAD TO HARARE AND RETURN ALONG THE SAME ROUTE.

E80 - KUWAIT - MAKAZA

FROM TAXI RANK IN SITE C KUWAIT, LEFT INTO SOLOMON TSHUKU STREET, LEFT INTO MAPHONGWANA AVENUE, RIGHT INTO LANSDOWNE ROAD, INTO LUZUKO AND DRIFTSAND, INTO OLD FAURE ROAD, BACK INTO LANSDOWNE ROAD, RIGHT INTO MEW WAY, LEFT INTO PAMA ROAD, RIGHT INTO KUSANA ROAD, RIGHT INTO MAKABENI ROAD, LEFT INTO SPINE ROAD, INTO LWANDLE DRIVE, INTO ALBERTINA SISULU, INTO MONGEZI ROAD, INTO LAWULO, RIGHT INTO LANSDOWNE ROAD, INTO TUTU AVENUE, RIGHT INTO LINDELA ROAD TO MAKAZA AND RETURN ALONG THE SAME ROUTE.

E81 KUWAIT - MACASSAR

FROM TAXI RANK IN SITE C KUWAIT, RIGHT INTO SOLOMON TSHUKU STREET, LEFT INTO LANSDOWNE ROAD, RIGHT INTO MEW WAY, LEFT INTO PAMA ROAD, LEFT INTO BONGA DRIVE (M45), INTO SULANI DRIVE, INTO NYATHI AVENUE, INTO LANSDOWNE ROAD, RIGHT INTO FUKUTHA ROAD, INTO CEKECHA ROAD TO MACASSAR AND RETURN ALONG THE SAME ROUTE

E10 KHAYELITSHA - ELSIES RIVER

FROM TAXI RANK IN KHAYELITSHA, INTO HOZA AVENUE, INTO LANSDOWNE ROAD, LEFT INTO TUNGWANE ROAD, LEFT ONTO N2, ALONG N2, ONTO BORCHARDS QUARRY OFF-RAMP, RIGHT INTO MODDERDAM ROAD, LEFT INTO 35TH STREET WHICH BECOMES VAN RIEBEECK ROAD, LEFT INTO EPPING AVENUE, OVER 21ST AVENUE, INTO CONSANI ROAD TO TAXI RANK AT ELSIES RIVER TERMINUS AND RETURN ALONG THE SAME ROUTE.

E11 KHAYELITSHA - PAROW RAILWAY STATION PAROW

FROM TAXI RANK IN KHAYELITSHA, INTO HOZA AVENUE, INTO LANSDOWNE ROAD, LEFT INTO TUNGWANE ROAD, LEFT ONTO N2, ALONG N2, ONTO BORCHARDS QUARRY OFF-RAMP, RIGHT INTO MODDERDAM ROAD, LEFT INTO 35TH STREET WHICH BECOMES VAN RIEBEECK ROAD, LEFT INTO EPPING AVENUE, OVER 21ST AVENUE, INTO CONSANI ROAD TO TAXI RANK AT ELSIES RIVER TERMINUS, RIGHT INTO HALT ROAD, RIGHT INTO VOORTREKKER ROAD, RIGHT INTO JAN VAN RIEBEECK ROAD, LEFT INTO ALEXANDER ROAD, RIGHT INTO STEENBRAS STREET, LEFT INTO CLOETE STREET TO PAROW RAILWAY STATION PAROW AND RETURN AS FOLLOWS: INTO CLOETE STREET, RIGHT INTO STEENBRAS STREET, LEFT INTO ALEXANDER ROAD, LEFT INTO JAN VAN RIEBEECK ROAD WHICH BECOMES 35TH STREET, RIGHT INTO MODDERDAM ROAD, LEFT INTO BORCHARDS QUARRY ROAD, ONTO N2, ALONG N2, LEFT AT MEW WAY OFF-RAMP, RIGHT INTO MEW WAY, RIGHT INTO LANSDOWNE ROAD, RIGHT INTO HOZA AVENUE TO TAXI RANK IN KHAYELITSHA. E12 KHAYELITSHA - TYGERBERG RAILWAY STATION PAROW

FROM TAXI RANK IN KHAYELITSHA, INTO HOZA AVENUE, INTO LANSDOWNE ROAD, LEFT INTO TUNGWANE ROAD, LEFT ONTO N2, ALONG N2, ONTO BORCHARDS QUARRY OFF-RAMP, RIGHT INTO MODDERDAM ROAD, LEFT INTO 35TH STREET WHICH BECOMES VAN RIEBEECK ROAD, LEFT INTO EPPING AVENUE, OVER 21ST AVENUE, INTO CONSANI ROAD TO TAXI RANK AT ELSIES RIVER TERMINUS, RIGHT INTO HALT ROAD, RIGHT INTO VOORTREKKER ROAD, RIGHT INTO JAN VAN RIEBEECK ROAD, LEFT INTO ALEXANDER ROAD, RIGHT INTO STEENBRAS STREET, LEFT INTO CLOETE STREET TO PAROW RAILWAY STATION PAROW, LEFT INTO PICTON STREET, INTO PAROW STREET, RIGHT INTO JEAN SIMONS STREET TOWARDS SANLAM CENTRE, LINK UP WITH RAILWAY STREET TO DROP-OFF ONLY, THROUGH SANLAM CENTRE PARKING AREA, LEFT INTO DE LA REY STREET, LEFT INTO FRANSIE VAN ZYL DRIVE, LEFT INTO TYGERBERG HOSPITAL TO DROP-OFF ONLY, LEFT INTO FRANSIE VAN ZYL DRIVE, LEFT INTO INDUSTRIAL RING ROAD, LEFT INTO STELLENBERG ROAD, RIGHT INTO RADNOR STREET TO PEP STORES HEAD OFFICE, LEFT INTO DE LA REY ROAD, RIGHT INTO MODDERDAM ROAD, LEFT INTO BORCHARDS QUARRY ROAD, LEFT ONTO N2, ALONG N2, LEFT AT MEW WAY OFF-RAMP, RIGHT INTO MEW WAY, RIGHT INTO LANSDOWNE ROAD, RIGHT INTO HOZA AVENUE TO TAXI RANK IN KHAYELITSHA. M50 KHAYELITSHA - MONTE VISTA

FROM SITE C INTO SOLOMON TSHUKU AVENUE LEFT INTO LANSDOWNE ROAD LEFT INTO TUNGWANA ROAD LEFT INTO N2 ALONG N2 ONTO BORCHARDS QUARRY OFF RAMP INTO MODDERDAM ROAD LEFT INTO 35TH STREET WHICH BECOMES VAN RIEBEECK ROAD WHICH BECOME GIEL BASSON DRIVE TURN LEFT RO FRANS CONRADIE DRIVE RIGHT INTO MONTE VISTA BOULEVARD TURN LEFT TO GET TO GLENNKUILE AVENUE RIGHT INTO DELMEIDE RIGHT INTO LECTWORTH DRIVE LEFT INTO KASTEEL STREET, VRYBURGER AVENUE, DE GRENDEL, RIGHT INTO CIRCLE COORNHOP STREET LEFT TO DE ALMEIDA THEN LEFT TO GET MONTAGUE AVENUE RIGHT TO MONTE VISTA BOULEVARD AND RETURN ALONG THE SAME ROUTE. M45 KHAYELITSHA - PANORAMA

FROM SITE C TAXI RANK INTO SOLOMON TSHUKU AVENUE LEFT INTO LANSDOWNE ROAD LEFT INTO TUNGWANA ROAD LEFT INTO N2 ALONG N2 ONTO BORCHARDS QUARRY OFF RAMP INTO MODDERDAM ROAD LEFT INTO 35TH STREET WHICH BECOMES VAN RIEBEECK ROAD WHICH BECOMES GIEL BASSON ROAD RIGHT TO FRANS CONRADIE LEFT AT MC INTYRE ROAD WHICH BECOMES PLATTEKLOOF ROAD LEFT INTO HENDRIK VERWOERD RIGHT INTO HENNIE WINTERBACH AND RETURN. K60 KHAYELITSHA - GOODWOOD

FROM SITE C TAXI RANK INTO SOLOMON TSHUKU AVENUE, TURN LEFT TO LANSDOWNE ROAD, LEFT INTO TUNGWANE ROAD, LEFT INTO N2, ALONG N2, ONTO BORCHARDS QUARRY OFF RAMP INTO MODDERDAM ROAD, LEFT ONTO 35TH STREET WHICH BECOMES VAN RIEBEECK ROAD, LEFT INTO EPPING AVENUE, OVER 21ST AVENUE INTO CONSANI ROAD TO TAXI RANK AT ELSIES RIVER TERMINUS RIGHT INTO HALT ROAD AND TURN LEFT TO VOORTREKKER ROAD. FROM VOORTREKKER ROAD TURN LEFT TO ANDERSON ROAD TO GOODWOOD STATION AND TURN RIGHT TO FITZROY ROAD TURN LEFT TO VOORTREKKER ROAD AND TURN LEFT TO VANGUARD DRIVE ONTO N7 ONTO N2 TURN RIGHT MEW WAY AND TURN RIGHT TO LANSDOWNE ROAD ONTO SOLOMON TSHUKU TO SITE C RANK RETURN VIA THE SAME ROUTE.

E98 KHAYELITSHA - UMTATA

FROM THE TAXI RANK AT THE TREK GARAGE IN LANSDOWNE ROAD KHAYELITSHA, LEFT INTO MEW WAY, LEFT ONTO R300, ONTO N1, ALONG N1 TO BEAUFORT WEST, INTO DONKIN STREET, RIGHT INTO VOORTREKKER STREET, INTO R61, ALONG R61 TO ABERDEEN, LEFT ONTO R57 TO GRAAFF REINET, THEN ALONG THE R61 TO QUEENSTOWN, RIGHT INTO ROBERTSON ROAD, RIGHT INTO CALDERWOOD STREET TO TAXI RANK IN CALDERWOOD STREET QUEENSTOWN, INTO R61 TO TAXI RANK IN UMTATA AND RETURN ALONG THE SAME ROUTE.

FROM TAXI RANK AT THE TREK GARAGE IN KHAYELITSHA, INTO LANSDOWNE ROAD, LEFT INTO MEW WAY, RIGHT ONTO N2, ALONG N2 TO KING WILLIAMSTOWN AND RETURN ALONG THE SAME ROUTE. E97 KHAYELITSHA - MDANTSANE FROM TAXI RANK AT THE TREK GARAGE IN KHAYELITSHA, INTO LANSDOWNE ROAD, LEFT INTO MEW WAY, RIGHT ONTO N2, ALONG N2 TO PORT ELIZABETH, INTO R72, ALONG R72 TO TAXI RANK IN MDANTSANE AND RETURN ALONG THE SAME ROUTE SUBJECT TO THE CONDITION THAT ON THE FORWARD JOURNEY NO PASSENGERS ARE PICKED -UP AFTER LEAVING KHAYELITSHA AND ON THE RETURN JOURNEY NO PASSENGERS ARE DROPPED-OFF BEFORE REACHING KHAYELITSHA. E99 KHAYELITSHA - MDANTSANE _____ FROM THE TREK GARAGE IN LANSDOWNE ROAD KHAYELITSHA, LEFT INTO MEW WAY, LEFT ONTO N2, LEFT ONTO R300, ONTO N1, ALONG N1 TO BEAUFORT WEST, RIGHT INTO R61, ALONG R61 TOWARDS GRAAFF REINETTE, TURN RIGHT TO PORT ELIZABETH, THROUGH JANSENVILLE, SOMERSET EAST, ADELAIDE, FORT BEAUFORT, MADALA, ALICE, KING WILLIAMS TOWN TO MDANTSANE AND RETURN ALONG THE SAME ROUTE SUBJECT TO THE CONDITION THAT ON THE FORWARD JOURNEY NO PASSENGERS ARE PICKED -UP AFTER LEAVING KHAYELITSHA AND ON THE RETURN JOURNEY NO PASSENGERS ARE DROPPED-OFF BEFORE REACHING KHAYELITSHA. M51 KHAYELITSHA - MATATIELE _____ FROM TAXI RANK AT THE TREK GARAGE IN LANSDOWNE ROAD KHAYELITSHA, LEFT INTO MEW-WAY, LEFT ONTO R300, ONTO N1 ALONG N1 TO BEAUFORT WEST, INTO DONKIN STREET, RIGHT INTO VOORTREKKER STREET, INTO R61 TO ABERDEEN, LEFT ONTO R57 TO GRAAF REINET, LEFT ONTO N10 TO MIDDELBURG, LEFT ONTO R58 TO STEYNSBURG, MOLTENO, DORDRECHT, ELLIOT, INDWE, MACLAER, MOUNT FLETCHER STRAIGHT TO MATATIELE AND RETURN THE SAME ROUTE. E20 KHAYELITSHA - TSOLO FROM TAXI RANK AT THE TREK GARAGE KHAYELITSHA, INTO LANSDOWNE ROAD, LEFT INTO MEW WAY, LEFT ONTO N2, ALONG N2, LEFT ONTO R300 TOWARDS N1, ONTO N1, ALONG N1 TO RICHMOND, RIGHT ONTO R398, ALONG R398 TO MIDDELBURG, ONTO R56, ALONG R56 TO INDWE, RIGHT ONTO R396, ALONG R396 TO TAXI RANK AT TSOLO AND RETURN ALONG THE SAME ROUTE. F61 KHAYELITSHA - TELLE BRIDGE FROM TAXI RANK AT TREK GARAGE IN LANSDOWNE ROAD KHAYELITSHA, LEFT INTO MEW WAY, LEFT ONTO N2, ALONG N2 TO R300, ONTO R300 TO N1, ONTO N1 TO COLESBERG, RIGHT ONTO R58 TO LADY GREY, RIGHT ONTO R393 TO STERKSPRUIT ONTO PALMIET AT TELLE BRIDGE AND RETURN ALONG THE SAME ROUTE. L80 KHAYELITSHA - WILLOWVALE ------FROM TAXI RANK AT THE TREK GARAGE IN LANSDOWNE ROAD KHAYELITSHA, LEFT INTO MEW WAY, LEFT ONTO R300, ONTO N1 ALONG N1 TO BEAUFORT WEST, INTO DONKIN STREET, RIGHT INTO VOORTREKKER STREET, INTO R61, ALONG R61 TO ABERDEEN, LEFT ONTO R57 TO GRAAFF REINET, THEN ALONG THE R61 TO QUEENSTOWN, COFIMVABA, TSOMO, NGQAMAKHWE, BUTTERWORTH, IDUTYWA STRAIGHT TO WILLOWVALE AND RETURN. S37 KHAYELITSHA - EAST LONDON ------FROM KHAYELITSHA , LEFT INTO LANSDOWNE ROAD, LEFT INTO MEW WAY, LEFT ONTO N2 OFF-RAMP TO THE R300, ONTO THE N1 PROCEED ALONG THE N1 TO BEAUFORT WEST, RIGHT INTO R61 TOWARDS GRAAF REINET, PEARSON THROUGH JANSENVILLE, SOMERSET EAST, ADELAIDE, ALICE, FORT BEAUFORT, MADALA, KING WILLIAMS

TOWN TECHO MEANTERNE FACT TONOR AND DETEIN ATONO THE CAME DOTINE

C38 KHAYELITSHA - QUEENSTOWN

FROM THE TAXI RANK AT THE TREK GARAGE IN LANSDOWNE ROAD KHAYELITSHA, LEFT INTO MEW WAY, LEFT ONTO R300, ONTO N1, ALONG N1 TO BEAUFORT WEST, INTO DONKIN STREET, RIGHT INTO VOORTREKKER STREET, INTO R61, ALONG R61 TO ABERDEEN, LEFT ONTO R57 TO GRAAFF REINET, THEN ALONG THE R61 TO QUEENSTOWN, RIGHT INTO ROBERTSON ROAD, RIGHT INTO CALDERWOOD STREET TO TAXI RANK IN CALDERWOOD STREET QUEENSTOWN AND RETURN ALONG THE SAME ROUTE.

M39 KHAYELITSHA - EAST LONDON

FROM KHAYELITSHA VIA SOMERSET WEST, SWELLENDAM, RIVERSDALE, GEORGE, KNYSNA, HUMANSDORP, PORT ELIZABETH, GRAHAMSTOWN, PEDDIE, KING WILLIAM'S TOWN TO EAST LONDON AND RETURN SUBJECT TO THE CONDITION THAT NO PERSONS MAY BE PICKED UP ON THE FORWARD JOURNEY AFTER LEAVING KHAYELITSHA AND ON THE RETURN JOURNEY NO PERSONS TO BE PICKED UP AFTER LEAVING EAST LONDON AND NOT SET DOWN BEFORE REACHING KHAYELITSHA.

L79 KHAYELITSHA - LADY FRERE

FROM TAXI RANK AT THE TREK GARAGE IN LANSDOWNE ROAD KHAYELITSHA, LEFT INTO MEW WAY, LEFT ONTO R300, ONTO N1 ALONG N1 TO BEAUFORT WEST INTO DONKIN STREET, RIGHT INTO VOORTREKKER STREET, INTO R61, ALONG R61 TO ABERDEEN, LEFT ONTO R57 TO GRAAF REINET, THEN ALONG THE R61 TO QUEENSTOWN, STRAIGHT TO LADY FRERE AND RETURN THE SAME ROUTE. E9 KHAYELITSHA - EAST LONDON

FROM TAXI RANK AT THE TREK GARAGE IN KHAYELITSHA, INTO LANSDOWNE ROAD, LEFT INTO MEW WAY, RIGHT ONTO N2, ALONG N2 TO KING WILLIAMS TOWN, ALONG N2 TO THE AMALINDA OFF-RAMP IN EAST LONDON, PROCEED ALONG THE OFF-RAMP TO THE STOP STREET, TURN RIGHT INTO VOORTREKKER ROAD AND PROCEED ALONG VOORTREKKER ROAD WHICH BECOMES AMALINDA MAIN ROAD TO THE FRERE HOSPITAL, TURN RIGHT INTO LENNOX ROAD AND PROCEED TO THE 4 WAY STOP AT THE ORIENTAL PLAZA, PROCEED ALONG MILNER ROAD TO THE STOP STREET, TURN RIGHT INTO ST. JOHN'S ROAD TO THE ROBOT, THEN TURN LEFT INTO NORTH WEST EXPRESS WAY, PROCEED ALONG NORTH WEST EXPRESS WAY WHICH BECOMES BUFFALO STREET, TURN INTO EAST LONDON TAXI CITY RANK AND RETURN.

OP.8331632. (2) MBONGWA NTOBIZINI N ID NO 8412130366080. (3) DISTRICT: WYNBERG. POSTAL ADDRESS: 39 CONTINUA STREET, TAMBO VILLAGE, MANENBERG, 7750. (4) NEW APPLICATION. (5) 1 X 4 PASSENGERS. (6) THE CONVEYANCE OF OTHER. (7) AUTHORITY: METERED TAXI SERVICE

WITH PICK UP RADIUS OF 10 KILOMETRES FROM PLACE OF BUSINESS SITUATED AT 39 CONTINUA STREET, TAMBO VILLAGE, MANENBERG TO POINTS SITUATED WITHIN A 50 KILOMETRE RADIUS AND RETURN. TARIFFS

FLAG FALL R2.00 RATE PER KILOMETRE R10.00 WAITING TIME PER HOUR R48.00

OP.8331633. (2) MBONGWA NTOBIZINI N ID NO 8412130366080. (3) DISTRICT: WYNBERG. POSTAL ADDRESS: 39 CONTINUA STREET, TAMBO VILLAGE, MANENBERG, 7750. (4) NEW APPLICATION. (5) 1 X 4 PASSENGERS. (6) THE CONVEYANCE OF OTHER. (7) AUTHORITY: METERED TAXI SERVICE WITH PICK UP RADIUS OF 10 KILOMETRES FROM PLACE OF BUSINESS SITUATED AT 39 CONTINUA STREET, TAMBO VILLAGE, MANENBERG TO POINTS SITUATED WITHIN A 50 KILOMETRE RADIUS AND RETURN. TARTFFS -----FLAG FALL R2.00 RATE PER KILOMETRE R10.00 WAITING TIME PER HOUR R48.00 OP.8331635. (2) NEL VINCENT PAUL VP ID NO 7203225183089. (3) DISTRICT: BELLVILLE. POSTAL ADDRESS: 5 FRITZ STREET, BELLVILLE SOUTH, 7530. (4) ADDITIONAL AUTHORITY. (5) 1 X 13 PASSENGERS. (6) THE CONVEYANCE OF OTHER. (7) AUTHORITY: CHARTER SERVICE . _ _ _ _ _ _ _ _ _ _ _ _ . FROM BELLVILLE TO PLACES WITHIN THE BORDERS OF SOUTH AFRICA AND RETURN. ADDITIONAL AUTHORITY _____ STAFF SERVICE _____ THE CONVEYANCE OF SHIFT EMPLOYEES FROM THEIR RESIDENCES SITUATED IN BELLVILLE SOUTH, BELLVILLE, BELHAR, BLACKHEATH, BRACKENFELL, MFULENI, KHAYELITSHA, MACASSAR, BISHOP LAVIS, ATHLONE, MITCHELLS PLAIN, KRAAIFONTEIN, KUILSRIVER, WALLACEDENE, NORTHPINE, STRANDFONTEIN AND MUIZENBERG TO THEIR PLACE OF EMPLOYMENT AT GKN SINTER METALS CAPE TOWN (PTY) LTD AND RETURN. TIMETABLE _____ DAY SHIFT 18H00 - 00H00 AFTERNOON SHIFT 15H00 - 23H00 23Н00 - 07Н00 NIGHT SHIFT EMERGENCY TRANSPORT TIME 00H00 - 07H00 OP.8331636. (2) ERISPE LIONEL EDWARD LE ID NO 6307085218082. (3) DISTRICT: WYNBERG. POSTAL ADDRESS: 44 ALMAR ROAD, LANSDOWNE, CAPE TOWN, 7780. (4) NEW APPLICATION. (5) 1 X 14 PASSENGERS. (6) THE CONVEYANCE OF OTHER. (7) AUTHORITY: STAFF SERVICE _____ THE CONVEYANCE OF STAFF OR EMPLOYEES FROM THEIR RESIDENCES SITUATED IN DIEP RIVER, MITCHELLS PLAIN, STRANDFONTEIN, GRASSY PARK, LOTUS RIVER AND BELLVILLE TO THEIR PLACE OF EMPLOYMENT AT GULF AND RETURN ALONG THE AME ROUTE. TIMETABLE _____ MORNING 06H00 - 07H30 AFTERNOON 23H30 - 04H30 CHARTER SERVICE _____ FROM PICK UP POINTS WITHIN A RADIUS OF 50 KILOMETRES FROM PLACE OF BUSINESS SITUATED AT 44 ALMAR ROAD, LANSDOWNE TO POINTS WITHIN THE WESTERN CAPE AND RETURN. OP.8331642. (2) TABOHANE KENEUWE K ID NO 7509221117081. (3) DISTRICT: VREDENBURG. POSTAL ADDRESS: 18 MOLOPO STREET, VREDENBERG, VREDENBERG, 7380. (4) NEW APPLICATION. (5) 1 X 14 PASSENGERS. (6) THE CONVEYANCE OF OTHER. (7) AUTHORITY: CHARE CEDUTCE

_____ THE CONVEYANCE OF STAFF OR EMPLOYEES FROM THEIR RESIDENCES SITUATED IN VREDENBURG TO THEIR PLACE OF EMPLOYMENT AT UMOYA AND MD PAVING AND RETURN ALONG THE SAME ROUTE. TIMETABLE _ _ _ _ _ _ _ _ _ _ 06H00 - 22H00 SCHOLAR SERVICE _____ THE CONVEYANCE OF LEARNERS FROM THEIR PLACES OF RESIDENCE SITUATED IN VREDENBURG TO THEIR RESPECTIVE SCHOOLS NAMELY LUTHANDO DAY CARE AND VREDENBURG HIGH AND RETURN ALONG THE SAME ROUTE. TIMETABLE _____ MORNING 06H00 - 08H30 AFTERNOON 12H00 - 17H00 CHARTER SERVICE _____ FROM PICK UP POINTS WITHIN A RADIUS OF 50 KILOMETRES FROM PLACE OF BUSINESS SITUATED AT 18 MOLOPO STREET, LOUWVILLE, VREDENBURG TO POINTS WITHIN THE REPUBLIC OF SOUTH AFRICA AND RETURN. OP.8331665. (2) MONDLI TSHAZI M ID NO 8606016238087. (3) DISTRICT: WYNBERG. POSTAL ADDRESS: 3040 MOHONTO STREET, PHILLIPPI, PHILLIPPI, 7750. (4) NEW APPLICATION. (5) 1 X 15 PASSENGERS. (6) THE CONVEYANCE OF OTHER. (7) AUTHORITY: CHARTER SERVICE _____ FROM PICK UP POINTS WITHIN A RADIUS OF 50 KILOMETRES FROM PLACE OF BUSINESS SITUATED AT 3040 MOHONTLO STREET, PHILLIPI TO POINTS WITHIN THE REPUBLIC OF SOUTH AFRICA AND RETURN. OP.8331666. (2) RAJAB PRISCILLA P ID NO 7403290210086. (3) DISTRICT: KUILSRIVIER. POSTAL ADDRESS: 14 DRAKENSTEIN ROAD, GREENFIELDS, BLACKHEATH, 7581 C/O MR G J SPEELMAN P O BOX 328, ELSIES RIVER, 7490. (4) NEW APPLICATION. (5) 1 X 10 PASSENGERS. (6) THE CONVEYANCE OF OTHER. (7) AUTHORITY: CHARTER SERVICES ------FROM PICK UP POINTS WITHIN A RADIUS OF 50 KILOMETRES FROM PLACE OF BUSINESS SITUATED IN GREENFIELDS, BLACKHEATH TO POINTS WITHIN THE REPUBLIC OF SOUTH AFRICA AND RETURN. STAFF SERVICES _____ THE CONVEYANCE OF STAFF OR EMPLOYEES FROM PLACE OF RESIDENCES IN DU NOON, MITCHELLS PLAIN, KHAYELITSHA, BELHAR, CAPE TOWN, MANENBERG, EERSTE RIVER, KRAAIFONTEIN AND ATLANTIS TO THEIR WORKPLACE CAPE FRUIT COOLERS IN KILLARNEY GARDENS AND RETURN. TIMETABLE _____ MORNING: 06H00 - 08H00 AFTERNOON: 15H00 - 17H00 EVENINGS: 19H00 -21H00 AND 23H00 - 01H00 OP.8331671. (2) TOPLESS TOURS (PTY) LTD ID NO 200201312307. (3) DISTRICT: REPUBLIC OF SA. POSTAL ADDRESS: P.O. BOX 379, PAARDEN EILAND, 7420. (4) NEW APPLICATION. (5) 1 X 100 PASSENGERS. (6) THE CONVEYANCE OF TOURISTS. (7) \TTTTTODTTV.

TOURIST SERVICE

PICK UP AND DROP OFF WITHIN THE REPUBLIC OF SOUTH AFRICA.

OP.8331680. (2) GIROUARD PHILIPPE P ID NO 6303246030185. (3) DISTRICT: WYNBERG. POSTAL ADDRESS: 80 EXETER ROAD, PLUMSTEAD, CAPE TOWN, 7800. (4) NEW APPLICATION. (5) 1 X 6 PASSENGERS. (6) THE CONVEYANCE OF OTHER. (7) AUTHORITY: CHARTER SERVICE

FROM PICK-UP POINTS SITUATED WITHIN A RADIUS OF 50 KILOMETERS FROM PLACE OF BUSINESS SITUATED IN PLUMSTEAD TO POINTS SITUATED WITHIN THE REPUBLIC OF SOUTH AFRICA AND RETURN. TOURIST SERVICE

FROM PICK-UP POINTS SITUATED WITHIN A RADIUS OF 50 KILOMETERS FROM PLACE OF BUSINESS SITUATED IN PLUMSTEAD TO POINTS SITUATED WITHIN THE REPUBLIC OF SOUTH AFRICA AND RETURN.

JOHANNESBURG

Address to which representations must be submitted: The Secretary, Local Road Transportation Board, Private Bag X12, Johannesburg, 2000, and the respective applicant.

Adres waarheen vertoë gerig moet word: Die Sekretaris, Plaaslike Padvervoerraad, Privaat Sak X12, Johannesburg, 2000, en die betrokke applikant.

Full particulars in respect of each application are open to inspection at the Local Road Transportation Board's office.

Volle besonderhede ten opsigte van elke aansoek lê ter insae by die Plaaslike Padvervoerraad se kantoor.

3) PO BOX16106, LYTTELTON, EKURHULENI, 1632

Gazette Number: GPGTSHW 703 (12 Jan 2016)

Centurion Taxi Association

5) 1 x 16 (Seating)

GPGTSHW 703

- 1) AOGPGP0115431 2) M P RASAKANYA 6809125493088
- 4) not available New OL
- 6)

6

- 7.1.) Proposed List of Routes
- 7.1.1.) Minibus taxi-type service
- 7.1.1.1. CENTURION CBD MAIN TAXI RANK (Origin), PRETORIA BLOED STREET RETAIL PARK MAIN TAXI RANK (Destination) - GPTSH(CETA)0801(1001U91001MX00055073)FROM CENTURION CBD MAIN TAXI RANK, LOAD, TURN LEFT INTO SOUTH STREET, PROCEED AND TURN RIGHT INTO GEHARD STREET, OFFLOAD AND LAOD. PROCEED AND TUN LEFT INTO JEAN AVENUE, OFFLOAD AND LAOD, PROCEED AND TURN RIGHT INTO RABIE STREET, OFFLOAD AND LAOD, PROCEED TO CANTONMENT, OFFLOAD AND LOAD, PROCEED AND TURN NLEFT INTO BOTHA AVENUE, OFFLOAD AND LAOD, PROCEED WITH M18 TO PRETORIA, OFFLOAD AND LOAD.PROCEED TO RAILWAY STREET. PROCEED AND TURN LEFT INTO SCHEIDING STREET.OFFLOAD AND LOAD, PROCEEDANND TUR NRIGHT INTO BOSMAN STREET, OFFFLOAD AND LOAD, PROCEED AND TURN LEFT INTO BLOED STREET, OFFLPOAD AND LOAD, PROCEEDAND TURN RIGHT INTO POTGIETER STREET, OFFLOAD AND LAOD, TURN LEFT INTO BELLE OMBRE STATION, OFFLOAD, TURN LEFT INTO BOOM STREET, TURN LDFT INTO POTGIETER STREET, PROCEEDAND TURN RIGHT INTO BELLE OMBRE TAXI RANK, OFFLOAD AND LOAD, TURN LEFT INTO BOOM STREET, PROCEED AND TURN RIGHT INTO BLOED STREET RETAIL PARK. TAXI RANK, OFFLOAD AND LOAD. RETURN BACK TO BLOED STREET, TURN LEFT INTO ANDRIES STREET, LOAD, PROCEED WITH ANDRIES STREET, TURN RIGHT INTO MINAAR, PROCEED AND TURN LEFT INTO PAUL KRUGER STREET, PROCEED TO SCHIEDING STREET, LOAD, PROCEED BACK TO CENTURION CBD MAIN TAXI RANK WITH THE SAME ROUTE. ROUTE 'A' WITHIN THE MUNICIPALITY BOUNDARIES OF CENTURION.
- 7.1.1.2. MARABASTAD/ BELLE OMBRE MAIN TAXI RANK (Origin), PIERRE VAN RYN SHOPPING CENTRE TAXI RANK (Destination) GPTSH (CETA)0802(1001UA1001UB00055076)FROM MARABASTAD/ BELLE OMBRE, LOAD, TURN LEFT INTO BOOM STREET, TURN LEFT INTO POTGIETER STREET, PROCEED AND TURN RIGHT INTO BELLE OMBRE TAXI RANK, OFFLOAD AND LOAD, TURN LEFT INTO BOOM STREET, PROCEED AND TURN RIGHT INTO BLOED STREET RETAIL PARK TAXI RANK, OFFLOAD AND LOAD. AND LOAD. RETURN BACK TO BLOED STREET, TURN LEFT INTO ANDRIES STREET, LOAD, PROCEED WITH ANDRIES STREET, TURN RIGHT INTO MINAAR, PROCEED AND TURN LEFT INTO PAUL KRUGER STREET, PROCEED TO SCHIEDING STREET, PROCED TO ANDRIES STREET, PROCEED TO NELSON MANDELA DRIVE/R21, PROCEED TO SCHIEDING STREET, PROCED TO ANDRIES STREET, OFFLOAD AND LOAD, TURN LEFT INTO HANS STRIJDOM DRIVE, PROCEED AND TURN RIGHT INTO KIRRIE KLAPPER STREET, OFFLOAD AND LOAD, PROCEED TO PIERRE VAN RYNEVELDT SHOPPING CENTRE,OFFLOAD AND LOAD, PROCEED TO NELMAPIUS DRIVE AND BACK WITH RYNEVELD STREET, TURN RIGHT INTO DAN PIENAAR, OFFLOAD AND LOAD, AND TURN LEFT INTO KIRKNEST AND RETURN BACK TO MARABASTAD/ BELLE OMBRE TAXI RANK.
- 7.1.1.3. MARABASTAD/ BELLE OMBRE MAIN TAXI RANK (Origin), PINE DENE RAILWAY STATION TAXI RANK (Destination) - GPTSH(CETA)0803(1001UA1001UC00055079)FROM MARABASTAD/ BELLE OMBRE TAXI RANK, LOAD, TUR NLEFT ITO BOOM STREET, PROCEED TO BLOED STREET RETAIL PARK TAXI RANK,OFFLOAD AND LOAD, PROCEED AND TURN LEFT INTO ANDRIES STREET TAXI RANK, OFFLOAD AND LAOD, PROCEED AND TURN RIGHT INTO MINAAR STEET, OFFLOAD AND LOAD, TURN LEFT INTO PAUL KRUGER STREET, OFFLOAD AND LOAD, PROCEED AND TURN RIGHT INTO ANDRIES STREET, TURN RIGHT INTO NELSON MANDELA DRIVE, OFFLOAD AND LOAD, PROCEED TO M18, OFFLOAD AT FOUNTAIN, PROCEED TO BOTHA AVENUE, OFFLOAD AND LOAD, PROCEED TO CENTURION STATION TAXI RANK, OFFLOAD AND LOAD,PROCEED TO DOREENKLOOF TAXI RANK, OFFLOAD AND LOAD, PROCEED TO IRENE STATION TAXI RANK, OFFLOAD AND LAOD, PROCEED AND ENTER PINEDENE RAILWAY STATION TAXI RANK, OFFLOAD AND LOAD. RETURN BACK TO MARABASTAD/ BELLE OMBRE TAXI RANK.
- 7.1.1.4. CENTURION CBD MAIN TAXI RANK (Origin), CENTURION STATION TAXI RANK (Destination) -GPTSH(CETA)0804(1001U91001UD00055082)FROM CENTURION CBD MAIN TAXI RANK, LOAD, TURN LEFT INTO SOUTH STREET, TURN RIGHT INTO GEHARD STREET,OFFLOAD AND LAOD, PROCEED TO STATION ROAD,OFFLOAD AND LOAD, PROCEE AND ENTER CENTURION STATION TAXI RANK, OFFLOAD AND LOAD.

RETURN BACK WITH THE SAME ROUTE TO CENTURION CBD MAIN TAXI RANK.

7.1.1.5. CENTURION CBD MAIN TAXI RANK (Origin), CENTURION STATION TAXI RANK (Destination) -GPTSH(CETA)0804-A1(1001U91001UD00055084)ALTERNATIVE A1: FROM CENTURION STATION TAXI RANK, LOAD, TURN LEFT INTO LENCHEN STREET, PROCEED STRAIGHT WITH LENCHEN STREET, OFFLOAD AND LOAD ALL THE WAY, TURN LEDT INTO CLIFTEN STREET, TURN RIGHT INTO STATION ROAD, OFFLOAD AND LOAD, PROCEED STRAIGHT AND ENTER CENTURION STATION TAXI RANK, OFFLOAD AND LOAD. RETURN BACK WITH THE SAME ROUTE TO CENTURION CBD MAIN TAXI RANK.

7.1.1.6. CENTURION CBD MAIN TAXI RANK (Origin), R21 BUSINESS PARK (Destination) -

GPTSH(CETA)0805(1001U91001UE00055086)FROM CENTURION CBD MAIN TAXI RANK, LOAD, TURN RIGHT INTO SOUTH STREET, LEFT INTO JOHN VORSTER DRIVE, OFFLOAD AND LOAD, PROCED AND TUR NLEFT INTO NELMAPIUS ROAD, OFFLOAD AND LOAD, PROCEED TO IRENE STATION TAXI RANK, OFFLOAD AND LOAD, TURN LEFT INTO NELMAPIUS ROAD, PROCEED STRAIGHT WHILE OFFLOAD AND LOADING ONT THE WAY, TURN LEFT INTO RYNEVELDT STREET, OFFLOAD AND LOAD, PROCEED TO RYNEVELDT SHOPPING CENTRE, OFFLOAD AND LOAD, RETURN BACK BY TURNING LEFT INTO NELMAPIUS STREET, OFFLOADING AND LOADING ALL THE WAY

BACK TO CENTURION CBD MAIN TAXI RANK

7.1.1.7. CENTURION CBD MAIN TAXI RANK (Origin), OLIVENHOUTBOSCH TAXI RANK (Destination) -GPTSH(CETA)0806(1001U91001QK00055091)FROM CENTURION CBD MAIN TAXI RANK, LOAD, TURN LEFT INTO SOUTH EAST STREET, TURN RIGHT INTO LENCHEN STREET, TUR NLEFT INTO JOHN VORSTER DRIVE, TURN RIGHT INTO N1/KRUGERSDORP FREEWAY, TURN LEFT INTO R55, TURN RIGHT INTO OLIVENHOUTBOSCH EXT. 12 & 13, OFFLOAD AND LOAD, PROCEED AND ENTER OLIVENHOUTBOSCH TAXI RANK, OFFLOAD AND LOAD

RETURN BACK TO OLIVENHOUTBOSCH TAXI RANK WITH THE SAME ROUTE.

7.1.1.8. CENTURION CBD MAIN TAXI RANK (Origin), OLIVENHOUTBOSCH TAXI RANK (Destination) -GPTSH(CETA)0806.A1(1001U91001QK00055092)ALTERNATIVE A1: FROM CENTURION CBD MAIN TAXI RANK, LOAD, TURN LEFT INTO SOUTH EAST STREET, TURN LEFT INTO HENDRICK VERWOED DRIVE, OFFLOAD AND LOAD, PROCEED AND TURN RIGHT INTO WILLEM BOTHA STREET, OFFLOAD AND LOAD, PROCEED TURN LEFT INTO RUIMTE AND ROOIHUSKRAAL, OFFLOAD AND LOAD, PROCEED AND TURN LEFT INTO R55, OFFLOAD AN LOAD, PROCEED TO OLIVENHOUTBOSCH EXT. 12 & 13, OFFLOAD AND LOAD, PROCEED AND ENTER OLIVENHOUTBOSCH TAXI RANK, OFFLOAD AND LOAD.

RETURN BACK TO OLIVENHOUTBOSCH TAXI RANK WITH THE SAME ROUTE.

7.1.1.9. IRENE RAILWAY STATION TAXI RANK (Origin), HIGHVELD /TEKNOPARK (Destination) -GPTSH(CETA)0807(1000KT1001UF00055093)FROM IRENE RAILWAY STATION TAXI RANK, LOAD, TURN LEFT INTO M18, TURN RIGHT INTO NELMAPIUS DRIVE, TURN RIHGT INTO JIHN VORSTER DRIVE, OFFLOAD AND LOAD, TURN LEFT INTO OAK AVENUE, OFFLOAD AND LOAD, PROCEED TO 91 OAK AVENUE, OFFLOAD AND LOAD, RETURN BACK WITH OAK AVENUE, TURN LEFT INTO WITCH HEZEL AVENUE, OFFLOAD AND LOAD, PROCEED TO ECO SHOPPING COMPLEX, OFFLOAD AND LOAD.

RETURN WITH THE SAME ROUTE BACK TO IRENE RAILWAY STATION TAXI RANK.

7.1.1.1 IRENE RAILWAY STATION TAXI RANK (Origin), BRACKFONTEIN INFORMAL TAXI RANK (Destination) -GPTSH(CETA)0808(1000KT1001UG00055094)FROM IRENE RAILWAY STATION TAXI RANK, LOAD, TURN LEFT INTO M18, TURN RIGHT INTO NELMAPIUS DRIVE, OFFLOAD AND LOAD, PROCEED AND TURN LEFT INTO OLD JOHANNESBURG ROAD, OFFLOAD ND LOAD, TURN LEFT INTO BRACKFONTEIN, OFFLOAD AND LOAD, PROCEED AND TURN RIGHTOLIVENHOUTBOSCH M36, OFFLOAD AND LOAD, PROCEED TO CHECKERS WAREHOUSE, OFFLOAD AND LOAD.

RETURN BACK WITH THE SAME ROUTE, OLD JOHANNESBURG ROAD, PROCEED AND PASS NELMAPIUS, PROCEED TO GATEWAY INDUSTRIAL PARK, OFFLOAD AND LOAD, PROCEED STRAIGHT AND ENTER IRENE RAILWAY STATION TAXI RANK.

7.1.1.1 CENTURION CBD MAIN TAXI RANK (Origin), WIERDAPARK MAIN TAXI RANK (Destination) -GPTSH(CETA)0809(1001U91001QL00055095)FROM CENTURION CBD MAIN TAXI RANK, LOAD, TURN LEFT INTO SOUTH EAST STREET, TURN LEFT INTO HENDRICK VERWOED DRIVE, OFFLOAD AND LOAD, PROCEED AND TURN RIGHT INTO WILLEM BOTHA STREET, OFFLOAD AND LOAD, PROCEED TURN LEFT INTO RUIMTE AND ROOIHUSKRAAL, OFFLOAD AND LOAD, PROCEED AND ENTER WIERDA PARK TAXI RANK, OFFLOADA ND I OAD

RETURN BACK TO CENTURION CBD MAIN TAXI RANK USING THE SAME ROUTE

1) AOGPGP0115431 7	2) M P RASAKANYA 6809125493088	 PO BOX16106, Centurion Taxi a 	LYTTELTON, EKURHULENI, 163 Association	2
not available	New OL	5) 1 x 16 (Seating))	
6)		Gazette Number:	GPGTSHW 703 (12 Jan 2016)	
				2

GALONO (1401100). OF GEORETING (12 0411 2010)

ς,

7.1.) Proposed List of Routes

- 7.1.1.) Minibus taxi-type service
- 7.1.1.1. CENTURION CBD MAIN TAXI RANK (Origin), PRETORIA BLOED STREET RETAIL PARK MAIN TAXI RANK (Destination) - GPTSH(CETA)0801(1001U91001MX00055073)FROM CENTURION CBD MAIN TAXI RANK, LOAD. TURN LEFT INTO SOUTH STREET, PROCEED AND TURN RIGHT INTO GEHARD STREET, OFFLOAD AND LAOD PROCEED AND TUN LEFT INTO JEAN AVENUE, OFFLOAD AND LAOD, PROCEED AND TURN RIGHT INTO RABIE STREET, OFFLOAD AND LAOD, PROCEED TO CANTONMENT, OFFLOAD AND LOAD, PROCEED AND TURN NLEFT INTO BOTHA AVENUE, OFFLOAD AND LAOD, PROCEED WITH M18 TO PRETORIA, OFFLOAD AND LOAD, PROCEED TO RAILWAY STREET, PROCEED AND TURN LEFT INTO SCHEIDING STREET, OFFLOAD AND LOAD, PROCEEDANND TUR NRIGHT INTO BOSMAN STREET, OFFFLOAD AND LOAD, PROCEED AND TURN LEFT INTO BLOED STREET, OFFLPOAD AND LOAD, PROCEEDAND TURN RIGHT INTO POTGIETER STREET, OFFLOAD AND LAOD, TURN LEFT INTO BELLE OMBRE STATION, OFFLOAD, TURN LEFT INTO BOOM STREET TURN LDFT INTO POTGIETER STREET, PROCEEDAND TURN RIGHT INTO BELLE OMBRE TAXI RANK, OFFLOAD AND LOAD, TURN LEFT INTO BOOM STREET, PROCEED AND TURN RIGHT INTO BLOED STREET RETAIL PARK TAXI RANK, OFFLOAD AND LOAD. RETURN BACK TO BLOED STREET, TURN LEFT INTO ANDRIES STREET, LOAD, PROCEED WITH ANDRIES STREET, TURN RIGHT INTO MINAAR, PROCEED AND TURN LEFT INTO PAUL KRUGER STREET, PROCEED TO SCHIEDING STREET, LOAD, PROCEED BACK TO CENTURION CBD MAIN TAXI RANK WITH THE SAME ROUTE. ROUTE 'A' WITHIN THE MUNICIPALITY BOUNDARIES OF CENTURION.
- 7.1.1.2. MARABASTAD/ BELLE OMBRE MAIN TAXI RANK (Origin), PIERRE VAN RYN SHOPPING CENTRE TAXI RANK (Destination) - GPTSH (CETA)0802(1001UA1001UB00055076)FROM MARABASTAD/ BELLE OMBRE, LOAD, TURN LEFT INTO BOOM STREET, TURN LEFT INTO POTGIETER STREET, PROCEED AND TURN RIGHT INTO BELLE OMBRE TAXI RANK, OFFLOAD AND LOAD, TURN LEFT INTO BOOM STREET, PROCEED AND TURN RIGHT INTO BLOED STREET RETAIL PARK TAXI RANK, OFFLOAD AND LOAD. RETURN BACK TO BLOED STREET, TURN LEFT INTO ANDRIES STREET, LOAD, PROCEED WITH ANDRIES STREET, TURN RIGHT INTO MINAAR, PROCEED AND TURN LEFT INTO PAUL KRUGER STREET, PROCEED TO SCHIEDING STREET, PROCED TO ANDRIES STREET, PROCEED TO NELSON MANDELA DRIVE/R21, PROCEED TO MONUMENT PARK, OFFLOAD AND LOAD, TURN LEFT INTO HANS STRIJDOM DRIVE, PROCEED AND TURN RIGHT INTO KIRRIE KLAPPER STREET, OFFLOAD AND LOAD, PROCEED TO PIERRE VAN RYNEVELDT SHOPPING CENTRE,OFFLOAD AND LOAD, PROCEED TO NELMAPIUS DRIVE AND BACK WITH RYNEVELD STREET, TURN RIGHT INTO DAN PIENAAR, OFFLOAD AND LOAD, AND TURN LEFT INTO KIRKNEST AND RETURN BACK TO MARABASTAD/ BELLE OMBRE TAXI RANK.
- 7.1.1.3. MARABASTAD/ BELLE OMBRE MAIN TAXI RANK (Origin), PINE DENE RAILWAY STATION TAXI RANK (Destination) - GPTSH(CETA)0803(1001UA1001UC00055079)FROM MARABASTAD/ BELLE OMBRE TAXI RANK, LOAD, TUR NLEFT ITO BOOM STREET, PROCEED TO BLOED STREET RETAIL PARK TAXI RANK,OFFLOAD AND LOAD, PROCEED AND TURN LEFT INTO ANDRIES STREET TAXI RANK, OFFLOAD AND LAOD, PROCEED AND TURN RIGHT INTO MINAAR STEET, OFFLOAD AND LOAD, TURN LEFT INTO PAUL KRUGER STREET, OFFLOAD AND LOAD, PROCEED AND TURN RIGHT INTO ANDRIES STREET, TURN RIGHT INTO NELSON MANDELA DRIVE, OFFLOAD AND LOAD, PROCEED TO M18, OFFLOAD AT FOUNTAIN, PROCEED TO BOTHA AVENUE, OFFLOAD AND LOAD, PROCEED TO CENTURION STATION TAXI RANK, OFFLOAD AND LOAD,PROCEED TO DOREENKLOOF TAXI RANK, OFFLOAD AND LOAD, PROCEED TO IRENE STATION TAXI RANK, OFFLOAD AND LAOD, PROCEED AND ENTER PINEDENE RAILWAY STATION TAXI RANK, OFFLOAD AND LOAD. RETURN BACK TO MARABASTAD/ BELLE OMBRE TAXI RANK.
- 7.1.1.4. CENTURION CBD MAIN TAXI RANK (Origin), CENTURION STATION TAXI RANK (Destination) -GPTSH(CETA)0804(1001U91001UD00055082)FROM CENTURION CBD MAIN TAXI RANK, LOAD, TURN LEFT INTO SOUTH STREET, TURN RIGHT INTO GEHARD STREET,OFFLOAD AND LAOD, PROCEED TO STATION ROAD,OFFLOAD AND LOAD, PROCEE AND ENTER CENTURION STATION TAXI RANK, OFFLOAD AND LOAD.

RETURN BACK WITH THE SAME ROUTE TO CENTURION CBD MAIN TAXI RANK.

7.1.1.5. CENTURION CBD MAIN TAXI RANK (Origin), CENTURION STATION TAXI RANK (Destination) -GPTSH(CETA)0804-A1(1001U91001UD00055084)ALTERNATIVE A1: FROM CENTURION STATION TAXI RANK, LOAD, TURN LEFT INTO LENCHEN STREET, PROCEED STRAIGHT WITH LENCHEN STREET, OFFLOAD AND LOAD ALL THE WAY, TURN LEDT INTO CLIFTEN STREET, TURN RIGHT INTO STATION ROAD, OFFLOAD AND LOAD, PROCEED STRAIGHT AND ENTER CENTURION STATION TAXI RANK, OFFLOAD AND LOAD.

RETURN BACK WITH THE SAME ROUTE TO CENTURION CBD MAIN TAXI RANK.

7.1.1.6. CENTURION CBD MAIN TAXI RANK (Origin), R21 BUSINESS PARK (Destination) -

GPTSH(CETA)0805(1001U91001UE00055086)FROM CENTURION CBD MAIN TAXI RANK, LOAD, TURN RIGHT INTO SOUTH STREET, LEFT INTO JOHN VORSTER DRIVE, OFFLOAD AND LOAD, PROCED AND TUR NLEFT INTO NELMAPIUS ROAD, OFFFLOAD AND LOAD, PROCEED TO IRENE STATION TAXI RANK, OFFLOAD AND LOAD, TURN LEFT INTO NELMAPIUS ROAD, PROCEED STRAIGHT WHILE OFFLOAD AND LOADING ONT THE WAY, TURN LEFT INTO RYNEVELDT STREET, OFFLOAD AND LOAD, PROCEED TO RYNEVELDT SHOPPING CENTRE, OFFLOAD AND LOAD,

RETURN BACK BY TURNING LEFT INTO NELMAPIUS STREET, OFFLOADING AND LOADING ALL THE WAY BACK TO CENTURION CBD MAIN TAXI RANK

7.1.1.7. CENTURION CBD MAIN TAXI RANK (Origin), OLIVENHOUTBOSCH TAXI RANK (Destination) -GPTSH(CETA)0806(1001U91001QK00055091)FROM CENTURION CBD MAIN TAXI RANK, LOAD, TURN LEFT INTO SOUTH EAST STREET, TURN RIGHT INTO LENCHEN STREET, TUR NLEFT INTO JOHN VORSTER DRIVE, TURN RIGHT INTO N1/KRUGERSDORP FREEWAY, TURN LEFT INTO R55, TURN RIGHT INTO OLIVENHOUTBOSCH EXT. 12 & 13, OFFLOAD AND LOAD, PROCEED AND ENTER OLIVENHOUTBOSCH TAXI RANK, OFFLOAD AND LOAD

RETURN BACK TO OLIVENHOUTBOSCH TAXI RANK WITH THE SAME ROUTE.

7.1.1.8. CENTURION CBD MAIN TAXI RANK (Origin), OLIVENHOUTBOSCH TAXI RANK (Destination) -GPTSH(CETA)0806.A1(1001U91001QK00055092)ALTERNATIVE A1: FROM CENTURION CBD MAIN TAXI RANK, LOAD, TURN LEFT INTO SOUTH EAST STREET, TURN LEFT INTO HENDRICK VERWOED DRIVE, OFFLOAD AND LOAD, PROCEED AND TURN RIGHT INTO WILLEM BOTHA STREET, OFFLOAD AND LOAD, PROCEED TURN LEFT INTO RUIMTE AND ROOIHUSKRAAL, OFFLOAD AND LOAD, PROCEED AND TURN LEFT INTO R55, OFFLOAD AN LOAD, PROCEED TO OLIVENHOUTBOSCH EXT. 12 & 13, OFFLOAD AND LOAD, PROCEED AND ENTER OLIVENHOUTBOSCH TAXI RANK, OFFLOAD AND LOAD.

RETURN BACK TO OLIVENHOUTBOSCH TAXI RANK WITH THE SAME ROUTE.

7.1.1.9. IRENE RAILWAY STATION TAXI RANK (Origin), HIGHVELD /TEKNOPARK (Destination) -GPTSH(CETA)0807(1000KT1001UF00055093)FROM IRENE RAILWAY STATION TAXI RANK, LOAD, TURN LEFT INTO M18, TURN RIGHT INTO NELMAPIUS DRIVE, TURN RIHGT INTO JIHN VORSTER DRIVE, OFFLOAD AND LOAD, TURN LEFT INTO OAK AVENUE, OFFLOAD AND LOAD, PROCEED TO 91 OAK AVENUE, OFFLOAD AND LOAD, RETURN BACK WITH OAK AVENUE, TURN LEFT INTO WITCH HEZEL AVENUE, OFFLOAD AND LOAD, PROCEED TO ECO SHOPPING COMPLEX, OFFLOAD AND LOAD.

RETURN WITH THE SAME ROUTE BACK TO IRENE RAILWAY STATION TAXI RANK.

7.1.1.1 IRENE RAILWAY STATION TAXI RANK (Origin), BRACKFONTEIN INFORMAL TAXI RANK (Destination) -GPTSH(CETA)0808(1000KT1001UG00055094)FROM IRENE RAILWAY STATION TAXI RANK, LOAD, TURN LEFT INTO M18, TURN RIGHT INTO NELMAPIUS DRIVE,OFFLOAD AND LOAD, PROCEED AND TURN LEFT INTO OLD JOHANNESBURG ROAD,OFFLOAD ND LOAD, TURN LEFT INTO BRACKFONTEIN, OFFLOAD AND LOAD, PROCEED AND TURN RIGHTOLIVENHOUTBOSCH M36, OFFLOAD AND LOAD, PROCEED TO CHECKERS WAREHOUSE, OFFLOAD AND LOAD.

RETURN BACK WITH THE SAME ROUTE, OLD JOHANNESBURG ROAD, PROCEED AND PASS NELMAPIUS, PROCEED TO GATEWAY INDUSTRIAL PARK, OFFLOAD AND LOAD, PROCEED STRAIGHT AND ENTER IRENE RAILWAY STATION TAXI RANK.

7.1.1.1 CENTURION CBD MAIN TAXI RANK (Origin), WIERDAPARK MAIN TAXI RANK (Destination) -GPTSH(CETA)0809(1001U91001QL00055095)FROM CENTURION CBD MAIN TAXI RANK, LOAD, TURN LEFT INTO SOUTH EAST STREET, TURN LEFT INTO HENDRICK VERWOED DRIVE, OFFLOAD AND LOAD, PROCEED AND TURN RIGHT INTO WILLEM BOTHA STREET, OFFLOAD AND LOAD, PROCEED TURN LEFT INTO RUIMTE AND ROOIHUSKRAAL, OFFLOAD AND LOAD, PROCEED AND ENTER WIERDA PARK TAXI RANK, OFFLOADA ND LOAD.

RETURN BACK TO CENTURION CBD MAIN TAXI RANK USING THE SAME ROUTE.

7.1.1.) Minibus taxi-type service

1) AOGPGP0115431 2) M P RASAKANYA 6809125493088 8	3) PO BOX16106, LYTTELTON, EKURHULENI, 1632 Centurion Taxi Association
 4) not available New OL 6) 	5) 1 x 14 (Seating) Gazette Number: GPGTSHW 703 (12 Jan 2016)
7.1.) Proposed List of Routes	

- 7.1.1.1. CENTURION CBD MAIN TAXI RANK (Origin), PRETORIA BLOED STREET RETAIL PARK MAIN TAXI RANK (Destination) GPTSH(CETA)0801(1001U91001MX00055073)FROM CENTURION CBD MAIN TAXI RANK, LOAD, TURN LEFT INTO SOUTH STREET, PROCEED AND TURN RIGHT INTO GEHARD STREET, OFFLOAD AND LAOD, PROCEED AND TUN LEFT INTO JEAN AVENUE, OFFLOAD AND LAOD, PROCEED AND TURN RIGHT INTO RABIE STREET, OFFLOAD AND LAOD, PROCEED TO CANTONMENT, OFFLOAD AND LOAD, PROCEED AND TURN NLEFT INTO BOTHA AVENUE, OFFLOAD AND LAOD, PROCEED WITH M18 TO PRETORIA, OFFLOAD AND LOAD, PROCEED TO RAILWAY STREET, PROCEED AND TURN LEFT INTO SCHEIDING STREET,OFFLOAD AND LOAD, PROCEED AND TURN NLEFT INTO BOTHA AVENUE, OFFLOAD AND LAOD, PROCEED AND TURN SCHEIDING STREET,OFFLOAD AND LOAD, PROCEED AND TURN RIGHT INTO BOSMAN STREET, OFFLOAD AND LOAD, PROCEED AND TURN RIGHT INTO BOSMAN STREET, OFFLOAD AND LOAD, PROCEED AND TURN LEFT INTO BLOED STREET, OFFLOAD AND LOAD, PROCEED AND TURN LEFT INTO BLOED STREET, OFFLOAD AND LOAD, PROCEEDAND TURN RIGHT INTO POTGIETER STREET, TURN LDFT INTO POTGIETER STREET, PROCEED AND TURN RIGHT INTO BLE OMBRE TAXI RANK, OFFLOAD AND LOAD, TURN LEFT INTO BOOM STREET, PROCEED AND TURN RIGHT INTO BLE OMBRE TAXI RANK, OFFLOAD AND LOAD, RETURN BACK TO BLOED STREET, TURN LEFT INTO ANDRIES STREET, LOAD, PROCEED AND TURN RIGHT INTO BLE STREET, LOAD, PROCEED WITH ANDRIES STREET, TURN RIGHT INTO BLOED STREET RETAIL PARK TAXI RANK, OFFLOAD AND LOAD. RETURN BACK TO BLOED STREET, TURN LEFT INTO ANDRIES STREET, LOAD, PROCEED WITH ANDRIES STREET, TURN RIGHT INTO MINAAR, PROCEED AND TURN LEFT INTO PAUL KRUGER STREET, PROCEED TO SCHIEDING STREET, LOAD, PROCEED AND TURN LEFT INTO PAUL KRUGER STREET, PROCEED TO SCHIEDING STREET, LOAD, PROCEED BACK TO CENTURION CBD MAIN TAXI RANK WITH THE SAME ROUTE. ROUTE 'A' WITHIN THE MUNICIPALITY BOUNDARIES OF CENTURION.
- 7.1.1.2. MARABASTAD/ BELLE OMBRE MAIN TAXI RANK (Origin), PIERRE VAN RYN SHOPPING CENTRE TAXI RANK (Destination) - GPTSH (CETA)0802(1001UA1001UB00055076)FROM MARABASTAD/ BELLE OMBRE, LOAD, TURN LEFT INTO BOOM STREET, TURN LEFT INTO POTGIETER STREET, PROCEED AND TURN RIGHT INTO BELLE OMBRE TAXI RANK, OFFLOAD AND LOAD, TURN LEFT INTO BOOM STREET, PROCEED AND TURN RIGHT INTO BLOED STREET RETAIL PARK TAXI RANK, OFFLOAD AND LOAD. RETURN BACK TO BLOED STREET, TURN LEFT INTO ANDRIES STREET, LOAD, PROCEED WITH ANDRIES STREET, TURN RIGHT INTO MINAAR, PROCEED AND TURN LEFT INTO PAUL KRUGER STREET, PROCEED TO SCHIEDING STREET, PROCED TO ANDRIES STREET, PROCEED TO NELSON MANDELA DRIVE/R21, PROCEED TO MONUMENT PARK, OFFLOAD AND LOAD, TURN LEFT INTO HANS STRIJDOM DRIVE, PROCEED AND TURN RIGHT INTO KIRRIE KLAPPER STREET, OFFLOAD AND LOAD, PROCEED TO PIERRE VAN RYNEVELDT SHOPPING CENTRE,OFFLOAD AND LOAD, PROCEED TO NELMAPIUS DRIVE AND BACK WITH RYNEVELD STREET, TURN RIGHT INTO DAN PIENAAR, OFFLOAD AND LOAD, AND TURN LEFT INTO KIRKNEST AND RETURN BACK TO MARABASTAD/ BELLE OMBRE TAXI RANK.
- 7.1.1.3. MARABASTAD/ BELLE OMBRE MAIN TAXI RANK (Origin), PINE DENE RAILWAY STATION TAXI RANK (Destination) - GPTSH(CETA)0803(1001UA1001UC00055079)FROM MARABASTAD/ BELLE OMBRE TAXI RANK, LOAD, TUR NLEFT ITO BOOM STREET, PROCEED TO BLOED STREET RETAIL PARK TAXI RANK,OFFLOAD AND LOAD, PROCEED AND TURN LEFT INTO ANDRIES STREET TAXI RANK, OFFLOAD AND LAOD, PROCEED AND TURN RIGHT INTO MINAAR STEET, OFFLOAD AND LOAD, TURN LEFT INTO PAUL KRUGER STREET, OFFLOAD AND LOAD, PROCEED AND TURN RIGHT INTO ANDRIES STREET, TURN RIGHT INTO NELSON MANDELA DRIVE, OFFLOAD AND LOAD, PROCEED TO M18, OFFLOAD AT FOUNTAIN, PROCEED TO BOTHA AVENUE, OFFLOAD AND LOAD, PROCEED TO CENTURION STATION TAXI RANK, OFFLOAD AND LOAD,PROCEED TO DOREENKLOOF TAXI RANK, OFFLOAD AND LOAD, PROCEED TO IRENE STATION TAXI RANK, OFFLOAD AND LAOD, PROCEED AND ENTER PINEDENE RAILWAY STATION TAXI RANK, OFFLOAD AND LOAD. RETURN BACK TO MARABASTAD/ BELLE OMBRE TAXI RANK.
- 7.1.1.4. CENTURION CBD MAIN TAXI RANK (Origin), CENTURION STATION TAXI RANK (Destination) -GPTSH(CETA)0804(1001U91001UD00055082)FROM CENTURION CBD MAIN TAXI RANK, LOAD, TURN LEFT INTO SOUTH STREET, TURN RIGHT INTO GEHARD STREET,OFFLOAD AND LAOD, PROCEED TO STATION ROAD,OFFLOAD AND LOAD, PROCEE AND ENTER CENTURION STATION TAXI RANK, OFFLOAD AND LOAD.

RETURN BACK WITH THE SAME ROUTE TO CENTURION CBD MAIN TAXI RANK.

7.1.1.5. CENTURION CBD MAIN TAXI RANK (Origin), CENTURION STATION TAXI RANK (Destination) -GPTSH(CETA)0804-A1(1001U91001UD00055084)ALTERNATIVE A1: FROM CENTURION STATION TAXI RANK, LOAD, TURN LEFT INTO LENCHEN STREET, PROCEED STRAIGHT WITH LENCHEN STREET, OFFLOAD AND LOAD ALL THE WAY, TURN LEDT INTO CLIFTEN STREET, TURN RIGHT INTO STATION ROAD, OFFLOAD AND LOAD, PROCEED STRAIGHT AND ENTER CENTURION STATION TAXI RANK, OFFLOAD AND LOAD.

RETURN BACK WITH THE SAME ROUTE TO CENTURION CBD MAIN TAXI RANK.

7.1.1.6. CENTURION CBD MAIN TAXI RANK (Origin), R21 BUSINESS PARK (Destination) -GPTSH(CETA)0805(1001U91001UE00055086)FROM CENTURION CBD MAIN TAXI RANK, LOAD, TURN RIGHT INTO SOUTH STREET, LEFT INTO JOHN VORSTER DRIVE, OFFLOAD AND LOAD, PROCED AND TUR NLEFT INTO NELMAPIUS ROAD, OFFFLOAD AND LOAD, PROCEED TO IRENE STATION TAXI RANK, OFFLOAD AND LOAD, TURN LEFT INTO NELMAPIUS ROAD, PROCEED STRAIGHT WHILE OFFLOAD AND LOADING ONT THE

WAY, TURN LEFT INTO RYNEVELDT STREET, OFFLOAD AND LOAD, PROCEED TO RYNEVELDT SHOPPING CENTRE, OFFLOAD AND LOAD, RETURN BACK BY TURNING LEFT INTO NELMAPIUS STREET, OFFLOADING AND LOADING ALL THE WAY BACK TO CENTURION CBD MAIN TAXI RANK

7.1.1.7. CENTURION CBD MAIN TAXI RANK (Origin), OLIVENHOUTBOSCH TAXI RANK (Destination) -GPTSH(CETA)0806(1001U91001QK00055091)FROM CENTURION CBD MAIN TAXI RANK, LOAD, TURN LEFT INTO SOUTH EAST STREET, TURN RIGHT INTO LENCHEN STREET, TUR NLEFT INTO JOHN VORSTER DRIVE, TURN RIGHT INTO N1/KRUGERSDORP FREEWAY, TURN LEFT INTO R55, TURN RIGHT INTO OLIVENHOUTBOSCH EXT. 12 & 13, OFFLOAD AND LOAD, PROCEED AND ENTER OLIVENHOUTBOSCH TAXI RANK, OFFLOAD AND LOAD

RETURN BACK TO OLIVENHOUTBOSCH TAXI RANK WITH THE SAME ROUTE.

7.1.1.8. CENTURION CBD MAIN TAXI RANK (Origin), OLIVENHOUTBOSCH TAXI RANK (Destination) -GPTSH(CETA)0806.A1(1001U91001QK00055092)ALTERNATIVE A1: FROM CENTURION CBD MAIN TAXI RANK, LOAD, TURN LEFT INTO SOUTH EAST STREET, TURN LEFT INTO HENDRICK VERWOED DRIVE, OFFLOAD AND LOAD, PROCEED AND TURN RIGHT INTO WILLEM BOTHA STREET, OFFLOAD AND LOAD, PROCEED TURN LEFT INTO RUIMTE AND ROOIHUSKRAAL, OFFLOAD AND LOAD, PROCEED AND TURN LEFT INTO R55, OFFLOAD AN LOAD, PROCEED TO OLIVENHOUTBOSCH EXT. 12 & 13, OFFLOAD AND LOAD, PROCEED AND ENTER OLIVENHOUTBOSCH TAXI RANK, OFFLOAD AND LOAD.

RETURN BACK TO OLIVENHOUTBOSCH TAXI RANK WITH THE SAME ROUTE.

7.1.1.9. IRENE RAILWAY STATION TAXI RANK (Origin), HIGHVELD /TEKNOPARK (Destination) -GPTSH(CETA)0807(1000KT1001UF00055093)FROM IRENE RAILWAY STATION TAXI RANK, LOAD, TURN LEFT INTO M18, TURN RIGHT INTO NELMAPIUS DRIVE, TURN RIHGT INTO JIHN VORSTER DRIVE, OFFLOAD AND LOAD, TURN LEFT INTO OAK AVENUE, OFFLOAD AND LOAD, PROCEED TO 91 OAK AVENUE, OFFLOAD AND LOAD, RETURN BACK WITH OAK AVENUE, TURN LEFT INTO WITCH HEZEL AVENUE, OFFLOAD AND LOAD, PROCEED TO ECO SHOPPING COMPLEX, OFFLOAD AND LOAD.

RETURN WITH THE SAME ROUTE BACK TO IRENE RAILWAY STATION TAXI RANK.

7.1.1.1 IRENE RAILWAY STATION TAXI RANK (Origin), BRACKFONTEIN INFORMAL TAXI RANK (Destination) -GPTSH(CETA)0808(1000KT1001UG00055094)FROM IRENE RAILWAY STATION TAXI RANK, LOAD, TURN LEFT INTO M18, TURN RIGHT INTO NELMAPIUS DRIVE,OFFLOAD AND LOAD, PROCEED AND TURN LEFT INTO OLD JOHANNESBURG ROAD,OFFLOAD ND LOAD, TURN LEFT INTO BRACKFONTEIN, OFFLOAD AND LOAD, PROCEED AND TURN RIGHTOLIVENHOUTBOSCH M36, OFFLOAD AND LOAD, PROCEED TO CHECKERS WAREHOUSE, OFFLOAD AND LOAD.

RETURN BACK WITH THE SAME ROUTE, OLD JOHANNESBURG ROAD, PROCEED AND PASS NELMAPIUS, PROCEED TO GATEWAY INDUSTRIAL PARK, OFFLOAD AND LOAD, PROCEED STRAIGHT AND ENTER IRENE RAILWAY STATION TAXI RANK.

7.1.1.1 CENTURION CBD MAIN TAXI RANK (Origin), WIERDAPARK MAIN TAXI RANK (Destination) -GPTSH(CETA)0809(1001U91001QL00055095)FROM CENTURION CBD MAIN TAXI RANK, LOAD, TURN LEFT INTO SOUTH EAST STREET, TURN LEFT INTO HENDRICK VERWOED DRIVE, OFFLOAD AND LOAD, PROCEED AND TURN RIGHT INTO WILLEM BOTHA STREET, OFFLOAD AND LOAD, PROCEED TURN LEFT INTO RUIMTE AND ROOIHUSKRAAL, OFFLOAD AND LOAD, PROCEED AND ENTER WIERDA PARK TAXI RANK, OFFLOADA ND LOAD.

RETURN BACK TO CENTURION CBD MAIN TAXI RANK USING THE SAME ROUTE.

1) AOGPGP0115905 2) W MASHELE 8209 9	95728083 3) 382 TRUST FARM, HAMMASKRAAL, PRETORIA, 0400 GAMOKONE STINKWATER HAMMANSKRAAL TAXI ASSOCIATION.
4) not available New OL6)	5) 1 x 15 (Seating) Gazette Number: GPGTSHW 703 (12 Jan 2016)

7.1.) Proposed List of Routes

7.1.1.) Minibus taxi-type service

7.1.1.1. MARABASTAD MAIN TAXI RANK (Origin), HAMMANSKRAAL/(TEMBA CITY) MAIN TAXI RANK (Destination) -GPTSHGSHTA1201(1001IF1001MW00052375)FROM MARABASTAD TAXI RANK, LOAD, PROCEED TO SEVENTH STREET, TURN RIGHT INTO BLOED STREET, TURN RIGHTI INTO D.F. MALAN STREET, PROCEED AND TURN

LEFT INTO PAULKRUGER STREET TURN RIGHT INTO (ROSSLYN ROAD) R101, PROCEED AND TURN LEFT TO HAMMANSKRAAL ROAD, OFFLOAD, , , PROCEED AND TURN LEFT INTO KUDUBE ROAD, PROCEED AND TURN RIGHT INTO JUBILEE ROAD, OFFLOAD, PROCEED TO TEMBA CITY SHOPPING CENTRE TEMPORARY ALLOCATED RANK, OFFLOAD, RETURN BACK TO JUBILEE ROAD AND TURN LEFT INTO KUDUBE ROAD, PROCEED AND TURN RIGHT INTO R101, PASS HAMMANSKRAAL TAXI RANK, PROCEED WITH R101 UNTIL ROSSLYN ROAD, OFFLOAD AND LOAD, PROCEED AND TURN LEFT INTO PAUL KRUGER STREET, OFFLOAD AND LOAD, PROCEED TO WONDERBOOM OFFLOAD AND LOAD, PROCEED AND TURN RIGHT INTO D.F MALAN STREET, OFFLOAD AND LAOD, TURN LEFT INTO BOOM STREET,OFFLOAD, PROCEED AND TURN RIGHT INTO SCHURBART STREET, OFFLAOD, PROCEED AND TURN LEFT INTO VERMULEN STREET , OFFLOAD, PROCEED AND TURN LEFT INTO BEATRIX STREET, OFFLOAD, TURN LEFT INTO PROES STREET, PROCEED AND TURN RIGHT INTO DU TOIT STREET, PROCEED AND TURN LEFT INTO BLOED STREET, PROCEED AND TURN RIGHT INTO VADERWALDT STREET, PROCEED AND ENTER BLOED STREET TAXI RANK, OFFLOAD AND LOAD. NO LOADING OF PASSENGERS ON RETURN TRIP AT HAMMANSKRAAL TAXI RANK AND ON THE ROUTE IN HAMMANSKRAAL.

7.1.1.2. BAZAAR MAIN TAXI RANK (Origin), MAKAPANSTAD MAIN TAXI RANK (Destination) -GPTSH(GSHTA)1202(1001TA1001T400054323)FROM BAZAAR TAXI RANK,LOAD, PROCEED TO SEVENTH STREET,PROCEED AND TURN LEFT INTO BOOM STREET,PROCEED AND TURN LEFT INTO PAUL KRUGER STREET, PROCEED TO WONDERBOOM, OFFLOAD AND LOAD, PROCEED AND TURN LEFT INTO ROSSLYN ROAD, TURN RIGHT INTO SOUTPAN ROAD,OFFLOAD AND LOAD, PROCEED TO BLOCK R,OFFLOAD AND LOAD,PROCEED TO BLOCK V,OFFLOAD AND LOAD, PROCEED TO MOTLE, OFFLOAD AND LOAD, PROCEED TO SWARTDAM, OFFLOAD AND LOAD, PROCEED TO MAKAPANSTAD TAXI RANK, OFFLOAD AND LOAD.

RETURN BACK THE SAME ROUTE TO BAZAAR.

- 7.1.1.3. KOPANONG TAXI RANK (Origin), MABOPANE STATION MAIN TAXI RANK (Destination) -GPTSH(GSHTA)1205(1001T81001T900054324)FROM KOPANONG TAXI RANK, LOAD, PROCEED AND TURN LEFT INTO R101, TURN LEFT INTO KUDUBE ROAD, PROCEED TO KANAKA, OFFLOAD AND LOAD,PROCEED TO SEKAMPANENG, DROP OFF AND LOAD, PROCEED TO SUURMAN, DROP OFF AND LOAD, PROCEED TO DILOPYE DROP OFF AND LOAD, PROCEED TO STINKWATER ,DROP OFF AND LOAD, PROCEED TO EESTERUS DROP OFF AND LOAD, PROCEED TO F4 DROP OFF AND LOAD PROCEED TO MABOPANE TAXI RANK DROP OFF AND LOAD RETURN BACK THE SAME ROUTE
- 7.1.1.4. SOUTPAN MAIN TAXI RANK (Origin), TEMBA MAGISTRATE COURT TAXI RANK (Destination) -GPTSH(GSHTA)1204(1001T71001T600054325)FROM SOUTPAN TAXI RANK,LOAD, PROCEED TO SOUTPAN ROAD, PROCEED STRAIGHT TO MOTLE,OFFLOAD AND LOAD, PROCEED TO MOGOGELE,OFFLOAD AND LOAD, PROCEEDAND TURN LEFT INTO STINKWATER,OFFLOAD AND LAOD, PROCEED TO DILOPYE,OFFLOAD AND LAOD, PROCEED TO SUURMAN,OFFLOAD AND LOAD, PROCEED TO SEKAMPANENG,OFFLOAD AND LOAD, PROCEED TO TEMBA MAGISTRATE COURT, OFFLOAD AND LOAD.

RETURN THE SAME ROUTE.

7.1.1.5. BLOED STREET TAXI RANK (Origin), STINKWATER (Destination) -GPTSHGSHTA1203(1001051001T500054683)FROM BLOED STREET MAIN TAXI RANK,LOAD, PROCEED AND TURN RIGHT INTO PAUL KRUGER STREET, OFFLOAD AND LOAD, PROCEED TO WONDERBOOM, OFFLOAD AND LOAD, PROCEED INTO ONDERSTEPOORT, INTO LEFT INTO ROSSLYN ROAD, TURN RIGHT INTO ROSSLYN ROAD ,OFFLOAD AND LOAD, TURN RIGHT INTO SOUTPAN ROAD,PROCEED TO BLOCK R, OFFLOAD AND LOAD, TURN RIGHT INTO KUDUBE ROAD, OFFLOAD AND LOAD, PROCEED TO BLOCK T, OFFLOAD AND LOAD, PROCEED TO F4, PROCEED TO EERSTERUS, OFFLOAD AND LOAD, PROCEED TO MOGOGELO, OFFLOAD AND LOAD, PROCEED TO STINKWATER, OFFLOAD AND LOAD, PROCEED TO REFENTSE RDP SETLEMENT, OFFLOAD AND LOAD, PROCEED TO DILOPYE SUURMAN SKAMPANENG, OFF LOAD AND LOAD, PROCEED TO KANANA OFFLAOD AND LAOD.

RETURN BACK THE SAME WAY TO BLOED STREET MAIN TAXI I RANK.

7.1.1.6. MARABASTAD MAIN TAXI RANK (Origin), Newcastle Taxi Rank (Destination) -

GPTSH(GSHTA)1206-INP(1001IF20018Z10175862)FROM MARABASTAD BAZAAR TAXI RANK LOAD, TURN LEFT TO SEVENTH STREET, TURN LEFT INTO BOOM STREET, TURN RIGHT TO SCHUBART STREET, TURN LEFT TO SKINNER STREET, TURN RIGHT TO PAUL KRUGER STREET, TURN RIGHT TO SCHUBART STREET, PROCEED TO BOSMAN STREET, TURN LEFT TO JACOB MARIE LOAD AT BOSMAN STATION TAXI RANK, PROCEED ON JACOB MARIE AND TURN LEFT TO N1, PROCEED TO M1 SOUTH AND PROCEED TO N1, ,TURN LEFT INTO M2 EAST,TURN LEFT INTO N3, PROCEED AND TURN LEFT INTO R26 IN VILLIERS,TURN RIGHT INTO R103,PROCEED AND TURN LEFT INTO R543,TURN RIGHT INTO NEWCASTLE ROAD,PROCEED AND TURN RIGHT INTO VOLKRUST ROAD,TURN RIGHT INTO MURCHISON STREET,TURN RIGHT INTO VOORTREKKER ROAD, PROCEED AND ENTER NEWCASTLE MAIN TAXI RANK, DROP OFF AND LOAD, RETURN BACK USING THE SAME ROUTE

- 7.1.1.7. MARABASTAD MAIN TAXI RANK (Origin), Umtata Main Rank (Destination) -
 - GPTSH(GSHTA)1207-INP(1001IF30014B10175863)FROM MARABASTAD BAZAAR TAXI RANK LOAD, TURN LEFT TO SEVENTH STREET, TURN LEFT INTO BOOM STREET, TURN RIGHT TO SCHUBART STREET, TURN LEFT TO SKINNER STREET, TURN RIGHT TO PAUL KRUGER STREET, TURN RIGHT TO SCHUBART STREET, PROCEED TO BOSMAN STREET, TURN LEFT TO JACOB MARIE LOAD AT BOSMAN STATION TAXI RANK, PROCEED ON JACOB MARIE AND TURN LEFT TO N1, PROCEED TO M1 SOUTH AND PROCEED TO JOIN N1. TOWARDS JOHANNESBURG, TAKE THE EXIT TOWARDS EASTERN BYPASS/N3, KEEP LEFT TOWARDS N3 EAST AND JOIN N3 EAST TOWARDS HEIDELBURG/DURBAN/ N17 SPRINGS, PROCEED STRAIGHT AND PASS HEIDELBERG, VILLIERS, WARDEN, HARRISMITH, ESCOURT, MOOI RIVER, HOWICK, PROCEED STRAIGHT AND TURN RIGHT INTO CITY STREET AT PETERMARITZBURG, PROCEED AND TURN LEFT INTO CHURCH STREET, PROCEED AND TURN RIGHT INTO R56, PROCEED STRAIGHT PASS RICHMOND, IXOPO,UMZIMKHULU DROP OFF AND PROCEED STRAIGHT TO KOKSATAD DROP OFF, PROCEED TO MATATIELE DROP OFF, AND RETURN TO KOKSTAD PROCEED AND JOIN N2 TOWARDS MT AYLIFF DROP OFF, MT FRERE DROP OFF, QUMBU DROP OFF, TSOLO DROP OFF PROCEED STRAIGHT INTO MADEIRA STREET, TURN LEFT INTO EAGLE STREET TEMPORALY ALLOCATED TAXI RANK, LOAD AND RETURN THE SAME ROUTE.
- 7.1.1.8. HAMMANSKRAAL MAIN TAXI RANK (Origin), Thabazimbi (Thabazimbi) (Destination) -GPTSH(GSHTA)1208-INP(1001N15201JO10175864)FROM HAMMANSKRAAL TAXI RANK TO R101, PROCEED TURN LEFT AT BONACORD, PROCEED TURN RIGHT TO N4 ROAD PROCEED, TURN LEFT TO ROSLYN R566, TURN LEFT AGAIN, PROCEED ROSLYN, PROCEED STRAIGHT TO DE WILDT SETTLEMENT LOAD AND OFF LOAD, PROCEED TO BRITS AND TURN RIGHT AT R512, HENDRICVERVOED AVENUE, TURN RIGHT AT CROCODILE STREET TO BRITS TAXI RANK, LOAD AND OFF LOAD,RETURN SAME ROAD TO R566 PROCEED,TURN LEFT TO N4 ROAD PROCEED ,OFF RAMP AT SUN CITY ROAD,PROCEED, TURN RIGHT TO MAJAKANENG ROAD,PROCEED AND TURN RIGHT AT FOUR WAY STOP,JOIN NORTHEM ROAD, PROCEED TILL NORTHEM TAXI RANK, LOAD AND OFF LOAD,PROCEED TO THOMELA TAXI RANK, LOAD AND OFF LOAD, PROCEED TO THABAZIMBI TAXI RANK, LOAD AND OFF LOAD. RETURN SAME ROADS LOAD AND OFF LOAD.
- 7.1.1.9. MARABASTAD MAIN TAXI RANK (Origin), Umtata Main Rank (Destination) -GPTSH(GSHTA)1207A(1001IF30014B10178613)FROM MARABASTAD BAZAAR TAXI RANK LOAD, TURN LEFT TO SEVENTH STREET, TURN LEFT INTO BOOM STREET, TURN RIGHT TO SCHUBART STREET, TURN LEFT TO SKINNER STREET, TURN RIGHT TO PAUL KRUGER STREET, TURN RIGHT TO SCHEIDING STREET, PROCEED TO BOSMAN STREET, TURN LEFT TO JACOB MARIE LOAD AT BOSMAN STATION TAXI RANK, PROCEED ON JACOB MARIE AND TURN LEFT TO N1, PROCEED TO M1 SOUTH AND PROCEED TO JOIN N1. PROCEED AND PASS KROONSTAD, VENTERSBURG, WELKOM, PROCCED TO WYNBURG, PROCEED TO BLOEMFONTEIN, OFFRAMP AND JOIN N6, PROCEED TO RIEDERSBURG DROP OFF, PROCEED AND PASS SMITHFIELD, ROUXVILLE, ALIWAL NORTH DROP OFF ALL THE WAY, PROCEED AND TURN LEFT INTO R56, PROCEED TO LADYGREY, BARKLEY EAST PROCEED TO ELLIOT OFF RAMP ALL THE WAY, PROCEED TO ENGCOBO, TURN LEFT INTO R61, TURN RIGHT INTO MADEIRA STREET, TURN LEFT INTO EAGLE STREET TEMPORARY ALLOCATED TAXI RANK, OFFLOAD AND LOAD. RETURN BACK THE SAME ROUTE.
- 7.1.1.1 MARABASTAD MAIN TAXI RANK (Origin), Moria City (Polokwane Rural) (Destination) -GPTSH(GSHTA)1208A(1001IF520Al810178617)FROM MARABASTAD TAXI RANK LOAD, PROCEED AND TURN LEFT INTO SENTH STREET, TURN LEFT TO BOOM STREET, PROCEED AND TURN LEFT INTO PAUL KRUGER STREET, TURN RIGHT INTO ROSSLYN ROAD, TURN LEFT INTO R101, PROCEED AND TURN LEFT INTO HAMMANSKRAAL TAXI RANK, LOAD AND OFFLOAD, PROCEED TO JOIN N1 NORTH, PROCEED TO MOKOPANE TAXI RANK OFFLOAD, PROCEED AND JOIN N1 AGAIN TO POLOKWANE, OFFRAMP INTO GROBLER STREET, PROCEED STRAIGHT TO MORIA CITY AND RETURN BACK THE SAME ROUTE
- 7.1.1.1 MARABASTAD MAIN TAXI RANK (Origin), Postmasburg Taxi Rank (Destination) -GPTSH(GSHTA)1289INP(1001IF9001DM10181013)FROM MARABASTAD TAXI RANK, LOAD, PROCEED TO SEVENTH STREET, TURN RIGHT INTO BLOED
 STREET, TURN RIGHTI INTO N1, TURN LEFT INTO N14 PROCEED STRAIGHT AND TURN RIGHT INTO KRUGERSDORP TO VENTERSDORP (N.WEST)PROCEED WITH N14 TO OLIFANTSHOEK, PROCEED STRAGHT TO POSTMASBURG TAXI RANK.
 ALTINATIVE ROUTE: FROM N1 TURN LEFT INTO N12, PROCEED AND OFFRAMP INTO R54, PROCEED TO BLOEMHOFF, PROCEED STRAIGHT TO WARRENTON, PROCEED AND TURN RIGHT INTO R374 TO BAKLY WEST, TURN RIGHT INTO R31 TO KURUMAN, PROCEED TO POSTMASBURG TAXI RANK OFF-LOAD AND LOAD, RETURN BACK THE SAME ROUTE.
 No. Route Description Route Name National Route Code Board Route Code Route Nodes Printed
- 1) AOGPGP0116274 2) BP SKOSANA 8410066129084 6
- 4) not available New OL
- 6)

- 3) 3 KERK STREET, KEMPTON PARK, EKURHULENI, 1619 Centurion Taxi Association
 5) 1 x 15 (Seating)
- Gazette Number: GPGTSHW 703 (12 Jan 2016)
- 8

GALONO (1401150). OF GEORETING (12 04112010)

٠,

7.1.) Proposed List of Routes

7.1.1.) Minibus taxi-type service

7.1.1.1. CENTURION CBD MAIN TAXI RANK (Origin), WIERDAPARK MAIN TAXI RANK (Destination) -GPTSH(CETA)0809(1001U91001QL00055095)FROM CENTURION CBD MAIN TAXI RANK, LOAD, TURN LEFT INTO SOUTH EAST STREET, TURN LEFT INTO HENDRICK VERWOED DRIVE, OFFLOAD AND LOAD, PROCEED AND TURN RIGHT INTO WILLEM BOTHA STREET, OFFLOAD AND LOAD, PROCEED TURN LEFT INTO RUIMTE AND ROOIHUSKRAAL, OFFLOAD AND LOAD, PROCEED AND ENTER WIERDA PARK TAXI RANK, OFFLOADA ND LOAD.

RETURN BACK TO CENTURION CBD MAIN TAXI RANK USING THE SAME ROUTE.

7.1.1.2. IRENE RAILWAY STATION TAXI RANK (Origin), BRACKFONTEIN INFORMAL TAXI RANK (Destination) -GPTSH(CETA)0808(1000KT1001UG00055094)FROM IRENE RAILWAY STATION TAXI RANK, LOAD, TURN LEFT INTO M18, TURN RIGHT INTO NELMAPIUS DRIVE,OFFLOAD AND LOAD, PROCEED AND TURN LEFT INTO OLD JOHANNESBURG ROAD,OFFLOAD ND LOAD, TURN LEFT INTO BRACKFONTEIN, OFFLOAD AND LOAD, PROCEED AND TURN RIGHTOLIVENHOUTBOSCH M36, OFFLOAD AND LOAD, PROCEED TO CHECKERS WAREHOUSE, OFFLOAD AND LOAD.

RETURN BACK WITH THE SAME ROUTE, OLD JOHANNESBURG ROAD, PROCEED AND PASS NELMAPIUS, PROCEED TO GATEWAY INDUSTRIAL PARK, OFFLOAD AND LOAD, PROCEED STRAIGHT AND ENTER IRENE RAILWAY STATION TAXI RANK.

7.1.1.3. IRENE RAILWAY STATION TAXI RANK (Origin), HIGHVELD /TEKNOPARK (Destination) -GPTSH(CETA)0807(1000KT1001UF00055093)FROM IRENE RAILWAY STATION TAXI RANK, LOAD, TURN LEFT INTO M18, TURN RIGHT INTO NELMAPIUS DRIVE, TURN RIHGT INTO JIHN VORSTER DRIVE, OFFLOAD AND LOAD, TURN LEFT INTO OAK AVENUE, OFFLOAD AND LOAD, PROCEED TO 91 OAK AVENUE, OFFLOAD AND LOAD, RETURN BACK WITH OAK AVENUE, TURN LEFT INTO WITCH HEZEL AVENUE, OFFLOAD AND LOAD, PROCEED TO ECO SHOPPING COMPLEX, OFFLOAD AND LOAD.

RETURN WITH THE SAME ROUTE BACK TO IRENE RAILWAY STATION TAXI RANK.

7.1.1.4. CENTURION CBD MAIN TAXI RANK (Origin), OLIVENHOUTBOSCH TAXI RANK (Destination) -GPTSH(CETA)0806.A1(1001U91001QK00055092)ALTERNATIVE A1: FROM CENTURION CBD MAIN TAXI RANK, LOAD, TURN LEFT INTO SOUTH EAST STREET, TURN LEFT INTO HENDRICK VERWOED DRIVE, OFFLOAD AND LOAD, PROCEED AND TURN RIGHT INTO WILLEM BOTHA STREET, OFFLOAD AND LOAD, PROCEED TURN LEFT INTO RUIMTE AND ROOIHUSKRAAL, OFFLOAD AND LOAD, PROCEED AND TURN LEFT INTO R55, OFFLOAD AN LOAD, PROCEED TO OLIVENHOUTBOSCH EXT. 12 & 13, OFFLOAD AND LOAD, PROCEED AND ENTER OLIVENHOUTBOSCH TAXI RANK, OFFLOAD AND LOAD.

RETURN BACK TO OLIVENHOUTBOSCH TAXI RANK WITH THE SAME ROUTE.

7.1.1.5. CENTURION CBD MAIN TAXI RANK (Origin), OLIVENHOUTBOSCH TAXI RANK (Destination) -GPTSH(CETA)0806(1001U91001QK00055091)FROM CENTURION CBD MAIN TAXI RANK, LOAD, TURN LEFT INTO SOUTH EAST STREET, TURN RIGHT INTO LENCHEN STREET, TUR NLEFT INTO JOHN VORSTER DRIVE, TURN RIGHT INTO N1/KRUGERSDORP FREEWAY, TURN LEFT INTO R55, TURN RIGHT INTO OLIVENHOUTBOSCH EXT. 12 & 13, OFFLOAD AND LOAD, PROCEED AND ENTER OLIVENHOUTBOSCH TAXI RANK, OFFLOAD AND LOAD

RETURN BACK TO OLIVENHOUTBOSCH TAXI RANK WITH THE SAME ROUTE.

- 7.1.1.6. CENTURION CBD MAIN TAXI RANK (Origin), R21 BUSINESS PARK (Destination) -GPTSH(CETA)0805(1001U91001UE00055086)FROM CENTURION CBD MAIN TAXI RANK, LOAD, TURN RIGHT INTO SOUTH STREET, LEFT INTO JOHN VORSTER DRIVE, OFFLOAD AND LOAD, PROCED AND TUR NLEFT INTO NELMAPIUS ROAD, OFFFLOAD AND LOAD, PROCEED TO IRENE STATION TAXI RANK, OFFLOAD AND LOAD, TURN LEFT INTO NELMAPIUS ROAD, PROCEED STRAIGHT WHILE OFFLOAD AND LOADING ONT THE WAY, TURN LEFT INTO RYNEVELDT STREET, OFFLOAD AND LOAD, PROCEED TO RYNEVELDT SHOPPING CENTRE, OFFLOAD AND LOAD, RETURN BACK BY TURNING LEFT INTO NELMAPIUS STREET, OFFLOADING AND LOADING ALL THE WAY BACK TO CENTURION CBD MAIN TAXI RANK
- 7.1.1.7. CENTURION CBD MAIN TAXI RANK (Origin), CENTURION STATION TAXI RANK (Destination) -GPTSH(CETA)0804-A1(1001U91001UD00055084)ALTERNATIVE A1: FROM CENTURION STATION TAXI RANK, LOAD, TURN LEFT INTO LENCHEN STREET, PROCEED STRAIGHT WITH LENCHEN STREET, OFFLOAD AND LOAD ALL THE WAY, TURN LEDT INTO CLIFTEN STREET, TURN RIGHT INTO STATION ROAD, OFFLOAD AND LOAD, PROCEED STRAIGHT AND ENTER CENTURION STATION TAXI

RANK, OFFLOAD AND LOAD.

RETURN BACK WITH THE SAME ROUTE TO CENTURION CBD MAIN TAXI RANK.

7.1.1.8. CENTURION CBD MAIN TAXI RANK (Origin), CENTURION STATION TAXI RANK (Destination) -GPTSH(CETA)0804(1001U91001UD00055082)FROM CENTURION CBD MAIN TAXI RANK, LOAD, TURN LEFT INTO SOUTH STREET, TURN RIGHT INTO GEHARD STREET,OFFLOAD AND LAOD, PROCEED TO STATION ROAD,OFFLOAD AND LOAD, PROCEE AND ENTER CENTURION STATION TAXI RANK, OFFLOAD AND LOAD.

RETURN BACK WITH THE SAME ROUTE TO CENTURION CBD MAIN TAXI RANK.

- 7.1.1.9. MARABASTAD/ BELLE OMBRE MAIN TAXI RANK (Origin), PINE DENE RAILWAY STATION TAXI RANK (Destination) - GPTSH(CETA)0803(1001UA1001UC00055079)FROM MARABASTAD/ BELLE OMBRE TAXI RANK, LOAD, TUR NLEFT ITO BOOM STREET, PROCEED TO BLOED STREET RETAIL PARK TAXI RANK,OFFLOAD AND LOAD, PROCEED AND TURN LEFT INTO ANDRIES STREET TAXI RANK, OFFLOAD AND LAOD, PROCEED AND TURN RIGHT INTO MINAAR STEET, OFFLOAD AND LOAD, TURN LEFT INTO PAUL KRUGER STREET, OFFLOAD AND LOAD, PROCEED AND TURN RIGHT INTO ANDRIES STREET, TURN RIGHT INTO NELSON MANDELA DRIVE, OFFLOAD AND LOAD, PROCEED TO M18, OFFLOAD AT FOUNTAIN, PROCEED TO BOTHA AVENUE, OFFLOAD AND LOAD, PROCEED TO CENTURION STATION TAXI RANK, OFFLOAD AND LOAD,PROCEED TO DOREENKLOOF TAXI RANK, OFFLOAD AND LOAD, PROCEED TO IRENE STATION TAXI RANK, OFFLOAD AND LAOD, PROCEED AND ENTER PINEDENE RAILWAY STATION TAXI RANK, OFFLOAD AND LOAD. RETURN BACK TO MARABASTAD/ BELLE OMBRE TAXI RANK.
- 7.1.1.1 MARABASTAD/ BELLE OMBRE MAIN TAXI RANK (Origin), PIERRE VAN RYN SHOPPING CENTRE TAXI RANK (Destination) GPTSH (CETA)0802(1001UA1001UB00055076)FROM MARABASTAD/ BELLE OMBRE, LOAD, TURN LEFT INTO BOOM STREET, TURN LEFT INTO POTGIETER STREET, PROCEED AND TURN RIGHT INTO BELLE OMBRE TAXI RANK, OFFLOAD AND LOAD, TURN LEFT INTO BOOM STREET, PROCEED AND TURN RIGHT INTO BLOED STREET RETAIL PARK TAXI RANK, OFFLOAD AND LOAD. RETURN BACK TO BLOED STREET, TURN LEFT INTO ANDRIES STREET, LOAD, PROCEED WITH ANDRIES STREET, TURN RIGHT INTO MINAAR, PROCEED AND TURN LEFT INTO PAUL KRUGER STREET, PROCEED TO SCHIEDING STREET, PROCED TO ANDRIES STREET, PROCEED TO ANDRIES STREET, PROCED TO ANDRIES STREET, PROCEED TO NELSON MANDELA DRIVE/R21, PROCEED TO SCHIEDING STREET, PROCED TO ANDRIES STREET, NOT HANS STRIJDOM DRIVE, PROCEED AND TURN RIGHT INTO KIRRIE KLAPPER STREET, OFFLOAD AND LOAD, PROCEED TO PIERRE VAN RYNEVELDT SHOPPING CENTRE,OFFLOAD AND LOAD, PROCEED TO NELMAPIUS DRIVE AND BACK WITH RYNEVELD STREET, TURN RIGHT INTO DAN PIENAAR, OFFLOAD AND LOAD, AND TURN LEFT INTO KIRKNEST AND RETURN BACK TO MARABASTAD/ BELLE OMBRE TAXI RANK.
- 7.1.1.1 CENTURION CBD MAIN TAXI RANK (Origin), PRETORIA BLOED STREET RETAIL PARK MAIN TAXI RANK (Destination) - GPTSH(CETA)0801(1001U91001MX00055073)FROM CENTURION CBD MAIN TAXI RANK, LOAD, TURN LEFT INTO SOUTH STREET, PROCEED AND TURN RIGHT INTO GEHARD STREET, OFFLOAD AND LAOD, PROCEED AND TUN LEFT INTO JEAN AVENUE, OFFLOAD AND LAOD, PROCEED AND TURN RIGHT INTO RABIE STREET, OFFLOAD AND LAOD, PROCEED TO CANTONMENT, OFFLOAD AND LOAD, PROCEED AND TURN NLEFT INTO BOTHA AVENUE, OFFLOAD AND LAOD, PROCEED WITH M18 TO PRETORIA, OFFLOAD AND LOAD, PROCEED TO RAILWAY STREET, PROCEED AND TURN LEFT INTO SCHEIDING STREET, OFFLOAD AND LOAD, PROCEEDANND TUR NRIGHT INTO BOSMAN STREET, OFFFLOAD AND LOAD, PROCEED AND TURN LEFT INTO BLOED STREET, OFFLPOAD AND LOAD, PROCEEDAND TURN RIGHT INTO POTGIETER STREET, OFFLOAD AND LAOD, TURN LEFT INTO BELLE OMBRE STATION, OFFLOAD, TURN LEFT INTO BOOM STREET, TURN LDFT INTO POTGIETER STREET, PROCEEDAND TURN RIGHT INTO BELLE OMBRE TAXI RANK, OFFLOAD AND LOAD, TURN LEFT INTO BOOM STREET, PROCEED AND TURN RIGHT INTO BLOED STREET RETAIL PARK. TAXI RANK, OFFLOAD AND LOAD. RETURN BACK TO BLOED STREET, TURN LEFT INTO ANDRIES STREET, LOAD, PROCEED WITH ANDRIES STREET, TURN RIGHT INTO MINAAR, PROCEED AND TURN LEFT INTO PAUL KRUGER STREET, PROCEED TO SCHIEDING STREET, LOAD, PROCEED BACK TO CENTURION CBD MAIN TAXI RANK WITH THE SAME ROUTE. ROUTE 'A' WITHIN THE MUNICIPALITY BOUNDARIES OF CENTURION.

1) AOGPGP0116329 2) PA Motau 6006130864086 4

4) not available New OL

6)

7.1.) Proposed List of Routes

7.1.1.) Minibus taxi-type service

3) APPOLLO BUILDING 3RD FLOOR, PRETORIA, PRETORIA, 0122 Centurion Taxi Association
5) 1 x 15 (Seating)
Gazette Number: GPGTSHW 703 (12 Jan 2016)

- 7.1.1.1. CENTURION CBD MAIN TAXI RANK (Origin), PRETORIA BLOED STREET RETAIL PARK MAIN TAXI RANK (Destination) GPTSH(CETA)0801(1001U91001MX00055073)FROM CENTURION CBD MAIN TAXI RANK, LOAD, TURN LEFT INTO SOUTH STREET, PROCEED AND TURN RIGHT INTO GEHARD STREET, OFFLOAD AND LAOD, PROCEED AND TUN LEFT INTO JEAN AVENUE, OFFLOAD AND LAOD, PROCEED AND TURN RIGHT INTO RABIE STREET, OFFLOAD AND LAOD, PROCEED TO CANTONMENT, OFFLOAD AND LOAD, PROCEED AND TURN NLEFT INTO BOTHA AVENUE, OFFLOAD AND LAOD, PROCEED WITH M18 TO PRETORIA, OFFLOAD AND LOAD, PROCEED TO RAILWAY STREET, PROCEED AND TURN LEFT INTO SCHEIDING STREET, OFFLOAD AND LOAD, PROCEED AND TURN NLEFT INTO BOTHA AVENUE, OFFLOAD AND LAOD, PROCEED AND TURN LEFT INTO BLOED STREET, OFFLOAD AND LOAD, PROCEED AND TURN RIGHT INTO BOSMAN STREET, OFFLOAD AND LOAD, PROCEED AND TURN LEFT INTO BLOED STREET, OFFLOAD AND LOAD, PROCEED AND TURN LEFT INTO BLOED STREET, OFFLOAD AND LOAD, PROCEED AND TURN RIGHT INTO POTGIETER STREET, OFFLOAD AND LOAD, PROCEEDAND TURN RIGHT INTO BLOED STREET, TURN LEFT INTO BOOM STREET, PROCEED AND TURN RIGHT INTO BLE OMBRE TAXI RANK, OFFLOAD AND LOAD, TURN LEFT INTO BOOM STREET, PROCEED AND TURN RIGHT INTO BLE OMBRE TAXI RANK, OFFLOAD AND LOAD, RETURN BACK TO BLOED STREET, TURN LEFT INTO ANDRIES STREET, LOAD, PROCEED AND TURN RIGHT INTO BLOED STREET RETAIL PARK TAXI RANK, OFFLOAD AND LOAD. RETURN BACK TO BLOED STREET, TURN LEFT INTO ANDRIES STREET, LOAD, PROCEED AND TURN LEFT INTO PAUL KRUGER STREET, PROCEED TO SCHIEDING STREET, LOAD, PROCEED AND TURN LEFT INTO PAUL KRUGER STREET, PROCEED TO SCHIEDING STREET, LOAD, PROCEED BACK TO CENTURION CBD MAIN TAXI RANK WITH THE SAME ROUTE. ROUTE 'A' WITHIN THE MUNICIPALITY BOUNDARIES OF CENTURION.
- 7.1.1.2. CENTURION CBD MAIN TAXI RANK (Origin), OLIVENHOUTBOSCH TAXI RANK (Destination) -GPTSH(CETA)0806.A1(1001U91001QK00055092)ALTERNATIVE A1: FROM CENTURION CBD MAIN TAXI RANK, LOAD, TURN LEFT INTO SOUTH EAST STREET, TURN LEFT INTO HENDRICK VERWOED DRIVE, OFFLOAD AND LOAD, PROCEED AND TURN RIGHT INTO WILLEM BOTHA STREET, OFFLOAD AND LOAD, PROCEED TURN LEFT INTO RUIMTE AND ROOIHUSKRAAL, OFFLOAD AND LOAD, PROCEED AND TURN LEFT INTO R55, OFFLOAD AN LOAD, PROCEED TO OLIVENHOUTBOSCH EXT. 12 & 13, OFFLOAD AND LOAD, PROCEED AND ENTER OLIVENHOUTBOSCH TAXI RANK, OFFLOAD AND LOAD.

RETURN BACK TO OLIVENHOUTBOSCH TAXI RANK WITH THE SAME ROUTE.

7.1.1.3. IRENE RAILWAY STATION TAXI RANK (Origin), HIGHVELD /TEKNOPARK (Destination) -GPTSH(CETA)0807(1000KT1001UF00055093)FROM IRENE RAILWAY STATION TAXI RANK, LOAD, TURN LEFT INTO M18, TURN RIGHT INTO NELMAPIUS DRIVE, TURN RIHGT INTO JIHN VORSTER DRIVE, OFFLOAD AND LOAD, TURN LEFT INTO OAK AVENUE, OFFLOAD AND LOAD, PROCEED TO 91 OAK AVENUE, OFFLOAD AND LOAD, RETURN BACK WITH OAK AVENUE, TURN LEFT INTO WITCH HEZEL AVENUE, OFFLOAD AND LOAD, PROCEED TO ECO SHOPPING COMPLEX, OFFLOAD AND LOAD.

RETURN WITH THE SAME ROUTE BACK TO IRENE RAILWAY STATION TAXI RANK.

7.1.1.4. IRENE RAILWAY STATION TAXI RANK (Origin), BRACKFONTEIN INFORMAL TAXI RANK (Destination) -GPTSH(CETA)0808(1000KT1001UG00055094)FROM IRENE RAILWAY STATION TAXI RANK, LOAD, TURN LEFT INTO M18, TURN RIGHT INTO NELMAPIUS DRIVE,OFFLOAD AND LOAD, PROCEED AND TURN LEFT INTO OLD JOHANNESBURG ROAD,OFFLOAD ND LOAD, TURN LEFT INTO BRACKFONTEIN, OFFLOAD AND LOAD, PROCEED AND TURN RIGHTOLIVENHOUTBOSCH M36, OFFLOAD AND LOAD, PROCEED TO CHECKERS WAREHOUSE, OFFLOAD AND LOAD.

RETURN BACK WITH THE SAME ROUTE, OLD JOHANNESBURG ROAD, PROCEED AND PASS NELMAPIUS, PROCEED TO GATEWAY INDUSTRIAL PARK, OFFLOAD AND LOAD, PROCEED STRAIGHT AND ENTER IRENE RAILWAY STATION TAXI RANK.

7.1.1.5. CENTURION CBD MAIN TAXI RANK (Origin), WIERDAPARK MAIN TAXI RANK (Destination) -GPTSH(CETA)0809(1001U91001QL00055095)FROM CENTURION CBD MAIN TAXI RANK, LOAD, TURN LEFT INTO SOUTH EAST STREET, TURN LEFT INTO HENDRICK VERWOED DRIVE, OFFLOAD AND LOAD, PROCEED AND TURN RIGHT INTO WILLEM BOTHA STREET, OFFLOAD AND LOAD, PROCEED TURN LEFT INTO RUIMTE AND ROOIHUSKRAAL, OFFLOAD AND LOAD, PROCEED AND ENTER WIERDA PARK TAXI RANK, OFFLOADA ND LOAD.

RETURN BACK TO CENTURION CBD MAIN TAXI RANK USING THE SAME ROUTE.

7.1.1.6. MARABASTAD/ BELLE OMBRE MAIN TAXI RANK (Origin), PIERRE VAN RYN SHOPPING CENTRE TAXI RANK (Destination) - GPTSH (CETA)0802(1001UA1001UB00055076)FROM MARABASTAD/ BELLE OMBRE, LOAD, TURN LEFT INTO BOOM STREET, TURN LEFT INTO POTGIETER STREET, PROCEED AND TURN RIGHT INTO BELLE OMBRE TAXI RANK, OFFLOAD AND LOAD, TURN LEFT INTO BOOM STREET, PROCEED AND TURN RIGHT INTO BLOED STREET RETAIL PARK TAXI RANK, OFFLOAD AND LOAD. RETURN BACK TO BLOED STREET, TURN LEFT INTO ANDRIES STREET, LOAD, PROCEED WITH ANDRIES STREET, TURN RIGHT INTO MINAAR, PROCEED AND TURN LEFT INTO PAUL KRUGER STREET, PROCEED TO SCHIEDING STREET, PROCED TO ANDRIES STREET, PROCEED TO NELSON MANDELA DRIVE/R21, PROCEED TO MONUMENT PARK, OFFLOAD AND LOAD, TURN LEFT INTO HANS STRIJDOM DRIVE, PROCEED AND TURN RIGHT INTO KIRRIE KLAPPER STREET, OFFLOAD AND LOAD, PROCEED TO PIERRE VAN RYNEVELDT SHOPPING CENTRE,OFFLOAD AND LOAD, PROCEED TO NELMAPIUS DRIVE AND BACK WITH RYNEVELD STREET, TURN RIGHT INTO DAN PIENAAR, OFFLOAD AND LOAD, AND TURN LEFT INTO KIRKNEST AND

RETURN BACK TO MARABASTAD/ BELLE OMBRE TAXI RANK.

- 7.1.1.7. MARABASTAD/ BELLE OMBRE MAIN TAXI RANK (Origin), PINE DENE RAILWAY STATION TAXI RANK (Destination) - GPTSH(CETA)0803(1001UA1001UC00055079)FROM MARABASTAD/ BELLE OMBRE TAXI RANK, LOAD, TUR NLEFT ITO BOOM STREET, PROCEED TO BLOED STREET RETAIL PARK TAXI RANK,OFFLOAD AND LOAD, PROCEED AND TURN LEFT INTO ANDRIES STREET TAXI RANK, OFFLOAD AND LAOD, PROCEED AND TURN RIGHT INTO MINAAR STEET, OFFLOAD AND LOAD, TURN LEFT INTO PAUL KRUGER STREET, OFFLOAD AND LOAD, PROCEED AND TURN RIGHT INTO ANDRIES STREET, TURN RIGHT INTO NELSON MANDELA DRIVE, OFFLOAD AND LOAD, PROCEED TO M18, OFFLOAD AT FOUNTAIN, PROCEED TO BOTHA AVENUE, OFFLOAD AND LOAD, PROCEED TO CENTURION STATION TAXI RANK, OFFLOAD AND LOAD,PROCEED TO DOREENKLOOF TAXI RANK, OFFLOAD AND LOAD, PROCEED TO IRENE STATION TAXI RANK, OFFLOAD AND LAOD, PROCEED AND ENTER PINEDENE RAILWAY STATION TAXI RANK, OFFLOAD AND LOAD. RETURN BACK TO MARABASTAD/ BELLE OMBRE TAXI RANK.
- 7.1.1.8. CENTURION CBD MAIN TAXI RANK (Origin), CENTURION STATION TAXI RANK (Destination) -GPTSH(CETA)0804(1001U91001UD00055082)FROM CENTURION CBD MAIN TAXI RANK, LOAD, TURN LEFT INTO SOUTH STREET, TURN RIGHT INTO GEHARD STREET,OFFLOAD AND LAOD, PROCEED TO STATION ROAD,OFFLOAD AND LOAD, PROCEE AND ENTER CENTURION STATION TAXI RANK, OFFLOAD AND LOAD.

RETURN BACK WITH THE SAME ROUTE TO CENTURION CBD MAIN TAXI RANK.

7.1.1.9. CENTURION CBD MAIN TAXI RANK (Origin), CENTURION STATION TAXI RANK (Destination) -GPTSH(CETA)0804-A1(1001U91001UD00055084)ALTERNATIVE A1: FROM CENTURION STATION TAXI RANK, LOAD, TURN LEFT INTO LENCHEN STREET, PROCEED STRAIGHT WITH LENCHEN STREET, OFFLOAD AND LOAD ALL THE WAY, TURN LEDT INTO CLIFTEN STREET, TURN RIGHT INTO STATION ROAD, OFFLOAD AND LOAD, PROCEED STRAIGHT AND ENTER CENTURION STATION TAXI RANK, OFFLOAD AND LOAD.

RETURN BACK WITH THE SAME ROUTE TO CENTURION CBD MAIN TAXI RANK.

- 7.1.1.1 CENTURION CBD MAIN TAXI RANK (Origin), R21 BUSINESS PARK (Destination) -GPTSH(CETA)0805(1001U91001UE00055086)FROM CENTURION CBD MAIN TAXI RANK, LOAD, TURN RIGHT INTO SOUTH STREET, LEFT INTO JOHN VORSTER DRIVE, OFFLOAD AND LOAD, PROCED AND TUR NLEFT INTO NELMAPIUS ROAD, OFFLOAD AND LOAD, PROCEED TO IRENE STATION TAXI RANK, OFFLOAD AND LOAD, TURN LEFT INTO NELMAPIUS ROAD, PROCEED STRAIGHT WHILE OFFLOAD AND LOADING ONT THE WAY, TURN LEFT INTO RELMAPIUS ROAD, PROCEED, OFFLOAD AND LOAD, PROCEED TO RYNEVELDT SHOPPING CENTRE, OFFLOAD AND LOAD, RETURN BACK BY TURNING LEFT INTO NELMAPIUS STREET, OFFLOADING AND LOADING ALL THE WAY BACK TO CENTURION CBD MAIN TAXI RANK
- 7.1.1.1 CENTURION CBD MAIN TAXI RANK (Origin), OLIVENHOUTBOSCH TAXI RANK (Destination) -GPTSH(CETA)0806(1001U91001QK00055091)FROM CENTURION CBD MAIN TAXI RANK, LOAD, TURN LEFT INTO SOUTH EAST STREET, TURN RIGHT INTO LENCHEN STREET, TUR NLEFT INTO JOHN VORSTER DRIVE, TURN RIGHT INTO N1/KRUGERSDORP FREEWAY, TURN LEFT INTO R55, TURN RIGHT INTO OLIVENHOUTBOSCH EXT. 12 & 13, OFFLOAD AND LOAD, PROCEED AND ENTER OLIVENHOUTBOSCH TAXI RANK, OFFLOAD AND LOAD

RETURN BACK TO OLIVENHOUTBOSCH TAXI RANK WITH THE SAME ROUTE.

1) AOGPGP0116329 2) PA Motau 6006130864086	3) APPOLLO BUILDING 3RD FLOOR, PRETORIA,
9	PRETORIA, 0122 Centurion Taxi Association
4) not available New OL	5) 1 x 15 (Seating)
6)	Gazette Number: GPGTSHW 703 (12 Jan 2016)

7.1.) Proposed List of Routes

7.1.1.) Minibus taxi-type service

7.1.1.1. CENTURION CBD MAIN TAXI RANK (Origin), PRETORIA BLOED STREET RETAIL PARK MAIN TAXI RANK (Destination) - GPTSH(CETA)0801(1001U91001MX00055073)FROM CENTURION CBD MAIN TAXI RANK, LOAD, TURN LEFT INTO SOUTH STREET, PROCEED AND TURN RIGHT INTO GEHARD STREET,OFFLOAD AND LAOD, PROCEED AND TUN LEFT INTO JEAN AVENUE, OFFLOAD AND LAOD, PROCEED AND TURN RIGHT INTO RABIE

STREET, OFFLOAD AND LAOD, PROCEED TO CANTONMENT, OFFLOAD AND LOAD, PROCEED AND TURN NLEFT INTO BOTHA AVENUE, OFFLOAD AND LAOD, PROCEED WITH M18 TO PRETORIA, OFFLOAD AND LOAD, PROCEED TO RAILWAY STREET, PROCEED AND TURN LEFT INTO SCHEIDING STREET, OFFLOAD AND LOAD, PROCEED AND TUR NRIGHT INTO BOSMAN STREET, OFFFLOAD AND LOAD, PROCEED AND TURN LEFT INTO BLOED STREET, OFFLOAD AND LOAD, PROCEED AND TURN LEFT INTO BLOED STREET, OFFLOAD AND LOAD, PROCEED AND TURN LEFT INTO BLOED STREET, OFFLOAD AND LOAD, PROCEED AND TURN LEFT INTO BOOM STREET, TURN LDFT INTO POTGIETER STREET, PROCEED AND TURN RIGHT INTO BOOM STREET, TURN LDFT INTO POTGIETER STREET, PROCEED AND TURN RIGHT INTO BLOED STREET RANK, OFFLOAD AND LOAD, TURN LEFT INTO BOOM STREET, PROCEED AND TURN RIGHT INTO BLOED STREET RETAIL PARK TAXI RANK, OFFLOAD AND LOAD. RETURN BACK TO BLOED STREET, TURN LEFT INTO ANDRIES STREET, LOAD, PROCEED AND TURN LEFT INTO PAUL KRUGER STREET, PROCEED TO SCHIEDING STREET, LOAD, PROCEED BACK TO CENTURION CBD MAIN TAXI RANK WITH THE SAME ROUTE. ROUTE 'A' WITHIN THE MUNICIPALITY BOUNDARIES OF CENTURION.

7.1.1.2. MARABASTAD/ BELLE OMBRE MAIN TAXI RANK (Origin), PIERRE VAN RYN SHOPPING CENTRE TAXI RANK (Destination) - GPTSH (CETA)0802(1001UA1001UB00055076)FROM MARABASTAD/ BELLE OMBRE, LOAD, TURN LEFT INTO BOOM STREET, TURN LEFT INTO POTGIETER STREET, PROCEED AND TURN RIGHT INTO BELLE OMBRE TAXI RANK, OFFLOAD AND LOAD, TURN LEFT INTO BOOM STREET, PROCEED AND TURN RIGHT INTO BLOED STREET RETAIL PARK TAXI RANK, OFFLOAD AND LOAD. RETURN BACK TO BLOED STREET, TURN LEFT INTO ANDRIES STREET, LOAD, PROCEED WITH ANDRIES STREET, TURN RIGHT INTO MINAAR, PROCEED AND TURN LEFT INTO PAUL KRUGER STREET, PROCEED TO SCHIEDING STREET, PROCED TO ANDRIES STREET, PROCEED TO NELSON MANDELA DRIVE/R21, PROCEED TO MONUMENT PARK, OFFLOAD AND LOAD, TURN LEFT INTO HANS STRIJDOM DRIVE, PROCEED AND TURN RIGHT INTO KIRRIE KLAPPER STREET, OFFLOAD AND LOAD, PROCEED TO PIERRE VAN RYNEVELDT SHOPPING CENTRE,OFFLOAD AND LOAD, PROCEED TO NELMAPIUS DRIVE AND BACK WITH RYNEVELD STREET, TURN RIGHT INTO DAN PIENAAR, OFFLOAD AND LOAD, AND TURN LEFT INTO KIRKNEST AND RETURN BACK TO MARABASTAD/ BELLE OMBRE TAXI RANK.

- 7.1.1.3. MARABASTAD/ BELLE OMBRE MAIN TAXI RANK (Origin), PINE DENE RAILWAY STATION TAXI RANK (Destination) - GPTSH(CETA)0803(1001UA1001UC00055079)FROM MARABASTAD/ BELLE OMBRE TAXI RANK, LOAD, TUR NLEFT ITO BOOM STREET, PROCEED TO BLOED STREET RETAIL PARK TAXI RANK,OFFLOAD AND LOAD, PROCEED AND TURN LEFT INTO ANDRIES STREET TAXI RANK, OFFLOAD AND LAOD, PROCEED AND TURN RIGHT INTO MINAAR STEET, OFFLOAD AND LOAD, TURN LEFT INTO PAUL KRUGER STREET, OFFLOAD AND LOAD, PROCEED AND TURN RIGHT INTO ANDRIES STREET, TURN RIGHT INTO NELSON MANDELA DRIVE, OFFLOAD AND LOAD, PROCEED TO M18, OFFLOAD AT FOUNTAIN, PROCEED TO BOTHA AVENUE, OFFLOAD AND LOAD, PROCEED TO CENTURION STATION TAXI RANK, OFFLOAD AND LOAD,PROCEED TO DOREENKLOOF TAXI RANK, OFFLOAD AND LOAD, PROCEED TO IRENE STATION TAXI RANK, OFFLOAD AND LAOD, PROCEED AND ENTER PINEDENE RAILWAY STATION TAXI RANK, OFFLOAD AND LOAD. RETURN BACK TO MARABASTAD/ BELLE OMBRE TAXI RANK.
- 7.1.1.4. CENTURION CBD MAIN TAXI RANK (Origin), CENTURION STATION TAXI RANK (Destination) -GPTSH(CETA)0804(1001U91001UD00055082)FROM CENTURION CBD MAIN TAXI RANK, LOAD, TURN LEFT INTO SOUTH STREET, TURN RIGHT INTO GEHARD STREET,OFFLOAD AND LAOD, PROCEED TO STATION ROAD,OFFLOAD AND LOAD, PROCEE AND ENTER CENTURION STATION TAXI RANK, OFFLOAD AND LOAD.

RETURN BACK WITH THE SAME ROUTE TO CENTURION CBD MAIN TAXI RANK.

7.1.1.5. CENTURION CBD MAIN TAXI RANK (Origin), CENTURION STATION TAXI RANK (Destination) -GPTSH(CETA)0804-A1(1001U91001UD00055084)ALTERNATIVE A1: FROM CENTURION STATION TAXI RANK, LOAD, TURN LEFT INTO LENCHEN STREET, PROCEED STRAIGHT WITH LENCHEN STREET, OFFLOAD AND LOAD ALL THE WAY, TURN LEDT INTO CLIFTEN STREET, TURN RIGHT INTO STATION ROAD, OFFLOAD AND LOAD, PROCEED STRAIGHT AND ENTER CENTURION STATION TAXI RANK, OFFLOAD AND LOAD.

RETURN BACK WITH THE SAME ROUTE TO CENTURION CBD MAIN TAXI RANK.

7.1.1.6. CENTURION CBD MAIN TAXI RANK (Origin), R21 BUSINESS PARK (Destination) -GPTSH(CETA)0805(1001U91001UE00055086)FROM CENTURION CBD MAIN TAXI RANK, LOAD, TURN RIGHT INTO SOUTH STREET, LEFT INTO JOHN VORSTER DRIVE, OFFLOAD AND LOAD, PROCED AND TUR NLEFT INTO NELMAPIUS ROAD, OFFFLOAD AND LOAD, PROCEED TO IRENE STATION TAXI RANK, OFFLOAD AND LOAD, TURN LEFT INTO NELMAPIUS ROAD, PROCEED STRAIGHT WHILE OFFLOAD AND LOADING ONT THE WAY, TURN LEFT INTO RYNEVELDT STREET, OFFLOAD AND LOAD, PROCEED TO RYNEVELDT SHOPPING CENTRE, OFFLOAD AND LOAD, RETURN BACK BY TURNING LEFT INTO NELMAPIUS STREET, OFFLOADING AND LOADING ALL THE WAY

RETURN BACK BY TURNING LEFT INTO NELMAPIUS STREET, OFFLOADING AND LOADING ALL THE WAY BACK TO CENTURION CBD MAIN TAXI RANK

7.1.1.7. CENTURION CBD MAIN TAXI RANK (Origin), OLIVENHOUTBOSCH TAXI RANK (Destination) -GPTSH(CETA)0806(1001U91001QK00055091)FROM CENTURION CBD MAIN TAXI RANK, LOAD, TURN LEFT INTO SOUTH EAST STREET, TURN RIGHT INTO LENCHEN STREET, TUR NLEFT INTO JOHN VORSTER DRIVE, TURN RIGHT INTO N1/KRUGERSDORP FREEWAY, TURN LEFT INTO R55, TURN RIGHT INTO OLIVENHOUTBOSCH EXT. 12 & 13, OFFLOAD AND LOAD, PROCEED AND ENTER OLIVENHOUTBOSCH TAXI RANK, OFFLOAD AND LOAD

RETURN BACK TO OLIVENHOUTBOSCH TAXI RANK WITH THE SAME ROUTE.

7.1.1.8. CENTURION CBD MAIN TAXI RANK (Origin), OLIVENHOUTBOSCH TAXI RANK (Destination) -GPTSH(CETA)0806.A1(1001U91001QK00055092)ALTERNATIVE A1: FROM CENTURION CBD MAIN TAXI RANK, LOAD, TURN LEFT INTO SOUTH EAST STREET, TURN LEFT INTO HENDRICK VERWOED DRIVE, OFFLOAD AND LOAD, PROCEED AND TURN RIGHT INTO WILLEM BOTHA STREET, OFFLOAD AND LOAD, PROCEED TURN LEFT INTO RUIMTE AND ROOIHUSKRAAL, OFFLOAD AND LOAD, PROCEED AND TURN LEFT INTO R55, OFFLOAD AN LOAD, PROCEED TO OLIVENHOUTBOSCH EXT. 12 & 13, OFFLOAD AND LOAD, PROCEED AND ENTER OLIVENHOUTBOSCH TAXI RANK, OFFLOAD AND LOAD.

RETURN BACK TO OLIVENHOUTBOSCH TAXI RANK WITH THE SAME ROUTE.

7.1.1.9. IRENE RAILWAY STATION TAXI RANK (Origin), HIGHVELD /TEKNOPARK (Destination) -GPTSH(CETA)0807(1000KT1001UF00055093)FROM IRENE RAILWAY STATION TAXI RANK, LOAD, TURN LEFT INTO M18, TURN RIGHT INTO NELMAPIUS DRIVE, TURN RIHGT INTO JIHN VORSTER DRIVE, OFFLOAD AND LOAD, TURN LEFT INTO OAK AVENUE, OFFLOAD AND LOAD, PROCEED TO 91 OAK AVENUE, OFFLOAD AND LOAD, RETURN BACK WITH OAK AVENUE, TURN LEFT INTO WITCH HEZEL AVENUE, OFFLOAD AND LOAD, PROCEED TO ECO SHOPPING COMPLEX, OFFLOAD AND LOAD.

RETURN WITH THE SAME ROUTE BACK TO IRENE RAILWAY STATION TAXI RANK.

7.1.1.1 IRENE RAILWAY STATION TAXI RANK (Origin), BRACKFONTEIN INFORMAL TAXI RANK (Destination) -GPTSH(CETA)0808(1000KT1001UG00055094)FROM IRENE RAILWAY STATION TAXI RANK, LOAD, TURN LEFT INTO M18, TURN RIGHT INTO NELMAPIUS DRIVE,OFFLOAD AND LOAD, PROCEED AND TURN LEFT INTO OLD JOHANNESBURG ROAD,OFFLOAD ND LOAD, TURN LEFT INTO BRACKFONTEIN, OFFLOAD AND LOAD, PROCEED AND TURN RIGHTOLIVENHOUTBOSCH M36, OFFLOAD AND LOAD, PROCEED TO CHECKERS WAREHOUSE, OFFLOAD AND LOAD.

RETURN BACK WITH THE SAME ROUTE, OLD JOHANNESBURG ROAD, PROCEED AND PASS NELMAPIUS, PROCEED TO GATEWAY INDUSTRIAL PARK, OFFLOAD AND LOAD, PROCEED STRAIGHT AND ENTER IRENE RAILWAY STATION TAXI RANK.

7.1.1.1 CENTURION CBD MAIN TAXI RANK (Origin), WIERDAPARK MAIN TAXI RANK (Destination) -GPTSH(CETA)0809(1001U91001QL00055095)FROM CENTURION CBD MAIN TAXI RANK, LOAD, TURN LEFT INTO SOUTH EAST STREET, TURN LEFT INTO HENDRICK VERWOED DRIVE, OFFLOAD AND LOAD, PROCEED AND TURN RIGHT INTO WILLEM BOTHA STREET, OFFLOAD AND LOAD, PROCEED TURN LEFT INTO RUIMTE AND ROOIHUSKRAAL, OFFLOAD AND LOAD, PROCEED AND ENTER WIERDA PARK TAXI RANK, OFFLOADA ND LOAD.

RETURN BACK TO CENTURION CBD MAIN TAXI RANK USING THE SAME ROUTE.

1) AOGPGP0116330 2 2	2) PA Motau 6006130864086	,	DING 3RD FLOOR, PRETORIA, 22 Centurion Taxi Association
4) not available6)	New OL	5) 1 x 15 (Seating) Gazette Number:	GPGTSHW 703 (12 Jan 2016)

7.1.) Proposed List of Routes

7.1.1.) Minibus taxi-type service

7.1.1.1. CENTURION CBD MAIN TAXI RANK (Origin), PRETORIA BLOED STREET RETAIL PARK MAIN TAXI RANK (Destination) - GPTSH(CETA)0801(1001U91001MX00055073)FROM CENTURION CBD MAIN TAXI RANK, LOAD, TURN LEFT INTO SOUTH STREET, PROCEED AND TURN RIGHT INTO GEHARD STREET,OFFLOAD AND LAOD, PROCEED AND TUN LEFT INTO JEAN AVENUE, OFFLOAD AND LAOD, PROCEED AND TURN RIGHT INTO RABIE STREET, OFFLOAD AND LAOD, PROCEED TO CANTONMENT, OFFLOAD AND LOAD, PROCEED AND TURN NLEFT INTO BOTHA AVENUE, OFFLOAD AND LAOD, PROCEED WITH M18 TO PRETORIA, OFFLOAD AND LOAD,PROCEED TO RAILWAY STREET, PROCEED AND TURN LEFT INTO SCHEIDING STREET,OFFLOAD AND LOAD, PROCEED AND TUR NRIGHT INTO BOSMAN STREET, OFFLOAD AND LOAD, PROCEED AND TURN

LEFT INTO BLOED STREET, OFFLPOAD AND LOAD, PROCEEDAND TURN RIGHT INTO POTGIETER STREET, OFFLOAD AND LAOD, TURN LEFT INTO BELLE OMBRE STATION, OFFLOAD, TURN LEFT INTO BOOM STREET, TURN LDFT INTO POTGIETER STREET, PROCEEDAND TURN RIGHT INTO BELLE OMBRE TAXI RANK, OFFLOAD AND LOAD, TURN LEFT INTO BOOM STREET, PROCEED AND TURN RIGHT INTO BLOED STREET RETAIL PARK TAXI RANK, OFFLOAD AND LOAD. RETURN BACK TO BLOED STREET, TURN LEFT INTO ANDRIES STREET, LOAD, PROCEED WITH ANDRIES STREET, TURN RIGHT INTO MINAAR, PROCEED AND TURN LEFT INTO PAUL KRUGER STREET, PROCEED TO SCHIEDING STREET, LOAD, PROCEED BACK TO CENTURION CBD MAIN TAXI RANK WITH THE SAME ROUTE. ROUTE 'A' WITHIN THE MUNICIPALITY BOUNDARIES OF CENTURION.

- 7.1.1.2. MARABASTAD/ BELLE OMBRE MAIN TAXI RANK (Origin), PIERRE VAN RYN SHOPPING CENTRE TAXI RANK (Destination) - GPTSH (CETA)0802(1001UA1001UB00055076)FROM MARABASTAD/ BELLE OMBRE, LOAD, TURN LEFT INTO BOOM STREET, TURN LEFT INTO POTGIETER STREET, PROCEED AND TURN RIGHT INTO BELLE OMBRE TAXI RANK, OFFLOAD AND LOAD, TURN LEFT INTO BOOM STREET, PROCEED AND TURN RIGHT INTO BLOED STREET RETAIL PARK TAXI RANK, OFFLOAD AND LOAD. RETURN BACK TO BLOED STREET, TURN LEFT INTO ANDRIES STREET, LOAD, PROCEED WITH ANDRIES STREET, TURN RIGHT INTO MINAAR, PROCEED AND TURN LEFT INTO PAUL KRUGER STREET, PROCEED TO SCHIEDING STREET, PROCED TO ANDRIES STREET, PROCEED TO NELSON MANDELA DRIVE/R21, PROCEED TO MONUMENT PARK, OFFLOAD AND LOAD, TURN LEFT INTO HANS STRIJDOM DRIVE, PROCEED AND TURN RIGHT INTO KIRRIE KLAPPER STREET, OFFLOAD AND LOAD, PROCEED TO PIERRE VAN RYNEVELDT SHOPPING CENTRE,OFFLOAD AND LOAD, PROCEED TO NELMAPIUS DRIVE AND BACK WITH RYNEVELD STREET, TURN RIGHT INTO DAN PIENAAR, OFFLOAD AND LOAD, AND TURN LEFT INTO KIRKNEST AND RETURN BACK TO MARABASTAD/ BELLE OMBRE TAXI RANK.
- 7.1.1.3. MARABASTAD/ BELLE OMBRE MAIN TAXI RANK (Origin), PINE DENE RAILWAY STATION TAXI RANK (Destination) - GPTSH(CETA)0803(1001UA1001UC00055079)FROM MARABASTAD/ BELLE OMBRE TAXI RANK, LOAD, TUR NLEFT ITO BOOM STREET, PROCEED TO BLOED STREET RETAIL PARK TAXI RANK,OFFLOAD AND LOAD, PROCEED AND TURN LEFT INTO ANDRIES STREET TAXI RANK, OFFLOAD AND LAOD, PROCEED AND TURN RIGHT INTO MINAAR STEET, OFFLOAD AND LOAD, TURN LEFT INTO PAUL KRUGER STREET, OFFLOAD AND LOAD, PROCEED AND TURN RIGHT INTO ANDRIES STREET, TURN RIGHT INTO NELSON MANDELA DRIVE, OFFLOAD AND LOAD, PROCEED TO M18, OFFLOAD AT FOUNTAIN, PROCEED TO BOTHA AVENUE, OFFLOAD AND LOAD, PROCEED TO CENTURION STATION TAXI RANK, OFFLOAD AND LOAD,PROCEED TO DOREENKLOOF TAXI RANK, OFFLOAD AND LOAD, PROCEED TO IRENE STATION TAXI RANK, OFFLOAD AND LAOD, PROCEED AND ENTER PINEDENE RAILWAY STATION TAXI RANK, OFFLOAD AND LOAD. RETURN BACK TO MARABASTAD/ BELLE OMBRE TAXI RANK.
- 7.1.1.4. CENTURION CBD MAIN TAXI RANK (Origin), CENTURION STATION TAXI RANK (Destination) -GPTSH(CETA)0804(1001U91001UD00055082)FROM CENTURION CBD MAIN TAXI RANK, LOAD, TURN LEFT INTO SOUTH STREET, TURN RIGHT INTO GEHARD STREET,OFFLOAD AND LAOD, PROCEED TO STATION ROAD,OFFLOAD AND LOAD, PROCEE AND ENTER CENTURION STATION TAXI RANK, OFFLOAD AND LOAD.

RETURN BACK WITH THE SAME ROUTE TO CENTURION CBD MAIN TAXI RANK.

7.1.1.5. CENTURION CBD MAIN TAXI RANK (Origin), CENTURION STATION TAXI RANK (Destination) -GPTSH(CETA)0804-A1(1001U91001UD00055084)ALTERNATIVE A1: FROM CENTURION STATION TAXI RANK, LOAD, TURN LEFT INTO LENCHEN STREET, PROCEED STRAIGHT WITH LENCHEN STREET, OFFLOAD AND LOAD ALL THE WAY, TURN LEDT INTO CLIFTEN STREET, TURN RIGHT INTO STATION ROAD, OFFLOAD AND LOAD, PROCEED STRAIGHT AND ENTER CENTURION STATION TAXI RANK, OFFLOAD AND LOAD.

RETURN BACK WITH THE SAME ROUTE TO CENTURION CBD MAIN TAXI RANK.

- 7.1.1.6. CENTURION CBD MAIN TAXI RANK (Origin), R21 BUSINESS PARK (Destination) -GPTSH(CETA)0805(1001U91001UE00055086)FROM CENTURION CBD MAIN TAXI RANK, LOAD, TURN RIGHT INTO SOUTH STREET, LEFT INTO JOHN VORSTER DRIVE, OFFLOAD AND LOAD, PROCED AND TUR NLEFT INTO NELMAPIUS ROAD, OFFFLOAD AND LOAD, PROCEED TO IRENE STATION TAXI RANK, OFFLOAD AND LOAD, TURN LEFT INTO NELMAPIUS ROAD, PROCEED STRAIGHT WHILE OFFLOAD AND LOADING ONT THE WAY, TURN LEFT INTO RYNEVELDT STREET, OFFLOAD AND LOAD, PROCEED TO RYNEVELDT SHOPPING CENTRE, OFFLOAD AND LOAD, RETURN BACK BY TURNING LEFT INTO NELMAPIUS STREET, OFFLOADING AND LOADING ALL THE WAY BACK TO CENTURION CBD MAIN TAXI RANK
- 7.1.1.7. CENTURION CBD MAIN TAXI RANK (Origin), OLIVENHOUTBOSCH TAXI RANK (Destination) -GPTSH(CETA)0806(1001U91001QK00055091)FROM CENTURION CBD MAIN TAXI RANK, LOAD, TURN LEFT INTO

SOUTH EAST STREET, TURN RIGHT INTO LENCHEN STREET, TUR NLEFT INTO JOHN VORSTER DRIVE, TURN RIGHT INTO N1/KRUGERSDORP FREEWAY, TURN LEFT INTO R55, TURN RIGHT INTO OLIVENHOUTBOSCH EXT. 12 & 13, OFFLOAD AND LOAD, PROCEED AND ENTER OLIVENHOUTBOSCH TAXI RANK, OFFLOAD AND LOAD

RETURN BACK TO OLIVENHOUTBOSCH TAXI RANK WITH THE SAME ROUTE.

7.1.1.8. CENTURION CBD MAIN TAXI RANK (Origin), OLIVENHOUTBOSCH TAXI RANK (Destination) -GPTSH(CETA)0806.A1(1001U91001QK00055092)ALTERNATIVE A1: FROM CENTURION CBD MAIN TAXI RANK, LOAD, TURN LEFT INTO SOUTH EAST STREET, TURN LEFT INTO HENDRICK VERWOED DRIVE, OFFLOAD AND LOAD, PROCEED AND TURN RIGHT INTO WILLEM BOTHA STREET, OFFLOAD AND LOAD, PROCEED TURN LEFT INTO RUIMTE AND ROOIHUSKRAAL, OFFLOAD AND LOAD, PROCEED AND TURN LEFT INTO R55, OFFLOAD AN LOAD, PROCEED TO OLIVENHOUTBOSCH EXT. 12 & 13, OFFLOAD AND LOAD, PROCEED AND ENTER OLIVENHOUTBOSCH TAXI RANK, OFFLOAD AND LOAD.

RETURN BACK TO OLIVENHOUTBOSCH TAXI RANK WITH THE SAME ROUTE.

7.1.1.9. IRENE RAILWAY STATION TAXI RANK (Origin), HIGHVELD /TEKNOPARK (Destination) -GPTSH(CETA)0807(1000KT1001UF00055093)FROM IRENE RAILWAY STATION TAXI RANK, LOAD, TURN LEFT INTO M18, TURN RIGHT INTO NELMAPIUS DRIVE, TURN RIHGT INTO JIHN VORSTER DRIVE, OFFLOAD AND LOAD, TURN LEFT INTO OAK AVENUE, OFFLOAD AND LOAD, PROCEED TO 91 OAK AVENUE, OFFLOAD AND LOAD, RETURN BACK WITH OAK AVENUE, TURN LEFT INTO WITCH HEZEL AVENUE, OFFLOAD AND LOAD, PROCEED TO ECO SHOPPING COMPLEX, OFFLOAD AND LOAD.

RETURN WITH THE SAME ROUTE BACK TO IRENE RAILWAY STATION TAXI RANK.

7.1.1.1 IRENE RAILWAY STATION TAXI RANK (Origin), BRACKFONTEIN INFORMAL TAXI RANK (Destination) -GPTSH(CETA)0808(1000KT1001UG00055094)FROM IRENE RAILWAY STATION TAXI RANK, LOAD, TURN LEFT INTO M18, TURN RIGHT INTO NELMAPIUS DRIVE,OFFLOAD AND LOAD, PROCEED AND TURN LEFT INTO OLD JOHANNESBURG ROAD,OFFLOAD ND LOAD, TURN LEFT INTO BRACKFONTEIN, OFFLOAD AND LOAD, PROCEED AND TURN RIGHTOLIVENHOUTBOSCH M36, OFFLOAD AND LOAD, PROCEED TO CHECKERS WAREHOUSE, OFFLOAD AND LOAD.

RETURN BACK WITH THE SAME ROUTE, OLD JOHANNESBURG ROAD, PROCEED AND PASS NELMAPIUS, PROCEED TO GATEWAY INDUSTRIAL PARK, OFFLOAD AND LOAD, PROCEED STRAIGHT AND ENTER IRENE RAILWAY STATION TAXI RANK.

7.1.1.1 CENTURION CBD MAIN TAXI RANK (Origin), WIERDAPARK MAIN TAXI RANK (Destination) -GPTSH(CETA)0809(1001U91001QL00055095)FROM CENTURION CBD MAIN TAXI RANK, LOAD, TURN LEFT INTO SOUTH EAST STREET, TURN LEFT INTO HENDRICK VERWOED DRIVE, OFFLOAD AND LOAD, PROCEED AND TURN RIGHT INTO WILLEM BOTHA STREET, OFFLOAD AND LOAD, PROCEED TURN LEFT INTO RUIMTE AND ROOIHUSKRAAL, OFFLOAD AND LOAD, PROCEED AND ENTER WIERDA PARK TAXI RANK, OFFLOADA ND LOAD.

RETURN BACK TO CENTURION CBD MAIN TAXI RANK USING THE SAME ROUTE.

1) AOGPGP0116332 2) JB MAHLANGU 6904035882080	 39 CORDELFOS STREET, WESPARK, PRETORIA,
2	0183 Centurion Taxi Association
 4) not available New OL 6) 	5) 1 x 15 (Seating) Gazette Number: GPGTSHW 703 (12 Jan 2016)

- 7.1.) Proposed List of Routes
- 7.1.1.) Minibus taxi-type service
- 7.1.1.1. CENTURION CBD MAIN TAXI RANK (Origin), PRETORIA BLOED STREET RETAIL PARK MAIN TAXI RANK (Destination) GPTSH(CETA)0801(1001U91001MX00055073)FROM CENTURION CBD MAIN TAXI RANK, LOAD, TURN LEFT INTO SOUTH STREET, PROCEED AND TURN RIGHT INTO GEHARD STREET,OFFLOAD AND LAOD, PROCEED AND TUN LEFT INTO JEAN AVENUE, OFFLOAD AND LAOD, PROCEED AND TURN RIGHT INTO RABIE STREET, OFFLOAD AND LAOD, PROCEED TO CANTONMENT, OFFLOAD AND LOAD, PROCEED AND TURN NLEFT INTO BOTHA AVENUE, OFFLOAD AND LAOD, PROCEED WITH M18 TO PRETORIA, OFFLOAD AND LOAD, PROCEED TO RAILWAY STREET, PROCEED AND TURN LEFT INTO SCHEIDING STREET,OFFLOAD AND LOAD, PROCEED AND TURN LEFT INTO BLOED STREET, OFFLOAD AND LOAD, PROCEED AND TURN LEFT INTO BLOED STREET, OFFLOAD AND LOAD, PROCEED AND TURN LEFT INTO BLOED STREET, OFFLOAD AND LOAD, PROCEEDAND TURN LEFT INTO BLOED STREET, OFFLOAD AND LOAD, PROCEEDAND TURN LEFT INTO BLOED STREET, OFFLOAD AND LOAD, PROCEEDAND TURN LEFT INTO BLOED STREET, OFFLOAD AND LOAD, PROCEEDAND TURN LEFT INTO BLOED STREET, OFFLOAD AND LOAD, PROCEEDAND TURN LEFT INTO BLOED STREET, OFFLOAD AND LOAD, PROCEEDAND TURN LEFT INTO BLOED STREET, OFFLOAD AND LOAD, PROCEEDAND TURN LEFT INTO BLOED STREET, PROCEEDAND TURN RIGHT INTO BLOED STREET, TURN LEFT INTO BOOM STREET, PROCEEDAND TURN RIGHT INTO BLOED STREET RETAIL PARK

TAXI RANK, OFFLOAD AND LOAD. RETURN BACK TO BLOED STREET, TURN LEFT INTO ANDRIES STREET, LOAD, PROCEED WITH ANDRIES STREET, TURN RIGHT INTO MINAAR, PROCEED AND TURN LEFT INTO PAUL KRUGER STREET, PROCEED TO SCHIEDING STREET, LOAD, PROCEED BACK TO CENTURION CBD MAIN TAXI RANK WITH THE SAME ROUTE. ROUTE 'A' WITHIN THE MUNICIPALITY BOUNDARIES OF CENTURION.

- 7.1.1.2. MARABASTAD/ BELLE OMBRE MAIN TAXI RANK (Origin), PIERRE VAN RYN SHOPPING CENTRE TAXI RANK (Destination) - GPTSH (CETA)0802(1001UA1001UB00055076)FROM MARABASTAD/ BELLE OMBRE, LOAD, TURN LEFT INTO BOOM STREET, TURN LEFT INTO POTGIETER STREET, PROCEED AND TURN RIGHT INTO BELLE OMBRE TAXI RANK, OFFLOAD AND LOAD, TURN LEFT INTO BOOM STREET, PROCEED AND TURN RIGHT INTO BLOED STREET RETAIL PARK TAXI RANK, OFFLOAD AND LOAD. RETURN BACK TO BLOED STREET, TURN LEFT INTO ANDRIES STREET, LOAD, PROCEED WITH ANDRIES STREET, TURN RIGHT INTO MINAAR, PROCEED AND TURN LEFT INTO PAUL KRUGER STREET, PROCEED TO SCHIEDING STREET, PROCED TO ANDRIES STREET, PROCEED TO NELSON MANDELA DRIVE/R21, PROCEED TO MONUMENT PARK, OFFLOAD AND LOAD, TURN LEFT INTO HANS STRIJDOM DRIVE, PROCEED AND TURN RIGHT INTO KIRRIE KLAPPER STREET, OFFLOAD AND LOAD, PROCEED TO PIERRE VAN RYNEVELDT SHOPPING CENTRE,OFFLOAD AND LOAD, PROCEED TO NELMAPIUS DRIVE AND BACK WITH RYNEVELD STREET, TURN RIGHT INTO DAN PIENAAR, OFFLOAD AND LOAD, AND TURN LEFT INTO KIRKNEST AND RETURN BACK TO MARABASTAD/ BELLE OMBRE TAXI RANK.
- 7.1.1.3. MARABASTAD/ BELLE OMBRE MAIN TAXI RANK (Origin), PINE DENE RAILWAY STATION TAXI RANK (Destination) - GPTSH(CETA)0803(1001UA1001UC00055079)FROM MARABASTAD/ BELLE OMBRE TAXI RANK, LOAD, TUR NLEFT ITO BOOM STREET, PROCEED TO BLOED STREET RETAIL PARK TAXI RANK,OFFLOAD AND LOAD, PROCEED AND TURN LEFT INTO ANDRIES STREET TAXI RANK, OFFLOAD AND LAOD, PROCEED AND TURN RIGHT INTO MINAAR STEET, OFFLOAD AND LOAD, TURN LEFT INTO PAUL KRUGER STREET, OFFLOAD AND LOAD, PROCEED AND TURN RIGHT INTO ANDRIES STREET, TURN RIGHT INTO NELSON MANDELA DRIVE, OFFLOAD AND LOAD, PROCEED TO M18, OFFLOAD AT FOUNTAIN, PROCEED TO BOTHA AVENUE, OFFLOAD AND LOAD, PROCEED TO CENTURION STATION TAXI RANK, OFFLOAD AND LOAD,PROCEED TO DOREENKLOOF TAXI RANK, OFFLOAD AND LOAD, PROCEED TO IRENE STATION TAXI RANK, OFFLOAD AND LAOD, PROCEED AND ENTER PINEDENE RAILWAY STATION TAXI RANK, OFFLOAD AND LOAD. RETURN BACK TO MARABASTAD/ BELLE OMBRE TAXI RANK.
- 7.1.1.4. CENTURION CBD MAIN TAXI RANK (Origin), CENTURION STATION TAXI RANK (Destination) -GPTSH(CETA)0804(1001U91001UD00055082)FROM CENTURION CBD MAIN TAXI RANK, LOAD, TURN LEFT INTO SOUTH STREET, TURN RIGHT INTO GEHARD STREET,OFFLOAD AND LAOD, PROCEED TO STATION ROAD,OFFLOAD AND LOAD, PROCEE AND ENTER CENTURION STATION TAXI RANK, OFFLOAD AND LOAD.

RETURN BACK WITH THE SAME ROUTE TO CENTURION CBD MAIN TAXI RANK.

7.1.1.5. CENTURION CBD MAIN TAXI RANK (Origin), CENTURION STATION TAXI RANK (Destination) -GPTSH(CETA)0804-A1(1001U91001UD00055084)ALTERNATIVE A1: FROM CENTURION STATION TAXI RANK, LOAD, TURN LEFT INTO LENCHEN STREET, PROCEED STRAIGHT WITH LENCHEN STREET, OFFLOAD AND LOAD ALL THE WAY, TURN LEDT INTO CLIFTEN STREET, TURN RIGHT INTO STATION ROAD, OFFLOAD AND LOAD, PROCEED STRAIGHT AND ENTER CENTURION STATION TAXI RANK, OFFLOAD AND LOAD.

RETURN BACK WITH THE SAME ROUTE TO CENTURION CBD MAIN TAXI RANK.

- 7.1.1.6. CENTURION CBD MAIN TAXI RANK (Origin), R21 BUSINESS PARK (Destination) -GPTSH(CETA)0805(1001U91001UE00055086)FROM CENTURION CBD MAIN TAXI RANK, LOAD, TURN RIGHT INTO SOUTH STREET, LEFT INTO JOHN VORSTER DRIVE, OFFLOAD AND LOAD, PROCED AND TUR NLEFT INTO NELMAPIUS ROAD, OFFFLOAD AND LOAD, PROCEED TO IRENE STATION TAXI RANK, OFFLOAD AND LOAD, TURN LEFT INTO NELMAPIUS ROAD, PROCEED STRAIGHT WHILE OFFLOAD AND LOADING ONT THE WAY, TURN LEFT INTO RYNEVELDT STREET, OFFLOAD AND LOAD, PROCEED TO RYNEVELDT SHOPPING CENTRE, OFFLOAD AND LOAD, RETURN BACK BY TURNING LEFT INTO NELMAPIUS STREET, OFFLOADING AND LOADING ALL THE WAY BACK TO CENTURION CBD MAIN TAXI RANK
- 7.1.1.7. CENTURION CBD MAIN TAXI RANK (Origin), OLIVENHOUTBOSCH TAXI RANK (Destination) -GPTSH(CETA)0806(1001U91001QK00055091)FROM CENTURION CBD MAIN TAXI RANK, LOAD, TURN LEFT INTO SOUTH EAST STREET, TURN RIGHT INTO LENCHEN STREET, TUR NLEFT INTO JOHN VORSTER DRIVE, TURN RIGHT INTO N1/KRUGERSDORP FREEWAY, TURN LEFT INTO R55, TURN RIGHT INTO OLIVENHOUTBOSCH EXT. 12 & 13, OFFLOAD AND LOAD, PROCEED AND ENTER OLIVENHOUTBOSCH TAXI RANK, OFFLOAD AND LOAD

RETURN BACK TO OLIVENHOUTBOSCH TAXI RANK WITH THE SAME ROUTE.

7.1.1.8. CENTURION CBD MAIN TAXI RANK (Origin), OLIVENHOUTBOSCH TAXI RANK (Destination) -GPTSH(CETA)0806.A1(1001U91001QK00055092)ALTERNATIVE A1: FROM CENTURION CBD MAIN TAXI RANK, LOAD, TURN LEFT INTO SOUTH EAST STREET, TURN LEFT INTO HENDRICK VERWOED DRIVE, OFFLOAD AND LOAD, PROCEED AND TURN RIGHT INTO WILLEM BOTHA STREET, OFFLOAD AND LOAD, PROCEED TURN LEFT INTO RUIMTE AND ROOIHUSKRAAL, OFFLOAD AND LOAD, PROCEED AND TURN LEFT INTO R55, OFFLOAD AN LOAD, PROCEED TO OLIVENHOUTBOSCH EXT. 12 & 13, OFFLOAD AND LOAD, PROCEED AND ENTER OLIVENHOUTBOSCH TAXI RANK, OFFLOAD AND LOAD.

RETURN BACK TO OLIVENHOUTBOSCH TAXI RANK WITH THE SAME ROUTE.

7.1.1.9. IRENE RAILWAY STATION TAXI RANK (Origin), HIGHVELD /TEKNOPARK (Destination) -GPTSH(CETA)0807(1000KT1001UF00055093)FROM IRENE RAILWAY STATION TAXI RANK, LOAD, TURN LEFT INTO M18, TURN RIGHT INTO NELMAPIUS DRIVE, TURN RIHGT INTO JIHN VORSTER DRIVE, OFFLOAD AND LOAD, TURN LEFT INTO OAK AVENUE, OFFLOAD AND LOAD, PROCEED TO 91 OAK AVENUE, OFFLOAD AND LOAD, RETURN BACK WITH OAK AVENUE, TURN LEFT INTO WITCH HEZEL AVENUE, OFFLOAD AND LOAD, PROCEED TO ECO SHOPPING COMPLEX, OFFLOAD AND LOAD.

RETURN WITH THE SAME ROUTE BACK TO IRENE RAILWAY STATION TAXI RANK.

7.1.1.1 IRENE RAILWAY STATION TAXI RANK (Origin), BRACKFONTEIN INFORMAL TAXI RANK (Destination) -GPTSH(CETA)0808(1000KT1001UG00055094)FROM IRENE RAILWAY STATION TAXI RANK, LOAD, TURN LEFT INTO M18, TURN RIGHT INTO NELMAPIUS DRIVE,OFFLOAD AND LOAD, PROCEED AND TURN LEFT INTO OLD JOHANNESBURG ROAD,OFFLOAD ND LOAD, TURN LEFT INTO BRACKFONTEIN, OFFLOAD AND LOAD, PROCEED AND TURN RIGHTOLIVENHOUTBOSCH M36, OFFLOAD AND LOAD, PROCEED TO CHECKERS WAREHOUSE, OFFLOAD AND LOAD.

RETURN BACK WITH THE SAME ROUTE, OLD JOHANNESBURG ROAD, PROCEED AND PASS NELMAPIUS, PROCEED TO GATEWAY INDUSTRIAL PARK, OFFLOAD AND LOAD, PROCEED STRAIGHT AND ENTER IRENE RAILWAY STATION TAXI RANK.

7.1.1.1 CENTURION CBD MAIN TAXI RANK (Origin), WIERDAPARK MAIN TAXI RANK (Destination) -GPTSH(CETA)0809(1001U91001QL00055095)FROM CENTURION CBD MAIN TAXI RANK, LOAD, TURN LEFT INTO SOUTH EAST STREET, TURN LEFT INTO HENDRICK VERWOED DRIVE, OFFLOAD AND LOAD, PROCEED AND TURN RIGHT INTO WILLEM BOTHA STREET, OFFLOAD AND LOAD, PROCEED TURN LEFT INTO RUIMTE AND ROOIHUSKRAAL, OFFLOAD AND LOAD, PROCEED AND ENTER WIERDA PARK TAXI RANK, OFFLOADA ND LOAD.

RETURN BACK TO CENTURION CBD MAIN TAXI RANK USING THE SAME ROUTE.

1) AOGPGP0116333 2) DD MAUTLA 6603290437081	 165 VERGEETMY NIE ELENSPOORT, PRETORIA,
4	PRETORIA, 0165 Centurion Taxi Association
4) not available New OL6)	5) 1 x 15 (Seating) Gazette Number: GPGTSHW 703 (12 Jan 2016)

7.1.) Proposed List of Routes

- 7.1.1.) Minibus taxi-type service
- 7.1.1.1. CENTURION CBD MAIN TAXI RANK (Origin), PRETORIA BLOED STREET RETAIL PARK MAIN TAXI RANK (Destination) - GPTSH(CETA)0801(1001U91001MX00055073)FROM CENTURION CBD MAIN TAXI RANK, LOAD. TURN LEFT INTO SOUTH STREET, PROCEED AND TURN RIGHT INTO GEHARD STREET, OFFLOAD AND LAOD, PROCEED AND TUN LEFT INTO JEAN AVENUE, OFFLOAD AND LAOD, PROCEED AND TURN RIGHT INTO RABIE STREET, OFFLOAD AND LAOD, PROCEED TO CANTONMENT, OFFLOAD AND LOAD, PROCEED AND TURN NLEFT INTO BOTHA AVENUE, OFFLOAD AND LAOD, PROCEED WITH M18 TO PRETORIA, OFFLOAD AND LOAD, PROCEED TO RAILWAY STREET, PROCEED AND TURN LEFT INTO SCHEIDING STREET, OFFLOAD AND LOAD, PROCEEDANND TUR NRIGHT INTO BOSMAN STREET, OFFFLOAD AND LOAD, PROCEED AND TURN LEFT INTO BLOED STREET, OFFLPOAD AND LOAD, PROCEEDAND TURN RIGHT INTO POTGIETER STREET. OFFLOAD AND LAOD, TURN LEFT INTO BELLE OMBRE STATION, OFFLOAD, TURN LEFT INTO BOOM STREET, TURN LDFT INTO POTGIETER STREET, PROCEEDAND TURN RIGHT INTO BELLE OMBRE TAXI RANK, OFFLOAD AND LOAD, TURN LEFT INTO BOOM STREET, PROCEED AND TURN RIGHT INTO BLOED STREET RETAIL PARK TAXI RANK, OFFLOAD AND LOAD. RETURN BACK TO BLOED STREET, TURN LEFT INTO ANDRIES STREET LOAD, PROCEED WITH ANDRIES STREET, TURN RIGHT INTO MINAAR, PROCEED AND TURN LEFT INTO PAUL KRUGER STREET, PROCEED TO SCHIEDING STREET, LOAD, PROCEED BACK TO CENTURION CBD MAIN TAXI RANK WITH THE SAME ROUTE. ROUTE 'A' WITHIN THE MUNICIPALITY BOUNDARIES OF CENTURION.

- 7.1.1.2. MARABASTAD/ BELLE OMBRE MAIN TAXI RANK (Origin), PIERRE VAN RYN SHOPPING CENTRE TAXI RANK (Destination) - GPTSH (CETA)0802(1001UA1001UB00055076)FROM MARABASTAD/ BELLE OMBRE, LOAD, TURN LEFT INTO BOOM STREET, TURN LEFT INTO POTGIETER STREET, PROCEED AND TURN RIGHT INTO BELLE OMBRE TAXI RANK, OFFLOAD AND LOAD, TURN LEFT INTO BOOM STREET, PROCEED AND TURN RIGHT INTO BLOED STREET RETAIL PARK TAXI RANK, OFFLOAD AND LOAD. RETURN BACK TO BLOED STREET, TURN LEFT INTO ANDRIES STREET, LOAD, PROCEED WITH ANDRIES STREET, TURN RIGHT INTO MINAAR, PROCEED AND TURN LEFT INTO PAUL KRUGER STREET, PROCEED TO SCHIEDING STREET, PROCED TO ANDRIES STREET, PROCEED TO NELSON MANDELA DRIVE/R21, PROCEED TO MONUMENT PARK, OFFLOAD AND LOAD, TURN LEFT INTO HANS STRIJDOM DRIVE, PROCEED AND TURN RIGHT INTO KIRRIE KLAPPER STREET, OFFLOAD AND LOAD, PROCEED TO PIERRE VAN RYNEVELDT SHOPPING CENTRE,OFFLOAD AND LOAD, PROCEED TO NELMAPIUS DRIVE AND BACK WITH RYNEVELD STREET, TURN RIGHT INTO DAN PIENAAR, OFFLOAD AND LOAD, AND TURN LEFT INTO KIRKNEST AND RETURN BACK TO MARABASTAD/ BELLE OMBRE TAXI RANK.
- 7.1.1.3. MARABASTAD/ BELLE OMBRE MAIN TAXI RANK (Origin), PINE DENE RAILWAY STATION TAXI RANK (Destination) - GPTSH(CETA)0803(1001UA1001UC00055079)FROM MARABASTAD/ BELLE OMBRE TAXI RANK, LOAD, TUR NLEFT ITO BOOM STREET, PROCEED TO BLOED STREET RETAIL PARK TAXI RANK,OFFLOAD AND LOAD, PROCEED AND TURN LEFT INTO ANDRIES STREET TAXI RANK, OFFLOAD AND LAOD, PROCEED AND TURN RIGHT INTO MINAAR STEET, OFFLOAD AND LOAD, TURN LEFT INTO PAUL KRUGER STREET, OFFLOAD AND LOAD, PROCEED AND TURN RIGHT INTO ANDRIES STREET, TURN RIGHT INTO NELSON MANDELA DRIVE, OFFLOAD AND LOAD, PROCEED TO M18, OFFLOAD AT FOUNTAIN, PROCEED TO BOTHA AVENUE, OFFLOAD AND LOAD, PROCEED TO CENTURION STATION TAXI RANK, OFFLOAD AND LOAD,PROCEED TO DOREENKLOOF TAXI RANK, OFFLOAD AND LOAD, PROCEED TO IRENE STATION TAXI RANK, OFFLOAD AND LAOD, PROCEED AND ENTER PINEDENE RAILWAY STATION TAXI RANK, OFFLOAD AND LOAD. RETURN BACK TO MARABASTAD/ BELLE OMBRE TAXI RANK.
- 7.1.1.4. CENTURION CBD MAIN TAXI RANK (Origin), CENTURION STATION TAXI RANK (Destination) -GPTSH(CETA)0804(1001U91001UD00055082)FROM CENTURION CBD MAIN TAXI RANK, LOAD, TURN LEFT INTO SOUTH STREET, TURN RIGHT INTO GEHARD STREET,OFFLOAD AND LAOD, PROCEED TO STATION ROAD,OFFLOAD AND LOAD, PROCEE AND ENTER CENTURION STATION TAXI RANK, OFFLOAD AND LOAD.

RETURN BACK WITH THE SAME ROUTE TO CENTURION CBD MAIN TAXI RANK.

7.1.1.5. CENTURION CBD MAIN TAXI RANK (Origin), CENTURION STATION TAXI RANK (Destination) -GPTSH(CETA)0804-A1(1001U91001UD00055084)ALTERNATIVE A1: FROM CENTURION STATION TAXI RANK, LOAD, TURN LEFT INTO LENCHEN STREET, PROCEED STRAIGHT WITH LENCHEN STREET, OFFLOAD AND LOAD ALL THE WAY, TURN LEDT INTO CLIFTEN STREET, TURN RIGHT INTO STATION ROAD, OFFLOAD AND LOAD, PROCEED STRAIGHT AND ENTER CENTURION STATION TAXI RANK, OFFLOAD AND LOAD.

RETURN BACK WITH THE SAME ROUTE TO CENTURION CBD MAIN TAXI RANK.

- 7.1.1.6. CENTURION CBD MAIN TAXI RANK (Origin), R21 BUSINESS PARK (Destination) -GPTSH(CETA)0805(1001U91001UE00055086)FROM CENTURION CBD MAIN TAXI RANK, LOAD, TURN RIGHT INTO SOUTH STREET, LEFT INTO JOHN VORSTER DRIVE, OFFLOAD AND LOAD, PROCED AND TUR NLEFT INTO NELMAPIUS ROAD, OFFFLOAD AND LOAD, PROCEED TO IRENE STATION TAXI RANK, OFFLOAD AND LOAD, TURN LEFT INTO NELMAPIUS ROAD, PROCEED STRAIGHT WHILE OFFLOAD AND LOADING ONT THE WAY, TURN LEFT INTO RYNEVELDT STREET, OFFLOAD AND LOAD, PROCEED TO RYNEVELDT SHOPPING CENTRE, OFFLOAD AND LOAD, RETURN BACK BY TURNING LEFT INTO NELMAPIUS STREET, OFFLOADING AND LOADING ALL THE WAY BACK TO CENTURION CBD MAIN TAXI RANK
- 7.1.1.7. CENTURION CBD MAIN TAXI RANK (Origin), OLIVENHOUTBOSCH TAXI RANK (Destination) -GPTSH(CETA)0806(1001U91001QK00055091)FROM CENTURION CBD MAIN TAXI RANK, LOAD, TURN LEFT INTO SOUTH EAST STREET, TURN RIGHT INTO LENCHEN STREET, TUR NLEFT INTO JOHN VORSTER DRIVE, TURN RIGHT INTO N1/KRUGERSDORP FREEWAY, TURN LEFT INTO R55, TURN RIGHT INTO OLIVENHOUTBOSCH EXT. 12 & 13, OFFLOAD AND LOAD, PROCEED AND ENTER OLIVENHOUTBOSCH TAXI RANK, OFFLOAD AND LOAD

RETURN BACK TO OLIVENHOUTBOSCH TAXI RANK WITH THE SAME ROUTE.

7.1.1.8. CENTURION CBD MAIN TAXI RANK (Origin), OLIVENHOUTBOSCH TAXI RANK (Destination) -

GPTSH(CETA)0806.A1(1001U91001QK00055092)ALTERNATIVE A1: FROM CENTURION CBD MAIN TAXI RANK, LOAD, TURN LEFT INTO SOUTH EAST STREET, TURN LEFT INTO HENDRICK VERWOED DRIVE, OFFLOAD AND LOAD, PROCEED AND TURN RIGHT INTO WILLEM BOTHA STREET, OFFLOAD AND LOAD, PROCEED TURN LEFT INTO RUIMTE AND ROOIHUSKRAAL, OFFLOAD AND LOAD, PROCEED AND TURN LEFT INTO R55, OFFLOAD AN LOAD, PROCEED TO OLIVENHOUTBOSCH EXT. 12 & 13, OFFLOAD AND LOAD, PROCEED AND ENTER OLIVENHOUTBOSCH TAXI RANK, OFFLOAD AND LOAD.

RETURN BACK TO OLIVENHOUTBOSCH TAXI RANK WITH THE SAME ROUTE.

7.1.1.9. IRENE RAILWAY STATION TAXI RANK (Origin), HIGHVELD /TEKNOPARK (Destination) -GPTSH(CETA)0807(1000KT1001UF00055093)FROM IRENE RAILWAY STATION TAXI RANK, LOAD, TURN LEFT INTO M18, TURN RIGHT INTO NELMAPIUS DRIVE, TURN RIHGT INTO JIHN VORSTER DRIVE, OFFLOAD AND LOAD, TURN LEFT INTO OAK AVENUE, OFFLOAD AND LOAD, PROCEED TO 91 OAK AVENUE, OFFLOAD AND LOAD, RETURN BACK WITH OAK AVENUE, TURN LEFT INTO WITCH HEZEL AVENUE, OFFLOAD AND LOAD, PROCEED TO ECO SHOPPING COMPLEX, OFFLOAD AND LOAD.

RETURN WITH THE SAME ROUTE BACK TO IRENE RAILWAY STATION TAXI RANK.

7.1.1.1 IRENE RAILWAY STATION TAXI RANK (Origin), BRACKFONTEIN INFORMAL TAXI RANK (Destination) -GPTSH(CETA)0808(1000KT1001UG00055094)FROM IRENE RAILWAY STATION TAXI RANK, LOAD, TURN LEFT INTO M18, TURN RIGHT INTO NELMAPIUS DRIVE,OFFLOAD AND LOAD, PROCEED AND TURN LEFT INTO OLD JOHANNESBURG ROAD,OFFLOAD ND LOAD, TURN LEFT INTO BRACKFONTEIN, OFFLOAD AND LOAD, PROCEED AND TURN RIGHTOLIVENHOUTBOSCH M36, OFFLOAD AND LOAD, PROCEED TO CHECKERS WAREHOUSE, OFFLOAD AND LOAD.

RETURN BACK WITH THE SAME ROUTE, OLD JOHANNESBURG ROAD, PROCEED AND PASS NELMAPIUS, PROCEED TO GATEWAY INDUSTRIAL PARK, OFFLOAD AND LOAD, PROCEED STRAIGHT AND ENTER IRENE RAILWAY STATION TAXI RANK.

7.1.1.1 CENTURION CBD MAIN TAXI RANK (Origin), WIERDAPARK MAIN TAXI RANK (Destination) -GPTSH(CETA)0809(1001U91001QL00055095)FROM CENTURION CBD MAIN TAXI RANK, LOAD, TURN LEFT INTO SOUTH EAST STREET, TURN LEFT INTO HENDRICK VERWOED DRIVE, OFFLOAD AND LOAD, PROCEED AND TURN RIGHT INTO WILLEM BOTHA STREET, OFFLOAD AND LOAD, PROCEED TURN LEFT INTO RUIMTE AND ROOIHUSKRAAL, OFFLOAD AND LOAD, PROCEED AND ENTER WIERDA PARK TAXI RANK, OFFLOADA ND LOAD. RETURN BACK TO CENTURION CBD MAIN TAXI RANK USING THE SAME ROUTE.

1) AOGPGP0116333 2) DD MAUTLA 6603290437081	 165 VERGEETMY NIE ELENSPOORT, PRETORIA,
6	PRETORIA, 0165 Centurion Taxi Association
4) not available New OL6)	5) 1 x 15 (Seating) Gazette Number: GPGTSHW 703 (12 Jan 2016)

7.1.) Proposed List of Routes

7.1.1.) Minibus taxi-type service

- 7.1.1.1. CENTURION CBD MAIN TAXI RANK (Origin), PRETORIA BLOED STREET RETAIL PARK MAIN TAXI RANK (Destination) - GPTSH(CETA)0801(1001U91001MX00055073)FROM CENTURION CBD MAIN TAXI RANK, LOAD, TURN LEFT INTO SOUTH STREET, PROCEED AND TURN RIGHT INTO GEHARD STREET, OFFLOAD AND LAOD. PROCEED AND TUN LEFT INTO JEAN AVENUE, OFFLOAD AND LAOD, PROCEED AND TURN RIGHT INTO RABIE STREET, OFFLOAD AND LAOD, PROCEED TO CANTONMENT, OFFLOAD AND LOAD, PROCEED AND TURN NLEFT INTO BOTHA AVENUE, OFFLOAD AND LAOD, PROCEED WITH M18 TO PRETORIA, OFFLOAD AND LOAD, PROCEED TO RAILWAY STREET, PROCEED AND TURN LEFT INTO SCHEIDING STREET, OFFLOAD AND LOAD, PROCEEDANND TUR NRIGHT INTO BOSMAN STREET, OFFFLOAD AND LOAD, PROCEED AND TURN LEFT INTO BLOED STREET, OFFLPOAD AND LOAD, PROCEEDAND TURN RIGHT INTO POTGIETER STREET, OFFLOAD AND LAOD, TURN LEFT INTO BELLE OMBRE STATION, OFFLOAD, TURN LEFT INTO BOOM STREET, TURN LDFT INTO POTGIETER STREET, PROCEEDAND TURN RIGHT INTO BELLE OMBRE TAXI RANK, OFFLOAD AND LOAD, TURN LEFT INTO BOOM STREET, PROCEED AND TURN RIGHT INTO BLOED STREET RETAIL PARK TAXI RANK, OFFLOAD AND LOAD. RETURN BACK TO BLOED STREET, TURN LEFT INTO ANDRIES STREET, LOAD, PROCEED WITH ANDRIES STREET, TURN RIGHT INTO MINAAR, PROCEED AND TURN LEFT INTO PAUL KRUGER STREET, PROCEED TO SCHIEDING STREET, LOAD, PROCEED BACK TO CENTURION CBD MAIN TAXI RANK WITH THE SAME ROUTE. ROUTE 'A' WITHIN THE MUNICIPALITY BOUNDARIES OF CENTURION.
- 7.1.1.2. MARABASTAD/ BELLE OMBRE MAIN TAXI RANK (Origin), PIERRE VAN RYN SHOPPING CENTRE TAXI RANK (Destination) - GPTSH (CETA)0802(1001UA1001UB00055076)FROM MARABASTAD/ BELLE OMBRE, LOAD, TURN

LEFT INTO BOOM STREET, TURN LEFT INTO POTGIETER STREET, PROCEED AND TURN RIGHT INTO BELLE OMBRE TAXI RANK, OFFLOAD AND LOAD, TURN LEFT INTO BOOM STREET, PROCEED AND TURN RIGHT INTO BLOED STREET RETAIL PARK TAXI RANK, OFFLOAD AND LOAD. RETURN BACK TO BLOED STREET, TURN LEFT INTO ANDRIES STREET, LOAD, PROCEED WITH ANDRIES STREET, TURN RIGHT INTO MINAAR, PROCEED AND TURN LEFT INTO PAUL KRUGER STREET, PROCEED TO SCHIEDING STREET, PROCED TO ANDRIES STREET, PROCEED TO NELSON MANDELA DRIVE/R21, PROCEED TO MONUMENT PARK, OFFLOAD AND LOAD, TURN LEFT INTO HANS STRIJDOM DRIVE, PROCEED AND TURN RIGHT INTO KIRRIE KLAPPER STREET, OFFLOAD AND LOAD, PROCEED TO PIERRE VAN RYNEVELDT SHOPPING CENTRE,OFFLOAD AND LOAD, PROCEED TO NELMAPIUS DRIVE AND BACK WITH RYNEVELD STREET, TURN RIGHT INTO DAN PIENAAR, OFFLOAD AND LOAD, AND TURN LEFT INTO KIRKNEST AND RETURN BACK TO MARABASTAD/ BELLE OMBRE TAXI RANK.

- 7.1.1.3. MARABASTAD/ BELLE OMBRE MAIN TAXI RANK (Origin), PINE DENE RAILWAY STATION TAXI RANK (Destination) - GPTSH(CETA)0803(1001UA1001UC00055079)FROM MARABASTAD/ BELLE OMBRE TAXI RANK, LOAD, TUR NLEFT ITO BOOM STREET, PROCEED TO BLOED STREET RETAIL PARK TAXI RANK,OFFLOAD AND LOAD, PROCEED AND TURN LEFT INTO ANDRIES STREET TAXI RANK, OFFLOAD AND LAOD, PROCEED AND TURN RIGHT INTO MINAAR STEET, OFFLOAD AND LOAD, TURN LEFT INTO PAUL KRUGER STREET, OFFLOAD AND LOAD, PROCEED AND TURN RIGHT INTO ANDRIES STREET, TURN RIGHT INTO NELSON MANDELA DRIVE, OFFLOAD AND LOAD, PROCEED TO M18, OFFLOAD AT FOUNTAIN, PROCEED TO BOTHA AVENUE, OFFLOAD AND LOAD, PROCEED TO CENTURION STATION TAXI RANK, OFFLOAD AND LOAD,PROCEED TO DOREENKLOOF TAXI RANK, OFFLOAD AND LOAD, PROCEED TO IRENE STATION TAXI RANK, OFFLOAD AND LAOD, PROCEED AND ENTER PINEDENE RAILWAY STATION TAXI RANK, OFFLOAD AND LOAD. RETURN BACK TO MARABASTAD/ BELLE OMBRE TAXI RANK.
- 7.1.1.4. CENTURION CBD MAIN TAXI RANK (Origin), CENTURION STATION TAXI RANK (Destination) -GPTSH(CETA)0804(1001U91001UD00055082)FROM CENTURION CBD MAIN TAXI RANK, LOAD, TURN LEFT INTO SOUTH STREET, TURN RIGHT INTO GEHARD STREET,OFFLOAD AND LAOD, PROCEED TO STATION ROAD,OFFLOAD AND LOAD, PROCEE AND ENTER CENTURION STATION TAXI RANK, OFFLOAD AND LOAD.

RETURN BACK WITH THE SAME ROUTE TO CENTURION CBD MAIN TAXI RANK.

7.1.1.5. CENTURION CBD MAIN TAXI RANK (Origin), CENTURION STATION TAXI RANK (Destination) -GPTSH(CETA)0804-A1(1001U91001UD00055084)ALTERNATIVE A1: FROM CENTURION STATION TAXI RANK, LOAD, TURN LEFT INTO LENCHEN STREET, PROCEED STRAIGHT WITH LENCHEN STREET, OFFLOAD AND LOAD ALL THE WAY, TURN LEDT INTO CLIFTEN STREET, TURN RIGHT INTO STATION ROAD, OFFLOAD AND LOAD, PROCEED STRAIGHT AND ENTER CENTURION STATION TAXI RANK, OFFLOAD AND LOAD.

RETURN BACK WITH THE SAME ROUTE TO CENTURION CBD MAIN TAXI RANK.

7.1.1.6. CENTURION CBD MAIN TAXI RANK (Origin), R21 BUSINESS PARK (Destination) -GPTSH(CETA)0805(1001U91001UE00055086)FROM CENTURION CBD MAIN TAXI RANK, LOAD, TURN RIGHT INTO SOUTH STREET, LEFT INTO JOHN VORSTER DRIVE, OFFLOAD AND LOAD, PROCED AND TUR NLEFT INTO NELMAPIUS ROAD, OFFFLOAD AND LOAD, PROCEED TO IRENE STATION TAXI RANK, OFFLOAD AND LOAD, TURN LEFT INTO NELMAPIUS ROAD, PROCEED STRAIGHT WHILE OFFLOAD AND LOADING ONT THE WAY, TURN LEFT INTO RYNEVELDT STREET, OFFLOAD AND LOAD, PROCEED TO RYNEVELDT SHOPPING CENTRE, OFFLOAD AND LOAD, RETURN BACK BY TURNING LEFT INTO NELMAPIUS STREET, OFFLOADING AND LOADING ALL THE WAY

RETURN BACK BY TURNING LEFT INTO NELMAPIUS STREET, OFFLOADING AND LOADING ALL THE WAY BACK TO CENTURION CBD MAIN TAXI RANK

7.1.1.7. CENTURION CBD MAIN TAXI RANK (Origin), OLIVENHOUTBOSCH TAXI RANK (Destination) -GPTSH(CETA)0806(1001U91001QK00055091)FROM CENTURION CBD MAIN TAXI RANK, LOAD, TURN LEFT INTO SOUTH EAST STREET, TURN RIGHT INTO LENCHEN STREET, TUR NLEFT INTO JOHN VORSTER DRIVE, TURN RIGHT INTO N1/KRUGERSDORP FREEWAY, TURN LEFT INTO R55, TURN RIGHT INTO OLIVENHOUTBOSCH EXT. 12 & 13, OFFLOAD AND LOAD, PROCEED AND ENTER OLIVENHOUTBOSCH TAXI RANK, OFFLOAD AND LOAD

RETURN BACK TO OLIVENHOUTBOSCH TAXI RANK WITH THE SAME ROUTE.

7.1.1.8. CENTURION CBD MAIN TAXI RANK (Origin), OLIVENHOUTBOSCH TAXI RANK (Destination) -GPTSH(CETA)0806.A1(1001U91001QK00055092)ALTERNATIVE A1: FROM CENTURION CBD MAIN TAXI RANK, LOAD, TURN LEFT INTO SOUTH EAST STREET, TURN LEFT INTO HENDRICK VERWOED DRIVE, OFFLOAD AND LOAD, PROCEED AND TURN RIGHT INTO WILLEM BOTHA

STREET, OFFLOAD AND LOAD, PROCEED TURN LEFT INTO RUIMTE AND ROOIHUSKRAAL, OFFLOAD AND LOAD, PROCEED AND TURN LEFT INTO R55, OFFLOAD AN LOAD, PROCEED TO OLIVENHOUTBOSCH EXT. 12 & 13, OFFLOAD AND LOAD, PROCEED AND ENTER OLIVENHOUTBOSCH TAXI RANK, OFFLOAD AND LOAD.

RETURN BACK TO OLIVENHOUTBOSCH TAXI RANK WITH THE SAME ROUTE.

7.1.1.9. IRENE RAILWAY STATION TAXI RANK (Origin), HIGHVELD /TEKNOPARK (Destination) -GPTSH(CETA)0807(1000KT1001UF00055093)FROM IRENE RAILWAY STATION TAXI RANK, LOAD, TURN LEFT INTO M18, TURN RIGHT INTO NELMAPIUS DRIVE, TURN RIHGT INTO JIHN VORSTER DRIVE, OFFLOAD AND LOAD, TURN LEFT INTO OAK AVENUE, OFFLOAD AND LOAD, PROCEED TO 91 OAK AVENUE, OFFLOAD AND LOAD, RETURN BACK WITH OAK AVENUE, TURN LEFT INTO WITCH HEZEL AVENUE, OFFLOAD AND LOAD, PROCEED TO ECO SHOPPING COMPLEX, OFFLOAD AND LOAD.

RETURN WITH THE SAME ROUTE BACK TO IRENE RAILWAY STATION TAXI RANK.

7.1.1.1 IRENE RAILWAY STATION TAXI RANK (Origin), BRACKFONTEIN INFORMAL TAXI RANK (Destination) -GPTSH(CETA)0808(1000KT1001UG00055094)FROM IRENE RAILWAY STATION TAXI RANK, LOAD, TURN LEFT INTO M18, TURN RIGHT INTO NELMAPIUS DRIVE,OFFLOAD AND LOAD, PROCEED AND TURN LEFT INTO OLD JOHANNESBURG ROAD,OFFLOAD ND LOAD, TURN LEFT INTO BRACKFONTEIN, OFFLOAD AND LOAD, PROCEED AND TURN RIGHTOLIVENHOUTBOSCH M36, OFFLOAD AND LOAD, PROCEED TO CHECKERS WAREHOUSE, OFFLOAD AND LOAD.

RETURN BACK WITH THE SAME ROUTE, OLD JOHANNESBURG ROAD, PROCEED AND PASS NELMAPIUS, PROCEED TO GATEWAY INDUSTRIAL PARK, OFFLOAD AND LOAD, PROCEED STRAIGHT AND ENTER IRENE RAILWAY STATION TAXI RANK.

7.1.1.1 CENTURION CBD MAIN TAXI RANK (Origin), WIERDAPARK MAIN TAXI RANK (Destination) -GPTSH(CETA)0809(1001U91001QL00055095)FROM CENTURION CBD MAIN TAXI RANK, LOAD, TURN LEFT INTO SOUTH EAST STREET, TURN LEFT INTO HENDRICK VERWOED DRIVE, OFFLOAD AND LOAD, PROCEED AND TURN RIGHT INTO WILLEM BOTHA STREET, OFFLOAD AND LOAD, PROCEED TURN LEFT INTO RUIMTE AND ROOIHUSKRAAL, OFFLOAD AND LOAD, PROCEED AND ENTER WIERDA PARK TAXI RANK, OFFLOADA ND LOAD.

RETURN BACK TO CENTURION CBD MAIN TAXI RANK USING THE SAME ROUTE.

1) AOGPGP0116333 2) DD MAUTLA 6603290437081 7	 165 VERGEETMY NIE ELENSPOORT, PRETORIA, PRETORIA, 0165 Centurion Taxi Association
4) not available New OL6)	5) 1 x 15 (Seating) Gazette Number: GPGTSHW 703 (12 Jan 2016)
0)	

7.1.) Proposed List of Routes

7.1.1.) Minibus taxi-type service

- 7.1.1.1. CENTURION CBD MAIN TAXI RANK (Origin), PRETORIA BLOED STREET RETAIL PARK MAIN TAXI RANK (Destination) - GPTSH(CETA)0801(1001U91001MX00055073)FROM CENTURION CBD MAIN TAXI RANK, LOAD, TURN LEFT INTO SOUTH STREET, PROCEED AND TURN RIGHT INTO GEHARD STREET, OFFLOAD AND LAOD, PROCEED AND TUN LEFT INTO JEAN AVENUE, OFFLOAD AND LAOD, PROCEED AND TURN RIGHT INTO RABIE STREET, OFFLOAD AND LAOD, PROCEED TO CANTONMENT, OFFLOAD AND LOAD, PROCEED AND TURN NLEFT INTO BOTHA AVENUE, OFFLOAD AND LAOD, PROCEED WITH M18 TO PRETORIA, OFFLOAD AND LOAD, PROCEED TO RAILWAY STREET, PROCEED AND TURN LEFT INTO SCHEIDING STREET, OFFLOAD AND LOAD, PROCEEDANND TUR NRIGHT INTO BOSMAN STREET, OFFFLOAD AND LOAD, PROCEED AND TURN LEFT INTO BLOED STREET, OFFLPOAD AND LOAD, PROCEEDAND TURN RIGHT INTO POTGIETER STREET OFFLOAD AND LAOD, TURN LEFT INTO BELLE OMBRE STATION, OFFLOAD, TURN LEFT INTO BOOM STREET, TURN LDFT INTO POTGIETER STREET, PROCEEDAND TURN RIGHT INTO BELLE OMBRE TAXI RANK, OFFLOAD AND LOAD, TURN LEFT INTO BOOM STREET, PROCEED AND TURN RIGHT INTO BLOED STREET RETAIL PARK TAXI RANK, OFFLOAD AND LOAD. RETURN BACK TO BLOED STREET, TURN LEFT INTO ANDRIES STREET, LOAD, PROCEED WITH ANDRIES STREET, TURN RIGHT INTO MINAAR, PROCEED AND TURN LEFT INTO PAUL KRUGER STREET, PROCEED TO SCHIEDING STREET, LOAD, PROCEED BACK TO CENTURION CBD MAIN TAXI RANK WITH THE SAME ROUTE. ROUTE 'A' WITHIN THE MUNICIPALITY BOUNDARIES OF CENTURION.
- 7.1.1.2. MARABASTAD/ BELLE OMBRE MAIN TAXI RANK (Origin), PIERRE VAN RYN SHOPPING CENTRE TAXI RANK (Destination) - GPTSH (CETA)0802(1001UA1001UB00055076)FROM MARABASTAD/ BELLE OMBRE, LOAD, TURN LEFT INTO BOOM STREET, TURN LEFT INTO POTGIETER STREET, PROCEED AND TURN RIGHT INTO BELLE OMBRE TAXI RANK, OFFLOAD AND LOAD, TURN LEFT INTO BOOM STREET, PROCEED AND TURN RIGHT INTO BLOED STREET RETAIL PARK TAXI RANK, OFFLOAD AND LOAD. RETURN BACK TO BLOED STREET, TURN LEFT INTO ANDRIES STREET, LOAD, PROCEED WITH ANDRIES

STREET, TURN RIGHT INTO MINAAR, PROCEED AND TURN LEFT INTO PAUL KRUGER STREET, PROCEED TO SCHIEDING STREET, PROCED TO ANDRIES STREET, PROCEED TO NELSON MANDELA DRIVE/R21, PROCEED TO MONUMENT PARK, OFFLOAD AND LOAD, TURN LEFT INTO HANS STRIJDOM DRIVE, PROCEED AND TURN RIGHT INTO KIRRIE KLAPPER STREET, OFFLOAD AND LOAD, PROCEED TO PIERRE VAN RYNEVELDT SHOPPING CENTRE,OFFLOAD AND LOAD, PROCEED TO NELMAPIUS DRIVE AND BACK WITH RYNEVELD STREET, TURN RIGHT INTO DAN PIENAAR, OFFLOAD AND LOAD, AND TURN LEFT INTO KIRKNEST AND RETURN BACK TO MARABASTAD/ BELLE OMBRE TAXI RANK.

- 7.1.1.3. MARABASTAD/ BELLE OMBRE MAIN TAXI RANK (Origin), PINE DENE RAILWAY STATION TAXI RANK (Destination) - GPTSH(CETA)0803(1001UA1001UC00055079)FROM MARABASTAD/ BELLE OMBRE TAXI RANK, LOAD, TUR NLEFT ITO BOOM STREET, PROCEED TO BLOED STREET RETAIL PARK TAXI RANK,OFFLOAD AND LOAD, PROCEED AND TURN LEFT INTO ANDRIES STREET TAXI RANK, OFFLOAD AND LAOD, PROCEED AND TURN RIGHT INTO MINAAR STEET, OFFLOAD AND LOAD, TURN LEFT INTO PAUL KRUGER STREET, OFFLOAD AND LOAD, PROCEED AND TURN RIGHT INTO ANDRIES STREET, TURN RIGHT INTO NELSON MANDELA DRIVE, OFFLOAD AND LOAD, PROCEED TO M18, OFFLOAD AT FOUNTAIN, PROCEED TO BOTHA AVENUE, OFFLOAD AND LOAD, PROCEED TO CENTURION STATION TAXI RANK, OFFLOAD AND LOAD,PROCEED TO DOREENKLOOF TAXI RANK, OFFLOAD AND LOAD, PROCEED TO IRENE STATION TAXI RANK, OFFLOAD AND LAOD, PROCEED AND ENTER PINEDENE RAILWAY STATION TAXI RANK, OFFLOAD AND LOAD. RETURN BACK TO MARABASTAD/ BELLE OMBRE TAXI RANK.
- 7.1.1.4. CENTURION CBD MAIN TAXI RANK (Origin), CENTURION STATION TAXI RANK (Destination) -GPTSH(CETA)0804(1001U91001UD00055082)FROM CENTURION CBD MAIN TAXI RANK, LOAD, TURN LEFT INTO SOUTH STREET, TURN RIGHT INTO GEHARD STREET,OFFLOAD AND LAOD, PROCEED TO STATION ROAD,OFFLOAD AND LOAD, PROCEE AND ENTER CENTURION STATION TAXI RANK, OFFLOAD AND LOAD.

RETURN BACK WITH THE SAME ROUTE TO CENTURION CBD MAIN TAXI RANK.

7.1.1.5. CENTURION CBD MAIN TAXI RANK (Origin), CENTURION STATION TAXI RANK (Destination) -GPTSH(CETA)0804-A1(1001U91001UD00055084)ALTERNATIVE A1: FROM CENTURION STATION TAXI RANK, LOAD, TURN LEFT INTO LENCHEN STREET, PROCEED STRAIGHT WITH LENCHEN STREET, OFFLOAD AND LOAD ALL THE WAY, TURN LEDT INTO CLIFTEN STREET, TURN RIGHT INTO STATION ROAD, OFFLOAD AND LOAD, PROCEED STRAIGHT AND ENTER CENTURION STATION TAXI RANK, OFFLOAD AND LOAD.

RETURN BACK WITH THE SAME ROUTE TO CENTURION CBD MAIN TAXI RANK.

- 7.1.1.6. CENTURION CBD MAIN TAXI RANK (Origin), R21 BUSINESS PARK (Destination) -GPTSH(CETA)0805(1001U91001UE00055086)FROM CENTURION CBD MAIN TAXI RANK, LOAD, TURN RIGHT INTO SOUTH STREET, LEFT INTO JOHN VORSTER DRIVE, OFFLOAD AND LOAD, PROCED AND TUR NLEFT INTO NELMAPIUS ROAD, OFFFLOAD AND LOAD, PROCEED TO IRENE STATION TAXI RANK, OFFLOAD AND LOAD, TURN LEFT INTO NELMAPIUS ROAD, PROCEED STRAIGHT WHILE OFFLOAD AND LOADING ONT THE WAY, TURN LEFT INTO RYNEVELDT STREET, OFFLOAD AND LOAD, PROCEED TO RYNEVELDT SHOPPING CENTRE, OFFLOAD AND LOAD, RETURN BACK BY TURNING LEFT INTO NELMAPIUS STREET, OFFLOADING AND LOADING ALL THE WAY BACK TO CENTURION CBD MAIN TAXI RANK
- 7.1.1.7. CENTURION CBD MAIN TAXI RANK (Origin), OLIVENHOUTBOSCH TAXI RANK (Destination) -GPTSH(CETA)0806(1001U91001QK00055091)FROM CENTURION CBD MAIN TAXI RANK, LOAD, TURN LEFT INTO SOUTH EAST STREET, TURN RIGHT INTO LENCHEN STREET, TUR NLEFT INTO JOHN VORSTER DRIVE, TURN RIGHT INTO N1/KRUGERSDORP FREEWAY, TURN LEFT INTO R55, TURN RIGHT INTO OLIVENHOUTBOSCH EXT. 12 & 13, OFFLOAD AND LOAD, PROCEED AND ENTER OLIVENHOUTBOSCH TAXI RANK, OFFLOAD AND LOAD

RETURN BACK TO OLIVENHOUTBOSCH TAXI RANK WITH THE SAME ROUTE.

7.1.1.8. CENTURION CBD MAIN TAXI RANK (Origin), OLIVENHOUTBOSCH TAXI RANK (Destination) -GPTSH(CETA)0806.A1(1001U91001QK00055092)ALTERNATIVE A1: FROM CENTURION CBD MAIN TAXI RANK, LOAD, TURN LEFT INTO SOUTH EAST STREET, TURN LEFT INTO HENDRICK VERWOED DRIVE, OFFLOAD AND LOAD, PROCEED AND TURN RIGHT INTO WILLEM BOTHA STREET, OFFLOAD AND LOAD, PROCEED TURN LEFT INTO RUIMTE AND ROOIHUSKRAAL, OFFLOAD AND LOAD, PROCEED AND TURN LEFT INTO R55, OFFLOAD AN LOAD, PROCEED TO OLIVENHOUTBOSCH EXT. 12 & 13, OFFLOAD AND LOAD, PROCEED AND ENTER OLIVENHOUTBOSCH TAXI RANK, OFFLOAD AND LOAD.

RETURN BACK TO OLIVENHOUTBOSCH TAXI RANK WITH THE SAME ROUTE.

7.1.1.9. IRENE RAILWAY STATION TAXI RANK (Origin), HIGHVELD /TEKNOPARK (Destination) -GPTSH(CETA)0807(1000KT1001UF00055093)FROM IRENE RAILWAY STATION TAXI RANK, LOAD, TURN LEFT INTO M18, TURN RIGHT INTO NELMAPIUS DRIVE, TURN RIHGT INTO JIHN VORSTER DRIVE, OFFLOAD AND LOAD, TURN LEFT INTO OAK AVENUE, OFFLOAD AND LOAD, PROCEED TO 91 OAK AVENUE, OFFLOAD AND LOAD, RETURN BACK WITH OAK AVENUE, TURN LEFT INTO WITCH HEZEL AVENUE, OFFLOAD AND LOAD, PROCEED TO ECO SHOPPING COMPLEX, OFFLOAD AND LOAD.

RETURN WITH THE SAME ROUTE BACK TO IRENE RAILWAY STATION TAXI RANK.

7.1.1.1 IRENE RAILWAY STATION TAXI RANK (Origin), BRACKFONTEIN INFORMAL TAXI RANK (Destination) -GPTSH(CETA)0808(1000KT1001UG00055094)FROM IRENE RAILWAY STATION TAXI RANK, LOAD, TURN LEFT INTO M18, TURN RIGHT INTO NELMAPIUS DRIVE,OFFLOAD AND LOAD, PROCEED AND TURN LEFT INTO OLD JOHANNESBURG ROAD,OFFLOAD ND LOAD, TURN LEFT INTO BRACKFONTEIN, OFFLOAD AND LOAD, PROCEED AND TURN RIGHTOLIVENHOUTBOSCH M36, OFFLOAD AND LOAD, PROCEED TO CHECKERS WAREHOUSE, OFFLOAD AND LOAD.

RETURN BACK WITH THE SAME ROUTE, OLD JOHANNESBURG ROAD, PROCEED AND PASS NELMAPIUS, PROCEED TO GATEWAY INDUSTRIAL PARK, OFFLOAD AND LOAD, PROCEED STRAIGHT AND ENTER IRENE RAILWAY STATION TAXI RANK.

7.1.1.1 CENTURION CBD MAIN TAXI RANK (Origin), WIERDAPARK MAIN TAXI RANK (Destination) -GPTSH(CETA)0809(1001U91001QL00055095)FROM CENTURION CBD MAIN TAXI RANK, LOAD, TURN LEFT INTO SOUTH EAST STREET, TURN LEFT INTO HENDRICK VERWOED DRIVE, OFFLOAD AND LOAD, PROCEED AND TURN RIGHT INTO WILLEM BOTHA STREET, OFFLOAD AND LOAD, PROCEED TURN LEFT INTO RUIMTE AND ROOIHUSKRAAL, OFFLOAD AND LOAD, PROCEED AND ENTER WIERDA PARK TAXI RANK, OFFLOADA ND LOAD.

RETURN BACK TO CENTURION CBD MAIN TAXI RANK USING THE SAME ROUTE.

1)	AOGPGP0116334 0	2) DD MAUTLA 6603290437081	 165 VERGEETMY NIE ELENSPOORT, PRETORIA PRETORIA, 0165 Centurion Taxi Association 	۹,
'	not available	New OL	5) 1 x 15 (Seating)	
6)			Gazette Number: GPGTSHW 703 (12 Jan 2016)	

- 7.1.) Proposed List of Routes
- 7.1.1.) Minibus taxi-type service
- 7.1.1.1. CENTURION CBD MAIN TAXI RANK (Origin), PRETORIA BLOED STREET RETAIL PARK MAIN TAXI RANK (Destination) - GPTSH(CETA)0801(1001U91001MX00055073)FROM CENTURION CBD MAIN TAXI RANK, LOAD, TURN LEFT INTO SOUTH STREET, PROCEED AND TURN RIGHT INTO GEHARD STREET, OFFLOAD AND LAOD PROCEED AND TUN LEFT INTO JEAN AVENUE, OFFLOAD AND LAOD, PROCEED AND TURN RIGHT INTO RABIE STREET, OFFLOAD AND LAOD, PROCEED TO CANTONMENT, OFFLOAD AND LOAD, PROCEED AND TURN NLEFT INTO BOTHA AVENUE, OFFLOAD AND LAOD, PROCEED WITH M18 TO PRETORIA, OFFLOAD AND LOAD, PROCEED TO RAILWAY STREET, PROCEED AND TURN LEFT INTO SCHEIDING STREET, OFFLOAD AND LOAD, PROCEEDANND TUR NRIGHT INTO BOSMAN STREET, OFFFLOAD AND LOAD, PROCEED AND TURN LEFT INTO BLOED STREET, OFFLPOAD AND LOAD, PROCEEDAND TURN RIGHT INTO POTGIETER STREET, OFFLOAD AND LAOD, TURN LEFT INTO BELLE OMBRE STATION, OFFLOAD, TURN LEFT INTO BOOM STREET TURN LDFT INTO POTGIETER STREET, PROCEEDAND TURN RIGHT INTO BELLE OMBRE TAXI RANK, OFFLOAD AND LOAD, TURN LEFT INTO BOOM STREET, PROCEED AND TURN RIGHT INTO BLOED STREET RETAIL PARK. TAXI RANK, OFFLOAD AND LOAD. RETURN BACK TO BLOED STREET, TURN LEFT INTO ANDRIES STREET, LOAD, PROCEED WITH ANDRIES STREET, TURN RIGHT INTO MINAAR, PROCEED AND TURN LEFT INTO PAUL KRUGER STREET, PROCEED TO SCHIEDING STREET, LOAD, PROCEED BACK TO CENTURION CBD MAIN TAXI RANK WITH THE SAME ROUTE. ROUTE 'A' WITHIN THE MUNICIPALITY BOUNDARIES OF CENTURION.
- 7.1.1.2. MARABASTAD/ BELLE OMBRE MAIN TAXI RANK (Origin), PIERRE VAN RYN SHOPPING CENTRE TAXI RANK (Destination) - GPTSH (CETA)0802(1001UA1001UB00055076)FROM MARABASTAD/ BELLE OMBRE, LOAD, TURN LEFT INTO BOOM STREET, TURN LEFT INTO POTGIETER STREET, PROCEED AND TURN RIGHT INTO BELLE OMBRE TAXI RANK, OFFLOAD AND LOAD, TURN LEFT INTO BOOM STREET, PROCEED AND TURN RIGHT INTO BLOED STREET RETAIL PARK TAXI RANK, OFFLOAD AND LOAD. RETURN BACK TO BLOED STREET, TURN LEFT INTO ANDRIES STREET, LOAD, PROCEED WITH ANDRIES STREET, TURN RIGHT INTO MINAAR, PROCEED AND TURN LEFT INTO PAUL KRUGER STREET, PROCEED TO SCHIEDING STREET, PROCED TO ANDRIES STREET, PROCEED TO NELSON MANDELA DRIVE/R21, PROCEED TO MONUMENT PARK, OFFLOAD AND LOAD, TURN LEFT INTO HANS STRIJDOM DRIVE, PROCEED AND TURN RIGHT INTO KIRRIE KLAPPER STREET, OFFLOAD AND LOAD, PROCEED TO PIERRE VAN RYNEVELDT

SHOPPING CENTRE, OFFLOAD AND LOAD, PROCEED TO NELMAPIUS DRIVE AND BACK WITH RYNEVELD STREET, TURN RIGHT INTO DAN PIENAAR, OFFLOAD AND LOAD, AND TURN LEFT INTO KIRKNEST AND RETURN BACK TO MARABASTAD/ BELLE OMBRE TAXI RANK.

- 7.1.1.3. MARABASTAD/ BELLE OMBRE MAIN TAXI RANK (Origin), PINE DENE RAILWAY STATION TAXI RANK (Destination) - GPTSH(CETA)0803(1001UA1001UC00055079)FROM MARABASTAD/ BELLE OMBRE TAXI RANK, LOAD, TUR NLEFT ITO BOOM STREET, PROCEED TO BLOED STREET RETAIL PARK TAXI RANK,OFFLOAD AND LOAD, PROCEED AND TURN LEFT INTO ANDRIES STREET TAXI RANK, OFFLOAD AND LAOD, PROCEED AND TURN RIGHT INTO MINAAR STEET, OFFLOAD AND LOAD, TURN LEFT INTO PAUL KRUGER STREET, OFFLOAD AND LOAD, PROCEED AND TURN RIGHT INTO ANDRIES STREET, TURN RIGHT INTO NELSON MANDELA DRIVE, OFFLOAD AND LOAD, PROCEED TO M18, OFFLOAD AT FOUNTAIN, PROCEED TO BOTHA AVENUE, OFFLOAD AND LOAD, PROCEED TO CENTURION STATION TAXI RANK, OFFLOAD AND LOAD,PROCEED TO DOREENKLOOF TAXI RANK, OFFLOAD AND LOAD, PROCEED TO IRENE STATION TAXI RANK, OFFLOAD AND LAOD, PROCEED AND ENTER PINEDENE RAILWAY STATION TAXI RANK, OFFLOAD AND LOAD. RETURN BACK TO MARABASTAD/ BELLE OMBRE TAXI RANK.
- 7.1.1.4. CENTURION CBD MAIN TAXI RANK (Origin), CENTURION STATION TAXI RANK (Destination) -GPTSH(CETA)0804(1001U91001UD00055082)FROM CENTURION CBD MAIN TAXI RANK, LOAD, TURN LEFT INTO SOUTH STREET, TURN RIGHT INTO GEHARD STREET,OFFLOAD AND LAOD, PROCEED TO STATION ROAD,OFFLOAD AND LOAD, PROCEE AND ENTER CENTURION STATION TAXI RANK, OFFLOAD AND LOAD.

RETURN BACK WITH THE SAME ROUTE TO CENTURION CBD MAIN TAXI RANK.

7.1.1.5. CENTURION CBD MAIN TAXI RANK (Origin), CENTURION STATION TAXI RANK (Destination) -GPTSH(CETA)0804-A1(1001U91001UD00055084)ALTERNATIVE A1: FROM CENTURION STATION TAXI RANK, LOAD, TURN LEFT INTO LENCHEN STREET, PROCEED STRAIGHT WITH LENCHEN STREET, OFFLOAD AND LOAD ALL THE WAY, TURN LEDT INTO CLIFTEN STREET, TURN RIGHT INTO STATION ROAD, OFFLOAD AND LOAD, PROCEED STRAIGHT AND ENTER CENTURION STATION TAXI RANK, OFFLOAD AND LOAD.

RETURN BACK WITH THE SAME ROUTE TO CENTURION CBD MAIN TAXI RANK.

- 7.1.1.6. CENTURION CBD MAIN TAXI RANK (Origin), R21 BUSINESS PARK (Destination) -GPTSH(CETA)0805(1001U91001UE00055086)FROM CENTURION CBD MAIN TAXI RANK, LOAD, TURN RIGHT INTO SOUTH STREET, LEFT INTO JOHN VORSTER DRIVE, OFFLOAD AND LOAD, PROCED AND TUR NLEFT INTO NELMAPIUS ROAD, OFFFLOAD AND LOAD, PROCEED TO IRENE STATION TAXI RANK, OFFLOAD AND LOAD, TURN LEFT INTO NELMAPIUS ROAD, PROCEED STRAIGHT WHILE OFFLOAD AND LOADING ONT THE WAY, TURN LEFT INTO RYNEVELDT STREET, OFFLOAD AND LOAD, PROCEED TO RYNEVELDT SHOPPING CENTRE, OFFLOAD AND LOAD, RETURN BACK BY TURNING LEFT INTO NELMAPIUS STREET, OFFLOADING AND LOADING ALL THE WAY BACK TO CENTURION CBD MAIN TAXI RANK
- 7.1.1.7. CENTURION CBD MAIN TAXI RANK (Origin), OLIVENHOUTBOSCH TAXI RANK (Destination) -GPTSH(CETA)0806(1001U91001QK00055091)FROM CENTURION CBD MAIN TAXI RANK, LOAD, TURN LEFT INTO SOUTH EAST STREET, TURN RIGHT INTO LENCHEN STREET, TUR NLEFT INTO JOHN VORSTER DRIVE, TURN RIGHT INTO N1/KRUGERSDORP FREEWAY, TURN LEFT INTO R55, TURN RIGHT INTO OLIVENHOUTBOSCH EXT. 12 & 13, OFFLOAD AND LOAD, PROCEED AND ENTER OLIVENHOUTBOSCH TAXI RANK, OFFLOAD AND LOAD

RETURN BACK TO OLIVENHOUTBOSCH TAXI RANK WITH THE SAME ROUTE.

7.1.1.8. CENTURION CBD MAIN TAXI RANK (Origin), OLIVENHOUTBOSCH TAXI RANK (Destination) -GPTSH(CETA)0806.A1(1001U91001QK00055092)ALTERNATIVE A1: FROM CENTURION CBD MAIN TAXI RANK, LOAD, TURN LEFT INTO SOUTH EAST STREET, TURN LEFT INTO HENDRICK VERWOED DRIVE, OFFLOAD AND LOAD, PROCEED AND TURN RIGHT INTO WILLEM BOTHA STREET, OFFLOAD AND LOAD, PROCEED TURN LEFT INTO RUIMTE AND ROOIHUSKRAAL, OFFLOAD AND LOAD, PROCEED AND TURN LEFT INTO R55, OFFLOAD AN LOAD, PROCEED TO OLIVENHOUTBOSCH EXT. 12 & 13, OFFLOAD AND LOAD, PROCEED AND ENTER OLIVENHOUTBOSCH TAXI RANK, OFFLOAD AND LOAD.

RETURN BACK TO OLIVENHOUTBOSCH TAXI RANK WITH THE SAME ROUTE.

7.1.1.9. IRENE RAILWAY STATION TAXI RANK (Origin), HIGHVELD /TEKNOPARK (Destination) -GPTSH(CETA)0807(1000KT1001UF00055093)FROM IRENE RAILWAY STATION TAXI RANK, LOAD, TURN LEFT INTO M18, TURN RIGHT INTO NELMAPIUS DRIVE, TURN RIHGT INTO JIHN VORSTER DRIVE, OFFLOAD AND LOAD, TURN LEFT INTO OAK AVENUE, OFFLOAD AND LOAD, PROCEED TO 91 OAK AVENUE, OFFLOAD AND LOAD, RETURN BACK WITH OAK AVENUE, TURN LEFT INTO WITCH HEZEL AVENUE, OFFLOAD AND LOAD, PROCEED TO ECO SHOPPING COMPLEX, OFFLOAD AND LOAD.

RETURN WITH THE SAME ROUTE BACK TO IRENE RAILWAY STATION TAXI RANK.

7.1.1.1 IRENE RAILWAY STATION TAXI RANK (Origin), BRACKFONTEIN INFORMAL TAXI RANK (Destination) -GPTSH(CETA)0808(1000KT1001UG00055094)FROM IRENE RAILWAY STATION TAXI RANK, LOAD, TURN LEFT INTO M18, TURN RIGHT INTO NELMAPIUS DRIVE, OFFLOAD AND LOAD, PROCEED AND TURN LEFT INTO OLD JOHANNESBURG ROAD, OFFLOAD ND LOAD, TURN LEFT INTO BRACKFONTEIN, OFFLOAD AND LOAD, PROCEED AND TURN RIGHTOLIVENHOUTBOSCH M36, OFFLOAD AND LOAD, PROCEED TO CHECKERS WAREHOUSE, OFFLOAD AND LOAD.

RETURN BACK WITH THE SAME ROUTE, OLD JOHANNESBURG ROAD, PROCEED AND PASS NELMAPIUS, PROCEED TO GATEWAY INDUSTRIAL PARK, OFFLOAD AND LOAD, PROCEED STRAIGHT AND ENTER IRENE RAILWAY STATION TAXI RANK.

7.1.1.1 CENTURION CBD MAIN TAXI RANK (Origin), WIERDAPARK MAIN TAXI RANK (Destination) -GPTSH(CETA)0809(1001U91001QL00055095)FROM CENTURION CBD MAIN TAXI RANK, LOAD, TURN LEFT INTO SOUTH EAST STREET, TURN LEFT INTO HENDRICK VERWOED DRIVE, OFFLOAD AND LOAD, PROCEED AND TURN RIGHT INTO WILLEM BOTHA STREET, OFFLOAD AND LOAD, PROCEED TURN LEFT INTO RUIMTE AND ROOIHUSKRAAL, OFFLOAD AND LOAD, PROCEED AND ENTER WIERDA PARK TAXI RANK, OFFLOADA ND I OAD

RETURN BACK TO CENTURION CBD MAIN TAXI RANK USING THE SAME ROUTE.

1) AOGPGP011633 2	5 2) BP SKOSANA 8410066129084	,	T, KEMPTON PARK, EKURHULENI, Taxi Association
 4) not available 6) 	New OL	5) 1 x 15 (Seating) Gazette Number:	GPGTSHW 703 (12 Jan 2016)

7.1.) Proposed List of Routes

- 7.1.1.) Minibus taxi-type service
- 7.1.1.1. CENTURION CBD MAIN TAXI RANK (Origin), PRETORIA BLOED STREET RETAIL PARK MAIN TAXI RANK (Destination) - GPTSH(CETA)0801(1001U91001MX00055073)FROM CENTURION CBD MAIN TAXI RANK, LOAD, TURN LEFT INTO SOUTH STREET, PROCEED AND TURN RIGHT INTO GEHARD STREET, OFFLOAD AND LAOD, PROCEED AND TUN LEFT INTO JEAN AVENUE, OFFLOAD AND LAOD, PROCEED AND TURN RIGHT INTO RABIE STREET, OFFLOAD AND LAOD, PROCEED TO CANTONMENT, OFFLOAD AND LOAD, PROCEED AND TURN NLEFT INTO BOTHA AVENUE, OFFLOAD AND LAOD, PROCEED WITH M18 TO PRETORIA, OFFLOAD AND LOAD, PROCEED TO RAILWAY STREET, PROCEED AND TURN LEFT INTO SCHEIDING STREET, OFFLOAD AND LOAD, PROCEEDANND TUR NRIGHT INTO BOSMAN STREET, OFFFLOAD AND LOAD, PROCEED AND TURN LEFT INTO BLOED STREET, OFFLPOAD AND LOAD, PROCEEDAND TURN RIGHT INTO POTGIETER STREET, OFFLOAD AND LAOD, TURN LEFT INTO BELLE OMBRE STATION, OFFLOAD, TURN LEFT INTO BOOM STREET, TURN LDFT INTO POTGIETER STREET, PROCEEDAND TURN RIGHT INTO BELLE OMBRE TAXI RANK, OFFLOAD AND LOAD, TURN LEFT INTO BOOM STREET, PROCEED AND TURN RIGHT INTO BLOED STREET RETAIL PARK TAXI RANK, OFFLOAD AND LOAD. RETURN BACK TO BLOED STREET, TURN LEFT INTO ANDRIES STREET, LOAD, PROCEED WITH ANDRIES STREET, TURN RIGHT INTO MINAAR, PROCEED AND TURN LEFT INTO PAUL KRUGER STREET, PROCEED TO SCHIEDING STREET, LOAD, PROCEED BACK TO CENTURION CBD MAIN TAXI RANK WITH THE SAME ROUTE. ROUTE 'A' WITHIN THE MUNICIPALITY BOUNDARIES OF CENTURION.
- 7.1.1.2. MARABASTAD/ BELLE OMBRE MAIN TAXI RANK (Origin), PIERRE VAN RYN SHOPPING CENTRE TAXI RANK (Destination) - GPTSH (CETA)0802(1001UA1001UB00055076)FROM MARABASTAD/ BELLE OMBRE, LOAD, TURN LEFT INTO BOOM STREET, TURN LEFT INTO POTGIETER STREET, PROCEED AND TURN RIGHT INTO BELLE OMBRE TAXI RANK, OFFLOAD AND LOAD, TURN LEFT INTO BOOM STREET, PROCEED AND TURN RIGHT INTO BLOED STREET RETAIL PARK TAXI RANK, OFFLOAD AND LOAD. RETURN BACK TO BLOED STREET, TURN LEFT INTO ANDRIES STREET, LOAD, PROCEED WITH ANDRIES STREET, TURN RIGHT INTO MINAAR, PROCEED AND TURN LEFT INTO PAUL KRUGER STREET, PROCEED TO SCHIEDING STREET, PROCED TO ANDRIES STREET, PROCEED TO NELSON MANDELA DRIVE/R21, PROCEED TO MONUMENT PARK, OFFLOAD AND LOAD, TURN LEFT INTO HANS STRIJDOM DRIVE, PROCEED AND TURN RIGHT INTO KIRRIE KLAPPER STREET, OFFLOAD AND LOAD, PROCEED TO PIERRE VAN RYNEVELDT SHOPPING CENTRE, OFFLOAD AND LOAD, PROCEED TO NELMAPIUS DRIVE AND BACK WITH RYNEVELD STREET, TURN RIGHT INTO DAN PIENAAR, OFFLOAD AND LOAD, AND TURN LEFT INTO KIRKNEST AND RETURN BACK TO MARABASTAD/ BELLE OMBRE TAXI RANK.

- 7.1.1.3. MARABASTAD/ BELLE OMBRE MAIN TAXI RANK (Origin), PINE DENE RAILWAY STATION TAXI RANK (Destination) - GPTSH(CETA)0803(1001UA1001UC00055079)FROM MARABASTAD/ BELLE OMBRE TAXI RANK, LOAD, TUR NLEFT ITO BOOM STREET, PROCEED TO BLOED STREET RETAIL PARK TAXI RANK,OFFLOAD AND LOAD, PROCEED AND TURN LEFT INTO ANDRIES STREET TAXI RANK, OFFLOAD AND LAOD, PROCEED AND TURN RIGHT INTO MINAAR STEET, OFFLOAD AND LOAD, TURN LEFT INTO PAUL KRUGER STREET, OFFLOAD AND LOAD, PROCEED AND TURN RIGHT INTO ANDRIES STREET, TURN RIGHT INTO NELSON MANDELA DRIVE, OFFLOAD AND LOAD, PROCEED TO M18, OFFLOAD AT FOUNTAIN, PROCEED TO BOTHA AVENUE, OFFLOAD AND LOAD, PROCEED TO CENTURION STATION TAXI RANK, OFFLOAD AND LOAD,PROCEED TO DOREENKLOOF TAXI RANK, OFFLOAD AND LOAD, PROCEED TO IRENE STATION TAXI RANK, OFFLOAD AND LAOD, PROCEED AND ENTER PINEDENE RAILWAY STATION TAXI RANK, OFFLOAD AND LOAD. RETURN BACK TO MARABASTAD/ BELLE OMBRE TAXI RANK.
- 7.1.1.4. CENTURION CBD MAIN TAXI RANK (Origin), CENTURION STATION TAXI RANK (Destination) -GPTSH(CETA)0804(1001U91001UD00055082)FROM CENTURION CBD MAIN TAXI RANK, LOAD, TURN LEFT INTO SOUTH STREET, TURN RIGHT INTO GEHARD STREET,OFFLOAD AND LAOD, PROCEED TO STATION ROAD,OFFLOAD AND LOAD, PROCEE AND ENTER CENTURION STATION TAXI RANK, OFFLOAD AND LOAD.

RETURN BACK WITH THE SAME ROUTE TO CENTURION CBD MAIN TAXI RANK.

7.1.1.5. CENTURION CBD MAIN TAXI RANK (Origin), CENTURION STATION TAXI RANK (Destination) -GPTSH(CETA)0804-A1(1001U91001UD00055084)ALTERNATIVE A1: FROM CENTURION STATION TAXI RANK, LOAD, TURN LEFT INTO LENCHEN STREET, PROCEED STRAIGHT WITH LENCHEN STREET, OFFLOAD AND LOAD ALL THE WAY, TURN LEDT INTO CLIFTEN STREET, TURN RIGHT INTO STATION ROAD, OFFLOAD AND LOAD, PROCEED STRAIGHT AND ENTER CENTURION STATION TAXI RANK, OFFLOAD AND LOAD.

RETURN BACK WITH THE SAME ROUTE TO CENTURION CBD MAIN TAXI RANK.

- 7.1.1.6. CENTURION CBD MAIN TAXI RANK (Origin), R21 BUSINESS PARK (Destination) -GPTSH(CETA)0805(1001U91001UE00055086)FROM CENTURION CBD MAIN TAXI RANK, LOAD, TURN RIGHT INTO SOUTH STREET, LEFT INTO JOHN VORSTER DRIVE, OFFLOAD AND LOAD, PROCED AND TUR NLEFT INTO NELMAPIUS ROAD, OFFFLOAD AND LOAD, PROCEED TO IRENE STATION TAXI RANK, OFFLOAD AND LOAD, TURN LEFT INTO NELMAPIUS ROAD, PROCEED STRAIGHT WHILE OFFLOAD AND LOADING ONT THE WAY, TURN LEFT INTO RYNEVELDT STREET, OFFLOAD AND LOAD, PROCEED TO RYNEVELDT SHOPPING CENTRE, OFFLOAD AND LOAD, RETURN BACK BY TURNING LEFT INTO NELMAPIUS STREET, OFFLOADING AND LOADING ALL THE WAY BACK TO CENTURION CBD MAIN TAXI RANK
- 7.1.1.7. CENTURION CBD MAIN TAXI RANK (Origin), OLIVENHOUTBOSCH TAXI RANK (Destination) -GPTSH(CETA)0806(1001U91001QK00055091)FROM CENTURION CBD MAIN TAXI RANK, LOAD, TURN LEFT INTO SOUTH EAST STREET, TURN RIGHT INTO LENCHEN STREET, TUR NLEFT INTO JOHN VORSTER DRIVE, TURN RIGHT INTO N1/KRUGERSDORP FREEWAY, TURN LEFT INTO R55, TURN RIGHT INTO OLIVENHOUTBOSCH EXT. 12 & 13, OFFLOAD AND LOAD, PROCEED AND ENTER OLIVENHOUTBOSCH TAXI RANK, OFFLOAD AND LOAD

RETURN BACK TO OLIVENHOUTBOSCH TAXI RANK WITH THE SAME ROUTE.

7.1.1.8. CENTURION CBD MAIN TAXI RANK (Origin), OLIVENHOUTBOSCH TAXI RANK (Destination) -GPTSH(CETA)0806.A1(1001U91001QK00055092)ALTERNATIVE A1: FROM CENTURION CBD MAIN TAXI RANK, LOAD, TURN LEFT INTO SOUTH EAST STREET, TURN LEFT INTO HENDRICK VERWOED DRIVE, OFFLOAD AND LOAD, PROCEED AND TURN RIGHT INTO WILLEM BOTHA STREET, OFFLOAD AND LOAD, PROCEED TURN LEFT INTO RUIMTE AND ROOIHUSKRAAL, OFFLOAD AND LOAD, PROCEED AND TURN LEFT INTO R55, OFFLOAD AN LOAD, PROCEED TO OLIVENHOUTBOSCH EXT. 12 & 13, OFFLOAD AND LOAD, PROCEED AND ENTER OLIVENHOUTBOSCH TAXI RANK, OFFLOAD AND LOAD.

RETURN BACK TO OLIVENHOUTBOSCH TAXI RANK WITH THE SAME ROUTE.

7.1.1.9. IRENE RAILWAY STATION TAXI RANK (Origin), HIGHVELD /TEKNOPARK (Destination) -GPTSH(CETA)0807(1000KT1001UF00055093)FROM IRENE RAILWAY STATION TAXI RANK, LOAD, TURN LEFT INTO M18, TURN RIGHT INTO NELMAPIUS DRIVE, TURN RIHGT INTO JIHN VORSTER DRIVE, OFFLOAD AND LOAD, TURN LEFT INTO OAK AVENUE, OFFLOAD AND LOAD, PROCEED TO 91 OAK AVENUE, OFFLOAD AND

LOAD, RETURN BACK WITH OAK AVENUE, TURN LEFT INTO WITCH HEZEL AVENUE, OFFLOAD AND LOAD, PROCEED TO ECO SHOPPING COMPLEX, OFFLOAD AND LOAD.

RETURN WITH THE SAME ROUTE BACK TO IRENE RAILWAY STATION TAXI RANK.

7.1.1.1 IRENE RAILWAY STATION TAXI RANK (Origin), BRACKFONTEIN INFORMAL TAXI RANK (Destination) -GPTSH(CETA)0808(1000KT1001UG00055094)FROM IRENE RAILWAY STATION TAXI RANK, LOAD, TURN LEFT INTO M18, TURN RIGHT INTO NELMAPIUS DRIVE,OFFLOAD AND LOAD, PROCEED AND TURN LEFT INTO OLD JOHANNESBURG ROAD,OFFLOAD ND LOAD, TURN LEFT INTO BRACKFONTEIN, OFFLOAD AND LOAD, PROCEED AND TURN RIGHTOLIVENHOUTBOSCH M36, OFFLOAD AND LOAD, PROCEED TO CHECKERS WAREHOUSE, OFFLOAD AND LOAD.

RETURN BACK WITH THE SAME ROUTE, OLD JOHANNESBURG ROAD, PROCEED AND PASS NELMAPIUS, PROCEED TO GATEWAY INDUSTRIAL PARK, OFFLOAD AND LOAD, PROCEED STRAIGHT AND ENTER IRENE RAILWAY STATION TAXI RANK.

7.1.1.1 CENTURION CBD MAIN TAXI RANK (Origin), WIERDAPARK MAIN TAXI RANK (Destination) -GPTSH(CETA)0809(1001U91001QL00055095)FROM CENTURION CBD MAIN TAXI RANK, LOAD, TURN LEFT INTO SOUTH EAST STREET, TURN LEFT INTO HENDRICK VERWOED DRIVE, OFFLOAD AND LOAD, PROCEED AND TURN RIGHT INTO WILLEM BOTHA STREET, OFFLOAD AND LOAD, PROCEED TURN LEFT INTO RUIMTE AND ROOIHUSKRAAL, OFFLOAD AND LOAD, PROCEED AND ENTER WIERDA PARK TAXI RANK, OFFLOADA ND LOAD.

RETURN BACK TO CENTURION CBD MAIN TAXI RANK USING THE SAME ROUTE.

1) AOGPGP0116335 2) THOMAS PATRUTCH MOKOENA	3) 17 MOGOLODI STREET, SUN VALLEY, PRETORIA,
8 6701135573084	0001 Centurion Taxi Association
4) not available New OL	5) 1 x 15 (Seating)
6)	Gazette Number: GPGTSHW 703 (12 Jan 2016)

7.1.) Proposed List of Routes

7.1.1.) Minibus taxi-type service

- 7.1.1.1. CENTURION CBD MAIN TAXI RANK (Origin), PRETORIA BLOED STREET RETAIL PARK MAIN TAXI RANK (Destination) - GPTSH(CETA)0801(1001U91001MX00055073)FROM CENTURION CBD MAIN TAXI RANK, LOAD, TURN LEFT INTO SOUTH STREET, PROCEED AND TURN RIGHT INTO GEHARD STREET, OFFLOAD AND LAOD, PROCEED AND TUN LEFT INTO JEAN AVENUE, OFFLOAD AND LAOD, PROCEED AND TURN RIGHT INTO RABIE STREET, OFFLOAD AND LAOD, PROCEED TO CANTONMENT, OFFLOAD AND LOAD, PROCEED AND TURN NLEFT INTO BOTHA AVENUE, OFFLOAD AND LAOD, PROCEED WITH M18 TO PRETORIA, OFFLOAD AND LOAD.PROCEED TO RAILWAY STREET, PROCEED AND TURN LEFT INTO SCHEIDING STREET, OFFLOAD AND LOAD, PROCEEDANND TUR NRIGHT INTO BOSMAN STREET, OFFFLOAD AND LOAD, PROCEED AND TURN LEFT INTO BLOED STREET, OFFLPOAD AND LOAD, PROCEEDAND TURN RIGHT INTO POTGIETER STREET. OFFLOAD AND LAOD, TURN LEFT INTO BELLE OMBRE STATION, OFFLOAD, TURN LEFT INTO BOOM STREET, TURN LDFT INTO POTGIETER STREET, PROCEEDAND TURN RIGHT INTO BELLE OMBRE TAXI RANK, OFFLOAD AND LOAD, TURN LEFT INTO BOOM STREET, PROCEED AND TURN RIGHT INTO BLOED STREET RETAIL PARK TAXI RANK, OFFLOAD AND LOAD. RETURN BACK TO BLOED STREET, TURN LEFT INTO ANDRIES STREET, LOAD, PROCEED WITH ANDRIES STREET, TURN RIGHT INTO MINAAR, PROCEED AND TURN LEFT INTO PAUL KRUGER STREET, PROCEED TO SCHIEDING STREET, LOAD, PROCEED BACK TO CENTURION CBD MAIN TAXI RANK WITH THE SAME ROUTE. ROUTE 'A' WITHIN THE MUNICIPALITY BOUNDARIES OF CENTURION.
- 7.1.1.2. MARABASTAD/ BELLE OMBRE MAIN TAXI RANK (Origin), PIERRE VAN RYN SHOPPING CENTRE TAXI RANK (Destination) GPTSH (CETA)0802(1001UA1001UB00055076)FROM MARABASTAD/ BELLE OMBRE, LOAD, TURN LEFT INTO BOOM STREET, TURN RIGHT INTO BELLE OMBRE TAXI RANK, OFFLOAD AND LOAD, TURN LEFT INTO BOOM STREET, PROCEED AND TURN RIGHT INTO BELLE OMBRE TAXI RANK, OFFLOAD AND LOAD, TURN LEFT INTO BOOM STREET, PROCEED AND TURN RIGHT INTO BLOED STREET RETAIL PARK TAXI RANK, OFFLOAD AND LOAD. RETURN BACK TO BLOED STREET, TURN LEFT INTO ANDRIES STREET, LOAD, PROCEED WITH ANDRIES STREET, TURN RIGHT INTO MINAAR, PROCEED AND TURN LEFT INTO PAUL KRUGER STREET, PROCEED TO SCHIEDING STREET, PROCED TO ANDRIES STREET, PROCED TO NELSON MANDELA DRIVE/R21, PROCEED TO SCHIEDING STREET, PROCED TO ANDRIES STREET, NOT HANS STRIJDOM DRIVE, PROCEED AND TURN RIGHT INTO KIRRIE KLAPPER STREET, OFFLOAD AND LOAD, PROCEED TO PIERRE VAN RYNEVELDT SHOPPING CENTRE,OFFLOAD AND LOAD, PROCEED TO NELMAPIUS DRIVE AND BACK WITH RYNEVELD STREET, TURN RIGHT INTO DAN PIENAAR, OFFLOAD AND LOAD, AND TURN LEFT INTO KIRKNEST AND RETURN BACK TO MARABASTAD/ BELLE OMBRE TAXI RANK.
- 7.1.1.3. MARABASTAD/ BELLE OMBRE MAIN TAXI RANK (Origin), PINE DENE RAILWAY STATION TAXI RANK (Destination) - GPTSH(CETA)0803(1001UA1001UC00055079)FROM MARABASTAD/ BELLE OMBRE TAXI RANK, LOAD, TUR NLEFT ITO BOOM STREET, PROCEED TO BLOED STREET RETAIL PARK TAXI RANK,OFFLOAD AND LOAD,

PROCEED AND TURN LEFT INTO ANDRIES STREET TAXI RANK, OFFLOAD AND LAOD, PROCEED AND TURN RIGHT INTO MINAAR STEET, OFFLOAD AND LOAD, TURN LEFT INTO PAUL KRUGER STREET, OFFLOAD AND LOAD, PROCEED AND TURN RIGHT INTO ANDRIES STREET, TURN RIGHT INTO NELSON MANDELA DRIVE, OFFLOAD AND LOAD, PROCEED TO M18, OFFLOAD AT FOUNTAIN, PROCEED TO BOTHA AVENUE, OFFLOAD AND LOAD, PROCEED TO CENTURION STATION TAXI RANK, OFFLOAD AND LOAD, PROCEED TO DOREENKLOOF TAXI RANK, OFFLOAD AND LOAD, PROCEED TO IRENE STATION TAXI RANK, OFFLOAD AND LAOD, PROCEED AND ENTER PINEDENE RAILWAY STATION TAXI RANK, OFFLOAD AND LOAD. RETURN BACK TO MARABASTAD/ BELLE OMBRE TAXI RANK.

7.1.1.4. CENTURION CBD MAIN TAXI RANK (Origin), CENTURION STATION TAXI RANK (Destination) -GPTSH(CETA)0804(1001U91001UD00055082)FROM CENTURION CBD MAIN TAXI RANK, LOAD, TURN LEFT INTO SOUTH STREET, TURN RIGHT INTO GEHARD STREET,OFFLOAD AND LAOD, PROCEED TO STATION ROAD,OFFLOAD AND LOAD, PROCEE AND ENTER CENTURION STATION TAXI RANK, OFFLOAD AND LOAD.

RETURN BACK WITH THE SAME ROUTE TO CENTURION CBD MAIN TAXI RANK.

7.1.1.5. CENTURION CBD MAIN TAXI RANK (Origin), CENTURION STATION TAXI RANK (Destination) -GPTSH(CETA)0804-A1(1001U91001UD00055084)ALTERNATIVE A1: FROM CENTURION STATION TAXI RANK, LOAD, TURN LEFT INTO LENCHEN STREET, PROCEED STRAIGHT WITH LENCHEN STREET, OFFLOAD AND LOAD ALL THE WAY, TURN LEDT INTO CLIFTEN STREET, TURN RIGHT INTO STATION ROAD, OFFLOAD AND LOAD, PROCEED STRAIGHT AND ENTER CENTURION STATION TAXI RANK, OFFLOAD AND LOAD.

RETURN BACK WITH THE SAME ROUTE TO CENTURION CBD MAIN TAXI RANK.

- 7.1.1.6. CENTURION CBD MAIN TAXI RANK (Origin), R21 BUSINESS PARK (Destination) -GPTSH(CETA)0805(1001U91001UE00055086)FROM CENTURION CBD MAIN TAXI RANK, LOAD, TURN RIGHT INTO SOUTH STREET, LEFT INTO JOHN VORSTER DRIVE, OFFLOAD AND LOAD, PROCED AND TUR NLEFT INTO NELMAPIUS ROAD, OFFFLOAD AND LOAD, PROCEED TO IRENE STATION TAXI RANK, OFFLOAD AND LOAD, TURN LEFT INTO NELMAPIUS ROAD, PROCEED STRAIGHT WHILE OFFLOAD AND LOADING ONT THE WAY, TURN LEFT INTO RYNEVELDT STREET, OFFLOAD AND LOAD, PROCEED TO RYNEVELDT SHOPPING CENTRE, OFFLOAD AND LOAD, RETURN BACK BY TURNING LEFT INTO NELMAPIUS STREET, OFFLOADING AND LOADING ALL THE WAY BACK TO CENTURION CBD MAIN TAXI RANK
- 7.1.1.7. CENTURION CBD MAIN TAXI RANK (Origin), OLIVENHOUTBOSCH TAXI RANK (Destination) -GPTSH(CETA)0806(1001U91001QK00055091)FROM CENTURION CBD MAIN TAXI RANK, LOAD, TURN LEFT INTO SOUTH EAST STREET, TURN RIGHT INTO LENCHEN STREET, TUR NLEFT INTO JOHN VORSTER DRIVE, TURN RIGHT INTO N1/KRUGERSDORP FREEWAY, TURN LEFT INTO R55, TURN RIGHT INTO OLIVENHOUTBOSCH EXT. 12 & 13, OFFLOAD AND LOAD, PROCEED AND ENTER OLIVENHOUTBOSCH TAXI RANK, OFFLOAD AND LOAD

RETURN BACK TO OLIVENHOUTBOSCH TAXI RANK WITH THE SAME ROUTE.

7.1.1.8. CENTURION CBD MAIN TAXI RANK (Origin), OLIVENHOUTBOSCH TAXI RANK (Destination) -GPTSH(CETA)0806.A1(1001U91001QK00055092)ALTERNATIVE A1: FROM CENTURION CBD MAIN TAXI RANK, LOAD, TURN LEFT INTO SOUTH EAST STREET, TURN LEFT INTO HENDRICK VERWOED DRIVE, OFFLOAD AND LOAD, PROCEED AND TURN RIGHT INTO WILLEM BOTHA STREET, OFFLOAD AND LOAD, PROCEED TURN LEFT INTO RUIMTE AND ROOIHUSKRAAL, OFFLOAD AND LOAD, PROCEED AND TURN LEFT INTO R55, OFFLOAD AN LOAD, PROCEED TO OLIVENHOUTBOSCH EXT. 12 & 13, OFFLOAD AND LOAD, PROCEED AND ENTER OLIVENHOUTBOSCH TAXI RANK, OFFLOAD AND LOAD.

RETURN BACK TO OLIVENHOUTBOSCH TAXI RANK WITH THE SAME ROUTE.

7.1.1.9. IRENE RAILWAY STATION TAXI RANK (Origin), HIGHVELD /TEKNOPARK (Destination) -GPTSH(CETA)0807(1000KT1001UF00055093)FROM IRENE RAILWAY STATION TAXI RANK, LOAD, TURN LEFT INTO M18, TURN RIGHT INTO NELMAPIUS DRIVE, TURN RIHGT INTO JIHN VORSTER DRIVE, OFFLOAD AND LOAD, TURN LEFT INTO OAK AVENUE, OFFLOAD AND LOAD, PROCEED TO 91 OAK AVENUE, OFFLOAD AND LOAD, RETURN BACK WITH OAK AVENUE, TURN LEFT INTO WITCH HEZEL AVENUE, OFFLOAD AND LOAD, PROCEED TO ECO SHOPPING COMPLEX, OFFLOAD AND LOAD.

RETURN WITH THE SAME ROUTE BACK TO IRENE RAILWAY STATION TAXI RANK.

7.1.1.1 IRENE RAILWAY STATION TAXI RANK (Origin), BRACKFONTEIN INFORMAL TAXI RANK (Destination) -GPTSH(CETA)0808(1000KT1001UG00055094)FROM IRENE RAILWAY STATION TAXI RANK, LOAD, TURN LEFT INTO M18, TURN RIGHT INTO NELMAPIUS DRIVE,OFFLOAD AND LOAD, PROCEED AND TURN LEFT INTO OLD JOHANNESBURG ROAD,OFFLOAD ND LOAD, TURN LEFT INTO BRACKFONTEIN, OFFLOAD AND LOAD, PROCEED AND TURN RIGHTOLIVENHOUTBOSCH M36, OFFLOAD AND LOAD, PROCEED TO CHECKERS WAREHOUSE, OFFLOAD AND LOAD.

RETURN BACK WITH THE SAME ROUTE, OLD JOHANNESBURG ROAD, PROCEED AND PASS NELMAPIUS, PROCEED TO GATEWAY INDUSTRIAL PARK, OFFLOAD AND LOAD, PROCEED STRAIGHT AND ENTER IRENE RAILWAY STATION TAXI RANK.

7.1.1.1 CENTURION CBD MAIN TAXI RANK (Origin), WIERDAPARK MAIN TAXI RANK (Destination) -GPTSH(CETA)0809(1001U91001QL00055095)FROM CENTURION CBD MAIN TAXI RANK, LOAD, TURN LEFT INTO SOUTH EAST STREET, TURN LEFT INTO HENDRICK VERWOED DRIVE, OFFLOAD AND LOAD, PROCEED AND TURN RIGHT INTO WILLEM BOTHA STREET, OFFLOAD AND LOAD, PROCEED TURN LEFT INTO RUIMTE AND ROOIHUSKRAAL, OFFLOAD AND LOAD, PROCEED AND ENTER WIERDA PARK TAXI RANK, OFFLOADA ND LOAD.

RETURN BACK TO CENTURION CBD MAIN TAXI RANK USING THE SAME ROUTE.

1) AOGPGP0116336 2) SM MALATA 5112015543083 4	 7468 SECTION V, MAMELODI, PRETORIA, 0122 Centurion Taxi Association
4) not available New OL	5) 1 x 13 (Seating)
6)	Gazette Number: GPGTSHW 703 (12 Jan 2016)

- 7.1.) Proposed List of Routes
- 7.1.1.) Minibus taxi-type service
- 7.1.1.1. CENTURION CBD MAIN TAXI RANK (Origin), PRETORIA BLOED STREET RETAIL PARK MAIN TAXI RANK (Destination) - GPTSH(CETA)0801(1001U91001MX00055073)FROM CENTURION CBD MAIN TAXI RANK, LOAD, TURN LEFT INTO SOUTH STREET, PROCEED AND TURN RIGHT INTO GEHARD STREET, OFFLOAD AND LAOD. PROCEED AND TUN LEFT INTO JEAN AVENUE, OFFLOAD AND LAOD, PROCEED AND TURN RIGHT INTO RABIE STREET, OFFLOAD AND LAOD, PROCEED TO CANTONMENT, OFFLOAD AND LOAD, PROCEED AND TURN NLEFT INTO BOTHA AVENUE, OFFLOAD AND LAOD, PROCEED WITH M18 TO PRETORIA, OFFLOAD AND LOAD, PROCEED TO RAILWAY STREET, PROCEED AND TURN LEFT INTO SCHEIDING STREET, OFFLOAD AND LOAD, PROCEEDANND TUR NRIGHT INTO BOSMAN STREET, OFFFLOAD AND LOAD, PROCEED AND TURN LEFT INTO BLOED STREET, OFFLPOAD AND LOAD, PROCEEDAND TURN RIGHT INTO POTGIETER STREET. OFFLOAD AND LAOD, TURN LEFT INTO BELLE OMBRE STATION, OFFLOAD, TURN LEFT INTO BOOM STREET, TURN LDFT INTO POTGIETER STREET, PROCEEDAND TURN RIGHT INTO BELLE OMBRE TAXI RANK, OFFLOAD AND LOAD, TURN LEFT INTO BOOM STREET, PROCEED AND TURN RIGHT INTO BLOED STREET RETAIL PARK TAXI RANK, OFFLOAD AND LOAD. RETURN BACK TO BLOED STREET, TURN LEFT INTO ANDRIES STREET, LOAD, PROCEED WITH ANDRIES STREET, TURN RIGHT INTO MINAAR, PROCEED AND TURN LEFT INTO PAUL KRUGER STREET, PROCEED TO SCHIEDING STREET, LOAD, PROCEED BACK TO CENTURION CBD MAIN TAXI RANK WITH THE SAME ROUTE. ROUTE 'A' WITHIN THE MUNICIPALITY BOUNDARIES OF CENTURION.
- 7.1.1.2. MARABASTAD/ BELLE OMBRE MAIN TAXI RANK (Origin), PIERRE VAN RYN SHOPPING CENTRE TAXI RANK (Destination) - GPTSH (CETA)0802(1001UA1001UB00055076)FROM MARABASTAD/ BELLE OMBRE, LOAD, TURN LEFT INTO BOOM STREET, TURN LEFT INTO POTGIETER STREET, PROCEED AND TURN RIGHT INTO BELLE OMBRE TAXI RANK, OFFLOAD AND LOAD, TURN LEFT INTO BOOM STREET, PROCEED AND TURN RIGHT INTO BLOED STREET RETAIL PARK TAXI RANK, OFFLOAD AND LOAD. RETURN BACK TO BLOED STREET, TURN LEFT INTO ANDRIES STREET, LOAD, PROCEED WITH ANDRIES STREET, TURN RIGHT INTO MINAAR, PROCEED AND TURN LEFT INTO PAUL KRUGER STREET, PROCEED TO SCHIEDING STREET, PROCED TO ANDRIES STREET, PROCEED TO NELSON MANDELA DRIVE/R21, PROCEED TO MONUMENT PARK, OFFLOAD AND LOAD, TURN LEFT INTO HANS STRIJDOM DRIVE, PROCEED AND TURN RIGHT INTO KIRRIE KLAPPER STREET, OFFLOAD AND LOAD, PROCEED TO PIERRE VAN RYNEVELDT SHOPPING CENTRE,OFFLOAD AND LOAD, PROCEED TO NELMAPIUS DRIVE AND BACK WITH RYNEVELD STREET, TURN RIGHT INTO DAN PIENAAR, OFFLOAD AND LOAD, AND TURN LEFT INTO KIRKNEST AND RETURN BACK TO MARABASTAD/ BELLE OMBRE TAXI RANK.
- 7.1.1.3. MARABASTAD/ BELLE OMBRE MAIN TAXI RANK (Origin), PINE DENE RAILWAY STATION TAXI RANK (Destination) - GPTSH(CETA)0803(1001UA1001UC00055079)FROM MARABASTAD/ BELLE OMBRE TAXI RANK, LOAD, TUR NLEFT ITO BOOM STREET, PROCEED TO BLOED STREET RETAIL PARK TAXI RANK,OFFLOAD AND LOAD, PROCEED AND TURN LEFT INTO ANDRIES STREET TAXI RANK, OFFLOAD AND LAOD, PROCEED AND TURN RIGHT INTO MINAAR STEET, OFFLOAD AND LOAD, TURN LEFT INTO PAUL KRUGER STREET, OFFLOAD AND LOAD, PROCEED AND TURN RIGHT INTO ANDRIES STREET, TURN RIGHT INTO NELSON MANDELA DRIVE, OFFLOAD AND LOAD, PROCEED TO M18, OFFLOAD AT FOUNTAIN, PROCEED TO BOTHA AVENUE, OFFLOAD

AND LOAD, PROCEED TO CENTURION STATION TAXI RANK, OFFLOAD AND LOAD, PROCEED TO DOREENKLOOF TAXI RANK, OFFLOAD AND LOAD, PROCEED TO IRENE STATION TAXI RANK, OFFLOAD AND LAOD, PROCEED AND ENTER PINEDENE RAILWAY STATION TAXI RANK, OFFLOAD AND LOAD. RETURN BACK TO MARABASTAD/ BELLE OMBRE TAXI RANK.

7.1.1.4. CENTURION CBD MAIN TAXI RANK (Origin), CENTURION STATION TAXI RANK (Destination) -GPTSH(CETA)0804(1001U91001UD00055082)FROM CENTURION CBD MAIN TAXI RANK, LOAD, TURN LEFT INTO SOUTH STREET, TURN RIGHT INTO GEHARD STREET,OFFLOAD AND LAOD, PROCEED TO STATION ROAD,OFFLOAD AND LOAD, PROCEE AND ENTER CENTURION STATION TAXI RANK, OFFLOAD AND LOAD.

RETURN BACK WITH THE SAME ROUTE TO CENTURION CBD MAIN TAXI RANK.

7.1.1.5. CENTURION CBD MAIN TAXI RANK (Origin), CENTURION STATION TAXI RANK (Destination) -GPTSH(CETA)0804-A1(1001U91001UD00055084)ALTERNATIVE A1: FROM CENTURION STATION TAXI RANK, LOAD, TURN LEFT INTO LENCHEN STREET, PROCEED STRAIGHT WITH LENCHEN STREET, OFFLOAD AND LOAD ALL THE WAY, TURN LEDT INTO CLIFTEN STREET, TURN RIGHT INTO STATION ROAD, OFFLOAD AND LOAD, PROCEED STRAIGHT AND ENTER CENTURION STATION TAXI RANK, OFFLOAD AND LOAD.

RETURN BACK WITH THE SAME ROUTE TO CENTURION CBD MAIN TAXI RANK.

- 7.1.1.6. CENTURION CBD MAIN TAXI RANK (Origin), R21 BUSINESS PARK (Destination) -GPTSH(CETA)0805(1001U91001UE00055086)FROM CENTURION CBD MAIN TAXI RANK, LOAD, TURN RIGHT INTO SOUTH STREET, LEFT INTO JOHN VORSTER DRIVE, OFFLOAD AND LOAD, PROCED AND TUR NLEFT INTO NELMAPIUS ROAD, OFFFLOAD AND LOAD, PROCEED TO IRENE STATION TAXI RANK, OFFLOAD AND LOAD, TURN LEFT INTO NELMAPIUS ROAD, PROCEED STRAIGHT WHILE OFFLOAD AND LOADING ONT THE WAY, TURN LEFT INTO RYNEVELDT STREET, OFFLOAD AND LOAD, PROCEED TO RYNEVELDT SHOPPING CENTRE, OFFLOAD AND LOAD, RETURN BACK BY TURNING LEFT INTO NELMAPIUS STREET, OFFLOADING AND LOADING ALL THE WAY BACK TO CENTURION CBD MAIN TAXI RANK
- 7.1.1.7. CENTURION CBD MAIN TAXI RANK (Origin), OLIVENHOUTBOSCH TAXI RANK (Destination) -GPTSH(CETA)0806(1001U91001QK00055091)FROM CENTURION CBD MAIN TAXI RANK, LOAD, TURN LEFT INTO SOUTH EAST STREET, TURN RIGHT INTO LENCHEN STREET, TUR NLEFT INTO JOHN VORSTER DRIVE, TURN RIGHT INTO N1/KRUGERSDORP FREEWAY, TURN LEFT INTO R55, TURN RIGHT INTO OLIVENHOUTBOSCH EXT. 12 & 13, OFFLOAD AND LOAD, PROCEED AND ENTER OLIVENHOUTBOSCH TAXI RANK, OFFLOAD AND LOAD

RETURN BACK TO OLIVENHOUTBOSCH TAXI RANK WITH THE SAME ROUTE.

7.1.1.8. CENTURION CBD MAIN TAXI RANK (Origin), OLIVENHOUTBOSCH TAXI RANK (Destination) -GPTSH(CETA)0806.A1(1001U91001QK00055092)ALTERNATIVE A1: FROM CENTURION CBD MAIN TAXI RANK, LOAD, TURN LEFT INTO SOUTH EAST STREET, TURN LEFT INTO HENDRICK VERWOED DRIVE, OFFLOAD AND LOAD, PROCEED AND TURN RIGHT INTO WILLEM BOTHA STREET, OFFLOAD AND LOAD, PROCEED TURN LEFT INTO RUIMTE AND ROOIHUSKRAAL, OFFLOAD AND LOAD, PROCEED AND TURN LEFT INTO R55, OFFLOAD AN LOAD, PROCEED TO OLIVENHOUTBOSCH EXT. 12 & 13, OFFLOAD AND LOAD, PROCEED AND ENTER OLIVENHOUTBOSCH TAXI RANK, OFFLOAD AND LOAD.

RETURN BACK TO OLIVENHOUTBOSCH TAXI RANK WITH THE SAME ROUTE.

7.1.1.9. IRENE RAILWAY STATION TAXI RANK (Origin), HIGHVELD /TEKNOPARK (Destination) -GPTSH(CETA)0807(1000KT1001UF00055093)FROM IRENE RAILWAY STATION TAXI RANK, LOAD, TURN LEFT INTO M18, TURN RIGHT INTO NELMAPIUS DRIVE, TURN RIHGT INTO JIHN VORSTER DRIVE, OFFLOAD AND LOAD, TURN LEFT INTO OAK AVENUE, OFFLOAD AND LOAD, PROCEED TO 91 OAK AVENUE, OFFLOAD AND LOAD, RETURN BACK WITH OAK AVENUE, TURN LEFT INTO WITCH HEZEL AVENUE, OFFLOAD AND LOAD, PROCEED TO ECO SHOPPING COMPLEX, OFFLOAD AND LOAD.

RETURN WITH THE SAME ROUTE BACK TO IRENE RAILWAY STATION TAXI RANK.

7.1.1.1 IRENE RAILWAY STATION TAXI RANK (Origin), BRACKFONTEIN INFORMAL TAXI RANK (Destination) -GPTSH(CETA)0808(1000KT1001UG00055094)FROM IRENE RAILWAY STATION TAXI RANK, LOAD, TURN LEFT INTO M18, TURN RIGHT INTO NELMAPIUS DRIVE,OFFLOAD AND LOAD, PROCEED AND TURN LEFT INTO OLD

JOHANNESBURG ROAD,OFFLOAD ND LOAD, TURN LEFT INTO BRACKFONTEIN, OFFLOAD AND LOAD, PROCEED AND TURN RIGHTOLIVENHOUTBOSCH M36, OFFLOAD AND LOAD, PROCEED TO CHECKERS WAREHOUSE, OFFLOAD AND LOAD.

RETURN BACK WITH THE SAME ROUTE, OLD JOHANNESBURG ROAD, PROCEED AND PASS NELMAPIUS, PROCEED TO GATEWAY INDUSTRIAL PARK, OFFLOAD AND LOAD, PROCEED STRAIGHT AND ENTER IRENE RAILWAY STATION TAXI RANK.

7.1.1.1 CENTURION CBD MAIN TAXI RANK (Origin), WIERDAPARK MAIN TAXI RANK (Destination) -GPTSH(CETA)0809(1001U91001QL00055095)FROM CENTURION CBD MAIN TAXI RANK, LOAD, TURN LEFT INTO SOUTH EAST STREET, TURN LEFT INTO HENDRICK VERWOED DRIVE, OFFLOAD AND LOAD, PROCEED AND TURN RIGHT INTO WILLEM BOTHA STREET, OFFLOAD AND LOAD, PROCEED TURN LEFT INTO RUIMTE AND ROOIHUSKRAAL, OFFLOAD AND LOAD, PROCEED AND ENTER WIERDA PARK TAXI RANK, OFFLOADA ND LOAD.

RETURN BACK TO CENTURION CBD MAIN TAXI RANK USING THE SAME ROUTE.

1) AOGPGP0116354 2) MS MOHLALA 6604245389088	 PO BOX 16106, LYTTELTON MANOR, CENTURION,
0	0157 Centurion Taxi Association
 4) not available New OL 6) 	5) 1 x 15 (Seating) Gazette Number: GPGTSHW 703 (12 Jan 2016)

- 7.1.) Proposed List of Routes
- 7.1.1.) Minibus taxi-type service
- 7.1.1.1. CENTURION CBD MAIN TAXI RANK (Origin), PRETORIA BLOED STREET RETAIL PARK MAIN TAXI RANK (Destination) - GPTSH(CETA)0801(1001U91001MX00055073)FROM CENTURION CBD MAIN TAXI RANK, LOAD, TURN LEFT INTO SOUTH STREET, PROCEED AND TURN RIGHT INTO GEHARD STREET, OFFLOAD AND LAOD, PROCEED AND TUN LEFT INTO JEAN AVENUE, OFFLOAD AND LAOD, PROCEED AND TURN RIGHT INTO RABIE STREET, OFFLOAD AND LAOD, PROCEED TO CANTONMENT, OFFLOAD AND LOAD, PROCEED AND TURN NLEFT INTO BOTHA AVENUE, OFFLOAD AND LAOD, PROCEED WITH M18 TO PRETORIA, OFFLOAD AND LOAD, PROCEED TO RAILWAY STREET, PROCEED AND TURN LEFT INTO SCHEIDING STREET, OFFLOAD AND LOAD, PROCEEDANND TUR NRIGHT INTO BOSMAN STREET, OFFFLOAD AND LOAD, PROCEED AND TURN LEFT INTO BLOED STREET, OFFLPOAD AND LOAD, PROCEEDAND TURN RIGHT INTO POTGIETER STREET, OFFLOAD AND LAOD, TURN LEFT INTO BELLE OMBRE STATION, OFFLOAD, TURN LEFT INTO BOOM STREET, TURN LDFT INTO POTGIETER STREET, PROCEEDAND TURN RIGHT INTO BELLE OMBRE TAXI RANK, OFFLOAD AND LOAD, TURN LEFT INTO BOOM STREET, PROCEED AND TURN RIGHT INTO BLOED STREET RETAIL PARK TAXI RANK, OFFLOAD AND LOAD. RETURN BACK TO BLOED STREET, TURN LEFT INTO ANDRIES STREET, LOAD, PROCEED WITH ANDRIES STREET, TURN RIGHT INTO MINAAR, PROCEED AND TURN LEFT INTO PAUL KRUGER STREET, PROCEED TO SCHIEDING STREET, LOAD, PROCEED BACK TO CENTURION CBD MAIN TAXI RANK WITH THE SAME ROUTE. ROUTE 'A' WITHIN THE MUNICIPALITY BOUNDARIES OF CENTURION.
- 7.1.1.2. MARABASTAD/ BELLE OMBRE MAIN TAXI RANK (Origin), PIERRE VAN RYN SHOPPING CENTRE TAXI RANK (Destination) GPTSH (CETA)0802(1001UA1001UB00055076)FROM MARABASTAD/ BELLE OMBRE, LOAD, TURN LEFT INTO BOOM STREET, TURN LEFT INTO POTGIETER STREET, PROCEED AND TURN RIGHT INTO BELLE OMBRE TAXI RANK, OFFLOAD AND LOAD, TURN LEFT INTO BOOM STREET, PROCEED AND TURN RIGHT INTO BLOED STREET RETAIL PARK TAXI RANK, OFFLOAD AND LOAD. RETURN BACK TO BLOED STREET, TURN LEFT INTO ANDRIES STREET, LOAD, PROCEED WITH ANDRIES STREET, TURN RIGHT INTO MINAAR, PROCEED AND TURN LEFT INTO PAUL KRUGER STREET, PROCEED TO SCHIEDING STREET, PROCED TO ANDRIES STREET, PROCEED TO NELSON MANDELA DRIVE/R21, PROCEED TO SCHIEDING STREET, PROCED TO ANDRIES STREET, PROCEED TO NELSON MANDELA DRIVE/R21, PROCEED TO MONUMENT PARK, OFFLOAD AND LOAD, TURN LEFT INTO HANS STRIJDOM DRIVE, PROCEED AND TURN RIGHT INTO KIRRIE KLAPPER STREET, OFFLOAD AND LOAD, PROCEED TO PIERRE VAN RYNEVELDT SHOPPING CENTRE,OFFLOAD AND LOAD, PROCEED TO NELMAPIUS DRIVE AND BACK WITH RYNEVELD STREET, TURN RIGHT INTO DAN PIENAAR, OFFLOAD AND LOAD, AND TURN LEFT INTO KIRKNEST AND RETURN BACK TO MARABASTAD/ BELLE OMBRE TAXI RANK.
- 7.1.1.3. MARABASTAD/ BELLE OMBRE MAIN TAXI RANK (Origin), PINE DENE RAILWAY STATION TAXI RANK (Destination) - GPTSH(CETA)0803(1001UA1001UC00055079)FROM MARABASTAD/ BELLE OMBRE TAXI RANK, LOAD, TUR NLEFT ITO BOOM STREET, PROCEED TO BLOED STREET RETAIL PARK TAXI RANK,OFFLOAD AND LOAD, PROCEED AND TURN LEFT INTO ANDRIES STREET TAXI RANK, OFFLOAD AND LAOD, PROCEED AND TURN RIGHT INTO MINAAR STEET, OFFLOAD AND LOAD, TURN LEFT INTO PAUL KRUGER STREET, OFFLOAD AND LOAD, PROCEED AND TURN RIGHT INTO ANDRIES STREET, TURN RIGHT INTO NELSON MANDELA DRIVE, OFFLOAD AND LOAD, PROCEED TO M18, OFFLOAD AT FOUNTAIN, PROCEED TO BOTHA AVENUE, OFFLOAD AND LOAD, PROCEED TO CENTURION STATION TAXI RANK, OFFLOAD AND LOAD,PROCEED TO DOREENKLOOF TAXI RANK, OFFLOAD AND LOAD, PROCEED TO IRENE STATION TAXI RANK, OFFLOAD AND LAOD, PROCEED AND ENTER PINEDENE RAILWAY STATION TAXI RANK, OFFLOAD AND LOAD. RETURN BACK TO MARABASTAD/ BELLE OMBRE TAXI RANK.

7.1.1.4. CENTURION CBD MAIN TAXI RANK (Origin), CENTURION STATION TAXI RANK (Destination) -GPTSH(CETA)0804(1001U91001UD00055082)FROM CENTURION CBD MAIN TAXI RANK, LOAD, TURN LEFT INTO SOUTH STREET, TURN RIGHT INTO GEHARD STREET,OFFLOAD AND LAOD, PROCEED TO STATION ROAD,OFFLOAD AND LOAD, PROCEE AND ENTER CENTURION STATION TAXI RANK, OFFLOAD AND LOAD.

RETURN BACK WITH THE SAME ROUTE TO CENTURION CBD MAIN TAXI RANK.

7.1.1.5. CENTURION CBD MAIN TAXI RANK (Origin), CENTURION STATION TAXI RANK (Destination) -GPTSH(CETA)0804-A1(1001U91001UD00055084)ALTERNATIVE A1: FROM CENTURION STATION TAXI RANK, LOAD, TURN LEFT INTO LENCHEN STREET, PROCEED STRAIGHT WITH LENCHEN STREET, OFFLOAD AND LOAD ALL THE WAY, TURN LEDT INTO CLIFTEN STREET, TURN RIGHT INTO STATION ROAD, OFFLOAD AND LOAD, PROCEED STRAIGHT AND ENTER CENTURION STATION TAXI RANK, OFFLOAD AND LOAD.

RETURN BACK WITH THE SAME ROUTE TO CENTURION CBD MAIN TAXI RANK.

- 7.1.1.6. CENTURION CBD MAIN TAXI RANK (Origin), R21 BUSINESS PARK (Destination) -GPTSH(CETA)0805(1001U91001UE00055086)FROM CENTURION CBD MAIN TAXI RANK, LOAD, TURN RIGHT INTO SOUTH STREET, LEFT INTO JOHN VORSTER DRIVE, OFFLOAD AND LOAD, PROCED AND TUR NLEFT INTO NELMAPIUS ROAD, OFFFLOAD AND LOAD, PROCEED TO IRENE STATION TAXI RANK, OFFLOAD AND LOAD, TURN LEFT INTO NELMAPIUS ROAD, PROCEED STRAIGHT WHILE OFFLOAD AND LOADING ONT THE WAY, TURN LEFT INTO RYNEVELDT STREET, OFFLOAD AND LOAD, PROCEED TO RYNEVELDT SHOPPING CENTRE, OFFLOAD AND LOAD, RETURN BACK BY TURNING LEFT INTO NELMAPIUS STREET, OFFLOADING AND LOADING ALL THE WAY BACK TO CENTURION CBD MAIN TAXI RANK
- 7.1.1.7. CENTURION CBD MAIN TAXI RANK (Origin), OLIVENHOUTBOSCH TAXI RANK (Destination) -GPTSH(CETA)0806(1001U91001QK00055091)FROM CENTURION CBD MAIN TAXI RANK, LOAD, TURN LEFT INTO SOUTH EAST STREET, TURN RIGHT INTO LENCHEN STREET, TUR NLEFT INTO JOHN VORSTER DRIVE, TURN RIGHT INTO N1/KRUGERSDORP FREEWAY, TURN LEFT INTO R55, TURN RIGHT INTO OLIVENHOUTBOSCH EXT. 12 & 13, OFFLOAD AND LOAD, PROCEED AND ENTER OLIVENHOUTBOSCH TAXI RANK, OFFLOAD AND LOAD

RETURN BACK TO OLIVENHOUTBOSCH TAXI RANK WITH THE SAME ROUTE.

7.1.1.8. CENTURION CBD MAIN TAXI RANK (Origin), OLIVENHOUTBOSCH TAXI RANK (Destination) -GPTSH(CETA)0806.A1(1001U91001QK00055092)ALTERNATIVE A1: FROM CENTURION CBD MAIN TAXI RANK, LOAD, TURN LEFT INTO SOUTH EAST STREET, TURN LEFT INTO HENDRICK VERWOED DRIVE, OFFLOAD AND LOAD, PROCEED AND TURN RIGHT INTO WILLEM BOTHA STREET, OFFLOAD AND LOAD, PROCEED TURN LEFT INTO RUIMTE AND ROOIHUSKRAAL, OFFLOAD AND LOAD, PROCEED AND TURN LEFT INTO R55, OFFLOAD AN LOAD, PROCEED TO OLIVENHOUTBOSCH EXT. 12 & 13, OFFLOAD AND LOAD, PROCEED AND ENTER OLIVENHOUTBOSCH TAXI RANK, OFFLOAD AND LOAD.

RETURN BACK TO OLIVENHOUTBOSCH TAXI RANK WITH THE SAME ROUTE.

7.1.1.9. IRENE RAILWAY STATION TAXI RANK (Origin), HIGHVELD /TEKNOPARK (Destination) -GPTSH(CETA)0807(1000KT1001UF00055093)FROM IRENE RAILWAY STATION TAXI RANK, LOAD, TURN LEFT INTO M18, TURN RIGHT INTO NELMAPIUS DRIVE, TURN RIHGT INTO JIHN VORSTER DRIVE, OFFLOAD AND LOAD, TURN LEFT INTO OAK AVENUE, OFFLOAD AND LOAD, PROCEED TO 91 OAK AVENUE, OFFLOAD AND LOAD, RETURN BACK WITH OAK AVENUE, TURN LEFT INTO WITCH HEZEL AVENUE, OFFLOAD AND LOAD, PROCEED TO ECO SHOPPING COMPLEX, OFFLOAD AND LOAD.

RETURN WITH THE SAME ROUTE BACK TO IRENE RAILWAY STATION TAXI RANK.

7.1.1.1 IRENE RAILWAY STATION TAXI RANK (Origin), BRACKFONTEIN INFORMAL TAXI RANK (Destination) -GPTSH(CETA)0808(1000KT1001UG00055094)FROM IRENE RAILWAY STATION TAXI RANK, LOAD, TURN LEFT INTO M18, TURN RIGHT INTO NELMAPIUS DRIVE,OFFLOAD AND LOAD, PROCEED AND TURN LEFT INTO OLD JOHANNESBURG ROAD,OFFLOAD ND LOAD, TURN LEFT INTO BRACKFONTEIN, OFFLOAD AND LOAD, PROCEED AND TURN RIGHTOLIVENHOUTBOSCH M36, OFFLOAD AND LOAD, PROCEED TO CHECKERS WAREHOUSE, OFFLOAD AND LOAD. RETURN BACK WITH THE SAME ROUTE, OLD JOHANNESBURG ROAD, PROCEED AND PASS NELMAPIUS, PROCEED TO GATEWAY INDUSTRIAL PARK, OFFLOAD AND LOAD, PROCEED STRAIGHT AND ENTER IRENE RAILWAY STATION TAXI RANK.

7.1.1.1 CENTURION CBD MAIN TAXI RANK (Origin), WIERDAPARK MAIN TAXI RANK (Destination) -GPTSH(CETA)0809(1001U91001QL00055095)FROM CENTURION CBD MAIN TAXI RANK, LOAD, TURN LEFT INTO SOUTH EAST STREET, TURN LEFT INTO HENDRICK VERWOED DRIVE, OFFLOAD AND LOAD, PROCEED AND TURN RIGHT INTO WILLEM BOTHA STREET, OFFLOAD AND LOAD, PROCEED TURN LEFT INTO RUIMTE AND ROOIHUSKRAAL, OFFLOAD AND LOAD, PROCEED AND ENTER WIERDA PARK TAXI RANK, OFFLOADA ND LOAD. RETURN BACK TO CENTURION CBD MAIN TAXI RANK USING THE SAME ROUTE.

1) AOGPGP0116422 2) L. 1	J NTULI 7002065877085	3) STAND 693, S Centurion Tax	SOSHANGUVE, PRETORIA, 0152 i Association
4) not available New	OL	5) 1 x 15 (Seatin	g)
6)		Gazette Number:	GPGTSHW 703 (12 Jan 2016)

7.1.) Proposed List of Routes

- 7.1.1.) Minibus taxi-type service
- 7.1.1.1. CENTURION CBD MAIN TAXI RANK (Origin), PRETORIA BLOED STREET RETAIL PARK MAIN TAXI RANK (Destination) - GPTSH(CETA)0801(1001U91001MX00055073)FROM CENTURION CBD MAIN TAXI RANK, LOAD, TURN LEFT INTO SOUTH STREET, PROCEED AND TURN RIGHT INTO GEHARD STREET, OFFLOAD AND LAOD, PROCEED AND TUN LEFT INTO JEAN AVENUE, OFFLOAD AND LAOD, PROCEED AND TURN RIGHT INTO RABIE STREET, OFFLOAD AND LAOD, PROCEED TO CANTONMENT, OFFLOAD AND LOAD, PROCEED AND TURN NLEFT INTO BOTHA AVENUE, OFFLOAD AND LAOD, PROCEED WITH M18 TO PRETORIA, OFFLOAD AND LOAD, PROCEED TO RAILWAY STREET, PROCEED AND TURN LEFT INTO SCHEIDING STREET, OFFLOAD AND LOAD, PROCEEDANND TUR NRIGHT INTO BOSMAN STREET, OFFFLOAD AND LOAD, PROCEED AND TURN LEFT INTO BLOED STREET, OFFLPOAD AND LOAD, PROCEEDAND TURN RIGHT INTO POTGIETER STREET OFFLOAD AND LAOD, TURN LEFT INTO BELLE OMBRE STATION, OFFLOAD, TURN LEFT INTO BOOM STREET, TURN LDFT INTO POTGIETER STREET, PROCEEDAND TURN RIGHT INTO BELLE OMBRE TAXI RANK, OFFLOAD AND LOAD, TURN LEFT INTO BOOM STREET, PROCEED AND TURN RIGHT INTO BLOED STREET RETAIL PARK. TAXI RANK, OFFLOAD AND LOAD. RETURN BACK TO BLOED STREET, TURN LEFT INTO ANDRIES STREET. LOAD, PROCEED WITH ANDRIES STREET, TURN RIGHT INTO MINAAR, PROCEED AND TURN LEFT INTO PAUL KRUGER STREET, PROCEED TO SCHIEDING STREET, LOAD, PROCEED BACK TO CENTURION CBD MAIN TAXI RANK WITH THE SAME ROUTE. ROUTE 'A' WITHIN THE MUNICIPALITY BOUNDARIES OF CENTURION.
- 7.1.1.2. MARABASTAD/ BELLE OMBRE MAIN TAXI RANK (Origin), PIERRE VAN RYN SHOPPING CENTRE TAXI RANK (Destination) - GPTSH (CETA)0802(1001UA1001UB00055076)FROM MARABASTAD/ BELLE OMBRE, LOAD, TURN LEFT INTO BOOM STREET, TURN LEFT INTO POTGIETER STREET, PROCEED AND TURN RIGHT INTO BELLE OMBRE TAXI RANK, OFFLOAD AND LOAD, TURN LEFT INTO BOOM STREET, PROCEED AND TURN RIGHT INTO BLOED STREET RETAIL PARK TAXI RANK, OFFLOAD AND LOAD. RETURN BACK TO BLOED STREET, TURN LEFT INTO ANDRIES STREET, LOAD, PROCEED WITH ANDRIES STREET, TURN RIGHT INTO MINAAR, PROCEED AND TURN LEFT INTO PAUL KRUGER STREET, PROCEED TO SCHIEDING STREET, PROCED TO ANDRIES STREET, PROCEED TO NELSON MANDELA DRIVE/R21, PROCEED TO MONUMENT PARK, OFFLOAD AND LOAD, TURN LEFT INTO HANS STRIJDOM DRIVE, PROCEED AND TURN RIGHT INTO KIRRIE KLAPPER STREET, OFFLOAD AND LOAD, PROCEED TO PIERRE VAN RYNEVELDT SHOPPING CENTRE,OFFLOAD AND LOAD, PROCEED TO NELMAPIUS DRIVE AND BACK WITH RYNEVELD STREET, TURN RIGHT INTO DAN PIENAAR, OFFLOAD AND LOAD, AND TURN LEFT INTO KIRKNEST AND RETURN BACK TO MARABASTAD/ BELLE OMBRE TAXI RANK.
- 7.1.1.3. MARABASTAD/ BELLE OMBRE MAIN TAXI RANK (Origin), PINE DENE RAILWAY STATION TAXI RANK (Destination) - GPTSH(CETA)0803(1001UA1001UC00055079)FROM MARABASTAD/ BELLE OMBRE TAXI RANK, LOAD, TUR NLEFT ITO BOOM STREET, PROCEED TO BLOED STREET RETAIL PARK TAXI RANK,OFFLOAD AND LOAD, PROCEED AND TURN LEFT INTO ANDRIES STREET TAXI RANK, OFFLOAD AND LAOD, PROCEED AND TURN RIGHT INTO MINAAR STEET, OFFLOAD AND LOAD, TURN LEFT INTO PAUL KRUGER STREET, OFFLOAD AND LOAD, PROCEED AND TURN RIGHT INTO ANDRIES STREET, TURN RIGHT INTO NELSON MANDELA DRIVE, OFFLOAD AND LOAD, PROCEED TO M18, OFFLOAD AT FOUNTAIN, PROCEED TO BOTHA AVENUE, OFFLOAD AND LOAD, PROCEED TO CENTURION TAXI RANK, OFFLOAD AND LOAD,PROCEED TO DOREENKLOOF TAXI RANK, OFFLOAD AND LOAD, PROCEED TO IRENE STATION TAXI RANK, OFFLOAD AND LAOD, PROCEED AND ENTER PINEDENE RAILWAY STATION TAXI RANK, OFFLOAD AND LOAD. RETURN BACK TO MARABASTAD/ BELLE OMBRE TAXI RANK.
- 7.1.1.4. CENTURION CBD MAIN TAXI RANK (Origin), CENTURION STATION TAXI RANK (Destination) -GPTSH(CETA)0804(1001U91001UD00055082)FROM CENTURION CBD MAIN TAXI RANK, LOAD, TURN LEFT INTO

SOUTH STREET, TURN RIGHT INTO GEHARD STREET, OFFLOAD AND LAOD, PROCEED TO STATION ROAD, OFFLOAD AND LOAD, PROCEE AND ENTER CENTURION STATION TAXI RANK, OFFLOAD AND LOAD.

RETURN BACK WITH THE SAME ROUTE TO CENTURION CBD MAIN TAXI RANK.

7.1.1.5. CENTURION CBD MAIN TAXI RANK (Origin), CENTURION STATION TAXI RANK (Destination) -GPTSH(CETA)0804-A1(1001U91001UD00055084)ALTERNATIVE A1: FROM CENTURION STATION TAXI RANK, LOAD, TURN LEFT INTO LENCHEN STREET, PROCEED STRAIGHT WITH LENCHEN STREET, OFFLOAD AND LOAD ALL THE WAY, TURN LEDT INTO CLIFTEN STREET, TURN RIGHT INTO STATION ROAD, OFFLOAD AND LOAD, PROCEED STRAIGHT AND ENTER CENTURION STATION TAXI RANK, OFFLOAD AND LOAD.

RETURN BACK WITH THE SAME ROUTE TO CENTURION CBD MAIN TAXI RANK.

- 7.1.1.6. CENTURION CBD MAIN TAXI RANK (Origin), R21 BUSINESS PARK (Destination) -GPTSH(CETA)0805(1001U91001UE00055086)FROM CENTURION CBD MAIN TAXI RANK, LOAD, TURN RIGHT INTO SOUTH STREET, LEFT INTO JOHN VORSTER DRIVE, OFFLOAD AND LOAD, PROCED AND TUR NLEFT INTO NELMAPIUS ROAD, OFFFLOAD AND LOAD, PROCEED TO IRENE STATION TAXI RANK, OFFLOAD AND LOAD, TURN LEFT INTO NELMAPIUS ROAD, PROCEED STRAIGHT WHILE OFFLOAD AND LOADING ONT THE WAY, TURN LEFT INTO RYNEVELDT STREET, OFFLOAD AND LOAD, PROCEED TO RYNEVELDT SHOPPING CENTRE, OFFLOAD AND LOAD, RETURN BACK BY TURNING LEFT INTO NELMAPIUS STREET, OFFLOADING AND LOADING ALL THE WAY BACK TO CENTURION CBD MAIN TAXI RANK
- 7.1.1.7. CENTURION CBD MAIN TAXI RANK (Origin), OLIVENHOUTBOSCH TAXI RANK (Destination) -GPTSH(CETA)0806(1001U91001QK00055091)FROM CENTURION CBD MAIN TAXI RANK, LOAD, TURN LEFT INTO SOUTH EAST STREET, TURN RIGHT INTO LENCHEN STREET, TUR NLEFT INTO JOHN VORSTER DRIVE, TURN RIGHT INTO N1/KRUGERSDORP FREEWAY, TURN LEFT INTO R55, TURN RIGHT INTO OLIVENHOUTBOSCH EXT. 12 & 13, OFFLOAD AND LOAD, PROCEED AND ENTER OLIVENHOUTBOSCH TAXI RANK, OFFLOAD AND LOAD

RETURN BACK TO OLIVENHOUTBOSCH TAXI RANK WITH THE SAME ROUTE.

7.1.1.8. CENTURION CBD MAIN TAXI RANK (Origin), OLIVENHOUTBOSCH TAXI RANK (Destination) -GPTSH(CETA)0806.A1(1001U91001QK00055092)ALTERNATIVE A1: FROM CENTURION CBD MAIN TAXI RANK, LOAD, TURN LEFT INTO SOUTH EAST STREET, TURN LEFT INTO HENDRICK VERWOED DRIVE, OFFLOAD AND LOAD, PROCEED AND TURN RIGHT INTO WILLEM BOTHA STREET, OFFLOAD AND LOAD, PROCEED TURN LEFT INTO RUIMTE AND ROOIHUSKRAAL, OFFLOAD AND LOAD, PROCEED AND TURN LEFT INTO R55, OFFLOAD AN LOAD, PROCEED TO OLIVENHOUTBOSCH EXT. 12 & 13, OFFLOAD AND LOAD, PROCEED AND ENTER OLIVENHOUTBOSCH TAXI RANK, OFFLOAD AND LOAD.

RETURN BACK TO OLIVENHOUTBOSCH TAXI RANK WITH THE SAME ROUTE.

7.1.1.9. IRENE RAILWAY STATION TAXI RANK (Origin), HIGHVELD /TEKNOPARK (Destination) -GPTSH(CETA)0807(1000KT1001UF00055093)FROM IRENE RAILWAY STATION TAXI RANK, LOAD, TURN LEFT INTO M18, TURN RIGHT INTO NELMAPIUS DRIVE, TURN RIHGT INTO JIHN VORSTER DRIVE, OFFLOAD AND LOAD, TURN LEFT INTO OAK AVENUE, OFFLOAD AND LOAD, PROCEED TO 91 OAK AVENUE, OFFLOAD AND LOAD, RETURN BACK WITH OAK AVENUE, TURN LEFT INTO WITCH HEZEL AVENUE, OFFLOAD AND LOAD, PROCEED TO ECO SHOPPING COMPLEX, OFFLOAD AND LOAD.

RETURN WITH THE SAME ROUTE BACK TO IRENE RAILWAY STATION TAXI RANK.

7.1.1.1 IRENE RAILWAY STATION TAXI RANK (Origin), BRACKFONTEIN INFORMAL TAXI RANK (Destination) -GPTSH(CETA)0808(1000KT1001UG00055094)FROM IRENE RAILWAY STATION TAXI RANK, LOAD, TURN LEFT INTO M18, TURN RIGHT INTO NELMAPIUS DRIVE,OFFLOAD AND LOAD, PROCEED AND TURN LEFT INTO OLD JOHANNESBURG ROAD,OFFLOAD ND LOAD, TURN LEFT INTO BRACKFONTEIN, OFFLOAD AND LOAD, PROCEED AND TURN RIGHTOLIVENHOUTBOSCH M36, OFFLOAD AND LOAD, PROCEED TO CHECKERS WAREHOUSE, OFFLOAD AND LOAD.

RETURN BACK WITH THE SAME ROUTE, OLD JOHANNESBURG ROAD, PROCEED AND PASS NELMAPIUS, PROCEED TO GATEWAY INDUSTRIAL PARK, OFFLOAD AND LOAD, PROCEED STRAIGHT AND ENTER IRENE RAILWAY STATION TAXI RANK.

7.1.1.1 CENTURION CBD MAIN TAXI RANK (Origin), WIERDAPARK MAIN TAXI RANK (Destination) -GPTSH(CETA)0809(1001U91001QL00055095)FROM CENTURION CBD MAIN TAXI RANK, LOAD, TURN LEFT INTO SOUTH EAST STREET, TURN LEFT INTO HENDRICK VERWOED DRIVE, OFFLOAD AND LOAD, PROCEED AND TURN RIGHT INTO WILLEM BOTHA STREET, OFFLOAD AND LOAD, PROCEED TURN LEFT INTO RUIMTE AND ROOIHUSKRAAL, OFFLOAD AND LOAD, PROCEED AND ENTER WIERDA PARK TAXI RANK, OFFLOADA ND LOAD.

RETURN BACK TO CENTURION CBD MAIN TAXI RANK USING THE SAME ROUTE.

1) AOGPGP0116548 2) P MGIDI 5610135471085 0	 346 BLOCK T, SOSHANGUVE, PRETORIA, 0152 GAMOKONE STINKWATER HAMMANSKRAAL TAXI ASSOCIATION.
4) not available New OL	5) 1 x 15 (Seating)
6)	Gazette Number: GPGTSHW 703 (12 Jan 2016)
7.1.) Proposed List of Routes	

7.1.1.) Minibus taxi-type service

- 7.1.1.1. MARABASTAD MAIN TAXI RANK (Origin), Postmasburg Taxi Rank (Destination) -GPTSH(GSHTA)1289INP(1001IF9001DM10181013)FROM MARABASTAD TAXI RANK, LOAD, PROCEED TO SEVENTH STREET, TURN RIGHT INTO BLOED
 STREET, TURN RIGHTI INTO N1, TURN LEFT INTO N14 PROCEED STRAIGHT AND TURN RIGHT INTO KRUGERSDORP TO VENTERSDORP (N.WEST)PROCEED WITH N14 TO OLIFANTSHOEK, PROCEED STRAGHT TO POSTMASBURG TAXI RANK.
 ALTINATIVE ROUTE: FROM N1 TURN LEFT INTO N12, PROCEED AND OFFRAMP INTO R54, PROCEED TO BLOEMHOFF, PROCEED STRAIGHT TO WARRENTON, PROCEED AND TURN RIGHT INTO R374 TO BAKLY WEST, TURN RIGHT INTO R31 TO KURUMAN, PROCEED TO POSTMASBURG TAXI RANK OFF-LOAD AND LOAD, RETURN BACK THE SAME ROUTE.
 No. Route Description Route Name National Route Code Board Route Code Route Nodes Printed
- 7.1.1.2. MARABASTAD MAIN TAXI RANK (Origin), Moria City (Polokwane Rural) (Destination) -GPTSH(GSHTA)1208A(1001IF520AI810178617)FROM MARABASTAD TAXI RANK LOAD, PROCEED AND TURN LEFT INTO SENTH STREET, TURN LEFT TO BOOM STREET, PROCEED AND TURN LEFT INTO PAUL KRUGER STREET, TURN RIGHT INTO ROSSLYN ROAD, TURN LEFT INTO R101, PROCEED AND TURN LEFT INTO HAMMANSKRAAL TAXI RANK, LOAD AND OFFLOAD, PROCEED TO JOIN N1 NORTH, PROCEED TO MOKOPANE TAXI RANK OFFLOAD, PROCEED AND JOIN N1 AGAIN TO POLOKWANE, OFFRAMP INTO GROBLER STREET, PROCEED STRAIGHT TO MORIA CITY AND RETURN BACK THE SAME ROUTE
- 7.1.1.3. MARABASTAD MAIN TAXI RANK (Origin), Umtata Main Rank (Destination) -GPTSH(GSHTA)1207A(1001IF30014B10178613)FROM MARABASTAD BAZAAR TAXI RANK LOAD, TURN LEFT TO SEVENTH STREET, TURN LEFT INTO BOOM STREET, TURN RIGHT TO SCHUBART STREET, TURN LEFT TO SKINNER STREET, TURN RIGHT TO PAUL KRUGER STREET, TURN RIGHT TO SCHEIDING STREET, PROCEED TO BOSMAN STREET, TURN LEFT TO JACOB MARIE LOAD AT BOSMAN STATION TAXI RANK, PROCEED ON JACOB MARIE AND TURN LEFT TO N1, PROCEED TO M1 SOUTH AND PROCEED TO JOIN N1. PROCEED AND PASS KROONSTAD, VENTERSBURG, WELKOM, PROCCED TO WYNBURG, PROCEED TO BLOEMFONTEIN, OFFRAMP AND JOIN N6, PROCEED TO RIEDERSBURG DROP OFF, PROCEED AND PASS SMITHFIELD, ROUXVILLE, ALIWAL NORTH DROP OFF ALL THE WAY, PROCEED AND TURN LEFT INTO R56, PROCEED TO LADYGREY, BARKLEY EAST PROCEED TO ELLIOT OFF RAMP ALL THE WAY, PROCEED TO ENGCOBO, TURN LEFT INTO R61, TURN RIGHT INTO MADEIRA STREET, TURN LEFT INTO EAGLE STREET TEMPORARY ALLOCATED TAXI RANK, OFFLOAD AND LOAD. RETURN BACK THE SAME ROUTE.
- 7.1.1.4. HAMMANSKRAAL MAIN TAXI RANK (Origin), Thabazimbi (Thabazimbi) (Destination) -GPTSH(GSHTA)1208-INP(1001N15201JO10175864)FROM HAMMANSKRAAL TAXI RANK TO R101, PROCEED TURN LEFT AT BONACORD, PROCEED TURN RIGHT TO N4 ROAD PROCEED, TURN LEFT TO ROSLYN R566, TURN LEFT AGAIN, PROCEED ROSLYN, PROCEED STRAIGHT TO DE WILDT SETTLEMENT LOAD AND OFF LOAD, PROCEED TO BRITS AND TURN RIGHT AT R512, HENDRICVERVOED AVENUE, TURN RIGHT AT CROCODILE STREET TO BRITS TAXI RANK, LOAD AND OFF LOAD, RETURN SAME ROAD TO R566 PROCEED, TURN LEFT TO N4 ROAD PROCEED, OFF RAMP AT SUN CITY ROAD, PROCEED, TURN RIGHT TO MAJAKANENG ROAD, PROCEED AND TURN RIGHT AT FOUR WAY STOP, JOIN NORTHEM ROAD, PROCEED TILL NORTHEM TAXI RANK, LOAD AND OFF LOAD, RETURN SAME ROADS LOAD AND OFF LOAD, PROCEED TO THABAZIMBI TAXI RANK, LOAD AND OFF LOAD. RETURN SAME ROADS LOAD AND OFF LOAD.
- 7.1.1.5. MARABASTAD MAIN TAXI RANK (Origin), Umtata Main Rank (Destination) -GPTSH(GSHTA)1207-INP(1001IF30014B10175863)FROM MARABASTAD BAZAAR TAXI RANK LOAD, TURN LEFT TO SEVENTH STREET, TURN LEFT INTO BOOM STREET, TURN RIGHT TO SCHUBART STREET, TURN LEFT TO SKINNER STREET, TURN RIGHT TO PAUL KRUGER STREET, TURN RIGHT TO SCHEIDING STREET, PROCEED TO BOSMAN STREET, TURN LEFT TO JACOB MARIE LOAD AT BOSMAN STATION TAXI RANK, PROCEED ON JACOB MARIE AND TURN LEFT TO N1, PROCEED TO M1 SOUTH AND PROCEED TO JOIN N1. TOWARDS

JOHANNESBURG, TAKE THE EXIT TOWARDS EASTERN BYPASS/N3, KEEP LEFT TOWARDS N3 EAST AND JOIN N3 EAST TOWARDS HEIDELBURG/DURBAN/ N17 SPRINGS, PROCEED STRAIGHT AND PASS HEIDELBERG, VILLIERS, WARDEN, HARRISMITH, ESCOURT, MOOI RIVER, HOWICK, PROCEED STRAIGHT AND TURN RIGHT INTO CITY STREET AT PETERMARITZBURG, PROCEED AND TURN LEFT INTO CHURCH STREET, PROCEED AND TURN RIGHT INTO R56, PROCEED STRAIGHT PASS RICHMOND, IXOPO, UMZIMKHULU DROP OFF AND PROCEED STRAIGHT TO KOKSATAD DROP OFF, PROCEED TO MATATIELE DROP OFF AND RETURN TO KOKSTAD PROCEED AND JOIN N2 TOWARDS MT AYLIFF DROP OFF, MT FRERE DROP OFF, QUMBU DROP OFF, TSOLO DROP OFF PROCEED STRAIGHT INTO MADEIRA STREET, TURN LEFT INTO EAGLE STREET TEMPORALY ALLOCATED TAXI RANK, LOAD AND RETURN THE SAME ROUTE.

- 7.1.1.6. MARABASTAD MAIN TAXI RANK (Origin), HAMMANSKRAAL/(TEMBA CITY) MAIN TAXI RANK (Destination) -GPTSHGSHTA1201(1001IF1001MW00052375)FROM MARABASTAD TAXI RANK, LOAD, PROCEED TO SEVENTH STREET, TURN RIGHT INTO BLOED STREET, TURN RIGHTI INTO D.F. MALAN STREET, PROCEED AND TURN LEFT INTO PAULKRUGER STREET TURN RIGHT INTO (ROSSLYN ROAD) R101, PROCEED AND TURN LEFT TO HAMMANSKRAAL ROAD, OFFLOAD, , , PROCEED AND TURN LEFT INTO KUDUBE ROAD, PROCEED AND TURN RIGHT INTO JUBILEE ROAD, OFFLOAD, PROCEED TO TEMBA CITY SHOPPING CENTRE TEMPORARY ALLOCATED RANK, OFFLOAD, RETURN BACK TO JUBILEE ROAD AND TURN LEFT INTO KUDUBE ROAD, PROCEED AND TURN RIGHT INTO R101, PASS HAMMANSKRAAL TAXI RANK, PROCEED WITH R101 UNTIL ROSSLYN ROAD, OFFLOAD AND LOAD, PROCEED AND TURN LEFT INTO PAUL KRUGER STREET, OFFLOAD AND LOAD, PROCEED TO WONDERBOOM OFFLOAD AND LOAD, PROCEED AND TURN RIGHT INTO D.F MALAN STREET, OFFLOAD AND LAOD, TURN LEFT INTO BOOM STREET, OFFLOAD, PROCEED AND TURN RIGHT INTO SCHURBART STREET, OFFLAOD, PROCEED AND TURN LEFT INTO VERMULEN STREET, OFFLOAD, PROCEED AND TURN LEFT INTO BEATRIX STREET, OFFLOAD, TURN LEFT INTO PROES STREET, PROCEED AND TURN RIGHT INTO DU TOIT STREET, PROCEED AND TURN LEFT INTO BLOED STREET, PROCEED AND TURN RIGHT INTO VADERWALDT STREET, PROCEED AND ENTER BLOED STREET TAXI RANK, OFFLOAD AND LOAD. NO LOADING OF PASSENGERS ON RETURN TRIP AT HAMMANSKRAAL TAXI RANK AND ON THE ROUTE IN HAMMANSKRAAL.
- 7.1.1.7. BAZAAR MAIN TAXI RANK (Origin), MAKAPANSTAD MAIN TAXI RANK (Destination) -GPTSH(GSHTA)1202(1001TA1001T400054323)FROM BAZAAR TAXI RANK,LOAD, PROCEED TO SEVENTH STREET,PROCEED AND TURN LEFT INTO BOOM STREET,PROCEED AND TURN LEFT INTO PAUL KRUGER STREET, PROCEED TO WONDERBOOM, OFFLOAD AND LOAD, PROCEED AND TURN LEFT INTO ROSSLYN ROAD, TURN RIGHT INTO SOUTPAN ROAD,OFFLOAD AND LOAD, PROCEED TO BLOCK R,OFFLOAD AND LOAD,PROCEED TO BLOCK V,OFFLOAD AND LOAD, PROCEED TO MOTLE, OFFLOAD AND LOAD, PROCEED TO SWARTDAM, OFFLOAD AND LOAD, PROCEED TO MAKAPANSTAD TAXI RANK, OFFLOAD AND LOAD.

RETURN BACK THE SAME ROUTE TO BAZAAR.

- 7.1.1.8. KOPANONG TAXI RANK (Origin), MABOPANE STATION MAIN TAXI RANK (Destination) -GPTSH(GSHTA)1205(1001T81001T900054324)FROM KOPANONG TAXI RANK, LOAD, PROCEED AND TURN LEFT INTO R101, TURN LEFT INTO KUDUBE ROAD, PROCEED TO KANAKA, OFFLOAD AND LOAD,PROCEED TO SEKAMPANENG, DROP OFF AND LOAD, PROCEED TO SUURMAN, DROP OFF AND LOAD, PROCEED TO DILOPYE DROP OFF AND LOAD, PROCEED TO STINKWATER ,DROP OFF AND LOAD, PROCEED TO EESTERUS DROP OFF AND LOAD, PROCEED TO F4 DROP OFF AND LOAD PROCEED TO MABOPANE TAXI RANK DROP OFF AND LOAD RETURN BACK THE SAME ROUTE
- 7.1.1.9. SOUTPAN MAIN TAXI RANK (Origin), TEMBA MAGISTRATE COURT TAXI RANK (Destination) -GPTSH(GSHTA)1204(1001T71001T600054325)FROM SOUTPAN TAXI RANK,LOAD, PROCEED TO SOUTPAN ROAD, PROCEED STRAIGHT TO MOTLE,OFFLOAD AND LOAD, PROCEED TO MOGOGELE,OFFLOAD AND LOAD, PROCEEDAND TURN LEFT INTO STINKWATER,OFFLOAD AND LAOD, PROCEED TO DILOPYE,OFFLOAD AND LAOD, PROCEED TO SUURMAN,OFFLOAD AND LOAD, PROCEED TO SEKAMPANENG,OFFLOAD AND LOAD, PROCEED TO TEMBA MAGISTRATE COURT, OFFLOAD AND LOAD.

RETURN THE SAME ROUTE.

7.1.1.1 BLOED STREET TAXI RANK (Origin), STINKWATER (Destination) -

GPTSHGSHTA1203(1001051001T500054683)FROM BLOED STREET MAIN TAXI RANK,LOAD, PROCEED AND TURN RIGHT INTO PAUL KRUGER STREET, OFFLOAD AND LOAD, PROCEED TO WONDERBOOM, OFFLOAD AND LOAD, PROCEED INTO ONDERSTEPOORT, INTO LEFT INTO ROSSLYN ROAD, TURN RIGHT INTO ROSSLYN ROAD, OFFLOAD AND LOAD, TURN RIGHT INTO ROSSLYN ROAD, OFFLOAD AND LOAD, TURN RIGHT INTO SOUTPAN ROAD,PROCEED TO BLOCK R, OFFLOAD AND LOAD, TURN RIGHT INTO KUDUBE ROAD, OFFLOAD AND LOAD, PROCEED TO BLOCK T, OFFLOAD AND LOAD, PROCEED TO F4, PROCEED TO EERSTERUS, OFFLOAD AND LOAD, PROCEED TO MOGOGELO, OFFLOAD AND LOAD, PROCEED TO STINKWATER, OFFLOAD AND LOAD, PROCEED TO REFENTSE RDP SETLEMENT, OFFLOAD AND LOAD, PROCEED TO DILOPYE SUURMAN SKAMPANENG, OFF LOAD AND LOAD, PROCEED TO KANANA OFFLAOD AND LAOD.

RETURN BACK THE SAME WAY TO BLOED STREET MAIN TAXI I RANK.

7.1.1.1 MARABASTAD MAIN TAXI RANK (Origin), Newcastle Taxi Rank (Destination) -GPTSH(GSHTA)1206-INP(1001IF20018Z10175862)FROM MARABASTAD BAZAAR TAXI RANK LOAD, TURN LEFT TO SEVENTH STREET, TURN LEFT INTO BOOM STREET, TURN RIGHT TO SCHUBART STREET, TURN LEFT TO SKINNER STREET, TURN RIGHT TO PAUL KRUGER STREET, TURN RIGHT TO SCHEIDING STREET, PROCEED TO BOSMAN STREET, TURN LEFT TO JACOB MARIE LOAD AT BOSMAN STATION TAXI RANK, PROCEED ON JACOB MARIE AND TURN LEFT TO N1, PROCEED TO M1 SOUTH AND PROCEED TO N1, ,TURN LEFT INTO M2 EAST,TURN LEFT INTO N3,PROCEED AND TURN LEFT INTO R26 IN VILLIERS,TURN RIGHT INTO R103,PROCEED AND TURN LEFT INTO R543,TURN RIGHT INTO NEWCASTLE ROAD,PROCEED AND TURN RIGHT INTO VOLKRUST ROAD,TURN RIGHT INTO MURCHISON STREET,TURN RIGHT INTO VOORTREKKER ROAD, PROCEED AND ENTER NEWCASTLE MAIN TAXI RANK,DROP OFF AND LOAD, RETURN BACK USING THE SAME ROUTE

1) AOGPGP0116588 2) ELLEN TEFU 6407110350080	 P O BOX 56138, ARCADIA, TSHWANE, 0007
7	Atteridgeville Saulsville Taxi Owners Association
 4) not available New OL 6) 	5) 1 x 15 (Seating) Gazette Number: GPGTSHW 703 (12 Jan 2016)

- 7.1.) Proposed List of Routes
- 7.1.1.) Minibus taxi-type service
- 7.1.1.1. MPHALANE MAIN TAXI RANK (Origin), BLOED STREET RETAIL PARK MAIN TAXI RANK (Destination) -GPTSHASTOA0201(1000K01001Q500052573)FROM MPHALANE MAIN TAXI RANK,LOAD,TURN INTO RIGHT INTO MAUNDE STREET,TURN LEFT INTO HLAHLA STREET,TURN RIGHT INTO MAREKA STREET,JOIN SEISO STREET,TURN RIGHT INTO R104, PROCEED ,DROP OFF AND LOAD,TURN LEFT INTO BOOM STREET,TURN LEFT INTO ANDRIES STREET,TURN RIGHT INTO VERMEULIN STREET,TURN LEFT INTO DU-TOIT STREET, ENTER BLOED STREET RETAIL PARK MAIN TAXI RANK.

RETURN:

FROM PRETORIA RETAIL PARK MAIN TAXI RANK,LOAD,TURN LEFT INTO BLOED STREET,TURN LEFT INTO DF MALAN ROAD,TURN RIGHT INTO R104, DROP OFF AND LOAD,PROCEED STRAIGHT,TURN LEFT INTO SEISO STREET,JOIN MAREKA STREET,TURN LEFT INTO HLAHLA STREET, TURN RIGHT MAUNDE STREET,DROP OFF AND LOAD ,PROCEED INTO EXTENTION 6,7,17 DROP OFF ONLY,RETURN BACK TO MPHALANE MAIN TAXI RANK.

7.1.1.2. MPHALANE MAIN TAXI RANK (Origin), BLOED STREET RETAIL PARK MAIN TAXI RANK (Destination) -GPTSHASTOA0201A1(1000K01001Q500052574)ALTERNATIVE:A1 FROM MPHALANE MAIN TAXI RANK,LOAD,TURN RIGHT INTO R104,TURN LEFT INTO PAND ROAD,DROP OFF AND LOAD,PROCEED TO LUITUS TURN RIGHT INTO ARCADIAN,OFFRAMP INTO N4 TO KWAGAA PLAZA,JOIN VOM HAGEN STREET,TURN RIGHT DF MALN ,TURN LEFT INTO STRUBEN STREET,TURN RIGHT INTO SHURBAT STREET,TURN LEFT INTO VERMEULIN STREET,TURN LEFT INTO DU-TOIT STREET,ENTER BLOED STREET RETAIL PARK MAIN TAXI RANK.

RETURN:

FROM PRETORIA RETAIL PARK MAIN TAXI RANK,LOAD,TURN LEFT INTO BLOED STREET,TURN LEFT INTO DF MALAN ROAD,TURN LEFT INTO VOM-HAGEN STREET,JOIN N4,OFF-RAMP JOIN ARCADIAN STREET,PROCEED TURN LEFT INTO LAUTUS STREET,PASS LUITUS SECTION JOIN R104,DROP OFF,TURN LEFT INTO MASUPA STREET,ENTRE MPHALANE MAIN TAXI RANK.

7.1.1.3. MPHALANE MAIN TAXI RANK (Origin), VANDERWALT STREET TAXI RANK (Destination) -GPTSHASTOA0202(1000K01000LC00052575)FROM MPHALANE MAIN TAXI RANK,LOAD,TURN RIGHT INTO MAUNDE STREET,TURN LEFT INTO KWAGGA ROAD,TURN RIGHT INTO SOUTER STREET,DROP OFF AND LOAD,JOIN SCHUMAN STREET,DROP OFF ONLY,PROCEED ,TURN LEFT INTO DU-TOIT STREET,DROP OFF,TURN LEFT INTO PRETORIUS STREET,TURN RIGHT INTO WANDER-WALT STREET, WANDER WALT TAXI RANK.

RETURN:

FROM WANDER- WALT MAIN TAXI RANK,LOAD,TURN LEFT INTO PROES STREET,TURN LEFT INTO SCHURBAT STREET,TURN RIGHT INTO SKINNNER STREET, JOIN MICHEL STREET,DROP OFF AND LOAD,TURN LEFT INTO KWAGGA ROAD,DROP OFF AND LOAD,TURN RIHGT INTO MAUNDE STREET,ENTER MPHALANE MAIN TAXI RANK.

ALTERNATIVE RETURN:

FROM WANDER- WALT MAIN TAXI RANK,LOAD,TURN LEFT INTO PROES STREET,RIGHT INTO DF MALAN ROAD TURN LEFT INTO VOM-HAGEN STREET,JOIN N4 PROCEED INTO KWAGGA PLAZAAR,OFF-RAMP AND JOIN

ACADIAN STREET, PROCEED INTO KALAFONG HOSPITAL , DROP OFF ONLY, TURN RIGHT INTO MORWE STREET, TURN LEFT INTO KOMANE STREET, TURN RIGHT INTO RAMUSHU STREET, DROP OFF ONLY, TURN LEFT INTO SEKHU STREET, TURN RIGHT INTO RAMOKGOPA STREET, ENTER MPHALANE MAIN TAXI RANK.

7.1.1.4. ATTERIDGEVILLE MPHALANE MAIN TAXI RANK (Origin), LAUDIUM MAIN TAXI RANK (Destination) -GPTSHASTOA0203(1000JT1001QF00052576)FROM MPHALANE MAIN TAXI RANK,LOAD,TURN RIGHT INTO MAUNDE STREET,PROCEED STRAIGHT INTO ISCOR TAXI RANK DROP ONLY,ALONG THE ROUTE OF DROP OFF AND LOAD,TURN LEFT INTO KWAGA ROAD,TURN RIGHT INTO TRANSORANGE STREET,DROP OFF AND LOAD,TURN LEFT INTO KWAGA ROAD,TURN RIGHT INTO JEWEL STREET,TURN RIGHT INTO TANGERINE STREET,PROCEED STRAIGHT TO 9TH STREET,ENTER LAUDIUM MAIN TAXI RANK.

RETURN:

FROM LAUDIUM MAIN TAXI RANK,LOAD,TURN LEFT INTO JEWEL STREET,PROCEED AND TURN LEFT INTO KWAGA ROAD,TURN LEFT INTO ISCOR TAXI RANK DROP OFF AND LOAD,TURN RIGHT INTO MAUNDE STREET,DROP OFF ONLY,PROCEED AND DROP OFF INTO BRAZAVILLE,EXTENTION 6,DROP OFF ONLY,EXTERNTION 17, PHOMOLONG DROP OFF ONLY,JOIN MAUNDE STREET, ENTER MPHALANE MAIN TAXI RANK.

- 7.1.1.5. MPHALANE MAIN TAXI RANK (Origin), ISCOR MAIN TAXI RANK (Destination) -GPTSHASTOA0204(1000K01000K900052581)FROM MPHALANE MAIN TAXI RANK,TURN RIGHT INTO MAUNDE STREET,PROCEED STRAIGHT TURN LEFT INTO SEKHU STREET,TURN RIGHT INTO MORWE STREET,TURN LEFT INTO TLOU STREET,TURN RIGHT INTO R104,TURN LEFT INTO CITRON STREET,TURN LEFT INTO MAKHOSONKE STREET,TURN LEFT INTO RUTH FIRST,JOIN CITRON STREET,TURN LEFT INTO TLOU STREET,TURN RIGHT INTO MORWE STREET,TURN LEFT INTO SEKHU STREET,TURN LEFT INTO MAUNDE STREET,PROCEED STRAIGHT INTO ISCOR MAIN TAXI RANK, RETURN SAME ROUTE
- 7.1.1.6. ATTERIDGEVILLE MPHALANE MAIN TAXI RANK (Origin), SAUSVILLE STATION MAIN TAXI RANK (Destination) -GPTSHASTOA0205(1000JT1000K100052583)FROM ATTRIDGEVILLE MAIN TAXI RANK,LOAD,TURN LEFT INTO MAUNDE STREET,TURN RIGHT INTO MASUPA STREET,PROCEED STRAIGHT,PASS SAULSVILLE STATION,DROP OFF AND LOAD,TURN RIGHT INTO SEKHU STREET,DROP OFF AND LOAD,TURN RIGHT INTO MAUNDE STREET,ENTRE MPHALANE MAIN TAXI RANK.RETURN BACK USING THE SAME ROUTE
- 7.1.1.7. ATTERIDGEVILLE MPHALANE MAIN TAXI RANK (Origin), SAUSVILLE STATION MAIN TAXI RANK (Destination) -GPSHASTOA0205A1(1000JS1000K100052586)ALTERNATIVE:A1 FROM MPHALANE MAIN TAXI RANK ,LOAD,TURN LEFT INTO MAUNDE STREET,PROCEED STRAIGHT INTO PHOMOLONG SECTION,DROP OFF AND LOAD ,BRAZAVILLE, DROP OFF AND LOAD MABUNDA SECTION,DROP OFF AND LOAD,EXTENTION 17,DROP OFF AND LOAD,SUPERMAKET DROP OFF AND LOAD,TURN LEFT INTO MOJAJI STREET,TURN LEFT INTO TLHAKOLE STREET,TURN RIGHT INTO CHAUKE STREET, PROCEED TURN LEFT INTO MASUPA STREET,PROCEED STRAIGHT INTO SAUSVILLE STATION.RETUN BACK SAME ROUTE. BACK TO MPHALANE MAIN TAXI RANK.
- 7.1.1.8. MPHALANE MAIN TAXI RANK (Origin), KALAFONG HOSPITAL TAXI RANK (Destination) -GPTSHASTOA0206(1000K01000K300052588)FROM MPHALANE MAIN TAXI RANK, ,TURN LEFT INTO MAUNDE STREET,TURN LEFT INTO KHOZA STREET,DROP OFF AND LOAD,PROCEED STRAIGHT TO TECHNICAL,DROP OFF AND LOAD,TURN RIGHT INTO KALAFONG MAIN TAXI RANK,RETURN BACK SAME ROUTE TO MPHALANE MAIN TAXI RANK
- 7.1.1.9. MPHALANE MAIN TAXI RANK (Origin), KALAFONG HOSPITAL TAXI RANK (Destination) -GPTSHASTOA0206A1(1000K01000K300052589)ALTERNATIVE A1: FROM MPHALANE MAIN TAXI RANK,LOAD,TURN RIGHT INTO MAUNDE STREET,DROP OFF AND LOAD,TURN LEFT INTO HLAHLA STREET,TURN RIGHT INTO MAREKA STREET,JOIN SEEISO STREET,DFROP OFF AND LOAD,TURN RIGHT INTO KALAFONG HOSPITAL,DROP OFF AND LOAD,RETURN BACK SAME ROUTE TO MPHALANE MAIN TAXI RANK
- 7.1.1.1 MPHALANE MAIN TAXI RANK (Origin), LAUDIUM MAIN TAXI RANK (Destination) -GPTSHASTOA0207(1000K01001QF00052590)FROM MPHALANE MAIN TAXI RANK,LOAD,TURN INTO RIGHT INTO MAUNDE STREET,DROP OFF AND LOAD,TURN RIGHT INTO KWAGA ROAD,TURN RIGHT INTO SCHURINEBERG STREET,ENTRE LADIUM MAIN TAXI RANK

RETURN:

FROM LAUDIUM MAIN TAXI RANK,LOAD,TURN RIGHT INTO SCHURINEBERG STREET,TURN LEFT INTO KWAGA ROAD,TURN LEFT INTO MAUNDE STREET,DROP OFF AND LOAD,PROCEED INTO EXTENTION 6,7,17,DROP OFF AND LOAD,RETURN BACK TO MPHALANE MAIN TAXI RANK.

7.1.1.1 MPHALANE MAIN TAXI RANK (Origin), ATTERIDGEVILLE STATION TAXI RANK (Destination) -

GPTSHASTOA0208(1000K01000JT00052592)FROM MPHALANE MAIN TAXI RANK,TURN RIGHT INTO MAUNDE STREET,TURN RIGHT INTO HLAHLA STREER,PROCEED STRAIGHT TURN LEFT INTO LETSWALO STREET,TURN LEFT INTO MADIBA STREET,DROP OFF AND LOAD,TURN RIGHT INTO MAGOMBANE STREET,TURN LEFT INTO MAUNDE STREET,TURN RIGHT INTO HLAHLA STREET,PROCEED STRIAGHT INTO MORWE STREET,TURN RIGHT ENTER ATTRIDGEVILLE STATION,DROP OFF AND LOAD,RETURN BACK SAME ROUTE BACK TO MPHALANE MAIN TAXI RANK.

- 7.1.1.1 MPHALANE MAIN TAXI RANK (Origin), EXTENSION 6,7&17;RAZAVILLE;PHOMOLONG (Destination) -GPTSHASTOA0209(1000K01000GX00052593)FROM MPHALANE MAIN TAXI RANK,TURN LEFT INTO MAUNDE STREET,PROCEED,PASS PHOMOLONG SECTION,DROP OFF AND LOAD,BRAZAVILLE,SUPERMARKET DROP OFF AND LOAD,TURN LEFT INTO MASUPA STREET,TURN RIGHT INTO RAMOKGOPA STREET DROP OFF AND LOAD,TURN LEFT INTO KOMANE STREET,TURN RIGHT INTO MORWE STREET,RETURN BACK SAME ROUTE TO MPHALANE MAIN TAXI RANK.
- 7.1.1.1 MPHALANE MAIN TAXI RANK (Origin), PRETORIA RETAIL PARK MAIN TAXI RANK (Destination) -GPTSHASTOA0210(1000K01001MX00052594)FROM MPHALANE MAIN TAXI RANK,TURN LEFT INTO MASUPA STREET,TURN RIGHT INTO CHURCH STREET (R104),TURN LEFT INTO DF MALAN ROAD,TURN RIGHT INTO BOOM STREET,TURN LEFT INTO MARABASTARD MAIN TAXI RANK,DROP OFF ONLY,TURN RIGHT INTO ANDRIES STREET,TURN LEFT INTO VERMEULIN STREET,TURN LEFT INTO VANDER-WALT MAIN TAXI RANK.

RETURN:

FROM WANDER- WALT MAIN TAXI RANK,LOAD,TURN LEFT INTO PROED STREET,RIGHT INTO DF MALAN ROAD,OFF-RAMP INTO T.U.T,TURN LEFT INTO VAN-DEMBERG STREET,TURN RIGHT INTO STAATSARTILLERIE STREET,TURN LEFT INTO DUPLESSI STREET,TURN LEFT INTO ALBERTINO STREET,TURN RIGHT INTO MOKEL STREET,TURN LEFT INTO SECHARACHANG STREET,TURN RIGHT INTO N4,OFFRAMP INTO ARCADIAN STREET,TURN LEFT INTO LAUTUS STREET,PROCEED TO LAUTUAS EXTENTION,TURN RIGHT JOIN R104,TURN LEFT INTO MASUPA STREET,TURN RIGHT INTO MAUNDE STREET,JOIN R511,TURN LEFT INTO R512,TURN LEFT INTO R104, PROCEED INTO BROEDERSTROOM TAXI RANK,DROP OFF AND LOAD,PROCEED AND TURN RIGHT INTO MPHALANE MAIN TAXI RANK.

- 1) AOGPGP0117045 2) NICHOLLAS SINANJA TJIANE
7 70102059010873) 1901/04 LEGONG STREET, OLIEVENHOUTBOSCH,
TSHWANE, 0001 Zwanani Marabastad Taxi
Association4) not availableNew OL5) 1 x 15 (Seating)
Gazette Number:6)GPGTSHW 703 (12 Jan 2016)
- 7.1.) Proposed List of Routes
- 7.1.1.) Minibus taxi-type service
- 7.1.1.1. OLIVENHOUTBOSCH TAXI RANK (Origin), PRETORIA(MARABASTAD/BELLE OMBRE) MAIN TAXI RANK (Destination) GPTSHZMTA3801(1000JQ1001N400052233)FROM OLIVENHOUTBOSCH TEMPORARY TAXI RANK,LOAD, PROCEED TO BOHLALE STREET, TURN RIGHT INTO NALEDI STREET, TURN LEFT INTO LEGONG STREET, TURN RIGHT INTO NALEDI, TURN LEFT INTO BOHLALE STREET, PROCEED BACK TO OLIVENHOUTBOSCH TEMPORARY TAXI RANK, TURN RIGHT INTO R55, OFFLOAD AND LOAD, PROCEED STRAIGHT AND TURN LEFT INTO LOGNER STREET, TURN RIGHT INTO JOHAN, AVENUE, TURN RIGHT INTO MIMOSA STREET, LOAD AND OFF LOAD, PROCEED AND TURN RIGHT INTO R55, OFFLOAD AND LOAD, PROCEED STRAIGHT AND PASS LADIUM, TURN RIGHT INTO M2 EAST, TURN LEFT INTO BUITEKANT STREET, RIGHT INTO SOUTER STREET,PROCEED STRAIGHT INTO SCHOEMAN STREET, OFFLOAD AND LOAD, TURN LEFT INTO VANDERWALT STREET, TURN LEFT INTO BLOED STREET, OFFLOAD AND LOAD, TURN RIGHT INTO BLOED STREET, TURN RIGHT INTO POTGOITER AND PRCOCEED INTO BELLE OMBRE/MARABASTAD TAXI RANK, OFF LOAD AND LOAD.

RETURN TRIP:

FROM BELLE OMBRE/MAARABATAD TAXI RANK, LOAD, PROCEED STRAIGH INTO SCHURBERT STREET, TURN RIGHT INTO M2 WEST, PROCEED AND TURN LEFT INTO MITCHELL STREET, OFFLOAD AND LOAD, PROCEED AND TURN LEFT INTO R55, PROCEED AND TURN RIGHT INTO MIMOSA STREET, TURN LEFT JOHAN AVENUE, OFF LOAD AND LOAD, TURN LEFT INTO LOCHNER STREET, OFFLOAD AND LOAD, AND TURN RIGHT INTO R55, OFFLOAD AND LOAD, PROCEED AND TURN RIGHT INTO SAAMRAND STREET, PROCEED AND ENTER OLIVENHOUTBOSCH TEMPORARY TAXI RANK.

7.1.1.2. PRETORIA(MARABASTAD/BELLE OMBRE) MAIN TAXI RANK (Origin), WIERDAPARK MAIN TAXI RANK (Destination) - GPTSHZMTA3802(1001N41000JZ00052234)FROM BELLE OMBRE /MARABASTAD TAXI RANK, LOAD, PROCEED INTO SCHUBERT STREET, PROCED AND TURN LEFT INTO R101, OFFLOAD AND LOAD, PROCEED AND TURN RIGHT INTO R114, LOAD AND OFF LOAD, TURN LEFT INTO WILLEM BOTHA STREET, TURN INTO RUIMTE

STREET, OFF LOAD ONLY, TURN LEFT INTO CHRIS HOUGAARD STREET, TRUN RIGHT SUSAN STREET, TURN LEFT INTO THUINS VAN NIEKERK STREET, PROCEED STRAIGHT LOAD AND OFF LOAD, TURN RIGHT INTO ROOIHUISKRAAL ROAD, OFF LOAD AND LOAD, TURN LEFT INTO REDDENBURG STREET, OFF LOAD AND LOAD, PROCEED STRAIGHT INTO LENCHEN STREET, TURN LEFT INTO ROOIHUISKRAAL ROAD, TURN RIGHT INTO RUIMTE STREET, PROCEED STRAIGHT AND ENTER WIEDAPARK MAIN TAXI RANK, OFF LOAD AND LOAD.

RETURN TRIP:

FROM WIERDAPARK MAIN TAXI RANK, LOAD, TURN RIGHT INTO RUIMTE STREET, LEFT INTO WILLEM BOTHA STREET, TURN RIGHT INTO R114, TURN LEFT R101, OFFLOAD AND LOAD, PROCEED STRAIGHTAND TURN LEFT INTO GULFOSS STREET, RIGHT INTO WIENDELA STREET, LEFT INTO BERENITIA STREET, TURN RIGHT INTO F. JORD STREET, PROCEED AND TURN RIGHT INTO M24, PROCEED AND TURN LEFT INTO R101, PROCEED INTO POTGITER STREET, TURN RIGHT INTO JACOB MAER STREET, TURN LEFT INTO WANDERWALT STREET, OFF LOAD ONLY, TURN LEFT INTO BLOED STREET, PROCEED STRAIGHT AND TURN RIGHT INTO JERUSALEM STREET, TURN RIGHT INTO BOOM STREET, TURN LEFT INTO POTGIETER STREET, PROCEED AND ENTER BELLE OMBRE/MARABASTAD TAXI RANK, OFF LOAD AND LOAD.

7.1.1.3. PRETORIA(MARABASTAD/BELLE OMBRE) MAIN TAXI RANK (Origin), ROOIHUISKRAAL TEMPORARY RANK (Destination) - GPTSHZMTA3803(1001N41205MA00052235)FROM BELLE OMBRE TAXI RANK, LOAD, PROCEED AND ENTER INTO SCHUBERT STREET, PROCEED AND TURN RIGHT INTO N14, PROCEED STRAIGHT AND TURN RIGHT INTO LITTLETEN ROAD,LOAD AND OFF LOAD, TURN LEFT INTO R101, PROCEED LOAD AND OFF LOAD, TURN RIGHT INTO UITSIG STREET, TURN LEFT INTO MARABOE STREET, TURN RIGHT INTO HOFSANGER STREET, TURN RIGHT INTO KESTREN STREET, TURN LEFT INTO SDRICK STREET, TURN LEFT INTO ROOIHUISKRAAL ROAD, TURN RIGHT INTO BOTHRILL STREET, TURN LEFT INTO SEDRICK STREET, TURN RIGHT INTO BRADLEY STREET, TURN INTO CROSSLEY STREET, TURN LEFT INTO PORTER STREET, TURN RIGHT INTO BECKER STREET, TURN RIGHT INTO BEDFORD STREET, TURN RIGHT INTO PANORAMA STREET, LOAD AND OFF LOAD , PROCEED STRAIGHT BACK TO ROOIHUISKRAAL TEMPORAY RANK OFF LOAD AND LOAD.

RETURN TRIP:

FROM ROOIHUISKRAALTEMPORAY RANK, TURN RIGHT INTO KESTREL STREET, TURN LEFT INTO HOFSANGER STREET, TURN LEFT INTO MARABOE STREET, TURN RIGHT INTO UITSIG STREET, TURN LEFT INTO R101, LOAD AND OFF LOAD, PROCEED STRAIGHTAND TURN RIGHT INTO LITTLETEN ROAD, TURN LEFT INTO N14, PROCEED INTO POTGIETER STREET, PROCEED AND TURGHT RIGHT INTO STRUBEN STREET, TURN LEFT INTO VANDERWLT STREET, OFF LOAD AND LOAD, TURN LEFT INTO BLOED STREET, TURN RIGHT INTO JERUSALEM STREET, TURN RIGHT INTO BOOM STREET, TURN LEFT INO POTGIETER STREET, PROCEED AND ENTER BELLE OMBRE/ MARABASTAD TAXI RANK OFF LOAD AND LOAD.

7.1.1.4. OLIVENHOUTBOSCH TAXI RANK (Origin), CENTURION MAIN TAXI RANK (Destination) -GPTSHZMTA3804(1000JQ1001PY00052236)FROM OLIVENHOUTBOSCH TEMPORARY TAXI RANK, LOAD, TURN RIGHT INTO R55, TURN RIGHT INTO N14, PROCEED STRAIGHT AND TURN LEFT INTO JOHN VORSTER DRIVE OFF LOAD AND LOAD, TURN RIGHT INTO LENCHEN STREET, TURN LEFT INTO SOUTH STREET, PROCEED AND ENTER CENTURION TAXI RANK, OFF LOAD AND LOAD.

RETURN TRIP:

FROM CENTURION TAXI RANK, LOAD AND TURN RIGHT INTO SOUTH STREET, TURN RIGHT INTO AKERBOOM STREET, TURN LEFT INTO JOHN VOSTER STREET, TURN RIGHT INTO KRUGERSDORP HIGHWAY, PROCEED AND TURN LEFT INTO R55, TURN LEFT INTO SAAMRAAND STREET, PROCEED AND ENTER OLIVENHOUTBOSCH TEMPORAY TAXI RANK, OFF LOAD AND LOAD.

7.1.1.5. OLIVENHOUTBOSCH TAXI RANK (Origin), CENTURION MAIN TAXI RANK (Destination) -GPTSHZMTA3804A1(1000JQ1001PY00052237)ALTERNATIVE ROUTE: FROM OLIVENHOUTBOSCH TEMPORARY TAXI RANK, LOAD, TURN RIGHT INTO R55, TURN RIGHT INTO LOCHNER STREET, TURN RIGHT INTO BARD STREET, LEFT R114, RIGHT INTO CHRIS HOGAARD STREET, LEFT INTO RUIMTE STREET, LOAD AND OFF LOAD, TURN RIGHT INTO WILLEM BOTHA STREET, TURN LEFT INTO HENDRIEK VERWOED STREET, PROCEED AND TURN RIGHT INTO JOHN VOSTER DRIVE, TURN LEST INTO LOCCHEN STREET, TURN LEFT INTO SOUTH STREET AND ENTER THE CENTURION TAXI RANK, LOAD AND OFF LOAD.

RETURN ROUTE:

FROM CENTURION MAIN TAXI RANK, LOAD, TURN LEFT INTO LANCHEN STREET, TURN LEFT INTO SOUTH STREET, TURN LEFT INTO HENDRIEK VERWOERD STREET, OFFLOAD AND LOAD, TURN RIGTH INTO WILLEM BOTHA STREET, OFFLOAD AND LOAD, TURN LEFT INTO RUIMTE STREET, OFFLOAD AND LOAD, TURN RIGHT INTO CHRIS HOUGARD STREET, TURN LEFT INTO R114, OFFLOAD AND LOAD, TURN LEFT INTO R55, OFFLOAD AND LOAD, TURN LET INTO SAAMRAND STREET, PROCEED AND TURN LEFT INTO OLIVENHOUTSBOSCH MAIN TAXI RANK.

- 7.1.1.6. PRETORIA(MARABASTAD/BELLE OMBRE) MAIN TAXI RANK (Origin), KNOEPIESLANGTE K52 TEMPORARY RANK (Destination) - GPTSHZMTA3805(1001N41001PA00052238)FROM BELLE OMBRE TAXI RANK, LOAD, PROCEED AND ENTER INTO SCHUBERT STREET,PROCEED AND ENTER R101, PROCEED AND TURN RIGHT INTO M10, TURN LEFT INTO R55, TURN RIGHT INTO MIMOSA, PROCEED STRAIGHT AND TURN RIGHT INTO K52, OFF LOAD AND LOAD. RETURN USING THE SAME ROUTE
- 7.1.1.7. PRETORIA(MARABASTAD/BELLE OMBRE) MAIN TAXI RANK (Origin), VOORTREKKERHOOGTE TEMPORARY TAXI RANK (Destination) - GPTSHZMTA3806(1001N41000K800052239)FROM BELLE OMBRE TAXI RANK, LOAD, TURN LEFT INTO BOOM STREET, TURN RIGHT INTO PRINSLOO STREET, TURN RIGHT INTO PRETORIUS STREET,LOAD AND OFF LOAD, TURN LEFT INTO SCHUBERT STREET, PROCEED INTO R101, TURN RIGHT INTO ROGER DYASON STREET, PROCEED INTO VOORTREKKER ROAD, TURN RIGHT INTO HENDRICK POTGITIER STREET, TURN LEFT INTO ALBERT STREET, TURN RIGHT INTO TOBIAS STREET, TURN LEFT INTO JAN WOLMARANS STREET, TURN RIGHT INTO TOBIAS STREET, TURN RIGHT INTO ALBERT STREET, TURN RIGHT INTO ALBERT STREET, TURN LEFT INTO ANDRIES PIETORIOUS STREET, TURN RIGHT INTO VOORTREKKER ROAD, OFFLOAD AND LOAD, TURN LEFT INTO M24, PROCEED STRAIGHT AND ENTER VOORTREKKERHOOGTE TEMPORARY TAXI RANK, OFF LOAD AND LOAD. RETURN USING THE SAME ROUTE.
- 7.1.1.8. PRETORIA(MARABASTAD/BELLE OMBRE) MAIN TAXI RANK (Origin), THE REEDS INFORMAL TAXI RANK (Destination) GPTSHZMTA3807(1001N41001KL00052240)FROM BELLE OMBER MAIN TAXI RANK, LOAD, PROCEED AND TURN RIGHT INTO MOGAL STREET, TURN LEFT INTO COWIE STREET, TURN LEFT INTO STREUBEN STREET, TURN RIGHT INTO SCHUBART STREET, PROCEED INTO R101, OFFLOAD AND LOAD, TURN RIGHT INTO M10, OFFLOAD AND LOAD, TURN LEFT INTO WILLEM BOTHA STREET, OFFLOAD AND LOAD, TURN RIGHT INTO R114, OFFLOAD AND LOAD, TURN LEFT INTO ROOIHUISKRAAL ROAD, PROCEED STRAIGHT AND TURN LEFT INTO HENDRIEK VERWOERD STREET, TURN RIGHT INTO THEUNS VAN NIEKERK, OFFLOAD AND LOAD, TURN RIGHT INTO RIGHT INTO ESCOURT STREET, OFFLOAD AND LOAD, TURN RIGHT INTO ROOIHUIKRAAL ROAD, TURN RIGHT INTO PANORAMA STREET, OFFLOAD AND LOAD, TURN LEFT INTO ROOIHUIKRAAL ROAD, TURN RIGHT INTO PANORAMA STREET, OFFLOAD AND LOAD, TURN LEFT INTO ROOIHUIKRAAL ROAD, TURN RIGHT INTO PANORAMA STREET, OFFLOAD AND LOAD, TURN LEFT INTO ROOIHUIKRAAL ROAD, TURN RIGHT INTO PANORAMA STREET, OFFLOAD AND LOAD, TURN LEFT INTO NAIL STREET, TURN RIGHT INTO NAIL STREET, TURN RIGHT INTO JAN ELLIS STREET, OFFLOAD AND LOAD, TURN LEFT INTO NAIL STREET, TURN RIGHT INTO JAN LLIS STREET, OFFLOAD AND LOAD, TURN LEFT INTO PANORAMA STREET, OFFLOAD AND LOAD, TURN LEFT INTO PANORAMA STREET, PROCEED AND TURN LEFT INTO PANORAMA STREET, OFFLOAD AND LOAD, TURN LEFT INTO PANORAMA STREET, PROCEED AND TURN LEFT INTO PANORAMA STREET, PROCEED AND TURN LEFT INTO PANORAMA STREET, PROCEED TO THE REEDS INFORMAL TAXI RANK, OFFLOAD AND LOAD.

RETURN ROUTE:

PROCEED WITH THE SAME ROUTE ON RETURN UNTIL R101, FROM THERE PROCEED STRAIGHT INTO POTGIETER STREET, PROCEED STRAIGHT AND ENTER BELLE OMBRE MAIN TAXI RANK, OFFLOAD AND LOAD.

1) AOGPGP0117561 2) THOMAS RAVELE 780731551608 9	 3) 786 BLOCK MM, SOSHANGUVE, TSHWANE, 0152 Soshanguve Taxi Owners Association
4) not available New OL	5) 1 x 15 (Seating)
6)	Gazette Number: GPGTSHW 703 (12 Jan 2016)

7.1.) Proposed List of Routes

7.1.1.) Minibus taxi-type service

- 7.1.1.1. SOSHANGUVE RIETGAT MAIN TAXI RANK (Origin), ALL LOCAL OPERATIONS (Destination) -GPTSH(SOTOA)3608(1001OK1001UN00055571)FROM ALL SECTIONS OF SOSHNGUVE i.e. BLOCKS AA, BB, CC, DD, FF, GG, HH, JJ, KK, MM, NN, SS, TT, XX, UU, YY, WW, F, G, L, M, N, P, R, S, T, U, V, W, X, Y AND EXTENSIONS 1 – 13 AND ALL FUTURE EXTENSIONS AND RETURN.
- 7.1.1.2. SOSHANGUVE RIETGAT MAIN TAXI RANK (Origin), WONDERPARK SHOPPING COMPLEX TAXI RANK (Destination) - GPTSH(SOTOA)3607.A1(10010K1001UM00055570)FROM SOSHANGUVE RIETGAT MAIN TAXI RANK, LOAD, TURN RIGHT INTO BUITEKANT STREET, PROCEED AND PASS COMMISSIONER STREET, PROCEED ALONG SIDE BLOCK M, OFFLOAD AND LOAD, PROCEED STAIGHT BETWENN BLOCK UU AND WW, OFFLOAD AND LOAD. TURN LEFT INTO M20, TURN RIGHT INTO BLOCK XX, PROCEED INTO BLOCK XX INFORMAL TAXI RANK, LOAD AND OFFLOAD, PROCEED AND TURN LEFT INTO M20, TURN LEFT INTO M20 BETWEEN EXT.4,5, AND 9, PROCEED STRAIGHT INTO TURN RIGHT INTO PIET PRETORIUS STREET, TURN RIGHT INTO ROSSLYN TAXI RANK, LOAD AND OFFLOAD, PROCEED AND TURN RIGHT INTO PIET PRETORIUS STREET, TURN LEFT INTO R566, TURN RIGHT INTO DOREEN STREET, OFFLOAD AND LOAD, TURN LEFT INTO FIRST ROAD, TURN RIGHT INTO HENDRICH STREET, PROCEED AND ENTER WONERPARK SHOPPING COMPLEX INFORMAL TAXI RANK. OFFLOAD AND LOAD.

RETURN USING SAME ROUTE

7.1.1.3. SOSHANGUVE TRANSFER TEMPORARY TAXI RANK (Origin), WINTERVELD CHECKERS SHOPPING CENTRE (Destination) - GPTSHSOTOA3602(10010M12056F00052053)FROM SOSHANGUVE TRANSFER TEMPORARY TAXI RANK, LOAD, PROCEED STRAIGHT INTO COMMISSIONER STREET, OFFLOAD AND LOAD, PROCEED TO WALTER, OFFLOAD AND LOAD,PROCEED ALONG BLOCK E AND LEWATE POLICE STATION, OFFLOAD AND LOAD, PROCEED TO MAGATOE, OFFLOAD AND LOAD, PROCEED INTO CHECKERS SHOPPING CENTRE, OFFLOAD AND LOAD.

RETURN BACK USING THE SAME ROUTE.

7.1.1.4. SOSHANGUVE RIETGAT MAIN TAXI RANK (Origin), PRETORIA BLOED STREET MAIN TAXI RANK (Destination) -GPTSHSOTOA3601A2(1000MW1001MX00051948)ALTERNATIVE ROUTE A2: FROM SOSHANGUVE RIETGAT MAIN TAXI RANK, LOAD, TURN RIGHT INTO BUITEKANT STREET, PROCEED AND PASS COMMISSIONER STREET, PROCEED ALONG SIDE BLOCK M, OFFLOAD AND LOAD, TURN RIGHT INTO RUTH FIRST, OFFLOAD AND LOAD, TURN LEFT INTO M17 CENTRAL HOUSE ROAD, OFF LOAD AND LOAD, PROCEEDAND TURN LEFT INTO M20 BETWEEN EXT.8 AND 3, PROCEED AND TURN RIGHT INTO M20, BETWEEN EXT.4.5, AND 9, PROCEED STRAIGHT INTO ROSSLYN, PASS R566 INTO DOREEN STREET, OFFLOAD AND LOAD, TURN LEFT INTO FIRST ROAD, TURN RIGHT INTO HENDRICH STREET, PROCEED AND ENTER WONERPARK SHOPPING COMPLEX, OFFLOAD AND LOAD, TURN LEFT INTO HENDRICH STREET, PROCEED AND TURN LEFT INTO R513, PROCEED STRAIGHT INTO PRETORIA NORTH, OFFLOAD AND LOAD, TURN LEFT DAN DE WIT NEL, OFFLOAD AND LOAD, TURN RIGHT INTO GERT MARITZ STREET, LOAD AND OFFLOAD, TURN LEFT INTO EMILY HOPHOUSE STREET, TURN RIGHT PRETORIA NORTH SHOPRITE CHECKERS TEMPORARY ALLOCATED TAXI RANK, OFFLOAD AND LOAD, TURN LEFT INTO FERT MARITZ STREET, TURN RIGHT INTO KOOS DE LA REY STREET, OFFLOAD AND LOAD, TURN LEFT INTO RACHEL DE BEER, PROCEED STRAIGHT INTO WONDERBOOM INFORMAL TAXI RANK, DROP OFF AND LOAD, PROCEED INTO PAUL KRUGER STREET, TURN LEFT INTO BOOM STREET, OFFLOAD ONLY, TURN RIGHT INTO ADRIES STREET, OFFLOAD ONLY, LEFT INTO VERMUELEN, OFFFLOAD ONLY, TURN LEFT INTO VAN DER WALT STREET, OFFLOAD ONLY, TURN RIGHT INTO BOOM STREET, OFFLOAD ONLY, TURN RIGHT INTO BLOED STREET, PROCEED AND TURN RIGHT INTO BLOED STREET TAXI RANK, OFFLOAD AND LOAD,

RETURN ROUTE:

FROM BLOED STREET MAIN TAXI RANK, LOAD, TURN RIGHT INTO BLOED STREET, TURN RIGHT INTO PAUL KRUGER STREET, PROCEED ON SAME ROUTE AS TAKEN WHEN COMING, UP UNTIL SOSHANGUVE REITGAT MAIN TAXI RANK.

7.1.1.5. SOSHANGUVE RIETGAT MAIN TAXI RANK (Origin), PRETORIA BLOED STREET MAIN TAXI RANK (Destination) -GPTSHSOTOA3601A3(1000MW1001MX00051947)ALTERNATIVE ROUTE: A3 FROM SOSHANGUVE RIETGAT MAIN TAXI RANK, LOAD, TURN RIGHT INTO BUITEKANT STREET, PROCEED AND PASS COMMISSIONER STREET, TURN RIGHT INTO RUTH FIRST STREET, OFFLOAD AND LOAD, TURN LEFT INTO M17, OFFLOAD AND LOAD, PROCEED AND TURN LEFT INTO M20, PROCEED TO BLOCK XX, LOAD AND OFFLOAD, AND TURN LEFT INTO R80, PROCEED AND TURN LEFT INTO BREMMER STREET, OFFLOAD ONLY, TURN LEFT INTO WILHELEM STREET, OFFLOAD ONLY, TURN LEFT INTO CLEREMONT STREET, OFFLOAD ONLY, TURN RIGHT INTO MOET STREET, OFFLOAD, TURN RIGHT INTO D.F MALAN STREET, OFFLOAD, TURN LEFT INTO BOOM STREET, OFFLOAD AND LOAD, PROCEED AND TURN RIGHT INTO BLOE STREET, PROCEED AND TURN RIGHT INTO BLOED STREET MAIN TAXI RANK, OFFLOAD AND LOAD.

RETURN ROUTE:

FORM PRETORIA BLOED STREET MAIN TAXI RANK, LOAD, TURN RIGHT INTO BLOED STREET, TURN RIGHT INTO D.F MALAN STREET,.....PROCEED ON THE SOME ROUTE AS TAKEN WHEN COMING, UP UNTIL SOSHANGUVE REITGAT MAIN TAXI RANK,

7.1.1.6. SOSHANGUVE RIETGAT MAIN TAXI RANK (Origin), PRETORIA BLOED STREET MAIN TAXI RANK (Destination) -GPTSHSOTOA3601A1(1000MW1001MX00051946)ALTERNATIVE ROUTE:A1 FROM MABOPANE STATION REITGART TAXI RANK, LOAD, TURN LEFT INTO BUITEKANT STREET, TURN RIGHT INTO MASHAMAITE FOURWAY STOP, PROCEED TO BLOCK BB AND FF, LOAD AND OFFLOAD, PROCEED TO BLOCK KK, LOAD AND OFFLOAD, TURN LEFT INTO SOUTPAN ROAD,LOAD AND OFFLOAD, PROCEED AND TURN RIGHT INTO SOSHANGUVE BLOCK T, LOAD AND OFFLOAD, PROCEED TO BLOCK V, LOAD AND OFFLOAD, TURN RIGHT INTO LUCAS MANGOPE HIGHWAY, TURN LEFT INTO BLOCK W AND BLOCK S, PROCEED STRAIGHT BETWEEN BLOCK X AND BLOCK R, LOAD AND OFFLOAD, PROCEED TO BLOCK Y AND BLOCK P, LOAD AND OFFLOAD, TURN RIGHT BETWEEN BLOCK MM AND BLOCK P, LOAD AND OFFLOAD, TURN LEFT INTO M35 (SOUTPAN ROAD), LOAD AND OFFLOAD, PROCEED AND TURN LEFT INTO R566, LOAD AND OFFLOAD, TURN RIGHT INTO LAVENDER STREET, LOAD AND OFFLOAD, TURN LEFT INTO VOORTREKKER STREET, LOAD AND OFFLOAD, TURN RIGHT INTO DOCTOR SAVAGE ROAD, OFFLOAD AND LOAD, TURN RIGHT INTO PRETORIA BLOED STREET MAIN TAXI RANK. LOAD AND OFFLOAD.

RETURN ROUTE

FROM BLOED STREET MAIN TAXI RANK. LOAD, TURN RIGHT INTO BLOED STREET, TURN RIGHT INTO VAN DER WALT STREET, TURN RIGHT INTO BOOM STREET, TURN LEFT INTO DOCTOR SAVAGE STREET, CONTINUE ON SAME ROUTE AS TAKEN WHEN COMING LOADING AND OFFLOADING FROM THIS POINT.

7.1.1.7. SOSHANGUVE RIETGAT MAIN TAXI RANK (Origin), PRETORIA BLOED STREET MAIN TAXI RANK (Destination) GPTSHSOTOA3601A4(1000MW1001MX00051945)FROM SOSHANGUVE REIGART MAIN TAXI RANK, LOAD, TURN LEFT INTO BUITEKANT STREET, PROCEED TO BLOCK BB, OFF LOAD AND LOAD, PROCEED TO BLOCK FF, LOAD AND OFF LOAD, PROCEED TO BLOCK NN, OFFLOAD AND LOAD, PROCEED TO BLOCK GG AND LL, OFFLOAD AND LOAD, PROCEED AND PASS MANGOPE HIGHWAY, PROCEED TO BLOCK JJ AND HH, LOAD AND OFFLOAD, PROCEED STRAIGHT BETWEEN APLA AND BLOCK HH, OFFLOAD AND LOAD, PROCEED STRAIGHT ALONGSIDE BLOCK HH AND ACA JOE, OFFLOAD AND LOAD, PROCEED TO KOPANONG POLICE STATION, OFFLOAD AND LOAD, PROCEED STRAIGHT ALONG BLOCK GG, OFFLOAD AND LOAD, PROCEED ALONG BLOCK FF, OFFLOAD AND LOAD, PROCEED ALONG BLOCK BB AND BLOCK DD, OFFLOAD AND LOAD, PROCEED STRAIGHT BETWEEN BLOCK AA AND CC, OFFLOAD AND LOAD, PROCEED TO BLOCK G AND F, OFFLOAD AND LOAD, PROCEED BETWEEN BLOCK F ND H, OFFLOAD AND LOAD, TURN LEFT INTO TOTAL GARAGE, OFF LOAD AND LOAD, TURN LEFT INTO COMMISSIONER STREET, OFFLOAD AND LOAD, PROCEED TO TRANSFER TAXI RANK , OFFLOAD AND LOAD, TURN RIGHT INTO R80, PROCEED AND PASS WONDERPARK SHOPPING COMPLEX, PROCEED AND TURN RIGHT INTO D.F MALAN ROAD, LOAD AND OFFLOD, TURN LEFT INTO BOOM STREET, LOAD AND OFFLOAD, PROCEED AND TURN RIGHT INTO SCHUBBART STREET, LOAD AND OFFLOAD, TURN LEFT INTO VERMUELEN STREET, OFFLOAD AND LOAD, PROCEED STRAIGHT AND TURN LEFT INTO BEATRICE STREET, OFFLOAD AND LOAD, TURN LEFT INTO SOUTSPANBERG ROAD, OFFLOAD AND LOAD, PROCEED INTO DR SALVAGE ROAD, TURN RIGHT INTO BLOED STREET, PROCEED AND TURN RIGHT INTO PRETORIA BLOED STREET MAIN TAXI RANK OFF LOAD AND LOAD.

RETURN ROUTE:

FROM PRETORIA BLOED STREETMAIN TAXI RANK, LOAD, TURN RIGHT INTO BLOED STREET, PROCEED AND TURN RIGHT INTO DF MALAN DRIVE, PROCEED ON SAME ROUTE AS TAKEN WHEN COMING, UP TO RIETGAT TAXI RANK.

7.1.1.8. SOSHANGUVE RIETGAT MAIN TAXI RANK (Origin), PRETORIA BLOED STREET MAIN TAXI RANK (Destination) -GPTSHSOTOA3601(1000MW1001FJ00051943)FROM SOSHANGUVE RIETGART MAIN TAXI RANK, LOAD, TURN RIGHT INTO BUITEKANT STREET, PROCEED AND TURN LEFT INTO COMMISSIONER STREET, LOAD, PROCEED INTO R80, PROCEED AND WONDERPARK SHOPPING COMPLEX, PROCEED AND TURN RIGHT INTO D.F MALAN ROAD, LOAD AND OFFLOD, TURN LEFT INTO BOOM STREET, LOAD AND OFFLOAD, PROCEED AND TURN RIGHT INTO SCHUBBART STREET, LOAD AND OFFLOAD, TURN LEFT INTO VERMUELEN STREET, OFFLOAD AND LOAD, TURN LEFT INTO DU TOIT STREET, OFFLOAD AND LOAD, TURN RIGHT INTO BLOED STREET MAIN TAXI RANK. DROP OFF AND LOAD.

RETURN ROUTE

FROM PRETORIA BLOED STREET MAIN TAXI RANK, LOAD, TURN RIGHT INTO BLOED STREET, RIGHT INTO D.F. MALAN, PROCEED ON THE SAME ROUTE AS TAKEN ON FORWARD JOURNEY.

7.1.1.9. SOSHANGUVE RIETGAT MAIN TAXI RANK (Origin), GA-RANKUWA GEORGE MUKHARI HOSPITAL TAXI RANK (Destination) - GPTSHSOTOA3604(1000MW1000MP00051942)FROM SOSHANGUVE TRANSFER TAXI RANK, LOAD, TURN RIGHT INTO BUITEKANT STREET,TURN RIGHT INTO RUTH FIRST STREET, LEFT INTO M17, PROCEED STRAIGHT BETWEEN BLOCK TT AND EXT 1, PASS M20, PROCEED STRAIGHT BETWEEN EXT 8 AND 11, AND FUTURE EXT 15, OFFLOAD AND LOAD ALL THE WAY, TURN RIGHT INTO GA-RANKUWA/ GEORGE MUKHARI HOSPITAL TAXI RANK, OFFLOAD AND LOAD.

RETURN BACK THE SAME ROUTE ... UP UNTIL SOSHANGUVE RIETGAT MAIN TAXI RANK.

7.1.1.1 SOSHANGUVE RIETGAT MAIN TAXI RANK (Origin), GA-RANKUWA GEORGE MUKHARI HOSPITAL TAXI RANK (Destination) - GPTSHSOTOA3603(1000MW1000MP00051941)FROM SOSHANGUVE TRANSFER TAXI RANK, LOAD, PROCEED INTO COMMISSIONER STREET, PASS BUITEKANT STREET, PROCEED AND TURN LEFT AT WALTER'S GARAGE, LOAD AND OFFLOAD ALL THE WAY, TURN LEFT INTO LOVEDAY STREET, TURN RIGHT IN BETWEEN BLOCK C AND UX, PROCEED AND TURN LEFT INTO LUCAS MANGOPE HIGHWAY, PROCEED STRAIGHT INTO ZONE 16, PROCEED AND TURN LEFT INTO ZONE 1, TURN LEFT INTO GA-RANKUWA GEORGE MUKHARI HOSPITAL TAXI RANK, OFFLOAD AND LOAD.

RETURN BACK USING THE SAME ROUTE......UP UNTIL SOSHANGUVE TRANSFER TEMPORARY TAXI RANK.

1) AOGPGP0117765 2) LS KEKANA 5501185287085 6	 146 8TH STREET EXTENSION 7, ATTERIGDEVILLE, PRETORIA, 0008 Atteridgeville Saulsville Taxi Owners Association
4) not available New OL6)	5) 1 x 13 (Seating) Gazette Number: GPGTSHW 703 (12 Jan 2016)

- 7.1.) Proposed List of Routes
- 7.1.1.) Minibus taxi-type service
- 7.1.1.1. MPHALANE MAIN TAXI RANK (Origin), BLOED STREET RETAIL PARK MAIN TAXI RANK (Destination) -GPTSHASTOA0201(1000K01001Q500052573)FROM MPHALANE MAIN TAXI RANK,LOAD,TURN INTO RIGHT INTO MAUNDE STREET,TURN LEFT INTO HLAHLA STREET,TURN RIGHT INTO MAREKA STREET,JOIN SEISO STREET,TURN RIGHT INTO R104, PROCEED ,DROP OFF AND LOAD,TURN LEFT INTO BOOM STREET,TURN LEFT INTO ANDRIES STREET,TURN RIGHT INTO VERMEULIN STREET,TURN LEFT INTO DU-TOIT STREET, ENTER BLOED STREET RETAIL PARK MAIN TAXI RANK.

RETURN:

FROM PRETORIA RETAIL PARK MAIN TAXI RANK,LOAD,TURN LEFT INTO BLOED STREET,TURN LEFT INTO DF MALAN ROAD,TURN RIGHT INTO R104, DROP OFF AND LOAD,PROCEED STRAIGHT,TURN LEFT INTO SEISO STREET,JOIN MAREKA STREET,TURN LEFT INTO HLAHLA STREET, TURN RIGHT MAUNDE STREET,DROP OFF AND LOAD,PROCEED INTO EXTENTION 6,7,17 DROP OFF ONLY,RETURN BACK TO MPHALANE MAIN TAXI RANK.

7.1.1.2. MPHALANE MAIN TAXI RANK (Origin), BLOED STREET RETAIL PARK MAIN TAXI RANK (Destination) -GPTSHASTOA0201A1(1000K01001Q500052574)ALTERNATIVE:A1

FROM MPHALANE MAIN TAXI RANK,LOAD,TURN RIGHT INTO R104,TURN LEFT INTO PAND ROAD,DROP OFF AND LOAD,PROCEED TO LUITUS TURN RIGHT INTO ARCADIAN,OFFRAMP INTO N4 TO KWAGAA PLAZA,JOIN VOM HAGEN STREET,TURN RIGHT DF MALN ,TURN LEFT INTO STRUBEN STREET,TURN RIGHT INTO SHURBAT STREET,TURN LEFT INTO VERMEULIN STREET,TURN LEFT INTO DU-TOIT STREET,ENTER BLOED STREET RETAIL PARK MAIN TAXI RANK.

RETURN:

FROM PRETORIA RETAIL PARK MAIN TAXI RANK,LOAD,TURN LEFT INTO BLOED STREET,TURN LEFT INTO DF MALAN ROAD,TURN LEFT INTO VOM-HAGEN STREET,JOIN N4,OFF-RAMP JOIN ARCADIAN STREET,PROCEED TURN LEFT INTO LAUTUS STREET,PASS LUITUS SECTION JOIN R104,DROP OFF,TURN LEFT INTO MASUPA STREET,ENTRE MPHALANE MAIN TAXI RANK.

7.1.1.3. MPHALANE MAIN TAXI RANK (Origin), VANDERWALT STREET TAXI RANK (Destination) -

GPTSHASTOA0202(1000K01000LC00052575)FROM MPHALANE MAIN TAXI RANK,LOAD,TURN RIGHT INTO MAUNDE STREET,TURN LEFT INTO KWAGGA ROAD,TURN RIGHT INTO SOUTER STREET,DROP OFF AND LOAD,JOIN SCHUMAN STREET,DROP OFF ONLY,PROCEED ,TURN LEFT INTO DU-TOIT STREET,DROP OFF,TURN LEFT INTO PRETORIUS STREET,TURN RIGHT INTO WANDER-WALT STREET, WANDER WALT TAXI RANK.

RETURN:

FROM WANDER- WALT MAIN TAXI RANK,LOAD,TURN LEFT INTO PROES STREET,TURN LEFT INTO SCHURBAT STREET,TURN RIGHT INTO SKINNNER STREET, JOIN MICHEL STREET,DROP OFF AND LOAD,TURN LEFT INTO KWAGGA ROAD,DROP OFF AND LOAD,TURN RIHGT INTO MAUNDE STREET,ENTER MPHALANE MAIN TAXI RANK.

ALTERNATIVE RETURN:

FROM WANDER- WALT MAIN TAXI RANK,LOAD,TURN LEFT INTO PROES STREET,RIGHT INTO DF MALAN ROAD TURN LEFT INTO VOM-HAGEN STREET,JOIN N4 PROCEED INTO KWAGGA PLAZAAR,OFF-RAMP AND JOIN ACADIAN STREET,PROCEED INTO KALAFONG HOSPITAL ,DROP OFF ONLY,TURN RIGHT INTO MORWE STREET,TURN LEFT INTO KOMANE STREET,TURN RIGHT INTO RAMUSHU STREET,DROP OFF ONLY,TURN LEFT INTO SEKHU STREET,TURN RIGHT INTO RAMOKGOPA STREET,ENTER MPHALANE MAIN TAXI RANK.

7.1.1.4. ATTERIDGEVILLE MPHALANE MAIN TAXI RANK (Origin), LAUDIUM MAIN TAXI RANK (Destination) -GPTSHASTOA0203(1000JT1001QF00052576)FROM MPHALANE MAIN TAXI RANK,LOAD,TURN RIGHT INTO MAUNDE STREET,PROCEED STRAIGHT INTO ISCOR TAXI RANK DROP ONLY,ALONG THE ROUTE OF DROP OFF AND LOAD,TURN LEFT INTO KWAGA ROAD,TURN RIGHT INTO TRANSORANGE STREET,DROP OFF AND LOAD,TURN LEFT INTO KWAGA ROAD,TURN RIGHT INTO JEWEL STREET,TURN RIGHT INTO TANGERINE STREET,PROCEED STRAIGHT TO 9TH STREET,ENTER LAUDIUM MAIN TAXI RANK.

RETURN:

FROM LAUDIUM MAIN TAXI RANK,LOAD,TURN LEFT INTO JEWEL STREET,PROCEED AND TURN LEFT INTO KWAGA ROAD,TURN LEFT INTO ISCOR TAXI RANK DROP OFF AND LOAD,TURN RIGHT INTO MAUNDE STREET,DROP OFF ONLY,PROCEED AND DROP OFF INTO BRAZAVILLE,EXTENTION 6,DROP OFF ONLY,EXTERNTION 17, PHOMOLONG DROP OFF ONLY,JOIN MAUNDE STREET, ENTER MPHALANE MAIN TAXI RANK.

7.1.1.5. MPHALANE MAIN TAXI RANK (Origin), ISCOR MAIN TAXI RANK (Destination) -GPTSHASTOA0204(1000K01000K900052581)FROM MPHALANE MAIN TAXI RANK,TURN RIGHT INTO MAUNDE STREET,PROCEED STRAIGHT TURN LEFT INTO SEKHU STREET,TURN RIGHT INTO MORWE STREET,TURN

LEFT INTO TLOU STREET, TURN RIGHT INTO R104, TURN LEFT INTO CITRON STREET, TURN LEFT INTO MAKHOSONKE STREET, TURN LEFT INTO RUTH FIRST, JOIN CITRON STREET, TURN LEFT INTO TLOU STREET, TURN RIGHT INTO MORWE STREET, TURN LEFT INTO SEKHU STREET, TUNR LEFT INTO MAUNDE STREET, PROCEED STRAIGHT INTO ISCOR MAIN TAXI RANK, RETURN SAME ROUTE

- 7.1.1.6. ATTERIDGEVILLE MPHALANE MAIN TAXI RANK (Origin), SAUSVILLE STATION MAIN TAXI RANK (Destination) -GPTSHASTOA0205(1000JT1000K100052583)FROM ATTRIDGEVILLE MAIN TAXI RANK,LOAD,TURN LEFT INTO MAUNDE STREET,TURN RIGHT INTO MASUPA STREET,PROCEED STRAIGHT,PASS SAULSVILLE STATION,DROP OFF AND LOAD,TURN RIGHT INTO SEKHU STREET,DROP OFF AND LOAD,TURN RIGHT INTO MAUNDE STREET,ENTRE MPHALANE MAIN TAXI RANK.RETURN BACK USING THE SAME ROUTE
- 7.1.1.7. ATTERIDGEVILLE MPHALANE MAIN TAXI RANK (Origin), SAUSVILLE STATION MAIN TAXI RANK (Destination) -GPSHASTOA0205A1(1000JS1000K100052586)ALTERNATIVE:A1 FROM MPHALANE MAIN TAXI RANK ,LOAD,TURN LEFT INTO MAUNDE STREET,PROCEED STRAIGHT INTO PHOMOLONG SECTION,DROP OFF AND LOAD ,BRAZAVILLE, DROP OFF AND LOAD MABUNDA SECTION,DROP OFF AND LOAD,EXTENTION 17,DROP OFF AND LOAD,SUPERMAKET DROP OFF AND LOAD,TURN LEFT INTO MOJAJI STREET,TURN LEFT INTO TLHAKOLE STREET,TURN RIGHT INTO CHAUKE STREET, PROCEED TURN LEFT INTO MASUPA STREET,PROCEED STRAIGHT INTO SAUSVILLE STATION.RETUN BACK SAME ROUTE. BACK TO MPHALANE MAIN TAXI RANK.
- 7.1.1.8. MPHALANE MAIN TAXI RANK (Origin), KALAFONG HOSPITAL TAXI RANK (Destination) -GPTSHASTOA0206(1000K01000K300052588)FROM MPHALANE MAIN TAXI RANK, ,TURN LEFT INTO MAUNDE STREET,TURN LEFT INTO KHOZA STREET,DROP OFF AND LOAD,PROCEED STRAIGHT TO TECHNICAL,DROP OFF AND LOAD,TURN RIGHT INTO KALAFONG MAIN TAXI RANK,RETURN BACK SAME ROUTE TO MPHALANE MAIN TAXI RANK
- 7.1.1.9. MPHALANE MAIN TAXI RANK (Origin), KALAFONG HOSPITAL TAXI RANK (Destination) -GPTSHASTOA0206A1(1000K01000K300052589)ALTERNATIVE A1: FROM MPHALANE MAIN TAXI RANK,LOAD,TURN RIGHT INTO MAUNDE STREET,DROP OFF AND LOAD,TURN LEFT INTO HLAHLA STREET,TURN RIGHT INTO MAREKA STREET,JOIN SEEISO STREET,DFROP OFF AND LOAD,TURN RIGHT INTO KALAFONG HOSPITAL,DROP OFF AND LOAD,RETURN BACK SAME ROUTE TO MPHALANE MAIN TAXI RANK
- 7.1.1.1 MPHALANE MAIN TAXI RANK (Origin), LAUDIUM MAIN TAXI RANK (Destination) -GPTSHASTOA0207(1000K01001QF00052590)FROM MPHALANE MAIN TAXI RANK,LOAD,TURN INTO RIGHT INTO MAUNDE STREET,DROP OFF AND LOAD,TURN RIGHT INTO KWAGA ROAD,TURN RIGHT INTO SCHURINEBERG STREET,ENTRE LADIUM MAIN TAXI RANK

RETURN:

FROM LAUDIUM MAIN TAXI RANK,LOAD,TURN RIGHT INTO SCHURINEBERG STREET,TURN LEFT INTO KWAGA ROAD,TURN LEFT INTO MAUNDE STREET,DROP OFF AND LOAD,PROCEED INTO EXTENTION 6,7,17,DROP OFF AND LOAD,RETURN BACK TO MPHALANE MAIN TAXI RANK.

- 7.1.1.1 MPHALANE MAIN TAXI RANK (Origin), ATTERIDGEVILLE STATION TAXI RANK (Destination) -GPTSHASTOA0208(1000K01000JT00052592)FROM MPHALANE MAIN TAXI RANK,TURN RIGHT INTO MAUNDE STREET,TURN RIGHT INTO HLAHLA STREER,PROCEED STRAIGHT TURN LEFT INTO LETSWALO STREET,TURN LEFT INTO MADIBA STREET,DROP OFF AND LOAD,TURN RIGHT INTO MAGOMBANE STREET,TURN LEFT INTO MAUNDE STREET,TURN RIGHT INTO HLAHLA STREET,PROCEED STRIAGHT INTO MORWE STREET,TURN RIGHT ENTER ATTRIDGEVILLE STATION,DROP OFF AND LOAD,RETURN BACK SAME ROUTE BACK TO MPHALANE MAIN TAXI RANK.
- 7.1.1.1 MPHALANE MAIN TAXI RANK (Origin), EXTENSION 6,7&17;RAZAVILLE;PHOMOLONG (Destination) -GPTSHASTOA0209(1000K01000GX00052593)FROM MPHALANE MAIN TAXI RANK,TURN LEFT INTO MAUNDE STREET,PROCEED,PASS PHOMOLONG SECTION,DROP OFF AND LOAD,BRAZAVILLE,SUPERMARKET DROP OFF AND LOAD,TURN LEFT INTO MASUPA STREET,TURN RIGHT INTO RAMOKGOPA STREET DROP OFF AND LOAD,TURN LEFT INTO KOMANE STREET,TURN RIGHT INTO MORWE STREET,RETURN BACK SAME ROUTE TO MPHALANE MAIN TAXI RANK.
- 7.1.1.1 MPHALANE MAIN TAXI RANK (Origin), PRETORIA RETAIL PARK MAIN TAXI RANK (Destination) -GPTSHASTOA0210(1000K01001MX00052594)FROM MPHALANE MAIN TAXI RANK,TURN LEFT INTO MASUPA STREET,TURN RIGHT INTO CHURCH STREET (R104),TURN LEFT INTO DF MALAN ROAD,TURN RIGHT INTO BOOM STREET,TURN LEFT INTO MARABASTARD MAIN TAXI RANK,DROP OFF ONLY,TURN RIGHT INTO ANDRIES STREET,TURN LEFT INTO VERMEULIN STREET,TURN LEFT INTO VANDER-WALT MAIN TAXI RANK.

RETURN:

FROM WANDER- WALT MAIN TAXI RANK,LOAD,TURN LEFT INTO PROED STREET,RIGHT INTO DF MALAN ROAD,OFF-RAMP INTO T.U.T,TURN LEFT INTO VAN-DEMBERG STREET,TURN RIGHT INTO STAATSARTILLERIE STREET,TURN LEFT INTO DUPLESSI STREET,TURN LEFT INTO ALBERTINO STREET,TURN RIGHT INTO MOKEL STREET,TURN LEFT INTO SECHARACHANG STREET,TURN RIGHT INTO N4,OFFRAMP INTO ARCADIAN STREET,TURN LEFT INTO LAUTUS STREET,PROCEED TO LAUTUAS EXTENTION,TURN RIGHT JOIN R104,TURN LEFT INTO MASUPA STREET,TURN RIGHT INTO MAUNDE STREET,JOIN R511,TURN LEFT INTO R512,TURN LEFT INTO R104, PROCEED INTO BROEDERSTROOM TAXI RANK,DROP OFF AND LOAD,PROCEED AND TURN RIGHT INTO MPHALANE MAIN TAXI RANK.

1) AOGPGP0117768 2) LEOPE LEVY LEPHALALA 6 7202175580088

4) not available New OL6)

 P.O.BOX 13466, THE TRAMSHED, PRETORIA, 0183 Atteridgeville Saulsville Taxi Owners Association
 1 x 15 (Seating)
 Gazette Number: GPGTSHW 703 (12 Jan 2016)

7.1.) Proposed List of Routes

7.1.1.) Minibus taxi-type service

7.1.1.1. ATTERIDGEVILLE MPHALANE MAIN TAXI RANK (Origin), SAUSVILLE STATION MAIN TAXI RANK (Destination) -GPSHASTOA0205A1(1000JS1000K100052586)ALTERNATIVE:A1 FROM MPHALANE MAIN TAXI RANK ,LOAD,TURN LEFT INTO MAUNDE STREET,PROCEED STRAIGHT INTO PHOMOLONG SECTION,DROP OFF AND LOAD ,BRAZAVILLE, DROP OFF AND LOAD MABUNDA SECTION,DROP OFF AND LOAD,EXTENTION 17,DROP OFF AND LOAD,SUPERMAKET DROP OFF AND LOAD,TURN LEFT INTO MOJAJI STREET,TURN LEFT INTO TLHAKOLE STREET,TURN RIGHT INTO CHAUKE STREET, PROCEED TURN LEFT INTO MASUPA STREET,PROCEED STRAIGHT INTO SAUSVILLE STATION.RETUN BACK SAME ROUTE. BACK TO MPHALANE MAIN TAXI RANK.

7.1.1.2. MPHALANE MAIN TAXI RANK (Origin), KALAFONG HOSPITAL TAXI RANK (Destination) -GPTSHASTOA0206(1000K01000K300052588)FROM MPHALANE MAIN TAXI RANK, ,TURN LEFT INTO MAUNDE STREET,TURN LEFT INTO KHOZA STREET,DROP OFF AND LOAD,PROCEED STRAIGHT TO TECHNICAL,DROP OFF AND LOAD,TURN RIGHT INTO KALAFONG MAIN TAXI RANK,RETURN BACK SAME ROUTE TO MPHALANE MAIN TAXI RANK

- 7.1.1.3. MPHALANE MAIN TAXI RANK (Origin), KALAFONG HOSPITAL TAXI RANK (Destination) -GPTSHASTOA0206A1(1000K01000K300052589)ALTERNATIVE A1: FROM MPHALANE MAIN TAXI RANK,LOAD,TURN RIGHT INTO MAUNDE STREET,DROP OFF AND LOAD,TURN LEFT INTO HLAHLA STREET,TURN RIGHT INTO MAREKA STREET,JOIN SEEISO STREET,DFROP OFF AND LOAD,TURN RIGHT INTO KALAFONG HOSPITAL,DROP OFF AND LOAD,RETURN BACK SAME ROUTE TO MPHALANE MAIN TAXI RANK
- 7.1.1.4. MPHALANE MAIN TAXI RANK (Origin), LAUDIUM MAIN TAXI RANK (Destination) -GPTSHASTOA0207(1000K01001QF00052590)FROM MPHALANE MAIN TAXI RANK,LOAD,TURN INTO RIGHT INTO MAUNDE STREET,DROP OFF AND LOAD,TURN RIGHT INTO KWAGA ROAD,TURN RIGHT INTO SCHURINEBERG STREET,ENTRE LADIUM MAIN TAXI RANK

RETURN:

FROM LAUDIUM MAIN TAXI RANK,LOAD,TURN RIGHT INTO SCHURINEBERG STREET,TURN LEFT INTO KWAGA ROAD,TURN LEFT INTO MAUNDE STREET,DROP OFF AND LOAD,PROCEED INTO EXTENTION 6,7,17,DROP OFF AND LOAD,RETURN BACK TO MPHALANE MAIN TAXI RANK.

- 7.1.1.5. MPHALANE MAIN TAXI RANK (Origin), ATTERIDGEVILLE STATION TAXI RANK (Destination) -GPTSHASTOA0208(1000K01000JT00052592)FROM MPHALANE MAIN TAXI RANK,TURN RIGHT INTO MAUNDE STREET,TURN RIGHT INTO HLAHLA STREER,PROCEED STRAIGHT TURN LEFT INTO LETSWALO STREET,TURN LEFT INTO MADIBA STREET,DROP OFF AND LOAD,TURN RIGHT INTO MAGOMBANE STREET,TURN LEFT INTO MAUNDE STREET,TURN RIGHT INTO HLAHLA STREET,PROCEED STRIAGHT INTO MORWE STREET,TURN RIGHT ENTER ATTRIDGEVILLE STATION,DROP OFF AND LOAD,RETURN BACK SAME ROUTE BACK TO MPHALANE MAIN TAXI RANK.
- 7.1.1.6. MPHALANE MAIN TAXI RANK (Origin), EXTENSION 6,7&17;RAZAVILLE;PHOMOLONG (Destination) -GPTSHASTOA0209(1000K01000GX00052593)FROM MPHALANE MAIN TAXI RANK,TURN LEFT INTO MAUNDE STREET,PROCEED,PASS PHOMOLONG SECTION,DROP OFF AND LOAD,BRAZAVILLE,SUPERMARKET DROP OFF AND LOAD,TURN LEFT INTO MASUPA STREET,TURN RIGHT INTO RAMOKGOPA STREET DROP OFF AND LOAD,TURN LEFT INTO KOMANE STREET,TURN RIGHT INTO MORWE STREET,RETURN BACK SAME ROUTE TO MPHALANE MAIN TAXI RANK.

7.1.1.7. MPHALANE MAIN TAXI RANK (Origin), PRETORIA RETAIL PARK MAIN TAXI RANK (Destination) -GPTSHASTOA0210(1000K01001MX00052594)FROM MPHALANE MAIN TAXI RANK,TURN LEFT INTO MASUPA STREET,TURN RIGHT INTO CHURCH STREET (R104),TURN LEFT INTO DF MALAN ROAD,TURN RIGHT INTO BOOM STREET,TURN LEFT INTO MARABASTARD MAIN TAXI RANK,DROP OFF ONLY,TURN RIGHT INTO ANDRIES STREET,TURN LEFT INTO VERMEULIN STREET,TURN LEFT INTO VANDER-WALT MAIN TAXI RANK.

RETURN:

FROM WANDER- WALT MAIN TAXI RANK,LOAD,TURN LEFT INTO PROED STREET,RIGHT INTO DF MALAN ROAD,OFF-RAMP INTO T.U.T,TURN LEFT INTO VAN-DEMBERG STREET,TURN RIGHT INTO STAATSARTILLERIE STREET,TURN LEFT INTO DUPLESSI STREET,TURN LEFT INTO ALBERTINO STREET,TURN RIGHT INTO MOKEL STREET,TURN LEFT INTO SECHARACHANG STREET,TURN RIGHT INTO N4,OFFRAMP INTO ARCADIAN STREET,TURN LEFT INTO LAUTUS STREET,PROCEED TO LAUTUAS EXTENTION,TURN RIGHT JOIN R104,TURN LEFT INTO MASUPA STREET,TURN RIGHT INTO MAUNDE STREET,JOIN R511,TURN LEFT INTO R512,TURN LEFT INTO R104, PROCEED INTO BROEDERSTROOM TAXI RANK,DROP OFF AND LOAD,PROCEED AND TURN RIGHT INTO MPHALANE MAIN TAXI RANK.

7.1.1.8. MPHALANE MAIN TAXI RANK (Origin), BLOED STREET RETAIL PARK MAIN TAXI RANK (Destination) -GPTSHASTOA0201(1000K01001Q500052573)FROM MPHALANE MAIN TAXI RANK,LOAD,TURN INTO RIGHT INTO MAUNDE STREET,TURN LEFT INTO HLAHLA STREET,TURN RIGHT INTO MAREKA STREET,JOIN SEISO STREET,TURN RIGHT INTO R104, PROCEED ,DROP OFF AND LOAD,TURN LEFT INTO BOOM STREET,TURN LEFT INTO ANDRIES STREET,TURN RIGHT INTO VERMEULIN STREET,TURN LEFT INTO DU-TOIT STREET, ENTER BLOED STREET RETAIL PARK MAIN TAXI RANK.

RETURN:

FROM PRETORIA RETAIL PARK MAIN TAXI RANK,LOAD,TURN LEFT INTO BLOED STREET,TURN LEFT INTO DF MALAN ROAD,TURN RIGHT INTO R104, DROP OFF AND LOAD,PROCEED STRAIGHT,TURN LEFT INTO SEISO STREET,JOIN MAREKA STREET,TURN LEFT INTO HLAHLA STREET, TURN RIGHT MAUNDE STREET,DROP OFF AND LOAD ,PROCEED INTO EXTENTION 6,7,17 DROP OFF ONLY,RETURN BACK TO MPHALANE MAIN TAXI RANK.

7.1.1.9. MPHALANE MAIN TAXI RANK (Origin), BLOED STREET RETAIL PARK MAIN TAXI RANK (Destination) - GPTSHASTOA0201A1(1000K01001Q500052574)ALTERNATIVE:A1

FROM MPHALANE MAIN TAXI RANK,LOAD,TURN RIGHT INTO R104,TURN LEFT INTO PAND ROAD,DROP OFF AND LOAD,PROCEED TO LUITUS TURN RIGHT INTO ARCADIAN,OFFRAMP INTO N4 TO KWAGAA PLAZA,JOIN VOM HAGEN STREET,TURN RIGHT DF MALN ,TURN LEFT INTO STRUBEN STREET,TURN RIGHT INTO SHURBAT STREET,TURN LEFT INTO VERMEULIN STREET,TURN LEFT INTO DU-TOIT STREET,ENTER BLOED STREET RETAIL PARK MAIN TAXI RANK.

RETURN:

FROM PRETORIA RETAIL PARK MAIN TAXI RANK,LOAD,TURN LEFT INTO BLOED STREET,TURN LEFT INTO DF MALAN ROAD,TURN LEFT INTO VOM-HAGEN STREET,JOIN N4,OFF-RAMP JOIN ARCADIAN STREET,PROCEED TURN LEFT INTO LAUTUS STREET,PASS LUITUS SECTION JOIN R104,DROP OFF,TURN LEFT INTO MASUPA STREET,ENTRE MPHALANE MAIN TAXI RANK.

7.1.1.1 MPHALANE MAIN TAXI RANK (Origin), VANDERWALT STREET TAXI RANK (Destination) -GPTSHASTOA0202(1000K01000LC00052575)FROM MPHALANE MAIN TAXI RANK,LOAD,TURN RIGHT INTO MAUNDE STREET,TURN LEFT INTO KWAGGA ROAD,TURN RIGHT INTO SOUTER STREET,DROP OFF AND LOAD,JOIN SCHUMAN STREET,DROP OFF ONLY,PROCEED ,TURN LEFT INTO DU-TOIT STREET,DROP OFF,TURN LEFT INTO PRETORIUS STREET,TURN RIGHT INTO WANDER-WALT STREET, WANDER WALT TAXI RANK.

RETURN:

FROM WANDER- WALT MAIN TAXI RANK,LOAD,TURN LEFT INTO PROES STREET,TURN LEFT INTO SCHURBAT STREET,TURN RIGHT INTO SKINNNER STREET, JOIN MICHEL STREET,DROP OFF AND LOAD,TURN LEFT INTO KWAGGA ROAD,DROP OFF AND LOAD,TURN RIHGT INTO MAUNDE STREET,ENTER MPHALANE MAIN TAXI RANK.

ALTERNATIVE RETURN:

FROM WANDER- WALT MAIN TAXI RANK,LOAD,TURN LEFT INTO PROES STREET,RIGHT INTO DF MALAN ROAD TURN LEFT INTO VOM-HAGEN STREET,JOIN N4 PROCEED INTO KWAGGA PLAZAAR,OFF-RAMP AND JOIN ACADIAN STREET,PROCEED INTO KALAFONG HOSPITAL ,DROP OFF ONLY,TURN RIGHT INTO MORWE STREET,TURN LEFT INTO KOMANE STREET,TURN RIGHT INTO RAMUSHU STREET,DROP OFF ONLY,TURN LEFT INTO SEKHU STREET,TURN RIGHT INTO RAMOKGOPA STREET,ENTER MPHALANE MAIN TAXI RANK.

7.1.1.1 ATTERIDGEVILLE MPHALANE MAIN TAXI RANK (Origin), LAUDIUM MAIN TAXI RANK (Destination) -GPTSHASTOA0203(1000JT1001QF00052576)FROM MPHALANE MAIN TAXI RANK,LOAD,TURN RIGHT INTO MAUNDE STREET,PROCEED STRAIGHT INTO ISCOR TAXI RANK DROP ONLY,ALONG THE ROUTE OF DROP OFF AND LOAD,TURN LEFT INTO KWAGA ROAD,TURN RIGHT INTO TRANSORANGE STREET,DROP OFF AND LOAD, TURN LEFT INTO KWAGA ROAD, TURN RIGHT INTO JEWEL STREET, TURN RIGHT INTO TANGERINE STREET, PROCEED STRAIGHT TO 9TH STREET, ENTER LAUDIUM MAIN TAXI RANK.

RETURN:

FROM LAUDIUM MAIN TAXI RANK,LOAD,TURN LEFT INTO JEWEL STREET,PROCEED AND TURN LEFT INTO KWAGA ROAD,TURN LEFT INTO ISCOR TAXI RANK DROP OFF AND LOAD,TURN RIGHT INTO MAUNDE STREET,DROP OFF ONLY,PROCEED AND DROP OFF INTO BRAZAVILLE,EXTENTION 6,DROP OFF ONLY,EXTERNTION 17, PHOMOLONG DROP OFF ONLY,JOIN MAUNDE STREET, ENTER MPHALANE MAIN TAXI RANK.

- 7.1.1.1 MPHALANE MAIN TAXI RANK (Origin), ISCOR MAIN TAXI RANK (Destination) -GPTSHASTOA0204(1000K01000K900052581)FROM MPHALANE MAIN TAXI RANK,TURN RIGHT INTO MAUNDE STREET,PROCEED STRAIGHT TURN LEFT INTO SEKHU STREET,TURN RIGHT INTO MORWE STREET,TURN LEFT INTO TLOU STREET,TURN RIGHT INTO R104,TURN LEFT INTO CITRON STREET,TURN LEFT INTO MAKHOSONKE STREET,TURN LEFT INTO RUTH FIRST,JOIN CITRON STREET,TURN LEFT INTO TLOU STREET,TURN RIGHT INTO MORWE STREET,TURN LEFT INTO SEKHU STREET,TURN LEFT INTO TLOU STREET,PROCEED STRAIGHT INTO ISCOR MAIN TAXI RANK, RETURN SAME ROUTE
- 7.1.1.1 ATTERIDGEVILLE MPHALANE MAIN TAXI RANK (Origin), SAUSVILLE STATION MAIN TAXI RANK (Destination) -GPTSHASTOA0205(1000JT1000K100052583)FROM ATTRIDGEVILLE MAIN TAXI RANK,LOAD,TURN LEFT INTO MAUNDE STREET,TURN RIGHT INTO MASUPA STREET,PROCEED STRAIGHT,PASS SAULSVILLE STATION,DROP OFF AND LOAD,TURN RIGHT INTO SEKHU STREET,DROP OFF AND LOAD,TURN RIGHT INTO MAUNDE STREET,ENTRE MPHALANE MAIN TAXI RANK.RETURN BACK USING THE SAME ROUTE

3) 9 LEGOAI STREET, ATTERIDGEVILLE, TSHWANE, 0008 Atteridgeville Saulsville Taxi Owners Association

Gazette Number: GPGTSHW 703 (12 Jan 2016)

1) AOGPGP0117838 2)	JUSTICE KHUBU MASHAPA
8	7712295613080

4) not available New OL

6)

7.1.) Proposed List of Routes

7.1.1.) Minibus taxi-type service

7.1.1.1. MPHALANE MAIN TAXI RANK (Origin), PRETORIA RETAIL PARK MAIN TAXI RANK (Destination) -GPTSHASTOA0210(1000K01001MX00052594)FROM MPHALANE MAIN TAXI RANK,TURN LEFT INTO MASUPA STREET,TURN RIGHT INTO CHURCH STREET (R104),TURN LEFT INTO DF MALAN ROAD,TURN RIGHT INTO BOOM STREET,TURN LEFT INTO MARABASTARD MAIN TAXI RANK,DROP OFF ONLY,TURN RIGHT INTO ANDRIES STREET,TURN LEFT INTO VERMEULIN STREET,TURN LEFT INTO VANDER-WALT MAIN TAXI RANK.

RETURN:

FROM WANDER- WALT MAIN TAXI RANK,LOAD,TURN LEFT INTO PROED STREET,RIGHT INTO DF MALAN ROAD,OFF-RAMP INTO T.U.T,TURN LEFT INTO VAN-DEMBERG STREET,TURN RIGHT INTO STAATSARTILLERIE STREET,TURN LEFT INTO DUPLESSI STREET,TURN LEFT INTO ALBERTINO STREET,TURN RIGHT INTO MOKEL STREET,TURN LEFT INTO SECHARACHANG STREET,TURN RIGHT INTO N4,OFFRAMP INTO ARCADIAN STREET,TURN LEFT INTO LAUTUS STREET,PROCEED TO LAUTUAS EXTENTION,TURN RIGHT JOIN R104,TURN LEFT INTO MASUPA STREET,TURN RIGHT INTO MAUNDE STREET,JOIN R511,TURN LEFT INTO R512,TURN LEFT INTO R104, PROCEED INTO BROEDERSTROOM TAXI RANK,DROP OFF AND LOAD,PROCEED AND TURN RIGHT INTO MPHALANE MAIN TAXI RANK.

5) 1 x 15 (Seating)

- 7.1.1.2. MPHALANE MAIN TAXI RANK (Origin), EXTENSION 6,7&17;RAZAVILLE;PHOMOLONG (Destination) -GPTSHASTOA0209(1000K01000GX00052593)FROM MPHALANE MAIN TAXI RANK,TURN LEFT INTO MAUNDE STREET,PROCEED,PASS PHOMOLONG SECTION,DROP OFF AND LOAD,BRAZAVILLE,SUPERMARKET DROP OFF AND LOAD,TURN LEFT INTO MASUPA STREET,TURN RIGHT INTO RAMOKGOPA STREET DROP OFF AND LOAD,TURN LEFT INTO KOMANE STREET,TURN RIGHT INTO MORWE STREET,RETURN BACK SAME ROUTE TO MPHALANE MAIN TAXI RANK.
- 7.1.1.3. MPHALANE MAIN TAXI RANK (Origin), ATTERIDGEVILLE STATION TAXI RANK (Destination) -GPTSHASTOA0208(1000K01000JT00052592)FROM MPHALANE MAIN TAXI RANK,TURN RIGHT INTO MAUNDE STREET,TURN RIGHT INTO HLAHLA STREER,PROCEED STRAIGHT TURN LEFT INTO LETSWALO STREET,TURN LEFT INTO MADIBA STREET,DROP OFF AND LOAD,TURN RIGHT INTO MAGOMBANE STREET,TURN LEFT INTO MAUNDE STREET,TURN RIGHT INTO HLAHLA STREET,PROCEED STRIAGHT INTO MORWE STREET,TURN LEFT INTO RIGHT ENTER ATTRIDGEVILLE STATION,DROP OFF AND LOAD,RETURN BACK SAME ROUTE BACK TO MPHALANE MAIN TAXI RANK.

7.1.1.4. MPHALANE MAIN TAXI RANK (Origin), LAUDIUM MAIN TAXI RANK (Destination) -

GPTSHASTOA0207(1000K01001QF00052590)FROM MPHALANE MAIN TAXI RANK,LOAD,TURN INTO RIGHT INTO MAUNDE STREET,DROP OFF AND LOAD,TURN RIGHT INTO KWAGA ROAD,TURN RIGHT INTO SCHURINEBERG STREET,ENTRE LADIUM MAIN TAXI RANK

RETURN:

FROM LAUDIUM MAIN TAXI RANK,LOAD,TURN RIGHT INTO SCHURINEBERG STREET,TURN LEFT INTO KWAGA ROAD,TURN LEFT INTO MAUNDE STREET,DROP OFF AND LOAD,PROCEED INTO EXTENTION 6,7,17,DROP OFF AND LOAD,RETURN BACK TO MPHALANE MAIN TAXI RANK.

7.1.1.5. MPHALANE MAIN TAXI RANK (Origin), KALAFONG HOSPITAL TAXI RANK (Destination) -GPTSHASTOA0206A1(1000K01000K300052589)ALTERNATIVE A1: FROM MPHALANE MAIN TAXI RANK,LOAD,TURN RIGHT INTO MAUNDE STREET,DROP OFF AND LOAD,TURN LEFT INTO HLAHLA STREET,TURN RIGHT INTO MAREKA STREET,JOIN SEEISO STREET,DFROP OFF AND LOAD,TURN RIGHT INTO KALAFONG HOSPITAL,DROP OFF AND LOAD,RETURN BACK SAME ROUTE TO MPHALANE MAIN TAXI RANK

- 7.1.1.6. MPHALANE MAIN TAXI RANK (Origin), KALAFONG HOSPITAL TAXI RANK (Destination) -GPTSHASTOA0206(1000K01000K300052588)FROM MPHALANE MAIN TAXI RANK, ,TURN LEFT INTO MAUNDE STREET,TURN LEFT INTO KHOZA STREET,DROP OFF AND LOAD,PROCEED STRAIGHT TO TECHNICAL,DROP OFF AND LOAD,TURN RIGHT INTO KALAFONG MAIN TAXI RANK,RETURN BACK SAME ROUTE TO MPHALANE MAIN TAXI RANK
- 7.1.1.7. ATTERIDGEVILLE MPHALANE MAIN TAXI RANK (Origin), SAUSVILLE STATION MAIN TAXI RANK (Destination) -GPSHASTOA0205A1(1000JS1000K100052586)ALTERNATIVE:A1 FROM MPHALANE MAIN TAXI RANK ,LOAD,TURN LEFT INTO MAUNDE STREET,PROCEED STRAIGHT INTO PHOMOLONG SECTION,DROP OFF AND LOAD ,BRAZAVILLE, DROP OFF AND LOAD MABUNDA SECTION,DROP OFF AND LOAD,EXTENTION 17,DROP OFF AND LOAD,SUPERMAKET DROP OFF AND LOAD,TURN LEFT INTO MOJAJI STREET,TURN LEFT INTO TLHAKOLE STREET,TURN RIGHT INTO CHAUKE STREET, PROCEED TURN LEFT INTO MASUPA STREET,PROCEED STRAIGHT INTO SAUSVILLE STATION.RETUN BACK SAME ROUTE. BACK TO MPHALANE MAIN TAXI RANK.
- 7.1.1.8. ATTERIDGEVILLE MPHALANE MAIN TAXI RANK (Origin), SAUSVILLE STATION MAIN TAXI RANK (Destination) -GPTSHASTOA0205(1000JT1000K100052583)FROM ATTRIDGEVILLE MAIN TAXI RANK,LOAD,TURN LEFT INTO MAUNDE STREET,TURN RIGHT INTO MASUPA STREET,PROCEED STRAIGHT,PASS SAULSVILLE STATION,DROP OFF AND LOAD,TURN RIGHT INTO SEKHU STREET,DROP OFF AND LOAD,TURN RIGHT INTO MAUNDE STREET,ENTRE MPHALANE MAIN TAXI RANK.RETURN BACK USING THE SAME ROUTE
- 7.1.1.9. MPHALANE MAIN TAXI RANK (Origin), ISCOR MAIN TAXI RANK (Destination) -GPTSHASTOA0204(1000K01000K900052581)FROM MPHALANE MAIN TAXI RANK,TURN RIGHT INTO MAUNDE STREET,PROCEED STRAIGHT TURN LEFT INTO SEKHU STREET,TURN RIGHT INTO MORWE STREET,TURN LEFT INTO TLOU STREET,TURN RIGHT INTO R104,TURN LEFT INTO CITRON STREET,TURN LEFT INTO MAKHOSONKE STREET,TURN LEFT INTO RUTH FIRST,JOIN CITRON STREET,TURN LEFT INTO TLOU STREET,TURN RIGHT INTO MORWE STREET,TURN LEFT INTO SEKHU STREET,TURN LEFT INTO MAUNDE STREET,TURN RIGHT INTO MORWE STREET,TURN LEFT INTO SEKHU STREET,TUNR LEFT INTO MAUNDE STREET,PROCEED STRAIGHT INTO ISCOR MAIN TAXI RANK, RETURN SAME ROUTE
- 7.1.1.1 ATTERIDGEVILLE MPHALANE MAIN TAXI RANK (Origin), LAUDIUM MAIN TAXI RANK (Destination) -GPTSHASTOA0203(1000JT1001QF00052576)FROM MPHALANE MAIN TAXI RANK,LOAD,TURN RIGHT INTO MAUNDE STREET,PROCEED STRAIGHT INTO ISCOR TAXI RANK DROP ONLY,ALONG THE ROUTE OF DROP OFF AND LOAD,TURN LEFT INTO KWAGA ROAD,TURN RIGHT INTO TRANSORANGE STREET,DROP OFF AND LOAD,TURN LEFT INTO KWAGA ROAD,TURN RIGHT INTO JEWEL STREET,TURN RIGHT INTO TANGERINE STREET,PROCEED STRAIGHT TO 9TH STREET,ENTER LAUDIUM MAIN TAXI RANK.

RETURN:

FROM LAUDIUM MAIN TAXI RANK,LOAD,TURN LEFT INTO JEWEL STREET,PROCEED AND TURN LEFT INTO KWAGA ROAD,TURN LEFT INTO ISCOR TAXI RANK DROP OFF AND LOAD,TURN RIGHT INTO MAUNDE STREET,DROP OFF ONLY,PROCEED AND DROP OFF INTO BRAZAVILLE,EXTENTION 6,DROP OFF ONLY,EXTERNTION 17, PHOMOLONG DROP OFF ONLY,JOIN MAUNDE STREET, ENTER MPHALANE MAIN TAXI RANK.

7.1.1.1 MPHALANE MAIN TAXI RANK (Origin), VANDERWALT STREET TAXI RANK (Destination) -GPTSHASTOA0202(1000K01000LC00052575)FROM MPHALANE MAIN TAXI RANK,LOAD,TURN RIGHT INTO MAUNDE STREET,TURN LEFT INTO KWAGGA ROAD,TURN RIGHT INTO SOUTER STREET,DROP OFF AND LOAD,JOIN SCHUMAN STREET,DROP OFF ONLY,PROCEED ,TURN LEFT INTO DU-TOIT STREET,DROP OFF,TURN LEFT INTO PRETORIUS STREET,TURN RIGHT INTO WANDER-WALT STREET, WANDER WALT TAXI

RANK.

RETURN:

FROM WANDER- WALT MAIN TAXI RANK,LOAD,TURN LEFT INTO PROES STREET,TURN LEFT INTO SCHURBAT STREET,TURN RIGHT INTO SKINNNER STREET, JOIN MICHEL STREET,DROP OFF AND LOAD,TURN LEFT INTO KWAGGA ROAD,DROP OFF AND LOAD,TURN RIHGT INTO MAUNDE STREET,ENTER MPHALANE MAIN TAXI RANK.

ALTERNATIVE RETURN:

FROM WANDER- WALT MAIN TAXI RANK,LOAD,TURN LEFT INTO PROES STREET,RIGHT INTO DF MALAN ROAD TURN LEFT INTO VOM-HAGEN STREET,JOIN N4 PROCEED INTO KWAGGA PLAZAAR,OFF-RAMP AND JOIN ACADIAN STREET,PROCEED INTO KALAFONG HOSPITAL ,DROP OFF ONLY,TURN RIGHT INTO MORWE STREET,TURN LEFT INTO KOMANE STREET,TURN RIGHT INTO RAMUSHU STREET,DROP OFF ONLY,TURN LEFT INTO SEKHU STREET,TURN RIGHT INTO RAMOKGOPA STREET,ENTER MPHALANE MAIN TAXI RANK.

7.1.1.1 MPHALANE MAIN TAXI RANK (Origin), BLOED STREET RETAIL PARK MAIN TAXI RANK (Destination) -GPTSHASTOA0201A1(1000K01001Q500052574)ALTERNATIVE:A1

FROM MPHALANE MAIN TAXI RANK,LOAD,TURN RIGHT INTO R104,TURN LEFT INTO PAND ROAD,DROP OFF AND LOAD,PROCEED TO LUITUS TURN RIGHT INTO ARCADIAN,OFFRAMP INTO N4 TO KWAGAA PLAZA,JOIN VOM HAGEN STREET,TURN RIGHT DF MALN ,TURN LEFT INTO STRUBEN STREET,TURN RIGHT INTO SHURBAT STREET,TURN LEFT INTO VERMEULIN STREET,TURN LEFT INTO DU-TOIT STREET,ENTER BLOED STREET RETAIL PARK MAIN TAXI RANK.

RETURN:

FROM PRETORIA RETAIL PARK MAIN TAXI RANK,LOAD,TURN LEFT INTO BLOED STREET,TURN LEFT INTO DF MALAN ROAD,TURN LEFT INTO VOM-HAGEN STREET,JOIN N4,OFF-RAMP JOIN ARCADIAN STREET,PROCEED TURN LEFT INTO LAUTUS STREET,PASS LUITUS SECTION JOIN R104,DROP OFF,TURN LEFT INTO MASUPA STREET,ENTRE MPHALANE MAIN TAXI RANK.

7.1.1.1 MPHALANE MAIN TAXI RANK (Origin), BLOED STREET RETAIL PARK MAIN TAXI RANK (Destination) -GPTSHASTOA0201(1000K01001Q500052573)FROM MPHALANE MAIN TAXI RANK,LOAD,TURN INTO RIGHT INTO MAUNDE STREET,TURN LEFT INTO HLAHLA STREET,TURN RIGHT INTO MAREKA STREET,JOIN SEISO STREET,TURN RIGHT INTO R104, PROCEED ,DROP OFF AND LOAD,TURN LEFT INTO BOOM STREET,TURN LEFT INTO ANDRIES STREET,TURN RIGHT INTO VERMEULIN STREET,TURN LEFT INTO DU-TOIT STREET, ENTER BLOED STREET RETAIL PARK MAIN TAXI RANK.

RETURN:

FROM PRETORIA RETAIL PARK MAIN TAXI RANK,LOAD,TURN LEFT INTO BLOED STREET,TURN LEFT INTO DF MALAN ROAD,TURN RIGHT INTO R104, DROP OFF AND LOAD,PROCEED STRAIGHT,TURN LEFT INTO SEISO STREET,JOIN MAREKA STREET,TURN LEFT INTO HLAHLA STREET, TURN RIGHT MAUNDE STREET,DROP OFF AND LOAD,PROCEED INTO EXTENTION 6,7,17 DROP OFF ONLY,RETURN BACK TO MPHALANE MAIN TAXI RANK.

1) AOGPGP0117894 2) ALPHONSINA LONIA MTETWA 3 6208230327085	 86 MAUNDE STREET, ATTERIDGEVILLE, TSHWANE, 0008 Atteridgeville Saulsville Taxi Owners Association
4) not available New OL	5) 1 x 15 (Seating)
6)	Gazette Number: GPGTSHW 703 (12 Jan 2016)

7.1.) Proposed List of Routes

7.1.1.) Minibus taxi-type service

7.1.1.1. MPHALANE MAIN TAXI RANK (Origin), BLOED STREET RETAIL PARK MAIN TAXI RANK (Destination) -GPTSHASTOA0201(1000K01001Q500052573)FROM MPHALANE MAIN TAXI RANK,LOAD,TURN INTO RIGHT INTO MAUNDE STREET,TURN LEFT INTO HLAHLA STREET,TURN RIGHT INTO MAREKA STREET,JOIN SEISO STREET,TURN RIGHT INTO R104, PROCEED ,DROP OFF AND LOAD,TURN LEFT INTO BOOM STREET,TURN LEFT INTO ANDRIES STREET,TURN RIGHT INTO VERMEULIN STREET,TURN LEFT INTO DU-TOIT STREET, ENTER BLOED STREET RETAIL PARK MAIN TAXI RANK.

RETURN:

FROM PRETORIA RETAIL PARK MAIN TAXI RANK,LOAD,TURN LEFT INTO BLOED STREET,TURN LEFT INTO DF MALAN ROAD,TURN RIGHT INTO R104, DROP OFF AND LOAD,PROCEED STRAIGHT,TURN LEFT INTO SEISO STREET,JOIN MAREKA STREET,TURN LEFT INTO HLAHLA STREET, TURN RIGHT MAUNDE STREET,DROP OFF AND LOAD ,PROCEED INTO EXTENTION 6,7,17 DROP OFF ONLY,RETURN BACK TO MPHALANE MAIN TAXI RANK.

7.1.1.2. MPHALANE MAIN TAXI RANK (Origin), BLOED STREET RETAIL PARK MAIN TAXI RANK (Destination) -GPTSHASTOA0201A1(1000K01001Q500052574)ALTERNATIVE:A1

FROM MPHALANE MAIN TAXI RANK,LOAD,TURN RIGHT INTO R104,TURN LEFT INTO PAND ROAD,DROP OFF AND LOAD,PROCEED TO LUITUS TURN RIGHT INTO ARCADIAN,OFFRAMP INTO N4 TO KWAGAA PLAZA,JOIN VOM HAGEN STREET,TURN RIGHT DF MALN ,TURN LEFT INTO STRUBEN STREET,TURN RIGHT INTO SHURBAT STREET,TURN LEFT INTO VERMEULIN STREET,TURN LEFT INTO DU-TOIT STREET,ENTER BLOED STREET RETAIL PARK MAIN TAXI RANK.

RETURN:

FROM PRETORIA RETAIL PARK MAIN TAXI RANK,LOAD,TURN LEFT INTO BLOED STREET,TURN LEFT INTO DF MALAN ROAD,TURN LEFT INTO VOM-HAGEN STREET,JOIN N4,OFF-RAMP JOIN ARCADIAN STREET,PROCEED TURN LEFT INTO LAUTUS STREET,PASS LUITUS SECTION JOIN R104,DROP OFF,TURN LEFT INTO MASUPA STREET,ENTRE MPHALANE MAIN TAXI RANK.

7.1.1.3. MPHALANE MAIN TAXI RANK (Origin), VANDERWALT STREET TAXI RANK (Destination) -GPTSHASTOA0202(1000K01000LC00052575)FROM MPHALANE MAIN TAXI RANK,LOAD,TURN RIGHT INTO MAUNDE STREET,TURN LEFT INTO KWAGGA ROAD,TURN RIGHT INTO SOUTER STREET,DROP OFF AND LOAD,JOIN SCHUMAN STREET,DROP OFF ONLY,PROCEED ,TURN LEFT INTO DU-TOIT STREET,DROP OFF,TURN LEFT INTO PRETORIUS STREET,TURN RIGHT INTO WANDER-WALT STREET, WANDER WALT TAXI RANK.

RETURN:

FROM WANDER- WALT MAIN TAXI RANK,LOAD,TURN LEFT INTO PROES STREET,TURN LEFT INTO SCHURBAT STREET,TURN RIGHT INTO SKINNNER STREET, JOIN MICHEL STREET,DROP OFF AND LOAD,TURN LEFT INTO KWAGGA ROAD,DROP OFF AND LOAD,TURN RIHGT INTO MAUNDE STREET,ENTER MPHALANE MAIN TAXI RANK.

ALTERNATIVE RETURN:

FROM WANDER- WALT MAIN TAXI RANK,LOAD,TURN LEFT INTO PROES STREET,RIGHT INTO DF MALAN ROAD TURN LEFT INTO VOM-HAGEN STREET,JOIN N4 PROCEED INTO KWAGGA PLAZAAR,OFF-RAMP AND JOIN ACADIAN STREET,PROCEED INTO KALAFONG HOSPITAL ,DROP OFF ONLY,TURN RIGHT INTO MORWE STREET,TURN LEFT INTO KOMANE STREET,TURN RIGHT INTO RAMUSHU STREET,DROP OFF ONLY,TURN LEFT INTO SEKHU STREET,TURN RIGHT INTO RAMOKGOPA STREET,ENTER MPHALANE MAIN TAXI RANK.

7.1.1.4. ATTERIDGEVILLE MPHALANE MAIN TAXI RANK (Origin), LAUDIUM MAIN TAXI RANK (Destination) -GPTSHASTOA0203(1000JT1001QF00052576)FROM MPHALANE MAIN TAXI RANK,LOAD,TURN RIGHT INTO MAUNDE STREET,PROCEED STRAIGHT INTO ISCOR TAXI RANK DROP ONLY,ALONG THE ROUTE OF DROP OFF AND LOAD,TURN LEFT INTO KWAGA ROAD,TURN RIGHT INTO TRANSORANGE STREET,DROP OFF AND LOAD,TURN LEFT INTO KWAGA ROAD,TURN RIGHT INTO JEWEL STREET,TURN RIGHT INTO TANGERINE STREET,PROCEED STRAIGHT TO 9TH STREET,ENTER LAUDIUM MAIN TAXI RANK.

RETURN:

FROM LAUDIUM MAIN TAXI RANK,LOAD,TURN LEFT INTO JEWEL STREET,PROCEED AND TURN LEFT INTO KWAGA ROAD,TURN LEFT INTO ISCOR TAXI RANK DROP OFF AND LOAD,TURN RIGHT INTO MAUNDE STREET,DROP OFF ONLY,PROCEED AND DROP OFF INTO BRAZAVILLE,EXTENTION 6,DROP OFF ONLY,EXTERNTION 17, PHOMOLONG DROP OFF ONLY,JOIN MAUNDE STREET, ENTER MPHALANE MAIN TAXI RANK.

- 7.1.1.5. MPHALANE MAIN TAXI RANK (Origin), ISCOR MAIN TAXI RANK (Destination) -GPTSHASTOA0204(1000K01000K900052581)FROM MPHALANE MAIN TAXI RANK,TURN RIGHT INTO MAUNDE STREET,PROCEED STRAIGHT TURN LEFT INTO SEKHU STREET,TURN RIGHT INTO MORWE STREET,TURN LEFT INTO TLOU STREET,TURN RIGHT INTO R104,TURN LEFT INTO CITRON STREET,TURN LEFT INTO MAKHOSONKE STREET,TURN LEFT INTO R104,TURN LEFT INTO STREET,TURN LEFT INTO TLOU STREET,TURN RIGHT INTO R0104,TURN LEFT INTO SEKHU STREET,TURN LEFT INTO TLOU STREET,TURN RIGHT INTO MORWE STREET,TURN LEFT INTO SEKHU STREET,TURN LEFT INTO MAUNDE STREET,PROCEED STRAIGHT INTO ISCOR MAIN TAXI RANK, RETURN SAME ROUTE
- 7.1.1.6. ATTERIDGEVILLE MPHALANE MAIN TAXI RANK (Origin), SAUSVILLE STATION MAIN TAXI RANK (Destination) -GPTSHASTOA0205(1000JT1000K100052583)FROM ATTRIDGEVILLE MAIN TAXI RANK,LOAD,TURN LEFT INTO MAUNDE STREET,TURN RIGHT INTO MASUPA STREET,PROCEED STRAIGHT,PASS SAULSVILLE STATION,DROP OFF AND LOAD,TURN RIGHT INTO SEKHU STREET,DROP OFF AND LOAD,TURN RIGHT INTO MAUNDE STREET,ENTRE MPHALANE MAIN TAXI RANK.RETURN BACK USING THE SAME ROUTE
- 7.1.1.7. ATTERIDGEVILLE MPHALANE MAIN TAXI RANK (Origin), SAUSVILLE STATION MAIN TAXI RANK (Destination) -GPSHASTOA0205A1(1000JS1000K100052586)ALTERNATIVE:A1 FROM MPHALANE MAIN TAXI RANK ,LOAD,TURN LEFT INTO MAUNDE STREET,PROCEED STRAIGHT INTO PHOMOLONG SECTION,DROP OFF AND LOAD ,BRAZAVILLE, DROP OFF AND LOAD MABUNDA SECTION,DROP OFF AND LOAD,EXTENTION 17,DROP OFF AND LOAD,SUPERMAKET DROP OFF AND LOAD,TURN LEFT INTO MOJAJI STREET,TURN LEFT INTO TLHAKOLE STREET,TURN RIGHT INTO CHAUKE STREET, PROCEED TURN

LEFT INTO MASUPA STREET, PROCEED STRAIGHT INTO SAUSVILLE STATION. RETUN BACK SAME ROUTE. BACK TO MPHALANE MAIN TAXI RANK.

- 7.1.1.8. MPHALANE MAIN TAXI RANK (Origin), KALAFONG HOSPITAL TAXI RANK (Destination) -GPTSHASTOA0206(1000K01000K300052588)FROM MPHALANE MAIN TAXI RANK, ,TURN LEFT INTO MAUNDE STREET,TURN LEFT INTO KHOZA STREET,DROP OFF AND LOAD,PROCEED STRAIGHT TO TECHNICAL,DROP OFF AND LOAD,TURN RIGHT INTO KALAFONG MAIN TAXI RANK,RETURN BACK SAME ROUTE TO MPHALANE MAIN TAXI RANK
- 7.1.1.9. MPHALANE MAIN TAXI RANK (Origin), KALAFONG HOSPITAL TAXI RANK (Destination) -GPTSHASTOA0206A1(1000K01000K300052589)ALTERNATIVE A1: FROM MPHALANE MAIN TAXI RANK,LOAD,TURN RIGHT INTO MAUNDE STREET,DROP OFF AND LOAD,TURN LEFT INTO HLAHLA STREET,TURN RIGHT INTO MAREKA STREET,JOIN SEEISO STREET,DFROP OFF AND LOAD,TURN RIGHT INTO KALAFONG HOSPITAL,DROP OFF AND LOAD,RETURN BACK SAME ROUTE TO MPHALANE MAIN TAXI RANK
- 7.1.1.1 MPHALANE MAIN TAXI RANK (Origin), LAUDIUM MAIN TAXI RANK (Destination) -GPTSHASTOA0207(1000K01001QF00052590)FROM MPHALANE MAIN TAXI RANK,LOAD,TURN INTO RIGHT INTO MAUNDE STREET,DROP OFF AND LOAD,TURN RIGHT INTO KWAGA ROAD,TURN RIGHT INTO SCHURINEBERG STREET,ENTRE LADIUM MAIN TAXI RANK

RETURN:

FROM LAUDIUM MAIN TAXI RANK,LOAD,TURN RIGHT INTO SCHURINEBERG STREET,TURN LEFT INTO KWAGA ROAD,TURN LEFT INTO MAUNDE STREET,DROP OFF AND LOAD,PROCEED INTO EXTENTION 6,7,17,DROP OFF AND LOAD,RETURN BACK TO MPHALANE MAIN TAXI RANK.

- 7.1.1.1 MPHALANE MAIN TAXI RANK (Origin), ATTERIDGEVILLE STATION TAXI RANK (Destination) -GPTSHASTOA0208(1000K01000JT00052592)FROM MPHALANE MAIN TAXI RANK,TURN RIGHT INTO MAUNDE STREET,TURN RIGHT INTO HLAHLA STREER,PROCEED STRAIGHT TURN LEFT INTO LETSWALO STREET,TURN LEFT INTO MADIBA STREET,DROP OFF AND LOAD,TURN RIGHT INTO MAGOMBANE STREET,TURN LEFT INTO MAUNDE STREET,TURN RIGHT INTO HLAHLA STREET,PROCEED STRIAGHT INTO MORWE STREET,TURN LEFT INTO RIGHT ENTER ATTRIDGEVILLE STATION,DROP OFF AND LOAD,RETURN BACK SAME ROUTE BACK TO MPHALANE MAIN TAXI RANK.
- 7.1.1.1 MPHALANE MAIN TAXI RANK (Origin), EXTENSION 6,7&17;RAZAVILLE;PHOMOLONG (Destination) -GPTSHASTOA0209(1000K01000GX00052593)FROM MPHALANE MAIN TAXI RANK,TURN LEFT INTO MAUNDE STREET,PROCEED,PASS PHOMOLONG SECTION,DROP OFF AND LOAD,BRAZAVILLE,SUPERMARKET DROP OFF AND LOAD,TURN LEFT INTO MASUPA STREET,TURN RIGHT INTO RAMOKGOPA STREET DROP OFF AND LOAD,TURN LEFT INTO KOMANE STREET,TURN RIGHT INTO MORWE STREET,RETURN BACK SAME ROUTE TO MPHALANE MAIN TAXI RANK.
- 7.1.1.1 MPHALANE MAIN TAXI RANK (Origin), PRETORIA RETAIL PARK MAIN TAXI RANK (Destination) -GPTSHASTOA0210(1000K01001MX00052594)FROM MPHALANE MAIN TAXI RANK,TURN LEFT INTO MASUPA STREET,TURN RIGHT INTO CHURCH STREET (R104),TURN LEFT INTO DF MALAN ROAD,TURN RIGHT INTO BOOM STREET,TURN LEFT INTO MARABASTARD MAIN TAXI RANK,DROP OFF ONLY,TURN RIGHT INTO ANDRIES STREET,TURN LEFT INTO VERMEULIN STREET,TURN LEFT INTO VANDER-WALT MAIN TAXI RANK.

RETURN:

FROM WANDER- WALT MAIN TAXI RANK,LOAD,TURN LEFT INTO PROED STREET,RIGHT INTO DF MALAN ROAD,OFF-RAMP INTO T.U.T,TURN LEFT INTO VAN-DEMBERG STREET,TURN RIGHT INTO STAATSARTILLERIE STREET,TURN LEFT INTO DUPLESSI STREET,TURN LEFT INTO ALBERTINO STREET,TURN RIGHT INTO MOKEL STREET,TURN LEFT INTO SECHARACHANG STREET,TURN RIGHT INTO N4,OFFRAMP INTO ARCADIAN STREET,TURN LEFT INTO LAUTUS STREET,PROCEED TO LAUTUAS EXTENTION,TURN RIGHT JOIN R104,TURN LEFT INTO MASUPA STREET,TURN RIGHT INTO MAUNDE STREET,JOIN R511,TURN LEFT INTO R512,TURN LEFT INTO R104, PROCEED INTO BROEDERSTROOM TAXI RANK,DROP OFF AND LOAD,PROCEED AND TURN RIGHT INTO MPHALANE MAIN TAXI RANK.

1) AOGPGP0117895 2) KOBELA ELIZABETH MOLEWA 1 8505020664082

4) not available New OL

6)

3) AD450 JEFFSVILLE, SAULSVILLE, TSHWANE, 0125 Atteridgeville Saulsville Taxi Owners Association
5) 1 x 15 (Seating)
Gazette Number: GPGTSHW 703 (12 Jan 2016)

7.1.) Proposed List of Routes

- 7.1.1.) Minibus taxi-type service
- 7.1.1.1. MPHALANE MAIN TAXI RANK (Origin), ISCOR MAIN TAXI RANK (Destination) -
 - GPTSHASTOA0204(1000K01000K900052581)FROM MPHALANE MAIN TAXI RANK,TURN RIGHT INTO MAUNDE STREET,PROCEED STRAIGHT TURN LEFT INTO SEKHU STREET,TURN RIGHT INTO MORWE STREET,TURN LEFT INTO TLOU STREET,TURN RIGHT INTO R104,TURN LEFT INTO CITRON STREET,TURN LEFT INTO MAKHOSONKE STREET,TURN LEFT INTO RUTH FIRST,JOIN CITRON STREET,TURN LEFT INTO TLOU STREET,TURN RIGHT INTO MORWE STREET,TURN LEFT INTO SEKHU STREET,TUNR LEFT INTO MAUNDE STREET,PROCEED STRAIGHT INTO ISCOR MAIN TAXI RANK, RETURN SAME ROUTE
- 7.1.1.2. ATTERIDGEVILLE MPHALANE MAIN TAXI RANK (Origin), SAUSVILLE STATION MAIN TAXI RANK (Destination) -GPTSHASTOA0205(1000JT1000K100052583)FROM ATTRIDGEVILLE MAIN TAXI RANK,LOAD,TURN LEFT INTO MAUNDE STREET,TURN RIGHT INTO MASUPA STREET,PROCEED STRAIGHT,PASS SAULSVILLE STATION,DROP OFF AND LOAD,TURN RIGHT INTO SEKHU STREET,DROP OFF AND LOAD,TURN RIGHT INTO MAUNDE STREET,ENTRE MPHALANE MAIN TAXI RANK.RETURN BACK USING THE SAME ROUTE
- 7.1.1.3. ATTERIDGEVILLE MPHALANE MAIN TAXI RANK (Origin), SAUSVILLE STATION MAIN TAXI RANK (Destination) -GPSHASTOA0205A1(1000JS1000K100052586)ALTERNATIVE:A1 FROM MPHALANE MAIN TAXI RANK ,LOAD,TURN LEFT INTO MAUNDE STREET,PROCEED STRAIGHT INTO PHOMOLONG SECTION,DROP OFF AND LOAD ,BRAZAVILLE, DROP OFF AND LOAD MABUNDA SECTION,DROP OFF AND LOAD,EXTENTION 17,DROP OFF AND LOAD,SUPERMAKET DROP OFF AND LOAD,TURN LEFT INTO MOJAJI STREET,TURN LEFT INTO TLHAKOLE STREET,TURN RIGHT INTO CHAUKE STREET, PROCEED TURN LEFT INTO MASUPA STREET,PROCEED STRAIGHT INTO SAUSVILLE STATION.RETUN BACK SAME ROUTE. BACK TO MPHALANE MAIN TAXI RANK.
- 7.1.1.4. MPHALANE MAIN TAXI RANK (Origin), LAUDIUM MAIN TAXI RANK (Destination) -GPTSHASTOA0207(1000K01001QF00052590)FROM MPHALANE MAIN TAXI RANK,LOAD,TURN INTO RIGHT INTO MAUNDE STREET,DROP OFF AND LOAD,TURN RIGHT INTO KWAGA ROAD,TURN RIGHT INTO SCHURINEBERG STREET,ENTRE LADIUM MAIN TAXI RANK

RETURN:

FROM LAUDIUM MAIN TAXI RANK,LOAD,TURN RIGHT INTO SCHURINEBERG STREET,TURN LEFT INTO KWAGA ROAD,TURN LEFT INTO MAUNDE STREET,DROP OFF AND LOAD,PROCEED INTO EXTENTION 6,7,17,DROP OFF AND LOAD,RETURN BACK TO MPHALANE MAIN TAXI RANK.

- 7.1.1.5. MPHALANE MAIN TAXI RANK (Origin), KALAFONG HOSPITAL TAXI RANK (Destination) -GPTSHASTOA0206A1(1000K01000K300052589)ALTERNATIVE A1: FROM MPHALANE MAIN TAXI RANK,LOAD,TURN RIGHT INTO MAUNDE STREET,DROP OFF AND LOAD,TURN LEFT INTO HLAHLA STREET,TURN RIGHT INTO MAREKA STREET,JOIN SEEISO STREET,DFROP OFF AND LOAD,TURN RIGHT INTO KALAFONG HOSPITAL,DROP OFF AND LOAD,RETURN BACK SAME ROUTE TO MPHALANE MAIN TAXI RANK
- 7.1.1.6. MPHALANE MAIN TAXI RANK (Origin), KALAFONG HOSPITAL TAXI RANK (Destination) -GPTSHASTOA0206(1000K01000K300052588)FROM MPHALANE MAIN TAXI RANK, ,TURN LEFT INTO MAUNDE STREET,TURN LEFT INTO KHOZA STREET,DROP OFF AND LOAD,PROCEED STRAIGHT TO TECHNICAL,DROP OFF AND LOAD,TURN RIGHT INTO KALAFONG MAIN TAXI RANK,RETURN BACK SAME ROUTE TO MPHALANE MAIN TAXI RANK
- 7.1.1.7. ATTERIDGEVILLE MPHALANE MAIN TAXI RANK (Origin), LAUDIUM MAIN TAXI RANK (Destination) -GPTSHASTOA0203(1000JT1001QF00052576)FROM MPHALANE MAIN TAXI RANK,LOAD,TURN RIGHT INTO MAUNDE STREET,PROCEED STRAIGHT INTO ISCOR TAXI RANK DROP ONLY,ALONG THE ROUTE OF DROP OFF AND LOAD,TURN LEFT INTO KWAGA ROAD,TURN RIGHT INTO TRANSORANGE STREET,DROP OFF AND LOAD,TURN LEFT INTO KWAGA ROAD,TURN RIGHT INTO JEWEL STREET,TURN RIGHT INTO TANGERINE STREET,PROCEED STRAIGHT TO 9TH STREET,ENTER LAUDIUM MAIN TAXI RANK.

RETURN:

FROM LAUDIUM MAIN TAXI RANK,LOAD,TURN LEFT INTO JEWEL STREET,PROCEED AND TURN LEFT INTO KWAGA ROAD,TURN LEFT INTO ISCOR TAXI RANK DROP OFF AND LOAD,TURN RIGHT INTO MAUNDE STREET,DROP OFF ONLY,PROCEED AND DROP OFF INTO BRAZAVILLE,EXTENTION 6,DROP OFF ONLY,EXTERNTION 17, PHOMOLONG DROP OFF ONLY,JOIN MAUNDE STREET, ENTER MPHALANE MAIN TAXI RANK.

7.1.1.8. MPHALANE MAIN TAXI RANK (Origin), VANDERWALT STREET TAXI RANK (Destination) -GPTSHASTOA0202(1000K01000LC00052575)FROM MPHALANE MAIN TAXI RANK,LOAD,TURN RIGHT INTO MAUNDE STREET,TURN LEFT INTO KWAGGA ROAD,TURN RIGHT INTO SOUTER STREET,DROP OFF AND LOAD,JOIN SCHUMAN STREET,DROP OFF ONLY,PROCEED ,TURN LEFT INTO DU-TOIT STREET,DROP

OFF, TURN LEFT INTO PRETORIUS STREET, TURN RIGHT INTO WANDER-WALT STREET, WANDER WALT TAXI RANK.

RETURN:

FROM WANDER- WALT MAIN TAXI RANK,LOAD,TURN LEFT INTO PROES STREET,TURN LEFT INTO SCHURBAT STREET,TURN RIGHT INTO SKINNNER STREET, JOIN MICHEL STREET,DROP OFF AND LOAD,TURN LEFT INTO KWAGGA ROAD,DROP OFF AND LOAD,TURN RIHGT INTO MAUNDE STREET,ENTER MPHALANE MAIN TAXI RANK.

ALTERNATIVE RETURN:

FROM WANDER- WALT MAIN TAXI RANK,LOAD,TURN LEFT INTO PROES STREET,RIGHT INTO DF MALAN ROAD TURN LEFT INTO VOM-HAGEN STREET,JOIN N4 PROCEED INTO KWAGGA PLAZAAR,OFF-RAMP AND JOIN ACADIAN STREET,PROCEED INTO KALAFONG HOSPITAL ,DROP OFF ONLY,TURN RIGHT INTO MORWE STREET,TURN LEFT INTO KOMANE STREET,TURN RIGHT INTO RAMUSHU STREET,DROP OFF ONLY,TURN LEFT INTO SEKHU STREET,TURN RIGHT INTO RAMOKGOPA STREET,ENTER MPHALANE MAIN TAXI RANK.

7.1.1.9. MPHALANE MAIN TAXI RANK (Origin), BLOED STREET RETAIL PARK MAIN TAXI RANK (Destination) -GPTSHASTOA0201A1(1000K01001Q500052574)ALTERNATIVE:A1

FROM MPHALANE MAIN TAXI RANK, LOAD, TURN RIGHT INTO R104, TURN LEFT INTO PAND ROAD, DROP OFF AND LOAD, PROCEED TO LUITUS TURN RIGHT INTO ARCADIAN, OFFRAMP INTO N4 TO KWAGAA PLAZA, JOIN VOM HAGEN STREET, TURN RIGHT DF MALN, TURN LEFT INTO STRUBEN STREET, TURN RIGHT INTO SHURBAT STREET, TURN LEFT INTO VERMEULIN STREET, TURN LEFT INTO DU-TOIT STREET, ENTER BLOED STREET RETAIL PARK MAIN TAXI RANK.

RETURN:

FROM PRETORIA RETAIL PARK MAIN TAXI RANK,LOAD,TURN LEFT INTO BLOED STREET,TURN LEFT INTO DF MALAN ROAD,TURN LEFT INTO VOM-HAGEN STREET,JOIN N4,OFF-RAMP JOIN ARCADIAN STREET,PROCEED TURN LEFT INTO LAUTUS STREET,PASS LUITUS SECTION JOIN R104,DROP OFF,TURN LEFT INTO MASUPA STREET,ENTRE MPHALANE MAIN TAXI RANK.

7.1.1.1 MPHALANE MAIN TAXI RANK (Origin), BLOED STREET RETAIL PARK MAIN TAXI RANK (Destination) -GPTSHASTOA0201(1000K01001Q500052573)FROM MPHALANE MAIN TAXI RANK,LOAD,TURN INTO RIGHT INTO MAUNDE STREET,TURN LEFT INTO HLAHLA STREET,TURN RIGHT INTO MAREKA STREET,JOIN SEISO STREET,TURN RIGHT INTO R104, PROCEED ,DROP OFF AND LOAD,TURN LEFT INTO BOOM STREET,TURN LEFT INTO ANDRIES STREET,TURN RIGHT INTO VERMEULIN STREET,TURN LEFT INTO DU-TOIT STREET, ENTER BLOED STREET RETAIL PARK MAIN TAXI RANK.

RETURN:

FROM PRETORIA RETAIL PARK MAIN TAXI RANK,LOAD,TURN LEFT INTO BLOED STREET,TURN LEFT INTO DF MALAN ROAD,TURN RIGHT INTO R104, DROP OFF AND LOAD,PROCEED STRAIGHT,TURN LEFT INTO SEISO STREET,JOIN MAREKA STREET,TURN LEFT INTO HLAHLA STREET, TURN RIGHT MAUNDE STREET,DROP OFF AND LOAD ,PROCEED INTO EXTENTION 6,7,17 DROP OFF ONLY,RETURN BACK TO MPHALANE MAIN TAXI RANK.

- 7.1.1.1 MPHALANE MAIN TAXI RANK (Origin), ATTERIDGEVILLE STATION TAXI RANK (Destination) -GPTSHASTOA0208(1000K01000JT00052592)FROM MPHALANE MAIN TAXI RANK,TURN RIGHT INTO MAUNDE STREET,TURN RIGHT INTO HLAHLA STREER,PROCEED STRAIGHT TURN LEFT INTO LETSWALO STREET,TURN LEFT INTO MADIBA STREET,DROP OFF AND LOAD,TURN RIGHT INTO MAGOMBANE STREET,TURN LEFT INTO MAUNDE STREET,TURN RIGHT INTO HLAHLA STREET,PROCEED STRIAGHT INTO MORWE STREET,TURN RIGHT ENTER ATTRIDGEVILLE STATION,DROP OFF AND LOAD,RETURN BACK SAME ROUTE BACK TO MPHALANE MAIN TAXI RANK.
- 7.1.1.1 MPHALANE MAIN TAXI RANK (Origin), EXTENSION 6,7&17;RAZAVILLE;PHOMOLONG (Destination) -GPTSHASTOA0209(1000K01000GX00052593)FROM MPHALANE MAIN TAXI RANK,TURN LEFT INTO MAUNDE STREET,PROCEED,PASS PHOMOLONG SECTION,DROP OFF AND LOAD,BRAZAVILLE,SUPERMARKET DROP OFF AND LOAD,TURN LEFT INTO MASUPA STREET,TURN RIGHT INTO RAMOKGOPA STREET DROP OFF AND LOAD,TURN LEFT INTO KOMANE STREET,TURN RIGHT INTO MORWE STREET,RETURN BACK SAME ROUTE TO MPHALANE MAIN TAXI RANK.
- 7.1.1.1 MPHALANE MAIN TAXI RANK (Origin), PRETORIA RETAIL PARK MAIN TAXI RANK (Destination) -GPTSHASTOA0210(1000K01001MX00052594)FROM MPHALANE MAIN TAXI RANK,TURN LEFT INTO MASUPA STREET,TURN RIGHT INTO CHURCH STREET (R104),TURN LEFT INTO DF MALAN ROAD,TURN RIGHT INTO BOOM STREET,TURN LEFT INTO MARABASTARD MAIN TAXI RANK,DROP OFF ONLY,TURN RIGHT INTO ANDRIES STREET,TURN LEFT INTO VERMEULIN STREET,TURN LEFT INTO VANDER-WALT MAIN TAXI RANK.

RETURN:

FROM WANDER- WALT MAIN TAXI RANK, LOAD, TURN LEFT INTO PROED STREET, RIGHT INTO DF MALAN

ROAD,OFF-RAMP INTO T.U.T,TURN LEFT INTO VAN-DEMBERG STREET,TURN RIGHT INTO STAATSARTILLERIE STREET,TURN LEFT INTO DUPLESSI STREET,TURN LEFT INTO ALBERTINO STREET,TURN RIGHT INTO MOKEL STREET,TURN LEFT INTO SECHARACHANG STREET,TURN RIGHT INTO N4,OFFRAMP INTO ARCADIAN STREET,TURN LEFT INTO LAUTUS STREET,PROCEED TO LAUTUAS EXTENTION,TURN RIGHT JOIN R104,TURN LEFT INTO MASUPA STREET,TURN RIGHT INTO MAUNDE STREET,JOIN R511,TURN LEFT INTO R512,TURN LEFT INTO R104, PROCEED INTO BROEDERSTROOM TAXI RANK,DROP OFF AND LOAD,PROCEED AND TURN RIGHT INTO MPHALANE MAIN TAXI RANK.

1) AOGPGP0117901 2) S MOKWELE 6209010728088 3	 PO Box 1649, Hammanskraal, Tshwane, 0400 GAMOKONE STINKWATER HAMMANSKRAAL TAXI ASSOCIATION.
4) not available New OL	5) 1 x 15 (Seating)
6)	Gazette Number: GPGTSHW 703 (12 Jan 2016)
7.1.) Proposed List of Routes	

7.1.1.) Minibus taxi-type service

7.1.1.1. MARABASTAD MAIN TAXI RANK (Origin), Postmasburg Taxi Rank (Destination) -GPTSH(GSHTA)1289INP(1001IF9001DM10181013)FROM MARABASTAD TAXI RANK, LOAD, PROCEED TO SEVENTH STREET, TURN RIGHT INTO BLOED
STREET, TURN RIGHTI INTO N1, TURN LEFT INTO N14 PROCEED STRAIGHT AND TURN RIGHT INTO KRUGERSDORP TO VENTERSDORP (N.WEST)PROCEED WITH N14 TO OLIFANTSHOEK, PROCEED STRAGHT TO POSTMASBURG TAXI RANK.
ALTINATIVE ROUTE: FROM N1 TURN LEFT INTO N12, PROCEED AND OFFRAMP INTO R54, PROCEED TO BLOEMHOFF, PROCEED STRAIGHT TO WARRENTON, PROCEED AND TURN RIGHT INTO R374 TO BAKLY WEST, TURN RIGHT INTO R31 TO KURUMAN, PROCEED TO POSTMASBURG TAXI RANK OFF-LOAD AND LOAD, RETURN BACK THE SAME ROUTE.
No. Route Description Route Name National Route Code Board Route Code Route Nodes Printed

- 7.1.1.2. MARABASTAD MAIN TAXI RANK (Origin), HAMMANSKRAAL/(TEMBA CITY) MAIN TAXI RANK (Destination) -GPTSHGSHTA1201(1001IF1001MW00052375)FROM MARABASTAD TAXI RANK, LOAD, PROCEED TO SEVENTH STREET, TURN RIGHT INTO BLOED STREET, TURN RIGHTI INTO D.F. MALAN STREET, PROCEED AND TURN LEFT INTO PAULKRUGER STREET TURN RIGHT INTO (ROSSLYN ROAD) R101, PROCEED AND TURN LEFT TO HAMMANSKRAAL ROAD, OFFLOAD, , , PROCEED AND TURN LEFT INTO KUDUBE ROAD, PROCEED AND TURN RIGHT INTO JUBILEE ROAD, OFFLOAD, PROCEED TO TEMBA CITY SHOPPING CENTRE TEMPORARY ALLOCATED RANK, OFFLOAD, RETURN BACK TO JUBILEE ROAD AND TURN LEFT INTO KUDUBE ROAD PROCEED AND TURN RIGHT INTO R101, PASS HAMMANSKRAAL TAXI RANK, PROCEED WITH R101 UNTIL ROSSLYN ROAD, OFFLOAD AND LOAD, PROCEED AND TURN LEFT INTO PAUL KRUGER STREET, OFFLOAD AND LOAD, PROCEED TO WONDERBOOM OFFLOAD AND LOAD, PROCEED AND TURN RIGHT INTO D.F MALAN STREET, OFFLOAD AND LAOD, TURN LEFT INTO BOOM STREET, OFFLOAD, PROCEED AND TURN RIGHT INTO SCHURBART STREET, OFFLAOD, PROCEED AND TURN LEFT INTO VERMULEN STREET, OFFLOAD, PROCEED AND TURN LEFT INTO BEATRIX STREET, OFFLOAD, TURN LEFT INTO PROES STREET, PROCEED AND TURN RIGHT INTO DU TOIT STREET, PROCEED AND TURN LEFT INTO BLOED STREET, PROCEED AND TURN RIGHT INTO VADERWALDT STREET, PROCEED AND ENTER BLOED STREET TAXI RANK, OFFLOAD AND LOAD. NO LOADING OF PASSENGERS ON RETURN TRIP AT HAMMANSKRAAL TAXI RANK AND ON THE ROUTE IN HAMMANSKRAAL.
- 7.1.1.3. BAZAAR MAIN TAXI RANK (Origin), MAKAPANSTAD MAIN TAXI RANK (Destination) -GPTSH(GSHTA)1202(1001TA1001T400054323)FROM BAZAAR TAXI RANK,LOAD, PROCEED TO SEVENTH STREET,PROCEED AND TURN LEFT INTO BOOM STREET,PROCEED AND TURN LEFT INTO PAUL KRUGER STREET, PROCEED TO WONDERBOOM, OFFLOAD AND LOAD, PROCEED AND TURN LEFT INTO ROSSLYN ROAD, TURN RIGHT INTO SOUTPAN ROAD,OFFLOAD AND LOAD, PROCEED TO BLOCK R,OFFLOAD AND LOAD,PROCEED TO BLOCK V,OFFLOAD AND LOAD, PROCEED TO MOTLE, OFFLOAD AND LOAD, PROCEED TO SWARTDAM, OFFLOAD AND LOAD, PROCEED TO MAKAPANSTAD TAXI RANK, OFFLOAD AND LOAD.

RETURN BACK THE SAME ROUTE TO BAZAAR.

7.1.1.4. KOPANONG TAXI RANK (Origin), MABOPANE STATION MAIN TAXI RANK (Destination) -GPTSH(GSHTA)1205(1001T81001T900054324)FROM KOPANONG TAXI RANK, LOAD, PROCEED AND TURN LEFT INTO R101, TURN LEFT INTO KUDUBE ROAD, PROCEED TO KANAKA, OFFLOAD AND LOAD, PROCEED TO SEKAMPANENG, DROP OFF AND LOAD, PROCEED TO SUURMAN, DROP OFF AND LOAD, PROCEED TO DILOPYE DROP OFF AND LOAD , PROCEED TO STINKWATER ,DROP OFF AND LOAD, PROCEED TO EESTERUS DROP OFF AND LOAD, PROCEED TO F4 DROP OFF AND LOAD PROCEED TO MABOPANE TAXI RANK DROP

OFF AND LOAD RETURN BACK THE SAME ROUTE

7.1.1.5. SOUTPAN MAIN TAXI RANK (Origin), TEMBA MAGISTRATE COURT TAXI RANK (Destination) -GPTSH(GSHTA)1204(1001T71001T600054325)FROM SOUTPAN TAXI RANK,LOAD, PROCEED TO SOUTPAN ROAD, PROCEED STRAIGHT TO MOTLE,OFFLOAD AND LOAD, PROCEED TO MOGOGELE,OFFLOAD AND LOAD, PROCEEDAND TURN LEFT INTO STINKWATER,OFFLOAD AND LAOD, PROCEED TO DILOPYE,OFFLOAD AND LAOD, PROCEED TO SUURMAN,OFFLOAD AND LOAD, PROCEED TO SEKAMPANENG,OFFLOAD AND LOAD, PROCEED TO TEMBA MAGISTRATE COURT, OFFLOAD AND LOAD.

RETURN THE SAME ROUTE.

7.1.1.6. BLOED STREET TAXI RANK (Origin), STINKWATER (Destination) -

GPTSHGSHTA1203(1001051001T500054683)FROM BLOED STREET MAIN TAXI RANK,LOAD, PROCEED AND TURN RIGHT INTO PAUL KRUGER STREET, OFFLOAD AND LOAD, PROCEED TO WONDERBOOM, OFFLOAD AND LOAD, PROCEED INTO ONDERSTEPOORT, INTO LEFT INTO ROSSLYN ROAD, TURN RIGHT INTO ROSSLYN ROAD, OFFLOAD AND LOAD, TURN RIGHT INTO SOUTPAN ROAD,PROCEED TO BLOCK R, OFFLOAD AND LOAD, TURN RIGHT INTO KUDUBE ROAD, OFFLOAD AND LOAD, PROCEED TO BLOCK T, OFFLOAD AND LOAD, PROCEED TO F4, PROCEED TO EERSTERUS, OFFLOAD AND LOAD, PROCEED TO MOGOGELO, OFFLOAD AND LOAD, PROCEED TO STINKWATER, OFFLOAD AND LOAD, PROCEED TO REFENTSE RDP SETLEMENT, OFFLOAD AND LOAD, PROCEED TO DILOPYE SUURMAN SKAMPANENG, OFF LOAD AND LOAD, PROCEED TO KANANA OFFLAOD AND LAOD.

RETURN BACK THE SAME WAY TO BLOED STREET MAIN TAXI I RANK.

- 7.1.1.7. MARABASTAD MAIN TAXI RANK (Origin), Moria City (Polokwane Rural) (Destination) -GPTSH(GSHTA)1208A(1001IF520AI810178617)FROM MARABASTAD TAXI RANK LOAD, PROCEED AND TURN LEFT INTO SENTH STREET, TURN LEFT TO BOOM STREET, PROCEED AND TURN LEFT INTO PAUL KRUGER STREET, TURN RIGHT INTO ROSSLYN ROAD, TURN LEFT INTO R101, PROCEED AND TURN LEFT INTO HAMMANSKRAAL TAXI RANK, LOAD AND OFFLOAD, PROCEED TO JOIN N1 NORTH, PROCEED TO MOKOPANE TAXI RANK OFFLOAD, PROCEED AND JOIN N1 AGAIN TO POLOKWANE, OFFRAMP INTO GROBLER STREET, PROCEED STRAIGHT TO MORIA CITY AND RETURN BACK THE SAME ROUTE
- 7.1.1.8. MARABASTAD MAIN TAXI RANK (Origin), Umtata Main Rank (Destination) -GPTSH(GSHTA)1207A(1001IF30014B10178613)FROM MARABASTAD BAZAAR TAXI RANK LOAD, TURN LEFT TO SEVENTH STREET, TURN LEFT INTO BOOM STREET, TURN RIGHT TO SCHUBART STREET, TURN LEFT TO SKINNER STREET, TURN RIGHT TO PAUL KRUGER STREET, TURN RIGHT TO SCHEIDING STREET, PROCEED TO BOSMAN STREET, TURN LEFT TO JACOB MARIE LOAD AT BOSMAN STATION TAXI RANK, PROCEED ON JACOB MARIE AND TURN LEFT TO N1, PROCEED TO M1 SOUTH AND PROCEED TO JOIN N1. PROCEED AND PASS KROONSTAD, VENTERSBURG, WELKOM, PROCCED TO WYNBURG, PROCEED TO BLOEMFONTEIN, OFFRAMP AND JOIN N6, PROCEED TO RIEDERSBURG DROP OFF, PROCEED AND PASS SMITHFIELD, ROUXVILLE, ALIWAL NORTH DROP OFF ALL THE WAY, PROCEED AND TURN LEFT INTO R56, PROCEED TO LADYGREY, BARKLEY EAST PROCEED TO ELLIOT OFF RAMP ALL THE WAY, PROCEED TO ENGCOBO, TURN LEFT INTO R61, TURN RIGHT INTO MADEIRA STREET, TURN LEFT INTO EAGLE STREET TEMPORARY ALLOCATED TAXI RANK, OFFLOAD AND LOAD. RETURN BACK THE SAME ROUTE.
- 7.1.1.9. HAMMANSKRAAL MAIN TAXI RANK (Origin), Thabazimbi (Thabazimbi) (Destination) -GPTSH(GSHTA)1208-INP(1001N15201JO10175864)FROM HAMMANSKRAAL TAXI RANK TO R101, PROCEED TURN LEFT AT BONACORD, PROCEED TURN RIGHT TO N4 ROAD PROCEED, TURN LEFT TO ROSLYN R566, TURN LEFT AGAIN, PROCEED ROSLYN, PROCEED STRAIGHT TO DE WILDT SETTLEMENT LOAD AND OFF LOAD, PROCEED TO BRITS AND TURN RIGHT AT R512, HENDRICVERVOED AVENUE, TURN RIGHT AT CROCODILE STREET TO BRITS TAXI RANK, LOAD AND OFF LOAD, RETURN SAME ROAD TO R566 PROCEED, TURN LEFT TO N4 ROAD PROCEED ,OFF RAMP AT SUN CITY ROAD, PROCEED, TURN RIGHT TO MAJAKANENG ROAD, PROCEED AND TURN RIGHT AT FOUR WAY STOP, JOIN NORTHEM ROAD, PROCEED TILL NORTHEM TAXI RANK, LOAD AND OFF LOAD, RETURN SAME ROADS LOAD AND OFF LOAD, PROCEED TO THABAZIMBI TAXI RANK, LOAD AND OFF LOAD. RETURN SAME ROADS LOAD AND OFF LOAD.
- 7.1.1.1 MARABASTAD MAIN TAXI RANK (Origin), Umtata Main Rank (Destination) -GPTSH(GSHTA)1207-INP(1001IF30014B10175863)FROM MARABASTAD BAZAAR TAXI RANK LOAD, TURN LEFT TO SEVENTH STREET, TURN LEFT INTO BOOM STREET, TURN RIGHT TO SCHUBART STREET, TURN LEFT TO SKINNER STREET, TURN RIGHT TO PAUL KRUGER STREET, TURN RIGHT TO SCHUBART STREET, PROCEED TO BOSMAN STREET, TURN LEFT TO JACOB MARIE LOAD AT BOSMAN STATION TAXI RANK, PROCEED ON JACOB MARIE AND TURN LEFT TO N1, PROCEED TO M1 SOUTH AND PROCEED TO JOIN N1. TOWARDS JOHANNESBURG, TAKE THE EXIT TOWARDS EASTERN BYPASS/N3, KEEP LEFT TOWARDS N3 EAST AND JOIN N3 EAST TOWARDS HEIDELBURG/DURBAN/ N17 SPRINGS, PROCEED STRAIGHT AND PASS HEIDELBERG, VILLIERS, WARDEN, HARRISMITH, ESCOURT, MOOI RIVER, HOWICK, PROCEED STRAIGHT AND TURN RIGHT INTO CITY STREET AT PETERMARITZBURG, PROCEED AND TURN LEFT INTO CHURCH STREET, PROCEED AND TURN RIGHT INTO R56, PROCEED STRAIGHT PASS RICHMOND, IXOPO,UMZIMKHULU DROP OFF AND

This gazette is also available free online at www.gpwonline.co.za

PROCEED STRAIGHT TO KOKSATAD DROP OFF. PROCEED TO MATATIELE DROP OFF AND RETURN TO KOKSTAD PROCEED AND JOIN N2 TOWARDS MT AYLIFF DROP OFF, MT FRERE DROP OFF, QUMBU DROP OFF, TSOLO DROP OFF PROCEED STRAIGHT INTO MADEIRA STREET, TURN LEFT INTO EAGLE STREET TEMPORALY ALLOCATED TAXI RANK, LOAD AND RETURN THE SAME ROUTE.

7.1.1.1 MARABASTAD MAIN TAXI RANK (Origin), Newcastle Taxi Rank (Destination) -

GPTSH(GSHTA)1206-INP(1001IF20018Z10175862)FROM MARABASTAD BAZAAR TAXI RANK LOAD. TURN LEFT TO SEVENTH STREET, TURN LEFT INTO BOOM STREET, TURN RIGHT TO SCHUBART STREET, TURN LEFT TO SKINNER STREET, TURN RIGHT TO PAUL KRUGER STREET, TURN RIGHT TO SCHEIDING STREET, PROCEED TO BOSMAN STREET, TURN LEFT TO JACOB MARIE LOAD AT BOSMAN STATION TAXI RANK, PROCEED ON JACOB MARIE AND TURN LEFT TO N1, PROCEED TO M1 SOUTH AND PROCEED TO N1,, ,TURN LEFT INTO M2 EAST, TURN LEFT INTO N3 , PROCEED AND TURN LEFT INTO R26 IN VILLIERS, TURN RIGHT INTO R103, PROCEED AND TURN LEFT INTO R543, TURN RIGHT INTO NEWCASTLE ROAD, PROCEED AND TURN RIGHT INTO VOLKRUST ROAD, TURN RIGHT INTO MURCHISON STREET, TURN RIGHT INTO VOORTREKKER ROAD, PROCEED AND ENTER NEWCASTLE MAIN TAXI RANK, DROP OFF AND LOAD, RETURN BACK USING THE SAME ROUTE

- 1) AOGPGP0117954 2) L.L NGCOBO 7001055500087 3) 349 KRUGER AVENUE, KLOOFSIEG-CENTURION, TSHWANE, 0046 Centurion Taxi Association 0 4) not available 5) 1 x 14 (Seating) New OL Gazette Number: GPGTSHW 703 (12 Jan 2016)
- 6)
- 7.1.) Proposed List of Routes
- 7.1.1.) Minibus taxi-type service
- 7.1.1.1. CENTURION CBD MAIN TAXI RANK (Origin), PRETORIA BLOED STREET RETAIL PARK MAIN TAXI RANK (Destination) - GPTSH(CETA)0801(1001U91001MX00055073)FROM CENTURION CBD MAIN TAXI RANK, LOAD, TURN LEFT INTO SOUTH STREET, PROCEED AND TURN RIGHT INTO GEHARD STREET, OFFLOAD AND LAOD PROCEED AND TUN LEFT INTO JEAN AVENUE, OFFLOAD AND LAOD, PROCEED AND TURN RIGHT INTO RABIE STREET, OFFLOAD AND LAOD, PROCEED TO CANTONMENT, OFFLOAD AND LOAD, PROCEED AND TURN NLEFT INTO BOTHA AVENUE, OFFLOAD AND LAOD, PROCEED WITH M18 TO PRETORIA, OFFLOAD AND LOAD, PROCEED TO RAILWAY STREET, PROCEED AND TURN LEFT INTO SCHEIDING STREET, OFFLOAD AND LOAD, PROCEEDANND TUR NRIGHT INTO BOSMAN STREET, OFFFLOAD AND LOAD, PROCEED AND TURN LEFT INTO BLOED STREET, OFFLPOAD AND LOAD, PROCEEDAND TURN RIGHT INTO POTGIETER STREET, OFFLOAD AND LAOD, TURN LEFT INTO BELLE OMBRE STATION, OFFLOAD, TURN LEFT INTO BOOM STREET, TURN LDFT INTO POTGIETER STREET, PROCEEDAND TURN RIGHT INTO BELLE OMBRE TAXI RANK, OFFLOAD AND LOAD, TURN LEFT INTO BOOM STREET, PROCEED AND TURN RIGHT INTO BLOED STREET RETAIL PARK. TAXI RANK, OFFLOAD AND LOAD. RETURN BACK TO BLOED STREET, TURN LEFT INTO ANDRIES STREET LOAD, PROCEED WITH ANDRIES STREET, TURN RIGHT INTO MINAAR, PROCEED AND TURN LEFT INTO PAUL KRUGER STREET, PROCEED TO SCHIEDING STREET, LOAD, PROCEED BACK TO CENTURION CBD MAIN TAXI RANK WITH THE SAME ROUTE. ROUTE 'A' WITHIN THE MUNICIPALITY BOUNDARIES OF CENTURION.
- 7.1.1.2. MARABASTAD/ BELLE OMBRE MAIN TAXI RANK (Origin), PIERRE VAN RYN SHOPPING CENTRE TAXI RANK (Destination) - GPTSH (CETA)0802(1001UA1001UB00055076)FROM MARABASTAD/ BELLE OMBRE, LOAD, TURN LEFT INTO BOOM STREET, TURN LEFT INTO POTGIETER STREET, PROCEED AND TURN RIGHT INTO BELLE OMBRE TAXI RANK, OFFLOAD AND LOAD, TURN LEFT INTO BOOM STREET, PROCEED AND TURN RIGHT INTO BLOED STREET RETAIL PARK TAXI RANK, OFFLOAD AND LOAD. RETURN BACK TO BLOED STREET, TURN LEFT INTO ANDRIES STREET, LOAD, PROCEED WITH ANDRIES STREET, TURN RIGHT INTO MINAAR, PROCEED AND TURN LEFT INTO PAUL KRUGER STREET, PROCEED TO SCHIEDING STREET, PROCED TO ANDRIES STREET, PROCEED TO NELSON MANDELA DRIVE/R21, PROCEED TO MONUMENT PARK, OFFLOAD AND LOAD, TURN LEFT INTO HANS STRIJDOM DRIVE, PROCEED AND TURN RIGHT INTO KIRRIE KLAPPER STREET, OFFLOAD AND LOAD, PROCEED TO PIERRE VAN RYNEVELDT SHOPPING CENTRE, OFFLOAD AND LOAD, PROCEED TO NELMAPIUS DRIVE AND BACK WITH RYNEVELD STREET, TURN RIGHT INTO DAN PIENAAR, OFFLOAD AND LOAD, AND TURN LEFT INTO KIRKNEST AND RETURN BACK TO MARABASTAD/ BELLE OMBRE TAXI RANK.
- 7.1.1.3. MARABASTAD/ BELLE OMBRE MAIN TAXI RANK (Origin), PINE DENE RAILWAY STATION TAXI RANK (Destination) - GPTSH(CETA)0803(1001UA1001UC00055079)FROM MARABASTAD/ BELLE OMBRE TAXI RANK, LOAD, TUR NLEFT ITO BOOM STREET, PROCEED TO BLOED STREET RETAIL PARK TAXI RANK OFFLOAD AND LOAD, PROCEED AND TURN LEFT INTO ANDRIES STREET TAXI RANK, OFFLOAD AND LAOD, PROCEED AND TURN RIGHT INTO MINAAR STEET, OFFLOAD AND LOAD, TURN LEFT INTO PAUL KRUGER STREET, OFFLOAD AND LOAD, PROCEED AND TURN RIGHT INTO ANDRIES STREET, TURN RIGHT INTO NELSON MANDELA DRIVE, OFFLOAD AND LOAD, PROCEED TO M18, OFFLOAD AT FOUNTAIN, PROCEED TO BOTHA AVENUE, OFFLOAD AND LOAD, PROCEED TO CENTURION STATION TAXI RANK, OFFLOAD AND LOAD, PROCEED TO DOREENKLOOF TAXI RANK, OFFLOAD AND LOAD, PROCEED TO IRENE STATION TAXI RANK, OFFLOAD AND LAOD, PROCEED AND ENTER PINEDENE RAILWAY STATION TAXI RANK, OFFLOAD AND LOAD.

RETURN BACK TO MARABASTAD/ BELLE OMBRE TAXI RANK.

7.1.1.4. CENTURION CBD MAIN TAXI RANK (Origin), CENTURION STATION TAXI RANK (Destination) -GPTSH(CETA)0804(1001U91001UD00055082)FROM CENTURION CBD MAIN TAXI RANK, LOAD, TURN LEFT INTO SOUTH STREET, TURN RIGHT INTO GEHARD STREET,OFFLOAD AND LAOD, PROCEED TO STATION ROAD,OFFLOAD AND LOAD, PROCEE AND ENTER CENTURION STATION TAXI RANK, OFFLOAD AND LOAD.

RETURN BACK WITH THE SAME ROUTE TO CENTURION CBD MAIN TAXI RANK.

7.1.1.5. CENTURION CBD MAIN TAXI RANK (Origin), CENTURION STATION TAXI RANK (Destination) -GPTSH(CETA)0804-A1(1001U91001UD00055084)ALTERNATIVE A1: FROM CENTURION STATION TAXI RANK, LOAD, TURN LEFT INTO LENCHEN STREET, PROCEED STRAIGHT WITH LENCHEN STREET, OFFLOAD AND LOAD ALL THE WAY, TURN LEDT INTO CLIFTEN STREET, TURN RIGHT INTO STATION ROAD, OFFLOAD AND LOAD, PROCEED STRAIGHT AND ENTER CENTURION STATION TAXI RANK, OFFLOAD AND LOAD.

RETURN BACK WITH THE SAME ROUTE TO CENTURION CBD MAIN TAXI RANK.

- 7.1.1.6. CENTURION CBD MAIN TAXI RANK (Origin), R21 BUSINESS PARK (Destination) -GPTSH(CETA)0805(1001U91001UE00055086)FROM CENTURION CBD MAIN TAXI RANK, LOAD, TURN RIGHT INTO SOUTH STREET, LEFT INTO JOHN VORSTER DRIVE, OFFLOAD AND LOAD, PROCED AND TUR NLEFT INTO NELMAPIUS ROAD, OFFFLOAD AND LOAD, PROCEED TO IRENE STATION TAXI RANK, OFFLOAD AND LOAD, TURN LEFT INTO NELMAPIUS ROAD, PROCEED STRAIGHT WHILE OFFLOAD AND LOADING ONT THE WAY, TURN LEFT INTO RYNEVELDT STREET, OFFLOAD AND LOAD, PROCEED TO RYNEVELDT SHOPPING CENTRE, OFFLOAD AND LOAD, RETURN BACK BY TURNING LEFT INTO NELMAPIUS STREET, OFFLOADING AND LOADING ALL THE WAY BACK TO CENTURION CBD MAIN TAXI RANK
- 7.1.1.7. CENTURION CBD MAIN TAXI RANK (Origin), OLIVENHOUTBOSCH TAXI RANK (Destination) -GPTSH(CETA)0806(1001U91001QK00055091)FROM CENTURION CBD MAIN TAXI RANK, LOAD, TURN LEFT INTO SOUTH EAST STREET, TURN RIGHT INTO LENCHEN STREET, TUR NLEFT INTO JOHN VORSTER DRIVE, TURN RIGHT INTO N1/KRUGERSDORP FREEWAY, TURN LEFT INTO R55, TURN RIGHT INTO OLIVENHOUTBOSCH EXT. 12 & 13, OFFLOAD AND LOAD, PROCEED AND ENTER OLIVENHOUTBOSCH TAXI RANK, OFFLOAD AND LOAD

RETURN BACK TO OLIVENHOUTBOSCH TAXI RANK WITH THE SAME ROUTE.

7.1.1.8. CENTURION CBD MAIN TAXI RANK (Origin), OLIVENHOUTBOSCH TAXI RANK (Destination) -GPTSH(CETA)0806.A1(1001U91001QK00055092)ALTERNATIVE A1: FROM CENTURION CBD MAIN TAXI RANK, LOAD, TURN LEFT INTO SOUTH EAST STREET, TURN LEFT INTO HENDRICK VERWOED DRIVE, OFFLOAD AND LOAD, PROCEED AND TURN RIGHT INTO WILLEM BOTHA STREET, OFFLOAD AND LOAD, PROCEED TURN LEFT INTO RUIMTE AND ROOIHUSKRAAL, OFFLOAD AND LOAD, PROCEED AND TURN LEFT INTO R55, OFFLOAD AN LOAD, PROCEED TO OLIVENHOUTBOSCH EXT. 12 & 13, OFFLOAD AND LOAD, PROCEED AND ENTER OLIVENHOUTBOSCH TAXI RANK, OFFLOAD AND LOAD.

RETURN BACK TO OLIVENHOUTBOSCH TAXI RANK WITH THE SAME ROUTE.

7.1.1.9. IRENE RAILWAY STATION TAXI RANK (Origin), HIGHVELD /TEKNOPARK (Destination) -GPTSH(CETA)0807(1000KT1001UF00055093)FROM IRENE RAILWAY STATION TAXI RANK, LOAD, TURN LEFT INTO M18, TURN RIGHT INTO NELMAPIUS DRIVE, TURN RIHGT INTO JIHN VORSTER DRIVE, OFFLOAD AND LOAD, TURN LEFT INTO OAK AVENUE, OFFLOAD AND LOAD, PROCEED TO 91 OAK AVENUE, OFFLOAD AND LOAD, RETURN BACK WITH OAK AVENUE, TURN LEFT INTO WITCH HEZEL AVENUE, OFFLOAD AND LOAD, PROCEED TO ECO SHOPPING COMPLEX, OFFLOAD AND LOAD.

RETURN WITH THE SAME ROUTE BACK TO IRENE RAILWAY STATION TAXI RANK.

7.1.1.1 IRENE RAILWAY STATION TAXI RANK (Origin), BRACKFONTEIN INFORMAL TAXI RANK (Destination) -GPTSH(CETA)0808(1000KT1001UG00055094)FROM IRENE RAILWAY STATION TAXI RANK, LOAD, TURN LEFT INTO M18, TURN RIGHT INTO NELMAPIUS DRIVE,OFFLOAD AND LOAD, PROCEED AND TURN LEFT INTO OLD JOHANNESBURG ROAD,OFFLOAD ND LOAD, TURN LEFT INTO BRACKFONTEIN, OFFLOAD AND LOAD, PROCEED AND TURN RIGHTOLIVENHOUTBOSCH M36, OFFLOAD AND LOAD, PROCEED TO CHECKERS WAREHOUSE, OFFLOAD AND LOAD.

RETURN BACK WITH THE SAME ROUTE, OLD JOHANNESBURG ROAD, PROCEED AND PASS NELMAPIUS, PROCEED TO GATEWAY INDUSTRIAL PARK, OFFLOAD AND LOAD, PROCEED STRAIGHT AND ENTER IRENE RAILWAY STATION TAXI RANK.

7.1.1.1 CENTURION CBD MAIN TAXI RANK (Origin), WIERDAPARK MAIN TAXI RANK (Destination) -GPTSH(CETA)0809(1001U91001QL00055095)FROM CENTURION CBD MAIN TAXI RANK, LOAD, TURN LEFT INTO SOUTH EAST STREET, TURN LEFT INTO HENDRICK VERWOED DRIVE, OFFLOAD AND LOAD, PROCEED AND TURN RIGHT INTO WILLEM BOTHA STREET, OFFLOAD AND LOAD, PROCEED TURN LEFT INTO RUIMTE AND ROOIHUSKRAAL, OFFLOAD AND LOAD, PROCEED AND ENTER WIERDA PARK TAXI RANK, OFFLOADA ND LOAD.

RETURN BACK TO CENTURION CBD MAIN TAXI RANK USING THE SAME ROUTE.

1) AOGPGP0117954 2) L.L NGCOBO 7001055500087	 349 KRUGER AVENUE, KLOOFSIEG-CENTURION,
2	TSHWANE, 0046 Centurion Taxi Association
4) not available New OL6)	5) 1 x 14 (Seating) Gazette Number: GPGTSHW 703 (12 Jan 2016)

- 7.1.) Proposed List of Routes
- 7.1.1.) Minibus taxi-type service
- 7.1.1.1. CENTURION CBD MAIN TAXI RANK (Origin), PRETORIA BLOED STREET RETAIL PARK MAIN TAXI RANK (Destination) - GPTSH(CETA)0801(1001U91001MX00055073)FROM CENTURION CBD MAIN TAXI RANK, LOAD, TURN LEFT INTO SOUTH STREET, PROCEED AND TURN RIGHT INTO GEHARD STREET, OFFLOAD AND LAOD. PROCEED AND TUN LEFT INTO JEAN AVENUE, OFFLOAD AND LAOD, PROCEED AND TURN RIGHT INTO RABIE STREET, OFFLOAD AND LAOD, PROCEED TO CANTONMENT, OFFLOAD AND LOAD, PROCEED AND TURN NLEFT INTO BOTHA AVENUE, OFFLOAD AND LAOD, PROCEED WITH M18 TO PRETORIA, OFFLOAD AND LOAD, PROCEED TO RAILWAY STREET, PROCEED AND TURN LEFT INTO SCHEIDING STREET, OFFLOAD AND LOAD, PROCEEDANND TUR NRIGHT INTO BOSMAN STREET, OFFFLOAD AND LOAD, PROCEED AND TURN LEFT INTO BLOED STREET, OFFLPOAD AND LOAD, PROCEEDAND TURN RIGHT INTO POTGIETER STREET. OFFLOAD AND LAOD, TURN LEFT INTO BELLE OMBRE STATION, OFFLOAD, TURN LEFT INTO BOOM STREET, TURN LDFT INTO POTGIETER STREET, PROCEEDAND TURN RIGHT INTO BELLE OMBRE TAXI RANK, OFFLOAD AND LOAD, TURN LEFT INTO BOOM STREET, PROCEED AND TURN RIGHT INTO BLOED STREET RETAIL PARK. TAXI RANK, OFFLOAD AND LOAD. RETURN BACK TO BLOED STREET, TURN LEFT INTO ANDRIES STREET, LOAD, PROCEED WITH ANDRIES STREET, TURN RIGHT INTO MINAAR, PROCEED AND TURN LEFT INTO PAUL KRUGER STREET, PROCEED TO SCHIEDING STREET, LOAD, PROCEED BACK TO CENTURION CBD MAIN TAXI RANK WITH THE SAME ROUTE. ROUTE 'A' WITHIN THE MUNICIPALITY BOUNDARIES OF CENTURION.
- 7.1.1.2. MARABASTAD/ BELLE OMBRE MAIN TAXI RANK (Origin), PIERRE VAN RYN SHOPPING CENTRE TAXI RANK (Destination) GPTSH (CETA)0802(1001UA1001UB00055076)FROM MARABASTAD/ BELLE OMBRE, LOAD, TURN LEFT INTO BOOM STREET, TURN LEFT INTO POTGIETER STREET, PROCEED AND TURN RIGHT INTO BELLE OMBRE TAXI RANK, OFFLOAD AND LOAD, TURN LEFT INTO BOOM STREET, PROCEED AND TURN RIGHT INTO BLOED STREET RETAIL PARK TAXI RANK, OFFLOAD AND LOAD. RETURN BACK TO BLOED STREET, TURN LEFT INTO ANDRIES STREET, LOAD, PROCEED WITH ANDRIES STREET, TURN RIGHT INTO MINAAR, PROCEED AND TURN LEFT INTO PAUL KRUGER STREET, PROCEED TO SCHIEDING STREET, PROCED TO ANDRIES STREET, PROCEED TO MANDELA DRIVE/R21, PROCEED TO SCHIEDING STREET, PROCED TO ANDRIES STREET, PROCEED TO NELSON MANDELA DRIVE/R21, PROCEED TO MONUMENT PARK, OFFLOAD AND LOAD, TURN LEFT INTO HANS STRIJDOM DRIVE, PROCEED AND TURN RIGHT INTO KIRRE KLAPPER STREET, OFFLOAD AND LOAD, PROCEED TO PIERRE VAN RYNEVELDT SHOPPING CENTRE,OFFLOAD AND LOAD, PROCEED TO NELMAPIUS DRIVE AND BACK WITH RYNEVELD STREET, TURN RIGHT INTO DAN PIENAAR, OFFLOAD AND LOAD, AND TURN LEFT INTO KIRKNEST AND RETURN BACK TO MARABASTAD/ BELLE OMBRE TAXI RANK.
- 7.1.1.3. MARABASTAD/ BELLE OMBRE MAIN TAXI RANK (Origin), PINE DENE RAILWAY STATION TAXI RANK (Destination) - GPTSH(CETA)0803(1001UA1001UC00055079)FROM MARABASTAD/ BELLE OMBRE TAXI RANK, LOAD, TUR NLEFT ITO BOOM STREET, PROCEED TO BLOED STREET RETAIL PARK TAXI RANK,OFFLOAD AND LOAD, PROCEED AND TURN LEFT INTO ANDRIES STREET TAXI RANK, OFFLOAD AND LAOD, PROCEED AND TURN RIGHT INTO MINAAR STEET, OFFLOAD AND LOAD, TURN LEFT INTO PAUL KRUGER STREET, OFFLOAD AND LOAD, PROCEED AND TURN RIGHT INTO ANDRIES STREET, TURN RIGHT INTO NELSON MANDELA DRIVE, OFFLOAD AND LOAD, PROCEED TO M18, OFFLOAD AT FOUNTAIN, PROCEED TO BOTHA AVENUE, OFFLOAD AND LOAD, PROCEED TO CENTURION STATION TAXI RANK, OFFLOAD AND LOAD,PROCEED TO DOREENKLOOF TAXI RANK, OFFLOAD AND LOAD, PROCEED TO IRENE STATION TAXI RANK, OFFLOAD AND LAOD, PROCEED AND ENTER PINEDENE RAILWAY STATION TAXI RANK, OFFLOAD AND LOAD. RETURN BACK TO MARABASTAD/ BELLE OMBRE TAXI RANK.
- 7.1.1.4. CENTURION CBD MAIN TAXI RANK (Origin), CENTURION STATION TAXI RANK (Destination) -

GPTSH(CETA)0804(1001U91001UD00055082)FROM CENTURION CBD MAIN TAXI RANK, LOAD, TURN LEFT INTO SOUTH STREET, TURN RIGHT INTO GEHARD STREET,OFFLOAD AND LAOD, PROCEED TO STATION ROAD,OFFLOAD AND LOAD, PROCEE AND ENTER CENTURION STATION TAXI RANK, OFFLOAD AND LOAD.

RETURN BACK WITH THE SAME ROUTE TO CENTURION CBD MAIN TAXI RANK.

7.1.1.5. CENTURION CBD MAIN TAXI RANK (Origin), CENTURION STATION TAXI RANK (Destination) -GPTSH(CETA)0804-A1(1001U91001UD00055084)ALTERNATIVE A1: FROM CENTURION STATION TAXI RANK, LOAD, TURN LEFT INTO LENCHEN STREET, PROCEED STRAIGHT WITH LENCHEN STREET, OFFLOAD AND LOAD ALL THE WAY, TURN LEDT INTO CLIFTEN STREET, TURN RIGHT INTO STATION ROAD, OFFLOAD AND LOAD, PROCEED STRAIGHT AND ENTER CENTURION STATION TAXI RANK, OFFLOAD AND LOAD.

RETURN BACK WITH THE SAME ROUTE TO CENTURION CBD MAIN TAXI RANK.

- 7.1.1.6. CENTURION CBD MAIN TAXI RANK (Origin), R21 BUSINESS PARK (Destination) -GPTSH(CETA)0805(1001U91001UE00055086)FROM CENTURION CBD MAIN TAXI RANK, LOAD, TURN RIGHT INTO SOUTH STREET, LEFT INTO JOHN VORSTER DRIVE, OFFLOAD AND LOAD, PROCED AND TUR NLEFT INTO NELMAPIUS ROAD, OFFFLOAD AND LOAD, PROCEED TO IRENE STATION TAXI RANK, OFFLOAD AND LOAD, TURN LEFT INTO NELMAPIUS ROAD, PROCEED STRAIGHT WHILE OFFLOAD AND LOADING ONT THE WAY, TURN LEFT INTO RYNEVELDT STREET, OFFLOAD AND LOAD, PROCEED TO RYNEVELDT SHOPPING CENTRE, OFFLOAD AND LOAD, RETURN BACK BY TURNING LEFT INTO NELMAPIUS STREET, OFFLOADING AND LOADING ALL THE WAY BACK TO CENTURION CBD MAIN TAXI RANK
- 7.1.1.7. CENTURION CBD MAIN TAXI RANK (Origin), OLIVENHOUTBOSCH TAXI RANK (Destination) -GPTSH(CETA)0806(1001U91001QK00055091)FROM CENTURION CBD MAIN TAXI RANK, LOAD, TURN LEFT INTO SOUTH EAST STREET, TURN RIGHT INTO LENCHEN STREET, TUR NLEFT INTO JOHN VORSTER DRIVE, TURN RIGHT INTO N1/KRUGERSDORP FREEWAY, TURN LEFT INTO R55, TURN RIGHT INTO OLIVENHOUTBOSCH EXT. 12 & 13, OFFLOAD AND LOAD, PROCEED AND ENTER OLIVENHOUTBOSCH TAXI RANK, OFFLOAD AND LOAD

RETURN BACK TO OLIVENHOUTBOSCH TAXI RANK WITH THE SAME ROUTE.

7.1.1.8. CENTURION CBD MAIN TAXI RANK (Origin), OLIVENHOUTBOSCH TAXI RANK (Destination) -GPTSH(CETA)0806.A1(1001U91001QK00055092)ALTERNATIVE A1: FROM CENTURION CBD MAIN TAXI RANK, LOAD, TURN LEFT INTO SOUTH EAST STREET, TURN LEFT INTO HENDRICK VERWOED DRIVE, OFFLOAD AND LOAD, PROCEED AND TURN RIGHT INTO WILLEM BOTHA STREET, OFFLOAD AND LOAD, PROCEED TURN LEFT INTO RUIMTE AND ROOIHUSKRAAL, OFFLOAD AND LOAD, PROCEED AND TURN LEFT INTO R55, OFFLOAD AN LOAD, PROCEED TO OLIVENHOUTBOSCH EXT. 12 & 13, OFFLOAD AND LOAD, PROCEED AND ENTER OLIVENHOUTBOSCH TAXI RANK, OFFLOAD AND LOAD.

RETURN BACK TO OLIVENHOUTBOSCH TAXI RANK WITH THE SAME ROUTE.

7.1.1.9. IRENE RAILWAY STATION TAXI RANK (Origin), HIGHVELD /TEKNOPARK (Destination) -GPTSH(CETA)0807(1000KT1001UF00055093)FROM IRENE RAILWAY STATION TAXI RANK, LOAD, TURN LEFT INTO M18, TURN RIGHT INTO NELMAPIUS DRIVE, TURN RIHGT INTO JIHN VORSTER DRIVE, OFFLOAD AND LOAD, TURN LEFT INTO OAK AVENUE, OFFLOAD AND LOAD, PROCEED TO 91 OAK AVENUE, OFFLOAD AND LOAD, RETURN BACK WITH OAK AVENUE, TURN LEFT INTO WITCH HEZEL AVENUE, OFFLOAD AND LOAD, PROCEED TO ECO SHOPPING COMPLEX, OFFLOAD AND LOAD.

RETURN WITH THE SAME ROUTE BACK TO IRENE RAILWAY STATION TAXI RANK.

7.1.1.1 IRENE RAILWAY STATION TAXI RANK (Origin), BRACKFONTEIN INFORMAL TAXI RANK (Destination) -GPTSH(CETA)0808(1000KT1001UG00055094)FROM IRENE RAILWAY STATION TAXI RANK, LOAD, TURN LEFT INTO M18, TURN RIGHT INTO NELMAPIUS DRIVE,OFFLOAD AND LOAD, PROCEED AND TURN LEFT INTO OLD JOHANNESBURG ROAD,OFFLOAD ND LOAD, TURN LEFT INTO BRACKFONTEIN, OFFLOAD AND LOAD, PROCEED AND TURN RIGHTOLIVENHOUTBOSCH M36, OFFLOAD AND LOAD, PROCEED TO CHECKERS WAREHOUSE, OFFLOAD AND LOAD.

RETURN BACK WITH THE SAME ROUTE, OLD JOHANNESBURG ROAD, PROCEED AND PASS NELMAPIUS, PROCEED TO GATEWAY INDUSTRIAL PARK, OFFLOAD AND LOAD, PROCEED STRAIGHT AND ENTER IRENE RAILWAY STATION TAXI RANK.

7.1.1.1 CENTURION CBD MAIN TAXI RANK (Origin), WIERDAPARK MAIN TAXI RANK (Destination) -GPTSH(CETA)0809(1001U91001QL00055095)FROM CENTURION CBD MAIN TAXI RANK, LOAD, TURN LEFT INTO SOUTH EAST STREET, TURN LEFT INTO HENDRICK VERWOED DRIVE, OFFLOAD AND LOAD, PROCEED AND TURN RIGHT INTO WILLEM BOTHA STREET, OFFLOAD AND LOAD, PROCEED TURN LEFT INTO RUIMTE AND ROOIHUSKRAAL, OFFLOAD AND LOAD, PROCEED AND ENTER WIERDA PARK TAXI RANK, OFFLOADA ND LOAD. RETURN BACK TO CENTURION CBD MAIN TAXI RANK USING THE SAME ROUTE.

JOHANNESBURG

Address to which representations must be submitted: The Secretary, Local Road Transportation Board, Private Bag X12, Johannesburg, 2000, and the respective applicant.

Adres waarheen vertoë gerig moet word: Die Sekretaris, Plaaslike Padvervoerraad, Privaat Sak X12, Johannesburg, 2000, en die betrokke applikant.

Full particulars in respect of each application are open to inspection at the Local Road Transportation Board's office.

Volle besonderhede ten opsigte van elke aansoek lê ter insae by die Plaaslike Padvervoerraad se kantoor.

0152

5) 1 x 4 (Seating)

3) 7343 EXT 3A, SOSHANGUVE SOUTH, PRETORIA,

Gazette Number: NMBTSHW47 (11 Nov 2015)

NMBTSHW47

- 1) AOGPGP0118143 2) THABO ALFRED LEKHOANA
 - 6607115548089 8 New OL
- 4) not available
- 6)
- 7.1.) Proposed List of Routes
- 7.1.1.) Metered taxi

7.1.1.1. Area of Operation - The conveyance: Metered taxi service.

National Route code: Board route code:

Destination: To any where in the Republic of South Africa. (This must be in accordance with the application made before the Gauteng Provincial Regulatory Entity.).

Origin: The operator is allowed to start the journey from CNR SCHEIDING & PAUL KRUGER(PRETORIA STATION) IN TSHWANE METRO.

Description:

Time Tables: Not applicable

Service conditions imposed by the Gauteng Provincial Regulatory Entity:

1. This operating license is subject to all relevant provisions of the National Land Transport Act 05 of 2009, the National Land Transport Regulations of 2009, the Regulations of Gauteng Public Transport Regulatory Entity of 2011, National Road Traffic Act 93 of 1996, Regulations in terms of the National Road Traffic Act, 1996 and all the by-laws relevant to the local authorities where the operator operates.

2. A valid certificate of fitness (COF) must be submitted to the Gauteng Provincial Regulatory Entity., on an annual basis, that is, one year from the date of issue.

3. The distinguishing mark issued with the operating licence must be displayed on the vehicle at all times in the manner prescribed

4. The operator is allowed to operate a public transport service by means of a motor vehicle which is designed, or lawfully adapted, in compliance with the National Road Traffic Act, (Act No. 93 of 1996), to carry fewer than 7 seated persons, including the driver, where that vehicle:

(a) is available for hire by hailing, by telephone or otherwise;

(b) may stand for hire at a rank as defined above; and

(c) is equipped with a sealed meter calibrated to the specific vehicle in use, in good working order, for the purpose of determining the fare payable.

5. Metered taxis may leave their defined areas of operation if:

They carry the same passengers to and from their destinations or if the taxi returns empty.

6. The vehicle must be marked in the prescribed manner.

7. The vehicle that was approved for the operations shall not be altered without the Gauteng Provincial Regulatory Entity's approval.

A metered taxi may be operated at a fare not determined by the meter if the fare for the particular journey is agreed before the journey begins.

8. The authority and conditions contained herein may be reviewed at any time.

NOTE: THESE CONDITIONS MUST BE DISPLAYED WITHIN THE VEHICLE AT ALL TIMES. -

GPBRCMETTMTC1(136V34136V3400204580)The conveyance: Metered taxi service.

National Route code:

Board route code:

Destination: To any where in the Republic of South Africa. (This must be in accordance with the application made before the Gauteng Provincial Regulatory Entity.).

Origin: The operator is allowed to start the journey from CNR SCHEIDING & PAUL KRUGER(PRETORIA STATION) IN TSHWANE METRO.

Description:

Time Tables: Not applicable

Service conditions imposed by the Gauteng Provincial Regulatory Entity:

1. This operating license is subject to all relevant provisions of the National Land Transport Act 05 of 2009, the National Land Transport Regulations of 2009, the Regulations of Gauteng Public Transport Regulatory Entity of 2011, National Road Traffic Act 93 of 1996, Regulations in terms of the National Road Traffic Act, 1996 and all the by-laws relevant to the local authorities where the operator operates.

2. A valid certificate of fitness (COF) must be submitted to the Gauteng Provincial Regulatory Entity., on an annual basis, that is, one year from the date of issue.

3. The distinguishing mark issued with the operating licence must be displayed on the vehicle at all times in the manner prescribed.

4. The operator is allowed to operate a public transport service by means of a motor vehicle which is designed, or lawfully adapted, in compliance with the National Road Traffic Act, (Act No. 93 of 1996), to carry fewer than 7 seated persons, including the driver, where that vehicle:

(a) is available for hire by hailing, by telephone or otherwise;

(b) may stand for hire at a rank as defined above; and

(c) is equipped with a sealed meter calibrated to the specific vehicle in use, in good working order, for the purpose of determining the fare payable.

5. Metered taxis may leave their defined areas of operation if:

They carry the same passengers to and from their destinations or if the taxi returns empty.

6. The vehicle must be marked in the prescribed manner.

7. The vehicle that was approved for the operations shall not be altered without the Gauteng Provincial Regulatory Entity's approval.

7. A metered taxi may be operated at a fare not determined by the meter if the fare for the particular journey is agreed before the journey begins.

8. The authority and conditions contained herein may be reviewed at any time.

NOTE: THESE CONDITIONS MUST BE DISPLAYED WITHIN THE VEHICLE AT ALL TIMES.

1) AOGPGP0118145 2) JOSHUA NKHULU KEKANA	 279 DOMLAR STREET, HAMMANSKRAAL,
4 7101315380088	PRETORIA. 0407
4) not available New OL6)	5) 1 x 15 (Seating) Gazette Number: NMBTSHW47 (11 Nov 2015)

7.1.) Proposed List of Routes

7.1.1.) Charter service

7.1.1.1. Pretoria (Origin), Pretoria (Destination) - GPBRCCHARTER02(1100HM1100HM00210425)THE CONVEYANCE OF : CHARTER TYPE SERVICES.

NATIONAL ROUTE CODE:

BOARD ROUTE CODE:GPBRCCHARTER02

DESTINATION: To points with a common destination within the boundaries of the Republic of South Africa and back to points within the province of Gauteng.

ORIGIN: From points situated within the Province of Gauteng.

DESCRIPTION: Trips must be between points situated within the Province of Gauteng to points with a common destination within the boundaries of the Republic of South Africa and transporting the same group back to the starting points within the Province of Gauteng.

TIME-TABLE: Pre-arranged trips.

SERVICE CONDITIONS IMPOSED BY GAUTENG PROVINCIAL REGULATORY ENTITY :

1. This operating license is subject to all relevant provisions of the National Land Transport Act 05 of 2009, the National Land Transport Regulations of 2009, the Regulations of Gauteng Public Transport Regulatory Entity of 2011, National Road Traffic Act 93 of 1996, Regulations in terms of the National Road Traffic Act, 1996 and all the by-laws relevant to the local authority within the applicant's area of operation.

2. A valid certificate of fitness (COF) must be submitted to the Gauteng Provincial Regulatory Entity on an annual basis, that is, one year from the date of issue.

3. The vehicle that was approved for the operations shall not be altered without the approval of the Gauteng Provincial Regulatory Entity.

4. The distinguishing mark issued with the operating licence must be displayed on the vehicle at all times in the manner prescribed.

5. This service is for the conveyance of groups of passengers on pre-arranged trips including special events with a chauffer driven vehicle.

6. A "special event" means a cultural, marriage, funerals, religious, sporting (supporters or participants), recreational event, or any entertainment, conference, exhibition or show, which is to occur or be held on a specific day or a number of specific consecutive days at a predetermined venue or venues.

7. The vehicle must be marked in the prescribed manner.

8. In the case of a long distance service the holder must keep in the vehicle a complete passenger list as prescribed, namely, name of passenger, contact person, contact number and address.

9. The authority and conditions contained herein may be reviewed at any time.

NOTE: THESE CONDITIONS MUST BE DISPLAYED WITHIN THE VEHICLE AT ALL TIMES.

1) AOGPGP0118 8	147 2) PAULOS HLAMALANE SHILANGE 6802026404080	3) 7879 EXT 3, SC	OSHANGUVE, PRETORIA, 0152
4) not available	New OL	5) 1 x 15 (Seating))
6)		Gazette Number:	NMBTSHW47 (11 Nov 2015)
7.1.) Proposed List of Routes7.1.1.) Charter service			
 7.1.1.1. Pretoria (Origin), Pretoria (Destination) - GPBRCCHARTER02(1100HM1100HM00210425)THE CONVEYANCE OF : CHARTER TYPE SERVICES. NATIONAL ROUTE CODE: BOARD ROUTE CODE:GPBRCCHARTER02 DESTINATION: To points with a common destination within the boundaries of the Republic of South Africa and back to points within the province of Gauteng. ORIGIN: From points situated within the Province of Gauteng. DESCRIPTION: Trips must be between points situated within the Province of Gauteng to points with a common destination within the Province of Gauteng. 			
			2

TIME-TABLE: Pre-arranged trips.

SERVICE CONDITIONS IMPOSED BY GAUTENG PROVINCIAL REGULATORY ENTITY :

1. This operating license is subject to all relevant provisions of the National Land Transport Act 05 of 2009, the National Land Transport Regulations of 2009, the Regulations of Gauteng Public Transport Regulatory Entity of 2011, National Road Traffic Act 93 of 1996, Regulations in terms of the National Road Traffic Act, 1996 and all the by-laws relevant to the local authority within the applicant's area of operation.

2. A valid certificate of fitness (COF) must be submitted to the Gauteng Provincial Regulatory Entity on an annual basis, that is, one year from the date of issue.

3. The vehicle that was approved for the operations shall not be altered without the approval of the Gauteng Provincial Regulatory Entity.

4. The distinguishing mark issued with the operating licence must be displayed on the vehicle at all times in the manner prescribed.

5. This service is for the conveyance of groups of passengers on pre-arranged trips including special events with a chauffer driven vehicle.

6. A "special event" means a cultural, marriage, funerals, religious, sporting (supporters or participants), recreational event, or any entertainment, conference, exhibition or show, which is to occur or be held on a specific day or a number of specific consecutive days at a predetermined venue or venues.

7. The vehicle must be marked in the prescribed manner.

8. In the case of a long distance service the holder must keep in the vehicle a complete passenger list as prescribed, namely, name of passenger, contact person, contact number and address.

9. The authority and conditions contained herein may be reviewed at any time.

NOTE: THESE CONDITIONS MUST BE DISPLAYED WITHIN THE VEHICLE AT ALL TIMES.

 1) AOGPGP011814 9	7 2) PAULOS HLAMALANE SHILANGE 6802026404080	3) 7879 EXT 3, SOSHANGUVE, PRETORIA, 0152
4) not available	New OL	5) 1 x 14 (Seating)
6)		Gazette Number: NMBTSHW47 (11 Nov 2015)
0)		
7.1.) Proposed List		
7.1.1.) Charter serv	ice	
 7.1.1.1. Pretoria (OI CHARTER NATIONAL BOARD RC DESTINAT points withii ORIGIN: Fr DESCRIPT destination points withii TIME-TABL SERVICE O 1. This opel Land Trans Road Traffit the local au 2. A valid of that is, one 3. The veh Regulatory 4. The distin prescribed. 5. This serv chauffer dri 6. A "special event, or ar specific cor 7. The vehit 8. In the cas namely, nar 9. The auth 	rigin), Pretoria (Destination) - GPBRCCHAR TYPE SERVICES. ROUTE CODE: DUTE CODE:GPBRCCHARTER02 ION: To points with a common destination w in the province of Gauteng. om points situated within the Province of Ga ION: Trips must be between points situated within the boundaries of the Republic of Sou in the Province of Gauteng. E: Pre-arranged trips. CONDITIONS IMPOSED BY GAUTENG PR rating license is subject to all relevant provis port Regulations of 2009, the Regulations of c Act 93 of 1996, Regulations in terms of the thority within the applicant's area of operatio extificate of fitness (COF) must be submitted year from the date of issue. icle that was approved for the operating lice ven vehicle. al event'' means a cultural, marriage, funeral y entertainment, conference, exhibition or s issecutive days at a predetermined venue or cle must be marked in the prescribed manne	within the Province of Gauteng to points with a common uth Africa and transporting the same group back to the starting OVINCIAL REGULATORY ENTITY : sions of the National Land Transport Act 05 of 2009, the National f Gauteng Public Transport Regulatory Entity of 2011, National e National Road Traffic Act, 1996 and all the by-laws relevant to on. d to the Gauteng Provincial Regulatory Entity on an annual basis, all not be altered without the approval of the Gauteng Provincial ence must be displayed on the vehicle at all times in the manner engers on pre-arranged trips including special events with a ls, religious, sporting (supporters or participants), recreational how, which is to occur or be held on a specific day or a number of venues. er. t keep in the vehicle a complete passenger list as prescribed, umber and address. e reviewed at any time.
 ,	0 2) THABO DAVID SEKOERE	3) 359 6TH AVENUE, PRETORIA, PRETORIA, 0002
7	7702195654086	
		2

5) 1 x 14 (Seating)

Gazette Number: NMBTSHW47 (11 Nov 2015)

4) not available New OL

6)

7.1.) Proposed List of Routes

7.1.1.) Charter service

7.1.1.1. Pretoria (Origin), Pretoria (Destination) - GPBRCCHARTER02(1100HM1100HM00210425)THE CONVEYANCE OF : CHARTER TYPE SERVICES.

NATIONAL ROUTE CODE:

BOARD ROUTE CODE: GPBRCCHARTER02

DESTINATION: To points with a common destination within the boundaries of the Republic of South Africa and back to points within the province of Gauteng.

ORIGIN: From points situated within the Province of Gauteng.

DESCRIPTION: Trips must be between points situated within the Province of Gauteng to points with a common destination within the boundaries of the Republic of South Africa and transporting the same group back to the starting points within the Province of Gauteng.

TIME-TABLE: Pre-arranged trips.

SERVICE CONDITIONS IMPOSED BY GAUTENG PROVINCIAL REGULATORY ENTITY :

1. This operating license is subject to all relevant provisions of the National Land Transport Act 05 of 2009, the National Land Transport Regulations of 2009, the Regulations of Gauteng Public Transport Regulatory Entity of 2011, National Road Traffic Act 93 of 1996, Regulations in terms of the National Road Traffic Act, 1996 and all the by-laws relevant to the local authority within the applicant's area of operation.

2. A valid certificate of fitness (COF) must be submitted to the Gauteng Provincial Regulatory Entity on an annual basis, that is, one year from the date of issue.

3. The vehicle that was approved for the operations shall not be altered without the approval of the Gauteng Provincial Regulatory Entity.

4. The distinguishing mark issued with the operating licence must be displayed on the vehicle at all times in the manner prescribed.

5. This service is for the conveyance of groups of passengers on pre-arranged trips including special events with a chauffer driven vehicle.

6. A "special event" means a cultural, marriage, funerals, religious, sporting (supporters or participants), recreational event, or any entertainment, conference, exhibition or show, which is to occur or be held on a specific day or a number of specific consecutive days at a predetermined venue or venues.

7. The vehicle must be marked in the prescribed manner.

8. In the case of a long distance service the holder must keep in the vehicle a complete passenger list as prescribed,

namely, name of passenger, contact person, contact number and address.

9. The authority and conditions contained herein may be reviewed at any time.

NOTE: THESE CONDITIONS MUST BE DISPLAYED WITHIN THE VEHICLE AT ALL TIMES.

3) NO: 09 WILLEM STREET, PHILLIP NEL PARK,		
TORIA WEST, 0183		
5 (Seating)		
Number: NMBTSHW47 (11 Nov 2015)		

7.1.) Proposed List of Routes

7.1.1.) Charter service

7.1.1.1. Pretoria (Origin), Pretoria (Destination) - GPBRCCHARTER02(1100HM1100HM00210425)THE CONVEYANCE OF : CHARTER TYPE SERVICES.

NATIONAL ROUTE CODE:

BOARD ROUTE CODE: GPBRCCHARTER02

DESTINATION: To points with a common destination within the boundaries of the Republic of South Africa and back to points within the province of Gauteng.

ORIGIN: From points situated within the Province of Gauteng.

DESCRIPTION: Trips must be between points situated within the Province of Gauteng to points with a common destination within the boundaries of the Republic of South Africa and transporting the same group back to the starting points within the Province of Gauteng.

TIME-TABLE: Pre-arranged trips.

SERVICE CONDITIONS IMPOSED BY GAUTENG PROVINCIAL REGULATORY ENTITY :

1. This operating license is subject to all relevant provisions of the National Land Transport Act 05 of 2009, the National Land Transport Regulations of 2009, the Regulations of Gauteng Public Transport Regulatory Entity of 2011, National Road Traffic Act 93 of 1996, Regulations in terms of the National Road Traffic Act, 1996 and all the by-laws relevant to the local authority within the applicant's area of operation.

2. A valid certificate of fitness (COF) must be submitted to the Gauteng Provincial Regulatory Entity on an annual basis, that is, one year from the date of issue.

3. The vehicle that was approved for the operations shall not be altered without the approval of the Gauteng Provincial Regulatory Entity.

4. The distinguishing mark issued with the operating licence must be displayed on the vehicle at all times in the manner

prescribed.

5. This service is for the conveyance of groups of passengers on pre-arranged trips including special events with a chauffer driven vehicle.

6. A "special event" means a cultural, marriage, funerals, religious, sporting (supporters or participants), recreational event, or any entertainment, conference, exhibition or show, which is to occur or be held on a specific day or a number of specific consecutive days at a predetermined venue or venues.

7. The vehicle must be marked in the prescribed manner.

8. In the case of a long distance service the holder must keep in the vehicle a complete passenger list as prescribed,

namely, name of passenger, contact person, contact number and address.

9. The authority and conditions contained herein may be reviewed at any time. NOTE: THESE CONDITIONS MUST BE DISPLAYED WITHIN THE VEHICLE AT ALL TIMES.

1) AOGPGP0118152 2) LIVHUWANI LITHOBO 8404070946088 3) 48A FISH EAGLE, AMBERFIELD HEIGHTS, CENTURION, 0157 4) not available New OL 5) 1 x 15 (Seating) Gazette Number: NMBTSHW47 (11 Nov 2015) 6) 7.1.) Proposed List of Routes 7.1.1.) Charter service 7.1.1.1. Pretoria (Origin), Pretoria (Destination) - GPBRCCHARTER02(1100HM1100HM00210425)THE CONVEYANCE OF : CHARTER TYPE SERVICES. NATIONAL ROUTE CODE: BOARD ROUTE CODE: GPBRCCHARTER02 DESTINATION: To points with a common destination within the boundaries of the Republic of South Africa and back to points within the province of Gauteng. ORIGIN: From points situated within the Province of Gauteng. DESCRIPTION: Trips must be between points situated within the Province of Gauteng to points with a common destination within the boundaries of the Republic of South Africa and transporting the same group back to the starting points within the Province of Gauteng. TIME-TABLE: Pre-arranged trips SERVICE CONDITIONS IMPOSED BY GAUTENG PROVINCIAL REGULATORY ENTITY : 1. This operating license is subject to all relevant provisions of the National Land Transport Act 05 of 2009, the National Land Transport Regulations of 2009, the Regulations of Gauteng Public Transport Regulatory Entity of 2011, National Road Traffic Act 93 of 1996, Regulations in terms of the National Road Traffic Act, 1996 and all the by-laws relevant to the local authority within the applicant's area of operation. 2. A valid certificate of fitness (COF) must be submitted to the Gauteng Provincial Regulatory Entity on an annual basis, that is, one year from the date of issue. 3. The vehicle that was approved for the operations shall not be altered without the approval of the Gauteng Provincial Regulatory Entity. 4. The distinguishing mark issued with the operating licence must be displayed on the vehicle at all times in the manner prescribed. 5. This service is for the conveyance of groups of passengers on pre-arranged trips including special events with a chauffer driven vehicle. 6. A "special event" means a cultural, marriage, funerals, religious, sporting (supporters or participants), recreational event, or any entertainment, conference, exhibition or show, which is to occur or be held on a specific day or a number of specific consecutive days at a predetermined venue or venues. 7. The vehicle must be marked in the prescribed manner. 8. In the case of a long distance service the holder must keep in the vehicle a complete passenger list as prescribed, namely, name of passenger, contact person, contact number and address. 9. The authority and conditions contained herein may be reviewed at any time. NOTE: THESE CONDITIONS MUST BE DISPLAYED WITHIN THE VEHICLE AT ALL TIMES. 1) AOGPGP0118152 2) FIXEN NKOMO 40461637T0002 3) 508 CAPOLETO, 202 MEARS STREET, PRETORIA, 0002 8 4) not available New OL 5) 1 x 13 (Seating) Gazette Number: NMBTSHW47 (11 Nov 2015) 6) 7.1.) Proposed List of Routes 7.1.1.) Educational Transport 7.1.1.1. Sunnyside (Pretoria) (Origin), Valhalla (Pretoria) (Destination) - GPBRCEDUNKOMOF(1205NB1205U200218190)The conveyance of Education service: National Route code: Board route code: Destination: VALHALLA PRIMARY SCHOOL.

Origin: SUNNYSIDE.

Description: The Education service is specifically for the conveyance of learners, students, pre-school children, and supervisors between places of residence (their) and Education, institutions.

Time Tables: The schedules for this service is as follows:

Departure times:6H00 TO 8H00

Return times:14H00 TO 16H00

Service conditions imposed by the Gauteng Provincial Regulatory Entity:

1. This operating license is subject to all relevant provisions of the National Land Transport Act 05 of 2009, the National Land Transport Regulations of 2009, the Regulations of Gauteng Public Transport Regulatory Entity of 2011, National Road Traffic Act 93 of 1996, Regulations in terms of the National Road Traffic Act, 1996 and all the by-laws relevant to the local authorities where the operator operates.

2. A valid certificate of fitness (COF) must be submitted to the Board on an annual basis, that is, one year from the date of issue.

3. The distinguishing mark issued with the operating licence must be displayed on the vehicle at all times in the manner prescribed.

4. The operator is also allowed to transport individuals or groups of passengers (Learners and educators) to and from their educational institution on unscheduled trips that are concerned exclusively with education-related activities.

5. The holder of this operating licence must have in their vehicle, at all times, a completed passenger list reflecting the name, contact person, contact number and address of each passenger.

6. The vehicle that was approved for the operations shall not be altered without the Gauteng Provincial Regulatory Entity approval.

7. The authority and conditions contained herein may be reviewed at any time.

NOTE: THESE CONDITIONS MUST BE DISPLAYED WITHIN THE VEHICLE AT ALL TIMES.

7.1.2.) Charter service

7.1.2.1. Pretoria (Origin), Pretoria (Destination) - GPBRCCHARTER02(1100HM1100HM00210425)THE CONVEYANCE OF : CHARTER TYPE SERVICES.

NATIONAL ROUTE CODE:

BOARD ROUTE CODE: GPBRCCHARTER02

DESTINATION: To points with a common destination within the boundaries of the Republic of South Africa and back to points within the province of Gauteng.

ORIGIN: From points situated within the Province of Gauteng.

DESCRIPTION: Trips must be between points situated within the Province of Gauteng to points with a common destination within the boundaries of the Republic of South Africa and transporting the same group back to the starting points within the Province of Gauteng.

TIME-TABLE: Pre-arranged trips.

SERVICE CONDITIONS IMPOSED BY GAUTENG PROVINCIAL REGULATORY ENTITY :

1. This operating license is subject to all relevant provisions of the National Land Transport Act 05 of 2009, the National Land Transport Regulations of 2009, the Regulations of Gauteng Public Transport Regulatory Entity of 2011, National Road Traffic Act 93 of 1996, Regulations in terms of the National Road Traffic Act, 1996 and all the by-laws relevant to the local authority within the applicant's area of operation.

2. A valid certificate of fitness (COF) must be submitted to the Gauteng Provincial Regulatory Entity on an annual basis, that is, one year from the date of issue.

3. The vehicle that was approved for the operations shall not be altered without the approval of the Gauteng Provincial Regulatory Entity.

4. The distinguishing mark issued with the operating licence must be displayed on the vehicle at all times in the manner prescribed.

5. This service is for the conveyance of groups of passengers on pre-arranged trips including special events with a chauffer driven vehicle.

6. A "special event" means a cultural, marriage, funerals, religious, sporting (supporters or participants), recreational event, or any entertainment, conference, exhibition or show, which is to occur or be held on a specific day or a number of specific consecutive days at a predetermined venue or venues.

7. The vehicle must be marked in the prescribed manner.

8. In the case of a long distance service the holder must keep in the vehicle a complete passenger list as prescribed, namely, name of passenger, contact person, contact number and address.

The authority and conditions contained herein may be reviewed at any time.

NOTE: THESE CONDITIONS MUST BE DISPLAYED WITHIN THE VEHICLE AT ALL TIMES.

1) AOGPGP0118153 2) LELAKA TOURS SHUTTLE SERVICES3) 172 KHUDU STREET, ATTRIDGEVILLE, PRETORIA, 5 2007/023635/23 0152

4) not available New OL

6)

5) 1 x 4 (Seating) Gazette Number: NMBTSHW47 (11 Nov 2015)

7.1.) Proposed List of Routes

6

7.1.1.) Metered taxi

7.1.1.1. Area of Operation - The conveyance: Metered taxi service.

National Route code:

Board route code:

Destination: To any where in the Republic of South Africa. (This must be in accordance with the application made before the Gauteng Provincial Regulatory Entity.).

Origin: The operator is allowed to start the journey from CNR SCHEIDING & PAUL KRUGER(PRETORIA STATION) IN TSHWANE METRO.

Description:

Time Tables: Not applicable

Service conditions imposed by the Gauteng Provincial Regulatory Entity:

1. This operating license is subject to all relevant provisions of the National Land Transport Act 05 of 2009, the National Land Transport Regulations of 2009, the Regulations of Gauteng Public Transport Regulatory Entity of 2011, National Road Traffic Act 93 of 1996, Regulations in terms of the National Road Traffic Act, 1996 and all the by-laws relevant to the local authorities where the operator operates.

2. A valid certificate of fitness (COF) must be submitted to the Gauteng Provincial Regulatory Entity., on an annual basis, that is, one year from the date of issue.

3. The distinguishing mark issued with the operating licence must be displayed on the vehicle at all times in the manner prescribed.

⁴. The operator is allowed to operate a public transport service by means of a motor vehicle which is designed, or lawfully adapted, in compliance with the National Road Traffic Act, (Act No. 93 of 1996), to carry fewer than 7 seated persons, including the driver, where that vehicle:

(a) is available for hire by hailing, by telephone or otherwise;

(b) may stand for hire at a rank as defined above; and

(c) is equipped with a sealed meter calibrated to the specific vehicle in use, in good working order, for the purpose of determining the fare payable.

5. Metered taxis may leave their defined areas of operation if:

They carry the same passengers to and from their destinations or if the taxi returns empty.

6. The vehicle must be marked in the prescribed manner.

7. The vehicle that was approved for the operations shall not be altered without the Gauteng Provincial Regulatory Entity's approval.

7. A metered taxi may be operated at a fare not determined by the meter if the fare for the particular journey is agreed before the journey begins.

8. The authority and conditions contained herein may be reviewed at any time.

NOTE: THESE CONDITIONS MUST BE DISPLAYED WITHIN THE VEHICLE AT ALL TIMES. -

GPBRCMETTMTC1(136V34136V3400204580)The conveyance: Metered taxi service.

National Route code:

Board route code:

Destination: To any where in the Republic of South Africa. (This must be in accordance with the application made before the Gauteng Provincial Regulatory Entity.).

Origin: The operator is allowed to start the journey from CNR SCHEIDING & PAUL KRUGER(PRETORIA STATION) IN TSHWANE METRO.

Description:

Time Tables: Not applicable

Service conditions imposed by the Gauteng Provincial Regulatory Entity:

1. This operating license is subject to all relevant provisions of the National Land Transport Act 05 of 2009, the National Land Transport Regulations of 2009, the Regulations of Gauteng Public Transport Regulatory Entity of 2011, National Road Traffic Act 93 of 1996, Regulations in terms of the National Road Traffic Act, 1996 and all the by-laws relevant to the local authorities where the operator operates.

2. A valid certificate of fitness (COF) must be submitted to the Gauteng Provincial Regulatory Entity., on an annual basis, that is, one year from the date of issue.

3. The distinguishing mark issued with the operating licence must be displayed on the vehicle at all times in the manner prescribed.

4. The operator is allowed to operate a public transport service by means of a motor vehicle which is designed, or lawfully adapted, in compliance with the National Road Traffic Act, (Act No. 93 of 1996), to carry fewer than 7 seated persons, including the driver, where that vehicle:

(a) is available for hire by hailing, by telephone or otherwise;

(b) may stand for hire at a rank as defined above; and

(c) is equipped with a sealed meter calibrated to the specific vehicle in use, in good working order, for the purpose of determining the fare payable.

5. Metered taxis may leave their defined areas of operation if:

They carry the same passengers to and from their destinations or if the taxi returns empty.

6. The vehicle must be marked in the prescribed manner.

7. The vehicle that was approved for the operations shall not be altered without the Gauteng Provincial Regulatory Entity's approval.

7. A metered taxi may be operated at a fare not determined by the meter if the fare for the particular journey is agreed before the journey begins.

8. The authority and conditions contained herein may be reviewed at any time.

NOTE: THESE CONDITIONS MUST BE DISPLAYED WITHIN THE VEHICLE AT ALL TIMES.

1) AOGPGP0118161 2) SHIMBENYANA ANDRIES CHUMA 4 5808305318082	3) 1205 BLOCK G, SOSHANGUVE, TSHWANE, 0152
4) LGPGP0189433 Additional Authority6)	5) 1 x 8 (Seating) Gazette Number: NMBTSHW47 (11 Nov 2015)
7.1.) Proposed List of Routes7.1.1.) Staff service	
 7.1.1.1 Soshanguve (Northern Pretoria) (Origin), Pretoria West GPBRCSTAFFCHUMA(12055T1205UD00218383)THE NATIONAL ROUTE CODE: BOARD ROUTE CODE: GPBRCSTAFFCHUMA DESTINATION: To places of Employment at NECSA in Municipality. ORIGIN: Employees will be transported from SOSHANG DESCRIPTION: Staff service means a public transport of employer or a vehicle provided by a public transport of exclusively for the conveyance of the employer's emplo TIME TABLES: The schedules for this service are as fo DEPARTURE TIMES: 06h00 AM – 07H30 AM RETURN TIME: 16H30 PM – 18H30 PM ROUTE DESCRIPTION: Depart from House no 1205 Block G at 06h00am at Nts Bushveld road, continue straight and turn left into Buitel employees at 06h10am and 06h15 am respectively, the 06h20am next to Vicks Pub on M17 Road then go straig at 06h25 on M17 continue with M17 then turn left into N with R566 then turn left into DEWId road then turn right TOTAL garage via Sediba Shopping Complex then procinto Elias Motswaledi Street into NECSA complex-PHEI we will return the same trip in reverse and last drop of a SERVICE CONDITIONS IMPOSED BY THE GAUTENC 1. This operating license is subject to all relevant provisi Land Transport Regulations of 2009, the Regulations of Road Traffic Act 93 of 1996, Regulations in terms of the the local authorities where the operator operates. 2.A valid certificate of fitness (COF) must be submitted that is, one year from the date of issue. 3. The distinguishing mark issued with the operating lice prescribed. 4. In the case of a long distance service the holder must namely, name of passenger, contact person, contact nu 5. The vehicle that was approved for the operations shal approval. 6. The authority and conditions contained herein may be 	E CONVEYANCE OF STAFF TRANSPORT SERVICE: PHELINDABA via Hartebeespport within TSHWANE Metropolitan GUVE in TSHWANE Metropolitan Municipality. service by road provided by means of a vehicle owned by an erator in terms of a contract with the employer, when used yees; llows: sikelo Stret then turn right into Thelele street then turn right into kant street until Block WW four-Way Stop, then pick up two en turn left into M17 Road, proceed to pick up employees at ght until the traffic lights Four-Way Stop, pick up other employees /21 then right at traffic Lights into R566 from Rosslyn. Proceed : into R513 until we join R511 via Hartebeespoort then turn left at ceed via Xanadu Estate then turn right into R512 then right again LINDABA to drop off all Employees at 07h30am. In the afternoon at residential areas is 18h30pm. G PROVINCIAL REGULATORY ENTITY: ions of the National Land Transport Act 05 of 2009, the National f Gauteng Public Transport Regulatory Entity of 2011, National e National Road Traffic Act, 1996 and all the by-laws relevant to to the Gauteng Provincial Regulatory Entity on an annual basis, ence must be displayed on the vehicle at all times in the manner t keep in the vehicle a complete passenger list as prescribed, unber and address. II not be altered without the Gauteng Provincial Regulatory Entity
CONDITIONS MUST BE DISPLAYED WITHIN THE VE	
7.1.2.) Charter service	
7.1.2.1. Pretoria (Origin), Pretoria (Destination) - GPBRCCHAR CHARTER TYPE SERVICES. NATIONAL ROUTE CODE: BOARD ROUTE CODE:GPBRCCHARTER02	
points within the province of Gauteng. ORIGIN: From points situated within the Province of Ga DESCRIPTION: Trips must be between points situated	within the Province of Gauteng to points with a common uth Africa and transporting the same group back to the starting
 This operating license is subject to all relevant provis Land Transport Regulations of 2009, the Regulations of Road Traffic Act 93 of 1996, Regulations in terms of the the local authority within the applicant's area of operatic 	sions of the National Land Transport Act 05 of 2009, the National f Gauteng Public Transport Regulatory Entity of 2011, National e National Road Traffic Act, 1996 and all the by-laws relevant to
	8

that is, one year from the date of issue.

3. The vehicle that was approved for the operations shall not be altered without the approval of the Gauteng Provincial Regulatory Entity.

4. The distinguishing mark issued with the operating licence must be displayed on the vehicle at all times in the manner prescribed.

5. This service is for the conveyance of groups of passengers on pre-arranged trips including special events with a chauffer driven vehicle.

6. A "special event" means a cultural, marriage, funerals, religious, sporting (supporters or participants), recreational event, or any entertainment, conference, exhibition or show, which is to occur or be held on a specific day or a number of specific consecutive days at a predetermined venue or venues.

7. The vehicle must be marked in the prescribed manner.

8. In the case of a long distance service the holder must keep in the vehicle a complete passenger list as prescribed, namely, name of passenger, contact person, contact number and address.

9. The authority and conditions contained herein may be reviewed at any time.

NOTE: THESE CONDITIONS MUST BE DISPLAYED WITHIN THE VEHICLE AT ALL TIMES.

7.2.) Current List of Routes

7.2.1.) Charter service

7.2.1.1. Pretoria (Origin), Pretoria (Destination) - GPBRCCHARTER02(1100HM1100HM00210425)THE CONVEYANCE OF : CHARTER TYPE SERVICES.

NATIONAL ROUTE CODE:

BOARD ROUTE CODE: GPBRCCHARTER02

DESTINATION: To points with a common destination within the boundaries of the Republic of South Africa and back to points within the province of Gauteng.

ORIGIN: From points situated within the Province of Gauteng.

DESCRIPTION: Trips must be between points situated within the Province of Gauteng to points with a common destination within the boundaries of the Republic of South Africa and transporting the same group back to the starting points within the Province of Gauteng.

TIME-TABLE: Pre-arranged trips.

SERVICE CONDITIONS IMPOSED BY GAUTENG PROVINCIAL REGULATORY ENTITY :

1. This operating license is subject to all relevant provisions of the National Land Transport Act 05 of 2009, the National Land Transport Regulations of 2009, the Regulations of Gauteng Public Transport Regulatory Entity of 2011, National Road Traffic Act 93 of 1996, Regulations in terms of the National Road Traffic Act, 1996 and all the by-laws relevant to the local authority within the applicant's area of operation.

2. A valid certificate of fitness (COF) must be submitted to the Gauteng Provincial Regulatory Entity on an annual basis, that is, one year from the date of issue.

3. The vehicle that was approved for the operations shall not be altered without the approval of the Gauteng Provincial Regulatory Entity.

4. The distinguishing mark issued with the operating licence must be displayed on the vehicle at all times in the manner prescribed.

5. This service is for the conveyance of groups of passengers on pre-arranged trips including special events with a chauffer driven vehicle.

6. A "special event" means a cultural, marriage, funerals, religious, sporting (supporters or participants), recreational event, or any entertainment, conference, exhibition or show, which is to occur or be held on a specific day or a number of specific consecutive days at a predetermined venue or venues.

7. The vehicle must be marked in the prescribed manner.

8. In the case of a long distance service the holder must keep in the vehicle a complete passenger list as prescribed, namely, name of passenger, contact person, contact number and address.

9. The authority and conditions contained herein may be reviewed at any time.

NOTE: THESE CONDITIONS MUST BE DISPLAYED WITHIN THE VEHICLE AT ALL TIMES.

1) AOGPGP0118163 2) MOCHEKO TINNES PHELA 4 8402026125088	 16 IKHOLA STREET, LOTUS GARDENS, PRETORIA, 0125 	
4) not available New OL	5) 1 x 15 (Seating)	
6)	Gazette Number: NMBTSHW47 (11 Nov 2015)	
7.1.) Proposed List of Routes7.1.1.) Charter service		
 7.1.1.1. Pretoria (Origin), Pretoria (Destination) - GPBRCCHARTER02(1100HM1100HM00210425)THE CONVEYANCE OF CHARTER TYPE SERVICES. NATIONAL ROUTE CODE: BOARD ROUTE CODE:GPBRCCHARTER02 DESTINATION: To points with a common destination within the boundaries of the Republic of South Africa and back points within the province of Gauteng. 		

ORIGIN: From points situated within the Province of Gauteng.

DESCRIPTION: Trips must be between points situated within the Province of Gauteng to points with a common destination within the boundaries of the Republic of South Africa and transporting the same group back to the starting points within the Province of Gauteng.

TIME-TABLE: Pre-arranged trips.

SERVICE CONDITIONS IMPOSED BY GAUTENG PROVINCIAL REGULATORY ENTITY :

1. This operating license is subject to all relevant provisions of the National Land Transport Act 05 of 2009, the National Land Transport Regulations of 2009, the Regulations of Gauteng Public Transport Regulatory Entity of 2011, National Road Traffic Act 93 of 1996, Regulations in terms of the National Road Traffic Act, 1996 and all the by-laws relevant to the local authority within the applicant's area of operation.

2. A valid certificate of fitness (COF) must be submitted to the Gauteng Provincial Regulatory Entity on an annual basis, that is, one year from the date of issue.

3. The vehicle that was approved for the operations shall not be altered without the approval of the Gauteng Provincial Regulatory Entity.

4. The distinguishing mark issued with the operating licence must be displayed on the vehicle at all times in the manner prescribed.

5. This service is for the conveyance of groups of passengers on pre-arranged trips including special events with a chauffer driven vehicle.

6. A "special event" means a cultural, marriage, funerals, religious, sporting (supporters or participants), recreational event, or any entertainment, conference, exhibition or show, which is to occur or be held on a specific day or a number of specific consecutive days at a predetermined venue or venues.

7. The vehicle must be marked in the prescribed manner.

8. In the case of a long distance service the holder must keep in the vehicle a complete passenger list as prescribed, namely, name of passenger, contact person, contact number and address.

9. The authority and conditions contained herein may be reviewed at any time.

NOTE: THESE CONDITIONS MUST BE DISPLAYED WITHIN THE VEHICLE AT ALL TIMES.

1) AOGPGP011816	64 2) HAROON ISMAIL 9002155300087	3) 220 PEARL STREET, LAUDIUM, PRETORIA, 0037	
6 4) not available 6)	New OL	5) 1 x 12 (Seating) Gazette Number: NMBTSHW47 (11 Nov 2015)	
0)			

7.1.) Proposed List of Routes

7.1.1.) Tourist service

7.1.1.1. Pretoria CBD (Pretoria) (Origin), Pretoria CBD (Pretoria) (Destination) -

GPBRCTOURIST02(1205N91205N900210398)THE CONVEYANCE OF: TOURIST SERVICES.

NATIONAL ROUTE ROUTE:

BOARD ROUTE CODE: GPBRCTOURIST02

DESTINATION: To all tourist attractions within the Republic of South Africa.

ORIGIN: From points within Gauteng.

DESCRIPTION: Tourists and their personal effects from points within Gauteng to tourist attractions within the Republic of South Africa and return.

TIME-TABLE: On pre-arranged trips.

SERVICES CONDITIONS IMPOSED BY GAUTENG PROVINCIAL REGULATORY ENTITY:

This operating license is subject to all relevant provisions of the National Land Transport Act 05 of 2009, the National Land Transport Regulations of 2009, the Regulations of Gauteng Public Transport Regulatory Entity of 2011, National Road Traffic Act 93 of 1996, Regulations in terms of the National Road Traffic Act, 1996 and all the by-laws relevant to the local authorities where the operator operates.

2. A valid certificate of fitness (COF) must be submitted to the Gauteng Provincial Regulatory Entity on an annual basis, that is, one year from the date of issue.

3. The distinguishing mark issued with the operating licence must be displayed on the vehicle at all times in the manner prescribed.

A. No daily scheduled services operating in accordance with a timetable will be undertaken by the holder of this operating license in terms of this authority from any point referred to in the said authority to any other point referred to herein.
 The same tourist shall embark and disembark at the same point of embarking not withstanding that the point of embarking may differ from the point of disembarking.

6. Tourists travel as a group and the tourists. The comprising such a group shall embark and disembark as a group at the same point of embarking not withstanding that the point of embarking may differ from the point of disembarking.

7.1.2.) Charter service

7.1.2.1. Pretoria (Origin), Pretoria (Destination) - GPBRCCHARTER02(1100HM1100HM00210425)THE CONVEYANCE OF : CHARTER TYPE SERVICES.

NATIONAL ROUTE CODE:

BOARD ROUTE CODE: GPBRCCHARTER02

DESTINATION: To points with a common destination within the boundaries of the Republic of South Africa and back to points within the province of Gauteng.

ORIGIN: From points situated within the Province of Gauteng.

DESCRIPTION: Trips must be between points situated within the Province of Gauteng to points with a common destination within the boundaries of the Republic of South Africa and transporting the same group back to the starting points within the Province of Gauteng.

TIME-TABLE: Pre-arranged trips.

SERVICE CONDITIONS IMPOSED BY GAUTENG PROVINCIAL REGULATORY ENTITY :

1. This operating license is subject to all relevant provisions of the National Land Transport Act 05 of 2009, the National Land Transport Regulations of 2009, the Regulations of Gauteng Public Transport Regulatory Entity of 2011, National Road Traffic Act 93 of 1996, Regulations in terms of the National Road Traffic Act, 1996 and all the by-laws relevant to the local authority within the applicant's area of operation.

2. A valid certificate of fitness (COF) must be submitted to the Gauteng Provincial Regulatory Entity on an annual basis, that is, one year from the date of issue.

3. The vehicle that was approved for the operations shall not be altered without the approval of the Gauteng Provincial Regulatory Entity.

4. The distinguishing mark issued with the operating licence must be displayed on the vehicle at all times in the manner prescribed.

5. This service is for the conveyance of groups of passengers on pre-arranged trips including special events with a chauffer driven vehicle.

6. A "special event" means a cultural, marriage, funerals, religious, sporting (supporters or participants), recreational event, or any entertainment, conference, exhibition or show, which is to occur or be held on a specific day or a number of specific consecutive days at a predetermined venue or venues.

5) 1 x 15 (Seating)

Gazette Number: NMBTSHW47 (11 Nov 2015)

7. The vehicle must be marked in the prescribed manner.

8. In the case of a long distance service the holder must keep in the vehicle a complete passenger list as prescribed, namely, name of passenger, contact person, contact number and address.

9. The authority and conditions contained herein may be reviewed at any time.

NOTE: THESE CONDITIONS MUST BE DISPLAYED WITHIN THE VEHICLE AT ALL TIMES.

1) AOGPGP0118167 2) LEHLOHONOLO ELIZABETH BUSANG 3) 515 BLOCK U, MABOPANE, PRETORIA, 0190 4 9207070872082

not available	New OL
---------------------------------	--------

6)

7.1.) Proposed List of Routes

7.1.1.) Educational Transport

7.1.1.1. Mabopane UnitU (Pretoria Rural) (Origin), Laudium (Centurion) (Destination) -

GPBRCEDUBUSANG(12062L1205TW00216666)The conveyance of Education service:

National Route code:

Board route code:

Destination: LAUDIUM PRIMARY SCHOOL.

Origin: MABOPANE BLOCK U.

Description: The Education service is specifically for the conveyance of learners, students, pre-school children, and supervisors between places of residence (their) and Education, institutions.

Time Tables: The schedules for this service is as follows:

Departure times:6H00 TO 8H00

Return times:14H00 TO 16H00

Service conditions imposed by the Gauteng Provincial Regulatory Entity:

1. This operating license is subject to all relevant provisions of the National Land Transport Act 05 of 2009, the National Land Transport Regulations of 2009, the Regulations of Gauteng Public Transport Regulatory Entity of 2011, National Road Traffic Act 93 of 1996, Regulations in terms of the National Road Traffic Act, 1996 and all the by-laws relevant to the local authorities where the operator operates.

2. A valid certificate of fitness (COF) must be submitted to the Board on an annual basis, that is, one year from the date of issue.

3. The distinguishing mark issued with the operating licence must be displayed on the vehicle at all times in the manner prescribed.

4. The operator is also allowed to transport individuals or groups of passengers (Learners and educators) to and from their educational institution on unscheduled trips that are concerned exclusively with education-related activities.

5. The holder of this operating licence must have in their vehicle, at all times, a completed passenger list reflecting the name, contact person, contact number and address of each passenger.

6. The vehicle that was approved for the operations shall not be altered without the Gauteng Provincial Regulatory Entity approval.

7. The authority and conditions contained herein may be reviewed at any time.

NOTE: THESE CONDITIONS MUST BE DISPLAYED WITHIN THE VEHICLE AT ALL TIMES.

1) AOGPGP0118167 2) LEHLOHONOLO ELIZABETH BUSANG3) 515 BLOCK U, MABOPANE, PRETORIA, 0190 6 9207070872082 4) not available New OL 5) 1 x 15 (Seating) 6) Gazette Number: NMBTSHW47 (11 Nov 2015) 7.1.) Proposed List of Routes 7.1.1.) Educational Transport 7.1.1.1. Mabopane UnitU (Pretoria Rural) (Origin), Laudium (Centurion) (Destination) -GPBRCEDUBUSANG(12062L1205TW00216666)The conveyance of Education service: National Route code: Board route code: Destination: LAUDIUM PRIMARY SCHOOL. Origin: MABOPANE BLOCK U. Description: The Education service is specifically for the conveyance of learners, students, pre-school children, and supervisors between places of residence (their) and Education, institutions. Time Tables: The schedules for this service is as follows: Departure times:6H00 TO 8H00 Return times:14H00 TO 16H00 Service conditions imposed by the Gauteng Provincial Regulatory Entity: 1. This operating license is subject to all relevant provisions of the National Land Transport Act 05 of 2009, the National Land Transport Regulations of 2009, the Regulations of Gauteng Public Transport Regulatory Entity of 2011, National Road Traffic Act 93 of 1996, Regulations in terms of the National Road Traffic Act, 1996 and all the by-laws relevant to the local authorities where the operator operates. 2. A valid certificate of fitness (COF) must be submitted to the Board on an annual basis, that is, one year from the date of issue 3. The distinguishing mark issued with the operating licence must be displayed on the vehicle at all times in the manner prescribed. 4. The operator is also allowed to transport individuals or groups of passengers (Learners and educators) to and from their educational institution on unscheduled trips that are concerned exclusively with education-related activities. 5. The holder of this operating licence must have in their vehicle, at all times, a completed passenger list reflecting the name, contact person, contact number and address of each passenger. 6. The vehicle that was approved for the operations shall not be altered without the Gauteng Provincial Regulatory Entity approval. 7. The authority and conditions contained herein may be reviewed at any time. NOTE: THESE CONDITIONS MUST BE DISPLAYED WITHIN THE VEHICLE AT ALL TIMES. 1) AOGPGP0118174 2) Buscor (Pty) Ltd 2000/018878/07 3) P O BOX 1319, NELSPRUIT, MPUMALANGA, 1200 5 4) not available New OI 5) 1 x 53 (Seating) Gazette Number: NMBTSHW47 (11 Nov 2015) 6) 7.1.) Proposed List of Routes 7.1.1.) Charter service 7.1.1.1. Pretoria (Origin), Pretoria (Destination) - GPBRCCHARTER02(1100HM1100HM00210425)THE CONVEYANCE OF : CHARTER TYPE SERVICES. NATIONAL ROUTE CODE: BOARD ROUTE CODE: GPBRCCHARTER02 DESTINATION: To points with a common destination within the boundaries of the Republic of South Africa and back to points within the province of Gauteng. ORIGIN: From points situated within the Province of Gauteng. DESCRIPTION: Trips must be between points situated within the Province of Gauteng to points with a common destination within the boundaries of the Republic of South Africa and transporting the same group back to the starting points within the Province of Gauteng. TIME-TABLE: Pre-arranged trips SERVICE CONDITIONS IMPOSED BY GAUTENG PROVINCIAL REGULATORY ENTITY : 1. This operating license is subject to all relevant provisions of the National Land Transport Act 05 of 2009, the National Land Transport Regulations of 2009, the Regulations of Gauteng Public Transport Regulatory Entity of 2011, National Road Traffic Act 93 of 1996, Regulations in terms of the National Road Traffic Act, 1996 and all the by-laws relevant to the local authority within the applicant's area of operation.

2. A valid certificate of fitness (COF) must be submitted to the Gauteng Provincial Regulatory Entity on an annual basis, that is, one year from the date of issue.

3. The vehicle that was approved for the operations shall not be altered without the approval of the Gauteng Provincial Regulatory Entity.

4. The distinguishing mark issued with the operating licence must be displayed on the vehicle at all times in the manner prescribed.

5. This service is for the conveyance of groups of passengers on pre-arranged trips including special events with a chauffer driven vehicle.

12

6. A "special event" means a cultural, marriage, funerals, religious, sporting (supporters or participants), recreational event, or any entertainment, conference, exhibition or show, which is to occur or be held on a specific day or a number of specific consecutive days at a predetermined venue or venues.

7. The vehicle must be marked in the prescribed manner.

8. In the case of a long distance service the holder must keep in the vehicle a complete passenger list as prescribed,

namely, name of passenger, contact person, contact number and address.

9. The authority and conditions contained herein may be reviewed at any time.

NOTE: THESÉ CONDITIONS MUST BE DISPLAYED WITHIN THE VEHICLE AT ALL TIMES.

4	1) AOGPGP0118174 2) TSHILIDZI STEPHEN SADIKI 8 7212215646088 4) not available New OL 6)	 3) 207 PALM VILLA PRETORIA, 000 5) 1 x 14 (Seating) Gazette Number: 	
	7.1.) Proposed List of Routes		
	7.1.1.) Charter service		
	 7.1.1.1. Pretoria (Origin), Pretoria (Destination) - GPBRCCHAR' CHARTER TYPE SERVICES. NATIONAL ROUTE CODE: BOARD ROUTE CODE:GPBRCCHARTER02 DESTINATION: To points with a common destination wit points within the province of Gauteng. ORIGIN: From points situated within the Province of Ga DESCRIPTION: Trips must be between points situated or destination within the boundaries of the Republic of Sour points within the Province of Gauteng. TIME-TABLE: Pre-arranged trips. SERVICE CONDITIONS IMPOSED BY GAUTENG PRO 1. This operating license is subject to all relevant provisi Land Transport Regulations of 2009, the Regulations of Road Traffic Act 93 of 1996, Regulations in terms of the the local authority within the applicant's area of operatio 2. A valid certificate of fitness (COF) must be submitted that is, one year from the date of issue. 3. The vehicle that was approved for the operations shat Regulatory Entity. 4. The distinguishing mark issued with the operating lices prescribed. 5. This service is for the conveyance of groups of passe chauffer driven vehicle. 6. A "special event" means a cultural, marriage, funerali event, or any entertainment, conference, exhibition or sl specific consecutive days at a predetermined venue or v 7. The vehicle must be marked in the prescribed manne 8. In the case of a long distance service the holder must namely, name of passenger, contact person, contact nu 9. The authority and conditions contained herein may be NOTE: THESE CONDITIONS MUST BE DISPLAYED V 	ithin the boundaries of within the Province of th Africa and transpo- OVINCIAL REGULAT ions of the National L Gauteng Public Trar National Road Traffi n. I to the Gauteng Prov all not be altered with ence must be displayed engers on pre-arranged s, religious, sporting how, which is to occur venues. The religious of the vehicle a imber and address. The reviewed at any tim WITHIN THE VEHICI	of the Republic of South Africa and back to f Gauteng to points with a common orting the same group back to the starting TORY ENTITY : and Transport Act 05 of 2009, the National hsport Regulatory Entity of 2011, National ic Act, 1996 and all the by-laws relevant to vincial Regulatory Entity on an annual basis, out the approval of the Gauteng Provincial ed on the vehicle at all times in the manner ed trips including special events with a (supporters or participants), recreational ir or be held on a specific day or a number of a complete passenger list as prescribed, ne.
	4 7305235215080 4 New OL	PRETORIA, 008 5) 1 x 4 (Seating)	
	6)		NMBTSHW47 (11 Nov 2015)
	7.1.) Proposed List of Routes7.1.1.) Tourist service		
ī	7.1.1.1. Pretoria CBD (Pretoria) (Origin), Pretoria CBD (Pretoria) GPBRCTOURIST02(1205N91205N900210398)THE CO NATIONAL ROUTE ROUTE: BOARD ROUTE CODE:GPBRCTOURIST02 DESTINATION: To all tourist attractions within the Repu ORIGIN: From points within Gauteng	ONVEYANCE OF: TO	DURIST SERVICES.

ORIGIN: From points within Gauteng.

DESCRIPTION: Tourists and their personal effects from points within Gauteng to tourist attractions within the Republic of South Africa and return.

TIME-TABLE: On pre-arranged trips.

SERVICES CONDITIONS IMPOSED BY GAUTENG PROVINCIAL REGULATORY ENTITY:

This operating license is subject to all relevant provisions of the National Land Transport Act 05 of 2009, the National Land Transport Regulations of 2009, the Regulations of Gauteng Public Transport Regulatory Entity of 2011, National Road Traffic Act 93 of 1996, Regulations in terms of the National Road Traffic Act, 1996 and all the by-laws relevant to the local authorities where the operator operates.

2. A valid certificate of fitness (COF) must be submitted to the Gauteng Provincial Regulatory Entity on an annual basis, that is, one year from the date of issue.

3. The distinguishing mark issued with the operating licence must be displayed on the vehicle at all times in the manner prescribed.

No daily scheduled services operating in accordance with a timetable will be undertaken by the holder of this operating license in terms of this authority from any point referred to in the said authority to any other point referred to herein.
 The same tourist shall embark and disembark at the same point of embarking not withstanding that the point of embarking may differ from the point of disembarking.

6. Tourists travel as a group and the tourists. The comprising such a group shall embark and disembark as a group at the same point of embarking not withstanding that the point of embarking may differ from the point of disembarking.

7.1.2.) Charter service

7.1.2.1. Pretoria (Origin), Pretoria (Destination) - GPBRCCHARTER02(1100HM1100HM00210425)THE CONVEYANCE OF : CHARTER TYPE SERVICES.

NATIONAL ROUTE CODE:

BOARD ROUTE CODE: GPBRCCHARTER02

DESTINATION: To points with a common destination within the boundaries of the Republic of South Africa and back to points within the province of Gauteng.

ORIGIN: From points situated within the Province of Gauteng.

DESCRIPTION: Trips must be between points situated within the Province of Gauteng to points with a common destination within the boundaries of the Republic of South Africa and transporting the same group back to the starting points within the Province of Gauteng.

TIME-TABLE: Pre-arranged trips.

SERVICE CONDITIONS IMPOSED BY GAUTENG PROVINCIAL REGULATORY ENTITY :

1. This operating license is subject to all relevant provisions of the National Land Transport Act 05 of 2009, the National Land Transport Regulations of 2009, the Regulations of Gauteng Public Transport Regulatory Entity of 2011, National Road Traffic Act 93 of 1996, Regulations in terms of the National Road Traffic Act, 1996 and all the by-laws relevant to the local authority within the applicant's area of operation.

2. A valid certificate of fitness (COF) must be submitted to the Gauteng Provincial Regulatory Entity on an annual basis, that is, one year from the date of issue.

3. The vehicle that was approved for the operations shall not be altered without the approval of the Gauteng Provincial Regulatory Entity.

4. The distinguishing mark issued with the operating licence must be displayed on the vehicle at all times in the manner prescribed.

5. This service is for the conveyance of groups of passengers on pre-arranged trips including special events with a chauffer driven vehicle.

6. A "special event" means a cultural, marriage, funerals, religious, sporting (supporters or participants), recreational event, or any entertainment, conference, exhibition or show, which is to occur or be held on a specific day or a number of specific consecutive days at a predetermined venue or venues.

7. The vehicle must be marked in the prescribed manner.

8. In the case of a long distance service the holder must keep in the vehicle a complete passenger list as prescribed,

namely, name of passenger, contact person, contact number and address.

9. The authority and conditions contained herein may be reviewed at any time.

NOTE: THESE CONDITIONS MUST BE DISPLAYED WITHIN THE VEHICLE AT ALL TIMES.

MTHATHA

Address to which representations must be submitted: The Secretary: Local Road Transportation Board, Private Bag X5036, Mthatha, 5100, and the respective applicant.

Adres waarheen vertoë gerig moet word: Die Sekretaris, Plaaslike Padvervoerraad, Privaat Sak X5036, Mthatha, 5100, en die betrokke applikant.

The detailed route description is available at the Transportation Board Offices in Mthatha.

ORT106NAT				
1) AOECORTL10748 9	2) SAMANO TRADING PROJECTS 2005/163589/23		SIKISIKI, LUSIKISIKI, 4820	
 4) not available 6) 	New OL	5) 1 x 64 (Seating) Gazette Number:	ORT106NAT - CHARTER (03 Feb 2016)	
7.1.) Proposed List (7.1.1.) Charter servio				
their person			900136478)The conveyence of persons and Republic of South Africa and return with the	
1) AOECORTL10754 2	2) SIMLINDILE HINTSA 6505057238083		S TRADING 186, NO 5 MDITSHWA RIDGE PARK, 5100	
 4) not available 6) 	New OL	5) 1 x 65 (Seating) Gazette Number:	ORT106NAT - CHARTER (03 Feb 2016)	
7.1.) Proposed List (7.1.1.) Charter servi				
7.1.1.1. Mthatha (Or their persona	igin), Mthatha (Destination) - ecbrcortdchart al effect on pre-arranged trips from Mthatha ns, subject to specified conditions.			
1) AOECORTL10780	2) SANELE GADE 8809186197089	3) PO. BOX, LUSIK	KISIKI, 4820	
 4) not available 6) 	New OL	5) 1 x 31 (Seating) Gazette Number:	ORT106NAT - CHARTER (03 Feb 2016)	
7.1.) Proposed List (7.1.1.) Charter servi				
their person			900136478)The conveyence of persons and Republic of South Africa and return with the	
1) AOECORTL11402 2	22) PZ SIGABA 7001235944080	3) MAZIZINI STOR TAXI OWNERS	E, BOX 3, P O BITYI, 5103 UMTATA ASSOCIATION	
 4) not available 6) 	New OL	5) 1 x 64 (Seating) Gazette Number:	ORT106NAT - CHARTER (03 Feb 2016)	
7.1.) Proposed List (7.1.1.) Charter servi			2010)	
7.1.1.1. Mthatha (Or their person	igin), Mthatha (Destination) - ecbrcortdchart al effect on pre-arranged trips from Mthatha ns, subject to specified conditions.			
1) AOECORTL11403 8	32) SITHULE NASIPHI SIYOTHULA N 9102015940088	3) 26 MTHUNZI NT MTHATHA, 5099	THIKA AVENUE, MBUQE EXT,	
 4) not available 6) 	New OL	5) 1 x 6 (Seating) Gazette Number:	ORT106NAT - CHARTER (03 Feb 2016)	
7.1.) Proposed List (7.1.1.) Charter servi				
7.1.1.1. Mthatha (Or their persona	igin), Mthatha (Destination) - ecbrcortdchart al effect on pre-arranged trips from Mthatha ns, subject to specified conditions.			
1) AOECORTL11405 7	2) LINDIWE XONGO 6907250327087	3) P/BAG X993, M ⁻	THATHA, MTHATHA, 5099	
4) not available 6)	New OL	5) 1 x 22 (Seating) Gazette Number:	ORT106NAT - CHARTER (03 Feb 2016)	

7.1.1.1. Mthatha (Origin), Mthatha (Destination) - ecbrcortdchart003(3100LI3100LI00129933)The conveyence of persons and

7.1.) Proposed List of Routes7.1.1.) Charter service

		al effect on pre-arranged trips from Mthatha is, subject to specified conditions.	to points within the F	Republic of South Africa and return with the
1) AOE 0	CORTL11406	2) BONGILE GADE 6212105159086	3) P.O. BOX 319, L	LUSIKISIKI, LUSIKISIKI, 4820
-	available	New OL	5) 1 x 64 (Seating) Gazette Number:	ORT106NAT - CHARTER (03 Feb 2016)
	Proposed List of Charter service			
,	Lusikisiki (Or their persona	igin), Lusikisiki (Destination) - ecbrcortdchai		900136478)The conveyence of persons and Republic of South Africa and return with the
1) AOE 4	CORTL11414	2) MANXEBA INVESTMENT 2014046541	073) BOX 9098,	NORTHCREST, MTHATHA, 5099
	available	New OL	5) 1 x 15 (Seating) Gazette Number:	ORT106NAT - CHARTER (03 Feb 2016)
	Proposed List o Charter servio			
7.1.1.1.	their persona	gin), Mthatha (Destination) - ecbrcortdchart(al effect on pre-arranged trips from Mthatha is, subject to specified conditions.	(/ /
1) AOE 1	CORTL11415	2) PETER EDWIN 5207275240089	3) 58 NYATHI CRE 5099	ESENT, NORTH CREST, MTHATHA,
4) not a 6)	available	New OL	5) 1 x 32 (Seating) Gazette Number:	ORT106NAT - CHARTER (03 Feb 2016)
	Proposed List o Charter servio			
,	Mthatha (Ori	gin), Mthatha (Destination) - ecbrcortdchart(al effect on pre-arranged trips from Mthatha as, subject to specified conditions.		
1) AOE 6	CORTL11427	2) MANXEBA INVESTMENT 2014046541	073) BOX 9098,	NORTHCREST, MTHATHA, 5099
	available	New OL	5) 1 x 15 (Seating) Gazette Number:	ORT106NAT - CHARTER (03 Feb 2016)
7.1.1.)	Proposed List o Charter servio Mthatha (Ori		003(3100LI3100LI00	129933)The conveyence of persons and
		al effect on pre-arranged trips from Mthatha is, subject to specified conditions.	to points within the F	Republic of South Africa and return with the
1) AOE 9	CORTL11427	2) MANXEBA INVESTMENT 2014046541	073) BOX 9098,	NORTHCREST, MTHATHA, 5099
-	available	New OL	5) 1 x 15 (Seating) Gazette Number:	ORT106NAT - CHARTER (03 Feb 2016)
	Proposed List c Charter servic			· · · · · · · · · · · · · · · · · · ·

7.1.1.1. Mthatha (Origin), Mthatha (Destination) - ecbrcortdchart003(3100LI3100LI00129933)The conveyence of persons and

their personal effect on pre-arranged trips from Mthatha to points within the Republic of South Africa and return with the same persons, subject to specified conditions.

1) AOECORTL114352) CK AND AA ENTERPRISE 6 200719697823	3) NO.31 UKHOZI STREET, SOUTHERNWOOD, MTHATHA, 5099
4) not available New OL6)	5) 1 x 65 (Seating) Gazette Number: ORT106NAT - CHARTER (03 Feb 2016)
7.1.) Proposed List of Routes7.1.1.) Charter service	
	hart003(3100LI3100LI00129933)The conveyence of persons and atha to points within the Republic of South Africa and return with the
1) AOECORTL115032) Thalisa Trading Enterprise 1 2010/038443/23	3) BOX 1210, MTHATHA, 5099
4) not available New OL6)	5) 1 x 74 (Seating) Gazette Number: ORT106NAT - CHARTER (03 Feb 2016)
7.1.) Proposed List of Routes7.1.1.) Scheduled service	
	hart003(3100LI3100LI00129933)The conveyence of persons and atha to points within the Republic of South Africa and return with the
1) AOECORTL115032) Thalisa Trading Enterprise 2 2010/038443/23	3) BOX 1210, MTHATHA, 5099
4) not available New OL6)	5) 1 x 74 (Seating) Gazette Number: ORT106NAT - CHARTER (03 Feb 2016)
7.1.) Proposed List of Routes7.1.1.) Scheduled service	
	hart003(3100LI3100LI00129933)The conveyence of persons and atha to points within the Republic of South Africa and return with the
1) AOECORTL115032) MXOLOSI MAGULA 680519577708	UNCEDO SERVICE TAXI ASSOCIATION
4) not available New OL6)	5) 1 x 21 (Seating) Gazette Number: abrep (20 Dec 2015)
1) AOECORTL115142) SIYAKUDUMISA THIXO TRADING 1 ENTERPRISE 2009/115995/23	G 3) P.O. BOX 783, MTHATHA, MTHATHA, 5099
4) not available New OL6)	5) 1 x 65 (Seating) Gazette Number: ORT106NAT - CHARTER (03 Feb 2016)
7.1.) Proposed List of Routes7.1.1.) Scheduled service	
particular bus route and their personal effects from N Queenstown, along R61 to Tarkastad, Cradock into	ination) - ecbrcortdbus047(3100P24209J210132743)Persons on a Mthatha bus rank join R61 to Engcobo, via Cofimvaba, along R61 to N9 via Graaff-Reinet,along N9 to Aberdeen, along R61 to Beaufort s rank, Gugulethu bus rank, Khayelitsha bus rank, tur left to R300 and bute in the oppposite direction

7.1.2.) Charter service

7.1.2.1. Mthatha (Origin), Mthatha (Destination) - ecbrcortdchart003(3100LI3100LI00129933)The conveyence of persons and their personal effect on pre-arranged trips from Mthatha to points within the Republic of South Africa and return with the same persons, subject to specified conditions.

1) AOE(7	CORTL11517		MTHATHA CHRISTIAN CHURCH 119005240004	3) P.O.BOX 5131, I	MTHATHA, MTHAHA, 5099
4) not av 6)	vailable		w OL	5) 1 x 28 (Seating) Gazette Number:	ORT106NAT - CHARTER (03 Feb 2016)
	roposed List o Charter servio		outes		
7.1.1.1.	their persona	al ef			129933)The conveyence of persons and Republic of South Africa and return with the
1) AOE0 2	CORTL11518	2)	mthatha chritian church 1190005280004	43) P.O.BOX 5131, I	MTHATHA, MTHATHA, 5099
4) not av 6)	vailable	Ne	w OL	5) 1 x 22 (Seating) Gazette Number:	ORT106NAT - CHARTER (03 Feb 2016)
	roposed List o Charter servio		outes		
7.1.1.1.	their persona	al ef	, Mthatha (Destination) - ecbrcortdchart0 fect on pre-arranged trips from Mthatha t ubject to specified conditions.	003(3100LI3100LI00 to points within the F	129933)The conveyence of persons and Republic of South Africa and return with the
1) AOE(3	CORTL11528	2)	NCEBA NOGEWANE 7609155876080	3) ECATIOC TETA	NE STREET, MTHATHA, 5100
4) not av6)	vailable	Ne	w OL	5) 1 x 6 (Seating) Gazette Number:	ORT106NAT - CHARTER (03 Feb 2016)
7.1.1.)	their persona	ce gin) al ef	, Mthatha (Destination) - ecbrcortdchart0		129933)The conveyence of persons and Republic of South Africa and return with the
1) AOE(1	CORTL11628		KINGSWAY MULTI PURPOSE 20130172924	3) P O BOX 347, N	GQELENI, NGQELENI, 5140
4) not av 6)	vailable	Ne	w OL	5) 1 x 31 (Seating) Gazette Number:	ORT106NAT - CHARTER (03 Feb 2016)
	roposed List o Charter servio		outes		
7.1.1.1.	their persona	al ef			700137047)The conveyence of persons and the Republic of South Africa and return with
1) AOE0 9	CORTL11647	2)	PETER EDWIN 5207275240089	3) 58 NYATHI CRE 5099	SENT, NORTH CREST, MTHATHA,
 4) not av 6) 	vailable	Ne	w OL	5) 1 x 26 (Seating) Gazette Number:	ORT106NAT - CHARTER (03 Feb 2016)
7.1.1.) I	their persona	vice gin) al ef	, Mthatha (Destination) - ecbrcortdchart0		129933)The conveyence of persons and Republic of South Africa and return with the
1) AOE0 9	CORTL11648	2)	DB GWILIKA 5411225142086	3) PO BOX 265, LU	JSIKISIKI, LUSIKISIKI, 4820
4) not av	vailable	Ne	w OL	5) 1 x 59 (Seating)	

6)	Gazette Number: ORT106NAT - CHARTER (03 Feb 2016)				
7.1.) Proposed List of Routes7.1.1.) Charter service					
7.1.1.1. Lusikisiki (Origin), Lusikisiki (Destination) - ecbrcortdcha their personal effect on pre-arranged trips from Lusikisik same persons, subject to specified conditions.	rt013(3100C93100C900136478)The conveyence of persons and i to points within the Republic of South Africa and return with the				
1) AOECORTL113792) ANDISWA KLAAS 8411160623089 5	3) 38 MBOLOMPO STREET, IKWEZI TOWNSHIP, MTHATHA, 5100 UMTATA TAXI OWNERS				
4) not available New OL6)	ASSOCIATION 5) 1 x 15 (Seating) Gazette Number: ORT106NAT (21 Jan 2016)				
1) AOECORTL113902) Mpatiswa Timakhwe 6606145796080 3	3) LINGELIHLE STORE, PO BOX 317, UMTATA, 5100 UMTATA TAXI OWNERS ASSOCIATION				
4) not available New OL6)	5) 1 x 9 (Seating) Gazette Number: ORT106NAT (21 Jan 2016)				
1) AOECORTL113902) S. NGQUKUMBA 7911075487083 7	3) PHELANI STORE, P.O. BOX 81, UMTATA, 5099 UMTATA TAXI OWNERS ASSOCIATION				
4) not available New OL6)	5) 1 x 9 (Seating) Gazette Number: ORT106NAT (21 Jan 2016)				
1) AOECORTL113912) FUNDISILE MAHALA 4805185141080 6	3) Eyethu Store, P.O Box 864, Umtata, 5100 UMTATA TAXI OWNERS ASSOCIATION				
4) not available New OL6)	5) 1 x 9 (Seating) Gazette Number: ORT106NAT (21 Jan 2016)				
1) AOECORTL113922) L Mbizo 6711115981082	3) P.O.Box 52, Umtata, Umtata, 5100 UMTATA TAXI OWNERS ASSOCIATION				
4) not available New OL6)	5) 1 x 15 (Seating) Gazette Number: ORT106NAT (21 Jan 2016)				
1) AOECORTL113942) H. K. NOMGEJO 5401015735082	3) IBANGWENI LOC, LIBODE, LIBODE, 5110 UMTATA TAXI OWNERS ASSOCIATION				
4) not available New OL6)	5) 1 x 13 (Seating) Gazette Number: ORT106NAT (21 Jan 2016)				
1) AOECORTL113942) Zolisa Cefu 7604225838087 2	3) 61 Jubilee Square, Umtata, Umtata, 5100 UMTATA TAXI OWNERS ASSOCIATION				
4) not available New OL 6)	5) 1 x 15 (Seating) Gazette Number: ORT106NAT (21 Jan 2016)				
1) AOECORTL113942) WANDILE MACINGWANE	3) ROSE MISSION, MTHATHA, MTHATHA, 5099				
7 8602225695084 4) not available New OL 6)	UMTATA TAXI OWNERS ASSOCIATION 5) 1 x 15 (Seating) Gazette Number: ORT106NAT (21 Jan 2016)				
1) AOECORTL113942) MNCEDISI CENGANI 7911185797082	3) 581 KAPAYI STREET, NGANGELIZWE, UMTATA,				
9 4) not available New OL 6)	5100 UMTATA TAXI OWNERS ASSOCIATION 5) 1 x 15 (Seating) Gazette Number: ORT106NAT (21 Jan 2016)				
1) AOECORTL113952) N.N. NDAMASE 6005240198088 2	3) 61 JUBILEE SQUARE, BRIDGE STREET, UMTATA, 5099 UMTATA TAXI OWNERS ASSOCIATION				

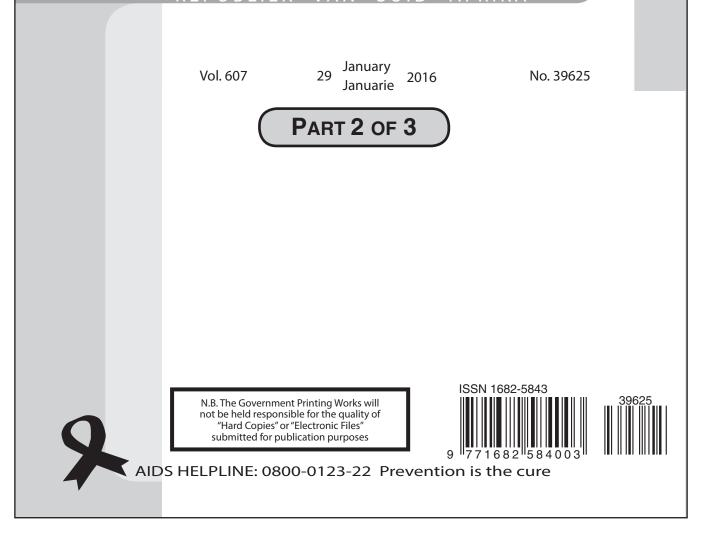
```
5) 1 x 15 (Seating)
4) not available
                  New OL
                                                                       ORT106NAT (21 Jan 2016)
6)
                                                       Gazette Number:
1) AOECORTL113952) L Mbizo 6711115981082
                                                        3) P.O.Box 52, Umtata, Umtata, 5100 UMTATA TAXI
  3
                                                          OWNERS ASSOCIATION
                                                        5) 1 x 15 (Seating)
4) not available
                  New OL
6)
                                                       Gazette Number: ORT1O6NAT (21 Jan 2016)
1) AOECORTL113952) S. ZIMELA 5005075801088
                                                        3) 61 JUBILEE SQUARE, UMTATA, UMTATA, 5100
  4
                                                          UMTATA TAXI OWNERS ASSOCIATION
4) not available
                  New OL
                                                        5) 1 x 9 (Seating)
                                                                       ORT1O6NAT (21 Jan 2016)
6)
                                                       Gazette Number:
1) AOECORTL113962) MCEBISI AMOS KALAKO 74020261120873) P.O. Box 34, Umtata, Umtata, 5099 UMTATA TAXI
                                                         OWNERS ASSOCIATION
  1
                                                        5) 1 x 15 (Seating)
4) not available
                  New OL
6)
                                                       Gazette Number: ORT1O6NAT (21 Jan 2016)
1) AOECORTL114012) AYANDA NTSHOLO 8501166279082
                                                        3) PO BOX 1219, MTHATHA, MTHATHA, 5099 UMTATA
                                                          TAXI OWNERS ASSOCIATION
  1
4) not available
                  New OL
                                                        5) 1 x 10 (Seating)
6)
                                                       Gazette Number: ORT1O6NAT (21 Jan 2016)
1) AOECORTL114022) Mhlangabezi Sapepa 7702145587089
                                                       3) P.O.Box 975, Umtata, Umtata, 5100 UMTATA TAXI
                                                          OWNERS ASSOCIATION
  4
                                                        5) 1 x 13 (Seating)
4) LECORTL77270 Amendment of Route
                                                       Gazette Number: ORT1O6NAT (21 Jan 2016)
6)
1) AOECORTL114052) M.W. Phindani 5807115769088
                                                        3) 61 Jubilee Square, Umtata, Umtata, 5100 UMTATA
                                                          TAXI OWNERS ASSOCIATION
  3
4) not available
                                                       5) 1 x 15 (Seating)
                  New OL
                                                       Gazette Number: ORT1O6NAT (21 Jan 2016)
6)
1) AOECORTL114072) BP MRWETYANA 6903235842084
                                                        3) 61 JUBILEE SQUARE, BRIDGE STREET, UMTATA,
  0
                                                          5099 UMTATA TAXI OWNERS ASSOCIATION
4) not available
                  New OL
                                                        5) 1 x 15 (Seating)
                                                       Gazette Number: ORT106NAT (21 Jan 2016)
6)
1) AOECORTL114262) CYNTHIA NOKUZOLA MKUBA
                                                        3) 1735 NGOZI STREET, NGANGELIZWE, UMTATA,
  8
                     5211300148085
                                                          5100 UMTATA TAXI OWNERS ASSOCIATION
                                                        5) 1 x 14 (Seating)
4) not available
                  New OL
6)
                                                       Gazette Number: ORT1O6NAT (21 Jan 2016)
1) AOECORTL114352) DM Maquvana 6806126452089
                                                        3) P.O Box 248, Umtata, Umtata, 5100 UMTATA TAXI
  3
                                                          OWNERS ASSOCIATION
                                                        5) 1 x 15 (Seating)
4) not available
                  New OL
                                                       Gazette Number:
                                                                       ORT106NAT (21 Jan 2016)
6)
1) AOECORTL114572) ZF GAQISA 6112215699080
                                                       3) NTOKOZWENI STORE, PO VIEDGESVILLE,
                                                          UMTATA, 5100 UMTATA TAXI OWNERS
  6
                                                          ASSOCIATION
4) not available
                  New OL
                                                       5) 1 x 15 (Seating)
```

CONTINUES ON PAGE 130 - PART 2

This gazette is also available free online at www.gpwonline.co.za



Government Gazette Staatskoerant REPUBLIC OF SOUTH AFRICA REPUBLIEK VAN SUID AFRIKA



6) Gazette Number: ORT1O6NAT (21 Jan 2016) 3) NTOKOZWENI STORE, PO VIEDGESVILLE, 1) AOECORTL114582) ZF GAQISA 6112215699080 UMTATA, 5100 UMTATA TAXI OWNERS 1 ASSOCIATION 5) 1 x 13 (Seating) 4) not available New OL 6) Gazette Number: ORT106NAT (21 Jan 2016) 1) AOECORTL114592) HT Siswana 5303165261085 3) P.O.Box 110664, Elliotdale, Elliotdale, 5100 UMTATA 4 TAXI OWNERS ASSOCIATION 5) 1 x 15 (Seating) 4) not available New OL 6) Gazette Number: ORT106NAT (21 Jan 2016) 3) P.O.Box 198, Mthatha, Mthatha, 5100 UMTATA TAXI 1) AOECORTL114592) Lindikaya Mqana 7109205153085 6 OWNERS ASSOCIATION 4) not available New OL 5) 1 x 14 (Seating) 6) Gazette Number: ORT106NAT (21 Jan 2016) 1) AOECORTL114662) CRISIS ZULU 8010045800084 3) 8 LUSASA STREET, MBUQE EXT, MTHATHA, 5099 5 UMTATA TAXI OWNERS ASSOCIATION 4) not available New OL 5) 1 x 15 (Seating) 6) Gazette Number: ORT106NAT (21 Jan 2016) 1) AOECORTL114672) L. F. SONGQWABA 8208275806082 3) MANDELA PARK, XABA STREET, MTHATHA, 5099 3 UMTATA TAXI OWNERS ASSOCIATION 5) 1 x 14 (Seating) 4) not available New OI ORT106NAT (21 Jan 2016) 6) Gazette Number: 1) AOECORTL114672) D NTLUZO 8904156035086 3) 1240 HLISO STREET, NGANGELIZWE, MTHATHA, 9 5099 UMTATA TAXI OWNERS ASSOCIATION 5) 1 x 15 (Seating) 4) not available New OL 6) Gazette Number: ORT106NAT (21 Jan 2016) 1) AOECORTL114682) LUNGEPHI. N MAHUKWINI 3) 1707 MAVUSO STREET, NGANGELIZWE LOC., 5909115977081 UMTATA, 5100 UMTATA TAXI OWNERS 1 ASSOCIATION 4) not available New OL 5) 1 x 11 (Seating) 6) Gazette Number: ORT106NAT (21 Jan 2016) 1) AOECORTL114682) M FOJO 7703275607085 3) 1224 HLISO STREET, NGANGELIZWE, MTHATHA, 5099 UMTATA TAXI OWNERS ASSOCIATION 2 5) 1 x 14 (Seating) 4) not available New OI 6) Gazette Number: ORT1O6NAT (21 Jan 2016) 1) AOECORTL114692) M FOJO 7703275607085 3) 1224 HLISO STREET, NGANGELIZWE, MTHATHA, 9 5099 UMTATA TAXI OWNERS ASSOCIATION 5) 1 x 15 (Seating) 4) not available New OL ORT106NAT (21 Jan 2016) 6) Gazette Number: 1) AOECORTL114702) ANELE JONIE HLAZO 81012556380803) NOSIZWE STORE, P.O. BOX 1018, UMTATA, 5099 UMTATA TAXI OWNERS ASSOCIATION 0 5) 1 x 15 (Seating) 4) not available New OL 6) Gazette Number: ORT106NAT (21 Jan 2016)

```
3) 61 JUBILEE STREET, BRIDGE STREET, UMTATA,
1) AOECORTL114702) VINCENT MQONDISI ZIMELA
                     5708015800082
                                                         5099 UMTATA TAXI OWNERS ASSOCIATION
  1
                                                       5) 1 x 9 (Seating)
4) not available
                  New OL
6)
                                                       Gazette Number:
                                                                       ORT106NAT (21 Jan 2016)
1) AOECORTL114702) Thulani Dayimani 6505265740086
                                                       3) 518 Kobo Street, Ngangelizwe T/Ship, Mthatha, 5100
  2
                                                         UMTATA TAXI OWNERS ASSOCIATION
4) LECORTL70950 Amendment of Route
                                                       5) 1 x 15 (Seating)
                                                                       ORT106NAT (21 Jan 2016)
6)
                                                       Gazette Number:
1) AOECORTL114702) M NONYASHE 8008025438081
                                                       3) PO BOX 53094, MTHATHA, MTHATHA, 5099 UMTATA
                                                         TAXI OWNERS ASSOCIATION
  3
4) not available
                  New OL
                                                       5) 1 x 15 (Seating)
6)
                                                       Gazette Number: ORT1O6NAT (21 Jan 2016)
1) AOECORTL115032) P.B. GOSO 6705205882085
                                                       3) 61 JUBILEE SQUARE, UMTATA, UMTATA, 5100
  5
                                                         UMTATA TAXI OWNERS ASSOCIATION
                                                       5) 1 x 15 (Seating)
4) LECORTL78292
                 Amendment of Route
6)
                                                       Gazette Number: ORT1O6NAT (21 Jan 2016)
1) AOECORTL115132) LINDIKHYAYA NALISILE 77021061510813)
                                                             UPPER CENTULI STORE, P.O. BOX 88,
                                                         VIEDGESSVILLE, UMTATA, 5102 UMTATA TAXI
  3
                                                         OWNERS ASSOCIATION
                                                       5) 1 x 15 (Seating)
4) LECORTL70795 Amendment of Route
6)
                                                       Gazette Number:
                                                                      ORT106NAT (21 Jan 2016)
1) AOECORTL115132) HT Siswana 5303165261085
                                                       3) P.O.Box 110664, Elliotdale, Elliotdale, 5100 UMTATA
  6
                                                         TAXI OWNERS ASSOCIATION
                                                       5) 1 x 15 (Seating)
4) not available
                  New OL
                                                                       ORT106NAT (21 Jan 2016)
6)
                                                       Gazette Number:
                                                       3) Mali Store P.O.BOX 6, Viedgesville, MTHATHA, 5099
1) AOECORTL115142) SA Ngewana 7712015516084
  0
                                                         UMTATA TAXI OWNERS ASSOCIATION
4) not available
                  New OL
                                                       5) 1 x 15 (Seating)
                                                                       ORT106NAT (21 Jan 2016)
6)
                                                       Gazette Number:
                                                       3) 772 MADIKANE STREET, NGANGELIZWE LOC.,
1) AOECORTL115172) THOMAS MAGULA 6509235741083
  3
                                                         UMTATA, 5100 UMTATA TAXI OWNERS
                                                         ASSOCIATION
not available
                  New OL
                                                       5) 1 x 15 (Seating)
                                                       Gazette Number:
                                                                       ORT106NAT (21 Jan 2016)
6)
1) AOECORTL115182) SISEKO MKIZWANA 8810136044082
                                                       3) 4 MZIMBA STREET, NORTHCREST, MTHATHA, 5100
  5
                                                         UMTATA TAXI OWNERS ASSOCIATION
                                                       5) 1 x 15 (Seating)
4) not available
                  New OL
6)
                                                       Gazette Number: ORT1O6NAT (21 Jan 2016)
1) AOECORTL115202) MM Nobambela 7001106558084
                                                       3) Tabase loc., Tabase Admin. Area, UMTATA, 5100
  7
                                                         UMTATA TAXI OWNERS ASSOCIATION
not available
                  New OL
                                                       5) 1 x 15 (Seating)
6)
                                                       Gazette Number: ORT1O6NAT (21 Jan 2016)
1) AOECORTL115212) ZIMISILE SKOSANA 7906265556085
                                                       3) 307 B CITY CENTRE COMPLEX, YORK ROAD,
                                                         UMTATA, 5100 UMTATA UNCEDO SERVICE TAXI
                                                         ASSOCIATION
4) not available
                  New OL
                                                       5) 1 x 15 (Seating)
```

```
6)
                                                        Gazette Number: ORT1O6NAT (21 Jan 2016)
                                                        3) 61 JUBILEE SQUARE, BRIDGE STREET, UMTATA,
1) AOECORTL115242) BP MRWETYANA 6903235842084
  6
                                                          5099 UMTATA TAXI OWNERS ASSOCIATION
                                                        5) 1 x 21 (Seating)
4) not available
                   New OL
                                                        Gazette Number: ORT1O6NAT (21 Jan 2016)
6)
1) AOECORTL115272) Hlanganisa Mazwi 7501315568089
                                                        3) P.O. Box 353, Tsolo, Tsolo, 5170 UMTATA TAXI
                                                          OWNERS ASSOCIATION
  8
4) not available
                   New OL
                                                        5) 1 x 15 (Seating)
6)
                                                        Gazette Number:
                                                                         ORT106NAT (21 Jan 2016)
1) AOECORTL115272) Mkholisi Mtirara 6901026827082
                                                        3) Mpheko loc, Mpheko, Umtata, 5100 UMTATA TAXI
  9
                                                          OWNERS ASSOCIATION
4) LECORTL64342 Amendment of Route
                                                        5) 1 x 15 (Seating)
6)
                                                        Gazette Number:
                                                                         ORT106NAT (21 Jan 2016)
1) AOECORTL115282) Mkholisi Mtirara 6901026827082
                                                        3) Mpheko loc, Mpheko, Umtata, 5100 UMTATA TAXI
  0
                                                          OWNERS ASSOCIATION
                                                        5) 1 x 13 (Seating)
4) LECORTL41422 Amendment of Route
6)
                                                        Gazette Number:
                                                                        ORT106NAT (21 Jan 2016)
1) AOECORTL115282) R.N. RAWANA 5507215173088
                                                        3) 61 JUBILEE SQUARE, UMTATA, UMTATA, 5100
                                                          UMTATA TAXI OWNERS ASSOCIATION
  5
4) not available
                   New OL
                                                        5) 1 x 9 (Seating)
6)
                                                        Gazette Number:
                                                                        ORT106NAT (21 Jan 2016)
1) AOECORTL115282) D NTLUZO 8904156035086
                                                        3) 1240 HLISO STREET, NGANGELIZWE, MTHATHA,
  9
                                                          5099 UMTATA TAXI OWNERS ASSOCIATION
                                                        5) 1 x 15 (Seating)
4) not available
                   New OL
6)
                                                        Gazette Number: ORT1O6NAT (21 Jan 2016)
1) AOECORTL115382) NX Candulwandle 7306225739089
                                                        3) Private Bag X 4, Umtata, Umtata, 5100 UMTATA TAXI
                                                          OWNERS ASSOCIATION
  0
4) not available
                   New OL
                                                        5) 1 x 15 (Seating)
                                                                         ORT106NAT (21 Jan 2016)
6)
                                                        Gazette Number:
1) AOECORTL115392) M. GONIWE 6706255976082
                                                        3) MANDELA PARK, P.O BOX 58089, UMTATA, 5099
                                                          UMTATA TAXI OWNERS ASSOCIATION
  4
4) not available
                   New OL
                                                        5) 1 x 15 (Seating)
6)
                                                        Gazette Number:
                                                                         ORT106NAT (21 Jan 2016)
1) AOECORTL115412) Sesethu Shadrack Solani 86033055270803)
                                                              Box 61, Mthatha, MTHATHA, 5100 UMTATA TAXI
                                                           OWNERS ASSOCIATION
  5
                                                        5) 1 x 15 (Seating)
4) not available
                   New OL
                                                        Gazette Number:
                                                                        ORT106NAT (21 Jan 2016)
6)
1) AOECORTL115412) K.B. DINALE 5912165970089
                                                        3) 61 JUBILEE SQUARE, UMTATA, UMTATA, 5100
                                                          UMTATA TAXI OWNERS ASSOCIATION
  6
4) not available
                   New OL
                                                        5) 1 x 15 (Seating)
                                                        Gazette Number: ORT1O6NAT (21 Jan 2016)
6)
7.1.) Proposed List of Routes
7.1.1.) Minibus taxi-type service
```

7.1.1.1. Siwalala Taxi Rank (Origin), Pietermaritzburg (PMB/Msunduzi) (Destination) -

ecbrcortd016(30014I22068T10046672)From Umtata Taxi Rank along N2 to join Umzimkhulu route at Weza Junction to Pietermaritzburg and return

7.1.1.2. Siwalala Taxi Rank (Origin), Cape Town CBD (City of Cape Town) (Destination) -

ecbrcortd017(30014I4209SS10046673)From Umtata Taxi Rank along N2 join R63 Komga, King William's Town, join N2

Peddie, Grahamstown to Port Elizabeth, Humansdorp, Plettenberg Bay, Knysna, George, Mossel Bay, Riversdale,

Swellendam, Strank to Cape Town and return

7.1.1.3. Siwalala Taxi Rank (Origin), Cape Town CBD (City of Cape Town) (Destination) -

ecbrcortd018(30014l4209SS10046674)From Umtata Taxi Rank join R61 to Engcobo, Cofimvaba, Queenstown turn left

join R61 to Tarkastad, Cradock, Graaff Reinet, via Aberdeen, Beaufort West turn left join in Lower Ramra, Laingsburg,

Touws River, Worcester, Paarl to Cape Town and return

7.1.1.4. Siwalala Taxi Rank (Origin), Siwalala Taxi Rank (Destination) - ecbrcortd022(30014I30014I00046705)From Umtata Main Taxi Rank to any point within Umtata and return back to main rank

7.1.1.5. Siwalala Taxi Rank (Origin), Umtata NU (King Sabata Dalindyebo Rural) (Destination) -

ecbrcortd023(30014I3202US00046706)From Umtata main Taxi Rank to locations along N2 to Sibangweni, Maqanyeni,

Gotyibeni, Lurasini, Bafazi, Mhlakulo, Tankini and Jojweni and back to Umtata main Taxi Rank

7.1.1.6. Siwalala Taxi Rank (Origin), Mqanduli (Destination) - ecbrcortd024(30014I3100EK00046708)From Umtata main taxi rank along N2 to Idutywa and turn left at Viedgesville to Mqanduli and return

7.1.1.7. Umtata (Origin), Libode (Destination) - ecbrcortd025(3100LI3100BW10046709)From Umtata Circus Triangle rank along R61 to Libode and Ntlaza Hospital and return

7.1.1.8. Umtata (Origin), Port St Johns (Destination) - ecbrcortd026(3100LI3100HF10046714)From Umtata Circus Triangle Rank along R61 to Port St. Johns and return

7.1.1.9. Siwalala Taxi Rank (Origin), Idutywa (Destination) - ecbrcortd027(30014I31008B10046715)From Umtata Main Taxi Rank along N2 to Idutywa and return. (no passengers to be picked up en route)

7.1.1.1 Siwalala Taxi Rank (Origin), Butterworth (Destination) - ecbrcortd028(30014I31002F10046716)From Umtata Main Taxi Rank along N2 to Butterworth and return (no passengers to be picked up en route)

7.1.1.1 Siwalala Taxi Rank (Origin), Engcobo (Destination) - ecbrcortd029(30014I31005D10046718)From Umtata Main Taxi Rank to Engcobo Taxi Rank and return (no passengers to be picked up en route)

7.1.1.1 Siwalala Taxi Rank (Origin), Mount Frere (Destination) - ecbrcortd030(30014I3100O310046719)From Umtata main taxi rank along Nr to Mount Frere and return (no passengers to be picked up en route)

7.1.1.1 Siwalala Taxi Rank (Origin), Bizana (Destination) - ecbrcortd031(30014I31001F10046720)From Umtata main taxi rank along N2 turn right at Phakade Junction towards Magusheni and turn left at Magusheni to Bizana and return (no

passengers to be picked up en route)

7.1.1.1 Siwalala Taxi Rank (Origin), Matatiele (Destination) - ecbrcortd032(30014l2100D510046721)From Umtata main taxi rank along N2 and turn left to join R56 to Matatiele and return (no passengers to be picked up en route)

7.1.1.1 Siwalala Taxi Rank (Origin), Umzimkulu (Destination) - ecbrcortd033(30014l3100LL10046722)From Umtata main taxi

rank along N2 and turn left at Weza to Umzimkhulu and return (no passengers to be picked up en route)

7.1.1.1 Siwalala Taxi Rank (Origin), Johannesburg Other (Johannesburg South) (Destination) -

This gazette is also available free online at www.gpwonline.co.za

ecbrcortd034(30014I12059J10046723)From Umtata main taxi rank along R61 to Engcobo, Queenstown, Aliwal North, via Bloemfontein, join N1 to Johannesburg. (no passengers to be picked up en route)

7.1.1.1 Siwalala Taxi Rank (Origin), Rustenburg (Destination) - ecbrcortd035(30014I12059J10046724)From Umtata main taxi rank along R61 to Engcobo join the route to Elliot, Barkley East, Aliwal North bypass Bloemfontein join N1 and later R30 to Rustenburg (no passengers to be picked up en route)

7.1.1.1 Siwalala Taxi Rank (Origin), Johannesburg Other (Johannesburg South) (Destination) -

ecbrcortd036(30014I12059J10046726)From Umtata main taxi rank along N2 and join route to Umzimkhulu at Weza

junction via Pietermaritzburg to Johannesburg and return (no passengers to be picked up en route)

7.1.1.1 Siwalala Taxi Rank (Origin), Rustenburg (Destination) - ecbrcortd037(30014l6100lN10046727)From Umtata main taxi rank along N2 and join route to Kokstad and pass through Kokstad and Bulwa to join N3 and go via Johannesburg to Rustenburg and return (no passengers to be picked up en route)

7.1.1.2 Siwalala Taxi Rank (Origin), Durban CBD (Durban Metro) (Destination) - ecbrcortd038(30014I2206LS10046728)From Umtata main taxi rank along N2 to Durban (South Coast route) and return

7.1.1.2 Siwalala Taxi Rank (Origin), Durban Metro (Destination) - ecbrcortd039(30014l21004R10046729)From Umtata main taxi rank along N2 to join a route to Pietermaritzburg at Weza junction to Durban via Pietermaritzburg and return

7.1.1.2 Umtata (Origin), Umtata (Destination) - ecbrcortd343(3100LI3100LI00048024)From Mamela Taxi Rank join R61 to Police Camp, Central, Fort Gale, Nelson Mandela Hospital and pick up and drop passengers back to town.

7.1.1.2 Umtata (Origin), Umtata (Destination) - ecbrcortd344(3100LI3100LI00048025)From Mamela Taxi Rank join R61 to to
 Mandela Park, start to drop to the following stops: Ezinkunini, Ezigusheni, turn left to Mandela, JJ stop, Funda stop,
 Paraffin, Emaggirheni stop, Fix Stop, Datyana Stop, Circle and back to town (pick up passengers)

7.1.1.2 Umtata (Origin), Umtata (Destination) - ecbrcortd345(3100LI3100LI00048026)From Mamela Taxi Rank join R61 to Slovo Park drop: Ematyeni stop, Slovo Gate, Mtheleli stop, Koyana stop, Mjulwa stop, Maqondana stop, Circle stop back to

town (pick up passengers)

7.1.1.2 Umtata (Origin), Umtata (Destination) - ecbrcortd346(3100LI3100LI00048027)From Mamela Taxi Rank join R61 to Chris
 Hani stop at No 6 turn up to Ultra City junction stop, Zibaya, Lusanda, Lindile back to join R61 turn left to Bedford
 Hospital, pick Drop passengers and back to town with passengers

7.1.1.2 Umtata (Origin), Umtata (Destination) - ecbrcortd372(3100LI3100LI00048028)From Circus Triangle Taxi rank, join R61 to Buntingville and turn right to join T30 and start drop off and pick up to the following stops: Two Trees, Mhlana,

MaMpondo, Ndamase S.S.S. and return back at Nimhi stop via the same route.

7.1.1.2 Umtata (Origin), Umtata (Destination) - ecbrcortd370(3100LI3100LI00048029)From Circus Triangle Taxi rank, join R61 to Corana and start to drop off and pick up to the following stops: Ntloko, Joyce, Vuma, Ngebulana, Ntongana, Ndlelembini and return back to Ngqeleni junction via the same route.

7.1.1.2 Umtata (Origin), Umtata (Destination) - ecbrcortd371(3100Ll3100Ll00048030)From Circus Triangle Taxi rank, join R61 to Misty Mount and start to drop off and pick up to the following stops: Lubobeni, Morrisson, St Patricks, Nkawukazi,

Mazetsheni, Songqengqa, Nkosazan, Wholesale and return back via the same route.

7.1.1.2 Umtata (Origin), Umtata (Destination) - ecbrcortd373(3100LI3100LI00048031)From Circus Triangle Taxi rank, join R61 to Ngobozi and turn right across the bridge and pick up to the following stops: Tankini, Makalini, Mbulelo and Ntaphane via the same route.

7.1.1.3 Umtata (Origin), Umtata (Destination) - ecbrcortd374(3100LI3100LI00048032)From Circus Triangle Taxi rank, join R61 to Ngqeleni and then turn right to T30 before Buntingville bridge, turn right to Mandlovini and start to drop off and pick up the following: Ndindimeni, Mandlovini and turn back to town in kwaNtsaka via the same route.

7.1.1.3 Umtata (Origin), Umtata (Destination) - ecbrcortd381(3100LI3100LI00048033)From Golden Egg Taxi rank join N2 proceed straight, turn left to Ngweni, Sakhela to Madondile, turn left to Joko, to Mvezo, drop off and pick up via the same route.

7.1.1.3 Umtata (Origin), Umtata (Destination) - ecbrcortd382(3100LI3100LI00048034)From Golden Egg Taxi rank join N2 proceed to Bityi, Mqekezweni, to Julukuqu to Tyelebana, turn left to Malindi, drop off and pick up return via same route.
7.1.1.3 Umtata (Origin), Umtata (Destination) - ecbrcortd384(3100LI3100LI00048035)From Golden Egg Taxi rank join N2 proceed to Mthentu, turn right to Ndibela, Krune, drop off and pick up via the same route.

7.1.1.3 Umtata (Origin), Umtata (Destination) - ecbrcortd375(3100LI3100LI00048036)From Golden Egg Taxi rank join N2 to Holiday Inn, Enkulukweni, Ultra City, South Ridge (Turn left to South ridge), Sidwadwa, College, Amendu, Manpower, turn right to Upper Zimbane, Mpukwedlada, Bam Ekoneni, Eskolweni, turn right to Dalubuhle, Tip Top, Eskolweni, Eposini, Tripple Six, Emangcwabeni, turn right to Cash Build, ZamaZama to Capital, Enkontyweni, drop off and pick up, return via same route.

7.1.1.3 Umtata (Origin), Umtata (Destination) - ecbrcortd386(3100LI3100LI00048037)From Golden Egg Taxi rank join N2 to Maweleni, turn left to Mandlovini, to Emaholweni, drop off and pick up via the same route.

7.1.1.3 Umtata (Origin), Umtata (Destination) - ecbrcortd380(3100LI3100LI00048038)From Golden Egg Taxi rank join N2 to Qweqwe, Payne, proceed to Maweleni, New Town to Upper Qweqwe, proceed to Centuli, turn back to Mthentu, Mzinya, Mbashe drop off and pick up via the same route.

7.1.1.3 Umtata (Origin), Umtata (Destination) - ecbrcortd385(3100LI3100LI00048039)From Golden Egg Taxi rank join N2 to Xugxwala, turn right to Mqekezweni, turn left to Julukuqu, Mpikwana, Gxwalubomvu, turn left to Msana, drop off and pick up via the same route.

7.1.1.3 Umtata (Origin), Umtata (Destination) - ecbrcortd383(3100LI3100LI00048040)From Golden Egg Taxi rank join N2, proceed to Ematyeni Engqina to Lukhwethu, China, Mkhweza to Daligugu, drop off and pick up via same route.

7.1.1.3 Umtata (Origin), Umtata (Destination) - ecbrcortd379(3100Ll3100Ll00048041)From Golden Egg Taxi rank join N2, turn left at first robots to Southern wood, proceed to Weirs Cash and Carry junction to Metro, turn to Ostrich, proceed to Kuyasa, turn left to Vulindlela Heights, Pick and Pay, Falcon Street, Distillers to King Fish, turn to Flamingo drive, to Ntsasa, drop off and pick up via same route.

7.1.1.4 Umtata (Origin), Umtata (Destination) - ecbrcortd377(3100Ll3100Ll00048042)From Golden Egg Taxi rank join N2, turn left to Southern Wood, proceed to Ezintsimbini to main circle, drop off and pickk up via the same route.

7.1.1.4 Umtata (Origin), Umtata (Destination) - ecbrcortd376(3100Ll3100Ll00048044)From Golden Egg Taxi rank join Qokolweni road, turn right to Tesco drive in Emasoka, turn to Emergency via Sun City proceed to Jam Alley, Jejane, Elityeni, turn right to Sopia, drop off and pick up via the same route.

7.1.1.4 Umtata (Origin), Umtata (Destination) - ecbrcortd378(3100LI3100LI00048043)From Golden Egg Taxi rank join Nto Mthatha General Hospital, proceed to Fort Gale, straight to Sissons Street to Nelson Mandela Hospital back to Myezo and Unitra, drop off and pick up via same route.

7.1.1.4 Umtata (Origin), Umtata (Destination) - ecbrcortd353(3100LI3100LI00048045)From Mamela Taxi Rank join R61 Efata

start to drop to following stops: Cicira, KwaSimango, Noluthando, KwaDosi, Emajonini, Ross, Erangeni, Ngcenganestop, Gqabata and back to town (pick the passengers)

7.1.1.4 Umtata (Origin), Umtata (Destination) - ecbrcortd352(3100LI3100LI00048046)From Mamela Taxi Rank join R61 to Baziya start to drop to the following stops: Ngqunge stop, Mampingeni, Sigubudu, Makaula, Biziya Mission, Jungqe, Choghlan and back to town (pick passengers)

7.1.1.4 Umtata (Origin), Umtata (Destination) - ecbrcortd355(3100LI3100LI00048047)From Mamela Taxi Rank join R61 to Kambi start to drop to the following stops: Ezihagwini, Lusaka, Noluthando, Matshongwe stop, and back to town (pick the passengers)

7.1.1.4 Umtata (Origin), Umtata (Destination) - ecbrcortd350(3100LI3100LI00048048)From Mamela Taxi Rank join R61 to Kwarini, Xongora, Ntilini, Tungwana, Makamba, Dwaleni, Konqeni, Sabe stop and pick and drop passengers to town.
7.1.1.4 Umtata (Origin), Umtata (Destination) - ecbrcortd351(3100LI3100LI00048049)From Mamela Taxi Rank join R61 to Langeni start to drop to the following stops Tabase, Venkileni, Nombewu, Skrobeni, Lwandlana stop, Gqogqorha, Mpafane and back to town (pick the passengers)

7.1.1.4 Umtata (Origin), Umtata (Destination) - ecbrcortd347(3100LI3100LI00048050)From Mamela Taxi Rank join R61 to Maranisini Clinic, Radebe stop, Mavis, Komkhulu, Joyi, Mangisa, Matankini, Passage, Emangcwabeni, Siphambuka, and pick and drop passengers back to town.

7.1.1.4 Umtata (Origin), Umtata (Destination) - ecbrcortd356(3100LI3100LI00048051)From Mamela Taxi Rank join R61 to Mbozisa start to drop to the following stops: Ntlanzi, Sigangeni, kwaNdungwana, Baziya forest and Mbozisa and back to town (pick the passengers).

7.1.1.5 Umtata (Origin), Umtata (Destination) - ecbrcortd354(3100LI3100LI00048052)From Mamela Taxi Rank join R61 to Mpeko start to drop the following stops: Kaplan, Tshemese, KwaNcokazi, kwaMadosini, eClinic, kuGontyo, eBuntu, Centuli and back to town (pick the passengers)

7.1.1.5 Umtata (Origin), Umtata (Destination) - ecbrcortd348(3100LI3100LI00048053)From Mamela Taxi Rank join R61 to Ntshangase, Nkotana stop and pick and drop passengers back to town.

7.1.1.5 Umtata (Origin), Umtata (Destination) - ecbrcortd349(3100Ll3100Ll00048054)From Mamela Taxi Rank join R61 to Sgubudu stop, KwaLufefeni, Ezimeyileni, Xaba, Mcothi, Cimela, Pumalishwa, KwaMajezi, Ntsebebacile, kuG, Emajola, Mpandela and pick and drop passengers to town.

7.1.1.5 Umtata (Origin), Umtata (Destination) - ecbrcortd366(3100LI3100LI00048055)From Mthatha CBD area, turn left into N2, proceed straight by N2 road, left turn by the N2 traffic lights, join John Beer drive, proceed until you reach Gladys King Junior Secondary School, come back with the same route back to the traffic lights and join N2 back to Mthatha.

7.1.1.5 Umtata (Origin), Umtata (Destination) - ecbrcortd367(3100LI3100LI00048056)From Mthatha CBD area, turn left into N2, proceed straight by N2 road, right turn by the N2 traffic lights, join Gerald Hawke's street, go straight and pass Hill Crest, join Mnyamanzi Street at Hillcrest Extension, proceed straight to Maydene Farm and come back using the same route, join N2 to Mthatha.

7.1.1.5 Umtata (Origin), Umtata (Destination) - ecbrcortd368(3100Ll3100Ll00048057)From Mthatha CBD area, turn left into N2, proceed straight by N2 road, turn left after bridge mtors, proceed straight to Fifth Avenue and you join N2 from Durban coming back to Umthatha

7.1.1.5 Umtata (Origin), Umtata (Destination) - ecbrcortd369(3100LI3100LI00048058)From Mthatha North Crest rank, turn left at

This gazette is also available free online at www.gpwonline.co.za

the Kentucky robots, join N2 from Durban pass robots on the N2, turn left after robots join Nqadu road, go straight to Phase 1, Phase 2, Phase 3 and come back again to join the John Beer Drive to the robots, join N2 from Durban back to town.

7.1.1.5 Umtata (Origin), Umtata (Destination) - ecbrcortd357(3100LI3100LI00048059)From Ngangelizwe, Ikwezi, Waterfall taxi sub-rank with passengers to any point within Umtata dropping down and picking passengers, dropping down and picking up passengers on the way back.

7.1.1.5 Umtata (Origin), Umtata (Destination) - ecbrcortd358(3100Ll3100Ll00048060)From Ngangelizwe, Ikwezi, Waterfall taxi sub-rank with passengers to locations along N2, dropping down and picking up passengers at Southernwood, Zimbane Valley, Eskom, Unitra, Hospital and Transkei college and return back with passengers, dropping down and picking up passengers on the way to the sub-rank.

7.1.1.5 Siwalala Taxi Rank (Origin), Siwalala Taxi Rank (Destination) - ecbrcortd359(30014I30014I00048061)From Umtata main rank up to York Road, turn right Nelson Mandela Drive, Pass Umtata General Hospital, Myezo, Holiday Inn, Old Nkululekwani and drive through Ultra City to Lindile area and back to Umtata Taxi Rank (dropping off and picking up the same route).

7.1.1.6 Siwalala Taxi Rank (Origin), Umtata (Destination) - ecbrcortd361(30014I3100LI00048062)From Umtata main rank up to York Road, turn right Nelson Mandela Drive, Pass Umtata General Hospital, Myezo, Holiday Inn, Old Nkululekwani and drive through Ultra City and turn to Old Payne (drop off and pick up)

7.1.1.6 Siwalala Taxi Rank (Origin), Umtata (Destination) - ecbrcortd364(30014I3100LI00048063)From Umtata main rank up to York Road, turn right Nelson Mandela Drive, Pass Umtata General Hospital, Myezo, Holiday Inn, Old Nkululekwani, pass Ultra City, Payne to Qweqwe, turn right to Luthuthu and return with the same route (drop off and pick up)

7.1.1.6 Siwalala Taxi Rank (Origin), Umtata (Destination) - ecbrcortd363(30014I3100LI00048064)From Umtata main rank up to York Road, turn right Nelson Mandela Drive, Pass Umtata General Hospital, Myezo, Holiday Inn, Old Nkululekwani. Pass Umtata city and turn right to Old Payne (drop off and return with the same route)

7.1.1.6 Siwalala Taxi Rank (Origin), Umtata (Destination) - ecbrcortd365(30014I3100LI00048065)From Umtata main rank up to York Road, turn right Nelson Mandela Drive, Pass Umtata General Hospital, Myezo, Holiday Inn, Qewqwe and turn left at Maweleni bus stop to Ntshele Location and turn back o the same route (drop off and pick up).

7.1.1.6 Siwalala Taxi Rank (Origin), Umtata (Destination) - ecbrcortd362(30014I3100LI00048066)From Umtata main rank up to York Road, turn right Nelson Mandela Drive, Pass Umtata General Hospital, through Myezo, Holiday Inn, new Payne, Ngxubevange, (drop off and pick up) turn back on the same route.

7.1.1.6 Siwalala Taxi Rank (Origin), Umtata (Destination) - ecbrcortd360(30014I3100LI00048067)From Umtata main rank up to York Road, turn right Nelson Mandela Drive, to Ultra City, turn left, pass Eastern Cape Technikon after facility turn right to

New Payne (drop off and pick up) 1) AOECORTL114352) CELIWE MAQEKENI 7612290667083 2 4) not available New OL 6)	 3) P.O. BOX 62, ELLIOTDALE, ELLIOTDALE, 5070 Elliotdale Taxi Association 5) 1 x 15 (Seating) Gazette Number: ORT106NAT - ELLIOT (02 Feb 2016)
 AOECORTL115022) HERMAN NCIPHA 6202165107083 9 4) not available New OL 6) 	 3) P.O. BOX 62, ELLIOTDALE, ELLIOTDALE, 5070 Elliotdale Taxi Association 5) 1 x 15 (Seating) Gazette Number: ORT106NAT - ELLIOT (02 Feb 2016)

138 No. 39625

GOVERNMENT GAZETTE, 29 JANUARY 2016

1) AOECORTL115062) S NDESI 7203305836085 5	3) ZITULELE HOSPITAL, MQANDULI, MQANDULI, 5280 Elliotdale Taxi Association
4) not available New OL6)	5) 1 x 15 (Seating) Gazette Number: ORT106NAT - ELLIOT (02 Feb 2016)
1) AOECORTL115132) N NGAPHI 7804281109080 8	 NGQATYANA STORE, ELLIOTDALE, ELLIOTDALE, 5010 Elliotdale Taxi Association
4) not available New OL6)	5) 1 x 15 (Seating) Gazette Number: ORT106NAT - ELLIOT (02 Feb 2016)
1) AOECORTL115162) MISSION MLAHLWA 6204156099089	2) D.O. Boy 7. ELLIOTDALE, 5070 Elliotdolo Tavi
5	Association
4) not available New OL6)	5) 1 x 15 (Seating) Gazette Number: ORT106NAT - ELLIOT (02 Feb 2016)
1) AOECORTL115162) P RAZIYA 6708065182083	3) Miller Mission, ELLIOTDALE, ELLIOTDALE, 5070
6 4) not available New OL	Elliotdale Taxi Association 5) 1 x 15 (Seating)
6)	Gazette Number: ORT106NAT - ELLIOT (02 Feb 2016)
1) AOECORTL115162) MBECU NKEFANE 3502075154080 8	3) P.O. Box 12, ELLIOTDALE, 5070 Elliotdale Taxi Association
4) not available New OL6)	5) 1 x 15 (Seating) Gazette Number: ORT106NAT - ELLIOT (02 Feb 2016)
1) AOECORTL115202) OT MLANDU 6609155704085 8	3) 21 Swart Street, North Crest, Umtata, 5099 Elliotdale Taxi Association
4) not available New OL6)	5) 1 x 13 (Seating) Gazette Number: ORT106NAT - ELLIOT (02 Feb 2016)
1) AOECORTL115212) ZIMISILE SKOSANA 7906265556085 6	3) 307 B CITY CENTRE COMPLEX, YORK ROAD, UMTATA, 5100 UMTATA UNCEDO SERVICE TAXI ASSOCIATION
4) not available New OL6)	5) 1 x 15 (Seating) Gazette Number: ORT106NAT - ELLIOT (02 Feb 2016)
Elliotdale AA (Mbhashe Rural) (Origin), Idutywa (Destination) - e Rank, along unmarked road to N2, along N2 to Idutywa	cbrcad124(3202VS31008B00044890)From Elliotdale
7.1.1.2. Elliotdale AA (Mbhashe Rural) (Origin), Siwalala Taxi R Elliotdale Rank, along unmarked road to N2, along N2 to	
	xi Rank(Cape Town) (Destination) - e Rank, along unmarked road to N2, along N2 to Komga, along n and Somerset West to authorized Cape Town Rank and return.
	e Rank, along unmarked road to N2, along N2 to Butterworth, join /n, join R61 via Cradock, join N9 to Aberdeen, join R61 to Beaufort

- 7.1.1.5. Elliotdale AA (Mbhashe Rural) (Origin), Villiers (Destination) ecbrcad128(3202VS7100AX10044894)From Elliotdale Rank, along unmarked road to N2, along N2 via Idutywa to Butterworth, along Nqamakwe Road, right along R61 to Engcobo, along road via Cala Pass to Elliot, along R58 via Barkly East and Lady Grey, along R392 via Sterkspruit, along R726 via Zastron, along R26 via Wepener, Hobhouse, Lady Brand to Clocolan, along R708 to Marquard, along R707 to Senekal, along R720 via Steynsrus, along R34 to Heilbron, along R26 via Frankfort to Villiers Rank and return.
- 7.1.1.6. Elliotdale AA (Mbhashe Rural) (Origin), Welkom (Destination) ecbrcad129(3202VS7100MF10044896)From Elliotdale Rank, along unmarked road to N2, along N2 via Idutywa to Butterworth, join R409 via Nqamakwe, along R61, along N6 to Bloemfontein, along R30 to authorized Welkom Rank and return.
- 7.1.1.7. Elliotdale AA (Mbhashe Rural) (Origin), Rustenburg (Destination) ecbrcad130(3202VS6100IN10044898)From Elliotdale Rank, along unmarked road to N2, along N2 via Idutywa to Butterworth, join R409 via Nqamakwe, along R61, along N6 to Bloemfontein, along R30 via Klerksdorp to authorized Rustenburg Rank and return.

- 7.1.1.8. Elliotdale AA (Mbhashe Rural) (Origin), Johannesburg Taxi Rank (Destination) ecbrcad131(3202VS1000Z310044899)From Elliotdale Rank, along unmarked road to N2, along N2 via Idutywa to Butterworth, join R409 via Nqamakwe, along R61, along N6 to Bloemfontein, along N1 via Kroonstad to authorized Johannesburg Rank and return.
- 7.1.1.9. Elliotdale AA (Mbhashe Rural) (Origin), Johannesburg Taxi Rank (Destination) ecbrcad132(3202VS1000Z310044901)From Elliotdale Rank, along unmarked road to N2, along N2 via Idutywa to Butterworth, along Nqamakwe Road, right along R61 to Engcobo, along road via Cala Pass to Elliot, along R58 via Barkly East and Lady Grey, along R392 via Sterkspruit, along R726 via Zastron, along R26 via Wepener, Hobhouse, Lady Brand to Clocolan, along R708 to Marquard, along R707 to Senekal, along R720 via Steynsrus, along R34 to Heilbron, along R26 via Frankfort to N3, along N3 to authorized Johannesburg Rank and return.
- 7.1.1.1 Elliotdale (Origin), Pretorius & Van Der Waldt (Pretorius & Van Der Waldt) (Destination) ecbrcad133(3100551000L810044905)From Elliotdale Rank, along unmarked road to N2, along N2 to Butterworth, join R409 via Nqamakwe Road, along R61, along N6 to Bloemfontein, along N1 via Kroonstad and Johannesburg to authorized Pretoria Rank and return.
- 7.1.1.1 Elliotdale AA (Mbhashe Rural) (Origin), Mbhashe Rural (Destination) ecbrcad123a(3202VS3100DA00162780)From Elliotdale Rank to Locations within the Mbashe/King Sabata Dalindyebo Municipal area and return.
- 7.1.1.1 Elliotdale (Origin), Cape Town Taxi Rank(Cape Town) (Destination) ecbrcad1231(3100554000WB10201524)From Elliotdale Taxi Rank along unmarked road join N2 via Idutywa, Butterworth, East London, join R72 via Port Alfred, Alexandria, or take R63 via Komga, Bisho, King William's Town, Peddie, Grahamstown, Port Elizabeth, Humansdortp, Plettenbergbay, Knysna, Wilderness, George, Mosselbay, Albertina, Riversdale, Heidelberg, Swellendam, Riversonderend, Caledon, Botrivier, Grabouw, Strand, Somerset West, Khayelitsha, or via Hermanus along R320 or along N2 join R60 via Ashton, Robertson, Worcester, or along R43 via Villersdorp, or towards Alice, Fort Beaufort, Adelaide, Bedford, Cookhouse, Somerset East, Pearston, Graaff-Reinet, join N9 via Aberdeen, join R61 via Beaufort West, Worcester, Paarl, Bellville, or towards Ndabakazi Junction, join R409 via Ngqamakwe, Tsomo, join R61 via Queenstown, Tarkastad, Cradock, join N10 take R61 and join N9 towards Graaff-Reinet to Cape Town and return either way on the same route.
- 7.1.1.1 Elliotdale (Origin), Johannesburg Taxi Rank (Destination) ecbrcad1232(3100551000Z310201525)From Elliotdale Taxi

Rank along unmarked road, join N2 via Umtata, Mount Frere, Kokstad, join R617 via Franklin, Underberg, Bulwer, join N3 via Howick, Mooi River, Escourt, Van Renen, Harrismith, Warden, Villiers, or join R393 towards Elliot via Barkly East, along R58 turn off R392 towards Sterkspruit, join R726 towards N1 join N5 via Winburg, Senekal or join R61 via Cofimvaba, Queenstown, join N6 via Jamestown, Aliwal North, Rouxville, Smithfield, Redersburg, Bloemfontein, join N1 via Kroonstad, or join R30 via Bradford, Theunissen, Virginia, Welkom, Odendaalsrus, Bothaville, Orkney, Klerksdorp, Ventersdorp, Derby, Rustenburg, join R510 towards Northam, join N12 or via Potchefstroom, join R26 via Zastron, Wepener, Hobhouse, join N8 towards Lady Brand, via Bethlehem, join R714 towards Warden along N3 join R103 towards Vrede join R546 via Standerton, Secunda to Johannesburg Taxi Rank and return either way.

,	1	2) Christina Tembeka Gxabhu 4211230102088 New OL	Owners Associat 5) 1 x 15 (Seating)	aggstaff, Flagstaff, 4810 Flagstaff Taxi ion ORT106NAT - FTOA (10 Feb 2016)
,	7	2) SI Mdiya 8405125677081 New OL	Owners Associat 5) 1 x 14 (Seating)	sikisiki, Lusikisiki, 4820 Flagstaff Taxi ion ORT106NAT - FTOA (10 Feb 2016)
	9	2) SI Mdiya 8405125677081 New OL	Owners Associat 5) 1 x 21 (Seating)	sikisiki, Lusikisiki, 4820 Flagstaff Taxi ion ORT106NAT - FTOA (10 Feb 2016)
,	0	2) NONKONZO NGXALIWE 72060710860 New OL	Flagstaff Taxi Ow 5) 1 x 15 (Seating)	35, FLAGSTAFF, FLAGSTAFF, 4810 mers Association ORT106NAT - FTOA (10 Feb 2016)
1)	AOECORTL115182 3	2) MA MBHALI 8205055629080	,	LAGSTAFF, FLAGSTAFF, 4810 Iners Association

3) P.O. BOX 553, FLAGSTAFF, FLAGSTAFF, 4810

Gazette Number: ORT106NAT - FTOA (10 Feb 2016)

Flagstaff Taxi Owners Association

5) 1 x 21 (Seating)

4) not available 6)	New OL	5) 1 x 15 (Seating Gazette Number:) ORT106NAT - FTOA (10 Feb 2016)

1) AOECORTL115212) MA MBHALI 8205055629080

1 4) not available New OL

6)

7.1.) Proposed List of Routes

7.1.1.) Minibus taxi-type service

- 7.1.1.1. Flagstaff (Origin), Flagstaff (Destination) ecbrcortd325(31005O31005O00047884)From Flagstaff Taxi rank to any point within Flagstaff and drop off and pock up and back to flagstaff taxi rank.
- 7.1.1.2. Flagstaff (Origin), Mkambathi AA (Ingquza Rural) (Destination) ecbrcortd326(31005O3206F700047885)From Flagstaff taxi rank to locations along T21 to Holy Cross hospital and Mkambati.
- 7.1.1.3. Flagstaff (Origin), Kimbili (Ingquza Rural) (Destination) ecbrcortd327(31005O320AKM00047886)From Flagstaff Taxi rank to locations along T21 and turn right at JB to Mangquza, Sicwenza and Kimbili, drop off and pick up and return via the same route.
- 7.1.1.4. Flagstaff (Origin), Sikitini (Ingquza Rural) (Destination) ecbrcortd328(31005O320AKN00047913)From Flagstaff taxi rank along R61 to Plangeni, Nkozo and turn right at Nkozo to Mcelu, Mneketshe, Sikitini and return. Drop off and pick up and return via the same route.
- 7.1.1.5. Flagstaff (Origin), Kokstad (Destination) ecbrcortd329(31005O21009Z10047914)From Flagstaff along R61, turn left at Magusheni and join R56 at Pakade to Kokstad taxi rank, drop off and pick up and return via the same route.
- 7.1.1.6. Flagstaff (Origin), Bizana (Destination) ecbrcortd330(31005O31001F10047915)From Flagstaff along R61, turn right at Magusheni and join N2 to Bizana taxi rank, drop off and pick up and return via the same route. No passengers to be picked up en route.
- 7.1.1.7. Flagstaff (Origin), Lusikisiki (Destination) ecbrcortd331(31005O3100C900047916)From Flagstaff taxi rank along R61 to Lusikisiki, drop off and pick up and return via the same route. No passengers to be picked up en route.
- 7.1.1.8. Flagstaff (Origin), Port St Johns (Destination) ecbrcortd332(31005O3100HF10047917)From Flagstaff taxi rank along R61 and pass Lusikisiki to Port St Johns taxi rank. Drop off and pick up and return via the same route.
- 7.1.1.9. Flagstaff (Origin), Cape Town CBD (City of Cape Town) (Destination) ecbrcortd333(31005O4209SS10047918)From Flagstaff taxi rank along R61 and join R56 to Brooksnek and join N2 to Mount Ayliff, Mount Frere, Qumbu, Umtata, Gcuwa, East London, King William's Town, Grahamstown, Port Elizabeth, Mossel Bay to Cape Town taxi rank and return.
- 7.1.1.1 Flagstaff (Origin), Cape Town CBD (City of Cape Town) (Destination) ecbrcortd334(31005O4209SS10047919)From Flagstaff taxi rank along R61 via Lusikisiki, Port St Johns, Umtata, Ngcobo, Cofimvaba, Queenstown, Beaufort West and join N1 to Cape Town. Drop off and pick up and return via the same route.
- 7.1.1.1 Flagstaff (Origin), Orkney (Destination) ecbrcortd335(31005O6100G710047920)From Flagstaff along R61, join N2 at Pakade to Kokstad, Umzimkulu, Ixopo, Richmond, join N3 to Howick, Escourt, van Reenen, Harrismith, Warden, Villiers,

Messina. Join R17 to Boksburg, Watville, Springs, Nigel, Delmas, Delville to Lesley. Join N3 to Johannesburg and R511 to Rustenberg, Brends, Northern Taxi Rank and proceed to Tabazimbi and join R76 to Wings, Carletonville and join MR 409 to Vereeniging, N2 to Potchestroom, Klerksdorp and join R30 to Orkney taxi rank, turn back at Orkney taxi rank to Flagstaff rank.

- 7.1.1.1 Flagstaff (Origin), Springs (Springs) (Destination) ecbrcortd336(31005O1203D510047921)From Flagstaff rank along R61 join N2 to Kokstad, Umzimkulu, Pietermaritzburg and join N3 to Escourt, Johannesburg, Rustenburg, Standton, Secunda, Witbank, Middelburg, Springs Taxi rank, drop off and pick up and return via the same route.
- 7.1.1.1 Flagstaff (Origin), Stanger (KwaDukuza/Stanger) (Destination) ecbrcortd337(31005O22027Q10047922)From Flagstaff taxi rank along R61 to Port Shepstone (South Coast Route) join N2 to Durban, Tongaat, Stanger taxi rank, drop off and pick up and return via the same

 AOECORTL114592) N MAHLATHI 7604061318087 3 4) not available New OL 6) 	 3) BOX 4, FLAGSTAFF, FLAGSTAFF, 4810 FLAGSTAFF UNCEDO SERVICE TAXI ASSOCIATION 5) 1 x 14 (Seating) Gazette Number: ORT106NAT - FUSTA (09 Feb 2016)
 AOECORTL115392) Vusumzi Faku 8503135888084 1 4) LECORTL54049 Amendment of Route 6) 	 3) P. O. BOX 1239, FLAGSTAFF, FLAGSTAFF, 4810 FLAGSTAFF UNCEDO SERVICE TAXI ASSOCIATION 5) 1 x 15 (Seating) Gazette Number: ORT106NAT - FUSTA (09 Feb 2016)

- 7.1.) Proposed List of Routes
- 7.1.1.) Minibus taxi-type service
- 7.1.1.1. Flagstaff (Origin), Flagstaff (Destination) ecbrcortd325(31005O31005O00047884)From Flagstaff Taxi rank to any point within Flagstaff and drop off and pock up and back to flagstaff taxi rank.
- 7.1.1.2. Flagstaff (Origin), Kokstad (Destination) ecbrcortd329(31005O21009Z10047914)From Flagstaff along R61, turn left at Magusheni and join R56 at Pakade to Kokstad taxi rank, drop off and pick up and return via the same route.
- 7.1.1.3. Flagstaff (Origin), Bizana (Destination) ecbrcortd330(31005O31001F10047915)From Flagstaff along R61, turn right at Magusheni and join N2 to Bizana taxi rank, drop off and pick up and return via the same route. No passengers to be picked up en route.
- 7.1.1.4. Flagstaff (Origin), Lusikisiki (Destination) ecbrcortd331(31005O3100C900047916)From Flagstaff taxi rank along R61 to Lusikisiki, drop off and pick up and return via the same route. No passengers to be picked up en route.
- 7.1.1.5. Flagstaff (Origin), Bukuveni (Ingquza Rural) (Destination) ecbrcortd338(31005O320AKO00047924)From Flagstaff main Taxi Rank join R61 to Nomyayi, Mngeyani, Thell, Quate, Mnyamezeli, Sigcau, Ngcungeni, Marahsu, Xopozo, Bayi, Nonkonyana, Mafadobo, Ntlenzi, Via Mfundisweni, Bukuveni and return.
- 7.1.1.6. Flagstaff (Origin), Noncedile (Ingquza Rural) (Destination) ecbrcortd340(31005O320AKP00047929)From Flagstaff taxi rank along R61 and turn right at Sipaqeni, Thwazi, J.B., Mkhumle, Roscruge, Qubula, Nxanxade, via Holy Cross Hospital, Doseni, Vlei, Noncedile and return.
- 7.1.1.7. Flagstaff (Origin), Nkozo (Ingquza Rural) (Destination) ecbrcortd339(31005O320AKQ00047931)From Flagstaff taxi rank to Msikaba, Mpuku, Mamjoli, Ngozi, Mavuka, Maflethini, Plangeni, Clondon, Bukazi, Boundary, Nkozo and return.
- 7.1.1.8. Flagstaff (Origin), Umtata (Destination) ecbrcortd341(31005O3100LI10047936)From Flagstaff main taxi rank to Umtata and return. (No passengers to be picked up en route.)
- 7.1.1.9. Flagstaff (Origin), Durban CBD (Durban Metro) (Destination) ecbrcortd342(31005O2206LS10047937)From Flagstaff main taxi rank join R61 to Kokstad, Umzimkulu, Port Edward via Margate to Port Shepstone, Durban, Tongaat, Stanger and return on the same route to Pietermaritzburg, at Weza junction proceed to Durban. No passengers to be picked up en route.
- 7.1.1.1 Flagstaff Taxi Rank (Origin), Cape Town Taxi Rank(Cape Town) (Destination) ecbrcan0325(3001E94000WB10186179)From Flagstaff Taxi Rank along R61 via Lusikisiki, Port St. Johns, Libode, Mthatha, Ngcobo, Cofimvaba, Queenstown, Tarkastad, Cradock, Graaff-Reinet, Beaufort West, Laingsburg, Wocerter, Touwsriver, Paarl, Belville or via Dutywa, Butterworth, Komga, King William's Town, Alice, Fort Beautfort, Adelaide, Bedford, Somerset East, Aberdeen or via East London, Port Alfred or via Peddie, Grahamstown, Port Elizabeth, Jeffreys Bay, Storms River, Plattenberg Bay, Knysna, George, Mossel Bay, Riversdale, Swellendam, Somerset West, Strand, Khayelitsha, Phillipi, or via Kokstad, Cedarville, Matatiele, Mount Fletcher, Maclear, Ugie, Elliot, Dordrecht, Molteno, Stynsburg, Hoffmeyer, Nyanga, Langa to Cape Town and return either way on the same routes.
- 7.1.1.1 Flagstaff Taxi Rank (Origin), Durban Taxi Rank (Warwick Avenue) (Destination) ecbrcan(3001E920019810186180)From Flagstaff taxi rank along R61 via Magusheni, Bizana, mzamba, Margate, Port Edward or via Kokstad, Harding, Port Shepstone, Amanzimtoti, Scottsburough, Tongaat, Stanger to Durban Wemmer taxi rank and return either way on the same routes.
- 7.1.1.1 Flagstaff Taxi Rank (Origin), Rustenburg Taxi Rank(Rustenburg) (Destination) ecbrcan0327(3001E96000YJ10186181)From Flagstaff taxi rank along R61 via Phakade, along N2 via Mount Ayliff, Mount Frere, Qumbu, Mthatha, join R61 via Ngcobo, Cala, Elliot, Barkley East, Aliwal North, Rouxville, Weppenaar, Hobhouse, Ladybrandt, Fouriesburg, Clocholan, Bethlehem or via Smithfield, Redersburg, Bloemfontein, Brandfort, Theunnesen, Virginia, Welkom, Kleksdorp, Heinnemann, Vredefort, Parys or along N1 via Kroonstad, Sasolburg, Vereeniging, Carltonville, Potchefstroom, Johannesburg, Boksburg, Watville, Springs, Orkney, Nigel, Delmas, De Villiers, Lesly, along R39 via Ventersdorp or along N2 via Kokstad, Mzimkulu, Ixopo, Richmond, Pietermaritzburg, join N3 via Hiddelburg, Standerton, Secunda Nigel, Pietersburg, Brits, Northern, Tabazimbi to Rustenburg and return either way on the same routes.

,	AOECORTL113952) Sivuyile NTLOKO 8212265872088 8 not available New OL	 3) P.O. BOX 87, LIBODE, LIBODE, 5160 Libode Taxi Owner Owners Association 5) 1 x 15 (Seating) Gazette Number: ORT106NAT - LIBODE (11 Feb 2016)
,	AOECORTL113962) CK Nkonzo 5108035155080 0 not available New OL	 3) Coza Store, Libode, Libode, 5160 Libode Taxi Owner Owners Association 5) 1 x 15 (Seating) Gazette Number: ORT106NAT - LIBODE (11 Feb 2016)

- 1) AOECORTL114012) LOYISO MBOYI 5708245240083
- 4) not available New OL
- 6)

5

1) AOECORTL115022) N Madlulela 6907185811080 7

4) not available New OL6)

7.1.) Proposed List of Routes 7.1.1.) Minibus taxi-type service 3) P.O.Box 112, Libode, Libode, 5160 Libode Taxi Owner Owners Association
5) 1 x 21 (Seating)
Gazette Number: ORT106NAT - LIBODE (11 Feb 2016)

3) Box 112, Libode, Libode, 5160 Libode Taxi Owner Owners Association
5) 1 x 9 (Seating)
Gazette Number: ORT106NAT - LIBODE (11 Feb 2016)

- 7.1.1.1. Libode (Origin), Johannesburg Other (Johannesburg South) (Destination) ecbrcortd268(3100BW12059J10047821)From Libode Taxi Rank join R61 to Engcobo, Queenstown, Aliwal North, via Bloemfontein, join N1 to Johannesburg and return. (Drop off and pick up)
- 7.1.1.2. Libode (Origin), Johannesburg Other (Johannesburg South) (Destination) ecbrcortd269(3100BW12059J10047822)From Libode Taxi Rank join R61 to Engcobo, join route to Elliot, Barkley East, Aliwal North via Bloemfontein, join N1 to Johannesburg and return (Drop off and pick up)
- 7.1.1.3. Libode (Origin), Johannesburg Other (Johannesburg South) (Destination) ecbrcortd270(3100BW12059J10047823)From Libode Taxi Rank join R61 to Umtata along N2 and join route to Umzimkhulu Weza junction via Pietermaritzburg to Johannesburg and return (Drop off and pick up)
- 7.1.1.4. Libode (Origin), Rustenburg (Destination) ecbrcortd271(3100BW6100IN10047824)From Libode Taxi Rank join R61 to Queenstown to join N1 and R30 to Rustenberg and return to Libode Taxi rank (Drop off and pick up)
- 7.1.1.5. Libode (Origin), Durban Metro (Destination) ecbrcortd272(3100BW21004R10047825)From Libode Taxi Rank join R61 to Umtata along N2 to Durban (Wild Coast Route) and return. (Drop off and pick up)
- 7.1.1.6. Libode (Origin), Pietermaritzburg (PMB/Msunduzi) (Destination) ecbrcortd273(3100BW22068T10047826)From Libode Taxi Rank join R61 to Umtata to join N2 to Pietermaritzburg and return (Drop off and pick up)
- 7.1.1.7. Libode (Origin), King Williams Town (Via Point 1), Port Elizabeth (Via Point 2), Cape Town CBD (City of Cape Town) (Destination) - ecbrcortd274(3100BW4209SS10047827)From Libode Taxi Rank join R61 to Umtata, join N2 to King William's Town, Peddie, Port Elizabeth, Mossel Bay, Cape Town and return (Drop off and pick up)
- 7.1.1.8. Libode (Origin), Queenstown (Via Point 1), Graaff-Reinet (Via Point 2), Cape Town CBD (City of Cape Town) (Destination) - ecbrcortd275(3100BW4209SS10047829)From Libode Taxi Rank join R61 to Umtata to Queenstown, Graaff Reinet, Laingsburg, Cape Town and return (Drop off and pick up)
- 7.1.1.9. Libode (Origin), Siwalala Taxi Rank (Destination) ecbrcortd276(3100BW30014I10047830)From Libode Taxi Rank join R61 to Umtata taxi rank (Drop off and pick up) return via the same route.
- 7.1.1.1 Libode (Origin), Lusikisiki (Destination) ecbrcortd277(3100BW3100C910047834)From Libode Taxi Rank via Ntlaza to Port St Johns, Lusikisiki (Drop off and pick up) return via the same route.
- 7.1.1.1 Libode (Origin), Maqingeni AA (Nyandeni Rural) (Destination) ecbrcortd278(3100BW3202YT00047835)From Libode Taxi Rank to Mkhunjazi, turn left to Maqhingeni (drop of and pick up) return via the same route.

- 7.1.1.1 Libode (Origin), Mkhankatho (Nyandeni Rural) (Destination) ecbrcortd279(3100BW320AKD00047836)From Libode taxi rank via Goshill to Mkhankatho (drop off and pick up) return via the same route.
- 7.1.1.1 Libode (Origin), Mevana AA (Nyandeni Rural) (Destination) ecbrcortd280(3100BW3202Z400047837)From Libode taxi rank join R61 to Mgwenyabe, Cibeni, Rautini and Mevana(drop off and pick up) return via the same route.
- 7.1.1.1 Libode (Origin), Mangcwanguleni (Nyandeni Rural) (Destination) ecbrcortd281(3100BW320AKA00047838)From Libode taxi rank to Tyara, Marubeni, Mtombe, Mangcwanguleni (drop off and pick up) return via the same route.
- 7.1.1.1 Libode (Origin), Lukhulu (Nyandeni Rural) (Destination) ecbrcortd282(3100BW320AKB00047839)From Libode taxi rank to Mbobeleni, Nkanga, Zibungu, Lukhulu via Zele (drop off and pick up) return via the same route.
- 7.1.1.1 Libode (Origin), Luthubeni (Nyandeni Rural) (Destination) ecbrcortd283(3100BW320AKC00047840)From Libode taxi rank via Makhotyana to Mhlanganisweni, Dokodela, Ngavungavu, Coza, Mjobeni, Sqikini, Zandukwana, Luthubeni (drop off and pick up) return via the same route.
- 7.1.1.1 Libode (Origin), Sibangweni AA (Nyandeni Rural) (Destination) ecbrcortd284(3100BW3202WU00047841)From Libode taxi rank Nyandeni, Rainy, Ntabantezi, Sibangweni (drop off and pick up) return via the same route.
- 7.1.1.1 Libode (Origin), Nogaya AA (Nyandeni Rural) (Destination) ecbrcortd285(3100BW32031Y00047842)From Libode taxi rank to Mbalisweni join N2 and cross Tsitsa Bridge, turn right via Shawbarry to Mbalisweni / Nogaya (drop off and pick up) return via the same route.
- 7.1.1.1 Libode (Origin), Masameni AA (Nyandeni Rural) (Destination) ecbrcortd286(3100BW3202Y500047843)From Libode taxi rank to Mngamnye, Mfabantu, Mchonco, Masameni and return. (drop off and pick up)
- 7.1.1.2 Libode (Origin), Corana AA (Nyandeni Rural) (Destination) ecbrcortd287(3100BW3202XT00047844)From Libode taxi rank to Lutshini, Misty mount, Dininkosi, Mdlankomo, Gxulu, Corana (drop off and pick up) return via the same route.
- 7.1.1.2 Libode (Origin), Idutywa (Destination) ecbrcortd288(3100BW31008B10047845)From Libode taxi rank join R61 to Umtata, join N2 to Dutywa and return (Drop off and pick up)
- 7.1.1.2 Libode (Origin), Butterworth (Destination) ecbrcortd289(3100BW31002F10047846)From Libode taxi rank along N2 to Butterworth (Drop off and pick up) Return via the same route.
- 7.1.1.2 Libode (Origin), Engcobo (Destination) ecbrcortd290(3100BW31005D10047847)From Libode taxi rank join R61 to Engcobo and return. (Drop off and pick up)
- 7.1.1.2 Libode (Origin), Bizana (Destination) ecbrcortd291(3100BW31001F10047848)From Libode taxi rank join R61 to Umtata along N2 to Mount Frere, Mount Ayliff, turn right at Phakade junction towards Magusheni and turn left at Magusheni to Bhizana and return.(Drop off and pick up)
- 7.1.1.2 Libode (Origin), Matatiele (Destination) ecbrcortd292(3100BW2100D510047849)From Libode taxi rank to Umtata along N2 and turn left to join R51 to Matatiele and return. (Drop off and pick up)

7.1.1.2 Libode (Origin), Umzimkulu (Destination) - ecbrcortd293(3100BW3100LL10047850)From Libode taxi rank join R61 to Umtata along N2 and turn left at Weza to Umzimkhulu and return. (Drop off and pick up)

```
1) AOECORTL113902) M. DANISO 7902275828085
                                                             3) P.O.BOX 502, LUSIKISIKI, LUSIKISIKI, 4820 Lusikisiki
                                                               Taxi Owners Association
  8
4) not available
                    New OI
                                                             5) 1 x 15 (Seating)
                                                                             ORT106NAT - LTOA (08 Feb 2016)
6)
                                                            Gazette Number:
1) AOECORTL113972) M Zulu 6510205906086

    P.O.Box 192, Lusikisiki, Lusikisiki, 4820 Lusikisiki Taxi

  0
                                                               Owners Association
4) not available
                                                             5) 1 x 9 (Seating)
                    New OL
                                                            Gazette Number:
                                                                               ORT106NAT - LTOA (08 Feb 2016)
6)
1) AOECORTL115162) SD Mndela 5909125922085
                                                             3) P.O Box 502, Lusikisiki, Lusikisiki, 4820 Lusikisiki Taxi
  7
                                                               Owners Association
                                                             5) 1 x 13 (Seating)
not available
                    New OL
                                                            Gazette Number: ORT106NAT - LTOA (08 Feb 2016)
6)
1) AOECORTL115252) B NYENYISO 3901018804084
                                                             3) Box 502, Lusikisiki, Lusikisiki, 4820 Lusikisiki Taxi
  6
                                                               Owners Association
4) not available
                    New OL
                                                             5) 1 x 15 (Seating)
6)
                                                            Gazette Number: ORT106NAT - LTOA (08 Feb 2016)
```

1) AOECORTL115452) SINDILE CYPRIAN KWETANE

7405046167080 9

4) not available New OL

7.1.) Proposed List of Routes

6)

3) P.O. BOX 502, LUSIKISIKI, LUSKISIKI, 4820 Lusikisiki Taxi Owners Association 5) 1 x 15 (Seating) Gazette Number: ORTORE (30 Jan 2016)

- 7.1.1.) Minibus taxi-type service
- 7.1.1.1. Lusikisiki (Origin), Lusikisiki (Destination) ecbrcortd154(3100C93100C900046881)From Lusikisiki taxi rank to any point within Lusikisiki and return.
- 7.1.1.2. Lusikisiki (Origin), Lusikisiki (Destination) ecbrcortd155(3100C93100C900046882)From Lusikisiki to locations aloing R61 to Mrudu, Mzintlava, Luqhoqhweni, Ntongwana, Ntafufu, Nomvalo, Gemvale and return.
- 7.1.1.3. Lusikisiki (Origin), Lusikisiki (Destination) ecbrcortd156(3100C93100C900046883)From Lusikisiki to Ntsimbini and turn

right to Mcwabantsasa, Jambeni, Sihlito to Bambisada hospital and return.

- 7.1.1.4. Lusikisiki (Origin), Mantlaneni AA (Ingquza Rural) (Destination) ecbrcortd157(3100C932033C00046884)From Lusikisiki taxi rank to Tshandatshe location and turn left to Mthinmde, Lutshaya, Mantlaneni, Tembukazi and return.
- 7.1.1.5. Lusikisiki (Origin), Lusikisiki (Destination) ecbrcortd158(3100C93100C900046885)From Lusikisiki taxi rank to Tshandatshi, kwaDick, Pemerton, Qebedu, Nkozo, Bukazi, Nkozo to Plangeni and return.
- 7.1.1.6. Lusikisiki (Origin), Msikaba AA (Ingquza Rural) (Destination) ecbrcortd160(3100C93203JH00046887)From Lusikisiki to Nkunzimbini kwaRhole to Msikaba, turn right to Luphathana and return
- 7.1.1.7. Lusikisiki (Origin), Mbotyi AA (Ingquza Rural) (Destination) ecbrcortd161(3100C93203HE00046888)From Lusikisiki taxi rank to Hombe location, Magwa, Ntsubane to Mbotyi Location.
- 7.1.1.8. Lusikisiki (Origin), Flagstaff (Destination) ecbrcortd162(3100C931005O00046889)From Lusikisiki taxi rank along R61 to Flagstaff and return. (No passengers to be picked up enroute.)
- 7.1.1.9. Lusikisiki (Origin), Stanger Taxi Rank (Destination) ecbrcortd163(3100C931001F10046890)From Lusikisiki taxi rank to Stanger via Siphaqeni junction join N2 via Kokstad, Port Shepstone, Isipingo, Durban, Tongaat (Dop-off and No picking-up of passengers on via areas) to Stanger and return.
- 7.1.1.1 Lusikisiki (Origin), Kokstad (Destination) ecbrcortd164(3100C921009Z10046891)From Lusikisiki taxi rank along R61 and join N2 to Kokstad and return.
- Lusikisiki (Origin), Port St Johns (Destination) ecbrcortd165(3100C93100HF10046892)From Lusikisiki taxi rank along 7111 R61 to Port St Johns and return (No passengers to be picked up enroute.)
- 7.1.1.1 Lusikisiki (Origin), Umtata (Destination) ecbrcortd166(3100C93100LI10046893)From Lusikisiki taxi rank along R61 to Umtata and return.
- 7.1.1.1 Lusikisiki (Origin), Port Shepstone (Destination) ecbrcortd167(3100C92100HE10046894) From Lusikisiki taxi rank along R61, join N2 to Port Shepstone and return.
- 7.1.1.1 Lusikisiki (Origin), Margate (Destination) ecbrcortd168(3100C92100CY10046895)From Lusikisiki taxi rank along R61, join N2 to Margate and return.
- 7.1.1.1 Lusikisiki (Origin), Durban Metro (Destination) ecbrcortd169(3100C921004R10046896)From Lusikisiki taxi rank along R61, join N2 to Durban and return.
- 7.1.1.1 Lusikisiki (Origin), Pinetown (Durban Metro) (Destination) ecbrcortd170(3100C92206RK10046897)From Lusikisiki taxi rank along R61, join N2 to Pinetown and return.
- 7.1.1.1 Lusikisiki (Origin), Pietermaritzburg (PMB/Msunduzi) (Destination) ecbrcortd171(3100C922068T10046898)From Lusikisiki taxi rank along R61, join N2 to Pietermaritzburg and return.
- 7.1.1.1 Lusikisiki (Origin), Isipingo (Durban Metro) (Destination) ecbrcortd172(3100C92209WC10046899)From Lusikisiki taxi rank along R61, join N2 to Durban, Isipingo and return.
- 7.1.1.1 Lusikisiki (Origin), Johannesburg Other (Johannesburg South) (Destination) ecbrcortd173(3100C912059J10046900)From Lusikisiki taxi rank along R61, join N2 and N3 to Johannesburg and return.
- 7.1.1.2 Lusikisiki (Origin), Rustenburg (Destination) ecbrcortd174(3100C96100IN10046901)From Lusikisiki taxi rank along R61, join N2 and N3 to Rustenburg and return.
- 7.1.1.2 Lusikisiki (Origin), Rustenburg (Destination) ecbrcortd175(3100C911002P10046902)From Lusikisiki taxi rank to Mkambati (Drop-off and Pick-up passengers) to Rustenburg taking R61, join N2 take R58 via Umzimkulu, Ixopo, Richmond, Pietermaritzburg, join N3 via Secunda, Daveyton, Johannesburg, Carletonville to Rustenburg (Drop-off but No picking up of passengers on via areas) and return.

- 7.1.1.2 Lusikisiki (Origin), Bloemfontein (Destination) ecbrcortd176(3100C971001G10046903)From Lusikisiki taxi rank along R61, join N2 and N3 to Welkom and Bloemfontein and return.
- 7.1.1.2 Lusikisiki (Origin), Cape Town CBD (City of Cape Town) (Destination) ecbrcortd177(3100C94209SS10046904)From Lusikisiki taxi rank along R61, join N2 to King William's Town, Peddie, Port ELizabeth Mosselbay to Cape Town and return.
- 7.1.1.2 Lusikisiki (Origin), Lusikisiki (Destination) ecbrcortd154(3100C93100C900046881)From Lusikisiki taxi rank to any point within Lusikisiki and return
- 7.1.1.2 Lusikisiki (Origin), Lusikisiki (Destination) ecbrcortd155(3100C93100C900046882)From Lusikisiki to locations aloing R61 to Mrudu, Mzintlava, Luqhoqhweni, Ntongwana, Ntafufu, Nomvalo, Gemvale and return.
- 7.1.1.2 Lusikisiki (Origin), Lusikisiki (Destination) ecbrcortd156(3100C93100C900046883)From Lusikisiki to Ntsimbini and turn right to Mcwabantsasa, Jambeni, Sihlito to Bambisada hospital and return.
- 7.1.1.2 Lusikisiki (Origin), Mantlaneni AA (Ingquza Rural) (Destination) ecbrcortd157(3100C932033C00046884)From Lusikisiki taxi rank to Tshandatshe location and turn left to Mthinmde, Lutshaya, Mantlaneni, Tembukazi and return.
- 7.1.1.2 Lusikisiki (Origin), Lusikisiki (Destination) ecbrcortd158(3100C93100C900046885)From Lusikisiki taxi rank to Tshandatshi, kwaDick, Pemerton, Qebedu, Nkozo, Bukazi, Nkozo to Plangeni and return.
- 7.1.1.2 Lusikisiki (Origin), Msikaba AA (Ingquza Rural) (Destination) ecbrcortd160(3100C93203JH00046887)From Lusikisiki to Nkunzimbini kwaRhole to Msikaba, turn right to Luphathana and return
- 7.1.1.3 Lusikisiki (Origin), Mbotyi AA (Ingquza Rural) (Destination) ecbrcortd161(3100C93203HE00046888)From Lusikisiki taxi rank to Hombe location, Magwa, Ntsubane to Mbotyi Location.
- 7.1.1.3 Lusikisiki (Origin), Flagstaff (Destination) ecbrcortd162(3100C931005O00046889)From Lusikisiki taxi rank along R61 to Flagstaff and return. (No passengers to be picked up enroute.)
- 7.1.1.3 Lusikisiki (Origin), Stanger Taxi Rank (Destination) ecbrcortd163(3100C931001F10046890)From Lusikisiki taxi rank to Stanger via Siphaqeni junction join N2 via Kokstad,Port Shepstone,Isipingo,Durban,Tongaat (Dop-off and No picking-up of passengers on via areas) to Stanger and return.
- 7.1.1.3 Lusikisiki (Origin), Kokstad (Destination) ecbrcortd164(3100C921009Z10046891)From Lusikisiki taxi rank along R61 and join N2 to Kokstad and return.
- 7.1.1.3 Lusikisiki (Origin), Port St Johns (Destination) ecbrcortd165(3100C93100HF10046892)From Lusikisiki taxi rank along R61 to Port St Johns and return (No passengers to be picked up enroute.)
- 7.1.1.3 Lusikisiki (Origin), Umtata (Destination) ecbrcortd166(3100C93100LI10046893)From Lusikisiki taxi rank along R61 to Umtata and return.
- 7.1.1.3 Lusikisiki (Origin), Port Shepstone (Destination) ecbrcortd167(3100C92100HE10046894)From Lusikisiki taxi rank along R61, join N2 to Port Shepstone and return.
- 7.1.1.3 Lusikisiki (Origin), Margate (Destination) ecbrcortd168(3100C92100CY10046895)From Lusikisiki taxi rank along R61, join N2 to Margate and return.
- 7.1.1.3 Lusikisiki (Origin), Durban Metro (Destination) ecbrcortd169(3100C921004R10046896)From Lusikisiki taxi rank along R61, join N2 to Durban and return.
- 7.1.1.3 Lusikisiki (Origin), Pinetown (Durban Metro) (Destination) ecbrcortd170(3100C92206RK10046897)From Lusikisiki taxi rank along R61, join N2 to Pinetown and return.
- 7.1.1.4 Lusikisiki (Origin), Pietermaritzburg (PMB/Msunduzi) (Destination) ecbrcortd171(3100C922068T10046898)From Lusikisiki taxi rank along R61, join N2 to Pietermaritzburg and return.
- 7.1.1.4 Lusikisiki (Origin), Isipingo (Durban Metro) (Destination) ecbrcortd172(3100C92209WC10046899)From Lusikisiki taxi rank along R61, join N2 to Durban, Isipingo and return.
- 7.1.1.4 Lusikisiki (Origin), Johannesburg Other (Johannesburg South) (Destination) ecbrcortd173(3100C912059J10046900)From Lusikisiki taxi rank along R61, join N2 and N3 to Johannesburg and return.
- 7.1.1.4 Lusikisiki (Origin), Rustenburg (Destination) ecbrcortd174(3100C96100IN10046901)From Lusikisiki taxi rank along R61, join N2 and N3 to Rustenburg and return.
- 7.1.1.4 Lusikisiki (Origin), Rustenburg (Destination) ecbrcortd175(3100C911002P10046902)From Lusikisiki taxi rank to Mkambati (Drop-off and Pick-up passengers) to Rustenburg taking R61, join N2 take R58 via Umzimkulu,Ixopo,Richmond, Pietermaritzburg,join N3 via Secunda, Daveyton,Johannesburg,Carletonville to Rustenburg (Drop-off but No picking up of passengers on via areas) and return.
- 7.1.1.4 Lusikisiki (Origin), Bloemfontein (Destination) ecbrcortd176(3100C971001G10046903)From Lusikisiki taxi rank along

R61, join N2 and N3 to Welkom and Bloemfontein and return.

) (Destination) - ecbrcortd177(3100C94209SS10046904)From Town, Peddie, Port ELizabeth Mosselbay to Cape Town and
return. 1) AOECORTL113942) ZWELOXOLO WELLINGTON HLEZA 5 5508255728088	3) P.O BOX 392, LUSIKISIKI, LUSIKISIKI, 4820 Lusikisiki Uncedo taxi service association
 4) not available New OL 6) 	5) 1 x 15 (Seating) Gazette Number: ORT106NAT - LUSTA (05 Feb 2016)
1) AOECORTL113962) Z J HLEZA 7501155999089 2	3) P.O. BOX 392, BOXER BUILDING, MAIN STREET, LUSIKISIKI, 4820 Lusikisiki Uncedo taxi service association
4) not available New OL6)	5) 1 x 15 (Seating) Gazette Number: ORT106NAT - LUSTA (05 Feb 2016)
1) AOECORTL113962) Bhulu Yengwa 7401046060086 3	 P.O.Box 321, Lusikisiki, Lusikisiki, 4820 Lusikisiki Taxi Owners Association
4) not available New OL6)	5) 1 x 15 (Seating) Gazette Number: ORT106NAT - LUSTA (05 Feb 2016)
1) AOECORTL113962) M BESINI 7508245612085	3) P.O BOX 392, LUSIKISIKI, LUSIKISIKI, 4820 Lusikisiki Uncedo taxi service association
4) not available New OL6)	5) 1 x 14 (Seating) Gazette Number: ORT106NAT - LUSTA (05 Feb 2016)
1) AOECORTL114022) SI Mdiya 6610035073089	3) P.O.Box 131, Lusikisiki, Lusikisiki, 4820 Lusikisiki Uncedo taxi service association
4) not available New OL6)	5) 1 x 13 (Seating) Gazette Number: ORT106NAT - LUSTA (05 Feb 2016)
 AOECORTL114022) NN VINTWEMBI 7307035858085 9 4) not available New OL 	 P.O BOX 392, LUSIKISIKI, LUSIKISIKI, 4820 Lusikisiki Uncedo taxi service association 1 x 15 (Seating)
6)	Gazette Number: ORT106NAT - LUSTA (05 Feb 2016)
1) AOECORTL114032) ALFRED VUYISILE SAMBELA 4 6603106255081	 MATEKO A/A, LUSIKISIKII, LUSIKISIKI, 4820 Lusikisiki Uncedo taxi service association
4) not available New OL6)	5) 1 x 21 (Seating) Gazette Number: ORT106NAT - LUSTA (05 Feb 2016)
1) AOECORTL114092) ALFRED VUYISILE SAMBELA 5 6603106255081 4) not available New OL	 MATEKO A/A, LUSIKISIKII, LUSIKISIKI, 4820 Lusikisiki Uncedo taxi service association 1 x 16 (Sociting)
6)	5) 1 x 16 (Seating) Gazette Number: ORT106NAT - LUSTA (05 Feb 2016)
 AOECORTL114142) LWANDILE MCINGA 8601175801080 1 4) not available New OL 	 P.O BOX 392, LUSIKISIKI, LUSIKISIKI, 4820 Lusikisiki Uncedo taxi service association 1 x 15 (Seating)
6)	Gazette Number: ORT106NAT - LUSTA (05 Feb 2016)
1) AOECORTL114262) M Ngozi 7005076024084 9 4) not available New OL	 P.O. Box 318, Lusikisiki, Lusikisiki, 4820 Lusikisiki Uncedo taxi service association 1 x 21 (Seating)
6)	Gazette Number: ORT106NAT - LUSTA (05 Feb 2016)

1) AOECORTL114662) J MFUKULI 5006265204083 6		 PO BOX 392, LUSIKISIKI, LUSIKISIKI, 4820 Lusikisiki Uncedo taxi service association 		
	available	New OL	5) 1 x 15 (Seating)	
1) AOE 7	CORTL1150	32) TT MAFAKA 6306025192084	3) P O BOX 16, LU Uncedo taxi sen	ISIKISIKI, LUSIKISIKI, 5400 Lusikisiki vice association
4) not a 6)	available	New OL	5) 1 x 15 (Seating) Gazette Number:	
1) AOE 7	CORTL11527	72) T. GEBAYO 7907195674089		LUSIKISIKI, LUSIKISIKI, 4820 o taxi service association
4) not a 6)	available	New OL	5) 1 x 15 (Seating) Gazette Number:	
1) AOE 7	CORTL11537	72) L. Mbebeza 7008220821082	3) P.O. Box 209, L Uncedo taxi sen	usikisiki, Lusikisiki, 4820 Lusikisiki vice association
4) not a 6)	available	New OL	5) 1 x 15 (Seating) Gazette Number:	ORT106NAT - LUSTA (05 Feb 2016)
	Proposed List Minibus taxi-			
7.1.1.1.	uNcedo mai dropping an	prigin), Bambisana (Ingquza Rural) (Destinat in taxi rank with passengers along R61 to Po d picking passengers at Ngobozana, Mcwab id Nyathi, and return back with passengers,	ort Śt Johns and turn bantsasa, Jambeni, S	right at Ezimtakeni location along T54,
7.1.1.2. Lusikisiki (Origin), Flagstaff (Destination) - ecbrcortd199(3100C931005O00047295)From Lusikisiki uNcedo main Taxi Rank with passengers along R61 to Flagstaff passing to Holy Cross Taxi Rank and dropping and picking up passengers on the way back to Lusikisiki main taxi rank with passengers.				
7.1.1.3.		o Bizana and turn right, join T61 to Mzamba		296)From Lusikisiki uNcedo with passangers passengers to Lusikisiki uNcedo main taxi
7.1.1.4.		gers to Umthatha uNcedo Taxi Rank and re		297)From Lusikisiki uNcedo Main Taxi rank ngers. (NB Passengers can be dropped en
7.1.1.5.	with passen Libode. Stra	gers along R61 to Port St Johns and across	the Umzimvubu rive	299)From Lusikisiki uNcedo main Taxi Rank r and turn right to Umthatha via Ntlaza, pass Ncedo main taxi rank. (NB Passengers can
7.1.1.6.	rank with pa	brigin), Rustenburg (Destination) - ecbrcortd2 issengers along R61 to Kokstad and turn rig irg and join N3 to Secunda, Daveton,and Ca in taxi rank.	ht on R62 to Umzimk	khulu and join route to Pietermaritzburg to
7.1.1.7.	rank with pa		nt at Magusheni junct	R10047301)From Lusikisiki uNcedo main taxi ion to Bizana straight to Mzamba and across
7.1.1.8.	rank with pa	rigin), Durban Metro (Destination) - ecbrcort issengers along R61 to Bizana,join the route back to Lusikisiki uNcedo main taxi rank		R10047302)From Lusikisiki uNcedo main taxi rgate, Port Shepstone, straight to Durban
7.1.1.9.	rank with pa	rigin), Port Shepstone (Destination) - ecbroc issengers along R61 and turn right at Magus ction via Margate, straight to Port Shepstone	sheni join R61 route t	o Bizana and join route to Port Edward at
7.1.1.1	uNcedo mai Bisana strai	in taxi rank with passengers along R61 to To	ongaat and Stanger a ban, Tongaat, Stang	er and return back to Lusikisiki Uncedo main

7.1.1.1 Lusikisiki (Origin), Lusikisiki (Lusikisiki) (Destination) - ecbrcortd196(3100C93203IY00047711)From Lusikisiki uNcedo

main taxi rank with passengers to Location aloing R61 dropping and picking at Ngobozana, Tshandatshe College, Mbila, Khoso, Mavovana, Ekhwezi, Dick, Maflethini, Mpungutye, Palmerton, Flagstaff 30, Six Trees, Egeyithini, Hill Side, NtabazeZalu, Zi Hagwini, Qebedu, Magwanbu, eCaweni, Thafalibanzi, Three Poles, Nkosini/Flagstaff 20, Maqanda, Nkozo, Gxelesha, Gusini, Boundary, Bukazi, eKhondayile, ePlanangeni, eMaflethiini and Bisi and return back with passengers, dropping and picking up passengers on the way back to the uNcedo main rank

- 7.1.1.1 Lusikisiki (Origin), Port St. Johns Rural (Destination) ecbrcortd195(3100C93100HG10047712)From Lusikisiki uNcedo main Taxi Rank with passengers to location along the R61 to Port St Johns, dropping and picking passenders and Lusikisiki Uncedo taxi rank with passengers along the R61 to Port St Johns and turn left at Egoso Location and straight to Msikaba Area, dropping and picking passengers on the way and return back to Lusikisiki uNcedo main taxi rank with passengers on the way back.
- 7.1.1.1 Lusikisiki (Origin), Holy Cross (Ingguza Rural) (Destination) ecbrcortd197(3100C932021400047713)From Lusikisiki

uNcedo taxi main rank with passengers aloing T52 to Holy Cross, turn right next to St Elizabeth Hospital and join route to Qaukeni Palace straight to Holy Cross, dropping and picking passengers on way back.

- 7.1.1.1 Lusikisiki (Origin), Lusikisiki (Destination) ecbrcortd194(3100C93100C900047714)From Lusikisiki uNcendo Taxi rank with passengers to any point within Lusikisiki dropping and picking up passengers and return back to the main Rank with passengers, dropping and picking up passengers on the way back
- 7.1.1.1 Lusikisiki (Origin), Kokstad (Destination) ecbrcortd202(3100C921009Z10047715)From Lusikisiki uNcedo main taxi rank with passengers along R61 and turn right to join N2 to Kokstad and return with passengers to Lusikisiki uNcedo main taxi rank

```
1) AOECORTL113562) MLINDENI MAKHEHLENI 81091861210843)
                                                              NOMZI STORE. P/ BAG 534, MQANDULI, MQANDULI,
  0
                                                           5080 Mganduli Taxi Association
                                                         5) 1 x 15 (Seating)
4) not available
                   New OL
                                                                          ORT106NAT - MQANDULI (25 Jan 2016)
6)
                                                         Gazette Number:
1) AOECORTL113562) CHRIS SKENJANA 7212275876088
                                                         3) KWAIMAN STORE, P.O BOX 63, MQANDULI,
  2
                                                           MQANDULI, 5080 Mqanduli Taxi Association
4) not available
                   New OL
                                                         5) 1 x 15 (Seating)
6)
                                                                          ORT106NAT - MQANDULI (25 Jan
                                                         Gazette Number:
                                                                          2016)
1) AOECORTL113572) SIPHIWO SIGONYA 7401018893084
                                                         3) Tafalehashe, P.O. Box 520, MQANDULI, 5080
  3
                                                           Mganduli Taxi Association
4) not available
                   New OL
                                                         5) 1 x 15 (Seating)
6)
                                                         Gazette Number:
                                                                          ORT106NAT - MQANDULI (25 Jan
                                                                          2016)
1) AOECORTL113732) THOBILE MAVUMENGWANA
                                                         3) P.O BOX 676, MQANDULI, MQANDULI, 5080 Mganduli
                     7701018122081
  9
                                                           Taxi Association
4) not available
                   New OL
                                                         5) 1 x 15 (Seating)
6)
                                                         Gazette Number:
                                                                          ORT106NAT - MQANDULI (25 Jan
                                                                          2016)
1) AOECORTL113902) PUMZILE SIPOPO MTENGWANE
                                                         3) MANCAM STORE, MQANDULI, MQANDULI, 5080
  6
                      6603055820083
                                                            Mganduli Taxi Association
                                                         5) 1 x 15 (Seating)
4) not available
                   New OL
6)
                                                         Gazette Number:
                                                                          ORT106NAT - MQANDULI (25 Jan
                                                                          2016)
1) AOECORTL114012) B.N. SOMHLAHLO 6812261086088
                                                         3) BOX 676, MQANDULI, MQANDULI, 5080 Mqanduli
  2
                                                           Taxi Association
4) not available
                   New OL
                                                         5) 1 x 13 (Seating)
6)
                                                         Gazette Number:
                                                                          ORT106NAT - MQANDULI (25 Jan
                                                                          2016)
1) AOECORTL114072) SIMPIWE MVUNGE 7409256132081
                                                         3) P.O BOX 676, MQANDULI, MQANDULI, 5080 Mganduli
  5
                                                           Taxi Association
                   New OL
                                                         5) 1 x 14 (Seating)
4) not available
                                                         Gazette Number: ORT106NAT - MQANDULI (25 Jan
6)
```

No. 39625 149

```
2016)
```

1) AOECORTL114212) Onke Mnto 7209275959088 3) P.O BOX 524, MXAMBULI STORE, MQANDULI, 5080 3 Mganduli Taxi Association 5) 1 x 15 (Seating) 4) LECORTL76605 Amendment of Route 6) ORT106NAT - MQANDULI (25 Jan Gazette Number: 2016) 1) AOECORTL114222) N PINDANI 5603115777084 3) KHAYALETHU CAFE, BOX 61, ELLIOTDALE, 5070 Mganduli Taxi Association 4) LECORTL61683 Amendment of Route 5) 1 x 15 (Seating) 6) ORT106NAT - MQANDULI (25 Jan Gazette Number: 2016) 1) AOECORTL114582) MZOLISI, ALFRED NENZE 3) NEW REST, MQANDULUI, MQANDULI, 5080 Mqanduli 4 5811116302089 Taxi Association 4) not available New OL 5) 1 x 14 (Seating) 6) Gazette Number: ORT106NAT - MQANDULI (25 Jan 2016) 1) AOECORTL114662) K. TYUKA 5001055755089 3) TWALIKHULU LOCATION, MQANDULI, MQANDULI, 9 5080 Mganduli Taxi Association 4) not available 5) 1 x 13 (Seating) New OL 6) Gazette Number: ORT106NAT - MQANDULI (25 Jan 2016) 3) Ntokwezeni Store, P.O. Viedgesville, Umtata, 5100 1) AOECORTL114702) ZOLA VINCENT MBOBELA 6002245269089 Mqanduli Taxi Association 6 4) not available New OL 5) 1 x 9 (Seating) 6) Gazette Number: ORT106NAT - MQANDULI (25 Jan 2016) 1) AOECORTL114702) ZOLA VINCENT MBOBELA 3) Ntokwezeni Store, P.O. Viedgesville, Umtata, 5100 8 6002245269089 Mqanduli Taxi Association 4) not available New OL 5) 1 x 15 (Seating) 6) Gazette Number: ORT106NAT - MQANDULI (25 Jan 2016) 1) AOECORTL115022) F. MBONDO 7602185794084 3) KWAAIMAN A/A, P.O. OLD MOLOR, MQANDULI, 5080 5 Mganduli Taxi Association 5) 1 x 15 (Seating) 4) not available New OL 6) Gazette Number: ORT106NAT - MQANDULI (25 Jan 2016) 1) AOECORTL115022) M. TWALIKULU 7112210676082 3) P.O. BOX 37, MQANDULI, MQANDULI, 5080 Mqanduli 6 Taxi Association LECORTL73230 Amendment of Route 5) 1 x 15 (Seating) 6) ORT106NAT - MQANDULI (25 Jan Gazette Number: 2016) 1) AOECORTL115082) N SONGWEVU 7012286079080 3) NGCWANGUBA STORE, MQANDULI, MQANDULI, 5080 Mqanduli Taxi Association 2 5) 1 x 15 (Seating) 4) not available New OL ORT106NAT - MQANDULI (25 Jan 6) Gazette Number: 2016)

150 No. 39625

1) AOE 3 4) not a 6)) JOSEPH SIYEYANA 7301205834083 New OL	 3) GOGOZAYO ST Mqanduli Taxi A 5) 1 x 15 (Seating) Gazette Number: 	
1) AOE 4 4) not a 6)) Q MTELELI 7304026019082 New OL	3) PO BOX 60, ELI Mqanduli Taxi A 5) 1 x 15 (Seating) Gazette Number:	LIOTDALE, ELLIOTDALE, 5070 ssociation ORT106NAT - MQANDULI (25 Jan 2016)
2 4) LEC0 6)	ORTL74056 A) J NDIBONGO 5810195624082 Amendment of Route	3) COFFEE BAY, M Mqanduli Taxi A 5) 1 x 14 (Seating) Gazette Number:	MQANDULI, MQANDULI, 5080 ssociation ORT106NAT - MQANDULI (25 Jan 2016)
7.1.1.)				
7.1.1.2.		gin), Hole in the Wall (King Sabata Dalindy 3100EK320AHV00046744)From Mqanduli		
7.1.1.3.	Mqanduli (Orig rank to Zitulele		- ecbrcortd051(3100	DEK3202W700046745)From Mqanduli taxi
7.1.1.4.	Mqanduli (Orio Taxi rank to E		nation) - ecbrcortd05	2(3100EK3202VS10046746)From Mqanduli
7.1.1.5.	1.5. Mqanduli (Origin), Umtata (Destination) - ecbrcortd053(3100EK3100LI00046748)From Mqanduli taxi rank to Mthatha			
7.1.1.6.		gin), Madondile (Mbhashe Rural) (Destinat arabe and Madondile	ion) - ecbrcortd054(3	3100EK320AHW10046750)From Mqanduli
7.1.1.7.	I.1.7. Mqanduli (Origin), Mkhathazo AA (Mbhashe Rural) (Destination) - ecbrcortd055(3100EK3204OE10046752)From Mqanduli taxi rank to Mpame and Mkathazo			
7.1.1.8.	 Mqanduli (Origin), Umtata (Destination) - ecbrcortd056(3100EK3100LI00046753)From Mqanduli taxi rank to Mthatha via Qokolweni 			
7.1.1.9.	1.9. Mqanduli (Origin), Empindweni (King Sabata Dalindyebo Rural) (Destination) - ecbrcortd057(3100EK320AHX00046756)From Mqanduli taxi rank to Empindweni			
7.1.1.1				
7.1.1.1				
7.1.1.1	ecbrcortd060(R61 towards E Reddersburg,I Oddendaal, B	gin), Johannesburg Other (Johannesburg S 3100EK12059J10046761)From Mqanduli f Engcobo, pass Cofimvaba towards Queens Bloemfontein join N1 towards Kroonstad ta eggersdal, Bothaville, Orkney, Klerksdorp, iding enroute to destination and return the	taxi rank, join N2 tow stown, Jamestown, A ike off-ramp towards Derby, Carltonville t	vards Mthatha turn left near Ultra City join Niwal North, Rouxville, Smithfield, Brandford, Tennyson, Virginia, Welkom, o Johannesburg taxi rank ONLY off-loading
7.1.1.1		gin), Durban CBD (Durban Metro) (Destina ntata, join N2 towards Umtata, Qumbu, Mt		(3100EK2206LS10046762)From Mqanduli R56 towards Mzimkhulu, pass Ixopo,
		ards Pietermaritzburg, join N3 to Durban C and return the same route backwards.	ONLY off-loading WI	THOUT loading on designated areas or
7.1.1.1	Mqanduli taxi towards Peddi	gin), Cape Town CBD (City of Cape Town) rank, join N2 towards Dutywa, Butterworth ie, Grahamstown, Port Elizabeth,Plattenbe uthorized rank in Cape Town ONLY droppi	, join R63 towards K erg Bay,Knaysna, Ge	omga, Bisho, King William's Town,join N2

the destination and return the same route.

- 7.1.1.1 Mqanduli (Origin), Nyanga Junction (City of Cape Town) (Stopping Point 1), Nyanga Junction rank (Destination) ecbrcortd063(3100EK4000QU10046765)From Mqanduli taxi rank,join N2 towards Mthatha turn left near Ultra City garage join R61 towards Ngcobo, pass Cofimvaba towards Queenstown, Tarkastad, Cradock, Graaff Reinet, Beaufort West, Lainsburg, Tousrivier, pass Worcester, towards the tunnel, Paarl to Cape Town Nyanga Junction Rank, ONLY dropping on designated areas or taxi/bus stops WITHOUT loading,passengers enrote and return the same route backwards.
- 7.1.1.1 Mqanduli (Origin), Johannesburg Other (Johannesburg South) (Destination) ecbrcortd294(3100EK12059J10047853)From Mqanduli Taxi rank, join N2 to Umzimkhulu via Pietermaritzburg to Johannesburg and return.
- 7.1.1.1 Mqanduli (Origin), Klerksdorp Taxi Rank(Klerksdorp) (Destination) ecbrcortd610(3100EK6000XZ10143105)From Mqanduli taxi rank to Rustenburg taking N2 towards Mthatha turn left near Ultra City join R61 towards Ngcobo, turn right towards Cala join R56 towards Elliot, join R58 towards Barkley East pass Lady Grey turn right join R392 towards Sterkspruit join R726 towards Zastron join R26 towards Weppenaar, Dewetsdorp, Winburg, Tenneyson, Welkom, Oddendal, Beggersdal, Carlton ville, Bothaville, Orkney, Klerksdorp, Derby ONLY off-loading WITHOUT loading passengers on designated areas or taxi/bus stops and return the same route backwards.
- 7.1.1.1 Mqanduli (Origin), Rustenburg (Rustenburg) (Destination) ecbrcortd656(3100EK6204YI10148140)From authorized Mqanduli Taxi Rank to Rustenburg, along R311 join N2 towards Mthatha, join R61 towards Ngcobo, turn right towards Cala join R56 towards Elliot, turn left join R58 towards Barkley East, Lady Grey, Alwal North, join N6 towards Rouxville, Smthfield, Reddersburg, towards Bloemfontein, join N1 take off-ramp towards Brandfort, Theunneyson, Viginia, Welkom, Oddendal, Bergersdal, Bothaville, Orkney, Klerksdorp, Derby, Swartklip to Rustenburg and return the same route (dropping without loading en-route, both directions)
- 7.1.1.1 Mqanduli Taxi Rank (Origin), Rustenburg Taxi Rank(Rustenburg) (Destination) ecbrcortd0656(3001EM6000YJ10192924)From Mqanduli taxi rank to Rustenburg, along R311 towards Mthatha join R61 towards Ngcobo, Cala join R56 towards Elliot, join R58 towards Barkley East, Lady Grey, Alwal North, Rouxville, Smithfield, Reddersburg, Bloemfontein, join N1 towards Kroonstad, Koppies, Heilbron, Vredefort, Parys, Sasolberg,Vanderbijlpark,Vereeniging, Foscherville, Carltonville, Evaton or take off-ramp towards Brandfort, Theunneyson, Virginia, Welkom, Oddendalsrus, Bergersdal, Bothaville, Orkney, Klerksdorp, or towards Sterkspruit, Zastron join R28 towards Wepenaar, Hobhouse, Ladybrandt, Ficksburg, Fouriesburg, Clokolan, Senekal, Bethlehem, Waden, Villiers, Vrede, Standerton, Secunda, Devon or Nigel, Heilbron, Koppies, Springs, Germiston, Johannesburg, Krugersdorp, Rustenburg mines to Rustenburg taxi rank and return either way.
- 7.1.1.2 Mqanduli Taxi Rank (Origin), Nyanga (City of Cape Town) (Destination) ecbrcortd0657(3001EM4209SX10207996)From Mqanduli taxi rank join N1 to Idutywa,Gcuwa,KeiRiver,East Londol join Port Alfred R72,proceed to Grahamstown join N2 Swartkops,Njoli drop and pickup,proceed to Port Elizabeth, drop and pickup procees to Jeffreysbay, Humansdorp,Plettenburgbay,Knysna,drop and pickup,George,Mosselbay,Riversdale,Heidernberg,Swellendam,Riversondered,Caledon,Botherville,Grabou,drop and pickup,Strand, Stellenbosch,drop and pickup,Khayelitsha drop and pickup,Nyanga drop and pickup,Mfuleni taxi rank drop and pickup,join N1 to Tarkastad,Cradock,drop and pickup,Graaf Reinet,Beaufort West,drop and pickup,Join N1 to Tarkastad,Cradock,drop and pickup,Sardine taxi rank drop on the same route. Or join N1 to Umtata,Idutywa,Gcuwa,Kei River,Join Komga,to KingWilliamstown,Join Peddie,Grahamstown,Port Elizabeth,drop nd pickup,proceed to Humansdorp, Tsitsikama,Jeffreysbay,drop and pickup,Knysna,Plettenburgbay, drop and pickup,George,Rippersville, Swellendam,Riversonderd,Graansbaai,Harmusus or towards Caledon, Grabou, Stellenbosch,Kayelitsha,drop and pickup,Nyanga taxi rank drop and pickup and reurn on the same rank
- 7.1.1.2 Mqanduli Taxi Rank (Origin), Johannesburg Taxi Rank (Destination) ecbrcortd0658(3001EM1000Z310207997)From Mqanduli taxi rank join N2 towards Tsolo, Qumbu, Mt. Frere, Mt.Ayliff, Kokstad. Umzikhulu,Xopo, Richmond, Maritzburg,Mooi River,towards Harding,Ezingolweni,PortSherpston,Durban taxi rank drop and pickup to N3 to Pinetown, drop and pickup proceed to Escort, LadySmith, Vandrenan,Harrismith,Warden,Villiers,Boksburg,proceed to Johannesburg drop and pickup and return on the same route
- 7.1.1.2 Mqanduli (Origin), Northam Platinum Mine/Amandebuilt Mines (Destination) ecbrcortd06560(3100EK5100S210216135)From Mqanduli taxi association join R311 towards Umtata join R61 towards Engcobo, Cala join R56 towards Elliot then join R58 towards Barkly East, Lady Grey, Aliwal North, Rouxvile Smithfield, Reddensburg, bypass Bloemfontein the join N1 towards Kroonstad,Parys, Sasolburg, Van Derby drop and pickup proceed to Vereninging, Foscherville,Caltonville,Evaton, or take off ramp towards,Brandford,Theunneson,Virginia,Welkom,drop and pickup Orkney,Ventersdorp,Derby,towards Sterkspruit,Zastron, join R28 towards Wepenaar, Hobhouse, LadyBrand, Ficksburg,Fouriesburg, Cloklaan,Senekal,Bethlehem,Wadeville, Vrede, Standerton, taxi rank, drop and pickup, Secunda taxi rank drop and pickup, to Devon or Johannesburg drop and pickup, proceed to Krugersdorp drop and pickup, Rustenburg drop and pickup, Swartklep mines drop and pickup to Amabuit mines drop and pickup via Thabazimbi to Northam drop and pickup and return on the same route.
 AOECORTL113942) V. YOLWA 8006275708088 3
- 4) not available New OL
- 6)

S) MAIN STREET, NGGELENI, NGGELENI, STO NGQELENI TAXI ASSOCIATION 5) 1 x 15 (Seating) Gazette Number: ORT106NAT - NGQELENI (16 Feb 2016) 152 No. 39625

1) AOECORTL113972) V. YOLWA 8006275708088 3) MAIN STREET, NGQELENI, NGQELENI, 5100 NGQELENI TAXI ASSOCIATION 6 5) 1 x 15 (Seating) 4) not available New OL 6) Gazette Number: ORT106NAT - NGQELENI (16 Feb 2016) 1) AOECORTL114152) B Sinda 6401255968087 3) P.O. Box 177, Ngqeleni, Ngqeleni, 5140 NGQELENI 4 TAXI ASSOCIATION 5) 1 x 13 (Seating) 4) not available New OL ORT106NAT - NGQELENI (16 Feb 6) Gazette Number: 2016) 1) AOECORTL114212) B Sinda 6401255968087 3) P.O. Box 177, Ngqeleni, Ngqeleni, 5140 NGQELENI TAXI ASSOCIATION 6 5) 1 x 13 (Seating) not available New OL 6) Gazette Number: ORT106NAT - NGQELENI (16 Feb 2016) 1) AOECORTL115202) M DABASA 5001045827089 3) OLD BUNTING, P O BOX 95, NGQELENI, 5100 6 NGQELENI TAXI ASSOCIATION 5) 1 x 21 (Seating) 4) not available New OL 6) Gazette Number: ORT106NAT - NGQELENI (16 Feb 2016) 1) AOECORTL115212) SIKHUMBUZO, WELLINGTON 3) BOX 361, NGQELENI, NGQELENI, 5140 NGQELENI 0 NGWENDU 7809186064082 TAXI ASSOCIATION 5) 1 x 13 (Seating) 4) not available New OL ORT106NAT - NGQELENI (16 Feb 6) Gazette Number: 2016) 7.1.) Proposed List of Routes 7.1.1.) Minibus taxi-type service 7.1.1.1. Ngqeleni (Origin), Umtata (Destination) - ecbrcortd085(3100F73100LI10046808)From Ngqeleni join R61 at Corona junction to Umtata taxi rank and return 7.1.1.2. Ntlaza (Ngqeleni) (Origin), Umtata (Destination) - ecbrcortd086(320Al63100Ll10046809)From Ntlaza rank to Umtata and return. 7.1.1.3. Ngqeleni (Origin), Mthatha Mouth (King Sabata Dalindyebo Rural) (Destination) ecbrcortd087(3100F7320AI710046811)From Ngqeleni turn left at Coffee shop to Mqwangqweni, Msintsini, Lujizweni, Canzibe, Zixambuzi, Ntshilini, Mthatha Mouth and return. 7.1.1.4. Ngqeleni (Origin), Ngqeleni (Destination) - ecbrcortd089(3100F73100F700046813)From Ngqeleni to Mketo, Lutsheko, Dlanjwa, Ntlaza hospital and return. 7.1.1.5. Ntlaza (Ngqeleni) (Origin), Ntlaza (Ngqeleni) (Destination) - ecbrcortd090(320Al6320Al600046814)From Ntlaza to Mampondomiseni, Mdumazulu, Old Bunting, Nothintsila, Hluleka and return. 7.1.1.6. Ngqeleni (Origin), Port St Johns (Destination) - ecbrcortd091(3100F73100HF10046815)From Ngqeleni to Port St. Johns 7.1.1.7. Ngqeleni (Origin), Idutywa (Destination) - ecbrcortd092(3100F731008B10046816)From Ngqeleni rank turn left at Corona junction to Umtata and take N2 to Idutywa and return. 7.1.1.8. Ngqeleni (Origin), Butterworth (Destination) - ecbrcortd093(3100F731002F10046817)From Ngqeleni taxi rank along N2 to Butterworth and return. 7.1.1.9. Ngqeleni (Origin), Engcobo (Destination) - ecbrcortd094(3100F731005D10046818)From Ngqeleni taxi rank join R61 to Engcobo and return. Ngqeleni (Origin), Bizana (Destination) - ecbrcortd095(3100F731001F10046819)From Ngqeleni taxi rank join R61 to 7.1.1.1 Umtata along N2 to Mount Frere, Mount Ayliff, turn right at Phakade junction towards Magusheni and turn left at Magusheni to Bizana and return. 7.1.1.1 Ngqeleni (Origin), Matatiele (Destination) - ecbrcortd096(3100F72100D510046820)From Ngqeleni to Umtata along N2 and turn left to join R56 to Matatiele and return.

- 7.1.1.1 Ngqeleni (Origin), Umzimkulu (Destination) ecbrcortd097(3100F73100LL10046821)From Ngqeleni join R61 to Umtata along N2 and turn left at Weza ot Umzimkhulu and return.
- 7.1.1.1 Ngqeleni (Origin), Johannesburg Other (Johannesburg South) (Destination) ecbrcortd098(3100F712059J10046822)From Ngqeleni taxi rank join R61 to Engcobo, Queenstown, Aliwal North via Bloemfontein, join N1 to Johannesburg and return
- 7.1.1.1 Ngqeleni (Origin), Johannesburg Other (Johannesburg South) (Destination) ecbrcortd099(3100F712059J10046823)From Ngqeleni taxi rank join R61 to Engcobo join route to Elliot, Barkly East, Aliwal North via Bloemfontein join N1 to Johannesburg and return.
- 7.1.1.1 Ngqeleni (Origin), Johannesburg Other (Johannesburg South) (Destination) ecbrcortd100(3100F712059J10046824)From Ngqeleni taxi rank join R61 to Umtata along N2 and join foute to Umzimkhulu to Weza junction via Pietermaritzburg to Johannesburg and return.
- 7.1.1.1 Ngqeleni (Origin), Rustenburg (Destination) ecbrcortd101(3100F76100IN10046825)From Ngqeleni taxi rank join R61 to Queenstown to join N1 and R30 to Rustenburg and return.
- 7.1.1.1 Ngqeleni (Origin), Durban CBD (Durban Metro) (Destination) ecbrcortd102(3100F72206LS10046826)From Ngqeleni Taxi rank join R61 to Umtata along N2 to Durban (South Coast route) and return.
- 7.1.1.1 Ngqeleni (Origin), Pietermaritzburg (PMB/Msunduzi) (Destination) ecbrcortd103(3100F722068T10046827)From Ngqeleni taxi rank join R61 to Umtata to join N2 to Pietermaritzburg and return.
- 7.1.1.1 Ngqeleni (Origin), Cape Town CBD (City of Cape Town) (Destination) ecbrcortd104(3100F74209SS10046828)From Ngqeleni taxi rank join R61 to Umtata to join N2 to King William's Town, Peddie, Port Elizabeth, Mossel Bay to Cape Town and return.
- 7.1.1.2 Ngqeleni (Origin), Cape Town CBD (City of Cape Town) (Destination) ecbrcortd105(3100F74209SS10046829)From Ngqeleni taxi rank join R61 to Umtata to Queenstown, Graaff Reintet, Laingsburg, Cape Town and return.

```
1) AOECORTL113942) BAFAZANA ANGELINA BUBI
                                                        3) P.O BOX 2, PORT ST JOHNS, PORT ST JOHNS, 5120
                     5609140784086
                                                          PORT ST JOHNS TAXI OWNERS ASSOCIATION
  4
                                                        5) 1 x 14 (Seating)
4) not available
                  New OL
                                                       Gazette Number: ORT106NAT - PSJ (12 Feb 2016)
6)
1) AOECORTL114152) VELAPHI FANELE 6503255931088
                                                        3) P.O. Box 151, Port St Johns, Port St Johns, 5100
  8
                                                          PORT ST JOHNS TAXI OWNERS ASSOCIATION
                                                        5) 1 x 15 (Seating)
4) not available
                  New OL
6)
                                                       Gazette Number: ORT106NAT - PSJ (12 Feb 2016)
                                                        3) P.O. Box 151, Port St Johns, Port St Johns, 5100
1) AOECORTL114222) VELAPHI FANELE 6503255931088
  9
                                                          PORT ST JOHNS TAXI OWNERS ASSOCIATION
                                                        5) 1 x 15 (Seating)
4) not available
                  New OL
                                                                        ORT106NAT - PSJ (12 Feb 2016)
6)
                                                       Gazette Number:
1) AOECORTL114352) Z. MVAKWENDLU 6207165249082
                                                        3) Tyityane J.P.S, P.O Box 55, Port St Johns, 5120 PORT
                                                          ST JOHNS TAXI OWNERS ASSOCIATION
  4
                                                        5) 1 x 15 (Seating)
4) not available
                  New OL
                                                                        ORT106NAT - PSJ (12 Feb 2016)
6)
                                                       Gazette Number:
1) AOECORTL115172) RICHARD KETILE 7312285873081
                                                        3) PO BOX 5941, PORT ST JOHNS, PORT ST JOHNS,
  2
                                                          5120 PORT ST JOHNS TAXI OWNERS
                                                          ASSOCIATION
4) not available
                  New OL
                                                        5) 1 x 14 (Seating)
6)
                                                       Gazette Number:
                                                                        ORT106NAT - PSJ (12 Feb 2016)
1) AOECORTL115202) M. P. NONGONWANA 53070300340803) PO BOX 1406, MTHATHA, MTHATHA, 5099 PORT ST
                                                          JOHNS TAXI OWNERS ASSOCIATION
  5
                                                        5) 1 x 15 (Seating)
4) not available
                  New OI
                                                       Gazette Number: ORT106NAT - PSJ (12 Feb 2016)
6)
```

- 7.1.) Proposed List of Routes
- 7.1.1.) Minibus taxi-type service
- 7.1.1.1. Port St Johns (Origin), Kokstad (Destination) ecbrcortd324(3100HF21009Z10047883)From Port St Johns Taxi Rank join R61 to Bizana turn left at Magusheni junction, follow the route untill Phakade junction, turn right to Kokstad. (Drop off and Pick up)and return via the same route.
- 7.1.1.2. Port St Johns (Origin), Siwalala Taxi Rank (Destination) ecbrcortd323(3100HF30014I10047882)From Port St Johns taxi rank join R61 to Umtata Taxi rank (Drop off and pick up)return via the same route
- 7.1.1.3. Port St Johns (Origin), Bizana (Destination) ecbrcortd322(3100HF31001F10047881)From Port St Johns Taxi Rank join R61 to Bizana(Drop off and Pick up)and return via the same route.
- 7.1.1.4. Port St Johns (Origin), Lusikisiki (Destination) ecbrcortd321(3100HF3100C910047880)From Port St Johns Taxi Rank join R61 to Lusikisiki (Drop off and Pick up)and return via the same route.
- 7.1.1.5. Port St Johns (Origin), Flagstaff (Destination) ecbrcortd320(3100HF31005O10047879)From Port St Johns Taxi Rank join R61 to Flagstaff (Drop off and Pick up)and return via the same route.
- 7.1.1.6. Port St Johns (Origin), Mvume (Port St. Johns Rural) (Destination) ecbrcortd319(3100HF320AKL00047878)From Port St Johns Taxi Rank join R61 to Sikhalweni, Mantusini, Mvume (Drop off and Pick up)and return via the same route.
- 7.1.1.7. Port St Johns (Origin), Mfadaleni (Port St. Johns Rural) (Destination) ecbrcortd318(3100HF320AKK00047877)From Port St Johns Taxi Rank join R61 to Buto, Mahlathini, Kwanyana, Ndimakude, Mfadeleni (Drop off and Pick up)and return via the same route.
- 7.1.1.8. Port St Johns (Origin), Kwa-Gingqi (Port St. Johns Rural) (Destination) ecbrcortd317(3100HF3203H100047876)From Port St Johns Taxi Rank join R61 to Mthalala, Nkwilini, Gomolo, Qandu, Kwagingqi (Drop off and Pick up)and return via the same route.
- 7.1.1.9. Port St Johns (Origin), Cwebeni (Port St. Johns Rural) (Destination) ecbrcortd316(3100HF320AKJ00047875)From Port St Johns Taxi Rank join R61 to Bolani, Cwebeni (Drop off and Pick up)and return via the same route.
- 7.1.1.1 Port St Johns (Origin), Bomsi (Port St. Johns Rural) (Destination) ecbrcortd315(3100HF320AKI00047874)From Port St Johns Taxi Rank join R61 to Dumasi, Mfahla, Mgxabakazi, Tombo. Ntsimbini, Buthulo, Dangwana, Bomsi (Drop off and Pick up)and return via the same route
- 7.1.1.1 Port St Johns (Origin), Vukandlule (Port St. Johns Rural) (Destination) ecbrcortd314(3100HF320AKH00047873)From Port St Johns Taxi Rank join R61 turn left to Caguba, Sicambeni, Vukandlule (Drop off and Pick up)and return via the same route
- 7.1.1.1 Port St Johns (Origin), Mgwenyane (Port St. Johns Rural) (Destination) ecbrcortd313(3100HF320AKG00047872)From Port St Johns Taxi Rank join R61 turn right to Mkhanzini, Swazini, Khohlo, Luphaphasi, Ngxongweni, Tyityana, Qhukuswayo, Mbabalane, Machibi, Majola, Buje, Sipu-sipu, Mevana, Cibini Mgwenyane (Drop off and Pick up)and return via the same route.
- 7.1.1.1 Port St Johns (Origin), Dingindawo (Port St. Johns Rural) (Destination) ecbrcortd312(3100HF3203H600047871)From Port St Johns Taxi Rank join R61 turn right to Mthimde, Kwangcoya, Kwadlelengana, Ntshamathe, Dingindawo (Drop off and Pick up)and return via the same route
- 7.1.1.1 Port St Johns (Origin), Kwanyathi (Port St. Johns Rural) (Destination) ecbrcortd311(3100HF320AKF00047870)From Port St Johns Taxi Rank join R61 turn right to Mzintlava, Bambisani, Luzupu, Lutshaya, Kwanyathi (Drop off and Pick up)and return via the same route
- 7.1.1.1 Port St Johns (Origin), Mateku (Port St. Johns Rural) (Destination) ecbrcortd310(3100HF3203HB00047869)From Port St Johns taxi rank join R61 turn right to Sandlulube, Ntongwana, Manteku. (Drop off and pick up)return via the same route.
- 7.1.1.1 Port St Johns (Origin), Gqubeni AA (Port St. Johns Rural) (Destination) ecbrcortd309(3100HF3203GB00047868)From Port St Johns taxi rank join R61 turn right to Nomvalo, Ntafufu, Gqubeni (Drop off and pick up)return via the same route.
- 7.1.1.1 Port St Johns (Origin), Dedeni (Port St. Johns Rural) (Destination) ecbrcortd308(3100HF320AKE00047867)From Port St Johns taxi rank join R61 turn right to Agate, Terres, Noqhekwana, Dedeni (Drop off and pick up)return via the same route.
- 7.1.1.1 Port St Johns (Origin), Lujazo (Port St. Johns Rural) (Destination) ecbrcortd307(3100HF3203H900047866)From Port St Johns taxi rank join R61 turn right to Mswakazi, Gemvale, Mtambalala, Luphoko, Lujazo (Drop off and pick up)return via the same route.
- 7.1.1.1 Port St Johns (Origin), Lusikisiki (Destination) ecbrcortd306(3100HF3100C910047865)From Port St Johns taxi rank join R61 turn right to Lusikisiki taxi rank (Drop off and pick up)return via the same route
- 7.1.1.2 Port St Johns (Origin), Libode (Destination) ecbrcortd305(3100HF3100BW10047864) From Port St Johns taxi rank join

R61 via Ntlaza to Libode (Drop off and pick up)return via the same route.

- 7.1.1.2 Port St Johns (Origin), Siwalala Taxi Rank (Destination) ecbrcortd304(3100HF30014I10047863)From Port St Johns Taxi Rank join R61 to Umtata (Drop off and Pick up)and return via the same route.
- 7.1.1.2 Port St Johns (Origin), Umtata (Via Point 1), Queenstown (Via Point 2), Graaff-Reinet (Via Point 3), Cape Town CBD (City of Cape Town) (Destination) ecbrcortd303(3100HF4209SS10047862)From Port St Johns taxi rank join R61 to Umtata to Queenstown, Graaff Reinet, join N1 to Beaufort West, Laingsburg, Worcester, Cape Town and return. (Drop off and pick up)
- 7.1.1.2 Port St Johns (Origin), East London (Via Point 1), King Williams Town (Via Point 2), Grahamstown (Via Point 3), Port Elizabeth (Via Point 4), Cape Town CBD (City of Cape Town) (Destination) ecbrcortd302(3100HF4209SS10047861)From Port St Johns taxi rank join R61 to Umtata, join N2 to Idutywa, Butterworth, East London, King William's Town, Grahamstown, Port Elizabeth, Cape Town and return. (Drop off and pick up)
- 7.1.1.2 Port St Johns (Origin), Durban Metro (Destination) ecbrcortd301(3100HF21004R10047860)From Port St Johns join R61 to to Lusikisiki, Flagstaff, Bizana, Port Edward along N2 to Durban (Wild Coast Route) and return. (Drop off and pick up)
- 7.1.1.2 Port St Johns (Origin), Pietermaritzburg (PMB/Msunduzi) (Destination) ecbrcortd300(3100HF22068T10047859)From Port St Johns join R61 to Lusikisiki, Flagstaff, Bizana, Port Edward, along N2 to Durban (Wild Coast Route) join N3 to Pietermaritzburg and return. (Drop off and pick up)
- 7.1.1.2 Port St Johns (Origin), Johannesburg Other (Johannesburg South) (Destination) ecbrcortd299(3100HF12059J10047858)From Port St Johns join R61 to Lusikisiki, Flagstaff, Bizana, Port Edward, Durban, join N3 to Johannesburg and return. (Drop off and pick up)
- 7.1.1.2 Port St Johns (Origin), Rustenburg (Destination) ecbrcortd298(3100HF6100IN10047857)From Port St Johns join R61 to Queenstown to join N1 and R30 to Rustenburg and return. (Drop off and pick up)
- 7.1.1.2 Port St Johns (Origin), Johannesburg Other (Johannesburg South) (Destination) ecbrcortd297(3100HF12059J10047856)From Port St Johns join R61 to Umtata, join N2 route to Umzimkulu, Wesa junction via Pietermaritzburg to Johannesburg and return (Drop off and pick up)
- 7.1.1.2 Port St Johns (Origin), Johannesburg Other (Johannesburg South) (Destination) ecbrcortd296(3100HF12059J10047855)From Port St Johns join R61 to Engcobo, join route to Elliot, Barkley East, Aliwal North via Bloemfontein, join N1 to Johannesburg and return (Drop off and pick up)

```
7.1.1.3 Port St Johns (Origin), Johannesburg Other (Johannesburg South) (Destination) -
       ecbrcortd295(3100HF12059J10047854)From Port St Johns join R61 to Engcobo, Queenstown, Aliwal North, via
       Bloemfontein, join N1 to Johannesburg and return (Drop off and pick up)
                                                         3) BALASI A.Á, QUMBU, QUMBU, 5180 QUMBU
1) AOECORTL115062) ZD MAJOBELA 6203036087181
  8
                                                           UNCEDO SERVICE TAXI ASSOCIATION
4) not available
                   New OL
                                                         5) 1 x 15 (Seating)
6)
                                                        Gazette Number: ORT106NAT - QUMBU (15 Feb 2016)
                                                         3) BLACK HILL STORE, QUMBU, QUMBU, 5180 QUMBU
1) AOECORTL115162) Z JOJA 7211015481084
                                                           UNCEDO SERVICE TAXI ASSOCIATION
  1
                                                         5) 1 x 15 (Seating)
4) not available
                   New OL
                                                                         ORT106NAT - QUMBU (15 Feb 2016)
6)
                                                        Gazette Number:
1) AOECORTL115212) NCEDANI MLETE 7207056088085
                                                         3) P.O. Box 12, ELLIOTDALE, 5070 Elliotdale Taxi
                                                           Association
  3
4) not available
                   New OL
                                                         5) 1 x 14 (Seating)
                                                        Gazette Number: ORT106NAT - QUMBU (15 Feb 2016)
6)
1) AOECORTL115222) A MNYANDA 9006066857085
                                                         3) P.O BOX 227, QUMBU, QUMBU, 5180 QUMBU
                                                           UNCEDO SERVICE TAXI ASSOCIATION
  1
                                                         5) 1 x 15 (Seating)
4) not available
                   New OL
                                                        Gazette Number: ORT106NAT - QUMBU (15 Feb 2016)
6)
1) AOECORTL115282) Xolile D Sotso 6711105489088
                                                         3) Box 402, Qumbu, Qumbu, 5180 QUMBU UNCEDO
                                                           SERVICE TAXI ASSOCIATION
  2
not available
                   New OL
                                                         5) 1 x 15 (Seating)
                                                        Gazette Number: ORT106NAT - QUMBU (15 Feb 2016)
6)
```

0

4) not available New OL6)

3) P.O. BOX 227, QUMBU, QUMBU, 5180 QUMBU UNCEDO SERVICE TAXI ASSOCIATION
5) 1 x 21 (Seating)
Gazette Number: ORT106NAT - QUMBU (15 Feb 2016)

- 7.1.) Proposed List of Routes
- 7.1.1.) Minibus taxi-type service
- 7.1.1.1. Qumbu (Origin), Qumbu (Destination) ecbrcortd248(3100NG3100NG00047354)From Qumbu Taxi rank to any point within Qumbu and return back to Qumbu rank
- 7.1.1.2. Qumbu (Origin), Umtata (Destination) ecbrcortd249(3100NG3100LI10047355)From Qumbu rank to Mvumelwano, Lower Roza, Tsitsa, Lotana, Mbokotwana, Tsolo junction, via Tsolo back to N2 to Sidwadweni to Mthatha drop off and pick up and return back to Qumbu rank.
- 7.1.1.3. Qumbu (Origin), Mount Fletcher (Destination) ecbrcortd250(3100NG3100EH10047356)From Qumbu rank join Caba road to Ntywenka via Balasi Chulunca Gabhele, join Maclear road to Mount Fletcher, drop off and pick up and back to Qumbu rank.
- 7.1.1.4. Qumbu (Origin), Tshikitsha (Mhlontlo Rural) (Destination) ecbrcortd251(3100NG320AJS00047357)From Qumbu rank to Katkop via Marambeni, Mahlungulu, Qanqu, Ntaboduli, Ngxaxha,Maladini, Sofonia, Kotlopong, Khubusi, Gqwesa, Mjikelweni, Mdabukweni, Etwa, Qutira, Ndakeni, Tshikitsha, drop off and pick up and back to Qumbu rank.
- 7.1.1.5. Qumbu (Origin), Buwa AA (Mhlontlo Rural) (Destination) ecbrcortd252(3100NG32035L00047360)From Qumbu rank to Nogaya via Shawbury road Tsita junction, Zimbileni, Shawbury, Tina Falls, Godini, Emampingeni, Ngwemnyama, Khwam, Mabaleni, Mdeni, Buhlungwana, Gabazi, Newstead, Skobeni, Dungu, Mjilana, Ngxakolo, Ngcolokini, Gqunu, Mangwaneni, Nqongo Buwa, drop off and pick up and back to Qumbu rank.
- 7.1.1.6. Qumbu (Origin), Port Elizabeth (Destination) ecbrcortd253(3100NG3100NP10047362)From Qumbu to Port Elizabeth, via Mvumelwano, Ndwane, Lower Roza, Tsitsa, Mbokotwana, Laleni, Lotana, Tsolo junction via Tsolo back to N2 to Mthatha via Sidwadweni, Mthatha join N2 to Idutywa, Butterworth via East London, Komga, Bhisho, King William's Town, Grahamstown, Peddie to Port Elizabeth, drop off and pick up and return to Qumbu rank.
- 7.1.1.7. Qumbu (Origin), Lusikisiki (Destination) ecbrcortd254(3100NG3100C910047364)From Qumbu rank to Lusikisiki via Mthatha, Nggeleni, Libode, Port St Johns to Lusikisiki, drop off and pick up and return back to Qumbu rank.
- 7.1.1.8. Qumbu (Origin), Port Edward (Umtamvuma/Port Edward) (Destination) ecbrcortd255(3100NG2206FG10047366)From Qumbu rank to Port Edward via Bizana,Mount Frere via Ntabankulu to Mount Ayliff, Pakade, Flagstaff, Magusheni to Mzamba, drop off and ppick up and return back to Qumbu rank.
- 7.1.1.9. Qumbu (Origin), Pietermaritzburg (PMB/Msunduzi) (Destination) ecbrcortd256(3100NG22068T10047367)From Qumbu rank to Matatiele / Mzimkulu via Kokstad to Mount Fletcher and return back to Kokstad, join R56 Umzimkulu road via Weza to Ixopo, Richmond to Pietermaritzburg, drop off and pick up and return back to Qumbu rank.
- 7.1.1.1 Qumbu (Origin), Cala (Destination) ecbrcortd257(3100NG31002G10047368)From Qumbu rank to Mthatha via Engcobo to Cala, drop off and pick up and return back to Qumbu rank.
- 7.1.1.1 Qumbu (Origin), Carletonville (Destination) ecbrcortd258(3100NG11002P10047369)From Qumbu rank join N2 to Mthatha via Engcobo, Queenstown, Aliwal North, Bloemfontein, Welkom to Carltonville, drop off and pick up and return back to Qumbu rank.
- 7.1.1.1 Qumbu (Origin), Johannesburg Other (Johannesburg South) (Destination) ecbrcortd259(3100NG12059J10047370)Frm Qumbu rank join N2 to Tsolo, Maclear, Elliot, Barkley East, Lady Grey, Sterkspruit, Zastron, Hope House, Maseru, Clocolan to Johannesburg, drop off and pick up and return back to Qumbu rank.
- 7.1.1.1 Qumbu (Origin), Johannesburg Other (Johannesburg South) (Destination) ecbrcortd260(3100NG12059J10047371)From Qumbu rank join N2 to Kokstad, Franklin, Swartberg, Underberg, Bulwer, Howick join N3 via Springs, Secunda, Witbank back to N3 to Johannesburg, drop off and pick up and return back to Qumbu rank.
- 7.1.1.1 Qumbu (Origin), Pretoria (Destination) ecbrcortd261(3100NG1100HM10047372)From Qumbu rank join N2 to Durban via Harding, Port Shepstone via R56 to Umzimkulu, Ixopo, Richmond to Pietermaritzburg and join N3 to Pretoria via Rustenburg, drop off and pick up and return back to Qumbu rank.
- 7.1.1.1 Qumbu (Origin), Pretoria (Destination) ecbrcortd262(3100NG1100HM10047373)From Qumbu rank join N2 to Pretoria via Rustenburg, drop off and pick up and return back to Qumbu rank.
- 7.1.1.1 Qumbu (Origin), Rustenburg (Destination) ecbrcortd263(3100NG6100IN10047374)From Qumbu rank join N2 to Tembisa, Mount Frere, Mount Ayliff via Ntabankulu to Kokstad, R56 to Umzimkulu, Ixopo, Richmond, Pietermaritzburg

and join N3 to Boksburg, Benoni, Voslorus, Thema, Germiston, Kempton Park, Midrand, Rustenburg, drop off and pick up and return to Qumbu rank.

7.1.1.1 Qumbu (Origin), Cape Town CBD (City of Cape Town) (Destination) - ecbrcortd264(3100NG4209SS10047375)From

¹⁾ AOECORTL116462) MXOLOSI MAGULA 6805195777087

Qumbu rank join N2 to Tsolo, Maclear, Elliot, Indwe, Dordrecht, Molteno, Middleburg, Hanover, Three Sisters, Beaufort West, Laingsburg, Worcester, Paarl, Belville to Cape Town, Drop off and pick up and return back to Qumbu rank.

7.1.1.1 Qumbu (Origin), Cape Town CBD (City of Cape Town) (Destination) - ecbrcortd265(3100NG4209SS10047376)From Qumbu join N2 to Mthatha, Idutywa, Komga, Butterworth, East London via King William's Town, Peddie, Grahamstown, Port Elizabeth, Knysna, Mossel Bay, George, Grabou, Sommerset East to Cape Town, drop off and pick up and return back to Qumbu rank

```
7.1.1.1 Qumbu (Origin), Kimberley (Destination) - ecbrcortd266(3100NG91009M10047377)From Qumbu to rank join N2 to
        Mthatha, Engcobo, Cofimvaba, Queenstown, Tarkastad, Cradock, Graaff Reinet, Aberdeen, join Beaufort West, Cape
        Town, Malmesbury, Black Mountain, Springbok, Upington, Kimberley, drop off and pick up and return back to Qumbu
        rank
1) AOECORTL113952) Z Velem 5803035933086
                                                         3) Main Street, Tsolo, Tsolo, 5170 TSOLO UNCEDO
                                                           SERVICE TAXI ASSOCIATION
  6
                                                         5) 1 x 15 (Seating)
4) not available
                   New OL
6)
                                                        Gazette Number: ORT106NAT - TSOLO (04 Feb 2016)
1) AOECORTL113972) M. SILWANA 8809236092082
                                                         3) MAIN STREET, TSOLO, TSOLO, 5170 TSOLO
  3
                                                           UNCEDO SERVICE TAXI ASSOCIATION
4) not available
                   New OL
                                                         5) 1 x 15 (Seating)
                                                        Gazette Number: ORT106NAT - TSOLO (04 Feb 2016)
6)
1) AOECORTL114012) E M MPEHLE 3612045099081
                                                         3) Zingcuka A/A, Tsolo, Tsolo, 5170 TSOLO UNCEDO
  7
                                                           SERVICE TAXI ASSOCIATION
                   New OL
4) not available
                                                         5) 1 x 9 (Seating)
6)
                                                                         ORT106NAT - TSOLO (04 Feb 2016)
                                                        Gazette Number:
1) AOECORTL114042) M SOKOMBELA 8001055360085
                                                         3) BOXER BUILDING, P.O. BOX 506, TSOLO, 5170
                                                           TSOLO UNCEDO SERVICE TAXI ASSOCIATION
  1
                                                         5) 1 x 15 (Seating)
4) not available
                   New OL
6)
                                                        Gazette Number:
                                                                        ORT106NAT - TSOLO (04 Feb 2016)
1) AOECORTL114072) M MASANGWANA 5205275152080
                                                         3) PO BOX 131, TSOLO, TSOLO, 5170 TSOLO UNCEDO
  4
                                                           SERVICE TAXI ASSOCIATION
4) not available
                                                         5) 1 x 15 (Seating)
                   New OI
6)
                                                        Gazette Number:
                                                                        ORT106NAT - TSOLO (04 Feb 2016)
1) AOECORTL114222) M SIGANGA 4711115370080
                                                         3) NCEMBU A/A, TSOLO, TSOLO, 5170 TSOLO
  2
                                                           UNCEDO SERVICE TAXI ASSOCIATION
                                                         5) 1 x 15 (Seating)
4) not available
                   New OI
6)
                                                        Gazette Number:
                                                                        ORT106NAT - TSOLO (04 Feb 2016)
1) AOECORTL114272) P. Masekwane 6505175787086
                                                         3) Boxer Building, P.O. Box 506, Tsolo, 5170 TSOLO
                                                           UNCEDO SERVICE TAXI ASSOCIATION
  1
                                                         5) 1 x 13 (Seating)
4) not available
                   New OL
                                                                        ORT106NAT - TSOLO (04 Feb 2016)
6)
                                                        Gazette Number:
1) AOECORTL115372) M MPONCO 6102026704088
                                                         PRIVATE BAG X1010, TSOLO, TSOLO, 5170 TSOLO
                                                           UNCEDO SERVICE TAXI ASSOCIATION
  8
                                                         5) 1 x 14 (Seating)
4) not available
                   New OL
6)
                                                        Gazette Number: ORT106NAT - TSOLO (04 Feb 2016)
1) AOECORTL115422) L. YASO 7507175900080
                                                         3) P.O.BOX 60, VUSUMUZI STORE, TSOLO, 5170
  9
                                                           TSOLO UNCEDO SERVICE TAXI ASSOCIATION
                                                         5) 1 x 6 (Seating)
4) not available
                   New OL
6)
                                                        Gazette Number:
                                                                        ORT106NAT - TSOLO (04 Feb 2016)
7.1.) Proposed List of Routes
```

- 7.1.1.) Minibus taxi-type service
- 7.1.1.1. Tsolo (Origin), Johannesburg Other (Johannesburg South) (Destination) ecbrcortd084(3100L012059J10046807)From Tsolo taxi rank to Sterkspruit, Wepenaar, Lady Brand, Senegal, Vereeniging to Johannesburg and return.
- 7.1.1.2. Tsolo (Origin), Cape Town CBD (City of Cape Town) (Destination) ecbrcortd083(3100L04209SS10046806)From Tsolo taxi rank to Elliot, Indwe, Dordrecht, Molteno, Steynsburg, Middleburg Cape, Hanover, Three Sisters, Beaufort West to Cape Town and return.
- 7.1.1.3. Tsolo (Origin), Cape Town CBD (City of Cape Town) (Destination) ecbrcortd082(3100L04209SS10046805)From Tsolo taxi rank along R61 to Queenstown, Graaff Reinet, Laingsburg, Cape Town and return.
- 7.1.1.4. Tsolo (Origin), Cape Town CBD (City of Cape Town) (Destination) ecbrcortd081(3100L04209SS10046804)From Tsolo taxi rank, join N2 pass King William's Town, Peddie, Port Elizabeth, Mosselbay, Cape Town and return.
- 7.1.1.5. Tsolo (Origin), Pietermaritzburg (PMB/Msunduzi) (Destination) ecbrcortd080(3100L022068T10046803)From Tsolo taxi rank join N2 to Umzimkhulu route at Weza junction to Pietermaritzburg and return.
- 7.1.1.6. Tsolo (Origin), Durban Metro (Destination) ecbrcortd079(3100L021004R10046802)Ftom Tsolo taxi rank join N2 to Durban (South Coast Route) and return.
- 7.1.1.7. Tsolo (Origin), Rustenburg (Destination) ecbrcortd078(3100L06100IN10046780)From Tsolo taxi rank to join N1 and later R30 to Rustenburg and return
- 7.1.1.8. Tsolo (Origin), Johannesburg Other (Johannesburg South) (Destination) ecbrcortd077(3100L012059J10046779)From Tsolo taxi rank join N2 to Umzimkhulu at Weza junction via Pietermaritzburg to Johannesburg and return.
- 7.1.1.9. Tsolo (Origin), Johannesburg Other (Johannesburg South) (Destination) ecbrcortd076(3100L012059J10046778)From Tsolo taxi rank to Maclear, Barkly East, Aliwal North via Bloemfontein, join N1 to Johannesburg and return.
- 7.1.1.1 Tsolo (Origin), Sterkspruit (Destination) ecbrcortd075(3100L03100K110046777)From Tsolo taxi rank to Maclear, Ugie, Elliot, Barkly East, Sterkspruit and return.
- Tsolo (Origin), East London (East London) (Destination) ecbrcortd074(3100L0320AEU10046776)From Tsolo taxi rank 7.1.1.1 join N2 to Umtata, Idutywa, Butterworth, Nciba to East London and return.
- 7.1.1.1 Tsolo (Origin), Matatiele (Destination) ecbrcortd073(3100L02100D510046775)From Tsolo taxi rank, Maclear, Mount Fletcher, Matatiele and return,
- 7.1.1.1 Tsolo (Origin), Qumbu (Destination) - ecbrcortd072(3100L03100NG00046774)From Tsolo taxi rank join N2 to Qanda, Haltini, Mbokothwana, Tsitsa, Ncalukeni, Mvumelwano, Qumbu and return.
- 7.1.1.1 Tsolo (Origin), Kokstad (Destination) ecbrcortd071(3100L021009Z10046773)From Tsolo taxi rank join N2 to Qumba, Mount Frere, Mount Ayliff, Kokstad and return
- 7.1.1.1 Tsolo (Origin), St Cathberts AA (Mhlontlo Rural) (Destination) ecbrcortd070(3100L03203US00046772)From Tsolo taxi rank to Bijolo, Gotsi, Mayaluleni, Beledale, Nomadolo, St Cuthbert's and return.
- Tsolo (Origin), Maclear (Destination) ecbrcortd069(3100L03100CE10046771)From Tsolo taxi rank to Bijolo, Manka, 7.1.1.1 Ngambane, Bhobho, Somerville, St Augustines, Ntywenka, Junction Mthembu, Ladini, Ntlangeni, Adons, Mtshemla, Dlokweni, Malinge, Khwatsha, Emtini, Caweni, Nobuntu, Hopedale, Potjies, Mbidlana, Chebenca location, Maclear and return.
- 7.1.1.1 Tsolo (Origin), Umtata (Destination) ecbrcortd068(3100L03100L110046770)From Tsolo Taxi rank to Nqambane, Nomhala, Lujecweni, Majaba, Mpoza, Ncembu, Langeni to Umtata and return.
- Tsolo (Origin), Matyeba AA (Mhlontlo Rural) (Destination) ecbrcortd067(3100L03203V300046769)From Tsolo taxi rank 7.1.1.1 to Tyeni, Xabane, Lower Mjika, Matyeba, Lucingweni, Mpindweni, Ncambedlana and return.
- 7.1.1.1 Tsolo (Origin), Port St Johns (Destination) ecbrcortd066(3100L03100HF10046768)From Tsolo taxk rank join N2 to Umtata along R61 to Libode, Ntlaza, Port St. Johns and return.
- 7.1.1.2 Tsolo (Origin), Tsolo (Destination) ecbrcortd065(3100L03100L000046767)From Tsolo taxi rank to loacations along N2 to Jokweni, Tankini, Mhlakulo, Bafazi, Lurasini, Gotyibeni, Maqatyeni, Sibangweni and return.
- 7.1.1.2 Tsolo (Origin), Tsolo (Destination) ecbrcortd064(3100L03100L000046766)From Tsolo taxi rank to point within Tsolo and return

lotalli	
1) AOECORTL113572) Zukile Sikwana 7106126346087	3) 47 Eagle Street, Umtata, Umtata, 5100 UMTATA
0	UNCEDO SERVICE TAXI ASSOCIATION
4) not available New OL	5) 1 x 15 (Seating)
6)	Gazette Number: ORT106NAT - UUSTA (20 Jan 2

6)

ORT106NAT - UUSTA (20 Jan 2016)

```
1) AOECORTL113732) Zukile Sikwana 7106126346087
                                                       3) 47 Eagle Street, Umtata, Umtata, 5100 UMTATA
                                                          UNCEDO SERVICE TAXI ASSOCIATION
  6
                                                       5) 1 x 15 (Seating)
4) not available
                  New OL
6)
                                                       Gazette Number: ORT106NAT - UUSTA (20 Jan 2016)
1) AOECORTL113902) M NDAYI 6808286469085
                                                       3) NO 940 BOOI STREET, NGANGELIZWE LOCATION,
  9
                                                          UMTATA, 5100 UMTATA UNCEDO SERVICE TAXI
                                                          ASSOCIATION
                                                       5) 1 x 15 (Seating)
not available
                  New OL
                                                                       ORT106NAT - UUSTA (20 Jan 2016)
6)
                                                       Gazette Number:
1) AOECORTL113942) W. MKHIZE 8301295825081
                                                       3) 307 B CITY CENTRE COMPLEX, YORK ROAD,
  6
                                                          UMTATA, 5100 UMTATA UNCEDO SERVICE TAXI
                                                          ASSOCIATION
                                                       5) 1 x 7 (Seating)
4) not available
                  New OL
                                                                        ORT106NAT - UUSTA (20 Jan 2016)
6)
                                                       Gazette Number:
1) AOECORTL113942) ETHERIDGE SIPHIWO PHUNGUZWA 3) BELE A/A, TSOLO, TSOLO, 5170 TSOLO UNCEDO
                                                          SERVICE TAXI ASSOCIATION
  8
                     5408295718084
4) not available
                  New OL
                                                        5) 1 x 6 (Seating)
6)
                                                                        ORT106NAT - UUSTA (20 Jan 2016)
                                                       Gazette Number:
1) AOECORTL114012) Vuyani Ntingi 7507195643082
                                                       3) 47 Eagle Street, Umtata, Umtata, 5100 UMTATA
  3
                                                         UNCEDO SERVICE TAXI ASSOCIATION
4) not available
                  New OL
                                                       5) 1 x 6 (Seating)
                                                                        ORT106NAT - UUSTA (20 Jan 2016)
6)
                                                       Gazette Number:
1) AOECORTL114022) Vuyani Ntingi 7507195643082
                                                       3) 47 Eagle Street, Umtata, Umtata, 5100 UMTATA
  6
                                                          UNCEDO SERVICE TAXI ASSOCIATION
                                                       5) 1 x 15 (Seating)
4) not available
                  New OL
                                                       Gazette Number: ORT106NAT - UUSTA (20 Jan 2016)
6)
1) AOECORTL114092) Nomlindo Mpisane 8412070637086
                                                       3) PO BOX 58288, MANDELA PARK, MTHATHA, 5099
  6
                                                         UMTATA TAXI OWNERS ASSOCIATION
                                                       5) 1 x 9 (Seating)
4) not available
                  New OL
6)
                                                       Gazette Number:
                                                                       ORT106NAT - UUSTA (20 Jan 2016)
1) AOECORTL114132) BA MKALA 6401017635081
                                                       3) 307B CITY CENTRE COMPLEX, YORK ROAD,
                                                         UMTATA, 5100 UMTATA UNCEDO SERVICE TAXI
  9
                                                          ASSOCIATION
                                                       5) 1 x 15 (Seating)
4) not available
                  New OL
                                                       Gazette Number: ORT106NAT - UUSTA (20 Jan 2016)
6)
                                                       3) 307B CITY CENTRE COMPLEX, YORK ROAD,
1) AOECORTL114202) BA MKALA 6401017635081
                                                          UMTATA, 5100 UMTATA UNCEDO SERVICE TAXI
  6
                                                          ASSOCIATION
                                                       5) 1 x 15 (Seating)
4) not available
                  New OL
6)
                                                       Gazette Number:
                                                                       ORT106NAT - UUSTA (20 Jan 2016)
1) AOECORTL114212) L.G. MKHIZE 8710145432080
                                                        3) 307B CITY CENTRE COMPLEX, YORK ROAD,
  9
                                                          UMTATA, 5100 UMTATA UNCEDO SERVICE TAXI
                                                          ASSOCIATION
4) not available
                  New OL
                                                        5) 1 x 15 (Seating)
                                                       Gazette Number: ORT106NAT - UUSTA (20 Jan 2016)
6)
```

```
3) 307 B CITY CENTRE COMPLEX, YORK ROAD,
1) AOECORTL114222) B GONYELA 7302115946082
                                                         UMTATA, 5100 UMTATA UNCEDO SERVICE TAXI
  5
                                                         ASSOCIATION
                                                       5) 1 x 15 (Seating)
4) not available
                  New OL
6)
                                                       Gazette Number: ORT106NAT - UUSTA (20 Jan 2016)
1) AOECORTL114222) Siyabonga Elvis Mdunyelwa
                                                       3) 1ST FLOOR BMX BUILDING, NO.47 EAGLE STREET,
  8
                     7702185571084
                                                         UMTATA, 5099 UMTATA UNCEDO SERVICE TAXI
                                                         ASSOCIATION
                                                       5) 1 x 15 (Seating)
4) not available
                  New OL
                                                       Gazette Number: ORT106NAT - UUSTA (20 Jan 2016)
6)
1) AOECORTL114232) S JEVU 7702135486086
                                                       3) 307B City Centre Complex, York Road, Umtata, 5100
  4
                                                          UMTATA UNCEDO SERVICE TAXI ASSOCIATION
                                                       5) 1 x 15 (Seating)
not available
                  New OL
6)
                                                                       ORT106NAT - UUSTA (20 Jan 2016)
                                                       Gazette Number:
1) AOECORTL114272) M.M. MKIZE 5601235159084
                                                       3) BOX 87, MZIMKHULU, MZIMKHULU, 3297 UMTATA
  2
                                                         UNCEDO SERVICE TAXI ASSOCIATION
4) not available
                  New OL
                                                       5) 1 x 13 (Seating)
                                                                       ORT106NAT - UUSTA (20 Jan 2016)
6)
                                                       Gazette Number:
1) AOECORTL114272) M.M. MKIZE 5601235159084
                                                       3) BOX 87, MZIMKHULU, MZIMKHULU, 3297 UMTATA
  3
                                                         UNCEDO SERVICE TAXI ASSOCIATION
4) not available
                  New OL
                                                       5) 1 x 15 (Seating)
                                                       Gazette Number: ORT106NAT - UUSTA (20 Jan 2016)
6)
                                                       3) BOX 87, MZIMKHULU, MZIMKHULU, 3297 UMTATA
1) AOECORTL114272) M.M. MKIZE 5601235159084
  4
                                                         UNCEDO SERVICE TAXI ASSOCIATION
                                                       5) 1 x 15 (Seating)
4) not available
                  New OL
6)
                                                                       ORT106NAT - UUSTA (20 Jan 2016)
                                                       Gazette Number:
1) AOECORTL114342) NELISWA PRINCESS SMAUZA
                                                       3) 112 NQADU ROAD, UMTHATHA, UMTHATHA, 5099
                                                         UMTATA TAXI OWNERS ASSOCIATION
  9
                     6303032156087
                                                       5) 1 x 15 (Seating)
4) not available
                  New OL
6)
                                                       Gazette Number:
                                                                       ORT106NAT - UUSTA (20 Jan 2016)
1) AOECORTL114582) ZIMISILE SKOSANA 7906265556085
                                                       3) 307 B CITY CENTRE COMPLEX, YORK ROAD,
                                                         UMTATA, 5100 UMTATA UNCEDO SERVICE TAXI
                                                         ASSOCIATION
                                                       5) 1 x 13 (Seating)
4) not available
                  New OL
                                                                       ORT106NAT - UUSTA (20 Jan 2016)
6)
                                                       Gazette Number:
1) AOECORTL114582) Themba Ronny Mrubata 69122059780833) 47 Eagle Street, Umtata, Umtata, 5100 UMTATA
                                                         UNCEDO SERVICE TAXI ASSOCIATION
  8
                                                       5) 1 x 6 (Seating)
4) not available
                  New OL
6)
                                                       Gazette Number:
                                                                        ORT106NAT - UUSTA (20 Jan 2016)
                                                       3) 307 B CITY CENTRE COMPLEX, YORK ROAD,
1) AOECORTL114592) M. DLAMINI 8903185977086
  0
                                                         UMTATA, 5100 UMTATA UNCEDO SERVICE TAXI
                                                         ASSOCIATION
                                                       5) 1 x 14 (Seating)
4) not available
                  New OI
                                                       Gazette Number: ORT106NAT - UUSTA (20 Jan 2016)
6)
```

1) AOECORTL114592) 1	NCWANE, ANNA, GLORIA SIBONGILE3 7802060633080	307 B CITY CENTRE COMPLEX, YO UMTATA, 5100 UMTATA UNCEDO ASSOCIATION	ORK ROAD, SERVICE TAXI
4) not available N	ew OL	5) 1 x 14 (Seating)	
1) AOECORTL115172) 0	MZUVUMILE P. BONTSA 700706612908	93) 68 MABOVULA STREET, NGAN UMTATA, 5099 UMTATA UNCEDO ASSOCIATION	
4) LECORTL61497 A 6)		5) 1 x 13 (Seating) azette Number: ORT106NAT - UUS	STA (20 Jan 2016)
7.1.) Proposed List of I 7.1.1.) Minibus taxi-typ			
7.1.1.1. Umtata (Origin), Umtata (Destination) - ecbrcortd006(310 urn to Siwalala taxi rank	LI3100LI00046660)From Siwalala Tax	i rank to any point within
	Rank (Origin), Kambi AA (King Sabata Dalii 0014l3202WH00046663)From Umtata Tax		and return
join N2 to Mqa	Rank (Origin), Port Elizabeth (Destination) - nduli, Xhora, Idutywa, Butterworth, via East mstown to Port Elizabeth and return		
	Rank (Origin), Zastron (Destination) - ecbrc o, Cofimvaba, Queenstown, join R50 to Ell		
ecbrcortd012(3	Rank (Origin), Port Edward (Umtamvuma/P 0014l2206FG10046667)From Umtata taxi na, Mzamba, Port Edward and return		t St Johns, Lusikisiki,
), Ixopo (Destination) - ecbrcortd013(3100L kstad to Umzimkulu, Ixopo and return	21008Q10046668)From Umtata join N	l2 to Qumbu, Mt Frere,
), Kokstad (Destination) - ecbrcortd014(310 etcher, Matatiele, Kokstad and return	0LI21009Z10046670)From Umtata join	Nr to Tsolo, Maclear,
	Rank (Origin), Durban Metro (Destination) - stad, Harding, Margate, Port Shepstone, H)From Umtata Taxi Rank
	Rank (Origin), Pietermaritzburg (PMB/Msun 0014l22068T10046672)From Umtata Taxi rg and return		te at Weza Junction to
ecbrcortd017(3 Peddie, Graha	Rank (Origin), Cape Town CBD (City of Cap 0014l4209SS10046673)From Umtata Tax mstown to Port Elizabeth, Humansdorp, Ple trank to Cape Town and return	Rank along N2 join R63 Komga, King	
ecbrcortd018(3 join R61 to Tar	Rank (Origin), Cape Town CBD (City of Cap 0014l4209SS10046674)From Umtata Tax kastad, Cradock, Graaff Reinet, via Aberde Vorcester, Paarl to Cape Town and return	Rank join R61 to Engcobo, Cofimvaba	
ecbrcortd019(3 Jamestown, Al	Rank (Origin), Johannesburg Other (Johanr 0014I12059J10046675)From Umtata Taxi iwal North, Rouxville, Smithfield, Redersbu Johannesburg and return	Rank join R61 to Engcobo, Cofimvaba,	
join R61 to Eng	Rank (Origin), Rustenburg (Destination) - er gcobo join R50 to Elliot, Barkley East, Sterk elkom, Odendaalsrus, Bothaville, Orkney,	spruit, Zastron, Wepenar, Dewetsdorp,	Bloemfontein, Bramfort,
ecbrcortd021(3 Umzimkhulu, b	Rank (Origin), Johannesburg Other (Johanr 0014l12059J10046677)From Umtata Taxi kopo, Richmond, Pietermaritzburg, join N3 ksburg to Johannesburg and return	Rank join N2 to Qumbu, Mr Frere, Mt A	
ecbrcortd023(3	Rank (Origin), Umtata NU (King Sabata Dal 0014l3202US00046706)From Umtata mai ssini, Bafazi, Mhlakulo, Tankini and Jojweni	Taxi Rank to locations along N2 to Sil	bangweni, Maqanyeni,

7.1.1.1 Siwalala Taxi Rank (Origin), Johannesburg Other (Johannesburg South) (Destination) -

ecbrcortd247(30014I12059J10047353)From Umtata taxi rank, join N2 to Qumbu, Mount Frere, Mount Ayliff, Kokstad, Swartberg, Underberg, Bouloa, Join N3, Mooirivier, Escort, Ladysmith, Harrismith, Warden, Villiers, Heidelburg, Boksburg

to Johannesburg (drop off and pick up) and return via the same route.

7.1.1.1 Umtata (Origin), Qokolweni AA (King Sabata Dalindyebo Rural) (Destination) ecbrcortd267(3100L13202WL00047725)From Siwalala Taxi rank along locations to Qokolweni (drop off and pick up) and return via same route.

PORT ELIZABETH

Address to which representations must be submitted: The Secretary, Local Road Transportation Board, Private Bag X6010, Port Elizabeth, 6056, and the respective applicant.

Adres waarheen vertoë gerig moet word: Die Sekretaris, Plaaslike Padvervoerraad, Privaat Sak X6010, Port Elizabeth, 6056, en die betrokke applikant.

Full particulars in respect of each application are open to inspection at the Local Road Transportation Board's office.

Volle besonderhede ten opsigte van elke aansoek lê ter insae by die Plaaslike Padvervoerraad se kantoor.

GGECWD241

- 1) AOECWDLB1150 2) L.Q PRINCE 7108045032087 21
- 4) not available New OL
- 6) East Cape Long Distance Taxi Association 14 Yew Street, Sanctor, Port Elizabeth, 6020
- 7.1.) Proposed List of Routes
- 7.1.1.) Minibus taxi-type service

- 3) 6 ROMNEYA CRESCENT, GELVAN PARK, PORT ELIZABETH, 6020 East Cape Long Distance Taxi Association
- 5) 1 x 15 (Seating)

Gazette Number: GGECWD241 (30 Jan 2016)

- 7.1.1.1. Korsten (Nelson Mandela Rural) (Origin), Cleary Park (Nelson Mandela Rural) (Destination) ecbrcwd074(3200CY3209PK00045431)From taxi rank in Claire Str, Korsten into Cottrell Str into Highfield Rd into Ablett Str into Standford Rd into Aubrey Str or Beetlestone Rd into Kobus Rd into Gail Rd or into Baatjies Str, Helenvale into Fitchards Str Terminus into Old Standford Rd back into Standford Rd into University Rd and into Cleary Park Taxi rank and return via the same route.
- 7.1.1.2. Korsten (Nelson Mandela Rural) (Origin), Bethelsdorp (Nelson Mandela Rural) (Destination) ecbrcwd078(3200CY32007C00045436)From taxi rank in Claire Str, Korsten into Cottrell Str into Durban Rd or Standford Rd straight to Cleary Park Taxi Rank into Rensburg Street into Soudien Rd into Akeer Str into Lawrence Erasmus Dr to Ext. 27/28/29/31/32/33/34 into Rensburg Str into Barberry Dr into Velocia Dr into Strelitzia Str into Barberry Dr into Pincushion Str into Rensburg Str into Butterlilly into Barberry Dr into Rensburg Str and return via the same route.
- 7.1.1.3. Korsten (Nelson Mandela Rural) (Origin), Greenacres (Nelson Mandela Rural) (Destination) ecbrcwd080(3200CY3209PF00045438)From taxi rank in Claire Str, Korsten into Cottrell Str into Durban Rd into C.J. Langenhoven Dr into Ring Rd into Greenacres taxi rank and return via the same route.
- 7.1.1.4. Norwich (Nelson Mandela Rural) (Origin), Greenacres (Nelson Mandela Rural) (Destination) ecbrcwd083(3209UM3209PF00045441)From Norwich taxi rank into Strand Str into Grace Str into Govan Mbeki Ave into Whites Rd into Western Rd into Rink Str or around Park Dr and into Rink Str into Cape Rd or straight into Westbourne Rd into Buckingham Rd or from Cape Rd into Albany Rd and into Buckingham Rd into Mount Rd into Cape Rd into Conningham Rd into Norvic Lane and into Rochelle Rd into Pimlicko Str into Ring Rd into Greenacres Taxi Rank and return via the same route.
- 7.1.1.5. Norwich (Nelson Mandela Rural) (Origin), Timothy Valley (Port Elizabeth) (Destination) ecbrcwd084(3209UM320AGE00045445)From Norwich taxi rank into Strand Str into Holland Str pass Griffen Str taxi rank into Govan Mbeki Ave onto N2 freeway untill Standford Rd offramp into Standford Rd to Cleary Park taxi rank through Salsoneville into Rensburg Str, Arcadia into Soudien Rd into William Slabbert Dr, Bloemendal to Timothy Valley (Ext 21) and return via the same route.
- 7.1.1.6. Norwich (Nelson Mandela Rural) (Origin), Timothy Valley (Port Elizabeth) (Destination) ecbrcwd085(3209UM320AGE00045446)From Norwich taxi rank into Strand Str into Russell Rd into Govan Mbeki Ave into Theale Str into Fettes Rd into Harrower Rd into Cottrell Str into Highfield Rd into Ablett Str into Standford Rd (or alternatively from Govan Mbeki Ave into Uitenhage Rd into Kempston Rd into Standford Rd) into Aubrey Str into Beetlestone Rd into Kobus Rd into Gail Rd into Helenvale terminus into Standford Rd to Cleary Park taxi rank through Salsoneville into Rensburg Str, Arcadia into Soudien Rd into William Slabbert Dr, Bloemendal to Timothy Valley (Ext 21) and return via the same route.

1) AOECWDLB1150 34	2) Cliford Lulamile Majo 5407245744083	3 3) 1254 Madikane Street, Kwazkhele, Port Elizabeth PORT ELIZABETH UNCEDO SERVICE TAXI ASSOCIATION	, 6205
not available	New OL	5) 1 x 15 (Seating)	
6) PORT ELIZABETH	I UNCEDO SERVICE TAXI ASSOCIATION	ON Gazette Number: GGECWD241 (30 Jan 2016)	

7.1.) Proposed List of Routes

7.1.1.) Minibus taxi-type service

P.O. Box 145, Main street, Port Elizabeth, 6001

- 7.1.1.1. Port Elizabeth (Origin), Port Elizabeth (Destination) ecbrcwd428(3100NP3100NP00045875)From NU2 taxi rank, Motherwell turn into Ngonyama Rd, then into Maku Rd into Addo Rd into NU2, turn left to city off ramp M4 to Sidon Str into Darling Str into Govan Mbeki Ave, turn into Cawood Str, North End and return via the same route.
- 7.1.1.2. Port Elizabeth (Origin), Uitenhage (Destination) ecbrcwd429(3100NP3100L900045876)From Njoli Square taxi rank, Kwazakhele up Daku Rd, into Struandale Rd into Spondo Str into Uitenhage Rd via Despatch then join Algoa Rd turn into Drostdy Str into Constitution Rd taxi rank, Uitenhage and return via Kwamagxaki Ralo Str then Koyana Str into Njoli Rd to Njoli Square taxi rank.
- 7.1.1.3. Port Elizabeth (Origin), Port Elizabeth (Destination) ecbrcwd433(3100NP3100NP00045881)From Ngonyama taxi rank, Motherwell into Ngonyama Rd into Maku Rd into Addo Rd onto the N2 turn left to Kempston Rd off ramp up CJ Langenhoven Rd into Cape Rd into William Moffett Rd into Buffelsfontein Rd proceed till end of the Road at the Chinese

1

Shop (Mount Pleasant) and return via the same route.

- 7.1.1.4. Port Elizabeth (Origin), Port Elizabeth (Destination) ecbrcwd434(3100NP3100NP00045883)From Ngonyama taxi rank, Motherwell into Ngonyama Rd into Maku Rd into Addo Rd onto the N2 turn left to city off ramp M4 turn left to Humewood then into University Rd proceed to UPE Entrance, Summerstrand (drop off only) and return via the same route.
- 7.1.1.5. Port Elizabeth (Origin), Port Elizabeth (Destination) ecbrcwd435(3100NP3100NP00045884)From Ngonyama taxi rank, Motherwell into Ngonyama Rd into Maku Rd into Addo Rd onto the N2 turn left to Kempston Rd off ramp up CJ Langenhoven Rd turn left to Greenacres Shopping Complex taxi rank and return via the same Route
- 7.1.1.6. Njoli Square (Nelson Mandela Rural) (Origin), Khayelitsha (Khayelitsha) (Destination) ecbrcwd443(3209UO4200P910045899)From Njoli taxi rank, Kwazakhele alond Daku Rd, into Struandale Rd, into Ntshekisa Rd, into Uitenhage Rd onto the N2, via Humansdorp, via Plettenberg Bay, Skosana taxi rank, (drop off & pick up) via Knysna, Nelson Str taxi rank (drop off & pick up) via George, Cradock Str taxi rank (drop off & pick up) via Mosselbay, Bill Jeffrey Dr taxi rank (drop off & pick up) via Riversdale, via Riviersonderend, via Swellendam, via Caledon, via Grabouw via Somerset West proceed to the Khayelitsha taxi rank, Cape Town (drop off & pick up) and return via the same route.
- 7.1.1.7. Njoli Square (Nelson Mandela Rural) (Origin), Johannesburg Other (Johannesburg South) (Destination) ecbrcwd444(3209UO12059J10045901)From Njoli taxi rank, Kwazakhele down Daku Rd then onto the M17 into Addo Rd onto the N2 Freeway, then onto the R67 via Whittlesea taxi rank (drop off & pick up) via Queenstown, turn onto the N6 via Aliwal North, via Rouxville, via Smithfield, via Reddersburg, via Bloemfontein, via Kroonstad, via Ventersburg then proceed to the Park Station taxi rank, Johannesburg (drop off & pick up) and return via Colesburg, onto the N9, via Noupoort, via Middelburg, via Cradock then onto the N10 via Cookhouse, via Paterson, onto the N2, into Addo Rd, onto M17 then into Daku Rd to Njoli taxi rank, Kwazakhele, Port Elizabeth.
- 7.1.1.8. Njoli Square (Nelson Mandela Rural) (Origin), Umtata (Destination) ecbrcwd448(3209UO3100LI10045905)From Njoli taxi rank, Kwazakhele down Daku Rd then onto the M17 into Addo Rd onto the N2 via Grahamstown, Raglan Str taxi rank (drop off & pick up) via Peddie taxi rank (drop off & pick up) via King William's Town, Market Square taxi rank (drop off & pick up) via Komga via Butterworth, Grubb Str taxi rank (drop off & pick up) then via Idutywa to Eagle Str taxi rank, Umtata (drop off & pick up) and return via the same route.

1) AOECWDLB1150 2) MPAKAMISE, RAYMOND RAULA 45 4810155523085	3) 9 MBENDLANA STREET, NU6 SWARTKOPS VALLEY, PORT ELIZABETH, 6211 PORT ELIZABETH AND DISTRICTS TAXI ASSOCIATION
4) not available New OL	5) 1 x 15 (Seating)
6) PORT ELIZABETH AND DISTRICTS TAXI ASSOCIATION 801 CORNER HOUSE, MAIN STREET, PORT ELIZABETH, 6001	Gazette Number: GGECWD241 (30 Jan 2016)

- 7.1.) Proposed List of Routes
- 7.1.1.) Minibus taxi-type service
- 7.1.1.1. NU6 Motherwell (Nelson Mandela Rural) (Origin), Griffin Street Taxi Rank (Port Elizabeth) (Destination) ecbrcwd038(3209UR320AG900045315)From NU6 taxi rank, Weza Str, Motherwell into Nzunga Str onto M17 into old Grahamstown Rd through Swartkops, onto N2 freeway through to Griffen Str taxi rank and return via M17 into Nzunga Str into Weza Str into Nyara str into Kaulela Str into Tyityaba Str into Nkcembe Str to Xhama str taxi rank, N12, Motherwell.
- 7.1.1.2. Motherwell (Nelson Mandela Rural) (Origin), DURBAN (Korsten) (Destination) ecbrcwd039(3200JS332AQQ00045316)From NU1 taxi rank, Motherwell along Ngonyama str into Maku rd into Addo rd onto N2 Freeway into Kempston rd into Durban rd taxi rank, Korsten and return via Kempston rd, N2, Addo rd, onto M17 into Tyinirha str into Ngonyama str to NU6 taxi rank.
- 7.1.1.3. Griffin Street Taxi Rank (Port Elizabeth) (Origin), Mount Pleasant B(Urban) (Nelson Mandela Rural) (Destination) ecbrcwd044(320AG93209US00045347)From Griffen Str taxi rank, Holland Str into Govan Mbeki Ave onto Settlers freeway into Walmer Boulevard into 5th Ave into Villiers Rd into 6th Ave into Main Road (Walmer) into William Moffat Str into Harold Str (Charlo) into Walter Rd into Buffelsfontein Rd (Mount Pleasant) into Athlone Str into Cyrill Str taxi rank and return via High Str same route or Buffelsfontein, Walmer Boulevard, onto Settlers freeway, Strand Str to Griffen Str taxi rank.
- 7.1.1.4. MKWENKWE (KwaDwesi) (Origin), DURBAN (Korsten) (Destination) ecbrcwd047(332EVB332AQQ00045350)From Mkwenkwe str taxi rank, Kwadwesi along Mkwenkwe str cross Uitenhage rd into Ralo str into Bethelsdorp rd into Uitenhage rd into Chase str into Keeton str into Lindsay rd into Standford rd into Durban rd taxi rank, Korsten and return via the same route.
- 7.1.1.5. DURBAN (Korsten) (Origin), St. Albans Prison (Nelson Mandela Rural) (Destination) ecbrcwd048(332AQQ32001O00045351)From Durban rd taxi rank, Korsten into Kempston rd into Bird Dr into Cape Rd to St. Albans Prison taxi rank and return via the same route.

7.1.1.6. Griffin Street Taxi Rank (Port Elizabeth) (Origin), East London (Destination) -

ecbrcwd055(320AG931004U10045358)From Griffen Str taxi rank Holland Str into Govan Mbeki Avenue onto Settlers Freeway, N2 north via Colchester, via Grahamstown, via Beaufort Street taxi rank (drop off) via Peddie taxi rank (drop off) to Cathcart Str taxi rank, King William's Town (pick up & drop off) proceed onto N2 to Mdantsane, Qumza High Way taxi rank, East London (pick up & drop off) and return via the same route.

- 7.1.1.7. NJOLI (Kwazakhele) (Origin), Durban Metro (Destination) ecbrcwd056(332GEE21004R10045359)From Singlemen's Quarters taxi rank, Njoli Rd, Kwazakhele into Ntshekisa Str into Ferguson Rd into old Grahamstown rd onto N2 via Nanaga via Grahamstown via Peddie via King William's Town via Komga via Butterworth (drop off) via Idutywa (drop off), via Umtata Main rank, York rd (drop off & pick up) via Qumbu (drop off) via Mount Frere via Mount Ayliff via Kokstad via Hardin via Port Shepstone via Empangeni to Beria Str taxi rank, Durban (pick up & drop off) and return via the same route.
- 7.1.1.8. NJOLI (Kwazakhele) (Origin), Engcobo (Destination) ecbrcwd058(332GEE31005D10045362)From Singlemen's Quarters taxi rank, Njoli rd, Kwazakhele into Ntshekisa Str into Ferguson Rd into old Grahamstown Rdn into Baxter Rd into Burman Rd onto N2 via Nanaga via Grahamstown, via Fort Beaufort via Seymour via Whittlesea via Queenstown via Cofimvaba to Engcobo High str taxi rank (pick up & drop off) and return via the same route.
- 1) AOECWDLB1150 2) Macebo Victor Mbeki 7907075851088 53
 4) not available New OL
 6) PORT ELIZABETH AND DISTRICTS TAXI ASSOCIATION 801 CORNER HOUSE, MAIN STREET, PORT ELIZABETH,
 3) 10 ECHOLA STREET, NU5 MOTHERWELL, PORT ELIZABETH, 6211 PORT ELIZABETH AND DISTRICTS TAXI ASSOCIATION
 5) 1 x 12 (Seating)
 Gazette Number: GGECWD241 (30 Jan 2016)
- 7.1.) Proposed List of Routes

6001

- 7.1.1.) Minibus taxi-type service
- 7.1.1.1. Soweto-on-Sea (Nelson Mandela Rural) (Origin), DURBAN (Korsten) (Destination) ecbrcwd026(3200D9332AQQ00045304)From Soweto taxi rank, Johnson Rd, Zwide along Johnson Road into Koyana Str into Spondo Str into Uitenhage Rd into Chase Str into Keeton Str into Lindsay Rd into Standford Rd into Durban Rd taxi rank, Korsten and return via the same route.
- 7.1.1.2. NU6 Motherwell (Nelson Mandela Rural) (Origin), Griffin Street Taxi Rank (Port Elizabeth) (Destination) ecbrcwd038(3209UR320AG900045315)From NU6 taxi rank, Weza Str, Motherwell into Nzunga Str onto M17 into old Grahamstown Rd through Swartkops, onto N2 freeway through to Griffen Str taxi rank and return via M17 into Nzunga Str into Weza Str into Nyara str into Kaulela Str into Tyityaba Str into Nkcembe Str to Xhama str taxi rank, N12, Motherwell.
- 7.1.1.3. Motherwell (Nelson Mandela Rural) (Origin), DURBAN (Korsten) (Destination) ecbrcwd039(3200JS332AQQ00045316)From NU1 taxi rank, Motherwell along Ngonyama str into Maku rd into Addo rd onto N2 Freeway into Kempston rd into Durban rd taxi rank, Korsten and return via Kempston rd, N2, Addo rd, onto M17 into Tyinirha str into Ngonyama str to NU6 taxi rank.
- 7.1.1.4. MKWENKWE (KwaDwesi) (Origin), DURBAN (Korsten) (Destination) ecbrcwd047(332EVB332AQQ00045350)From Mkwenkwe str taxi rank, Kwadwesi along Mkwenkwe str cross Uitenhage rd into Ralo str into Bethelsdorp rd into Uitenhage rd into Chase str into Keeton str into Lindsay rd into Standford rd into Durban rd taxi rank, Korsten and return via the same route.
- 7.1.1.5. DURBAN (Korsten) (Origin), St. Albans Prison (Nelson Mandela Rural) (Destination) ecbrcwd048(332AQQ32001O00045351)From Durban rd taxi rank, Korsten into Kempston rd into Bird Dr into Cape Rd to St. Albans Prison taxi rank and return via the same route.
- 7.1.1.6. Griffin Street Taxi Rank (Port Elizabeth) (Origin), East London (Destination) ecbrcwd055(320AG931004U10045358)From Griffen Str taxi rank Holland Str into Govan Mbeki Avenue onto Settlers Freeway, N2 north via Colchester, via Grahamstown, via Beaufort Street taxi rank (drop off) via Peddie taxi rank (drop off) to Cathcart Str taxi rank, King William's Town (pick up & drop off) proceed onto N2 to Mdantsane, Qumza High Way taxi rank, East London (pick up & drop off) and return via the same route.
- 7.1.1.7. NJOLI (Kwazakhele) (Origin), Durban Metro (Destination) ecbrcwd056(332GEE21004R10045359)From Singlemen's Quarters taxi rank, Njoli Rd, Kwazakhele into Ntshekisa Str into Ferguson Rd into old Grahamstown rd onto N2 via Nanaga via Grahamstown via Peddie via King William's Town via Komga via Butterworth (drop off) via Idutywa (drop off), via Umtata Main rank, York rd (drop off & pick up) via Qumbu (drop off) via Mount Frere via Mount Ayliff via Kokstad via Hardin via Port Shepstone via Empangeni to Beria Str taxi rank, Durban (pick up & drop off) and return via the same route.
- 7.1.1.8. Griffin Street Taxi Rank (Port Elizabeth) (Origin), Humansdorp (Destination) ecbrcwd062(320AG931008810045366)From Griffin Str taxi rank Holland Str into Govan Mbeki Ave onto Settlers

3

Freeway, onto N2 via R330 to Hankey Main Rd taxi rank (pick up & drop off) proceed R330 to Meerblock taxi rank, Jeffreys Bay (pick up & drop off) back onto R330 onto R102 to Humansdorp taxi rank (pick up & drop off) and return via R102 onto N2 to Griffen Str taxi rank, Port Elizabeth.

1) AOECWDLB1150 2) M POKBAS 6104035031081 86	3) 79 Olienhout Ave, Alicedale, 6135 NORWICH LONG DISTANCE TAXI ASSOCIATION
4) not available New OL	5) 1 x 6 (Seating)
6) NORWICH LONG DISTANCE TAXI ASSOCIATION PO BOX 22078, MAIN STREET, PORT ELIZABETH, 6001	Gazette Number: GGECWD241 (30 Jan 2016)
7.1.) Proposed List of Routes	
7.1.1.) Minibus taxi-type service	

7.1.1.1. Alicedale (Alicedale) (Origin), Alicedale (Alicedale) (Destination) - ecbrcwd210(32006P32006P00045609)1. From Norwich rank on the corner of Main rd & Ontspanning rd into Olienhout rd busshelter into Protea str busshelter into Alwyn str busshelter into Olienhout busshelter and return via the same route.

2. From Norwich rank on the corner of Main rd & Ontspanning str into Gcayiya str busshelter into Zote str busshelter into Susongiqoi str and return via the same route.

- 7.1.1.2. Alicedale (Alicedale) (Origin), Norwich (Nelson Mandela Rural) (Destination) ecbrcwd211(32006P3209UM10045610)From Norwich rank on the corner of Main rd & Ontspanning str into Main rd to the station busshelter (drop off & pick up) into Gravel rd onto N10 to Paterson into Pullen str into Clay str taxi rank, Paterson (drop off & pick up) onto the N2 into Colchester str to Colchester Garage (drop off & pick up) back onto N2 onto Settlers freeway into Strand str to Norwich taxi rank (drop off & pick up), Port Elizabeth and return via the same route.
- 7.1.1.3. Alicedale (Alicedale) (Origin), Cape Town CBD (City of Cape Town) (Destination) ecbrcwd212(32006P4209SS10045611)From Norwich rank on the corner of Main rd & Ontspanning str into Main rd to the station busshelter (drop off & pick up) into Gravel rd onto N10 to Paterson into Pullen str into Clay str taxi rank, Paterson (drop off & pick up) onto the N2 into Colchester str to Colchester Garage (drop off & pick up) back onto N2 onto Settlers freeway into Strand str to Norwich taxi rank (drop off & pick up), Port Elizabeth back into Strand str into Victoria Quay into Manchester onto the N2 via Humansdorp taxi rank (drop off & pick up) via Uitkyk str taxi rank, Kareedouw (drop off & pick up) via Joubertina taxi rank on the corner of Canvada str & Main str (drop off & pick up) onto R62 via Rooi Appel str taxi rank, Louterwater (drop off & pick up) via Haarlem Post Office busshelter (drop off & pick up) via Uniondale Post Office busshelter (drop off & pick up) via De Rust taxi rank (drop off & pick up) via Dysseldorp taxi rank (drop off & pick up) via Cinop off & pick up) via Uniondale Post Office busshelter (drop off & pick up) via Berk up) via Calitzdorp via Ladismith via Barrydale via Montagu via Ashton via Robertson via Worcester to Belhar taxi rankon the corner of Alabama & Hanover Str, Cape Town (drop off & pick up) and return via the same route.
- 7.1.1.4. Alicedale (Alicedale) (Origin), Cape Town CBD (City of Cape Town) (Destination) ecbrcwd213(32006P4209SS10045612)From Norwich rank on the corner of Main rd & Ontspanning str into Main rd to the station busshelter (drop off & pick up) into Gravel rd onto N10 to Paterson into Pullen str into Clay str taxi rank, Paterson (drop off & pick up) onto the N2 into Colchester str to Colchester Garage (drop off & pick up) back onto N2 onto Settlers freeway into Strand str to Norwich taxi rank (drop off & pick up), Port Elizabeth back into Strand str into Victoria Quay into Manchester onto the N2 via Humansdorp taxi rank (drop off & pick up) via New Horizons taxi rank, Plettenberg Bay (drop off & pick up)via Knysna taxi rank in Nelson str (drop off & pick up) via St. Marks Square taxi rank, George (drop off & pick up) via Mossel Bay taxi rank in Bill Jeffrey Dr (drop off & pick up) proceed to Belhar taxi rank on the corner of Alabama & Hanover Str, Cape Town (drop off & pick up) and return via the same route.

7.1.1.5. Alicedale (Alicedale) (Origin), Oudtshoorn (Destination) - ecbrcwd214(32006P4100GA10045613)From Norwich rank on the corner of Main rd & Ontspanning str into Main rd to the station busshelter (drop off & pick up) into Gravel rd onto N10 via Cookhouse (drop off & pick up) via Francis str taxi rank, Somerset East (drop off & pick up) via Grens str taxi rank, Pearston (drop off & pick up) via taxi rank on the corner of Narsing str & Snowdrop str, Graaff-Reinet (drop off & pick up) onto N9 via Jones str taxi rank, Aberdeen (drop off & pick up) via Willowmore taxi rank (drop off & pick up) proceed to Bond str taxi rank, Oudtshoorn (drop off & pick up) and return via the same route.

- 7.1.1.6. Alicedale (Alicedale) (Origin), Middelburg EC (Destination) ecbrcwd215(32006P3100DM10045614)From Norwich rank on the corner of Main rd & Ontspanning str into Main rd to the station busshelter (drop off & pick up) into Gravel rd onto N10 via Cookhouse (drop off & pick up) via Beeren Str taxi rank, Cradock (drop off & pick up) proceed to Middelburg taxi rank (drop off & pick up) and return via the same route.
- 7.1.1.7. Alicedale (Alicedale) (Origin), Aberdeen (Destination) ecbrcwd216(32006P31000110045616)From Norwich rank on the corner of Main rd & Ontspanning str into Main rd to the station busshelter (drop off & pick up) into Gravel rd onto N10 to Paterson into Pullen str into Clay str taxi rank, Paterson (drop off & pick up) onto the N2 into Colchester str to Colchester Garage (drop off & pick up) back onto N2 onto Settlers freeway into Strand str to Norwich taxi rank (drop off & pick up), Port Elizabeth back into Strand str into Victoria Quay into Manchester str into Govan Mbeki ave into Commercial rd via Uitenhage via Despatch to Constitution rd taxi rank, Uitenhage (drop off & pick up) via Glencorner (R75) via Springbok str

taxi rank, Jansenville drop off & pick up) via the taxi rank on the corner of Narsing & Snowdrop str, Graaff-Reinet (drop off & pick up) proceed via the N9 to Jones str taxi rank, Aberdeen (drop off & pick up) and return via the same route.

7.1.1.8. Alicedale (Alicedale) (Origin), Willowmore (Destination) - ecbrcwd217(32006P3100MR10045618)From Norwich rank on the corner of Main rd & Ontspanning str into Main rd to the station busshelter (drop off & pick up) into Gravel rd onto N10 to Paterson into Pullen str into Clay str taxi rank, Paterson (drop off & pick up) onto the N2 into Colchester to Colchester Garage (drop off & pick up) back onto N2 onto Settlers freeway into Strand str to Norwich taxi rank (drop off & pick up), Port Elizabeth back into Strand Str into Victoria Quay into Manchester str into Govan Mbeki ave into Commercial rd Via Uitenhage via Despatch to Constitution rd taxi rank, Uitenhage (drop off & pick up) via Glencorner via via Kleinpoort (R329) via Steytlerville taxi rank (drop off & pick up) proceed to Dam str taxi rank, Willowmore (drop off & pick up) and return via the same route.

1) AOECWDLB1150 2) VK TOM TAXI SERVICE 2005116512233) 16 MCKINNON STREET, ROWALLAN PARK, PORT 99 ELIZABETH, 6025
4) not availableNew OL5) 1 x 15 (Seating)6)Gazette Number:GGECWD241 (30 Jan 2016)
7.1.) Proposed List of Routes7.1.1.) Charter service
7.1.1.1. Nelson Mandela Metropolitan area (Origin), Nelson Mandela Metropolitan area (Destination) -
ECBRCWDCHART001(3100P03100P000128167)FROM POINTS SITUATED WITHIN THE NELSON MANDELA METROPOLITAN AREA OF PORT ELIZABETH TO POINTS SITUATED WITHIN THE REPUBLIC OF SOUTH AFRICA AND RETURN.
1) AOECWDLB1151 2) MLUNGISI WINNARD FONYA 00 4909305621086 3) 28 MTSHEKISANE STREET, KWA-DWESI, PORT ELIZABETH, 6201 NORWICH LONG DISTANCE TAXI ASSOCIATION
4) not available New OL 5) 1 x 14 (Seating)
 NORWICH LONG DISTANCE TAXI ASSOCIATION PO BOX Gazette Number: GGECWD241 (30 Jan 2016) 22078, MAIN STREET, PORT ELIZABETH, 6001
7.1.) Proposed List of Routes7.1.1.) Minibus taxi-type service
7.1.1.1. Norwich (Nelson Mandela Rural) (Origin), UPE (Urban) (Nelson Mandela Rural) (Destination) -
ecbrcwd191(3209UM3209UN00045578)From Norwich rank along Strand Str into Humewood Dr into Admirelity Dr into University dr and turn into rank at UPE and return via the same route.
7.1.1.2. Norwich (Nelson Mandela Rural) (Origin), UPE (Urban) (Nelson Mandela Rural) (Destination) - ecbrcwd192(3209UM3209UN00045579)From Norwich rank along Strand Str into Humewood Dr right on 2nd Avenue, into College Campus into 3rd Avenue, into Erasmus Dr into Admirelity Dr into University Dr turn into rank at UPE and return via the same route.
7.1.1.3. Norwich (Nelson Mandela Rural) (Origin), Forest Hill (Nelson Mandela Rural) (Destination) - ecbrcwd193(3209UM3200CR00045580)From Norwich rank along Strand Street into Walmer Boulevard into Mitchell Str, along Forest Hill Drive until end at bus shelters and return via the same route.
7.1.1.4. Norwich (Nelson Mandela Rural) (Origin), Uitenhage (Destination) - ecbrcwd194(3209UM3100L900045581)From Norwich rank along Strand Street into Russell Rd, into Govan Mbeki Ave, Along Commercial Rd, into Uitenhage Rd, into Dyke Rd, into Old Uitenhage Rd, into Constitution rank, Uitenhage and return via the same route.
7.1.1.5. Norwich (Nelson Mandela Rural) (Origin), Seaview (Seaview) (Destination) - ecbrcwd195(3209UM32001J00045583)From Norwich rank along Strand Str into M9 into Walmer Boulevard into Fifth Ave, into Villiers Rd into Sixth Ave into Main Rd (Walmer) into 17th Ave into Harold Str (Charlo) into Walter Rd into Buffelsfontein Rd (Mount Pleasant) into Seaview Rd into Old Seaview Road Bus shelters and return via the same route.
7.1.1.6. Norwich (Nelson Mandela Rural) (Origin), Missionvale (Nelson Mandela Rural) (Destination) - ecbrcwd196(3209UM32007W00045584)From Norwich rank along Strand Str into Russell Rd into Govan Mbeki Ave into Uitenhage Rd into Commercial Rd into Uitenhage Rd into Dyke Rd into Rottingdean Rd into St. Leonards Rd into Dyke Road into Old Bethelsdorp Rd into Old Uitenhage Rd (Missionvale) to bus shelters at Vista University and return via the same route.
7.1.1.7. Norwich (Nelson Mandela Rural) (Origin), Greenacres (Nelson Mandela Rural) (Destination) - ecbrcwd197(3209UM3209PF00045585)From Norwich rank along Strand Str into Baakens str into Whites str into Rink str into Cape rd into Hospitaal str into Buckingham str into Mount rd into Cape rd into Greyville str into Rink str to Greenacres
5

taxi rank and return via the same route.

- 7.1.1.8. Norwich (Nelson Mandela Rural) (Origin), Walmer (Nelson Mandela Rural) (Destination) ecbrcwd198(3209UM3200CH00045586)From Norwich rank along Strand Str into Baakens str into Whites str into Rink str into Cape rd into William Moffet rd into Walmer main rd into 6th ave into De Villiers str into 5th ave into Hugh rd into Walmer rd onto M9 into Strand str to Norwich taxi rank.
- 7.1.1.9. Norwich (Nelson Mandela Rural) (Origin), Cape Town CBD (City of Cape Town) (Destination) ecbrcwd199(3209UM4209SS10045588)From Norwich Taxi Rank into Strand Str into Victoria Quay, into Manchester Str, into Govan Mbeki Ave into Mount Rd onto the N2, via Humansdorp Taxi Rank (drop off & pick up) via the New Horizons taxi rank, Plettenberg Bay (drop off & pick up) via Knysna Taxi Rank in Nelson Street (drop off & pick up) via Norwich Taxi Rank, St. Marks Square, George (pick up & drop off) via Mossel Bay Taxi rank in Bill Jeffrey Dr (pick up & drop off) to Belhar taxi rank on the corner of Alabama & Hanover Str, Cape Town (pick up & drop off) and return via the same route.
- 7.1.1.1 Norwich (Nelson Mandela Rural) (Origin), Cape Town CBD (City of Cape Town) (Destination) ecbrcwd200(3209UM4209SS10045590)From Norwich taxi rank into Strand Str into Victoria Quay, into Manchester Str, into Govan Mbeki Ave into Mount Rd, onto the N2 via Kareedouw (pick up & drop off) via Canvada Str bus shelters, Joubertina (pick up & drop off) via Krakeel via Louterwater (pick up & drop off) via Misgund (pick up & drop off) via Haarlem (pick up & drop off) via Avontuur (pick up & drop off) via Uniondale (R62) (pick up & drop off) via De Rust (R339) (pick up & drop off) via Dysselsdorp (N12) via Springbok Avenue Circle, Oudtshoorn (pick up & drop off) via Calitzdorp (R62) via Ladismith via Barrydale via Montagu via Ashton (N15) via Robertson via Worcester (N1) via Paarl to Belhar taxi rank on the corner of Alabama & Hanover Str, Cape Town (pick up & drop off) and return via the same route.
- 7.1.1.1 Norwich (Nelson Mandela Rural) (Origin), Aberdeen (Destination) ecbrcwd201(3209UM31000110045591)From Norwich Taxi Rank into Strand Str into Victoria Quay, into Manchester Str, into Govan Mbeki Aven into Commercial Rd into Uitenhage Rd via Constitution taxi rank, Uitenhage (pick up & drop off) via Glenconnor (R75) via Springbok Str, Jansenville (pick up & drop off) via taxi rank on corner of Narsing & Snowdrop Str, Graaff-Reinet (pick up & drop off) via the N9 to Jones Str, Aberdeen (pick up & drop off) and return via the same route.
- 7.1.1.1 Norwich (Nelson Mandela Rural) (Origin), Middelburg EC (Destination) ecbrcwd202(3209UM3100DM10045592)From Norwich Taxi Rank into Strand Str into Victoria Quay into Manchester Str, into Govan Mbeki Ave via Uitenhage Rd to Despatch, Constitution taxi rank, Uitenhage (pick up & drop off), Glenconnor (R75), via Springbok Str, Jansenville (pick up & drop off) via taxi rank on corner of Narsing & Snowdrop Str, Graaff-Reinet (pick up & drop off) onto N9 to Middelburg Station (pick up & drop off) and return via the same route.
- 7.1.1.1 Norwich (Nelson Mandela Rural) (Origin), Cradock (Destination) ecbrcwd203(3209UM31003H10045594)From Norwich Taxi Rank into Strand Str into Victoria Quay into Manchester Str, into Govan Mbeki Ave onto N2 via Colchester, via Paterson rank (pick up & drop off), via Cookhouse Station (pick up & drop off) via Norwich Long Distance Taxi Rank, Francis Str, Somerset East (pick up & drop off) to Beeren Str taxi rank, Cradock (pick up & drop off) and return via the same route.
- 7.1.1.1 Norwich (Nelson Mandela Rural) (Origin), East London Taxi City Rank (Destination) ecbrcwd204(3209UM30013F10045595)From Norwich Taxi Rank into Strand Str into Victoria Quay into Manchester Str, into Govan Mbeki Ave, onto N2 north via Colchester, Grahamstown, Peddie, King William's Town to East London City Taxi Rank (drop off only) and return via the same route.
- 7.1.1.1 Norwich (Nelson Mandela Rural) (Origin), East London Taxi City Rank (Destination) ecbrcwd205(3209UM30013F10045596)From Norwich Taxi Rank into Strand Str into Victoria Quay into Manchester Str, into Govan Mbeki Ave, onto N2 north via Colchester, Alexandria, Port Alfred to East London City Taxi Rank (drop off only) and return via the same route.
- 7.1.1.1 Norwich (Nelson Mandela Rural) (Origin), Upington (Destination) ecbrcwd206(3209UM9100LS10045598)From Norwich Taxi Rank into Strand Str into Victoria Quay into Manchester Str, into Govan Mbeki Ave, to Uitenhage Rd into Despatch then via Constitution taxi rank, Uitenhage, via Springbok str, Jansenville (R75)(pick up & drop off), via taxi rank on corner of Narsing & Snowdrop Str, Graaff-Reinet (R63), via Middelburg station(N9) via De Aar station (N10), via Britstown (N10), via Prieska (N10), to Good Hope taxi rank, Upington (pick up & drop off) and return via the same route.
- 7.1.1.1 Norwich (Nelson Mandela Rural) (Origin), Willowmore (Destination) ecbrcwd207(3209UM3100MR10045604)From Norwich Taxi Rank into Strand Str into Victoria Quay into Manchester Str, into Govan Mbeki Ave to Uitenhage Rd via Constitution taxi rank, Uitenhage (pick up & drop off) via Glenconnor via Kleinpoort (R329) via Steytlerville (pick up & drop off) to Dam Str taxi rank, Willowmore (pick up & drop off) and return via the same route.
- 7.1.1.1 Norwich (Nelson Mandela Rural) (Origin), Graaff-Reinet (Destination) ecbrcwd208(3209UM31006B10045606)From Norwich Taxi Rank into Strand Str into Victoria Quay into Manchester Str, Into Govan Mbeki Ave onto N2 North via Colchester via Paterson rank (pick up & drop off)(N10) via Cookhouse station (pick up & drop off) via Francis Str taxi rank, Somerset East (pick up & drop off) via Pearston (pick up & drop off) to taxi rank on corner of Narsing & Snowdrop Str, Graaff-Reinet (pick up & drop off) and return via Jansenville, Glenconnor, Uitenhage to Strand Str, Port Elizabeth.

170 No. 39625

7.1.1.1 Norwich (Nelson Mandela Rural) (Origin), Alicedale (Destination) - ecbrcwd209(3209UM31000C10045608)From Norwich Taxi Rank into Strand Str into Victoria Quay into Manchester Str, Into Govan Mbeki Ave onto N2 via Colchester (drop off & pick up) onto N10 via Paterson rank (pick up & drop off) proceed to Alicedale taxi rank (drop off & pick up) and return via the same route.

1) AOE 05	CWDLB1151	2) African Renaissance Supplies 200503547923	3) PO BOX 8021, 9 6060	SCHAUDERVILLE, PORT ELIZABETH,
4) not a 6)	available	New OL	5) 1 x 8 (Seating) Gazette Number:	GGECWD241 (30 Jan 2016)
71) D	range of List a	f Doutoo		· · · · ·
,	roposed List o Charter servi			
7.1.1.1.	ECBRCWD		M POINTS SITUATE	
1) AOE 06	CWDLB1151	2) M Vuke 6603165740080	,	eet, NU 7 Motherwell, Port Elizabeth, ZABETH AND DISTRICTS TAXI
,	available	New OL	5) 1 x 15 (Seating)	
	CORNER HO	HAND DISTRICTS TAXI ASSOCIATION USE, MAIN STREET, PORT ELIZABETH,	Gazette Number:	GGECWD241 (30 Jan 2016)
7.1.) Pr	roposed List o	f Routes		
7.1.1.)	Minibus taxi-t	type service		
7.1.1.1.	ecbrcwd035 into Uitenha	lelson Mandela Rural) (Origin), Griffin Stree (32007X320AG900045312)From Crown tax ge rd into Commercial Rd into Govan Mbek Rd into Uitenhage Rd into Johnson rd into I	ki rank, Koyana Str, N i Ave into Griffen Str	/eeplaas along Koyana Str into Spondo str taxi rank And return via Settlers freeway into
7.1.1.2.	ecbrcwd038 Grahamstow		rank, Weza Str, Moth through to Griffen Str	
7.1.1.3.	ecbrcwd046 rd into Ralo	(E (KwaDwesi) (Origin), Griffin Street Taxi R (332EVB320AG900045349)From Mkwenkw str into Bethelsdorp rd into Uitenhage rd into ia the same route.	ve str taxi rank, Kwad	wesi along Mkwenkwe str cross Uitenhage
7.1.1.4.	Mkwenkwe s		r cross Uitenhage rd	
7.1.1.5.	Quarters tax Nanaga via via Umtata M		Str into Ferguson Ro Town via Komga via umbu (drop off) via N	d into old Grahamstown rd onto N2 via Butterworth (drop off) via Idutywa (drop off), Mount Frere via Mount Ayliff via Kokstad via
7.1.1.6.	Quarters tax into Burman	zakhele) (Origin), Engcobo (Destination) - e ki rank, Njoli rd, Kwazakhele into Ntshekisa S Rd onto N2 via Nanaga via Grahamstown, o Engcobo High str taxi rank (pick up & dro	Str into Ferguson Rd , via Fort Beaufort via	into old Grahamstown Rdn into Baxter Rd a Seymour via Whittlesea via Queenstown via
7.1.1.7.		t Taxi Rank (Port Elizabeth) (Origin), Humai (320AG931008810045366)Erom Griffin Str		

ecbrcwd062(320AG931008810045366)From Griffin Str taxi rank Holland Str into Govan Mbeki Ave onto Settlers Freeway, onto N2 via R330 to Hankey Main Rd taxi rank (pick up & drop off) proceed R330 to Meerblock taxi rank, Jeffreys Bay (pick up & drop off) back onto R330 onto R102 to Humansdorp taxi rank (pick up & drop off) and return via R102 onto N2 to Griffen Str taxi rank, Port Elizabeth.

7

7.1.1.8. KwaNoxolo (Nelson Mandela Rural) (Origin), Griffin Street Taxi Rank (Port Elizabeth) (Destination) ecbrcwd032(320079320AG900045309)From KwaNoxolo Township taxi rank into old Uitenhage Rd through Kleinskool, Main Rd, Missionvale into Uitenhage Rd into Commercial Rd, into Govan Mbeki Ave into Griffen Str taxi rank and return via Holland str onto Settlers Freeway into Commercial Rd into Uitenhage Rd, Main Rd, Missionvale, Kleinskool to KwaNoxolo taxi rank.

1) AOECWDLB1151 2) E.N. LYONS 9203125132085 08	3) 60 BETRAM ROAD, BLOEMENDAL, PORT ELIZABETH, 6059 NORTHERN AREAS TAXI ASSOCIATION
4) not available New OL	5) 1 x 15 (Seating)
6) NORTHERN AREAS TAXI ASSOCIATION 64 De Grass street, Bethelsdorp ext 21, Port Elizabeth, 6051	Gazette Number: GGECWD241 (30 Jan 2016)

- 7.1.1.) Minibus taxi-type service
- 7.1.1.1. Port Elizabeth (Origin), Port Elizabeth (Destination) ecbrcwd308(3100NP3100NP00045723)From Bloemendal Extensions 21, 23, 27, 28, 31, 32 into William Slammert Str into Soudien Rd into Rensburg Str proceed to Stanford Rd, Salt Lake taxi rank, via Windvogel terminus via Baatjies Str to Gelvan Terminus, Kobus Rd into Springbok Str into Beetlestone Rd into Stanford Rd into Ablett Str taxi rank, Korsten then into Highfield Rd into Cottrell Str into Stanford Rd into Harrower Rd into Govan Mbeki Ave into Strand Str taxi rank or

from Harrower Rd into Fettes Rd into Theale Str then into Govan Mbeki ave into Strand Str taxi rank return via the same route

or return via Strand str into Govan Mbeki Ave into Uitenhage Rd in Kempston Rd into Standford Rd.

- 7.1.1.2. Port Elizabeth (Origin), Port Elizabeth (Destination) ecbrcwd309(3100NP3100NP00045724)From Kleinskool Main Rd (Café) into Rensburg Str into Soudien Rd into Rensburg Str proceed to Stanford Rd, Salt Lake taxi rank, via Windvogel terminus via Baatjies Str to Gelvan Terminus, Kobus Rd into Springbok Str into Beetlestone Rd into Stanford Rd into Ablett Str taxi rank, Korsten then into Highfield Rd into Cottrell Str into Stanford Rd into Harrower Rd into Govan Mbeki Ave into Strand Str taxi rank
 - or

or

from Harrower Rd into Fettes Rd into Theale Str then into Govan Mbeki ave into Strand Str taxi rank return via the same route

or return via Strand str into Govan Mbeki Ave into Uitenhage Rd in Kempston Rd into Standford Rd.

7.1.1.3. Port Elizabeth (Origin), Port Elizabeth (Destination) - ecbrcwd310(3100NP3100NP00045725)From Booysens Park Shopping Centre, Booysens Park Dr into Stanford Rd, Salt Lake taxi rank, via Windvogel terminus via Baatjies Str to Gelvan Terminus, Kobus Rd into Springbok Str into Beetlestone Rd into Stanford Rd into Ablett Str taxi rank, Korsten then into Highfield Rd into Cottrell Str into Stanford Rd into Harrower Rd into Govan Mbeki Ave into Strand Str taxi rank or

from Harrower Rd into Fettes Rd into Theale Str then into Govan Mbeki ave into Strand Str taxi rank return via the same route

or return via Strand str into Govan Mbeki Ave into Uitenhage Rd in Kempston Rd into Standford Rd.

7.1.1.4. Port Elizabeth (Origin), Port Elizabeth (Destination) - ecbrcwd311(3100NP3100NP00045726)From Vista University, Old Uitenhage Rd into Bethelsdorp Rd, into Dyke Rd into St Leonards Dr into Rottingdean Str into Ditchling into Chase str into Ablett Str taxi rank, Korsten then into Highfield Rd into Cottrell Str into Stanford Rd into Harrower Rd into Govan Mbeki Ave into Strand Str taxi rank

from Harrower Rd into Fettes Rd into Theale Str then into Govan Mbeki ave into Strand Str taxi rank return via the same route

or return via Strand str into Govan Mbeki Ave into Uitenhage Rd in Kempston Rd into Standford Rd.

7.1.1.5. Port Elizabeth (Origin), Humansdorp (Destination) - ecbrcwd312(3100NP31008810045727)From Strand Str Taxi Terminus into Govan Mbeki Ave onto the N2 Freeway into Old Cape Rd via Thornhill Railway Station (pick up & drop off), via Block Terminus, Jeffreys Bay (pick up & drop off) and then proceed to Humansdorp Taxi Rank (drop off only) and return via the same route.

return via Thornhill cross the N2 Freeway to Loerie taxi rank (drop off & pick up) and then proceed to Hankey and Patensie taxi ranks (pick up & drop off) and return via the same route.

1) AOECWDLB1151 09	2) E.N. LYONS 9203125132085	3) 60 BETRAM ROAD, BLOEMENDAL, PORT ELIZABETH, 6059 NORTHERN AREAS TAXI
4) not available	New OL	ASSOCIATION 5) 1 x 15 (Seating)

^{7.1.)} Proposed List of Routes

6) NORTHERN AREAS TAXI ASSOCIATION 64 De Grass street, Bethelsdorp ext 21, Port Elizabeth, 6051 Gazette Number: GGECWD241 (30 Jan 2016)

7.1.) Proposed List of Routes

7.1.1.) Minibus taxi-type service

7.1.1.1. Port Elizabeth (Origin), Port Elizabeth (Destination) - ecbrcwd308(3100NP3100NP00045723)From Bloemendal Extensions 21, 23, 27, 28, 31, 32 into William Slammert Str into Soudien Rd into Rensburg Str proceed to Stanford Rd, Salt Lake taxi rank, via Windvogel terminus via Baatjies Str to Gelvan Terminus, Kobus Rd into Springbok Str into Beetlestone Rd into Stanford Rd into Ablett Str taxi rank, Korsten then into Highfield Rd into Cottrell Str into Stanford Rd into Harrower Rd into Govan Mbeki Ave into Strand Str taxi rank

from Harrower Rd into Fettes Rd into Theale Str then into Govan Mbeki ave into Strand Str taxi rank return via the same route

or return via Strand str into Govan Mbeki Ave into Uitenhage Rd in Kempston Rd into Standford Rd.

7.1.1.2. Port Elizabeth (Origin), Port Elizabeth (Destination) - ecbrcwd309(3100NP3100NP00045724)From Kleinskool Main Rd (Café) into Rensburg Str into Soudien Rd into Rensburg Str proceed to Stanford Rd, Salt Lake taxi rank, via Windvogel terminus via Baatjies Str to Gelvan Terminus, Kobus Rd into Springbok Str into Beetlestone Rd into Stanford Rd into Ablett Str taxi rank, Korsten then into Highfield Rd into Cottrell Str into Stanford Rd into Harrower Rd into Govan Mbeki Ave into Strand Str taxi rank

from Harrower Rd into Fettes Rd into Theale Str then into Govan Mbeki ave into Strand Str taxi rank return via the same route

or return via Strand str into Govan Mbeki Ave into Uitenhage Rd in Kempston Rd into Standford Rd.

7.1.1.3. Port Elizabeth (Origin), Port Elizabeth (Destination) - ecbrcwd310(3100NP3100NP00045725)From Booysens Park Shopping Centre, Booysens Park Dr into Stanford Rd, Salt Lake taxi rank, via Windvogel terminus via Baatjies Str to Gelvan Terminus, Kobus Rd into Springbok Str into Beetlestone Rd into Stanford Rd into Ablett Str taxi rank, Korsten then into Highfield Rd into Cottrell Str into Stanford Rd into Harrower Rd into Govan Mbeki Ave into Strand Str taxi rank or

from Harrower Rd into Fettes Rd into Theale Str then into Govan Mbeki ave into Strand Str taxi rank return via the same route

or return via Strand str into Govan Mbeki Ave into Uitenhage Rd in Kempston Rd into Standford Rd.

7.1.1.4. Port Elizabeth (Origin), Port Elizabeth (Destination) - ecbrcwd311(3100NP3100NP00045726)From Vista University, Old Uitenhage Rd into Bethelsdorp Rd, into Dyke Rd into St Leonards Dr into Rottingdean Str into Ditchling into Chase str into Ablett Str taxi rank, Korsten then into Highfield Rd into Cottrell Str into Stanford Rd into Harrower Rd into Govan Mbeki Ave into Strand Str taxi rank or

from Harrower Rd into Fettes Rd into Theale Str then into Govan Mbeki ave into Strand Str taxi rank return via the same route

or return via Strand str into Govan Mbeki Ave into Uitenhage Rd in Kempston Rd into Standford Rd.

7.1.1.5. Port Elizabeth (Origin), Humansdorp (Destination) - ecbrcwd312(3100NP31008810045727)From Strand Str Taxi Terminus into Govan Mbeki Ave onto the N2 Freeway into Old Cape Rd via Thornhill Railway Station (pick up & drop off), via Block Terminus, Jeffreys Bay (pick up & drop off) and then proceed to Humansdorp Taxi Rank (drop off only) and return via the same route. or

return via Thornhill cross the N2 Freeway to Loerie taxi rank (drop off & pick up) and then proceed to Hankey and Patensie taxi ranks (pick up & drop off) and return via the same route.

1) AOEC	WDLB1151	2)	ALROY GREGORY THERON
11			6208215142087

4) not available New OL

6) Uitenhage Taxi Association 24 Stormvoel Street, Mountain View, Mountain View, 6241

3) 247 Arcacia Street, Rosedale, Uitenhage, 6229 Uitenhage Taxi Association
5) 1 x 15 (Seating)
Gazette Number: GGECWD241 (30 Jan 2016)

7.1.) Proposed List of Routes

7.1.1.) Minibus taxi-type service

- 7.1.1.1. Uitenhage (Origin), Pearston (Destination) ecbrcwd400(3100L93100GO10045843)From Johan Cronje taxi rank into Baird str into Caledon str into Church Lane onto R334 onto Graaff-Reinet rd into Daniel Pienaar str then onto R102 onto N2 via Clay str taxi rank, Paterson (drop off & pick up) onto N10 via Alicedale taxi rank (drop off & pick up) via Cookhouse (drop off & pick up) proceed to Grens str taxi rank, Pearston (drop off & pick up) and return via the same route.
- 7.1.1.2. Uitenhage (Origin), Aberdeen (Aberdeen) (Destination) ecbrcwd402(3100L932005H10045845)From Johan Cronje taxi rank into Baird str into Caledon str into Church Lane onto R334 onto Graaff-Reinet rd R75 via Glenconner via Springbok str, Jansenville (drop off & pick up) via taxi rank on the corner of Narsing & Snowdrop str, Graaff-Reinet (drop off & pick

up) proceed via N9 to Jones str taxi rank, Aberdeen (drop off & pick up) and return via the same route.

- 7.1.1.3. Uitenhage (Origin), Cape Town CBD (City of Cape Town) (Destination) ecbrcwd403(3100L94209SS10045846)From Johan Cronje taxi rank into Baird str into Durban str into Cuyler str onto R334 proceed then turn onto N2 via Humansdorp taxi rank (drop off & pick up) via New Horizon taxi rank, Plettenberg Bay (drop off & pick up) via Nelson str taxi rank, Knysna (drop off & pick up) via St. Marks Square taxi rank, George (drop off & pick up) via taxi rank in Bill Jeffrey Dr, Mossel Bay (drop off & pick up) proceed to Belville, Belhar Delft taxi rank on the corner of Alabama & Hanover rd, Cape Town (drop off & pick up) and return via the same route.
- 7.1.1.4. Uitenhage (Origin), Willowmore (Destination) ecbrcwd404(3100L93100MR10045848)From Johan Cronje taxi rank into Baird str into Caledon str into Church Lane onto R334 onto Graaff-Reinet rd R75 via Glenconner via Kleinpoort via Steytlerville taxi rank to Dam str taxi rank, Willowmore (drop off & pick up) and return via the same route.
- 7.1.1.5. Uitenhage (Origin), Oudtshoorn (Destination) ecbrcwd405(3100L94100GA10045849)From Johan Cronje taxi rank into Baird str into Durban str into Cuyler str onto R334 proceed then turn onto N2 via Humansdorp taxi rank (drop off & pick up) via Uitkyk str taxi rank, Kareedouw (drop off & pick up) via taxi rank on the corner of Canvada str and Main str, Joubertina (drop off & pick up) onto R62 via Rooi Appel str taxi rank, Louterwater (drop off & pick up) via Haarlem Busshelter (drop off & pick up) via Uniondale busshelter (drop off & pick up) via De Rust taxi rak (drop off & pick up) via Dysseldorp taxi rank (drop off & pick up) proceed to Unieplein taxi rank, Oudtshoorn (drop off & pick up) and return via the same route.
- 7.1.1.6. Uitenhage (Origin), Norwich (Nelson Mandela Rural) (Destination) ecbrcwd399(3100L93209UM00045842)From Johan Cronje taxi rank into Baird str into Durban rd into Old Port Elizabeth/Uitenhage rd into Nooitgedacht into Standford rd to Saltlake taxi rank (drop off & pick up), back into Standford rd into Cotrell str into Durban rd to Westa taxi rank (drop off & pick up) into Kempston rd into Fettes rd into Harrower rd into Mount rd over freeway into Strand str to Norwich taxi rank, Port Elizabeth (drop off & pick up) and return via the same route.
- 7.1.1.7. Uitenhage (Origin), Norwich (Nelson Mandela Rural) (Destination) ecbrcwd398(3100L93209UM00045841)From Johan Cronje taxi rank into Johan Cronje Str into Rich Str into Market Str into Durban Rd into Algoa Rd into Old Uitenhage Rd via Sansuzi, via Kleinskool, via Missionvale into Old Bethelsdorp Rd into Dyke Rd into St. Leonard Str into Rottingdean Str into Dyke Rd into Uitenhage Rd into Commercial Rd into Uitenhage Rd into Govan Mbeki Ave into Victoria Quay into Strand Str to Norwich taxi rank, Port Elizabeth (drop off & pick up) and return via the same route.
- 7.1.1.8. Uitenhage (Origin), Uitenhage (Destination) ecbrcwd397(3100L93100L900045840)From Johan Cronje taxi rank into Johan Cronje Str into Rich Str into Market Str into Caledon Str into Kamesh Str into Caledon Str into Kamesh Rd into Tarpon Cresc into Tuna Dr into Lapland and return via the same route.
- 7.1.1.9. Uitenhage (Origin), Uitenhage (Destination) ecbrcwd395(3100L93100L900045835)From Johan Cronje taxi rank into Rich Str into Market Str into Caledon Str into Kamesh Rd into Mountain Dr into Rooibok Str into Tuna Str into Barracuda Str into Lovebird Str into Pappegaai Str into Muscony Str into Patrys Str into Starling Dr into Acasia Dr into Kamesh Rd into Caledon Str into Bird Str into Johan Cronje taxi rank.
- 7.1.1.1 Uitenhage (Origin), Uitenhage (Destination) ecbrcwd393(3100L93100L900045833)From Johan Cronje taxi rank, Johan Cronje Str into Rich Str into Constitution Rd into Still Rd into Bubbs Ave to Uitenhage Station into Still Rd into Algoa Rd to Goodyear proceed to Volkswagen in Algoa Rd and back into Durban Rd into Market Str into Rich Str and return to Johan Cronje taxi rank.
- 7.1.1.1 Uitenhage (Origin), Uitenhage (Destination) ecbrcwd392(3100L93100L900045831)From Johan Cronje taxi rank, Johan Cronje Str into Rich Str into Market Str into Caledon Str into Kamesh Rd into Acasia Str into Chestnut Str into Bloekom Str into Carl Vianncy Str into Van Rooyen Str into Dower Str into Gibbon Str into Durban Rd into Bird Str into Johan Cronje taxi rank.
- 7.1.1.1 Uitenhage (Origin), Uitenhage (Destination) ecbrcwd391(3100L93100L900045830)From Johan Cronje Taxi Rank, Johan Cronje Str into Rich Str into Market Str into Caledon Str into 24th Ave into Seagull Dr into Aasvoel Str into Heron Dr into Falcon Str into Lovebird Str into Acasia Str into Kwevoel Str into Osprey Str into Lanner Str into Warbler Str into Hadedah Str into Grasvoel Str into Kamesh Rd into Caledon Str into Bird Str into Johan Cronje taxi rank.
- 1) AOECWDLB1151 2) ZL MANGALISO 7805235289084 16
- 4) not available New OL
- 6) PORT ELIZABETH AND DISTRICTS TAXI ASSOCIATION 801 CORNER HOUSE, MAIN STREET, PORT ELIZABETH, 6001
- 3) 16 QUINA STREET, NU4B MOTHERWELL, PORT ELIZABETH, 6001 PORT ELIZABETH AND DISTRICTS TAXI ASSOCIATION
 5) 1 x 14 (Seating)
- Gazette Number: GGECWD241 (30 Jan 2016)

- 7.1.) Proposed List of Routes
- 7.1.1.) Minibus taxi-type service

10

7.1.1.1. Njoli Square (Nelson Mandela Rural) (Origin), Griffin Street Taxi Rank (Port Elizabeth) (Destination) ecbrcwd021(3209UO320AG900045298)From Njoli Square, Kwazakhele along Njoli Rd into Ntshekisa Str into Commercial Rd, Govan Mbeki Ave to Griffen Str Taxi Rank and return via Holland Str into Govan Mbeki

Ave onto Settlers Freeway into Burman Road into Old Grahamstown Rd into Ferguson via Mendi Rd into Ngesi str into Ntshekisa Rd into Njoli Road to Njoli Square,Kwazakhele.

- 7.1.1.2. NU6 Motherwell (Nelson Mandela Rural) (Origin), Griffin Street Taxi Rank (Port Elizabeth) (Destination) ecbrcwd038(3209UR320AG900045315)From NU6 taxi rank, Weza Str, Motherwell into Nzunga Str onto M17 into old Grahamstown Rd through Swartkops, onto N2 freeway through to Griffen Str taxi rank and return via M17 into Nzunga Str into Weza Str into Nyara str into Kaulela Str into Tyityaba Str into Nkcembe Str to Xhama str taxi rank, N12, Motherwell.
- 7.1.1.3. GOVAN MBEKI (PE-Central) (Origin), UPE (Urban) (Nelson Mandela Rural) (Destination) ecbrcwd042(332AG83209UN00045342)From Griffen str taxi rank, Holland Str into Govan Mbeki Ave onto Settlers freeway into Humewood Dr into 2nd Ave into College Campus, into 3rd Ave into Erasmus dr into Admirelity Dr into University Drive and turn at UPE Entrance and return via the same route.
- 7.1.1.4. Griffin Street Taxi Rank (Port Elizabeth) (Origin), Mount Pleasant B(Urban) (Nelson Mandela Rural) (Destination) ecbrcwd044(320AG93209US00045347)From Griffen Str taxi rank, Holland Str into Govan Mbeki Ave onto Settlers freeway into Walmer Boulevard into 5th Ave into Villiers Rd into 6th Ave into Main Road (Walmer) into William Moffat Str into Harold Str (Charlo) into Walter Rd into Buffelsfontein Rd (Mount Pleasant) into Athlone Str into Cyrill Str taxi rank and return via High Str same route or Buffelsfontein, Walmer Boulevard, onto Settlers freeway, Strand Str to Griffen Str taxi rank.
- 7.1.1.5. MKWENKWE (KwaDwesi) (Origin), Griffin Street Taxi Rank (Port Elizabeth) (Destination) ecbrcwd046(332EVB320AG900045349)From Mkwenkwe str taxi rank, Kwadwesi along Mkwenkwe str cross Uitenhage rd into Ralo str into Bethelsdorp rd into Uitenhage rd into Commercial rd into Govan Mbeki Ave into Griffen str taxi rank and return via the same route.
- 7.1.1.6. NJOLI (Kwazakhele) (Origin), Durban Metro (Destination) ecbrcwd056(332GEE21004R10045359)From Singlemen's Quarters taxi rank, Njoli Rd, Kwazakhele into Ntshekisa Str into Ferguson Rd into old Grahamstown rd onto N2 via Nanaga via Grahamstown via Peddie via King William's Town via Komga via Butterworth (drop off) via Idutywa (drop off), via Umtata Main rank, York rd (drop off & pick up) via Qumbu (drop off) via Mount Frere via Mount Ayliff via Kokstad via Hardin via Port Shepstone via Empangeni to Beria Str taxi rank, Durban (pick up & drop off) and return via the same route.
- 7.1.1.7. NJOLI (Kwazakhele) (Origin), Engcobo (Destination) ecbrcwd058(332GEE31005D10045362)From Singlemen's Quarters taxi rank, Njoli rd, Kwazakhele into Ntshekisa Str into Ferguson Rd into old Grahamstown Rdn into Baxter Rd into Burman Rd onto N2 via Nanaga via Grahamstown, via Fort Beaufort via Seymour via Whittlesea via Queenstown via Cofimvaba to Engcobo High str taxi rank (pick up & drop off) and return via the same route.
- 7.1.1.8. Griffin Street Taxi Rank (Port Elizabeth) (Origin), Humansdorp (Destination) ecbrcwd062(320AG931008810045366)From Griffin Str taxi rank Holland Str into Govan Mbeki Ave onto Settlers Freeway, onto N2 via R330 to Hankey Main Rd taxi rank (pick up & drop off) proceed R330 to Meerblock taxi rank, Jeffreys Bay (pick up & drop off) back onto R330 onto R102 to Humansdorp taxi rank (pick up & drop off) and return via R102 onto N2 to Griffen Str taxi rank, Port Elizabeth.
- 3) 16 QUINA STREET, NU4B MOTHERWELL, PORT ELIZABETH, 6001 PORT ELIZABETH AND 1) AOECWDLB1151 2) ZL MANGALISO 7805235289084 17 DISTRICTS TAXI ASSOCIATION 4) not available New OL 5) 1 x 15 (Seating) 6) PORT ELIZABETH AND DISTRICTS TAXI ASSOCIATION Gazette Number: GGECWD241 (30 Jan 2016) 801 CORNER HOUSE, MAIN STREET, PORT ELIZABETH, 6001 7.1.) Proposed List of Routes 7.1.1.) Minibus taxi-type service 7.1.1.1. Njoli Square (Nelson Mandela Rural) (Origin), Griffin Street Taxi Rank (Port Elizabeth) (Destination) ecbrcwd021(3209UO320AG900045298)From Njoli Square, Kwazakhele along Njoli Rd into Ntshekisa Str into Commercial Rd, Govan Mbeki Ave to Griffen Str Taxi Rank and return via Holland Str into Govan Mbeki Ave onto Settlers Freeway into Burman Road into Old Grahamstown Rd into Ferguson via Mendi Rd into Ngesi str into Ntshekisa Rd into Njoli Road to Njoli Square, Kwazakhele. 7.1.1.2. Seyisi Square (Nelson Mandela Rural) (Origin), Griffin Street Taxi Rank (Port Elizabeth) (Destination) ecbrcwd023(3209UP320AG900045300)From Seyisi Square taxi rank, Kwazakhele along Seyisi Str into Maganda Str into Moduka Str into Ntshekisa Str into Commercial Rd into Govan Mbeki Ave to Griffin Str taxi rank and return via Holland Str

into Govan Mbeki Ave onto Settlers Freeway into Burman Road into Old Grahamstown Rd into Ferguson Rd into Ave A into Tshangana Str into Maqanda Str into Seyisi Square taxi rank.

- 7.1.1.3. Veeplaas (Nelson Mandela Rural) (Origin), Griffin Street Taxi Rank (Port Elizabeth) (Destination) ecbrcwd030(32007X320AG900045308)From Crown taxi rank, Koyana Str, Veeplaas along Koyana Str into Njoli Rd into Ntshekisa str into Commercial Rd into Govan Mbeki Ave into Griffen Str taxi rank And return via the same route or via Settlers freeway into Commercial Rd into Uitenhage Rd into Spondo Str into Soweto Square into Mbane str into Koyana Str to Crown taxi rank, Koyana Str.
- 7.1.1.4. NU6 Motherwell (Nelson Mandela Rural) (Origin), Griffin Street Taxi Rank (Port Elizabeth) (Destination) ecbrcwd038(3209UR320AG900045315)From NU6 taxi rank, Weza Str, Motherwell into Nzunga Str onto M17 into old Grahamstown Rd through Swartkops, onto N2 freeway through to Griffen Str taxi rank and return via M17 into Nzunga Str into Weza Str into Nyara str into Kaulela Str into Tyityaba Str into Nkcembe Str to Xhama str taxi rank, N12, Motherwell.
- 7.1.1.5. GOVAN MBEKI (PE-Central) (Origin), UPE (Urban) (Nelson Mandela Rural) (Destination) ecbrcwd041(332AG83209UN00045341)From Griffen str taxi rank, Holland Str into Govan Mbeki Ave onto Settlers Freeway into Humewood Dr into Admirelity Dr into University Dr and turn at UPE Entrance and return via the same route.
- 7.1.1.6. NJOLI (Kwazakhele) (Origin), Siwalala Taxi Rank (Destination) ecbrcwd057(332GEE30014l10045360)From Singlemen's Quarters taxi rank, Njoli Rd, Kwazakhele into Ntshekisa Str into Ferguson Rd into old Grahamstown rd onto N2 via Nanaga via Grahamstown via Peddie via King William's Town via Komga via Butterworth (drop off) via Idutywa (drop off), via Umtata Main rank, York rd (pick up & drop off) and return via the same route.
- 7.1.1.7. NJOLI (Kwazakhele) (Origin), Engcobo (Destination) ecbrcwd058(332GEE31005D10045362)From Singlemen's Quarters taxi rank, Njoli rd, Kwazakhele into Ntshekisa Str into Ferguson Rd into old Grahamstown Rdn into Baxter Rd into Burman Rd onto N2 via Nanaga via Grahamstown, via Fort Beaufort via Seymour via Whittlesea via Queenstown via Cofimvaba to Engcobo High str taxi rank (pick up & drop off) and return via the same route.
- 7.1.1.8. Griffin Street Taxi Rank (Port Elizabeth) (Origin), Humansdorp (Destination) ecbrcwd062(320AG931008810045366)From Griffin Str taxi rank Holland Str into Govan Mbeki Ave onto Settlers Freeway, onto N2 via R330 to Hankey Main Rd taxi rank (pick up & drop off) proceed R330 to Meerblock taxi rank, Jeffreys Bay (pick up & drop off) back onto R330 onto R102 to Humansdorp taxi rank (pick up & drop off) and return via R102 onto N2 to Griffen Str taxi rank, Port Elizabeth.
- 1) AOECWDLB1151 2) LS SONGO 6707235336082 29
- 4) not available New OL
- 6) PORT ELIZABETH AND DISTRICTS TAXI ASSOCIATION 801 CORNER HOUSE, MAIN STREET, PORT ELIZABETH, 6001
- 65 RUBIN CRESCENT, SUMMERSTRAND, PORT ELIZABETH, 6000 PORT ELIZABETH AND DISTRICTS TAXI ASSOCIATION
 1 x 15 (Seating)
 Gazette Number: GGECWD241 (30 Jan 2016)

- 7.1.) Proposed List of Routes
- 7.1.1.) Minibus taxi-type service
- 7.1.1.1. Njoli Square (Nelson Mandela Rural) (Origin), Griffin Street Taxi Rank (Port Elizabeth) (Destination) ecbrcwd021(3209UO320AG900045298)From Njoli Square, Kwazakhele along Njoli Rd into Ntshekisa Str into Commercial Rd, Govan Mbeki Ave to Griffen Str Taxi Rank and return via Holland Str into Govan Mbeki Ave oto Settlers Ereeway into Burman Road into Old Grahamstown Rd into Ferruson

Ave onto Settlers Freeway into Burman Road into Old Grahamstown Rd into Ferguson via Mendi Rd into Ngesi str into Ntshekisa Rd into Njoli Road to Njoli Square,Kwazakhele.

- 7.1.1.2. GOVAN MBEKI (PE-Central) (Origin), UPE (Urban) (Nelson Mandela Rural) (Destination) ecbrcwd042(332AG83209UN00045342)From Griffen str taxi rank, Holland Str into Govan Mbeki Ave onto Settlers freeway into Humewood Dr into 2nd Ave into College Campus, into 3rd Ave into Erasmus dr into Admirelity Dr into University Drive and turn at UPE Entrance and return via the same route.
- 7.1.1.3. Griffin Street Taxi Rank (Port Elizabeth) (Origin), Forest Hill (Nelson Mandela Rural) (Destination) ecbrcwd043(320AG93200CR00045346)From Griffen Str taxi rank, Holland Str into Govan Mbeki Ave onto Settlers freeway into Walmer Boulevard into Mitchell Str into Forest Hill Dr until end at shelters and return via the same route.
- 7.1.1.4. Griffin Street Taxi Rank (Port Elizabeth) (Origin), Mount Pleasant B(Urban) (Nelson Mandela Rural) (Destination) ecbrcwd044(320AG93209US00045347)From Griffen Str taxi rank, Holland Str into Govan Mbeki Ave onto Settlers freeway into Walmer Boulevard into 5th Ave into Villiers Rd into 6th Ave into Main Road (Walmer) into William Moffat Str into Harold Str (Charlo) into Walter Rd into Buffelsfontein Rd (Mount Pleasant) into Athlone Str into Cyrill Str taxi rank and return via High Str same route or Buffelsfontein, Walmer Boulevard, onto Settlers freeway, Strand Str to Griffen Str taxi rank.

- 7.1.1.5. MKWENKWE (KwaDwesi) (Origin), Griffin Street Taxi Rank (Port Elizabeth) (Destination) ecbrcwd046(332EVB320AG900045349)From Mkwenkwe str taxi rank, Kwadwesi along Mkwenkwe str cross Uitenhage rd into Ralo str into Bethelsdorp rd into Uitenhage rd into Commercial rd into Govan Mbeki Ave into Griffen str taxi rank and return via the same route.
- 7.1.1.6. Griffin Street Taxi Rank (Port Elizabeth) (Origin), East London (Destination) ecbrcwd055(320AG931004U10045358)From Griffen Str taxi rank Holland Str into Govan Mbeki Avenue onto Settlers Freeway, N2 north via Colchester, via Grahamstown, via Beaufort Street taxi rank (drop off) via Peddie taxi rank (drop off) to Cathcart Str taxi rank, King William's Town (pick up & drop off) proceed onto N2 to Mdantsane, Qumza High Way taxi rank, East London (pick up & drop off) and return via the same route.
- 7.1.1.7. NJOLI (Kwazakhele) (Origin), Durban Metro (Destination) ecbrcwd056(332GEE21004R10045359)From Singlemen's Quarters taxi rank, Njoli Rd, Kwazakhele into Ntshekisa Str into Ferguson Rd into old Grahamstown rd onto N2 via Nanaga via Grahamstown via Peddie via King William's Town via Komga via Butterworth (drop off) via Idutywa (drop off), via Umtata Main rank, York rd (drop off & pick up) via Qumbu (drop off) via Mount Frere via Mount Ayliff via Kokstad via Hardin via Port Shepstone via Empangeni to Beria Str taxi rank, Durban (pick up & drop off) and return via the same route.
- 7.1.1.8. NJOLI (Kwazakhele) (Origin), Engcobo (Destination) ecbrcwd058(332GEE31005D10045362)From Singlemen's Quarters taxi rank, Njoli rd, Kwazakhele into Ntshekisa Str into Ferguson Rd into old Grahamstown Rdn into Baxter Rd into Burman Rd onto N2 via Nanaga via Grahamstown, via Fort Beaufort via Seymour via Whittlesea via Queenstown via Cofimvaba to Engcobo High str taxi rank (pick up & drop off) and return via the same route.

1) AOECWDLB1151 34	2) MFUNDO JURIE 7608265763089	3) 3 ROCKCLIFFE ELIZABETH, 60	EPLACE, HUMEWOOD, PORT					
4) not available	New OL	5) 1 x 4 (Seating)						
6)		Gazette Number:	GGECWD241 (30 Jan 2016)					
7.1.) Proposed List of Routes7.1.1.) Metered taxi								
ELIZABETH ECBRCWD		OVINCE OF THE EA	STERN CAPE AND RETURN					
1) AOECWDLB1151 43	2) A JOHN 7605285334081	3) 3 LYNN STREE ELIZABETH, 60	T, BLUEWATER BAY, PORT 001					
4) not available	New OL	5) 1 x 21 (Seating)						
6)		Gazette Number:	GGECWD241 (30 Jan 2016)					
7.1.) Proposed List	of Routes							
7.1.1.) Charter serv	ice							
7.1.1.1. Nelson Mandela Metropolitan area (Origin), Nelson Mandela Metropolitan area (Destination) - ECBRCWDCHART001(3100P03100P000128167)FROM POINTS SITUATED WITHIN THE NELSON MANDELA METROPOLITAN AREA OF PORT ELIZABETH TO POINTS SITUATED WITHIN THE REPUBLIC OF SOUTH AFRICA AND RETURN.								
1) AOECWDLB1151 76	2) JBG JANTJIES 6211055254087		STYTLER TOWNSHIP, PORT 001 NORWICH LONG DISTANCE TAXI					
4) not available	New OL	5) 1 x 15 (Seating))					
	B DISTANCE TAXI ASSOCIATION PO BOX REET, PORT ELIZABETH, 6001	Gazette Number:	GGECWD241 (30 Jan 2016)					
7.1.) Proposed List of Routes								
7.1.1.) Minibus taxi-type service								
7.1.1.1. Norwich (Nelson Mandela Rural) (Origin), UPE (Urban) (Nelson Mandela Rural) (Destination) - ecbrcwd191(3209UM3209UN00045578)From Norwich rank along Strand Str into Humewood Dr into Admirelity Dr into University dr and turn into rank at UPE and return via the same route.								

- 7.1.1.2. Norwich (Nelson Mandela Rural) (Origin), UPE (Urban) (Nelson Mandela Rural) (Destination) ecbrcwd192(3209UM3209UN00045579)From Norwich rank along Strand Str into Humewood Dr right on 2nd Avenue, into College Campus into 3rd Avenue, into Erasmus Dr into Admirelity Dr into University Dr turn into rank at UPE and return via the same route.
- 7.1.1.3. Norwich (Nelson Mandela Rural) (Origin), Forest Hill (Nelson Mandela Rural) (Destination) ecbrcwd193(3209UM3200CR00045580)From Norwich rank along Strand Street into Walmer Boulevard into Mitchell Str, along Forest Hill Drive until end at bus shelters and return via the same route.
- 7.1.1.4. Norwich (Nelson Mandela Rural) (Origin), Uitenhage (Destination) ecbrcwd194(3209UM3100L900045581)From Norwich rank along Strand Street into Russell Rd, into Govan Mbeki Ave, Along Commercial Rd, into Uitenhage Rd, into Dyke Rd, into Old Uitenhage Rd, into Constitution rank, Uitenhage and return via the same route.
- 7.1.1.5. Norwich (Nelson Mandela Rural) (Origin), Seaview (Seaview) (Destination) ecbrcwd195(3209UM32001J00045583)From Norwich rank along Strand Str into M9 into Walmer Boulevard into Fifth Ave, into Villiers Rd into Sixth Ave into Main Rd (Walmer) into 17th Ave into Harold Str (Charlo) into Walter Rd into Buffelsfontein Rd (Mount Pleasant) into Seaview Rd into Old Seaview Road Bus shelters and return via the same route.
- 7.1.1.6. Norwich (Nelson Mandela Rural) (Origin), Missionvale (Nelson Mandela Rural) (Destination) ecbrcwd196(3209UM32007W00045584)From Norwich rank along Strand Str into Russell Rd into Govan Mbeki Ave into Uitenhage Rd into Commercial Rd into Uitenhage Rd into Dyke Rd into Rottingdean Rd into St. Leonards Rd into Dyke Road into Old Bethelsdorp Rd into Old Uitenhage Rd (Missionvale) to bus shelters at Vista University and return via the same route.
- 7.1.1.7. Norwich (Nelson Mandela Rural) (Origin), Greenacres (Nelson Mandela Rural) (Destination) ecbrcwd197(3209UM3209PF00045585)From Norwich rank along Strand Str into Baakens str into Whites str into Rink str into Cape rd into Hospitaal str into Buckingham str into Mount rd into Cape rd into Greyville str into Rink str to Greenacres taxi rank and return via the same route.
- 7.1.1.8. Norwich (Nelson Mandela Rural) (Origin), Walmer (Nelson Mandela Rural) (Destination) ecbrcwd198(3209UM3200CH00045586)From Norwich rank along Strand Str into Baakens str into Whites str into Rink str into Cape rd into William Moffet rd into Walmer main rd into 6th ave into De Villiers str into 5th ave into Hugh rd into Walmer rd onto M9 into Strand str to Norwich taxi rank.
- 7.1.1.9. Norwich (Nelson Mandela Rural) (Origin), Cape Town CBD (City of Cape Town) (Destination) ecbrcwd199(3209UM4209SS10045588)From Norwich Taxi Rank into Strand Str into Victoria Quay, into Manchester Str, into Govan Mbeki Ave into Mount Rd onto the N2, via Humansdorp Taxi Rank (drop off & pick up) via the New Horizons taxi rank, Plettenberg Bay (drop off & pick up) via Knysna Taxi Rank in Nelson Street (drop off & pick up) via Norwich Taxi Rank, St. Marks Square, George (pick up & drop off) via Mossel Bay Taxi rank in Bill Jeffrey Dr (pick up & drop off) to Belhar taxi rank on the corner of Alabama & Hanover Str, Cape Town (pick up & drop off) and return via the same route.
- 7.1.1.1 Norwich (Nelson Mandela Rural) (Origin), Cape Town CBD (City of Cape Town) (Destination) ecbrcwd200(3209UM4209SS10045590)From Norwich taxi rank into Strand Str into Victoria Quay, into Manchester Str, into Govan Mbeki Ave into Mount Rd, onto the N2 via Kareedouw (pick up & drop off) via Canvada Str bus shelters, Joubertina (pick up & drop off) via Krakeel via Louterwater (pick up & drop off) via Misgund (pick up & drop off) via Haarlem (pick up & drop off) via Avontuur (pick up & drop off) via Uniondale (R62) (pick up & drop off) via De Rust (R339) (pick up & drop off) via Dysselsdorp (N12) via Springbok Avenue Circle, Oudtshoorn (pick up & drop off) via Calitzdorp (R62) via Ladismith via Barrydale via Montagu via Ashton (N15) via Robertson via Worcester (N1) via Paarl to Belhar taxi rank on the corner of Alabama & Hanover Str, Cape Town (pick up & drop off) and return via the same route.
- 7.1.1.1 Norwich (Nelson Mandela Rural) (Origin), Aberdeen (Destination) ecbrcwd201(3209UM31000110045591)From Norwich Taxi Rank into Strand Str into Victoria Quay, into Manchester Str, into Govan Mbeki Aven into Commercial Rd into Uitenhage Rd via Constitution taxi rank, Uitenhage (pick up & drop off) via Glenconnor (R75) via Springbok Str, Jansenville (pick up & drop off) via taxi rank on corner of Narsing & Snowdrop Str, Graaff-Reinet (pick up & drop off) via the N9 to Jones Str, Aberdeen (pick up & drop off) and return via the same route.
- 7.1.1.1 Norwich (Nelson Mandela Rural) (Origin), Middelburg EC (Destination) ecbrcwd202(3209UM3100DM10045592)From Norwich Taxi Rank into Strand Str into Victoria Quay into Manchester Str, into Govan Mbeki Ave via Uitenhage Rd to Despatch, Constitution taxi rank, Uitenhage (pick up & drop off), Glenconnor (R75), via Springbok Str, Jansenville (pick up & drop off) via taxi rank on corner of Narsing & Snowdrop Str, Graaff-Reinet (pick up & drop off) onto N9 to Middelburg Station (pick up & drop off) and return via the same route.
- 7.1.1.1 Norwich (Nelson Mandela Rural) (Origin), Cradock (Destination) ecbrcwd203(3209UM31003H10045594)From Norwich Taxi Rank into Strand Str into Victoria Quay into Manchester Str, into Govan Mbeki Ave onto N2 via Colchester, via Paterson rank (pick up & drop off), via Cookhouse Station (pick up & drop off) via Norwich Long Distance Taxi Rank, Francis Str, Somerset East (pick up & drop off) to Beeren Str taxi rank, Cradock (pick up & drop off) and return via the same route.

- 178 No. 39625
- 7.1.1.1 Norwich (Nelson Mandela Rural) (Origin), East London Taxi City Rank (Destination) ecbrcwd204(3209UM30013F10045595)From Norwich Taxi Rank into Strand Str into Victoria Quay into Manchester Str, into Govan Mbeki Ave, onto N2 north via Colchester, Grahamstown, Peddie, King William's Town to East London City Taxi Rank (drop off only) and return via the same route.
- 7.1.1.1 Norwich (Nelson Mandela Rural) (Origin), East London Taxi City Rank (Destination) ecbrcwd205(3209UM30013F10045596)From Norwich Taxi Rank into Strand Str into Victoria Quay into Manchester Str, into Govan Mbeki Ave, onto N2 north via Colchester, Alexandria, Port Alfred to East London City Taxi Rank (drop off only) and return via the same route.
- 7.1.1.1 Norwich (Nelson Mandela Rural) (Origin), Upington (Destination) ecbrcwd206(3209UM9100LS10045598)From Norwich Taxi Rank into Strand Str into Victoria Quay into Manchester Str, into Govan Mbeki Ave, to Uitenhage Rd into Despatch then via Constitution taxi rank, Uitenhage, via Springbok str, Jansenville (R75)(pick up & drop off), via taxi rank on corner of Narsing & Snowdrop Str, Graaff-Reinet (R63), via Middelburg station(N9) via De Aar station (N10), via Britstown (N10), via Prieska (N10), to Good Hope taxi rank, Upington (pick up & drop off) and return via the same route.
- 7.1.1.1 Norwich (Nelson Mandela Rural) (Origin), Willowmore (Destination) ecbrcwd207(3209UM3100MR10045604)From Norwich Taxi Rank into Strand Str into Victoria Quay into Manchester Str, into Govan Mbeki Ave to Uitenhage Rd via Constitution taxi rank, Uitenhage (pick up & drop off) via Glenconnor via Kleinpoort (R329) via Steytlerville (pick up & drop off) to Dam Str taxi rank, Willowmore (pick up & drop off) and return via the same route.
- 7.1.1.1 Norwich (Nelson Mandela Rural) (Origin), Graaff-Reinet (Destination) ecbrcwd208(3209UM31006B10045606)From Norwich Taxi Rank into Strand Str into Victoria Quay into Manchester Str, Into Govan Mbeki Ave onto N2 North via Colchester via Paterson rank (pick up & drop off)(N10) via Cookhouse station (pick up & drop off) via Francis Str taxi rank, Somerset East (pick up & drop off) via Pearston (pick up & drop off) to taxi rank on corner of Narsing & Snowdrop Str, Graaff-Reinet (pick up & drop off) and return via Jansenville, Glenconnor, Uitenhage to Strand Str, Port Elizabeth.
- 7.1.1.1 Norwich (Nelson Mandela Rural) (Origin), Alicedale (Destination) ecbrcwd209(3209UM31000C10045608)From Norwich Taxi Rank into Strand Str into Victoria Quay into Manchester Str, Into Govan Mbeki Ave onto N2 via Colchester (drop off & pick up) onto N10 via Paterson rank (pick up & drop off) proceed to Alicedale taxi rank (drop off & pick up) and return via the same route.

1) AOECWDLB1151 78	2) SUN VALLEY TRANSPORT CC 200003479323	3) P.O. BOX 431, KIRWOOD, 6120
4) not available 6)	New OL	5) 1 x 61 (Seating) Gazette Number: GGECWD241 (30 Jan 2016)

- 7.1.) Proposed List of Routes
- 7.1.1.) Staff service
- 7.1.1.1. Kirkwood (Origin), Kirkwood (Destination) ECBRCWDSTAFF033(31009Q31009Q00154235)EMPLOYEES IN THE EMPLOYMENT OF VARIOUS CITRUS PACKHOUSES AND FARMS BETWEEN THEIR PLACES OF RESIDENCE AND VARIOUS CITRUS PACKHOUSES AND FARMS WITHIN THE SUNDAYS RIVER VALLEY.
- 7.1.2.) Charter service
- 7.1.2.1. Kirkwood (Origin), Kirkwood (Destination) ECBRCWDCHART057(31009Q31009Q00128404)FROM POINTS SITUATED WITHIN THE SUNDAYS RIVER VALLEY MUNICIPAL AREA OF KIRKWOOD TO POINTS SITUATED WITHIN THE REPUBLIC OF SOUTH AFRICA AND RETURN.

 1) AOECWDLB1151 79	2) JBG JANTJIES 6211055254087	, ,	STYTLER TOWNSHIP, PORT 01 NORWICH LONG DISTANCE TAXI
		ASSOCIATION	
4) not available	New OL	5) 1 x 15 (Seating)	
,	DISTANCE TAXI ASSOCIATION PO BOX EET, PORT ELIZABETH, 6001	Gazette Number:	GGECWD241 (30 Jan 2016)
7.1.) Proposed List o	f Routes		

7.1.1.) Minibus taxi-type service

- 7.1.1.1. Norwich (Nelson Mandela Rural) (Origin), Seaview (Seaview) (Destination) ecbrcwd195(3209UM32001J00045583)From Norwich rank along Strand Str into M9 into Walmer Boulevard into Fifth Ave, into Villiers Rd into Sixth Ave into Main Rd (Walmer) into 17th Ave into Harold Str (Charlo) into Walter Rd into Buffelsfontein Rd (Mount Pleasant) into Seaview Rd into Old Seaview Road Bus shelters and return via the same route.
- 7.1.1.2. Norwich (Nelson Mandela Rural) (Origin), Missionvale (Nelson Mandela Rural) (Destination) -

ecbrcwd196(3209UM32007W00045584)From Norwich rank along Strand Str into Russell Rd into Govan Mbeki Ave into Uitenhage Rd into Commercial Rd into Uitenhage Rd into Dyke Rd into Rottingdean Rd into St. Leonards Rd into Dyke Road into Old Bethelsdorp Rd into Old Uitenhage Rd (Missionvale) to bus shelters at Vista University and return via the same route.

- 7.1.1.3. Norwich (Nelson Mandela Rural) (Origin), Greenacres (Nelson Mandela Rural) (Destination) ecbrcwd197(3209UM3209PF00045585)From Norwich rank along Strand Str into Baakens str into Whites str into Rink str into Cape rd into Hospitaal str into Buckingham str into Mount rd into Cape rd into Greyville str into Rink str to Greenacres taxi rank and return via the same route.
- 7.1.1.4. Norwich (Nelson Mandela Rural) (Origin), Walmer (Nelson Mandela Rural) (Destination) ecbrcwd198(3209UM3200CH00045586)From Norwich rank along Strand Str into Baakens str into Whites str into Rink str into Cape rd into William Moffet rd into Walmer main rd into 6th ave into De Villiers str into 5th ave into Hugh rd into Walmer rd onto M9 into Strand str to Norwich taxi rank.
- 7.1.1.5. Norwich (Nelson Mandela Rural) (Origin), Cape Town CBD (City of Cape Town) (Destination) ecbrcwd199(3209UM4209SS10045588)From Norwich Taxi Rank into Strand Str into Victoria Quay, into Manchester Str, into Govan Mbeki Ave into Mount Rd onto the N2, via Humansdorp Taxi Rank (drop off & pick up) via the New Horizons taxi rank, Plettenberg Bay (drop off & pick up) via Knysna Taxi Rank in Nelson Street (drop off & pick up) via Norwich Taxi Rank, St. Marks Square, George (pick up & drop off) via Mossel Bay Taxi rank in Bill Jeffrey Dr (pick up & drop off) to Belhar taxi rank on the corner of Alabama & Hanover Str, Cape Town (pick up & drop off) and return via the same route.
- 7.1.1.6. Norwich (Nelson Mandela Rural) (Origin), Cape Town CBD (City of Cape Town) (Destination) ecbrcwd200(3209UM4209SS10045590)From Norwich taxi rank into Strand Str into Victoria Quay, into Manchester Str, into Govan Mbeki Ave into Mount Rd, onto the N2 via Kareedouw (pick up & drop off) via Canvada Str bus shelters, Joubertina (pick up & drop off) via Krakeel via Louterwater (pick up & drop off) via Misgund (pick up & drop off) via Haarlem (pick up & drop off) via Avontuur (pick up & drop off) via Uniondale (R62) (pick up & drop off) via De Rust (R339) (pick up & drop off) via Dysselsdorp (N12) via Springbok Avenue Circle, Oudtshoorn (pick up & drop off) via Calitzdorp (R62) via Ladismith via Barrydale via Montagu via Ashton (N15) via Robertson via Worcester (N1) via Paarl to Belhar taxi rank on the corner of Alabama & Hanover Str, Cape Town (pick up & drop off) and return via the same route.
- 7.1.1.7. Norwich (Nelson Mandela Rural) (Origin), Aberdeen (Destination) ecbrcwd201(3209UM31000110045591)From Norwich Taxi Rank into Strand Str into Victoria Quay, into Manchester Str, into Govan Mbeki Aven into Commercial Rd into Uitenhage Rd via Constitution taxi rank, Uitenhage (pick up & drop off) via Glenconnor (R75) via Springbok Str, Jansenville (pick up & drop off) via taxi rank on corner of Narsing & Snowdrop Str, Graaff-Reinet (pick up & drop off) via the N9 to Jones Str, Aberdeen (pick up & drop off) and return via the same route.
- 7.1.1.8. Norwich (Nelson Mandela Rural) (Origin), Middelburg EC (Destination) ecbrcwd202(3209UM3100DM10045592)From Norwich Taxi Rank into Strand Str into Victoria Quay into Manchester Str, into Govan Mbeki Ave via Uitenhage Rd to Despatch, Constitution taxi rank, Uitenhage (pick up & drop off), Glenconnor (R75), via Springbok Str, Jansenville (pick up & drop off) via taxi rank on corner of Narsing & Snowdrop Str, Graaff-Reinet (pick up & drop off) onto N9 to Middelburg Station (pick up & drop off) and return via the same route.
- 7.1.1.9. Norwich (Nelson Mandela Rural) (Origin), Cradock (Destination) ecbrcwd203(3209UM31003H10045594)From Norwich Taxi Rank into Strand Str into Victoria Quay into Manchester Str, into Govan Mbeki Ave onto N2 via Colchester, via Paterson rank (pick up & drop off), via Cookhouse Station (pick up & drop off) via Norwich Long Distance Taxi Rank, Francis Str, Somerset East (pick up & drop off) to Beeren Str taxi rank, Cradock (pick up & drop off) and return via the same route.
- 7.1.1.1 Norwich (Nelson Mandela Rural) (Origin), East London Taxi City Rank (Destination) ecbrcwd204(3209UM30013F10045595)From Norwich Taxi Rank into Strand Str into Victoria Quay into Manchester Str, into Govan Mbeki Ave, onto N2 north via Colchester, Grahamstown, Peddie, King William's Town to East London City Taxi Rank (drop off only) and return via the same route.
- 7.1.1.1 Norwich (Nelson Mandela Rural) (Origin), East London Taxi City Rank (Destination) ecbrcwd205(3209UM30013F10045596)From Norwich Taxi Rank into Strand Str into Victoria Quay into Manchester Str, into Govan Mbeki Ave, onto N2 north via Colchester, Alexandria, Port Alfred to East London City Taxi Rank (drop off only) and return via the same route.
- 7.1.1.1 Norwich (Nelson Mandela Rural) (Origin), Willowmore (Destination) ecbrcwd207(3209UM3100MR10045604)From Norwich Taxi Rank into Strand Str into Victoria Quay into Manchester Str, into Govan Mbeki Ave to Uitenhage Rd via Constitution taxi rank, Uitenhage (pick up & drop off) via Glenconnor via Kleinpoort (R329) via Steytlerville (pick up & drop off) to Dam Str taxi rank, Willowmore (pick up & drop off) and return via the same route.
- 7.1.1.1 Norwich (Nelson Mandela Rural) (Origin), Graaff-Reinet (Destination) ecbrcwd208(3209UM31006B10045606)From Norwich Taxi Rank into Strand Str into Victoria Quay into Manchester Str, Into Govan Mbeki Ave onto N2 North via Colchester via Paterson rank (pick up & drop off)(N10) via Cookhouse station (pick up & drop off) via Francis Str taxi rank, Somerset East (pick up & drop off) via Pearston (pick up & drop off) to taxi rank on corner of Narsing & Snowdrop

- Str, Graaff-Reinet (pick up & drop off) and return via Jansenville, Glenconnor, Uitenhage to Strand Str, Port Elizabeth.
- 7.1.1.1 Norwich (Nelson Mandela Rural) (Origin), Alicedale (Destination) ecbrcwd209(3209UM31000C10045608)From Norwich Taxi Rank into Strand Str into Victoria Quay into Manchester Str, Into Govan Mbeki Ave onto N2 via Colchester (drop off & pick up) onto N10 via Paterson rank (pick up & drop off) proceed to Alicedale taxi rank (drop off & pick up) and return via the same route.
- 7.1.1.1 Norwich (Nelson Mandela Rural) (Origin), UPE (Urban) (Nelson Mandela Rural) (Destination) ecbrcwd191(3209UM3209UN00045578)From Norwich rank along Strand Str into Humewood Dr into Admirelity Dr into University dr and turn into rank at UPE and return via the same route.
- 7.1.1.1 Norwich (Nelson Mandela Rural) (Origin), UPE (Urban) (Nelson Mandela Rural) (Destination) ecbrcwd192(3209UM3209UN00045579)From Norwich rank along Strand Str into Humewood Dr right on 2nd Avenue, into College Campus into 3rd Avenue, into Erasmus Dr into Admirelity Dr into University Dr turn into rank at UPE and return via the same route.
- 7.1.1.1 Norwich (Nelson Mandela Rural) (Origin), Forest Hill (Nelson Mandela Rural) (Destination) ecbrcwd193(3209UM3200CR00045580)From Norwich rank along Strand Street into Walmer Boulevard into Mitchell Str, along Forest Hill Drive until end at bus shelters and return via the same route.
- 7.1.1.1 Norwich (Nelson Mandela Rural) (Origin), Uitenhage (Destination) ecbrcwd194(3209UM3100L900045581)From Norwich rank along Strand Street into Russell Rd, into Govan Mbeki Ave, Along Commercial Rd, into Uitenhage Rd, into Dyke Rd, into Old Uitenhage Rd, into Constitution rank, Uitenhage and return via the same route.
- 7.1.1.1 Norwich (Nelson Mandela Rural) (Origin), Upington (Destination) ecbrcwd206(3209UM9100LS10045598)From Norwich Taxi Rank into Strand Str into Victoria Quay into Manchester Str, into Govan Mbeki Ave, to Uitenhage Rd into Despatch then via Constitution taxi rank, Uitenhage, via Springbok str, Jansenville (R75)(pick up & drop off), via taxi rank on corner of Narsing & Snowdrop Str, Graaff-Reinet (R63), via Middelburg station(N9) via De Aar station (N10), via Britstown (N10), via Prieska (N10), to Good Hope taxi rank, Upington (pick up & drop off) and return via the same route.
- 1) AOECWDLB1151
 2) JBG JANTJIES 6211055254087
 3) 1 ELM PLACE, STYTLER TOWNSHIP, PORT ELIZABETH, 6001 NORWICH LONG DISTANCE TAXI ASSOCIATION

 4) not available
 New OL
 5) 1 x 15 (Seating)
- NORWICH LONG DISTANCE TAXI ASSOCIATION PO BOX Gazette Number: GGECWD241 (30 Jan 2016) 22078, MAIN STREET, PORT ELIZABETH, 6001
- 7.1.) Proposed List of Routes
- 7.1.1.) Minibus taxi-type service
- 7.1.1.1. Norwich (Nelson Mandela Rural) (Origin), UPE (Urban) (Nelson Mandela Rural) (Destination) ecbrcwd191(3209UM3209UN00045578)From Norwich rank along Strand Str into Humewood Dr into Admirelity Dr into University dr and turn into rank at UPE and return via the same route.
- 7.1.1.2. Norwich (Nelson Mandela Rural) (Origin), UPE (Urban) (Nelson Mandela Rural) (Destination) ecbrcwd192(3209UM3209UN00045579)From Norwich rank along Strand Str into Humewood Dr right on 2nd Avenue, into College Campus into 3rd Avenue, into Erasmus Dr into Admirelity Dr into University Dr turn into rank at UPE and return via the same route.
- 7.1.1.3. Norwich (Nelson Mandela Rural) (Origin), Forest Hill (Nelson Mandela Rural) (Destination) ecbrcwd193(3209UM3200CR00045580)From Norwich rank along Strand Street into Walmer Boulevard into Mitchell Str, along Forest Hill Drive until end at bus shelters and return via the same route.
- 7.1.1.4. Norwich (Nelson Mandela Rural) (Origin), Uitenhage (Destination) ecbrcwd194(3209UM3100L900045581)From Norwich rank along Strand Street into Russell Rd, into Govan Mbeki Ave, Along Commercial Rd, into Uitenhage Rd, into Dyke Rd, into Old Uitenhage Rd, into Constitution rank, Uitenhage and return via the same route.
- 7.1.1.5. Norwich (Nelson Mandela Rural) (Origin), Seaview (Seaview) (Destination) ecbrcwd195(3209UM32001J00045583)From Norwich rank along Strand Str into M9 into Walmer Boulevard into Fifth Ave, into Villiers Rd into Sixth Ave into Main Rd (Walmer) into 17th Ave into Harold Str (Charlo) into Walter Rd into Buffelsfontein Rd (Mount Pleasant) into Seaview Rd into Old Seaview Road Bus shelters and return via the same route.
- 7.1.1.6. Norwich (Nelson Mandela Rural) (Origin), Missionvale (Nelson Mandela Rural) (Destination) ecbrcwd196(3209UM32007W00045584)From Norwich rank along Strand Str into Russell Rd into Govan Mbeki Ave into Uitenhage Rd into Commercial Rd into Uitenhage Rd into Dyke Rd into Rottingdean Rd into St. Leonards Rd into Dyke Road into Old Bethelsdorp Rd into Old Uitenhage Rd (Missionvale) to bus shelters at Vista University and return via the same route.

- 7.1.1.7. Norwich (Nelson Mandela Rural) (Origin), Greenacres (Nelson Mandela Rural) (Destination) ecbrcwd197(3209UM3209PF00045585)From Norwich rank along Strand Str into Baakens str into Whites str into Rink str into Cape rd into Hospitaal str into Buckingham str into Mount rd into Cape rd into Greyville str into Rink str to Greenacres taxi rank and return via the same route.
- 7.1.1.8. Norwich (Nelson Mandela Rural) (Origin), Walmer (Nelson Mandela Rural) (Destination) ecbrcwd198(3209UM3200CH00045586)From Norwich rank along Strand Str into Baakens str into Whites str into Rink str into Cape rd into William Moffet rd into Walmer main rd into 6th ave into De Villiers str into 5th ave into Hugh rd into Walmer rd onto M9 into Strand str to Norwich taxi rank.
- 7.1.1.9. Norwich (Nelson Mandela Rural) (Origin), Cape Town CBD (City of Cape Town) (Destination) ecbrcwd199(3209UM4209SS10045588)From Norwich Taxi Rank into Strand Str into Victoria Quay, into Manchester Str, into Govan Mbeki Ave into Mount Rd onto the N2, via Humansdorp Taxi Rank (drop off & pick up) via the New Horizons taxi rank, Plettenberg Bay (drop off & pick up) via Knysna Taxi Rank in Nelson Street (drop off & pick up) via Norwich Taxi Rank, St. Marks Square, George (pick up & drop off) via Mossel Bay Taxi rank in Bill Jeffrey Dr (pick up & drop off) to Belhar taxi rank on the corner of Alabama & Hanover Str, Cape Town (pick up & drop off) and return via the same route.
- 7.1.1.1 Norwich (Nelson Mandela Rural) (Origin), Cape Town CBD (City of Cape Town) (Destination) ecbrcwd200(3209UM4209SS10045590)From Norwich taxi rank into Strand Str into Victoria Quay, into Manchester Str, into Govan Mbeki Ave into Mount Rd, onto the N2 via Kareedouw (pick up & drop off) via Canvada Str bus shelters, Joubertina (pick up & drop off) via Krakeel via Louterwater (pick up & drop off) via Misgund (pick up & drop off) via Haarlem (pick up & drop off) via Avontuur (pick up & drop off) via Uniondale (R62) (pick up & drop off) via De Rust (R339) (pick up & drop off) via Dysselsdorp (N12) via Springbok Avenue Circle, Oudtshoorn (pick up & drop off) via Calitzdorp (R62) via Ladismith via Barrydale via Montagu via Ashton (N15) via Robertson via Worcester (N1) via Paarl to Belhar taxi rank on the corner of Alabama & Hanover Str, Cape Town (pick up & drop off) and return via the same route.
- 7.1.1.1 Norwich (Nelson Mandela Rural) (Origin), Aberdeen (Destination) ecbrcwd201(3209UM31000110045591)From Norwich Taxi Rank into Strand Str into Victoria Quay, into Manchester Str, into Govan Mbeki Aven into Commercial Rd into Uitenhage Rd via Constitution taxi rank, Uitenhage (pick up & drop off) via Glenconnor (R75) via Springbok Str, Jansenville (pick up & drop off) via taxi rank on corner of Narsing & Snowdrop Str, Graaff-Reinet (pick up & drop off) via the N9 to Jones Str, Aberdeen (pick up & drop off) and return via the same route.
- 7.1.1.1 Norwich (Nelson Mandela Rural) (Origin), Middelburg EC (Destination) ecbrcwd202(3209UM3100DM10045592)From Norwich Taxi Rank into Strand Str into Victoria Quay into Manchester Str, into Govan Mbeki Ave via Uitenhage Rd to Despatch, Constitution taxi rank, Uitenhage (pick up & drop off), Glenconnor (R75), via Springbok Str, Jansenville (pick up & drop off) via taxi rank on corner of Narsing & Snowdrop Str, Graaff-Reinet (pick up & drop off) onto N9 to Middelburg Station (pick up & drop off) and return via the same route.
- 7.1.1.1 Norwich (Nelson Mandela Rural) (Origin), Cradock (Destination) ecbrcwd203(3209UM31003H10045594)From Norwich Taxi Rank into Strand Str into Victoria Quay into Manchester Str, into Govan Mbeki Ave onto N2 via Colchester, via Paterson rank (pick up & drop off), via Cookhouse Station (pick up & drop off) via Norwich Long Distance Taxi Rank, Francis Str, Somerset East (pick up & drop off) to Beeren Str taxi rank, Cradock (pick up & drop off) and return via the same route.
- 7.1.1.1 Norwich (Nelson Mandela Rural) (Origin), East London Taxi City Rank (Destination) ecbrcwd204(3209UM30013F10045595)From Norwich Taxi Rank into Strand Str into Victoria Quay into Manchester Str, into Govan Mbeki Ave, onto N2 north via Colchester, Grahamstown, Peddie, King William's Town to East London City Taxi Rank (drop off only) and return via the same route.
- 7.1.1.1 Norwich (Nelson Mandela Rural) (Origin), East London Taxi City Rank (Destination) ecbrcwd205(3209UM30013F10045596)From Norwich Taxi Rank into Strand Str into Victoria Quay into Manchester Str, into Govan Mbeki Ave, onto N2 north via Colchester, Alexandria, Port Alfred to East London City Taxi Rank (drop off only) and return via the same route.
- 7.1.1.1 Norwich (Nelson Mandela Rural) (Origin), Upington (Destination) ecbrcwd206(3209UM9100LS10045598)From Norwich Taxi Rank into Strand Str into Victoria Quay into Manchester Str, into Govan Mbeki Ave, to Uitenhage Rd into Despatch then via Constitution taxi rank, Uitenhage, via Springbok str, Jansenville (R75)(pick up & drop off), via taxi rank on corner of Narsing & Snowdrop Str, Graaff-Reinet (R63), via Middelburg station(N9) via De Aar station (N10), via Britstown (N10), via Prieska (N10), to Good Hope taxi rank, Upington (pick up & drop off) and return via the same route.
- 7.1.1.1 Norwich (Nelson Mandela Rural) (Origin), Willowmore (Destination) ecbrcwd207(3209UM3100MR10045604)From Norwich Taxi Rank into Strand Str into Victoria Quay into Manchester Str, into Govan Mbeki Ave to Uitenhage Rd via Constitution taxi rank, Uitenhage (pick up & drop off) via Glenconnor via Kleinpoort (R329) via Steytlerville (pick up & drop off) to Dam Str taxi rank, Willowmore (pick up & drop off) and return via the same route.
- 7.1.1.1 Norwich (Nelson Mandela Rural) (Origin), Graaff-Reinet (Destination) ecbrcwd208(3209UM31006B10045606)From Norwich Taxi Rank into Strand Str into Victoria Quay into Manchester Str, Into Govan Mbeki Ave onto N2 North via Colchester via Paterson rank (pick up & drop off)(N10) via Cookhouse station (pick up & drop off) via Francis Str taxi

rank, Somerset East (pick up & drop off) via Pearston (pick up & drop off) to taxi rank on corner of Narsing & Snowdrop Str, Graaff-Reinet (pick up & drop off) and return via Jansenville, Glenconnor, Uitenhage to Strand Str, Port Elizabeth.

7.1.1.1 Norwich (Nelson Mandela Rural) (Origin), Alicedale (Destination) - ecbrcwd209(3209UM31000C10045608)From Norwich Taxi Rank into Strand Str into Victoria Quay into Manchester Str, Into Govan Mbeki Ave onto N2 via Colchester (drop off & pick up) onto N10 via Paterson rank (pick up & drop off) proceed to Alicedale taxi rank (drop off & pick up) and return via the same route.

1) AOECWDLB1151	2)	W.A. S	Simons	6603125238084
84				

⁴⁾ not available New OL

- 12 Link Road, Kabega, Port Elizabeth, 6025 NORWICH LONG DISTANCE TAXI ASSOCIATION
- 5) 1 x 15 (Seating)
- 6) NORWICH LONG DISTANCE TAXI ASSOCIATION PO BOX Gazette Number: GGECWD241 (30 Jan 2016) 22078, MAIN STREET, PORT ELIZABETH, 6001

7.1.1.) Minibus taxi-type service

- 7.1.1.1. Norwich (Nelson Mandela Rural) (Origin), UPE (Urban) (Nelson Mandela Rural) (Destination) ecbrcwd191(3209UM3209UN00045578)From Norwich rank along Strand Str into Humewood Dr into Admirelity Dr into University dr and turn into rank at UPE and return via the same route.
- 7.1.1.2. Norwich (Nelson Mandela Rural) (Origin), UPE (Urban) (Nelson Mandela Rural) (Destination) ecbrcwd192(3209UM3209UN00045579)From Norwich rank along Strand Str into Humewood Dr right on 2nd Avenue, into College Campus into 3rd Avenue, into Erasmus Dr into Admirelity Dr into University Dr turn into rank at UPE and return via the same route.
- 7.1.1.3. Norwich (Nelson Mandela Rural) (Origin), Forest Hill (Nelson Mandela Rural) (Destination) ecbrcwd193(3209UM3200CR00045580)From Norwich rank along Strand Street into Walmer Boulevard into Mitchell Str, along Forest Hill Drive until end at bus shelters and return via the same route.
- 7.1.1.4. Norwich (Nelson Mandela Rural) (Origin), Uitenhage (Destination) ecbrcwd194(3209UM3100L900045581)From Norwich rank along Strand Street into Russell Rd, into Govan Mbeki Ave, Along Commercial Rd, into Uitenhage Rd, into Dyke Rd, into Old Uitenhage Rd, into Constitution rank, Uitenhage and return via the same route.
- 7.1.1.5. Norwich (Nelson Mandela Rural) (Origin), Seaview (Seaview) (Destination) ecbrcwd195(3209UM32001J00045583)From Norwich rank along Strand Str into M9 into Walmer Boulevard into Fifth Ave, into Villiers Rd into Sixth Ave into Main Rd (Walmer) into 17th Ave into Harold Str (Charlo) into Walter Rd into Buffelsfontein Rd (Mount Pleasant) into Seaview Rd into Old Seaview Road Bus shelters and return via the same route.
- 7.1.1.6. Norwich (Nelson Mandela Rural) (Origin), Missionvale (Nelson Mandela Rural) (Destination) ecbrcwd196(3209UM32007W00045584)From Norwich rank along Strand Str into Russell Rd into Govan Mbeki Ave into Uitenhage Rd into Commercial Rd into Uitenhage Rd into Dyke Rd into Rottingdean Rd into St. Leonards Rd into Dyke Road into Old Bethelsdorp Rd into Old Uitenhage Rd (Missionvale) to bus shelters at Vista University and return via the same route.
- 7.1.1.7. Norwich (Nelson Mandela Rural) (Origin), Greenacres (Nelson Mandela Rural) (Destination) ecbrcwd197(3209UM3209PF00045585)From Norwich rank along Strand Str into Baakens str into Whites str into Rink str into Cape rd into Hospitaal str into Buckingham str into Mount rd into Cape rd into Greyville str into Rink str to Greenacres taxi rank and return via the same route.
- 7.1.1.8. Norwich (Nelson Mandela Rural) (Origin), Walmer (Nelson Mandela Rural) (Destination) ecbrcwd198(3209UM3200CH00045586)From Norwich rank along Strand Str into Baakens str into Whites str into Rink str into Cape rd into William Moffet rd into Walmer main rd into 6th ave into De Villiers str into 5th ave into Hugh rd into Walmer rd onto M9 into Strand str to Norwich taxi rank.
- 7.1.1.9. Norwich (Nelson Mandela Rural) (Origin), Cape Town CBD (City of Cape Town) (Destination) ecbrcwd199(3209UM4209SS10045588)From Norwich Taxi Rank into Strand Str into Victoria Quay, into Manchester Str, into Govan Mbeki Ave into Mount Rd onto the N2, via Humansdorp Taxi Rank (drop off & pick up) via the New Horizons taxi rank, Plettenberg Bay (drop off & pick up) via Knysna Taxi Rank in Nelson Street (drop off & pick up) via Norwich Taxi Rank, St. Marks Square, George (pick up & drop off) via Mossel Bay Taxi rank in Bill Jeffrey Dr (pick up & drop off) to Belhar taxi rank on the corner of Alabama & Hanover Str, Cape Town (pick up & drop off) and return via the same route.
- 7.1.1.1 Norwich (Nelson Mandela Rural) (Origin), Cape Town CBD (City of Cape Town) (Destination) ecbrcwd200(3209UM4209SS10045590)From Norwich taxi rank into Strand Str into Victoria Quay, into Manchester Str, into Govan Mbeki Ave into Mount Rd, onto the N2 via Kareedouw (pick up & drop off) via Canvada Str bus shelters, Joubertina (pick up & drop off) via Krakeel via Louterwater (pick up & drop off) via Misgund (pick up & drop off) via Haarlem (pick up & drop off) via Avontuur (pick up & drop off) via Uniondale (R62) (pick up & drop off) via De Rust (R339)

^{7.1.)} Proposed List of Routes

(pick up & drop off) via Dysselsdorp (N12) via Springbok Avenue Circle, Oudtshoorn (pick up & drop off) via Calitzdorp (R62) via Ladismith via Barrydale via Montagu via Ashton (N15) via Robertson via Worcester (N1) via Paarl to Belhar taxi rank on the corner of Alabama & Hanover Str, Cape Town (pick up & drop off) and return via the same route.

- 7.1.1.1 Norwich (Nelson Mandela Rural) (Origin), Aberdeen (Destination) ecbrcwd201(3209UM31000110045591)From Norwich Taxi Rank into Strand Str into Victoria Quay, into Manchester Str, into Govan Mbeki Aven into Commercial Rd into Uitenhage Rd via Constitution taxi rank, Uitenhage (pick up & drop off) via Glenconnor (R75) via Springbok Str, Jansenville (pick up & drop off) via taxi rank on corner of Narsing & Snowdrop Str, Graaff-Reinet (pick up & drop off) via the N9 to Jones Str, Aberdeen (pick up & drop off) and return via the same route.
- 7.1.1.1 Norwich (Nelson Mandela Rural) (Origin), Middelburg EC (Destination) ecbrcwd202(3209UM3100DM10045592)From Norwich Taxi Rank into Strand Str into Victoria Quay into Manchester Str, into Govan Mbeki Ave via Uitenhage Rd to Despatch, Constitution taxi rank, Uitenhage (pick up & drop off), Glenconnor (R75), via Springbok Str, Jansenville (pick up & drop off) via taxi rank on corner of Narsing & Snowdrop Str, Graaff-Reinet (pick up & drop off) onto N9 to Middelburg Station (pick up & drop off) and return via the same route.
- 7.1.1.1 Norwich (Nelson Mandela Rural) (Origin), Cradock (Destination) ecbrcwd203(3209UM31003H10045594)From Norwich Taxi Rank into Strand Str into Victoria Quay into Manchester Str, into Govan Mbeki Ave onto N2 via Colchester, via Paterson rank (pick up & drop off), via Cookhouse Station (pick up & drop off) via Norwich Long Distance Taxi Rank, Francis Str, Somerset East (pick up & drop off) to Beeren Str taxi rank, Cradock (pick up & drop off) and return via the same route.
- 7.1.1.1 Norwich (Nelson Mandela Rural) (Origin), East London Taxi City Rank (Destination) ecbrcwd204(3209UM30013F10045595)From Norwich Taxi Rank into Strand Str into Victoria Quay into Manchester Str, into Govan Mbeki Ave, onto N2 north via Colchester, Grahamstown, Peddie, King William's Town to East London City Taxi Rank (drop off only) and return via the same route.
- 7.1.1.1 Norwich (Nelson Mandela Rural) (Origin), East London Taxi City Rank (Destination) ecbrcwd205(3209UM30013F10045596)From Norwich Taxi Rank into Strand Str into Victoria Quay into Manchester Str, into Govan Mbeki Ave, onto N2 north via Colchester, Alexandria, Port Alfred to East London City Taxi Rank (drop off only) and return via the same route.
- 7.1.1.1 Norwich (Nelson Mandela Rural) (Origin), Upington (Destination) ecbrcwd206(3209UM9100LS10045598)From Norwich Taxi Rank into Strand Str into Victoria Quay into Manchester Str, into Govan Mbeki Ave, to Uitenhage Rd into Despatch then via Constitution taxi rank, Uitenhage, via Springbok str, Jansenville (R75)(pick up & drop off), via taxi rank on corner of Narsing & Snowdrop Str, Graaff-Reinet (R63), via Middelburg station(N9) via De Aar station (N10), via Britstown (N10), via Prieska (N10), to Good Hope taxi rank, Upington (pick up & drop off) and return via the same route.
- 7.1.1.1 Norwich (Nelson Mandela Rural) (Origin), Willowmore (Destination) ecbrcwd207(3209UM3100MR10045604)From Norwich Taxi Rank into Strand Str into Victoria Quay into Manchester Str, into Govan Mbeki Ave to Uitenhage Rd via Constitution taxi rank, Uitenhage (pick up & drop off) via Glenconnor via Kleinpoort (R329) via Steytlerville (pick up & drop off) to Dam Str taxi rank, Willowmore (pick up & drop off) and return via the same route.
- 7.1.1.1 Norwich (Nelson Mandela Rural) (Origin), Graaff-Reinet (Destination) ecbrcwd208(3209UM31006B10045606)From Norwich Taxi Rank into Strand Str into Victoria Quay into Manchester Str, Into Govan Mbeki Ave onto N2 North via Colchester via Paterson rank (pick up & drop off)(N10) via Cookhouse station (pick up & drop off) via Francis Str taxi rank, Somerset East (pick up & drop off) via Pearston (pick up & drop off) to taxi rank on corner of Narsing & Snowdrop Str, Graaff-Reinet (pick up & drop off) and return via Jansenville, Glenconnor, Uitenhage to Strand Str, Port Elizabeth.
- 7.1.1.1 Norwich (Nelson Mandela Rural) (Origin), Alicedale (Destination) ecbrcwd209(3209UM31000C10045608)From Norwich Taxi Rank into Strand Str into Victoria Quay into Manchester Str, Into Govan Mbeki Ave onto N2 via Colchester (drop off & pick up) onto N10 via Paterson rank (pick up & drop off) proceed to Alicedale taxi rank (drop off & pick up) and return via the same route.

1) AOECWDLB1151	2) MANDISA MATA 6706280641081	3) 10 CROUSE S	TREET, VALENCIA, ADDO, 6105 PORT
87		ELIZABETH UN	ICEDO SERVICE TAXI ASSOCIATION
not available	New OL	5) 1 x 15 (Seating)
6) PORT ELIZABETH	I UNCEDO SERVICE TAXI ASSOCIATION	Gazette Number:	GGECWD241 (30 Jan 2016)
P.O. Box 145, Mai	n street, Port Elizabeth, 6001		

7.1.) Proposed List of Routes

7.1.1.) Minibus taxi-type service

- 7.1.1.1. Port Elizabeth (Origin), Port Elizabeth (Destination) ecbrcwd428(3100NP3100NP00045875)From NU2 taxi rank, Motherwell turn into Ngonyama Rd, then into Maku Rd into Addo Rd into NU2, turn left to city off ramp M4 to Sidon Str into Darling Str into Govan Mbeki Ave, turn into Cawood Str, North End and return via the same route.
- 7.1.1.2. Port Elizabeth (Origin), Uitenhage (Destination) ecbrcwd429(3100NP3100L900045876)From Njoli Square taxi rank,

Kwazakhele up Daku Rd, into Struandale Rd into Spondo Str into Uitenhage Rd via Despatch then join Algoa Rd turn into Drostdy Str into Constitution Rd taxi rank, Uitenhage and return via Kwamagxaki Ralo Str then Koyana Str into Njoli Rd to Njoli Square taxi rank.

- 7.1.1.3. Port Elizabeth (Origin), Port Elizabeth (Destination) ecbrcwd433(3100NP3100NP00045881)From Ngonyama taxi rank, Motherwell into Ngonyama Rd into Maku Rd into Addo Rd onto the N2 turn left to Kempston Rd off ramp up CJ Langenhoven Rd into Cape Rd into William Moffett Rd into Buffelsfontein Rd proceed till end of the Road at the Chinese Shop (Mount Pleasant) and return via the same route.
- 7.1.1.4. Port Elizabeth (Origin), Port Elizabeth (Destination) ecbrcwd434(3100NP3100NP00045883)From Ngonyama taxi rank, Motherwell into Ngonyama Rd into Maku Rd into Addo Rd onto the N2 turn left to city off ramp M4 turn left to Humewood then into University Rd proceed to UPE Entrance, Summerstrand (drop off only) and return via the same route.
- 7.1.1.5. Port Elizabeth (Origin), Port Elizabeth (Destination) ecbrcwd435(3100NP3100NP00045884)From Ngonyama taxi rank, Motherwell into Ngonyama Rd into Maku Rd into Addo Rd onto the N2 turn left to Kempston Rd off ramp up CJ Langenhoven Rd turn left to Greenacres Shopping Complex taxi rank and return via the same Route
- 7.1.1.6. Njoli Square (Nelson Mandela Rural) (Origin), Khayelitsha (Khayelitsha) (Destination) ecbrcwd443(3209UO4200P910045899)From Njoli taxi rank, Kwazakhele alond Daku Rd, into Struandale Rd, into Ntshekisa Rd, into Uitenhage Rd onto the N2, via Humansdorp, via Plettenberg Bay, Skosana taxi rank, (drop off & pick up) via Knysna, Nelson Str taxi rank (drop off & pick up) via George, Cradock Str taxi rank (drop off & pick up) via Mosselbay, Bill Jeffrey Dr taxi rank (drop off & pick up) via Riversdale, via Riviersonderend, via Swellendam, via Caledon, via Grabouw via Somerset West proceed to the Khayelitsha taxi rank, Cape Town (drop off & pick up) and return via the same route.
- 7.1.1.7. Njoli Square (Nelson Mandela Rural) (Origin), Johannesburg Other (Johannesburg South) (Destination) ecbrcwd444(3209UO12059J10045901)From Njoli taxi rank, Kwazakhele down Daku Rd then onto the M17 into Addo Rd onto the N2 Freeway, then onto the R67 via Whittlesea taxi rank (drop off & pick up) via Queenstown, turn onto the N6 via Aliwal North, via Rouxville, via Smithfield, via Reddersburg, via Bloemfontein, via Kroonstad, via Ventersburg then proceed to the Park Station taxi rank, Johannesburg (drop off & pick up) and return via Colesburg, onto the N9, via Noupoort, via Middelburg, via Cradock then onto the N10 via Cookhouse, via Paterson, onto the N2, into Addo Rd, onto M17 then into Daku Rd to Njoli taxi rank, Kwazakhele, Port Elizabeth.
- 7.1.1.8. Njoli Square (Nelson Mandela Rural) (Origin), Umtata (Destination) ecbrcwd448(3209UO3100L110045905)From Njoli taxi rank, Kwazakhele down Daku Rd then onto the M17 into Addo Rd onto the N2 via Grahamstown, Raglan Str taxi rank (drop off & pick up) via Peddie taxi rank (drop off & pick up) via King William's Town, Market Square taxi rank (drop off & pick up) via Komga via Butterworth, Grubb Str taxi rank (drop off & pick up) then via Idutywa to Eagle Str taxi rank, Umtata (drop off & pick up) and return via the same route.

1) AOECWDLB1151 2) C.W Potgieter 5507315040088 98	 26 Amelia Str., Gelvan Park, Port Elizabeth, 6020 East Cape Long Distance Taxi Association
4) not available New OL	5) 1 x 15 (Seating)
 East Cape Long Distance Taxi Association 14 Yew Street, Sanctor, Port Elizabeth, 6020 	Gazette Number: GGECWD241 (30 Jan 2016)

7.1.) Proposed List of Routes

- 7.1.1.1. Korsten (Nelson Mandela Rural) (Origin), Timothy Valley (Port Elizabeth) (Destination) ecbrcwd075(3200CY320AGE00045433)From taxi rank in Claire Str, Korsten into Cottrell Str into Durban or Standford Rd Straight to Cleary Park taxi rank through Salsoneville into Rensburg Str, Arcadia into Soudien Rd into William Slabbert Dr, Bloemendal to Timothy Valley (Ext 21) and return via the same route.
- 7.1.1.2. Korsten (Nelson Mandela Rural) (Origin), Bethelsdorp (Nelson Mandela Rural) (Destination) ecbrcwd078(3200CY32007C00045436)From taxi rank in Claire Str, Korsten into Cottrell Str into Durban Rd or Standford Rd straight to Cleary Park Taxi Rank into Rensburg Street into Soudien Rd into Akeer Str into Lawrence Erasmus Dr to Ext. 27/28/29/31/32/33/34 into Rensburg Str into Barberry Dr into Velocia Dr into Strelitzia Str into Barberry Dr into Pincushion Str into Rensburg Str into Butterlilly into Barberry Dr into Rensburg Str and return via the same route.
- 7.1.1.3. Korsten (Nelson Mandela Rural) (Origin), Greenacres (Nelson Mandela Rural) (Destination) ecbrcwd080(3200CY3209PF00045438)From taxi rank in Claire Str, Korsten into Cottrell Str into Durban Rd into C.J. Langenhoven Dr into Ring Rd into Greenacres taxi rank and return via the same route.
- 7.1.1.4. Norwich (Nelson Mandela Rural) (Origin), Greenacres (Nelson Mandela Rural) (Destination) ecbrcwd083(3209UM3209PF00045441)From Norwich taxi rank into Strand Str into Grace Str into Govan Mbeki Ave into Whites Rd into Western Rd into Rink Str or around Park Dr and into Rink Str into Cape Rd or straight into Westbourne Rd into Buckingham Rd or from Cape Rd into Albany Rd and into Buckingham Rd into Mount Rd into Cape Rd into Conningham Rd into Norvic Lane and into Rochelle Rd into Pimlicko Str into Ring Rd into Greenacres Taxi Rank and

^{7.1.1.)} Minibus taxi-type service

return via the same route.

- 7.1.1.5. Norwich (Nelson Mandela Rural) (Origin), Timothy Valley (Port Elizabeth) (Destination) ecbrcwd084(3209UM320AGE00045445)From Norwich taxi rank into Strand Str into Holland Str pass Griffen Str taxi rank into Govan Mbeki Ave onto N2 freeway untill Standford Rd offramp into Standford Rd to Cleary Park taxi rank through Salsoneville into Rensburg Str, Arcadia into Soudien Rd into William Slabbert Dr, Bloemendal to Timothy Valley (Ext 21) and return via the same route.
- 7.1.1.6. Norwich (Nelson Mandela Rural) (Origin), Timothy Valley (Port Elizabeth) (Destination) ecbrcwd085(3209UM320AGE00045446)From Norwich taxi rank into Strand Str into Russell Rd into Govan Mbeki Ave into Theale Str into Fettes Rd into Harrower Rd into Cottrell Str into Highfield Rd into Ablett Str into Standford Rd (or alternatively from Govan Mbeki Ave into Uitenhage Rd into Kempston Rd into Standford Rd) into Aubrey Str into Beetlestone Rd into Kobus Rd into Gail Rd into Helenvale terminus into Standford Rd to Cleary Park taxi rank through Salsoneville into Rensburg Str, Arcadia into Soudien Rd into William Slabbert Dr, Bloemendal to Timothy Valley (Ext 21) and return via the same route.

3) 7 MAJOLA STREET, KWANOBUHLE, UITENHAGE,

6242 UITENHAGE UNCEDO SERVICE TAXI

Gazette Number: GGECWD241 (30 Jan 2016)

ASSOCIATION

5) 1 x 15 (Seating)

- 1) AOECWDLB1152 2) Q.N. DLALA 4803010588088 29
- 4) not available New OL
- 6) UITENHAGE UNCEDO SERVICE TAXI ASSOCIATION PO BOX 1384, UITENHAGE, UITENHAGE, 6230
- 7.1.) Proposed List of Routes
- 7.1.1.) Minibus taxi-type service
- 7.1.1.1. Uitenhage (Origin), Uitenhage (Via Point 1), Uitenhage (Destination) ecbrcwd457(3100L93100L900045915)From Constitution Str taxi rank, into Drostdy Str into Durban Str into Magennis Str into Melbrookes Str into Matanzima Rd into Jabavu Str into Mabandla Rd into Hopa Str into Bucwa Str into Philmon Kona Str into Zolile Nogcazi into Douz Str into Triza Str back to Zolile Nogcazi Str into Philmon Kona Str into Fundam Str into Bucwa Str into Bantom Str into Mabandla Rd into Matanzima Rd, Melbrookes Ave, into Magennis Str, Durban Str, Drostdy Str back to Constitution Str taxi rank.
- 7.1.1.2. Uitenhage (Origin), Uitenhage (Destination) ecbrcwd458(3100L93100L900045916)From Constitution Str taxi rank, into Drostdy Str across Durban Str into Magennis Str into Melbrookes Str into Matanzima Rd, into Ponana Tini Rd, into Pityana Str into Dlala Str into Mtyingizane Str into Kinikini Str into Mondile Str into Philani Ntsika Str into Ngeyakhe Str into 1st Ave into 2nd Ave, into Ngeyakhe Str into Philani Ntsika Str, right into Lawrence Vinqi Str and return via the same route.
- 7.1.1.3. Uitenhage (Origin), Uitenhage (Destination) ecbrcwd459(3100L93100L900045917)From Constitution Str taxi rank, into Drostdy Str into Durban Rd, into Magennis Str into Melbrookes Str into Matanzima Rd, into Ponana Tini Rd, into Tize Str into Ponana Tini Rd, into Lawrence Vinqi Str into Cushe Str into Matomela Str into Tenth Ave stop at Ntili Str and return into Tenth Ave into Lawrence Vinqi Str into Ponana Tini Rd, and return to Constitution Str taxi rank via Matanzima Rd, Melbrookes Str, Magennis Str, Durban Str and Drostdy Str.
- 7.1.1.4. Uitenhage (Origin), Uitenhage (Destination) ecbrcwd460(3100L93100L900045918)From Constitution Str taxi rank, into Drostdy Str into Durban Str turn into Gibbon Str turn to Dover Ave into Van Rooyen Str into Carl Vianey Str into McCarthy Str into Bloekom Str into Chestnut Str onto Acacia Str into Pappegaai Str into Patrys Str into Muscovey Str into Lovebird Str left into Kamesh Rd, into Lapland into Tuna Str into Kamesh Rd and return via the same route. OR

Return from Tuna Str Circle, straight into Kamesh Str, into Lanner Str turn into Acacia Str, into Tired Rd, into Malad Str into Seagull Str into Plover Str into Rosedale Dr, into Acacia Str into Kamesh Str, straight into Caledon Str, turn into Bird Str into Johan Cronje Square through Rich Str and return to Constitution Str taxi rank.

- 7.1.1.5. Uitenhage (Origin), Uitenhage (Destination) ecbrcwd461(3100L93100L900045919)From Constitution Str taxi rank, turn left into Upper Drostdy Str into Constitution Str, into Chase Str, into Caledon Str, straight into Kamesh Str, into Bloekom Str, into Chestnut Str, into Acacia Str, into Pappegaai Str, into Patrys Str, into Muscovey Str, on to Lovebird Str, into Kamesh Str, over the bridge into Lapland, into Tuna Str and stop at Tuna Circle and return via the same route to Constitution Str taxi rank.
- 7.1.1.6. Uitenhage (Origin), Korsten (Nelson Mandela Rural) (Destination) ecbrcwd462(3100L93200CY00045921)ROUTE 1 From Constitution Str taxi rank, Uitenhage into upper Drostdy Str, into Caledon Str, proceed to Union Rd and join Old Uitenhage Rd, into Algoa Rd into Commercial Rd into upper Kempston Rd into Stanford Rd into Berg Str Square taxi rank, Korsten (pick up & drop off)and return past Livingstone Hospital, right into Chase Str into Algoa Rd and into old Uitenhage Rd to Constitution Str taxi rank, Uitenhage.

ROUTE 2

From Constitution Str taxi rank, Uitenhage into upper Drostdy Str into Caledon Str proceed to Union Rd and join old Uitenhage Rd into Algoa Rd into Chase Rd, into Keeton Str, into Lindsay Rd, into Stanford Rd, into Jackson Str,

into Durban Rd, down Cottrell Str into Stanford Rd and turn into Berg Str Square taxi rank, Korsten (pick up & drop off) and return via Kempston Rd into Commercial Rd onto Uitenhage Rd, into Despatch Main Rd into Durban Rd into Drostdy and proceed to Constitution Str taxi rank, Uitenhage.

ROUTE 3

From Constitution Str taxi rank, Uitenhage into Ralo Str (Kwamagxaki) into Koyana Str turn left at Njoli Square and proceed with upper Daku Rd into Struandale Rd proceed into Spondo Str, into Algoa Rd down Chase Str into Stanford Rd proceed and turn into Newell Str into Durban Rd down Cottrell Str into Stanford Rd to Berg Str Square taxi rank, Korsten (pick up & drop off) and return via the same route.

7.1.1.7. Uitenhage (Origin), Motherwell (Nelson Mandela Rural) (Destination) - ecbrcwd463(3100L93200JS00045922)ROUTE 1 From Constitution Taxi Rank, Uitenhage into Constitution Rd, into Chase Str, into Caledon Str, into Van der Stel Str, into Daniel Pienaar, into Amanzi Estate, back to Coega Rd, into Addo Rd, into Maku Rd, into Ngonyama Rd, straight to Edolweni taxi rank, Motherwell (pick up & drop off) and return via the same route.

ROUTE 2

From Constitution Taxi Rank, Uitenhage into Constitution Rd, into Upper Drostdy, into Caledon Str, down Union to R333, into R20, into Coega Rd, into Addo Rd, into Maku Rd, into Ngonyama Rd, straight to Edolweni taxi rank, Motherwell (pick up & drop off) and return via the same route.

7.1.1.8. Uitenhage (Origin), Addo (Sunday's River Valley Rural) (Destination) - ecbrcwd464(3100L932006B10045923)ROUTE 1 From Constitution Str Taxi Rank, Uitenhage into Constitution Rd, into Chase Str into Caldedon Str, into Van Der Stel Str, into Daniel Pienaar, into Amanzi Estate, back to Coega Rd, into Addo Rd, into Maku Rd, into Ngonyama Rd, into Nomathamsanga Rd to Addo Taxi Rank, Addo (pick up & drop off) and return via the same route.

ROUTE 2

From Constitution Str Taxi Rank, Uitenhage into Constitution Rd, into Upper Drostdy, into Caledon Str down Union to R333 into R20, into Coega Rd, into Addo Rd into Maku Rd, into Ngonyama Rd into Nomathamsanqa Rd, to Addo Taxi Rank, Addo (pick up & drop off) and return via the same route.

- 7.1.1.9. Uitenhage (Origin), Mdantsane (East London) (Destination) ecbrcwd465(3100L93204IW10045925)From Kwamboya taxi rank, Kwanobuhle, into Mabandla Rd into Matanzima Rd, into Melbrookes Ave into Coega Rd onto N2 to Makanas Kop Taxi rank, Raglan Rd, Grahamstown (pick up & drop off), via Peddie to Cathcart Str taxi rank, King William's Town (drop off), via Berlin, Fort Jackson to Uncedo Highway Taxi Rank, Mdantsane, East London (pick up & drop off) and return via the same route.
- 7.1.1.1 Uitenhage (Origin), Queenstown (Destination) ecbrcwd466(3100L93100HT10045927)From Kwamboya taxi rank, Kwanobuhle, into Mabandla Rd into Matanzima Rd, into Melbrookes Ave into Coega Rd onto N2 through Patterson, via Zuurberg, via Kommadagga, via Rippon, via Somerset-East, via Cookhouse (Shell Garage)(pick up & drop off) proceed to Uncedo Taxi Rank, Bedford (pick up & drop off), to Uncedo Taxi Rank, Queen Str, Adelaide (pick up & drop off) onto Uncedo Taxi Rank, Campbell Str, Fort Beaufort (pick up & drop off), via Balfour, via Seymour, to Whittle Sea Taxi Rank, (pick up & drop off) to Uncedo Taxi Rank, Somerset Str, Queenstown (drop off) and return via the same route.

7.1.1.1 Uitenhage (Origin), Johannesburg Other (Johannesburg South) (Destination) ecbrcwd467(3100L912059J10045928)ROUTE 1
From Constitution Rd taxi rank, Uitenhage via Paterson via Cookhouse via Bedford via Adelaide via Fort Beaufort
proceed to Seymour to Whittlesea proceed to Queenstown and proceed to Aliwal North to Bloemfontein, proceed with N1
to Kokstad and to Park Station, Johannesburg (drop off) and return via the same route.

ROUTE 2

From Constitution Rd taxi rank, Uitenhage via Jansenville via Graaff-Reinet via Middelburg via Noupoort via Colesburg via Springfontein via Bloemfontein to Kroonstad and to Park Station, Johannesburg (drop off) and return via the same route.

- 7.1.1.1 Uitenhage (Origin), Durban Metro (Destination) ecbrcwd468(3100L921004R10045929)From Constitution Rd taxi rank, Uitenhage via Grahamstown via Peddie via King William's Town via Komga to Butterworth via Umtata go pass Qumbu pass Mount Ayliff via Kokstad via Port Shepstone and to Walmer Hostel, Durban (drop off) and return via the same route.
- 7.1.1.1 Uitenhage (Origin), Khayelitsha (Khayelitsha) (Destination) ecbrcwd469(3100L94200P910045930)From Kwamboya taxi rank, Kwanobuhle into Mabandla Rd into Matanzima Rd into Melbrookes Ave into Magennis Str into Durban Str into Cuyler Str onto Old Cape Rd via Rocklands via JeffreysBay via Hankey via Boskor past Humansdorp (N2) via Plettenberg Bay via Knysna (N2) via Thembalethu taxi rank, George (pick up & drop off) via Mossel Bay via Riversdale via Heidelberg (N2) via Swellendam via Riviersonderend via Caledon via Grabouw (N2) via Somerset West via Strand to Site "C" taxi rank, Khayelitsha, Cape Town (drop off & pick up) and return via the same route.
- 7.1.1.1 Uitenhage (Origin), Graaff-Reinet (Destination) ecbrcwd470(3100L931006B10045931)From Constitution Str taxi rank, Uitenhage into Drostdy Str, into Constitution Str into Market Str into Caledon Str, into Church Str onto Graaff-Reinet Rd, right onto R75 via Kleinpoort, Wolwefontein, Jansenville onto Graaff-Reinet Uncedo taxi rank at Goedals Square (drop off & pick up) and return via the same route.

- 7.1.1.1 Uitenhage (Origin), Steytlerville (Destination) ecbrcwd471(3100L93100K510045933)From Constitution Str taxi rank, Uitenhage into Drostdy Str into Constitution Str into Market Str, into Caledon Str, into Church Str onto Graaff-Reinet Rd, onto R75 via Kleinpoort via Wolwefontein onto R329 via Baroe into Mandela Rd Taxi Rank, Piet Retief Str Steytlerville (drop off & pick up) and return via the same route.
- 7.1.1.1 Uitenhage (Origin), Klipplaat (Destination) ecbrcwd472(3100L931009U10045934)From Constitution Str taxi rank, Uitenhage into Drostdy Str into Constitution Str into Market Str into Caledon Str into Church Str onto Graaff-Reinet Rd, onto R75 via Kleinpoort, Glenconnor, through Wolwefontein onto R329 to Baroe, turn onto gravel Rd to Klipplaat taxi rank (drop off & pick up) and return via the same route.
- 7.1.1.1 Uitenhage (Origin), Willowmore (Destination) ecbrcwd473(3100L93100MR10045935)From Constitution Str taxi rank, Uitenhage into Drostdy Str into Constitution Str into Market Str, into Caledon Str into Church Str onto Graaff-Reinet Rd, onto R75 via Kleinpoort, Glen Connor, Wolwefontein onto R329 to Baroe and onto Steytlerville into Mandela Rd Taxi Rank, Piet Retief Str, Steytlerville (drop off & pick up), into Dam Str tax rank, Willowmore (drop off & pick up) and return via the same route.
- 7.1.1.1 Uitenhage (Origin), Umtata (Destination) ecbrcwd474(3100L93100LI10045937)From Kwamboya taxi rank, Kwanobuhle, down Mabandla Rd, into Matanzima Rd to Melbrookes Ave, into Coega Rd, onto N2 through Grahamstown, via Fort Brown, via Fort Beaufort, via Alice, via Middeldrift to Cathcart Str taxi rank, King William's Town, via Komga to Station Str taxi rank, Butterworth via Idutywa, Mqanduli Main Rd Taxi rank, via Engcobo, via Tsolo to York Rd taxi rank, Umtata (drop off & pick up) and return via the same route.

1) AOECWDLB1152 30	2) P Twani 5709165615080	, ,	J8, Motherwell, Port Elizabeth, 6211 TH UNCEDO SERVICE TAXI
4) not available	New OL	5) 1 x 12 (Seating)	
	HUNCEDO SERVICE TAXI ASSOCIATION n street, Port Elizabeth, 6001	Gazette Number:	GGECWD241 (30 Jan 2016)

7.1.) Proposed List of Routes

7.1.1.) Minibus taxi-type service

- 7.1.1.1. Port Elizabeth (Origin), Port Elizabeth (Destination) ecbrcwd428(3100NP3100NP00045875)From NU2 taxi rank, Motherwell turn into Ngonyama Rd, then into Maku Rd into Addo Rd into NU2, turn left to city off ramp M4 to Sidon Str into Darling Str into Govan Mbeki Ave, turn into Cawood Str, North End and return via the same route.
- 7.1.1.2. Port Elizabeth (Origin), Uitenhage (Destination) ecbrcwd429(3100NP3100L900045876)From Njoli Square taxi rank, Kwazakhele up Daku Rd, into Struandale Rd into Spondo Str into Uitenhage Rd via Despatch then join Algoa Rd turn into Drostdy Str into Constitution Rd taxi rank, Uitenhage and return via Kwamagxaki Ralo Str then Koyana Str into Njoli Rd to Njoli Square taxi rank.
- 7.1.1.3. Port Elizabeth (Origin), Port Elizabeth (Destination) ecbrcwd433(3100NP3100NP00045881)From Ngonyama taxi rank, Motherwell into Ngonyama Rd into Maku Rd into Addo Rd onto the N2 turn left to Kempston Rd off ramp up CJ Langenhoven Rd into Cape Rd into William Moffett Rd into Buffelsfontein Rd proceed till end of the Road at the Chinese Shop (Mount Pleasant) and return via the same route.
- 7.1.1.4. Port Elizabeth (Origin), Port Elizabeth (Destination) ecbrcwd434(3100NP3100NP00045883)From Ngonyama taxi rank, Motherwell into Ngonyama Rd into Maku Rd into Addo Rd onto the N2 turn left to city off ramp M4 turn left to Humewood then into University Rd proceed to UPE Entrance, Summerstrand (drop off only) and return via the same route.
- 7.1.1.5. Port Elizabeth (Origin), Port Elizabeth (Destination) ecbrcwd435(3100NP3100NP00045884)From Ngonyama taxi rank, Motherwell into Ngonyama Rd into Maku Rd into Addo Rd onto the N2 turn left to Kempston Rd off ramp up CJ Langenhoven Rd turn left to Greenacres Shopping Complex taxi rank and return via the same Route
- 7.1.1.6. Njoli Square (Nelson Mandela Rural) (Origin), Khayelitsha (Khayelitsha) (Destination) ecbrcwd443(3209UO4200P910045899)From Njoli taxi rank, Kwazakhele alond Daku Rd, into Struandale Rd, into Ntshekisa Rd, into Uitenhage Rd onto the N2, via Humansdorp, via Plettenberg Bay, Skosana taxi rank, (drop off & pick up) via Knysna, Nelson Str taxi rank (drop off & pick up) via George, Cradock Str taxi rank (drop off & pick up) via Mosselbay, Bill Jeffrey Dr taxi rank (drop off & pick up) via Riversdale, via Riviersonderend, via Swellendam, via Caledon, via Grabouw via Somerset West proceed to the Khayelitsha taxi rank, Cape Town (drop off & pick up) and return via the same route.
- 7.1.1.7. Njoli Square (Nelson Mandela Rural) (Origin), Johannesburg Other (Johannesburg South) (Destination) ecbrcwd444(3209UO12059J10045901)From Njoli taxi rank, Kwazakhele down Daku Rd then onto the M17 into Addo Rd onto the N2 Freeway, then onto the R67 via Whittlesea taxi rank (drop off & pick up) via Queenstown, turn onto the N6 via Aliwal North, via Rouxville, via Smithfield, via Reddersburg, via Bloemfontein, via Kroonstad, via Ventersburg then proceed to the Park Station taxi rank, Johannesburg (drop off & pick up) and return via Colesburg, onto the N9, via Noupoort, via Middelburg, via Cradock then onto the N10 via Cookhouse, via Paterson, onto the N2, into Addo Rd, onto

M17 then into Daku Rd to Njoli taxi rank, Kwazakhele, Port Elizabeth.

7.1.1.8. Njoli Square (Nelson Mandela Rural) (Origin), Umtata (Destination) - ecbrcwd448(3209UO3100L110045905)From Njoli taxi rank, Kwazakhele down Daku Rd then onto the M17 into Addo Rd onto the N2 via Grahamstown, Raglan Str taxi rank (drop off & pick up) via Peddie taxi rank (drop off & pick up) via King William's Town, Market Square taxi rank (drop off & pick up) via Komga via Butterworth, Grubb Str taxi rank (drop off & pick up) then via Idutywa to Eagle Str taxi rank, Umtata (drop off & pick up) and return via the same route.

 AOECWDLB1152 2) ALAN FOGARTY'S HOLIDAY SERVIC 33 AND TOURS 200515064023 4) not available New OL 6) 	 E39 30 BIRD STREET, CENTRAL, PORT ELIZABETH, 6001 5) 1 x 8 (Seating) Gazette Number: GGECWD241 (30 Jan 2016)
7.1.) Proposed List of Routes7.1.1.) Tourist service	
(
1) AOECWDLB1152 2) Andile Austin Andries 7701275771083 34	 20 Kiva Street, Kwa-Nobuhle, Uitenhage, 6242 UITENHAGE UNCEDO SERVICE TAXI ASSOCIATION
4) not available New OL	5) 1 x 13 (Seating)
6) UITENHAGE UNCEDO SERVICE TAXI ASSOCIATION PO BOX 1384, UITENHAGE, UITENHAGE, 6230	Gazette Number: GGECWD241 (30 Jan 2016)

7.1.) Proposed List of Routes

7.1.1.) Minibus taxi-type service

- 7.1.1.1. Uitenhage (Origin), Uitenhage (Via Point 1), Uitenhage (Destination) ecbrcwd457(3100L93100L900045915)From Constitution Str taxi rank, into Drostdy Str into Durban Str into Magennis Str into Melbrookes Str into Matanzima Rd into Jabavu Str into Mabandla Rd into Hopa Str into Bucwa Str into Philmon Kona Str into Zolile Nogcazi into Douz Str into Triza Str back to Zolile Nogcazi Str into Philmon Kona Str into Fundam Str into Bucwa Str into Bantom Str into Mabandla Rd into Matanzima Rd, Melbrookes Ave, into Magennis Str, Durban Str, Drostdy Str back to Constitution Str taxi rank.
- 7.1.1.2. Uitenhage (Origin), Uitenhage (Destination) ecbrcwd458(3100L93100L900045916)From Constitution Str taxi rank, into Drostdy Str across Durban Str into Magennis Str into Melbrookes Str into Matanzima Rd, into Ponana Tini Rd, into Pityana Str into Dlala Str into Mtyingizane Str into Kinikini Str into Mondile Str into Philani Ntsika Str into Ngeyakhe Str into 1st Ave into 2nd Ave, into Ngeyakhe Str into Philani Ntsika Str, right into Lawrence Vinqi Str and return via the same route.
- 7.1.1.3. Uitenhage (Origin), Uitenhage (Destination) ecbrcwd459(3100L93100L900045917)From Constitution Str taxi rank, into Drostdy Str into Durban Rd, into Magennis Str into Melbrookes Str into Matanzima Rd, into Ponana Tini Rd, into Tize Str into Ponana Tini Rd, into Lawrence Vinqi Str into Cushe Str into Matomela Str into Tenth Ave stop at Ntili Str and return into Tenth Ave into Lawrence Vinqi Str into Ponana Tini Rd, and return to Constitution Str taxi rank via Matanzima Rd, Melbrookes Str, Magennis Str, Durban Str and Drostdy Str.
- 7.1.1.4. Uitenhage (Origin), Uitenhage (Destination) ecbrcwd460(3100L93100L900045918)From Constitution Str taxi rank, into Drostdy Str into Durban Str turn into Gibbon Str turn to Dover Ave into Van Rooyen Str into Carl Vianey Str into McCarthy Str into Bloekom Str into Chestnut Str onto Acacia Str into Pappegaai Str into Patrys Str into Muscovey Str into Lovebird Str left into Kamesh Rd, into Lapland into Tuna Str into Kamesh Rd and return via the same route. OR

Return from Tuna Str Circle, straight into Kamesh Str, into Lanner Str turn into Acacia Str, into Tired Rd, into Malad Str into Seagull Str into Plover Str into Rosedale Dr, into Acacia Str into Kamesh Str, straight into Caledon Str, turn into Bird Str into Johan Cronje Square through Rich Str and return to Constitution Str taxi rank.

- 7.1.1.5. Uitenhage (Origin), Uitenhage (Destination) ecbrcwd461(3100L93100L900045919)From Constitution Str taxi rank, turn left into Upper Drostdy Str into Constitution Str, into Chase Str, into Caledon Str, straight into Kamesh Str, into Bloekom Str, into Chestnut Str, into Acacia Str, into Pappegaai Str, into Patrys Str, into Muscovey Str, on to Lovebird Str, into Kamesh Str, over the bridge into Lapland, into Tuna Str and stop at Tuna Circle and return via the same route to Constitution Str taxi rank.
- 7.1.1.6. Uitenhage (Origin), Korsten (Nelson Mandela Rural) (Destination) ecbrcwd462(3100L93200CY00045921)ROUTE 1 From Constitution Str taxi rank, Uitenhage into upper Drostdy Str, into Caledon Str, proceed to Union Rd and join Old

Uitenhage Rd, into Algoa Rd into Commercial Rd into upper Kempston Rd into Stanford Rd into Berg Str Square taxi rank, Korsten (pick up & drop off)and return past Livingstone Hospital, right into Chase Str into Algoa Rd and into old Uitenhage Rd to Constitution Str taxi rank, Uitenhage.

ROUTE 2

From Constitution Str taxi rank, Uitenhage into upper Drostdy Str into Caledon Str proceed to Union Rd and join old Uitenhage Rd into Algoa Rd into Chase Rd, into Keeton Str, into Lindsay Rd, into Stanford Rd, into Jackson Str, into Durban Rd, down Cottrell Str into Stanford Rd and turn into Berg Str Square taxi rank, Korsten (pick up & drop off) and return via Kempston Rd into Commercial Rd onto Uitenhage Rd, into Despatch Main Rd into Durban Rd into Drostdy and proceed to Constitution Str taxi rank, Uitenhage.

ROUTE 3

From Constitution Str taxi rank, Uitenhage into Ralo Str (Kwamagxaki) into Koyana Str turn left at Njoli Square and proceed with upper Daku Rd into Struandale Rd proceed into Spondo Str, into Algoa Rd down Chase Str into Stanford Rd proceed and turn into Newell Str into Durban Rd down Cottrell Str into Stanford Rd to Berg Str Square taxi rank, Korsten (pick up & drop off) and return via the same route.

7.1.1.7. Uitenhage (Origin), Motherwell (Nelson Mandela Rural) (Destination) - ecbrcwd463(3100L93200JS00045922)ROUTE 1 From Constitution Taxi Rank, Uitenhage into Constitution Rd, into Chase Str, into Caledon Str, into Van der Stel Str, into Daniel Pienaar, into Amanzi Estate, back to Coega Rd, into Addo Rd, into Maku Rd, into Ngonyama Rd, straight to Edolweni taxi rank, Motherwell (pick up & drop off) and return via the same route.

ROUTE 2

From Constitution Taxi Rank, Uitenhage into Constitution Rd, into Upper Drostdy, into Caledon Str, down Union to R333, into R20, into Coega Rd, into Addo Rd, into Maku Rd, into Ngonyama Rd, straight to Edolweni taxi rank, Motherwell (pick up & drop off) and return via the same route.

7.1.1.8. Uitenhage (Origin), Addo (Sunday's River Valley Rural) (Destination) - ecbrcwd464(3100L932006B10045923)ROUTE 1 From Constitution Str Taxi Rank, Uitenhage into Constitution Rd, into Chase Str into Caldedon Str, into Van Der Stel Str, into Daniel Pienaar, into Amanzi Estate, back to Coega Rd, into Addo Rd, into Maku Rd, into Ngonyama Rd, into Nomathamsanqa Rd to Addo Taxi Rank, Addo (pick up & drop off) and return via the same route.

ROUTE 2

From Constitution Str Taxi Rank, Uitenhage into Constitution Rd, into Upper Drostdy, into Caledon Str down Union to R333 into R20, into Coega Rd, into Addo Rd into Maku Rd, into Ngonyama Rd into Nomathamsanqa Rd, to Addo Taxi Rank, Addo (pick up & drop off) and return via the same route.

- 7.1.1.9. Uitenhage (Origin), Mdantsane (East London) (Destination) ecbrcwd465(3100L93204IW10045925)From Kwamboya taxi rank, Kwanobuhle, into Mabandla Rd into Matanzima Rd, into Melbrookes Ave into Coega Rd onto N2 to Makanas Kop Taxi rank, Raglan Rd, Grahamstown (pick up & drop off), via Peddie to Cathcart Str taxi rank, King William's Town (drop off), via Berlin, Fort Jackson to Uncedo Highway Taxi Rank, Mdantsane, East London (pick up & drop off) and return via the same route.
- 7.1.1.1 Uitenhage (Origin), Queenstown (Destination) ecbrcwd466(3100L93100HT10045927)From Kwamboya taxi rank, Kwanobuhle, into Mabandla Rd into Matanzima Rd, into Melbrookes Ave into Coega Rd onto N2 through Patterson, via Zuurberg, via Kommadagga, via Rippon, via Somerset-East, via Cookhouse (Shell Garage)(pick up & drop off) proceed to Uncedo Taxi Rank, Bedford (pick up & drop off), to Uncedo Taxi Rank, Queen Str, Adelaide (pick up & drop off) onto Uncedo Taxi Rank, Campbell Str, Fort Beaufort (pick up & drop off), via Balfour, via Seymour, to Whittle Sea Taxi Rank, (pick up & drop off) to Uncedo Taxi Rank, Somerset Str, Queenstown (drop off) and return via the same route.

7.1.1.1 Uitenhage (Origin), Johannesburg Other (Johannesburg South) (Destination) ecbrcwd467(3100L912059J10045928)ROUTE 1 From Constitution Rd taxi rank, Uitenhage via Paterson via Cookhouse via Bedford via Adelaide via Fort Beaufort proceed to Seymour to Whittlesea proceed to Queenstown and proceed to Aliwal North to Bloemfontein, proceed with N1 to Kokstad and to Park Station, Johannesburg (drop off) and return via the same route.

ROUTE 2

From Constitution Rd taxi rank, Uitenhage via Jansenville via Graaff-Reinet via Middelburg via Noupoort via Colesburg via Springfontein via Bloemfontein to Kroonstad and to Park Station, Johannesburg (drop off) and return via the same route.

- 7.1.1.1 Uitenhage (Origin), Durban Metro (Destination) ecbrcwd468(3100L921004R10045929)From Constitution Rd taxi rank, Uitenhage via Grahamstown via Peddie via King William's Town via Komga to Butterworth via Umtata go pass Qumbu pass Mount Ayliff via Kokstad via Port Shepstone and to Walmer Hostel, Durban (drop off) and return via the same route.
- 7.1.1.1 Uitenhage (Origin), Khayelitsha (Khayelitsha) (Destination) ecbrcwd469(3100L94200P910045930)From Kwamboya taxi rank, Kwanobuhle into Mabandla Rd into Matanzima Rd into Melbrookes Ave into Magennis Str into Durban Str into Cuyler Str onto Old Cape Rd via Rocklands via JeffreysBay via Hankey via Boskor past Humansdorp (N2) via Plettenberg Bay via Knysna (N2) via Thembalethu taxi rank, George (pick up & drop off) via Mossel Bay via Riversdale via Heidelberg (N2) via Swellendam via Riviersonderend via Caledon via Grabouw (N2) via Somerset West via Strand to

Site "C" taxi rank, Khayelitsha, Cape Town (drop off & pick up) and return via the same route.

- 7.1.1.1 Uitenhage (Origin), Graaff-Reinet (Destination) ecbrcwd470(3100L931006B10045931)From Constitution Str taxi rank, Uitenhage into Drostdy Str, into Constitution Str into Market Str into Caledon Str, into Church Str onto Graaff-Reinet Rd, right onto R75 via Kleinpoort, Wolwefontein, Jansenville onto Graaff-Reinet Uncedo taxi rank at Goedals Square (drop off & pick up) and return via the same route.
- 7.1.1.1 Uitenhage (Origin), Steytlerville (Destination) ecbrcwd471(3100L93100K510045933)From Constitution Str taxi rank, Uitenhage into Drostdy Str into Constitution Str into Market Str, into Caledon Str, into Church Str onto Graaff-Reinet Rd, onto R75 via Kleinpoort via Wolwefontein onto R329 via Baroe into Mandela Rd Taxi Rank, Piet Retief Str Steytlerville (drop off & pick up) and return via the same route.
- 7.1.1.1 Uitenhage (Origin), Klipplaat (Destination) ecbrcwd472(3100L931009U10045934)From Constitution Str taxi rank, Uitenhage into Drostdy Str into Constitution Str into Market Str into Caledon Str into Church Str onto Graaff-Reinet Rd, onto R75 via Kleinpoort, Glenconnor, through Wolwefontein onto R329 to Baroe, turn onto gravel Rd to Klipplaat taxi rank (drop off & pick up) and return via the same route.
- 7.1.1.1 Uitenhage (Origin), Willowmore (Destination) ecbrcwd473(3100L93100MR10045935)From Constitution Str taxi rank, Uitenhage into Drostdy Str into Constitution Str into Market Str, into Caledon Str into Church Str onto Graaff-Reinet Rd, onto R75 via Kleinpoort, Glen Connor, Wolwefontein onto R329 to Baroe and onto Steytlerville into Mandela Rd Taxi Rank, Piet Retief Str, Steytlerville (drop off & pick up), into Dam Str tax rank, Willowmore (drop off & pick up) and return via the same route.
- 7.1.1.1 Uitenhage (Origin), Umtata (Destination) ecbrcwd474(3100L93100LI10045937)From Kwamboya taxi rank, Kwanobuhle, down Mabandla Rd, into Matanzima Rd to Melbrookes Ave, into Coega Rd, onto N2 through Grahamstown, via Fort Brown, via Fort Beaufort, via Alice, via Middeldrift to Cathcart Str taxi rank, King William's Town, via Komga to Station Str taxi rank, Butterworth via Idutywa, Mqanduli Main Rd Taxi rank, via Engcobo, via Tsolo to York Rd taxi rank, Umtata (drop off & pick up) and return via the same route.

1) AOECWDLB115 36	2 2) ALAN FOGARTY'S HOLIDAY SERVIC AND TOURS 200515064023	2E39) 30 BIRD STREE 6001	ET, CENTRAL, PORT ELIZABETH,
not available	New OL	5) 1 x 7 (Seating)	
6)		Gazette Number:	GGECWD241 (30 Jan 2016)
7.1.) Proposed List	of Routes		
7.1.1.) Tourist serv	ice		
ELIZABET ECBRCWI	eration - FROM POINTS SITUATED WITHIN H TO POINTS SITUATED WITHIN THE REF DTOUR001(ECECBRCWDTOUR0128654)FF DLITAN AREA OF PORT ELIZABETH TO PC JRN.	PUBLIC OF SOUTH A	AFRICA AND RETURN TED WITHIN THE NELSON MANDELA
 1) AOECWDLB115 49	2 2) E W Blauw 5206115277087	ELIZABETH, 60	Street, Rowallan Park, PORT 01 PORT ELIZABETH AND XI ASSOCIATION
4) not available	New OL	5) 1 x 15 (Seating)	
	TH AND DISTRICTS TAXI ASSOCIATION OUSE, MAIN STREET, PORT ELIZABETH,	Gazette Number:	GGECWD241 (30 Jan 2016)
7.1.) Proposed List	of Routes		
7.1.1.) Minibus tax	i-type service		
ecbrcwd02	.1.1. Njoli Square (Nelson Mandela Rural) (Origin), Griffin Street Taxi Rank (Port Elizabeth) (Destination) - ecbrcwd021(3209UO320AG900045298)From Njoli Square, Kwazakhele along Njoli Rd into Ntshekisa Str into Commercial Rd,		
Ave onto S	eki Ave to Griffen Str Taxi Rank and return vi Settlers Freeway into Burman Road into Old C Rd into Ngesi str into Ntshekisa Rd into Njoli	Grahamstown Rd into	Ferguson
ecbrcwd02	re (Nelson Mandela Rural) (Origin), Korsten (2(3209UO3200CY00045299)From Njoli Squ n Str into Lindsay Rd into Standford Rd into E	are, Kwazakhele alo	ng Njoli Rd into Ntshekisa Str into Chase Str
7.1.1.3. KwaNoxolo	o (Nelson Mandela Rural) (Origin), Griffin Stre	eet Taxi Rank (Port E	Elizabeth) (Destination) -

ecbrcwd032(320079320AG900045309)From KwaNoxolo Township taxi rank into old Uitenhage Rd through Kleinskool, Main Rd, Missionvale into Uitenhage Rd into Commercial Rd, into Govan Mbeki Ave into Griffen Str taxi rank and return via Holland str onto Settlers Freeway into Commercial Rd into Uitenhage Rd, Main Rd, Missionvale, Kleinskool to KwaNoxolo taxi rank.

- 7.1.1.4. XHAMA (Motherwell) (Origin), Griffin Street Taxi Rank (Port Elizabeth) (Destination) ecbrcwd040(3328W2320AG900045340)From Xhama Str taxi rank, NU12, Motherwell into Nkcembe str into Ngedle str into Addo rd onto N2 Freeway (Settlers) via Russell rd to Griffen str taxi rank and return via the same route.
- 7.1.1.5. MKWENKWE (KwaDwesi) (Origin), Griffin Street Taxi Rank (Port Elizabeth) (Destination) ecbrcwd046(332EVB320AG900045349)From Mkwenkwe str taxi rank, Kwadwesi along Mkwenkwe str cross Uitenhage rd into Ralo str into Bethelsdorp rd into Uitenhage rd into Commercial rd into Govan Mbeki Ave into Griffen str taxi rank and return via the same route.
- 7.1.1.6. Griffin Street Taxi Rank (Port Elizabeth) (Origin), East London (Destination) ecbrcwd055(320AG931004U10045358)From Griffen Str taxi rank Holland Str into Govan Mbeki Avenue onto Settlers Freeway, N2 north via Colchester, via Grahamstown, via Beaufort Street taxi rank (drop off) via Peddie taxi rank (drop off) to Cathcart Str taxi rank, King William's Town (pick up & drop off) proceed onto N2 to Mdantsane, Qumza High Way taxi rank, East London (pick up & drop off) and return via the same route.
- 7.1.1.7. Griffin Street Taxi Rank (Port Elizabeth) (Origin), Humansdorp (Destination) ecbrcwd062(320AG931008810045366)From Griffin Str taxi rank Holland Str into Govan Mbeki Ave onto Settlers Freeway, onto N2 via R330 to Hankey Main Rd taxi rank (pick up & drop off) proceed R330 to Meerblock taxi rank, Jeffreys Bay (pick up & drop off) back onto R330 onto R102 to Humansdorp taxi rank (pick up & drop off) and return via R102 onto N2 to Griffen Str taxi rank, Port Elizabeth.

1) AOECWDLB1152	2 2) Michael VAN DE MERWE 46050	065115083 P.O. BOX 2880	7, SUNRIDGE PARK, PORT
52		ELIZABETH, 60	000
not available	New OL	5) 1 x 7 (Seating)	
6)		Gazette Number:	GGECWD241 (30 Jan 2016)

7.1.) Proposed List of Routes

7.1.1.) Tourist service

- 7.1.1.1. Area of Operation FROM POINTS SITUATED WITHIN THE NELSON MANDELA METROPOLITAN AREA OF PORT ELIZABETH TO POINTS SITUATED WITHIN THE REPUBLIC OF SOUTH AFRICA AND RETURN. -ECBRCWDTOUR001(ECECBRCWDTOUR0128654)FROM POINTS SITUATED WITHIN THE NELSON MANDELA METROPOLITAN AREA OF PORT ELIZABETH TO POINTS SITUATED WITHIN THE REPUBLIC OF SOUTH AFRICA AND RETURN.
- 7.1.2.) Charter service
- 7.1.2.1. Nelson Mandela Metropolitan area (Origin), Nelson Mandela Metropolitan area (Destination) -ECBRCWDCHART001(3100P03100P000128167)FROM POINTS SITUATED WITHIN THE NELSON MANDELA METROPOLITAN AREA OF PORT ELIZABETH TO POINTS SITUATED WITHIN THE REPUBLIC OF SOUTH AFRICA AND RETURN.

1) AOECWDLB1152 2) William Dalasile 4902275631086 66	3) 533A Kati Street, Kwa Zakhele, Port Elizabeth, 6204	
4) not available New OL6)	5) 1 x 15 (Seating) Gazette Number: GGECWD241 (30 Jan 2016)	
7.1.) Proposed List of Routes7.1.1.) Charter service		
7.1.1.1. Nelson Mandela Metropolitan area (Origin), Nelson Mandela Metropolitan area (Destination) - ECBRCWDCHART001(3100P03100P000128167)FROM POINTS SITUATED WITHIN THE NELSON MANDELA METROPOLITAN AREA OF PORT ELIZABETH TO POINTS SITUATED WITHIN THE REPUBLIC OF SOUTH AFRICA AND RETURN.		

a Street, Zwide, Port Elizabeth, 6201 PORT
H UNCEDO SERVICE TAXI ASSOCIATION
ating)
per: GGECWD241 (30 Jan 2016)

P.O. Box 145, Main street, Port Elizabeth, 6001

7.1.) Proposed List of Routes

7.1.1.) Minibus taxi-type service

- 7.1.1.1. Port Elizabeth (Origin), Port Elizabeth (Destination) ecbrcwd428(3100NP3100NP00045875)From NU2 taxi rank, Motherwell turn into Ngonyama Rd, then into Maku Rd into Addo Rd into NU2, turn left to city off ramp M4 to Sidon Str into Darling Str into Govan Mbeki Ave, turn into Cawood Str, North End and return via the same route.
- 7.1.1.2. Port Elizabeth (Origin), Uitenhage (Destination) ecbrcwd429(3100NP3100L900045876)From Njoli Square taxi rank, Kwazakhele up Daku Rd, into Struandale Rd into Spondo Str into Uitenhage Rd via Despatch then join Algoa Rd turn into Drostdy Str into Constitution Rd taxi rank, Uitenhage and return via Kwamagxaki Ralo Str then Koyana Str into Njoli Rd to Njoli Square taxi rank.
- 7.1.1.3. Port Elizabeth (Origin), Port Elizabeth (Destination) ecbrcwd433(3100NP3100NP00045881)From Ngonyama taxi rank, Motherwell into Ngonyama Rd into Maku Rd into Addo Rd onto the N2 turn left to Kempston Rd off ramp up CJ Langenhoven Rd into Cape Rd into William Moffett Rd into Buffelsfontein Rd proceed till end of the Road at the Chinese Shop (Mount Pleasant) and return via the same route.
- 7.1.1.4. Port Elizabeth (Origin), Port Elizabeth (Destination) ecbrcwd434(3100NP3100NP00045883)From Ngonyama taxi rank, Motherwell into Ngonyama Rd into Maku Rd into Addo Rd onto the N2 turn left to city off ramp M4 turn left to Humewood then into University Rd proceed to UPE Entrance, Summerstrand (drop off only) and return via the same route.
- 7.1.1.5. Port Elizabeth (Origin), Port Elizabeth (Destination) ecbrcwd435(3100NP3100NP00045884)From Ngonyama taxi rank, Motherwell into Ngonyama Rd into Maku Rd into Addo Rd onto the N2 turn left to Kempston Rd off ramp up CJ Langenhoven Rd turn left to Greenacres Shopping Complex taxi rank and return via the same Route
- 7.1.1.6. Njoli Square (Nelson Mandela Rural) (Origin), Khayelitsha (Khayelitsha) (Destination) ecbrcwd443(3209UO4200P910045899)From Njoli taxi rank, Kwazakhele alond Daku Rd, into Struandale Rd, into Ntshekisa Rd, into Uitenhage Rd onto the N2, via Humansdorp, via Plettenberg Bay, Skosana taxi rank, (drop off & pick up) via Knysna, Nelson Str taxi rank (drop off & pick up) via George, Cradock Str taxi rank (drop off & pick up) via Mosselbay, Bill Jeffrey Dr taxi rank (drop off & pick up) via Riversdale, via Riviersonderend, via Swellendam, via Caledon, via Grabouw via Somerset West proceed to the Khayelitsha taxi rank, Cape Town (drop off & pick up) and return via the same route.
- 7.1.1.7. Njoli Square (Nelson Mandela Rural) (Origin), Johannesburg Other (Johannesburg South) (Destination) ecbrcwd444(3209UO12059J10045901)From Njoli taxi rank, Kwazakhele down Daku Rd then onto the M17 into Addo Rd onto the N2 Freeway, then onto the R67 via Whittlesea taxi rank (drop off & pick up) via Queenstown, turn onto the N6 via Aliwal North, via Rouxville, via Smithfield, via Reddersburg, via Bloemfontein, via Kroonstad, via Ventersburg then proceed to the Park Station taxi rank, Johannesburg (drop off & pick up) and return via Colesburg, onto the N9, via Noupoort, via Middelburg, via Cradock then onto the N10 via Cookhouse, via Paterson, onto the N2, into Addo Rd, onto M17 then into Daku Rd to Njoli taxi rank, Kwazakhele, Port Elizabeth.
- 7.1.1.8. Njoli Square (Nelson Mandela Rural) (Origin), East London (Destination) ecbrcwd445(3209UO31004U10045902)From Njoli taxi rank, Kwazakhele down Daku Rd then onto the M17 into Addo Rd onto the N2 via Ncanaha onto the R72 via Alexandria taxi rank (drop off & pick up) via Kenton-on-sea taxi rank (drop off & pick up) via Port Alfred taxi rank (drop off & pick up) proceed to North Str taxi rank, East London (drop off & pick up) and return via the same route.
- 7.1.1.9. Njoli Square (Nelson Mandela Rural) (Origin), Umtata (Destination) ecbrcwd448(3209UO3100L110045905)From Njoli taxi rank, Kwazakhele down Daku Rd then onto the M17 into Addo Rd onto the N2 via Grahamstown, Raglan Str taxi rank (drop off & pick up) via Peddie taxi rank (drop off & pick up) via King William's Town, Market Square taxi rank (drop off & pick up) via Komga via Butterworth, Grubb Str taxi rank (drop off & pick up) then via Idutywa to Eagle Str taxi rank, Umtata (drop off & pick up) and return via the same route.

1) AOECWDLB1152 2) W.A. Simons 660 73		Cabega, Port Elizabeth, 6025 NORWICH CE TAXI ASSOCIATION
4) not available New OL	5) 1 x 15 (Seating))
 NORWICH LONG DISTANCE TAXI AS 22078, MAIN STREET, PORT ELIZABE 		GGECWD241 (30 Jan 2016)
7.1.) Proposed List of Routes		

7.1.1.) Minibus taxi-type service

- 7.1.1.1. Norwich (Nelson Mandela Rural) (Origin), UPE (Urban) (Nelson Mandela Rural) (Destination) ecbrcwd191(3209UM3209UN00045578)From Norwich rank along Strand Str into Humewood Dr into Admirelity Dr into University dr and turn into rank at UPE and return via the same route.
- 7.1.1.2. Norwich (Nelson Mandela Rural) (Origin), UPE (Urban) (Nelson Mandela Rural) (Destination) -

ecbrcwd192(3209UM3209UN00045579)From Norwich rank along Strand Str into Humewood Dr right on 2nd Avenue, into College Campus into 3rd Avenue, into Erasmus Dr into Admirelity Dr into University Dr turn into rank at UPE and return via the same route.

- 7.1.1.3. Norwich (Nelson Mandela Rural) (Origin), Forest Hill (Nelson Mandela Rural) (Destination) ecbrcwd193(3209UM3200CR00045580)From Norwich rank along Strand Street into Walmer Boulevard into Mitchell Str, along Forest Hill Drive until end at bus shelters and return via the same route.
- 7.1.1.4. Norwich (Nelson Mandela Rural) (Origin), Uitenhage (Destination) ecbrcwd194(3209UM3100L900045581)From Norwich rank along Strand Street into Russell Rd, into Govan Mbeki Ave, Along Commercial Rd, into Uitenhage Rd, into Dyke Rd, into Old Uitenhage Rd, into Constitution rank, Uitenhage and return via the same route.
- 7.1.1.5. Norwich (Nelson Mandela Rural) (Origin), Seaview (Seaview) (Destination) ecbrcwd195(3209UM32001J00045583)From Norwich rank along Strand Str into M9 into Walmer Boulevard into Fifth Ave, into Villiers Rd into Sixth Ave into Main Rd (Walmer) into 17th Ave into Harold Str (Charlo) into Walter Rd into Buffelsfontein Rd (Mount Pleasant) into Seaview Rd into Old Seaview Road Bus shelters and return via the same route.
- 7.1.1.6. Norwich (Nelson Mandela Rural) (Origin), Missionvale (Nelson Mandela Rural) (Destination) ecbrcwd196(3209UM32007W00045584)From Norwich rank along Strand Str into Russell Rd into Govan Mbeki Ave into Uitenhage Rd into Commercial Rd into Uitenhage Rd into Dyke Rd into Rottingdean Rd into St. Leonards Rd into Dyke Road into Old Bethelsdorp Rd into Old Uitenhage Rd (Missionvale) to bus shelters at Vista University and return via the same route.
- 7.1.1.7. Norwich (Nelson Mandela Rural) (Origin), Greenacres (Nelson Mandela Rural) (Destination) ecbrcwd197(3209UM3209PF00045585)From Norwich rank along Strand Str into Baakens str into Whites str into Rink str into Cape rd into Hospitaal str into Buckingham str into Mount rd into Cape rd into Greyville str into Rink str to Greenacres taxi rank and return via the same route.
- 7.1.1.8. Norwich (Nelson Mandela Rural) (Origin), Walmer (Nelson Mandela Rural) (Destination) ecbrcwd198(3209UM3200CH00045586)From Norwich rank along Strand Str into Baakens str into Whites str into Rink str into Cape rd into William Moffet rd into Walmer main rd into 6th ave into De Villiers str into 5th ave into Hugh rd into Walmer rd onto M9 into Strand str to Norwich taxi rank.
- 7.1.1.9. Norwich (Nelson Mandela Rural) (Origin), Cape Town CBD (City of Cape Town) (Destination) ecbrcwd199(3209UM4209SS10045588)From Norwich Taxi Rank into Strand Str into Victoria Quay, into Manchester Str, into Govan Mbeki Ave into Mount Rd onto the N2, via Humansdorp Taxi Rank (drop off & pick up) via the New Horizons taxi rank, Plettenberg Bay (drop off & pick up) via Knysna Taxi Rank in Nelson Street (drop off & pick up) via Norwich Taxi Rank, St. Marks Square, George (pick up & drop off) via Mossel Bay Taxi rank in Bill Jeffrey Dr (pick up & drop off) to Belhar taxi rank on the corner of Alabama & Hanover Str, Cape Town (pick up & drop off) and return via the same route.
- 7.1.1.1 Norwich (Nelson Mandela Rural) (Origin), Cape Town CBD (City of Cape Town) (Destination) ecbrcwd200(3209UM4209SS10045590)From Norwich taxi rank into Strand Str into Victoria Quay, into Manchester Str, into Govan Mbeki Ave into Mount Rd, onto the N2 via Kareedouw (pick up & drop off) via Canvada Str bus shelters, Joubertina (pick up & drop off) via Krakeel via Louterwater (pick up & drop off) via Misgund (pick up & drop off) via Haarlem (pick up & drop off) via Avontuur (pick up & drop off) via Uniondale (R62) (pick up & drop off) via De Rust (R339) (pick up & drop off) via Dysselsdorp (N12) via Springbok Avenue Circle, Oudtshoorn (pick up & drop off) via Calitzdorp (R62) via Ladismith via Barrydale via Montagu via Ashton (N15) via Robertson via Worcester (N1) via Paarl to Belhar taxi rank on the corner of Alabama & Hanover Str, Cape Town (pick up & drop off) and return via the same route.
- 7.1.1.1 Norwich (Nelson Mandela Rural) (Origin), Aberdeen (Destination) ecbrcwd201(3209UM31000110045591)From Norwich Taxi Rank into Strand Str into Victoria Quay, into Manchester Str, into Govan Mbeki Aven into Commercial Rd into Uitenhage Rd via Constitution taxi rank, Uitenhage (pick up & drop off) via Glenconnor (R75) via Springbok Str, Jansenville (pick up & drop off) via taxi rank on corner of Narsing & Snowdrop Str, Graaff-Reinet (pick up & drop off) via the N9 to Jones Str, Aberdeen (pick up & drop off) and return via the same route.
- 7.1.1.1 Norwich (Nelson Mandela Rural) (Origin), Middelburg EC (Destination) ecbrcwd202(3209UM3100DM10045592)From Norwich Taxi Rank into Strand Str into Victoria Quay into Manchester Str, into Govan Mbeki Ave via Uitenhage Rd to Despatch, Constitution taxi rank, Uitenhage (pick up & drop off), Glenconnor (R75), via Springbok Str, Jansenville (pick up & drop off) via taxi rank on corner of Narsing & Snowdrop Str, Graaff-Reinet (pick up & drop off) onto N9 to Middelburg Station (pick up & drop off) and return via the same route.
- 7.1.1.1 Norwich (Nelson Mandela Rural) (Origin), Cradock (Destination) ecbrcwd203(3209UM31003H10045594)From Norwich Taxi Rank into Strand Str into Victoria Quay into Manchester Str, into Govan Mbeki Ave onto N2 via Colchester, via Paterson rank (pick up & drop off), via Cookhouse Station (pick up & drop off) via Norwich Long Distance Taxi Rank, Francis Str, Somerset East (pick up & drop off) to Beeren Str taxi rank, Cradock (pick up & drop off) and return via the same route.
- 7.1.1.1 Norwich (Nelson Mandela Rural) (Origin), East London Taxi City Rank (Destination) -

ecbrcwd204(3209UM30013F10045595)From Norwich Taxi Rank into Strand Str into Victoria Quav into Manchester Str. into Govan Mbeki Ave, onto N2 north via Colchester, Grahamstown, Peddie, King William's Town to East London City Taxi Rank (drop off only) and return via the same route.

- 7.1.1.1 Norwich (Nelson Mandela Rural) (Origin), East London Taxi City Rank (Destination) ecbrcwd205(3209UM30013F10045596)From Norwich Taxi Rank into Strand Str into Victoria Quay into Manchester Str, into Govan Mbeki Ave, onto N2 north via Colchester, Alexandria, Port Alfred to East London City Taxi Rank (drop off only) and return via the same route.
- 7.1.1.1 Norwich (Nelson Mandela Rural) (Origin), Upington (Destination) ecbrcwd206(3209UM9100LS10045598)From Norwich Taxi Rank into Strand Str into Victoria Quay into Manchester Str, into Govan Mbeki Ave, to Uitenhage Rd into Despatch then via Constitution taxi rank, Uitenhage, via Springbok str, Jansenville (R75)(pick up & drop off), via taxi rank on corner of Narsing & Snowdrop Str, Graaff-Reinet (R63), via Middelburg station(N9) via De Aar station (N10), via Britstown (N10), via Prieska (N10), to Good Hope taxi rank, Upington (pick up & drop off) and return via the same route.
- 7.1.1.1 Norwich (Nelson Mandela Rural) (Origin), Willowmore (Destination) ecbrcwd207(3209UM3100MR10045604)From Norwich Taxi Rank into Strand Str into Victoria Quay into Manchester Str, into Govan Mbeki Ave to Uitenhage Rd via Constitution taxi rank, Uitenhage (pick up & drop off) via Glenconnor via Kleinpoort (R329) via Steytlerville (pick up & drop off) to Dam Str taxi rank, Willowmore (pick up & drop off) and return via the same route.
- 7.1.1.1 Norwich (Nelson Mandela Rural) (Origin), Graaff-Reinet (Destination) ecbrcwd208(3209UM31006B10045606)From Norwich Taxi Rank into Strand Str into Victoria Quay into Manchester Str. Into Govan Mbeki Ave onto N2 North via Colchester via Paterson rank (pick up & drop off)(N10) via Cookhouse station (pick up & drop off) via Francis Str taxi rank, Somerset East (pick up & drop off) via Pearston (pick up & drop off) to taxi rank on corner of Narsing & Snowdrop Str, Graaff-Reinet (pick up & drop off) and return via Jansenville, Glenconnor, Uitenhage to Strand Str, Port Elizabeth.
- 7.1.1.1 Norwich (Nelson Mandela Rural) (Origin), Alicedale (Destination) ecbrcwd209(3209UM31000C10045608)From Norwich Taxi Rank into Strand Str into Victoria Quay into Manchester Str, Into Govan Mbeki Ave onto N2 via Colchester (drop off & pick up) onto N10 via Paterson rank (pick up & drop off) proceed to Alicedale taxi rank (drop off & pick up) and return via the same route.
- 1) AOECWDLB1152 2) Z WILLIAMS 9511240243086 90
- 4) not available New OL
- 6) NORTHERN AREAS TAXI ASSOCIATION 64 De Grass

3) 36 BEETLESTONE RD, GELVAN PARK, PORT ELIZABETH. 6020 NORTHERN AREAS TAXI ASSOCIATION 5) 1 x 15 (Seating)

Gazette Number: GGECWD241 (30 Jan 2016)

- street, Bethelsdorp ext 21, Port Elizabeth, 6051
- 7.1.) Proposed List of Routes
- 7.1.1.) Minibus taxi-type service
- 7.1.1.1. Port Elizabeth (Origin), Port Elizabeth (Destination) ecbrcwd308(3100NP3100NP00045723)From Bloemendal Extensions 21, 23, 27, 28, 31, 32 into William Slammert Str into Soudien Rd into Rensburg Str proceed to Stanford Rd, Salt Lake taxi rank, via Windvogel terminus via Baatijes Str to Gelvan Terminus, Kobus Rd into Springbok Str into Beetlestone Rd into Stanford Rd into Ablett Str taxi rank, Korsten then into Highfield Rd into Cottrell Str into Stanford Rd into Harrower Rd into Govan Mbeki Ave into Strand Str taxi rank or

from Harrower Rd into Fettes Rd into Theale Str then into Govan Mbeki ave into Strand Str taxi rank return via the same route

or return via Strand str into Govan Mbeki Ave into Uitenhage Rd in Kempston Rd into Standford Rd.

7.1.1.2. Port Elizabeth (Origin), Port Elizabeth (Destination) - ecbrcwd309(3100NP3100NP00045724)From Kleinskool Main Rd (Café) into Rensburg Str into Soudien Rd into Rensburg Str proceed to Stanford Rd, Salt Lake taxi rank, via Windvogel terminus via Baatjies Str to Gelvan Terminus, Kobus Rd into Springbok Str into Beetlestone Rd into Stanford Rd into Ablett Str taxi rank, Korsten then into Highfield Rd into Cottrell Str into Stanford Rd into Harrower Rd into Govan Mbeki Ave into Strand Str taxi rank or

from Harrower Rd into Fettes Rd into Theale Str then into Govan Mbeki ave into Strand Str taxi rank return via the same route

or return via Strand str into Govan Mbeki Ave into Uitenhage Rd in Kempston Rd into Standford Rd.

7.1.1.3. Port Elizabeth (Origin), Port Elizabeth (Destination) - ecbrcwd310(3100NP3100NP00045725)From Booysens Park Shopping Centre, Booysens Park Dr into Stanford Rd, Salt Lake taxi rank, via Windvogel terminus via Baatjies Str to Gelvan Terminus, Kobus Rd into Springbok Str into Beetlestone Rd into Stanford Rd into Ablett Str taxi rank, Korsten then into Highfield Rd into Cottrell Str into Stanford Rd into Harrower Rd into Govan Mbeki Ave into Strand Str taxi rank

from Harrower Rd into Fettes Rd into Theale Str then into Govan Mbeki ave into Strand Str taxi rank return via the same route

or return via Strand str into Govan Mbeki Ave into Uitenhage Rd in Kempston Rd into Standford Rd.

7.1.1.4. Port Elizabeth (Origin), Port Elizabeth (Destination) - ecbrcwd311(3100NP3100NP00045726)From Vista University, Old Uitenhage Rd into Bethelsdorp Rd, into Dyke Rd into St Leonards Dr into Rottingdean Str into Ditchling into Chase str into Ablett Str taxi rank, Korsten then into Highfield Rd into Cottrell Str into Stanford Rd into Harrower Rd into Govan Mbeki Ave into Strand Str taxi rank

from Harrower Rd into Fettes Rd into Theale Str then into Govan Mbeki ave into Strand Str taxi rank return via the same route

or return via Strand str into Govan Mbeki Ave into Uitenhage Rd in Kempston Rd into Standford Rd.

7.1.1.5. Port Elizabeth (Origin), Humansdorp (Destination) - ecbrcwd312(3100NP31008810045727)From Strand Str Taxi Terminus into Govan Mbeki Ave onto the N2 Freeway into Old Cape Rd via Thornhill Railway Station (pick up & drop off), via Block Terminus, Jeffreys Bay (pick up & drop off) and then proceed to Humansdorp Taxi Rank (drop off only) and return via the same route. or

return via Thornhill cross the N2 Freeway to Loerie taxi rank (drop off & pick up) and then proceed to Hankey and Patensie taxi ranks (pick up & drop off) and return via the same route.

- AOECWDLB1152 2) Z WILLIAMS 9511240243086 92
 3) 36 BEETLESTONE RD, GELVAN PARK, PORT ELIZABETH, 6020 NORTHERN AREAS TAXI ASSOCIATION
 not available New OL
 NORTHERN AREAS TAXI ASSOCIATION 64 DE Grass street, Bethelsdorp ext 21, Port Elizabeth, 6051
 NORTHERN AREAS TAXI ASSOCIATION 64 DE Grass
- 7.1.) Proposed List of Routes

or

- 7.1.1.) Minibus taxi-type service
- 7.1.1.1. Port Elizabeth (Origin), Port Elizabeth (Destination) ecbrcwd308(3100NP3100NP00045723)From Bloemendal Extensions 21, 23, 27, 28, 31, 32 into William Slammert Str into Soudien Rd into Rensburg Str proceed to Stanford Rd, Salt Lake taxi rank, via Windvogel terminus via Baatjies Str to Gelvan Terminus, Kobus Rd into Springbok Str into Beetlestone Rd into Stanford Rd into Ablett Str taxi rank, Korsten then into Highfield Rd into Cottrell Str into Stanford Rd into Harrower Rd into Govan Mbeki Ave into Strand Str taxi rank or

from Harrower Rd into Fettes Rd into Theale Str then into Govan Mbeki ave into Strand Str taxi rank return via the same route

or return via Strand str into Govan Mbeki Ave into Uitenhage Rd in Kempston Rd into Standford Rd.

7.1.1.2. Port Elizabeth (Origin), Port Elizabeth (Destination) - ecbrcwd309(3100NP3100NP00045724)From Kleinskool Main Rd (Café) into Rensburg Str into Soudien Rd into Rensburg Str proceed to Stanford Rd, Salt Lake taxi rank, via Windvogel terminus via Baatjies Str to Gelvan Terminus, Kobus Rd into Springbok Str into Beetlestone Rd into Stanford Rd into Ablett Str taxi rank, Korsten then into Highfield Rd into Cottrell Str into Stanford Rd into Harrower Rd into Govan Mbeki Ave into Strand Str taxi rank

or

from Harrower Rd into Fettes Rd into Theale Str then into Govan Mbeki ave into Strand Str taxi rank return via the same route

or return via Strand str into Govan Mbeki Ave into Uitenhage Rd in Kempston Rd into Standford Rd.

7.1.1.3. Port Elizabeth (Origin), Port Elizabeth (Destination) - ecbrcwd310(3100NP3100NP00045725)From Booysens Park Shopping Centre, Booysens Park Dr into Stanford Rd, Salt Lake taxi rank, via Windvogel terminus via Baatjies Str to Gelvan Terminus, Kobus Rd into Springbok Str into Beetlestone Rd into Stanford Rd into Ablett Str taxi rank, Korsten then into Highfield Rd into Cottrell Str into Stanford Rd into Harrower Rd into Govan Mbeki Ave into Strand Str taxi rank or

from Harrower Rd into Fettes Rd into Theale Str then into Govan Mbeki ave into Strand Str taxi rank return via the same route

or return via Strand str into Govan Mbeki Ave into Uitenhage Rd in Kempston Rd into Standford Rd.

7.1.1.4. Port Elizabeth (Origin), Port Elizabeth (Destination) - ecbrcwd311(3100NP3100NP00045726)From Vista University, Old Uitenhage Rd into Bethelsdorp Rd, into Dyke Rd into St Leonards Dr into Rottingdean Str into Ditchling into Chase str into Ablett Str taxi rank, Korsten then into Highfield Rd into Cottrell Str into Stanford Rd into Harrower Rd into Govan Mbeki Ave into Strand Str taxi rank or

from Harrower Rd into Fettes Rd into Theale Str then into Govan Mbeki ave into Strand Str taxi rank return via the same route

or return via Strand str into Govan Mbeki Ave into Uitenhage Rd in Kempston Rd into Standford Rd.

7.1.1.5. Port Elizabeth (Origin), Humansdorp (Destination) - ecbrcwd312(3100NP31008810045727)From Strand Str Taxi

Terminus into Govan Mbeki Ave onto the N2 Freeway into Old Cape Rd via Thornhill Railway Station (pick up & drop off), via Block Terminus, Jeffreys Bay (pick up & drop off) and then proceed to Humansdorp Taxi Rank (drop off only) and return via the same route.

return via Thornhill cross the N2 Freeway to Loerie taxi rank (drop off & pick up) and then proceed to Hankey and Patensie taxi ranks (pick up & drop off) and return via the same route.

 AOECWDLB1152 2) T A Langtry 6905055234086
 93
 A) not available
 New OL
 NORTHERN AREAS TAXI ASSOCIATION 64 DE Grass street, Bethelsdorp ext 21, Port Elizabeth, 6051
 AOECWDLB1152 2) T A Langtry 6905055234086
 3) 83 Springbok Street, Gelvandale, PORT ELIZABETH, 6020 NORTHERN AREAS TAXI ASSOCIATION
 5) 1 x 15 (Seating)
 Gazette Number: GGECWD241 (30 Jan 2016)

or

7.1.1.) Minibus taxi-type service

7.1.1.1. Port Elizabeth (Origin), Port Elizabeth (Destination) - ecbrcwd308(3100NP3100NP00045723)From Bloemendal Extensions 21, 23, 27, 28, 31, 32 into William Slammert Str into Soudien Rd into Rensburg Str proceed to Stanford Rd, Salt Lake taxi rank, via Windvogel terminus via Baatjies Str to Gelvan Terminus, Kobus Rd into Springbok Str into Beetlestone Rd into Stanford Rd into Ablett Str taxi rank, Korsten then into Highfield Rd into Cottrell Str into Stanford Rd into Harrower Rd into Govan Mbeki Ave into Strand Str taxi rank or

from Harrower Rd into Fettes Rd into Theale Str then into Govan Mbeki ave into Strand Str taxi rank return via the same route

or return via Strand str into Govan Mbeki Ave into Uitenhage Rd in Kempston Rd into Standford Rd.

7.1.1.2. Port Elizabeth (Origin), Port Elizabeth (Destination) - ecbrcwd309(3100NP3100NP00045724)From Kleinskool Main Rd (Café) into Rensburg Str into Soudien Rd into Rensburg Str proceed to Stanford Rd, Salt Lake taxi rank, via Windvogel terminus via Baatjies Str to Gelvan Terminus, Kobus Rd into Springbok Str into Beetlestone Rd into Stanford Rd into Ablett Str taxi rank, Korsten then into Highfield Rd into Cottrell Str into Stanford Rd into Harrower Rd into Govan Mbeki Ave into Strand Str taxi rank or

from Harrower Rd into Fettes Rd into Theale Str then into Govan Mbeki ave into Strand Str taxi rank return via the same route

or return via Strand str into Govan Mbeki Ave into Uitenhage Rd in Kempston Rd into Standford Rd.

7.1.1.3. Port Elizabeth (Origin), Port Elizabeth (Destination) - ecbrcwd310(3100NP3100NP00045725)From Booysens Park Shopping Centre, Booysens Park Dr into Stanford Rd, Salt Lake taxi rank, via Windvogel terminus via Baatjies Str to Gelvan Terminus, Kobus Rd into Springbok Str into Beetlestone Rd into Stanford Rd into Ablett Str taxi rank, Korsten then into Highfield Rd into Cottrell Str into Stanford Rd into Harrower Rd into Govan Mbeki Ave into Strand Str taxi rank or

from Harrower Rd into Fettes Rd into Theale Str then into Govan Mbeki ave into Strand Str taxi rank return via the same route

or return via Strand str into Govan Mbeki Ave into Uitenhage Rd in Kempston Rd into Standford Rd.

7.1.1.4. Port Elizabeth (Origin), Port Elizabeth (Destination) - ecbrcwd311(3100NP3100NP00045726)From Vista University, Old Uitenhage Rd into Bethelsdorp Rd, into Dyke Rd into St Leonards Dr into Rottingdean Str into Ditchling into Chase str into Ablett Str taxi rank, Korsten then into Highfield Rd into Cottrell Str into Stanford Rd into Harrower Rd into Govan Mbeki Ave into Strand Str taxi rank

from Harrower Rd into Fettes Rd into Theale Str then into Govan Mbeki ave into Strand Str taxi rank return via the same route

or return via Strand str into Govan Mbeki Ave into Uitenhage Rd in Kempston Rd into Standford Rd.

7.1.1.5. Port Elizabeth (Origin), Humansdorp (Destination) - ecbrcwd312(3100NP31008810045727)From Strand Str Taxi Terminus into Govan Mbeki Ave onto the N2 Freeway into Old Cape Rd via Thornhill Railway Station (pick up & drop off), via Block Terminus, Jeffreys Bay (pick up & drop off) and then proceed to Humansdorp Taxi Rank (drop off only) and return via the same route. or

return via Thornhill cross the N2 Freeway to Loerie taxi rank (drop off & pick up) and then proceed to Hankey and Patensie taxi ranks (pick up & drop off) and return via the same route.

1) AOECWDLB1152 2) Y Hoosen 4302265046082 94	 36 Beeetlestone Road, Port Elizabeth, Port Elizabeth, 6001 NORTHERN AREAS TAXI ASSOCIATION
4) not available New OL	5) 1 x 15 (Seating)
6) NORTHERN AREAS TAXI ASSOCIATION 64 De Grass	Gazette Number: GGECWD241 (30 Jan 2016)

^{7.1.)} Proposed List of Routes

street, Bethelsdorp ext 21, Port Elizabeth, 6051

7.1.) Proposed List of Routes

7.1.1.) Minibus taxi-type service

7.1.1.1. Port Elizabeth (Origin), Port Elizabeth (Destination) - ecbrcwd308(3100NP3100NP00045723)From Bloemendal Extensions 21, 23, 27, 28, 31, 32 into William Slammert Str into Soudien Rd into Rensburg Str proceed to Stanford Rd, Salt Lake taxi rank, via Windvogel terminus via Baatjies Str to Gelvan Terminus, Kobus Rd into Springbok Str into Beetlestone Rd into Stanford Rd into Ablett Str taxi rank, Korsten then into Highfield Rd into Cottrell Str into Stanford Rd into Harrower Rd into Govan Mbeki Ave into Strand Str taxi rank

from Harrower Rd into Fettes Rd into Theale Str then into Govan Mbeki ave into Strand Str taxi rank return via the same route

or return via Strand str into Govan Mbeki Ave into Uitenhage Rd in Kempston Rd into Standford Rd.

- 7.1.1.2. Port Elizabeth (Origin), Port Elizabeth (Destination) ecbrcwd309(3100NP3100NP00045724)From Kleinskool Main Rd (Café) into Rensburg Str into Soudien Rd into Rensburg Str proceed to Stanford Rd, Salt Lake taxi rank, via Windvogel terminus via Baatjies Str to Gelvan Terminus, Kobus Rd into Springbok Str into Beetlestone Rd into Stanford Rd into Ablett Str taxi rank, Korsten then into Highfield Rd into Cottrell Str into Stanford Rd into Harrower Rd into Govan Mbeki Ave into Strand Str taxi rank
 - or

or

or

from Harrower Rd into Fettes Rd into Theale Str then into Govan Mbeki ave into Strand Str taxi rank return via the same route

or return via Strand str into Govan Mbeki Ave into Uitenhage Rd in Kempston Rd into Standford Rd.

7.1.1.3. Port Elizabeth (Origin), Port Elizabeth (Destination) - ecbrcwd310(3100NP3100NP00045725)From Booysens Park Shopping Centre, Booysens Park Dr into Stanford Rd, Salt Lake taxi rank, via Windvogel terminus via Baatjies Str to Gelvan Terminus, Kobus Rd into Springbok Str into Beetlestone Rd into Stanford Rd into Ablett Str taxi rank, Korsten then into Highfield Rd into Cottrell Str into Stanford Rd into Harrower Rd into Govan Mbeki Ave into Strand Str taxi rank or

from Harrower Rd into Fettes Rd into Theale Str then into Govan Mbeki ave into Strand Str taxi rank return via the same route

or return via Strand str into Govan Mbeki Ave into Uitenhage Rd in Kempston Rd into Standford Rd.

7.1.1.4. Port Elizabeth (Origin), Port Elizabeth (Destination) - ecbrcwd311(3100NP3100NP00045726)From Vista University, Old Uitenhage Rd into Bethelsdorp Rd, into Dyke Rd into St Leonards Dr into Rottingdean Str into Ditchling into Chase str into Ablett Str taxi rank, Korsten then into Highfield Rd into Cottrell Str into Stanford Rd into Harrower Rd into Govan Mbeki Ave into Strand Str taxi rank

from Harrower Rd into Fettes Rd into Theale Str then into Govan Mbeki ave into Strand Str taxi rank return via the same route

or return via Strand str into Govan Mbeki Ave into Uitenhage Rd in Kempston Rd into Standford Rd.

7.1.1.5. Port Elizabeth (Origin), Humansdorp (Destination) - ecbrcwd312(3100NP31008810045727)From Strand Str Taxi Terminus into Govan Mbeki Ave onto the N2 Freeway into Old Cape Rd via Thornhill Railway Station (pick up & drop off), via Block Terminus, Jeffreys Bay (pick up & drop off) and then proceed to Humansdorp Taxi Rank (drop off only) and return via the same route. or

return via Thornhill cross the N2 Freeway to Loerie taxi rank (drop off & pick up) and then proceed to Hankey and Patensie taxi ranks (pick up & drop off) and return via the same route.

1) AOECWDLB1152 2) Y Hoosen 4302265046082 95	3) 36 Beeetlestone Road, Port Elizabeth, Port Elizabeth, 6001 NORTHERN AREAS TAXI ASSOCIATION
4) not available New OL	5) 1 x 15 (Seating)
6) NORTHERN AREAS TAXI ASSOCIATION 64 De Grass street, Bethelsdorp ext 21, Port Elizabeth, 6051	Gazette Number: GGECWD241 (30 Jan 2016)
7.1.) Proposed List of Routes	

7.1.) Proposed List of Roules

or

7.1.1.) Minibus taxi-type service

7.1.1.1. Port Elizabeth (Origin), Port Elizabeth (Destination) - ecbrcwd308(3100NP3100NP00045723)From Bloemendal Extensions 21, 23, 27, 28, 31, 32 into William Slammert Str into Soudien Rd into Rensburg Str proceed to Stanford Rd, Salt Lake taxi rank, via Windvogel terminus via Baatjies Str to Gelvan Terminus, Kobus Rd into Springbok Str into Beetlestone Rd into Stanford Rd into Ablett Str taxi rank, Korsten then into Highfield Rd into Cottrell Str into Stanford Rd into Harrower Rd into Govan Mbeki Ave into Strand Str taxi rank

from Harrower Rd into Fettes Rd into Theale Str then into Govan Mbeki ave into Strand Str taxi rank return via the same route

or return via Strand str into Govan Mbeki Ave into Uitenhage Rd in Kempston Rd into Standford Rd.

or

7.1.1.2. Port Elizabeth (Origin), Port Elizabeth (Destination) - ecbrcwd309(3100NP3100NP00045724)From Kleinskool Main Rd (Café) into Rensburg Str into Soudien Rd into Rensburg Str proceed to Stanford Rd, Salt Lake taxi rank, via Windvogel terminus via Baatjies Str to Gelvan Terminus, Kobus Rd into Springbok Str into Beetlestone Rd into Stanford Rd into Ablett Str taxi rank, Korsten then into Highfield Rd into Cottrell Str into Stanford Rd into Harrower Rd into Govan Mbeki Ave into Strand Str taxi rank

from Harrower Rd into Fettes Rd into Theale Str then into Govan Mbeki ave into Strand Str taxi rank return via the same route

or return via Strand str into Govan Mbeki Ave into Uitenhage Rd in Kempston Rd into Standford Rd.

7.1.1.3. Port Elizabeth (Origin), Port Elizabeth (Destination) - ecbrcwd310(3100NP3100NP00045725)From Booysens Park Shopping Centre, Booysens Park Dr into Stanford Rd, Salt Lake taxi rank, via Windvogel terminus via Baatjies Str to Gelvan Terminus, Kobus Rd into Springbok Str into Beetlestone Rd into Stanford Rd into Ablett Str taxi rank, Korsten then into Highfield Rd into Cottrell Str into Stanford Rd into Harrower Rd into Govan Mbeki Ave into Strand Str taxi rank or

from Harrower Rd into Fettes Rd into Theale Str then into Govan Mbeki ave into Strand Str taxi rank return via the same route

or return via Strand str into Govan Mbeki Ave into Uitenhage Rd in Kempston Rd into Standford Rd.

7.1.1.4. Port Elizabeth (Origin), Port Elizabeth (Destination) - ecbrcwd311(3100NP3100NP00045726)From Vista University, Old Uitenhage Rd into Bethelsdorp Rd, into Dyke Rd into St Leonards Dr into Rottingdean Str into Ditchling into Chase str into Ablett Str taxi rank, Korsten then into Highfield Rd into Cottrell Str into Stanford Rd into Harrower Rd into Govan Mbeki Ave into Strand Str taxi rank

from Harrower Rd into Fettes Rd into Theale Str then into Govan Mbeki ave into Strand Str taxi rank return via the same route

or return via Strand str into Govan Mbeki Ave into Uitenhage Rd in Kempston Rd into Standford Rd.

7.1.1.5. Port Elizabeth (Origin), Humansdorp (Destination) - ecbrcwd312(3100NP31008810045727)From Strand Str Taxi Terminus into Govan Mbeki Ave onto the N2 Freeway into Old Cape Rd via Thornhill Railway Station (pick up & drop off), via Block Terminus, Jeffreys Bay (pick up & drop off) and then proceed to Humansdorp Taxi Rank (drop off only) and return via the same route.

return via Thornhill cross the N2 Freeway to Loerie taxi rank (drop off & pick up) and then proceed to Hankey and Patensie taxi ranks (pick up & drop off) and return via the same route.

1) AOECWDLB1153 2) MZWANDILE THAMSANQA NHASE 00 6308315516089	3) P.O BOX 102, NEW BRIGHTON, PORT ELIZABETH, 6200 NORWICH LONG DISTANCE TAXI ASSOCIATION
4) LECWDLB75295 Amendment of Route	5) 1 x 14 (Seating)
6) NORWICH LONG DISTANCE TAXI ASSOCIATION PO BOX 22078, MAIN STREET, PORT ELIZABETH, 6001	Gazette Number: GGECWD241 (30 Jan 2016)

7.1.) Proposed List of Routes

7.1.1.) Minibus taxi-type service

- 7.1.1.1. Norwich (Nelson Mandela Rural) (Origin), Uitenhage (Destination) ecbrcwd194(3209UM3100L900045581)From Norwich rank along Strand Street into Russell Rd, into Govan Mbeki Ave, Along Commercial Rd, into Uitenhage Rd, into Dyke Rd, into Old Uitenhage Rd, into Constitution rank, Uitenhage and return via the same route.
- 7.1.1.2. Norwich (Nelson Mandela Rural) (Origin), Seaview (Seaview) (Destination) ecbrcwd195(3209UM32001J00045583)From Norwich rank along Strand Str into M9 into Walmer Boulevard into Fifth Ave, into Villiers Rd into Sixth Ave into Main Rd (Walmer) into 17th Ave into Harold Str (Charlo) into Walter Rd into Buffelsfontein Rd (Mount Pleasant) into Seaview Rd into Old Seaview Road Bus shelters and return via the same route.
- 7.1.1.3. Norwich (Nelson Mandela Rural) (Origin), Missionvale (Nelson Mandela Rural) (Destination) ecbrcwd196(3209UM32007W00045584)From Norwich rank along Strand Str into Russell Rd into Govan Mbeki Ave into Uitenhage Rd into Commercial Rd into Uitenhage Rd into Dyke Rd into Rottingdean Rd into St. Leonards Rd into Dyke Road into Old Bethelsdorp Rd into Old Uitenhage Rd (Missionvale) to bus shelters at Vista University and return via the same route.
- 7.1.1.4. Norwich (Nelson Mandela Rural) (Origin), Cape Town CBD (City of Cape Town) (Destination) ecbrcwd199(3209UM4209SS10045588)From Norwich Taxi Rank into Strand Str into Victoria Quay, into Manchester Str, into Govan Mbeki Ave into Mount Rd onto the N2, via Humansdorp Taxi Rank (drop off & pick up) via the New Horizons taxi rank, Plettenberg Bay (drop off & pick up) via Knysna Taxi Rank in Nelson Street (drop off & pick up) via Norwich Taxi Rank, St. Marks Square, George (pick up & drop off) via Mossel Bay Taxi rank in Bill Jeffrey Dr (pick up & drop off) to Belhar taxi rank on the corner of Alabama & Hanover Str, Cape Town (pick up & drop off) and return via the same

route.

- 7.1.1.5. Norwich (Nelson Mandela Rural) (Origin), Cape Town CBD (City of Cape Town) (Destination) ecbrcwd200(3209UM4209SS10045590)From Norwich taxi rank into Strand Str into Victoria Quay, into Manchester Str, into Govan Mbeki Ave into Mount Rd, onto the N2 via Kareedouw (pick up & drop off) via Canvada Str bus shelters, Joubertina (pick up & drop off) via Krakeel via Louterwater (pick up & drop off) via Misgund (pick up & drop off) via Haarlem (pick up & drop off) via Avontuur (pick up & drop off) via Uniondale (R62) (pick up & drop off) via De Rust (R339) (pick up & drop off) via Dysselsdorp (N12) via Springbok Avenue Circle, Oudtshoorn (pick up & drop off) via Calitzdorp (R62) via Ladismith via Barrydale via Montagu via Ashton (N15) via Robertson via Worcester (N1) via Paarl to Belhar taxi rank on the corner of Alabama & Hanover Str, Cape Town (pick up & drop off) and return via the same route.
- 7.1.1.6. Norwich (Nelson Mandela Rural) (Origin), Middelburg EC (Destination) ecbrcwd202(3209UM3100DM10045592)From Norwich Taxi Rank into Strand Str into Victoria Quay into Manchester Str, into Govan Mbeki Ave via Uitenhage Rd to Despatch, Constitution taxi rank, Uitenhage (pick up & drop off), Glenconnor (R75), via Springbok Str, Jansenville (pick up & drop off) via taxi rank on corner of Narsing & Snowdrop Str, Graaff-Reinet (pick up & drop off) onto N9 to Middelburg Station (pick up & drop off) and return via the same route.
- 7.1.1.7. Norwich (Nelson Mandela Rural) (Origin), Cradock (Destination) ecbrcwd203(3209UM31003H10045594)From Norwich Taxi Rank into Strand Str into Victoria Quay into Manchester Str, into Govan Mbeki Ave onto N2 via Colchester, via Paterson rank (pick up & drop off), via Cookhouse Station (pick up & drop off) via Norwich Long Distance Taxi Rank, Francis Str, Somerset East (pick up & drop off) to Beeren Str taxi rank, Cradock (pick up & drop off) and return via the same route.
- 7.1.1.8. Norwich (Nelson Mandela Rural) (Origin), Aberdeen (Destination) ecbrcwd201(3209UM31000110045591)From Norwich Taxi Rank into Strand Str into Victoria Quay, into Manchester Str, into Govan Mbeki Aven into Commercial Rd into Uitenhage Rd via Constitution taxi rank, Uitenhage (pick up & drop off) via Glenconnor (R75) via Springbok Str, Jansenville (pick up & drop off) via taxi rank on corner of Narsing & Snowdrop Str, Graaff-Reinet (pick up & drop off) via the N9 to Jones Str, Aberdeen (pick up & drop off) and return via the same route.
- 7.1.1.9. Norwich (Nelson Mandela Rural) (Origin), East London Taxi City Rank (Destination) ecbrcwd204(3209UM30013F10045595)From Norwich Taxi Rank into Strand Str into Victoria Quay into Manchester Str, into Govan Mbeki Ave, onto N2 north via Colchester, Grahamstown, Peddie, King William's Town to East London City Taxi Rank (drop off only) and return via the same route.
- 7.1.1.1 Norwich (Nelson Mandela Rural) (Origin), Upington (Destination) ecbrcwd206(3209UM9100LS10045598)From Norwich Taxi Rank into Strand Str into Victoria Quay into Manchester Str, into Govan Mbeki Ave, to Uitenhage Rd into Despatch then via Constitution taxi rank, Uitenhage, via Springbok str, Jansenville (R75)(pick up & drop off), via taxi rank on corner of Narsing & Snowdrop Str, Graaff-Reinet (R63), via Middelburg station(N9) via De Aar station (N10), via Britstown (N10), via Prieska (N10), to Good Hope taxi rank, Upington (pick up & drop off) and return via the same route.
- 7.2.) Current List of Routes
- 7.2.1.) Minibus taxi-type service
- 7.2.1.1. Norwich (Nelson Mandela Rural) (Origin), Uitenhage (Destination) ecbrcwd194(3209UM3100L900045581)From Norwich rank along Strand Street into Russell Rd, into Govan Mbeki Ave, Along Commercial Rd, into Uitenhage Rd, into Dyke Rd, into Old Uitenhage Rd, into Constitution rank, Uitenhage and return via the same route.
- 7.2.1.2. Norwich (Nelson Mandela Rural) (Origin), Seaview (Seaview) (Destination) ecbrcwd195(3209UM32001J00045583)From Norwich rank along Strand Str into M9 into Walmer Boulevard into Fifth Ave, into Villiers Rd into Sixth Ave into Main Rd (Walmer) into 17th Ave into Harold Str (Charlo) into Walter Rd into Buffelsfontein Rd (Mount Pleasant) into Seaview Rd into Old Seaview Road Bus shelters and return via the same route.
- 7.2.1.3. Norwich (Nelson Mandela Rural) (Origin), Missionvale (Nelson Mandela Rural) (Destination) ecbrcwd196(3209UM32007W00045584)From Norwich rank along Strand Str into Russell Rd into Govan Mbeki Ave into Uitenhage Rd into Commercial Rd into Uitenhage Rd into Dyke Rd into Rottingdean Rd into St. Leonards Rd into Dyke Road into Old Bethelsdorp Rd into Old Uitenhage Rd (Missionvale) to bus shelters at Vista University and return via the same route.
- 7.2.1.4. Norwich (Nelson Mandela Rural) (Origin), Cape Town CBD (City of Cape Town) (Destination) ecbrcwd199(3209UM4209SS10045588)From Norwich Taxi Rank into Strand Str into Victoria Quay, into Manchester Str, into Govan Mbeki Ave into Mount Rd onto the N2, via Humansdorp Taxi Rank (drop off & pick up) via the New Horizons taxi rank, Plettenberg Bay (drop off & pick up) via Knysna Taxi Rank in Nelson Street (drop off & pick up) via Norwich Taxi Rank, St. Marks Square, George (pick up & drop off) via Mossel Bay Taxi rank in Bill Jeffrey Dr (pick up & drop off) to Belhar taxi rank on the corner of Alabama & Hanover Str, Cape Town (pick up & drop off) and return via the same route.
- 7.2.1.5. Norwich (Nelson Mandela Rural) (Origin), Cape Town CBD (City of Cape Town) (Destination) ecbrcwd200(3209UM4209SS10045590)From Norwich taxi rank into Strand Str into Victoria Quay, into Manchester Str,

into Govan Mbeki Ave into Mount Rd, onto the N2 via Kareedouw (pick up & drop off) via Canvada Str bus shelters, Joubertina (pick up & drop off) via Krakeel via Louterwater (pick up & drop off) via Misgund (pick up & drop off) via Haarlem (pick up & drop off) via Avontuur (pick up & drop off) via Uniondale (R62) (pick up & drop off) via De Rust (R339) (pick up & drop off) via Dysselsdorp (N12) via Springbok Avenue Circle, Oudtshoorn (pick up & drop off) via Calitzdorp (R62) via Ladismith via Barrydale via Montagu via Ashton (N15) via Robertson via Worcester (N1) via Paarl to Belhar taxi rank on the corner of Alabama & Hanover Str, Cape Town (pick up & drop off) and return via the same route.

- 7.2.1.6. Norwich (Nelson Mandela Rural) (Origin), Middelburg EC (Destination) ecbrcwd202(3209UM3100DM10045592)From Norwich Taxi Rank into Strand Str into Victoria Quay into Manchester Str, into Govan Mbeki Ave via Uitenhage Rd to Despatch, Constitution taxi rank, Uitenhage (pick up & drop off), Glenconnor (R75), via Springbok Str, Jansenville (pick up & drop off) via taxi rank on corner of Narsing & Snowdrop Str, Graaff-Reinet (pick up & drop off) onto N9 to Middelburg Station (pick up & drop off) and return via the same route.
- 7.2.1.7. Norwich (Nelson Mandela Rural) (Origin), Cradock (Destination) ecbrcwd203(3209UM31003H10045594)From Norwich Taxi Rank into Strand Str into Victoria Quay into Manchester Str, into Govan Mbeki Ave onto N2 via Colchester, via Paterson rank (pick up & drop off), via Cookhouse Station (pick up & drop off) via Norwich Long Distance Taxi Rank, Francis Str, Somerset East (pick up & drop off) to Beeren Str taxi rank, Cradock (pick up & drop off) and return via the same route.
- 1) AOECWDLB1153 2) J MARAMBANA 5105305155089 03
- 4) not available New OL
- 6) PORT ELIZABETH AND DISTRICTS TAXI ASSOCIATION 801 CORNER HOUSE, MAIN STREET, PORT ELIZABETH, 6001
- 7.1.) Proposed List of Routes
- 7.1.1.) Minibus taxi-type service

ELIZABETH, 6205 PORT ELIZABETH AND DISTRICTS TAXI ASSOCIATION 5) 1 x 15 (Seating) Gazette Number: GGECWD241 (30 Jan 2016)

3) 9715 BUYAMBO STREET, KWAZAKHELE, PORT

7.1.1.1. Njoli Square (Nelson Mandela Rural) (Origin), Griffin Street Taxi Rank (Port Elizabeth) (Destination) ecbrcwd021(3209UO320AG900045298)From Njoli Square, Kwazakhele along Njoli Rd into Ntshekisa Str into Commercial Rd, Govan Mbeki Ave to Griffen Str Taxi Rank and return via Holland Str into Govan Mbeki Ave orthe Sorthers Economic to Rurano Read into Old Concentration Rd into Economic

Ave onto Settlers Freeway into Burman Road into Old Grahamstown Rd into Ferguson via Mendi Rd into Ngesi str into Ntshekisa Rd into Njoli Road to Njoli Square,Kwazakhele.

- 7.1.1.2. Seyisi Square (Nelson Mandela Rural) (Origin), Griffin Street Taxi Rank (Port Elizabeth) (Destination) ecbrcwd023(3209UP320AG900045300)From Seyisi Square taxi rank, Kwazakhele along Seyisi Str into Maqanda Str into Moduka Str into Ntshekisa Str into Commercial Rd into Govan Mbeki Ave to Griffin Str taxi rank and return via Holland Str into Govan Mbeki Ave onto Settlers Freeway into Burman Road into Old Grahamstown Rd into Ferguson Rd into Ave A into Tshangana Str into Maqanda Str into Seyisi Square taxi rank.
- 7.1.1.3. KwaNoxolo (Nelson Mandela Rural) (Origin), Griffin Street Taxi Rank (Port Elizabeth) (Destination) ecbrcwd032(320079320AG900045309)From KwaNoxolo Township taxi rank into old Uitenhage Rd through Kleinskool, Main Rd, Missionvale into Uitenhage Rd into Commercial Rd, into Govan Mbeki Ave into Griffen Str taxi rank and return via Holland str onto Settlers Freeway into Commercial Rd into Uitenhage Rd, Main Rd, Missionvale, Kleinskool to KwaNoxolo taxi rank.
- 7.1.1.4. XHAMA (Motherwell) (Origin), Griffin Street Taxi Rank (Port Elizabeth) (Destination) ecbrcwd040(3328W2320AG900045340)From Xhama Str taxi rank, NU12, Motherwell into Nkcembe str into Ngedle str into Addo rd onto N2 Freeway (Settlers) via Russell rd to Griffen str taxi rank and return via the same route.
- 7.1.1.5. Griffin Street Taxi Rank (Port Elizabeth) (Origin), Mount Pleasant B(Urban) (Nelson Mandela Rural) (Destination) ecbrcwd044(320AG93209US00045347)From Griffen Str taxi rank, Holland Str into Govan Mbeki Ave onto Settlers freeway into Walmer Boulevard into 5th Ave into Villiers Rd into 6th Ave into Main Road (Walmer) into William Moffat Str into Harold Str (Charlo) into Walter Rd into Buffelsfontein Rd (Mount Pleasant) into Athlone Str into Cyrill Str taxi rank and return via High Str same route or Buffelsfontein, Walmer Boulevard, onto Settlers freeway, Strand Str to Griffen Str taxi rank.
- 7.1.1.6. NJOLI (Kwazakhele) (Origin), Siwalala Taxi Rank (Destination) ecbrcwd057(332GEE30014I10045360)From Singlemen's Quarters taxi rank, Njoli Rd, Kwazakhele into Ntshekisa Str into Ferguson Rd into old Grahamstown rd onto N2 via Nanaga via Grahamstown via Peddie via King William's Town via Komga via Butterworth (drop off) via Idutywa (drop off), via Umtata Main rank, York rd (pick up & drop off) and return via the same route.
- 7.1.1.7. NJOLI (Kwazakhele) (Origin), Engcobo (Destination) ecbrcwd058(332GEE31005D10045362)From Singlemen's Quarters taxi rank, Njoli rd, Kwazakhele into Ntshekisa Str into Ferguson Rd into old Grahamstown Rdn into Baxter Rd into Burman Rd onto N2 via Nanaga via Grahamstown, via Fort Beaufort via Seymour via Whittlesea via Queenstown via

Cofimvaba to Engcobo High str taxi rank (pick up & drop off) and return via the same route.

7.1.1.8. Griffin Street Taxi Rank (Port Elizabeth) (Origin), Humansdorp (Destination) -

ecbrcwd062(320AG931008810045366)From Griffin Str taxi rank Holland Str into Govan Mbeki Ave onto Settlers Freeway, onto N2 via R330 to Hankey Main Rd taxi rank (pick up & drop off) proceed R330 to Meerblock taxi rank, Jeffreys Bay (pick up & drop off) back onto R330 onto R102 to Humansdorp taxi rank (pick up & drop off) and return via R102 onto N2 to Griffen Str taxi rank, Port Elizabeth.

1)	AOECWDLB1153 08	2) MN Hawu 5409095725089	,	16 Goniwe Crescent, Masangwana Village, New Brighton, Port Elizabeth, 6200 PORT ELIZABETH UNCEDO SERVICE TAXI ASSOCIATION
4)	not available	New OL	5)	1 x 15 (Seating)
		I UNCEDO SERVICE TAXI ASSOCIATION n street, Port Elizabeth, 6001	Ga	azette Number: GGECWD241 (30 Jan 2016)

7.1.) Proposed List of Routes

7.1.1.) Minibus taxi-type service

- 7.1.1.1. Port Elizabeth (Origin), Port Elizabeth (Destination) ecbrcwd428(3100NP3100NP00045875)From NU2 taxi rank, Motherwell turn into Ngonyama Rd, then into Maku Rd into Addo Rd into NU2, turn left to city off ramp M4 to Sidon Str into Darling Str into Govan Mbeki Ave, turn into Cawood Str, North End and return via the same route.
- 7.1.1.2. Port Elizabeth (Origin), Port Elizabeth (Destination) ecbrcwd436(3100NP3100NP00045885)From Salamntu taxi rank, Kwazakhele into Daku Rd into Seyisi Str into Matomela through to Maqanda Str into Tshangana Str through to Ave A into Ferguson Rd into old Grahamstown Rd into Baxter Rd into Burman Rd through to M4 to Govan Mbeki Ave to Cawood Str taxi rank, North End and return via the same route.
- 7.1.1.3. Port Elizabeth (Origin), Port Elizabeth (Destination) ecbrcwd438(3100NP3100NP00045887)From Daku taxi rank, Kwazakhele into Daku Rd into Njoli Rd into Ntshekisa Rd into Mati Rd into Commercial Rd into Uitenhage Rd to Govan Mbeki Ave into Holland Str into Victoria Quay to Cawood Str taxi rank, North End and return via the same route.
- 7.1.1.4. Port Elizabeth (Origin), Port Elizabeth (Destination) ecbrcwd439(3100NP3100NP00045893)From Kwapama taxi rank, Kwazakhele up Njoli Rd into Ntshekisa Rd through to Mati Rd into Commercial Rd into Uitenhage Main Rd then through Govan Mbeki Ave into Holland Str into Victoria Quay to Cawood Str taxi rank, North End and return via the same route.
- 7.1.1.5. Njoli Square (Nelson Mandela Rural) (Origin), Durban Metro (Destination) ecbrcwd441(3209UO21004R10045896)From Njoli taxi rank, Kwazakhele down Daku Rd then onto the M17 into Addo Rd onto the N2 via Grahamstown, Raglan Str taxi rank (drop off & pick up) via Peddie taxi rank (drop off & pick up) via King William's Town, Market Square taxi rank (drop off & pick up) via Butterworth, Grubb Str taxi rank (drop off & pick up) then via Idutywa, via Umtata, Eagle Str taxi rank (drop off & pick up) via Qumba, via Mount Frere, via Mount Ayliff, via Kokstad, via Hardin, via Port Shepstone, proceed to the Swintin Str taxi rank next to the Walmer Hostel, Durban (drop off & pick up) and return via the same route.
- 7.1.1.6. Njoli Square (Nelson Mandela Rural) (Origin), Queenstown (Destination) ecbrcwd442(3209UO3100HT10045898)From Njoli taxi rank, Kwazakhele down Daku Rd then onto the M17 into Addo Rd onto the N2 via Grahamstown, Raglan Str taxi rank (drop off & pick up) turn back onto the N2, and join the R67, onto the R63 via Fort Beaufort, Camble Str taxi rank (drop off & pick up) via Seymore taxi rank (drop off & pick up) via Whittlesea taxi rank (drop off & pick up) proceed to the Victoria Rd city taxi rank, Queenstown (drop off & pick up) and return via the same route.
- 7.1.1.7. Njoli Square (Nelson Mandela Rural) (Origin), Khayelitsha (Khayelitsha) (Destination) ecbrcwd443(3209UO4200P910045899)From Njoli taxi rank, Kwazakhele alond Daku Rd, into Struandale Rd, into Ntshekisa Rd, into Uitenhage Rd onto the N2, via Humansdorp, via Plettenberg Bay, Skosana taxi rank, (drop off & pick up) via Knysna, Nelson Str taxi rank (drop off & pick up) via George, Cradock Str taxi rank (drop off & pick up) via Mosselbay, Bill Jeffrey Dr taxi rank (drop off & pick up) via Riversdale, via Riviersonderend, via Swellendam, via Caledon, via Grabouw via Somerset West proceed to the Khayelitsha taxi rank, Cape Town (drop off & pick up) and return via the same route.
- 7.1.1.8. Port Elizabeth (Origin), Port Elizabeth (Destination) ecbrcwd434(3100NP3100NP00045883)From Ngonyama taxi rank, Motherwell into Ngonyama Rd into Maku Rd into Addo Rd onto the N2 turn left to city off ramp M4 turn left to Humewood then into University Rd proceed to UPE Entrance, Summerstrand (drop off only) and return via the same route.

1) AOECWDLB1153	2) MAFU WILMOT MSIZI 52012357	28085 3) 28 MANGCAKA	STREET, KWAMAGXAKI, PORT
09		ELIZABETH, 62	01 PORT ELIZABETH UNCEDO
		SERVICE TAXI	ASSOCIATION
not available	New OL	5) 1 x 15 (Seating)	
6) PORT FI IZABETH	HUNCEDO SERVICE TAXI ASSOCIA	ATION Gazette Number	GGFCWD241 (30 .lan 2016)

P.O. Box 145, Main street, Port Elizabeth, 6001

7.1.) Proposed List of Routes

7.1.1.) Minibus taxi-type service

- 7.1.1.1. Port Elizabeth (Origin), Port Elizabeth (Destination) ecbrcwd428(3100NP3100NP00045875)From NU2 taxi rank, Motherwell turn into Ngonyama Rd, then into Maku Rd into Addo Rd into NU2, turn left to city off ramp M4 to Sidon Str into Darling Str into Govan Mbeki Ave, turn into Cawood Str, North End and return via the same route.
- 7.1.1.2. Port Elizabeth (Origin), Uitenhage (Destination) ecbrcwd429(3100NP3100L900045876)From Njoli Square taxi rank, Kwazakhele up Daku Rd, into Struandale Rd into Spondo Str into Uitenhage Rd via Despatch then join Algoa Rd turn into Drostdy Str into Constitution Rd taxi rank, Uitenhage and return via Kwamagxaki Ralo Str then Koyana Str into Njoli Rd to Njoli Square taxi rank.
- 7.1.1.3. Port Elizabeth (Origin), Port Elizabeth (Destination) ecbrcwd433(3100NP3100NP00045881)From Ngonyama taxi rank, Motherwell into Ngonyama Rd into Maku Rd into Addo Rd onto the N2 turn left to Kempston Rd off ramp up CJ Langenhoven Rd into Cape Rd into William Moffett Rd into Buffelsfontein Rd proceed till end of the Road at the Chinese Shop (Mount Pleasant) and return via the same route.
- 7.1.1.4. Port Elizabeth (Origin), Port Elizabeth (Destination) ecbrcwd434(3100NP3100NP00045883)From Ngonyama taxi rank, Motherwell into Ngonyama Rd into Maku Rd into Addo Rd onto the N2 turn left to city off ramp M4 turn left to Humewood then into University Rd proceed to UPE Entrance, Summerstrand (drop off only) and return via the same route.
- 7.1.1.5. Port Elizabeth (Origin), Port Elizabeth (Destination) ecbrcwd435(3100NP3100NP00045884)From Ngonyama taxi rank, Motherwell into Ngonyama Rd into Maku Rd into Addo Rd onto the N2 turn left to Kempston Rd off ramp up CJ Langenhoven Rd turn left to Greenacres Shopping Complex taxi rank and return via the same Route
- 7.1.1.6. Njoli Square (Nelson Mandela Rural) (Origin), Khayelitsha (Khayelitsha) (Destination) ecbrcwd443(3209UO4200P910045899)From Njoli taxi rank, Kwazakhele alond Daku Rd, into Struandale Rd, into Ntshekisa Rd, into Uitenhage Rd onto the N2, via Humansdorp, via Plettenberg Bay, Skosana taxi rank, (drop off & pick up) via Knysna, Nelson Str taxi rank (drop off & pick up) via George, Cradock Str taxi rank (drop off & pick up) via Mosselbay, Bill Jeffrey Dr taxi rank (drop off & pick up) via Riversdale, via Riviersonderend, via Swellendam, via Caledon, via Grabouw via Somerset West proceed to the Khayelitsha taxi rank, Cape Town (drop off & pick up) and return via the same route.
- 7.1.1.7. Njoli Square (Nelson Mandela Rural) (Origin), Johannesburg Other (Johannesburg South) (Destination) ecbrcwd444(3209UO12059J10045901)From Njoli taxi rank, Kwazakhele down Daku Rd then onto the M17 into Addo Rd onto the N2 Freeway, then onto the R67 via Whittlesea taxi rank (drop off & pick up) via Queenstown, turn onto the N6 via Aliwal North, via Rouxville, via Smithfield, via Reddersburg, via Bloemfontein, via Kroonstad, via Ventersburg then proceed to the Park Station taxi rank, Johannesburg (drop off & pick up) and return via Colesburg, onto the N9, via Noupoort, via Middelburg, via Cradock then onto the N10 via Cookhouse, via Paterson, onto the N2, into Addo Rd, onto M17 then into Daku Rd to Njoli taxi rank, Kwazakhele, Port Elizabeth.
- 7.1.1.8. Njoli Square (Nelson Mandela Rural) (Origin), Umtata (Destination) ecbrcwd448(3209UO3100L110045905)From Njoli taxi rank, Kwazakhele down Daku Rd then onto the M17 into Addo Rd onto the N2 via Grahamstown, Raglan Str taxi rank (drop off & pick up) via Peddie taxi rank (drop off & pick up) via King William's Town, Market Square taxi rank (drop off & pick up) via Komga via Butterworth, Grubb Str taxi rank (drop off & pick up) then via Idutywa to Eagle Str taxi rank, Umtata (drop off & pick up) and return via the same route.

 1) AOECWDLB1153 16	2) M. PLAATJIES 5809195026082	,	'ENUE, AEROVILLE, SOMERSET RWICH LONG DISTANCE TAXI
not available	New OL	5) 1 x 15 (Seating)	
/	DISTANCE TAXI ASSOCIATION PO BOX EET, PORT ELIZABETH, 6001	Gazette Number:	GGECWD241 (30 Jan 2016)
7.1.) Proposed List o	f Routes		

7.1.1.) Minibus taxi-type service

- 7.1.1.1. Somerset East (Origin), Port Elizabeth (Destination) ecbrcwd298(3100JI3100NP10045713)From taxi rank in Francis str into Worcester str onto R63 via Cookhouse station (pick up & drop off) onto N10 via Golden Valley bus shelter (pick up & drop off) via Middleton (pick up & drop off) via Alicedale taxi rank on the corner of Main rd and Ontspanning str (drop off & pick up) via Paterson bus shelters (pick up & drop off) via N2 into Colchester str into Colchester garage (pick up & drop off) onto Settlers Freeway to Norwich taxi rank, Strand str, Port Elizabeth (pick up & drop off) and return via the same route.
- 7.1.1.2. Somerset East (Origin), Somerset East (Destination) ecbrcwd297(3100JI3100JI00045712)From taxi rank in Francis str into Worcester str into Charles str into Glen Avon rd into First Ave , New Brighton into Mjadu str into Takayi str into Mkuli str into Grootboom str into Queen str into Indwe str into Gugulethu str and return via the same route.

- 7.1.1.3. Somerset East (Origin), Somerset East (Destination) ecbrcwd296(3100JI3100JI00045711)From taxi rank in Francis str into First Ave, old location into Koffie str into Eight Ave, old location into into Glen Avon into Siyanxoba str into Nompumelelo into Hlungulu str into Zebra str and return via the same route.
- 7.1.1.4. Somerset East (Origin), Somerset East (Destination) ecbrcwd294(3100JI3100JI00045709)From taxi rank in Francis str into Worcester str into Henry str into Nel str into Paulet str into Kalelaway into Paulsmith into Fontein str into Mackay str into Paulet str into Pastorie str into January str and return via the same route.
- 7.1.1.5. Somerset East (Origin), Somerset East (Destination) ecbrcwd293(3100JI3100JI00045708)From taxi rank in Francis str into Berg str into Jonas str into Kalelaway into Paulsmith into Berg str into Primrose into Protea cresc into Belgraviaway into Primrose str into Belgravia rd and return via the same route.
- 7.1.1.6. Somerset East (Origin), Somerset East (Destination) ecbrcwd292(3100JI3100JI00045707)From taxi rank in Francis str into Worcester str into Charles str into old Suurberg rd into Coetzee dr into Perserverance str into Grace Cresc into Gemsbok str into Flamingo str into Porcupine str into Mossie str into Inyala str into Falcon str into Bossery str into Perserverance str into Coetzee str into Hope str into Bird dr into Carnation str into Petunia dr an return via the same route.
- 7.1.1.7. Somerset East (Origin), Somerset East (Destination) ecbrcwd295(3100JI3100JI00045710)From taxi rank in Francis str into Beaufort str into Paulet str into Bell str into Ngoli str into Havelock str into Hill str into Hospitaal str and return via the same route.
- 7.1.1.8. Somerset East (Origin), Cape Town CBD (City of Cape Town) (Destination) ecbrcwd299(3100JI4209SS10045714)From taxi rank in Francis str into Worcester str onto R63 via Cookhouse station (pick up & drop off) onto N10 via Golden Valley bus shelter (pick up & drop off) via Alicedale taxi rank on the corner of Main rd and Ontspanning str (drop off & pick up) via Paterson bus shelters (pick up & drop off) via N2 into Colchester str into Colchester garage (pick up & drop off) onto Settlers Freeway to Norwich taxi rank, Strand str, Port Elizabeth (pick up & drop off) proceed Elizabeth back onto the N2 via Humansdorp taxi rank (drop off & pick up) via New Horizons taxi rank, Plettenberg Bay (drop off & pick up) via Knysna taxi rank in Nelson str (drop off & pick up) via St. Marks Square taxi rank, George (drop off & pick up) via Mossel Bay taxi rank in Bill Jeffrey Dr (drop off & pick up) proceed to Belhar taxi rank on the corner of Alabama & Hanover Str, Cape Town (drop off & pick up) and return via the same route.
- 7.1.1.9. Somerset East (Origin), Oudtshoorn (Destination) ecbrcwd300(3100JI4100GA10045715)From taxi rank in Francis str into Worcester str onto R62 via Pearston taxi rank (drop off & pick up) onto R75 via taxi rank on corner of Narsing & Snowdrop Str, Graaff-Reinet (pick up & drop off) onto N9 via Jones str taxi rank, Aberdeen (pick up & drop off) via Dam str taxi rank, Willowmore (drop off & pick up) proceed to Oudtshoorn taxi rank (drop off & pick up) and return via the same route.
- 7.1.1.1 Somerset East (Origin), Cape Town CBD (City of Cape Town) (Destination) ecbrcwd301(3100JI4209SS10045716)From taxi rank in Francis str into Worcester str onto R62 via Pearston taxi rank (drop off & pick up) onto R75 via taxi rank on corner of Narsing & Snowdrop Str, Graaff-Reinet (pick up & drop off) onto N9 via Jones str taxi rank, Aberdeen (pick up & drop off) onto R61 via Beaufort West via Leeugamka via Laingsburg via Touwsrivier via De Doorns via Worcester via Paarl proceed to Belhar taxi rank on the corner of Alabama & Hanover Str, Cape Town (pick up & drop off) and return via the same route.
- 7.1.1.1 Somerset East (Origin), East London (Destination) ecbrcwd303(3100JI31004U10045718)From taxi rank in Francis str into Worcester str onto R63 via Cookhouse station (pick up & drop off) onto N10 via Bedford taxi rank (pick up & drop off) via Fort Beaufort taxi rank (pick up & drop off) via Alice taxi rank (pick up & drop off) via Forum taxi rank, Lookey Str, King William's Town (pick up & drop off) to East London city taxi rank (drop off & pick up) and return via the same route.
- 7.1.1.1 Somerset East (Origin), Upington (Destination) ecbrcwd304(3100JI9100LS10045719)From taxi rank in Francis str into Worcester str onto R63 via Cookhouse station (pick up & drop off) via Beeren Str taxi rank, Cradock (pick up & drop off) via Middelburg station (pick up & drop off) onto the N10 via De Aar station (pick up & drop off) via Britstown via Prieska to Good Hope taxi rank, Upington (pick up & drop off) and return via the same route.

174) not available New 0

4) not available New OL6)

5) 1 x 21 (Seating) Gazette Number: GGECWD241 (30 Jan 2016)

7.1.) Proposed List of Routes

7.1.1.) Charter service

7.1.1.1. Grahamstown (Origin), Grahamstown (Destination) - ECBRCWDCHART027(31006E31006E00128374)FROM POINTS SITUATED WITHIN THE MAKANA MUNICIPAL AREA OF GRAHAMSTOWN TO POINTS SITUATED WITHIN THE REPUBLIC OF SOUTH AFRICA AND RETURN.

¹⁾ AOECWDLB1153 2) TASKHOTA TRADING 2008/184587/233) P.O. Box 8025, Joza, Grahamstown, 6143

1) AOECWDLB1153 2) MNCEDISI HARDWARD JOHN 18 7211125289088	3) 20 MARLA CRESCENT, BLUE WATER BAY, PORT ELIZABETH, 6210 PORT ELIZABETH UNCEDO SERVICE TAXI ASSOCIATION
4) not available New OL	5) 1 x 15 (Seating)
 PORT ELIZABETH UNCEDO SERVICE TAXI ASSOCIATIOI P.O. Box 145, Main street, Port Elizabeth, 6001 	N Gazette Number: GGECWD241 (30 Jan 2016)
7.1.) Proposed List of Routes	
7.1.1.) Minibus taxi-type service	
7.1.1.1. Port Elizabeth (Origin), Port Elizabeth (Destination) - ed Motherwell turn into Ngonyama Rd, then into Maku Rd into Darling Str into Govan Mbeki Ave, turn into Cawoo	into Addo Rd into NU2, turn left to city off ramp M4 to Sidon Str
	wd429(3100NP3100L900045876)From Njoli Square taxi rank, ndo Str into Uitenhage Rd via Despatch then join Algoa Rd turn into nd return via Kwamagxaki Ralo Str then Koyana Str into Njoli Rd to
Motherwell into Ngonyama Rd into Maku Rd into Addo	cbrcwd433(3100NP3100NP00045881)From Ngonyama taxi rank, Rd onto the N2 turn left to Kempston Rd off ramp up CJ into Buffelsfontein Rd proceed till end of the Road at the Chinese
Motherwell into Ngonyama Rd into Maku Rd into Addo	cbrcwd434(3100NP3100NP00045883)From Ngonyama taxi rank, Rd onto the N2 turn left to city off ramp M4 turn left to Humewood merstrand (drop off only) and return via the same route.
	cbrcwd435(3100NP3100NP00045884)From Ngonyama taxi rank, Rd onto the N2 turn left to Kempston Rd off ramp up CJ mplex taxi rank and return via the same Route
Ntshekisa Rd, into Uitenhage Rd onto the N2 , via Hun up) via Knysna, Nelson Str taxi rank (drop off & pick up Mosselbay, Bill Jeffrey Dr taxi rank (drop off & pick up)	sha (Khayelitsha) (Destination) - rank, Kwazakhele alond Daku Rd, into Struandale Rd, into nansdorp, via Plettenberg Bay, Skosana taxi rank, (drop off & pick o) via George, Cradock Str taxi rank (drop off & pick up) via via Riversdale, via Riviersonderend, via Swellendam, via Caledon, litsha taxi rank, Cape Town (drop off & pick up) and return via the
onto the N2 Freeway, then onto the R67 via Whittlesea via Aliwal North, via Rouxville, via Smithfield, via Redd proceed to the Park Station taxi rank, Johannesburg (d	rank, Kwazakhele down Daku Rd then onto the M17 into Addo Rd a taxi rank (drop off & pick up) via Queenstown, turn onto the N6 ersburg, via Bloemfontein, via Kroonstad, via Ventersburg then drop off & pick up) and return via Colesburg, onto the N9, via 10 via Cookhouse, via Paterson, onto the N2, into Addo Rd, onto

7.1.1.8. Njoli Square (Nelson Mandela Rural) (Origin), Umtata (Destination) - ecbrcwd448(3209UO3100L110045905)From Njoli taxi rank, Kwazakhele down Daku Rd then onto the M17 into Addo Rd onto the N2 via Grahamstown, Raglan Str taxi rank (drop off & pick up) via Peddie taxi rank (drop off & pick up) via King William's Town, Market Square taxi rank (drop off & pick up) via Komga via Butterworth, Grubb Str taxi rank (drop off & pick up) then via Idutywa to Eagle Str taxi rank, Umtata (drop off & pick up) and return via the same route.

5) 1 x 21 (Seating) Gazette Number: GGECWD241 (30 Jan 2016)

- 7.1.) Proposed List of Routes
- 7.1.1.) Charter service
- 7.1.1.1. Grahamstown (Origin), Grahamstown (Destination) ECBRCWDCHART027(31006E31006E00128374)FROM POINTS SITUATED WITHIN THE MAKANA MUNICIPAL AREA OF GRAHAMSTOWN TO POINTS SITUATED WITHIN THE REPUBLIC OF SOUTH AFRICA AND RETURN.

¹⁾ AOECWDLB1153 2) TASKHOTA TRADING 2008/184587/233) P.O. Box 8025, Joza, Grahamstown, 6143 19

⁴⁾ not available New OL

⁶⁾

- 1) AOECWDLB1153 2) MNCEDISI HARDWARD JOHN 20 7211125289088
- 3) 20 MARLA CRESCENT, BLUE WATER BAY, PORT ELIZABETH, 6210 PORT ELIZABETH UNCEDO SERVICE TAXI ASSOCIATION

4) not available New OL

5) 1 x 15 (Seating)

6) PORT ELIZABETH UNCEDO SERVICE TAXI ASSOCIATION Gazette Number: GGECWD241 (30 Jan 2016) P.O. Box 145, Main street, Port Elizabeth, 6001

7.1.) Proposed List of Routes

7.1.1.) Minibus taxi-type service

- 7.1.1.1. Port Elizabeth (Origin), Port Elizabeth (Destination) ecbrcwd428(3100NP3100NP00045875)From NU2 taxi rank, Motherwell turn into Ngonyama Rd, then into Maku Rd into Addo Rd into NU2, turn left to city off ramp M4 to Sidon Str into Darling Str into Govan Mbeki Ave, turn into Cawood Str, North End and return via the same route.
- 7.1.1.2. Port Elizabeth (Origin), Uitenhage (Destination) ecbrcwd429(3100NP3100L900045876)From Njoli Square taxi rank, Kwazakhele up Daku Rd, into Struandale Rd into Spondo Str into Uitenhage Rd via Despatch then join Algoa Rd turn into Drostdy Str into Constitution Rd taxi rank, Uitenhage and return via Kwamagxaki Ralo Str then Koyana Str into Njoli Rd to Njoli Square taxi rank.
- 7.1.1.3. Port Elizabeth (Origin), Port Elizabeth (Destination) ecbrcwd433(3100NP3100NP00045881)From Ngonyama taxi rank, Motherwell into Ngonyama Rd into Maku Rd into Addo Rd onto the N2 turn left to Kempston Rd off ramp up CJ Langenhoven Rd into Cape Rd into William Moffett Rd into Buffelsfontein Rd proceed till end of the Road at the Chinese Shop (Mount Pleasant) and return via the same route.
- 7.1.1.4. Port Elizabeth (Origin), Port Elizabeth (Destination) ecbrcwd434(3100NP3100NP00045883)From Ngonyama taxi rank, Motherwell into Ngonyama Rd into Maku Rd into Addo Rd onto the N2 turn left to city off ramp M4 turn left to Humewood then into University Rd proceed to UPE Entrance, Summerstrand (drop off only) and return via the same route.
- 7.1.1.5. Port Elizabeth (Origin), Port Elizabeth (Destination) ecbrcwd435(3100NP3100NP00045884)From Ngonyama taxi rank, Motherwell into Ngonyama Rd into Maku Rd into Addo Rd onto the N2 turn left to Kempston Rd off ramp up CJ Langenhoven Rd turn left to Greenacres Shopping Complex taxi rank and return via the same Route
- 7.1.1.6. Njoli Square (Nelson Mandela Rural) (Origin), Khayelitsha (Khayelitsha) (Destination) ecbrcwd443(3209UO4200P910045899)From Njoli taxi rank, Kwazakhele alond Daku Rd, into Struandale Rd, into Ntshekisa Rd, into Uitenhage Rd onto the N2, via Humansdorp, via Plettenberg Bay, Skosana taxi rank, (drop off & pick up) via Knysna, Nelson Str taxi rank (drop off & pick up) via George, Cradock Str taxi rank (drop off & pick up) via Mosselbay, Bill Jeffrey Dr taxi rank (drop off & pick up) via Riversdale, via Riviersonderend, via Swellendam, via Caledon, via Grabouw via Somerset West proceed to the Khayelitsha taxi rank, Cape Town (drop off & pick up) and return via the same route.
- 7.1.1.7. Njoli Square (Nelson Mandela Rural) (Origin), Johannesburg Other (Johannesburg South) (Destination) ecbrcwd444(3209UO12059J10045901)From Njoli taxi rank, Kwazakhele down Daku Rd then onto the M17 into Addo Rd onto the N2 Freeway, then onto the R67 via Whittlesea taxi rank (drop off & pick up) via Queenstown, turn onto the N6 via Aliwal North, via Rouxville, via Smithfield, via Reddersburg, via Bloemfontein, via Kroonstad, via Ventersburg then proceed to the Park Station taxi rank, Johannesburg (drop off & pick up) and return via Colesburg, onto the N9, via Noupoort, via Middelburg, via Cradock then onto the N10 via Cookhouse, via Paterson, onto the N2, into Addo Rd, onto M17 then into Daku Rd to Njoli taxi rank, Kwazakhele, Port Elizabeth.
- 7.1.1.8. Njoli Square (Nelson Mandela Rural) (Origin), Umtata (Destination) ecbrcwd448(3209UO3100L110045905)From Njoli taxi rank, Kwazakhele down Daku Rd then onto the M17 into Addo Rd onto the N2 via Grahamstown, Raglan Str taxi rank (drop off & pick up) via Peddie taxi rank (drop off & pick up) via King William's Town, Market Square taxi rank (drop off & pick up) via Komga via Butterworth, Grubb Str taxi rank (drop off & pick up) then via Idutywa to Eagle Str taxi rank, Umtata (drop off & pick up) and return via the same route.

1) AOECWDLB1153 2) TASKHOTA TRADING 2008/184587/233) P.O. Box 8025, Joza, Grahamstown, 6143 21

6)

7.1.) Proposed List of Routes

- 7.1.1.) Charter service
- 7.1.1.1. Grahamstown (Origin), Grahamstown (Destination) ECBRCWDCHART027(31006E31006E00128374)FROM POINTS SITUATED WITHIN THE MAKANA MUNICIPAL AREA OF GRAHAMSTOWN TO POINTS SITUATED WITHIN THE REPUBLIC OF SOUTH AFRICA AND RETURN.

5) 1 x 21 (Seating)

Gazette Number: GGECWD241 (30 Jan 2016)

⁴⁾ not available New OL

1) AOECWDLB1153 2) TASKHO 22	TA TRADING 2008/184587/2	33) P.O. Box 8025,	Joza, Grahamstown, 6143
4) not available New OL6)		5) 1 x 16 (Seating) Gazette Number:	GGECWD241 (30 Jan 2016)
7.1.) Proposed List of Routes 7.1.1.) Charter service			
	MAKANA MÙNICIPAL AREA ((31006E31006E00128374)FROM POINTS N TO POINTS SITUATED WITHIN THE
1) AOECWDLB1153 2) S MPOFA 23	NA 6705165605088	ELIZABETH, 62	REET, NU4A MOTHERWELL, PORT 11 PORT ELIZABETH AND KI ASSOCIATION
 4) not available New OL 6) PORT ELIZABETH AND DISTR 801 CORNER HOUSE, MAIN S² 6001 		5) 1 x 15 (Seating)	
7.1.) Proposed List of Routes7.1.1.) Minibus taxi-type service			
Commercial Rd, Govan Mbeki Ave to Griffe Ave onto Settlers Freeway		are, Kwazakhele aloi a Holland Str into Go Grahamstown Rd into	ng Njoli Ŕd`into Ntshekísa Str into van Mbeki Ferguson
Moduka Str into Ntshekisa into Govan Mbeki Ave ont	G900045300)From Seyisi Squ Str into Commercial Rd into C	uare taxi rank, Kwaz Govan Mbeki Ave to an Road into Old Gra	t Elizabeth) (Destination) - akhele along Seyisi Str into Maqanda Str into Griffin Str taxi rank and return via Holland Str hamstown Rd into Ferguson Rd into Ave A
Grahamstown Rd through	G900045315)From NU6 taxi Swartkops, onto N2 freeway t	rank, Weza Str, Moth through to Griffen Sti	ort Elizabeth) (Destination) - nerwell into Nzunga Str onto M17 into old taxi rank and return via M17 into Nzunga Str Str to Xhama str taxi rank, N12, Motherwell.
ecbrcwd044(320AG93209 freeway into Walmer Bould into Harold Str (Charlo) int	US00045347)From Griffen St evard into 5th Ave into Villiers o Walter Rd into Buffelsfontein	r taxi rank, Holland S Rd into 6th Ave into n Rd (Mount Pleasar	Nelson Mandela Rural) (Destination) - Str into Govan Mbeki Ave onto Settlers Main Road (Walmer) into William Moffat Str ht) into Athlone Str into Cyrill Str taxi rank and sttlers freeway, Strand Str to Griffen Str taxi
Mkwenkwe str taxi rank, K	wadwesi along Mkwenkwe str	cross Uitenhage rd	wd047(332EVB332AQQ00045350)From into Ralo str into Bethelsdorp rd into into Durban rd taxi rank, Korsten and return
Freeway, N2 north via Col off) to Cathcart Str taxi rar	4U10045358)From Griffen Str chester, via Grahamstown, vi	r taxi rank Holland Si a Beaufort Street tax up & drop off) procee	r into Govan Mbeki Avenue onto Settlers ki rank (drop off) via Peddie taxi rank (drop d onto N2 to Mdantsane, Qumza High Way
Freeway, onto N2 via R33	8810045366)From Griffin Str 0 to Hankey Main Rd taxi rank op off) back onto R330 onto R	taxi rank Holland Str k (pick up & drop off)	- into Govan Mbeki Ave onto Settlers proceed R330 to Meerblock taxi rank, taxi rank (pick up & drop off) and return via
			31005D10045362)From Singlemen's into old Grahamstown Rdn into Baxter Rd

into Burman Rd onto N2 via Nanaga via Grahamstown, via Fort Beaufort via Seymour via Whittlesea via Queenstown via Cofimvaba to Engcobo High str taxi rank (pick up & drop off) and return via the same route.

1) AOE0 28	CWDLB1153 2) MM LEWIS 7105215123084	3) 33 MARY BOYD AVENUE, KENSINGTON, PORT ELIZABETH, 6001 NORWICH LONG DISTANCE TAXI ASSOCIATION
4) not av	vailable New OL	5) 1 x 15 (Seating)
6) NOR	WICH LONG DISTANCE TAXI ASSOCIATION PO BOX 8, MAIN STREET, PORT ELIZABETH, 6001	
,	oposed List of Routes Minibus taxi-type service	
7.1.1.1.	Norwich (Nelson Mandela Rural) (Origin), UPE (Urban) ecbrcwd191(3209UM3209UN00045578)From Norwich University dr and turn into rank at UPE and return via th	rank along Strand Str into Humewood Dr into Admirelity Dr into
7.1.1.2.		(Nelson Mandela Rural) (Destination) - rank along Strand Str into Humewood Dr right on 2nd Avenue, into Admirelity Dr into University Dr turn into rank at UPE and
7.1.1.3.	Norwich (Nelson Mandela Rural) (Origin), Forest Hill (Ne ecbrcwd193(3209UM3200CR00045580)From Norwich along Forest Hill Drive until end at bus shelters and retu	rank along Strand Street into Walmer Boulevard into Mitchell Str,
7.1.1.4.		estination) - ecbrcwd194(3209UM3100L900045581)From Govan Mbeki Ave, Along Commercial Rd, into Uitenhage Rd, into Uitenhage and return via the same route.
7.1.1.5.	Ave, into Villiers Rd into Sixth Ave into Main Rd (Walme	aview) (Destination) - ank along Strand Str into M9 into Walmer Boulevard into Fifth er) into 17th Ave into Harold Str (Charlo) into Walter Rd into o Old Seaview Road Bus shelters and return via the same route.
7.1.1.6.	Uitenhage Rd into Commercial Rd into Uitenhage Rd in	Nelson Mandela Rural) (Destination) - rank along Strand Str into Russell Rd into Govan Mbeki Ave into to Dyke Rd into Rottingdean Rd into St. Leonards Rd into Dyke lissionvale) to bus shelters at Vista University and return via the
7.1.1.7.		Nelson Mandela Rural) (Destination) - rank along Strand Str into Baakens str into Whites str into Rink str Mount rd into Cape rd into Greyville str into Rink str to Greenacres
7.1.1.8.		son Mandela Rural) (Destination) - rank along Strand Str into Baakens str into Whites str into Rink str into 6th ave into De Villiers str into 5th ave into Hugh rd into
7.1.1.9.	Taxi Rank into Strand Str into Victoria Quay, into Manch Uitenhage Rd via Constitution taxi rank, Uitenhage (pick	f Narsing & Snowdrop Str, Graaff-Reinet (pick up & drop off) via
7.1.1.1	Norwich Taxi Rank into Strand Str into Victoria Quay int Despatch, Constitution taxi rank, Uitenhage (pick up & c	EC (Destination) - ecbrcwd202(3209UM3100DM10045592)From o Manchester Str, into Govan Mbeki Ave via Uitenhage Rd to drop off), Glenconnor (R75), via Springbok Str, Jansenville . Snowdrop Str, Graaff-Reinet (pick up & drop off) onto N9 to e same route.
7.1.1.1	Taxi Rank into Strand Str into Victoria Quay into Manch Paterson rank (pick up & drop off), via Cookhouse Stati	stination) - ecbrcwd203(3209UM31003H10045594)From Norwich ester Str, into Govan Mbeki Ave onto N2 via Colchester, via ion (pick up & drop off) via Norwich Long Distance Taxi Rank, en Str taxi rank, Cradock (pick up & drop off) and return via the

- 7.1.1.1 Norwich (Nelson Mandela Rural) (Origin), East London Taxi City Rank (Destination) ecbrcwd204(3209UM30013F10045595)From Norwich Taxi Rank into Strand Str into Victoria Quay into Manchester Str, into Govan Mbeki Ave, onto N2 north via Colchester, Grahamstown, Peddie, King William's Town to East London City Taxi Rank (drop off only) and return via the same route.
- 7.1.1.1 Norwich (Nelson Mandela Rural) (Origin), East London Taxi City Rank (Destination) ecbrcwd205(3209UM30013F10045596)From Norwich Taxi Rank into Strand Str into Victoria Quay into Manchester Str, into Govan Mbeki Ave, onto N2 north via Colchester, Alexandria, Port Alfred to East London City Taxi Rank (drop off only) and return via the same route.
- 7.1.1.1 Norwich (Nelson Mandela Rural) (Origin), Willowmore (Destination) ecbrcwd207(3209UM3100MR10045604)From Norwich Taxi Rank into Strand Str into Victoria Quay into Manchester Str, into Govan Mbeki Ave to Uitenhage Rd via Constitution taxi rank, Uitenhage (pick up & drop off) via Glenconnor via Kleinpoort (R329) via Steytlerville (pick up & drop off) to Dam Str taxi rank, Willowmore (pick up & drop off) and return via the same route.
- 7.1.1.1 Norwich (Nelson Mandela Rural) (Origin), Graaff-Reinet (Destination) ecbrcwd208(3209UM31006B10045606)From Norwich Taxi Rank into Strand Str into Victoria Quay into Manchester Str, Into Govan Mbeki Ave onto N2 North via Colchester via Paterson rank (pick up & drop off)(N10) via Cookhouse station (pick up & drop off) via Francis Str taxi rank, Somerset East (pick up & drop off) via Pearston (pick up & drop off) to taxi rank on corner of Narsing & Snowdrop Str, Graaff-Reinet (pick up & drop off) and return via Jansenville, Glenconnor, Uitenhage to Strand Str, Port Elizabeth.
- 7.1.1.1 Norwich (Nelson Mandela Rural) (Origin), Alicedale (Destination) ecbrcwd209(3209UM31000C10045608)From Norwich Taxi Rank into Strand Str into Victoria Quay into Manchester Str, Into Govan Mbeki Ave onto N2 via Colchester (drop off & pick up) onto N10 via Paterson rank (pick up & drop off) proceed to Alicedale taxi rank (drop off & pick up) and return via the same route.
- 7.1.1.1 Norwich (Nelson Mandela Rural) (Origin), Cape Town CBD (City of Cape Town) (Destination) ecbrcwd199(3209UM4209SS10045588)From Norwich Taxi Rank into Strand Str into Victoria Quay, into Manchester Str, into Govan Mbeki Ave into Mount Rd onto the N2, via Humansdorp Taxi Rank (drop off & pick up) via the New Horizons taxi rank, Plettenberg Bay (drop off & pick up) via Knysna Taxi Rank in Nelson Street (drop off & pick up) via Norwich Taxi Rank, St. Marks Square, George (pick up & drop off) via Mossel Bay Taxi rank in Bill Jeffrey Dr (pick up & drop off) to Belhar taxi rank on the corner of Alabama & Hanover Str, Cape Town (pick up & drop off) and return via the same route.
- 7.1.1.1 Norwich (Nelson Mandela Rural) (Origin), Cape Town CBD (City of Cape Town) (Destination) ecbrcwd200(3209UM4209SS10045590)From Norwich taxi rank into Strand Str into Victoria Quay, into Manchester Str, into Govan Mbeki Ave into Mount Rd, onto the N2 via Kareedouw (pick up & drop off) via Canvada Str bus shelters, Joubertina (pick up & drop off) via Krakeel via Louterwater (pick up & drop off) via Misgund (pick up & drop off) via Haarlem (pick up & drop off) via Avontuur (pick up & drop off) via Uniondale (R62) (pick up & drop off) via De Rust (R339) (pick up & drop off) via Dysselsdorp (N12) via Springbok Avenue Circle, Oudtshoorn (pick up & drop off) via Calitzdorp (R62) via Ladismith via Barrydale via Montagu via Ashton (N15) via Robertson via Worcester (N1) via Paarl to Belhar taxi rank on the corner of Alabama & Hanover Str, Cape Town (pick up & drop off) and return via the same route.
- 7.1.1.1 Norwich (Nelson Mandela Rural) (Origin), Upington (Destination) ecbrcwd206(3209UM9100LS10045598)From Norwich Taxi Rank into Strand Str into Victoria Quay into Manchester Str, into Govan Mbeki Ave, to Uitenhage Rd into Despatch then via Constitution taxi rank, Uitenhage, via Springbok str, Jansenville (R75)(pick up & drop off), via taxi rank on corner of Narsing & Snowdrop Str, Graaff-Reinet (R63), via Middelburg station(N9) via De Aar station (N10), via Britstown (N10), via Prieska (N10), to Good Hope taxi rank, Upington (pick up & drop off) and return via the same route.

1) AOECWDLB1153 2) S LABITI 7007245423080 37	3) 95 MGWALI STREET, NU12A MOTHERWELL, PORT ELIZABETH, 6211 PORT ELIZABETH UNCEDO SERVICE TAXI ASSOCIATION
4) not available New OL	5) 1 x 15 (Seating)
 PORT ELIZABETH UNCEDO SERVICE TAXI ASSOCIATION P.O. Box 145, Main street, Port Elizabeth, 6001 	Gazette Number: GGECWD241 (30 Jan 2016)
7.1.) Proposed List of Routes	
7.1.1.) Minibus taxi-type service	

- 7.1.1.1. Port Elizabeth (Origin), Port Elizabeth (Destination) ecbrcwd432(3100NP3100NP00045880)From Ngonyama taxi rank, Motherwell into Ngonyama Rd into Maku Rd into Addo Rd onto the N2 turn left to city off ramp M4 to Sidon Str into Darling Str into Govan Mbeki Ave into Holland Str into Victoria Quay to Cawood Str taxi rank, North End and return via the same route.
- 7.1.1.2. Port Elizabeth (Origin), Port Elizabeth (Destination) ecbrcwd434(3100NP3100NP00045883)From Ngonyama taxi rank, Motherwell into Ngonyama Rd into Maku Rd into Addo Rd onto the N2 turn left to city off ramp M4 turn left to Humewood then into University Rd proceed to UPE Entrance, Summerstrand (drop off only) and return via the same route.

- 7.1.1.3. Port Elizabeth (Origin), Port Elizabeth (Destination) ecbrcwd435(3100NP3100NP00045884)From Ngonyama taxi rank, Motherwell into Ngonyama Rd into Maku Rd into Addo Rd onto the N2 turn left to Kempston Rd off ramp up CJ Langenhoven Rd turn left to Greenacres Shopping Complex taxi rank and return via the same Route
- 7.1.1.4. Port Elizabeth (Origin), Port Elizabeth (Destination) ecbrcwd438(3100NP3100NP00045887)From Daku taxi rank, Kwazakhele into Daku Rd into Njoli Rd into Ntshekisa Rd into Mati Rd into Commercial Rd into Uitenhage Rd to Govan Mbeki Ave into Holland Str into Victoria Quay to Cawood Str taxi rank, North End and return via the same route.
- 7.1.1.5. Motherwell (Nelson Mandela Rural) (Origin), Korsten (Nelson Mandela Rural) (Destination) ecbrcwd440(3200JS3200CY00045895)From Ngonyama taxi rank, Motherwell into Ngonyama Rd into Maku Rd into Addo Rd onto the N2 join Uitenhage Rd turn left then turn right into Cadle Str into Sutton Rd into Lindsay Rd into Standford Rd into Cottrell Str to Berg Str taxi rank, Korsten and return via the same route.
- 7.1.1.6. Njoli Square (Nelson Mandela Rural) (Origin), Durban Metro (Destination) ecbrcwd441(3209UO21004R10045896)From Njoli taxi rank, Kwazakhele down Daku Rd then onto the M17 into Addo Rd onto the N2 via Grahamstown, Raglan Str taxi rank (drop off & pick up) via Peddie taxi rank (drop off & pick up) via King William's Town, Market Square taxi rank (drop off & pick up) via Butterworth, Grubb Str taxi rank (drop off & pick up) then via Idutywa, via Umtata, Eagle Str taxi rank (drop off & pick up) via Qumba, via Mount Frere, via Mount Ayliff, via Kokstad, via Hardin, via Port Shepstone, proceed to the Swintin Str taxi rank next to the Walmer Hostel, Durban (drop off & pick up) and return via the same route.
- 7.1.1.7. Njoli Square (Nelson Mandela Rural) (Origin), Queenstown (Destination) ecbrcwd442(3209UO3100HT10045898)From Njoli taxi rank, Kwazakhele down Daku Rd then onto the M17 into Addo Rd onto the N2 via Grahamstown, Raglan Str taxi rank (drop off & pick up) turn back onto the N2, and join the R67, onto the R63 via Fort Beaufort, Camble Str taxi rank (drop off & pick up) via Seymore taxi rank (drop off & pick up) via Whittlesea taxi rank (drop off & pick up) proceed to the Victoria Rd city taxi rank, Queenstown (drop off & pick up) and return via the same route.
- 7.1.1.8. Njoli Square (Nelson Mandela Rural) (Origin), Khayelitsha (Khayelitsha) (Destination) ecbrcwd443(3209UO4200P910045899)From Njoli taxi rank, Kwazakhele alond Daku Rd, into Struandale Rd, into Ntshekisa Rd, into Uitenhage Rd onto the N2, via Humansdorp, via Plettenberg Bay, Skosana taxi rank, (drop off & pick up) via Knysna, Nelson Str taxi rank (drop off & pick up) via George, Cradock Str taxi rank (drop off & pick up) via Mosselbay, Bill Jeffrey Dr taxi rank (drop off & pick up) via Riversdale, via Riviersonderend, via Swellendam, via Caledon, via Grabouw via Somerset West proceed to the Khayelitsha taxi rank, Cape Town (drop off & pick up) and return via the same route.

1) AOE 62	CWDLB1153	2) YOLANDA PHYLLIS GEORGE 6405030221084	3) 7 BARLERIA CI	LOSE, EXT 31, BETHELSDORP, 6059
4) not a	ivailable	New OL	5) 1 x 14 (Seating)	1
6)			Gazette Number:	GGECWD241 (30 Jan 2016)
7.1.) Pr	oposed List o	f Routes		
7.1.1.)	Charter servi	ce		
7.1.1.1.	ECBRCWD		M POINTS SITUATE	
1) AOE 67	CWDLB1153	2) RJ Plaatjies 7205295096083		ose, Booysens Park, Port Elizabeth, H LONG DISTANCE TAXI
4) not a	ivailable	New OL	5) 1 x 15 (Seating)	1
,		DISTANCE TAXI ASSOCIATION PO BOX EET, PORT ELIZABETH, 6001	Gazette Number:	GGECWD241 (30 Jan 2016)
7.1.) Pr	oposed List o	of Routes		
7.1.1.)	Minibus taxi-t	type service		
7.1.1.1. Norwich (Nelson Mandela Rural) (Origin), UPE (Urban) (Nelson Mandela Rural) (Destination) - ecbrcwd191(3209UM3209UN00045578)From Norwich rank along Strand Str into Humewood Dr into Admirelity Dr into University dr and turn into rank at UPE and return via the same route.				
7.1.1.2.		elson Mandela Rural) (Origin), UPE (Urban) (3209UM3209UN00045579)From Norwich		

into College Campus into 3rd Avenue, into Erasmus Dr into Admirelity Dr into University Dr turn into rank at UPE and return via the same route.

- 7.1.1.3. Norwich (Nelson Mandela Rural) (Origin), Forest Hill (Nelson Mandela Rural) (Destination) ecbrcwd193(3209UM3200CR00045580)From Norwich rank along Strand Street into Walmer Boulevard into Mitchell Str, along Forest Hill Drive until end at bus shelters and return via the same route.
- 7.1.1.4. Norwich (Nelson Mandela Rural) (Origin), Uitenhage (Destination) ecbrcwd194(3209UM3100L900045581)From Norwich rank along Strand Street into Russell Rd, into Govan Mbeki Ave, Along Commercial Rd, into Uitenhage Rd, into Dyke Rd, into Old Uitenhage Rd, into Constitution rank, Uitenhage and return via the same route.
- 7.1.1.5. Norwich (Nelson Mandela Rural) (Origin), Seaview (Seaview) (Destination) ecbrcwd195(3209UM32001J00045583)From Norwich rank along Strand Str into M9 into Walmer Boulevard into Fifth Ave, into Villiers Rd into Sixth Ave into Main Rd (Walmer) into 17th Ave into Harold Str (Charlo) into Walter Rd into Buffelsfontein Rd (Mount Pleasant) into Seaview Rd into Old Seaview Road Bus shelters and return via the same route.
- 7.1.1.6. Norwich (Nelson Mandela Rural) (Origin), Missionvale (Nelson Mandela Rural) (Destination) ecbrcwd196(3209UM32007W00045584)From Norwich rank along Strand Str into Russell Rd into Govan Mbeki Ave into Uitenhage Rd into Commercial Rd into Uitenhage Rd into Dyke Rd into Rottingdean Rd into St. Leonards Rd into Dyke Road into Old Bethelsdorp Rd into Old Uitenhage Rd (Missionvale) to bus shelters at Vista University and return via the same route.
- 7.1.1.7. Norwich (Nelson Mandela Rural) (Origin), Greenacres (Nelson Mandela Rural) (Destination) ecbrcwd197(3209UM3209PF00045585)From Norwich rank along Strand Str into Baakens str into Whites str into Rink str into Cape rd into Hospitaal str into Buckingham str into Mount rd into Cape rd into Greyville str into Rink str to Greenacres taxi rank and return via the same route.
- 7.1.1.8. Norwich (Nelson Mandela Rural) (Origin), Walmer (Nelson Mandela Rural) (Destination) ecbrcwd198(3209UM3200CH00045586)From Norwich rank along Strand Str into Baakens str into Whites str into Rink str into Cape rd into William Moffet rd into Walmer main rd into 6th ave into De Villiers str into 5th ave into Hugh rd into Walmer rd onto M9 into Strand str to Norwich taxi rank.
- 7.1.1.9. Norwich (Nelson Mandela Rural) (Origin), Cape Town CBD (City of Cape Town) (Destination) ecbrcwd199(3209UM4209SS10045588)From Norwich Taxi Rank into Strand Str into Victoria Quay, into Manchester Str, into Govan Mbeki Ave into Mount Rd onto the N2, via Humansdorp Taxi Rank (drop off & pick up) via the New Horizons taxi rank, Plettenberg Bay (drop off & pick up) via Knysna Taxi Rank in Nelson Street (drop off & pick up) via Norwich Taxi Rank, St. Marks Square, George (pick up & drop off) via Mossel Bay Taxi rank in Bill Jeffrey Dr (pick up & drop off) to Belhar taxi rank on the corner of Alabama & Hanover Str, Cape Town (pick up & drop off) and return via the same route.
- 7.1.1.1 Norwich (Nelson Mandela Rural) (Origin), Cape Town CBD (City of Cape Town) (Destination) ecbrcwd200(3209UM4209SS10045590)From Norwich taxi rank into Strand Str into Victoria Quay, into Manchester Str, into Govan Mbeki Ave into Mount Rd, onto the N2 via Kareedouw (pick up & drop off) via Canvada Str bus shelters, Joubertina (pick up & drop off) via Krakeel via Louterwater (pick up & drop off) via Misgund (pick up & drop off) via Haarlem (pick up & drop off) via Avontuur (pick up & drop off) via Uniondale (R62) (pick up & drop off) via De Rust (R339) (pick up & drop off) via Dysselsdorp (N12) via Springbok Avenue Circle, Oudtshoorn (pick up & drop off) via Calitzdorp (R62) via Ladismith via Barrydale via Montagu via Ashton (N15) via Robertson via Worcester (N1) via Paarl to Belhar taxi rank on the corner of Alabama & Hanover Str, Cape Town (pick up & drop off) and return via the same route.
- 7.1.1.1 Norwich (Nelson Mandela Rural) (Origin), Aberdeen (Destination) ecbrcwd201(3209UM31000110045591)From Norwich Taxi Rank into Strand Str into Victoria Quay, into Manchester Str, into Govan Mbeki Aven into Commercial Rd into Uitenhage Rd via Constitution taxi rank, Uitenhage (pick up & drop off) via Glenconnor (R75) via Springbok Str, Jansenville (pick up & drop off) via taxi rank on corner of Narsing & Snowdrop Str, Graaff-Reinet (pick up & drop off) via the N9 to Jones Str, Aberdeen (pick up & drop off) and return via the same route.
- 7.1.1.1 Norwich (Nelson Mandela Rural) (Origin), Middelburg EC (Destination) ecbrcwd202(3209UM3100DM10045592)From Norwich Taxi Rank into Strand Str into Victoria Quay into Manchester Str, into Govan Mbeki Ave via Uitenhage Rd to Despatch, Constitution taxi rank, Uitenhage (pick up & drop off), Glenconnor (R75), via Springbok Str, Jansenville (pick up & drop off) via taxi rank on corner of Narsing & Snowdrop Str, Graaff-Reinet (pick up & drop off) onto N9 to Middelburg Station (pick up & drop off) and return via the same route.
- 7.1.1.1 Norwich (Nelson Mandela Rural) (Origin), Cradock (Destination) ecbrcwd203(3209UM31003H10045594)From Norwich Taxi Rank into Strand Str into Victoria Quay into Manchester Str, into Govan Mbeki Ave onto N2 via Colchester, via Paterson rank (pick up & drop off), via Cookhouse Station (pick up & drop off) via Norwich Long Distance Taxi Rank, Francis Str, Somerset East (pick up & drop off) to Beeren Str taxi rank, Cradock (pick up & drop off) and return via the same route.
- 7.1.1.1 Norwich (Nelson Mandela Rural) (Origin), East London Taxi City Rank (Destination) ecbrcwd204(3209UM30013F10045595)From Norwich Taxi Rank into Strand Str into Victoria Quay into Manchester Str, into Govan Mbeki Ave, onto N2 north via Colchester, Grahamstown, Peddie, King William's Town to East London City Taxi Rank (drop off only) and return via the same route.

- 7.1.1.1 Norwich (Nelson Mandela Rural) (Origin), East London Taxi City Rank (Destination) ecbrcwd205(3209UM30013F10045596)From Norwich Taxi Rank into Strand Str into Victoria Quay into Manchester Str, into Govan Mbeki Ave, onto N2 north via Colchester, Alexandria, Port Alfred to East London City Taxi Rank (drop off only) and return via the same route.
- 7.1.1.1 Norwich (Nelson Mandela Rural) (Origin), Upington (Destination) ecbrcwd206(3209UM9100LS10045598)From Norwich Taxi Rank into Strand Str into Victoria Quay into Manchester Str, into Govan Mbeki Ave, to Uitenhage Rd into Despatch then via Constitution taxi rank, Uitenhage, via Springbok str, Jansenville (R75)(pick up & drop off), via taxi rank on corner of Narsing & Snowdrop Str, Graaff-Reinet (R63), via Middelburg station(N9) via De Aar station (N10), via Britstown (N10), via Prieska (N10), to Good Hope taxi rank, Upington (pick up & drop off) and return via the same route.
- 7.1.1.1 Norwich (Nelson Mandela Rural) (Origin), Willowmore (Destination) ecbrcwd207(3209UM3100MR10045604)From Norwich Taxi Rank into Strand Str into Victoria Quay into Manchester Str, into Govan Mbeki Ave to Uitenhage Rd via Constitution taxi rank, Uitenhage (pick up & drop off) via Glenconnor via Kleinpoort (R329) via Steytlerville (pick up & drop off) to Dam Str taxi rank, Willowmore (pick up & drop off) and return via the same route.
- 7.1.1.1 Norwich (Nelson Mandela Rural) (Origin), Graaff-Reinet (Destination) ecbrcwd208(3209UM31006B10045606)From Norwich Taxi Rank into Strand Str into Victoria Quay into Manchester Str, Into Govan Mbeki Ave onto N2 North via Colchester via Paterson rank (pick up & drop off)(N10) via Cookhouse station (pick up & drop off) via Francis Str taxi rank, Somerset East (pick up & drop off) via Pearston (pick up & drop off) to taxi rank on corner of Narsing & Snowdrop Str, Graaff-Reinet (pick up & drop off) and return via Jansenville, Glenconnor, Uitenhage to Strand Str, Port Elizabeth.
- 7.1.1.1 Norwich (Nelson Mandela Rural) (Origin), Alicedale (Destination) ecbrcwd209(3209UM31000C10045608)From Norwich Taxi Rank into Strand Str into Victoria Quay into Manchester Str, Into Govan Mbeki Ave onto N2 via Colchester (drop off & pick up) onto N10 via Paterson rank (pick up & drop off) proceed to Alicedale taxi rank (drop off & pick up) and return via the same route.
- 1) AOECWDLB1153 2) N.C. VIMBAYO 5810260838088 68
- 4) not available New OL

- 3) 24 COSA STREET, ZWIDE, PORT ELIZABETH, 6001 PORT ELIZABETH UNCEDO SERVICE TAXI ASSOCIATION
- 5) 1 x 12 (Seating)
- 6) PORT ELIZABETH UNCEDO SERVICE TAXI ASSOCIATION Gazette Number: GGECWD241 (30 Jan 2016) P.O. Box 145, Main street, Port Elizabeth, 6001
- 7.1.) Proposed List of Routes
- 7.1.1.) Minibus taxi-type service
- 7.1.1.1. Njoli Square (Nelson Mandela Rural) (Origin), Umtata (Destination) ecbrcwd448(3209UO3100L110045905)From Njoli taxi rank, Kwazakhele down Daku Rd then onto the M17 into Addo Rd onto the N2 via Grahamstown, Raglan Str taxi rank (drop off & pick up) via Peddie taxi rank (drop off & pick up) via King William's Town, Market Square taxi rank (drop off & pick up) via Komga via Butterworth, Grubb Str taxi rank (drop off & pick up) then via Idutywa to Eagle Str taxi rank, Umtata (drop off & pick up) and return via the same route.
- 7.1.1.2. Port Elizabeth (Origin), Port Elizabeth (Destination) ecbrcwd428(3100NP3100NP00045875)From NU2 taxi rank, Motherwell turn into Ngonyama Rd, then into Maku Rd into Addo Rd into NU2, turn left to city off ramp M4 to Sidon Str into Darling Str into Govan Mbeki Ave, turn into Cawood Str, North End and return via the same route.
- 7.1.1.3. Port Elizabeth (Origin), Uitenhage (Destination) ecbrcwd429(3100NP3100L900045876)From Njoli Square taxi rank, Kwazakhele up Daku Rd, into Struandale Rd into Spondo Str into Uitenhage Rd via Despatch then join Algoa Rd turn into Drostdy Str into Constitution Rd taxi rank, Uitenhage and return via Kwamagxaki Ralo Str then Koyana Str into Njoli Rd to Njoli Square taxi rank.
- 7.1.1.4. Port Elizabeth (Origin), Port Elizabeth (Destination) ecbrcwd433(3100NP3100NP00045881)From Ngonyama taxi rank, Motherwell into Ngonyama Rd into Maku Rd into Addo Rd onto the N2 turn left to Kempston Rd off ramp up CJ Langenhoven Rd into Cape Rd into William Moffett Rd into Buffelsfontein Rd proceed till end of the Road at the Chinese Shop (Mount Pleasant) and return via the same route.
- 7.1.1.5. Port Elizabeth (Origin), Port Elizabeth (Destination) ecbrcwd434(3100NP3100NP00045883)From Ngonyama taxi rank, Motherwell into Ngonyama Rd into Maku Rd into Addo Rd onto the N2 turn left to city off ramp M4 turn left to Humewood then into University Rd proceed to UPE Entrance, Summerstrand (drop off only) and return via the same route.
- 7.1.1.6. Port Elizabeth (Origin), Port Elizabeth (Destination) ecbrcwd435(3100NP3100NP00045884)From Ngonyama taxi rank, Motherwell into Ngonyama Rd into Maku Rd into Addo Rd onto the N2 turn left to Kempston Rd off ramp up CJ Langenhoven Rd turn left to Greenacres Shopping Complex taxi rank and return via the same Route
- 7.1.1.7. Njoli Square (Nelson Mandela Rural) (Origin), Khayelitsha (Khayelitsha) (Destination) ecbrcwd443(3209UO4200P910045899)From Njoli taxi rank, Kwazakhele alond Daku Rd, into Struandale Rd, into Ntshekisa Rd, into Uitenhage Rd onto the N2, via Humansdorp, via Plettenberg Bay, Skosana taxi rank, (drop off & pick

up) via Knysna, Nelson Str taxi rank (drop off & pick up) via George, Cradock Str taxi rank (drop off & pick up) via Mosselbay, Bill Jeffrey Dr taxi rank (drop off & pick up) via Riversdale, via Riviersonderend, via Swellendam, via Caledon, via Grabouw via Somerset West proceed to the Khayelitsha taxi rank, Cape Town (drop off & pick up) and return via the same route.

7.1.1.8. Njoli Square (Nelson Mandela Rural) (Origin), Johannesburg Other (Johannesburg South) (Destination) - ecbrcwd444(3209UO12059J10045901)From Njoli taxi rank, Kwazakhele down Daku Rd then onto the M17 into Addo Rd onto the N2 Freeway, then onto the R67 via Whittlesea taxi rank (drop off & pick up) via Queenstown, turn onto the N6 via Aliwal North, via Rouxville, via Smithfield, via Reddersburg, via Bloemfontein, via Kroonstad, via Ventersburg then proceed to the Park Station taxi rank, Johannesburg (drop off & pick up) and return via Colesburg, onto the N9, via Noupoort, via Middelburg, via Cradock then onto the N10 via Cookhouse, via Paterson, onto the N2, into Addo Rd, onto M17 then into Daku Rd to Njoli taxi rank, Kwazakhele, Port Elizabeth.

1) AOECWDLB1153 2)	FRANCOIS EUGENE ELVIS KAPANK	3) 49 CANVADA, RAVINA, JOUBERTINA, 6410
69	8110265046085	NORWICH LONG DISTANCE TAXI ASSOCIATION

4) not available New OL

5) 1 x 9 (Seating)

6) NORWICH LONG DISTANCE TAXI ASSOCIATION PO BOX Gazette Number: GGECWD241 (30 Jan 2016) 22078, MAIN STREET, PORT ELIZABETH, 6001

- 7.1.) Proposed List of Routes
- 7.1.1.) Minibus taxi-type service
- 7.1.1.1. Joubertina (Origin), Norwich (Nelson Mandela Rural) (Destination) ecbrcwd242(3100903209UM10045646)From taxi rank on the corner of Canvada str & Main Rd onto R62 via Uitkyk str taxi rank, Kareedouw (drop off & pick up) via Humansdorp taxi rank (drop off & pick up) via Jeffreys Bay taxi rank (drop off & pick up) proceed to Govan Mbeki Ave into Russell Rd into Strand str to Norwich taxi rank, Port Elizabeth (drop off & pick up) and return via the same route.
- 7.1.1.2. Joubertina (Origin), Norwich (Nelson Mandela Rural) (Destination) ecbrcwd243(3100903209UM10045647)From taxi rank on the corner of Canvada str & Main Rd onto R62 via Rooi Appel str taxi rank, Louterwater (drop off & pick up) via Haarlem Post Office Busshelter (drop off & pick up) via Uniondale Post Office busshelter (drop off & pick up) onto N9 via Dam Str taxi rank, Willowmore (drop off & pick up) via Jones str taxi rank, Aberdeen (drop off & pick up) via taxi rank on the corner of Narsing str & Snowdrop str, Graaff-Reinet (drop off & pick up) via Grens str taxi rank, Pearston (drop off & pick up) via Paterson taxi rank (drop off & pick up) back onto N2 onto Settlers freeway into Strand str to Norwich taxi rank (drop off & pick up), Port Elizabeth and return via the same route.
- 7.1.1.3. Joubertina (Origin), Cookhouse (Destination) ecbrcwd244(31009031003E10045648)From taxi rank on the corner of Canvada str & Main Rd onto R62 via Rooi Appel str taxi rank, Louterwater (drop off & pick up) via Haarlem Post Office Busshelter (drop off & pick up) via Uniondale Post Office busshelter (drop off & pick up) onto N9 via Dam str taxi rank, Willowmore (drop off & pick up) via Jones str taxi rank, Aberdeen (drop off & pick up) via taxi rank on the corner of Narsing str & Snowdrop str, Graaff-Reinet (drop off & pick up) via Van der Walt str taxi rank, Middelburg (drop off & pick up) via Beeren str taxi rank, Cradock (drop off & pick up) to Cookhouse busshelter (drop off & pick up) and return via the same route.
- 7.1.1.4. Joubertina (Origin), Cape Town CBD (City of Cape Town) (Destination) ecbrcwd245(3100904209SS10045649)From taxi rank on the corner of Canvada str & Main Rd onto R62 via Rooi Appel str taxi rank, Louterwater (drop off & pick up) via Haarlem Post Office Busshelter (drop off & pick up) via Uniondale Post Office busshelter (drop off & pick up) via De Rust busshelter (drop off & pick up) via Dysseldorp taxi rank (drop off & pick up) via Unieplein taxi rank, Oudtshoorn (drop off & pick up) via Calitzdorp via Ladismith via Montagu via Robertson proceed to Belhar taxi rank on the corner of Alabama & Hanover Str, Cape Town (drop off & pick up) and return via the same route.
- 7.1.1.5. Joubertina (Origin), Cape Town CBD (City of Cape Town) (Destination) ecbrcwd246(3100904209SS10045650)From taxi rank on the corner of Canvada str & Main Rd onto R62 via Rooi Appel str taxi rank, Louterwater (drop off & pick up) via Haarlem Post Office Busshelter (drop off & pick up) onto N9 via St. Marks Square taxi rank, George (drop off & pick up) via Mossel Bay taxi rank in Bill Jeffrey Dr (drop off & pick up) proceed to Belhar taxi rank on the corner of Alabama & Hanover Str, Cape Town (drop off & pick up) and return via the same route.
- 7.1.1.6. Joubertina (Origin), King Williams Town (Destination) ecbrcwd247(31009031009P10045651)From taxi rank on the corner of Canvada str & Main Rd onto R62 via Uitkyk str taxi rank, Kareedouw (drop off & pick up) via Humansdorp taxi rank (drop off & pick up) via Jeffreys Bay taxi rank (drop off & pick up) proceed to Govan Mbeki Ave into Russell Rd into Strand str to Norwich taxi rank, Port Elizabeth (drop off & pick up) proceed via Grahamstown via Peddie to Lookey str taxi rank, King Williams Town (drop off & pick up) and return via the same route.
- 7.1.1.7. Joubertina (Origin), Joubertina (Destination) ecbrcwd241(31009031009000045645)From taxi rank on the corner of Canvada str & Main Rd onto R62 into Kritzingers str via old railway station via Heide str into Alberta str into L.F. Manuel str back to the taxi rank on the corner of Canvada str & Main Rd.

3) 20 Geduld Street, Palmridge, Port Elizabeth, 6059

Gazette Number: GGECWD241 (30 Jan 2016)

Algoa Taxi Association

5) 1 x 14 (Seating)

- 1) AOECWDLB1154 2) Beverly Clive Billett 6109215127088 02
- 4) not available New OL
- 6) Algoa Taxi Association PO Box 82, Cleary Estate, Port Elizabeth, 6059
- 7.1.) Proposed List of Routes
- 7.1.1.) Minibus taxi-type service
- 7.1.1.1. Cleary Park (Nelson Mandela Rural) (Origin), STRAND(S/B) (PE-Central) (Destination) ecbrcwd008(3209PK332F7Y00045282)a) From Cleary Park taxi rank into University rd into Standford rd into Gail rd into Kobus rd into Beetlestone rd into Standford rd into Ablett str into Highfield rd into Cottrell str into Standford rd across into Harrower rd into Fettes rd left at Traffic circle to Hennens and into Govan Mbeki ave proceed until Russell rd and then into Strand str until rank and return via the same route.

From Cleary Park taxi rank into University rd into Standford rd proceed until Bridge turn left on N2 and proceed to b) town into Strand str until taxi rank and return via Govan Mbeki into Harrower rd across into Standford rd proceed into University rd into Cleary Park taxi rank.

7.1.1.2. Cleary Park (Nelson Mandela Rural) (Origin), Bloemendal (Nelson Mandela Rural) (Destination) ecbrcwd010(3209PK32007P00045284)a) From Cleary Park taxi rank into Norman Middleton into Standford rd proceed until Heathcote rd and into William Slammert and proceed to corner of William Slammert & Lawrence Erasmus dr and return via the same route.

From Cleary Park taxi rank into Norman Middleton across into Rensburg str into Soudien rd into William b) Slammert into Kroonenberg then into William Slammert and return via the same route.

7.1.1.3. Cleary Park (Nelson Mandela Rural) (Origin), Booysens Park (Nelson Mandela Rural) (Destination) -ecbrcwd011(3209PK32007600045286)(a) From Cleary Park taxi rank into Norman Middleton into Standford rd into Booysens Park dr until the 4th stop. Turn into William Slammert dr proceed to Ext 3 & 4 and return via the same route to Booysens Park dr then into Coriander str into Sapphire Cresc into Coral rd to the corner of Coral & Booysens Park dr and turn to new area Ext 3 & 4 and return along the same route.

From Cleary Park taxi rank into Norman Middleton into Standford Rd into Booysens Park drive until Booysens (b) Park Shopping Centre taxi rank and return via the same route

1) AOECWDLB1154 2) SIZWE ROTHMAN MBANJWA	3) 41 MANKAYI STREET, KWANOBUHLE, UITENHAGE,
04 6407045617082	6242 Uitenhage and District Taxi Association
4) not available New OL	5) 1 x 15 (Seating)
6) Uitenhage and District Taxi Association PO Box 1330,	Gazette Number: GGECWD241 (30 Jan 2016)

clation PO Box 1330, Uitenhage, Uitenhage, 6230

7.1.) Proposed List of Routes

7.1.1.) Minibus taxi-type service

7.1.1.1. Uitenhage (Origin), Uitenhage (Destination) - ecbrcwd375(3100L93100L900045813)a) From Durban Str Taxi Rank into Durban Str into Magennis Str into MelBrookes Ave cross the bridge into Matanzima Rd into Ponana Tini Rd into Zinto Str cross Pityana Str into Mondile Rd, join Ponana Tini Rd again and return via the same route.

From Durban Str Taxi Rank into Durban Str into Magennis Str into MelBrookes Ave cross the bridge into b) Matanzima Rd into Ponana Tini Rd into Mondile rd into Pilani Ntsiko Rd into Ngeyakhe Str into 1st Ave into Pilani Ntsiko Rd into Lawrence Vinqi Rd into Ponana Tini Rd and return via the same route.

From Durban Str Taxi Rank into Durban Str into Magennis Str into MelBrookes Ave cross the bridge into c) Matanzima Rd into Ponana Tini Rd into Mbengo Rd into Pilani Ntsiko Rd into Lawrence Vinqi into Ponana Tini Rd and return via the same route.

From Durban Str Taxi Rank into Durban Str into Magennis Str into MelBrooks Ave cross the bridge into d) Matanzima Rd into Ponana Tini Rd into Mondile str into Makapa Str into Dlala Str into Ponana Tini Rd and return via the same route or

From Makapa Str into Nyanda Str into Nxarane Str cross Pityana Str into Ponana Tini Rd and return to Durban Str Taxi Rank.

7.1.1.2. Uitenhage (Origin), Uitenhage (Destination) - ecbrcwd376(3100L93100L900045814)a) From Durban Str Taxi Rank into Durban Str into Magennis Rd into MelBrooks Rd into Matanzima Rd into Kama Str into Ngangelizwe into Ndlambe into Potao Str into Tshiwo Str into Phalo Str into Khozi into Hlungulu into Hintsa into Phalo Str into Matanzima Rd into Nkulu Str into Siwasa Str into Siwani into Tyhulu Str into Rayi Str into Relu Str joining Bucwa Str into Kwinana Str into Lindani

Cresc then into Mabandla Square and return via the same route.

b) From Durban Str Taxi Rank into Durban Str into Magennis Rd into Melbrooks Rd into Matanzima Rd into Mabandla Rd into Bantom Str cross Bucwa Str then cross Nkohli Str then cross Zolile Nogcazi Str down into Bantom to the end of Tyok's ville, then into Helen Joseph into Philemon Kona into Fundam into Bucwa into Kwinana into Lindani Cresc into Mabandla Square and return via the same route.

- 7.1.1.3. Uitenhage (Origin), Kirkwood (Destination) ecbrcwd377(3100L931009Q10045815)From Durban Str Taxi Rank, Uitenhage into lower Drostdy join Caledon into Church Str then Graaff-Reinet Rd, turn onto R75 to Moses Mabida taxi rank, Kirkwood (pick up & drop off) and return via the same route. Or alternatively via Addo taxi rank.
- 7.1.1.4. Uitenhage (Origin), Port Elizabeth (Destination) ecbrcwd378(3100L93100NP00045816)From Durban Str Taxi Rank, Uitenhage into Durban Str into Algoa Rd via Despatch join R75 then into Uitenhage Road via Kwamagxaki and Kwadwesi then into Govan Mbeki ave into Holland Str into Strand Str Taxi Rank, Port Elizabeth and return via the same route.
- 7.1.1.5. Uitenhage (Origin), Njoli Square (Nelson Mandela Rural) (Destination) ecbrcwd379(3100L93209UO00045817)From Durban Str Taxi Rank, Uitenhage into Durban Str into Algoa Rd via Despatch, join R75 into Ralo then into Koyana then into Njoli Square taxi rank and return via Daku Rd, Struandale Rd, Koyana Str and join R75 back to Durban Str Taxi Rank, Uitenhage.
- 7.1.1.6. Uitenhage (Origin), Uitenhage (Destination) ecbrcwd380(3100L93100L900045818)From Durban Str Taxi rank into Durban Str into Gibon Str into Kamesh Rd then turn into 24th Ave into Maduna Rd into 20th Ave, Tambo Village, then join 24th Ave and return via the same route.
- 7.1.1.7. Uitenhage (Origin), Despatch (Destination) ecbrcwd381(3100L931004700045819)From Durban Str taxi rank proceed into Algoa Rd pass Goodyear and Volkswagen factories pass the bridge and turn into Botha Rd into Main Rd, Despatch proceed across the robot into Azalia Park and turn back into Main Rd, Despatch proceed until turn into Handel Str into Berg Str into Bergsig Str proceed to Daleview pass Resevoir Hills proceed and turn into Lorrie Rd pass Kayamnandi Cemetary into Thobil Busakwe Str down to 4-way stop proceed into Fort Calata Str proceed pass Nomathamsanqa School into Nonthinga Str proceed to J Moroko Str join Busakwe Str into Chief Albert Luthuli Rd into Voortrekker Str into Botha Str proceed into Durban Str to Durban str taxi rank, Uitenhage.
- 7.1.1.8. Uitenhage (Origin), Uitenhage (Destination) ecbrcwd382(3100L93100L900045820)From Durban Str taxi rank into Caledon Str proceed into Market Str into Birds Str into John Str (pick up and drop off) proceed into Cuyler Str cross bridge to join Rocklands Rd (pick up and drop off) to Rocklands turn into Wide Horizon Rd and to all farms surroundings or proceed straight to Rocklands garage (pick up & drop off), proceed via Thornhill and all surroundings farms and via Fairview (pick up and drop off) proceed to St. Albans (pick up & drop off) and return via the same route.
- 7.1.1.9. Uitenhage (Origin), Umtata (Destination) ecbrcwd383(3100L93100LI10045821)From Durban Str Taxi Rank, Uitenhage into Durban Str into Drostdy Rd into Caledon Str to Riebeeck Hoogte into Daniel Pienaar Rd into Addo Rd into Coega Rd join the N2 via Beaufort str taxi rank, Grahamstown (pick up & drop off) via Peddie (pick up & drop off) via Walker str taxi rank, King William's Town (pick up & drop off) via Main str, Bisho (pick up & drop off) via Butterworth via Main str, Komga (pick up & drop off) via Main str, Idutywa (pick up & drop off) straight into Mandela Dr into the taxi rank at York Rd, Umtata (pick up & drop off)and return via the same route.
- 7.1.1.1 Uitenhage (Origin), Graaff-Reinet (Destination) ecbrcwd384(3100L931006B10045822)From Durban Str Taxi Rank, Uitenhage into Durban Str into Market Str into Caledon Str into Church Str join Graaff-Reinet Rd onto the R75 via Bricks Field str, Jansenville (pick up & drop off) to Goedhals Square, Graaff-Reinet (pick up & drop off) and return via the same route.

1) AOECWDLB1154 2) MG STOKWE 4906045349085 05

6) Uitenhage and District Taxi Association PO Box 1330, Uitenhage, Uitenhage, 6230

7.1.) Proposed List of Routes

- 7.1.1.) Minibus taxi-type service
- 7.1.1.1. Uitenhage (Origin), Uitenhage (Destination) ecbrcwd375(3100L93100L900045813)a) From Durban Str Taxi Rank into Durban Str into Magennis Str into MelBrookes Ave cross the bridge into Matanzima Rd into Ponana Tini Rd into Zinto Str cross Pityana Str into Mondile Rd, join Ponana Tini Rd again and return via the same route.

b) From Durban Str Taxi Rank into Durban Str into Magennis Str into MelBrookes Ave cross the bridge into Matanzima Rd into Ponana Tini Rd into Mondile rd into Pilani Ntsiko Rd into Ngeyakhe Str into 1st Ave into Pilani Ntsiko Rd into Lawrence Vingi Rd into Ponana Tini Rd and return via the same route.

5) 1 x 21 (Seating)

3) 1 Nkombisa Street, KwaNobuhle, Uitenhage, 6242 Uitenhage and District Taxi Association

Gazette Number: GGECWD241 (30 Jan 2016)

⁴⁾ not available New OL

c) From Durban Str Taxi Rank into Durban Str into Magennis Str into MelBrookes Ave cross the bridge into Matanzima Rd into Ponana Tini Rd into Mbengo Rd into Pilani Ntsiko Rd into Lawrence Vinqi into Ponana Tini Rd and return via the same route.

d) From Durban Str Taxi Rank into Durban Str into Magennis Str into MelBrooks Ave cross the bridge into Matanzima Rd into Ponana Tini Rd into Mondile str into Makapa Str into Dlala Str into Ponana Tini Rd and return via the same route or

From Makapa Str into Nyanda Str into Nxarane Str cross Pityana Str into Ponana Tini Rd and return to Durban Str Taxi Rank.

7.1.1.2. Uitenhage (Origin), Uitenhage (Destination) - ecbrcwd376(3100L93100L900045814)a) From Durban Str Taxi Rank into Durban Str into Magennis Rd into MelBrooks Rd into Matanzima Rd into Kama Str into Ngangelizwe into Ndlambe into Potao Str into Tshiwo Str into Phalo Str into Khozi into Hlungulu into Hintsa into Phalo Str into Matanzima Rd into Nkulu Str into Siwasa Str into Siwani into Tyhulu Str into Rayi Str into Relu Str joining Bucwa Str into Kwinana Str into Lindani Cresc then into Mabandla Square and return via the same route.

b) From Durban Str Taxi Rank into Durban Str into Magennis Rd into Melbrooks Rd into Matanzima Rd into Mabandla Rd into Bantom Str cross Bucwa Str then cross Nkohli Str then cross Zolile Nogcazi Str down into Bantom to the end of Tyok's ville, then into Helen Joseph into Philemon Kona into Fundam into Bucwa into Kwinana into Lindani Cresc into Mabandla Square and return via the same route.

- 7.1.1.3. Uitenhage (Origin), Kirkwood (Destination) ecbrcwd377(3100L931009Q10045815)From Durban Str Taxi Rank, Uitenhage into lower Drostdy join Caledon into Church Str then Graaff-Reinet Rd, turn onto R75 to Moses Mabida taxi rank, Kirkwood (pick up & drop off) and return via the same route. Or alternatively via Addo taxi rank.
- 7.1.1.4. Uitenhage (Origin), Port Elizabeth (Destination) ecbrcwd378(3100L93100NP00045816)From Durban Str Taxi Rank, Uitenhage into Durban Str into Algoa Rd via Despatch join R75 then into Uitenhage Road via Kwamagxaki and Kwadwesi then into Govan Mbeki ave into Holland Str into Strand Str Taxi Rank, Port Elizabeth and return via the same route.
- 7.1.1.5. Uitenhage (Origin), Njoli Square (Nelson Mandela Rural) (Destination) ecbrcwd379(3100L93209UO00045817)From Durban Str Taxi Rank, Uitenhage into Durban Str into Algoa Rd via Despatch, join R75 into Ralo then into Koyana then into Njoli Square taxi rank and return via Daku Rd, Struandale Rd, Koyana Str and join R75 back to Durban Str Taxi Rank, Uitenhage.
- 7.1.1.6. Uitenhage (Origin), Uitenhage (Destination) ecbrcwd380(3100L93100L900045818)From Durban Str Taxi rank into Durban Str into Gibon Str into Kamesh Rd then turn into 24th Ave into Maduna Rd into 20th Ave, Tambo Village, then join 24th Ave and return via the same route.
- 7.1.1.7. Uitenhage (Origin), Despatch (Destination) ecbrcwd381(3100L931004700045819)From Durban Str taxi rank proceed into Algoa Rd pass Goodyear and Volkswagen factories pass the bridge and turn into Botha Rd into Main Rd, Despatch proceed across the robot into Azalia Park and turn back into Main Rd, Despatch proceed until turn into Handel Str into Berg Str into Bergsig Str proceed to Daleview pass Resevoir Hills prceed and turn into Lorrie Rd pass Kayamnandi Cemetary into Thobil Busakwe Str down to 4-way stop proceed into Fort Calata Str proceed pass Nomathamsanqa School into Nonthinga Str proceed to J Moroko Str join Busakwe Str into Chief Albert Luthuli Rd into Voortrekker Str into Botha Str proceed into Durban Str to Durban str taxi rank, Uitenhage.
- 7.1.1.8. Uitenhage (Origin), Uitenhage (Destination) ecbrcwd382(3100L93100L900045820)From Durban Str taxi rank into Caledon Str proceed into Market Str into Birds Str into John Str (pick up and drop off) proceed into Cuyler Str cross bridge to join Rocklands Rd (pick up and drop off) to Rocklands turn into Wide Horizon Rd and to all farms surroundings or proceed straight to Rocklands garage (pick up & drop off), proceed via Thornhill and all surroundings farms and via Fairview (pick up and drop off) proceed to St. Albans (pick up & drop off) and return via the same route.
- 7.1.1.9. Uitenhage (Origin), Umtata (Destination) ecbrcwd383(3100L93100LI10045821)From Durban Str Taxi Rank, Uitenhage into Durban Str into Drostdy Rd into Caledon Str to Riebeeck Hoogte into Daniel Pienaar Rd into Addo Rd into Coega Rd join the N2 via Beaufort str taxi rank, Grahamstown (pick up & drop off) via Peddie (pick up & drop off) via Walker str taxi rank, King William's Town (pick up & drop off) via Main str, Bisho (pick up & drop off) via Butterworth via Main str, Komga (pick up & drop off) via Main str, Idutywa (pick up & drop off) straight into Mandela Dr into the taxi rank at York Rd, Umtata (pick up & drop off)and return via the same route.
- 7.1.1.1 Uitenhage (Origin), Graaff-Reinet (Destination) ecbrcwd384(3100L931006B10045822)From Durban Str Taxi Rank, Uitenhage into Durban Str into Market Str into Caledon Str into Church Str join Graaff-Reinet Rd onto the R75 via Bricks Field str, Jansenville (pick up & drop off) to Goedhals Square, Graaff-Reinet (pick up & drop off) and return via the same route.

1) AOECWDLB1154 2) MG ROOIBAARD 8201255939080 06

3) 491 REYIXNI STREET, KIRKWOOD, KIRKWOOD, 1206 Uitenhage and District Taxi Association

- 4) not available New OL
- 6) Uitenhage and District Taxi Association PO Box 1330, Uitenhage, Uitenhage, 6230

5) 1 x 15 (Seating) Gazette Number: GGECWD241 (30 Jan 2016)

- 7.1.) Proposed List of Routes
- 7.1.1.) Minibus taxi-type service
- 7.1.1.1. Kirkwood (Origin), Kirkwood (Destination) ecbrcwd385(31009Q31009Q00045824)From taxi rank in Ghetto Str, Moses Mabida Location via Police squatter camp proceed and join Enon Rd into Sonop Str into Main Str to Main Str taxi rank, Kirkwood and return via the same route.
- 7.1.1.2. Kirkwood (Origin), Kirkwood (Destination) ecbrcwd386(31009Q31009Q00045825)From taxi rank in Main Str, Kirkwood into Main Str into Sonop Str into Kanaal Rd into Bergsig Location into Aarens Str proceed untill the end of Aarens Str and return via the same route.
- 7.1.1.3. Kirkwood (Origin), Kirkwood (Destination) ecbrcwd387(31009Q31009Q00045826)From taxi rank in Ghetto Str, Moses Mabida Location via Police squatter camp proceed and join Enon Rd proceed over bridge at the end of Tar rd into gravel rd proceed to Enon turn into New Brighton Rd at Bercheba Village and return same route but into Y-junction and turn into Sylvia Farm back to Enon into Sonop Str to taxi rank in Main Str, Kirkwood.
- 7.1.1.4. Kirkwood (Origin), Kirkwood (Destination) ecbrcwd388(31009Q31009Q00045827)From taxi rank in Main Str, Kirkwood proceed via Kirkwood via A & S Malmason Cash Store into Cross Rd into J.C. Stein Prison and return until Cross Rd over P.J. Northies bridge proced via Strus Rand Estate Land Farm via Prehlers Philleng Farm proceed via Streginald R.C. Primary School via J.N. Venter farm via John Erasmus farm proceed into Main Str to taxi rank in Main Str, Kirkwood.
- 7.1.1.5. Kirkwood (Origin), Uitenhage (Destination) ecbrcwd389(31009Q3100L910045828)From taxi rank in Ghetto Str, Moses Mabida Location via Police squatter camp proceed into Cross Rd proceed cross railway crossing line over bridge turn into road that lead to Graaff-Reinet Rd proceed to Uitenhage via Caledon Str into Market Str into Durban Str into Lower Drostdy Str into Durban str taxi rank, Uitenhage and return via the same route.
- 7.1.1.6. Kirkwood (Origin), Umtata (Destination) ecbrcwd390(31009Q3100L110045829)From taxi rank in Ghetto Str, Moses Mabida Location via Police squatter camp proceed into Cross Rd proceed cross railway crossing line over bridge turn into road that lead to Graaff-Reinet Rd proceed to Uitenhage via Caledon Str into Market Str into Durban Str into Lower Drostdy Str into Durban str taxi rank, Uitenhage (pick up & drop off) then proceed back into Durban Str into Drostdy Rd into Caledon Str to Riebeeck Hoogte into Daniel Pienaar Rd into Addo Rd into Coega Rd join the N2 via Beaufort str taxi rank, Grahamstown (pick up & drop off) via Peddie (pick up & drop off) via Walker str taxi rank, King William's Town (pick up & drop off) via Main str, Bisho (pick up & drop off) via Butterworth via Main str, Komga (pick up & drop off) via Main str, Idutywa (pick up & drop off) straight into Mandela Dr into the taxi rank at York Rd, Umtata (pick up & drop off)and return via the same route.

1) AOECWDLB1154 2) JB JACOBS 5005115032082 17	3) 13 Arkeldien Str, Chatty Ext 17, PORT ELIZABETH, 6059 NORWICH LONG DISTANCE TAXI ASSOCIATION
4) not available New OL	5) 1 x 13 (Seating)
6) NORWICH LONG DISTANCE TAXI ASSOCIATION PO BOX 22078, MAIN STREET, PORT ELIZABETH, 6001	Gazette Number: GGECWD241 (30 Jan 2016)

7.1.) Proposed List of Routes

7.1.1.) Minibus taxi-type service

- 7.1.1.1. Norwich (Nelson Mandela Rural) (Origin), Alicedale (Destination) ecbrcwd209(3209UM31000C10045608)From Norwich Taxi Rank into Strand Str into Victoria Quay into Manchester Str, Into Govan Mbeki Ave onto N2 via Colchester (drop off & pick up) onto N10 via Paterson rank (pick up & drop off) proceed to Alicedale taxi rank (drop off & pick up) and return via the same route.
- 7.1.1.2. Norwich (Nelson Mandela Rural) (Origin), Graaff-Reinet (Destination) ecbrcwd208(3209UM31006B10045606)From Norwich Taxi Rank into Strand Str into Victoria Quay into Manchester Str, Into Govan Mbeki Ave onto N2 North via Colchester via Paterson rank (pick up & drop off)(N10) via Cookhouse station (pick up & drop off) via Francis Str taxi rank, Somerset East (pick up & drop off) via Pearston (pick up & drop off) to taxi rank on corner of Narsing & Snowdrop Str, Graaff-Reinet (pick up & drop off) and return via Jansenville, Glenconnor, Uitenhage to Strand Str, Port Elizabeth.
- 7.1.1.3. Norwich (Nelson Mandela Rural) (Origin), Willowmore (Destination) ecbrcwd207(3209UM3100MR10045604)From Norwich Taxi Rank into Strand Str into Victoria Quay into Manchester Str, into Govan Mbeki Ave to Uitenhage Rd via Constitution taxi rank, Uitenhage (pick up & drop off) via Glenconnor via Kleinpoort (R329) via Steytlerville (pick up & drop off) to Dam Str taxi rank, Willowmore (pick up & drop off) and return via the same route.
- 7.1.1.4. Norwich (Nelson Mandela Rural) (Origin), Upington (Destination) ecbrcwd206(3209UM9100LS10045598)From Norwich Taxi Rank into Strand Str into Victoria Quay into Manchester Str, into Govan Mbeki Ave, to Uitenhage Rd into Despatch then via Constitution taxi rank, Uitenhage, via Springbok str, Jansenville (R75)(pick up & drop off), via taxi rank on corner

of Narsing & Snowdrop Str, Graaff-Reinet (R63), via Middelburg station(N9) via De Aar station (N10), via Britstown (N10), via Prieska (N10), to Good Hope taxi rank, Upington (pick up & drop off) and return via the same route.

- 7.1.1.5. Norwich (Nelson Mandela Rural) (Origin), East London Taxi City Rank (Destination) ecbrcwd205(3209UM30013F10045596)From Norwich Taxi Rank into Strand Str into Victoria Quay into Manchester Str, into Govan Mbeki Ave, onto N2 north via Colchester, Alexandria, Port Alfred to East London City Taxi Rank (drop off only) and return via the same route.
- 7.1.1.6. Norwich (Nelson Mandela Rural) (Origin), Cradock (Destination) ecbrcwd203(3209UM31003H10045594)From Norwich Taxi Rank into Strand Str into Victoria Quay into Manchester Str, into Govan Mbeki Ave onto N2 via Colchester, via Paterson rank (pick up & drop off), via Cookhouse Station (pick up & drop off) via Norwich Long Distance Taxi Rank, Francis Str, Somerset East (pick up & drop off) to Beeren Str taxi rank, Cradock (pick up & drop off) and return via the same route.
- 7.1.1.7. Norwich (Nelson Mandela Rural) (Origin), East London Taxi City Rank (Destination) ecbrcwd204(3209UM30013F10045595)From Norwich Taxi Rank into Strand Str into Victoria Quay into Manchester Str, into Govan Mbeki Ave, onto N2 north via Colchester, Grahamstown, Peddie, King William's Town to East London City Taxi Rank (drop off only) and return via the same route.
- 7.1.1.8. Norwich (Nelson Mandela Rural) (Origin), Middelburg EC (Destination) ecbrcwd202(3209UM3100DM10045592)From Norwich Taxi Rank into Strand Str into Victoria Quay into Manchester Str, into Govan Mbeki Ave via Uitenhage Rd to Despatch, Constitution taxi rank, Uitenhage (pick up & drop off), Glenconnor (R75), via Springbok Str, Jansenville (pick up & drop off) via taxi rank on corner of Narsing & Snowdrop Str, Graaff-Reinet (pick up & drop off) onto N9 to Middelburg Station (pick up & drop off) and return via the same route.
- 7.1.1.9. Norwich (Nelson Mandela Rural) (Origin), UPE (Urban) (Nelson Mandela Rural) (Destination) ecbrcwd191(3209UM3209UN00045578)From Norwich rank along Strand Str into Humewood Dr into Admirelity Dr into University dr and turn into rank at UPE and return via the same route.
- 7.1.1.1 Norwich (Nelson Mandela Rural) (Origin), UPE (Urban) (Nelson Mandela Rural) (Destination) ecbrcwd192(3209UM3209UN00045579)From Norwich rank along Strand Str into Humewood Dr right on 2nd Avenue, into College Campus into 3rd Avenue, into Erasmus Dr into Admirelity Dr into University Dr turn into rank at UPE and return via the same route.
- 7.1.1.1 Norwich (Nelson Mandela Rural) (Origin), Seaview (Seaview) (Destination) ecbrcwd195(3209UM32001J00045583)From Norwich rank along Strand Str into M9 into Walmer Boulevard into Fifth Ave, into Villiers Rd into Sixth Ave into Main Rd (Walmer) into 17th Ave into Harold Str (Charlo) into Walter Rd into Buffelsfontein Rd (Mount Pleasant) into Seaview Rd into Old Seaview Road Bus shelters and return via the same route.
- 7.1.1.1 Norwich (Nelson Mandela Rural) (Origin), Uitenhage (Destination) ecbrcwd194(3209UM3100L900045581)From Norwich rank along Strand Street into Russell Rd, into Govan Mbeki Ave, Along Commercial Rd, into Uitenhage Rd, into Dyke Rd, into Old Uitenhage Rd, into Constitution rank, Uitenhage and return via the same route.
- 7.1.1.1 Norwich (Nelson Mandela Rural) (Origin), Forest Hill (Nelson Mandela Rural) (Destination) ecbrcwd193(3209UM3200CR00045580)From Norwich rank along Strand Street into Walmer Boulevard into Mitchell Str, along Forest Hill Drive until end at bus shelters and return via the same route.
- 7.1.1.1 Norwich (Nelson Mandela Rural) (Origin), Aberdeen (Destination) ecbrcwd201(3209UM31000110045591)From Norwich Taxi Rank into Strand Str into Victoria Quay, into Manchester Str, into Govan Mbeki Aven into Commercial Rd into Uitenhage Rd via Constitution taxi rank, Uitenhage (pick up & drop off) via Glenconnor (R75) via Springbok Str, Jansenville (pick up & drop off) via taxi rank on corner of Narsing & Snowdrop Str, Graaff-Reinet (pick up & drop off) via the N9 to Jones Str, Aberdeen (pick up & drop off) and return via the same route.
- 7.1.1.1 Norwich (Nelson Mandela Rural) (Origin), Cape Town CBD (City of Cape Town) (Destination) ecbrcwd199(3209UM4209SS10045588)From Norwich Taxi Rank into Strand Str into Victoria Quay, into Manchester Str, into Govan Mbeki Ave into Mount Rd onto the N2, via Humansdorp Taxi Rank (drop off & pick up) via the New Horizons taxi rank, Plettenberg Bay (drop off & pick up) via Knysna Taxi Rank in Nelson Street (drop off & pick up) via Norwich Taxi Rank, St. Marks Square, George (pick up & drop off) via Mossel Bay Taxi rank in Bill Jeffrey Dr (pick up & drop off) to Belhar taxi rank on the corner of Alabama & Hanover Str, Cape Town (pick up & drop off) and return via the same route.
- 7.1.1.1 Norwich (Nelson Mandela Rural) (Origin), Cape Town CBD (City of Cape Town) (Destination) ecbrcwd200(3209UM4209SS10045590)From Norwich taxi rank into Strand Str into Victoria Quay, into Manchester Str, into Govan Mbeki Ave into Mount Rd, onto the N2 via Kareedouw (pick up & drop off) via Canvada Str bus shelters, Joubertina (pick up & drop off) via Krakeel via Louterwater (pick up & drop off) via Misgund (pick up & drop off) via Haarlem (pick up & drop off) via Avontuur (pick up & drop off) via Uniondale (R62) (pick up & drop off) via De Rust (R339) (pick up & drop off) via Dysselsdorp (N12) via Springbok Avenue Circle, Oudtshoorn (pick up & drop off) via Calitzdorp (R62) via Ladismith via Barrydale via Montagu via Ashton (N15) via Robertson via Worcester (N1) via Paarl to Belhar taxi rank on the corner of Alabama & Hanover Str, Cape Town (pick up & drop off) and return via the same route.

- 7.1.1.1 Norwich (Nelson Mandela Rural) (Origin), Walmer (Nelson Mandela Rural) (Destination) ecbrcwd198(3209UM3200CH00045586)From Norwich rank along Strand Str into Baakens str into Whites str into Rink str into Cape rd into William Moffet rd into Walmer main rd into 6th ave into De Villiers str into 5th ave into Hugh rd into Walmer rd onto M9 into Strand str to Norwich taxi rank.
- 7.1.1.1 Norwich (Nelson Mandela Rural) (Origin), Greenacres (Nelson Mandela Rural) (Destination) ecbrcwd197(3209UM3209PF00045585)From Norwich rank along Strand Str into Baakens str into Whites str into Rink str into Cape rd into Hospitaal str into Buckingham str into Mount rd into Cape rd into Greyville str into Rink str to Greenacres taxi rank and return via the same route.
- 7.1.1.1 Norwich (Nelson Mandela Rural) (Origin), Missionvale (Nelson Mandela Rural) (Destination) ecbrcwd196(3209UM32007W00045584)From Norwich rank along Strand Str into Russell Rd into Govan Mbeki Ave into Uitenhage Rd into Commercial Rd into Uitenhage Rd into Dyke Rd into Rottingdean Rd into St. Leonards Rd into Dyke Road into Old Bethelsdorp Rd into Old Uitenhage Rd (Missionvale) to bus shelters at Vista University and return via the same route.
- 1) AOECWDLB1154 2) JB JACOBS 5005115032082 3) 13 Arkeldien Str, Chatty Ext 17, PORT ELIZABETH, 6059 NORWICH LONG DISTANCE TAXI 18 ASSOCIATION 5) 1 x 15 (Seating) 4) not available New OI 6) NORWICH LONG DISTANCE TAXI ASSOCIATION PO BOX Gazette Number: GGECWD241 (30 Jan 2016) 22078, MAIN STREET, PORT ELIZABETH, 6001 7.1.) Proposed List of Routes 7.1.1.) Minibus taxi-type service 7.1.1.1. Norwich (Nelson Mandela Rural) (Origin), Greenacres (Nelson Mandela Rural) (Destination) ecbrcwd197(3209UM3209PF00045585)From Norwich rank along Strand Str into Baakens str into Whites str into Rink str into Cape rd into Hospitaal str into Buckingham str into Mount rd into Cape rd into Greyville str into Rink str to Greenacres taxi rank and return via the same route. 7.1.1.2. Norwich (Nelson Mandela Rural) (Origin), Missionvale (Nelson Mandela Rural) (Destination) ecbrcwd196(3209UM32007W00045584)From Norwich rank along Strand Str into Russell Rd into Govan Mbeki Ave into Uitenhage Rd into Commercial Rd into Uitenhage Rd into Dyke Rd into Rottingdean Rd into St. Leonards Rd into Dyke Road into Old Bethelsdorp Rd into Old Uitenhage Rd (Missionvale) to bus shelters at Vista University and return via the same route. 7.1.1.3. Norwich (Nelson Mandela Rural) (Origin), Walmer (Nelson Mandela Rural) (Destination) ecbrcwd198(3209UM3200CH00045586)From Norwich rank along Strand Str into Baakens str into Whites str into Rink str into Cape rd into William Moffet rd into Walmer main rd into 6th ave into De Villiers str into 5th ave into Hugh rd into Walmer rd onto M9 into Strand str to Norwich taxi rank. 7.1.1.4. Norwich (Nelson Mandela Rural) (Origin), Cape Town CBD (City of Cape Town) (Destination) ecbrcwd200(3209UM4209SS10045590)From Norwich taxi rank into Strand Str into Victoria Quay, into Manchester Str, into Govan Mbeki Ave into Mount Rd, onto the N2 via Kareedouw (pick up & drop off) via Canvada Str bus shelters, Joubertina (pick up & drop off) via Krakeel via Louterwater (pick up & drop off) via Misgund (pick up & drop off) via Haarlem (pick up & drop off) via Avontuur (pick up & drop off) via Uniondale (R62) (pick up & drop off) via De Rust (R339) (pick up & drop off) via Dysselsdorp (N12) via Springbok Avenue Circle, Oudtshoorn (pick up & drop off) via Calitzdorp
- 7.1.1.5. Norwich (Nelson Mandela Rural) (Origin), Cape Town CBD (City of Cape Town) (Destination) ecbrcwd199(3209UM4209SS10045588)From Norwich Taxi Rank into Strand Str into Victoria Quay, into Manchester Str, into Govan Mbeki Ave into Mount Rd onto the N2, via Humansdorp Taxi Rank (drop off & pick up) via the New Horizons taxi rank, Plettenberg Bay (drop off & pick up) via Knysna Taxi Rank in Nelson Street (drop off & pick up) via Norwich Taxi Rank, St. Marks Square, George (pick up & drop off) via Mossel Bay Taxi rank in Bill Jeffrey Dr (pick up & drop off) to Belhar taxi rank on the corner of Alabama & Hanover Str, Cape Town (pick up & drop off) and return via the same route.

rank on the corner of Alabama & Hanover Str, Cape Town (pick up & drop off) and return via the same route.

(R62) via Ladismith via Barrydale via Montagu via Ashton (N15) via Robertson via Worcester (N1) via Paarl to Belhar taxi

- 7.1.1.6. Norwich (Nelson Mandela Rural) (Origin), Aberdeen (Destination) ecbrcwd201(3209UM31000110045591)From Norwich Taxi Rank into Strand Str into Victoria Quay, into Manchester Str, into Govan Mbeki Aven into Commercial Rd into Uitenhage Rd via Constitution taxi rank, Uitenhage (pick up & drop off) via Glenconnor (R75) via Springbok Str, Jansenville (pick up & drop off) via taxi rank on corner of Narsing & Snowdrop Str, Graaff-Reinet (pick up & drop off) via the N9 to Jones Str, Aberdeen (pick up & drop off) and return via the same route.
- 7.1.1.7. Norwich (Nelson Mandela Rural) (Origin), Forest Hill (Nelson Mandela Rural) (Destination) ecbrcwd193(3209UM3200CR00045580)From Norwich rank along Strand Street into Walmer Boulevard into Mitchell Str, along Forest Hill Drive until end at bus shelters and return via the same route.

- 7.1.1.8. Norwich (Nelson Mandela Rural) (Origin), Uitenhage (Destination) ecbrcwd194(3209UM3100L900045581)From Norwich rank along Strand Street into Russell Rd, into Govan Mbeki Ave, Along Commercial Rd, into Uitenhage Rd, into Dyke Rd, into Old Uitenhage Rd, into Constitution rank, Uitenhage and return via the same route.
- 7.1.1.9. Norwich (Nelson Mandela Rural) (Origin), Seaview (Seaview) (Destination) ecbrcwd195(3209UM32001J00045583)From Norwich rank along Strand Str into M9 into Walmer Boulevard into Fifth Ave, into Villiers Rd into Sixth Ave into Main Rd (Walmer) into 17th Ave into Harold Str (Charlo) into Walter Rd into Buffelsfontein Rd (Mount Pleasant) into Seaview Rd into Old Seaview Road Bus shelters and return via the same route.
- 7.1.1.1 Norwich (Nelson Mandela Rural) (Origin), UPE (Urban) (Nelson Mandela Rural) (Destination) ecbrcwd192(3209UM3209UN00045579)From Norwich rank along Strand Str into Humewood Dr right on 2nd Avenue, into College Campus into 3rd Avenue, into Erasmus Dr into Admirelity Dr into University Dr turn into rank at UPE and return via the same route.
- 7.1.1.1 Norwich (Nelson Mandela Rural) (Origin), UPE (Urban) (Nelson Mandela Rural) (Destination) ecbrcwd191(3209UM3209UN00045578)From Norwich rank along Strand Str into Humewood Dr into Admirelity Dr into University dr and turn into rank at UPE and return via the same route.
- 7.1.1.1 Norwich (Nelson Mandela Rural) (Origin), Middelburg EC (Destination) ecbrcwd202(3209UM3100DM10045592)From Norwich Taxi Rank into Strand Str into Victoria Quay into Manchester Str, into Govan Mbeki Ave via Uitenhage Rd to Despatch, Constitution taxi rank, Uitenhage (pick up & drop off), Glenconnor (R75), via Springbok Str, Jansenville (pick up & drop off) via taxi rank on corner of Narsing & Snowdrop Str, Graaff-Reinet (pick up & drop off) onto N9 to Middelburg Station (pick up & drop off) and return via the same route.
- 7.1.1.1 Norwich (Nelson Mandela Rural) (Origin), East London Taxi City Rank (Destination) ecbrcwd204(3209UM30013F10045595)From Norwich Taxi Rank into Strand Str into Victoria Quay into Manchester Str, into Govan Mbeki Ave, onto N2 north via Colchester, Grahamstown, Peddie, King William's Town to East London City Taxi Rank (drop off only) and return via the same route.
- 7.1.1.1 Norwich (Nelson Mandela Rural) (Origin), Cradock (Destination) ecbrcwd203(3209UM31003H10045594)From Norwich Taxi Rank into Strand Str into Victoria Quay into Manchester Str, into Govan Mbeki Ave onto N2 via Colchester, via Paterson rank (pick up & drop off), via Cookhouse Station (pick up & drop off) via Norwich Long Distance Taxi Rank, Francis Str, Somerset East (pick up & drop off) to Beeren Str taxi rank, Cradock (pick up & drop off) and return via the same route.
- 7.1.1.1 Norwich (Nelson Mandela Rural) (Origin), East London Taxi City Rank (Destination) ecbrcwd205(3209UM30013F10045596)From Norwich Taxi Rank into Strand Str into Victoria Quay into Manchester Str, into Govan Mbeki Ave, onto N2 north via Colchester, Alexandria, Port Alfred to East London City Taxi Rank (drop off only) and return via the same route.
- 7.1.1.1 Norwich (Nelson Mandela Rural) (Origin), Upington (Destination) ecbrcwd206(3209UM9100LS10045598)From Norwich Taxi Rank into Strand Str into Victoria Quay into Manchester Str, into Govan Mbeki Ave, to Uitenhage Rd into Despatch then via Constitution taxi rank, Uitenhage, via Springbok str, Jansenville (R75)(pick up & drop off), via taxi rank on corner of Narsing & Snowdrop Str, Graaff-Reinet (R63), via Middelburg station(N9) via De Aar station (N10), via Britstown (N10), via Prieska (N10), to Good Hope taxi rank, Upington (pick up & drop off) and return via the same route.
- 7.1.1.1 Norwich (Nelson Mandela Rural) (Origin), Willowmore (Destination) ecbrcwd207(3209UM3100MR10045604)From Norwich Taxi Rank into Strand Str into Victoria Quay into Manchester Str, into Govan Mbeki Ave to Uitenhage Rd via Constitution taxi rank, Uitenhage (pick up & drop off) via Glenconnor via Kleinpoort (R329) via Steytlerville (pick up & drop off) to Dam Str taxi rank, Willowmore (pick up & drop off) and return via the same route.
- 7.1.1.1 Norwich (Nelson Mandela Rural) (Origin), Graaff-Reinet (Destination) ecbrcwd208(3209UM31006B10045606)From Norwich Taxi Rank into Strand Str into Victoria Quay into Manchester Str, Into Govan Mbeki Ave onto N2 North via Colchester via Paterson rank (pick up & drop off)(N10) via Cookhouse station (pick up & drop off) via Francis Str taxi rank, Somerset East (pick up & drop off) via Pearston (pick up & drop off) to taxi rank on corner of Narsing & Snowdrop Str, Graaff-Reinet (pick up & drop off) and return via Jansenville, Glenconnor, Uitenhage to Strand Str, Port Elizabeth.
- 7.1.1.1 Norwich (Nelson Mandela Rural) (Origin), Alicedale (Destination) ecbrcwd209(3209UM31000C10045608)From Norwich Taxi Rank into Strand Str into Victoria Quay into Manchester Str, Into Govan Mbeki Ave onto N2 via Colchester (drop off & pick up) onto N10 via Paterson rank (pick up & drop off) proceed to Alicedale taxi rank (drop off & pick up) and return via the same route.
- 1) AOECWDLB1154 2) MW TSOTSHA 5911135623083 26
- 4) not available New OL
- 6) Uitenhage and District Taxi Association PO Box 1330, Uitenhage Uitenhage 6230
- 3) 21 Siwasa Street, KwaNobuhle, Uitenhage, 6232 Uitenhage and District Taxi Association
 5) 1 x 15 (Seating)
 Gazette Number: GGECWD241 (30 Jan 2016)

7.1.) Proposed List of Routes

7.1.1.) Minibus taxi-type service

7.1.1.1. Uitenhage (Origin), Uitenhage (Destination) - ecbrcwd376(3100L93100L900045814)a) From Durban Str Taxi Rank into Durban Str into Magennis Rd into MelBrooks Rd into Matanzima Rd into Kama Str into Ngangelizwe into Ndlambe into Potao Str into Tshiwo Str into Phalo Str into Khozi into Hlungulu into Hintsa into Phalo Str into Matanzima Rd into Nkulu Str into Siwasa Str into Siwani into Tyhulu Str into Rayi Str into Relu Str joining Bucwa Str into Kwinana Str into Lindani Cresc then into Mabandla Square and return via the same route.

b) From Durban Str Taxi Rank into Durban Str into Magennis Rd into Melbrooks Rd into Matanzima Rd into Mabandla Rd into Bantom Str cross Bucwa Str then cross Nkohli Str then cross Zolile Nogcazi Str down into Bantom to the end of Tyok's ville, then into Helen Joseph into Philemon Kona into Fundam into Bucwa into Kwinana into Lindani Cresc into Mabandla Square and return via the same route.

- 7.1.1.2. Uitenhage (Origin), Uitenhage (Destination) ecbrcwd382(3100L93100L900045820)From Durban Str taxi rank into Caledon Str proceed into Market Str into Birds Str into John Str (pick up and drop off) proceed into Cuyler Str cross bridge to join Rocklands Rd (pick up and drop off) to Rocklands turn into Wide Horizon Rd and to all farms surroundings or proceed straight to Rocklands garage (pick up & drop off), proceed via Thornhill and all surroundings farms and via Fairview (pick up and drop off) proceed to St. Albans (pick up & drop off) and return via the same route.
- 7.1.1.3. Uitenhage (Origin), Umtata (Destination) ecbrcwd383(3100L93100L110045821)From Durban Str Taxi Rank, Uitenhage into Durban Str into Drostdy Rd into Caledon Str to Riebeeck Hoogte into Daniel Pienaar Rd into Addo Rd into Coega Rd join the N2 via Beaufort str taxi rank, Grahamstown (pick up & drop off) via Peddie (pick up & drop off) via Walker str taxi rank, King William's Town (pick up & drop off) via Main str, Bisho (pick up & drop off) via Butterworth via Main str, Komga (pick up & drop off) via Main str, Idutywa (pick up & drop off) straight into Mandela Dr into the taxi rank at York Rd, Umtata (pick up & drop off)and return via the same route.
- 7.1.1.4. Uitenhage (Origin), Njoli Square (Nelson Mandela Rural) (Destination) ecbrcwd379(3100L93209UO00045817)From Durban Str Taxi Rank, Uitenhage into Durban Str into Algoa Rd via Despatch, join R75 into Ralo then into Koyana then into Njoli Square taxi rank and return via Daku Rd, Struandale Rd, Koyana Str and join R75 back to Durban Str Taxi Rank, Uitenhage.
- 7.1.1.5. Uitenhage (Origin), Port Elizabeth (Destination) ecbrcwd378(3100L93100NP00045816)From Durban Str Taxi Rank, Uitenhage into Durban Str into Algoa Rd via Despatch join R75 then into Uitenhage Road via Kwamagxaki and Kwadwesi then into Govan Mbeki ave into Holland Str into Strand Str Taxi Rank, Port Elizabeth and return via the same route.
- 7.1.1.6. Uitenhage (Origin), Kirkwood (Destination) ecbrcwd377(3100L931009Q10045815)From Durban Str Taxi Rank, Uitenhage into lower Drostdy join Caledon into Church Str then Graaff-Reinet Rd, turn onto R75 to Moses Mabida taxi rank, Kirkwood (pick up & drop off) and return via the same route. Or alternatively via Addo taxi rank.
- 7.1.1.7. Uitenhage (Origin), Graaff-Reinet (Destination) ecbrcwd384(3100L931006B10045822)From Durban Str Taxi Rank, Uitenhage into Durban Str into Market Str into Caledon Str into Church Str join Graaff-Reinet Rd onto the R75 via Bricks Field str, Jansenville (pick up & drop off) to Goedhals Square, Graaff-Reinet (pick up & drop off) and return via the same route.

1) AOECWDLB1154 2) MW TSOTSHA 5911135623083 27	 21 Siwasa Street, KwaNobuhle, Uitenhage, 6232 Uitenhage and District Taxi Association
4) not available New OL	5) 1 x 14 (Seating)
6) Uitenhage and District Taxi Association PO Box 1330,	Gazette Number: GGECWD241 (30 Jan 2016)

Uitenhage, Uitenhage, 6230

- 7.1.) Proposed List of Routes
- 7.1.1.) Minibus taxi-type service
- 7.1.1.1. Uitenhage (Origin), Umtata (Destination) ecbrcwd383(3100L93100L110045821)From Durban Str Taxi Rank, Uitenhage into Durban Str into Drostdy Rd into Caledon Str to Riebeeck Hoogte into Daniel Pienaar Rd into Addo Rd into Coega Rd join the N2 via Beaufort str taxi rank, Grahamstown (pick up & drop off) via Peddie (pick up & drop off) via Walker str taxi rank, King William's Town (pick up & drop off) via Main str, Bisho (pick up & drop off) via Butterworth via Main str, Komga (pick up & drop off) via Main str, Idutywa (pick up & drop off) straight into Mandela Dr into the taxi rank at York Rd, Umtata (pick up & drop off)and return via the same route.
- 7.1.1.2. Uitenhage (Origin), Graaff-Reinet (Destination) ecbrcwd384(3100L931006B10045822)From Durban Str Taxi Rank, Uitenhage into Durban Str into Market Str into Caledon Str into Church Str join Graaff-Reinet Rd onto the R75 via Bricks Field str, Jansenville (pick up & drop off) to Goedhals Square, Graaff-Reinet (pick up & drop off) and return via the same route.

- 7.1.1.3. Uitenhage (Origin), Kirkwood (Destination) ecbrcwd377(3100L931009Q10045815)From Durban Str Taxi Rank, Uitenhage into lower Drostdy join Caledon into Church Str then Graaff-Reinet Rd, turn onto R75 to Moses Mabida taxi rank, Kirkwood (pick up & drop off) and return via the same route. Or alternatively via Addo taxi rank.
- 7.1.1.4. Uitenhage (Origin), Uitenhage (Destination) ecbrcwd376(3100L93100L900045814)a) From Durban Str Taxi Rank into Durban Str into Magennis Rd into MelBrooks Rd into Matanzima Rd into Kama Str into Ngangelizwe into Ndlambe into Potao Str into Tshiwo Str into Phalo Str into Khozi into Hlungulu into Hintsa into Phalo Str into Matanzima Rd into Nkulu Str into Siwasa Str into Siwani into Tyhulu Str into Rayi Str into Relu Str joining Bucwa Str into Kwinana Str into Lindani Cresc then into Mabandla Square and return via the same route.

b) From Durban Str Taxi Rank into Durban Str into Magennis Rd into Melbrooks Rd into Matanzima Rd into Mabandla Rd into Bantom Str cross Bucwa Str then cross Nkohli Str then cross Zolile Nogcazi Str down into Bantom to the end of Tyok's ville, then into Helen Joseph into Philemon Kona into Fundam into Bucwa into Kwinana into Lindani Cresc into Mabandla Square and return via the same route.

- 7.1.1.5. Uitenhage (Origin), Port Elizabeth (Destination) ecbrcwd378(3100L93100NP00045816)From Durban Str Taxi Rank, Uitenhage into Durban Str into Algoa Rd via Despatch join R75 then into Uitenhage Road via Kwamagxaki and Kwadwesi then into Govan Mbeki ave into Holland Str into Strand Str Taxi Rank, Port Elizabeth and return via the same route.
- 7.1.1.6. Uitenhage (Origin), Despatch (Destination) ecbrcwd381(3100L931004700045819)From Durban Str taxi rank proceed into Algoa Rd pass Goodyear and Volkswagen factories pass the bridge and turn into Botha Rd into Main Rd, Despatch proceed across the robot into Azalia Park and turn back into Main Rd, Despatch proceed until turn into Handel Str into Berg Str into Bergsig Str proceed to Daleview pass Resevoir Hills proceed and turn into Lorrie Rd pass Kayamnandi Cemetary into Thobil Busakwe Str down to 4-way stop proceed into Fort Calata Str proceed pass Nomathamsanqa School into Nonthinga Str proceed to J Moroko Str join Busakwe Str into Chief Albert Luthuli Rd into Voortrekker Str into Botha Str proceed into Durban Str to Durban str taxi rank, Uitenhage.
- 7.1.1.7. Uitenhage (Origin), Njoli Square (Nelson Mandela Rural) (Destination) ecbrcwd379(3100L93209UO00045817)From Durban Str Taxi Rank, Uitenhage into Durban Str into Algoa Rd via Despatch, join R75 into Ralo then into Koyana then into Njoli Square taxi rank and return via Daku Rd, Struandale Rd, Koyana Str and join R75 back to Durban Str Taxi Rank, Uitenhage.
- 7.1.1.8. Uitenhage (Origin), Uitenhage (Destination) ecbrcwd375(3100L93100L900045813)a) From Durban Str Taxi Rank into Durban Str into Magennis Str into MelBrookes Ave cross the bridge into Matanzima Rd into Ponana Tini Rd into Zinto Str cross Pityana Str into Mondile Rd, join Ponana Tini Rd again and return via the same route.

b) From Durban Str Taxi Rank into Durban Str into Magennis Str into MelBrookes Ave cross the bridge into Matanzima Rd into Ponana Tini Rd into Mondile rd into Pilani Ntsiko Rd into Ngeyakhe Str into 1st Ave into Pilani Ntsiko Rd into Lawrence Vingi Rd into Ponana Tini Rd and return via the same route.

c) From Durban Str Taxi Rank into Durban Str into Magennis Str into MelBrookes Ave cross the bridge into Matanzima Rd into Ponana Tini Rd into Mbengo Rd into Pilani Ntsiko Rd into Lawrence Vinqi into Ponana Tini Rd and return via the same route.

d) From Durban Str Taxi Rank into Durban Str into Magennis Str into MelBrooks Ave cross the bridge into Matanzima Rd into Ponana Tini Rd into Mondile str into Makapa Str into Dlala Str into Ponana Tini Rd and return via the same route or

From Makapa Str into Nyanda Str into Nxarane Str cross Pityana Str into Ponana Tini Rd and return to Durban Str Taxi Rank.

1) AOECWDLB1154 2) B.J Speelman 8106066554087 30	 T HLABA CRESCENT, LANGA LOCATION, UITENHAGE, 6230 Uitenhage and District Taxi Association
4) not available New OL	5) 1 x 15 (Seating)
 6) Uitenhage and District Taxi Association PO Box 1330, Uitenhage, Uitenhage, 6230 	Gazette Number: GGECWD241 (30 Jan 2016)
7.1.) Proposed List of Routes	

7.1.1.) Minibus taxi-type service

7.1.1.1. Uitenhage (Origin), Uitenhage (Destination) - ecbrcwd375(3100L93100L900045813)a) From Durban Str Taxi Rank into Durban Str into Magennis Str into MelBrookes Ave cross the bridge into Matanzima Rd into Ponana Tini Rd into Zinto Str cross Pityana Str into Mondile Rd, join Ponana Tini Rd again and return via the same route.

b) From Durban Str Taxi Rank into Durban Str into Magennis Str into MelBrookes Ave cross the bridge into Matanzima Rd into Ponana Tini Rd into Mondile rd into Pilani Ntsiko Rd into Ngeyakhe Str into 1st Ave into Pilani Ntsiko

Rd into Lawrence Vingi Rd into Ponana Tini Rd and return via the same route.

c) From Durban Str Taxi Rank into Durban Str into Magennis Str into MelBrookes Ave cross the bridge into Matanzima Rd into Ponana Tini Rd into Mbengo Rd into Pilani Ntsiko Rd into Lawrence Vinqi into Ponana Tini Rd and return via the same route.

d) From Durban Str Taxi Rank into Durban Str into Magennis Str into MelBrooks Ave cross the bridge into Matanzima Rd into Ponana Tini Rd into Mondile str into Makapa Str into Dlala Str into Ponana Tini Rd and return via the same route or

From Makapa Str into Nyanda Str into Nxarane Str cross Pityana Str into Ponana Tini Rd and return to Durban Str Taxi Rank.

7.1.1.2. Uitenhage (Origin), Uitenhage (Destination) - ecbrcwd376(3100L93100L900045814)a) From Durban Str Taxi Rank into Durban Str into Magennis Rd into MelBrooks Rd into Matanzima Rd into Kama Str into Ngangelizwe into Ndlambe into Potao Str into Tshiwo Str into Phalo Str into Khozi into Hlungulu into Hintsa into Phalo Str into Matanzima Rd into Nkulu Str into Siwasa Str into Siwani into Tyhulu Str into Rayi Str into Relu Str joining Bucwa Str into Kwinana Str into Lindani Cresc then into Mabandla Square and return via the same route.

b) From Durban Str Taxi Rank into Durban Str into Magennis Rd into Melbrooks Rd into Matanzima Rd into Mabandla Rd into Bantom Str cross Bucwa Str then cross Nkohli Str then cross Zolile Nogcazi Str down into Bantom to the end of Tyok's ville, then into Helen Joseph into Philemon Kona into Fundam into Bucwa into Kwinana into Lindani Cresc into Mabandla Square and return via the same route.

- 7.1.1.3. Uitenhage (Origin), Njoli Square (Nelson Mandela Rural) (Destination) ecbrcwd379(3100L93209UO00045817)From Durban Str Taxi Rank, Uitenhage into Durban Str into Algoa Rd via Despatch, join R75 into Ralo then into Koyana then into Njoli Square taxi rank and return via Daku Rd, Struandale Rd, Koyana Str and join R75 back to Durban Str Taxi Rank, Uitenhage.
- 7.1.1.4. Uitenhage (Origin), Despatch (Destination) ecbrcwd381(3100L931004700045819)From Durban Str taxi rank proceed into Algoa Rd pass Goodyear and Volkswagen factories pass the bridge and turn into Botha Rd into Main Rd, Despatch proceed across the robot into Azalia Park and turn back into Main Rd, Despatch proceed until turn into Handel Str into Berg Str into Bergsig Str proceed to Daleview pass Resevoir Hills proceed and turn into Lorrie Rd pass Kayamnandi Cemetary into Thobil Busakwe Str down to 4-way stop proceed into Fort Calata Str proceed pass Nomathamsanqa School into Nonthinga Str proceed to J Moroko Str join Busakwe Str into Chief Albert Luthuli Rd into Voortrekker Str into Botha Str proceed into Durban Str to Durban str taxi rank, Uitenhage.
- 7.1.1.5. Uitenhage (Origin), Umtata (Destination) ecbrcwd383(3100L93100L110045821)From Durban Str Taxi Rank, Uitenhage into Durban Str into Drostdy Rd into Caledon Str to Riebeeck Hoogte into Daniel Pienaar Rd into Addo Rd into Coega Rd join the N2 via Beaufort str taxi rank, Grahamstown (pick up & drop off) via Peddie (pick up & drop off) via Walker str taxi rank, King William's Town (pick up & drop off) via Main str, Bisho (pick up & drop off) via Butterworth via Main str, Komga (pick up & drop off) via Main str, Idutywa (pick up & drop off) straight into Mandela Dr into the taxi rank at York Rd, Umtata (pick up & drop off)and return via the same route.
- 7.1.1.6. Uitenhage (Origin), Uitenhage (Destination) ecbrcwd382(3100L93100L900045820)From Durban Str taxi rank into Caledon Str proceed into Market Str into Birds Str into John Str (pick up and drop off) proceed into Cuyler Str cross bridge to join Rocklands Rd (pick up and drop off) to Rocklands turn into Wide Horizon Rd and to all farms surroundings or proceed straight to Rocklands garage (pick up & drop off), proceed via Thornhill and all surroundings farms and via Fairview (pick up and drop off) proceed to St. Albans (pick up & drop off) and return via the same route.
- 7.1.1.7. Uitenhage (Origin), Port Elizabeth (Destination) ecbrcwd378(3100L93100NP00045816)From Durban Str Taxi Rank, Uitenhage into Durban Str into Algoa Rd via Despatch join R75 then into Uitenhage Road via Kwamagxaki and Kwadwesi then into Govan Mbeki ave into Holland Str into Strand Str Taxi Rank, Port Elizabeth and return via the same route.
- 7.1.1.8. Uitenhage (Origin), Kirkwood (Destination) ecbrcwd377(3100L931009Q10045815)From Durban Str Taxi Rank, Uitenhage into lower Drostdy join Caledon into Church Str then Graaff-Reinet Rd, turn onto R75 to Moses Mabida taxi rank, Kirkwood (pick up & drop off) and return via the same route. Or alternatively via Addo taxi rank.
- 7.1.1.9. Uitenhage (Origin), Uitenhage (Destination) ecbrcwd380(3100L93100L900045818)From Durban Str Taxi rank into Durban Str into Gibon Str into Kamesh Rd then turn into 24th Ave into Maduna Rd into 20th Ave, Tambo Village, then join 24th Ave and return via the same route.
- 7.1.1.1 Uitenhage (Origin), Graaff-Reinet (Destination) ecbrcwd384(3100L931006B10045822)From Durban Str Taxi Rank, Uitenhage into Durban Str into Market Str into Caledon Str into Church Str join Graaff-Reinet Rd onto the R75 via Bricks Field str, Jansenville (pick up & drop off) to Goedhals Square, Graaff-Reinet (pick up & drop off) and return via the same route.

5) 1 x 15 (Seating)

3) 11 Niekerk Street, Arcadia, Port Elizabeth, 6059 East

Cape Long Distance Taxi Association

Gazette Number: GGECWD241 (30 Jan 2016)

- 1) AOECWDLB1154 2) W Van Eyck 5109100111081 40
- 4) not available New OL
- 6) East Cape Long Distance Taxi Association 14 Yew Street, Sanctor, Port Elizabeth, 6020
- 7.1.) Proposed List of Routes
- 7.1.1.) Minibus taxi-type service
- 7.1.1.1. Norwich (Nelson Mandela Rural) (Origin), Greenacres (Nelson Mandela Rural) (Destination) ecbrcwd083(3209UM3209PF00045441)From Norwich taxi rank into Strand Str into Grace Str into Govan Mbeki Ave into Whites Rd into Western Rd into Rink Str or around Park Dr and into Rink Str into Cape Rd or straight into Westbourne Rd into Buckingham Rd or from Cape Rd into Albany Rd and into Buckingham Rd into Mount Rd into Cape Rd into Conningham Rd into Norvic Lane and into Rochelle Rd into Pimlicko Str into Ring Rd into Greenacres Taxi Rank and return via the same route.
- 7.1.1.2. Norwich (Nelson Mandela Rural) (Origin), Timothy Valley (Port Elizabeth) (Destination) ecbrcwd084(3209UM320AGE00045445)From Norwich taxi rank into Strand Str into Holland Str pass Griffen Str taxi rank into Govan Mbeki Ave onto N2 freeway untill Standford Rd offramp into Standford Rd to Cleary Park taxi rank through Salsoneville into Rensburg Str, Arcadia into Soudien Rd into William Slabbert Dr, Bloemendal to Timothy Valley (Ext 21) and return via the same route.
- 7.1.1.3. Korsten (Nelson Mandela Rural) (Origin), Uitenhage (Destination) ecbrcwd079(3200CY3100L900045437)From taxi rank in Claire Str, Korsten into Cottrell Str into Durban Rd or Standford Rd proceed into Rensburg Str into Soudien Rd and then into Old Uitenhage Rd to Durban Rd taxi rank, Uitenhage and return via the same route.
- 7.1.1.4. Korsten (Nelson Mandela Rural) (Origin), Greenacres (Nelson Mandela Rural) (Destination) ecbrcwd080(3200CY3209PF00045438)From taxi rank in Claire Str, Korsten into Cottrell Str into Durban Rd into C.J. Langenhoven Dr into Ring Rd into Greenacres taxi rank and return via the same route.
- 7.1.1.5. Greenacres (Nelson Mandela Rural) (Origin), Timothy Valley (Port Elizabeth) (Destination) ecbrcwd081(3209PF320AGE00045439)From Greenacres taxi rank into Ring Rd into C.J. Langenhoven Dr into Durban Rd into Cottrell Str into Highfield Rd into Ablett Str into Standford Rd into Aubrey Str into Beetlestone Rd into Kobus Rd into Gail Rd into Helenvale terminus into Standford Rd to Cleary Park taxi rank through Salsoneville into Rensburg Str, Arcadia into Soudien Rd into William Slabbert Dr, Bloemendal to Timothy Valley (Ext 21) and return via the same route.
- 7.1.1.6. Greenacres (Nelson Mandela Rural) (Origin), North End (Nelson Mandela Rural) (Destination) ecbrcwd082(3209PF3200D400045440)From Greenacres taxi rank into Cape Rd into Albany Rd into Govan Mbeki Ave to Pier 14 proceed into Theale Str back into Govan Mbeki Ave and return via the same route.
- 7.1.1.7. Korsten (Nelson Mandela Rural) (Origin), Cleary Park (Nelson Mandela Rural) (Destination) ecbrcwd074(3200CY3209PK00045431)From taxi rank in Claire Str, Korsten into Cottrell Str into Highfield Rd into Ablett Str into Standford Rd into Aubrey Str or Beetlestone Rd into Kobus Rd into Gail Rd or into Baatjies Str, Helenvale into Fitchards Str Terminus into Old Standford Rd back into Standford Rd into University Rd and into Cleary Park Taxi rank and return via the same route.
- 7.1.1.8. Korsten (Nelson Mandela Rural) (Origin), Timothy Valley (Port Elizabeth) (Destination) ecbrcwd075(3200CY320AGE00045433)From taxi rank in Claire Str, Korsten into Cottrell Str into Durban or Standford Rd Straight to Cleary Park taxi rank through Salsoneville into Rensburg Str, Arcadia into Soudien Rd into William Slabbert Dr, Bloemendal to Timothy Valley (Ext 21) and return via the same route.
- 7.1.1.9. Korsten (Nelson Mandela Rural) (Origin), Walmer (Nelson Mandela Rural) (Destination) ecbrcwd076(3200CY3200CH00045434)From taxi rank in Claire Str, Korsten into Cottrell Str into Durban Rd into Langenhoven Dr into Norvic Lane into Haven Rd into Ring Rd proceed into Pickering Str into Second Ave into Frank Str into Sixth Ave into Cape Rd into William Moffet Express Way into Allan Dr into Wheeler Dr into Mildon Rd into Channon Str into William Moffet Express Way into Main Road Walmer to Walmer Park Shopping Complex.

Return : From Walmer Park Shopping Complex into William Moffet Express Way into Circular Dr into A.G. Visser Lane into Overbaakens Rd into William Moffet Express Way towards shopping complex right at San Africa out at San Africa into William Moffet Express Way into Cape Rd into Langenhoven Dr into Durban Rd into Cottrell Str into taxi rank, Claire Str, Korsten.

Alternative Return Route : From William Moffet Express Way into Cape Rd into Sixth Ave into Burt Dr into Langenhoven Dr into Durban Rd into Cottrell Str into taxi rank, Claire Str, Korsten.

7.1.1.1 Korsten (Nelson Mandela Rural) (Origin), Norwich (Nelson Mandela Rural) (Destination) ecbrcwd077(3200CY3209UM00045435)From taxi rank in Claire Str, Korsten into Highfield Rd into Haworthia Dr into Saliehout Str, u-turn at Stream Str back into Saliehout Str into Haworthia Dr into Gail Rd into Saggitarius Rd, u-turn into Saggitarius Str into Gail Rd into Haworthia Dr into Calendula Dr, u-turn at Linum Str back into Calendula Dr into Haworthia Dr into Highfield Rd into Cottrell Str into Standford Rd via Harrower Rd via Fettes Rd via Kempston Rd via Uitenhage Rd via Govan Mbeki Ave via Holland Str via Russell Rd into Strand Str to Norwich taxi rank and return via the

same route.

- 7.1.1.1 Korsten (Nelson Mandela Rural) (Origin), Bethelsdorp (Nelson Mandela Rural) (Destination) ecbrcwd078(3200CY32007C00045436)From taxi rank in Claire Str, Korsten into Cottrell Str into Durban Rd or Standford Rd straight to Cleary Park Taxi Rank into Rensburg Street into Soudien Rd into Akeer Str into Lawrence Erasmus Dr to Ext. 27/28/29/31/32/33/34 into Rensburg Str into Barberry Dr into Velocia Dr into Strelitzia Str into Barberry Dr into Pincushion Str into Rensburg Str into Butterlilly into Barberry Dr into Rensburg Str and return via the same route.
- 7.1.1.1 Norwich (Nelson Mandela Rural) (Origin), Timothy Valley (Port Elizabeth) (Destination) ecbrcwd085(3209UM320AGE00045446)From Norwich taxi rank into Strand Str into Russell Rd into Govan Mbeki Ave into Theale Str into Fettes Rd into Harrower Rd into Cottrell Str into Highfield Rd into Ablett Str into Standford Rd (or alternatively from Govan Mbeki Ave into Uitenhage Rd into Kempston Rd into Standford Rd) into Aubrey Str into Beetlestone Rd into Kobus Rd into Gail Rd into Helenvale terminus into Standford Rd to Cleary Park taxi rank through Salsoneville into Rensburg Str, Arcadia into Soudien Rd into William Slabbert Dr, Bloemendal to Timothy Valley (Ext 21) and return via the same route.
- 1) AOECWDLB1154 2) W Van Eyck 5109100111081
- 41
- 4) not available New OL
- 6) East Cape Long Distance Taxi Association 14 Yew Street, Sanctor, Port Elizabeth, 6020
- 11 Niekerk Street, Arcadia, Port Elizabeth, 6059 East Cape Long Distance Taxi Association
- 5) 1 x 15 (Seating)
- Gazette Number: GGECWD241 (30 Jan 2016)

- 7.1.) Proposed List of Routes
- 7.1.1.) Minibus taxi-type service
- 7.1.1.1. Korsten (Nelson Mandela Rural) (Origin), Bethelsdorp (Nelson Mandela Rural) (Destination) ecbrcwd078(3200CY32007C00045436)From taxi rank in Claire Str, Korsten into Cottrell Str into Durban Rd or Standford Rd straight to Cleary Park Taxi Rank into Rensburg Street into Soudien Rd into Akeer Str into Lawrence Erasmus Dr to Ext. 27/28/29/31/32/33/34 into Rensburg Str into Barberry Dr into Velocia Dr into Strelitzia Str into Barberry Dr into Pincushion Str into Rensburg Str into Butterlilly into Barberry Dr into Rensburg Str and return via the same route.
- 7.1.1.2. Korsten (Nelson Mandela Rural) (Origin), Uitenhage (Destination) ecbrcwd079(3200CY3100L900045437)From taxi rank in Claire Str, Korsten into Cottrell Str into Durban Rd or Standford Rd proceed into Rensburg Str into Soudien Rd and then into Old Uitenhage Rd to Durban Rd taxi rank, Uitenhage and return via the same route.
- 7.1.1.3. Korsten (Nelson Mandela Rural) (Origin), Walmer (Nelson Mandela Rural) (Destination) -

ecbrcwd076(3200CY3200CH00045434)From taxi rank in Claire Str, Korsten into Cottrell Str into Durban Rd into Langenhoven Dr into Norvic Lane into Haven Rd into Ring Rd proceed into Pickering Str into Second Ave into Frank Str into Sixth Ave into Cape Rd into William Moffet Express Way into Allan Dr into Wheeler Dr into Mildon Rd into Channon Str into William Moffet Express Way into Main Road Walmer to Walmer Park Shopping Complex.

Return : From Walmer Park Shopping Complex into William Moffet Express Way into Circular Dr into A.G. Visser Lane into Overbaakens Rd into William Moffet Express Way towards shopping complex right at San Africa out at San Africa into William Moffet Express Way into Cape Rd into Langenhoven Dr into Durban Rd into Cottrell Str into taxi rank, Claire Str, Korsten.

Alternative Return Route : From William Moffet Express Way into Cape Rd into Sixth Ave into Burt Dr into Langenhoven Dr into Durban Rd into Cottrell Str into taxi rank, Claire Str, Korsten.

7.1.1.4. Korsten (Nelson Mandela Rural) (Origin), Norwich (Nelson Mandela Rural) (Destination) -

ecbrcwd077(3200CY3209UM00045435)From taxi rank in Claire Str, Korsten into Highfield Rd into Haworthia Dr into Saliehout Str, u-turn at Stream Str back into Saliehout Str into Haworthia Dr into Gail Rd into Saggitarius Rd, u-turn into Saggitarius Str into Gail Rd into Haworthia Dr into Calendula Dr, u-turn at Linum Str back into Calendula Dr into Haworthia Dr into Highfield Rd into Cottrell Str into Standford Rd via Harrower Rd via Fettes Rd via Kempston Rd via Uitenhage Rd via Govan Mbeki Ave via Holland Str via Russell Rd into Strand Str to Norwich taxi rank and return via the same route.

- 7.1.1.5. Korsten (Nelson Mandela Rural) (Origin), Cleary Park (Nelson Mandela Rural) (Destination) ecbrcwd074(3200CY3209PK00045431)From taxi rank in Claire Str, Korsten into Cottrell Str into Highfield Rd into Ablett Str into Standford Rd into Aubrey Str or Beetlestone Rd into Kobus Rd into Gail Rd or into Baatjies Str, Helenvale into Fitchards Str Terminus into Old Standford Rd back into Standford Rd into University Rd and into Cleary Park Taxi rank and return via the same route.
- 7.1.1.6. Korsten (Nelson Mandela Rural) (Origin), Timothy Valley (Port Elizabeth) (Destination) ecbrcwd075(3200CY320AGE00045433)From taxi rank in Claire Str, Korsten into Cottrell Str into Durban or Standford Rd Straight to Cleary Park taxi rank through Salsoneville into Rensburg Str, Arcadia into Soudien Rd into William Slabbert Dr, Bloemendal to Timothy Valley (Ext 21) and return via the same route.
- 7.1.1.7. Greenacres (Nelson Mandela Rural) (Origin), North End (Nelson Mandela Rural) (Destination) -

ecbrcwd082(3209PF3200D400045440)From Greenacres taxi rank into Cape Rd into Albany Rd into Govan Mbeki Ave to Pier 14 proceed into Theale Str back into Govan Mbeki Ave and return via the same route.

- 7.1.1.8. Norwich (Nelson Mandela Rural) (Origin), Greenacres (Nelson Mandela Rural) (Destination) ecbrcwd083(3209UM3209PF00045441)From Norwich taxi rank into Strand Str into Grace Str into Govan Mbeki Ave into Whites Rd into Western Rd into Rink Str or around Park Dr and into Rink Str into Cape Rd or straight into Westbourne Rd into Buckingham Rd or from Cape Rd into Albany Rd and into Buckingham Rd into Mount Rd into Cape Rd into Conningham Rd into Norvic Lane and into Rochelle Rd into Pimlicko Str into Ring Rd into Greenacres Taxi Rank and return via the same route.
- 7.1.1.9. Korsten (Nelson Mandela Rural) (Origin), Greenacres (Nelson Mandela Rural) (Destination) ecbrcwd080(3200CY3209PF00045438)From taxi rank in Claire Str, Korsten into Cottrell Str into Durban Rd into C.J. Langenhoven Dr into Ring Rd into Greenacres taxi rank and return via the same route.
- 7.1.1.1 Greenacres (Nelson Mandela Rural) (Origin), Timothy Valley (Port Elizabeth) (Destination) ecbrcwd081(3209PF320AGE00045439)From Greenacres taxi rank into Ring Rd into C.J. Langenhoven Dr into Durban Rd into Cottrell Str into Highfield Rd into Ablett Str into Standford Rd into Aubrey Str into Beetlestone Rd into Kobus Rd into Gail Rd into Helenvale terminus into Standford Rd to Cleary Park taxi rank through Salsoneville into Rensburg Str, Arcadia into Soudien Rd into William Slabbert Dr, Bloemendal to Timothy Valley (Ext 21) and return via the same route.
- 7.1.1.1 Norwich (Nelson Mandela Rural) (Origin), Timothy Valley (Port Elizabeth) (Destination) ecbrcwd084(3209UM320AGE00045445)From Norwich taxi rank into Strand Str into Holland Str pass Griffen Str taxi rank into Govan Mbeki Ave onto N2 freeway untill Standford Rd offramp into Standford Rd to Cleary Park taxi rank through Salsoneville into Rensburg Str, Arcadia into Soudien Rd into William Slabbert Dr, Bloemendal to Timothy Valley (Ext 21) and return via the same route.
- 7.1.1.1 Norwich (Nelson Mandela Rural) (Origin), Timothy Valley (Port Elizabeth) (Destination) ecbrcwd085(3209UM320AGE00045446)From Norwich taxi rank into Strand Str into Russell Rd into Govan Mbeki Ave into Theale Str into Fettes Rd into Harrower Rd into Cottrell Str into Highfield Rd into Ablett Str into Standford Rd (or alternatively from Govan Mbeki Ave into Uitenhage Rd into Kempston Rd into Standford Rd) into Aubrey Str into Beetlestone Rd into Kobus Rd into Gail Rd into Helenvale terminus into Standford Rd to Cleary Park taxi rank through Salsoneville into Rensburg Str, Arcadia into Soudien Rd into William Slabbert Dr, Bloemendal to Timothy Valley (Ext 21) and return via the same route.
- 1) AOECWDLB1154 2) J JOOSTE 5305065115089 76

3) P.O. BOX 21427, CENTRAL, PORT ELIZABETH, 6000 NORWICH LONG DISTANCE TAXI ASSOCIATION
5) 1 x 15 (Seating)

4) not available New OL
5) 1 x 15 (Seating)
6) NORWICH LONG DISTANCE TAXI ASSOCIATION PO BOX Gazette Number: GGECWD241 (30 Jan 2016) 22078, MAIN STREET, PORT ELIZABETH, 6001

7.1.) Proposed List of Routes

7.1.1.) Minibus taxi-type service

- 7.1.1.1. Norwich (Nelson Mandela Rural) (Origin), Graaff-Reinet (Destination) ecbrcwd208(3209UM31006B10045606)From Norwich Taxi Rank into Strand Str into Victoria Quay into Manchester Str, Into Govan Mbeki Ave onto N2 North via Colchester via Paterson rank (pick up & drop off)(N10) via Cookhouse station (pick up & drop off) via Francis Str taxi rank, Somerset East (pick up & drop off) via Pearston (pick up & drop off) to taxi rank on corner of Narsing & Snowdrop Str, Graaff-Reinet (pick up & drop off) and return via Jansenville, Glenconnor, Uitenhage to Strand Str, Port Elizabeth.
- 7.1.1.2. Norwich (Nelson Mandela Rural) (Origin), Upington (Destination) ecbrcwd206(3209UM9100LS10045598)From Norwich Taxi Rank into Strand Str into Victoria Quay into Manchester Str, into Govan Mbeki Ave, to Uitenhage Rd into Despatch then via Constitution taxi rank, Uitenhage, via Springbok str, Jansenville (R75)(pick up & drop off), via taxi rank on corner of Narsing & Snowdrop Str, Graaff-Reinet (R63), via Middelburg station(N9) via De Aar station (N10), via Britstown (N10), via Prieska (N10), to Good Hope taxi rank, Upington (pick up & drop off) and return via the same route.
- 7.1.1.3. Norwich (Nelson Mandela Rural) (Origin), East London Taxi City Rank (Destination) ecbrcwd205(3209UM30013F10045596)From Norwich Taxi Rank into Strand Str into Victoria Quay into Manchester Str, into Govan Mbeki Ave, onto N2 north via Colchester, Alexandria, Port Alfred to East London City Taxi Rank (drop off only) and return via the same route.
- 7.1.1.4. Norwich (Nelson Mandela Rural) (Origin), East London Taxi City Rank (Destination) ecbrcwd204(3209UM30013F10045595)From Norwich Taxi Rank into Strand Str into Victoria Quay into Manchester Str, into Govan Mbeki Ave, onto N2 north via Colchester, Grahamstown, Peddie, King William's Town to East London City Taxi Rank (drop off only) and return via the same route.
- 7.1.1.5. Norwich (Nelson Mandela Rural) (Origin), Cradock (Destination) ecbrcwd203(3209UM31003H10045594)From Norwich Taxi Rank into Strand Str into Victoria Quay into Manchester Str, into Govan Mbeki Ave onto N2 via Colchester, via Paterson rank (pick up & drop off), via Cookhouse Station (pick up & drop off) via Norwich Long Distance Taxi Rank,

Francis Str, Somerset East (pick up & drop off) to Beeren Str taxi rank, Cradock (pick up & drop off) and return via the same route.

- 7.1.1.6. Norwich (Nelson Mandela Rural) (Origin), Aberdeen (Destination) ecbrcwd201(3209UM31000110045591)From Norwich Taxi Rank into Strand Str into Victoria Quay, into Manchester Str, into Govan Mbeki Aven into Commercial Rd into Uitenhage Rd via Constitution taxi rank, Uitenhage (pick up & drop off) via Glenconnor (R75) via Springbok Str, Jansenville (pick up & drop off) via taxi rank on corner of Narsing & Snowdrop Str, Graaff-Reinet (pick up & drop off) via the N9 to Jones Str, Aberdeen (pick up & drop off) and return via the same route.
- 7.1.1.7. Norwich (Nelson Mandela Rural) (Origin), Middelburg EC (Destination) ecbrcwd202(3209UM3100DM10045592)From Norwich Taxi Rank into Strand Str into Victoria Quay into Manchester Str, into Govan Mbeki Ave via Uitenhage Rd to Despatch, Constitution taxi rank, Uitenhage (pick up & drop off), Glenconnor (R75), via Springbok Str, Jansenville (pick up & drop off) via taxi rank on corner of Narsing & Snowdrop Str, Graaff-Reinet (pick up & drop off) onto N9 to Middelburg Station (pick up & drop off) and return via the same route.
- 7.1.1.8. Norwich (Nelson Mandela Rural) (Origin), UPE (Urban) (Nelson Mandela Rural) (Destination) ecbrcwd192(3209UM3209UN00045579)From Norwich rank along Strand Str into Humewood Dr right on 2nd Avenue, into College Campus into 3rd Avenue, into Erasmus Dr into Admirelity Dr into University Dr turn into rank at UPE and return via the same route.
- 7.1.1.9. Norwich (Nelson Mandela Rural) (Origin), UPE (Urban) (Nelson Mandela Rural) (Destination) ecbrcwd191(3209UM3209UN00045578)From Norwich rank along Strand Str into Humewood Dr into Admirelity Dr into University dr and turn into rank at UPE and return via the same route.
- 7.1.1.1 Norwich (Nelson Mandela Rural) (Origin), Seaview (Seaview) (Destination) ecbrcwd195(3209UM32001J00045583)From Norwich rank along Strand Str into M9 into Walmer Boulevard into Fifth Ave, into Villiers Rd into Sixth Ave into Main Rd (Walmer) into 17th Ave into Harold Str (Charlo) into Walter Rd into Buffelsfontein Rd (Mount Pleasant) into Seaview Rd into Old Seaview Road Bus shelters and return via the same route.
- 7.1.1.1 Norwich (Nelson Mandela Rural) (Origin), Uitenhage (Destination) ecbrcwd194(3209UM3100L900045581)From Norwich rank along Strand Street into Russell Rd, into Govan Mbeki Ave, Along Commercial Rd, into Uitenhage Rd, into Dyke Rd, into Old Uitenhage Rd, into Constitution rank, Uitenhage and return via the same route.
- 7.1.1.1 Norwich (Nelson Mandela Rural) (Origin), Forest Hill (Nelson Mandela Rural) (Destination) ecbrcwd193(3209UM3200CR00045580)From Norwich rank along Strand Street into Walmer Boulevard into Mitchell Str, along Forest Hill Drive until end at bus shelters and return via the same route.
- 7.1.1.1 Norwich (Nelson Mandela Rural) (Origin), Cape Town CBD (City of Cape Town) (Destination) ecbrcwd200(3209UM4209SS10045590)From Norwich taxi rank into Strand Str into Victoria Quay, into Manchester Str, into Govan Mbeki Ave into Mount Rd, onto the N2 via Kareedouw (pick up & drop off) via Canvada Str bus shelters, Joubertina (pick up & drop off) via Krakeel via Louterwater (pick up & drop off) via Misgund (pick up & drop off) via Haarlem (pick up & drop off) via Avontuur (pick up & drop off) via Uniondale (R62) (pick up & drop off) via De Rust (R339) (pick up & drop off) via Dysselsdorp (N12) via Springbok Avenue Circle, Oudtshoorn (pick up & drop off) via Calitzdorp (R62) via Ladismith via Barrydale via Montagu via Ashton (N15) via Robertson via Worcester (N1) via Paarl to Belhar taxi rank on the corner of Alabama & Hanover Str, Cape Town (pick up & drop off) and return via the same route.
- 7.1.1.1 Norwich (Nelson Mandela Rural) (Origin), Cape Town CBD (City of Cape Town) (Destination) ecbrcwd199(3209UM4209SS10045588)From Norwich Taxi Rank into Strand Str into Victoria Quay, into Manchester Str, into Govan Mbeki Ave into Mount Rd onto the N2, via Humansdorp Taxi Rank (drop off & pick up) via the New Horizons taxi rank, Plettenberg Bay (drop off & pick up) via Knysna Taxi Rank in Nelson Street (drop off & pick up) via Norwich Taxi Rank, St. Marks Square, George (pick up & drop off) via Mossel Bay Taxi rank in Bill Jeffrey Dr (pick up & drop off) to Belhar taxi rank on the corner of Alabama & Hanover Str, Cape Town (pick up & drop off) and return via the same route.
- 7.1.1.1 Norwich (Nelson Mandela Rural) (Origin), Walmer (Nelson Mandela Rural) (Destination) ecbrcwd198(3209UM3200CH00045586)From Norwich rank along Strand Str into Baakens str into Whites str into Rink str into Cape rd into William Moffet rd into Walmer main rd into 6th ave into De Villiers str into 5th ave into Hugh rd into Walmer rd onto M9 into Strand str to Norwich taxi rank.
- 7.1.1.1 Norwich (Nelson Mandela Rural) (Origin), Greenacres (Nelson Mandela Rural) (Destination) ecbrcwd197(3209UM3209PF00045585)From Norwich rank along Strand Str into Baakens str into Whites str into Rink str into Cape rd into Hospitaal str into Buckingham str into Mount rd into Cape rd into Greyville str into Rink str to Greenacres taxi rank and return via the same route.
- 7.1.1.1 Norwich (Nelson Mandela Rural) (Origin), Missionvale (Nelson Mandela Rural) (Destination) ecbrcwd196(3209UM32007W00045584)From Norwich rank along Strand Str into Russell Rd into Govan Mbeki Ave into Uitenhage Rd into Commercial Rd into Uitenhage Rd into Dyke Rd into Rottingdean Rd into St. Leonards Rd into Dyke Road into Old Bethelsdorp Rd into Old Uitenhage Rd (Missionvale) to bus shelters at Vista University and return via the same route.

- 1) AOECWDLB1154 2) M C TANALI 6607125823084 94
- 4) not available New OL

7.1.) Proposed List of Routes7.1.1.) Minibus taxi-type service

- 6) PORT ELIZABETH AND DISTRICTS TAXI ASSOCIATION 801 CORNER HOUSE, MAIN STREET, PORT ELIZABETH, 6001
- 3) 36 SONGOLOLO STREET, WALMER, PORT ELIZABETH, 6070 PORT ELIZABETH AND DISTRICTS TAXI ASSOCIATION
- 5) 1 x 15 (Seating)

- 7.1.1.1. Griffin Street Taxi Rank (Port Elizabeth) (Origin), Humansdorp (Destination) ecbrcwd062(320AG931008810045366)From Griffin Str taxi rank Holland Str into Govan Mbeki Ave onto Settlers Freeway, onto N2 via R330 to Hankey Main Rd taxi rank (pick up & drop off) proceed R330 to Meerblock taxi rank, Jeffreys Bay (pick up & drop off) back onto R330 onto R102 to Humansdorp taxi rank (pick up & drop off) and return via R102 onto N2 to Griffen Str taxi rank, Port Elizabeth.
- 7.1.1.2. Veeplaas (Nelson Mandela Rural) (Origin), Griffin Street Taxi Rank (Port Elizabeth) (Destination) ecbrcwd030(32007X320AG900045308)From Crown taxi rank, Koyana Str, Veeplaas along Koyana Str into Njoli Rd into Ntshekisa str into Commercial Rd into Govan Mbeki Ave into Griffen Str taxi rank And return via the same route or via Settlers freeway into Commercial Rd into Uitenhage Rd into Spondo Str into Soweto Square into Mbane str into Koyana Str to Crown taxi rank, Koyana Str.
- 7.1.1.3. Griffin Street Taxi Rank (Port Elizabeth) (Origin), Mount Pleasant B(Urban) (Nelson Mandela Rural) (Destination) ecbrcwd044(320AG93209US00045347)From Griffen Str taxi rank, Holland Str into Govan Mbeki Ave onto Settlers freeway into Walmer Boulevard into 5th Ave into Villiers Rd into 6th Ave into Main Road (Walmer) into William Moffat Str into Harold Str (Charlo) into Walter Rd into Buffelsfontein Rd (Mount Pleasant) into Athlone Str into Cyrill Str taxi rank and return via High Str same route or Buffelsfontein, Walmer Boulevard, onto Settlers freeway, Strand Str to Griffen Str taxi rank.
- 7.1.1.4. Griffin Street Taxi Rank (Port Elizabeth) (Origin), Walmer (Nelson Mandela Rural) (Destination) ecbrcwd045(320AG93200CH00045348)From Griffen Str taxi rank, Holland Str into Govan Mbeki Ave into Russell Rd via Cape Rd into Target Kloof Str into River Rd into 8th Ave into Main Road (Walmer) into 9th Ave cross Heugh Rd into Fountain Str to Fountain Str taxi rank and return via the same route, or via Heugh Rd into 6th Ave into Target Kloof, into Cape Rd, Russell Rd to Griffen Str taxi rank.
- 7.1.1.5. MKWENKWE (KwaDwesi) (Origin), Griffin Street Taxi Rank (Port Elizabeth) (Destination) ecbrcwd046(332EVB320AG900045349)From Mkwenkwe str taxi rank, Kwadwesi along Mkwenkwe str cross Uitenhage rd into Ralo str into Bethelsdorp rd into Uitenhage rd into Commercial rd into Govan Mbeki Ave into Griffen str taxi rank and return via the same route.
- 7.1.1.6. MKWENKWE (KwaDwesi) (Origin), DURBAN (Korsten) (Destination) ecbrcwd047(332EVB332AQQ00045350)From Mkwenkwe str taxi rank, Kwadwesi along Mkwenkwe str cross Uitenhage rd into Ralo str into Bethelsdorp rd into Uitenhage rd into Chase str into Keeton str into Lindsay rd into Standford rd into Durban rd taxi rank, Korsten and return via the same route.
- 7.1.1.7. Griffin Street Taxi Rank (Port Elizabeth) (Origin), East London (Destination) ecbrcwd055(320AG931004U10045358)From Griffen Str taxi rank Holland Str into Govan Mbeki Avenue onto Settlers Freeway, N2 north via Colchester, via Grahamstown, via Beaufort Street taxi rank (drop off) via Peddie taxi rank (drop off) to Cathcart Str taxi rank, King William's Town (pick up & drop off) proceed onto N2 to Mdantsane, Qumza High Way taxi rank, East London (pick up & drop off) and return via the same route.
- 7.1.1.8. NJOLI (Kwazakhele) (Origin), Durban Metro (Destination) ecbrcwd056(332GEE21004R10045359)From Singlemen's Quarters taxi rank, Njoli Rd, Kwazakhele into Ntshekisa Str into Ferguson Rd into old Grahamstown rd onto N2 via Nanaga via Grahamstown via Peddie via King William's Town via Komga via Butterworth (drop off) via Idutywa (drop off), via Umtata Main rank, York rd (drop off & pick up) via Qumbu (drop off) via Mount Frere via Mount Ayliff via Kokstad via Hardin via Port Shepstone via Empangeni to Beria Str taxi rank, Durban (pick up & drop off) and return via the same route.
- 1) AOECWDLB1154 2) Thembinkosi Siyolo 7510285327087 95

6) PORT ELIZABETH AND DISTRICTS TAXI ASSOCIATION 801 CORNER HOUSE, MAIN STREET, PORT ELIZABETH, 6001 3) 10 Masoka Str, Zwide, Port Elizabeth, 6001 PORT ELIZABETH AND DISTRICTS TAXI ASSOCIATION
 5) 1 x 12 (Seating)
 Gazette Number: GGECWD241 (30 Jan 2016)

Gazette Number: GGECWD241 (30 Jan 2016)

⁴⁾ not available New OL

- 7.1.) Proposed List of Routes
- 7.1.1.) Minibus taxi-type service
- 7.1.1.1. NJOLI (Kwazakhele) (Origin), Durban Metro (Destination) ecbrcwd056(332GEE21004R10045359)From Singlemen's Quarters taxi rank, Njoli Rd, Kwazakhele into Ntshekisa Str into Ferguson Rd into old Grahamstown rd onto N2 via Nanaga via Grahamstown via Peddie via King William's Town via Komga via Butterworth (drop off) via Idutywa (drop off), via Umtata Main rank, York rd (drop off & pick up) via Qumbu (drop off) via Mount Frere via Mount Ayliff via Kokstad via Hardin via Port Shepstone via Empangeni to Beria Str taxi rank, Durban (pick up & drop off) and return via the same route.
- 7.1.1.2. Veeplaas (Nelson Mandela Rural) (Origin), Griffin Street Taxi Rank (Port Elizabeth) (Destination) ecbrcwd030(32007X320AG900045308)From Crown taxi rank, Koyana Str, Veeplaas along Koyana Str into Njoli Rd into Ntshekisa str into Commercial Rd into Govan Mbeki Ave into Griffen Str taxi rank And return via the same route or via Settlers freeway into Commercial Rd into Uitenhage Rd into Spondo Str into Soweto Square into Mbane str into Koyana Str to Crown taxi rank, Koyana Str.
- 7.1.1.3. Griffin Street Taxi Rank (Port Elizabeth) (Origin), East London (Destination) ecbrcwd055(320AG931004U10045358)From Griffen Str taxi rank Holland Str into Govan Mbeki Avenue onto Settlers Freeway, N2 north via Colchester, via Grahamstown, via Beaufort Street taxi rank (drop off) via Peddie taxi rank (drop off) to Cathcart Str taxi rank, King William's Town (pick up & drop off) proceed onto N2 to Mdantsane, Qumza High Way taxi rank, East London (pick up & drop off) and return via the same route.
- 7.1.1.4. KwaNoxolo (Nelson Mandela Rural) (Origin), Griffin Street Taxi Rank (Port Elizabeth) (Destination) ecbrcwd032(320079320AG900045309)From KwaNoxolo Township taxi rank into old Uitenhage Rd through Kleinskool, Main Rd, Missionvale into Uitenhage Rd into Commercial Rd, into Govan Mbeki Ave into Griffen Str taxi rank and return via Holland str onto Settlers Freeway into Commercial Rd into Uitenhage Rd, Main Rd, Missionvale, Kleinskool to KwaNoxolo taxi rank.
- 7.1.1.5. NU6 Motherwell (Nelson Mandela Rural) (Origin), Griffin Street Taxi Rank (Port Elizabeth) (Destination) ecbrcwd038(3209UR320AG900045315)From NU6 taxi rank, Weza Str, Motherwell into Nzunga Str onto M17 into old Grahamstown Rd through Swartkops, onto N2 freeway through to Griffen Str taxi rank and return via M17 into Nzunga Str into Weza Str into Nyara str into Kaulela Str into Tyityaba Str into Nkcembe Str to Xhama str taxi rank, N12, Motherwell.
- 7.1.1.6. Njoli Square (Nelson Mandela Rural) (Origin), Korsten (Nelson Mandela Rural) (Destination) ecbrcwd022(3209UO3200CY00045299)From Njoli Square, Kwazakhele along Njoli Rd into Ntshekisa Str into Chase Str into Keeton Str into Lindsay Rd into Standford Rd into Durban Rd taxi rank, Korsten and return via the same route.
- 7.1.1.7. Griffin Street Taxi Rank (Port Elizabeth) (Origin), Humansdorp (Destination) ecbrcwd062(320AG931008810045366)From Griffin Str taxi rank Holland Str into Govan Mbeki Ave onto Settlers Freeway, onto N2 via R330 to Hankey Main Rd taxi rank (pick up & drop off) proceed R330 to Meerblock taxi rank, Jeffreys Bay (pick up & drop off) back onto R330 onto R102 to Humansdorp taxi rank (pick up & drop off) and return via R102 onto N2 to Griffen Str taxi rank, Port Elizabeth.
- 7.1.1.8. Njoli Square (Nelson Mandela Rural) (Origin), Griffin Street Taxi Rank (Port Elizabeth) (Destination) ecbrcwd021(3209UO320AG900045298)From Njoli Square, Kwazakhele along Njoli Rd into Ntshekisa Str into Commercial Rd, Govan Mbeki Ave to Griffen Str Taxi Rank and return via Holland Str into Govan Mbeki Ave onto Settlers Freeway into Burman Road into Old Grahamstown Rd into Ferguson via Mendi Rd into Ngesi str into Ntshekisa Rd into Njoli Road to Njoli Square,Kwazakhele.

1) AOECWDLB1154 2) LUVIWO GALEGY SIDIMBA 96 7112095495087	3) 62985 QAQAWULI STREET, Kwa-Zakhele, Port Elizabeth, 6000 PORT ELIZABETH AND DISTRICTS TAXI ASSOCIATION
4) not available New OL	5) 1 x 15 (Seating)
6) PORT ELIZABETH AND DISTRICTS TAXI ASSOCIATION 801 CORNER HOUSE, MAIN STREET, PORT ELIZABETH, 6001	Gazette Number: GGECWD241 (30 Jan 2016)
7.1.) Proposed List of Routes	
7.1.1.) Minibus taxi-type service	
 7.1.1.1. Njoli Square (Nelson Mandela Rural) (Origin), Griffin S ecbrcwd021(3209UO320AG900045298)From Njoli Squ Commercial Rd, Govan Mbeki Ave to Griffen Str Taxi Rank and return v Ave onto Settlers Freeway into Burman Road into Old via Mendi Rd into Ngesi str into Ntshekisa Rd into Njoli 	uare, Kwazakhele along Njoli Rd`into Ntshekisa Str into ria Holland Str into Govan Mbeki Grahamstown Rd into Ferguson

- 7.1.1.2. Griffin Street Taxi Rank (Port Elizabeth) (Origin), Humansdorp (Destination) ecbrcwd062(320AG931008810045366)From Griffin Str taxi rank Holland Str into Govan Mbeki Ave onto Settlers Freeway, onto N2 via R330 to Hankey Main Rd taxi rank (pick up & drop off) proceed R330 to Meerblock taxi rank, Jeffreys Bay (pick up & drop off) back onto R330 onto R102 to Humansdorp taxi rank (pick up & drop off) and return via R102 onto N2 to Griffen Str taxi rank, Port Elizabeth.
- 7.1.1.3. Seyisi Square (Nelson Mandela Rural) (Origin), Griffin Street Taxi Rank (Port Elizabeth) (Destination) ecbrcwd023(3209UP320AG900045300)From Seyisi Square taxi rank, Kwazakhele along Seyisi Str into Maqanda Str into Moduka Str into Ntshekisa Str into Commercial Rd into Govan Mbeki Ave to Griffin Str taxi rank and return via Holland Str into Govan Mbeki Ave onto Settlers Freeway into Burman Road into Old Grahamstown Rd into Ferguson Rd into Ave A into Tshangana Str into Maqanda Str into Seyisi Square taxi rank.
- 7.1.1.4. Seyisi Square (Nelson Mandela Rural) (Origin), DURBAN (Korsten) (Destination) ecbrcwd024(3209UP332AQQ00045301)From Seyisi Square taxi rank, Kwazakhele along Seyisi Str into Maqanda Str into Moduka Str into Ntshekisa Str into Chase Str into Keeton Str into Rd into Standford Rd into Durban Road taxi rank, Korsten and return via the same route.
- 7.1.1.5. KwaNoxolo (Nelson Mandela Rural) (Origin), Griffin Street Taxi Rank (Port Elizabeth) (Destination) ecbrcwd032(320079320AG900045309)From KwaNoxolo Township taxi rank into old Uitenhage Rd through Kleinskool, Main Rd, Missionvale into Uitenhage Rd into Commercial Rd, into Govan Mbeki Ave into Griffen Str taxi rank and return via Holland str onto Settlers Freeway into Commercial Rd into Uitenhage Rd. Main Rd, Missionvale, Kleinskool to KwaNoxolo taxi rank.
- 7.1.1.6. NU6 Motherwell (Nelson Mandela Rural) (Origin), Griffin Street Taxi Rank (Port Elizabeth) (Destination) ecbrcwd038(3209UR320AG900045315)From NU6 taxi rank, Weza Str, Motherwell into Nzunga Str onto M17 into old Grahamstown Rd through Swartkops, onto N2 freeway through to Griffen Str taxi rank and return via M17 into Nzunga Str into Weza Str into Nyara str into Kaulela Str into Tyityaba Str into Nkcembe Str to Xhama str taxi rank, N12, Motherwell.
- 7.1.1.7. Griffin Street Taxi Rank (Port Elizabeth) (Origin), East London (Destination) ecbrcwd055(320AG931004U10045358)From Griffen Str taxi rank Holland Str into Govan Mbeki Avenue onto Settlers Freeway, N2 north via Colchester, via Grahamstown, via Beaufort Street taxi rank (drop off) via Peddie taxi rank (drop off) to Cathcart Str taxi rank, King William's Town (pick up & drop off) proceed onto N2 to Mdantsane, Qumza High Way taxi rank, East London (pick up & drop off) and return via the same route.
- 7.1.1.8. NJOLI (Kwazakhele) (Origin), Durban Metro (Destination) ecbrcwd056(332GEE21004R10045359)From Singlemen's Quarters taxi rank, Njoli Rd, Kwazakhele into Ntshekisa Str into Ferguson Rd into old Grahamstown rd onto N2 via Nanaga via Grahamstown via Peddie via King William's Town via Komga via Butterworth (drop off) via Idutywa (drop off), via Umtata Main rank, York rd (drop off & pick up) via Qumbu (drop off) via Mount Frere via Mount Ayliff via Kokstad via Hardin via Port Shepstone via Empangeni to Beria Str taxi rank, Durban (pick up & drop off) and return via the same route.

1) AOECWDLB1155 21	2) L.M. GOLIATH 8312095913084	,	IREET, NU 7 MOTHERWELL, PORT 11 NORWICH LONG DISTANCE TAXI
not available	New OL	5) 1 x 15 (Seating)	
6) NORWICH LONG	DISTANCE TAXI ASSOCIATION PO BOX	Gazette Number:	GGECWD241 (30 Jan 2016)

6) NORWICH LONG DISTANCE TAXI ASSOCIATION PO BOX Gazette Number: GGECWD241 (30 Jan 2016) 22078, MAIN STREET, PORT ELIZABETH, 6001

7.1.) Proposed List of Routes

7.1.1.) Minibus taxi-type service

- 7.1.1.1. Norwich (Nelson Mandela Rural) (Origin), Walmer (Nelson Mandela Rural) (Destination) ecbrcwd198(3209UM3200CH00045586)From Norwich rank along Strand Str into Baakens str into Whites str into Rink str into Cape rd into William Moffet rd into Walmer main rd into 6th ave into De Villiers str into 5th ave into Hugh rd into Walmer rd onto M9 into Strand str to Norwich taxi rank.
- 7.1.1.2. Norwich (Nelson Mandela Rural) (Origin), Greenacres (Nelson Mandela Rural) (Destination) ecbrcwd197(3209UM3209PF00045585)From Norwich rank along Strand Str into Baakens str into Whites str into Rink str into Cape rd into Hospitaal str into Buckingham str into Mount rd into Cape rd into Greyville str into Rink str to Greenacres taxi rank and return via the same route.
- 7.1.1.3. Norwich (Nelson Mandela Rural) (Origin), Cape Town CBD (City of Cape Town) (Destination) ecbrcwd200(3209UM4209SS10045590)From Norwich taxi rank into Strand Str into Victoria Quay, into Manchester Str, into Govan Mbeki Ave into Mount Rd, onto the N2 via Kareedouw (pick up & drop off) via Canvada Str bus shelters, Joubertina (pick up & drop off) via Krakeel via Louterwater (pick up & drop off) via Misgund (pick up & drop off) via Haarlem (pick up & drop off) via Avontuur (pick up & drop off) via Uniondale (R62) (pick up & drop off) via De Rust (R339) (pick up & drop off) via Dysselsdorp (N12) via Springbok Avenue Circle, Oudtshoorn (pick up & drop off) via Calitzdorp (R62) via Ladismith via Barrydale via Montagu via Ashton (N15) via Robertson via Worcester (N1) via Paarl to Belhar taxi

rank on the corner of Alabama & Hanover Str, Cape Town (pick up & drop off) and return via the same route.

- 7.1.1.4. Norwich (Nelson Mandela Rural) (Origin), Cape Town CBD (City of Cape Town) (Destination) ecbrcwd199(3209UM4209SS10045588)From Norwich Taxi Rank into Strand Str into Victoria Quay, into Manchester Str, into Govan Mbeki Ave into Mount Rd onto the N2, via Humansdorp Taxi Rank (drop off & pick up) via the New Horizons taxi rank, Plettenberg Bay (drop off & pick up) via Knysna Taxi Rank in Nelson Street (drop off & pick up) via Norwich Taxi Rank, St. Marks Square, George (pick up & drop off) via Mossel Bay Taxi rank in Bill Jeffrey Dr (pick up & drop off) to Belhar taxi rank on the corner of Alabama & Hanover Str, Cape Town (pick up & drop off) and return via the same route.
- 7.1.1.5. Norwich (Nelson Mandela Rural) (Origin), Aberdeen (Destination) ecbrcwd201(3209UM31000110045591)From Norwich Taxi Rank into Strand Str into Victoria Quay, into Manchester Str, into Govan Mbeki Aven into Commercial Rd into Uitenhage Rd via Constitution taxi rank, Uitenhage (pick up & drop off) via Glenconnor (R75) via Springbok Str, Jansenville (pick up & drop off) via taxi rank on corner of Narsing & Snowdrop Str, Graaff-Reinet (pick up & drop off) via the N9 to Jones Str, Aberdeen (pick up & drop off) and return via the same route.
- 7.1.1.6. Norwich (Nelson Mandela Rural) (Origin), Uitenhage (Destination) ecbrcwd194(3209UM3100L900045581)From Norwich rank along Strand Street into Russell Rd, into Govan Mbeki Ave, Along Commercial Rd, into Uitenhage Rd, into Dyke Rd, into Old Uitenhage Rd, into Constitution rank, Uitenhage and return via the same route.
- 7.1.1.7. Norwich (Nelson Mandela Rural) (Origin), Forest Hill (Nelson Mandela Rural) (Destination) ecbrcwd193(3209UM3200CR00045580)From Norwich rank along Strand Street into Walmer Boulevard into Mitchell Str, along Forest Hill Drive until end at bus shelters and return via the same route.
- 7.1.1.8. Norwich (Nelson Mandela Rural) (Origin), Missionvale (Nelson Mandela Rural) (Destination) ecbrcwd196(3209UM32007W00045584)From Norwich rank along Strand Str into Russell Rd into Govan Mbeki Ave into Uitenhage Rd into Commercial Rd into Uitenhage Rd into Dyke Rd into Rottingdean Rd into St. Leonards Rd into Dyke Road into Old Bethelsdorp Rd into Old Uitenhage Rd (Missionvale) to bus shelters at Vista University and return via the same route.
- 7.1.1.9. Norwich (Nelson Mandela Rural) (Origin), Seaview (Seaview) (Destination) ecbrcwd195(3209UM32001J00045583)From Norwich rank along Strand Str into M9 into Walmer Boulevard into Fifth Ave, into Villiers Rd into Sixth Ave into Main Rd (Walmer) into 17th Ave into Harold Str (Charlo) into Walter Rd into Buffelsfontein Rd (Mount Pleasant) into Seaview Rd into Old Seaview Road Bus shelters and return via the same route.
- 7.1.1.1 Norwich (Nelson Mandela Rural) (Origin), UPE (Urban) (Nelson Mandela Rural) (Destination) ecbrcwd192(3209UM3209UN00045579)From Norwich rank along Strand Str into Humewood Dr right on 2nd Avenue, into College Campus into 3rd Avenue, into Erasmus Dr into Admirelity Dr into University Dr turn into rank at UPE and return via the same route.
- 7.1.1.1 Norwich (Nelson Mandela Rural) (Origin), UPE (Urban) (Nelson Mandela Rural) (Destination) ecbrcwd191(3209UM3209UN00045578)From Norwich rank along Strand Str into Humewood Dr into Admirelity Dr into University dr and turn into rank at UPE and return via the same route.
- 7.1.1.1 Norwich (Nelson Mandela Rural) (Origin), Middelburg EC (Destination) ecbrcwd202(3209UM3100DM10045592)From Norwich Taxi Rank into Strand Str into Victoria Quay into Manchester Str, into Govan Mbeki Ave via Uitenhage Rd to Despatch, Constitution taxi rank, Uitenhage (pick up & drop off), Glenconnor (R75), via Springbok Str, Jansenville (pick up & drop off) via taxi rank on corner of Narsing & Snowdrop Str, Graaff-Reinet (pick up & drop off) onto N9 to Middelburg Station (pick up & drop off) and return via the same route.
- 7.1.1.1 Norwich (Nelson Mandela Rural) (Origin), East London Taxi City Rank (Destination) ecbrcwd204(3209UM30013F10045595)From Norwich Taxi Rank into Strand Str into Victoria Quay into Manchester Str, into Govan Mbeki Ave, onto N2 north via Colchester, Grahamstown, Peddie, King William's Town to East London City Taxi Rank (drop off only) and return via the same route.
- 7.1.1.1 Norwich (Nelson Mandela Rural) (Origin), Cradock (Destination) ecbrcwd203(3209UM31003H10045594)From Norwich Taxi Rank into Strand Str into Victoria Quay into Manchester Str, into Govan Mbeki Ave onto N2 via Colchester, via Paterson rank (pick up & drop off), via Cookhouse Station (pick up & drop off) via Norwich Long Distance Taxi Rank, Francis Str, Somerset East (pick up & drop off) to Beeren Str taxi rank, Cradock (pick up & drop off) and return via the same route.
- 7.1.1.1 Norwich (Nelson Mandela Rural) (Origin), East London Taxi City Rank (Destination) ecbrcwd205(3209UM30013F10045596)From Norwich Taxi Rank into Strand Str into Victoria Quay into Manchester Str, into Govan Mbeki Ave, onto N2 north via Colchester, Alexandria, Port Alfred to East London City Taxi Rank (drop off only) and return via the same route.
- 7.1.1.1 Norwich (Nelson Mandela Rural) (Origin), Upington (Destination) ecbrcwd206(3209UM9100LS10045598)From Norwich Taxi Rank into Strand Str into Victoria Quay into Manchester Str, into Govan Mbeki Ave, to Uitenhage Rd into Despatch then via Constitution taxi rank, Uitenhage, via Springbok str, Jansenville (R75)(pick up & drop off), via taxi rank on corner

of Narsing & Snowdrop Str, Graaff-Reinet (R63), via Middelburg station(N9) via De Aar station (N10), via Britstown (N10), via Prieska (N10), to Good Hope taxi rank, Upington (pick up & drop off) and return via the same route.

- 7.1.1.1 Norwich (Nelson Mandela Rural) (Origin), Graaff-Reinet (Destination) ecbrcwd208(3209UM31006B10045606)From Norwich Taxi Rank into Strand Str into Victoria Quay into Manchester Str, Into Govan Mbeki Ave onto N2 North via Colchester via Paterson rank (pick up & drop off)(N10) via Cookhouse station (pick up & drop off) via Francis Str taxi rank, Somerset East (pick up & drop off) via Pearston (pick up & drop off) to taxi rank on corner of Narsing & Snowdrop Str, Graaff-Reinet (pick up & drop off) and return via Jansenville, Glenconnor, Uitenhage to Strand Str, Port Elizabeth.
- 7.1.1.1 Norwich (Nelson Mandela Rural) (Origin), Willowmore (Destination) ecbrcwd207(3209UM3100MR10045604)From Norwich Taxi Rank into Strand Str into Victoria Quay into Manchester Str, into Govan Mbeki Ave to Uitenhage Rd via Constitution taxi rank, Uitenhage (pick up & drop off) via Glenconnor via Kleinpoort (R329) via Steytlerville (pick up & drop off) to Dam Str taxi rank, Willowmore (pick up & drop off) and return via the same route.
- 7.1.1.1 Norwich (Nelson Mandela Rural) (Origin), Alicedale (Destination) ecbrcwd209(3209UM31000C10045608)From Norwich Taxi Rank into Strand Str into Victoria Quay into Manchester Str, Into Govan Mbeki Ave onto N2 via Colchester (drop off & pick up) onto N10 via Paterson rank (pick up & drop off) proceed to Alicedale taxi rank (drop off & pick up) and return via the same route.

1) AOECWDLB1155 35	2) SHANE SHALTON DANIELS 7208115128086	PORT ELIZABE	ESCENT, EXT27 - BETHELSDORP, TH, 6059 NORWICH LONG I ASSOCIATION
4) not available	New OL	5) 1 x 15 (Seating)	
,	DISTANCE TAXI ASSOCIATION PO BOX EET, PORT ELIZABETH, 6001	Gazette Number:	GGECWD241 (30 Jan 2016)
7.1.) Proposed List of	f Routes		

7.1.1.) Minibus taxi-type service

- 7.1.1.1. Norwich (Nelson Mandela Rural) (Origin), Alicedale (Destination) ecbrcwd209(3209UM31000C10045608)From Norwich Taxi Rank into Strand Str into Victoria Quay into Manchester Str, Into Govan Mbeki Ave onto N2 via Colchester (drop off & pick up) onto N10 via Paterson rank (pick up & drop off) proceed to Alicedale taxi rank (drop off & pick up) and return via the same route.
- 7.1.1.2. Norwich (Nelson Mandela Rural) (Origin), Willowmore (Destination) ecbrcwd207(3209UM3100MR10045604)From Norwich Taxi Rank into Strand Str into Victoria Quay into Manchester Str, into Govan Mbeki Ave to Uitenhage Rd via Constitution taxi rank, Uitenhage (pick up & drop off) via Glenconnor via Kleinpoort (R329) via Steytlerville (pick up & drop off) to Dam Str taxi rank, Willowmore (pick up & drop off) and return via the same route.
- 7.1.1.3. Norwich (Nelson Mandela Rural) (Origin), Graaff-Reinet (Destination) ecbrcwd208(3209UM31006B10045606)From Norwich Taxi Rank into Strand Str into Victoria Quay into Manchester Str, Into Govan Mbeki Ave onto N2 North via Colchester via Paterson rank (pick up & drop off)(N10) via Cookhouse station (pick up & drop off) via Francis Str taxi rank, Somerset East (pick up & drop off) via Pearston (pick up & drop off) to taxi rank on corner of Narsing & Snowdrop Str, Graaff-Reinet (pick up & drop off) and return via Jansenville, Glenconnor, Uitenhage to Strand Str, Port Elizabeth.
- 7.1.1.4. Norwich (Nelson Mandela Rural) (Origin), Upington (Destination) ecbrcwd206(3209UM9100LS10045598)From Norwich Taxi Rank into Strand Str into Victoria Quay into Manchester Str, into Govan Mbeki Ave, to Uitenhage Rd into Despatch then via Constitution taxi rank, Uitenhage, via Springbok str, Jansenville (R75)(pick up & drop off), via taxi rank on corner of Narsing & Snowdrop Str, Graaff-Reinet (R63), via Middelburg station(N9) via De Aar station (N10), via Britstown (N10), via Prieska (N10), to Good Hope taxi rank, Upington (pick up & drop off) and return via the same route.
- 7.1.1.5. Norwich (Nelson Mandela Rural) (Origin), East London Taxi City Rank (Destination) ecbrcwd205(3209UM30013F10045596)From Norwich Taxi Rank into Strand Str into Victoria Quay into Manchester Str, into Govan Mbeki Ave, onto N2 north via Colchester, Alexandria, Port Alfred to East London City Taxi Rank (drop off only) and return via the same route.
- 7.1.1.6. Norwich (Nelson Mandela Rural) (Origin), Cradock (Destination) ecbrcwd203(3209UM31003H10045594)From Norwich Taxi Rank into Strand Str into Victoria Quay into Manchester Str, into Govan Mbeki Ave onto N2 via Colchester, via Paterson rank (pick up & drop off), via Cookhouse Station (pick up & drop off) via Norwich Long Distance Taxi Rank, Francis Str, Somerset East (pick up & drop off) to Beeren Str taxi rank, Cradock (pick up & drop off) and return via the same route.
- 7.1.1.7. Norwich (Nelson Mandela Rural) (Origin), East London Taxi City Rank (Destination) ecbrcwd204(3209UM30013F10045595)From Norwich Taxi Rank into Strand Str into Victoria Quay into Manchester Str, into Govan Mbeki Ave, onto N2 north via Colchester, Grahamstown, Peddie, King William's Town to East London City Taxi Rank (drop off only) and return via the same route.
- 7.1.1.8. Norwich (Nelson Mandela Rural) (Origin), Middelburg EC (Destination) ecbrcwd202(3209UM3100DM10045592)From

Norwich Taxi Rank into Strand Str into Victoria Quay into Manchester Str, into Govan Mbeki Ave via Uitenhage Rd to Despatch, Constitution taxi rank, Uitenhage (pick up & drop off), Glenconnor (R75), via Springbok Str, Jansenville (pick up & drop off) via taxi rank on corner of Narsing & Snowdrop Str, Graaff-Reinet (pick up & drop off) onto N9 to Middelburg Station (pick up & drop off) and return via the same route.

- 7.1.1.9. Norwich (Nelson Mandela Rural) (Origin), UPE (Urban) (Nelson Mandela Rural) (Destination) ecbrcwd192(3209UM3209UN00045579)From Norwich rank along Strand Str into Humewood Dr right on 2nd Avenue, into College Campus into 3rd Avenue, into Erasmus Dr into Admirelity Dr into University Dr turn into rank at UPE and return via the same route.
- 7.1.1.1 Norwich (Nelson Mandela Rural) (Origin), UPE (Urban) (Nelson Mandela Rural) (Destination) ecbrcwd191(3209UM3209UN00045578)From Norwich rank along Strand Str into Humewood Dr into Admirelity Dr into University dr and turn into rank at UPE and return via the same route.
- 7.1.1.1 Norwich (Nelson Mandela Rural) (Origin), Missionvale (Nelson Mandela Rural) (Destination) ecbrcwd196(3209UM32007W00045584)From Norwich rank along Strand Str into Russell Rd into Govan Mbeki Ave into Uitenhage Rd into Commercial Rd into Uitenhage Rd into Dyke Rd into Rottingdean Rd into St. Leonards Rd into Dyke Road into Old Bethelsdorp Rd into Old Uitenhage Rd (Missionvale) to bus shelters at Vista University and return via the same route.
- 7.1.1.1 Norwich (Nelson Mandela Rural) (Origin), Seaview (Seaview) (Destination) ecbrcwd195(3209UM32001J00045583)From Norwich rank along Strand Str into M9 into Walmer Boulevard into Fifth Ave, into Villiers Rd into Sixth Ave into Main Rd (Walmer) into 17th Ave into Harold Str (Charlo) into Walter Rd into Buffelsfontein Rd (Mount Pleasant) into Seaview Rd into Old Seaview Road Bus shelters and return via the same route.
- 7.1.1.1 Norwich (Nelson Mandela Rural) (Origin), Forest Hill (Nelson Mandela Rural) (Destination) ecbrcwd193(3209UM3200CR00045580)From Norwich rank along Strand Street into Walmer Boulevard into Mitchell Str. along Forest Hill Drive until end at bus shelters and return via the same route.
- 7.1.1.1 Norwich (Nelson Mandela Rural) (Origin), Uitenhage (Destination) ecbrcwd194(3209UM3100L900045581)From Norwich rank along Strand Street into Russell Rd, into Govan Mbeki Ave, Along Commercial Rd, into Uitenhage Rd, into Dyke Rd, into Old Uitenhage Rd, into Constitution rank, Uitenhage and return via the same route.
- 7.1.1.1 Norwich (Nelson Mandela Rural) (Origin), Aberdeen (Destination) ecbrcwd201(3209UM31000110045591)From Norwich Taxi Rank into Strand Str into Victoria Quay, into Manchester Str, into Govan Mbeki Aven into Commercial Rd into Uitenhage Rd via Constitution taxi rank, Uitenhage (pick up & drop off) via Glenconnor (R75) via Springbok Str, Jansenville (pick up & drop off) via taxi rank on corner of Narsing & Snowdrop Str, Graaff-Reinet (pick up & drop off) via the N9 to Jones Str, Aberdeen (pick up & drop off) and return via the same route.
- 7.1.1.1 Norwich (Nelson Mandela Rural) (Origin), Cape Town CBD (City of Cape Town) (Destination) ecbrcwd200(3209UM4209SS10045590)From Norwich taxi rank into Strand Str into Victoria Quay, into Manchester Str, into Govan Mbeki Ave into Mount Rd, onto the N2 via Kareedouw (pick up & drop off) via Canvada Str bus shelters, Joubertina (pick up & drop off) via Krakeel via Louterwater (pick up & drop off) via Misgund (pick up & drop off) via Haarlem (pick up & drop off) via Avontuur (pick up & drop off) via Uniondale (R62) (pick up & drop off) via De Rust (R339) (pick up & drop off) via Dysselsdorp (N12) via Springbok Avenue Circle, Oudtshoorn (pick up & drop off) via Calitzdorp (R62) via Ladismith via Barrydale via Montagu via Ashton (N15) via Robertson via Worcester (N1) via Paarl to Belhar taxi rank on the corner of Alabama & Hanover Str, Cape Town (pick up & drop off) and return via the same route.
- 7.1.1.1 Norwich (Nelson Mandela Rural) (Origin), Cape Town CBD (City of Cape Town) (Destination) ecbrcwd199(3209UM4209SS10045588)From Norwich Taxi Rank into Strand Str into Victoria Quay, into Manchester Str, into Govan Mbeki Ave into Mount Rd onto the N2, via Humansdorp Taxi Rank (drop off & pick up) via the New Horizons taxi rank, Plettenberg Bay (drop off & pick up) via Knysna Taxi Rank in Nelson Street (drop off & pick up) via Norwich Taxi Rank, St. Marks Square, George (pick up & drop off) via Mossel Bay Taxi rank in Bill Jeffrey Dr (pick up & drop off) to Belhar taxi rank on the corner of Alabama & Hanover Str, Cape Town (pick up & drop off) and return via the same route
- 7.1.1.1 Norwich (Nelson Mandela Rural) (Origin), Walmer (Nelson Mandela Rural) (Destination) ecbrcwd198(3209UM3200CH00045586)From Norwich rank along Strand Str into Baakens str into Whites str into Rink str into Cape rd into William Moffet rd into Walmer main rd into 6th ave into De Villiers str into 5th ave into Hugh rd into Walmer rd onto M9 into Strand str to Norwich taxi rank.
- 7.1.1.1 Norwich (Nelson Mandela Rural) (Origin), Greenacres (Nelson Mandela Rural) (Destination) ecbrcwd197(3209UM3209PF00045585)From Norwich rank along Strand Str into Baakens str into Whites str into Rink str into Cape rd into Hospitaal str into Buckingham str into Mount rd into Cape rd into Greyville str into Rink str to Greenacres taxi rank and return via the same route.

7208115128086 36

1) AOECWDLB1155 2) SHANE SHALTON DANIELS 3) 18 LAMONT CRESCENT, EXT27 - BETHELSDORP, PORT ELIZABETH, 6059 NORWICH LONG

4) not available New OL

DISTANCE TAXI ASSOCIATION

5) 1 x 15 (Seating)

- 6) NORWICH LONG DISTANCE TAXI ASSOCIATION PO BOX Gazette Number: GGECWD241 (30 Jan 2016) 22078, MAIN STREET, PORT ELIZABETH, 6001
- 7.1.) Proposed List of Routes

7.1.1.) Minibus taxi-type service

- 7.1.1.1. Norwich (Nelson Mandela Rural) (Origin), Missionvale (Nelson Mandela Rural) (Destination) ecbrcwd196(3209UM32007W00045584)From Norwich rank along Strand Str into Russell Rd into Govan Mbeki Ave into Uitenhage Rd into Commercial Rd into Uitenhage Rd into Dyke Rd into Rottingdean Rd into St. Leonards Rd into Dyke Road into Old Bethelsdorp Rd into Old Uitenhage Rd (Missionvale) to bus shelters at Vista University and return via the same route.
- 7.1.1.2. Norwich (Nelson Mandela Rural) (Origin), Walmer (Nelson Mandela Rural) (Destination) ecbrcwd198(3209UM3200CH00045586)From Norwich rank along Strand Str into Baakens str into Whites str into Rink str into Cape rd into William Moffet rd into Walmer main rd into 6th ave into De Villiers str into 5th ave into Hugh rd into Walmer rd onto M9 into Strand str to Norwich taxi rank.
- 7.1.1.3. Norwich (Nelson Mandela Rural) (Origin), Greenacres (Nelson Mandela Rural) (Destination) ecbrcwd197(3209UM3209PF00045585)From Norwich rank along Strand Str into Baakens str into Whites str into Rink str into Cape rd into Hospitaal str into Buckingham str into Mount rd into Cape rd into Greyville str into Rink str to Greenacres taxi rank and return via the same route.
- 7.1.1.4. Norwich (Nelson Mandela Rural) (Origin), Cape Town CBD (City of Cape Town) (Destination) ecbrcwd199(3209UM4209SS10045588)From Norwich Taxi Rank into Strand Str into Victoria Quay, into Manchester Str, into Govan Mbeki Ave into Mount Rd onto the N2, via Humansdorp Taxi Rank (drop off & pick up) via the New Horizons taxi rank, Plettenberg Bay (drop off & pick up) via Knysna Taxi Rank in Nelson Street (drop off & pick up) via Norwich Taxi Rank, St. Marks Square, George (pick up & drop off) via Mossel Bay Taxi rank in Bill Jeffrey Dr (pick up & drop off) to Belhar taxi rank on the corner of Alabama & Hanover Str, Cape Town (pick up & drop off) and return via the same route.
- 7.1.1.5. Norwich (Nelson Mandela Rural) (Origin), Cape Town CBD (City of Cape Town) (Destination) ecbrcwd200(3209UM4209SS10045590)From Norwich taxi rank into Strand Str into Victoria Quay, into Manchester Str, into Govan Mbeki Ave into Mount Rd, onto the N2 via Kareedouw (pick up & drop off) via Canvada Str bus shelters, Joubertina (pick up & drop off) via Krakeel via Louterwater (pick up & drop off) via Misgund (pick up & drop off) via Haarlem (pick up & drop off) via Avontuur (pick up & drop off) via Uniondale (R62) (pick up & drop off) via De Rust (R339) (pick up & drop off) via Dysselsdorp (N12) via Springbok Avenue Circle, Oudtshoorn (pick up & drop off) via Calitzdorp (R62) via Ladismith via Barrydale via Montagu via Ashton (N15) via Robertson via Worcester (N1) via Paarl to Belhar taxi rank on the corner of Alabama & Hanover Str, Cape Town (pick up & drop off) and return via the same route.
- 7.1.1.6. Norwich (Nelson Mandela Rural) (Origin), Aberdeen (Destination) ecbrcwd201(3209UM31000110045591)From Norwich Taxi Rank into Strand Str into Victoria Quay, into Manchester Str, into Govan Mbeki Aven into Commercial Rd into Uitenhage Rd via Constitution taxi rank, Uitenhage (pick up & drop off) via Glenconnor (R75) via Springbok Str, Jansenville (pick up & drop off) via taxi rank on corner of Narsing & Snowdrop Str, Graaff-Reinet (pick up & drop off) via the N9 to Jones Str, Aberdeen (pick up & drop off) and return via the same route.
- 7.1.1.7. Norwich (Nelson Mandela Rural) (Origin), Uitenhage (Destination) ecbrcwd194(3209UM3100L900045581)From Norwich rank along Strand Street into Russell Rd, into Govan Mbeki Ave, Along Commercial Rd, into Uitenhage Rd, into Dyke Rd, into Old Uitenhage Rd, into Constitution rank, Uitenhage and return via the same route.
- 7.1.1.8. Norwich (Nelson Mandela Rural) (Origin), Forest Hill (Nelson Mandela Rural) (Destination) ecbrcwd193(3209UM3200CR00045580)From Norwich rank along Strand Street into Walmer Boulevard into Mitchell Str, along Forest Hill Drive until end at bus shelters and return via the same route.
- 7.1.1.9. Norwich (Nelson Mandela Rural) (Origin), Seaview (Seaview) (Destination) ecbrcwd195(3209UM32001J00045583)From Norwich rank along Strand Str into M9 into Walmer Boulevard into Fifth Ave, into Villiers Rd into Sixth Ave into Main Rd (Walmer) into 17th Ave into Harold Str (Charlo) into Walter Rd into Buffelsfontein Rd (Mount Pleasant) into Seaview Rd into Old Seaview Road Bus shelters and return via the same route.
- 7.1.1.1 Norwich (Nelson Mandela Rural) (Origin), UPE (Urban) (Nelson Mandela Rural) (Destination) ecbrcwd192(3209UM3209UN00045579)From Norwich rank along Strand Str into Humewood Dr right on 2nd Avenue, into College Campus into 3rd Avenue, into Erasmus Dr into Admirelity Dr into University Dr turn into rank at UPE and return via the same route.
- 7.1.1.1 Norwich (Nelson Mandela Rural) (Origin), UPE (Urban) (Nelson Mandela Rural) (Destination) ecbrcwd191(3209UM3209UN00045578)From Norwich rank along Strand Str into Humewood Dr into Admirelity Dr into University dr and turn into rank at UPE and return via the same route.
- 7.1.1.1 Norwich (Nelson Mandela Rural) (Origin), Middelburg EC (Destination) ecbrcwd202(3209UM3100DM10045592)From

Norwich Taxi Rank into Strand Str into Victoria Quay into Manchester Str, into Govan Mbeki Ave via Uitenhage Rd to Despatch, Constitution taxi rank, Uitenhage (pick up & drop off), Glenconnor (R75), via Springbok Str, Jansenville (pick up & drop off) via taxi rank on corner of Narsing & Snowdrop Str, Graaff-Reinet (pick up & drop off) onto N9 to Middelburg Station (pick up & drop off) and return via the same route.

- 7.1.1.1 Norwich (Nelson Mandela Rural) (Origin), East London Taxi City Rank (Destination) ecbrcwd204(3209UM30013F10045595)From Norwich Taxi Rank into Strand Str into Victoria Quay into Manchester Str, into Govan Mbeki Ave, onto N2 north via Colchester, Grahamstown, Peddie, King William's Town to East London City Taxi Rank (drop off only) and return via the same route.
- 7.1.1.1 Norwich (Nelson Mandela Rural) (Origin), Cradock (Destination) ecbrcwd203(3209UM31003H10045594)From Norwich Taxi Rank into Strand Str into Victoria Quay into Manchester Str, into Govan Mbeki Ave onto N2 via Colchester, via Paterson rank (pick up & drop off), via Cookhouse Station (pick up & drop off) via Norwich Long Distance Taxi Rank, Francis Str, Somerset East (pick up & drop off) to Beeren Str taxi rank, Cradock (pick up & drop off) and return via the same route.
- 7.1.1.1 Norwich (Nelson Mandela Rural) (Origin), East London Taxi City Rank (Destination) ecbrcwd205(3209UM30013F10045596)From Norwich Taxi Rank into Strand Str into Victoria Quay into Manchester Str, into Govan Mbeki Ave, onto N2 north via Colchester, Alexandria, Port Alfred to East London City Taxi Rank (drop off only) and return via the same route.
- 7.1.1.1 Norwich (Nelson Mandela Rural) (Origin), Upington (Destination) ecbrcwd206(3209UM9100LS10045598)From Norwich Taxi Rank into Strand Str into Victoria Quay into Manchester Str, into Govan Mbeki Ave, to Uitenhage Rd into Despatch then via Constitution taxi rank, Uitenhage, via Springbok str, Jansenville (R75)(pick up & drop off), via taxi rank on corner of Narsing & Snowdrop Str, Graaff-Reinet (R63), via Middelburg station(N9) via De Aar station (N10), via Britstown (N10), via Prieska (N10), to Good Hope taxi rank, Upington (pick up & drop off) and return via the same route.
- 7.1.1.1 Norwich (Nelson Mandela Rural) (Origin), Willowmore (Destination) ecbrcwd207(3209UM3100MR10045604)From Norwich Taxi Rank into Strand Str into Victoria Quay into Manchester Str, into Govan Mbeki Ave to Uitenhage Rd via Constitution taxi rank, Uitenhage (pick up & drop off) via Glenconnor via Kleinpoort (R329) via Steytlerville (pick up & drop off) to Dam Str taxi rank, Willowmore (pick up & drop off) and return via the same route.
- 7.1.1.1 Norwich (Nelson Mandela Rural) (Origin), Graaff-Reinet (Destination) ecbrcwd208(3209UM31006B10045606)From Norwich Taxi Rank into Strand Str into Victoria Quay into Manchester Str, Into Govan Mbeki Ave onto N2 North via Colchester via Paterson rank (pick up & drop off)(N10) via Cookhouse station (pick up & drop off) via Francis Str taxi rank, Somerset East (pick up & drop off) via Pearston (pick up & drop off) to taxi rank on corner of Narsing & Snowdrop Str, Graaff-Reinet (pick up & drop off) and return via Jansenville, Glenconnor, Uitenhage to Strand Str, Port Elizabeth.
- 7.1.1.1 Norwich (Nelson Mandela Rural) (Origin), Alicedale (Destination) ecbrcwd209(3209UM31000C10045608)From Norwich Taxi Rank into Strand Str into Victoria Quay into Manchester Str, Into Govan Mbeki Ave onto N2 via Colchester (drop off & pick up) onto N10 via Paterson rank (pick up & drop off) proceed to Alicedale taxi rank (drop off & pick up) and return via the same route.

·	2) John George DICKER 4709085035089			· · · · · · · · · · · · · · · · · · ·
57			ELIZABETH, 60	70
not available	New OL	5)	1 x 6 (Seating)	
6)		Ga	azette Number:	GGECWD241 (30 Jan 2016)

7.1.) Proposed List of Routes

7.1.1.) Metered taxi

7.1.1.1. Area of Operation - FROM POINTS SITUATED WITHIN THE NELSON MANDELA METROPOLITAN AREA OF PORT ELIZABETH TO POINTS SITUATED WITHIN THE PROVINCE OF THE EASTERN CAPE AND RETURN. -ECBRCWDMCAB002(ECECBRCWDMCAB0128722)FROM POINTS SITUATED WITHIN THE NELSON MANDELA METROPOLITAN AREA OF PORT ELIZABETH TO POINTS SITUATED WITHIN THE PROVINCE OF THE EASTERN CAPE AND RETURN.

1) AOECWDLB1155	2)	MP	Majola	7106075526085
70				

3) 5 Orsmond Street, Despatch, 6205 PORT ELIZABETH UNCEDO SERVICE TAXI ASSOCIATION

4) not available New OL

- 5) 1 x 15 (Seating)
- 6) PORT ELIZABETH UNCEDO SERVICE TAXI ASSOCIATION Gazette Number: GGECWD241 (30 Jan 2016) P.O. Box 145, Main street, Port Elizabeth, 6001

7.1.) Proposed List of Routes

7.1.1.) Minibus taxi-type service

- 7.1.1.1. Port Elizabeth (Origin), Port Elizabeth (Destination) ecbrcwd428(3100NP3100NP00045875)From NU2 taxi rank, Motherwell turn into Ngonyama Rd, then into Maku Rd into Addo Rd into NU2, turn left to city off ramp M4 to Sidon Str into Darling Str into Govan Mbeki Ave, turn into Cawood Str, North End and return via the same route.
- 7.1.1.2. Port Elizabeth (Origin), Uitenhage (Destination) ecbrcwd429(3100NP3100L900045876)From Njoli Square taxi rank, Kwazakhele up Daku Rd, into Struandale Rd into Spondo Str into Uitenhage Rd via Despatch then join Algoa Rd turn into Drostdy Str into Constitution Rd taxi rank, Uitenhage and return via Kwamagxaki Ralo Str then Koyana Str into Njoli Rd to Njoli Square taxi rank.
- 7.1.1.3. Port Elizabeth (Origin), Port Elizabeth (Destination) ecbrcwd430(3100NP3100NP00045877)From Kwalamani taxi rank, Kwazakhele into Koyana Str through to Spondo Str into Uitenhage Rd into Chase Str into Keeton Str into Lindsay Rd into Standford Rd into Harrower Rd to New Law Courts, North End and return via the same route.
- 7.1.1.4. Njoli Square (Nelson Mandela Rural) (Origin), Khayelitsha (Khayelitsha) (Destination) ecbrcwd443(3209UO4200P910045899)From Njoli taxi rank, Kwazakhele alond Daku Rd, into Struandale Rd, into Ntshekisa Rd, into Uitenhage Rd onto the N2, via Humansdorp, via Plettenberg Bay, Skosana taxi rank, (drop off & pick up) via Knysna, Nelson Str taxi rank (drop off & pick up) via George, Cradock Str taxi rank (drop off & pick up) via Mosselbay, Bill Jeffrey Dr taxi rank (drop off & pick up) via Riversdale, via Riviersonderend, via Swellendam, via Caledon, via Grabouw via Somerset West proceed to the Khayelitsha taxi rank, Cape Town (drop off & pick up) and return via the same route.
- 7.1.1.5. Port Elizabeth (Origin), Port Elizabeth (Destination) ecbrcwd434(3100NP3100NP00045883)From Ngonyama taxi rank, Motherwell into Ngonyama Rd into Maku Rd into Addo Rd onto the N2 turn left to city off ramp M4 turn left to Humewood then into University Rd proceed to UPE Entrance, Summerstrand (drop off only) and return via the same route.
- 7.1.1.6. Port Elizabeth (Origin), Port Elizabeth (Destination) ecbrcwd435(3100NP3100NP00045884)From Ngonyama taxi rank, Motherwell into Ngonyama Rd into Maku Rd into Addo Rd onto the N2 turn left to Kempston Rd off ramp up CJ Langenhoven Rd turn left to Greenacres Shopping Complex taxi rank and return via the same Route
- 7.1.1.7. Njoli Square (Nelson Mandela Rural) (Origin), Durban Metro (Destination) ecbrcwd441(3209UO21004R10045896)From Njoli taxi rank, Kwazakhele down Daku Rd then onto the M17 into Addo Rd onto the N2 via Grahamstown, Raglan Str taxi rank (drop off & pick up) via Peddie taxi rank (drop off & pick up) via King William's Town, Market Square taxi rank (drop off & pick up) via Butterworth, Grubb Str taxi rank (drop off & pick up) then via Idutywa, via Umtata, Eagle Str taxi rank (drop off & pick up) via Qumba, via Mount Frere, via Mount Ayliff, via Kokstad, via Hardin, via Port Shepstone, proceed to the Swintin Str taxi rank next to the Walmer Hostel, Durban (drop off & pick up) and return via the same route.
- 7.1.1.8. Njoli Square (Nelson Mandela Rural) (Origin), Queenstown (Destination) ecbrcwd442(3209UO3100HT10045898)From Njoli taxi rank, Kwazakhele down Daku Rd then onto the M17 into Addo Rd onto the N2 via Grahamstown, Raglan Str taxi rank (drop off & pick up) turn back onto the N2, and join the R67, onto the R63 via Fort Beaufort, Camble Str taxi rank (drop off & pick up) via Seymore taxi rank (drop off & pick up) via Whittlesea taxi rank (drop off & pick up) proceed to the Victoria Rd city taxi rank, Queenstown (drop off & pick up) and return via the same route.

 1) AOECWDLB1155 2) SELWYN KAPUTOE 6308255139082 3) 20 HARRY TRIECHART, CLEARY ESATE, PORT ELIZABETH, 6281 4) not available New OL 5) 1 x 13 (Seating) 6) Gazette Number: GGECWD241 (30 Jan 2016) 7.1.) Proposed List of Routes 7.1.1. Nelson Mandela Metropolitan area (Origin), Nelson Mandela Metropolitan area (Destination) - ECBRCWDCHART001(3100P03100P000128167)FROM POINTS SITUATED WITHIN THE NELSON MANDELA METROPOLITAN AREA OF PORT ELIZABETH TO POINTS SITUATED WITHIN THE REPUBLIC OF SOUTH AFF AND RETURN. 1) AOECWDLB1156 2) S Williams 5608275107089 3) P. O. Box 225, PATENSIE, 6335 14 4) not available New OL 5) 1 x 15 (Seating) 6) Gazette Number: GGECWD241 (30 Jan 2016) 7.1.) Proposed List of Routes 7.1.1. Orarter service 7.1.1. Patensie (Origin), Patensie (Destination) - ECBRCWDCHART021(3100GK3100GK00128339)FROM POINTS SITUATED WITHIN THE REPUBLIC OF SOUTH AFFIC/WITHIN THE KOUGA MUNICIPAL AREA OF PATENSIE SITUATED WITHIN THE REPUBLIC OF SOUTH AFFIC/WITHIN THE KOUGA MUNICIPAL AREA OF PATENSIE SITUATED WITHIN THE REPUBLIC OF SOUTH AFFIC/WITHIN THE KOUGA MUNICIPAL AREA OF PATENSIE SITUATED WITHIN THE REPUBLIC OF SOUTH AFFIC/WITHIN THE KOUGA MUNICIPAL AREA OF PATENSIE SITUATED WITHIN THE REPUBLIC OF SOUTH AFFIC/WITHIN THE KOUGA MUNICIPAL AREA OF PATENSIE SITUATED WITHIN THE REPUBLIC OF SOUTH AFFIC/WITHIN THE KOUGA MUNICIPAL AREA OF PATENSIE SITUATED WITHIN THE REPUBLIC OF SOUTH AFFIC/WITHIN THE KOUGA MUNICIPAL AREA OF PATENSIE SITUATED WITHIN THE REPUBLIC OF SOUTH AFFIC/WITHIN THE KOUGA MUNICIPAL AREA OF PATENSIE SITUATED WITHIN THE REPUBLIC OF SOUTH AFFIC/WITHIN THE KOUGA MUNICIPAL AREA OF PATENSIE SITUATED WITHIN THE REPUBLIC OF SOUTH AFFIC/WITHIN THE KOUGA MUNICIPAL AREA OF PATENSIE SITUATED WITHIN THE REPUBLIC OF SOUTH AFFIC/WITHIN THE KOUGA MUNICIPAL AREA OF PATENSIE SITUATED WITHIN THE REPUBLIC OF SOUTH AFFIC/WITHIN THE KOUGA MUNICIPAL AREA OF PATENSIE SITUATED WITHIN THE REPUBLIC OF SOUTH AFFIC/WITHIN THE KOUGA MUNI					
 Gazette Number: GGECWD241 (30 Jan 2016) 7.1.) Proposed List of Routes 7.1.1.) Charter service 7.1.1.1. Nelson Mandela Metropolitan area (Origin), Nelson Mandela Metropolitan area (Destination) - ECBRCWDCHART001(3100P03100P000128167)FROM POINTS SITUATED WITHIN THE NELSON MANDELA METROPOLITAN AREA OF PORT ELIZABETH TO POINTS SITUATED WITHIN THE REPUBLIC OF SOUTH AFF AND RETURN. 1) AOECWDLB1156 2) S Williams 5608275107089 3) P. O. Box 225, PATENSIE, 6335 14 4) not available New OL 5) 1 x 15 (Seating) 6) Gazette Number: GGECWD241 (30 Jan 2016) 7.1.1.) Charter service 7.1.1.1. Patensie (Origin), Patensie (Destination) - ECBRCWDCHART021(3100GK3100GK00128339)FROM POINTS SITU WITHIN THE KOUGA MUNICIPAL AREA OF PATENSIE SITUATED WITHIN THE REPUBLIC OF SOUTH AFRIC/ 		2) SELWYN KAPUTOE 6308255139082	,		₹T
 7.1.) Proposed List of Routes 7.1.1.) Charter service 7.1.1.1. Nelson Mandela Metropolitan area (Origin), Nelson Mandela Metropolitan area (Destination) - ECBRCWDCHART001(3100P03100P000128167)FROM POINTS SITUATED WITHIN THE NELSON MANDELA METROPOLITAN AREA OF PORT ELIZABETH TO POINTS SITUATED WITHIN THE REPUBLIC OF SOUTH AFF AND RETURN. 1) AOECWDLB1156 2) S Williams 5608275107089 3) P. O. Box 225, PATENSIE, 6335 14 4) not available New OL 5) 1 x 15 (Seating) 6) Gazette Number: GGECWD241 (30 Jan 2016) 7.1.) Proposed List of Routes 7.1.1. Patensie (Origin), Patensie (Destination) - ECBRCWDCHART021(3100GK3100GK00128339)FROM POINTS SITU WITHIN THE KOUGA MUNICIPAL AREA OF PATENSIE SITUATED WITHIN THE REPUBLIC OF SOUTH AFRIC/ 	not available	New OL	5) 1 x 13 (Seating)		
 7.1.1) Charter service 7.1.1.1. Nelson Mandela Metropolitan area (Origin), Nelson Mandela Metropolitan area (Destination) - ECBRCWDCHART001(3100P03100P000128167)FROM POINTS SITUATED WITHIN THE NELSON MANDELA METROPOLITAN AREA OF PORT ELIZABETH TO POINTS SITUATED WITHIN THE REPUBLIC OF SOUTH AFF AND RETURN. 1) AOECWDLB1156 2) S Williams 5608275107089 3) P. O . Box 225, PATENSIE, 6335 14 4) not available New OL 5) 1 x 15 (Seating) 6) Gazette Number: GGECWD241 (30 Jan 2016) 7.1.1) Charter service 7.1.1. Patensie (Origin), Patensie (Destination) - ECBRCWDCHART021(3100GK3100GK00128339)FROM POINTS SITU WITHIN THE KOUGA MUNICIPAL AREA OF PATENSIE SITUATED WITHIN THE REPUBLIC OF SOUTH AFRIC/ 			Gazette Number:	GGECWD241 (30 Jan 2016)	
 7.1.1.1. Nelson Mandela Metropolitan area (Origin), Nelson Mandela Metropolitan area (Destination) - ECBRCWDCHART001(3100P03100P000128167)FROM POINTS SITUATED WITHIN THE NELSON MANDELA METROPOLITAN AREA OF PORT ELIZABETH TO POINTS SITUATED WITHIN THE REPUBLIC OF SOUTH AFF AND RETURN. 1) AOECWDLB1156 2) S Williams 5608275107089 3) P. O . Box 225, PATENSIE, 6335 14 4) not available New OL 5) 1 x 15 (Seating) 6) Gazette Number: GGECWD241 (30 Jan 2016) 7.1.) Proposed List of Routes 7.1.1. Patensie (Origin), Patensie (Destination) - ECBRCWDCHART021(3100GK3100GK00128339)FROM POINTS SITU WITHIN THE KOUGA MUNICIPAL AREA OF PATENSIE SITUATED WITHIN THE REPUBLIC OF SOUTH AFRIC/ 	1.) Proposed List of	f Routes			
ECBRCWDCHART001(3100P03100P0300128167)FROM POINTS SITUATED WITHIN THE NELSON MANDELA METROPOLITAN AREA OF PORT ELIZABETH TO POINTS SITUATED WITHIN THE REPUBLIC OF SOUTH AFF AND RETURN. 1) AOECWDLB1156 2) S Williams 5608275107089 3) P. O . Box 225, PATENSIE, 6335 14 4) not available New OL 5) 1 x 15 (Seating) 6) Gazette Number: GGECWD241 (30 Jan 2016) 7.1.) Proposed List of Routes 7.1.1) Charter service 7.1.1. Patensie (Origin), Patensie (Destination) - ECBRCWDCHART021(3100GK3100GK00128339)FROM POINTS SITU WITHIN THE KOUGA MUNICIPAL AREA OF PATENSIE SITUATED WITHIN THE REPUBLIC OF SOUTH AFRIC/	1.1.) Charter servic	ce de la companya de			
14 4) not available New OL 5) 1 x 15 (Seating) 6) Gazette Number: GGECWD241 (30 Jan 2016) 7.1.) Proposed List of Routes 7.1.1.) Charter service 7.1.1. Patensie (Origin), Patensie (Destination) - ECBRCWDCHART021(3100GK3100GK00128339)FROM POINTS SITU WITHIN THE KOUGA MUNICIPAL AREA OF PATENSIE SITUATED WITHIN THE REPUBLIC OF SOUTH AFRICA	ECBRCWDC METROPOLI	CHART001(3100P03100P000128167)FROM ITAN AREA OF PORT ELIZABETH TO PO	M POINTS SITUATE	D ŴITHIN THẾ NELSON MANE	
4) not available New OL 5) 1 x 15 (Seating) Gazette Number: GGECWD241 (30 Jan 2016) 7.1.) Proposed List of Routes 7.1.1) Charter service 7.1.1.1. Patensie (Origin), Patensie (Destination) - ECBRCWDCHART021(3100GK3100GK00128339)FROM POINTS SITU WITHIN THE KOUGA MUNICIPAL AREA OF PATENSIE SITUATED WITHIN THE REPUBLIC OF SOUTH AFRICA		2) S Williams 5608275107089	3) P. O . Box 225,	PATENSIE, 6335	
 6) Gazette Number: GGECWD241 (30 Jan 2016) 7.1.) Proposed List of Routes 7.1.1.) Charter service 7.1.1.1. Patensie (Origin), Patensie (Destination) - ECBRCWDCHART021(3100GK3100GK00128339)FROM POINTS SITU WITHIN THE KOUGA MUNICIPAL AREA OF PATENSIE SITUATED WITHIN THE REPUBLIC OF SOUTH AFRICA 		New OL	5) 1 x 15 (Seating)		
 7.1.1.) Charter service 7.1.1.1. Patensie (Origin), Patensie (Destination) - ECBRCWDCHART021(3100GK3100GK00128339)FROM POINTS SITU WITHIN THE KOUGA MUNICIPAL AREA OF PATENSIE SITUATED WITHIN THE REPUBLIC OF SOUTH AFRICA 			, (),		
7.1.1.1. Patensie (Origin), Patensie (Destination) - ECBRCWDCHART021(3100GK3100GK00128339)FROM POINTS SITU WITHIN THE KOUGA MUNICIPAL AREA OF PATENSIE SITUATED WITHIN THE REPUBLIC OF SOUTH AFRICA	, ,				
WITHIN THE KOUGA MUNICIPAL AREA OF PATENSIE SITUATED WITHIN THE REPUBLIC OF SOUTH AFRICA	1.1.) Charter servic	e .			

RETURN.

1) AOE 78	CWDLB1156 2) NS Pinda 6305051736087	3) 227 Ysterhout Street, Algoa Park, Port Elizabeth, 6001 PORT ELIZABETH UNCEDO SERVICE TAXI ASSOCIATION
4) not a	vailable New OL	5) 1 x 15 (Seating)
,	T ELIZABETH UNCEDO SERVICE TAXI ASSOCIATION Box 145, Main street, Port Elizabeth, 6001	, , ,
7.1.) Pr	oposed List of Routes	
7.1.1.)	Minibus taxi-type service	
7.1.1.1.		brcwd434(3100NP3100NP00045883)From Ngonyama taxi rank, Rd onto the N2 turn left to city off ramp M4 turn left to Humewood nerstrand (drop off only) and return via the same route.
7.1.1.2.	Port Elizabeth (Origin), Port Elizabeth (Destination) - ec Motherwell into Ngonyama Rd into Maku Rd into Addo I Langenhoven Rd turn left to Greenacres Shopping Com	
7.1.1.3.	Ntshekisa Rd, into Uitenhage Rd onto the N2, via Humup) via Knysna, Nelson Str taxi rank (drop off & pick up) Mosselbay, Bill Jeffrey Dr taxi rank (drop off & pick up)	ha (Khayelitsha) (Destination) - ank, Kwazakhele alond Daku Rd, into Struandale Rd, into ansdorp, via Plettenberg Bay, Skosana taxi rank, (drop off & pick via George, Cradock Str taxi rank (drop off & pick up) via via Riversdale, via Riviersonderend, via Swellendam, via Caledon, tsha taxi rank, Cape Town (drop off & pick up) and return via the
7.1.1.4.	onto the N2 Freeway, then onto the R67 via Whittlesea via Aliwal North, via Rouxville, via Smithfield, via Redde proceed to the Park Station taxi rank, Johannesburg (dr	ank, Kwazakhele down Daku Rd then onto the M17 into Addo Rd taxi rank (drop off & pick up) via Queenstown, turn onto the N6 rsburg, via Bloemfontein, via Kroonstad, via Ventersburg then op off & pick up) and return via Colesburg, onto the N9, via 0 via Cookhouse, via Paterson, onto the N2, into Addo Rd, onto
7.1.1.5.	Motherwell into Ngonyama Rd into Maku Rd into Addo I	brcwd433(3100NP3100NP00045881)From Ngonyama taxi rank, Rd onto the N2 turn left to Kempston Rd off ramp up CJ nto Buffelsfontein Rd proceed till end of the Road at the Chinese
7.1.1.6.		brcwd428(3100NP3100NP00045875)From NU2 taxi rank, nto Addo Rd into NU2, turn left to city off ramp M4 to Sidon Str I Str, North End and return via the same route.
7.1.1.7.	Port Elizabeth (Origin). Uitenhage (Destination) - ecbroy	vd429(3100NP3100L900045876)From Njoli Square taxi rank,

7.1.1.7. Port Elizabeth (Origin), Uitenhage (Destination) - ecbrcwd429(3100NP3100L900045876)From Njoli Square taxi rank, Kwazakhele up Daku Rd, into Struandale Rd into Spondo Str into Uitenhage Rd via Despatch then join Algoa Rd turn into Drostdy Str into Constitution Rd taxi rank, Uitenhage and return via Kwamagxaki Ralo Str then Koyana Str into Njoli Rd to Njoli Square taxi rank.

- 7.1.1.8. Njoli Square (Nelson Mandela Rural) (Origin), Umtata (Destination) ecbrcwd448(3209UO3100L110045905)From Njoli taxi rank, Kwazakhele down Daku Rd then onto the M17 into Addo Rd onto the N2 via Grahamstown, Raglan Str taxi rank (drop off & pick up) via Peddie taxi rank (drop off & pick up) via King William's Town, Market Square taxi rank (drop off & pick up) via Komga via Butterworth, Grubb Str taxi rank (drop off & pick up) then via Idutywa to Eagle Str taxi rank, Umtata (drop off & pick up) and return via the same route.
- 7.1.1.9. Njoli Square (Nelson Mandela Rural) (Origin), East London (Destination) ecbrcwd445(3209UO31004U10045902)From Njoli taxi rank, Kwazakhele down Daku Rd then onto the M17 into Addo Rd onto the N2 via Ncanaha onto the R72 via Alexandria taxi rank (drop off & pick up) via Kenton-on-sea taxi rank (drop off & pick up) via Port Alfred taxi rank (drop off & pick up) proceed to North Str taxi rank, East London (drop off & pick up) and return via the same route.

1) AOECWDLB1156 99	2) DM Vellem 6305065353085	 18A Genera Jansen, Zwide, Port Elizabeth, 6201 PORT ELIZABETH UNCEDO SERVICE TAXI ASSOCIATION
4) not available	New OL	5) 1 x 15 (Seating)
	HUNCEDO SERVICE TAXI ASSOCIATIC n street Port Flizabeth 6001	N Gazette Number: GGECWD241 (30 Jan 2016)

7.1.) Proposed List of Routes

7.1.1.) Minibus taxi-type service

- 7.1.1.1. Njoli Square (Nelson Mandela Rural) (Origin), East London (Destination) ecbrcwd445(3209UO31004U10045902)From Njoli taxi rank, Kwazakhele down Daku Rd then onto the M17 into Addo Rd onto the N2 via Ncanaha onto the R72 via Alexandria taxi rank (drop off & pick up) via Kenton-on-sea taxi rank (drop off & pick up) via Port Alfred taxi rank (drop off & pick up) proceed to North Str taxi rank, East London (drop off & pick up) and return via the same route.
- 7.1.1.2. Njoli Square (Nelson Mandela Rural) (Origin), Umtata (Destination) ecbrcwd448(3209UO3100L110045905)From Njoli taxi rank, Kwazakhele down Daku Rd then onto the M17 into Addo Rd onto the N2 via Grahamstown, Raglan Str taxi rank (drop off & pick up) via Peddie taxi rank (drop off & pick up) via King William's Town, Market Square taxi rank (drop off & pick up) via Komga via Butterworth, Grubb Str taxi rank (drop off & pick up) then via Idutywa to Eagle Str taxi rank, Umtata (drop off & pick up) and return via the same route.
- 7.1.1.3. Port Elizabeth (Origin), Uitenhage (Destination) ecbrcwd429(3100NP3100L900045876)From Njoli Square taxi rank, Kwazakhele up Daku Rd, into Struandale Rd into Spondo Str into Uitenhage Rd via Despatch then join Algoa Rd turn into Drostdy Str into Constitution Rd taxi rank, Uitenhage and return via Kwamagxaki Ralo Str then Koyana Str into Njoli Rd to Njoli Square taxi rank.
- 7.1.1.4. Port Elizabeth (Origin), Port Elizabeth (Destination) ecbrcwd428(3100NP3100NP00045875)From NU2 taxi rank, Motherwell turn into Ngonyama Rd, then into Maku Rd into Addo Rd into NU2, turn left to city off ramp M4 to Sidon Str into Darling Str into Govan Mbeki Ave, turn into Cawood Str, North End and return via the same route.
- 7.1.1.5. Port Elizabeth (Origin), Port Elizabeth (Destination) ecbrcwd433(3100NP3100NP00045881)From Ngonyama taxi rank, Motherwell into Ngonyama Rd into Maku Rd into Addo Rd onto the N2 turn left to Kempston Rd off ramp up CJ Langenhoven Rd into Cape Rd into William Moffett Rd into Buffelsfontein Rd proceed till end of the Road at the Chinese Shop (Mount Pleasant) and return via the same route.
- 7.1.1.6. Njoli Square (Nelson Mandela Rural) (Origin), Johannesburg Other (Johannesburg South) (Destination) ecbrcwd444(3209UO12059J10045901)From Njoli taxi rank, Kwazakhele down Daku Rd then onto the M17 into Addo Rd onto the N2 Freeway, then onto the R67 via Whittlesea taxi rank (drop off & pick up) via Queenstown, turn onto the N6 via Aliwal North, via Rouxville, via Smithfield, via Reddersburg, via Bloemfontein, via Kroonstad, via Ventersburg then proceed to the Park Station taxi rank, Johannesburg (drop off & pick up) and return via Colesburg, onto the N9, via Noupoort, via Middelburg, via Cradock then onto the N10 via Cookhouse, via Paterson, onto the N2, into Addo Rd, onto M17 then into Daku Rd to Njoli taxi rank, Kwazakhele, Port Elizabeth.
- 7.1.1.7. Njoli Square (Nelson Mandela Rural) (Origin), Khayelitsha (Khayelitsha) (Destination) ecbrcwd443(3209UO4200P910045899)From Njoli taxi rank, Kwazakhele alond Daku Rd, into Struandale Rd, into Ntshekisa Rd, into Uitenhage Rd onto the N2, via Humansdorp, via Plettenberg Bay, Skosana taxi rank, (drop off & pick up) via Knysna, Nelson Str taxi rank (drop off & pick up) via George, Cradock Str taxi rank (drop off & pick up) via Mosselbay, Bill Jeffrey Dr taxi rank (drop off & pick up) via Riversdale, via Riviersonderend, via Swellendam, via Caledon, via Grabouw via Somerset West proceed to the Khayelitsha taxi rank, Cape Town (drop off & pick up) and return via the same route.
- 7.1.1.8. Port Elizabeth (Origin), Port Elizabeth (Destination) ecbrcwd435(3100NP3100NP00045884)From Ngonyama taxi rank, Motherwell into Ngonyama Rd into Maku Rd into Addo Rd onto the N2 turn left to Kempston Rd off ramp up CJ Langenhoven Rd turn left to Greenacres Shopping Complex taxi rank and return via the same Route
- 7.1.1.9. Port Elizabeth (Origin), Port Elizabeth (Destination) ecbrcwd434(3100NP3100NP00045883)From Ngonyama taxi rank, Motherwell into Ngonyama Rd into Maku Rd into Addo Rd onto the N2 turn left to city off ramp M4 turn left to Humewood then into University Rd proceed to UPE Entrance, Summerstrand (drop off only) and return via the same route.

1) AOECWDLB1157 2) J JOOSTE 5305065115089 02	3) P.O. BOX 21427, CENTRAL, PORT ELIZABETH, 6000 NORWICH LONG DISTANCE TAXI ASSOCIATION
4) not available New OL	5) 1 x 15 (Seating)
6) NORWICH LONG DISTANCE TAXI ASSOCIATION PO BOX 22078, MAIN STREET, PORT ELIZABETH, 6001	Gazette Number: GGECWD241 (30 Jan 2016)
7.1.) Proposed List of Routes	

7.1.1.) Minibus taxi-type service

- 7.1.1.1. Norwich (Nelson Mandela Rural) (Origin), UPE (Urban) (Nelson Mandela Rural) (Destination) ecbrcwd191(3209UM3209UN00045578)From Norwich rank along Strand Str into Humewood Dr into Admirelity Dr into University dr and turn into rank at UPE and return via the same route.
- 7.1.1.2. Norwich (Nelson Mandela Rural) (Origin), UPE (Urban) (Nelson Mandela Rural) (Destination) ecbrcwd192(3209UM3209UN00045579)From Norwich rank along Strand Str into Humewood Dr right on 2nd Avenue,

into College Campus into 3rd Avenue, into Erasmus Dr into Admirelity Dr into University Dr turn into rank at UPE and return via the same route.

- 7.1.1.3. Norwich (Nelson Mandela Rural) (Origin), Seaview (Seaview) (Destination) ecbrcwd195(3209UM32001J00045583)From Norwich rank along Strand Str into M9 into Walmer Boulevard into Fifth Ave, into Villiers Rd into Sixth Ave into Main Rd (Walmer) into 17th Ave into Harold Str (Charlo) into Walter Rd into Buffelsfontein Rd (Mount Pleasant) into Seaview Rd into Old Seaview Road Bus shelters and return via the same route.
- 7.1.1.4. Norwich (Nelson Mandela Rural) (Origin), Missionvale (Nelson Mandela Rural) (Destination) ecbrcwd196(3209UM32007W00045584)From Norwich rank along Strand Str into Russell Rd into Govan Mbeki Ave into Uitenhage Rd into Commercial Rd into Uitenhage Rd into Dyke Rd into Rottingdean Rd into St. Leonards Rd into Dyke Road into Old Bethelsdorp Rd into Old Uitenhage Rd (Missionvale) to bus shelters at Vista University and return via the same route.
- 7.1.1.5. Norwich (Nelson Mandela Rural) (Origin), Forest Hill (Nelson Mandela Rural) (Destination) ecbrcwd193(3209UM3200CR00045580)From Norwich rank along Strand Street into Walmer Boulevard into Mitchell Str, along Forest Hill Drive until end at bus shelters and return via the same route.
- 7.1.1.6. Norwich (Nelson Mandela Rural) (Origin), Uitenhage (Destination) ecbrcwd194(3209UM3100L900045581)From Norwich rank along Strand Street into Russell Rd, into Govan Mbeki Ave, Along Commercial Rd, into Uitenhage Rd, into Dyke Rd, into Old Uitenhage Rd, into Constitution rank, Uitenhage and return via the same route.
- 7.1.1.7. Norwich (Nelson Mandela Rural) (Origin), Aberdeen (Destination) ecbrcwd201(3209UM31000110045591)From Norwich Taxi Rank into Strand Str into Victoria Quay, into Manchester Str, into Govan Mbeki Aven into Commercial Rd into Uitenhage Rd via Constitution taxi rank, Uitenhage (pick up & drop off) via Glenconnor (R75) via Springbok Str, Jansenville (pick up & drop off) via taxi rank on corner of Narsing & Snowdrop Str, Graaff-Reinet (pick up & drop off) via the N9 to Jones Str, Aberdeen (pick up & drop off) and return via the same route.
- 7.1.1.8. Norwich (Nelson Mandela Rural) (Origin), Middelburg EC (Destination) ecbrcwd202(3209UM3100DM10045592)From Norwich Taxi Rank into Strand Str into Victoria Quay into Manchester Str, into Govan Mbeki Ave via Uitenhage Rd to Despatch, Constitution taxi rank, Uitenhage (pick up & drop off), Glenconnor (R75), via Springbok Str, Jansenville (pick up & drop off) via taxi rank on corner of Narsing & Snowdrop Str, Graaff-Reinet (pick up & drop off) onto N9 to Middelburg Station (pick up & drop off) and return via the same route.
- 7.1.1.9. Norwich (Nelson Mandela Rural) (Origin), Cape Town CBD (City of Cape Town) (Destination) ecbrcwd199(3209UM4209SS10045588)From Norwich Taxi Rank into Strand Str into Victoria Quay, into Manchester Str, into Govan Mbeki Ave into Mount Rd onto the N2, via Humansdorp Taxi Rank (drop off & pick up) via the New Horizons taxi rank, Plettenberg Bay (drop off & pick up) via Knysna Taxi Rank in Nelson Street (drop off & pick up) via Norwich Taxi Rank, St. Marks Square, George (pick up & drop off) via Mossel Bay Taxi rank in Bill Jeffrey Dr (pick up & drop off) to Belhar taxi rank on the corner of Alabama & Hanover Str, Cape Town (pick up & drop off) and return via the same route.
- 7.1.1.1 Norwich (Nelson Mandela Rural) (Origin), Cape Town CBD (City of Cape Town) (Destination) ecbrcwd200(3209UM4209SS10045590)From Norwich taxi rank into Strand Str into Victoria Quay, into Manchester Str, into Govan Mbeki Ave into Mount Rd, onto the N2 via Kareedouw (pick up & drop off) via Canvada Str bus shelters, Joubertina (pick up & drop off) via Krakeel via Louterwater (pick up & drop off) via Misgund (pick up & drop off) via Haarlem (pick up & drop off) via Avontuur (pick up & drop off) via Uniondale (R62) (pick up & drop off) via De Rust (R339) (pick up & drop off) via Dysselsdorp (N12) via Springbok Avenue Circle, Oudtshoorn (pick up & drop off) via Calitzdorp (R62) via Ladismith via Barrydale via Montagu via Ashton (N15) via Robertson via Worcester (N1) via Paarl to Belhar taxi rank on the corner of Alabama & Hanover Str, Cape Town (pick up & drop off) and return via the same route.
- 7.1.1.1 Norwich (Nelson Mandela Rural) (Origin), Greenacres (Nelson Mandela Rural) (Destination) ecbrcwd197(3209UM3209PF00045585)From Norwich rank along Strand Str into Baakens str into Whites str into Rink str into Cape rd into Hospitaal str into Buckingham str into Mount rd into Cape rd into Greyville str into Rink str to Greenacres taxi rank and return via the same route.
- 7.1.1.1 Norwich (Nelson Mandela Rural) (Origin), Walmer (Nelson Mandela Rural) (Destination) ecbrcwd198(3209UM3200CH00045586)From Norwich rank along Strand Str into Baakens str into Whites str into Rink str into Cape rd into William Moffet rd into Walmer main rd into 6th ave into De Villiers str into 5th ave into Hugh rd into Walmer rd onto M9 into Strand str to Norwich taxi rank.
- 7.1.1.1 Norwich (Nelson Mandela Rural) (Origin), Graaff-Reinet (Destination) ecbrcwd208(3209UM31006B10045606)From Norwich Taxi Rank into Strand Str into Victoria Quay into Manchester Str, Into Govan Mbeki Ave onto N2 North via Colchester via Paterson rank (pick up & drop off)(N10) via Cookhouse station (pick up & drop off) via Francis Str taxi rank, Somerset East (pick up & drop off) via Pearston (pick up & drop off) to taxi rank on corner of Narsing & Snowdrop Str, Graaff-Reinet (pick up & drop off) and return via Jansenville, Glenconnor, Uitenhage to Strand Str, Port Elizabeth.
- 7.1.1.1 Norwich (Nelson Mandela Rural) (Origin), East London Taxi City Rank (Destination) ecbrcwd205(3209UM30013F10045596)From Norwich Taxi Rank into Strand Str into Victoria Quay into Manchester Str,

into Govan Mbeki Ave, onto N2 north via Colchester, Alexandria, Port Alfred to East London City Taxi Rank (drop off only) and return via the same route.

- 7.1.1.1 Norwich (Nelson Mandela Rural) (Origin), Upington (Destination) ecbrcwd206(3209UM9100LS10045598)From Norwich Taxi Rank into Strand Str into Victoria Quay into Manchester Str, into Govan Mbeki Ave, to Uitenhage Rd into Despatch then via Constitution taxi rank, Uitenhage, via Springbok str, Jansenville (R75)(pick up & drop off), via taxi rank on corner of Narsing & Snowdrop Str, Graaff-Reinet (R63), via Middelburg station(N9) via De Aar station (N10), via Britstown (N10), via Prieska (N10), to Good Hope taxi rank, Upington (pick up & drop off) and return via the same route.
- 7.1.1.1 Norwich (Nelson Mandela Rural) (Origin), Cradock (Destination) ecbrcwd203(3209UM31003H10045594)From Norwich Taxi Rank into Strand Str into Victoria Quay into Manchester Str, into Govan Mbeki Ave onto N2 via Colchester, via Paterson rank (pick up & drop off), via Cookhouse Station (pick up & drop off) via Norwich Long Distance Taxi Rank, Francis Str, Somerset East (pick up & drop off) to Beeren Str taxi rank, Cradock (pick up & drop off) and return via the same route.
- 7.1.1.1 Norwich (Nelson Mandela Rural) (Origin), East London Taxi City Rank (Destination) ecbrcwd204(3209UM30013F10045595)From Norwich Taxi Rank into Strand Str into Victoria Quay into Manchester Str, into Govan Mbeki Ave, onto N2 north via Colchester, Grahamstown, Peddie, King William's Town to East London City Taxi Rank (drop off only) and return via the same route.

1) AOECWDLB1157 2) Lendl Warren 8205215086080 22	 6 Anna Street, Riebeech Hoogte, Uitenhage, 6229 Uitenhage Taxi Association
4) not available New OL	5) 1 x 15 (Seating)
6) Uitenhage Taxi Association 24 Stormvoel Street, Mountain	Gazette Number: GGECWD241 (30 Jan 2016)
View, Mountain View, 6241	

7.1.) Proposed List of Routes

7.1.1.) Minibus taxi-type service

- 7.1.1.1. Uitenhage (Origin), Uitenhage (Destination) ecbrcwd392(3100L93100L900045831)From Johan Cronje taxi rank, Johan Cronje Str into Rich Str into Market Str into Caledon Str into Kamesh Rd into Acasia Str into Chestnut Str into Bloekom Str into Carl Vianncy Str into Van Rooyen Str into Dower Str into Gibbon Str into Durban Rd into Bird Str into Johan Cronje taxi rank.
- 7.1.1.2. Uitenhage (Origin), Uitenhage (Destination) ecbrcwd391(3100L93100L900045830)From Johan Cronje Taxi Rank, Johan Cronje Str into Rich Str into Market Str into Caledon Str into 24th Ave into Seagull Dr into Aasvoel Str into Heron Dr into Falcon Str into Lovebird Str into Acasia Str into Kwevoel Str into Osprey Str into Lanner Str into Warbler Str into Hadedah Str into Grasvoel Str into Kamesh Rd into Caledon Str into Bird Str into Johan Cronje taxi rank.
- 7.1.1.3. Uitenhage (Origin), Uitenhage (Destination) ecbrcwd393(3100L93100L900045833)From Johan Cronje taxi rank, Johan Cronje Str into Rich Str into Constitution Rd into Still Rd into Bubbs Ave to Uitenhage Station into Still Rd into Algoa Rd to Goodyear proceed to Volkswagen in Algoa Rd and back into Durban Rd into Market Str into Rich Str and return to Johan Cronje taxi rank.
- 7.1.1.4. Uitenhage (Origin), Uitenhage (Destination) ecbrcwd394(3100L93100L900045834)From Johan Cronje taxi rank into Bird Str into Durban Rd into Cuyler Str into Fitzpatrick Str to Hella Factory and return via the same route.
- 7.1.1.5. Uitenhage (Origin), Uitenhage (Destination) ecbrcwd395(3100L93100L900045835)From Johan Cronje taxi rank into Rich Str into Market Str into Caledon Str into Kamesh Rd into Mountain Dr into Rooibok Str into Tuna Str into Barracuda Str into Lovebird Str into Pappegaai Str into Muscony Str into Patrys Str into Starling Dr into Acasia Dr into Kamesh Rd into Caledon Str into Bird Str into Johan Cronje taxi rank.
- 7.1.1.6. Uitenhage (Origin), Uitenhage (Destination) ecbrcwd396(3100L93100L900045837)From Johan Cronje taxi rank into Johan Cronje Str into Rich Str into Market Str into Caledon Str into Graaff Reinet Rd into Van der Stel Str into Daniel Pienaar Str (Daniel Pienaar School) and return via the same route.
- 7.1.1.7. Uitenhage (Origin), Uitenhage (Destination) ecbrcwd397(3100L93100L900045840)From Johan Cronje taxi rank into Johan Cronje Str into Rich Str into Market Str into Caledon Str into Kamesh Str into Caledon Str into Kamesh Rd into Tarpon Cresc into Tuna Dr into Lapland and return via the same route.
- 7.1.1.8. Uitenhage (Origin), Norwich (Nelson Mandela Rural) (Destination) ecbrcwd398(3100L93209UM00045841)From Johan Cronje taxi rank into Johan Cronje Str into Rich Str into Market Str into Durban Rd into Algoa Rd into Old Uitenhage Rd via Sansuzi, via Kleinskool, via Missionvale into Old Bethelsdorp Rd into Dyke Rd into St. Leonard Str into Rottingdean Str into Dyke Rd into Uitenhage Rd into Commercial Rd into Uitenhage Rd into Govan Mbeki Ave into Victoria Quay into Strand Str to Norwich taxi rank, Port Elizabeth (drop off & pick up) and return via the same route.
- 7.1.1.9. Uitenhage (Origin), Norwich (Nelson Mandela Rural) (Destination) ecbrcwd399(3100L93209UM00045842)From Johan Cronje taxi rank into Baird str into Durban rd into Old Port Elizabeth/Uitenhage rd into Nooitgedacht into Standford rd to

Saltlake taxi rank (drop off & pick up), back into Standford rd into Cotrell str into Durban rd to Westa taxi rank (drop off & pick up) into Kempston rd into Fettes rd into Harrower rd into Mount rd over freeway into Strand str to Norwich taxi rank, Port Elizabeth (drop off & pick up) and return via the same route.

- 7.1.1.1 Uitenhage (Origin), Pearston (Destination) ecbrcwd400(3100L93100GO10045843)From Johan Cronje taxi rank into Baird str into Caledon str into Church Lane onto R334 onto Graaff-Reinet rd into Daniel Pienaar str then onto R102 onto N2 via Clay str taxi rank, Paterson (drop off & pick up) onto N10 via Alicedale taxi rank (drop off & pick up) via Cookhouse (drop off & pick up) proceed to Grens str taxi rank, Pearston (drop off & pick up) and return via the same route.
- 7.1.1.1 Uitenhage (Origin), Middelburg EC (Destination) ecbrcwd401(3100L93100DM10045844)From Johan Cronje taxi rank into Baird str into Caledon str into Church Lane onto R334 onto Graaff-Reinet rd into Daniel Pienaar str then onto R102 onto N2 via Clay str taxi rank, Paterson (drop off & pick up) onto N10 via Alicedale taxi rank (drop off & pick up) via Cookhouse (drop off & pick up) proceed to Beeren str taxi rank, Cradock (drop off & pick up) and return via the same route.
- 7.1.1.1 Uitenhage (Origin), Aberdeen (Aberdeen) (Destination) ecbrcwd402(3100L932005H10045845)From Johan Cronje taxi rank into Baird str into Caledon str into Church Lane onto R334 onto Graaff-Reinet rd R75 via Glenconner via Springbok str, Jansenville (drop off & pick up) via taxi rank on the corner of Narsing & Snowdrop str, Graaff-Reinet (drop off & pick up) proceed via N9 to Jones str taxi rank, Aberdeen (drop off & pick up) and return via the same route.
- 7.1.1.1 Uitenhage (Origin), Cape Town CBD (City of Cape Town) (Destination) ecbrcwd403(3100L94209SS10045846)From Johan Cronje taxi rank into Baird str into Durban str into Cuyler str onto R334 proceed then turn onto N2 via Humansdorp taxi rank (drop off & pick up) via New Horizon taxi rank, Plettenberg Bay (drop off & pick up) via Nelson str taxi rank, Knysna (drop off & pick up) via St. Marks Square taxi rank, George (drop off & pick up) via taxi rank in Bill Jeffrey Dr, Mossel Bay (drop off & pick up) proceed to Belville, Belhar Delft taxi rank on the corner of Alabama & Hanover rd, Cape Town (drop off & pick up) and return via the same route.
- 7.1.1.1 Uitenhage (Origin), Willowmore (Destination) ecbrcwd404(3100L93100MR10045848)From Johan Cronje taxi rank into Baird str into Caledon str into Church Lane onto R334 onto Graaff-Reinet rd R75 via Glenconner via Kleinpoort via Steytlerville taxi rank to Dam str taxi rank, Willowmore (drop off & pick up) and return via the same route.
- 7.1.1.1 Uitenhage (Origin), Oudtshoorn (Destination) ecbrcwd405(3100L94100GA10045849)From Johan Cronje taxi rank into Baird str into Durban str into Cuyler str onto R334 proceed then turn onto N2 via Humansdorp taxi rank (drop off & pick up) via Uitkyk str taxi rank, Kareedouw (drop off & pick up) via taxi rank on the corner of Canvada str and Main str, Joubertina (drop off & pick up) onto R62 via Rooi Appel str taxi rank, Louterwater (drop off & pick up) via Haarlem Busshelter (drop off & pick up) via Uniondale busshelter (drop off & pick up) via De Rust taxi rank (drop off & pick up) via Dysseldorp taxi rank (drop off & pick up) proceed to Unieplein taxi rank, Oudtshoorn (drop off & pick up) and return via the same route.

1) AOECWDLB1157 2) Lendl Warren 8205215086080 24	 6 Anna Street, Riebeech Hoogte, Uitenhage, 6229 Uitenhage Taxi Association 	
4) not available New OL	5) 1 x 15 (Seating)	
 Uitenhage Taxi Association 24 Stormvoel Street, Mountain View, Mountain View, 6241 	Gazette Number: GGECWD241 (30 Jan 2016)	

- 7.1.) Proposed List of Routes
- 7.1.1.) Minibus taxi-type service
- 7.1.1.1. Uitenhage (Origin), Oudtshoorn (Destination) ecbrcwd405(3100L94100GA10045849)From Johan Cronje taxi rank into Baird str into Durban str into Cuyler str onto R334 proceed then turn onto N2 via Humansdorp taxi rank (drop off & pick up) via Uitkyk str taxi rank, Kareedouw (drop off & pick up) via taxi rank on the corner of Canvada str and Main str, Joubertina (drop off & pick up) onto R62 via Rooi Appel str taxi rank, Louterwater (drop off & pick up) via Haarlem Busshelter (drop off & pick up) via Uniondale busshelter (drop off & pick up) via De Rust taxi rank (drop off & pick up) via Dysseldorp taxi rank (drop off & pick up) proceed to Unieplein taxi rank, Oudtshoorn (drop off & pick up) and return via the same route.
- 7.1.1.2. Uitenhage (Origin), Aberdeen (Aberdeen) (Destination) ecbrcwd402(3100L932005H10045845)From Johan Cronje taxi rank into Baird str into Caledon str into Church Lane onto R334 onto Graaff-Reinet rd R75 via Glenconner via Springbok str, Jansenville (drop off & pick up) via taxi rank on the corner of Narsing & Snowdrop str, Graaff-Reinet (drop off & pick up) proceed via N9 to Jones str taxi rank, Aberdeen (drop off & pick up) and return via the same route.
- 7.1.1.3. Uitenhage (Origin), Cape Town CBD (City of Cape Town) (Destination) ecbrcwd403(3100L94209SS10045846)From Johan Cronje taxi rank into Baird str into Durban str into Cuyler str onto R334 proceed then turn onto N2 via Humansdorp taxi rank (drop off & pick up) via New Horizon taxi rank, Plettenberg Bay (drop off & pick up) via Nelson str taxi rank, Knysna (drop off & pick up) via St. Marks Square taxi rank, George (drop off & pick up) via taxi rank in Bill Jeffrey Dr, Mossel Bay (drop off & pick up) proceed to Belville, Belhar Delft taxi rank on the corner of Alabama & Hanover rd, Cape Town (drop off & pick up) and return via the same route.

- 7.1.1.4. Uitenhage (Origin), Willowmore (Destination) ecbrcwd404(3100L93100MR10045848)From Johan Cronje taxi rank into Baird str into Caledon str into Church Lane onto R334 onto Graaff-Reinet rd R75 via Glenconner via Kleinpoort via Steytlerville taxi rank to Dam str taxi rank, Willowmore (drop off & pick up) and return via the same route.
- 7.1.1.5. Uitenhage (Origin), Middelburg EC (Destination) ecbrcwd401(3100L93100DM10045844)From Johan Cronje taxi rank into Baird str into Caledon str into Church Lane onto R334 onto Graaff-Reinet rd into Daniel Pienaar str then onto R102 onto N2 via Clay str taxi rank, Paterson (drop off & pick up) onto N10 via Alicedale taxi rank (drop off & pick up) via Cookhouse (drop off & pick up) proceed to Beeren str taxi rank, Cradock (drop off & pick up) and return via the same route.
- 7.1.1.6. Uitenhage (Origin), Norwich (Nelson Mandela Rural) (Destination) ecbrcwd399(3100L93209UM00045842)From Johan Cronje taxi rank into Baird str into Durban rd into Old Port Elizabeth/Uitenhage rd into Nooitgedacht into Standford rd to Saltlake taxi rank (drop off & pick up), back into Standford rd into Cotrell str into Durban rd to Westa taxi rank (drop off & pick up) into Kempston rd into Fettes rd into Harrower rd into Mount rd over freeway into Strand str to Norwich taxi rank, Port Elizabeth (drop off & pick up) and return via the same route.
- 7.1.1.7. Uitenhage (Origin), Norwich (Nelson Mandela Rural) (Destination) ecbrcwd398(3100L93209UM00045841)From Johan Cronje taxi rank into Johan Cronje Str into Rich Str into Market Str into Durban Rd into Algoa Rd into Old Uitenhage Rd via Sansuzi, via Kleinskool, via Missionvale into Old Bethelsdorp Rd into Dyke Rd into St. Leonard Str into Rottingdean Str into Dyke Rd into Uitenhage Rd into Commercial Rd into Uitenhage Rd into Govan Mbeki Ave into Victoria Quay into Strand Str to Norwich taxi rank, Port Elizabeth (drop off & pick up) and return via the same route.
- 7.1.1.8. Uitenhage (Origin), Pearston (Destination) ecbrcwd400(3100L93100GO10045843)From Johan Cronje taxi rank into Baird str into Caledon str into Church Lane onto R334 onto Graaff-Reinet rd into Daniel Pienaar str then onto R102 onto N2 via Clay str taxi rank, Paterson (drop off & pick up) onto N10 via Alicedale taxi rank (drop off & pick up) via Cookhouse (drop off & pick up) proceed to Grens str taxi rank, Pearston (drop off & pick up) and return via the same route.
- 7.1.1.9. Uitenhage (Origin), Uitenhage (Destination) ecbrcwd397(3100L93100L900045840)From Johan Cronje taxi rank into Johan Cronje Str into Rich Str into Market Str into Caledon Str into Kamesh Str into Caledon Str into Kamesh Rd into Tarpon Cresc into Tuna Dr into Lapland and return via the same route.
- 7.1.1.1 Uitenhage (Origin), Uitenhage (Destination) ecbrcwd394(3100L93100L900045834)From Johan Cronje taxi rank into Bird Str into Durban Rd into Cuyler Str into Fitzpatrick Str to Hella Factory and return via the same route.
- 7.1.1.1 Uitenhage (Origin), Uitenhage (Destination) ecbrcwd396(3100L93100L900045837)From Johan Cronje taxi rank into Johan Cronje Str into Rich Str into Market Str into Caledon Str into Graaff Reinet Rd into Van der Stel Str into Daniel Pienaar Str (Daniel Pienaar School) and return via the same route.
- 7.1.1.1 Uitenhage (Origin), Uitenhage (Destination) ecbrcwd395(3100L93100L900045835)From Johan Cronje taxi rank into Rich Str into Market Str into Caledon Str into Kamesh Rd into Mountain Dr into Rooibok Str into Tuna Str into Barracuda Str into Lovebird Str into Pappegaai Str into Muscony Str into Patrys Str into Starling Dr into Acasia Dr into Kamesh Rd into Caledon Str into Bird Str into Johan Cronje taxi rank.
- 7.1.1.1 Uitenhage (Origin), Uitenhage (Destination) ecbrcwd393(3100L93100L900045833)From Johan Cronje taxi rank, Johan Cronje Str into Rich Str into Constitution Rd into Still Rd into Bubbs Ave to Uitenhage Station into Still Rd into Algoa Rd to Goodyear proceed to Volkswagen in Algoa Rd and back into Durban Rd into Market Str into Rich Str and return to Johan Cronje taxi rank.
- 7.1.1.1 Uitenhage (Origin), Uitenhage (Destination) ecbrcwd391(3100L93100L900045830)From Johan Cronje Taxi Rank, Johan Cronje Str into Rich Str into Market Str into Caledon Str into 24th Ave into Seagull Dr into Aasvoel Str into Heron Dr into Falcon Str into Lovebird Str into Acasia Str into Kwevoel Str into Osprey Str into Lanner Str into Warbler Str into Hadedah Str into Grasvoel Str into Kamesh Rd into Caledon Str into Bird Str into Johan Cronje taxi rank.
- 7.1.1.1 Uitenhage (Origin), Uitenhage (Destination) ecbrcwd392(3100L93100L900045831)From Johan Cronje taxi rank, Johan Cronje Str into Rich Str into Market Str into Caledon Str into Kamesh Rd into Acasia Str into Chestnut Str into Bloekom Str into Carl Vianncy Str into Van Rooyen Str into Dower Str into Gibbon Str into Durban Rd into Bird Str into Johan Cronje taxi rank.

3) 6 Anna Street, Riebeech Hoogte, Uitenhage, 6229

Gazette Number: GGECWD241 (30 Jan 2016)

Uitenhage Taxi Association

5) 1 x 15 (Seating)

1) AOECWDLB1157 2) Lendl Warren 8205215086080

- 6) Uitenhage Taxi Association 24 Stormvoel Street, Mountain View, Mountain View, 6241
- 7.1.) Proposed List of Routes
- 7.1.1.) Minibus taxi-type service

7.1.1.1. Uitenhage (Origin), Uitenhage (Destination) - ecbrcwd391(3100L93100L900045830)From Johan Cronje Taxi Rank,

²⁷

⁴⁾ not available New OL

Johan Cronje Str into Rich Str into Market Str into Caledon Str into 24th Ave into Seagull Dr into Aasvoel Str into Heron Dr into Falcon Str into Lovebird Str into Acasia Str into Kwevoel Str into Osprey Str into Lanner Str into Warbler Str into Hadedah Str into Grasvoel Str into Kamesh Rd into Caledon Str into Bird Str into Johan Cronje taxi rank.

- 7.1.1.2. Uitenhage (Origin), Uitenhage (Destination) ecbrcwd392(3100L93100L900045831)From Johan Cronje taxi rank, Johan Cronje Str into Rich Str into Market Str into Caledon Str into Kamesh Rd into Acasia Str into Chestnut Str into Bloekom Str into Carl Vianncy Str into Van Rooyen Str into Dower Str into Gibbon Str into Durban Rd into Bird Str into Johan Cronje taxi rank.
- 7.1.1.3. Uitenhage (Origin), Uitenhage (Destination) ecbrcwd393(3100L93100L900045833)From Johan Cronje taxi rank, Johan Cronje Str into Rich Str into Constitution Rd into Still Rd into Bubbs Ave to Uitenhage Station into Still Rd into Algoa Rd to Goodyear proceed to Volkswagen in Algoa Rd and back into Durban Rd into Market Str into Rich Str and return to Johan Cronje taxi rank.
- 7.1.1.4. Uitenhage (Origin), Uitenhage (Destination) ecbrcwd394(3100L93100L900045834)From Johan Cronje taxi rank into Bird Str into Durban Rd into Cuyler Str into Fitzpatrick Str to Hella Factory and return via the same route.
- 7.1.1.5. Uitenhage (Origin), Uitenhage (Destination) ecbrcwd395(3100L93100L900045835)From Johan Cronje taxi rank into Rich Str into Market Str into Caledon Str into Kamesh Rd into Mountain Dr into Rooibok Str into Tuna Str into Barracuda Str into Lovebird Str into Pappegaai Str into Muscony Str into Patrys Str into Starling Dr into Acasia Dr into Kamesh Rd into Caledon Str into Bird Str into Johan Cronje taxi rank.
- 7.1.1.6. Uitenhage (Origin), Uitenhage (Destination) ecbrcwd396(3100L93100L900045837)From Johan Cronje taxi rank into Johan Cronje Str into Rich Str into Market Str into Caledon Str into Graaff Reinet Rd into Van der Stel Str into Daniel Pienaar Str (Daniel Pienaar School) and return via the same route.
- 7.1.1.7. Uitenhage (Origin), Uitenhage (Destination) ecbrcwd397(3100L93100L900045840)From Johan Cronje taxi rank into Johan Cronje Str into Rich Str into Market Str into Caledon Str into Kamesh Str into Caledon Str into Kamesh Rd into Tarpon Cresc into Tuna Dr into Lapland and return via the same route.
- 7.1.1.8. Uitenhage (Origin), Norwich (Nelson Mandela Rural) (Destination) ecbrcwd398(3100L93209UM00045841)From Johan Cronje taxi rank into Johan Cronje Str into Rich Str into Market Str into Durban Rd into Algoa Rd into Old Uitenhage Rd via Sansuzi, via Kleinskool, via Missionvale into Old Bethelsdorp Rd into Dyke Rd into St. Leonard Str into Rottingdean Str into Dyke Rd into Uitenhage Rd into Commercial Rd into Uitenhage Rd into Govan Mbeki Ave into Victoria Quay into Strand Str to Norwich taxi rank, Port Elizabeth (drop off & pick up) and return via the same route.
- 7.1.1.9. Uitenhage (Origin), Norwich (Nelson Mandela Rural) (Destination) ecbrcwd399(3100L93209UM00045842)From Johan Cronje taxi rank into Baird str into Durban rd into Old Port Elizabeth/Uitenhage rd into Nooitgedacht into Standford rd to Saltlake taxi rank (drop off & pick up), back into Standford rd into Cotrell str into Durban rd to Westa taxi rank (drop off & pick up) into Kempston rd into Fettes rd into Harrower rd into Mount rd over freeway into Strand str to Norwich taxi rank, Port Elizabeth (drop off & pick up) and return via the same route.
- 7.1.1.1 Uitenhage (Origin), Pearston (Destination) ecbrcwd400(3100L93100GO10045843)From Johan Cronje taxi rank into Baird str into Caledon str into Church Lane onto R334 onto Graaff-Reinet rd into Daniel Pienaar str then onto R102 onto N2 via Clay str taxi rank, Paterson (drop off & pick up) onto N10 via Alicedale taxi rank (drop off & pick up) via Cookhouse (drop off & pick up) proceed to Grens str taxi rank, Pearston (drop off & pick up) and return via the same route.
- 7.1.1.1 Uitenhage (Origin), Middelburg EC (Destination) ecbrcwd401(3100L93100DM10045844)From Johan Cronje taxi rank into Baird str into Caledon str into Church Lane onto R334 onto Graaff-Reinet rd into Daniel Pienaar str then onto R102 onto N2 via Clay str taxi rank, Paterson (drop off & pick up) onto N10 via Alicedale taxi rank (drop off & pick up) via Cookhouse (drop off & pick up) proceed to Beeren str taxi rank, Cradock (drop off & pick up) and return via the same route.
- 7.1.1.1 Uitenhage (Origin), Aberdeen (Aberdeen) (Destination) ecbrcwd402(3100L932005H10045845)From Johan Cronje taxi rank into Baird str into Caledon str into Church Lane onto R334 onto Graaff-Reinet rd R75 via Glenconner via Springbok str, Jansenville (drop off & pick up) via taxi rank on the corner of Narsing & Snowdrop str, Graaff-Reinet (drop off & pick up) proceed via N9 to Jones str taxi rank, Aberdeen (drop off & pick up) and return via the same route.
- 7.1.1.1 Uitenhage (Origin), Cape Town CBD (City of Cape Town) (Destination) ecbrcwd403(3100L94209SS10045846)From Johan Cronje taxi rank into Baird str into Durban str into Cuyler str onto R334 proceed then turn onto N2 via Humansdorp taxi rank (drop off & pick up) via New Horizon taxi rank, Plettenberg Bay (drop off & pick up) via Nelson str taxi rank, Knysna (drop off & pick up) via St. Marks Square taxi rank, George (drop off & pick up) via taxi rank in Bill Jeffrey Dr, Mossel Bay (drop off & pick up) proceed to Belville, Belhar Delft taxi rank on the corner of Alabama & Hanover rd, Cape Town (drop off & pick up) and return via the same route.
- 7.1.1.1 Uitenhage (Origin), Willowmore (Destination) ecbrcwd404(3100L93100MR10045848)From Johan Cronje taxi rank into Baird str into Caledon str into Church Lane onto R334 onto Graaff-Reinet rd R75 via Glenconner via Kleinpoort via Steytlerville taxi rank to Dam str taxi rank, Willowmore (drop off & pick up) and return via the same route.

- 7.1.1.1 Uitenhage (Origin), Oudtshoorn (Destination) ecbrcwd405(3100L94100GA10045849)From Johan Cronje taxi rank into Baird str into Durban str into Cuyler str onto R334 proceed then turn onto N2 via Humansdorp taxi rank (drop off & pick up) via Uitkyk str taxi rank, Kareedouw (drop off & pick up) via taxi rank on the corner of Canvada str and Main str, Joubertina (drop off & pick up) onto R62 via Rooi Appel str taxi rank, Louterwater (drop off & pick up) via Haarlem Busshelter (drop off & pick up) via Uniondale busshelter (drop off & pick up) via De Rust taxi rak (drop off & pick up) via Dysseldorp taxi rank (drop off & pick up) proceed to Unieplein taxi rank, Oudtshoorn (drop off & pick up) and return via the same route.
- 1) AOECWDLB1157 2) Lendl Warren 8205215086080 29

- 6) Uitenhage Taxi Association 24 Stormvoel Street, Mountain View, Mountain View, 6241
- 3) 6 Anna Street, Riebeech Hoogte, Uitenhage, 6229 Uitenhage Taxi Association 5) 1 x 15 (Seating)
- Gazette Number: GGECWD241 (30 Jan 2016)

7.1.) Proposed List of Routes

- 7.1.1.) Minibus taxi-type service
- 7.1.1.1. Uitenhage (Origin), Oudtshoorn (Destination) ecbrcwd405(3100L94100GA10045849)From Johan Cronje taxi rank into Baird str into Durban str into Cuyler str onto R334 proceed then turn onto N2 via Humansdorp taxi rank (drop off & pick up) via Uitkyk str taxi rank, Kareedouw (drop off & pick up) via taxi rank on the corner of Canvada str and Main str, Joubertina (drop off & pick up) onto R62 via Rooi Appel str taxi rank, Louterwater (drop off & pick up) via Haarlem Busshelter (drop off & pick up) via Uniondale busshelter (drop off & pick up) via De Rust taxi rak (drop off & pick up) via Dysseldorp taxi rank (drop off & pick up) proceed to Unieplein taxi rank, Oudtshoorn (drop off & pick up) and return via the same route.
- 7.1.1.2. Uitenhage (Origin), Willowmore (Destination) ecbrcwd404(3100L93100MR10045848)From Johan Cronje taxi rank into Baird str into Caledon str into Church Lane onto R334 onto Graaff-Reinet rd R75 via Glenconner via Kleinpoort via Steytlerville taxi rank to Dam str taxi rank, Willowmore (drop off & pick up) and return via the same route.
- 7.1.1.3. Uitenhage (Origin), Cape Town CBD (City of Cape Town) (Destination) ecbrcwd403(3100L94209SS10045846)From Johan Cronje taxi rank into Baird str into Durban str into Cuyler str onto R334 proceed then turn onto N2 via Humansdorp taxi rank (drop off & pick up) via New Horizon taxi rank, Plettenberg Bay (drop off & pick up) via Nelson str taxi rank, Knysna (drop off & pick up) via St. Marks Square taxi rank, George (drop off & pick up) via taxi rank in Bill Jeffrey Dr, Mossel Bay (drop off & pick up) proceed to Belville, Belhar Delft taxi rank on the corner of Alabama & Hanover rd, Cape Town (drop off & pick up) and return via the same route.
- 7.1.1.4. Uitenhage (Origin), Middelburg EC (Destination) ecbrcwd401(3100L93100DM10045844)From Johan Cronje taxi rank into Baird str into Caledon str into Church Lane onto R334 onto Graaff-Reinet rd into Daniel Pienaar str then onto R102 onto N2 via Clay str taxi rank, Paterson (drop off & pick up) onto N10 via Alicedale taxi rank (drop off & pick up) via Cookhouse (drop off & pick up) proceed to Beeren str taxi rank, Cradock (drop off & pick up) and return via the same route.
- 7.1.1.5. Uitenhage (Origin), Pearston (Destination) ecbrcwd400(3100L93100GO10045843)From Johan Cronje taxi rank into Baird str into Caledon str into Church Lane onto R334 onto Graaff-Reinet rd into Daniel Pienaar str then onto R102 onto N2 via Clay str taxi rank, Paterson (drop off & pick up) onto N10 via Alicedale taxi rank (drop off & pick up) via Cookhouse (drop off & pick up) proceed to Grens str taxi rank, Pearston (drop off & pick up) and return via the same route.
- 7.1.1.6. Uitenhage (Origin), Aberdeen (Aberdeen) (Destination) ecbrcwd402(3100L932005H10045845)From Johan Cronje taxi rank into Baird str into Caledon str into Church Lane onto R334 onto Graaff-Reinet rd R75 via Glenconner via Springbok str, Jansenville (drop off & pick up) via taxi rank on the corner of Narsing & Snowdrop str, Graaff-Reinet (drop off & pick up) proceed via N9 to Jones str taxi rank, Aberdeen (drop off & pick up) and return via the same route.
- 7.1.1.7. Uitenhage (Origin), Norwich (Nelson Mandela Rural) (Destination) ecbrcwd399(3100L93209UM00045842)From Johan Cronje taxi rank into Baird str into Durban rd into Old Port Elizabeth/Uitenhage rd into Nooitgedacht into Standford rd to Saltlake taxi rank (drop off & pick up), back into Standford rd into Cotrell str into Durban rd to Westa taxi rank (drop off & pick up) into Kempston rd into Fettes rd into Harrower rd into Mount rd over freeway into Strand str to Norwich taxi rank, Port Elizabeth (drop off & pick up) and return via the same route.
- 7.1.1.8. Uitenhage (Origin), Uitenhage (Destination) ecbrcwd397(3100L93100L900045840)From Johan Cronje taxi rank into Johan Cronje Str into Rich Str into Market Str into Caledon Str into Kamesh Str into Caledon Str into Kamesh Rd into Tarpon Cresc into Tuna Dr into Lapland and return via the same route.
- 7.1.1.9. Uitenhage (Origin), Norwich (Nelson Mandela Rural) (Destination) ecbrcwd398(3100L93209UM00045841)From Johan Cronje taxi rank into Johan Cronje Str into Rich Str into Market Str into Durban Rd into Algoa Rd into Old Uitenhage Rd via Sansuzi, via Kleinskool, via Missionvale into Old Bethelsdorp Rd into Dyke Rd into St. Leonard Str into Rottingdean Str into Dyke Rd into Uitenhage Rd into Commercial Rd into Uitenhage Rd into Govan Mbeki Ave into Victoria Quay into Strand Str to Norwich taxi rank, Port Elizabeth (drop off & pick up) and return via the same route.

⁴⁾ not available New OL

- 7.1.1.1 Uitenhage (Origin), Uitenhage (Destination) ecbrcwd395(3100L93100L900045835)From Johan Cronje taxi rank into Rich Str into Market Str into Caledon Str into Kamesh Rd into Mountain Dr into Rooibok Str into Tuna Str into Barracuda Str into Lovebird Str into Pappegaai Str into Muscony Str into Patrys Str into Starling Dr into Acasia Dr into Kamesh Rd into Caledon Str into Bird Str into Johan Cronje taxi rank.
- 7.1.1.1 Uitenhage (Origin), Uitenhage (Destination) ecbrcwd394(3100L93100L900045834)From Johan Cronje taxi rank into Bird Str into Durban Rd into Cuyler Str into Fitzpatrick Str to Hella Factory and return via the same route.
- 7.1.1.1 Uitenhage (Origin), Uitenhage (Destination) ecbrcwd393(3100L93100L900045833)From Johan Cronje taxi rank, Johan Cronje Str into Rich Str into Constitution Rd into Still Rd into Bubbs Ave to Uitenhage Station into Still Rd into Algoa Rd to Goodyear proceed to Volkswagen in Algoa Rd and back into Durban Rd into Market Str into Rich Str and return to Johan Cronje taxi rank.
- 7.1.1.1 Uitenhage (Origin), Uitenhage (Destination) ecbrcwd396(3100L93100L900045837)From Johan Cronje taxi rank into Johan Cronje Str into Rich Str into Market Str into Caledon Str into Graaff Reinet Rd into Van der Stel Str into Daniel Pienaar Str (Daniel Pienaar School) and return via the same route.
- 7.1.1.1 Uitenhage (Origin), Uitenhage (Destination) ecbrcwd391(3100L93100L900045830)From Johan Cronje Taxi Rank, Johan Cronje Str into Rich Str into Market Str into Caledon Str into 24th Ave into Seagull Dr into Aasvoel Str into Heron Dr into Falcon Str into Lovebird Str into Acasia Str into Kwevoel Str into Osprey Str into Lanner Str into Warbler Str into Hadedah Str into Grasvoel Str into Kamesh Rd into Caledon Str into Bird Str into Johan Cronje taxi rank.
- 7.1.1.1 Uitenhage (Origin), Uitenhage (Destination) ecbrcwd392(3100L93100L900045831)From Johan Cronje taxi rank, Johan Cronje Str into Rich Str into Market Str into Caledon Str into Kamesh Rd into Acasia Str into Chestnut Str into Bloekom Str into Carl Vianncy Str into Van Rooyen Str into Dower Str into Gibbon Str into Durban Rd into Bird Str into Johan Cronje taxi rank.
- 1) AOECWDLB1157 2) ZOLISA MABUZA 8608286431087 32
- 4) not available New OL

- 3) 1645 DURA STREET, NOMATHAMSANQA LOCATION, ADDO, 6150 PORT ELIZABETH UNCEDO SERVICE TAXI ASSOCIATION
- 5) 1 x 15 (Seating)
- 6) PORT ELIZABETH UNCEDO SERVICE TAXI ASSOCIATION Gazette Number: GGECWD241 (30 Jan 2016) P.O. Box 145, Main street, Port Elizabeth, 6001
- 7.1.) Proposed List of Routes
- 7.1.1.) Minibus taxi-type service
- 7.1.1.1. Njoli Square (Nelson Mandela Rural) (Origin), Umtata (Destination) ecbrcwd448(3209UO3100L110045905)From Njoli taxi rank, Kwazakhele down Daku Rd then onto the M17 into Addo Rd onto the N2 via Grahamstown, Raglan Str taxi rank (drop off & pick up) via Peddie taxi rank (drop off & pick up) via King William's Town, Market Square taxi rank (drop off & pick up) via Komga via Butterworth, Grubb Str taxi rank (drop off & pick up) then via Idutywa to Eagle Str taxi rank, Umtata (drop off & pick up) and return via the same route.
- 7.1.1.2. Port Elizabeth (Origin), Port Elizabeth (Destination) ecbrcwd435(3100NP3100NP00045884)From Ngonyama taxi rank, Motherwell into Ngonyama Rd into Maku Rd into Addo Rd onto the N2 turn left to Kempston Rd off ramp up CJ Langenhoven Rd turn left to Greenacres Shopping Complex taxi rank and return via the same Route
- 7.1.1.3. Njoli Square (Nelson Mandela Rural) (Origin), Khayelitsha (Khayelitsha) (Destination) ecbrcwd443(3209UO4200P910045899)From Njoli taxi rank, Kwazakhele alond Daku Rd, into Struandale Rd, into Ntshekisa Rd, into Uitenhage Rd onto the N2, via Humansdorp, via Plettenberg Bay, Skosana taxi rank, (drop off & pick up) via Knysna, Nelson Str taxi rank (drop off & pick up) via George, Cradock Str taxi rank (drop off & pick up) via Mosselbay, Bill Jeffrey Dr taxi rank (drop off & pick up) via Riversdale, via Riviersonderend, via Swellendam, via Caledon, via Grabouw via Somerset West proceed to the Khayelitsha taxi rank, Cape Town (drop off & pick up) and return via the same route.
- 7.1.1.4. Njoli Square (Nelson Mandela Rural) (Origin), Johannesburg Other (Johannesburg South) (Destination) ecbrcwd444(3209UO12059J10045901)From Njoli taxi rank, Kwazakhele down Daku Rd then onto the M17 into Addo Rd onto the N2 Freeway, then onto the R67 via Whittlesea taxi rank (drop off & pick up) via Queenstown, turn onto the N6 via Aliwal North, via Rouxville, via Smithfield, via Reddersburg, via Bloemfontein, via Kroonstad, via Ventersburg then proceed to the Park Station taxi rank, Johannesburg (drop off & pick up) and return via Colesburg, onto the N9, via Noupoort, via Middelburg, via Cradock then onto the N10 via Cookhouse, via Paterson, onto the N2, into Addo Rd, onto M17 then into Daku Rd to Njoli taxi rank, Kwazakhele, Port Elizabeth.
- 7.1.1.5. Njoli Square (Nelson Mandela Rural) (Origin), East London (Destination) ecbrcwd445(3209UO31004U10045902)From Njoli taxi rank, Kwazakhele down Daku Rd then onto the M17 into Addo Rd onto the N2 via Ncanaha onto the R72 via Alexandria taxi rank (drop off & pick up) via Kenton-on-sea taxi rank (drop off & pick up) via Port Alfred taxi rank (drop off & pick up) proceed to North Str taxi rank, East London (drop off & pick up) and return via the same route.

- 7.1.1.6. Port Elizabeth (Origin), Port Elizabeth (Destination) ecbrcwd433(3100NP3100NP00045881)From Ngonyama taxi rank, Motherwell into Ngonyama Rd into Maku Rd into Addo Rd onto the N2 turn left to Kempston Rd off ramp up CJ Langenhoven Rd into Cape Rd into William Moffett Rd into Buffelsfontein Rd proceed till end of the Road at the Chinese Shop (Mount Pleasant) and return via the same route.
- 7.1.1.7. Port Elizabeth (Origin), Port Elizabeth (Destination) ecbrcwd434(3100NP3100NP00045883)From Ngonyama taxi rank, Motherwell into Ngonyama Rd into Maku Rd into Addo Rd onto the N2 turn left to city off ramp M4 turn left to Humewood then into University Rd proceed to UPE Entrance, Summerstrand (drop off only) and return via the same route.
- 7.1.1.8. Port Elizabeth (Origin), Port Elizabeth (Destination) ecbrcwd428(3100NP3100NP00045875)From NU2 taxi rank, Motherwell turn into Ngonyama Rd, then into Maku Rd into Addo Rd into NU2, turn left to city off ramp M4 to Sidon Str into Darling Str into Govan Mbeki Ave, turn into Cawood Str, North End and return via the same route.
- 7.1.1.9. Port Elizabeth (Origin), Uitenhage (Destination) ecbrcwd429(3100NP3100L900045876)From Njoli Square taxi rank, Kwazakhele up Daku Rd, into Struandale Rd into Spondo Str into Uitenhage Rd via Despatch then join Algoa Rd turn into Drostdy Str into Constitution Rd taxi rank, Uitenhage and return via Kwamagxaki Ralo Str then Koyana Str into Njoli Rd to Njoli Square taxi rank.

1) AOECWDLB1159 06	9 2) MM Ndzimela 6602105619081	3) 2390 BECHEN HOOP STREET, ALGOA PARK, PORT ELIZABETH, 6211 PORT ELIZABETH UNCEDO
		SERVICE TAXI ASSOCIATION
4) not available	New OL	5) 1 x 15 (Seating)

6) PORT ELIZABETH UNCEDO SERVICE TAXI ASSOCIATION Gazette Number: GGECWD241 (30 Jan 2016) P.O. Box 145, Main street, Port Elizabeth, 6001

7.1.) Proposed List of Routes

- 7.1.1.) Minibus taxi-type service
- 7.1.1.1. Port Elizabeth (Origin), Port Elizabeth (Destination) ecbrcwd434(3100NP3100NP00045883)From Ngonyama taxi rank, Motherwell into Ngonyama Rd into Maku Rd into Addo Rd onto the N2 turn left to city off ramp M4 turn left to Humewood then into University Rd proceed to UPE Entrance, Summerstrand (drop off only) and return via the same route.
- 7.1.1.2. Port Elizabeth (Origin), Port Elizabeth (Destination) ecbrcwd433(3100NP3100NP00045881)From Ngonyama taxi rank, Motherwell into Ngonyama Rd into Maku Rd into Addo Rd onto the N2 turn left to Kempston Rd off ramp up CJ Langenhoven Rd into Cape Rd into William Moffett Rd into Buffelsfontein Rd proceed till end of the Road at the Chinese Shop (Mount Pleasant) and return via the same route.
- 7.1.1.3. Port Elizabeth (Origin), Uitenhage (Destination) ecbrcwd429(3100NP3100L900045876)From Njoli Square taxi rank, Kwazakhele up Daku Rd, into Struandale Rd into Spondo Str into Uitenhage Rd via Despatch then join Algoa Rd turn into Drostdy Str into Constitution Rd taxi rank, Uitenhage and return via Kwamagxaki Ralo Str then Koyana Str into Njoli Rd to Njoli Square taxi rank.
- 7.1.1.4. Njoli Square (Nelson Mandela Rural) (Origin), Khayelitsha (Khayelitsha) (Destination) ecbrcwd443(3209UO4200P910045899)From Njoli taxi rank, Kwazakhele alond Daku Rd, into Struandale Rd, into Ntshekisa Rd, into Uitenhage Rd onto the N2, via Humansdorp, via Plettenberg Bay, Skosana taxi rank, (drop off & pick up) via Knysna, Nelson Str taxi rank (drop off & pick up) via George, Cradock Str taxi rank (drop off & pick up) via Mosselbay, Bill Jeffrey Dr taxi rank (drop off & pick up) via Riversdale, via Riviersonderend, via Swellendam, via Caledon, via Grabouw via Somerset West proceed to the Khayelitsha taxi rank, Cape Town (drop off & pick up) and return via the same route.
- 7.1.1.5. Port Elizabeth (Origin), Port Elizabeth (Destination) ecbrcwd435(3100NP3100NP00045884)From Ngonyama taxi rank, Motherwell into Ngonyama Rd into Maku Rd into Addo Rd onto the N2 turn left to Kempston Rd off ramp up CJ Langenhoven Rd turn left to Greenacres Shopping Complex taxi rank and return via the same Route
- 7.1.1.6. Port Elizabeth (Origin), Port Elizabeth (Destination) ecbrcwd428(3100NP3100NP00045875)From NU2 taxi rank, Motherwell turn into Ngonyama Rd, then into Maku Rd into Addo Rd into NU2, turn left to city off ramp M4 to Sidon Str into Darling Str into Govan Mbeki Ave, turn into Cawood Str, North End and return via the same route.
- 7.1.1.7. Njoli Square (Nelson Mandela Rural) (Origin), Umtata (Destination) ecbrcwd448(3209UO3100L110045905)From Njoli taxi rank, Kwazakhele down Daku Rd then onto the M17 into Addo Rd onto the N2 via Grahamstown, Raglan Str taxi rank (drop off & pick up) via Peddie taxi rank (drop off & pick up) via King William's Town, Market Square taxi rank (drop off & pick up) via Komga via Butterworth, Grubb Str taxi rank (drop off & pick up) then via Idutywa to Eagle Str taxi rank, Umtata (drop off & pick up) and return via the same route.
- 7.1.1.8. Njoli Square (Nelson Mandela Rural) (Origin), Johannesburg Other (Johannesburg South) (Destination) ecbrcwd444(3209UO12059J10045901)From Njoli taxi rank, Kwazakhele down Daku Rd then onto the M17 into Addo Rd onto the N2 Freeway, then onto the R67 via Whittlesea taxi rank (drop off & pick up) via Queenstown, turn onto the N6 via Aliwal North, via Rouxville, via Smithfield, via Reddersburg, via Bloemfontein, via Kroonstad, via Ventersburg then

proceed to the Park Station taxi rank, Johannesburg (drop off & pick up) and return via Colesburg, onto the N9, via Noupoort, via Middelburg, via Cradock then onto the N10 via Cookhouse, via Paterson, onto the N2, into Addo Rd, onto M17 then into Daku Rd to Njoli taxi rank, Kwazakhele, Port Elizabeth.

1) AOECWDLB115 51	9 2) BRUCE WHINSIN Mapoe 8002085256	60 87 85 Pappegaai S	Street, Uitenhage, 6230
4) not available6)	New OL	5) 1 x 7 (Seating) Gazette Number:	GGECWD241 (30 Jan 2016)
7.1.) Proposed List	of Routes		
7.1.1.) Metered tax			
		ROVINCE OF THE EAR ROM POINTS SITUA	ASTERN CAPE AND RETURN
1) AOECWDLB115 54	9 2) INCEBA ZAKHE TRADING ENTERPI (PTY)LTD 201513165807	RISSE 702 Hirschoff fla	ats, Forest Hill, Port Elizabeth, 6013
4) not available	New OL	5) 1 x 6 (Seating)	
6)		Gazette Number:	GGECWD241 (30 Jan 2016)
7.1.) Proposed List 7.1.1.) Charter serv			
ECBRCWE		M POINTS SITUATE	
1) AOECWDLB115 55	9 2) INCEBA ZAKHE TRADING ENTERPI (PTY)LTD 201513165807	RISSE 702 Hirschoff fla	ats, Forest Hill, Port Elizabeth, 6013
4) not available	New OL	5) 1 x 6 (Seating)	00501/0044 (20 1 2040)
6)		Gazette Number:	GGECWD241 (30 Jan 2016)
7.1.) Proposed List 7.1.1.) Charter serv			
ECBRCWE		OM POINTS SITUATE	
1) AOECWDLB115 61	9 2) P CARELSEN 5906065069083	POTR ELIZABE	TREET, EXT 27 BETHELSDORP, ETH, 6001 NORWICH LONG KI ASSOCIATION
4) not available	New OL	5) 1 x 15 (Seating))
,	G DISTANCE TAXI ASSOCIATION PO BOX REET, PORT ELIZABETH, 6001	Gazette Number:	GGECWD241 (30 Jan 2016)
7.1.) Proposed List 7.1.1.) Minibus taxi			
,	lelson Mandela Rural) (Origin), Walmer (Nel	son Mandela Rural) (Destination) -
ecbrcwd19 into Cape r		rank along Strand St into 6th ave into De	tr into Baakens str into Whites str into Rink str
ecbrcwd19 Uitenhage	Rd into Commercial Rd into Uitenhage Rd in	rank along Strand S nto Dyke Rd into Rott	tr into Russell Rd into Govan Mbeki Ave into

same route.

- 7.1.1.3. Norwich (Nelson Mandela Rural) (Origin), Greenacres (Nelson Mandela Rural) (Destination) ecbrcwd197(3209UM3209PF00045585)From Norwich rank along Strand Str into Baakens str into Whites str into Rink str into Cape rd into Hospitaal str into Buckingham str into Mount rd into Cape rd into Greyville str into Rink str to Greenacres taxi rank and return via the same route.
- 7.1.1.4. Norwich (Nelson Mandela Rural) (Origin), Cape Town CBD (City of Cape Town) (Destination) ecbrcwd199(3209UM4209SS10045588)From Norwich Taxi Rank into Strand Str into Victoria Quay, into Manchester Str, into Govan Mbeki Ave into Mount Rd onto the N2, via Humansdorp Taxi Rank (drop off & pick up) via the New Horizons taxi rank, Plettenberg Bay (drop off & pick up) via Knysna Taxi Rank in Nelson Street (drop off & pick up) via Norwich Taxi Rank, St. Marks Square, George (pick up & drop off) via Mossel Bay Taxi rank in Bill Jeffrey Dr (pick up & drop off) to Belhar taxi rank on the corner of Alabama & Hanover Str, Cape Town (pick up & drop off) and return via the same route.
- 7.1.1.5. Norwich (Nelson Mandela Rural) (Origin), Cape Town CBD (City of Cape Town) (Destination) ecbrcwd200(3209UM4209SS10045590)From Norwich taxi rank into Strand Str into Victoria Quay, into Manchester Str, into Govan Mbeki Ave into Mount Rd, onto the N2 via Kareedouw (pick up & drop off) via Canvada Str bus shelters, Joubertina (pick up & drop off) via Krakeel via Louterwater (pick up & drop off) via Misgund (pick up & drop off) via Haarlem (pick up & drop off) via Avontuur (pick up & drop off) via Uniondale (R62) (pick up & drop off) via De Rust (R339) (pick up & drop off) via Dysselsdorp (N12) via Springbok Avenue Circle, Oudtshoorn (pick up & drop off) via Calitzdorp (R62) via Ladismith via Barrydale via Montagu via Ashton (N15) via Robertson via Worcester (N1) via Paarl to Belhar taxi rank on the corner of Alabama & Hanover Str, Cape Town (pick up & drop off) and return via the same route.
- 7.1.1.6. Norwich (Nelson Mandela Rural) (Origin), Uitenhage (Destination) ecbrcwd194(3209UM3100L900045581)From Norwich rank along Strand Street into Russell Rd, into Govan Mbeki Ave, Along Commercial Rd, into Uitenhage Rd, into Dyke Rd, into Old Uitenhage Rd, into Constitution rank, Uitenhage and return via the same route.
- 7.1.1.7. Norwich (Nelson Mandela Rural) (Origin), Seaview (Seaview) (Destination) ecbrcwd195(3209UM32001J00045583)From Norwich rank along Strand Str into M9 into Walmer Boulevard into Fifth Ave, into Villiers Rd into Sixth Ave into Main Rd (Walmer) into 17th Ave into Harold Str (Charlo) into Walter Rd into Buffelsfontein Rd (Mount Pleasant) into Seaview Rd into Old Seaview Road Bus shelters and return via the same route.
- 7.1.1.8. Norwich (Nelson Mandela Rural) (Origin), UPE (Urban) (Nelson Mandela Rural) (Destination) ecbrcwd192(3209UM3209UN00045579)From Norwich rank along Strand Str into Humewood Dr right on 2nd Avenue, into College Campus into 3rd Avenue, into Erasmus Dr into Admirelity Dr into University Dr turn into rank at UPE and return via the same route.
- 7.1.1.9. Norwich (Nelson Mandela Rural) (Origin), Forest Hill (Nelson Mandela Rural) (Destination) ecbrcwd193(3209UM3200CR00045580)From Norwich rank along Strand Street into Walmer Boulevard into Mitchell Str, along Forest Hill Drive until end at bus shelters and return via the same route.
- 7.1.1.1 Norwich (Nelson Mandela Rural) (Origin), UPE (Urban) (Nelson Mandela Rural) (Destination) ecbrcwd191(3209UM3209UN00045578)From Norwich rank along Strand Str into Humewood Dr into Admirelity Dr into University dr and turn into rank at UPE and return via the same route.
- 7.1.1.1 Norwich (Nelson Mandela Rural) (Origin), Cradock (Destination) ecbrcwd203(3209UM31003H10045594)From Norwich Taxi Rank into Strand Str into Victoria Quay into Manchester Str, into Govan Mbeki Ave onto N2 via Colchester, via Paterson rank (pick up & drop off), via Cookhouse Station (pick up & drop off) via Norwich Long Distance Taxi Rank, Francis Str, Somerset East (pick up & drop off) to Beeren Str taxi rank, Cradock (pick up & drop off) and return via the same route.
- 7.1.1.1 Norwich (Nelson Mandela Rural) (Origin), Aberdeen (Destination) ecbrcwd201(3209UM31000110045591)From Norwich Taxi Rank into Strand Str into Victoria Quay, into Manchester Str, into Govan Mbeki Aven into Commercial Rd into Uitenhage Rd via Constitution taxi rank, Uitenhage (pick up & drop off) via Glenconnor (R75) via Springbok Str, Jansenville (pick up & drop off) via taxi rank on corner of Narsing & Snowdrop Str, Graaff-Reinet (pick up & drop off) via the N9 to Jones Str, Aberdeen (pick up & drop off) and return via the same route.
- 7.1.1.1 Norwich (Nelson Mandela Rural) (Origin), Middelburg EC (Destination) ecbrcwd202(3209UM3100DM10045592)From Norwich Taxi Rank into Strand Str into Victoria Quay into Manchester Str, into Govan Mbeki Ave via Uitenhage Rd to Despatch, Constitution taxi rank, Uitenhage (pick up & drop off), Glenconnor (R75), via Springbok Str, Jansenville (pick up & drop off) via taxi rank on corner of Narsing & Snowdrop Str, Graaff-Reinet (pick up & drop off) onto N9 to Middelburg Station (pick up & drop off) and return via the same route.
- 7.1.1.1 Norwich (Nelson Mandela Rural) (Origin), East London Taxi City Rank (Destination) ecbrcwd205(3209UM30013F10045596)From Norwich Taxi Rank into Strand Str into Victoria Quay into Manchester Str, into Govan Mbeki Ave, onto N2 north via Colchester, Alexandria, Port Alfred to East London City Taxi Rank (drop off only) and return via the same route.

- 7.1.1.1 Norwich (Nelson Mandela Rural) (Origin), East London Taxi City Rank (Destination) ecbrcwd204(3209UM30013F10045595)From Norwich Taxi Rank into Strand Str into Victoria Quay into Manchester Str, into Govan Mbeki Ave, onto N2 north via Colchester, Grahamstown, Peddie, King William's Town to East London City Taxi Rank (drop off only) and return via the same route.
- 7.1.1.1 Norwich (Nelson Mandela Rural) (Origin), Willowmore (Destination) ecbrcwd207(3209UM3100MR10045604)From Norwich Taxi Rank into Strand Str into Victoria Quay into Manchester Str, into Govan Mbeki Ave to Uitenhage Rd via Constitution taxi rank, Uitenhage (pick up & drop off) via Glenconnor via Kleinpoort (R329) via Steytlerville (pick up & drop off) to Dam Str taxi rank, Willowmore (pick up & drop off) and return via the same route.
- 7.1.1.1 Norwich (Nelson Mandela Rural) (Origin), Upington (Destination) ecbrcwd206(3209UM9100LS10045598)From Norwich Taxi Rank into Strand Str into Victoria Quay into Manchester Str, into Govan Mbeki Ave, to Uitenhage Rd into Despatch then via Constitution taxi rank, Uitenhage, via Springbok str, Jansenville (R75)(pick up & drop off), via taxi rank on corner of Narsing & Snowdrop Str, Graaff-Reinet (R63), via Middelburg station(N9) via De Aar station (N10), via Britstown (N10), via Prieska (N10), to Good Hope taxi rank, Upington (pick up & drop off) and return via the same route.
- 7.1.1.1 Norwich (Nelson Mandela Rural) (Origin), Graaff-Reinet (Destination) ecbrcwd208(3209UM31006B10045606)From Norwich Taxi Rank into Strand Str into Victoria Quay into Manchester Str, Into Govan Mbeki Ave onto N2 North via Colchester via Paterson rank (pick up & drop off)(N10) via Cookhouse station (pick up & drop off) via Francis Str taxi rank, Somerset East (pick up & drop off) via Pearston (pick up & drop off) to taxi rank on corner of Narsing & Snowdrop Str, Graaff-Reinet (pick up & drop off) and return via Jansenville, Glenconnor, Uitenhage to Strand Str, Port Elizabeth.
- 7.1.1.1 Norwich (Nelson Mandela Rural) (Origin), Alicedale (Destination) ecbrcwd209(3209UM31000C10045608)From Norwich Taxi Rank into Strand Str into Victoria Quay into Manchester Str, Into Govan Mbeki Ave onto N2 via Colchester (drop off & pick up) onto N10 via Paterson rank (pick up & drop off) proceed to Alicedale taxi rank (drop off & pick up) and return via the same route.
- 1) AOECWDLB1159 2) MM Ndudula 6902285358082 97
- 4) not available New OL

- 3) 51 EILEEN DRIVE, BLUEWATER, PORT ELIZABETH, 6201 PORT ELIZABETH UNCEDO SERVICE TAXI ASSOCIATION
- 5) 1 x 13 (Seating)
- 6) PORT ELIZABETH UNCEDO SERVICE TAXI ASSOCIATION Gazette Number: GGECWD241 (30 Jan 2016) P.O. Box 145, Main street, Port Elizabeth, 6001
- 7.1.) Proposed List of Routes
- 7.1.1.) Minibus taxi-type service
- 7.1.1.1. Njoli Square (Nelson Mandela Rural) (Origin), Queenstown (Destination) ecbrcwd442(3209UO3100HT10045898)From Njoli taxi rank, Kwazakhele down Daku Rd then onto the M17 into Addo Rd onto the N2 via Grahamstown, Raglan Str taxi rank (drop off & pick up) turn back onto the N2, and join the R67, onto the R63 via Fort Beaufort, Camble Str taxi rank (drop off & pick up) via Seymore taxi rank (drop off & pick up) via Whittlesea taxi rank (drop off & pick up) proceed to the Victoria Rd city taxi rank, Queenstown (drop off & pick up) and return via the same route.
- 7.1.1.2. Njoli Square (Nelson Mandela Rural) (Origin), Khayelitsha (Khayelitsha) (Destination) ecbrcwd443(3209UO4200P910045899)From Njoli taxi rank, Kwazakhele alond Daku Rd, into Struandale Rd, into Ntshekisa Rd, into Uitenhage Rd onto the N2, via Humansdorp, via Plettenberg Bay, Skosana taxi rank, (drop off & pick up) via Knysna, Nelson Str taxi rank (drop off & pick up) via George, Cradock Str taxi rank (drop off & pick up) via Mosselbay, Bill Jeffrey Dr taxi rank (drop off & pick up) via Riversdale, via Riviersonderend, via Swellendam, via Caledon, via Grabouw via Somerset West proceed to the Khayelitsha taxi rank, Cape Town (drop off & pick up) and return via the same route.
- 7.1.1.3. Port Elizabeth (Origin), Port Elizabeth (Destination) ecbrcwd435(3100NP3100NP00045884)From Ngonyama taxi rank, Motherwell into Ngonyama Rd into Maku Rd into Addo Rd onto the N2 turn left to Kempston Rd off ramp up CJ Langenhoven Rd turn left to Greenacres Shopping Complex taxi rank and return via the same Route
- 7.1.1.4. Port Elizabeth (Origin), Port Elizabeth (Destination) ecbrcwd438(3100NP3100NP00045887)From Daku taxi rank, Kwazakhele into Daku Rd into Njoli Rd into Ntshekisa Rd into Mati Rd into Commercial Rd into Uitenhage Rd to Govan Mbeki Ave into Holland Str into Victoria Quay to Cawood Str taxi rank, North End and return via the same route.
- 7.1.1.5. Njoli Square (Nelson Mandela Rural) (Origin), Durban Metro (Destination) ecbrcwd441(3209UO21004R10045896)From Njoli taxi rank, Kwazakhele down Daku Rd then onto the M17 into Addo Rd onto the N2 via Grahamstown, Raglan Str taxi rank (drop off & pick up) via Peddie taxi rank (drop off & pick up) via King William's Town, Market Square taxi rank (drop off & pick up) via Butterworth, Grubb Str taxi rank (drop off & pick up) then via Idutywa, via Umtata, Eagle Str taxi rank (drop off & pick up) via Qumba, via Mount Frere, via Mount Ayliff, via Kokstad, via Hardin, via Port Shepstone, proceed to the Swintin Str taxi rank next to the Walmer Hostel, Durban (drop off & pick up) and return via the same route.
- 7.1.1.6. Port Elizabeth (Origin), Uitenhage (Destination) ecbrcwd429(3100NP3100L900045876)From Njoli Square taxi rank,

Kwazakhele up Daku Rd, into Struandale Rd into Spondo Str into Uitenhage Rd via Despatch then join Algoa Rd turn into Drostdy Str into Constitution Rd taxi rank, Uitenhage and return via Kwamagxaki Ralo Str then Koyana Str into Njoli Rd to Njoli Square taxi rank.

- 7.1.1.7. Port Elizabeth (Origin), Port Elizabeth (Destination) ecbrcwd433(3100NP3100NP00045881)From Ngonyama taxi rank, Motherwell into Ngonyama Rd into Maku Rd into Addo Rd onto the N2 turn left to Kempston Rd off ramp up CJ Langenhoven Rd into Cape Rd into William Moffett Rd into Buffelsfontein Rd proceed till end of the Road at the Chinese Shop (Mount Pleasant) and return via the same route.
- 7.1.1.8. Port Elizabeth (Origin), Port Elizabeth (Destination) ecbrcwd434(3100NP3100NP00045883)From Ngonyama taxi rank, Motherwell into Ngonyama Rd into Maku Rd into Addo Rd onto the N2 turn left to city off ramp M4 turn left to Humewood then into University Rd proceed to UPE Entrance, Summerstrand (drop off only) and return via the same route.

1) AOECWDLB1160 2) T Q RWANQA 5708160784081 57	3) P.O. BOX 6140, GRAHAMSTOWN, GRAHAMSTOWN, 6139 GRAHAMSTOWN UNCEDO SERVICE TAXI ASSOCIATION
4) not available New OL	5) 1 x 15 (Seating)
6) GRAHAMSTOWN UNCEDO SERVICE TAXI ASSOCIATION P O BOX 140, GRAHAMSTOWN, GRAHAMSTOWN, 6140	Gazette Number: GGECWD241 (30 Jan 2016)

- 7.1.) Proposed List of Routes
- 7.1.1.) Minibus taxi-type service
- 7.1.1.1. Grahamstown (Origin), Kwazakhele (Nelson Mandela Rural) (Destination) ecbrcwd425(31006E3200DA10045872)From Uncedo taxi rank upper Raglan Rd, down Raglan Rd joining Beaufort Str via Shoprite Local Taxi rank (pick up) up George Str onto N2 via Bathurst Taxi Rank (George Str) (drop off & pick up) via Port Alfred Taxi rank (drop off & pick up) and onto R72 via Kenton on Sea taxi rank (drop off & pick up) then onto R72 then turn left via Ncanara onto N2, then down Daku Rd to Njoli Square taxi rank, Kwazakhele, Port Elizabeth (drop off & pick up) and return via the same route.
- 7.1.1.2. Grahamstown (Origin), Grahamstown (Destination) ecbrcwd422(31006E31006E00045869)1. From Extension 6, 8 and 9 Joza Township taxi ranks via Sonny Str into Vellem Str, Nompondo Str down Mandela Str into Albert Str down Raglan and Beaufort Str into Hill Str or Bathurst Str into High Str into Somerset Str – up Cradock Rd to upside Army Base and back down Cradock Rd through Howick Str into Constitution and up Milner Str to Settlers Hospital and back into Bathurst Str into Baufort Str into Raglan Rd up N2 into Ncame Str into Sonny Str to Extension 6, 8 and 9 Joza Township taxi rank.

Or

From Extension 6, 8 and 9 Joza Township taxi rank via Sonny Str into Vellem,

Nompondo Str through Mandela and Albert Str into Raglan Road through Beaufort into Hill Str or Bathurst Str into High into Somerset Str via Constitution Str into Milner Str via Settlers Hospital and back up Ilchester down Taunton Rd and back down Templeton Drive into Park Rd into Caldicott into Albany Road into Fitchat Str via Mandela to Joza route and return via the same route.

2. From OK-Checkers taxi rank in High Str via Bathurst or Hill Str down Beaufort Str, Raglan Rd into Albert Str up Mandela Str down Ncame Str to Extension 7, 8 and 9 Joza Township taxi ranks and return via the same route.

 From Shoprite Taxi rank into Market Str into York Str down Beaufort Str joining Raglan Rd through Mandela Str and Sonny via Extension 5 to Extension 7, 8 and 9 Joza Township taxi rank and return via the same route. Or

From Shoprite Taxi rank down Market Str into York Str down Beaufort Str – Raglan Road into Albert Str up Victoria Road to Hlalani Location pass Lombo Str into Mandela Str via Xolani Location and return into "O" Str through Mandela Str to Shoprite Taxi rank and return.

4. From Queen Str Sheltered Taxi rank into Link Str though Beaufort Str and up Raglan Rd through N2 National Road into Ncame Str into Sonny Str via Extension 5 to Extension 6 and return via the same route.

7.1.1.3. Grahamstown (Origin), Johannesburg Other (Johannesburg South) (Destination) -

ecbrcwd427(31006E12059J10045874)From Uncedo Taxi Rank upper Raglan Rd, then onto N2 onto R67, onto R63 via Fort Beaufort Camble Str taxi rank (drop off & pick up) turn Camble Str, onto R67 to Alice Taxi rank (drop off & pick up) and return through R67 then Camble Str, join R67 via Seymour Taxi Rank (drop off & pick up) and via Whittlesea Taxi rank (drop off & pick up) to Queenstown turn onto N6 via Aliwal North via Boxville via Smithfield via Reddersburg then via Bloemfontein via Kroonstad via Ventersburg to Johannesburg Park Station Taxi Rank (drop off & pick up) and return via the same route.

7.1.1.4. Grahamstown (Origin), Khayelitsha (Khayelitsha) (Destination) - ecbrcwd423(31006E4200P910045870)From Uncedo Taxi rank, upper Raglan Rd down Raglan Rd then straight up Beaufort Str and then turn onto N2 then turn via Motherwell or down Daku Rd taxi rank, Port Elizabeth (drop off & pick up) again up Daku Rd then turn Struandale Rd then turn Ntshekisa Rd then turn Uitenhage Rd then turn right Cape Rd then onto the N2 via Humansdorp to Skosana Taxi rank, Plettenberg Bay (pick up & drop off) via Nelson Str, Knysna to Cradock Str Taxi Rank, George (drop off & pick up) to taxi

rank in Bill Jeffrey Drive, Mosselbay (pick up & drop off) via Riversdale, River Sonderend, via Swellendam, Caledon, Grabouw, Somerset West then to Khayelitsha taxi rank, Cape Town (pick up & drop off) and return via the same route.

- 7.1.1.5. Grahamstown (Origin), Queenstown (Destination) ecbrcwd426(31006E3100HT10045873)From Uncedo taxi rank, upper Raglan Rd, onto N2, onto R67, onto R63 via Fort Beaufort, Camble Str taxi rank (drop off & pick up) and turn Camble Str and onto R67 Alice Taxi rank (drop off & pick up) and return through R67 then Camble Str then onto R67 via Seymour Taxi Rank (drop off & pick up) via Whittlesea Taxi Rank (drop off & pick up) to Victoria Rd Taxi Rank, Queenstown (drop off & pick up) and return via the same route.
- 7.1.1.6. Grahamstown (Origin), Durban Metro (Destination) ecbrcwd424(31006E21004R10045871)From Uncedo Taxi Rank upper Raglan Rd up Raglan Rd then M2 via Peddie Taxi rank (drop off & pick up) via King William's Town Market Square taxi rank (drop off & pick up) via Komga via Butterworth, Grubb Street taxi rank (drop off & pick up) then via Idutywa then to Umtata, Eagle Str taxi rank (drop off & pick up) then to Qumba via Mount Frere, via Mount Ayliff via Kokstad, via Hardin Port Shepstone to Swintin Str taxi rank next to Walmer Hostel, Durban (drop off & pick up) and return via the same route.

25	2) 5 WAY ENTERPRISES (PTY) LTD 201510375107	3) 47 KOEN CRESCENT, CLEARY ESTATE, PORT ELIZABETH, 6059	
 4) not available 6) 	New OL	5) 1 x 6 (Seating) Gazette Number: GGECWD241 (30 Jan 2016)	
7.1.) Proposed List c 7.1.1.) Metered taxi			
ELIZABETH ECBRCWD	I TO POINTS SITUATED WITHIN THE PRO MCAB002(ECECBRCWDMCAB0128722)F LITAN AREA OF PORT ELIZABETH TO PC	N THE NELSON MANDELA METROPOLITAN AREA O DVINCE OF THE EASTERN CAPE AND RETURN ROM POINTS SITUATED WITHIN THE NELSON MAN DINTS SITUATED WITHIN THE PROVINCE OF THE EA	DELA
1) AOECWDLB1161 27	2) 5 WAY ENTERPRISES (PTY) LTD 201510375107	3) 47 KOEN CRESCENT, CLEARY ESTATE, PORT ELIZABETH, 6059	
 4) not available 6) 	New OL	5) 1 x 6 (Seating) Gazette Number: GGECWD241 (30 Jan 2016)	
7.1.) Proposed List c 7.1.1.) Metered taxi			
ELIZABETH ECBRCWD	I TO POINTS SITUATED WITHIN THE PRO MCAB002(ECECBRCWDMCAB0128722)F LITAN AREA OF PORT ELIZABETH TO PO	N THE NELSON MANDELA METROPOLITAN AREA OF DVINCE OF THE EASTERN CAPE AND RETURN ROM POINTS SITUATED WITHIN THE NELSON MAN DINTS SITUATED WITHIN THE PROVINCE OF THE EA	DELA
´30	2) 5 WAY ENTERPRISES (PTY) LTD 201510375107	3) 47 KOEN CRESCENT, CLEARY ESTATE, PORT ELIZABETH, 6059	
 4) not available 6) 	New OL	5) 1 x 4 (Seating) Gazette Number: GGECWD241 (30 Jan 2016)	
7.1.) Proposed List c 7.1.1.) Metered taxi			
ELIZABETH ECBRCWD	I TO POINTS SITUATED WITHIN THE PRO MCAB002(ECECBRCWDMCAB0128722)F LITAN AREA OF PORT ELIZABETH TO PO	N THE NELSON MANDELA METROPOLITAN AREA OF DVINCE OF THE EASTERN CAPE AND RETURN ROM POINTS SITUATED WITHIN THE NELSON MAN DINTS SITUATED WITHIN THE PROVINCE OF THE EA	DELA
1) AOECWDLB1161 55	2) B DU TOIT 5810285222086	3) 18 NEDA CRESCENT, FERNWOOD PARK EXT 2 PORT ELIZABETH, 6059 NORWICH LONG DISTANCE TAXI ASSOCIATION	9,
4) not available	New OL	5) 1 x 15 (Seating)	87

- 6) NORWICH LONG DISTANCE TAXI ASSOCIATION PO BOX Gazette Number: GGECWD241 (30 Jan 2016) 22078, MAIN STREET, PORT ELIZABETH, 6001
- 7.1.) Proposed List of Routes

7.1.1.) Minibus taxi-type service

- 7.1.1.1. Norwich (Nelson Mandela Rural) (Origin), UPE (Urban) (Nelson Mandela Rural) (Destination) ecbrcwd191(3209UM3209UN00045578)From Norwich rank along Strand Str into Humewood Dr into Admirelity Dr into University dr and turn into rank at UPE and return via the same route.
- 7.1.1.2. Norwich (Nelson Mandela Rural) (Origin), Forest Hill (Nelson Mandela Rural) (Destination) ecbrcwd193(3209UM3200CR00045580)From Norwich rank along Strand Street into Walmer Boulevard into Mitchell Str, along Forest Hill Drive until end at bus shelters and return via the same route.
- 7.1.1.3. Norwich (Nelson Mandela Rural) (Origin), UPE (Urban) (Nelson Mandela Rural) (Destination) ecbrcwd192(3209UM3209UN00045579)From Norwich rank along Strand Str into Humewood Dr right on 2nd Avenue, into College Campus into 3rd Avenue, into Erasmus Dr into Admirelity Dr into University Dr turn into rank at UPE and return via the same route.
- 7.1.1.4. Norwich (Nelson Mandela Rural) (Origin), Seaview (Seaview) (Destination) ecbrcwd195(3209UM32001J00045583)From Norwich rank along Strand Str into M9 into Walmer Boulevard into Fifth Ave, into Villiers Rd into Sixth Ave into Main Rd (Walmer) into 17th Ave into Harold Str (Charlo) into Walter Rd into Buffelsfontein Rd (Mount Pleasant) into Seaview Rd into Old Seaview Road Bus shelters and return via the same route.
- 7.1.1.5. Norwich (Nelson Mandela Rural) (Origin), Uitenhage (Destination) ecbrcwd194(3209UM3100L900045581)From Norwich rank along Strand Street into Russell Rd, into Govan Mbeki Ave, Along Commercial Rd, into Uitenhage Rd, into Dyke Rd, into Old Uitenhage Rd, into Constitution rank, Uitenhage and return via the same route.
- 7.1.1.6. Norwich (Nelson Mandela Rural) (Origin), Cape Town CBD (City of Cape Town) (Destination) ecbrcwd200(3209UM4209SS10045590)From Norwich taxi rank into Strand Str into Victoria Quay, into Manchester Str, into Govan Mbeki Ave into Mount Rd, onto the N2 via Kareedouw (pick up & drop off) via Canvada Str bus shelters, Joubertina (pick up & drop off) via Krakeel via Louterwater (pick up & drop off) via Misgund (pick up & drop off) via Haarlem (pick up & drop off) via Avontuur (pick up & drop off) via Uniondale (R62) (pick up & drop off) via De Rust (R339) (pick up & drop off) via Dysselsdorp (N12) via Springbok Avenue Circle, Oudtshoorn (pick up & drop off) via Calitzdorp (R62) via Ladismith via Barrydale via Montagu via Ashton (N15) via Robertson via Worcester (N1) via Paarl to Belhar taxi rank on the corner of Alabama & Hanover Str, Cape Town (pick up & drop off) and return via the same route.
- 7.1.1.7. Norwich (Nelson Mandela Rural) (Origin), Cape Town CBD (City of Cape Town) (Destination) ecbrcwd199(3209UM4209SS10045588)From Norwich Taxi Rank into Strand Str into Victoria Quay, into Manchester Str, into Govan Mbeki Ave into Mount Rd onto the N2, via Humansdorp Taxi Rank (drop off & pick up) via the New Horizons taxi rank, Plettenberg Bay (drop off & pick up) via Knysna Taxi Rank in Nelson Street (drop off & pick up) via Norwich Taxi Rank, St. Marks Square, George (pick up & drop off) via Mossel Bay Taxi rank in Bill Jeffrey Dr (pick up & drop off) to Belhar taxi rank on the corner of Alabama & Hanover Str, Cape Town (pick up & drop off) and return via the same route.
- 7.1.1.8. Norwich (Nelson Mandela Rural) (Origin), Greenacres (Nelson Mandela Rural) (Destination) ecbrcwd197(3209UM3209PF00045585)From Norwich rank along Strand Str into Baakens str into Whites str into Rink str into Cape rd into Hospitaal str into Buckingham str into Mount rd into Cape rd into Greyville str into Rink str to Greenacres taxi rank and return via the same route.
- 7.1.1.9. Norwich (Nelson Mandela Rural) (Origin), Missionvale (Nelson Mandela Rural) (Destination) ecbrcwd196(3209UM32007W00045584)From Norwich rank along Strand Str into Russell Rd into Govan Mbeki Ave into Uitenhage Rd into Commercial Rd into Uitenhage Rd into Dyke Rd into Rottingdean Rd into St. Leonards Rd into Dyke Road into Old Bethelsdorp Rd into Old Uitenhage Rd (Missionvale) to bus shelters at Vista University and return via the same route.
- 7.1.1.1 Norwich (Nelson Mandela Rural) (Origin), Walmer (Nelson Mandela Rural) (Destination) ecbrcwd198(3209UM3200CH00045586)From Norwich rank along Strand Str into Baakens str into Whites str into Rink str into Cape rd into William Moffet rd into Walmer main rd into 6th ave into De Villiers str into 5th ave into Hugh rd into Walmer rd onto M9 into Strand str to Norwich taxi rank.
- 7.1.1.1 Norwich (Nelson Mandela Rural) (Origin), Alicedale (Destination) ecbrcwd209(3209UM31000C10045608)From Norwich Taxi Rank into Strand Str into Victoria Quay into Manchester Str, Into Govan Mbeki Ave onto N2 via Colchester (drop off & pick up) onto N10 via Paterson rank (pick up & drop off) proceed to Alicedale taxi rank (drop off & pick up) and return via the same route.
- 7.1.1.1 Norwich (Nelson Mandela Rural) (Origin), Graaff-Reinet (Destination) ecbrcwd208(3209UM31006B10045606)From Norwich Taxi Rank into Strand Str into Victoria Quay into Manchester Str, Into Govan Mbeki Ave onto N2 North via Colchester via Paterson rank (pick up & drop off)(N10) via Cookhouse station (pick up & drop off) via Francis Str taxi rank, Somerset East (pick up & drop off) via Pearston (pick up & drop off) to taxi rank on corner of Narsing & Snowdrop

- Str, Graaff-Reinet (pick up & drop off) and return via Jansenville, Glenconnor, Uitenhage to Strand Str, Port Elizabeth.
- 7.1.1.1 Norwich (Nelson Mandela Rural) (Origin), Willowmore (Destination) ecbrcwd207(3209UM3100MR10045604)From Norwich Taxi Rank into Strand Str into Victoria Quay into Manchester Str, into Govan Mbeki Ave to Uitenhage Rd via Constitution taxi rank, Uitenhage (pick up & drop off) via Glenconnor via Kleinpoort (R329) via Steytlerville (pick up & drop off) to Dam Str taxi rank, Willowmore (pick up & drop off) and return via the same route.
- 7.1.1.1 Norwich (Nelson Mandela Rural) (Origin), Upington (Destination) ecbrcwd206(3209UM9100LS10045598)From Norwich Taxi Rank into Strand Str into Victoria Quay into Manchester Str, into Govan Mbeki Ave, to Uitenhage Rd into Despatch then via Constitution taxi rank, Uitenhage, via Springbok str, Jansenville (R75)(pick up & drop off), via taxi rank on corner of Narsing & Snowdrop Str, Graaff-Reinet (R63), via Middelburg station(N9) via De Aar station (N10), via Britstown (N10), via Prieska (N10), to Good Hope taxi rank, Upington (pick up & drop off) and return via the same route.
- 7.1.1.1 Norwich (Nelson Mandela Rural) (Origin), East London Taxi City Rank (Destination) ecbrcwd205(3209UM30013F10045596)From Norwich Taxi Rank into Strand Str into Victoria Quay into Manchester Str, into Govan Mbeki Ave, onto N2 north via Colchester, Alexandria, Port Alfred to East London City Taxi Rank (drop off only) and return via the same route.
- 7.1.1.1 Norwich (Nelson Mandela Rural) (Origin), East London Taxi City Rank (Destination) ecbrcwd204(3209UM30013F10045595)From Norwich Taxi Rank into Strand Str into Victoria Quay into Manchester Str, into Govan Mbeki Ave, onto N2 north via Colchester, Grahamstown, Peddie, King William's Town to East London City Taxi Rank (drop off only) and return via the same route.
- 7.1.1.1 Norwich (Nelson Mandela Rural) (Origin), Middelburg EC (Destination) ecbrcwd202(3209UM3100DM10045592)From Norwich Taxi Rank into Strand Str into Victoria Quay into Manchester Str, into Govan Mbeki Ave via Uitenhage Rd to Despatch, Constitution taxi rank, Uitenhage (pick up & drop off), Glenconnor (R75), via Springbok Str, Jansenville (pick up & drop off) via taxi rank on corner of Narsing & Snowdrop Str, Graaff-Reinet (pick up & drop off) onto N9 to Middelburg Station (pick up & drop off) and return via the same route.
- 7.1.1.1 Norwich (Nelson Mandela Rural) (Origin), Aberdeen (Destination) ecbrcwd201(3209UM31000110045591)From Norwich Taxi Rank into Strand Str into Victoria Quay, into Manchester Str, into Govan Mbeki Aven into Commercial Rd into Uitenhage Rd via Constitution taxi rank, Uitenhage (pick up & drop off) via Glenconnor (R75) via Springbok Str, Jansenville (pick up & drop off) via taxi rank on corner of Narsing & Snowdrop Str, Graaff-Reinet (pick up & drop off) via the N9 to Jones Str, Aberdeen (pick up & drop off) and return via the same route.
- 7.1.1.1 Norwich (Nelson Mandela Rural) (Origin), Cradock (Destination) ecbrcwd203(3209UM31003H10045594)From Norwich Taxi Rank into Strand Str into Victoria Quay into Manchester Str, into Govan Mbeki Ave onto N2 via Colchester, via Paterson rank (pick up & drop off), via Cookhouse Station (pick up & drop off) via Norwich Long Distance Taxi Rank, Francis Str, Somerset East (pick up & drop off) to Beeren Str taxi rank, Cradock (pick up & drop off) and return via the same route.

1) AOECWDLB1161 70	2) NE PATALA 5508130748087	, ,	A LOCATION, GRAHAMSTOWN, 6139 /N TAXI ASSOCIATION
not available	New OL	5) 1 x 15 (Seating)	
,	TAXI ASSOCIATION 7 LINK STREET, GRAHAMSTOWN, 6140	Gazette Number:	GGECWD241 (30 Jan 2016)

7.1.) Proposed List of Routes

7.1.1.) Minibus taxi-type service

- 7.1.1.1. Grahamstown (Origin), Grahamstown (Grahamstown) (Destination) ecbrcwd0985(31006E32008300201545)From Queen Street Taxi Rank, join High Street, Elliff Street, via Hoegenoeg, Extension 10 and return on the same route.
- 7.1.1.2. Grahamstown (Origin), Grahamstown (Grahamstown) (Destination) ecbrcwd0986(31006E32008300201546)From Queens Street, join Beaufort Street, Raglan Road via Vukani Location, Kenya, "B" Street, "D" Street, Newtown Extension join Raglan Road and return on the same route.
- 7.1.1.3. Grahamstown (Origin), Durban Taxi Rank (Destination) ecbrcwd0988(31006E20018410205273)From Grahamstown Taxi Rank, Link Street, join Beaufort Street via Raglan Road, join N2 via Peddie, King William's Town, Butterworth, Idutywa, Umtata, Kokstad, Port Sheptone to Durban Taxi Rank (drop off and pick up) and return via the same route.
- 7.1.1.4. Grahamstown (Origin), Alicedale (Destination) ecbrcwd0989(31006E31000C00205274)From Link Street Taxi Rank, Grahamstown join Beaufort Street, join N2 to Nonzwakazi Taxi, Alicedale (drop off and pick up) and return via the same route.
- 7.1.1.5. Grahamstown (Origin), Grahamstown (Destination) ecbrcwd09890(31006E31006E00205287)From Link Street Taxi Rank, Grahamstown, join Beaufort Street and turn to Cradock Road to Riebeeck East Taxi Rank (drop off and pick up) and return via the same route.

7.1.1.6. Grahamstown (Origin), Grahamstown (Destination) - ecbrcwd086(31006E31006E00045447)1. From Queen Str taxi rank into Chapel Str into Beaufort Str and Raglan Rd into Albert Rd into "A" Street into Kenya into "B" Street into "D" Street then into Newtown Extension into Raglan Rd and return via the same route.

From Queen Str taxi rank into Chapel Str into Beaufort Str and Raglan Rd into Albert Rd into Mandela Rd -2. Tantyi, turn into Ncame Str, Joza into Sani Str, Extension 5, 6, 7 and 8, then turn into Vellem Str into Nompondo and return via the same route.

3. From Queen Str taxi rank into Chapel Str into Beaufort Str and Raglan Rd into Albert Rd into "B" Street into "D" Street then into Newtown Extension into Raglan Rd and return via the same route.

- 7.1.1.7. Grahamstown (Origin), Motherwell (Nelson Mandela Rural) (Destination) ecbrcwd087(31006E3200JS10045448)From taxi rank, Link str, Grahamstown into Beaufort str onto N2 freeway via Colchester to Ngxungxu taxi rank, Ngonyama str, Motherwell, Port Elizabeth (pick up & drop off) and return via the same route.
- 7.1.1.8. Grahamstown (Origin), Khayelitsha (Khayelitsha) (Destination) ecbrcwd088(31006E4200P910045449)From taxi rank, Link str, Grahamstown into Beaufort str onto N2 freeway via Colchester via Port Elizabeth via Hankey via Humansdorp via N2 Freeway via Kwanothula taxi rank, Plettenberg Bay (pick up & drop off) via taxi rank into Nielson Str, Knysna (pick up & drop off) via Thembalethu taxi rank, George (pick up & drop off) via Kwanongaba taxi rank, Mossel Bay (pick up & drop off) proceed to Khayelitsha taxi rank, Cape Town (pick up & drop off) and return via the same route.
- 7.1.1.9. Grahamstown (Origin), King Williams Town Taxi Rank (Destination) ecbrcwd089(31006E30012U10045450)From taxi rank, Link str, Grahamstown via Beaufort str via Raglan rd onto N2 freeway via Peddie to King taxi rank, Tyler str, King William's Town (pick up & drop off) and return via the same route.
- Grahamstown (Origin), Cradock (Destination) ecbrcwd090(31006E31003H10045451)From taxi rank, Link str, 7.1.1.1 Grahamstown via Beaufort str into Somerset str via Cradock rd via Bedford taxi rank (pick up & drop off) proceed to Lingelihle taxi rank, Cradock (pick up & drop off) and return via the same route.
- 7.1.1.1 Grahamstown (Origin), Graaff-Reinet (Destination) ecbrcwd091(31006E31006B10045452)From taxi rank, Link str, Grahamstown via Beaufort str into Somerset str via Riebeeck East via Kommadagga, via Cradock via Somerset East taxi rank (pick up & drop off) proceed to Goedhals Square taxi rank, Graaff-Reinet (pick up & drop off) and return via the same route.
- 7.1.1.1 Grahamstown (Origin), Humansdorp (Destination) ecbrcwd092(31006E31008810045454)From taxi rank, Link str, Grahamstown via Beaufort str via Raglan Rd onto N2 freeway via Colchester via Port Elizabeth proceed to Humansdorp taxi rank (pick up & drop off) and return via the same route.
- 7.1.1.1 Grahamstown (Origin), Alice (Destination) ecbrcwd093(31006E31000B10045455)From taxi rank, Link str, Grahamstown via Beaufort str via Raglan Rd onto N2 freeway via Fort Beaufort to Alice taxi rank (pick up & drop off) and return via the same route.
- 7.1.1.1 Grahamstown (Origin), Umtata (Destination) ecbrcwd094(31006E3100LI10045456)From taxi rank, Link str, Grahamstown via Beaufort str via Raglan rd onto N2 freeway via Peddie via King taxi rank, Tyler str, King William's Town (pick up & drop off) via Kei rd via Butterworth via Idutywa proceed to Golden Egg taxi rank, Umtata (pick up & drop off) and return via the same route.
- 7.1.1.1 Grahamstown (Origin), Uitenhage (Destination) ecbrcwd095(31006E3100L910045457)From taxi rank. Link str. Grahamstown via Beaufort str via Raglan rd onto N2 freeway via Colchester via Ngxungxu taxi rank, Ngonyama str, Motherwell, Port Elizabeth (pick up & drop off) proceed to Durban rd taxi rank, Uitenhage (pick up & drop off) and return via the same route.
- 7.1.1.1 Grahamstown (Origin), Johannesburg Taxi Rank (Destination) ecbrcwd096(31006E1000Z310045458)From taxi rank, Link str, Grahamstown via Beaufort str via Raglan rd onto N2 freeway via Fort Beaufort via Seymore via Whittlesea, Queenstown via Jamestown via Aliwal North via Rouxville, via Bloemfontein proceed to Park Station taxi rank, Johannesburg (pick up & drop off) and return via the same route.
- 7.1.1.1 Grahamstown (Origin), Keiskammahoek (Destination) ecbrcwd097(31006E31009D10045459)From taxi rank, Link str, Grahamstown via Beaufort str via Raglan rd onto N2 freeway via Peddie via King William's Town onto the R63 then onto R62 to Keiskamma Hoek taxi rank (pick up & drop off) and return via the same route.
- Grahamstown (Origin), Mdantsane (East London) (Destination) ecbrcwd098(31006E3204IW10045461)From taxi rank, 7.1.1.1 Link str, Grahamstown via Beaufort str via Raglan rd onto N2 freeway via Peddie via King William's Town proceed to Highway taxi rank, Mdantsane, East London (pick up & drop off) and return via the same route.

27

1) AOECWDLB1162 2) Dikela Tours 200817360423 3) 20 NGCANGCA STREET, KWAMAGXAKI, PORT ELIZABETH, 6201

4) not av 6)	vailable	New OL	,	1 x 13 (Seating) azette Number:		an 2016)	
,	oposed List o Educational T						
7.1.1.1.	ECBRÓWDE GREENFIEL	ver Valley Rural (Origin), Addo EDU047(3100KB32006B0013 .DS FARM, HILLSIDE FARM, RT FARM, VAALKRANTZ FAI	37013)FROM THE , GUNTHIA FARM	E RESÍDENTÍAL / /I, WALLACEDAL	AREAS OF SANDFON E FARM, MARAISHO	OP FARM,	
7.1.2.) (Charter servio	ce					
7.1.2.1.	ECBRCWD	dela Metropolitan area (Origin CHART001(3100P03100P000 .ITAN AREA OF PORT ELIZA RN.)128167)FROM F	OINTS SITUATE	D WITHIN THE NELS		
 1) AOE0 69	CWDLB1162	2) NOSOMI CONSTANCE T 5604280746086	TITI 3)	45 CWILI STRE ELIZABETH, 60	ET, NU 5 MOTHERW 01	ELL, PORT	
4) not av	vailable	New OL	,	1 x 6 (Seating) azette Number:	GGECWD241 (30 Ja	an 2016)	
6)			G	azelle Number.	GGECWD241 (30 Ja	an 2010)	
'	oposed List o Charter servio						
7.1.1.1.	ECBRCWD	dela Metropolitan area (Origin CHART001(3100P03100P000 ITAN AREA OF PORT ELIZA RN.)128167)FROM F	OINTS SITUATE	D WITHIN THE NELS		
 1) AOE0 78	CWDLB1162	2) HC BEZUIDENHOUT 560	01285072088 3)	6001 NORWICH	rt, Algoa Park, PORT I LONG DISTANCE T/		
,		2) HC BEZUIDENHOUT 560 New OL	,		LONG DISTANCE T		
78 4) not av 6) NOR 22078	vailable WICH LONG 8, MAIN STR	New OL DISTANCE TAXI ASSOCIAT EET, PORT ELIZABETH, 600	5) ION PO BOX G	6001 NORWICH ASSOCIATION 1 x 15 (Seating)	LONG DISTÂNCE T	AXI	
78 4) not av 6) NOR 22078 7.1.) Pro	vailable WICH LONG	New OL DISTANCE TAXI ASSOCIAT EET, PORT ELIZABETH, 600 f Routes	5) ION PO BOX G	6001 NORWICH ASSOCIATION 1 x 15 (Seating)	LONG DISTÂNCE T	AXI	
78 4) not av 6) NOR\ 22078 7.1.) Pro 7.1.1) I	vailable WICH LONG 8, MAIN STR oposed List o Minibus taxi-t Norwich (Ne ecbrcwd198 into Cape rd	New OL DISTANCE TAXI ASSOCIAT EET, PORT ELIZABETH, 600 f Routes	5) ION PO BOX G 1 Walmer (Nelson From Norwich ran almer main rd into	6001 NORWICH ASSOCIATION 1 x 15 (Seating) azette Number: Mandela Rural) (k along Strand St	I LOÑG DISTANCE T/ GGECWD241 (30 Ja Destination) - r into Baakens str into	AXI an 2016) Whites str into Rink str	
78 4) not av 6) NOR\ 22078 7.1.) Pro 7.1.1.) I 7.1.1.1	vailable WICH LONG 8, MAIN STR oposed List o Minibus taxi-t Norwich (Ne ecbrcwd198 into Cape rd Walmer rd o Norwich (Ne ecbrcwd196 Uitenhage R	New OL DISTANCE TAXI ASSOCIAT EET, PORT ELIZABETH, 600 f Routes ype service Ison Mandela Rural) (Origin), (3209UM3200CH00045586)F into William Moffet rd into Wa	5) ION PO BOX G Ta Walmer (Nelson From Norwich ran almer main rd into vich taxi rank. Missionvale (Nel From Norwich ran tenhage Rd into I	6001 NORWICH ASSOCIATION 1 x 15 (Seating) azette Number: Mandela Rural) (k along Strand St ofth ave into De son Mandela Rur k along Strand St Dyke Rd into Rotti	I LONG DISTANCE T GGECWD241 (30 Ja Destination) - r into Baakens str into Villiers str into 5th ave al) (Destination) - r into Russell Rd into 0 ngdean Rd into St. Lei	AXI an 2016) Whites str into Rink str into Hugh rd into Govan Mbeki Ave into onards Rd into Dyke	
78 4) not av 6) NOR\ 2207{ 7.1.) Pro 7.1.1.) I 7.1.1.1.	vailable WICH LONG 8, MAIN STR oposed List o Minibus taxi-t Norwich (Ne ecbrcwd198 into Cape rd Walmer rd o Norwich (Ne ecbrcwd196 Uitenhage R Road into Ol same route. Norwich (Ne ecbrcwd197 into Cape rd	New OL DISTANCE TAXI ASSOCIAT EET, PORT ELIZABETH, 600 f Routes ype service Ison Mandela Rural) (Origin), (3209UM3200CH00045586)F into William Moffet rd into Wa nto M9 into Strand str to Norw Ison Mandela Rural) (Origin), (3209UM32007W00045584)F d into Commercial Rd into Uit	5) ION PO BOX G 1 Walmer (Nelson From Norwich ran almer main rd into vich taxi rank. Missionvale (Nel From Norwich ran tenhage Rd into I tenhage Rd (Miss Greenacres (Nel rom Norwich ran	6001 NORWICH ASSOCIATION 1 x 15 (Seating) azette Number: Mandela Rural) (k along Strand St o 6th ave into De son Mandela Rur k along Strand St joyke Rd into Rotti ionvale) to bus sh son Mandela Rur c along Strand Str	GGECWD241 (30 Ja GGECWD241 (30 Ja Destination) - r into Baakens str into Villiers str into 5th ave al) (Destination) - r into Russell Rd into C ngdean Rd into St. Lev letters at Vista Univers al) (Destination) -	AXI whites str into Rink str into Hugh rd into Govan Mbeki Ave into onards Rd into Dyke sity and return via the Whites str into Rink str	
78 4) not av 6) NOR 22078 7.1.) Pro 7.1.1.1 7.1.1.1. 7.1.1.2. 7.1.1.2.	vailable WICH LONG 8, MAIN STR oposed List o Minibus taxi-t Norwich (Ne ecbrcwd198 into Cape rd Walmer rd o Norwich (Ne ecbrcwd196 Uitenhage R Road into Ol same route. Norwich (Ne ecbrcwd197 into Cape rd taxi rank and Norwich (Ne ecbrcwd197 into Cape rd taxi rank and Norwich (Ne	New OL DISTANCE TAXI ASSOCIAT EET, PORT ELIZABETH, 600 f Routes ype service Ison Mandela Rural) (Origin), (3209UM3200CH00045586)F into William Moffet rd into Wa nto M9 into Strand str to Norw Ison Mandela Rural) (Origin), (3209UM32007W0045584)F id into Commercial Rd into Uit d Bethelsdorp Rd into Old Uit Ison Mandela Rural) (Origin), (3209UM3209PF00045585)F into Hospitaal str into Bucking	5) ION PO BOX G Malmer (Nelson From Norwich ran almer main rd into vich taxi rank. Missionvale (Nel From Norwich ran tenhage Rd into I tenhage Rd into I tenhage Rd into I tenhage Rd into I tenhage Rd (Miss Greenacres (Nel rom Norwich ran gham str into Mou Cape Town CBE rom Norwich Tax the N2, via Hum k up) via Knysna ck up & drop off) N	6001 NORWICH ASSOCIATION 1 x 15 (Seating) azette Number: Mandela Rural) (k along Strand St 6th ave into De son Mandela Rur k along Strand St yke Rd into Rotti ionvale) to bus st son Mandela Rur k along Strand St yke Rd into Rotti ionvale) to bus st son Mandela Rur k along Strand St unt rd into Cape ro i Rank into Strand ansdorp Taxi Rar Taxi Rank in Nels ia Mossel Bay Ta	GGECWD241 (30 Ja GGECWD241 (30 Ja Destination) - r into Baakens str into Villiers str into 5th ave al) (Destination) - r into Russell Rd into C ngdean Rd into St. Level leiters at Vista Universe al) (Destination) - into Baakens str into 1 d into Greyville str into d into Greyville str into wn) (Destination) - d Str into Victoria Quay ik (drop off & pick up) 1 on Street (drop off & pick up) 1 pixi rank in Bill Jeffrey D	AXI an 2016) Whites str into Rink str into Hugh rd into Govan Mbeki Ave into onards Rd into Dyke sity and return via the Whites str into Rink str Rink str to Greenacres y, into Manchester Str, via the New Horizons bick up) via Norwich Dr (pick up & drop off)	
78 4) not av 6) NOR\ 2207{ 7.1.) Pro 7.1.1.) I 7.1.1.1. 7.1.1.2. 7.1.1.2.	vailable WICH LONG 8, MAIN STR oposed List o Minibus taxi-t Norwich (Ne ecbrcwd198 into Cape rd Walmer rd o Norwich (Ne ecbrcwd196 Uitenhage R Road into Ol same route. Norwich (Ne ecbrcwd197 into Cape rd taxi rank and Norwich (Ne ecbrcwd199 into Govan M taxi rank, PI Taxi Rank, S to Belhar tax route.	New OL DISTANCE TAXI ASSOCIAT EET, PORT ELIZABETH, 600 f Routes ype service Ison Mandela Rural) (Origin), (3209UM3200CH00045586)F into William Moffet rd into Wa nto M9 into Strand str to Norw Ison Mandela Rural) (Origin), (3209UM32007W00045584)F d into Commercial Rd into Uit d Bethelsdorp Rd into Old Uit Ison Mandela Rural) (Origin), (3209UM3209PF00045585)F into Hospitaal str into Bucking d return via the same route. Ison Mandela Rural) (Origin), (3209UM4209SS10045588)F Mbeki Ave into Mount Rd onto ettenberg Bay (drop off & pick St. Marks Square, George (pic	5) ION PO BOX G Malmer (Nelson From Norwich ran almer main rd into vich taxi rank. Missionvale (Nel From Norwich ran tenhage Rd into D tenhage Rd (Miss Greenacres (Nel rom Norwich ran gham str into Mou Cape Town CBD from Norwich ran gham str into Mou Cape Town CBD from Norwich Tax to the N2, via Hum k up) via Knysna k up via Knysna k up drop off) v ma & Hanover Str	6001 NORWICH ASSOCIATION 1 x 15 (Seating) azette Number: Mandela Rural) (k along Strand St ofth ave into De son Mandela Rur k along Strand St Dyke Rd into Rotti ionvale) to bus sh son Mandela Rur k along Strand St unt rd into Cape To i Rank into Strand ansdorp Taxi Rar Taxi Rank in Nels ria Mossel Bay Ta c, Cape Town (pic	GGECWD241 (30 Ja GGECWD241 (30 Ja Destination) - r into Baakens str into /illiers str into 5th ave al) (Destination) - r into Russell Rd into C ngdean Rd into St. Lea leiters at Vista Univers al) (Destination) - into Baakens str into ' d into Greyville str into d into Greyville str into d str into Victoria Quay ik (drop off & pick up) ' on Street (drop off & p ixi rank in Bill Jeffrey E k up & drop off) and re	AXI an 2016) Whites str into Rink str into Hugh rd into Govan Mbeki Ave into onards Rd into Dyke sity and return via the Whites str into Rink str Rink str to Greenacres y, into Manchester Str, via the New Horizons bick up) via Norwich Dr (pick up & drop off)	

ecbrcwd200(3209UM4209SS10045590)From Norwich taxi rank into Strand Str into Victoria Quay, into Manchester Str, into Govan Mbeki Ave into Mount Rd, onto the N2 via Kareedouw (pick up & drop off) via Canvada Str bus shelters, Joubertina (pick up & drop off) via Krakeel via Louterwater (pick up & drop off) via Misgund (pick up & drop off) via Haarlem (pick up & drop off) via Avontuur (pick up & drop off) via Uniondale (R62) (pick up & drop off) via De Rust (R339) (pick up & drop off) via Dysselsdorp (N12) via Springbok Avenue Circle, Oudtshoorn (pick up & drop off) via Calitzdorp (R62) via Ladismith via Barrydale via Montagu via Ashton (N15) via Robertson via Worcester (N1) via Paarl to Belhar taxi rank on the corner of Alabama & Hanover Str, Cape Town (pick up & drop off) and return via the same route.

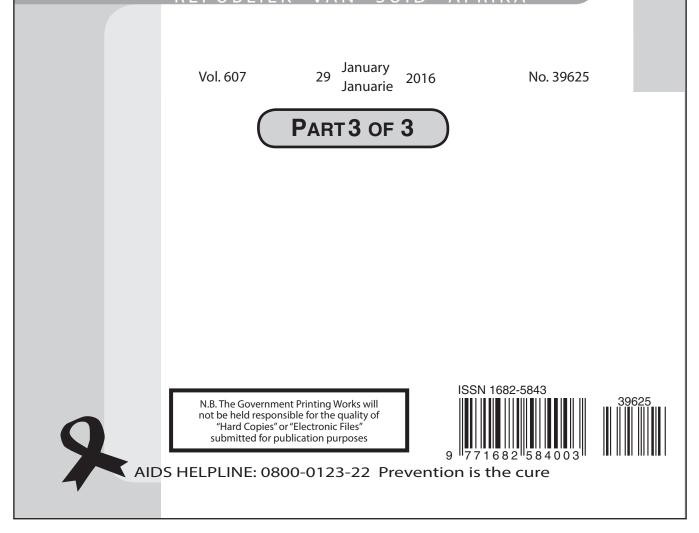
- 7.1.1.6. Norwich (Nelson Mandela Rural) (Origin), Seaview (Seaview) (Destination) ecbrcwd195(3209UM32001J00045583)From Norwich rank along Strand Str into M9 into Walmer Boulevard into Fifth Ave, into Villiers Rd into Sixth Ave into Main Rd (Walmer) into 17th Ave into Harold Str (Charlo) into Walter Rd into Buffelsfontein Rd (Mount Pleasant) into Seaview Rd into Old Seaview Road Bus shelters and return via the same route.
- 7.1.1.7. Norwich (Nelson Mandela Rural) (Origin), UPE (Urban) (Nelson Mandela Rural) (Destination) ecbrcwd191(3209UM3209UN00045578)From Norwich rank along Strand Str into Humewood Dr into Admirelity Dr into University dr and turn into rank at UPE and return via the same route.
- 7.1.1.8. Norwich (Nelson Mandela Rural) (Origin), UPE (Urban) (Nelson Mandela Rural) (Destination) ecbrcwd192(3209UM3209UN00045579)From Norwich rank along Strand Str into Humewood Dr right on 2nd Avenue, into College Campus into 3rd Avenue, into Erasmus Dr into Admirelity Dr into University Dr turn into rank at UPE and return via the same route.
- 7.1.1.9. Norwich (Nelson Mandela Rural) (Origin), Forest Hill (Nelson Mandela Rural) (Destination) ecbrcwd193(3209UM3200CR00045580)From Norwich rank along Strand Street into Walmer Boulevard into Mitchell Str, along Forest Hill Drive until end at bus shelters and return via the same route.
- 7.1.1.1 Norwich (Nelson Mandela Rural) (Origin), Uitenhage (Destination) ecbrcwd194(3209UM3100L900045581)From Norwich rank along Strand Street into Russell Rd, into Govan Mbeki Ave, Along Commercial Rd, into Uitenhage Rd, into Dyke Rd, into Old Uitenhage Rd, into Constitution rank, Uitenhage and return via the same route.
- 7.1.1.1 Norwich (Nelson Mandela Rural) (Origin), Aberdeen (Destination) ecbrcwd201(3209UM31000110045591)From Norwich Taxi Rank into Strand Str into Victoria Quay, into Manchester Str, into Govan Mbeki Aven into Commercial Rd into Uitenhage Rd via Constitution taxi rank, Uitenhage (pick up & drop off) via Glenconnor (R75) via Springbok Str, Jansenville (pick up & drop off) via taxi rank on corner of Narsing & Snowdrop Str, Graaff-Reinet (pick up & drop off) via the N9 to Jones Str, Aberdeen (pick up & drop off) and return via the same route.
- 7.1.1.1 Norwich (Nelson Mandela Rural) (Origin), Cradock (Destination) ecbrcwd203(3209UM31003H10045594)From Norwich Taxi Rank into Strand Str into Victoria Quay into Manchester Str, into Govan Mbeki Ave onto N2 via Colchester, via Paterson rank (pick up & drop off), via Cookhouse Station (pick up & drop off) via Norwich Long Distance Taxi Rank, Francis Str, Somerset East (pick up & drop off) to Beeren Str taxi rank, Cradock (pick up & drop off) and return via the same route.
- 7.1.1.1 Norwich (Nelson Mandela Rural) (Origin), Middelburg EC (Destination) ecbrcwd202(3209UM3100DM10045592)From Norwich Taxi Rank into Strand Str into Victoria Quay into Manchester Str, into Govan Mbeki Ave via Uitenhage Rd to Despatch, Constitution taxi rank, Uitenhage (pick up & drop off), Glenconnor (R75), via Springbok Str, Jansenville (pick up & drop off) via taxi rank on corner of Narsing & Snowdrop Str, Graaff-Reinet (pick up & drop off) onto N9 to Middelburg Station (pick up & drop off) and return via the same route.
- 7.1.1.1 Norwich (Nelson Mandela Rural) (Origin), East London Taxi City Rank (Destination) ecbrcwd204(3209UM30013F10045595)From Norwich Taxi Rank into Strand Str into Victoria Quay into Manchester Str, into Govan Mbeki Ave, onto N2 north via Colchester, Grahamstown, Peddie, King William's Town to East London City Taxi Rank (drop off only) and return via the same route.
- 7.1.1.1 Norwich (Nelson Mandela Rural) (Origin), East London Taxi City Rank (Destination) ecbrcwd205(3209UM30013F10045596)From Norwich Taxi Rank into Strand Str into Victoria Quay into Manchester Str, into Govan Mbeki Ave, onto N2 north via Colchester, Alexandria, Port Alfred to East London City Taxi Rank (drop off only) and return via the same route.
- 7.1.1.1 Norwich (Nelson Mandela Rural) (Origin), Willowmore (Destination) ecbrcwd207(3209UM3100MR10045604)From Norwich Taxi Rank into Strand Str into Victoria Quay into Manchester Str, into Govan Mbeki Ave to Uitenhage Rd via Constitution taxi rank, Uitenhage (pick up & drop off) via Glenconnor via Kleinpoort (R329) via Steytlerville (pick up & drop off) to Dam Str taxi rank, Willowmore (pick up & drop off) and return via the same route.
- 7.1.1.1 Norwich (Nelson Mandela Rural) (Origin), Upington (Destination) ecbrcwd206(3209UM9100LS10045598)From Norwich Taxi Rank into Strand Str into Victoria Quay into Manchester Str, into Govan Mbeki Ave, to Uitenhage Rd into Despatch then via Constitution taxi rank, Uitenhage, via Springbok str, Jansenville (R75)(pick up & drop off), via taxi rank on corner of Narsing & Snowdrop Str, Graaff-Reinet (R63), via Middelburg station(N9) via De Aar station (N10), via Britstown (N10), via Prieska (N10), to Good Hope taxi rank, Upington (pick up & drop off) and return via the same route.

CONTINUES ON PAGE 258 - PART 3

This gazette is also available free online at www.gpwonline.co.za



Government Gazette Staatskoerant REPUBLIC OF SOUTH AFRICA REPUBLIEK VAN SUID AFRICA



- 7.1.1.1 Norwich (Nelson Mandela Rural) (Origin), Graaff-Reinet (Destination) ecbrcwd208(3209UM31006B10045606)From Norwich Taxi Rank into Strand Str into Victoria Quay into Manchester Str, Into Govan Mbeki Ave onto N2 North via Colchester via Paterson rank (pick up & drop off)(N10) via Cookhouse station (pick up & drop off) via Francis Str taxi rank, Somerset East (pick up & drop off) via Pearston (pick up & drop off) to taxi rank on corner of Narsing & Snowdrop Str, Graaff-Reinet (pick up & drop off) and return via Jansenville, Glenconnor, Uitenhage to Strand Str, Port Elizabeth.
- 7.1.1.1 Norwich (Nelson Mandela Rural) (Origin), Alicedale (Destination) ecbrcwd209(3209UM31000C10045608)From Norwich Taxi Rank into Strand Str into Victoria Quay into Manchester Str, Into Govan Mbeki Ave onto N2 via Colchester (drop off & pick up) onto N10 via Paterson rank (pick up & drop off) proceed to Alicedale taxi rank (drop off & pick up) and return via the same route.

1) AOECWDLB1162 80	2) KC Mgcuwe 5709015479083	´ G), Grahamstown, Grahar WWN UNCEDO SERVICI N	,
not available	New OL	5) 1	x 9 (Seating)	
	UNCEDO SERVICE TAXI ASSOCIATION AHAMSTOWN, GRAHAMSTOWN, 6140	Gaze	ette Number	GGECWD241 (30 Ja	n 2016)

7.1.) Proposed List of Routes

7.1.1.) Minibus taxi-type service

- 7.1.1.1. Grahamstown (Origin), Durban Metro (Destination) ecbrcwd424(31006E21004R10045871)From Uncedo Taxi Rank upper Raglan Rd up Raglan Rd then M2 via Peddie Taxi rank (drop off & pick up) via King William's Town Market Square taxi rank (drop off & pick up) via Komga via Butterworth, Grubb Street taxi rank (drop off & pick up) then via Idutywa then to Umtata, Eagle Str taxi rank (drop off & pick up) then to Qumba via Mount Frere, via Mount Ayliff via Kokstad, via Hardin Port Shepstone to Swintin Str taxi rank next to Walmer Hostel, Durban (drop off & pick up) and return via the same route.
- 7.1.1.2. Grahamstown (Origin), Kwazakhele (Nelson Mandela Rural) (Destination) ecbrcwd425(31006E3200DA10045872)From Uncedo taxi rank upper Raglan Rd, down Raglan Rd joining Beaufort Str via Shoprite Local Taxi rank (pick up) up George Str onto N2 via Bathurst Taxi Rank (George Str) (drop off & pick up) via Port Alfred Taxi rank (drop off & pick up) and onto R72 via Kenton on Sea taxi rank (drop off & pick up) then onto R72 then turn left via Ncanara onto N2, then down Daku Rd to Njoli Square taxi rank, Kwazakhele, Port Elizabeth (drop off & pick up) and return via the same route.
- 7.1.1.3. Grahamstown (Origin), Queenstown (Destination) ecbrcwd426(31006E3100HT10045873)From Uncedo taxi rank, upper Raglan Rd, onto N2, onto R67, onto R63 via Fort Beaufort, Camble Str taxi rank (drop off & pick up) and turn Camble Str and onto R67 Alice Taxi rank (drop off & pick up) and return through R67 then Camble Str then onto R67 via Seymour Taxi Rank (drop off & pick up) via Whittlesea Taxi Rank (drop off & pick up) to Victoria Rd Taxi Rank, Queenstown (drop off & pick up) and return via the same route.
- 7.1.1.4. Grahamstown (Origin), Johannesburg Other (Johannesburg South) (Destination) ecbrcwd427(31006E12059J10045874)From Uncedo Taxi Rank upper Raglan Rd, then onto N2 onto R67, onto R63 via Fort Beaufort Camble Str taxi rank (drop off & pick up) turn Camble Str, onto R67 to Alice Taxi rank (drop off & pick up) and return through R67 then Camble Str, join R67 via Seymour Taxi Rank (drop off & pick up) and via Whittlesea Taxi rank (drop off & pick up) to Queenstown turn onto N6 via Aliwal North via Boxville via Smithfield via Reddersburg then via Bloemfontein via Kroonstad via Ventersburg to Johannesburg Park Station Taxi Rank (drop off & pick up) and return via the same route.
- 7.1.1.5. Grahamstown (Origin), Grahamstown (Destination) ecbrcwd422(31006E31006E00045869)1. From Extension 6, 8 and 9 Joza Township taxi ranks via Sonny Str into Vellem Str, Nompondo Str down Mandela Str into Albert Str down Raglan and Beaufort Str into Hill Str or Bathurst Str into High Str into Somerset Str up Cradock Rd to upside Army Base and back down Cradock Rd through Howick Str into Constitution and up Milner Str to Settlers Hospital and back into Bathurst Str into Baufort Str into Raglan Rd up N2 into Ncame Str into Sonny Str to Extension 6, 8 and 9 Joza Township taxi rank.
 - Or

From Extension 6, 8 and 9 Joza Township taxi rank via Sonny Str into Vellem,

Nompondo Str through Mandela and Albert Str into Raglan Road through Beaufort into Hill Str or Bathurst Str into High into Somerset Str via Constitution Str into Milner Str via Settlers Hospital and back up Ilchester down Taunton Rd and back down Templeton Drive into Park Rd into Caldicott into Albany Road into Fitchat Str via Mandela to Joza route and return via the same route.

2. From OK-Checkers taxi rank in High Str via Bathurst or Hill Str down Beaufort Str, Raglan Rd into Albert Str up Mandela Str down Ncame Str to Extension 7, 8 and 9 Joza Township taxi ranks and return via the same route.

3. From Shoprite Taxi rank into Market Str into York Str down Beaufort Str joining Raglan Rd through Mandela Str and Sonny via Extension 5 to Extension 7, 8 and 9 Joza Township taxi rank and return via the same route.

From Shoprite Taxi rank down Market Str into York Str down Beaufort Str – Raglan Road into Albert Str up Victoria Road

to Hlalani Location pass Lombo Str into Mandela Str via Xolani Location and return into "O" Str through Mandela Str to Shoprite Taxi rank and return.

4. From Queen Str Sheltered Taxi rank into Link Str though Beaufort Str and up Raglan Rd through N2 National Road into Ncame Str into Sonny Str via Extension 5 to Extension 6 and return via the same route.

7.1.1.6. Grahamstown (Origin), Khayelitsha (Khayelitsha) (Destination) - ecbrcwd423(31006E4200P910045870)From Uncedo Taxi rank, upper Raglan Rd down Raglan Rd then straight up Beaufort Str and then turn onto N2 then turn via Motherwell or down Daku Rd taxi rank, Port Elizabeth (drop off & pick up) again up Daku Rd then turn Struandale Rd then turn Ntshekisa Rd then turn Uitenhage Rd then turn right Cape Rd then onto the N2 via Humansdorp to Skosana Taxi rank, Plettenberg Bay (pick up & drop off) via Nelson Str, Knysna to Cradock Str Taxi Rank, George (drop off & pick up) to taxi rank in Bill Jeffrey Drive, Mosselbay (pick up & drop off) via Riversdale, River Sonderend, via Swellendam, Caledon, Grabouw, Somerset West then to Khayelitsha taxi rank, Cape Town (pick up & drop off) and return via the same route.

1) AOECWDLB1162 2) M PAUL 7303285180080 98	3) 30 ARMSTRONG STREET, MALABAR, PORT ELIZABETH, 6001 NORTHERN AREAS TAXI ASSOCIATION
4) not available New OL	5) 1 x 15 (Seating)
6) NORTHERN AREAS TAXI ASSOCIATION 64 De Grass	Gazette Number: GGECWD241 (30 Jan 2016)

- b) NORTHERN AREAS TAXTASSOCIATION 64 De Gras street, Bethelsdorp ext 21, Port Elizabeth, 6051
- 7.1.) Proposed List of Routes
- 7.1.1.) Minibus taxi-type service
- 7.1.1.1. Port Elizabeth (Origin), Port Elizabeth (Destination) ecbrcwd308(3100NP3100NP00045723)From Bloemendal Extensions 21, 23, 27, 28, 31, 32 into William Slammert Str into Soudien Rd into Rensburg Str proceed to Stanford Rd, Salt Lake taxi rank, via Windvogel terminus via Baatjies Str to Gelvan Terminus, Kobus Rd into Springbok Str into Beetlestone Rd into Stanford Rd into Ablett Str taxi rank, Korsten then into Highfield Rd into Cottrell Str into Stanford Rd into Harrower Rd into Govan Mbeki Ave into Strand Str taxi rank or

from Harrower Rd into Fettes Rd into Theale Str then into Govan Mbeki ave into Strand Str taxi rank return via the same route

or return via Strand str into Govan Mbeki Ave into Uitenhage Rd in Kempston Rd into Standford Rd.

7.1.1.2. Port Elizabeth (Origin), Port Elizabeth (Destination) - ecbrcwd309(3100NP3100NP00045724)From Kleinskool Main Rd (Café) into Rensburg Str into Soudien Rd into Rensburg Str proceed to Stanford Rd, Salt Lake taxi rank, via Windvogel terminus via Baatjies Str to Gelvan Terminus, Kobus Rd into Springbok Str into Beetlestone Rd into Stanford Rd into Ablett Str taxi rank, Korsten then into Highfield Rd into Cottrell Str into Stanford Rd into Harrower Rd into Govan Mbeki Ave into Strand Str taxi rank or

from Harrower Rd into Fettes Rd into Theale Str then into Govan Mbeki ave into Strand Str taxi rank return via the same route

or return via Strand str into Govan Mbeki Ave into Uitenhage Rd in Kempston Rd into Standford Rd.

7.1.1.3. Port Elizabeth (Origin), Port Elizabeth (Destination) - ecbrcwd310(3100NP3100NP00045725)From Booysens Park Shopping Centre, Booysens Park Dr into Stanford Rd, Salt Lake taxi rank, via Windvogel terminus via Baatjies Str to Gelvan Terminus, Kobus Rd into Springbok Str into Beetlestone Rd into Stanford Rd into Ablett Str taxi rank, Korsten then into Highfield Rd into Cottrell Str into Stanford Rd into Harrower Rd into Govan Mbeki Ave into Strand Str taxi rank or

from Harrower Rd into Fettes Rd into Theale Str then into Govan Mbeki ave into Strand Str taxi rank return via the same route

or return via Strand str into Govan Mbeki Ave into Uitenhage Rd in Kempston Rd into Standford Rd.

7.1.1.4. Port Elizabeth (Origin), Port Elizabeth (Destination) - ecbrcwd311(3100NP3100NP00045726)From Vista University, Old Uitenhage Rd into Bethelsdorp Rd, into Dyke Rd into St Leonards Dr into Rottingdean Str into Ditchling into Chase str into Ablett Str taxi rank, Korsten then into Highfield Rd into Cottrell Str into Stanford Rd into Harrower Rd into Govan Mbeki Ave into Strand Str taxi rank or

from Harrower Rd into Fettes Rd into Theale Str then into Govan Mbeki ave into Strand Str taxi rank return via the same route

or return via Strand str into Govan Mbeki Ave into Uitenhage Rd in Kempston Rd into Standford Rd.

7.1.1.5. Port Elizabeth (Origin), Humansdorp (Destination) - ecbrcwd312(3100NP31008810045727)From Strand Str Taxi Terminus into Govan Mbeki Ave onto the N2 Freeway into Old Cape Rd via Thornhill Railway Station (pick up & drop off), via Block Terminus, Jeffreys Bay (pick up & drop off) and then proceed to Humansdorp Taxi Rank (drop off only) and return via the same route.

return via Thornhill cross the N2 Freeway to Loerie taxi rank (drop off & pick up) and then proceed to Hankey and

Patensie taxi ranks (pick up & drop off) and return via the same route.

1) AOE 03	CWDLB1163	2) Sithembile Aubrey Mpako 60090858420	083) 159 Admiralty w	vay, Summerstrand, Port Elizabeth, 6001
4) not a 6)	vailable	New OL	5) 1 x 4 (Seating) Gazette Number:	GGECWD241 (30 Jan 2016)
,	oposed List o Metered taxi	of Routes		
7.1.1.1.	ELIZABETH ECBRCWD		OVINCE OF THE EA	STERN CAPE AND RETURN
1) AOE 09	CWDLB1163	2) Luyanda Patric Lukhwe 720305574008	ELIZABETH, 60	REET, ROWALLAN PARK, PORT)01 PORT ELIZABETH AND XI ASSOCIATION
6) POR	CORNER HO	New OL H AND DISTRICTS TAXI ASSOCIATION DUSE, MAIN STREET, PORT ELIZABETH,	5) 1 x 15 (Seating) Gazette Number:) GGECWD241 (30 Jan 2016)
,	oposed List o Minibus taxi-			
7.1.1.1.	ecbrcwd021 Commercial Govan Mbe Ave onto Se	e (Nelson Mandela Rural) (Origin), Griffin Str (3209UO320AG900045298)From Njoli Squ I Rd, ki Ave to Griffen Str Taxi Rank and return vi ettlers Freeway into Burman Road into Old G d into Ngesi str into Ntshekisa Rd into Njoli	are, Kwazakhele alo a Holland Str into Go Grahamstown Rd into	ng Njoli Rd into Ntshekisa Str into ovan Mbeki o Ferguson
7.1.1.2.	ecbrcwd022	e (Nelson Mandela Rural) (Origin), Korsten (2(3209UO3200CY00045299)From Njoli Squ Str into Lindsay Rd into Standford Rd into D	are, Kwazakhele alo	ng Njoli Rd into Ntshekisa Str into Chase Str
7.1.1.3.	ecbrcwd024 into Moduka	re (Nelson Mandela Rural) (Origin), DURBA (3209UP332AQQ00045301)From Seyisi So a Str into Ntshekisa Str into Chase Str into K d return via the same route.	quare taxi rank, Kwa	
7.1.1.4.	ecbrcwd026 into Sponde		axi rank, Johnson Ro	nation) - d, Zwide along Johnson Road into Koyana Str ay Rd into Standford Rd into Durban Rd taxi
7.1.1.5.	ecbrcwd039 onto N2 Fre	(Nelson Mandela Rural) (Origin), DURBAN (9(3200JS332AQQ00045316)From NU1 taxi eway into Kempston rd into Durban rd taxi r a str into Ngonyama str to NU6 taxi rank.	rank, Motherwell alo	
7.1.1.6.	ecbrcwd055 Freeway, Na off) to Catho	t Taxi Rank (Port Elizabeth) (Origin), East L 5(320AG931004U10045358)From Griffen St 2 north via Colchester, via Grahamstown, v cart Str taxi rank, King William's Town (pick v ast London (pick up & drop off) and return vi	r taxi rank Holland S ia Beaufort Street ta: up & drop off) procee	tr into Govan Mbeki Avenue onto Settlers
7.1.1.7.	Quarters tax Nanaga via via Umtata I		Str into Ferguson R Town via Komga via umbu (drop off) via N	d into old Grahamstown rd onto N2 via a Butterworth (drop off) via Idutywa (drop off), Mount Frere via Mount Ayliff via Kokstad via

- 7.1.1.8. NGONYAMA (Motherwell) (Origin), Uitenhage (Destination) ecbrcwd059(332KSP3100L900045363)From Ngxungxu taxi rank, NU1, Ngonyama str, Motherwell along Ngoyama str into Maku rd into Addo rd onto M20 onto M6 Despatch rd into Durban rd taxi rank, Uitenhage (pick up & drop off) and return via the same route.
- 1) AOECWDLB1163 2) N I Noveve 4605050638081 31

4) not available New OL

6) Uitenhage and District Taxi Association PO Box 1330, Uitenhage , Uitenhage , 6230

7.1.) Proposed List of Routes

7.1.1.) Minibus taxi-type service

Uitenhage and District Taxi Association 5) 1 x 10 (Seating) Gazette Number: GGECWD241 (30 Jan 2016)

3) 167 MABANDLA ROAD, KwaNobuhle, Uitenhage, 6242

- 7.1.1.1. Uitenhage (Origin), Graaff-Reinet (Destination) ecbrcwd384(3100L931006B10045822)From Durban Str Taxi Rank, Uitenhage into Durban Str into Market Str into Caledon Str into Church Str join Graaff-Reinet Rd onto the R75 via Bricks Field str, Jansenville (pick up & drop off) to Goedhals Square, Graaff-Reinet (pick up & drop off) and return via the same route.
- 7.1.1.2. Uitenhage (Origin), Uitenhage (Destination) ecbrcwd375(3100L93100L900045813)a) From Durban Str Taxi Rank into Durban Str into Magennis Str into MelBrookes Ave cross the bridge into Matanzima Rd into Ponana Tini Rd into Zinto Str cross Pityana Str into Mondile Rd, join Ponana Tini Rd again and return via the same route.

b) From Durban Str Taxi Rank into Durban Str into Magennis Str into MelBrookes Ave cross the bridge into Matanzima Rd into Ponana Tini Rd into Mondile rd into Pilani Ntsiko Rd into Ngeyakhe Str into 1st Ave into Pilani Ntsiko Rd into Lawrence Vingi Rd into Ponana Tini Rd and return via the same route.

c) From Durban Str Taxi Rank into Durban Str into Magennis Str into MelBrookes Ave cross the bridge into Matanzima Rd into Ponana Tini Rd into Mbengo Rd into Pilani Ntsiko Rd into Lawrence Vinqi into Ponana Tini Rd and return via the same route.

d) From Durban Str Taxi Rank into Durban Str into Magennis Str into MelBrooks Ave cross the bridge into Matanzima Rd into Ponana Tini Rd into Mondile str into Makapa Str into Dlala Str into Ponana Tini Rd and return via the same route or

From Makapa Str into Nyanda Str into Nxarane Str cross Pityana Str into Ponana Tini Rd and return to Durban Str Taxi Rank.

- 7.1.1.3. Uitenhage (Origin), Port Elizabeth (Destination) ecbrcwd378(3100L93100NP00045816)From Durban Str Taxi Rank, Uitenhage into Durban Str into Algoa Rd via Despatch join R75 then into Uitenhage Road via Kwamagxaki and Kwadwesi then into Govan Mbeki ave into Holland Str into Strand Str Taxi Rank, Port Elizabeth and return via the same route.
- 7.1.1.4. Uitenhage (Origin), Njoli Square (Nelson Mandela Rural) (Destination) ecbrcwd379(3100L93209UO00045817)From Durban Str Taxi Rank, Uitenhage into Durban Str into Algoa Rd via Despatch, join R75 into Ralo then into Koyana then into Njoli Square taxi rank and return via Daku Rd, Struandale Rd, Koyana Str and join R75 back to Durban Str Taxi Rank, Uitenhage.
- 7.1.1.5. Uitenhage (Origin), Uitenhage (Destination) ecbrcwd376(3100L93100L900045814)a) From Durban Str Taxi Rank into Durban Str into Magennis Rd into MelBrooks Rd into Matanzima Rd into Kama Str into Ngangelizwe into Ndlambe into Potao Str into Tshiwo Str into Phalo Str into Khozi into Hlungulu into Hintsa into Phalo Str into Matanzima Rd into Nkulu Str into Siwasa Str into Siwani into Tyhulu Str into Rayi Str into Relu Str joining Bucwa Str into Kwinana Str into Lindani Cresc then into Mabandla Square and return via the same route.

b) From Durban Str Taxi Rank into Durban Str into Magennis Rd into Melbrooks Rd into Matanzima Rd into Mabandla Rd into Bantom Str cross Bucwa Str then cross Nkohli Str then cross Zolile Nogcazi Str down into Bantom to the end of Tyok's ville, then into Helen Joseph into Philemon Kona into Fundam into Bucwa into Kwinana into Lindani Cresc into Mabandla Square and return via the same route.

- 7.1.1.6. Uitenhage (Origin), Kirkwood (Destination) ecbrcwd377(3100L931009Q10045815)From Durban Str Taxi Rank, Uitenhage into lower Drostdy join Caledon into Church Str then Graaff-Reinet Rd, turn onto R75 to Moses Mabida taxi rank, Kirkwood (pick up & drop off) and return via the same route. Or alternatively via Addo taxi rank.
- 7.1.1.7. Uitenhage (Origin), Uitenhage (Destination) ecbrcwd382(3100L93100L900045820)From Durban Str taxi rank into Caledon Str proceed into Market Str into Birds Str into John Str (pick up and drop off) proceed into Cuyler Str cross bridge to join Rocklands Rd (pick up and drop off) to Rocklands turn into Wide Horizon Rd and to all farms surroundings or proceed straight to Rocklands garage (pick up & drop off), proceed via Thornhill and all surroundings farms and via Fairview (pick up and drop off) proceed to St. Albans (pick up & drop off) and return via the same route.

- 7.1.1.8. Uitenhage (Origin), Umtata (Destination) ecbrcwd383(3100L93100L110045821)From Durban Str Taxi Rank, Uitenhage into Durban Str into Drostdy Rd into Caledon Str to Riebeeck Hoogte into Daniel Pienaar Rd into Addo Rd into Coega Rd join the N2 via Beaufort str taxi rank, Grahamstown (pick up & drop off) via Peddie (pick up & drop off) via Walker str taxi rank, King William's Town (pick up & drop off) via Main str, Bisho (pick up & drop off) via Butterworth via Main str, Komga (pick up & drop off) via Main str, Idutywa (pick up & drop off) straight into Mandela Dr into the taxi rank at York Rd, Umtata (pick up & drop off)and return via the same route.
- 7.1.1.9. Uitenhage (Origin), Uitenhage (Destination) ecbrcwd380(3100L93100L900045818)From Durban Str Taxi rank into Durban Str into Gibon Str into Kamesh Rd then turn into 24th Ave into Maduna Rd into 20th Ave, Tambo Village, then join 24th Ave and return via the same route.
- 7.1.1.1 Uitenhage (Origin), Despatch (Destination) ecbrcwd381(3100L931004700045819)From Durban Str taxi rank proceed into Algoa Rd pass Goodyear and Volkswagen factories pass the bridge and turn into Botha Rd into Main Rd, Despatch proceed across the robot into Azalia Park and turn back into Main Rd, Despatch proceed until turn into Handel Str into Berg Str into Bergsig Str proceed to Daleview pass Resevoir Hills prceed and turn into Lorrie Rd pass Kayamnandi Cemetary into Thobil Busakwe Str down to 4-way stop proceed into Fort Calata Str proceed pass Nomathamsanqa School into Nonthinga Str proceed to J Moroko Str join Busakwe Str into Chief Albert Luthuli Rd into Voortrekker Str into Botha Str proceed into Durban Str to Durban str taxi rank, Uitenhage.

1) AOECWDLB1163 2) MONEYLINE 1275 199801455823 52	3) PO BOX 7751, ROGGEBAAI, 8012			
4) not available New OL6)	5) 1 x 13 (Seating) Gazette Number: GGECWD241 (30 Jan 2016)			
7.1.) Proposed List of Routes				
7.1.1.) Charter service				
	andela Metropolitan area (Destination) - OM POINTS SITUATED WITHIN THE NELSON MANDELA OINTS SITUATED WITHIN THE REPUBLIC OF SOUTH AFRICA			
1) AOECWDLB1163 2) MONEYLINE 1275 199801455823 55	3) PO BOX 7751, ROGGEBAAI, 8012			
4) not available New OL6)	5) 1 x 13 (Seating) Gazette Number: GGECWD241 (30 Jan 2016)			
7.1.) Proposed List of Routes7.1.1.) Charter service				
	andela Metropolitan area (Destination) - OM POINTS SITUATED WITHIN THE NELSON MANDELA POINTS SITUATED WITHIN THE REPUBLIC OF SOUTH AFRICA			
1) AOECWDLB1163 2) MONEYLINE 1275 199801455823 57	3) PO BOX 7751, ROGGEBAAI, 8012			
4) not available New OL6)	5) 1 x 13 (Seating) Gazette Number: GGECWD241 (30 Jan 2016)			
7.1.) Proposed List of Routes7.1.1.) Charter service				
7.1.1.1. Nelson Mandela Metropolitan area (Origin), Nelson Mandela Metropolitan area (Destination) - ECBRCWDCHART001(3100P03100P000128167)FROM POINTS SITUATED WITHIN THE NELSON MANDELA METROPOLITAN AREA OF PORT ELIZABETH TO POINTS SITUATED WITHIN THE REPUBLIC OF SOUTH AFRICA AND RETURN.				
1) AOECWDLB1163 2) LINDSAY, JOY ZIMRI 840531010508 86	3) 2 HELENA COURT, NEWTON STREET, NEWTON PARK, PORT ELIZABETH, 6045 NORWICH LONG DISTANCE TAXI ASSOCIATION			
4) not available New OL	5) 1 x 15 (Seating)			
	97			

- 6) NORWICH LONG DISTANCE TAXI ASSOCIATION PO BOX Gazette Number: GGECWD241 (30 Jan 2016) 22078, MAIN STREET, PORT ELIZABETH, 6001
- 7.1.) Proposed List of Routes

7.1.1.) Minibus taxi-type service

- 7.1.1.1. Norwich (Nelson Mandela Rural) (Origin), UPE (Urban) (Nelson Mandela Rural) (Destination) ecbrcwd191(3209UM3209UN00045578)From Norwich rank along Strand Str into Humewood Dr into Admirelity Dr into University dr and turn into rank at UPE and return via the same route.
- 7.1.1.2. Norwich (Nelson Mandela Rural) (Origin), Uitenhage (Destination) ecbrcwd194(3209UM3100L900045581)From Norwich rank along Strand Street into Russell Rd, into Govan Mbeki Ave, Along Commercial Rd, into Uitenhage Rd, into Dyke Rd, into Old Uitenhage Rd, into Constitution rank, Uitenhage and return via the same route.
- 7.1.1.3. Norwich (Nelson Mandela Rural) (Origin), Seaview (Seaview) (Destination) ecbrcwd195(3209UM32001J00045583)From Norwich rank along Strand Str into M9 into Walmer Boulevard into Fifth Ave, into Villiers Rd into Sixth Ave into Main Rd (Walmer) into 17th Ave into Harold Str (Charlo) into Walter Rd into Buffelsfontein Rd (Mount Pleasant) into Seaview Rd into Old Seaview Road Bus shelters and return via the same route.
- 7.1.1.4. Norwich (Nelson Mandela Rural) (Origin), UPE (Urban) (Nelson Mandela Rural) (Destination) ecbrcwd192(3209UM3209UN00045579)From Norwich rank along Strand Str into Humewood Dr right on 2nd Avenue, into College Campus into 3rd Avenue, into Erasmus Dr into Admirelity Dr into University Dr turn into rank at UPE and return via the same route.
- 7.1.1.5. Norwich (Nelson Mandela Rural) (Origin), Forest Hill (Nelson Mandela Rural) (Destination) ecbrcwd193(3209UM3200CR00045580)From Norwich rank along Strand Street into Walmer Boulevard into Mitchell Str, along Forest Hill Drive until end at bus shelters and return via the same route.
- 7.1.1.6. Norwich (Nelson Mandela Rural) (Origin), Cape Town CBD (City of Cape Town) (Destination) ecbrcwd200(3209UM4209SS10045590)From Norwich taxi rank into Strand Str into Victoria Quay, into Manchester Str, into Govan Mbeki Ave into Mount Rd, onto the N2 via Kareedouw (pick up & drop off) via Canvada Str bus shelters, Joubertina (pick up & drop off) via Krakeel via Louterwater (pick up & drop off) via Misgund (pick up & drop off) via Haarlem (pick up & drop off) via Avontuur (pick up & drop off) via Uniondale (R62) (pick up & drop off) via De Rust (R339) (pick up & drop off) via Dysselsdorp (N12) via Springbok Avenue Circle, Oudtshoorn (pick up & drop off) via Calitzdorp (R62) via Ladismith via Barrydale via Montagu via Ashton (N15) via Robertson via Worcester (N1) via Paarl to Belhar taxi rank on the corner of Alabama & Hanover Str, Cape Town (pick up & drop off) and return via the same route.
- 7.1.1.7. Norwich (Nelson Mandela Rural) (Origin), Aberdeen (Destination) ecbrcwd201(3209UM31000110045591)From Norwich Taxi Rank into Strand Str into Victoria Quay, into Manchester Str, into Govan Mbeki Aven into Commercial Rd into Uitenhage Rd via Constitution taxi rank, Uitenhage (pick up & drop off) via Glenconnor (R75) via Springbok Str, Jansenville (pick up & drop off) via taxi rank on corner of Narsing & Snowdrop Str, Graaff-Reinet (pick up & drop off) via the N9 to Jones Str, Aberdeen (pick up & drop off) and return via the same route.
- 7.1.1.8. Norwich (Nelson Mandela Rural) (Origin), Missionvale (Nelson Mandela Rural) (Destination) ecbrcwd196(3209UM32007W00045584)From Norwich rank along Strand Str into Russell Rd into Govan Mbeki Ave into Uitenhage Rd into Commercial Rd into Uitenhage Rd into Dyke Rd into Rottingdean Rd into St. Leonards Rd into Dyke Road into Old Bethelsdorp Rd into Old Uitenhage Rd (Missionvale) to bus shelters at Vista University and return via the same route.
- 7.1.1.9. Norwich (Nelson Mandela Rural) (Origin), Greenacres (Nelson Mandela Rural) (Destination) ecbrcwd197(3209UM3209PF00045585)From Norwich rank along Strand Str into Baakens str into Whites str into Rink str into Cape rd into Hospitaal str into Buckingham str into Mount rd into Cape rd into Greyville str into Rink str to Greenacres taxi rank and return via the same route.
- 7.1.1.1 Norwich (Nelson Mandela Rural) (Origin), Walmer (Nelson Mandela Rural) (Destination) ecbrcwd198(3209UM3200CH00045586)From Norwich rank along Strand Str into Baakens str into Whites str into Rink str into Cape rd into William Moffet rd into Walmer main rd into 6th ave into De Villiers str into 5th ave into Hugh rd into Walmer rd onto M9 into Strand str to Norwich taxi rank.
- 7.1.1.1 Norwich (Nelson Mandela Rural) (Origin), Cape Town CBD (City of Cape Town) (Destination) ecbrcwd199(3209UM4209SS10045588)From Norwich Taxi Rank into Strand Str into Victoria Quay, into Manchester Str, into Govan Mbeki Ave into Mount Rd onto the N2, via Humansdorp Taxi Rank (drop off & pick up) via the New Horizons taxi rank, Plettenberg Bay (drop off & pick up) via Knysna Taxi Rank in Nelson Street (drop off & pick up) via Norwich Taxi Rank, St. Marks Square, George (pick up & drop off) via Mossel Bay Taxi rank in Bill Jeffrey Dr (pick up & drop off) to Belhar taxi rank on the corner of Alabama & Hanover Str, Cape Town (pick up & drop off) and return via the same route.
- 7.1.1.1 Norwich (Nelson Mandela Rural) (Origin), Alicedale (Destination) ecbrcwd209(3209UM31000C10045608)From Norwich Taxi Rank into Strand Str into Victoria Quay into Manchester Str, Into Govan Mbeki Ave onto N2 via Colchester (drop off & pick up) onto N10 via Paterson rank (pick up & drop off) proceed to Alicedale taxi rank (drop off & pick up) and return

via the same route.

- 7.1.1.1 Norwich (Nelson Mandela Rural) (Origin), Graaff-Reinet (Destination) ecbrcwd208(3209UM31006B10045606)From Norwich Taxi Rank into Strand Str into Victoria Quay into Manchester Str. Into Govan Mbeki Ave onto N2 North via Colchester via Paterson rank (pick up & drop off)(N10) via Cookhouse station (pick up & drop off) via Francis Str taxi rank, Somerset East (pick up & drop off) via Pearston (pick up & drop off) to taxi rank on corner of Narsing & Snowdrop Str, Graaff-Reinet (pick up & drop off) and return via Jansenville, Glenconnor, Uitenhage to Strand Str, Port Elizabeth.
- 7.1.1.1 Norwich (Nelson Mandela Rural) (Origin), Upington (Destination) ecbrcwd206(3209UM9100LS10045598)From Norwich Taxi Rank into Strand Str into Victoria Quay into Manchester Str, into Govan Mbeki Ave, to Uitenhage Rd into Despatch then via Constitution taxi rank, Uitenhage, via Springbok str, Jansenville (R75)(pick up & drop off), via taxi rank on corner of Narsing & Snowdrop Str, Graaff-Reinet (R63), via Middelburg station(N9) via De Aar station (N10), via Britstown (N10), via Prieska (N10), to Good Hope taxi rank, Upington (pick up & drop off) and return via the same route.
- 7.1.1.1 Norwich (Nelson Mandela Rural) (Origin), Willowmore (Destination) ecbrcwd207(3209UM3100MR10045604)From Norwich Taxi Rank into Strand Str into Victoria Quay into Manchester Str, into Govan Mbeki Ave to Uitenhage Rd via Constitution taxi rank, Uitenhage (pick up & drop off) via Glenconnor via Kleinpoort (R329) via Steytlerville (pick up & drop off) to Dam Str taxi rank, Willowmore (pick up & drop off) and return via the same route.
- 7.1.1.1 Norwich (Nelson Mandela Rural) (Origin), East London Taxi City Rank (Destination) ecbrcwd204(3209UM30013F10045595)From Norwich Taxi Rank into Strand Str into Victoria Quay into Manchester Str. into Govan Mbeki Ave, onto N2 north via Colchester, Grahamstown, Peddie, King William's Town to East London City Taxi Rank (drop off only) and return via the same route.
- 7.1.1.1 Norwich (Nelson Mandela Rural) (Origin), East London Taxi City Rank (Destination) ecbrcwd205(3209UM30013F10045596)From Norwich Taxi Rank into Strand Str into Victoria Quay into Manchester Str, into Govan Nbeki Ave, onto N2 north via Colchester, Alexandria, Port Alfred to East London City Taxi Rank (drop off only) and return via the same route.
- 7.1.1.1 Norwich (Nelson Mandela Rural) (Origin), Middelburg EC (Destination) ecbrcwd202(3209UM3100DM10045592)From Norwich Taxi Rank into Strand Str into Victoria Quay into Manchester Str, into Govan Mbeki Ave via Uitenhage Rd to Despatch, Constitution taxi rank, Uitenhage (pick up & drop off), Glenconnor (R75), via Springbok Str, Jansenville (pick up & drop off) via taxi rank on corner of Narsing & Snowdrop Str, Graaff-Reinet (pick up & drop off) onto N9 to Middelburg Station (pick up & drop off) and return via the same route.
- 7.1.1.1 Norwich (Nelson Mandela Rural) (Origin), Cradock (Destination) ecbrcwd203(3209UM31003H10045594)From Norwich Taxi Rank into Strand Str into Victoria Quay into Manchester Str, into Govan Mbeki Ave onto N2 via Colchester, via Paterson rank (pick up & drop off), via Cookhouse Station (pick up & drop off) via Norwich Long Distance Taxi Rank, Francis Str, Somerset East (pick up & drop off) to Beeren Str taxi rank, Cradock (pick up & drop off) and return via the same route.

1) AOECWDLB1163	2) KIRAVISTA (PTY)LTD 201409659907	3) PO BOX 313, HUMANSDORP, 6300
98		
not available	New OL	5) 1 x 21 (Seating)

4) not available New OI

6)

7.1.) Proposed List of Routes

7.1.1.) Charter service

7.1.1.1. Humansdorp (Origin), Humansdorp (Destination) - ECBRCWDCHART015(31008831008800128188)FROM POINTS SITUATED WITHIN THE KOUGA MUNICIPAL ÁREA OF HUMANSDORP TO POINTS SITUATED WITHIN THE REPUBLIC OF SOUTH AFRICA AND RETURN.

1) AOECWDLB1164	2) Xola, Cherrington Nomadwayi
32	5811255857083
4) LECWDLB11815	Additional Authority
6) Uitenhage and Dis	trict Taxi Association PO Box 1330,

- 3) 15 Mboya Street, Langa Location, UITENHAGE, 6229 Uitenhage and District Taxi Association
- 5) 1 x 13 (Seating)
- Gazette Number: GGECWD241 (30 Jan 2016)

Gazette Number: GGECWD241 (30 Jan 2016)

Uitenhage, Uitenhage, 6230 7.1.) Proposed List of Routes

7.1.1.) Minibus taxi-type service

7.1.1.1. Uitenhage (Origin), Uitenhage (Destination) - ecbrcwd375(3100L93100L900045813)a) From Durban Str Taxi Rank into Durban Str into Magennis Str into MelBrookes Ave cross the bridge into Matanzima Rd into Ponana Tini Rd into Zinto Str cross Pityana Str into Mondile Rd, join Ponana Tini Rd again and return via the same route.

b) From Durban Str Taxi Rank into Durban Str into Magennis Str into MelBrookes Ave cross the bridge into Matanzima Rd into Ponana Tini Rd into Mondile rd into Pilani Ntsiko Rd into Ngeyakhe Str into 1st Ave into Pilani Ntsiko Rd into Lawrence Vinqi Rd into Ponana Tini Rd and return via the same route.

c) From Durban Str Taxi Rank into Durban Str into Magennis Str into MelBrookes Ave cross the bridge into Matanzima Rd into Ponana Tini Rd into Mbengo Rd into Pilani Ntsiko Rd into Lawrence Vinqi into Ponana Tini Rd and return via the same route.

d) From Durban Str Taxi Rank into Durban Str into Magennis Str into MelBrooks Ave cross the bridge into Matanzima Rd into Ponana Tini Rd into Mondile str into Makapa Str into Dlala Str into Ponana Tini Rd and return via the same route or

From Makapa Str into Nyanda Str into Nxarane Str cross Pityana Str into Ponana Tini Rd and return to Durban Str Taxi Rank.

7.1.1.2. Uitenhage (Origin), Uitenhage (Destination) - ecbrcwd376(3100L93100L900045814)a) From Durban Str Taxi Rank into Durban Str into Magennis Rd into MelBrooks Rd into Matanzima Rd into Kama Str into Ngangelizwe into Ndlambe into Potao Str into Tshiwo Str into Phalo Str into Khozi into Hlungulu into Hintsa into Phalo Str into Matanzima Rd into Nkulu Str into Siwasa Str into Siwani into Tyhulu Str into Rayi Str into Relu Str joining Bucwa Str into Kwinana Str into Lindani Cresc then into Mabandla Square and return via the same route.

b) From Durban Str Taxi Rank into Durban Str into Magennis Rd into Melbrooks Rd into Matanzima Rd into Mabandla Rd into Bantom Str cross Bucwa Str then cross Nkohli Str then cross Zolile Nogcazi Str down into Bantom to the end of Tyok's ville, then into Helen Joseph into Philemon Kona into Fundam into Bucwa into Kwinana into Lindani Cresc into Mabandla Square and return via the same route.

- 7.1.1.3. Uitenhage (Origin), Despatch (Destination) ecbrcwd381(3100L931004700045819)From Durban Str taxi rank proceed into Algoa Rd pass Goodyear and Volkswagen factories pass the bridge and turn into Botha Rd into Main Rd, Despatch proceed across the robot into Azalia Park and turn back into Main Rd, Despatch proceed until turn into Handel Str into Berg Str into Bergsig Str proceed to Daleview pass Resevoir Hills prceed and turn into Lorrie Rd pass Kayamnandi Cemetary into Thobil Busakwe Str down to 4-way stop proceed into Fort Calata Str proceed pass Nomathamsanqa School into Nonthinga Str proceed to J Moroko Str join Busakwe Str into Chief Albert Luthuli Rd into Voortrekker Str into Botha Str proceed into Durban Str to Durban str taxi rank, Uitenhage.
- 7.1.1.4. Uitenhage (Origin), Umtata (Destination) ecbrcwd383(3100L93100L110045821)From Durban Str Taxi Rank, Uitenhage into Durban Str into Drostdy Rd into Caledon Str to Riebeeck Hoogte into Daniel Pienaar Rd into Addo Rd into Coega Rd join the N2 via Beaufort str taxi rank, Grahamstown (pick up & drop off) via Peddie (pick up & drop off) via Walker str taxi rank, King William's Town (pick up & drop off) via Main str, Bisho (pick up & drop off) via Butterworth via Main str, Komga (pick up & drop off) via Main str, Idutywa (pick up & drop off) straight into Mandela Dr into the taxi rank at York Rd, Umtata (pick up & drop off)and return via the same route.
- 7.1.1.5. Uitenhage (Origin), Uitenhage (Destination) ecbrcwd382(3100L93100L900045820)From Durban Str taxi rank into Caledon Str proceed into Market Str into Birds Str into John Str (pick up and drop off) proceed into Cuyler Str cross bridge to join Rocklands Rd (pick up and drop off) to Rocklands turn into Wide Horizon Rd and to all farms surroundings or proceed straight to Rocklands garage (pick up & drop off), proceed via Thornhill and all surroundings farms and via Fairview (pick up and drop off) proceed to St. Albans (pick up & drop off) and return via the same route.
- 7.1.1.6. Uitenhage (Origin), Kirkwood (Destination) ecbrcwd377(3100L931009Q10045815)From Durban Str Taxi Rank, Uitenhage into lower Drostdy join Caledon into Church Str then Graaff-Reinet Rd, turn onto R75 to Moses Mabida taxi rank, Kirkwood (pick up & drop off) and return via the same route. Or alternatively via Addo taxi rank.
- 7.1.1.7. Uitenhage (Origin), Njoli Square (Nelson Mandela Rural) (Destination) ecbrcwd379(3100L93209UO00045817)From Durban Str Taxi Rank, Uitenhage into Durban Str into Algoa Rd via Despatch, join R75 into Ralo then into Koyana then into Njoli Square taxi rank and return via Daku Rd, Struandale Rd, Koyana Str and join R75 back to Durban Str Taxi Rank, Uitenhage.
- 7.1.1.8. Uitenhage (Origin), Port Elizabeth (Destination) ecbrcwd378(3100L93100NP00045816)From Durban Str Taxi Rank, Uitenhage into Durban Str into Algoa Rd via Despatch join R75 then into Uitenhage Road via Kwamagxaki and Kwadwesi then into Govan Mbeki ave into Holland Str into Strand Str Taxi Rank, Port Elizabeth and return via the same route.
- 7.1.1.9. Uitenhage (Origin), Uitenhage (Destination) ecbrcwd380(3100L93100L900045818)From Durban Str Taxi rank into Durban Str into Gibon Str into Kamesh Rd then turn into 24th Ave into Maduna Rd into 20th Ave, Tambo Village, then join 24th Ave and return via the same route.
- 7.1.1.1 Uitenhage (Origin), Graaff-Reinet (Destination) ecbrcwd384(3100L931006B10045822)From Durban Str Taxi Rank, Uitenhage into Durban Str into Market Str into Caledon Str into Church Str join Graaff-Reinet Rd onto the R75 via Bricks Field str, Jansenville (pick up & drop off) to Goedhals Square, Graaff-Reinet (pick up & drop off) and return via the same route.

7.2.) Current List of Routes

7.2.1.) Minibus taxi-type service

7.2.1.1. Uitenhage (Origin), Uitenhage (Destination) - ecbrcwd375(3100L93100L900045813)a) From Durban Str Taxi Rank into Durban Str into Magennis Str into MelBrookes Ave cross the bridge into Matanzima Rd into Ponana Tini Rd into Zinto Str cross Pityana Str into Mondile Rd, join Ponana Tini Rd again and return via the same route.

b) From Durban Str Taxi Rank into Durban Str into Magennis Str into MelBrookes Ave cross the bridge into Matanzima Rd into Ponana Tini Rd into Mondile rd into Pilani Ntsiko Rd into Ngeyakhe Str into 1st Ave into Pilani Ntsiko Rd into Lawrence Vinqi Rd into Ponana Tini Rd and return via the same route.

c) From Durban Str Taxi Rank into Durban Str into Magennis Str into MelBrookes Ave cross the bridge into Matanzima Rd into Ponana Tini Rd into Mbengo Rd into Pilani Ntsiko Rd into Lawrence Vinqi into Ponana Tini Rd and return via the same route.

d) From Durban Str Taxi Rank into Durban Str into Magennis Str into MelBrooks Ave cross the bridge into Matanzima Rd into Ponana Tini Rd into Mondile str into Makapa Str into Dlala Str into Ponana Tini Rd and return via the same route or

From Makapa Str into Nyanda Str into Nxarane Str cross Pityana Str into Ponana Tini Rd and return to Durban Str Taxi Rank.

7.2.1.2. Uitenhage (Origin), Uitenhage (Destination) - ecbrcwd376(3100L93100L900045814)a) From Durban Str Taxi Rank into Durban Str into Magennis Rd into MelBrooks Rd into Matanzima Rd into Kama Str into Ngangelizwe into Ndlambe into Potao Str into Tshiwo Str into Phalo Str into Khozi into Hlungulu into Hintsa into Phalo Str into Matanzima Rd into Nkulu Str into Siwasa Str into Siwani into Tyhulu Str into Rayi Str into Relu Str joining Bucwa Str into Kwinana Str into Lindani Cresc then into Mabandla Square and return via the same route.

b) From Durban Str Taxi Rank into Durban Str into Magennis Rd into Melbrooks Rd into Matanzima Rd into Mabandla Rd into Bantom Str cross Bucwa Str then cross Nkohli Str then cross Zolile Nogcazi Str down into Bantom to the end of Tyok's ville, then into Helen Joseph into Philemon Kona into Fundam into Bucwa into Kwinana into Lindani Cresc into Mabandla Square and return via the same route.

- 7.2.1.3. Uitenhage (Origin), Kirkwood (Destination) ecbrcwd377(3100L931009Q10045815)From Durban Str Taxi Rank, Uitenhage into lower Drostdy join Caledon into Church Str then Graaff-Reinet Rd, turn onto R75 to Moses Mabida taxi rank, Kirkwood (pick up & drop off) and return via the same route. Or alternatively via Addo taxi rank.
- 7.2.1.4. Uitenhage (Origin), Port Elizabeth (Destination) ecbrcwd378(3100L93100NP00045816)From Durban Str Taxi Rank, Uitenhage into Durban Str into Algoa Rd via Despatch join R75 then into Uitenhage Road via Kwamagxaki and Kwadwesi then into Govan Mbeki ave into Holland Str into Strand Str Taxi Rank, Port Elizabeth and return via the same route.
- 7.2.1.5. Uitenhage (Origin), Njoli Square (Nelson Mandela Rural) (Destination) ecbrcwd379(3100L93209UO00045817)From Durban Str Taxi Rank, Uitenhage into Durban Str into Algoa Rd via Despatch, join R75 into Ralo then into Koyana then into Njoli Square taxi rank and return via Daku Rd, Struandale Rd, Koyana Str and join R75 back to Durban Str Taxi Rank, Uitenhage.
- 7.2.1.6. Uitenhage (Origin), Uitenhage (Destination) ecbrcwd380(3100L93100L900045818)From Durban Str Taxi rank into Durban Str into Gibon Str into Kamesh Rd then turn into 24th Ave into Maduna Rd into 20th Ave, Tambo Village, then join 24th Ave and return via the same route.
- 7.2.1.7. Uitenhage (Origin), Despatch (Destination) ecbrcwd381(3100L931004700045819)From Durban Str taxi rank proceed into Algoa Rd pass Goodyear and Volkswagen factories pass the bridge and turn into Botha Rd into Main Rd, Despatch proceed across the robot into Azalia Park and turn back into Main Rd, Despatch proceed until turn into Handel Str into Berg Str into Bergsig Str proceed to Daleview pass Resevoir Hills prceed and turn into Lorrie Rd pass Kayamnandi Cemetary into Thobil Busakwe Str down to 4-way stop proceed into Fort Calata Str proceed pass Nomathamsanqa School into Nonthinga Str proceed to J Moroko Str join Busakwe Str into Chief Albert Luthuli Rd into Voortrekker Str into Botha Str proceed into Durban Str to Durban str taxi rank, Uitenhage.
- 7.2.1.8. Uitenhage (Origin), Umtata (Destination) ecbrcwd383(3100L93100L110045821)From Durban Str Taxi Rank, Uitenhage into Durban Str into Drostdy Rd into Caledon Str to Riebeeck Hoogte into Daniel Pienaar Rd into Addo Rd into Coega Rd join the N2 via Beaufort str taxi rank, Grahamstown (pick up & drop off) via Peddie (pick up & drop off) via Walker str taxi rank, King William's Town (pick up & drop off) via Main str, Bisho (pick up & drop off) via Butterworth via Main str, Komga (pick up & drop off) via Main str, Idutywa (pick up & drop off) straight into Mandela Dr into the taxi rank at York Rd, Umtata (pick up & drop off)and return via the same route.
- 7.2.1.9. Uitenhage (Origin), Graaff-Reinet (Destination) ecbrcwd384(3100L931006B10045822)From Durban Str Taxi Rank, Uitenhage into Durban Str into Market Str into Caledon Str into Church Str join Graaff-Reinet Rd onto the R75 via Bricks

Field str, Jansenville (pick up & drop off) to Goedhals Square, Graaff-Reinet (pick up & drop off) and return via the same route.

3) 14 Muscovy Drive, Mountain Veiw, Uitenhage, 6229

Gazette Number: GGECWD241 (30 Jan 2016)

Uitenhage Taxi Association

5) 1 x 15 (Seating)

- 1) AOECWDLB1164 2) Nigel Clint Daniels 8305185247082 71
- 4) not available New OL
- 6) Uitenhage Taxi Association 24 Stormvoel Street, Mountain View, Mountain View, 6241

7.1.) Proposed List of Routes

- 7.1.1.) Minibus taxi-type service
- 7.1.1.1. Uitenhage (Origin), Uitenhage (Destination) ecbrcwd391(3100L93100L900045830)From Johan Cronje Taxi Rank, Johan Cronje Str into Rich Str into Market Str into Caledon Str into 24th Ave into Seagull Dr into Aasvoel Str into Heron Dr into Falcon Str into Lovebird Str into Acasia Str into Kwevoel Str into Osprey Str into Lanner Str into Warbler Str into Hadedah Str into Grasvoel Str into Kamesh Rd into Caledon Str into Bird Str into Johan Cronje taxi rank.
- 7.1.1.2. Uitenhage (Origin), Uitenhage (Destination) ecbrcwd392(3100L93100L900045831)From Johan Cronje taxi rank, Johan Cronje Str into Rich Str into Market Str into Caledon Str into Kamesh Rd into Acasia Str into Chestnut Str into Bloekom Str into Carl Vianncy Str into Van Rooyen Str into Dower Str into Gibbon Str into Durban Rd into Bird Str into Johan Cronje taxi rank.
- 7.1.1.3. Uitenhage (Origin), Uitenhage (Destination) ecbrcwd395(3100L93100L900045835)From Johan Cronje taxi rank into Rich Str into Market Str into Caledon Str into Kamesh Rd into Mountain Dr into Rooibok Str into Tuna Str into Barracuda Str into Lovebird Str into Pappegaai Str into Muscony Str into Patrys Str into Starling Dr into Acasia Dr into Kamesh Rd into Caledon Str into Bird Str into Johan Cronje taxi rank.
- 7.1.1.4. Uitenhage (Origin), Uitenhage (Destination) ecbrcwd396(3100L93100L900045837)From Johan Cronje taxi rank into Johan Cronje Str into Rich Str into Market Str into Caledon Str into Graaff Reinet Rd into Van der Stel Str into Daniel Pienaar Str (Daniel Pienaar School) and return via the same route.
- 7.1.1.5. Uitenhage (Origin), Uitenhage (Destination) ecbrcwd393(3100L93100L900045833)From Johan Cronje taxi rank, Johan Cronje Str into Rich Str into Constitution Rd into Still Rd into Bubbs Ave to Uitenhage Station into Still Rd into Algoa Rd to Goodyear proceed to Volkswagen in Algoa Rd and back into Durban Rd into Market Str into Rich Str and return to Johan Cronje taxi rank.
- 7.1.1.6. Uitenhage (Origin), Uitenhage (Destination) ecbrcwd397(3100L93100L900045840)From Johan Cronje taxi rank into Johan Cronje Str into Rich Str into Market Str into Caledon Str into Kamesh Str into Caledon Str into Kamesh Rd into Tarpon Cresc into Tuna Dr into Lapland and return via the same route.
- 7.1.1.7. Uitenhage (Origin), Norwich (Nelson Mandela Rural) (Destination) ecbrcwd398(3100L93209UM00045841)From Johan Cronje taxi rank into Johan Cronje Str into Rich Str into Market Str into Durban Rd into Algoa Rd into Old Uitenhage Rd via Sansuzi, via Kleinskool, via Missionvale into Old Bethelsdorp Rd into Dyke Rd into St. Leonard Str into Rottingdean Str into Dyke Rd into Uitenhage Rd into Commercial Rd into Uitenhage Rd into Govan Mbeki Ave into Victoria Quay into Strand Str to Norwich taxi rank, Port Elizabeth (drop off & pick up) and return via the same route.
- 7.1.1.8. Uitenhage (Origin), Norwich (Nelson Mandela Rural) (Destination) ecbrcwd399(3100L93209UM00045842)From Johan Cronje taxi rank into Baird str into Durban rd into Old Port Elizabeth/Uitenhage rd into Nooitgedacht into Standford rd to Saltlake taxi rank (drop off & pick up), back into Standford rd into Cotrell str into Durban rd to Westa taxi rank (drop off & pick up) into Kempston rd into Fettes rd into Harrower rd into Mount rd over freeway into Strand str to Norwich taxi rank, Port Elizabeth (drop off & pick up) and return via the same route.
- 7.1.1.9. Uitenhage (Origin), Pearston (Destination) ecbrcwd400(3100L93100GO10045843)From Johan Cronje taxi rank into Baird str into Caledon str into Church Lane onto R334 onto Graaff-Reinet rd into Daniel Pienaar str then onto R102 onto N2 via Clay str taxi rank, Paterson (drop off & pick up) onto N10 via Alicedale taxi rank (drop off & pick up) via Cookhouse (drop off & pick up) proceed to Grens str taxi rank, Pearston (drop off & pick up) and return via the same route.
- 7.1.1.1 Uitenhage (Origin), Middelburg EC (Destination) ecbrcwd401(3100L93100DM10045844)From Johan Cronje taxi rank into Baird str into Caledon str into Church Lane onto R334 onto Graaff-Reinet rd into Daniel Pienaar str then onto R102 onto N2 via Clay str taxi rank, Paterson (drop off & pick up) onto N10 via Alicedale taxi rank (drop off & pick up) via Cookhouse (drop off & pick up) proceed to Beeren str taxi rank, Cradock (drop off & pick up) and return via the same route.

1) AOECWDLB1164 2) LM Gijana 5403215698086 74

3) 297 BUTHELEZI STREET, KAMVELIHLE, PORT ELIZABETH, 6211 PORT ELIZABETH UNCEDO SERVICE TAXI ASSOCIATION

4) not available New OL

5) 1 x 15 (Seating)

- 6) PORT ELIZABETH UNCEDO SERVICE TAXI ASSOCIATION Gazette Number: GGECWD241 (30 Jan 2016) P.O. Box 145, Main street, Port Elizabeth, 6001
- 7.1.) Proposed List of Routes
- 7.1.1.) Minibus taxi-type service
- 7.1.1.1. Port Elizabeth (Origin), Uitenhage (Destination) ecbrcwd429(3100NP3100L900045876)From Njoli Square taxi rank, Kwazakhele up Daku Rd, into Struandale Rd into Spondo Str into Uitenhage Rd via Despatch then join Algoa Rd turn into Drostdy Str into Constitution Rd taxi rank, Uitenhage and return via Kwamagxaki Ralo Str then Koyana Str into Njoli Rd to Njoli Square taxi rank.
- 7.1.1.2. Port Elizabeth (Origin), Port Elizabeth (Destination) ecbrcwd428(3100NP3100NP00045875)From NU2 taxi rank, Motherwell turn into Ngonyama Rd, then into Maku Rd into Addo Rd into NU2, turn left to city off ramp M4 to Sidon Str into Darling Str into Govan Mbeki Ave, turn into Cawood Str, North End and return via the same route.
- 7.1.1.3. Port Elizabeth (Origin), Port Elizabeth (Destination) ecbrcwd433(3100NP3100NP00045881)From Ngonyama taxi rank, Motherwell into Ngonyama Rd into Maku Rd into Addo Rd onto the N2 turn left to Kempston Rd off ramp up CJ Langenhoven Rd into Cape Rd into William Moffett Rd into Buffelsfontein Rd proceed till end of the Road at the Chinese Shop (Mount Pleasant) and return via the same route.
- 7.1.1.4. Port Elizabeth (Origin), Port Elizabeth (Destination) ecbrcwd434(3100NP3100NP00045883)From Ngonyama taxi rank, Motherwell into Ngonyama Rd into Maku Rd into Addo Rd onto the N2 turn left to city off ramp M4 turn left to Humewood then into University Rd proceed to UPE Entrance, Summerstrand (drop off only) and return via the same route.
- 7.1.1.5. Njoli Square (Nelson Mandela Rural) (Origin), Khayelitsha (Khayelitsha) (Destination) ecbrcwd443(3209UO4200P910045899)From Njoli taxi rank, Kwazakhele alond Daku Rd, into Struandale Rd, into Ntshekisa Rd, into Uitenhage Rd onto the N2, via Humansdorp, via Plettenberg Bay, Skosana taxi rank, (drop off & pick up) via Knysna, Nelson Str taxi rank (drop off & pick up) via George, Cradock Str taxi rank (drop off & pick up) via Mosselbay, Bill Jeffrey Dr taxi rank (drop off & pick up) via Riversdale, via Riviersonderend, via Swellendam, via Caledon, via Grabouw via Somerset West proceed to the Khayelitsha taxi rank, Cape Town (drop off & pick up) and return via the same route.
- 7.1.1.6. Njoli Square (Nelson Mandela Rural) (Origin), East London (Destination) ecbrcwd445(3209UO31004U10045902)From Njoli taxi rank, Kwazakhele down Daku Rd then onto the M17 into Addo Rd onto the N2 via Ncanaha onto the R72 via Alexandria taxi rank (drop off & pick up) via Kenton-on-sea taxi rank (drop off & pick up) via Port Alfred taxi rank (drop off & pick up) proceed to North Str taxi rank, East London (drop off & pick up) and return via the same route.
- 7.1.1.7. Port Elizabeth (Origin), Port Elizabeth (Destination) ecbrcwd435(3100NP3100NP00045884)From Ngonyama taxi rank, Motherwell into Ngonyama Rd into Maku Rd into Addo Rd onto the N2 turn left to Kempston Rd off ramp up CJ Langenhoven Rd turn left to Greenacres Shopping Complex taxi rank and return via the same Route
- 7.1.1.8. Njoli Square (Nelson Mandela Rural) (Origin), Johannesburg Other (Johannesburg South) (Destination) ecbrcwd444(3209UO12059J10045901)From Njoli taxi rank, Kwazakhele down Daku Rd then onto the M17 into Addo Rd onto the N2 Freeway, then onto the R67 via Whittlesea taxi rank (drop off & pick up) via Queenstown, turn onto the N6 via Aliwal North, via Rouxville, via Smithfield, via Reddersburg, via Bloemfontein, via Kroonstad, via Ventersburg then proceed to the Park Station taxi rank, Johannesburg (drop off & pick up) and return via Colesburg, onto the N9, via Noupoort, via Middelburg, via Cradock then onto the N10 via Cookhouse, via Paterson, onto the N2, into Addo Rd, onto M17 then into Daku Rd to Njoli taxi rank, Kwazakhele, Port Elizabeth.
- 7.1.1.9. Njoli Square (Nelson Mandela Rural) (Origin), Umtata (Destination) ecbrcwd448(3209UO3100L110045905)From Njoli taxi rank, Kwazakhele down Daku Rd then onto the M17 into Addo Rd onto the N2 via Grahamstown, Raglan Str taxi rank (drop off & pick up) via Peddie taxi rank (drop off & pick up) via King William's Town, Market Square taxi rank (drop off & pick up) via Komga via Butterworth, Grubb Str taxi rank (drop off & pick up) then via Idutywa to Eagle Str taxi rank, Umtata (drop off & pick up) and return via the same route.

1) AOECWDLB1164 92	2) B Kelemi 5710025660084	, 0	t, NU 9 Motherwell, Port Elizabeth, ZABETH UNCEDO SERVICE TAXI
not available	New OL	5) 1 x 15 (Seating)	
6) PORT ELIZABETH	UNCEDO SERVICE TAXI ASSOCIATION	Gazette Number:	GGECWD241 (30 Jan 2016)

P.O. Box 145, Main street, Port Elizabeth, 6001

7.1.) Proposed List of Routes

7.1.1.) Minibus taxi-type service

7.1.1.1. Njoli Square (Nelson Mandela Rural) (Origin), Umtata (Destination) - ecbrcwd448(3209UO3100L110045905)From Njoli taxi rank, Kwazakhele down Daku Rd then onto the M17 into Addo Rd onto the N2 via Grahamstown, Raglan Str taxi rank (drop off & pick up) via Peddie taxi rank (drop off & pick up) via King William's Town, Market Square taxi rank (drop

off & pick up) via Komga via Butterworth, Grubb Str taxi rank (drop off & pick up) then via Idutywa to Eagle Str taxi rank, Umtata (drop off & pick up) and return via the same route.

- 7.1.1.2. Port Elizabeth (Origin), Port Elizabeth (Destination) ecbrcwd435(3100NP3100NP00045884)From Ngonyama taxi rank, Motherwell into Ngonyama Rd into Maku Rd into Addo Rd onto the N2 turn left to Kempston Rd off ramp up CJ Langenhoven Rd turn left to Greenacres Shopping Complex taxi rank and return via the same Route
- 7.1.1.3. Njoli Square (Nelson Mandela Rural) (Origin), East London (Destination) ecbrcwd445(3209UO31004U10045902)From Njoli taxi rank, Kwazakhele down Daku Rd then onto the M17 into Addo Rd onto the N2 via Ncanaha onto the R72 via Alexandria taxi rank (drop off & pick up) via Kenton-on-sea taxi rank (drop off & pick up) via Port Alfred taxi rank (drop off & pick up) proceed to North Str taxi rank, East London (drop off & pick up) and return via the same route.
- 7.1.1.4. Njoli Square (Nelson Mandela Rural) (Origin), Johannesburg Other (Johannesburg South) (Destination) ecbrcwd444(3209UO12059J10045901)From Njoli taxi rank, Kwazakhele down Daku Rd then onto the M17 into Addo Rd onto the N2 Freeway, then onto the R67 via Whittlesea taxi rank (drop off & pick up) via Queenstown, turn onto the N6 via Aliwal North, via Rouxville, via Smithfield, via Reddersburg, via Bloemfontein, via Kroonstad, via Ventersburg then proceed to the Park Station taxi rank, Johannesburg (drop off & pick up) and return via Colesburg, onto the N9, via Noupoort, via Middelburg, via Cradock then onto the N10 via Cookhouse, via Paterson, onto the N2, into Addo Rd, onto M17 then into Daku Rd to Njoli taxi rank, Kwazakhele, Port Elizabeth.
- 7.1.1.5. Njoli Square (Nelson Mandela Rural) (Origin), Khayelitsha (Khayelitsha) (Destination) ecbrcwd443(3209UO4200P910045899)From Njoli taxi rank, Kwazakhele alond Daku Rd, into Struandale Rd, into Ntshekisa Rd, into Uitenhage Rd onto the N2, via Humansdorp, via Plettenberg Bay, Skosana taxi rank, (drop off & pick up) via Knysna, Nelson Str taxi rank (drop off & pick up) via George, Cradock Str taxi rank (drop off & pick up) via Mosselbay, Bill Jeffrey Dr taxi rank (drop off & pick up) via Riversdale, via Riviersonderend, via Swellendam, via Caledon, via Grabouw via Somerset West proceed to the Khayelitsha taxi rank, Cape Town (drop off & pick up) and return via the same route.
- 7.1.1.6. Port Elizabeth (Origin), Port Elizabeth (Destination) ecbrcwd434(3100NP3100NP00045883)From Ngonyama taxi rank, Motherwell into Ngonyama Rd into Maku Rd into Addo Rd onto the N2 turn left to city off ramp M4 turn left to Humewood then into University Rd proceed to UPE Entrance, Summerstrand (drop off only) and return via the same route.
- 7.1.1.7. Port Elizabeth (Origin), Port Elizabeth (Destination) ecbrcwd433(3100NP3100NP00045881)From Ngonyama taxi rank, Motherwell into Ngonyama Rd into Maku Rd into Addo Rd onto the N2 turn left to Kempston Rd off ramp up CJ Langenhoven Rd into Cape Rd into William Moffett Rd into Buffelsfontein Rd proceed till end of the Road at the Chinese Shop (Mount Pleasant) and return via the same route.
- 7.1.1.8. Port Elizabeth (Origin), Uitenhage (Destination) ecbrcwd429(3100NP3100L900045876)From Njoli Square taxi rank, Kwazakhele up Daku Rd, into Struandale Rd into Spondo Str into Uitenhage Rd via Despatch then join Algoa Rd turn into Drostdy Str into Constitution Rd taxi rank, Uitenhage and return via Kwamagxaki Ralo Str then Koyana Str into Njoli Rd to Njoli Square taxi rank.
- 7.1.1.9. Port Elizabeth (Origin), Port Elizabeth (Destination) ecbrcwd428(3100NP3100NP00045875)From NU2 taxi rank, Motherwell turn into Ngonyama Rd, then into Maku Rd into Addo Rd into NU2, turn left to city off ramp M4 to Sidon Str into Darling Str into Govan Mbeki Ave, turn into Cawood Str, North End and return via the same route.

This gazette is also available free online at www.gpwonline.co.za

Printed by and obtainable from the Government Printer, Bosman Street, Private Bag X85, Pretoria, 0001 Contact Centre Tel: 012-748 6200. eMail: info.egazette@gpw.gov.za Publications: Tel: (012) 748 6053, 748 6061, 748 6065