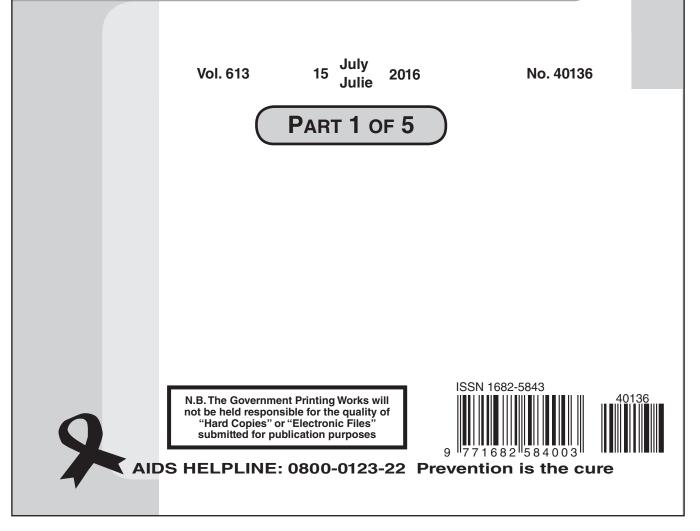


Government Gazette Staatskoerant REPUBLIC OF SOUTH AFRICA REPUBLIEK VAN SUID AFRIKA



Government Printing Works Notice submission deadlines

Government Printing Works has over the last few months implemented rules for completing and submitting the electronic Adobe Forms when you, the customer, submit your notice request.

In line with these business rules, GPW has revised the notice submission deadlines for all gazettes. Please refer to the GPW website <u>www.gpwonline.co.za</u> to familiarise yourself with the new deadlines.

CANCELLATIONS

Cancellation of notice submissions are accepted by GPW according to the deadlines stated in the table above. Non-compliance to these deadlines will result in your request being failed. **Please pay special attention to the different deadlines for each gazette**.

Please note that any notices cancelled after the cancellation deadline will be published and charged at full cost.

Requests for cancellation must be sent by the original sender of the notice and must accompanied by the relevant notice reference number (N-) in the email body.

AMENOMENTS TO NOTICES



With effect <u>from 01 October</u>, GPW will not longer accept amendments to notices. The cancellation process will need to be followed and a new notice submitted thereafter for the next available publication date.

CUSTOMER INQUIRIES

Many of our customers request immediate feedback/confirmation of notice placement in the gazette from our Contact Centre once they have submitted their notice – While GPW deems it one of their highest priorities and responsibilities to provide customers with this requested feedback and the best service at all times, we are only able to do so once we have started processing your notice submission.

GPW has a <u>2-working day turnaround time for processing notices</u> received according to the business rules and deadline submissions.

Please keep this in mind when making inquiries about your notice submission at the Contact Centre.

PROOF OF PAYMENTS REMINDER

GPW reminds you that all notice submissions **MUST** be submitted with an accompanying proof of payment (PoP) or purchase order (PO). If any PoP's or PO's are received without a notice submission, it will be failed and your notice will not be processed.

When submitting your notice request to <u>submit.egazette@gpw.gov.za</u>, please ensure that a purchase order (GPW Account customer) or proof of payment (non-GPW Account customer) is included with your notice submission. All documentation relating to the notice submission must be in a single email.

A reminder that documents must be attached separately in your email to GPW. (In other words, your email should have an Adobe Form plus proof of payment/purchase order – 2 separate attachments – where notice content is applicable, it should also be a 3rd separate attachment).

REMINDER OF THE GPW BUSINESS RULES

- □ Single notice, single email with proof of payment or purchase order.
- All documents must be attached separately in your email to GPW.
- 1 notice = 1 form, i.e. each notice must be on a separate form
- Please submit your notice **ONLY ONCE.**
- Requests for information, quotations and inquiries must be sent to the Contact Centre **ONLY**.
- The notice information that you send us on the form is what we publish. Please do not put any instructions in the email body.



| rinting | |
|---|--|
| epartment: overnment Printing Works EPUBLIC OF SOUTH AFRICA | |





This gazette is also available free online at www.gpwonline.co.za

No. 40136 3

IMPORTANT NOTICE:

THE GOVERNMENT PRINTING WORKS WILL NOT BE HELD RESPONSIBLE FOR ANY ERRORS THAT MIGHT OCCUR DUE TO THE SUBMISSION OF INCOMPLETE / INCORRECT / ILLEGIBLE COPY.

No future queries will be handled in connection with the above.

| Contents | |
|--|----------------------|
| | Page |
| Transmert Demontration | No. |
| Transport, Department of | |
| Cross Border Road Transport Agency: Applications for Permits | |
| Menlyn | 4 |
| Applications concerning Operating Licences | |
| Goodwood | |
| Johannesburg – 83 | EKU - NMBT 05 PART 2 |
| Johannesburg – EKU - AMEND 03 | |
| Johannesburg – EKU - AMEND 04 | |
| Johannesburg – EKU - NEW APP 04 | |
| Johannesburg – EKU - NEW APP 05 | |
| Johannesburg – EKU - NEW OL EXP 04 PART 1 | |
| Johannesburg – EKU - NEW OL EXP 04 PART 2 | |
| Johannesburg – EKU - NEW OL EXP 04 PART 3 | |
| Johannesburg – EKU - NEW OL EXP 05 PART 1 | |
| Johannesburg – EKU - NEW OL EXP 05 PART 2 | |
| Johannesburg – EKU - NMBT 05 PART 1 | |
| Johannesburg – EKU - NMBT 06 PART 1 | |
| Johannesburg – EKU - NMBT 06 PART 2 | |
| Johannesburg – EKU - TRANS 03 | |
| Johannesburg – NMBTSHW68 | |
| Johannesburg – NMBTSHW69 | |
| Mthatha — ORT110 NAT | |
| | |

CROSS-BORDER ROAD TRANSPORT AGENCY

APPLICATIONS FOR PERMITS

Particulars in respect of applications for permits as submitted to the Cross-Border Road Transport Agency, indicating, firstly, the reference number, and then-

- (i) the name of the applicant and the name of the applicant's representative, if applicable;
- (ii) the country of departure, destination and, where applicable, transit;
- (iii) the applicant's postal address or, in the case of a representative applying on behalf of the applicant, the representative's postal address;
- (iv) the number and type of vehicles, including the carrying capacity of each vehicle; and
- (v) a full route description

Particulars concerning any existing authorization of the applicant must be available for scrutiny at the offices of the Agency.

In terms of the regulation 3 of the Cross-Border Road Transport Regulations, 1998, if any interested party wants to object to an application being granted, he or she has to do so by putting the reasons therefor in writing and handing over five copies thereof personally, or by posting them by registered post, to the Regulatory Committee, and so handing over or posting one copy thereof to the applicant or his or her representative, within 21 days of the publication in the Gazette.

MENLYN

Address to which representations must be submitted:

The Chief Executive Officer, PO Box 560, Menlyn, 0063 and the respective applicant.

Full particulars in respect of each applicant are open to inspection at the Regulatory Committee, Glen Manor Office Block, Building No 3, Frikkie de Beer Street, Menlyn, Pretoria, 0063.

O.P. 814818(2) NKOMO M I.N. 6802286267086(3) Regions: Republic of South Africa/Zimbabwe (4) C/O MOGALE CITY CROSS BORDER TRANSPORT P O BOX 9481 TOEKOMRUS 1739 (5) **New Permit** (6) 1 x 16 passenger Micro bus (7) Taxi Passengers and their personal effects from Mogale City Taxi Rank, into Market Street, into Luipaard Street, onto the R28, onto the N14, pass Muldersdrift, onto the N1, pass Pretoria, Naboomspruit, Potgietersrus, Pietersburg, Louis Trichardt and Musina to RSA/ZIMBABWE Border at Beit Bridge border post, onto the A4 pass Bubi, Mwenzi, Ngundu, Masvingo, Chivhu and Beatrice to Harare Taxi Rank. Return via the same route in reverse. Subject to the Station Taxi Rank and set down at Harare Taxi Rank in Zimbabwe and that on the return journey passengers may be picked up from Harare Taxi Rank in Zimbabwe and set down at Mogale City Krugersdorp Station Taxi Rank. No intermediate passengers may be conveyed on the route.

O.P. 816058(2) PHOMOLO TRAVEL CC I.N. 200517172723(3) Regions: Republic of South Africa -Tourism (4) PO BOX 215 FRANSCHOEK 7690 (5) New Permit (6) 1 x 14 passenger Micro bus (7) SOUTH AFRICA-SWAZILAND: Tourists and their personal effects from points within South Africa to points within Swaziland through the RSA/Swaziland border at (see list below); and/or tourists from points within Swaziland to points within South Africa through the Swaziland/RSA border at (see border post list below): South Africa/Swaziland: Mananga Border Gate; Jeppe's Reef/Matsamo; Josefsdal/Bulembu; Oshoek/Ngwenya; Waverley/Lunatsi; Nerston/Sandlane; Houtkop; Bothashoop/Gege; Onverwacht/Salitje; Mahamba; Emahlathini/Sicunusa; Golela/Lavumisa. **SWAZILAND - MOZAMBIQUE**: Tourists and their personal effects from points within Swaziland to points within Mozambique through the Swaziland/Mozambique border at border post (see list below); and/or tourists and their personal effects from points within Mozambique to points within Swaziland through the Mozambique/Swaziland border at (see border post list below): Swaziland/Mozambique: Lomahasha/Namaacha; Mhlumeni/Goba Fronteira. **MOZAMBIQUE-MALAWI**: Tourists and their personal effects from points within Mozambique to points within Malawi through the Mozambique/Malawi border at (see border post list below); and/or tourists and their personal effects from points within Malawi to points within Mozambique through the Malawi/Mozambique border at (see border list below): Mozambique/Malawi: Ulongwe/Dedza; Zobue/Mwanza; Milange/Mulanje; post Mandimba/Chiponde. MOZAMBIQUE-ZIMBABWE: Tourists and their personal effects from points within Mozambique to points within Zimbabwe through the Mozambique/Zimbabwe border at (see border post list below); and/or tourists and their personal effects from points within Zimbabwe to points within Mozambique through the Mozambique/Zimbabwe border at: (see border post list below): Mozambique/Zimbabwe: Chicualacuala/Sango; Espungabera/Mount Selinda; Machipanda/Forbes-Mutare; Rotanda/Cashel; Cochemane/Nyamapanda; Mukumbura/Mukumbura; Zomba/Kanyemba. SOUTH AFRICA-MOZAMBIQUE: Tourists and their personal effects from points within South Africa to points within Mozambique through the RSA/Mozambique border at (see border post list below); and/or tourists and their personal effects from points within Mozambique to points within South Africa through the Mozambique/RSA border at (see border post list below): South Africa/Mozambique: Lebombo/Ressano Garcia; Kosi Bay (Tourist use only); Giriyondo (Tourist use only); Pafuri (Tourist use only). SOUTH AFRICA-ZIMBABWE: Tourists and their personal effects from points within South Africa to points within Zimbabwe through the RSA/Zimbabwe border at (see border post list below); and/or tourists and their personal effects from points within Zimbabwe to points within South Africa through the Zimbabwe/RSA border at (see border post list below): South Africa/Zimbabwe: Beit Bridge/Beit Bridge. **ZIMBABWE-ZAMBIA:** Tourists and their personal effects from points within Zimbabwe to points within Zambia through the Zimbabwe/Zambia border at (see border post list below); and/or tourists and their personal effects from points within Zambia to points within Zimbabwe through the Zambia/Zimbabwe border at (see border post list below): Zimbabwe/Zambia: Victoria Falls/Livingstone; Kariba; Chirundu. ZAMBIA-MALAWI: Tourists and their personal effects from points within Zambia to points within Malawi through the Zambia/Malawi border at (see border post list below); and/or tourists and their personal effects from points within Malawi to points within Zambia through the Malawi/Zambia border at (see border post list below): Zambia/Malawi: Chipata/Mchinji: Chitipa/Nyika Plateau. ZIMBABWE-BOTSWANA: Tourists and their personal effects from points within Zimbabwe to points within Botswana through the Zimbabwe/Botswana border at (see border post list below); and/or tourists and their personal effects from points within Botswana to points within Zimbabwe through the Botswana/Zimbabwe border at (see border post list below): Zimbabwe/Botswana: Kazungula/Kazungula Road; Pandamatenga; Plumtree/Ramokawebana. SOUTH AFRICA-BOTSWANA: Tourists and their personal effects from points within South Africa to points within Botswana through the RSA/Botswana border at (see border post list below); and/or tourists and their personal effects from points within Botswana to points within South Africa through the Botswana/RSA border at (see border post list below): South Africa/Botswana: Boshoek; Bray; Derdepoort/Sikwane; Gemsbok; Groblersbrug/Martin's Drift; Kopfontein/Tlokweng; Makgobistad; McCarthysrust; Middelputs; Makopong; Platjan/Baine's Drift; Pontdrift/Mashatu; Ramatlabama; Skilpadshek/Pioneer Gate; Stockpoort/Parr's Halt; Swartkoppiesfontein/Ramotswa; Zanzibar. BOTSWANA-ZAMBIA: Tourists and their personal effects from points within Botswana to points within Zambia through the Botswana/Zambia border at (see border post list below); and/or tourists and their personal effects from points within Zambia to points within Botswana through the Zambia/Botswana border at (see border post list below): Botswana/ Zambia: Kazungula Ferry/Kazungula Ferry; Ferry/Kazungula Ferry. **BOTSWANA-NAMIBIA**: Tourists and their personal effects from points within Botswana to points within Namibia through the Botswana/Namibia border

at (see border post list below); and/or tourists and their personal effects from points within Namibia to points within Botswana through the Namibia/Botswana border at (see border post list below): Botswana/Namibia: Ngoma Bridge/Ngoma; Shakawe/Muhembo; Buitepos/Mamuno. NAMIBIA-ZAMBIA: Tourists and their personal effects from points within Namibia to points within Zambia through the Namibia/Zambia border at (see border post list below); and/or tourists and their personal effects from points within Zambia to points within Namibia through the Zambia/Namibia border at (see border post list below): Namibia/Zambia: Katima Mulilo/Sesheke. SOUTH AFRICA-NAMIBIA: Tourists and their personal effects from points within South Africa to points within Namibia through the RSA/Namibia border at: (see border post list below); and/or tourists and their personal effects from points within Namibia to points within South Africa through the Namibia/RSA border at (see border post list below): South Africa/Namibia: Klein Menasse/Rietfontein; Nakop/Ariamsvlei; Noenieput; Onseepkans/Velloorsdrift; Vioolsdrift/Noordoewer; Mata-Mata (Tourist use only); Welverdiend; Sendelingsdrif (Tourist use only). SOUTH AFRICA-LESOTHO: Tourists and their personal effects from points within South Africa to points within Lesotho through the RSA/Lesotho border at: (see border post list below); and/or tourists and their personal effects from points within Lesotho to points within South Africa through the Lesotho/RSA border at (see border post list below): South Africa/Lesotho: Caledonspoort; Ficksburg Bridge/Maputsoe; Makhaleen Bridge; Maseru Bridge; Monantsa's Pass; Ongeluksnek; Peka Bridge; Qacha's Nek; Ramatseliso's Gate; Sani Pass; Sepapu's Gate; Bushman's Nek/Nkonkoana; Tele Bridge; Van Rooyen's Gate/Mafeteng. General Condition: Any tour conducted in terms of this permit and route description must start and/or end within the Republic of South Africa.

O.P. 816310(2) DHLAMINI A I.N. 6604135839085(3) Regions: Republic of South Africa/Zimbabwe (4) C/O VAAL MAPUTO TAXI ASSOCIATION 900 DIEPSLOOT EXT 2 JOHANNESBURG 2194 (5) **New Permit** (6) 1 x 16 passenger Micro bus(7) Taxi Passengers and their personal effects from Sebokeng Taxi Rank, into Moshoeshoe Road, into Potchefstroom Road, onto the Golden highway, onto the N12 South/West Interchange pass Johannesburg onto the M1 North pass Midrand, Centurion and Pretoria, pass the Zambezi Toll Plaza, onto the N1 North pass Bela-Bela, Mokopane, Polokwane, Makhado and Musina to the RSA/Zimbabwe Border at Beit Bridge Border Post, onto the A6, proceed and pass West Nicholson, Gwanda, Esigodini to Bulawayo, turn right onto the A5 to Gweru Bus and Taxi Rank. Return via the same route in reverse. Subject to the condition that on the forward journey passengers may be picked up only from Sebokeng Taxi Rank and set down at Gweru Bus Taxi Rank in Zimbabwe and that on the return journey passengers may be picked up only from Gweru Bus Taxi Rank in Zimbabwe and set down at Sebokeng Taxi Rank. No intermediate passengers may be conveyed on the route.

O.P. 816446(2) MACAMO OS I.N. 40242F0MG0007 (3) Regions: Republic of South Africa/Mozambique (4) C/O BOKSBURG CROSS BORDER TAXI ASSOCIATION KIMAX BUILDING 69 MARKET STREET 1ST FLOOR 2 BOKSBURG 1460 (5) **New Permit** (6) 1 x 14 passenger Micro bus (7) Taxi passengers and their personal effects from Market Street Taxi Rank in Boksburg, onto the R21, onto the N12 pass Benoni, Springs, Delmas, Ogies, onto the N4 pass Witbank, Middelburg, Belfast, Machadodorp, Waterval-Boven, Ngodwana, Nelspruit, Kaapmuiden, Hectorspruit, Malelane and Komatipoort through the RSA/Mozambique border at Lebombo/Ressano Garcia border post, onto the EN4 pass Moamba Tollgate, Matola Tollgate and Maputo, onto the EN1 pass Macia, Xai-Xai, Inharrime, Maxixe and Massinga to Beira Taxi Rank. Return via the same route in reverse. Subject to the condition that on the forward journey passengers will be picked up from Market Street Taxi Rank in Boksburg and set down at Beira Taxi Rank, Mozambique and that on the return journey passengers will be picked up from Market Street Taxi Rank in Boksburg. No intermediate passengers may be conveyed on the route.

O.P. 816460(2) THOKA RS I.N. 6306160593088(3) Regions: Republic of South Africa/Tempelhof (4) C/O MUSINA METER TAXI P O BOX 739 MUSINA 0900(5) **New Permit** (6) 1 x 5 passenger Motorcar (7) Meter Taxi Passengers and their personal effects from Musina Town, Old AutoZone Building in Limpopo Laan in Musina, onto the N1 to the RSA/Zimbabwe Border at Beit Bridge Border Post and drop passengers at Templehof. Return via the same route in reverse. Subject to the condition that on the forward journey passengers may only be picked up from Old AutoZone Building in Limpopo Laan in Musina and set down at Templehof and that on the return journey passengers may only be picked up from Templehof and set down at Old AutoZone Building in Limpopo Laan in Musina. Templehof Taxi Rank must only be used as a drop off and pick up point. No intermediate passengers may be conveyed on the route.

O.P. 816492(2) JUMBO TOURS CC I.N. 201107938523 (3) Regions: Republic of South Africa - Tourism (4) C/O INTERAFRICA TRANSPORT PERMITS CC (5) **New Permit** (6) 1 x 7 passenger Micro bus (7) **SOUTH AFRICA-SWAZILAND:** Tourists and their personal effects from points within South Africa to points within Swaziland through the RSA/Swaziland border at (see list below); and/or tourists from points within Swaziland to points within South Africa through the Swaziland/RSA border at (see border post list below): South Africa/Swaziland: Mananga Border Gate; Jeppe's Reef/Matsamo; Josefsdal/Bulembu; Oshoek/Ngwenya; Waverley/Lunatsi; Nerston/Sandlane; Houtkop; Bothashoop/Gege; Onverwacht/Salitje; Mahamba; Emahlathini/Sicunusa; Golela/Lavumisa. **SWAZILAND - MOZAMBIQUE:** Tourists and their personal effects from points within Swaziland to points and through the Swaziland/Mozambique border at border post (see list below); and/or tourists and their personal effects from points within Swaziland through the Swaziland/Mozambique border at border post (see list below); and/or tourists and their personal effects from points within Swaziland through the Swaziland/Mozambique border at border post (see list below); and/or tourists and their personal effects from points within Swaziland through the Swaziland/Mozambique border at border post (see list below); and/or tourists and their personal effects from points within Swaziland through the Swaziland through the Swaziland/Mozambique border at border post (see list below); and/or tourists and their personal effects from points within Mozambique to points within Swaziland through the Swaziland through th

Mozambique/Swaziland border at (see border post list below): Swaziland/Mozambique: Lomahasha/Namaacha; Mhlumeni/Goba Fronteira. **MOZAMBIQUE-MALAWI**: Tourists and their personal effects from points within Mozambique to points within Malawi through the Mozambique/Malawi border at (see border post list below); and/or tourists and their personal effects from points within Malawi to points within Mozambique through the Malawi/Mozambique border at (see border list below): Mozambique/Malawi: Ulongwe/Dedza; Zobue/Mwanza; Milange/Mulanje; post Mandimba/Chiponde. MOZAMBIQUE-ZIMBABWE: Tourists and their personal effects from points within Mozambique to points within Zimbabwe through the Mozambique/Zimbabwe border at (see border post list below); and/or tourists and their personal effects from points within Zimbabwe to points within Mozambique through the Mozambique/Zimbabwe border at: (see border post list below): Mozambique/Zimbabwe: Chicualacuala/Sango; Espungabera/Mount Selinda; Machipanda/Forbes-Mutare; Rotanda/Cashel; Cochemane/Nyamapanda; Mukumbura/Mukumbura; Zomba/Kanyemba. SOUTH AFRICA-MOZAMBIQUE: Tourists and their personal effects from points within South Africa to points within Mozambique through the RSA/Mozambique border at (see border post list below); and/or tourists and their personal effects from points within Mozambique to points within South Africa through the Mozambique/RSA border at (see border post list below): South Africa/Mozambique: Lebombo/Ressano Garcia; Kosi Bay (Tourist use only); Giriyondo (Tourist use only); Pafuri (Tourist use only). SOUTH AFRICA-ZIMBABWE: Tourists and their personal effects from points within South Africa to points within Zimbabwe through the RSA/Zimbabwe border at (see border post list below); and/or tourists and their personal effects from points within Zimbabwe to points within South Africa through the Zimbabwe/RSA border at (see border post list below): South Africa/Zimbabwe: Beit Bridge/Beit Bridge. ZIMBABWE-ZAMBIA: Tourists and their personal effects from points within Zimbabwe to points within Zambia through the Zimbabwe/Zambia border at (see border post list below); and/or tourists and their personal effects from points within Zambia to points within Zimbabwe through the Zambia/Zimbabwe border at (see border post list below): Zimbabwe/Zambia: Victoria Falls/Livingstone; Kariba; Chirundu. ZAMBIA-MALAWI: Tourists and their personal effects from points within Zambia to points within Malawi through the Zambia/Malawi border at (see border post list below); and/or tourists and their personal effects from points within Malawi to points within Zambia through the Malawi/Zambia border at (see border post list below): Zambia/Malawi: Chipata/Mchinji: Chitipa/Nyika Plateau. ZIMBABWE-BOTSWANA: Tourists and their personal effects from points within Zimbabwe to points within Botswana through the Zimbabwe/Botswana border at (see border post list below); and/or tourists and their personal effects from points within Botswana to points within Zimbabwe through the Botswana/Zimbabwe border at (see border post list below): Zimbabwe/Botswana: Kazungula/Kazungula Road; Pandamatenga; Plumtree/Ramokawebana. SOUTH AFRICA-BOTSWANA: Tourists and their personal effects from points within South Africa to points within Botswana through the RSA/Botswana border at (see border post list below); and/or tourists and their personal effects from points within Botswana to points within South Africa through the Botswana/RSA border at (see border post list below): South Africa/Botswana: Boshoek; Bray; Derdepoort/Sikwane; Gemsbok; Groblersbrug/Martin's Drift; Kopfontein/Tlokweng; Makgobistad; McCarthysrust; Middelputs; Makopong; Platjan/Baine's Drift; Pontdrift/Mashatu; Ramatlabama; Skilpadshek/Pioneer Gate; Stockpoort/Parr's Halt; Swartkoppiesfontein/Ramotswa; Zanzibar. BOTSWANA-ZAMBIA: Tourists and their personal effects from points within Botswana to points within Zambia through the Botswana/Zambia border at (see border post list below); and/or tourists and their personal effects from points within Zambia to points within Botswana through the Zambia/Botswana border at (see border post list below): Botswana/ Zambia: Kazungula Ferry/Kazungula Ferry, BOTSWANA-NAMIBIA: Tourists and their personal effects from points within Botswana to points within Namibia through the Botswana/Namibia border at (see border post list below); and/or tourists and their personal effects from points within Namibia to points within Botswana through the Namibia/Botswana border at (see border post list below): Botswana/Namibia: Ngoma Bridge/Ngoma; Shakawe/Muhembo; Buitepos/Mamuno. NAMIBIA-ZAMBIA: Tourists and their personal effects from points within Namibia to points within Zambia through the Namibia/Zambia border at (see border post list below); and/or tourists and their personal effects from points within Zambia to points within Namibia through the Zambia/Namibia border at (see border post list below): Namibia/Zambia: Katima Mulilo/Sesheke. SOUTH AFRICA-NAMIBIA: Tourists and their personal effects from points within South Africa to points within Namibia through the RSA/Namibia border at: (see border post list below); and/or tourists and their personal effects from points within Namibia to points within South Africa through the Namibia/RSA border at (see border post list below): South Africa/Namibia: Klein Menasse/Rietfontein; Nakop/Ariamsvlei; Noenieput; Onseepkans/Velloorsdrift; Vioolsdrift/Noordoewer; Mata-Mata (Tourist use only); Welverdiend; Sendelingsdrif (Tourist use only). SOUTH AFRICA-LESOTHO: Tourists and their personal effects from points within South Africa to points within Lesotho through the RSA/Lesotho border at: (see border post list below); and/or tourists and their personal effects from points within Lesotho to points within South Africa through the Lesotho/RSA border at (see border post list below): South Africa/Lesotho: Caledonspoort; Ficksburg Bridge/Maputsoe; Makhaleen Bridge; Maseru Bridge; Monantsa's Pass; Ongeluksnek; Peka Bridge; Qacha's Nek; Ramatseliso's Gate; Sani Pass; Sepapu's Gate; Bushman's Nek/Nkonkoana; Tele Bridge; Van Rooyen's Gate/Mafeteng. General Condition: Any tour conducted in terms of this permit and route description must start and/or end within the Republic of South Africa.

O.P. 816674(2) PK TRAVEL AND TOURS PTY LTD I.N. 201536187607(3) Regions: Republic of South Africa - Tourism (4) C/O INTERAFRICA TRANSPORT PERMITS CC (4) 9 HILLPARK CLOSE SASTRI PARK

PHOENIX 4068 (5) New Permit (6) 1 x 23 passenger Midi-Bus (7) SOUTH AFRICA-SWAZILAND: Tourists and their personal effects from points within South Africa to points within Swaziland through the RSA/Swaziland border at (see list below); and/or tourists from points within Swaziland to points within South Africa through the Swaziland/RSA border at (see border post list below): South Africa/Swaziland: Mananga Border Gate; Jeppe's Reef/Matsamo; Josefsdal/Bulembu; Oshoek/Ngwenya; Waverley/Lunatsi; Nerston/Sandlane; Houtkop; Bothashoop/Gege; Onverwacht/Salitje; Mahamba; Emahlathini/Sicunusa; Golela/Lavumisa. SWAZILAND - MOZAMBIQUE: Tourists and their personal effects from points within Swaziland to points within Mozambique through the Swaziland/Mozambique border at border post (see list below); and/or tourists and their personal effects from points within Mozambique to points within Swaziland through the Mozambique/Swaziland border at (see border post list below): Swaziland/Mozambique: Lomahasha/Namaacha; Mhlumeni/Goba Fronteira. MOZAMBIQUE-MALAWI: Tourists and their personal effects from points within Mozambique to points within Malawi through the Mozambique/Malawi border at (see border post list below); and/or tourists and their personal effects from points within Malawi to points within Mozambique through the Malawi/Mozambique border at (see border post list below): Mozambique/Malawi: Ulongwe/Dedza; Zobue/Mwanza; Milange/Mulanje; Mandimba/Chiponde. MOZAMBIQUE-ZIMBABWE: Tourists and their personal effects from points within Mozambique to points within Zimbabwe through the Mozambique/Zimbabwe border at (see border post list below); and/or tourists and their personal effects from points within Zimbabwe to points within Mozambique through the Mozambique/Zimbabwe border at: (see border post list below): Mozambique/Zimbabwe: Chicualacuala/Sango; Espungabera/Mount Selinda; Machipanda/Forbes-Mutare; Rotanda/Cashel; Cochemane/Nyamapanda; Mukumbura/Mukumbura; Zomba/Kanyemba. SOUTH AFRICA-MOZAMBIQUE: Tourists and their personal effects from points within South Africa to points within Mozambique through the RSA/Mozambique border at (see border post list below); and/or tourists and their personal effects from points within Mozambique to points within South Africa through the Mozambique/RSA border at (see border post list below): South Africa/Mozambique: Lebombo/Ressano Garcia; Kosi Bay (Tourist use only); Giriyondo (Tourist use only); Pafuri (Tourist use only). SOUTH AFRICA-ZIMBABWE: Tourists and their personal effects from points within South Africa to points within Zimbabwe through the RSA/Zimbabwe border at (see border post list below); and/or tourists and their personal effects from points within Zimbabwe to points within South Africa through the Zimbabwe/RSA border at (see border post list below): South Africa/Zimbabwe: Beit Bridge/Beit Bridge. ZIMBABWE-ZAMBIA: Tourists and their personal effects from points within Zimbabwe to points within Zambia through the Zimbabwe/Zambia border at (see border post list below); and/or tourists and their personal effects from points within Zambia to points within Zimbabwe through the Zambia/Zimbabwe border at (see border post list below): Zimbabwe/Zambia: Victoria Falls/Livingstone; Kariba; Chirundu. ZAMBIA-MALAWI: Tourists and their personal effects from points within Zambia to points within Malawi through the Zambia/Malawi border at (see border post list below); and/or tourists and their personal effects from points within Malawi to points within Zambia through the Malawi/Zambia border at (see border post list below): Zambia/Malawi: Chipata/Mchinji: Chitipa/Nyika Plateau. **ZIMBABWE-BOTSWANA**: Tourists and their personal effects from points within Zimbabwe to points within Botswana through the Zimbabwe/Botswana border at (see border post list below); and/or tourists and their personal effects from points within Botswana to points within Zimbabwe through the Botswana/Zimbabwe border at (see border post list below): Zimbabwe/Botswana: Kazungula/Kazungula Road; Pandamatenga; Plumtree/Ramokawebana. SOUTH AFRICA-BOTSWANA: Tourists and their personal effects from points within South Africa to points within Botswana through the RSA/Botswana border at (see border post list below); and/or tourists and their personal effects from points within Botswana to points within South Africa through the Botswana/RSA border at (see border post list below): South Africa/Botswana: Boshoek; Bray; Derdepoort/Sikwane; Gemsbok; Groblersbrug/Martin's Drift; Kopfontein/Tlokweng; Makgobistad; McCarthysrust; Middelputs; Makopong; Platjan/Baine's Drift; Pontdrift/Mashatu; Ramatlabama; Skilpadshek/Pioneer Gate; Stockpoort/Parr's Halt; Swartkoppiesfontein/Ramotswa; Zanzibar. **BOTSWANA-ZAMBIA**: Tourists and their personal effects from points within Botswana to points within Zambia through the Botswana/Zambia border at (see border post list below); and/or tourists and their personal effects from points within Zambia to points within Botswana through the Zambia/Botswana border at (see border post list below): Botswana/ Zambia: Kazungula Ferry/Kazungula Ferry; Ferry/Kazungula Ferry. BOTSWANA-NAMIBIA: Tourists and their personal effects from points within Botswana to points within Namibia through the Botswana/Namibia border at (see border post list below); and/or tourists and their personal effects from points within Namibia to points within Botswana through the Namibia/Botswana border at (see border post list below): Botswana/Namibia: Ngoma Bridge/Ngoma; Shakawe/Muhembo; Buitepos/Mamuno. NAMIBIA-ZAMBIA: Tourists and their personal effects from points within Namibia to points within Zambia through the Namibia/Zambia border at (see border post list below); and/or tourists and their personal effects from points within Zambia to points within Namibia through the Zambia/Namibia border at (see border post list below): Namibia/Zambia: Katima Mulilo/Sesheke. SOUTH AFRICA-NAMIBIA: Tourists and their personal effects from points within South Africa to points within Namibia through the RSA/Namibia border at: (see border post list below); and/or tourists and their personal effects from points within Namibia to points within South Africa through the Namibia/RSA border at (see border post list below): South Africa/Namibia: Klein Menasse/Rietfontein; Nakop/Ariamsvlei; Noenieput; Onseepkans/Velloorsdrift; Vioolsdrift/Noordoewer; Mata-Mata (Tourist use only); Welverdiend; Sendelingsdrif (Tourist use only). SOUTH AFRICA-LESOTHO: Tourists and their personal effects from points within South Africa to points within Lesotho through the RSA/Lesotho border at: (see

border post list below); and/or tourists and their personal effects from points within Lesotho to points within South Africa through the Lesotho/RSA border at (see border post list below): South Africa/Lesotho: Caledonspoort; Ficksburg Bridge/Maputsoe; Makhaleen Bridge; Maseru Bridge; Monantsa's Pass; Ongeluksnek; Peka Bridge; Qacha's Nek; Ramatseliso's Gate; Sani Pass; Sepapu's Gate; Bushman's Nek/Nkonkoana; Tele Bridge; Van Rooyen's Gate/Mafeteng. **General Condition**: Any tour conducted in terms of this permit and route description must start and/or end within the Republic of South Africa.

O.P. 816755(2) MPOFU P I.N. 6912085838084(3) Regions: Republic of South Africa/Zimbabwe (4) C/O MOGALE CITY CROSS BORDER TRANSPORT P O BOX 9481 TOEKOMRUS 1739 (5) **New Permit** (6) 1 x 14 passenger Micro bus (7) Taxi Passengers and their personal effects from Mogale City Taxi Rank into Market Street, into Luipaard Street, onto the R28, onto the N14, pass Muldersdrift, onto the N1, pass Pretoria, Naboomspruit, Potgietersrus, Pietersburg, Louis Trichardt and Musina to RSA/ZIMBABWE Border at Beit Bridge border post, onto the A4 pass Bubi, Mwenzi, Ngundu, Masvingo, Chivhu and Beatrice to Harare Taxi Rank. Return via the same route in reverse. Subject to the condition that on the forward journey passengers may be picked up from Mogale City Krugersdorp Station Taxi Rank and set down at Harare Taxi Rank in Zimbabwe and that on the return journey Krugersdorp Station Taxi Rank. No intermediate passengers may be conveyed on the route.

O.P. 816925(2) ZOTEKANA B I.N. 8512235899081(3) Regions: Republic of South Africa/Mozambique (4) C/O BOKSBURG CROSS BORDER TAXI ASSOCIATION KIMAX BUILDING 69 MARKET STREET 1ST FLOOR 2 BOKSBURG 1460(5) **New Permit** (6) 1 x 16 passenger Micro bus (7) Taxi passengers and their personal effects from Market Street Taxi Rank in Boksburg, onto the R21, onto the N12 pass Benoni, Springs, Delmas, Ogies, onto the N4 pass Witbank, Middelburg, Belfast, Machadodorp, Waterval-Boven, Ngodwana, Nelspruit, Kaapmuiden, Hectorspruit, Malelane and Komatipoort through the RSA/Mozambique border at Lebombo/Ressano Garcia border post, onto the EN4 pass Moamba Tollgate, Matola Tollgate and Maputo, onto the EN1 pass Macia, Xai-Xai, Inharrime, Maxixe and Massinga to Beira Taxi Rank. Return via the same route in reverse. Subject to the condition that on the forward journey passengers will be picked up from Market Street Taxi Rank in Boksburg and set down at Beira Taxi Rank, Mozambique and that on the return journey passengers will be picked up from Beira Taxi Rank, Mozambique and set down at Market Street Taxi Rank in Boksburg. No intermediate passengers may be conveyed on the route.

O.P. 816944(2) J R CHOEU AFRICA CC I.N. 200724838723 (3) Regions: Republic of South Africa/Malawi (4) P O BOX 2250 BEDFORDVIEW 2008 (5) New Permit (6) 2 x 70 passenger BUS-SEMI-LUXURY(Above 30 Passengers) (7) EXISTING ROUTE - JOHANNESBURG-LILONGWE Passengers on a particular route and their personal effects from Fleet Africa Bus Rank, Main Road, turn left onto Henry Nxumalo, right into Jeppe Street, left into Sauer Street, join Smith Street, right onto N1 north, pass Midrand, Pretoria, Polokwane, Makhado and Musina to the RSA/Zimbabwe border at Beit Bridge, onto A4 pass Masvingo, Chirumanzu, Mvuma, Chivu, Beatrice Harare, onto the A2 to the Zimbabwe/Mozambique border at Nyamapanda/Cochemane border post, cross the Zambezi river, proceed on 103 north, pass Moatize to Mozambique/Malawi border at Zobue/Mwanza Border Post proceed on the 103 highway, turn right onto S137 to Business Time Express, Paul Kagame Road, Lilongwe. Return via the same route in reverse. Subject to the condition that on the foward journey passengers may only be picked up from Fleet Africa Bus Rank and set down at Business Time Express, Lilongwe and that on the return journey passengers may only be picked up from Business Time Express, Lilonque and set down at Fleet Africa Bus rank. No intermediate passengers may be conveyed on the route. Notwithstanding the time tables set out in this permit, JR Choeu Africa CC shall be afforded 2 hours grace period prior to and after the times stipulated in the time table due to unforseen circumstances beyond the control of JR Choeu Africa CC with specific reference to delays at border posts, accidents and road works en route. The provisions in this paragraph shall not apply to commencement times from Johannesburg and Harare respectively. Timetable: JR CHOEU AFRICA. JHB TO LILONGWE

Forward Time Table Details - Daily Category Time Dist (km) Place Description

| D | 09H00 | 0 | JOHANNESBURG | FLEET AFRICA |
|---|-------|-----|--------------|------------------------|
| A | 15H00 | 317 | POLOKWANE | BIG BITE (REFUELING) |
| D | 15H30 | 0 | POLOKWANE | BIG BITE |
| A | 18H30 | 219 | BEIT BRIDGE | BORDER POST (STOPOVER) |
| D | 19H30 | 0 | BEIT BRIDGE | BORDER POST |
| A | 05H30 | 582 | HARARE | FILLING STATION |

| D | 06H00 | 0 | HARARE | FILLING STATION |
|--------|--------|-----|----------------|-----------------------------|
| A | 07H30 | 243 | NYAMAPANDA | BORDER POST (STOPOVER) |
| D | 08H30 | 0 | NYAMAPANDA | BORDER POST |
| A | 10H00 | 140 | TETE | ZAMBEZI |
| D | 10H30 | 0 | TETE | ZAMBEZI |
| A | 12H30 | 134 | MWANZA | BORDER POST (STOPOVER) |
| D | 13H30 | 0 | MWANZA | BORDER POST |
| A | 17H30 | 135 | ZOMBA | FILLING STATION (REFUELING) |
| D | 18H00 | 0 | ZOMBA | FILLING STATION |
| S | 20H00 | 236 | LILONGWE | GABRO LIMITED |
| | | | etails - Daily | |
| Catego | ory T: | ıme | Dist (km) | Place Description |
| D | 06H00 | 0 | LILONGWE | GABRO LIMITED |
| A | 08H00 | 236 | ZOMBA | FILLING STATION (STOPOVER) |
| D | 08H30 | 0 | ZOMBA | FILLING STATION |
| A | 11H30 | 135 | MWANZA | BORDER POST (STOPOVER) |
| D | 12H30 | 0 | MWANZA | BORDER POST |
| A | 14H30 | 134 | TETE | ZAMBEZI (REFRESHMENT) |
| D | 15H00 | 0 | TETE | ZAMBEZI |
| A | 18H00 | 140 | NYAMAPANDA | BORDER POST (STOPOVER) |
| D | 19H00 | 0 | NYAMAPANDA | BORDER POST |
| A | 22H00 | 243 | HARARE | FILLING STATION (REFUELING) |
| D | 22H30 | 0 | HARARE | FILLING STATION |
| A | 09H30 | 582 | BEIT BRIDGE | BORDER POST (STOPOVER) |
| D | 11H30 | 0 | BEIT BRIDGE | BORDER POST |
| A | 15H30 | 219 | POLOKWANE | BIG BITE (REFUELING) |
| D | 16H00 | 0 | POLOKWANE | BIG BITE |
| A | 19H30 | 317 | JOHANNESBURG | FLEET AFRICA |

AMDENDED ROUTE - JOHANNESBURG-LILONGWE Passengers on a particular route and their personal effects from Fleet Africa Bus Rank, Main Road, onto Henry Nxumalo, into Jeppe Street, into Sauer Street, into Smith Street, onto the N1 north, pass Midrand, Pretoria, Polokwane, Makhado and Musina to the RSA/Zimbabwe border at Beit Bridge, onto the A4 pass Masvingo, Chirumanzu, Mvuma, Chivu, Beatrice, Harare, onto the A2 to the Zimbabwe/Mozambique border at Nyamapanda/Cochemane border post, cross the Zambezi river, proceed on 103 north, pass Moatize to Mozambique/Malawi border at Calumue/Dedza Border Post proceed on the 103 highway to Lilongwe. Return via the same route in reverse. Subject to the condition that on the forward journey passengers may only be picked up from Fleet Africa Bus Rank and set down at Lilongwe and that on the return journey passengers may only be picked up from Lilongwe and set down at Fleet Africa Bus rank. No intermediate passengers may be conveyed on the route. Notwithstanding the time tables set out in this permit, JR Choeu Africa CC shall be afforded 2 hours grace period prior to and after the times stipulated in the time table due to unforeseen circumstances beyond the control of JR Choeu

Africa CC with specific reference to delays at border posts, accidents and road works en route. The provisions in this paragraph shall not apply to commencement times from Johannesburg and Harare respectively.

| Forwa Cateo | | 'able De Time | etails - Daily Dist (km) | Place Description |
|--------------------------------|---|---------------------------|--|--|
| D | 09:00 | 0 | Johannesburg | Fleet Africa Cross Border |
| А | 18:30 | 219 | Beit Bridge | Border Post |
| D | 19:30 | 0 | Beit Bridge | Border Post |
| A | 07:30 | 243 | Nyamapanda | Border Post |
| D | 08:30 | 0 | Nyamapanda | Border Post |
| A | 12:30 | 134 | Calumue Border | Post |
| D | 13:30 | 0 | Dedza Border | Post |
| А | 20:00 | 236 | Lilongwe | Gabro limited |
| | | | | |
| | | | tails - Daily Dist (km) | Place Description |
| | | 'ime | Dist (km) | Place Description Gabro Limited |
| Categ | gory I | 'ime O | Dist (km) | Gabro Limited |
| Cateo D | gory 1 06:00 | 'ime 0 135 | Dist (km) Lilongwe | Gabro Limited Post |
| Cateo D A | gory 1 06:00 11:30 | 'ime 0 135 | Dist (km) Lilongwe Dedza Border | Gabro Limited Post Post |
| Cates D A D | gory 1 06:00 11:30 12:30 | 'ime 0 135 0 | Dist (km) Lilongwe Dedza Border Calumue Border Nyamapanda | Gabro Limited Post Post |
| Cateo D A D A | gory 1 06:00 11:30 12:30 07:30 | 0 135 0 243 | Dist (km) Lilongwe Dedza Border Calumue Border Nyamapanda | Gabro Limited Post Post Border Post |
| Categ D A D A D | gory 1 06:00 11:30 12:30 07:30 08:30 | 0 135 0 243 0 | Dist (km) Lilongwe Dedza Border Calumue Border Nyamapanda Nyamapanda Beit Bridge | Gabro Limited Post Post Border Post Border Post Border Post |

O.P. 817016(2) EMPANDENI BURIAL SOCIETY I.N. 201221535808(3) Regions: Republic of South Africa/Zimbabwe (4) 753A ZOLA 3 THUSINI STREET SOWETO 1868(5) New Permit (6) 1 x 16 passenger Micro bus (7) Funeral Organised Group and their personal effects from Doves Funeral Parlour Offices at 10 Jorrisen Street, Braamfontein in South Africa to the RSA/Zimbabwe Border at Beit Bridge Border Post to Zimbabwe and return. Alternative route: Funeral Organised Group and their personal effects from Doves Funeral Parlour Offices at 10 Jorrisen Street, Braamfontein in South Africa to the RSA/Zimbabwe Border at Beit Bridge Border Post to Zimbabwe and return. Alternative route: Funeral Organised Group and their personal effects from Doves Funeral Parlour Offices at 10 Jorrisen Street, Braamfontein in South Africa to the RSA/Botswana Border at Martins Drift Border Post or Tlokweng Border Post, transit Botswana to the Botswana/Zimbabwe Border at Plumtree Border Post to Zimbabwe and return through the same route in reverse.

O.P. 817053(2) SUNWAY SAFARIS CC I.N. 199403921723(3) Regions: Republic of South Africa -Tourism (4) C/O INTERAFRICA TRANSPORT PERMITS CC (4) PO BOX 2807 SUNNING HILL 2157 (5) New Permit (6) 1 x 15 passenger Micro bus (7) SOUTH AFRICA-SWAZILAND: Tourists and their personal effects from points within South Africa to points within Swaziland through the RSA/Swaziland border at (see list below); and/or tourists from points within Swaziland to points within South Africa through the Swaziland/RSA border at (see border post list below): South Africa/Swaziland: Mananga Border Gate; Jeppe's Reef/Matsamo; Josefsdal/Bulembu; Oshoek/Ngwenya; Waverley/Lunatsi; Nerston/Sandlane; Houtkop; Bothashoop/Gege; Onverwacht/Salitje; Mahamba; Emahlathini/Sicunusa; Golela/Lavumisa. SWAZILAND - MOZAMBIQUE: Tourists and their personal effects from points within Swaziland to points within Mozambique through the Swaziland/Mozambique border at border post (see list below); and/or tourists and their personal effects from points within Mozambique to points within Swaziland through the Mozambique/Swaziland border at (see border post list below): Swaziland/Mozambique: Lomahasha/Namaacha; Mhlumeni/Goba Fronteira. MOZAMBIQUE-MALAWI: Tourists and their personal effects from points within Mozambique to points within Malawi through the Mozambique/Malawi border at (see border post list below); and/or tourists and their personal effects from points within Malawi to points within Mozambique through the Malawi/Mozambique

border at (see border post list below): Mozambique/Malawi: Ulongwe/Dedza; Zobue/Mwanza; Milange/Mulanje; Mandimba/Chiponde. MOZAMBIQUE-ZIMBABWE: Tourists and their personal effects from points within Mozambique to points within Zimbabwe through the Mozambique/Zimbabwe border at (see border post list below); and/or tourists and their personal effects from points within Zimbabwe to points within Mozambique through the Mozambique/Zimbabwe border at: (see border post list below): Mozambique/Zimbabwe: Chicualacuala/Sango; Espungabera/Mount Selinda; Machipanda/Forbes-Mutare; Rotanda/Cashel; Cochemane/Nyamapanda; Mukumbura/Mukumbura; Zomba/Kanyemba. SOUTH AFRICA-MOZAMBIQUE: Tourists and their personal effects from points within South Africa to points within Mozambique through the RSA/Mozambique border at (see border post list below); and/or tourists and their personal effects from points within Mozambique to points within South Africa through the Mozambique/RSA border at (see border post list below): South Africa/Mozambique: Lebombo/Ressano Garcia; Kosi Bay (Tourist use only); Giriyondo (Tourist use only); Pafuri (Tourist use only). SOUTH AFRICA-ZIMBABWE: Tourists and their personal effects from points within South Africa to points within Zimbabwe through the RSA/Zimbabwe border at (see border post list below); and/or tourists and their personal effects from points within Zimbabwe to points within South Africa through the Zimbabwe/RSA border at (see border post list below): South Africa/Zimbabwe: Beit Bridge/Beit Bridge. ZIMBABWE-ZAMBIA: Tourists and their personal effects from points within Zimbabwe to points within Zambia through the Zimbabwe/Zambia border at (see border post list below); and/or tourists and their personal effects from points within Zambia to points within Zimbabwe through the Zambia/Zimbabwe border at (see border post list below): Zimbabwe/Zambia: Victoria Falls/Livingstone; Kariba; Chirundu. ZAMBIA-MALAWI: Tourists and their personal effects from points within Zambia to points within Malawi through the Zambia/Malawi border at (see border post list below); and/or tourists and their personal effects from points within Malawi to points within Zambia through the Malawi/Zambia border at (see border post list below): Zambia/Malawi: Chipata/Mchinji: Chitipa/Nyika Plateau. **ZIMBABWE-BOTSWANA**: Tourists and their personal effects from points within Zimbabwe to points within Botswana through the Zimbabwe/Botswana border at (see border post list below); and/or tourists and their personal effects from points within Botswana to points within Zimbabwe through the Botswana/Zimbabwe border at (see border post list below): Zimbabwe/Botswana: Kazungula/Kazungula Road; Pandamatenga; Plumtree/Ramokawebana. SOUTH AFRICA-BOTSWANA: Tourists and their personal effects from points within South Africa to points within Botswana through the RSA/Botswana border at (see border post list below); and/or tourists and their personal effects from points within Botswana to points within South Africa through the Botswana/RSA border at (see border post list below): South Africa/Botswana: Boshoek; Bray; Derdepoort/Sikwane; Gemsbok; Groblersbrug/Martin's Drift; Kopfontein/Tlokweng; Makgobistad; McCarthysrust; Middelputs; Makopong; Platjan/Baine's Drift; Pontdrift/Mashatu; Ramatlabama; Skilpadshek/Pioneer Gate; Stockpoort/Parr's Halt; Swartkoppiesfontein/Ramotswa; Zanzibar. BOTSWANA-ZAMBIA: Tourists and their personal effects from points within Botswana to points within Zambia through the Botswana/Zambia border at (see border post list below); and/or tourists and their personal effects from points within Zambia to points within Botswana through the Zambia/Botswana border at (see border post list below): Botswana/ Zambia: Kazungula Ferry/Kazungula Ferry; Ferry/Kazungula Ferry. **BOTSWANA-NAMIBIA**: Tourists and their personal effects from points within Botswana to points within Namibia through the Botswana/Namibia border at (see border post list below); and/or tourists and their personal effects from points within Namibia to points within Botswana through the Namibia/Botswana border at (see border post list below): Botswana/Namibia: Ngoma Bridge/Ngoma; Shakawe/Muhembo; Buitepos/Mamuno. NAMIBIA-ZAMBIA: Tourists and their personal effects from points within Namibia to points within Zambia through the Namibia/Zambia border at (see border post list below); and/or tourists and their personal effects from points within Zambia to points within Namibia through the Zambia/Namibia border at (see border post list below): Namibia/Zambia: Katima Mulilo/Sesheke. SOUTH AFRICA-NAMIBIA: Tourists and their personal effects from points within South Africa to points within Namibia through the RSA/Namibia border at: (see border post list below); and/or tourists and their personal effects from points within Namibia to points within South Africa through the Namibia/RSA border at (see border post list below): South Africa/Namibia: Klein Menasse/Rietfontein; Nakop/Ariamsvlei; Noenieput; Onseepkans/Velloorsdrift; Vioolsdrift/Noordoewer; Mata-Mata (Tourist use only); Welverdiend; Sendelingsdrif (Tourist use only). SOUTH AFRICA-LESOTHO: Tourists and their personal effects from points within South Africa to points within Lesotho through the RSA/Lesotho border at: (see border post list below); and/or tourists and their personal effects from points within Lesotho to points within South Africa through the Lesotho/RSA border at (see border post list below): South Africa/Lesotho: Caledonspoort; Ficksburg Bridge/Maputsoe; Makhaleen Bridge; Maseru Bridge; Monantsa's Pass; Ongeluksnek; Peka Bridge; Qacha's Nek; Ramatseliso's Gate; Sani Pass; Sepapu's Gate; Bushman's Nek/Nkonkoana; Tele Bridge; Van Rooyen's Gate/Mafeteng. General Condition: Any tour conducted in terms of this permit and route description must start and/or end within the Republic of South Africa.

O.P. 817114(2) SITSHONI T I.N. 6012256230086(3) Regions: Republic of South Africa/Zimbabwe (4) C/O ZIMEABWE INTERNATIONAL LONG DISTANCE TAXI ASSOCIATION PO BOX 1152 CROWN MINES 2025(5) New Permit (6) 1 x 23 passenger Midi-Bus (7) Taxi Passengers and their personal effects from Park Station, into De Villiers Street, into Rissik Street, into Wolmarans Street, into Viljoen Street, into Smith Street, onto the M1, onto the N1 pass Midrand, Pretoria, Bela-Bela, Mookgophong and Polokwane, onto the N1, into Groblers Street, into Market Street, onto the N1 pass Makhado and Musina to the RSA/Zimbabwe border at Beit Bridge border post onto the A6, proceed and pass West Nicholson, Gwanda, Esigodini, Bulawayo, onto the A7, pass Marula to Plumtree Taxi Rank. Return via the same route in reverse. Subject to the condition that on the forward journey passengers will be picked up from Park Station Taxi Rank and set down at Plumtree Taxi Rank in Zimbabwe, and that on the return journey passengers will be picked up from Plumtree Taxi Rank in Zimbabwe and set down at Park Station, Johannesburg. No intermediate passengers may be conveyed on the route.

O.P. 817178(2) KEKANE J T I.N. 8405025895080(3) Regions: Republic of South Africa/Zimbabwe (4) C/O NANCEFIELD TAXI ASSOCIATION BOX 499 MUSINA 0900(5) **New Permit** (6) 1 x 13 passenger Micro bus (7) Taxi passengers and their personal effects from Musina Taxi Rank onto the N1, onto the R10, turn left and turn left into Nancefield Location with Ralph Small Street, into Elias Ramuthivheli Street, into Pontdrift Road, onto the R572 to the RSA/Zimbabwe Border at Beit Bridge Border Post, onto the A6, pass West Nicholson, Gwanda, and Esigodini to Bulawayo. Return via the same route in reverse. Subject to the condition that on the forward journey passengers may only be picked up from Musina Taxi Rank and set down at Entumbane District Commercial Centre Bus Terminus in Bulawayo in Zimbabwe and that on the return journey passengers may only be picked up from Entumbane District Commercial Centre Bus Terminus in Bulawayo in Zimbabwe and set down at the Musina Taxi Rank. No intermediate passengers may be conveyed on the route.

APPLICATIONS CONCERNING OPERATING LICENCES

Particulars in respect of applications concerning operating licences and permits (as submitted to the respective Provincial Regulatory Entities/Operating Licensing Boards or the National Public Transport Regulator) indicating, firstly, the reference number, and then—

- (a) the name of the applicant;
- (b) the place where the applicant conducts his/her/its business or wishes to conduct such business, as well as his/her/its postal address;
- (c) the nature of the application, that is whether it is an application for-
 - (i) the granting of an operating licence;
 - (ii) the granting of additional authority;
 - (iii) the amendment of a route;
 - (iv) the amendment of a time-table;
 - (v) the amendment of tariffs;
 - (vi) the transfer of an operating licence or permit;
 - (vii) the change of the name of the undertaking concerned;
 - (viii) an additional vehicle with existing authorisation; or,
 - (ix) the conversion of a permit to an operating licence (conversion from radius/area based permit to route specific operating licence in case of a minibus taxi-type or scheduled service);

as well as, in the case of an application contemplated in (ii) to (ix)-

- (x) the number of the operating licence or permit concerned.
- (d) the number and type of the vehicle or vehicles, including the passenger carrying capacity of the vehicle or vehicles involved in the application;
- (e) the nature of the public transport or proposed public transport; and
- (f) the points between or the route or routes along or the area or areas within which the public transport is conducted or the proposed public transport is to be conducted,

where any of (a) to (f) above are applicable, are published below in terms of section 59 of the National Land Transport Act, 2009 (Act No. 5 of 2009).

In terms of regulation 17 (4) of the National Land Transport Regulations, 2009, written representations supporting or opposing these applications must be lodged by hand with, or sent by registered post, electronic mail (e-mail) or fax to, the Provincial Regulatory Entity/Operating Licensing Board concerned/Public Transport Regulatory Entity, in quadruplicate and lodged by hand with, or sent by registered post, e-mail or fax to, the applicant at his/her/its advertised address [see (b) above], in single copy, within 21 (twenty-one) days from the date of this publication.

AANSOEKE AANGAANDE BEDRYFSLISENSIES

Besonderhede ten opsigte van aansoeke om bedryfslisensies en permitte (soos by die onderskeie Provinsiale Reguleringsentiteite/Bedryfslisensierade of die Nasionale Openbare Vervoerreguleerder), met aanduiding van, eerstens die verwysingsnommer, en dan-

- (a) die naam van die aansoeker;
- (b) die plek waar die aansoeker sy/haar besigheid dryf of wil dryf, asook sy/haar posadres;
- (c) die aard van die aansoek, dit wil sê of dit 'n aansoek is om-
 - (i) die toestaan van 'n bedryfslisensie;
 - (ii) die toestaan van bykomende magtiging;
 - (iii) die wysiging van 'n roete;

- (iv) die wysiging van 'n tydtafel;
- (v) die wysiging van tariewe;
- (vi) die oordrag van 'n bedryfslisensie of permit;
- (vii) die verandering van die naam van die betrokke onderneming;
- (viii) 'n bykomende voertuig met bestaande magtiging; of
- (ix) die omskakeling van 'n permit in 'n bedryfslisensie (omskakeling van radius/gebiedgebaseerde permit na roetespesifieke bedryfslisensie in die geval van 'n minibus taxitipe of geskeduleerde diens);

asook in die geval van 'n aansoek in (ii) tot (ix) bedoel-

- (x) die nommer van die betrokke bedryfslisensie of permit;
- (d) die getal en tipe voertuig of voertuie, met inbegrip van die passasierdravermoë van die voertuig of voertuie wat by die aansoek betrokke is;
- (e) die aard van die openbare vervoer of voorgenome openbare vervoer; en,
- (f) die punte waartussen, die roete of roetes waaroor, of die gebied of geiede waarbinne die openbare vervoer of voorgestelde openbare vervoer onderneem word of staan te word,

waar enige van (a) tot (f) hierbo van toepassing is, word ingevolge artikel 59 van die Wet op Nasionale Landvervoer, 2009 (Wet No. 5 van 2009), hieronder gepubliseer.

Ingevolge regulasie 17 (4) van die Nasionale Landvervoerregulasies, 2009, moet skriftelike vertoë ter ondersteuning of bestryding van hierdie aansoeke, binne 21 (een-en-twintig) dae vanaf die datum van hierdie publikasie, in viervoud, óf per hand ingedien word by, óf per geregistreerde pos gestuur word aan, die betrokke Provinsiale Reguleringsentiteit/Bedryfslisensieraad of die Nasionale Openbare Vervoerreguleerder en in enkelvoud óf per hand ingedien word óf per geregistreerde pos gestuur word aan die aansoeker by sy gepubliseerde adres [kyk (b) hierbo].

GOODWOOD

Address to which representations must be submitted: The Secretary, Local Road Transportation Board, Private Bag X8, Goodwood, 7460, and the respective applicant.

Adres waarheen vertoë gerig moet word: Die Sekretaris, Plaaslike Padvervoerraad, Privaat Sak X8, Goodwood, 7460, en die betrokke applikant.

Full particulars in respect of each application are open to inspection at the Local Road Transportation Board's Office, 5 Magnolia, Valencia Park, 1201.

Volle besonderhede ten opsigte van elke aansoek lê ter insae by die Plaaslike Padvervoerraad se Kantoor, Magnolia 5, Valencia Park, 1201.

OP.8330393. (2) RWANGURWANGU KHOLISILE WILLIAM KW ID NO 4804155677082. (3) DISTRICT: GEORGE. POSTAL ADDRESS: POSBUS 3680, GEORGE INDUSTRIA, 6530. (4) NEW APPLICATION. (5) 1 X 15 PASSENGERS. (6) THE CONVEYANCE OF TAXI PASSENGERS. (7) AUTHORITY: MINIBUS TAXI SERVICE

880 THEMBALETHU - GEORGE

FROM POINTS WITHIN THE SUBURD OF THEMBALETHU ALONG SANDKRAAL ROAD, LEFT INTO NGCAKANI STREET, RIGHT INTO SANDKRAAL ROAD, LEFT TO NEW EXTENSION WITHOUT STREET NAMES, LEFT INTO SANDKRAAL ROAD, INTO ALBERT STREET, RIGHT INTO CRADOCK STREET, RIGHT INTO TAXI RANK INTO CRADOCK STREET GEORGE AND RETURN ALONG THE SAME ROUTE SUBJECT TO CONDITION THAT NO PASSENGERS ARE PICK UP ALONG SANDKRAAL ROAD. I88 GEORGE - OUDTSHOORN

FROM CRADOCK STREET TAXI RANK, LEFT INTO CRADOCK STREET, RIGHT INTO MARKET STREET, RIGHT INTO YORK STREET, LEFT INTO LANGENHOVEN ROAD MOVE PASS OUTENIKWA PASS, LEFT TO OUDTSHOORN FROM LANGENHOVEN ROAD, RIGHT INTO HOOG STREET, RIGHT INTO VOORTREKKER ROAD, LEFT INTO ADDERLEY STREET TILL TAXI RANK AND RETURN. I89 GEORGE - MOSSEL BAY

FROM TAXI RANK IN CRADOCK STREET, LEFT INTO CRADOCK STREET, RIGHT IN MARK STREET, LEFT INTO YORK STREET, RIGHT INTO N2, LEFT INTO LINKS ROAD, RIGHT INTO LOUIS FOURIE ROAD, LEFT INTO GEORGE ROAD, RIGHT INTO KERK STREET, LEFT INTO MARSH STREET, RIGHT INTO ZIETSMAN STEER TO TAXI RANK AND RETURN. 190 GEORGE - BEAUFORT WEST

FROM CRADOCK TAXI RANK, LEFT INTO CRADOCK STREET, RIGHT INTO MARK STREET, RIGHT INTO YORK STREET, LEFT INTO LANGENHOVEN ROAD MOVE PASS OUTENIKWA PASS, LEFT TO OUDTSHOORN FROM LANGENHOVEN ROAD, RIGHT INTO BARON VAN RHEEDE STREET TO ROBOT STRAIGHT TO R62, RIGHT INTO N1 MOVE INTO DONKIN STREET TO TAXI RANK IN DONKIN STREET AND RETURN. 191 GEORGE - LADISMITH

FROM CRADOCK STREET GEORGE, JOIN WILLINGTON STREET, TURN LEFT TO HIBERNIA STREET, STRAIGHT TO R62 TO LANGHOVEN STREET AND RETURN RIGHT TO HIGH STREET AND TURN RIGHT AGAIN TO REGION STREET TO TAXI RANK AT OUDTSHOORN, JOIN R62 TO CALITZDORP TO RUITERS PADKAFEE IN ZOAR TO TAXI RANK IN KING STREET LADISMITH AND RETURN. M4 GEORGE - GRAAFF - REINETT

FROM THEMBALETHU TAXI RANK, RIGHT INTO SANDKRAAL ROAD, CROSS TO ALBERT STREET, RIGHT INTO YORK STREET, LEFT INTO LANGENHOVEN ROAD CROSS TO N9 -UNIONDALE, VIA WILLOWMORE, VIA ABERDEEN, GRAAFF-REINET AND RETURN. M2 GEORGE - QUEENSTOWN

FROM THEMBALETHU TAXI RANK, RIGHT INTO SANDKRAAL ROAD ACROSS TO ALBERT STREET, RIGHT INTO YORK STREET, LEFT INTO LANGENHOVEN ROAD ACROSS TO N9 -UNIONDALE, WILLOWMORE, ABERDEEN, GRAAFF-REINET, MIDDLEBURG, RIGHT AT N10 TO CRADOCK PROCEED TO R61 TO QUEENSTOWN AND RETURN. M3 GEORGE - PORT ELIZABETH

FROM THEMBALETHU, RIGHT INTO SANDKRAAL ROAD, RIGHT AT N2 VIA KNYSNA, VIA PLETTENBERG BAY, VIA HUMANDORPS, VIA JEFFREYS BAY, VIA UITENHAGE ROAD TO NBEKISH ROAD TO STRUANDALE ROAD TO DEK ROAD AND TO NJOLI AT PORT ELIZABETH AND RETURN.

P4 GEORGE - EAST LONDON

FROM THEMBALETHU TAXI RANK, TO SANDKRAAL ROAD, ONTO N2 VIA KNYSNA, VIA PLETTENBERG BAY, VIA HUMANSDORP, VIA PORT ALFRED PROCEED TO EAST LONDON ENTER BUFFALO STREET TURN LEFT TO EMTHINI TAXI RANK IN EAST LONDON AND RETURN BACK VIA THE SAME ROUTE. M5 GEORGE - SADA/WHITTLESEA

FROM THEMBALETHU, RIGHT INTO SANDKRAAL ROAD, RIGHT AT N2 VIA KNYSNA, VIA PLETTENBERG BAY, VIA HUMANSDORP, VIA JEFFREYS BAY VIA PORT ELIZABETH VIA

GRAHAMSTOWN VIA FORT BEAUFORT, VIA SEAMORE TO WHITTLESEA TAXI RANK AND RETURN. N61 GEORGE - UMTATA

FROM THEMBALETHU TAXI RANK TO SANDKRAAL ROAD, ONTO N2, VIA KNYSNA, VIA PLETTENBERG BAY, VIA HUMANSDORP, VIA PORT ELIZABETH, VIA GRAHAMSTOWN, VIA KING WILLIAMS TOWN, VIA KOMGA, VIA BUTTERWORTH TO UMTATA TAXI RANK AND RETURN VIA THE SAME ROUTE. N62 GEORGE - UMQANDULI

FROM THEMBALETHU TAXI RANK, TO SANDKRAAL ROAD, ONTO N2 VIA KNYSNA, VIA PLETTENBERG BAY, VIA HUMANSDORP, VIA PORT ELIZABETH, VIA GRAHAMSTOWN, VIA KING WILLIAMS TOWN, VIA KOMGA, VIA BUTTERWORTH, VIA IDUTYWA TURN RIGHT TO UMQANDULI AND RETURN BACK VIA THE SAME ROUTE. O66 GEORGE - CAPE TOWN / BELLVILLE

FROM THEMBALETHU TAXI RANK TURN RIGHT ONTO SANDKRAAL ROAD, TURN LEFT ON N2, TURN LEFT, VIA MOSSELBAY, VIA RIVERSDALE, VIA SWELLENDAM, VIA RIVIERSONDEREND, VIA GRABOUW, N2 ALONG ANDRIES PRETORIUS TO SOMERSET WEST RANK, DROP OFF ONLY, PROCEED ALONG N2, TURN INTO R300, TURN LEFT INTO STRAND (VOORTREKKER ROAD) AND PROCEED TO RANK TO BELLVILLE, DROP OFF AND PICK UP AND RETURN VIA THE SAME ROUTE.

OP.8332866. (2) WILLIAMS LEON L ID NO 7412055235089. (3) DISTRICT: WYNBERG. POSTAL ADDRESS: 91 TAURUS ROAD, SURREY ESTATE, ATHLONE, 7764. (4) ADDITIONAL AUTHORITY, PERMIT NO. 520795/7 FROM WILLIAMS LEON L (15 X PASSENGERS, DISTRICT: WYNBERG). (5) 1 X 15 PASSENGERS. (6) THE CONVEYANCE OF TAXI PASSENGERS. (7) AUTHORITY: Permit No. 520795/7

224 MANENBERG - CAPE TOWN

ADDITIONAL AUTHORITY

MINIBUS TAXI SERVICE

223 MANENBERG - MOWBRAY

FROM THE TAXI RANK AT THE DOWNS MANENBERG, INTO THE DOWNS ROAD, INTO MANENBERG AVENUE, LEFT INTO RUIMTE AVENUE, RIGHT INTO JORDAN STREET, LEFT INTO DUINEFONTEIN ROAD, ALONG DUINEFONTEIN ROAD, LEFT INTO KLIPFONTEIN ROAD, ALONG KLIPFONTEIN ROAD, WHICH BECOMES DURBAN ROAD TO MOWBRAY TAXI RANK MOWBRAY AND RETURN ALONG THE SAME ROUTE. A89 MANENBERG - CAPE TOWN

FROM TAXI RANK AT THE DOWNS MANENBERG, INTO THE DOWNS ROAD, INTO MANENBERG AVENUE, ALONG MANENBERG AVENUE, LEFT INTO RUIMTE AVENUE, RIGHT INTO JORDAN STREET, LEFT INTO DUINEFONTEIN STREET, ALONG DUINEFONTEIN STREET, LEFT ONTO N2, ALONG N2 WHICH BECOMES SETTLERS WAY, ALONG SETTLERS WAY INTO EASTERN BOULEVARD, ALONG EASTERN BOULEVARD, LEFT INTO OSWALD PIROW STREET, RIGHT INTO TOP DECK CAPE TOWN RAILWAY STATION CAPE TOWN AND RETURN ALONG THE SAME ROUTE SUBJECT TO THE CONDITION THAT NO PASSENGERS ARE PICKED-UP AT TOP DECK CAPE TOWN RAILWAY STATION CAPE TOWN. 531 MANENBERG - MOWBRAY

FROM THE TAXI RANK AT NYANGA JUNCTION MANENBERG, RIGHT INTO MANENBERG AVENUE, LEFT INTO RUIMTE AVENUE, RIGHT INTO JORDAN STREET, LEFT INTO DUINEFONTEIN ROAD, ALONG DUINEFONTEIN ROAD, LEFT INTO KLIPFONTEIN ROAD, ALONG KLIPFONTEIN ROAD, WHICH BECOMES DURBAN ROAD TO MOWBRAY TAXI RANK MOWBRAY AND RETURN ALONG THE SAME ROUTE SUBJECT TO THE CONDITION THAT NO PASSENGERS ARE PICKED UP AT MOWBRAY. 222 MANENBERG - CLAREMONT

FROM TAXI RANK AT THE DOWNS MANENBERG, INTO THE DOWNS ROAD, INTO MANENBERG AVENUE, LEFT INTO ORION ROAD, RIGHT INTO TURFHALL ROAD, LEFT INTO NEWFIELDS ROAD, RIGHT INTO LODEWYK ROAD, LEFT INTO SURRAN ROAD, RIGHT INTO HANOVER PARK AVENUE, LEFT INTO TURFHALL ROAD, RIGHT INTO PRINCE ARTHUR STREET, LEFT INTO LANSDOWNE ROAD WHICH BECOMES STANHOPE ROAD, RIGHT INTO STATION ROAD TO TAXI RANK AT CLAREMONT RAILWAY STATION CLAREMONT AND RETURN ALONG THE SAME ROUTE. 477 MANENBERG - CLAREMONT

FROM TAXI RANK AT THE DOWNS MANENBERG, INTO THE DOWNS ROAD, INTO MANENBERG AVENUE, LEFT INTO RUIMTE ROAD, LEFT INTO ORION ROAD, RIGHT INTO TURFHALL ROAD, RIGHT INTO PRINCE ARTHUR ROAD, LEFT INTO LANSDOWNE ROAD WHICH BECOMES STANHOPE ROAD, RIGHT INTO STATION ROAD TO TAXI RANK AT CLAREMONT RAILWAY STATION CLAREMONT AND RETURN ALONG THE SAME ROUTE. R5 MANENBERG - CENTURY CITY

FROM THE TAXI RANK AT THE DOWNS IN MANENBERG INTO THE DOWNS ROAD, RIGHT INTO MANENBERG AVENUE, ALONG MANEBERG AVENUE, LEFT INTO RUIMTE ROAD RIGHT INTO JORDAN STREET PROCEED ALONG JORDAAN STREET LEFT INTO DUINEFONTEIN ROAD WHICH BECOMES MODDERDAM ROAD LEFT INTO N2 OFF RAMP ONTO N2 PROCEED TILL N2 OFF RAMP ONTO VANGUARD DRIVE TURN LEFT INTO VANGUARD DRIVE PROCEED ALONG VANGUARD DRIVE ONTO N7 LEFT INTO BOSMANSDAM TURN LEFT INTO RATANGA ROAD TURN RIGHT INTO CENTURY CITY TAXI RANK. TURN LEFT INTO RATANGA ROAD LEFT INTO N1 ONTO GOODWOOD OFF RAMP ONTO VANGUARD DRIVE PROCEED ALONG VANGUARD DRIVE TURN LEFT INTO TURFHALL ROAD TURN RIGHT INTO MANENBERG AVENUE TO THE DOWNS TAXI RANK. CHARTER SERVICE

FROM PICK UP POINTS WITHIN A RADIUS OF 35KM FROM PLACE OF BUSINESS WHICH IS SITUATED AT NO 91 TAURUS ROAD, SURREY ESTATE, ATHLONE TO POINTS WITHIN THE REPUBLIC OF SOUTH AFRICA AND RETURN THE SAME ROUTE.

OP.8339727. (2) MOFO BREAKFAST ID NO 7004105369081. (3) DISTRICT: CAPE TOWN. POSTAL ADDRESS: 9 SUIKERBOS STREET, KWANOKUTHULA, RIVERSDALE, 6670. (4) NEW APPLICATION. (5) 1 X 4 PASSENGERS. (6) THE CONVEYANCE OF OTHER. (7) AUTHORITY: L13 RIVERSDALE - RIVERSDALE

FROM TAXI RANK SITUATED IN CHURCH STREET RIVERSDALE,LEFT INTO MAIN ROAD,LEFT INTO VAN DER BERG STREET,CONTIBUE ON IN GROSSKOF STREET,LEFT INTO HEESE STREET,CONTINUE ON IN ALWYN AVENUE,DIRECTLY INTO BUITEKANT STREET,LEFT IN GOECIA AVENUE,RIGHT INTO UITSIG AVENUE,LEFT INTO VYGIELAAN ALOERIDGE AND RETURN. L14 RIVERSDALE - RIVERSDALE

FROM TAXI RANK SITUATED IN CHURCH STREET RIVERSDALE, LEFT INTO MAIN ROAD, LEFT INTO VAN DER BERG STREET, ALONG GROSSKOF STREET, RIGHT INTO HEESE STREET, LEFT INTO PETRESEN STREET, RIGHT INTO ROULENHEIMER STREET, LEFT INTO VERSVELD STREET, LEFT INTO VARKIEVISSER STREET, RIGHT INTO MAANLIG STREET, RIGHT INTO SONSKYN STREET, LEFT INTO PANOROMA STREET MORESTONE AND RETURN.

N47 RIVERSDALE - RIVERSDALE

FROM THE TAXI RANK IN KWANOKUTHULA BARRACUDA DTREET ACROSS N2 HEIDELBERG WAY, LEFT IN VAN DEN BERG STREET RIGHT INTO MICHAEL STREET, STRAIGHT INTO RIVERSDALE TAXI RANK AND BACK TO KWANOKUTHULA ALONG THE SAME ROUTE.

OP.8340150. (2) BLOU MLUNGISI M ID NO 5907315369083. (3) DISTRICT: GEORGE. POSTAL ADDRESS: PACALTSDORP, 11 MUISVOEL, GEORGE, 6536. (4) ADDITIONAL AUTHORITY, PERMIT NO. 1787177/2 FROM BLOU MLUNGISI M (13 X PASSENGERS, DISTRICT: GEORGE). (5) 1 X 13 PASSENGERS. (6) THE CONVEYANCE OF TAXI PASSENGERS. (7) AUTHORITY: Permit No. 1787177/2

880 THEMBALETHU - GEORGE

ADDITIONAL AUTHORITY

188 GEORGE - OUDTSHOORN

FROM CRADOCK STREET TAXI RANK, LEFT INTO CRADOCK STREET, RIGHT INTO MARKET STREET, RIGHT INTO YORK STREET, LEFT INTO LANGENHOVEN ROAD MOVE PASS OUTENIKWA PASS, LEFT TO OUDTSHOORN FROM LANGENHOVEN ROAD, RIGHT INTO HOOG STREET, RIGHT INTO VOORTREKKER ROAD, LEFT INTO ADDERLEY STREET TILL TAXI RANK AND RETURN. I89 GEORGE - MOSSELBAAI FROM TAXI RANK IN CRADOCK STREET, LEFT INTO CRADOCK STREET, RIGHT IN MARK STREET, LEFT INTO YORK STREET, RIGHT INTO N2, LEFT INTO LINKS ROAD, RIGHT INTO LOUIS FOURIE ROAD, LEFT INTO GEORGE ROAD, RIGHT INTO KERK STREET, LEFT INTO MARSH STREET, RIGHT INTO ZIETSMAN STEER TO TAXI RANK AND RETURN. 190 GEORGE - BEAUFORT WEST

FROM CRADOCK TAXI RANK, LEFT INTO CRADOCK STREET, RIGHT INTO MARK STREET, RIGHT INTO YORK STREET, LEFT INTO LANGENHOVEN ROAD MOVE PASS OUTENIKWA PASS, LEFT TO OUDTSHOORN FROM LANGENHOVEN ROAD, RIGHT INTO BARON VAN RHEEDE STREET TO ROBOT STRAIGHT TO R62, RIGHT INTO N1 MOVE INTO DONKIN STREET TO TAXI RANK IN DONKIN STREET AND RETURN. M4 GEORGE - GRAAFF-REINETT

FROM THEMBALETHU TAXI RANK, RIGHT INTO SANDKRAAL ROAD, CROSS TO ALBERT STREET, RIGHT INTO YORK STREET, LEFT INTO LANGENHOVEN ROAD CROSS TO N9 -UNIONDALE, VIA WILLOWMORE, VIA ABERDEEN, GRAAFF-REINET AND RETURN. M2 GEORGE - QUEENSTOWN

FROM THEMBALETHU TAXI RANK, RIGHT INTO SANDKRAAL ROAD CROSS TO ALBERT STREET, RIGHT INTO YORK STREET, LEFT INTO LANGENHOVEN ROAD CROSS TO N9 -UNIONDALE, WILLOWMORE, ABERDEEN, GRAAFF-REINET, MIDDLEBURG, RIGHT AT N10 TO CRADOCK TO R61 TO QUEENSTOWN AND RETURN. M5 GEORGE - WHITTLESEA

FROM THEMBALETHU, RIGHT INTO SANDKRAAL ROAD, RIGHT AT N2 VIA KNYSNA, VIA PLETTENBERG BAY, VIA HUMANSDORP, VIA JEFFREYS BAY VIA PORT ELIZABETH VIA GRAHAMSTOWN VIA FORT BEAUFORT, VIA SEAMORE TO WHITTLESEA TAXI RANK AND RETURN.

N61 GEORGE - UMTATA

FROM THEMBALETHU TAXI RANK TO SANDKRAAL ROAD, ONTO N2, VIA KNYSNA, VIA PLETTENBERG BAY, VIA HUMANSDORP, VIA PORT ELIZABETH, VIA GRAHAMSTOWN, VIA KING WILLIAMS TOWN, VIA KOMGA, VIA BUTTERWORTH TO UMTATA TAXI RANK AND RETURN VIA THE SAME ROUTE. N62 GEORGE - UMQANDULI

FROM THEMBALETHU TAXI RANK, TO SANDKRAAL ROAD, ONTO N2 VIA KNYSNA, VIA PLETTENBERG BAY, VIA HUMANSDORP, VIA PORT ELIZABETH, VIA GRAHAMSTOWN, VIA KING WILLIAMS TOWN, VIA KOMGA, VIA BUTTERWORTH, VIA IDUTYWA TURN RIGHT TO UMQANDULI AND RETURN BACK VIA THE SAME ROUTE. N63 GEORGE - EAST LONDON

FROM THEMBALETHU TAXI RANK, TO SANDKRAAL ROAD, ONTO N2 VIA KNYSNA, VIA PLETTENBERG BAY, VIA HUMANSDORP, VIA PORT ELIZABETH, VIA PORT ALFRED PROCEED TO EAST LONDON ENTER BUFFALO STREET, TURN LEFT TO EMTHINI TAXI RANK IN EAST LONDON AND RETURN BACK VIA THE SAME ROUTE. P3 THEMBALETHU - ELLIOTDALE

FROM THEMBALETHU TAXI RANK TO SANDKRAAL ROAD, ONTO THE N2 VIA KNYSNA, VIA PLETTENBERG BAY, VIA HUMANSDORP, VIA PORT ELIZABETH, VIA GRAHAMSTOWN, VIA KING WILLIAM'S TOWN, VIA KOMGA, VIA BUTTERWORTH, VIA VIEGSVILLE, VIA UMQANDULI TO ELLIOTDALE TAXI RANK AND RETURN VIA SAME ROUTE. P4 THEMBALETHU - EAST LONDON

FROM THEMBALETHU TAXI RANK, TO SANDKRAAL ROAD, ONTO N2 VIA KNYSNA, VIA PLETTENBERG BAY, VIA HUMANSDORP, VIA PORT ALFRED PROCEED TO EAST LONDON ENTER BUFFALO STREET TURN LEFT TO EMTHINI TAXI RANK IN EAST LONDON AND RETURN BACK VIA THE SAME ROUTE. P5 THEMBALETHU - LADY FRERE

15 MEMBALE MO - LADTIN

FROM THEMBALETHU TAXI RANK, TO SANDKRAAL ENTER ALBERT STREET TURN LEFT IN YORKS STREET VIA UNIONDALE, VIA WILLOWMORE, VIA ABERDEEN, VIA GRAAFF-REINET, VIA MIDDLEBERG, VIA CRADOCK, VIA TARKASTAD, VIA QUEENTOWNS TO LADY FRERE TAXI RANK AND RETURN BACK VIA SAME ROUTE. S57 THEMBALETHU - LUSIKISIKI

FROM THEMBALETHU TAXI RANK TO SANDKRAAL ROAD, ONTO N2 VIA KNYSNA VIA PLETTENBERG BAY VIA HUMANSDORP VIA PORT ELIZABETH VIA GRAHAMSTOWN VIA KING WILLIAMS TOWN VIA KOMGA VIA BUTTERWORTH VIA UMTATA VIA MISTY MOUNT VIA NTLAZA, PORT ST JOHNS AND PROCEED TO LUSIKISIKI TAXI RANK OFF LOAD AND PICK UP AND RETURN VIA THE SAME ROUTE. M3 GEORGE - PORT ELIZABETH

FROM THEMBALETHU, RIGHT INTO SANDKRAAL ROAD, RIGHT AT N2 VIA KNYSNA, VIA PLETTENBERG BAY, VIA HUMANDORPS, VIA JEFFREYS BAY, VIA UITENHAGE ROAD TO NBEKISH ROAD TO STRUANDALE ROAD TO DEK ROAD AND TO NJOLI AT PORT ELIZABETH AND RETURN.

N64 GEORGE - WORCESTER

FROM THEMBALETHU TAXI RANK TO SANDKRAAL ROAD ENTER N2 VIA MOSSELBAY VIA SWELLENDAM VIA ASHTON VIA ROBERTSON PROCEED TO WORCESTER ALONG HIGH STREET, TURN RIGHT AT BARING STREET AND PROCEED TILL TULBAGH STREET, TURN RIGHT TO TAXI RANK IN TULBAGH STREET AND RETURN ALONG THE SAME ROUTE. O66 GEORGE TO CAPE TOWN / BELLVILLE

FROM THEMBALETHU TAXI RANK TURN RIGHT ONTO SANDKRAAL ROAD, TURN LEFT ON N2, TURN LEFT, VIA MOSSELBAY, VIA RIVERSDALE, VIA SWELLENDAM, VIA RIVIERSONDEREND, VIA GRABOUW, N2 ALONG ANDRIES PRETORIUS TO SOMERSET WEST RANK, DROP OFF ONLY, PROCEED ALONG N2, TURN INTO R300, TURN LEFT INTO STRAND (VOORTREKKER ROAD) AND PROCEED TO RANK TO BELLVILLE, DROP OFF AND PICK UP AND RETURN VIA THE SAME ROUTE.

OP.8341795. (2) WILLIAMS FRANCOIS F ID NO 7406105287082. (3) DISTRICT: KUILSRIVIER. POSTAL ADDRESS: 6 NICOLETTE CLOSE, BRENTWOOD PARK, BLUE DOWNS, 7100. (4) NEW APPLICATION/LATE RENEWAL. (5) 1 X 15 PASSENGERS. (6) THE CONVEYANCE OF TAXI PASSENGERS. (7) AUTHORITY: C02 DELFT SOUTH - ELSIES RIVER

FROM TAXI RANK IN MANGO STREET DELFT SOUTH, RIGHT INTO VOORBRUG AVENUE, RIGHT INTO DELFT MAIN ROAD, OVER STELLENBOSCH ARTERIAL ROAD, INTO BELHAR DRIVE, LEFT INTO BLOEMENDAL ROAD, RIGHT INTO BATAVIA STREET, LEFT INTO HEERENGRACHT AVENUE, LEFT INTO ERICA ROAD, LEFT INTO CHESTNUT WAY, INTO AKKERBOOM ROAD, LEFT INTO MODDERDAM ROAD, RIGHT INTO 35TH STREET, LEFT INTO OWEN ROAD, RIGHT INTO HALT ROAD TO TAXI TERMINUS ELSIES RIVER AND RETURN ALONG THE SAME ROUTE SUBJECT TO THE CONDITION THAT PASSENGERS WILL ONLY BE PICKED UP FROM DISKOM IN HALT ROAD AND FURTHER THAT RANKING WILL ONLY TAKE PLACE AT DISKOM WHERE ONLY 10 MINUTES WILL BE ALLOWED TO LOAD PASSENGERS ON THE RETURN TRIP FROM ELSIES RIVER RAILWAY STATION. J65 LEIDEN DELFT- ELSIES RIVER

FROM TAXI RANK LEIDEN INTO LEIDEN DRIVE, LEFT DELFT MAIN ROAD OVER STELLENBOSCH ARTERIAL INTO BELHAR DRIVE, LEFT ERICA DRIVE, RIGHT AKKERBOOM, LEFT MODDERDAM ROAD, RIGHT 35TH STREET, LEFT OVER ROAD, RIGHT HALT ROAD TO ELSIES RIVER STATION RETURN ALONG THE SAME ROUTE PICKING UP PASSENGERS. 52 EINDHOVEN DELFT - ELSIES RIVER

FROM TAXI RANK AT EINDHOVEN DELFT, INTO DELFT MAIN ROAD, LEFT INTO STELLENBOSCH ARTERIAL ROAD, ACROSS MODDERDAM ROAD, INTO 35TH AVENUE, LEFT INTO OWEN ROAD, RIGHT INTO HALT ROAD TO TAXI RANK AT ELSIES RIVER RAILWAY STATION AND RETURN ALONG THE SAME ROUTE.

OP.8342102. (2) BAADJIES G. G ID NO 5110185026087. (3) DISTRIK: PIKETBERG. POSADRES: 9 FREEZIA STREET, PIKETBERG, PIKETBERG, 7320. (4) NUWE AANSOEK. (5) 1 X 6 PASSASIERS. (6) DIE VERVOER VAN TAXI PASSASIERS. (7) MAGTIGING: MINIBUS TAXI SERVICE

SEDAN SERVICE

FROM PICK-UP POINTS SITUATED WITHIN A 10 KILOMETRE RADIUS FROM PLACE OF BUSINESS SITUATED AT 9 FREEZIA STREET, PIKETBERG TO POINTS SITUATED WITHIN A 10 KILOMETRE RADIUS AND RETURN.

OP.8342241. (2) MNCEDISI JOHATHAN MZIMKULU MJ ID NO 7604065889083. (3) DISTRIK: VREDENBURG. POSADRES: 62 KWARTELSTREET, WITTERKLIP, VREDENBURG, 7380. (4) NUWE AANSOEK. (5) 1 X 15 PASSASIERS. (6) DIE VERVOER VAN ANDER. (7) MAGTIGING: CHARTER SERVICE FROM PICK UP POINTS WITHIN A RADIUS OF 50 KILOMETRES FROM PLACE OF BUSINESS SITUATED AT 62 KWARTEL STREET, WITTERKLIP, VREDENBURG TO POINTS WITHIN THE REPUBLIC OF SOUTH AFRICA AND RETURN. OP.8342378. (2) SMITH MICHAEL EDMUND ME ID NO 4905235116080. (3) DISTRIK: PIKETBERG. POSADRES: POSBUS 75, GOEDVERWACHT, 7323. (4) ADDITIONAL AUTHORITY, PERMIT NO. 501689/5 VAN SMITH MICHAEL EDMUND ME (60 X PASSASIERS, DISTRIK: PIKETBERG). (5) 1 X 60 PASSASIERS. (6) DIE VERVOER VAN PERSONE OOR 'N BEPAALDE BUSROETE. (7) MAGTIGING: Permit No. 501689/5 ADDITIONAL AUTHORITY SCHOLAR SERVICE THE CONVEYANCE OF LEARNERS FROM SALDANHA AND PATERNOSTER TO THEIR RESPECTIVE SCHOOL NAMELY WEST COAST COLLEGE AND RETURN. TIMETABLE MORNING PICK UP 06H00 AND 08H00 AFTERNOON PICK UP 12H00 AND 14H00 AFTERNOON RETURN TIME IS BETWEEN 14H00 AND 16H00 EVENING TIME IS BETWEEN 18H00 AND 20H00 (EVENING CLASSES) OP.8342379. (2) SMITH MICHAEL EDMUND ME ID NO 4905235116080. (3) DISTRIK: PIKETBERG. POSADRES: POSBUS 75, GOEDVERWACHT, 7323. (4) ADDITIONAL AUTHORITY, PERMIT NO. 500564/8 VAN SMITH MICHAEL EDMUND ME (22 X PASSASIERS, DISTRIK: PIKETBERG). (5) 1 X 22 PASSASIERS. (6) DIE VERVOER VAN PERSONE OOR 'N BEPAALDE BUSROETE. (7) MAGTIGING: Permit No. 500564/8 ADDITIONAL AUTHORITY STAFF SERVICE THE CONVEYANCE OF STAFF FROM THEIR RESIDENCES SITUATED IN HOPEFIELD AND VREDENBURG TO THEIR PLACE OF EMPLOYMENT AT SEA HARVEST IN SALDANHA AND RETURN. TIMETABLE DAY SHIFT: 05H30 - 17H00 NIGHT SHIFT: 15H30 - 02H00 AND 03H00 SCHOLAR SERVICE THE CONVEYANCE OF LEARNERS FROM SALDANHA AND PATERNOSTER TO THEIR RESPECTIVE SCHOOL NAMELY WEST COAST COLLEGE IN VREDENBURG AND RETURN. TIMETABLE MORNING PICK UP 06H00 AND 08H00 AFTERNOON PICK UP 12H00 AND 14H00 AFTERNOON RETURN TIME IS BETWEEN 14H00 AND 16H00 EVENING TIME IS BETWEEN 18H00 AND 20H00 (EVENING CLASSES) OP.8342380. (2) MICHAEL E SMITH BK ID NO 201011639423. (3) DISTRIK: PIKETBERG. POSADRES: P O BOX 75, GOEDVERWAG, GOEDVERWAG, 7323. (4) ADDITIONAL AUTHORITY, PERMIT NO. 1806220/1 VAN MICHAEL E SMITH BK (64 X PASSASIERS, DISTRIK: PIKETBERG). (5) 1 X 64 PASSASIERS. (6) DIE VERVOER VAN ANDER. (7) MAGTIGING:

Permit No. 1806220/1 SCHEDULED BUS SERVICE

UNSCHEDULED BUS SERVICE

UNSCHEDULED BUS SERVICE

CONVEYANCE OF PENSIONERS

STAFF SERVICE STAFF SERVICE SCHOLAR SERVICE (WCED) CHARTER SERVICE ADDITIONAL AUTHORITY STAFF SERVICE THE CONVEYANCE OF STAFF FROM THEIR RESIDENCES SITUATED IN HOPEFIELD AND VREDENBURG TO THEIR PLACE OF EMPLOYMENT AT SEA HARVEST IN SALDANHA AND RETURN. TIMETABLE DAY SHIFT: 05H30 - 17H00 NIGHT SHIFT: 15H30 - 02H00 AND 03H00 SCHOLAR SERVICE THE CONVEYANCE OF LEARNERS FROM SALDANHA AND PATERNOSTER TO THEIR RESPECTIVE SCHOOL NAMELY WEST COAST COLLEGE IN VREDENBURG AND RETURN. TIMETABLE MORNING PICK UP 06H00 AND 08H00 AFTERNOON PICK UP 12H00 AND 14H00 AFTERNOON RETURN TIME IS BETWEEN 14H00 AND 16H00 EVENING TIME IS BETWEEN 18H00 AND 20H00 (EVENING CLASSES) OP.8342383. (2) MICHAEL E SMITH BK ID NO 201011639423. (3) DISTRIK: PIKETBERG. POSADRES: P O BOX 75, GOEDVERWAG, GOEDVERWAG, 7323. (4) ADDITIONAL AUTHORITY, PERMIT NO. 1854012/0 VAN MICHAEL E SMITH BK (65 X PASSASIERS, DISTRIK: PIKETBERG). (5) 1 X 65 PASSASIERS. (6) DIE VERVOER VAN ANDER. (7) MAGTIGING: Permit No. 1854012/0 CHARTER SERVICE STAFF SERVICE STAFF SERVICE ADDITIONAL AUTHORITY STAFF SERVICE THE CONVEYANCE OF STAFF FROM THEIR RESIDENCES SITUATED IN HOPEFIELD AND VREDENBURG TO THEIR PLACE OF EMPLOYMENT AT SEA HARVEST IN SALDANHA AND RETURN. TIMETABLE DAY SHIFT: 05H30 - 17H00 NIGHT SHIFT: 15H30 - 02H00 AND 03H00 SCHOLAR SERVICE THE CONVEYANCE OF LEARNERS FROM SALDANHA AND PATERNOSTER TO THEIR RESPECTIVE SCHOOL NAMELY WEST COAST COLLEGE AND RETURN. TIMETABLE MORNING PICK UP 06H00 AND 08H00 AFTERNOON PICK UP 12H00 AND 14H00 AFTERNOON RETURN TIME IS BETWEEN 14H00 AND 16H00 EVENING TIME IS BETWEEN 18H00 AND 20H00 (EVENING CLASSES) OP.8342482. (2) NTETA KHAYALETHU CHRIS KC ID NO 7210106907080. (3) DISTRICT: CAPE TOWN. POSTAL

ADDRESS: 43 QUEEN STREET, KWA NONQABA, MOSSEL BAY, 6500. (4) ADDITIONAL AUTHORITY, PERMIT NO. 1849918/0 FROM NTETA KHAYALETHU CHRIS KC (15 X PASSENGERS, DISTRICT: CAPE TOWN). (5) 1 X 15 PASSENGERS. (6) THE CONVEYANCE OF TAXI PASSENGERS. (7) AUTHORITY: Permit No. 1849918/0 MINIBUS TAXI SERVICE

N1 MOSSEL BAY - STERKSPRUIT

N2 MOSSEL BAY - UMTATA

U52 MOSSEL BAY - LUSIKISIKI

V28 MOSSEL BAY - MITCHELL'S PLAIN

ADDITIONAL AUTHORITY

P79 MOSSEL BAY - LUSIKISIKI

FROM MOSSEL BAY VIA N2, GEORGE, KNYSNA, PLETTENEBRG BAY, TSITSIKAMA, PORT ELIZABETH, UITENHAGE, COLCHESTER, CRADOCK, PORT ALFRED, GRAHAMSTOWN, PEDDIE, KING WILLIAMS TOWN, BISHO, KOMGA, BUTTERWORTH, IDUTYWA, UMTATA TO LUSIKISIKI AND RETURN.

W84 MOSSEL BAY - PORT ELIZABETH (NORWICH RANK)

FROM MOSSEL BAY TAXI RANK JOIN N2 VIA GEORGE SMALL TOWNS AND VILLAGE / FARMS VIA WILDERNESS VIA SEDGEFIELD VIA KNYSNA VIA PLETTENBERG BAY VIA TSITSIKAMA VIA HUMANSDORP TO PORT ELIZABETH (NORWICH RANK) AND RETURN. STAFF SERVICES

THE CONVEYANCE OF STAFF FROM THEIR RESIDENTIAL AREAS IN MOSSEL BAY TO THEIR RESPECTIVE PLACE OF EMPLOYMENT AT CAPE HARVANA RESTAURANT, THE SEA GYPSY CAFE, PRONTO GRILLE AND CARVERY, KING FISHER RESTAURANT, PATRICKS RESTAURANT, SEVUNA FISHING AND RETURN. TIMETABLE

MORNING: 06H00 - 09H00 AFTERNOON: 16H00 - 17H00 NIGHT : 23H00 - 00H00

OP.8342493. (2) FUBA SIZWE JOSEPH SJ ID NO 6208235610089. (3) DISTRICT: CAPE TOWN. POSTAL ADDRESS: BOX 3680, GEORGE INDUSTRIA, GEORGE, 6530. (4) ADDITIONAL AUTHORITY, PERMIT NO. 1851630/0 FROM FUBA SIZWE JOSEPH SJ (6 X PASSENGERS, DISTRICT: CAPE TOWN). (5) 1 X 6 PASSENGERS. (6) THE CONVEYANCE OF TAXI PASSENGERS. (7) AUTHORITY:

Permit No. 1851630/0 MINIBUS TAXI SERVICE

188 GEORGE - OUDTSHOORN

189 GEORGE - MOSSEL BAY

190 GEORGE - BEAUFORT WEST

191 GEORGE - LADISMITH

M2 GEORGE - QUEENSTOWN

M4 GEORGE - GRAAFF REINET

M3 GEORGE - PORT ELIZABETH

N61 GEORGE - UMTATA

M5 GEORGE - WHITTLESEA

P3 THEMBALETHU - ELLIOTDALE

P4 THEMBALETHU - EAST LONDON

P5 THEMBALETHU - LADY FRERE

ADDITIONAL AUTHORITY

O66 GEORGE TO CAPE TOWN / BELLVILLE

FROM THEMBALETHU TAXI RANK TURN RIGHT ONTO SANDKRAAL ROAD, TURN LEFT ON N2, TURN LEFT, VIA MOSSELBAY, VIA RIVERSDALE, VIA SWELLENDAM, VIA RIVIERSONDEREND, VIA GRABOUW, N2 ALONG ANDRIES PRETORIUS TO SOMERSET WEST RANK, DROP OFF ONLY, PROCEED ALONG N2, TURN INTO R300, TURN LEFT INTO STRAND (VOORTREKKER ROAD) AND PROCEED TO RANK TO BELLVILLE, DROP OFF AND PICK UP AND RETURN VIA THE SAME ROUTE. N64 GEORGE - WORCESTER

FROM THEMBALETHU TAXI RANK TO SANDKRAAL ROAD ENTER N2 VIA MOSSELBAY VIA SWELLENDAM VIA ASHTON VIA ROBERTSON PROCEED TO WORCESTER ALONG HIGH STREET, TURN RIGHT AT BARING STREET AND PROCEED TILL TULBAGH STREET, TURN RIGHT TO TAXI RANK IN TULBAGH STREET AND RETURN ALONG THE SAME ROUTE. 933 GROOT BRAK RIVER - GEORGE

FROM GREEN HAVEN BUS STOP INTO AMY SEARLE ROAD GROOT BRAK RIVER RIGHT INTO AMY SEARLE STREET LEFT INTO LANG STREET INTO CHARLES STREET RIGHT INTO STASIE ROAD LEFT INTO R102 LEFT INTO YORK STREET RIGHT INTO COURTNEY STREET TILL FRIENDLY GROCER PARKING AREA GEORGE AND RETURN ALONG THE SAME ROUTE. N63 GEORGE - EAST LONDON

FROM THEMBALETHU TAXI RANK, TO SANDKRAAL ROAD, ONTO N2 VIA KNYSNA, VIA PLETTENBERG BAY, VIA HUMANSDORP, VIA PORT ELIZABETH, VIA PORT ALFRED PROCEED TO EAST LONDON ENTER BUFFALO STREET, TURN LEFT TO EMTHINI TAXI RANK IN EAST LONDON AND RETURN BACK VIA THE SAME ROUTE. N62 GEORGE - UMQANDULI

FROM THEMBALETHU TAXI RANK, TO SANDKRAAL ROAD, ONTO N2 VIA KNYSNA, VIA PLETTENBERG BAY, VIA HUMANSDORP, VIA PORT ELIZABETH, VIA GRAHAMSTOWN, VIA KING WILLIAMS TOWN, VIA KOMGA, VIA BUTTERWORTH, VIA IDUTYWA TURN RIGHT TO UMQANDULI AND RETURN BACK VIA THE SAME ROUTE. S57 THEMBALETHU - LUSIKISIKI

FROM THEMBALETHU TAXI RANK TO SANDKRAAL ROAD, ONTO N2 VIA KNYSNA VIA PLETTENBERG BAY VIA HUMANSDORP VIA PORT ELIZABETH VIA GRAHAMSTOWN VIA KING WILLIAMS TOWN VIA KOMGA VIA BUTTERWORTH VIA UMTATA VIA MISTY MOUNT VIA NTLAZA, PORT ST JOHNS AND PROCEED TO LUSIKISIKI TAXI RANK OFF LOAD AND PICK UP AND RETURN VIA THE SAME ROUTE.

OP.8342498. (2) JANSEN ANNELIZA NADIA AN ID NO 8509070214087. (3) DISTRICT: KNYSNA. POSTAL ADDRESS: 1495 LOUI STREET, KRANSHOEK, PLETTENBERGBAAI, 6600. (4) NEW APPLICATION. (5) 1 X 15 PASSENGERS. (6) THE CONVEYANCE OF TAXI PASSENGERS. (7) AUTHORITY: MIBUS TAXI SERVICE

777 - KWANOKUTHULA TO PLETTENBERG BAY

FROM TAXI RANK AT CORNER OF SKOSANA AND SISHUBU STREETS KWANONKUTHULA, INTO SISHUBA STREET, RIGHT ONTO THE N2, ALONG N2, RIGHT INTO MARINE DRIVE, LEFT INTO SEAWITCH AVENUE TO THE TAXI RANK IN PLETTENBERG BAY AND RETURN ALONG THE SAME ROUTE.

826 PLETTENBERG BAY - KNYSNA

FROM TAXI RANK AT PLETTENBERG BAY INTO HOOG STREET RIGHT INTO MARINE ROAD LEFT INTO N2 LINK TO MAIN STREET KNYSNA LEFT INTO GREY STREET LEFT INTO NELSON STREET TO TAXI RANK AT KNYSNA DROP OFF ONLY AND RETURN ALONG THE SAME ROUTE.

O88 KWANOKOTHULA TO KHAYELITSHA (CAPE TOWN)

FROM KWANOKUTHULA TAXI RANK TURN LEFT INTO SKOSANA STREET THEN RIGHT INTO SISHUBA STREET, PROCEED TO THE N2 AND TURN LEFT AT THE N2, PROCEED ON THE N2 VIA KNYSNA, THEMBALETHU, MOSSEL BAY, RIVERSDALE, SWELLENDAM, RIVIERSONDEREND, GRABOUW, SOMERSET WEST, TO KHAYELITSHA RANL, DROP OFF AND PICK UP AND RETURN VIA THE SAME ROUTE. 089 KWANOKUTHULA TO EAST LONDON FROM KWANOKUTHULA TAXI RANK TURN LEFT INTO SKOSANA STREET THEN RIGHT INTO SISHUBA STREET PROCEED TOWARDS N2 AND TURN RIGHT AT THE N2, PROCEED ON N2 VIA HUMANSDORP VIA NJOLI SQUARE, THROUGH GRAHAMSTOWN, VIA PEDDIE THROUGH KING WILLIAM'S TOWN, PROCEED PAST BERLIN AND PROCEED TO EMTHINI TAXI RANK IN EAST LONDON AND RETURN VIA SAME ROUTE. 090 KWANOKUTHULA TO UMTHATHA

FROM KWANOKUTHULA TAXI RANK, LEFT INTO SKOSANA STREET, RIGHT INTO SISHUBA STREET, RIGHT AT N2, PROCEED VIA HUMANSDORP VIA NJOLI SQUARE, VIA GRAHAMSTOWN, VIA PEDDIE, THROUGH KING WILLIAM'S TOWN, THROUGH KOMGA, VIA BUTTERWORTH TAXI RANK, VIA IDUTYWA, PROCEED TO UMTHATHA TAXI RANK AND RETURN BY THE SAME ROUTE. 091 KWANOKUTHULA TO QUEENSTOWN

FROM KWANOKUTHULA TAXI RANK, LEFT INTO SKOSANA STREET, RIGHT INTO SISHUBA STREET, RIGHT INTO N2, PROCEED VIA HUMANSDORP, VIA NJOLI SQUARE, VIA GRAHAMSTOWN, VIA FORT BEAUFORT, VIA SEYMORE, VIA WHITTLESEA AND PROCEED TO QUEENSTOWN TAXI RANK, DROP OFF AND PICK UP AND RETURN VIA SAME ROUTE. O93 KWANOKUTHULA TO LADY FRERE

FROM KWANOKUTHULA TAXI RANK, LEFT INTO SKOSANA STREET, RIGHT INTO SISHUBA STREET, RIGHT AT N2, PASS HUMANSDORP VIA NJOLI SQUARE, VIA GRAHAMSTOWN, VIA FORT BEAUFORT, VIA SADA / WHITTLESEA VIA QUEENSTOWN PROCEED TO LADY FRERE AND RETURN VIA SAME ROUTE. 094 KWANOKUTHULA TO LUSIKISIKI

FROM KWANOKUTHULA TAXI RANK, LEFT INTO SKOSANA STREET, RIGHT INTO SISHUBA STREET, RIGHT ON THE N2, PROCEED PAST HUMANSDORP, VIA NJOLI SQUARE, VIA GRAHAMSTOWN, VIA PEDDIE, THROUGH KING WILLIAM'S TOWN, PASS KOMGA, THROUGH BUTTERWORTH, VIA IDUTYWA, THROUGH PASS THROUGH UMTATA, LIBODE AND PORT ST JOHNS, PROCEED TO LUSIKISIKI TAXI RANK AND RETURN VIA SAME ROUTE. 095 PLETTENBERG BAY TO OUDTSHOORN

FROM PLETTENBERG BAY TAXI RANK VIA KNYSNA VIA MOSSELBAY PROCEED TO OUDTSHOORN TAXI RANK AND RETURN VIA THE SAME ROUTE. (DROP OFF ONLY) 096 KWANOKUTHULA TO EAST LONDON

FROM KWANOKUTHULA TAXI RANK, LEFT INTO SKOSANA STREET, RIGHT INTO SISHUBA STREET, RIGHT ON N2, PROCEED VIA HUMANSDORP, VIA NJOLI SQUARE, PROCEED TO ALEXANDRIA PASS THROUGH ALEXANDRIA PROCEED TOWARDS PORT ALFRED, PROCEED TO EAST LONDON, TURN LEFT AT BUFFOLO STREET AND AGAIN LEFT TO EMTHINI TAXI RANK IN EAST LONDON AND RETURN ALONG THE SAME ROUTE. 097 KWANOKUTHULA TO MDANTSANE

FROM KWANOKUTHULA TAXI RANK, LEFT INTO SKOSANA STREET, RIGHT INTO SKOSANA RIGHT ON N2, PROCEED VIA HUMANSDORP, VIA NJOLI SQUARE, VIA GRAHAMSTOWN, VIA PEDDIE, THROUGH KING WILLIAM'S TOWN, PASS BERLIN PROCEED TO MDANTSANE TAXI RANK AND RETURN ALONG THE SAME ROUTE. 092 KWANOKUTHULA - MIDDLEBURG CAPE

FROM KWANOKUTHULA TAXI RANK, LEFT INTO SKOSANA STREET, RIGHT INTO SKOSANA STREET LEFT AT N2, PASS KNYSNA VIA GEORGE, PASS WILLOWMORE, PASS ABERDEEN, PASS GRAAFF REINET AND PROCEED TO MIDDELBURG CAPE TAXI RANK AND RETURN BY THE SAME ROUTE. KWANOKUTHULA - DUINE

FROM KWANOKUTHULA TAXI RANK INTO SISHUBA STREET, RIGHT IN N2 LEFT IN PIENSANG ROAD, RIGHT TO ROBBERG ROAD, LONGSHIPS DRIVE AND RETURN. KWANOKUTHULA - KEURBOOMS

FROM KWANOKUTHULA TAXI RANK INTO SISHUBA STREET, RIGHT IN N2, RIGHT TO KEURBOOMS STRAND AND RETURN. KWANOKUTHULA - MARKETSQUARE

FROM THE TAXI RANK AT CONER OF SLOSANA AND SIHUBA STREET KWANOKUTHULA, INTO SISHUBA STREET, RIGHT INTO N2 ALONG N2, RIGHT INTO MARINE DRIVE, LEFT INTO

SEAWICH AVENUE TO TAXI RANK IN PLETTENBERGBAY, FROM PLETTENBERG BAY TAXI RANK LEFT INTO HIGH STREET, LEFT TO BEACON WAY TROUGH INTO MARKET SQUARE AND RETURN ALONG THE SAME ROUTE. PLETTENBERG - OUDTSHOORN

PLETTENBERG BAY TAXI RANK INTO MARINE DIVE LEFT ON N2 PROCEED VIA KNYSNA, VIA SEDGEFIELD, VIA WILDERNES, PROCEED TO GEORGE AND RETRUN VIA SAME ROUTE. PLETTENBERG BAY - MOSSELBAY

PLETTENBERG BAY TAXI RANK TURN RIGHT INTO MARINE DRIVE TURN LEFT ON N2, VIA KNYSNA, VIA SEDGEFIELD, VIA WILDERSNESS VIA GEORGE TURN LEFT OFF N2 TO LANGEBERG MAAL TURN RIGHT AND PROCEED TO MOSSELBAY TAXI RANK AND RETURN VIA THE SAME ROUTE.

OP.8342499. (2) JANSEN ANNELIZA NADIA AN ID NO 8509070214087. (3) DISTRICT: OUDTSHOORN. POSTAL ADDRESS: 1495 LOUI STREET, KRANSHOEK, PLETTENBERGBAAI, 6600. (4) NEW APPLICATION. (5) 1 X 15 PASSENGERS. (6) THE CONVEYANCE OF TAXI PASSENGERS. (7) AUTHORITY: MIBUS TAXI SERVICE

777 - KWANOKUTHULA TO PLETTENBERG BAY

FROM TAXI RANK AT CORNER OF SKOSANA AND SISHUBU STREETS KWANONKUTHULA, INTO SISHUBA STREET, RIGHT ONTO THE N2, ALONG N2, RIGHT INTO MARINE DRIVE, LEFT INTO SEAWITCH AVENUE TO THE TAXI RANK IN PLETTENBERG BAY AND RETURN ALONG THE SAME ROUTE.

826 PLETTENBERG BAY - KNYSNA

FROM TAXI RANK AT PLETTENBERG BAY INTO HOOG STREET RIGHT INTO MARINE ROAD LEFT INTO N2 LINK TO MAIN STREET KNYSNA LEFT INTO GREY STREET LEFT INTO NELSON STREET TO TAXI RANK AT KNYSNA DROP OFF ONLY AND RETURN ALONG THE SAME ROUTE.

O88 KWANOKOTHULA TO KHAYELITSHA (CAPE TOWN)

FROM KWANOKUTHULA TAXI RANK TURN LEFT INTO SKOSANA STREET THEN RIGHT INTO SISHUBA STREET, PROCEED TO THE N2 AND TURN LEFT AT THE N2, PROCEED ON THE N2 VIA KNYSNA, THEMBALETHU, MOSSEL BAY, RIVERSDALE, SWELLENDAM, RIVIERSONDEREND, GRABOUW, SOMERSET WEST, TO KHAYELITSHA RANL, DROP OFF AND PICK UP AND RETURN VIA THE SAME ROUTE. 089 KWANOKUTHULA TO EAST LONDON

FROM KWANOKUTHULA TAXI RANK TURN LEFT INTO SKOSANA STREET THEN RIGHT INTO SISHUBA STREET PROCEED TOWARDS N2 AND TURN RIGHT AT THE N2, PROCEED ON N2 VIA HUMANSDORP VIA NJOLI SQUARE, THROUGH GRAHAMSTOWN, VIA PEDDIE THROUGH KING WILLIAM'S TOWN, PROCEED PAST BERLIN AND PROCEED TO EMTHINI TAXI RANK IN EAST LONDON AND RETURN VIA SAME ROUTE. 090 KWANOKUTHULA TO UMTHATHA

FROM KWANOKUTHULA TAXI RANK, LEFT INTO SKOSANA STREET, RIGHT INTO SISHUBA STREET, RIGHT AT N2, PROCEED VIA HUMANSDORP VIA NJOLI SQUARE, VIA GRAHAMSTOWN, VIA PEDDIE, THROUGH KING WILLIAM'S TOWN, THROUGH KOMGA, VIA BUTTERWORTH TAXI RANK, VIA IDUTYWA, PROCEED TO UMTHATHA TAXI RANK AND RETURN BY THE SAME ROUTE.

O91 KWANOKUTHULA TO QUEENSTOWN

FROM KWANOKUTHULA TAXI RANK, LEFT INTO SKOSANA STREET, RIGHT INTO SISHUBA STREET, RIGHT INTO N2, PROCEED VIA HUMANSDORP, VIA NJOLI SQUARE, VIA GRAHAMSTOWN, VIA FORT BEAUFORT, VIA SEYMORE, VIA WHITTLESEA AND PROCEED TO QUEENSTOWN TAXI RANK, DROP OFF AND PICK UP AND RETURN VIA SAME ROUTE. 093 KWANOKUTHULA TO LADY FRERE

FROM KWANOKUTHULA TAXI RANK, LEFT INTO SKOSANA STREET, RIGHT INTO SISHUBA STREET, RIGHT AT N2, PASS HUMANSDORP VIA NJOLI SQUARE, VIA GRAHAMSTOWN, VIA FORT BEAUFORT, VIA SADA / WHITTLESEA VIA QUEENSTOWN PROCEED TO LADY FRERE AND RETURN VIA SAME ROUTE. 094 KWANOKUTHULA TO LUSIKISIKI

FROM KWANOKUTHULA TAXI RANK, LEFT INTO SKOSANA STREET, RIGHT INTO SISHUBA

STREET, RIGHT ON THE N2, PROCEED PAST HUMANSDORP, VIA NJOLI SQUARE, VIA GRAHAMSTOWN, VIA PEDDIE, THROUGH KING WILLIAM'S TOWN, PASS KOMGA, THROUGH BUTTERWORTH, VIA IDUTYWA, THROUGH PASS THROUGH UMTATA, LIBODE AND PORT ST JOHNS, PROCEED TO LUSIKISIKI TAXI RANK AND RETURN VIA SAME ROUTE. **095 PLETTENBERG BAY TO OUDTSHOORN**

FROM PLETTENBERG BAY TAXI RANK VIA KNYSNA VIA MOSSELBAY PROCEED TO OUDTSHOORN TAXI RANK AND RETURN VIA THE SAME ROUTE. (DROP OFF ONLY) **096 KWANOKUTHULA TO EAST LONDON**

FROM KWANOKUTHULA TAXI RANK, LEFT INTO SKOSANA STREET, RIGHT INTO SISHUBA STREET, RIGHT ON N2, PROCEED VIA HUMANSDORP, VIA NJOLI SQUARE, PROCEED TO ALEXANDRIA PASS THROUGH ALEXANDRIA PROCEED TOWARDS PORT ALFRED, PROCEED TO EAST LONDON, TURN LEFT AT BUFFOLO STREET AND AGAIN LEFT TO EMTHINI TAXI RANK IN EAST LONDON AND RETURN ALONG THE SAME ROUTE. **097 KWANOKUTHULA TO MDANTSANE**

FROM KWANOKUTHULA TAXI RANK, LEFT INTO SKOSANA STREET, RIGHT INTO SKOSANA RIGHT ON N2, PROCEED VIA HUMANSDORP, VIA NJOLI SQUARE, VIA GRAHAMSTOWN, VIA PEDDIE, THROUGH KING WILLIAM'S TOWN, PASS BERLIN PROCEED TO MDANTSANE TAXI RANK AND RETURN ALONG THE SAME ROUTE. **092 KWANOKUTHULA - MIDDLEBURG CAPE**

FROM KWANOKUTHULA TAXI RANK, LEFT INTO SKOSANA STREET, RIGHT INTO SKOSANA STREET LEFT AT N2, PASS KNYSNA VIA GEORGE, PASS WILLOWMORE, PASS ABERDEEN, PASS GRAAFF REINET AND PROCEED TO MIDDELBURG CAPE TAXI RANK AND RETURN BY THE SAME ROUTE. **KWANOKUTHULA - DUINE**

FROM KWANOKUTHULA TAXI RANK INTO SISHUBA STREET, RIGHT IN N2 LEFT IN PIENSANG ROAD, RIGHT TO ROBBERG ROAD, LONGSHIPS DRIVE AND RETURN. **KWANOKUTHULA - KEURBOOMS**

FROM KWANOKUTHULA TAXI RANK INTO SISHUBA STREET, RIGHT IN N2, RIGHT TO KEURBOOMS STRAND AND RETURN. **KWANOKUTHULA - MARKETSQUARE**

FROM THE TAXI RANK AT CONER OF SLOSANA AND SIHUBA STREET KWANOKUTHULA, INTO SISHUBA STREET, RIGHT INTO N2 ALONG N2, RIGHT INTO MARINE DRIVE, LEFT INTO SEAWICH AVENUE TO TAXI RANK IN PLETTENBERGBAY, FROM PLETTENBERG BAY TAXI RANK LEFT INTO HIGH STREET, LEFT TO BEACON WAY TROUGH INTO MARKET SQUARE AND RETURN ALONG THE SAME ROUTE. PLETTENBERG - OUDTSHOORN

PLETTENBERG BAY TAXI RANK INTO MARINE DIVE LEFT ON N2 PROCEED VIA KNYSNA. VIA SEDGEFIELD, VIA WILDERNES, PROCEED TO GEORGE AND RETRUN VIA SAME ROUTE. PLETTENBERG BAY - MOSSELBAY

PLETTENBERG BAY TAXI RANK TURN RIGHT INTO MARINE DRIVE TURN LEFT ON N2. VIA KNYSNA, VIA SEDGEFIELD, VIA WILDERSNESS VIA GEORGE TURN LEFT OFF N2 TO LANGEBERG MAAL TURN RIGHT AND PROCEED TO MOSSELBAY TAXI RANK AND RETURN VIA THE SAME ROUTE.

KWANONKUTHULA - WITTEDRIFT

FROM KWANONKUTHULA TAXI RANK INTO SISHUBA STREET, RIGHT INN N2, LEFT IN WITTEDRIFT ROAD TO WITTEDRIFT AND BACK THE SAME ROUTE. **KWANONKUTHULA - CRAGS**

FROM KWANONKUTHULA TAXI RANK INTO SISHUBA STREET, RIGHT IN N2 TOWARDS PORT ELIZABETH, RIGHT INTO THE CRAGS AND RETURN THE SAME ROUTE. **KWANONKUTHULA - KRANSHOOK**

FROM KWANONKUTHULA TAXI RANK INTO SISHUBA STREET, RIGHT IN N2, RIGHT PIESANG ROAD, RIGHT IN ROBBER ROAD, THROUGHT AIRPORT ROAD, LEFT INTO KRAANSHOEK AND RETURN ALONG THE SAME ROUTE. PLETTENBERG BAY - BOSSIESGIF AND QOLWENI

FROM TAXI RANK AT PLETTENBERG BAY INTO HIGH STREET RIGHT INTO MARINE DRIVE THROU CROSS THE N2 CIRCLR INTO PLETTENBERG INDUSTRIAL TO QOLWENI AND BOSSIESGIF AND RETRUN ALONG THE SAME ROUTE.

OP.8342500. (2) JANSEN ANNELIZA NADIA AN ID NO 8509070214087. (3) DISTRICT: KNYSNA. POSTAL ADDRESS: 1495 LOUI STREET, KRANSHOEK, PLETTENBERGBAAI, 6600. (4) NEW APPLICATION. (5) 1 X 15 PASSENGERS. (6) THE CONVEYANCE OF TAXI PASSENGERS. (7) AUTHORITY: MIBUS TAXI SERVICE

777 - KWANOKUTHULA TO PLETTENBERG BAY

FROM TAXI RANK AT CORNER OF SKOSANA AND SISHUBU STREETS KWANONKUTHULA, INTO SISHUBA STREET, RIGHT ONTO THE N2, ALONG N2, RIGHT INTO MARINE DRIVE, LEFT INTO SEAWITCH AVENUE TO THE TAXI RANK IN PLETTENBERG BAY AND RETURN ALONG THE SAME ROUTE.

826 PLETTENBERG BAY - KNYSNA

FROM TAXI RANK AT PLETTENBERG BAY INTO HOOG STREET RIGHT INTO MARINE ROAD LEFT INTO N2 LINK TO MAIN STREET KNYSNA LEFT INTO GREY STREET LEFT INTO NELSON STREET TO TAXI RANK AT KNYSNA DROP OFF ONLY AND RETURN ALONG THE SAME ROUTE.

O88 KWANOKOTHULA TO KHAYELITSHA (CAPE TOWN)

FROM KWANOKUTHULA TAXI RANK TURN LEFT INTO SKOSANA STREET THEN RIGHT INTO SISHUBA STREET, PROCEED TO THE N2 AND TURN LEFT AT THE N2, PROCEED ON THE N2 VIA KNYSNA, THEMBALETHU, MOSSEL BAY, RIVERSDALE, SWELLENDAM, RIVIERSONDEREND, GRABOUW, SOMERSET WEST, TO KHAYELITSHA RANL, DROP OFF AND PICK UP AND RETURN VIA THE SAME ROUTE. 089 KWANOKUTHULA TO EAST LONDON

FROM KWANOKUTHULA TAXI RANK TURN LEFT INTO SKOSANA STREET THEN RIGHT INTO SISHUBA STREET PROCEED TOWARDS N2 AND TURN RIGHT AT THE N2, PROCEED ON N2 VIA HUMANSDORP VIA NJOLI SQUARE, THROUGH GRAHAMSTOWN, VIA PEDDIE THROUGH KING WILLIAM'S TOWN, PROCEED PAST BERLIN AND PROCEED TO EMTHINI TAXI RANK IN EAST LONDON AND RETURN VIA SAME ROUTE. 090 KWANOKUTHULA TO UMTHATHA

FROM KWANOKUTHULA TAXI RANK, LEFT INTO SKOSANA STREET, RIGHT INTO SISHUBA STREET, RIGHT AT N2, PROCEED VIA HUMANSDORP VIA NJOLI SQUARE, VIA GRAHAMSTOWN, VIA PEDDIE, THROUGH KING WILLIAM'S TOWN, THROUGH KOMGA, VIA BUTTERWORTH TAXI RANK, VIA IDUTYWA, PROCEED TO UMTHATHA TAXI RANK AND RETURN BY THE SAME ROUTE. 091 KWANOKUTHULA TO QUEENSTOWN

OF RWANOROTHOLA TO QU

FROM KWANOKUTHULA TAXI RANK, LEFT INTO SKOSANA STREET, RIGHT INTO SISHUBA STREET, RIGHT INTO N2, PROCEED VIA HUMANSDORP, VIA NJOLI SQUARE, VIA GRAHAMSTOWN, VIA FORT BEAUFORT, VIA SEYMORE, VIA WHITTLESEA AND PROCEED TO QUEENSTOWN TAXI RANK, DROP OFF AND PICK UP AND RETURN VIA SAME ROUTE. O93 KWANOKUTHULA TO LADY FRERE

FROM KWANOKUTHULA TAXI RANK, LEFT INTO SKOSANA STREET, RIGHT INTO SISHUBA STREET, RIGHT AT N2, PASS HUMANSDORP VIA NJOLI SQUARE, VIA GRAHAMSTOWN, VIA FORT BEAUFORT, VIA SADA / WHITTLESEA VIA QUEENSTOWN PROCEED TO LADY FRERE AND RETURN VIA SAME ROUTE.

094 KWANOKUTHULA TO LUSIKISIKI

FROM KWANOKUTHULA TAXI RANK, LEFT INTO SKOSANA STREET, RIGHT INTO SISHUBA STREET, RIGHT ON THE N2, PROCEED PAST HUMANSDORP, VIA NJOLI SQUARE, VIA GRAHAMSTOWN, VIA PEDDIE, THROUGH KING WILLIAM'S TOWN, PASS KOMGA, THROUGH BUTTERWORTH, VIA IDUTYWA, THROUGH PASS THROUGH UMTATA, LIBODE AND PORT ST JOHNS, PROCEED TO LUSIKISIKI TAXI RANK AND RETURN VIA SAME ROUTE. 095 PLETTENBERG BAY TO OUDTSHOORN

FROM PLETTENBERG BAY TAXI RANK VIA KNYSNA VIA MOSSELBAY PROCEED TO OUDTSHOORN TAXI RANK AND RETURN VIA THE SAME ROUTE. (DROP OFF ONLY) 096 KWANOKUTHULA TO EAST LONDON

RIGHT ON N2, PROCEED VIA HUMANSDORP, VIA NJOLI SQUARE, VIA GRAHAMSTOWN, VIA PEDDIE, THROUGH KING WILLIAM'S TOWN, PASS BERLIN PROCEED TO MDANTSANE TAXI RANK AND RETURN ALONG THE SAME ROUTE. 092 KWANOKUTHULA - MIDDLEBURG CAPE

FROM KWANOKUTHULA TAXI RANK, LEFT INTO SKOSANA STREET, RIGHT INTO SKOSANA STREET LEFT AT N2, PASS KNYSNA VIA GEORGE, PASS WILLOWMORE, PASS ABERDEEN, PASS GRAAFF REINET AND PROCEED TO MIDDELBURG CAPE TAXI RANK AND RETURN BY THE SAME ROUTE.

KWANOKUTHULA - DUINE

FROM KWANOKUTHULA TAXI RANK INTO SISHUBA STREET, RIGHT IN N2 LEFT IN PIENSANG ROAD, RIGHT TO ROBBERG ROAD, LONGSHIPS DRIVE AND RETURN. KWANOKUTHULA - KEURBOOMS

FROM KWANOKUTHULA TAXI RANK INTO SISHUBA STREET, RIGHT IN N2, RIGHT TO KEURBOOMS STRAND AND RETURN. KWANOKUTHULA - MARKETSQUARE

FROM THE TAXI RANK AT CONER OF SLOSANA AND SIHUBA STREET KWANOKUTHULA, INTO SISHUBA STREET, RIGHT INTO N2 ALONG N2, RIGHT INTO MARINE DRIVE, LEFT INTO SEAWICH AVENUE TO TAXI RANK IN PLETTENBERGBAY, FROM PLETTENBERG BAY TAXI RANK LEFT INTO HIGH STREET, LEFT TO BEACON WAY TROUGH INTO MARKET SQUARE AND RETURN ALONG THE SAME ROUTE. PLETTENBERG - OUDTSHOORN

PLETTENBERG BAY TAXI RANK INTO MARINE DIVE LEFT ON N2 PROCEED VIA KNYSNA, VIA SEDGEFIELD, VIA WILDERNES, PROCEED TO GEORGE AND RETRUN VIA SAME ROUTE. PLETTENBERG BAY - MOSSELBAY

PLETTENBERG BAY TAXI RANK TURN RIGHT INTO MARINE DRIVE TURN LEFT ON N2, VIA KNYSNA, VIA SEDGEFIELD, VIA WILDERSNESS VIA GEORGE TURN LEFT OFF N2 TO LANGEBERG MAAL TURN RIGHT AND PROCEED TO MOSSELBAY TAXI RANK AND RETURN VIA THE SAME ROUTE. KWANONKUTHULA - WITTEDRIFT

FROM KWANONKUTHULA TAXI RANK INTO SISHUBA STREET, RIGHT INN N2, LEFT IN WITTEDRIFT ROAD TO WITTEDRIFT AND BACK THE SAME ROUTE. KWANONKUTHULA - CRAGS

FROM KWANONKUTHULA TAXI RANK INTO SISHUBA STREET, RIGHT IN N2 TOWARDS PORT ELIZABETH, RIGHT INTO THE CRAGS AND RETURN THE SAME ROUTE. KWANONKUTHULA - KRANSHOOK

FROM KWANONKUTHULA TAXI RANK INTO SISHUBA STREET, RIGHT IN N2, RIGHT PIESANG ROAD, RIGHT IN ROBBER ROAD, THROUGHT AIRPORT ROAD, LEFT INTO KRAANSHOEK AND RETURN ALONG THE SAME ROUTE. PLETTENBERG BAY - BOSSIESGIF AND QOLWENI

FROM TAXI RANK AT PLETTENBERG BAY INTO HIGH STREET RIGHT INTO MARINE DRIVE THROU CROSS THE N2 CIRCLR INTO PLETTENBERG INDUSTRIAL TO QOLWENI AND BOSSIESGIF AND RETRUN ALONG THE SAME ROUTE.

OP.8342763. (2) SIFINGO M ID NO 7001026644089. (3) DISTRICT: CAPE TOWN. POSTAL ADDRESS: PO BOX 3680, GEORGE INDUSTRIA, GEORGE, 6530. (4) ADDITIONAL AUTHORITY, PERMIT NO. 1844421/0 FROM SIFINGO M (6 X PASSENGERS, DISTRICT: CAPE TOWN). (5) 1 X 6 PASSENGERS. (6) THE CONVEYANCE OF OTHER. (7) AUTHORITY:

Permit No. 1844421/0 MINIBUS TAXI SERVICE **188 GEORGE - OUDTSHOORN**

189 GEORGE - MOSSEL BAY

190 GEORGE - BEAUFORT WEST

M2 GEORGE - QUEENSTOWN

M5 GEORGE - WHITTLESEA

M3 GEORGE - PORT ELIZABETH

N61 GEORGE - UMTATA

N62 GEORGE - UMQANDULI

N63 GEORGE - EAST LONDON

P3 THEMBALETHU ELLIOTDALE

P4 GEORGE - EAST LONDON

P5 THEMBALETHU - LADY FRERE

S57 THEMBALETHU - LUSIKISIKI

ADDITIONAL AUTHORITY

M4 GEORGE - GRAAFF-REINETT

FROM THEMBALETHU TAXI RANK, RIGHT INTO SANDKRAAL ROAD, CROSS TO ALBERT STREET, RIGHT INTO YORK STREET, LEFT INTO LANGENHOVEN ROAD CROSS TO N9 -UNIONDALE, VIA WILLOWMORE, VIA ABERDEEN, GRAAFF-REINET AND RETURN. M3 GEORGE - PORT ELIZABETH

FROM THEMBALETHU, RIGHT INTO SANDKRAAL ROAD, RIGHT AT N2 VIA KNYSNA, VIA PLETTENBERG BAY, VIA HUMANDORPS, VIA JEFFREYS BAY, VIA UITENHAGE ROAD TO NBEKISH ROAD TO STRUANDALE ROAD TO DEK ROAD AND TO NJOLI AT PORT ELIZABETH AND RETURN.

N64 GEORGE - WORCESTER

FROM THEMBALETHU TAXI RANK TO SANDKRAAL ROAD ENTER N2 VIA MOSSELBAY VIA SWELLENDAM VIA ASHTON VIA ROBERTSON PROCEED TO WORCESTER ALONG HIGH STREET, TURN RIGHT AT BARING STREET AND PROCEED TILL TULBAGH STREET, TURN RIGHT TO TAXI RANK IN TULBAGH STREET AND RETURN ALONG THE SAME ROUTE. O66 GEORGE TO CAPE TOWN / BELLVILLE

FROM THEMBALETHU TAXI RANK TURN RIGHT ONTO SANDKRAAL ROAD, TURN LEFT ON N2, TURN LEFT, VIA MOSSELBAY, VIA RIVERSDALE, VIA SWELLENDAM, VIA RIVIERSONDEREND, VIA GRABOUW, N2 ALONG ANDRIES PRETORIUS TO SOMERSET WEST RANK, DROP OFF ONLY, PROCEED ALONG N2, TURN INTO R300, TURN LEFT INTO STRAND (VOORTREKKER ROAD) AND PROCEED TO RANK TO BELLVILLE, DROP OFF AND PICK UP AND RETURN VIA THE SAME ROUTE.

OP.8342954. (2) ZARAHA LODGE (PTY) LTD ID NO 201317119007. (3) DISTRICT: MOSSELBAAI. POSTAL ADDRESS: PO BOX 291, MOSSEL BAY, MOSSEL BAY, 6500. (4) NEW APPLICATION. (5) 1 X 4 PASSENGERS. (6) THE CONVEYANCE OF OTHER. (7) AUTHORITY: METERED TAXI SERVICE

FROM PICK UP POINTS SITUATED WITHIN A RADIUS OF 60 KILOMETRES FROM MOSSELBAY AND SUUROUNDING TO AIRPORT AND RETURN. TARIFFS

START (FLAG FALL)......R2, 00 FOR EACH KILOMETRE.....R10, WAITING TIME: FOR EVERY HOUR WAITING TIME.....R48, 00 (ONLY TO BE CHARGED WHEN THE HIRER REQUESTED THE TAXI TO WAIT) LUGGAGE FOR THE FIRST 25 KILOGRAMNO CHARGE FOR EVERY EXTRA 25 KILOGRAM OR PART THEREOF ... R1, 00 OP.8342955. (2) ZARAHA LODGE (PTY) LTD ID NO 201317119007. (3) DISTRICT: MOSSELBAAI. POSTAL ADDRESS: PO BOX 291, MOSSEL BAY, MOSSEL BAY, 6500. (4) NEW APPLICATION. (5) 1 X 4 PASSENGERS. (6) THE CONVEYANCE OF OTHER. (7) AUTHORITY: METERED TAXI SERVICE FROM PICK UP POINTS SITUATED WITHIN A RADIUS OF 60 KILOMETRES FROM MOSSELBAY AND SUUROUNDING TO AIRPORT AND RETURN. TARIFFS START (FLAG FALL)......R2, 00 FOR EACH KILOMETRE.....R10, WAITING TIME: FOR EVERY HOUR WAITING TIME R48, 00 (ONLY TO BE CHARGED WHEN THE HIRER REQUESTED THE TAXI TO WAIT) LUGGAGE FOR THE FIRST 25 KILOGRAMNO CHARGE FOR EVERY EXTRA 25 KILOGRAM OR PART THEREOF ... R1, 00 OP.8343433. (2) NDZAWUMBI KHAYAKAZI K ID NO 7907250480083. (3) DISTRICT: WYNBERG. POSTAL ADDRESS: 55 HOBO-HOBO STREET, ILITHA PARK, KHAYELITSHA, 7784. (4) NEW APPLICATION. (5) 1 X 15 PASSENGERS. (6) THE CONVEYANCE OF OTHER. (7) AUTHORITY: CHARTER SERVICE FROM PICK-UP POINTS SITUATED WITHIN A RADIUS OF 20 KILOMETRES FROM PLACE OF BUSINESS SITUATED IN LITHA PARK, KHAYELITSHA TO POINTS WITHIN THE REPUBLIC OF SOUTH AFRICA AND RETURN. OP.8343504. (2) PETERSEN CLEMENT ESAU CE ID NO 7601115167080. (3) DISTRICT: GEORGE. POSTAL ADDRESS: P O BOX 3566, GEORGE INDUSTRIA, GEORGE, 6536. (4) NEW APPLICATION. (5) 1 X 15 PASSENGERS. (6) THE CONVEYANCE OF TAXI PASSENGERS. (7) AUTHORITY: **188 GEORGE - OUDTSHOORN** FROM CRADOCK STREET TAXI RANK, LEFT INTO CRADOCK STREET, RIGHT INTO MARKET STREET, RIGHT INTO YORK STREET, LEFT INTO LANGENHOVEN ROAD MOVE PASS OUTENIKWA PASS, LEFT TO OUDTSHOORN FROM LANGENHOVEN ROAD, RIGHT INTO HOOG STREET, RIGHT INTO VOORTREKKER ROAD, LEFT INTO ADDERLEY STREET TILL TAXI RANK AND RETURN. **189 GEORGE - MOSSELBAAI** FROM TAXI RANK IN CRADOCK STREET, LEFT INTO CRADOCK STREET, RIGHT IN MARK STREET, LEFT INTO YORK STREET, RIGHT INTO N2, LEFT INTO LINKS ROAD, RIGHT INTO LOUIS FOURIE ROAD, LEFT INTO GEORGE ROAD, RIGHT INTO KERK STREET, LEFT INTO MARSH STREET, RIGHT INTO ZIETSMAN STEER TO TAXI RANK AND RETURN. **191 GEORGE - LADISMITH** FROM CRADOCK STREET GEORGE, JOIN WILLINGTON STREET, TURN LEFT TO HIBERNIA STREET, STRAIGHT TO R62 TO LANGHOVEN STREET AND RETURN RIGHT TO HIGH STREET AND TURN RIGHT AGAIN TO REGION STREET TO TAXI RANK AT OUDTSHOORN, JOIN R62 TO CALITZDORP TO RUITERS PADKAFEE IN ZOAR TO TAXI RANK IN KING STREET LADISMITH AND RETURN. OP.8343624. (2) MABUTHO MONDE CULLINGWORTH MC ID NO 5110225634080. (3) DISTRICT: WYNBERG. POSTAL ADDRESS: 49 MSHUMPELA WAY, SETTLERS VIEW, LANGA, 7455. (4) ADDITIONAL AUTHORITY, PERMIT NO. 512532/6 FROM MABUTHO MONDE CULLINGWORTH MC (15 X PASSENGERS, DISTRICT: WYNBERG). (5) 1 X 15 PASSENGERS. (6) THE CONVEYANCE OF TAXI PASSENGERS. (7) AUTHORITY: Permit No. 512532/6 **C98 LANGA - KILLARNEY**

9 LANGA - CAPE TOWN

H4 LANGA - KING WILLIAMS TOWN

L64 LANGA - UMTATA

C49 LANGA - UMTATA

C50 LANGA - EAST LONDON

V62 LANGA - MDANTSANE

ADDITIONAL AUTHORITY

MINIBUS TAXI SERVICE

E59 LANGA - CAPE TOWN

FROM TAXI RANK AT LANGA OPPOSITE MUNICIPAL OFFICES IN WASHINGTON DRIVE LANGA, INTO WASHINGTON DRIVE, LEFT INTO BUNGA ROAD, RIGHT ONTO N2, ALONG N2 WHICH BECOMES SETTLERS WAY, ALONG SETTLERS WAY, LEFT ONTO OFF-RAMP AT MOWBRAY, RIGHT INTO MAIN ROAD MOWBRAY, ALONG MAIN ROAD WHICH BECOMES VICTORIA ROAD, THEN BECOMES SIR LOWRYS ROAD, ALONG SIR LOWRYS ROAD, RIGHT INTO OSWALD PIROW STREET, LEFT ONTO TOP DECK CAPE TOWN RAILWAY STATION CAPE TOWN AND RETURN AS FOLLOWS: LEFT INTO OSWALD PIROW STREET, RIGHT INTO HERTZOG BOULEVARD WHICH BECOMES EASTERN BOULEVARD, ONTO SETTLERS WAY, ALONG SETTLERS WAY, LEFT INTO BUNGA ROAD, RIGHT INTO WASHINGTON STREET LANGA. 034 LANGA - CAPE TOWN - BELLVILLE VOORTREKKER ROAD

FROM TAXI RANK AT LANGA OPPOSITE MUNICIPAL OFFICES, ALONG WASHINGTON DRIVE, LEFT INTO BHUNGA ROAD, RIGHT INTO N2 SETTLERS WAY, ALONG EASTERN BOULEVARD, LEFT INTO OSWALD PIROW ROAD, RIGHT INTO TOP DECK CAPE TOWN RAILWAY STATION, FROM CAPE TOWN STATION DECK, LEFT INTO OSWALD PIROW STREET, ON THE N1 HIGHWAY, TURN RIGHT INTO VANGUARD DRIVE, TURN LEFT INTO VOORTREKKER CONTINUE ALONG VOORTREKKER ROAD, DROP OFF AND PICK UP RIGHT INTO CHARL MALAN STREET TO RANK AT BELLVILLE RAILWAY STATION. O35 LANGA - CAPE TOWN - BELLVILLE VIA N1

FROM TAXI RANK AT LANGA OPPOSITE MUNICIPAL OFFICES, ALONG WASHINGTON DRIVE, LEFT INTO BHUNGA ROAD, RIGHT INTO N2, SETTLERS WAY, ALONG EASTERN BOULEVARD, LEFT INTO OSWALD PIROW ROAD, RIGHT INTO TOP DECK CAPE TOWN RAILWAY STATION, FROM CAPE TOWN STATION DECK, LEFT INTO OSWALD PIROW STREET, RIGHT INTO N1 HIGHWAY, LEFT INTO DURBAN ROAD RAMP, RIGHT INTO DURBAN ROAD - DROP OFF ONLY, LEFT INTO VOORTREKKER ROAD, RIGHT INTO CHARL MALAN STREET TO RANK AT BELLVILLE RAILWAY STATION.

OP.8343764. (2) MATIMA LEBONA SAMUEL LS ID NO 7011145726089. (3) DISTRICT: MOSSELBAAI. POSTAL ADDRESS: P O BOX 806, DAGAMASKOP, MOSSELBAAI, 6501. (4) ADDITIONAL AUTHORITY, PERMIT NO. 1700429/8 FROM MATIMA LEBONA SAMUEL LS (15 X PASSENGERS, DISTRICT: MOSSELBAAI). (5) 1 X 15 PASSENGERS. (6) THE CONVEYANCE OF TAXI PASSENGERS. (7) AUTHORITY:

Permit No. 1700429/8 MINIBUS TAXI SERVICE

858 MOSSEL BAY - MOSSEL BAY

P79 MOSSEL BAY - LUSIKISIKI

N1 MOSSEL BAY - STERKSPRUIT

N2 MOSSEL BAY - UMTATA

CHARTER SERVICE

STAFF

ADDITIONAL AUTHORITY

MINIBUS TAXI SERVICE

J9 MOSSELBAAI - OUDTSHOORN

FROM MOSSEL BAY TAXI STAND, TURN RIGHT INTO MARSH STREET, TURN RIGHT INTO LOUIS FOURIE, OVER ROBINSEN PASS TURN LEFT INTO VOLMOED ROAD TURN LEFT AT R63 AND FOLLOW TO TAXI RANK COMMUNITY HALL, BERGSIG CALITZDORP AND RETURN ALONG THE SAME ROUTE. J76 MOSSELBAAI - KAAPSTAD

FROM MIKEVA LONG DISTANCE STAND, MOSSELBAY, RIGHT TO BILL JEFFERY AVENUE, RIGHT INTO MOSSEL STREET. RIGHT TO LOUIS FOURIE WAY, CONTINUES TO N2, RIGHT INTO STATION ROAD, ALBERTINIA SHELL GARAGE, LEFT TO STATION ROAD, RIGHT TO N2. RIVERSDAL- RIGHT TO MAIN ROAD TO THE POST OFFICE AND BACK TO THE N2, RIGHT TO EKSTEEN STREET TO BP GARAGE TO HEIDELBERG, RIGHT TO EKSTEEN, RIGHT TO N2, RIGHT TO VLEIDAMSTASIE TO SLANGRIVIER AND LEFT TO THE N2, RIGHT TO MAIN ROAD SUURBRAAK TO POLICE STATION AND RIGHT, BACK TO THE N2 LEFT TO BP GARAGE LEFT TO N2, RIGHT TO SWELLENGREBEL HOTEL TO SWELLENDAM MAIN ROAD AND BACK TO THE N2. LEFT TO MAIN ROAD TO CALEDON POST OFFICE AND BACK TO THE N2, LEFT TO BOTRIVIER HOTEL TO MAIN ROAD , TURN RIGHT, BACK TO N2LEFT TO TOYOTA GARAGE, SOMERSET WEST, LEFT BACK TO THE N2 CONTINUE, LEFT TO STRAND STREET, RIGHT TO DARLING STREET, TO NG TRANSPORT CAPE TOWN STATION AND RETURN ALONG THE SAME ROUTE. MOSSEL BAY - PORT ELIZBETH

FROM MOSSEL -BAY TAXI RANK JOIN N2 VIA GEORGE VIA WILDERSNESS VIA, VIA PLETTENBERG -BAY VIA TSITSIKAMA VIA HUMANDORP TO PORT ELIZABETH(NOR -WICH RANK) VIA SMALL TOWNS, VILLAGES, FARMS AND RETURN. SCHOLAR SERVICE

THE CONVEYANCE FO SCHOLARS FROM THEIR RESIDENCES SITUATED IN MOSSEL BAY TO THEIR RESPECTIVE SCHOOLS T NDANDA PRIMARY AND ISALTHISO PRIMARY AND RETURN. TIME TABLE

MORNING: 06H00 - 08H00 AFTERNOON: 12H00 - 17H00 STAFF SERVICE

THE CONVEYANCE OF WORKERS FROM THEIR RESIDENCE SITUATED IN MOSSEL - BAY TO THEIR PLACE OF EMPLOYMENT EXECUTIVE, ACVV KENANI SERVICE CENTRE FOR ELDERLY AND AHEAD TRADING AND RETURN. TIME TABLE

MORNING: 06H00 AFTERNOON:18H00

OP.8343800. (2) SOUWESIA COACH TRANSPORT CC ID NO 200304916323. (3) DISTRICT: CAPE TOWN. POSTAL ADDRESS: P O BOX 392, GREENHAVEN, GROOT BRAKRIVIER, 6525. (4) ADDITIONAL AUTHROITY, PERMIT NO. 1847824/0 FROM SOUWESIA COACH TRANSPORT CC (15 X PASSENGERS, DISTRICT: CAPE TOWN). (5) 1 X 15 PASSENGERS. (6) THE CONVEYANCE OF TAXI PASSENGERS. (7) AUTHORITY: Permit No. 1847824/0

MINIBUS TAXI SERVICES:-

933 GREAT BRAK RIVER - GEORGE

932 GREAT BRAK RIVER - MOSSEL BAY

CHARTER SERVICE

ADDITIONAL AUTHORITY

MINIBUS TAXI SERVICE

W22 GREAT BRAK RIVER - MOSSEL BAY

FROM GREEN HAVEN BUS STATION IN AMY SEARLE GREAT BARK RIVER, RIGHT IN LONG STREET, IN R102, IN TERGNIET, IN RHEEBOK UNTIL LITTLE BRAK RIVER ON R102LOUIS FOURIE ROAD RIGHT INTO CHURCH STREET, LEFT IN MONTAGU STREET, LEFT IN POWRIE STREET INTO MOSSEL BAY TAXI RANK IN ERNEST ROBIN STREET, MOSSEL BAY OFF LOAD AND BACK LOAD OF PASSENGERS OVER THE SAME ROUTE. W64 GREAT BRAK RIVER - GEORGE

FROM GREEN HAVEN BUS STATION IN AMY SEARLE ROAD, GREAT BRAK RIVER LEFT IN LONG STREET IN CHARLES STREET, LEFT IN STATION ROAD, OVER R102 IN GLENTANA, IN R102, IN YORK STREET, LEFT DOWN TILL RIGHT IN CATHEDRAL STREET, INTO BUS TERMINUS ST MARK'S SQUARE OFF LOAD AND BACK LOAD OF PASSENGERS OVER THE SAME ROUTE.

CHARTER SERVICE

WITH PICK UP IN BUSINESS SITUATED IN GREAT BRAK RIVER TO POINTS IN THE WESTERN CAPE, SOUTH CAPE, EASTERN CAPE TO OFF LOAD AND BACK LOADS OFF PASSENGERS OVER THE SAME ROUTE.

OP.8343801. (2) UITHALER GERT G ID NO 5702205058015. (3) DISTRICT: CAPE TOWN. POSTAL ADDRESS: POSBUS 392, GREEN HAVEN, GROOT BRAKRIVIER, 6526. (4) ADDITIONAL AUTHORITY, PERMIT NO. 1847828/0 FROM UITHALER GERT G (9 X PASSENGERS, DISTRICT: CAPE TOWN). (5) 1 X 9 PASSENGERS. (6) THE CONVEYANCE OF TAXI PASSENGERS. (7) AUTHORITY:

Permit No. 1847828/0 MINIBUS TAXI SERVICES:-

933 GREAT BRAK RIVER - GEORGE

932 GREAT BRAK RIVER - MOSSEL BAY

CHARTER SERVICE

ADDITIONAL AUTHORITY

MINIBUS TAXI SERVICE

W22 GREAT BRAK RIVER - MOSSEL BAY

FROM GREEN HAVEN BUS STATION IN AMY SEARLE GREAT BARK RIVER, RIGHT IN LONG STREET, IN R102, IN TERGNIET, IN RHEEBOK UNTIL LITTLE BRAK RIVER ON R102LOUIS FOURIE ROAD RIGHT INTO CHURCH STREET, LEFT IN MONTAGU STREET, LEFT IN POWRIE STREET INTO MOSSEL BAY TAXI RANK IN ERNEST ROBIN STREET, MOSSEL BAY OFF LOAD AND BACK LOAD OF PASSENGERS OVER THE SAME ROUTE. W64 GREAT BRAK RIVER - GEORGE

FROM GREEN HAVEN BUS STATION IN AMY SEARLE ROAD, GREAT BRAK RIVER LEFT IN LONG STREET IN CHARLES STREET, LEFT IN STATION ROAD, OVER R102 IN GLENTANA, IN R102, IN YORK STREET, LEFT DOWN TILL RIGHT IN CATHEDRAL STREET, INTO BUS TERMINUS ST MARK'S SQUARE OFF LOAD AND BACK LOAD OF PASSENGERS OVER THE SAME ROUTE. CHARTER SERVICE

WITH PICK UP IN BUSINESS SITUATED IN GREAT BRAK RIVER TO POINTS IN THE WESTERN CAPE, SOUTH CAPE, EASTERN CAPE TO OFF LOAD AND BACK LOADS OFF PASSENGERS OVER THE SAME ROUTE.

OP.8344302. (2) LULAMILE KENNETH ZANGQA ID NO 7311225461080. (3) DISTRICT: KNYSNA. POSTAL ADDRESS: PO BOX 3680, GEORGE INDISTRIA, GEORGE, 6530. (4) NEW APPLICATION. (5) 1 X 15 PASSENGERS. (6) THE CONVEYANCE OF TAXI PASSENGERS. (7) AUTHORITY: P87 SIZAMILE TOWNSHIP - SEDGEFIELD

FROM OSTERVANGERWEG IN SIZAMILE TO QUALI STREET AND TURN RIGHT TO KING FISHER STREET TURN LEFT ON THE CIRCLE TO TARENTAL STREET IN SEDGEFIELD TO THE TAXI RANK AND RETURN VIA THE SAME ROUTE. J18 SEDGEFIELD - KNYSNA

FROM TAXI RANK IN KING FISCHER STREET, SEDGEFIELD, RIGHT ONTO N2 TURN RIGHT INTO MAIN STREET ONTO N2 PROCEED TO KNYSNA THEN TURN RIGHT INTO NELSON STREET PROCEED TO TAXI RANK IN KNYSNA TURN RIGHT INTO RAWSON STREET PROCEED MAIN ROAD ONTO N2 TURN LEFT ONTO N2 AND RETURN ALONG THE SAME ROUTE. P88 GEORGE - SEDGEFIELD

FROM SEDGEFIELD TAXI RANK TO N2 VIA KLEINKRANS VIA WILDERNESS PROCEED TO

CRADOCK STREET, GEORGE TAXI RANK DROP OFF AND PICK UP AND RETURN VIA THE SAME ROUTE. **U55 SEDGEFIELD - SEDGEFIELD** FROM SEDGEFIELD TAXI RANK TO POINTS WITHIN THE MUNICIPALITY AREA OF SEDGEFIELD AND RETURN. OP.8344307. (2) THEMBALETHU ELLIOT NOGILANA ID NO 7902105986087. (3) DISTRICT: KNYSNA. POSTAL ADDRESS: PO BOX 3680, GEORGE INDUSTRIA, GEORGE, 6530. (4) NEW APPLICATION. (5) 1 X 15 PASSENGERS. (6) THE CONVEYANCE OF TAXI PASSENGERS. (7) AUTHORITY: **P87 SIZAMILE TOWNSHIP - SEDGEFIELD** FROM OSTERVANGERWEG IN SIZAMILE TO QUALI STREET AND TURN RIGHT TO KING FISHER STREET TURN LEFT ON THE CIRCLE TO TARENTAL STREET IN SEDGEFIELD TO THE TAXI RANK AND RETURN VIA THE SAME ROUTE. J18 SEDGEFIELD - KNYSNA FROM TAXI RANK IN KING FISCHER STREET, SEDGEFIELD, RIGHT ONTO N2 TURN RIGHT INTO MAIN STREET ONTO N2 PROCEED TO KNYSNA THEN TURN RIGHT INTO NELSON STREET PROCEED TO TAXI RANK IN KNYSNA TURN RIGHT INTO RAWSON STREET PROCEED MAIN ROAD ONTO N2 TURN LEFT ONTO N2 AND RETURN ALONG THE SAME ROUTE. **P88 GEORGE - SEDGEFIELD** FROM SEDGEFIELD TAXI RANK TO N2 VIA KLEINKRANS VIA WILDERNESS PROCEED TO CRADOCK STREET, GEORGE TAXI RANK DROP OFF AND PICK UP AND RETURN VIA THE SAME ROUTE. **U55 SEDGEFIELD - SEDGEFIELD** FROM SEDGEFIELD TAXI RANK TO POINTS WITHIN THE MUNICIPALITY AREA OF SEDGEFIELD AND RETURN. OP.8344310. (2) LULEKA TYABEKANA ID NO 7709140622084. (3) DISTRICT: KNYSNA. POSTAL ADDRESS: PO BOX 3680, GEORGE INDUSTRIA, GEORGE, 6530. (4) NEW APPLICATION. (5) 1 X 15 PASSENGERS. (6) THE CONVEYANCE OF TAXI PASSENGERS. (7) AUTHORITY: **P87 SIZAMILE TOWNSHIP - SEDGEFIELD** FROM OSTERVANGERWEG IN SIZAMILE TO QUALI STREET AND TURN RIGHT TO KING FISHER STREET TURN LEFT ON THE CIRCLE TO TARENTAL STREET IN SEDGEFIELD TO THE TAXI RANK AND RETURN VIA THE SAME ROUTE. J18 SEDGEFIELD - KNYSNA FROM TAXI RANK IN KING FISCHER STREET, SEDGEFIELD, RIGHT ONTO N2 TURN RIGHT INTO MAIN STREET ONTO N2 PROCEED TO KNYSNA THEN TURN RIGHT INTO NELSON STREET PROCEED TO TAXI RANK IN KNYSNA TURN RIGHT INTO RAWSON STREET PROCEED MAIN ROAD ONTO N2 TURN LEFT ONTO N2 AND RETURN ALONG THE SAME ROUTE. **P88 GEORGE - SEDGEFIELD** FROM SEDGEFIELD TAXI RANK TO N2 VIA KLEINKRANS VIA WILDERNESS PROCEED TO CRADOCK STREET, GEORGE TAXI RANK DROP OFF AND PICK UP AND RETURN VIA THE SAME ROUTE. **U55 SEDGEFIELD - SEDGEFIELD**

FROM SEDGEFIELD TAXI RANK TO POINTS WITHIN THE MUNICIPALITY AREA OF SEDGEFIELD AND RETURN.

OP.8344426. (2) KALENI SIPHO JACKSON SJ ID NO 6912126347087. (3) DISTRICT: GEORGE. POSTAL ADDRESS: P O BOX 3680, GEORGE INDUSTRIA, GEORGE, 6530. (4) NEW APPLICATION. (5) 1 X 13 PASSENGERS. (6) THE CONVEYANCE OF TAXI PASSENGERS. (7) AUTHORITY: 880 THEMBALETHU - GEORGE

FROM POINTS WITHIN THE SUBURD OF THEMBALETHU ALONG SANDKRAAL ROAD, LEFT INTO NGAKANI STREET, RIGHT INTO SANDKRAAL ROAD, LEFT TO NEW EXTENSION WITHOUT STREET NAMES, LEFT INTO SANDKRAAL ROAD, INTO ALBERT STREET, RIGHT INTO CRADOCK STREET, RIGHT INTO TAXI RANK INTO CRADOCK STREET GEORGE AND RETURN ALONG THE SAME ROUTE SUBJECT TO CONDITION THAT NO PASSENGERS ARE PICK UP ALONG SANDKRAAL ROAD. I88 GEORGE - OUDTSHOORN FROM CRADOCK STREET TAXI RANK, LEFT INTO CRADOCK STREET, RIGHT INTO MARKET STREET, RIGHT INTO YORK STREET, LEFT INTO LANGENHOVEN ROAD MOVE PASS OUTENIKWA PASS, LEFT TO OUDTSHOORN FROM LANGENHOVEN ROAD, RIGHT INTO HOOG STREET, RIGHT INTO VOORTREKKER ROAD, LEFT INTO ADDERLEY STREET TILL TAXI RANK AND RETURN. I89 GEORGE - MOSSELBAAI

FROM TAXI RANK IN CRADOCK STREET, LEFT INTO CRADOCK STREET, RIGHT IN MARK STREET, LEFT INTO YORK STREET, RIGHT INTO N2, LEFT INTO LINKS ROAD, RIGHT INTO LOUIS FOURIE ROAD, LEFT INTO GEORGE ROAD, RIGHT INTO KERK STREET, LEFT INTO MARSH STREET, RIGHT INTO ZIETSMAN STEER TO TAXI RANK AND RETURN. 190 GEORGE - BEAUFORT WEST

FROM CRADOCK TAXI RANK, LEFT INTO CRADOCK STREET, RIGHT INTO MARK STREET, RIGHT INTO YORK STREET, LEFT INTO LANGENHOVEN ROAD MOVE PASS OUTENIKWA PASS, LEFT TO OUDTSHOORN FROM LANGENHOVEN ROAD, RIGHT INTO BARON VAN RHEEDE STREET TO ROBOT STRAIGHT TO R62, RIGHT INTO N1 MOVE INTO DONKIN STREET TO TAXI RANK IN DONKIN STREET AND RETURN. 191 GEORGE - LADISMITH

FROM CRADOCK STREET GEORGE, JOIN WILLINGTON STREET, TURN LEFT TO HIBERNIA STREET, STRAIGHT TO R62 TO LANGHOVEN STREET AND RETURN RIGHT TO HIGH STREET AND TURN RIGHT AGAIN TO REGION STREET TO TAXI RANK AT OUDTSHOORN, JOIN R62 TO CALITZDORP TO RUITERS PADKAFEE IN ZOAR TO TAXI RANK IN KING STREET LADISMITH AND RETURN.

OP.8344432. (2) PLETT SHELF 39 CC ID NO 200619832023. (3) DISTRICT: CAPE TOWN. POSTAL ADDRESS: PO BOX 2259, PLETTENBERG BAY, PLETTENBERG BAY, 6600. (4) ADDITIONAL AUTHORITY, PERMIT NO. 1814936/1 FROM PLETT SHELF 39 CC (13 X PASSENGERS, DISTRICT: CAPE TOWN). (5) 1 X 13 PASSENGERS. (6) THE CONVEYANCE OF TOURISTS. (7) AUTHORITY:

Permit No. 1814936/1 TOURIST SERVICE

ADDITIONAL AUTHORITY

SCHOLAR SERVICE

TRANSFER SCHOLARS FROM ULTRA CITY IN PLETTENBERG BAY ON MONDAY MORNINGS TO BOARDING SCHOOL OUTENIQUA HIGH SCHOOL, YORK HIGH SCHOOL AND GLEN HOUSE SCHOOL AND BACK ON A FRIDAY AFTERNOON. TIME TABLE

DEPARTURE PLETTENBERG BAY TO GEORGE

SUNDAYS AT 19H00 DROP OFF AT YORK HIGH DEPARTURE PLETTENBERG BAY TO GEORGE

MONDAY AT 05H30 PICK UP FROM ULTRA CITY IN PLETTENBERG BAY MONDAY AT 08H00 DROP OFF AT OUTENIQUA HIGH, YORK HIGH AND GLENWOOD HOUSE DEPARTURE GEORGE TO PLETTENBERG BAY

FRIDAYS AT 14H30 PICK UP FROM YORK HIGH, OUTENIQUA HIGH AND GLENWOOD HOUSE FRIDAYS AT 17H00 DROP OFF AT ULTRA CITY PLETTENBERG BAY

OP.8344433. (2) PLETT SHELF 39 CC ID NO 200619832023. (3) DISTRICT: KNYSNA. POSTAL ADDRESS: PO BOX 2259, PLETTENBERG BAY, PLETTENBERG BAY, 6600. (4) ADDITIONAL AUTHORITY, PERMIT NO. 1806361/2 FROM PLETT SHELF 39 CC (8 X PASSENGERS, DISTRICT: KNYSNA). (5) 1 X 8 PASSENGERS. (6) THE CONVEYANCE OF TOURISTS. (7) AUTHORITY: Permit No. 1806361/2

TOURIST SERVICE

ADDITIONAL AUTHORITY

SCHOLAR SERVICE

TRANSFER SCHOLARS FROM ULTRA CITY IN PLETTENBERG BAY ON MONDAY MORNINGS TO BOARDING SCHOOL OUTENIQUA HIGH SCHOOL, YORK HIGH SCHOOL AND GLEN HOUSE SCHOOL AND BACK ON A FRIDAY AFTERNOON. TIME TABLE

DEPARTURE PLETTENBERG BAY TO GEORGE

SUNDAYS AT 19H00 DROP OFF AT YORK HIGH DEPARTURE PLETTENBERG BAY TO GEORGE

MONDAY AT 05H30 PICK UP FROM ULTRA CITY IN PLETTENBERG BAY MONDAY AT 08H00 DROP OFF AT OUTENIQUA HIGH, YORK HIGH AND GLENWOOD HOUSE DEPARTURE GEORGE TO PLETTENBERG BAY

FRIDAYS AT 14H30 PICK UP FROM YORK HIGH, OUTENIQUA HIGH AND GLENWOOD HOUSE FRIDAYS AT 17H00 DROP OFF AT ULTRA CITY PLETTENBERG BAY

OP.8344654. (2) NTETA KHAYALETHU CHRIS KC ID NO 7210106907080. (3) DISTRICT: MOSSELBAAI. POSTAL ADDRESS: 43 QUEEN STREET, KWA NONQABA, MOSSEL BAY, 6500. (4) NEW APPLICATION. (5) 1 X 15 PASSENGERS. (6) THE CONVEYANCE OF TAXI PASSENGERS. (7) AUTHORITY: MINIBUS TAXI SERVICES

858 MOSSEL BAY - MOSSEL BAY

FROM THE TAXI RANK IN MOSSEL BAY TO POINTS WITHIN THE MUNICIPAL AREA OF MOSSEL BAY AND RETURN. K27 MOSSEL BAY - GEORGE

FROM MOSSEL BAY TAXI RANK IN MATFIELD STREET RIGHT INTO MARSH STREET RIGHT INTO LOUIS FOURIE ROAD LEFT ONTO N2 LEFT TO GROOT BRAKRIVIER PROCEED UNTIL GROOT BRAKRIVIER AND RETURN LEFT ONTO R102 LEFT INTO YORK STREET RIGHT INTO MARK STREET LEFT INTO CRADOCK STREET RIGHT INTO GEORGE RANK AND RETURN. J09 MOSSEL BAY - OUDTSHOORN

FROM MOSSEL BAY TAXI RANK TURN RIGHT INTO MARSH STREET TURN RIGHT LOUIS FOURIE ROAD CROSS ROBINSEN PASS TURN RIGHT INTO VOORTREKKER STREET LEFT INTO ADDERLEY STREET LEFT INTO BOND STREET PROCEED UNTIL UNION SQUARE TAXI RANK OUDTSHOORN AND RETURN ALONG THE SAME ROUTE.

OP.8344918. (2) BUWA MICHAEL MASAKA MM ID NO 6609265457087. (3) DISTRICT: KNYSNA. POSTAL ADDRESS: P.O. BOX 1070, KNYSNA, 6570. (4) NEW APPLICATION. (5) 1 X 15 PASSENGERS. (6) THE CONVEYANCE OF TAXI PASSENGERS. (7) AUTHORITY: 867 KNYSNA - KNYSNA

FROM TAXI RANK AT KNYSNA TO POINTS WITHIN THE MUNICIPAL AREA OF KNYSNA AND RETURN. 996 KNYSNA - HORNLEE

990 KNTSNA - HOKNLEE

FROM TAXI RANK AT NELSON STREET KNYSNA RIGHT INTO ST GEORGE STREET LEFT INTO MARKET STREET RIGHT INTO MAIN STREET TO INTERSECTION WITH N2 RIGHT WITH TURN OFF TO HORNLEE LEFT INTO SUNRIDGE STREET LEFT INTO DAVIDSON STREET HORNLEE AND RETURN ALONG THE SAME ROUTE 998 KNYSNA - CONCORDIA (KNYSNA)

FROM TAXI RANK AT NELSON STREET KNYSNA RIGHT INTO ST GEORGE STREET RIGHT INTO GREY STREET STRAIGHT PASS WHITE INFORMAL SETTLEMENT TO CONCARDIA (KNYSNA) AND RETURN ALONG THE SAME ROUTE. 999 KNYSNA - KEURHOEK

FROM TAXI RANK AT NELSON STREET KNYSNA RIGHT INTO ST GEORGE STREET RIGHT INTO GREY STREET LEFT INTO INTERSECTION WITH N2 ALONG N2 FOR 8KM TILL TURN OFF TO KEURHOEK SUBURB AND RETURN ALONG THE SAME ROUTE. 997 KNYSNA - NEKKIES

FROM TAXI RANK AT NELSON STREET KNYSNA RIGHT INTO ST GEORGE STREET LEFT INTO MARKET STREET RIGHT INTO MAIN STREET TO INTERSECTION WITH N2 ALONG THE N2 LEFT WITH TURN OFF TO NEKKIES LEFT INTO UNION ROAD TILL DROP OFF POINT INTO NEKKIES AND RETURN ALONG THE SAME ROUTE.

OP.8344925. (2) NOPOTE FREDDIE F ID NO 6608125365084. (3) DISTRICT: KNYSNA. POSTAL ADDRESS: P.O. BOX 1070, KNYSNA, 6570. (4) ADDITIONAL AUTHORITY, PERMIT NO. 1855137/0 FROM NOPOTE FREDDIE F (15 X PASSENGERS, DISTRICT: KNYSNA). (5) 1 X 15 PASSENGERS. (6) THE CONVEYANCE OF TAXI PASSENGERS. (7) AUTHORITY:

Permit No. 1855137/0

974 KNYSNA - DAMSEBOS

996 KNYSNA - HORNLEE

P86 KNYSNA SANLAM TAXI RANK - PORT ELIZABETH

P83 KNYSNA SANLAM TAXI RANK - QUEENSTOWN

P85 KNYSNA SANLAM TAXI RANK - UMTATA

P82 KNYSNA SANLAM TAXI RANK - KEISKAMMAHOEK

P84 KNYSNA SANLAM TAXI RANK - LUSIKISIKI

P81 KNYSNA SANLAM TAXI RANK - EAST LONDON

T88 KNYSNA SANLAM TAXI RANK - KHAYELITSHA, SITE B ADDITIONAL AUTHORITY

MINIBUS TAXI SERVICE

N14 KNYSNA - KING WILLIAMS TOWN

FROM THE TAXI RANK TO NELSON STREET, TURN RIGHT AT THE ROBOT, TURN RIGHT AGAIN OUT OF TOWN, ON N2, VIA PLETTENBERGBAY, VIA HUMANSDORP, PORT ELIZABETH, GRAHAMSTOWN, PEDDIE AND KING WILLIAMS TOWN, DROP OFF AT THE RANK IN KING WILLIAMS TOWN, COME BACK TO PORT ELIZABETH, LOAD AT THE RANK AND RETURN TO KNYSNA. P24 KNYSNA - PLETTENBERG BAY

P24 KNYSNA - PLETTENBERG BAY

FROM TAXI RANK IN NELSON STREET, KNYSNA ALONG THE N2 TO PLETTENBERG BAY, TURN OFF FOR KWANOKUTHULA, RIGHT TO SHUBA STREET DROP OFF IN KWANOKUTHULA TAXI RANK AND RETURN TO KNYSNA WITH THE SAME ROUTE, NO PASSENGERS TO BE PICKED UP, ONLY DROP OFF AND RETURN ALONG THE SAME ROUTE. W42 KNYSNA - SEDGEFIELD

FROM KNYSNA TAXI RANK IN NELSON STREET ONTO N2 TO SEDGEFIELD TAXI RANK IN VINK STREET AND RETURN. V64 KNYSNA - JOHANNESBURG

FROM SANLAM TAXI RANK IN KNYSNA VIA SEDGEFIELD VIA GEORGE VIA OUDTSHOORN VIA DE RUST VIA BEAUFORT WEST VIA COLESBURG VIA BLOEMFONTEIN VIA WELKOM VIA KROONSTAD TO JOHANNESBURG PARK STATION TAXI RANK. DROP OFF AND PICK UP AND RETURN ALONG THE SAME ROUTE.

P80 KNYSNA SANLAM TAXI RANK - CAPE TOWN

FROM SANLAM TAXI RANK IN KNYSNA JOIN THE N2 VIA SEDGEFIELD VIA WILDERNESS VIA GEORGE VIA MOSSEL BAY VIA ALBERTINA VIA RIVERSDALE VIA SWELLENDAM VIA RIVIERSONDEREND VIA SOMERSET WEST PROCEED TO CAPE TOWN TAXI RANK DROP OFF, NYANGA TAXI RANK DROP OFF, KHAYELITHSA RANK DROP OFF AND BELLVILLE TAXI RANK DROP OFF AND COME BACK SAME ROUTE.

OP.8344930. (2) SIMPIWE HLANGANI ID NO 8401016302087. (3) DISTRICT: GEORGE. POSTAL ADDRESS: 2117 LANGENI STREET, THEMBALETHU, GEORGE, 6529. (4) NEW APPLICATION. (5) 1 X 18 PASSENGERS. (6) THE CONVEYANCE OF OTHER. (7) AUTHORITY: SCHOLAR SERVICE

THE CONVEYANCE OF LEARNERS FROM THEIR RESIDENCES SITUATED IN PACALTSDORP, ROSEMORE, PARKDENE AND THEMBALETHU TO MASIBAMBANE EDUCARE CENTRE IN GEORGE AND RETURN AS PER TIMETABLE. TIMETABLE MORNINGS: 06H00 TO 08H00 AFTERNOON: 13H00 TO 16H00 CHARTER SERVICE FROM PICK-UP POINTS SITUATED WITHIN THE MUNICIPALITY OF GEORGE TO POINTS SITUATED WITHIN THE REPUBLIC OF SOUTH AFRICA AND RETURN. OP.8345129. (2) LUCKY BOLITYE L ID NO 7401036105081. (3) DISTRICT: GEORGE. POSTAL ADDRESS: 5733 LIWANI STREET ZONE 9, THEMBALETHU, GEORGE, 6530. (4) ADDITIONAL AUTHORITY, PERMIT NO. 1616205/7 FROM LUCKY BOLITYE L (15 X PASSENGERS, DISTRICT: GEORGE). (5) 1 X 15 PASSENGERS. (6) THE CONVEYANCE OF TAXI PASSENGERS. (7) AUTHORITY: Permit No. 1616205/7 MINIBUS TAXI SERVICE 880 THEMBALETHU - GEORGE **190 GEORGE - BEAUFORT WEST 191 GEORGE - LADISMITH** 752 THEMBALETHU - GEORGE N44 THEMBALETHU - OUBAAI GOLF CLUB N45 THEMBALETHU - BLANCO **N7 GEORGE - WILDERNESS** M4 GEORGE - GRAAFF - REINETT M2 GEORGE - QUEENSTOWN M3 GEORGE - PORT ELIZABETH N61 GEORGE - UMTATA _____ N62 GEORGE - UMQANDULI N63 GEORGE - EAST LONDON P3 THEMBALETHU ELLIOTDALE P4 THEMBALETHU - EAST LONDON P5 THEMBALETHU - LADY FRERE S57 THEMBALETHU - LUSIKISIKI ADDITIONAL AUTHORITY MINIBUS TAXI SERVICE **188 GEORGE - OUDTSHOORN** FROM CRADOCK STREET TAXI RANK, LEFT INTO CRADOCK STREET, RIGHT INTO MARKET STREET, RIGHT INTO YORK STREET, LEFT INTO LANGENHOVEN ROAD MOVE PASS OUTENIKWA PASS, LEFT TO OUDTSHOORN FROM LANGENHOVEN ROAD, RIGHT INTO HOOG STREET, RIGHT INTO VOORTREKKER ROAD, LEFT INTO ADDERLEY STREET TILL TAXI RANK AND RETURN. **189 GEORGE - MOSSELBAAI** FROM TAXI RANK IN CRADOCK STREET, LEFT INTO CRADOCK STREET, RIGHT IN MARK

FROM TAXI RANK IN CRADOCK STREET, LEFT INTO CRADOCK STREET, RIGHT IN MARK STREET, LEFT INTO YORK STREET, RIGHT INTO N2, LEFT INTO LINKS ROAD, RIGHT INTO LOUIS FOURIE ROAD, LEFT INTO GEORGE ROAD, RIGHT INTO KERK STREET, LEFT INTO MARSH STREET, RIGHT INTO ZIETSMAN STEER TO TAXI RANK AND RETURN. M5 GEORGE - WHITTLESEA

FROM THEMBALETHU, RIGHT INTO SANDKRAAL ROAD, RIGHT AT N2 VIA KNYSNA, VIA PLETTENBERG BAY, VIA HUMANSDORP, VIA JEFFREYS BAY VIA PORT ELIZABETH VIA GRAHAMSTOWN VIA FORT BEAUFORT, VIA SEAMORE TO WHITTLESEA TAXI RANK AND RETURN.

N64 GEORGE - WORCESTER

FROM THEMBALETHU TAXI RANK TO SANDKRAAL ROAD ENTER N2 VIA MOSSELBAY VIA SWELLENDAM VIA ASHTON VIA ROBERTSON PROCEED TO WORCESTER ALONG HIGH STREET, TURN RIGHT AT BARING STREET AND PROCEED TILL TULBAGH STREET, TURN RIGHT TO TAXI RANK IN TULBAGH STREET AND RETURN ALONG THE SAME ROUTE. O66 GEORGE TO CAPE TOWN / BELLVILLE

FROM THEMBALETHU TAXI RANK TURN RIGHT ONTO SANDKRAAL ROAD, TURN LEFT ON N2, TURN LEFT, VIA MOSSELBAY, VIA RIVERSDALE, VIA SWELLENDAM, VIA RIVIERSONDEREND, VIA GRABOUW, N2 ALONG ANDRIES PRETORIUS TO SOMERSET WEST RANK, DROP OFF ONLY, PROCEED ALONG N2, TURN INTO R300, TURN LEFT INTO STRAND (VOORTREKKER ROAD) AND PROCEED TO RANK TO BELLVILLE, DROP OFF AND PICK UP AND RETURN VIA THE SAME ROUTE.

OP.8345217. (2) MAJOLA DERRICK MBONGENI DM ID NO 6202286125089. (3) DISTRICT: KNYSNA. POSTAL ADDRESS: BOX 388, KNYSNA, 6570. (4) NEW APPLICATION. (5) 1 X 15 PASSENGERS. (6) THE CONVEYANCE OF TAXI PASSENGERS. (7) AUTHORITY: 996 KNYSNA - HORNLEE

FROM TAXI RANK AT NELSON STREET KNYSNA RIGHT INTO GEORGE STREET LEFT INTO MARKET STREET RIGHT INTO MAIN STREET PROCEED TO INTERSECTION WITH N2 RIGHT WITH TURN OFF TO HORNLEE LEFT INTO SUNRIDGE STREET LEFT INTO DAVIDSON STREET HORNLEE AND RETURN ALONG THE SAME ROUTE 997 KNYSNA - NEKKIES

FROM TAXI RANK AT NELSON STREET KNYSNA RIGHT INTO GEORGE STREET LEFT INTO MARKET STREET RIGHT INTO MAIN STREET TO INTERSECTION WITH N2 ALONG THE N2 LEFT WITH TURN OFF TO NEKKIES LEFT INTO UNION ROAD TILL DROP OFF POINT INTO NEKKIES AND RETURN ALONG THE SAME ROUTE. 998 KNYSNA - CONCORDIA (KNYSNA)

FROM TAXI RANK AT NELSON STREET KNYSNA RIGHT INTO GEORGE STREET RIGHT INTO GREY STREET STRAIGHT PASS WHITE INFORMAL SETTLEMENT TO CONCARDIA (KNYSNA) AND RETURN ALONG THE SAME ROUTE. 999 KNYSNA - KEURHOEK

FROM TAXI RANK AT NELSON STREET KNYSNA RIGHT INTO GEORGE STREET RIGHT INTO GREY STREET LEFT INTO INTERSECTION WITH N2 ALONG N2 FOR 8KM TILL TURN OFF TO KEURHOEK SUBURB AND RETURN ALONG THE SAME ROUTE. 867 KNYSNA - KNYSNA

FROM TAXI RANK AT KNYSNA TO POINTS WITHIN THE MUNICIPAL AREA OF KNYSNA AND RETURN.

OP.8345219. (2) MAHLATI ZOYIKILE Z ID NO 7201046062086. (3) DISTRICT: KNYSNA. POSTAL ADDRESS: P O BOX 1070, KNYSNA, KNYSNA, 6570. (4) NEW APPLICATION. (5) 1 X 15 PASSENGERS. (6) THE CONVEYANCE OF TAXI PASSENGERS. (7) AUTHORITY: 974 KNYSNA - DAMSEBOS

FROM TAXI RANK IN NELSON STREET KNYSNA, RIGHT INTO GEORGE STREET, LEFT INTO MARKET STREET, RIGHT INTO MAIN ROAD, STRAIGHT ONTO THE N2 PROCEED TO TURN-OFF FOR DAMSEBOS TO DAMSEBOS AND RETURN ALONG THE SAME ROUTE. 997 KNYSNA - NEKKIES

FROM TAXI RANK AT NELSON STREET KNYSNA RIGHT INTO GEORGE STREET LEFT INTO MARKET STREET RIGHT INTO MAIN STREET TO INTERSECTION WITH N2 ALONG THE N2 LEFT WITH TURN OFF TO NEKKIES LEFT INTO UNION ROAD TILL DROP OFF POINT INTO NEKKIES AND RETURN ALONG THE SAME ROUTE. 998 KNYSNA - CONCORDIA (KNYSNA) FROM TAXI RANK AT NELSON STREET KNYSNA RIGHT INTO GEORGE STREET RIGHT INTO GREY STREET STRAIGHT PASS WHITE INFORMAL SETTLEMENT TO CONCARDIA (KNYSNA) AND RETURN ALONG THE SAME ROUTE. OP.8345223. (2) JEBE SANDILE JACKSON SJ ID NO 7308195275086. (3) DISTRICT: KNYSNA. POSTAL ADDRESS: 7011 NTALANGA STREET, KHAYALETHU SOUTH, KNYSNA, 6570. (4) NEW APPLICATION. (5) 1 X 7 PASSENGERS. (6) THE CONVEYANCE OF OTHER. (7) AUTHORITY: SCHOLAR SERVICE THE CONVEYANCE OF LEARNERS FROM THEIR RESIDENCES SITUATED IN KNYSNA TO CONCORDIA HIGH SCHOOL, SEDGEFIELD PRIMARY SCHOOL AND PERCY MDALA HIGH SCHOOL AND RETURN AS PER TIMETABLE. TIMETABLE CHARTER SERVICE FROM PICK-UP POINTS SITUATED WITHIN THE MUNICIPALITY OF KNYSNA TO POINTS WITHIN THE REPUBLIC OF SOUTH AFRICA AND RETURN. OP.8345282. (2) THEMBELA MAFUNA ID NO 8303101170082. (3) DISTRICT: GEORGE. POSTAL ADDRESS: 4267 ZONE 6, THEMBALETHU, GEORGE, 6529. (4) NEW APPLICATION. (5) 1 X 7 PASSENGERS. (6) THE CONVEYANCE OF OTHER. (7) AUTHORITY: CHARTER SERVICE FROM PLACE OF BUSINESS SITUATED AT 4267 ZONE 6, THEMBALETHU, GEORGE TO POINTS SITUATED WITHIN THE WESTERN AND EASTERN CAPE AND RETURN. OP.8345441. (2) PINTO AND SON'S BUS SERVICES (PTY) LTD ID NO 201405527507. (3) DISTRICT: WYNBERG. POSTAL ADDRESS: 268 SECOND AVENUE, GRASSY PARK, GRASSY PARK, 7941. (4) NEW APPLICATION. (5) 1 X 49 PASSENGERS. (6) THE CONVEYANCE OF OTHER. (7) AUTHORITY: CHARTER SERVICES FROM PICK UP POINTS WITHIN A RADIUS OF 35 KILOMETRES FROM PLACE OF BUSINESS SITUATED AT 268 SECOND AVENUE, GRASSY PARK TO POINTS WITHIN THE REPULIC OF SOUTH AFRICA AND RETURN. SCHOLARS SERVICES THE CONVEYANCE OF LEARNERS FROM THEIR PLACES OF RESIDENCES IN GRASSY PARK, STRANDFONTEIN, PELICAN PARK, LAVENDER HILL, STEENBERG, RETREAT TO THEIR RESPECTIVE SCHOOLS NAMELY FAIRVIEW PRIMARY AND ST. CLEMENTS(RC) PRIMARY SCHOOL AND RETURN. TIMETABLE MORNING: 06H00 - 08H30 AFTERNOON: 12H30 - 16H30 OP.8345468. (2) MCINENI NTOMBEMBI LIESBET NL ID NO 6811030652089. (3) DISTRICT: GEORGE. POSTAL ADDRESS: BOX 3680, GEORGE INDUSTRIA, GEORGE, 6530. (4) NEW APPLICATION. (5) 1 X 15 PASSENGERS. (6) THE CONVEYANCE OF TAXI PASSENGERS. (7) AUTHORITY: 880 THEMBALETHU - GEORGE FROM POINTS WITHIN THE SUBURD OF THEMBALETHU ALONG SANDKRAAL ROAD, LEFT INTO NGAKANI STREET, RIGHT INTO SANDKRAAL ROAD, LEFT TO NEW EXTENSION WITHOUT STREET NAMES, LEFT INTO SANDKRAAL ROAD, INTO ALBERT STREET, RIGHT INTO CRADOCK STREET, RIGHT INTO TAXI RANK INTO CRADOCK STREET GEORGE AND RETURN ALONG THE SAME ROUTE SUBJECT TO CONDITION THAT NO PASSENGERS ARE PICK UP ALONG SANDKRAAL ROAD. **188 GEORGE - OUDTSHOORN** FROM CRADOCK STREET TAXI RANK, LEFT INTO CRADOCK STREET, RIGHT INTO MARKET STREET, RIGHT INTO YORK STREET, LEFT INTO LANGENHOVEN ROAD MOVE PASS OUTENIKWA PASS, LEFT TO OUDTSHOORN FROM LANGENHOVEN ROAD, RIGHT INTO HOOG STREET, RIGHT INTO VOORTREKKER ROAD, LEFT INTO ADDERLEY STREET TILL TAXI RANK AND RETURN.

189 GEORGE - MOSSELBAAI

FROM TAXI RANK IN CRADOCK STREET, LEFT INTO CRADOCK STREET, RIGHT IN MARK STREET, LEFT INTO YORK STREET, RIGHT INTO N2, LEFT INTO LINKS ROAD, RIGHT INTO LOUIS FOURIE ROAD, LEFT INTO GEORGE ROAD, RIGHT INTO KERK STREET, LEFT INTO MARSH STREET, RIGHT INTO ZIETSMAN STEER TO TAXI RANK AND RETURN. 190 GEORGE - BEAUFORT WEST

FROM CRADOCK TAXI RANK, LEFT INTO CRADOCK STREET, RIGHT INTO MARK STREET, RIGHT INTO YORK STREET, LEFT INTO LANGENHOVEN ROAD MOVE PASS OUTENIKWA PASS, LEFT TO OUDTSHOORN FROM LANGENHOVEN ROAD, RIGHT INTO BARON VAN RHEEDE STREET TO ROBOT STRAIGHT TO R62, RIGHT INTO N1 MOVE INTO DONKIN STREET TO TAXI RANK IN DONKIN STREET AND RETURN. 191 GEORGE - LADISMITH

FROM CRADOCK STREET GEORGE, JOIN WILLINGTON STREET, TURN LEFT TO HIBERNIA STREET, STRAIGHT TO R62 TO LANGHOVEN STREET AND RETURN RIGHT TO HIGH STREET AND TURN RIGHT AGAIN TO REGION STREET TO TAXI RANK AT OUDTSHOORN, JOIN R62 TO CALITZDORP TO RUITERS PADKAFEE IN ZOAR TO TAXI RANK IN KING STREET LADISMITH AND RETURN. 752 THEMBALETHU - GEORGE

FROM SANDKRAAL ROAD THEMBALETHU INTO SANKRAAL ROAD, LEFT INTO N2, LEFT AT CROSSING TO PICK 'N PAY THEN TO CHECKERS COURTNAY STREET FORWARD TILL FRIENDLY GROCER, RIGHT INTO WELLINGTON STREET TILL PALLOT DENNE OORD AND RETURN INTO COURTNAY STREET, RIGHT INTO YORK STREET, LEFT AT THE COURT THEN TO DROP OFF AT GAME RETURN TO YORK STREET, RIGHT INTO VICTORIA STREET, LEFT INTO CRADOCK STREET TO GEORGE TAXI RANK GEORGE AND RETURN ALONG THE SAME ROUTE.

OP.8345592. (2) MK EXOTIC TOURS ID NO 201105907523. (3) DISTRICT: CAPE TOWN. POSTAL ADDRESS: 56 KROMBOOM ROAD, RONDEBOSCH EAST, RONDEBOSCH EAST, 7700 C/O MR B I MISKEY 6 TIERHOUT STREET, BLOMMENDAL, BELLVILLE, 7530. (4) NEW APPL. (5) 1 X 5 PASSENGERS. (6) THE CONVEYANCE OF OTHER. (7) AUTHORITY: UNSCHEDULED SERVICE

GUESTS OF THE MOUNT NELSON HOTEL LTD - FROM THE PREMISES OF THE MOUNT NELSON HOTEL SITUATED AT 76 ORANGE STREET, CAPE TOWN TO POINTS SITUATED WITHIN THE BOUNDARIES OF THE WESTERN CAPE AND RETURN.

OP.8345827. (2) ADAMS NOEROENIESA N N ID NO 7706040069085. (3) DISTRICT: WYNBERG. POSTAL ADDRESS: 22 ROSLYN REDDY AVENUE, GRASSY PARK, GRASSY PARK, 7941. (4) NEW APPLICATION. (5) 1 X 10 PASSENGERS. (6) THE CONVEYANCE OF OTHER. (7) AUTHORITY: SCHOLAR SERVICE

THE CONVEYANCE OF LEARNERS FROM THEIR RESIDENCES SITUATED IN GRASSY PARK, LOTUS RIVER, OTTERY, ZEEKOEIVLEI, STEENBERG, PLUMSTEAD, FAIRVIEW AND PELICAN PARK TO VISTA NOVA SCHOOL IN RONDEBOSCH AND RETURN AS PER TIMETABLE. TIMETABLE

MORNINGS: 06H00 TO 08H00 AFTERNOON: 12H00 TO 16H00

OP.8345837. (2) NKASANA LWANDO L ID NO 8802175143081. (3) DISTRICT: ROBERTSON. POSTAL ADDRESS: B19 KREWU STREET, ZOLANI, ASHTON, 6715. (4) NEW APPLICATION. (5) 1 X 15 PASSENGERS. (6) THE CONVEYANCE OF OTHER. (7) AUTHORITY: MINIBUS TAXI SERVICE

W65 ASHTON - ASHTON

FROM THE TAXI RANK IN THE MAIN ROAD OF ASHTON TO PLACES WITHIN THE MUNICIPAL AREA OF ASHTON AND RETURN. D95 ZOLANI - ASHTON

FROM THE LIBRARY TAXI RANK IN BUILDING STREET IN ZOLANI, RIGHT ONTO R60, ALONG R60, LEFT ONTO R62, PROCEED TO ASHTON MAIN ROAD, TO ASHTON POST OFFICE TAXI RANK AND RETURN ALONG THE SAME ROUTE. SCHOLAR SERVICE THE COVEYANCE OF LEARNERS FROM THEIR RESIDENCES SITUATED IN ASHTON TO THEIR RESPECTIVE SCHOOLS NAMELY ASHTON C.P. SCHOOL, ASHTON SECONDARY SCHOOL, ASHTON PRIMARY SCHOOL AND H. VENTER PRIMARY SCHOOL AND RETURN AS PER TIMETABLE. TIMETABLE

MORNINGS: 06H00 TO 08H00 AFTERNOONS: 12H00 TO 16H00 STAFF SERVICE

THE COVEYANCE OF STAFF FROM THEIR RESIDENCES SITUATED IN ASHTON TO THEIR PLACE OF WORK NAMELY AVO SERVICE STATION AND RETURN AS PER TIMETABLE. TIMETABLE

MORNINGS: 06H00 TO 08H00 AFTERNOON: 14H00 TO 22H00 CHARTER SERVICE

FROM PICK-UP POINTS SITUATED WITHIN A RADIUS OF 35 KILOMETRES FROM ASHTON TO POINTS WITHIN THE REPUBLIC OF SOUTH AFRICA AND RETURN.

OP.8345838. (2) STEPHEN FLESCH ID NO 200508098523. (3) DISTRICT: WYNBERG. POSTAL ADDRESS: 213 FERNBRIDGE, ALNICK ROAD, DIEP RIVER, 7800. (4) NEW APPLICATION. (5) 1 X 4 PASSENGERS. (6) THE CONVEYANCE OF OTHER. (7) AUTHORITY: CHARTER SERVICES

FROM PICK UP POINTS WITHIN A RADIUS OF 50 KILOMETRES FROM PLACE OF BUSINESS SITUATED AT 11 PENINSULA ROAD, ZEEKOEIVLEI TO POINTS WITHIN THE WESTERN CAPE AND RETURN.

OP.8345848. (2) TALIEP JUNAID J ID NO 7010075726085. (3) DISTRICT: WYNBERG. POSTAL ADDRESS: 97 ASHBOOK CRESCENT, MORGANS VILLAGE, WOODLANDS, MITCHELL'S PLAIN, 7785. (4) NEW APPLICATION. (5) 1 X 15 PASSENGERS. (6) THE CONVEYANCE OF OTHER. (7) AUTHORITY: CHARTER SERVICE

FROM PICK-UP POINTS SITUATED WITHIN A RADIUS OF 50 KILOMETRES FROM PLACE OF BUSINESS SITUATED AT 97 ASHBROOK CRESCENT, WOODLANDS, MITCHELL'S PLAIN TO POINTS SITUATED WITHIN THE REPUBLIC OF SOUTH AFRICA AND RETURN.

OP.8345871. (2) K2016125909(SOUTH AFRICA) (PTY) LTD ID NO 201612590907. (3) DISTRICT: KUILSRIVIER. POSTAL ADDRESS: UNIT 156 HAASENDAL, BRACKENFELL, CAPE TOWN, 7560. (4) NEW APPLICATION. (5) 1 X 6 PASSENGERS. (6) THE CONVEYANCE OF OTHER. (7) AUTHORITY: CHARTER SERVICE

FROM PICK-UP POINTS SITUATED WITHIN A RADIUS OF 200 KILOMETRES FROM PLACE OF BUSINESS SITUATED AT UNIT 156, HAZENDAL, BRACKENFELL TO POINTS WITHIN THE WESTERN CAPE AND RETURN.

OP.8345873. (2) D.J MAREE ENTERPRISES ID NO 199600614523. (3) DISTRICT: KUILSRIVIER. POSTAL ADDRESS: 39 ZAMBESI ROAD, BONNIE BROOK, KRAAIFONTEIN, 7570. (4) NEW APPLICATION. (5) 1 X 13 PASSENGERS. (6) THE CONVEYANCE OF OTHER. (7) AUTHORITY: TOURIST SERVICE

FROM PICK-UP POINTS SITUATED WITHIN A RADIUS OF 50 KILOMETRES FROM PLACE OF BUSINESS SITUATED AT 28 PATRYS CRESCENT, BRACKENFELL TO POINTS WITHIN THE REPUBLIC OF SOUTH AFRICA AND RETURN.

OP.8345874. (2) D.J MAREE ENTERPRISES ID NO 199600614523. (3) DISTRICT: KUILSRIVIER. POSTAL ADDRESS: 39 ZAMBESI ROAD, BONNIE BROOK, KRAAIFONTEIN, 7570. (4) NEW APPLICATION. (5) 1 X 13 PASSENGERS. (6) THE CONVEYANCE OF OTHER. (7) AUTHORITY: TOURIST SERVICE

FROM PICK-UP POINTS SITUATED WITHIN A RADIUS OF 50 KILOMETRES FROM PLACE OF BUSINESS SITUATED AT 28 PATRYS CRESCENT, BRACKENFELL TO POINTS WITHIN THE REPUBLIC OF SOUTH AFRICA AND RETURN.

OP.8345875. (2) PROTOSCAPE 65 T/A RUMADANI TRANS & TOURS ID NO 200907244423. (3) DISTRICT: KUILSRIVIER. POSTAL ADDRESS: 39 ZAMBESI ROAD, BONNIE BROOK, KRAAIFONTEIN, 7570. (4) NEW APPLICATION. (5) 1 X 13 PASSENGERS. (6) THE CONVEYANCE OF OTHER. (7) AUTHORITY: TOURIST SERVICE

FROM PICK-UP POINTS SITUATED WITHIN A RADIUS OF 50 KILOMETRES FROM PLACE OF BUSINESS SITUATED AT 28 PATRYS CRESCENT, BRACKENFELL TO POINTS WITHIN THE REPUBLIC OF SOUTH AFRICA AND RETURN.

OP.8345876. (2) PROTOSCAPE 65 T/A RUMADANI TRANS & TOURS ID NO 200907244423. (3) DISTRICT: KUILSRIVIER. POSTAL ADDRESS: 39 ZAMBESI ROAD, BONNIE BROOK, KRAAIFONTEIN, 7570. (4) NEW APPLICATION. (5) 1 X 13 PASSENGERS. (6) THE CONVEYANCE OF OTHER. (7) AUTHORITY: TOURIST SERVICE

FROM PICK-UP POINTS SITUATED WITHIN A RADIUS OF 50 KILOMETRES FROM PLACE OF BUSINESS SITUATED AT 28 PATRYS CRESCENT, BRACKENFELL TO POINTS WITHIN THE REPUBLIC OF SOUTH AFRICA AND RETURN.

OP.8345904. (2) WESSOU FRANKLIN CECIL FC ID NO 6411215178081. (3) DISTRICT: OUDTSHOORN. POSTAL ADDRESS: JUBILEE STRAAT 16, OUDTSHOORN, OUDTSHOORN, 6623. (4) ADDITIONAL AUTHORITY, PERMIT NO. 519650/11 FROM WESSOU FRANKLIN CECIL FC (14 X PASSENGERS, DISTRICT: OUDTSHOORN). (5) 1 X 14 PASSENGERS. (6) THE CONVEYANCE OF TAXI PASSENGERS. (7) AUTHORITY: Permit No. 519650/11

MINIBUS TAXI SERVICE

695 OUDTSHOORN - OUDTSHOORN NORTH

696 OUDTSHOORN - OUDTSHOORN NORTH

976 OUDTSHOORN - OUDTSHOORN NORTH

D58 OUDTSHOORN - DYSSELSDORP

978 OUDTSHOORN - WABOOMSKRAAL - GEORGE

982 OUDTSHOORN - MOSSEL BAY

CHARTER SERVICES

ADDITIONAL AUTHORITY

MINIBUS TAXI SERVICE

OUDTSHOORN - PORT ELIZABETH

FROM TAXI RANK AT UNION SQUARE OUDTSHOORN INTO BOND STREET, RIGHT INTO ADDERLY STREET, LEFT INTO VOORTREKKER ROAD, DYSSELSDORP, DE RUST, UNIONDALE, HAARLEM, LOUTERWATER, JOUBERTINA, KAREDO, HUMANSDORP LEFT ON THE N2 JEFFERYSBAAI, UITENHAGE, PORT ELIZABETH AND LEFT OF THE N2 AGOEPARK, MITCHELL VILL, UMJOLY SQUARE AND RETURN. V55 OUDTSHOORN - GEORGE

FROM TAXI RANK AT UNION SQUARE OUDTSHOORN INTO BONDSTREET RIGHT INTO ADDERLEY STREET, RIGHT INTO VOORTREKKER ROAD, LEFT INTO HIGH STREET, LEFT INTO LANGENHOVEN ROAD, OVER THE OUTENIQUA PASS INTO HIBERNIA STREET, RIGHT INTO CRADOCK STREET TAXI RANK IN GEORGE AND RETURN. 982 OUDTSHOORN - MOSSEL BAY

FROM UNIE SQUARE OUDTSHOORN CROSS ROBINSON PASS INTO FOURIE AVE LEFT INTO GEORGE ROAD RIGHT INTO KERK STREET LEFT MARSH STREET RIGHT INTO ZIETSMAN STREET RIGHT INTO MATFIELD STREET INTO ERNEST ROBINSON STREET TO TAXI RANK AT MOSSEL BAY AND RETURN ALONG THE SAME ROUTE SUBJECT THAT THE PASSENGERS ARE ONLY DROP-OFF IN MOSSEL BAY AND THAT NO PASSENGERS MAYBE PICK-UP IN THE MUNICIPALITY AREA OF MOSSEL BAY OP.8345905. (2) WESSOU FRANKLIN CECIL FC ID NO 6411215178081. (3) DISTRICT: OUDTSHOORN. POSTAL ADDRESS: JUBILEE STRAAT 16, OUDTSHOORN, OUDTSHOORN, 6623. (4) ADDITIONAL AUTHORITY, PERMIT NO. 519358/10 FROM WESSOU FRANKLIN CECIL FC (14 X PASSENGERS, DISTRICT: OUDTSHOORN). (5) 1 X 14 PASSENGERS. (6) THE CONVEYANCE OF OTHER. (7) AUTHORITY: Permit No. 519358/10

MINIBUS TAXI SERVICE

695 OUDTSHOORN - OUDTSHOORN NORTH

696 OUDTSHOORN - OUDTSHOORN NORTH

781 OUDTSHOORN - OUDTSHOORN - NORTH

976 OUDTSHOORN - OUDTSHOORN NORTH

A98 OUDTSHOORN - CALITSDORP

995 OUDTSHOORN - MOUNT HOPE

D57 OUDTSHOORN - MATJIESRIVIER

D62 OUDTSHOORN - VOLMOED

978 OUDTSHOORN - WABOOMSKRAAL - GEORGE

982 OUDTSHOORN - MOSSEL BAY

D60 OUDTSHOORN - VLAKTE FARM

D63 OUDTSHOORN - SPITSKOP

CHARTER SERVICES

ADDITIONAL AUTHORITY

OUDSHOORN - PORT ELIZABETH

FROM TAXI RANK AT UNION SQUARE OUDTSHOORN INTO BOND STREET, RIGHT INTO ADDERLEY STREET, LEFT INTO VOORTREKKER ROAD, DYSSELSDORP, DE RUST, UNIONDALE, HAARLEM, LOUTERWATER, KRAKEEL, JOUBERTINA, KAREDO, HUMANSDORP LEFT ON THE N2 JEFFREYS BAY, UITENHAGE, PORT ELIZABETH AND LEFT OF THE N2 AGOEPARK, MITCHELL VILL, UMJOLY SQUARE AND RETURN. V55 OUDTSHOORN - GEORGE

FROM TAXI RANK AT UNION SQUARE OUDTSHOORN INTO BONDSTREET RIGHT INTO ADDERLEY STREET, RIGHT INTO VOORTREKKER ROAD, LEFT INTO HIGH STREET, LEFT INTO LANGENHOVEN ROAD, OVER THE OUTENIQUA PASS INTO HIBERNIA STREET, RIGHT INTO CRADOCK STREET TAXI RANK IN GEORGE AND RETURN. 982 OUDTSHOORN - MOSSEL BAY

FROM UNIE SQUARE OUDTSHOORN CROSS ROBINSON PASS INTO FOURIE AVE LEFT INTO GEORGE ROAD RIGHT INTO KERK STREET LEFT MARSH STREET RIGHT INTO ZIETSMAN STREET RIGHT INTO MATFIELD STREET INTO ERNEST ROBINSON STREET TO TAXI RANK AT MOSSEL BAY AND RETURN ALONG THE SAME ROUTE SUBJECT THAT THE PASSENGERS ARE ONLY DROP-OFF IN MOSSEL BAY AND THAT NO PASSENGERS MAYBE PICK-UP IN THE MUNICIPALITY AREA OF MOSSEL BAY CHARTER SERVICES

FROM PICK UP POINTS WITHIN A RADIUS OF 150 KILOMETRES FROM PLACE OF BUSINESS SITUATED AT 16 JUBILEE STREET, OUDTSHOORN TO POINTS WITHIN THE REPUBLIC OF SOUTH AFRICA AND RETURN.

OP.8345927. (2) NGIXI LUVUYO WILSON LW ID NO 6210125940089. (3) DISTRICT: GEORGE. POSTAL ADDRESS: BOX 3680, GEORGE INDUSTRIA, GEORGE, 6530. (4) NEW APPLICATION. (5) 1 X 0 PASSENGERS. (6) THE CONVEYANCE OF TAXI PASSENGERS. (7) AUTHORITY: 880 THEMBALETHU - GEORGE

FROM POINTS WITHIN THE SUBURD OF THEMBALETHU ALONG SANDKRAAL ROAD, LEFT INTO NGAKANI STREET, RIGHT INTO SANDKRAAL ROAD, LEFT TO NEW EXTENSION WITHOUT STREET NAMES, LEFT INTO SANDKRAAL ROAD, INTO ALBERT STREET, RIGHT INTO CRADOCK STREET, RIGHT INTO TAXI RANK INTO CRADOCK STREET GEORGE AND RETURN ALONG THE SAME ROUTE SUBJECT TO CONDITION THAT NO PASSENGERS ARE PICK UP ALONG SANDKRAAL ROAD.

OP.8345938. (2) MATOKAZI RICHARD ID NO 6206126095089. (3) DISTRICT: KUILSRIVIER. POSTAL ADDRESS: 37 FILMOR STREET, WESBANK, KUILSRIVIER, 7581 C/O KHOLIWE NXHOWA J7 NALEDI CRESCENT, MFULENI. (4) ADDITIONAL AUTHORITY, PERMIT NO. 1601920/6 FROM MATOKAZI RICHARD (15 X PASSENGERS, DISTRICT: KUILSRIVIER). (5) 1 X 15 PASSENGERS. (6) THE CONVEYANCE OF TAXI PASSENGERS. (7) AUTHORITY: Permit No. 1601920/6

D89 MFULENI - EAST LONDON

E56 MFULENI - PORT ELIZABETH

E57 - MFULENI - PORT ELIZABETH

37 MFULENI - BLACKHEATH

K69 MFULENI - KUILSRIVER

L16 MFULENI - TOP DECK CAPE TOWN RAILWAY STATION, CAPE TOWN

ADDITIONAL AUTHORITY

MINIBUS TAXI SERVICE

Q78 MFULENI - IDUTYWA

FROM MFULENI TAXI RANK IN MAIN ROAD LEFT INTO EERSTERIVER WAY LEFT INTO ROTTERDAM ROAD LEFT INTO MIDDLE ROAD RIGHT ONTO R300 ONTO N1 ALONG INTO BEAUFORT WEST RIGHT ONTO R61, COFIMVABA TURN RIGHT TO TSOMO, MGQAMAKWE, BUTTERWORTH, IDUTYWA AND RETURN ALONG THE SAME ROUTE. P95 MFULENI - GATYANA

FROM MFULENI TAXI RANK IN EERSTE RIVER THEN LEFT INTO HINDLE ROAD RIGHT ONTO R300 ONTO N1 ALONG GRAAFF REINET, CRADOCK, TARKASTAD, QUEENSTOWN PASS THROUGH TURN LEFT OVER THE BRIDGE INTO COFIMVABA RIGHT INTO TSOMO ALONG NGQAMAKHWE, NDABKAZI, GCUMA, IDUTYWA UNTIL GATYANA AND RETURN TO THE SAME PLACE.

E56 MFULENI - MACLEAR

FROM TAXI RANK IN MFULENI, INTO MAIN ROAD, LEFT INTO EERSTE RIVER WAY, LEFT INTO ROTTERDAM ROAD, LEFT INTO HINDLE ROAD, RIGHT ONTO R300, ONTO N1, ALONG N1 TO HANOVER, RIGHT INTO R56, ALONG R56 TO TAXI RANK IN MACLEAR AND RETURN ALONG THE SAME ROUTE. E55 MFULENI - UMTATA

FROM TAXI RANK IN MFULENI, INTO MAIN ROAD, LEFT INTO EERSTE RIVER WAY, LEFT INTO ROTTERDAM ROAD, LEFT INTO HINDLE ROAD, RIGHT ONTO R300, ONTO N1, ALONG N1 TO BEAUFORT WEST, RIGHT INTO R61, ALONG R61 TO UMTATA WHICH BECOMES MAIN ROAD UMTATA, TO TAXI RANK IN MAIN ROAD UMTATA AND RETURN ALONG THE SAME ROUTE.

T83 MFULENI - EAST LONDON

FROM MFULENI PUBLIC TRANSPORT INTERCHANGE, SITUATED C/O MFULENI MAIN ROAD AND NQUBELANI ROAD, RIGHT INTO MFULENI MAIN ROAD, LEFT INTO EERSTE RIVER WAY, LEFT INTO FAURE - KLIPFONTEIN ROAD, LEFT INTO HINDLE ROAD, RIGHT ONTO THE R300, ONTO THE N1 PROCEED ALONG THE N1 TO BEAUFORT WEST, RIGHT INTO R61 TOWARDS GRAAFF - REINET, TURN RIGHT INTO PORT ELIZABETH, THROUGH JANSENVILLE, SOMERSET EAST, ADELAIDE, ALICE, FORT BEAUFORT, MADALA, KING WILLIAMS TOWN, BISHO, MDANTSHANE, EAST LONDON AND RETURN ALONG THE SAME ROUTE.

T84 MFULENI - WILLOWVALE

FROM MFULENI PUBLIC TRANSPORT INTERCHANGE, SITUATED C/O MFULENI MAIN ROAD AND NQUBELANI ROAD, RIGHT INTO MFULENI MAIN ROAD, LEFT INTO EERSTE RIVER WAY, LEFT INTO FAURE - KLIPFONTEIN ROAD,LEFT INTO HINDLE ROAD, RIGHT ONTO THE R300, ONTO THE N1 PROCEED ALONG THE N1 TO BEAUFORT WEST, RIGHT INTO R61 COFIMVABA, TURN RIGHT INTO TSOMO, NGQAMAKWE, BUTTERWORTH, IDUTYWA, TURN RIGHT R410 GATYANE, SHUNSHINE RAND WILLOWVALE AND RETURN. M56 MFULENI - TSOLO

FROM MFULENI VIA PAARL, WORCESTER, TOUWSRIVER, LAINGSBURG, LEEU-GAMKA, BEAUFORT-WEST, THREE SISTERS, RICHMOND, MIDDLEBURG, STEYNSBURG, MOLTENO, DORDRECHT, INDWE, ELLIOT, MACLEAR TO REPUBLIC OF SOUTH AFRICAS/TRANSKEI BORDER AT TSOLO AND RETURN: SUBJECT TO THE CONDITION THAT NO PERSONS MAY BE PICKED UP ON THE FORWARD JOURNEY AFTER LEAVING MFULENI AND ON THE RETURN JOURNEY NO PERSONS MAY BE SET DOWN BEFORE REACHING MFULENI. M54 MFULENI - EAST LONDON VIA KING WILLIAM'S TOWN

FROM MFULENI VIA SOMERSET WEST, SWELLENDAM, RIVERSDALE, GEORGE, KNYSNA, HUMANSDORP, PORT ELIZABETH, GRAHAMSTOWN TO RSA/CISKEI BORDER AT FISH RIVER NEAR PEDDIE AND FROM RSA/CISKEI BORDER AT RAYI TO EAST LONDON VIA KING WILLIAM'S TOWN AND RETURN SUBJECT TO THE CONDITION THAT NO PERSONS MAY BE PICKED UP ON THE FORWARD JOURNEY AFTER LEAVING MFULENI AND ON THE RETURN JOURNEY NO PERSONS MAY BE SET DOWN BEFORE REACHING MFULENI.

THIS OPERATING LICENCE HAS ALREADY BEEN USED FOR SCRAPPING/RECAPITALISATION AND A SECOND APPLICATION FOR SCRAPPING MAY NOT BE MADE WITH THIS OPERATING LICENCE.

OP.8345939. (2) MATOKAZI RICHARD ID NO 6206126095089. (3) DISTRICT: KUILSRIVIER. POSTAL ADDRESS: 37 FILMOR STREET, WESBANK, KUILSRIVIER, 7581 C/O KHOLIWE NXHOWA J7 NALEDI CRESCENT, MFULENI. (4) ADDITIONAL AUTHORITY, PERMIT NO. 1761417/7 FROM MATOKAZI RICHARD (15 X PASSENGERS, DISTRICT: KUILSRIVIER). (5) 1 X 15 PASSENGERS. (6) THE CONVEYANCE OF TAXI PASSENGERS. (7) AUTHORITY:

Permit No. 1761417/7 37 MFULENI- BLACKHEATH

470 MFULENI - KUILSRIVER

D89 MFULENI - EAST LONDON

E55 MFULENI - UMTATA

E56 MFULENI - MACLEAR

E57 MFULENI - PORT ELIZABETH

Q79 MFULENI - GATYANE WILLOWVALLE

Q78 MFULENI - IDUTYWA

ADDITIONAL AUTHORITY

MINIBUS TAXI SERVICE

K69 MFULENI - KUILSRIVER

FROM MFULENI TAXI RANK, TURN RIGHT INTO MAIN ROAD, TURN LEFT INTO EERSTE RIVER WAY TO THREE WAY STOP, TURN LEFT INTO BUTTSKOP ROAD, TURN LEFT INTO RANKGE ROAD, RIGHT INTO BLACKHEATH RAILWAY STATION DROP OFF PASSENGERS, TURN RIGHT INTO RANGE ROAD, TURN RIGHT INTO STELLENBOSCH ARTERIAL, TURN LEFT INTO STRAND ROAD WHICH BECOMES VAN RIEBEECK ROAD, TURN LEFT INTO CARINUS STREET TO KUILSRIVER TAXI RANK AND RETURN. L16 MFULENI - TOP DECK CAPE TOWN RAILWAY STATION, CAPE TOWN

FROM TAXI RANK IN MAIN ROAD, TURN RIGHT INTO LOYOLO STREET, TURN LEFT INTO NKOHLA STREET, TURN LEFT INTO SCHOOL STREET, TURN RIGHT INTO INCINIBA STREET, TURN LEFT INTO INQILO STREET, TURN RIGHT INTO OLD FAURE ROAD, TURN

LEFT INTO MEWAY ROAD, TURN RIGHT INTO OFF RAMP TO N2, TURN LEFT INTO SIR LOWRY ROAD, TURN RIGHT INTO STATION TOP DECK CAPE TOWN RAILWAY STATION, CAPE TOWN AND RETURN ALONG THE SAME ROUTE.

THIS OPERATING LICENCE HAS ALREADY BEEN USED FOR SCRAPPING/RECAPITALISATION AND A SECOND APPLICATION FOR SCRAPPING MAY NOT BE MADE WITH THIS OPERATING LICENCE.

OP.8345948. (2) JEAN MARK ITHIER JM ID NO 6507156052183. (3) DISTRICT: GOODWOOD. POSTAL ADDRESS: 14 LINDEN WAY, PINELANDS, CAPE TOWN, 7405. (4) NEW APPLICATION. (5) 1 X 13 PASSENGERS. (6) THE CONVEYANCE OF OTHER. (7) AUTHORITY: TOURIST SERVICE

FROM PICK-UP POINTS SITUATED WITHIN A RADIUS OF 50 KILOMETRES FROM PLACE OF BUSINESS SITUATED AT 14 LINDEN WAY, PINELANDS TO POINTS SITUATED WITHIN THE WESTERN CAPE AND RETURN.

OP.8345965. (2) VISAGIE EUNICE RECADIO ER ID NO 7311215194089. (3) DISTRICT: ROBERTSON. POSTAL ADDRESS: 60 ROLBOS STREET, ROBERTSON, 6705. (4) NEW APPLICATION. (5) 1 X 22 PASSENGERS. (6) THE CONVEYANCE OF OTHER. (7) AUTHORITY: CHARTER SERVICES

FROM PICK UP POINTS WITHIN A RADIUS OF 50 KILOMETRES FROM PLACE IOF BUSINESS SITUATED AT 48 ROLBOS STREET, ROBERTSON TO POINTS WITHIN THE REPUBLIC OF SOUTH AFRICA AND RETURN. SCHOLARS SERVICES

THE CONVEYANCE OF LEARNERS FROM THEIR RESIDENCES IN ROBERTSON TO THEIR RESPECTIVE SCHOOL NAMELY ANNE FREDERICKS PRE- PRIMARY CRECHE, VERGESIG PRIMARY, DE VILLIERS PRIMARY AND LANGEBERG SECONDARY SCHOOL AND RETURN. TIMETABLE

MORNING: 06H00 - 08H00 AFTERNOON: 13H00 - 16H00 STAFF SERVICES

THE CONVEYANCE OF STAFF OR EMPLOYEES FROM THEIR RESIDENCES SITUATED IN ROBERTSON TO THEIR WORKPLACE ROBERTSON SHELL GARAGE AND LANGEBERG AND ASHTON FOODS AND RETURN. TIMETABLE

MORNING: 06H00 - 14H00 AFTERNOON: 14H00 - 22H00 EVENING: 22H00 - 06H00 WINTER TIMETABLE

DAY SHIFT: 06H00 - 16H00 NIGHT SHIFT: 17H00 - 03H00

OP.8345982. (2) SANDAZA LINDIWE PATRICIA LP ID NO 6801010630080. (3) DISTRICT: BELLVILLE. POSTAL ADDRESS: 15201 KUPISO STREET, BLOEKOMBOS, KRAAIFONTEIN, 7570. (4) ADDITIONAL AUTHORITY, PERMIT NO. 1855197/0 FROM SANDAZA LINDIWE PATRICIA LP (15 X PASSENGERS, DISTRICT: BELLVILLE). (5) 1 X 15 PASSENGERS. (6) THE CONVEYANCE OF TAXI PASSENGERS. (7) AUTHORITY: Permit No. 1855197/0 FAC DI OFTICONDOS - DELLVILLE

F15 BLOEKOMBOS - BELLVILLE

ADDITIONAL AUTHORITY

172 BLOEKOMBOS - WALLACEDENE - BELLVILLE

FROM TAXI RANK IN BLOEKOMBOS IN OLD PAARL ROAD, RIGHT INTO VOORTREKKER ROAD, RIGHT INTO STATION STREET, LEFT INTO 12TH AVENUE TILL THE STATION, LEFT INTO MARK STREET TILL 9TH AVENUE, LEFT INTO KERK STREET, RIGHT INTO VOORTREKKER ROAD, LEFT INTO BOTFONTEIN ROAD, LEFT INTO BOESAK STREET, RIGHT INTO LABOHEME ROAD, RIGHT INTO BOTFONTEIN ROAD, INTO VAN RIEBEECK ROAD, BRIGHTON ROAD, LANGBERG ROAD TILLDURBANVILLE, LEFT INTO WELLINGTON TILL NUWE STREET, DURBANVILLE RETURN WITH WELLINGTON, RIGHT WITH LANGEBERG ROAD, BRIGHTON ROAD, VAN RIEBEECK ROAD, RIGHT INTO VAN DER MERWE STREET, LEFT INTO PETUNIA STREET, RIGHT WITH AANBLOM STREET, LEFT INTO VAN DER MERWE STREET, RIGHT INTO REMBRANDT STREET, LEFT INTO MILTON ROAD, RIGHT INTO MILNER STREET, RIGHT INTO GRAAF STREET, RIGHT INTO VAN DER MERWE STRAIGHT INTO FRANS CONRADIE AVENUE, LEFT INTO OKAVANGO, RIGHT WITH OLD PAARL ROAD, BELLVILLE, RIGHT VOORTREKKER ROAD, LEFT INTO MODDERDAM ROAD, RIGHT INTO BELRAIL ROAD TILL TAXI RANK IN BELLVILLE RAILWAY STATION AND RETURN ALONG THE SAME ROUTE.

G14 BLOEKOMBOS - DURBANVILLE

FROM TAXI RANK IN OLD PAARL ROAD BLOEKOMBOS, INTO OLD PAARL ROAD, ALONG OLD PAARL ROAD, RIGHT INTO VAN RIEBEECK ROAD, RIGHT ONTO N1, ALONG N1, LEFT AT JOOSTENBERG VLAKTE TURN-OFF, INTO KLIPHEUWEL ROAD, INTO FISANTEKRAAL FARM, LEFT INTO LICHTENBERG ROAD, LEFT INTO KLIPHEUWEL ROAD, ALONG KLIPHEUWEL ROAD WHICH BECOMES WELLINGTON ROAD, RIGHT INTO NEW STREET DURBANVILLE TO TAXI RANK AT DURBANVILLE AND RETURN ALONG THE SAME ROUTE. N83 BLOEKOMBOS - CAPE GATE CENTRE

FROM BLOEKOMBOS PUBLIC TRANSPORT INTERCHANGE, RIGHT INTO BRIGHTON ROAD, LEFT INTO DARWIN STREET, TURN RIGHT INTO CAPE GATE CENTRE AND RETURN INTO DARWIN, RIGHT INTO OKAVANGO AND RETURN ALONG THE SAME ROUTE. N87 BLOEKOMBOS - CAPE GATE

FROM BLOEKOMBOS PUBLIC TRANSPORT INTERCHANGE, LEFT INTO OLD PAARL, TURN RIGHT AT THE CIRCLE (M167), LEFT INTO N1, TURN OFF AT THE OKAVANGO ROAD, RIGHT INTO CAPE GATE CENTRE AND RETURN ALONG THE SAME ROUTE, INTO SAM NTOKOZELA ALONG THIS ROAD TO TAXI RANK. 466 BLOEKOMBOS - WALLACEDENE

FROM TAXI RANK IN OLD PAARL ROAD BLOEKOMBOS, INTO VOORTREKKER ROAD, RIGHT INTO STATION ROAD KRAAIFONTEIN, BACK INTO STATION ROAD, RIGHT INTO OLD PAARL ROAD, LEFT INTO BOTFONTEIN ROAD, LEFT INTO LABOHEME ROAD TO TAXI RANK IN BOESAK STREET WALLACEDENE AND RETURN ALONG THE SAME ROUTE. 468 BLOEKOMBOS - DURBANVILLE

FROM TAXI RANK IN OLD PAARL ROAD BLOEKOMBOS, ALONG OLD PAARL ROAD, INTO VOORTREKKER ROAD, RIGHT INTO VAN RIEBEECK ROAD, INTO BRIGHTON ROAD, INTO LANGEBERG ROAD, LEFT INTO WELLINGTON ROAD TO TAXI RANK IN NUWE STREET DURBANVILLE AND RETURN ALONG THE SAME ROUTE. SUBJECT TO THE CONDITION THAT PASSENGERS ARE ONLY DROPPED-OFF IN DURBANVILLE AND NOT PICKED-UP. G13 BLOEKOMBOS - KRAAIFONTEIN STATION KRAAIFONTEIN

FROM TAXI RANK IN OLD PAARL ROAD BLOEKOMBOS, INTO OLD PAARL ROAD, INTO VOORTREKKER ROAD, RIGHT INTO STATION ROAD KRAAIFONTEIN , ALONG STATION ROAD TO KRAAIFONTEIN RAILWAY STATION KRAAIFONTEIN AND RETURN ALONG THE SAME ROUTE.

OP.8345985. (2) BENJAMIN BRADLEY B ID NO 7608255244082. (3) DISTRICT: WYNBERG. POSTAL ADDRESS: 14 SUNBIRD COURT, BRIDGETOWN, ATHLONE, 7764. (4) NEW APPLICATION. (5) 1 X 3 PASSENGERS. (6) THE CONVEYANCE OF OTHER. (7) AUTHORITY: CHARTER SERVICE

FROM PICK-UP POINTS SITUATED WITHIN A RADIUS OF 35 KILOMETRES FROM PLACE OF BUSINESS SITUATED AT 66 TARENTAAL ROAD, ATHLONE TO POINTS SITUATED WITHIN THE REPUBLIC OF SOUTH AFRICA AND RETURN. TOURIST SERVICE

FROM PICK-UP POINTS SITUATED WITHIN A RADIUS OF 35 KILOMETRES FROM PLACE OF BUSINESS SITUATED AT 66 TARENTAAL ROAD, ATHLONE TO POINTS SITUATED WITHIN THE REPUBLIC OF SOUTH AFRICA AND RETURN.

OP.8345986. (2) BENJAMIN BRADLEY B ID NO 7608255244082. (3) DISTRICT: WYNBERG. POSTAL ADDRESS: 14 SUNBIRD COURT, BRIDGETOWN, ATHLONE, 7764. (4) LATE RENEWAL WITH ADD AUTH. (5) 1 X 13 PASSENGERS. (6) THE CONVEYANCE OF OTHER. (7) AUTHORITY: CHARTER SERVICE FROM PICK-UP POINTS SITUATED WITHIN A RADIUS OF 35 KILOMETRES FROM PLACE OF BUSINESS SITUATED AT 66 TARENTAAL ROAD, ATHLONE TO POINTS SITUATED WITHIN THE REPUBLIC OF SOUTH AFRICA AND RETURN. TOURIST SERVICE

FROM PICK-UP POINTS SITUATED WITHIN A RADIUS OF 35 KILOMETRES FROM PLACE OF BUSINESS SITUATED AT 66 TARENTAAL ROAD, ATHLONE TO POINTS SITUATED WITHIN THE REPUBLIC OF SOUTH AFRICA AND RETURN.

OP.8345989. (2) JAMODIEN MOGAMAT SAMIER SM ID NO 8706075342083. (3) DISTRICT: WYNBERG. POSTAL ADDRESS: 41 SCHROEDOR ROAD, PINATI ESTATE, LANSDOWNE, 7782. (4) NEW APPLICATION. (5) 1 X 14 PASSENGERS. (6) THE CONVEYANCE OF OTHER. (7) AUTHORITY: CHARTER SERVICES

FROM PICK UP POINTS WITHIN A RADIUS OF 10 KILOMETRES FROM PLACE OF BUSINESS SITUATED AT 4A LOWER YORK ROAD, LANSDONE TO POINTS WITHIN THE REPUBLIC OF SOUTH AFRICA AND RETURN.

OP.8345997. (2) KOLBE MOGAMAT M ID NO 6108245774083. (3) DISTRICT: PIKETBERG. POSTAL ADDRESS: 2 PETUNIA STREET, PIKETBERG, PIKETBERG, 7320. (4) NEW APPLICATION. (5) 1 X 15 PASSENGERS. (6) THE CONVEYANCE OF OTHER. (7) AUTHORITY: CHARTER SERVICES

FROM PICK UP POINTS WITHIN A RADIUS OF 10 KILOMETRES FROM PLACE OF BUSINESS SITUATED AT 2 PETUNIA STREET, PIKETBERG TO POINTS WITHIN THE REPUBLIC OF SOUTH AFRICA AND RETURN.

OP.8346003. (2) MQHAKAZA MABOYISANA M M ID NO 7112245720087. (3) DISTRICT: HERMANUS. POSTAL ADDRESS: BOX 783 THEMBELIHLE, STANFORD, HERMANUS, 7210. (4) NEW APPLICATION. (5) 1 X 16 PASSENGERS. (6) THE CONVEYANCE OF OTHER. (7) AUTHORITY: CHARTER SERVICE

FROM PICK-UP POINTS SITUATED WITHIN A RADIUS OF 30 KILOMETRES FROM PLACE OF BUSINESS SITUATED AT 1622 COMPACTOR STREET, THEMBELIHLE, STANFORD TO POINTS SITUATED WITHIN THE REPUBLIC OF SOUTRH AFRICA AND RETURN.

OP.8346006. (2) NCAMISO THEMBAKAZI T ID NO 7910260780088. (3) DISTRICT: WYNBERG. POSTAL ADDRESS: A19BC MAKWETLA STREET, SITE C, KHAYELITSHA, 7784. (4) NEW APPLICATION. (5) 1 X 15 PASSENGERS. (6) THE CONVEYANCE OF OTHER. (7) AUTHORITY: CHARTER SERVICES

FROM PICK UP POINTS WITHIN A RADIUS OF 20 KILOMETRES FROM PLACE OF BUSINESS SITUATED AT A91B CLEARANCE MAKWETU STREET, SITE C, KHAYELITSHA TO POINTS WITHIN THE REPUBLIC OF SOUTH AFRICA AND RETURN.

OP.8346007. (2) MANGALI'S TRANSPORT SERVICES ID NO 201514457107. (3) DISTRICT: EERSTE RIVER. POSTAL ADDRESS: 28 JACANA CRESCENT, ELECTRIC CITY, EERSTE RIVIER, 7100. (4) NEW APPLICATION. (5) 1 X 16 PASSENGERS. (6) THE CONVEYANCE OF TAXI PASSENGERS. (7) AUTHORITY: CHARTER SERVICES

FROM PICK UP POINTS WITHIN A RADIUS OF 50 KILOMETRES FROM PLACE OF BUSINESS SITUATED AT 28 JACANA CRESCENT, ELECTRIC CITY, EERSTE RIVER TO POINTS WITHIN THE REPUBLIC OF SOUTH AFRICA AND RETURN ALONG THE SAME ROUTE.

OP.8346016. (2) DIETLOFF NORMAN N ID NO 4909065071084. (3) DISTRICT: PAARL. POSTAL ADDRESS: 71 SONATA AVE, GREENFIELDS, PAARL, 7646. (4) NEW APPLICATION. (5) 1 X 9 PASSENGERS. (6) THE CONVEYANCE OF OTHER. (7) AUTHORITY: SCHOLAR TRANSPORT

FROM PLACE OF BUSINESS SITUATED IN GROENHEUWEL PAARL IN A PICK UP RADIUS TO PAARLZICHT PRIMARY SCHOOL AND RETURN. TIMETABLE

PICK UP MORNING: 07H00 DROP OFF MORNING: 07H50 PICK UP AFTERNOON: 14H00 DROP OFF AFTERNOON: 15H30

OP.8346018. (2) NGUBENI BONGINKOSI EMMANUEL BE ID NO 7101255796087. (3) DISTRICT: CAPE TOWN. POSTAL ADDRESS: P.O. BOX 804, KHAYALETHU, KNYSNA, 6570. (4) ADDITIONAL AUTHORITY, PERMIT NO. 1791996/4 FROM NGUBENI BONGINKOSI EMMANUEL BE (13 X PASSENGERS, DISTRICT: CAPE TOWN). (5) 1 X 13 PASSENGERS. (6) THE CONVEYANCE OF OTHER. (7) AUTHORITY:

Permit No. 1791996/4 CHARTER SERVICE

ADDITIONAL AUTHORITY

867 KNYSNA - KNYSNA

FROM TAXI RANK AT KNYSNA TO POINTS WITHIN THE MUNICIPAL AREA OF KNYSNA AND RETURN.

996 KNYSNA - HORNLEE

FROM TAXI RANK AT NELSON STREET KNYSNA RIGHT INTO ST GEORGE STREET LEFT INTO MARKET STREET RIGHT INTO MAIN STREET TO INTERSECTION WITH N2 RIGHT WITH TURN OFF TO HORNLEE LEFT INTO SUNRIDGE STREET LEFT INTO DAVIDSON STREET HORNLEE AND RETURN ALONG THE SAME ROUTE 997 KNYSNA - NEKKIES

FROM TAXI RANK AT NELSON STREET KNYSNA RIGHT INTO ST GEORGE STREET LEFT INTO MARKET STREET RIGHT INTO MAIN STREET TO INTERSECTION WITH N2 ALONG THE N2 LEFT WITH TURN OFF TO NEKKIES LEFT INTO UNION ROAD TILL DROP OFF POINT INTO NEKKIES AND RETURN ALONG THE SAME ROUTE. 998 KNYSNA - CONCORDIA (KNYSNA)

FROM TAXI RANK AT NELSON STREET KNYSNA RIGHT INTO ST GEORGE STREET RIGHT INTO GREY STREET STRAIGHT PASS WHITE INFORMAL SETTLEMENT TO CONCARDIA (KNYSNA) AND RETURN ALONG THE SAME ROUTE. 999 KNYSNA - KEURHOEK

FROM TAXI RANK AT NELSON STREET KNYSNA RIGHT INTO ST GEORGE STREET RIGHT INTO GREY STREET LEFT INTO INTERSECTION WITH N2 ALONG N2 FOR 8KM TILL TURN OFF TO KEURHOEK SUBURB AND RETURN ALONG THE SAME ROUTE.

OP.8346021. (2) KALO ZAMEKILE Z ID NO 4912275436089. (3) DISTRICT: CERES. POSTAL ADDRESS: 7446 NKONJANE STREET, NDULI, CERES, 6835. (4) NEW APPLICATION. (5) 1 X 14 PASSENGERS. (6) THE CONVEYANCE OF TAXI PASSENGERS. (7) AUTHORITY: MINIBUS TAXI SERVICE

822 NDULI - CERES

FROM TAXI RANK AT CHRIS HANI DRIVE NDULI STRAIGHT INTO VOORTREKKER STREET RIGHT INTO OWEN STREET LEFT INTO RIVIERKANT STREET LEFT INTO HUGO STREET LEFT INTO 4TH AVENUE RIGHT INTO FAURE STREET LEFT INTO VOS STREET TILL CPP FACTORY TURN AROUND TO VOS STREET LEFT INTO JOUBERT STREET LEFT INTO CILLIER STREET RIGHT INTO RETIEF STREET LEFT INTO VOS STREET CERES AND RETURN ALONG THE SAME ROUTE H16 NDULI - NIEWEDORP (CERES)

FROM TAXI RANK IN CHRIS HANI ROAD NDULI, LEFT VOORTREKKER, RIGHT VOS STREET INTO NIEUWEDORP TAXI RANK, CERES AND RETURN ALONG THE SAME ROUTE. U93 CERES - WELLINGTON

FROM THE TAXI RANK IN VOORTREKKER STREET, CERES TURN LEFT INTO VOORTREKKER STREET PROCEED ALONG VOORTREKKER STREET ONTO THE R46 PROCEED ON THE R46 PASSING THE TOWNS OF WOLSELEY, TULBAGH, GOUDA, HERMON TO WELLINGTON RAILWAY STATION AND RETURN ALONG THE SAME ROUTE. PLEASE NOT THAT THIS AUTHORITY SHOULD NOT ALLOW OPERATORS TO DEVIATE FROM THE R46 TO PICK UP PASSENGERS IN THE TOWNS OF WOLSELEY, TULBAGH, GOUDA AND HERMON. THUS OPERATORS MUST REMAIN ON R46 FROM CERES TO WELLINGTON. LONG DISTANCE SERVICE

M98 NDULI, CERES - STERKSPRUIT

FROM NDULI CERES TAXI RANK TO TOUWSRIVER, LAINSBURG, BEAUFORT WEST, THREE SISTERS, RICHMOND, HANOVER, COLESBERG, VENTERSTAD, BURGERSDORP, ALIWAL-NORTH, STERKSPRUIT AND RETURN ALONG THE SAME ROUTE. J85 CERES - STERKSPRUIT

FROM CERES NDULI TAXI RANK, CHRIS HANI STREET, LEFT INTO CERES PROCEED UNTIL WORCESTER ONTO N1, DE DOORNS, TOUWSRIVER, LAINGSBURG, LEEU GAMKA, BEAUFORT WEST, RIGHT ONTO R61, ABERDEEN (N9), GRAAFF-REINET, BETHESDA ROAD, PROCEED ALONG THE R61 UNTIL QUEENSTOWN, LEFT ONTO N6, ALONG N6 UNTIL ALIWAL NORTH, RIGHT INTO LADY GREY, LEFT TO STERKSPRUIT AND RETURN. T93 CERES - ZASTRON

FROM NDULI TAXI RANK TURN RIGHT INTO CHRIS HANI DRIVE, TURN LEFT ONTO R46 THEN INTO VOORTREKKER ROAD CERES, THEN ONTO R46 TURN LEFT ONTO R301, TURN LEFT ONTO R43, TURN ONTO N1(NEAR WORCESTER) PROCEED WITH N1 THROUGH DE DOORNS, TOUWSRIVER, LAINGSBURG, PRINCE ALBERT, LEEU - GAMKA VIA BEAUFORT WEST TO THREE SISTERS, RICHMOND, HANOVER TO COLESBURG PROCEED TO VENTERSTAAT, BURGERSDORP TO ALIWAL NORTH CROSS ORANGE RIVER TO ROUXVILLE TO ZASTRON AND RETURN ALONG THE SAME ROUTE. CHARTER SERVICE

FROM PICK-UP POINTS SITUATED WITHIN A RADIUS OF 50 KILOMETRES FROM PLACE OF BUSINESS WHICH IS SITUATED AT 7446 NKONJANE STREET, NDULI TO POINTS SITUATED WITHIN THE REPUBLIC OF SOUTH AFRICA AND RETURN.

OP.8346022. (2) KALO ZAMEKILE Z ID NO 4912275436089. (3) DISTRICT: CERES. POSTAL ADDRESS: 7446 NKONJANE STREET, NDULI, CERES, 6835. (4) ADDITIONAL AUTHORITY, PERMIT NO. 521947/6 FROM KALO ZAMEKILE Z (15 X PASSENGERS, DISTRICT: CERES). (5) 1 X 15 PASSENGERS. (6) THE CONVEYANCE OF TAXI PASSENGERS. (7) AUTHORITY:

Permit No. 521947/6

822 NDULI - CERES

823 NDULI - CERES

H16 NDULI - NIEWEDORP (CERES)

T93 CERES - ZASTRON

K1 NDULI - STERKSPRUIT

M98 NDULI, CERES - STERKSPRUIT

J85 CERES - STERKSPRUIT

CHARTER SERVICE

ADDITIONAL AUTHORITY

MINIBUS TAXI SERVICE

W66 NDULI - CERES

FROM THE TAXI RANK SITUATED ON CHRIS HANI DRIVE, NDULI, PROCEED ON CHRIS HANI DRIVE, ACROSS THE R46 INTO THE RESIDENTIAL AREA OF VREDEBES, PROCEED THROUGH THE RESIDENTIAL AREA OF VREDEBES, TURN RIGHT ONTO THE R46, PROCEED ON TO VOORTREKKER STREET, CERES, TURN LEFT IN CELLIERS STREET IN TO THE TAXI RANK OF CERES AND RETURN ALONG THE SAME ROUTE. W54 NDULI - WELLINGTON

FROM THE TAXI RANK IN CHRIS HANI DRIVE NDULI PROCEED IN CHRIS HANI DRIVE, TURN LEFT ON THE R46 IN THE DIRECTION OF CERES, CONTINUE ONTO VOORTREKKER STREET, CERES, PROCEED ON R46 THROUGH MICHELL'S PASS, PASS THE TOWNS OF WOLSELEY, TULBAGH, GOUDA AND HERMON ON THE R46 TO WELLINGTON RAILWAY STATION AND RETURN ALONG THE SAME ROUTE. SUBJECT TO THE FOLLOWING CONDITION: THE OPERATOR WILL NOT BE ALLOWED TO DEVIATE FROM THE R46 TO ENTER THE TOWNS OF WOLSELEY AND TULBAGH. OPERATOR

SHOULD REMAIN ON THE R46. X10 CERES - AGTER WITZENBERG VALLEY FARMS

FROM THE TAXI RANK IN VOORTREKKER ROAD, CERES TURN LEFT INTO VOORTREKKER ROAD, TURN RIGHT INTO VOS STREET. PROCEED ON TO THE R303 TOWARDS HAMLET, PROCEED THROUGH VOORTREKKER ROAD, HAMLET, ONTO THE R303 THROUGH GYDO PASS, TURN LEFT ON THE R303 TO THE FARMS SLAGBOOM, VASTRAP, PAARDEKLOOF, DIE EIKE, STERKWATER, DE VLAKTE, DOORNKRAAL, DENNEKRUIN, WELGEMEEN AND ROSENDAL AND RETURN ALONG THE SAME ROUTE. X11 CERES - DE STRAAT

FROM THE TAXI RANK IN VOORTREKKER ROAD, CERES TURN LEFT INTO VOORTREKKER ROAD, TURN RIGHT INTO VOS STREET. PROCEED ON THE R303 THROUGH THE TOWN OF PRINCE ALFRED HAMLET, ONTO GYDO PASS, PROCEED STRAIGHT ONTO THE R303 TO THE FARMS NOOITGEDACHT, BOKVELDSKLOOF, ESPERANTO, PARYS, ROCKLANDS, DE KEUR, KROMFONTEIN, DRIEFONTEIN, LOCHLYN, WINKELHAAK, FONTEINTJIES, RIETFONTEIN, HELPMEKAAR, VOORSORG, WADRIF, MORESTER, REMHOOGTE, DONKERBOS, TANDFONTEIN AND DE STRAAT AND RETURN ALONG THE SAME ROUTE. X12 CERES - EZELFONTEIN

FROM THE TAXI RANK IN VOORTREKKER ROAD, CERES TURN RIGHT INTO VOORTREKKER ROAD, PROCEED ONTO THE R46, TURN RIGHT ONTO THE EZELFONTEIN ROAD TO THE FARMS LORRAINE, LOXTONIA, DWARSBERG, KAALBERG, KWEPERFONTEIN AND EZELFONTEIN AND RETURN ALONG THE SAME ROUTE. X13 CERES - LAASTEDRIF

FROM THE TAXI RANK IN VOORTREKKER ROAD, CERES TURN RIGHT INTO VOORTREKKER ROAD, PROCEED ONTO THE R46, TURN RIGHT ONTO THE SWAARMOED ROAD TOWARDS THE FARMS SWAARMOED, SKAAPRIVIER, KLIPFONTEIN, HOOGLAND, KLONDYKE, LAKENVLEI, GRROTVLAK AND LAASTERDRIF AND RETURN ALONG THE SAME ROUTE. X14 NDULI - WOLSELEY STATION

FROM THE TAXI RANK IN CHRIS HANI DRIVE, NDULI PROCEED DOWN CHRIS HANI DRIVE, TURN LEFT ON THE R46, PROCEED TO VOORTREKKER ROAD, CERES, ONTO THE R6 THROUGH MICHELL'S PASS, PROCEED ON R46, TURN LEFT INTO WOLSELEY, PROCEED THROUGH EEUFEES STREET, WOLSELEY, TURN LEFT INTO VOORTREKKER ROAD, TURN RIGHT INTO PINE VALLEY ROAD TO WOLSELEY STATION. X15 NDULI - ZASTRON

FROM THE TAXI RANK IN NDULI TURN RIGHT INTO CHRIS HANI DRIVE, TURN LEFT ON THE R46, THROUGH CERES TOWN, PROCEED ON THE R46, TURN LEFT ON THE R43, PROCEED TOWARDS WORCESTER, TURN LEFT ON THE N1, WORCESTER, PROCEED ON THE N1 THROUGH DE DOORNS, TOUWSRIVIER, LAINGSBURG, PRINCE ALBERT, LEEU GAMKA, BEAUFORT WEST, THREE SISTERS, HANOVER, COLESBURG, TURN LEFT TO BETHULE, SMITHFIELD ON THE R701 TO ROUXVILLE ON TO THE N6 TO ZASTRON AND RETURN ALONG THE SAME ROUTE.

OP.8346023. (2) INCHCAPE SHIPPING SERVICES SOUTH AFRICA ID NO 200800112007. (3) DISTRICT: BELLVILLE. POSTAL ADDRESS: P O BOX 3311, CAPE TOWN, 8001 C/O MR B I MISKEY 6 TIERHOUT STREET, BLOMMENDAL, BELLVILLE, 7530. (4) NEW APPLICATION. (5) 1 X 15 PASSENGERS. (6) THE CONVEYANCE OF OTHER. (7) AUTHORITY: UNSCHEDULED SERVICE / MARINE CREW

 1) BETWEEN CAPE TOWN HARBOUR, CAPE TOWN INTERNATIONAL AIRPORT, SIMONS TOWN HARBOUR, SALDANHA BAY, IMMIGRATION OFFICES, CUSTOMS OFFICES, DENTISTS, HOSPITALS, HOTELS, HOSTELS AND DOCTOR'S SITUATED WITHIN A RADIUS OF 50 KILOMETRES FROM HOLDERS PLACE OF BUSINESS SITUATED AT GROUND FLOOR, LAGOON BEACH OFFICE BLOCK, BOUNDARY ROAD, MILNERTON.
 2) FROM CAPE TOWN HARBOUR AND CAPE TOWN INTERNATIONAL AIRPORT TO SALDANHA BAY HARBOUR, MOSSEL BAY HARBOUR AND GEORGE AIRPORT AND RETURN.

OP.8346025. (2) INCHCAPE SHIPPING SERVICES SOUTH AFRICA ID NO 200800112007. (3) DISTRICT: BELLVILLE. POSTAL ADDRESS: P O BOX 3311, CAPE TOWN, 8001 C/O MR B I MISKEY 6 TIERHOUT STREET, BLOMMENDAL, BELLVILLE, 7530. (4) NEW APPLICATION. (5) 1 X 15 PASSENGERS. (6) THE CONVEYANCE OF OTHER. (7) AUTHORITY: UNSCHEDULED SERVICE / MARINE CREW

 1) BETWEEN CAPE TOWN HARBOUR, CAPE TOWN INTERNATIONAL AIRPORT, SIMONS TOWN HARBOUR, SALDANHA BAY, IMMIGRATION OFFICES, CUSTOMS OFFICES, DENTISTS, HOSPITALS, HOTELS, HOSTELS AND DOCTOR'S SITUATED WITHIN A RADIUS OF 50 KILOMETRES FROM HOLDERS PLACE OF BUSINESS SITUATED AT GROUND FLOOR, LAGOON BEACH OFFICE BLOCK, BOUNDARY ROAD, MILNERTON.
 2) FROM CAPE TOWN HARBOUR AND CAPE TOWN INTERNATIONAL AIRPORT TO SALDANHA BAY HARBOUR, MOSSEL BAY HARBOUR AND GEORGE AIRPORT AND RETURN.

OP.8346027. (2) JAFTHA MICHELE M ID NO 6912240133082. (3) DISTRICT: BELLVILLE. POSTAL ADDRESS: 257 8TH AVENUE, EIKENDAL, KRAAIFONTEIN, 7570 C/O MR B I MISKEY 6 TIERHOUT STREET, BLOMMENDAL, BELLVILLE, 7530. (4) NEW APPLICATION. (5) 1 X 13 PASSENGERS. (6) THE CONVEYANCE OF OTHER. (7) AUTHORITY: CHARTER SERVICE

FROM POINTS SITUATED WITHIN A RADIUS OF 40 KILOMETRES FROM HOLDER'S PLACE OF BUSINESS SITUATED AT 2ST 8TH AVENUE, EIKENDAL, KRAAIFONTEIN TO POINTS SITUATED WITHIN THE BOUNDARIES OF THE REPUBLIC OF SOUTH AFRICA AND RETURN. SCHOLAR SERVICE

THE CONVEYANCE OF LEARNERS FROM THEIR RESIDENCES SITUATED WITHIN KRAAIFONTEIN, NORTHPINE, BELMONT PARK, BERNADINO HEIGHTS, SCOTTSDENE, PEERLESS PARK, EIKENDAL AND BRACKENFELL TO THEIR RESPECTIVE SCHOOLS NAMELY MONUMENT PARK HIGH SCHOOL, BERNADINO HEIGHTS HIGH SCHOOL, SIMONSBERG PRIMARY SCHOOL, EBEN DONGES HIGH SCHOOL, EIKENDAL PRIMARY SCHOOL, SCOTTSVILLE PRIMARY SCHOOL, ARISTEA PRIMARY SCHOOL, FANIE THERON PRIMARY SCHOOL AND BROOKLANDS PRIMARY SCHOOL AND RETURN. TIMETABLE

MORNING 06H30 - 07H45 AFTERNOON 13H00 - 16H00

OP.8346028. (2) RUITERS DAVID D ID NO 5807015136081. (3) DISTRICT: PAARL. POSTAL ADDRESS: 8 BOSCH STREET, PAARL, PAARL, 7646. (4) NEW APPLICATION. (5) 1 X 22 PASSENGERS. (6) THE CONVEYANCE OF OTHER. (7) AUTHORITY: CHARTER SERVICE

FROM PICK UP POINTS WITHIN A RADIUS OF 35 KILOMETRES FROM PLACE OF BUSINESS SITUATED AT 8 BOSCH STREET, PAARL TO POINTS WITHIN THE REPUBLIC OF SOUTH AFRICA AND RETURN.

OP.8346029. (2) RUITERS DAVID D ID NO 5807015136081. (3) DISTRICT: PAARL. POSTAL ADDRESS: 8 BOSCH STREET, PAARL, PAARL, 7646. (4) NEW APPLICATION. (5) 1 X 22 PASSENGERS. (6) THE CONVEYANCE OF OTHER. (7) AUTHORITY: CHARTER SERVICE

FROM PICK UP POINTS WITHIN A RADIUS OF 35 KILOMETRES FROM PLACE OF BUSINESS SITUATED AT 8 BOSCH STREET, PAARL TO POINTS WITHIN THE REPUBLIC OF SOUTH AFRICA AND RETURN.

OP.8346030. (2) RUITERS DAVID D ID NO 5807015136081. (3) DISTRICT: PAARL. POSTAL ADDRESS: 8 BOSCH STREET, PAARL, PAARL, 7646. (4) NEW APPLICATION. (5) 1 X 22 PASSENGERS. (6) THE CONVEYANCE OF OTHER. (7) AUTHORITY: CHARTER SERVICE

FROM PICK UP POINTS WITHIN A RADIUS OF 35 KILOMETRES FROM PLACE OF BUSINESS SITUATED AT 8 BOSCH STREET, PAARL TO POINTS WITHIN THE REPUBLIC OF SOUTH AFRICA AND RETURN.

OP.8346032. (2) RUITERS DAVID D ID NO 5807015136081. (3) DISTRICT: PAARL. POSTAL ADDRESS: 8 BOSCH STREET, PAARL, PAARL, 7646. (4) NEW APPLICATION. (5) 1 X 22 PASSENGERS. (6) THE CONVEYANCE OF OTHER. (7) AUTHORITY: CHARTER SERVICE

FROM PICK UP POINTS WITHIN A RADIUS OF 35 KILOMETRES FROM PLACE OF BUSINESS SITUATED AT 8 BOSCH STREET, PAARL TO POINTS WITHIN THE REPUBLIC OF SOUTH AFRICA AND RETURN.

OP.8346045. (2) LOSE NKULULEKO N ID NO 7301018770086. (3) DISTRICT: CALEDON. POSTAL ADDRESS: 2642 FREEDOM STREET, BOTRIVIER, CALEDON, 7185. (4) NEW APPLICATION. (5) 1 X 22 PASSENGERS. (6) THE CONVEYANCE OF OTHER. (7) AUTHORITY: SCHOLARS SERVICES THE CONVEYANCE OF LEARNERS FROM THEIR PLACE OF RESIDENCE SITUATED AT BOTRIVER TO THEIR RESPECTIVE SCHOOL NAMELY DE RUST FUTURA ACADEMIC AND RETURN ALONG THE SAME ROUTE. TIMETABLE MORNING: 07H00 - 07H55 AFTERNOON: 14H00 - 14H50 OP.8346062. (2) VAN ROOI REMARNO FREDERICO RF ID NO 9106165127081. (3) DISTRICT: GANYESA. POSTAL ADDRESS: 25 9TH AVENUE, ELSIES RIVER, 7490. (4) NEW APPLICATION. (5) 1 X 13 PASSENGERS. (6) THE CONVEYANCE OF OTHER. (7) AUTHORITY: CHARTER FROM PICK UP POINTS WITHIN A RADIUS OF 50 KILOMETRES FROM PLACE OF BUSINESS SITUATED AT NO 25-9TH AVENUE, ELSIES RIVER TO POINTS WITHIN THE REPUBLIC OF SOUTH AFRICA AND RETURN. SCHOLAR THE CONVEYANCE OF LEARNERS FROM THEIR PLACE OF RESIDENCES SITUATED IN ELSIES RIVER TO THEIR RESPECTIVE SCHOOL NAMELY ELNOR PRIMARY AND RETURN. TIME TABLE MORNING 06H30 - 07H50 AFTERNOON 13H00 - 15H00 STAFF THE CONVEYANCE OF STAFF FROM THEIR RESIDENCES SITUATED IN BELLVILLE, ELSIES RIVER, KHAYELITSHA, DELFT, BELHAR, BISHOP LAVIS, LANGA, MITCHELLS PLAIN, MILNERTON TO THEIR WORKPLACE NAMELY H.F.C BUILDERS AND FLOOWORKS IN ELSIES RIVER AND RETURN. TIME TABLE 8/10 HOUR SHIFTS 08H00 - 17H00 - 01H00 DAY SHIFTS 08H00 - 17H00 - 02H00 WEEKEND SHIFT 09H00 - 15H00 - 01H00 OP.8346065. (2) BIZWAPHI S H SH ID NO 8210125833084. (3) DISTRICT: MOSSELBAAI. POSTAL ADDRESS: 19 THEMBELIHLE STREET, ELANGENI, MOSSEL-BAY, 6501. (4) NEW APPLICATION. (5) 1 X 15 PASSENGERS. (6) THE CONVEYANCE OF TAXI PASSENGERS. (7) AUTHORITY: MINIBUS TAXI SERVICE T62 MOSSEL BAY - KHAYELITSHA SITE C LONG DISTANCE FROM MOSSEL BAY TAXI RANK VIA N2 VIA RIVERSDALE VIA SWELLENDAM VIA HEIDELBERG VIA RIVIERSONDEREND VIA CALEDON VIA GRABOUW VIA SOMERSET WEST TO KHAYELITSHA LONG DISTANCE TAXI RANK (KUWAIT) AND RETURN. N10 MOSSEL BAY - PLETTENBERG BAY FROM TAXI RANK AT ERNEST ROBERTSON STREET RIGHT INTO MONTAQU STREET RIGHT INTO KERK STREET LEFT INTO GEORGE ROAD RIGHT INTO FOURI ROAD LEFT INTO LINK ROAD RIGHT ONTO N2 PROCEED TO PLETTENBERG BAY RIGHT INTO MARENE DRIVE LEFT INTO SEAWICH STREET RIGHT AND PROCEED TO TAXI RANK AT PLETTENBERG BAY SUBJECT TO THE FOLLOWING CONDITION THAT NO PASSENGERS MAY BE PICK UP AFTER DEPARTING FROM MOSSEL BAY AND ON THE RETURN JOURNEY THAT NO PASSENGERS MAY BE DROP OFF AFTER DEPARTING MOSSEL BAY. OP.8346070. (2) MANEVELD TERANCE MICHAEL TM ID NO 5811105053081. (3) DISTRICT: GANYESA. POSTAL ADDRESS: 5 KEURBOOM ROAD, THORNTON, THORNTON, 7460. (4) NEW APPLICATION. (5) 1 X 5 PASSENGERS. (6) THE CONVEYANCE OF OTHER. (7) AUTHORITY: CHARTER SERVICE

FROM PICK UP POINTS IN A RADIUS OF 20 KILOMETRES FROM PLACE OF BUSINESS

SITUATED AT THORNTON TO PLACES WITHIN THE WESTERN CAPE AND RETURN.

OP.8346103. (2) MAAWU QUMEKILE ID NO 5505085440082. (3) DISTRICT: WYNBERG. POSTAL ADDRESS: N0.9 YUSUF ARAFAT CRES., MAKHAYA, KHAYELITSHA, 7784. (4) NEW APPLICATION. (5) 1 X 16 PASSENGERS. (6) THE CONVEYANCE OF TAXI PASSENGERS. (7) AUTHORITY: 611 KHAYELITSHA - SOMERSET WEST

FROM THE TAXI RANK IN KHAYELITSHA, LEFT INTO BADEN POWELL DRIVE, ALONG BADEN POWELL DRIVE, RIGHT ONTO N2, ALONG N2, LEFT INTO VICTORIA ROAD SOMERSET WEST, RIGHT INTO ANDRIES PRETORUIS STREET TO TAXI RANK AT O K BAZAARS IN SOMERSET WEST AND RETURN ALONG THE SAME ROUTE SUBJECT TO THE FOLLOWING CONDITIONS: NO PASSENGERS ARE LOADED AT SOMERSET WEST AND THAT NO RANKING TAKES PLACE IN SOMERSET WEST. D98 KHAYELITSHA - GRABOUW

FROM TAXI RANK IN SITE C KHAYELITSHA,INTO HOZA STREET, LEFT INTO LANSDOWNE ROAD EXT, LEFT INTO BADEN POWELL DRIVE,RIGHT ONTO N2, ALONG N2, LEFT INTO OU KAAPSE ROAD GRABOUW,INTO MAIN ROAD TO TAXI RANK AT THE PLAIN GRABOUW AND RETURN ALONG THE SAME ROUTE SUBJECT TO THE CONDITION THAT NO PASSENGERS ARE PICKED UP AFTER LEAVING KHAYELITSH ON THE FORWARD JOURNEY AND ON THE RETURN JOURNEY NO PASSENGERS ARE DROPPED OFF BEFORE REACHING KHAYELITSHA. P26 KHAYELITSHA - STELLENBOSCH

FROM KHAYELITSHA TAXI RANK INTO BADEN POWELL DRIVE ALONG POWELL DRIVE RIVER RIGHT INTO ANNADALE ROAD LEFT ONTO BOULEVARD ROAD R44 ALONG BOULEVARD R44 RIGHT INTO DORP STREET TO TAXI RANK IN STELLENBOSCH AND RETURN ALONG THE SAME ROUTE.

P27 KHAYELITSHA - STELLENBOSCH

FROM KHAYELITSHA TAXI RANK INTO BADEN POWELL DRIVE ALONG BADEN POWELL RIGHT INTO ADAMS TAS ROAD ALONG ADAMS TAS ROAD RIGHT INTO DORP STREET TO TAXI RANK IN STELLENBOSCH AND RETURN ALONG THE SAME ROUTE. S18 KHAYELISHA - STELLENBOSCH

FROM KHAYELITSHA TAXI RANK LEFT TO BADEN POWELL DRIVE RIGHT TO ADAMS TAS ROAD,RIGHT TO MERRIMAN STREET,RIGHT TO BIRD STREET INTO MUEL STREET, LEFT TO PIET RETIEF STREET,RIGHT INTO VRDE STREET AND LEFT INTO KOCH STREET, RIGHT INTO VAN REED STREET,LEFT INTO R44 AND RIGHT INTO ANNANDALE ROAD, JOINING BADEN POWELL THEN RETURN TO KHAYELITSHA. E79 KUWAIT - HARARE

FROM TAXI RANK IN SITE C KUWAIT, LEFT INTO SOLOMON TSHUKU STREET, LEFT INTO MAPHONGWANA AVE, RIGHT INTO LANSDOWNE ROAD, INTO LUZUKO AND DRIFTSAND, INTO OLD FAURE ROAD, BACK INTO LANSDOWNE ROAD, RIGHT INTO MEW WAY, LEFT INTO PAMA ROAD, RIGHT INTO KUSANA ROAD, RIGHT INTO MAKABENI ROAD, LEFT INTO SPINE ROAD, LEFT INTO NTLAZANE ROAD, RIGHT INTO STEVE BIKO ROAD, LEFT INTO BUKWAYO ROAD, RIGHT INTO NCUMO ROAD, RIGHT INTO FUNZA STREET, INTO KUYASA, INTO WALTER SISULU ROAD, INTO MAKAYA OSCAR MPETHA, INTO TAMBO ROAD, INTO BATANDWA NDONDO ROAD TO HARARE AND RETURN ALONG THE SAME ROUTE. E80 KUWAIT - MAKAZA

FROM TAXI RANK IN SITE C KUWAIT,LEFT INTO SOLOMON TSHUKU STREET, LEFT INTO MAPHONGWANA AVE, RIGHT INTO LANSDOWNE ROAD, INTO LUZUKO AND DRIFTSAND, INTO OLD FAURE ROAD, BACK INTO LANSDOWNE ROAD, RIGHT INTO MEW WAY, LEFT INTO PAMA ROAD, RIGHT INTO KUSANA ROAD, RIGHT INTO MAKABENI ROAD, LEFT INTO SPINE ROAD, INTO LWANDLE DRIVE, INTO ALBERTINA SISULU, INTO MONGEZI ROAD, INTO LAWULO, RIGHT INTO LANSDOWNE ROAD, INTO TUTUAVE, RIGHT INTO LINDELA ROAD TO MAKAZA AND RETURN ALONG THE SAME ROUTE. E81 KUWAIT - MACASSAR

FROM TAXI RANK IN SITE C KUWAIT, RIGHT INTO SOLOMON THUKU STREET, LEFT INTO LANSDOWNE ROAD, RIGHT INTO MEW WAY, LEFT INTO PAMA ROAD, LEFT INTO BONGA DRIVE (M45), INTO SULANI DRIVE, INTO NYATHI AVE, INTO LANSDOWNE ROAD, RIGHT INTO FUKUTHA ROAD, INTO CEKECHA ROAD TO MACASSAR AND RETURN ALONG THE SAME ROUTE. OP.8346107. (2) BUNGANE KHANYISA ALBERTINA KA ID NO 6812300613082. (3) DISTRICT: WYNBERG. POSTAL ADDRESS: NO. 4 ZUZILE STREET, MANDELA PARK, KHAYELITSHA, 7784. (4) NEW APPLICATION. (5) 1 X 15 PASSENGERS. (6) THE CONVEYANCE OF OTHER. (7) AUTHORITY: CHARTER SERVICES

FROM PICK UP POINTS WITHIN A RADIUS OF 50 KILOMETRES FROM PLACE OF BUSINESS SITUATED AT NO. 4 ZUZILE STREET, MNADELA PARK, KHAYELITSHA TO POINTS WITHIN THE REPUBLIC OF SOUTH AFRICA AND RETURN.

OP.8346108. (2) MKHOHLI THALITHA THABISA TT ID NO 7604050942087. (3) DISTRICT: CAPE TOWN. POSTAL ADDRESS: 31539 COSMOS STREET, DU NOON, MILNERTON, 7102. (4) NEW APPLICATION. (5) 1 X 15 PASSENGERS. (6) THE CONVEYANCE OF OTHER. (7) AUTHORITY: CHARTER SERVICES

FROM PICK UP POINTS WITHIN A RADIUS OF 50 KILOMETRES FROM PLACE OF BUSINESS SITUATED AT NO. 31-539 COSMOS STREET, DU NOON, MILNERTON TO POINTS WITHIN THE REPUBLIC OF SOUTH AFRICA AND RETURN.

OP.8346147. (2) NDIBI W W ID NO 7510035565085. (3) DISTRICT: WYNBERG. POSTAL ADDRESS: A 433 B, MTHOBO STREET, SITE C KHAYELITSHA, 7784. (4) NEW APPLICATION. (5) 1 X 15 PASSENGERS. (6) THE CONVEYANCE OF TAXI PASSENGERS. (7) AUTHORITY: 28 KHAYELITSHA - MELKBOSSTRAND - KILLARNEY

FROM TAXI RANK AT SITE C KHAYELITSHA, LEFT INTO LANSDOWNE ROAD TOWARDS MEW WAY, LEFT AT TRAFFIC SIGNALS AT MEW WAY, LEFT ONTO N2, PROCEED ALONG N2, TURNING INTO VANGUARD DRIVE, LEFT INTO BOSMANSDAM ROAD, RIGHT INTO KOEBERG ROAD, ALONG KOEBERG ROAD, LEFT INTO BLAAUWBERG ROAD, RIGHT INTO OTTO DU PLESSIS DRIVE, INTO BLAAUWBERG, BACK INTO OTTO DU PLESSIS DRIVE, ALONG OTTO DU PLESSIS THROUGH MELKBOSSTRAND, INTO WEST COAST ROAD, LEFT INTO PHILLADELPHIA TURN OFF, ALONG PHILLADELPHIA ROAD, RIGHT ONTO N7, ALONG N7, RIGHT INTO POTSDAM ROAD TO KILLARNEY AND RETURN ALONG THE SAME ROUTE. M73 KHAYELITSHA - KILLARNEY

FROM TAXI RANK AT SITE C KHAYELITSHA, LEFT INTO LANDSOWNE ROAD TOWARDS MEW WAY, LEFT AT TRAFFIC SIGNALS AT MEW WAY, LEFT ONTO N2 PROCEED ALONG N2, TURNING INTO VANGUARD ALONG N7 AND TURN LEFT PLATTEKLOOF ROAD AND TURN RIGHT INTO KOEBERG ROAD TO KILLARNEY TAXI RANK AND RETURN ALONG THE SAME ROUTE.

G63 KHAYELITSHA - MAITLAND

FROM SITE C TAXI RANK INTO SOLOMON TSHUKU AVENUE TURN LEFT INTO LANSDOWNE ROAD TURN LEFT AT TRAFFIC LIGHTS INTO MEW WAY ROAD TURN INTO FREEWAY N2 PROCEED STRAIGHT TURN LEFT TO OVER THE BRIDGE TURN RIGHT TO N7 OVER THE BRIDGE TURN LEFT AND TURN TO GUNNERS CIRCLE TO VIKING ROAD RIGHT VOORTREKKER ROAD TO TURN RIGHT FERDALE STREET TO STATION MAITLAND AND RETURN.

E79 KUWAIT - HARARE

FROM TAXI RANK IN SITE C KUWAIT, LEFT INTO SOLOMON TSHUKU STREET, LEFT INTO MAPHONGWANA AVENUE, RIGHT INTO LANSDOWNE ROAD, INTO LUZUKO AND DRIFTSAND, INTO OLD FAURE ROAD, BACK INTO LANSDOWNE ROAD, RIGHT INTO MEW WAY, LEFT INTO PAMA ROAD, RIGHT INTO KUSANA ROAD, RIGHT INTO MAKABENI ROAD, LEFT INTO SPINE ROAD, LEFT INTO NTLAZANE ROAD, RIGHT INTO STEVE BIKO ROAD, LEFT INTO BUKWAYO ROAD, RIGHT INTO NCUMO ROAD, RIGHT INTO FUNZA STREET, INTO KUYASA, INTO WALTER SISULU ROAD, INTO MAKAYA OSCAR MPETHA, INTO TAMBO ROAD, INTO BATANDWA NDONDO ROAD TO HARARE AND RETURN ALONG THE SAME ROUTE. E80 KUWAIT - MAKAZA

FROM TAXI RANK IN SITE C KUWAIT, LEFT INTO SOLOMON TSHUKU STREET, LEFT INTO MAPHONGWANA AVENUE, RIGHT INTO LANSDOWNE ROAD, INTO LUZUKO AND DRIFTSAND, INTO OLD FAURE ROAD, BACK INTO LANSDOWNE ROAD, RIGHT INTO MEW WAY, LEFT INTO PAMA ROAD, RIGHT INTO KUSANA ROAD, RIGHT INTO MAKABENI ROAD, LEFT INTO SPINE ROAD, INTO LWANDLE DRIVE, INTO ALBERTINA SISULU, INTO MONGEZI ROAD, INTO LAWULO, RIGHT INTO LANSDOWNE ROAD, INTO TUTU AVENUE, RIGHT INTO LINDELA ROAD TO MAKAZA AND RETURN ALONG THE SAME ROUTE. E81 KUWAIT - MACASSAR

FROM TAXI RANK IN SITE C KUWAIT, RIGHT INTO SOLOMON TSHUKU STREET, LEFT INTO LANSDOWNE ROAD, RIGHT INTO MEW WAY, LEFT INTO PAMA ROAD, LEFT INTO BONGA DRIVE (M45), INTO SULANI DRIVE, INTO NYATHI AVENUE, INTO LANSDOWNE ROAD, RIGHT INTO FUKUTHA ROAD, INTO CEKECHA ROAD TO MACASSAR AND RETURN ALONG THE SAME ROUTE.

115 KHAYELITSHA - GOODWOOD - MAITLAND - KILLARNEY

FROM TAXI RANK AT SITE C KHAYELITSHA, TURN LEFT INTO LANSDOWNE ROAD TOWARDS MEW WAY, LEFT AT TRAFFIC

SIGNALS AT MEW WAY, LEFT ONTO N2, PROCEED ALONG N2, TURNING RIGHT INTO VANGUARD DRIVE OVER THE BRIDGE, PROCEED ALONG VANGUARD DRIVE, RIGHT INTO VIKING WAY, LEFT INTO SHOWGROUND AVENUE, LEFT INTO MAIL STREET, GOODWOOD (DROP-OFF) RETURN TO VIKING WAY, RIGHT INTO VANGUARD DRIVE, PROCEED ALONG VANGUARD DRIVE, TAKE OFF-RAMP ONTO VOORTREKKER ROAD, PROCEED ALONG VOORTREKKER ROAD (DROP-OFF) AT CREMATORIUM ROAD MUTUAL, PROCEED ALONG VOORTREKKER ROAD, LEFT INTO FERDALE ROAD TO MAITLAND STATION RETURN ALONG VOORTREKKER ROAD, TURN LEFT INTO VANGUARD DRIVE WHICH BECOMES N7, TAKE OFF-RONTO PLATTEKLOOF ROAD, PROCEED ALONG PLATTEKLOOF ROAD, TURN RIGHT INTO KOEBERG ROAD WHICH BECOMES POTSDAM ROAD TO TAXI RANK AT KILLARNEY AND RETURN ALONG THE SAME ROUTE. SUBJECT TO THE CONDITION THAT PASSENGERS MAY ONLY BE PICKED UP AT MAITLAND RANK ON RETURN JOURNEY AND NO PASSENGERS ARE PICKED UP ON FORWARD JOURNEY AFTER LEAVING KHAYELITSHA AND NO PASSENGERS ARE SET DOWN ON THE RETURN JOURNEY BEFORE REACHING KHAYELITSHA. M66 KHAYELITSHA - BLAAUWBERG

FROM TAXI RANK AT SITE C KHAYELITSHA, LEFT INTO LANSDOWNE ROAD TOWARDS MEW WAY, LEFT AT TRAFFIC SIGNALS AT MEW WAY, LEFT ONTO N2, PROCEED ALONG N2, TURNING INTO VANGUARD DRIVE, LEFT INTO BOSMANSDAM ROAD, RIGHT INTO MONTAGUE DRIVE AND TURN LEFT INTO RACE COURSE ROAD AND TURN RIGHT OTTO DU PLESSIS DRIVE AND TURN LEFT INTO OCEAN DRIVE AND LEFT INTO BAY BEACH AVENUE AND LEFT TO MARINE DRIVE AND RETURN SAME ROUTE LEFT INTO SIR DAVID BIRD AND TURN LEFT OTTO DU PLESIS PROCEED STRAIGHT INTO MELKBOS AND RETURN SAME ROUTE INTO BLAAUWBERG ROAD TO TAXI RANK IN TABLE VIEW RETURN ALONG THE SAME ROUTE.

E74 KHAYELITSHA - TABLE VIEW

FROM TAXI RANK AT SITE C, KHAYELITSHA LEFT INTO LANSDOWNE ROAD TOWARDS MEW WAY, LEFT AT TRAFFIC SIGNALS AT MEW WAY, LEFT ONTO N2, PROCEED ALONG N2, TURNING INTO VANGUARD DRIVE, LEFT INTO BOSMANSDAM ROAD, RIGHT INTO KOEBERG ROAD, ALONG KOEBERG ROAD, LEFT INTO BLAAUBERG ROAD TO TAXI RANK IN TABLE VIEW RETURN ALONG THE SAME ROUTE. M36 KHAYELITSHA - MELKBOS

FROM TAXI RANK AT SITE C KHAYELITSHA, LEFT INTO LANSDOWNE ROAD TOWARDS MEW WAY, LEFT AT TRAFFIC SIGNALS AT MEW WAY LEFT ONTO N2 PROCEED ALONG N2 TURNNING INTO VANGUARD DRIVE LEFT INTO BOSMANSDAM ROAD RIGHT INTO MONTAGUE DRIVE AND TURN LEFT INTO RACE COURSE ROAD AND TURN RIGHT INTO OTTO DU PLESSIS ROAD RYLAAN AND TURN LEFT INTO OCEAN DRIVE AND LEFT INTO BEACH ROAD AVENUE AND LEFT INTO MARINE DRIVE AND RETURN SAME ROUTE LEFT TO OTTO DU PLESSIS PROCEED STRAIGHT TO MELKBOS AND RETURN SAME ROUTE INTO BLAAUWBERG ROAD TO TAXI RANK IN TABLE VIEW RETURN ALONG THE SAME ROUTE. 536 KHAYELITSHA - UMTATA

FROM THE TREK GARAGE IN LANSDOWNE ROAD KHAYELITSHA, LEFT INTO MEW WAY, LEFT ONTO N2, LEFT ONTO R300, ONTO N1, ALONG N1 UNTIL BEAUFORT WEST, RIGHT INTO R61, ALONG R61 UNTIL UMTATA, R61 BECOMES MAIN ROAD UMTATA TO TAXI RANK IN MAIN ROAD UMTATA AND RETURN ALONG THE SAME ROUTE. M51 KHAYELITSHA - MATATIELE

FROM TAXI RANK AT THE TREK GARAGE IN LANSDOWNE ROAD KHAYELITSHA, LEFT INTO MEW-WAY, LEFT ONTO R300, ONTO N1 ALONG N1 TO BEAUFORT WEST, INTO DONKIN STREET, RIGHT INTO VOORTREKKER STREET, INTO R61 TO ABERDEEN, LEFT ONTO R57 TO GRAAF REINET, LEFT ONTO N10 TO MIDDELBURG, LEFT ONTO R58 TO STEYNSBURG, MOLTENO, DORDRECHT, ELLIOT, INDWE, MACLAER, MOUNT FLETCHER STRAIGHT TO MATATIELE AND RETURN THE SAME ROUTE. S39 KHAYELITSHA - TELLE BRIDGE

FROM KHAYELITSHA, LEFT INTO LANSDOWNE ROAD, LEFT INTO MEW WAY, LEFT ONTO N2 OFF-RAMP TO THE R300, ONTO THE N1 PROCEED ALONG THE N1 TO BEAUFORT WEST, THREE SISTERS, RICHMOND, HANOVER, COLESBURG, VENTERSTAD, BURGERSDORP, ALIWAL NORTH, LADY GREY RIGHT ONTO R393 TO STERKSPRUIT, PALMIET AT TELLE BRIDGE AND RETURN.

537 KHAYELITSHA - EAST LONDON

FROM THE TREK GARAGE IN LANSDOWNE ROAD KHAYELITSHA, LEFT INTO MEW WAY, LEFT ONTO N2, LEFT ONTO R300, ONTO N1, ALONG N1 UNTIL BEAUFORT WEST, RIGHT INTO R61, ALONG R61 TOWARDS GRAAFF REINETTE, TURN RIGHT TO PORT ELIZABETH, THROUGH JANSENVILLE, SOMERSET EAST, ADELAIDE, FORT BEAUFORT, MADALA, ALICE, KING WILLIAMS TOWN TO EAST LONDON AND RETURN ALONG THE SAME ROUTE. E20 KHAYELITSHA - TSOLO

FROM TAXI RANK AT THE TREK GARAGE KHAYELITSHA, INTO LANSDOWNE ROAD, LEFT INTO MEW WAY, LEFT ONTO N2, ALONG N2, LEFT ONTO R300 TOWARDS N1, ONTO N1, ALONG N1 TO RICHMOND, RIGHT ONTO R398, ALONG R398 TO MIDDELBURG, ONTO R56, ALONG R56 TO INDWE, RIGHT ONTO R396, ALONG R396 TO TAXI RANK AT TSOLO AND RETURN ALONG THE SAME ROUTE. E97 KHAYELITSHA - MDANTSANE

FROM TAXI RANK AT THE TREK GARAGE IN KHAYELITSHA, INTO LANSDOWNE ROAD, LEFT INTO MEW WAY, RIGHT ONTO N2, ALONG N2 TO PORT ELIZABETH, INTO R72, ALONG R72 TO TAXI RANK IN MDANTSANE AND RETURN ALONG THE SAME ROUTE SUBJECT TO THE CONDITION THAT ON THE FORWARD JOURNEY NO PASSENGERS ARE PICKED -UP AFTER LEAVING KHAYELITSHA AND ON THE RETURN JOURNEY NO PASSENGERS ARE DROPPED-OFF BEFORE REACHING KHAYELITSHA. E98 KHAYELITSHA - UMTATA

FROM THE TAXI RANK AT THE TREK GARAGE IN LANSDOWNE ROAD KHAYELITSHA, LEFT INTO MEW WAY, LEFT ONTO R300, ONTO N1, ALONG N1 TO BEAUFORT WEST, INTO DONKIN STREET, RIGHT INTO VOORTREKKER STREET, INTO R61, ALONG R61 TO ABERDEEN, LEFT ONTO R57 TO GRAAFF REINET, THEN ALONG THE R61 TO QUEENSTOWN, RIGHT INTO ROBERTSON ROAD, RIGHT INTO CALDERWOOD STREET TO TAXI RANK IN CALDERWOOD STREET QUEENSTOWN, INTO R61 TO TAXI RANK IN UMTATA AND RETURN ALONG THE SAME ROUTE.

E99 KHAYELITSHA - MDANTSANE

FROM THE TREK GARAGE IN LANSDOWNE ROAD KHAYELITSHA, LEFT INTO MEW WAY, LEFT ONTO N2, LEFT ONTO R300, ONTO N1, ALONG N1 TO BEAUFORT WEST, RIGHT INTO R61, ALONG R61 TOWARDS GRAAFF REINETTE, TURN RIGHT TO PORT ELIZABETH, THROUGH JANSENVILLE, SOMERSET EAST, ADELAIDE, FORT BEAUFORT, MADALA, ALICE, KING WILLIAMS TOWN TO MDANTSANE AND RETURN ALONG THE SAME ROUTE SUBJECT TO THE CONDITION THAT ON THE FORWARD JOURNEY NO PASSENGERS ARE PICKED -UP AFTER LEAVING KHAYELITSHA AND ON THE RETURN JOURNEY NO PASSENGERS ARE DROPPED-OFF BEFORE REACHING KHAYELITSHA. L79 KHAYELITSHA - LADY FRERE

FROM TAXI RANK AT THE TREK GARAGE IN LANSDOWNE ROAD KHAYELITSHA, LEFT INTO MEW WAY, LEFT ONTO R300, ONTO N1 ALONG N1 TO BEAUFORT WEST INTO DONKIN STREET, RIGHT INTO VOORTREKKER STREET, INTO R61, ALONG R61 TO ABERDEEN, LEFT ONTO R57 TO GRAAF REINET, THEN ALONG THE R61 TO QUEENSTOWN, STRAIGHT TO LADY FRERE AND RETURN THE SAME ROUTE. F55 KHAYELITSHA - KING WILLIAMS TOWN

FROM TAXI RANK AT THE TREK GARAGE IN KHAYELITSHA, INTO LANSDOWNE ROAD, LEFT INTO MEW WAY, RIGHT ONTO N2, ALONG N2 TO KING WILLIAMSTOWN AND RETURN ALONG THE SAME ROUTE.

F61 KHAYELITSHA - TELLE BRIDGE

FROM TAXI RANK AT TREK GARAGE IN LANSDOWNE ROAD KHAYELITSHA, LEFT INTO MEW WAY, LEFT ONTO N2, ALONG N2 TO R300, ONTO R300 TO N1, ONTO N1 TO COLESBERG, RIGHT ONTO R58 TO LADY GREY, RIGHT ONTO R393 TO STERKSPRUIT ONTO PALMIET AT TELLE BRIDGE AND RETURN ALONG THE SAME ROUTE. L80 KHAYELITSHA - WILLOWVALE

FROM TAXI RANK AT THE TREK GARAGE IN LANSDOWNE ROAD KHAYELITSHA, LEFT INTO

MEW WAY, LEFT ONTO R300, ONTO N1 ALONG N1 TO BEAUFORT WEST, INTO DONKIN STREET, RIGHT INTO VOORTREKKER STREET, INTO R61, ALONG R61 TO ABERDEEN, LEFT ONTO R57 TO GRAAFF REINET, THEN ALONG THE R61 TO QUEENSTOWN, COFIMVABA, TSOMO, NGQAMAKHWE, BUTTERWORTH, IDUTYWA STRAIGHT TO WILLOWVALE AND RETURN.

C38 KHAYELITSHA - QUEENSTOWN

FROM THE TAXI RANK AT THE TREK GARAGE IN LANSDOWNE ROAD KHAYELITSHA, LEFT INTO MEW WAY, LEFT ONTO R300, ONTO N1, ALONG N1 TO BEAUFORT WEST, INTO DONKIN STREET, RIGHT INTO VOORTREKKER STREET, INTO R61, ALONG R61 TO ABERDEEN, LEFT ONTO R57 TO GRAAFF REINET, THEN ALONG THE R61 TO QUEENSTOWN, RIGHT INTO ROBERTSON ROAD, RIGHT INTO CALDERWOOD STREET TO TAXI RANK IN CALDERWOOD STREET QUEENSTOWN AND RETURN ALONG THE SAME ROUTE. E09 KHAYELITSHA - EAST LONDON

FROM TAXI RANK AT THE TREK GARAGE IN KHAYELITSHA, INTO LANSDOWNE ROAD, LEFT INTO MEW WAY, RIGHT ONTO N2, ALONG N2 TO KING WILLIAMS TOWN, ALONG N2 TO THE AMALINDA OFF-RAMP IN EAST LONDON, PROCEED ALONG THE OFF-RAMP TO THE STOP STREET, TURN RIGHT INTO VOORTREKKER ROAD AND PROCEED ALONG VOORTREKKER ROAD WHICH BECOMES AMALINDA MAIN ROAD TO THE FRERE HOSPITAL, TURN RIGHT INTO LENNOX ROAD AND PROCEED TO THE 4 WAY STOP AT THE ORIENTAL PLAZA, PROCEED ALONG MILNER ROAD TO THE STOP STREET, TURN RIGHT INTO ST. JOHN'S ROAD TO THE ROBOT, THEN TURN LEFT INTO NORTH WEST EXPRESS WAY, PROCEED ALONG NORTH WEST EXPRESS WAY WHICH BECOMES BUFFALO STREET, TURN INTO EAST LONDON TAXI CITY RANK AND RETURN.

OP.8346155. (2) SESMAN LUVUYO MAXWELL LM ID NO 7902275422087. (3) DISTRICT: BELLVILLE. POSTAL ADDRESS: 276 BESTER HMES, OLD CROSS ROADS, NYANGA, 7755. (4) ADDITIONAL AUTHORITY, PERMIT NO. 1857687/0 FROM SESMAN LUVUYO MAXWELL LM (15 X PASSENGERS, DISTRICT: BELLVILLE). (5) 1 X 15 PASSENGERS. (6) THE CONVEYANCE OF TAXI PASSENGERS. (7) AUTHORITY:

Permit No. 1857687/0

1 BELLVILLE - DURBANVILLE

4 BELLVILLE - MOWBRAY

40 BELLVILLE - WALLACEDENE

405 BELLVILLE - BLOEKOMBOS

602 BELLVILLE - WELGEMOED

ADDITIONAL AUTHORITY

175 BELLVILLE - EVERSDAL

FROM TAXI RANK IN BELLVILLE, INTO CHARL MALAN STREET, RIGHT INTO VOORTREKKER ROAD, LEFT WITH OLD PAARL ROAD, LEFT INTO BILL BEZUDENHOUT AVENUE, RIGHT INTO SUIKERBOSSIE STREET, LEFT INTO OLD OAK ROAD, RIGHT INTO PANORAMA ROAD, LEFT INTO MOUNTAINVIEW, RIGHT INTO EDELWEIS STREET, RIGHT INTO KENDAL ROAD, RIGHT INTO SONDAL CROSS EVERSDAL ROAD INTO MOPANIE STREET, LEFT INTO BETHANIE STREET, RIGHT INTO VYEBOOM STREET, EVERSDAL AND RETURN AS FOLLOW: RIGHT INTO HEBRON STREET CROSS EVERSDAL ROAD, INTO CHANTELEUR CROSS MOUNTANVIEW INTO PANORAM ROAD CROSS OLD PAARL ROAD, INTO SOM STREET, LEFT INTO BILL BEZUIDENHOUT, RIGHT INTO OLD PAARL ROAD, RIGHT INTO VOORTREKKER ROAD, LEFT INTO CHARL MALAN STREET TO TAXI RANK IN BELLVILLE RAILWAY STATION. P73 BELLIVLLE - GUGULETHU

FROM BELLVILLE INTERCHANGE, RIGHT BELLRAIL ROAD, MODDERDAM ROAD, LEFT BORCHARDS QUARRY RIGHT NY 5, NY 6, LEFT NY 108, LEFT NY 1 TO GUGULETHU TAXI RANK AND RETURN ALONG THE SAME ROUTE. 2 BELLVILLE - NYANGA

FROM TAXI RANK AT BELLVILLE, RIGHT INTO CHARL MALAN STREET, RIGHT INTO BELLRAIL ROAD, RIGHT INTO MODDERDAM ROAD, LEFT INTO BORCHARDS QUARRY ROAD, RIGHT INTO NY 108, LEFT INTO OWEN ROAD, LEFT INTO MILLERS ROAD, RIGHT INTO ZWELITSHA DRIVE, RIGHT INTO SITHANDATHU ROAD TO NYANGA TAXI RANK AND RETURN FROM TAXI RANK AT BELLVILLE, INTO STATION ROAD, RIGHT INTO DURBAN ROAD, LEFT INTO AJ WEST ROAD, LEFT INTO MARKET STREET, RIGHT INTO LANDROS STREET,

ALONG THE SAME ROUTE. 601 BELLVILLE - WELGEMOED

LEFT INTO VOORTREKKER ROAD, RIGHT INTO LINCOLN AVENUE, LEFT INTO FRANS CONRADIE DRIVE, RIGHT INTO MIKE PIENAAR DRIVE, LEFT AT KARL BREMER TO DROP-OFF AND PICK-UP, LEFT INTO MIKE PIENAAR, INTO JIP DE JAGER DRIVE, RIGHT INTO VAN RIEBEECKHOF ROAD TO WELGEDACHT, WELGEMOED TO DROP-OFF AND PICK-UP ONLY AND RETURN ALONG THE SAME ROUTE. U59 BELLVILLE - MOORREESBURG FROM BELLVILLE STATION TRANSPORT, LEFT INTO BELLRAIL ROAD, RIGHT CHARL MALAN STREET, LEFT INTO VOORTREKKER ROAD, RIGHT INTO DURBAN ROAD, LEFT ONTO N1 OFF RAMP ONTO N1 PROCEED STRAIGHT ALONG THE N1, RIGHT ONTO N7 OFF RAMP ONTO THE N7 PROCEED STRAIGHT ALONG THE N7 TO MALMESBURY TO MOORREESBURG AND RETURN ALONG THE SAME ROUTE. **K92 BELLVILLE - STELLENBOSCH** FROM BELLVILLE INTERCHANGE LEFT INTO MODDERDAM ROAD, RIGHT INTO VOORTREKKER ROAD, THAT BECOMES STRAND STREET, LEFT INTO LABELLA ROAD, RIGHT INTO BOTTELARY ROAD, RIGHT INTO R304, JOINS BIRD ROAD, TO TAXI RANK AND RETURN ALONG THE SAME ROUTE. P51 BELLVILLE - LANGA FROM BELLVILLE TAXI RANK, CHARL MALN STREET, LEFT VOORTREKKER ROAD, LEFT VANGUARD DRIVE, RIGHT TO LANGA TAXI RANK AND RETURN ALONG THE SAME ROUTE. K57 BELLVILLE - LOWER CROSS ROADS FROM TAXI RANK AT BELLVILLE RIGHT INTO CHARL MALAN STREET RIGHT INTO BELRAIL ROAD RIGHT INTO MODDERDAM ROAD LEFT INTO BORCHARDS QUARRY ROAD RIGHT INTO NY108 LEFT INTO OWEN ROAD LEFT INTO M5 DRIVE PROCEED TO PHILLIPI NGULUBE ROAD LEFT SYMPHONY ROAD PROCEED RIGHT STOCK ROAD LEFT NGWEBEBA ROAD AND RETURN THE SAME ROUTE. Q56 BELLVILLE - LOWER CROSS ROADS FROM BELLVILLE INTERCHANGE MODDERDAM ROAD LEFT STELLENBOSCH ROAD RIGHT TO M171 TO SYMPHONY WAY TURN LEFT NONDLWANA ROAD NTLOYIYA ROAD RIGHT QAQNZI STREET LEFT TO LOWER CROSS ROADS TAXI RANK. P72 BELLVILLE - SOMARA FROM BELLVILLE INTERCHANGE RIGHT INTO BELLRAIL ROAD, MODDERDAM ROAD, LEFT INTO BORCHARDS QUARRY, RIGHT MILLER N5, RIGHT NY 6, LEFT NY 108, LET NY 1, RIGHT LANSDOWNE LEFT IN DUINEFONTEIN EXT, LEFT INTO VANGUARD DRIVE, LEFT INTO OLIVER TAMBO DRIVE TO RANK AND RETURN ALONG THE SAME ROUTE. P54 BELLVILLE - CAPE GATE MALL FROM BELLVILLE PUBLIC TRANSPORT INTERCHANGE, RIGHT INTO CHARL MALAN LEFT VOORTREKKER RIGHT INTO DURBAN ROAD, RIGHT INTO N1, LEFT INTO OKAVANGO ROAD, RIGHT INTO CAPE GATE CENTRE AND RETURN ALONG THE SAME ROUTE. P55 BELLVILLE - TYGER VALLEY MALL VIA TYGER WATERFRONT FROM BELLVILLE PUBLIC TRANSPORT INTERCHANGE, LEFT INTO BELLRAIL ROAD, RIGHT INTO CHARL MALAN, LEFT VOORTREKKER ROAD, RIGHT INTO DURBAN ROAD, LEFT INTO BILL BEZUIDENHOUT, RIGHT INTO FRANS CONRADIE, (DROP OFF ONLY AT WOODBRIDGE SHOPPING CENTRE AND TYGER WATERFRONT AREA, RIGHT INTO TYGER VALLEY MALL AND RETURN ALONG THE SAME ROUTE. P56 BELLVILLE - VREDEKLOOF FROM BELLVILLE PUBLIC TRANSPORT INTERCHANGE, BELLRAIL ROAD, LEFT MODDERDAM ROAD, RIGHT VOORTREKKER ROAD, LEFT INTO OLD PAARL, LEFT INTO BILL BEZUIDENHOUT, RIGHT INTO SUIKERBOSSIE ROAD, LEFT INTO OLD OAK, RIGHT INTO EVERSDAL/STELLENRYK, RIGHT INTO DE BRON, RIGHT INTO VREDEKLOOF, LEFT INTO BOULEVARD ROAD, RIGHT INTO DE BRON ROAD AND RETURN ALONG THE SAME ROUTE. J33 BELLVILLE - CENTURY CITY VIA N1

FROM BELLVILLE TAXI RANK INTO SOUTH STREET, RIGHT INTO DURBAN ROAD, LEFT

ONTO N1 FREEWAY, LEFT INTO SABLE ROAD, RIGHT INTO RATANGA ROAD AND RIGHT INTO CENTURY CITY TAXI RANK AND RETURN ALONG THE SAME ROUTE. F43 BELLVILLE - ATLANTIS

FROM TAXI RANK AT BELLVILLE RAILWAY STATION BELLVILLE, INTO SOUTH ROAD, RIGHT INTO DURBAN ROAD, ALONG DURBAN ROAD WHICH BECOMES WILLIE VAN SCHOOR ROAD, ALONG WILLIE VAN SCHOOR ROAD WHICH BECOMES DURBANVILLE ROAD, ALONG DURBANVILLE ROAD, AT CIRCLE IN DURBANVILLE INTO KOEBERG ROAD, INTO ADDERLEY STREET, INTO R304, ALONG R304 TO ATLANTIS, LEFT INTO REYGERSDAL ROAD, RIGHT INTO WESFLEUR CIRCLE, LEFT INTO TAXI RANK AT WESFLEUR ATLANTIS AND RETURN ALONG THE SAME ROUTE. Q74 BELLVILLE - CERES

QI I DELEVIELE

FROM BELLVILLE TAXI RANK CHARL MALAN ROAD, VOORTREKKER ROAD, R300, N1, KLAPMUTS ROAD TO WELLINGTON ROAD, R303 PAST HERMON, TULBAGH, WOLSELY TO CERES AND RETURN ALONG THE SAME ROUTE. DROP OFF ONLY. N73 BELLVILLE - DU NOON

FROM BELLVILLE TAXI RANK INTO CHARL MALAN LEFT INTO VOORTREKKER RIGHT INTO DURBAN ROAD INTO FRANS CONRADIE INTO MCINTYRE, INTO PLATTEKLOOF ROAD INTO POTSDAM INTO DU NOON TAXI RANK AND RETURN ALONG THE SAME ROUTE. R94 BELLVILLE - ROBERTSON

FROM BELLVILLE STATION TRANSPORT INTERCHANGE OFF BELLRAIL ROAD, LEFT INTO BELLRAIL ROAD, RIGHT INTO CHARL MALAN STREET, LEFT INTO VOORTREKKER ROAD, RIGHT INTO DURBAN ROAD (NO PICK UP & DROP OFFS) RIGHT ONTO N1 OFF-RAMP ONTO THE N1 VIA HOOG STREET, LEFT INTO HOOG STREET VIA WORCESTER VIA R60 RIGHT INTO ROBERTSON TAXI RANK AND RETURN ALONG THE SAME ROUTE. H56 BELLVILLE - HERMANUS

FROM TAXI RANK AT BELLVILLE CHARL MALAN STREET RIGHT INTO VOORTREKKER STREET RIGHT INTO R300 LEFT INTO N2 ALONG N2 TO SOMERSET WEST, GRABOUW, BOTRIVER LEFT INTO HAWSTON, ZWELIHLENA HERMANUS TAXI RANK AND RETURN ALONG THE SAME ROUTE. H57 BELLVILLE - WORCESTER

FROM TAXI RANK AT BELLVILLE LEFT INTO CHARL MALAN STREET RIGHT INTO VOORTREKKER STREET LEFT INTO R300 KUILSRIVER NATIONAL ROAD RIGHT N1 PASS PAARL TILL FIRST ROBOT TILL WORCESTER TURN RIGHT INTO BRANDWEG ROAD ALONG RABIE AVENUE LEFT INTO TULBACH STREET TILL TAXI RANK AT THE CORNER OF BARING AND TULBACH STREET AT WORCESTER AND RETURN ALONG THE SAME ROUTE. K91 BELLVILLE - GEORGE

FROM BELLVILLE INTERCHANGE, RIGHT INTO VOORTREKKER ROAD, R300, N2, SOMERSET WEST, GRABOUW, CALEDON, HEIDELBERG, MOSSEL BAY TO GEORGE TAXI RANK AND RETURN ALONG THE SAME ROUTE. M42 BELLVILLE - EAST LONDON

FROM BELLVILLE VIA PAARL, WORCESTER, TOUWSRIVER, LAINGSBURG, LEEU GAMKA, BEAUFORT WEST, ABERDEEN, PEARSTON, SOMERSET EAST, COOKHOUSE, ADELAIDE, FORT BEAUFORT, ALICE, MIDDELDRIFT, KEISKAMMAHOEK, KING WILLIAM'S TOWN, BISHO TO EAST LONDON AND RETURN ALONG THE SAME ROUTE. J23 BELLVILLE - EAST LONDON

FROM BELLVILLE TAXI RANK INTO CHARL MALAN, RIGHT VOORTREKKER ROAD, RIGHT R300, LEFT N2, PROCEED ON N2 PAST SOMERSET WEST, GRABOUW, CALEDON, RIVIERSONDEREND, RIVERSDAL, MOSSEL BAY, GEORGE, KNYSNA, PLETTENBERG BAY, HUMANSDORP, PORT ELIZABETH, GRAHAMSTOWN INTO R72, ALONG R72 TO TAXI RANK IN EAST LONDON AND RETURN ALONG THE SAME ROUTE. G30 BELLVILLE - UMTATA

FROM TAXI RANK AT BELLVILLE, IN CHARL MALAN STREET, RIGHT INTO VOORTREKKER STREET, LEFT INTO R300, RIGHT IN N1, ALONG N1 TO BEAUFORT WEST, RIGHT IN R61, ALONG R61 TO ABERDEEN, LEFT IN R57 TO GRAAFF-REINET, RIGHT IN R62, IN R61 TO TAXI RANK IN UMTATA AND BACK ON THE SAME ROUTE. T7 BELLVILLE - STERKSPRUIT

FROM BELLVILLE STATION TRANSPORT INTERCHANGE OFF BELLRAIL ROAD, LEFT INTO BELLRAIL ROAD, RIGHT INTO CHARL MALAN STREET, LEFT INTO VOORTREKKER ROAD, RIGHT INTO DURBAN ROAD, (NO PICK UP AND DROP OFFS) RIGHT ONTO N1 OFF-RAMP ONTO THE N1, VIA PAARL, WORCESTER, LAINGSBURG, BEAUFORT WEST, THREE SISTERS, RICHMOND, HANOVER, VENTERSTAD, BURGERSDORP, ALIWAL NORTH TO STERKSPRUIT AND RETURN ALONG THE SAME ROUTE. T11 BELLVILLE - MATATIELE

FROM BELLVILLE STATION TRANSPORT INTERCHANGE OFF BELLRAIL ROAD, LEFT INTO BELLRAIL ROAD, RIGHT INTO CHARL MALAN STREET, LEFT INTO VOORTREKKER ROAD, RIGHT INTO DURBAN ROAD, (NO PICK UP AND DROP OFFS) RIGHT ONTO N1 OFF-RAMP ONTO THE N1, VIA PAARL, WORCESTER, LAINGSBURG, BEAUFORT WEST, THREE SISTERS, RICHMOND, HANOVER, MIDDELBURG, STEYNSBURG, MOLTENO, DORDRECHT, ELLIOT, UGIE, MACLEAR, MOUNT FLETCHER TO MATATIELE AND RETURN ALONG THE SAME ROUTE.

T12 BELLVILLE - CALA

FROM BELLVILLE STATION TRANSPORT INTERCHANGE OFF BELLRAIL ROAD, LEFT INTO BELLRAIL ROAD, RIGHT INTO CHARL MALAN STREET, LEFT INTO VOORTREKKER ROAD, RIGHT INTO DURBAN ROAD, (NO PICK UP AND DROP OFFS) RIGHT ONTO N1 OFF-RAMP ONTO THE N1, VIA PAARL, WORCESTER, LAINGSBURG, BEAUFORT WEST, ABERDEEN, GRAAF REINET, CRADOCK, TARKASTAD, QUEENSTOWN, LADY FRERE TO CALA AND RETURN ALONG THE SAME ROUTE. T13 BELLVILLE - WILLOWVALE

FROM BELLVILLE STATION TRANSPORT INTERCHANGE OFF BELLRAIL ROAD, LEFT INTO BELLRAIL ROAD, RIGHT INTO CHARL MALAN STREET, LEFT INTO VOORTREKKER ROAD, RIGHT INTO DURBAN ROAD, (NO PICK UP AND DROP OFFS) RIGHT ONTO N1 OFF-RAMP ONTO THE N1, VIA PAARL, WORCESTER, LAINGSBURG, BEAUFORT WEST, ABERDEEN, GRAAF REINET, CRADOCK, TARKASTAD, QUEENSTOWN, COFIMVABA, TSOMO, NGQAMAKWE, CENTANE TO WILLOWVALE AND RETURN ALONG THE SAME ROUTE. T3 BELLVILLE - MATATIELE

FROM BELLVILLE STATION TRANSPORT INTERCHANGE OFF BELLRAIL ROAD, LEFT INTO BELLRAIL ROAD, RIGHT INTO CHARL MALAN STREET, LEFT INTO VOORTREKKER ROAD, RIGHT INTO DURBAN ROAD, (NO PICK UP AND DROP OFFS) RIGHT ONTO N1 OFF-RAMP ONTO THE N1 VIA PAARL, WORCESTER, LAINGSBURG, BEAUFORT WEST, ABERDEEN, GRAAFF REINET, MIDDELBURG, STEYNSBURG, MOLTENO, DORDRECHT, INDWE, ELLIOT, UGIE, MACLEAR, MOUNT FLETCHER TO MATATIELE AND RETURN ALONG THE SAME ROUTE. T4 BELLVILLE - MATATIELE

FROM BELLVILLE STATION TRANSPORT INTERCHANGE OFF BELLRAIL ROAD, LEFT INTO BELLRAIL ROAD, RIGHT INTO CHARL MALAN STREET, LEFT INTO VOORTREKKER ROAD, RIGHT INTO DURBAN ROAD, (NO PICK UP AND DROP OFFS) RIGHT ONTO N1 OFF-RAMP ONTO THE N1, VIA PAARL, WORCESTER, LAINGSBURG, BEAUFORT WEST, ABERDEEN, GRAAFF REINET, CRADOCK, TARKASTAD, QUEENSTOWN, LADY FRERE, CALA, ELLIOT, UGIE, MACLEAR, MOUNT FLETCHER TO MATATIELE AND RETURN ALONG THE SAME ROUTE. T5 BELLVILLE - UMTATA

FROM BELLVILLE STATION TRANSPORT INTERCHANGE OFF BELLRAIL ROAD, LEFT INTO BELLRAIL ROAD, RIGHT INTO CHARL MALAN STREET, LEFT INTO VOORTREKKER ROAD, RIGHT INTO DURBAN ROAD, (NO PICK UP AND DROP OFFS) RIGHT ONTO N1 OFF-RAMP ONTO THE N1, VIA PAARL, WORCESTER, LAINGSBURG, BEAUFORT WEST, ABERDEEN, GRAAFF REINET, MIDDELBURG, STEYNSBURG, CRADOCK, SADA, QUEENSTOWN, LADY FRERE, COFIMVABA, TSOMO, ENGCOBO, DORDRECHT, INDWE, UGIE, MACLEAR, TSOLO, QUMBU, MOUNT FRERE, MOUNT FLETCHER, MATATIELE, KOKSTAD, PEARSTON, ADELAIDE, FORT BEAUFORT, ALICE, PEDDIE, KING WILLIAMSTOWN, EAST LONDON, BUTTERWORTH, CENTANE, IDUTYWA, WILLOWVALE TO UMTATA AND RETURN ALONG THE SAME ROUTE. T6 BELLVILLE - KING WILLIAMS TOWN

FROM BELLVILLE STATION TRANSPORT INTERCHANGE OFF BELLRAIL ROAD, LEFT INTO BELLRAIL ROAD, RIGHT INTO CHARL MALAN STREET, LEFT INTO VOORTREKKER ROAD, RIGHT INTO DURBAN ROAD, (NO PICK UP AND DROP OFFS) RIGHT ONTO N1 OFF-RAMP ONTO THE N1, VIA PAARL, WORCESTER, LAINGSBURG, BEAUFORT WEST, ABERDEEN, GRAAFF REINET, CRADOCK, TARKASTAD, QUEENSTOWN, CATHACART, STUTTERHEIM TO KING WILLIAMS TOWN AND RETURN ALONG THE SAME ROUTE. K90 BELLVILLE - KING WILLIAM'S TOWN FROM BELLVILLE - INTERCHANGE INTO CHARL MALAN (RT) VOORTREKKER ROAD (LT) R300 - (RT) N1 PROCEED OVER N1 PAST PAARL, WORCESTER, DE DOORNS, TOUWSRIVER, LAINGSBURG, BEAUFORT WEST, (RT) INTO R61 PAST ABERDEEN, GRAAFF REINET, PROCEED PAST BEDFORD, ADELAIDE, FORT BEAUFORT, PROCEED OVER R63 TURN - (LT) HIGH STREET TO ALICE TAXI RANK. (LT) R63 TO KEISKAMMAHOEK TAXI RANK OPPOSITE POST OFFICE, PROCEED WITH R352 TO TANDALA - (LT) N2. PROCEED ALONG N2 (RT) TO WELLINGTON STREET TO KING WILLIAM'S TOWN TAXI RANK AND RETURN ALONG THE SAME ROUTE. **T8 BELLVILLE - LADY FRERE**

FROM BELLVILLE STATION TRANSPORT INTERCHANGE OFF BELLRAIL ROAD, LEFT INTO BELLRAIL ROAD, RIGHT INTO CHARL MALAN STREET, LEFT INTO VOORTREKKER ROAD, RIGHT INTO DURBAN ROAD, (NO PICK UP AND DROP OFFS) RIGHT ONTO N1 OFF-RAMP ONTO THE N1, VIA PAARL, WORCESTER, LAINGSBURG, BEAUFORT WEST, ABERDEEN, GRAAFF REINET, CRADOCK, TARKASTAD, QUEENSTOWN TO LADY FRERE AND RETURN ALONG THE SAME ROUTE.

T10 BELLVILLE - IDUTYWA

FROM BELLVILLE STATION TRANSPORT INTERCHANGE OFF BELLRAIL ROAD, LEFT INTO BELLRAIL ROAD, RIGHT INTO CHARL MALAN STREET, LEFT INTO VOORTREKKER ROAD, RIGHT INTO DURBAN ROAD, (NO PICK UP AND DROP OFFS) RIGHT ONTO N1 OFF-RAMP ONTO THE N1, VIA PAARL, WORCESTER, LAINGSBURG, BEAUFORT WEST, ABERDEEN, GRAAFF REINET, CRADOCK, TARKASTAD, QUEENSTOWN, COFIMVABA, TSOMO, NGQAMAKWE, BUTTERWORTH TO IDUTYWA AND RETURN ALONG THE SAME ROUTE. V89 BELLVILLE - VREDENDAL

FROM BELLVILLE STATION TRANSPORT INTERCHANGE OFF BELLRAIL ROAD, LEFT INTO

BELLRAIL ROAD, RIGHT INTO CHARL MALAN STREET, LEFT INTO VOORTREKKER ROAD, RIGHT INTO DURBAN ROAD, (NO PICK UP & DROP OFFS) LEFT ONTO N1 OFF- RAMP ONTO THE N1, PROCEED ALONG THE N1 RIGHT ONTO N7 OFF-RAMP ONTO N7 PROCEED STRAIGHT ALONG THE N7 TOWARDS MALMESBURY, MOORREESBURG, PIKETBERG, CITRUSDAL, CLANWILLIAMS TOWN, KLAWER TO VREDENDAL AND RETURN ALONG THE SAME ROUTE

U61 BELLVILLE - BONNIEVALE

FROM BELLVILLE STATION TRANSPORT, LEFT INTO BELLRAIL ROAD, RIGHT CHARL MALAN, LEFT INTO VOORTREKKER ROAD, RIGHT INTO DURBAN ROAD, RIGHT ONTO N1 OFF - RAMP ONTO N1 PROCEED STRAIGHT ALONG THE N1 TO PAARL, WORCESTER, ROBERTSON PAST ASHTON TURN RIGHT TO BONNIEVALE AND RETURN ALONG THE SAME ROUTE.

U64 BELLVILLE - DURBAN

FROM BELLVILLE STATION TRANSPORT, LEFT INTO BELLRAIL ROAD, RIGHT CHARL MALAN, LEFT INTO VOORTREKKER ROAD, RIGHT INTO DURBAN ROAD, RIGHT ONTO N1 OFF - RAMP ONTO N1 PROCEED STRAIGHT ALONG THE N1 TO PAARL, WORCESTER, LAINGSBURG, BEAUFORT WEST, RICHMOND, HANOVER, MIDDELBURG, STEYNSBURG MOLTENO, DODRECHT, INDWE, ELLIOT, UGIE, MACLEAR, MOUNT FLETCHER, MATATIELE, KOKSTAD TO DURBAN AND RETURN ALONG THE SAME ROUTE. T16 BELLVILLE - PORT ELIZABETH

FROM BELLVILLE STATION TRANSPORT INTERCHANGE OFF BELLRAIL ROAD, LEFT INTO BELLRAIL ROAD, RIGHT INTO CHARL MALAN STREET, LEFT INTO VOORTREKKER ROAD, RIGHT INTO DURBAN ROAD, (NO PICK UP AND DROP OFFS) RIGHT ONTO N1 OFF-RAMP ONTO THE N1, VIA PAARL, WORCESTER, ASHTON, SWELLENDAM, HEIDELBERG, GEORGE, KNYSNA, PLETTENBERG BAY TO PORT ELIZABETH AND RETURN ALONG THE SAME ROUTE. N88 BELLVILLE - ROBERTSON VIA ASHTON

FROM BELLVILLE INTERCHANGE, VOORTREKKER, RIGHT DURBAN ROAD VIA N1, PAARL, WORCESTER, ROBERTSON, MONTAGUE TO ASHTON TAXI RANK AND RETURN ALONG THE SAME ROUTE. T14 BELLVILEE - UMTATA

FROM BELLVILLE STATION TRANSPORT INTERCHANG OFF BELLRAIL ROAD, LEFT INTO BELLRAIL ROAD, RIGHT INTO CHARL MALAN STREET, LEFT INTO VOORTREKKER ROAD, RIGHT INTO DURBAN ROAD, (NO PICK UP AND DROP OFFS) RIGHT ONTO N1 OFF-RAMP ONTO THE N1, VIA PAARL, WORCESTER, LAINGSBURG, BEAUFORT WEST, ABERDEEN,

GRAAFF REINET, CRADOCK, TARKASTAD, QUEENSTOWN, COFIMVABA, TSOMO, NGQAMAKWE, CENTANE, WILLOWVALE, IDUTYWA, ELLIOTDALE, MQANDULI TO UMTATA AND RETURN ALONG THE SAME ROUTE. U58 BELLVILLE - VILLIERSDORP

FROM BELLVILLE STATION TRANSPORT, RIGHT INTO BELLRAIL ROAD, LEFT INTO ROBERT SOBUKWE ROAD, RIGHT INTO VOORTREKKER ROAD WHICH BECOMES STRAND ROAD, WHICH BECOMES VAN RIEBEECK ROAD (R102) LEFT ONTO THE N2 PROCEED STRAIGHT ALONG THE N2 TO GRABOUW TO VILLIERSDORP AND RETURN ALONG THE SAME ROUTE.

OP.8346158. (2) MADIKANE MTUTUZELI M ID NO 7809145777089. (3) DISTRICT: KUILSRIVIER. POSTAL ADDRESS: X 286 SITE B, GAZI STREET, KHAYELITSHA, 7784. (4) ADDITIONAL AUTHORITY, PERMIT NO. 1843906/1 FROM MADIKANE MTUTUZELI M (15 X PASSENGERS, DISTRICT: KUILSRIVIER). (5) 1 X 15 PASSENGERS. (6) THE CONVEYANCE OF TAXI PASSENGERS. (7) AUTHORITY:

Permit No. 1843906/1 O41 MFULENI - ELSIES RIVER

Q8 MFULENI - PAROW RAILWAY STATION

ADDITIONAL AUTHORITY

MINIBUS TAXI SERVICE

O40 MFULENI - TYGERBERG RAILWAY STATION PAROW

FROM TAXI RANK AT MAIN ROAD IN MFULENI, LEFT INTO EERSTERIVER WAY, LEFT INTO ROTTERDAM ROAD, LEFT INTO HINDLE ROAD RIGHT INTO SILVERSANDS, LEFT INTO NELSON MANDELA DRIVE (NO PICK UP ALONG SILVERSANDS AND NELSON MANDELA DRIVE) RIGHT INTO R300, LEFT INTO STELLENBOCSH ARTERIAL INTO 35TH STREET WHICH BECOMES VAN RIEBEECK ROAD, LEFT INTO EPPING AVENUE, OVER 21ST, INTO CONSANI ROAD TO TAXI RANK AT ELSIES RIVER TERMINUS, RIGHT INTO HALT ROAD, RIGHT INTO VOORTREKKER ROAD, RIGHT INTO JAN VAN RIEBEECK ROAD, LEFT INTO ALEXANDER ROAD, RIGHT INTO STEENBRAS STREET, LEFT INTO CLOETE STREET TO PAROW STREET, RIGHT INTO JEAN SIMONS STREET TOWARDS SANLAM CENTRE LINK UP WITH RAILWAY STREET TO DROP - OFF ONLY AT SANLAM CENTRE.

W79 MFULENI - MUTUAL STATION

FROM MFULENI PUBLIC TRANSPORT INTERCHANGE, SITUATED C/O O.NKQUBELA, MTAMVUNA AND UZUMBE STREET, RIGHT INTO O. NKUBELA STREET, PROCEED STRAIGHT ALONG O NKQUBELA STREET, RIGHT INTO SAXDOWNS ROAD, LEFT INTO HINDLE ROAD, LEFT ONTO KUILS RIVER FREEWAY (R300), LEFT ONTO N2 OFF- RAMP STRAIGHT ONTO THE N2 PROCEED STRAIGHT ALONG THE N2, LEFT ONTO SETTLERS DRIVER OFF- RAMP, RIGHT INTO RAAPENBERG ROAD, LEFT ALEXANDRA STREET, RIGHT INTO BARKLEY ROAD, TURN LEFT THEN RIGHT INTO SUNRISE CIRCLE, LEFT INTO AVONDUUR ROAD, LEFT INTO FOREST DRIVE, LEFT INTO JAN SMUTS DRIVE, RIGHT INTO MUTUAL WAY RIGHT TO MUTUAL STATION AND RETURN ALONG THE SAME WAY. W80 MFULENI - GOODWOOD VIA ELSIES RIVER

FROM MFULENI PUBLIC TRANSPORT INTERCHANGE, SITUATED C/O O.NKQUBELA, MTAMVUNA AND UZUMBE STREET, RIGHT INTO O. NKUBELA STREET, PROCEED STRAIGHT ALONG O NKQUBELA STREET, RIGHT INTO SAXDOWNS ROAD, LEFT INTO HINDLE ROAD, LEFT ONTO KUILS RIVER FREEWAY (R300), LEFT ONTO N2 OFF- RAMP STRAIGHT ONTO THE N2 PROCEED STRAIGHT ALONG THE N2, LEFT ONTO N2 OFF- RAMP, RIGHT INTO BORCHERDS QUARRY ROAD, RIGHT INTO ROBERT SOBUKWE ROAD, LEFT INTO 35TH STREET, WHICH BECOMES VAN RIEBEECK ROAD, LEFT INTO 21ST AVENUE, RIGHT INTO CONSANI ROAD TO ELSIES RIVER PUBLIC TRANSPORT INTERCHANGE, RIGHT INTO HALT ROAD, LEFT INTO VOORTREKKER ROAD, LEFT TO ANDERSON ROAD TO GOODWOOD STATION, RIGHT INTO FITZROY ROAD, LEFT INTO VOORTREKKER ROAD, LEFT INTO JAKES GERWEL DRIVE, LEFT ONTO THE N2 OFF- RAMP ONTO THE N2, PROCEED STRAIGHT ALONG THE N2, LEFT INTO N2 OFF-RAMP INTO KUILS RIVER FREEWAY (R300), LEFT ONTO HINDLE ROAD OFF- RAMP RIGHT INTO HINDLE ROAD, RIGHT INTO SAXDOWN ROAD LEFT INTO O. NKQUBELA STREET, RIGHT INTO UZUMBE STREET, LEFT INTO MFULENI PUBLIC TRANSPORT INTERCHANGE. W81 MFULENI - MONTE VISTA VIA EDGEMEAD

FROM MFULENI PUBLIC TRANSPORT INTERCHANGE, SITUATED C/O O.NKQUBELA, MTAMVUNA AND UZUMBE STREET, RIGHT INTO O. NKUBELA STREET, PROCEED STRAIGHT ALONG O NKQUBELA STREET, RIGHT INTO SAXDOWNS ROAD, LEFT INTO HINDLE ROAD, LEFT ONTO KUILS RIVER FREEWAY (R300), LEFT ONTO N2 OFF- RAMP STRAIGHT ONTO THE N2 PROCEED STRAIGHT ALONG THE N2, LEFT ONTO N2 OFF- RAMP, RIGHT INTO BORCHERDS QUARRY ROAD, RIGHT INTO ROBERT SOBUKWE ROAD, LEFT INTO 35TH STREET, WHICH BECOMES JAN VAN RIEBEECK ROAD, LEFT INTO 21ST AVENUE, RIGHT INTO CONSANI ROAD TO ELSIES RIVER PUBLIC TRANSPORT INTERCHANGE, RIGHT INTO HALT ROAD, LEFT INTO VOORTREKKER ROAD, RIGHT INTO VASCO BOULEVARD WHICH BECOMES MONTE VISTA BOULEVARD, LEFT INTO CAMOENS AVENUE WHICH BECOMES D'ALMEIDA AVENUE, RIGHT INTO LETCHWORT DRIVE, LEFT INTO KASTEEL STREET, TURN RIGHT INTO CIRCLE DE GRENDEL AVENUE, LEFT INTO VRYBURGER AVENUE, RIGHT INTO WYLAND ROAD, RIGHT INTO SPILBERGEN STREET, LEFT INTO COORNHOOP STREET, LEFT INTO D'ALMEIDA AVENUE, LEFT INTO MONTAGUE WAY, RIGHT INTO MONTE VISTA BOULEVARD, WHICH BECOMES VASCO BOULEVARD, RIGHT INTO VOORTREKKER ROAD, LEFT INTO JAKES GERWEL, LEFT ONTO THE N2 OFF- RAMP ONTO THE N2, PROCEED STRAIGHT ALONG THE N2, LEFT INTO N2 OFF- RAMP INTO KUILS RIVER FREEWAY (R300), LEFT ONTO HINDLE ROAD OFF- RAMP, RIGHT INTO HINDLE ROAD, RIGHT INTO SAXDOWN ROAD, LEFT INTO O, NKQUBELA STREET, RIGHT INTO UZUMBE STREET, LEFT INTO MFULENI PUBLIC TRANSPORT INTERCHANGE. W82 MFULENI - EPPING

FROM MFULENI PUBLIC TRANSPORT INTERCHANGE, SITUATED C/O O.NKQUBELA, MTAMVUNA AND UZUMBE STREET, RIGHT INTO O. NKUBELA STREET, PROCEED STRAIGHT ALONG O NKQUBELA STREET, RIGHT INTO SAXDOWNS ROAD, LEFT INTO HINDLE ROAD, LEFT ONTO KUILS RIVER FREEWAY (R300), LEFT ONTO N2 OFF- RAMP STRAIGHT ONTO THE N2 PROCEED STRAIGHT ALONG THE N2, LEFT ONTO N2 OFF- RAMP, RIGHT INTO BORCHERDS QUARRY ROAD, RIGHT INTO ROBERT SOBUKWE ROAD, LEFT INTO 35TH STREET, LEFT INTO OWEN STREET, STRAIGHT OVER VALHALLA DRIVE, LEFT INTO BOFORS CIRCLE TO BONTEHEUWEL STATION AND RETURN ALONG THE SAME ROUTE LONG DISTANCE

E57 MFULENI - PORT ELIZABETH

FROM TAXI RANK IN MFULENI, INTO MAIN ROAD, RIGHT INTO EERSTE RIVER WAY, LEFT ONTO N2, ALONG N2 TO PORT ELIZABETH, LEFT INTO IBHAYI, OVER UITENHAGE ROAD, INTO NTSHEKISA ROAD, LEFT INTO NORBONGO ROAD TO TAXI RANK AT NJOLI SQUARE PORT ELIZABETH AND RETURN ALONG THE SAME ROUTE. E56 MFULENI - MACLEAR

FROM TAXI RANK IN MFULENI, INTO MAIN ROAD, LEFT INTO EERSTE RIVER WAY, LEFT INTO ROTTERDAM ROAD, LEFT INTO HINDLE ROAD, RIGHT ONTO R300, ONTO N1, ALONG N1 TO HANOVER, RIGHT INTO R56, ALONG R56 TO TAXI RANK IN MACLEAR AND RETURN ALONG THE SAME ROUTE. E55 MFULENI - UMTATA

FROM TAXI RANK IN MFULENI, INTO MAIN ROAD, LEFT INTO EERSTE RIVER WAY, LEFT INTO ROTTERDAM ROAD, LEFT INTO HINDLE ROAD, RIGHT ONTO R300, ONTO N1, ALONG N1 TO BEAUFORT WEST, RIGHT INTO R61, ALONG R61 TO UMTATA WHICH BECOMES MAIN ROAD UMTATA, TO TAXI RANK IN MAIN ROAD UMTATA AND RETURN ALONG THE SAME ROUTE.

M56 MFULENI - TSOLO

FROM MFULENI VIA PAARL, WORCESTER, TOUWSRIVER, LAINGSBURG, LEEU-GAMKA, BEAUFORT-WEST, THREE SISTERS, RICHMOND, MIDDLEBURG, STEYNSBURG, MOLTENO, DORDRECHT, INDWE, ELLIOT, MACLEAR TO REPUBLIC OF SOUTH AFRICAS/TRANSKEI BORDER AT TSOLO AND RETURN: SUBJECT TO THE CONDITION THAT NO PERSONS MAY BE PICKED UP ON THE FORWARD JOURNEY AFTER LEAVING MFULENI AND ON THE RETURN JOURNEY NO PERSONS MAY BE SET DOWN BEFORE REACHING MFULENI. P95 MFULENI - GATYANA

FROM MFULENI TAXI RANK IN EERSTE RIVER THEN LEFT INTO HINDLE ROAD RIGHT ONTO R300 ONTO N1 ALONG GRAAFF REINET, CRADOCK, TARKASTAD, QUEENSTOWN PASS THROUGH TURN LEFT OVER THE BRIDGE INTO COFIMVABA RIGHT INTO TSOMO ALONG NGQAMAKHWE, NDABKAZI, GCUMA, IDUTYWA UNTIL GATYANA AND RETURN TO THE SAME PLACE.

Q78 MFULENI - IDUTYWA

FROM MFULENI TAXI RANK IN MAIN ROAD LEFT INTO EERSTERIVER WAY LEFT INTO

ROTTERDAM ROAD LEFT INTO MIDDLE ROAD RIGHT ONTO R300 ONTO N1 ALONG INTO BEAUFORT WEST RIGHT ONTO R61, COFIMVABA TURN RIGHT TO TSOMO, MGQAMAKWE, BUTTERWORTH, IDUTYWA AND RETURN ALONG THE SAME ROUTE. T83 MFULENI - EAST LONDON

FROM MFULENI PUBLIC TRANSPORT INTERCHANGE, SITUATED C/O MFULENI MAIN ROAD AND NQUBELANI ROAD, RIGHT INTO MFULENI MAIN ROAD, LEFT INTO EERSTE RIVER WAY, LEFT INTO FAURE - KLIPFONTEIN ROAD, LEFT INTO HINDLE ROAD, RIGHT ONTO THE R300, ONTO THE N1 PROCEED ALONG THE N1 TO BEAUFORT WEST, RIGHT INTO R61 TOWARDS GRAAFF - REINET, TURN RIGHT INTO PORT ELIZABETH, THROUGH JANSENVILLE, SOMERSET EAST, ADELAIDE, ALICE, FORT BEAUFORT, MADALA, KING WILLIAMS TOWN, BISHO, MDANTSHANE, EAST LONDON AND RETURN ALONG THE SAME ROUTE.

T84 MFULENI - WILLOWVALE

FROM MFULENI PUBLIC TRANSPORT INTERCHANGE, SITUATED C/O MFULENI MAIN ROAD AND NQUBELANI ROAD, RIGHT INTO MFULENI MAIN ROAD, LEFT INTO EERSTE RIVER WAY, LEFT INTO FAURE - KLIPFONTEIN ROAD,LEFT INTO HINDLE ROAD, RIGHT ONTO THE R300, ONTO THE N1 PROCEED ALONG THE N1 TO BEAUFORT WEST, RIGHT INTO R61 COFIMVABA, TURN RIGHT INTO TSOMO, NGQAMAKWE, BUTTERWORTH, IDUTYWA, TURN RIGHT R410 GATYANE, SHUNSHINE RAND WILLOWVALE AND RETURN.

THIS OPERATING LICENCE HAS ALREADY BEEN USED FOR SCRAPPING/RECAPITALISATION AND A SECOND APPLICATION FOR SCRAPPING MAY NOT BE MADE WITH THIS OPERATING LICENCE.

OP.8346159. (2) MHAMBI MZIYANDA AMOS MA ID NO 6506225687086. (3) DISTRICT: WYNBERG. POSTAL ADDRESS: 11 CHERRY CLOSE, THEMBANI, KHAYELITSHA, 7784. (4) NEW APPLICATION. (5) 1 X 14 PASSENGERS. (6) THE CONVEYANCE OF OTHER. (7) AUTHORITY: SCHOLARS SERVICES

THE CONVEYANCE OF LEARNERS FROM THEIR PLACE OF RESIDENCES IN SITE B, MAKHAYA, KHAYELITSHA SECTIONS TO THEIR RESPECTIVE SCHOOLS NAMELY WALMER ESTATE PRIMARY, HOLY CROSS RC PRIMARY AND GOOD HOPE SEMINARY JUNIOR SCHOOL AND RETURN. TIMETABLE

MORNING: 05H30 - 07H30

AFTERNOON: 14H30 - 16H30

OP.8346168. (2) TEMMERS KAREL K ID NO 6411115170089. (3) DISTRICT: WYNBERG. POSTAL ADDRESS: 35 ST BLAISE CRESCENT, MONTAGU VILLAGE, LAVENDER HILL, 7945. (4) NEW APPLICATION. (5) 1 X 14 PASSENGERS. (6) THE CONVEYANCE OF OTHER. (7) AUTHORITY: CHARTER SERVICES

FROM PICK UP POINTS WITHIN A RADIUS OF 50 KILOMETRES FROM PLACE OF BUSINESS SITUATED AT 35 ST. BLAISE CRESCENT, MONTAGU VILLAGE, LAVENDER HILL TO POINTS WITHIN THE REPUBLIC OF SOUTH AFRICA AND RETURN.

OP.8346169. (2) BORENS ALEC COLLIN AC ID NO 6310185811087. (3) DISTRICT: MONTAGU. POSTAL ADDRESS: BOESAKSTRAAT NO.7, MONTAGU, 6720. (4) NEW APPLICATION. (5) 1 X 22 PASSENGERS. (6) THE CONVEYANCE OF OTHER. (7) AUTHORITY: CHARTER SERVICE

FROM PICK UP POINTS WITHIN A RADIUS OF 30 KILOMETRES FROM PLACE OF BUSINESS SITUATED IN MONTAGUE TO POINTS WITHIN THE WESTERN CAPE AND RETURN. LEARNERS

THE TRANSPORTATION OF LEARNERS IN RESPECT OF CONTRACT B/WCED 2015/41 -ROUTE 041: FROM DRIEBERGE, TWEERIVIERE, GROENLAND, GROOTLAND, PATATSFONTEIN, PIETERSFONTEIN AND GOEDEMOED TO KEISIE PRIMARY SCHOOL. STAFF SERVICE

CONVEYANCE OF STAFF IN THE EMPLOYMENT OF LANGEBERG & ASHTON FOODS (PTY) LTD SITUATED IN ASHTON FROM THEIR PLACES OF RESIDENCE IN ROBERTSON TO THEIR PLACE OF EMPLOYMENT AND RETURN.

TIMETABLE DURING THE SUMMER TIME ARE: MORNING SHIFT 06H00 TILL 14H00 AFTERNOON SHIFT 14H00 TILL 22H00 EVENING SHIFT 22H00 TILL 06H00 TIMETABLE DURING THE WINTER TIME ARE: DAY SHIFT 06H00 TILL 16H00 NIGHT SHIFT 17H00 TILL 03H00 OP.8346173. (2) BULEE TRANSPORT ID NO 201543030807. (3) DISTRICT: TULBAGH. POSTAL ADDRESS: 13 MADANI STREET, PINE VALLEY, WOLSELEY, 6830. (4) NEW APPLICATION. (5) 1 X 7 PASSENGERS. (6) THE CONVEYANCE OF OTHER. (7) AUTHORITY: SCHOLAR SERVICE THE CONVEYANCE OF LEARNERS FROM THEIR RESIDENCES SITUATED IN WOLSELEY TO THEIR RESPECTIVE SCHOOL NAMELY W.F LOOTS PRIMARY AND RETURN. TIMETABLE MORNING 06H00 - 08H30 AFTERNOON 13H00 - 14H00 STAFF SERVICE THE CONVEYANCE OF STAFF FROM THEIR RESIDENCES SITUATED IN WOLSELEY TO THEIR PLACES OF WORK BEING KFC CERES AND RHODES FOOD GROUP AND RETURN. TIMETABLE SHIFTS: MORNING SHIFT 06H00 - 14H00 AFTERNOON SHIFT 14H00 - 22H00 EVENING SHIFT 22H00 - 06H00 OP.8346178. (2) KEPELELE PHUMLANI P ID NO 8502165715084. (3) DISTRICT: WYNBERG. POSTAL ADDRESS: ZONE 25 BLOCK 23, NO.15, LANGA, 7455. (4) NEW APPLICATION. (5) 1 X 7 PASSENGERS. (6) THE CONVEYANCE OF OTHER. (7) AUTHORITY: SCHOLAR THE CONVEYANCE OF LEARNERS FROM THEIR RESIDENCES SITUATED IN NYANGA, LOWER CROSSROADS, GUGULETHU, PHILLIPI TO THEIR RESPECTIVE SCHOOL NAMELY LWAZI PRIMARY AND RETURN. TIME TABLE MORNING 06H00 - 08H00 AFTERNOON 12H00 - 16H00 OP.8346179. (2) KEPELELE PHUMLANI P ID NO 8502165715084. (3) DISTRICT: WYNBERG. POSTAL ADDRESS: ZONE 25 BLOCK 23, NO.15, LANGA, 7455. (4) NEW APPLICATION. (5) 1 X 7 PASSENGERS. (6) THE CONVEYANCE OF OTHER. (7) AUTHORITY: SCHOLAR THE CONVEYANCE OF LEARNERS FROM THEIR RESIDENCES SITUATED IN NYANGA, LOWER CROSSROADS, GUGULETHU, PHILLIPI TO THEIR RESPECTIVE SCHOOL NAMELY LWAZI PRIMARY AND RETURN. TIME TABLE MORNING 05H30 - 08H00 AFTERNOON 12H00 - 16H00 OP.8346180. (2) KEPELELE PHUMLANI P ID NO 8502165715084. (3) DISTRICT: WYNBERG. POSTAL ADDRESS: ZONE 25 BLOCK 23, NO.15, LANGA, 7455. (4) NEW APPLICATION. (5) 1 X 7 PASSENGERS. (6) THE CONVEYANCE OF OTHER. (7) AUTHORITY: SCHOLAR THE CONVEYANCE OF LEARNERS FROM THEIR RESIDENCES SITUATED IN NYANGA, LOWER CROSSROADS, GUGULETHU, PHILLIPI TO THEIR RESPECTIVE SCHOOL NAMELY LWAZI PRIMARY AND RETURN. TIME TABLE

MORNING 06H00 - 08H00 AFTERNOON 12H00 - 16H00

OP.8346202. (2) THOMAS STEVEN JAMES HARCOURT SJH ID NO 5808285094083. (3) DISTRICT: GOODWOOD. POSTAL ADDRESS: UNIT 8 SANTOS PARK, 414 VOORTREKKER ROAD, MAITLAND, 7405. (4) NEW APPLICATION. (5) 1 X 13 PASSENGERS. (6) THE CONVEYANCE OF OTHER. (7) AUTHORITY: TOURIST SERVICES

FROM PICK UP POINTS WITHIN A RADIUS OF 35 KILOMETRES FROM PLACE OF BUSINESS SITUATED AT 414 VOORTREKKER ROAD, MAITLAND TO POINTS WITHIN THE REPUBLIC OF SOUTH AFRICA AND RETURN.

OP.8346204. (2) MQHAKAZA MABOYISANA M M ID NO 7112245720087. (3) DISTRICT: HERMANUS. POSTAL ADDRESS: BOX 783 THEMBELIHLE, STANFORD, HERMANUS, 7210. (4) ADDITIONAL AUTHORITY, PERMIT NO. 1809243/5 FROM MQHAKAZA MABOYISANA M M (15 X PASSENGERS, DISTRICT: HERMANUS). (5) 1 X 15 PASSENGERS. (6) THE CONVEYANCE OF OTHER. (7) AUTHORITY:

Permit No. 1809243/5

775 MASAKHANE TOWNSHIP GANSBAAI - GANSBAAI

Q47 GANSBAAI - BELLVILLE

M97 GANSBAAI - HERMANUS

Q48 GANSBAAI - MQUANDULI

W88 GANSBAAI - ELLIOTDALE

CHARTER SERVICE

ADDITIONAL AUTHORITY

MINIBUS TAXI SERVICE

C11 STANFORD - HERMANUS

FROM TAXI RANK AT QUEEN VICTORIA STREET STANFORD LEFT INTO KERK STREET LEFT INTO SKOOL STREET RIGHT INTO KANNEMEYER STREET RIGHT INTO DREYER STREET LEFT INTO MATILDA MAY STREET LEFT ONTO R43 CROSS 7TH STREET VOELKLIP CROSS MAIN ROA DHERMANUS RIGHT INTO LORD ROBERTS STREET LEFT INTO MITCHELL STREET TO TAXI RANK AT HERMANUS AND RETURN ALONG THE SAME ROUTE.

OP.8346209. (2) CAMINO TOURS ID NO 200822833023. (3) DISTRICT: STELLENBOSCH. POSTAL ADDRESS: 4 DEWERSIG, MOLTENO STREET, STELLENBOSCH, 7600. (4) NEW APPLICATION. (5) 1 X 4 PASSENGERS. (6) THE CONVEYANCE OF OTHER. (7) AUTHORITY: TOURIST SERVICES

FROM PICK UP POINTS WITHIN A RADIUS OF 60 KILOMETRES FROM PLACE OF BUSINESS SITUATED AT STELLENBOSCH TO POINTS WITHIN THE WESTERN CAPE PROVINCE AND RETURN.

OP.8346210. (2) CRYSTAL PRODUCTIONS ID NO 200820073323. (3) DISTRICT: CAPE TOWN. POSTAL ADDRESS: P.O. BOX 50596, WATERFRONT, 8002. (4) NEW APPLICATION. (5) 1 X 9 PASSENGERS. (6) THE CONVEYANCE OF OTHER. (7) AUTHORITY: CHARTER SERVICES

FROM PICK UP POINTS WITHIN A RADIUS OF 35 KILOMETRES FROM PLACE OF BUSINESS SITUATED AT 26 WAYFARER AVENUE, MILNERTON TO POINTS WITHIN THE WESTERN CAPE PROVINCE AND RETURN.

OP.8346221. (2) MONEYLINE 1275 ID NO 199801455823. (3) DISTRICT: CAPE TOWN. POSTAL ADDRESS: P O BOX 7751, ROGGEBAAI, CAPE TOWN, 8012. (4) NEW APPLICATION. (5) 1 X 10 PASSENGERS. (6) THE CONVEYANCE OF OTHER. (7) AUTHORITY: STAFF SERVICES

GRANTED MARITIME CREW LOGISTICALLY MANAGED BY PORTCO SA (PTY) LTD, BARWILL SA (PTY) LTD AND GAC SHIPPING (PTY) LTD FROM AND TO CAPE TOWN DOCKS, CAPE TOWN INTERNATIONAL AIRPORT, HOTELS AND HOSTELS SITUATED WITHIN CAPE TOWN, SALDANHA BAY PORT, SIMON'S TOWN DOCKS TO OFFICES OF HOME AFFAIRS, CUSTOMS AND EXCISE, DOCTORS, DENTISTS, HOSPITALS AND HOTELS AS AND WHEN REQUIRED AND RETURN.

OP.8346222. (2) MONEYLINE 1275 ID NO 199801455823. (3) DISTRICT: CAPE TOWN. POSTAL ADDRESS: P O BOX 7751, ROGGEBAAI, CAPE TOWN, 8012. (4) NEW APPLICATION. (5) 1 X 14 PASSENGERS. (6) THE CONVEYANCE OF OTHER. (7) AUTHORITY: STAFF SERVICES

GRANTED MARITIME CREW LOGISTICALLY MANAGED BY PORTCO SA (PTY) LTD, BARWILL SA (PTY) LTD AND GAC SHIPPING (PTY) LTD FROM AND TO CAPE TOWN DOCKS, CAPE TOWN INTERNATIONAL AIRPORT, HOTELS AND HOSTELS SITUATED WITHIN CAPE TOWN, SALDANHA BAY PORT, SIMON'S TOWN DOCKS TO OFFICES OF HOME AFFAIRS, CUSTOMS AND EXCISE, DOCTORS, DENTISTS, HOSPITALS AND HOTELS AS AND WHEN REQUIRED AND RETURN.

OP.8346232. (2) VICTORIA SIHAWU V ID NO 4809150755080. (3) DISTRICT: CAPE TOWN. POSTAL ADDRESS: 93 KIPLING AVENUE, MANDALAY, MANDALAY, 7785. (4) ADDITIONAL AUTHORITY, PERMIT NO. 1804867/0 FROM VICTORIA SIHAWU V (14 X PASSENGERS, DISTRICT: CAPE TOWN). (5) 1 X 14 PASSENGERS. (6) THE CONVEYANCE OF OTHER. (7) AUTHORITY:

Permit No. 1804867/0 CHARTER SERVICE

ADDITIONAL AUTHORITY

SCHOLARS SERVICES

THE CONVEYANCE OF LEARNERS FROM THEIR RESIDENCES SITUATED IN MANDALAY, MOUNT CLAIR, KWEZI PARK, BHONGWENI, THEMBANI, SITE C, DRIFTSANDS, LOWER CROSS ROADS, PHILLIPI, NYANGA, K.T.C AND GUGULETHU TO THEIR RESPECTIVE SCHOOLS NAMELY ST. PAUL'S PRIMARY, ST. MARY'S PRIMARY, GOOD HOPE SEMINARY JUNIOR, LEARN OF LIVE:SCHOOL OF SKILLS, PRESTWICH STREET PRIMARY, ELLERTON PRIMARY, SEA POINT PRIMARY AND TAFELBERG CRECHE AND RETURN. TIMETABLE

MORNING: 05H00 - 09H00 AFTERNOON: 12H00 - 17H00 STAFF SERVICES

THE CONVEYANCE OF STAFF OR EMPLOYEES FROM THEIR RESIDENCES SITUATED IN BHONGWENI, GUGULETHU, LANGA, DELFT, BONTEHEUWEL, ALL AREAS IN KHAYELITSHA, CAPE TOWN TO THEIR PLACE OF WORK MCDONALDS AND RETURN. TIMETABLE

NIGHT: 21H00 - 03H00

OP.8346245. (2) LUVALO ALBERT NKOSIKHONA AN ID NO 7911275725084. (3) DISTRICT: HEIDELBERG (CAPE). POSTAL ADDRESS: 31678 USASAZO STREET, DUNOON, MILNERTON, 7441. (4) NEW APPLICATION. (5) 1 X 16 PASSENGERS. (6) THE CONVEYANCE OF OTHER. (7) AUTHORITY: STAFF SERVICE

THE CONVEYANCE OF STAFF FROM THEIR PLACES OF RESIDENCES SITUATED AT ATLATIS AND WITSAND TO THEIR PLACES OF EMPLOYMENT NAMLEY REDLOCK SECURITY SERVICE SITUATED IN TABLEVIEW AND RETURN. TIME TABLE

MORNING: 05H15 - 08H30 AFTERNOON: 17H15 - 20H00

OP.8346254. (2) ROOS PIETER KUHN PK ID NO 7302015091088. (3) DISTRICT: SOMERSET WEST. POSTAL ADDRESS: 10 HEWAT CRESCENT, MORNINGSIDE, SOMERSET WEST, 7130. (4) NEW APPLICATION. (5) 1 X 5 PASSENGERS. (6) THE CONVEYANCE OF OTHER. (7) AUTHORITY: TOURIST SERVICES

FROM PICK UP POINTS WITHIN A RADIUS OF 50 KILOMETRES FROM PLACE OF BUSINESS SITUATED AT 10 HEWAT CRESCENT, MORNINGSIDE, SOMERSET WEST TO POINTS WITHIN THE WESTERN CAPE AND RETURN.

OP.8346256. (2) ROOS PIETER KUHN PK ID NO 7302015091088. (3) DISTRICT: SOMERSET WEST. POSTAL ADDRESS: 10 HEWAT CRESCENT, MORNINGSIDE, SOMERSET WEST, 7130. (4) NEW APPLICATION. (5) 1 X 7 PASSENGERS. (6) THE CONVEYANCE OF OTHER. (7) AUTHORITY: TOURIST SERVICES

FROM PICK UP POINTS WITHIN A RADIUS OF 50 KILOMETRES FROM PLACE OF BUSINESS SITUATED AT 10 HEWAT CRESCENT, MORNINGSIDE, SOMERSET WEST TO POINTS WITHIN THE WESTERN CAPE AND RETURN.

OP.8346257. (2) BALENI BUNTU CHRISTOPHER BC ID NO 7203025918080. (3) DISTRICT: KUILSRIVIER. POSTAL ADDRESS: 1301 DIKINYEZA STREET, KHAYELITSHA, KHAYELITSHA, 7784. (4) NEW APPLICATION. (5) 1 X 16 PASSENGERS. (6) THE CONVEYANCE OF TAXI PASSENGERS. (7) AUTHORITY: M7 DELFT SOUTH - EPPING

FROM TAXI RANK AT DELFT SOUTH VIA DELFT MAIN ROAD INTO STELLENBOSCH ARTERIAL ROAD INTO MODDERDAM ROAD INTO VALHALLA DRIVE, INTO CARRIER WAY, INTO BOFORS CIRCLE INTO EPPING TWO RANK AT BONTEHEUWEL STATION ON EPPING SIDE AND RETURN ALONG THE SAME ROUTE.

OP.8346258. (2) FM TOURS ID NO 201541792007. (3) DISTRICT: WYNBERG. POSTAL ADDRESS: 169 SANDOWN ROAD, RONDEBOSCH, CAPE TOWN, 7758. (4) NEW APPLICATION. (5) 1 X 10 PASSENGERS. (6) THE CONVEYANCE OF OTHER. (7) AUTHORITY: STAFF SERVICE

THE CONVEYANCE OF STAFF FROM THEIR RESIDENCES SITUATED IN HOUT BAY, WYNBERG, SEA POINT, RETREAT, GRASSY PARK AND DIEP RIVER TO THEIR RESPECTIVE WORKPLACES NAMELY SMSC CONSULTING IN RONDEBOSCH AND THE DALLIANCE RESTAURANT AT WATERFRONT AND RETURN AS PER TIMETABLE. TIMETABLE:

MORNINGS: 06H00 TO 08H30 AFTERNOONS: 15H30 TO 18H30 EVENINGS: 21H30 TO 12H30 TOURIST SERVICE

FROM PICK-UP POINT SITUATED AT THE WATERFRONT SOUTHERN SUN HOTEL TO POINTS WITHIN THE REPUBLIC OF SOUTH AFRICA AND RETURN.

OP.8346259. (2) NKOMANA NOMFEZEKO N ID NO 7803040583080. (3) DISTRICT: KUILSRIVIER. POSTAL ADDRESS: 24475, N2 GATEWAY, DELFT, 7100. (4) NEW APPLICATION. (5) 1 X 16 PASSENGERS. (6) THE CONVEYANCE OF TAXI PASSENGERS. (7) AUTHORITY: M7 DELFT SOUTH - EPPING

FROM TAXI RANK AT DELFT SOUTH VIA DELFT MAIN ROAD INTO STELLENBOSCH ARTERIAL ROAD INTO MODDERDAM ROAD INTO VALHALLA DRIVE, INTO CARRIER WAY, INTO BOFORS CIRCLE INTO EPPING TWO RANK AT BONTEHEUWEL STATION ON EPPING SIDE AND RETURN ALONG THE SAME ROUTE.

OP.8346262. (2) QIQIMANA NOZIBELE CYNTHIA NC ID NO 7712251249085. (3) DISTRICT: KUILSRIVIER. POSTAL ADDRESS: 3431 ALBERT LUTHULI STREET, WATEREDEN VALLEY, MITCHELLS PLAIN, 7785. (4) NEW APPLICATION. (5) 1 X 16 PASSENGERS. (6) THE CONVEYANCE OF TAXI PASSENGERS. (7) AUTHORITY: M7 DELFT SOUTH - EPPING

FROM TAXI RANK AT DELFT SOUTH VIA DELFT MAIN ROAD INTO STELLENBOSCH ARTERIAL ROAD INTO MODDERDAM ROAD INTO VALHALLA DRIVE, INTO CARRIER WAY, INTO BOFORS CIRCLE INTO EPPING TWO RANK AT BONTEHEUWEL STATION ON EPPING SIDE AND RETURN ALONG THE SAME ROUTE.

OP.8346266. (2) MAKAE EDWARD E ID NO 8403205408089. (3) DISTRICT: KUILSRIVIER. POSTAL ADDRESS: 27 GCISA STREET, HARARE, KHAYELITSHA, 7784. (4) NEW APPLICATION. (5) 1 X 16 PASSENGERS. (6) THE CONVEYANCE OF TAXI PASSENGERS. (7) AUTHORITY: M7 DELFT SOUTH - EPPING

FROM TAXI RANK AT DELFT SOUTH VIA DELFT MAIN ROAD INTO STELLENBOSCH ARTERIAL ROAD INTO MODDERDAM ROAD INTO VALHALLA DRIVE, INTO CARRIER WAY, INTO BOFORS CIRCLE INTO EPPING TWO RANK AT BONTEHEUWEL STATION ON EPPING SIDE AND RETURN ALONG THE SAME ROUTE.

OP.8346267. (2) NGQOLEKA MZWANDILE M ID NO 8208046003084. (3) DISTRICT: KUILSRIVIER. POSTAL ADDRESS: AA 123 TOWN TWO, KHAYELITSHA, 7784. (4) NEW APPLICATION. (5) 1 X 16 PASSENGERS. (6) THE CONVEYANCE OF TAXI PASSENGERS. (7) AUTHORITY: M7 DELFT SOUTH - EPPING

FROM TAXI RANK AT DELFT SOUTH VIA DELFT MAIN ROAD INTO STELLENBOSCH ARTERIAL ROAD INTO MODDERDAM ROAD INTO VALHALLA DRIVE, INTO CARRIER WAY, INTO BOFORS CIRCLE INTO EPPING TWO RANK AT BONTEHEUWEL STATION ON EPPING SIDE AND RETURN ALONG THE SAME ROUTE.

OP.8346269. (2) NYUMBEKA MOSES M ID NO 8604155470082. (3) DISTRICT: KUILSRIVIER. POSTAL ADDRESS: ERF 6019, 30 LUDIDI CRESCENT, KHAYELITSHA, 7784. (4) NEW APPLICATION. (5) 1 X 14 PASSENGERS. (6) THE CONVEYANCE OF TAXI PASSENGERS. (7) AUTHORITY: M7 DELFT SOUTH - EPPING

FROM TAXI RANK AT DELFT SOUTH VIA DELFT MAIN ROAD INTO STELLENBOSCH ARTERIAL ROAD INTO MODDERDAM ROAD INTO VALHALLA DRIVE, INTO CARRIER WAY, INTO BOFORS CIRCLE INTO EPPING TWO RANK AT BONTEHEUWEL STATION ON EPPING SIDE AND RETURN ALONG THE SAME ROUTE.

OP.8346270. (2) NTWANAMBI NKOLISO N ID NO 7601045959085. (3) DISTRICT: KUILSRIVIER. POSTAL ADDRESS: 9253 OUHOUT STR, DELFT SOUTH, DELFT SOUTH, 7100. (4) NEW APPLICATION. (5) 1 X 14 PASSENGERS. (6) THE CONVEYANCE OF TAXI PASSENGERS. (7) AUTHORITY: M7 DELFT SOUTH - EPPING

FROM TAXI RANK AT DELFT SOUTH VIA DELFT MAIN ROAD INTO STELLENBOSCH ARTERIAL ROAD INTO MODDERDAM ROAD INTO VALHALLA DRIVE, INTO CARRIER WAY, INTO BOFORS CIRCLE INTO EPPING TWO RANK AT BONTEHEUWEL STATION ON EPPING SIDE AND RETURN ALONG THE SAME ROUTE.

OP.8346271. (2) LINDIKHAYA WILFRED SIYEKA WS ID NO 8305045646085. (3) DISTRICT: KUILSRIVIER. POSTAL ADDRESS: N 11 GXIMBA STREET, KHAYELITSHA, KHAYELITSHA, 7784. (4) NEW APPLICATION. (5) 1 X 14 PASSENGERS. (6) THE CONVEYANCE OF TAXI PASSENGERS. (7) AUTHORITY: M7 DELFT SOUTH - EPPING

FROM TAXI RANK AT DELFT SOUTH VIA DELFT MAIN ROAD INTO STELLENBOSCH ARTERIAL ROAD INTO MODDERDAM ROAD INTO VALHALLA DRIVE, INTO CARRIER WAY, INTO BOFORS CIRCLE INTO EPPING TWO RANK AT BONTEHEUWEL STATION ON EPPING SIDE AND RETURN ALONG THE SAME ROUTE.

OP.8346276. (2) PHUNGUPHUNGU OWEN MZIMASI OM ID NO 8705245462086. (3) DISTRICT: KUILSRIVIER. POSTAL ADDRESS: 73942 FAYAYO STREET, ZWEZWE, KHAYELITSHA, 7784. (4) NEW APPLICATION. (5) 1 X 16 PASSENGERS. (6) THE CONVEYANCE OF TAXI PASSENGERS. (7) AUTHORITY: M7 DELFT SOUTH - EPPING

FROM TAXI RANK AT DELFT SOUTH VIA DELFT MAIN ROAD INTO STELLENBOSCH ARTERIAL ROAD INTO MODDERDAM ROAD INTO VALHALLA DRIVE, INTO CARRIER WAY, INTO BOFORS CIRCLE INTO EPPING TWO RANK AT BONTEHEUWEL STATION ON EPPING SIDE AND RETURN ALONG THE SAME ROUTE.

OP.8346278. (2) PHUZA BONGANI GOODMAN BG ID NO 7206266054085. (3) DISTRICT: KUILSRIVIER. POSTAL ADDRESS: 46 LUVUYO DRIVE, BONGWENI, KHAYELITSHA, 7784. (4) NEW APPLICATION. (5) 1 X 16 PASSENGERS. (6) THE CONVEYANCE OF TAXI PASSENGERS. (7) AUTHORITY: M7 DELFT SOUTH - EPPING

FROM TAXI RANK AT DELFT SOUTH VIA DELFT MAIN ROAD INTO STELLENBOSCH ARTERIAL ROAD INTO MODDERDAM ROAD INTO VALHALLA DRIVE, INTO CARRIER WAY, INTO BOFORS CIRCLE INTO EPPING TWO RANK AT BONTEHEUWEL STATION ON EPPING SIDE AND RETURN ALONG THE SAME ROUTE.

OP.8346280. (2) TSHOLOBA LL LL ID NO 7806155609087. (3) DISTRICT: KUILSRIVIER. POSTAL ADDRESS: 18 TUGELA AVE, BONGWENI, KHAYELITSHA, 7784. (4) NEW APPLICATION. (5) 1 X 14 PASSENGERS. (6) THE CONVEYANCE OF TAXI PASSENGERS. (7) AUTHORITY: M7 DELFT SOUTH - EPPING FROM TAXI RANK AT DELFT SOUTH VIA DELFT MAIN ROAD INTO STELLENBOSCH ARTERIAL ROAD INTO MODDERDAM ROAD INTO VALHALLA DRIVE, INTO CARRIER WAY, INTO BOFORS CIRCLE INTO EPPING TWO RANK AT BONTEHEUWEL STATION ON EPPING SIDE AND RETURN ALONG THE SAME ROUTE. OP.8346281. (2) SMITH MOEGAMMAD-ZAIN MZ ID NO 7305055010082. (3) DISTRICT: KUILSRIVIER. POSTAL ADDRESS: 32 HEATH ROAD, AUSTINVILLE, BLACKHEATH, 7100. (4) NEW APPLICATION. (5) 1 X 4 PASSENGERS. (6) THE CONVEYANCE OF OTHER. (7) AUTHORITY: METERED TAXI SERVICE FROM PICK UP POINTS WITHIN A RADIUS OF 50 KILOMETRES FROM BLACKHEATH AND RETURN. TARIFFS START(FLAGFALL)......R2,00 FOR EACH KILOMETRE.....R10,00 WAITING TIME: FOR EVERY HOUR WAITING TIME R48,00 (ONLY TO BE CHARGED WHEN THE HIRER REQUESTED THE TAXI TO WAIT) LUGGAGE FOR THE FIRST 25 KILOGRAMNO CHARGE FOR EVERY EXTRA 25 KILOGRAM OR PART THEREOF ... R1,00 OP.8346282. (2) SMITH MOEGAMMAD-ZAIN MZ ID NO 7305055010082. (3) DISTRICT: KUILSRIVIER. POSTAL ADDRESS: 32 HEATH ROAD, AUSTINVILLE, BLACKHEATH, 7100. (4) NEW APPLICATION. (5) 1 X 4 PASSENGERS. (6) THE CONVEYANCE OF OTHER. (7) AUTHORITY: METERED TAXI SERVICE FROM PICK UP POINTS WITHIN A RADIUS OF 50 KILOMETRES FROM BLACKHEATH AND RETURN. TARIFFS START(FLAGFALL).....R2,00 FOR EACH KILOMETRE.....R10.00 WAITING TIME: FOR EVERY HOUR WAITING TIME R48,00 (ONLY TO BE CHARGED WHEN THE HIRER REQUESTED THE TAXI TO WAIT) LUGGAGE FOR THE FIRST 25 KILOGRAMNO CHARGE FOR EVERY EXTRA 25 KILOGRAM OR PART THEREOF ... R1,00 OP.8346283. (2) MDIKANE THANDO T ID NO 8504046282086. (3) DISTRICT: KUILSRIVIER. POSTAL ADDRESS: DD130 MANYANO STREET, TOWN TWO, KHAYELITSHA, 7784. (4) NEW APPLICATION. (5) 1 X 16 PASSENGERS. (6) THE CONVEYANCE OF TAXI PASSENGERS. (7) AUTHORITY: M7 DELFT SOUTH - EPPING FROM TAXI RANK AT DELFT SOUTH VIA DELFT MAIN ROAD INTO STELLENBOSCH ARTERIAL ROAD INTO MODDERDAM ROAD INTO VALHALLA DRIVE, INTO CARRIER WAY, INTO BOFORS CIRCLE INTO EPPING TWO RANK AT BONTEHEUWEL STATION ON EPPING SIDE AND RETURN ALONG THE SAME ROUTE. OP.8346289. (2) NYIRABASHITSI FATUMA F ID NO 7310231331261. (3) DISTRICT: WYNBERG. POSTAL ADDRESS: UPPER NO 20TH AVENUE, SHERWOOD PARK, MANENBERG, 7764. (4) NEW APPLICATION. (5) 1 X 4 PASSENGERS. (6) THE CONVEYANCE OF OTHER. (7) AUTHORITY: METERED TAXI SERVICES WITH PICK UP RADIUS OF 10 KILOMETRES FROM PLACE OF BUSINESS SITUATED FROM 20-5TH AVENUE, SHERWOOD PARK, MANENBERG TO POINTS SITUATED WITHIN A 50 KILOMETRES RADIUS AND RETURN. TARIFFS START(FLAGFALL)......R2,00 FOR EACH KILOMETRE.....R10,00 WAITING TIME: FOR EVERY HOUR WAITING TIME R48,00 (ONLY TO BE CHARGED WHEN THE HIRER REQUESTED THE TAXI TO WAIT) LUGGAGE: FOR THE FIRST 25 KILOGRAMNO CHARGE

FOR EVERY EXTRA 25 KILOGRAM OR PART THEREOF ... R1,00

OP.8346297. (2) MAKHOSI AMEN LUCAS AL ID NO 6811286077080. (3) DISTRICT: WYNBERG. POSTAL ADDRESS: 56027 KUYASA STREET, KHAYELITSHA, KHAYELITSHA, 7784. (4) NEW APPLICATION. (5) 1 X 23 PASSENGERS. (6) THE CONVEYANCE OF OTHER. (7) AUTHORITY: CHARTER SERVICES

FROM PICK UP POINTS WITHIN A RADIUS OF 30 KILOMETRES FROM PLACE OF BUSINESS SITUATED AT 56027 NXALA STREET, KHAYELITSHA TO POINTS WITHIN THE REPUBLIC OF SOUTH AFRICA AND RETURN.

OP.8346301. (2) MBANJWA MSHIKASHIKA ZELULE MZ ID NO 7011035834084. (3) DISTRICT: SOMERSET WEST. POSTAL ADDRESS: P O BOX 1372, SOMERSET WEST, 7129 C/O LWANDLE TAXI ASSOCIATION P.O. BOX 1372, LWANDLE, SOMERSET WEST, 7129. (4) ADDITIONAL AUTHORITY, PERMIT NO. 508075/5 FROM MBANJWA MSHIKASHIKA ZELULE MZ (15 X PASSENGERS, DISTRICT: SOMERSET WEST). (5) 1 X 15 PASSENGERS. (6) THE CONVEYANCE OF TAXI PASSENGERS. (7) AUTHORITY:

Permit No. 508075/5

177 - MACASSAR - MADALABOS - SOMERSET WES

178 - MACASSAR - ZANDVLIETWEG - SOMERSET WES

179 - MACASSAR - DE BEERS - SOMERSET WES

180 - MACASSAR - R102 - FIRGROVE

181 - MACASSAR - FIRGROVE - SOMERSET WES

182 - MACASSAR - R102 - SOMERSET WES

508 MACASSAR - STRAND

509 - MACASSAR - STRAND

510 - MACASSAR - STRAND

185 MACASSAR - EERSTERIVIER

190 MACASSAR - STEYNSRUS - SOMERSET-WES

CHARTER SERVICES

ADDITIONAL AUTHORITY

N39 LWANDLE - COFIMVABA

FROM LWANDLE VIA N1 PASS WORCESTER, LAINGSBURG, BEAUFORT WEST, GRAAFF REINET, CRADOCK, QUEENSTOWN TO COFIMVABA AND RETURN ALONG THE SAME ROUTE. N75 LWANDLE - TSOMO

FROM LWANDLE TAXI RANK, RIGHT INTO VULINDLELA ROAD, LEFT INTO N2, ALONG IN R44 PASS TO STELLENBOSCH, VIA N1 TO PAARL, WORCESTER, TOUWSRIVER, LAINGSBURG, BEAUFORT WEST, R61, ABERDEEN, ALONG R57, GRAAF REINET, CRADOCK, TARKASTAD, QUEENSTOWN, COFIMVABA TO TSOMO TAXI RANK AND RETURN ALONG THE SAME ROUTE. N76 LWANDLE - TSOMO

FROM LWANDLE TAXI RANK, RIGHT INTO VULINDLELA ROAD, RIGHT INTO N2, PASSED GRABOUW, BOTRIVIER, CALEDON, RIVIERSONDEREND, SWELLENDAM, HEIDELBERG, ALBERTINIA, MOSSEL BAY, GEORGE, KNYSNA, PLETTENBERG BAY, PORT ELIZABETH, GRAHAMSTOWN, KING WILLIAMSTOWN, EAST LONDON, BUTTERWORTH, NGQAMAKWE TO TSOMO TAXI RANK AND RETURN ALONG THE SAME ROUTE. M58 LWANDLE - IDUTYWA

FROM LWANDLE VIA N2, GRABOUW, BOTRIVIER, CALEDON, RIVIERSONDEREND, SWELLENDAM, HEIDELBERG, ALBERTINIA, MOSSEL BAY, GEORGE, KNYSNA, PLETTENBERG BAY, PORT ELIZABETH, GRAHAMSTOWN, KING WILLIAMS TOWN, EAST LONDON, BUTTERWORTH TO IDUTYWA. DROP OFF ONLY.

N20 LWANDLE - ALICE

FROM LWANDLE VIA R44 TO N1 PASSED WORCESTER, LAINGSBURG, BEAUFORT WEST, GRAAF REINET, PEARSTON, SOMERSET EAST, COOKHOUSE, ADELAIDE, FORT BEAUFORT TO ALICE AND RETURN ALONG THE SAME ROUTE. Q10 LWANDLE - ALICE

FROM LWANDLE TAXI RANK RIGHT INTO N2 GRABOUW, CALEDON, MOSSEL BAY, SWELLENDAM, TSITSIKAMA, KNYSNA, PORT ELIZABETH, GRAHAMSTOWN, PEDDIE, BEDFORD, KING WILLIAMS TOWN, STUTTERHEIM, CATOCART TO ALICE AND RETURN VIA THE SAME ROUTE. G31 LWANDLE - UMTATA

FROM TAXI RANK AT LWANDLE LEFT ONTO N2 RIGHT ONTO R44 THROUGH STELLENBOSCH RIGHT ONTO N1 PASS PAARL, WORCESTER, TOUWSRIVER, LAINGSBURG TILL BEAUFORT WEST INTO BEAUFORT WEST RIGHT ONTO R61 ALONG R61 TILL ABERDEEN LEFT ONTO R57 ALONG R57 TILL GRAAF REINET RIGHT ONTO R61 TILL CRADOCK ALONG R61 TILL TARKASTAD, QUEENSTOWN TILL UMTATA INTO MAIN STREET TO TAXI RANK AT UMTATA AND RETURN ALONG THE SAME ROUTE. V27 LWANDLE - MATATIEL

FROM LWANDLE MINIBUS TAXI TERMINUS RIGHT INTO VULINDLELA ROAD,LEFT ONTO N2 VIA BROADWAY ROAD (R44) STELLENBOSCH, PAARL, N1 PASS WORCESTER, LAINGSBURG, BEAUFORT WEST, R61 ALONG R57 GRAAFF- REINET, CRADOCK, QUEENSTOWN LEFT INTO R56 RIGHT ALONG R410 LADY FRERE, CALA, ELLIOT, UGIE, MACLEAR, MOUNT FLETCHER TO MATATIEL AND RETURN ALONG THE SAME ROUTE. N25 LWANDLE - MOUNT FLETCHER

FROM LWANDLE TAXI RANK VIA N1 DIRECTION WORCESTER, LAINGSBURG, BEAUFORT WEST TURN RIGHT INTO R61 CARRY ON TO GRAAF REINETT UP TO MIDDELBURG THEN TO STEYNSBURG THROUGH TO MOLTENO TO DORDRECHT CARRY ON TO INDWE THROUGH TO ELLIOTT UP TO MACLAIR AND UP TO MOUNT FLETCHER AND RETURN ALONG THE SAME ROUTE.

N38 LWANDLE - EAST LONDON

FROM LWANDLE VIA N1, PASSED WORCESTER, LAINGSBURG, BEAUFORT WEST, GRAAFF REINET, PEARSTON, COOKHOUSE, SOMERSET EAST, ADELAIDE, FORT BEAUFORT, ALICE, KING WILLIAMS TOWN, TO EAST LONDON AND RETURN ALONG THE SAME ROUTE. G36 LWANDLE - KING WILLIAMS TOWN

FROM LWANDLE LEFT ONTO N2 PROCEED UNTIL THE R310 BRIDGE ALONG THE R310 RIGHT INTO KLIPHEUWEL ROAD RIGHT ONTO N1 ALONG N1 PROCEED UNTIL BEAUFORT WEST RIGHT ONTO R61 PROCEED UNTIL CRADOCK ONTO R63 PROCEED UNTIL TAXI RANK AT KING WILLIAMS TOWN AND RETURN ALONG THE SAME ROUTE. J49 LWANDLE - DURBAN

FROM LWANDLE VIA N1, WORCESTER, LAINGSBURG, BEAUFORT WEST, GRAAFF-REINET, MIDDELBURG, STEYNSBURG, MOLTENO, DORDRECHT, ELLIOT, INDWE, MACLEAR, TSOLO, MOUNT FRERE, KOKSTAD, PIETERMARITZBURG TO DURBAN AND RETURN. Q11 LWANDLE - IDUTYWA

FROM LWANDLE TAXI RANK LEFT INTO N2, R44, STELLNBOSCH, INTO N1, PAARL, WORCESTER, TOUWSRIVIER, LAINGSBURG, BEAUFORT WEST, R61, ABERDEEN, TOUWSRIVER, R57, GRAAFF REINET, CRADOCK, TARKASTAD, QUEENSTOWN, COFIMVABA, TSOMO, BUTTERWORTH TO IDUTYWA AND RETURN SAME ROUTE AND DROP OFF.

OP.8346327. (2) WILLIAMS ATTIE A A ID NO 5010255130084. (3) DISTRICT: BELLVILLE. POSTAL ADDRESS: 11 VERA STREET, SCOTTSDENE, KRAAIFONTEIN, 7570. (4) ADDITIONAL AUTHORITY, PERMIT NO. 1813362/0 FROM WILLIAMS ATTIE A A (13 X PASSENGERS, DISTRICT: BELLVILLE). (5) 1 X 13 PASSENGERS. (6) THE CONVEYANCE OF OTHER. (7) AUTHORITY: Permit No. 1813362/0

Permit No. 181

LEARNERS

ADDITIONAL AUTHORITY

CHARTER SERVICES

FROM PICK UP POINTS WITHIN A RADIUS OF 50 KILOMETRES FROM PLACE OF BUSINESS SITUATED AT 11 VERA STREET, SCOTTSDENE, KRAAIFONTEIN TO POINTS WITHIN THE REPUBLIC OF SOUTH AFRICA AND RETURN.

OP.8346335. (2) EZ SHUTTLE (PTY) LTD ID NO 200703440207. (3) DISTRICT: KUILSRIVIER. POSTAL ADDRESS: 16 SUID STREET, KUILSRIVER, CAPE TOWN, 7580. (4) NEW APPLICATION. (5) 1 X 4 PASSENGERS. (6) THE CONVEYANCE OF OTHER. (7) AUTHORITY: CHARTER SERVICES

FROM PICK UP POINTS WITHIN A RADIUS OF 50 KILOMETRES FROM PLACE OF BUSINESS SITUATED AT 16 SUID STREET, KUILS RIVER TO POINTS WITHIN THE WESTERN CAPE AND RETURN.

OP.8346336. (2) EZ SHUTTLE (PTY) LTD ID NO 200703440207. (3) DISTRICT: KUILSRIVIER. POSTAL ADDRESS: 16 SUID STREET, KUILSRIVER, CAPE TOWN, 7580. (4) NEW APPLICATION. (5) 1 X 13 PASSENGERS. (6) THE CONVEYANCE OF OTHER. (7) AUTHORITY: CHARTER SERVICES

FROM PICK UP POINTS WITHIN A RADIUS OF 50 KILOMETRES FROM PLACE OF BUSINESS SITUATED AT 16 SUID STREET, KUILS RIVER TO POINTS WITHIN THE WESTERN CAPE AND RETURN.

OP.8346337. (2) EZ SHUTTLE (PTY) LTD ID NO 200703440207. (3) DISTRICT: KUILSRIVIER. POSTAL ADDRESS: 16 SUID STREET, KUILSRIVER, CAPE TOWN, 7580. (4) NEW APPLICATION. (5) 1 X 5 PASSENGERS. (6) THE CONVEYANCE OF OTHER. (7) AUTHORITY: CHARTER SERVICES

FROM PICK UP POINTS WITHIN A RADIUS OF 50 KILOMETRES FROM PLACE OF BUSINESS SITUATED AT 16 SUID STREET, KUILS RIVER TO POINTS WITHIN THE WESTERN CAPE AND RETURN.

OP.8346338. (2) EZ SHUTTLE (PTY) LTD ID NO 200703440207. (3) DISTRICT: KUILSRIVIER. POSTAL ADDRESS: 16 SUID STREET, KUILSRIVER, CAPE TOWN, 7580. (4) NEW APPLICATION. (5) 1 X 5 PASSENGERS. (6) THE CONVEYANCE OF OTHER. (7) AUTHORITY: CHARTER SERVICES

FROM PICK UP POINTS WITHIN A RADIUS OF 50 KILOMETRES FROM PLACE OF BUSINESS SITUATED AT 16 SUID STREET, KUILS RIVER TO POINTS WITHIN THE WESTERN CAPE AND RETURN.

OP.8346339. (2) SAN-LEE TOURS ID NO 200621544323. (3) DISTRICT: WYNBERG. POSTAL ADDRESS: 9 THIRD AVENUE, FAIRWAYS, FAIRWAYS, 7800. (4) NEW APPLICATION. (5) 1 X 15 PASSENGERS. (6) THE CONVEYANCE OF OTHER. (7) AUTHORITY: TOURIST SERVICES

FROM PICK UP POINTS WITHIN A RADIUS OF 30 KILOMETRES FROM PLACE OF BUSINESS SITUATED AT 9 THIRD AVENUE, FAIRWAYS TO POINTS WITHIN THE REPUBLIC OF SOUTH AFRICA AND RETURN.

OP.8346340. (2) EZ SHUTTLE (PTY) LTD ID NO 200703440207. (3) DISTRICT: KUILSRIVIER. POSTAL ADDRESS: 16 SUID STREET, KUILSRIVER, CAPE TOWN, 7580. (4) NEW APPLICATION. (5) 1 X 4 PASSENGERS. (6) THE CONVEYANCE OF OTHER. (7) AUTHORITY: CHARTER SERVICES

FROM PICK UP POINTS WITHIN A RADIUS OF 50 KILOMETRES FROM PLACE OF BUSINESS SITUATED AT 16 SUID STREET, KUILS RIVER TO POINTS WITHIN THE WESTERN CAPE AND RETURN.

OP.8346342. (2) PHALI NKOSIKHO WILLIAM NW ID NO 8004185384082. (3) DISTRICT: CALEDON. POSTAL ADDRESS: NO.6 ERICA CRESCENT, VILLIERSDORP, 6848. (4) ADDITIONAL AUTHORITY, PERMIT NO. 1793626/3 FROM PHALI NKOSIKHO WILLIAM NW (14 X PASSENGERS, DISTRICT: CALEDON). (5) 1 X 14 PASSENGERS. (6) THE CONVEYANCE OF TAXI PASSENGERS. (7) AUTHORITY: Permit No. 1793626/3

E7 GONIWE PARK VILLIERSDORP - BELLVILLE

G29 GONIWE PARK VILLIERSDORP - WORCESTER

ADDIONAL AUTHORITY

MINIBUS TAXI SERVICE

D82 VILLIERSDORP - GONIWE PARK

FROM TAXI RANK AT MAIN STREET VILLIERSDORP INTO MAIN STREET LEFT INTO VAN RINEBBECK STREET LEFT INTO VICTORIA STRET RIGHT INTO BUITEKANT STREET LEFT INTO GRAAFF STREET RIGHT INTO PROTEA STREET RIGHT INTO BEGONIA STREET LEFT INTO SERRURIA STREET INTO SERRURIA STREET TILL TELEPHONE BOOTH OUTSIDE GONIWE PARK AND RETURN ALONG THE SAME ROUTE. K95 GONIWE PARK VILLIERSDORP - CALEDON

FROM TAXI RANK VILLIERSDORP ALONG RIGHT SIDE R43, LEFT THEEWATERSKLOOFDAM TO N2 ALONG N2 LEFT SIDE TO CALEDON TAXI RANK DROP OFF AND RETURN ALONG THE SAME ROUTE TO VILLIERSDORP.

K94 GONIWE PARK VILLIERSDORP - GRABOUW

FROM TAXI RANK IN BEGONIA STREET, GONIWE PARK, VILLIERSDORP ALONG BUITEKANT STREET, RIGHT INTO R321, ALONG R321 TO GRABOUW IN TAXI RANK DROP OFF. RETURN ALONG THE SAME ROUTE TO VILLIERSDORP TAXI RANK. D74 GONIWE PARK VILLIERSDORP - MATATIELE

FROM TAXI RANK IN GONIWE PARK VILLIERSDORP, INTO TAXI RANK AT VILLIERSDORP, LEFT INTO R43, ALONG R43 INTO DURBAN STREET WORCESTER, INTO N1, ALONG N1 TO BEAUFORT WEST, RIGHT INTO R61, ALONG R61 TO QUEENSTOWN, LEFT INTO R396 TO INDWE, RIGHT INTO R56 TO MACLEAR, RIGHT INTO R396 TO TSOLO, INTO N2, ALONG N2 TO KOKSTAD, LEFT INTO R56 TO TAXI RANK AT MATATIELE AND RETURN ALONG THE SAME ROUTE.

V41 VILLIERSDORP - MOUNT FLETCHER

FROM TAXI RANK IN VILLIERSDORP ALONG THE R43 ONTO THE N1ALONG THE N1 TO BEAUFORT WEST RIGHT ONTO R61 THROUGH GRAAFF REINET ALONG THE N9 TO MIDDELBURG TO R56 THROUGH STEYNSBURG, MOLTENO, DORDRECHT, INDWE, ELLIOT, UGIE, MACLEAR TO MOUNT FLETCHER AND RETURN ALONG THE SAME ROUTE. V39 VILLIERSDORP - MQANDULI

FROM TAXI RANK IN VILLIERSDORP LEFT ONTO R321 TO N2 TO CALEDON, SWELLENDAM, GEORGE, KNYSNA, PORT ELIZABETH, GRAHAMSTOWN, KING WILLIAMSTOWN TO R63, KOMGA, TURN LEFT TO N2 TO BUTTERWORTH, INDUTWA TURN RIGHT TO VIEDGESVILLE ONTO UNKNOWN ROAD TO MQANDULI TAXI RANK AND RETURN ALONG SAME ROUTE. V40 VILLIERSDORP - UMTATA

FROM TAXI RANK IN VILLIERSDORP LEFT ONTO R321 TO N2 TO CALEDON, SWELLENDAM, GEORGE, KNYSNA, PORT ELIZABETH, GRAHAMSTOWN, KING WILLIAMSTOWN TO R63, KOMGA, TURN LEFT TO N2 TO BUTTERWORTH, INDUTWA TURN RIGHT TO VIEDGESVILLE ONTO UNKNOWN ROAD TO MQANDULI TAXI RANK AND RETURN ALONG SAME ROUTE. V42 VILLIERSDORP - ELLIOTSDALE

FROM TAXI RANK IN VILLIERSDORP RIGHT ONTO R43 TO N1, R61, LAINGSBURG, BEAUFORT WEST, GRAAFF REINET, PEARSON, SOMERSET EAST, ADELAINE, FORT BEAUFORT, ALICE, QONCE, QUMRHA, BUTTERWORTH, IDUTYWA, UMTATA, MQANDULI, ELLIOTDALE AND RETURN ALONG THE SAME ROUTE. N59 VILLIERSDORP - HERMANUS AND KLEINMOND

FROM TAXI RANK RIGHT SIDE INTO R43, TURN LEFT SIDE TO CALEDON ROAD RIGHT TO HERMANUS IN ZWELITSHA DROP OFF. D97 VILLIERSDORP - STETYN FARMS VILLIERSDORP

FROM TAXI RANK AT MAIN STREET AT VILLIERSDORP TO FARMS SITUATED ON THE R321 AND R43 TILL FARMS AT STETYN FARMS AT VILLIERSDORP AND RETURN ALONG THE SAME ROUTE. E38 VILLIERSDORP - HIGH NOON

FROM TAXI RANK IN MAIN ROAD VILLIERSDORP, ONTO R43, ALONG R43 TO TURN-OFF TO HIGH NOON, LEFT AT TURN-OFF TO FARM HIGH NOON AND RETURN ALONG THE SAME ROUTE.

E18 GONIWE PARK VILLIERSDORP - SOMERSET WEST

FROM TAXI RANK IN BEGONIA STREET GONIWE PARK VILLIERSDORP, ALONG BUITEKANT STREET, RIGHT ONTO R321, ALONG R321 TO GRABOUW, RIGHT INTO MAIN ROAD GRABOUW, ALONG MAIN ROAD WHICH BECOMES OU KAAPSE ROAD, RIGHT ONTO N2, ALONG N2, RIGHT INTO VICTORIA ROAD SOMERSET WEST, INTO ANDRIES PRETORIUS STREET, INTO CHURCH STREET TO TAXI RANK AT OK BAZAARS SOMERSET WEST AND RETURN ALONG THE SAME ROUTE.

OP.8346346. (2) DAVIDS MOGAMAT ZANE ZM ID NO 7106205549080. (3) DISTRICT: CAPE TOWN. POSTAL ADDRESS: 10 GRAND VUE ROAD, WALMER ESTATE, WOODSTOCK, 7925. (4) NEW APPLICATION. (5) 1 X 15 PASSENGERS. (6) THE CONVEYANCE OF TAXI PASSENGERS. (7) AUTHORITY: 144.KOEBERG STATION - TABLEVIEW - MELKBOSSTRAND

FROM TAXI RANK AT KOEBERG RAILWAY STATION, INTO CAMP ROAD, RIGHT INTO BEACH ROAD, LEFT INTO KOEBERG ROAD, LEFT INTO SECTION ROAD, RIGHT INTO KINGS ROAD, ALONG KINGS ROAD, RIGHT INTO WEMYSS STREET, LEFT INTO KOEBERG ROAD, LEFT INTO BOUNDARY ROAD OR LOXTON ROAD OR RACE COURSE ROAD, RIGHT INTO OTTO DU PLESSIS ROAD, RIGHT INTO BLAAUWBERG ROAD, INTO SERVICE ROAD INTO MARINE CIRCLE, RIGHT INTO BEACH ROAD, INTO PERLEMOEN STREET, LEFT INTO WAVE STREET, INTO OTTO DU PLESSIS DRIVE, ALONG OTTO DU PLESSIS DRIVE TO MELKBOSSTRAND AND RETURN AS FOLLOWS: OTTO DU PLESSIS DRIVE, LEFT INTO BLAAUWBERG BOULEVARD, BAYSIDE CENTRE TABLE VIEW PICK-UP POINT, LEFT INTO RAATZ DRIVE, RIGHT INTO JANSENS AVE, LEFT INTO BLAAUWBERG ROAD, ALONG BLAAUWBERG ROAD, RIGHT INTO KOEBERG ROAD, LEFT INTO FREEDOM ROAD RETURN INTO KOEBERG ROAD, LEFT INTO TYGERHOF ROAD, RIGHT INTO DANIEL ROAD,INTO CHEPSTOWE ROAD, RIGHT INTO GANNET ROAD, LEFT INTO CLUCKMANN ROAD, LEFT INTO NAHUM ROAD, INTO WILLIAM MASON ROAD, LEFT INTO KOEBERG ROAD, ALONG KOEBERG ROAD, LEFT INTO PIET GROBLER ROAD, RIGHT INTO PRINCESS ALICE ROAD, LEFT INTO CLARENDON STREET OR LADY ANNE ROAD, LEFT INTO KOEBERG ROAD RIGHT INTO CORONATION ROAD OR VOORTREKKER ROAD LEFT INTO CAMP ROAD TO KOEBERG RAILWAY STATION

145.KOEBERG STATION - FRANKDALE

FROM TAXI RANK AT KOEBERG RAILWAY STATION INTO CAMP ROAD, RIGHT INTO BEACH ROAD OR VOORTREKKER ROAD, LEFT INTO KOEBERG ROAD, RIGHT INTO BOSMANSDAM ROAD, RIGHT INTO SUMMERS GREENS MAIN ROAD TOWARDS CENTURY CITY, RETURN ALONG MAIN ROAD, INTO RAILWAY ROAD MONTAGUE GARDENS, LEFT INTO LINK ROAD, LEFT INTO MONTAGUE DRIVE, RIGHT INTO MARCONI ROAD, LEFT INTO MONTAGUE DRIVE, RIGHT INTO KOEBERG ROAD, ALONG KOEBERG ROAD INTO POTSDAM ROAD THROUGH KILLARNEY GARDENS, DE NOON, LEFT INTO N7, ALONG N7 PAST FRANKDALE AND MORNINGSTAR, RETURN AS FOLLOWS: LEFT INTO M19, ALONG M19, LEFT INTO WEST COAST ROAD, ALONG WEST COAST ROAD, RIGHT INTO SANDOWN ROAD, TURN BACK INTO WEST COAST ROAD, RIGHT INTO OTTO DU PLESSIS DRIVE, LEFT INTO ZASTRON ROAD, RIGHT INTO ASCOT ROAD, INTO UNION ROAD, LEFT INTO BOUNDARY ROAD, RIGHT INTO KOEBERG ROAD, LEFT INTO ROYAL ROAD, CORONATION ROAD OR VOORTREKKER ROAD, RIGHT INTO STATION ROAD TO MAITLAND STATION AND RETURN INTO KOEBERG ROAD, LEFT INTO CAMP ROAD TO KOEBERG RAILWAY STATION. 146.KOEBERG STATION - SANDRIFT

FROM TAXI RANK AT KOEBERG RAILWAY STATION INTO CAMP ROAD, RIGHT INTO BEACH ROAD, LEFT INTO KOEBERG ROAD, RIGHT ONTO N1, LEFT INTO BOSMANSDAM ROAD, RIGHT INTO MONTAGUE DRIVE, LEFT INTO KOEBERG ROAD, LEFT INTO BOSMANSDAM ROAD, RIGHT INTO COSAIR ROAD SANDRIFT AND RETURN AS FOLLOWS: RIGHT INTO PRINGLE ROAD, RIGHT INTO TYGERHOF ROAD, LEFT INTO KOEBERG ROAD, RIGHT INTO WYMESS ROAD, LEFT INTO KINGS ROAD, LEFT INTO VAN RIEBEECK STREET OR SECTION STREET, RIGHT INTO KOEBERG ROAD, LEFT INTO CORONATION ROAD, RIGHT INTO STATION ROAD MAITLAND, RETURN TO VOORTREKKER ROAD, LEFT INTO CAMP ROAD TO KOEBERG RAILWAY STATION.

147.KOEBERG STATION - SANDRIFT - MONTAGUE GARDENS

FROM TAXI RANK AT KOEBERG RAILWAY STATION, INTO CAMP ROAD, RIGHT INTO BEACH ROAD, LEFT INTO KOEBERG ROAD, ALONG KOEBERG RAOD, RIGHT INTO BOSMANSDAM ROAD VIA SANDRIFT, LEFT INTO MONTAGUE DRIVE MONTAGUE GARDENS AND RETURN AS FOLLOWS: LEFT INTO FREEDOM ROAD OR RACE COURSE ROAD, LEFT INTO KOEBERG ROAD, VIA CAMBRIDGE TAXI RANK, PROCEED ALONG KOEBERG ROAD, LEFT INTO ROYAL ROAD, RIGHT INTO STATION ROAD, TO MAITLAND RAILWAY STATION, RETURN TO VOORTREKKER ROAD, LEFT INTO CAMP ROAD TO KOEBERG RAILWAY STATION. 148.KOEBERG STATION - MILNERTON

FROM TAXI RANK AT KOEBERG RALWAY STATION INTO CAMP ROAD, RIGHT INTO BEACH ROAD, LEFT INTO KOEBERG ROAD, PROCEED ALONG KOEBERG ROAD, LEFT INTO IXIA ROAD MILNERTON AND RETURN AS FOLLOWS: LEFT INTO LANGERMANN AVE, RIGHT INTO ERICA ROAD, LEFT INTO GRAAFF AVE, LEFT INTO ZASTRON ROAD, RIGHT INTO ASCOT ROAD, LEFT INTO LOXTON ROAD, RIGHT INTO KOEBERG ROAD VIA CAMBRIDGE TAXI RANK, PROCEED ALONG KOEBERG ROAD, LEFT INTO CORONATION ROAD, RIGHT INTO STATION ROAD TO MAITLAND RAILWAY STATION, RETURN INTO VOORTREKKER ROAD, LEFT INTO CAMP ROAD TO KOEBERG RAILWAY STATION. 149.KOEBERG STATION - CAMBRIDGE

FROM TAXI RANK KOEBERG RAILWAY STATION INTO CAMP ROAD, RIGHT INTO BEACH ROAD, LEFT INTO KOEBERG ROAD, ALONG KOEBERG ROAD, RIGHT INTO DE GRENDEL ROAD, LEFT INTO MASSON STREET, LEFT INTO MANSELL OR NOBLE STREET, RIGHT INTO KOEBERG ROAD TO CAMBRIDGE TAXI RANK AND RETURN AS FOLLOWS: PROCEED ALONG KOEBERG ROAD, LEFT INTO CORONATION ROAD, RIGHT INTO STATION ROAD TO MAITLAND RAILWAY STATION, RETURN INTO VOORTREKKER ROAD, LEFT INTO CAMP ROAD TO KOEBERG RAILWAY STATION.

OP.8346347. (2) ESACK IMRAAN AHMED IA ID NO 8911045109089. (3) DISTRICT: WYNBERG. POSTAL ADDRESS: NO 5 MANLY ROAD, ATHLONE, ATHLONE, 7764. (4) NEW APPLICATION. (5) 1 X 5 PASSENGERS. (6) THE CONVEYANCE OF OTHER. (7) AUTHORITY: TOURIST SERVICES

FROM PICK POINTS WITHIN A RADIUS OF 35 KILOMETRES FROM PLACE OF BUSINESS SITUATED AT 5 MANLY ROAD, ATHLONE TO POINTS WITHIN THE REPUBLIC OF SOUTH AFRICA AND RETURN.

OP.8346348. (2) DUBENI CINGIKAYA C ID NO 6309125857085. (3) DISTRICT: HERMANUS. POSTAL ADDRESS: PO BOX 353, GANSBAAI, GANSBAAI, 7226. (4) NEW APPLICATION. (5) 1 X 16 PASSENGERS. (6) THE CONVEYANCE OF OTHER. (7) AUTHORITY: CHARTER SERVICES

FROM PICK UP POINTS WITHIN A RADIUS OF 35 KILOMETRES FROM PLACE OF BUSINESS SITUATED AT 29 TAMBO STREET, GANS BAY TO POINTS WITHIN THE REPUBLIC OF SOUTH AFRICA AND RETURN.

OP.8346358. (2) NKANUNU SIMON SIMION SS ID NO 6711225721089. (3) DISTRICT: WYNBERG. POSTAL ADDRESS: 10 SANGXA STREET, ILITHA PARK, KHAYELITSHA, 7784. (4) NEW APPLICATION. (5) 1 X 7 PASSENGERS. (6) THE CONVEYANCE OF OTHER. (7) AUTHORITY: SCHOLARS SERVICES

THE CONVEYANCE OF LEARNERS FROM THEIR PLACE OF RESIDENCES IN KHAYELITSHA AND MANDALAY TO THEIR RESPECTIVE SCHOOL NAMELY OAKLAND HIGH IN LANDSDOWNE AND RETURN. TIMETABLE

MORNING: 05H00 - 09H30 AFTERNOON: 13H00 - 17H30

OP.8346388. (2) RENE RONELLE CECILIA RC ID NO 6412040200082. (3) DISTRICT: STRAND. POSTAL ADDRESS: 10 CHEETAA STREET, MACASSAR, SOMERSET WEST, 7134. (4) NEW APPLICATION. (5) 1 X 12 PASSENGERS. (6) THE CONVEYANCE OF OTHER. (7) AUTHORITY: SCHOLARS SERVICES

THE CONVEYANCE OF LEARNERS FROM THEIR PLACES OF RESIDENCE SITUATED IN MACASSAR TO THEIR RESPECTIVE SCHOOLS NAMELY OKLAHOMA STREET PRIMARY AND FIRGROVE PRIMARY SCHOOL AND RETURN. TIMETABLE

MORNING: 07H00 - 08H00 AFTERNOON:12H15 - 14H30

OP.8346436. (2) GERMS JENNIFER ANN JA ID NO 6711230127082. (3) DISTRICT: GANYESA. POSTAL ADDRESS: 117 MILLENIUM BUSINESS PARK, EDISON WAY, CENTURY CITY, 7441. (4) NEW APPLICATION. (5) 1 X 4 PASSENGERS. (6) THE CONVEYANCE OF OTHER. (7) AUTHORITY: METERED TAXI SERVICE FROM PLACE OF BUSINESS SITUATED AT 117 MILLENNIUM BUSINESS PARK, EDISON WAY, CENTURY CITY TO POINTS WITHIN A 40 KILOMETRE RADIUS AND RETURN. TARIFFS START (FLAG FALL).....R2, 00 FOR EACH KILOMETRE.....R10, 00 WAITING TIME FOR EVERY HOUR WAITING TIME R48, 00 (ONLY TO BE CHARGED WHEN THE HIRER REQUESTED THE TAXI TO WAIT) LUGGAGE FOR THE FIRST 25 KILOGRAMSNO CHARGE FOR EVERY EXTRA 25 KILOGRAMS OR PART THEREOF ... R1, 00 OP.8346437. (2) GERMS JENNIFER ANN JA ID NO 6711230127082. (3) DISTRICT: GANYESA. POSTAL ADDRESS: 117 MILLENIUM BUSINESS PARK, EDISON WAY, CENTURY CITY, 7441. (4) NEW APPLICATION. (5) 1 X 4 PASSENGERS. (6) THE CONVEYANCE OF OTHER. (7) AUTHORITY: METERED TAXI SERVICE FROM PLACE OF BUSINESS SITUATED AT 117 MILLENNIUM BUSINESS PARK, EDISON WAY, CENTURY CITY TO POINTS WITHIN A 40 KILOMETRE RADIUS AND RETURN. TARIFFS START (FLAG FALL).....R2, 00 FOR EACH KILOMETRE.....R10, 00 WAITING TIME FOR EVERY HOUR WAITING TIME.....R48, 00 (ONLY TO BE CHARGED WHEN THE HIRER REQUESTED THE TAXI TO WAIT) LUGGAGE FOR THE FIRST 25 KILOGRAMSNO CHARGE FOR EVERY EXTRA 25 KILOGRAMS OR PART THEREOF ... R1, 00 OP.8346438. (2) GERMS JENNIFER ANN JA ID NO 6711230127082. (3) DISTRICT: GANYESA. POSTAL ADDRESS: 117 MILLENIUM BUSINESS PARK, EDISON WAY, CENTURY CITY, 7441. (4) NEW APPLICATION. (5) 1 X 4 PASSENGERS. (6) THE CONVEYANCE OF OTHER. (7) AUTHORITY: METERED TAXI SERVICE FROM PLACE OF BUSINESS SITUATED AT 117 MILLENNIUM BUSINESS PARK, EDISON WAY, CENTURY CITY TO POINTS WITHIN A 40 KILOMETRE RADIUS AND RETURN. TARIFFS START (FLAG FALL).....R2, 00 FOR EACH KILOMETRE.....R10, 00 WAITING TIME FOR EVERY HOUR WAITING TIME R48, 00 (ONLY TO BE CHARGED WHEN THE HIRER REQUESTED THE TAXI TO WAIT) LUGGAGE FOR THE FIRST 25 KILOGRAMSNO CHARGE FOR EVERY EXTRA 25 KILOGRAMS OR PART THEREOF ... R1, 00 OP.8346439. (2) GERMS JENNIFER ANN JA ID NO 6711230127082. (3) DISTRICT: GANYESA. POSTAL ADDRESS: 117 MILLENIUM BUSINESS PARK, EDISON WAY, CENTURY CITY, 7441. (4) NEW APPLICATION. (5) 1 X 4 PASSENGERS. (6) THE CONVEYANCE OF OTHER. (7) AUTHORITY: METERED TAXI SERVICE FROM PLACE OF BUSINESS SITUATED AT 117 MILLENNIUM BUSINESS PARK, EDISON WAY, CENTURY CITY TO POINTS WITHIN A 40 KILOMETRE RADIUS AND RETURN. TARIFFS START (FLAG FALL).....R2, 00

FOR EACH KILOMETRE.....R10, 00 WAITING TIME FOR EVERY HOUR WAITING TIME.....R48, 00 (ONLY TO BE CHARGED WHEN THE HIRER REQUESTED THE TAXI TO WAIT) LUGGAGE -------FOR THE FIRST 25 KILOGRAMSNO CHARGE FOR EVERY EXTRA 25 KILOGRAMS OR PART THEREOF ... R1, 00

JOHANNESBURG

Address to which representations must be submitted: The Secretary, Local Road Transportation Board, Private Bag X12, Johannesburg, 2000, and the respective applicant.

Adres waarheen vertoë gerig moet word: Die Sekretaris, Plaaslike Padvervoerraad, Privaat Sak X12, Johannesburg, 2000, en die betrokke applikant.

Full particulars in respect of each application are open to inspection at the Local Road Transportation Board's office.

Volle besonderhede ten opsigte van elke aansoek lê ter insae by die Plaaslike Padvervoerraad se kantoor.

EKU - NMBT 05 PART 2

1) AOGPGP0119395 2) JOHN THABO TSHABALALA

- 2 7207315510085
- 4) not available New OL

6)

- 7.1.) Proposed List of Routes
- 7.1.1.) Tourist service
- 7.1.1.1. Area of Operation The conveyance: Tourist service.

National Route code:

Board route code:

Destination: To all tourist attractions within the Republic of South Africa.

Origin: From points within Gauteng.

Description: Tourists and their personal effects from points within Gauteng to tourist attractions within the Republic of South Africa and return.

Time Tables: On pre-arranged trips.

Service conditions imposed by the Gauteng Provincial Regulatory Entity:

1. This operating license is subject to all relevant provisions of the National Land Transport Act 05 of 2009, the National Land Transport Regulations of 2009, the Regulations of Gauteng Public Transport Regulatory Entity of 2011, National Road Traffic Act 93 of 1996, Regulations in terms of the National Road Traffic Act, 1996 and all the by-laws relevant to the local authorities where the operator operates.

2. A valid certificate of fitness (COF) must be submitted to the Gauteng Provincial Regulatory Entity on an annual basis, that is, one year from the date of issue.

3. The distinguishing mark issued with the operating licence must be displayed on the vehicle at all times in the manner prescribed.

4. No daily scheduled services operating in accordance with a timetable will be undertaken by the holder of this operating license in terms of this authority from any point referred to in the said authority to any other point referred to herein.
5. The same tourist shall embark and disembark at the same point of embarking not withstanding that the point of embarking may differ from the point of disembarking.

6. Tourists travel as a group and the tourists. The comprising such a group shall embark and disembark as a group at the same point of embarking not withstanding that the point of embarking may differ from the point of disembarking.

7. When tourists are conveyed the driver of the vehicle to which this operating license relates or any other person accompanying the tourists, furnishes such tourists with information or comments with regard to any matter, such a driver or any other person must be registered as a tourist guide for the relevant geographical area in which the conveyance takes place or be registered as a specialist tour guide (section 21 of the Tourism Act) tour guide appropriate to that area or relevant matter.

8. In the case of a vehicle transporting less than nine passengers the driver can also act as the tour guide provided that he/she is qualified to do so.

9. The vehicle that was approved for the operations shall not be altered without the the Gauteng Provincial Regulatory Entity approval

10. The authority and conditions contained herein may be reviewed at any time.

NOTE: THESE CONDITIONS MUST BE DISPLAYED WITHIN THE VEHICLE AT ALL TIMES.

- GPBRCTOURIST2(GPGPBRCTOURIS0204268)The conveyance: Tourist service.

National Route code:

Board route code:

Destination: To all tourist attractions within the Republic of South Africa.

Origin: From points within Gauteng.

Description: Tourists and their personal effects from points within Gauteng to tourist attractions within the Republic of South Africa and return.

Time Tables: On pre-arranged trips.

Service conditions imposed by the Gauteng Provincial Regulatory Entity:

1. This operating license is subject to all relevant provisions of the National Land Transport Act 05 of 2009, the National Land Transport Regulations of 2009, the Regulations of Gauteng Public Transport Regulatory Entity of 2011, National Road Traffic Act 93 of 1996, Regulations in terms of the National Road Traffic Act, 1996 and all the by-laws relevant to the local authorities where the operator operates.

2. A valid certificate of fitness (COF) must be submitted to the Gauteng Provincial Regulatory Entity on an annual basis, that is, one year from the date of issue.

3. The distinguishing mark issued with the operating licence must be displayed on the vehicle at all times in the manner prescribed.

4. No daily scheduled services operating in accordance with a timetable will be undertaken by the holder of this operating license in terms of this authority from any point referred to in the said authority to any other point referred to herein.
5. The same tourist shall embark and disembark at the same point of embarking not withstanding that the point of embarking may differ from the point of disembarking.

6. Tourists travel as a group and the tourists. The comprising such a group shall embark and disembark as a group at the same point of embarking not withstanding that the point of embarking may differ from the point of disembarking.

7. When tourists are conveyed the driver of the vehicle to which this operating license relates or any other person accompanying the tourists, furnishes such tourists with information or comments with regard to any matter, such a driver or any other person must be registered as a tourist guide for the relevant geographical area in which the conveyance takes place or be registered as a specialist tour guide (section 21 of the Tourism Act) tour guide appropriate to that area or relevant matter.

3) 3376 BUCK CLOSE, DAWN PARK, BOKSBURG, 1459

5) 1 x 4 (Seating) Gazette Number: EKU - NMBT 05 (25 Jun 2016) 8. In the case of a vehicle transporting less than nine passengers the driver can also act as the tour guide provided that he/she is qualified to do so.

9. The vehicle that was approved for the operations shall not be altered without the the Gauteng Provincial Regulatory Entity approval

10. The authority and conditions contained herein may be reviewed at any time.

NOTE: THESE CONDITIONS MUST BE DISPLAYED WITHIN THE VEHICLE AT ALL TIMES.

7.1.1.2. Area of Operation - The conveyance: Tourist service.

National Route code: Board route code:

Destination: To all tourist attractions within the Republic of South Africa.

Origin: From points within Gauteng.

Description: Tourists and their personal effects from points within Gauteng to tourist attractions within the Republic of South Africa and return.

Time Tables: On pre-arranged trips.

Service conditions imposed by the Gauteng Provincial Regulatory Entity:

1. This operating license is subject to all relevant provisions of the National Land Transport Act 05 of 2009, the National Land Transport Regulations of 2009, the Regulations of Gauteng Public Transport Regulatory Entity of 2011, National Road Traffic Act 93 of 1996, Regulations in terms of the National Road Traffic Act, 1996 and all the by-laws relevant to the local authorities where the operator operates.

2. A valid certificate of fitness (COF) must be submitted to the Gauteng Provincial Regulatory Entity on an annual basis, that is, one year from the date of issue.

3. The distinguishing mark issued with the operating licence must be displayed on the vehicle at all times in the manner prescribed.

4. No daily scheduled services operating in accordance with a timetable will be undertaken by the holder of this operating license in terms of this authority from any point referred to in the said authority to any other point referred to herein.5. The same tourist shall embark and disembark at the same point of embarking not withstanding that the point of embarking may differ from the point of disembarking.

6. Tourists travel as a group and the tourists. The comprising such a group shall embark and disembark as a group at the same point of embarking not withstanding that the point of embarking may differ from the point of disembarking.

7. When tourists are conveyed the driver of the vehicle to which this operating license relates or any other person accompanying the tourists, furnishes such tourists with information or comments with regard to any matter, such a driver or any other person must be registered as a tourist guide for the relevant geographical area in which the conveyance takes place or be registered as a specialist tour guide (section 21 of the Tourism Act) tour guide appropriate to that area or relevant matter.

8. In the case of a vehicle transporting less than nine passengers the driver can also act as the tour guide provided that he/she is qualified to do so.

9. The vehicle that was approved for the operations shall not be altered without the the Gauteng Provincial Regulatory Entity approval

10. The authority and conditions contained herein may be reviewed at any time.

NOTE: THESE CONDITIONS MUST BE DISPLAYED WITHIN THE VEHICLE AT ALL TIMES.

- GPBRCTOURIST1(GPGPBRCTOURIS0204266)The conveyance: Tourist service.

National Route code:

Board route code:

Destination: To all tourist attractions within the Republic of South Africa.

Origin: From points within Gauteng.

Description: Tourists and their personal effects from points within Gauteng to tourist attractions within the Republic of South Africa and return.

Time Tables: On pre-arranged trips.

Service conditions imposed by the Gauteng Provincial Regulatory Entity:

1. This operating license is subject to all relevant provisions of the National Land Transport Act 05 of 2009, the National Land Transport Regulations of 2009, the Regulations of Gauteng Public Transport Regulatory Entity of 2011, National Road Traffic Act 93 of 1996, Regulations in terms of the National Road Traffic Act, 1996 and all the by-laws relevant to the local authorities where the operator operates.

2. A valid certificate of fitness (COF) must be submitted to the Gauteng Provincial Regulatory Entity on an annual basis, that is, one year from the date of issue.

3. The distinguishing mark issued with the operating licence must be displayed on the vehicle at all times in the manner prescribed.

No daily scheduled services operating in accordance with a timetable will be undertaken by the holder of this operating license in terms of this authority from any point referred to in the said authority to any other point referred to herein.
 The same tourist shall embark and disembark at the same point of embarking not withstanding that the point of embarking may differ from the point of disembarking.

6. Tourists travel as a group and the tourists. The comprising such a group shall embark and disembark as a group at the same point of embarking not withstanding that the point of embarking may differ from the point of disembarking.

7. When tourists are conveyed the driver of the vehicle to which this operating license relates or any other person accompanying the tourists, furnishes such tourists with information or comments with regard to any matter, such a driver or any other person must be registered as a tourist guide for the relevant geographical area in which the conveyance takes place or be registered as a specialist tour guide (section 21 of the Tourism Act) tour guide appropriate to that area or relevant matter.

8. In the case of a vehicle transporting less than nine passengers the driver can also act as the tour guide provided that

he/she is qualified to do so.

9. The vehicle that was approved for the operations shall not be altered without the the Gauteng Provincial Regulatory Entity approval

10. The authority and conditions contained herein may be reviewed at any time.

NOTE: THESE CONDITIONS MUST BE DISPLAYED WITHIN THE VEHICLE AT ALL TIMES.

7.1.1.3. Pretoria CBD (Pretoria) (Origin), Pretoria CBD (Pretoria) (Destination) -

GPBRCTOURIST02(1205N91205N900210398)THE CONVEYANCE OF: TOURIST SERVICES.

NATIONAL ROUTE ROUTE:

BOARD ROUTE CODE: GPBRCTOURIST02

DESTINATION: To all tourist attractions within the Republic of South Africa.

ORIGIN: From points within Gauteng.

DESCRIPTION: Tourists and their personal effects from points within Gauteng to tourist attractions within the Republic of South Africa and return.

TIME-TABLE: On pre-arranged trips.

SERVICES CONDITIONS IMPOSED BY GAUTENG PROVINCIAL REGULATORY ENTITY:

This operating license is subject to all relevant provisions of the National Land Transport Act 05 of 2009, the National Land Transport Regulations of 2009, the Regulations of Gauteng Public Transport Regulatory Entity of 2011, National Road Traffic Act 93 of 1996, Regulations in terms of the National Road Traffic Act, 1996 and all the by-laws relevant to the local authorities where the operator operates.

2. A valid certificate of fitness (COF) must be submitted to the Gauteng Provincial Regulatory Entity on an annual basis, that is, one year from the date of issue.

3. The distinguishing mark issued with the operating licence must be displayed on the vehicle at all times in the manner prescribed.

4. No daily scheduled services operating in accordance with a timetable will be undertaken by the holder of this operating license in terms of this authority from any point referred to in the said authority to any other point referred to herein.5. The same tourist shall embark and disembark at the same point of embarking not withstanding that the point of embarking may differ from the point of disembarking.

6. Tourists travel as a group and the tourists. The comprising such a group shall embark and disembark as a group at the same point of embarking not withstanding that the point of embarking may differ from the point of disembarking.

7.1.1.4. Pretoria CBD (Pretoria) (Origin), Pretoria CBD (Pretoria) (Destination) -

GPBRCTOURIST01(1205N91205N900210397)THE CONVEYANCE OF: TOURIST SERVICES.

NATIONAL ROUTE ROUTE:

BOARD ROUTE CODE: GPBRCTOURIST01

DESTINATION: To all tourist attractions within the Republic of South Africa.

ORIGIN: From points within Gauteng.

DESCRIPTION: Tourists and their personal effects from points within Gauteng to tourist attractions within the Republic of South Africa and return.

TIME-TABLE: On pre-arranged trips.

SERVICES CONDITIONS IMPOSED BY GAUTENG PROVINCIAL REGULATORY ENTITY:

This operating license is subject to all relevant provisions of the National Land Transport Act 05 of 2009, the National Land Transport Regulations of 2009, the Regulations of Gauteng Public Transport Regulatory Entity of 2011, National Road Traffic Act 93 of 1996, Regulations in terms of the National Road Traffic Act, 1996 and all the by-laws relevant to the local authorities where the operator operates.

2. A valid certificate of fitness (COF) must be submitted to the Gauteng Provincial Regulatory Entity on an annual basis, that is, one year from the date of issue.

3. The distinguishing mark issued with the operating licence must be displayed on the vehicle at all times in the manner prescribed.

4. No daily scheduled services operating in accordance with a timetable will be undertaken by the holder of this operating license in terms of this authority from any point referred to in the said authority to any other point referred to herein.
5. The same tourist shall embark and disembark at the same point of embarking not withstanding that the point of embarking may differ from the point of disembarking.

6. Tourists travel as a group and the tourists. The comprising such a group shall embark and disembark as a group at the same point of embarking not withstanding that the point of embarking may differ from the point of disembarking.

7.1.1.5. Area of Operation - The conveyance: Tourist service.

National Route code:

Board route code:

Destination: To all tourist attractions within the Republic of South Africa.

Origin: From points within Gauteng.

Description: Tourists and their personal effects from points within Gauteng to tourist attractions within the Republic of South Africa and return.

Time Tables: On pre-arranged trips.

Service conditions imposed by the Gauteng Provincial Regulatory Entity:

1. This operating license is subject to all relevant provisions of the National Land Transport Act 05 of 2009, the National Land Transport Regulations of 2009, the Regulations of Gauteng Public Transport Regulatory Entity of 2011, National Road Traffic Act 93 of 1996, Regulations in terms of the National Road Traffic Act, 1996 and all the by-laws relevant to the local authorities where the operator operates.

2. A valid certificate of fitness (COF) must be submitted to the Gauteng Provincial Regulatory Entity on an annual basis,

that is, one year from the date of issue. 3. The distinguishing mark issued with the operating licence must be displayed on the vehicle at all times in the manner

prescribed.
4. No daily scheduled services operating in accordance with a timetable will be undertaken by the holder of this operating license in terms of this authority from any point referred to in the said authority to any other point referred to herein.
5. The same tourist shall embark and disembark at the same point of embarking not withstanding that the point of embarking may differ from the point of disembarking.
6. Tourists travel as a group and the tourists. The comprising such a group shall embark and disembark as a group at the same point of embarking may differ from the point withstanding that the point of embarking may differ from the point of the vehicle to which this operating license relates or any other person accompanying the tourists, furnishes such tourists with information or comments with regard to any matter, such a driver or any other person must be registered as a tourist guide for the relevant geographical area in which the conveyance

takes place or be registered as a specialist tour guide (section 21 of the Tourism Act) tour guide appropriate to that area or relevant matter.8. In the case of a vehicle transporting less than nine passengers the driver can also act as the tour guide provided that

he/she is qualified to do so. 9. The vehicle that was approved for the operations shall not be altered without the the Gauteng Provincial Regulatory Entity approval

10. The authority and conditions contained herein may be reviewed at any time.

NOTE: THESE CONDITIONS MUST BE DISPLAYED WITHIN THE VEHICLE AT ALL TIMES.

- GPBRCTOURIST(12059J12059J00204015)The conveyance: Tourist service.

National Route code:

Board route code:

Destination: To all tourist attractions within the Republic of South Africa.

Origin: From points within Gauteng.

Description: Tourists and their personal effects from points within Gauteng to tourist attractions within the Republic of South Africa and return.

Time Tables: On pre-arranged trips.

Service conditions imposed by the Gauteng Provincial Regulatory Entity:

1. This operating license is subject to all relevant provisions of the National Land Transport Act 05 of 2009, the National Land Transport Regulations of 2009, the Regulations of Gauteng Public Transport Regulatory Entity of 2011, National Road Traffic Act 93 of 1996, Regulations in terms of the National Road Traffic Act, 1996 and all the by-laws relevant to the local authorities where the operator operates.

2. A valid certificate of fitness (COF) must be submitted to the Gauteng Provincial Regulatory Entity on an annual basis, that is, one year from the date of issue.

3. The distinguishing mark issued with the operating licence must be displayed on the vehicle at all times in the manner prescribed.

4. No daily scheduled services operating in accordance with a timetable will be undertaken by the holder of this operating license in terms of this authority from any point referred to in the said authority to any other point referred to herein.5. The same tourist shall embark and disembark at the same point of embarking not withstanding that the point of embarking may differ from the point of disembarking.

6. Tourists travel as a group and the tourists. The comprising such a group shall embark and disembark as a group at the same point of embarking not withstanding that the point of embarking may differ from the point of disembarking.

7. When tourists are conveyed the driver of the vehicle to which this operating license relates or any other person accompanying the tourists, furnishes such tourists with information or comments with regard to any matter, such a driver or any other person must be registered as a tourist guide for the relevant geographical area in which the conveyance takes place or be registered as a specialist tour guide (section 21 of the Tourism Act) tour guide appropriate to that area or relevant matter.

8. In the case of a vehicle transporting less than nine passengers the driver can also act as the tour guide provided that he/she is qualified to do so.

9. The vehicle that was approved for the operations shall not be altered without the the Gauteng Provincial Regulatory Entity approval

10. The authority and conditions contained herein may be reviewed at any time.

NOTE: THESE CONDITIONS MUST BE DISPLAYED WITHIN THE VEHICLE AT ALL TIMES.

| 1) AOGPGP0119417 2) TSHOLOFELO MARIA NKHUMISHE | 3) 1927/33 PHOMOLONG SECTION, MOFOKENG |
|--|---|
| 8 9005150813087 | STREET, TEMBISA, 1632 |
| 4) not available New OL | 5) 1 x 15 (Seating) |
| 6) | Gazette Number: EKU - NMBT 05 (25 Jun 2016) |
| | |

7.1.) Proposed List of Routes

7.1.1.) Staff service

7.1.1.1. Tembisa (Midrand/Rabie Ridge/Ivory Park) (Origin), Kempton Park CBD (Kempton Park/Tembisa) (Destination) -GPBRCSTAFFNKHUMISHE(1205LZ1205KW00230828)The conveyance of Staff transport service: National Route code: Board route code:

Destination: KEMPTON PARK IN EKURHULENI METRO

Origin: TEMBISA IN EKURHULENI METRO .

Description: Staff service means a public transport service by road provided by means of a vehicle owned by an employer or a vehicle provided by a public transport operator in terms of a contract with the employer, when used exclusively for the conveyance of the employer's employees;

Time Tables: The schedules for this service are as follows:

Departure times: 05H00-06H30

Return time: 17H00-20H00

Service conditions imposed by the Gauteng Provincial Regulatory Entity:

1. This operating license is subject to all relevant provisions of the National Land Transport Act 05 of 2009, the National Land Transport Regulations of 2009, the Regulations of Gauteng Public Transport Regulatory Entity of 2011, National Road Traffic Act 93 of 1996, Regulations in terms of the National Road Traffic Act, 1996 and all the by-laws relevant to the local authorities where the operator operates.

2. A valid certificate of fitness (COF) must be submitted to the the Gauteng Provincial Regulatory Entity on an annual basis, that is, one year from the date of issue.

3. The distinguishing mark issued with the operating licence must be displayed on the vehicle at all times in the manner prescribed.

4. The vehicle that was approved for the operations shall not be altered without the Gauteng Provincial Regulatory Entity approval.

5. The authority and conditions contained herein may be reviewed at any time.

NOTE: THESE CONDITIONS MUST BE DISPLAYED WITHIN THE VEHICLE AT ALL TIMES.

| 1) AOGPGP01194 | 47 2) SOTHOLE TOURS AND | 3) 3749 DONGA STREET, TSAKANE, EKURHULENI, | |
|---------------------------------|-------------------------|---|--|
| 6 | TRANSFERS(PTY)LTD 2014 | 4/151619/07 1550 | |
| not available | New OL | 5) 1 x 7 (Seating) | |
| 6) | | Gazette Number: EKU - NMBT 05 (25 Jun 2016) | |

7.1.) Proposed List of Routes

7.1.1.) Tourist service

7.1.1.1. Area of Operation - The conveyance: Tourist service.

National Route code:

Board route code:

Destination: To all tourist attractions within the Republic of South Africa.

Origin: From points within Gauteng.

Description: Tourists and their personal effects from points within Gauteng to tourist attractions within the Republic of South Africa and return.

Time Tables: On pre-arranged trips.

Service conditions imposed by the Gauteng Provincial Regulatory Entity:

1. This operating license is subject to all relevant provisions of the National Land Transport Act 05 of 2009, the National Land Transport Regulations of 2009, the Regulations of Gauteng Public Transport Regulatory Entity of 2011, National Road Traffic Act 93 of 1996, Regulations in terms of the National Road Traffic Act, 1996 and all the by-laws relevant to the local authorities where the operator operates.

2. A valid certificate of fitness (COF) must be submitted to the Gauteng Provincial Regulatory Entity on an annual basis, that is, one year from the date of issue.

3. The distinguishing mark issued with the operating licence must be displayed on the vehicle at all times in the manner prescribed.

4. No daily scheduled services operating in accordance with a timetable will be undertaken by the holder of this operating license in terms of this authority from any point referred to in the said authority to any other point referred to herein. 5. The same tourist shall embark and disembark at the same point of embarking not withstanding that the point of

embarking may differ from the point of disembarking.

 Tourists travel as a group and the tourists. The comprising such a group shall embark and disembark as a group at the same point of embarking not withstanding that the point of embarking may differ from the point of disembarking.
 When tourists are conveyed the driver of the vehicle to which this operating license relates or any other person

accompanying the tourists, furnishes such tourists with information or comments with regard to any matter, such a driver or any other person must be registered as a tourist guide for the relevant geographical area in which the conveyance takes place or be registered as a specialist tour guide (section 21 of the Tourism Act) tour guide appropriate to that area or relevant matter.

8. In the case of a vehicle transporting less than nine passengers the driver can also act as the tour guide provided that he/she is gualified to do so.

9. The vehicle that was approved for the operations shall not be altered without the the Gauteng Provincial Regulatory Entity approval

10. The authority and conditions contained herein may be reviewed at any time.

NOTE: THESE CONDITIONS MUST BE DISPLAYED WITHIN THE VEHICLE AT ALL TIMES.

- GPBRCTOURIST2(GPGPBRCTOURIS0204268)The conveyance: Tourist service.

National Route code:

Board route code:

Destination: To all tourist attractions within the Republic of South Africa.

Origin: From points within Gauteng.

Description: Tourists and their personal effects from points within Gauteng to tourist attractions within the Republic of South Africa and return.

Time Tables: On pre-arranged trips.

Service conditions imposed by the Gauteng Provincial Regulatory Entity:

1. This operating license is subject to all relevant provisions of the National Land Transport Act 05 of 2009, the National Land Transport Regulations of 2009, the Regulations of Gauteng Public Transport Regulatory Entity of 2011, National Road Traffic Act 93 of 1996, Regulations in terms of the National Road Traffic Act, 1996 and all the by-laws relevant to the local authorities where the operator operates.

2. A valid certificate of fitness (COF) must be submitted to the Gauteng Provincial Regulatory Entity on an annual basis, that is, one year from the date of issue.

3. The distinguishing mark issued with the operating licence must be displayed on the vehicle at all times in the manner prescribed.

No daily scheduled services operating in accordance with a timetable will be undertaken by the holder of this operating license in terms of this authority from any point referred to in the said authority to any other point referred to herein.
 The same tourist shall embark and disembark at the same point of embarking not withstanding that the point of embarking may differ from the point of disembarking.

6. Tourists travel as a group and the tourists. The comprising such a group shall embark and disembark as a group at the same point of embarking not withstanding that the point of embarking may differ from the point of disembarking.

7. When tourists are conveyed the driver of the vehicle to which this operating license relates or any other person accompanying the tourists, furnishes such tourists with information or comments with regard to any matter, such a driver or any other person must be registered as a tourist guide for the relevant geographical area in which the conveyance takes place or be registered as a specialist tour guide (section 21 of the Tourism Act) tour guide appropriate to that area or relevant matter.

8. In the case of a vehicle transporting less than nine passengers the driver can also act as the tour guide provided that he/she is qualified to do so.

9. The vehicle that was approved for the operations shall not be altered without the the Gauteng Provincial Regulatory Entity approval

10. The authority and conditions contained herein may be reviewed at any time.

NOTE: THESE CONDITIONS MUST BE DISPLAYED WITHIN THE VEHICLE AT ALL TIMES.

7.1.1.2. Area of Operation - The conveyance: Tourist service.

National Route code:

Board route code:

Destination: To all tourist attractions within the Republic of South Africa.

Origin: From points within Gauteng.

Description: Tourists and their personal effects from points within Gauteng to tourist attractions within the Republic of South Africa and return.

Time Tables: On pre-arranged trips.

Service conditions imposed by the Gauteng Provincial Regulatory Entity:

1. This operating license is subject to all relevant provisions of the National Land Transport Act 05 of 2009, the National Land Transport Regulations of 2009, the Regulations of Gauteng Public Transport Regulatory Entity of 2011, National Road Traffic Act 93 of 1996, Regulations in terms of the National Road Traffic Act, 1996 and all the by-laws relevant to the local authorities where the operator operates.

2. A valid certificate of fitness (COF) must be submitted to the Gauteng Provincial Regulatory Entity on an annual basis, that is, one year from the date of issue.

3. The distinguishing mark issued with the operating licence must be displayed on the vehicle at all times in the manner prescribed.

4. No daily scheduled services operating in accordance with a timetable will be undertaken by the holder of this operating license in terms of this authority from any point referred to in the said authority to any other point referred to herein.
5. The same tourist shall embark and disembark at the same point of embarking not withstanding that the point of embarking may differ from the point of disembarking.

6. Tourists travel as a group and the tourists. The comprising such a group shall embark and disembark as a group at the same point of embarking not withstanding that the point of embarking may differ from the point of disembarking.

7. When tourists are conveyed the driver of the vehicle to which this operating license relates or any other person accompanying the tourists, furnishes such tourists with information or comments with regard to any matter, such a driver or any other person must be registered as a tourist guide for the relevant geographical area in which the conveyance takes place or be registered as a specialist tour guide (section 21 of the Tourism Act) tour guide appropriate to that area or relevant matter.

8. In the case of a vehicle transporting less than nine passengers the driver can also act as the tour guide provided that he/she is gualified to do so.

9. The vehicle that was approved for the operations shall not be altered without the the Gauteng Provincial Regulatory Entity approval

10. The authority and conditions contained herein may be reviewed at any time.

NOTE: THESE CONDITIONS MUST BE DISPLAYED WITHIN THE VEHICLE AT ALL TIMES.

- GPBRCTOURIST1(GPGPBRCTOURIS0204266)The conveyance: Tourist service.

National Route code:

Board route code:

Destination: To all tourist attractions within the Republic of South Africa.

Origin: From points within Gauteng.

Description: Tourists and their personal effects from points within Gauteng to tourist attractions within the Republic of

South Africa and return.

Time Tables: On pre-arranged trips.

Service conditions imposed by the Gauteng Provincial Regulatory Entity:

1. This operating license is subject to all relevant provisions of the National Land Transport Act 05 of 2009, the National Land Transport Regulations of 2009, the Regulations of Gauteng Public Transport Regulatory Entity of 2011, National Road Traffic Act 93 of 1996, Regulations in terms of the National Road Traffic Act, 1996 and all the by-laws relevant to the local authorities where the operator operates.

2. A valid certificate of fitness (COF) must be submitted to the Gauteng Provincial Regulatory Entity on an annual basis, that is, one year from the date of issue.

3. The distinguishing mark issued with the operating licence must be displayed on the vehicle at all times in the manner prescribed.

4. No daily scheduled services operating in accordance with a timetable will be undertaken by the holder of this operating license in terms of this authority from any point referred to in the said authority to any other point referred to herein.
5. The same tourist shall embark and disembark at the same point of embarking not withstanding that the point of embarking movies differ from the point of embarking.

embarking may differ from the point of disembarking.

6. Tourists travel as a group and the tourists. The comprising such a group shall embark and disembark as a group at the same point of embarking not withstanding that the point of embarking may differ from the point of disembarking.

7. When tourists are conveyed the driver of the vehicle to which this operating license relates or any other person accompanying the tourists, furnishes such tourists with information or comments with regard to any matter, such a driver or any other person must be registered as a tourist guide for the relevant geographical area in which the conveyance takes place or be registered as a specialist tour guide (section 21 of the Tourism Act) tour guide appropriate to that area or relevant matter.

8. In the case of a vehicle transporting less than nine passengers the driver can also act as the tour guide provided that he/she is qualified to do so.

9. The vehicle that was approved for the operations shall not be altered without the the Gauteng Provincial Regulatory Entity approval

10. The authority and conditions contained herein may be reviewed at any time.

NOTE: THESE CONDITIONS MUST BE DISPLAYED WITHIN THE VEHICLE AT ALL TIMES.

7.1.1.3. Pretoria CBD (Pretoria) (Origin), Pretoria CBD (Pretoria) (Destination) -

GPBRCTOURIST01(1205N91205N900210397)THE CONVEYANCE OF: TOURIST SERVICES.

NATIONAL ROUTE ROUTE:

BOARD ROUTE CODE: GPBRCTOURIST01

DESTINATION: To all tourist attractions within the Republic of South Africa.

ORIGIN: From points within Gauteng.

DESCRIPTION: Tourists and their personal effects from points within Gauteng to tourist attractions within the Republic of South Africa and return.

TIME-TABLE: On pre-arranged trips.

SERVICES CONDITIONS IMPOSED BY GAUTENG PROVINCIAL REGULATORY ENTITY:

This operating license is subject to all relevant provisions of the National Land Transport Act 05 of 2009, the National Land Transport Regulations of 2009, the Regulations of Gauteng Public Transport Regulatory Entity of 2011, National Road Traffic Act 93 of 1996, Regulations in terms of the National Road Traffic Act, 1996 and all the by-laws relevant to the local authorities where the operator operates.

2. A valid certificate of fitness (COF) must be submitted to the Gauteng Provincial Regulatory Entity on an annual basis, that is, one year from the date of issue.

3. The distinguishing mark issued with the operating licence must be displayed on the vehicle at all times in the manner prescribed.

No daily scheduled services operating in accordance with a timetable will be undertaken by the holder of this operating license in terms of this authority from any point referred to in the said authority to any other point referred to herein.
 The same tourist shall embark and disembark at the same point of embarking not withstanding that the point of embarking may differ from the point of disembarking.

6. Tourists travel as a group and the tourists. The comprising such a group shall embark and disembark as a group at the same point of embarking not withstanding that the point of embarking may differ from the point of disembarking.

7.1.1.4. Pretoria CBD (Pretoria) (Origin), Pretoria CBD (Pretoria) (Destination) -

GPBRCTOURIST02(1205N91205N900210398)THE CÓNVEYANCE OF: TOURIST SERVICES. NATIONAL ROUTE ROUTE:

BOARD ROUTE CODE:GPBRCTOURIST02

DESTINATION: To all tourist attractions within the Republic of South Africa.

ORIGIN: From points within Gauteng.

DESCRIPTION: Tourists and their personal effects from points within Gauteng to tourist attractions within the Republic of South Africa and return.

TIME-TABLE: On pre-arranged trips.

SERVICES CONDITIONS IMPOSED BY GAUTENG PROVINCIAL REGULATORY ENTITY:

This operating license is subject to all relevant provisions of the National Land Transport Act 05 of 2009, the National Land Transport Regulations of 2009, the Regulations of Gauteng Public Transport Regulatory Entity of 2011, National Road Traffic Act 93 of 1996, Regulations in terms of the National Road Traffic Act, 1996 and all the by-laws relevant to the local authorities where the operator operates.

2. A valid certificate of fitness (COF) must be submitted to the Gauteng Provincial Regulatory Entity on an annual basis, that is, one year from the date of issue.

3. The distinguishing mark issued with the operating licence must be displayed on the vehicle at all times in the manner prescribed.

4. No daily scheduled services operating in accordance with a timetable will be undertaken by the holder of this operating license in terms of this authority from any point referred to in the said authority to any other point referred to herein.
5. The same tourist shall embark and disembark at the same point of embarking not withstanding that the point of embarking may differ from the point of disembarking.

6. Tourists travel as a group and the tourists. The comprising such a group shall embark and disembark as a group at the same point of embarking not withstanding that the point of embarking may differ from the point of disembarking.

7.1.1.5. Area of Operation - The conveyance: Tourist service.

National Route code:

Board route code:

Destination: To all tourist attractions within the Republic of South Africa.

Origin: From points within Gauteng.

Description: Tourists and their personal effects from points within Gauteng to tourist attractions within the Republic of South Africa and return.

Time Tables: On pre-arranged trips.

Service conditions imposed by the Gauteng Provincial Regulatory Entity:

1. This operating license is subject to all relevant provisions of the National Land Transport Act 05 of 2009, the National Land Transport Regulations of 2009, the Regulations of Gauteng Public Transport Regulatory Entity of 2011, National Road Traffic Act 93 of 1996, Regulations in terms of the National Road Traffic Act, 1996 and all the by-laws relevant to the local authorities where the operator operates.

2. A valid certificate of fitness (COF) must be submitted to the Gauteng Provincial Regulatory Entity on an annual basis, that is, one year from the date of issue.

3. The distinguishing mark issued with the operating licence must be displayed on the vehicle at all times in the manner prescribed.

4. No daily scheduled services operating in accordance with a timetable will be undertaken by the holder of this operating license in terms of this authority from any point referred to in the said authority to any other point referred to herein.
5. The same tourist shall embark and disembark at the same point of embarking not withstanding that the point of embarking may differ from the point of disembarking.

embarking may differ from the point of disembarking.

6. Tourists travel as a group and the tourists. The comprising such a group shall embark and disembark as a group at the same point of embarking not withstanding that the point of embarking may differ from the point of disembarking.

7. When tourists are conveyed the driver of the vehicle to which this operating license relates or any other person accompanying the tourists, furnishes such tourists with information or comments with regard to any matter, such a driver or any other person must be registered as a tourist guide for the relevant geographical area in which the conveyance takes place or be registered as a specialist tour guide (section 21 of the Tourism Act) tour guide appropriate to that area or relevant matter.

8. In the case of a vehicle transporting less than nine passengers the driver can also act as the tour guide provided that he/she is qualified to do so.

9. The vehicle that was approved for the operations shall not be altered without the the Gauteng Provincial Regulatory Entity approval

10. The authority and conditions contained herein may be reviewed at any time.

NOTE: THESE CONDITIONS MUST BE DISPLAYED WITHIN THE VEHICLE AT ALL TIMES.

- GPBRCTOURIST(12059J12059J00204015)The conveyance: Tourist service.

National Route code:

Board route code:

Destination: To all tourist attractions within the Republic of South Africa.

Origin: From points within Gauteng.

Description: Tourists and their personal effects from points within Gauteng to tourist attractions within the Republic of South Africa and return.

Time Tables: On pre-arranged trips.

Service conditions imposed by the Gauteng Provincial Regulatory Entity:

1. This operating license is subject to all relevant provisions of the National Land Transport Act 05 of 2009, the National Land Transport Regulations of 2009, the Regulations of Gauteng Public Transport Regulatory Entity of 2011, National Road Traffic Act 93 of 1996, Regulations in terms of the National Road Traffic Act, 1996 and all the by-laws relevant to the local authorities where the operator operates.

2. A valid certificate of fitness (COF) must be submitted to the Gauteng Provincial Regulatory Entity on an annual basis, that is, one year from the date of issue.

3. The distinguishing mark issued with the operating licence must be displayed on the vehicle at all times in the manner prescribed.

4. No daily scheduled services operating in accordance with a timetable will be undertaken by the holder of this operating license in terms of this authority from any point referred to in the said authority to any other point referred to herein.
5. The same tourist shall embark and disembark at the same point of embarking not withstanding that the point of embarking may differ from the point of disembarking.

6. Tourists travel as a group and the tourists. The comprising such a group shall embark and disembark as a group at the same point of embarking not withstanding that the point of embarking may differ from the point of disembarking.
7. When tourists are conveyed the driver of the vehicle to which this operating license relates or any other person accompanying the tourists, furnishes such tourists with information or comments with regard to any matter, such a driver or any other person must be registered as a tourist guide for the relevant geographical area in which the conveyance takes place or be registered as a specialist tour guide (section 21 of the Tourism Act) tour guide appropriate to that area

or relevant matter.

8. In the case of a vehicle transporting less than nine passengers the driver can also act as the tour guide provided that he/she is gualified to do so.

9. The vehicle that was approved for the operations shall not be altered without the the Gauteng Provincial Regulatory Entity approval

10. The authority and conditions contained herein may be reviewed at any time.

NOTE: THESE CONDITIONS MUST BE DISPLAYED WITHIN THE VEHICLE AT ALL TIMES.

1) AOGPGP0119460 2) BIRCHWOOD HOTEL AND OR TAMBO3) P.O BOX 1106, OR TAMBO, EKURHULENI, 1627 2 CONFERENCE CENTRE CC 2012/041176/07 4) not available New OL 5) 1 x 15 (Seating)

6)

7.1.) Proposed List of Routes

7.1.1.) Charter service

7.1.1.1. Pretoria (Origin), Pretoria (Destination) - GPBRCCHARTER02(1100HM1100HM00210425)THE CONVEYANCE OF : CHARTER TYPE SERVICES.

NATIONAL ROUTE CODE:

BOARD ROUTE CODE: GPBRCCHARTER02

DESTINATION: To points with a common destination within the boundaries of the Republic of South Africa and back to points within the province of Gauteng.

Gazette Number: EKU - NMBT 05 (25 Jun 2016)

ORIGIN: From points situated within the Province of Gauteng.

DESCRIPTION: Trips must be between points situated within the Province of Gauteng to points with a common destination within the boundaries of the Republic of South Africa and transporting the same group back to the starting points within the Province of Gauteng.

TIME-TABLE: Pre-arranged trips.

SERVICE CONDITIONS IMPOSED BY GAUTENG PROVINCIAL REGULATORY ENTITY :

1. This operating license is subject to all relevant provisions of the National Land Transport Act 05 of 2009, the National Land Transport Regulations of 2009, the Regulations of Gauteng Public Transport Regulatory Entity of 2011, National Road Traffic Act 93 of 1996, Regulations in terms of the National Road Traffic Act, 1996 and all the by-laws relevant to the local authority within the applicant's area of operation.

2. A valid certificate of fitness (COF) must be submitted to the Gauteng Provincial Regulatory Entity on an annual basis, that is, one year from the date of issue.

3. The vehicle that was approved for the operations shall not be altered without the approval of the Gauteng Provincial Regulatory Entity.

4. The distinguishing mark issued with the operating licence must be displayed on the vehicle at all times in the manner prescribed.

5. This service is for the conveyance of groups of passengers on pre-arranged trips including special events with a chauffer driven vehicle.

6. A "special event" means a cultural, marriage, funerals, religious, sporting (supporters or participants), recreational event, or any entertainment, conference, exhibition or show, which is to occur or be held on a specific day or a number of specific consecutive days at a predetermined venue or venues.

7. The vehicle must be marked in the prescribed manner.

8. In the case of a long distance service the holder must keep in the vehicle a complete passenger list as prescribed,

namely, name of passenger, contact person, contact number and address. 9. The authority and conditions contained herein may be reviewed at any time.

NOTE: THESE CONDITIONS MUST BE DISPLAYED WITHIN THE VEHICLE AT ALL TIMES.

JOHANNESBURG

Address to which representations must be submitted: The Secretary, Local Road Transportation Board, Private Bag X12, Johannesburg, 2000, and the respective applicant.

Adres waarheen vertoë gerig moet word: Die Sekretaris, Plaaslike Padvervoerraad, Privaat Sak X12, Johannesburg, 2000, en die betrokke applikant.

Full particulars in respect of each application are open to inspection at the Local Road Transportation Board's office.

Volle besonderhede ten opsigte van elke aansoek lê ter insae by die Plaaslike Padvervoerraad se kantoor.

EKU - Amend 03

5) 1 x 15 (Seating)

- 1) AOGPGP0119407 2) sibongile mahlangu 6211180421080
- 3) 2 SALDAHNA ST, CRYSTAL PARK, BENONI, 1801 Benoni Taxi Association

Gazette Number: EKU - Amend 03 (15 Jun 2016)

- 4) LGPGP0194966 Amendment of Route
- 6)
- 7.1.) Proposed List of Routes
- 7.1.1.) Minibus taxi-type service
- 7.1.1.1. BARCELONA TAXI RANK (Origin), RYNFIELD TEMPORARY ALLOCATED TAXI RANK (Destination) -GPEMMBTA0155(1000PD1203E900051305)FROM BARCELONA TAXI RANK LOAD,PROCEED STRAIGHT INTO MORGAN MTEBATEBA ROAD,PROCEED STRAIGHT INTO DURANT ROAD, PROCEED STRAIGHT INTO SPRINGS ROAD DROP OFF AND LOAD,TURN LEFT INTO PRETORIA ROAD DROP OFF AND LOAD,PROCEED STRAIGHT INTO HASSIE PARK IN RYNFIELD DROP OFF AND LOAD AND RETURN BACK SAME ROUTE TO BARCELONA TAXI RANK.
- 7.1.1.2. MAHAMBA TAXI RANK (Origin), KINGSWAY TAXI RANK (Destination) -GPEMMBTA0154(1000BX1000P500051304)FROM APEX INDUSTRIAL TEMPORARY ALLOCATED TAXI RANK LOAD, PROCEED STRAIGHT INTO APEX STREET, TURN RIGHT INTO DE TROIT ROAD, PROCEED STRAIGHT INTO APEX ROAD, TURN LEFT INTO MAIN REEF ROAD, TURN RIGHT INTO R29, TURN LEFT INTO R51 DROP OFF AND LOAD, TURN LEFT INTO KINGSWAY TAXI RANK DROP OFF AND LOAD AND RETURN BACK SAME ROUTE TO APEX INDUSTRIAL TEMPORARY ALLOCATED TAXI RANK.,
- 7.1.1.3. ACTONVILLE CIRCLE TAXI RANK (Origin), KINGSWAY TAXI RANK (Destination) -GPEMMBTA0153(1000BW1000P500051303)FROM ACTONVILLE CIRCLE TAXI RANK LOAD, PROCEED STRAIGHT INTO READING ROAD, TURN LEFT INTO LANCASTER ROAD, TURN LEFT INTO R23, TURN RTGHT INTO MAIN REEF ROAD, TURN LOEFT INTO R29, TURN LEFT INTO R51, DROP OFF AND LOAD, TURN LEFT INTO KINGSWAY TAXI RANK DROP OFF AND LOAD AND RETURN BACK SAME ROUTE TO ACTONVILLE CIRCLE TAXI RANK.
- 7.1.1.4. DUNSWART STATION TAXI RANK (Origin), KINGSWAY TAXI RANK (Destination) -GPEMMBTA0151(1000J31000P500051302)FROM DUNSWART STATION TAXI RANK LOAD, TURN LEFT INTO LINCOLN STREET, TURN RIGHT INTO BENLEY STREET, TURN LEFT INTO READING ROAD, TURN LEFT INTO LANCASTER STREET, TURN LEFT INTO R23, TURN RIGHT INTO MAIN REEF ROAD, TURN LEFT INTO R29, TURN LEFT INTO R51, DROP OFF AND LOAD, TURN LEFT INTO KINGSWAY TAXI RANK DROP OFF LOAD AND RETURN BACK SAME ROUTE TO DUNSWART STATION TAXI RANK.
- 7.1.1.5. DAVEYTON MAIN TAXI RANK (Origin), SPRINGS STATION MAIN TAXI RANK (Destination) -GPEMMBTA0142(1000P81000OS00051301)FROM DAVEYTON STATION TAXI RANK LOAD,TURN RIGHT INTO EISELEN STREET, PROCEED STRAIGHT INTO HEALD ROAD,TURN RIGHT INTO KINGSWAY ROAD,TURN LEFT INTO R51 PAUL KRUGER ROAD,TURN LEFT INTO FOURTH AVENUE DROP OFF AND LOAD,TURN RIGHT INTO FIRST AVENUE DROP OFF AND LOAD,TURN LEFT INTO FIRST STREET DROP OFF AND LOAD,PROCEED STRAIGHT INTO SPRINGS STATION TAXI RANK DROP OFF AND LOAD AND RETURN BACK SAME ROUTE TO DAVEYTON MAIN TAXI RANK.
- 7.1.1.6. NORTHMEAD MALL TAXI RANK (Origin), DAVEYTON MAIN TAXI RANK (Destination) -GPEMMBTA0139(1000J41000P800051300)FROM NORTHMEAD MALL TAXI RANK LOAD, PROCEED STRAIGHT INTO SECOND STREET, TURN LEFT INTO FIFTH STREET, TURN RIGHT INTO SNAKE ROAD, TURN LEFT INTO N12, OFF-RAMP AND TURN LEFT INTO R51 PAUL KRUGER ROAD, TURN RIGHT INTO KINGSWAY ROAD, TURN LEFT INTO HEALD ROAD DROP OFF AND LOAD TURN LEFT INTO PASWANE STREET DROP OFF AND LOAD TURN LEFT INTO NGOMANE STREET DROP OFF AND LOAD, TURN RIGHT INTO SEHOKO STREET DROP OFF AND LOAD, PROCEED STRAIGHT INTO SIGALO STREET DROP OFF AND LOAD ALONG THE ROUTE, PROCEED STRAIGHT INTO TONGA STREET DROP OFF ALONG THE ROUTE. PROCEED STRAIGHT INTO RAMZA STREET DROP OFF AND LOAD ALONG THE ROUTE, PROCEED STRAIGHT INTO DUNGENI STREET DROP OFF AND LOAD ALONG THE ROUTE, TURN RIGHT INTO GUMEDE STREETDROP OFF AND LOAD ALONG THE ROUTE, PROCEED STRAIGHT INTO TURTON STREET DROP OFF AND LOAD. PROCEED STRAIGHT INTO MOCKE STREET DROP OFF AND LOAD ALONG THE ROUTE, PROCEED STRAIGHT INTO EISELEN STREET DROP OFF AND LOAD, TURN RIGHT INTO SEYISO STREET DROP OFF AND LOAD, TURN RIGHT INTO MOLOKO STREET DROP OFF AND LOAD, TURN RIGHT INTO INAMA STREET DROP OFF AND LOAD, TURN LEFT INTO EISELEN STREET DROP OFF AND LOAD ALONG THE ROUTE, PROCEED STRAIGHT INTO DAVEYTON MAIN TAXI RANK DROP OFF AND LOAD AND RETURN BACK SAME ROUTE TO NORTHMEAD MALL TAXI RANK.
- 7.1.1.7. DAVEYTON MAIN TAXI RANK (Origin), MAMELODI DENNEBOOM TAXI RANK (Destination) -GPEMMBTA0136(1000P81000PM10051299)FROM DAVEYTON MAIN TAXI RANK LOAD, TURN LEFT INTO EISELEN STREET, TURN LEFT INTO TURTON STREET PROCEED STRAIGHT AND JOIN LURRIE ROAD, TURN RIGHT INTO KERK STREET, TURN LEFT INTO GELDENHUIS ROAD, TURN RIGHT INTO R25 BAPSFONTEIN ROAD, TURN LEFT INTO WAPADRAND LYNWOOD ROAD, PROCEED STRAIGHT INTO SIMON VERMOOD ROAD, TURN RIGHT INTO WATLOO ROAD TURN RIGHT INTO TSAMAYA ROAD, TURN RIGHT INTO MAMELODI DENNEBOOM TAXI RANK DROP 0FF AND LOAD AND RETURN BACK SAME TO DAVEYTON MAIN TAXI RANK.
- 7.1.1.8. LAS VEGAS TAXI RANK (ETWATWA) (Origin), ATLAS TAXI RANK (Destination) -

GPEMMBTA0135(1000PE1205LI00051298)FROM LASVEGAS TAXI RANK(ETWATWA) LOAD, TURN LEFT INTO EISELEN STREET, TURN RIGHT INTO MADIKIZELA STREET, TURN RIGHT INTO HOLLFONTEIN ROAD, TURN RIGHT INTO N12, OFF RAMP AND TURN RIGHT INTO ATLAS ROAD DROP OFF AND LOAD, TURN RIGHT INTO FINCH ROAD, TURN LEFT INTO FINCH ROADAT ATLAS TAXI RANK DROP OFF AND LOAD AND RETURN BACK SAME ROUTE TO LASVEGAS TAXI RANK(ETWATWA).

- 7.1.1.9. ETWATWA WEST TAXI RANK (Origin), BENONI TRAFFIC CIRCLE CORNER OF LIVERPOOL, BIRNMINGHAM & READING STREET (Destination) GPEMMBTA0116A2(1001JI1000XP00051289)FROM BARCELONA TAXI RANK LOAD,PROCEED STRAIGHT INTO ETWATWA WEST TAXI RANK LOAD,PROCEED STRAIGHT INTO KOPIE MOTEBANG AVENUE,TURN RIGHT INTO HOLLFONTEIN ROAD,TURN RIGHT INTO N12,OFF RAMP INTO SNAKE ROAD,TURN RIGHT INTO NEW MODDER ROAD,PROCEED STRAIGHT AND JOIN AMPHILL ROAD DROP OFF AND LOAD, TURN LEFT INTO KIMBOLTON ROAD DROP OFF AND LOAD,PROCEED STRAIGHT AND JOIN LIVERPOOL ROAD,TURN RIGHT INTO LURTON ROAD DROP OFF AND LOAD,TURN LEFT INTO BIRMINGHAM ROAD DROP OFF AND LOAD,PROCEED STRAIGHT INTO BIRMINGHAM ROAD DROP OFF AND LOAD,PROCEED STRAIGHT INTO TRAFFIC CIRCLE AT BIRMINGHAM,LIVERPOOL AND READING STREET DROP OFF AND LOAD AND RETURN BACK SAME ROUTE TO ETWATWA WEST TAXI RANK.
- 7.1.1.1 ETWATWA WEST TAXI RANK (Origin), BENONI TRAFFIC CIRCLE CORNER OF LIVERPOOL, BIRNMINGHAM & READING STREET (Destination) GPEMMBTA0116A1(1001JI1000XP00051288)FROM BARCELONA TAXI RANK LOAD,PROCEED STRAIGHT INTO ETWATWA WEST TAXI RANK LOAD,PROCEED STRAIGHT INTO KOPIE MOTEBANG AVENUE,TURN RIGHT INTO HOLLFONTEIN ROAD,TURN RIGHT INTO N12,OFF RAMP INTO TOM JONES,TURN RIGHT INTO HARPUR STREET DROP OFF AND LOAD,TURN LEFT INTO LIVERPOOL STREET DROP OFF AND LOAD ,TURN LEFT INTO BIRMINGHAM ROAD DROP OFF AND LOAD,PROCEED STRAIGHT INTO BIRMINGHAM ROAD DROP OFF AND LOAD,PROCEED STRAIGHT INTO AND READING STREET DROP OFF AND LOAD AND RETURN BACK SAME ROUTE TO ETWATWA WEST TAXI RANK.
- 7.1.1.1 LAKESIDE TAXI RANK (Lake Side Mall) (Origin), FOURWAY STOP BP GARAGE TEMPORARY ALLOCATED TAXI RANK (BAPSFONTEIN) (Destination) - GPEMMBTA0110(1000P21000P800051282)FROM BENONI LAKESIDE TAXI RANK LOAD, TURN RIGHT INTO VOORTREKKER STREET, PROCEED AND JOIN SEVENTH STREET, TURN RIGHT INTO FIFTH STREET, TURN LEFT INTO PRETORIA ROAD, PROCEED STRAIGHT INTO BAPSFONTEIN FOURWAY STOP BP GARAGE TEMPORARY ALLOCATED TAXI RANK DROP OFF AND LOAD AND RETURN BACK SAME ROUTE TO BENONI LAKESIDE TAXI RANK.
- 7.1.1.1 LAKESIDE TAXI RANK (Lake Side Mall) (Origin), NORTHMEAD TAXI RANK (Destination) -GPEMMBTA0109(1000P21000J400051281)FROM BENONI LAKESIDE TAXI RANK LOAD, PROCEED STRAIGHT INTO KEMPSTON STREET, TURN RIGHT INTO VOORTREKKER STREET, PROCEED STRAIGHT AND JOIN SEVENTH STREET, TURN RIGHT INTO WEBB STREET, PROCEED STRAIGHT AND JOIN HANNEKOM STREET, TURN LEFT INTO OAK STREET, PROCEED STRAIGHT AND JOIN BENONI ROAD, TURN RIGHT INTO QUEENSBERRY STREET DROP OFF AND LOAD, TURN LEFT AND TURN RIGHT INTO HIGH ROAD, PROCEED STRAIGHT INTO GREAT NORTH ROAD DROP OFF AND LOAD, TURN RIGHT INTO BAILEY STREET DROP OFF AND LOAD, PROCEED STRAIGHT INTO STOCKROSS STREET, PROCEED STRAIGHT INTO SOUTHY STREET DROP OFF AND LOAD, PROCEED STRAIGHT INTO MAIN ROAD, PROCEED STRAIGHT INTO NORTHMEAD TAXI RANK DROP OFF AND LOAD AND RETURN BACK SAME ROUTE BACK TO BENONI LAKESIDE TAXI RANK.
- 7.1.1.1 DAVEYTON CENTRAL TAXI RANK (Origin), FARAMEYER HOSPITAL ROAD TAXI RANK (Destination) -GPEMMBTA0108(1000P81000KP00051280)FROM DAVEYTON CENTRAL TAXI RANK LOAD, PROCEED STRAIGHT INTO TURTON STREET, PROCEED STRAIGHT AND JOIN LURRIE ROAD, TURN LEFT INTO KERK STREET, PROCEED STRAIGHT INTO KINGSWAY ROAD, TURN RIGHT INTO PUTFONTEIN, PROCEED STRAIGHT INTO N12, TURN LEFT INTO TOM JONES STREET, TURN RIGHT INTO GREAT NORTH ROAD, TURN LEFT INTO MAIN ROAD, TURN RIGHT INTO BAILEY ROAD, PROCEED STRAIGHT AND JOIN MERCURY STREET, TURN RIGHT INTO SOUTHY STREET, PROCEED STRAIGHT INTO KEI STREET, PROCEED STRAIGHT INTO HOSPITAL ROAD TURN LEFT INTO HOSPITAL TAXI RANK DROP OFF AND LOAD AND RETURN BACK SAME ROUTE TO DAVEYTON CENTRAL TAXI RANK.
- 7.1.1.1 ETWATWA WEST TAXI RANK (Origin), DUNSWART STATION TAXI RANK (Destination) -GPEMMBTA0107A1(1001JI1000J300051279)FROM BARCELONA TAXI RANK LOAD,PROCEED STRAIGHT INTO TWATWA WEST TAXI RANK LOAD,PROCEED STRAIGHT INTO KOPIE MOTEBANG AVENUE,TURN RIGHT INTO HOLLFONTEIN ROAD,TURN RIGHT INTO N12,OFF RAMP INTO ATLAS ROAD, TURN RIGHT INTO COMMISIONER STREET,PROCEED STRAIGHT INTO DUNSWARD STATION TAXI RANK DROP OFF AND LOAD AND RETURN BACK SAME ROUTE TO TWATWA WEST TAXI RANK.
- 7.1.1.1 ETWATWA EAST LASVEGAS TAXI RANK (Origin), DUNSWART STATION TAXI RANK (Destination) -GPEMMBTA0107(1001JI1000J200051278)FROM ETWATWA EAST LASVEGAS TAXI RANK LOAD,PROCEED STRAIGHT INTO EISELEN STREET,TURN RIGHT INTO MADIKIZELA STREET,PROCEED STRAIGHT AND TURN RIGHT INTO HOLLFONTEIN ROAD,TURN RIGHT INTO N12,OFF RAMP INTO ATLAS ROAD,TURN RIGHT INTO COMMISIONER STREET,PROCEED STRAIGHT INTO DUNSWARD STATION TAXI RANK DROP OFF AND LOAD AND RETURN BACK SAME ROUTE TO THWATHWA EAST LASVEGAS TAXI RANK.

- 7.1.1.1 ETWATWA WEST TAXI RANK (Origin), HOSPITAL ROAD TAXI RANK (NORTHMEAD) (Destination) -GPEMMBTA0106A1(1001JI1000KP00051277)FROM BARCELONA TAXI RANK LOAD,PROCEED STRAIGHT INTO ETWATWA WEST TAXI RANK LOAD,PROCEED STRAIGHT INTO KOPIE MOTEBANG AVENUE,TURN RIGHT INTO HOLLFONTEIN ROAD,TURN RIGHT INTO N12,OFF RAMP INTO SNAKE ROAD,TURN RIGHT INTO PRETORIA ROAD,TURN LEFT INTO 11TH STREET,TURN RIGHT INTO O'LLERYMEIL STREET DROP- OFF AND LOAD,PROCEED STRAIGHT INTO STOCKROS STREET,DROP OFF AND LOAD,PROCEED STRAIGHT INTO HANNEKOM STREET DROP OFF AND LOAD ALONG THE ROUTE,PROCEED STRAIGHT INTO OAKS STREET DROP OFF AND LOAD ALONG THE ROUTE,PROCEED STRAIGHT INTO OAKS STREET STREET DROP OFF,PROCEED STRAIGHT INTO HOSPITAL ROAD DROP OFF,PROCEED STRAIGHT INTO WEBB STREET DROP OFF,PROCEED STRAIGHT INTO HOSPITAL ROAD TAXI RANK DROP OFF AND LOAD AND RETURN BACK SAME ROUTE TO ETWATWA WEST TAXI RANK.
- 7.1.1.1 ETWATWA EAST LASVEGAS TAXI RANK (Origin), HOSPITAL ROAD TAXI RANK (NORTHMEAD) (Destination) -GPEMMBTA0106(1001JI1000KP00051276)FROM ETWATWA EAST LASVEGAS TAXI RANK LOAD,PROCEED STRAIGHT INTO EISELEN STREET, TURN RIGHT INTO MADIKIZELA STREET,TURN RIGHT INTO HOLLFONTEIN ROAD TURN RIGHT INTO N12,OFF RAMP INTO SNAKE ROAD ,TURN RIGHT INTO PRETORIA ROAD,TURN LEFT INTO 11TH STREET,TURN RIGHT INTO O'LLERYMEIL STREET DROP- OFF AND LOAD,PROCEED STRAIGHT INTO STOCKROS STREET,DROP OFF AND LOAD,PROCEED STRAIGHT INTO HANNEKOM STREET DROP OFF AND LOAD ALONG THE ROUTE,PROCEED STRAIGHT INTO OAKS STREET DROP OFF AND LOAD ALONG THE ROUTE,PROCEED STRAIGHT INTO GREAT NORTH ROAD DROP OFF ALONG THE ROUTE,PROCEED STRAIGHT INTO HOSPITAL ROAD DROP OFF,PROCEED STRAIGHT INTO WEBB STREET DROP OFF,PROCEED STRAIGHT INTO HOSPITAL ROAD TAXI RANK DROP OFF AND LOAD AND RETURN BACK SAME ROUTE TO ETWATWA EAST LASVEGAS TAXI RANK.
- 7.1.1.1 BARCELONA TAXI RANK & ETWATWA WEST TAXI RANK (Origin), HOSPITAL ROAD TAXI RANK (FARAMEYER) (Destination) - GPEMMBTA0105A1(1000PD1000KP00051275)FROM BARCELONA TAXI RANK LOAD,PROCEED STRAIGHT INTO ETWATWA WEST TAXI RANK LOAD,PROCEED STRAIGHT INTO KOPIE MOTEBANG AVENUE,TURN RIGHT INTO HOLLFONTEIN ROAD,TURN RIGHT INTO N12,OFF RAMP INTO TOM JONES,TURN RIGHT INTO GREAT NORTH ROAD,TURN LEFT INTO MAIN STREET,TURN RIGHT INTO BAYLEY STREET,PROCEED STRAIGHT INTO SOUTHY STREET,PROCEED STRAIGHT INTO KEI ROAD,TURN LEFT INTO HOSPITAL ROAD TAXI RANK DROP OFF AND LOAD AND RETURN BACK SAME ROUTE TO THWATHWA EAST LASVEGAS TAXI RANK.
- 7.1.1.1 ETWATWA EAST LASVEGAS TAXI RANK (Origin), HOSPITAL ROAD TAXI RANK (FARAMEYER) (Destination) -GPEMMBTA0105(1001JI1000KP00051274)FROM ETWATWA EAST LASVEGAS TAXI RANK LOAD, PROCEED STRAIGHT EISELEN STREET, TURN RIGHT INTO MADIKIZELA STREET , PROCEED STRAIGHT AND TURN RIGHT INTO HOLLFONTEIN ROAD, TURN RIGHT INTO N12, OFF RAMP INTO TOM JONES, TURN RIGHT INTO GREAT NORTH ROAD, TURN LEFT INTO MAIN STREET, TURN RIGHT INTO BAYLEY STREET, PROCEED STRAIGHT INTO SOUTH STREET, PROCEED STRAIGHT INTO KEI ROAD, TURN LEFT INTO HOSPITAL ROAD TAXI RANK DROP OFF AND LOAD AND RETURN BACK SAME ROUTE TO THWATHWA EAST LASVEGAS TAXI RANK.
- 7.1.1.2 SEYISO & EISELEN STREET TEMPORARY ALLOCATED TAXI RANK (DAVEYTON) (Origin), BENONI TRAFFIC CIRCLE CORNER OF LIVERPOOL, BIRNMINGHAM & READING STREET (Destination) GPEMMBTA0104(1000P81000XP00051273)FROM SEYISO & EISELEN TEMPORARY ALLOCATED TAXI RANK LOAD, TURN RIGHT INTO MOCKE STREET, TURN RIGHT5 INTO EISELEN STREET, PROCEED STRAIGHT INTO HEALD STREET, PROCEED STRAIGHT INTO DAVEYTON ROAD, TURN RIGHT INTO NEW MODDER ROAD, TURN RIGHT INTO AMPHILL AVENUE DROP OFF AND LOAD ALONG THE ROUTE, PROCEED STRAIGHT INTO KIMBOLTON ROAD DROP OFF AND LOAD ALONG THE ROUTE, PROCEED STRAIGHT INTO KIMBOLTON ROAD DROP OFF AND LOAD ALONG THE ROUTE, PROCEED STRAIGHT INTO LIVERPOOL ROAD, TURN RIGHT INTO LUTON ROAD DROP OFF AND LOAD ALONG THE ROUTE, PROCEED STRAIGHT AND TURN LEFT INTO BIRMINGHAM ROAD DROP OFF AND LOAD ALONG THE ROUTE PROCEED STRAIGHT INTO LOAD ALONG THE ROUTE PROCEED STRAIGHT INTO LIVERPOOL ROAD, TURN RIGHT INTO LUTON ROAD DROP OFF AND LOAD ALONG THE ROUTE PROCEED STRAIGHT AND TURN LEFT INTO BIRMINGHAM ROAD DROP OFF AND LOAD ALONG THE ROUTE PROCEED STRAIGHT AND TURN LEFT INTO BIRMINGHAM AND READING STREET DROP OFF AND LOAD AND RETRUN BACK SAME ROUTE TO SEYISO & EISELEN TEMPORARY ALLOCATED TAXI RANK. ORIGIN & DESTINATION VISA VERSA????????
- 7.1.1.2 LAKESIDE TAXI RANK (Lake Side Mall) (Origin), SEYISO & EISELEN STREET TEMPORARY ALLOCATED TAXI RANK (DAVEYTON) (Destination) - GPEMMBTA0103A5(1000P21000P800051272)FROM TEMPORARY ALLOCATED TAXI RANK NEXT TO LAKESIDE MALL IN BENONI LOAD,TURN RIGHT INTO VOORTREKKER STREET,PROCEED STRAIGHT AND JOIN 7TH STREET,TURN RIGHT INTO 5TH STREET,TURN LEFT INTO 2ND STREET DROP OFF AND LOAD,TURN RIGHT INTO ELEVENTH STREET DROP OFF AND LOAD,TURN LEFT INTO PRETORIA ROAD DROP OFF AND LOAD,TURN RIGHT INTO SPRINGS ROAD R51 DROP OFF AND LOAD,TURN RIGHT INTO CONCOURT STREET/SENTRAST STREET DROP OFF AND LOAD,TURN LEFT INTO TOTIUS STREET DROP OFF AND LOAD,TURN RIGHT AND JOIN SPRINGS ROAD DROP OFFAND LOAD,TURN RIGHT INTO KINGSWAY ROAD DROP OFF AND LOAD,TURN LEFT INTO HEALD STREET, DROP OFF AND LOAD AND PROCEED STRAIGHT INTO VARIOUS ALTERNATIVES,DROP OFF AND LOAD AND RETURN BACK TO LAKESIDE TAXI RANK.
- 7.1.1.2 LAKESIDE TAXI RANK (Lake Side Mall) (Origin), SEYISO & EISELEN STREET TEMPORARY ALLOCATED TAXI RANK (DAVEYTON) (Destination) - GPEMMBTA0103A4(1000P21000P800051271)FROM TEMPORARY ALLOCATED TAXI RANK NEXT TO LAKESIDE MALL LOAD,TURN LEFT INTO VOORTREKKER STREET,TURN LEFT INTO KEMPSTON STREET,TURN RIGHT INTO WILLSTEAD STREET,TURN LEFT INTO PRINCESS STREET,PROCEED STRAIGHT AND JOIN NEW MODDE ROAD,TURN LEFT INTO DAVEYTON ROAD,PROCEED STRAIGHT INTO

HEALD STREET DROP OFF AND LOAD, PROCEED STRAIGHT AND JOIN EISELEN STREET, TURTN LEFT INTO MOCKE STREET DROP OFF AND LOAD, PROCEED STRAIGHT AND TURN LEFT INTO EISELEN STREET, PROCEED STRAIGHT INTO SEYISO AND EISELEN TEMPORARY ALLOCATED TAXI RANK DROP OFF AND LOAD, AND RETURN BACK SAME ROUTE TO LAKESIDE TAXI RANK.

- 7.1.1.2 LAKESIDE TAXI RANK (Lake Side Mall) (Origin), SEYISO & EISELEN STREET TEMPORARY ALLOCATED TAXI RANK (DAVEYTON) (Destination) - GPEMMBTA0103A3(1000P21000P800051269)FROM TEMPORARY ALLOCATED TAXI RANK NEXT TO LAKESIDE MALL IN BENONI LOAD,TURN LEFT INTO VOORTREKKER STREET,TURN LEFT INTO KEMPSTON STREET,TURN RIGHT INTO WILLSTEAD STREET,TURN LEFT INTO PRINCESS STREET,PROCEED STRAIGHT AND JOIN NEW MODDER ROAD,TURN LEFT INTO DAVEYTON ROAD,PROCEED STRAIGHT INTO HEALD STREET DROP OFF AND LOAD,TURN LEFT INTO NGOMANI STREET DROP OFF AND LOAD,TUN RIGHT INTO SIGALO STREET DROP OFF AND LOAD,TURN RIGHT INTI GIJA STREET DROP-OFF AND LOAD,PROCEED STRAIGHT INTO HLAKWANE STREET DROP OFF AND LOAD,PROCEED STRAIGHT INTO EISELEN DROP OFF AND LOAD,PROCEED STRAIGHT INTO SEYISO AND EISELEN STREET TEMPORARY ALLCATED TAXI RANK DROP OFF AND LOAD AND RETURN BACK SAME ROUTE TO LAKESIDE MALL TAXI RANK(BENONI).
- 7.1.1.2 LAKESIDE TAXI RANK (Lake Side Mall) (Origin), SEYISO & EISELEN STREET TEMPORARY ALLOCATED TAXI RANK (DAVEYTON) (Destination) - GPEMMBTA0103A2(1000P21000P800051268)FROM TEMPORARY ALLOCATED TAXI RANK NEXT TO LAKESIDE MALL IN BENONI LOAD, TURN LEFT INTO VOORTREKKER STREET, TURN LEFT INTO KEMPSTON STREET, TURN RIGHT INTO WILLSTEAD STREET, TURN LEFT INTO PRINCESS STREET, PROCEED STRAIGHT AND JOIN NEW MODDER ROAD, TURN LEFT INTO DAVEYTON ROAD, PROCEED STRAIGHT INTO HEALD STREET DROP OFF AND LOAD, PROCEED STRAIGHT INTO MATHEWSON STREET DROP OFF AND LOAD, TURN LEFT INTO PHASWANA STREET DROP OFF AND LOAD, PROCEED STRAIGHT AND TURN RIGHT INTO SEHOKO STREET DROP OFF AND LOAD, PROCEED STRAIGHT INTO THONGA STREET, DROP OFF AND LOAD, PROCEED STRAIGHT INTO RHAMZA STREET DROP OFF AND LOAD, PROCEED STRAIGHT AND TURN RIGHT INTO GUMEDE STREET DROP. OFF AND LOAD, TURN LEFT INTO MOCKE STREET DROP OFF AND LOAD, PROCEED STRAIGHT INTO RHAMZA STREET DROP OFF AND LOAD, PROCEED STRAIGHT AND TURN RIGHT INTO GUMEDE STREET DROP. OFF AND LOAD, TURN LEFT INTO MOCKE STREET DROP OFF AND LOAD, TURN LEFT INTO EISELEN STREET DROP. OFF AND LOAD, PROCEED STRAIGHT INTO EISELEN STREET TEMPORARY ALLOCATED TAXI RANK DROP OFF AND LOAD AND RETURN BACK SAME ROUTE TO LAKESIDE MALL TAXI RANK(BENONI).
- 7.1.1.2 LAKESIDE TAXI RANK (Lake Side Mall) (Origin), SEYISO & EISELEN STREET TEMPORARY ALLOCATED TAXI RANK (DAVEYTON) (Destination) - GPEMMBTA0103A1(1000P21000P800051265)FROM TEMPORARY ALLOCATED TAXI RANK NEXT TO LAKESIDE MALL IN BENONI LOAD,TURN LEFT INTO VOORTREKKER STREET,TURN LEFT INTO KEMPSTON STREET,TURN RIGHT INTO WILLSTEAD STREET,TURN LEFT INTO PRINCESS STREET,PROCEED STRAIGHT AND JOIN NEW MODDER ROAD,TURN LEFT INTO DAVEYTON ROAD,PROCEED STRAIGHT INTO HEALD STREET DROP OFF AND LOAD ,PROCEED STRAIGHT INTO MATHEWSON STREET DROP OFF AND LOAD,PROCEED STRAIGHT INTO BRITS STREET DROP OFF AND LOAD,U-TURN AT MATHEWSON STREET,TURN LEFT INTO SEHOKO STREET DROP OFF AND LOAD,PROCEED STRAIGHT INTO THONGA STREET DROP OFF AND LOAD, TURN LEFT INTO DUNGENI STREET DROP OFF AND LOAD,U-TURN AT DUNGENI STREET, INTO EISELEN STREET TEMPORARY ALLOCATED TAXI RANK DROP OFF AND LOAD AND RETURN BACK SAME ROUTE TO LAKESIDE TAXI RANK.
- 7.1.1.2 DAVEYTON MAIN TAXI RANK (Origin), APEX-INDUSTRIES TAXI RANK (Destination) -GPEMMBTA0130(1000J11000P500051009)FROM DAVEYTON TAXI RANK LOAD, TURN RIGHT INTO EISELEN STREET, PROCEED STRAIGHT INTO HEALD STREET, PROCEED STRAIGHT INTO DAVEYTON ROAD, TURN LEFT INTO MAIN REEF ROAD, TURN RIGHT INTO APEX ROAD DROP OFF AND LOAD, TURN LEFT INTO DE TROIT ROAD, TURN RIGHT INTO APEX STREET, IN APEX INDUSTRIES DROP OFF AND LOAD AND RETURN BACK SAME ROUTE TO DAVEYTON TAXI RANK.
- 7.1.1.2 BENONI STATION TAXI RANK (Origin), OAKMORE STATION TAXI RANK (Destination) -GPEMMBTA0129(1000P81000OS00051007)FROM BENONI STATION TAXI RANK LOAD,TURN LEFT INTO LURTON ROAD,TURN LEFT INTO LIVERPOOL ROAD, TURN RIGHT INTO HARPUR AVENUE,TURN LEFT INTO BUNYAN STREET, PROCEED STRAIGHT INTO GREAT NORTH ROAD,TURN RIGHT INTO HIGH ROAD,PROCEED STRAIGHT INTO R23,TURN RIGHT INTO WORTHS STREET,TURN LEFT INTO OAKMORE STATION TAXI RANK DROP OFF AND LOAD AND RETURN BACK SAME ROUTE TO BENONI STATION TAXI RANK.
- 7.1.1.2 BENONI STATION TAXI RANK (Origin), KEMPTON PARK STATION TAXI RANK (Destination) -GPEMMBTA0128(1000J41000P800051006)FROM BENONI STATION TAXI RANK LOAD, TURN LEFT INTO LURTON ROAD, TURN LEFT INTO LIVERPOOL ROAD, TURN RIGHT INTO HAPUR AVENUE, TURN LEFT INTO BUNYAN STREET , PROCEED STRAIGHT INTO GREAT NORTH ROAD, POMONA M32, TURN LEFT INTO ALBERTROSS ROAD, TURN RIGHT INTO LANGHOVEN STREET, TURN LEFT INTO CENTRAL AVENUE, TURN LEFT INTO PRETORIA ROAD, TURN RIGHT INTO KEPMTON PARK STATION TAXI RANK DROP OFF AND LOAD AND RETURN BACK SAME ROUTE TO BENONI STATION TAXI RANK.
- 7.1.1.2 BENONI STATION TAXI RANK (Origin), BARCELONA TAXI RANK (Destination) -GPEMMBTA0127(1000P81000PM10051005)FROM BENONI STATION TAXI RANK LOAD, TURN LEFT INTO LURTON ROAD, TURN LEFT INTO LIVERPOOL ROAD, TURN RIGHT INTO HAPUR AVENUE, TURN LEFT INTO BUNYAN STREET, TURN RIGHT INTO N12, OFF-RAMP AND TURN LEFT INTO PUTFONTEIN ROAD DROP OFF AND LOAD, TURN LEFT INTO R51 DROP OFF AND LOAD, PROCEED STRAIGHT INTO DURANT ROAD DROP OFF AND

LOAD, PROCEED STRAIGHT INTO MORGAN TEBATABA ROAD DROP OFF AND LOAD, PROCEED STRAIGHT INTO BARCELONA TAXI RANK DROP OFF AND LOAD AND RETURN BACK SAME ROUTE TO BENONI STATION TAXI RANK,

- 7.1.1.3 LAS VEGAS TAXI RANK (ETWATWA) (Origin), ATLASVILLE TAXI RANK (Destination) -GPEMMBTA0126(1000PE1205LI00051004)FROM LASVEGAS TAXI RANK(ETWATWA) LOAD,TURN LEFT INTO EISELEN STREET,TURN RIGHT INTO MADIKIZELA STREET,TURN RIGHT INTO HOLLFONTEIN ROAD,TURN RIGHT INTO N12,OFF RAMP AND TURN RIGHT INTO ATLAS ROAD DROP OFF AND LOAD,TURN RIGHT INTO FINCH ROAD,TURN LEFT INTO FINCH ROAD DROP OFF AND LOAD AND RETURN BACK SAME ROUTE TO ETWATWA TAXI RANK (ETWATWA).
- 7.1.1.3 DAVEYTON CENTRAL TAXI RANK (Origin), ATLASVILLE TAXI RANK (Destination) -GPEMMBTA0125(1000P81205LI00051002)FROM DAVEYTON CENTRAL TAXI RANK LOAD,PROCEED STRAIGHT INTO TURTON STREET,PROCEED STRAIGHT AND JOIN LURRIE ROAD,TURN LEFT INTO KERK STREET,TURN LEFT INTO R51 PAUL KRUGER ROAD,DROP OFF AND LOAD,TURN RIGHT INTO BEDFONTEIN ROAD DROP OFF AND LOAD,TURN RIGHT INTO N12,OFF RAMP AND TURN RIGHT INTO ATLAS ROAD DROP OFF AND LOAD ALONG THE ROUTE,TURN RIGHT INTO FINCH ROAD,TURN LEFT INTO ATLAS TAXI RANK DROP OFF AND LOAD AND RETURN BACK SAME ROUTE TO DAVEYTON CENTRAL TAXI RANK.
- 7.1.1.3 DAVEYTON MAIN TAXI RANK (Origin), PRETORIA LONG DISTANCE TAX RANK (Destination) -GPEMMBTA0156(1000P81001FJ10051306)FROM DAVEYTON TAXI RANK LOAD,PROCEED STRAIGHT INTO EISELEN STREET,TURN LEFT INTO TURTON STREET,PROCEED STRAIGHT INTO LURRIE ROAD,TURN RIGHT INTO KERK STREET,TURN LEFT INTO GELDENHUIS STREET R32,PROCEED STRAIGHT INTO BIRCH ROAD,PROCEED STRAIGHT AND JOIN ELMA ROAD,PROCEED STRAIGHT AND JOIN THIRD STREET,TURN RIGHT INTO R23,TURN RIGHT INTO R21,PROCEED STRAIGHT INTO MANDELA DRIVE,TURN LEFT INTO BOSMAN STREET,PROCEED STRAIGHT INTO PRETORIA LONG DISTANCE TAXI RANK DROP OFF AND LOAD,AND RETURN BACK SAME ROUTE TO DAVEYTON TAXI RANK.
- 7.1.1.3 DUNSWART STATION TAXI RANK (Origin), ATLAS TAXI RANK (Destination) -GPEMMBTA0123(1000P81000J400050998)FROM DUNSWART STATION TAXI RANK LOAD, TURN LEFT INTO COMMISIONER STREET, TURN RIGHT INTO MAIN REEF ROAD, TURN LEFT INTO EDWARD STREET DROP OFF AND LOAD, TURN RIGHT INTO SUNNYSIDE STREET DROP OFF AND LOAD, TURN RIGHT INTO LAKEFIELD ROAD DROP OFF AND LOAD, PROCEED STRAIGHT INTO MAIN REEF ROAD DROP OFF AND LOAD , TURN LEFT INTO FUELED STREET DROP OFF AND LOAD, PROCEED STRAIGHT INTO MERCURY STREET DROP OFF AND LOAD, PROCEED STRAIGHT INTO ATLAS TAXI RANK DROP OFF AND LOAD AND RETURN BACK SAME ROUTE TO DUNSWART STATION TAXI RANK.
- 7.1.1.3 BENONI STATION TAXI RANK (Origin), OAKMOOR A (OAKMOOR STATION) (Destination) -GPEMMBTA0121(1000P11000J000050997)FROM BENONI STATION TAXI RANK LOAD,TURN LEFT INTO LURTON ROAD,TURN LEFT INTO LIVERPOOL ROAD, TURN RIGHT INTO HARPUR AVENUE,TURN LEFT INTO BUNYAN STREET, PROCEED STRAIGHT INTO GREAT NORTH ROAD,TURN RIGHT INTO HIGH ROAD,PROCEED STRAIGHT INTO R23,TURN RIGHT INTO WORTHS STREET,TURN LEFT INTO OAKMORE STATION TAXI RANK DROP OFF AND LOAD AND RETURN BACK SAME ROUTE TO BENONI STATION TAXI RANK.
- 7.1.1.3 LAKESIDE TAXI RANK (Lake Side Mall) (Origin), SEYISO & EISELEN STREET TEMPORARY ALLOCATED TAXI RANK (DAVEYTON) (Destination) - GPEMMBTA0103(1384361A2UYM00050996)FROM TEMPORARY ALLOCATED TAXI RANK NEXT TO LAKESIDE MALL IN BENONI LOAD TURN LEFT INTO VOORTREKKER STREET TURN LEFT INTO KEMPSTON STREET, TURN RIGHT INTO WILLSTEAD STREET, TURN LEFT INTO PRINCESS STREET, PROCEED STRAIGHT AND JOIN NEW MODDER ROAD, TURN LEFT INTO DAVEYTON ROAD, PROCEED STRAIGHT INTO HEALD STREET DROP OFF AND LOAD, PROCEED STRAIGHT INTO MATHEWSON STREET DROP OFF AND LOAD, PROCEED STRAIGHT INTO PHASWANA STREET DROP OFF AND LOAD, PROCEED STREET INTO NGOMANE STREET DROP OFF AND LOAD, PROCEED STRAIGHT INTO MPISANE STREET DROP OFF AND LOAD, PROCEED STRAIGHT INTO TRAFFIC CIRCLE DROP OFF AND LOAD, PROCEED STRAIGHT INTO EISELEN STREEET DROP OFF AND LOAD, PROCEED STRAIGHT INTO DAVEYTON MALL TAXI RANK DROP OFF AND LOAD, PROCEED STRAIGHT INTO EISELEN AND DUNGENI STREET DROP OFF AND LOAD, PROCEED STRAIGHT INTO WESLEY, PROCEED STRAIGHT INTO GUMEDE STREET, PROCEED STRAIGHT INTO THITHA THEATRE DROP OFF AND LOAD, PROCEED STRAIGHT INTO TUTON STREET DROP OFF AND LOAD, PROCEED STRAIGHT INTO CATHOLIC CHURCH DROP OFF AND LOAD, PROCEED STRAIGHT INTO GUMBI STREET DROP OFF AND LOAD, PROCEEED STRAIGHT INTO KWA KHUMALO SHOP DROP OFF AND LOAD, PROCEED STRAIGHT INTO POLONY PASSAGE DROP OFF AND LOAD , PROCEED STRAIGHT INTO NKABINDE STREET DROP OFF AND LOAD, PROCEED STRAIGHT INTO BHEKUZULU AND EISELEN STREET DROP OFF AND LOAD, PROCEED STRAIGHT INTO INAMA STREET DROP OFF AND LOAD, PROCEED STRAIGHT INTO SEYISO AND EISELEN TEMPORARY ALLOCATED TAXI RANK DROP- OFF AND LOAD AND RETURN BACK SAME ROUTE TO LAKESIDE TAXI RANK.
- 7.1.1.3 DAVEYTON CENTRAL TAXI RANK (Origin), ATLASVILLE TAXI RANK (Destination) -GPEMMBTA0134(1000P81000P700050995)FROM DAVEYTON CENTRAL TAXI RANK LOAD, PROCEED STRAIGHT INTO TURTON STREET, PROCEED STRAIGHT AND JOIN LURRIE ROAD, TURN LEFT INTO KERK STREET, TURN

LEFT INTO R51 PAUL KRUGER ROAD, DROP OFF AND LOAD, TURN RIGHT INTO BEDFONTEIN ROAD DROP OFF AND LOAD, TURN RIGHT INTO N12, OFF RAMP AND TURN RIGHT INTO ATLAS ROAD DROP OFF AND LOAD ALONG THE ROUTE, TURN RIGHT INTO FINCH ROAD, TURN LEFT INTO ATLAS TAXI RANK DROP OFF AND LOAD AND RETURN BACK SAME ROUTE TO DAVEYTON CENTRAL TAXI RANK.

- 7.1.1.3 BARCELONA TAXI RANK (Origin), RYNFIELD TEMPORARY ALLOCATED TAXI RANK (Destination) -GPEMMBTA0133(1000PD1203E900050994)FROM BARCELONA TAXI RANK LOAD,PROCEED STRAIGHT INTO MORGAN MTEBATEBA ROAD,PROCEED STRAIGHT INTO DURANT ROAD, PROCEED STRAIGHT INTO SPRINGS ROAD DROP OFF AND LOAD,TURN LEFT INTO PRETORIA ROAD DROP OFF AND LOAD,PROCEED STRAIGHT INTO HASSIE PARK IN RYNFIELD DROP OFF AND LOAD AND RETURN BACK SAME ROUTE TO BARCELONA TAXI RANK.
- 7.1.1.3 LAS VEGAS TAXI RANK (ETWATWA) (Origin), SPRINGS STATION MAIN TAXI RANK (Destination) -GPEMMBTA0132(1000BX1000P500050993)FROM LASVEGAS TAXI RANK (ETWATWA) LOAD,TURN LEFT INTO EISELEN STREET,TURN RIGHT INTO R555, PROCEED STRAIGHT INTO PANSY STREET,PROCEED STRAIGHT INTO MAIN WELGEDACHT DROP OFF AND LOAD,TURN LEFT INTO R29 SPRINGS ROAD DROP OFF AND LOAD,TURN RIGHT INTO SECOND STREET DROP OFF AND LOAD,PROCEED STRAIGHT INTO SPRINGS STATION TAXI RANK DROP OFF AND LOAD AND RETURN BACK SAME ROUTE TO LASVEGAS TAXI RANK(ETWATWA).
- 7.1.1.3 BENONI STATION TAXI RANK (Origin), BARCELONA TAXI RANK (Destination) -GPEMMBTA0119(1000P11000PD00050981)FROM BENONI STATION TAXI RANK LOAD, TURN LEFT INTO LURTON ROAD, TURN LEFT INTO LIVERPOOL ROAD, TURN RIGHT INTO HAPUR AVENUE, TURN LEFT INTO BUNYAN STREET, TURN RIGHT INTO N12, OFF-RAMP AND TURN LEFT INTO PUTFONTEIN ROAD DROP OFF AND LOAD, TURN LEFT INTO R51 DROP OFF AND LOAD, PROCEED STRAIGHT INTO DURANT ROAD DROP OFF AND LOAD, PROCEED STRAIGHT INTO MORGAN TEBATABA ROAD DROP OFF AND LOAD, PROCEED STRAIGHT INTO BARCELONA TAXI RANK DROP OFF AND LOAD AND RETURN BACK SAME ROUTE TO BENONI STATION TAXI RANK,
- 7.1.1.4 DAVEYTON MAIN TAXI RANK (Origin), OAKMORE STATION TAXI RANK (Destination) -GPEMMBTA0118(1000J21000J300050980)FROM DAVEYTON MAIN TAXI RANK LOAD, TURN RIGHT INTO EISELEN STREET, PROCEED STRAIGHT INTO HEALD STREET, TURN RIGHT INTO KINGSWAY ROAD, TURN RIGHT INTO R51, TURN LEFT INTO SPRINGS ROAD, PROCEED STRAIGHT AND TURN RIGHT INTO PRETORIA ROAD, TURN LEFT INTO PUTFONTEIN ROAD, TURN RIGHT INTO R23, TURN RIGHT INTO OLD PRETORIA ROAD, TURN LEFT INTO OAKMOOR STATION TAXI RANK DROP OFF AND LOAD AND RETURN BACK SAME ROUTE TO DAVEYTON MAIN TAXI RANK.
- 7.1.1.4 ETWATWA EAST LASVEGAS TAXI RANK (Origin), BENONI TRAFFIC CIRCLE CORNER OF LIVERPOOL, BIRNMINGHAM & READING STREET (Destination) - GPEMMBTA0116(1000P81000XP00050977)FROM ETWATWA EAST LASVEGAS TAXI RANK LOAD,INTO EISELEN STREET,PROCEED STRAIGHT AND TURN RIGHT INTO MADIKIZELA STREET,TURN RIGHT INTO HOLLFONTEIN PROCEED STRAIGHT AND JOIN N12, OFF RAMP INTO SNAKE ROAD TURN RIGHT INTO NEW MODDER ROAD,PROCEED STRAIGHT AND JOIN AMPHILL ROAD DROP OFF AND LOAD, TURN LEFT INTO TOM JONES STREET DROP OFF AND LOAD,TURN RIGHT INTO HAPUR AVENUE DROP OFF AND LOAD, TURN LEFT INTO LIVERPOOL ROAD,TURN RIGHT INTO LURTON ROAD DROP OFF AND LOAD,TURN LEFT INTO BIRMINGHAM ROAD DROP OFF AND LOAD,PROCEED STRAIGHT INTO TRAFFIC CIRCLE AT BIRMINGHAM,LIVERPOOL AND READING DROP OFF AND LOAD AND RETURN BACK SAME ROUTE TO ETWATWA EAST LASVEGAS TAXI RANK.
- 7.1.1.4 DAVEYTON MAIN TAXI RANK (Origin), NORTHMEAD TAXI RANK (Destination) -GPEMMBTA0131(1205LB1000P500050976)FROM DAVEYTON TAXI RANK LOAD, PROCEED STRAIGHT INTO TURTON STREET, PROCEED STRAIGHT INTO LURRIE ROAD, TURN LEFT INTO KERK STREET, TURN LEFT INTO R51, TURN RIGHT INTO PUTFONTEIN ROAD, TURN RIGHT INTO N12, OFF RAMP INTO SNAKE ROAD, TURN RIGHT INTO PRETORIA ROAD, TURN LEFT INTO ELEVENTH STREET, TURN RIGHT INTO O'LERRYMEIL STREET, PROCEED STRAIGHT INTO STOCKROSS STREET, PROCEED STRAIGHT AND JOIN HANNEKOM STREET, PROCEED STRAIGHT INTO WEBB STREET DROP OFF AND LOAD, TURN RIGHT INTO GREAT NBORTH ROAD DROP OFF AND LOAD, TURN LEFT INTO HOSPITAL ROAD DROP OFF AND LOAD, TURN LEFT INTO NORTHMEAD TAXI RANK DROP OFF AND LOAD AND RETURN BACK SAME ROUTE TO DAVEYTON TAXI RANK.
- 7.1.1.4 BENONI STATION TAXI RANK (Origin), PRETORIA BOSMAN STATION TAXI RANK (Destination) -GPEMMBTA0114(1000P71000L810050975)FROM BENONI STATION TAXI RANK LOAD, PROCEED STRAIGHT INTO LURTON ROAD, TURN LEFT INTO LIVERPOOL STREET, TURN RIGHT INTO HARPUR AVENUE, TURN LEFT INTO BUNYAN STREET, PROCEED STRAIGHT AND JOIN GREAT NORTH ROAD, TURN RIGHT INTO HIGH ROAD, PROCEED STRAIGHT AND JOIN R25 (OLIFANTS ROAD) TURN RIGHT INTO FREEWAY R21, PROCEED STRAIGHT INTO MANDELA DRIVE, TURN LEFT INTO BOSMAN STREET, PROCEED STRAIGHT INTO BOSMAN STATION TAXI RANK DROP OFF AND LOAD AND RETURN BACK SAME ROUTE TO BENONI TAXI RANK.
- 7.1.1.4 BENONI STATION TAXI RANK (Origin), DAVEYTON MAIN TAXI RANK (Destination) -GPEMMBTA0113(1000XP1001FJ10050974)FROM BENONI STATION TAXI RANK LOAD,TURN LEFT INTO

LIVERPOOL ROAD, TURN RIGHT INTO HARPER AVENUE, TURN RIGHT INTO VOORTREKKER STREET, TURN LEFT INTO SNAKE ROAD, TURN RIGHT INTO MAIN REEF ROAD, TURN LEFT INTO DAVEYTON ROAD, PROCEED STRAIGHT AND JOIN HEALD STREET, PROCEED STRAIGHT INTO PHASWANE STREET DROP OFF AND LOAD, PROCEED STRAIGHT INTO NGOMANE STREET DROP OFF AND LOAD, PROCEED STRAIGHT INTO DUNGENI STREET DROP OFF AND LOAD, PROCEED STRAIGHT INTO SEHOKO STREET DROP OFF AND LOAD, PROCEED STRAIGHT INTO MOCKE STREET DROP OFF AND LOAD, PROCEED STRAIGHT INTO RAMZA STREET DROP OFF AND LOAD, PROCEED STRAIGHT INTO ITHONGA STREET DROP OFF AND LOAD, PROCEED STRAIGHT INTO ISIGALO STREET DROP OFF AND LOAD, PROCEED STRAIGHT INTO RAMZA OFF AND LOAD, PROCEED STRAIGHT INTO TURTON STREET DROP OFF AND LOAD, PROCEED STRAIGHT INTO MOLOKO STREET DROP OFF AND LOAD, PROCEED STRAIGHT INTO GUMEDE STREET DROP OFF AND LOAD, PROCEED STRAIGHT INTO TURTON STREET DROP OFF AND LOAD, PROCEED STRAIGHT INTO MOLOKO STREET DROP OFF AND LOAD, PROCEED STRAIGHT INTO BURDE STREET DROP OFF AND LOAD, PROCEED STRAIGHT INTO TURTON STREET DROP OFF AND LOAD, PROCEED STRAIGHT INTO MOLOKO STREET DROP OFF AND LOAD, PROCEED STRAIGHT INTO EISELEN STREET DROP OFF AND LOAD, TURN LEFT INTO SEYISO STREET, TURN RIGHT INTO MOLOKO STREET , TURN RIGHT INTO INAMA STREET, TURN LEFT INTO EISELEN STREET, PROCEED STRAIGHT INTO DAVEYTON MAIN TAXI RANK DROP OFF AND LOAD AND RETURN BACK SAME ROUTE TO BENONI STATION TAXI RANK.

- 7.1.1.4 BENONI MARKET TAXI RANK (Origin), MAMKELI STREET TEMPORARY ALLOCATED TAXI RANK (WATTVILLE) (Destination) - GPEMMBTA0115(1000XP1000P100050973)FROM BENONI MARKET TAXI RANK LOAD,TURN RIGHT INTO LURTON ROAD,TURN LEFT INTO BIRMINGHAM ROAD, TURN RIGHT INTO READING ROAD,PROCEED STRAIGHT AND JOIN MABUYA STREET DROP OFF AND LOAD,TURN LEFT INTO DUBE STREET DROP OFF AND LOAD,PROCEED STRAIGHT AND TURN RIGHT INTO XABA STREET DROP OFF AND LOAD,PROCEED STRAIGHT INTO MAMKELI STREET DROP OFF AND LOAD AND RETURN BACK SAME ROUTE TO BENONI MARKET TAXI RANK.
- 7.1.1.4 DAVEYTON MAIN TAXI RANK (Origin), DUNSWART STATION TAXI RANK (Destination) -GPEMMBTA0112(1000XP1000P800050972)FROM DAVEYTON MAIN TAXI RANK LOAD,PROCEED STRAIGHT INTO EISELEN STREET,PROCEED STRAIGHT AND JOIN HEALD STREET,PROCEED STRAIGHT INTO DAVEYTON ROAD,TURN RIGHT INTO NEW MODDER ROAD,PROCEED STRAIGHT AND JOIN AMPHILL AVENUE,PROCEED STRAIGHT AND JOIN MAIN REEF ROAD,TURN LEFT INTO COMMISSIONER STREET,TURN RIGHT INTO DUNSWART TAXI RANK DROP OFF AND LOAD AND RETURN BACK SAME ROUTE TO DAVEYTON MAIN TAXI RANK.
- 7.1.1.4 BARCELONA TAXI RANK (Origin), DUNSWART STATION TAXI RANK (Destination) -GPEMMBTA0111(1000P81000J100050971)FROM BARCELONA TAXI RANK LOAD, PROCEED STRAIGHT INTO ETWATWA WEST TAXI RANK LOAD,PROCEED STRAIGHT INTO KOPIE MOTEBANG AVENUE,TURN RIGHT INTO HOLLFONTEIN ROAD,TURN RIGHT INTO N12,OFF RAMP INTO ATLAS ROAD, TURN RIGHT INTO COMMISIONER STREET,PROCEED STRAIGHT INTO DUNSWARD STATION TAXI RANK DROP OFF AND LOAD AND RETURN BACK SAME ROUTE TO BARCELONA TAXI RANK.
- 7.1.1.4 DAVEYTON MAIN TAXI RANK (Origin), Graskop (Graskop) (Destination) -GPEMM(BTALD)0159(1001K08200XO10225148)FROM DAVEYTON TAXI RANK TO MATIBIDI TAXI RANK.

FORWARD JOURNEY:

FROM DAVEYTON MAIN TAXI RANK, DAVEYTON, DISTRICT BENONI IN EKURHULENI METROPOLITAN MUNICIPALITY AT GAUTENG PROVINCE, PROCEED TO HEALD STREET, TURN LEFT INTO KINGSWAY AND CONTINUE WITH KINGSWAY TO THE R22 ON-RAMP. PROCEED ALONG THE R22 TO WITBANK WHERE THE R22 BECOMES THE N4. CONTINUE ON THE N4 VIA MIDDLEBURG TO BELFAST. AT BELFAST TURN ONTO THE R540 TO LYDENBURG AT LYDENBURG TURN ONTO THE R36 AND TRAVEL VIA OHRIGSTAD TO MOGABA WHERETHE VEHILCE WILL TURN ONTO R532 AND TRAVEL TO 96 MATIBIDI LOCATION, SITUATED ON ELANDSFONTEIN 435, DISTRUCT PLIGRIMS REST IN MPUMALANGA PROVINCE.

RETURN JOURNEY:

FROM 96 MATIBIDI LOCATION, SITUATED ON ELANDSFONTEIN 435 DISTRICT PILGRIMS REST, THE VEHICLE WILL TRAVEL ALONG R532 TO MOGABA AND THEN TURN ONTO THE R36 AND TRAVEL VIA OHRIGSTAD TO LYDENBURG AT LYDENBURG THE VEHICLE WILL TURN ONTO THE R540 AND TRAVEL TO BELFAST AT BELFAST CONTINUE ON THE N4 VIA MIDDLEBURG PROCEED ALONG N4 TO WITBANK WHERE THE N4 BECOMES THE R22 TAKE THE R22 OFF-RAMP AND TRAVEL TO KINGSWAY AND CONTINUE WITH KINGSWAY TURNING RIGHT INTO HEALD STREET AND PROCEED TO DAVEYTON MAIN TAXI RANK, DAVEYTON DISTRICT BENONI AT EKURHULENI METROPOLITAN MUNICIPALITY IN GAUTENG PROVINCE.

7.1.1.4 Daveyton Central (Daveyton Central) (Origin), Burgersfort Taxi Rank (Destination) -

GPEMM(BTALD)0147(1000P850002Å10198850)FROM DAVEYTON CBD TAXI RANK LOAD, TURN RIGHT INTO EISELEN STREET, PROCEED STRAIGHT AND JOIN HEALD STREET, TURN RIGHT INTO KINGSWAY STREET, TURN LEFT INTO PAUL KRUGER ROAD R51, TURN LEFT INTO N12 WITBANK, PROCEED STRAIGHT AND JOIN N4,PROCEED STRAIGHT AND PASS TOLL GATE, TURN LEFT INTO VAN DYKSDRIFT, TURN RIGHT INTO HOSPITAL ROAD,PROCEED STRAIGHT INTO CHURCH STREET, TURN RIGHT INTO COWAN NTULI STREET, TURN LEFT INTO MEYER STREET,PROCEED STRAIGHT INTO R555,PROCEED STRAIGHT AND PASS STEELPOORT, TURN RIGHT INTO R555,TURN LEFT INTO BURGESFORT TAXI RANK DROP OFF AND LOAD AND RETURN BACK SAME ROUTE TO DAVEYTON CBD TAXI RANK.

- 7.1.1.5 BENONI STATION TAXI RANK (Origin), Piet Retief (Piet Retief) (Destination) -GPEMM(BTALD)0141(1000P18201I410198861)FROM BENONI STATION TAXI RANK LOAD, TURN LEFT INTO LUTON ROAD, TURN RIGHT INTO LIVERPOOL ROAD, TURN LEFT INTO LANCASTER ROAD,TURN LEFT INTO R23,TURN RIGHT INTO MAIN REEF ROAD, TURN RIGHT INTO R51,TURN LEFT INTO FOURTH STREET,TURN LEFT INTO R29,ERMELO ROAD,PROCEED STRAIGHT AND PASS BETHAL N17,PROCEED STRAIGHT INTO ERMELLO R29,PROCEED STRAIGHT AND TURN RIGHT INTO PIET RETIEF, TURN RIGHT INTO VOORTREKKER STREET INTO PIET RETIEF TAXI RANK DROP OFF AND LOAD AND RETURN BACK SAME ROUTE TO BENONI STATION TAXI RANK.
- 7.1.1.5 Daveyton Central (Daveyton Central) (Origin), Bushbuckridge (Bushbuckridge Rural) (Destination) -GPEMM(BTALD)0144(1000P8820AMP10198781)FROM DAVEYTON CBD TAXI RANK LOAD ,TURN RIGHT INTO EISELEN STREET,PROCEED STRAIGHT AND JOIN HEALD STREET, TURN RIGHT INTO KINGSWAY STREET, TURN LEFT INTO PAUL KRUGER ROAD R51, TURN LEFT INTO N12 WITBANK, PROCEED STRAIGHT AND JOIN N4,TURN LEFT INTO R40 WHITE RIVER,DROP OFF ALONG THE ROUTE,PROCEED STRAIGHT WITH R40 TO HAZYVIEW DROP OFF,PROCEED STRAIGHT INTO PAULIAN DRO OFF,PROCEED STRAIGHT WITH R40 TO BUSHBUCKRIDGE TAXI RANK DROP OFF AND LOAD AND RETURN BACK SAME ROUTE TO DAVEYTON CBD TAXI RANK.
- 7.1.1.5 DUNSWART STATION TAXI RANK (Origin), Dennilton (Greater Groblersdal Rural) (Destination) -GPEMM(BTALD)0145(1001JS5200UX10198863)FROM DUNSWART STATION TAXI RANK LOAD, TURN LEFT INTO COMMISIONER STREET,TURN RIGHT INTO MAIN REEF,PROCEED STRAIGHT INTO PRINCESS, PROCEED STRAIGHT AND JOIN NEW MODDER ROAD,TURN LEFT INTO SNAKE ROAD,INTO PRETORIA ROAD, PROCEED STRAIGHT INTO R25 (BAPSFONTEIN),PROCEED STRAIGHT AND PASS BRONKHORSTPRUIT,PROCEED STRAIGHT AND PASS VERENA DROP OFF ALONG THE ROUTE,PROCEED STRAIGHT INTO DENNILTON, TURN RIGHT INTO DENNILTON TAXI RANK DROP OFF AND LOAD AND RETURN SAME ROUTE TO DUNSWART STATION AXI RANK.
- 7.1.1.5 LAS VEGAS TAXI RANK (ETWATWA) (Origin), SPRINGS STATION MAIN TAXI RANK (Destination) -GPEMMBTA0124(1000PE1000OS00051000)FROM LASVEGAS TAXI RANK (ETHWATHWA) LOAD, TURN LEFT INTO EISELEN STREET, TURN RIGHT INTO R555, PROCEED STRAIGHT INTO PANSY STREET, PROCEED STRAIGHT INTO MAIN WELGEDACHT DROP OFF AND LOAD, TURN LEFT INTO R29 SPRINGS ROAD DROP OFF AND LOAD, TURN RIGHT INTO SECOND STREET DROP OFF AND LOAD, PROCEED STRAIGHT INTO SPRINGS STATION TAXI RANK DROP OFF AND LOAD AND RETURN BACK SAME ROUTE TO LASVEGAS TAXI RANK(ETHWATHWA).
- 7.1.1.5 DUNSWART STATION TAXI RANK (Origin), SIYABUSWA TAXI RANK (Destination) -GPEMM(BTALD)0166(1001JS10024O10198864)FROM DUNSWART STATION TAXI RANK LOAD, TURN LEFT COMMISSIONER STREET, TURN RIGHT INTO MAIN REEF ROAD PROCEED STRAIGHT AND JOIN PRINCESS AVENUE, PROCEED STRAIGHT AND JOIN NEW MODDER ROAD,TURN LEFT INTO SNAKE ROAD,PROCEED STRAIGHT AND JOIN PRETORIA ROAD, PROCEED STRAIGHT AND JOIN BAPSFONTAIN R25, TURN LEFT INTO EKANDUSTRIA R568,PROCEED STRAIGHT AND PASS KWA-MHLANGA, PROCEED STRAIGHT AND PASS VAALBANK TURN RIGHT INTO MAPHOHLA INTO SIYABUSWA TAXI RANK DROP OFF AND LOAD AND RETURN BACK SAME ROUTE TO DUNSWART STATION TAXI RANK.
- 7.1.1.5 BENONI STATION TAXI RANK (Origin), Groblersdal (Groblersdal) (Destination) -GPEMM(BTALD)0169(1000P15201NM10198865)FROM BENONI STATION TAXI RANK LOAD, TURN LEFT INTO LUTON ROAD, TURN LEFT INTO LIVERPOOL ROAD, TURN RIGHT INTO HARPUR AVENUE, TURN RIGHT INTO VOORTREKKER STREET, TURN LEFT INTO R23, PROCEED STRAIGHT AND JOIN SNAKE ROAD, PROCEED STRAIGHT AND JOIN PRETORIA ROAD R25 (BAPSFONTEIN), PROCEED STRAIGHT AND PASS BRONKHORSPRUIT, PAS VERENA, PROCEED STRAIGHT AND PASS DENNILTON. TURNRIGHTITNO R25, PROCEED STRAIGHT AND JOIN VAN RIEBEECK STREET, TURN RIGHT INTO VOORTREKKER STREET, TURN LEFT INTO KLIP STREET INTO GROBLERSDAL TAXI RANK DROP OFF AND LOAD AND RETURN BACK SAME ROUTE TO BENONI STATION TAXI RANK.
- 7.1.1.5 BENONI STATION TAXI RANK (Origin), Vryheid Taxi Rank (Destination) -GPEMM(BTALD)1133(1000P12001A410198868)BENONI STATION TAXI RANK VRYHEID TAXI RANK FROM BENONI STATION TAXI RANK LOAD,TURN RIGHT INTO LUTON ROAD, TURN RIGHT INTO LIVERPOOL STREET, TURN LEFT INTO LANCASTER ROAD, TURN RIGHT INTO R0AD,PROCEED STRAIGHT INTO STANDERTON,TURN LEFT ITNO R23,PROCEED STRAIGHT INTO BALFOUR ROAD,PROCEED STRAIGHT INTO STANDERTON,TURN RIGHT INTO WALTER SISULU DRIVE,TURN LEFT INTO DR. NELSON MANDELA DRIVE,RETURN BACK TO R23,PROCEED STRAIGHT INTO DAN PIENAAR STREET IN VOLKRUST,TURN LEFT INTO JOUBERT STREET, TURN RIGHT INTO LAINGSNEK STREET,PROCEED STRAIGHT INTO N11,PROCEED STRAIGHT AND TURN

RIGHT INTO ALLEN STREET IN NEW CASTLE, INTO NEWCASTLE TAXI RANK DROP OFF, TURN LEFT INTO ALLEN STREET, PROCEED STRAIGHT AND JOIN N11, PROCEED STRAIGHT AND TURN LEFT INTO R68, TURN LEFT INTO R621, PROCEED STRAIGHT INTO KARREL LANDMAN STREET, TURN LEFT INTO VICTORIA STREET, INTO DUNDEE TAXI RANK DROP OFF, PROCEED STRAIGHT INTO R34, PROCEED STRAIGHT AND PASS KNGSLEY, BLOODRIVER, PROCEED STRAIGHT INTO CHURH STREEET, TURNLEFT INTO VRYHEID TAXI RANK DROP OFF AND LOAD AND RETURN BACK SAME ROUTE TO BENONI STATION TAXI RANK.

- 7.1.1.5 DAVEYTON CENTRAL TAXI RANK (Origin), Ermelo (Ermelo) (Destination) -GPEMM(BTALD)0140(1001JU82026010198869)FROM DAVEYTON CBD TAXI RANK LOAD, TURN RIGHT INTO EISELEN STREET, PROCEED STRAIGHT AND JOIN HEALD STREET, TURN RIGHT KINGSWAY ROAD, TURN LEFT INTO PAUL KRUGER ROAD R51, TURN LEFT INTO FOURTH STREET, TURN LEFT INTO ERMELO ROAD R29 ,PROCEED STRAIGHT AND PASS BETHAL N17 ,PROCEED STRAIGHT AND TURN RIGHT INTO ERMELO TAXI RANK DROP OFF AND LOAD AND RETURN BACK SAME ROUTE TO DAVEYTON CBD TAXI RANK.
- 7.1.1.5 DAVEYTON CENTRAL TAXI RANK (Origin), KING WILLIAMSTOWN TAXI RANK (Destination) -GPEMM(BTALD)1121(1001JU10024Q00198871)FROM DAVEYTON CBD TAXI RANK LOAD,TURN RIGHT INTO EISELEN STREET, PROCEED STRAIGHT INTO HEADLD STREET,TURN RIGHT INTO KINGSWAY ROAD,TURN LEFT INTO PAUL KRUGER ROAD R51, TURN LEFT INTO N1, TURN RIGHT INTO 12, PROCEED STRAIGHT AND PASS THE FOLLOWING TOWNS :SASOL, KROONSTAD, VENTERSBURG,WYNBURG,BLOEMFONTEIN, RIEDERSBURG,SMITHFIELD,ROUXVILLE,PROCEED STRAIGHT INTO ALIWAL NORTH, DROP OFF,PROCEED STRAIGHT INTO JAMESTOWN DROP OFF,PROCEED STRAIGHT INTO QUEENSTOWN DROP OFF, PROCEED STRAIGHT INTO CATHCART DROP OFF,PROCEED STRAIGHT INTO STUTTERHEIM DROP OFF,PROCEED STRAIGHT AND TURN RIGHT INTO R46,PROCEED STRAIGHT INTO KING WILLIAM STOWN, INTO KING WILLIAMSTOWN TAXI RANK DROP OFF AND LOAD AND RETURN BACK SAME ROUTE TO DAVEYTON CBD TAXI RANK.
- 7.1.1.5 BENONI STATION TAXI RANK (Origin), Polokwane Indian Centre Taxi rank (Destination) -GPEMM(BTA-LD)0137(1000P150023G10198710)BENONI STATION TAXI RANK TO POLOKWANE TAXI RANK FROM BENONI STATION TAXI RANK LOAD,TURN RIGHT INTO LUTON ROAD,TURN LEFT INTO LIVERPOOL STREET,TURN RIGHT INTO HARPUR STREET,TURN LEFT INTO BUNYAN STREET,PROCEED STRAIGHT AND JOIN GREAT NORTH,TURN RIGHT INTO HIGH ROAD,PROCEED STRAIGHT AND JOIN R23,TURN RIGHT INTO R21,OFF RAMP INTO NI NORTH,TURN LEFT INTO R101,PROCEED STRAIGHT AND PASS NABOOMSPRUIT,POTGIETERRUS,PROCEED STRAIGHT WITH R101, PROCEED STRAIGHT INTO POLOKWANE TOWNLANDS,TURN RIGHT INTO POLOKWANE TAXI RANK DROP OFF AND LOAD AND RETURN BACK SAME ROUTE TO BENONI STATION TAXI RANK.
- 7.1.1.6 BENONI STATION TAXI RANK (Origin), Jane Furse Taxi rank(Ngwaritsi) (Destination) -GPEMM(BTALD)0143(1000P15000ZM10198782)FROM BENONI STATION RAXI RANK LOAD TURN LEFT INOT LUTON ROAD TURN RIGHT INTO LIVERPOOL ROAD TURN LEFT IOHARPUR STREET TURN RIGHT INO VOORTREEKEER TURN LEFT IO SNAKE ROAD PROCEED STRAIGHT ADNJOIN PRETORIA ROAD PROCEED STRAIGHT INO BAPSFONTEIN R25 PROCEED STRAIGHT INTO BRONKHORSTSPRUIT PROCEES INO DENNILTON PROCEED STRAIGHT INO GROBLESDAL PROCEED INTO STRAIGHT INO MOTETEMA PROCEED STRAIGHT INO TEFELKOP PROCEED STRAIGHT INTO MOSTERLOOS PROCEED STRAIGHT INO VLEISBOOM (MALAITA) PROCEED STRAIGHT INO NEBO PROCEED STRAIGHT INO GLENCOWIE PROCEED STRAIGHT INTO JANE FURSE TAXI RANK DROP OFF AND LOAD AND RETURN BACK SME ROUTE TO BENONI STATION TAXI RANK. KRUGER ROAD R51 TURN LEFT INTO N12 WITBANK PROCEED STRAIGHT AND JOIN NA TURN LEFT INTO R40 WHIT RIVER DROP OFF ALONG THE ROUTE PROCEED STRAIGHT WITH R40 TO RETURN BACK SAME ROUTE TO DAVEYTON CBD TAXI RANK.
- 7.2.) Current List of Routes
- 7.2.1.) Minibus taxi-type service
- 7.2.1.1. LAKESIDE TAXI RANK (Lake Side Mall) (Origin), SEYISO & EISELEN STREET TEMPORARY ALLOCATED TAXI RANK (DAVEYTON) (Destination) - GPEMMBTA0103A3(1000P21000P800051269)FROM TEMPORARY ALLOCATED TAXI RANK NEXT TO LAKESIDE MALL IN BENONI LOAD,TURN LEFT INTO VOORTREKKER STREET,TURN LEFT INTO KEMPSTON STREET,TURN RIGHT INTO WILLSTEAD STREET,TURN LEFT INTO PRINCESS STREET,PROCEED STRAIGHT AND JOIN NEW MODDER ROAD,TURN LEFT INTO DAVEYTON ROAD,PROCEED STRAIGHT INTO HEALD STREET DROP OFF AND LOAD,TURN LEFT INTO NGOMANI STREET DROP OFF AND LOAD,TUN RIGHT INTO SIGALO STREET DROP OFF AND LOAD,TURN RIGHT INTI GIJA STREET DROP-OFF AND LOAD,PROCEED STRAIGHT INTO HLAKWANE STREET DROP OFF AND LOAD,PROCEED STRAIGHT INTO EISELEN DROP OFF AND LOAD,PROCEED STRAIGHT INTO HLAKWANE STREET DROP OFF AND LOAD,PROCEED STRAIGHT INTO EISELEN DROP OFF AND LOAD,PROCEED STRAIGHT INTO SEYISO AND EISELEN STREET TEMPORARY ALLCATED TAXI RANK DROP OFF AND LOAD AND RETURN BACK SAME ROUTE TO LAKESIDE MALL TAXI RANK(BENONI).

- 7.2.1.2. LAKESIDE TAXI RANK (Lake Side Mall) (Origin), SEYISO & EISELEN STREET TEMPORARY ALLOCATED TAXI RANK (DAVEYTON) (Destination) - GPEMMBTA0103A4(1000P21000P800051271)FROM TEMPORARY ALLOCATED TAXI RANK NEXT TO LAKESIDE MALL LOAD, TURN LEFT INTO VOORTREKKER STREET, TURN LEFT INTO KEMPSTON STREET, TURN RIGHT INTO WILLSTEAD STREET, TURN LEFT INTO PRINCESS STREET, PROCEED STRAIGHT AND JOIN NEW MODDE ROAD, TURN LEFT INTO DAVEYTON ROAD, PROCEED STRAIGHT INTO HEALD STREET DROP OFF AND LOAD, PROCEED STRAIGHT AND JOIN EISELEN STREET, TURN LEFT INTO MOCKE STREET DROP OFF AND LOAD, PROCEED STRAIGHT AND TURN LEFT INTO EISELEN STREET, PROCEED STRAIGHT INTO SEYISO AND EISELEN TEMPORARY ALLOCATED TAXI RANK DROP OFF AND LOAD, AND RETURN BACK SAME ROUTE TO LAKESIDE TAXI RANK.
- 7.2.1.3. LAKESIDE TAXI RANK (Lake Side Mall) (Origin), SEYISO & EISELEN STREET TEMPORARY ALLOCATED TAXI RANK (DAVEYTON) (Destination) - GPEMMBTA0103A5(1000P21000P800051272)FROM TEMPORARY ALLOCATED TAXI RANK NEXT TO LAKESIDE MALL IN BENONI LOAD,TURN RIGHT INTO VOORTREKKER STREET,PROCEED STRAIGHT AND JOIN 7TH STREET,TURN RIGHT INTO 5TH STREET,TURN LEFT INTO 2ND STREET DROP OFF AND LOAD,TURN RIGHT INTO ELEVENTH STREET DROP OFF AND LOAD,TURN LEFT INTO PRETORIA ROAD DROP OFF AND LOAD,TURN RIGHT INTO SPRINGS ROAD R51 DROP OFF AND LOAD,TURN RIGHT INTO CONCOURT STREET/SENTRAST STREET DROP OFF AND LOAD,TURN LEFT INTO TOTIUS STREET DROP OFF AND LOAD,TURN RIGHT AND JOIN SPRINGS ROAD DROP OFFAND LOAD,TURN RIGHT INTO KOROURT STREET/SENTRAST STREET DROP OFF AND LOAD,TURN RIGHT INTO KINGSWAY ROAD DROP OFF AND LOAD,TURN LEFT INTO HEALD STREET, DROP OFF AND LOAD AND PROCEED STRAIGHT INTO VARIOUS ALTERNATIVES,DROP OFF AND LOAD AND RETURN BACK TO LAKESIDE TAXI RANK.
- 7.2.1.4. SEYISO & EISELEN STREET TEMPORARY ALLOCATED TAXI RANK (DAVEYTON) (Origin), BENONI TRAFFIC CIRCLE CORNER OF LIVERPOOL, BIRNMINGHAM & READING STREET (Destination) GPEMMBTA0104(1000P81000XP00051273)FROM SEYISO & EISELEN TEMPORARY ALLOCATED TAXI RANK LOAD, TURN RIGHT INTO MOCKE STREET, TURN RIGHT5 INTO EISELEN STREET, PROCEED STRAIGHT INTO HEALD STREET, PROCEED STRAIGHT INTO DAVEYTON ROAD, TURN RIGHT INTO NEW MODDER ROAD, TURN RIGHT INTO AMPHILL AVENUE DROP OFF AND LOAD ALONG THE ROUTE, PROCEED STRAIGHT INTO KIMBOLTON ROAD DROP OFF ANHD LOAD ALONG THE ROUTE, PROCEED STRAIGHT INTO LIVERPOOL ROAD, TURN RIGHT INTO LUTON ROAD DROP OFF AND LOAD ALONG THE ROUTE, PROCEED STRAIGHT INTO LIVERPOOL ROAD, TURN RIGHT INTO LUTON ROAD DROP OFF AND LOAD ALONG THE ROUTE, PROCEED STRAIGHT AND TURN LEFT INTO BIRMINGHAM ROAD DROP OFF AND LOAD ALONG THE ROUTE OFF AND LOAD AND RETRUN BACK SAME ROUTE TO SEYISO & EISELEN TEMPORARY ALLOCATED TAXI RANK. ORIGIN & DESTINATION VISA VERSA???????
- 7.2.1.5. ETWATWA EAST LASVEGAS TAXI RANK (Origin), HOSPITAL ROAD TAXI RANK (FARAMEYER) (Destination) -GPEMMBTA0105(1001JI1000KP00051274)FROM ETWATWA EAST LASVEGAS TAXI RANK LOAD,PROCEED STRAIGHT EISELEN STREET,TURN RIGHT INTO MADIKIZELA STREET ,PROCEED STRAIGHT AND TURN RIGHT INTO HOLLFONTEIN ROAD,TURN RIGHT INTO N12,OFF RAMP INTO TOM JONES,TURN RIGHT INTO GREAT NORTH ROAD,TURN LEFT INTO MAIN STREET,TURN RIGHT INTO BAYLEY STREET,PROCEED STRAIGHT INTO SOUTH STREET,PROCEED STRAIGHT INTO KEI ROAD,TURN LEFT INTO HOSPITAL ROAD TAXI RANK DROP OFF AND LOAD AND RETURN BACK SAME ROUTE TO THWATHWA EAST LASVEGAS TAXI RANK.
- 7.2.1.6. LAKESIDE TAXI RANK (Lake Side Mall) (Origin), SEYISO & EISELEN STREET TEMPORARY ALLOCATED TAXI RANK (DAVEYTON) (Destination) - GPEMMBTA0103A1(1000P21000P800051265)FROM TEMPORARY ALLOCATED TAXI RANK NEXT TO LAKESIDE MALL IN BENONI LOAD,TURN LEFT INTO VOORTREKKER STREET,TURN LEFT INTO KEMPSTON STREET,TURN RIGHT INTO WILLSTEAD STREET,TURN LEFT INTO PRINCESS STREET,PROCEED STRAIGHT AND JOIN NEW MODDER ROAD,TURN LEFT INTO DAVEYTON ROAD,PROCEED STRAIGHT INTO HEALD STREET DROP OFF AND LOAD, PROCEED STRAIGHT INTO MATHEWSON STREET DROP OFF AND LOAD,PROCEED STRAIGHT INTO BRITS STREET DROP OFF AND LOAD,U-TURN AT MATHEWSON STREET,TURN LEFT INTO SEHOKO STREET DROP OFF AND LOAD,PROCEED STRAIGHT INTO THONGA STREET DROP OFF AND LOAD, TURN LEFT INTO DUNGENI STREET DROP OFF AND LOAD,U-TURN AT BUNGENI STREET, INTO EISELEN STREET TEMPORARY ALLOCATED TAXI RANK DROP OFF AND LOAD,U-TURN AT DUNGENI STREET, INTO EISELEN STREET TEMPORARY ALLOCATED TAXI RANK DROP OFF AND LOAD AND RETURN BACK SAME ROUTE TO LAKESIDE TAXI RANK.
- 7.2.1.7. BARCELONA TAXI RANK (Origin), DUNSWART STATION TAXI RANK (Destination) -GPEMMBTA0111(1000P81000J100050971)FROM BARCELONA TAXI RANK LOAD, PROCEED STRAIGHT INTO ETWATWA WEST TAXI RANK LOAD,PROCEED STRAIGHT INTO KOPIE MOTEBANG AVENUE,TURN RIGHT INTO HOLLFONTEIN ROAD,TURN RIGHT INTO N12,OFF RAMP INTO ATLAS ROAD, TURN RIGHT INTO COMMISIONER STREET,PROCEED STRAIGHT INTO DUNSWARD STATION TAXI RANK DROP OFF AND LOAD AND RETURN BACK SAME ROUTE TO BARCELONA TAXI RANK.
- 7.2.1.8. LAS VEGAS TAXI RANK (ETWATWA) (Origin), ATLASVILLE TAXI RANK (Destination) -GPEMMBTA0126(1000PE1205LI00051004)FROM LASVEGAS TAXI RANK(ETWATWA) LOAD,TURN LEFT INTO EISELEN STREET,TURN RIGHT INTO MADIKIZELA STREET,TURN RIGHT INTO HOLLFONTEIN ROAD,TURN RIGHT INTO N12,OFF RAMP AND TURN RIGHT INTO ATLAS ROAD DROP OFF AND LOAD,TURN RIGHT INTO FINCH ROAD,TURN LEFT INTO FINCH ROAD DROP OFF AND LOAD AND RETURN BACK SAME ROUTE TO ETWATWA TAXI RANK (ETWATWA).
- 7.2.1.9. BENONI STATION TAXI RANK (Origin), BARCELONA TAXI RANK (Destination) -GPEMMBTA0127(1000P81000PM10051005)FROM BENONI STATION TAXI RANK LOAD, TURN LEFT INTO LURTON

ROAD, TURN LEFT INTO LIVERPOOL ROAD, TURN RIGHT INTO HAPUR AVENUE, TURN LEFT INTO BUNYAN STREET, TURN RIGHT INTO N12, OFF-RAMP AND TURN LEFT INTO PUTFONTEIN ROAD DROP OFF AND LOAD, TURN LEFT INTO R51 DROP OFF AND LOAD, PROCEED STRAIGHT INTO DURANT ROAD DROP OFF AND LOAD, PROCEED STRAIGHT INTO MORGAN TEBATABA ROAD DROP OFF AND LOAD, PROCEED STRAIGHT INTO BARCELONA TAXI RANK DROP OFF AND LOAD AND RETURN BACK SAME ROUTE TO BENONI STATION TAXI RANK,

- 7.2.1.1 BENONI STATION TAXI RANK (Origin), KEMPTON PARK STATION TAXI RANK (Destination) -GPEMMBTA0128(1000J41000P800051006)FROM BENONI STATION TAXI RANK LOAD, TURN LEFT INTO LURTON ROAD, TURN LEFT INTO LIVERPOOL ROAD, TURN RIGHT INTO HAPUR AVENUE, TURN LEFT INTO BUNYAN STREET , PROCEED STRAIGHT INTO GREAT NORTH ROAD, POMONA M32, TURN LEFT INTO ALBERTROSS ROAD, TURN RIGHT INTO LANGHOVEN STREET, TURN LEFT INTO CENTRAL AVENUE, TURN LEFT INTO PRETORIA ROAD, TURN RIGHT INTO KEPMTON PARK STATION TAXI RANK DROP OFF AND LOAD AND RETURN BACK SAME ROUTE TO BENONI STATION TAXI RANK.
- 7.2.1.1 BENONI STATION TAXI RANK (Origin), OAKMORE STATION TAXI RANK (Destination) -GPEMMBTA0129(1000P81000OS00051007)FROM BENONI STATION TAXI RANK LOAD, TURN LEFT INTO LURTON ROAD, TURN LEFT INTO LIVERPOOL ROAD, TURN RIGHT INTO HARPUR AVENUE, TURN LEFT INTO BUNYAN STREET, PROCEED STRAIGHT INTO GREAT NORTH ROAD, TURN RIGHT INTO HIGH ROAD, PROCEED STRAIGHT INTO R23, TURN RIGHT INTO WORTHS STREET, TURN LEFT INTO OAKMORE STATION TAXI RANK DROP OFF AND LOAD AND RETURN BACK SAME ROUTE TO BENONI STATION TAXI RANK.
- 7.2.1.1 DAVEYTON MAIN TAXI RANK (Origin), APEX-INDUSTRIES TAXI RANK (Destination) -GPEMMBTA0130(1000J11000P500051009)FROM DAVEYTON TAXI RANK LOAD, TURN RIGHT INTO EISELEN STREET, PROCEED STRAIGHT INTO HEALD STREET, PROCEED STRAIGHT INTO DAVEYTON ROAD, TURN LEFT INTO MAIN REEF ROAD, TURN RIGHT INTO APEX ROAD DROP OFF AND LOAD, TURN LEFT INTO DE TROIT ROAD, TURN RIGHT INTO APEX STREET, IN APEX INDUSTRIES DROP OFF AND LOAD AND RETURN BACK SAME ROUTE TO DAVEYTON TAXI RANK.
- 7.2.1.1 LAKESIDE TAXI RANK (Lake Side Mall) (Origin), DUNGENI (Daveyton) (Destination) -GPEMMBTA0102(1000P21383T900050992)FROM LAKESIDE MALL TAXI RANK LOAD, TURN LEFT INTO VOORTREKKER STREET, TURN LEFT INTO KEMPSTON STREET, TURN RIGHT INTO WILLSTEAD STREET, TURN LEFT INTO PRINCESS STREET, PROCEED STRAIGHT AND JOIN NEW MODDE ROAD, TURN LEFT INTO DAVEYTON ROAD, PROCEED STRAIGHT INTO HEALD STREET DROP OFF AND LOAD , PROCEED STRAIGHT INTO MATHEWSON STREET DROP OFF AND LOAD, PROCEED STRAIGHT INTO BRITS STREET DROP OFF AND LOAD, U-TURN AT MATHEWSON STREET, TURN LEFT INTO SEHOKO STREET DROP OFF AND LOAD, PROCEED STRAIGHT INTO THONGA STREET DROP OFF AND LOAD, TURN LEFT INTO DUNGENI STREET DROP OFF AND LOAD, U-TURN AT DUNGENI STREET, INTO EISELEN STREET DROP OFF AND LOAD AND RETURN BACK SAME ROUTE TO LAKESIDE TAXI RANK.
- 7.2.1.1 LAS VEGAS TAXI RANK (ETWATWA) (Origin), SPRINGS STATION MAIN TAXI RANK (Destination) -GPEMMBTA0132(1000BX1000P500050993)FROM LASVEGAS TAXI RANK (ETWATWA) LOAD,TURN LEFT INTO EISELEN STREET,TURN RIGHT INTO R555, PROCEED STRAIGHT INTO PANSY STREET,PROCEED STRAIGHT INTO MAIN WELGEDACHT DROP OFF AND LOAD,TURN LEFT INTO R29 SPRINGS ROAD DROP OFF AND LOAD,TURN RIGHT INTO SECOND STREET DROP OFF AND LOAD,PROCEED STRAIGHT INTO SPRINGS STATION TAXI RANK DROP OFF AND LOAD AND RETURN BACK SAME ROUTE TO LASVEGAS TAXI RANK(ETWATWA).
- 7.2.1.1 DAVEYTON CENTRAL TAXI RANK (Origin), ATLASVILLE TAXI RANK (Destination) -GPEMMBTA0134(1000P81000P700050995)FROM DAVEYTON CENTRAL TAXI RANK LOAD, PROCEED STRAIGHT INTO TURTON STREET, PROCEED STRAIGHT AND JOIN LURRIE ROAD, TURN LEFT INTO KERK STREET, TURN LEFT INTO R51 PAUL KRUGER ROAD, DROP OFF AND LOAD, TURN RIGHT INTO BEDFONTEIN ROAD DROP OFF AND LOAD, TURN RIGHT INTO N12, OFF RAMP AND TURN RIGHT INTO ATLAS ROAD DROP OFF AND LOAD ALONG THE ROUTE, TURN RIGHT INTO FINCH ROAD, TURN LEFT INTO ATLAS TAXI RANK DROP OFF AND LOAD AND RETURN BACK SAME ROUTE TO DAVEYTON CENTRAL TAXI RANK.
- 7.2.1.1 LAKESIDE TAXI RANK (Lake Side Mall) (Origin), SEYISO & EISELEN STREET TEMPORARY ALLOCATED TAXI RANK (DAVEYTON) (Destination) - GPEMMBTA0103(1384361A2UYM00050996)FROM TEMPORARY ALLOCATED TAXI RANK NEXT TO LAKESIDE MALL IN BENONI LOAD,TURN LEFT INTO VOORTREKKER STREET,TURN LEFT INTO KEMPSTON STREET,TURN RIGHT INTO WILLSTEAD STREET,TURN LEFT INTO PRINCESS STREET,PROCEED STRAIGHT AND JOIN NEW MODDER ROAD,TURN LEFT INTO DAVEYTON ROAD,PROCEED STRAIGHT INTO HEALD STREET DROP OFF AND LOAD,PROCEED STRAIGHT INTO MATHEWSON STREET DROP OFF AND LOAD,PROCEED STRAIGHT INTO PHASWANA STREET DROP OFF AND LOAD,PROCEED STREET INTO NGOMANE STREET DROP OFF AND LOAD,PROCEED STRAIGHT INTO MISANE STREET DROP OFF AND LOAD,PROCEED STRAIGHT INTO TRAFFIC CIRCLE DROP OFF AND LOAD,PROCEED STRAIGHT INTO EISELEN STREET DROP OFF AND LOAD,PROCEED STRAIGHT INTO MALL TAXI RANK DROP OFF AND LOAD,PROCEED STRAIGHT INTO EISELEN AND DUNGENI STREET DROP OFF AND LOAD,PROCEED STRAIGHT INTO WESLEY,PROCEED STRAIGHT INTO GUMEDE STREET,PROCEED STRAIGHT INTO THITHA THEATRE DROP OFF AND LOAD,PROCEED STRAIGHT INTO TUTON STREET DROP OFF AND LOAD,PROCEED

STRAIGHT INTO CATHOLIC CHURCH DROP OFF AND LOAD, PROCEED STRAIGHT INTO GUMBI STREET DROP OFF AND LOAD, PROCEED STRAIGHT INTO KWA KHUMALO SHOP DROP OFF AND LOAD, PROCEED STRAIGHT INTO POLONY PASSAGE DROP OFF AND LOAD, PROCEED STRAIGHT INTO NKABINDE STREET DROP OFF AND LOAD, PROCEED STRAIGHT INTO BHEKUZULU AND EISELEN STREET DROP OFF AND LOAD, PROCEED STRAIGHT INTO BHEKUZULU AND EISELEN STREET DROP OFF AND LOAD, PROCEED STRAIGHT INTO SEYISO AND EISELEN TEMPORARY ALLOCATED TAXI RANK DROP- OFF AND LOAD AND RETURN BACK SAME ROUTE TO LAKESIDE TAXI RANK.

- 7.2.1.1 DUNSWART STATION TAXI RANK (Origin), ATLAS TAXI RANK (Destination) -GPEMMBTA0123(1000P81000J400050998)FROM DUNSWART STATION TAXI RANK LOAD, TURN LEFT INTO COMMISIONER STREET, TURN RIGHT INTO MAIN REEF ROAD, TURN LEFT INTO EDWARD STREET DROP OFF AND LOAD, TURN RIGHT INTO SUNNYSIDE STREET DROP OFF AND LOAD, TURN RIGHT INTO LAKEFIELD ROAD DROP OFF AND LOAD, PROCEED STRAIGHT INTO MAIN REEF ROAD DROP OFF AND LOAD , TURN LEFT INTO FUELED STREET DROP OFF AND LOAD, PROCEED STRAIGHT INTO MAIN REEF ROAD DROP OFF AND LOAD , TURN LEFT INTO FUELED STREET DROP OFF AND LOAD, PROCEED STRAIGHT INTO MERCURY STREET DROP OFF AND LOAD, PROCEED STRAIGHT INTO ATLAS TAXI RANK DROP OFF AND LOAD AND RETURN BACK SAME ROUTE TO DUNSWART STATION TAXI RANK.
- 7.2.1.1 LAS VEGAS TAXI RANK (ETWATWA) (Origin), SPRINGS STATION MAIN TAXI RANK (Destination) -GPEMMBTA0124(1000PE1000OS00051000)FROM LASVEGAS TAXI RANK (ETHWATHWA) LOAD,TURN LEFT INTO EISELEN STREET,TURN RIGHT INTO R555, PROCEED STRAIGHT INTO PANSY STREET,PROCEED STRAIGHT INTO MAIN WELGEDACHT DROP OFF AND LOAD,TURN LEFT INTO R29 SPRINGS ROAD DROP OFF AND LOAD,TURN RIGHT INTO SECOND STREET DROP OFF AND LOAD,PROCEED STRAIGHT INTO SPRINGS STATION TAXI RANK DROP OFF AND LOAD AND RETURN BACK SAME ROUTE TO LASVEGAS TAXI RANK(ETHWATHWA).
- 7.2.1.1 DAVEYTON CENTRAL TAXI RANK (Origin), ATLASVILLE TAXI RANK (Destination) -GPEMMBTA0125(1000P81205LI00051002)FROM DAVEYTON CENTRAL TAXI RANK LOAD,PROCEED STRAIGHT INTO TURTON STREET,PROCEED STRAIGHT AND JOIN LURRIE ROAD,TURN LEFT INTO KERK STREET,TURN LEFT INTO R51 PAUL KRUGER ROAD,DROP OFF AND LOAD,TURN RIGHT INTO BEDFONTEIN ROAD DROP OFF AND LOAD,TURN RIGHT INTO N12,OFF RAMP AND TURN RIGHT INTO ATLAS ROAD DROP OFF AND LOAD ALONG THE ROUTE,TURN RIGHT INTO FINCH ROAD,TURN LEFT INTO ATLAS TAXI RANK DROP OFF AND LOAD AND RETURN BACK SAME ROUTE TO DAVEYTON CENTRAL TAXI RANK.
- 7.2.1.2 DAVEYTON MAIN TAXI RANK (Origin), DUNSWART STATION TAXI RANK (Destination) -GPEMMBTA0112(1000XP1000P800050972)FROM DAVEYTON MAIN TAXI RANK LOAD,PROCEED STRAIGHT INTO EISELEN STREET,PROCEED STRAIGHT AND JOIN HEALD STREET,PROCEED STRAIGHT INTO DAVEYTON ROAD,TURN RIGHT INTO NEW MODDER ROAD,PROCEED STRAIGHT AND JOIN AMPHILL AVENUE,PROCEED STRAIGHT AND JOIN MAIN REEF ROAD,TURN LEFT INTO COMMISSIONER STREET,TURN RIGHT INTO DUNSWART TAXI RANK DROP OFF AND LOAD AND RETURN BACK SAME ROUTE TO DAVEYTON MAIN TAXI RANK.
- 7.2.1.2 BENONI MARKET TAXI RANK (Origin), MAMKELI STREET TEMPORARY ALLOCATED TAXI RANK (WATTVILLE) (Destination) - GPEMMBTA0115(1000XP1000P100050973)FROM BENONI MARKET TAXI RANK LOAD, TURN RIGHT INTO LURTON ROAD, TURN LEFT INTO BIRMINGHAM ROAD, TURN RIGHT INTO READING ROAD, PROCEED STRAIGHT AND JOIN MABUYA STREET DROP OFF AND LOAD, TURN LEFT INTO DUBE STREET DROP OFF AND LOAD, PROCEED STRAIGHT AND TURN RIGHT INTO XABA STREET DROP OFF AND LOAD, PROCEED STRAIGHT INTO MAMKELI STREET DROP OFF AND LOAD AND RETURN BACK SAME ROUTE TO BENONI MARKET TAXI RANK.
- 7.2.1.2 BENONI STATION TAXI RANK (Origin), DAVEYTON MAIN TAXI RANK (Destination) -GPEMMBTA0113(1000XP1001FJ10050974)FROM BENONI STATION TAXI RANK LOAD, TURN LEFT INTO LIVERPOOL ROAD, TURN RIGHT INTO HARPER AVENUE, TURN RIGHT INTO VOORTREKKER STREET, TURN LEFT INTO SNAKE ROAD, TURN RIGHT INTO MAIN REEF ROAD, TURN LEFT INTO DAVEYTON ROAD, PROCEED STRAIGHT AND JOIN HEALD STREET, PROCEED STRAIGHT INTO PHASWANE STREET DROP OFF AND LOAD, PROCEED STRAIGHT INTO NGOMANE STREET DROP OFF AND LOAD, PROCEED STRAIGHT INTO DUNGENI STREET DROP OFF AND LOAD, PROCEED STRAIGHT INTO SEHOKO STREET DROP OFF AND LOAD, PROCEED STRAIGHT INTO MOCKE STREET DROP OFF AND LOAD, PROCEED STRAIGHT INTO RAMZA STREET DROP OFF AND LOAD, PROCEED STRAIGHT INTO SEHOKO STREET DROP OFF AND DONG STREET DROP OFF AND LOAD, PROCEED STRAIGHT INTO GUMEDE STREET DROP OFF AND LOAD, PROCEED STRAIGHT INTO THONGA STREET DROP OFF AND LOAD, PROCEED STRAIGHT INTO ISIGALO STREET DROP OFF AND LOAD, PROCEED STRAIGHT INTO GUMEDE STREET DROP OFF AND LOAD, PROCEED STRAIGHT INTO TURTON STREET DROP OFF AND LOAD, PROCEED STRAIGHT INTO MOLOKO STREET DROP OFF AND LOAD, PROCEED STRAIGHT INTO EISELEN STREET DROP OFF AND LOAD, TURN LEFT INTO SEYISO STREET, TURN RIGHT INTO MOLOKO STREET, TURN RIGHT INTO STREET, TURN LEFT INTO SEYISO STREET, PROCEED STRAIGHT INTO DAVEYTON MAIN TAXI RANK DROP OFF AND LOAD AND RETURN BACK SAME ROUTE TO BENONI STATION TAXI RANK.
- 7.2.1.2 BENONI STATION TAXI RANK (Origin), PRETORIA BOSMAN STATION TAXI RANK (Destination) -GPEMMBTA0114(1000P71000L810050975)FROM BENONI STATION TAXI RANK LOAD, PROCEED STRAIGHT INTO LURTON ROAD, TURN LEFT INTO LIVERPOOL STREET, TURN RIGHT INTO HARPUR AVENUE, TURN LEFT INTO

BUNYAN STREET, PROCEED STRAIGHT AND JOIN GREAT NORTH ROAD, TURN RIGHT INTO HIGH ROAD, PROCEED STRAIGHT AND JOIN R25 (OLIFANTS ROAD) TURN RIGHT INTO FREEWAY R21, PROCEED STRAIGHT INTO MANDELA DRIVE, TURN LEFT INTO BOSMAN STREET, PROCEED STRAIGHT INTO BOSMAN STATION TAXI RANK DROP OFF AND LOAD AND RETURN BACK SAME ROUTE TO BENONI TAXI RANK.

- 7.2.1.2 DAVEYTON MAIN TAXI RANK (Origin), NORTHMEAD TAXI RANK (Destination) -GPEMMBTA0131(1205LB1000P500050976)FROM DAVEYTON TAXI RANK LOAD, PROCEED STRAIGHT INTO TURTON STREET, PROCEED STRAIGHT INTO LURRIE ROAD, TURN LEFT INTO KERK STREET, TURN LEFT INTO R51, TURN RIGHT INTO PUTFONTEIN ROAD, TURN RIGHT INTO N12, OFF RAMP INTO SNAKE ROAD, TURN RIGHT INTO PRETORIA ROAD, TURN LEFT INTO ELEVENTH STREET, TURN RIGHT INTO O'LERRYMEIL STREET, PROCEED STRAIGHT INTO STOCKROSS STREET, PROCEED STRAIGHT AND JOIN HANNEKOM STREET, PROCEED STRAIGHT INTO WEBB STREET DROP OFF AND LOAD, TURN RIGHT INTO GREAT NBORTH ROAD DROP OFF AND LOAD, TURN LEFT INTO HOSPITAL ROAD DROP OFF AND LOAD, TURN LEFT INTO NORTHMEAD TAXI RANK DROP OFF AND LOAD AND RETURN BACK SAME ROUTE TO DAVEYTON TAXI RANK.
- 7.2.1.2 LAKESIDE TAXI RANK (Lake Side Mall) (Origin), SEYISO & EISELEN STREET TEMPORARY ALLOCATED TAXI RANK (DAVEYTON) (Destination) - GPEMMBTA0103A2(1000P21000P800051268)FROM TEMPORARY ALLOCATED TAXI RANK NEXT TO LAKESIDE MALL IN BENONI LOAD,TURN LEFT INTO VOORTREKKER STREET,TURN LEFT INTO KEMPSTON STREET,TURN RIGHT INTO WILLSTEAD STREET,TURN LEFT INTO PRINCESS STREET,PROCEED STRAIGHT AND JOIN NEW MODDER ROAD,TURN LEFT INTO DAVEYTON ROAD,PROCEED STRAIGHT INTO HEALD STREET DROP OFF AND LOAD,PROCEED STRAIGHT INTO MATHEWSON STREET DROP OFF AND LOAD,TURN LEFT INTO PHASWANA STREET DROP OFF AND LOAD,PROCEED STRAIGHT AND TURN RIGHT INTO SEHOKO STREET DROP OFF AND LOAD,PROCEED STRAIGHT INTO THONGA STREET,DROP OFF AND LOAD, PROCEED STRAIGHT INTO RHAMZA STREET DROP OFF AND LOAD,PROCEED STRAIGHT AND TURN RIGHT INTO GUMEDE STREET DROP-OFF AND LOAD,TURN LEFT INTO MOCKE STREET DROP OFF AND LOAD ,PROCEED STRAIGHT INTO RHAMZA STREET DROP OFF AND LOAD,PROCEED STRAIGHT AND TURN RIGHT INTO GUMEDE STREET DROP-OFF AND LOAD,TURN LEFT INTO MOCKE STREET DROP OFF AND LOAD ,TURN LEFT INTO EISELEN STREET DROP-OFF AND LOAD,PROCEED STRAIGHT INTO EISELEN STREET TEMPORARY ALLOCATED TAXI RANK DROP OFF AND LOAD AND RETURN BACK SAME ROUTE TO LAKESIDE MALL TAXI RANK(BENONI).
- 7.2.1.2 DAVEYTON CENTRAL TAXI RANK (Origin), FARAMEYER HOSPITAL ROAD TAXI RANK (Destination) -GPEMMBTA0108(1000P81000KP00051280)FROM DAVEYTON CENTRAL TAXI RANK LOAD,PROCEED STRAIGHT INTO TURTON STREET,PROCEED STRAIGHT AND JOIN LURRIE ROAD,TURN LEFT INTO KERK STREET,PROCEED STRAIGHT INTO KINGSWAY ROAD, TURN RIGHT INTO PUTFONTEIN, PROCEED STRAIGHT INTO N12,TURN LEFT INTO TOM JONES STREET,TURN RIGHT INTO GREAT NORTH ROAD,TURN LEFT INTO MAIN ROAD,TURN RIGHT INTO BAILEY ROAD,PROCEED STRAIGHT AND JOIN MERCURY STREET,TURN RIGHT INTO SOUTHY STREET,PROCEED STRAIGHT INTO KEI STREET,PROCEED STRAIGHT INTO HOSPITAL ROAD TURN LEFT INTO HOSPITAL TAXI RANK DROP OFF AND LOAD AND RETURN BACK SAME ROUTE TO DAVEYTON CENTRAL TAXI RANK.
- 7.2.1.2 LAKESIDE TAXI RANK (Lake Side Mall) (Origin), NORTHMEAD TAXI RANK (Destination) -GPEMMBTA0109(1000P21000J400051281)FROM BENONI LAKESIDE TAXI RANK LOAD, PROCEED STRAIGHT INTO KEMPSTON STREET, TURN RIGHT INTO VOORTREKKER STREET, PROCEED STRAIGHT AND JOIN SEVENTH STREET, TURN RIGHT INTO WEBB STREET, PROCEED STRAIGHT AND JOIN HANNEKOM STREET, TURN LEFT INTO OAK STREET, PROCEED STRAIGHT AND JOIN BENONI ROAD, TURN RIGHT INTO QUEENSBERRY STREET DROP OFF AND LOAD, TURN LEFT AND TURN RIGHT INTO HIGH ROAD, PROCEED STRAIGHT INTO GREAT NORTH ROAD DROP OFF AND LOAD, TURN RIGHT INTO BAILEY STREET DROP OFF AND LOAD, PROCEED STRAIGHT INTO STOCKROSS STREET, PROCEED STRAIGHT INTO SOUTHY STREET DROP OFF AND LOAD, PROCEED STRAIGHT INTO MAIN ROAD, PROCEED STRAIGHT INTO NORTHMEAD TAXI RANK DROP OFF AND LOAD AND RETURN BACK SAME ROUTE BACK TO BENONI LAKESIDE TAXI RANK.
- 7.2.1.2 LAKESIDE TAXI RANK (Lake Side Mall) (Origin), FOURWAY STOP BP GARAGE TEMPORARY ALLOCATED TAXI RANK (BAPSFONTEIN) (Destination) - GPEMMBTA0110(1000P21000P800051282)FROM BENONI LAKESIDE TAXI RANK LOAD, TURN RIGHT INTO VOORTREKKER STREET, PROCEED AND JOIN SEVENTH STREET, TURN RIGHT INTO FIFTH STREET, TURN LEFT INTO PRETORIA ROAD, PROCEED STRAIGHT INTO BAPSFONTEIN FOURWAY STOP BP GARAGE TEMPORARY ALLOCATED TAXI RANK DROP OFF AND LOAD AND RETURN BACK SAME ROUTE TO BENONI LAKESIDE TAXI RANK.
- 7.2.1.2 ETWATWA WEST TAXI RANK (Origin), BENONI TRAFFIC CIRCLE CORNER OF LIVERPOOL, BIRNMINGHAM & READING STREET (Destination) GPEMMBTA0116A1(1001JI1000XP00051288)FROM BARCELONA TAXI RANK LOAD,PROCEED STRAIGHT INTO ETWATWA WEST TAXI RANK LOAD,PROCEED STRAIGHT INTO KOPIE MOTEBANG AVENUE,TURN RIGHT INTO HOLLFONTEIN ROAD,TURN RIGHT INTO N12,OFF RAMP INTO TOM JONES,TURN RIGHT INTO HARPUR STREET DROP OFF AND LOAD,TURN LEFT INTO LIVERPOOL STREET DROP OFF AND LOAD ,TURN LEFT INTO BIRMINGHAM ROAD DROP OFF AND LOAD,PROCEED STRAIGHT INTO BIRMINGHAM ROAD DROP OFF AND LOAD,PROCEED STRAIGHT INTO TRAFFIC CIRCLE AT BIRMINGHAM,LIVERPOOL AND READING STREET DROP OFF AND LOAD AND RETURN BACK SAME ROUTE TO ETWATWA WEST TAXI RANK.
- 7.2.1.3 ETWATWA WEST TAXI RANK (Origin), BENONI TRAFFIC CIRCLE CORNER OF LIVERPOOL, BIRNMINGHAM & READING STREET (Destination) GPEMMBTA0116A2(1001JI1000XP00051289)FROM BARCELONA TAXI RANK

LOAD, PROCEED STRAIGHT INTO ETWATWA WEST TAXI RANK LOAD, PROCEED STRAIGHT INTO KOPIE MOTEBANG AVENUE, TURN RIGHT INTO HOLLFONTEIN ROAD, TURN RIGHT INTO N12, OFF RAMP INTO SNAKE ROAD, TURN RIGHT INTO NEW MODDER ROAD, PROCEED STRAIGHT AND JOIN AMPHILL ROAD DROP OFF AND LOAD, TURN LEFT INTO KIMBOLTON ROAD DROP OFF AND LOAD, PROCEED STRAIGHT AND JOIN LIVERPOOL ROAD, TURN RIGHT INTO LURTON ROAD DROP OFF AND LOAD, TURN LEFT INTO BIRMINGHAM ROAD DROP OFF AND LOAD, PROCEED STRAIGHT INTO TRAFFIC CIRCLE AT BIRMINGHAM, LIVERPOOL AND READING STREET DROP OFF AND LOAD AND RETURN BACK SAME ROUTE TO ETWATWA WEST TAXI RANK.

- 7.2.1.3 LAS VEGAS TAXI RANK (ETWATWA) (Origin), ATLAS TAXI RANK (Destination) -GPEMMBTA0135(1000PE1205LI00051298)FROM LASVEGAS TAXI RANK(ETWATWA) LOAD, TURN LEFT INTO EISELEN STREET, TURN RIGHT INTO MADIKIZELA STREET, TURN RIGHT INTO HOLLFONTEIN ROAD, TURN RIGHT INTO N12, OFF RAMP AND TURN RIGHT INTO ATLAS ROAD DROP OFF AND LOAD, TURN RIGHT INTO FINCH ROAD, TURN LEFT INTO FINCH ROADAT ATLAS TAXI RANK DROP OFF AND LOAD AND RETURN BACK SAME ROUTE TO LASVEGAS TAXI RANK(ETWATWA).
- 7.2.1.3 DAVEYTON MAIN TAXI RANK (Origin), MAMELODI DENNEBOOM TAXI RANK (Destination) -GPEMMBTA0136(1000P81000PM10051299)FROM DAVEYTON MAIN TAXI RANK LOAD,TURN LEFT INTO EISELEN STREET,TURN LEFT INTO TURTON STREET PROCEED STRAIGHT AND JOIN LURRIE ROAD,TURN RIGHT INTO KERK STREET,TURN LEFT INTO GELDENHUIS ROAD,TURN RIGHT INTO R25 BAPSFONTEIN ROAD,TURN LEFT INTO WAPADRAND LYNWOOD ROAD,PROCEED STRAIGHT INTO SIMON VERMOOD ROAD,TURN RIGHT INTO WATLOO ROAD TURN RIGHT INTO TSAMAYA ROAD,TURN RIGHT INTO MAMELODI DENNEBOOM TAXI RANK DROP 0FF AND LOAD AND RETURN BACK SAME TO DAVEYTON MAIN TAXI RANK.
- 7.2.1.3 NORTHMEAD MALL TAXI RANK (Origin), DAVEYTON MAIN TAXI RANK (Destination) -GPEMMBTA0139(1000J41000P800051300)FROM NORTHMEAD MALL TAXI RANK LOAD, PROCEED STRAIGHT INTO SECOND STREET, TURN LEFT INTO FIFTH STREET, TURN RIGHT INTO SNAKE ROAD, TURN LEFT INTO N12, OFF-RAMP AND TURN LEFT INTO R51 PAUL KRUGER ROAD, TURN RIGHT INTO KINGSWAY ROAD, TURN LEFT INTO HEALD ROAD DROP OFF AND LOAD, TURN LEFT INTO PASWANE STREET DROP OFF AND LOAD, TURN LEFT INTO NGOMANE STREET DROP OFF AND LOAD, TURN RIGHT INTO SEHOKO STREET DROP OFF AND LOAD, PROCEED STRAIGHT INTO SIGALO STREET DROP OFF AND LOAD ALONG THE ROUTE, PROCEED STRAIGHT INTO TONGA STREET DROP 0FF ALONG THE ROUTE , PROCEED STRAIGHT INTO RAMZA STREET DROP OFF AND LOAD ALONG THE ROUTE, PROCEED STRAIGHT INTO DUNGENI STREET DROP OFF AND LOAD ALONG THE ROUTE TURN RIGHT INTO GUMEDE STREETDROP OFF AND LOAD ALONG THE ROUTE PROCEED STRAIGHT INTO TURTON STREET DROP OFF AND LOAD, PROCEED STRAIGHT INTO MOCKE STREET DROP OFF AND LOAD ALONG THE ROUTE, PROCEED STRAIGHT INTO EISELEN STREET DROP OFF AND LOAD, TURN RIGHT INTO SEYISO STREET DROP OFF AND LOAD, TURN RIGHT INTO MOLOKO STREET DROP OFF AND LOAD, TURN RIGHT INTO INAMA STREET DROP OFF AND LOAD, TURN LEFT INTO EISELEN STREET DROP OFF AND LOAD ALONG THE ROUTE, PROCEED STRAIGHT INTO DAVEYTON MAIN TAXI RANK DROP OFF AND LOAD AND RETURN BACK SAME ROUTE TO NORTHMEAD MALL TAXI RANK.
- 7.2.1.3 DAVEYTON MAIN TAXI RANK (Origin), SPRINGS STATION MAIN TAXI RANK (Destination) -GPEMMBTA0142(1000P81000OS00051301)FROM DAVEYTON STATION TAXI RANK LOAD,TURN RIGHT INTO EISELEN STREET, PROCEED STRAIGHT INTO HEALD ROAD,TURN RIGHT INTO KINGSWAY ROAD,TURN LEFT INTO R51 PAUL KRUGER ROAD,TURN LEFT INTO FOURTH AVENUE DROP OFF AND LOAD,TURN RIGHT INTO FIRST AVENUE DROP OFF AND LOAD,TURN LEFT INTO FIRST STREET DROP OFF AND LOAD,PROCEED STRAIGHT INTO SPRINGS STATION TAXI RANK DROP OFF AND LOAD AND RETURN BACK SAME ROUTE TO DAVEYTON MAIN TAXI RANK.
- 7.2.1.3 DUNSWART STATION TAXI RANK (Origin), KINGSWAY TAXI RANK (Destination) -GPEMMBTA0151(1000J31000P500051302)FROM DUNSWART STATION TAXI RANK LOAD, TURN LEFT INTO LINCOLN STREET, TURN RIGHT INTO BENLEY STREET, TURN LEFT INTO READING ROAD, TURN LEFT INTO LANCASTER STREET, TURN LEFT INTO R23, TURN RIGHT INTO MAIN REEF ROAD, TURN LEFT INTO R29, TURN LEFT INTO R51, DROP OFF AND LOAD, TURN LEFT INTO KINGSWAY TAXI RANK DROP OFF LOAD AND RETURN BACK SAME ROUTE TO DUNSWART STATION TAXI RANK.
- 7.2.1.3 ACTONVILLE CIRCLE TAXI RANK (Origin), KINGSWAY TAXI RANK (Destination) -GPEMMBTA0153(1000BW1000P500051303)FROM ACTONVILLE CIRCLE TAXI RANK LOAD,PROCEED STRAIGHT INTO READING ROAD,TURN LEFT INTO LANCASTER ROAD,TURN LEFT INTO R23,TURN RTGHT INTO MAIN REEF ROAD,TURN LOEFT INTO R29,TURN LEFT INTO R51, DROP OFF AND LOAD,TURN LEFT INTO KINGSWAY TAXI RANK DROP OFF AND LOAD AND RETURN BACK SAME ROUTE TO ACTONVILLE CIRCLE TAXI RANK.
- 7.2.1.3 MAHAMBA TAXI RANK (Origin), KINGSWAY TAXI RANK (Destination) -GPEMMBTA0154(1000BX1000P500051304)FROM APEX INDUSTRIAL TEMPORARY ALLOCATED TAXI RANK LOAD, PROCEED STRAIGHT INTO APEX STREET, TURN RIGHT INTO DE TROIT ROAD, PROCEED STRAIGHT INTO APEX ROAD, TURN LEFT INTO MAIN REEF ROAD, TURN RIGHT INTO R29, TURN LEFT INTO R51 DROP OFF AND LOAD, TURN LEFT INTO KINGSWAY TAXI RANK DROP OFF AND LOAD AND RETURN BACK SAME ROUTE TO APEX INDUSTRIAL TEMPORARY ALLOCATED TAXI RANK.,

- 7.2.1.3 BARCELONA TAXI RANK (Origin), RYNFIELD TEMPORARY ALLOCATED TAXI RANK (Destination) -GPEMMBTA0155(1000PD1203E900051305)FROM BARCELONA TAXI RANK LOAD,PROCEED STRAIGHT INTO MORGAN MTEBATEBA ROAD,PROCEED STRAIGHT INTO DURANT ROAD, PROCEED STRAIGHT INTO SPRINGS ROAD DROP OFF AND LOAD,TURN LEFT INTO PRETORIA ROAD DROP OFF AND LOAD,PROCEED STRAIGHT INTO HASSIE PARK IN RYNFIELD DROP OFF AND LOAD AND RETURN BACK SAME ROUTE TO BARCELONA TAXI RANK.
- 7.2.1.3 DAVEYTON MAIN TAXI RANK (Origin), PRETORIA LONG DISTANCE TAX RANK (Destination) -GPEMMBTA0156(1000P81001FJ10051306)FROM DAVEYTON TAXI RANK LOAD,PROCEED STRAIGHT INTO EISELEN STREET,TURN LEFT INTO TURTON STREET,PROCEED STRAIGHT INTO LURRIE ROAD,TURN RIGHT INTO KERK STREET,TURN LEFT INTO GELDENHUIS STREET R32,PROCEED STRAIGHT INTO BIRCH ROAD,PROCEED STRAIGHT AND JOIN ELMA ROAD,PROCEED STRAIGHT AND JOIN THIRD STREET,TURN RIGHT INTO R23,TURN RIGHT INTO R21,PROCEED STRAIGHT INTO MANDELA DRIVE,TURN LEFT INTO BOSMAN STREET,PROCEED STRAIGHT INTO PRETORIA LONG DISTANCE TAXI RANK DROP OFF AND LOAD,AND RETURN BACK SAME ROUTE TO DAVEYTON TAXI RANK.
- 7.2.1.4 DAVEYTON CENTRAL TAXI RANK (Origin), ETWATWA EAST LASVEGAS TAXI RANK (Destination) -GPEMMBTA0158(1000P61001JI00051307)FROM DAVEYTON MAIN TAXI RANK LOAD, TURN LEFT INTO EISELEN STREET,TURN RIGHT INTO EISELEN STREET,TURN LEFT INTO KOPPIE MOTIBANG STREET DROP OFF AND LOAD,PROCEED STRAIGHT INTO LONDON CITY STREET DROP OFF AND LOAD,TURN LEFT INTO NGUNGUNYANE STREET DROP OFF AND LOD,TURN RIGHT ITO EMPILWENI STREET DROP OFF AND LOAD,PROCEED STRAIGHT INTO STATION STREET DROP OFF AND LOAD,TURN LEFT INTO EISELEN STREET DROP OFF AND LOAD,TURN LEFT INTO CHRIS HANI DRIVE DROP OFF AND LOAD, TURN RIGHT INTO MADIKIZELA ROAD DROP OFF AND LOAD,TURN RIGHT INTO GUINEA FOUL STREET DROP OFF AND LOAD,PROCEED STRAIGHT INTO MAIN STREET DROP OFF AND LOAD,TURN LEFT INTO EISELEN STREET DROP OFF AND LOAD TURN RIGHT INTO MAIN STREET DROP OFF AND LOAD,TURN LEFT INTO EISELEN STREET DROP OFF AND LOAD TURN RIGHT INTO ETWATWA EAST (LASVEGAS) TAXI RANK DROP OFF AND LOAD AND RETURN BACK SAME ROUTE TO DAVEYTON MAIN TAXI RANK.
- 7.2.1.4 ETWATWA EAST LASVEGAS TAXI RANK (Origin), BENONI TRAFFIC CIRCLE CORNER OF LIVERPOOL, BIRNMINGHAM & READING STREET (Destination) - GPEMMBTA0116(1000P81000XP00050977)FROM ETWATWA EAST LASVEGAS TAXI RANK LOAD,INTO EISELEN STREET,PROCEED STRAIGHT AND TURN RIGHT INTO MADIKIZELA STREET,TURN RIGHT INTO HOLLFONTEIN PROCEED STRAIGHT AND JOIN N12, OFF RAMP INTO SNAKE ROAD TURN RIGHT INTO NEW MODDER ROAD,PROCEED STRAIGHT AND JOIN AMPHILL ROAD DROP OFF AND LOAD, TURN LEFT INTO TOM JONES STREET DROP OFF AND LOAD,TURN RIGHT INTO HAPUR AVENUE DROP OFF AND LOAD, TURN LEFT INTO LIVERPOOL ROAD,TURN RIGHT INTO LURTON ROAD DROP OFF AND LOAD,TURN LEFT INTO BIRMINGHAM ROAD DROP OFF AND LOAD,PROCEED STRAIGHT INTO TRAFFIC CIRCLE AT BIRMINGHAM,LIVERPOOL AND READING DROP OFF AND LOAD AND RETURN BACK SAME ROUTE TO ETWATWA EAST LASVEGAS TAXI RANK.
- 7.2.1.4 DAVEYTON MAIN TAXI RANK (Origin), OAKMORE STATION TAXI RANK (Destination) -GPEMMBTA0118(1000J21000J300050980)FROM DAVEYTON MAIN TAXI RANK LOAD, TURN RIGHT INTO EISELEN STREET, PROCEED STRAIGHT INTO HEALD STREET, TURN RIGHT INTO KINGSWAY ROAD, TURN RIGHT INTO R51, TURN LEFT INTO SPRINGS ROAD, PROCEED STRAIGHT AND TURN RIGHT INTO PRETORIA ROAD, TURN LEFT INTO PUTFONTEIN ROAD, TURN RIGHT INTO R23, TURN RIGHT INTO OLD PRETORIA ROAD, TURN LEFT INTO OAKMOOR STATION TAXI RANK DROP OFF AND LOAD AND RETURN BACK SAME ROUTE TO DAVEYTON MAIN TAXI RANK.
- 7.2.1.4 BARCELONA TAXI RANK & ETWATWA WEST TAXI RANK (Origin), HOSPITAL ROAD TAXI RANK (FARAMEYER) (Destination) - GPEMMBTA0105A1(1000PD1000KP00051275)FROM BARCELONA TAXI RANK LOAD,PROCEED STRAIGHT INTO ETWATWA WEST TAXI RANK LOAD,PROCEED STRAIGHT INTO KOPIE MOTEBANG AVENUE,TURN RIGHT INTO HOLLFONTEIN ROAD,TURN RIGHT INTO N12,OFF RAMP INTO TOM JONES,TURN RIGHT INTO GREAT NORTH ROAD,TURN LEFT INTO MAIN STREET,TURN RIGHT INTO BAYLEY STREET,PROCEED STRAIGHT INTO SOUTHY STREET,PROCEED STRAIGHT INTO KEI ROAD,TURN LEFT INTO HOSPITAL ROAD TAXI RANK DROP OFF AND LOAD AND RETURN BACK SAME ROUTE TO THWATHWA EAST LASVEGAS TAXI RANK.
- 7.2.1.4 ETWATWA EAST LASVEGAS TAXI RANK (Origin), HOSPITAL ROAD TAXI RANK (NORTHMEAD) (Destination) -GPEMMBTA0106(1001JI1000KP00051276)FROM ETWATWA EAST LASVEGAS TAXI RANK LOAD,PROCEED STRAIGHT INTO EISELEN STREET, TURN RIGHT INTO MADIKIZELA STREET,TURN RIGHT INTO HOLLFONTEIN ROAD TURN RIGHT INTO N12,OFF RAMP INTO SNAKE ROAD ,TURN RIGHT INTO PRETORIA ROAD,TURN LEFT INTO 11TH STREET,TURN RIGHT INTO O'LLERYMEIL STREET DROP- OFF AND LOAD,PROCEED STRAIGHT INTO STOCKROS STREET,DROP OFF AND LOAD,PROCEED STRAIGHT INTO HANNEKOM STREET DROP OFF AND LOAD ALONG THE ROUTE,PROCEED STRAIGHT INTO OAKS STREET DROP OFF AND LOAD ALONG THE ROUTE,PROCEED STRAIGHT INTO GREAT NORTH ROAD DROP OFF ALONG THE ROUTE,PROCEED STRAIGHT INTO HOSPITAL ROAD DROP OFF,PROCEED STRAIGHT INTO WEBB STREET DROP OFF,PROCEED STRAIGHT INTO HOSPITAL ROAD TAXI RANK DROP OFF AND LOAD AND RETURN BACK SAME ROUTE TO ETWATWA EAST LASVEGAS TAXI RANK.

- 7.2.1.4 ETWATWA WEST TAXI RANK (Origin), HOSPITAL ROAD TAXI RANK (NORTHMEAD) (Destination) -GPEMMBTA0106A1(1001JI1000KP00051277)FROM BARCELONA TAXI RANK LOAD,PROCEED STRAIGHT INTO ETWATWA WEST TAXI RANK LOAD,PROCEED STRAIGHT INTO KOPIE MOTEBANG AVENUE,TURN RIGHT INTO HOLLFONTEIN ROAD,TURN RIGHT INTO N12,OFF RAMP INTO SNAKE ROAD,TURN RIGHT INTO PRETORIA ROAD,TURN LEFT INTO 11TH STREET,TURN RIGHT INTO O'LLERYMEIL STREET DROP- OFF AND LOAD,PROCEED STRAIGHT INTO STOCKROS STREET,DROP OFF AND LOAD,PROCEED STRAIGHT INTO HANNEKOM STREET DROP OFF AND LOAD ALONG THE ROUTE,PROCEED STRAIGHT INTO OAKS STREET DROP OFF AND LOAD ALONG THE ROUTE,PROCEED STRAIGHT INTO OAKS STREET ALONG THE ROUTE,PROCEED STRAIGHT INTO HOSPITAL ROAD DROP OFF,PROCEED STRAIGHT INTO WEBB STREET DROP OFF,PROCEED STRAIGHT INTO HOSPITAL ROAD TAXI RANK DROP OFF AND LOAD AND RETURN BACK SAME ROUTE TO ETWATWA WEST TAXI RANK.
- 7.2.1.4 ETWATWA EAST LASVEGAS TAXI RANK (Origin), DUNSWART STATION TAXI RANK (Destination) -GPEMMBTA0107(1001JI1000J200051278)FROM ETWATWA EAST LASVEGAS TAXI RANK LOAD,PROCEED STRAIGHT INTO EISELEN STREET,TURN RIGHT INTO MADIKIZELA STREET ,PROCEED STRAIGHT AND TURN RIGHT INTO HOLLFONTEIN ROAD,TURN RIGHT INTO N12,OFF RAMP INTO ATLAS ROAD,TURN RIGHT INTO COMMISIONER STREET,PROCEED STRAIGHT INTO DUNSWARD STATION TAXI RANK DROP OFF AND LOAD AND RETURN BACK SAME ROUTE TO THWATHWA EAST LASVEGAS TAXI RANK.
- 7.2.1.4 ETWATWA WEST TAXI RANK (Origin), DUNSWART STATION TAXI RANK (Destination) -GPEMMBTA0107A1(1001JI1000J300051279)FROM BARCELONA TAXI RANK LOAD,PROCEED STRAIGHT INTO TWATWA WEST TAXI RANK LOAD,PROCEED STRAIGHT INTO KOPIE MOTEBANG AVENUE,TURN RIGHT INTO HOLLFONTEIN ROAD,TURN RIGHT INTO N12,OFF RAMP INTO ATLAS ROAD, TURN RIGHT INTO COMMISIONER STREET,PROCEED STRAIGHT INTO DUNSWARD STATION TAXI RANK DROP OFF AND LOAD AND RETURN BACK SAME ROUTE TO TWATWA WEST TAXI RANK.

JOHANNESBURG

Address to which representations must be submitted: The Secretary, Local Road Transportation Board, Private Bag X12, Johannesburg, 2000, and the respective applicant.

Adres waarheen vertoë gerig moet word: Die Sekretaris, Plaaslike Padvervoerraad, Privaat Sak X12, Johannesburg, 2000, en die betrokke applikant.

Full particulars in respect of each application are open to inspection at the Local Road Transportation Board's office.

Volle besonderhede ten opsigte van elke aansoek lê ter insae by die Plaaslike Padvervoerraad se kantoor.

EKU - Amend 04

5) 1 x 13 (Seating)

- 1) AOGPGP0119436 2) ME MONANA 4203035570080
- 3) 16878 MBILASE STR, DAVEYTON, BENONI, 1520 Benoni Taxi Association

Gazette Number: EKU - Amend 04 (29 Jun 2016)

- 4) LGPGP0120109 Amendment of Route
- 6)
- 7.1.) Proposed List of Routes
- 7.1.1.) Minibus taxi-type service
- 7.1.1.1. BARCELONA TAXI RANK (Origin), DUNSWART STATION TAXI RANK (Destination) -GPEMMBTA0111(1000P81000J100050971)FROM BARCELONA TAXI RANK LOAD, PROCEED STRAIGHT INTO ETWATWA WEST TAXI RANK LOAD,PROCEED STRAIGHT INTO KOPIE MOTEBANG AVENUE,TURN RIGHT INTO HOLLFONTEIN ROAD,TURN RIGHT INTO N12,OFF RAMP INTO ATLAS ROAD, TURN RIGHT INTO COMMISIONER STREET,PROCEED STRAIGHT INTO DUNSWARD STATION TAXI RANK DROP OFF AND LOAD AND RETURN BACK SAME ROUTE TO BARCELONA TAXI RANK.
- 7.1.1.2. DAVEYTON MAIN TAXI RANK (Origin), DUNSWART STATION TAXI RANK (Destination) -GPEMMBTA0112(1000XP1000P800050972)FROM DAVEYTON MAIN TAXI RANK LOAD,PROCEED STRAIGHT INTO EISELEN STREET,PROCEED STRAIGHT AND JOIN HEALD STREET,PROCEED STRAIGHT INTO DAVEYTON ROAD,TURN RIGHT INTO NEW MODDER ROAD,PROCEED STRAIGHT AND JOIN AMPHILL AVENUE,PROCEED STRAIGHT AND JOIN MAIN REEF ROAD,TURN LEFT INTO COMMISSIONER STREET,TURN RIGHT INTO DUNSWART TAXI RANK DROP OFF AND LOAD AND RETURN BACK SAME ROUTE TO DAVEYTON MAIN TAXI RANK.
- 7.1.1.3. BENONI MARKET TAXI RANK (Origin), MAMKELI STREET TEMPORARY ALLOCATED TAXI RANK (WATTVILLE) (Destination) - GPEMMBTA0115(1000XP1000P100050973)FROM BENONI MARKET TAXI RANK LOAD,TURN RIGHT INTO LURTON ROAD,TURN LEFT INTO BIRMINGHAM ROAD, TURN RIGHT INTO READING ROAD,PROCEED STRAIGHT AND JOIN MABUYA STREET DROP OFF AND LOAD,TURN LEFT INTO DUBE STREET DROP OFF AND LOAD,PROCEED STRAIGHT AND TURN RIGHT INTO XABA STREET DROP OFF AND LOAD,PROCEED STRAIGHT INTO MAMKELI STREET DROP OFF AND LOAD AND RETURN BACK SAME ROUTE TO BENONI MARKET TAXI RANK.
- 7.1.1.4. BENONI STATION TAXI RANK (Origin), DAVEYTON MAIN TAXI RANK (Destination) -GPEMMBTA0113(1000XP1001FJ10050974)FROM BENONI STATION TAXI RANK LOAD, TURN LEFT INTO LIVERPOOL ROAD, TURN RIGHT INTO HARPER AVENUE, TURN RIGHT INTO VOORTREKKER STREET, TURN LEFT INTO SNAKE ROAD, TURN RIGHT INTO MAIN REEF ROAD, TURN LEFT INTO DAVEYTON ROAD, PROCEED STRAIGHT AND JOIN HEALD STREET, PROCEED STRAIGHT INTO PHASWANE STREET DROP OFF AND LOAD, PROCEED STRAIGHT INTO NGOMANE STREET DROP OFF AND LOAD, PROCEED STRAIGHT INTO MOLOAD, PROCEED STRAIGHT INTO DUNGENI STREET DROP OFF AND LOAD, PROCEED STRAIGHT INTO MOCKE STREET DROP OFF AND LOAD, PROCEED STRAIGHT INTO RAMZA STREET DROP OFF AND LOAD, PROCEED STRAIGHT INTO SEHOKO STREET DROP OFF AND LOAD, PROCEED STRAIGHT INTO MOCKE STREET DROP OFF AND LOAD, PROCEED STRAIGHT INTO RAMZA STREET DROP OFF AND LOAD, PROCEED STRAIGHT INTO ITHONGA STREET DROP OFF AND LOAD, PROCEED STRAIGHT INTO ISIGALO STREET DROP OFF AND LOAD, PROCEED STRAIGHT INTO GUMEDE STREET DROP OFF AND LOAD, PROCEED STRAIGHT INTO TURTON STREET DROP OFF AND LOAD, PROCEED STRAIGHT INTO MOLOKO STREET DROP OFF AND LOAD, PROCEED STRAIGHT INTO GUMEDE STREET DROP OFF AND LOAD, PROCEED STRAIGHT INTO TURTON STREET DROP OFF AND LOAD, PROCEED STRAIGHT INTO MOLOKO STREET DROP OFF AND LOAD, PROCEED STRAIGHT INTO INAMA STREET, TURN LEFT INTO SEYISO STREET, TURN RIGHT INTO MOLOKO STREET , TURN RIGHT INTO INAMA STREET, TURN LEFT INTO EISELEN STREET, PROCEED STRAIGHT INTO DAVEYTON MAIN TAXI RANK DROP OFF AND LOAD AND RETURN BACK SAME ROUTE TO BENONI STATION TAXI RANK.
- 7.1.1.5. BENONI STATION TAXI RANK (Origin), PRETORIA BOSMAN STATION TAXI RANK (Destination) -GPEMMBTA0114(1000P71000L810050975)FROM BENONI STATION TAXI RANK LOAD,PROCEED STRAIGHT INTO LURTON ROAD, TURN LEFT INTO LIVERPOOL STREET,TURN RIGHT INTO HARPUR AVENUE,TURN LEFT INTO BUNYAN STREET,PROCEED STRAIGHT AND JOIN GREAT NORTH ROAD,TURN RIGHT INTO HIGH ROAD,PROCEED STRAIGHT AND JOIN R25 (OLIFANTS ROAD) TURN RIGHT INTO FREEWAY R21,PROCEED STRAIGHT INTO MANDELA DRIVE ,TURN LEFT INTO BOSMAN STREET, PROCEED STRAIGHT INTO BOSMAN STATION TAXI RANK DROP OFF AND LOAD AND RETURN BACK SAME ROUTE TO BENONI TAXI RANK.
- 7.1.1.6. DAVEYTON MAIN TAXI RANK (Origin), NORTHMEAD TAXI RANK (Destination) -GPEMMBTA0131(1205LB1000P500050976)FROM DAVEYTON TAXI RANK LOAD, PROCEED STRAIGHT INTO TURTON STREET, PROCEED STRAIGHT INTO LURRIE ROAD, TURN LEFT INTO KERK STREET, TURN LEFT INTO R51, TURN RIGHT INTO PUTFONTEIN ROAD, TURN RIGHT INTO N12, OFF RAMP INTO SNAKE ROAD, TURN RIGHT INTO PRETORIA ROAD, TURN LEFT INTO ELEVENTH STREET, TURN RIGHT INTO O'LERRYMEIL STREET, PROCEED STRAIGHT INTO STOCKROSS STREET, PROCEED STRAIGHT AND JOIN HANNEKOM STREET, PROCEED STRAIGHT INTO WEBB STREET DROP OFF AND LOAD, TURN RIGHT INTO GREAT NBORTH ROAD DROP OFF AND LOAD, TURN LEFT INTO HOSPITAL ROAD DROP OFF AND LOAD, TURN LEFT INTO NORTHMEAD TAXI RANK DROP OFF AND LOAD AND RETURN BACK SAME ROUTE TO DAVEYTON TAXI RANK.
- 7.1.1.7. ETWATWA EAST LASVEGAS TAXI RANK (Origin), BENONI TRAFFIC CIRCLE CORNER OF LIVERPOOL, BIRNMINGHAM & READING STREET (Destination) - GPEMMBTA0116(1000P81000XP00050977)FROM ETWATWA EAST LASVEGAS TAXI RANK LOAD,INTO EISELEN STREET,PROCEED STRAIGHT AND TURN RIGHT INTO MADIKIZELA STREET,TURN RIGHT INTO HOLLFONTEIN PROCEED STRAIGHT AND JOIN N12, OFF RAMP INTO 1

SNAKE ROAD TURN RIGHT INTO NEW MODDER ROAD, PROCEED STRAIGHT AND JOIN AMPHILL ROAD DROP OFF AND LOAD, TURN LEFT INTO TOM JONES STREET DROP OFF AND LOAD, TURN RIGHT INTO HAPUR AVENUE DROP OFF AND LOAD, TURN LEFT INTO LIVERPOOL ROAD, TURN RIGHT INTO LURTON ROAD DROP OFF AND LOAD, TURN LEFT INTO BIRMINGHAM ROAD DROP OFF AND LOAD, PROCEED STRAIGHT INTO TRAFFIC CIRCLE AT BIRMINGHAM, LIVERPOOL AND READING DROP OFF AND LOAD AND RETURN BACK SAME ROUTE TO ETWATWA EAST LASVEGAS TAXI RANK.

- 7.1.1.8. DAVEYTON MAIN TAXI RANK (Origin), OAKMORE STATION TAXI RANK (Destination) -GPEMMBTA0118(1000J21000J300050980)FROM DAVEYTON MAIN TAXI RANK LOAD, TURN RIGHT INTO EISELEN STREET, PROCEED STRAIGHT INTO HEALD STREET, TURN RIGHT INTO KINGSWAY ROAD, TURN RIGHT INTO R51, TURN LEFT INTO SPRINGS ROAD, PROCEED STRAIGHT AND TURN RIGHT INTO PRETORIA ROAD, TURN LEFT INTO PUTFONTEIN ROAD, TURN RIGHT INTO R23, TURN RIGHT INTO OLD PRETORIA ROAD, TURN LEFT INTO OAKMOOR STATION TAXI RANK DROP OFF AND LOAD AND RETURN BACK SAME ROUTE TO DAVEYTON MAIN TAXI RANK.
- 7.1.1.9. BENONI STATION TAXI RANK (Origin), BARCELONA TAXI RANK (Destination) -GPEMMBTA0119(1000P11000PD00050981)FROM BENONI STATION TAXI RANK LOAD, TURN LEFT INTO LURTON ROAD, TURN LEFT INTO LIVERPOOL ROAD, TURN RIGHT INTO HAPUR AVENUE, TURN LEFT INTO BUNYAN STREET, TURN RIGHT INTO N12, OFF-RAMP AND TURN LEFT INTO PUTFONTEIN ROAD DROP OFF AND LOAD, TURN LEFT INTO R51 DROP OFF AND LOAD, PROCEED STRAIGHT INTO DURANT ROAD DROP OFF AND LOAD, PROCEED STRAIGHT INTO MORGAN TEBATABA ROAD DROP OFF AND LOAD, PROCEED STRAIGHT INTO BARCELONA TAXI RANK DROP OFF AND LOAD AND RETURN BACK SAME ROUTE TO BENONI STATION TAXI RANK,
- 7.1.1.1 LAKESIDE TAXI RANK (Lake Side Mall) (Origin), DUNGENI (Daveyton) (Destination) -GPEMMBTA0102(1000P21383T900050992)FROM LAKESIDE MALL TAXI RANK LOAD, TURN LEFT INTO VOORTREKKER STREET, TURN LEFT INTO KEMPSTON STREET, TURN RIGHT INTO WILLSTEAD STREET, TURN LEFT INTO PRINCESS STREET, PROCEED STRAIGHT AND JOIN NEW MODDE ROAD, TURN LEFT INTO DAVEYTON ROAD, PROCEED STRAIGHT INTO HEALD STREET DROP OFF AND LOAD , PROCEED STRAIGHT INTO MATHEWSON STREET DROP OFF AND LOAD, PROCEED STRAIGHT INTO BRITS STREET DROP OFF AND LOAD, U-TURN AT MATHEWSON STREET, TURN LEFT INTO SEHOKO STREET DROP OFF AND LOAD, PROCEED STRAIGHT INTO THONGA STREET DROP OFF AND LOAD, TURN LEFT INTO DUNGENI STREET DROP OFF AND LOAD, U-TURN AT DUNGENI STREET, INTO EISELEN STREET DROP OFF AND LOAD AND RETURN BACK SAME ROUTE TO LAKESIDE TAXI RANK.
- 7.1.1.1 LAS VEGAS TAXI RANK (ETWATWA) (Origin), SPRINGS STATION MAIN TAXI RANK (Destination) -GPEMMBTA0132(1000BX1000P500050993)FROM LASVEGAS TAXI RANK (ETWATWA) LOAD, TURN LEFT INTO EISELEN STREET, TURN RIGHT INTO R555, PROCEED STRAIGHT INTO PANSY STREET, PROCEED STRAIGHT INTO MAIN WELGEDACHT DROP OFF AND LOAD, TURN LEFT INTO R29 SPRINGS ROAD DROP OFF AND LOAD, TURN RIGHT INTO SECOND STREET DROP OFF AND LOAD, PROCEED STRAIGHT INTO SPRINGS STATION TAXI RANK DROP OFF AND LOAD AND RETURN BACK SAME ROUTE TO LASVEGAS TAXI RANK(ETWATWA).
- 7.1.1.1 BARCELONA TAXI RANK (Origin), RYNFIELD TEMPORARY ALLOCATED TAXI RANK (Destination) -GPEMMBTA0133(1000PD1203E900050994)FROM BARCELONA TAXI RANK LOAD,PROCEED STRAIGHT INTO MORGAN MTEBATEBA ROAD,PROCEED STRAIGHT INTO DURANT ROAD, PROCEED STRAIGHT INTO SPRINGS ROAD DROP OFF AND LOAD,TURN LEFT INTO PRETORIA ROAD DROP OFF AND LOAD,PROCEED STRAIGHT INTO HASSIE PARK IN RYNFIELD DROP OFF AND LOAD AND RETURN BACK SAME ROUTE TO BARCELONA TAXI RANK.
- 7.1.1.1 DAVEYTON CENTRAL TAXI RANK (Origin), ATLASVILLE TAXI RANK (Destination) -GPEMMBTA0134(1000P81000P700050995)FROM DAVEYTON CENTRAL TAXI RANK LOAD, PROCEED STRAIGHT INTO TURTON STREET, PROCEED STRAIGHT AND JOIN LURRIE ROAD, TURN LEFT INTO KERK STREET, TURN LEFT INTO R51 PAUL KRUGER ROAD, DROP OFF AND LOAD, TURN RIGHT INTO BEDFONTEIN ROAD DROP OFF AND LOAD, TURN RIGHT INTO N12, OFF RAMP AND TURN RIGHT INTO ATLAS ROAD DROP OFF AND LOAD ALONG THE ROUTE, TURN RIGHT INTO FINCH ROAD, TURN LEFT INTO ATLAS TAXI RANK DROP OFF AND LOAD AND RETURN BACK SAME ROUTE TO DAVEYTON CENTRAL TAXI RANK.
- 7.1.1.1 LAKESIDE TAXI RANK (Lake Side Mall) (Origin), SEYISO & EISELEN STREET TEMPORARY ALLOCATED TAXI RANK (DAVEYTON) (Destination) - GPEMMBTA0103(1384361A2UYM00050996)FROM TEMPORARY ALLOCATED TAXI RANK NEXT TO LAKESIDE MALL IN BENONI LOAD,TURN LEFT INTO VOORTREKKER STREET,TURN LEFT INTO KEMPSTON STREET,TURN RIGHT INTO WILLSTEAD STREET,TURN LEFT INTO PRINCESS STREET,PROCEED STRAIGHT AND JOIN NEW MODDER ROAD,TURN LEFT INTO DAVEYTON ROAD,PROCEED STRAIGHT INTO HEALD STREET DROP OFF AND LOAD,PROCEED STRAIGHT INTO MATHEWSON STREET DROP OFF AND LOAD,PROCEED STRAIGHT INTO PHASWANA STREET DROP OFF AND LOAD,PROCEED STREET INTO NGOMANE STREET DROP OFF AND LOAD,PROCEED STRAIGHT INTO MPISANE STREET DROP OFF AND LOAD,PROCEED STRAIGHT INTO TRAFFIC CIRCLE DROP OFF AND LOAD,PROCEED STRAIGHT INTO EISELEN STREET DROP OFF AND LOAD,PROCEED STRAIGHT INTO MALL TAXI RANK DROP OFF

AND LOAD, PROCEED STRAIGHT INTO EISELEN AND DUNGENI STREET DROP OFF AND LOAD, PROCEED STRAIGHT INTO WESLEY, PROCEED STRAIGHT INTO GUMEDE STREET, PROCEED STRAIGHT INTO THITHA THEATRE DROP OFF AND LOAD, PROCEED STRAIGHT INTO TUTON STREET DROP OFF AND LOAD, PROCEED STRAIGHT INTO CATHOLIC CHURCH DROP OFF AND LOAD, PROCEED STRAIGHT INTO GUMBI STREET DROP OFF AND LOAD, PROCEED STRAIGHT INTO GUMBI STREET DROP OFF AND LOAD, PROCEED STRAIGHT INTO WAK KHUMALO SHOP DROP OFF AND LOAD, PROCEED STRAIGHT INTO POLONY PASSAGE DROP OFF AND LOAD, PROCEED STRAIGHT INTO NKABINDE STREET DROP OFF AND LOAD, PROCEED STRAIGHT INTO BHEKUZULU AND EISELEN STREET DROP OFF AND LOAD, PROCEED STRAIGHT INTO SEYISO AND EISELEN TEMPORARY ALLOCATED TAXI RANK DROP- OFF AND LOAD AND RETURN BACK SAME ROUTE TO LAKESIDE TAXI RANK.

- 7.1.1.1 BENONI STATION TAXI RANK (Origin), OAKMOOR A (OAKMOOR STATION) (Destination) -GPEMMBTA0121(1000P11000J000050997)FROM BENONI STATION TAXI RANK LOAD,TURN LEFT INTO LURTON ROAD,TURN LEFT INTO LIVERPOOL ROAD, TURN RIGHT INTO HARPUR AVENUE,TURN LEFT INTO BUNYAN STREET, PROCEED STRAIGHT INTO GREAT NORTH ROAD,TURN RIGHT INTO HIGH ROAD,PROCEED STRAIGHT INTO R23,TURN RIGHT INTO WORTHS STREET,TURN LEFT INTO OAKMORE STATION TAXI RANK DROP OFF AND LOAD AND RETURN BACK SAME ROUTE TO BENONI STATION TAXI RANK.
- 7.1.1.1 DUNSWART STATION TAXI RANK (Origin), ATLAS TAXI RANK (Destination) -GPEMMBTA0123(1000P81000J400050998)FROM DUNSWART STATION TAXI RANK LOAD, TURN LEFT INTO COMMISIONER STREET, TURN RIGHT INTO MAIN REEF ROAD, TURN LEFT INTO EDWARD STREET DROP OFF AND LOAD, TURN RIGHT INTO SUNNYSIDE STREET DROP OFF AND LOAD, TURN RIGHT INTO LAKEFIELD ROAD DROP OFF AND LOAD, PROCEED STRAIGHT INTO MAIN REEF ROAD DROP OFF AND LOAD , TURN LEFT INTO FUELED STREET DROP OFF AND LOAD, PROCEED STRAIGHT INTO MAIN REEF ROAD DROP OFF AND LOAD , TURN LEFT INTO FUELED STREET DROP OFF AND LOAD, PROCEED STRAIGHT INTO MERCURY STREET DROP OFF AND LOAD, PROCEED STRAIGHT INTO ATLAS TAXI RANK DROP OFF AND LOAD AND RETURN BACK SAME ROUTE TO DUNSWART STATION TAXI RANK.
- 7.1.1.1 LAS VEGAS TAXI RANK (ETWATWA) (Origin), SPRINGS STATION MAIN TAXI RANK (Destination) -GPEMMBTA0124(1000PE1000OS00051000)FROM LASVEGAS TAXI RANK (ETHWATHWA) LOAD, TURN LEFT INTO EISELEN STREET, TURN RIGHT INTO R555, PROCEED STRAIGHT INTO PANSY STREET, PROCEED STRAIGHT INTO MAIN WELGEDACHT DROP OFF AND LOAD, TURN LEFT INTO R29 SPRINGS ROAD DROP OFF AND LOAD, TURN RIGHT INTO SECOND STREET DROP OFF AND LOAD, PROCEED STRAIGHT INTO SPRINGS STATION TAXI RANK DROP OFF AND LOAD AND RETURN BACK SAME ROUTE TO LASVEGAS TAXI RANK(ETHWATHWA).
- 7.1.1.1 DAVEYTON CENTRAL TAXI RANK (Origin), ATLASVILLE TAXI RANK (Destination) -GPEMMBTA0125(1000P81205LI00051002)FROM DAVEYTON CENTRAL TAXI RANK LOAD, PROCEED STRAIGHT INTO TURTON STREET, PROCEED STRAIGHT AND JOIN LURRIE ROAD, TURN LEFT INTO KERK STREET, TURN LEFT INTO R51 PAUL KRUGER ROAD, DROP OFF AND LOAD, TURN RIGHT INTO BEDFONTEIN ROAD DROP OFF AND LOAD, TURN RIGHT INTO N12, OFF RAMP AND TURN RIGHT INTO ATLAS ROAD DROP OFF AND LOAD ALONG THE ROUTE, TURN RIGHT INTO FINCH ROAD, TURN LEFT INTO ATLAS TAXI RANK DROP OFF AND LOAD AND RETURN BACK SAME ROUTE TO DAVEYTON CENTRAL TAXI RANK.
- 7.1.1.1 LAS VEGAS TAXI RANK (ETWATWA) (Origin), ATLASVILLE TAXI RANK (Destination) -GPEMMBTA0126(1000PE1205LI00051004)FROM LASVEGAS TAXI RANK(ETWATWA) LOAD, TURN LEFT INTO EISELEN STREET, TURN RIGHT INTO MADIKIZELA STREET, TURN RIGHT INTO HOLLFONTEIN ROAD, TURN RIGHT INTO N12, OFF RAMP AND TURN RIGHT INTO ATLAS ROAD DROP OFF AND LOAD, TURN RIGHT INTO FINCH ROAD, TURN LEFT INTO FINCH ROAD DROP OFF AND LOAD AND RETURN BACK SAME ROUTE TO ETWATWA TAXI RANK (ETWATWA).
- 7.1.1.2 BENONI STATION TAXI RANK (Origin), BARCELONA TAXI RANK (Destination) -GPEMMBTA0127(1000P81000PM10051005)FROM BENONI STATION TAXI RANK LOAD, TURN LEFT INTO LURTON ROAD, TURN LEFT INTO LIVERPOOL ROAD, TURN RIGHT INTO HAPUR AVENUE, TURN LEFT INTO BUNYAN STREET, TURN RIGHT INTO N12, OFF-RAMP AND TURN LEFT INTO PUTFONTEIN ROAD DROP OFF AND LOAD, TURN LEFT INTO R51 DROP OFF AND LOAD, PROCEED STRAIGHT INTO DURANT ROAD DROP OFF AND LOAD, PROCEED STRAIGHT INTO MORGAN TEBATABA ROAD DROP OFF AND LOAD, PROCEED STRAIGHT INTO BARCELONA TAXI RANK DROP OFF AND LOAD AND RETURN BACK SAME ROUTE TO BENONI STATION TAXI RANK,
- 7.1.1.2 BENONI STATION TAXI RANK (Origin), KEMPTON PARK STATION TAXI RANK (Destination) -GPEMMBTA0128(1000J41000P800051006)FROM BENONI STATION TAXI RANK LOAD,TURN LEFT INTO LURTON ROAD,TURN LEFT INTO LIVERPOOL ROAD,TURN RIGHT INTO HAPUR AVENUE,TURN LEFT INTO BUNYAN STREET ,PROCEED STRAIGHT INTO GREAT NORTH ROAD, POMONA M32,TURN LEFT INTO ALBERTROSS ROAD,TURN RIGHT INTO LANGHOVEN STREET,TURN LEFT INTO CENTRAL AVENUE, TURN LEFT INTO PRETORIA ROAD,TURN RIGHT INTO KEPMTON PARK STATION TAXI RANK DROP OFF AND LOAD AND RETURN BACK SAME ROUTE TO BENONI STATION TAXI RANK.
- 7.1.1.2 BENONI STATION TAXI RANK (Origin), OAKMORE STATION TAXI RANK (Destination) -

GPEMMBTA0129(1000P81000OS00051007)FROM BENONI STATION TAXI RANK LOAD, TURN LEFT INTO LURTON ROAD, TURN LEFT INTO LIVERPOOL ROAD, TURN RIGHT INTO HARPUR AVENUE, TURN LEFT INTO BUNYAN STREET, PROCEED STRAIGHT INTO GREAT NORTH ROAD, TURN RIGHT INTO HIGH ROAD, PROCEED STRAIGHT INTO R23, TURN RIGHT INTO WORTHS STREET, TURN LEFT INTO OAKMORE STATION TAXI RANK DROP OFF AND LOAD AND RETURN BACK SAME ROUTE TO BENONI STATION TAXI RANK.

- 7.1.1.2 DAVEYTON MAIN TAXI RANK (Origin), APEX-INDUSTRIES TAXI RANK (Destination) -GPEMMBTA0130(1000J11000P500051009)FROM DAVEYTON TAXI RANK LOAD, TURN RIGHT INTO EISELEN STREET, PROCEED STRAIGHT INTO HEALD STREET, PROCEED STRAIGHT INTO DAVEYTON ROAD, TURN LEFT INTO MAIN REEF ROAD, TURN RIGHT INTO APEX ROAD DROP OFF AND LOAD, TURN LEFT INTO DE TROIT ROAD, TURN RIGHT INTO APEX STREET, IN APEX INDUSTRIES DROP OFF AND LOAD AND RETURN BACK SAME ROUTE TO DAVEYTON TAXI RANK.
- 7.1.1.2 LAKESIDE TAXI RANK (Lake Side Mall) (Origin), SEYISO & EISELEN STREET TEMPORARY ALLOCATED TAXI RANK (DAVEYTON) (Destination) - GPEMMBTA0103A1(1000P21000P800051265)FROM TEMPORARY ALLOCATED TAXI RANK NEXT TO LAKESIDE MALL IN BENONI LOAD,TURN LEFT INTO VOORTREKKER STREET,TURN LEFT INTO KEMPSTON STREET,TURN RIGHT INTO WILLSTEAD STREET,TURN LEFT INTO PRINCESS STREET,PROCEED STRAIGHT AND JOIN NEW MODDER ROAD,TURN LEFT INTO DAVEYTON ROAD,PROCEED STRAIGHT INTO HEALD STREET DROP OFF AND LOAD ,PROCEED STRAIGHT INTO MATHEWSON STREET DROP OFF AND LOAD,PROCEED STRAIGHT INTO BRITS STREET DROP OFF AND LOAD,U-TURN AT MATHEWSON STREET,TURN LEFT INTO SEHOKO STREET DROP OFF AND LOAD,PROCEED STRAIGHT INTO THONGA STREET DROP OFF AND LOAD, TURN LEFT INTO DUNGENI STREET DROP OFF AND LOAD,U-TURN AT DUNGENI STREET, INTO EISELEN STREET TEMPORARY ALLOCATED TAXI RANK DROP OFF AND LOAD,U-TURN AT DUNGENI STREET, INTO EISELEN STREET TEMPORARY ALLOCATED TAXI RANK DROP OFF AND LOAD AND RETURN BACK SAME ROUTE TO LAKESIDE TAXI RANK.
- 7.1.1.2 LAKESIDE TAXI RANK (Lake Side Mall) (Origin), SEYISO & EISELEN STREET TEMPORARY ALLOCATED TAXI RANK (DAVEYTON) (Destination) - GPEMMBTA0103A2(1000P21000P800051268)FROM TEMPORARY ALLOCATED TAXI RANK NEXT TO LAKESIDE MALL IN BENONI LOAD, TURN LEFT INTO VOORTREKKER STREET, TURN LEFT INTO KEMPSTON STREET, TURN RIGHT INTO WILLSTEAD STREET, TURN LEFT INTO PRINCESS STREET, PROCEED STRAIGHT AND JOIN NEW MODDER ROAD, TURN LEFT INTO DAVEYTON ROAD, PROCEED STRAIGHT INTO HEALD STREET DROP OFF AND LOAD, PROCEED STRAIGHT INTO MATHEWSON STREET DROP OFF AND LOAD, TURN LEFT INTO PHASWANA STREET DROP OFF AND LOAD, PROCEED STRAIGHT AND TURN RIGHT INTO SEHOKO STREET DROP OFF AND LOAD, PROCEED STRAIGHT AND OFF AND LOAD, PROCEED STRAIGHT INTO RHAMZA STREET DROP OFF AND LOAD, PROCEED STRAIGHT AND TURN RIGHT INTO GUMEDE STREET DROP- OFF AND LOAD, TURN LEFT INTO MOCKE STREET DROP OFF AND LOAD, TURN LEFT INTO FISELEN STREET DROP- OFF AND LOAD, PROCEED STRAIGHT AND TURN RIGHT INTO GUMEDE STREET DROP- OFF AND LOAD, TURN LEFT INTO MOCKE STREET DROP OFF AND LOAD, TURN LEFT INTO EISELEN STREET DROP-OFF AND LOAD, PROCEED STRAIGHT AND MURN RIGHT INTO EISELEN STREET DROP-OFF AND LOAD, PROCEED STRAIGHT INTO EISELEN STREET DROP OFF AND LOAD, PROCEED TAXI RANK DROP OFF AND LOAD, PROCEED STRAIGHT INTO EISELEN STREET DROP-OFF AND LOAD, PROCEED TAXI RANK DROP OFF AND LOAD AND RETURN BACK SAME ROUTE TO LAKESIDE MALL TAXI RANK(BENONI).
- 7.1.1.2 LAKESIDE TAXI RANK (Lake Side Mall) (Origin), SEYISO & EISELEN STREET TEMPORARY ALLOCATED TAXI RANK (DAVEYTON) (Destination) - GPEMMBTA0103A3(1000P21000P800051269)FROM TEMPORARY ALLOCATED TAXI RANK NEXT TO LAKESIDE MALL IN BENONI LOAD,TURN LEFT INTO VOORTREKKER STREET,TURN LEFT INTO KEMPSTON STREET,TURN RIGHT INTO WILLSTEAD STREET,TURN LEFT INTO PRINCESS STREET,PROCEED STRAIGHT AND JOIN NEW MODDER ROAD,TURN LEFT INTO DAVEYTON ROAD,PROCEED STRAIGHT INTO HEALD STREET DROP OFF AND LOAD,TURN LEFT INTO NGOMANI STREET DROP OFF AND LOAD,TUN RIGHT INTO SIGALO STREET DROP OFF AND LOAD,TURN RIGHT INTI GIJA STREET DROP-OFF AND LOAD,PROCEED STRAIGHT INTO HLAKWANE STREET DROP OFF AND LOAD,PROCEED STRAIGHT INTO EISELEN DROP OFF AND LOAD,PROCEED STRAIGHT INTO SEYISO AND EISELEN STREET TEMPORARY ALLCATED TAXI RANK DROP OFF AND LOAD AND RETURN BACK SAME ROUTE TO LAKESIDE MALL TAXI RANK(BENONI).
- 7.1.1.2 LAKESIDE TAXI RANK (Lake Side Mall) (Origin), SEYISO & EISELEN STREET TEMPORARY ALLOCATED TAXI RANK (DAVEYTON) (Destination) - GPEMMBTA0103A4(1000P21000P800051271)FROM TEMPORARY ALLOCATED TAXI RANK NEXT TO LAKESIDE MALL LOAD,TURN LEFT INTO VOORTREKKER STREET,TURN LEFT INTO KEMPSTON STREET,TURN RIGHT INTO WILLSTEAD STREET,TURN LEFT INTO PRINCESS STREET,PROCEED STRAIGHT AND JOIN NEW MODDE ROAD,TURN LEFT INTO DAVEYTON ROAD,PROCEED STRAIGHT INTO HEALD STREET DROP OFF AND LOAD,PROCEED STRAIGHT AND JOIN EISELEN STREET,TURN LEFT INTO MOCKE STREET DROP OFF AND LOAD,PROCEED STRAIGHT AND TURN LEFT INTO EISELEN STREET,PROCEED STRAIGHT INTO SEYISO AND EISELEN TEMPORARY ALLOCATED TAXI RANK DROP OFF AND LOAD,AND RETURN BACK SAME ROUTE TO LAKESIDE TAXI RANK.
- 7.1.1.2 LAKESIDE TAXI RANK (Lake Side Mall) (Origin), SEYISO & EISELEN STREET TEMPORARY ALLOCATED TAXI RANK (DAVEYTON) (Destination) - GPEMMBTA0103A5(1000P21000P800051272)FROM TEMPORARY ALLOCATED TAXI RANK NEXT TO LAKESIDE MALL IN BENONI LOAD,TURN RIGHT INTO VOORTREKKER STREET,PROCEED STRAIGHT AND JOIN 7TH STREET,TURN RIGHT INTO 5TH STREET,TURN LEFT INTO 2ND STREET DROP OFF AND LOAD,TURN RIGHT INTO ELEVENTH STREET DROP OFF AND LOAD,TURN LEFT INTO PRETORIA ROAD DROP OFF AND LOAD,TURN RIGHT INTO SPRINGS ROAD R51 DROP OFF AND LOAD,TURN RIGHT INTO CONCOURT STREET/SENTRAST STREET DROP OFF AND LOAD,TURN LEFT INTO TOTIUS STREET DROP OFF AND LOAD,TURN RIGHT AND JOIN SPRINGS ROAD DROP OFFAND LOAD,TURN RIGHT INTO KINGSWAY ROAD DROP OFF AND LOAD,TURN RIGHT INTO HEALD STREET, DROP OFF AND LOAD AND PROCEED STRAIGHT INTO

VARIOUS ALTERNATIVES, DROP OFF AND LOAD AND RETURN BACK TO LAKESIDE TAXI RANK.

- 7.1.1.2 SEYISO & EISELEN STREET TEMPORARY ALLOCATED TAXI RANK (DAVEYTON) (Origin), BENONI TRAFFIC CIRCLE CORNER OF LIVERPOOL, BIRNMINGHAM & READING STREET (Destination) GPEMMBTA0104(1000P81000XP00051273)FROM SEYISO & EISELEN TEMPORARY ALLOCATED TAXI RANK LOAD, TURN RIGHT INTO MOCKE STREET, TURN RIGHT5 INTO EISELEN STREET, PROCEED STRAIGHT INTO HEALD STREET, PROCEED STRAIGHT INTO DAVEYTON ROAD, TURN RIGHT INTO NEW MODDER ROAD, TURN RIGHT INTO AMPHILL AVENUE DROP OFF AND LOAD ALONG THE ROUTE, PROCEED STRAIGHT INTO KIMBOLTON ROAD DROP OFF ANHD LOAD ALONG THE ROUTE, PROCEED STRAIGHT INTO LUVERPOOL ROAD, TURN RIGHT INTO LUTON ROAD DROP OFF AND LOAD ALONG THE ROUTE, PROCEED STRAIGHT AND TURN LEFT INTO BIRMINGHAM ROAD DROP OFF AND LOAD ALONG THE ROUTE, PROCEED STRAIGHT AND TURN LEFT INTO BIRMINGHAM ROAD DROP OFF AND LOAD ALONG THE ROUTE OFF AND LOAD ALONG THE ROUTE OFF AND LOAD AND READING STREET DROP OFF AND LOAD AND RETRUN BACK SAME ROUTE TO SEYISO & EISELEN TEMPORARY ALLOCATED TAXI RANK. ORIGIN & DESTINATION VISA VERSA???????
- 7.1.1.3 ETWATWA EAST LASVEGAS TAXI RANK (Origin), HOSPITAL ROAD TAXI RANK (FARAMEYER) (Destination) -GPEMMBTA0105(1001JI1000KP00051274)FROM ETWATWA EAST LASVEGAS TAXI RANK LOAD,PROCEED STRAIGHT EISELEN STREET,TURN RIGHT INTO MADIKIZELA STREET ,PROCEED STRAIGHT AND TURN RIGHT INTO HOLLFONTEIN ROAD,TURN RIGHT INTO N12,OFF RAMP INTO TOM JONES,TURN RIGHT INTO GREAT NORTH ROAD,TURN LEFT INTO MAIN STREET,TURN RIGHT INTO BAYLEY STREET,PROCEED STRAIGHT INTO SOUTH STREET,PROCEED STRAIGHT INTO KEI ROAD,TURN LEFT INTO HOSPITAL ROAD TAXI RANK DROP OFF AND LOAD AND RETURN BACK SAME ROUTE TO THWATHWA EAST LASVEGAS TAXI RANK.
- 7.1.1.3 BARCELONA TAXI RANK & ETWATWA WEST TAXI RANK (Origin), HOSPITAL ROAD TAXI RANK (FARAMEYER) (Destination) - GPEMMBTA0105A1(1000PD1000KP00051275)FROM BARCELONA TAXI RANK LOAD,PROCEED STRAIGHT INTO ETWATWA WEST TAXI RANK LOAD,PROCEED STRAIGHT INTO KOPIE MOTEBANG AVENUE,TURN RIGHT INTO HOLLFONTEIN ROAD,TURN RIGHT INTO N12,OFF RAMP INTO TOM JONES,TURN RIGHT INTO GREAT NORTH ROAD,TURN LEFT INTO MAIN STREET,TURN RIGHT INTO BAYLEY STREET,PROCEED STRAIGHT INTO SOUTHY STREET,PROCEED STRAIGHT INTO KEI ROAD,TURN LEFT INTO HOSPITAL ROAD TAXI RANK DROP OFF AND LOAD AND RETURN BACK SAME ROUTE TO THWATHWA EAST LASVEGAS TAXI RANK.
- 7.1.1.3 ETWATWA EAST LASVEGAS TAXI RANK (Origin), HOSPITAL ROAD TAXI RANK (NORTHMEAD) (Destination) -GPEMMBTA0106(1001JI1000KP00051276)FROM ETWATWA EAST LASVEGAS TAXI RANK LOAD,PROCEED STRAIGHT INTO EISELEN STREET, TURN RIGHT INTO MADIKIZELA STREET,TURN RIGHT INTO HOLLFONTEIN ROAD TURN RIGHT INTO N12,OFF RAMP INTO SNAKE ROAD ,TURN RIGHT INTO PRETORIA ROAD,TURN LEFT INTO 11TH STREET,TURN RIGHT INTO O'LLERYMEIL STREET DROP- OFF AND LOAD,PROCEED STRAIGHT INTO STOCKROS STREET,DROP OFF AND LOAD,PROCEED STRAIGHT INTO HANNEKOM STREET DROP OFF AND LOAD ALONG THE ROUTE,PROCEED STRAIGHT INTO OAKS STREET DROP OFF AND LOAD ALONG THE ROUTE,PROCEED STRAIGHT INTO GREAT NORTH ROAD DROP OFF ALONG THE ROUTE,PROCEED STRAIGHT INTO HOSPITAL ROAD DROP OFF,PROCEED STRAIGHT INTO WEBB STREET DROP OFF,PROCEED STRAIGHT INTO HOSPITAL ROAD TAXI RANK DROP OFF AND LOAD AND RETURN BACK SAME ROUTE TO ETWATWA EAST LASVEGAS TAXI RANK.
- 7.1.1.3 ETWATWA WEST TAXI RANK (Origin), HOSPITAL ROAD TAXI RANK (NORTHMEAD) (Destination) -GPEMMBTA0106A1(1001JI1000KP00051277)FROM BARCELONA TAXI RANK LOAD,PROCEED STRAIGHT INTO ETWATWA WEST TAXI RANK LOAD,PROCEED STRAIGHT INTO KOPIE MOTEBANG AVENUE,TURN RIGHT INTO HOLLFONTEIN ROAD,TURN RIGHT INTO N12,OFF RAMP INTO SNAKE ROAD,TURN RIGHT INTO PRETORIA ROAD,TURN LEFT INTO 11TH STREET,TURN RIGHT INTO O'LLERYMEIL STREET DROP- OFF AND LOAD,PROCEED STRAIGHT INTO STOCKROS STREET,DROP OFF AND LOAD,PROCEED STRAIGHT INTO HANNEKOM STREET DROP OFF AND LOAD ALONG THE ROUTE,PROCEED STRAIGHT INTO OAKS STREET DROP OFF AND LOAD ALONG THE ROUTE,PROCEED STRAIGHT INTO OAKS STREET DROP OFF AND LOAD ALONG THE ROUTE,PROCEED STRAIGHT INTO OFF ALONG THE ROUTE,PROCEED STRAIGHT INTO HOSPITAL ROAD DROP OFF,PROCEED STRAIGHT INTO WEBB STREET DROP OFF,PROCEED STRAIGHT INTO HOSPITAL ROAD TAXI RANK DROP OFF AND LOAD AND RETURN BACK SAME ROUTE TO ETWATWA WEST TAXI RANK.
- 7.1.1.3 ETWATWA EAST LASVEGAS TAXI RANK (Origin), DUNSWART STATION TAXI RANK (Destination) -GPEMMBTA0107(1001JI1000J200051278)FROM ETWATWA EAST LASVEGAS TAXI RANK LOAD,PROCEED STRAIGHT INTO EISELEN STREET,TURN RIGHT INTO MADIKIZELA STREET ,PROCEED STRAIGHT AND TURN RIGHT INTO HOLLFONTEIN ROAD,TURN RIGHT INTO N12,OFF RAMP INTO ATLAS ROAD,TURN RIGHT INTO COMMISIONER STREET,PROCEED STRAIGHT INTO DUNSWARD STATION TAXI RANK DROP OFF AND LOAD AND RETURN BACK SAME ROUTE TO THWATHWA EAST LASVEGAS TAXI RANK.
- 7.1.1.3 ETWATWA WEST TAXI RANK (Origin), DUNSWART STATION TAXI RANK (Destination) -GPEMMBTA0107A1(1001JI1000J300051279)FROM BARCELONA TAXI RANK LOAD,PROCEED STRAIGHT INTO TWATWA WEST TAXI RANK LOAD,PROCEED STRAIGHT INTO KOPIE MOTEBANG AVENUE,TURN RIGHT INTO HOLLFONTEIN ROAD,TURN RIGHT INTO N12,OFF RAMP INTO ATLAS ROAD, TURN RIGHT INTO COMMISIONER STREET,PROCEED STRAIGHT INTO DUNSWARD STATION TAXI RANK DROP OFF AND LOAD AND RETURN BACK SAME ROUTE TO TWATWA WEST TAXI RANK.

- 7.1.1.3 DAVEYTON CENTRAL TAXI RANK (Origin), FARAMEYER HOSPITAL ROAD TAXI RANK (Destination) -GPEMMBTA0108(1000P81000KP00051280)FROM DAVEYTON CENTRAL TAXI RANK LOAD,PROCEED STRAIGHT INTO TURTON STREET,PROCEED STRAIGHT AND JOIN LURRIE ROAD,TURN LEFT INTO KERK STREET,PROCEED STRAIGHT INTO KINGSWAY ROAD, TURN RIGHT INTO PUTFONTEIN, PROCEED STRAIGHT INTO N12,TURN LEFT INTO TOM JONES STREET,TURN RIGHT INTO GREAT NORTH ROAD,TURN LEFT INTO MAIN ROAD,TURN RIGHT INTO BAILEY ROAD,PROCEED STRAIGHT AND JOIN MERCURY STREET,TURN RIGHT INTO SOUTHY STREET,PROCEED STRAIGHT INTO KEI STREET,PROCEED STRAIGHT INTO HOSPITAL ROAD TURN LEFT INTO HOSPITAL TAXI RANK DROP OFF AND LOAD AND RETURN BACK SAME ROUTE TO DAVEYTON CENTRAL TAXI RANK.
- 7.1.1.3 LAKESIDE TAXI RANK (Lake Side Mall) (Origin), NORTHMEAD TAXI RANK (Destination) -GPEMMBTA0109(1000P21000J400051281)FROM BENONI LAKESIDE TAXI RANK LOAD, PROCEED STRAIGHT INTO KEMPSTON STREET, TURN RIGHT INTO VOORTREKKER STREET, PROCEED STRAIGHT AND JOIN SEVENTH STREET, TURN RIGHT INTO WEBB STREET, PROCEED STRAIGHT AND JOIN HANNEKOM STREET, TURN LEFT INTO OAK STREET, PROCEED STRAIGHT AND JOIN BENONI ROAD, TURN RIGHT INTO QUEENSBERRY STREET DROP OFF AND LOAD, TURN LEFT AND TURN RIGHT INTO HIGH ROAD, PROCEED STRAIGHT INTO GREAT NORTH ROAD DROP OFF AND LOAD, TURN RIGHT INTO BAILEY STREET DROP OFF AND LOAD, PROCEED STRAIGHT INTO STOCKROSS STREET, PROCEED STRAIGHT INTO SOUTHY STREET DROP OFF AND LOAD, PROCEED STRAIGHT INTO MAIN ROAD, PROCEED STRAIGHT INTO NORTHMEAD TAXI RANK DROP OFF AND LOAD AND RETURN BACK SAME ROUTE BACK TO BENONI LAKESIDE TAXI RANK.
- 7.1.1.3 LAKESIDE TAXI RANK (Lake Side Mall) (Origin), FOURWAY STOP BP GARAGE TEMPORARY ALLOCATED TAXI RANK (BAPSFONTEIN) (Destination) - GPEMMBTA0110(1000P21000P800051282)FROM BENONI LAKESIDE TAXI RANK LOAD, TURN RIGHT INTO VOORTREKKER STREET, PROCEED AND JOIN SEVENTH STREET, TURN RIGHT INTO FIFTH STREET, TURN LEFT INTO PRETORIA ROAD, PROCEED STRAIGHT INTO BAPSFONTEIN FOURWAY STOP BP GARAGE TEMPORARY ALLOCATED TAXI RANK DROP OFF AND LOAD AND RETURN BACK SAME ROUTE TO BENONI LAKESIDE TAXI RANK.
- 7.1.1.3 ETWATWA WEST TAXI RANK (Origin), BENONI TRAFFIC CIRCLE CORNER OF LIVERPOOL, BIRNMINGHAM & READING STREET (Destination) GPEMMBTA0116A1(1001JI1000XP00051288)FROM BARCELONA TAXI RANK LOAD,PROCEED STRAIGHT INTO ETWATWA WEST TAXI RANK LOAD,PROCEED STRAIGHT INTO KOPIE MOTEBANG AVENUE,TURN RIGHT INTO HOLLFONTEIN ROAD,TURN RIGHT INTO N12,OFF RAMP INTO TOM JONES,TURN RIGHT INTO HARPUR STREET DROP OFF AND LOAD,TURN LEFT INTO LIVERPOOL STREET DROP OFF AND LOAD ,TURN LEFT INTO BIRMINGHAM ROAD DROP OFF AND LOAD,PROCEED STRAIGHT INTO BIRMINGHAM ROAD DROP OFF AND LOAD,PROCEED STRAIGHT INTO TRAFFIC CIRCLE AT BIRMINGHAM,LIVERPOOL AND READING STREET DROP OFF AND LOAD AND RETURN BACK SAME ROUTE TO ETWATWA WEST TAXI RANK.
- 7.1.1.4 ETWATWA WEST TAXI RANK (Origin), BENONI TRAFFIC CIRCLE CORNER OF LIVERPOOL, BIRNMINGHAM & READING STREET (Destination) GPEMMBTA0116A2(1001JI1000XP00051289)FROM BARCELONA TAXI RANK LOAD,PROCEED STRAIGHT INTO ETWATWA WEST TAXI RANK LOAD,PROCEED STRAIGHT INTO KOPIE MOTEBANG AVENUE,TURN RIGHT INTO HOLLFONTEIN ROAD,TURN RIGHT INTO N12,OFF RAMP INTO SNAKE ROAD,TURN RIGHT INTO NEW MODDER ROAD,PROCEED STRAIGHT AND JOIN AMPHILL ROAD DROP OFF AND LOAD, TURN LEFT INTO KIMBOLTON ROAD DROP OFF AND LOAD,PROCEED STRAIGHT AND JOIN LIVERPOOL ROAD,TURN RIGHT INTO LURTON ROAD DROP OFF AND LOAD,TURN LEFT INTO BIRMINGHAM ROAD DROP OFF AND LOAD,PROCEED STRAIGHT INTO BIRMINGHAM ROAD DROP OFF AND LOAD,PROCEED STRAIGHT INTO TRAFFIC CIRCLE AT BIRMINGHAM,LIVERPOOL AND READING STREET DROP OFF AND LOAD AND RETURN BACK SAME ROUTE TO ETWATWA WEST TAXI RANK.
- 7.1.1.4 LAS VEGAS TAXI RANK (ETWATWA) (Origin), ATLAS TAXI RANK (Destination) -GPEMMBTA0135(1000PE1205LI00051298)FROM LASVEGAS TAXI RANK(ETWATWA) LOAD, TURN LEFT INTO EISELEN STREET, TURN RIGHT INTO MADIKIZELA STREET, TURN RIGHT INTO HOLLFONTEIN ROAD, TURN RIGHT INTO N12, OFF RAMP AND TURN RIGHT INTO ATLAS ROAD DROP OFF AND LOAD, TURN RIGHT INTO FINCH ROAD, TURN LEFT INTO FINCH ROADAT ATLAS TAXI RANK DROP OFF AND LOAD AND RETURN BACK SAME ROUTE TO LASVEGAS TAXI RANK(ETWATWA).
- 7.1.1.4 DAVEYTON MAIN TAXI RANK (Origin), MAMELODI DENNEBOOM TAXI RANK (Destination) -GPEMMBTA0136(1000P81000PM10051299)FROM DAVEYTON MAIN TAXI RANK LOAD, TURN LEFT INTO EISELEN STREET, TURN LEFT INTO TURTON STREET PROCEED STRAIGHT AND JOIN LURRIE ROAD, TURN RIGHT INTO KERK STREET, TURN LEFT INTO GELDENHUIS ROAD, TURN RIGHT INTO R25 BAPSFONTEIN ROAD, TURN LEFT INTO WAPADRAND LYNWOOD ROAD, PROCEED STRAIGHT INTO SIMON VERMOOD ROAD, TURN RIGHT INTO WATLOO ROAD TURN RIGHT INTO TSAMAYA ROAD, TURN RIGHT INTO MAMELODI DENNEBOOM TAXI RANK DROP 0FF AND LOAD AND RETURN BACK SAME TO DAVEYTON MAIN TAXI RANK.
- 7.1.1.4 NORTHMEAD MALL TAXI RANK (Origin), DAVEYTON MAIN TAXI RANK (Destination) -GPEMMBTA0139(1000J41000P800051300)FROM NORTHMEAD MALL TAXI RANK LOAD, PROCEED STRAIGHT INTO SECOND STREET, TURN LEFT INTO FIFTH STREET, TURN RIGHT INTO SNAKE ROAD, TURN LEFT INTO N12, OFF-RAMP AND TURN LEFT INTO R51 PAUL KRUGER ROAD, TURN RIGHT INTO KINGSWAY ROAD, TURN LEFT INTO HEALD ROAD DROP OFF AND LOAD, TURN LEFT INTO PASWANE STREET DROP OFF AND LOAD, TURN

LEFT INTO NGOMANE STREET DROP OFF AND LOAD, TURN RIGHT INTO SEHOKO STREET DROP OFF AND LOAD, PROCEED STRAIGHT INTO SIGALO STREET DROP OFF AND LOAD ALONG THE ROUTE, PROCEED STRAIGHT INTO TONGA STREET DROP OFF ALONG THE ROUTE, PROCEED STRAIGHT INTO RAMZA STREET DROP OFF AND LOAD ALONG THE ROUTE, TURN RIGHT INTO GUMEDE STRAIGHT INTO DUNGENI STREET DROP OFF AND LOAD ALONG THE ROUTE, TURN RIGHT INTO GUMEDE STRAIGHT INTO DUNGENI STREET DROP OFF AND LOAD ALONG THE ROUTE, PROCEED STRAIGHT INTO TURTON STREET DROP OFF AND LOAD, PROCEED STRAIGHT INTO MOCKE STREET DROP OFF AND LOAD ALONG THE ROUTE, PROCEED STRAIGHT INTO MOCKE STREET DROP OFF AND LOAD, PROCEED STRAIGHT INTO MOCKE STREET DROP OFF AND LOAD, TURN RIGHT INTO SEYISO STREET DROP OFF AND LOAD, TURN RIGHT INTO EISELEN STREET DROP OFF AND LOAD, TURN BACK SAME ROUTE TO NORTHMEAD MALL TAXI RANK.

- 7.1.1.4 DAVEYTON MAIN TAXI RANK (Origin), SPRINGS STATION MAIN TAXI RANK (Destination) -GPEMMBTA0142(1000P81000OS00051301)FROM DAVEYTON STATION TAXI RANK LOAD, TURN RIGHT INTO EISELEN STREET, PROCEED STRAIGHT INTO HEALD ROAD, TURN RIGHT INTO KINGSWAY ROAD, TURN LEFT INTO R51 PAUL KRUGER ROAD, TURN LEFT INTO FOURTH AVENUE DROP OFF AND LOAD, TURN RIGHT INTO FIRST AVENUE DROP OFF AND LOAD, TURN LEFT INTO FIRST STREET DROP OFF AND LOAD, PROCEED STRAIGHT INTO SPRINGS STATION TAXI RANK DROP OFF AND LOAD AND RETURN BACK SAME ROUTE TO DAVEYTON MAIN TAXI RANK.
- 7.1.1.4 DUNSWART STATION TAXI RANK (Origin), KINGSWAY TAXI RANK (Destination) -GPEMMBTA0151(1000J31000P500051302)FROM DUNSWART STATION TAXI RANK LOAD, TURN LEFT INTO LINCOLN STREET, TURN RIGHT INTO BENLEY STREET, TURN LEFT INTO READING ROAD, TURN LEFT INTO LANCASTER STREET, TURN LEFT INTO R23, TURN RIGHT INTO MAIN REEF ROAD, TURN LEFT INTO R29, TURN LEFT INTO R51, DROP OFF AND LOAD, TURN LEFT INTO KINGSWAY TAXI RANK DROP OFF LOAD AND RETURN BACK SAME ROUTE TO DUNSWART STATION TAXI RANK.
- 7.1.1.4 ACTONVILLE CIRCLE TAXI RANK (Origin), KINGSWAY TAXI RANK (Destination) -GPEMMBTA0153(1000BW1000P500051303)FROM ACTONVILLE CIRCLE TAXI RANK LOAD,PROCEED STRAIGHT INTO READING ROAD,TURN LEFT INTO LANCASTER ROAD,TURN LEFT INTO R23,TURN RTGHT INTO MAIN REEF ROAD,TURN LOEFT INTO R29,TURN LEFT INTO R51, DROP OFF AND LOAD,TURN LEFT INTO KINGSWAY TAXI RANK DROP OFF AND LOAD AND RETURN BACK SAME ROUTE TO ACTONVILLE CIRCLE TAXI RANK.
- 7.1.1.4 MAHAMBA TAXI RANK (Origin), KINGSWAY TAXI RANK (Destination) -GPEMMBTA0154(1000BX1000P500051304)FROM APEX INDUSTRIAL TEMPORARY ALLOCATED TAXI RANK LOAD, PROCEED STRAIGHT INTO APEX STREET, TURN RIGHT INTO DE TROIT ROAD, PROCEED STRAIGHT INTO APEX ROAD, TURN LEFT INTO MAIN REEF ROAD, TURN RIGHT INTO R29, TURN LEFT INTO R51 DROP OFF AND LOAD, TURN LEFT INTO KINGSWAY TAXI RANK DROP OFF AND LOAD AND RETURN BACK SAME ROUTE TO APEX INDUSTRIAL TEMPORARY ALLOCATED TAXI RANK.,
- 7.1.1.4 BARCELONA TAXI RANK (Origin), RYNFIELD TEMPORARY ALLOCATED TAXI RANK (Destination) -GPEMMBTA0155(1000PD1203E900051305)FROM BARCELONA TAXI RANK LOAD, PROCEED STRAIGHT INTO MORGAN MTEBATEBA ROAD, PROCEED STRAIGHT INTO DURANT ROAD, PROCEED STRAIGHT INTO SPRINGS ROAD DROP OFF AND LOAD, TURN LEFT INTO PRETORIA ROAD DROP OFF AND LOAD, PROCEED STRAIGHT INTO HASSIE PARK IN RYNFIELD DROP OFF AND LOAD AND RETURN BACK SAME ROUTE TO BARCELONA TAXI RANK.
- 7.1.1.4 DAVEYTON MAIN TAXI RANK (Origin), PRETORIA LONG DISTANCE TAX RANK (Destination) -GPEMMBTA0156(1000P81001FJ10051306)FROM DAVEYTON TAXI RANK LOAD,PROCEED STRAIGHT INTO EISELEN STREET,TURN LEFT INTO TURTON STREET,PROCEED STRAIGHT INTO LURRIE ROAD,TURN RIGHT INTO KERK STREET,TURN LEFT INTO GELDENHUIS STREET R32,PROCEED STRAIGHT INTO BIRCH ROAD,PROCEED STRAIGHT AND JOIN ELMA ROAD,PROCEED STRAIGHT AND JOIN THIRD STREET,TURN RIGHT INTO R23,TURN RIGHT INTO R21,PROCEED STRAIGHT INTO MANDELA DRIVE,TURN LEFT INTO BOSMAN STREET,PROCEED STRAIGHT INTO PRETORIA LONG DISTANCE TAXI RANK DROP OFF AND LOAD,AND RETURN BACK SAME ROUTE TO DAVEYTON TAXI RANK.
- 7.1.1.5 DAVEYTON CENTRAL TAXI RANK (Origin), ETWATWA EAST LASVEGAS TAXI RANK (Destination) -GPEMMBTA0158(1000P61001JI00051307)FROM DAVEYTON MAIN TAXI RANK LOAD, TURN LEFT INTO EISELEN STREET,TURN RIGHT INTO EISELEN STREET,TURN LEFT INTO KOPPIE MOTIBANG STREET DROP OFF AND LOAD,PROCEED STRAIGHT INTO LONDON CITY STREET DROP OFF AND LOAD,TURN LEFT INTO NGUNGUNYANE STREET DROP OFF AND LOD,TURN RIGHT ITO EMPILWENI STREET DROP OFF AND LOAD,PROCEED STRAIGHT INTO STATION STREET DROP OFF AND LOAD,TURN LEFT INTO EISELEN STREET DROP OFF AND LOAD,TURN LEFT INTO CHRIS HANI DRIVE DROP OFF AND LOAD, TURN RIGHT INTO MADIKIZELA ROAD DROP OFF AND LOAD,TURN RIGHT INTO GUINEA FOUL STREET DROP OFF AND LOAD,PROCEED STRAIGHT INTO MAIN STREET DROP OFF AND LOAD,TURN LEFT INTO EISELEN STREET DROP OFF AND LOAD TURN RIGHT INTO CHRIS HANI DRIVE DROP OFF AND LOAD, TURN RIGHT INTO MADIKIZELA ROAD DROP OFF AND LOAD,TURN RIGHT INTO GUINEA FOUL STREET DROP OFF AND LOAD,PROCEED STRAIGHT INTO MAIN STREET DROP OFF AND LOAD,TURN LEFT INTO EISELEN STREET DROP OFF AND LOAD TURN RIGHT INTO ETWATWA EAST (LASVEGAS) TAXI RANK DROP OFF AND LOAD AND RETURN BACK SAME ROUTE TO DAVEYTON MAIN TAXI RANK.

- **118** No. 40136
- 7.1.1.5 BENONI STATION TAXI RANK (Origin), Polokwane Indian Centre Taxi rank (Destination) -

GPEMM(BTA-LD)0137(1000P150023G10198710)BENONI STATION TAXI RANK TO PÓLOKWANE TAXI RANK FROM BENONI STATION TAXI RANK LOAD, TURN RIGHT INTO LUTON ROAD, TURN LEFT INTO LIVERPOOL STREET, TURN RIGHT INTO HARPUR STREET, TURN LEFT INTO BUNYAN STREET, PROCEED STRAIGHT AND JOIN GREAT NORTH, TURN RIGHT INTO HIGH ROAD, PROCEED STRAIGHT AND JOIN R23, TURN RIGHT INTO R21, OFF RAMP INTO NI NORTH, TURN LEFT INTO R101, PROCEED STRAIGHT AND PASS NABOOMSPRUIT, POTGIETERRUS, PROCEED STRAIGHT WITH R101, PROCEED STRAIGHT INTO POLOKWANE TOWNLANDS, TURN RIGHT INTO POLOKWANE TAXI RANK DROP OFF AND LOAD AND RETURN BACK SAME ROUTE TO BENONI STATION TAXI RANK.

- 7.1.1.5 Benoni Taxi Rank (Origin), Leporogong(Lebowakgomo) (Lepelle-Nkumpi Rural) (Destination) -GPEMM(BTALD)0138B(1000XP520ALB10198777)FROM BENONI STATION TAXI RANK LOAD,ITURN LEFT INTO LUTON ROAD,TURN LEFT INTO LIVERPOOL ROAD, TURN RIGHT INTO HAPUR AVENUE,TURN LEFT INTO BUNYAN STREET,PROCEED STRAIGHT AND JOIN GREAT NORTH, TURN RIGHT INTO HIGH ROAD,TURN RIGHT INTO R21,OFF-RAMP AND TURN RIGHT INTO N1, OFF-RAMP AND TURN RIGHT INTO SETTLERS, PROCEED STRAIGHT AND PASS ROADTAN, ZEBEDIELA, GROOTHOEK, TURN RIGHT TO LEBOWA-KGOMO, HABAKUK CHIKOANE TAXI RANK DROP OFF AND LOAD AND RETURN BACK SAME ROUTE TO BENONI STATION TAXI RANK.
- 7.1.1.5 BENONI STATION TAXI RANK (Origin), Kwamhlanga (Kwamahlanga) (Destination) -GPEMM(BTALD)0101(1000P18201D610198778)FROM BENONI STATION TAXI RANK LOAD, PROCEED STRAIGHT INTO LUTON ROAD, TURN LEFT INTO LIVERPOOL ROAD, TURN RIGHT INTO HARPUR AVENUE, TURN RIGHT INTO VOORTREKKER STREET, TURN LEFT INTO RANGEVIEW ROAD, PROCEED STRAIGHT AND JOIN SNAKE ROAD, PROCEED STRAIGHT AND JOIN PRETORIA ROAD, PROCEED STRAIGHT AND JOIN R25, BAPSFONTEIN ROAD, TURN LEFT INTO R568, PROCEED STRAIGHT INTO EKANGALA DROP OFF ALONG THE ROUTE, PROCEED STRAIGHT INTO KWAMHLANGA DROP OFF ALONG THE ROUTE, PROCEED STRAIGHT AND TURN RIGHT INTO KWA MHLANGA TAXI RANK DROP OFF AND LOAD AND RETURN BACK SAME ROUTE TO BENONI STATION TAXI RANK.
- 7.1.1.5 Daveyton Central (Daveyton Central) (Origin), Umtata Main Rank (Destination) -GPEMM(BTALD)0120(1000P830014B10198779)FROM DAVEYTON CBD TAXI RANK LOAD, TURN RIGHT INTO EISELEN STREET, PROCEED STRAIGHT INTO HEALD STREET, TURN RIGHT INTO KINGSWAY ROAD, TURN LEFT INTO PAUL KRUGER ROAD R51, TURN RIGHT INTO N12, TURN LEFT INTO N1, TURN RIGHT INTO 12, PROCEED STRAIGHT AND PASS THE FOLLOWING TOWNS SASOL, KROONSTAD, VENTERSBURG, WYNBURG, BLOEMFONTEIN, RIEDERSBURG, SMITHFIELD, ROUXVILLE, PROCEED STRAIGHT INTO ALIWAL NORTH, DROP OFF, PROCEED STRAIGHT INTO JAMESTOWN DROP OFF, PROCEED STRAIGHT INTO DODRECHT DROP OFF, PROCEED STRAIGHT INTO INDWE DROP OFF, PROCEED STRAIGHT INTO ELLIOT DROP OFF, PROCEED STRAIGHT INTO CALA DROP OFF, PROCEED STRAIGHT INTO ENGCOBO, DROP OFF, PROCEED STRAIGHT INTO UMTATA EAGLES TEMPORARY ALLOCATED TAXI RANK, DROP OFF AND LOD AND RETURN BACK SAME ROUTE TO DAVEYTON CBD TAXI RANK.
- 7.1.1.5 Daveyton Central (Daveyton Central) (Origin), Umtata Main Rank (Destination) -GPEMM(BTALD)0120A1(1000P830014B10198780)FROM DAVEYTON CBD TAXI RANK LOAD, TURN RIGHT INTO EISELEN STREET, PROCEED STRAIGHT INTO HEADLD STREET, TURN RIGHT INTO KINGSWAY ROAD, TURN LEFT INTO PAUL KRUGER ROAD R51, TURN RIGHT INTO N12, PROCEED STRAIGHT AND PASS HEIDELBURG, VILLIERS, WARDEN, HARRY SMITH, ESCOURT, MOOI RIVER, HOWICK, OFF RAMP INTO R99, TURN RIGHT INTO PIETERMARITZBURG, PROCEED STRAIGHT AMND PASS THE FOLLWING TOWNS RICHMOND, IXOPO, DROP OFF, PROCEED STRAIGHT AINOT UM, ZIMKHULU TAXI RANK DROP OFF, PROCEED STRAIGHT INTO KOKSTAD, DROP OFF, PROCEED STRAIGHT INTO MOUNT AYLIFF, DROP OFF, PROCEED STRAIGHT INTO MOUNT FRERE, DROP OFF, PROCEED STRAIGHT INTO QUMBU DROP OFF, PROCEED STRAIGHT INTO TSOLO DROP OFF, PROCEED STRAIGHT AND TURN RIGHT INTO MADEIRA STREET INTO EAGLES STREET TEMPORARY ALLOCATED TAXI RANK AND RETUIRN BACK SAME ROUTE TO DAVEYTTON CBD TAXI RANK.
- 7.1.1.5 Daveyton Central (Daveyton Central) (Origin), Bushbuckridge (Bushbuckridge Rural) (Destination) -GPEMM(BTALD)0144(1000P8820AMP10198781)FROM DAVEYTON CBD TAXI RANK LOAD ,TURN RIGHT INTO EISELEN STREET,PROCEED STRAIGHT AND JOIN HEALD STREET, TURN RIGHT INTO KINGSWAY STREET, TURN LEFT INTO PAUL KRUGER ROAD R51, TURN LEFT INTO N12 WITBANK, PROCEED STRAIGHT AND JOIN N4,TURN LEFT INTO R40 WHITE RIVER,DROP OFF ALONG THE ROUTE,PROCEED STRAIGHT WITH R40 TO HAZYVIEW DROP OFF,PROCEED STRAIGHT INTO PAULIAN DRO OFF,PROCEED STRAIGHT WITH R40 TO BUSHBUCKRIDGE TAXI RANK DROP OFF AND LOAD AND RETURN BACK SAME ROUTE TO DAVEYTON CBD TAXI RANK.
- 7.1.1.5 BENONI STATION TAXI RANK (Origin), Jane Furse Taxi rank(Ngwaritsi) (Destination) -GPEMM(BTALD)0143(1000P15000ZM10198782)FROM BENONI STATION RAXI RANK LOAD TURN LEFT INOT LUTON ROAD TURN RIGHT INTO LIVERPOOL ROAD TURN LEFT IOHARPUR STREET TURN RIGHT INO

VOORTREEKEER TURN LEFT IO SNAKE ROAD PROCEED STRAIGHT ADNJOIN PRETORIA ROAD PROCEED STRAIGHT INO BAPSFONTEIN R25 PROCEED STRAIGHT INTO BRONKHORSTSPRUIT PROCEES INO DENNILTON PROCEED STRAIGHT INO GROBLESDAL PROCEED INTO STRAIGHT INO MOTETEMA PROCEED STRAIGHT INO TEFELKOP PROCEED STRAIGHT INTO MOSTERLOOS PROCEED STRAIGHT INO VLEISBOOM (MALAITA) PROCEED STRAIGHT INO NEBO PROCEED STRAIGHT INO GLENCOWIE PROCEED STRAIGHT INTO JANE FURSE TAXI RANK DROP OFF AND LOAD AND RETURN BACK SME ROUTE TO BENONI STATION TAXI RANK. KRUGER ROAD R51 TURN LEFT INTO N12 WITBANK PROCEED STRAIGHT AND JOIN N4 TURN LEFT INTO R40 WHIT RIVER DROP OFF ALONG THE ROUTE PROCEED STRAIGHT WITH R40 TO RETURN BACK SAME ROUTE TO DAVEYTON CBD TAXI RANK.

- 7.1.1.5 Daveyton Central (Daveyton Central) (Origin), Burgersfort Taxi Rank (Destination) -GPEMM(BTALD)0147(1000P85000ZA10198850)FROM DAVEYTON CBD TAXI RANK LOAD ,TURN RIGHT INTO EISELEN STREET,PROCEED STRAIGHT AND JOIN HEALD STREET, TURN RIGHT INTO KINGSWAY STREET, TURN LEFT INTO PAUL KRUGER ROAD R51, TURN LEFT INTO N12 WITBANK, PROCEED STRAIGHT AND JOIN N4,PROCEED STRAIGHT AND PASS TOLL GATE,TURN LEFT INTO VAN DYKSDRIFT,TURN RIGHT INTO HOSPITAL ROAD,PROCEED STRAIGHT INTO CHURCH STREET,TURN RIGHT INTO COWAN NTULI STREET,TURN LEFT INTO MEYER STREET,PROCEED STRAIGHT INTO R555,PROCEED STRAIGHT AND PASS STEELPOORT, TURN RIGHT INTO R555,TURN LEFT INTO BURGESFORT TAXI RANK DROP OFF AND LOAD AND RETURN BACK SAME ROUTE TO DAVEYTON CBD TAXI RANK.
- 7.1.1.5 BENONI STATION TAXI RANK (Origin), Piet Retief (Piet Retief) (Destination) -GPEMM(BTALD)0141(1000P18201I410198861)FROM BENONI STATION TAXI RANK LOAD, TURN LEFT INTO LUTON ROAD, TURN RIGHT INTO LIVERPOOL ROAD, TURN LEFT INTO LANCASTER ROAD,TURN LEFT INTO R23,TURN RIGHT INTO MAIN REEF ROAD, TURN RIGHT INTO R51,TURN LEFT INTO FOURTH STREET,TURN LEFT INTO R29,ERMELO ROAD,PROCEED STRAIGHT AND PASS BETHAL N17,PROCEED STRAIGHT INTO ERMELLO R29,PROCEED STRAIGHT AND TURN RIGHT INTO PIET RETIEF ,TURN RIGHT INTO VOORTREKKER STREET INTO PIET RETIEF TAXI RANK DROP OFF AND LOAD AND RETURN BACK SAME ROUTE TO BENONI STATION TAXI RANK.
- 7.1.1.6 DUNSWART STATION TAXI RANK (Origin), Dennilton (Greater Groblersdal Rural) (Destination) -GPEMM(BTALD)0145(1001JS5200UX10198863)FROM DUNSWART STATION TAXI RANK LOAD, TURN LEFT INTO COMMISIONER STREET,TURN RIGHT INTO MAIN REEF,PROCEED STRAIGHT INTO PRINCESS, PROCEED STRAIGHT AND JOIN NEW MODDER ROAD,TURN LEFT INTO SNAKE ROAD,INTO PRETORIA ROAD, PROCEED STRAIGHT INTO R25 (BAPSFONTEIN),PROCEED STRAIGHT AND PASS BRONKHORSTPRUIT,PROCEED STRAIGHT AND PASS VERENA DROP OFF ALONG THE ROUTE,PROCEED STRAIGHT INTO DENNILTON, TURN RIGHT INTO DENNILTON TAXI RANK DROP OFF AND LOAD AND RETURN SAME ROUTE TO DUNSWART STATION AXI RANK.
- 7.1.1.6 DUNSWART STATION TAXI RANK (Origin), SIYABUSWA TAXI RANK (Destination) -GPEMM(BTALD)0166(1001JS10024O10198864)FROM DUNSWART STATION TAXI RANK LOAD, TURN LEFT COMMISSIONER STREET, TURN RIGHT INTO MAIN REEF ROAD PROCEED STRAIGHT AND JOIN PRINCESS AVENUE, PROCEED STRAIGHT AND JOIN NEW MODDER ROAD,TURN LEFT INTO SNAKE ROAD,PROCEED STRAIGHT AND JOIN PRETORIA ROAD, PROCEED STRAIGHT AND JOIN BAPSFONTAIN R25, TURN LEFT INTO EKANDUSTRIA R568,PROCEED STRAIGHT AND PASS KWA-MHLANGA, PROCEED STRAIGHT AND PASS VAALBANK TURN RIGHT INTO MAPHOHLA INTO SIYABUSWA TAXI RANK DROP OFF AND LOAD AND RETURN BACK SAME ROUTE TO DUNSWART STATION TAXI RANK.
- 7.1.1.6 BENONI STATION TAXI RANK (Origin), Groblersdal (Groblersdal) (Destination) -GPEMM(BTALD)0169(1000P15201NM10198865)FROM BENONI STATION TAXI RANK LOAD,TURN LEFT INTO LUTON ROAD,TURN LEFT INTO LIVERPOOL ROAD, TURN RIGHT INTO HARPUR AVENUE, TURN RIGHT INTO VOORTREKKER STREET,TURN LEFT INTO R23, PROCEED STRAIGHT AND JOIN SNAKE ROAD,PROCEED STRAIGHT AND JOIN PRETORIA ROAD R25 (BAPSFONTEIN),PROCEED STRAIGHT AND PASS BRONKHORSPRUIT,PAS VERENA,PROCEED STRAIGHT AND PAASS DENNILTON .TURNRIGHTITNO R25,PROCEED STRAIGHT AND JOIN VAN RIEBEECK STREET,TURN RIGHT INTO VOORTREKKER STREET,TURN LEFT INTO KLIP STREET INTO GROBLERSDAL TAXI RANK DROP OFF AND LOAD AND RETURN BACK SAME ROUTE TO BENONI STATION TAXI RANK.
- 7.1.1.6 BENONI STATION TAXI RANK (Origin), Vryheid Taxi Rank (Destination) -GPEMM(BTALD)1133(1000P12001A410198868)BENONI STATION TAXI RANK VRYHEID TAXI RANK FROM BENONI STATION TAXI RANK LOAD,TURN RIGHT INTO LUTON ROAD, TURN RIGHT INTO LIVERPOOL STREET, TURN LEFT INTO LANCASTER ROAD, TURN RIGHT INTO R23 HEIDELBURG ROAD,TURN LEFT INTO N3,TURN LEFT ITNO R23,PROCEED STRAIGHT INTO BALFOUR ROAD,PROCEED STRAIGHT INTO STANDERTON,TURN RIGHT INTO WALTER SISULU DRIVE,TURN LEFT INTO DR. NELSON MANDELA DRIVE,RETURN BACK TO

R23,PROCEED STRAIGHT INTO DAN PIENAAR STREET IN VOLKRUST,TURN LEFT INTO JOUBERT STREET, TURN RIGHT INTO LAINGSNEK STREET,PROCEED STRAIGHT INTO N11,PROCEED STRAIGHT AND TURN RIGHT INTO ALLEN STREET IN NEW CASTLE,INTO NEWCASTLE TAXI RANK DROP OFF,TURN LEFT INTO ALLEN STREET, PROCEED STRAIGHT AND JOIN N11, PROCEED STRAIGHT AND TURN LEFT INTO R68,TURN LEFT INTO R621,PROCEED STRAIGHT INTO KARREL LANDMAN STREET,TURN LEFT INTO VICTORIA STREET,INTO DUNDEE TAXI RANK DROP OFF, PROCEED STRAIGHT INTO R34,PROCEED STRAIGHT AND PASS KNGSLEY,BLOODRIVER,PROCEED STRAIGHT INTO CHURH STREEET,TURNLEFT INTO VRYHEID TAXI RANK DROP OFF AND LOAD AND RETURN BACK SAME ROUTE TO BENONI STATION TAXI RANK.

- 7.1.1.6 DAVEYTON CENTRAL TAXI RANK (Origin), Ermelo (Ermelo) (Destination) -GPEMM(BTALD)0140(1001JU82026010198869)FROM DAVEYTON CBD TAXI RANK LOAD,TURN RIGHT INTO EISELEN STREET,PROCEED STRAIGHT AND JOIN HEALD STREET, TURN RIGHT KINGSWAY ROAD, TURN LEFT INTO PAUL KRUGER ROAD R51,TURN LEFT INTO FOURTH STREET, TURN LEFT INTO ERMELO ROAD R29 ,PROCEED STRAIGHT AND PASS BETHAL N17 ,PROCEED STRAIGHT AND TURN RIGHT INTO ERMELO TAXI RANK DROP OFF AND LOAD AND RETURN BACK SAME ROUTE TO DAVEYTON CBD TAXI RANK.
- 7.1.1.6 DAVEYTON CENTRAL TAXI RANK (Origin), KING WILLIAMSTOWN TAXI RANK (Destination) -GPEMM(BTALD)1121(1001JU10024Q00198871)FROM DAVEYTON CBD TAXI RANK LOAD,TURN RIGHT INTO EISELEN STREET, PROCEED STRAIGHT INTO HEADLD STREET,TURN RIGHT INTO KINGSWAY ROAD,TURN LEFT INTO PAUL KRUGER ROAD R51, TURN LEFT INTO N1, TURN RIGHT INTO 12, PROCEED STRAIGHT AND PASS THE FOLLOWING TOWNS :SASOL, KROONSTAD, VENTERSBURG,WYNBURG,BLOEMFONTEIN, RIEDERSBURG,SMITHFIELD,ROUXVILLE,PROCEED STRAIGHT INTO ALIWAL NORTH, DROP OFF,PROCEED STRAIGHT INTO JAMESTOWN DROP OFF,PROCEED STRAIGHT INTO QUEENSTOWN DROP OFF,PROCEED STRAIGHT INTO CATHCART DROP OFF,PROCEED STRAIGHT INTO STUTTERHEIM DROP OFF,PROCEED STRAIGHT AND TURN RIGHT INTO R46,PROCEED STRAIGHT INTO KING WILLIAM STOWN, INTO KING WILLIAMSTOWN TAXI RANK DROP OFF AND LOAD AND RETURN BACK SAME ROUTE TO DAVEYTON CBD TAXI RANK.
- 7.1.1.6 DAVEYTON MAIN TAXI RANK (Origin), Graskop (Graskop) (Destination) -GPEMM(BTALD)0159(1001K08200XO10225148)FROM DAVEYTON TAXI RANK TO MATIBIDI TAXI RANK.

FORWARD JOURNEY:

FROM DAVEYTON MAIN TAXI RANK, DAVEYTON, DISTRICT BENONI IN EKURHULENI METROPOLITAN MUNICIPALITY AT GAUTENG PROVINCE, PROCEED TO HEALD STREET, TURN LEFT INTO KINGSWAY AND CONTINUE WITH KINGSWAY TO THE R22 ON-RAMP. PROCEED ALONG THE R22 TO WITBANK WHERE THE R22 BECOMES THE N4. CONTINUE ON THE N4 VIA MIDDLEBURG TO BELFAST. AT BELFAST TURN ONTO THE R540 TO LYDENBURG AT LYDENBURG TURN ONTO THE R36 AND TRAVEL VIA OHRIGSTAD TO MOGABA WHERETHE VEHILCE WILL TURN ONTO R532 AND TRAVEL TO 96 MATIBIDI LOCATION, SITUATED ON ELANDSFONTEIN 435, DISTRUCT PLIGRIMS REST IN MPUMALANGA PROVINCE.

RETURN JOURNEY:

FROM 96 MATIBIDI LOCATION, SITUATED ON ELANDSFONTEIN 435 DISTRICT PILGRIMS REST, THE VEHICLE WILL TRAVEL ALONG R532 TO MOGABA AND THEN TURN ONTO THE R36 AND TRAVEL VIA OHRIGSTAD TO LYDENBURG AT LYDENBURG THE VEHICLE WILL TURN ONTO THE R540 AND TRAVEL TO BELFAST AT BELFAST CONTINUE ON THE N4 VIA MIDDLEBURG PROCEED ALONG N4 TO WITBANK WHERE THE N4 BECOMES THE R22 TAKE THE R22 OFF-RAMP AND TRAVEL TO KINGSWAY AND CONTINUE WITH KINGSWAY TURNING RIGHT INTO HEALD STREET AND PROCEED TO DAVEYTON MAIN TAXI RANK, DAVEYTON DISTRICT BENONI AT EKURHULENI METROPOLITAN MUNICIPALITY IN GAUTENG PROVINCE.

7.2.) Current List of Routes

- 7.2.1.) Minibus taxi-type service
- 7.2.1.1. BARCELONA TAXI RANK (Origin), DUNSWART STATION TAXI RANK (Destination) -GPEMMBTA0111(1000P81000J100050971)FROM BARCELONA TAXI RANK LOAD, PROCEED STRAIGHT INTO ETWATWA WEST TAXI RANK LOAD,PROCEED STRAIGHT INTO KOPIE MOTEBANG AVENUE,TURN RIGHT INTO HOLLFONTEIN ROAD,TURN RIGHT INTO N12,OFF RAMP INTO ATLAS ROAD, TURN RIGHT INTO COMMISIONER STREET,PROCEED STRAIGHT INTO DUNSWARD STATION TAXI RANK DROP OFF AND LOAD AND RETURN BACK SAME ROUTE TO BARCELONA TAXI RANK.
- 7.2.1.2. BENONI STATION TAXI RANK (Origin), DAVEYTON MAIN TAXI RANK (Destination) -GPEMMBTA0113(1000XP1001FJ10050974)FROM BENONI STATION TAXI RANK LOAD,TURN LEFT INTO LIVERPOOL ROAD,TURN RIGHT INTO HARPER AVENUE,TURN RIGHT INTO VOORTREKKER STREET,TURN LEFT INTO SNAKE ROAD,TURN RIGHT INTO MAIN REEF ROAD,TURN LEFT INTO DAVEYTON ROAD,PROCEED STRAIGHT AND JOIN HEALD STREET,PROCEED STRAIGHT INTO PHASWANE STREET DROP OFF AND

LOAD, PROCEED STRAIGHT INTO NGOMANE STREET DROP OFF AND LOAD, PROCEED STRAIGHT INTO DUNGENI STREET DROP OFF AND LOAD, PROCEED STRAIGHT INTO SEHOKO STREET DROP OFF AND LOAD, PROCEED STRAIGHT INTO MOCKE STREET DROP OFF AND LOAD, PROCEED STRAIGHT INTO RAMZA STREET DROP OFF AND LOAD, PROCEED STRAIGHT INTO ITHONGA STREET DROP OFF AND LOAD, PROCEED STRAIGHT INTO ISIGALO STREET DROP OFF AND LOAD, PROCEED STRAIGHT INTO GUMEDE STREET DROP OFF AND LOAD ,PROCEED STRAIGHT INTO TURTON STREET DROP OFF AND LOAD, PROCEED STRAIGHT INTO MOLOKO STREET DROP OFF AND LOAD,PROCEED STRAIGHT INTO EISELEN STREET DROP OFF AND LOAD,TURN LEFT INTO SEYISO STREET,TURN RIGHT INTO MOLOKO STREET,TURN RIGHT INTO INAMA STREET,TURN LEFT INTO EISELEN STREET,PROCEED STRAIGHT INTO DAVEYTON MAIN TAXI RANK DROP OFF AND LOAD AND RETURN BACK SAME ROUTE TO BENONI STATION TAXI RANK.

- 7.2.1.3. ETWATWA EAST LASVEGAS TAXI RANK (Origin), BENONI TRAFFIC CIRCLE CORNER OF LIVERPOOL, BIRNMINGHAM & READING STREET (Destination) - GPEMMBTA0116(1000P81000XP00050977)FROM ETWATWA EAST LASVEGAS TAXI RANK LOAD,INTO EISELEN STREET,PROCEED STRAIGHT AND TURN RIGHT INTO MADIKIZELA STREET,TURN RIGHT INTO HOLLFONTEIN PROCEED STRAIGHT AND JOIN N12, OFF RAMP INTO SNAKE ROAD TURN RIGHT INTO NEW MODDER ROAD,PROCEED STRAIGHT AND JOIN AMPHILL ROAD DROP OFF AND LOAD, TURN LEFT INTO TOM JONES STREET DROP OFF AND LOAD,TURN RIGHT INTO HAPUR AVENUE DROP OFF AND LOAD, TURN LEFT INTO LIVERPOOL ROAD,TURN RIGHT INTO LURTON ROAD DROP OFF AND LOAD,TURN LEFT INTO BIRMINGHAM ROAD DROP OFF AND LOAD,PROCEED STRAIGHT INTO TRAFFIC CIRCLE AT BIRMINGHAM,LIVERPOOL AND READING DROP OFF AND LOAD AND RETURN BACK SAME ROUTE TO ETWATWA EAST LASVEGAS TAXI RANK.
- 7.2.1.4. DAVEYTON MAIN TAXI RANK (Origin), OAKMORE STATION TAXI RANK (Destination) -GPEMMBTA0118(1000J21000J300050980)FROM DAVEYTON MAIN TAXI RANK LOAD, TURN RIGHT INTO EISELEN STREET, PROCEED STRAIGHT INTO HEALD STREET, TURN RIGHT INTO KINGSWAY ROAD, TURN RIGHT INTO R51, TURN LEFT INTO SPRINGS ROAD, PROCEED STRAIGHT AND TURN RIGHT INTO PRETORIA ROAD, TURN LEFT INTO PUTFONTEIN ROAD, TURN RIGHT INTO R23, TURN RIGHT INTO OLD PRETORIA ROAD, TURN LEFT INTO OAKMOOR STATION TAXI RANK DROP OFF AND LOAD AND RETURN BACK SAME ROUTE TO DAVEYTON MAIN TAXI RANK.
- 7.2.1.5. SEYISO & EISELEN STREET TEMPORARY ALLOCATED TAXI RANK (DAVEYTON) (Origin), BENONI TRAFFIC CIRCLE CORNER OF LIVERPOOL, BIRNMINGHAM & READING STREET (Destination) GPEMMBTA0104(1000P81000XP00051273)FROM SEYISO & EISELEN TEMPORARY ALLOCATED TAXI RANK LOAD, TURN RIGHT INTO MOCKE STREET, TURN RIGHT5 INTO EISELEN STREET, PROCEED STRAIGHT INTO HEALD STREET, PROCEED STRAIGHT INTO DAVEYTON ROAD, TURN RIGHT INTO NEW MODDER ROAD, TURN RIGHT INTO AMPHILL AVENUE DROP OFF AND LOAD ALONG THE ROUTE, PROCEED STRAIGHT INTO KIMBOLTON ROAD DROP OFF ANHD LOAD ALONG THE ROUTE, PROCEED STRAIGHT INTO LUVERPOOL ROAD, TURN RIGHT INTO LUTON ROAD DROP OFF AND LOAD ALONG THE ROUTE , PROCEED STRAIGHT AND TURN LEFT INTO BIRMINGHAM ROAD DROP OFF AND LOAD ALONG THE ROUTE , PROCEED STRAIGHT AND TURN LEFT INTO BIRMINGHAM ROAD DROP OFF AND LOAD ALONG THE ROUTE , PROCEED STRAIGHT INTO TURN LEFT INTO BIRMINGHAM ROAD DROP OFF AND LOAD ALONG THE ROUTE , PROCEED STRAIGHT INTO TURN LEFT INTO BIRMINGHAM ROAD DROP OFF AND LOAD ALONG THE ROUTE , PROCEED STRAIGHT AND TURN LEFT INTO BIRMINGHAM ROAD DROP OFF AND LOAD ALONG THE ROUTE , PROCEED STRAIGHT INTO TRAFRIC CIRCLE CORNER OF LIVERPOOL, BIRMINGHSAM AND READING STREET DROP OFF AND LOAD AND RETRUN BACK SAME ROUTE TO SEYISO & EISELEN TEMPORARY ALLOCATED TAXI RANK. ORIGIN & DESTINATION VISA VERSA???????
- 7.2.1.6. ETWATWA EAST LASVEGAS TAXI RANK (Origin), DUNSWART STATION TAXI RANK (Destination) -GPEMMBTA0107(1001JI1000J200051278)FROM ETWATWA EAST LASVEGAS TAXI RANK LOAD,PROCEED STRAIGHT INTO EISELEN STREET,TURN RIGHT INTO MADIKIZELA STREET ,PROCEED STRAIGHT AND TURN RIGHT INTO HOLLFONTEIN ROAD,TURN RIGHT INTO N12,OFF RAMP INTO ATLAS ROAD,TURN RIGHT INTO COMMISIONER STREET,PROCEED STRAIGHT INTO DUNSWARD STATION TAXI RANK DROP OFF AND LOAD AND RETURN BACK SAME ROUTE TO THWATHWA EAST LASVEGAS TAXI RANK.
- 7.2.1.7. ETWATWA WEST TAXI RANK (Origin), DUNSWART STATION TAXI RANK (Destination) -GPEMMBTA0107A1(1001JI1000J300051279)FROM BARCELONA TAXI RANK LOAD,PROCEED STRAIGHT INTO TWATWA WEST TAXI RANK LOAD,PROCEED STRAIGHT INTO KOPIE MOTEBANG AVENUE,TURN RIGHT INTO HOLLFONTEIN ROAD,TURN RIGHT INTO N12,OFF RAMP INTO ATLAS ROAD, TURN RIGHT INTO COMMISIONER STREET,PROCEED STRAIGHT INTO DUNSWARD STATION TAXI RANK DROP OFF AND LOAD AND RETURN BACK SAME ROUTE TO TWATWA WEST TAXI RANK.
- 7.2.1.8. ETWATWA WEST TAXI RANK (Origin), BENONI TRAFFIC CIRCLE CORNER OF LIVERPOOL, BIRNMINGHAM & READING STREET (Destination) GPEMMBTA0116A1(1001JI1000XP00051288)FROM BARCELONA TAXI RANK LOAD,PROCEED STRAIGHT INTO ETWATWA WEST TAXI RANK LOAD,PROCEED STRAIGHT INTO KOPIE MOTEBANG AVENUE,TURN RIGHT INTO HOLLFONTEIN ROAD,TURN RIGHT INTO N12,OFF RAMP INTO TOM JONES,TURN RIGHT INTO HARPUR STREET DROP OFF AND LOAD,TURN LEFT INTO LIVERPOOL STREET DROP OFF AND LOAD ,TURN LEFT INTO BIRMINGHAM ROAD DROP OFF AND LOAD,PROCEED STRAIGHT INTO BIRMINGHAM ROAD DROP OFF AND LOAD,PROCEED STRAIGHT INTO TRAFFIC CIRCLE AT BIRMINGHAM,LIVERPOOL AND READING STREET DROP OFF AND LOAD AND RETURN BACK SAME ROUTE TO ETWATWA WEST TAXI RANK.
- 7.2.1.9. ETWATWA WEST TAXI RANK (Origin), BENONI TRAFFIC CIRCLE CORNER OF LIVERPOOL, BIRNMINGHAM & READING STREET (Destination) GPEMMBTA0116A2(1001JI1000XP00051289)FROM BARCELONA TAXI RANK

LOAD, PROCEED STRAIGHT INTO ETWATWA WEST TAXI RANK LOAD, PROCEED STRAIGHT INTO KOPIE MOTEBANG AVENUE, TURN RIGHT INTO HOLLFONTEIN ROAD, TURN RIGHT INTO N12, OFF RAMP INTO SNAKE ROAD, TURN RIGHT INTO NEW MODDER ROAD, PROCEED STRAIGHT AND JOIN AMPHILL ROAD DROP OFF AND LOAD, TURN LEFT INTO KIMBOLTON ROAD DROP OFF AND LOAD, PROCEED STRAIGHT AND JOIN LIVERPOOL ROAD, TURN RIGHT INTO LURTON ROAD DROP OFF AND LOAD, TURN LEFT INTO BIRMINGHAM ROAD DROP OFF AND LOAD, PROCEED STRAIGHT INTO TRAFFIC CIRCLE AT BIRMINGHAM, LIVERPOOL AND READING STREET DROP OFF AND LOAD AND RETURN BACK SAME ROUTE TO ETWATWA WEST TAXI RANK.

- 7.2.1.1 DAVEYTON MAIN TAXI RANK (Origin), SPRINGS STATION MAIN TAXI RANK (Destination) -GPEMMBTA0142(1000P81000OS00051301)FROM DAVEYTON STATION TAXI RANK LOAD, TURN RIGHT INTO EISELEN STREET, PROCEED STRAIGHT INTO HEALD ROAD, TURN RIGHT INTO KINGSWAY ROAD, TURN LEFT INTO R51 PAUL KRUGER ROAD, TURN LEFT INTO FOURTH AVENUE DROP OFF AND LOAD, TURN RIGHT INTO FIRST AVENUE DROP OFF AND LOAD, TURN LEFT INTO FIRST STREET DROP OFF AND LOAD, PROCEED STRAIGHT INTO SPRINGS STATION TAXI RANK DROP OFF AND LOAD AND RETURN BACK SAME ROUTE TO DAVEYTON MAIN TAXI RANK.
- 1) AOGPGP0119437 2) SC MONANA 6312256011084

3) 16878 MBILASE CRESENT, DAVEYTON, BENONI, 1520 Benoni Taxi Association

4) LGPGP0159300 Amendment of Route6)

5) 1 x 14 (Seating) Gazette Number: EKU - Amend 04 (29 Jun 2016)

- 7.1.) Proposed List of Routes
- 7.1.1.) Minibus taxi-type service
- 7.1.1.1. BENONI STATION TAXI RANK (Origin), OAKMORE STATION TAXI RANK (Destination) -GPEMMBTA0129(1000P81000OS00051007)FROM BENONI STATION TAXI RANK LOAD, TURN LEFT INTO LURTON ROAD, TURN LEFT INTO LIVERPOOL ROAD, TURN RIGHT INTO HARPUR AVENUE, TURN LEFT INTO BUNYAN STREET, PROCEED STRAIGHT INTO GREAT NORTH ROAD, TURN RIGHT INTO HIGH ROAD, PROCEED STRAIGHT INTO R23, TURN RIGHT INTO WORTHS STREET, TURN LEFT INTO OAKMORE STATION TAXI RANK DROP OFF AND LOAD AND RETURN BACK SAME ROUTE TO BENONI STATION TAXI RANK.
- 7.1.1.2. DAVEYTON MAIN TAXI RANK (Origin), APEX-INDUSTRIES TAXI RANK (Destination) -GPEMMBTA0130(1000J11000P500051009)FROM DAVEYTON TAXI RANK LOAD, TURN RIGHT INTO EISELEN STREET, PROCEED STRAIGHT INTO HEALD STREET, PROCEED STRAIGHT INTO DAVEYTON ROAD, TURN LEFT INTO MAIN REEF ROAD, TURN RIGHT INTO APEX ROAD DROP OFF AND LOAD, TURN LEFT INTO DE TROIT ROAD, TURN RIGHT INTO APEX STREET, IN APEX INDUSTRIES DROP OFF AND LOAD AND RETURN BACK SAME ROUTE TO DAVEYTON TAXI RANK.
- 7.1.1.3. LAKESIDE TAXI RANK (Lake Side Mall) (Origin), SEYISO & EISELEN STREET TEMPORARY ALLOCATED TAXI RANK (DAVEYTON) (Destination) - GPEMMBTA0103A1(1000P21000P800051265)FROM TEMPORARY ALLOCATED TAXI RANK NEXT TO LAKESIDE MALL IN BENONI LOAD,TURN LEFT INTO VOORTREKKER STREET,TURN LEFT INTO KEMPSTON STREET,TURN RIGHT INTO WILLSTEAD STREET,TURN LEFT INTO PRINCESS STREET,PROCEED STRAIGHT AND JOIN NEW MODDER ROAD,TURN LEFT INTO DAVEYTON ROAD,PROCEED STRAIGHT INTO HEALD STREET DROP OFF AND LOAD ,PROCEED STRAIGHT INTO MATHEWSON STREET DROP OFF AND LOAD,PROCEED STRAIGHT INTO BRITS STREET DROP OFF AND LOAD,U-TURN AT MATHEWSON STREET,TURN LEFT INTO SEHOKO STREET DROP OFF AND LOAD,PROCEED STRAIGHT INTO THONGA STREET DROP OFF AND LOAD, TURN LEFT INTO DUNGENI STREET DROP OFF AND LOAD,U-TURN AT DUNGENI STREET, INTO EISELEN STREET TEMPORARY ALLOCATED TAXI RANK DROP OFF AND LOAD,U-TURN AT RETURN BACK SAME ROUTE TO LAKESIDE TAXI RANK.
- 7.1.1.4. LAKESIDE TAXI RANK (Lake Side Mall) (Origin), SEYISO & EISELEN STREET TEMPORARY ALLOCATED TAXI RANK (DAVEYTON) (Destination) - GPEMMBTA0103A2(1000P21000P800051268)FROM TEMPORARY ALLOCATED TAXI RANK NEXT TO LAKESIDE MALL IN BENONI LOAD, TURN LEFT INTO VOORTREKKER STREET, TURN LEFT INTO KEMPSTON STREET, TURN RIGHT INTO WILLSTEAD STREET, TURN LEFT INTO PRINCESS STREET, PROCEED STRAIGHT AND JOIN NEW MODDER ROAD, TURN LEFT INTO DAVEYTON ROAD, PROCEED STRAIGHT INTO HEALD STREET DROP OFF AND LOAD, PROCEED STRAIGHT INTO MATHEWSON STREET DROP OFF AND LOAD, TURN LEFT INTO PHASWANA STREET DROP OFF AND LOAD, PROCEED STRAIGHT AND TURN RIGHT INTO SEHOKO STREET DROP OFF AND LOAD, PROCEED STRAIGHT INTO THONGA STREET, DROP OFF AND LOAD, PROCEED STRAIGHT INTO RHAMZA STREET DROP OFF AND LOAD, PROCEED STRAIGHT AND TURN RIGHT INTO GUMEDE STREET DROP- OFF AND LOAD, TURN LEFT INTO MOCKE STREET DROP OFF AND LOAD, PROCEED STRAIGHT INTO RHAMZA STREET DROP OFF AND LOAD, PROCEED STRAIGHT AND TURN RIGHT INTO GUMEDE STREET DROP- OFF AND LOAD, TURN LEFT INTO MOCKE STREET DROP OFF AND LOAD, TURN LEFT INTO EISELEN STREET DROP-OFF AND LOAD, PROCEED STRAIGHT INTO EISELEN STREET TEMPORARY ALLOCATED TAXI RANK DROP OFF AND LOAD AND RETURN BACK SAME ROUTE TO LAKESIDE MALL TAXI RANK(BENONI).
- 7.1.1.5. LAKESIDE TAXI RANK (Lake Side Mall) (Origin), SEYISO & EISELEN STREET TEMPORARY ALLOCATED TAXI RANK (DAVEYTON) (Destination) - GPEMMBTA0103A3(1000P21000P800051269)FROM TEMPORARY ALLOCATED

TAXI RANK NEXT TO LAKESIDE MALL IN BENONI LOAD, TURN LEFT INTO VOORTREKKER STREET, TURN LEFT INTO KEMPSTON STREET, TURN RIGHT INTO WILLSTEAD STREET, TURN LEFT INTO PRINCESS STREET, PROCEED STRAIGHT AND JOIN NEW MODDER ROAD, TURN LEFT INTO DAVEYTON ROAD, PROCEED STRAIGHT INTO HEALD STREET DROP OFF AND LOAD, TURN LEFT INTO NGOMANI STREET DROP OFF AND LOAD, TUN RIGHT INTO SIGALO STREET DROP OFF AND LOAD, TURN RIGHT INTI GIJA STREET DROP-OFF AND LOAD, PROCEED STRAIGHT INTO HLAKWANE STREET DROP OFF AND LOAD, PROCEED STRAIGHT AND TURN LEFT INTO TUTON STREET DROP-OFF AND LOAD, PROCEED STRAIGHT AND TURN COFF AND LOAD, PROCEED STRAIGHT INTO SEYISO AND EISELEN STREET TEMPORARY ALLCATED TAXI RANK DROP OFF AND LOAD AND RETURN BACK SAME ROUTE TO LAKESIDE MALL TAXI RANK(BENONI).

- 7.1.1.6. LAKESIDE TAXI RANK (Lake Side Mall) (Origin), SEYISO & EISELEN STREET TEMPORARY ALLOCATED TAXI RANK (DAVEYTON) (Destination) - GPEMMBTA0103A4(1000P21000P800051271)FROM TEMPORARY ALLOCATED TAXI RANK NEXT TO LAKESIDE MALL LOAD, TURN LEFT INTO VOORTREKKER STREET, TURN LEFT INTO KEMPSTON STREET, TURN RIGHT INTO WILLSTEAD STREET, TURN LEFT INTO PRINCESS STREET, PROCEED STRAIGHT AND JOIN NEW MODDE ROAD, TURN LEFT INTO DAVEYTON ROAD, PROCEED STRAIGHT INTO HEALD STREET DROP OFF AND LOAD, PROCEED STRAIGHT AND JOIN EISELEN STREET, TURN LEFT INTO MOCKE STREET DROP OFF AND LOAD, PROCEED STRAIGHT AND TURN LEFT INTO EISELEN STREET, PROCEED STRAIGHT INTO SEYISO AND EISELEN TEMPORARY ALLOCATED TAXI RANK DROP OFF AND LOAD, AND RETURN BACK SAME ROUTE TO LAKESIDE TAXI RANK.
- 7.1.1.7. LAKESIDE TAXI RANK (Lake Side Mall) (Origin), SEYISO & EISELEN STREET TEMPORARY ALLOCATED TAXI RANK (DAVEYTON) (Destination) - GPEMMBTA0103A5(1000P21000P800051272)FROM TEMPORARY ALLOCATED TAXI RANK NEXT TO LAKESIDE MALL IN BENONI LOAD,TURN RIGHT INTO VOORTREKKER STREET,PROCEED STRAIGHT AND JOIN 7TH STREET,TURN RIGHT INTO 5TH STREET,TURN LEFT INTO 2ND STREET DROP OFF AND LOAD,TURN RIGHT INTO ELEVENTH STREET DROP OFF AND LOAD,TURN LEFT INTO PRETORIA ROAD DROP OFF AND LOAD,TURN RIGHT INTO SPRINGS ROAD R51 DROP OFF AND LOAD,TURN RIGHT INTO CONCOURT STREET/SENTRAST STREET DROP OFF AND LOAD,TURN LEFT INTO TOTIUS STREET DROP OFF AND LOAD,TURN RIGHT AND JOIN SPRINGS ROAD DROP OFFAND LOAD,TURN RIGHT INTO KINGSWAY ROAD DROP OFF AND LOAD,TURN LEFT INTO HEALD STREET, DROP OFF AND LOAD AND PROCEED STRAIGHT INTO VARIOUS ALTERNATIVES,DROP OFF AND LOAD AND RETURN BACK TO LAKESIDE TAXI RANK.
- 7.1.1.8. SEYISO & EISELEN STREET TEMPORARY ALLOCATED TAXI RANK (DAVEYTON) (Origin), BENONI TRAFFIC CIRCLE CORNER OF LIVERPOOL, BIRNMINGHAM & READING STREET (Destination) GPEMMBTA0104(1000P81000XP00051273)FROM SEYISO & EISELEN TEMPORARY ALLOCATED TAXI RANK LOAD, TURN RIGHT INTO MOCKE STREET, TURN RIGHT5 INTO EISELEN STREET, PROCEED STRAIGHT INTO HEALD STREET, PROCEED STRAIGHT INTO DAVEYTON ROAD, TURN RIGHT INTO NEW MODDER ROAD, TURN RIGHT INTO AMPHILL AVENUE DROP OFF AND LOAD ALONG THE ROUTE, PROCEED STRAIGHT INTO KIMBOLTON ROAD DROP OFF ANHD LOAD ALONG THE ROUTE, PROCEED STRAIGHT INTO LIVERPOOL ROAD, TURN RIGHT INTO LUTON ROAD DROP OFF AND LOAD ALONG THE ROUTE, PROCEED STRAIGHT INTO LIVERPOOL ROAD, TURN RIGHT INTO LUTON ROAD DROP OFF AND LOAD ALONG THE ROUTE, PROCEED STRAIGHT AND TURN LEFT INTO BIRMINGHAM ROAD DROP OFF AND LOAD ALONG THE ROUTE, PROCEED STRAIGHT AND TURN LEFT INTO BIRMINGHAM ROAD DROP OFF AND LOAD ALONG THE ROUTE OR STRAIGHT INTO TRAFRIC CIRCLE CORNER OF LIVERPOOL, BIRMINGHSAM AND READING STREET DROP OFF AND LOAD AND RETRUN BACK SAME ROUTE TO SEYISO & EISELEN TEMPORARY ALLOCATED TAXI RANK. ORIGIN & DESTINATION VISA VERSA???????
- 7.1.1.9. ETWATWA EAST LASVEGAS TAXI RANK (Origin), HOSPITAL ROAD TAXI RANK (FARAMEYER) (Destination) -GPEMMBTA0105(1001JI1000KP00051274)FROM ETWATWA EAST LASVEGAS TAXI RANK LOAD,PROCEED STRAIGHT EISELEN STREET,TURN RIGHT INTO MADIKIZELA STREET ,PROCEED STRAIGHT AND TURN RIGHT INTO HOLLFONTEIN ROAD,TURN RIGHT INTO N12,OFF RAMP INTO TOM JONES,TURN RIGHT INTO GREAT NORTH ROAD,TURN LEFT INTO MAIN STREET,TURN RIGHT INTO BAYLEY STREET,PROCEED STRAIGHT INTO SOUTH STREET,PROCEED STRAIGHT INTO KEI ROAD,TURN LEFT INTO HOSPITAL ROAD TAXI RANK DROP OFF AND LOAD AND RETURN BACK SAME ROUTE TO THWATHWA EAST LASVEGAS TAXI RANK.
- 7.1.1.1 BARCELONA TAXI RANK & ETWATWA WEST TAXI RANK (Origin), HOSPITAL ROAD TAXI RANK (FARAMEYER) (Destination) - GPEMMBTA0105A1(1000PD1000KP00051275)FROM BARCELONA TAXI RANK LOAD,PROCEED STRAIGHT INTO ETWATWA WEST TAXI RANK LOAD,PROCEED STRAIGHT INTO KOPIE MOTEBANG AVENUE,TURN RIGHT INTO HOLLFONTEIN ROAD,TURN RIGHT INTO N12,OFF RAMP INTO TOM JONES,TURN RIGHT INTO GREAT NORTH ROAD,TURN LEFT INTO MAIN STREET,TURN RIGHT INTO BAYLEY STREET,PROCEED STRAIGHT INTO SOUTHY STREET,PROCEED STRAIGHT INTO KEI ROAD,TURN LEFT INTO HOSPITAL ROAD TAXI RANK DROP OFF AND LOAD AND RETURN BACK SAME ROUTE TO THWATHWA EAST LASVEGAS TAXI RANK.
- 7.1.1.1 ETWATWA EAST LASVEGAS TAXI RANK (Origin), HOSPITAL ROAD TAXI RANK (NORTHMEAD) (Destination) -GPEMMBTA0106(1001JI1000KP00051276)FROM ETWATWA EAST LASVEGAS TAXI RANK LOAD,PROCEED STRAIGHT INTO EISELEN STREET, TURN RIGHT INTO MADIKIZELA STREET,TURN RIGHT INTO HOLLFONTEIN ROAD TURN RIGHT INTO N12,OFF RAMP INTO SNAKE ROAD ,TURN RIGHT INTO PRETORIA ROAD,TURN LEFT INTO 11TH STREET,TURN RIGHT INTO O'LLERYMEIL STREET DROP- OFF AND LOAD,PROCEED STRAIGHT INTO STOCKROS STREET,DROP OFF AND LOAD,PROCEED STRAIGHT INTO HANNEKOM STREET DROP OFF AND LOAD ALONG THE ROUTE,PROCEED STRAIGHT INTO OAKS STREET DROP OFF AND LOAD ALONG THE ROUTE,PROCEED STRAIGHT INTO GREAT NORTH ROAD DROP OFF ALONG THE ROUTE,PROCEED STRAIGHT INTO HOSPITAL ROAD DROP OFF,PROCEED STRAIGHT INTO WEBB STREET DROP OFF,PROCEED STRAIGHT

INTO HOSPITAL ROAD TAXI RANK DROP OFF AND LOAD AND RETURN BACK SAME ROUTE TO ETWATWA EAST LASVEGAS TAXI RANK.

- 7.1.1.1 ETWATWA WEST TAXI RANK (Origin), HOSPITAL ROAD TAXI RANK (NORTHMEAD) (Destination) -GPEMMBTA0106A1(1001JI1000KP00051277)FROM BARCELONA TAXI RANK LOAD,PROCEED STRAIGHT INTO ETWATWA WEST TAXI RANK LOAD,PROCEED STRAIGHT INTO KOPIE MOTEBANG AVENUE,TURN RIGHT INTO HOLLFONTEIN ROAD,TURN RIGHT INTO N12,OFF RAMP INTO SNAKE ROAD,TURN RIGHT INTO PRETORIA ROAD,TURN LEFT INTO 11TH STREET,TURN RIGHT INTO O'LLERYMEIL STREET DROP- OFF AND LOAD,PROCEED STRAIGHT INTO STOCKROS STREET,DROP OFF AND LOAD,PROCEED STRAIGHT INTO HANNEKOM STREET DROP OFF AND LOAD ALONG THE ROUTE,PROCEED STRAIGHT INTO OKS STREET DROP OFF AND LOAD ALONG THE ROUTE,PROCEED STRAIGHT INTO OKS STREET ALONG THE ROUTE,PROCEED STRAIGHT INTO HOSPITAL ROAD DROP OFF,PROCEED STRAIGHT INTO WEBB STREET DROP OFF,PROCEED STRAIGHT INTO HOSPITAL ROAD TAXI RANK DROP OFF AND LOAD AND RETURN BACK SAME ROUTE TO ETWATWA WEST TAXI RANK.
- 7.1.1.1 ETWATWA EAST LASVEGAS TAXI RANK (Origin), DUNSWART STATION TAXI RANK (Destination) -GPEMMBTA0107(1001JI1000J200051278)FROM ETWATWA EAST LASVEGAS TAXI RANK LOAD,PROCEED STRAIGHT INTO EISELEN STREET,TURN RIGHT INTO MADIKIZELA STREET,PROCEED STRAIGHT AND TURN RIGHT INTO HOLLFONTEIN ROAD,TURN RIGHT INTO N12,OFF RAMP INTO ATLAS ROAD,TURN RIGHT INTO COMMISIONER STREET,PROCEED STRAIGHT INTO DUNSWARD STATION TAXI RANK DROP OFF AND LOAD AND RETURN BACK SAME ROUTE TO THWATHWA EAST LASVEGAS TAXI RANK.
- 7.1.1.1 BARCELONA TAXI RANK (Origin), DUNSWART STATION TAXI RANK (Destination) -GPEMMBTA0111(1000P81000J100050971)FROM BARCELONA TAXI RANK LOAD, PROCEED STRAIGHT INTO ETWATWA WEST TAXI RANK LOAD,PROCEED STRAIGHT INTO KOPIE MOTEBANG AVENUE,TURN RIGHT INTO HOLLFONTEIN ROAD,TURN RIGHT INTO N12,OFF RAMP INTO ATLAS ROAD, TURN RIGHT INTO COMMISIONER STREET,PROCEED STRAIGHT INTO DUNSWARD STATION TAXI RANK DROP OFF AND LOAD AND RETURN BACK SAME ROUTE TO BARCELONA TAXI RANK.
- 7.1.1.1 DAVEYTON MAIN TAXI RANK (Origin), DUNSWART STATION TAXI RANK (Destination) -GPEMMBTA0112(1000XP1000P800050972)FROM DAVEYTON MAIN TAXI RANK LOAD,PROCEED STRAIGHT INTO EISELEN STREET,PROCEED STRAIGHT AND JOIN HEALD STREET,PROCEED STRAIGHT INTO DAVEYTON ROAD,TURN RIGHT INTO NEW MODDER ROAD,PROCEED STRAIGHT AND JOIN AMPHILL AVENUE,PROCEED STRAIGHT AND JOIN MAIN REEF ROAD,TURN LEFT INTO COMMISSIONER STREET,TURN RIGHT INTO DUNSWART TAXI RANK DROP OFF AND LOAD AND RETURN BACK SAME ROUTE TO DAVEYTON MAIN TAXI RANK.
- 7.1.1.1 BENONI MARKET TAXI RANK (Origin), MAMKELI STREET TEMPORARY ALLOCATED TAXI RANK (WATTVILLE) (Destination) - GPEMMBTA0115(1000XP1000P100050973)FROM BENONI MARKET TAXI RANK LOAD, TURN RIGHT INTO LURTON ROAD, TURN LEFT INTO BIRMINGHAM ROAD, TURN RIGHT INTO READING ROAD, PROCEED STRAIGHT AND JOIN MABUYA STREET DROP OFF AND LOAD, TURN LEFT INTO DUBE STREET DROP OFF AND LOAD, PROCEED STRAIGHT AND TURN RIGHT INTO XABA STREET DROP OFF AND LOAD, PROCEED STRAIGHT INTO MAMKELI STREET DROP OFF AND LOAD AND RETURN BACK SAME ROUTE TO BENONI MARKET TAXI RANK.
- 7.1.1.1 BENONI STATION TAXI RANK (Origin), DAVEYTON MAIN TAXI RANK (Destination) -GPEMMBTA0113(1000XP1001FJ10050974)FROM BENONI STATION TAXI RANK LOAD, TURN LEFT INTO LIVERPOOL ROAD, TURN RIGHT INTO HARPER AVENUE, TURN RIGHT INTO VOORTREKKER STREET, TURN LEFT INTO SNAKE ROAD, TURN RIGHT INTO MAIN REEF ROAD, TURN LEFT INTO DAVEYTON ROAD, PROCEED STRAIGHT AND JOIN HEALD STREET, PROCEED STRAIGHT INTO PHASWANE STREET DROP OFF AND LOAD, PROCEED STRAIGHT INTO NGOMANE STREET DROP OFF AND LOAD, PROCEED STRAIGHT INTO DUNGENI STREET DROP OFF AND LOAD, PROCEED STRAIGHT INTO SEHOKO STREET DROP OFF AND LOAD, PROCEED STRAIGHT INTO MOCKE STREET DROP OFF AND LOAD, PROCEED STRAIGHT INTO RAMZA STREET DROP OFF AND LOAD, PROCEED STRAIGHT INTO SEHOKO STREET DROP OFF AND OFF AND LOAD, PROCEED STRAIGHT INTO MOCKE STREET DROP OFF AND LOAD, PROCEED STRAIGHT INTO RAMZA STREET DROP OFF AND LOAD, PROCEED STRAIGHT INTO ITHONGA STREET DROP OFF AND LOAD, PROCEED STRAIGHT INTO ISIGALO STREET DROP OFF AND LOAD, PROCEED STRAIGHT INTO GUMEDE STREET DROP OFF AND LOAD ,PROCEED STRAIGHT INTO TURTON STREET DROP OFF AND LOAD,PROCEED STRAIGHT INTO MOLOKO STREET DROP OFF AND LOAD,PROCEED STRAIGHT INTO EISELEN STREET DROP OFF AND LOAD,TURN LEFT INTO SEYISO STREET,TURN RIGHT INTO MOLOKO STREET DROP OFF AND LOAD,TURN LEFT INTO EISELEN STREET,PROCEED STRAIGHT INTO DAVEYTON MAIN TAXI RANK DROP OFF AND LOAD AND RETURN BACK SAME ROUTE TO BENONI STATION TAXI RANK.
- 7.1.1.1 BENONI STATION TAXI RANK (Origin), PRETORIA BOSMAN STATION TAXI RANK (Destination) -GPEMMBTA0114(1000P71000L810050975)FROM BENONI STATION TAXI RANK LOAD, PROCEED STRAIGHT INTO LURTON ROAD, TURN LEFT INTO LIVERPOOL STREET, TURN RIGHT INTO HARPUR AVENUE, TURN LEFT INTO BUNYAN STREET, PROCEED STRAIGHT AND JOIN GREAT NORTH ROAD, TURN RIGHT INTO HIGH ROAD, PROCEED STRAIGHT AND JOIN R25 (OLIFANTS ROAD) TURN RIGHT INTO FREEWAY R21, PROCEED STRAIGHT INTO MANDELA DRIVE, TURN LEFT INTO BOSMAN STREET, PROCEED STRAIGHT INTO BOSMAN STATION TAXI RANK DROP OFF AND LOAD AND RETURN BACK SAME ROUTE TO BENONI TAXI RANK.

- 7.1.1.1 DAVEYTON MAIN TAXI RANK (Origin), NORTHMEAD TAXI RANK (Destination) -GPEMMBTA0131(1205LB1000P500050976)FROM DAVEYTON TAXI RANK LOAD, PROCEED STRAIGHT INTO TURTON STREET, PROCEED STRAIGHT INTO LURRIE ROAD, TURN LEFT INTO KERK STREET, TURN LEFT INTO R51, TURN RIGHT INTO PUTFONTEIN ROAD, TURN RIGHT INTO N12, OFF RAMP INTO SNAKE ROAD, TURN RIGHT INTO PRETORIA ROAD, TURN LEFT INTO ELEVENTH STREET, TURN RIGHT INTO O'LERRYMEIL STREET, PROCEED STRAIGHT INTO STOCKROSS STREET, PROCEED STRAIGHT AND JOIN HANNEKOM STREET, PROCEED STRAIGHT INTO WEBB STREET DROP OFF AND LOAD, TURN RIGHT INTO GREAT NBORTH ROAD DROP OFF AND LOAD, TURN LEFT INTO HOSPITAL ROAD DROP OFF AND LOAD, TURN LEFT INTO NORTHMEAD TAXI RANK DROP OFF AND LOAD AND RETURN BACK SAME ROUTE TO DAVEYTON TAXI RANK.
- 7.1.1.2 ETWATWA EAST LASVEGAS TAXI RANK (Origin), BENONI TRAFFIC CIRCLE CORNER OF LIVERPOOL, BIRNMINGHAM & READING STREET (Destination) - GPEMMBTA0116(1000P81000XP00050977)FROM ETWATWA EAST LASVEGAS TAXI RANK LOAD,INTO EISELEN STREET,PROCEED STRAIGHT AND JOIN N12, OFF RAMP INTO MADIKIZELA STREET,TURN RIGHT INTO HOLLFONTEIN PROCEED STRAIGHT AND JOIN N12, OFF RAMP INTO SNAKE ROAD TURN RIGHT INTO NEW MODDER ROAD,PROCEED STRAIGHT AND JOIN AMPHILL ROAD DROP OFF AND LOAD, TURN LEFT INTO TOM JONES STREET DROP OFF AND LOAD,TURN RIGHT INTO HAPUR AVENUE DROP OFF AND LOAD, TURN LEFT INTO LIVERPOOL ROAD,TURN RIGHT INTO LURTON ROAD DROP OFF AND LOAD,TURN LEFT INTO BIRMINGHAM ROAD DROP OFF AND LOAD,PROCEED STRAIGHT INTO TRAFFIC CIRCLE AT BIRMINGHAM,LIVERPOOL AND READING DROP OFF AND LOAD AND RETURN BACK SAME ROUTE TO ETWATWA EAST LASVEGAS TAXI RANK.
- 7.1.1.2 DAVEYTON MAIN TAXI RANK (Origin), OAKMORE STATION TAXI RANK (Destination) -GPEMMBTA0118(1000J21000J300050980)FROM DAVEYTON MAIN TAXI RANK LOAD, TURN RIGHT INTO EISELEN STREET, PROCEED STRAIGHT INTO HEALD STREET, TURN RIGHT INTO KINGSWAY ROAD, TURN RIGHT INTO R51, TURN LEFT INTO SPRINGS ROAD, PROCEED STRAIGHT AND TURN RIGHT INTO PRETORIA ROAD, TURN LEFT INTO PUTFONTEIN ROAD, TURN RIGHT INTO R23, TURN RIGHT INTO OLD PRETORIA ROAD, TURN LEFT INTO OAKMOOR STATION TAXI RANK DROP OFF AND LOAD AND RETURN BACK SAME ROUTE TO DAVEYTON MAIN TAXI RANK.
- 7.1.1.2 BENONI STATION TAXI RANK (Origin), BARCELONA TAXI RANK (Destination) -GPEMMBTA0119(1000P11000PD00050981)FROM BENONI STATION TAXI RANK LOAD, TURN LEFT INTO LURTON ROAD, TURN LEFT INTO LIVERPOOL ROAD, TURN RIGHT INTO HAPUR AVENUE, TURN LEFT INTO BUNYAN STREET, TURN RIGHT INTO N12, OFF-RAMP AND TURN LEFT INTO PUTFONTEIN ROAD DROP OFF AND LOAD, TURN LEFT INTO R51 DROP OFF AND LOAD, PROCEED STRAIGHT INTO DURANT ROAD DROP OFF AND LOAD, PROCEED STRAIGHT INTO MORGAN TEBATABA ROAD DROP OFF AND LOAD, PROCEED STRAIGHT INTO BARCELONA TAXI RANK DROP OFF AND LOAD AND RETURN BACK SAME ROUTE TO BENONI STATION TAXI RANK,
- 7.1.1.2 LAKESIDE TAXI RANK (Lake Side Mall) (Origin), DUNGENI (Daveyton) (Destination) -GPEMMBTA0102(1000P21383T900050992)FROM LAKESIDE MALL TAXI RANK LOAD, TURN LEFT INTO VOORTREKKER STREET, TURN LEFT INTO KEMPSTON STREET, TURN RIGHT INTO WILLSTEAD STREET, TURN LEFT INTO PRINCESS STREET, PROCEED STRAIGHT AND JOIN NEW MODDE ROAD, TURN LEFT INTO DAVEYTON ROAD, PROCEED STRAIGHT INTO HEALD STREET DROP OFF AND LOAD , PROCEED STRAIGHT INTO MATHEWSON STREET DROP OFF AND LOAD, PROCEED STRAIGHT INTO BRITS STREET DROP OFF AND LOAD, U-TURN AT MATHEWSON STREET, TURN LEFT INTO SEHOKO STREET DROP OFF AND LOAD, PROCEED STRAIGHT INTO THONGA STREET DROP OFF AND LOAD, TURN LEFT INTO DUNGENI STREET DROP OFF AND LOAD, U-TURN AT DUNGENI STREET, INTO EISELEN STREET DROP OFF AND LOAD AND RETURN BACK SAME ROUTE TO LAKESIDE TAXI RANK.
- 7.1.1.2 LAS VEGAS TAXI RANK (ETWATWA) (Origin), SPRINGS STATION MAIN TAXI RANK (Destination) -GPEMMBTA0132(1000BX1000P500050993)FROM LASVEGAS TAXI RANK (ETWATWA) LOAD, TURN LEFT INTO EISELEN STREET, TURN RIGHT INTO R555, PROCEED STRAIGHT INTO PANSY STREET, PROCEED STRAIGHT INTO MAIN WELGEDACHT DROP OFF AND LOAD, TURN LEFT INTO R29 SPRINGS ROAD DROP OFF AND LOAD, TURN RIGHT INTO SECOND STREET DROP OFF AND LOAD, PROCEED STRAIGHT INTO SPRINGS STATION TAXI RANK DROP OFF AND LOAD AND RETURN BACK SAME ROUTE TO LASVEGAS TAXI RANK(ETWATWA).
- 7.1.1.2 BARCELONA TAXI RANK (Origin), RYNFIELD TEMPORARY ALLOCATED TAXI RANK (Destination) -GPEMMBTA0133(1000PD1203E900050994)FROM BARCELONA TAXI RANK LOAD, PROCEED STRAIGHT INTO MORGAN MTEBATEBA ROAD, PROCEED STRAIGHT INTO DURANT ROAD, PROCEED STRAIGHT INTO SPRINGS ROAD DROP OFF AND LOAD, TURN LEFT INTO PRETORIA ROAD DROP OFF AND LOAD, PROCEED STRAIGHT INTO HASSIE PARK IN RYNFIELD DROP OFF AND LOAD AND RETURN BACK SAME ROUTE TO BARCELONA TAXI RANK.
- 7.1.1.2 DAVEYTON CENTRAL TAXI RANK (Origin), ATLASVILLE TAXI RANK (Destination) -GPEMMBTA0134(1000P81000P700050995)FROM DAVEYTON CENTRAL TAXI RANK LOAD, PROCEED STRAIGHT INTO TURTON STREET, PROCEED STRAIGHT AND JOIN LURRIE ROAD, TURN LEFT INTO KERK STREET, TURN LEFT INTO R51 PAUL KRUGER ROAD, DROP OFF AND LOAD, TURN RIGHT INTO BEDFONTEIN ROAD DROP OFF

AND LOAD, TURN RIGHT INTO N12, OFF RAMP AND TURN RIGHT INTO ATLAS ROAD DROP OFF AND LOAD ALONG THE ROUTE, TURN RIGHT INTO FINCH ROAD, TURN LEFT INTO ATLAS TAXI RANK DROP OFF AND LOAD AND RETURN BACK SAME ROUTE TO DAVEYTON CENTRAL TAXI RANK.

- 7.1.1.2 LAKESIDE TAXI RANK (Lake Side Mall) (Origin), SEYISO & EISELEN STREET TEMPORARY ALLOCATED TAXI RANK (DAVEYTON) (Destination) - GPEMMBTA0103(1384361A2UYM00050996)FROM TEMPORARY ALLOCATED TAXI RANK NEXT TO LAKESIDE MALL IN BENONI LOAD TURN LEFT INTO VOORTREKKER STREET TURN LEFT INTO KEMPSTON STREET, TURN RIGHT INTO WILLSTEAD STREET, TURN LEFT INTO PRINCESS STREET, PROCEED STRAIGHT AND JOIN NEW MODDER ROAD, TURN LEFT INTO DAVEYTON ROAD, PROCEED STRAIGHT INTO HEALD STREET DROP OFF AND LOAD, PROCEED STRAIGHT INTO MATHEWSON STREET DROP OFF AND LOAD, PROCEED STRAIGHT INTO PHASWANA STREET DROP OFF AND LOAD, PROCEED STREET INTO NGOMANE STREET DROP OFF AND LOAD, PROCEED STRAIGHT INTO MPISANE STREET DROP OFF AND LOAD, PROCEED STRAIGHT INTO TRAFFIC CIRCLE DROP OFF AND LOAD, PROCEED STRAIGHT INTO EISELEN STREEET DROP OFF AND LOAD PROCEED STRAIGHT INTO DAVEYTON MALL TAXI RANK DROP OFF AND LOAD, PROCEED STRAIGHT INTO EISELEN AND DUNGENI STREET DROP OFF AND LOAD, PROCEED STRAIGHT INTO WESLEY, PROCEED STRAIGHT INTO GUMEDE STREET, PROCEED STRAIGHT INTO THITHA THEATRE DROP OFF AND LOAD, PROCEED STRAIGHT INTO TUTON STREET DROP OFF AND LOAD, PROCEED STRAIGHT INTO CATHOLIC CHURCH DROP OFF AND LOAD, PROCEED STRAIGHT INTO GUMBI STREET DROP OFF AND LOAD, PROCEEED STRAIGHT INTO KWA KHUMALO SHOP DROP OFF AND LOAD, PROCEED STRAIGHT INTO POLONY PASSAGE DROP OFF AND LOAD , PROCEED STRAIGHT INTO NKABINDE STREET DROP OFF AND LOAD, PROCEED STRAIGHT INTO BHEKUZULU AND EISELEN STREET DROP OFF AND LOAD, PROCEED STRAIGHT INTO INAMA STREET DROP OFF AND LOAD PROCEED STRAIGHT INTO SEYISO AND EISELEN TEMPORARY ALLOCATED TAXI RANK DROP- OFF AND LOAD AND RETURN BACK SAME ROUTE TO LAKESIDE TAXI RANK.
- 7.1.1.2 BENONI STATION TAXI RANK (Origin), OAKMOOR A (OAKMOOR STATION) (Destination) -GPEMMBTA0121(1000P11000J00050997)FROM BENONI STATION TAXI RANK LOAD, TURN LEFT INTO LURTON ROAD, TURN LEFT INTO LIVERPOOL ROAD, TURN RIGHT INTO HARPUR AVENUE, TURN LEFT INTO BUNYAN STREET, PROCEED STRAIGHT INTO GREAT NORTH ROAD, TURN RIGHT INTO HIGH ROAD, PROCEED STRAIGHT INTO R23, TURN RIGHT INTO WORTHS STREET, TURN LEFT INTO OAKMORE STATION TAXI RANK DROP OFF AND LOAD AND RETURN BACK SAME ROUTE TO BENONI STATION TAXI RANK.
- 7.1.1.2 DUNSWART STATION TAXI RANK (Origin), ATLAS TAXI RANK (Destination) -GPEMMBTA0123(1000P81000J400050998)FROM DUNSWART STATION TAXI RANK LOAD, TURN LEFT INTO COMMISIONER STREET, TURN RIGHT INTO MAIN REEF ROAD, TURN LEFT INTO EDWARD STREET DROP OFF AND LOAD, TURN RIGHT INTO SUNNYSIDE STREET DROP OFF AND LOAD, TURN RIGHT INTO LAKEFIELD ROAD DROP OFF AND LOAD, PROCEED STRAIGHT INTO MAIN REEF ROAD DROP OFF AND LOAD , TURN LEFT INTO FUELED STREET DROP OFF AND LOAD, PROCEED STRAIGHT INTO MAIN REEF ROAD DROP OFF AND LOAD , TURN LEFT INTO FUELED STREET DROP OFF AND LOAD, PROCEED STRAIGHT INTO MERCURY STREET DROP OFF AND LOAD, PROCEED STRAIGHT INTO ATLAS TAXI RANK DROP OFF AND LOAD AND RETURN BACK SAME ROUTE TO DUNSWART STATION TAXI RANK.
- 7.1.1.3 LAS VEGAS TAXI RANK (ETWATWA) (Origin), SPRINGS STATION MAIN TAXI RANK (Destination) -GPEMMBTA0124(1000PE1000OS00051000)FROM LASVEGAS TAXI RANK (ETHWATHWA) LOAD,TURN LEFT INTO EISELEN STREET,TURN RIGHT INTO R555, PROCEED STRAIGHT INTO PANSY STREET,PROCEED STRAIGHT INTO MAIN WELGEDACHT DROP OFF AND LOAD,TURN LEFT INTO R29 SPRINGS ROAD DROP OFF AND LOAD,TURN RIGHT INTO SECOND STREET DROP OFF AND LOAD,PROCEED STRAIGHT INTO SPRINGS STATION TAXI RANK DROP OFF AND LOAD AND RETURN BACK SAME ROUTE TO LASVEGAS TAXI RANK(ETHWATHWA).
- 7.1.1.3 DAVEYTON CENTRAL TAXI RANK (Origin), ATLASVILLE TAXI RANK (Destination) -GPEMMBTA0125(1000P81205LI00051002)FROM DAVEYTON CENTRAL TAXI RANK LOAD,PROCEED STRAIGHT INTO TURTON STREET,PROCEED STRAIGHT AND JOIN LURRIE ROAD,TURN LEFT INTO KERK STREET,TURN LEFT INTO R51 PAUL KRUGER ROAD,DROP OFF AND LOAD,TURN RIGHT INTO BEDFONTEIN ROAD DROP OFF AND LOAD,TURN RIGHT INTO N12,OFF RAMP AND TURN RIGHT INTO ATLAS ROAD DROP OFF AND LOAD ALONG THE ROUTE,TURN RIGHT INTO FINCH ROAD,TURN LEFT INTO ATLAS TAXI RANK DROP OFF AND LOAD AND RETURN BACK SAME ROUTE TO DAVEYTON CENTRAL TAXI RANK.
- 7.1.1.3 LAS VEGAS TAXI RANK (ETWATWA) (Origin), ATLASVILLE TAXI RANK (Destination) -GPEMMBTA0126(1000PE1205LI00051004)FROM LASVEGAS TAXI RANK(ETWATWA) LOAD,TURN LEFT INTO EISELEN STREET,TURN RIGHT INTO MADIKIZELA STREET,TURN RIGHT INTO HOLLFONTEIN ROAD,TURN RIGHT INTO N12,OFF RAMP AND TURN RIGHT INTO ATLAS ROAD DROP OFF AND LOAD,TURN RIGHT INTO FINCH ROAD,TURN LEFT INTO FINCH ROAD DROP OFF AND LOAD AND RETURN BACK SAME ROUTE TO ETWATWA TAXI RANK (ETWATWA).
- 7.1.1.3 BENONI STATION TAXI RANK (Origin), BARCELONA TAXI RANK (Destination) -GPEMMBTA0127(1000P81000PM10051005)FROM BENONI STATION TAXI RANK LOAD, TURN LEFT INTO LURTON ROAD, TURN LEFT INTO LIVERPOOL ROAD, TURN RIGHT INTO HAPUR AVENUE, TURN LEFT INTO BUNYAN STREET, TURN RIGHT INTO N12, OFF-RAMP AND TURN LEFT INTO PUTFONTEIN ROAD DROP OFF AND LOAD, TURN LEFT INTO R51 DROP OFF AND LOAD, PROCEED STRAIGHT INTO DURANT ROAD DROP OFF AND

LOAD, PROCEED STRAIGHT INTO MORGAN TEBATABA ROAD DROP OFF AND LOAD, PROCEED STRAIGHT INTO BARCELONA TAXI RANK DROP OFF AND LOAD AND RETURN BACK SAME ROUTE TO BENONI STATION TAXI RANK,

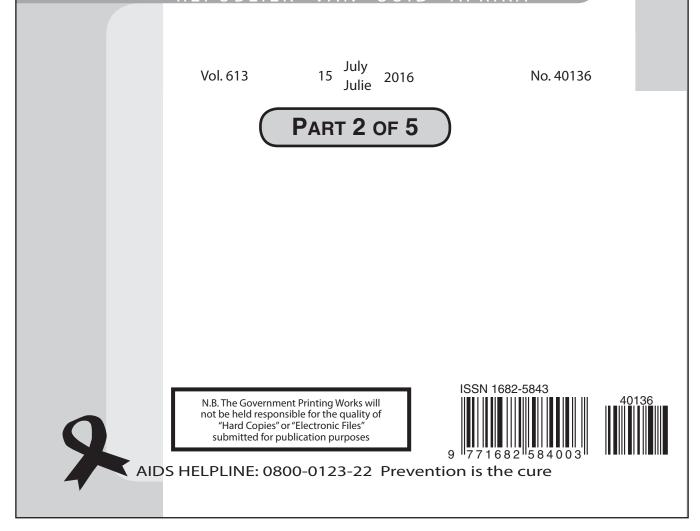
- 7.1.1.3 BENONI STATION TAXI RANK (Origin), KEMPTON PARK STATION TAXI RANK (Destination) -GPEMMBTA0128(1000J41000P800051006)FROM BENONI STATION TAXI RANK LOAD, TURN LEFT INTO LURTON ROAD, TURN LEFT INTO LIVERPOOL ROAD, TURN RIGHT INTO HAPUR AVENUE, TURN LEFT INTO BUNYAN STREET , PROCEED STRAIGHT INTO GREAT NORTH ROAD, POMONA M32, TURN LEFT INTO ALBERTROSS ROAD, TURN RIGHT INTO LANGHOVEN STREET, TURN LEFT INTO CENTRAL AVENUE, TURN LEFT INTO PRETORIA ROAD, TURN RIGHT INTO KEPMTON PARK STATION TAXI RANK DROP OFF AND LOAD AND RETURN BACK SAME ROUTE TO BENONI STATION TAXI RANK.
- 7.1.1.3 ETWATWA WEST TAXI RANK (Origin), DUNSWART STATION TAXI RANK (Destination) -GPEMMBTA0107A1(1001JI1000J300051279)FROM BARCELONA TAXI RANK LOAD,PROCEED STRAIGHT INTO TWATWA WEST TAXI RANK LOAD,PROCEED STRAIGHT INTO KOPIE MOTEBANG AVENUE,TURN RIGHT INTO HOLLFONTEIN ROAD,TURN RIGHT INTO N12,OFF RAMP INTO ATLAS ROAD, TURN RIGHT INTO COMMISIONER STREET,PROCEED STRAIGHT INTO DUNSWARD STATION TAXI RANK DROP OFF AND LOAD AND RETURN BACK SAME ROUTE TO TWATWA WEST TAXI RANK.
- 7.1.1.3 DAVEYTON CENTRAL TAXI RANK (Origin), FARAMEYER HOSPITAL ROAD TAXI RANK (Destination) -GPEMMBTA0108(1000P81000KP00051280)FROM DAVEYTON CENTRAL TAXI RANK LOAD,PROCEED STRAIGHT INTO TURTON STREET,PROCEED STRAIGHT AND JOIN LURRIE ROAD,TURN LEFT INTO KERK STREET,PROCEED STRAIGHT INTO KINGSWAY ROAD, TURN RIGHT INTO PUTFONTEIN, PROCEED STRAIGHT INTO N12,TURN LEFT INTO TOM JONES STREET,TURN RIGHT INTO GREAT NORTH ROAD,TURN LEFT INTO MAIN ROAD,TURN RIGHT INTO BAILEY ROAD,PROCEED STRAIGHT AND JOIN MERCURY STREET,TURN RIGHT INTO SOUTHY STREET,PROCEED STRAIGHT INTO KEI STREET,PROCEED STRAIGHT INTO HOSPITAL ROAD TURN LEFT INTO HOSPITAL TAXI RANK DROP OFF AND LOAD AND RETURN BACK SAME ROUTE TO DAVEYTON CENTRAL TAXI RANK.
- 7.1.1.3 LAKESIDE TAXI RANK (Lake Side Mall) (Origin), NORTHMEAD TAXI RANK (Destination) -GPEMMBTA0109(1000P21000J400051281)FROM BENONI LAKESIDE TAXI RANK LOAD, PROCEED STRAIGHT INTO KEMPSTON STREET,TURN RIGHT INTO VOORTREKKER STREET, PROCEED STRAIGHT AND JOIN SEVENTH STREET,TURN RIGHT INTO WEBB STREET,PROCEED STRAIGHT AND JOIN HANNEKOM STREET,TURN LEFT INTO OAK STREET,PROCEED STRAIGHT AND JOIN BENONI ROAD,TURN RIGHT INTO QUEENSBERRY STREET DROP OFF AND LOAD,TURN LEFT AND TURN RIGHT INTO HIGH ROAD ,PROCEED STRAIGHT INTO GREAT NORTH ROAD DROP OFF AND LOAD,TURN RIGHT INTO BAILEY STREET DROP OFF AND LOAD,PROCEED STRAIGHT INTO STOCKROSS STREET,PROCEED STRAIGHT INTO SOUTHY STREET DROP OFF AND LOAD,PROCEED STRAIGHT INTO MAIN ROAD ,PROCEED STRAIGHT INTO NORTHMEAD TAXI RANK DROP OFF AND LOAD AND RETURN BACK SAME ROUTE BACK TO BENONI LAKESIDE TAXI RANK.
- 7.1.1.3 LAKESIDE TAXI RANK (Lake Side Mall) (Origin), FOURWAY STOP BP GARAGE TEMPORARY ALLOCATED TAXI RANK (BAPSFONTEIN) (Destination) - GPEMMBTA0110(1000P21000P800051282)FROM BENONI LAKESIDE TAXI RANK LOAD, TURN RIGHT INTO VOORTREKKER STREET, PROCEED AND JOIN SEVENTH STREET, TURN RIGHT INTO FIFTH STREET, TURN LEFT INTO PRETORIA ROAD, PROCEED STRAIGHT INTO BAPSFONTEIN FOURWAY STOP BP GARAGE TEMPORARY ALLOCATED TAXI RANK DROP OFF AND LOAD AND RETURN BACK SAME ROUTE TO BENONI LAKESIDE TAXI RANK.
- 7.1.1.3 ETWATWA WEST TAXI RANK (Origin), BENONI TRAFFIC CIRCLE CORNER OF LIVERPOOL, BIRNMINGHAM & READING STREET (Destination) GPEMMBTA0116A1(1001JI1000XP00051288)FROM BARCELONA TAXI RANK LOAD,PROCEED STRAIGHT INTO ETWATWA WEST TAXI RANK LOAD,PROCEED STRAIGHT INTO KOPIE MOTEBANG AVENUE,TURN RIGHT INTO HOLLFONTEIN ROAD,TURN RIGHT INTO N12,OFF RAMP INTO TOM JONES,TURN RIGHT INTO HARPUR STREET DROP OFF AND LOAD,TURN LEFT INTO LIVERPOOL STREET DROP OFF AND LOAD ,TURN LEFT INTO BIRMINGHAM ROAD DROP OFF AND LOAD,PROCEED STRAIGHT INTO BIRMINGHAM ROAD DROP OFF AND LOAD,PROCEED STRAIGHT INTO AND READING STREET DROP OFF AND LOAD AND RETURN BACK SAME ROUTE TO ETWATWA WEST TAXI RANK.
- 7.1.1.4 ETWATWA WEST TAXI RANK (Origin), BENONI TRAFFIC CIRCLE CORNER OF LIVERPOOL, BIRNMINGHAM & READING STREET (Destination) GPEMMBTA0116A2(1001JI1000XP00051289)FROM BARCELONA TAXI RANK LOAD,PROCEED STRAIGHT INTO ETWATWA WEST TAXI RANK LOAD,PROCEED STRAIGHT INTO KOPIE MOTEBANG AVENUE,TURN RIGHT INTO HOLLFONTEIN ROAD,TURN RIGHT INTO N12,OFF RAMP INTO SNAKE ROAD,TURN RIGHT INTO NEW MODDER ROAD,PROCEED STRAIGHT AND JOIN AMPHILL ROAD DROP OFF AND LOAD, TURN LEFT INTO KIMBOLTON ROAD DROP OFF AND LOAD,PROCEED STRAIGHT AND JOIN LIVERPOOL ROAD,TURN RIGHT INTO LURTON ROAD DROP OFF AND LOAD,TURN LEFT INTO BIRMINGHAM ROAD DROP OFF AND LOAD,PROCEED STRAIGHT INTO BIRMINGHAM ROAD DROP OFF AND LOAD, PROCEED STRAIGHT INTO BIRMINGHAM READING STREET DROP OFF AND LOAD AND RETURN BACK SAME ROUTE TO ETWATWA WEST TAXI RANK.

CONTINUES ON PAGE 130 - PART 2

This gazette is also available free online at www.gpwonline.co.za



Government Gazette Staatskoerant REPUBLIC OF SOUTH AFRICA REPUBLIEK VAN SUID AFRIKA



- 7.1.1.4 LAS VEGAS TAXI RANK (ETWATWA) (Origin), ATLAS TAXI RANK (Destination) -GPEMMBTA0135(1000PE1205LI00051298)FROM LASVEGAS TAXI RANK(ETWATWA) LOAD, TURN LEFT INTO EISELEN STREET, TURN RIGHT INTO MADIKIZELA STREET, TURN RIGHT INTO HOLLFONTEIN ROAD, TURN RIGHT INTO N12, OFF RAMP AND TURN RIGHT INTO ATLAS ROAD DROP OFF AND LOAD, TURN RIGHT INTO FINCH ROAD, TURN LEFT INTO FINCH ROADAT ATLAS TAXI RANK DROP OFF AND LOAD AND RETURN BACK SAME ROUTE TO LASVEGAS TAXI RANK(ETWATWA).
- 7.1.1.4 DAVEYTON MAIN TAXI RANK (Origin), MAMELODI DENNEBOOM TAXI RANK (Destination) -GPEMMBTA0136(1000P81000PM10051299)FROM DAVEYTON MAIN TAXI RANK LOAD, TURN LEFT INTO EISELEN STREET, TURN LEFT INTO TURTON STREET PROCEED STRAIGHT AND JOIN LURRIE ROAD, TURN RIGHT INTO KERK STREET, TURN LEFT INTO GELDENHUIS ROAD, TURN RIGHT INTO R25 BAPSFONTEIN ROAD, TURN LEFT INTO WAPADRAND LYNWOOD ROAD, PROCEED STRAIGHT INTO SIMON VERMOOD ROAD, TURN RIGHT INTO WATLOO ROAD TURN RIGHT INTO TSAMAYA ROAD, TURN RIGHT INTO MAMELODI DENNEBOOM TAXI RANK DROP 0FF AND LOAD AND RETURN BACK SAME TO DAVEYTON MAIN TAXI RANK.

7.1.1.4 NORTHMEAD MALL TAXI RANK (Origin), DAVEYTON MAIN TAXI RANK (Destination) -

GPEMMBTA0139(1000J41000P800051300)FROM NORTHMEAD MALL TAXI RANK LOAD, PROCEED STRAIGHT INTO SECOND STREET, TURN LEFT INTO FIFTH STREET, TURN RIGHT INTO SNAKE ROAD, TURN LEFT INTO N12, OFF-RAMP AND TURN LEFT INTO R51 PAUL KRUGER ROAD, TURN RIGHT INTO KINGSWAY ROAD, TURN LEFT INTO HEALD ROAD DROP OFF AND LOAD, TURN LEFT INTO PASWANE STREET DROP OFF AND LOAD, TURN LEFT INTO NGOMANE STREET DROP OFF AND LOAD, TURN RIGHT INTO SEHOKO STREET DROP OFF AND LOAD, PROCEED STRAIGHT INTO SIGALO STREET DROP OFF AND LOAD ALONG THE ROUTE, PROCEED STRAIGHT INTO TONGA STREET DROP OFF ALONG THE ROUTE , PROCEED STRAIGHT INTO RAMZA STREET DROP OFF AND LOAD ALONG THE ROUTE, PROCEED STRAIGHT INTO RAMZA STREET DROP OFF AND LOAD ALONG THE ROUTE, PROCEED STRAIGHT INTO RAMZA STREET DROP OFF AND LOAD ALONG THE ROUTE, PROCEED STRAIGHT INTO DUNGENI STREET DROP OFF AND LOAD ALONG THE ROUTE, TURN RIGHT INTO GUMEDE STREETDROP OFF AND LOAD ALONG THE ROUTE, PROCEED STRAIGHT INTO TURTON STREET DROP OFF AND LOAD, PROCEED STRAIGHT INTO MOCKE STREET DROP OFF AND LOAD ALONG THE ROUTE, PROCEED STRAIGHT INTO MOCKE STREET DROP OFF AND LOAD ALONG THE ROUTE, PROCEED STRAIGHT INTO MOCKE STREET DROP OFF AND LOAD ALONG THE ROUTE, PROCEED STRAIGHT INTO MOLOKO STREET DROP OFF AND LOAD ALONG THE ROUTE, PROCEED STRAIGHT INTO MOLOKO STREET DROP OFF AND LOAD, TURN RIGHT INTO INAMA STREET DROP OFF AND LOAD, TURN RIGHT INTO MOLOKO STREET DROP OFF AND LOAD ALONG THE ROUTE, PROCEED STRAIGHT INTO MOLOKO STREET DROP OFF AND LOAD, TURN RIGHT INTO INAMA STREET DROP OFF AND LOAD, TURN LEFT INTO EISELEN STREET DROP OFF AND LOAD ALONG THE ROUTE, PROCEED STRAIGHT INTO MAIN TAXI RANK DROP OFF AND LOAD AND RETURN BACK SAME ROUTE TO NORTHMEAD MALL TAXI RANK.

- 7.1.1.4 DAVEYTON MAIN TAXI RANK (Origin), SPRINGS STATION MAIN TAXI RANK (Destination) -GPEMMBTA0142(1000P81000OS00051301)FROM DAVEYTON STATION TAXI RANK LOAD,TURN RIGHT INTO EISELEN STREET, PROCEED STRAIGHT INTO HEALD ROAD,TURN RIGHT INTO KINGSWAY ROAD,TURN LEFT INTO R51 PAUL KRUGER ROAD,TURN LEFT INTO FOURTH AVENUE DROP OFF AND LOAD,TURN RIGHT INTO FIRST AVENUE DROP OFF AND LOAD,TURN LEFT INTO FIRST STREET DROP OFF AND LOAD,PROCEED STRAIGHT INTO SPRINGS STATION TAXI RANK DROP OFF AND LOAD AND RETURN BACK SAME ROUTE TO DAVEYTON MAIN TAXI RANK.
- 7.1.1.4 DUNSWART STATION TAXI RANK (Origin), KINGSWAY TAXI RANK (Destination) -GPEMMBTA0151(1000J31000P500051302)FROM DUNSWART STATION TAXI RANK LOAD, TURN LEFT INTO LINCOLN STREET, TURN RIGHT INTO BENLEY STREET, TURN LEFT INTO READING ROAD, TURN LEFT INTO LANCASTER STREET, TURN LEFT INTO R23, TURN RIGHT INTO MAIN REEF ROAD, TURN LEFT INTO R29, TURN LEFT INTO R51, DROP OFF AND LOAD, TURN LEFT INTO KINGSWAY TAXI RANK DROP OFF LOAD AND RETURN BACK SAME ROUTE TO DUNSWART STATION TAXI RANK.
- 7.1.1.4 ACTONVILLE CIRCLE TAXI RANK (Origin), KINGSWAY TAXI RANK (Destination) -GPEMMBTA0153(1000BW1000P500051303)FROM ACTONVILLE CIRCLE TAXI RANK LOAD,PROCEED STRAIGHT INTO READING ROAD,TURN LEFT INTO LANCASTER ROAD,TURN LEFT INTO R23,TURN RTGHT INTO MAIN REEF ROAD,TURN LOEFT INTO R29,TURN LEFT INTO R51, DROP OFF AND LOAD,TURN LEFT INTO KINGSWAY TAXI RANK DROP OFF AND LOAD AND RETURN BACK SAME ROUTE TO ACTONVILLE CIRCLE TAXI RANK.
- 7.1.1.4 MAHAMBA TAXI RANK (Origin), KINGSWAY TAXI RANK (Destination) -GPEMMBTA0154(1000BX1000P500051304)FROM APEX INDUSTRIAL TEMPORARY ALLOCATED TAXI RANK LOAD, PROCEED STRAIGHT INTO APEX STREET, TURN RIGHT INTO DE TROIT ROAD, PROCEED STRAIGHT INTO APEX ROAD, TURN LEFT INTO MAIN REEF ROAD, TURN RIGHT INTO R29, TURN LEFT INTO R51 DROP OFF AND LOAD, TURN LEFT INTO KINGSWAY TAXI RANK DROP OFF AND LOAD AND RETURN BACK SAME ROUTE TO APEX INDUSTRIAL TEMPORARY ALLOCATED TAXI RANK.,
- 7.1.1.4 BARCELONA TAXI RANK (Origin), RYNFIELD TEMPORARY ALLOCATED TAXI RANK (Destination) -GPEMMBTA0155(1000PD1203E900051305)FROM BARCELONA TAXI RANK LOAD,PROCEED STRAIGHT INTO MORGAN MTEBATEBA ROAD,PROCEED STRAIGHT INTO DURANT ROAD, PROCEED STRAIGHT INTO SPRINGS ROAD DROP OFF AND LOAD,TURN LEFT INTO PRETORIA ROAD DROP OFF AND LOAD,PROCEED STRAIGHT INTO HASSIE PARK IN RYNFIELD DROP OFF AND LOAD AND RETURN BACK SAME ROUTE TO BARCELONA TAXI RANK.
- 7.1.1.4 DAVEYTON MAIN TAXI RANK (Origin), PRETORIA LONG DISTANCE TAX RANK (Destination) -GPEMMBTA0156(1000P81001FJ10051306)FROM DAVEYTON TAXI RANK LOAD,PROCEED STRAIGHT INTO

EISELEN STREET, TURN LEFT INTO TURTON STREET, PROCEED STRAIGHT INTO LURRIE ROAD, TURN RIGHT INTO KERK STREET, TURN LEFT INTO GELDENHUIS STREET R32, PROCEED STRAIGHT INTO BIRCH ROAD, PROCEED STRAIGHT AND JOIN ELMA ROAD, PROCEED STRAIGHT AND JOIN THIRD STREET, TURN RIGHT INTO R23, TURN RIGHT INTO R21, PROCEED STRAIGHT INTO MANDELA DRIVE, TURN LEFT INTO BOSMAN STREET, PROCEED STRAIGHT INTO PRETORIA LONG DISTANCE TAXI RANK DROP OFF AND LOAD, AND RETURN BACK SAME ROUTE TO DAVEYTON TAXI RANK.

- 7.1.1.5 DAVEYTON CENTRAL TAXI RANK (Origin), ETWATWA EAST LASVEGAS TAXI RANK (Destination) -GPEMMBTA0158(1000P61001JI00051307)FROM DAVEYTON MAIN TAXI RANK LOAD, TURN LEFT INTO EISELEN STREET,TURN RIGHT INTO EISELEN STREET,TURN LEFT INTO KOPPIE MOTIBANG STREET DROP OFF AND LOAD,PROCEED STRAIGHT INTO LONDON CITY STREET DROP OFF AND LOAD,TURN LEFT INTO NGUNGUNYANE STREET DROP OFF AND LOD,TURN RIGHT ITO EMPILWENI STREET DROP OFF AND LOAD,PROCEED STRAIGHT INTO STATION STREET DROP OFF AND LOAD,TURN LEFT INTO EISELEN STREET DROP OFF AND LOAD,TURN LEFT INTO CHRIS HANI DRIVE DROP OFF AND LOAD, TURN RIGHT INTO MADIKIZELA ROAD DROP OFF AND LOAD,TURN RIGHT INTO GUINEA FOUL STREET DROP OFF AND LOAD,PROCEED STRAIGHT INTO MAIN STREET DROP OFF AND LOAD,TURN LEFT INTO EISELEN STREET DROP OFF AND LOAD TURN RIGHT INTO GUINEA FOUL STREET DROP OFF AND LOAD,PROCEED STRAIGHT INTO MAIN STREET DROP OFF AND LOAD,TURN LEFT INTO EISELEN STREET DROP OFF AND LOAD TURN RIGHT INTO ETWATWA EAST (LASVEGAS) TAXI RANK DROP OFF AND LOAD AND RETURN BACK SAME ROUTE TO DAVEYTON MAIN TAXI RANK.
- 7.1.1.5 BENONI STATION TAXI RANK (Origin), Polokwane Indian Centre Taxi rank (Destination) -GPEMM(BTA-LD)0137(1000P150023G10198710)BENONI STATION TAXI RANK TO POLOKWANE TAXI RANK FROM BENONI STATION TAXI RANK LOAD,TURN RIGHT INTO LUTON ROAD,TURN LEFT INTO LIVERPOOL STREET,TURN RIGHT INTO HARPUR STREET,TURN LEFT INTO BUNYAN STREET,PROCEED STRAIGHT AND JOIN GREAT NORTH,TURN RIGHT INTO HIGH ROAD,PROCEED STRAIGHT AND JOIN R23,TURN RIGHT INTO R21,OFF RAMP INTO NI NORTH,TURN LEFT INTO R101,PROCEED STRAIGHT AND PASS NABOOMSPRUIT,POTGIETERRUS,PROCEED STRAIGHT WITH R101, PROCEED STRAIGHT INTO POLOKWANE TOWNLANDS,TURN RIGHT INTO POLOKWANE TAXI RANK DROP OFF AND LOAD AND RETURN BACK SAME ROUTE TO BENONI STATION TAXI RANK.
- 7.1.1.5 Benoni Taxi Rank (Origin), Leporogong(Lebowakgomo) (Lepelle-Nkumpi Rural) (Destination) -GPEMM(BTALD)0138B(1000XP520ALB10198777)FROM BENONI STATION TAXI RANK LOAD,ITURN LEFT INTO LUTON ROAD,TURN LEFT INTO LIVERPOOL ROAD, TURN RIGHT INTO HAPUR AVENUE,TURN LEFT INTO BUNYAN STREET,PROCEED STRAIGHT AND JOIN GREAT NORTH, TURN RIGHT INTO HIGH ROAD,TURN RIGHT INTO R21,OFF-RAMP AND TURN RIGHT INTO N1, OFF-RAMP AND TURN RIGHT INTO SETTLERS, PROCEED STRAIGHT AND PASS ROADTAN, ZEBEDIELA, GROOTHOEK, TURN RIGHT TO LEBOWA-KGOMO, HABAKUK CHIKOANE TAXI RANK DROP OFF AND LOAD AND RETURN BACK SAME ROUTE TO BENONI STATION TAXI RANK.
- 7.1.1.5 BENONI STATION TAXI RANK (Origin), Kwamhlanga (Kwamahlanga) (Destination) -GPEMM(BTALD)0101(1000P18201D610198778)FROM BENONI STATION TAXI RANK LOAD, PROCEED STRAIGHT INTO LUTON ROAD, TURN LEFT INTO LIVERPOOL ROAD, TURN RIGHT INTO HARPUR AVENUE, TURN RIGHT INTO VOORTREKKER STREET, TURN LEFT INTO RANGEVIEW ROAD, PROCEED STRAIGHT AND JOIN SNAKE ROAD, PROCEED STRAIGHT AND JOIN PRETORIA ROAD, PROCEED STRAIGHT AND JOIN R25, BAPSFONTEIN ROAD, TURN LEFT INTO R568, PROCEED STRAIGHT INTO EKANGALA DROP OFF ALONG THE ROUTE, PROCEED STRAIGHT INTO KWAMHLANGA DROP OFF ALONG THE ROUTE, PROCEED STRAIGHT AND TURN RIGHT INTO KWA MHLANGA TAXI RANK DROP OFF AND LOAD AND RETURN BACK SAME ROUTE TO BENONI STATION TAXI RANK.
- 7.1.1.5 Daveyton Central (Daveyton Central) (Origin), Umtata Main Rank (Destination) -GPEMM(BTALD)0120(1000P830014B10198779)FROM DAVEYTON CBD TAXI RANK LOAD, TURN RIGHT INTO EISELEN STREET, PROCEED STRAIGHT INTO HEALD STREET, TURN RIGHT INTO KINGSWAY ROAD, TURN LEFT INTO PAUL KRUGER ROAD R51, TURN RIGHT INTO N12, TURN LEFT INTO N1, TURN RIGHT INTO 12, PROCEED STRAIGHT AND PASS THE FOLLOWING TOWNS SASOL, KROONSTAD, VENTERSBURG, WYNBURG, BLOEMFONTEIN, RIEDERSBURG, SMITHFIELD, ROUXVILLE, PROCEED STRAIGHT INTO ALIWAL NORTH, DROP OFF, PROCEED STRAIGHT INTO JAMESTOWN DROP OFF, PROCEED STRAIGHT INTO DODRECHT DROP OFF, PROCEED STRAIGHT INTO INDWE DROP OFF, PROCEED STRAIGHT INTO ELLIOT DROP OFF, PROCEED STRAIGHT INTO CALA DROP OFF, PROCEED STRAIGHT INTO ENGCOBO, DROP OFF, PROCEED STRAIGHT INTO UMTATA EAGLES TEMPORARY ALLOCATED TAXI RANK, DROP OFF AND LOD AND RETURN BACK SAME ROUTE TO DAVEYTON CBD TAXI RANK.
- 7.1.1.5 Daveyton Central (Daveyton Central) (Origin), Umtata Main Rank (Destination) -GPEMM(BTALD)0120A1(1000P830014B10198780)FROM DAVEYTON CBD TAXI RANK LOAD, TURN RIGHT INTO EISELEN STREET, PROCEED STRAIGHT INTO HEADLD STREET, TURN RIGHT INTO KINGSWAY ROAD, TURN LEFT INTO PAUL KRUGER ROAD R51, TURN RIGHT INTO N12, PROCEED STRAIGHT AND PASS HEIDELBURG, VILLIERS, WARDEN, HARRY SMITH, ESCOURT, MOOI RIVER, HOWICK, OFF RAMP INTO R99, TURN RIGHT INTO PIETERMARITZBURG, PROCEED STRAIGHT AMND PASS THE FOLLWING TOWNS

RICHMOND, IXOPO, DROP OFF, PROCEED STRAIGHT AINOT UM, ZIMKHULU TAXI RANK DROP OFF, PROCEED STRAIGHT INTO KOKSTAD, DROP OFF, PROCEED STRAIGHT INTO MOUNT AYLIFF, DROP OFF, PROCEED STRAIGHT INTO MOUNT FRERE, DROP OFF, PROCEED STRAIGHT INTO QUMBU DROP OFF, PROCEED STRAIGHT INTO TSOLO DROP OFF, PROCEED STRAIGHT AND TURN RIGHT INTO MADEIRA STREET INTO EAGLES STREET TEMPORARY ALLOCATED TAXI RANK AND RETUIRN BACK SAME ROUTE TO DAVEYTTON CBD TAXI RANK.

- 7.1.1.5 Daveyton Central (Daveyton Central) (Origin), Bushbuckridge (Bushbuckridge Rural) (Destination) -GPEMM(BTALD)0144(1000P8820AMP10198781)FROM DAVEYTON CBD TAXI RANK LOAD ,TURN RIGHT INTO EISELEN STREET,PROCEED STRAIGHT AND JOIN HEALD STREET, TURN RIGHT INTO KINGSWAY STREET, TURN LEFT INTO PAUL KRUGER ROAD R51, TURN LEFT INTO N12 WITBANK, PROCEED STRAIGHT AND JOIN N4,TURN LEFT INTO R40 WHITE RIVER,DROP OFF ALONG THE ROUTE,PROCEED STRAIGHT WITH R40 TO HAZYVIEW DROP OFF,PROCEED STRAIGHT INTO PAULIAN DRO OFF,PROCEED STRAIGHT WITH R40 TO BUSHBUCKRIDGE TAXI RANK DROP OFF AND LOAD AND RETURN BACK SAME ROUTE TO DAVEYTON CBD TAXI RANK.
- 7.1.1.5 BENONI STATION TAXI RANK (Origin), Jane Furse Taxi rank(Ngwaritsi) (Destination) -GPEMM(BTALD)0143(1000P15000ZM10198782)FROM BENONI STATION RAXI RANK LOAD TURN LEFT INOT LUTON ROAD TURN RIGHT INTO LIVERPOOL ROAD TURN LEFT IOHARPUR STREET TURN RIGHT INO VOORTREEKEER TURN LEFT IO SNAKE ROAD PROCEED STRAIGHT ADNJOIN PRETORIA ROAD PROCEED STRAIGHT INO BAPSFONTEIN R25 PROCEED STRAIGHT INTO BRONKHORSTSPRUIT PROCEES INO DENNILTON PROCEED STRAIGHT INO GROBLESDAL PROCEED INTO STRAIGHT INO MOTETEMA PROCEED STRAIGHT INO TEFELKOP PROCEED STRAIGHT INTO MOSTERLOOS PROCEED STRAIGHT INO VLEISBOOM (MALAITA) PROCEED STRAIGHT INO NEBO PROCEED STRAIGHT INO GLENCOWIE PROCEED STRAIGHT INTO JANE FURSE TAXI RANK DROP OFF AND LOAD AND RETURN BACK SME ROUTE TO BENONI STATION TAXI RANK. KRUGER ROAD R51 TURN LEFT INTO N12 WITBANK PROCEED STRAIGHT AND JOIN N4 TURN LEFT INTO R40 WHIT RIVER DROP OFF ALONG THE ROUTE PROCEED STRAIGHT WITH R40 TO HAZYVIEW DROP OFF PROCEED STRAIGHT INO PAULIAN DROP OFF PROCEED STRAIGHT WITH R40 TO RETURN BACK SAME ROUTE TO DAVEYTON CBD TAXI RANK.
- 7.1.1.5 Daveyton Central (Daveyton Central) (Origin), Burgersfort Taxi Rank (Destination) -GPEMM(BTALD)0147(1000P85000ZA10198850)FROM DAVEYTON CBD TAXI RANK LOAD ,TURN RIGHT INTO EISELEN STREET,PROCEED STRAIGHT AND JOIN HEALD STREET, TURN RIGHT INTO KINGSWAY STREET, TURN LEFT INTO PAUL KRUGER ROAD R51, TURN LEFT INTO N12 WITBANK, PROCEED STRAIGHT AND JOIN N4,PROCEED STRAIGHT AND PASS TOLL GATE,TURN LEFT INTO VAN DYKSDRIFT,TURN RIGHT INTO HOSPITAL ROAD,PROCEED STRAIGHT INTO CHURCH STREET,TURN RIGHT INTO COWAN NTULI STREET,TURN LEFT INTO MEYER STREET,PROCEED STRAIGHT INTO R555,PROCEED STRAIGHT AND PASS STEELPOORT, TURN RIGHT INTO R555,TURN LEFT INTO BURGESFORT TAXI RANK DROP OFF AND LOAD AND RETURN BACK SAME ROUTE TO DAVEYTON CBD TAXI RANK.
- 7.1.1.5 BENONI STATION TAXI RANK (Origin), Piet Retief (Piet Retief) (Destination) -GPEMM(BTALD)0141(1000P18201I410198861)FROM BENONI STATION TAXI RANK LOAD, TURN LEFT INTO LUTON ROAD, TURN RIGHT INTO LIVERPOOL ROAD, TURN LEFT INTO LANCASTER ROAD,TURN LEFT INTO R23,TURN RIGHT INTO MAIN REEF ROAD, TURN RIGHT INTO R51,TURN LEFT INTO FOURTH STREET,TURN LEFT INTO R29,ERMELO ROAD,PROCEED STRAIGHT AND PASS BETHAL N17,PROCEED STRAIGHT INTO ERMELLO R29,PROCEED STRAIGHT AND TURN RIGHT INTO PIET RETIEF ,TURN RIGHT INTO VOORTREKKER STREET INTO PIET RETIEF TAXI RANK DROP OFF AND LOAD AND RETURN BACK SAME ROUTE TO BENONI STATION TAXI RANK.
- 7.1.1.6 DUNSWART STATION TAXI RANK (Origin), Dennilton (Greater Groblersdal Rural) (Destination) -GPEMM(BTALD)0145(1001JS5200UX10198863)FROM DUNSWART STATION TAXI RANK LOAD, TURN LEFT INTO COMMISIONER STREET,TURN RIGHT INTO MAIN REEF,PROCEED STRAIGHT INTO PRINCESS, PROCEED STRAIGHT AND JOIN NEW MODDER ROAD,TURN LEFT INTO SNAKE ROAD,INTO PRETORIA ROAD, PROCEED STRAIGHT INTO R25 (BAPSFONTEIN),PROCEED STRAIGHT AND PASS BRONKHORSTPRUIT,PROCEED STRAIGHT AND PASS VERENA DROP OFF ALONG THE ROUTE,PROCEED STRAIGHT INTO DENNILTON, TURN RIGHT INTO DENNILTON TAXI RANK DROP OFF AND LOAD AND RETURN SAME ROUTE TO DUNSWART STATION AXI RANK.
- 7.1.1.6 DUNSWART STATION TAXI RANK (Origin), SIYABUSWA TAXI RANK (Destination) -GPEMM(BTALD)0166(1001JS10024O10198864)FROM DUNSWART STATION TAXI RANK LOAD, TURN LEFT COMMISSIONER STREET, TURN RIGHT INTO MAIN REEF ROAD PROCEED STRAIGHT AND JOIN PRINCESS AVENUE, PROCEED STRAIGHT AND JOIN NEW MODDER ROAD,TURN LEFT INTO SNAKE ROAD,PROCEED STRAIGHT AND JOIN PRETORIA ROAD, PROCEED STRAIGHT AND JOIN BAPSFONTAIN R25, TURN LEFT INTO EKANDUSTRIA R568,PROCEED STRAIGHT AND PASS KWA-MHLANGA, PROCEED STRAIGHT AND PASS VAALBANK TURN RIGHT INTO MAPHOHLA INTO SIYABUSWA TAXI RANK DROP OFF AND LOAD AND RETURN

BACK SAME ROUTE TO DUNSWART STATION TAXI RANK.

- 7.1.1.6 BENONI STATION TAXI RANK (Origin), Groblersdal (Groblersdal) (Destination) -GPEMM(BTALD)0169(1000P15201NM10198865)FROM BENONI STATION TAXI RANK LOAD, TURN LEFT INTO LUTON ROAD, TURN LEFT INTO LIVERPOOL ROAD, TURN RIGHT INTO HARPUR AVENUE, TURN RIGHT INTO VOORTREKKER STREET, TURN LEFT INTO R23, PROCEED STRAIGHT AND JOIN SNAKE ROAD, PROCEED STRAIGHT AND JOIN PRETORIA ROAD R25 (BAPSFONTEIN), PROCEED STRAIGHT AND PASS BRONKHORSPRUIT, PAS VERENA, PROCEED STRAIGHT AND PASS DENNILTON .TURNRIGHTITNO R25, PROCEED STRAIGHT AND JOIN VAN RIEBEECK STREET, TURN RIGHT INTO VOORTREKKER STREET, TURN LEFT INTO KLIP STREET INTO GROBLERSDAL TAXI RANK DROP OFF AND LOAD AND RETURN BACK SAME ROUTE TO BENONI STATION TAXI RANK.
- 7.1.1.6 BENONI STATION TAXI RANK (Origin), Vryheid Taxi Rank (Destination) -GPEMM(BTALD)1133(1000P12001A410198868)BENONI STATION TAXI RANK VRYHEID TAXI RANK FROM BENONI STATION TAXI RANK LOAD, TURN RIGHT INTO LUTON ROAD, TURN RIGHT INTO LIVERPOOL STREET, TURN LEFT INTO LANCASTER ROAD, TURN RIGHT INTO R23 HEIDELBURG ROAD, TURN LEFT INTO N3, TURN LEFT ITNO R23, PROCEED STRAIGHT INTO BALFOUR ROAD, PROCEED STRAIGHT INTO STANDERTON, TURN RIGHT INTO WALTER SISULU DRIVE, TURN LEFT INTO DR. NELSON MANDELA DRIVE, RETURN BACK TO R23, PROCEED STRAIGHT INTO DAN PIENAAR STREET IN VOLKRUST, TURN LEFT INTO JOUBERT STREET, TURN RIGHT INTO LAINGSNEK STREET.PROCEED STRAIGHT INTO N11.PROCEED STRAIGHT AND TURN RIGHT INTO ALLEN STREET IN NEW CASTLE, INTO NEWCASTLE TAXI RANK DROP OFF, TURN LEFT INTO ALLEN STREET, PROCEED STRAIGHT AND JOIN N11, PROCEED STRAIGHT AND TURN LEFT INTO R68, TURN LEFT INTO R621, PROCEED STRAIGHT INTO KARREL LANDMAN STREET, TURN LEFT INTO VICTORIA STREET, INTO DUNDEE TAXI RANK DROP OFF, PROCEED STRAIGHT INTO R34, PROCEED STRAIGHT AND PASS KNGSLEY, BLOODRIVER, PROCEED STRAIGHT INTO CHURH STREEET, TURNLEFT INTO VRYHEID TAXI RANK DROP OFF AND LOAD AND RETURN BACK SAME ROUTE TO BENONI STATION TAXI RANK.
- 7.1.1.6 DAVEYTON CENTRAL TAXI RANK (Origin), Ermelo (Ermelo) (Destination) -GPEMM(BTALD)0140(1001JU82026010198869)FROM DAVEYTON CBD TAXI RANK LOAD,TURN RIGHT INTO EISELEN STREET,PROCEED STRAIGHT AND JOIN HEALD STREET, TURN RIGHT KINGSWAY ROAD, TURN LEFT INTO PAUL KRUGER ROAD R51,TURN LEFT INTO FOURTH STREET, TURN LEFT INTO ERMELO ROAD R29 ,PROCEED STRAIGHT AND PASS BETHAL N17 ,PROCEED STRAIGHT AND TURN RIGHT INTO ERMELO TAXI RANK DROP OFF AND LOAD AND RETURN BACK SAME ROUTE TO DAVEYTON CBD TAXI RANK.
- 7.1.1.6 DAVEYTON CENTRAL TAXI RANK (Origin), KING WILLIAMSTOWN TAXI RANK (Destination) -GPEMM(BTALD)1121(1001JU10024Q00198871)FROM DAVEYTON CBD TAXI RANK LOAD,TURN RIGHT INTO EISELEN STREET, PROCEED STRAIGHT INTO HEADLD STREET,TURN RIGHT INTO KINGSWAY ROAD,TURN LEFT INTO PAUL KRUGER ROAD R51, TURN LEFT INTO N1, TURN RIGHT INTO 12, PROCEED STRAIGHT AND PASS THE FOLLOWING TOWNS :SASOL, KROONSTAD, VENTERSBURG,WYNBURG,BLOEMFONTEIN, RIEDERSBURG,SMITHFIELD,ROUXVILLE,PROCEED STRAIGHT INTO ALIWAL NORTH, DROP OFF,PROCEED STRAIGHT INTO JAMESTOWN DROP OFF,PROCEED STRAIGHT INTO QUEENSTOWN DROP OFF, PROCEED STRAIGHT INTO CATHCART DROP OFF,PROCEED STRAIGHT INTO STUTTERHEIM DROP OFF,PROCEED STRAIGHT AND TURN RIGHT INTO R46,PROCEED STRAIGHT INTO KING WILLIAM STOWN ,INTO KING WILLIAMSTOWN TAXI RANK DROP OFF AND LOAD AND RETURN BACK SAME ROUTE TO DAVEYTON CBD TAXI RANK .
- 7.1.1.6 DAVEYTON MAIN TAXI RANK (Origin), Graskop (Graskop) (Destination) -GPEMM(BTALD)0159(1001K08200XO10225148)FROM DAVEYTON TAXI RANK TO MATIBIDI TAXI RANK.

FORWARD JOURNEY:

FROM DAVEYTON MAIN TAXI RANK, DAVEYTON, DISTRICT BENONI IN EKURHULENI METROPOLITAN MUNICIPALITY AT GAUTENG PROVINCE, PROCEED TO HEALD STREET, TURN LEFT INTO KINGSWAY AND CONTINUE WITH KINGSWAY TO THE R22 ON-RAMP. PROCEED ALONG THE R22 TO WITBANK WHERE THE R22 BECOMES THE N4. CONTINUE ON THE N4 VIA MIDDLEBURG TO BELFAST. AT BELFAST TURN ONTO THE R540 TO LYDENBURG AT LYDENBURG TURN ONTO THE R36 AND TRAVEL VIA OHRIGSTAD TO MOGABA WHERETHE VEHILCE WILL TURN ONTO R532 AND TRAVEL TO 96 MATIBIDI LOCATION, SITUATED ON ELANDSFONTEIN 435, DISTRUCT PLIGRIMS REST IN MPUMALANGA PROVINCE.

RETURN JOURNEY:

FROM 96 MATIBIDI LOCATION, SITUATED ON ELANDSFONTEIN 435 DISTRICT PILGRIMS REST, THE VEHICLE WILL TRAVEL ALONG R532 TO MOGABA AND THEN TURN ONTO THE R36 AND TRAVEL VIA OHRIGSTAD TO LYDENBURG AT LYDENBURG THE VEHICLE WILL TURN ONTO THE R540 AND TRAVEL TO BELFAST AT BELFAST CONTINUE ON THE N4 VIA MIDDLEBURG PROCEED ALONG N4 TO WITBANK WHERE THE N4 BECOMES THE R22 TAKE THE R22 OFF-RAMP AND TRAVEL TO KINGSWAY AND CONTINUE WITH KINGSWAY

TURNING RIGHT INTO HEALD STREET AND PROCEED TO DAVEYTON MAIN TAXI RANK, DAVEYTON DISTRICT BENONI AT EKURHULENI METROPOLITAN MUNICIPALITY IN GAUTENG PROVINCE.

- 7.2.) Current List of Routes
- 7.2.1.) Minibus taxi-type service
- 7.2.1.1. BARCELONA TAXI RANK (Origin), DUNSWART STATION TAXI RANK (Destination) -GPEMMBTA0111(1000P81000J100050971)FROM BARCELONA TAXI RANK LOAD, PROCEED STRAIGHT INTO ETWATWA WEST TAXI RANK LOAD,PROCEED STRAIGHT INTO KOPIE MOTEBANG AVENUE,TURN RIGHT INTO HOLLFONTEIN ROAD,TURN RIGHT INTO N12,OFF RAMP INTO ATLAS ROAD, TURN RIGHT INTO COMMISIONER STREET,PROCEED STRAIGHT INTO DUNSWARD STATION TAXI RANK DROP OFF AND LOAD AND RETURN BACK SAME ROUTE TO BARCELONA TAXI RANK.
- 7.2.1.2. DAVEYTON MAIN TAXI RANK (Origin), DUNSWART STATION TAXI RANK (Destination) -GPEMMBTA0112(1000XP1000P800050972)FROM DAVEYTON MAIN TAXI RANK LOAD,PROCEED STRAIGHT INTO EISELEN STREET,PROCEED STRAIGHT AND JOIN HEALD STREET,PROCEED STRAIGHT INTO DAVEYTON ROAD,TURN RIGHT INTO NEW MODDER ROAD,PROCEED STRAIGHT AND JOIN AMPHILL AVENUE,PROCEED STRAIGHT AND JOIN MAIN REEF ROAD,TURN LEFT INTO COMMISSIONER STREET,TURN RIGHT INTO DUNSWART TAXI RANK DROP OFF AND LOAD AND RETURN BACK SAME ROUTE TO DAVEYTON MAIN TAXI RANK.
- 7.2.1.3. BENONI MARKET TAXI RANK (Origin), MAMKELI STREET TEMPORARY ALLOCATED TAXI RANK (WATTVILLE) (Destination) - GPEMMBTA0115(1000XP1000P100050973)FROM BENONI MARKET TAXI RANK LOAD, TURN RIGHT INTO LURTON ROAD, TURN LEFT INTO BIRMINGHAM ROAD, TURN RIGHT INTO READING ROAD, PROCEED STRAIGHT AND JOIN MABUYA STREET DROP OFF AND LOAD, TURN LEFT INTO DUBE STREET DROP OFF AND LOAD, PROCEED STRAIGHT AND TURN RIGHT INTO XABA STREET DROP OFF AND LOAD, PROCEED STRAIGHT INTO MAMKELI STREET DROP OFF AND LOAD AND RETURN BACK SAME ROUTE TO BENONI MARKET TAXI RANK.
- 7.2.1.4. BENONI STATION TAXI RANK (Origin), DAVEYTON MAIN TAXI RANK (Destination) -GPEMMBTA0113(1000XP1001FJ10050974)FROM BENONI STATION TAXI RANK LOAD, TURN LEFT INTO LIVERPOOL ROAD, TURN RIGHT INTO HARPER AVENUE, TURN RIGHT INTO VOORTREKKER STREET, TURN LEFT INTO SNAKE ROAD, TURN RIGHT INTO MAIN REEF ROAD, TURN LEFT INTO DAVEYTON ROAD, PROCEED STRAIGHT AND JOIN HEALD STREET, PROCEED STRAIGHT INTO PHASWANE STREET DROP OFF AND LOAD, PROCEED STRAIGHT INTO NGOMANE STREET DROP OFF AND LOAD, PROCEED STRAIGHT INTO NGOMANE STREET DROP OFF AND LOAD, PROCEED STRAIGHT INTO MOCKE STREET DROP OFF AND LOAD, PROCEED STRAIGHT INTO SHOKO STREET DROP OFF AND LOAD, PROCEED STRAIGHT INTO MOCKE STREET DROP OFF AND LOAD, PROCEED STRAIGHT INTO RAMZA STREET DROP OFF AND LOAD, PROCEED STRAIGHT INTO ITHONGA STREET DROP OFF AND LOAD, PROCEED STRAIGHT INTO ISIGALO STREET DROP OFF AND LOAD, PROCEED STRAIGHT INTO GUMEDE STREET DROP OFF AND LOAD, PROCEED STRAIGHT INTO TURTON STREET DROP OFF AND LOAD, PROCEED STRAIGHT INTO MOLOKO STREET DROP OFF AND LOAD, PROCEED STRAIGHT INTO GUMEDE STREET DROP OFF AND LOAD, PROCEED STRAIGHT INTO TURTON STREET DROP OFF AND LOAD, PROCEED STRAIGHT INTO MOLOKO STREET DROP OFF AND LOAD, PROCEED STRAIGHT INTO FIANG HOND LOAD, PROCEED STRAIGHT INTO TURTON STREET DROP OFF AND LOAD, PROCEED STRAIGHT INTO MOLOKO STREET DROP OFF AND LOAD, PROCEED STRAIGHT INTO EISELEN STREET DROP OFF AND LOAD, TURN LEFT INTO SEYISO STREET, TURN RIGHT INTO MOLOKO STREET , TURN RIGHT INTO INAMA STREET, TURN LEFT INTO EISELEN STREET, PROCEED STRAIGHT INTO DAVEYTON MAIN TAXI RANK DROP OFF AND LOAD AND RETURN BACK SAME ROUTE TO BENONI STATION TAXI RANK.
- 7.2.1.5. BENONI STATION TAXI RANK (Origin), PRETORIA BOSMAN STATION TAXI RANK (Destination) -GPEMMBTA0114(1000P71000L810050975)FROM BENONI STATION TAXI RANK LOAD,PROCEED STRAIGHT INTO LURTON ROAD, TURN LEFT INTO LIVERPOOL STREET,TURN RIGHT INTO HARPUR AVENUE,TURN LEFT INTO BUNYAN STREET,PROCEED STRAIGHT AND JOIN GREAT NORTH ROAD,TURN RIGHT INTO HIGH ROAD,PROCEED STRAIGHT AND JOIN R25 (OLIFANTS ROAD) TURN RIGHT INTO FREEWAY R21,PROCEED STRAIGHT INTO MANDELA DRIVE ,TURN LEFT INTO BOSMAN STREET, PROCEED STRAIGHT INTO BOSMAN STATION TAXI RANK DROP OFF AND LOAD AND RETURN BACK SAME ROUTE TO BENONI TAXI RANK.
- 7.2.1.6. DAVEYTON MAIN TAXI RANK (Origin), NORTHMEAD TAXI RANK (Destination) -GPEMMBTA0131(1205LB1000P500050976)FROM DAVEYTON TAXI RANK LOAD, PROCEED STRAIGHT INTO TURTON STREET, PROCEED STRAIGHT INTO LURRIE ROAD, TURN LEFT INTO KERK STREET, TURN LEFT INTO R51, TURN RIGHT INTO PUTFONTEIN ROAD, TURN RIGHT INTO N12, OFF RAMP INTO SNAKE ROAD, TURN RIGHT INTO PRETORIA ROAD, TURN LEFT INTO ELEVENTH STREET, TURN RIGHT INTO O'LERRYMEIL STREET, PROCEED STRAIGHT INTO STOCKROSS STREET, PROCEED STRAIGHT AND JOIN HANNEKOM STREET, PROCEED STRAIGHT INTO WEBB STREET DROP OFF AND LOAD, TURN RIGHT INTO GREAT NBORTH ROAD DROP OFF AND LOAD, TURN LEFT INTO HOSPITAL ROAD DROP OFF AND LOAD, TURN LEFT INTO NORTHMEAD TAXI RANK DROP OFF AND LOAD AND RETURN BACK SAME ROUTE TO DAVEYTON TAXI RANK.
- 7.2.1.7. ETWATWA EAST LASVEGAS TAXI RANK (Origin), BENONI TRAFFIC CIRCLE CORNER OF LIVERPOOL, BIRNMINGHAM & READING STREET (Destination) - GPEMMBTA0116(1000P81000XP00050977)FROM ETWATWA EAST LASVEGAS TAXI RANK LOAD,INTO EISELEN STREET,PROCEED STRAIGHT AND TURN RIGHT INTO MADIKIZELA STREET,TURN RIGHT INTO HOLLFONTEIN PROCEED STRAIGHT AND JOIN N12, OFF RAMP INTO

SNAKE ROAD TURN RIGHT INTO NEW MODDER ROAD, PROCEED STRAIGHT AND JOIN AMPHILL ROAD DROP OFF AND LOAD, TURN LEFT INTO TOM JONES STREET DROP OFF AND LOAD, TURN RIGHT INTO HAPUR AVENUE DROP OFF AND LOAD, TURN LEFT INTO LIVERPOOL ROAD, TURN RIGHT INTO LURTON ROAD DROP OFF AND LOAD, TURN LEFT INTO BIRMINGHAM ROAD DROP OFF AND LOAD, PROCEED STRAIGHT INTO TRAFFIC CIRCLE AT BIRMINGHAM, LIVERPOOL AND READING DROP OFF AND LOAD AND RETURN BACK SAME ROUTE TO ETWATWA EAST LASVEGAS TAXI RANK.

- 7.2.1.8. DAVEYTON MAIN TAXI RANK (Origin), OAKMORE STATION TAXI RANK (Destination) -GPEMMBTA0118(1000J21000J300050980)FROM DAVEYTON MAIN TAXI RANK LOAD, TURN RIGHT INTO EISELEN STREET, PROCEED STRAIGHT INTO HEALD STREET, TURN RIGHT INTO KINGSWAY ROAD, TURN RIGHT INTO R51, TURN LEFT INTO SPRINGS ROAD, PROCEED STRAIGHT AND TURN RIGHT INTO PRETORIA ROAD, TURN LEFT INTO PUTFONTEIN ROAD, TURN RIGHT INTO R23, TURN RIGHT INTO OLD PRETORIA ROAD, TURN LEFT INTO OAKMOOR STATION TAXI RANK DROP OFF AND LOAD AND RETURN BACK SAME ROUTE TO DAVEYTON MAIN TAXI RANK.
- 7.2.1.9. LAKESIDE TAXI RANK (Lake Side Mall) (Origin), DUNGENI (Daveyton) (Destination) -GPEMMBTA0102(1000P21383T900050992)FROM LAKESIDE MALL TAXI RANK LOAD, TURN LEFT INTO VOORTREKKER STREET, TURN LEFT INTO KEMPSTON STREET, TURN RIGHT INTO WILLSTEAD STREET, TURN LEFT INTO PRINCESS STREET, PROCEED STRAIGHT AND JOIN NEW MODDE ROAD, TURN LEFT INTO DAVEYTON ROAD, PROCEED STRAIGHT INTO HEALD STREET DROP OFF AND LOAD , PROCEED STRAIGHT INTO MATHEWSON STREET DROP OFF AND LOAD, PROCEED STRAIGHT INTO BRITS STREET DROP OFF AND LOAD, U-TURN AT MATHEWSON STREET, TURN LEFT INTO SEHOKO STREET DROP OFF AND LOAD, PROCEED STRAIGHT INTO THONGA STREET DROP OFF AND LOAD, TURN LEFT INTO DUNGENI STREET DROP OFF AND LOAD, U-TURN AT DUNGENI STREET, INTO EISELEN STREET DROP OFF AND LOAD AND RETURN BACK SAME ROUTE TO LAKESIDE TAXI RANK.
- 7.2.1.1 LAS VEGAS TAXI RANK (ETWATWA) (Origin), SPRINGS STATION MAIN TAXI RANK (Destination) -GPEMMBTA0132(1000BX1000P500050993)FROM LASVEGAS TAXI RANK (ETWATWA) LOAD, TURN LEFT INTO EISELEN STREET, TURN RIGHT INTO R555, PROCEED STRAIGHT INTO PANSY STREET, PROCEED STRAIGHT INTO MAIN WELGEDACHT DROP OFF AND LOAD, TURN LEFT INTO R29 SPRINGS ROAD DROP OFF AND LOAD, TURN RIGHT INTO SECOND STREET DROP OFF AND LOAD, PROCEED STRAIGHT INTO SPRINGS STATION TAXI RANK DROP OFF AND LOAD AND RETURN BACK SAME ROUTE TO LASVEGAS TAXI RANK(ETWATWA).
- 7.2.1.1 DAVEYTON CENTRAL TAXI RANK (Origin), ATLASVILLE TAXI RANK (Destination) -GPEMMBTA0134(1000P81000P700050995)FROM DAVEYTON CENTRAL TAXI RANK LOAD, PROCEED STRAIGHT INTO TURTON STREET, PROCEED STRAIGHT AND JOIN LURRIE ROAD, TURN LEFT INTO KERK STREET, TURN LEFT INTO R51 PAUL KRUGER ROAD, DROP OFF AND LOAD, TURN RIGHT INTO BEDFONTEIN ROAD DROP OFF AND LOAD, TURN RIGHT INTO N12, OFF RAMP AND TURN RIGHT INTO ATLAS ROAD DROP OFF AND LOAD ALONG THE ROUTE, TURN RIGHT INTO FINCH ROAD, TURN LEFT INTO ATLAS TAXI RANK DROP OFF AND LOAD AND RETURN BACK SAME ROUTE TO DAVEYTON CENTRAL TAXI RANK.
- 7.2.1.1 LAKESIDE TAXI RANK (Lake Side Mall) (Origin), SEYISO & EISELEN STREET TEMPORARY ALLOCATED TAXI RANK (DAVEYTON) (Destination) - GPEMMBTA0103(1384361A2UYM00050996)FROM TEMPORARY ALLOCATED TAXI RANK NEXT TO LAKESIDE MALL IN BENONI LOAD TURN LEFT INTO VOORTREKKER STREET TURN LEFT INTO KEMPSTON STREET, TURN RIGHT INTO WILLSTEAD STREET, TURN LEFT INTO PRINCESS STREET, PROCEED STRAIGHT AND JOIN NEW MODDER ROAD, TURN LEFT INTO DAVEYTON ROAD, PROCEED STRAIGHT INTO HEALD STREET DROP OFF AND LOAD PROCEED STRAIGHT INTO MATHEWSON STREET DROP OFF AND LOAD, PROCEED STRAIGHT INTO PHASWANA STREET DROP OFF AND LOAD, PROCEED STREET INTO NGOMANE STREET DROP OFF AND LOAD, PROCEED STRAIGHT INTO MPISANE STREET DROP OFF AND LOAD, PROCEED STRAIGHT INTO TRAFFIC CIRCLE DROP OFF AND LOAD, PROCEED STRAIGHT INTO EISELEN STREEET DROP OFF AND LOAD, PROCEED STRAIGHT INTO DAVEYTON MALL TAXI RANK DROP OFF AND LOAD, PROCEED STRAIGHT INTO EISELEN AND DUNGENI STREET DROP OFF AND LOAD, PROCEED STRAIGHT INTO WESLEY PROCEED STRAIGHT INTO GUMEDE STREET PROCEED STRAIGHT INTO THITHA THEATRE DROP OFF AND LOAD PROCEED STRAIGHT INTO TUTON STREET DROP OFF AND LOAD PROCEED STRAIGHT INTO CATHOLIC CHURCH DROP OFF AND LOAD, PROCEED STRAIGHT INTO GUMBI STREET DROP OFF AND LOAD, PROCEEED STRAIGHT INTO KWA KHUMALO SHOP DROP OFF AND LOAD, PROCEED STRAIGHT INTO POLONY PASSAGE DROP OFF AND LOAD .PROCEED STRAIGHT INTO NKABINDE STREET DROP OFF AND LOAD, PROCEED STRAIGHT INTO BHEKUZULU AND EISELEN STREET DROP OFF AND LOAD, PROCEED STRAIGHT INTO INAMA STREET DROP OFF AND LOAD, PROCEED STRAIGHT INTO SEYISO AND EISELEN TEMPORARY ALLOCATED TAXI RANK DROP- OFF AND LOAD AND RETURN BACK SAME ROUTE TO LAKESIDE TAXI RANK.
- 7.2.1.1 DUNSWART STATION TAXI RANK (Origin), ATLAS TAXI RANK (Destination) -GPEMMBTA0123(1000P81000J400050998)FROM DUNSWART STATION TAXI RANK LOAD, TURN LEFT INTO COMMISIONER STREET, TURN RIGHT INTO MAIN REEF ROAD, TURN LEFT INTO EDWARD STREET DROP OFF AND LOAD, TURN RIGHT INTO SUNNYSIDE STREET DROP OFF AND LOAD, TURN RIGHT INTO LAKEFIELD ROAD DROP OFF AND LOAD, PROCEED STRAIGHT INTO MAIN REEF ROAD DROP OFF AND LOAD , TURN LEFT INTO FUELED STREET DROP OFF AND LOAD, PROCEED STRAIGHT INTO MERCURY STREET DROP OFF AND

LOAD, PROCEED STRAIGHT INTO ATLAS TAXI RANK DROP OFF AND LOAD AND RETURN BACK SAME ROUTE TO DUNSWART STATION TAXI RANK.

- 7.2.1.1 LAS VEGAS TAXI RANK (ETWATWA) (Origin), SPRINGS STATION MAIN TAXI RANK (Destination) -GPEMMBTA0124(1000PE1000OS00051000)FROM LASVEGAS TAXI RANK (ETHWATHWA) LOAD, TURN LEFT INTO EISELEN STREET, TURN RIGHT INTO R555, PROCEED STRAIGHT INTO PANSY STREET, PROCEED STRAIGHT INTO MAIN WELGEDACHT DROP OFF AND LOAD, TURN LEFT INTO R29 SPRINGS ROAD DROP OFF AND LOAD, TURN RIGHT INTO SECOND STREET DROP OFF AND LOAD, PROCEED STRAIGHT INTO SPRINGS STATION TAXI RANK DROP OFF AND LOAD AND RETURN BACK SAME ROUTE TO LASVEGAS TAXI RANK(ETHWATHWA).
- 7.2.1.1 DAVEYTON CENTRAL TAXI RANK (Origin), ATLASVILLE TAXI RANK (Destination) -GPEMMBTA0125(1000P81205LI00051002)FROM DAVEYTON CENTRAL TAXI RANK LOAD, PROCEED STRAIGHT INTO TURTON STREET, PROCEED STRAIGHT AND JOIN LURRIE ROAD, TURN LEFT INTO KERK STREET, TURN LEFT INTO R51 PAUL KRUGER ROAD, DROP OFF AND LOAD, TURN RIGHT INTO BEDFONTEIN ROAD DROP OFF AND LOAD, TURN RIGHT INTO N12, OFF RAMP AND TURN RIGHT INTO ATLAS ROAD DROP OFF AND LOAD ALONG THE ROUTE, TURN RIGHT INTO FINCH ROAD, TURN LEFT INTO ATLAS TAXI RANK DROP OFF AND LOAD AND RETURN BACK SAME ROUTE TO DAVEYTON CENTRAL TAXI RANK.
- 7.2.1.1 LAS VEGAS TAXI RANK (ETWATWA) (Origin), ATLASVILLE TAXI RANK (Destination) -GPEMMBTA0126(1000PE1205LI00051004)FROM LASVEGAS TAXI RANK(ETWATWA) LOAD, TURN LEFT INTO EISELEN STREET, TURN RIGHT INTO MADIKIZELA STREET, TURN RIGHT INTO HOLLFONTEIN ROAD, TURN RIGHT INTO N12, OFF RAMP AND TURN RIGHT INTO ATLAS ROAD DROP OFF AND LOAD, TURN RIGHT INTO FINCH ROAD, TURN LEFT INTO FINCH ROAD DROP OFF AND LOAD AND RETURN BACK SAME ROUTE TO ETWATWA TAXI RANK (ETWATWA).
- 7.2.1.1 BENONI STATION TAXI RANK (Origin), BARCELONA TAXI RANK (Destination) -GPEMMBTA0127(1000P81000PM10051005)FROM BENONI STATION TAXI RANK LOAD, TURN LEFT INTO LURTON ROAD, TURN LEFT INTO LIVERPOOL ROAD, TURN RIGHT INTO HAPUR AVENUE, TURN LEFT INTO BUNYAN STREET, TURN RIGHT INTO N12, OFF-RAMP AND TURN LEFT INTO PUTFONTEIN ROAD DROP OFF AND LOAD, TURN LEFT INTO R51 DROP OFF AND LOAD, PROCEED STRAIGHT INTO DURANT ROAD DROP OFF AND LOAD, PROCEED STRAIGHT INTO MORGAN TEBATABA ROAD DROP OFF AND LOAD, PROCEED STRAIGHT INTO BARCELONA TAXI RANK DROP OFF AND LOAD AND RETURN BACK SAME ROUTE TO BENONI STATION TAXI RANK,
- 7.2.1.1 BENONI STATION TAXI RANK (Origin), KEMPTON PARK STATION TAXI RANK (Destination) -GPEMMBTA0128(1000J41000P800051006)FROM BENONI STATION TAXI RANK LOAD, TURN LEFT INTO LURTON ROAD, TURN LEFT INTO LIVERPOOL ROAD, TURN RIGHT INTO HAPUR AVENUE, TURN LEFT INTO BUNYAN STREET , PROCEED STRAIGHT INTO GREAT NORTH ROAD, POMONA M32, TURN LEFT INTO ALBERTROSS ROAD, TURN RIGHT INTO LANGHOVEN STREET, TURN LEFT INTO CENTRAL AVENUE, TURN LEFT INTO PRETORIA ROAD, TURN RIGHT INTO KEPMTON PARK STATION TAXI RANK DROP OFF AND LOAD AND RETURN BACK SAME ROUTE TO BENONI STATION TAXI RANK.
- 7.2.1.1 BENONI STATION TAXI RANK (Origin), OAKMORE STATION TAXI RANK (Destination) -GPEMMBTA0129(1000P81000OS00051007)FROM BENONI STATION TAXI RANK LOAD,TURN LEFT INTO LURTON ROAD,TURN LEFT INTO LIVERPOOL ROAD, TURN RIGHT INTO HARPUR AVENUE,TURN LEFT INTO BUNYAN STREET, PROCEED STRAIGHT INTO GREAT NORTH ROAD,TURN RIGHT INTO HIGH ROAD,PROCEED STRAIGHT INTO R23,TURN RIGHT INTO WORTHS STREET,TURN LEFT INTO OAKMORE STATION TAXI RANK DROP OFF AND LOAD AND RETURN BACK SAME ROUTE TO BENONI STATION TAXI RANK.
- 7.2.1.2 DAVEYTON MAIN TAXI RANK (Origin), APEX-INDUSTRIES TAXI RANK (Destination) -GPEMMBTA0130(1000J11000P500051009)FROM DAVEYTON TAXI RANK LOAD, TURN RIGHT INTO EISELEN STREET, PROCEED STRAIGHT INTO HEALD STREET, PROCEED STRAIGHT INTO DAVEYTON ROAD, TURN LEFT INTO MAIN REEF ROAD, TURN RIGHT INTO APEX ROAD DROP OFF AND LOAD, TURN LEFT INTO DE TROIT ROAD, TURN RIGHT INTO APEX STREET, IN APEX INDUSTRIES DROP OFF AND LOAD AND RETURN BACK SAME ROUTE TO DAVEYTON TAXI RANK.
- 7.2.1.2 LAKESIDE TAXI RANK (Lake Side Mall) (Origin), SEYISO & EISELEN STREET TEMPORARY ALLOCATED TAXI RANK (DAVEYTON) (Destination) - GPEMMBTA0103A1(1000P21000P800051265)FROM TEMPORARY ALLOCATED TAXI RANK NEXT TO LAKESIDE MALL IN BENONI LOAD,TURN LEFT INTO VOORTREKKER STREET,TURN LEFT INTO KEMPSTON STREET,TURN RIGHT INTO WILLSTEAD STREET,TURN LEFT INTO PRINCESS STREET,PROCEED STRAIGHT AND JOIN NEW MODDER ROAD,TURN LEFT INTO DAVEYTON ROAD,PROCEED STRAIGHT INTO HEALD STREET DROP OFF AND LOAD ,PROCEED STRAIGHT INTO MATHEWSON STREET DROP OFF AND LOAD,PROCEED STRAIGHT INTO BRITS STREET DROP OFF AND LOAD,U-TURN AT MATHEWSON STREET,TURN LEFT INTO SEHOKO STREET DROP OFF AND LOAD,PROCEED STRAIGHT INTO THONGA STREET DROP OFF AND LOAD, TURN LEFT INTO DUNGENI STREET DROP OFF AND LOAD,U-TURN AT DUNGENI STREET, INTO EISELEN STREET TEMPORARY ALLOCATED TAXI RANK DROP OFF AND LOAD,U-TURN AT DUNGENI STREET, INTO EISELEN STREET TEMPORARY ALLOCATED TAXI RANK DROP OFF AND LOAD AND RETURN BACK SAME ROUTE TO LAKESIDE TAXI RANK.

- 7.2.1.2 LAKESIDE TAXI RANK (Lake Side Mall) (Origin), SEYISO & EISELEN STREET TEMPORARY ALLOCATED TAXI RANK (DAVEYTON) (Destination) - GPEMMBTA0103A2(1000P21000P800051268)FROM TEMPORARY ALLOCATED TAXI RANK NEXT TO LAKESIDE MALL IN BENONI LOAD, TURN LEFT INTO VOORTREKKER STREET, TURN LEFT INTO KEMPSTON STREET, TURN RIGHT INTO WILLSTEAD STREET, TURN LEFT INTO PRINCESS STREET, PROCEED STRAIGHT AND JOIN NEW MODDER ROAD, TURN LEFT INTO DAVEYTON ROAD, PROCEED STRAIGHT INTO HEALD STREET DROP OFF AND LOAD, PROCEED STRAIGHT INTO MATHEWSON STREET DROP OFF AND LOAD, TURN LEFT INTO PHASWANA STREET DROP OFF AND LOAD, PROCEED STRAIGHT AND TURN RIGHT INTO SEHOKO STREET DROP OFF AND LOAD, PROCEED STRAIGHT INTO THONGA STREET, DROP OFF AND LOAD, PROCEED STRAIGHT INTO RHAMZA STREET DROP OFF AND LOAD, PROCEED STRAIGHT AND TURN RIGHT INTO GUMEDE STREET DROP- OFF AND LOAD, TURN LEFT INTO MOCKE STREET DROP OFF AND LOAD, TURN LEFT INTO EISELEN STREET DROP- OFF AND LOAD, PROCEED STRAIGHT AND TURN RIGHT INTO EISELEN STREET DROP-OFF AND LOAD, PROCEED STRAIGHT INTO EISELEN STREET DROP OFF AND LOAD, TURN LEFT INTO PHASWANE STREET DROP OFF AND LOAD, PROCEED STRAIGHT AND TURN RIGHT INTO GUMEDE STREET DROP- OFF AND LOAD, TURN LEFT INTO MOCKE STREET DROP OFF AND LOAD, TURN LEFT INTO EISELEN STREET DROP-OFF AND LOAD, PROCEED STRAIGHT INTO EISELEN STREET TEMPORARY ALLOCATED TAXI RANK DROP OFF AND LOAD AND RETURN BACK SAME ROUTE TO LAKESIDE MALL TAXI RANK(BENONI).
- 7.2.1.2 LAKESIDE TAXI RANK (Lake Side Mall) (Origin), SEYISO & EISELEN STREET TEMPORARY ALLOCATED TAXI RANK (DAVEYTON) (Destination) - GPEMMBTA0103A3(1000P21000P800051269)FROM TEMPORARY ALLOCATED TAXI RANK NEXT TO LAKESIDE MALL IN BENONI LOAD,TURN LEFT INTO VOORTREKKER STREET,TURN LEFT INTO KEMPSTON STREET,TURN RIGHT INTO WILLSTEAD STREET,TURN LEFT INTO PRINCESS STREET,PROCEED STRAIGHT AND JOIN NEW MODDER ROAD,TURN LEFT INTO DAVEYTON ROAD,PROCEED STRAIGHT INTO HEALD STREET DROP OFF AND LOAD,TURN LEFT INTO NGOMANI STREET DROP OFF AND LOAD,TUN RIGHT INTO SIGALO STREET DROP OFF AND LOAD,TURN RIGHT INTI GIJA STREET DROP-OFF AND LOAD,PROCEED STRAIGHT INTO HLAKWANE STREET DROP OFF AND LOAD,PROCEED STRAIGHT INTO STREET DROP-OFF AND LOAD,PROCEED STRAIGHT INTO STREET DROP-OFF AND LOAD,PROCEED STRAIGHT INTO STREET DROP-OFF AND LOAD,PROCEED STRAIGHT INTO EISELEN DROP OFF AND LOAD,PROCEED STRAIGHT INTO SEYISO AND EISELEN STREET TEMPORARY ALLCATED TAXI RANK (BENONI).
- 7.2.1.2 LAKESIDE TAXI RANK (Lake Side Mall) (Origin), SEYISO & EISELEN STREET TEMPORARY ALLOCATED TAXI RANK (DAVEYTON) (Destination) - GPEMMBTA0103A4(1000P21000P800051271)FROM TEMPORARY ALLOCATED TAXI RANK NEXT TO LAKESIDE MALL LOAD, TURN LEFT INTO VOORTREKKER STREET, TURN LEFT INTO KEMPSTON STREET, TURN RIGHT INTO WILLSTEAD STREET, TURN LEFT INTO PRINCESS STREET, PROCEED STRAIGHT AND JOIN NEW MODDE ROAD, TURN LEFT INTO DAVEYTON ROAD, PROCEED STRAIGHT INTO HEALD STREET DROP OFF AND LOAD, PROCEED STRAIGHT AND JOIN EISELEN STREET, TURN LEFT INTO MOCKE STREET DROP OFF AND LOAD, PROCEED STRAIGHT AND TURN LEFT INTO EISELEN STREET, PROCEED STRAIGHT INTO SEYISO AND EISELEN TEMPORARY ALLOCATED TAXI RANK DROP OFF AND LOAD, AND RETURN BACK SAME ROUTE TO LAKESIDE TAXI RANK.
- 7.2.1.2 LAKESIDE TAXI RANK (Lake Side Mall) (Origin), SEYISO & EISELEN STREET TEMPORARY ALLOCATED TAXI RANK (DAVEYTON) (Destination) - GPEMMBTA0103A5(1000P21000P800051272)FROM TEMPORARY ALLOCATED TAXI RANK NEXT TO LAKESIDE MALL IN BENONI LOAD,TURN RIGHT INTO VOORTREKKER STREET,PROCEED STRAIGHT AND JOIN 7TH STREET,TURN RIGHT INTO 5TH STREEET,TURN LEFT INTO 2ND STREET DROP OFF AND LOAD,TURN RIGHT INTO ELEVENTH STREET DROP OFF AND LOAD,TURN LEFT INTO PRETORIA ROAD DROP OFF AND LOAD,TURN RIGHT INTO SPRINGS ROAD R51 DROP OFF AND LOAD,TURN RIGHT INTO CONCOURT STREET/SENTRAST STREET DROP OFF AND LOAD,TURN LEFT INTO TOTIUS STREET DROP OFF AND LOAD,TURN RIGHT AND JOIN SPRINGS ROAD DROP OFFAND LOAD,TURN RIGHT INTO KINGSWAY ROAD DROP OFF AND LOAD,TURN LEFT INTO HEALD STREET, DROP OFF AND LOAD AND PROCEED STRAIGHT INTO VARIOUS ALTERNATIVES,DROP OFF AND LOAD AND RETURN BACK TO LAKESIDE TAXI RANK.
- 7.2.1.2 SEYISO & EISELEN STREET TEMPORARY ALLOCATED TAXI RANK (DAVEYTON) (Origin), BENONI TRAFFIC CIRCLE CORNER OF LIVERPOOL, BIRNMINGHAM & READING STREET (Destination) GPEMMBTA0104(1000P81000XP00051273)FROM SEYISO & EISELEN TEMPORARY ALLOCATED TAXI RANK LOAD, TURN RIGHT INTO MOCKE STREET, TURN RIGHT5 INTO EISELEN STREET, PROCEED STRAIGHT INTO HEALD STREET, PROCEED STRAIGHT INTO DAVEYTON ROAD, TURN RIGHT INTO NEW MODDER ROAD, TURN RIGHT INTO AMPHILL AVENUE DROP OFF AND LOAD ALONG THE ROUTE, PROCEED STRAIGHT INTO KIMBOLTON ROAD DROP OFF ANHD LOAD ALONG THE ROUTE, PROCEED STRAIGHT INTO LIVERPOOL ROAD, TURN RIGHT INTO LUTON ROAD DROP OFF AND LOAD ALONG THE ROUTE, PROCEED STRAIGHT INTO LIVERPOOL ROAD, TURN RIGHT INTO LUTON ROAD DROP OFF AND LOAD ALONG THE ROUTE, PROCEED STRAIGHT AND TURN LEFT INTO BIRMINGHAM ROAD DROP OFF AND LOAD ALONG THE ROUTE PROCEED STRAIGHT INTO TAFRIC CIRCLE CORNER OF LIVERPOOL, BIRMINGHSAM AND READING STREET DROP OFF AND LOAD AND RETRUN BACK SAME ROUTE TO SEYISO & EISELEN TEMPORARY ALLOCATED TAXI RANK. ORIGIN & DESTINATION VISA VERSA??????
- 7.2.1.2 ETWATWA EAST LASVEGAS TAXI RANK (Origin), HOSPITAL ROAD TAXI RANK (FARAMEYER) (Destination) -GPEMMBTA0105(1001JI1000KP00051274)FROM ETWATWA EAST LASVEGAS TAXI RANK LOAD,PROCEED STRAIGHT EISELEN STREET,TURN RIGHT INTO MADIKIZELA STREET ,PROCEED STRAIGHT AND TURN RIGHT INTO HOLLFONTEIN ROAD,TURN RIGHT INTO N12,OFF RAMP INTO TOM JONES,TURN RIGHT INTO GREAT NORTH ROAD,TURN LEFT INTO MAIN STREET,TURN RIGHT INTO BAYLEY STREET,PROCEED STRAIGHT INTO SOUTH STREET,PROCEED STRAIGHT INTO KEI ROAD,TURN LEFT INTO HOSPITAL ROAD TAXI RANK DROP OFF AND LOAD AND RETURN BACK SAME ROUTE TO THWATHWA EAST LASVEGAS TAXI RANK.
- 7.2.1.2 BARCELONA TAXI RANK & ETWATWA WEST TAXI RANK (Origin), HOSPITAL ROAD TAXI RANK (FARAMEYER)

(Destination) - GPEMMBTA0105A1(1000PD1000KP00051275)FROM BARCELONA TAXI RANK LOAD,PROCEED STRAIGHT INTO ETWATWA WEST TAXI RANK LOAD,PROCEED STRAIGHT INTO KOPIE MOTEBANG AVENUE,TURN RIGHT INTO HOLLFONTEIN ROAD,TURN RIGHT INTO N12,OFF RAMP INTO TOM JONES,TURN RIGHT INTO GREAT NORTH ROAD,TURN LEFT INTO MAIN STREET,TURN RIGHT INTO BAYLEY STREET,PROCEED STRAIGHT INTO SOUTHY STREET,PROCEED STRAIGHT INTO KEI ROAD,TURN LEFT INTO HOSPITAL ROAD TAXI RANK DROP OFF AND LOAD AND RETURN BACK SAME ROUTE TO THWATHWA EAST LASVEGAS TAXI RANK.

- 7.2.1.2 ETWATWA EAST LASVEGAS TAXI RANK (Origin), HOSPITAL ROAD TAXI RANK (NORTHMEAD) (Destination) -GPEMMBTA0106(1001JI1000KP00051276)FROM ETWATWA EAST LASVEGAS TAXI RANK LOAD,PROCEED STRAIGHT INTO EISELEN STREET, TURN RIGHT INTO MADIKIZELA STREET,TURN RIGHT INTO HOLLFONTEIN ROAD TURN RIGHT INTO N12,OFF RAMP INTO SNAKE ROAD,TURN RIGHT INTO PRETORIA ROAD,TURN LEFT INTO 11TH STREET,TURN RIGHT INTO O'LLERYMEIL STREET DROP- OFF AND LOAD,PROCEED STRAIGHT INTO STOCKROS STREET,DROP OFF AND LOAD,PROCEED STRAIGHT INTO HANNEKOM STREET DROP OFF AND LOAD ALONG THE ROUTE,PROCEED STRAIGHT INTO OAKS STREET DROP OFF AND LOAD ALONG THE ROUTE,PROCEED STRAIGHT INTO GREAT NORTH ROAD DROP OFF ALONG THE ROUTE,PROCEED STRAIGHT INTO HOSPITAL ROAD DROP OFF,PROCEED STRAIGHT INTO WEBB STREET DROP OFF,PROCEED STRAIGHT INTO HOSPITAL ROAD TAXI RANK DROP OFF AND LOAD AND RETURN BACK SAME ROUTE TO ETWATWA EAST LASVEGAS TAXI RANK.
- 7.2.1.3 ETWATWA WEST TAXI RANK (Origin), HOSPITAL ROAD TAXI RANK (NORTHMEAD) (Destination) -GPEMMBTA0106A1(1001JI1000KP00051277)FROM BARCELONA TAXI RANK LOAD,PROCEED STRAIGHT INTO ETWATWA WEST TAXI RANK LOAD,PROCEED STRAIGHT INTO KOPIE MOTEBANG AVENUE,TURN RIGHT INTO HOLLFONTEIN ROAD,TURN RIGHT INTO N12,OFF RAMP INTO SNAKE ROAD,TURN RIGHT INTO PRETORIA ROAD,TURN LEFT INTO 11TH STREET,TURN RIGHT INTO O'LLERYMEIL STREET DROP- OFF AND LOAD,PROCEED STRAIGHT INTO STOCKROS STREET,DROP OFF AND LOAD,PROCEED STRAIGHT INTO HANNEKOM STREET DROP OFF AND LOAD ALONG THE ROUTE,PROCEED STRAIGHT INTO OAKS STREET DROP OFF AND LOAD ALONG THE ROUTE,PROCEED STRAIGHT INTO OAKS STREET DROP OFF AND LOAD ALONG THE ROUTE,PROCEED STRAIGHT INTO WEBB STREET DROP OFF,PROCEED STRAIGHT INTO HOSPITAL ROAD DROP OFF, AND LOAD AND RETURN BACK SAME ROUTE TO ETWATWA WEST TAXI RANK.
- 7.2.1.3 ETWATWA EAST LASVEGAS TAXI RANK (Origin), DUNSWART STATION TAXI RANK (Destination) -GPEMMBTA0107(1001JI1000J200051278)FROM ETWATWA EAST LASVEGAS TAXI RANK LOAD,PROCEED STRAIGHT INTO EISELEN STREET,TURN RIGHT INTO MADIKIZELA STREET ,PROCEED STRAIGHT AND TURN RIGHT INTO HOLLFONTEIN ROAD,TURN RIGHT INTO N12,OFF RAMP INTO ATLAS ROAD,TURN RIGHT INTO COMMISIONER STREET,PROCEED STRAIGHT INTO DUNSWARD STATION TAXI RANK DROP OFF AND LOAD AND RETURN BACK SAME ROUTE TO THWATHWA EAST LASVEGAS TAXI RANK.
- 7.2.1.3 ETWATWA WEST TAXI RANK (Origin), DUNSWART STATION TAXI RANK (Destination) -GPEMMBTA0107A1(1001JI1000J300051279)FROM BARCELONA TAXI RANK LOAD,PROCEED STRAIGHT INTO TWATWA WEST TAXI RANK LOAD,PROCEED STRAIGHT INTO KOPIE MOTEBANG AVENUE,TURN RIGHT INTO HOLLFONTEIN ROAD,TURN RIGHT INTO N12,OFF RAMP INTO ATLAS ROAD, TURN RIGHT INTO COMMISIONER STREET,PROCEED STRAIGHT INTO DUNSWARD STATION TAXI RANK DROP OFF AND LOAD AND RETURN BACK SAME ROUTE TO TWATWA WEST TAXI RANK.
- 7.2.1.3 DAVEYTON CENTRAL TAXI RANK (Origin), FARAMEYER HOSPITAL ROAD TAXI RANK (Destination) -GPEMMBTA0108(1000P81000KP00051280)FROM DAVEYTON CENTRAL TAXI RANK LOAD, PROCEED STRAIGHT INTO TURTON STREET, PROCEED STRAIGHT AND JOIN LURRIE ROAD, TURN LEFT INTO KERK STREET, PROCEED STRAIGHT INTO KINGSWAY ROAD, TURN RIGHT INTO PUTFONTEIN, PROCEED STRAIGHT INTO N12, TURN LEFT INTO TOM JONES STREET, TURN RIGHT INTO GREAT NORTH ROAD, TURN LEFT INTO MAIN ROAD, TURN RIGHT INTO BAILEY ROAD, PROCEED STRAIGHT AND JOIN MERCURY STREET, TURN RIGHT INTO SOUTHY STREET, PROCEED STRAIGHT INTO KEI STREET, PROCEED STRAIGHT INTO HOSPITAL ROAD TURN LEFT INTO HOSPITAL TAXI RANK DROP OFF AND LOAD AND RETURN BACK SAME ROUTE TO DAVEYTON CENTRAL TAXI RANK.
- 7.2.1.3 LAKESIDE TAXI RANK (Lake Side Mall) (Origin), NORTHMEAD TAXI RANK (Destination) -GPEMMBTA0109(1000P21000J400051281)FROM BENONI LAKESIDE TAXI RANK LOAD, PROCEED STRAIGHT INTO KEMPSTON STREET, TURN RIGHT INTO VOORTREKKER STREET, PROCEED STRAIGHT AND JOIN SEVENTH STREET, TURN RIGHT INTO WEBB STREET, PROCEED STRAIGHT AND JOIN HANNEKOM STREET, TURN LEFT INTO OAK STREET, PROCEED STRAIGHT AND JOIN BENONI ROAD, TURN RIGHT INTO QUEENSBERRY STREET DROP OFF AND LOAD, TURN LEFT AND TURN RIGHT INTO HIGH ROAD, PROCEED STRAIGHT INTO GREAT NORTH ROAD DROP OFF AND LOAD, TURN RIGHT INTO BAILEY STREET DROP OFF AND LOAD, PROCEED STRAIGHT INTO STOCKROSS STREET, PROCEED STRAIGHT INTO SOUTHY STREET DROP OFF AND LOAD, PROCEED STRAIGHT INTO MAIN ROAD, PROCEED STRAIGHT INTO NORTHMEAD TAXI RANK DROP OFF AND LOAD AND RETURN BACK SAME ROUTE BACK TO BENONI LAKESIDE TAXI RANK.
- 7.2.1.3 LAKESIDE TAXI RANK (Lake Side Mall) (Origin), FOURWAY STOP BP GARAGE TEMPORARY ALLOCATED TAXI RANK (BAPSFONTEIN) (Destination) - GPEMMBTA0110(1000P21000P800051282)FROM BENONI LAKESIDE TAXI

RANK LOAD, TURN RIGHT INTO VOORTREKKER STREET, PROCEED AND JOIN SEVENTH STREET, TURN RIGHT INTO FIFTH STREET, TURN LEFT INTO PRETORIA ROAD, PROCEED STRAIGHT INTO BAPSFONTEIN FOURWAY STOP BP GARAGE TEMPORARY ALLOCATED TAXI RANK DROP OFF AND LOAD AND RETURN BACK SAME ROUTE TO BENONI LAKESIDE TAXI RANK.

- 7.2.1.3 ETWATWA WEST TAXI RANK (Origin), BENONI TRAFFIC CIRCLE CORNER OF LIVERPOOL, BIRNMINGHAM & READING STREET (Destination) GPEMMBTA0116A1(1001JI1000XP00051288)FROM BARCELONA TAXI RANK LOAD,PROCEED STRAIGHT INTO ETWATWA WEST TAXI RANK LOAD,PROCEED STRAIGHT INTO KOPIE MOTEBANG AVENUE,TURN RIGHT INTO HOLLFONTEIN ROAD,TURN RIGHT INTO N12,OFF RAMP INTO TOM JONES,TURN RIGHT INTO HARPUR STREET DROP OFF AND LOAD,TURN LEFT INTO LIVERPOOL STREET DROP OFF AND LOAD ,TURN LEFT INTO BIRMINGHAM ROAD DROP OFF AND LOAD,PROCEED STRAIGHT INTO BIRMINGHAM ROAD DROP OFF AND LOAD,PROCEED STRAIGHT INTO TRAFFIC CIRCLE AT BIRMINGHAM,LIVERPOOL AND READING STREET DROP OFF AND LOAD AND RETURN BACK SAME ROUTE TO ETWATWA WEST TAXI RANK.
- 7.2.1.3 ETWATWA WEST TAXI RANK (Origin), BENONI TRAFFIC CIRCLE CORNER OF LIVERPOOL, BIRNMINGHAM & READING STREET (Destination) GPEMMBTA0116A2(1001JI1000XP00051289)FROM BARCELONA TAXI RANK LOAD,PROCEED STRAIGHT INTO ETWATWA WEST TAXI RANK LOAD,PROCEED STRAIGHT INTO KOPIE MOTEBANG AVENUE,TURN RIGHT INTO HOLLFONTEIN ROAD,TURN RIGHT INTO N12,OFF RAMP INTO SNAKE ROAD,TURN RIGHT INTO NEW MODDER ROAD,PROCEED STRAIGHT AND JOIN AMPHILL ROAD DROP OFF AND LOAD, TURN LEFT INTO KIMBOLTON ROAD DROP OFF AND LOAD,PROCEED STRAIGHT AND JOIN LIVERPOOL ROAD,TURN RIGHT INTO LURTON ROAD DROP OFF AND LOAD,TURN LEFT INTO BIRMINGHAM ROAD DROP OFF AND LOAD,PROCEED STRAIGHT INTO BIRMINGHAM ROAD DROP OFF AND LOAD,PROCEED STRAIGHT INTO TRAFFIC CIRCLE AT BIRMINGHAM,LIVERPOOL AND READING STREET DROP OFF AND LOAD AND RETURN BACK SAME ROUTE TO ETWATWA WEST TAXI RANK.
- 7.2.1.3 LAS VEGAS TAXI RANK (ETWATWA) (Origin), ATLAS TAXI RANK (Destination) -GPEMMBTA0135(1000PE1205LI00051298)FROM LASVEGAS TAXI RANK(ETWATWA) LOAD, TURN LEFT INTO EISELEN STREET, TURN RIGHT INTO MADIKIZELA STREET, TURN RIGHT INTO HOLLFONTEIN ROAD, TURN RIGHT INTO N12, OFF RAMP AND TURN RIGHT INTO ATLAS ROAD DROP OFF AND LOAD, TURN RIGHT INTO FINCH ROAD, TURN LEFT INTO FINCH ROADAT ATLAS TAXI RANK DROP OFF AND LOAD AND RETURN BACK SAME ROUTE TO LASVEGAS TAXI RANK(ETWATWA).
- 7.2.1.3 DAVEYTON MAIN TAXI RANK (Origin), MAMELODI DENNEBOOM TAXI RANK (Destination) -GPEMMBTA0136(1000P81000PM10051299)FROM DAVEYTON MAIN TAXI RANK LOAD,TURN LEFT INTO EISELEN STREET,TURN LEFT INTO TURTON STREET PROCEED STRAIGHT AND JOIN LURRIE ROAD,TURN RIGHT INTO KERK STREET,TURN LEFT INTO GELDENHUIS ROAD,TURN RIGHT INTO R25 BAPSFONTEIN ROAD,TURN LEFT INTO WAPADRAND LYNWOOD ROAD,PROCEED STRAIGHT INTO SIMON VERMOOD ROAD,TURN RIGHT INTO WATLOO ROAD TURN RIGHT INTO TSAMAYA ROAD,TURN RIGHT INTO MAMELODI DENNEBOOM TAXI RANK DROP 0FF AND LOAD AND RETURN BACK SAME TO DAVEYTON MAIN TAXI RANK.
- 7.2.1.4 NORTHMEAD MALL TAXI RANK (Origin), DAVEYTON MAIN TAXI RANK (Destination) -GPEMMBTA0139(1000J41000P800051300)FROM NORTHMEAD MALL TAXI RANK LOAD. PROCEED STRAIGHT INTO SECOND STREET, TURN LEFT INTO FIFTH STREET, TURN RIGHT INTO SNAKE ROAD, TURN LEFT INTO N12, OFF-RAMP AND TURN LEFT INTO R51 PAUL KRUGER ROAD, TURN RIGHT INTO KINGSWAY ROAD, TURN LEFT INTO HEALD ROAD DROP OFF AND LOAD, TURN LEFT INTO PASWANE STREET DROP OFF AND LOAD, TURN LEFT INTO NGOMANE STREET DROP OFF AND LOAD, TURN RIGHT INTO SEHOKO STREET DROP OFF AND LOAD, PROCEED STRAIGHT INTO SIGALO STREET DROP OFF AND LOAD ALONG THE ROUTE, PROCEED STRAIGHT INTO TONGA STREET DROP OFF ALONG THE ROUTE. PROCEED STRAIGHT INTO RAMZA STREET DROP OFF AND LOAD ALONG THE ROUTE, PROCEED STRAIGHT INTO DUNGENI STREET DROP OFF AND LOAD ALONG THE ROUTE, TURN RIGHT INTO GUMEDE STREETDROP OFF AND LOAD ALONG THE ROUTE, PROCEED STRAIGHT INTO TURTON STREET DROP OFF AND LOAD, PROCEED STRAIGHT INTO MOCKE STREET DROP OFF AND LOAD ALONG THE ROUTE, PROCEED STRAIGHT INTO EISELEN STREET DROP OFF AND LOAD, TURN RIGHT INTO SEVISO STREET DROP OFF AND LOAD, TURN RIGHT INTO MOLOKO STREET DROP OFF AND LOAD, TURN RIGHT INTO INAMA STREET DROP OFF AND LOAD, TURN LEFT INTO EISELEN STREET DROP OFF AND LOAD ALONG THE ROUTE, PROCEED STRAIGHT INTO DAVEYTON MAIN TAXI RANK DROP OFF AND LOAD AND RETURN BACK SAME ROUTE TO NORTHMEAD MALL TAXI RANK.
- 7.2.1.4 DAVEYTON MAIN TAXI RANK (Origin), SPRINGS STATION MAIN TAXI RANK (Destination) -GPEMMBTA0142(1000P81000OS00051301)FROM DAVEYTON STATION TAXI RANK LOAD,TURN RIGHT INTO EISELEN STREET, PROCEED STRAIGHT INTO HEALD ROAD,TURN RIGHT INTO KINGSWAY ROAD,TURN LEFT INTO R51 PAUL KRUGER ROAD,TURN LEFT INTO FOURTH AVENUE DROP OFF AND LOAD,TURN RIGHT INTO FIRST AVENUE DROP OFF AND LOAD,TURN LEFT INTO FIRST STREET DROP OFF AND LOAD,PROCEED STRAIGHT INTO SPRINGS STATION TAXI RANK DROP OFF AND LOAD AND RETURN BACK SAME ROUTE TO DAVEYTON MAIN TAXI RANK.
- 7.2.1.4 DUNSWART STATION TAXI RANK (Origin), KINGSWAY TAXI RANK (Destination) -GPEMMBTA0151(1000J31000P500051302)FROM DUNSWART STATION TAXI RANK LOAD, TURN LEFT INTO LINCOLN STREET, TURN RIGHT INTO BENLEY STREET, TURN LEFT INTO READING ROAD, TURN LEFT INTO

LANCASTER STREET, TURN LEFT INTO R23, TURN RIGHT INTO MAIN REEF ROAD, TURN LEFT INTO R29, TURN LEFT INTO R51, DROP OFF AND LOAD, TURN LEFT INTO KINGSWAY TAXI RANK DROP OFF LOAD AND RETURN BACK SAME ROUTE TO DUNSWART STATION TAXI RANK.

- 7.2.1.4 ACTONVILLE CIRCLE TAXI RANK (Origin), KINGSWAY TAXI RANK (Destination) -GPEMMBTA0153(1000BW1000P500051303)FROM ACTONVILLE CIRCLE TAXI RANK LOAD, PROCEED STRAIGHT INTO READING ROAD, TURN LEFT INTO LANCASTER ROAD, TURN LEFT INTO R23, TURN RTGHT INTO MAIN REEF ROAD, TURN LOEFT INTO R29, TURN LEFT INTO R51, DROP OFF AND LOAD, TURN LEFT INTO KINGSWAY TAXI RANK DROP OFF AND LOAD AND RETURN BACK SAME ROUTE TO ACTONVILLE CIRCLE TAXI RANK.
- 7.2.1.4 MAHAMBA TAXI RANK (Origin), KINGSWAY TAXI RANK (Destination) -GPEMMBTA0154(1000BX1000P500051304)FROM APEX INDUSTRIAL TEMPORARY ALLOCATED TAXI RANK LOAD, PROCEED STRAIGHT INTO APEX STREET, TURN RIGHT INTO DE TROIT ROAD, PROCEED STRAIGHT INTO APEX ROAD, TURN LEFT INTO MAIN REEF ROAD, TURN RIGHT INTO R29, TURN LEFT INTO R51 DROP OFF AND LOAD, TURN LEFT INTO KINGSWAY TAXI RANK DROP OFF AND LOAD AND RETURN BACK SAME ROUTE TO APEX INDUSTRIAL TEMPORARY ALLOCATED TAXI RANK.,
- 7.2.1.4 BARCELONA TAXI RANK (Origin), RYNFIELD TEMPORARY ALLOCATED TAXI RANK (Destination) -GPEMMBTA0155(1000PD1203E900051305)FROM BARCELONA TAXI RANK LOAD, PROCEED STRAIGHT INTO MORGAN MTEBATEBA ROAD, PROCEED STRAIGHT INTO DURANT ROAD, PROCEED STRAIGHT INTO SPRINGS ROAD DROP OFF AND LOAD, TURN LEFT INTO PRETORIA ROAD DROP OFF AND LOAD, PROCEED STRAIGHT INTO HASSIE PARK IN RYNFIELD DROP OFF AND LOAD AND RETURN BACK SAME ROUTE TO BARCELONA TAXI RANK.
- 7.2.1.4 DAVEYTON MAIN TAXI RANK (Origin), PRETORIA LONG DISTANCE TAX RANK (Destination) -GPEMMBTA0156(1000P81001FJ10051306)FROM DAVEYTON TAXI RANK LOAD,PROCEED STRAIGHT INTO EISELEN STREET,TURN LEFT INTO TURTON STREET,PROCEED STRAIGHT INTO LURRIE ROAD,TURN RIGHT INTO KERK STREET,TURN LEFT INTO GELDENHUIS STREET R32,PROCEED STRAIGHT INTO BIRCH ROAD,PROCEED STRAIGHT AND JOIN ELMA ROAD,PROCEED STRAIGHT AND JOIN THIRD STREET,TURN RIGHT INTO R23,TURN RIGHT INTO R21,PROCEED STRAIGHT INTO MANDELA DRIVE,TURN LEFT INTO BOSMAN STREET,PROCEED STRAIGHT INTO PRETORIA LONG DISTANCE TAXI RANK DROP OFF AND LOAD,AND RETURN BACK SAME ROUTE TO DAVEYTON TAXI RANK.
- 7.2.1.4 DAVEYTON CENTRAL TAXI RANK (Origin), ETWATWA EAST LASVEGAS TAXI RANK (Destination) -GPEMMBTA0158(1000P61001JI00051307)FROM DAVEYTON MAIN TAXI RANK LOAD, TURN LEFT INTO EISELEN STREET,TURN RIGHT INTO EISELEN STREET,TURN LEFT INTO KOPPIE MOTIBANG STREET DROP OFF AND LOAD,PROCEED STRAIGHT INTO LONDON CITY STREET DROP OFF AND LOAD,TURN LEFT INTO NGUNGUNYANE STREET DROP OFF AND LOD,TURN RIGHT ITO EMPILWENI STREET DROP OFF AND LOAD,PROCEED STRAIGHT INTO STATION STREET DROP OFF AND LOAD,TURN LEFT INTO EISELEN STREET DROP OFF AND LOAD,TURN LEFT INTO CHRIS HANI DRIVE DROP OFF AND LOAD, TURN RIGHT INTO MADIKIZELA ROAD DROP OFF AND LOAD,TURN RIGHT INTO GUINEA FOUL STREET DROP OFF AND LOAD,PROCEED STRAIGHT INTO MAIN STREET DROP OFF AND LOAD,TURN LEFT INTO EISELEN STREET DROP OFF AND LOAD TURN RIGHT INTO MAIN STREET DROP OFF AND LOAD,TURN LEFT INTO EISELEN STREET DROP OFF AND LOAD TURN RIGHT INTO ETWATWA EAST (LASVEGAS) TAXI RANK DROP OFF AND LOAD AND RETURN BACK SAME ROUTE TO DAVEYTON MAIN TAXI RANK.

JOHANNESBURG

Address to which representations must be submitted: The Secretary, Local Road Transportation Board, Private Bag X12, Johannesburg, 2000, and the respective applicant.

Adres waarheen vertoë gerig moet word: Die Sekretaris, Plaaslike Padvervoerraad, Privaat Sak X12, Johannesburg, 2000, en die betrokke applikant.

Full particulars in respect of each application are open to inspection at the Local Road Transportation Board's office.

Volle besonderhede ten opsigte van elke aansoek lê ter insae by die Plaaslike Padvervoerraad se kantoor.

EKU - NEW APP 04

5) 1 x 15 (Seating)

3) 194 EMNDENI SOUTH, KWA-XUMA, SOWETO, 1868 Germiston Pietersburg Long Distance Taxi Association

Gazette Number: EKU - New App 04 (26 Jun 2016)

- 1) AOGPGP0119379 2) M NSELE 5903215521089
- 4) not available New OL
- 6)

2

-)
- 7.1.) Proposed List of Routes
- 7.1.1.) Minibus taxi-type service
- 7.1.1.1. GERMISTON STATION MAIN TAXI RANK (Origin), PIETERSBURG PICK'N PAY TAXI RANK* (Destination) -GPEMM(GPLDTA)0601(1001N310020210056503)FROM GERMISTON STATION TAXI RANK LOAD, PROCEED STRAIGHT INTO PLANTATION STREET, TURN RIGHT INTO HIGH ROAD, PROCEED STRAIGHT INTO R21, PROCEED STRAIGHT TO R24, TURN LEFT TO JOIN N1, PROCEED STRAIGHT INTO MOKGOPONG DROP OFF, PROCEED STRAIGHT INTO MOKOPANE DROP OFF, PROCEED STRAIGHT INTO POLOKWANE PICK N' PAY TAXI RANK DROP OFF AND LOAD.

RETURN ROUTE:FROM POLOKWANE TAXI RANK PROCEED STRAIGHT INTO PAUL KRUGER STREET,PROCEED STRAIGHT AND TURN RIGHT INTO NELSON MANDELA,PROCEED STRAIGHT INTO N1, TURN LEFT INTO R21 PROCEED STRAIGHT INTO O.R. TAMBO INTERNATIONAL AIRPORT DROP OFF, AND RETURN BACK SAME ROUTE TO GERMISTON TAXI RANK.

7.1.1.2. GERMISTON STATION MAIN TAXI RANK (Origin), PIETERSBURG PICK'N PAY TAXI RANK* (Destination) -GPEMM(GPLDTA)0601.A1(1001N310020210056504)FROM GERMISTON STATION TAXI RANK LOAD,PROCEED STRAIGHT INTO PLANTATION ROAD, TURN RIGHT INTO HIGH ROAD,TURN LEFT INTO PARK ROAD,PROCEED STRAIGHT AND JOIN JACK STREET, PROCEED STRAIGHT INTO M2 SOUTH,OFFRAMP INTO N3 SOUTH,OFF RAMP INTO R24,PROCEED STRAIGHT AND OFF RAMP INTO R21, PASS O.R. TAMBO INTERNATIONAL AIRPORT,PROCEED STRAIGHT INTO N1 NORTH,PROCEED STRAIGHT INTO MOKGOPONG DROP OFF, PROCEED STRAIGHT INTO M0KOPANE DROP OFF, PROCEED STRAIGHT INTO POLOKWANE PICK N' PAY TAXI RANK DROP OFF AND LOAD.

RETURN ROUTE:FROM POLOKWANE TAXI RANK PROCEED STRAIGHT INTO PAUL KRUGER STREET,PROCEED STRAIGHT AND TURN RIGHT INTO NELSON MANDELA,PROCEED STRAIGHT INTO N1, TURN LEFT INTO R21 PROCEED STRAIGHT INTO O.R. TAMBO INTERNATIONAL AIRPORT DROP OFF, AND RETURN BACK SAME ROUTE TO GERMISTON TAXI RANK.

- 7.1.1.3. GERMISTON STATION MAIN TAXI RANK (Origin), ZEBEDIELA MOLETLANE TAXI RANK* (Destination) -GPEMM(GPLDTA)0602(1001N310020310056505)FROM GERMISTON STATION TAXI RANK LOAD,PROCEED STRAIGHT INTO PLANTATION ROAD, TURN RIGHT INTO HIGH ROAD, TURN LEFT INTO PARK ROAD,PROCEED STRAIGHT AND JOIN JACK STREET, PROCEED STRAIGHT INTO M2 SOUTH,OFFRAMP INTO N3 SOUTH,OFF RAMP INTO R24,PROCEED STRAIGHT AND OFF RAMP INTO R21, PASS O.R. TAMBO INTERNATIONAL AIRPORT,PROCEED STRAIGHT AND OFF RAMP AND TURN RIGHT INTO R516,CODRINGTON,PROCEED STRAIGHT AND PASS TUIN PLAAS,TURN LEFT AND PASS CRECY, TURN RIGHT AND PASS RODTDAN,PROCEED STRAIGHT AND TURN RIGHT INTO ZEBEDIELA MOLETLANE TAXI RANK DROP OFF AND LOAD AND RETURN BACK SAME ROUTE TO GERMISTON STATION TAXI RANK.
- 7.1.1.4. GERMISTON STATION MAIN TAXI RANK (Origin), ZEBEDIELA MOLETLANE TAXI RANK* (Destination) -GPEMM(GPLDTA)0602.A1(1001N310020310056506)FROM GERMISTON STATION TAXI RANK LOAD,PROCEED STRAIGHT INTO PLANTATION ROAD, TURN RIGHT INTO HIGH ROAD,TURN LEFT INTO PARK ROAD,PROCEED STRAIGHT AND JOIN JACK STREET, PROCEED STRAIGHT INTO M2 SOUTH,OFFRAMP INTO N3 SOUTH,OFF RAMP INTO R24,PROCEED STRAIGHT AND OFF RAMP INTO R21, PASS O.R. TAMBO INTERNATIONAL AIRPORT,PROCEED STRAIGHT INTO N1 NORTH,OFF RAMP INTO ZAMBEZI TOLL GATE ,TURNM RIGHT INTO MOLOTO ROAD,PROCEED STRAIGHT AND PASS KWA MHLANGA,PROCEED STRAIGHT INTO MARBLE HALL DROP OFF,PROCEED STRAIGHT INTO ZEBEDIELA MOLETLANE TAXI RANK DROP OFF AND LOAD AND RETURN BACK SAME ROUTE TO GERMISTON STATION TAXI RANK.
- 7.1.1.5. GERMISTON STATION MAIN TAXI RANK (Origin), Tzaneen (Tzaneen) (Destination) -GPEMM(GPLDTA)0603(1001N35208Q010058447)FROM GERMISTON STATION TAXI RANK LOAD,PROCEED STRAIGHT INTO PLANTATION ROAD, TURN RIGHT INTO HIGH ROAD,TURN LEFT INTO PARK ROAD,PROCEED STRAIGHT AND JOIN JACK STREET, PROCEED STRAIGHT INTO M2 SOUTH,OFFRAMP INTO N3 SOUTH,OFF RAMP INTO R24,PROCEED STRAIGHT AND OFF RAMP INTO R21, PASS O.R. TAMBO INTERNATIONAL AIRPORT,PROCEED STRAIGHT INTO N1 NORTH,OFF RAMP INTO ZAMBEZI TOLL GATE, PROCEED STRAIGHT AND PASS MOKGOPONG DROP OFF ALONG THE ROUTE,PROCEED STRAIGHT INTO MOKOPANE DROP OFF,PROCEED STRAIGHT INTO POLOKWANE,TURN LEFT INTO R71,PROCEED STRAIGHT INTO TURFLOOP UNIVERSITY DROP OFF,PROCEED STRAIGHT BOYNE DROP OFF,PROCEED STRAIGHT AND PASS HANNESBURG,PROCEED STRAIGHT AND TURN RIGHT INTO GEORGES VALLEY OR MAKGOBASKLOOF ,PROCEED STRAIGHT INTO PUSELA TAXI RANK (TZANEEN) DROP OFF ONLY AND RETURN BACK SAME ROUTE TO GERMISTON STATION TAXI RANK.
- 7.1.1.6. GERMISTON STATION MAIN TAXI RANK (Origin), Louis Trichardt (Louis Trichardt) (Destination) -GPEMM(GPLDTA)0604(1001N352081O10058448)FROM GERMISTON STATION TAXI RANK LOAD, PROCEED STRAIGHT INTO PLANTATION ROAD, TURN RIGHT INTO HIGH ROAD, TURN LEFT INTO PARK ROAD, PROCEED STRAIGHT AND JOIN JACK STREET, PROCEED STRAIGHT INTO M2 SOUTH, OFFRAMP INTO N3 SOUTH, OFF

RAMP INTO R24, PROCEED STRAIGHT AND OFF RAMP INTO R21, PASS O.R. TAMBO INTERNATIONAL AIRPORT, PROCEED STRAIGHT INTO N1 NORTH, OFF RAMP INTO ZAMBEZI TOLL GATE, PROCEED STRAIGHT AND PASS MOKGOPONG DROP OFF ALONG THE ROUTE, PROCEED STRAIGHT INTO MOKOPANE DROP OFF, PROCEED STRAIGHT INTO POLOKWANE, AND JOIN GROBLER STREET, TURN LEFT INTO CHURCH STREET, TURN RIGHT INTO EXECELIUS STREET, TURN LEFT INTO N1 NORTH, PROCEED STRAIGHT INTO RAMOKGOPA DROP OFF, PROCEED STRAIGHT INTO LOUIS TRICHARD TAXI RANK DROP OFF ONLY AND RETURN BACK SAME ROUTE TO GERMISTON STATION TAXI RANK.

- 7.1.1.7. GERMISTON STATION MAIN TAXI RANK (Origin), Giyani Taxi Rank (Destination) -GPEMM(GPLDTA)0605(1001N35001EP10058449)FROM GERMISTON STATION TAXI RANK LOAD, PROCEED STRAIGHT INTO PLANTATION ROAD, TURN RIGHT INTO HIGH ROAD, TURN LEFT INTO PARK ROAD, PROCEED STRAIGHT AND JOIN JACK STREET, PROCEED STRAIGHT INTO M2 SOUTH, OFFRAMP INTO N3 SOUTH, OFF RAMP INTO R24, PROCEED STRAIGHT AND OFF RAMP INTO R21, PASS O.R. TAMBO INTERNATIONAL AIRPORT,PROCEED STRAIGHT INTO N1 NORTH, OFF RAMP INTO ZAMBEZI TOLL GATE, PROCEED STRAIGHT AND PASS MOKGOPONG DROP OFF ALONG THE ROUTE,PROCEED STRAIGHT INTO MOKOPANE DROP OFF, PROCEED STRAIGHT INTO POLOKWANE, TURN LEFT INTO R71, PROCEED STRAIGHT INTO DUIWELKLOOF DROP OFF, PROCEED STRAIGHT INTO KGAPANE DROP OFF, PROCEED STRAIGHT INTO MOEKETSI DROP OFF,TURN LEFT INTO MODJADJI ROAD DROP OFF, PROCEED STRAIGHT INTO MOEKETSI DROP OFF,TURN LEFT INTO MODJADJI ROAD DROP OFF, PROCEED STRAIGHT INTO MOEKETSI DROP OFF,TURN LEFT INTO NUCHENSANI ROAD, PROCEED STRAIGHT AND TURN RIGHT INTO GIYANI MAIN ROAD, TURN LEFT INTO NKHENSANI ROAD, PROCEED STRAIGHT AND TURN LEFT INTO GIYANI TAXI RANK DROP OFF ONLY AND RETURN BACK SAME ROUTE TO GERMISTON STATION TAXI RANK.
- 7.1.1.8. GERMISTON STATION MAIN TAXI RANK (Origin), Ellisras (Ellisras) (Destination) -GPEMM(GPLDTA)0609(1001N35201KK10195351)FROM GERMISTON STATION TAXI RANK PROCEED STRAIGHT INTO PLANTATION STREET, TURN RIGHT INTO HIGH ROAD, PROCEED STRAIGHT INTO R21, PASS O.R. TAMBO INTERNATIONAL AIRPORT STRAIGHT TO N1 NORTH, OFF-RAMP AND TURN RIGHT INTO R516, LEFT TO BELA-BELA RIGHT TO R101 WARBATHS, LEFT TO R511 THABAZIMBI RIGHT RO R510 TO ELLISRAS (LEPHALALE) TO O.R. TAMBO STR, TO SHOPRITE TAXI RANK OFF LOAD, LOAD AND RETURN VIA SAME ROUT ALTERNATIVELY R511 TO BRITS, PROCEED TO PRETORIA RIGHT TO BRITS PLAZA TO N4 TO N1 TO R21 TO GERMISTON TAXI RANK.
- 7.1.1.9. GERMISTON STATION MAIN TAXI RANK (Origin), Lebowakgomo (Lepelle-Nkumpi Rural) (Destination) -GPEMM(GPLDTA)0608(1001N352097V10195353) GERMISTON TAXI RANK MPHAHLELE (MMAMALO) TAXI RANK FROM GERMISTON STATION TAXI RANK PROCEED STRAIGHT INTO PLANTATION STREET, TURN RIGHT INTO HIGH ROAD, PROCEED STRAIGHT INTO R21, PASS O.R. TAMBO INTERNATIONAL AIRPORT STRAIGHT TO N1 NORTH, OFF-RAMP AND TURN RIGHT INTO R516, CODRINGTON, PROCEED STRAIGHT AND PASS TUIN PLASS, TURN LEFT AND PASS CRECY, TURN RIGHT AND PASS ROEDTAN, TURN RIGHT INTO ZEBEDIELA, TO MOLETLANE TAXI RANK AND DROP-OFF, TURN RIGHT TO GROOTHOEK HOSPITAL AND TURN RIGHT TO LEBOWAKGOMO TAXI RANK DROP-OFF AND PROCEED TO GA-MPHAHLELE-MMAMALO TAXI RANK & PUDUNGWANA OFF LOAD, LOAD AND RETURN VIA SAME ROUTE.
- 7.1.1.1 GERMISTON STATION MAIN TAXI RANK (Origin), Ga-Mphahlele (Lepelle-Nkumpi Rural) (Destination) -GPEMM(GPLDTA)0608 A1(1001N3520BAA10195354)FROM GERMISTON STATION RANK PROCEED STRAIGHT INTO PLANTATION STREET, TURN RIGHT INTO HIGH ROAD, PROCEED STRAIGHT INTO R21, PASS O.R. TAMBO INTERNATIONAL AIRPORT STRAIGHT TO N1 NORTH, OFF-RAMP INTO ZAMBEZI PLAZA TO MOLOTO ROAD, PROCEED STRAIGHT AND PASS KWA-MHLANGA INTO MARBLE HALL DROP-OFF INTO ZEBEDIELA, TO MOLETLANE TAXI RANK AND DROP-OFF, TURN RIGHT TO GROOTHOEK HOSPITAL AND TURN RIGHT TO LEBOWAKGOMO TAXI RANK DROP-OFF AND PROCEED TO GA-MPHAHLELE-MMAMALO TAXI RANK & PUDUNGWANA OFF LOAD, LOAD AND RETURN VIA SAME ROUTE.
- 7.1.1.1 GERMISTON STATION MAIN TAXI RANK (Origin), HAMMANSKRAAL MAIN TAXI RANK (Destination) -GPEMM(GPLDTA)0607(1001N31001N110195356)FROM GERMISTON STATION TAXI RANK PROCEED STRAIGHT INTO PLANTATION STREET, TURN RIGHT INTO HIGH ROAD, PROCEED STRAIGHT INTO R21, TURN LEFT INTO PHUMULANI PLAZA, OFF-RAMP TO HAMMANSKRAAL TOLL GATE, TURN LEFT TO HAMMANSKRAAL TAXI RANK, OFF LOAD, LOAD AND RETURN VIA SAME ROUTE/ALTERNATIVELY INTO R101 VIA PRETORIA THEN JOIN N1 SOUTH, THEN INTO R21 TO GERMISTON STATION TAXI RANK.
- 7.1.1.1 GERMISTON STATION MAIN TAXI RANK (Origin), Rustenburg Taxi Rank(Rustenburg) (Destination) -GPEMM(GPLDTA)0606(1001N36000YJ10195357)FROM GERMISTON STATION TAXI RANK PROCEED STRAIGHT INTO PLANTATION STREET, TURN RIGHT INTO HIGH ROAD, PROCEED STRAIGHT INTO R21, PROCEED STRAIGHT TO R24, TURN LEFT TO JOIN N1, TURN LEFT INTO PHUMULANI PLAZA N4, PASS BRITS PLAZA, SANDTON AVENUE, MARIKANA PLAZA OFF-RAMP, BUFFALO STR, HAWICK ROAD TO RUSTENBURG TAXI RANK & RETURN VIA SAME ROUTE.
- 7.1.1.1 GERMISTON STATION MAIN TAXI RANK (Origin), KROMHOEK TAXI RAXI (Destination) -GPEMM(GPLDTA)06010(1001N310024K00195510)FROM GERMISTON STATION TAXI RANK PROCEED STRAIGHT

INTO PLANTATION STREET, TURN RIGHT INTO HIGH ROAD, PROCEED STRAIGHT INTO R21, PASS O.R. TAMBO INTERNATIONAL AIRPORT STRAIGHT TO N1 NORTH TO MOKGOPONG, MOKOPANE TO POLOKWANE TURN LEFT TO R521 PROCEED JOIN R567 (NELSON MANDELA DRIVE) PROCEED TO MOGWADI (DENDRON) TURN LEFT TO SENWABARWANA (BOCHUM) OFF LOAD AT RANK PROCEED TO KROMHOEK TAXI RANK VIA ENDERMAAK AND PROCEED TO GOBOKANANG, ELDORADO TAXI RANK, VIVO, RIGHT TO R521, DENDRON, VIVO, PROCEED TO KROMHOEK TAXI RANK, OFF LOAD, LOAD AND RETURN VIA SAME ROUTE.

| 1) AOGPGP0119403 2) | MD DHLADHLA 6805255252088 |
|---------------------|---------------------------|
| 6 | |

4) not available New OL

6)

 3) 557 MPELA STREET, MABIYA, VOSLOORUS, 1475 Vosloorus & Boksburg District Taxi Association
 5) 1 x 21 (Seating)
 Gazette Number: EKU - New App 04 (26 Jun 2016)

- 7.1.) Proposed List of Routes
- 7.1.1.) Minibus taxi-type service
- 7.1.1.1. VOSLOORUS TRANSFER TAXI RANK (Origin), JOHANNESBURG JACK MINCER TAXI RANK (Destination) -GPEMM(VBDTA)3101(10010V1001YI10057213)FROM VOSLOORUS TRANSFER TAXI RANK LOAD, PROCEED STRAIGHT INTO N3, PROCEED STRAIGHT INTO M2 WEST PROCEED OFF RAMP LEFT INTO CLEVELAND DROP OFF, RETURN BACK TO M2 WEST OFF RAMP LEFT INTO BENROSE DROP OFF, RETURN BACK TO M2 WEST PROCEED STRAIGHT AND OFF RAMP INTO JOE SLOVO DRIVE PROCEED AND TURN LEFT INTO MOSELEY STREET DROP OFF TURN RIGHT INTO END STREET DROP OFF, TURN LEFT INTO JEPPE STREET DROP OFF PROCEED STRAIGHT AND TURN RIGHT INTO KRUIS STREET DROP OFF, TURN RIGHT INTO BREE STREET DROP OFF AND TURN LEFT INTO WANDERERS STREET DROP OFF, TURN RIGHT INTO PLEIN STREET DROP OFF PROCEED STRAIGHT INTO JOHANNESBURG JACK MINCER TAXI RANK DROP OFF AND LOAD. IN RETURN TURN RIGHT INTO PLEIN STREET, TURN RIGHT INTO BANKET STREET, TURN LEFT INTO BREE STREET, TURN LEFT INTO END STREET, TURN RIGHT INTO BANKET STREET, TURN LEFT INTO BREE STREET, TURN LEFT INTO END STREET, TURN RIGHT INTO BANKET STREET, TURN LEFT INTO BREE STREET, TURN LEFT INTO END STREET, TURN RIGHT INTO BANKET STREET, TURN RIGHT INTO SIVERWRIGHT AVENUE M2 EAST, RETURN BACK THE SAME ROUTE TO VOSLOORUS TRANSFER TAXI RANK.
- 7.1.1.2. VOSLOORUS TRANSFER TAXI RANK (Origin), JOHANNESBURG JACK MINCER TAXI RANK (Destination) -GPEMM(VBDTA)3101A1(10010V1001YI10057214)FROM VOSLOORUS TRANSFER TAXI RANK LOAD, PROCEED STRAIGHT INTO N3, PROCEED STRAIGHT INTO M2 WEST PROCEED OFF RAMP LEFT INTO CLEVELAND DROP OFF, RETURN BACK TO M2 WEST OFF RAMP LEFT INTO BENROSE DROP OFF, RETURN BACK TO M2 WEST PROCEED STRAIGHT AND OFF RAMP LEFT INTO JOE SLOVO DRIVE PROCEED AND TURN LEFT INTO ANDERSON STREET DROP OFF, TURN RIGHT INTO TROYE STREET DROP OFF, TURN LEFT INTO JEPPE STREET DROP OFF, TURN RIGHT INTO KRUIS STREET DROP OFF, TURN RIGHT INTO BREE STREET DROP OFF AND TURN LEFT INTO WANDERERS STREET DROP OFF, TURN RIGHT INTO PLEIN STREET DROP OFF PROCEED STRAIGHT INTO JOHANNESBURG JACK MINCER TAXI RANK DROP OFF AND LOAD. IN RETURN TURN RIGHT INTO PLEIN STREET, TURN RIGHT INTO BANKET STREET, TURN LEFT INTO BREE STREET, TURN LEFT INTO PLEIN STREET, TURN RIGHT INTO BANKET STREET, TURN LEFT INTO BREE STREET, TURN LEFT INTO PLEIN STREET, TURN RIGHT INTO BANKET STREET, TURN LEFT INTO BREE STREET, TURN LEFT INTO END STREET, TURN RIGHT INTO ROCKEY STREET, TURN RIGHT INTO SIVERWRIGHT AVENUE M2 EAST, RETURN BACK THE SAME ROUTE TO VOSLOORUS TRANSFER TAXI RANK.
- 7.1.1.3. Vosloorus Taxi Rank (Origin), JOHANNESBURG JACK MINCER TAXI RANK (Destination) -GPEMM(VBDTA)3102(10017V1001YI10057215)FROM VOSLOORUS SEBENZA TAXI RANK LOAD, TURN RIGHT INTO SAM SEKOATI STREET, TURN RIGHT INTO BARRY MARIAS STREET AND TURN LEFT INTO N3 , PROCEED STRAIGHT INTO M2 WEST PROCEED OFF RAMP LEFT INTO CLEVELAND DROP OFF, RETURN BACK TO M2 WEST OFF RAMP LEFT INTO BENROSE DROP OFF, RETURN BACK TO M2 WEST PROCEED STRAIGHT AND OFF RAMP LEFT INTO JOE SLOVO DRIVE PROCEED AND TURN LEFT INTO MOSELEY STREET DROP OFF TURN RIGHT INTO END STREET DROP OFF, TURN LEFT INTO JEPPE STREET DROP OFF PROCEED STRAIGHT AND TURN RIGHT INTO KRUIS STREET DROP OFF, TURN RIGHT INTO BREE STREET DROP OFF AND TURN LEFT INTO WANDERERS STREET DROP OFF, TURN RIGHT INTO BEIN STREET DROP OFF PROCEED STRAIGHT INTO JOHANNESBURG JACK MINCER TAXI RANK DROP OFF AND LOAD. IN RETURN TURN RIGHT INTO PLEIN STREET, TURN RIGHT INTO BANKET STREET, TURN LEFT INTO BREE STREET, TURN LEFT INTO PLEIN STREET, TURN RIGHT INTO BANKET STREET, TURN LEFT INTO BREE STREET, TURN LEFT INTO PLEIN STREET, TURN RIGHT INTO BANKET STREET, TURN LEFT INTO BREE STREET, TURN LEFT INTO PLEIN STREET, TURN RIGHT INTO BANKET STREET, TURN RIGHT INTO SIVERWRIGHT AVENUE M2 EAST, RETURN BACK THE SAME ROUTE TO VOSLOORUS TRANSFER TAXI RANK.
- 7.1.1.4. Vosloorus Taxi Rank (Origin), JOHANNESBURG JACK MINCER TAXI RANK (Destination) -GPEMM(VBDTA)3102A1(10017V1001YI10057216)FROM SEBENZA TAXI RANK LOAD, TURN RIGHT INTO SAM SEKOATI STREET, TURN RIGHT INTO BARRY MARIAS STREET AND TURN LEFT INTO N3, PROCEED STRAIGHT INTO M2 WEST PROCEED OFF RAMP LEFT INTO CLEVELAND DROP OFF, RETURN BACK TO M2 WEST OFF RAMP LEFT INTO BENROSE DROP OFF, RETURN BACK TO M2 WEST PROCEED STRAIGHT AND OFF RAMP LEFT INTO JOE SLOVO DRIVE PROCEED AND TURN LEFT INTO ANDERSON STREET DROP OFF, TURN RIGHT INTO TROYE STREET DROP OFF, TURN LEFT INTO JEPPE STREET DROP OFF, TURN RIGHT INTO KRUIS STREET DROP OFF, TURN RIGHT INTO BREE STREET DROP OFF AND TURN LEFT INTO WANDERERS STREET DROP OFF, TURN RIGHT INTO PLEIN STREET DROP OFF PROCEED STRAIGHT INTO JOHANNESBURG JACK MINCER TAXI RANK DROP OFF AND LOAD.

IN RETURN TURN RIGHT INTO PLEIN STREET, TURN RIGHT INTO BANKET STREET, TURN LEFT INTO BREE STREET, TURN LEFT INTO END STREET, TURN RIGHT INTO ROCKEY STREET, TURN RIGHT INTO

SIVERWRIGHT AVENUE M2 EAST, RETURN BACK THE SAME ROUTE TO VOSLOORUS TRANSFER TAXI RANK.

- 7.1.1.5. VOSLOORUS CORNER MZUKUZA STREET & KUSASA STREET TEMPORARY ALLOCATED TAXI RANK (Origin), JOHANNESBURG JACK MINCER TAXI RANK (Destination) - GPEMM(VBDTA)3103(10022N1001YI10057217)FROM VOSLOORUS CORNER MZUKUZA STREET & KUSASA STREET TEMPORARY ALLOCATED TAXI RANK LOAD, TURN LEFT INTO KUSASA STREET, TURN RIGHT INTO NGUZA STREET, OR PROCEED AND JOIN SAM SEKOATI AVENUE, TURN LEFT SITHOHIMELA STREET, TURN RIGHT INTO SAM SEKOATI AVENUE, TURN RIGHT INTO BARRY MARIAS STREET AND TURN LEFT INTO N3, PROCEED STRAIGHT INTO M2 WEST PROCEED OFF RAMP LEFT INTO CLEVELAND DROP OFF, RETURN BACK TO M2 WEST OFF RAMP LEFT INTO BENROSE DROP OFF, RETURN BACK TO M2 WEST PROCEED STRAIGHT AND OFF RAMP LEFT INTO JOE SLOVO DRIVE PROCEED AND TURN LEFT INTO ANDERSON STREET DROP OFF, TURN RIGHT INTO TROYE STREET DROP OFF, TURN LEFT INTO JEPPE STREET DROP OFF, TURN RIGHT INTO KRUIS STREET DROP OFF, TURN RIGHT INTO BREE STREET DROP OFF AND TURN LEFT INTO WANDERERS STREET DROP OFF, TURN RIGHT INTO PLEIN STREET DROP OFF PROCEED STRAIGHT INTO JOHANNESBURG JACK MINCER TAXI RANK DROP OFF AND LOAD. IN RETURN TURN RIGHT INTO PLEIN STREET, TURN RIGHT INTO BANKET STREET, TURN LEFT INTO BREE STREET, TURN LEFT INTO END STREET, TURN RIGHT INTO ROCKEY STREET, TURN RIGHT INTO SIVERWRIGHT AVENUE M2 EAST, RETURN BACK THE SAME ROUTE TO VOSLOORUS CORNER MZUKUZA STREET & KUSASA STREET TEMPORARY ALLOCATED TAXI RANK.
- 7.1.1.6. VOSLOORUS CORNER MZUKUZA STREET & KUSASA STREET TEMPORARY ALLOCATED TAXI RANK (Origin), JOHANNESBURG JACK MINCER TAXI RANK (Destination) - GPEMM(VBDTA)3103A1(10022N1001Y110057218)FROM VOSLOORUS CORNER MZUKUZA STREET & KUSASA STREET TEMPORARY ALLOCATED TAXI RANK LOAD, TURN LEFT INTO KUSASA STREET, TURN RIGHT INTO NGUZA STREET, OR PROCEED STRAIGHT AND JOIN SAM SEKOATI AVENUE, TURN LEFT INTO SITHOHIMELA STREET, TURN RIGHT INTO SAM SEKOATI AVENUE, TURN RIGHT INTO BARRY MARIAS STREET AND TURN LEFT INTO N3 , PROCEED STRAIGHT INTO M2 WEST PROCEED OFF RAMP LEFT INTO CLEVELAND DROP OFF, RETURN BACK TO M2 WEST OFF RAMP LEFT INTO BENROSE DROP OFF, RETURN BACK TO M2 WEST PROCEED STRAIGHT AND OFF RAMP LEFT INTO JOE SLOVO DRIVE PROCEED AND TURN LEFT, PROCEED STRAIGHT AND OFF RAMP LEFT INTO JOE SLOVO DRIVE PROCEED AND TURN LEFT, PROCEED STRAIGHT AND OFF RAMP LEFT INTO JOE SLOVO DRIVE PROCEED AND TURN LEFT INTO MOSELEY STREET DROP OFF TURN RIGHT INTO END STREET DROP OFF, TURN LEFT INTO JEPPE STREET DROP OFF PROCEED STRAIGHT AND TURN RIGHT INTO KRUIS STREET DROP OFF, TURN RIGHT INTO BREE STREET DROP OFF AND TURN LEFT INTO WANDERERS STREET DROP OFF, TURN RIGHT INTO BREE STREET DROP OFF PROCEED STRAIGHT INTO JOHANNESBURG JACK MINCER TAXI RANK DROP OFF AND LOAD.

IN RETURN TURN RIGHT INTO PLEIN STREET, TURN RIGHT INTO BANKET STREET, TURN LEFT INTO BREE STREET, TURN LEFT INTO END STREET, TURN RIGHT INTO ROCKEY STREET, TURN RIGHT INTO SIVERWRIGHT AVENUE M2 EAST, RETURN BACK THE SAME ROUTE TO VOSLOORUS TRANSFER TAXI RANK.

7.1.1.7. VOSLOORUS LESEDI TAXI RANK (Origin), JOHANNESBURG JACK MINCER TAXI RANK (Destination) -GPEMM(VBDTA)3104(1002201001YI10057219)FROM VOSLOORUS LESEDI TAXI RANK LOAD, TURN RIGHT INTO MC BOTHA STREET, TURN LEFT INTO MOAGI STREET PROCEED AND JOIN T.P SILUMA DRIVE AND TURN RIGHT INTO BRICKFIELD ROAD AND TURN LEFT INTO N3 WEST PROCEED STRAIGHT INTO M2 WEST PROCEED OFF RAMP LEFT INTO CLEVELAND DROP OFF, RETURN BACK TO M2 WEST OFF RAMP LEFT INTO BENROSE DROP OFF, RETURN BACK TO M2 WEST PROCEED STRAIGHT AND OFF RAMP LEFT INTO JOE SLOVO DRIVE PROCEED AND TURN LEFT, PROCEED STRAIGHT AND OFF RAMP LEFT INTO JOE SLOVO DRIVE PROCEED AND TURN LEFT, PROCEED STRAIGHT AND OFF RAMP LEFT INTO JOE SLOVO DRIVE PROCEED AND TURN LEFT INTO MOSELEY STREET DROP OFF TURN RIGHT INTO END STREET DROP OFF, TURN LEFT INTO JEPPE STREET DROP OFF PROCEED STRAIGHT AND TURN RIGHT INTO KRUIS STREET DROP OFF, TURN RIGHT INTO BREE STREET DROP OFF AND TURN LEFT INTO WANDERERS STREET DROP OFF, TURN RIGHT INTO PLEIN STREET DROP OFF PROCEED STRAIGHT INTO JOHANNESBURG JACK MINCER TAXI RANK DROP OFF AND LOAD.

IN RETURN TURN RIGHT INTO PLEIN STREET, TURN RIGHT INTO BANKET STREET, TURN LEFT INTO BREE STREET, TURN LEFT INTO END STREET, TURN RIGHT INTO ROCKEY STREET, TURN RIGHT INTO SIVERWRIGHT AVENUE M2 EAST, RETURN BACK THE SAME ROUTE TO VOSLOORUS LESEDI TAXI RANK.

7.1.1.8. VOSLOORUS LESEDI TAXI RANK (Origin), JOHANNESBURG JACK MINCER TAXI RANK (Destination) -GPEMM(VBDTA)3104A1(1002201001YI10057220)FROM VOSLOORUS LESEDI TAXI RANK LOAD, TURN RIGHT INTO MC BOTHA STREET, TURN LEFT INTO MOAGI STREET PROCEED AND JOIN T.P SILUMA DRIVE AND TURN RIGHT INTO BRICKFIELD ROAD AND TURN LEFT INTO N3 WEST PROCEED STRAIGHT INTO M2 WEST PROCEED OFF RAMP LEFT INTO CLEVELAND DROP OFF, RETURN BACK TO M2 WEST OFF RAMP LEFT INTO BENROSE DROP OFF, RETURN BACK TO M2 WEST PROCEED STRAIGHT AND OFF RAMP LEFT INTO JOE SLOVO DRIVE PROCEED AND TURN LEFT, PROCEED STRAIGHT AND OFF RAMP LEFT INTO JOE SLOVO DRIVE PROCEED AND TURN LEFT, PROCEED STRAIGHT AND OFF RAMP LEFT INTO JOE SLOVO DRIVE PROCEED AND TURN LEFT, PROCEED STRAIGHT AND OFF, RAMP LEFT INTO JOE SLOVO DRIVE PROCEED AND TURN LEFT, PROCEED STRAIGHT AND OFF, RAMP LEFT INTO JOE SLOVO DRIVE PROCEED AND TURN LEFT, PROCEED STRAIGHT AND OFF, RAMP LEFT INTO JOE SLOVO DRIVE PROCEED AND TURN LEFT, PROCEED STRAIGHT AND OFF, RAMP LEFT INTO JOE SLOVO DRIVE PROCEED AND TURN LEFT INTO ANDERSON STREET DROP OFF, TURN RIGHT INTO TROYE STREET DROP OFF, TURN LEFT INTO JEPPE STREET DROP OFF, TURN RIGHT INTO KRUIS STREET DROP OFF, TURN RIGHT INTO BREE STREET DROP OFF AND TURN LEFT INTO WANDERERS STREET DROP OFF, TURN RIGHT INTO PLEIN STREET DROP OFF PROCEED STRAIGHT INTO JOHANNESBURG JACK MINCER TAXI RANK DROP OFF AND LOAD.

IN RETURN TURN RIGHT INTO PLEIN STREET, TURN RIGHT INTO BANKET STREET, TURN LEFT INTO BREE STREET, TURN LEFT INTO END STREET, TURN RIGHT INTO ROCKEY STREET, TURN RIGHT INTO SIVERWRIGHT AVENUE M2 EAST, RETURN BACK THE SAME ROUTE TO VOSLOORUS LESEDI TAXI RANK. 7.1.1.9. VOSLOORUS PHASE 1 NGANU STREET TEMPORARY ALLOCATED TAXI RANK (Origin), JOHANNESBURG JACK MINCER TAXI RANK (Destination) - GPEMM(VBDTA)3105(10022P1001Y110057221)FROM VOSLOORUS PHASE 1 NGANU STREET TEMPORARY ALLOCATED TAXI RANK LOAD, TURN RIGHT INTO NGUNU STREET PROCEED AND TURN RIGHT INTO KHOZA STREET, TURN LEFT INTO ROETS DRIVE PROCEED AND TURN RIGHT INTO MC BOTHA STREET, TURN LEFT INTO MOAGI STREET PROCEED AND JOIN T.P SILUMA DRIVE AND TURN RIGHT INTO BRICKFIELD ROAD AND TURN LEFT INTO N3 WEST PROCEED STRAIGHT INTO M2 WEST PROCEED OFF RAMP LEFT INTO CLEVELAND DROP OFF, RETURN BACK TO M2 WEST OFF RAMP LEFT INTO BENROSE DROP OFF, RETURN BACK TO M2 WEST PROCEED STRAIGHT AND OFF RAMP LEFT INTO JOE SLOVO DRIVE PROCEED AND TURN LEFT, PROCEED STRAIGHT AND OFF RAMP LEFT INTO JOE SLOVO DRIVE PROCEED AND TURN LEFT, PROCEED STRAIGHT AND OFF RAMP LEFT INTO JOE SLOVO DRIVE PROCEED AND TURN LEFT, PROCEED STRAIGHT AND OFF RAMP LEFT INTO JOE SLOVO DRIVE PROCEED AND TURN LEFT, PROCEED STRAIGHT AND DFF RAMP LEFT INTO JOE SLOVO DRIVE PROCEED AND TURN LEFT, PROCEED STRAIGHT AND TURN RIGHT INTO END STREET DROP OFF, TURN RIGHT INTO MOSELEY STREET DROP OFF TURN RIGHT INTO KRUIS STREET DROP OFF, TURN RIGHT INTO BREE STREET DROP OFF AND TURN LEFT INTO WANDERERS STREET DROP OFF, TURN RIGHT INTO PLEIN STREET DROP OFF PROCEED STRAIGHT INTO JOHANNESBURG JACK MINCER TAXI RANK DROP OFF AND LOAD.

IN RETURN TURN RIGHT INTO PLEIN STREET, TURN RIGHT INTO BANKET STREET, TURN LEFT INTO BREE STREET, TURN LEFT INTO END STREET, TURN RIGHT INTO ROCKEY STREET, TURN RIGHT INTO SIVERWRIGHT AVENUE M2 EAST, RETURN BACK THE SAME ROUTE TO VOSLOORUS LESEDI TAXI RANK.

7.1.1.1 VOSLOORUS PHASE 1 NGANU STREET TEMPORARY ALLOCATED TAXI RANK (Origin), JOHANNESBURG JACK MINCER TAXI RANK (Destination) - GPEMM(VBDTA)3105A1(10022P1001YI10057222)FROM VOSLOORUS PHASE 1 NGANU STREET TEMPORARY ALLOCATED TAXI RANK LOAD, , TURN RIGHT INTO NGUNU STREET PROCEED AND TURN RIGHT INTO KHOZA STREET, TURN LEFT INTO ROETS DRIVE PROCEED AND TURN RIGHT INTO KHOZA STREET, TURN LEFT INTO ROETS DRIVE PROCEED AND TURN RIGHT INTO MC BOTHA STREET, TURN LEFT INTO MOAGI STREET PROCEED AND JOIN T.P SILUMA DRIVE AND TURN RIGHT INTO BRICKFIELD ROAD AND TURN LEFT INTO N3 WEST PROCEED STRAIGHT INTO M2 WEST PROCEED OFF RAMP LEFT INTO CLEVELAND DROP OFF, RETURN BACK TO M2 WEST OFF RAMP LEFT INTO BENROSE DROP OFF, RETURN BACK TO M2 WEST PROCEED STRAIGHT AND OFF RAMP LEFT INTO JOE SLOVO DRIVE PROCEED AND TURN LEFT. INTO ANDERSON STREET DROP OFF, TURN RIGHT INTO TROYE STREET DROP OFF, TURN LEFT INTO JEPPE STREET DROP OFF, TURN RIGHT INTO KRUIS STREET DROP OFF, TURN RIGHT INTO BREE STREET DROP OFF AND TURN LEFT INTO JOHANNESBURG JACK MINCER TAXI RANK DROP OFF AND LOAD.

IN RETURN TURN RIGHT INTO PLEIN STREET, TURN RIGHT INTO BANKET STREET, TURN LEFT INTO BREE STREET, TURN LEFT INTO END STREET, TURN RIGHT INTO ROCKEY STREET, TURN RIGHT INTO SIVERWRIGHT AVENUE M2 EAST, RETURN BACK THE SAME ROUTE TO VOSLOORUS PHASE 1 NGANU STREET TEMPORARY ALLOCATED TAXI RANK.

7.1.1.1 VOSLOORUS TRANSFER TAXI RANK (Origin), JOHANNESBURG JACK MINCER TAXI RANK (Destination) -GPEMM(VBDTA)3106(10010V1001YI10057223)FROM VOSLOORUS TRANSFER TAXI RANK LOAD,PROCEED STRAIGHT INTO N3,PROCEED STRAIGHT AND JOIN M2,PROCEED STRAIGHT AND TURN RIGHT INTO REFINERY ROAD,TURN LEFT INTO PARK STREET,PROCEED STRAIGHT INTO JACK STREET,PROCEED STRAIGHT AND TURN RIGHT INTO RAILWAY STREET,TURN LEFT INTO PLANTATION STREET DROP OFF AND LOAD.

RETURN ROUTE: FROM TAXI RANK PROCEED STRAIGHT INTO PLANTATION STREET, TURN RIGHT INTO PARK ROAD, PROCEED STRAIGHT INTO JACK STREET AND RETURN BACK SAME ROUTE TO VOSLOORUS TRANSFER TAXI RANK.

7.1.1.1 DUNSWART STATION TAXI RANK (Origin), ELANDSFONTEIN STATION TAXI RANK (Destination) -GPEMM(VBDTA)3107(1001JS1000IP00057224)FROM DUNSWART TAXI RANK LOAD, TURN LEFT INTO MAIN REEF ROAD,PROCEED STRAIGHT INTO CASON ROAD, PROCEED STRAIGHT AND PASS ANGELO AND LILLIANTON,PROCEED STRAIGHT INTO KNIGHTS HOSPITAL DROP OFF AND LOAD,TURN LEFT INTO MAIN STREET,PROCEED STRAIGHT AND PASS WITFIELD INDUSTRIA,PROCEED STRAIGHT INTO N12,TURN LEFT INTO JET PARK ROAD,TURN RIGHT INTO JET PARK ROAD,PROCEED STRAIGHT INTO ELANDSFONTEIN TAXI RANK DROP OFF AND LOAD AND RETURN BACK SAME ROUTE TO DUNSWART TAXI RANK.

ALTERNATIVE RETURN ROUTE:FROM ELANDSFONTEIN TAXI RANK,PROCEED STRAIGHT INTO J.P.ROAD,TURN RIGHT INTO GRIFFITHS ROAD,TURN LEFT INTO JONES ROAD,PROCEED STRAIGHT AND PASS E MPERORS PALACE DROP OFF AND LOAD,RETURN BACK TO JONES ROAD,TURN RIGHT INTO JONES ROAD,TURN LEFT INTO SPRINGBOK ROAD DROP OFF A AND LOAD,TURN LEFT INTO YALDWYN ROAD DROP OFF AND LOAD,PROCEED STRAIGHT INTO RICH ROAD,TUR LEFT INTO ATLAS ROAD,TURN RIGHT IN TO MERCURY STREET,PASS FINCH STREET,PROCEED STRAIGHT AN D TURN LEFT INTO VERNUS STREET,TURN LEFT INTO REIER STREET DROP OFF AND LOAD,TURN RIGHT INTO ATLAS VILLE TAXI RANK DROP OFF AND LOAD,TURN RIGHT INTO FINCH STREET.PROCEED STRAIGHT INTO ELIZABETH ROAD,PROCEED STRAIGHT INTO BARTLET ROAD,PASS THE FOLLOWING TOWNS: BEYERS PARK,IMPALA PARK,TURN LEFT INTO DOMEHL ROAD,PROCEED STRAIGHT AND TURN RIGHT INTO SKEW ROAD,TURN LEFT INTO PAUL SMITH ROAD,TURN RIGHT INTO ATLAS ROAD,TURN LEFT INTO COMMISIONER STREET,TURN RIGHT INTO CASON STREET INTO MAIN REEF ROAD INTO DUNSWART TAXI RANK.

- 7.1.1.1 DUNSWART STATION TAXI RANK (Origin), ELANDSFONTEIN STATION TAXI RANK (Destination) GPEMM (VBDTA)3107(1001JS1000IP00057225)FROM DUNSWART TAXI RANK LOAD,TURN LEFT INTO MAIN REEF ROAD,PROCEED STRAIGHT INTO CASON ROAD,TURN RIGHT INTO PRETORIA ROAD, PROCEED STRAIGHT INTO JET PARK ROAD,TURN RIGHT INTO JET PARK ROAD,TURN LEFT INTO JET PARK ROAD,INTO ELANDSFONTEIN TAXI RANK DROP OFF AND LOAD,AND RETURN BACK SAME ROUTE TO DUNSWART TAXI RANK.
- 7.1.1.1 DUNSWART STATION TAXI RANK (Origin), ELANDSFONTEIN STATION TAXI RANK (Destination) GPEMM (VBDTA)3107A1(1001JS1000IP00057226)FROM DUNSWART TAXI RANK LOAD,TURN LEFT INTO MAIN REEF ROAD,PROCEED STRAIGHT INTO CASON ROAD,TURN RIGHT INTO PRETORIA ROAD, PROCEED STRAIGHT INTO JET PARK ROAD,TURN RIGHT INTO JET PARK ROAD,TURN LEFT INTO JET PARK ROAD,INTO ELANDSFONTEIN TAXI RANK DROP OFF AND LOAD,AND RETURN BACK SAME ROUTE TO DUNSWART TAXI RANK.
- 7.1.1.1 MAILULA TAXI RANK(VOSLOORUS) (Origin), BOKSBURG TOWN MARKET TAXI RANK (Destination) GPEMM (VBDTA)3111(10022Q1001NW00057227)FROM VOSLOORUS MAILULA TAXI RANK LOAD, TURN RIGHT INTO ROETS DRIVE, TURN LEFT INTO MOAGI STREET, TURN RIGHT INTO GAMPU STREET, TURN RIGHT INTO MABASO STREET, PROCEED STRAIGHT AND JOIN M.C. BOTHA DRIVE, PROCEED STRAIGHT AND JOIN BARRY MARAIS DRIVE, TURN RIGHT INTO OLD HEIDELBURG ROAD, TURN LEFT INTO HEIDELBURG ROAD, PROCEED STRAIGHT AND PASS VEGIELAND DROP OFF AND LOAD , TURN RIGHT INTO NORTH BOUNDARY ROAD, TURN RIGHT INTO AGULHAAS STREET, PASS GROENEVALE AND KLIPOORTJIE DROP OFF AND LOAD, TURN LEFT INTO RONDEBULT DROP OFF AND LOAD. PROCEED STRAIGHT AND OFF RAMP INTO M46.TURN LEFT INTO COMMISSIONER STREET INTO EAST RAND STATION DROP OFF AND LOAD, RETURN BACK TO COMMISSIONER STREET, TURN LEFT INTO RISSIK STREET, PROCEED STRAIGHT INTO COMET ROAD, PROCED STRAIGHT AND TURN RIGHT INTO RONDEBULT ROAD, PROCEED STRAIGHT AND TURN LEFT INTO RIETFONTEIN DROP OFF AND LOAD DROP OFF AND LOAD, PROCEED STRAIGHT INTO EAST RAND MALL DROP OFF AND LOAD, TURN RIGHT INTO NORTH RAND ROAD, PROCEED STRAIGHT AND TURN RIGHT INTO PRITCHARD STREET, PROCEED STRAIGHT AND TURN RIUGHT INTO LEEWPOORT STREET, TURN LEFT INTO PRETORIA ROAD, TURN LEFT INTO ADDERLEY ROAD INTO BOKSBURG TAXI RANK DROP OFF AND LOAD AND RETURN BACK SAME ROUTE TO MAILULA TAXI RANK (VOSLOORUS).
- 7.1.1.1 VOSLOORUS TRANSFER TAXI RANK (Origin), BOKSBURG TOWN MARKET TAXI RANK (Destination) GPEMM (VBDTA)3111 A1(10010V1001NW00057228)FROM VOSLOORUS TRANSFER TAXI RANK LOAD,PROCEED STRAIGHT INTO BARRY MARAIS DRIVE,TURN LEFT INTO VILLA LIZA DROP OFF AND LOAD ALONG THE ROUTE,PROCEED STRAIGHT INTO DAWN PARK DROP OFF AND LOAD ALONG THE ROUTE,TURN LEFT INTO RONDEBULT,TURN RIGHT INTO KING FISHER STREET,PROCEED STRAIGHT AND PASS SUNWARD PARK HOSPITAL DROP OFF AND LOAD ALONG THE ROUTE ,TURN LEFT INTO TRICHART STREET, PROCEED STRAIGHT AND PASS PARK RAND DROP OFF AND LOAD,TURN LEFT INTO ADDERLEY ROAD INTO BOKSBURG TAXI RANK DROP OFF AND LOAD AND RETURN BACK SAME ROUTE TO VOSLOORUS TAXI RANK.
- 7.1.1.1 VOSLOORUS TRANSFER TAXI RANK (Origin), DUNSWART STATION TAXI RANK (Destination) GPEMM (VBDTA)3113(10010V1001JS00057229)FROM VOSLOORUS TRANSFER TAXI RANK LOAD,PROCEED STRAIGHT INTO BARRY MARAIS ROAD,PROCEED STRAIGHT INTO OLD HEIDELBURG ROAD DROP OFF AND LOAD,PROCEED STRAIGHT WITH BARRY MARAIS DRIVE,TO VILLA LIZA DROP OFF AND LOAD,PROCEED STRAIGHT INTO DAWN PARK DROP OFF AND LOAD,PROCEED STRAIGHT INTO DAWN PARK DROP OFF AND LOAD,PROCEED STRAIGHT INTO DAWN PARK DROP OFF AND LOAD,PROCEED STRAIGHT INTO BOKSBURG PRISON DROP OFF AND LOAD,PROCEED STRAIGHT INTO VAN DYK ROAD,PROCEED STRAIGHT INTO ALLAS ROAD,PROCEED STRAIGHT INTO PAUL SMITH ROAD,PROCEED STRAIGHT INTO INDUSTRIAL SITE DROP OFF AND LOAD,TURN LEFT INTO 14TH AVENUE,TURN LEFT INTO MAIN REEF ROAD,INTO DUNSWART STATION TAXI RANK DROP OFF AND LOAD.
- 7.1.1.1 VOSLOORUS TRANSFER TAXI RANK (Origin), DUNSWART STATION TAXI RANK (Destination) GPEMM (VBDTA)3113 A1(10010V1001JS00057230)FROM VOSLOORUS TRANSFER TAXI RANK LOAD,PROCEED STRAIGHT INTO BARRY MARAIS ROAD,PROCEED STRAIGHT INTO OLD HEIDELBURG ROAD DROP OFF AND LOAD,PROCEED STRAIGHT WITH BARRY MARAIS DRIVE,TO VILLA LIZA DROP OFF AND LOAD,PROCEED STRAIGHT INTO DAWN PARK DROPOFF AND LOAD,PROCEED STRAIGHT INTO HOLOMISA DROP OFF AND LOAD,PROCEED STRAIGHT INTO BOKSBURG PRISON DROP OFF AND LOAD,PROCEED STRAIGHT INTO VAN DYK ROAD, TURN LEFT INTO BAKPAN ROAD,TURN RIGHT INTO COMMISSIONER STREET INTO LEVER BROTHERS DROP OFF AND LOAD,PASS COLGATE PALMOLIVE,PROCEED STRAIGHT AND TURN LEFT INTO MAIN REEF ROAD INTO DUNSWART STATION TAXI RANK DROP OFF AND LOAD AND RETURN BACK SAME ROUTE TO VOSLOORUS TRANSFER TAXI RANK.
- 7.1.1.1 DUNSWART STATION TAXI RANK (Origin), KEMPTON PARK STATION TAXI RANK (Destination) -

GPEMM(VBDTA)3114(1001JS1001K600057231)FROM DUNSWART TAXI RANK LOAD, TURN LEFT INTO MAIN REEFR ROAD, PROCEED STRAIGHT INTO CASON ROAD, PROCEED STRAIGHT AN DTUR RIGHT INTO RIETFONTEIN ROAD, PROCFEED TRAIGHT INTO R21, OFF RAMP INTO GRIFFITHS ROAD, TURNN RIGHT INTO GRIFFITHS ROAD, TURN LEFT INTO JONES ROAD, PROCEED STRAIGHT AND PASS EMPERORS PALACE DROP OFF AND LOAD, TURN RIGHT INTO PRETORIA ROAD, PROCEED STRAIGHT INTO RHODES FIELD DROP OFF AND LOAD, TURN LEFT INTO KEMPTON PARK STATION TAXI RANK DROP OFF AND LOAD AND RETURN BACK SAME ROUTE TO DUNSWART TAXI RANK.

ALTERNATIVE RETURN ROUTE:FROM TAXI RANK TURN LEFT INTO PRETORIA ROAD,TURN RIGHT INTO CENTRAL AVENUE,TURN RIGHT INTO LANGENHOVEN ROAD,TURN LEFT INTO ALBETROS STREET,PROCEED STRAIGHT AND OFF RAMP INTO R23 BENONI ROAD,TURN RIGHT INTO ATLAS ROAD,PROCEED STRAIGHT INTO M43,TURN LEFT INTO COMMISSIONER STREET,TURN RIGHT INTO MAIN REEF ROAD INTO DUNSWART TAXI RANK.

7.1.1.2 ZONKIZIZWE EXTENSION 2 (SUNRISE) (Origin), GERMISTON STATION MAIN TAXI RANK (Destination) -GPEMM(VBDTA)3115(10022R1001N300057232)FROM ZONKIZIZWE EXTENSION 2(SUNRISE) TEMPORARY ALLOCATED TAXI RANK LOAD,PROCEED STRAIGHT INTO KHOTSO STREET,TURN LEFT INTO MERCURY STREET AND VERNUS STREET DROP OFF AND LOAD,PROCEED STRAIGHT INTO BIERMAN STREET,PROCEED STRAIGHT AND JOIN BRICKFIELD ROAD,PROCEED STRAIGHT AND JOIN LEONDALE ROAD DROP OFF AND LOAD,PROCEED STRAIGHT AND JOIN OSBORN ROAD DROP OFF AND LOAD,TURN LEFT INTO ROSSOUW STREET,PROCEED STRAIGHT AND JOIN WADEVILLE ROAD,TURN LEFT INTO DAVIDSON STREET,PRPOCEED STRAIGHT AND TURN LEFT INTO DEKEMA STREET,PROCEED STRAIGHT AND TURN LEFT INTO OSBORN STREET,PROCEED STRAIGHT AND JOIN OLIVIER ROAD,PROCEED STRAIGHT INTO VOORTREKKER STREET,TURN LEFT INTO ELSBURG ROAD DROP OFF AND LOAD,PROCEED STRAIGHT INTO MEYER STREET DROP OFF AND LOAD,TURN RIGHT INTO JACK STREET DROP OFF AND LOAD,PROCEED STRAIGHT AND JOIN PARK,TURN RIGHT INTO RAILWAY STREET TURN LEFT INTO GERMISTON STATION TAXI RANK DROP OFF AND LOAD.

RETURN ROUTE: FROM THE TAXI RANK TURN RIGHT INTO PLANTATION ROAD, TURN LEFT INTO RAILWAY STREET,TURN RIGHT INTO LINTON JONES,TURN LEFT INTO VICTORIA STREET,TURN LEFT INTO ELSBURG AND RETURN BACK THE SAME ROUTE TO ZONKIZIZWE EXTENION 2 (SUNRISE) TEMPORARY ALLOCATED TAXI RANK.

7.1.1.2 VOSLOORUS TRANSFER TAXI RANK (Origin), ALBERTON TAXI RANK (Destination) -GPEMM(VBDTA)3116(10010V10010U00057233)FROM VOSLOORUS TRANSFER TAXI RANK LOAD, PROCEED STRAIGHT INTO N3,PROCEED STRAIGHT AND OFF RAMP INTO GREY AVENUE,TURN LEFT INTO KRITZINGER ROAD,PROCEED STRAIGHT AND TURN RIGHT INTO KRITZINGER ROAD DROP OFF AND LOAD,TURN RIGHT INTO BLOWTALP STREET,PROCEED STRAIGHT AND TURN LEFT INTO RADIO ROAD DROP OFF AND LOAD,TURN RIGHT INTO ANDRIES PRETORIUS ROAD DROP OFF AND LOAD,TURN LEFT INTO 2ND AVENUE DROP OFF AND LOAD,TURN RIGHT INTO HENDRICK POT GIETER DROP OFF AND LOAD,TURN LEFT INTO 7TH STREET,PROCEED STRAIGHT AND JOIN REDRUTHN STREET DROP OFF AND LOAD,TURN LEFT INTO CLINTON ROAD,PROCEED STRAIGHT INTO SHOPRITE DROP OFF AND LOAD,PROCEEE TRAIGHT INTO UNION HOSPITAL DROP OFF AND LOAD,TURN RIGHT INTO RINGPAD WEG,TURN LEFT INTO HELSTON ROAD,TURN RIGHT INTO VOORTREKKER STREET,TURN LEFT INTO RING ROAD EAST INTO ALBERTON TAXI RANK DROP OFF AND LOAD.

RETURN ROUTE: FROM TAXI RANK TURN LEFT INTO PADSTOW STREET, TURN LEFT INTO VOORTREKKER STREET, TURN RIGHT INTO RING ROAD EAST, TURN LEFT INTO HEIDELBURG ROAD, PROCEED STRAIGHT AND OFF RAMP INTO N3, OFF RAMP INTO VOSLOORUS, TURN RIGHT INTO BARRY MARAIS DRIVE INTO VOSLOORUS TRANSFER TAXI RANK.

ALTERNATIVE RETURN ROUTE:FROM TAXI RANK RETURN UNTIL BARRY MARAIS DRIVE,TURN RIGHT INTO M.C. BOTHA DRIVE, TURN LEFT INTO SAM SEKOATI DRIVE, TURN RIGHT INTO MASIANOKE STREET,PROCEED STRAIGHT AND PASS KINGDOM HALL,PROCEED TRAIGHT AND TURN LEFT INTO MOAGI STREET,PROCEED STRAIGHT AND TURN RIGHT INTO ROETS DRIVE DROP OFF AND LOAD,PROCEED STRAIGHT AND TURN RIGHT INTO DIBETSO STREET DROP OFF AND LOAD,TURN LEFT INTO MOAGI STREET,TURN RIGHT INTO HATTINGH DRIVE,TURN LEFT INTO M.C.BOTHA DRIVE INTO VOSLOORUS TRANSFER TAXI RANK DROP OFF AND LOAD.

7.1.1.2 VOSLOORUS TRANSFER TAXI RANK (Origin), ALBERTON TAXI RANK (Destination) - GPEMM(VBDTA)3116 A1(10010V10010U00057234)FROM VOSLOORUS TRANSFER TAXI RANK LOAD, PROCEED STRAIGHT INTO N3,OFF RAMP INTO HEIDELBURG ROAD,TURN RIGHT INTO HEIDELBURG ROAD ,TURN LEFT INTO VEREENIGING ROAD,TURN RIGHT INTO ANDRE MARIUS STREET,PROCEED STRAIGHT AND JOIN BOSWORTH STREET DROP OFF AND LOAD,TURN RIGHT INTO POT GIETER STREET DROP OFF AND LOAD,TURN RIGHT INTO DAN JACOBS STREET,TURN LEFT INTO VEREENIGING ROAD,TURN LEFT INTO HEIDELBURGB ROAD,TURN RIGHT INTO VOORTREKKER STREET,TURN RIGHT INTO RING ROAD EAST,INTO ALBERTON TAXI RANK DROP OFF AND LOAD AND RETURN BACK SAME ROUTE TO VOSLOORUS TRANSFER TAXI RANK.

ALTERNATIVE RETURN ROUTE: FROM TAXI RANK TURN LEFT INTO PADSTOW STREET, TURN LEFT INTO VOORTREKKER STREET, TURN RIGHT INTO RING ROAD EAS, TURN LEFT INTO HEIDELBURG ROAD, PROCEED

STRAIGHT AND PASS LEONDALE, ROODEKOP, TURN RIGHT INTO OLD HEIDELBURG ROAD, TURN RIGHT INTO LEONDALE ROAD, TURN RIGHT INTO BRINKFIELD STREET, TURN LEFT INTO MOAGI STREET, INTO SPRUITVIEW SHOPPING COMPLEX DROP OFF AND LOAD, TURN LEFT INTO NOMBHELA DRIVE, PROCEED STRAIGHT AND TURN LEFT INTO M.C. BOTHA DRIVE INTO VOSLOORUS TRANSFRER TAXI RANK DROP OFF AND LOAD.

7.1.1.2 VOSLOORUS TRANSFER TAXI RANK (Origin), GERMISTON STATION MAIN TAXI RANK (Destination) -GPEMM(VBDTA)3117(10010V1001N300057235)FROM VOSLOORUS TRANSFER TAXI RANK LOAD, TURN RIGHT INTO BARRY MARAIS STREET, TURN RIGHT INTO OLD HEIDELBURG ROAD, TURN LEFT INTO HEIDELBURG ROAD, PROCEEED STRAIGHT INTO PLANTATION FARM DROP OFF AND LOAD, PROCEED STRAIGHT AND PASS RONDEBULT SCHOOL DROP OFF AND LOAD, PROCEED STRAIGHT INTO VEGIELAND DROP OFF AND LOAD, PROCEED STRAIGHT INTO ELSPARK PICK'N PAY DROP OFF AND LOAD, PROCEED STRAIGHT INTO GRACELAND DROP OFF AND LOAD, PROCEED STRAIGHT AND TURN LEFT INTO BURG ROAD, TURN RIGHT INTO VOORTREKKER STREET, TURN RIGHT INTO VOORTRELKKER STREET, PROCEED STRAIGHT AND PASS ELISBSURG STATION DROP OFF AND LOAD, TURN LEFT INTO ELSBURG ROAD, PROCEED STRAIGHT AND PASS PARK HILL, PROCEED STRAIGHT AND JOIN PRESIDENT STREET, PROCEED STRAIGHT AND JOIN MEYER STREET DROP OFF AND LOAD, PROCEED STRAIGHT AND JOIN JACK STREET DROP OFF, TURN RIGHT INTO RAILWAY STREET, TURN LEFT INTO PLANTATION STREET INTO GERMISTON STATION TAXI RANK DROP OFF AND LOAD.

RETURN ROUTE: FROM THE TAXI RANK, TURN LEFT INTO RAILWAY STREET, TURN LEFT INTO LINTON JONES STREET, PROCEED STRAIGHT AND JOIN LOWER STREET, TURN RIGHT INTO ELBURG ROAD, TURN LEFT INTO HEIDELBURG ROAD AND RETURN BACK SAME ROUTE TO VOSLOORUS TRANSFER TAXI RANK.

- 7.1.1.2 MAILULA TAXI RANK(VOSLOORUS) (Origin), GERMISTON STATION MAIN TAXI RANK (Destination) -GPEMM(VBDTA)3118(10022Q1001N300057236)FROM MAILULA TAXI RANK LOAD,TURN LEFT INTO MAHOOADISA ROAD,TURN RIGHT INTO BIERMAN STREET,PROCEEED STRAIGHT INTO BRINKFIELD STREET,PROCEED STRAIGHT INTO LEONDALE ROAD,PROCEED STRAIGHT AND TURN LEFT INTO OLD HEIDELBURG ROAD,TURN RIGHT INTO VAN DYK ROAD,TURN LEFT INTO OSBORN ROAD,PROCEED STRAIGHT INTO OLIVER STREET DROP OFF, PROCEED STRAIGHT INTO VOORTREKKER STREET,TURN LEFT INTO ELIBURG ROAD,PROCEED STRAIGHT INTO PRESIDENT STREET,TURN LEFT INTO MEYER STREET DROP OFF,TURN RIGHT INTO JACK STREET,TURN RIGHT INTO RAILWAY STREET,TURN LEFT INTO PLANTATION STREET INTO GERMISTON STATION TAXI RANK DROP OFF AND LOAD AND RETURN BACK SAME ROUTE TO MAILULA TAXI RANK.
- 7.1.1.2 VOSLOORUS LESEDI TAXI RANK (Origin), GERMISTON STATION MAIN TAXI RANK (Destination) -GPEMM(VBDTA)3119(1002201001N300057237)FROM VOSLOORUS LESEDI TAXI RANK LOAD, TURN RIGHT INTO M.C BOTHA ROAD, PROCEED STRAIGHT AND JOIN BARRY MARAIS, TURN LEFT INTO OLD HEIDELBERG ROAD, PROCEED STRAIGHT AND TURN RIGHT TO VAN DYK ROAD, TURN LEFT INTO OSBORN STREET, PROCEED STRAIGHT INTO OLIVER STREET DROP OFF, PROCEED STRAIGHT INTO VOORTREKKER STREET, TURN LEFT INTO ELISBURG ROAD, PROCEED STRAIGHT INTO PRESIDENT STREET, TURN LEFT INTO MEYER STREET DROP OFF, TURN RIGHT INTO JACK STREET, TURN RIGHT INTO RAILWAY STREET, TURN LEFT INTO PLANTATION STREET INTO GERMISTON STATION TAXI RANK DROP OFF AND LOAD AND RETURN BACK SAME ROUTE TO VOSLOORUS LESEDI TAXI RANK.
- 7.1.1.2 SPRUITVIEW SHOPPING CENTRE (Origin), GERMISTON STATION MAIN TAXI RANK (Destination) -GPEMM(VBDTA)3120(1001US1001N300057238)FROM SPRUITVIEW SHOPPING COMPLEX TAXI RANK LOAD,TURN RIGHT INTO MOAGI STREET,TURN RIGHT INTO BRICKFIELD STREET,PROCEED STRAIGHT INTO LEONDALE ROAD,PROCEED STRAIGHT AND PASS PHUMULA, PROCEED STRAIGHT INTO OSBORN ROAD, PROCEED STRAIGHT INTO OLIVIER STREET,PROCEED STRAIGHT INTO VOORTREKKER STREET,PROCEED STRAIGHT INTO TURN LEFT INTO ELSBURG ROAD,PROCEED STRAIGHT AND PASS PARK HILL,PROCEED STRAIGHT AND JOIN PRESIDENT STREET,PROCEED STRAIGHT AND JOIN MEYER STREET DROP OFF AND LOAD,PROCEED STRAIGHT AND JOIN JACK STREET DROP OFF,TURN RIGHT INTO RAILWAY STREET,TURN LEFT INTO PLANTATION STREET INTO GERMISTON STATION TAXI RANK DROP OFF AND LOAD. RETURN ROUTE: FROM THE TAXI RANK,TURN LEFT INTO RAILWAY STREET,TURN LEFT INTO LINTON JONES STREET,PROCEED STRAIGHT AND JOIN LOWER STREET,TURN RIGHT INTO ELBURG ROAD, TURN LEFT INTO HEIDELBURG ROAD AND RETURN BACK AME ROUTE TO SPRUITVIEW SHOPPING COMPLEX TAXI RANK.
- 7.1.1.2 PHUMULA TEMPORARY ALLOCATED TAXI RANK (Origin), JOHANNESBURG JACK MINCER TAXI RANK (Destination) - GPEMM(VBDTA)3121(10022S1001YI10057239)FROM PHUMULA TEMPORARY ALLOCATED TAXI RANK LOAD,TURN LEFT INTO OLD HEIDELBURG ROAD,PROCEED STRAIGHT AND PASS ROODEKOP DROP OFF,PROCEED STRAIGHT AND TURN RIGHT INTO N3,PROCEED STRAIGHT INTO M2 WEST,TURN LOEFT INTO JOE SLOVO DRIVE,TURN LEFT INTO SIMMET STREET DROP OFF,PROCEED STRAIGHT INTO JEPPE STREET DROP OFF,TURN RIGHT INTO KRUIS STREET DROP OFF,TURN RIGHT INTO WANDERERS STREET DROP OFF,TURN RIGHT INTO PLEIN STREET DROP OFF,TURN RIGHT INTO KLEIN STREET DROP OFF,TURN LEFT INTO BREE STREET DROP OFF,TURN LEFT INTO TROY STREET DROP OFF,TURN LEFT INTO JACK MINCER TAXI RANK DROP OFF AND LOAD AND RETURN BACK SAME ROUTE TO PHUMULA TEMPORARY ALLOCATED

TAXI RANK.

- 7.1.1.2 DUNSWART STATION TAXI RANK (Origin), Malandela(Tsakane) (Malandela) (Destination) -GPEMM(VBDTA)3122(1001JS10000900057240)FROM DUNSWART STATION TAXI RANK LOAD, TURNN RIGHT INTO MAINREEF ROAD, TURN LEFT INTO COMMISSIONER STREE, TURN LEFT INTO ATLAS STREET, PROCEED STRAIGHT INTO VAN DYK ROAD, TURN LEFT INTO JUBILLEE ROAD, PROCEED STRAIGHT INTO LOUW STREET, PROCEED STRAIGHT INTO R554 BRAKPAN ROAD, PROCEED STRAIGHT INTO CARNIVAL CITY DROP OFF AND LOAD, TURN RIGHT INTO HEIDELBURG ROAD, PROCEED STRAIGHT AND PASS DALPARK EXT.1 DROP OFF AND LOAD, TURN RIGHT INTO HEIDELBURG ROAD, PROCEED STRAIGHT AND PASS DALPARK EXT.1 DROP OFF AND LOAD, TURN RIGHT INTO 12TH STREET, PROCEED STRAIGHT AND JOIN ZULU STREET, TURN LEFT INTO MALANDELA STREET, TURN LEFT INTO MHLAMBE STREET, INTO MALANDELA TAXI RANK DROP OFF AND LOAD AND RETURN BACK SAME ROUTE TO DUNSWART TAXI RANK.
- 7.1.1.2 DUNSWART STATION TAXI RANK (Origin), DUDUZA TAXI RANK BAY NO.803 (Destination) -GPEMM(VBDTA)3122A1(1001JS1001V800057241)FROM DUNSWART STATION TAXI RANK LOAD, TURN RIGHT INTO MAIN REEF ROAD ,TURN LEFT INTO COMMISSIONER STREE,TURN LEFT INTO ATLAS STREET, PROCEED STRAIGHT INTO VAN DYK ROAD,TURN LEFT INTO JUBILLEE ROAD,PROCEED STRAIGHT AND PASS CARNIVAL MALL DROP OFF AND LOAD,TURN RIGHT INTO HEIDELBURG ROAD, ,TURN LEFT INTO GELUKSDAL ROAD DROP OFF AND LOAD,TURN RIGHT INTO 12TH STREET,PROCEED STRAIGHT AND JOIN ZULU STREET,TURN LEFT INTO MALANDELA STREET DROP OFF AND LOAD,TURN LEFT INTO NABEZITHA STRAIGHT DROP OFF AND LOAD,PROCEED STRAIGHT INTO DUDUZA TAXI RANJK DROP OFF AND LOAD. RETURN ROUTE: FROM TAXI RANK TURN LEFT INTO VLAKFONTEIN ROAD,PROCEED STRAIGHT INTO 12TH STREET,PROCEED STRAIGHT AND TURN LEFT INTO EGO STREET,TURN LEFT INTO SPRINGS ROAD,TURN RIGHT INTO R23 BENONI,TURN LEFT INTO JUBILEE STREET AND RETURN SAME ROUTE TO DUNSWART TAXI RANK.
- 7.1.1.3 VALELISA TEMPORARY ALLOCATED TAXI RANK(DAWN PARK) (Origin), GERMISTON STATION MAIN TAXI RANK (Destination) - GPEMM(VBDTA)3123(10022T1001N300057242)FROM VALELISA TEMPORARY ALLOCATED TAXI RANK LOAD,PROCEED STRAIGHT INTO LAMA STREET,TURN RIGHT INTO WATERBUCK STREET,TURN RIGHT INTO ELEPHANT STREET,TURN LEFT INTO PATRIDGE STREET,PROCEED STRAIGHT INTO DAWN PARK TAXI RANK LOAD,RETURN BACK TO PATRIDGE STREET,TURN LEFT INTO BARRY MARAIS STREET,PROCEED STRAIGHT AND PASS HOLOMISA,TURN LEFT INTO EAST CENTRAL ROAD,PRO CEED STRAIGHT AND PASS WINDMILL PARK,TURN RIGHT INTO RONDEBULT ROAD,TURN LEFT INTO VAN DYK ROAD, PROCEED STRAIGHT AND TURN RIGHT INTO OLD HEIDELBURG ROAD,PROCEED STRAIGHT INTO ELSPARK PICK'N PAY DROP OFF AND LOAD,PROCEED STRAIGHT INTO GRACELAND DROP OFF AND LOAD,PROCEED STRAIGHT AND TURN LEFT INTO BURG ROAD,TURN RIGHT INTO VOORTREKKER STREET,TURN RIGHT INTO VOORTREKKER STREET,PROCEED STRAIGHT AND PASS ELISBURG STATION DROP OFF AND LOAD,TURN LEFT INTO ELSBURG ROAD,PROCEED STRAIGHT AND PASS PARK HILL,PROCEED STRAIGHT AND JOIN PRESIDENT STREET,PROCEED STRAIGHT AND JOIN MEYER STREET DROP OFF AND LOAD,PROCEED STRAIGHT AND JOIN JACK STREET DROP OFF,TURN RIGHT INTO RAILWAY STREET,TURN LEFT INTO PLANTATION STREET INTO GERMISTON STATION TAXI RANK DROP OFF AND LOAD.

RETURN ROUTE: FROM THE TAXI RANK, TURN LEFT INTO RAILWAY STREET, TURN LEFT INTO LINTON JONES STREET, PROCEED STRAIGHT AND JOIN LOWER STREET, TURN RIGHT INTO ELBURG ROAD, TURN LEFT INTO HEIDELBURG ROAD, TURN LEFT INTO WEST CENTRAL, PROCEED STRAIGHT INTO SOUTH BOUNDARY, TURN RIGHT INTO EAST CENTRAL , AND RETURN BACK ROUTE TO VALELISA TEMPORARY ALLOCATED TAXI RANK(DAWN PARK)

7.1.1.3 SUNWARD PARK PICK' PAY TEMPORARY ALLOCATED TAXI RANK (Origin), GERMISTON STATION MAIN TAXI RANK (Destination) - GPEMM(VBDTA)3125(10022U1001N300057243)FROM SUNWARD PARK PICK 'N PAY TAXI RANK LOAD,PROCEED STRAIGHT INTO KING FISHER STREET, PROCEED STRAIGHT INTO FREEWAY PARK,TURN RIGHT INTO HEIDELBURG ROAD,PROCEED STRAIGHT INTO GRACELAND DROP OFF AND LOAD,PROCEED STRAIGHT AND TURN LEFT INTO BRUG STREET,TURN RIGHT INTO VOORTREKKER STREET DROP OFF AND LOAD,TURN LEFT INTO ELSBURG ROAD,PROCEED STRAIGHT INTO PRESIDENT STREET DROP OFF AND LOAD, PROCEED STRAIGHT AND JOIN MEYER STREET DROP OFF AND LOAD,PROCEED STRAIGHT AND JOIN JACK STREET DROP OFF,TURN RIGHT INTO RAILWAY STREET,TURN LEFT INTO PLANTATION STREET INTO GERMISTON STATION TAXI RANK DROP OFF AND LOAD.

RETURN ROUTE: FROM THE TAXI RANK, TURN LEFT INT0 RAILWAY STREET, TURN LEFT INTO LINTON JONES STREET, PROCEED STRAIGHT AND JOIN LOWER STREET, TURN RIGHT INTO ELSBURG ROAD, TURN LEFT INTO HEIDELBURG ROAD, PROCEED STRAIGHT INTO KING FISHER STREET, AND RETURN BACK SAME ROUTE TO SUNWARD PARK PICK' PAY TEMPORARY ALLOCATED TAXI RANK.

7.1.1.3 DUNSWART STATION TAXI RANK (Origin), KINGFISHER (Freeway Park) (Destination) -GPEMM(VBDTA)3127(1001JS1001N300057244)FROM DUNSWART TAXI RANK LOAD,TURN RIGHT INTO MAIN REEF ROAD,TURN LEFT INTO COMMISSIONER TREET,TURN LEFT INTO ATLAS ROAD,PROCEED STRAIGHT INTO VAN DYK ROAD,TURN RIGHT INJTO MIMOSA STREET,PROCEED STRAIGHT INTO PARK RAND SHOPPING

COMPLEX DROP OFF AND LOAD, PROCEED STRAIGHT INTO VAN WYK RYLAAN, TURN LEFT INTO OPPERMAN STREET DROP OFF AND LOAD, TURN LEFT INTO SLATTER STREET DROP OFF AND LOAD, TURN RIGHT INTO KIRSCH STREET DROP OFF AND LOAD, TURN LEFT INTO TRICHARD TREET DROP OFF AND LOAD, PROCEED STRAIGHT INTO PARK RAND DROP OFF AND LOAD, TURN RIGHT INTO KING FISHER AVENUE DROP OFF AND LOAD, TURN LEFT INTO MORGENSTER ROAD DROP OFF AND LOAD, TURN LEFT INTO RONDEBULT ROAD, TURN RIGHT INTO KING FISHER AVENUE DROP OFF AND LOAD, TURN BACK SAME ROUTE TO DUNSWART TAXI RANK.

- 7.1.1.3 DUNSWART STATION TAXI RANK (Origin), GERMISTON STATION MAIN TAXI RANK (Destination) -GPEMM(VBDTA)3128(1001JS1001N300057245)FROM DUNSWART STATION TAXI RANK LOAD, PROCEED STRAIGHT INTO ATLAS ROAD,TURN RIGHT INTO MAIN REEF ROAD, TURN RIGHT INTO COMMISSIONER STREET,PROCEED STRAIGHT INTO LEEUPORT, PROCEED STRAIGHT AND PASS BOKSBURG TAXI RANK DROP OFF AND LOAD, PROCEED STRAIGHT AND TURN RIGHT INTO RONDEBULT ROAD,OFF RAMP INTO M46, TURN LEFT INTO COMMISSIONER STREET, PROCEED STRAIGHT INTO EAST RAND STATION DROP OFF AND LOAD, PROCEED STRAIGHT INTO LINTON JONES STREET DROP OFF AND LOAD,PROCEED STRAIGHT INTO RAMAPHOSA SQUATTER CAMP DROP OFF AND LOAD,PROCEED STRAIGHT INTO DELMO GARDENS,PROCEED STRAIGHT INTO DELMO PARK DROP OFF AND LOAD,PROCEED STRAIGHT INTO ANGELO HOSTEL, TURN RIGHT INTO RAILWAY STREET,TURN RIGHT INTO PLANTATION STREET INTO GERMISTON STATION TAXI RANK DROP OFF AND LOAD AND RETURN BACK SAME ROUTE TO DUNSWART STATION TAXI RANK.
- 7.1.1.3 DUNSWART STATION TAXI RANK (Origin), JOHANNESBURG JACK MINCER TAXI RANK (Destination) -GPEMM(VBDTA)3129(1001JS1001YI10057246)FROM DUNSWART TAXI RAN LOAD,TURN LEFT INTO MIAN REEF ROAD,PROCEED STRAIGHT INTO CASON ROAD DROP OFF AND LOAD,TURN RIGHT INTO RIETFONTEIN ROAD,TURN RIGHT INTO BENTEL ROAD DROP OFF AND LOAD,PROCEED STRAIGHT INTO EAST RAND MALL DROP OFF AND LOAD,RETURN BACK TO BENTEL ROAD,TURN RIGHT INTO RIETFONTEIN ROAD,PROCEED STRAIGHT INTO R21,OFF RAMP INTO N12 TO WEST,PROCEED STRAIGHT AND OFF RAMP INTO R29,PROCEED STRAIGHT INTO BROADWAY ROAD,PROCEED STRAIGHT INTO KISHENER STREET,PROCEED STRAIGHT INTO BEZUIDENHOUT DROP OFF AND LOAD,PROCEED STRAIGHT INTO COMMISSIONER STREET,TURN RIGHT INTO TROY STREET,PROCEED STRAIGHT INTO TWIST STREET,TURN LEFT INTO PLEIN STREET INTO JOHANNEBURG JACK MINCER TAXI RANK DROP OFF AND LOAD.

RETURN ROUTE: FROM TAXI RANK, TURN LEFT INTO TWIST STREET, PROCEED STRAIGHT INTO SMITH STREET, TURN LEFT INTO BEZUIDENHOUT STREET ANDN RETURN BACK SAME ROUTE TO DUNSWART TAXI RANK.

- 7.1.1.3 BOKSBURG TOWN MARKET TAXI RANK (Origin), GERMISTON STATION MAIN TAXI RANK (Destination) -GPEMM(VBDTA)3130(1001NW1001N300057247)ROM BOKSBURG TAXI RANK LOAD,TURN LEFT INTO LEEWPOORT STREET, TURN RIGHT INTO RONDEBULT ROAD, OFF RAMP INTO M46, TURN LEFT INTO COMMISSIONER STREET, PROCEED STRAIGHT INTO EAST RAND STATION DROP OFF AND LOAD, PROCEED STRAIGHT INTO LINTON JONES STREET DROP OFF AND LOAD,PROCEED STRAIGHT INTO RAMOPHOSA SQUATTER CAMP DROP OFF AND LOAD,PROCEED STRAIGHT INTO DELMO GARDENS,PROCEED STRAIGHT INTO DELMO PARK DROP OFF AND LOAD,PROCEED STRAIGHT INTO ANGELO HOSTEL, TURN RIGHT INTO RAILWAY STREET,TURN RIGHT INTO PLANTATION STREET INTO GERMISTON STATION TAXI RANK DROP OFF AND LOAD AND RETURN BACK SAME ROUTE TO DUNSWART STATION TAXI RANK.
- 7.1.1.3 BOKSBURG TOWN MARKET TAXI RANK (Origin), BENONI STATION TAXI RANK (Destination) -GPEMM(VBDTA)3131(1001NW1000P100057248)3131 FROM BOKSBURG TAXI RANK LOAD, PROCEED STRAIGHT INTO LEEUWPOORT STREET DROP OFF AND LOAD, PROCEED STRAIGHT INTO COMMISSIONER STREET DROP OFF AND LOAD,TURN RIGHT INTO LINCOLN ROAD DROP OFF AND LOAD,TURN RIGHT INTO BIRMINGHAM STREET DROP OFF AND LOAD,TURN LEFT INTO LUTON ROAD INTO BENONI STATION TAXI RANK DROP OFF AND LOAD AND RETURN BACK SAME ROUTE TO BOSBURG TAXI RANK.
- 7.1.1.3 VOSLOORUS TRANSFER TAXI RANK (Origin), BENONI STATION-LAKESIDE MAIN TAXI RANK (Destination) -GPEMM(VBDTA)3132(10010V1001SY00057249)FROM VOSLOORUS TRANSFER TAXI RANK LOAD, TURN RIGHT INTO BARRY MARAIS STREET, TURN RIGHT INTO VAN DYK STREET, TURN RIGHT INTO BRAKPAN ROAD, DROP OFF AT CARNIVAL CITY, TURN LEFT INTO HEIDELBURG ROAD, PROCEED STRAIGHT ANDN TURN LEFT INTO ACTOVILLE, TURN RIGHT INTO LUTON STREET, INTO BENONI STATION TAXI RANK DROP OFF AND LOAD, PROCEED STRAIGHT INTO LIVERPOOL STREET, TURN RIGHT INTO HARPUR STREET, TURN LEFT INTO VOORTREKKER STREET, PROCEED STRAIGHT INTO NORTHMEAD, PROCEED STRAIGHT INTO SOUTH AND MAIN STREET DROP OFF AND LOAD, PROCEED STRAIGHT INTO LAKEIDE MALL TAXI RANK DROP OFF AND LOAD.

RETURN ROUTE: FROM LAKESIDE MALL TAXI RANK, TURN LEFT INTO WILLSTEAD STREET, TURN LEFT INTO VOORTREKKER STREET, TURN RIGHT INTO TOM JONES STREET, INTO HEIDELBURG ROAD INTO VOSLOORUS TRANFER TAXI RANK.

7.1.1.3 VOSLOORUS TRANSFER TAXI RANK (Origin), BENONI STATION-LAKESIDE MAIN TAXI RANK (Destination) -GPEMM(VBDTA)3132A1(10010V1001SY00057250)FROM VOSLOORUS TRANSFER TAXI RANK LOAD,TURN RIGHT

INTO BARRY MARAIS STREET, PROCEED STRAIGHT AND JOIN VAN DYK STREET, TURN RIGHT INTI JUBILLEE STREET, PROCEED STRAIGHT INTO CARNIVAL MALL DROP OFF AND LOAD, TURN LEFT INTO HEIDELBURG ROAD, PROCEED STRAIGHT ANDN TURN LEFT INTO ACTOVILLE, TURN RIGHT INTO LUTON STREET, INTO BENONI STATION TAXI RANK DROP OFF AND LOAD, PROCEED STRAIGHT INTO LIVERPOOL STREET, TURN RIGHT INTO HARPUR STREET, TURN LEFT INTO VOORTREKKER STREET, PROCEED STRAIGHT INTO NORTHMEAD, PROCEED STRAIGHT INTO SOUTH AND MAIN STREET DROP OFF AND LOAD, PROCEED STRAIGHT INTO LOAD, PROCEED STRAIGHT INTO SOUTH AND MAIN STREET DROP OFF AND LOAD, PROCEED STRAIGHT INTO LAKESIDE MALL TAXI RANK DROP OFF AND LOAD.

RETURN ROUTE: FROM LAKESIDE MALL TAXI RANK,TURN LEFT INTO WILLSTEAD STREET ,TURN LEFT INTO VOORTREKKER STREET,TURN RIGHT INTO TOM JONES STREET, INTO HEIDELBURG ROAD INTO VOSLOORUS TRANFER TAXI RANK.

7.1.1.3 EAST RAND MALL TEMPORARY ALLOCATED TAXI RANK (Origin), DAVEYTON MAIN TAXI RANK (Destination) -GPEMM(VBDTA)3134(1001001001K000057251)FROM EAST RAND MALL ALLOCATED TAXI RANK LOAD, TURN RIGHT INTO NORTH RAND ROAD DROP OFF AND LOAD, TURN LEFT INTO ATLAS ROAD DROP OFF LOAD, PROCEED STRAIGHT AND JOIN N12, OFF RAMP INTO HEALD ROAD, TURN RIGHT INTO R51 DROP OFF AND LOAD, PROCEED STRAIGHT INTO DAVEYTON TAXI RANK DROP OFF AND LOAD AND RETURN BACK SAME ROUTE TO EAST RAND MALL TEMPORARY ALLOCATED TAXI RANK.

ALTERNATIVE RETURN ROUTE: FROM THE TAXI RANK, TURN LEFT INTO EISELEN STREET, TURN RIGHT INTO HEALD ROAD, PROCEED STRAIGHT AND JOIN HARRY GWALA, PROCEED STRAIGHT INTO CLOVERDEAN, TURN LEFT INTO PUTFONTEIN ROAD, PROCEED STRAIGHT AND TURN RIGHT INTO N12, TURN LEFT INTO RIETFONTEIN ROAD, INTO EAST RAND MALL TEMPORARY ALLOCATED TAXI RANK.

- 7.1.1.4 DUNSWART STATION TAXI RANK (Origin), Pongola Taxi Rank (Destination) -GPEMM(VBDTA)3108.INP(1001JS20019F10119225)FROM DUNSWART STATION TAXI RANK LOAD, TURN RIGHT INTO MAIN REEF ROAD, TURN RIGHT INTO VAN DYK, TURN LEFT INTO JUBILEE ROAD, TURN RIGHT INTO HEIDELBERG ROAD AND TURN LEFT INTO N17 FREEWAY TO LEANDRA, TURN RIGHT INTO N2 ROAD, PROCEED STRAIGHT INTO KINROSS DROP OFF, PASS THE FOLLOWING TOWNS: TRICHARDT DROP OFF, BETHAL DROP OFF, ERMELO DROP OFF, PIET RETIEF TAXI RANK DROP OFF, PROCEED STRAIGHT INTO PONGOLA TAXI RANK DROP OFF AND LOAD AND RETURN BACK SAME ROUTE TO DUNSWART STATION TAXI RANK.
- 7.1.1.4 VOSLOORUS TRANSFER TAXI RANK (Origin), Pietermaritzburg Taxi Rank (Destination) -GPEMM(VBDTA)3109.INP(10010V20018310119226)FROM VOSLOORUS TRANSFER TAXI RANK LOAD, TURN RIGHT INTO BARRY MARAIS ROAD, TURN LEFT INTO N3, PROCEED STRAIGHT INTO HEIDELBERG, PASS THE FOLLOWING TOWNS: VILLIERS, WARDEN, HARRYSMITH, DROP OFF, VAN REENEN, PROCEED STRAIGHT INTO LADYSMITH TAXI RANK DROP OFF, PROCEED STRAIGHT INTO COLENZO, ESCOURT, MOOI RIVER INTO PIETERMARITZBURG TAXI RANK DROP OFF ONLY AND RETURN BACK SAME ROUTE TO LADYSMITH TAXI RANK LOAD AND RETURN BACK SAME ROUTE TO VOSLOORUS TRANSFER TAXI RANK.
- 7.1.1.4 VOSLOORUS TRANSFER TAXI RANK (Origin), Pietersburg Central (Pietersburg) (Destination) -GPEMM(VBDTA)3110.INP(10010V52090G10119227)FROM VOSLOORUS TRANSFER TAXI RANK, TURN RIGHT INTO BARRY MARAIS ROAD, TURN LEFT INTO M43, TURN LEFT INTO RIETFONTEIN ROAD, PROCCED STRAIGHT AND JOIN R21, AND PASS JOHANNESBURG INTERNATIONAL AIRPORT, PROCEED AND TURN LEFT ON THE OFF RAMP JOINING N1, PROCEED STRAIGHT INTO PIETERSBURG FREEWAY AND INTO PIETERSBURG STATION DROP OFF AND LOAD AND RETURN BACK SAME ROUTE TO VOSLOORUS TRANSFER TAXI RANK.
- 7.1.1.4 VOSLOORUS TRANSFER TAXI RANK (Origin), Ulundi Plaza Taxi Rank (Destination) -GPEMM(VBDTA)3112.INP(10010V20019I10119229)FROM VOSLOORUS TRANSFER TAXI RANK LOAD TURN RIGHT INTO BARRY MARAIS, TURN LEFT INTO N3, TURN LEFT INTO R23 BALFOUR ROAD, PROCEED STRAIGHT INTO MPUMALANGA, PROCEED STRAIGHT INTO R23, PROCEED STRAIGHT INTO STANDERTON TAXI RANK DROP OFF RETURN BACK TO R23, TURN RIGHT INTO ROMBARD STREET, TURN LEFT INTO HANDEL STREET, PROCEED STRAIGHT INTO VOLKRUST TAXI RANK DROP OFF, PROCEED STRAIGHT INTO N11, TURN LEFT INTO R34, PASS UTRECHT R33, TURN LEFT INTO R34, PROCEED STRAIGHT INTO VRYHEID ROAD, INTO VRYHEID TAXI RANK DROP OFF, PASS BABANANGO, PROCEED STRAIGHT INTO R34 MELMOTH ROAD, PROCEED STRAIGHT INTO MELMOTH TAXI RANK DROP OFF, TURN RIGHT INTO PRINCESS MAGOGO STREET, PROCEED STRAIGHT INTO R66 MAHLABATHINI, TURN RIGHT INTO MKABAYI STREET, PROCEED STRAIGHT INTO ULUNDI TAXI RANK DROP OFF AND LOAD AND RETURN BACK SAME ROUTE TO VOSLOORUS TRANSFER TAXI RANK.
- 7.1.1.4 VOSLOORUS TRANSFER TAXI RANK (Origin), Ulundi Plaza Taxi Rank (Destination) -GPEMM(VBDTA)3112..A1.INP(1001OV20019I10119230)FROM VOSLOORUS TRANSFER TAXI RANK LOAD TURN RIGHT INTO BARRY MARAIS, TURN LEFT INTO N3, TURN LEFT INTO R23 BALFOUR ROAD, PROCEED STRAIGHT INTO MPUMALANGA, PROCEED STRAIGHT INTO R23, PROCEED STRAIGHT INTO STANDERTON

TAXI RANK DROP OFF RETURN BACK TO R23, TURN RIGHT INTO ROMBARD STREET, TURN LEFT INTO HANDEL STREET, PROCEED STRAIGHT INTO VOLKRUST TAXI RANK DROP OFF, PROCEED STRAIGHT INTO N11, TURN LEFT INTO R34, PASS UTRECHT R33, TURN LEFT INTO R34, PROCEED STRAIGHT INTO VRYHEID ROAD, INTO VRYHEID TAXI RANK DROP OFF, PASS BABANANGO, PROCEED STRAIGHT INTO R34 MELMOTH ROAD, PROCEED STRAIGHT INTO MELMOTH TAXI RANK DROP OFF, TURN RIGHT INTO PRINCESS MAGOGO STREET, PROCEED STRAIGHT INTO R66 MAHLABATHINI, TURN LEFT INTO R244 NTLAZATSHE ROAD, TURN LEFT INTO R700 DLEBE ROAD, PROCEED STRAIGHT INTO ULUNDI TAXI RANK DROP OFF AND LOAD AND RETURN BACK SAME ROUTE TO VOSLOORUS TRANSFER TAXI RANK.

- 7.1.1.4 VOSLOORUS TRANSFER TAXI RANK (Origin), Vryheid Taxi Rank (Destination) -GPEMM(VBDTA)3124.INP(10010V2001A410119231)FROM VOSLOORUS TRANSFER TAXI RANK LOAD, TURN RIGHT INTO BARRY MARAIS, TURN LEFT INTO N3, TURN LEFT INTO R23 BALFOUR ROAD, PROCEED STRAIGHT INTO MPUMALANGA, PROCEED STRAIGHT INTO R23, PROCEED STRAIGHT INTO STANDERTON TAXI RANK DROP OFF RETURN BACK TO R23, TURN RIGHT INTO ROMBARD STREET, TURN LEFT INTO HANDEL STREET, PROCEED STRAIGHT INTO VOLKRUST TAXI RANK DROP OFF, TURN LEFT INTO N11, TURN LEFT INTO R34 UTRECHT, PROCEED STRAIGHT AND TURN LEFT INTO VRYHEID TOWN INTO VRYHEID TAXI RANK DROP OFF, PROCEED STRAIGHT INTO MONDLO TAXI RANK DROP OFF AND LOAD AND RETURN BACK SAME ROUTE TO VOSLOORUS TRANSFER TAXI RANK.
- 7.1.1.4 VOSLOORUS TRANSFER TAXI RANK (Origin), Nqutu Taxi Rank (Destination) -GPEMM(VBDTA)3126.INP(10010V2001A010119233)FROM VOSLOORUS TRANSFER TAXI RANK LOAD, TURN RIGHT INTO BARRY MARAIS ROAD, TURN LEFT INTO N3 FREEWAY, PASS HEIDELBURG AND TURN LEFT INTO R23, PASS THE FOLLOWING TOWNS :BALFOUR, GREYLINGSTAD, STANDERTON, VOLKSRAST, PROCEED STRAIGHT AND JOIN N11, PASS NEWCASTLE, TURN LEFT INTO DUNNOUSER, TURN LEFT INTO R621, DUNDEE ROAD, TURN LEFT INTO DUNDEE TAXI RANK DROP OFF, RETURN BACK TO R621, TURN LEFT INTO R68, PROCEED STRAIGHT INTO NQUTU TAXI RANK DROP OFF AND LOAD AND RETURN BACK SAME ROUTE TO VOSLOORUS TRANSFER TAXI RANK.
 ALTERNATIVE RETURN ROUTE: FROM NQUTHU TAXI RANK TURN RIGHT INTO R34, PROCEED STRAIGHT INTO BLOOD RIVER, PROCEEED STRAIGHT INTO UTRECHT, PROCEED STRAIGHT AND JOIN N11, BACK SAME ROUTE TO VOSLOORUS TRANSFER TAXI RANK.
- 7.1.1.4 VOSLOORUS TRANSFER TAXI RANK (Origin), Newcastle Taxi Rank (Destination) -GPEMM(VBDTA)3133.INP(10010V20018Z10119234)FROM VOSLOORUS TRANSFER TAXI RANK LOAD, TURN RIGHT INTO BARRY MARAIS ROAD,TURN LEFT INTO N3 FREEWAY, PASS HEIDELBURG AND TURN LEFT INTO R23, PASS THE FOLLOWING TOWNS: BALFOUR, GREYLINGSTAD, STANDERTON, VOLKSRAST, PROCEED STRAIGHT AND JOIN N11, PROCEED STRAIGHT INTO NEWCASTLE TAXI RANK DROP OFF AND LOAD AND RETURN BACK SAME ROUTE TO VOSLOORUS TRANSFER TAXI RANK.
- 7.1.1.4 VOSLOORUS TRANSFER TAXI RANK (Origin), Dennilton (Greater Groblersdal Rural) (Destination) -GPEMM(VBDTA)3137.INP(10010V8200UX10119236)FROM DUNSWARTSTATION TAXI RANK LOAD, PROCEED STRAIGHT INTO ATLAS ROAD, TURN RIGHT INTO N12 FREEWAY OFF-RAMP, PROCEED STRAIGHT INTO OLD PRETORIA ROAD R25, PROCEED STRAIGHT INTO BAPSFONTEIN DROP OFF, PROCEED STRAIGHT INTO BRONKHORSPRUIT DROP OFF, PROCEED STRAIGHT INTO VERENA DROP OFF, PROCEED STRAIGHT INTO DENNILTON TAXI RANK DROP OFF AND LOAD, AND RETURN BACK THE SAME ROUTE TO VOSLOORUS TRAN SFER TAXI RANK.
- 7.1.1.4 VOSLOORUS TRANSFER TAXI RANK (Origin), Nkandla Taxi Rank (Destination) -GPEMM(VBDTA)3141.INP(10010V20019Z10119238)FROM VOSLOORUS TRANSFER TAXI RANK LOAD, TURN RIGHT INTO BARRY MARAIS ROAD, TURN LEFT INTO N3, PASS HEIDELBURG, PROCEED STRAIGHT AND OFF RAMP INTO R23, PROCEED STRAIGHT INTO BALFOUR, PROCEED STRAIGHT AND PASS STANDERTON,TURN RIGHT INTO N11, TURN LEFT INTO R34, PROCEED STRAIGHT INTO UTRECHT, PROCEED STRAIGHT AND PASS BLOOD RIVER, PROCEED STRAIGHT AND PASS NQUTHU,PROCEED STRAIGHT AND TURN RIGHT INTO PROCEED STRAIGHT INTO FO/3 ROAD, PROCEED STRAIGHT INTO FORTRUIS SHOP,DROP OFF, PROCEED STRAIGHT INTO NKANDLA, TURN RIGHT INTO NKANDLA TAXI RANK DROP OFF AND LOAD AND RETURN BACK SAME ROUTE TO VOSLOORUS TRANSFER TAXI RANK.
- 7.1.1.5 VOSLOORUS TRANSFER TAXI RANK (Origin), Babanango Taxi Rank (Destination) -GPEMM(VBDTA)3142.INP(10010V20019R10119240)FROM VOSLOORUS TRANSFER TAXI RANK LOAD TURN RIGHT INTO BARRY MARAIS ROAD, TURN LEFT INTO N3, PASS HEIDELBURG, TURN LEFT INTO R23, PASS BALFOUR, GREYLINGSTAD, STANDERTON, VOLKRAST, PROCEED STRAIGHT AND JOIN N11, TURN LEFT INTO UTRECHT R34, PROCEED STRAIGHT INTO BLOOD RIVER, PROCEED STRAIGHT INTO NQUTHU TAXI RANK, PROCEED STRAIGHT INTO BABANANGO TAXI RANK DROP OFF AND LOAD AND RETURN BACK SAME ROUTE TO VOSLOORUS TRANSFER TAXI RANK.

7.1.1.5 VOSLOORUS TRANSFER TAXI RANK (Origin), Dundee Taxi Rank (Destination) -GPEMM(VBDTA)3143.INP(10010V2001AT10119241)FROM VOSLOORUS TRANSFER TAXI RANK LOAD,TURN RIGHT INTO BARRY MARAIS ROAD,TURN LEFT INTO N3, PASS HEIDELBURG,TURN LEFT INTO R23, PASS BALFOUR, GREYLINGSTAD, STANDERTON, VOLKRAST, PROCEED STRAIGHT AND JOIN N11, PASS NEW CASTLE, TURN LEFT INTO DUNHOUSER R621, TURN LEFT INTO DUNDEE TAXI RANK DROP OFF AND LOAD AND RETURN BACK SAME ROUTE TO VOSLOORUS TRANSFER TAXI RANK.

7.1.1.5 VOSLOORUS TRANSFER TAXI RANK (Origin), Nongoma Taxi Rank (Destination) -GPEMM(VBDTA)3144.INP(10010V20019H10119242)FROM VOSLOORUS TRANSFER TAXI RANK LOAD, TURN RIGHT INTO BARRY MARAIS ROAD, TURN LEFT INTO N3, PASS HEIDELBURG,TURN LEFT INTO R23, PASS BALFOUR, GREYLINGSTAD, STANDERTON, BOMBARD STREET, HANDEL STREET, BOTHA ROAD, STANDERTON TOWN, VOLKRAST, JUBERT LAINGSNER VOLKRAST TOWNPROCEED STRAIGHT AND JOIN N11, TURN LEFT INTO R34, PASS UTRECHT ROAD, TURN LEFT INTO BLOOD RIVER, PROCEED STRAIGHT INTO VRYHEID TOWN, TURN LEFT INTO HLOBANE R69, PASS ALFA, PASS NGOME, TURN RIGHT INTO R618, PROCEED STRAIGHT INTO NONGOMA TAXI RANK DROP OFF AND LOAD AND RETURN BACK SAME ROUTE TO VOSLOORUS TRANSFER TAXI RANK.

- 1) AOGPGP0119403 2) MD DHLADHLA 6805255252088
83) 557 MPELA STREET, MABIYA, VOSLOORUS, 1475
Vosloorus & Boksburg District Taxi Association4) not availableNew OL5) 1 x 21 (Seating)6)Gazette Number:EKU New App 04 (26 Jun 2016)
- 7.1.) Proposed List of Routes
- 7.1.1.) Minibus taxi-type service
- 7.1.1.1 VOSLOORUS TRANSFER TAXI RANK (Origin), JOHANNESBURG JACK MINCER TAXI RANK (Destination) -GPEMM(VBDTA)3101(10010V1001YI10057213)FROM VOSLOORUS TRANSFER TAXI RANK LOAD, PROCEED STRAIGHT INTO N3, PROCEED STRAIGHT INTO M2 WEST PROCEED OFF RAMP LEFT INTO CLEVELAND DROP OFF, RETURN BACK TO M2 WEST OFF RAMP LEFT INTO BENROSE DROP OFF, RETURN BACK TO M2 WEST PROCEED STRAIGHT AND OFF RAMP INTO JOE SLOVO DRIVE PROCEED AND TURN LEFT INTO MOSELEY STREET DROP OFF TURN RIGHT INTO END STREET DROP OFF, TURN LEFT INTO JEPPE STREET DROP OFF PROCEED STRAIGHT AND TURN RIGHT INTO END STREET DROP OFF, TURN RIGHT INTO BREE STREET DROP OFF AND TURN LEFT INTO WANDERERS STREET DROP OFF, TURN RIGHT INTO PLEIN STREET DROP OFF PROCEED STRAIGHT INTO JOHANNESBURG JACK MINCER TAXI RANK DROP OFF AND LOAD. IN RETURN TURN RIGHT INTO PLEIN STREET, TURN RIGHT INTO BANKET STREET, TURN LEFT INTO BREE STREET, TURN LEFT INTO PLEIN STREET, TURN RIGHT INTO BANKET STREET, TURN LEFT INTO BREE STREET, TURN LEFT INTO PLEIN STREET, TURN RIGHT INTO BANKET STREET, TURN RIGHT INTO SIVERWRIGHT AVENUE M2 EAST, RETURN BACK THE SAME ROUTE TO VOSLOORUS TRANSFER TAXI RANK.
- 7.1.1.2. VOSLOORUS TRANSFER TAXI RANK (Origin), JOHANNESBURG JACK MINCER TAXI RANK (Destination) -GPEMM(VBDTA)3101A1(10010V1001YI10057214)FROM VOSLOORUS TRANSFER TAXI RANK LOAD, PROCEED STRAIGHT INTO N3, PROCEED STRAIGHT INTO M2 WEST PROCEED OFF RAMP LEFT INTO CLEVELAND DROP OFF, RETURN BACK TO M2 WEST OFF RAMP LEFT INTO BENROSE DROP OFF, RETURN BACK TO M2 WEST PROCEED STRAIGHT AND OFF RAMP LEFT INTO JOE SLOVO DRIVE PROCEED AND TURN LEFT INTO ANDERSON STREET DROP OFF, TURN RIGHT INTO TROYE STREET DROP OFF, TURN LEFT INTO JEPPE STREET DROP OFF, TURN RIGHT INTO KRUIS STREET DROP OFF, TURN RIGHT INTO BREE STREET DROP OFF AND TURN LEFT INTO WANDERERS STREET DROP OFF, TURN RIGHT INTO BREE STREET DROP OFF PROCEED STRAIGHT INTO JOHANNESBURG JACK MINCER TAXI RANK DROP OFF AND LOAD. IN RETURN TURN RIGHT INTO PLEIN STREET, TURN RIGHT INTO BANKET STREET, TURN LEFT INTO BREE STREET, TURN LEFT INTO PLEIN STREET, TURN RIGHT INTO BANKET STREET, TURN LEFT INTO BREE STREET, TURN LEFT INTO PLEIN STREET, TURN RIGHT INTO BANKET STREET, TURN LEFT INTO BREE STREET, TURN LEFT INTO END STREET, TURN RIGHT INTO BANKET STREET, TURN RIGHT INTO SIVERWRIGHT AVENUE M2 EAST, RETURN BACK THE SAME ROUTE TO VOSLOORUS TRANSFER TAXI RANK.
- 7.1.1.3. Vosloorus Taxi Rank (Origin), JOHANNESBURG JACK MINCER TAXI RANK (Destination) -GPEMM(VBDTA)3102(10017V1001YI10057215)FROM VOSLOORUS SEBENZA TAXI RANK LOAD, TURN RIGHT INTO SAM SEKOATI STREET, TURN RIGHT INTO BARRY MARIAS STREET AND TURN LEFT INTO N3 , PROCEED STRAIGHT INTO M2 WEST PROCEED OFF RAMP LEFT INTO CLEVELAND DROP OFF, RETURN BACK TO M2 WEST OFF RAMP LEFT INTO BENROSE DROP OFF, RETURN BACK TO M2 WEST PROCEED STRAIGHT AND OFF RAMP LEFT INTO JOE SLOVO DRIVE PROCEED AND TURN LEFT INTO MOSELEY STREET DROP OFF TURN RIGHT INTO END STREET DROP OFF, TURN LEFT INTO JEPPE STREET DROP OFF PROCEED STRAIGHT AND TURN RIGHT INTO KRUIS STREET DROP OFF, TURN RIGHT INTO BREE STREET DROP OFF AND TURN LEFT INTO WANDERERS STREET DROP OFF, TURN RIGHT INTO PLEIN STREET DROP OFF PROCEED STRAIGHT INTO JOHANNESBURG JACK MINCER TAXI RANK DROP OFF AND LOAD. IN RETURN TURN RIGHT INTO PLEIN STREET, TURN RIGHT INTO BANKET STREET, TURN LEFT INTO BREE STREET, TURN LEFT INTO PLEIN STREET, TURN RIGHT INTO BANKET STREET, TURN LEFT INTO BREE STREET, TURN LEFT INTO PLEIN STREET, TURN RIGHT INTO BANKET STREET, TURN RIGHT INTO BREE

SIVERWRIGHT AVENUE M2 EAST, RETURN BACK THE SAME ROUTE TO VOSLOORUS TRANSFER TAXI RANK.

7.1.1.4. Vosloorus Taxi Rank (Origin), JOHANNESBURG JACK MINCER TAXI RANK (Destination) -

GPEMM(VBDTA)3102A1(10017V1001YI10057216)FROM SEBENZA TAXI RANK LOAD, TURN RIGHT INTO SAM SEKOATI STREET, TURN RIGHT INTO BARRY MARIAS STREET AND TURN LEFT INTO N3, PROCEED STRAIGHT INTO M2 WEST PROCEED OFF RAMP LEFT INTO CLEVELAND DROP OFF, RETURN BACK TO M2 WEST OFF RAMP LEFT INTO BENROSE DROP OFF, RETURN BACK TO M2 WEST PROCEED STRAIGHT AND OFF RAMP LEFT INTO JOE SLOVO DRIVE PROCEED AND TURN LEFT INTO ANDERSON STREET DROP OFF, TURN RIGHT INTO TROYE STREET DROP OFF, TURN LEFT INTO JEPPE STREET DROP OFF, TURN RIGHT INTO KRUIS STREET DROP OFF, TURN RIGHT INTO BREE STREET DROP OFF AND TURN LEFT INTO WANDERERS STREET DROP OFF, TURN RIGHT INTO PLEIN STREET DROP OFF PROCEED STRAIGHT INTO JOHANNESBURG JACK MINCER TAXI RANK DROP OFF AND LOAD.

IN RETURN TURN RIGHT INTO PLEIN STREET, TURN RIGHT INTO BANKET STREET, TURN LEFT INTO BREE STREET, TURN LEFT INTO END STREET, TURN RIGHT INTO ROCKEY STREET, TURN RIGHT INTO SIVERWRIGHT AVENUE M2 EAST, RETURN BACK THE SAME ROUTE TO VOSLOORUS TRANSFER TAXI RANK.

- 7.1.1.5. VOSLOORUS CORNER MZUKUZA STREET & KUSASA STREET TEMPORARY ALLOCATED TAXI RANK (Origin), JOHANNESBURG JACK MINCER TAXI RANK (Destination) - GPEMM(VBDTA)3103(10022N1001YI10057217)FROM VOSLOORUS CORNER MZUKUZA STREET & KUSASA SÍREET TEMPORARY ALLOCATED TAXI RANK LÓAD. TURN LEFT INTO KUSASA STREET, TURN RIGHT INTO NGUZA STREET, OR PROCEED AND JOIN SAM SEKOATI AVENUE, TURN LEFT SITHOHIMELA STREET, TURN RIGHT INTO SAM SEKOATI AVENUE, TURN RIGHT INTO BARRY MARIAS STREET AND TURN LEFT INTO N3 , PROCEED STRAIGHT INTO M2 WEST PROCEED OFF RAMP LEFT INTO CLEVELAND DROP OFF, RETURN BACK TO M2 WEST OFF RAMP LEFT INTO BENROSE DROP OFF, RETURN BACK TO M2 WEST PROCEED STRAIGHT AND OFF RAMP LEFT INTO JOE SLOVO DRIVE PROCEED AND TURN LEFT INTO ANDERSON STREET DROP OFF, TURN RIGHT INTO TROYE STREET DROP OFF, TURN LEFT INTO JEPPE STREET DROP OFF, TURN RIGHT INTO KRUIS STREET DROP OFF, TURN RIGHT INTO BREE STREET DROP OFF AND TURN LEFT INTO WANDERERS STREET DROP OFF, TURN RIGHT INTO PLEIN STREET DROP OFF PROCEED STRAIGHT INTO JOHANNESBURG JACK MINCER TAXI RANK DROP OFF AND LOAD. IN RETURN TURN RIGHT INTO PLEIN STREET, TURN RIGHT INTO BANKET STREET, TURN LEFT INTO BREE STREET, TURN LEFT INTO END STREET, TURN RIGHT INTO ROCKEY STREET, TURN RIGHT INTO SIVERWRIGHT AVENUE M2 EAST, RETURN BACK THE SAME ROUTE TO VOSLOORUS CORNER MZUKUZA STREET & KUSASA STREET TEMPORARY ALLOCATED TAXI RANK.
- 7.1.1.6. VOSLOORUS CORNER MZUKUZA STREET & KUSASA STREET TEMPORARY ALLOCATED TAXI RANK (Origin), JOHANNESBURG JACK MINCER TAXI RANK (Destination) - GPEMM(VBDTA)3103A1(10022N1001YI10057218)FROM VOSLOORUS CORNER MZUKUZA STREET & KUSASA STREET TEMPORARY ALLOCATED TAXI RANK LOAD, TURN LEFT INTO KUSASA STREET, TURN RIGHT INTO NGUZA STREET, OR PROCEED STRAIGHT AND JOIN SAM SEKOATI AVENUE, TURN LEFT INTO SITHOHIMELA STREET, TURN RIGHT INTO SAM SEKOATI AVENUE, TURN RIGHT INTO BARRY MARIAS STREET AND TURN LEFT INTO N3 , PROCEED STRAIGHT INTO M2 WEST PROCEED OFF RAMP LEFT INTO CLEVELAND DROP OFF, RETURN BACK TO M2 WEST OFF RAMP LEFT INTO JOE SLOVO DRIVE PROCEED AND TURN LEFT, PROCEED STRAIGHT AND OFF RAMP LEFT INTO JOE SLOVO DRIVE PROCEED AND TURN LEFT, PROCEED STRAIGHT AND OFF RAMP LEFT INTO JOE SLOVO DRIVE PROCEED AND TURN LEFT, PROCEED STRAIGHT AND OFF RAMP LEFT INTO JOE SLOVO DRIVE PROCEED AND TURN LEFT, PROCEED STRAIGHT AND OFF RAMP LEFT INTO JOE SLOVO DRIVE PROCEED AND TURN LEFT, PROCEED STRAIGHT AND TURN RIGHT INTO END STREET DROP OFF, TURN LEFT INTO JEPPE STREET DROP OFF PROCEED STRAIGHT AND TURN RIGHT INTO KRUIS STREET DROP OFF, TURN RIGHT INTO BREE STREET DROP OFF AND TURN LEFT INTO JOHANNESBURG JACK MINCER TAXI RANK DROP OFF AND LOAD.

IN RETURN TURN RIGHT INTO PLEIN STREET, TURN RIGHT INTO BANKET STREET, TURN LEFT INTO BREE STREET, TURN LEFT INTO END STREET, TURN RIGHT INTO ROCKEY STREET, TURN RIGHT INTO SIVERWRIGHT AVENUE M2 EAST, RETURN BACK THE SAME ROUTE TO VOSLOORUS TRANSFER TAXI RANK.

7.1.1.7. VOSLOORUS LESEDI TAXI RANK (Origin), JOHANNESBURG JACK MINCER TAXI RANK (Destination) -GPEMM(VBDTA)3104(1002201001YI10057219)FROM VOSLOORUS LESEDI TAXI RANK LOAD, TURN RIGHT INTO MC BOTHA STREET, TURN LEFT INTO MOAGI STREET PROCEED AND JOIN T.P SILUMA DRIVE AND TURN RIGHT INTO BRICKFIELD ROAD AND TURN LEFT INTO N3 WEST PROCEED STRAIGHT INTO M2 WEST PROCEED OFF RAMP LEFT INTO CLEVELAND DROP OFF, RETURN BACK TO M2 WEST OFF RAMP LEFT INTO BENROSE DROP OFF, RETURN BACK TO M2 WEST PROCEED STRAIGHT AND OFF RAMP LEFT INTO JOE SLOVO DRIVE PROCEED AND TURN LEFT, PROCEED STRAIGHT AND OFF RAMP LEFT INTO JOE SLOVO DRIVE PROCEED AND TURN LEFT, PROCEED STRAIGHT AND OFF RAMP LEFT INTO JOE SLOVO DRIVE PROCEED AND TURN LEFT INTO MOSELEY STREET DROP OFF TURN RIGHT INTO END STREET DROP OFF, TURN LEFT INTO JEPPE STREET DROP OFF PROCEED STRAIGHT AND TURN RIGHT INTO KRUIS STREET DROP OFF, TURN RIGHT INTO BREE STREET DROP OFF AND TURN LEFT INTO WANDERERS STREET DROP OFF, TURN RIGHT INTO PLEIN STREET DROP OFF PROCEED STRAIGHT INTO JOHANNESBURG JACK MINCER TAXI RANK DROP OFF AND LOAD.

IN RETURN TURN RIGHT INTO PLEIN STREET, TURN RIGHT INTO BANKET STREET, TURN LEFT INTO BREE STREET, TURN LEFT INTO END STREET, TURN RIGHT INTO ROCKEY STREET, TURN RIGHT INTO SIVERWRIGHT AVENUE M2 EAST, RETURN BACK THE SAME ROUTE TO VOSLOORUS LESEDI TAXI RANK.

7.1.1.8. VOSLOORUS LESEDI TAXI RANK (Origin), JOHANNESBURG JACK MINCER TAXI RANK (Destination) -GPEMM(VBDTA)3104A1(1002201001YI10057220)FROM VOSLOORUS LESEDI TAXI RANK LOAD, TURN RIGHT INTO MC BOTHA STREET, TURN LEFT INTO MOAGI STREET PROCEED AND JOIN T.P SILUMA DRIVE AND TURN RIGHT INTO BRICKFIELD ROAD AND TURN LEFT INTO N3 WEST PROCEED STRAIGHT INTO M2 WEST PROCEED OFF RAMP LEFT INTO CLEVELAND DROP OFF, RETURN BACK TO M2 WEST OFF RAMP LEFT INTO

BENROSE DROP OFF, RETURN BACK TO M2 WEST PROCEED STRAIGHT AND OFF RAMP LEFT INTO JOE SLOVO DRIVE PROCEED AND TURN LEFT, PROCEED STRAIGHT AND OFF RAMP LEFT INTO JOE SLOVO DRIVE PROCEED AND TURN LEFT INTO ANDERSON STREET DROP OFF, TURN RIGHT INTO TROYE STREET DROP OFF, TURN LEFT INTO JEPPE STREET DROP OFF, TURN RIGHT INTO KRUIS STREET DROP OFF, TURN RIGHT INTO BREE STREET DROP OFF AND TURN LEFT INTO WANDERERS STREET DROP OFF, TURN RIGHT INTO PLEIN STREET DROP OFF PROCEED STRAIGHT INTO JOHANNESBURG JACK MINCER TAXI RANK DROP OFF AND LOAD.

IN RETURN TURN RIGHT INTO PLEIN STREET, TURN RIGHT INTO BANKET STREET, TURN LEFT INTO BREE STREET, TURN LEFT INTO END STREET, TURN RIGHT INTO ROCKEY STREET, TURN RIGHT INTO SIVERWRIGHT AVENUE M2 EAST, RETURN BACK THE SAME ROUTE TO VOSLOORUS LESEDI TAXI RANK.

7.1.1.9. VOSLOORUS PHASE 1 NGANU STREET TEMPORARY ALLOCATED TAXI RANK (Origin), JOHANNESBURG JACK MINCER TAXI RANK (Destination) - GPEMM(VBDTA)3105(10022P1001Y110057221)FROM VOSLOORUS PHASE 1 NGANU STREET TEMPORARY ALLOCATED TAXI RANK LOAD, TURN RIGHT INTO NGUNU STREET PROCEED AND TURN RIGHT INTO KHOZA STREET, TURN LEFT INTO ROETS DRIVE PROCEED AND TURN RIGHT INTO MC BOTHA STREET, TURN LEFT INTO MOAGI STREET PROCEED AND JOIN T.P SILUMA DRIVE AND TURN RIGHT INTO BRICKFIELD ROAD AND TURN LEFT INTO N3 WEST PROCEED STRAIGHT INTO M2 WEST PROCEED OFF RAMP LEFT INTO CLEVELAND DROP OFF, RETURN BACK TO M2 WEST OFF RAMP LEFT INTO JOE SLOVO DRIVE PROCEED AND TURN LEFT, PROCEED STRAIGHT AND OFF RAMP LEFT INTO JOE SLOVO DRIVE PROCEED AND TURN LEFT, PROCEED STRAIGHT AND OFF RAMP LEFT INTO JOE SLOVO DRIVE PROCEED AND TURN LEFT, PROCEED STRAIGHT AND OFF RAMP LEFT INTO JOE SLOVO DRIVE PROCEED AND TURN LEFT, PROCEED STRAIGHT AND OFF RAMP LEFT INTO JOE SLOVO DRIVE PROCEED AND TURN LEFT, PROCEED STRAIGHT AND OFF RAMP LEFT INTO JOE SLOVO DRIVE PROCEED AND TURN LEFT INTO MOSELEY STREET DROP OFF TURN RIGHT INTO END STREET DROP OFF, TURN LEFT INTO JEPPE STREET DROP OFF PROCEED STRAIGHT AND TURN RIGHT INTO KRUIS STREET DROP OFF, TURN RIGHT INTO BREE STREET DROP OFF AND TURN RIGHT INTO KRUIS STREET DROP OFF, TURN RIGHT INTO PLEIN STREET DROP OFF PROCEED STRAIGHT INTO JOHANNESBURG JACK MINCER TAXI RANK DROP OFF AND LOAD.

IN RETURN TURN RIGHT INTO PLEIN STREET, TURN RIGHT INTO BANKET STREET, TURN LEFT INTO BREE STREET, TURN LEFT INTO END STREET, TURN RIGHT INTO ROCKEY STREET, TURN RIGHT INTO SIVERWRIGHT AVENUE M2 EAST, RETURN BACK THE SAME ROUTE TO VOSLOORUS LESEDI TAXI RANK.

7.1.1.1 VOSLOORUS PHASE 1 NGANU STREET TEMPORARY ALLOCATED TAXI RANK (Origin), JOHANNESBURG JACK MINCER TAXI RANK (Destination) - GPEMM(VBDTA)3105A1(10022P1001YI10057222)FROM VOSLOORUS PHASE 1 NGANU STREET TEMPORARY ALLOCATED TAXI RANK LOAD, , TURN RIGHT INTO NGUNU STREET PROCEED AND TURN RIGHT INTO KHOZA STREET, TURN LEFT INTO ROETS DRIVE PROCEED AND TURN RIGHT INTO MCO BOTHA STREET, TURN LEFT INTO MOAGI STREET PROCEED AND JOIN T.P SILUMA DRIVE AND TURN RIGHT INTO BRICKFIELD ROAD AND TURN LEFT INTO N3 WEST PROCEED STRAIGHT INTO M2 WEST PROCEED OFF RAMP LEFT INTO CLEVELAND DROP OFF, RETURN BACK TO M2 WEST OFF RAMP LEFT INTO BENROSE DROP OFF, RETURN BACK TO M2 WEST PROCEED STRAIGHT AND OFF RAMP LEFT INTO JOE SLOVO DRIVE PROCEED AND TURN LEFT, PROCEED STRAIGHT AND OFF RAMP LEFT INTO JOE SLOVO DRIVE PROCEED AND TURN LEFT, PROCEED STRAIGHT AND OFF RAMP LEFT INTO JOE SLOVO DRIVE PROCEED AND TURN LEFT INTO ANDERSON STREET DROP OFF, TURN RIGHT INTO TROYE STREET DROP OFF, TURN LEFT INTO JEPPE STREET DROP OFF, TURN RIGHT INTO KRUIS STREET DROP OFF, TURN RIGHT INTO BREE STREET DROP OFF AND TURN LEFT INTO WANDERERS STREET DROP OFF, TURN RIGHT INTO PLEIN STREET DROP OFF PROCEED STRAIGHT INTO JOHANNESBURG JACK MINCER TAXI RANK DROP OFF AND LOAD.

IN RETURN TURN RIGHT INTO PLEIN STREET, TURN RIGHT INTO BANKET STREET, TURN LEFT INTO BREE STREET, TURN LEFT INTO END STREET, TURN RIGHT INTO ROCKEY STREET, TURN RIGHT INTO SIVERWRIGHT AVENUE M2 EAST, RETURN BACK THE SAME ROUTE TO VOSLOORUS PHASE 1 NGANU STREET TEMPORARY ALLOCATED TAXI RANK.

7.1.1.1 VOSLOORUS TRANSFER TAXI RANK (Origin), JOHANNESBURG JACK MINCER TAXI RANK (Destination) -GPEMM(VBDTA)3106(10010V1001YI10057223)FROM VOSLOORUS TRANSFER TAXI RANK LOAD,PROCEED STRAIGHT INTO N3,PROCEED STRAIGHT AND JOIN M2,PROCEED STRAIGHT AND TURN RIGHT INTO REFINERY ROAD,TURN LEFT INTO PARK STREET,PROCEED STRAIGHT INTO JACK STREET,PROCEED STRAIGHT AND TURN RIGHT INTO RAILWAY STREET,TURN LEFT INTO PLANTATION STREET DROP OFF AND LOAD.

RETURN ROUTE: FROM TAXI RANK PROCEED STRAIGHT INTO PLANTATION STREET, TURN RIGHT INTO PARK ROAD, PROCEED STRAIGHT INTO JACK STREET AND RETURN BACK SAME ROUTE TO VOSLOORUS TRANSFER TAXI RANK.

7.1.1.1 DUNSWART STATION TAXI RANK (Origin), ELANDSFONTEIN STATION TAXI RANK (Destination) -GPEMM(VBDTA)3107(1001JS1000IP00057224)FROM DUNSWART TAXI RANK LOAD,TURN LEFT INTO MAIN REEF ROAD,PROCEED STRAIGHT INTO CASON ROAD, PROCEED STRAIGHT AND PASS ANGELO AND LILLIANTON,PROCEED STRAIGHT INTO KNIGHTS HOSPITAL DROP OFF AND LOAD,TURN LEFT INTO MAIN STREET,PROCEED STRAIGHT AND PASS WITFIELD INDUSTRIA,PROCEED STRAIGHT INTO N12,TURN LEFT INTO JET PARK ROAD,TURN RIGHT INTO JET PARK ROAD,PROCEED STRAIGHT INTO ELANDSFONTEIN TAXI RANK DROP OFF AND LOAD AND RETURN BACK SAME ROUTE TO DUNSWART TAXI RANK. ALTERNATIVE RETURN ROUTE:FROM ELANDSFONTEIN TAXI RANK,PROCEED STRAIGHT INTO J.P.ROAD,TURN RIGHT INTO GRIFFITHS ROAD,TURN LEFT INTO JONES ROAD,PROCEED STRAIGHT AND PASS E MPERORS PALACE DROP OFF AND LOAD,RETURN BACK TO JONES ROAD,TURN RIGHT INTO JONES ROAD,TURN LEFT INTO SPRINGBOK ROAD DROP OFF A AND LOAD,TURN LEFT INTO YALDWYN ROAD DROP OFF AND LOAD,PROCEED STRAIGHT INTO RICH ROAD,TUR LEFT INTO ATLAS ROAD,TURN RIGHT IN TO MERCURY STREET,PASS FINCH STREET,PROCEED STRAIGHT AN D TURN LEFT INTO VERNUS STREET,TURN LEFT INTO REIER STREET DROP OFF AND LOAD,TURN RIGHT INTO ATLAS VILLE TAXI RANK DROP OFF AND LOAD,TURN RIGHT INTO FINCH STREET.PROCEED STRAIGHT INTO ELIZABETH ROAD,PROCEED STRAIGHT INTO BARTLET ROAD,PASS THE FOLLOWING TOWNS: BEYERS PARK,IMPALA PARK,TURN LEFT INTO DOMEHL ROAD,PROCEED STRAIGHT AND TURN RIGHT INTO SKEW ROAD,TURN LEFT INTO PAUL SMITH ROAD,TURN RIGHT INTO ATLAS ROAD,TURN LEFT INTO COMMISIONER STREET,TURN RIGHT INTO CASON STREET INTO MAIN REEF ROAD INTO DUNSWART TAXI RANK.

- 7.1.1.1 DUNSWART STATION TAXI RANK (Origin), ELANDSFONTEIN STATION TAXI RANK (Destination) GPEMM (VBDTA)3107(1001JS1000IP00057225)FROM DUNSWART TAXI RANK LOAD,TURN LEFT INTO MAIN REEF ROAD,PROCEED STRAIGHT INTO CASON ROAD,TURN RIGHT INTO PRETORIA ROAD, PROCEED STRAIGHT INTO JET PARK ROAD,TURN RIGHT INTO JET PARK ROAD,TURN LEFT INTO JET PARK ROAD,INTO ELANDSFONTEIN TAXI RANK DROP OFF AND LOAD,AND RETURN BACK SAME ROUTE TO DUNSWART TAXI RANK.
- 7.1.1.1 DUNSWART STATION TAXI RANK (Origin), ELANDSFONTEIN STATION TAXI RANK (Destination) GPEMM (VBDTA)3107A1(1001JS1000IP00057226)FROM DUNSWART TAXI RANK LOAD,TURN LEFT INTO MAIN REEF ROAD,PROCEED STRAIGHT INTO CASON ROAD,TURN RIGHT INTO PRETORIA ROAD, PROCEED STRAIGHT INTO JET PARK ROAD,TURN RIGHT INTO JET PARK ROAD,TURN LEFT INTO JET PARK ROAD,INTO ELANDSFONTEIN TAXI RANK DROP OFF AND LOAD,AND RETURN BACK SAME ROUTE TO DUNSWART TAXI RANK.
- 7.1.1.1 MAILULA TAXI RANK(VOSLOORUS) (Origin), BOKSBURG TOWN MARKET TAXI RANK (Destination) GPEMM (VBDTA)3111(10022Q1001NW00057227)FROM VOSLOORUS MAILULA TAXI RANK LOAD, TURN RIGHT INTO ROETS DRIVE, TURN LEFT INTO MOAGI STREET, TURN RIGHT INTO GAMPU STREET, TURN RIGHT INTO MABASO STREET, PROCEED STRAIGHT AND JOIN M.C. BOTHA DRIVE, PROCEED STRAIGHT AND JOIN BARRY MARAIS DRIVE, TURN RIGHT INTO OLD HEIDELBURG ROAD, TURN LEFT INTO HEIDELBURG ROAD, PROCEED STRAIGHT AND PASS VEGIELAND DROP OFF AND LOAD , TURN RIGHT INTO NORTH BOUNDARY ROAD, TURN RIGHT INTO AGULHAAS STREET, PASS GROENEVALE AND KLIPOORTJIE DROP OFF AND LOAD, TURN LEFT INTO RONDEBULT DROP OFF AND LOAD, PROCEED STRAIGHT AND OFF RAMP INTO M46, TURN LEFT INTO COMMISSIONER STREET INTO EAST RAND STATION DROP OFF AND LOAD, RETURN BACK TO COMMISSIONER STREET.TURN LEFT INTO RISSIK STREET, PROCEED STRAIGHT INTO COMET ROAD, PROCED STRAIGHT AND TURN RIGHT INTO RONDEBULT ROAD, PROCEED STRAIGHT AND TURN LEFT INTO RIETFONTEIN DROP OFF AND LOAD DROP OFF AND LOAD PROCEED STRAIGHT INTO EAST RAND MALL DROP OFF AND LOAD TURN RIGHT INTO NORTH RAND ROAD, PROCEED STRAIGHT AND TURN RIGHT INTO PRITCHARD STREET, PROCEED STRAIGHT AND TURN RIUGHT INTO LEEWPOORT STREET, TURN LEFT INTO PRETORIA ROAD, TURN LEFT INTO ADDERLEY ROAD INTO BOKSBURG TAXI RANK DROP OFF AND LOAD AND RETURN BACK SAME ROUTE TO MAILULA TAXI RANK (VOSLOORUS).
- 7.1.1.1 VOSLOORUS TRANSFER TAXI RANK (Origin), BOKSBURG TOWN MARKET TAXI RANK (Destination) GPEMM (VBDTA)3111 A1(10010V1001NW00057228)FROM VOSLOORUS TRANSFER TAXI RANK LOAD,PROCEED STRAIGHT INTO BARRY MARAIS DRIVE,TURN LEFT INTO VILLA LIZA DROP OFF AND LOAD ALONG THE ROUTE,PROCEED STRAIGHT INTO DAWN PARK DROP OFF AND LOAD ALONG THE ROUTE,TURN LEFT INTO RONDEBULT,TURN RIGHT INTO KING FISHER STREET,PROCEED STRAIGHT AND PASS SUNWARD PARK HOSPITAL DROP OFF AND LOAD ALONG THE ROUTE ,TURN LEFT INTO TRICHART STREET, PROCEED STRAIGHT AND PASS PARK RAND DROP OFF AND LOAD,TURN LEFT INTO ADDERLEY ROAD INTO BOKSBURG TAXI RANK DROP OFF AND LOAD AND RETURN BACK SAME ROUTE TO VOSLOORUS TAXI RANK.
- 7.1.1.1 VOSLOORUS TRANSFER TAXI RANK (Origin), DUNSWART STATION TAXI RANK (Destination) GPEMM (VBDTA)3113(10010V1001JS00057229)FROM VOSLOORUS TRANSFER TAXI RANK LOAD,PROCEED STRAIGHT INTO BARRY MARAIS ROAD,PROCEED STRAIGHT INTO OLD HEIDELBURG ROAD DROP OFF AND LOAD,PROCEED STRAIGHT WITH BARRY MARAIS DRIVE,TO VILLA LIZA DROP OFF AND LOAD,PROCEED STRAIGHT INTO DAWN PARK DROP OFF AND LOAD,PROCEED STRAIGHT INTO HOLOMISA DROP OFF AND LOAD,PROCEED STRAIGHT INTO BOKSBURG PRISON DROP OFF AND LOAD,PROCEED STRAIGHT INTO VAN DYK ROAD,PROCEED STRAIGHT INTO ATLAS ROAD,PROCEED STRAIGHT INTO PAUL SMITH ROAD,PROCEED STRAIGHT INTO INDUSTRIAL SITE DROP OFF AND LOAD,TURN LEFT INTO 14TH AVENUE,TURN LEFT INTO MAIN REEF ROAD,INTO DUNSWART STATION TAXI RANK DROP OFF AND LOAD.
- 7.1.1.1 VOSLOORUS TRANSFER TAXI RANK (Origin), DUNSWART STATION TAXI RANK (Destination) GPEMM

(VBDTA)3113 A1(10010V1001JS00057230)FROM VOSLOORUS TRANSFER TAXI RANK LOAD, PROCEED STRAIGHT INTO BARRY MARAIS ROAD, PROCEED STRAIGHT INTO OLD HEIDELBURG ROAD DROP OFF AND LOAD, PROCEED STRAIGHT WITH BARRY MARAIS DRIVE, TO VILLA LIZA DROP OFF AND LOAD, PROCEED STRAIGHT INTO DAWN PARK DROPOFF AND LOAD, PROCEED STRAIGHT INTO HOLOMISA DROP OFF AND LOAD, PROCEED STRAIGHT INTO BOKSBURG PRISON DROP OFF AND LOAD, PROCEED STRAIGHT INTO VAN DYK ROAD, TURN LEFT INTO BAKPAN ROAD, TURN RIGHT INTO COMMISSIONER STREET INTO LEVER BROTHERS DROP OFF AND LOAD, PASS COLGATE PALMOLIVE, PROCEED STRAIGHT AND TURN LEFT INTO MAIN REEF ROAD INTO DUNSWART STATION TAXI RANK DROP OFF AND LOAD AND RETURN BACK SAME ROUTE TO VOSLOORUS TRANSFER TAXI RANK.

7.1.1.1 DUNSWART STATION TAXI RANK (Origin), KEMPTON PARK STATION TAXI RANK (Destination) -GPEMM(VBDTA)3114(1001JS1001K600057231)FROM DUNSWART TAXI RANK LOAD,TURN LEFT INTO MAIN REEFR ROAD,PROCEED STRAIGHT INTO CASON ROAD,PROCEED STRAIGHT AN DTUR RIGHT INTO RIETFONTEIN ROAD,PROCFEED TRAIGHT INTO R21,OFF RAMP INTO GRIFFITHS ROAD,TURNN RIGHT INTO GRIFFITHS ROAD,TURN LEFT INTO JONES ROAD,PROCEED STRAIGHT AND PASS EMPERORS PALACE DROP OFF AND LOAD,TURN RIGHT INTO PRETORIA ROAD, PROCEED STRAIGHT INTO RHODES FIELD DROP OFF AND LOAD,TURN LEFT INTO KEMPTON PARK STATION TAXI RANK DROP OFF AND LOAD AND RETURN BACK SAME ROUTE TO DUNSWART TAXI RANK.

ALTERNATIVE RETURN ROUTE: FROM TAXI RANK TURN LEFT INTO PRETORIA ROAD, TURN RIGHT INTO CENTRAL AVENUE, TURN RIGHT INTO LANGENHOVEN ROAD, TURN LEFT INTO ALBETROS STREET, PROCEED STRAIGHT AND OFF RAMP INTO R23 BENONI ROAD, TURN RIGHT INTO ATLAS ROAD, PROCEED STRAIGHT INTO M43, TURN LEFT INTO COMMISSIONER STREET, TURN RIGHT INTO MAIN REEF ROAD INTO DUNSWART TAXI RANK.

7.1.1.2 ZONKIZIZWE EXTENSION 2 (SUNRISE) (Origin), GERMISTON STATION MAIN TAXI RANK (Destination) -GPEMM(VBDTA)3115(10022R1001N300057232)FROM ZONKIZIZWE EXTENSION 2(SUNRISE) TEMPORARY ALLOCATED TAXI RANK LOAD,PROCEED STRAIGHT INTO KHOTSO STREET,TURN LEFT INTO MERCURY STREET AND VERNUS STREET DROP OFF AND LOAD,PROCEED STRAIGHT INTO BIERMAN STREET,PROCEED STRAIGHT AND JOIN BRICKFIELD ROAD,PROCEED STRAIGHT AND JOIN LEONDALE ROAD DROP OFF AND LOAD,PROCEED STRAIGHT AND JOIN OSBORN ROAD DROP OFF AND LOAD,TURN LEFT INTO ROSSOUW STREET,PROCEED STRAIGHT AND JOIN WADEVILLE ROAD,TURN LEFT INTO DAVIDSON STREET,PRPOCEED STRAIGHT AND TURN LEFT INTO DEKEMA STREET,PROCEED STRAIGHT AND TURN LEFT INTO OSBORN STREET,PROCEED STRAIGHT AND JOIN OLIVIER ROAD,PROCEED STRAIGHT INTO VOORTREKKER STREET,TURN LEFT INTO ELSBURG ROAD DROP OFF AND LOAD,PROCEED STRAIGHT INTO MEYER STREET DROP OFF AND LOAD,TURN RIGHT INTO JACK STREET DROP OFF AND LOAD,PROCEED STRAIGHT AND JOIN PARK,TURN RIGHT INTO RAILWAY STREET TURN LEFT INTO GERMISTON STATION TAXI RANK DROP OFF AND LOAD.

RETURN ROUTE: FROM THE TAXI RANK TURN RIGHT INTO PLANTATION ROAD, TURN LEFT INTO RAILWAY STREET,TURN RIGHT INTO LINTON JONES,TURN LEFT INTO VICTORIA STREET,TURN LEFT INTO ELSBURG AND RETURN BACK THE SAME ROUTE TO ZONKIZIZWE EXTENION 2 (SUNRISE) TEMPORARY ALLOCATED TAXI RANK.

7.1.1.2 VOSLOORUS TRANSFER TAXI RANK (Origin), ALBERTON TAXI RANK (Destination) -GPEMM(VBDTA)3116(10010V10010U00057233)FROM VOSLOORUS TRANSFER TAXI RANK LOAD, PROCEED STRAIGHT INTO N3,PROCEED STRAIGHT AND OFF RAMP INTO GREY AVENUE,TURN LEFT INTO KRITZINGER ROAD,PROCEED STRAIGHT AND TURN RIGHT INTO KRITZINGER ROAD DROP OFF AND LOAD,TURN RIGHT INTO BLOWTALP STREET,PROCEED STRAIGHT AND TURN LEFT INTO RADIO ROAD DROP OFF AND LOAD,TURN RIGHT INTO ANDRIES PRETORIUS ROAD DROP OFF AND LOAD,TURN LEFT INTO 2ND AVENUE DROP OFF AND LOAD,TURN RIGHT INTO HENDRICK POT GIETER DROP OFF AND LOAD,TURN LEFT INTO 7TH STREET,PROCEED STRAIGHT AND JOIN REDRUTHN STREET DROP OFF AND LOAD,TURN LEFT INTO CLINTON ROAD,PROCEED STRAIGHT INTO SHOPRITE DROP OFF AND LOAD,PROCEEE TRAIGHT INTO UNION HOSPITAL DROP OFF AND LOAD,TURN RIGHT INTO RINGPAD WEG,TURN LEFT INTO HELSTON ROAD,TURN RIGHT INTO VOORTREKKER STREET,TURN LEFT INTO RING ROAD EAST INTO ALBERTON TAXI RANK DROP OFF AND LOAD.

RETURN ROUTE: FROM TAXI RANK TURN LEFT INTO PADSTOW STREET, TURN LEFT INTO VOORTREKKER STREET, TURN RIGHT INTO RING ROAD EAST, TURN LEFT INTO HEIDELBURG ROAD, PROCEED STRAIGHT AND OFF RAMP INTO N3, OFF RAMP INTO VOSLOORUS, TURN RIGHT INTO BARRY MARAIS DRIVE INTO VOSLOORUS TRANSFER TAXI RANK.

ALTERNATIVE RETURN ROUTE: FROM TAXI RANK RETURN UNTIL BARRY MARAIS DRIVE, TURN RIGHT INTO M.C. BOTHA DRIVE, TURN LEFT INTO SAM SEKOATI DRIVE, TURN RIGHT INTO MASIANOKE STREET, PROCEED STRAIGHT AND PASS KINGDOM HALL, PROCEED TRAIGHT AND TURN LEFT INTO MOAGI STREET, PROCEED STRAIGHT AND TURN RIGHT INTO ROETS DRIVE DROP OFF AND LOAD, PROCEED STRAIGHT AND TURN RIGHT INTO DIBETSO STREET DROP OFF AND LOAD, TURN LEFT INTO MOAGI STREET, TURN RIGHT INTO HATTINGH DRIVE, TURN LEFT INTO M.C.BOTHA DRIVE INTO VOSLOORUS TRANSFER TAXI RANK DROP OFF AND LOAD. 7.1.1.2 VOSLOORUS TRANSFER TAXI RANK (Origin), ALBERTON TAXI RANK (Destination) - GPEMM(VBDTA)3116 A1(10010V10010U00057234)FROM VOSLOORUS TRANSFER TAXI RANK LOAD, PROCEED STRAIGHT INTO N3,OFF RAMP INTO HEIDELBURG ROAD,TURN RIGHT INTO HEIDELBURG ROAD ,TURN LEFT INTO VEREENIGING ROAD,TURN RIGHT INTO ANDRE MARIUS STREET,PROCEED STRAIGHT AND JOIN BOSWORTH STREET DROP OFF AND LOAD,TURN RIGHT INTO POT GIETER STREET DROP OFF AND LOAD,TURN RIGHT INTO DAN JACOBS STREET,TURN LEFT INTO VEREENIGING ROAD,TURN LEFT INTO HEIDELBURGB ROAD,TURN RIGHT INTO VOORTREKKER STREET,TURN RIGHT INTO RING ROAD EAST,INTO ALBERTON TAXI RANK DROP OFF AND LOAD AND RETURN BACK SAME ROUTE TO VOSLOORUS TRANSFER TAXI RANK.

ALTERNATIVE RETURN ROUTE: FROM TAXI RANK TURN LEFT INTO PADSTOW STREET, TURN LEFT INTO VOORTREKKER STREET, TURN RIGHT INTO RING ROAD EAS, TURN LEFT INTO HEIDELBURG ROAD, PROCEED STRAIGHT AND PASS LEONDALE, ROODEKOP, TURN RIGHT INTO OLD HEIDELBURG ROAD, TURN RIGHT INTO LEONDALE ROAD, TURN RIGHT INTO BRINKFIELD STREET, TURN LEFT INTO MOAGI STREET, INTO SPRUITVIEW SHOPPING COMPLEX DROP OFF AND LOAD, TURN LEFT INTO NOMBHELA DRIVE, PROCEED STRAIGHT AND TURN LEFT INTO M.C. BOTHA DRIVE INTO VOSLOORUS TRANSFRER TAXI RANK DROP OFF AND LOAD.

7.1.1.2 VOSLOORUS TRANSFER TAXI RANK (Origin), GERMISTON STATION MAIN TAXI RANK (Destination) -GPEMM(VBDTA)3117(10010V1001N300057235)FROM VOSLOORUS TRANSFER TAXI RANK LOAD, TURN RIGHT INTO BARRY MARAIS STREET, TURN RIGHT INTO OLD HEIDELBURG ROAD, TURN LEFT INTO HEIDELBURG ROAD, PROCEEED STRAIGHT INTO PLANTATION FARM DROP OFF AND LOAD, PROCEED STRAIGHT AND PASS RONDEBULT SCHOOL DROP OFF AND LOAD, PROCEED STRAIGHT INTO VEGIELAND DROP OFF AND LOAD, PROCEED STRAIGHT INTO ELSPARK PICK'N PAY DROP OFF AND LOAD, PROCEED STRAIGHT INTO GRACELAND DROP OFF AND LOAD, PROCEED STRAIGHT AND TURN LEFT INTO BURG ROAD, TURN RIGHT INTO VOORTREKKER STREET, TURN RIGHT INTO VOORTRELKKER STREET, PROCEED STRAIGHT AND PASS ELISBSURG STATION DROP OFF AND LOAD, TURN LEFT INTO ELSBURG ROAD, PROCEED STRAIGHT AND PASS PARK HILL, PROCEED STRAIGHT AND JOIN PRESIDENT STREET, PROCEED STRAIGHT AND JOIN MEYER STREET DROP OFF AND LOAD, PROCEED STRAIGHT AND JOIN JACK STREET DROP OFF, TURN RIGHT INTO RAILWAY STREET, TURN LEFT INTO PLANTATION STREET INTO GERMISTON STATION TAXI RANK DROP OFF AND LOAD.

RETURN ROUTE: FROM THE TAXI RANK,TURN LEFT INT0 RAILWAY STREET,TURN LEFT INTO LINTON JONES STREET,PROCEED STRAIGHT AND JOIN LOWER STREET,TURN RIGHT INTO ELBURG ROAD, TURN LEFT INTO HEIDELBURG ROAD AND RETURN BACK SAME ROUTE TO VOSLOORUS TRANSFER TAXI RANK.

- 7.1.1.2 MAILULA TAXI RANK(VOSLOORUS) (Origin), GERMISTON STATION MAIN TAXI RANK (Destination) -GPEMM(VBDTA)3118(10022Q1001N300057236)FROM MAILULA TAXI RANK LOAD,TURN LEFT INTO MAHOOADISA ROAD,TURN RIGHT INTO BIERMAN STREET,PROCEEED STRAIGHT INTO BRINKFIELD STREET,PROCEED STRAIGHT INTO LEONDALE ROAD,PROCEED STRAIGHT AND TURN LEFT INTO OLD HEIDELBURG ROAD,TURN RIGHT INTO VAN DYK ROAD,TURN LEFT INTO OSBORN ROAD,PROCEED STRAIGHT INTO OLIVER STREET DROP OFF, PROCEED STRAIGHT INTO VOORTREKKER STREET,TURN LEFT INTO ELIBURG ROAD,PROCEED STRAIGHT INTO PRESIDENT STREET,TURN LEFT INTO MEYER STREET DROP OFF,TURN RIGHT INTO JACK STREET,TURN RIGHT INTO RAILWAY STREET,TURN LEFT INTO PLANTATION STREET INTO GERMISTON STATION TAXI RANK DROP OFF AND LOAD AND RETURN BACK SAME ROUTE TO MAILULA TAXI RANK.
- 7.1.1.2 VOSLOORUS LESEDI TAXI RANK (Origin), GERMISTON STATION MAIN TAXI RANK (Destination) -GPEMM(VBDTA)3119(10022O1001N300057237)FROM VOSLOORUS LESEDI TAXI RANK LOAD, TURN RIGHT INTO M.C BOTHA ROAD, PROCEED STRAIGHT AND JOIN BARRY MARAIS, TURN LEFT INTO OLD HEIDELBERG ROAD, PROCEED STRAIGHT AND TURN RIGHT TO VAN DYK ROAD, TURN LEFT INTO OSBORN STREET, PROCEED STRAIGHT INTO OLIVER STREET DROP OFF, PROCEED STRAIGHT INTO VOORTREKKER STREET, TURN LEFT INTO ELISBURG ROAD, PROCEED STRAIGHT INTO PRESIDENT STREET, TURN LEFT INTO MEYER STREET DROP OFF, TURN RIGHT INTO JACK STREET, TURN RIGHT INTO RAILWAY STREET, TURN LEFT INTO PLANTATION STREET INTO GERMISTON STATION TAXI RANK DROP OFF AND LOAD AND RETURN BACK SAME ROUTE TO VOSLOORUS LESEDI TAXI RANK.
- 7.1.1.2 SPRUITVIEW SHOPPING CENTRE (Origin), GERMISTON STATION MAIN TAXI RANK (Destination) -GPEMM(VBDTA)3120(1001US1001N300057238)FROM SPRUITVIEW SHOPPING COMPLEX TAXI RANK LOAD, TURN RIGHT INTO MOAGI STREET, TURN RIGHT INTO BRICKFIELD STREET, PROCEED STRAIGHT INTO LEONDALE ROAD, PROCEED STRAIGHT AND PASS PHUMULA, PROCEED STRAIGHT INTO OSBORN ROAD, PROCEED STRAIGHT INTO OLIVIER STREET, PROCEED STRAIGHT INTO VOORTREKKER STREET, PROCEED STRAIGHT INTO TURN LEFT INTO ELSBURG ROAD, PROCEED STRAIGHT AND PASS PARK HILL, PROCEED STRAIGHT AND JOIN PRESIDENT STREET, PROCEED STRAIGHT AND DASS PARK HILL, PROCEED STRAIGHT AND JOIN PRESIDENT STREET, PROCEED STRAIGHT AND DASS PARK HILL, PROCEED STRAIGHT AND JOIN PRESIDENT STREET, PROCEED STRAIGHT AND DASS PARK HILL, PROCEED STRAIGHT AND JOIN PRESIDENT STREET, PROCEED STRAIGHT AND DASS PARK HILL, PROCEED STRAIGHT AND JOIN PRESIDENT STREET, PROCEED STRAIGHT AND DASS PARK HILL, PROCEED STRAIGHT AND JOIN PRESIDENT STREET, PROCEED STRAIGHT AND DASS PARK HILL, PROCEED STRAIGHT AND JOIN PRESIDENT STREET, PROCEED STRAIGHT AND DONE STREET, TURN LEFT INTO PLANTATION STREET INTO GERMISTON STATION TAXI RANK DROP OFF AND LOAD, PROCEED STRAIGHT AND JOIN JOKS STREET INTO RAILWAY STREET, TURN LEFT INTO LINTON JONES STREET, PROCEED STRAIGHT AND JOIN LOWER STREET, TURN RIGHT INTO ELBURG ROAD, TURN LEFT INTO HEIDELBURG ROAD AND RETURN BACK AME ROUTE TO SPRUITVIEW SHOPPING COMPLEX TAXI RANK.

- 7.1.1.2 PHUMULA TEMPORARY ALLOCATED TAXI RANK (Origin), JOHANNESBURG JACK MINCER TAXI RANK (Destination) - GPEMM(VBDTA)3121(10022S1001YI10057239)FROM PHUMULA TEMPORARY ALLOCATED TAXI RANK LOAD,TURN LEFT INTO OLD HEIDELBURG ROAD,PROCEED STRAIGHT AND PASS ROODEKOP DROP OFF,PROCEED STRAIGHT AND TURN RIGHT INTO N3,PROCEED STRAIGHT INTO M2 WEST,TURN LOEFT INTO JOE SLOVO DRIVE,TURN LEFT INTO SIMMET STREET DROP OFF,PROCEED STRAIGHT INTO JEPPE STREET DROP OFF,TURN RIGHT INTO KRUIS STREET DROP OFF,TURN RIGHT INTO WANDERERS STREET DROP OFF,TURN RIGHT INTO PLEIN STREET DROP OFF,TURN RIGHT INTO KALEIN STREET DROP OFF,TURN RIGHT INTO PLEIN STREET DROP OFF,TURN RIGHT INTO KLEIN STREET DROP OFF,TURN RIGHT INTO PLEIN STREET DROP OFF,TURN RIGHT INTO KLEIN STREET DROP OFF,TURN LEFT INTO BREE STREET DROP OFF,TURN LEFT INTO TROY STREET DROP OFF,TURN LEFT INTO BREE STREET DROP OFF, TURN BACK SAME ROUTE TO PHUMULA TEMPORARY ALLOCATED TAXI RANK DROP OFF AND LOAD AND RETURN BACK SAME ROUTE TO PHUMULA TEMPORARY ALLOCATED TAXI RANK.
- 7.1.1.2 DUNSWART STATION TAXI RANK (Origin), Malandela(Tsakane) (Malandela) (Destination) -GPEMM(VBDTA)3122(1001JS10000900057240)FROM DUNSWART STATION TAXI RANK LOAD, TURNN RIGHT INTO MAINREEF ROAD, TURN LEFT INTO COMMISSIONER STREE, TURN LEFT INTO ATLAS STREET, PROCEED STRAIGHT INTO VAN DYK ROAD,TURN LEFT INTO JUBILLEE ROAD,PROCEED STRAIGHT INTO LOUW STREET,PROCEED STRAIGHT INTO R554 BRAKPAN ROAD,PROCEED STRAIGHT INTO CARNIVAL CITY DROP OFF AND LOAD,TURN RIGHT INTO HEIDELBURG ROAD,PROCEED STRAIGHT AND PASS DALPARK EXT.1 DROP OFF AND LOAD,PROCEED STRAIGHT INTO HEIDELBURG ROAD,PROCEED STRAIGHT AND PASS DALPARK EXT.1 DROP OFF AND LOAD,TURN RIGHT INTO 12TH STREET,PROCEED STRAIGHT AND JOIN ZULU STREET,TURN LEFT INTO MALANDELA STREET,TURN LEFT INTO MHLAMBE STREET,INTO MALANDELA TAXI RANK DROP OFF AND LOAD AND RETURN BACK SAME ROUTE TO DUNSWART TAXI RANK.
- 7.1.1.2 DUNSWART STATION TAXI RANK (Origin), DUDUZA TAXI RANK BAY NO.803 (Destination) -GPEMM(VBDTA)3122A1(1001JS1001V800057241)FROM DUNSWART STATION TAXI RANK LOAD, TURN RIGHT INTO MAIN REEF ROAD ,TURN LEFT INTO COMMISSIONER STREE,TURN LEFT INTO ATLAS STREET, PROCEED STRAIGHT INTO VAN DYK ROAD,TURN LEFT INTO JUBILLEE ROAD,PROCEED STRAIGHT AND PASS CARNIVAL MALL DROP OFF AND LOAD,TURN RIGHT INTO HEIDELBURG ROAD, ,TURN LEFT INTO GELUKSDAL ROAD DROP OFF AND LOAD,TURN RIGHT INTO 12TH STREET,PROCEED STRAIGHT AND JOIN ZULU STREET,TURN LEFT INTO MALANDELA STREET DROP OFF AND LOAD,TURN LEFT INTO NABEZITHA STRAIGHT DROP OFF AND LOAD,PROCEED STRAIGHT INTO DUDUZA TAXI RANJK DROP OFF AND LOAD. RETURN ROUTE: FROM TAXI RANK TURN LEFT INTO VLAKFONTEIN ROAD,PROCEED STRAIGHT INTO 12TH STREET,PROCEED STRAIGHT AND TURN LEFT INTO EGO STREET,TURN LEFT INTO SPRINGS ROAD,TURN RIGHT INTO R23 BENONI,TURN LEFT INTO JUBILEE STREET AND RETURN SAME ROUTE TO DUNSWART TAXI RANK.
- 7.1.1.3 VALELISA TEMPORARY ALLOCATED TAXI RANK(DAWN PARK) (Origin), GERMISTON STATION MAIN TAXI RANK (Destination) - GPEMM(VBDTA)3123(10022T1001N300057242)FROM VALELISA TEMPORARY ALLOCATED TAXI RANK LOAD,PROCEED STRAIGHT INTO LAMA STREET,TURN RIGHT INTO WATERBUCK STREET,TURN RIGHT INTO ELEPHANT STREET,TURN LEFT INTO PATRIDGE STREET,PROCEED STRAIGHT INTO DAWN PARK TAXI RANK LOAD,RETURN BACK TO PATRIDGE STREET,TURN LEFT INTO BARRY MARAIS STREET,PROCEED STRAIGHT AND PASS HOLOMISA,TURN LEFT INTO EAST CENTRAL ROAD,PRO CEED STRAIGHT AND PASS WINDMILL PARK,TURN RIGHT INTO RONDEBULT ROAD,TURN LEFT INTO VAN DYK ROAD, PROCEED STRAIGHT AND TURN RIGHT INTO OLD HEIDELBURG ROAD,PROCEED STRAIGHT INTO ELSPARK PICK'N PAY DROP OFF AND LOAD,PROCEED STRAIGHT INTO GRACELAND DROP OFF AND LOAD,PROCEED STRAIGHT AND TURN LEFT INTO BURG ROAD,TURN RIGHT INTO VOORTREKKER STREET,TURN RIGHT INTO VOORTREKKER STREET,PROCEED STRAIGHT AND PASS ELISBURG STATION DROP OFF AND LOAD,TURN LEFT INTO ELSBURG ROAD,PROCEED STRAIGHT AND PASS PARK HILL,PROCEED STRAIGHT AND JOIN PRESIDENT STREET,PROCEED STRAIGHT AND JOIN MEYER STREET DROP OFF AND LOAD,PROCEED STRAIGHT AND JOIN JACK STREET DROP OFF,TURN RIGHT INTO RAILWAY STREET,TURN LEFT INTO PLANTATION STREET INTO GERMISTON STATION TAXI RANK DROP OFF AND LOAD.

RETURN ROUTE: FROM THE TAXI RANK, TURN LEFT INTO RAILWAY STREET, TURN LEFT INTO LINTON JONES STREET, PROCEED STRAIGHT AND JOIN LOWER STREET, TURN RIGHT INTO ELBURG ROAD, TURN LEFT INTO HEIDELBURG ROAD, TURN LEFT INTO WEST CENTRAL, PROCEED STRAIGHT INTO SOUTH BOUNDARY, TURN RIGHT INTO EAST CENTRAL , AND RETURN BACK ROUTE TO VALELISA TEMPORARY ALLOCATED TAXI RANK(DAWN PARK)

7.1.1.3 SUNWARD PARK PICK' PAY TEMPORARY ALLOCATED TAXI RANK (Origin), GERMISTON STATION MAIN TAXI RANK (Destination) - GPEMM(VBDTA)3125(10022U1001N300057243)FROM SUNWARD PARK PICK 'N PAY TAXI RANK LOAD,PROCEED STRAIGHT INTO KING FISHER STREET, PROCEED STRAIGHT INTO FREEWAY PARK,TURN RIGHT INTO HEIDELBURG ROAD,PROCEED STRAIGHT INTO GRACELAND DROP OFF AND LOAD,PROCEED STRAIGHT AND TURN LEFT INTO BRUG STREET,TURN RIGHT INTO VOORTREKKER STREET DROP OFF AND LOAD,TURN LEFT INTO ELSBURG ROAD,PROCEED STRAIGHT INTO PRESIDENT STREET DROP OFF AND LOAD, PROCEED STRAIGHT AND JOIN MEYER STREET DROP OFF AND LOAD,PROCEED STRAIGHT AND JOIN JACK STREET DROP OFF,TURN RIGHT INTO RAILWAY STREET,TURN LEFT INTO PLANTATION STREET INTO GERMISTON STATION TAXI RANK DROP OFF AND LOAD.

RETURN ROUTE: FROM THE TAXI RANK,TURN LEFT INT0 RAILWAY STREET,TURN LEFT INTO LINTON JONES STREET,PROCEED STRAIGHT AND JOIN LOWER STREET,TURN RIGHT INTO ELSBURG ROAD, TURN LEFT INTO HEIDELBURG ROAD,PROCEED STRAIGHT INTO KING FISHER STREET,AND RETURN BACK SAME ROUTE TO SUNWARD PARK PICK' PAY TEMPORARY ALLOCATED TAXI RANK.

- 7.1.1.3 DUNSWART STATION TAXI RANK (Origin), KINGFISHER (Freeway Park) (Destination) -GPEMM(VBDTA)3127(1001JS1001N300057244)FROM DUNSWART TAXI RANK LOAD,TURN RIGHT INTO MAIN REEF ROAD,TURN LEFT INTO COMMISSIONER TREET,TURN LEFT INTO ATLAS ROAD,PROCEED STRAIGHT INTO VAN DYK ROAD,TURN RIGHT INJTO MIMOSA STREET,PROCEED STRAIGHT INTO PARK RAND SHOPPING COMPLEX DROP OFF AND LOAD,PROCEED STRAIGHT INTO VAN WYK RYLAAN,TURN LEFT INTO OPPERMAN STREET DROP OFF AND LOAD,TURN LEFT INTO SLATTER STREET DROP OFF AND LOAD,TURN RIGHT INTO KIRSCH STREET DROP OFF AND LOAD,TURN LEFT INTO TRICHARD TREET DROP OFF AND LOAD,PROCEED STRAIGHT INTO PARK RAND DROP OFF AND LOAD,TURN RIGHT INTO KING FISHER AVENUE DROP OFF AND LOAD,PROCEED STRAIGHT AND TURN LEFT INTO MORGENSTER ROAD DROP OFF AND LOAD,TURN LEFT INTO RONDEBULT ROAD,TURN RIGHT INTO KING FISHER AVENUE DROP OFF AND LOAD,TURN BACK SAME ROUTE TO DUNSWART TAXI RANK.
- 7.1.1.3 DUNSWART STATION TAXI RANK (Origin), GERMISTON STATION MAIN TAXI RANK (Destination) -GPEMM(VBDTA)3128(1001JS1001N300057245)FROM DUNSWART STATION TAXI RANK LOAD, PROCEED STRAIGHT INTO ATLAS ROAD,TURN RIGHT INTO MAIN REEF ROAD, TURN RIGHT INTO COMMISSIONER STREET,PROCEED STRAIGHT INTO LEEUPORT, PROCEED STRAIGHT AND PASS BOKSBURG TAXI RANK DROP OFF AND LOAD, PROCEED STRAIGHT AND TURN RIGHT INTO RONDEBULT ROAD,OFF RAMP INTO M46, TURN LEFT INTO COMMISSIONER STREET, PROCEED STRAIGHT INTO EAST RAND STATION DROP OFF AND LOAD, PROCEED STRAIGHT INTO LINTON JONES STREET DROP OFF AND LOAD,PROCEED STRAIGHT INTO RAMAPHOSA SQUATTER CAMP DROP OFF AND LOAD,PROCEED STRAIGHT INTO DELMO GARDENS,PROCEED STRAIGHT INTO DELMO PARK DROP OFF AND LOAD,PROCEED STRAIGHT INTO ANGELO HOSTEL, TURN RIGHT INTO RAILWAY STREET,TURN RIGHT INTO PLANTATION STREET INTO GERMISTON STATION TAXI RANK DROP OFF AND LOAD AND RETURN BACK SAME ROUTE TO DUNSWART STATION TAXI RANK.
- 7.1.1.3 DUNSWART STATION TAXI RANK (Origin), JOHANNESBURG JACK MINCER TAXI RANK (Destination) -GPEMM(VBDTA)3129(1001JS1001YI10057246)FROM DUNSWART TAXI RAN LOAD,TURN LEFT INTO MIAN REEF ROAD,PROCEED STRAIGHT INTO CASON ROAD DROP OFF AND LOAD,TURN RIGHT INTO RIETFONTEIN ROAD,TURN RIGHT INTO BENTEL ROAD DROP OFF AND LOAD,PROCEED STRAIGHT INTO EAST RAND MALL DROP OFF AND LOAD,RETURN BACK TO BENTEL ROAD,TURN RIGHT INTO RIETFONTEIN ROAD,PROCEED STRAIGHT INTO R21,OFF RAMP INTO N12 TO WEST,PROCEED STRAIGHT AND OFF RAMP INTO R29,PROCEED STRAIGHT INTO BROADWAY ROAD,PROCEED STRAIGHT INTO KISHENER STREET,PROCEED STRAIGHT INTO BEZUIDENHOUT DROP OFF AND LOAD,PROCEED STRAIGHT INTO COMMISSIONER STREET,TURN RIGHT INTO TROY STREET,PROCEED STRAIGHT INTO TWIST STREET,TURN LEFT INTO PLEIN STREET INTO JOHANNEBURG JACK MINCER TAXI RANK DROP OFF AND LOAD.

RETURN ROUTE: FROM TAXI RANK, TURN LEFT INTO TWIST STREET, PROCEED STRAIGHT INTO SMITH STREET, TURN LEFT INTO BEZUIDENHOUT STREET ANDN RETURN BACK SAME ROUTE TO DUNSWART TAXI RANK.

- 7.1.1.3 BOKSBURG TOWN MARKET TAXI RANK (Origin), GERMISTON STATION MAIN TAXI RANK (Destination) -GPEMM(VBDTA)3130(1001NW1001N300057247)ROM BOKSBURG TAXI RANK LOAD, TURN LEFT INTO LEEWPOORT STREET, TURN RIGHT INTO RONDEBULT ROAD, OFF RAMP INTO M46, TURN LEFT INTO COMMISSIONER STREET, PROCEED STRAIGHT INTO EAST RAND STATION DROP OFF AND LOAD, PROCEED STRAIGHT INTO LINTON JONES STREET DROP OFF AND LOAD,PROCEED STRAIGHT INTO RAMOPHOSA SQUATTER CAMP DROP OFF AND LOAD,PROCEED STRAIGHT INTO DELMO GARDENS,PROCEED STRAIGHT INTO DELMO PARK DROP OFF AND LOAD,PROCEED STRAIGHT INTO ANGELO HOSTEL, TURN RIGHT INTO RAILWAY STREET,TURN RIGHT INTO PLANTATION STREET INTO GERMISTON STATION TAXI RANK DROP OFF AND LOAD AND RETURN BACK SAME ROUTE TO DUNSWART STATION TAXI RANK.
- 7.1.1.3 BOKSBURG TOWN MARKET TAXI RANK (Origin), BENONI STATION TAXI RANK (Destination) -GPEMM(VBDTA)3131(1001NW1000P100057248)3131 FROM BOKSBURG TAXI RANK LOAD, PROCEED STRAIGHT INTO LEEUWPOORT STREET DROP OFF AND LOAD, PROCEED STRAIGHT INTO COMMISSIONER STREET DROP OFF AND LOAD, TURN RIGHT INTO LINCOLN ROAD DROP OFF AND LOAD, TURN RIGHT INTO BIRMINGHAM STREET DROP OFF AND LOAD, TURN LEFT INTO LUTON ROAD INTO BENONI STATION TAXI RANK DROP OFF AND LOAD AND RETURN BACK SAME ROUTE TO BOSBURG TAXI RANK.
- 7.1.1.3 VOSLOORUS TRANSFER TAXI RANK (Origin), BENONI STATION-LAKESIDE MAIN TAXI RANK (Destination) -GPEMM(VBDTA)3132(10010V1001SY00057249)FROM VOSLOORUS TRANSFER TAXI RANK LOAD, TURN RIGHT INTO BARRY MARAIS STREET, TURN RIGHT INTO VAN DYK STREET, TURN RIGHT INTO BRAKPAN ROAD, DROP OFF AT CARNIVAL CITY, TURN LEFT INTO HEIDELBURG ROAD, PROCEED STRAIGHT ANDN TURN LEFT INTO ACTOVILLE, TURN RIGHT INTO LUTON STREET, INTO BENONI STATION TAXI RANK DROP OFF AND

LOAD, PROCEED STRAIGHT INTO LIVERPOOL STREET, TURN RIGHT INTO HARPUR STREET, TURN LEFT INTO VOORTREKKER STREET, PROCEED STRAIGHT INTO NORTHMEAD, PROCEED STRAIGHT INTO SOUTH AND MAIN STREET DROP OFF AND LOAD, PROCEED STRAIGHT INTO LAKEIDE MALL TAXI RANK DROP OFF AND LOAD.

RETURN ROUTE: FROM LAKESIDE MALL TAXI RANK,TURN LEFT INTO WILLSTEAD STREET, TURN LEFT INTO VOORTREKKER STREET,TURN RIGHT INTO TOM JONES STREET, INTO HEIDELBURG ROAD INTO VOSLOORUS TRANFER TAXI RANK.

7.1.1.3 VOSLOORUS TRANSFER TAXI RANK (Origin), BENONI STATION-LAKESIDE MAIN TAXI RANK (Destination) -GPEMM(VBDTA)3132A1(10010V1001SY00057250)FROM VOSLOORUS TRANSFER TAXI RANK LOAD,TURN RIGHT INTO BARRY MARAIS STREET,PROCEED STRAIGHT AND JOIN VAN DYK STREET,TURN RIGHT INTI JUBILLEE STREET,PROCEED STRAIGHT INTO CARNIVAL MALL DROP OFF AND LOAD,TURN LEFT INTO HEIDELBURG ROAD, PROCEED STRAIGHT ANDN TURN LEFT INTO ACTOVILLE,TURN RIGHT INTO LUTON STREET,INTO BENONI STATION TAXI RANK DROP OFF AND LOAD,PROCEED STRAIGHT INTO LIVERPOOL STREET,TURN RIGHT INTO HARPUR STREET,TURN LEFT INTO VOORTREKKER STREET,PROCEED STRAIGHT INTO NORTHMEAD,PROCEED STRAIGHT INTO SOUTH AND MAIN STREET DROP OFF AND LOAD,PROCEED STRAIGHT INTO LAKESIDE MALL TAXI RANK DROP OFF AND LOAD.

RETURN ROUTE: FROM LAKESIDE MALL TAXI RANK,TURN LEFT INTO WILLSTEAD STREET ,TURN LEFT INTO VOORTREKKER STREET,TURN RIGHT INTO TOM JONES STREET, INTO HEIDELBURG ROAD INTO VOSLOORUS TRANFER TAXI RANK.

7.1.1.3 EAST RAND MALL TEMPORARY ALLOCATED TAXI RANK (Origin), DAVEYTON MAIN TAXI RANK (Destination) -GPEMM(VBDTA)3134(1001001001K000057251)FROM EAST RAND MALL ALLOCATED TAXI RANK LOAD, TURN RIGHT INTO NORTH RAND ROAD DROP OFF AND LOAD,TURN LEFT INTO ATLAS ROAD DROP OFF LOAD,PROCEED STRAIGHT AND JOIN N12,OFF RAMP INTO HEALD ROAD,TURN RIGHT INTO R51 DROP OFF AND LOAD,PROCEED STRAIGHT INTO DAVEYTON TAXI RANK DROP OFF AND LOAD AND RETURN BACK SAME ROUTE TO EAST RAND MALL TEMPORARY ALLOCATED TAXI RANK.

ALTERNATIVE RETURN ROUTE: FROM THE TAXI RANK, TURN LEFT INTO EISELEN STREET, TURN RIGHT INTO HEALD ROAD, PROCEED STRAIGHT AND JOIN HARRY GWALA, PROCEED STRAIGHT INTO CLOVERDEAN, TURN LEFT INTO PUTFONTEIN ROAD, PROCEED STRAIGHT AND TURN RIGHT INTO N12, TURN LEFT INTO RIETFONTEIN ROAD, INTO EAST RAND MALL TEMPORARY ALLOCATED TAXI RANK.

- 7.1.1.4 DUNSWART STATION TAXI RANK (Origin), Pongola Taxi Rank (Destination) -GPEMM(VBDTA)3108.INP(1001JS20019F10119225)FROM DUNSWART STATION TAXI RANK LOAD, TURN RIGHT INTO MAIN REEF ROAD, TURN RIGHT INTO VAN DYK, TURN LEFT INTO JUBILEE ROAD, TURN RIGHT INTO HEIDELBERG ROAD AND TURN LEFT INTO N17 FREEWAY TO LEANDRA, TURN RIGHT INTO N2 ROAD, PROCEED STRAIGHT INTO KINROSS DROP OFF, PASS THE FOLLOWING TOWNS: TRICHARDT DROP OFF, BETHAL DROP OFF, ERMELO DROP OFF, PIET RETIEF TAXI RANK DROP OFF, PROCEED STRAIGHT AND JOIN N2, PROCEED STRAIGHT INTO PONGOLA TAXI RANK DROP OFF AND LOAD AND RETURN BACK SAME ROUTE TO DUNSWART STATION TAXI RANK.
- 7.1.1.4 VOSLOORUS TRANSFER TAXI RANK (Origin), Pietermaritzburg Taxi Rank (Destination) -GPEMM(VBDTA)3109.INP(10010V20018310119226)FROM VOSLOORUS TRANSFER TAXI RANK LOAD, TURN RIGHT INTO BARRY MARAIS ROAD, TURN LEFT INTO N3, PROCEED STRAIGHT INTO HEIDELBERG, PASS THE FOLLOWING TOWNS: VILLIERS, WARDEN, HARRYSMITH, DROP OFF, VAN REENEN, PROCEED STRAIGHT INTO LADYSMITH TAXI RANK DROP OFF, PROCEED STRAIGHT INTO COLENZO, ESCOURT, MOOI RIVER INTO PIETERMARITZBURG TAXI RANK DROP OFF ONLY AND RETURN BACK SAME ROUTE TO LADYSMITH TAXI RANK LOAD AND RETURN BACK SAME ROUTE TO VOSLOORUS TRANSFER TAXI RANK.
- 7.1.1.4 VOSLOORUS TRANSFER TAXI RANK (Origin), Pietersburg Central (Pietersburg) (Destination) -GPEMM(VBDTA)3110.INP(10010V52090G10119227)FROM VOSLOORUS TRANSFER TAXI RANK, TURN RIGHT INTO BARRY MARAIS ROAD, TURN LEFT INTO M43, TURN LEFT INTO RIETFONTEIN ROAD, PROCCED STRAIGHT AND JOIN R21, AND PASS JOHANNESBURG INTERNATIONAL AIRPORT, PROCEED AND TURN LEFT ON THE OFF RAMP JOINING N1, PROCEED STRAIGHT INTO PIETERSBURG FREEWAY AND INTO PIETERSBURG STATION DROP OFF AND LOAD AND RETURN BACK SAME ROUTE TO VOSLOORUS TRANSFER TAXI RANK.
- 7.1.1.4 VOSLOORUS TRANSFER TAXI RANK (Origin), Ulundi Plaza Taxi Rank (Destination) -GPEMM(VBDTA)3112.INP(10010V20019I10119229)FROM VOSLOORUS TRANSFER TAXI RANK LOAD TURN RIGHT INTO BARRY MARAIS, TURN LEFT INTO N3, TURN LEFT INTO R23 BALFOUR ROAD, PROCEED STRAIGHT INTO MPUMALANGA, PROCEED STRAIGHT INTO R23, PROCEED STRAIGHT INTO STANDERTON TAXI RANK DROP OFF RETURN BACK TO R23, TURN RIGHT INTO ROMBARD STREET, TURN LEFT INTO HANDEL STREET, PROCEED STRAIGHT INTO VOLKRUST TAXI RANK DROP OFF, PROCEED STRAIGHT INTO N11, TURN LEFT INTO R34, PASS UTRECHT R33, TURN LEFT INTO R34, PROCEED STRAIGHT INTO VRYHEID

ROAD, INTO VRYHEID TAXI RANK DROP OFF, PASS BABANANGO, PROCEED STRAIGHT INTO R34 MELMOTH ROAD, PROCEED STRAIGHT INTO MELMOTH TAXI RANK DROP OFF, TURN RIGHT INTO PRINCESS MAGOGO STREET, PROCEED STRAIGHT INTO R66 MAHLABATHINI, TURN RIGHT INTO MKABAYI STREET, PROCEED STRAIGHT INTO ULUNDI TAXI RANK DROP OFF AND LOAD AND RETURN BACK SAME ROUTE TO VOSLOORUS TRANSFER TAXI RANK.

7.1.1.4 VOSLOORUS TRANSFER TAXI RANK (Origin), Ulundi Plaza Taxi Rank (Destination) -

- GPEMM(VBDTA)3112..A1.INP(10010V20019I10119230)FROM VOSLOORUS TRANSFER TAXI RANK LOAD TURN RIGHT INTO BARRY MARAIS, TURN LEFT INTO N3, TURN LEFT INTO R23 BALFOUR ROAD, PROCEED STRAIGHT INTO MPUMALANGA, PROCEED STRAIGHT INTO R23, PROCEED STRAIGHT INTO STANDERTON TAXI RANK DROP OFF RETURN BACK TO R23, TURN RIGHT INTO ROMBARD STREET, TURN LEFT INTO HANDEL STREET, PROCEED STRAIGHT INTO VOLKRUST TAXI RANK DROP OFF, PROCEED STRAIGHT INTO N11, TURN LEFT INTO R34, PASS UTRECHT R33, TURN LEFT INTO R34, PROCEED STRAIGHT INTO VRYHEID ROAD, INTO VRYHEID TAXI RANK DROP OFF, PASS BABANANGO, PROCEED STRAIGHT INTO R34 MELMOTH ROAD, PROCEED STRAIGHT INTO MELMOTH TAXI RANK DROP OFF, TURN RIGHT INTO PRINCESS MAGOGO STREET, PROCEED STRAIGHT INTO R66 MAHLABATHINI, TURN LEFT INTO R244 NTLAZATSHE ROAD, TURN LEFT INTO R700 DLEBE ROAD, PROCEED STRAIGHT INTO ULUNDI TAXI RANK DROP OFF AND LOAD AND RETURN BACK SAME ROUTE TO VOSLOORUS TRANSFER TAXI RANK.
- 7.1.1.4 VOSLOORUS TRANSFER TAXI RANK (Origin), Vryheid Taxi Rank (Destination) -GPEMM(VBDTA)3124.INP(10010V2001A410119231)FROM VOSLOORUS TRANSFER TAXI RANK LOAD, TURN RIGHT INTO BARRY MARAIS, TURN LEFT INTO N3, TURN LEFT INTO R23 BALFOUR ROAD, PROCEED STRAIGHT INTO MPUMALANGA, PROCEED STRAIGHT INTO R23, PROCEED STRAIGHT INTO STANDERTON TAXI RANK DROP OFF RETURN BACK TO R23, TURN RIGHT INTO ROMBARD STREET, TURN LEFT INTO HANDEL STREET, PROCEED STRAIGHT INTO VOLKRUST TAXI RANK DROP OFF, TURN LEFT INTO N11, TURN LEFT INTO R34 UTRECHT, PROCEED STRAIGHT AND TURN LEFT INTO VRYHEID TOWN INTO VRYHEID TAXI RANK DROP OFF, PROCEED STRAIGHT INTO MONDLO TAXI RANK DROP OFF AND LOAD AND RETURN BACK SAME ROUTE TO VOSLOORUS TRANSFER TAXI RANK.

7.1.1.4 VOSLOORUS TRANSFER TAXI RANK (Origin), Nqutu Taxi Rank (Destination) -GPEMM(VBDTA)3126.INP(10010V2001A010119233)FROM VOSLOORUS TRANSFER TAXI RANK LOAD, TURN RIGHT INTO BARRY MARAIS ROAD, TURN LEFT INTO N3 FREEWAY, PASS HEIDELBURG AND TURN LEFT INTO R23, PASS THE FOLLOWING TOWNS :BALFOUR, GREYLINGSTAD, STANDERTON, VOLKSRAST, PROCEED STRAIGHT AND JOIN N11, PASS NEWCASTLE, TURN LEFT INTO DUNNOUSER, TURN LEFT INTO R621, DUNDEE ROAD, TURN LEFT INTO DUNDEE TAXI RANK DROP OFF, RETURN BACK TO R621, TURN LEFT INTO R68, PROCEED STRAIGHT INTO NQUTU TAXI RANK DROP OFF AND LOAD AND RETURN BACK SAME ROUTE TO VOSLOORUS TRANSFER TAXI RANK.
ALTERNATIVE RETURN ROUTE: FROM NQUTHU TAXI RANK TURN RIGHT INTO R34, PROCEED STRAIGHT INTO BLOOD RIVER, PROCEEED STRAIGHT INTO UTRECHT, PROCEED STRAIGHT AND JOIN N11, BACK SAME ROUTE TO VOSLOORUS TRANSFER TAXI RANK.

- 7.1.1.4 VOSLOORUS TRANSFER TAXI RANK (Origin), Newcastle Taxi Rank (Destination) -GPEMM(VBDTA)3133.INP(10010V20018Z10119234)FROM VOSLOORUS TRANSFER TAXI RANK LOAD, TURN RIGHT INTO BARRY MARAIS ROAD,TURN LEFT INTO N3 FREEWAY, PASS HEIDELBURG AND TURN LEFT INTO R23, PASS THE FOLLOWING TOWNS: BALFOUR, GREYLINGSTAD, STANDERTON, VOLKSRAST, PROCEED STRAIGHT AND JOIN N11, PROCEED STRAIGHT INTO NEWCASTLE TAXI RANK DROP OFF AND LOAD AND RETURN BACK SAME ROUTE TO VOSLOORUS TRANSFER TAXI RANK.
- 7.1.1.4 VOSLOORUS TRANSFER TAXI RANK (Origin), Dennilton (Greater Groblersdal Rural) (Destination) -GPEMM(VBDTA)3137.INP(10010V8200UX10119236)FROM DUNSWARTSTATION TAXI RANK LOAD, PROCEED STRAIGHT INTO ATLAS ROAD, TURN RIGHT INTO N12 FREEWAY OFF-RAMP, PROCEED STRAIGHT INTO OLD PRETORIA ROAD R25, PROCEED STRAIGHT INTO BAPSFONTEIN DROP OFF, PROCEED STRAIGHT INTO BRONKHORSPRUIT DROP OFF, PROCEED STRAIGHT INTO VERENA DROP OFF, PROCEED STRAIGHT INTO DENNILTON TAXI RANK DROP OFF AND LOAD, AND RETURN BACK THE SAME ROUTE TO VOSLOORUS TRAN SFER TAXI RANK.
- 7.1.1.4 VOSLOORUS TRANSFER TAXI RANK (Origin), Nkandla Taxi Rank (Destination) -GPEMM(VBDTA)3141.INP(10010V20019Z10119238)FROM VOSLOORUS TRANSFER TAXI RANK LOAD, TURN RIGHT INTO BARRY MARAIS ROAD, TURN LEFT INTO N3, PASS HEIDELBURG, PROCEED STRAIGHT AND OFF RAMP INTO R23, PROCEED STRAIGHT INTO BALFOUR, PROCEED STRAIGHT AND PASS STANDERTON,TURN RIGHT INTO N11, TURN LEFT INTO R34, PROCEED STRAIGHT INTO UTRECHT, PROCEED STRAIGHT AND PASS BLOOD RIVER, PROCEED STRAIGHT AND PASS NQUTHU,PROCEED STRAIGHT AND TURN RIGHT INTO PROCEED STRAIGHT INTO POS/3 ROAD, PROCEED STRAIGHT INTO FORTRUIS SHOP,DROP OFF, PROCEED STRAIGHT INTO NKANDLA, TURN RIGHT INTO NKANDLA TAXI RANK DROP OFF AND LOAD AND RETURN BACK SAME ROUTE TO VOSLOORUS TRANSFER TAXI RANK.

- 7.1.1.5 VOSLOORUS TRANSFER TAXI RANK (Origin), Babanango Taxi Rank (Destination) -GPEMM(VBDTA)3142.INP(10010V20019R10119240)FROM VOSLOORUS TRANSFER TAXI RANK LOAD TURN RIGHT INTO BARRY MARAIS ROAD, TURN LEFT INTO N3, PASS HEIDELBURG, TURN LEFT INTO R23, PASS BALFOUR, GREYLINGSTAD, STANDERTON, VOLKRAST, PROCEED STRAIGHT AND JOIN N11, TURN LEFT INTO UTRECHT R34, PROCEED STRAIGHT INTO BLOOD RIVER, PROCEED STRAIGHT INTO NQUTHU TAXI RANK, PROCEED STRAIGHT INTO BABANANGO TAXI RANK DROP OFF AND LOAD AND RETURN BACK SAME ROUTE TO VOSLOORUS TRANSFER TAXI RANK.
- 7.1.1.5 VOSLOORUS TRANSFER TAXI RANK (Origin), Dundee Taxi Rank (Destination) -GPEMM(VBDTA)3143.INP(10010V2001AT10119241)FROM VOSLOORUS TRANSFER TAXI RANK LOAD,TURN RIGHT INTO BARRY MARAIS ROAD,TURN LEFT INTO N3, PASS HEIDELBURG,TURN LEFT INTO R23, PASS BALFOUR, GREYLINGSTAD, STANDERTON, VOLKRAST, PROCEED STRAIGHT AND JOIN N11, PASS NEW CASTLE, TURN LEFT INTO DUNHOUSER R621, TURN LEFT INTO DUNDEE TAXI RANK DROP OFF AND LOAD AND RETURN BACK SAME ROUTE TO VOSLOORUS TRANSFER TAXI RANK.

7.1.1.5 VOSLOORUS TRANSFER TAXI RANK (Origin), Nongoma Taxi Rank (Destination) -GPEMM(VBDTA)3144.INP(1001OV20019H10119242)FROM VOSLOORUS TRANSFER TAXI RANK LOAD, TURN RIGHT INTO BARRY MARAIS ROAD, TURN LEFT INTO N3, PASS HEIDELBURG,TURN LEFT INTO R23, PASS BALFOUR, GREYLINGSTAD, STANDERTON, BOMBARD STREET, HANDEL STREET, BOTHA ROAD, STANDERTON TOWN, VOLKRAST, JUBERT LAINGSNER VOLKRAST TOWNPROCEED STRAIGHT AND JOIN N11, TURN LEFT INTO R34, PASS UTRECHT ROAD, TURN LEFT INTO BLOOD RIVER, PROCEED STRAIGHT INTO VRYHEID TOWN, TURN LEFT INTO HLOBANE R69, PASS ALFA, PASS NGOME, TURN RIGHT INTO R618, PROCEED STRAIGHT INTO NONGOMA TAXI RANK DROP OFF AND LOAD AND RETURN BACK SAME ROUTE TO VOSLOORUS TRANSFER TAXI RANK.

| 1) AOGPGP0119407 2) BE KUMALO 5304255652084 0 | 3) 2903 EMDENI EXT, P O KWA XUMA, SOWETO, 1868 WITWATERSRAND AFRICAN TAXI OWNERS ASSOCIATION |
|--|--|
| 4) not available New OL6) | 5) 1 x 15 (Seating) Gazette Number: EKU - New App 04 (26 Jun 2016) |

- 7.1.) Proposed List of Routes
- 7.1.1.) Minibus taxi-type service
- 7.1.1.1. DOBSONVILLE (ISLAND) TAXI RANK) (Origin), JEPPE STATION TAXI RANK @ c/o John Page Drive and Main Street) (Destination) GPCOJ(WATA)7904(1001ZD1001Y500119848)FROM DOBSONVILLE ISLAND TEMPORARY ALLOCATED TAXI RANK, LOAD, AT MAPHAELA STREET, TURN RIGHT INTO MZIMBE STREET, LOADING OVER THE BRIDGE AT MBALO STREET, TURNING RIGHT INTO TSHABALALA STREET, STRAIGHT TO EMNDENI BAZAAR, LEFT INTO OBED STREET, RIGHT INTO MASHAYA ROAD, TO BOLANI ROAD, OFFLOAD AND LOAD ALONG BOLANI ROAD, PROCEED INTO MPHOTHI STREET, TO MAKHETHA STORES, LOAD AND OFFLOAD, TURN RIGHT THROUGH RIVE ROSES OR MOFOLO PARK THEN TURN LEFT INTO MICUBE STREET, TURN RIGHT INTO MTIPA STREET, TURN INTO KHUMALO STREET, TURN LEFT INTO KLIPVALLEY ROAD TURN RIGHT AT SOWETO HIGHWAY TURN LEFT INTO MAIN STREET NOORDGESIG STRAIGHT WITH NEW CANDA ROAD TURN RIGHT INTO MAIN REEF ROAD OFF LOAD AND OAD PROCEED STRAIGHT TO CROESUS STATION OFF LOAD AND LOAD AND PROCEED WITH MAIN REEF ROAD TURN LEFT INTO PARK STREET IN FORDSBURG TURN RIGHT INTO MAIN REEF ROAD OFFLOAD AND LOAD AT ORIENTAL PLAZA RANK THEN PROCEED TO MARKET STREET, OFF LOAD AND LOAD TURN RIGT INTO JOHN PAGE STREET OFFLOAD AND LOAD AT JEPPE STATION TAXI RANK. OFF LOAD AND LOAD.

ALTERNATIVELY: FROM KHUMALO, PROCEED STRAIGHT AND TURN LEFT INTO MOOKI STREET, PROCEED AND TURN RIGHT INTO SOWETO HIGHWAY.

ON RETURN USE COMMISSIONER STREET UNTIL FORDSBURG AND PROCEED ON SAME ROUTE BACK TO DOBSONVILLE ISLAND TAXI RANK.

7.1.1.2. DOBSONVILLE (ISLAND) TAXI RANK) (Origin), JEPPE STATION TAXI RANK @ c/o John Page Drive and Main Street) (Destination) - GPCOJ(WATA)7904.A1(1001ZD1001Y500119850)FROM DOBSONVILLE ISLAND TEMPORARY ALLOCATED TAXI RANK, LOAD, TURNING RIGHT INTO TSHABALALA STREET, STRAIGHT TO EMNDENI BAZAAR LEFT INTO OBED STREET, RIGHT INTO MASHAYA ROAD, TO BOLANI ROAD, OFFLOAD AND LOANG ALONG BOLANI ROAD, PROCEED INTO MPHUTHI STREET, TO MAKHETHA STORES, LOAD AND OFFLOAD, TURN RIGHT INTO MZILIKAZI ROAD FIVE ROSES OR MOFOLO PARK THEN TURN LEFT INTO MNCUBE STREET, TURN RIGHT INTO MTIPA STREET, TURN RIGHT INTO KHUMALO STREET, TURN LEFT INTO KLIPVALLEY ROAD, TURN RIGHT AT SOWETO HIGHWAY TURN LEFT INTO MAIN STREET NOORDGESIG STRAIGHT WITH NEW CANADA ROAD

TURN RIGHT INTO MAIN REEF ROAD OFFLOAD AND LOAD PROCEED STRAIGHT TO CROESUS STATION OFF LOAD AND LOAD AND PROCEED WITH MAIN REEF ROAD TURN LEFT INTO PARK STREET IN FORDSBURG TURN RIGHT INTO MAIN REEF ROAD OFFLOAD AND LOAD ATA PLAZA RANK THEN RPCOEED TO MARKET STREET, OFF LOAD AND LOAD TURN RIGHT INTO JOHN PAGE STREET OFF LOAD AND LOAD AT JEPPE STATION TAXI RANK, OFF LOAD AND LOAD.

ALTERNATIVELY: FROM MPHUTHI STREET, TURN RIGHT INTO ROODEPOORT ROAD, PROCEED TO CROSS ROADS, TURN LEFT INTO NANCEFIELD ROAD, TURN LEFT INTO KLIPVALLEY..AND PROCEED TO TOWN AS ABOVE.

ON RETURN USE COMMISSIONER STREET UNTIL FORDSBURG AND PROCEED ON SAME ROUTE BACK TO DOBSONVILLE ISLAND TAXI RANK.

7.1.1.3. DOBSONVILLE (ISLAND) TAXI RANK) (Origin), JEPPE STATION TAXI RANK @ c/o John Page Drive and Main Street) (Destination) - GPCOJ(WATA)7904.A2(1001ZD1001Y500119851)FROM DOBSONVILLE ISLAND TEMPORARY ALLOCATED TAXI RANK, LOAD, TURN RIGHT INTO MAPHAELA STREET, TURN RIGHT INTO MZIMBE STREET, LOADING OVER THE BRIDGE, MBALO STREET, TURNING RIGHT INTO TSHABALALA STREET STRAIGHT TO EMNDENI BAZAAR LEFT TO OBED STREET, RIGHT INTO MASHAYA ROAD, BOLANI ROAD JOINING MPHUTHI STREET TURN RIGHT MZILIKAZI ROAD, FIVE ROSES PARK, TURNING LEFT INTO MNCUBE DRIVE, TURNING RIGHT MTIPA STREET, RIGHT TO KHUMALO STREET LEFT INTO KLIPVALLEY ROAD, TURN RIGHT INTO SOWETO HIGHWAY JOINING OPHIR ROAD TURNING LEFT PROCEED INTO EARP STRAAT AT WESTGATE STATION, STRAIGHT WITH NTEMI PILISO STREET TURN RIGHT INTO MARKET STREET TURN RIGHT AT JOHN PAGE STREET AT JEPPE STREET TAXI RANK OFFLOAD AND LOAD.

ON RETURN USE COMMISSIONER STREET UNTIL FORDSBURG AND PROCEED ON SAME KROUTE BACK TO DOBSONVILLE ISLAND TAXI RANK.

7.1.1.4. DOBSONVILLE (ISLAND) TAXI RANK) (Origin), JEPPE STATION TAXI RANK @ c/o John Page Drive and Main Street) (Destination) - GPCOJ(WATA)7904.A3(1001ZD1001Y500119852)FROM DOBSONVILLE ISLAND TEMPORARY ALLOCATED TAXI RANK, LOAD, TURN RIGHT INTO MAPHAELA STREET, TURNING RIGHT INTO MZIMBE STREET, LOADING OVER THE BRIDGE TURNING RIGHT INTO TSHABALALA STREET STRAIGHT INTO EMNDENI BAZAAR LEFT OBED STRAIGHT INTO MASHAYA ROAD, TO BOLANI ROAD JOINING MPHUTHI STREET, TURNING RIGHT INTO ROODEPOORT ROAD, PASS CROSSROAD, TURNING LEFT INTO NANCEFIELD ROAD, TURN LEFT INTO KLIPVALLEY ROAD TRUNING RIGHT INTO SOFASONKE STREET, TURN LEFT INTO MOOKI STREET TURN RIGHT INTO SOWETO HIGHWAY THEN TURN LEFT FROM OPHIR ROAD INTO WENDEEL STREET JOINING TREU STREET TURNING RIGHT INTO MAIN REEF ROAD AT FORDSBURG LOADING AND OFF LOADING, PROCEED STRAIGHT JOINING MARKET STREET TURN INTO JOHNPAGE AT JEPPE STATION TAXI RANK. OFFLOAD AND LOAD.

ON RETURN USE COMMISSIONER STREET UNTIL FORDSBURG AND PROCCED ON SAME ROUTE BACK TO DOBSONVILLE ISLAND TAXI RANK.

7.1.1.5. DOBSONVILLE (ISLAND) TAXI RANK) (Origin), JEPPE STATION TAXI RANK @ c/o John Page Drive and Main Street) (Destination) - GPCOJ(WATA)7904.A4(1001ZD1001Y500119854)FROM DOBSONVILLE ISLAND ALLOCATION TEMPORARY TAXI RANK, LOAD, TURN RIGHT INTO MAPHAELA STREET, TURN RIGHT INTO MZIMBE STREET TURN LEFT INTO MBALO STREET PASS HECTOR PETERSON SCHOOL TURN RIGHT INTO TSHABALALA STREET TURN LEFT AT T-JUNCTION INTO JACO DRIVE TO B.P. GARAGE IN EXTENTION THREE DOBSONVILLE TURN RIGHT INTO MNTANGANYI STREET, JOINING MAIN ROAD DOWN TO NDLINGILIZI JOINING MNISI STREET, MEADOWLANDS INTO FOBBS STREET AT SIBONISILE GARAGE, TURN HALF AT INTERSECTION ONTO SUNDERS STREET THROUGH MEADOWLANDS SAPS DOWN TO VINCENT ROAD TO SPUTNIK GARAGE JOINING SOWETO HIGHWAY, TURNING LEFT INTO MAIN ROAD IN NOORDGESIG THROUGH NEW CANADA STREET, TURN RIGHT INTO MAIN REEF ROAD, LOADING AND OFF LOADING PASSING CROESUS STATION OFFLOADING AND LOADING, PASSING FORDSBURG JOINING MARKET STREET OFF LOADING RIGHT THORUGH MARKET STREET AND TURN RIGHT JOHN PAGE STREET AT JEPPE STATION RANK AND U-TURN BACK TO COMMISSIONER STREET.

ON RETURN USE COMMISSIONER STREET UNTIL FORDSBURG AND PROCEED ON SAME ROUTE BACK TO DOBSONVILLE ISLAND TAXI RANK.

7.1.1.6. DOBSONVILLE (ISLAND) TAXI RANK) (Origin), JEPPE STATION TAXI RANK @ c/o John Page Drive and Main Street) (Destination) - GPCOJ(WATA)7904.A5(1001ZD1001Y500119855)FROM DOBSONVILLE ISLAND TEMPORARY ALLOCATED TAXI RANK, LOAD, TURN RIGHT INTO MAPHAELA STREET, TURN RIGHT INTO ZEMBE STREET, TURN LEFT INTO MBALO STREET, PASS HECTOR PETERSON SCHOOL, TURN RIGHT INTO TSHABALALA STREET AND TURN LEFT AT THE T-JUNCTION INTO JACO DRIVE TO B.P. GARAGE IN EXTENSION 3 IN DOBSONVILLE TURN RIGHT INTO MNTANGANYI STREET, JOINING MAIN ROAD DOWN TO NDINGILIZI JOINING MNISI STREET UP TO MEADWOLANDS INTO FOBBS STREET AT SEBENZILE GARAGE. TURN LEFT AT INTERSECTION INTO SAUNDERS STREET RIGHT THROUGH MEADOWLANDS SAPS DOWN TO VINCENT ROAD TO SPUNK GARAGE JOIN SOWETO HIGHWAY STRAIGHT TO BOOYSENS. JOIN OPHIR ROAD TURN LEFT AT LUBNERS PROCEED INTO OPHIR STREET JOIN NTEMI PILISO AT WESTGATE DOWN TO MARKET STREET OFF LOADING AND LOADING AND U-TURN, TURN RIGHT INTO JOHN PAGE STREET AND ENTER JEPPER STATION TAXI RANK. OFFLOAD AND LOAD.

ON RETURN USE COMMISSIONER STREET TURN LEFT INTO NTEMI PILISO STREET AND PROCEED ON SAME ROUTE BACK TO GREEN VILLAGE.

7.1.1.7. DOBSONVILLE (ISLAND) TAXI RANK) (Origin), JEPPE STATION TAXI RANK @ c/o John Page Drive and Main Street) (Destination) - GPCOJ(WATA)7904.A6(1001ZD1001Y500119856)FROM DOBSONVILLE ISLAND TEMPORARY ALLOCATED TAXI RANK, LOAD, TURN RIGT INTO MAPHAELA STREET, TURN RIGHT INTO ZEMBE STREET, TURN LEFT INTO MBALO STREET PASS HECTOR PETERSON SCHOOL, TURN RIGHT INTO TSHABALALA STREET TURN LEFT AT T-JUNCTION INTO JACO DRIVE TO BP GARAGE IN EXTENSION 3 DOBSONVILLE, TURN RIGHT INTO MNTANGANYI STREET JOINING MAIN ROAD DOWN TO NDINGILIZI, JOINING MNISI STREET INTO MEADOWLANDS, INTO FOBBS STREET AT SEBENZILE GARAGE TURN LEFT AT INTERSECTION INTO SAUNDERS STREET THROUGH MEADOWLANDS SAPS. DOWN TO VINCENT ROAD TO SPUNIK GARAGE JOINING SOWETO HIGHWAY, TURN LEFT INTO MAIN ROAD AT NOORDGESIG STRAIGHT WITH NEW CANADA ROAD UP TO MAIN REEF ROAD TURNING RIGHT OFF LOADING AND LOADING. PROCEED STRAIGHT WITH MAIN REEF ROAD AND TURN LEFT INTO PARK AVENUE TURNING RIGHT INTO MAIN ROAD OFFLOADING AND LOADING AT ORIENTAL PLAZA THEN PROCEED TO MARKET STREET LOADING AND OFFLOADING TURNING RIGHT INTO JOHN PAGE STREET TO JEPPE STATION TAXI RANK OFFLOAD AND LOAD.

ON RETURN USE COMMISSIONER STREET UNTIL FORDSBURG AND PROCEED ON SAME ROUTE BACK TO DOBSONVILLE ISLAND TAXI RANK.

7.1.1.8. DOBSONVILLE (ISLAND) TAXI RANK) (Origin), JEPPE STATION TAXI RANK @ c/o John Page Drive and Main Street) (Destination) - GPCOJ(WATA)7904.A7(1001ZD1001Y500119858)FROM DOBSONVILLE ISLAND TEMPORARY ALLOCATED TAXI RANK, LOAD, TURN RIGHT INTO MAPHAELA STREET, TURN RIGHT MZIMBA STREET LOADING OVER THE BRIDGE MBALO STREET TURNING RIGHT INTO TSHABALALA STREET TO EMNDENI BAZAAR LEFT INTO OBED STREET RIGHT INTO MASHAYA ROAD TO BOLANI ROAD STRAIGHT JOINING MPHUTHI STREET, TURN RIGHT INTO MZILIKAZI STREET, FIVE ROASES, TURNING LEFT INTO MNCUBE DRIVE TURNING RIGHT INTO MTIPA STREET TURNING RIGHT INTO KHUMALO STREET TURN LEFT INTO KLIPVALLEY ROAD TURN RIGHT INTO SOWETO HIGHWAY, TURN LEFT INTO MAIN ROAD AT NOORDGESIG JOINING NEW CANADA ROAD TURN RIGHT INTO MAIN REEF ROAD, PASS CROESUS STATION PROCEED INTO MAIN REEF ROAD TURN LEFT INTO PARK STREET TURN RIGHT INTO MAIN ROAD TO PLAZA TAXI RANK PROCEED TO MARKET STREET TURN RIGHT INTO JOHN PAGE STREET AT JEPPE STATION RANK LOADING AND OFFLOADING AND LOAD,

ON RETURN USE COMMISSIONER STREET UNTIL FORDSBURG AND PROCEED ON SAME ROUTE BACK TO DOBSONVILLE ISLAND TAXI RANK.

7.1.1.9. DOBSONVILLE (ISLAND) TAXI RANK) (Origin), JEPPE STATION TAXI RANK @ c/o John Page Drive and Main Street) (Destination) - GPCOJ(WATA)7904.A8(1001ZD1001Y500119859)FROM DOBSONVILLE ISLAND TEMPORARY ALLOCATED TAXI RANK, LOAD, TURN RIGHT INTO MAPHAELA STREET TURN RIGHT INTO ZEMBE STREET PASS HECTOR PETERSON SCHOOL INTO MBALI STREET TURN RIGHT INTO TSHABALALA STREET STRAIGHT INTO BAZAAR TURN LEFT INTO OBED STREET TURN RIGHT INTO MASHAYA STREET ROAD TO BOLANI ROAD, LOAD AND OFFLOAD ALONG BOLANI, PROCEED INTO MPHUTHI STREET, TURN RIGHT INTO ROODEPOORT ROAD, TURN PROCEED TO CROSSROADS, TURN LEFT INTO NANCEFIELD ROAD TURN LEFT AT KLIPVALLEY ROAD AND TURN RIGHT AT SOFASONKE INTO MOKI STREET JOIN MAIN ROADAT NOORDGESIG THROUGH NEW CANADA ROAD JTURNING RIGHT INTO MAIN REEF ROAD LOADING AND OFFLOADING PASSING TO CORESUS OFFLOADING AND LOADING PROCEE IN MAIN REEF ROAD TO FORDSBURG STRAIGHT TO MARKET STREET TURNING TO RIGHT AT JOHN PAGE STREET, TO JEPPE TAXI RANK.

ON RETURN USE COMMISSIONER STREET UNTIL FORDSBURG AND PROCEED ON SAME ROUTE BACK TO DOBSONVILLE ISLAND TAXI RANK.

7.1.1.1 DOBSONVILLE (ISLAND) TAXI RANK) (Origin), HIGHGATE SHOPPING CENTRE TAXI RANK (Destination) -GPCOJ(WATA)7905(1001ZD1001XC00119860)FROM DOBSONVILLE ISLAND TEMPORARY ALLOCATED TAXI RANK, LOAD, TURN RIGHT INTO MAPHAELA STREET, TURN RIGHT INTO ZEMBE TURN LEFT INTO MBALO STREET PASS HECTOR PETERSON SCHOOL TURN RIGHT INTO TSHABLALA STREET TURN LEFT AT T-JUNCTION INTO JACO STREET TO B.P. GARAGE IN DOBSONVILLE EXTENSION THREE TURN RIGHT INTO MNTANGANYI STREET JOINING MAIN REEF ROAD DOWN TO NDINGILIZI JOINING AT SEBENZILE GARAGE TURN LEFT AT INTERSECTION INTO SAUNDERS STREET THROUGH MEADOWLANDS SAPS DOWN TO VINCENT ROAD TO SPUTNIK GARAGE JOINING SOWETO HIGHWAY TURN LEFT INTO MAIN RAOD NOORDGESIG STRAIGHT TO NEW CANADA ROAD, PASS MAIN REEF ROAD INTERSECTION THROUGH COMMANDO ROAD TURNING LEFT INTO HIGHGATE SHOOPING CENTRE INTO HIGH GATE TAXI RANK, OFFLOAD AND LOAD AND RETURN BACK THE SAME ROUTE.

7.1.1.1 Orlando Station (Orlando Station) (Origin), JEPPE STATION TAXI RANK @ c/o John Page Drive and Main Street) (Destination) - GPCOJ(WATA)7906(1000891001Y500119862)7906 FROM ORLANDO POLICE STATION TEMPORARY ALLOCATED TAXI RANK, LOAD, PROCEED INTO MOOKI STREET LOADING AT ORLANDO COURT AT ORLANDO STADIUM STRAIGHT IN MOOKI STREET ACROSS SOWETO HIGHWAY INTERSECTION, INTO MAIN ROAD IN NOORDGESIG, STRAIGHT TO NEW CANADA ROAD TURN RIGHT INTO MAIN REEF ROAD LOADING AND OFFLOADING PROCEED STRAIGHT LOADING AND OFFLOADING AT CROESUS STATION. PROCEED IN MAIN REEF ROAD INTO LEFT AT TREU STREET IN FORDSBURG PROCEED IN BACK PARK STREET TURNING RIGHT INTO MAIN ROAD LOADING AND OFFLOADING AT ORIENTAL PLAZA THEN PROCED TO MARKET STREET LOADING AND OFFLOADING TURN RIGHT INTO JOHN PAGE STREET IN JEPPE STATION TAXI RANK. OFFLOAD AND LOAD.

ON RETURN USE COMMISSIONER STREET UNTIL FORDSBURG AND PROCEED ON SAME ROUTE BACK TO DOBSONVILLE ISLAND TAXI RANK.

7.1.1.1 Orlando Station (Orlando Station) (Origin), JEPPE STATION TAXI RANK @ c/o John Page Drive and Main Street) (Destination) - GPCOJ(WATA)7906.A1(1000891001Y500119863)FROM ORLANDO POLICE STATION TEMPORAY ALLOCATED TAXI RANK, LOAD, PROCEED INTO MOOKI STREET PASS ORLANDO COURT LOADING AT ORLANDO STADIUM STRAIGHT ON MOOKI STREET, TURN RIGHT TO SOWETO HIGHWAY, TURNING LEFT INTO OPHIR STREET, TURN PROCEED TO WESTGATE STATION, PROCEED INTO NTEMI PILISO, TURN RIGHT INTO MARKET STREET, PROCEED TO JOHN PAGE STREET, PCOEED AND ENTER JEPPE STATION TAXI RANK, OFFLOAD AND LOAD.

ON RETURN USE COMMISSIONER STREET TURN LEFT INTO NTEMI PILISO STREET AND PROCEED ON SAME ROUTE BACK TO ORLANDO POLICE STATION TAXI RANK.

7.1.1.1 Orlando Station (Orlando Station) (Origin), JEPPE STATION TAXI RANK @ c/o John Page Drive and Main Street) (Destination) - GPCO(WATA)7906.A2(1000891001Y500119865)FROM ORLANDO TAXI RANK, LOAD, TURN RIGHT INTO RATHEBE STREET, PROCEED AND JOIN MOOKI STREET, TURN RIGHT INTO SOWETO HIGH WAY, PROCEED INTO BOOYSENS OPHIRTON ROAD, TURN LEFT INTO OPHIR ROAD, PROCEED INTO KIMBERLEY – BOOYSENS ROAD, PROCEED AND JOIN EARP STREET, PROCEED INTO WEBBER STREET, PROCEED INTO WESTEX STREET, TURN RIGHT INTO TRUMP STREET, TURN LEFT INTO WEST STREET, TURN RIGHT INTO MARKET STREET, TURN RIGHT INTO COMMISSIONER STREET TAXI RANK,OFF – LOAD, LOAD,

RETURN BACK THE SAME ROUTE.

7.1.1.1 Orlando Station (Orlando Station) (Origin), PRITCHARD - VON WEILLIGH (Destination) -

GPCOJ(WATA)7907(1000891A443X00119866)FROM THE ORLANDO STATION TEMPORARY ALLOCATED TAXI RANK IN MOORKI STREET, LOADING AT ORLANDO COURT, LOADING AT ORLANDO STADIUM PROCEEDING IN MOOKI STREET UP TO SOWETO HIGHWAY INTERSECTION TURNING RIGHT INTO SOWETO HIGHWAY PROCEEING TO BOOYSENS TURNING LEFT INTO OPHIR ROAD PROCEED INTO EARP STREET, WEBBER STREET INTO NTEMI PILISO AT WESTGATE DOWN TURN RIGHT INTO MARKET STREET TURNING LEFT INTO VON WEILLIGH STREET THEN RIGHT INTO PRITCHARD AND VON WEILLIGH STREET TEMPORARY ALLOCATED TAXI RANK OFF LOAD AND LOAD.

RETURN ROUTE:

U-TURNING BACK TO VON WELLIGH TURNING RIGHT INTO COMMISSIONER STREET TURNING LEFT AT SIMMONDS STREET JOINING BOOYSENS ROAD RIGHT INTO MENTZ STREET PROCEEDING TO OPHIR ROAD, BOOYSENS JOINING SOWETO HIGHWAY OR COMMISSIONR STREET TURNING LEFT INTO WEST STREET TURNING RIGHT INTO TRIUMPH STREET JOINING PAT MBATHA MOTOWAY TO SOWETO HIGHWAY.

ALTERNATIVE RETURN:

COMMISSIONER STREET PROCEEDING STRAIGHT THROUGH FORDSBURG TURNING LEFT INTO TREU STREET; TURNING RIGHT INTO WENDELL STREET, TURN RIGHT INTO OPHIR ROAD IN BOOYSENS. PROCEEDING INTO SOWETO HIGHWAY.

ALTERNATIVE RETURN:

COMMISSIONER PROCEEDING STRAIGHT THROUGH FORDSBURG TURNING LEFT INTO TREU STREET; TURNING RIGHT INTO WENDELL STREET, TURN RIGHT INTO OPHIR BOOYSENS ROAD IN BOOYSENS PROCEEDING IN SOWETO HIGHWAY.

ALTERNATIVE RETURN:

COMMISSIONER STREET TURNING LEFT INTO WEST STREET TURNING RIGHT INTO TRIUMPH STREET TURNING LEFT INTO WESTEX, EARP STREET, OPHIR STREET LEFT INTO OPHIR BOOYSENS ROAD STRAIGHT INTO SOWETO HIGHWAY TURNING LEFT INTO MPANZA STREET, TURNING LEFT AT CIRCLE THROUGH TO PLANTATION JOINING NICHOLAS STREET LEFT AT CHAKANE TAXI RANK TO MASOPHA STREET DOWN TO

ORLANDO STATION TAXI RANK.

ALTERNATIVE RETURN:

SOWETO HIGHWAY TURNING LEFT AT MOOKI STREET, STRAIGHT TO ORLANDO TAXI TURNING LEFT INTO MASOPHA STREET, TURNING RIGHT INTO NICHOLAS STREET OFFLOADING AT CHAKANE RANDK AND BACK TO ORLADNO STATION TAXI RANK.

7.1.1.1 Green Village (Shenza St) (Origin), Mofolo-North (Diepkloof / Meadowlands) (Destination) -GPCOJ(WATA)7908(10003Z12058U00119868)FROM GREEN VILLAGE TEMPORARY ALLOCATED TAXI RANK, LOAD TURN RIGHT INTO PARIS AVENUE, PROCEED TO PITSE STREET EMNDENI, TURNING LEFT INTO ZAMUKULUNGISA STREET, IN FIRST GATE TAXI RANK EMNDENI, PROCEED TO ZOLA CLINIC AND PASS OBED STREET, TURN LEFT TO BENDILE STREET, LOADING TO KOMA STREET, INTO IKHWEZI STATION TAXI RANK OFFLOADING AND LOADING.

BACK SAME WAY TO GREENVILLAGE TAXI RANK.

7.1.1.1 Zola (Doornkop / Soweto) (Origin), Mofolo-North (Diepkloof / Meadowlands) (Destination) -GPCOJ(WATA)7909(12058312058U00119869)FROM ZOLA NORTH TAXI RANK (MORNING RANK) LOAD PROCEED BOKAZI STREET IN ZOLA NORTH, TURN LEFT INTO BENDILE STREET, THROUGH TO JABULANI, TURN LEFT INTO KOMA ROAD, STRAIGHT TO IKHWEZI STATION TAXI RANK OFFLOADING AND LOADING.

BACK THE SAME WAY TO ZOLA NORTH MORNING RANK.

7.1.1.1 Naledi Station (Nkadimeng st) (Origin), Emdeni (Doornkop / Soweto) (Destination) -GPCOJ(WATA)7910(10004612057U00119870)FROM NALEDI STATION TAXI RANK, TURN RIGHT INTO MELATO STREET, PROCEED TO KGAREBE STREET, TURN LEFT INTO ZAMOKULUNGISA STREET, TURN RIGHT INTO SONDELA STREET, TURN LEFT INTO BOTANI STREET, TURN LEFT INTO BIYELA STREET, PROCEED TO EMNDENI EXTENSION TEMPORARY ALLOCATED TAXI RANK, OFF LOAD AND LOAD

ON RETURN TURN LEFT INTO TSUKUDU STREET TURN RIGHT INTO PHINDWA STREET, TURN LEFT INTO VILIKAZI STREET, TURN RIGHT INTO LENGKOROANE STREET, TURN LEFT INTO MAMASILANOKA STREET, PROCEED STRAIGHT INTO TSEPE STREET, TURN RIGHT INTO VILAKAZI STREET, TURN RIGHT INTO TONKI STREET, TURN LEFT INTO PITSE STREET, TURN RIGHT INTO BENDILE STREET, PROCEED STRAIGHT INTO LEGWALE, TURN RIGHT INTO KGAREBE AND PROCEED TO NALEDI STATION. OFF LOAD AND LOAD EMNDENI EXTENSION.

RETURN ON THE SAME ROUTE.

7.1.1.1 Jabulani (Doornkop / Soweto) (Origin), Zola (Doornkop / Soweto) (Destination) -GPCOJ(WATA)7911(12058M12058300119871)FROM JABULANI INHLANZANE STATION, TURN LEFT INTO BOLANI ROAD, TURN RIGHT INTO MAPHUMULO STREET, PROCEED TO ZOLA 1 TEMPORARY ALLOCATED TAXI RANK OFF LOAD AND LOAD.

ON RETURN TURN LEFT INTO MALUNGA STREET, TURN LEFT INTO MAPHANGO STREET, TURN LEFT INTO BOLANI STREET PROCEED BACK TO JABULANI NHLANZANE STATION.

7.1.1.1 Mofolo-South (Doornkop / Soweto) (Origin), DOBSONVILLE (ISLAND) TAXI RANK) (Destination) -GPCOJ(WATA)7912(12058P1001ZD00119872)FROM THE TAXI RANK PROCEED WITH THE KOMA STREET, TURN RIGHT INTO ROODEPOORT, TURN LEFT INTO ZULU DRIVE, PROCEED STRAIGHT INTO MAHALEFELE, PROCEED STRAIGHT INTO PELA ROAD, PROCEED STRAIGHT INTO KUMALO STREET, TURN LEFT INTO KLIPSPRUIT VALLEY MAIN ROAD, TURN RIGHT INTO SOWETO HIGHWAY, PROCEED STRAIGHT INTO BOOYSENS – OPHIRTON ROAD, TURN LEFT INTO OPHIR ROAD, PROCEED STRAIGHT INTO KIMBERLEY – BOOYSENS ROAD, PROCEED STRAIGHT INTO EARP STREET, PROCEED AND JOIN WEBBER STREET, PROCEED INTO THE TAXI RANK, OFF – LOAD, LOAD

RETURN BACK THE SAME ROUTE.

- 7.1.1.2 Mofolo-North (Diepkloof / Meadowlands) (Origin), Meadowlands Taxi Rank(Zone 10) (Destination) -GPCOJ(WATA)7913(12058U10017U00119873)FROM IKHWEZI STATION TAXI RANK, LOAD, PROCEED TRHOUGH MMILA STREET TO MEADOWLANDS ZONE TEN (10) OFFLOAD AND LOAD BACK THE SAME WAY TO IKHWEZI STATION RANK.
- 7.1.1.2 Green Village (Shenza St) (Origin), BARAGWANATH HOSPITAL MAIN TAXI RANK (Destination) -GPCOJ(WATA)7916.A1(10003Z1001S300120138)FROM GREEN VILLAGE TEMPORARY ALLOCATED TAXI RANK,

LOAD, TURN RIGHT INTO PARIS AVENUE, TO PITSE STREET, INTO EMDENI TURNING RIGHT INTO ZAMUKULUNGISA STREET, AT FIRST-GATE TAXI RANK, EMDENI, TURNING LEFT INTO MASHAYA STREET, TURN LEFT INTO BOLANI ROAD, LOADING ALONG BOLANI ROAD PROCEED TO INHLANZANE HOSTEL RANK, PROCEED INTO MPHUTHI STREET IN CJW, PROCEED TO MAKHETHA SHOPS RANK, LOAD AND OFFLOAD, PROCEED AND CROSS ROODEPOORT ROAD, TURN LEFT INTO NANCEFIELD ROAD AT CROSS-ROAD, PROCEED TO MOKOENA STREET AND PASS THE NANCEFIELD HOSTEL, TURNING LEFT INTO POTCHEFSTROOM ROAD, PROCEED INTO BARAGWANATH RANK OFFLOADING AND LOADING.

RETURN USING THE SAME WAY BACK.

- 7.1.1.2 Green Village (Shenza St) (Origin), BARAGWANATH HOSPITAL MAIN TAXI RANK (Destination) -GPCOJ(WATA)7916(10003Z1001S300120139)FROM GREEN VILLAGE TEMPORARY ALLOCATED TAXI RANK, LOAD, TURN RIGHT INTO PARIS AVENUE, TO PITSE STREET, INTO EMNDENI TURNING RIGHT INTO ZMUKULUNGISA STREET, AT FIRST-GATE TAXI RANK, EMNDENI, TURNING LEFT INTO MASHAYA STREET, TURN LEFT INTO BOLANI ROAD, LOADING ALONG BOLANI ROAD PROCEED TO INHLANZANE HOSTEL RANK, PROCEED INTO MPHUTHI STREET IN CJW, PROCEED TO MAKHETHA SHOPS RANK, LOAD AND OFFLOAD, PROCEED AND CROSS ROODEPOORT ROAD, TO TURN RIGHT INTO MZILIKAZI ROAD, PROCEED AND PASS FIVE-ROSE PARK (MOFOLO PARK), TURN LEFT INTO MNCUBE DRIVE, TURN RIGHT INTO MPITA DRIVE, THEN LEFT AT ORLANDO WEST INTO KHUMALO STREET, PROCEED WITH SOFASONKE STREET, TURN RIGHT INTO MASOPHA STREET, IN ORLANDO EAST, PROCEED STRAIGHT TO JACK KLIPPEN ROAD, IN DIEPKLOOF, PROCEED UNTIL TURN RIGHT INTO IMMINK DRIVE PROCEED AND TURN LEFT INTO BARAGWANATH TAXI RANK OFFLOAD AND LOAD. RETURN USING SAME ROUTE
- 7.1.1.2 Green Village (Shenza St) (Origin), BARAGWANATH HOSPITAL MAIN TAXI RANK (Destination) -GPCOJ(WATA)7916.A2(10003Z1001S300120140)FROM GREEN VILLAGE TEMPORARY ALLOCATED TAXI RANK, LOAD, PROCEED INTO PARIS STREET, PROCEED OVER THE BRIDGE INTO PITSE STREET, TURN LEFT INTO ZAMULUKUNGISA STREET, AT FIRST-GATE RANK AT EMNDENI, LOADING PROCEED TO OBED STREET, TURN LEFT INTO BENDILE STREET, TO IKHWEZI STATION RANK LOAD AND THEN TURN LEFT INTO ZULU STREET, PROCEED INTO MAHALEFELE STREET, LOAD AND OFF LOAD AT MAPONYA SHOPPING COMPLEX RANK PROCEED DOWN PELA STREET, STRAIGHT TO KHUMALO STREET, IN ORLANDO WEST INTO SOFASONKE STREET IN ORLANDO EAST, TURN LEFT INTO MOOKI STREET, THEN TURN RIGHT INTO MASOPHA STREET AT ORLANDO STATION, PROCEED THROUGH REITZ CIRCLE TURNING INTO NICHOLAS STREET, DOWN TO POWER STATION TURN LEFT ITNO POTCHESTROOM ROAD AND TURN LEFT INTO BARAGWANATH TAXI RANK. OFFLOAD AND LOAD.

RETURN USING SAME ROUTE.

- 7.1.1.2 DOBSONVILLE (ISLAND) TAXI RANK) (Origin), Mofolo-North (Diepkloof / Meadowlands) (Destination) -GPCOJ(WATA)7915(1001ZD12058U00120141)FROM DOBSONVILLE ISLAND TEMPORARY ALLOCATED TAXI RANK, LOAD, PROCEED INTO MAPHAELA STREET, TURN RIGHT INTO MZIMBA STREET, LOADING OVER THE BRIDGE PROCEED INTO MBALO STREET TURNING RIGHT INTO TSHABALALA STREET TO EMDENI BAZAAR TURNING LEFT INTO ZAMUKULUNGISA STREET PROCEED WITH OBED STREET INTO BENDILE STREET INTO KOMA ROAD INTO IKHWEZI STATION OFFLOAD AND LOAD U-TURN BACK TO ISLAND.
- 7.1.1.2 Cross Rd A (Roodepoort) (Origin), DOBSONVILLE (ISLAND) TAXI RANK) (Destination) -GPCOJ(WATA)7912.A1(10005X1001ZD00120142)FROM MOFOLO SOUTH CROSS-ROAD TAXI RANK, LOAD, PROCEED INTO ROODEPOORT ROAD, TURN RIGHT TO KOMA ROAD, TURN LEFT INTO IKHWEZI DRIVE, PROCEED DOWN INDINGILIZI RANK, TURN LEFT INTO MNISI STREET, PROCEED INTO MAIN ROAD LOADING AND OFFLOADING AND LOADING, TURN LEFT AT B.P. GARAGE INTO JAGA DRIVE, PROCEED DOWN TO TSHABALALA STREET, TURN RIGHT AND LEFT TO MBALO STREET, TO HECTOR PETERSON SCHOOL, TURN RIGHT TO MAPHAILA PROCEED TO DOBSONVILLE ISLAND TEMPORARY ALLOCATED TAXI RANK AND BACK THE SAME ROUTE.
- 7.1.1.2 Naledi Station (Nkadimeng st) (Origin), Merafe Station (Next to Mapetla Bottle Store) (Destination) -GPCOJ(WATA)7914(10004610004D00120143)FROM NALEDI STATION TAXI RANK, LOAD, PROCEED TO NKADIMENT STREET, TURN RIGHT INTO WITH MPHATLALATSANE STREET IN NALEDI, TURN RIGHT MODUTLWA STREET, TURN RIGHT INTO MOETI STREET, TURN RIGHT INTO MPHATLALATSANE STREET, TURN RIGHT INTO MERAFE ROAD, PROCEED TO MERAFE STATION TAXI RANK OFFLOAD AND LOAD AND BACK THE SAME WAY TO NALEDI STATION.
- 7.1.1.2 DOBSONVILLE (ISLAND) TAXI RANK) (Origin), BARAGWANATH HOSPITAL MAIN TAXI RANK (Destination) -GPCOJ(WATA)7917(1001ZD1001S300120173)FROM DOBSONVILLE ISLAND TEMPORARY ALLOCATED TAXI RANK, LOAD, PROCEED INTO MAPHAELA STREET, TURN RIGHT INTO MZIMBE STREET, LOADING OVER THE BRIDGE MBALO STREET, TURNING RIGHT INTO TSHABALALA STREET, TO EMNDENI BAZAAR, TURN LEFT INTO

ZAMUKULUNGISA STREET, PROCEED INTO BENDILE STREET INTO KOMA ROAD INTO IKHWEZI STATION, TURN LEFT INTO ROODEPOORT ROAD AT CROSS-ROAD, TURN LEFT INTO NANCEFIELD ROAD TURN LEFT ITNO KLIPVALLEY ROAD TURN RIGHT INTO SOFASONKE STREET, TURN LEFT INTO MOOKI TURN RIGHT INTO MASOPHA STREET, TURN LEFT AT CIRCLE INTO NICHOLAS STREET TURN LEFT INTO OLD POTCHEFSTROOM ROAD TURN LEFT ITNO BARAGWANATH TAXI RANK.

BACK THE SAME WAY

7.1.1.2 DOBSONVILLE (ISLAND) TAXI RANK) (Origin), BARAGWANATH HOSPITAL MAIN TAXI RANK (Destination) -GPCOJ(WATA)7917.A1(1001ZD1001S300120174)FROM DOBSONVILLE ISLAND TEMPORARY ALLOCATED TAXI RANK, LOAD, PROCEED INTO MAPHAELA STREET TURN RIGHT INTO MZIMBE STREET, TURN LEFT INTO MBALO STREET, PASS HECTOR PETERSON SCHOOL, TURN RIGHT INTO TSHABALALA STREET, LEFT INTO JACO STREET AT T-JUNCTION DOBSONVILLE TURN RIGHT MNTANGANYI STREET AT B.P. GARAGE PROCEED TO MAIN ROAD DOWN TO NDINGILIZI TURN RIGHT INTO IKHWEZI DRIVE JOINING ROODEPOORT ROAD AT IKHWEZI STATION TURN LEFT TO NXUMALO STREET LOADING AT MTHETHWA STORES PROCEED TO MNCUBE DRIVE TO DUBE STATION AND TURN LEFT TO MAHALEFELE STREET TO MAPONYA SUPER MAKRET JOIN PELA STREET TO KHUMALO STREET, PROCEED AND CROSS KLIPSPRUIT ROAD, JOIN SOFASONKE STREET TURN LEFT TO MOOKI STREET TURN RIGHT TO MASOPHA AT SAPS JOIN JACK KLIPPIN STREET STRAIGHT TO DIEPKLOOF BAR TURN RIGHT TO IMMINK STREET TO BARAGWANATH TAXI RANK OFFLOAD AND LOAD.

RETURN BACK THE SAME ROUTE.

- 7.1.1.2 DOBSONVILLE (ISLAND) TAXI RANK) (Origin), BARAGWANATH HOSPITAL MAIN TAXI RANK (Destination) -GPCOJ(WATA)7917.A2(1001ZD1001S300120175)FROM DOBSONVILLE ISLAND TEMPORARY ALLOCATED TAXI RANK, LOAD, PROCEED INTO MAPHAELA STREET, TURN RIGHT INTO MZEMBE STREET, TURN LEFT INTO MBALO STREET, PASS HECTOR PETERSON SCHOOL, TURN RIGHT INTO TSHABALALA STREET, LEFT INTO JACO STREET, AT T-JUNCTION IN DOBSONVILLE, TURN RIGHT INTO MNTANGANYI STREET AT B.P. GARAGE, PROCEED TO MAIN ROAD DOWIN TO INDINGILIZI TURN RIGHT INTO IKHWEZI DRIVE JOINING ROODEPOORT ROAD AT IKHWEZI STATION PROCEED IN ROODEPOORT ROAD, TURNING LEFT TO ZULU STREET, JOINING MAHALEFELE STREET TO MAPONYA SUPER MARKET TO PELA STREET DOWN TO KHUMALO STREET, CROSS KLIPSPRUIT VALLEY ROAD TO SOFASONKE STREET OVER THE RAILWAY LINE TURN LEFT TO MASOPHA, PROCEED TO JACK KLIPPIN TO DIEPKLOOF BAR, TURN RIGHT TO IMMINK STREET, TO BARAGWANATH RANK AND BACK SAME ROUTE.
- 7.1.1.3 DOBSONVILLE (ISLAND) TAXI RANK) (Origin), BARAGWANATH HOSPITAL MAIN TAXI RANK (Destination) -GPCOJ(WATA)7917.A3(1001ZD1001S300120176)FROM DOBSONVILLE ISLAND TEMPORARY ALLOCATED TAXI RANK, LOAD, PROCEED INTO MAPHAELA STREET, TURN RIGHT INTO MZIMBE STREET, LOADING OVER THE BRIDGE MBALO STREET, TURNING RIGHT INTO TSHABALALA STREET, TO EMNDENI BAZAAR, TURN LEFT INTO ZAMUKULUNGISA STREET, PROCEED INTO OBED ROAD, TURN LEFT INTO BENDILE ROAD, TURN RIGHT INTO MTSHAYA, TURN LEFT INTO BOLANI ROAD, LOAD AND OFFLOAD ALONG BOLANI ROAD, PROCEED INTO MPHUTHI STREET, TURN RIGHT INTO ROODEPOORT ROAD, TURN LEFT NANCEFIELD ROAD, PROCEED STRAIGHT INTO MOKOENA STREET, TURN LEFT INTO OLD POTCHEFSTROOM ROAD, PROCEED STRAIGHT TO BARAGWANATH TAXI RANK OFFLOAD AND LOAD.

RETURN USING SAME ROUTE.

7.1.1.3 DOBSONVILLE (ISLAND) TAXI RANK) (Origin), BARAGWANATH HOSPITAL MAIN TAXI RANK (Destination) -GPCOJ(WATA)7917.A4(1001ZD1001S300120177)FROM DOBSONVILLE ISLAND TEMPORARY ALLOCATED TAXI RANK, LOAD, PROCEED INTO MAPHAELA STREET, TURN RIGHT INTO MZEMBE STREET, TURN LEFT INTO MBALO STREET, PASS HECTOR PETERSON SCHOOL, TURN RIGHT INTO TSHABALALA STREET, LEFT INTO JACO STREET, AT T-JUNCTION IN DOBSONVILLE, TURN RIGHT INTO MNTANGANI STREET AT B.P. GARAGE, PROCEED TO MAIN ROAD DOWN TO INDINGILIZI TURN RIGHT INTO IKHWEZI DRIVE JOINING ROODEPOORT ROAD AT IKHWEZI STATION, TURN LEFT ITNO MNCUBE DRIVE, PROCEED AND PASS MTHETHWA STORES, PROCEED NURN LEFT INTO MAHALEFELE ROAD, PROCEED AND PASS MAPONYA SUPER MARKET, PROCEED STRAIGHT INTO KHUMALO STREET, PROCEED AND CROSS KLIPVALLEY ROAD, PROCEED INTO SOFASONKE STREET, TURN LEFT INTO MOOKI STREET, TURN RIGHT INTO MSOPHA STREET, PROCEED INTO JACK KLIPPEN STREET DIEPKLOOF, TURN RIGHT INTO IMMINK DRIVE, PROCEED STRAIGHT TO BARAGWANATH TAXI RANK OFFLOAD AND LOAD.

RETURN USING SAME ROUTE.

7.1.1.3 Orlando Station (Orlando Station) (Origin), BARAGWANATH HOSPITAL MAIN TAXI RANK (Destination) -GPCOJ(WATA)7918(1000891001S300120178)FROM ORLANDO STATION TAXI RANK, LOAD, PROCEED MOOKI STREET, PROCEED LOADING AND OFF LOADING INTO MASOPHA STREET, PROCEED TO JACK KLIPPEN

STREET, IN DIEPKLOOF, UP TO ZONE 5 DIEPKLOOF TURN RIGHT TO IMMINK DRIVE LOADING AND OFFLOADING RIGHT DOWN TO DIEPKLOOF ZONE 6, TURN LEFT INTO BARAGWANATH RANK OFF LOAD AND LOAD.

RETURN USING THE SAME ROUTE.

7.1.1.3 Jabulani (Doornkop / Soweto) (Origin), Moletsane (Doornkop / Soweto) (Destination) -GPCOJ(WATA)7919(12058M12058100120179)FROM JABULANI INHLANZANE STATION TAXI RANK, LOAD, TURN LEFT INTO BOLANI ROAD, TURN LEFT KOMA ROAD, TURN RIGHT INTO LEGWALE STREET, TURN RIGHT INTO MOLIWA STREET.

ON RETURN TURN RIGHT INTO BOLANI STREET AND RETURN BACK TO INHLANZANE STATION TAXI RANK.

7.1.1.3 Jabulani (Doornkop / Soweto) (Origin), Zola (Doornkop / Soweto) (Destination) -GPCOJ(WATA)7920(12058M12058300120180)FROM JABULANI INHLANZANE STATION TAXI RANK, LOAD, TURN LEFT INTO BOLANI ROAD, TURN RIGHT INTO MAPHUMULO ROAD, TURN LEFT INTO MALUNGA ROAD, TURN LEFT INTO MAPHANGO ROAD,

ON RETURN TURN LEFT INTO BOLANI STREET AND RETURN BACK TO INHLANZANE STATION TAXI RANK.

7.1.1.3 Jabulani (Doornkop / Soweto) (Origin), Jabulani (Doornkop / Soweto) (Destination) -GPCOJ(WATA)7921(12058M12058M00120181)FROM JABULANI INHLANZANE STATION TAXI RANK, LOAD, TURN LEFT INTO BOLANI ROAD, TURN RIGHT INTO KOMA ROAD, TURN RIGHT INTO MAJOLA STREET, TURN LEFT INTO DLAMINI AVENUE, TURN LEFT INTO MASINGAFI ROAD, TURN LEFT INTO KOMA ROAD AND RETURN BACK TO JABULANI INHLANZANE STATION TAXI RANK. OFF LOAD AND LOAD.

RETURN BACK THE SAME ROUTE.

7.1.1.3 Orlando Station (Orlando Station) (Origin), BARAGWANATH HOSPITAL MAIN TAXI RANK (Destination) -GPCOJ(WATA)7918.A1(1000891001S300120182)FROM ORLANDO STATION TAXI RANK, LAOD, PROCEED ON MOOKI STREET, PROCEED INTO MASOPHA STREET. TURNING RIGHT AT REITZ CIRCLE INTO NICHOLAS STREET, PROCEED DOWN TO POWER STATION, LOADING AND OFFLOAD ALONG NICHOLAS STREET, UP TO ORLANDO GARAGE AND TURN LEFT INTO POTCHEFSTROOM ROAD STRAIGHT AND TURNING LEFT ITNO BARAGWANATH TAXI RANK.

RETURN USING SAME ROUTE.

7.1.1.3 Green Village (Shenza St) (Origin), JEPPE STATION TAXI RANK @ c/o John Page Drive and Main Street) (Destination) - GPCOJ(WATA)7901(10003Z1001Y500119741)FROM GREEN VILLAGE TEMPORARY ALLOCATED TAXI RANK LOAD, TURN LEFT INTO PARIS AVENUE, PROCEED TO EMNDENI IN PITSE STREET TURNING LEFT INTO BENDILE STREET, THROUGH TO IKWEZI TAXI RANK, INTO ROODEPOORT ROAD, PROCEED UNTIL TURN LEFT INTO MNCUBE DRIVE IN DUBE-MOFOLO. LOADING AT MTHETHWA STORES IN MOFOLO PROCEED TO TAKE LEFT INTO MAHALEFELE STREET IN DUBE, INTO KHUMALO STREET IN ORLANDO WEST PROCEEDING, STRAIGHT OVER RAILWAY BRIDGE TURNING LEFT INTO MOOKI STREET, LOADING AT ORLANDO S.A.P.S, AND TURNING RIGHT INTO SOWETO HIGHWAY PROCEEDING TO ORPHITON STREET IN BOOYSENS TURNING LEFT INTO WENDELL ROAD TURNING LEFT AGAIN INTO TREU STREET PROCEEDING STRAIGHT THROUGH MAIN REEF INTERSECTION INTO PARK STREET, TURNING RIGHT INTO MAIN ROAD IN MAYFAIR OFF-LOADING AND LOADING AT FORDSBURG PLAZA. THEN PROCEED IN MARKET STREET LAODING AND OFF-LOADING UNTIL TURNING RIGHT INTO JOHN PAGE STREET AT JEPPE STATION TAXI RANK, OFFLOAD AND LOAD.

ON RETURN USE COMMISSIONER STREET UNTIL FORDSBURG AND PROCEED ON SAME ROUTE BACK TO GREEN VILLAGE.

7.1.1.3 Green Village (Shenza St) (Origin), HIGHGATE SHOPPING CENTRE TAXI RANK (Destination) -GPCOJ(WATA)7902(10003Z1001XC00119742)FROM GREEN VILLAGE TEMPORARY ALLOCATED TAXI RANK, LOAD, TURN LEFT INTO PARIS AVENUE. PROCEED TO EMNDENI IN PITSE STREET TURNING LEFT INTO BENDILE STREET THROUGH IKHWEZI TAXI INTO ROODEPOORT ROAD, PROCEED UNTIL TURN LEFT INTO MNCUBE DRIVE IN DUBE, MOFOLO LOADING AT MTHETHWA STORES IN MOFOLO PROCEED TO TAKE LEFT INTO MAHALEFELE STREET IN DUBE, INTO KHUMALO STREET IN ORLANDO WEST, PROCEED STRAIGHT OVER RAILWAY BRIDGE TURNING LEFT INTO MOOKI STREET PASS ORLANDO S.A.P.S AND PROCEED STRAIGHT THROUGH SOWETO HIGHWAY INTERSECTION INTO MAIN ROAD IN NOORDGESIG PROCEEDING TO NEW CANADA PASS MAIN REEF INTERSECTION INTO COMMANDO ROAD TURNING LEFT HIGHTGATE TAXI RANK/OFF-LOAD AND LOAD.

RETURN USING SAME ROUTE

7.1.1.3 Green Village (Shenza St) (Origin), HIGHGATE SHOPPING CENTRE TAXI RANK (Destination) -GPCOJ(WATA)7902.A1(10003Z1001XC00119744)FROM GREEN VILLAGE TEMPORARY ALLOCATED TAXI RANK,

LOAD, TURN LEFT INTO PARIS, PROCEED INTO PITSE STREET IN EMNDENI PROCEED TO MATSHAYA STREET, INTO BOANI ROAD, PROCEED INTO MPHUTHI STREET IN CWJ. PROCEEDING STRAIGHT OVER ROODEPOORT ROAD INTERSECTIOJ, TURN RIGHT INTO MZILIKAZI ROAD, MOFOLO PARK/FIVE ROSES, INTO MTIPA STREET, TURN RIGHT INTO KHUMALO STREET INTO ORLANDO WEST AND PROCEED INTO MOOKI STREET, PROCEED THROUGH SOWETO HIGHWAY INTERSECTION INTO MAIN ROAD NOORDEGESIG JOINING NEW-CANADA STREET PASSING THROUGH MAIN REEF INTERSECTION INTO COMMANDO ROAD TURNING LEFT INTO HIGHGATE TAXI RANK OFF-LOAD AND LOAD

RETURN USING SAME ROUTE.

7.1.1.4 Green Village (Shenza St) (Origin), JEPPE STATION TAXI RANK @ c/o John Page Drive and Main Street) (Destination) - GPCOJ(WATA)7903(10003Z1001Y500119745)FROM GREEN VILLAGE TEMPORARY ALLOCATED TAXI RANK, LOAD, TURN LEFT INTO PARIS AVENUE, PROCEED INTO PARK STREET, PROCEEDING STRAIGHT TO EMNDENI THROUGH PITSE STREET TURNING LEFT INTO BENDILE STREET, THROUGH TO IKHWEZI TAXI RANK, INTO ROODEPOORT ROAD, PROCEED UNTIL TURN LEFT INTO MNCUBE DRIVE LOADING AT MTHETHWA STORES IN MOFOLO PROCEED TO TAKE LEFT TO MAHALEFELE STREET, INTO KHUMALO STREET IN ORLANDO WEST, PROCEEDING AND TURNING LEFT INTO MOOKI STREET PASS ORLANDO SAPS, THROUGH SOWETO HIGHWAY INTERSECTION INTO MAIN ROAD, NOORDEGESIG, PROCEED INTO NEW-CANADA ROAD, TURNING RIGHT INTO MAIN REEF ROAD. LOADING AND OFF- LOADING PROCEED IN MAIN REEF ROAD LOADING AND OFF-LOADING AT CROESUS STATION TAXI RANK PROCEEDING THROUGH OFF LOADING AND LOADING AND AT FORDSBURG TAXI RANK IN MAIN REEF ROAD, PROCEEDING JOINING MARKET STREET, OFF LOADING AND LOADING, PROCEEDING UNTIL TURNING RIGHT INTO JOHN PAGE STREET AT JEPPE STATION TAXI RANK. OFF-LOADING AND LOAD.

ON RETURN USE COMMISSIONER STREET UNTIL FORDSBURG AND PROCEED ON THE SAME ROUTE BACK TO GREEN VILLAGE.

7.1.1.4 Green Village (Shenza St) (Origin), JEPPE STATION TAXI RANK @ c/o John Page Drive and Main Street) (Destination) - GPCOJ(WATA)7903.A1(10003Z1001Y500119747)FROM GREEN VILLAGE TEMPORARY ALLOCATED TAXI RANK, LOAD, TURN LEFT INTO PARIS AVENUE, PROCEED IN PITSE STREET TO EMNDENI TURNING RIGHT INTO ZAMUKULUNGISA STREET THEN, LEFT INTO MATSHAYA STREET, INTO BOLANI ROAD PASS JABULANI FIRE STATION INTO MPHUTHI STREET IN C.W.J. LOADING AT MAKHETHA STORES TURNING RIGHT INTO ROODEPOORT ROAD, TURNING LEFT INTO NANCEFIELD ROAD, THEN TURN LEFT AT VALLEY ROAD THEN TURN RIGHT INTO SOFASONSKE STREET, IN ORLANDO EAST TURN LEFT INTO MOOKI STREET LOADING AT ORLANDO STATION, ORLANDO COURT, ORLANDO STADIUM, TURN RIGHT INTO SOWETO HIGHWAY, PROCEED STRAIGHT TURN OPHIR STREET, PROCEED TO ERP STREET, INTO NTEMI PILISO STREET AT WESTGATE, DOWN TO TURN RIGHT INTO MARKET STREET OFF LOADING AND LOADING PROCEED THROUGH MARKET STREET TURNING RIGHT INTO JOHN PAGE STREET AT JEPPE, LAODING OFF AND LOADING AT JEPPE STATION TAXI RANK

ON RETURN USE COMMISSIONER STREET TURN LEFT INTO NTEMI PILISO STREET AND PROCEED ON SAME ROUTE BACK TO GREEN VILLAGE.

7.1.1.4 Green Village (Shenza St) (Origin), JEPPE STATION TAXI RANK @ c/o John Page Drive and Main Street) (Destination) - GPCOJ(WATA)7903.A2(10003Z1001Y500119748)FROM GREEN VILLAGE TEMPORARY ALLOCATED TAXI RANK, LOAD, TURN LEFT INTO PARIS AVENUE, PROCEED TO EMNDENI IN PITSE STREET, TURN LEFT INTO MATSHAYA STREET, PROCEED TO BOLANI STREET, IN JABULANI FIRE STATION TO MPHUTHI STREET, IN CWJ PROCEED OVER ROODEPOORT ROAD, TURN RIGHT TO MZILIKAZI ROAD, PROCEED AND PASS FIVE ROASES PARK, TURN LEFT INTO MNCUBE DRIVE AND RIGHT INTO MTIPA STREET, TURN RIGHT INTO KHUMALO STREET, IN ORLANDO WEST PROCEED OVER RAILWAY LINE IN ORLANDO EAST TURN LEFT INTO MOOKI STREET, LOADING AT ORLANDO BRIDGE, ORLANDO STATION, ORLANDO COURT, ORLANDO STADIUM PROCEEDING AND TURNING RIGHT INTO SOWETO HIGHWAY, TO BOOYSENS LEFT INTO OPHIR STREET, ERP STREET, WEBBERS STREET, INTO NTEMI PILISO STREET AT WESTGATE, DOWN TO MARKET STREET, OFF LOADING AN LOADING, PROCEED THROUGH MARKET STREET, TURNING RIGHT INTO JOHN PAGE STREET OFF LOADING AT JEPPE STATION TAXI RANK.

ON RETURN USE COMMISSIONER STREET TURN LEFT INTO NTEMI PILISO STREET AND PROCEED ON SAME ROUTE BACK TO GREEN VILLAGE.

7.1.1.4 Green Village (Shenza St) (Origin), JEPPE STATION TAXI RANK @ c/o John Page Drive and Main Street) (Destination) - GPCOJ(WATA)7903.A5(10003Z1001Y500119846)FROM GREEN VILLAGE TEMPORARY ALLOCATED TAXI RANK, LOAD, TURN LEFT INTO PARIS AVENUE, PROCEED TO EMNDENI IN PITSE STREET, TURN LEFT ITNO MATSHAYA ROAD, INTO BOLANI ROAD, AT JABULANI FIRE STATION, INTO MPHUTHI STREET IN C.W.J PROCED OVER ROODEPOORT ROAD TURN RIGHT INTO KHUMALO STREET IN ORLANDO WEST, TURN LEFT INTO KLIPRIVIER VALLEY ROAD PROCEED AND TURN RIGHT INTO SOWETO HIGHWAY TURN LEFT AT SOWETO HIGHWAY AND MOOKI STREET INTO MAIN ROAD IN NOORDGESIG, STRAIGHT INTO NEW CANADA ROAD, UPTO MAIN REEF ROAD TURNING RIGHT, LOADING AND OFF LOADING, PROCEED STRAIGHT LOADING AND

OFF LOADING AT CROESUS STATION PROCEED IN MAIN REEF ROAD TURN LEFT INTO PARK STREET TURNING RIGHT INTO MAIN ROAD IN MAYFAIR OFF LOADING AND LOADING AT ORIENTAL PLAZA THEN PROCEED TO MARKET STREET LOADING AND OFF LOADING TURNING RIGHT INTO JOHN PAGE STREET AT JEPPE STATION RANK OFF-LOAD AND LOAD.

ON RETURN USE COMMISSIONER STREET UNTIL FORDSBURG AND PROCEED ON SAME ROUTE BACK TO GREEN VILLAGE.

7.1.1.4 Green Village (Shenza St) (Origin), JEPPE STATION TAXI RANK @ c/o John Page Drive and Main Street) (Destination) - GPCOJ(WATA)7903.A3(10003Z1001Y500119749)FROM GREEN VILLAGE TEMPORARY ALLOCATED TAXI RANK, TURN LEFT INTO PARIS AVENUE, PROCEED TO PITSE STREET, TO EMNDENI TURNING LEFT INTO ZAMUKULUNGISA STREET, LOADING AT EMNDENI THROUGH IKHWEZI IN BENDILE STREET, PROCEEDING INTO IKHWEZI STATION TURNING LEFT INTO ROODEPOORT ROAD, UNTIL TURN LEFT INTO MNCUBE DRIVE, LOADING AT MTHETHWA STORES IN MOFOLO PROCEED TO TAKE LEFT INTO MAHALEFELE STREET, IN DUBE, TO KHUMALO STREET, IN ORLANDO WEST, LOADING AT MAKHETHA GARAGE PROCEED IN KHUMALO STREET, TO ORLANDO WEST TURNING INTO MOOKI STREET, LOADING AT ORLANDO BRIDGE, ORLANDO SAPS, ORLANDO COURT, ORLANDO STADIUM, PROCEE IN MOOKI STREET, TURN RIGHT INTO SOWETO HIGHWAY PROCEEDING TO BOOYSENS INTO OPHIR STREET TURNING LEFT INTO ERP STREET, ALUBNERS TO WEBBER STREET, INTO NTEMI PILISO, AT WESTGATE DOWN TO TURN RIGHT INTO MARKET STREET, OFF LOADING AND LOADING PROCEEDING THROUGH MARKET, TURNING INTO JOHN PAGE STREET OFF LOADING AND LOADING AT JEPPE STATION TAXI RANK.

ON RETURN USE COMMISSIONER STREET TURN LEFT INTO NTEMI PILISO STREET AND PROCEED ON SAME ROUTE BACK TO GREEN VILLAGE.

7.1.1.4 Green Village (Shenza St) (Origin), JEPPE STATION TAXI RANK @ c/o John Page Drive and Main Street) (Destination) - GPCOJ(WATA)7903.A4(10003Z1001Y500119750)FROM GREEN VILLAGE TEMPORARY ALLOCATED TAXI RANK, LOAD, TURN LEFT INTO PARIS AVENUE PROCEED IN PITSE STREET IN EMNDENI TURNING RIGHT INTO ZAMUKULUNGISA STREET, TURN LEFT INTO MATSHAYA ROAD, INTO BOLANI ROAD, AT JABULANI FIRE STATION, INTO MPHUTHI STREET IN C.W.J PROCEED OVER ROODEPOORT ROAD TURN RIGHT INTO KHUMALO STREET AT ORLANDO WEST STRAIGHT AND TURN LEFT INTO MOOKI STREET LOADING AT ORLANDO BRIDGE ORLANDO SAPS ORLANDO COURT, ORLANDO STADIUM THEN ACROSS SOWETO HIGHWAY INTO MAIN ROAD, TURNING RIGHT INTO MAIN REEF ROAD, OFF LOADING AND LOADING PROCEEDING IN MAIN REEF ROAD, LOADING AND AT CROESUS STATION, PROCEED, OFF LOADING AND LOADING UNTIL TURNING RIGHT INTO JOHN PAGE STREET IN JEPPE OFF LOADING AT JEPPE STATION TAXI RANK.

ON RETURN USE COMMISSIONER STREET UNTIL FORDSBURG AND PROCEED ON SAME ROUTE BACK TO GREEN VILLAGE.

1) AOGPGP0119407 2) S.A MASUKU 6007055313083
83) 9148B ORLANDO WEST, P.O. PHIRIMA, ORLANDO,
1804 WITWATERSRAND AFRICAN TAXI OWNERS
ASSOCIATION4) not availableNew OL5) 1 x 15 (Seating)6)Gazette Number:EKU - New App 04 (26 Jun 2016)

7.1.) Proposed List of Routes

- 7.1.1.) Minibus taxi-type service
- 7.1.1.1. Green Village (Shenza St) (Origin), JEPPE STATION TAXI RANK @ c/o John Page Drive and Main Street) (Destination) - GPCOJ(WATA)7903.A4(10003Z1001Y500119750)FROM GREEN VILLAGE TEMPORARY ALLOCATED TAXI RANK, LOAD, TURN LEFT INTO PARIS AVENUE PROCEED IN PITSE STREET IN EMNDENI TURNING RIGHT INTO ZAMUKULUNGISA STREET, TURN LEFT INTO MATSHAYA ROAD, INTO BOLANI ROAD, AT JABULANI FIRE STATION, INTO MPHUTHI STREET IN C.W.J PROCEED OVER ROODEPOORT ROAD TURN RIGHT INTO KHUMALO STREET AT ORLANDO WEST STRAIGHT AND TURN LEFT INTO MOOKI STREET LOADING AT ORLANDO BRIDGE ORLANDO SAPS ORLANDO COURT, ORLANDO STADIUM THEN ACROSS SOWETO HIGHWAY INTO MAIN ROAD, TURNING RIGHT INTO MAIN REEF ROAD, OFF LOADING AND LOADING PROCEEDING IN MAIN REEF ROAD, LOADING AND AT CROESUS STATION, PROCEED, OFF LOADING AND LOADING UNTIL TURNING RIGHT INTO JOHN PAGE STREET IN JEPPE OFF LOADING AT JEPPE STATION TAXI RANK.

ON RETURN USE COMMISSIONER STREET UNTIL FORDSBURG AND PROCEED ON SAME ROUTE BACK TO GREEN VILLAGE.

7.1.1.2. Green Village (Shenza St) (Origin), JEPPE STATION TAXI RANK @ c/o John Page Drive and Main Street) (Destination) - GPCOJ(WATA)7903.A5(10003Z1001Y500119846)FROM GREEN VILLAGE TEMPORARY ALLOCATED TAXI RANK, LOAD, TURN LEFT INTO PARIS AVENUE, PROCEED TO EMNDENI IN PITSE STREET, TURN LEFT ITNO MATSHAYA ROAD, INTO BOLANI ROAD, AT JABULANI FIRE STATION, INTO MPHUTHI STREET IN C.W.J PROCED OVER ROODEPOORT ROAD TURN RIGHT INTO KHUMALO STREET IN ORLANDO WEST, TURN LEFT INTO KLIPRIVIER VALLEY ROAD PROCEED AND TURN RIGHT INTO SOWETO HIGHWAY TURN LEFT AT SOWETO HIGHWAY AND MOOKI STREET INTO MAIN ROAD IN NOORDGESIG, STRAIGHT INTO NEW CANADA ROAD, UPTO MAIN REEF ROAD TURNING RIGHT, LOADING AND OFF LOADING, PROCEED STRAIGHT LOADING AND OFF LOADING AT CROESUS STATION PROCEED IN MAIN REEF ROAD TURN LEFT INTO PARK STREET TURNING RIGHT INTO MAIN ROAD IN MAYFAIR OFF LOADING AND LOADING AT ORIENTAL PLAZA THEN PROCEED TO MARKET STREET LOADING AND OFF LOADING RIGHT INTO JOHN PAGE STREET AT JEPPE STATION RANK OFF-LOAD AND LOAD.

ON RETURN USE COMMISSIONER STREET UNTIL FORDSBURG AND PROCEED ON SAME ROUTE BACK TO GREEN VILLAGE.

7.1.1.3. DOBSONVILLE (ISLAND) TAXI RANK) (Origin), JEPPE STATION TAXI RANK @ c/o John Page Drive and Main Street) (Destination) - GPCOJ(WATA)7904(1001ZD1001Y500119848)FROM DOBSONVILLE ISLAND TEMPORARY ALLOCATED TAXI RANK, LOAD, AT MAPHAELA STREET, TURN RIGHT INTO MZIMBE STREET, LOADING OVER THE BRIDGE AT MBALO STREET, TURNING RIGHT INTO TSHABALALA STREET, STRAIGHT TO EMNDENI BAZAAR, LEFT INTO OBED STREET, RIGHT INTO MASHAYA ROAD, TO BOLANI ROAD, OFFLOAD AND LOAD ALONG BOLANI ROAD, PROCEED INTO MPHUTHI STREET, TO MAKHETHA STORES, LOAD AND OFFLOAD, TURN RIGHT THROUGH RIVE ROSES OR MOFOLO PARK THEN TURN LEFT INTO MICUBE STREET, TURN RIGHT INTO MTIPA STREET, TURN INTO KHUMALO STREET, TURN LEFT INTO KLIPVALLEY ROAD TURN RIGHT AT SOWETO HIGHWAY TURN LEFT INTO MAIN STREET NOORDGESIG STRAIGHT WITH NEW CANDA ROAD TURN RIGHT INTO MAIN REEF ROAD OFF LOAD AND OAD PROCEED STRAIGHT TO CROESUS STATION OFF LOAD AND LOAD AND PROCEED WITH MAIN REEF ROAD TURN LEFT INTO PARK STREET IN FORDSBURG TURN RIGHT INTO MAIN REEF ROAD OFFLOAD AND LOAD AT ORIENTAL PLAZA RANK THEN PROCEED TO MARKET STREET, OFF LOAD AND LOAD TURN RIGT INTO JOHN PAGE STREET OFFLOAD AND LOAD AT JEPPE STATION TAXI RANK. OFF LOAD AND LOAD.

ALTERNATIVELY: FROM KHUMALO, PROCEED STRAIGHT AND TURN LEFT INTO MOOKI STREET, PROCEED AND TURN RIGHT INTO SOWETO HIGHWAY.

ON RETURN USE COMMISSIONER STREET UNTIL FORDSBURG AND PROCEED ON SAME ROUTE BACK TO DOBSONVILLE ISLAND TAXI RANK.

7.1.1.4. Green Village (Shenza St) (Origin), JEPPE STATION TAXI RANK @ c/o John Page Drive and Main Street) (Destination) - GPCOJ(WATA)7903.A2(10003Z1001Y500119748)FROM GREEN VILLAGE TEMPORARY ALLOCATED TAXI RANK, LOAD, TURN LEFT INTO PARIS AVENUE, PROCEED TO EMNDENI IN PITSE STREET, TURN LEFT INTO MATSHAYA STREET, PROCEED TO BOLANI STREET, IN JABULANI FIRE STATION TO MPHUTHI STREET, IN CWJ PROCEED OVER ROODEPOORT ROAD, TURN RIGHT TO MZILIKAZI ROAD, PROCEED AND PASS FIVE ROASES PARK, TURN LEFT INTO MNCUBE DRIVE AND RIGHT INTO MTIPA STREET, TURN RIGHT INTO KHUMALO STREET, IN ORLANDO WEST PROCEED OVER RAILWAY LINE IN ORLANDO EAST TURN LEFT INTO MOOKI STREET, LOADING AT ORLANDO BRIDGE, ORLANDO STATION, ORLANDO COURT, ORLANDO STADIUM PROCEEDING AND TURNING RIGHT INTO SOWETO HIGHWAY, TO BOOYSENS LEFT INTO OPHIR STREET, ERP STREET, WEBBERS STREET, INTO NTEMI PILISO STREET AT WESTGATE, DOWN TO MARKET STREET, OFF LOADING AN LOADING, PROCEED THROUGH MARKET STREET, TURNING RIGHT INTO JOHN PAGE STREET OFF LOADING AT JEPPE STATION TAXI RANK.

ON RETURN USE COMMISSIONER STREET TURN LEFT INTO NTEMI PILISO STREET AND PROCEED ON SAME ROUTE BACK TO GREEN VILLAGE.

7.1.1.5. Green Village (Shenza St) (Origin), JEPPE STATION TAXI RANK @ c/o John Page Drive and Main Street) (Destination) - GPCOJ(WATA)7903.A3(10003Z1001Y500119749)FROM GREEN VILLAGE TEMPORARY ALLOCATED TAXI RANK, TURN LEFT INTO PARIS AVENUE, PROCEED TO PITSE STREET, TO EMNDENI TURNING LEFT INTO ZAMUKULUNGISA STREET, LOADING AT EMNDENI THROUGH IKHWEZI IN BENDILE STREET, PROCEEDING INTO IKHWEZI STATION TURNING LEFT INTO ROODEPOORT ROAD, UNTIL TURN LEFT INTO MNCUBE DRIVE, LOADING AT MTHETHWA STORES IN MOFOLO PROCEED TO TAKE LEFT INTO MAHALEFELE STREET, IN DUBE, TO KHUMALO STREET, IN ORLANDO WEST, LOADING AT MAKHETHA GARAGE PROCEED IN KHUMALO STREET, TO ORLANDO WEST TURNING INTO MOOKI STREET, LOADING AT ORLANDO BRIDGE, ORLANDO SAPS, ORLANDO COURT, ORLANDO STADIUM, PROCEE IN MOOKI STREET, TURN RIGHT INTO SOWETO HIGHWAY PROCEEDING TO BOOYSENS INTO OPHIR STREET TURNING LEFT INTO ERP STREET, AT LUBNERS TO WEBBER STREET, INTO NTEMI PILISO, AT WESTGATE DOWN TO TURN RIGHT INTO MARKET STREET, OFF LOADING AND LOADING PROCEEDING THROUGH MARKET, TURNING INTO JOHN PAGE STREET OFF LOADING AND LOADING AT JEPPE STATION TAXI RANK.

ON RETURN USE COMMISSIONER STREET TURN LEFT INTO NTEMI PILISO STREET AND PROCEED ON SAME

ROUTE BACK TO GREEN VILLAGE.

7.1.1.6. Green Village (Shenza St) (Origin), JEPPE STATION TAXI RANK @ c/o John Page Drive and Main Street) (Destination) - GPCOJ(WATA)7903(10003Z1001Y500119745)FROM GREEN VILLAGE TEMPORARY ALLOCATED TAXI RANK, LOAD, TURN LEFT INTO PARIS AVENUE, PROCEED INTO PARK STREET, PROCEEDING STRAIGHT TO EMNDENI THROUGH PITSE STREET TURNING LEFT INTO BENDILE STREET, THROUGH TO IKHWEZI TAXI RANK, INTO ROODEPOORT ROAD, PROCEED UNTIL TURN LEFT INTO MNCUBE DRIVE LOADING AT MTHETHWA STORES IN MOFOLO PROCEED TO TAKE LEFT TO MAHALEFELE STREET, INTO KHUMALO STREET IN ORLANDO WEST, PROCEEDING AND TURNING LEFT INTO MOOKI STREET PASS ORLANDO SAPS, THROUGH SOWETO HIGHWAY INTERSECTION INTO MAIN ROAD, NOORDEGESIG, PROCEED INTO NEW-CANADA ROAD, TURNING RIGHT INTO MAIN REEF ROAD. LOADING AND OFF- LOADING PROCEED IN MAIN REEF ROAD LOADING AND OFF-LOADING AT CROESUS STATION TAXI RANK PROCEEDING THROUGH OFF LOADING AND LOADING AND AT FORDSBURG TAXI RANK IN MAIN REEF ROAD, PROCEEDING JOINING MARKET STREET, OFF LOADING AND LOADING, PROCEEDING UNTIL TURNING RIGHT INTO JOHN PAGE STREET AT JEPPE STATION TAXI RANK. OFF-LOADING AND LOAD.

ON RETURN USE COMMISSIONER STREET UNTIL FORDSBURG AND PROCEED ON THE SAME ROUTE BACK TO GREEN VILLAGE.

7.1.1.7. Green Village (Shenza St) (Origin), JEPPE STATION TAXI RANK @ c/o John Page Drive and Main Street) (Destination) - GPCOJ(WATA)7903.A1(10003Z1001Y500119747)FROM GREEN VILLAGE TEMPORARY ALLOCATED TAXI RANK, LOAD, TURN LEFT INTO PARIS AVENUE, PROCEED IN PITSE STREET TO EMNDENI TURNING RIGHT INTO ZAMUKULUNGISA STREET THEN, LEFT INTO MATSHAYA STREET, INTO BOLANI ROAD PASS JABULANI FIRE STATION INTO MPHUTHI STREET IN C.W.J. LOADING AT MAKHETHA STORES TURNING RIGHT INTO ROODEPOORT ROAD, TURNING LEFT INTO NANCEFIELD ROAD, THEN TURN LEFT AT VALLEY ROAD THEN TURN RIGHT INTO SOFASONSKE STREET, IN ORLANDO EAST TURN LEFT INTO MOOKI STREET LOADING AT ORLANDO STATION, ORLANDO COURT, ORLANDO STADIUM, TURN RIGHT INTO SOWETO HIGHWAY, PROCEED STRAIGHT TURN OPHIR STREET, PROCEED TO ERP STREET, INTO NTEMI PILISO STREET AT WESTGATE, DOWN TO TURN RIGHT INTO MARKET STREET OFF LOADING AND LOADING PROCEED THROUGH MARKET STREET TURNING RIGHT INTO JOHN PAGE STREET AT JEPPE, LAODING OFF AND LOADING AT JEPPE STATION TAXI RANK

ON RETURN USE COMMISSIONER STREET TURN LEFT INTO NTEMI PILISO STREET AND PROCEED ON SAME ROUTE BACK TO GREEN VILLAGE.

7.1.1.8. Green Village (Shenza St) (Origin), HIGHGATE SHOPPING CENTRE TAXI RANK (Destination) -GPCOJ(WATA)7902(10003Z1001XC00119742)FROM GREEN VILLAGE TEMPORARY ALLOCATED TAXI RANK, LOAD, TURN LEFT INTO PARIS AVENUE. PROCEED TO EMNDENI IN PITSE STREET TURNING LEFT INTO BENDILE STREET THROUGH IKHWEZI TAXI INTO ROODEPOORT ROAD, PROCEED UNTIL TURN LEFT INTO MNCUBE DRIVE IN DUBE, MOFOLO LOADING AT MTHETHWA STORES IN MOFOLO PROCEED TO TAKE LEFT INTO MAHALEFELE STREET IN DUBE, INTO KHUMALO STREET IN ORLANDO WEST, PROCEED STRAIGHT OVER RAILWAY BRIDGE TURNING LEFT INTO MOOKI STREET PASS ORLANDO S.A.P.S AND PROCEED STRAIGHT THROUGH SOWETO HIGHWAY INTERSECTION INTO MAIN ROAD IN NOORDGESIG PROCEEDING TO NEW CANADA PASS MAIN REEF INTERSECTION INTO COMMANDO ROAD TURNING LEFT HIGHTGATE TAXI RANK/OFF-LOAD AND LOAD.

RETURN USING SAME ROUTE

7.1.1.9. Green Village (Shenza St) (Origin), HIGHGATE SHOPPING CENTRE TAXI RANK (Destination) -GPCOJ(WATA)7902.A1(10003Z1001XC00119744)FROM GREEN VILLAGE TEMPORARY ALLOCATED TAXI RANK, LOAD, TURN LEFT INTO PARIS, PROCEED INTO PITSE STREET IN EMNDENI PROCEED TO MATSHAYA STREET, INTO BOANI ROAD, PROCEED INTO MPHUTHI STREET IN CWJ. PROCEEDING STRAIGHT OVER ROODEPOORT ROAD INTERSECTIOJ, TURN RIGHT INTO MZILIKAZI ROAD, MOFOLO PARK/FIVE ROSES, INTO MTIPA STREET, TURN RIGHT INTO KHUMALO STREET INTO ORLANDO WEST AND PROCEED INTO MOOKI STREET, PROCEED THROUGH SOWETO HIGHWAY INTERSECTION INTO MAIN ROAD NOORDEGESIG JOINING NEW-CANADA STREET PASSING THROUGH MAIN REEF INTERSECTION INTO COMMANDO ROAD TURNING LEFT INTO HIGHGATE TAXI RANK OFF-LOAD AND LOAD

RETURN USING SAME ROUTE.

7.1.1.1 Orlando Station (Orlando Station) (Origin), BARAGWANATH HOSPITAL MAIN TAXI RANK (Destination) -GPCOJ(WATA)7918.A1(1000891001S300120182)FROM ORLANDO STATION TAXI RANK, LAOD, PROCEED ON MOOKI STREET, PROCEED INTO MASOPHA STREET. TURNING RIGHT AT REITZ CIRCLE INTO NICHOLAS STREET, PROCEED DOWN TO POWER STATION, LOADING AND OFFLOAD ALONG NICHOLAS STREET, UP TO ORLANDO GARAGE AND TURN LEFT INTO POTCHEFSTROOM ROAD STRAIGHT AND TURNING LEFT ITNO BARAGWANATH TAXI RANK. RETURN USING SAME ROUTE.

7.1.1.1 Green Village (Shenza St) (Origin), JEPPE STATION TAXI RANK @ c/o John Page Drive and Main Street) (Destination) - GPCOJ(WATA)7901(10003Z1001Y500119741)FROM GREEN VILLAGE TEMPORARY ALLOCATED TAXI RANK LOAD, TURN LEFT INTO PARIS AVENUE, PROCEED TO EMNDENI IN PITSE STREET TURNING LEFT INTO BENDILE STREET, THROUGH TO IKWEZI TAXI RANK, INTO ROODEPOORT ROAD, PROCEED UNTIL TURN LEFT INTO MNCUBE DRIVE IN DUBE-MOFOLO. LOADING AT MTHETHWA STORES IN MOFOLO PROCEED TO TAKE LEFT INTO MAHALEFELE STREET IN DUBE, INTO KHUMALO STREET IN ORLANDO WEST PROCEEDING, STRAIGHT OVER RAILWAY BRIDGE TURNING LEFT INTO MOOKI STREET, LOADING AT ORLANDO S.A.P.S, AND TURNING RIGHT INTO SOWETO HIGHWAY PROCEEDING TO ORPHITON STREET IN BOOYSENS TURNING LEFT INTO WENDELL ROAD TURNING LEFT, TURNING RIGHT INTO MAIN ROAD IN MAYFAIR OFF-LOADING AND LOADING AT FORDSBURG PLAZA. THEN PROCEED IN MARKET STREET LAODING AND OFF-LOADING UNTIL TURNING RIGHT INTO JOHN PAGE STREET AT JEPPE STATION TAXI RANK, OFFLOAD AND LOAD.

ON RETURN USE COMMISSIONER STREET UNTIL FORDSBURG AND PROCEED ON SAME ROUTE BACK TO GREEN VILLAGE.

7.1.1.1 Jabulani (Doornkop / Soweto) (Origin), Zola (Doornkop / Soweto) (Destination) -GPCOJ(WATA)7920(12058M12058300120180)FROM JABULANI INHLANZANE STATION TAXI RANK, LOAD, TURN LEFT INTO BOLANI ROAD, TURN RIGHT INTO MAPHUMULO ROAD, TURN LEFT INTO MALUNGA ROAD, TURN LEFT INTO MAPHANGO ROAD,

ON RETURN TURN LEFT INTO BOLANI STREET AND RETURN BACK TO INHLANZANE STATION TAXI RANK.

7.1.1.1 Jabulani (Doornkop / Soweto) (Origin), Jabulani (Doornkop / Soweto) (Destination) -GPCOJ(WATA)7921(12058M12058M00120181)FROM JABULANI INHLANZANE STATION TAXI RANK, LOAD, TURN LEFT INTO BOLANI ROAD, TURN RIGHT INTO KOMA ROAD, TURN RIGHT INTO MAJOLA STREET, TURN LEFT INTO DLAMINI AVENUE, TURN LEFT INTO MASINGAFI ROAD, TURN LEFT INTO KOMA ROAD AND RETURN BACK TO JABULANI INHLANZANE STATION TAXI RANK. OFF LOAD AND LOAD.

RETURN BACK THE SAME ROUTE.

7.1.1.1 Orlando Station (Orlando Station) (Origin), BARAGWANATH HOSPITAL MAIN TAXI RANK (Destination) -GPCOJ(WATA)7918(1000891001S300120178)FROM ORLANDO STATION TAXI RANK, LOAD, PROCEED MOOKI STREET, PROCEED LOADING AND OFF LOADING INTO MASOPHA STREET, PROCEED TO JACK KLIPPEN STREET, IN DIEPKLOOF, UP TO ZONE 5 DIEPKLOOF TURN RIGHT TO IMMINK DRIVE LOADING AND OFFLOADING RIGHT DOWN TO DIEPKLOOF ZONE 6, TURN LEFT INTO BARAGWANATH RANK OFF LOAD AND LOAD.

RETURN USING THE SAME ROUTE.

7.1.1.1 Jabulani (Doornkop / Soweto) (Origin), Moletsane (Doornkop / Soweto) (Destination) -GPCOJ(WATA)7919(12058M12058100120179)FROM JABULANI INHLANZANE STATION TAXI RANK, LOAD, TURN LEFT INTO BOLANI ROAD, TURN LEFT KOMA ROAD, TURN RIGHT INTO LEGWALE STREET, TURN RIGHT INTO MOLIWA STREET,

ON RETURN TURN RIGHT INTO BOLANI STREET AND RETURN BACK TO INHLANZANE STATION TAXI RANK.

7.1.1.1 DOBSONVILLE (ISLAND) TAXI RANK) (Origin), BARAGWANATH HOSPITAL MAIN TAXI RANK (Destination) -GPCOJ(WATA)7917.A3(1001ZD1001S300120176)FROM DOBSONVILLE ISLAND TEMPORARY ALLOCATED TAXI RANK, LOAD, PROCEED INTO MAPHAELA STREET, TURN RIGHT INTO MZIMBE STREET, LOADING OVER THE BRIDGE MBALO STREET, TURNING RIGHT INTO TSHABALALA STREET, TO EMNDENI BAZAAR, TURN LEFT INTO ZAMUKULUNGISA STREET, PROCEED INTO OBED ROAD, TURN LEFT INTO BENDILE ROAD, TURN RIGHT INTO MTSHAYA, TURN LEFT INTO BOLANI ROAD, LOAD AND OFFLOAD ALONG BOLANI ROAD, PROCEED INTO MPHUTHI STREET, TURN RIGHT INTO ROODEPOORT ROAD, TURN LEFT NANCEFIELD ROAD, PROCEED STRAIGHT INTO MOKOENA STREET, TURN LEFT INTO OLD POTCHEFSTROOM ROAD, PROCEED STRAIGHT TO BARAGWANATH TAXI RANK OFFLOAD AND LOAD.

RETURN USING SAME ROUTE.

7.1.1.1 DOBSONVILLE (ISLAND) TAXI RANK) (Origin), BARAGWANATH HOSPITAL MAIN TAXI RANK (Destination) -GPCOJ(WATA)7917.A4(1001ZD1001S300120177)FROM DOBSONVILLE ISLAND TEMPORARY ALLOCATED TAXI RANK, LOAD, PROCEED INTO MAPHAELA STREET, TURN RIGHT INTO MZEMBE STREET, TURN LEFT INTO MBALO STREET, PASS HECTOR PETERSON SCHOOL, TURN RIGHT INTO TSHABALALA STREET, LEFT INTO JACO STREET, AT T-JUNCTION IN DOBSONVILLE, TURN RIGHT INTO MNTANGANI STREET AT B.P. GARAGE, PROCEED TO MAIN ROAD DOWN TO INDINGILIZI TURN RIGHT INTO IKHWEZI DRIVE JOINING ROODEPOORT

ROAD AT IKHWEZI STATION, TURN LEFT ITNO MNCUBE DRIVE, PROCEED AND PASS MTHETHWA STORES, PROCEED AND TURN LEFT INTO MAHALEFELE ROAD, PROCEED AND PASS MAPONYA SUPER MARKET, PROCEED STRAIGHT INTO KHUMALO STREET, PROCEED AND CROSS KLIPVALLEY ROAD, PROCEED INTO SOFASONKE STREET, TURN LEFT INTO MOOKI STREET, TURN RIGHT INTO MSOPHA STREET, PROCEED INTO JACK KLIPPEN STREET DIEPKLOOF, TURN RIGHT INTO IMMINK DRIVE, PROCEED STRAIGHT TO BARAGWANATH TAXI RANK OFFLOAD AND LOAD.

RETURN USING SAME ROUTE.

7.1.1.1 DOBSONVILLE (ISLAND) TAXI RANK) (Origin), BARAGWANATH HOSPITAL MAIN TAXI RANK (Destination) -GPCOJ(WATA)7917.A1(1001ZD1001S300120174)FROM DOBSONVILLE ISLAND TEMPORARY ALLOCATED TAXI RANK, LOAD, PROCEED INTO MAPHAELA STREET TURN RIGHT INTO MZIMBE STREET, TURN LEFT INTO MBALO STREET, PASS HECTOR PETERSON SCHOOL, TURN RIGHT INTO TSHABALALA STREET, LEFT INTO JACO STREET AT T-JUNCTION DOBSONVILLE TURN RIGHT MNTANGANYI STREET AT B.P. GARAGE PROCEED TO MAIN ROAD DOWN TO NDINGILIZI TURN RIGHT INTO IKHWEZI DRIVE JOINING ROODEPOORT ROAD AT IKHWEZI STATION TURN LEFT TO NXUMALO STREET LOADING AT MTHETHWA STORES PROCEED TO MNCUBE DRIVE TO DUBE STATION AND TURN LEFT TO MAHALEFELE STREET TO MAPONYA SUPER MAKRET JOIN PELA STREET TO KHUMALO STREET, PROCEED AND CROSS KLIPSPRUIT ROAD, JOIN SOFASONKE STREET TURN LEFT TO MOOKI STREET TURN RIGHT TO MASOPHA AT SAPS JOIN JACK KLIPPIN STREET STRAIGHT TO DIEPKLOOF BAR TURN RIGHT TO IMMINK STREET TO BARAGWANATH TAXI RANK OFFLOAD AND LOAD.

RETURN BACK THE SAME ROUTE.

- 7.1.1.1 DOBSONVILLE (ISLAND) TAXI RANK) (Origin), BARAGWANATH HOSPITAL MAIN TAXI RANK (Destination) -GPCOJ(WATA)7917.A2(1001ZD1001S300120175)FROM DOBSONVILLE ISLAND TEMPORARY ALLOCATED TAXI RANK, LOAD, PROCEED INTO MAPHAELA STREET, TURN RIGHT INTO MZEMBE STREET, TURN LEFT INTO MBALO STREET, PASS HECTOR PETERSON SCHOOL, TURN RIGHT INTO TSHABALALA STREET, LEFT INTO JACO STREET, AT T-JUNCTION IN DOBSONVILLE, TURN RIGHT INTO MNTANGANYI STREET AT B.P. GARAGE, PROCEED TO MAIN ROAD DOWIN TO INDINGILIZI TURN RIGHT INTO IKHWEZI DRIVE JOINING ROODEPOORT ROAD AT IKHWEZI STATION PROCEED IN ROODEPOORT ROAD, TURNING LEFT TO ZULU STREET, JOINING MAHALEFELE STREET TO MAPONYA SUPER MARKET TO PELA STREET DOWN TO KHUMALO STREET, CROSS KLIPSPRUIT VALLEY ROAD TO SOFASONKE STREET OVER THE RAILWAY LINE TURN LEFT TO MASOPHA, PROCEED TO JACK KLIPPIN TO DIEPKLOOF BAR, TURN RIGHT TO IMMINK STREET, TO BARAGWANATH RANK AND BACK SAME ROUTE.
- 7.1.1.2 Naledi Station (Nkadimeng st) (Origin), Merafe Station (Next to Mapetla Bottle Store) (Destination) -GPCOJ(WATA)7914(10004610004D00120143)FROM NALEDI STATION TAXI RANK, LOAD, PROCEED TO NKADIMENT STREET, TURN RIGHT INTO WITH MPHATLALATSANE STREET IN NALEDI, TURN RIGHT MODUTLWA STREET, TURN RIGHT INTO MOETI STREET, TURN RIGHT INTO MPHATLALATSANE STREET, TURN RIGHT INTO MERAFE ROAD, PROCEED TO MERAFE STATION TAXI RANK OFFLOAD AND LOAD AND BACK THE SAME WAY TO NALEDI STATION.
- 7.1.1.2 DOBSONVILLE (ISLAND) TAXI RANK) (Origin), BARAGWANATH HOSPITAL MAIN TAXI RANK (Destination) -GPCOJ(WATA)7917(1001ZD1001S300120173)FROM DOBSONVILLE ISLAND TEMPORARY ALLOCATED TAXI RANK, LOAD, PROCEED INTO MAPHAELA STREET, TURN RIGHT INTO MZIMBE STREET, LOADING OVER THE BRIDGE MBALO STREET, TURNING RIGHT INTO TSHABALALA STREET, TO EMNDENI BAZAAR, TURN LEFT INTO ZAMUKULUNGISA STREET, PROCEED INTO BENDILE STREET INTO KOMA ROAD INTO IKHWEZI STATION, TURN LEFT INTO ROODEPOORT ROAD AT CROSS-ROAD, TURN LEFT INTO MANCEFIELD ROAD TURN LEFT ITNO KLIPVALLEY ROAD TURN RIGHT INTO SOFASONKE STREET, TURN LEFT INTO MOOKI TURN RIGHT INTO MASOPHA STREET, TURN LEFT AT CIRCLE INTO NICHOLAS STREET TURN LEFT INTO OLD POTCHEFSTROOM ROAD TURN LEFT ITNO BARAGWANATH TAXI RANK.

BACK THE SAME WAY

- 7.1.1.2 DOBSONVILLE (ISLAND) TAXI RANK) (Origin), Mofolo-North (Diepkloof / Meadowlands) (Destination) -GPCOJ(WATA)7915(1001ZD12058U00120141)FROM DOBSONVILLE ISLAND TEMPORARY ALLOCATED TAXI RANK, LOAD, PROCEED INTO MAPHAELA STREET, TURN RIGHT INTO MZIMBA STREET, LOADING OVER THE BRIDGE PROCEED INTO MBALO STREET TURNING RIGHT INTO TSHABALALA STREET TO EMDENI BAZAAR TURNING LEFT INTO ZAMUKULUNGISA STREET PROCEED WITH OBED STREET INTO BENDILE STREET INTO KOMA ROAD INTO IKHWEZI STATION OFFLOAD AND LOAD U-TURN BACK TO ISLAND.
- 7.1.1.2 Cross Rd A (Roodepoort) (Origin), DOBSONVILLE (ISLAND) TAXI RANK) (Destination) -GPCOJ(WATA)7912.A1(10005X1001ZD00120142)FROM MOFOLO SOUTH CROSS-ROAD TAXI RANK, LOAD,

PROCEED INTO ROODEPOORT ROAD, TURN RIGHT TO KOMA ROAD, TURN LEFT INTO IKHWEZI DRIVE, PROCEED DOWN INDINGILIZI RANK, TURN LEFT INTO MNISI STREET, PROCEED INTO MAIN ROAD LOADING AND OFFLOADING AND LOADING, TURN LEFT AT B.P. GARAGE INTO JAGA DRIVE, PROCEED DOWN TO TSHABALALA STREET, TURN RIGHT AND LEFT TO MBALO STREET, TO HECTOR PETERSON SCHOOL, TURN RIGHT TO MAPHAILA PROCEED TO DOBSONVILLE ISLAND TEMPORARY ALLOCATED TAXI RANK AND BACK THE SAME ROUTE.

- 7.1.1.2 Green Village (Shenza St) (Origin), BARAGWANATH HOSPITAL MAIN TAXI RANK (Destination) -GPCOJ(WATA)7916(10003Z1001S300120139)FROM GREEN VILLAGE TEMPORARY ALLOCATED TAXI RANK, LOAD, TURN RIGHT INTO PARIS AVENUE, TO PITSE STREET, INTO EMNDENI TURNING RIGHT INTO ZMUKULUNGISA STREET, AT FIRST-GATE TAXI RANK, EMNDENI, TURNING LEFT INTO MASHAYA STREET, TURN LEFT INTO BOLANI ROAD, LOADING ALONG BOLANI ROAD PROCEED TO INHLANZANE HOSTEL RANK, PROCEED INTO MPHUTHI STREET IN CJW, PROCEED TO MAKHETHA SHOPS RANK, LOAD AND OFFLOAD, PROCEED AND CROSS ROODEPOORT ROAD, TO TURN RIGHT INTO MZILIKAZI ROAD, PROCEED AND PASS FIVE-ROSE PARK (MOFOLO PARK), TURN LEFT INTO MNCUBE DRIVE, TURN RIGHT INTO MPITA DRIVE, THEN LEFT AT ORLANDO WEST INTO KHUMALO STREET, PROCEED WITH SOFASONKE STREET, TURN RIGHT INTO MASOPHA STREET, IN ORLANDO EAST, PROCEED STRAIGHT TO JACK KLIPPEN ROAD, IN DIEPKLOOF, PROCEED UNTIL TURN RIGHT INTO IMMINK DRIVE PROCEED AND TURN LEFT INTO BARAGWANATH TAXI RANK OFFLOAD AND LOAD. RETURN USING SAME ROUTE
- 7.1.1.2 Green Village (Shenza St) (Origin), BARAGWANATH HOSPITAL MAIN TAXI RANK (Destination) -GPCOJ(WATA)7916.A2(10003Z1001S300120140)FROM GREEN VILLAGE TEMPORARY ALLOCATED TAXI RANK, LOAD, PROCEED INTO PARIS STREET, PROCEED OVER THE BRIDGE INTO PITSE STREET, TURN LEFT INTO ZAMULUKUNGISA STREET, AT FIRST-GATE RANK AT EMNDENI, LOADING PROCEED TO OBED STREET, TURN LEFT INTO BENDILE STREET, TO IKHWEZI STATION RANK LOAD AND THEN TURN LEFT INTO ZULU STREET, PROCEED INTO MAHALEFELE STREET, LOAD AND OFF LOAD AT MAPONYA SHOPPING COMPLEX RANK PROCEED DOWN PELA STREET, STRAIGHT TO KHUMALO STREET, IN ORLANDO WEST INTO SOFASONKE STREET IN ORLANDO EAST, TURN LEFT INTO MOOKI STREET, THEN TURN RIGHT INTO MASOPHA STREET AT ORLANDO STATION, PROCEED THROUGH REITZ CIRCLE TURNING INTO NICHOLAS STREET, DOWN TO POWER STATION TURN LEFT ITNO POTCHESTROOM ROAD AND TURN LEFT INTO BARAGWANATH TAXI RANK. OFFLOAD AND LOAD.

RETURN USING SAME ROUTE.

- 7.1.1.2 Mofolo-North (Diepkloof / Meadowlands) (Origin), Meadowlands Taxi Rank(Zone 10) (Destination) -GPCOJ(WATA)7913(12058U10017U00119873)FROM IKHWEZI STATION TAXI RANK, LOAD, PROCEED TRHOUGH MMILA STREET TO MEADOWLANDS ZONE TEN (10) OFFLOAD AND LOAD BACK THE SAME WAY TO IKHWEZI STATION RANK.
- 7.1.1.2 Green Village (Shenza St) (Origin), BARAGWANATH HOSPITAL MAIN TAXI RANK (Destination) -GPCOJ(WATA)7916.A1(10003Z1001S300120138)FROM GREEN VILLAGE TEMPORARY ALLOCATED TAXI RANK, LOAD, TURN RIGHT INTO PARIS AVENUE, TO PITSE STREET, INTO EMDENI TURNING RIGHT INTO ZAMUKULUNGISA STREET, AT FIRST-GATE TAXI RANK, EMDENI, TURNING LEFT INTO MASHAYA STREET, TURN LEFT INTO BOLANI ROAD, LOADING ALONG BOLANI ROAD PROCEED TO INHLANZANE HOSTEL RANK, PROCEED INTO MPHUTHI STREET IN CJW, PROCEED TO MAKHETHA SHOPS RANK, LOAD AND OFFLOAD, PROCEED AND CROSS ROODEPOORT ROAD, TURN LEFT INTO NANCEFIELD ROAD AT CROSS-ROAD, PROCEED TO MOKOENA STREET AND PASS THE NANCEFIELD HOSTEL, TURNING LEFT INTO POTCHEFSTROOM ROAD, PROCEED INTO BARAGWANATH RANK OFFLOADING AND LOADING.

RETURN USING THE SAME WAY BACK.

7.1.1.2 Jabulani (Doomkop / Soweto) (Origin), Zola (Doomkop / Soweto) (Destination) -GPCOJ(WATA)7911(12058M12058300119871)FROM JABULANI INHLANZANE STATION, TURN LEFT INTO BOLANI ROAD, TURN RIGHT INTO MAPHUMULO STREET, PROCEED TO ZOLA 1 TEMPORARY ALLOCATED TAXI RANK OFF LOAD AND LOAD.

ON RETURN TURN LEFT INTO MALUNGA STREET, TURN LEFT INTO MAPHANGO STREET, TURN LEFT INTO BOLANI STREET PROCEED BACK TO JABULANI NHLANZANE STATION.

7.1.1.2 Mofolo-South (Doornkop / Soweto) (Origin), DOBSONVILLE (ISLAND) TAXI RANK) (Destination) -GPCOJ(WATA)7912(12058P1001ZD00119872)FROM THE TAXI RANK PROCEED WITH THE KOMA STREET, TURN RIGHT INTO ROODEPOORT, TURN LEFT INTO ZULU DRIVE, PROCEED STRAIGHT INTO MAHALEFELE, PROCEED STRAIGHT INTO PELA ROAD, PROCEED STRAIGHT INTO KUMALO STREET, TURN LEFT INTO KLIPSPRUIT VALLEY MAIN ROAD, TURN RIGHT INTO SOWETO HIGHWAY, PROCEED STRAIGHT INTO BOOYSENS – OPHIRTON ROAD, TURN LEFT INTO OPHIR ROAD, PROCEED STRAIGHT INTO KIMBERLEY – BOOYSENS ROAD, PROCEED STRAIGHT INTO EARP STREET, PROCEED AND JOIN WEBBER STREET,

PROCEED INTO THE TAXI RANK, OFF - LOAD, LOAD

RETURN BACK THE SAME ROUTE.

7.1.1.3 Zola (Doornkop / Soweto) (Origin), Mofolo-North (Diepkloof / Meadowlands) (Destination) -GPCOJ(WATA)7909(12058312058U00119869)FROM ZOLA NORTH TAXI RANK (MORNING RANK) LOAD PROCEED BOKAZI STREET IN ZOLA NORTH, TURN LEFT INTO BENDILE STREET, THROUGH TO JABULANI, TURN LEFT INTO KOMA ROAD, STRAIGHT TO IKHWEZI STATION TAXI RANK OFFLOADING AND LOADING.

BACK THE SAME WAY TO ZOLA NORTH MORNING RANK.

7.1.1.3 Naledi Station (Nkadimeng st) (Origin), Emdeni (Doornkop / Soweto) (Destination) -GPCOJ(WATA)7910(10004612057U00119870)FROM NALEDI STATION TAXI RANK, TURN RIGHT INTO MELATO STREET, PROCEED TO KGAREBE STREET, TURN LEFT INTO ZAMOKULUNGISA STREET, TURN RIGHT INTO SONDELA STREET, TURN LEFT INTO BOTANI STREET, TURN LEFT INTO BIYELA STREET, PROCEED TO EMNDENI EXTENSION TEMPORARY ALLOCATED TAXI RANK, OFF LOAD AND LOAD

ON RETURN TURN LEFT INTO TSUKUDU STREET TURN RIGHT INTO PHINDWA STREET, TURN LEFT INTO VILIKAZI STREET, TURN RIGHT INTO LENGKOROANE STREET, TURN LEFT INTO MAMASILANOKA STREET, PROCEED STRAIGHT INTO TSEPE STREET, TURN RIGHT INTO VILAKAZI STREET, TURN RIGHT INTO TONKI STREET, TURN LEFT INTO PITSE STREET, TURN RIGHT INTO BENDILE STREET, PROCEED STRAIGHT INTO LEGWALE, TURN RIGHT INTO KGAREBE AND PROCEED TO NALEDI STATION. OFF LOAD AND LOAD EMNDENI EXTENSION.

RETURN ON THE SAME ROUTE.

7.1.1.3 Orlando Station (Orlando Station) (Origin), PRITCHARD - VON WEILLIGH (Destination) -

GPCOJ(WATA)7907(1000891A443X00119866)FROM THE ORLANDO STATION TEMPORARY ALLOCATED TAXI RANK IN MOORKI STREET, LOADING AT ORLANDO COURT, LOADING AT ORLANDO STADIUM PROCEEDING IN MOOKI STREET UP TO SOWETO HIGHWAY INTERSECTION TURNING RIGHT INTO SOWETO HIGHWAY PROCEEING TO BOOYSENS TURNING LEFT INTO OPHIR ROAD PROCEED INTO EARP STREET, WEBBER STREET INTO NTEMI PILISO AT WESTGATE DOWN TURN RIGHT INTO MARKET STREET TURNING LEFT INTO VON WEILLIGH STREET THEN RIGHT INTO PRITCHARD AND VON WEILLIGH STREET TEMPORARY ALLOCATED TAXI RANK OFF LOAD AND LOAD.

RETURN ROUTE:

U-TURNING BACK TO VON WELLIGH TURNING RIGHT INTO COMMISSIONER STREET TURNING LEFT AT SIMMONDS STREET JOINING BOOYSENS ROAD RIGHT INTO MENTZ STREET PROCEEDING TO OPHIR ROAD, BOOYSENS JOINING SOWETO HIGHWAY OR COMMISSIONR STREET TURNING LEFT INTO WEST STREET TURNING RIGHT INTO TRIUMPH STREET JOINING PAT MBATHA MOTOWAY TO SOWETO HIGHWAY.

ALTERNATIVE RETURN:

COMMISSIONER STREET PROCEEDING STRAIGHT THROUGH FORDSBURG TURNING LEFT INTO TREU STREET; TURNING RIGHT INTO WENDELL STREET, TURN RIGHT INTO OPHIR ROAD IN BOOYSENS. PROCEEDING INTO SOWETO HIGHWAY.

ALTERNATIVE RETURN:

COMMISSIONER PROCEEDING STRAIGHT THROUGH FORDSBURG TURNING LEFT INTO TREU STREET; TURNING RIGHT INTO WENDELL STREET, TURN RIGHT INTO OPHIR BOOYSENS ROAD IN BOOYSENS PROCEEDING IN SOWETO HIGHWAY.

ALTERNATIVE RETURN:

COMMISSIONER STREET TURNING LEFT INTO WEST STREET TURNING RIGHT INTO TRIUMPH STREET TURNING LEFT INTO WESTEX, EARP STREET, OPHIR STREET LEFT INTO OPHIR BOOYSENS ROAD STRAIGHT INTO SOWETO HIGHWAY TURNING LEFT INTO MPANZA STREET, TURNING LEFT AT CIRCLE THROUGH TO PLANTATION JOINING NICHOLAS STREET LEFT AT CHAKANE TAXI RANK TO MASOPHA STREET DOWN TO ORLANDO STATION TAXI RANK.

ALTERNATIVE RETURN:

SOWETO HIGHWAY TURNING LEFT AT MOOKI STREET, STRAIGHT TO ORLANDO TAXI TURNING LEFT INTO MASOPHA STREET, TURNING RIGHT INTO NICHOLAS STREET OFFLOADING AT CHAKANE RANDK AND BACK TO ORLADNO STATION TAXI RANK.

7.1.1.3 Green Village (Shenza St) (Origin), Mofolo-North (Diepkloof / Meadowlands) (Destination) -

GPCOJ(WATA)7908(10003Z12058U00119868)FROM GREEN VILLAGE TEMPORARY ALLOCATED TAXI RANK, LOAD TURN RIGHT INTO PARIS AVENUE, PROCEED TO PITSE STREET EMNDENI, TURNING LEFT INTO ZAMUKULUNGISA STREET, IN FIRST GATE TAXI RANK EMNDENI, PROCEED TO ZOLA CLINIC AND PASS OBED STREET, TURN LEFT TO BENDILE STREET, LOADING TO KOMA STREET, INTO IKHWEZI STATION TAXI RANK OFFLOADING AND LOADING.

BACK SAME WAY TO GREENVILLAGE TAXI RANK.

7.1.1.3 Orlando Station (Orlando Station) (Origin), JEPPE STATION TAXI RANK @ c/o John Page Drive and Main Street) (Destination) - GPCOJ(WATA)7906.A1(1000891001Y500119863)FROM ORLANDO POLICE STATION TEMPORAY ALLOCATED TAXI RANK, LOAD, PROCEED INTO MOOKI STREET PASS ORLANDO COURT LOADING AT ORLANDO STADIUM STRAIGHT ON MOOKI STREET, TURN RIGHT TO SOWETO HIGHWAY, TURNING LEFT INTO OPHIR STREET, TURN PROCEED TO WESTGATE STATION, PROCEED INTO NTEMI PILISO, TURN RIGHT INTO MARKET STREET, PROCEED TO JOHN PAGE STREET, PCOEED AND ENTER JEPPE STATION TAXI RANK, OFFLOAD AND LOAD.

ON RETURN USE COMMISSIONER STREET TURN LEFT INTO NTEMI PILISO STREET AND PROCEED ON SAME ROUTE BACK TO ORLANDO POLICE STATION TAXI RANK.

7.1.1.3 Orlando Station (Orlando Station) (Origin), JEPPE STATION TAXI RANK @ c/o John Page Drive and Main Street) (Destination) - GPCO(WATA)7906.A2(1000891001Y500119865)FROM ORLANDO TAXI RANK, LOAD, TURN RIGHT INTO RATHEBE STREET, PROCEED AND JOIN MOOKI STREET, TURN RIGHT INTO SOWETO HIGH WAY, PROCEED INTO BOOYSENS OPHIRTON ROAD, TURN LEFT INTO OPHIR ROAD, PROCEED INTO KIMBERLEY – BOOYSENS ROAD, PROCEED AND JOIN EARP STREET, PROCEED INTO WEBBER STREET, PROCEED INTO WESTEX STREET, TURN RIGHT INTO TRUMP STREET, TURN LEFT INTO WEST STREET, TURN RIGHT INTO MARKET STREET, TURN RIGHT INTO COMMISSIONER STREET TAXI RANK,OFF – LOAD, LOAD,

RETURN BACK THE SAME ROUTE.

- 7.1.1.3 DOBSONVILLE (ISLAND) TAXI RANK) (Origin), HIGHGATE SHOPPING CENTRE TAXI RANK (Destination) -GPCOJ(WATA)7905(1001ZD1001XC00119860)FROM DOBSONVILLE ISLAND TEMPORARY ALLOCATED TAXI RANK, LOAD, TURN RIGHT INTO MAPHAELA STREET, TURN RIGHT INTO ZEMBE TURN LEFT INTO MBALO STREET PASS HECTOR PETERSON SCHOOL TURN RIGHT INTO TSHABLALA STREET TURN LEFT AT T-JUNCTION INTO JACO STREET TO B.P. GARAGE IN DOBSONVILLE EXTENSION THREE TURN RIGHT INTO MNTANGANYI STREET JOINING MAIN REEF ROAD DOWN TO NDINGILIZI JOINING AT SEBENZILE GARAGE TURN LEFT AT INTERSECTION INTO SAUNDERS STREET THROUGH MEADOWLANDS SAPS DOWN TO VINCENT ROAD TO SPUTNIK GARAGE JOINING SOWETO HIGHWAY TURN LEFT INTO MAIN RAOD NOORDGESIG STRAIGHT TO NEW CANADA ROAD, PASS MAIN REEF ROAD INTERSECTION THROUGH COMMANDO ROAD TURNING LEFT INTO HIGHGATE SHOOPING CENTRE INTO HIGH GATE TAXI RANK, OFFLOAD AND LOAD AND RETURN BACK THE SAME ROUTE.
- 7.1.1.3 Orlando Station (Orlando Station) (Origin), JEPPE STATION TAXI RANK @ c/o John Page Drive and Main Street) (Destination) - GPCOJ(WATA)7906(1000891001Y500119862)7906 FROM ORLANDO POLICE STATION TEMPORARY ALLOCATED TAXI RANK, LOAD, PROCEED INTO MOOKI STREET LOADING AT ORLANDO COURT AT ORLANDO STADIUM STRAIGHT IN MOOKI STREET ACROSS SOWETO HIGHWAY INTERSECTION, INTO MAIN ROAD IN NOORDGESIG, STRAIGHT TO NEW CANADA ROAD TURN RIGHT INTO MAIN REEF ROAD LOADING AND OFFLOADING PROCEED STRAIGHT LOADING AND OFFLOADING AT CROESUS STATION. PROCEED IN MAIN REEF ROAD INTO LEFT AT TREU STREET IN FORDSBURG PROCEED IN BACK PARK STREET TURNING RIGHT INTO MAIN ROAD LOADING AND OFFLOADING AT ORIENTAL PLAZA THEN PROCED TO MARKET STREET LOADING AND OFFLOADING TURN RIGHT INTO JOHN PAGE STREET IN JEPPE STATION TAXI RANK. OFFLOAD AND LOAD.

ON RETURN USE COMMISSIONER STREET UNTIL FORDSBURG AND PROCEED ON SAME ROUTE BACK TO DOBSONVILLE ISLAND TAXI RANK.

7.1.1.3 DOBSONVILLE (ISLAND) TAXI RANK) (Origin), JEPPE STATION TAXI RANK @ c/o John Page Drive and Main Street) (Destination) - GPCOJ(WATA)7904.A7(1001ZD1001Y500119858)FROM DOBSONVILLE ISLAND TEMPORARY ALLOCATED TAXI RANK, LOAD, TURN RIGHT INTO MAPHAELA STREET, TURN RIGHT MZIMBA STREET LOADING OVER THE BRIDGE MBALO STREET TURNING RIGHT INTO TSHABALALA STREET TO EMNDENI BAZAAR LEFT INTO OBED STREET RIGHT INTO MASHAYA ROAD TO BOLANI ROAD STRAIGHT JOINING MPHUTHI STREET, TURN RIGHT INTO MZILIKAZI STREET, FIVE ROASES, TURNING LEFT INTO MNCUBE DRIVE TURNING RIGHT INTO MTIPA STREET TURNING RIGHT INTO KHUMALO STREET TURN LEFT INTO KLIPVALLEY ROAD TURN RIGHT INTO SOWETO HIGHWAY, TURN LEFT INTO MAIN ROAD AT NOORDGESIG JOINING NEW CANADA ROAD TURN RIGHT INTO MAIN REEF ROAD, PASS CROESUS STATION PROCEED INTO MAIN REEF ROAD TURN LEFT INTO PARK STREET TURN RIGHT INTO MAIN ROAD TO PLAZA TAXI RANK PROCEED TO MARKET STREET TURN RIGHT INTO JOHN PAGE STREET AT JEPPE STATION RANK LOADING AND OFFLOADING AND LOAD.

ON RETURN USE COMMISSIONER STREET UNTIL FORDSBURG AND PROCEED ON SAME ROUTE BACK TO DOBSONVILLE ISLAND TAXI RANK.

7.1.1.3 DOBSONVILLE (ISLAND) TAXI RANK) (Origin), JEPPE STATION TAXI RANK @ c/o John Page Drive and Main Street) (Destination) - GPCOJ(WATA)7904.A8(1001ZD1001Y500119859)FROM DOBSONVILLE ISLAND TEMPORARY ALLOCATED TAXI RANK, LOAD, TURN RIGHT INTO MAPHAELA STREET TURN RIGHT INTO ZEMBE STREET PASS HECTOR PETERSON SCHOOL INTO MBALI STREET TURN RIGHT INTO TSHABALALA STREET STRAIGHT INTO BAZAAR TURN LEFT INTO OBED STREET TURN RIGHT INTO MASHAYA STREET ROAD TO BOLANI ROAD, LOAD AND OFFLOAD ALONG BOLANI, PROCEED INTO MPHUTHI STREET, TURN RIGHT INTO ROODEPOORT ROAD, TURN PROCEED TO CROSSROADS, TURN LEFT INTO NANCEFIELD ROAD TURN LEFT AT KLIPVALLEY ROAD AND TURN RIGHT AT SOFASONKE INTO MOKI STREET JOIN MAIN ROADAT NOORDGESIG THROUGH NEW CANADA ROAD JTURNING RIGHT INTO MAIN REEF ROAD LOADING AND OFFLOADING PASSING TO CORESUS OFFLOADING AND LOADING PROCEE IN MAIN REEF ROAD TO FORDSBURG STRAIGHT TO MARKET STREET TURNING TO RIGHT AT JOHN PAGE STREET, TO JEPPE TAXI RANK.

ON RETURN USE COMMISSIONER STREET UNTIL FORDSBURG AND PROCEED ON SAME ROUTE BACK TO DOBSONVILLE ISLAND TAXI RANK.

7.1.1.4 DOBSONVILLE (ISLAND) TAXI RANK) (Origin), JEPPE STATION TAXI RANK @ c/o John Page Drive and Main Street) (Destination) - GPCOJ(WATA)7904.A5(1001ZD1001Y500119855)FROM DOBSONVILLE ISLAND TEMPORARY ALLOCATED TAXI RANK, LOAD, TURN RIGHT INTO MAPHAELA STREET, TURN RIGHT INTO ZEMBE STREET, TURN LEFT INTO MBALO STREET, PASS HECTOR PETERSON SCHOOL, TURN RIGHT INTO TSHABALALA STREET AND TURN LEFT AT THE T-JUNCTION INTO JACO DRIVE TO B.P. GARAGE IN EXTENSION 3 IN DOBSONVILLE TURN RIGHT INTO MNTANGANYI STREET, JOINING MAIN ROAD DOWN TO NDINGILIZI JOINING MNISI STREET UP TO MEADWOLANDS INTO FOBBS STREET AT SEBENZILE GARAGE. TURN LEFT AT INTERSECTION INTO SAUNDERS STREET RIGHT THROUGH MEADOWLANDS SAPS DOWN TO VINCENT ROAD TO SPUNK GARAGE JOIN SOWETO HIGHWAY STRAIGHT TO BOOYSENS. JOIN OPHIR ROAD TURN LEFT AT LUBNERS PROCEED INTO OPHIR STREET JOIN NTEMI PILISO AT WESTGATE DOWN TO MARKET STREET OFF LOADING AND LOADING AND U-TURN, TURN RIGHT INTO JOHN PAGE STREET AND ENTER JEPPER STATION TAXI RANK. OFFLOAD AND LOAD.

ON RETURN USE COMMISSIONER STREET TURN LEFT INTO NTEMI PILISO STREET AND PROCEED ON SAME ROUTE BACK TO GREEN VILLAGE.

7.1.1.4 DOBSONVILLE (ISLAND) TAXI RANK) (Origin), JEPPE STATION TAXI RANK @ c/o John Page Drive and Main Street) (Destination) - GPCOJ(WATA)7904.A6(1001ZD1001Y500119856)FROM DOBSONVILLE ISLAND TEMPORARY ALLOCATED TAXI RANK, LOAD, TURN RIGT INTO MAPHAELA STREET, TURN RIGHT INTO ZEMBE STREET, TURN LEFT INTO MBALO STREET PASS HECTOR PETERSON SCHOOL, TURN RIGHT INTO TSHABALALA STREET TURN LEFT AT T-JUNCTION INTO JACO DRIVE TO BP GARAGE IN EXTENSION 3 DOBSONVILLE, TURN RIGHT INTO MNTANGANYI STREET JOINING MAIN ROAD DOWN TO NDINGILIZI, JOINING MNISI STREET INTO MEADOWLANDS, INTO FOBBS STREET AT SEBENZILE GARAGE TURN LEFT AT INTERSECTION INTO SAUNDERS STREET THROUGH MEADOWLANDS SAPS. DOWN TO VINCENT ROAD TO SPUNIK GARAGE JOINING SOWETO HIGHWAY, TURN LEFT INTO MAIN ROAD AT NOORDGESIG STRAIGHT WITH NEW CANADA ROAD UP TO MAIN REEF ROAD TURNING RIGHT OFF LOADING AND LOADING. PROCEED STRAIGHT WITH MAIN REEF ROAD AND TURN LEFT INTO PARK AVENUE TURNING RIGHT INTO MAIN ROAD OFFLOADING AND LOADING AT ORIENTAL PLAZA THEN PROCEED TO MARKET STREET LOADING AND OFFLOADING TURNING RIGHT INTO JOHN PAGE STREET TO JEPPE STATION TAXI RANK OFFLOAD AND LOAD.

ON RETURN USE COMMISSIONER STREET UNTIL FORDSBURG AND PROCEED ON SAME ROUTE BACK TO DOBSONVILLE ISLAND TAXI RANK.

7.1.1.4 DOBSONVILLE (ISLAND) TAXI RANK) (Origin), JEPPE STATION TAXI RANK @ c/o John Page Drive and Main Street) (Destination) - GPCOJ(WATA)7904.A3(1001ZD1001Y500119852)FROM DOBSONVILLE ISLAND TEMPORARY ALLOCATED TAXI RANK, LOAD, TURN RIGHT INTO MAPHAELA STREET, TURNING RIGHT INTO MZIMBE STREET, LOADING OVER THE BRIDGE TURNING RIGHT INTO TSHABALALA STREET STRAIGHT INTO EMNDENI BAZAAR LEFT OBED STRAIGHT INTO MASHAYA ROAD, TO BOLANI ROAD JOINING MPHUTHI STREET, TURNING RIGHT INTO ROODEPOORT ROAD, PASS CROSSROAD, TURNING LEFT INTO NANCEFIELD ROAD, TURN LEFT INTO KLIPVALLEY ROAD TRUNING RIGHT INTO SOFASONKE STREET, TURN LEFT INTO MOOKI STREET TURN RIGHT INTO SOWETO HIGHWAY THEN TURN LEFT FROM OPHIR ROAD INTO WENDEEL STREET JOINING TREU STREET TURNING RIGHT INTO MAIN REEF ROAD AT FORDSBURG LOADING AND OFF LOADING, PROCEED STRAIGHT JOINING MARKET STREET TURN INTO JOHNPAGE AT JEPPE STATION TAXI RANK. OFFLOAD AND LOAD.

ON RETURN USE COMMISSIONER STREET UNTIL FORDSBURG AND PROCCED ON SAME ROUTE BACK TO DOBSONVILLE ISLAND TAXI RANK.

7.1.1.4 DOBSONVILLE (ISLAND) TAXI RANK) (Origin), JEPPE STATION TAXI RANK @ c/o John Page Drive and Main Street) (Destination) - GPCOJ(WATA)7904.A4(1001ZD1001Y500119854)FROM DOBSONVILLE ISLAND ALLOCATION TEMPORARY TAXI RANK, LOAD, TURN RIGHT INTO MAPHAELA STREET, TURN RIGHT INTO MZIMBE STREET TURN LEFT INTO MBALO STREET PASS HECTOR PETERSON SCHOOL TURN RIGHT INTO TSHABALALA STREET TURN LEFT AT T-JUNCTION INTO JACO DRIVE TO B.P. GARAGE IN EXTENTION THREE DOBSONVILLE TURN RIGHT INTO MNTANGANYI STREET, JOINING MAIN ROAD DOWN TO NDLINGILIZI JOINING MNISI STREET, MEADOWLANDS INTO FOBBS STREET AT SIBONISILE GARAGE, TURN HALF AT INTERSECTION ONTO SUNDERS STREET THROUGH MEADOWLANDS SAPS DOWN TO VINCENT ROAD TO SPUTNIK GARAGE JOINING SOWETO HIGHWAY, TURNING LEFT INTO MAIN ROAD IN NOORDGESIG THROUGH NEW CANADA STREET, TURN RIGHT INTO MAIN REEF ROAD, LOADING AND OFF LOADING PASSING CROESUS STATION OFFLOADING AND LOADING, PASSING FORDSBURG JOINING MARKET STREET OFF LOADING RIGHT THORUGH MARKET STREET AND TURN RIGHT JOHN PAGE STREET AT JEPPE STATION RANK AND U-TURN BACK TO COMMISSIONER STREET.

ON RETURN USE COMMISSIONER STREET UNTIL FORDSBURG AND PROCEED ON SAME ROUTE BACK TO DOBSONVILLE ISLAND TAXI RANK.

7.1.1.4 DOBSONVILLE (ISLAND) TAXI RANK) (Origin), JEPPE STATION TAXI RANK @ c/o John Page Drive and Main Street) (Destination) - GPCOJ(WATA)7904.A1(1001ZD1001Y500119850)FROM DOBSONVILLE ISLAND TEMPORARY ALLOCATED TAXI RANK, LOAD, TURNING RIGHT INTO TSHABALALA STREET, STRAIGHT TO EMNDENI BAZAAR LEFT INTO OBED STREET, RIGHT INTO MASHAYA ROAD, TO BOLANI ROAD, OFFLOAD AND LOANG ALONG BOLANI ROAD, PROCEED INTO MPHUTHI STREET, TO MAKHETHA STORES, LOAD AND OFFLOAD, TURN RIGHT INTO MZILIKAZI ROAD FIVE ROSES OR MOFOLO PARK THEN TURN LEFT INTO MLIPAS STREET, TURN RIGHT INTO MTIPA STREET, TURN RIGHT INTO KHUMALO STREET, TURN LEFT INTO KLIPVALLEY ROAD, TURN RIGHT AT SOWETO HIGHWAY TURN LEFT INTO MAIN STREET NOORDGESIG STRAIGHT WITH NEW CANADA ROAD TURN RIGHT INTO MAIN REEF ROAD OFFLOAD AND LOAD PROCEED STRAIGHT TO CROESUS STATION OFFLOAD AND LOAD PROCEED WITH MAIN REEF ROAD TURN LEFT INTO PARK STREET IN FORDSBURG TURN RIGHT INTO MAIN REEF ROAD OFFLOAD AND LOAD ATA PLAZA RANK THEN RPCOED TO MARKET STREET, OFF LOAD AND LOAD TURN RIGHT INTO MAIN REEF ROAD OFFLOAD AND LOAD ATA PLAZA RANK THEN RPCOED TO MARKET STREET, OFF LOAD AND LOAD TURN RIGHT INTO JOHN PAGE STREET OFF LOAD AND LOAD AT JEPPE STATION TAXI RANK, OFF LOAD AND LOAD.

ALTERNATIVELY: FROM MPHUTHI STREET, TURN RIGHT INTO ROODEPOORT ROAD, PROCEED TO CROSS ROADS, TURN LEFT INTO NANCEFIELD ROAD, TURN LEFT INTO KLIPVALLEY..AND PROCEED TO TOWN AS ABOVE.

ON RETURN USE COMMISSIONER STREET UNTIL FORDSBURG AND PROCEED ON SAME ROUTE BACK TO DOBSONVILLE ISLAND TAXI RANK.

7.1.1.4 DOBSONVILLE (ISLAND) TAXI RANK) (Origin), JEPPE STATION TAXI RANK @ c/o John Page Drive and Main Street) (Destination) - GPCOJ(WATA)7904.A2(1001ZD1001Y500119851)FROM DOBSONVILLE ISLAND TEMPORARY ALLOCATED TAXI RANK, LOAD, TURN RIGHT INTO MAPHAELA STREET, TURN RIGHT INTO MZIMBE STREET, LOADING OVER THE BRIDGE, MBALO STREET, TURNING RIGHT INTO TSHABALALA STREET STRAIGHT TO EMNDENI BAZAAR LEFT TO OBED STREET, RIGHT INTO MASHAYA ROAD, BOLANI ROAD JOINING MPHUTHI STREET TURN RIGHT MZILIKAZI ROAD, FIVE ROSES PARK, TURNING LEFT INTO MNCUBE DRIVE, TURNING RIGHT MTIPA STREET, RIGHT TO KHUMALO STREET LEFT INTO KLIPVALLEY ROAD, TURN RIGHT INTO SOWETO HIGHWAY JOINING OPHIR ROAD TURNING LEFT PROCEED INTO EARP STRAAT AT WESTGATE STATION, STRAIGHT WITH NTEMI PILISO STREET TURN RIGHT INTO MARKET STREET TURN RIGHT AT JOHN PAGE STREET AT JEPPE STREET TAXI RANK OFFLOAD AND LOAD.

ON RETURN USE COMMISSIONER STREET UNTIL FORDSBURG AND PROCEED ON SAME KROUTE BACK TO DOBSONVILLE ISLAND TAXI RANK.

| 1) AOGPGP0119412 2) MM MHLONGO 6010245419083 | 3) 182 VUSIMUZI SECTION, TEMBISA, EKURHULENI, |
|--|--|
| 4 | 1632 KEMPTON PARK TAXI ASSOCIATION |
| 4) not available New OL | 5) 1 x 15 (Seating) |
| 6) | Gazette Number: EKU - New App 04 (26 Jun 2016) |
| 7.1.) Proposed List of Routes | |

7.1.1.) Minibus taxi-type service

7.1.1.1. KEMPTON PARK HOLDING AREA TEMPORARY ALLOCATED TAXI RANK (Origin), POMONA CORNER HIGH STREET AND THOMAS STREET TEMPORARY ALLOCATED TAXI RANK (Destination) -GPEMMKPTA1410(1001TJ1001TR00054650)FROM KEMPTON PARK HOLDING TEMPORARY ALLOCATED TAXI RANK LOAD TURN RIGHT INTO PRETORIA ROAD TURN LEFT INTO PARK STREET TURN RUGHT

LANGENHOVEN STREET TURN LEFT INTO ALBATROS PROCEED STRAIGHT TO POMONA ROAD DROP OFF AND LOAD PROCEED STRAIGHT TO 3RD AVENUE PROCEED STRAIGHT TO ELM ROAD TURN RIGHT INTO GLEN GORIE STREET PROCEED TO BENONI TURN RIGHT INTO QUEENSBERY STREET DROP OFF AND LOAD, PROCEED AND TURN LEFT AT THOMAS DROP OFF AND LOAD TURN RIGHT OR LEFT INTO HIGH ROAD DROP OFF AND LOAD PROCEED ON LEFT ON HIGH ROAD TURN RIGHT INTO GREAT NORTH TURN LEFT INTO POMONA ROAD TO JOIN ALBATROS TURN RIGHT CIPRESS STREET AND TURN LEFT TO JOIN PARK STREET OR TURN RIGHT INTO GLADIATOR AND TURN LEFT TO JOIN PARK TURN RIGHT AT PRETORUIS STREET AND LEFT INTO KEMPTON PARK HOLDING AREA.

- 7.1.1.2. KEMPTON PARK HOLDING AREA TEMPORARY ALLOCATED TAXI RANK (Origin), DAVEYTON SQUARE TAXI RANK (Destination) - GPEMMKPTA1416(1001TJ1001TP00054651)FROM KEMPTON PARK HOLDING AREA TEMPORARY ALLOCATED TAXI RANK LOAD TURN RIGHT INTO PRETORIA ROAD TURN LEFT INTO PARKS ROAD (3 OPTIONS) GLADIATOR, CYPRESS AND LANGENHOVEN TURN RIGHT INTO ALBATROS PROCEED STRAIGHT INTO POMONA ROAD PROCEED TO 3RD AVENUE PROCEED STRAIGHT INTO ELM ROAD PROCEED STRAIGHT INTO BIRCH ROAD TURN LEFT INTO ZESFONTEIN ROAD TURN RIGHT INTO GELDENHUIS ROAD TURN RIGHT INTO KERK STREET TURN LEFT INTO LURIE STREET PROCEED STRAIGHT TO JOIN TURTON PROCEED STRAIGHT TO ESSELEN TURN RIGHT INTO EMBUSWENI TO JOIN DAVEYTON SQUARE TAXI RANK DROP OFF AND LOAD, AND RETURN BACK SAME ROUTE TO ISANDO/CROWN CORK TAXI RANK AT FOUNDARY ROAD.
- 7.1.1.3. KEMPTON PARK HOLDING AREA TEMPORARY ALLOCATED TAXI RANK (Origin), ALEXANDRA (WYNBERG) CORNER 4TH STREET AND NORTH STREET (Destination) - GPEMMKPTA1414(1001TJ1001TT10054652)FROM KEMPTON PARK HOLDING AREA TEMPORARY ALLOCATED TAXI RANK LOAD TURN RIGHT INTO PRETORIA TURN RIGHT INTO PLEIN ST6REET TURN RIGHT INTO ZUURFONTEIN ROAD LEFT INTO PARKLAND ROAD LEFT INTO MODDERFONTEIN PROCEED STRAIGHTDROP OFF AND LOAD RIGHT INTO WORDS WORTH PROCEED TO MAIN ROAD PROCEED STRAIGHT INTO CUNNING ROAD DROP OFF AND LOAD PROCEDE STRAIGHT TURN LEFT INTO WYNBERG/ LONDON ROAD PROCEED STRAIGHT TO ARKWRIGHT TURN RIGHT INTO 3RD STREET TURN L EFT DROP OFF AND LOAD AND TURN RIGHT INTO 4TH STREET PROCEED TO ALEXANDRA (WYNBERG) CORNER 4TH STREET AND NORTH STREET.

ALTERNATIVE ROUTE:

FROM CUNNING ROAD PROCEED STRAIGHT TO 13TH AVENUE DROP OFFR AND LOAD TURN LEFT INTO ROOSEVELDT DROP OFF ALONG THE ROUTE, TURN RIGHT INTO 1ST AVENUE TURN LEFT INTO 2ND STREET TURN LEFT AND TURN RIGHT INTO 4TH STREET AT THE TAXI RANK DROP OFF AND LOAD RETURN SAME ROUTE.

- 7.1.1.4. KEMPTON PARK HOLDING AREA TEMPORARY ALLOCATED TAXI RANK (Origin), BRAKPAN TAXI RANK (Destination) - GPEMMKPTA1413(1001TJ1001O700054653)FROM KEMPTON PARK HOLDING AREA TEMPORARY ALLOCATED TAXI RANK LOAD TURN LEFT INTO PRETORIA ROAD ,TURN RIGHT INTO CENTRAL AVENUE JOIN VOORTREKKER STREET JOIN R21 PROCEED STRAIGHT TO JOIN N2 TURN LEFT INTO N12 PROCEED STRAIGHT TURN RIGHT INTO SNAKE ROAD,TURN LEFT INTO M46 ROAD PROCEED STRAIGHT DROP OFF AND LOAD ALONG THE ROUTE TURN LEFT INTO BRAKPAN ROAD PROCEED STRAIGHT TO STATION ROAD DROP OFF AND LOAD AT BRAKPAN TAXI RANK AND RETURN BACK SAME ROUTE.
- 7.1.1.5. KEMPTON PARK HOLDING AREA TEMPORARY ALLOCATED TAXI RANK (Origin), BOKSBURG DUNSWART TAXI RANK (Destination) - GPEMMKPTA1412(1001TJ1001TN00054654)FROM KEMPTON PARK HOLDING AREA TEMPORARY ALLOCATED TAXI RANK LOAD TURN LEFT INTO PRETORIA ROAD TURN RIGHT INTO CENTRAL AVENUE TO JOIN VOORTREKKER ROAD, JOIN R21 PROCEED STRAIGHT TO JOIN RIETFONTEIN DROP OFF AND LOAD AT EAST RAND MALL PROCEED STRAIGHT AND DROP OFF ALONG THE ROAD TURN LEFT INTO CARSON STREET TO JOIN MAIN REEF ROAD INTO THE DUNSWART TAXI RANK , RETURN ON R21 TURN LEFT INTO GRIFFITHS STREET DROP OFF TURN RIGHT INTO PRETORIA ROAD DROP OFF PROCEED TO YORK STREET PROCEED STRAIGHT TO PRETORIA ROAD TURN LEFT INTO A HOLDING AREA.
- 7.1.1.6. KEMPTON PARK HOLDING AREA TEMPORARY ALLOCATED TAXI RANK (Origin), BOKSBURG DUNSWART TAXI RANK (Destination) - GPEMMKPTA1412A1(1001TJ1001TN00054655)FROM KEMPTON PARK HOLDING AREA TEMPORARY ALLOCATED TAXI RANK LOAD TURN RIGHT INTO PRETORIA ROAD TURN LEFT INTO PARK STREET, TURN RIGHT INTO GLADIATOR STREET/ CYPRESS/ LANGENHOVEN STREET TURN RIGHT INTO ALBATROS STREET DROP OFF AND LOAD ALONG THE ROUTE PROCEED STRAIGHT AND TURN AND RIGHT INTO GREAT NORTH TURN RIGHT INTO ATLAS ROAD DROP OFF AND LOAD PROCEED STRAIGHT AND TURN LEFT AND RIGHT INTO MAIN REEF ROAD INTO DUNSWART DROP OFF AND LOAD.
- 7.1.1.7. KEMPTON PARK HOLDING AREA TEMPORARY ALLOCATED TAXI RANK (Origin), JOHANNESBURG CORNER DE VILLIERS STREET AND CLAIM STREET TEMPORARY ALLOCATED TAXI RANK (Destination) -GPEMMKPTA1404A1(1001TJ1001TS10054656)FROM KEMPTON PARK HOLDING AREA TEMPORARY ALLOCATED TAXI RANK LOAD, TURN LEFT INTO PRETORIA ROAD, PROCEED AND TURN RIGHT CENTRAL AVENUE, PROCEED AND JOIN VOORTREKKER ROAD, PROCEED AND TURN RIGHT INTO R21, PROCEED STRAIGHT AND JOIN R24, PROCEED AND JOIN N12, PROCEED AND JOIN BROADWAY ROAD DROP OFF, PROCEED AND JOIN KITCHENER AVENUE DROP OFF, PROCEED AND JOIN BEZEDUINHOUT ROAD DROP OFF, PROCEED AND JOIN

COMMISSIONER STREET DROP OFF, AND TURN RIGHT INTO TROYE STREET DROP OFF, PROCEED AND JOIN TWIST STREET DROP OFF, TURN RIGHT INTO NOORD STREET DROP OFF, TURN RIGHT INTO JOHANNESBURG CORNER DE VILLIERS STREET AND CLAIM STREET TEMPORARY ALLOCATED TAXI RANK DROP OFF AND LOAD.

RETURN: FROM JOHANNESBURG CORNER DE VILLIERS STREET AND CLAIM STREET TEMPORARY ALLOCATED TAXI RANK, PROCEED AND INTO CLAIM STREET AND TURN LEFT INTO MARKET STREET, RETURN BACK THE SAME ROUTE UNTIL R24, TURN LEFT INTO BARBARA ROAD, TURN BARBARA ZONE ROAD DROP OFF AND LOAD, PROCEED AND JOIN ANDRE GREYVENSTEIN STREET DROP OFF AND LOAD, TURN LEFT INTO YORK STREET DROP OFF AND LOAD PROCEED AND JOIN PRETORIA ROAD DROP OFF AND LOAD, TURN LEFT INTO KEMPTON PARK HOLDING AREA TEMPORARY ALLOCATED TAXI RANK.

- 7.1.1.8. KEMPTON PARK HOLDING AREA TEMPORARY ALLOCATED TAXI RANK (Origin), IMPALA TEMPORARY ALLOCATED TAXI RANK (Destination) - GPEMMKPTA1405(1001TJ1001TK00054657)FROM KEMPTON PARK HOLDING AREA TEMPORARY ALLOCATED TAXI RANK LOAD, TURN LEFT INTO PRETORIA ROAD, PROCEED AND TURN RIGHT CENTRAL AVENUE, PROCEED AND JOIN VOORTREKKER ROAD, PROCEED AND TURN LEFT TO JOIN R21, PROCEED STRAIGHT AND TURN LEFT AND TURN RIGHT INTO ATLAS ROAD DROP OFF AND LOAD,TURN RIGHT AND PROCEED STRAIGHT AND TURN RIGHT INTO BONAERO DRIVE, TURN RIGHT AND MAKE A U- TURN , DROP OFF AND LOAD AT SAFAIR FACTORY TURN RIGHT AT JMB HERTZOG PROCEED STRAIGHT AND JOIN TEMPEL HOF SOUTH AND TURN RIGHT INTO ALTLAS TURN RIGHT INTO DENEL AVIATION ,TURN RIGHT INTO ATLAS ROAD ,TURN LEFT INTO FINCH ROAD DROP OFF AND LOAD ,TURN RIGHT INTO REIER ROAD DROP OFF AND LOAD, PROCEED TO JOIN MERCURY STREET, TURN RIGHT INTO ATLAS DROP OFF AND LOAD AT IMPALA TEMPORARY ALLOCATED TAXI RANK RETURN BACK TO JOIN ATLAS ROAD,TURN RIGHT AND TURN LEFT INTO GREAT NORTH PROCEED STRAIGHT ANRD TURN LEFT TO JOIN POMONA ROAD PROCEED AND JOIN ALBATROS TURN RIGHT CIPRESS STREET AND TURN LEFT TO JOIN PARK STREET OR TURN RIGHT INTO GLADIATOR AND TURN LEFT TO JOIN PARK TURN RIGHT AT PRETORUIS STREET AND LEFT INTO KEMPTON PARK HOLDING AREA TEMPORARY ALLOCATED.
- 7.1.1.9. ISANDO CROWN CORK TAXI RANK (Origin), KEMPTON PARK HOLDING AREA TEMPORARY ALLOCATED TAXI RANK (Destination) - GPEMMKPTA1417(1001TM1001TJ00054658)FROM KEMPTON PARK HOLDING AREA TEMPORARY ALLOCATED TAXI RANK LOAD, TURN LEFT INTO PRETORIA ROAD, PROCEED AND TURN RIGHT CENTRAL AVENUE, PROCEED AND JOIN VOORTREKKER ROAD, PROCEED AND TURN RIGHT INTO R21, PROCEED STRAIGHT AND JOIN R24, PROCEED AND JOIN N12, PROCEED AND JOIN BROADWAY ROAD DROP OFF, PROCEED AND JOIN KITCHENER AVENUE DROP OFF, PROCEED AND JOIN BEZEDUINHOUT ROAD DROP OFF, PROCEED AND JOIN COMMISSIONER STREET DROP OFF, AND TURN RIGHT INTO TROYE STREET DROP OFF, PROCEED AND JOIN TWIST STREET DROP OFF, TURN RIGHT INTO NOORD STREET DROP OFF, TURN RIGHT INTO JOHANNESBURG CORNER DE VILLIERS STREET AND CLAIM STREET TEMPORARY ALLOCATED TAXI RANK DROP OFF AND LOAD.

RETURN: FROM JOHANNESBURG CORNER DE VILLIERS STREET AND CLAIM STREET TEMPORARY ALLOCATED TAXI RANK, PROCEED AND INTO CLAIM STREET AND TURN LEFT INTO MARKET STREET,

RETURN BACK THE SAME ROUTE UNTIL R24, TURN LEFT INTO BARBARA ROAD, TURN BARBARA ZONE ROAD DROP OFF AND LOAD, PROCEED AND JOIN ANDRE GREYVENSTEIN STREET DROP OFF AND LOAD, TURN LEFT INTO YORK STREET DROP OFF AND LOAD PROCEED AND JOIN PRETORIA ROAD DROP OFF AND LOAD, TURN LEFT INTO KEMPTON PARK HOLDING AREA TEMPORARY ALLOCATED TAXI RANK.

7.1.1.1 KEMPTON PARK HOLDING AREA TEMPORARY ALLOCATED TAXI RANK (Origin), JOHANNESBURG CORNER DE VILLIERS STREET AND CLAIM STREET TEMPORARY ALLOCATED TAXI RANK (Destination) - GPEMMKPTA1404(1001TJ1001TS10054659)FROM KEMPTON PARK HOLDING AREA TEMPORARY ALLOCATED TAXI RANK LOAD, TURN LEFT INTO PRETORIA ROAD, PROCEED AND TURN RIGHT CENTRAL ROAD, PROCEED AND JOIN VOORTREKKER ROAD, PROCEED AND TURN RIGHT INTO R21, PROCEED STRAIGHT AND JOIN R24, PROCEED AND JOIN N12, PROCEED AND JOIN BROADWAY ROAD DROP OFF, PROCEED AND JOIN KITCHENER AVENUE DROP OFF, PROCEED AND JOIN BEZEDUINHOUT ROAD DROP OFF, PROCEED AND JOIN KITCHENER AVENUE DROP OFF, PROCEED AND JOIN BEZEDUINHOUT ROAD DROP OFF, PROCEED AND JOIN COMMISSIONER STREET DROP OFF, AND TURN RIGHT INTO TROYE STREET DROP OFF, PROCEED AND JOIN TWIST STREET DROP OFF, TURN RIGHT INTO NOORD STREET DROP OFF, TURN RIGHT INTO JOHANNESBURG CORNER DE VILLIERS STREET AND CLAIM STREET TEMPORARY ALLOCATED TAXI RANK DROP OFF AND LOAD.
IN RETURN: FROM JOHANNESBURG CORNER DE VILLIERS STREET AND CLAIM STREET TEMPORARY ALLOCATED TAXI RANK, PROCEED AND INTO CLAIM STREET AND CLAIM STREET TEMPORARY ALLOCATED TAXI RANK, PROCEED AND INTO CLAIM STREET AND TURN LEFT INTO MARKET STREET, ALLOCATED TAXI RANK, PROCEED AND INTO CLAIM STREET AND TURN LEFT INTO MARKET STREET, ALLOCATED TAXI RANK, PROCEED AND INTO CLAIM STREET AND TURN LEFT INTO MARKET STREET, ALLOCATED TAXI RANK, PROCEED AND INTO CLAIM STREET AND TURN LEFT INTO MARKET STREET, ALLOCATED TAXI RANK, PROCEED AND INTO CLAIM STREET AND TURN LEFT INTO MARKET STREET, ALLOCATED TAXI RANK, PROCEED AND INTO CLAIM STREET AND TURN LEFT INTO MARKET STREET, ALLOCATED TAXI RANK, PROCEED AND INTO CLAIM STREET AND TURN LEFT INTO MARKET STREET, ALLOCATED TAXI RANK, PROCEED AND INTO CLAIM STREET AND TURN LEFT INTO MARKET STREET, ALLOCATED TAXI RANK, PROCEED AND INTO CLAIM STREET AND TURN LEFT INTO MARKET STREET, ALLOCATED TAXI RANK

RETURN BACK THE SAME ROUTE TO KEMPTON PARK HOLDING AREA TEMPORARY ALLOCATED TAXI RANK.

7.1.1.1 KEMPTON PARK MAIN TAXI RANK (Origin), TEMBISA HOSPITAL TAXI RANK(MAIN LINE) (Destination) -GPEMMKPTA1402A1(1001N71001SE00054660)FROM KEMPTON PARK MAIN TAXI RANK LOAD, INTO KRAAYENBRINK STREET, TURN LEFT INTO PRETORIA ROAD, PROCEED ALONG THE ROUTE DROP OFF AND LOAD, PROCEED STRAIGHT AND TURN LEFT INTO TEMBISA NEW ROAD ALONG THE ROUTE DROP OFF AND LOAD, PROCEED AND JOIN RUTH FIRST DROP OFF AND LOAD, TURN RIGHT INTO ZEPH MOTHOPENG ALONG THE ROUTE DROP OFF AND LOAD, PROCEED AND JOIN GRIFFITHS MXENGE STREET DROP OFF AND LOAD, PROCEED AND JOIN GRIFFITHS MXENGE STREET DROP OFF AND LOAD, PROCEED AND TURN RIGHT INTO FLINT MAZIBUKO STREET DROP OFF AND LOAD, PROCEED INTO TEMBISA HOSPITAL TAXI RANK AT CORNER

FLINT MAZIBUKO STREET DROP OFF AND LOAD.

RETURN ROUTE : FROM TEMBISA HOSPITAL TAXI RANK AT CORNER FLINT MAZIBUKO AND SAMORA MACHEL STREET, JOIN SAMORA MACHEL, TURN RIGHT INTO REV RTJ NAMANE STREET ALONG THE ROUTE DROP OFF AND LOAD, RETURN BACK THE SAME ROUTE TO KEMPTON PARK MAIN TAXI RANK.

- 7.1.1.1 KEMPTON PARK MAIN TAXI RANK (Origin), RABIE RIDGE TAXI RANK (Destination) -GPEMMKPTA1401(1001N71001TI00054669)FROM KEMPTON PARK MAIN TAXI RANK LOAD, TURN LEFT INTO PRETORIA ROAD PROCEED AND TURN LEFT INTO C.R SWART, PROCEED STRAIGHT AND JOIN ZUURFONTEIN ROAD ALONG THE ROUTE DROP OFF AND LOAD, PROCEED STRAIGHT AND TURN LEFT INTO MODDERFONTEIN ROAD DROP OFF, PROCEED AND TURN RIGHT INTO RIETDUIKER ROAD DROP OFF, TURN LEFT KRAAI STREET DROP OFF, TURN LEFT INTO RABIE RIDGE TAXI RANK, DROP OFF AND LOAD RETURN BACK THE SAME ROUTE TO KEMPTON PARK MAIN TAXI RANK.
- 7.1.1.1 KEMPTON PARK MAIN TAXI RANK (Origin), TEMBISA HOSPITAL TAXI RANK(MAIN LINE) (Destination) -GPEMMKPTA1402(1001N71001SE00054670)FROM KEMPTON PARK MAIN TAXI RANK LOAD, TURN LEFT INTO PRETORIA ROAD PROCEED AND TURN LEFT INTO C.R SWART, PROCEED STRAIGHT AND JOIN ZUURFONTEIN ROAD ALONG THE ROUTE DROP OFF AND LOAD, PROCEED STRAIGHT AND JOIN ANDREW MAPHETHU DRIVE DROP OFF AND LOAD, PROCEED ON ANDREW MAPHETHU ALONG THE ROUTE PASS THE FOLLOWING PLACES: MTHAMBEKA, SANGWENI, THITENG, LEKANENG, MPHO, ISIVANA, ISIZIBA, ENDULWENI ALONG THE ROUTE DROP OFF AND LOAD. PROCEED AND TURN RIGHT INTO HLAHLANDLELA STREET DROP OFF. PROCEED AND TURN RIGHT INTO SAM MOLELE STREET DROP OFF, PROCEED AND TURN RIGHT INTO BRIAN MAZIBUKO DRIVE DROP OFF, PROCEED STRAIGHT UNTIL T-JUNCTION TURN RIGHT INTO REV RTJ NAMANE DRIVE DROP OFF AND LOAD, PROCEED TURN LEFT INTO RUTH FIRST STREET DROP OFF AND LOAD, PROCEED TURN RIGHT INTO ZEPH MOTHOPENG STREET DROP OFF AND LOAD, PROCEED AND JOIN GRIFFITHS MXENGE STREET DROP OFF AND LOAD, PROCEED AND TURN RIGHT INTO FLINT MAZIBUKO STREET DROP OFF AND LOAD, PROCEED INTO TEMBISA HOSPITAL TAXI RANK AT CORNER FLINT MAZIBUKO STREET AND SAMORA MACHEL STREET DROP OFF AND LOAD. IN RETURN: FROM TEMBISA HOSPITAL TAXI RANK AT CORNER FLINT MAZIBUKO AND SAMORA MACHEL STREET, TURN RIGHT INTO REV RTJ NAMANE AND RETURN BACK THE SAME ROUTE TO KEMPTON PARK. MAIN TAXI RANK.
- 7.1.1.1 KEMPTON PARK MAIN TAXI RANK (Origin), MIDRAND MAIN TAXI RANK (Destination) -GPEMMKPTA1411(1001N71001KO10054671)FROM KEMPTON PARK MAIN TAXI RANK LOAWD TURN RIGHT INTO KRAAYENBRINK TURN LEFT INTO PRETORIA OLD TURN LEFT INTO C.R.SWART PROCEED STRAIGHT IN TO ZUURFONTEIN TURN LEFT INTO ALLANDALE ROAD TURN RIGHT INTO R101 TURN LEFT INTO SUTTIE ROAD PROCEED STRAGHT TO JOIN JAMES STREET TURN RIGHT INTO OLD PRETORIA ROAD DROP OFF AND LOAQD PROCEED STRAIGHT AND TURN RIGHT INTO SOUTH STREET AND TURN LEFT INTO MARKET STREET TO MIDRAND TAXI RANK RETURN BACK SAME ROUTE.
- 7.1.1.1 TEMBISA HOSPITAL TAXI RANK(MAIN LINE) (Origin), SPARTAN INDUSTRIAL AREA CORNER FITTER AND GREEN ROAD (Destination) - GPEMMKPTA1408(1001SE1001TL00054672)FROM TEMBISA HOSPITAL LOAD TURN RIGHT INTO SAMORA MARCHEL TURN RIGHT INTO REVEREND NAMANI (3 OPTIONS) MAINLINE, STRAGHT LINE & RABASOTHO LINE TURN LEFT AND RIGHT INTO ANDREW MAPHETHO DRIVE PROCEED AND JOIN ZUURFONTEIN ROAD TURN RIGHT INTO PLEIN STREET DROP OF AND LOAD TURN LEFT INTO LOVATO STREET TURN RIGHT INTO FOREMAN DROP OFF AND LOAD TURN LEFT INTO VUURSLAG STREET DROP OFF AND LOAD BACK INTO FOREMAN PROCEED UNTIL JOIN PLEIN ROAD DROP OFF AND LOAD TURN RIGHT INTO CHESTNUT STREET DROP OFF AND LOAD OR PROCEED TO NEWTON STREET DROP OFF AND LOAD OR TURN INTO KELVIN ROAD DROP OFF AND LOADS TO JOIN CORNER FITTER ROAD AND CHESTNUT DROP OFF AND LOAD.
- 7.1.1.1 TEMBISA HOSPITAL TAXI RANK(MAIN LINE) (Origin), ELANDSFONTEIN TEMPORARY ALLOCATED TAXI RANK (Destination) - GPEMMKPTA1415(1001SE1001TO00054673)FROM TEMBISA HOSPITAL LOAD TURN RIGHT INTO SAMORA MARCHEL TURN RIGHT INTO REVEREND NAMANI (3 OPTIONS) MAINLINE, STRAGHT LINE & RABASOTHO LINE TURN LEFT, OR RIGHT OR STRAIGHT INTO ANDREW MAPHETHO DRIVE PROCEED AND JOIN ZUURFONTEIN ROAD TO JOIN ISANDO ROAD PROCEED STRAIGHT DROP OFF AND LOAD TURN LEFT INTO DIESEL STREET TURN RIGHT INTO HATTINGH STREET PROCEED STRAIGHT INTO PROCEED STRAIGHT INTO CORNER KRAFT AND AMBER STREET ALONG THE ROUTE DROP OFF AND LOAD AND RETURN SAME ROUTE.
- 7.1.1.1 TEMBISA HOSPITAL TAXI RANK(MAIN LINE) (Origin), CROYDON TAXI RANK (Destination) -GPEMMKPTA1418A1(1001SE1001TQ00054674)FROM TEMBISA HOSPITAL LOAD TURN RIGHT INTO SAMORA MARCHEL TURN RIGHT INTO REVEREND NAMANI (3 OPTIONS) MAINLINE, STRAGHT LINE & RABASOTHO LINE TURN LEFT,OR TURN RIGHT OR PROCEED STRAIGHT INTO ANDREW MAPHETHO DRIVE PROCEED AND JOIN ZUURFONTEIN ROAD TO JOIN ISANDO ROAD TURN RIGHT INTO SERENA STREET DROP OFF AND LOAD ALONG THE ROUTE,TURN RIGHT INTO JACOB LOOTS PROCEED STRAIGHT INTO MAJOR MILLER, MAKE A U-TURN RETURN SAME ROUTE TILL TURN RIGHT INTO ISANDO ROAD TURN RIGHT INTO BRABAZON TO JOIN CROYDON TAXI RANK DROP OFF AND LOAD AND RETURN BACK SAME ROUTE TO TEMBISA HOSPITAL TAXI

RANK.

- 7.1.1.1 TEMBISA HOSPITAL TAXI RANK(MAIN LINE) (Origin), ISANDO CROWN CORK TAXI RANK (Destination) -GPEMMKPTA1409(1001SE1001TM00054675)FROM TEMBISA HOSPITAL LOAD TURN RIGHT INTO SAMORA MARCHEL TURN RIGHT INTO REVEREND NAMANI (3 OPTIONS) MAINLINE, STRAIGHT LINE & RABASOTHO LINE TURN LEFT, OR RIGHT OR STRAIGHT INTO ANDREW MAPHETHO DRIVE PROCEED AND JOIN ZUURFONTEIN ROAD TO JOIN ISANDO ROAD TURN LEFT INTO BREWERY STREET TURN RIGHT INTO MONTEER STREET DROP OFF AND LOAD TURN RIGHT INTO FONDARY ROAD DROP OFF AND LOAD TO CROWNCORK ISANDO TAXI RANK AND RETURN BACK SAME ROUTE.
- 7.1.1.1 TEMBISA HOSPITAL TAXI RANK(MAIN LINE) (Origin), CROYDON TAXI RANK (Destination) -GPEMMKPTA1418(1001SE1001TQ00054676)FROM TEMBISA HOSPITAL LOAD TURN RIGHT INTO SAMORA MARCHEL TURN RIGHT INTO REVEREND NAMANI (3 OPTIONS) MAINLINE, STRAIGHT LINE & RABASOTHO LINE TURN LEFT, OR RIGHT OR STRAIGHT INTO ANDREW MAPHETHO DRIVE PROCEED AND JOIN ZUURFONTEIN ROAD TO JOIN ISANDO ROAD TURN RIGHT INTO BRABAZON INTO CROYDON TAXI RANK DDROP OFF AND LOAD AND RETURN SAME ROUTE TO TEMBISA HOSPITAL TAXI RANK.
- 7.1.1.2 KEMPTON PARK HOLDING AREA TEMPORARY ALLOCATED TAXI RANK (Origin), GERMISTON MAIN TAXI RANK (Destination) GPEMMKPTA1407(1001TJ1001MM00054677)kempKEMPTON PARK HOLDING AREA TEMPORARY ALLOCATED TAXI RANK LOAD TURN RIGHT INTO PRETOTRIA ROAD PROCEED STRAIGHT TO JOIN YORK STREET PROCEED STRAIGHT TO JET PARK ROAD DROP OFF AND LOAD ALONG THE ROUTE TURN RIGHT INTO NORTH REEF, TURN LEFT INTO KRAFT STREET PROCEED STRAIGHT TUR LEFT TO ACACIA STREET PROCEED STRAIGHT TO HOMESTEAD STREET TURN RIGHT INTO MAIN REEF ROAD DROP OFF AND LOAD ALONG THE ROUTE TURN LEFT INTO STANLEY STREET DROP OFF AND LOAD ALONG THE ROUTE TURN LEFT INTO STANLEY STREET DROP OFF AND LOAD ALONG THE ROUTE TURN LEFT INTO STANLEY STREET DROP OFF AND LOAD ALONG THE ROUTE TURN RIGHT INTO KESWICK ROAD PROCEED STRAIGHT TO JOIN VICTORIA ROAD TURN LEFT INTO JACK STREET PROCEED STRAIGHT TO PARK, TURN RIGHT INTO RAILWAY STREET TURN LEFT INTO PLANTATION ROAD TURN RIGHT INTO THE GERMISTON MAIN TAXI RANK.
- 7.1.1.2 KEMPTON PARK MAIN TAXI RANK (Origin), PHOMOLONG TAXI RANK (Destination) -GPEMMKPTA1406(1001N71001MS00054678)KEMPTON PARK MAIN TAXI RANK LOAD TURN LEFT INTO PRETORIA ROAD PROCEED STRAIGHT AND TURN RIGHT INTO C.R. SWART DRIVE, TO JOIN ZUURFONTEIN ROAD ALONG THE ROUTE DROP OFF AND LOAD PROCEED STRAIGHT TO ANDREW MAPHETO ALONG THE ROUTE DROP OFF AND LOAD ,TURN LEFT INTO S.M. SONGO ROAD DROP OFF AND LOAD ALONG THE ROUTE , TURN LEFT INTO MADUNA DRIVE , TURN RIGHT INTO EDWARD AVENUE TURN LEFT TO PHOMOLONG TAXI RANK RETURN BACK TURN RIGHT INOT EDWARD ROAD TURN RIGHT INTO MADUNA, TURN LEFT INTO S.M.SONGO ,TURN RIGHT INTO ANDREW MAPHETHO TO KEMPTON PARK MAIN TAXI RANK.
- 7.1.1.2 KEMPTON PARK HOLDING AREA TEMPORARY ALLOCATED TAXI RANK (Origin), Witbank (Witbank) (Destination) -GPEMMKPTA1410INP(1001TJ8203FF10178431)FROM KEMPTON PARK HOLDING AREA TURN RIGHT TO CENTRAL AVENUE TRAIGHT TO JOIN R21 AND PROCEED STRAIGHT TURN RIGHT TO JOIN M87 PROCEED STRAIGHT TO TURN RIGHT TO R50 TURN LEFT TO BAPSFONTEIN R25 PROCEED TO BRONKHORSPRUIT TURN RIGHT TO JOIN N4 HIGHWAY, PROCEED AND JOIN MAIN STREET, PROCEED STRAIGHT TO WITBANK TAXI RANK AND RETURN TO THE SAME ROUTE.
 B.FROM KEMPTON PARK HOLDING AREA TURN RIGHT TO CENTRAL AVENUE STRAIGHT TO JOIN R21 TURN RIGHT TO JOIN ATLAS ROAD TURN LEFT TO JOIN N12 TURN HIGH WAY PROCEED STRAIGHT TO WITBANK TAXI RANK AND RETURN TO THE SAME.
- 7.1.1.2 KEMPTON PARK MAIN TAXI RANK (Origin), Moletlane Village (Lepelle-Nkumpi Rural) (Destination) -GPEMMKPTA1412A(1001N7520AKX10184123)FROM KEMPTON PARK HOLDING AREA TURN RIGHT TO CENTRAL AVENUE

STRAIGHT TO JOIN R21PROCEED STRAIGHT TURN OFF TO JOIN N1 HIGHWAY PROCEED STRAIGHT TURN RIGHT TO SETLERS ROAD TURN LEFT TO CRECY R516 TURN LEFT TO RPEDTAN R516 PROCEED STRAIGHT TO MOLETLANE VILLAGE DISCO RANK AND PROCEED

- 7.1.1.2 KEMPTON PARK HOLDING AREA TEMPORARY ALLOCATED TAXI RANK (Origin), Witbank (Witbank) (Destination) -GPEMMKPTA1410A1INP(1001TJ8203FF10184570) FROM KEMPTON PARK HOLDING AREA TURN RIGHT TO CENTRAL AVENUE STRAIGHT TO JOIN R21 TURN RIGHT TO JOIN ATLAS ROAD TURN LEFT TO JOIN N12, PROCEED AND OFFRAMP INTO R555, TURN RIGHT INTO MAIN STREET AND PROCEED STRAIGHT TO WITBANK TAXI RANK AND RETURN TO THE SAME.
- 7.1.1.2 KEMPTON PARK HOLDING AREA TEMPORARY ALLOCATED TAXI RANK (Origin), Kwamhlanga (Kwamahlanga) (Destination) GPEMMKPTA1419INP(1001TJ8201D610184571)

FROM KEMPTON PARK HOLDING AREA TURN RIGHT TO CENTRAL AVENUE STRAIGHT TO JOIN R21 PROCEED STRAIGHT TURN RIGHT TO M87

PROCEED STRAIGHT TURN RIGHT R50 BAPSFONTEIN TURN LEFT TO R568 TURN RIGHT TO JOIN ATLAS ROAD TURN LEFT TO JOIN N25 PROCEED STRAIGHT TURN LEFT TO R568 EKANDUSTRIA PROCEED STRAIGHT TO KWA-MHLANGA TURN RIGHT TO JOIN MOLOTO ROAD PROCEED STRAIGHT TO SIYABUSWA TAXI RANK RETURN THE SAME ROUTE.

7.1.1.2 KEMPTON PARK HOLDING AREA TEMPORARY ALLOCATED TAXI RANK (Origin), Kwamhlanga NU (Kwamahlanga) (Destination) - GPEMMNKPTA1420INP(1001TJ8201D510184572)FROM KEMPTON PARK HOLDING AREA TURN RIGHT TO CENTRAL AVENUE STRAIGHT TO JOIN R21 PROCEED STRAIGHT TURN RIGHT TO JOIN N1 HIGHWAY PROCEED STRAIGHT TURN RIGHT TO ZAMBESI DRIVE AND TURN LEFT TO JOIN MOLOTO ROAD AND PROCEED STRAIGHT TO KWA-MHLANGA TAXI RANK AND RETURN THE SAME ROUTE.

7.1.1.2 KEMPTON PARK HOLDING AREA TEMPORARY ALLOCATED TAXI RANK (Origin), Lebowakgomo (Lepelle-Nkumpi Rural) (Destination) - GPEMMKPTA1421INP(1001TJ52097V10184573)FROM KEMPTON PARK HOLDING AREA TURN RIGHT TO CENTRAL AVENUE STRAIGHT TO JOIN R21 PROCEED STRAIGHT TURN RIGHT TO M87 PROCEED STRAIGHT AND TURN RIGHT TO R50 BAPSFONTEIN TURN LEFT R25 PROCEED STRAIGHT TURN LEFT TO R568 ENKANDUSTRIA PROCEED STRAIGHT TO KWA-MHLANGA TURN RIGHT TO JOIN MOLOTO ROAD PROCEED STRAIGHT TO KWA-MHLANGA TURN RIGHT TO JOIN MOLOTO ROAD PROCEED STRAIGHT TO MARBLE HULL TURN LEFT YO R518 PROCEED STRAIGHT TO MOLETLANE VILLAGE DISCO RANK, PROCEED STRAIGHT TURN RIGHT TO LEBOWAKGOMO AND STRAIGHT TO PODINGWANE 1&2 AND RETURN TO THE SAME ROUTE.

7.1.1.2 KEMPTON PARK HOLDING AREA TEMPORARY ALLOCATED TAXI RANK (Origin), Bushbuckridge (Bushbuckridge Rural) (Destination) - GPEMMKPTA1422INP(1001TJ820AMP10184574)FROM KEMPTON PARK HOLDING AREA TURN RIGHT TO CENTRAL AVENUE STRAIGHT TO JOIN R21 PROCEED STRAIGHT TURN RIGHT TO M87 PROCEED STRAIGHT AND TURN RIGHT TO R50 BAPSFONTEIN TURN LEFT R25 PROCEED STRAIGHT TO WITBANK AND PROCEED STRAIGHT TO BRONKHORSPRUIT TURN RIGHT TO JOIN N4 HIGH WAY PROCEED STRAIGHT TO WITBANK AND PROCEED STRAIGHT TO BELFAST PROCEED STRAIGHT TO NELSPRUIT AND TURN LEFT TO R40 STRAIGHT TO HAZEYVIEW AND STRAIGHT TO BUSHBUCKRIDGE PROCEED STRAIGHT TO ACORNHOEK TAXI RANK AND RETURN THE SAME ROUTE.

- 7.1.1.2 KEMPTON PARK HOLDING AREA TEMPORARY ALLOCATED TAXI RANK (Origin), Acomhoek (Bushbuckridge Rural) (Destination) - GPEMMKPTA1423INP(1001TJ8209C110184575)FROM KEMPTON PARK HOLDING AREA TURN RIGHT TO CENTRAL AVENUE STRAIGHT TO JOIN R21 TURN RIGHT ATLAS ROAD AND TURN LEFT TO JOIN N12 HIGHWAY STRAIGHT TO WITBANK AND STRAIGHT TO BELFAST AND TURN LEFT TO R33 AND TURN RIGHT TO R540 DULLSTROOM AND TURN LEFT TO MASHISHI VOORTREKKER STREET TURN RIGHT TO DECLERO STREET AND PROCEED STRAIGHT TO LYDENBURG AND PROCEED STRAIGHT TO R36 OHRIGSTAD TURN RIGHT TO R53 STRAIGHT TO ACORNHOEK TAXI RANK AND RETURN THE SAME ROUTE.
- 7.1.1.3 KEMPTON PARK HOLDING AREA TEMPORARY ALLOCATED TAXI RANK (Origin), PIETERSBURG RSA TAXI RANK (Destination) - GPEMMKPTA1424INP(1001TJ50022Y10184576)FROM KEMPTON PARK HOLDING AREA TURN RIGHT TO CENTRAL AVENUE STRAIGHT TO JOIN R21, PROCEED STRAIGHT TO MOKOPANE, PROCEED STRAIGHT TO NABOOM SPRUIT AND PROCEED STRAIGHT TO POTGIETERSRUS PROCEED STRAIGHT TO PIETERSBURG PICK N PAY TAXI RANK AND RETURN THE THE SAME ROUTE.
- 7.1.1.3 KEMPTON PARK MAIN TAXI RANK (Origin), Schoemansdal (Nkomazi Rural) (Destination) -GPEMMKPTA1426INP(1001N78207AA10186167)FROM KEMPTON PARK MAIN TAXI RANK, PRETORIA ROAD TO SCHOEMANSDAL JUNCTION SHOPPING PLAZA TAXI RANK IN MPUMALANGA PROVINCE.

FROM KEMPTON PARK MAIN TAXI RANK PRETORIA ROAD, TURN RIGHT CENTRAL AVE AND JOIN R21 FREE WAY OFF RAMP INTO ATLAS ROAD, PROCEED STRAIGHT AND TURN LEFT INTO N12 WITBANK FREE WAY, PROCEED STRAIGHT INTO N4 MIDDLEBURG TOLL ROUTE PROCEED STRAIGHT AND PASS MACHADO TOLL GATE INTO N4 ROUTE AND PASS NELSPRUIT CBD, CROSS OVER R40 INTO SAMORA MICHEL DRIVE, PROCEED INTO N4 PASS KANYAMAZANE AND MATSULA OFF RAMP INTO KHOMAZI TOLL PLAZA GATE STRAIGHT WITH N4 PASS MALELANA AIR STREET AND DROP OFF PROCEED AND TURN LEFT INTO JEPPES REEF R570, PROCEED STRAIGHT TO SCHOEMANSDAL JUNCTION SHOPPING PLAZA TAXI RANK, DROP OFF AND LOAD AS PER ARRANGEMENT AND RETURN WITH THE SAME ROUTE TO KEMPTON PARK TAXI RANK.

7.1.1.3 KEMPTON PARK MAIN TAXI RANK (Origin), Thohoyandou (Thohayandou) (Destination) -GPEMMKPTA1426-IV(1001N75209HL10186308)VENDA TAXI RANK (MVUSULUDZO) DESCRIPTION: FROM KEMPTON PARK TAXI RANK JOIN PRETORIA ROAD TURN LEFT JOIN R21, TURN RIGHT INTO N1 PROCEED STRAIGHT INTO KRANSKOP TOLL GATE

PROCEED STRAIGHT INTO GROBLER STREET TURN LEFT INTO MARKS STREET PROCEED STRAIGHT AND JOIN LANDROS MARE TURN RIGHT INTO N1 PASS BOTLOKWA TAXI RANK DROP OFF AND PROCEED STRAIGHT ON N1 TO MAKHADO TAXI RANK DOP OFF TURN RIGHT AND JOIN R524 TO THOHOYANDOU TURN LEFT INTO MAIN ROAD TURN RIGHT INTO THE DEPARTMENT OF LABOUR TURN LEFT INTO MVUSULUDZO TAXI RANK DROP OFF AND LOAD RETURN BACK THE SAME ROUTE TO OAKMOOR WEST TAXI

| 1) AOGPGP0119417 2) J.E NKOSI 7003155294082 2 | 3) 6172 ZONE1 ZONKE ZIZWE, KATHLEHONG/GERMISTON, EKURHULENI, 1401 GREATER GERMISTON TAXI ASSOCIATION |
|--|--|
| 4) not available New OL6) | 5) 1 x 14 (Seating) Gazette Number: EKU - New App 04 (26 Jun 2016) |

- 7.1.) Proposed List of Routes
- 7.1.1.) Minibus taxi-type service
- 7.1.1.1. EASTGATE MAIN TAXI RANK @ THE SHOPPING CENTRE (Origin), ELANDSFONTEIN STATION TAXI RANK (Destination) - GPEMM(GGTA)0901(1001LD1000IP00055577)FROM EASTGATE SHOPPING CENTRE TAXI RANK LOAD, TURN RIGHT INTO BRAADFORD ROAD, TURN LEFT INTO SMITH ROAD DROP OFF AND LOAD, PROCEED STRAIGHT INTO KLOOF STREET DROP OFF AND LOAD, TURN LEFT INTO VAN BUREN STREET DROP OFF AND LOAD, PROCEED STRAIGHT AND JOIN NORTH REEF ROAD DROP OFF AND LOAD, TURN LEFT INTO BARBARA ROAD DROP OFF AND LOAD, TURN RIGHT INTO ATLAS ROAD DROP OFF AND LOAD, TURN LEFT INTO CRAFT ROAD DROP OFF AND LOAD, TURN LEFT INTO AMBER STREET DROP OFF AND LOAD, TURN RIGHT INTO ELANDFONTEIN STATION TAXI RANK DROP OFF AND LOAD.

RETURN ROUTE: TURN RIGHT INTO AMBER ROAD, TURN LEFT INTO SERENADE STREET, TURN RIGHT INTO ATLAS ROAD, AND RETURN BACK SAME ROUTE TO EASTGATE SHOPPING CENTRE TAXI RANK.

7.1.1.2. EASTGATE MAIN TAXI RANK @ THE SHOPPING CENTRE (Origin), ELANDSFONTEIN STATION TAXI RANK (Destination) - GPEMM(GGTA)0901.A1(1001LD1000IP00055578)FROM EASTGATE SHOPPING CENTRE TAXI RANK LOAD, TURN RIGHT INTO BRAADFORD ROAD, TURN LEFT INTO NICOL ROAD, TURN RIGHT INTO ABROATH ROAD, TURN LEFT INTO SMITH ROAD, PROCEED STRAIGHT AND JOIN KLOOF, TURN LEFT INTO VAN BUREN STREET DROP OFF AND LOAD, PROCEED STRAIGHT AND JOIN NORTH REEF ROAD DROP OFF AND LOAD, TURN LEFT INTO SAM GREEN ROAD DROP OFF AND LOAD, PROCEED STRAIGHT AND JOIN NORTH REEF, TORIGHT AND JOIN TUNEY STREET, TURN LEFT INTO BARBARA STREET, TURN RIGHT INTO OLIFANTS STREET, PROCEED STRAIGHT AND JOIN SERENADE ROAD, TURN LEFT INTO ELANDFONTEIN STATION TAXI RANK DROP OFF AND LOAD.

RETURN ROUTE: TURN RIGHT INTO AMBER ROAD, TURN LEFT ITNO SERENADE STREET, TURN RIGHT INTO ATLAS ROAD, AND RETURN BACK SAME ROUTE TO EASTGATE SHOPPING CENTRE TAXI RANK.

7.1.1.3. EASTGATE MAIN TAXI RANK @ THE SHOPPING CENTRE (Origin), ELANDSFONTEIN STATION TAXI RANK (Destination) - GPEMM(GGTA)0901.A2(1001LD1000IP00055579)FROM EASTGATE SHOPPING CENTRE TAXI RANK LOAD, TURN LEFT INTO BRAADFORD ROAD, PROCEED STRAIGHT INTO N12, PROCEED STRAIGHT AND TURN LEFT INTO KRAFT ROAD, TURN LEFT INTO AMBER ROAD, TURN RIGHT INTO ELANDSFONTEIN STATION TAXI RANK.

RETURN ROUTE: TURN RIGHT INTO AMBER ROAD, TURN LEFT ITNO SERENADE STREET, TURN RIGHT INTO ATLAS ROAD, AND RETURN BACK SAME ROUTE TO EASTGATE SHOPPING CENTRE TAXI RANK.

7.1.1.4. EASTGATE MAIN TAXI RANK @ THE SHOPPING CENTRE (Origin), EDENMALL TAXI RANK (Destination) -GPEMM(GGTA)0902(1001LD1001MN00055580)FROM EAST GATE SHOPPING CENTRE TAXI RANK LOAD,TURN LEFT INTO BRAAD FORD STREET,TURN RIGHT INTO VISCOUNT ROAD, TURN LEFT INTO ABROATH ROAD,TURN LET INTO VAN DER LINDEN ROAD DROP OFF AND LOAD,TURN RIGHT INTO BOEING WEST DROP OFF AND LOAD,PROCEED STRAIGHT INTO CVIC DRIVE DROP OFF AND LOAD,TURN LEFT INTO PEN HURST STREET DROP OFF AND LOAD,TURN RIGHT INTO FAIRWAY AVENUE DROP OFF AND LOAD,TURN RIGHT INTO MARAIS STREET DROP OFF AND LOAD, TURN LET INTO BOEING EAST DROP OFF AND LOAD,TURN LEFT INTO 1ST STREET DROP OFF AND LOAD,TURN RIGHT INTO 2ND STREET DROP OFF AND LOAD,TURN LEFT INTO VOORTREKKER STREET DROP OFF AND LOAD,TURN RIGHT INTO ZND STREET DROP OFF AND LOAD,TURN LEFT INTO LOAD.

RETURN ROUTE : FROM EDENMALL TAXI RANK, TURN RIGHT INTO VOORTREKKER STREET, TURN RIGHT INTO 3RD STREET, TURN LEFT INTO 8TH STREET LOAD, TURN RIGHT INTO HOWARD ROAD DROP OFF AND LOAD, TURN LEFT INTO 1ST STREET AND RETURN BACK SAME ROUTE TO EASTGATE SHOPPING CENTRE TAXI RANK.

7.1.1.5. GERMISTON STATION MAIN TAXI RANK (Origin), EASTLEIGH COMMUTA CENTRE TAXI RANK (EDENVALE) (Destination) - GPEMM(GGTA)0903(1001N31001U000055581)FROM GERMISTON STATION TAXI RANK LOAD,TURN RIGHT INTO PLANTATION ROAD,TURN RIGHT INTO RAND ROAD,TURN LEFT IN TO PARK ROAD,TURN RIGHT INTO MEYERS STREET,PROCEED STRRAIGHT INTO JOHAN RISSIK ROAD DROP OFF AND LOAD,PROCEED STRAIGHT INTO MAY DEEP ROAD TO PARK ROAD TURN RIGHT TO MEYER STREET,DROP OFF AND LOAD, TURN LEFT INTO MAIN REEF ROAD,PROCEEED STRAIGHT INTO SHAMROCK ROAD DROP OFF AND LOAD,PROCEED STRAIGHT INTO A.G. DE WET AVENUE,DROP OFF AND LOAD,PROCEED STRAIGHT INTO EDENVALE ROAD DROP OFF AND LOAD,PROCEED STRAIGHT INTO VAN RIEBEECK AVENUE DROP OFF AND LOAD,TURN RIGHT INTO 2ND STREET,DROP OFF AND LOAD,TURN LEFT INTO MAIN ROAD,DROP OFF AND LOAD,PROCEED STRAIGHT INTO EASTLEIGH COMMUNITY MAIN TAXI RANK DROP OFF AND LOAD.

RETURN ROUTE: TURN RIGHT INTO MAIN ROAD, PROCEED STRAIGHT AND TURN RIGHT INTO HOUT STREET DROP OFF AND LOAD, AND RETURN BACK SAME ROUTE TO GERMISTON STATION TAXI RANK.

7.1.1.6. GERMISTON STATION MAIN TAXI RANK (Origin), EASTLEIGH COMMUTA CENTRE TAXI RANK (EDENVALE) (Destination) - GPEMM(GGTA)0903.A1(1001N31001UO00055582)FROM GERMISTON STATION TAXI RANK LOAD, TURN RIGHT INTO PLANTATION ROAD, TURN RIGHT INTO RAND ROAD, TURN LEFT IN TO PARK ROAD, TURN RIGHT INTO MEYERS STREET, PROCEED STRRAIGHT INTO JOHAN RISSIK ROAD DROP OFF AND LOAD, PROCEED STRAIGHT INTO MAY DEEP ROAD TO PARK ROAD TURN RIGHT TO MEYER STREET, DROP OFF AND LOAD, TURN LEFT INTO MAIN REEF ROAD, PROCEEED STRAIGHT INTO SHAMROCK ROAD DROP OFF AND LOAD, TURN RIGHT INTO CHURCH HILL AVENUE, PROCEED STRAIGHT INTO MAIN ROAD DROP OFF AND LOAD, TURN RIGHT INTO CHURCH HILL AVENUE, DROP OFF AND LOAD, PROCEED STRAIGHT INTO BENVALE ROAD DROP OFF AND LOAD, PROCEED STRAIGHT INTO VAN RIEBEECK AVENUE DROP OFF AND LOAD, TURN RIGHT INTO 2ND STREET, DROP OFF AND LOAD, TURN LEFT INTO MAIN ROAD, DROP OFF AND LOAD, PROCEED STRAIGHT INTO EASTLEIGH COMMUNITY MAIN TAXI RANK DROP OFF AND LOAD.

RETURN ROUTE: TURN RIGHT INTO MAIN ROAD, TURN LEFT INTO EDENVALE ROAD, PROCEED STRAIGHT AND TURN RIGHT INTO HOUT STREET DROP OFF AND LOAD, AND RETURN BACK SAME ROUTE TO GERMISTON STATION TAXI RANK.

ALTERNATIVE RETURN ROUTE: TURN LEFT INTO MAIN ROAD, PROCEED STRAIGHT AND TURN RIGHT INTO HOUT STREET DROP OFF AND LOAD, AND RETURN BACK SAME ROUTE TO GERMISTON STATION TAXI RANK.

- 7.1.1.7. GERMISTON STATION MAIN TAXI RANK (Origin), EASTLEIGH COMMUTA CENTRE TAXI RANK (EDENVALE) (Destination) - GPEMM(GGTA)0903.A2(1001N31001UO00055583)FROM GERMISTON STATION TAXI RANK LOAD, TURN RIGHT INTO PLANTATION ROAD, TURN RIGHT INTO RAND ROAD, TURN LEFT IN TO PARK ROAD, TURN RIGHT INTO MEYERS STREET, PROCEED STRAIGHT INTO JOHAN RISSIK ROAD DROP OFF AND LOAD, PROCEED STRAIGHT INTO MAY DEEP ROAD TO PARK ROAD TURN RIGHT TO MEYER STREET, DROP OFF AND LOAD, TURN LEFT INTO MAIN REEF ROAD, PROCEEED STRAIGHT INTO SHAMROCK ROAD DROP OFF AND LOAD, TURN RIGHT INTO CHURCH HILL AVENUE, PROCEED STRAIGHT INTO MAIN ROAD DROP OFF AND LOAD, TURN RIGHT INTO CHURCH HILL AVENUE, DROP OFF AND LOAD, PROCEED STRAIGHT INTO BENVALE ROAD DROP OFF AND LOAD, PROCEED STRAIGHT INTO VAN RIEBEECK AVENUE DROP OFF AND LOAD, TURN RIGHT INTO POT GIETER STREET DROP OFF AND LOAD, PROCEED STRAIGHT AND JOIN EDENVALE ROAD DROP OFF AND LOAD, PROCEED STRAIGHT INTO VAN RIEBEECK AVENUE DROP OFF AND LOAD, TURN RIGHT INTO POT GIETER STREET DROP OFF AND LOAD, PROCEED STRAIGHT AND JOIN EDENVALE ROAD DROP OFF AND LOAD, PROCEED STRAIGHT INTO EASTLEIGH TAXI RANK DROP OFF AND LOAD, AND RETURN BACK SAME ROUTE TO GERMISTON STATION TAXI RANK
- 7.1.1.8. GERMISTON STATION MAIN TAXI RANK (Origin), EDENVALE EXTENSION 1 TEMPORARY ALLOCATED TAXI RANK (Destination) - GPEMM(GGTA)0904(1001N31001UP00055586)FROM GERMISTON STATION TAXI RANK LOAD,TURN RIGHT INTO PLANTATION ROAD,TURN RIGHT INTO RAND ROAD,TURN LEFT IN TO PARK ROAD,TURN RIGHT INTO MEYERS STREET,PROCEED STRRAIGHT INTO JOHAN RISSIK ROAD DROP OFF AND LOAD,PROCEED STRAIGHT INTO MAY DEEP ROAD TO PARK ROAD TURN RIGHT TO MEYER STREET,DROP OFF AND LOAD, TURN LEFT INTO MAIN REEF ROAD,PROCEEED STRAIGHT INTO SHAMROCK ROAD DROP OFF AND LOAD,TURN RIGHT INTO CHURCH HILL AVENUE,PROCEED STRAIGHT INTO MAIN ROAD DROP OFF AND LOAD,TURN RIGHT INTO A.G. DE WET AVENUE,DROP OFF AND LOAD,PROCEED STRAIGHT INTO EDENVALE ROAD DROP OFF AND LOAD,PROCEED STRAIGHT INTO VAN RIEBEECK AVENUE DROP OFF AND LOAD AND RETURN BACK SAME ROUTE TO GERMISTON STATION TAXI RANK.
- 7.1.1.9. GERMISTON STATION MAIN TAXI RANK (Origin), EDENMALL TAXI RANK (Destination) -GPEMM(GGTA)0905(1001N31001MN00055592)FROM GERMISTON STATION TAXI RANK LOAD, TURN RIGHT INTO PLANTATION ROAD, TURN RIGHT INTO RAND ROAD, TURN LEFT IN TO PARK ROAD, TURN RIGHT INTO MEYERS STREET, PROCEED STRAIGHT INTO JOHAN RISSIK ROAD DROP OFF AND LOAD, PROCEED STRAIGHT INTO MAY DEEP ROAD TO PARK ROAD TURN RIGHT TO MEYER STREET, DROP OFF AND LOAD, TURN LEFT INTO MAIN REEF ROAD, PROCEEED STRAIGHT INTO SHAMROCK ROAD DROP OFF AND LOAD, TURN RIGHT INTO CHURCH HILL AVENUE, PROCEED STRAIGHT INTO MAIN ROAD DROP OFF AND LOAD, TURN RIGHT INTO A.G. DE WET AVENUE, DROP OFF AND LOAD, PROCEED STRAIGHT INTO BENALE ROAD DROP OFF AND LOAD, PROCEED STRAIGHT INTO VAN RIEBEECK AVENUE DROP OFF AND LOAD, TURN RIGHT INTO 3RD

STREET, TURN LEFT INTO VOORTREKKER STREET, TURN LEFT INTO EDEN MALL TAXI RANK DROP OFF AND LOAD AND RETURN BACK SAME ROUTE TO GERMISTON STATION TAXI RANK.

7.1.1.1 GERMISTON STATION MAIN TAXI RANK (Origin), SEBENZA TAXI RANK (Destination) -GPEMM(GGTA)0906(1001N31001UQ00055593)FROM GERMISTON STATION TAXI RANK LOAD, TURN RIGHT INTO PLANTATION ROAD, TURN RIGHT INTO RAND ROAD, TURN LEFT IN TO PARK ROAD, TURN RIGHT INTO MEYERS STREET, PROCEED STRRAIGHT INTO JOHAN RISSIK ROAD DROP OFF AND LOAD,PROCEED STRAIGHT INTO MAY DEEP ROAD TO PARK ROAD TURN RIGHT TO MEYER STREET, DROP OFF AND LOAD, TURN LEFT INTO MAIN REEF ROAD, PROCEEED STRAIGHT INTO SHAMROCK ROAD DROP OFF AND LOAD, PROCEED STRAIGHT INTO A.G. DE WET AVENUE, DROP OFF AND LOAD,PROCEED STRAIGHT INTO DEDENVALE ROAD, TURN RIGHT INTO DICKCAM ROAD, TURN RIGHT INTO HERMAN STREET DROP OFF AND LOAD,TURN LEFT INTO SHERLTON STREET DROP OFF AND LOAD,PROCEED STRAIGHT INTO DESCHANA ROAD DROP OFF AND LOAD,TURN RIGHT INTO VENDA ROAD DROP OFF AND LOAD,TURN LEFT INTO BEUKES ROAD DROP OFF AND LOAD,TURN RIGHT INTO VENDA ROAD DROP OFF AND LOAD,TURN LEFT INTO BEUKES ROAD DROP OFF AND LOAD,TURN RIGHT INTO BEWBES NORTH ROAD,TURN RIGHT INTO SEBENZA TAXI RANK DROP OFF AND LOAD AND

RETURN ROUTE: RETURN BACK UNTIL GERMISTON, TURN RIGHT INTO VICTORIA STREET, TURN LEFT INTO PARK ROAD DRO OFF, TURN RIGHT INTO RAILWAY STREET, DROP OFF, AND TURN LEFT INTO GERMISTON STATION TAXI RANK.

- 7.1.1.1 GERMISTON STATION MAIN TAXI RANK (Origin), TEMBISA THITENG TAXI RANK (Destination) -GPEMM(GGTA)0907(1001N31001MK00055594)FROM GERMISTON STATION TAXI RANK LOAD, TURN RIGHT INTO PLANTATION ROAD,TURN RIGHT INTO RAND ROAD,TURN LEFT IN TO PARK ROAD,TURN RIGHT INTO MEYERS STREET,PROCEED STRAIGHT INTO JOHAN RISSIK ROAD DROP OFF AND LOAD,PROCEED STRAIGHT INTO MAY DEEP ROAD TO PARK ROAD TURN RIGHT TO MEYER STREET,TURN RIGHT INTO MILNER STREET,PROCEED STRAIGHT INTO KESWICK STREET,TURN LEFT INTO STANLEY STREET,TURN RIGHT INTO MAIN REEF ROAD,TURN LFET INTO HOMESTEAD ROAD,PROCEED STRAIGHT INTO ACACIA ROAD,PROCEED STRAIGHT INTO BARBARA ROAD,TURN RIGHT INTO ELECTRON AVENUE,DROP OFF AND LOAD,TURN LEFT INTO ISANDO ROAD,DROP OFF AND LOAD,PROCEED STRAIGHT INTO ZUURFONTEIN ROAD DROP OFF AND LOAD,PROCEED STRAIGHT INTO ANDREW MAPHETHO DRIVE,DROP OFF AND LOAD,TURN RIGHT INTO BENJI STREET,TURN LEFT INTO THITENG TAXI RANK DROP OFF AND LOAD AND RETURN BACK SAME ROUTE TO GERMISTON STATION TAXI RANK.
- 7.1.1.1 GERMISTON STATION MAIN TAXI RANK (Origin), TEMBISA THITENG TAXI RANK (Destination) -GPEMM(GGTA)0907.A1(1001N31001MK00055595)FROM GERMISTON STATION TAXI RANK LOAD, TURN RIGHT INTO PLANTATION ROAD, TURN RIGHT INTO RAND ROAD, TURN LEFT IN TO PARK ROAD, TURN RIGHT INTO MEYERS STREET, PROCEED STRRAIGHT INTO JOHAN RISSIK ROAD DROP OFF AND LOAD, PROCEED STRAIGHT INTO MAY DEEP ROAD TO PARK ROAD TURN RIGHT TO MEYER STREET, DROP OFF AND LOAD, TURN LEFT INTO MAIN REEF ROAD, PROCEEED STRAIGHT INTO SHAMROCK ROAD DROP OFF AND LOAD, PROCEED STRAIGHT INTO A.G. DE WET AVENUE, DROP OFF AND LOAD, PROCEED STRAIGHT INTO EDENVALE ROAD, TURN RIGHT INTO DICKCAM ROAD, TURN RIGHT INTO HERMAN STREET DROP OFF AND LOAD, TURN LEFT INTO SHERLTON STREET, TURN RIGHT INTO SAND VALLE ROAD, PROCEED STRAIGHT INTO BRABAZONE ROAD, TURN LEFT INTO ISANDO ROAD, PROCEED STRAIGHT INTO ZUURFONTEIN ROAD DROP OFF AND LOAD, PROCEED STRAIGHT INTO ANDREW MAPHETHO DRIVE, DROP OFF AND LOAD, TURN RIGHT INTO BENJI STREET, TURN LEFT INTO THITENG TAXI RANK DROP OFF AND LOAD AND RETURN BACK SAME ROUTE TO GERMISTON STATION TAXI RANK.
- 7.1.1.1 GERMISTON STATION MAIN TAXI RANK (Origin), EASTGATE MAIN TAXI RANK @ THE SHOPPING CENTRE (Destination) - GPEMM(GGTA)0908(1001N31001LD00055596)FROM GERMISTON STATION TAXI RANK LOAD, TURN RIGHT INTO PLANTATION STREET, TURN RIGHT INTO RAND ROAD, TURN LEFT INTO PARK STREET , TURN LETF INTO JACK STREET, TURN RIGHT INTO MEYER STREET, TURN LEFT INTO EXODUS STREET, TURN LEFT INTO MAIN REEF ROAD, PROCEED STRAIGHT AND JOIN STANHOPE STREET, TURN RIGHT INTO MULLINS STREET, TURN RIGHT INTO OXFORD ROAD DROP OFF AND LOAD, TURN LEFT INTO SMITH ROAD DROP OFF AND LOAD, TURN RIGHT INTO BRAADFORD ROAD DROP OFF , TURN LEFT INTO VISCOUNT ROAD, TURN LEFT INTO EASTGATE SHOPPING CENTRE TAXI RANK DROP OFF AND LOAD,

RETURN ROUTE: RETURN BACK SAME ROUTE UNTIL EXODUS STREET, PROCEED STRAIGHT AND JOIN VICTORIA STREET, TURN LEFT INTO JACK STREET, PROCEED STRAIGHT AND JOIN RAILWAY STREET, TURN LEFT INTO GERMISTON STATION TAXI RANK.

ALTERNATIVE RETURN ROUTE: FROM EASTGATE TAXI RANK ,TURN LEFT INTO BRAAD FORD STREET,PROCEED STRAIGHT INTO N12,PROCEED STRAIGHT AND JOIN N3,OFF RAMP INTO REFINERY,TURN LEFT INTO JACK STREET AND RETURN BACK SAME ROUTE TO GERMISTON STATION TAXI RANK.

7.1.1.1 GERMISTON STATION MAIN TAXI RANK (Origin), EASTGATE MAIN TAXI RANK @ THE SHOPPING CENTRE (Destination) - GPEMM(GGTA)0908.A1(1001N31001LD00055597)FROM GERMISTON STATION TAXI RANK LOAD,TURN RIGHT INTO HIGH ROAD,TURN RIGHT INTO PARK ROAD,TURN RIGHT INTO JOUBERT

STREET, TURN LEFT INTO ODENDAAL ROAD, TURN RIGHT INTO MEYER STREET, PROCEED STRAIGHT AND JOIN RISSIK STREET, TURN LEFT INTO MAIN REEF ROAD DROP OFF AND LOAD, PROCEED STRAIGHT AND JOIN SHAMROCK ROAD DROP OFF AND LOAD, PROCEED STRAIGHT AND JOIN A.G. DE WET ROAD, DROP OFF AND LOAD, TURN LEFT INTO KLOOF ROAD DROP OFF AND LOAD, TURN RIGHT INTO KINGSROAD DROP OFF AND LOAD, TURN LEFT INTO VAN BUREN ROAD DROP OFF AND LOAD, PROCEED STRAIGHT AND JOIN SMITH DROP OFF, TURN RIGHT INTO BRAAD FORD ROAD DROP OFF, TURN LEFT INTO VISCOUNT ROAD TURN LEFT INTO EASTGATE SHOPPING CENTRE TAXI RANK DROP OFF AND LOAD, AND RETURN BACK SAME ROUTE TO GERMISTON STATION TAXI RANK.

- 7.1.1.1 GERMISTON STATION MAIN TAXI RANK (Origin), EASTGATE MAIN TAXI RANK @ THE SHOPPING CENTRE (Destination) - GPEMM(GGTA)0908.A2(1001N31001LD00055599)FROM GERMISTON STATION TAXI RANK LOAD,PROCEED STRAIGHT AND JOIN PLANTATION ROAD,TURN RIGHT INTO RAND ROAD,TURN LEFT INTO PARK STREET,TURN LEFT INTO JACK STREET,PROCEED STRAIGHT AND JOIN M2 WEST,PROCEED STRAIGHT AND JOIN N3 NORTH,VAN BUREN OFF RAMP DROP OFF AND LOAD,PROCEED STRSIGHT AND JOIN VANDEN LINDEN ROAD DROP OFF AND LOAD,TUTRN LEFT ITNO SMITH ROAD DROP OFF AND LOAD,TURN RIGHT INTO ABROATH ROAD DROP OFF AND LOAD,TUTRN LEFT ITNO VISCOUNT ROAD,TURN LEFT INTO EAST GATE SHOPPING CENTRE DROP OFF AND LOAD AND RREWTURNBACK SAME ROUTE TO GERMISTON STATION TAXI RANK.
- 7.1.1.1 GERMISTON STATION MAIN TAXI RANK (Origin), MIDRAND MAIN TAXI RANK (Destination) -GPEMM(GGTA)0909(1001N31001KO10055600)FROM GERMISTON STATION TAXI RANK LOAD, TURN TURN RIGHT INTO PLANTATION STREET, TURN RIGHT INTO RAND ROAD, TURN LEFT INTO PARK STREET , TURN LEFT INTO JACK STREET, PROCEED STRAIGHT INTO M2 WEST, TURN RIGHT INTO N3 NORTH , TURN RIGHT INTO MODDERFONTEIN OFF RAMP, DROP OFF AND LOAD, RETURN BACK TO N3 NORTH, TURN RIGHT INTO N1 NORTH, TURN RIGHT INTO ALANDALE ROAD, TURN LEFT INTO OLD PRETORIA ROAD DROP OFF AND LOAD AND RETURN BACK SAME ROUTE TO GERMISTON STATION TAXI RANK.
- 7.1.1.1 GERMISTON STATION MAIN TAXI RANK (Origin), TAXIDO JUNCTION PLATFORM 37, VEREENIGING (Destination) -GPEMM(GGTA)0910(1001N31001V210055603)FROM GERMISTON STATION TAXI RANK LOAD, TURN TURN RIGHT INTO PLANTATION STREET, TURN RIGHT INTO RAND ROAD, TURN LEFT INTO PARK STREET , TURN LEFT INTO JACK STREET, PROCEED STRAIGHT INTO M2 WEST, TURN RIGHT INTO N3 SOUTH, PROCEED STRAIGHT INTO N12, PROCEED STRAIGHT AND JOIN R59, OFF RAMP INTO SWARTKPOPPIES DROP OFF AND LOAD, OFF RAMP INTO KLIPRIVIER DROP OFF, OFF RAMP INTO RAND VAAL 39 DROP OFF AND LOAD, PROCEED STRAIGHT INTO BLOCKHOUSE STOP ONE DROP OFF AND LOAD, OFF RAMP INTO RAND EVATON DROP OFF AND LOAD, OFF RAMP INTO RAND VAAL WALKERVILLE, PROCEED STRAIGHT INTO HENLEY DRIVE DRO OFF AND LOAD, OFF RAMP INTO MEYER STREET DROP OFF, OFF RAMP INTO JOHANDEO ROAD DROP OFF AND LOAD, OFF RAMP INTO VERWOERD DROP OFF AND LOAD, PROCEED STRAIGHT INTO BLOCKHOUSE STOP ONE DROP OFF AND LOAD, OFF AND LOAD, PROCEED STRAIGHT INTO MEYER STREET DROP OFF, OFF RAMP INTO JOHANDEO ROAD DROP OFF AND LOAD, OFF RAMP INTO VERWOERD DROP OFF AND LOAD, PROCEED STRAIGHT INTO VILLIERS REDAN DROP OFF AND LOAD, OFF RAMP INTO VOORTREKKER STREET, DROP OFF, TURN LEFT INTO BEACONSFIELD, PROCEED STRAIGHT INTO VEREENIGING TAXIDO JUNCTION TAXI DROP OFF AND LOAD. RETURN ROUTE : RETURN BACK SAME ROUTE UNTIL GERMISTON, TURN RIGHT ITMO REFINERY ROAD., TURN LEFT INTO JACK STREET DROP OFF, PROCEED STRAIGHT INTO PARLK ROAD DROP OFF, TURN RIGHT INTO RAILWAY STREET, DROP OFF, TURN LEFT INTO GERMISTON STATION TAXI RANK.
- 7.1.1.1 GERMISTON STATION MAIN TAXI RANK (Origin), BENONI STATION TAXI RANK (Destination) -GPEMM(GGTA)0911(1001N31000P100055604)FROM GERMISTON STATION TAXI RANK LOAD,TURN LEFT INTO RAILWAY STREET,TURN LEFT INTO LINTON JONES STREET,PROCEED STRAIGHT AND JOIN TIDE ROAD,PROCEED STRAIGHT INTO LOWER BOKSBURG ROAD,PROCEED STRAIGHT INTO RONDEBULT ROAD,TURN LEFT INTO COMMISIONER STREET DROP OFF,PROCEED STRAIGHT INTO LEEUWPOORT STREET,PROCEED STRAIGHT AND JOIN COMMISIONER STREET DROP OFF, TURN RIGHT INTO LINCOLN ROAD DROP OFF,TURN RIGHT INTO BIRMINGHAM STREET,TURN LEFT INTO LYNTON STREET,DROP OFF AND LOAD,PROCEED STRAIGHT INTO BIRMINGHAM STREET,TURN LEFT INTO LYNTON STREET,DROP OFF AND SAME ROUTE TO GERMISTON STATION TAXI RANK.
- 7.1.1.1 GERMISTON STATION MAIN TAXI RANK (Origin), CORNER LUTHANDO STREET & LEONDALE ROAD (LEONDALE) (Destination) - GPEMM(GGTA)0912(1001N31001UR00055605)FROM GERMISTON STATION TAXI RANK LOAD,TURN LEFT INTO RAILWAY STREET, TURN RIGHT INTO OOSTHUIZEN STREET,TURN LEFT INTO VICTORIA STREET, PROCEED STRAIGHT AND JOIN ELSBURG ROAD DROP OFF AND LOAD,PROCEED STRAIGHT AND JOIN OLIVIER ROAD DROP OFF AND LOAD,PROCEED STRAIGHT AND JOIN WERBER ROAD,PROCEED STRAIGHT AND JOIN OSBORN ROAD,PROCEED STRAIGHT AND DROP OFF AND LOAD AT LICENCE DEPARTMENT,TURN RIGHT INTO VAN DYK ROAD R554,PROCEED STRAIGHT INTO HEIDELBURG ROAD DROP OFF AND LOAD,TURN LEFT INTO CALTEX GARAGE,BLOUBOK WEG DROP OFF AND LOAD,TURN RIGHT INTO CURRY STREET DROP OFF AND LOAD,TURN LEFT INTO AGAPANTUS WEG DROP OFF AND LOAD,TURN LEFT ITNO REEBOK STREET DROP OFF AND LOAD,PROCEED STRAIGHT INTO LUNDLELO STREET, DROP OFF AND LOAD,TURN LEFT INTO LUTHANDO STREET AND LEONDALE ROAD DROP OFF AND LOAD AND RETURN BACK SAME ROUTE UNTIL ELSBURG,JOIN MEYER STREET,TURN RIGHT INTO JACK STREET,TURN RIGHT INTO RAILWAY STREET,TURN LET INTO GERMISTON STATION TAXI RANK.
- 7.1.1.2 GERMISTON STATION MAIN TAXI RANK (Origin), LESEDI TAXI RANK (VOSLOORUS) (Destination) -

GPEMM(GGTA)0914(1001N31001UT00055610)FROM GERMISTON STATION TAXI RANK LOAD, TURN LEFT INTO RAILWAY STREET, TURN RIGHT INTO OOSTHUIZEN STREET, TURN LEFT INTO VICTORIA STREET, PROCEED STRAIGHT AND JOIN ELSBURG ROAD, PROCEED STRAIGHT AND JOIN OLIVIER ROAD, PROCEED STRAIGHT AND JOIN WERBER ROAD, PROCEED STRAIGHT AND JOIN OSBORN ROAD AND DEKEMA STREET, DROP OFF AND LOAD, PROCEED STRAIGHT AND JOIN LEONDALE ROAD, TURN LEFT INTO R103, OLD HEIDELBURG ROAD DROP OFF AND LOAD, TURN RIGHT INTO BARRY MARAIS DRIVE, TURN RIGHT INTO SAM SEKOATI AVENUE DROP OFF AND LOAD, PROCEED STRAIGHT AND JOIN UKUSAKUSA STREET DROP OFF AND LOAD, PROCEED STRAIGHT AND TURN RIGHT INTO UMZUKUZA STREET DROP OFF AND LOAD, PROCEED STRAIGHT INTO EXTENSION 25 DROP OFF AND LOAD, ROCEED STRAIGHT INTO EXTENSION 28 DROP OFF AND LOAD, PROCEED STRAIGHT INTO STREET DROP OFF AND LOAD, PROCEED STRAIGHT INTO EXTENSION 28 DROP OFF AND LOAD ALONG THE ROUTE, TURN RIGHT INTO UMZILA STREET DROP OFF AND LOAD ALONG THE ROUTE, TURN RIGHT INTO UMZILA STREET DROP OFF AND LOAD, TURN LEFT INTO BOTSWANA STREET DROP OFF AND LOAD, TURN RIGHT INTO KHOZA STREET DROP OFF AND LOAD, TURN LEFT INTO BOTSWANA STREET DROP OFF AND LOAD, TURN RIGHT INTO KHOZA STREET DFRO OFF AND LOAD, TURN LEFT INTO ROETS DRIVE, TURN RIGHT INOT M.C. BOTHA DRIVE, TURN RIGHT INTO LESEDI TAXI RANK(VOSLOORUS) DROP OFF AND LOAD.

RETURN ROUTE: FROM LESEDI TAXI RANK TURN RIGHT INTO M.C.BOTHA DRIVE, PROCEED STRAIGHT AND JOIN BARRY MARAIS DRIVE, TURN RIGHT INTO OLD HEIDELBURG ROAD, LOAD, AND REUTRN BACK SAME ROUTE TO GERMISTON STATION TAXI RANK.

ALTERNATIVE RETURN ROUTE: FROM LESEDI TAXI RANK TURN RIGHT INTO M.C.BOTHA DRIVE, PROCEED STRAIGHT AND JOIN BARRY MARAIS DRIVE, ON RAMP INTO N3, OFF RAMP INTO GERMISTON, PROCEED STRAIGHT AND JOIN REFINERY ROAD DROP OFF, TURN LEFT INTO JACK STREET DROP OFF, TURN RIGHT INTO RAILWAY STREET, TURN LEFT INTO GERMISTON STATION TAXI RANK.

- 7.1.1.2 GERMISTON STATION MAIN TAXI RANK (Origin), SPRUITVIEW SHOPPING CENTRE (Destination) -GPEMM(GGTA)0913(1001N31001US00055612)FROM GERMISTON STATION TAXI RANK LOAD, TURN LEFT INTO RAILWAY STREET, TURN RIGHT INTO OOSTHUIZEN STREET,TURN LEFT INTO VICTORIA STREET, PROCEED STRAIGHT AND JOIN ELSBURG ROAD DROP OFF AND LOAD,PROCEEED STRAIGHT AND JOIN OLIVIER ROAD DROP OFF AND LOAD,PROCEED STRAIGHT AND JOIN WERBER ROAD,PROCEED STRAIGHT AND JOIN OLIVIER ROAD DROP OFF AND LOAD,PROCEED STRAIGHT AND DOP OFF AND LOAD AT LICENCE DEPARTMENT,TURN RIGHT INTO VAN DYK ROAD R554,PROCEED STRAIGHT INTO LEONDALE ROAD,PROCEED STRAIGHT AND TURN RIGHT INTO SILUMA DRIVE DROP OFF AND LOAD,TURN LEFT INTO TSOMI STREET,TURN RIGHT INTO LEONDALE ROAD,TURN RIGHT INTO NOMBHELA ROAD DROP OFF AND LOAD,TURN RIGHT INTO THEKWANE DRIVE DROP OFF AND LOAD,TURN LEFT INTO RED SQUARE STREET(MFUNDO PARK) DROP OFF AND LOAD,TURN RIGHT INTO NGOLWANE STREET,TURN LEFT INTO LEFOKOANE STREET DROP OFF AND LOAD,TURN RIGHT INTO NGOLWANE STREET,TURN LEFT INTO SPRUITVIEW SHOPPING CENTER DROP OFF AND LOAD AND RETURN BACK SAME ROUTE UNTIL ELSBURG,JOIN MEYER STREET,TURN RIGHT INTO JACK STREET,TURN RIGHT INTO RAILWAY STREET,TURN LET INTO GERMISTON STATION TAXI RANK.
- 7.1.1.2 GERMISTON STATION MAIN TAXI RANK (Origin), VOSLOORUS TRANSFER TAXI RANK (Destination) -GPEMM(GGTA)0916(1001N31001OV00055616)FROM GERMISTON STATION TAXI RANK LOAD, TURN LEFT INTO RAILWAY STREET, TURN RIGHT INTO OOSTHUIZEN STREET, TURN LEFT INTO VICTORIA STREET, PROCEED STRAIGHT AND JOIN ELSBURG ROAD, PROCEED STRAIGHT AND JOIN OLIVIER ROAD, PROCEED STRAIGHT AND JOIN WERBER ROAD, PROCEED STRAIGHT AND JOIN OSBORN ROAD, TURN LEFT INTO NITROGEN STREET DROP OFF AND LOAD, TURN LEFT INTO DRAGON STREET DROP OFF AND LOAD, TURN RIGHT INTO OSBORN ROAD, PROCEED STRAIGHT INTO LEONDALE ROAD, TURN LEFT INTO R103, OLD HEIDELBURG ROAD DROP OFF AND LOAD, TURN RIGHT INTO BARRY MARAIS DRIVE, TURN LEFT INTO VOSLOORUS TRANSFER TAXI RANK DROP OFF AND LOAD AND RETURN BACK UNTIL ELSBURG JOIN MEYER STREET, TURN RIGHT INTO JACK STREET, TURN RIGHT INTO RAILWAY STREET, TURN LET INTO GERMISTON STATION TAXI RANK.
- 7.1.1.2 GERMISTON STATION MAIN TAXI RANK (Origin), CORNER LUTHANDO STREET & LEONDALE ROAD (LEONDALE) (Destination) - GPEMM(GGTA)0915(1001N31001UR00055617)FROM GERMISTON STATION RANK LOAD, FROM GERMISTON STATION TAXI RANK LOAD, TURN LEFT INTO RAILWAY STREET, TURN RIGHT INTO OOSTHUIZEN STREET,TURN LEFT INTO VICTORIA STREET, PROCEED STRAIGHT AND JOIN ELSBURG ROAD DROP OFF AND LOAD,PROCEED STRAIGHT AND JOIN OLIVIER ROAD DROP OFF AND LOAD,PROCEED STRAIGHT AND JOIN WERBER ROAD,PROCEED STRAIGHT AND JOIN OSBORN ROAD,PROCEED STRAIGHT AND DROP OFF AND LOAD AT LICENCE DEPARTMENT,TURN RIGHT INTO VAN DYK ROAD R554,PROCEED STRAIGHT AND JOIN LEONDALE ROAD,TURN LEFT INTO LUTHANDO STREET DROP OFF AND LOAD,TURN LEFT INTO LITHEMBA STREET,TURN RIGHT INTO BUSASA STREET, RETURN BACK TO LUTHANDO STREET AND LITHEMBA STREET DROP OFF AND LOAD AND RETURN BACK SAME ROUTE UNTIL ELSBURG JOIN MEYER STREET,TURN RIGHT INTO JACK STREET,TURN RIGHT INTO RAILWAY STREET,TURN LET INTO GERMISTON STATION TAXI RANK.
- 7.1.1.2 GERMISTON STATION MAIN TAXI RANK (Origin), JOHANNESBURG NOORD STREET TEMPORARY ALLOCATED TAXI RANK (Destination) - GPEMM(GGTA)0917.A1(1001N31001ND10055620)FROM GERMISTON STATION TAXI RANK LOAD,PROCEED STRAIGHT AND JOIN PLANTATION ROAD,TURN RIGHT INTO RAND ROAD,TURN LEFT INTO PARK STREET,TURN LEFT INTO JACK STREET,PROCEED STRAIGHT AND JOIN M2 WEST,OFF RAMP INTO CLEVELAND DROP OFF,ON RAMP AND JOIN M2 WEST,OFF RAMP INTO DENVER DROP OFF,ON RAMP INTO M2 WEST AND OFF RAMP INTO BENROSE DROP OFF,ON RAMP INTO M2 WEST,OFF RAMP INTO GAZAINE,ON RAMP INTO M2 WEST,ON RAMP INTO JOE SLOVO DRIVE,PROCEED STRAIGHT AND TURN LEFT INTO MOOI

STREET DROP OFF, TURN RIGHT INTO END STREET, PROCEED STRAIGHT AND JOIN NOORD STREET TEMPORARY ALLOCATED TAXI RANK DROP OFF AND LOAD.

RETURN ROUTE: FROM NOORD STREET,TURN RIGHT INTO END STREET,TURN LEFT INTO ROCKEY STREET,TURN RIGHT INTO SIVEWRIGHT STREET,PROCEED STRAIGHT AND ON RAMP INTO M2 EAST,TURN RIGHT INTO REFINERY ROAD,TURN LEFT INTO JACK STREET DROP OFF,PROCEED STRAIGHT AND JOIN PARK ROAD DROP OFF, TURN RIGHT INTO RAILWAY STREET DROP OFF,TURN LEFT INTO GERNISTON STATION TAXI RANK.

- 7.1.1.2 GERMISTON STATION MAIN TAXI RANK (Origin), JOHANNESBURG NOORD STREET TEMPORARY ALLOCATED TAXI RANK (Destination) - GPEMM(GGTA)0917(1001N31001ND10055621)FROM GERMISTON STATION TAXI RANK LOAD,PROCEED STRAIGHT AND JOIN PLANTATION ROAD,TURN RIGHT INTO RAND ROAD,TURN LEFT INTO PARK STREET,TURN LEFT INTO JACK STREET,PROCEED STRAIGHT AND JOIN M2 WEST,OFF RAMP INTO CLEVELAND DROP OFF,ON RAMP AND JOIN M2 WEST,OFF RAMP INTO DENVER DROP OFF,ON RAMP INTO M2 WEST AND OFF RAMP INTO BENROSE DROP OFF,ON RAMP INTO M2 WEST,OFF RAMP INTO GAZAINE,ON RAMP INTO M2 WEST,ON RAMP INTO JOE SLOVO DRIVE,OFF RAMP INTO ANDERSON STREET DROP OFF,TURN RIGHT INTO TROYE STREET DROP OFF,PROCEED STRAIGHT AND JOIN TWIST STREET,TURN RIGHT INTO NOORD STREET TEMPORARY ALLOCATED TAXI RANK DROP OFF AND LOAD . RETURN ROUTE: FROM NOORD STREET,TURN RIGHT INTO END STREET,TURN LEFT INTO ROCKEY STREET,TURN RIGHT INTO SIVEWRIGHT STREET,PROCEED STRAIGHT AND ON RAMP INTO M2 EAST,TURN RIGHT INTO REFINERY ROAD,TURN LEFT INTO JACK STREET DROP OFF,PROCEED STRAIGHT AND JON TAXI RANK ROAD DROP OFF, TURN RIGHT INTO RAILWAY STREET DROP OFF,TURN LEFT INTO GERMISTON STATION TAXI RANK.
- 7.1.1.2 GERMISTON STATION MAIN TAXI RANK (Origin), Brakpan Station (Station & Victoria) (Destination) -GPEMM(GGTA)0918(1001N31000OJ00055622)FROM GERMISTON STATION TAXI RANK LOAD,TURN LEFT INTO RAILWAY STREET,TURN LEFT INTO LINTON JONES STREET,PROCEED STRAIGHT AND JOIN TIDE ROAD,PROCEED STRAIGHT INTO LOWER BOKSBURG ROAD,PROCEED STRAIGHT INTO RONDEBULT ROAD,TURN LEFT INTO COMMISIONER STREET DROP OFF,PROCEED STRAIGHT INTO LEEUWPOORT STREET,TURN RIGHT INTO JUBILLE ROAD,PROCEED STRAIGHT AND JOIN AIRPORT ROAD,PROCEED STRAIGHT AND JOIN ATHLONE DRIVE,TURN LEFT INTO VAN DER WALT ROAD, DROP OFF,TURN RIGHT INTO VOORTREKKER STREET DROP OFF,PROCEED STRAIGHT INTO BRAKPAN STATION TAXI RANK DROP OFF AND LOAD AND RETURN BACK SAME ROUTE TO GERMISTON STATION TAXI RANK.
- 7.1.1.2 ZONKIZIZWE TAXI RANK (Origin), GERMISTON STATION MAIN TAXI RANK (Destination) -GPEMM(GGTA)0919(1001OT1001N300055623)FROM ZONKIZIZWE TAXI RANK LOAD, TURN LEFT INTO NIGEL ROAD R550, TURN LEFT INTO MAGAGULA STREET, DROP OFF AND LOAD, TURN LEFT INTO VLAKPLAAS, PROCEED STRAIGHT AND TURN LEFT INTO ALBERTON ROAD DROP OFF AND LOAD, TURN RIGHT INTO HEIDELBURG ROAD R35 DROP OFF AND LOAD, PROCEED STRAIGHT INTO RONDEBULT, PROCEED STRAIGHT INTO VAN DYK STREET, PASS ELSPARK DROP OFF AND LOAD, PROCEED STRAIGHT INTO GRACELAND DROP OFF AND LOAD, PROCEED STRAIGHT INTO EGOLI VILLAGE, DROP OFF, PROCEED STRAIGHT INTO SAREL HATTINGH STREET, TURN LEFT INTO HEIDELBURG ROAD, TURN LEFT INTO BRUG STREET, TURN RIGHT INTO VOORTREKKER STREET DROP OFF AND LOAD, TURN RIGHT INTO ELSBURG ROAD, PROCEED STRAIGHT AND JOIN MEYER STREET DROP OFF AND LOAD, TURN RIGHT INTO JACK STREET DROP OFF, PROCEED STRAIGHT INTO RAILWAY STREET DROP OFF, PROCEED STRAIGHT INTO GERMISTON STATION TAXI RANK.

RETURN ROUTE: FROM TAXI RANK TURN LEFT INTO INSTITUTE STREET, TURN RIGHT INTO QUARRY STREET, TURN LEFT INTO RAILWAY STREET.TURN RIGHT INTO DUNKIRK STREET, TURN LEFT INTO ELSBURG AND RETURN BACK SAME ROUTE TO ZONKIZIZWE TAXI RANK.

ALTERNATIVE RETURN ROUTE: FROM TAXI RANK TURN LEFT INTO LINTON JONES, PROCEED STRAIGHT AND JOIN LOWER BOKSBURG ROAD, PROCEED STRAIGHT AND JOIN COMMISIONER STREET, TURN RIGHT INTO ELSBURG ROAD M35, PROCEED STRAIGHT INTO RAMAPHOSA DROP OFF AND LOAD ALONG THE ROUTE UNTIL ZONKIZIZWE TAXI RANK, TURN LEFT INTO HEIDELBURG ROAD, TURN LEFT IT O KING FISHER STREET, PROCEED STRAIGHT INTO FREEWAY PARK DROP OFF AND LOAD, PROCEED STRAIGHT INTO SUNWARD PARK, U-TURN INTO KING FISHER STREET, TURN LEFT INTO HEIDELBURG ROAD, TURN LEFT INTO KING FISHER STREET, TURN LEFT INTO HEIDELBURG ROAD, TURN LEFT INTO KALBEJOU STREET, TURN LEFT INTO GROONEWALT STREET, TURN RIGHT INTO AGULLHAS STREET, PROCEED STRAIGHT INTO GROONEWALT STREET, TURN RIGHT INTO AGULLHAS STREET, PROCEED STRAIGHT INTO MAGAGULA STREET, NTO HEIDELBURG R103, TURN RIGHT INTO VLAKPAAS AND KLIP RIVIER, TURN RIGHT INTO MAGAGULA STREET DROP OFF, TURN RIGHT INTO RAND VAAL DROP OFF AND LOAD, TURN RIGHT INTO ZONKIZIZWE TAXI RANK DROP OFF AND LOAD.

7.1.1.2 GERMISTON STATION MAIN TAXI RANK (Origin), CORNER RADAMELA STREET & PHELANDABA STREET(RONDEBUILT) (Destination) - GPEMM(GGTA)0920(1001N31001UU00055624)FROM GERMISTON STATION TAXI RANK LOAD,TURN LEFT INTO RAILWAY STREET, TURN RIGHT INTO OOSTHUIZEN STREET,TURN LEFT INTO VICTORIA STREET, PROCEED STRAIGHT AND JOIN ELSBURG ROAD,PROCEED STRAIGHT AND JOIN OLIVIER ROAD,PROCEED STRAIGHT AND JOIN WERBER ROAD,PROCEED STRAIGHT AND JOIN OSBORN ROAD,TURN LEFT INTO NITROGEN STREET DROP OFF AND LOAD,TURN LEFT INTO DRAGON STREET DROP OFF AND LOAD, TURN RIGHT INTO OSBORN ROAD, PROCEED STRAIGHT INTO LEONDALE ROAD, TURN LEFT INTO R103, OLD HEIDELBURG ROAD, TURN LEFT INTO KERATANANG STREET DROP OFF, TURN RIGHT INTO PHELANDABA STREET AND RADAMELA STREET DROP OFF AND LOAD, AND RETURN BACK UNTIL ELSBURG JOIN MEYER STREET, TURN RIGHT INTO JACK STREET, TURN RIGHT INTO RAILWAY STREET, TURN LET INTO GERMISTON STATION TAXI RANK.

- 7.1.1.2 ZONKIZIZWE TAXI RANK (Origin), GERMISTON STATION MAIN TAXI RANK (Destination) -GPEMM(GGTA)0919.A1(1001OT1001N300055625)FROM ZONKIZIZWE TAXI RANK LOAD, TURN RIGHT INTO M53, PROCEED STRAIGHT AND JOIN MERCURY STREET DROP OFF, PROCEED STRAIGHT AND JOIN OSBORN STREET DROP OFF, PROCEED STRAIGHT AND JOIN OLIVER STREET DROP OFF, PROCEED STRAIGHT INTO ELSBURG DROP OFF AND LOAD, TURN RIGHT INTO AND DUNKIRK STREET DROP OFF AND LOAD, TURN LEFT INTO RAILWAY STREET DROP OFF, TURN RIGHT INTO GERMISTON STATION TAXI RANK DROP OFF AND LOAD AND RETURN BACK SAME ROUTE TO ZONKIZIZWE TAXI RANK.
- 7.1.1.3 GERMISTON STATION MAIN TAXI RANK (Origin), MANAKO SHOPPING CENTRE(WADEVILLE) (Destination) -GPEMM(GGTA)0921(1001N31001UV00055626)FROM GERMISTON STATION TAXI RANK LOAD, TURN LEFT INTO RAILWAY STREET, TURN RIGHT INTO OOSTHUIZEN STREET, TURN LEFT INTO VICTORIA STREET, PROCEED STRAIGHT AND JOIN ELSBURG ROAD DROP OFF, PROCEED STRAIGHT AND JOIN OLIVIER ROAD DROP OFF, PROCEED STRAIGHT AND JOIN WERBER ROAD DROP OFF, PROCEED STRAIGHT AND JOIN OSBORN ROAD DROP OFF, TURN RIGHT INTO DEKEMA ROAD DROP OFF, INTO MANAKO SHPOPPING CENTRE DROP OFF AND LOAD AND RETURN BACK SAME ROUTE TO GERMISTON STATION TAXI RANK.
- 7.1.1.3 GERMISTON STATION MAIN TAXI RANK (Origin), MANAKO SHOPPING CENTRE(WADEVILLE) (Destination) -GPEMM(GGTA)0921.A1(1001N31001UV00055627)FROM GERMISTON STATION TAXI RANK LOAD,TURN RIGHT INTO QUARRY STREET,TURN RIGHT INTO RAILWAY STREET,TURN RIGHT INTO LINTON JONES STREET,PROCEED STRAIGHT INTO POWER STREET, WERBER ROAD DROP OFF AND LOAD,PROCEED STRAIGHT AND JOIN OSBORN ROAD DROP OFF AND LOAD, TURN LEFT INTO LAMP STREET,TURN RIGHT INTO MANCHESTER STREET DROP OFF AND LOAD,TURN LEFT INTO DEKEMA STREET DROP OFF AND LOAD , TURN RIGHT INTO DEKEMA STREET,INTO MANAKO SHOPPING CENTRE DROP OFF AND LOAD. RETURN ROUTE:FROM MANAKO,TURN RIGHT INTO BLACK REEF ROAD,TURN RIGHT INTO RUSSEL ROAD DROP OFF AND LOAD,PROCEED STRAIGHT AND JOIN JOUBERT STREET,TURN RIGHT INTO MEYER STREET,TURN RIGHT INTO JACK STREET,TURN RIGHT INTO RAILWAY STREET,INTO GERMISTON STATION TAXI RANK.
- 7.1.1.3 GERMISTON STATION MAIN TAXI RANK (Origin), DUKATHOLE TAXI RANK (Destination) -GPEMM(GGTA)0922(1001N31000B400055628)FROM GERMISTON STATION TAXI RANK LOAD, TURN LEFT INTO RAILWAY STREET, DROP OFF AND LOAD, PROCRED STRAIGHT AND JOIN LABBAS ROAD, DROP OFF AND LOAD, TURN LEFT INTO VAN LINGEN STREET DROP OFF AND LOAD, TURN RIGHT INTO MOLLER ROAD DROP OFF AND LOAD, TURN RIGHT INTO LINK STREET DROP OFF AJND LOAD, TURN LEFT INTO JACK PINAAR STREET DROP OFF AND LOAD, PROCEED STRAIGHT AND JOIN VAN LINGEN STREET, PROCEED STRAIGHT INTO DUKATHOLE TAXI RANK DROP OFF AND LOAD AND RETURN BACK SAME ROUTE TO GERMISTON STATION TAXI RANK .
- 7.1.1.3 GERMISTON STATION MAIN TAXI RANK (Origin), DUKATHOLE EXTENSION 9 TEMPORARY ALLOCATED TAXI RANK (Destination) - GPEMM(GGTA)0922. A1(1001N31001UW00055629)FROM GERMISTON STATION TAXI RANK LOAD,TURN LEFT INTO RAILWAY STREET,DROP OFF AND LOAD,PROCEED STRAIGHT AND JOIN LABBAS ROAD,DROP OFF AND LOAD,TURN RIGHT INTO DUNKIRK ROAD,TURN LEFT INTO ELLISBURG ROAD DROP OFF AND LOAD,TURN LEFT INTO OSTEND STREET,PROCEED STRAIGHT INTO SIMON BEKKER ROAD,DROP OFF AND LOAD,TURN LEFT INTO HENDERSON ROAD,TURN RIGHT INTO MFULA ROAD,INTO DUKATHOLE EXTENSIN 9 TEMPORARY ALLOOCATED TAXI RANK DROP OFF AND LOAD AND RETURN BACK SAME ROUTE TO GERMISTON STATION TAXI RANK.

RETURN ROUTE :FROM EXTENSION 9 RANK, PROCEED STRAIGHT INTO MZIMAYI STREET, TURN LEFT INTO SENZELA STREET, TURN LEFT INTO SIMON BEKKER STREET, TURN LEFT INTO LOWER BOKSBURG DROP OFF AND LOAD, PROCEED STRAIGHT AND JOIN LINTON JONES ROAD, TURN RIGHT INTO RAILWAY STREET, TURN RIGHT INTO GERMISTON STATION TAXI RANK.

- 7.1.1.3 GERMISTON STATION MAIN TAXI RANK (Origin), PHOLA PARK TEMPORARY ALLOCATED TAXI RANK (Destination) - GPEMM(GGTA)0923.A1(1001N31001UX00055630)FROM GERMISTON STATION TAXI RANK LOAD, TURN RIGHT INTO RAILWAY STREET, TURN RIGHT INTO LINTON JONES STREET, PROCEED STRAIGHT INTO POWER STREET, WERBER ROAD DROP OFF AND LOAD, PROCEED STRAIGHT AND JOIN ALBERTON ROAD, TURN LEFT INTO 2ND AVENUE, TURN RIGHT INTO DU PLESSIS STREET DROP OFF, TURN RIGHT INTO VOORTREKKER STREET DROP OFF, ROAD, RIGHT INTO SWARTKPOPPIES ROAD DROP OFF, PROCEED STRAIGHT AND JOIN POTGIETER STREET DROP OFF, TURN LEFT INTO JACOB STREET DROP OFF, TURN RIGHT AND JOIN BOSWORTH STREET DROP OFF, PROCEED STRAIGHT AND JOIN KHUMALO STREET, PROCEED STRAIGHT INTO PHJOL PARK TEMPORARY ALLOCATED TAXI RANK DROP OFF AND LOAD, AND RETURN BACK SAME ROUTE TO GERMISTON STATION TAXI RANK.
- 7.1.1.3 GERMISTON STATION MAIN TAXI RANK (Origin), PHOLA PARK TEMPORARY ALLOCATED TAXI RANK

(Destination) - GPEMM(GGTA)0923(1001N31001UX00055631)FROM GERMISTON STATION TAXI RANK LOAD, TURN RIGHT INTO RAILWAY STREET, TURN RIGHT INTO LINTON JONES STREET, PROCEED STRAIGHT INTO POWER STREET, WERBER ROAD DROP OFF AND LOAD, PROCEED STRAIGHT AND JOIN ALBERTON ROAD, TURN LEFT INTO 2ND AVENUE, TURN RIGHT INTO DU PLESSIS STREET DROP OFF, TURN RIGHT INTO VOORTREKKER STREET DROP OFF, TURN RIGHT INTO RING ROAD DROP OFF, PROCEED STRAIGHT AND JOIN HEIDELBURG ROAD, PROCEED STRAIGHTAND JOIN VEREENIGING ROAD, TURN RIGHT AND JOIN BOSWORTH STREET DROP OFF, PROCEED STRAIGHT AND JOIN KHUMALO STREET, PROCEED STRAIGHT INTO PHJOL PARK TEMPORARY ALLOCATED TAXI RANK DROP OFF AND LOAD, AND RETURN BACK SAME ROUTE TO GERMISTON STATION TAXI RANK.

- 7.1.1.3 GERMISTON STATION MAIN TAXI RANK (Origin), PHOLA PARK TEMPORARY ALLOCATED TAXI RANK (Destination) - GPEMM(GGTA)0923.A2(1001N31001UX00055632)FROM GERMISTON STATION TAXI RANK LOAD,PROCEED STRAIGHT AND JOIN PLANTATION ROAD,TURN RIGHT INTO RAND ROAD,TURN LEFT INTO PARK STREET,TURN LEFT INTO JACK STREET,PROCEED STRAIGHT AND JOIN M2 WEST,TURNN LEFT ITNO N3,PROCEED STRAIGHT AND JOIN R59 VEREENIGING ROAD,OFF RAMP INTO JACKSON STREET,PROCEED STRAIGHT AND JOIN K146,TURN LEFT INTO PHOLA PARK TEMPORARY ALLOCATED TAXI RANK AND RETURN BACK SAME ROUTE TO GERMISTON STATION TAXI RANK
- 7.1.1.3 GERMISTON STATION MAIN TAXI RANK (Origin), KRAFT STREET & AMBER ROAD TEMPORARY ALOOCATED TAXI RANK(ELANDSFONTEIN) (Destination) - GPEMM(GGTA)0924(1001N31001UY00055633)FROM GERMISTON TAXI RANK LOAD, TURN RIGHT INTO PLANTATION, TURN RIGHT TO RAND ROAD TURN LEFT TO PARK ROAD, TURN RIGHT TO MEYER STREET, TURN LEFT INTO JOHANN RISSIK STREET, TURN RIGHT INTO RIETFONTEIN ROAD DROP OFF AND LOAD, PROCEED STRAIGHT AND JOIN PRETORIA ROAD, PROCEED STRAIGHT AND JOIN KRAFT ROAD DROP OFF AND LOAD, TURN LEFT INTO AMBER ROAD, TURN RIGHT INTO ELANDSFONTEIN TAXI RANK DROP OFF AND LOAD AND RETURN BACK THE SAME ROUTE UNTIL VICTORIA STREET, PROCEED STRAIGHT INTO STATION STREET, PROCEED STRAIGHT INTO RAILWAY STREET, TURN LEFT INTO GERMISTON STATION TAXI RANK.
- 7.1.1.3 GERMISTON STATION MAIN TAXI RANK (Origin), KRAFT STREET & AMBER ROAD TEMPORARY ALOOCATED TAXI RANK(ELANDSFONTEIN) (Destination) GPEMM(GGTA)0924.A1(1001N31001UY00055634)FROM GERMISTON TAXI RANK LOAD, TURN RIGHT INTO PLANTATION, TURN RIGHT TO RAND ROAD TURN LEFT TO PARK ROAD, TURN RIGHT TO MEYER STREET, TURN RIGHT INTO MILNER STREET, PROCEED STRAIGHT AND JOIN KNIGHTS ROAD, DROP OFF AND LOAD, TURN RIGHT INTO SHAFT ROAD, DROP OFF AND LOAD, TURN LEFTINTO STANLEY STREET DROP OFF AND LOAD, TURN RIGHT INTO MAIN REEF ROAD, DROP OFF AND LOAD, TURN RIGHT INTO MAIN REEF ROAD, DROP OFF AND LOAD, TURN RIGHT INTO MAIN REEF ROAD, DROP OFF AND LOAD, TURN LEFT INTO PIET ROAD DROP OFF AND LOAD, TURN RIGHT AND JOIN HOMESSTAD ROAD DROP OFF AND LOAD, PROCEED STRAIGHT AND JOIN HOMESSTAD ROAD DROP OFF AND LOAD, PROCEED STRAIGHT INTO RICHARD AVE,TURN RIGHT INTO ECTAVIA ROAD,TURN RIGHT INTO NORTH REEF ROAD DROP OFF AND LOAD, TURN LEFT INTO BARBARA ROAD DROP OFF AND LOAD, TURN LEFT INTO BARBARA ROAD,PROCEED STRAIGHT AND JOIN NORTH ROAD,PROCEED STRAIGHT AND JOIN ATLAS ROAD,TURN LEFT INTO SERENADE WEG,TURN LEFT INTO AMBER ROAD IN TO ELANDSFONTEIN TAXI RANK DROP OFF AND LOAD AND RETURN BACK SAME ROUTE TO GERMISTON STATION TAXI RANK.

ALTERNATIVE RETURN ROUTE:FROM ELANDSFONTEIN RANK, TURN RIGHT INTO TURN RIGHT INTO SERENADE WEG ,PROCEED STRAIGHT AND JOIN LOLIFANT STREET,TURN RIGHT INTO BARBARA ROAD,TURN RIGHT INTO TUNEY WEG DROP OFF AND LOAD,TURTNN LEFT INTO GROSS STREET,DROP OFF AND LOAD,PROCEED STRAIGHT INTO EXCESS STREET,DROP OFF AND LOAD,PROCEED STRAIGHT INTO GROSS STREET,TURN RIGHTINTO EVERGREEEN ROAD,TURN LEFT INTO SAMEGREEN ROAD DROP OFF AND LOAD,TURN RIGHT INTO WINDSOR STREET,DROP OFF AND LOAD,TURN LEFT INTO ROAD AVENUE,TURN RIGHT INTO PRETORIA ROAD,DROP- OFF AND LOAD,TURN LEFT INTO SHAMROCK ROAD,PROCEED STRAIGHT AND JOIN MAIN REEF ROAD,TURN RIGHT INTO JOHANN RISSIK ROAD, PROCEED STRAIGHT AND JOIN VICTORIA STREET,TURN LEFT INTO SIMMER STREET,TURN RIGHT INTO WATSON STREET,TURN LEFT INTO KNOX STREET DROP OFF,PROCEED STRAIGHT AND JOIN SATATION STREET,PROCEED STRAIGHT INTO RAILWAY STREET DROP OFF, INTO GERMISTON STATION TAXI RANK.

- 7.1.1.3 GERMISTON STATION MAIN TAXI RANK (Origin), GELDENHUIS ROAD TEMPORARY ALLOCATED TAXI RANK(MALVERN) (Destination) - GPEMM(GGTA)0925(1001N31001UZ10055635)FROM GERMISTON STATION TAXI RANK LOAD, TURN RIGHT INTO PLANTATION ROAD,TURN RIGHT INTO RAND ROAD,TURN LEFT INTO PARK ROAD,TURN RIGHT INTO MAYER STREET DROP OFF AND LOAD ALL THE WAY UNTIL GELDENHUIS ROAD ,TURN LEFT INTO JOHANN RISSIK STREET,TURN LEFT INTO WOYGHWOOD ROAD,TURN RIGHT INTO LOBELLA ROAD,TURN LEFT INTO CYDORVIA ROAD, JOIN GELDENHUIS ROAD TEMPORARY ALLOCATED TAXI RANK DROP OFF AND LOAD AND RETURN BACK SAME ROUTE TO GERMISTON STATION TAXI RANK.
- 7.1.1.4 GERMISTON STATION MAIN TAXI RANK (Origin), PLEIN STREET TEMPORARY ALLOCATED TAXI RANK(KEMPTON PARK) (Destination) - GPEMM(GGTA)0926(1001N31001V000055636)FROM GERMISTON STATION TAXI RANK,TURN RIGHT INTO PLANTATION ROAD,TURN RIGHT RAND ROAD,TURN LEFT INTO PARK ROAD, TURN RIGHT INTO MAYER STREET,TURN RIGHT INTO MILNER ROAD,PROCEED STRAIGHT AND JOIN KNIGHTS ROAD,TURN RIGHT INTO MAIN REEF ROAD,TURN LEFT INTO HOMESTEAD ROAD, PROCEED STRAIGHT AND JOIN BARBARA ROAD,PROCEED STRAIGHT INTO ISANDO ROAD DROP OFF AND LOAD TURN RIGHT INTO ANDRE GREYVENSTEIN ROAD, DROP OFF AND LOAD, TURN RIGHT INTO ELECTRON AVENUE,TURN RIGHT INTO PRETORIA ROAD,TURN LEFT INTO HOLIDAY,TURN LEFT INTO AIRPORT, DROP

OFF, ALONG THE AIRPORT, TURN LEFT IMTO VOORTREKKER STREET, PROCEED STRAIGHT AND JOIN CENTRAL AVENUE, DROP OFF, TURN LEFT OIMT PRETORIA ROAD, TURN RIGHT INTO PLEIN STREET DROP OFF AND LOAD.

RETURN ROUTE :FROM RANK TURN RIGHT INTO PRETORIA ROAD,PROCEED STRAIGHT AND JOIN JET PARK ROAD,TURN RIGHT INTO MAIN REEF ROAD,TURN LEFT INTO KRAFT ROAD AND RETURN BACK SAME ROUTE TO GERMISTON STATION TAXI RANK.

7.1.1.4 GERMISTON STATION MAIN TAXI RANK (Origin), FIELD WEG TEMPORARY ALLOCATED TAXI RANK (ENGELO) (Destination) - GPEMM(GGTA)0927(1001N31001V100055637)FROM GERMISTON STATION TAXI RANK LOAD, TURN RIGHT INTO PLANTATION, TURN RIGHT INTO RAND ROAD, TURN LEFT INTO PARK ROAD, TURN RIGHT INTO MAYER STREET, PROCEED STRAIGHT AND JOIN JOHANN RISSIK STREET, PROCEED STRAIGHT AND JOIN MAIN REEF ROAD, DROP OFF AND LOAD, PROCEED STRAIGHT INTO FIELD WEG TEMPORARY ALLOCATED TAXI RANK (ENGELO)DROP OFF AND LOAD AND RETURN BACK SAME ROUTE TO GERMISTON STATION TAXI RANK.

| 1) AOGPGP0119420 2) TF NONYANE 7802045559087 | 6505 PITSO STREET, THOKOZA, ALBERTON, 1426 |
|--|---|
| 7 | Greater Alberton Taxi Association |
| 4) not available New OL6) | 5) 1 x 13 (Seating) Gazette Number: EKU - New App 04 (26 Jun 2016) |

7.1.) Proposed List of Routes

- 7.1.1.) Minibus taxi-type service
- 7.1.1.1. THOKOZA TEMPORARY ALLOCATED TAXI RANK (Origin), DIMAPAINT TAXI RANK (Destination) -GPEMM(GATA)0717(1001P01001P600119764)FROM THOKOZA TEMPORARY ALLOCATED TAXI RANK LOAD, PROCEED STRAIGHT INTO BOSWORTH STREET DROP OFF AND LOAD, TURN RIGHT INTO DAN JACOBS STREET DROP OFF AND LOAD, TURN LEFT INTO OLD VEREENIGING ROAD DROP OFF AND LOAD, TURN LEFT INTO COMBRINK STREET DROP OFF AND LOAD, TURN LEFT INTO GARFIELD STREET DROP OFF AND LOAD AND RETURN BACK SAME ROUTE TO THOKOZA TEMPORARY ALLOCATED TAXI RANK.
- 7.1.1.2. THOKOZA TEMPORARY ALLOCATED TAXI RANK NEXT TO COUNCIL ADMINSTRARTION OFFICES (Origin), ALBERTON PADSTOW TAXI RANK (Destination) - GPEMMGATA0701(1001LN1000AR00051967)FROM THOKOZA TEMPORARY ALLOCATED TAXI RANK NEXT TO COUNCIL ADMNINSTRATION OFFICES LOAD, PROCEED STRAIGHT INTO KHUMULO STREET, PROCEED STRAIGHT INTO BOSWORTH STREET OR TURN LEFT INTO PORTGIETER STREET PROCEED STRAIGHT AND TURN LEFT INTO OLD VEREENIGING ROAD AND TURN LEFT INTO HEIDELBURG ROAD ALONG THE ROAD DROP OFF AND LOAD PROCEED STRAIGHT AND TURN RIGHT INTO VOORTREKKER ROAD DROP OFF AND LOAD, TURN RIGHT INTO PADSTOW STREET,PROCEED STRAIGHT INTO PADSTOW TAXI RANK DROP OFF AND LOAD,AND RETURN BACK SAME ROUTE OR JOIN VOORTREKKER ROAD PROCEED AND JOIN SWARTKOPPIES ROAD,TURN LEFT INTO POTGIETER ROAD AND TURN RIGHT INTO KHUMALO STREET DROP OFF AND LOAD AND TURN LEFT INTO NKAKHI STREET DROP OFF AND LOAD, TURN RIGHT INTO YENDE STREET DROP OFF AND LOAD AND RETURN BACK TO THOKOZA TEMPORARY ALLOCATED TAXI RANK NEXT TO COUNCIL ADMINSTRATION OFFICES DROP OFF AND LOAD.AND RETURN BACK SAME ROUTE TO THOKOZA TEMPORARY ALLOCATED TAXI RANK NEXT TO COUNCIL ADMINISTRATION OFFICES.
- 7.1.1.3. THOKOZA TEMPORARY ALLOCATED TAXI RANK NEXT TO COUNCIL ADMINSTRARTION OFFICES (Origin), ALBERTON DU PLESSIS TAXI RANK (Destination) - GPEMMGATA0701A1(1001LN1000AS00051968)FROM THOKOZA TEMPORARY ALLOCATED TAXI RANK NEXT TO COUNCIL ADMNINSTRATION OFFICES LOAD,PROCEED STRAIGHT INTO KHUMALO STREET, PROCEED STRAIGHT INTO BOSWORTH STREET OR TURN LEFT INTO PORTGIETER STREET PROCEED STRAIGHT AND TURN LEFT INTO OLD VEREENIGING ROAD AND TURN LEFT INTO HEIDELBURG ROAD ALONG THE ROAD DROP OFF AND LOAD PROCEED STRAIGHT AND TURN RIGHT INTO VOORTREKKER ROAD DROP OFF AND LOAD, PROCEED AND TURN LEFT INTO DU PLESSIS STREET DROP OFF AND PROCEED STRAIGHT AND TURN RIGHT INTO DU PLESSIS TAXI RANK DROP OFF AND LOAD,AND RETURN BACK SAME ROUTE TO THOKOZA TEMPORARY ALLOCATED TAXI RANK NEXT TO COUNCIL ADMINSTRATION OFFICES.
- 7.1.1.4. THOKOZA TEMPORARY ALLOCATED TAXI RANK NEXT TO COUNCIL ADMINSTRARTION OFFICES (Origin), ALBERTON NORTH TAXI RANK (Destination) - GPEMMGATA0701A2(1000AG1000AS00051969)FROM THOKOZA TEMPORARY ALLOCATED TAXI RANK NEXT TO COUNCIL ADMINSTRATION OFFICES LOAD, PROCEED STRAIGHT INTO KHUMALO STREET, PROCEED STRAIGHT INTO BOSWORTH STREET OR TURN LEFT INTO PORTGIETER STREET PROCEED STRAIGHT AND TURN LEFT INTO OLD VEREENIGING ROAD AND TURN LEFT INTO HEIDELBURG ROAD ALONG THE ROAD DROP OFF AND LOAD PROCEED STRAIGHT AND TURN RIGHT

INTO VOORTREKKER ROAD DROP OFF AND LOAD, PROCEED STRAIGHT AND JOIN HEILSTON STREET, AND TURN RIGHT INTO RING ROAD WEST ROAD, TURN RIGHT INTO CLINTON ROAD DROP OFF AND LOAD, TURN RIGHT INTO RED RUTH STREET DROP OFF AND LOAD, PROCEED STRAIGHT AND JOIN SEVENTH AVENUE TURN RIGHT INTO HENDRIK POTGIETER STREET, TURN LEFT INTO PIETER UYS AVENUE, TURN LEFT INTO RADIO ROAD AND TURN RIGHT INTO FIRST AVENUE AND TURN RIGHT INTO ALBERTON STATION ROAD DROP OFF AND LOAD AND RETURN TO ALBERTON NORTH TAXI RANK DROP OFF AND LOAD AND RETURN BACK SAME ROUTE TO THOKOZA TEMPORARY ALLOCATED TAXI RANK NEXT TO COUNCIL ADMINISTRATION OFFICES DROP OFF AND LOAD, PROCEED STRAIGHT INTO YENDE STREET DROP OFF AND LOAD AND RETURN BACK TO THOKOZA TEMPORARY ALLOCATED TAXI RANK NEXT TO COUNCIL ADMINISTRATION OFFICES DROP OFF AND LOAD, TURN RIGHT INTO YENDE STREET DROP OFF AND LOAD AND RETURN BACK TO THOKOZA TEMPORARY ALLOCATED TAXI RANK NEXT TO COUNCIL ADMINISTRATION AND RETURN BACK TO THOKOZA TEMPORARY ALLOCATED TAXI RANK NEXT TO COUNCIL ADMINISTRATION OFFICES DROP OFF AND LOAD, TURN RIGHT INTO YENDE STREET DROP OFF AND LOAD AND RETURN BACK TO THOKOZA TEMPORARY ALLOCATED TAXI RANK NEXT TO COUNCIL ADMINISTRATION OFFICES DROP OFF AND LOAD.

- 7.1.1.5. THOKOZA TEMPORARY ALLOCATED TAXI RANK NEXT TO COUNCIL ADMINSTRARTION OFFICES (Origin), ALBERTON NORTH TAXI RANK (Destination) - GPEMMGATA0701A3(1001LN1000AS00051970)FROM THOKOZA TEMPORARY ALLOCATED TAXI RANK NEXT TO COUNCIL ADMINSTRATION OFFICES LOAD, PROCEED STRAIGHT INTO KHUMALO STREET TURN LEFT INTO POTGIETER STREET, PROCEED STRAIGHT AND TURN RIGHT INTO SWARTKOPPIES ROAD ALONG THE ROUTE DROP OFF AND LOAD, PROCEED AND JOIN VOORTREKKER ROAD DROP OFF AND LOAD, PROCEED STRAIGHT AND JOIN HEILSTON STREET, AND TURN RIGHT INTO RING ROAD WEST ROAD, TURN RIGHT INTO CLINTON ROAD DROP OFF AND LOAD, TURN RIGHT INTO RED RUTH STREET DROP OFF AND LOAD, PROCEED STRAIGHT AND JOIN SEVENTH AVENUE TURN RIGHT INTO HENDRIK POTGIETER STREET, TURN LEFT INTO PIETER UYS AVENUE.TURN LEFT INTO RADIO ROAD ANDTURN RIGHT INTO FIRST AVENUE AND TURN RIGHT INTO ALBERTON STATION ROAD DROP OFF AND LOAD AND RETURN TO ALBERTON NORTH TAXI RANK DROP OFF AND LOAD AND RETURN BACK SAME ROUTE TO THOKOZA TEMPORARY ALLOCATED TAXI RANK NEXT TO COUNCIL ADMINISTRATION OFFICES DROP OFF AND LOAD, PROCEED STRAIGHT INTO KHUMALO STREET DROP OFF AND LOAD AND TURN LEFT INTO NKAKHI STREET DROP OFF AND LOAD, TURN RIGHT INTO YENDE STREET DROP OFF AND LOAD AND RETURN BACK TO THOKOZA TEMPORARY ALLOCATED TAXI RANK NEXT TO COUNCIL ADMINISTRATION OFFICES DROP OFF AND LOAD.
- 7.1.1.6. THOKOZA TEMPORARY ALLOCATED TAXI RANK NEXT TO COUNCIL ADMINSTRARTION OFFICES (Origin), ALBERTON DU PLESSIS TAXI RANK (Destination) - GPEMMGATA0701A4(1001LN1000AS00051971)FROM THOKOZA TEMPORARY ALLOCATED TAXI RANK NEXT TO COUNCIL ADMNINISTRATION OFFICES LOAD,PROCEED STRAIGHT INTO KHUMALO STREET, PROCEED STRAIGHT INTO BOSWORTH STREET OR TURN LEFT INTO PORTGIETER STREET PROCEED STRAIGHT AND TURN LEFT INTO OLD VEREENIGING ROAD, TURN LEFT INTO HEIDELBURG ROAD ALONG THE ROAD DROP OFF AND LOAD PROCEED STRAIGHT AND TURN RIGHT INTO VOORTREKKER ROAD DROP OFF AND LOAD, PROCEED AND TURN LEFT INTO DU PLESSIS STREET DROP OFF AND PROCEED STRAIGHT AND TURN RIGHT INTO VOORTREKKER ROAD DROP OFF AND LOAD, PROCEED AND JOIN OFF AND LOAD,RETURN BACK SAME ROUTE UNTIL VOORTREKKER ROAD PROCEED AND JOIN SWARTKOPPIES ROAD,TURN LEFT INTO POTGIETER ROAD AND TURN RIGHT INTO KHUMALO STREET DROP OFF AND LOAD AND TURN LEFT INTO NKAKHI STREET DROP OFF AND LOAD, TURN RIGHT INTO YENDE STREET DROP OFF AND LOAD AND RETURN BACK TO THOKOZA TEMPORARY ALLOCATED TAXI RANK NEXT TO COUNCIL ADMINISTRATION OFFICES DROP OFF AND LOAD.
- 7.1.1.7. THOKOZA TEMPORARY ALLOCATED TAXI RANK NEXT TO COUNCIL ADMINSTRARTION OFFICES (Origin), VEREENIGING TAXIDO JUCTION TAXI RANK (Destination) - GPEMMGATA0702(1001LN1001I310051972)FROM TEMPORARY ALLOCATED TAXI RANK NEXT TO COUNCIL ADMINSTRATION OFFICES LOAD, PROCEED STRAIGHT INTO KHUMALO STREET, PROCEED AND TURN RIGHT INTO POTGIETER STREET, TURN RIGHT INTO OLD VEREENIGING ROAD, PROCEED STRAIGHT AND TURN RIGHT INTO KLIPRIVEIR ROAD DROP OFF NEXT TO NAMPAK INDUSTRIAL AREA, PROCEED AND TURN LEFT INTO R59 PROCEED STRAIGHT AND OFF RAMP INTO VOORTREKKER STREET DROP OFF, TURN LEFT UNION STREET DROP OFF, TURN LEFT INTO BEACONSFIELD STREET DROP OFF, PROCEED STRAIGHT INTO VEREENIGING TAXIDO JUNCTION TAXI RANK DROP OFF AND LOAD. RETURN ROUTE: PROCEED STRAIGHT INTO SENATOR MARKS STREET, TURN RIGHT INTO VOORTREKKER

RETURN ROUTE: PROCEED STRAIGHT INTO SENATOR MARKS STREET, TURN RIGHT INTO VOORTREKKER STREET ON RAMP INTO R59 RETURN BACK THE SAME ROUTE AND DROP OFF ALONG THE ROUTE THOKOZA TEMPORARY ALLOCATED TAXI RANK NEXT TO COUNCIL ADMINSTRATION OFFICES.

7.1.1.8. THOKOZA TEMPORARY ALLOCATED TAXI RANK NEXT TO COUNCIL ADMINSTRARTION OFFICES (Origin), RESIDENSIA TEMPORARY ALLOCATED TAXI RANK(SHELL GARAGE) (Destination) -GPEMMGATA0703(1001LN1001JK10051973)FROM THOKOZA TEMPORARY ALLOCATED TAXI RANK NEXT TO COUNCIL ADMINISTRATION OFFICES LOAD, PROCEED STRAIGHT INTO KHUMALO STREET, PROCEED AND TURN RIGHT INTO POTGIETER STREET, TURN RIGHT INTO OLD VEREENIGING ROAD, PROCEED STRAIGHT AND TURN RIGHT INTO KLIPRIVIER ROAD DROP OFF NEXT TO NAMPAK INDUSTRIAL AREA, PROCEED STRAIGHT ON KLIPRIVIER ROAD, PROCEED AND JOIN M61 PROCEED STRAIGHT AND JOIN SPRINGBOK ROAD TURN RIGHT INTO R551 (DE DEUR) DROP OFF PROCEED AND TURN RIGHT INTO R82 JOHANNESBURG ROAD, TURN LEFT INTO R551 PROCEED AND TURN LEFT INTO SEBE STREET PROCEED STRAIGHT INTO RESIDENSIA TEMPORARY ALLOCATED TAXI RANK (SHELL GARAGE) DROP OFF AND LOAD, RETURN

- 7.1.1.9. THOKOZA TEMPORARY ALLOCATED TAXI RANK (Origin), ZONKIZIZWE TAXI RANK (Destination) -GPEMMGATA0704(1001LN1000A200051974)FROM THOKOZA TEMPORARY ALLOCATED TAXI RANK NEXT TO COUNCIL ADMINISTRATION OFFICES LOAD, PROCEED STRAIGHT INTO KHUMALO STREET PROCEED AND JOIN BOSWORTH STREET, TURN RIGHT INTO POTGIETER STREET, TURN RIGHT INTO OLD VEREENIGING ROAD, PROCEED STRAIGHT AND TURN LEFT INTO HEIDELBERG ROAD DROP OFF AND LOAD, TURN LEFT INTO ZONKIZIZWE TAXI RANK DROP OFF AND LOAD AND RETURN BACK SAME ROUTE TO THOKOZA TEMPORARY ALLOCATED TAXI RANK NEXT TO COUNCIL ADMINISTRATION OFFICES.
- 7.1.1.1 ALBERTON TAXI RANK (Origin), VOSLOORUS TRANSFER TAXI RANK (Destination) -GPEMMGATA0705(1000AS1001OA00051975)FROM ALBERTON TAXI RANK LOAD, TURN LEFT INTO PADSTOW STREET, TURN LEFT INTO VOORTREKKER STREET, TURN RIGHT INTO RING ROAD EAST, PROCEED STRAIGHT INTO HEIDELBERG ROAD, TURN LEFT INTO N3, OFF RAMP TO LEONDALE ROAD, TURN RIGHT INTO MOAGI ROAD, TURN LEFT INTO NOMBHELA STREET, TURN RIGHT INTO THEKWANE STREET, TURN LEFT INTO RED SQUARE STREET, TURN RIGHT INTO NOMBHELA STREET, PROCEED STRAIGHT TO GOLD SPOT TAXI RANK DROP OFF AND LOAD, PROCEED STRAIGHT INTO SAM SEKOATI AVENUE, TURN; LEFT INTO SITHOHIMELA STREET, TURN LEFT INTO UMKHOMISO STREET, TURN LEFT INTO MAHOODISA STREET, TURN RIGHT INTO MNGANU ROAD, TURN RIGHT INTO MBANDE STREET, PROCEED STRAIGHT INTO KHOZA ROAD, TURN LEFT INTO ROBOTS, PROCEED STRAIGHT TO JOIN M.C. BOTHA DRIVE, PROCEED STRAIGHT INTO BARRY MARAIS ROAD, TURN LEFT INTO M3, TURN LEFT INTO R554, TURN LEFT INTO M61 SOUTH VEREENIGING ROAD, TURN RIGHT INTO TO DAN JACOBS STREET, TURN RIGHT INTO BOSWORTH STREET, TURN RIGHT INTO POTGIETER STREET, TURN RIGHT IN TO SWARTKPOPPIES ROAD, PROCEED STRAIGHT INTO VOORTTREKKER STREET, TURN INTO RING ROAD WEST, KRITZINGER ROAD TURN TO BLOUTULP ROAD, TURN LEFT INTO JACOBA STREET, TURN RIGHT INTO PRINSLOO STREET, TURN LEFT INTO PIETER UYS, TURN RIGHT INTO HENDRICK POTGIETER STREET, TURN LEFT INTO SEVENTH AVENUE, PROCEED STRAIGHT INTO REDRUTH ROAD, TURN LEFT INTO CLINTON ROAD, TURN LEFT INTO HELSTON ROAD, BACK TO VOORTREKKER STREET.
- 7.1.1.1 THOKOZA TEMPORARY ALLOCATED TAXI RANK NEXT TO COUNCIL ADMINSTRARTION OFFICES (Origin), RANDHART(CORNER JACQUELINE STREET AND FORE STREET) PENZACE STREET (Destination) -GPEMMGATA0706(1001LN1354CD00051976)FROM THOKOZA TEMPORARY ALLOCATED TAXI RANK NEXT TO COUNCIL ADMINISTRATION OFFICES LOAD PROCEED STRAIGHT INTO KHUMALO STREET PROCEED AND JOIN BOSWORTH STREET, TURN LEFT INTO POTGIETER STREET, TURN RIGHT INTO SWARTKOPPPIES ROAD, TURN LEFT INTO JACQUELINE STREET DROP OFF AND LOAD ALONG THE ROUTE, PROCEED STRAIGHT AND TURN RIGHT INTO GENERAL ALBERT STREET DROP OFF AND LOAD ALONG THE ROUTE, TURN RIGHT INTO FORE STREET DROP OFF AND LOAD AND RETURN BACK SAME ROUTE TO THOKOZA TEMPORARY ALLOCATED TAXI RANK NEXT TO CONCIL ADMINISTRATION OFFICES.
- 7.1.1.1 ALBERTON TAXI RANK (Origin), Jane Furse Taxi rank(Ngwaritsi) (Destination) -GPEMMGATA0707(1000AS5000ZM10051977)FROM ALBERTON ROYAL YORK TAXI RANK LOAD TURN LEFT INTO RING ROAD, TURN RIGHT INTO VOORTREKKER STREET, TURN LEFT INTO N12 WITBANK FREEWAY OFF RAMP INTO R21 PASS JOHANNESBURG INTERNATIONAL AIRPORT, OFF RAMP INTO R21, OFF RAMP AND TURN RIGHT INTO R25, PASS BAPSFONTEIN DROP OFF AND LOAD, WELBEKEND DROP OFF AND LOAD, BRONKHORSPRUIT DROP OFF AND LOAD, PROCEED STRAIGHT INTO VERENA DROP OFF AND LOAD, PROCEED STRAIGHT INTO DINELTON DROP OFF AND LOAD, TURN RIGHT INTO VAN RIEBEECK STREET, AT GROBLESDAL DROP OFF AND LOAD, JOIN STOFBURG ROAD TURN RIGHT INTO WAN RIEBEECK STREET, AT GROBLESDAL DROP OFF AND LOAD, JOIN STOFBURG ROAD TURN LEFT INTO MOTETEMA ROAD ALONG THE ROUTE DROP OFF AND LOAD, AT TAFELKOP DROP OFF AND LOAD, LUKAU DROP OFF AND LOAD, AT MONSTERLOS DROP OFF AND LOAD, TURN LEFT INTO VLEISBOOM ROAD ALONG THE ROUTE DROP OFF AND LOAD, TURN LEFT INTO JANEFURSE TAXI RANK DROP OFF AND LOAD AND RETURN BACK THE SAME ROUTE TO ALBERTON ROYAL YORK TAXI RANK.
- 7.1.1.1 THOKOZA TEMPORARY ALLOCATED TAXI RANK NEXT TO COUNCIL ADMINSTRARTION OFFICES (Origin), BARAGWANATH HOSPITAL MAIN TAXI RANK (Destination) - GPEMMGATA0708(1001LN1001GE10051979)FROM THOKOZA TEMPORARY ALLOCATED TAXI RANK NEXT TO COUNCIL ADMINISTRATION OFFICES LOAD TURN LEFT INTO KHUMALO STREET PROCEED STRAIGHT AND JOIN BOSWORTH STREET LOAD, TURN LEFT INTO POTGIETER STREET LOAD, TURN LEFT INTO SWARTKOPPIES ROAD, PROCEED AND TURN RIGHT INTO R59, PROCEED STRAIGHT AND TURN LEFT INTO N12, PROCEED STRAIGHT INTO KLIPRIVIER ROAD DROP OFF AND LOAD, JOIN XAVIER STREET, TURN RIGHT INTO RIFLE RANGE ROAD(ROBERT SAM) DROP OFF AND LOAD, PROCEED STRAIGHT INTO MANSONCO DROP OFF AND LOAD TURN LEFT AND RIGHT INTO SABAX ROADT TURN RIGHT DROP OFF AND LOAD TURN LEFT INTO AERODROME ROAD DROP OFF AND LOAD, TURN RIGHT INTO SOUTH GATE MALL DROP OFF AND LOAD, TURN LEFT INTO POTCHEFSTROOM ROAD DROP OFF AND LOAD,PROCEED INTO BARAGWANATH HOSPITAL TAXI RANK
- 7.1.1.1 PHOLA PARK TAXI RANK(THOKOZA) (Origin), FARADAY TAXI RANK (Destination) -GPEMMGATA0711(10009Z1001JV00051982)FROM PHOLA PARK TAXI RANK LOAD, TURN RIGHT INO YENDE3 STREET, TURN RIGHT INTO K146, PROCEED STRAIGHT AND JOIN R59, PROCEED STRAIGHT AND JOIN N3/N12, PROCEED STRAIGHT INTO SOUTH RAND ROAD, TURN LEFT INTO HEIDELBURG ROAD, PROCEED STRAIGHT

AND JOIN JOE SLOVO DRIVE, TURN LEFT INTO END STREET, TURN LEFT INTO WEMMER JUBILLE STREET, TURN LEFT INTO ELOFF STREET, PROCEED STRAIGHT AND TURN LEFT INTO FARADAY TAXI RANK DROP OFF AND LOAD AND RETURN BACK SAME ROUTE TO THOKOZA TEMPORARY ALLOCATED TAXI RANK.

- 7.1.1.1 THOKOZA TEMPORARY ALLOCATED TAXI RANK (Origin), ORANGE FARM TAXI RANK (Destination) -GPEMMGATA0712(1001LN1001BP10051984)FROM THOKOZA TEMPORARY ALLOCATED TAXI RANK LOAD, TURN LEFT INTO KHUMALO STREET, PROCEED STRAIGHT INTO BOSWORTH, TURN LEFT INTO POTGIETER STREET DROP OFF AND LOAD, PROCEED STRAIGHT AND TURN LEFT INTO SWARTKOPPIES ROAD DROP OFF AND LOAD, PROCEED STRAIGHT AND TURN RIGHT INTO R550 VEREENIGING ROAD TURN RIGHT INTO R553 VANDERBIJL ROAD, PROCEED STRAIGHT AND TURN LEFT INTO LINK ROAD, TURN LEFT INTO ORANGE FARM TAXI RANK DROP OFF AND LOAD AND RETURN BACK SAME ROUTE TO THOKOZA TEMPORARY ALLOCATED TAXI RANK.
- 7.1.1.1 THOKOZA TEMPORARY ALLOCATED TAXI RANK (Origin), KRITZINGER STREET(VERWOERD PARK) (Destination) -GPEMMGATA0713(1001LN1000AS00051986)FROM THOKOZA TEMPORARY ALLOCATED TAXI RANK LOAD, TURN LEFT INTO KHUMALO STREET, PROCEE3D STRAIGHT INTO BOSWORTH STREET, TURN LEFT INTO VEREENIGING ROAD, PROCEED STRAIGHT AND TURN LEFT INTO HEIDELBURG ROAD, TURN RIGHT INTOI VOORTREKEER STREET, PROCEED STRAIGHT INTO RING ROAD EAST, TURN RIGHT INTO PADSTOW DROP OFF ALONG THE ROAD, TURN RIGHT INTO 2ND AVENUE STREET DROP OFF, PROCEED STRAIGHT INTO KRITZINGER STREET DROP OFF AND LOAD AND RETURN BACK SAME ROUTE TO THOKOZA TEMPORARY ALLOCATED TAXI RANK.
- 7.1.1.1 PALMRIDGE TEMPORARY ALLOCATED TAXI RANK (Origin), VAN RIEBEECK TAXI RANK(ALBERTON) (Destination) - GPEMMGATA0714(10009X1000AR00051987)FROM PALMRIDGE TEMPORARY ALLOCATED TAXI RANK LOAD, TURN RIGHT INTO CELTIS ROAD, TURN RIGHT INTO TEEBOS LANE ROAD, TURN RIGHT INTO K91, TURN LEFT INTO K46, PROCEED STRAIGHT AND TURN RIGHT INTO KLIPRIVIER, TURN LEFT INTO VEREENIGING ROAD, TURN LEFT INTO HEIDELBURG ROAD, TURN RIGHT INTO VOORTREKER ROAD DROP OFF AND LOAD, TURN LEFT INTO PENZANCE STREET, TURN RIGHT INTO CLINTON ROAD, TURN RIGHT INTO REDRUTH STREET, DROP OFF AND LOAD, PROCEED STRAIGHT INTO 7TH AVENUE DROP OFF AND LOAD, TURN RIGHT INTO HENDRICK POTGIETER STREET DROP OF AND LOAD, TURN LEFT INTO VAN RIBHET NTO HOAD, PROCEED STRAIGHT INTO RADIO ROAD, PROCEED STRAIGHT INTO VAN RIEBEECK TAXI RANK DROP OFF AND LOAD AND RETURN BACK SAME ROUTE TO PALMRIDGE TEMPORARY ALLOCATED TAXI RANK.
- 7.1.1.1 THOKOZA TEMPORARY ALLOCATED TAXI RANK (Origin), CORNER GARFIELD, POTGIETER STREET & SWARTKOPPIES/ALRODE SNACK BAR TEMPORARY ALLOCATED TAXI RANK(ALROD -GPEMMGATA0715(1001LN1000AE00051988)FROM THOKOZA TEMPORARY ALLOCATED TAXI RANK LOAD, TURN LEFT INTO KHUMALO STREET, PROCEED STRAIGHT INTO BOSWORTH STREERT, TURN LEFT INTO POT GIETER STREET DROP OFF AND LOAD, PROCEED STRAIGHT AND TURN RIGHT INTO DAN JACOBS STREET DROP OFF AND LOAD, TURN LEFT INTO CHRIS STREET OR ARNOLD STREET DROP OFF AND LOAD, TURN LEFT INTO GARFIELD STREET DROP OFF AND LOAD, TURN LEFT INTO SWARTKOPPIES STREET, TURN LEFT INTO POTGIEER STREET DROP OFF AND LOAD AND RETURN BACK SAME ROUTE TO THOKOZA TEMPORARY ALLOCATED TAXI RANK.
- 7.1.1.1 THOKOZA TEMPORARY ALLOCATED TAXI RANK (Origin), J.G. STRYDOM STREET & POTGIETER STREET (MAYBERRY PARK) (Destination) - GPEMMGATA0716(1001LN1205BZ00051989)FROM THOKOZA TEMPORARY ALLOCATED TAXI RANK, TURN LEFT INTO KHUMALO STREET, PROCEED STRAIGHT AND JOIN POTGIETER ROAD DROP OFF AND LOAD, TURN LEFT INTO BENTONITE STREET DROP OFF AND LOAD, TURN LEFT INTO FLAMINK STREET DROP OFF AND LOAD, PROCEED STRAIGHT AND TURN RIGHT INTO DELPHINIUM STREET DROP OFF AND, LOAD, TURN RIGHT INTO J.G. STRYDOM STREET DROP OFF AND LOAD AND RETURN BACK SAME ROUTE TO THOKOZA TEMPORARY ALLOCATED TAXI RANK.

7.1.1.2 PALMRIDGE TEMPORARY ALLOCATED TAXI RANK (Origin), JOHANNESBURG CORNER JOUBERT STREET & BREE STREET TEMPORARY ALLOCATED TAXI RANK (Destination) -GPEMMGATA0719(10009X1001NX10051991)FROM PALMRIDGE TEMPORARY ALLOCATED TAXI RANK LOAD, PROCEED STRAIGHT INTO CELTIS STREET, TURN RIGHT INTO TEEBOS LYN, PROCEED STRAIGHT AND TURN RIGHT INTO K91, TURN LEFT INTO K146, PROCEED STRAIGHT AND TURN LEFT INTO R556, PROCEED STRAIGHT AND TURN RIGHT INTO BOYSENS ROAD DROP OFF AND LOAD, TURN RIGHT INTO SAUER STREET DROP OFF, TURN RIGHT INTO BREE STREET DROP OFF AND L0AD,

RETURN ROUTE:FROM BREE AND JOUBERT STREET TAXI RANK, TURN RIGHT INTO JEPPE STREET, TURN LEFT INTO SIMMONDS STREET, PROCEED STRAIGHT AND JOIN BOYSENS STREET, TURN LEFT INTO R556, TURN RIGHT INTO K146, TURN RIGHT INTO K91, AND RETURN BACKI SAME ROUTE TO PALMRIDGE TEMPORARY ALLOCATED TAXI RANK.

7.1.1.2 PALMRIDGE TEMPORARY ALLOCATED TAXI RANK (Origin), JOHANNESBURG CORNER JOUBERT STREET & BREE STREET TEMPORARY ALLOCATED TAXI RANK (Destination) -GPEMMGATA0719A1(10009X1001NX10051992)FROM PALMRIDGE TEMPORARY ALLOCATED TAXI RANK LOAD, PROCEED STRAIGHT INTO CELTIS STREET, TURN RIGHT INTO TEEBOS LYN, PROCEED STRAIGHT AND JOIN PIETERSON ROAD, TURN RIGHT INTO ABRAHAM STREET, INTO ADEN PARK TAXI RANK LOAD, RETURN BACK TO ABRAHAM STREET AND JOIN PIETERSON STREET, TURN LEFT INOT K146, PROCED STRAIGHT AND TURN RIGHT INTO R556, PROCEED STRAIGHT INTO BOYSENS STREET DROP OFF AND LOAD, TURN RIGHT INTO

SAUER STREET DROP OFF, TURN RIGHT INTO BREE STREET DROP OFF AND LOAD,

RETURN ROUTE: FROM BREE AND JOUBERT STREET TAXI RANK, TURN RIGHT INTO JEPPE STREE, TURN LEFT INTO SIMMONDS STREET, PROCEED STRAIGHT AND JOIN BOYSENS STREET, TURN LEFT INTO R556, TURN RIGHT INTO K146, TURN RIGHT INTO K91, AND RETURN BACK SAME ROUTE TO PALMRIDGE TEMPORARY ALLOCATED TAXI RANK.

7.1.1.2 PHOLA PARK TAXI RANK(THOKOZA) (Origin), JOHANNESBURG NOORD STREET TEMPORARY ALLOCATED TAXI RANK (Destination) - GPEMMGATA0722(10010X1001ND10051993)FROM PHOLA PARK TAXI RANK LOAD, TURN RIGHT INTO YENDE STREET, TURN RIGHT INTO K146, PROCEED STRAIGHT AND JOIN R556, PROCEED STRAIGHT AND JOIN J.G.STRYDOM STREET, TURN LEFT INTO HENNIE ALBERT STREET, TURN RIGHT INTO MICHELLE STREET, TURN LEFT AND JOIN R59, TURN RIGHT INTO SOUTH RAND ROAD, PROCEED STRAIGHT AND TURN LEFT INTO HEIDELBURG ROAD, PROCEED STRAIGHT INTO JOE SLOVO DRIVE, TURN LEFT INTO END STREET, TURN LEFT INTO WEMMER JUBILLE STREET, TURN RIGHT INTO VON WILLIEGH DROP OFF, TURN LEFT INTO JEPPE STREET DROP OFF, TURN RIGHT INTO KRUIS STREET DROP OFF, TURN RIGHT INTO BREE STREET DROP OFF, TURN LEFT INTO PLEIN STREET, TURN RIGHT INTO NOORD TEMPORARY ALLOCATED TAXI RANK DROP OFF AND LOAD. RETURN ROUTE: FROM NOORD RANK TURN RIGHT INTO END STREET, TURN LEFT INTO ROCKEY STREET,

TURN RIGHT INTO SIVEWRIGHT STREET, PROCEED STRAIGHT AND JOIN M2, POROCEED STRAIGHT AND JOIN HEIDELBURG ROAD BACK TO PHOLA PARK TAXI RANK.

- 7.1.1.2 THOKOZA TEMPORARY ALLOCATED TAXI RANK (Origin), BRAKENHURST TEMPORARY ALLOCATED TAXI RANK (Destination) GPEMMGATA0723(1001P01001P700051994)FROM THOKOZA TEMPORARY ALLOCATED TAXI RANK LOAD, TURN LEFT INTO KHUMALO STREET, PROCEED STRAIGHT INTO BOSWORTH STREET, TURN LEFT INTO POTGIETER STREET DROP OFF AND LOAD, PROCEED STRAIGHT AND TURN LEFT INTO SWAARTKOPPIES ROAD, TURN LEFT INTO VERMOOTEN ROAD DROP OFF AND LOAD, TURN LEFT INTO ABEL MOLLER STREET DROP OFF AND LOAD, RETURN BACK TO VERMOOTEN STREET, PROCEED STRAIGHT INTO PRINCE ALBERT STREET DROP OFF AND LOAD, PROCEED STRAIGHT AND JOIN RAE FRANKEL STREET DROP OF AND LOAD, TURN LEFT INTO HENNIE ALBERT STREET DROP OFF AND LOAD, PROCEED STRAIGHT INTO POTF AND TURN RIGHT INTO ANDRIES STREET DROP OFF AND LOAD, TURN RIGHT INTO DE VAAL STREET DROP OFF AND LOAD, PROCEED STRAIGHT AND TURN RIGHT INTO RAE FRANKEL STREET DROP OFF AND LOAD, PROCEED STRAIGHT AND TURN RIGHT INTO BACK SAME ROUTE TO THOKOZA TEMPORARY ALLOCATED TAXI RANK.
- 7.1.1.2 THOKOZA TEMPORARY ALLOCATED TAXI RANK (Origin), BRAKENHURST TEMPORARY ALLOCATED TAXI RANK (Destination) GPEMMGATA0723A1(1001P01001P700051995)FROM THOKOZA TEMPORARY ALLOCATED TAXI RANK LOAD, TURN LEFT INTO KHUMALO STREET, TURN RIGHT INTO YENDE STREET, TURN RIGHT INTO K146 TURN LEFT INTO R556, TURN RIGHT INTO J.G.STRYDOM STREET DROP OFF AND LOAD, TURN LEFT INTO HENNIE ALBERT DROP OFF AND LOAD, TURN RIGHT INTO RAE FRANKEL STREET DROP OFF AND LOAD, PROCEED STRAIGHT AND JOIN PRINCE ALBERT DROP OFF AND LOAD, TURN LEFT INTO VERMOOTEN STREET DROP OFF AND LOAD, TURN RIGHT INTO ABEL MOLLER STREET DROP OFF AND LOAD, PROCEED STRAIGHT AND TURN RIGHT INTO BELPHINIUM STREET DROP OFF AND LOAD, PROCEED STRAIGHT AND TURN RIGHT INTO DELPHINIUM STREET DROP OFF AND LOAD, PROCEED STRAIGHT AND TURN RIGHT INTO ABEL MOLLER STREET DROP OFF AND LOAD, RIGHT INTO RAE FRANKEL STREET DROP OFF AND LOAD, AND RETURN BACK SAME ROUTE TO THOKOZA TEMPORARY ALLOCATED TAXI RANK.

| 1) AOGPGP0119426 2) SC MBHELE 7605125609080 | 3) 4545 ZONE 6, ZONKISIZWE, KATLEHONG, 1431 |
|---|---|
| 2 | ZONKIZIZWE TAXI ASSOCIATION |
| 4) not available New OL 6) | 5) 1 x 14 (Seating) Gazette Number: EKU - New App 04 (26 Jun 2016) |

7.1.) Proposed List of Routes

7.1.1.) Minibus taxi-type service

7.1.1.1. ZONKIZIZWE TAXI RANK (Origin), ESIHLAHLENI TEMPORARY ALLOCATED TAXI RANK (THOKOZA) (Destination) -GPEMM(ZOTA)3301(1001OT1001V300055871)FROM ZONKIZIZWE TAXI RANK LOAD, TURN RIGHT INTO HEIDELBURG ROAD, TURN RIGHT INTO OLD VEREENIGING ROAD DROP OFF, TURN LEFT INTO POTGIETER ROAD DROP OFF, TURN LEFT INTO BOSWORTH ROAD DROP OFF, PROCEED STRAIGHT AND JOIN KHUMALO

STREET DROP OFF, TURN RIGHT INTO ESIHLAHLENI TEMPORARY ALLOCATED TAXI RANK DROP OFF AND LOAD AND RETURN BACK SAME ROUTE TO ZONKIZIZWE TAXI RANK.

- 7.1.1.2. ZONKIZIZWE TAXI RANK (Origin), CORNER CELTIS STREET AND PALMRIDGE ROAD OPPOSITE COMMUNITY HALL (Destination) - GPEMM(ZOTA)3302(1001OT1001V400055872)FROM ZONKIZIZWE TAXI RANK LOAD,TURN RIGHT INTO HEIDELBURG ROAD,TURN RGHT INTO NAMHLANJE STREET DROP OFF AND LOAD,PROCEED STRAIGHT AND JOIN CELTIS STREET DROP OFF AND LOAD,TURN RIGHT INTO CORNER CELTIS STREET AND PALMRIDGE ROAD OPPOSITE COMMUNITY HALL DROP OFF AND LOAD AND RETURN BACK SAME ROUTE TO ZONKIZIZWE TAXI RANK.
- 7.1.1.3. ZONKIZIZWE TAXI RANK (Origin), CORNER CELTIS STREET AND PALMRIDGE ROAD OPPOSITE COMMUNITY HALL (Destination) - GPEMM(ZOTA)3302A1(1001OT1001V400055873)FROM ZONKIZIZWE TAXI RANK LOAD,TURN RIGHT INTO MERCURY ROAD,TURN LEFT INTO M7,PROCEED STRAIGHT INTO SONTONGA STREET DROP OFF AND LOAD,PROCEEED STRAIGHT AND TURN LEFT INTO PALMRIDGE ROAD DROP OFF AND LOAD,TURN RIGHT INTO CORNER CELTIS STREET AND PALMRIDGE ROAD OPPOSITE COMMUNITY HALL DROP OFF AND LOAD AND RETURN BACK SAME ROUTE TO ZONKIZIZWE TAXI RANK.
- 7.1.1.4. ZONKIZIZWE TAXI RANK (Origin), VOSLOORUS TRANSFER TAXI RANK (Destination) -GPEMM(ZOTA)3303(1001OT1001OV00055874)FROM ZONKIZIZWE TAXI RANK LOAD, TURN RIGHT INTO MERCURY ROAD DROP OFF AND LOAD, TURN RIGHT INTO M.C. BOTHA DRIVE DROP OFF AND LOAD, PROCEED STRAIGHT AND JOIN BARRY MARAIS ROAD, TURN RIGHT INTO VOSLOORUS TRANSFER TAXI RANK DROP OFF AND LOAD AND RETURN BACK SAME ROUTE TO ZONKIZIZWE TAXI RANK.
- 7.1.1.5. ZONKIZIZWE TAXI RANK (Origin), VOSLOORUS TRANSFER TAXI RANK (Destination) -GPEMM(ZOTA)3303A1(1001OT1001OV00055875)FROM ZONKIZIZWE TAXI RANK LOAD, TURN RIGHT INTO MERCURY ROAD, PROCEED STRAIGHT AND TURN RIGHT INTO M7, TURN LEFT INTO VLAKPAS DROP OFF AND LOAD, PROCEED STRAIGHT AND TURN LEFT INTO OLD HEIDELBURG ROAD DROP OFF AND LOAD, TURN LEFT INTO BARRY MARAIS ROAD, TURN LEFT INTO VOSLOORUS TRANSFER TAXI RANK DROP ODD AND LOAD AND RETURN BACK SAME ROUTE TO ZONKIZIZWE TAXI RANK.
- 7.1.1.6. ZONKIZIZWE TAXI RANK (Origin), VOSLOORUS TRANSFER TAXI RANK (Destination) -GPEMM(ZOTA)3303A2(1001OT1001OV00055877)FROM ZONKIZIZWE TAXI RANK LOAD, TURN LEFT INTO HEIDELBURG ROAD, TURN LEFT INTO T.J. TSHWANE DROP OFF AND LOAD, TURN LEFT INTO VLAKPLAS ROAD DROP OFF AND LOAD, PROCEED STRAIGHT AND JOIN OLD HEIDELBURG ROAD DROP OFF AND LOAD, TURN LEFT INTO BARRY MARAIS ROAD, TURN LEFT INTO VOSLOORUS TRANSFER TAXI RANK DROP OFF AND LOAD AND RETURN BACK SAME ROUTE TO ZONKIZIZWE TAXI RANK.
- 7.1.1.7. ZONKIZIZWE TAXI RANK (Origin), OPPOSITE KLIPRIVIER STATION (Destination) -GPEMM(ZOTA)3304(1001OT1001V500055878)FROM ZONKIZIZWE TAXI RANK LOAD, TURN RIGHT INTO HEIDELBURG ROAD DROP OFF AND LOAD, TURN LEFT INTO OLD VEREENIGING ROAD DROP OFF AND LOAD, PROCEED STRAIGHT INTO OPPOSITE KLIPRIVIER STATION DROP OFF AND LOAD AND RETURN BACK SAME ROUTE TO ZONKIZIZWE TAXI RANK.
- 7.1.1.8. ZONKIZIZWE TAXI RANK (Origin), VEREENIGING TAXIDO JUNCTION TAXI RANK (Destination) -GPEMM(ZOTA)3305(1001OT1001IW10055879)FROM ZONKIZIZWE TAXI RANK LOAD,TURN RIGHT HEIDELBURG ROAD,TURN LEFT INTO VEREENIGING ROAD R59,OFF RAMP INTO JOHANNESBURG ROAD PROCEED STRAIGHT AND JOIN VOORTREKKER ROAD,TURN LEFT INTO MARKET STREET,PROCEED STRAIGHT INTO VEREENIGING TAXI RANK DROP OFF AND LOAD AND RETURN BACK SAME ROUTE TO ZONKIZIZWE TAXI RANK.
- 7.1.1.9. ZONKIZIZWE TAXI RANK (Origin), NATALSPRUIT HOSPITAL TAXI RANK IN KATLEHONG (Destination) -GPEMM(ZOTA)3306(10010T1001L500055898)FROM ZONKIZIZWE TAXI RANK LOAD, TURN RIGHT INTO MERCURY STREET, TURN LEFT INTO VENUS STREET, TURN RIGHT INTO SONTONGA STREET, TURN LEFT INTO MUNICIPALITY AREA, PROCEED STRAIGHT AND TURN LEFT INTO TSWELOPELE, TURN RIGHT INTO KGOTSO PROCEED STRAIGHT AND TURN LEFT INTO NATALSPRUIT HOSPITAL TAXI RANK DROP OFF AND LOAD AND RETURN BACK SAME ROUTE TO ZONKIZIZWE TAXI RANK.
- 7.1.1.1 ZONKIZIZWE TAXI RANK (Origin), VEREENIGING TAXIDO JUNCTION TAXI RANK (Destination) -GPEMM(ZOTA)3305A1(1001OT1001IW10055899)FROM ZONKIZIZWE TAXI RANK LOAD, TURN RIGHT HEIDELBURG ROAD, PROCEED STRAIGHT AND JOIN MORRIS DRIVE DROP OFF AND LOAD, TURN RIGHT INTO JOHAN LE ROUX DRIVE,PROCEED STRAIGHT AND JOIN VEREENIGING ROAD R59,OFF RAMP INTO JOHANNESBURG ROAD,PROCEED STRAIGHT AND JOIN VOORTREKKER ROAD,TURN LEFT INTO MARKET STREET,PROCEED STRAIGHT INTO VEREENIGING TAXIDO JUNCTION TAXI RANK DROP OFF AND LOAD AND RETURN BACK SAME ROUTE TO ZNKIZIZWE TAXI RANK.

- 7.1.1.1 ZONKIZIZWE TAXI RANK (Origin), NATALSPRUIT HOSPITAL TAXI RANK IN KATLEHONG (Destination) -GPEMM(ZOTA)3306A1(1001OT1001L500055902)FROM ZONKIZIZWE TAXI RANK LOAD, TURN RIGHT INTO MERCURY STREET, TURN LEFT INTO M7 DROP OFF AND LOAD, TURN RIGHT INTO PALMRIDGE ROAD DROP OFF AND LOAD, TURN LEFT INTO VENUS STREET DROP OFF AND LOAD, TURN RIGHT INTO KGOTSO STREET DROP OFF AND LOAD ,PROCEED STRAIGHT INTO NATALSPRUIT HOSPITAL TAXI RANK DROP OFF AND LOAD AND RETURN BACK SAME ROUTE TO ZONKIZIZWE TAXI RANK.
- 7.1.1.1 ZONKIZIZWE TAXI RANK (Origin), GERMISTON STATION MAIN TAXI RANK (Destination) -GPEMM(ZOTA)3308(1001OT1001N300055903)FROM ZONKIZIZWE TAXI RANK LOAD, TURN LEFT INTO HEIDELBURG ROAD, TURN LEFT INTO VLAKPLAS ROAD, TURN LEFT INTO R103/ALBERTON ROAD, PROCEED STRAIGHT AND JOIN M35 GERMISTON/HEIDELBURG DROP OFF AND LOAD, PROCEED STRAIGHT AND TURN LEFT INTO ELSPARK M35 DROP OFF AND LOAD,TURN RIGHT INTO VOORTREKKER STREET,PROCEED STRAIGHT AND TURN LEFT INTO ELSBURG ROAD M53 DROP- OFF AND LOAD,PROCEED STRAIGHT AND JOIN MEYER STREET DROP OFF AND LOAD,TURN RIGHT INTO PARK STREET DROP OFF AND LOAD,TURN RIGHT INTO RAILWAY ROAD,PROCEED STRAIGHT INTO GERMISTON STATION TAXI RANK DROP OFF AND LOAD.

RETURN ROUTE: TURN LEFT INTO RAILWAY ROAD, TURN RIGHT INTO OOSTHUIZEN STREET, TURN LEFT INTO VICTORIA STREET, PROCEED STRAIGHT AND JOIN MEYER STREET AND RETURN BACK SAME ROUTE TO ZONKIZIZWE TAXI RANK.

- 7.1.1.1 ZONKIZIZWE TAXI RANK (Origin), FARADAY TAXI RANK (Destination) -GPEMM(ZOTA)3309(1001OT1001OZ10055904)FROM ZONKIZIZWE TAXI RANK LOAD, TURN RIGHT INTO HEIDELBURG ROAD, PROCEED STRAIGHT AND JOIN M7/KLIPRIVIER, PROCEED STRAIGHT AND JOIN VEREENIGING ROAD R59, OFF RAMP INTO KLIPRIVIER DROP OFF, PROCEED STRAIGHT AND TURN RGHT INTO BOYSENS ROAD DROP OFF, PROCEED STRAIGHT INTO SAUER STREET, TURN RIGHT INTO VLLAGE STREET, PROCEED STRAIGHT INTO WEMMER JUBILLE STREET, PROCEED STRAIGHT AND TURN RIGHT INTO FARADAY TAXI RANK DROP OFF LOAD AND RETURN BACK SAME ROUTE TO ZONKIZIZWE TAXI RANK.
- 7.1.1.1 TSIETSI TEMPORARY ALLOCATED TAXI RANK(CORNER MQANDANE & SONTONGA STREET (Origin), VOSLOORUS TRANSFER TAXI RANK (Destination) - GPEMM(ZOTA)3310(1001V61001OV00055905)FROM TSIETSI TEMPORARY ALLOCATED TAXI RANK CORNER MQANDANE STREET AND SONTONGA STREET LOAD,TURN LEFT INTO SONTONGA STREET,PROCEED STRAIGHT AND TURN RIGHT INTO M7,TURN LEFT INTO MERCURY STREET DROP OFF AND LOAD,TURN RIGHT INTO M.C. BOTHA AVENUE DROP OFF AND LOAD,PROCEED STRAIGHT AND JOIN BARRY MARAIS ROAD DROP OFF,TURN RIGHT INTO VOSLOORUS TRANFER TAXI RANK DROP OFF AND LOAD AND RETURN BACK SAME ROUTE TO TSIETSI TEMPORARY ALLOCATED TAXI RANK.
- 7.1.1.1 TSIETSI TEMPORARY ALLOCATED TAXI RANK(CORNER MQANDANE & SONTONGA STREET (Origin), VOSLOORUS TRANSFER TAXI RANK (Destination) - GPEMM(ZOTA)3310A1(1001V61001OV00055906)FROM TSIETSI TEMPORARY ALLOCATED TAXI RANK CORNER MQANDANE STREET AND SONTONGA STREET LOAD, TURN LEFT INTO SONTONGA STREET, TURN RIGHT INTO M7, TURN LEFT INTO MERCURY STREET DROP OFF AND LOAD, TURN RIGHT INTO VERNUS STREET DROP OFF, TURN LEFT INTO NGUZA STREET DROP OFF, PROCEED STRAIGHT AND TURN LEFT INTO SAM SEKOATI STREET DROP OFF, TURN RIGHT INTO VOSLOORUS TRANSFER TAXI RANK DROP OFF AND LOAD AND RETURN BACK SAME ROUTE TO TSIETSI TEMPORARY ALLOCATED TAXI RANK.
- 7.1.1.1 TSIETSI TEMPORARY ALLOCATED TAXI RANK(CORNER MQANDANE & SONTONGA STREET (Origin), HEIDELBERG MAIN TAXI RANK (Destination) - GPEMM(ZOTA)3311(1001V61001OI10055907)FROM TSIETSI TEMPORARY ALLOCATED TAXI RANK CORNER MQANDANE STREET AND SONTONGA STREET LOAD,TURN RIGHT INTO MQANDANE STREET,TURN RIGHT INTO NAMHLANJE STREET,TURN LEFT INTO HEIDELBERG ROAD, PROCEED STRAIGHT AND TURN RIGHT OLD HEIDELBERG ROAD R103,TURN RIGHT INTO R23,PROCEED STRAIGHT AND TURN LEFT INTO LEEUW STREET,TURN RIGHT INTO MARAIS STREET,TURN LEFT INTO VOORTREKKER STREET,PROCEED STRAIGHT INTO HEIDELBEG TAXI RANK DROP OFF AND LOAD AND RETURN BACK SAME ROUTE TO TSIETSI TEMPORARY ALLOCATED TAXI RANK.
- 7.1.1.1 TSIETSI TEMPORARY ALLOCATED TAXI RANK(CORNER MQANDANE & SONTONGA STREET (Origin), MEYERTON TAXI RANK (MEYERTON) (Destination) - GPEMM(ZOTA)3312(1001V610002J10055908)FROM TSIETSI TEMPORARY ALLOCATED TAXI RANK CORNER MQANDANE STREET AND SONTONGA STREET LOAD, TURN LEFT INTO MQANDANE STREET, PROCEED STRAIGHT INTO R550, AND TURN RIGHT INTO HEIDELBERG ROAD, TURN LEFT INTO OLD VEREENIGING ROAD, PROCEED STRAIGHT AND TURN LEFT INTO JOHN LE ROUX STREET, INTO MEYERTON TAXI RANK DROP OFF AND LOAD AND RETURN BACK SAME ROUTE TO TSIETSI TEMPORARY ALLOCATED TAXI RANK.

- 7.1.1.1 TSIETSI TEMPORARY ALLOCATED TAXI RANK(CORNER MQANDANE & SONTONGA STREET (Origin), VEREENIGING TAXIDO JUNCTION TAXI RANK (Destination) - GPEMM(ZOTA)3313(1001V61001IW10055917)FROM TSIETSI TEMPORARY ALLOCATED TAXI RANK CORNER MQANDANE STREET AND SONTONGA STREET LOAD, TURN LEFT INTO MQANDANE STREET, TURN LEFT INTO R550, TURN RIGHT INTO HEIDELBERG ROAD, PROCEED STRAIGHT AND TURN LEFT INTO R59, OFF RAMP AND TURN LEFT INTO JOHANNEBURG ROAD, PROCEED STRAIGHT INTO VOORTREKKER STREET DROP OFF, TURN LEFT INTO MARKET STREET, PROCEED STRAIGHT INTO VEREENIGING TAXIDO JUNCTION TAXI RANK DROP OFF AND LOAD AND RETURN BACK SAME ROUTE TO TSIETSI TEMPORARY ALLOCATED TAXI RANK.
- 7.1.1.1 TSIETSI TEMPORARY ALLOCATED TAXI RANK(CORNER MQANDANE & SONTONGA STREET (Origin), VEREENIGING TAXIDO JUNCTION TAXI RANK (Destination) -GPEMM(ZOTA)3313A1(1001V61001IW10055918)FROM TSIETSI TEMPORARY ALLOCATED TAXI RANK CORNER MQANDANE STREET AND SONTONGA STREET LOAD,TURN LEFT INTO MQANDANE STREET,TURN LEFT INTO R550,TURN RIGHT INTO HEIDELBERG ROAD,PROCEED STRAIGHT AND JOIN MORRIS DRIVE DROP OFF AND LOAD,PROCEED STRAIGHT AND JOIN VEREENIGING ROAD R59,OFF RAMP INTO JOHANNESBURG ROAD,PROCEED STRAIGHT AND JOIN VOORTREKKER ROAD,TURN LEFT INTO MARKET STREET,PROCEED STRAIGHT INTO VEREENIGING TAXIDO JUNCTION DROP OFF AND LOAD AND RETURN BACK SAME ROUTE TO TSIETSI TEMPORARY ALLOCATED TAXI RANK.
- 7.1.1.2 TSIETSI TEMPORARY ALLOCATED TAXI RANK(CORNER MQANDANE & SONTONGA STREET (Origin), KLIPRIVIER TEMPORARY ALLOCATED OPPOSITE KLIPRIVIER STATION (Destination) -GPEMM(ZOTA)3314(1001V610006N10055919)FROM TSIETSI TEMPORARY ALLOCATED TAXI RANK CORNER MQANDANE STREET AND SONTONGA STREET LOAD, TURN LEFT INTO MQANDANE STREET, TURN LEFT INTO R550, TURN RIGHT INTO HEIDELBERG ROAD DROP OFF AND LOAD, PROCEED STRAIGHT AND JOIN OLD VEREENIGING ROAD DROP OFF AND LOAD, PROCEED STRAIGHT INTO KLIPRIVIER ROAD DROP OFF AND LOAD AND RETURN BACK SAME ROUTE TO TSIETSI TEMPORARY ALLOCATED TAXI RANK.
- 7.1.1.2 TSIETSI TEMPORARY ALLOCATED TAXI RANK(CORNER MQANDANE & SONTONGA STREET (Origin), GERMISTON STATION MAIN TAXI RANK (Destination) - GPEMM(ZOTA)3315(1001V61001N300055934)FROM TSIETSI TEMPORARY ALLOCATED TAXI RANK CORNER MQANDANE STREET AND SONTONGA STREET LOAD,TURN LEFT INTO SONTONGA STREET,TURN RIGHT INTO M7,TURN LEFT INTO MERCURY STREET,PROCEED STRAIGHT INTO OSBORN STREET,DROP OFF,PROCEED STRAIGHT AND TURN LEFT INTO LINTON STREET,TURN LEFT INTO MEYER STREET DROP OFF,TURN RIGHT INTO PARK STREET DROP OFF,TURN RIGHT INTO RAILWAY STREET INTO GERMISTON STATION TAXI RANK DROP OFF AND LOAD.

RETURN ROUTE:FROM THE RANK TURN LEFT INTO RAILWAY STREET, PROCEED STRAIGHT AND TURN RIGHT INTO OOSTHUIZEN STREET, TURN LEFT INTO VICTORIA STREET, PROCEED STRAIGHT AND JOIN ELSBURG ROAD, TURN RIGHT INTO OSBORN AND RETURN BACK SAME ROUTE TO TSIETSI TEMPORARY ALLOCATED TAXI RANK.

7.1.1.2 TSIETSI TEMPORARY ALLOCATED TAXI RANK(CORNER MQANDANE & SONTONGA STREET (Origin), GERMISTON STATION MAIN TAXI RANK (Destination) - GPEMM(ZOTA)3315 A1(1001V61001N300055935)FROM TSIETSI TEMPORARY ALLOCATED TAXI RANK CORNER MQANDANE STREET AND SONTONGA STREET LOAD, TURN LEFT INTO SONTONGA STREET, TURN RIGHT INTO M7, TURN LEFT INTO MERCURY STREET, PROCEED STRAIGHT INTO OSBORN STREET, TURN RIGHT INTO BRAKPAN ROAD, TURN LEFT INTO ELISPARK ROAD M35, DROP OFF, PROCEED STRAIGHT AND TURN RIGHT INTO VOORTREKKER STREET DROP OFF, PROCEED STRAIGHT AND TURN LEFT INTO M53 ELSBURG ROAD DROP OFF, PROCEED STRAIGHT AND JOIN MEYER STREET DROP OFF, TURN RIGHT INTO PARK STREET DROP OFF, TURN RIGHT INTO RAILWAY STREET DROP OFF, PROCEED STRAIGHT INTRO GERMISTON STATION TAXI RANK DROP OFF AND LOAD,

RETURN ROUTE:FROM THE RANK TURN LEFT INTO RAILWAY STREET, PROCEED STRAIGHT AND TURN RIGHT INTO OOSTHUIZEN STREET, TURN LEFT INTO VICTORIA STREET, PROCEED STRAIGHT AND JOIN ELSBURG ROAD, AND RETURN BACK SAME ROUTE TO TSIETSI TEMPORARY ALLOCATED TAXI RANK.

7.1.1.2 TSIETSI TEMPORARY ALLOCATED TAXI RANK(CORNER MQANDANE & SONTONGA STREET (Origin), DUDUZA TAXI RANK BAY NO.803 (Destination) - GPEMM(ZOTA)3316(1001V61001V800055936)FROM TSIETSI TEMPORARY ALLOCATED TAXI RANK CORNER MQANDANE STREET AND SONTONGA STREET LOAD,TURN LEFT INTO NAMHLANJE STREET,PROCEED STRAIGHT AND TURN LEFT INTO R550,DROP OFF AND LOAD,PROCEED STRAIGHT AND JOIN SONNEKRAAL STREET DROP OFF AND LOAD,PROCEED STRAIGHT AND TURN RIGHT INTO NALALETSAP STREET DROP OFF AND LOAD,PROCEED STRAIGHT AND TURN RIGHT STREET DROP OFF AND LOAD,TURN LEFT INTO DUDUZA TAXI RANK DROP OFF AND LOAD AND RETURN BACK SAME ROUTE TO TSIETSI TEMPORARY ALLOCATED TAXI RANK CORNER MQANDANE STREET AND SONTONGA STREET. ALTERNATIVE RETURN ROUTE: RETURN BACK SAME ROUTE UNTIL R550, TURN RIGHT INTO VLAKPLAAS ROAD, TURN LEFT INTO M7 DROP OFF, PROCEED STRAIGHT AND TURN LEFT INTO SONTONGA STREET, TURN RIGHT INTO TSIETSI TEMPORARY ALLOCATED TAXI RANK CORNER MQANDANE STREET AND SONTONGA STREET.

- 7.1.1.2 TSIETSI TEMPORARY ALLOCATED TAXI RANK(CORNER MQANDANE & SONTONGA STREET (Origin), KWESINI STATION TEMPORARY ALLOCATED TAXI RANK NEXT TO HOSTEL (Destination) -GPEMM(ZOTA)3317(1001V61001V700055937)FROM TSIETSI TEMPORARY ALLOCATED TAXI RANK CORNER MQANDANE STREET AND SONTONGA STREET LOAD, TURN LEFT INTO SONTONGA STREET, TURN LEFT INTO M7, TURN RIGHT INTO KWANELE STREET DROP OFF, PROCEED STRAIGHT AND TURN RIGHT INTO KHUMALO STREET DROP OFF, PROCEED STRAIGHT INTO KWESINI STATION TEMPORARY ALLOCATED TAXI RANK DROP OFF AND LOAD AND RETURN BACK SAME ROUTE TO TSIETSI TEMPORARY ALLOCATED TAXI RANK.
- 7.1.1.2 TSIETSI TEMPORARY ALLOCATED TAXI RANK(CORNER MQANDANE & SONTONGA STREET (Origin), KWESINI STATION TEMPORARY ALLOCATED TAXI RANK NEXT TO HOSTEL (Destination) GPEMM(ZOTA)3317A1(1001V61001V700055938)FROM TSIETSI TEMPORARY ALLOCATED TAXI RANK CORNER MQANDANE STREET AND SONTONGA STREET LOAD,TURN LEFT INTO SONTONGA STREET,TURN LEFT INTO M7,PROCEED STRAIGHT INTO SONTONGA STREET,TURN RIGHT INTO A SHOPPING COMPLEX DROP OFF AND LOAD, TURN RIGHT INTO SONTONGA STREET,TURN LET INTO VERNUS STREET DROP OFF AND LOAD,TURN RIGHT INTO KWANELE STREET DROP OFF AND LOAD,PROCEED STRAIGHT INTO SONTONGA STREET DROP OFF AND LOAD,PROCEED STRAIGHT AND JOIN KHUMALO STREET DROP OFF AND LOAD,PROCEED STRAIGHT INTO KWESINI STATION TEMPORARY ALLOCATED TAXI RANK DROP OFF AND LOAD AND RETURN BACK SAME ROUTE TO TSIETSI TEMPORARY ALLOCATED TAXI RANK.
- 7.1.1.2 TSIETSI TEMPORARY ALLOCATED TAXI RANK(CORNER MQANDANE & SONTONGA STREET (Origin), KWESINI STATION TEMPORARY ALLOCATED TAXI RANK NEXT TO HOSTEL (Destination) GPEMM(ZOTA)3317A2(1001V61001V700055939)FROM TSIETSI TEMPORARY ALLOCATED TAXI RANK CORNER MQANDANE STREET AND SONTONGA STREET LOAD,TURN RIGHT INTO MQANDANE STREET,TURN RIGHT INTO UBUDE STREET DROP OFF AND LOAD ,TURN RIGHT INTO CELTIS STREET DROP OFF AND LOAD,TURN LEFT INTO PALMRIDGE ROAD DROP OFF AND LOAD,PROCEED STRAIGHT INTO KWANELE STREET DROP OFF AND LOAD, PROCEED STRAIGHT AND JOIN KHUMALO STREET DROP OFF AND LOAD,PROCEED STRAIGHT INTO KWESINI STATION TEMPORARY ALLOCATED TAXI RANK DROP OFF AND LOAD AND RETURN BACK SAME ROUTE TO TSIETSI TEMPORARY ALLOCATED TAXI RANK.
- 7.1.1.2 TSIETSI TEMPORARY ALLOCATED TAXI RANK(CORNER MQANDANE & SONTONGA STREET (Origin), PALMRIDGE TEMPORARY ALLOCATED TAXI RANK (Destination) -GPEMM(ZOTA)3318(1001V61001P200055940)FROM TSIETSI TEMPORARY ALLOCATED TAXI RANK CORNER MQANDANE STREET AND SONTONGA STREET LOAD, TURN RIGHT INTO MQANDANE STREET, TURN RIGHT INTO UBUDE STREET DROP OFF AND LOAD, TURN LEFT OR RIGHT INTO CELTIS STREET DROP OFF AND LOAD, TURN LEFT INTO PALMRIDGE TEMPORARY ALLOCATED TAXI RANK DROP OFF AND LOAD AND RETURN BACK AME ROUTE TO TSIETSI TEMPORARY ALLOCATED TAXI RANK.
- 7.1.1.2 TSIETSI TEMPORARY ALLOCATED TAXI RANK(CORNER MQANDANE & SONTONGA STREET (Origin), NATALSPRUIT HOSPITAL TAXI RANK IN KATLEHONG (Destination) -GPEMM(ZOTA)3319(1001V61001L500055941)FROM TSIETSI TEMPORARY ALLOCATED TAXI RANK CORNER MQANDANE STREET AND SONTONGA STREET LOAD,TURN LEFT INTO SONTONGA STREET,TURN LEFT INTO M7,PROCEED STRAIGHT INTO SONTONGA STREET,TURN RIGHT INTO A SHOPPING COMPLEX DROP OFF AND LOAD, TURN RIGHT INTO SONTONGA STREET,TURN LET INTO VERNUS STREET DROP OFF AND LOAD,TURN RIGHT INTO KWANELE STREET DROP OFF AND LOAD,TURN LEFT INTO VERNUS STREET DROP OFF AND LOAD,TURN RIGHT INTO KGOTSO STREET DROP OFF AND LOAD,PROCEED STRAIGHT INTO NATALSPRUIT HOSPITAL TAXI RANK DROP OFF AND LOAD AND RETURN BACK SAME ROUTE TO TSIETSI TEMPORARY ALLOCATED TAXI RANK.
- 7.1.1.2 TSIETSI TEMPORARY ALLOCATED TAXI RANK(CORNER MQANDANE & SONTONGA STREET (Origin), NATALSPRUIT HOSPITAL TAXI RANK IN KATLEHONG (Destination) -GPEMM(ZOTA)3319A1(1001V61001L500055942)FROM TSIETSI TEMPORARY ALLOCATED TAXI RANK CORNER MQANDANE STREET AND SONTONGA STREET LOAD, TURN LEFT INTO SONTONGA STREET, TURN LEFT INTO M7, PROCEED STRAIGHT INTO SONTONGA STREET, TURN LEFT INTO TSWELOPELE STREET DROP OFF AND LOAD, TURN RIGHT INTO KGOTSO STREET DROP OFF AND LOAD, PROCEED STRAIGHT INTO NATALSPRUIT HOSPITAL TAXI RANK DROP OFF AND LOAD AND RETURN BACK SAME ROUTE TO TSIETSI TEMPORARY ALLOCATED TAXI RANK.

- 1) AOGPGP0119433 2) M.N.Y NGOBESE 6107030452087
- 2
- 4) not available New OL
- 6)

- 3) 2481 IXIYA STREET, BOKSBURG, 1459, 1459 GREATER GERMISTON TAXI ASSOCIATION
- 5) 1 x 15 (Seating)
- Gazette Number: EKU New App 04 (26 Jun 2016)

- 7.1.) Proposed List of Routes
- 7.1.1.) Minibus taxi-type service
- 7.1.1.1. EASTGATE MAIN TAXI RANK @ THE SHOPPING CENTRE (Origin), ELANDSFONTEIN STATION TAXI RANK (Destination) - GPEMM(GGTA)0901(1001LD1000IP00055577)FROM EASTGATE SHOPPING CENTRE TAXI RANK LOAD,TURN RIGHT INTO BRAADFORD ROAD,TURN LEFT INTO SMITH ROAD DROP OFF AND LOAD, PROCEED STRAIGHT INTO KLOOF STREET DROP OFF AND LOAD,TURN LEFT INTO VAN BUREN STREET DROP OFF AND LOAD,PROCEED STRAIGHT AND JOIN NORTH REEF ROAD DROP OFF AND LOAD,TURN LEFT INTO BARBARA ROAD DROP OFF AND LOAD,TURN RIGHT INTO ATLAS ROAD DROP OFF AND LOAD,TURN LEFT INTO CRAFT ROAD DROP OFF AND LOAD,TURN LEFT INTO AMBER STREET DROP OFF AND LOAD, TURN RIGHT INTO ELANDFONTEIN STATION TAXI RANK DROP OFF AND LOAD.

RETURN ROUTE: TURN RIGHT INTO AMBER ROAD, TURN LEFT INTO SERENADE STREET, TURN RIGHT INTO ATLAS ROAD, AND RETURN BACK SAME ROUTE TO EASTGATE SHOPPING CENTRE TAXI RANK.

7.1.1.2. EASTGATE MAIN TAXI RANK @ THE SHOPPING CENTRE (Origin), ELANDSFONTEIN STATION TAXI RANK (Destination) - GPEMM(GGTA)0901.A1(1001LD1000IP00055578)FROM EASTGATE SHOPPING CENTRE TAXI RANK LOAD,TURN RIGHT INTO BRAADFORD ROAD,TURN LEFT INTO NICOL ROAD,TURN RIGHT INTO ABROATH ROAD,TURN LEFT INTO SMITH ROAD,PROCEED STRAIGHT AND JOIN KLOOF, TURN LEFT INTO VAN BUREN STREET DROP OFF AND LOAD,PROCEED STRAIGHT AND JOIN NORTH REEF ROAD DROP OFF AND LOAD,TURN LEFT INTO SAM GREEN ROAD DROP OFF AND LOAD,PROCEED STRAIGHT AND JOIN TUNEY STREET, TURN LEFT INTO BARBARA STREET,TURN RIGHT INTO OLIFANTS STREET,PROCEED STRAIGHT AND JOIN SERENADE ROAD,TURN LEFT INTO ELANDFONTEIN STATION TAXI RANK DROP OFF AND LOAD.

RETURN ROUTE: TURN RIGHT INTO AMBER ROAD, TURN LEFT ITNO SERENADE STREET, TURN RIGHT INTO ATLAS ROAD, AND RETURN BACK SAME ROUTE TO EASTGATE SHOPPING CENTRE TAXI RANK.

7.1.1.3. EASTGATE MAIN TAXI RANK @ THE SHOPPING CENTRE (Origin), ELANDSFONTEIN STATION TAXI RANK (Destination) - GPEMM(GGTA)0901.A2(1001LD1000IP00055579)FROM EASTGATE SHOPPING CENTRE TAXI RANK LOAD, TURN LEFT INTO BRAADFORD ROAD, PROCEED STRAIGHT INTO N12, PROCEED STRAIGHT AND TURN LEFT INTO KRAFT ROAD, TURN LEFT INTO AMBER ROAD, TURN RIGHT INTO ELANDSFONTEIN STATION TAXI RANK.

RETURN ROUTE: TURN RIGHT INTO AMBER ROAD, TURN LEFT ITNO SERENADE STREET, TURN RIGHT INTO ATLAS ROAD, AND RETURN BACK SAME ROUTE TO EASTGATE SHOPPING CENTRE TAXI RANK.

7.1.1.4. EASTGATE MAIN TAXI RANK @ THE SHOPPING CENTRE (Origin), EDENMALL TAXI RANK (Destination) -GPEMM(GGTA)0902(1001LD1001MN00055580)FROM EAST GATE SHOPPING CENTRE TAXI RANK LOAD,TURN LEFT INTO BRAAD FORD STREET,TURN RIGHT INTO VISCOUNT ROAD, TURN LEFT INTO ABROATH ROAD,TURN LET INTO VAN DER LINDEN ROAD DROP OFF AND LOAD,TURN RIGHT INTO BOEING WEST DROP OFF AND LOAD,PROCEED STRAIGHT INTO CIVIC DRIVE DROP OFF AND LOAD,TURN LEFT INTO PEN HURST STREET DROP OFF AND LOAD,TURN RIGHT INTO FAIRWAY AVENUE DROP OFF AND LOAD,TURN RIGHT INTO MARAIS STREET DROP OFF AND LOAD, TURN LET INTO BOEING EAST DROP OFF AND LOAD,TURN LEFT INTO 1ST STREET DROP OFF AND LOAD,TURN RIGHT INTO 2ND STREET DROP OFF AND LOAD,TURN LEFT INTO VOORTREKKER STREET DROP OFF AND LOAD,TURN RIGHT INTO ZND STREET DROP OFF AND LOAD,TURN LEFT INTO LOAD. RETURN ROUTE : EROM EDENMALL TAXI RANK TURN RIGHT INTO VOORTREKKER STREET TURN RIGHT INTO

RETURN ROUTE : FROM EDENMALL TAXI RANK, TURN RIGHT INTO VOORTREKKER STREET, TURN RIGHT INTO 3RD STREET, TURN LEFT INTO 8TH STREET LOAD, TURN RIGHT INTO HOWARD ROAD DROP OFF AND LOAD, TURN LEFT INTO 1ST STREET AND RETURN BACK SAME ROUTE TO EASTGATE SHOPPING CENTRE TAXI RANK.

7.1.1.5. GERMISTON STATION MAIN TAXI RANK (Origin), EASTLEIGH COMMUTA CENTRE TAXI RANK (EDENVALE) (Destination) - GPEMM(GGTA)0903(1001N31001U000055581)FROM GERMISTON STATION TAXI RANK LOAD, TURN RIGHT INTO PLANTATION ROAD, TURN RIGHT INTO RAND ROAD, TURN LEFT IN TO PARK ROAD, TURN RIGHT INTO MEYERS STREET, PROCEED STRRAIGHT INTO JOHAN RISSIK ROAD DROP OFF AND LOAD, PROCEED STRAIGHT INTO MAY DEEP ROAD TO PARK ROAD TURN RIGHT TO MEYER STREET, DROP OFF AND LOAD, TURN LEFT INTO MAIN REEF ROAD, PROCEEED STRAIGHT INTO SHAMROCK ROAD DROP OFF AND LOAD, PROCEED STRAIGHT INTO A.G. DE WET AVENUE, DROP OFF AND LOAD, PROCEED STRAIGHT INTO EDENVALE ROAD DROP OFF AND LOAD, PROCEED STRAIGHT INTO VAN RIEBEECK AVENUE DROP OFF AND LOAD, TURN RIGHT INTO 2ND STREET, DROP OFF AND LOAD, TURN LEFT INTO MAIN ROAD, DROP OFF AND LOAD, PROCEED STRAIGHT INTO EASTLEIGH COMMUNITY MAIN TAXI RANK DROP OFF AND LOAD.

RETURN ROUTE: TURN RIGHT INTO MAIN ROAD, PROCEED STRAIGHT AND TURN RIGHT INTO HOUT STREET DROP OFF AND LOAD, AND RETURN BACK SAME ROUTE TO GERMISTON STATION TAXI RANK.

7.1.1.6. GERMISTON STATION MAIN TAXI RANK (Origin), EASTLEIGH COMMUTA CENTRE TAXI RANK (EDENVALE) (Destination) - GPEMM(GGTA)0903.A1(1001N31001U000055582)FROM GERMISTON STATION TAXI RANK LOAD, TURN RIGHT INTO PLANTATION ROAD, TURN RIGHT INTO RAND ROAD, TURN LEFT IN TO PARK ROAD, TURN RIGHT INTO MEYERS STREET, PROCEED STRAIGHT INTO JOHAN RISSIK ROAD DROP OFF AND LOAD, PROCEED STRAIGHT INTO MAY DEEP ROAD TO PARK ROAD TURN RIGHT TO MEYERS STREET, DROP OFF AND LOAD, TURN LEFT INTO MAIN REEF ROAD, PROCEEED STRAIGHT INTO SHAMROCK ROAD DROP OFF AND LOAD, TURN RIGHT INTO CHURCH HILL AVENUE, PROCEED STRAIGHT INTO MAIN ROAD DROP OFF AND LOAD, TURN RIGHT INTO A.G. DE WET AVENUE, DROP OFF AND LOAD, PROCEED STRAIGHT INTO EDENVALE ROAD DROP OFF AND LOAD, PROCEED STRAIGHT INTO VAN RIEBEECK AVENUE DROP OFF AND LOAD, TURN RIGHT INTO 2ND STREET, DROP OFF AND LOAD, TURN LEFT INTO MAIN ROAD, DROP OFF AND LOAD, PROCEED STRAIGHT INTO EASTLEIGH COMMUNITY MAIN TAXI RANK DROP OFF AND LOAD.

RETURN ROUTE: TURN RIGHT INTO MAIN ROAD, TURN LEFT INTO EDENVALE ROAD, PROCEED STRAIGHT AND TURN RIGHT INTO HOUT STREET DROP OFF AND LOAD, AND RETURN BACK SAME ROUTE TO GERMISTON STATION TAXI RANK.

ALTERNATIVE RETURN ROUTE: TURN LEFT INTO MAIN ROAD, PROCEED STRAIGHT AND TURN RIGHT INTO HOUT STREET DROP OFF AND LOAD, AND RETURN BACK SAME ROUTE TO GERMISTON STATION TAXI RANK.

- 7.1.1.7. GERMISTON STATION MAIN TAXI RANK (Origin), EASTLEIGH COMMUTA CENTRE TAXI RANK (EDENVALE) (Destination) - GPEMM(GGTA)0903.A2(1001N31001UO00055583)FROM GERMISTON STATION TAXI RANK LOAD, TURN RIGHT INTO PLANTATION ROAD, TURN RIGHT INTO RAND ROAD, TURN LEFT IN TO PARK ROAD, TURN RIGHT INTO MEYERS STREET, PROCEED STRRAIGHT INTO JOHAN RISSIK ROAD DROP OFF AND LOAD, PROCEED STRAIGHT INTO MAY DEEP ROAD TO PARK ROAD TURN RIGHT TO MEYER STREET, DROP OFF AND LOAD, TURN LEFT INTO MAIN REEF ROAD, PROCEEED STRAIGHT INTO SHAMROCK ROAD DROP OFF AND LOAD, TURN RIGHT INTO CHURCH HILL AVENUE, PROCEED STRAIGHT INTO MAIN ROAD DROP OFF AND LOAD, TURN RIGHT INTO CHURCH HILL AVENUE, DROP OFF AND LOAD, PROCEED STRAIGHT INTO BENVALE ROAD DROP OFF AND LOAD, PROCEED STRAIGHT INTO VAN RIEBEECK AVENUE DROP OFF AND LOAD, TURN RIGHT INTO POT GIETER STREET DROP OFF AND LOAD, PROCEED STRAIGHT AND JOIN EDENVALE ROAD DROP OFF AND LOAD, PROCEED STRAIGHT INTO VAN RIEBEECK AVENUE DROP OFF AND LOAD, TURN RIGHT INTO POT GIETER STREET DROP OFF AND LOAD, PROCEED STRAIGHT AND JOIN EDENVALE ROAD DROP OFF AND LOAD, PROCEED STRAIGHT INTO EASTLEIGH TAXI RANK DROP OFF AND LOAD, AND RETURN BACK SAME ROUTE TO GERMISTON STATION TAXI RANK
- 7.1.1.8. GERMISTON STATION MAIN TAXI RANK (Origin), EDENVALE EXTENSION 1 TEMPORARY ALLOCATED TAXI RANK (Destination) - GPEMM(GGTA)0904(1001N31001UP00055586)FROM GERMISTON STATION TAXI RANK LOAD, TURN RIGHT INTO PLANTATION ROAD, TURN RIGHT INTO RAND ROAD, TURN LEFT IN TO PARK ROAD, TURN RIGHT INTO MEYERS STREET, PROCEED STRRAIGHT INTO JOHAN RISSIK ROAD DROP OFF AND LOAD, PROCEED STRAIGHT INTO MAY DEEP ROAD TO PARK ROAD TURN RIGHT TO MEYER STREET, DROP OFF AND LOAD, TURN LEFT INTO MAIN REEF ROAD, PROCEEED STRAIGHT INTO SHAMROCK ROAD DROP OFF AND LOAD, TURN RIGHT INTO CHURCH HILL AVENUE, PROCEED STRAIGHT INTO MAIN ROAD DROP OFF AND LOAD, TURN RIGHT INTO A.G. DE WET AVENUE, DROP OFF AND LOAD, PROCEED STRAIGHT INTO EDENVALE ROAD DROP OFF AND LOAD, PROCEED STRAIGHT INTO VAN RIEBEECK AVENUE DROP OFF AND LOAD AND RETURN BACK SAME ROUTE TO GERMISTON STATION TAXI RANK.
- 7.1.1.9. GERMISTON STATION MAIN TAXI RANK (Origin), EDENMALL TAXI RANK (Destination) -GPEMM(GGTA)0905(1001N31001MN00055592)FROM GERMISTON STATION TAXI RANK LOAD,TURN RIGHT INTO PLANTATION ROAD,TURN RIGHT INTO RAND ROAD,TURN LEFT IN TO PARK ROAD,TURN RIGHT INTO MEYERS STREET,PROCEED STRRAIGHT INTO JOHAN RISSIK ROAD DROP OFF AND LOAD,PROCEED STRAIGHT INTO MAY DEEP ROAD TO PARK ROAD TURN RIGHT TO MEYER STREET,DROP OFF AND LOAD,TURN RIGHT INTO MAIN REEF ROAD,PROCEED STRAIGHT INTO SHAMROCK ROAD DROP OFF AND LOAD,TURN RIGHT INTO CHURCH HILL AVENUE,PROCEED STRAIGHT INTO SHAMROCK ROAD DROP OFF AND LOAD,TURN RIGHT INTO A.G. DE WET AVENUE,DROP OFF AND LOAD,PROCEED STRAIGHT INTO EDENVALE ROAD DROP OFF AND LOAD,PROCEED STRAIGHT INTO VAN RIEBEECK AVENUE DROP OFF AND LOAD,TURN RIGHT INTO 3RD STREET,TURN LEFT INTO VOORTREKKER STREET,TURN LEFT INTO EDEN MALL TAXI RANK DROP OFF AND LOAD AND RETURN BACK SAME ROUTE TO GERMISTON STATION TAXI RANK.
- 7.1.1.1 GERMISTON STATION MAIN TAXI RANK (Origin), SEBENZA TAXI RANK (Destination) -GPEMM(GGTA)0906(1001N31001UQ00055593)FROM GERMISTON STATION TAXI RANK LOAD, TURN RIGHT INTO PLANTATION ROAD, TURN RIGHT INTO RAND ROAD, TURN LEFT IN TO PARK ROAD, TURN RIGHT INTO MEYERS STREET, PROCEED STRAIGHT INTO JOHAN RISSIK ROAD DROP OFF AND LOAD,PROCEED STRAIGHT INTO MAY DEEP ROAD TO PARK ROAD TURN RIGHT TO MEYER STREET, DROP OFF AND LOAD, TURN LEFT INTO MAIN REEF ROAD, PROCEEED STRAIGHT INTO SHAMROCK ROAD DROP OFF AND LOAD, PROCEED STRAIGHT INTO A.G. DE WET AVENUE, DROP OFF AND LOAD,PROCEED STRAIGHT INTO EDENVALE

ROAD, TURN RIGHT INTO DICKCAM ROAD, TURN RIGHT INTO HERMAN STREET DROP OFF AND LOAD, TURN LEFT INTO SHERLTON STREET DROP OFF AND LOAD, PROCEED STRAIGHT INTO HARRIS ROAD, PROCEED STRAIGHTINTO BESCHANA ROAD DROP OFF AND LOAD, TURN RIGHT INTO VENDA ROAD DROP OFF AND LOAD, TURN LEFT INTO BEUKES ROAD DROP OFF AND LOAD, TURN LEFT INTO BEWBES NORTH ROAD, TURN RIGHT INTO SEBENZA TAXI RANK DROP OFF AND LOAD AND

RETURN ROUTE: RETURN BACK UNTIL GERMISTON, TURN RIGHT INTO VICTORIA STREET, TURN LEFT INTO PARK ROAD DRO OFF, TURN RIGHT INTO RAILWAY STREET, DROP OFF, AND TURN LEFT INTO GERMISTON STATION TAXI RANK.

- 7.1.1.1 GERMISTON STATION MAIN TAXI RANK (Origin), TEMBISA THITENG TAXI RANK (Destination) -GPEMM(GGTA)0907(1001N31001MK00055594)FROM GERMISTON STATION TAXI RANK LOAD, TURN RIGHT INTO PLANTATION ROAD,TURN RIGHT INTO RAND ROAD,TURN LEFT IN TO PARK ROAD,TURN RIGHT INTO MEYERS STREET,PROCEED STRAIGHT INTO JOHAN RISSIK ROAD DROP OFF AND LOAD,PROCEED STRAIGHT INTO MAY DEEP ROAD TO PARK ROAD TURN RIGHT TO MEYER STREET,TURN RIGHT INTO MILNER STREET,PROCEED STRAIGHT INTO KESWICK STREET,TURN LEFT INTO STANLEY STREET,TURN RIGHT INTO MAIN REEF ROAD,TURN LFET INTO HOMESTEAD ROAD,PROCEED STRAIGHT INTO ACACIA ROAD,PROCEED STRAIGHT INTO BARBARA ROAD,TURN RIGHT INTO ELECTRON AVENUE,DROP OFF AND LOAD,TURN LEFT INTO ISANDO ROAD,DROP OFF AND LOAD,PROCEED STRAIGHT INTO ZUURFONTEIN ROAD DROP OFF AND LOAD,PROCEED STRAIGHT INTO ANDREW MAPHETHO DRIVE,DROP OFF AND LOAD,TURN RIGHT INTO BENJI STREET,TURN LEFT INTO THITENG TAXI RANK DROP OFF AND LOAD AND RETURN BACK SAME ROUTE TO GERMISTON STATION TAXI RANK.
- 7.1.1.1 GERMISTON STATION MAIN TAXI RANK (Origin), TEMBISA THITENG TAXI RANK (Destination) -GPEMM(GGTA)0907.A1(1001N31001MK00055595)FROM GERMISTON STATION TAXI RANK LOAD, TURN RIGHT INTO PLANTATION ROAD, TURN RIGHT INTO RAND ROAD, TURN LEFT IN TO PARK ROAD, TURN RIGHT INTO MEYERS STREET, PROCEED STRRAIGHT INTO JOHAN RISSIK ROAD DROP OFF AND LOAD, PROCEED STRAIGHT INTO MAY DEEP ROAD TO PARK ROAD TURN RIGHT TO MEYER STREET, DROP OFF AND LOAD, TURN LEFT INTO MAIN REEF ROAD, PROCEEED STRAIGHT INTO SHAMROCK ROAD DROP OFF AND LOAD, PROCEED STRAIGHT INTO A.G. DE WET AVENUE, DROP OFF AND LOAD, PROCEED STRAIGHT INTO EDENVALE ROAD, TURN RIGHT INTO DICKCAM ROAD, TURN RIGHT INTO HERMAN STREET DROP OFF AND LOAD, TURN LEFT INTO SHERLTON STREET, TURN RIGHT INTO SAND VALLE ROAD, PROCEED STRAIGHT INTO BRABAZONE ROAD, TURN LEFT INTO ISANDO ROAD, PROCEED STRAIGHT INTO ZUURFONTEIN ROAD DROP OFF AND LOAD, PROCEED STRAIGHT INTO ANDREW MAPHETHO DRIVE, DROP OFF AND LOAD, TURN RIGHT INTO BENJI STREET, TURN LEFT INTO THITENG TAXI RANK DROP OFF AND LOAD AND RETURN BACK SAME ROUTE TO GERMISTON STATION TAXI RANK.
- 7.1.1.1 GERMISTON STATION MAIN TAXI RANK (Origin), EASTGATE MAIN TAXI RANK @ THE SHOPPING CENTRE (Destination) - GPEMM(GGTA)0908(1001N31001LD00055596)FROM GERMISTON STATION TAXI RANK LOAD,TURN RIGHT INTO PLANTATION STREET,TURN RIGHT INTO RAND ROAD,TURN LEFT INTO PARK STREET ,TURN LETF INTO JACK STREET,TURN RIGHT INTO MEYER STREET,TURN LEFT INTO EXODUS STREET,TURN LEFT INTO MAIN REEF ROAD,PROCEED STRAIGHT AND JOIN STANHOPE STREET,TURN RIGHT INTO MULLINS STREET,TURN RIGHT INTO OXFORD ROAD DROP OFF AND LOAD,TURN LEFT INTO SMITH ROAD DROP OFF AND LOAD,TURN RIGHT INTO BRAADFORD ROAD DROP OFF ,TURN LEFT INTO VISCOUNT ROAD,TURN LEFT INTO EASTGATE SHOPPING CENTRE TAXI RANK DROP OFF AND LOAD,

RETURN ROUTE: RETURN BACK SAME ROUTE UNTIL EXODUS STREET, PROCEED STRAIGHT AND JOIN VICTORIA STREET, TURN LEFT INTO JACK STREET, PROCEED STRAIGHT AND JOIN RAILWAY STREET, TURN LEFT INTO GERMISTON STATION TAXI RANK.

ALTERNATIVE RETURN ROUTE: FROM EASTGATE TAXI RANK ,TURN LEFT INTO BRAAD FORD STREET,PROCEED STRAIGHT INTO N12,PROCEED STRAIGHT AND JOIN N3,OFF RAMP INTO REFINERY,TURN LEFT INTO JACK STREET AND RETURN BACK SAME ROUTE TO GERMISTON STATION TAXI RANK.

- 7.1.1.1 GERMISTON STATION MAIN TAXI RANK (Origin), EASTGATE MAIN TAXI RANK @ THE SHOPPING CENTRE (Destination) - GPEMM(GGTA)0908.A1(1001N31001LD00055597)FROM GERMISTON STATION TAXI RANK LOAD,TURN RIGHT INTO HIGH ROAD,TURN RIGHT INTO PARK ROAD,TURN RIGHT INTO JOUBERT STREET,TURN LEFT INTO ODENDAAL ROAD,TURN RIGHT INTO MEYER STREET,PROCEED STRAIGHT AND JOIN RISSIK STREET,TURN LEFT INTO MAIN REEF ROAD DROP OFF AND LOAD,PROCEED STRAIGHT AND JOIN SHAMROCK ROAD DROP OFF AND LOAD,PROCEED STRAIGHT AND JOIN A.G. DE WET ROAD,DROP OFF AND LOAD,TURN LEFT INTO KLOOF ROAD DROP OFF AND LOAD,TURN RIGHT INTO KINGSROAD DROP OFF AND LOAD,TURN LEFT INTO VAN BUREN ROAD DROP OFF AND LOAD,PROCEED STRAIGHT AND JOIN SMITH DROP OFF, TURN RIGHT INTO BRAAD FORD ROAD DROP OFF, TURN LEFT INTO VISCOUNT ROAD TURN LEFT INTO EASTGATE SHOPPING CENTRE TAXI RANK DROP OFF AND LOAD, AND RETURN BACK SAME ROUTE TO GERMISTON STATION TAXI RANK.
- 7.1.1.1 GERMISTON STATION MAIN TAXI RANK (Origin), EASTGATE MAIN TAXI RANK @ THE SHOPPING CENTRE

(Destination) - GPEMM(GGTA)0908.A2(1001N31001LD00055599)FROM GERMISTON STATION TAXI RANK LOAD,PROCEED STRAIGHT AND JOIN PLANTATION ROAD,TURN RIGHT INTO RAND ROAD,TURN LEFT INTO PARK STREET,TURN LEFT INTO JACK STREET,PROCEED STRAIGHT AND JOIN M2 WEST,PROCEED STRAIGHT AND JOIN N3 NORTH,VAN BUREN OFF RAMP DROP OFF AND LOAD,PROCEED STRSIGHT AND JOIN VANDEN LINDEN ROAD DROP OFF AND LOAD,TUTRN LEFT ITNO SMITH ROAD DROP OFF AND LOAD,TURN RIGHT ITNO ABROATH ROAD DROP OFF AND LOAD,TUTRN LEFT ITNO VISCOUNT ROAD,TURN LEFT INTO EAST GATE SHOPPING CENTRE DROP OFF AND LOAD AND RREWTURNBACK SAME ROUTE TO GERMISTON STATION TAXI RANK.

- 7.1.1.1 GERMISTON STATION MAIN TAXI RANK (Origin), MIDRAND MAIN TAXI RANK (Destination) -GPEMM(GGTA)0909(1001N31001KO10055600)FROM GERMISTON STATION TAXI RANK LOAD, TURN TURN RIGHT INTO PLANTATION STREET, TURN RIGHT INTO RAND ROAD, TURN LEFT INTO PARK STREET , TURN LEFT INTO JACK STREET, PROCEED STRAIGHT INTO M2 WEST, TURN RIGHT INTO N3 NORTH , TURN RIGHT INTO MODDERFONTEIN OFF RAMP, DROP OFF AND LOAD, RETURN BACK TO N3 NORTH, TURN RIGHT INTO N1 NORTH, TURN RIGHT INTO ALANDALE ROAD, TURN LEFT INTO OLD PRETORIA ROAD DROP OFF AND LOAD AND RETURN BACK SAME ROUTE TO GERMISTON STATION TAXI RANK.
- 7.1.1.1 GERMISTON STATION MAIN TAXI RANK (Origin), TAXIDO JUNCTION PLATFORM 37, VEREENIGING (Destination) -GPEMM(GGTA)0910(1001N31001V210055603)FROM GERMISTON STATION TAXI RANK LOAD, TURN TURN RIGHT INTO PLANTATION STREET, TURN RIGHT INTO RAND ROAD, TURN LEFT INTO PARK STREET , TURN LEFT INTO JACK STREET, PROCEED STRAIGHT INTO M2 WEST, TURN RIGHT INTO N3 SOUTH, PROCEED STRAIGHT INTO N12, PROCEED STRAIGHT AND JOIN R59, OFF RAMP INTO SWARTKPOPPIES DROP OFF AND LOAD, OFF RAMP INTO KLIPRIVIER DROP OFF, OFF RAMP INTO RAND VAAL 39 DROP OFF AND LOAD, PROCEED STRAIGHT INTO BLOCKHOUSE STOP ONE DROP OFF AND LOAD, OFF RAMP INTO RAND EVATON DROP OFF AND LOAD, OFF RAMP INTO RAND VAAL WALKERVILLE, PROCEED STRAIGHT INTO HENLEY DRIVE DRO OFF AND LOAD, PROCEED STRAIGHT INTO MEYER STREET DROP OFF, OFF RAMP INTO JOHANDEO ROAD DROP OFF AND LOAD, OFF RAMP INTO VERWOERD DROP OFF AND LOAD, PROCEED STRAIGHT INTO BEACONSFIELD, PROCEED STRAIGHT INTO VOORTREKKER STREET, DROP OFF, TURN LEFT INTO BEACONSFIELD, PROCEED STRAIGHT INTO VORTREKKER STREET, DROP OFF, TURN LEFT INTO BEACONSFIELD, PROCEED STRAIGHT INTO VEREENIGING TAXIDO JUNCTION TAXI DROP OFF AND LOAD. RETURN ROUTE : RETURN BACK SAME ROUTE UNTIL GERMISTON, TURN RIGHT ITMO REFINERY ROAD., TURN LEFT INTO JACK STREET DROP OFF, PROCEED STRAIGHT INTO REFINERY ROAD., TURN LEFT INTO JACK STREET DROP OFF, TURN LEFT INTO BEAK STREET, DROP OFF, TURN RIGHT INTO RAILWAY STREET, DROP OFF, TURN LEFT INTO GERMISTON STATION TAXI RANK.
- 7.1.1.1 GERMISTON STATION MAIN TAXI RANK (Origin), BENONI STATION TAXI RANK (Destination) -GPEMM(GGTA)0911(1001N31000P100055604)FROM GERMISTON STATION TAXI RANK LOAD,TURN LEFT INTO RAILWAY STREET,TURN LEFT INTO LINTON JONES STREET,PROCEED STRAIGHT AND JOIN TIDE ROAD,PROCEED STRAIGHT INTO LOWER BOKSBURG ROAD,PROCEED STRAIGHT INTO RONDEBULT ROAD,TURN LEFT INTO COMMISIONER STREET DROP OFF,PROCEED STRAIGHT INTO LEEUWPOORT STREET,PROCEED STRAIGHT AND JOIN COMMISIONER STREET DROP OFF, TURN RIGHT INTO LINCOLN ROAD DROP OFF,TURN RIGHT INTO BIRMINGHAM STREET,TURN LEFT INTO LYNTON STREET,DROP OFF AND LOAD,PROCEED STRAIGHT INTO BIRMINGHAM STREET,TURN LEFT INTO LYNTON STREET,DROP OFF AND SAME ROUTE TO GERMISTON STATION TAXI RANK.
- 7.1.1.1 GERMISTON STATION MAIN TAXI RANK (Origin), CORNER LUTHANDO STREET & LEONDALE ROAD (LEONDALE) (Destination) - GPEMM(GGTA)0912(1001N31001UR00055605)FROM GERMISTON STATION TAXI RANK LOAD, TURN LEFT INTO RAILWAY STREET, TURN RIGHT INTO OOSTHUIZEN STREET, TURN LEFT INTO VICTORIA STREET, PROCEED STRAIGHT AND JOIN ELSBURG ROAD DROP OFF AND LOAD,PROCEEED STRAIGHT AND JOIN OLIVIER ROAD DROP OFF AND LOAD,PROCEED STRAIGHT AND JOIN WERBER ROAD,PROCEED STRAIGHT AND JOIN OSBORN ROAD,PROCEED STRAIGHT AND DROP OFF AND LOAD AT LICENCE DEPARTMENT,TURN RIGHT INTO VAN DYK ROAD R554,PROCEED STRAIGHT INTO HEIDELBURG ROAD DROP OFF AND LOAD,TURN LEFT INTO CALTEX GARAGE,BLOUBOK WEG DROP OFF AND LOAD,TURN RIGHT INTO CURRY STREET DROP OFF AND LOAD,TURN LEFT INTO AGAPANTUS WEG DROP OFF AND LOAD,TURN LEFT ITNO REEBOK STREET DROP OFF AND LOAD,PROCEED STRAIGHT INTO LUNDLELO STREET, DROP OFF AND LOAD,TURN LEFT INTO LUTHANDO STREET AND LEONDALE ROAD DROP OFF AND LOAD,TURN RIGHT INTO VAN Y STREET TROP OFF AND LOAD,PROCEED STRAIGHT INTO LUNDLELO STREET, DROP OFF AND LOAD,TURN LEFT INTO LUTHANDO STREET AND LEONDALE ROAD DROP OFF AND LOAD AND RETURN BACK SAME ROUTE UNTIL ELSBURG,JOIN MEYER STREET,TURN RIGHT INTO JACK STREET,TURN RIGHT INTO RAILWAY STREET,TURN LET INTO GERMISTON STATION TAXI RANK.
- 7.1.1.2 GERMISTON STATION MAIN TAXI RANK (Origin), LESEDI TAXI RANK (VOSLOORUS) (Destination) -GPEMM(GGTA)0914(1001N31001UT00055610)FROM GERMISTON STATION TAXI RANK LOAD,TURN LEFT INTO RAILWAY STREET, TURN RIGHT INTO OOSTHUIZEN STREET,TURN LEFT INTO VICTORIA STREET, PROCEED STRAIGHT AND JOIN ELSBURG ROAD,PROCEED STRAIGHT AND JOIN OLIVIER ROAD,PROCEED STRAIGHT AND JOIN WERBER ROAD,PROCEED STRAIGHT AND JOIN OSBORN ROAD AND DEKEMA STREET, DROP OFF AND LOAD,PROCEED STRAIGHT AND JOIN LEONDALE ROAD,TURN LEFT INTO R103, OLD HEIDELBURG ROAD DROP OFF AND LOAD,TURN RIGHT INTO BARRY MARAIS DRIVE,TURN RIGHT INTO SAM SEKOATI AVENUE DROP OFF AND LOAD,PROCEED STRAIGHT AND JOIN UKUSAKUSA STREET DROP OFF AND LOAD,PROCEED STRAIGHT AND TURN RIGHT INTO UMZUKUZA STREET DROP OFF AND LOAD, PROCEED STRAIGHT INTO EXTENSION 25 DROP OFF AND LOAD,RETURN BACK TO SAM SEKOATI AVENUE,TURN LEFT INTO NGUZA STREET DROP OFF AND LOAD,PROCEED STRAIGHT INTO EXTENSION 28 DROP OFF AND LOAD ALONG THE ROUTE,TURN RIGHT INTO UMZILA STREET DROP OFF AND LOAD ,TURN LEFT INTO BOTSWANA STREET DROP

OFF AND LOAD, TURN RIGHT INTO KHOZA STREET DFRO OFF AND LOAD, TURN LEFT INTO ROETS DRIVE, TURN RIGHT INOT M.C. BOTHA DRIVE, TURN RIGHT INTO LESEDI TAXI RANK(VOSLOORUS) DROP OFF AND LOAD.

RETURN ROUTE: FROM LESEDI TAXI RANK TURN RIGHT INTO M.C.BOTHA DRIVE, PROCEED STRAIGHT AND JOIN BARRY MARAIS DRIVE, TURN RIGHT INTO OLD HEIDELBURG ROAD, LOAD, AND REUTRN BACK SAME ROUTE TO GERMISTON STATION TAXI RANK.

ALTERNATIVE RETURN ROUTE: FROM LESEDI TAXI RANK TURN RIGHT INTO M.C.BOTHA DRIVE, PROCEED STRAIGHT AND JOIN BARRY MARAIS DRIVE, ON RAMP INTO N3, OFF RAMP INTO GERMISTON, PROCEED STRAIGHT AND JOIN REFINERY ROAD DROP OFF, TURN LEFT INTO JACK STREET DROP OFF, TURN RIGHT INTO RAILWAY STREET, TURN LEFT INTO GERMISTON STATION TAXI RANK.

- 7.1.1.2 GERMISTON STATION MAIN TAXI RANK (Origin), SPRUITVIEW SHOPPING CENTRE (Destination) -GPEMM(GGTA)0913(1001N31001US00055612)FROM GERMISTON STATION TAXI RANK LOAD, TURN LEFT INTO RAILWAY STREET, TURN RIGHT INTO OOSTHUIZEN STREET,TURN LEFT INTO VICTORIA STREET, PROCEED STRAIGHT AND JOIN ELSBURG ROAD DROP OFF AND LOAD,PROCEED STRAIGHT AND JOIN OLIVIER ROAD DROP OFF AND LOAD,PROCEED STRAIGHT AND JOIN WERBER ROAD,PROCEED STRAIGHT AND JOIN OLIVIER ROAD DROP OFF AND LOAD,PROCEED STRAIGHT AND DOIN WERBER ROAD,PROCEED STRAIGHT AND JOIN OSBORN ROAD,PROCEED STRAIGHT AND DOP OFF AND LOAD AT LICENCE DEPARTMENT,TURN RIGHT INTO VAN DYK ROAD R554,PROCEED STRAIGHT INTO LEONDALE ROAD,PROCEED STRAIGHT AND TURN RIGHT INTO SILUMA DRIVE DROP OFF AND LOAD,TURN LEFT INTO TSOMI STREET,TURN RIGHT INTO LEONDALE ROAD,TURN RIGHT INTO NOMBHELA ROAD DROP OFF AND LOAD,TURN RIGHT INTO THEKWANE DRIVE DROP OFF AND LOAD,TURN LEFT INTO RED SQUARE STREET(MFUNDO PARK) DROP OFF AND LOAD,TURN RIGHT INTO NGOLWANE STREET,TURN LEFT INTO LEFOKOANE STREET DROP OFF AND LOAD,TURN RIGHT INTO NGOLWANE STREET,TURN LEFT INTO SPRUITVIEW SHOPPING CENTER DROP OFF AND LOAD AND RETURN BACK SAME ROUTE UNTIL ELSBURG,JOIN MEYER STREET,TURN RIGHT INTO JACK STREET,TURN RIGHT INTO RAILWAY STREET,TURN LET INTO GERMISTON STATION TAXI RANK.
- 7.1.1.2 GERMISTON STATION MAIN TAXI RANK (Origin), VOSLOORUS TRANSFER TAXI RANK (Destination) -GPEMM(GGTA)0916(1001N31001OV00055616)FROM GERMISTON STATION TAXI RANK LOAD,TURN LEFT INTO RAILWAY STREET, TURN RIGHT INTO OOSTHUIZEN STREET,TURN LEFT INTO VICTORIA STREET, PROCEED STRAIGHT AND JOIN ELSBURG ROAD,PROCEED STRAIGHT AND JOIN OLIVIER ROAD,PROCEED STRAIGHT AND JOIN WERBER ROAD,PROCEED STRAIGHT AND JOIN OSBORN ROAD,TURN LEFT INTO NITROGEN STREET DROP OFF AND LOAD,TURN LEFT INTO DRAGON STREET DROP OFF AND LOAD,TURN RIGHT INTO OSBORN ROAD,PROCEED STRAIGHT INTO LEONDALE ROAD,TURN LEFT INTO R103,OLD HEIDELBURG ROAD DROP OFF AND LOAD,TURN RIGHT INTO BARRY MARAIS DRIVE,TURN LEFT INTO VOSLOORUS TRANSFER TAXI RANK DROP OFF AND LOAD AND RETURN BACK UNTIL ELSBURG JOIN MEYER STREET,TURN RIGHT INTO JACK STREET,TURN RIGHT INTO RAILWAY STREET,TURN LET INTO GERMISTON STATION TAXI RANK.
- 7.1.1.2 GERMISTON STATION MAIN TAXI RANK (Origin), CORNER LUTHANDO STREET & LEONDALE ROAD (LEONDALE) (Destination) - GPEMM(GGTA)0915(1001N31001UR00055617)FROM GERMISTON STATION RANK LOAD, FROM GERMISTON STATION TAXI RANK LOAD, TURN LEFT INTO RAILWAY STREET, TURN RIGHT INTO OOSTHUIZEN STREET,TURN LEFT INTO VICTORIA STREET, PROCEED STRAIGHT AND JOIN ELSBURG ROAD DROP OFF AND LOAD,PROCEED STRAIGHT AND JOIN OLIVIER ROAD DROP OFF AND LOAD,PROCEED STRAIGHT AND JOIN WERBER ROAD,PROCEED STRAIGHT AND JOIN OSBORN ROAD,PROCEED STRAIGHT AND DROP OFF AND LOAD AT LICENCE DEPARTMENT,TURN RIGHT INTO VAN DYK ROAD R554,PROCEED STRAIGHT AND JOIN LEONDALE ROAD,TURN LEFT INTO LUTHANDO STREET DROP OFF AND LOAD,TURN LEFT INTO LITHEMBA STREET,TURN RIGHT INTO BUSASA STREET,RETURN BACK TO LUTHANDO STREET AND LITHEMBA STREET DROP OFF AND LOAD AND RETURN BACK SAME ROUTE UNTIL ELSBURG JOIN MEYER STREET,TURN RIGHT INTO JACK STREET,TURN RIGHT INTO RAILWAY STREET,TURN LET INTO GERMISTON STATION TAXI RANK.
- 7.1.1.2 GERMISTON STATION MAIN TAXI RANK (Origin), JOHANNESBURG NOORD STREET TEMPORARY ALLOCATED TAXI RANK (Destination) - GPEMM(GGTA)0917.A1(1001N31001ND10055620)FROM GERMISTON STATION TAXI RANK LOAD,PROCEED STRAIGHT AND JOIN PLANTATION ROAD,TURN RIGHT INTO RAND ROAD,TURN LEFT INTO PARK STREET,TURN LEFT INTO JACK STREET,PROCEED STRAIGHT AND JOIN M2 WEST,OFF RAMP INTO CLEVELAND DROP OFF,ON RAMP AND JOIN M2 WEST,OFF RAMP INTO DENVER DROP OFF,ON RAMP INTO M2 WEST AND OFF RAMP INTO BENROSE DROP OFF,ON RAMP INTO M2 WEST,OFF RAMP INTO GAZAINE,ON RAMP INTO M2 WEST,ON RAMP INTO JOE SLOVO DRIVE,PROCEED STRAIGHT AND TURN LEFT INTO MOOI STREET DROP OFF,TURN RIGHT INTO END STREET,PROCEED STRAIGHT AND JOIN NOORD STREET TEMPORARY ALLOCATED TAXI RANK DROP OFF AND LOAD.

RETURN ROUTE: FROM NOORD STREET, TURN RIGHT INTO END STREET, TURN LEFT INTO ROCKEY STREET, TURN RIGHT INTO SIVEWRIGHT STREET, PROCEED STRAIGHT AND ON RAMP INTO M2 EAST, TURN RIGHT INTO REFINERY ROAD, TURN LEFT INTO JACK STREET DROP OFF, PROCEED STRAIGHT AND JOIN PARK ROAD DROP OFF, TURN RIGHT INTO RAILWAY STREET DROP OFF, TURN LEFT INTO GERNISTON STATION TAXI RANK.

7.1.1.2 GERMISTON STATION MAIN TAXI RANK (Origin), JOHANNESBURG NOORD STREET TEMPORARY ALLOCATED

TAXI RANK (Destination) - GPEMM(GGTA)0917(1001N31001ND10055621)FROM GERMISTON STATION TAXI RANK LOAD,PROCEED STRAIGHT AND JOIN PLANTATION ROAD,TURN RIGHT INTO RAND ROAD,TURN LEFT INTO PARK STREET,TURN LEFT INTO JACK STREET,PROCEED STRAIGHT AND JOIN M2 WEST,OFF RAMP INTO CLEVELAND DROP OFF,ON RAMP AND JOIN M2 WEST,OFF RAMP INTO DENVER DROP OFF,ON RAMP INTO M2 WEST AND OFF RAMP INTO BENROSE DROP OFF,ON RAMP INTO M2 WEST,OFF RAMP INTO GAZAINE,ON RAMP INTO M2 WEST,OFF RAMP INTO M2 WEST,OFF RAMP INTO JOE SLOVO DRIVE,OFF RAMP INTO ANDERSON STREET DROP OFF,TURN RIGHT INTO TROYE STREET DROP OFF,PROCEED STRAIGHT AND JOIN TWIST STREET,TURN RIGHT INTO NOORD STREET TEMPORARY ALLOCATED TAXI RANK DROP OFF AND LOAD . RETURN ROUTE: FROM NOORD STREET,TURN RIGHT INTO END STREET,TURN RIGHT INTO SIVEWRIGHT STREET,PROCEED STRAIGHT AND ON RAMP INTO M2 EAST,TURN RIGHT INTO REFINERY ROAD,TURN LEFT INTO JACK STREET DROP OFF,PROCEED STRAIGHT AND DON RAMP INTO M2 EAST,TURN RIGHT INTO REFINERY ROAD,TURN LEFT INTO RAILWAY STREET DROP OFF,PROCEED STRAIGHT AND STATION TAXI RANK.

7.1.1.2 GERMISTON STATION MAIN TAXI RANK (Origin), Brakpan Station (Station & Victoria) (Destination) -GPEMM(GGTA)0918(1001N31000OJ0055622)FROM GERMISTON STATION TAXI RANK LOAD,TURN LEFT INTO RAILWAY STREET,TURN LEFT INTO LINTON JONES STREET,PROCEED STRAIGHT AND JOIN TIDE ROAD,PROCEED STRAIGHT INTO LOWER BOKSBURG ROAD,PROCEED STRAIGHT INTO RONDEBULT ROAD,TURN LEFT INTO COMMISIONER STREET DROP OFF,PROCEED STRAIGHT INTO LEEUWPOORT STREET,TURN RIGHT INTO JUBILLE ROAD,PROCEED STRAIGHT AND JOIN AIRPORT ROAD,PROCEED STRAIGHT AND JOIN ATHLONE DRIVE,TURN LEFT INTO VAN DER WALT ROAD, DROP OFF,TURN RIGHT INTO VOORTREKKER STREET DROP OFF,PROCEED STRAIGHT INTO BRAKPAN STATION TAXI RANK DROP OFF AND LOAD AND RETURN BACK SAME ROUTE TO GERMISTON STATION TAXI RANK.

7.1.1.2 ZONKIZIZWE TAXI RANK (Origin), GERMISTON STATION MAIN TAXI RANK (Destination) -GPEMM(GGTA)0919(1001OT1001N300055623)FROM ZONKIZIZWE TAXI RANK LOAD, TURN LEFT INTO NIGEL ROAD R550, TURN LEFT INTO MAGAGULA STREET, DROP OFF AND LOAD, TURN LEFT INTO VLAKPLAAS, PROCEED STRAIGHT AND TURN LEFT INTO ALBERTON ROAD DROP OFF AND LOAD, TURN RIGHT INTO HEIDELBURG ROAD R35 DROP OFF AND LOAD, PROCEED STRAIGHT INTO RONDEBULT, PROCEED STRAIGHT INTO VAN DYK STREET, PASS ELSPARK DROP OFF AND LOAD, PROCEED STRAIGHT INTO GRACELAND DROP OFF AND LOAD, PROCEED STRAIGHT INTO GRACELAND DROP OFF AND LOAD, PROCEED STRAIGHT INTO STREET, TURN RIGHT INTO VOORTREKKER STREET DROP OFF AND LOAD, TURN RIGHT INTO BRUG STREET, TURN RIGHT INTO VOORTREKKER STREET DROP OFF AND LOAD, TURN RIGHT INTO ELSBURG ROAD, PROCEED STRAIGHT AND JOIN MEYER STREET DROP OFF AND LOAD, TURN RIGHT INTO JACK STREET DROP OFF, PROCEED STRAIGHT INTO RAILWAY STREET DROP OFF, PROCEED STRAIGHT INTO GERMISTON STATION TAXI RANK.

RETURN ROUTE: FROM TAXI RANK TURN LEFT INTO INSTITUTE STREET, TURN RIGHT INTO QUARRY STREET, TURN LEFT INTO RAILWAY STREET.TURN RIGHT INTO DUNKIRK STREET, TURN LEFT INTO ELSBURG AND RETURN BACK SAME ROUTE TO ZONKIZIZWE TAXI RANK.

ALTERNATIVE RETURN ROUTE: FROM TAXI RANK TURN LEFT INTO LINTON JONES, PROCEED STRAIGHT AND JOIN LOWER BOKSBURG ROAD, PROCEED STRAIGHT AND JOIN COMMISIONER STREET, TURN RIGHT INTO ELSBURG ROAD M35, PROCEED STRAIGHT INTO RAMAPHOSA DROP OFF AND LOAD ALONG THE ROUTE UNTIL ZONKIZIZWE TAXI RANK, TURN LEFT INTO HEIDELBURG ROAD, TURN LEFT IT O KING FISHER STREET, PROCEED STRAIGHT INTO FREEWAY PARK DROP OFF AND LOAD, PROCEED STRAIGHT INTO SUNWARD PARK, U-TURN INTO KING FISHER STREET, TURN LEFT INTO HEIDELBURG ROAD, TURN LEFT INTO KALBEJOU STREET, TURN LEFT INTO GROONEWALT STREET, TURN RIGHT INTO AGULLHAS STREET, PROCEED STRAIGHT INTO GROONEWALT STREET, TURN RIGHT INTO AGULLHAS STREET, PROCEED STRAIGHT INTO GROAD, TURN LEFT INTO HEIDELBURG ROAD, TURN LEFT INTO OUTENIQUE STREET, JOIN HEIDELBURG ROAD M35, TURN LEFT INTO HEIDELBURG R103, TURN RIGHT INTO VLAKPAAS AND KLIP RIVIER, TURN RIGHT INTO MAGAGULA STREET DROP OFF, TURN RIGHT INTO RAND VAAL DROP OFF AND LOAD, TURN RIGHT INTO ZONKIZIZWE TAXI RANK DROP OFF AND LOAD.

- 7.1.1.2 GERMISTON STATION MAIN TAXI RANK (Origin), CORNER RADAMELA STREET & PHELANDABA STREET(RONDEBUILT) (Destination) - GPEMM(GGTA)0920(1001N31001UU00055624)FROM GERMISTON STATION TAXI RANK LOAD,TURN LEFT INTO RAILWAY STREET, TURN RIGHT INTO OOSTHUIZEN STREET,TURN LEFT INTO VICTORIA STREET, PROCEED STRAIGHT AND JOIN ELSBURG ROAD,PROCEED STRAIGHT AND JOIN OLIVIER ROAD,PROCEED STRAIGHT AND JOIN WERBER ROAD,PROCEED STRAIGHT AND JOIN OSBORN ROAD,TURN LEFT INTO NITROGEN STREET DROP OFF AND LOAD,TURN LEFT INTO DRAGON STREET DROP OFF AND LOAD,TURN RIGHT INTO OSBORN ROAD,PROCEED STRAIGHT INTO DRAGON STREET DROP OFF AND LOAD,TURN RIGHT INTO OSBORN ROAD,PROCEED STRAIGHT INTO DEONDALE ROAD,TURN LEFT INTO R103,OLD HEIDELBURG ROAD, TURN LEFT INTO KERATANANG STREET DROP OFF,TURN RIGHT INTO PHELANDABA STREET AND RADAMELA STREET DROP OFF AND LOAD, AND RETURN BACK UNTIL ELSBURG JOIN MEYER STREET,TURN RIGHT INTO JACK STREET,TURN RIGHT INTO RAILWAY STREET,TURN LET INTO GERMISTON STATION TAXI RANK.
- 7.1.1.2 ZONKIZIZWE TAXI RANK (Origin), GERMISTON STATION MAIN TAXI RANK (Destination) -GPEMM(GGTA)0919.A1(1001OT1001N300055625)FROM ZONKIZIZWE TAXI RANK LOAD,TURN RIGHT INTO M53,PROCEED STRAIGHT AND JOIN MERCURY STREET DROP OFF,PROCEED STRAIGHT AND JOIN OSBORN STREET DROP OFF,PROCEED STRAIGHT AND JOIN OLIVER STREET DROP OFF,PROCEED STRAIGHT INTO ELSBURG DROP OFF AND LOAD,TURN RIGHT INTO AND DUNKIRK STREET DROP OFF AND LOAD,TURN LEFT

INTO RAILWAY STREET DROP OFF, TURN RIGHT INTO GERMISTON STATION TAXI RANK DROP OFF AND LOAD AND RETURN BACK SAME ROUTE TO ZONKIZIZWE TAXI RANK.

- 7.1.1.3 GERMISTON STATION MAIN TAXI RANK (Origin), MANAKO SHOPPING CENTRE(WADEVILLE) (Destination) -GPEMM(GGTA)0921(1001N31001UV00055626)FROM GERMISTON STATION TAXI RANK LOAD, TURN LEFT INTO RAILWAY STREET, TURN RIGHT INTO OOSTHUIZEN STREET, TURN LEFT INTO VICTORIA STREET, PROCEED STRAIGHT AND JOIN ELSBURG ROAD DROP OFF, PROCEED STRAIGHT AND JOIN OLIVIER ROAD DROP OFF, PROCEED STRAIGHT AND JOIN WERBER ROAD DROP OFF, PROCEED STRAIGHT AND JOIN OSBORN ROAD DROP OFF, TURN RIGHT INTO DEKEMA ROAD DROP OFF, INTO MANAKO SHPOPPING CENTRE DROP OFF AND LOAD AND RETURN BACK SAME ROUTE TO GERMISTON STATION TAXI RANK.
- 7.1.1.3 GERMISTON STATION MAIN TAXI RANK (Origin), MANAKO SHOPPING CENTRE(WADEVILLE) (Destination) -GPEMM(GGTA)0921.A1(1001N31001UV00055627)FROM GERMISTON STATION TAXI RANK LOAD,TURN RIGHT INTO QUARRY STREET,TURN RIGHT INTO RAILWAY STREET,TURN RIGHT INTO LINTON JONES STREET,PROCEED STRAIGHT INTO POWER STREET, WERBER ROAD DROP OFF AND LOAD,PROCEED STRAIGHT AND JOIN OSBORN ROAD DROP OFF AND LOAD, TURN LEFT INTO LAMP STREET,TURN RIGHT INTO MANCHESTER STREET DROP OFF AND LOAD,TURN LEFT INTO DEKEMA STREET DROP OFF AND LOAD , TURN RIGHT INTO DEKEMA STREET,INTO MANAKO SHOPPING CENTRE DROP OFF AND LOAD. RETURN ROUTE:FROM MANAKO,TURN RIGHT INTO BLACK REEF ROAD,TURN RIGHT INTO RUSSEL ROAD DROP OFF AND LOAD,PROCEED STRAIGHT AND JOIN JOUBERT STREET,TURN LEFT ITNO MEYER STREET,TURN RIGHT INTO JACK STREET,TURN RIGHT INTO RAILWAY STREET,INTO GERMISTON STATION TAXI RANK.
- 7.1.1.3 GERMISTON STATION MAIN TAXI RANK (Origin), DUKATHOLE TAXI RANK (Destination) -GPEMM(GGTA)0922(1001N31000B400055628)FROM GERMISTON STATION TAXI RANK LOAD, TURN LEFT INTO RAILWAY STREET, DROP OFF AND LOAD, PROCRED STRAIGHT AND JOIN LABBAS ROAD, DROP OFF AND LOAD, TURN LEFT INTO VAN LINGEN STREET DROP OFF AND LOAD, TURN RIGHT INTO MOLLER ROAD DROP OFF AND LOAD, TURN RIGHT INTO LINK STREET DROP OFF AJND LOAD, TURN LEFT INTO JACK PINAAR STREET DROP OFF AND LOAD, PROCEED STRAIGHT AND JOIN VAN LINGEN STREET, PROCEED STRAIGHT INTO DUKATHOLE TAXI RANK DROP OFF AND LOAD AND RETURN BACK SAME ROUTE TO GERMISTON STATION TAXI RANK .
- 7.1.1.3 GERMISTON STATION MAIN TAXI RANK (Origin), DUKATHOLE EXTENSION 9 TEMPORARY ALLOCATED TAXI RANK (Destination) - GPEMM(GGTA)0922. A1(1001N31001UW00055629)FROM GERMISTON STATION TAXI RANK LOAD,TURN LEFT INTO RAILWAY STREET,DROP OFF AND LOAD,PROCEED STRAIGHT AND JOIN LABBAS ROAD,DROP OFF AND LOAD,TURN RIGHT INTO DUNKIRK ROAD,TURN LEFT INTO ELLISBURG ROAD DROP OFF AND LOAD,TURN LEFT INTO OSTEND STREET,PROCEED STRAIGHT INTO SIMON BEKKER ROAD,DROP OFF AND LOAD,TURN LEFT INTO HENDERSON ROAD,TURN RIGHT INTO MFULA ROAD,INTO DUKATHOLE EXTENSIN 9 TEMPORARY ALLOOCATED TAXI RANK DROP OFF AND LOAD AND RETURN BACK SAME ROUTE TO GERMISTON STATION TAXI RANK.

RETURN ROUTE :FROM EXTENSION 9 RANK,PROCEED STRAIGHT INTO MZIMAYI STREET,TURN LEFT INTO SENZELA STREET,TURN LEFT INTO SIMON BEKKER STREET,TURN LEFT INTO LOWER BOKSBURG DROP OFF AND LOAD,PROCEED STRAIGHT AND JOIN LINTON JONES ROAD,TURN RIGHT INTO RAILWAY STREET,TURN RIGHT INTO GERMISTON STATION TAXI RANK.

- 7.1.1.3 GERMISTON STATION MAIN TAXI RANK (Origin), PHOLA PARK TEMPORARY ALLOCATED TAXI RANK (Destination) - GPEMM(GGTA)0923.A1(1001N31001UX00055630)FROM GERMISTON STATION TAXI RANK LOAD,TURN RIGHT INTO RAILWAY STREET,TURN RIGHT INTO LINTON JONES STREET, PROCEED STRAIGHT INTO POWER STREET, WERBER ROAD DROP OFF AND LOAD,PROCEED STRAIGHT AND JOIN ALBERTON ROAD,TURN LEFT INTO 2ND AVENUE,TURN RIGHT INTO DU PLESSIS STREET DROP OFF,TURN RIGHT INTO VOORTREKKER STREET DROP OFF, ROAD, RIGHT INTO SWARTKPOPPIES ROAD DROP OFF, PROCEED STRAIGHT AND JOIN POTGIETER STREET DROP OFF, TURN LEFT INTO JACOB STREET DROP OFF, TURN RIGHT AND JOIN BOSWORTH STREET DROP OFF, PROCEED STRAIGHT AND JOIN KHUMALO STREET, PROCEED STRAIGHT INTO PHJOL PARK TEMPORARY ALLOCATED TAXI RANK DROP OFF AND LOAD,AND RETURN BACK SAME ROUTE TO GERMISTON STATION TAXI RANK.
- 7.1.1.3 GERMISTON STATION MAIN TAXI RANK (Origin), PHOLA PARK TEMPORARY ALLOCATED TAXI RANK (Destination) - GPEMM(GGTA)0923(1001N31001UX00055631)FROM GERMISTON STATION TAXI RANK LOAD, TURN RIGHT INTO RAILWAY STREET, TURN RIGHT INTO LINTON JONES STREET, PROCEED STRAIGHT INTO POWER STREET, WERBER ROAD DROP OFF AND LOAD, PROCEED STRAIGHT AND JOIN ALBERTON ROAD, TURN LEFT INTO 2ND AVENUE, TURN RIGHT INTO DU PLESSIS STREET DROP OFF, TURN RIGHT INTO VOORTREKKER STREET DROP OFF, TURN RIGHT INTO RING ROAD DROP OFF, PROCEED STRAIGHT AND JOIN HEIDELBURG ROAD, PROCEED STRAIGHTAND JOIN VEREENIGING ROAD, TURN RIGHT AND JOIN BOSWORTH STREET DROP OFF, PROCEED STRAIGHT AND JOIN KHUMALO STREET, PROCEED STRAIGHT INTO PHJOL PARK TEMPORARY ALLOCATED TAXI RANK DROP OFF AND LOAD, AND RETURN BACK SAME ROUTE TO GERMISTON STATION TAXI RANK.
- 7.1.1.3 GERMISTON STATION MAIN TAXI RANK (Origin), PHOLA PARK TEMPORARY ALLOCATED TAXI RANK

(Destination) - GPEMM(GGTA)0923.A2(1001N31001UX00055632)FROM GERMISTON STATION TAXI RANK LOAD,PROCEED STRAIGHT AND JOIN PLANTATION ROAD,TURN RIGHT INTO RAND ROAD,TURN LEFT INTO PARK STREET,TURN LEFT INTO JACK STREET,PROCEED STRAIGHT AND JOIN M2 WEST,TURNN LEFT ITNO N3,PROCEED STRAIGHT AND JOIN R59 VEREENIGING ROAD,OFF RAMP INTO JACKSON STREET,PROCEED STRAIGHT AND JOIN K146,TURN LEFT INTO PHOLA PARK TEMPORARY ALLOCATED TAXI RANK AND RETURN BACK SAME ROUTE TO GERMISTON STATION TAXI RANK

- 7.1.1.3 GERMISTON STATION MAIN TAXI RANK (Origin), KRAFT STREET & AMBER ROAD TEMPORARY ALOOCATED TAXI RANK(ELANDSFONTEIN) (Destination) - GPEMM(GGTA)0924(1001N31001UY00055633)FROM GERMISTON TAXI RANK LOAD, TURN RIGHT INTO PLANTATION, TURN RIGHT TO RAND ROAD TURN LEFT TO PARK ROAD, TURN RIGHT TO MEYER STREET, TURN LEFT INTO JOHANN RISSIK STREET, TURN RIGHT INTO RIETFONTEIN ROAD DROP OFF AND LOAD, PROCEED STRAIGHT AND JOIN PRETORIA ROAD, PROCEED STRAIGHT AND JOIN KRAFT ROAD DROP OFF AND LOAD, TURN LEFT INTO AMBER ROAD, TURN RIGHT INTO ELANDSFONTEIN TAXI RANK DROP OFF AND LOAD AND RETURN BACK THE SAME ROUTE UNTIL VICTORIA STREET, PROCEED STRAIGHT INTO STATION STREET, PROCEED STRAIGHT INTO RAILWAY STREET, TURN LEFT INTO GERMISTON STATION TAXI RANK.
- 7.1.1.3 GERMISTON STATION MAIN TAXI RANK (Origin), KRAFT STREET & AMBER ROAD TEMPORARY ALOOCATED TAXI RANK(ELANDSFONTEIN) (Destination) GPEMM(GGTA)0924.A1(1001N31001UY00055634)FROM GERMISTON TAXI RANK LOAD, TURN RIGHT INTO PLANTATION, TURN RIGHT TO RAND ROAD TURN LEFT TO PARK ROAD, TURN RIGHT TO MEYER STREET, TURN RIGHT INTO MILNER STREET, PROCEED STRAIGHT AND JOIN KNIGHTS ROAD, DROP OFF AND LOAD, TURN RIGHT INTO SHAFT ROAD, DROP OFF AND LOAD, TURN LEFTINTO STANLEY STREET DROP OFF AND LOAD, TURN RIGHT INTO MAIN REEF ROAD, DROP OFF AND LOAD, TURN RIGHT INTO PIET ROAD DROP OFF AND LOAD, PROCEED STRAIGHT AND JOIN HOMESSTAD ROAD DROP OFF AND LOAD, PROCEED STRAIGHT AND JOIN HOMESSTAD ROAD DROP OFF AND LOAD, PROCEED STRAIGHT AND JOIN BARBARA ROAD DROP OFF AND LOAD, TURN LEFT INTO BARBARA ROAD, PROCEED STRAIGHT AND JOIN NORTH REEF ROAD DROP OFF AND LOAD, TURN LEFT INTO BARBARA ROAD, PROCEED STRAIGHT AND JOIN NORTH ROAD, PROCEED STRAIGHT AND JOIN ATLAS ROAD, TURN LEFT INTO SERENADE WEG, TURN LEFT INTO AMBER ROAD IN TO ELANDSFONTEIN TAXI RANK DROP OFF AND LOAD AND RETURN BACK SAME ROUTE TO GERMISTON STATION TAXI RANK.

ALTERNATIVE RETURN ROUTE:FROM ELANDSFONTEIN RANK, TURN RIGHT INTO TURN RIGHT INTO SERENADE WEG ,PROCEED STRAIGHT AND JOIN LOLIFANT STREET,TURN RIGHT INTO BARBARA ROAD,TURN RIGHT INTO TUNEY WEG DROP OFF AND LOAD,TURTNN LEFT INTO GROSS STREET,DROP OFF AND LOAD,PROCEED STRAIGHT INTO EXCESS STREET,DROP OFF AND LOAD,PROCEED STRAIGHT INTO GROSS STREET,TURN RIGHTINTO EVERGREEEN ROAD,TURN LEFT INTO SAMEGREEN ROAD DROP OFF AND LOAD,TURN RIGHT INTO WINDSOR STREET,DROP OFF AND LOAD,TURN LEFT INTO ROAD AVENUE,TURN RIGHT INTO WINDSOR STREET,DROP OFF AND LOAD,TURN LEFT INTO ROAD AVENUE,TURN RIGHT INTO PRETORIA ROAD,DROP- OFF AND LOAD,TURN LEFT INTO SHAMROCK ROAD,PROCEED STRAIGHT AND JOIN MAIN REEF ROAD,TURN RIGHT INTO JOHANN RISSIK ROAD, PROCEED STRAIGHT AND JOIN VICTORIA STREET,TURN LEFT INTO SIMMER STREET,TURN RIGHT INTO WATSON STREET,TURN LEFT INTO KNOX STREET DROP OFF,PROCEED STRAIGHT AND JOIN SATATION STREET,PROCEED STRAIGHT INTO RAILWAY STREET DROP OFF, INTO GERMISTON STATION TAXI RANK.

- 7.1.1.3 GERMISTON STATION MAIN TAXI RANK (Origin), GELDENHUIS ROAD TEMPORARY ALLOCATED TAXI RANK(MALVERN) (Destination) - GPEMM(GGTA)0925(1001N31001UZ10055635)FROM GERMISTON STATION TAXI RANK LOAD, TURN RIGHT INTO PLANTATION ROAD,TURN RIGHT INTO RAND ROAD,TURN LEFT INTO PARK ROAD,TURN RIGHT INTO MAYER STREET DROP OFF AND LOAD ALL THE WAY UNTIL GELDENHUIS ROAD ,TURN LEFT INTO JOHANN RISSIK STREET,TURN LEFT INTO WOYGHWOOD ROAD,TURN RIGHT INTO LOBELLA ROAD,TURN LEFT INTO CYDORVIA ROAD, JOIN GELDENHUIS ROAD TEMPORARY ALLOCATED TAXI RANK DROP OFF AND LOAD AND RETURN BACK SAME ROUTE TO GERMISTON STATION TAXI RANK.
- 7.1.1.4 GERMISTON STATION MAIN TAXI RANK (Origin), PLEIN STREET TEMPORARY ALLOCATED TAXI RANK(KEMPTON PARK) (Destination) - GPEMM(GGTA)0926(1001N31001V000055636)FROM GERMISTON STATION TAXI RANK,TURN RIGHT INTO PLANTATION ROAD,TURN RIGHT RAND ROAD,TURN LEFT INTO PARK ROAD, TURN RIGHT INTO MAYER STREET,TURN RIGHT INTO MILNER ROAD,PROCEED STRAIGHT AND JOIN KNIGHTS ROAD,TURN RIGHT INTO MAIN REEF ROAD,TURN LEFT INTO HOMESTEAD ROAD, PROCEED STRAIGHT AND JOIN BARBARA ROAD,PROCEED STRAIGHT INTO ISANDO ROAD DROP OFF AND LOAD TURN RIGHT INTO ANDRE GREYVENSTEIN ROAD, DROP OFF AND LOAD, TURN RIGHT INTO ELECTRON AVENUE,TURN RIGHT INTO PRETORIA ROAD,TURN LEFT INTO HOLIDAY ,TURN LEFT INTO AIRPORT, DROP OFF, ALONG THE AIRPORT,TURN LEFT IMTO VOORTREKKER STREET,PROCEED STRAIGHT AND JOIN CENTRAL AVENUE,DROP OFF,TURN LEFT OIMT PRETORIA ROAD, TURN RIGHT INTO PLEIN STREET DROP OFF AND LOAD.

RETURN ROUTE :FROM RANK TURN RIGHT INTO PRETORIA ROAD,PROCEED STRAIGHT AND JOIN JET PARK ROAD,TURN RIGHT INTO MAIN REEF ROAD,TURN LEFT INTO KRAFT ROAD AND RETURN BACK SAME ROUTE TO GERMISTON STATION TAXI RANK.

7.1.1.4 GERMISTON STATION MAIN TAXI RANK (Origin), FIELD WEG TEMPORARY ALLOCATED TAXI RANK (ENGELO) (Destination) - GPEMM(GGTA)0927(1001N31001V100055637)FROM GERMISTON STATION TAXI RANK LOAD,TURN RIGHT INTO PLANTATION,TURN RIGHT INTO RAND ROAD, TURN LEFT INTO PARK ROAD, TURN RIGHT INTO MAYER STREET, PROCEED STRAIGHT AND JOIN JOHANN RISSIK STREET, PROCEED STRAIGHT AND JOIN MAIN REEF ROAD, DROP OFF AND LOAD, PROCEED STRAIGHT INTO FIELD WEG TEMPORARY ALLOCATED TAXI RANK (ENGELO)DROP OFF AND LOAD AND RETURN BACK SAME ROUTE TO GERMISTON STATION TAXI RANK.

- 7.1.1.4 GERMISTON MAIN TAXI RANK (Origin), RAMAPHOSA/REIGER PARK EXT1,2&5 TEMPORARY ALLOCATED TAXI RANK(FISH EAGLE TRAFFIC CIRCLE) (Destination - GPEMM(GGTA)1013(1001MM1001O300184904) GERMISTON MAIN TAXI RANK RAMAPHOSA TAXI RANK FROM GERMISTON TAXI RANK TURN LEFT INTO RAILWAY STREET, PROCEED AND JOIN LABASSEC STREET, TURN RIGHT INTO DUNKIRK STREET, TURN LEFT ELSBURG ROAD, PROCEED STRAIGHT AND TURN LEFT INTO VOORTREWKKER STREET, TURN LEFT INTO BRUG ROAD, PROCEED AND JOIN ELSBURG ROAD, TURN LEFT INTO RAMOPHOSA TAXI RANK AND RETURN BARG THE SAME ROUTE.
- 7.1.1.4 GERMISTON MAIN TAXI RANK (Origin), Malvern (Jules Str.& Geldenhuis Stenlope) (Destination) -GPEMM(GGTA)0923A(1001MM1000HO10184905)FROM GERMISTON STATION TAXI RANK LOAD, TURN RIGHT INTO PLANTATION ROAD,TURN RIGHT INTO RAND ROAD,TURN LEFT INTO PARK ROAD,TURN RIGHT INTO MAYER STREET DROP OFF AND LOAD ALL THE WAY UNTIL GELDENHUIS ROAD ,TURN LEFT INTO JOHANN RISSIK STREET,TURN LEFT INTO WOYGHWOOD ROAD,TURN RIGHT INTO LOBELLA ROAD,TURN LEFT INTO CYDORVIA ROAD, JOIN GELDENHUIS ROAD TEMPORARY ALLOCATED TAXI RANK DROP OFF AND LOAD AND RETURN BACK SAME ROUTE TO GERMISTON STATION TAXI RANK.
- 7.1.1.4 GERMISTON MAIN TAXI RANK (Origin), WINDMILL PARK TEMPORARY ALLOCATED TAXI RANK (Destination) -GPEMM(GGTA)1011(1001MM1001NZ00184906)FROM GERMISTON TAXI RANK TURN LEFT INTO RAILWAY STREET, TURN RIGHT INTO OOSTHUISEN STREET, TURN LEFT INTO VICTORIA STREET, TURN LEFT INTO VOORTREKKER STREET, PROCEED STRAIGHT AND TURN LEFT INTO BRUG STREET, TURN LEFT INTO HEIDELBURG ROAD, PROCEED STRAIGHT AND TURN LEFT INTO VAN-DYK ROAD, TURN RIGHT INTO (R21 BOKBURG) RONDEBUILT ROAD, TURN LEFT INTO EAST CENTRAL ROAD, PROCEED TO WIND MILL PARK TAXI RANK OFFLOAD AND LOAD, RETURN BACK THE SAME ROUTE.
- 7.1.1.4 GERMISTON MAIN TAXI RANK (Origin), CARNIVAL CITY TAXI RANK (Destination) -GPEMM(GGTA)1002(1001MM1001ZX00184907)GERMISTON PHUMLA/ BUHLE/ RONDEBUILT CARNIVAL TAXI RANK FROM PHUMLA LUTHANDO TAXI RANK, TURN RIGHT INTO LEONDALE ROAD, PROCEED STRAIGHT, TURN RIGHT INTO BRAKPAN ROAD, PROCEED STRAIGHT TO CARNIVAL, TURN LEFT INTO BENONI ROAD, TURN LEFT BOKSBURG ROAD M56, TURN LEFT INTO CARNIVAL TAXI RANK AND RETURN BURG THE SAME ROUTE

ROUTE B. FROM BUHLE PARK NITROGEN TAXI RANK, TURN RIGHT INTO OABORN ROAD, TURN LEFT AND JOIN VAN DYK, PROCEED AND JOIN BRAKPAN ROAD, PROCEED STRAIGHT TO AND OFFLOAD AT CARNIVAL, TURN LEFT INTO BENONI ROAD, TURN LEFT INTO BOKSBURG ROAD M56, TURN LEFT INTO TANGE VIEW AT CARNIVAL TAXI RANK, RETURN BACK THE SAME ROUTE.

ROUTE B. FROM RONDERBUILT PHELINDABA STREET, TURN LEFT TO RADAMELA ROAD, PROCEED AND JOIN HEIDELBURG ROAD, TURN RIGHT INTO LEONDALE ROAD, TUNR RIGHT INTO BRAKPAN ROAD, PROCEED STRAIGHT TO CARNIVAL OFFLOAD AND LOAD, TURN LEFT INTO BENONI ROAD, TURN LEFT INTO BOKSBURG ROAD M56, TURN LEFT INTO RANGE VIEW AND PROCEED STRAIGHT INTO CARNIVAL TAXI RANK, OFFLOD AND LOAD, RETURN BACK THE SAME ROUTE.

7.1.1.4 GERMISTON MAIN TAXI RANK (Origin), CARNIVAL CITY TAXI RANK (Destination) -

GPEMM(GGTA)1008(1001MM1001ZX00184909)GERMISTON MAIN TAXI RANK CARNIVAL MALL TAXI RANK PHUMLA –CARNIVAL MALL

LUTHANDO TAXI RANK STOP TURN RIGHT LEONDALE ROAD PROCEED STRAIGHT TURN RIGHT BRAKPAN RD PROCEED STRAIGHT OFF LOADING AT CARNIVAL TURN LEFT BENONI HRD TURN LEFT BOKSBURG ROAD (M56) TURN LEFT RANGE VIEW CARNIVAL TAXI RANK AND RETURN SAME ROUTE BUHLE PARK TO CARNIVAL MALL

NITROGEN TAXI RANK TURN RIGHT TO OSBON TURN LEFT JOIN VYN DYK BRAKPAN RD PROCEED STRAIGHT OFF LOADING AT CARNIVAL TURN LEFT BENONI RD TURN LEFT BOKSBURG ROAD(M56) TURN LEFT RANGE VIEW CARNIVAL TAXI RANK AND RETURN SAME ROUTE

RONDERBULT TO CARNIVAL MALL

PHELANDABA STR TURN LEFT TO RADAMELA TO JOIN HEIDELBURG ROAD TO TURN RIGHT LEONDALE ROAD BRAKPAN RD PROCEED STRAIGHT OFF LOADING AT CARNIVAL TURN LEFT BENONI RD TURN LEFT BOKSBURG RAOD (M56) TURN LEFT RANGE VIEW CARNIVAL TAXI RANK AND RETURN SAME ROUTE RONDERBULT – EAST RAND MALL

PHELANDABA STR TURN LEFT TO JOIN RADAMELA STR STOP SIGN TURN RIGHT TO JOIN HEIDELBURG RD TURN RIGHT JOIN LEONDALE RD TO JOIN VYN DYK RD TURN LEFT TO RICHARD ST PROCEED STRAIGHT BOKSBURG DROP OFF RIGHT OOSERLIG ST TURN LEFT COMMISSIONER RD TURN RIGHT TO COME T ROAD TURN RIGHT TO RONDERBULT ST PROCEED STRAIGHT TURN REETFONTEIN RD PROCEED STRAIGHT TURN RIGHT BENTHAL AVE TURN RIGHT EAST RAND MALL TAXI RANK AND RETURN

7.1.1.4 Leondale (Old Heidelberg) (Origin), KLEIN (Hillbrow) (Destination) - GPEMM(GGTA)1004(1000BG13612B10184911) LEONDALE TAXI RANK JOHANNESBURG FROM LEONDALE TAXI RANK PROCEED STRAIGHT

NAD JOIN GOUSBLOM WEG, TURN LEFT INTO DEDERVEN WEG, TURN RIGHT INTO BLOU BOK WEG, TURN LEFT INTO ALBERTON ROAD, TURN RIGHT INTO N3, PROCEED STRAIGHT AND OFF RAMP INTO M2, PROCEED AND OFFLOAD AT CLEVELAND, PROCEED WITH M2 AND OFFLOAD AT DENVER, PROCEED AND OFFLOAD AT BENROSE, PROCEED AND OFFRAMP INTO JOE SLOVO STREET, TURN LEFT INTO MOSELEY STREET, TURN RIGHT INTO END STREET, TURN LEFT INTO JEPPE STREET, TURN RIGHT INTO KRUIS STREET, PROCEED AND JOIN WANDERES STREET, TURN RIGHT INTO PLEIN STREET, PROCEED AND JOIN KLEIN STREET OFFLOAD AND LOAD, RETURN BACK THE SAME ROAD.

ROUTE B. FROM PHUMLA TAXI RANK LUTHANDO STREET, TURN LEFT INTO LEONDALE ROAD, TURN RIGHT TO JOIN N3, PROCEED STRAIGHT AND OFF RAMP INTO M2, PROCEED AND OFFLOAD AT CLEVELAND, PROCEED WITH M2 AND OFFLOAD AT DENVER, PROCEED AND OFFLOAD AT BENROSE, PROCEED AND OFFRAMP INTO JOE SLOVO STREET, TURN LEFT INTO MOSELEY STREET, TURN RIGHT INTO END STREET, TURN LEFT INTO JEPPE STREET, TURN RIGHT INTO KRUIS STREET, PROCEED AND JOIN WANDERES STREET, TURN RIGHT INTO PLEIN STREET, PROCEED AND JOIN KLEIN STREET OFFLOAD AND LOAD, RETURN BACK THE SAME ROAD.

ROUTE C. FROM RONDERBUILT PHELANDABA STREET, TURN LEFT INTO RATAMELA, TURN RIGHT INTO HEIDELBURG ROAD, PROCEED AND JOIN ALBERTON ROAD, TURN RIGHT INTO N3, PROCEED STRAIGHT AND OFF RAMP INTO M2, PROCEED AND OFFLOAD AT CLEVELAND, PROCEED WITH M2 AND OFFLOAD AT DENVER, PROCEED AND OFFLOAD AT BENROSE, PROCEED AND OFFRAMP INTO JOE SLOVO STREET, TURN LEFT INTO MOSELEY STREET, TURN RIGHT INTO END STREET, TURN LEFT INTO JEPPE STREET, TURN RIGHT INTO KRUIS STREET, PROCEED AND JOIN WANDERES STREET, TURN RIGHT INTO PLEIN STREET, PROCEED AND JOIN KLEIN STREET OFFLOAD AND LOAD, RETURN BACK THE SAME ROAD.

ROUTE D. FROM BUHLE PARK NITROGEN TAXI RANK, TURN RIGHT INTO OABORN ROAD, TURN RIGHT AND JOIN ALBERTON ROAD, PROCEED STRAIGHT AND JOIN N3, PROCEED STRAIGHT AND OFF RAMP INTO M2, PROCEED AND OFFLOAD AT CLEVELAND, PROCEED WITH M2 AND OFFLOAD AT DENVER, PROCEED AND OFFLOAD AT BENROSE, PROCEED AND OFFRAMP INTO JOE SLOVO STREET, TURN LEFT INTO MOSELEY STREET, TURN RIGHT INTO END STREET, TURN LEFT INTO JEPPE STREET, TURN RIGHT INTO KRUIS STREET, PROCEED AND JOIN WANDERES STREET, TURN RIGHT INTO PLEIN STREET, PROCEED AND JOIN KLEIN STREET OFFLOAD AND LOAD, RETURN BACK THE SAME ROAD.

7.1.1.4 GERMISTON MAIN TAXI RANK (Origin), Plein & Wanderas (Plein & Wanderers) (Destination) -GPEMM(GGTA)0924A1(1001MM1000FM10184912)FROM GERMISTON STATION TAXI RANK,TURN RIGHT INTO PLANTATION ROAD,TURN RIGHT RAND ROAD,TURN LEFT INTO PARK ROAD, TURN RIGHT INTO MAYER STREET,TURN RIGHT INTO MILNER ROAD,PROCEED STRAIGHT AND JOIN KNIGHTS ROAD,TURN RIGHT INTO MAIN REEF ROAD,TURN LEFT INTO HOMESTEAD ROAD, PROCEED STRAIGHT AND JOIN BARBARA ROAD,PROCEED STRAIGHT INTO ISANDO ROAD DROP OFF AND LOAD TURN RIGHT INTO ANDRE GREYVENSTEIN ROAD, DROP OFF AND LOAD, TURN RIGHT INTO ELECTRON AVENUE,TURN RIGHT INTO PRETORIA ROAD,TURN LEFT INTO HOLIDAY, TURN LEFT INTO AIRPORT, DROP OFF, ALONG THE AIRPORT,TURN LEFT IMTO VOORTREKKER STREET,PROCEED STRAIGHT AND JOIN CENTRAL AVENUE,DROP OFF,TURN LEFT OIMT PRETORIA ROAD, TURN RIGHT INTO PLEIN STREET DROP OFF AND LOAD.

RETURN ROUTE :FROM RANK TURN RIGHT INTO PRETORIA ROAD,PROCEED STRAIGHT AND JOIN JET PARK ROAD,TURN RIGHT INTO MAIN REEF ROAD,TURN LEFT INTO KRAFT ROAD AND RETURN BACK SAME ROUTE TO GERMISTON STATION TAXI RANK.

7.1.1.4 GERMISTON MAIN TAXI RANK (Origin), Villa Lisa (Boksburg) (Destination) -GPEMM(GGTA)1005(1001MM1205DC00184913) GERMISTON MAIN TAXI RANK DAWN PARK – VILLA LISSA TAXI RANK FROM GERMISTON TAXI RANK TURN LEFT INTO RAILWAY STREET, TURN RIGHT INTO OOSTHUISEN STREET, TURN LEFT INTO VICTORIA STREET, TURN LEFT INTO VOORTREKKER STREET, PROCEED STRAIGHT AND TURN LEFT INTO BRUG STREET, TURN LEFT INTO HEIDELBURG ROAD, TURN LEFT INTO WEST CENTRAL ROAD, OFFLOAD AND LOAD, TURN RIGHT INTO SABLE STREET OFFLOAD, PROCEED STRAIGHT AAND JOIN HASSIK STREET, , PROCEED AND JOIN PATRIDGE STREET OFFLOAD AND LOAD, TURN RIGHT INTO ELEPHANT STREET, TURN LEFT INTO WATERBURG STREET, TURN LEFT INTO LAMA STREET, PROCEED TO MABATO STREET, PROCEED STRAIGHT TO VILLA VISSA TAXI RANK AND RETURN BACK THE SAME ROUTE.

7.1.1.5 SPRUITVIEW SHOPPING CENTRE (Origin), ALBERTON TAXI RANK (Destination) -GPEMM(GGTA)0926A1(1001US1001OU00184914)SPRUITVIEW TAXI RANK ALBERTON TAXI RANK FROM SPRUITVIEW TAXI RANK TURN RIGHT INTO R53 AND PROCEED STRAIGHT AND TURN LEFT INTO R103, PROCEED AND TURN LEFT INTO R554, PROCEED STRAIGHT AND JOIN VOORTREKKER TO ALBERTON TAXI RANK. ALTERNATIVEL 1. FROM PHUMULA EXTENTION 21 TAXI RANK, TURN RIGHT INTO R53 AND PROCEED

STRAIGHT AND TURN LEFT INTO R103, PROCEED AND TURN LEFT INTO R554, PROCEED STRAIGHT AND JOIN VOORTREKKER TO ALBERTON TAXI RANK. ALTERNATIVEL 2. FROM SPAR TAXI RANK TURN RIGHT INTO GUOSBLOM STREET, TURN LEFT INTO

ALTERNATIVEL 2. FROM SPAR TAXI RANK TURN RIGHT INTO GUOSBLOM STREET, TURN LEFT INTO NEDERVEENWEG, PROCEED AND JOIN R554, PROCEED AND JOIN VOORTREKKER STREET TO ALBERTON TAXI RANK, RETURN BACK THE SAME ROUTE/S

7.1.1.5 GERMISTON STATION MAIN TAXI RANK (Origin), VEREENIGING TAXIDO JUCTION TAXI RANK (Destination) -GPEMM(GGTA)0908a(1001N31001I310185822)GERMISTON STATION TAXI RANK TAXIDO JUNCTION PLATFORM 37,VEREENIGING FROM GERMISTON STATION TAXI RANK LOAD,TURN RIGHT INTO PLANTATION

STREET.TURN RIGHT INTO RAND ROAD.TURN LEFT INTO PARK STREET.TURN LEFT INTO JACK STREET, PROCEED STRAIGHT INTO M2 WEST, TURN RIGHT INTO N3 SOUTH, PROCEED STRAIGHT INTO N12, PROCEED STRAIGHT AND JOIN R59, OFF RAMP INTO SWARTKPOPPIES DROP OFF AND LOAD, OFF RAMP INTO KLIPRIVIER DROP OFF. OFF RAMP INTO RAND VAAL 39 DROP OFF AND LOAD, PROCEED STRAIGHT INTO BLOCKHOUSE STOP ONE DROP OFF AND LOAD, OFF RAMP INTO RAND EVATON DROP OFF AND LOAD, OFF RAMP INTO RAND VAAL WALKERVILLE, PROCEED STRAIGHT INTO HENLEY DRIVE DRO OFF AND LOAD.PROCEED STRAIGHT INTO MEYER STREET DROP OFF.OFF RAMP INTO JOHANDEO ROAD DROP OFF AND LOAD, OFF RAMP INTO VERWOERD DROP OFF AND LOAD, PROCEED STRAIGHT INTO VILLIERS REDAN DROP OFF AND LOAD, OFF RAMP INTO VOORTREKKER STREET, DROP OFF, TURN LEFT INTO BEACONSFIELD, PROCEED STRAIGHT INTO VEREENIGING TAXIDO JUNCTION TAXI DROP OFF AND LOAD. RETURN ROUTE : RETURN BACK SAME ROUTE UNTIL GERMISTON, TURN RIGHT ITMO REFINERY ROAD., TURN LEFT INTO JACK STREET DROP OFF, PROCEED STRAIGHT INTO PARLK ROAD DROP OFF, TURN RIGHT INTO RAILWAY STREET, DROP OFF, TURN LEFT INTO GERMISTON STATION TAXI RANK. ALTINATIVE: FROM GERMISTON STATION MAIN TAXI RANK LOAD, TURN RIGHT INTO PLANTATION STREET. TURN RIGHT INTO RAND ROAD, TURN LEFT INTO PARK STREET, LEFT INTO JACK STREET, PROCEED STRAIGHT AND JOIN M2 WEST, TURN RIGHT INTO N3 SOUTH, PROCEED STRAGHT AND JOIN N12, PROCEED AND JOIN R59, OFF RAMP AT ROUX ROAD, PROCEED AND JOIN ST. PATRICK ROAD, DROP OFF AND LOAD, TURN LEFT INTO FALCON ROAD, TURN RIGHT INTO PALM SPRINS MALL TAXI RANK, TURN LEFT INTO R55, PROCEED STRAIGHT AND JOIN RESIDENSIA ROAD TO JOIN R82, TURN RIGHT AND PROCEED STRAIGHT TO VEREENIGING, TURN RIGHT INTO VEREENIGING TAXIDO JUNKTION TAXI RANK OFFPLOAD AND LOAD, RETURN ROUTE: TURN RIGHT INTO UNION STREET, TURN RIGHT INTO VOORTREKKER STREET R82, PROCEED AND JOIN R59, PROCEED AND AND JOIN MEYERTON ROAD, PROCEED AND TURN LEFT TO JOIN **R59 TO GERMISTON TAXI RANK.**

7.1.1.5 GERMISTON MAIN TAXI RANK (Origin), GELDENHUIS (Germiston Other) (Destination) -GPEMMGGTA0908(1001MM133SMP00185824)FROM GERMISTON STATION TAXI RANK LOAD, TURN RIGHT INTO PLANTATION ROAD,TURN RIGHT INTO RAND ROAD,TURN LEFT INTO PARK ROAD,TURN RIGHT INTO MAYER STREET DROP OFF AND LOAD ALL THE WAY UNTIL GELDENHUIS ROAD ,TURN LEFT INTO JOHANN RISSIK STREET,TURN LEFT INTO WOYGHWOOD ROAD,TURN RIGHT INTO LOBELLA ROAD,TURN LEFT INTO CYDORVIA ROAD, JOIN GELDENHUIS ROAD TEMPORARY ALLOCATED TAXI RANK DROP OFF AND LOAD AND RETURN BACK SAME ROUTE TO GERMISTON STATION TAXI RANK.

7.1.1.5 GERMISTON MAIN TAXI RANK (Origin), RANDBURG MAIN TAXI RANK (Destination) -GPEMM(GGTA)1019A(1001MM1001RB10185827)FROM GERMISTON TAXI RANK TURN RIGHT TO PLANTATION ROAD, TURN RIGHT TO HIGH ROAD, TURN LEFT TO PARK ROAD, PROCEED STRAIGHT TO JACK STREET, M2 WEST AND TURN RIGHT TO N3 NORTH FREEWAY OFFRAMP TO MARLBORO DRIVE, TURN LEFT DROP OFF AND LOAD, PROCEED STRAIGHT AND TURN LEFT TO KATHERINE STREET VIA SANDTON DROP AND LOAD AND PROCEED AND TURN RIGHT INTO WILLIAM NICOL DRIVE, TURN LEFT TO REPUBLIC DRIVE, TURN RIGHT INTO JAN SMUTS DRIVE, PROCEED STRAGHT TO RANDBURG TAXI RANK AND RETURN BACK TO GERMISTON THE SANE ROUTE.

7.1.1.5 GERMISTON MAIN TAXI RANK (Origin), ALBERTON TAXI RANK (Destination) -

GPEMM(GGTA)1012(1001MM1001OU00185828)FROM GERMISTON TAXI RANK TURN LEFT INTO RAILWAY STREET, TURN RIGHT INTO DUNKIRK ROAD, TURRN LEFT INTO M53 ELSBURG ROAD, PROCEED STRAIGHT AND TURN LEFT INTO VOORTREKKER STREET, TURN LEFT INTO DRUG ROAD, TURN RIGHT INTO M35 ELSPARK ROAD, TURN LEFT INTO R554 BRAKPAN ROAD, OFF LOAD AND LOAD, PROCEED AND TURN RIGHT TO JOIN R550 NIGEL ROAD, PROCEED AND TURN RIGHT INTO M63, PROCEED AND TURN RIGHT TO JOIN NORTH ROAD, TURN LEFT INTO NIGEL TAXI RANK, DROP OFF, PROCEED AND TURN LEFT INTO NORTHERN ROAD, TURN LEFT TO R51, TURN RIGHT TO NANNA STREET TURN LEFT TO ARALA PARK TAXI RANK, DROP OFF AND LOAD, RETURN BACK TO NIGEL TAXI RANK, TURN LEFT TO R51, TURM LEFT TO M63 DUNNO TIAR, TURN LEFT TO N17, TURN RIGHT TO M53 OSBORN ROAD, TURN LEFT TO ELSBURG ROAD, PROCEED AND JOIN PRESIDENT STREET TO JOIN MEYER STREET, TURN RIGHT TO JACK STREET, PROCEED AND JOIN PARK ROAD PROCEED, TURN RIGHT AND JOIN RAILWAY STREET, TURN LEFT INTO GERMISTON TAXI RANK DROP OFF AND LOAD.

ALTERNATIVE: FROM GERMISTON TAXI RANK TURN LEFT INTO RAILWAY STREET, TURN RIGHT INTO DUNKIRK ROAD, TURRN LEFT INTO M53 ELSBURG ROAD, LOAD FROM DEKEMA MALL WADEVILLE TURN LEFT AND RIGHT INTO DEKEMA ROAD, TURN RIGHT TO JOIN OSBORN ROAD M53, TURN LEFT TO JOIN R554 BRAKPAN ROAD, TURN RIGHT INTO M35 RONDEBULT ROAD, LEFT INTO R550 NIGEL ROAD, PROCEED STRAIGHT AND TURN LEFT INTO SONOROR STREET, TURN INTO DUDUZA TAXI RANK OFFLOAD AND LOAD, TURN LEFT ON THE SAME ROUTE AND RIGHT INTO R550 KLIPRIVIER ROAD, TURN RIGHT TO JOIN R103

ALBERTON ROAD, TURN LEFT INTO R554, RIGHT INTO BLACK REEF ROAD, PROCEED STRAIGHT AND JOIN M37, TURN RIGHT INTO DEKEMA ROAD M94 DROP OFF AND LOAD, RETURN THE SAME ROUTE.

7.1.1.5 GERMISTON MAIN TAXI RANK (Origin), Duduza (Duduza) (Destination) -GPEMM(GGTA)1010(1001MM1000OA00185829)FROM GERMISTON STATION RANK TURN LEFT INTO RAILWAY STREET, TURN RIGHT INTO DUNKIRK ROAD, TURN LEFT INTO ELSBURG ROAD,, PROCEED TO OLIVER ROAD, WEBBER ROAD, TURN LEFT INTO N17, OFFRAMP INTO BRAKPAN ROAD, TURN RIGHT INTO ERGO ROAD M45, TURN RIGHT INTO 14TH VAENUE, OFFLOAD AND TURN LEFT INTO VLAKFONTEIN ROAD,TURN RIGHT INTO DUDUZA MAIN TAXI RANK, RETURN BACK THE SAME ROUTE.
B. FROM DEKEMA MALL WADEVILLE TURN RIGHT INTO OSBORN ROAD M53, PROCEED STRAIGHT AND TURN LEFT INTO R554, PPROCEED STRAIGHT AND JOIN M63 SPRINGS ROAD LOAD AND OFFLOAD, TURN RIGHT INTO ERGO ROAD M45, TURN RIGHT INTO 12TH AVENUE, OFFLOAD AND LOAD, PROCEED TO VLAKFONTEIN ROAD OFFLOAD AND LOAD, PROCEED AND JOIN BLACK ROAD TO DUDUZA MAIN TAXI RANK OFFLOD AND LOAD, RETURN BACK THE SAME ROUTE

7.1.1.5 GERMISTON MAIN TAXI RANK (Origin), Duduza (Duduza) (Destination) -GPEMMGGTA1010(1001MM1000A00185833)FROM GERMISTON STATION RANK TURN LEFT INTO RAILWAY STREET, TURN RIGHT INTO DUNKIRK ROAD, TURN LEFT INTO ELSBURG ROAD,, PROCEED TO OLIVER ROAD, WEBBER ROAD, TURN LEFT INTO N17, OFFRAMP INTO BRAKPAN ROAD, TURN RIGHT INTO ERGO ROAD M45, TURN RIGHT INTO 14TH VAENUE, OFFLOAD AND TURN LEFT INTO VLAKFONTEIN ROAD,TURN RIGHT INTO DUDUZA MAIN TAXI RANK, RETURN BACK THE SAME ROUTE.
B. FROM DEKEMA MALL WADEVILLE TURN RIGHT INTO OSBORN ROAD M53, PROCEED STRAIGHT AND TURN LEFT INTO R554, PPROCEED STRAIGHT AND JOIN M63 SPRINGS ROAD LOAD AND OFFLOAD, TURN RIGHT INTO ERGO ROAD M45, TURN RIGHT INTO 12TH AVENUE, OFFLOAD AND LOAD, PROCEED TO VLAKFONTEIN ROAD OFFLOAD AND LOAD, PROCEED AND JOIN BLACK ROAD TO DUDUZA MAIN TAXI RANK OFFLOD AND LOAD, RETURN BACK THE SAME ROUTE

| 1) AOGPGP01194 3 | 33 2) M.N.Y NGOBESE 6107030452087 | 3) 2481 IXIYA STREET, BOKSBURG, 1459, 1459 GREATER GERMISTON TAXI ASSOCIATION | |
|---|-----------------------------------|--|--|
| 4) not available6) | New OL | 5) 1 x 15 (Seating) Gazette Number: EKU - New App 04 (26 Jun 2016) | |
| 0) | | | |

7.1.) Proposed List of Routes

- 7.1.1.) Minibus taxi-type service
- 7.1.1.1. EASTGATE MAIN TAXI RANK @ THE SHOPPING CENTRE (Origin), ELANDSFONTEIN STATION TAXI RANK (Destination) - GPEMM(GGTA)0901(1001LD1000IP00055577)FROM EASTGATE SHOPPING CENTRE TAXI RANK LOAD,TURN RIGHT INTO BRAADFORD ROAD,TURN LEFT INTO SMITH ROAD DROP OFF AND LOAD, PROCEED STRAIGHT INTO KLOOF STREET DROP OFF AND LOAD,TURN LEFT INTO VAN BUREN STREET DROP OFF AND LOAD,PROCEED STRAIGHT AND JOIN NORTH REEF ROAD DROP OFF AND LOAD,TURN LEFT INTO BARBARA ROAD DROP OFF AND LOAD,TURN RIGHT INTO ATLAS ROAD DROP OFF AND LOAD,TURN LEFT INTO CRAFT ROAD DROP OFF AND LOAD,TURN LEFT INTO AMBER STREET DROP OFF AND LOAD, TURN RIGHT INTO ELANDFONTEIN STATION TAXI RANK DROP OFF AND LOAD.

RETURN ROUTE: TURN RIGHT INTO AMBER ROAD, TURN LEFT INTO SERENADE STREET, TURN RIGHT INTO ATLAS ROAD, AND RETURN BACK SAME ROUTE TO EASTGATE SHOPPING CENTRE TAXI RANK.

7.1.1.2. EASTGATE MAIN TAXI RANK @ THE SHOPPING CENTRE (Origin), ELANDSFONTEIN STATION TAXI RANK (Destination) - GPEMM(GGTA)0901.A1(1001LD1000IP00055578)FROM EASTGATE SHOPPING CENTRE TAXI RANK LOAD, TURN RIGHT INTO BRAADFORD ROAD, TURN LEFT INTO NICOL ROAD, TURN RIGHT INTO ABROATH ROAD, TURN LEFT INTO SMITH ROAD, PROCEED STRAIGHT AND JOIN KLOOF, TURN LEFT INTO VAN BUREN STREET DROP OFF AND LOAD, PROCEED STRAIGHT AND JOIN NORTH REEF ROAD DROP OFF AND LOAD, TURN LEFT INTO SAM GREEN ROAD DROP OFF AND LOAD, PROCEED STRAIGHT AND JOIN TUNEY STREET, TURN LEFT INTO BARBARA STREET, TURN RIGHT INTO OLIFANTS STREET, PROCEED STRAIGHT AND JOIN SERENADE ROAD, TURN LEFT INTO ELANDFONTEIN STATION TAXI RANK DROP OFF AND LOAD.

RETURN ROUTE: TURN RIGHT INTO AMBER ROAD, TURN LEFT ITNO SERENADE STREET, TURN RIGHT INTO ATLAS ROAD, AND RETURN BACK SAME ROUTE TO EASTGATE SHOPPING CENTRE TAXI RANK.

7.1.1.3. EASTGATE MAIN TAXI RANK @ THE SHOPPING CENTRE (Origin), ELANDSFONTEIN STATION TAXI RANK (Destination) - GPEMM(GGTA)0901.A2(1001LD1000IP00055579)FROM EASTGATE SHOPPING CENTRE TAXI RANK LOAD, TURN LEFT INTO BRAADFORD ROAD, PROCEED STRAIGHT INTO N12, PROCEED STRAIGHT AND TURN LEFT INTO KRAFT ROAD, TURN LEFT INTO AMBER ROAD, TURN RIGHT INTO ELANDSFONTEIN STATION TAXI RANK.

RETURN ROUTE: TURN RIGHT INTO AMBER ROAD, TURN LEFT ITNO SERENADE STREET, TURN RIGHT INTO

ATLAS ROAD, AND RETURN BACK SAME ROUTE TO EASTGATE SHOPPING CENTRE TAXI RANK.

7.1.1.4. EASTGATE MAIN TAXI RANK @ THE SHOPPING CENTRE (Origin), EDENMALL TAXI RANK (Destination) -GPEMM(GGTA)0902(1001LD1001MN00055580)FROM EAST GATE SHOPPING CENTRE TAXI RANK LOAD,TURN LEFT INTO BRAAD FORD STREET,TURN RIGHT INTO VISCOUNT ROAD, TURN LEFT INTO ABROATH ROAD,TURN LET INTO VAN DER LINDEN ROAD DROP OFF AND LOAD,TURN RIGHT INTO BOEING WEST DROP OFF AND LOAD,PROCEED STRAIGHT INTO CIVIC DRIVE DROP OFF AND LOAD,TURN LEFT INTO PEN HURST STREET DROP OFF AND LOAD,TURN RIGHT INTO FAIRWAY AVENUE DROP OFF AND LOAD,TURN RIGHT INTO MARAIS STREET DROP OFF AND LOAD, TURN RIGHT INTO BOEING EAST DROP OFF AND LOAD,TURN LEFT INTO 1ST STREET DROP OFF AND LOAD,TURN RIGHT INTO 2ND STREET DROP OFF AND LOAD,TURN LEFT INTO VOORTREKKER STREET DROP OFF AND LOAD,TURN RIGHT INTO 2ND STREET DROP OFF AND LOAD,TURN LEFT INTO LOAD. RETURN ROUTE : FROM EDENMALL TAXI RANK,TURN RIGHT INTO VOORTREKKER STREET,TURN RIGHT INTO

RETURN ROUTE : FROM EDENMALL TAXI RANK,TURN RIGHT INTO VOORTREKKER STREET,TURN RIGHT INTO 3RD STREET,TURN LEFT INTO 8TH STREET LOAD, TURN RIGHT INTO HOWARD ROAD DROP OFF AND LOAD,TURN LEFT INTO 1ST STREET AND RETURN BACK SAME ROUTE TO EASTGATE SHOPPING CENTRE TAXI RANK.

7.1.1.5. GERMISTON STATION MAIN TAXI RANK (Origin), EASTLEIGH COMMUTA CENTRE TAXI RANK (EDENVALE) (Destination) - GPEMM(GGTA)0903(1001N31001UO00055581)FROM GERMISTON STATION TAXI RANK LOAD,TURN RIGHT INTO PLANTATION ROAD,TURN RIGHT INTO RAND ROAD,TURN LEFT IN TO PARK ROAD,TURN RIGHT INTO MEYERS STREET,PROCEED STRRAIGHT INTO JOHAN RISSIK ROAD DROP OFF AND LOAD,PROCEED STRAIGHT INTO MAY DEEP ROAD TO PARK ROAD TURN RIGHT TO MEYER STREET,DROP OFF AND LOAD, TURN LEFT INTO MAIN REEF ROAD,PROCEEED STRAIGHT INTO SHAMROCK ROAD DROP OFF AND LOAD,PROCEED STRAIGHT INTO A.G. DE WET AVENUE,DROP OFF AND LOAD,PROCEED STRAIGHT INTO EDENVALE ROAD DROP OFF AND LOAD,PROCEED STRAIGHT INTO VAN RIEBEECK AVENUE DROP OFF AND LOAD,TURN RIGHT INTO 2ND STREET,DROP OFF AND LOAD,TURN LEFT INTO MAIN ROAD,DROP OFF AND LOAD,PROCEED STRAIGHT INTO EASTLEIGH COMMUNITY MAIN TAXI RANK DROP OFF AND LOAD.

RETURN ROUTE: TURN RIGHT INTO MAIN ROAD, PROCEED STRAIGHT AND TURN RIGHT INTO HOUT STREET DROP OFF AND LOAD, AND RETURN BACK SAME ROUTE TO GERMISTON STATION TAXI RANK.

7.1.1.6. GERMISTON STATION MAIN TAXI RANK (Origin), EASTLEIGH COMMUTA CENTRE TAXI RANK (EDENVALE) (Destination) - GPEMM(GGTA)0903.A1(1001N31001UO00055582)FROM GERMISTON STATION TAXI RANK LOAD, TURN RIGHT INTO PLANTATION ROAD, TURN RIGHT INTO RAND ROAD, TURN LEFT IN TO PARK ROAD, TURN RIGHT INTO MEYERS STREET, PROCEED STRRAIGHT INTO JOHAN RISSIK ROAD DROP OFF AND LOAD, PROCEED STRAIGHT INTO MAY DEEP ROAD TO PARK ROAD TURN RIGHT TO MEYER STREET, DROP OFF AND LOAD, TURN LEFT INTO MAIN REEF ROAD, PROCEEED STRAIGHT INTO SHAMROCK ROAD DROP OFF AND LOAD, TURN RIGHT INTO CHURCH HILL AVENUE, PROCEED STRAIGHT INTO MAIN ROAD DROP OFF AND LOAD, TURN RIGHT INTO CHURCH HILL AVENUE, DROP OFF AND LOAD, PROCEED STRAIGHT INTO BEEVALE ROAD DROP OFF AND LOAD, PROCEED STRAIGHT INTO VAN RIEBEECK AVENUE DROP OFF AND LOAD, TURN RIGHT INTO 2.ND STREET, DROP OFF AND LOAD, TURN RIGHT INTO EASTLEIGH COMMUNITY MAIN TAXI RANK DROP OFF AND LOAD.

RETURN ROUTE: TURN RIGHT INTO MAIN ROAD, TURN LEFT INTO EDENVALE ROAD, PROCEED STRAIGHT AND TURN RIGHT INTO HOUT STREET DROP OFF AND LOAD, AND RETURN BACK SAME ROUTE TO GERMISTON STATION TAXI RANK.

ALTERNATIVE RETURN ROUTE: TURN LEFT INTO MAIN ROAD, PROCEED STRAIGHT AND TURN RIGHT INTO HOUT STREET DROP OFF AND LOAD, AND RETURN BACK SAME ROUTE TO GERMISTON STATION TAXI RANK.

- 7.1.1.7. GERMISTON STATION MAIN TAXI RANK (Origin), EASTLEIGH COMMUTA CENTRE TAXI RANK (EDENVALE) (Destination) - GPEMM(GGTA)0903.A2(1001N31001UO00055583)FROM GERMISTON STATION TAXI RANK LOAD, TURN RIGHT INTO PLANTATION ROAD, TURN RIGHT INTO RAND ROAD, TURN LEFT IN TO PARK ROAD, TURN RIGHT INTO MEYERS STREET, PROCEED STRRAIGHT INTO JOHAN RISSIK ROAD DROP OFF AND LOAD, PROCEED STRAIGHT INTO MAY DEEP ROAD TO PARK ROAD TURN RIGHT TO MEYER STREET, DROP OFF AND LOAD, TURN LEFT INTO MAIN REEF ROAD, PROCEEED STRAIGHT INTO SHAMROCK ROAD DROP OFF AND LOAD, TURN RIGHT INTO CHURCH HILL AVENUE, PROCEED STRAIGHT INTO MAIN ROAD DROP OFF AND LOAD, TURN RIGHT INTO CHURCH HILL AVENUE, DROP OFF AND LOAD, PROCEED STRAIGHT INTO BENVALE ROAD DROP OFF AND LOAD, PROCEED STRAIGHT INTO VAN RIEBEECK AVENUE DROP OFF AND LOAD, TURN RIGHT INTO POT GIETER STREET DROP OFF AND LOAD, PROCEED STRAIGHT AND JOIN EDENVALE ROAD DROP OFF AND LOAD, PROCEED STRAIGHT INTO VAN RIEBEECK AVENUE DROP OFF AND LOAD, TURN RIGHT INTO POT GIETER STREET DROP OFF AND LOAD, PROCEED STRAIGHT AND JOIN EDENVALE ROAD DROP OFF AND LOAD, PROCEED STRAIGHT INTO EASTLEIGH TAXI RANK DROP OFF AND LOAD, AND RETURN BACK SAME ROUTE TO GERMISTON STATION TAXI RANK
- 7.1.1.8. GERMISTON STATION MAIN TAXI RANK (Origin), EDENVALE EXTENSION 1 TEMPORARY ALLOCATED TAXI RANK (Destination) GPEMM(GGTA)0904(1001N31001UP00055586)FROM GERMISTON STATION TAXI RANK

LOAD, TURN RIGHT INTO PLANTATION ROAD, TURN RIGHT INTO RAND ROAD, TURN LEFT IN TO PARK ROAD, TURN RIGHT INTO MEYERS STREET, PROCEED STRAIGHT INTO JOHAN RISSIK ROAD DROP OFF AND LOAD, PROCEED STRAIGHT INTO MAY DEEP ROAD TO PARK ROAD TURN RIGHT TO MEYER STREET, DROP OFF AND LOAD, TURN LEFT INTO MAIN REEF ROAD, PROCEEED STRAIGHT INTO SHAMROCK ROAD DROP OFF AND LOAD, TURN RIGHT INTO CHURCH HILL AVENUE, PROCEED STRAIGHT INTO MAIN ROAD DROP OFF AND LOAD, TURN RIGHT INTO A.G. DE WET AVENUE, DROP OFF AND LOAD, PROCEED STRAIGHT INTO EDENVALE ROAD DROP OFF AND LOAD, PROCEED STRAIGHT INTO EDENVALE ROAD DROP OFF AND LOAD, PROCEED STRAIGHT INTO VAN RIEBEECK AVENUE DROP OFF AND LOAD AND RETURN BACK SAME ROUTE TO GERMISTON STATION TAXI RANK.

- 7.1.1.9. GERMISTON STATION MAIN TAXI RANK (Origin), EDENMALL TAXI RANK (Destination) -GPEMM(GGTA)0905(1001N31001MN00055592)FROM GERMISTON STATION TAXI RANK LOAD,TURN RIGHT INTO PLANTATION ROAD,TURN RIGHT INTO RAND ROAD,TURN LEFT IN TO PARK ROAD,TURN RIGHT INTO MEYERS STREET,PROCEED STRRAIGHT INTO JOHAN RISSIK ROAD DROP OFF AND LOAD,PROCEED STRAIGHT INTO MAY DEEP ROAD TO PARK ROAD TURN RIGHT TO MEYER STREET,DROP OFF AND LOAD, TURN LEFT INTO MAIN REEF ROAD,PROCEEED STRAIGHT INTO SHAMROCK ROAD DROP OFF AND LOAD,TURN RIGHT INTO CHURCH HILL AVENUE,PROCEED STRAIGHT INTO MAIN ROAD DROP OFF AND LOAD,TURN RIGHT INTO A.G. DE WET AVENUE,DROP OFF AND LOAD,PROCEED STRAIGHT INTO EDENVALE ROAD DROP OFF AND LOAD,PROCEED STRAIGHT INTO VAN RIEBEECK AVENUE DROP OFF AND LOAD,TURN RIGHT INTO 3RD STREET,TURN LEFT INTO VOORTREKKER STREET,TURN LEFT INTO EDEN MALL TAXI RANK DROP OFF AND LOAD AND RETURN BACK SAME ROUTE TO GERMISTON STATION TAXI RANK.
- 7.1.1.1 GERMISTON STATION MAIN TAXI RANK (Origin), SEBENZA TAXI RANK (Destination) -GPEMM(GGTA)0906(1001N31001UQ00055593)FROM GERMISTON STATION TAXI RANK LOAD, TURN RIGHT INTO PLANTATION ROAD, TURN RIGHT INTO RAND ROAD, TURN LEFT IN TO PARK ROAD, TURN RIGHT INTO MEYERS STREET, PROCEED STRRAIGHT INTO JOHAN RISSIK ROAD DROP OFF AND LOAD,PROCEED STRAIGHT INTO MAY DEEP ROAD TO PARK ROAD TURN RIGHT TO MEYER STREET, DROP OFF AND LOAD, TURN LEFT INTO MAIN REEF ROAD, PROCEEED STRAIGHT INTO SHAMROCK ROAD DROP OFF AND LOAD, PROCEED STRAIGHT INTO A.G. DE WET AVENUE, DROP OFF AND LOAD,PROCEED STRAIGHT INTO EDENVALE ROAD, TURN RIGHT INTO DICKCAM ROAD, TURN RIGHT INTO HERMAN STREET DROP OFF AND LOAD,TURN LEFT INTO SHERLTON STREET DROP OFF AND LOAD,PROCEED STRAIGHT INTO HARRIS ROAD,PROCEED STRAIGHTINTO BESCHANA ROAD DROP OFF AND LOAD,TURN RIGHT INTO VENDA ROAD DROP OFF AND LOAD,TURN LEFT INTO BEUKES ROAD DROP OFF AND LOAD,TURN LEFT INTO BEWBES NORTH ROAD,TURN RIGHT INTO SEBENZA TAXI RANK DROP OFF AND LOAD AND

RETURN ROUTE: RETURN BACK UNTIL GERMISTON, TURN RIGHT INTO VICTORIA STREET, TURN LEFT INTO PARK ROAD DRO OFF, TURN RIGHT INTO RAILWAY STREET, DROP OFF, AND TURN LEFT INTO GERMISTON STATION TAXI RANK.

- 7.1.1.1 GERMISTON STATION MAIN TAXI RANK (Origin), TEMBISA THITENG TAXI RANK (Destination) -GPEMM(GGTA)0907(1001N31001MK00055594)FROM GERMISTON STATION TAXI RANK LOAD, TURN RIGHT INTO PLANTATION ROAD,TURN RIGHT INTO RAND ROAD,TURN LEFT IN TO PARK ROAD,TURN RIGHT INTO MEYERS STREET,PROCEED STRAIGHT INTO JOHAN RISSIK ROAD DROP OFF AND LOAD,PROCEED STRAIGHT INTO MAY DEEP ROAD TO PARK ROAD TURN RIGHT TO MEYER STREET,TURN RIGHT INTO MILNER STREET,PROCEED STRAIGHT INTO KESWICK STREET,TURN LEFT INTO STANLEY STREET,TURN RIGHT INTO MAIN REEF ROAD,TURN LFET INTO HOMESTEAD ROAD,PROCEED STRAIGHT INTO ACACIA ROAD,PROCEED STRAIGHT INTO BARBARA ROAD,TURN RIGHT INTO ELECTRON AVENUE,DROP OFF AND LOAD,TURN LEFT INTO ISANDO ROAD,DROP OFF AND LOAD,PROCEED STRAIGHT INTO ZUURFONTEIN ROAD DROP OFF AND LOAD,PROCEED STRAIGHT INTO ANDREW MAPHETHO DRIVE,DROP OFF AND LOAD,TURN RIGHT INTO BENJI STREET,TURN LEFT INTO THITENG TAXI RANK DROP OFF AND LOAD AND RETURN BACK SAME ROUTE TO GERMISTON STATION TAXI RANK.
- 7.1.1.1 GERMISTON STATION MAIN TAXI RANK (Origin), TEMBISA THITENG TAXI RANK (Destination) -GPEMM(GGTA)0907.A1(1001N31001MK00055595)FROM GERMISTON STATION TAXI RANK LOAD, TURN RIGHT INTO PLANTATION ROAD, TURN RIGHT INTO RAND ROAD, TURN LEFT IN TO PARK ROAD, TURN RIGHT INTO MEYERS STREET, PROCEED STRRAIGHT INTO JOHAN RISSIK ROAD DROP OFF AND LOAD, PROCEED STRAIGHT INTO MAY DEEP ROAD TO PARK ROAD TURN RIGHT TO MEYER STREET, DROP OFF AND LOAD, TURN LEFT INTO MAIN REEF ROAD, PROCEEED STRAIGHT INTO SHAMROCK ROAD DROP OFF AND LOAD, PROCEED STRAIGHT INTO A.G. DE WET AVENUE, DROP OFF AND LOAD, PROCEED STRAIGHT INTO EDENVALE ROAD, TURN RIGHT INTO DICKCAM ROAD, TURN RIGHT INTO HERMAN STREET DROP OFF AND LOAD, TURN LEFT INTO SHERLTON STREET, TURN RIGHT INTO SAND VALLE ROAD, PROCEED STRAIGHT INTO BRABAZONE ROAD, TURN LEFT INTO ISANDO ROAD, PROCEED STRAIGHT INTO ZUURFONTEIN ROAD DROP OFF AND LOAD, PROCEED STRAIGHT INTO ANDREW MAPHETHO DRIVE, DROP OFF AND LOAD, TURN RIGHT INTO BENJI STREET, TURN LEFT INTO THITENG TAXI RANK DROP OFF AND LOAD AND RETURN BACK SAME ROUTE TO GERMISTON STATION TAXI RANK.
- 7.1.1.1 GERMISTON STATION MAIN TAXI RANK (Origin), EASTGATE MAIN TAXI RANK @ THE SHOPPING CENTRE (Destination) GPEMM(GGTA)0908(1001N31001LD00055596)FROM GERMISTON STATION TAXI RANK

LOAD, TURN RIGHT INTO PLANTATION STREET, TURN RIGHT INTO RAND ROAD, TURN LEFT INTO PARK STREET, TURN LEFT INTO JACK STREET, TURN RIGHT INTO MEYER STREET, TURN LEFT INTO EXODUS STREET, TURN LEFT INTO MAIN REEF ROAD, PROCEED STRAIGHT AND JOIN STANHOPE STREET, TURN RIGHT INTO MULLINS STREET, TURN RIGHT INTO OXFORD ROAD DROP OFF AND LOAD, TURN LEFT INTO SMITH ROAD DROP OFF AND LOAD, TURN RIGHT INTO BRAADFORD ROAD DROP OFF , TURN LEFT INTO VISCOUNT ROAD, TURN LEFT INTO EASTGATE SHOPPING CENTRE TAXI RANK DROP OFF AND LOAD,

RETURN ROUTE: RETURN BACK SAME ROUTE UNTIL EXODUS STREET, PROCEED STRAIGHT AND JOIN VICTORIA STREET, TURN LEFT INTO JACK STREET, PROCEED STRAIGHT AND JOIN RAILWAY STREET, TURN LEFT INTO GERMISTON STATION TAXI RANK.

ALTERNATIVE RETURN ROUTE: FROM EASTGATE TAXI RANK ,TURN LEFT INTO BRAAD FORD STREET,PROCEED STRAIGHT INTO N12,PROCEED STRAIGHT AND JOIN N3,OFF RAMP INTO REFINERY,TURN LEFT INTO JACK STREET AND RETURN BACK SAME ROUTE TO GERMISTON STATION TAXI RANK.

- 7.1.1.1 GERMISTON STATION MAIN TAXI RANK (Origin), EASTGATE MAIN TAXI RANK @ THE SHOPPING CENTRE (Destination) - GPEMM(GGTA)0908.A1(1001N31001LD00055597)FROM GERMISTON STATION TAXI RANK LOAD,TURN RIGHT INTO HIGH ROAD,TURN RIGHT INTO PARK ROAD,TURN RIGHT INTO JOUBERT STREET,TURN LEFT INTO ODENDAAL ROAD,TURN RIGHT INTO MEYER STREET,PROCEED STRAIGHT AND JOIN RISSIK STREET,TURN LEFT INTO MAIN REEF ROAD DROP OFF AND LOAD,PROCEED STRAIGHT AND JOIN SHAMROCK ROAD DROP OFF AND LOAD,PROCEED STRAIGHT AND JOIN A.G. DE WET ROAD,DROP OFF AND LOAD,TURN LEFT INTO KLOOF ROAD DROP OFF AND LOAD,TURN RIGHT INTO KINGSROAD DROP OFF AND DOFF, TURN LEFT INTO VAN BUREN ROAD DROP OFF AND LOAD,PROCEED STRAIGHT AND JOIN SMITH DROP OFF, TURN RIGHT INTO BRAAD FORD ROAD DROP OFF, TURN LEFT INTO VISCOUNT ROAD TURN LEFT INTO EASTGATE SHOPPING CENTRE TAXI RANK DROP OFF AND LOAD, AND RETURN BACK SAME ROUTE TO GERMISTON STATION TAXI RANK.
- 7.1.1.1 GERMISTON STATION MAIN TAXI RANK (Origin), EASTGATE MAIN TAXI RANK @ THE SHOPPING CENTRE (Destination) - GPEMM(GGTA)0908.A2(1001N31001LD00055599)FROM GERMISTON STATION TAXI RANK LOAD,PROCEED STRAIGHT AND JOIN PLANTATION ROAD,TURN RIGHT INTO RAND ROAD,TURN LEFT INTO PARK STREET,TURN LEFT INTO JACK STREET,PROCEED STRAIGHT AND JOIN M2 WEST,PROCEED STRAIGHT AND JOIN N3 NORTH,VAN BUREN OFF RAMP DROP OFF AND LOAD,PROCEED STRSIGHT AND JOIN VANDEN LINDEN ROAD DROP OFF AND LOAD,TUTRN LEFT ITNO SMITH ROAD DROP OFF AND LOAD,TURN RIGHT INTO ABROATH ROAD DROP OFF AND LOAD,TUTRN LEFT ITNO VISCOUNT ROAD,TURN LEFT INTO EAST GATE SHOPPING CENTRE DROP OFF AND LOAD AND RREWTURNBACK SAME ROUTE TO GERMISTON STATION TAXI RANK.
- 7.1.1.1 GERMISTON STATION MAIN TAXI RANK (Origin), MIDRAND MAIN TAXI RANK (Destination) -GPEMM(GGTA)0909(1001N31001KO10055600)FROM GERMISTON STATION TAXI RANK LOAD, TURN TURN RIGHT INTO PLANTATION STREET, TURN RIGHT INTO RAND ROAD, TURN LEFT INTO PARK STREET , TURN LEFT INTO JACK STREET, PROCEED STRAIGHT INTO M2 WEST, TURN RIGHT INTO N3 NORTH , TURN RIGHT INTO MODDERFONTEIN OFF RAMP, DROP OFF AND LOAD, RETURN BACK TO N3 NORTH, TURN RIGHT INTO N1 NORTH, TURN RIGHT INTO ALANDALE ROAD, TURN LEFT INTO OLD PRETORIA ROAD DROP OFF AND LOAD AND RETURN BACK SAME ROUTE TO GERMISTON STATION TAXI RANK.
- 7.1.1.1 GERMISTON MAIN TAXI RANK (Origin), RAMAPHOSA/REIGER PARK EXT1,2&5 TEMPORARY ALLOCATED TAXI RANK(FISH EAGLE TRAFFIC CIRCLE) (Destination - GPEMM(GGTA)1013(1001MM1001O300184904) GERMISTON MAIN TAXI RANK RAMAPHOSA TAXI RANK FROM GERMISTON TAXI RANK TURN LEFT INTO RAILWAY STREET, PROCEED AND JOIN LABASSEC STREET, TURN RIGHT INTO DUNKIRK STREET, TURN LEFT ELSBURG ROAD, PROCEED STRAIGHT AND TURN LEFT INTO VOORTREWKKER STREET, TURN LEFT INTO BRUG ROAD, PROCEED AND JOIN ELSBURG ROAD, TURN LEFT INTO RAMOPHOSA TAXI RANK AND RETURN BARG THE SAME ROUTE.
- 7.1.1.1 GERMISTON MAIN TAXI RANK (Origin), Malvern (Jules Str.& Geldenhuis Stenlope) (Destination) -GPEMM(GGTA)0923A(1001MM1000HO10184905)FROM GERMISTON STATION TAXI RANK LOAD, TURN RIGHT INTO PLANTATION ROAD,TURN RIGHT INTO RAND ROAD,TURN LEFT INTO PARK ROAD,TURN RIGHT INTO MAYER STREET DROP OFF AND LOAD ALL THE WAY UNTIL GELDENHUIS ROAD ,TURN LEFT INTO JOHANN RISSIK STREET,TURN LEFT INTO WOYGHWOOD ROAD,TURN RIGHT INTO LOBELLA ROAD,TURN LEFT INTO CYDORVIA ROAD, JOIN GELDENHUIS ROAD TEMPORARY ALLOCATED TAXI RANK DROP OFF AND LOAD AND RETURN BACK SAME ROUTE TO GERMISTON STATION TAXI RANK.
- 7.1.1.1 GERMISTON MAIN TAXI RANK (Origin), WINDMILL PARK TEMPORARY ALLOCATED TAXI RANK (Destination) -GPEMM(GGTA)1011(1001MM1001NZ00184906)FROM GERMISTON TAXI RANK TURN LEFT INTO RAILWAY STREET, TURN RIGHT INTO OOSTHUISEN STREET, TURN LEFT INTO VICTORIA STREET, TURN LEFT INTO VOORTREKKER STREET, PROCEED STRAIGHT AND TURN LEFT INTO BRUG STREET, TURN LEFT INTO HEIDELBURG ROAD, PROCEED STRAIGHT AND TURN LEFT INTO VAN-DYK ROAD, TURN RIGHT INTO (R21 BOKBURG) RONDEBUILT ROAD, TURN LEFT INTO EAST CENTRAL ROAD, PROCEED TO WIND MILL PARK TAXI RANK OFFLOAD AND LOAD, RETURN BACK THE SAME ROUTE.

7.1.1.2 GERMISTON MAIN TAXI RANK (Origin), CARNIVAL CITY TAXI RANK (Destination) -

GPEMM(GGTA)1002(1001MM1001ZX00184907)GERMISTON PHUMLA/ BUHLE/ RONDEBUILT CARNIVAL TAXI RANK FROM PHUMLA LUTHANDO TAXI RANK, TURN RIGHT INTO LEONDALE ROAD, PROCEED STRAIGHT, TURN RIGHT INTO BRAKPAN ROAD, PROCEED STRAIGHT TO CARNIVAL, TURN LEFT INTO BENONI ROAD, TURN LEFT BOKSBURG ROAD M56, TURN LEFT INTO CARNIVAL TAXI RANK AND RETURN BURG THE SAME ROUTE

ROUTE B. FROM BUHLE PARK NITROGEN TAXI RANK, TURN RIGHT INTO OABORN ROAD, TURN LEFT AND JOIN VAN DYK, PROCEED AND JOIN BRAKPAN ROAD, PROCEED STRAIGHT TO AND OFFLOAD AT CARNIVAL, TURN LEFT INTO BENONI ROAD, TURN LEFT INTO BOKSBURG ROAD M56, TURN LEFT INTO TANGE VIEW AT CARNIVAL TAXI RANK, RETURN BACK THE SAME ROUTE.

ROUTE B. FROM RONDERBUILT PHELINDABA STREET, TURN LEFT TO RADAMELA ROAD, PROCEED AND JOIN HEIDELBURG ROAD, TURN RIGHT INTO LEONDALE ROAD, TUNR RIGHT INTO BRAKPAN ROAD, PROCEED STRAIGHT TO CARNIVAL OFFLOAD AND LOAD, TURN LEFT INTO BENONI ROAD, TURN LEFT INTO BOKSBURG ROAD M56, TURN LEFT INTO RANGE VIEW AND PROCEED STRAIGHT INTO CARNIVAL TAXI RANK, OFFLOD AND LOAD, RETURN BACK THE SAME ROUTE.

7.1.1.2 GERMISTON MAIN TAXI RANK (Origin), CARNIVAL CITY TAXI RANK (Destination) -

GPEMM(GGTA)1008(1001MM1001ZX00184909)GERMISTON MAIN TAXI RANK CARNIVAL MALL TAXI RANK PHUMLA –CARNIVAL MALL

LUTHANDO TAXI RANK STOP TURN RIGHT LEONDALE ROAD PROCEED STRAIGHT TURN RIGHT BRAKPAN RD PROCEED STRAIGHT OFF LOADING AT CARNIVAL TURN LEFT BENONI HRD TURN LEFT BOKSBURG ROAD (M56) TURN LEFT RANGE VIEW CARNIVAL TAXI RANK AND RETURN SAME ROUTE BUHLE PARK TO CARNIVAL MALL

NITROGEN TAXI RANK TURN RIGHT TO OSBON TURN LEFT JOIN VYN DYK BRAKPAN RD PROCEED STRAIGHT OFF LOADING AT CARNIVAL TURN LEFT BENONI RD TURN LEFT BOKSBURG ROAD(M56) TURN LEFT RANGE VIEW CARNIVAL TAXI RANK AND RETURN SAME ROUTE RONDERBULT TO CARNIVAL MALL

PHELANDABA STR TURN LEFT TO RADAMELA TO JOIN HEIDELBURG ROAD TO TURN RIGHT LEONDALE ROAD BRAKPAN RD PROCEED STRAIGHT OFF LOADING AT CARNIVAL TURN LEFT BENONI RD TURN LEFT BOKSBURG RAOD (M56) TURN LEFT RANGE VIEW CARNIVAL TAXI RANK AND RETURN SAME ROUTE RONDERBULT – EAST RAND MALL

PHELANDABA STR TURN LEFT TO JOIN RADAMELA STR STOP SIGN TURN RIGHT TO JOIN HEIDELBURG RD TURN RIGHT JOIN LEONDALE RD TO JOIN VYN DYK RD TURN LEFT TO RICHARD ST PROCEED STRAIGHT BOKSBURG DROP OFF RIGHT OOSERLIG ST TURN LEFT COMMISSIONER RD TURN RIGHT TO COME T ROAD TURN RIGHT TO RONDERBULT ST PROCEED STRAIGHT TURN REETFONTEIN RD PROCEED STRAIGHT TURN RIGHT BENTHAL AVE TURN RIGHT EAST RAND MALL TAXI RANK AND RETURN

7.1.1.2 Leondale (Old Heidelberg) (Origin), KLEIN (Hillbrow) (Destination) - GPEMM(GGTA)1004(1000BG13612B10184911) LEONDALE TAXI RANK JOHANNESBURG FROM LEONDALE TAXI RANK PROCEED STRAIGHT NAD JOIN GOUSBLOM WEG, TURN LEFT INTO DEDERVEN WEG, TURN RIGHT INTO BLOU BOK WEG, TURN LEFT INTO ALBERTON ROAD, TURN RIGHT INTO N3, PROCEED STRAIGHT AND OFF RAMP INTO M2, PROCEED AND OFFLOAD AT CLEVELAND, PROCEED WITH M2 AND OFFLOAD AT DENVER, PROCEED AND OFFLOAD AT BENROSE, PROCEED AND OFFRAMP INTO JOE SLOVO STREET, TURN LEFT INTO MOSELEY STREET, TURN RIGHT INTO END STREET, TURN LEFT INTO JEPPE STREET, TURN RIGHT INTO KRUIS STREET, PROCEED AND JOIN WANDERES STREET, TURN RIGHT INTO PLEIN STREET, PROCEED AND JOIN KLEIN STREET OFFLOAD AND LOAD, RETURN BACK THE SAME ROAD.

ROUTE B. FROM PHUMLA TAXI RANK LUTHANDO STREET, TURN LEFT INTO LEONDALE ROAD, TURN RIGHT TO JOIN N3, PROCEED STRAIGHT AND OFF RAMP INTO M2, PROCEED AND OFFLOAD AT CLEVELAND, PROCEED WITH M2 AND OFFLOAD AT DENVER, PROCEED AND OFFLOAD AT BENROSE, PROCEED AND OFFRAMP INTO JOE SLOVO STREET, TURN LEFT INTO MOSELEY STREET, TURN RIGHT INTO END STREET, TURN LEFT INTO JEPPE STREET, TURN RIGHT INTO KRUIS STREET, PROCEED AND JOIN WANDERES STREET, TURN RIGHT INTO PLEIN STREET, PROCEED AND JOIN KLEIN STREET OFFLOAD AND LOAD, RETURN BACK THE SAME ROAD.

ROUTE C. FROM RONDERBUILT PHELANDABA STREET, TURN LEFT INTO RATAMELA, TURN RIGHT INTO HEIDELBURG ROAD, PROCEED AND JOIN ALBERTON ROAD, TURN RIGHT INTO N3, PROCEED STRAIGHT AND OFF RAMP INTO M2, PROCEED AND OFFLOAD AT CLEVELAND, PROCEED WITH M2 AND OFFLOAD AT DENVER, PROCEED AND OFFLOAD AT BENROSE, PROCEED AND OFFRAMP INTO JOE SLOVO STREET, TURN LEFT INTO MOSELEY STREET, TURN RIGHT INTO END STREET, TURN LEFT INTO JEPPE STREET, TURN RIGHT INTO KRUIS STREET, PROCEED AND JOIN WANDERES STREET, TURN RIGHT INTO PLEIN STREET, PROCEED AND JOIN KLEIN STREET OFFLOAD AND LOAD, RETURN BACK THE SAME ROAD.

ROUTE D. FROM BUHLE PARK NITROGEN TAXI RANK, TURN RIGHT INTO OABORN ROAD, TURN RIGHT AND JOIN ALBERTON ROAD, PROCEED STRAIGHT AND JOIN N3, PROCEED STRAIGHT AND OFF RAMP INTO M2, PROCEED AND OFFLOAD AT CLEVELAND, PROCEED WITH M2 AND OFFLOAD AT DENVER, PROCEED AND OFFLOAD AT BENROSE, PROCEED AND OFFRAMP INTO JOE SLOVO STREET, TURN LEFT INTO MOSELEY STREET, TURN RIGHT INTO END STREET, TURN LEFT INTO JEPPE STREET, TURN RIGHT INTO KRUIS STREET, PROCEED AND JOIN WANDERES STREET, TURN RIGHT INTO PLEIN STREET, PROCEED AND JOIN KLEIN STREET OFFLOAD AND LOAD, RETURN BACK THE SAME ROAD.

7.1.1.2 GERMISTON MAIN TAXI RANK (Origin), Plein & Wanderas (Plein & Wanderers) (Destination) -GPEMM(GGTA)0924A1(1001MM1000FM10184912)FROM GERMISTON STATION TAXI RANK, TURN RIGHT INTO PLANTATION ROAD, TURN RIGHT RAND ROAD, TURN LEFT INTO PARK ROAD, TURN RIGHT INTO MAYER STREET, TURN RIGHT INTO MILNER ROAD, PROCEED STRAIGHT AND JOIN KNIGHTS ROAD, TURN RIGHT INTO MAIN REEF ROAD, TURN LEFT INTO HOMESTEAD ROAD, PROCEED STRAIGHT AND JOIN BARBARA ROAD, PROCEED STRAIGHT INTO ISANDO ROAD DROP OFF AND LOAD TURN RIGHT INTO ANDRE GREYVENSTEIN ROAD, DROP OFF AND LOAD, TURN RIGHT INTO ELECTRON AVENUE, TURN RIGHT INTO PRETORIA ROAD, TURN LEFT INTO HOLIDAY , TURN LEFT INTO AIRPORT, DROP OFF, ALONG THE AIRPORT, TURN LEFT IMTO VOORTREKKER STREET, PROCEED STRAIGHT AND JOIN CENTRAL AVENUE, DROP OFF, TURN LEFT OIMT PRETORIA ROAD, TURN RIGHT INTO PLEIN STREET DROP OFF AND LOAD.

RETURN ROUTE : FROM RANK TURN RIGHT INTO PRETORIA ROAD, PROCEED STRAIGHT AND JOIN JET PARK ROAD TURN RIGHT INTO MAIN REEF ROAD TURN LEFT INTO KRAFT ROAD AND RETURN BACK SAME ROUTE TO GERMISTON STATION TAXI RANK

7.1.1.2 GERMISTON MAIN TAXI RANK (Origin), Villa Lisa (Boksburg) (Destination) -GPEMM(GGTA)1005(1001MM1205DC00184913) GERMISTON MAIN TAXI RANK DAWN PARK – VILLA LISSA TAXI RANK FROM GERMISTON TAXI RANK TURN LEFT INTO RAILWAY STREET, TURN RIGHT INTO OOSTHUISEN STREET, TURN LEFT INTO VICTORIA STREET, TURN LEFT INTO VOORTREKKER STREET, PROCEED STRAIGHT AND TURN LEFT INTO BRUG STREET, TURN LEFT INTO HEIDELBURG ROAD, TURN LEFT INTO WEST CENTRAL ROAD, OFFLOAD AND LOAD, TURN RIGHT INTO SABLE STREET OFFLOAD, PROCEED STRAIGHT AAND JOIN HASSIK STREET., PROCEED AND JOIN PATRIDGE STREET OFFLOAD AND LOAD, TURN RIGHT INTO ELEPHANT STREET, TURN LEFT INTO WATERBURG STREET, TURN LEFT INTO LAMA STREET, PROCEED TO MABATO STREET, PROCEED STRAIGHT TO VILLA VISSA TAXI RANK AND RETURN BACK THE SAME ROUTE.

7.1.1.2 SPRUITVIEW SHOPPING CENTRE (Origin), ALBERTON TAXI RANK (Destination) -GPEMM(GGTA)0926A1(1001US1001OU00184914)SPRUITVIEW TAXI RANK ALBERTON TAXI RANK FROM SPRUITVIEW TAXI RANK TURN RIGHT INTO R53 AND PROCEED STRAIGHT AND TURN LEFT INTO R103. PROCEED AND TURN LEFT INTO R554, PROCEED STRAIGHT AND JOIN VOORTREKKER TO ALBERTON TAXI RANK.

ALTERNATIVEL 1. FROM PHUMULA EXTENTION 21 TAXI RANK, TURN RIGHT INTO R53 AND PROCEED STRAIGHT AND TURN LEFT INTO R103, PROCEED AND TURN LEFT INTO R554, PROCEED STRAIGHT AND JOIN VOORTREKKER TO ALBERTON TAXI RANK.

ALTERNATIVEL 2. FROM SPAR TAXI RANK TURN RIGHT INTO GUOSBLOM STREET, TURN LEFT INTO NEDERVEENWEG, PROCEED AND JOIN R554, PROCEED AND JOIN VOORTREKKER STREET TO ALBERTON TAXI RANK, RETURN BACK THE SAME ROUTE/S

- 7.1.1.2 GERMISTON STATION MAIN TAXI RANK (Origin), VEREENIGING TAXIDO JUCTION TAXI RANK (Destination) -GPEMM(GGTA)0908a(1001N31001I310185822)GERMISTON STATION TAXI RANK TAXIDO JUNCTION PLATFORM 37, VEREENIGING FROM GERMISTON STATION TAXI RANK LOAD, TURN TURN RIGHT INTO PLANTATION STREET, TURN RIGHT INTO RAND ROAD, TURN LEFT INTO PARK STREET, TURN LEFT INTO JACK STREET, PROCEED STRAIGHT INTO M2 WEST, TURN RIGHT INTO N3 SOUTH, PROCEED STRAIGHT INTO N12, PROCEED STRAIGHT AND JOIN R59, OFF RAMP INTO SWARTKPOPPIES DROP OFF AND LOAD, OFF RAMP INTO KLIPRIVIER DROP OFF, OFF RAMP INTO RAND VAAL 39 DROP OFF AND LOAD, PROCEED STRAIGHT INTO BLOCKHOUSE STOP ONE DROP OFF AND LOAD, OFF RAMP INTO RAND EVATON DROP OFF AND LOAD, OFF RAMP INTO RAND VAAL WALKERVILLE.PROCEED STRAIGHT INTO HENLEY DRIVE DRO OFF AND LOAD, PROCEED STRAIGHT INTO MEYER STREET DROP OFF, OFF RAMP INTO JOHANDEO ROAD DROP OFF AND LOAD, OFF RAMP INTO VERWOERD DROP OFF AND LOAD, PROCEED STRAIGHT INTO VILLIERS REDAN DROP OFF AND LOAD, OFF RAMP INTO VOORTREKKER STREET, DROP OFF, TURN LEFT INTO BEACONSFIELD, PROCEED STRAIGHT INTO VEREENIGING TAXIDO JUNCTION TAXI DROP OFF AND LOAD. RETURN ROUTE : RETURN BACK SAME ROUTE UNTIL GERMISTON, TURN RIGHT ITMO REFINERY ROAD., TURN LEFT INTO JACK STREET DROP OFF. PROCEED STRAIGHT INTO PARLK ROAD DROP OFF. TURN RIGHT INTO RAILWAY STREET, DROP OFF, TURN LEFT INTO GERMISTON STATION TAXI RANK. ALTINATIVE: FROM GERMISTON STATION MAIN TAXI RANK LOAD, TURN RIGHT INTO PLANTATION STREET, TURN RIGHT INTO RAND ROAD, TURN LEFT INTO PARK STREET, LEFT INTO JACK STREET, PROCEED STRAIGHT AND JOIN M2 WEST, TURN RIGHT INTO N3 SOUTH, PROCEED STRAGHT AND JOIN N12, PROCEED AND JOIN R59, OFF RAMP AT ROUX ROAD, PROCEED AND JOIN ST. PATRICK ROAD, DROP OFF AND LOAD, TURN LEFT INTO FALCON ROAD, TURN RIGHT INTO PALM SPRINS MALL TAXI RANK, TURN LEFT INTO R55, PROCEED STRAIGHT AND JOIN RESIDENSIA ROAD TO JOIN R82, TURN RIGHT AND PROCEED STRAIGHT TO VEREENIGING, TURN RIGHT INTO VEREENIGING TAXIDO JUNKTION TAXI RANK OFFPLOAD AND LOAD, RETURN ROUTE: TURN RIGHT INTO UNION STREET, TURN RIGHT INTO VOORTREKKER STREET R82. PROCEED AND JOIN R59, PROCEED AND AND JOIN MEYERTON ROAD, PROCEED AND TURN LEFT TO JOIN **R59 TO GERMISTON TAXI RANK.**
- 7.1.1.2 GERMISTON MAIN TAXI RANK (Origin), GELDENHUIS (Germiston Other) (Destination) -GPEMMGGTA0908(1001MM133SMP00185824)FROM GERMISTON STATION TAXI RANK LOAD, TURN RIGHT INTO PLANTATION ROAD, TURN RIGHT INTO RAND ROAD, TURN LEFT INTO PARK ROAD, TURN RIGHT INTO MAYER STREET DROP OFF AND LOAD ALL THE WAY UNTIL GELDENHUIS ROAD , TURN LEFT INTO JOHANN RISSIK STREET, TURN LEFT INTO WOYGHWOOD ROAD, TURN RIGHT INTO LOBELLA ROAD, TURN LEFT INTO

CYDORVIA ROAD, JOIN GELDENHUIS ROAD TEMPORARY ALLOCATED TAXI RANK DROP OFF AND LOAD AND RETURN BACK SAME ROUTE TO GERMISTON STATION TAXI RANK.

7.1.1.2 GERMISTON MAIN TAXI RANK (Origin), Chris Hani Informal (Benoni) (Destination) - GPEMMGGTA1001 (1001MM1203EJ00185825)GERMISTON MAIN TAXI RANK RONDEBUILT / MAPLETON CHRIS HANI MALL TAXI RANK FROM RONDERBUILT CORNER RATAMELA AND PHILINDABA STREET TURN LEFT INTO PHELINDABA, TURN RIGHT INTO HEIDELBURG ROAD, TURN LEFT INTO LEONDALE ROAD, PROCEED AND JOIN BRICKFIELD ROAD, PROCEED STRAIGHT AND TURN LEFT INTO CHRIS HANI MALL TAXI RANK DROP OFF AND LOAD. RETURN BACK THE SAME ROUTE ROUTE B. FROM MAPLETON TAXI RANK TURN RIGHT LUTHANDO STREET, PROCEED STRAIGHT AND TURN LEFT INTO LEONDALE ROAD, PROCEED AND JOIN BRICKSFIELD ROAD, PROCEED STRAIGHT AND TURN LEFT INTO CHRISHANI MALL TAXI RANK, RETURN BACK THE SAME ROUTE.

- 7.1.1.2 GERMISTON MAIN TAXI RANK (Origin), RANDBURG MAIN TAXI RANK (Destination) -GPEMM(GGTA)1019A(1001MM1001RB10185827)FROM GERMISTON TAXI RANK TURN RIGHT TO PLANTATION ROAD, TURN RIGHT TO HIGH ROAD, TURN LEFT TO PARK ROAD, PROCEED STRAIGHT TO JACK STREET, M2 WEST AND TURN RIGHT TO N3 NORTH FREEWAY OFFRAMP TO MARLBORO DRIVE, TURN LEFT DROP OFF AND LOAD, PROCEED STRAIGHT AND TURN LEFT TO KATHERINE STREET VIA SANDTON DROP AND LOAD AND PROCEED AND TURN RIGHT INTO WILLIAM NICOL DRIVE, TURN LEFT TO REPUBLIC DRIVE, TURN RIGHT INTO JAN SMUTS DRIVE, PROCEED STRAGHT TO RANDBURG TAXI RANK AND RETURN BACK TO GERMISTON THE SANE ROUTE.
- 7.1.1.3 GERMISTON MAIN TAXI RANK (Origin), ALBERTON TAXI RANK (Destination) -GPEMM(GGTA)1012(1001MM1001OU00185828)FROM GERMISTON TAXI RANK TURN LEFT INTO RAILWAY STREET, TURN RIGHT INTO DUNKIRK ROAD, TURRN LEFT INTO M53 ELSBURG ROAD, PROCEED STRAIGHT AND TURN LEFT INTO VOORTREKKER STREET, TURN LEFT INTO DRUG ROAD, TURN RIGHT INTO M35 ELSPARK ROAD, TURN LEFT INTO R554 BRAKPAN ROAD, OFF LOAD AND LOAD, PROCEED AND TURN RIGHT TO JOIN R550 NIGEL ROAD, PROCEED AND TURN RIGHT INTO M63, PROCEED AND TURN RIGHT TO JOIN NORTH ROAD, TURN LEFT INTO NIGEL TAXI RANK, DROP OFF, PROCEED AND TURN LEFT INTO NORTHERN ROAD, TURN LEFT TO R51, TURN RIGHT TO NANNA STREET TURN LEFT TO ARALA PARK TAXI RANK, DROP OFF AND LOAD, RETURN BACK TO NIGEL TAXI RANK, TURN LEFT TO R51, TURM LEFT TO M63 DUNNO TIAR, TURN LEFT TO N17, TURN RIGHT TO M53 OSBORN ROAD, TURN LEFT TO ELSBURG ROAD, PROCEED AND JOIN PRESIDENT STREET TO JOIN MEYER STREET, TURN RIGHT TO JACK STREET, PROCEED AND JOIN PARK ROAD PROCEED, TURN RIGHT AND JOIN RAILWAY STREET, TURN LEFT INTO GERMISTON TAXI RANK DROP OFF AND LOAD.

ALTERNATIVE: FROM GERMISTON TAXI RANK TURN LEFT INTO RAILWAY STREET, TURN RIGHT INTO DUNKIRK ROAD, TURRN LEFT INTO M53 ELSBURG ROAD, LOAD FROM DEKEMA MALL WADEVILLE TURN LEFT AND RIGHT INTO DEKEMA ROAD, TURN RIGHT TO JOIN OSBORN ROAD M53, TURN LEFT TO JOIN R554 BRAKPAN ROAD, TURN RIGHT INTO M35 RONDEBULT ROAD, LEFT INTO R550 NIGEL ROAD, PROCEED STRAIGHT AND TURN LEFT INTO SONOROR STREET, TURN INTO DUDUZA TAXI RANK OFFLOAD AND LOAD, TURN LEFT ON THE SAME ROUTE AND RIGHT INTO R550 KLIPRIVIER ROAD, TURN RIGHT TO JOIN R103 ALBERTON ROAD, TURN LEFT INTO R554, RIGHT INTO BLACK REEF ROAD, PROCEED STRAIGHT AND JOIN M37, TURN RIGHT INTO DEKEMA ROAD M94 DROP OFF AND LOAD, RETURN THE SAME ROUTE.

7.1.1.3 GERMISTON MAIN TAXI RANK (Origin), Duduza (Duduza) (Destination) -

GPEMM(GGTA)1010(1001MM1000OA00185829) FROM GERMISTON STATION RANK TURN LEFT INTO RAILWAY STREET, TURN RIGHT INTO DUNKIRK ROAD, TURN LEFT INTO ELSBURG ROAD, PROCEED TO OLIVER ROAD, WEBBER ROAD, TURN LEFT INTO N17, OFFRAMP INTO BRAKPAN ROAD, TURN RIGHT INTO ERGO ROAD M45, TURN RIGHT INTO 14TH VAENUE, OFFLOAD AND TURN LEFT INTO VLAKFONTEIN ROAD, TURN RIGHT INTO DUDUZA MAIN TAXI RANK, RETURN BACK THE SAME ROUTE.

B. FROM DEKEMA MALL WADEVILLE TURN RIGHT INTO OSBORN ROAD M53, PROCEED STRAIGHT AND TURN LEFT INTO R554, PPROCEED STRAIGHT AND JOIN M63 SPRINGS ROAD LOAD AND OFFLOAD, TURN RIGHT INTO ERGO ROAD M45, TURN RIGHT INTO 12TH AVENUE, OFFLOAD AND LOAD, PROCEED TO VLAKFONTEIN ROAD OFFLOAD AND LOAD, PROCEED AND JOIN BLACK ROAD TO DUDUZA MAIN TAXI RANK OFFLOD AND LOAD, RETURN BACK THE SAME ROUTE

- 7.1.1.3 GERMISTON MAIN TAXI RANK (Origin), Duduza (Duduza) (Destination) -GPEMMGGTA1010(1001MM1000A00185833)FROM GERMISTON STATION RANK TURN LEFT INTO RAILWAY STREET, TURN RIGHT INTO DUNKIRK ROAD, TURN LEFT INTO ELSBURG ROAD,, PROCEED TO OLIVER ROAD, WEBBER ROAD, TURN LEFT INTO N17, OFFRAMP INTO BRAKPAN ROAD, TURN RIGHT INTO ERGO ROAD M45, TURN RIGHT INTO 14TH VAENUE, OFFLOAD AND TURN LEFT INTO VLAKFONTEIN ROAD,TURN RIGHT INTO DUDUZA MAIN TAXI RANK, RETURN BACK THE SAME ROUTE.
 B. FROM DEKEMA MALL WADEVILLE TURN RIGHT INTO OSBORN ROAD M53, PROCEED STRAIGHT AND TURN LEFT INTO R554, PPROCEED STRAIGHT AND JOIN M63 SPRINGS ROAD LOAD AND OFFLOAD, TURN RIGHT INTO ERGO ROAD M45, TURN RIGHT INTO 12TH AVENUE, OFFLOAD AND LOAD, PROCEED TO VLAKFONTEIN ROAD OFFLOAD AND LOAD, PROCEED AND JOIN BLACK ROAD TO DUDUZA MAIN TAXI RANK OFFLOD AND LOAD. RETURN BACK THE SAME ROUTE
- 7.1.1.3 GERMISTON STATION MAIN TAXI RANK (Origin), TAXIDO JUNCTION PLATFORM 37, VEREENIGING (Destination) -

GPEMM(GGTA)0910(1001N31001V210055603)FROM GERMISTON STATION TAXI RANK LOAD, TURN TURN RIGHT INTO PLANTATION STREET, TURN RIGHT INTO RAND ROAD, TURN LEFT INTO PARK STREET, TURN LEFT INTO JACK STREET, PROCEED STRAIGHT INTO M2 WEST, TURN RIGHT INTO N3 SOUTH, PROCEED STRAIGHT INTO N12, PROCEED STRAIGHT AND JOIN R59, OFF RAMP INTO SWARTKPOPPIES DROP OFF AND LOAD, OFF RAMP INTO KLIPRIVIER DROP OFF, OFF RAMP INTO RAND VAAL 39 DROP OFF AND LOAD, PROCEED STRAIGHT INTO BLOCKHOUSE STOP ONE DROP OFF AND LOAD, OFF RAMP INTO RAND EVATON DROP OFF AND LOAD, OFF RAMP INTO RAND VAAL WALKERVILLE, PROCEED STRAIGHT INTO HENLEY DRIVE DRO OFF AND LOAD, PROCEED STRAIGHT INTO MEYER STREET DROP OFF, OFF RAMP INTO JOHANDEO ROAD DROP OFF AND LOAD, OFF RAMP INTO VERWOERD DROP OFF AND LOAD, PROCEED STRAIGHT INTO VILLIERS REDAN DROP OFF AND LOAD, OFF RAMP INTO VOORTREKKER STREET, DROP OFF, TURN LEFT INTO BEACONSFIELD, PROCEED STRAIGHT INTO VEREUNIGING TAXIDO JUNCTION TAXI DROP OFF AND LOAD. RETURN ROUTE : RETURN BACK SAME ROUTE UNTIL GERMISTON, TURN RIGHT ITMO REFINERY ROAD., TURN LEFT INTO JACK STREET DROP OFF, TURN LEFT INTO GERMISTON STATION TAXI RANK.

- 7.1.1.3 GERMISTON STATION MAIN TAXI RANK (Origin), BENONI STATION TAXI RANK (Destination) -GPEMM(GGTA)0911(1001N31000P100055604)FROM GERMISTON STATION TAXI RANK LOAD,TURN LEFT INTO RAILWAY STREET,TURN LEFT INTO LINTON JONES STREET,PROCEED STRAIGHT AND JOIN TIDE ROAD,PROCEED STRAIGHT INTO LOWER BOKSBURG ROAD,PROCEED STRAIGHT INTO RONDEBULT ROAD,TURN LEFT INTO COMMISIONER STREET DROP OFF,PROCEED STRAIGHT INTO LEEUWPOORT STREET,PROCEED STRAIGHT AND JOIN COMMISIONER STREET DROP OFF ,TURN RIGHT INTO LINCOLN ROAD DROP OFF,TURN RIGHT INTO BIRMINGHAM STREET,TURN LEFT INTO LYNTON STREET,DROP OFF AND LOAD,PROCEED STRAIGHT INTO BENONI STATION TAXI RANK DROP OFF AND LOAD AND RETURN BACK SAME ROUTE TO GERMISTON STATION TAXI RANK.
- 7.1.1.3 GERMISTON STATION MAIN TAXI RANK (Origin), CORNER LUTHANDO STREET & LEONDALE ROAD (LEONDALE) (Destination) - GPEMM(GGTA)0912(1001N31001UR00055605)FROM GERMISTON STATION TAXI RANK LOAD,TURN LEFT INTO RAILWAY STREET, TURN RIGHT INTO OOSTHUIZEN STREET,TURN LEFT INTO VICTORIA STREET, PROCEED STRAIGHT AND JOIN ELSBURG ROAD DROP OFF AND LOAD,PROCEED STRAIGHT AND JOIN OLIVIER ROAD DROP OFF AND LOAD,PROCEED STRAIGHT AND JOIN WERBER ROAD,PROCEED STRAIGHT AND JOIN OSBORN ROAD,PROCEED STRAIGHT AND DROP OFF AND LOAD AT LICENCE DEPARTMENT,TURN RIGHT INTO VAN DYK ROAD R554,PROCEED STRAIGHT INTO HEIDELBURG ROAD DROP OFF AND LOAD,TURN LEFT INTO CALTEX GARAGE,BLOUBOK WEG DROP OFF AND LOAD,TURN RIGHT INTO CURRY STREET DROP OFF AND LOAD,TURN LEFT INTO AGAPANTUS WEG DROP OFF AND LOAD,TURN LEFT ITNO REEBOK STREET DROP OFF AND LOAD,PROCEED STRAIGHT INTO LUNDLELO STREET, DROP OFF AND LOAD,TURN LEFT INTO LUTHANDO STREET AND LEONDALE ROAD DROP OFF AND LOAD,TURN BACK SAME ROUTE UNTIL ELSBURG,JOIN MEYER STREET,TURN RIGHT INTO JACK STREET,TURN RIGHT INTO RAILWAY STREET,TURN LET INTO GERMISTON STATION TAXI RANK.
- 7.1.1.3 GERMISTON STATION MAIN TAXI RANK (Origin), LESEDI TAXI RANK (VOSLOORUS) (Destination) -GPEMM(GGTA)0914(1001N31001UT00055610)FROM GERMISTON STATION TAXI RANK LOAD, TURN LEFT INTO RAILWAY STREET, TURN RIGHT INTO OOSTHUIZEN STREET, TURN LEFT INTO VICTORIA STREET, PROCEED STRAIGHT AND JOIN ELSBURG ROAD, PROCEED STRAIGHT AND JOIN OLIVIER ROAD, PROCEED STRAIGHT AND JOIN WERBER ROAD, PROCEED STRAIGHT AND JOIN OSBORN ROAD AND DEKEMA STREET, DROP OFF AND LOAD, PROCEED STRAIGHT AND JOIN LEONDALE ROAD, TURN LEFT INTO R103, OLD HEIDELBURG ROAD DROP OFF AND LOAD, TURN RIGHT INTO BARRY MARAIS DRIVE, TURN RIGHT INTO SAM SEKOATI AVENUE DROP OFF AND LOAD, PROCEED STRAIGHT AND JOIN UKUSAKUSA STREET DROP OFF AND LOAD, PROCEED STRAIGHT AND TURN RIGHT INTO UMZUKUZA STREET DROP OFF AND LOAD, PROCEED STRAIGHT INTO EXTENSION 25 DROP OFF AND LOAD, RETURN BACK TO SAM SEKOATI AVENUE, TURN LEFT INTO NGUZA STREET DROP OFF AND LOAD, PROCEED STRAIGHT INTO EXTENSION 28 DROP OFF AND LOAD ALONG THE ROUTE, TURN RIGHT INTO UMZILA STREET DROP OFF AND LOAD TURN LEFT INTO NGUZA STREET DROP OFF AND LOAD, PROCEED STRAIGHT INTO EXTENSION 28 DROP OFF AND LOAD ALONG THE ROUTE, TURN RIGHT INTO UMZILA STREET DROP OFF AND LOAD, TURN LEFT INTO BOTSWANA STREET DROP OFF AND LOAD, TURN RIGHT INTO KHOZA STREET DROP OFF AND LOAD, TURN LEFT INTO ROETS DRIVE, TURN RIGHT INOT M.C. BOTHA DRIVE, TURN RIGHT INTO LESEDI TAXI RANK(VOSLOORUS) DROP OFF AND LOAD.

RETURN ROUTE: FROM LESEDI TAXI RANK TURN RIGHT INTO M.C.BOTHA DRIVE, PROCEED STRAIGHT AND JOIN BARRY MARAIS DRIVE, TURN RIGHT INTO OLD HEIDELBURG ROAD, LOAD, AND REUTRN BACK SAME ROUTE TO GERMISTON STATION TAXI RANK.

ALTERNATIVE RETURN ROUTE: FROM LESEDI TAXI RANK TURN RIGHT INTO M.C.BOTHA DRIVE, PROCEED STRAIGHT AND JOIN BARRY MARAIS DRIVE, ON RAMP INTO N3, OFF RAMP INTO GERMISTON, PROCEED STRAIGHT AND JOIN REFINERY ROAD DROP OFF, TURN LEFT INTO JACK STREET DROP OFF, TURN RIGHT INTO RAILWAY STREET, TURN LEFT INTO GERMISTON STATION TAXI RANK.

7.1.1.3 GERMISTON STATION MAIN TAXI RANK (Origin), SPRUITVIEW SHOPPING CENTRE (Destination) -GPEMM(GGTA)0913(1001N31001US00055612)FROM GERMISTON STATION TAXI RANK LOAD, TURN LEFT INTO RAILWAY STREET, TURN RIGHT INTO OOSTHUIZEN STREET,TURN LEFT INTO VICTORIA STREET, PROCEED STRAIGHT AND JOIN ELSBURG ROAD DROP OFF AND LOAD,PROCEEED STRAIGHT AND JOIN OLIVIER ROAD DROP OFF AND LOAD,PROCEED STRAIGHT AND JOIN WERBER ROAD,PROCEED STRAIGHT AND JOIN OSBORN ROAD,PROCEED STRAIGHT AND DROP OFF AND LOAD AT LICENCE DEPARTMENT,TURN RIGHT INTO

VAN DYK ROAD R554, PROCEED STRAIGHT INTO LEONDALE ROAD, PROCEED STRAIGHT AND TURN RIGHT INTO SILUMA DRIVE DROP OFF AND LOAD, TURN LEFT INTO TSOMI STREET, TURN RIGHT INTO LEONDALE ROAD, TURN RIGHT INTO NOMBHELA ROAD DROP OFF AND LOAD, TURN RIGHT INTO THEKWANE DRIVE DROP OFF AND LOAD, TURN LEFT INTO RED SQUARE STREET (MFUNDO PARK) DROP OFF AND LOAD, TURN RIGHT INTO NGOLWANE STREET, TURN LEFT INTO LEFOKOANE STREET DROP OFF AND LOAD, TURN LEFT INTO SPRUITVIEW SHOPPING CENTER DROP OFF AND LOAD AND RETURN BACK SAME ROUTE UNTIL ELSBURG, JOIN MEYER STREET, TURN RIGHT INTO JACK STREET, TURN RIGHT INTO RAILWAY STREET, TURN LET INTO GERMISTON STATION TAXI RANK.

- 7.1.1.3 GERMISTON STATION MAIN TAXI RANK (Origin), VOSLOORUS TRANSFER TAXI RANK (Destination) -GPEMM(GGTA)0916(1001N31001OV00055616)FROM GERMISTON STATION TAXI RANK LOAD, TURN LEFT INTO RAILWAY STREET, TURN RIGHT INTO OOSTHUIZEN STREET, TURN LEFT INTO VICTORIA STREET, PROCEED STRAIGHT AND JOIN ELSBURG ROAD, PROCEED STRAIGHT AND JOIN OLIVIER ROAD, PROCEED STRAIGHT AND JOIN WERBER ROAD, PROCEED STRAIGHT AND JOIN OSBORN ROAD, TURN LEFT INTO NITROGEN STREET DROP OFF AND LOAD, TURN LEFT INTO DRAGON STREET DROP OFF AND LOAD, TURN RIGHT INTO OSBORN ROAD, PROCEED STRAIGHT INTO LEONDALE ROAD, TURN LEFT INTO R103, OLD HEIDELBURG ROAD DROP OFF AND LOAD, TURN RIGHT INTO BARRY MARAIS DRIVE, TURN LEFT INTO VOSLOORUS TRANSFER TAXI RANK DROP OFF AND LOAD AND RETURN BACK UNTIL ELSBURG JOIN MEYER STREET, TURN RIGHT INTO JACK STREET, TURN RIGHT INTO RAILWAY STREET, TURN LET INTO GERMISTON STATION TAXI RANK.
- 7.1.1.3 GERMISTON STATION MAIN TAXI RANK (Origin), CORNER LUTHANDO STREET & LEONDALE ROAD (LEONDALE) (Destination) - GPEMM(GGTA)0915(1001N31001UR00055617)FROM GERMISTON STATION RANK LOAD, FROM GERMISTON STATION TAXI RANK LOAD, TURN LEFT INTO RAILWAY STREET, TURN RIGHT INTO OOSTHUIZEN STREET,TURN LEFT INTO VICTORIA STREET, PROCEED STRAIGHT AND JOIN ELSBURG ROAD DROP OFF AND LOAD,PROCEED STRAIGHT AND JOIN OLIVIER ROAD DROP OFF AND LOAD,PROCEED STRAIGHT AND JOIN WERBER ROAD,PROCEED STRAIGHT AND JOIN OSBORN ROAD,PROCEED STRAIGHT AND DROP OFF AND LOAD AT LICENCE DEPARTMENT,TURN RIGHT INTO VAN DYK ROAD R554,PROCEED STRAIGHT AND JOIN LEONDALE ROAD,TURN LEFT INTO LUTHANDO STREET DROP OFF AND LOAD,TURN LEFT INTO LITHEMBA STREET,TURN RIGHT INTO BUSASA STREET,RETURN BACK TO LUTHANDO STREET AND LITHEMBA STREET DROP OFF AND LOAD AND RETURN BACK SAME ROUTE UNTIL ELSBURG JOIN MEYER STREET,TURN RIGHT INTO JACK STREET,TURN RIGHT INTO RAILWAY STREET,TURN LET INTO GERMISTON STATION TAXI RANK.
- 7.1.1.4 GERMISTON STATION MAIN TAXI RANK (Origin), JOHANNESBURG NOORD STREET TEMPORARY ALLOCATED TAXI RANK (Destination) - GPEMM(GGTA)0917.A1(1001N31001ND10055620)FROM GERMISTON STATION TAXI RANK LOAD,PROCEED STRAIGHT AND JOIN PLANTATION ROAD,TURN RIGHT INTO RAND ROAD,TURN LEFT INTO PARK STREET,TURN LEFT INTO JACK STREET,PROCEED STRAIGHT AND JOIN M2 WEST,OFF RAMP INTO CLEVELAND DROP OFF,ON RAMP AND JOIN M2 WEST,OFF RAMP INTO DENVER DROP OFF,ON RAMP INTO M2 WEST AND OFF RAMP INTO BENROSE DROP OFF,ON RAMP INTO M2 WEST,OFF RAMP INTO GAZAINE,ON RAMP INTO M2 WEST,ON RAMP INTO JOE SLOVO DRIVE,PROCEED STRAIGHT AND TURN LEFT INTO MOOI STREET DROP OFF,TURN RIGHT INTO END STREET,PROCEED STRAIGHT AND JOIN NOORD STREET TEMPORARY ALLOCATED TAXI RANK DROP OFF AND LOAD.

RETURN ROUTE: FROM NOORD STREET, TURN RIGHT INTO END STREET, TURN LEFT INTO ROCKEY STREET, TURN RIGHT INTO SIVEWRIGHT STREET, PROCEED STRAIGHT AND ON RAMP INTO M2 EAST, TURN RIGHT INTO REFINERY ROAD, TURN LEFT INTO JACK STREET DROP OFF, PROCEED STRAIGHT AND JOIN PARK ROAD DROP OFF, TURN RIGHT INTO RAILWAY STREET DROP OFF, TURN LEFT INTO GERNISTON STATION TAXI RANK.

- 7.1.1.4 GERMISTON STATION MAIN TAXI RANK (Origin), JOHANNESBURG NOORD STREET TEMPORARY ALLOCATED TAXI RANK (Destination) - GPEMM(GGTA)0917(1001N31001ND10055621)FROM GERMISTON STATION TAXI RANK LOAD,PROCEED STRAIGHT AND JOIN PLANTATION ROAD,TURN RIGHT INTO RAND ROAD,TURN LEFT INTO PARK STREET,TURN LEFT INTO JACK STREET,PROCEED STRAIGHT AND JOIN M2 WEST,OFF RAMP INTO CLEVELAND DROP OFF,ON RAMP AND JOIN M2 WEST,OFF RAMP INTO DENVER DROP OFF,ON RAMP INTO M2 WEST AND OFF RAMP INTO BENROSE DROP OFF,ON RAMP INTO M2 WEST,OFF RAMP INTO GAZAINE,ON RAMP INTO M2 WEST,ON RAMP INTO JOE SLOVO DRIVE,OFF RAMP INTO ANDERSON STREET DROP OFF,TURN RIGHT INTO TROYE STREET DROP OFF,PROCEED STRAIGHT AND JOIN TWIST STREET,TURN RIGHT INTO NOORD STREET TEMPORARY ALLOCATED TAXI RANK DROP OFF AND LOAD . RETURN ROUTE: FROM NOORD STREET,TURN RIGHT INTO END STREET,TURN LEFT INTO ROCKEY STREET,TURN RIGHT INTO SIVEWRIGHT STREET,PROCEED STRAIGHT AND ON RAMP INTO M2 EAST,TURN RIGHT INTO REFINERY ROAD,TURN LEFT INTO JACK STREET DROP OFF,PROCEED STRAIGHT AND JON RAMP INTO M2 EAST,TURN ROOP OFF, TURN RIGHT INTO RAILWAY STREET DROP OFF,TURN LEFT INTO GERMISTON STATION TAXI RANK.
- 7.1.1.4 GERMISTON STATION MAIN TAXI RANK (Origin), Brakpan Station (Station & Victoria) (Destination) -GPEMM(GGTA)0918(1001N31000OJ00055622)FROM GERMISTON STATION TAXI RANK LOAD,TURN LEFT INTO RAILWAY STREET,TURN LEFT INTO LINTON JONES STREET,PROCEED STRAIGHT AND JOIN TIDE

ROAD, PROCEED STRAIGHT INTO LOWER BOKSBURG ROAD, PROCEED STRAIGHT INTO RONDEBULT ROAD, TURN LEFT INTO COMMISIONER STREET DROP OFF, PROCEED STRAIGHT INTO LEEUWPOORT STREET, TURN RIGHT INTO JUBILLE ROAD, PROCEED STRAIGHT AND JOIN AIRPORT ROAD, PROCEED STRAIGHT AND JOIN ATHLONE DRIVE, TURN LEFT INTO VAN DER WALT ROAD, DROP OFF, TURN RIGHT INTO VOORTREKKER STREET DROP OFF, PROCEED STRAIGHT INTO BRAKPAN STATION TAXI RANK DROP OFF AND LOAD AND RETURN BACK SAME ROUTE TO GERMISTON STATION TAXI RANK.

7.1.1.4 ZONKIZIZWE TAXI RANK (Origin), GERMISTON STATION MAIN TAXI RANK (Destination) -GPEMM(GGTA)0919(1001OT1001N300055623)FROM ZONKIZIZWE TAXI RANK LOAD, TURN LEFT INTO NIGEL ROAD R550, TURN LEFT INTO MAGAGULA STREET, DROP OFF AND LOAD, TURN LEFT INTO VLAKPLAAS, PROCEED STRAIGHT AND TURN LEFT INTO ALBERTON ROAD DROP OFF AND LOAD, TURN RIGHT INTO HEIDELBURG ROAD R35 DROP OFF AND LOAD, PROCEED STRAIGHT INTO RONDEBULT, PROCEED STRAIGHT INTO VAN DYK STREET, PASS ELSPARK DROP OFF AND LOAD, PROCEED STRAIGHT INTO GRACELAND DROP OFF AND LOAD, PROCEED STRAIGHT INTO EGOLI VILLAGE, DROP OFF, PROCEED STRAIGHT INTO SAREL HATTINGH STREET, TURN LEFT INTO HEIDELBURG ROAD, TURN LEFT INTO BRUG STREET, TURN RIGHT INTO VOORTREKKER STREET DROP OFF AND LOAD, TURN RIGHT INTO ELSBURG ROAD, PROCEED STRAIGHT AND JOIN MEYER STREET DROP OFF AND LOAD, TURN RIGHT INTO JACK STREET DROP OFF, PROCEED STRAIGHT INTO RAILWAY STREET DROP OFF, PROCEED STRAIGHT INTO GERMISTON STATION TAXI RANK.

RETURN ROUTE: FROM TAXI RANK TURN LEFT INTO INSTITUTE STREET, TURN RIGHT INTO QUARRY STREET, TURN LEFT INTO RAILWAY STREET.TURN RIGHT INTO DUNKIRK STREET, TURN LEFT INTO ELSBURG AND RETURN BACK SAME ROUTE TO ZONKIZIZWE TAXI RANK.

ALTERNATIVE RETURN ROUTE: FROM TAXI RANK TURN LEFT INTO LINTON JONES, PROCEED STRAIGHT AND JOIN LOWER BOKSBURG ROAD, PROCEED STRAIGHT AND JOIN COMMISIONER STREET, TURN RIGHT INTO ELSBURG ROAD M35, PROCEED STRAIGHT INTO RAMAPHOSA DROP OFF AND LOAD ALONG THE ROUTE UNTIL ZONKIZIZWE TAXI RANK, TURN LEFT INTO HEIDELBURG ROAD, TURN LEFT IT O KING FISHER STREET, PROCEED STRAIGHT INTO FREEWAY PARK DROP OFF AND LOAD, PROCEED STRAIGHT INTO SUNWARD PARK, U-TURN INTO KING FISHER STREET, TURN LEFT INTO HEIDELBURG ROAD, TURN LEFT INTO KALBEJOU STREET, TURN LEFT INTO GROONEWALT STREET, TURN RIGHT INTO AGULLHAS STREET, PROCEED STRAIGHT INTO GROONEWALT STREET, TURN RIGHT INTO AGULLHAS STREET, PROCEED STRAIGHT INTO GROAD, TURN LEFT INTO HEIDELBURG ROAD, TURN LEFT INTO OUTENIQUE STRAIGHT INTO NEIDELBURG ROAD M35, TURN LEFT INTO HEIDELBURG R103, TURN RIGHT INTO VLAKPAAS AND KLIP RIVIER, TURN RIGHT INTO MAGAGULA STREET DROP OFF, TURN RIGHT INTO RAND VAAL DROP OFF AND LOAD, TURN RIGHT INTO ZONKIZIZWE TAXI RANK DROP OFF AND LOAD.

- 7.1.1.4 GERMISTON STATION MAIN TAXI RANK (Origin), CORNER RADAMELA STREET & PHELANDABA STREET(RONDEBUILT) (Destination) - GPEMM(GGTA)0920(1001N31001UU00055624)FROM GERMISTON STATION TAXI RANK LOAD,TURN LEFT INTO RAILWAY STREET, TURN RIGHT INTO OOSTHUIZEN STREET,TURN LEFT INTO VICTORIA STREET, PROCEED STRAIGHT AND JOIN ELSBURG ROAD,PROCEED STRAIGHT AND JOIN OLIVIER ROAD,PROCEED STRAIGHT AND JOIN WERBER ROAD,PROCEED STRAIGHT AND JOIN OSBORN ROAD,TURN LEFT INTO NITROGEN STREET DROP OFF AND LOAD,TURN LEFT INTO DRAGON STREET DROP OFF AND LOAD,TURN RIGHT INTO OSBORN ROAD,PROCEED STRAIGHT INTO LEONDALE ROAD,TURN LEFT INTO R103,OLD HEIDELBURG ROAD, TURN LEFT INTO KERATANANG STREET DROP OFF, AND LOAD,TURN RIGHT INTO PHELANDABA STREET AND RADAMELA STREET DROP OFF AND LOAD, AND RETURN BACK UNTIL ELSBURG JOIN MEYER STREET,TURN RIGHT INTO JACK STREET,TURN RIGHT INTO RAILWAY STREET,TURN LET INTO GERMISTON STATION TAXI RANK.
- 7.1.1.4 ZONKIZIZWE TAXI RANK (Origin), GERMISTON STATION MAIN TAXI RANK (Destination) -GPEMM(GGTA)0919.A1(1001OT1001N300055625)FROM ZONKIZIZWE TAXI RANK LOAD, TURN RIGHT INTO M53, PROCEED STRAIGHT AND JOIN MERCURY STREET DROP OFF, PROCEED STRAIGHT AND JOIN OSBORN STREET DROP OFF, PROCEED STRAIGHT AND JOIN OLIVER STREET DROP OFF, PROCEED STRAIGHT INTO ELSBURG DROP OFF AND LOAD, TURN RIGHT INTO AND DUNKIRK STREET DROP OFF AND LOAD, TURN LEFT INTO RAILWAY STREET DROP OFF, TURN RIGHT INTO GERMISTON STATION TAXI RANK DROP OFF AND LOAD AND RETURN BACK SAME ROUTE TO ZONKIZIZWE TAXI RANK.
- 7.1.1.4 GERMISTON STATION MAIN TAXI RANK (Origin), MANAKO SHOPPING CENTRE(WADEVILLE) (Destination) -GPEMM(GGTA)0921(1001N31001UV00055626)FROM GERMISTON STATION TAXI RANK LOAD, TURN LEFT INTO RAILWAY STREET, TURN RIGHT INTO OOSTHUIZEN STREET, TURN LEFT INTO VICTORIA STREET, PROCEED STRAIGHT AND JOIN ELSBURG ROAD DROP OFF, PROCEED STRAIGHT AND JOIN OLIVIER ROAD DROP OFF, PROCEED STRAIGHT AND JOIN WERBER ROAD DROP OFF, PROCEED STRAIGHT AND JOIN OSBORN ROAD DROP OFF, TURN RIGHT INTO DEKEMA ROAD DROP OFF, INTO MANAKO SHPOPPING CENTRE DROP OFF AND LOAD AND RETURN BACK SAME ROUTE TO GERMISTON STATION TAXI RANK.
- 7.1.1.4 GERMISTON STATION MAIN TAXI RANK (Origin), MANAKO SHOPPING CENTRE(WADEVILLE) (Destination) -GPEMM(GGTA)0921.A1(1001N31001UV00055627)FROM GERMISTON STATION TAXI RANK LOAD,TURN RIGHT INTO QUARRY STREET,TURN RIGHT INTO RAILWAY STREET,TURN RIGHT INTO LINTON JONES STREET,PROCEED STRAIGHT INTO POWER STREET, WERBER ROAD DROP OFF AND LOAD,PROCEED STRAIGHT AND JOIN OSBORN ROAD DROP OFF AND LOAD, TURN LEFT INTO LAMP STREET,TURN RIGHT INTO MANCHESTER STREET DROP OFF AND LOAD,TURN LEFT INTO DEKEMA STREET DROP OFF AND LOAD, TURN RIGHT INTO DEKEMA STREET,INTO MANAKO SHOPPING CENTRE DROP OFF AND LOAD.

RETURN ROUTE:FROM MANAKO,TURN RIGHT INTO BLACK REEF ROAD,TURN RIGHT INTO RUSSEL ROAD DROP OFF AND LOAD,PROCEED STRAIGHT AND JOIN JOUBERT STREET,TURN LEFT ITNO MEYER STREET,TURN RIGHT INTO JACK STREET,TURN RIGHT INTO RAILWAY STREET,INTO GERMISTON STATION TAXI RANK.

- 7.1.1.4 GERMISTON STATION MAIN TAXI RANK (Origin), DUKATHOLE TAXI RANK (Destination) -GPEMM(GGTA)0922(1001N31000B400055628)FROM GERMISTON STATION TAXI RANK LOAD,TURN LEFT INTO RAILWAY STREET,DROP OFF AND LOAD,PROCRED STRAIGHT AND JOIN LABBAS ROAD, DROP OFF AND LOAD,TURN LEFT INTO VAN LINGEN STREET DROP OFF AND LOAD,TURN RIGHT INTO MOLLER ROAD DROP OFF AND LOAD,TURN RIGHT INTO LINK STREET DROP OFF AJND LOAD,TURN LEFT INTO JACK PINAAR STREET DROP OFF AND LOAD,PROCEED STRAIGHT AND JOIN VAN LINGEN STREET,PROCEED STRAIGHT INTO DUKATHOLE TAXI RANK DROP OFF AND LOAD AND RETURN BACK SAME ROUTE TO GERMISTON STATION TAXI RANK .
- 7.1.1.4 GERMISTON STATION MAIN TAXI RANK (Origin), DUKATHOLE EXTENSION 9 TEMPORARY ALLOCATED TAXI RANK (Destination) - GPEMM(GGTA)0922. A1(1001N31001UW00055629)FROM GERMISTON STATION TAXI RANK LOAD, TURN LEFT INTO RAILWAY STREET, DROP OFF AND LOAD, PROCEED STRAIGHT AND JOIN LABBAS ROAD, DROP OFF AND LOAD, TURN RIGHT INTO DUNKIRK ROAD, TURN LEFT INTO ELLISBURG ROAD DROP OFF AND LOAD, TURN LEFT INTO OSTEND STREET, PROCEED STRAIGHT INTO SIMON BEKKER ROAD, DROP OFF AND LOAD, TURN LEFT INTO HENDERSON ROAD, TURN RIGHT INTO MFULA ROAD, INTO DUKATHOLE EXTENSIN 9 TEMPORARY ALLOOCATED TAXI RANK DROP OFF AND LOAD AND RETURN BACK SAME ROUTE TO GERMISTON STATION TAXI RANK.

RETURN ROUTE :FROM EXTENSION 9 RANK, PROCEED STRAIGHT INTO MZIMAYI STREET, TURN LEFT INTO SENZELA STREET, TURN LEFT INTO SIMON BEKKER STREET, TURN LEFT INTO LOWER BOKSBURG DROP OFF AND LOAD, PROCEED STRAIGHT AND JOIN LINTON JONES ROAD, TURN RIGHT INTO RAILWAY STREET, TURN RIGHT INTO GERMISTON STATION TAXI RANK.

- 7.1.1.5 GERMISTON STATION MAIN TAXI RANK (Origin), PHOLA PARK TEMPORARY ALLOCATED TAXI RANK (Destination) - GPEMM(GGTA)0923.A1(1001N31001UX00055630)FROM GERMISTON STATION TAXI RANK LOAD, TURN RIGHT INTO RAILWAY STREET, TURN RIGHT INTO LINTON JONES STREET, PROCEED STRAIGHT INTO POWER STREET, WERBER ROAD DROP OFF AND LOAD,PROCEED STRAIGHT AND JOIN ALBERTON ROAD,TURN LEFT INTO 2ND AVENUE,TURN RIGHT INTO DU PLESSIS STREET DROP OFF,TURN RIGHT INTO VOORTREKKER STREET DROP OFF, ROAD, RIGHT INTO SWARTKPOPPIES ROAD DROP OFF, PROCEED STRAIGHT AND JOIN POTGIETER STREET DROP OFF, TURN LEFT INTO JACOB STREET DROP OFF, TURN RIGHT AND JOIN BOSWORTH STREET DROP OFF, PROCEED STRAIGHT AND JOIN KHUMALO STREET, PROCEED STRAIGHT INTO PHJOL PARK TEMPORARY ALLOCATED TAXI RANK DROP OFF AND LOAD,AND RETURN BACK SAME ROUTE TO GERMISTON STATION TAXI RANK.
- 7.1.1.5 GERMISTON STATION MAIN TAXI RANK (Origin), PHOLA PARK TEMPORARY ALLOCATED TAXI RANK (Destination) - GPEMM(GGTA)0923(1001N31001UX00055631)FROM GERMISTON STATION TAXI RANK LOAD,TURN RIGHT INTO RAILWAY STREET,TURN RIGHT INTO LINTON JONES STREET, PROCEED STRAIGHT INTO POWER STREET, WERBER ROAD DROP OFF AND LOAD,PROCEED STRAIGHT AND JOIN ALBERTON ROAD,TURN LEFT INTO 2ND AVENUE,TURN RIGHT INTO DU PLESSIS STREET DROP OFF,TURN RIGHT INTO VOORTREKKER STREET DROP OFF,TURN RIGHT INTO DU PLESSIS STREET DROP OFF,PROCEED STRAIGHT AND JOIN HEIDELBURG ROAD, PROCEED STRAIGHTAND JOIN VEREENIGING ROAD, TURN RIGHT AND JOIN BOSWORTH STREET DROP OFF, PROCEED STRAIGHT AND JOIN KHUMALO STREET, PROCEED STRAIGHT INTO PHJOL PARK TEMPORARY ALLOCATED TAXI RANK DROP OFF AND LOAD, AND RETURN BACK SAME ROUTE TO GERMISTON STATION TAXI RANK.
- 7.1.1.5 GERMISTON STATION MAIN TAXI RANK (Origin), PHOLA PARK TEMPORARY ALLOCATED TAXI RANK (Destination) - GPEMM(GGTA)0923.A2(1001N31001UX00055632)FROM GERMISTON STATION TAXI RANK LOAD,PROCEED STRAIGHT AND JOIN PLANTATION ROAD,TURN RIGHT INTO RAND ROAD,TURN LEFT INTO PARK STREET,TURN LEFT INTO JACK STREET,PROCEED STRAIGHT AND JOIN M2 WEST,TURNN LEFT INTO N3,PROCEED STRAIGHT AND JOIN R59 VEREENIGING ROAD,OFF RAMP INTO JACKSON STREET,PROCEED STRAIGHT AND JOIN K146,TURN LEFT INTO PHOLA PARK TEMPORARY ALLOCATED TAXI RANK AND RETURN BACK SAME ROUTE TO GERMISTON STATION TAXI RANK
- 7.1.1.5 GERMISTON STATION MAIN TAXI RANK (Origin), KRAFT STREET & AMBER ROAD TEMPORARY ALOOCATED TAXI RANK(ELANDSFONTEIN) (Destination) - GPEMM(GGTA)0924(1001N31001UY00055633)FROM GERMISTON TAXI RANK LOAD, TURN RIGHT INTO PLANTATION, TURN RIGHT TO RAND ROAD TURN LEFT TO PARK ROAD, TURN RIGHT TO MEYER STREET, TURN LEFT INTO JOHANN RISSIK STREET, TURN RIGHT INTO RIETFONTEIN ROAD DROP OFF AND LOAD, PROCEED STRAIGHT AND JOIN PRETORIA ROAD, PROCEED STRAIGHT AND JOIN KRAFT ROAD DROP OFF AND LOAD, TURN LEFT INTO AMBER ROAD, TURN RIGHT INTO ELANDSFONTEIN TAXI RANK DROP OFF AND LOAD AND RETURN BACK THE SAME ROUTE UNTIL VICTORIA STREET, PROCEED STRAIGHT INTO STATION STREET, PROCEED STRAIGHT INTO RAILWAY STREET, TURN LEFT INTO GERMISTON STATION TAXI RANK.

7.1.1.5 GERMISTON STATION MAIN TAXI RANK (Origin), KRAFT STREET & AMBER ROAD TEMPORARY ALOOCATED TAXI RANK(ELANDSFONTEIN) (Destination) - GPEMM(GGTA)0924.A1(1001N31001UY00055634)FROM GERMISTON TAXI RANK LOAD, TURN RIGHT INTO PLANTATION, TURN RIGHT TO RAND ROAD TURN LEFT TO PARK ROAD, TURN RIGHT TO MEYER STREET, TURN RIGHT INTO MILNER STREET, PROCEED STRAIGHT AND JOIN KNIGHTS ROAD, DROP OFF AND LOAD, TURN RIGHT INTO SHAFT ROAD, DROP OFF AND LOAD, TURN LEFTINTO STANLEY STREET DROP OFF AND LOAD, TURN RIGHT INTO MAIN REEF ROAD, DROP OFF AND LOAD, TURN RIGHT INTO MAIN REEF ROAD, DROP OFF AND LOAD, TURN RIGHT INTO MAIN REEF ROAD, DROP OFF AND LOAD, TURN LEFTINTO PIET ROAD DROP OFF AND LOAD, PROCEED STRAIGHT AND JOIN HOMESSTAD ROAD DROP OFF AND LOAD, PROCEED STRAIGHT AND JOIN HOMESSTAD ROAD DROP OFF AND LOAD, PROCEED STRAIGHT AND JOIN BARBARA ROAD DROP OFF AND LOAD, TURN LEFT INTO RICHARD AVE,TURN RIGHT INTO ECTAVIA ROAD,TURN RIGHT INTO NORTH REEF ROAD DROP OFF AND LOAD,TURN LEFT INTO BARBARA ROAD,PROCEED STRAIGHT AND JOIN NORTH ROAD,PROCEED STRAIGHT AND JOIN ATLAS ROAD,TURN LEFT INTO SERENADE WEG,TURN LEFT INTO AMBER ROAD IN TO ELANDSFONTEIN TAXI RANK DROP OFF AND LOAD AND RETURN BACK SAME ROUTE TO GERMISTON STATION TAXI RANK.

ALTERNATIVE RETURN ROUTE:FROM ELANDSFONTEIN RANK, TURN RIGHT INTO TURN RIGHT INTO SERENADE WEG ,PROCEED STRAIGHT AND JOIN LOLIFANT STREET,TURN RIGHT INTO BARBARA ROAD,TURN RIGHT INTO TUNEY WEG DROP OFF AND LOAD,TURTNN LEFT INTO GROSS STREET,DROP OFF AND LOAD,PROCEED STRIAGHT INTO EXCESS STREET,DROP OFF AND LOAD,PROCEED STRAIGHT INTO GROSS STREET,TURN RIGHTINTO EVERGREEEN ROAD,TURN LEFT INTO SAMEGREEN ROAD DROP OFF AND LOAD,TURN RIGHT INTO WINDSOR STREET,DROP OFF AND LOAD,TURN LEFT INTO ROAD AVENUE,TURN RIGHT INTO WINDSOR STREET,DROP OFF AND LOAD,TURN LEFT INTO ROAD AVENUE,TURN RIGHT INTO PRETORIA ROAD,DROP- OFF AND LOAD,TURN LEFT INTO SHAMROCK ROAD,PROCEED STRAIGHT AND JOIN MAIN REEF ROAD,TURN RIGHT INTO JOHANN RISSIK ROAD, PROCEED STRAIGHT AND JOIN VICTORIA STREET,TURN LEFT INTO SIMMER STREET,TURN RIGHT INTO WATSON STREET,TURN LEFT INTO KNOX STREET DROP OFF,PROCEED STRAIGHT AND JOIN SATATION STREET,PROCEED STRAIGHT INTO RAILWAY STREET DROP OFF ,INTO GERMISTON STATION TAXI RANK.

- 7.1.1.5 GERMISTON STATION MAIN TAXI RANK (Origin), GELDENHUIS ROAD TEMPORARY ALLOCATED TAXI RANK(MALVERN) (Destination) - GPEMM(GGTA)0925(1001N31001UZ10055635)FROM GERMISTON STATION TAXI RANK LOAD, TURN RIGHT INTO PLANTATION ROAD,TURN RIGHT INTO RAND ROAD,TURN LEFT INTO PARK ROAD,TURN RIGHT INTO MAYER STREET DROP OFF AND LOAD ALL THE WAY UNTIL GELDENHUIS ROAD ,TURN LEFT INTO JOHANN RISSIK STREET,TURN LEFT INTO WOYGHWOOD ROAD,TURN RIGHT INTO LOBELLA ROAD,TURN LEFT INTO CYDORVIA ROAD, JOIN GELDENHUIS ROAD TEMPORARY ALLOCATED TAXI RANK DROP OFF AND LOAD AND RETURN BACK SAME ROUTE TO GERMISTON STATION TAXI RANK.
- 7.1.1.5 GERMISTON STATION MAIN TAXI RANK (Origin), PLEIN STREET TEMPORARY ALLOCATED TAXI RANK(KEMPTON PARK) (Destination) - GPEMM(GGTA)0926(1001N31001V000055636)FROM GERMISTON STATION TAXI RANK, TURN RIGHT INTO PLANTATION ROAD, TURN RIGHT RAND ROAD, TURN LEFT INTO PARK ROAD, TURN RIGHT INTO MAYER STREET, TURN RIGHT INTO MILNER ROAD, PROCEED STRAIGHT AND JOIN KNIGHTS ROAD, TURN RIGHT INTO MAIN REEF ROAD, TURN LEFT INTO HOMESTEAD ROAD, PROCEED STRAIGHT AND JOIN BARBARA ROAD, PROCEED STRAIGHT INTO ISANDO ROAD DROP OFF AND LOAD TURN RIGHT INTO ANDRE GREYVENSTEIN ROAD, DROP OFF AND LOAD, TURN RIGHT INTO ELECTRON AVENUE, TURN RIGHT INTO PRETORIA ROAD, TURN LEFT INTO HOLIDAY ,TURN LEFT INTO AIRPORT, DROP OFF, ALONG THE AIRPORT, TURN LEFT IMTO VOORTREKKER STREET, PROCEED STRAIGHT AND JOIN CENTRAL AVENUE, DROP OFF, TURN LEFT OIMT PRETORIA ROAD, TURN RIGHT INTO PLEIN STREET DROP OFF AND LOAD.

RETURN ROUTE :FROM RANK TURN RIGHT INTO PRETORIA ROAD,PROCEED STRAIGHT AND JOIN JET PARK ROAD,TURN RIGHT INTO MAIN REEF ROAD,TURN LEFT INTO KRAFT ROAD AND RETURN BACK SAME ROUTE TO GERMISTON STATION TAXI RANK.

7.1.1.5 GERMISTON STATION MAIN TAXI RANK (Origin), FIELD WEG TEMPORARY ALLOCATED TAXI RANK (ENGELO) (Destination) - GPEMM(GGTA)0927(1001N31001V100055637)FROM GERMISTON STATION TAXI RANK LOAD,TURN RIGHT INTO PLANTATION,TURN RIGHT INTO RAND ROAD, TURN LEFT INTO PARK ROAD, TURN RIGHT INTO MAYER STREET, PROCEED STRAIGHT AND JOIN JOHANN RISSIK STREET, PROCEED STRAIGHT AND JOIN MAIN REEF ROAD, DROP OFF AND LOAD,PROCEED STRAIGHT INTO FIELD WEG TEMPORARY ALLOCATED TAXI RANK (ENGELO)DROP OFF AND LOAD AND RETURN BACK SAME ROUTE TO GERMISTON STATION TAXI RANK.

| 1) AOGPGP0119433 2) M.N.Y NGOBESE 6107030452087 5 | 3) 2481 IXIYA STREET, BOKSBURG, 1459, 1459 GREATER GERMISTON TAXI ASSOCIATION |
|--|--|
| 4) not available New OL | 5) 1 x 15 (Seating) |
| 6) | Gazette Number: EKU - New App 04 (26 Jun 2016) |
| | |

7.1.) Proposed List of Routes

7.1.1.) Minibus taxi-type service

7.1.1.1. EASTGATE MAIN TAXI RANK @ THE SHOPPING CENTRE (Origin), ELANDSFONTEIN STATION TAXI RANK (Destination) - GPEMM(GGTA)0901(1001LD1000IP00055577)FROM EASTGATE SHOPPING CENTRE TAXI RANK

LOAD, TURN RIGHT INTO BRAADFORD ROAD, TURN LEFT INTO SMITH ROAD DROP OFF AND LOAD, PROCEED STRAIGHT INTO KLOOF STREET DROP OFF AND LOAD, TURN LEFT INTO VAN BUREN STREET DROP OFF AND LOAD, PROCEED STRAIGHT AND JOIN NORTH REEF ROAD DROP OFF AND LOAD, TURN LEFT INTO BARBARA ROAD DROP OFF AND LOAD, TURN RIGHT INTO ATLAS ROAD DROP OFF AND LOAD, TURN LEFT INTO CRAFT ROAD DROP OFF AND LOAD, TURN LEFT INTO AMBER STREET DROP OFF AND LOAD, TURN RIGHT INTO ELANDFONTEIN STATION TAXI RANK DROP OFF AND LOAD.

RETURN ROUTE: TURN RIGHT INTO AMBER ROAD, TURN LEFT INTO SERENADE STREET, TURN RIGHT INTO ATLAS ROAD, AND RETURN BACK SAME ROUTE TO EASTGATE SHOPPING CENTRE TAXI RANK.

7.1.1.2. EASTGATE MAIN TAXI RANK @ THE SHOPPING CENTRE (Origin), ELANDSFONTEIN STATION TAXI RANK (Destination) - GPEMM(GGTA)0901.A1(1001LD1000IP00055578)FROM EASTGATE SHOPPING CENTRE TAXI RANK LOAD,TURN RIGHT INTO BRAADFORD ROAD,TURN LEFT INTO NICOL ROAD,TURN RIGHT INTO ABROATH ROAD,TURN LEFT INTO SMITH ROAD,PROCEED STRAIGHT AND JOIN KLOOF, TURN LEFT INTO VAN BUREN STREET DROP OFF AND LOAD,PROCEED STRAIGHT AND JOIN NORTH REEF ROAD DROP OFF AND LOAD,TURN LEFT INTO SAM GREEN ROAD DROP OFF AND LOAD,PROCEED STRAIGHT AND JOIN STREET, PROCEED STRAIGHT AND JOIN SERENADE ROAD,TURN LEFT INTO ELANDFONTEIN STATION TAXI RANK DROP OFF AND LOAD.

RETURN ROUTE: TURN RIGHT INTO AMBER ROAD, TURN LEFT ITNO SERENADE STREET, TURN RIGHT INTO ATLAS ROAD, AND RETURN BACK SAME ROUTE TO EASTGATE SHOPPING CENTRE TAXI RANK.

7.1.1.3. EASTGATE MAIN TAXI RANK @ THE SHOPPING CENTRE (Origin), ELANDSFONTEIN STATION TAXI RANK (Destination) - GPEMM(GGTA)0901.A2(1001LD1000IP00055579)FROM EASTGATE SHOPPING CENTRE TAXI RANK LOAD, TURN LEFT INTO BRAADFORD ROAD, PROCEED STRAIGHT INTO N12, PROCEED STRAIGHT AND TURN LEFT INTO KRAFT ROAD, TURN LEFT INTO AMBER ROAD, TURN RIGHT INTO ELANDSFONTEIN STATION TAXI RANK.

RETURN ROUTE: TURN RIGHT INTO AMBER ROAD, TURN LEFT ITNO SERENADE STREET, TURN RIGHT INTO ATLAS ROAD, AND RETURN BACK SAME ROUTE TO EASTGATE SHOPPING CENTRE TAXI RANK.

7.1.1.4. EASTGATE MAIN TAXI RANK @ THE SHOPPING CENTRE (Origin), EDENMALL TAXI RANK (Destination) -GPEMM(GGTA)0902(1001LD1001MN00055580)FROM EAST GATE SHOPPING CENTRE TAXI RANK LOAD,TURN LEFT INTO BRAAD FORD STREET,TURN RIGHT INTO VISCOUNT ROAD, TURN LEFT INTO ABROATH ROAD,TURN LET INTO VAN DER LINDEN ROAD DROP OFF AND LOAD,TURN RIGHT INTO BOEING WEST DROP OFF AND LOAD,PROCEED STRAIGHT INTO CIVIC DRIVE DROP OFF AND LOAD,TURN LEFT INTO PEN HURST STREET DROP OFF AND LOAD,TURN RIGHT INTO FAIRWAY AVENUE DROP OFF AND LOAD,TURN RIGHT INTO MARAIS STREET DROP OFF AND LOAD, TURN LET INTO BOEING EAST DROP OFF AND LOAD,TURN LEFT INTO 1ST STREET DROP OFF AND LOAD,TURN RIGHT INTO 2ND STREET DROP OFF AND LOAD,TURN LEFT INTO VOORTREKKER STREET DROP OFF AND LOAD,TURN LEFT INTO EDENMALL TAXI RANK DROP OFF AND LOAD.

RETURN ROUTE : FROM EDENMALL TAXI RANK, TURN RIGHT INTO VOORTREKKER STREET, TURN RIGHT INTO 3RD STREET, TURN LEFT INTO 8TH STREET LOAD, TURN RIGHT INTO HOWARD ROAD DROP OFF AND LOAD, TURN LEFT INTO 1ST STREET AND RETURN BACK SAME ROUTE TO EASTGATE SHOPPING CENTRE TAXI RANK.

7.1.1.5. GERMISTON STATION MAIN TAXI RANK (Origin), EASTLEIGH COMMUTA CENTRE TAXI RANK (EDENVALE) (Destination) - GPEMM(GGTA)0903(1001N31001UO00055581)FROM GERMISTON STATION TAXI RANK LOAD, TURN RIGHT INTO PLANTATION ROAD, TURN RIGHT INTO RAND ROAD, TURN LEFT IN TO PARK ROAD, TURN RIGHT INTO MEYERS STREET, PROCEED STRAIGHT INTO JOHAN RISSIK ROAD DROP OFF AND LOAD, PROCEED STRAIGHT INTO MAY DEEP ROAD TO PARK ROAD TURN RIGHT TO MEYERS STREET, DROP OFF AND LOAD, TURN LEFT INTO MAIN REEF ROAD, PROCEEED STRAIGHT INTO SHAMROCK ROAD DROP OFF AND LOAD, TURN LEFT INTO MAIN REEF ROAD, PROCEEED STRAIGHT INTO SHAMROCK ROAD DROP OFF AND LOAD, PROCEED STRAIGHT INTO A.G. DE WET AVENUE, DROP OFF AND LOAD, PROCEED STRAIGHT INTO EDENVALE ROAD DROP OFF AND LOAD, PROCEED STRAIGHT INTO VAN RIEBEECK AVENUE DROP OFF AND LOAD, TURN RIGHT INTO 2ND STREET, DROP OFF AND LOAD, TURN LEFT INTO MAIN ROAD, DROP OFF AND LOAD, PROCEED STRAIGHT INTO EASTLEIGH COMMUNITY MAIN TAXI RANK DROP OFF AND LOAD.

RETURN ROUTE: TURN RIGHT INTO MAIN ROAD, PROCEED STRAIGHT AND TURN RIGHT INTO HOUT STREET DROP OFF AND LOAD, AND RETURN BACK SAME ROUTE TO GERMISTON STATION TAXI RANK.

7.1.1.6. GERMISTON STATION MAIN TAXI RANK (Origin), EASTLEIGH COMMUTA CENTRE TAXI RANK (EDENVALE) (Destination) - GPEMM(GGTA)0903.A1(1001N31001U000055582)FROM GERMISTON STATION TAXI RANK LOAD, TURN RIGHT INTO PLANTATION ROAD, TURN RIGHT INTO RAND ROAD, TURN LEFT IN TO PARK ROAD, TURN RIGHT INTO MEYERS STREET, PROCEED STRAIGHT INTO JOHAN RISSIK ROAD DROP OFF AND LOAD, PROCEED STRAIGHT INTO MAY DEEP ROAD TO PARK ROAD TURN RIGHT TO MEYER STREET, DROP OFF AND LOAD, TURN LEFT INTO MAIN REEF ROAD, PROCEED STRAIGHT INTO SHAMROCK ROAD DROP OFF AND LOAD, TURN RIGHT INTO CHURCH HILL AVENUE, PROCEED STRAIGHT INTO MAIN ROAD DROP OFF AND LOAD, TURN RIGHT INTO A.G. DE WET AVENUE, DROP OFF AND LOAD, PROCEED STRAIGHT INTO EDENVALE ROAD DROP OFF AND LOAD, PROCEED STRAIGHT INTO VAN RIEBEECK AVENUE DROP OFF AND LOAD, TURN RIGHT INTO 2ND STREET, DROP OFF AND LOAD, TURN LEFT INTO MAIN ROAD, DROP OFF AND LOAD, PROCEED STRAIGHT INTO EASTLEIGH COMMUNITY MAIN TAXI RANK DROP OFF AND LOAD.

RETURN ROUTE: TURN RIGHT INTO MAIN ROAD, TURN LEFT INTO EDENVALE ROAD, PROCEED STRAIGHT AND TURN RIGHT INTO HOUT STREET DROP OFF AND LOAD, AND RETURN BACK SAME ROUTE TO GERMISTON STATION TAXI RANK.

ALTERNATIVE RETURN ROUTE: TURN LEFT INTO MAIN ROAD, PROCEED STRAIGHT AND TURN RIGHT INTO HOUT STREET DROP OFF AND LOAD, AND RETURN BACK SAME ROUTE TO GERMISTON STATION TAXI RANK.

- 7.1.1.7. GERMISTON STATION MAIN TAXI RANK (Origin), EASTLEIGH COMMUTA CENTRE TAXI RANK (EDENVALE) (Destination) - GPEMM(GGTA)0903.A2(1001N31001UO00055583)FROM GERMISTON STATION TAXI RANK LOAD, TURN RIGHT INTO PLANTATION ROAD, TURN RIGHT INTO RAND ROAD, TURN LEFT IN TO PARK ROAD, TURN RIGHT INTO MEYERS STREET, PROCEED STRRAIGHT INTO JOHAN RISSIK ROAD DROP OFF AND LOAD, PROCEED STRAIGHT INTO MAY DEEP ROAD TO PARK ROAD TURN RIGHT TO MEYER STREET, DROP OFF AND LOAD, TURN LEFT INTO MAIN REEF ROAD, PROCEEED STRAIGHT INTO SHAMROCK ROAD DROP OFF AND LOAD, TURN RIGHT INTO CHURCH HILL AVENUE, PROCEED STRAIGHT INTO MAIN ROAD DROP OFF AND LOAD, TURN RIGHT INTO CHURCH HILL AVENUE, DROP OFF AND LOAD, PROCEED STRAIGHT INTO BEENVALE ROAD DROP OFF AND LOAD, PROCEED STRAIGHT INTO VAN RIEBEECK AVENUE DROP OFF AND LOAD, TURN RIGHT INTO POT GIETER STREET DROP OFF AND LOAD, PROCEED STRAIGHT AND JOIN EDENVALE ROAD DROP OFF AND LOAD, PROCEED STRAIGHT INTO EASTLEIGH TAXI RANK DROP OFF AND LOAD,AND RETURN BACK SAME ROUTE TO GERMISTON STATION TAXI RANK
- 7.1.1.8. GERMISTON STATION MAIN TAXI RANK (Origin), EDENVALE EXTENSION 1 TEMPORARY ALLOCATED TAXI RANK (Destination) GPEMM(GGTA)0904(1001N31001UP00055586)FROM GERMISTON STATION TAXI RANK LOAD, TURN RIGHT INTO PLANTATION ROAD, TURN RIGHT INTO RAND ROAD, TURN LEFT IN TO PARK ROAD, TURN RIGHT INTO MEYERS STREET, PROCEED STRAIGHT INTO JOHAN RISSIK ROAD DROP OFF AND LOAD, PROCEED STRAIGHT INTO MAY DEEP ROAD TO PARK ROAD TURN RIGHT TO MEYERS STREET, DROP OFF AND LOAD, TURN LEFT INTO MAIN REEF ROAD, PROCEEED STRAIGHT INTO SHAMROCK ROAD DROP OFF AND LOAD, TURN RIGHT INTO CHURCH HILL AVENUE, PROCEED STRAIGHT INTO MAIN ROAD DROP OFF AND LOAD, TURN RIGHT INTO A.G. DE WET AVENUE, DROP OFF AND LOAD, PROCEED STRAIGHT INTO EDENVALE ROAD DROP OFF AND LOAD, PROCEED STRAIGHT INTO VAN RIEBEECK AVENUE DROP OFF AND LOAD AND RETURN BACK SAME ROUTE TO GERMISTON STATION TAXI RANK.
- 7.1.1.9. GERMISTON STATION MAIN TAXI RANK (Origin), EDENMALL TAXI RANK (Destination) -GPEMM(GGTA)0905(1001N31001MN00055592)FROM GERMISTON STATION TAXI RANK LOAD,TURN RIGHT INTO PLANTATION ROAD,TURN RIGHT INTO RAND ROAD,TURN LEFT IN TO PARK ROAD,TURN RIGHT INTO MEYERS STREET,PROCEED STRRAIGHT INTO JOHAN RISSIK ROAD DROP OFF AND LOAD,PROCEED STRAIGHT INTO MAY DEEP ROAD TO PARK ROAD TURN RIGHT TO MEYER STREET,DROP OFF AND LOAD,TURN LEFT INTO MAIN REEF ROAD,PROCEEED STRAIGHT INTO SHAMROCK ROAD DROP OFF AND LOAD,TURN RIGHT INTO CHURCH HILL AVENUE,PROCEED STRAIGHT INTO SHAMROCK ROAD DROP OFF AND LOAD,TURN RIGHT INTO A.G. DE WET AVENUE,DROP OFF AND LOAD,PROCEED STRAIGHT INTO EDENVALE ROAD DROP OFF AND LOAD,PROCEED STRAIGHT INTO VAN RIEBEECK AVENUE DROP OFF AND LOAD,TURN RIGHT INTO 3RD STREET,TURN LEFT INTO VOORTREKKER STREET,TURN LEFT INTO EDEN MALL TAXI RANK DROP OFF AND LOAD AND RETURN BACK SAME ROUTE TO GERMISTON STATION TAXI RANK.
- 7.1.1.1 GERMISTON STATION MAIN TAXI RANK (Origin), SEBENZA TAXI RANK (Destination) -GPEMM(GGTA)0906(1001N31001UQ00055593)FROM GERMISTON STATION TAXI RANK LOAD, TURN RIGHT INTO PLANTATION ROAD, TURN RIGHT INTO RAND ROAD, TURN LEFT IN TO PARK ROAD, TURN RIGHT INTO MEYERS STREET, PROCEED STRRAIGHT INTO JOHAN RISSIK ROAD DROP OFF AND LOAD,PROCEED STRAIGHT INTO MAY DEEP ROAD TO PARK ROAD TURN RIGHT TO MEYER STREET, DROP OFF AND LOAD, TURN LEFT INTO MAIN REEF ROAD, PROCEEED STRAIGHT INTO SHAMROCK ROAD DROP OFF AND LOAD, PROCEED STRAIGHT INTO A.G. DE WET AVENUE, DROP OFF AND LOAD,PROCEED STRAIGHT INTO EDENVALE ROAD, TURN RIGHT INTO DICKCAM ROAD, TURN RIGHT INTO HERMAN STREET DROP OFF AND LOAD,TURN LEFT INTO SHERLTON STREET DROP OFF AND LOAD,PROCEED STRAIGHT INTO HARRIS ROAD,PROCEED STRAIGHTINTO BESCHANA ROAD DROP OFF AND LOAD,TURN RIGHT INTO VENDA ROAD DROP OFF AND LOAD,TURN LEFT INTO BEUKES ROAD DROP OFF AND LOAD,TURN LEFT INTO SEBENZA TAXI RANK DROP OFF AND LOAD,TURN LEFT INTO BEWBES NORTH ROAD,TURN RIGHT INTO SEBENZA TAXI RANK DROP OFF AND LOAD AND

RETURN ROUTE: RETURN BACK UNTIL GERMISTON, TURN RIGHT INTO VICTORIA STREET, TURN LEFT INTO PARK ROAD DRO OFF, TURN RIGHT INTO RAILWAY STREET, DROP OFF, AND TURN LEFT INTO GERMISTON STATION TAXI RANK.

- 7.1.1.1 GERMISTON STATION MAIN TAXI RANK (Origin), TEMBISA THITENG TAXI RANK (Destination) -GPEMM(GGTA)0907(1001N31001MK00055594)FROM GERMISTON STATION TAXI RANK LOAD, TURN RIGHT INTO PLANTATION ROAD,TURN RIGHT INTO RAND ROAD,TURN LEFT IN TO PARK ROAD,TURN RIGHT INTO MEYERS STREET,PROCEED STRAIGHT INTO JOHAN RISSIK ROAD DROP OFF AND LOAD,PROCEED STRAIGHT INTO MAY DEEP ROAD TO PARK ROAD TURN RIGHT TO MEYER STREET,TURN RIGHT INTO MILNER STREET,PROCEED STRAIGHT INTO KESWICK STREET,TURN LEFT INTO STANLEY STREET,TURN RIGHT INTO MAIN REEF ROAD,TURN LFT INTO HOMESTEAD ROAD,PROCEED STRAIGHT INTO ACACIA ROAD,PROCEED STRAIGHT INTO BARBARA ROAD,TURN RIGHT INTO ELECTRON AVENUE,DROP OFF AND LOAD,TURN LEFT INTO ISANDO ROAD,DROP OFF AND LOAD,PROCEED STRAIGHT INTO ZUURFONTEIN ROAD DROP OFF AND LOAD,PROCEED STRAIGHT INTO ANDREW MAPHETHO DRIVE,DROP OFF AND LOAD,TURN RIGHT INTO BENJI STREET,TURN LEFT INTO THITENG TAXI RANK DROP OFF AND LOAD AND RETURN BACK SAME ROUTE TO GERMISTON STATION TAXI RANK.
- 7.1.1.1 GERMISTON STATION MAIN TAXI RANK (Origin), TEMBISA THITENG TAXI RANK (Destination) -GPEMM(GGTA)0907.A1(1001N31001MK00055595)FROM GERMISTON STATION TAXI RANK LOAD, TURN RIGHT INTO PLANTATION ROAD, TURN RIGHT INTO RAND ROAD, TURN LEFT IN TO PARK ROAD, TURN RIGHT INTO MEYERS STREET, PROCEED STRRAIGHT INTO JOHAN RISSIK ROAD DROP OFF AND LOAD, PROCEED STRAIGHT INTO MAY DEEP ROAD TO PARK ROAD TURN RIGHT TO MEYER STREET, DROP OFF AND LOAD, TURN LEFT INTO MAIN REEF ROAD, PROCEEED STRAIGHT INTO SHAMROCK ROAD DROP OFF AND LOAD, PROCEED STRAIGHT INTO A.G. DE WET AVENUE, DROP OFF AND LOAD, PROCEED STRAIGHT INTO EDENVALE ROAD, TURN RIGHT INTO DICKCAM ROAD, TURN RIGHT INTO HERMAN STREET DROP OFF AND LOAD, TURN LEFT INTO SHERLTON STREET, TURN RIGHT INTO SAND VALLE ROAD, PROCEED STRAIGHT INTO BRABAZONE ROAD, TURN LEFT INTO ISANDO ROAD, PROCEED STRAIGHT INTO ZUURFONTEIN ROAD DROP OFF AND LOAD, PROCEED STRAIGHT INTO ANDREW MAPHETHO DRIVE, DROP OFF AND LOAD, TURN RIGHT INTO BENJI STREET, TURN LEFT INTO THITENG TAXI RANK DROP OFF AND LOAD AND RETURN BACK SAME ROUTE TO GERMISTON STATION TAXI RANK.
- 7.1.1.1 GERMISTON STATION MAIN TAXI RANK (Origin), EASTGATE MAIN TAXI RANK @ THE SHOPPING CENTRE (Destination) - GPEMM(GGTA)0908(1001N31001LD00055596)FROM GERMISTON STATION TAXI RANK LOAD, TURN RIGHT INTO PLANTATION STREET, TURN RIGHT INTO RAND ROAD, TURN LEFT INTO PARK STREET , TURN LETF INTO JACK STREET, TURN RIGHT INTO MEYER STREET, TURN LEFT INTO EXODUS STREET, TURN LEFT INTO MAIN REEF ROAD, PROCEED STRAIGHT AND JOIN STANHOPE STREET, TURN RIGHT INTO MULLINS STREET, TURN RIGHT INTO OXFORD ROAD DROP OFF AND LOAD, TURN LEFT INTO SMITH ROAD DROP OFF AND LOAD, TURN RIGHT INTO BRAADFORD ROAD DROP OFF , TURN LEFT INTO VISCOUNT ROAD, TURN LEFT INTO EASTGATE SHOPPING CENTRE TAXI RANK DROP OFF AND LOAD,

RETURN ROUTE: RETURN BACK SAME ROUTE UNTIL EXODUS STREET, PROCEED STRAIGHT AND JOIN VICTORIA STREET, TURN LEFT INTO JACK STREET, PROCEED STRAIGHT AND JOIN RAILWAY STREET, TURN LEFT INTO GERMISTON STATION TAXI RANK.

ALTERNATIVE RETURN ROUTE: FROM EASTGATE TAXI RANK ,TURN LEFT INTO BRAAD FORD STREET,PROCEED STRAIGHT INTO N12,PROCEED STRAIGHT AND JOIN N3,OFF RAMP INTO REFINERY,TURN LEFT INTO JACK STREET AND RETURN BACK SAME ROUTE TO GERMISTON STATION TAXI RANK.

- 7.1.1.1 GERMISTON STATION MAIN TAXI RANK (Origin), EASTGATE MAIN TAXI RANK @ THE SHOPPING CENTRE (Destination) - GPEMM(GGTA)0908.A1(1001N31001LD00055597)FROM GERMISTON STATION TAXI RANK LOAD,TURN RIGHT INTO HIGH ROAD,TURN RIGHT INTO PARK ROAD,TURN RIGHT INTO JOUBERT STREET,TURN LEFT INTO ODENDAAL ROAD,TURN RIGHT INTO MEYER STREET,PROCEED STRAIGHT AND JOIN RISSIK STREET,TURN LEFT INTO MAIN REEF ROAD DROP OFF AND LOAD,PROCEED STRAIGHT AND JOIN SHAMROCK ROAD DROP OFF AND LOAD,PROCEED STRAIGHT AND JOIN A.G. DE WET ROAD,DROP OFF AND LOAD,TURN LEFT INTO KLOOF ROAD DROP OFF AND LOAD,TURN RIGHT INTO KINGSROAD DROP OFF AND LOAD,TURN LEFT INTO VAN BUREN ROAD DROP OFF AND LOAD,PROCEED STRAIGHT AND JOIN SMITH DROP OFF, TURN RIGHT INTO BRAAD FORD ROAD DROP OFF, TURN LEFT INTO VISCOUNT ROAD TURN LEFT INTO EASTGATE SHOPPING CENTRE TAXI RANK DROP OFF AND LOAD, AND RETURN BACK SAME ROUTE TO GERMISTON STATION TAXI RANK.
- 7.1.1.1 GERMISTON STATION MAIN TAXI RANK (Origin), EASTGATE MAIN TAXI RANK @ THE SHOPPING CENTRE (Destination) - GPEMM(GGTA)0908.A2(1001N31001LD00055599)FROM GERMISTON STATION TAXI RANK LOAD,PROCEED STRAIGHT AND JOIN PLANTATION ROAD,TURN RIGHT INTO RAND ROAD,TURN LEFT INTO PARK STREET,TURN LEFT INTO JACK STREET,PROCEED STRAIGHT AND JOIN M2 WEST,PROCEED STRAIGHT AND JOIN N3 NORTH,VAN BUREN OFF RAMP DROP OFF AND LOAD,PROCEED STRSIGHT AND JOIN VANDEN LINDEN ROAD DROP OFF AND LOAD,TUTRN LEFT ITNO SMITH ROAD DROP OFF AND LOAD,TURN RIGHT INTO ABROATH ROAD DROP OFF AND LOAD,TUTRN LEFT ITNO VISCOUNT ROAD,TURN LEFT INTO EAST GATE SHOPPING CENTRE DROP OFF AND LOAD AND RREWTURNBACK SAME ROUTE TO GERMISTON STATION TAXI RANK.
- 7.1.1.1 GERMISTON STATION MAIN TAXI RANK (Origin), MIDRAND MAIN TAXI RANK (Destination) -

GPEMM(GGTA)0909(1001N31001KO10055600)FROM GERMISTON STATION TAXI RANK LOAD, TURN TURN RIGHT INTO PLANTATION STREET, TURN RIGHT INTO RAND ROAD, TURN LEFT INTO PARK STREET , TURN LEFT INTO JACK STREET, PROCEED STRAIGHT INTO M2 WEST, TURN RIGHT INTO N3 NORTH , TURN RIGHT INTO MODDERFONTEIN OFF RAMP, DROP OFF AND LOAD, RETURN BACK TO N3 NORTH, TURN RIGHT INTO N1 NORTH, TURN RIGHT INTO ALANDALE ROAD, TURN LEFT INTO OLD PRETORIA ROAD DROP OFF AND LOAD AND RETURN BACK SAME ROUTE TO GERMISTON STATION TAXI RANK.

- 7.1.1.1 GERMISTON STATION MAIN TAXI RANK (Origin), TAXIDO JUNCTION PLATFORM 37, VEREENIGING (Destination) -GPEMM(GGTA)0910(1001N31001V210055603)FROM GERMISTON STATION TAXI RANK LOAD, TURN TURN RIGHT INTO PLANTATION STREET, TURN RIGHT INTO RAND ROAD, TURN LEFT INTO PARK STREET , TURN LEFT INTO JACK STREET, PROCEED STRAIGHT INTO M2 WEST, TURN RIGHT INTO N3 SOUTH, PROCEED STRAIGHT INTO N12, PROCEED STRAIGHT AND JOIN R59, OFF RAMP INTO SWARTKPOPPIES DROP OFF AND LOAD, OFF RAMP INTO KLIPRIVIER DROP OFF, OFF RAMP INTO RAND VAAL 39 DROP OFF AND LOAD, PROCEED STRAIGHT INTO BLOCKHOUSE STOP ONE DROP OFF AND LOAD, OFF RAMP INTO RAND EVATON DROP OFF AND LOAD, OFF RAMP INTO RAND VAAL WALKERVILLE, PROCEED STRAIGHT INTO HENLEY DRIVE DRO OFF AND LOAD, PROCEED STRAIGHT INTO MEYER STREET DROP OFF, OFF RAMP INTO JOHANDEO ROAD DROP OFF AND LOAD, OFF RAMP INTO VERWOERD DROP OFF AND LOAD, PROCEED STRAIGHT INTO BLOCKHOUSE STOP ONE DROP OFF OR DROP OFF AND LOAD, PROCEED STRAIGHT INTO MEYER STREET DROP OFF, OFF RAMP INTO JOHANDEO ROAD DROP OFF AND LOAD, OFF RAMP INTO VERWOERD DROP OFF AND LOAD, PROCEED STRAIGHT INTO VILLIERS REDAN DROP OFF AND LOAD, OFF RAMP INTO VOORTREKKER STREET, DROP OFF, TURN LEFT INTO BEACONSFIELD, PROCEED STRAIGHT INTO VEREENIGING TAXIDO JUNCTION TAXI DROP OFF AND LOAD. RETURN ROUTE : RETURN BACK SAME ROUTE UNTIL GERMISTON, TURN RIGHT ITMO REFINERY ROAD., TURN LEFT INTO JACK STREET DROP OFF, PROCEED STRAIGHT INTO PARLK ROAD DROP OFF, TURN RIGHT INTO RAILWAY STREET, DROP OFF, TURN LEFT INTO GERMISTON STATION TAXI RANK.
- 7.1.1.1 GERMISTON STATION MAIN TAXI RANK (Origin), BENONI STATION TAXI RANK (Destination) -GPEMM(GGTA)0911(1001N31000P100055604)FROM GERMISTON STATION TAXI RANK LOAD,TURN LEFT INTO RAILWAY STREET,TURN LEFT INTO LINTON JONES STREET,PROCEED STRAIGHT AND JOIN TIDE ROAD,PROCEED STRAIGHT INTO LOWER BOKSBURG ROAD,PROCEED STRAIGHT INTO RONDEBULT ROAD,TURN LEFT INTO COMMISIONER STREET DROP OFF,PROCEED STRAIGHT INTO LEEUWPOORT STREET,PROCEED STRAIGHT AND JOIN COMMISIONER STREET DROP OFF, TURN RIGHT INTO LINCOLN ROAD DROP OFF,TURN RIGHT INTO BIRMINGHAM STREET,TURN LEFT INTO LYNTON STREET,DROP OFF AND LOAD,PROCEED STRAIGHT INTO BIRMINGHAM STREET,TURN LEFT INTO LOAD AND RETURN BACK SAME ROUTE TO GERMISTON STATION TAXI RANK.
- 7.1.1.1 GERMISTON STATION MAIN TAXI RANK (Origin), CORNER LUTHANDO STREET & LEONDALE ROAD (LEONDALE) (Destination) GPEMM(GGTA)0912(1001N31001UR00055605)FROM GERMISTON STATION TAXI RANK LOAD,TURN LEFT INTO RAILWAY STREET, TURN RIGHT INTO OOSTHUIZEN STREET,TURN LEFT INTO VICTORIA STREET, PROCEED STRAIGHT AND JOIN ELSBURG ROAD DROP OFF AND LOAD,PROCEED STRAIGHT AND JOIN OLIVIER ROAD DROP OFF AND LOAD,PROCEED STRAIGHT AND JOIN OLIVIER ROAD DROP OFF AND LOAD,PROCEED STRAIGHT AND JOIN OLIVIER ROAD DROP OFF AND LOAD,PROCEED STRAIGHT AND DION OLIVIER ROAD DROP OFF AND LOAD,PROCEED STRAIGHT AND DOIN OLIVIER ROAD DROP OFF AND LOAD,PROCEED STRAIGHT AND DOP OFF AND LOAD AT LICENCE DEPARTMENT,TURN RIGHT INTO VAN DYK ROAD R554,PROCEED STRAIGHT INTO HEIDELBURG ROAD DROP OFF AND LOAD,TURN LEFT INTO CALTEX GARAGE,BLOUBOK WEG DROP OFF AND LOAD,TURN RIGHT INTO CURRY STREET DROP OFF AND LOAD,TURN LEFT INTO AGAPANTUS WEG DROP OFF AND LOAD,TURN LEFT INTO CUTHANDO STREET AND LEONDALE ROAD DROP OFF AND LOAD,TURN LEFT INTO LUTHANDO STREET AND LEONDALE ROAD DROP OFF AND LOAD,TURN LEFT INTO LUTHANDO STREET AND LEONDALE ROAD DROP OFF AND LOAD,TURN RIGHT INTO LUNDLELO STREET, DROP OFF AND LOAD,TURN LEFT INTO LUTHANDO STREET AND LEONDALE ROAD DROP OFF AND LOAD,TURN LEFT INTO LUTHANDO STREET, TURN RIGHT INTO JACK STREET,TURN RIGHT INTO RAILWAY STREET,TURN LET INTO GERMISTON STATION TAXI RANK.
- 7.1.1.2 GERMISTON STATION MAIN TAXI RANK (Origin), LESEDI TAXI RANK (VOSLOORUS) (Destination) -GPEMM(GGTA)0914(1001N31001UT00055610)FROM GERMISTON STATION TAXI RANK LOAD,TURN LEFT INTO RAILWAY STREET, TURN RIGHT INTO OOSTHUIZEN STREET,TURN LEFT INTO VICTORIA STREET, PROCEED STRAIGHT AND JOIN ELSBURG ROAD,PROCEED STRAIGHT AND JOIN OLIVIER ROAD,PROCEED STRAIGHT AND JOIN WERBER ROAD,PROCEED STRAIGHT AND JOIN OSBORN ROAD AND DEKEMA STREET, DROP OFF AND LOAD,PROCEED STRAIGHT AND JOIN LEONDALE ROAD,TURN LEFT INTO R103, OLD HEIDELBURG ROAD DROP OFF AND LOAD,TURN RIGHT INTO BARRY MARAIS DRIVE,TURN RIGHT INTO SAM SEKOATI AVENUE DROP OFF AND LOAD,PROCEED STRAIGHT AND JOIN UKUSAKUSA STREET DROP OFF AND LOAD,PROCEED STRAIGHT AND TURN RIGHT INTO UMZUKUZA STREET DROP OFF AND LOAD, PROCEED STRAIGHT INTO EXTENSION 25 DROP OFF AND LOAD,RETURN BACK TO SAM SEKOATI AVENUE,TURN LEFT INTO NGUZA STREET DROP OFF AND LOAD,PROCEED STRAIGHT INTO EXTENSION 28 DROP OFF AND LOAD ALONG THE ROUTE,TURN RIGHT INTO UMZILA STREET DROP OFF AND LOAD ALONG THE ROUTE,TURN RIGHT INTO UMZILA STREET DROP OFF AND LOAD ALONG THE ROUTE,TURN RIGHT INTO UMZILA STREET DROP OFF AND LOAD ALONG THE ROUTE,TURN RIGHT INTO UMZILA STREET DROP OFF AND LOAD, TURN LEFT INTO BOTSWANA STREET DROP OFF AND LOAD,TURN RIGHT INTO KHOZA STREET DROP OFF AND LOAD ALONG THE ROUTE,TURN RIGHT INTO KHOZA STREET DROP OFF AND LOAD, TURN LEFT INTO BOTSWANA STREET DROP OFF AND LOAD,TURN RIGHT INTO KHOZA STREET DFRO OFF AND LOAD,TURN LEFT INTO ROETS DRIVE,TURN RIGHT INOT M.C. BOTHA DRIVE,TURN RIGHT INTO LESEDI TAXI RANK(VOSLOORUS) DROP OFF AND LOAD.

RETURN ROUTE: FROM LESEDI TAXI RANK TURN RIGHT INTO M.C.BOTHA DRIVE, PROCEED STRAIGHT AND JOIN BARRY MARAIS DRIVE, TURN RIGHT INTO OLD HEIDELBURG ROAD, LOAD, AND REUTRN BACK SAME ROUTE TO GERMISTON STATION TAXI RANK.

ALTERNATIVE RETURN ROUTE: FROM LESEDI TAXI RANK TURN RIGHT INTO M.C.BOTHA DRIVE, PROCEED STRAIGHT AND JOIN BARRY MARAIS DRIVE, ON RAMP INTO N3, OFF RAMP INTO GERMISTON, PROCEED STRAIGHT AND JOIN REFINERY ROAD DROP OFF, TURN LEFT INTO JACK STREET DROP OFF, TURN RIGHT

INTO RAILWAY STREET, TURN LEFT INTO GERMISTON STATION TAXI RANK.

- 7.1.1.2 GERMISTON STATION MAIN TAXI RANK (Origin), SPRUITVIEW SHOPPING CENTRE (Destination) -GPEMM(GGTA)0913(1001N31001US00055612)FROM GERMISTON STATION TAXI RANK LOAD, TURN LEFT INTO RAILWAY STREET, TURN RIGHT INTO OOSTHUIZEN STREET,TURN LEFT INTO VICTORIA STREET, PROCEED STRAIGHT AND JOIN ELSBURG ROAD DROP OFF AND LOAD,PROCEED STRAIGHT AND JOIN OLIVIER ROAD DROP OFF AND LOAD,PROCEED STRAIGHT AND JOIN WERBER ROAD,PROCEED STRAIGHT AND JOIN OSBORN ROAD,PROCEED STRAIGHT AND DOP OFF AND LOAD AT LICENCE DEPARTMENT,TURN RIGHT INTO VAN DYK ROAD R554,PROCEED STRAIGHT INTO LEONDALE ROAD,PROCEED STRAIGHT AND TURN RIGHT INTO SILUMA DRIVE DROP OFF AND LOAD,TURN LEFT INTO TSOMI STREET,TURN RIGHT INTO LEONDALE ROAD,TURN RIGHT INTO NOMBHELA ROAD DROP OFF AND LOAD,TURN RIGHT INTO THEKWANE DRIVE DROP OFF AND LOAD,TURN LEFT INTO RED SQUARE STREET(MFUNDO PARK) DROP OFF AND LOAD,TURN RIGHT INTO NGOLWANE STREET,TURN LEFT INTO LEFOKOANE STREET DROP OFF AND LOAD,TURN RIGHT INTO NGOLWANE STREET,TURN LEFT INTO SPRUITVIEW SHOPPING CENTER DROP OFF AND LOAD AND RETURN BACK SAME ROUTE UNTIL ELSBURG,JOIN MEYER STREET,TURN RIGHT INTO JACK STREET,TURN RIGHT INTO RAILWAY STREET,TURN LET INTO GERMISTON STATION TAXI RANK.
- 7.1.1.2 GERMISTON STATION MAIN TAXI RANK (Origin), VOSLOORUS TRANSFER TAXI RANK (Destination) -GPEMM(GGTA)0916(1001N31001OV00055616)FROM GERMISTON STATION TAXI RANK LOAD, TURN LEFT INTO RAILWAY STREET, TURN RIGHT INTO OOSTHUIZEN STREET, TURN LEFT INTO VICTORIA STREET, PROCEED STRAIGHT AND JOIN ELSBURG ROAD, PROCEED STRAIGHT AND JOIN OLIVIER ROAD, PROCEED STRAIGHT AND JOIN WERBER ROAD, PROCEED STRAIGHT AND JOIN OSBORN ROAD, TURN LEFT INTO NITROGEN STREET DROP OFF AND LOAD, TURN LEFT INTO DRAGON STREET DROP OFF AND LOAD, TURN RIGHT INTO OSBORN ROAD, PROCEED STRAIGHT INTO LEONDALE ROAD, TURN LEFT INTO RIGHT INTO DROP OFF AND LOAD, TURN RIGHT INTO BARRY MARAIS DRIVE, TURN LEFT INTO VOSLOORUS TRANSFER TAXI RANK DROP OFF AND LOAD AND RETURN BACK UNTIL ELSBURG JOIN MEYER STREET, TURN RIGHT INTO JACK STREET, TURN RIGHT INTO RAILWAY STREET, TURN LET INTO GERMISTON STATION TAXI RANK.
- 7.1.1.2 GERMISTON STATION MAIN TAXI RANK (Origin), CORNER LUTHANDO STREET & LEONDALE ROAD (LEONDALE) (Destination) - GPEMM(GGTA)0915(1001N31001UR00055617)FROM GERMISTON STATION RANK LOAD, FROM GERMISTON STATION TAXI RANK LOAD, TURN LEFT INTO RAILWAY STREET, TURN RIGHT INTO OOSTHUIZEN STREET,TURN LEFT INTO VICTORIA STREET, PROCEED STRAIGHT AND JOIN ELSBURG ROAD DROP OFF AND LOAD,PROCEED STRAIGHT AND JOIN OLIVIER ROAD DROP OFF AND LOAD,PROCEED STRAIGHT AND JOIN WERBER ROAD,PROCEED STRAIGHT AND JOIN OSBORN ROAD,PROCEED STRAIGHT AND DROP OFF AND LOAD AT LICENCE DEPARTMENT,TURN RIGHT INTO VAN DYK ROAD R554,PROCEED STRAIGHT AND JOIN LEONDALE ROAD,TURN LEFT INTO LUTHANDO STREET DROP OFF AND LOAD,TURN LEFT INTO LITHEMBA STREET,TURN RIGHT INTO BUSASA STREET,RETURN BACK TO LUTHANDO STREET AND LITHEMBA STREET DROP OFF AND LOAD AND RETURN BACK SAME ROUTE UNTIL ELSBURG JOIN MEYER STREET,TURN RIGHT INTO JACK STREET,TURN RIGHT INTO RAILWAY STREET,TURN LET INTO GERMISTON STATION TAXI RANK.
- 7.1.1.2 GERMISTON STATION MAIN TAXI RANK (Origin), JOHANNESBURG NOORD STREET TEMPORARY ALLOCATED TAXI RANK (Destination) - GPEMM(GGTA)0917.A1(1001N31001ND10055620)FROM GERMISTON STATION TAXI RANK LOAD, PROCEED STRAIGHT AND JOIN PLANTATION ROAD, TURN RIGHT INTO RAND ROAD, TURN LEFT INTO PARK STREET, TURN LEFT INTO JACK STREET, PROCEED STRAIGHT AND JOIN M2 WEST, OFF RAMP INTO CLEVELAND DROP OFF, ON RAMP AND JOIN M2 WEST, OFF RAMP INTO DENVER DROP OFF, ON RAMP INTO M2 WEST AND OFF RAMP INTO BENROSE DROP OFF, ON RAMP INTO M2 WEST, OFF RAMP INTO GAZAINE, ON RAMP INTO M2 WEST, ON RAMP INTO JOE SLOVO DRIVE, PROCEED STRAIGHT AND TURN LEFT INTO MOOI STREET DROP OFF, TURN RIGHT INTO END STREET, PROCEED STRAIGHT AND JOIN NOORD STREET TEMPORARY ALLOCATED TAXI RANK DROP OFF AND LOAD.

RETURN ROUTE: FROM NOORD STREET, TURN RIGHT INTO END STREET, TURN LEFT INTO ROCKEY STREET, TURN RIGHT INTO SIVEWRIGHT STREET, PROCEED STRAIGHT AND ON RAMP INTO M2 EAST, TURN RIGHT INTO REFINERY ROAD, TURN LEFT INTO JACK STREET DROP OFF, PROCEED STRAIGHT AND JOIN PARK ROAD DROP OFF, TURN RIGHT INTO RAILWAY STREET DROP OFF, TURN LEFT INTO GERNISTON STATION TAXI RANK.

7.1.1.2 GERMISTON STATION MAIN TAXI RANK (Origin), JOHANNESBURG NOORD STREET TEMPORARY ALLOCATED TAXI RANK (Destination) - GPEMM(GGTA)0917(1001N31001ND10055621)FROM GERMISTON STATION TAXI RANK LOAD,PROCEED STRAIGHT AND JOIN PLANTATION ROAD,TURN RIGHT INTO RAND ROAD,TURN LEFT INTO PARK STREET,TURN LEFT INTO JACK STREET,PROCEED STRAIGHT AND JOIN M2 WEST,OFF RAMP INTO CLEVELAND DROP OFF,ON RAMP AND JOIN M2 WEST,OFF RAMP INTO DENVER DROP OFF,ON RAMP INTO M2 WEST AND OFF RAMP INTO BENROSE DROP OFF,ON RAMP INTO M2 WEST,OFF RAMP INTO GAZAINE,ON RAMP INTO M2 WEST,ON RAMP INTO JOE SLOVO DRIVE,OFF RAMP INTO ANDERSON STREET DROP OFF,TURN RIGHT INTO TROYE STREET DROP OFF,PROCEED STRAIGHT AND JOIN TWIST STREET,TURN RIGHT INTO NOORD STREET TEMPORARY ALLOCATED TAXI RANK DROP OFF AND LOAD . RETURN ROUTE: FROM NOORD STREET,TURN RIGHT INTO END STREET,TURN LEFT INTO ROCKEY STREET,TURN RIGHT INTO SIVEWRIGHT STREET,PROCEED STRAIGHT AND ON RAMP INTO M2 EAST,TURN

RIGHT INTO REFINERY ROAD, TURN LEFT INTO JACK STREET DROP OFF, PROCEED STRAIGHT AND JOIN PARK ROAD DROP OFF, TURN RIGHT INTO RAILWAY STREET DRO OFF, TURN LEFT INTO GERMISTON STATION TAXI RANK.

7.1.1.2 GERMISTON STATION MAIN TAXI RANK (Origin), Brakpan Station (Station & Victoria) (Destination) -GPEMM(GGTA)0918(1001N31000OJ00055622)FROM GERMISTON STATION TAXI RANK LOAD,TURN LEFT INTO RAILWAY STREET,TURN LEFT INTO LINTON JONES STREET,PROCEED STRAIGHT AND JOIN TIDE ROAD,PROCEED STRAIGHT INTO LOWER BOKSBURG ROAD,PROCEED STRAIGHT INTO RONDEBULT ROAD,TURN LEFT INTO COMMISIONER STREET DROP OFF,PROCEED STRAIGHT INTO LEEUWPOORT STREET,TURN RIGHT INTO JUBILLE ROAD,PROCEED STRAIGHT AND JOIN AIRPORT ROAD,PROCEED STRAIGHT AND JOIN ATHLONE DRIVE,TURN LEFT INTO VAN DER WALT ROAD, DROP OFF,TURN RIGHT INTO VOORTREKKER STREET DROP OFF,PROCEED STRAIGHT INTO BRAKPAN STATION TAXI RANK DROP OFF AND LOAD AND RETURN BACK SAME ROUTE TO GERMISTON STATION TAXI RANK.

7.1.1.2 ZONKIZIZWE TAXI RANK (Origin), GERMISTON STATION MAIN TAXI RANK (Destination) -GPEMM(GGTA)0919(1001OT1001N300055623)FROM ZONKIZIZWE TAXI RANK LOAD, TURN LEFT INTO NIGEL ROAD R550, TURN LEFT INTO MAGAGULA STREET, DROP OFF AND LOAD, TURN LEFT INTO VLAKPLAAS, PROCEED STRAIGHT AND TURN LEFT INTO ALBERTON ROAD DROP OFF AND LOAD, TURN RIGHT INTO HEIDELBURG ROAD R35 DROP OFF AND LOAD, PROCEED STRAIGHT INTO RONDEBULT, PROCEED STRAIGHT INTO VAN DYK STREET, PASS ELSPARK DROP OFF AND LOAD, PROCEED STRAIGHT INTO GRACELAND DROP OFF AND LOAD, PROCEED STRAIGHT INTO EGOLI VILLAGE, DROP OFF, PROCEED STRAIGHT INTO SAREL HATTINGH STREET, TURN LEFT INTO HEIDELBURG ROAD, TURN LEFT INTO BRUG STREET, TURN RIGHT INTO VOORTREKKER STREET DROP OFF AND LOAD, TURN RIGHT INTO ELSBURG ROAD, PROCEED STRAIGHT AND JOIN MEYER STREET DROP OFF AND LOAD, TURN RIGHT INTO JACK STREET DROP OFF, PROCEED STRAIGHT INTO RAILWAY STREET DROP OFF, PROCEED STRAIGHT INTO GERMISTON STATION TAXI RANK.

RETURN ROUTE: FROM TAXI RANK TURN LEFT INTO INSTITUTE STREET, TURN RIGHT INTO QUARRY STREET, TURN LEFT INTO RAILWAY STREET.TURN RIGHT INTO DUNKIRK STREET, TURN LEFT INTO ELSBURG AND RETURN BACK SAME ROUTE TO ZONKIZIZWE TAXI RANK.

ALTERNATIVE RETURN ROUTE: FROM TAXI RANK TURN LEFT INTO LINTON JONES, PROCEED STRAIGHT AND JOIN LOWER BOKSBURG ROAD, PROCEED STRAIGHT AND JOIN COMMISIONER STREET, TURN RIGHT INTO ELSBURG ROAD M35, PROCEED STRAIGHT INTO RAMAPHOSA DROP OFF AND LOAD ALONG THE ROUTE UNTIL ZONKIZIZWE TAXI RANK, TURN LEFT INTO HEIDELBURG ROAD, TURN LEFT IT O KING FISHER STREET, PROCEED STRAIGHT INTO FREEWAY PARK DROP OFF AND LOAD, PROCEED STRAIGHT INTO SUNWARD PARK, U-TURN INTO KING FISHER STREET, TURN LEFT INTO HEIDELBURG ROAD, TURN LEFT INTO KING FISHER STREET, TURN LEFT INTO HEIDELBURG ROAD, TURN LEFT INTO SUNWARD PARK, U-TURN INTO KING FISHER STREET, TURN LEFT INTO HEIDELBURG ROAD, TURN LEFT INTO KALBEJOU STREET, TURN LEFT INTO GROONEWALT STREET, TURN RIGHT INTO AGULLHAS STREET, PROCEED STRAIGHT INTO GROAD, TURN RIGHT INTO OUTENIQUE STREET, JOIN HEIDELBURG ROAD, TURN RIGHT INTO MAGAGULA STREET DROP OFF, TURN RIGHT INTO RAND VAAL DROP OFF AND LOAD, TURN RIGHT INTO ZONKIZIZWE TAXI RANK DROP OFF AND LOAD.

- 7.1.1.2 GERMISTON STATION MAIN TAXI RANK (Origin), CORNER RADAMELA STREET & PHELANDABA STREET(RONDEBUILT) (Destination) - GPEMM(GGTA)0920(1001N31001UU00055624)FROM GERMISTON STATION TAXI RANK LOAD,TURN LEFT INTO RAILWAY STREET, TURN RIGHT INTO OOSTHUIZEN STREET,TURN LEFT INTO VICTORIA STREET, PROCEED STRAIGHT AND JOIN ELSBURG ROAD,PROCEED STRAIGHT AND JOIN OLIVIER ROAD,PROCEED STRAIGHT AND JOIN WERBER ROAD,PROCEED STRAIGHT AND JOIN OSBORN ROAD,TURN LEFT INTO NITROGEN STREET DROP OFF AND LOAD,TURN LEFT INTO DRAGON STREET DROP OFF AND LOAD,TURN RIGHT INTO OSBORN ROAD,PROCEED STRAIGHT INTO LEONDALE ROAD,TURN LEFT INTO R103,OLD HEIDELBURG ROAD, TURN LEFT INTO KERATANANG STREET DROP OFF,TURN RIGHT INTO PHELANDABA STREET AND RADAMELA STREET DROP OFF AND LOAD, AND RETURN BACK UNTIL ELSBURG JOIN MEYER STREET,TURN RIGHT INTO JACK STREET,TURN RIGHT INTO RAILWAY STREET,TURN LET INTO GERMISTON STATION TAXI RANK.
- 7.1.1.2 ZONKIZIZWE TAXI RANK (Origin), GERMISTON STATION MAIN TAXI RANK (Destination) -GPEMM(GGTA)0919.A1(1001OT1001N300055625)FROM ZONKIZIZWE TAXI RANK LOAD, TURN RIGHT INTO M53, PROCEED STRAIGHT AND JOIN MERCURY STREET DROP OFF, PROCEED STRAIGHT AND JOIN OSBORN STREET DROP OFF, PROCEED STRAIGHT AND JOIN OLIVER STREET DROP OFF, PROCEED STRAIGHT INTO ELSBURG DROP OFF AND LOAD, TURN RIGHT INTO AND DUNKIRK STREET DROP OFF AND LOAD, TURN LEFT INTO RAILWAY STREET DROP OFF, TURN RIGHT INTO GERMISTON STATION TAXI RANK DROP OFF AND LOAD AND RETURN BACK SAME ROUTE TO ZONKIZIZWE TAXI RANK.
- 7.1.1.3 GERMISTON STATION MAIN TAXI RANK (Origin), MANAKO SHOPPING CENTRE(WADEVILLE) (Destination) -GPEMM(GGTA)0921(1001N31001UV00055626)FROM GERMISTON STATION TAXI RANK LOAD, TURN LEFT INTO RAILWAY STREET, TURN RIGHT INTO OOSTHUIZEN STREET, TURN LEFT INTO VICTORIA STREET, PROCEED STRAIGHT AND JOIN ELSBURG ROAD DROP OFF, PROCEED STRAIGHT AND JOIN OLIVIER ROAD DROP OFF, PROCEED STRAIGHT AND JOIN WERBER ROAD DROP OFF, PROCEED STRAIGHT AND JOIN OSBORN ROAD DROP OFF, TURN RIGHT INTO DEKEMA ROAD DROP OFF, INTO MANAKO SHPOPPING CENTRE DROP OFF AND LOAD AND RETURN BACK SAME ROUTE TO GERMISTON STATION TAXI RANK.

- 7.1.1.3 GERMISTON STATION MAIN TAXI RANK (Origin), MANAKO SHOPPING CENTRE(WADEVILLE) (Destination) -GPEMM(GGTA)0921.A1(1001N31001UV00055627)FROM GERMISTON STATION TAXI RANK LOAD,TURN RIGHT INTO QUARRY STREET,TURN RIGHT INTO RAILWAY STREET,TURN RIGHT INTO LINTON JONES STREET,PROCEED STRAIGHT INTO POWER STREET, WERBER ROAD DROP OFF AND LOAD,PROCEED STRAIGHT AND JOIN OSBORN ROAD DROP OFF AND LOAD, TURN LEFT INTO LAMP STREET,TURN RIGHT INTO MANCHESTER STREET DROP OFF AND LOAD,TURN LEFT INTO DEKEMA STREET DROP OFF AND LOAD , TURN RIGHT INTO DEKEMA STREET,INTO MANAKO SHOPPING CENTRE DROP OFF AND LOAD. RETURN ROUTE:FROM MANAKO,TURN RIGHT INTO BLACK REEF ROAD,TURN RIGHT INTO RUSSEL ROAD DROP OFF AND LOAD,PROCEED STRAIGHT AND JOIN JOUBERT STREET,TURN LEFT ITNO MEYER STREET,TURN RIGHT INTO JACK STREET,TURN RIGHT INTO RAILWAY STREET,INTO GERMISTON STATION TAXI RANK.
- 7.1.1.3 GERMISTON STATION MAIN TAXI RANK (Origin), DUKATHOLE TAXI RANK (Destination) -GPEMM(GGTA)0922(1001N31000B400055628)FROM GERMISTON STATION TAXI RANK LOAD, TURN LEFT INTO RAILWAY STREET, DROP OFF AND LOAD, PROCRED STRAIGHT AND JOIN LABBAS ROAD, DROP OFF AND LOAD, TURN LEFT INTO VAN LINGEN STREET DROP OFF AND LOAD, TURN RIGHT INTO MOLLER ROAD DROP OFF AND LOAD, TURN RIGHT INTO LINK STREET DROP OFF AJND LOAD, TURN LEFT INTO JACK PINAAR STREET DROP OFF AND LOAD, PROCEED STRAIGHT AND JOIN VAN LINGEN STREET, PROCEED STRAIGHT INTO DUKATHOLE TAXI RANK DROP OFF AND LOAD AND RETURN BACK SAME ROUTE TO GERMISTON STATION TAXI RANK .
- 7.1.1.3 GERMISTON STATION MAIN TAXI RANK (Origin), DUKATHOLE EXTENSION 9 TEMPORARY ALLOCATED TAXI RANK (Destination) - GPEMM(GGTA)0922. A1(1001N31001UW00055629)FROM GERMISTON STATION TAXI RANK LOAD, TURN LEFT INTO RAILWAY STREET, DROP OFF AND LOAD, PROCEED STRAIGHT AND JOIN LABBAS ROAD, DROP OFF AND LOAD, TURN RIGHT INTO DUNKIRK ROAD, TURN LEFT INTO ELLISBURG ROAD DROP OFF AND LOAD, TURN LEFT INTO OSTEND STREET, PROCEED STRAIGHT INTO SIMON BEKKER ROAD, DROP OFF AND LOAD, TURN LEFT INTO HENDERSON ROAD, TURN RIGHT INTO MFULA ROAD, INTO DUKATHOLE EXTENSIN 9 TEMPORARY ALLOOCATED TAXI RANK DROP OFF AND LOAD AND RETURN BACK SAME ROUTE TO GERMISTON STATION TAXI RANK.

RETURN ROUTE :FROM EXTENSION 9 RANK,PROCEED STRAIGHT INTO MZIMAYI STREET,TURN LEFT INTO SENZELA STREET,TURN LEFT INTO SIMON BEKKER STREET,TURN LEFT INTO LOWER BOKSBURG DROP OFF AND LOAD,PROCEED STRAIGHT AND JOIN LINTON JONES ROAD,TURN RIGHT INTO RAILWAY STREET,TURN RIGHT INTO GERMISTON STATION TAXI RANK.

- 7.1.1.3 GERMISTON STATION MAIN TAXI RANK (Origin), PHOLA PARK TEMPORARY ALLOCATED TAXI RANK (Destination) - GPEMM(GGTA)0923.A1(1001N31001UX00055630)FROM GERMISTON STATION TAXI RANK LOAD, TURN RIGHT INTO RAILWAY STREET, TURN RIGHT INTO LINTON JONES STREET, PROCEED STRAIGHT INTO POWER STREET, WERBER ROAD DROP OFF AND LOAD,PROCEED STRAIGHT AND JOIN ALBERTON ROAD,TURN LEFT INTO 2ND AVENUE,TURN RIGHT INTO DU PLESSIS STREET DROP OFF,TURN RIGHT INTO VOORTREKKER STREET DROP OFF, ROAD, RIGHT INTO SWARTKPOPPIES ROAD DROP OFF, PROCEED STRAIGHT AND JOIN POTGIETER STREET DROP OFF, TURN LEFT INTO JACOB STREET DROP OFF, TURN RIGHT AND JOIN BOSWORTH STREET DROP OFF, PROCEED STRAIGHT AND JOIN KHUMALO STREET, PROCEED STRAIGHT INTO PHJOL PARK TEMPORARY ALLOCATED TAXI RANK DROP OFF AND LOAD,AND RETURN BACK SAME ROUTE TO GERMISTON STATION TAXI RANK.
- 7.1.1.3 GERMISTON STATION MAIN TAXI RANK (Origin), PHOLA PARK TEMPORARY ALLOCATED TAXI RANK (Destination) - GPEMM(GGTA)0923(1001N31001UX00055631)FROM GERMISTON STATION TAXI RANK LOAD, TURN RIGHT INTO RAILWAY STREET, TURN RIGHT INTO LINTON JONES STREET, PROCEED STRAIGHT INTO POWER STREET, WERBER ROAD DROP OFF AND LOAD, PROCEED STRAIGHT AND JOIN ALBERTON ROAD, TURN LEFT INTO 2ND AVENUE, TURN RIGHT INTO DU PLESSIS STREET DROP OFF, TURN RIGHT INTO VOORTREKKER STREET DROP OFF, TURN RIGHT INTO RING ROAD DROP OFF, PROCEED STRAIGHT AND JOIN HEIDELBURG ROAD, PROCEED STRAIGHTAND JOIN VEREENIGING ROAD, TURN RIGHT AND JOIN BOSWORTH STREET DROP OFF, PROCEED STRAIGHT AND JOIN KHUMALO STREET, PROCEED STRAIGHT INTO PHJOL PARK TEMPORARY ALLOCATED TAXI RANK DROP OFF AND LOAD, AND RETURN BACK SAME ROUTE TO GERMISTON STATION TAXI RANK.
- 7.1.1.3 GERMISTON STATION MAIN TAXI RANK (Origin), PHOLA PARK TEMPORARY ALLOCATED TAXI RANK (Destination) - GPEMM(GGTA)0923.A2(1001N31001UX00055632)FROM GERMISTON STATION TAXI RANK LOAD,PROCEED STRAIGHT AND JOIN PLANTATION ROAD,TURN RIGHT INTO RAND ROAD,TURN LEFT INTO PARK STREET,TURN LEFT INTO JACK STREET,PROCEED STRAIGHT AND JOIN M2 WEST,TURNN LEFT INTO N3,PROCEED STRAIGHT AND JOIN R59 VEREENIGING ROAD,OFF RAMP INTO JACKSON STREET,PROCEED STRAIGHT AND JOIN K146,TURN LEFT INTO PHOLA PARK TEMPORARY ALLOCATED TAXI RANK AND RETURN BACK SAME ROUTE TO GERMISTON STATION TAXI RANK
- 7.1.1.3 GERMISTON STATION MAIN TAXI RANK (Origin), KRAFT STREET & AMBER ROAD TEMPORARY ALOOCATED TAXI RANK(ELANDSFONTEIN) (Destination) GPEMM(GGTA)0924(1001N31001UY00055633)FROM GERMISTON TAXI RANK LOAD, TURN RIGHT INTO PLANTATION, TURN RIGHT TO RAND ROAD TURN LEFT TO PARK

ROAD, TURN RIGHT TO MEYER STREET, TURN LEFT INTO JOHANN RISSIK STREET, TURN RIGHT INTO RIETFONTEIN ROAD DROP OFF AND LOAD, PROCEED STRAIGHT AND JOIN PRETORIA ROAD, PROCEED STRAIGHT AND JOIN KRAFT ROAD DROP OFF AND LOAD, TURN LEFT INTO AMBER ROAD, TURN RIGHT INTO ELANDSFONTEIN TAXI RANK DROP OFF AND LOAD AND RETURN BACK THE SAME ROUTE UNTIL VICTORIA STREET, PROCEED STRAIGHT INTO STATION STREET, PROCEED STRAIGHT INTO RAILWAY STREET, TURN LEFT INTO GERMISTON STATION TAXI RANK.

7.1.1.3 GERMISTON STATION MAIN TAXI RANK (Origin), KRAFT STREET & AMBER ROAD TEMPORARY ALOOCATED TAXI RANK(ELANDSFONTEIN) (Destination) - GPEMM(GGTA)0924.A1(1001N31001UY00055634)FROM GERMISTON TAXI RANK LOAD, TURN RIGHT INTO PLANTATION, TURN RIGHT TO RAND ROAD TURN LEFT TO PARK ROAD, TURN RIGHT TO MEYER STREET, TURN RIGHT INTO MILNER STREET, PROCEED STRAIGHT AND JOIN KNIGHTS ROAD, DROP OFF AND LOAD, TURN RIGHT INTO SHAFT ROAD, DROP OFF AND LOAD, TURN LEFTINTO STANLEY STREET DROP OFF AND LOAD, TURN RIGHT INTO MAIN REEF ROAD, DROP OFF AND LOAD, TURN RIGHT INTO MAIN REEF ROAD, DROP OFF AND LOAD, TURN RIGHT INTO MAIN REEF ROAD, DROP OFF AND LOAD, TURN LEFTINTO PIET ROAD DROP OFF AAND LOAD, PROCEED STRAIGHT AND JOIN HOMESSTAD ROAD DROP OFF AND LOAD, PROCEED STRAIGHT AND JOIN HOMESSTAD ROAD DROP OFF AND LOAD, PROCEED STRAIGHT AND JOIN NORTH REEF ROAD DROP OFF AND LOAD, TURN LEFT INTO BARBARA ROAD, PROCEED STRAIGHT AND JOIN NORTH REEF ROAD DROP OFF AND LOAD, TURN LEFT INTO BARBARA ROAD, PROCEED STRAIGHT AND JOIN NORTH ROAD, PROCEED STRAIGHT AND JOIN NORTH ROAD, PROCEED STRAIGHT AND JOIN ATLAS ROAD, TURN LEFT INTO SERENADE WEG, TURN LEFT INTO AMBER ROAD IN TO ELANDSFONTEIN TAXI RANK DROP OFF AND LOAD AND RETURN BACK SAME ROUTE TO GERMISTON STATION TAXI RANK.

ALTERNATIVE RETURN ROUTE:FROM ELANDSFONTEIN RANK, TURN RIGHT INTO TURN RIGHT INTO SERENADE WEG ,PROCEED STRAIGHT AND JOIN LOLIFANT STREET,TURN RIGHT INTO BARBARA ROAD,TURN RIGHT INTO TUNEY WEG DROP OFF AND LOAD,TURTNN LEFT INTO GROSS STREET,DROP OFF AND LOAD,PROCEED STRAIGHT INTO EXCESS STREET,DROP OFF AND LOAD,PROCEED STRAIGHT INTO GROSS STREET,TURN RIGHTINTO EVERGREEEN ROAD,TURN LEFT INTO SAMEGREEN ROAD DROP OFF AND LOAD,TURN RIGHT INTO WINDSOR STREET,DROP OFF AND LOAD,TURN LEFT INTO ROAD AVENUE,TURN RIGHT INTO WINDSOR STREET,DROP OFF AND LOAD,TURN LEFT INTO ROAD AVENUE,TURN RIGHT INTO PRETORIA ROAD,DROP- OFF AND LOAD,TURN LEFT INTO SHAMROCK ROAD,PROCEED STRAIGHT AND JOIN MAIN REEF ROAD,TURN RIGHT INTO JOHANN RISSIK ROAD, PROCEED STRAIGHT AND JOIN VICTORIA STREET,TURN LEFT INTO SIMMER STREET,TURN RIGHT INTO WATSON STREET,TURN LEFT INTO KNOX STREET DROP OFF,PROCEED STRAIGHT AND JOIN SATATION STREET,PROCEED STRAIGHT INTO RAILWAY STREET DROP OFF, INTO GERMISTON STATION TAXI RANK.

- 7.1.1.3 GERMISTON STATION MAIN TAXI RANK (Origin), GELDENHUIS ROAD TEMPORARY ALLOCATED TAXI RANK(MALVERN) (Destination) - GPEMM(GGTA)0925(1001N31001UZ10055635)FROM GERMISTON STATION TAXI RANK LOAD, TURN RIGHT INTO PLANTATION ROAD,TURN RIGHT INTO RAND ROAD,TURN LEFT INTO PARK ROAD,TURN RIGHT INTO MAYER STREET DROP OFF AND LOAD ALL THE WAY UNTIL GELDENHUIS ROAD ,TURN LEFT INTO JOHANN RISSIK STREET,TURN LEFT INTO WOYGHWOOD ROAD,TURN RIGHT INTO LOBELLA ROAD,TURN LEFT INTO CYDORVIA ROAD, JOIN GELDENHUIS ROAD TEMPORARY ALLOCATED TAXI RANK DROP OFF AND LOAD AND RETURN BACK SAME ROUTE TO GERMISTON STATION TAXI RANK.
- 7.1.1.4 GERMISTON STATION MAIN TAXI RANK (Origin), PLEIN STREET TEMPORARY ALLOCATED TAXI RANK(KEMPTON PARK) (Destination) - GPEMM(GGTA)0926(1001N31001V000055636)FROM GERMISTON STATION TAXI RANK,TURN RIGHT INTO PLANTATION ROAD,TURN RIGHT RAND ROAD,TURN LEFT INTO PARK ROAD, TURN RIGHT INTO MAYER STREET,TURN RIGHT INTO MILNER ROAD,PROCEED STRAIGHT AND JOIN KNIGHTS ROAD,TURN RIGHT INTO MAIN REEF ROAD,TURN LEFT INTO HOMESTEAD ROAD, PROCEED STRAIGHT AND JOIN BARBARA ROAD,PROCEED STRAIGHT INTO ISANDO ROAD DROP OFF AND LOAD TURN RIGHT INTO ANDRE GREYVENSTEIN ROAD, DROP OFF AND LOAD, TURN RIGHT INTO ELECTRON AVENUE,TURN RIGHT INTO PRETORIA ROAD,TURN LEFT INTO HOLIDAY ,TURN LEFT INTO AIRPORT, DROP OFF, ALONG THE AIRPORT,TURN LEFT IMTO VOORTREKKER STREET,PROCEED STRAIGHT AND JOIN CENTRAL AVENUE,DROP OFF,TURN LEFT OIMT PRETORIA ROAD, TURN RIGHT INTO PLEIN STREET DROP OFF AND LOAD.

RETURN ROUTE :FROM RANK TURN RIGHT INTO PRETORIA ROAD,PROCEED STRAIGHT AND JOIN JET PARK ROAD,TURN RIGHT INTO MAIN REEF ROAD,TURN LEFT INTO KRAFT ROAD AND RETURN BACK SAME ROUTE TO GERMISTON STATION TAXI RANK.

- 7.1.1.4 GERMISTON STATION MAIN TAXI RANK (Origin), FIELD WEG TEMPORARY ALLOCATED TAXI RANK (ENGELO) (Destination) - GPEMM(GGTA)0927(1001N31001V100055637)FROM GERMISTON STATION TAXI RANK LOAD, TURN RIGHT INTO PLANTATION, TURN RIGHT INTO RAND ROAD, TURN LEFT INTO PARK ROAD, TURN RIGHT INTO MAYER STREET, PROCEED STRAIGHT AND JOIN JOHANN RISSIK STREET, PROCEED STRAIGHT AND JOIN MAIN REEF ROAD, DROP OFF AND LOAD, PROCEED STRAIGHT INTO FIELD WEG TEMPORARY ALLOCATED TAXI RANK (ENGELO)DROP OFF AND LOAD AND RETURN BACK SAME ROUTE TO GERMISTON STATION TAXI RANK.
- 7.1.1.4 GERMISTON MAIN TAXI RANK (Origin), RAMAPHOSA/REIGER PARK EXT1,2&5 TEMPORARY ALLOCATED TAXI RANK(FISH EAGLE TRAFFIC CIRCLE) (Destination - GPEMM(GGTA)1013(1001MM1001O300184904) GERMISTON MAIN TAXI RANK RAMAPHOSA TAXI RANK FROM GERMISTON TAXI RANK TURN LEFT INTO RAILWAY STREET, PROCEED AND JOIN LABASSEC STREET, TURN RIGHT INTO DUNKIRK STREET, TURN LEFT ELSBURG

ROAD, PROCEED STRAIGHT AND TURN LEFT INTO VOORTREWKKER STREET, TURN LEFT INTO BRUG ROAD, PROCEED AND JOIN ELSBURG ROAD, TURN LEFT INTO RAMOPHOSA TAXI RANK AND RETURN BARG THE SAME ROUTE.

- 7.1.1.4 GERMISTON MAIN TAXI RANK (Origin), Malvern (Jules Str.& Geldenhuis Stenlope) (Destination) -GPEMM(GGTA)0923A(1001MM1000HO10184905)FROM GERMISTON STATION TAXI RANK LOAD, TURN RIGHT INTO PLANTATION ROAD,TURN RIGHT INTO RAND ROAD,TURN LEFT INTO PARK ROAD,TURN RIGHT INTO MAYER STREET DROP OFF AND LOAD ALL THE WAY UNTIL GELDENHUIS ROAD ,TURN LEFT INTO JOHANN RISSIK STREET,TURN LEFT INTO WOYGHWOOD ROAD,TURN RIGHT INTO LOBELLA ROAD,TURN LEFT INTO CYDORVIA ROAD, JOIN GELDENHUIS ROAD TEMPORARY ALLOCATED TAXI RANK DROP OFF AND LOAD AND RETURN BACK SAME ROUTE TO GERMISTON STATION TAXI RANK.
- 7.1.1.4 GERMISTON MAIN TAXI RANK (Origin), WINDMILL PARK TEMPORARY ALLOCATED TAXI RANK (Destination) -GPEMM(GGTA)1011(1001MM1001NZ00184906)FROM GERMISTON TAXI RANK TURN LEFT INTO RAILWAY STREET, TURN RIGHT INTO OOSTHUISEN STREET, TURN LEFT INTO VICTORIA STREET, TURN LEFT INTO VOORTREKKER STREET, PROCEED STRAIGHT AND TURN LEFT INTO BRUG STREET, TURN LEFT INTO HEIDELBURG ROAD, PROCEED STRAIGHT AND TURN LEFT INTO VAN-DYK ROAD, TURN RIGHT INTO (R21 BOKBURG) RONDEBUILT ROAD, TURN LEFT INTO EAST CENTRAL ROAD, PROCEED TO WIND MILL PARK TAXI RANK OFFLOAD AND LOAD, RETURN BACK THE SAME ROUTE.
- 7.1.1.4 GERMISTON MAIN TAXI RANK (Origin), CARNIVAL CITY TAXI RANK (Destination) -GPEMM(GGTA)1002(1001MM1001ZX00184907)GERMISTON PHUMLA/ BUHLE/ RONDEBUILT CARNIVAL TAXI RANK FROM PHUMLA LUTHANDO TAXI RANK, TURN RIGHT INTO LEONDALE ROAD, PROCEED STRAIGHT, TURN RIGHT INTO BRAKPAN ROAD, PROCEED STRAIGHT TO CARNIVAL, TURN LEFT INTO BENONI ROAD, TURN LEFT BOKSBURG ROAD M56, TURN LEFT INTO CARNIVAL TAXI RANK AND RETURN BURG THE SAME ROUTE ROUTE B. FROM BUHLE PARK NITROGEN TAXI RANK, TURN RIGHT INTO OABORN ROAD, TURN LEFT AND

ROUTE B. FROM BUHLE PARK NITROGEN TAXI RANK, TURN RIGHT INTO OABORN ROAD, TURN LEFT AND JOIN VAN DYK, PROCEED AND JOIN BRAKPAN ROAD, PROCEED STRAIGHT TO AND OFFLOAD AT CARNIVAL, TURN LEFT INTO BENONI ROAD, TURN LEFT INTO BOKSBURG ROAD M56, TURN LEFT INTO TANGE VIEW AT CARNIVAL TAXI RANK, RETURN BACK THE SAME ROUTE.

ROUTE B. FROM RONDERBUILT PHELINDABA STREET, TURN LEFT TO RADAMELA ROAD, PROCEED AND JOIN HEIDELBURG ROAD, TURN RIGHT INTO LEONDALE ROAD, TUNR RIGHT INTO BRAKPAN ROAD, PROCEED STRAIGHT TO CARNIVAL OFFLOAD AND LOAD, TURN LEFT INTO BENONI ROAD, TURN LEFT INTO BOKSBURG ROAD M56, TURN LEFT INTO RANGE VIEW AND PROCEED STRAIGHT INTO CARNIVAL TAXI RANK, OFFLOD AND LOAD, RETURN BACK THE SAME ROUTE.

7.1.1.4 GERMISTON MAIN TAXI RANK (Origin), CARNIVAL CITY TAXI RANK (Destination) -

GPEMM(GGTA)1008(1001MM1001ZX00184909)GERMISTON MAIN TAXI RANK CARNIVAL MALL TAXI RANK PHUMLA –CARNIVAL MALL

LUTHANDO TAXI RANK STOP TURN RIGHT LEONDALE ROAD PROCEED STRAIGHT TURN RIGHT BRAKPAN RD PROCEED STRAIGHT OFF LOADING AT CARNIVAL TURN LEFT BENONI HRD TURN LEFT BOKSBURG ROAD (M56) TURN LEFT RANGE VIEW CARNIVAL TAXI RANK AND RETURN SAME ROUTE BUHLE PARK TO CARNIVAL MALL

NITROGEN TAXI RANK TURN RIGHT TO OSBON TURN LEFT JOIN VYN DYK BRAKPAN RD PROCEED STRAIGHT OFF LOADING AT CARNIVAL TURN LEFT BENONI RD TURN LEFT BOKSBURG ROAD(M56) TURN LEFT RANGE VIEW CARNIVAL TAXI RANK AND RETURN SAME ROUTE RONDERBULT TO CARNIVAL MALL

PHELANDABA STR TURN LEFT TO RADAMELA TO JOIN HEIDELBURG ROAD TO TURN RIGHT LEONDALE ROAD BRAKPAN RD PROCEED STRAIGHT OFF LOADING AT CARNIVAL TURN LEFT BENONI RD TURN LEFT BOKSBURG RAOD (M56) TURN LEFT RANGE VIEW CARNIVAL TAXI RANK AND RETURN SAME ROUTE RONDERBULT – EAST RAND MALL

PHELANDABA STR TURN LEFT TO JOIN RADAMELA STR STOP SIGN TURN RIGHT TO JOIN HEIDELBURG RD TURN RIGHT JOIN LEONDALE RD TO JOIN VYN DYK RD TURN LEFT TO RICHARD ST PROCEED STRAIGHT BOKSBURG DROP OFF RIGHT OOSERLIG ST TURN LEFT COMMISSIONER RD TURN RIGHT TO COME T ROAD TURN RIGHT TO RONDERBULT ST PROCEED STRAIGHT TURN REETFONTEIN RD PROCEED STRAIGHT TURN RIGHT BENTHAL AVE TURN RIGHT EAST RAND MALL TAXI RANK AND RETURN

7.1.1.4 Leondale (Old Heidelberg) (Origin), KLEIN (Hillbrow) (Destination) - GPEMM(GGTA)1004(1000BG13612B10184911) LEONDALE TAXI RANK JOHANNESBURG FROM LEONDALE TAXI RANK PROCEED STRAIGHT NAD JOIN GOUSBLOM WEG, TURN LEFT INTO DEDERVEN WEG, TURN RIGHT INTO BLOU BOK WEG, TURN LEFT INTO ALBERTON ROAD, TURN RIGHT INTO N3, PROCEED STRAIGHT AND OFF RAMP INTO M2, PROCEED AND OFFLOAD AT CLEVELAND, PROCEED WITH M2 AND OFFLOAD AT DENVER, PROCEED AND OFFLOAD AT BENROSE, PROCEED AND OFFRAMP INTO JOE SLOVO STREET, TURN LEFT INTO MOSELEY STREET, TURN RIGHT INTO END STREET, TURN LEFT INTO JEPPE STREET, TURN RIGHT INTO KRUIS STREET, PROCEED AND JOIN WANDERES STREET, TURN RIGHT INTO PLEIN STREET, PROCEED AND JOIN KLEIN STREET OFFLOAD AND LOAD, RETURN BACK THE SAME ROAD.

ROUTE B. FROM PHUMLA TAXI RANK LUTHANDO STREET, TURN LEFT INTO LEONDALE ROAD, TURN RIGHT TO JOIN N3, PROCEED STRAIGHT AND OFF RAMP INTO M2, PROCEED AND OFFLOAD AT CLEVELAND, PROCEED WITH M2 AND OFFLOAD AT DENVER, PROCEED AND OFFLOAD AT BENROSE, PROCEED AND

OFFRAMP INTO JOE SLOVO STREET, TURN LEFT INTO MOSELEY STREET, TURN RIGHT INTO END STREET, TURN LEFT INTO JEPPE STREET, TURN RIGHT INTO KRUIS STREET, PROCEED AND JOIN WANDERES STREET, TURN RIGHT INTO PLEIN STREET, PROCEED AND JOIN KLEIN STREET OFFLOAD AND LOAD, RETURN BACK THE SAME ROAD.

ROUTE C. FROM RONDERBUILT PHELANDABA STREET, TURN LEFT INTO RATAMELA, TURN RIGHT INTO HEIDELBURG ROAD, PROCEED AND JOIN ALBERTON ROAD, TURN RIGHT INTO N3, PROCEED STRAIGHT AND OFF RAMP INTO M2, PROCEED AND OFFLOAD AT CLEVELAND, PROCEED WITH M2 AND OFFLOAD AT DENVER, PROCEED AND OFFLOAD AT BENROSE, PROCEED AND OFFRAMP INTO JOE SLOVO STREET, TURN LEFT INTO MOSELEY STREET, TURN RIGHT INTO END STREET, TURN LEFT INTO JEPPE STREET, TURN RIGHT INTO KRUIS STREET, PROCEED AND JOIN WANDERES STREET, TURN RIGHT INTO PLEIN STREET, PROCEED AND JOIN WANDERES STREET, TURN RIGHT INTO PLEIN STREET, PROCEED AND JOIN KLEIN STREET OFFLOAD AND LOAD, RETURN BACK THE SAME ROAD. ROUTE D. FROM BUHLE PARK NITROGEN TAXI RANK, TURN RIGHT INTO OABORN ROAD, TURN RIGHT AND JOIN ALBERTON ROAD, PROCEED STRAIGHT AND JOIN N3, PROCEED STRAIGHT AND OFF RAMP INTO M2, PROCEED AND OFFLOAD AT CLEVELAND, PROCEED WITH M2 AND OFFLOAD AT DENVER, PROCEED AND OFFLOAD AT DENVER, PROCEED AND OFFLOAD AT DENVER, PROCEED AND STREET, TURN RIGHT INTO MOSELEY STREET, TURN RIGHT INTO DID STREET, TURN RIGHT INTO MOSELEY STREET, TURN RIGHT INTO JOE SLOVO STREET, TURN RIGHT INTO MOSELEY STREET, TURN RIGHT INTO DID STREET, TURN RIGHT INTO MOSELEY STREET, TURN RIGHT INTO DID STREET, TURN RIGHT INTO MOSELEY STREET, TURN RIGHT INTO DID STREET, TURN RIGHT INTO KRUIS STREET, STREET, TURN RIGHT INTO PLEIN STREET, PROCEED AND JOIN KLEIN STREET OFFLOAD AND LOAD, RETURN BACK THE SAME ROAD.

7.1.1.4 GERMISTON MAIN TAXI RANK (Origin), Plein & Wanderas (Plein & Wanderers) (Destination) -GPEMM(GGTA)0924A1(1001MM1000FM10184912)FROM GERMISTON STATION TAXI RANK,TURN RIGHT INTO PLANTATION ROAD,TURN RIGHT RAND ROAD,TURN LEFT INTO PARK ROAD, TURN RIGHT INTO MAYER STREET,TURN RIGHT INTO MILNER ROAD,PROCEED STRAIGHT AND JOIN KNIGHTS ROAD,TURN RIGHT INTO MAIN REEF ROAD,TURN LEFT INTO HOMESTEAD ROAD, PROCEED STRAIGHT AND JOIN BARBARA ROAD,PROCEED STRAIGHT INTO ISANDO ROAD DROP OFF AND LOAD TURN RIGHT INTO ANDRE GREYVENSTEIN ROAD, DROP OFF AND LOAD, TURN RIGHT INTO ELECTRON AVENUE,TURN RIGHT INTO PRETORIA ROAD,TURN LEFT INTO HOLIDAY, TURN LEFT INTO AIRPORT, DROP OFF, ALONG THE AIRPORT,TURN LEFT INTO VOORTREKKER STREET,PROCEED STRAIGHT AND JOIN CENTRAL AVENUE,DROP OFF,TURN LEFT OIMT PRETORIA ROAD, TURN RIGHT INTO PLEIN STREET DROP OFF AND LOAD.

RETURN ROUTE :FROM RANK TURN RIGHT INTO PRETORIA ROAD,PROCEED STRAIGHT AND JOIN JET PARK ROAD,TURN RIGHT INTO MAIN REEF ROAD,TURN LEFT INTO KRAFT ROAD AND RETURN BACK SAME ROUTE TO GERMISTON STATION TAXI RANK.

7.1.1.4 GERMISTON MAIN TAXI RANK (Origin), Villa Lisa (Boksburg) (Destination) -

GPEMM(GGTA)1005(1001MM1205DC00184913) GERMISTON MAIN TAXI RANK DAWN PARK – VILLA LISSA TAXI RANK FROM GERMISTON TAXI RANK TURN LEFT INTO RAILWAY STREET, TURN RIGHT INTO OOSTHUISEN STREET, TURN LEFT INTO VICTORIA STREET, TURN LEFT INTO VOORTREKKER STREET, PROCEED STRAIGHT AND TURN LEFT INTO BRUG STREET, TURN LEFT INTO HEIDELBURG ROAD, TURN LEFT INTO WEST CENTRAL ROAD, OFFLOAD AND LOAD, TURN RIGHT INTO SABLE STREET OFFLOAD, PROCEED STRAIGHT AND JOIN HASSIK STREET, , PROCEED AND JOIN PATRIDGE STREET OFFLOAD AND LOAD, TURN RIGHT INTO ELEPHANT STREET, TURN LEFT INTO WATERBURG STREET, TURN LEFT INTO LAMA STREET, PROCEED TO MABATO STREET, PROCEED STRAIGHT TO VILLA VISSA TAXI RANK AND RETURN BACK THE SAME ROUTE.

7.1.1.5 SPRUITVIEW SHOPPING CENTRE (Origin), ALBERTON TAXI RANK (Destination) -GPEMM(GGTA)0926A1(1001US1001OU00184914)SPRUITVIEW TAXI RANK ALBERTON TAXI RANK FROM SPRUITVIEW TAXI RANK TURN RIGHT INTO R53 AND PROCEED STRAIGHT AND TURN LEFT INTO R103, PROCEED AND TURN LEFT INTO R554, PROCEED STRAIGHT AND JOIN VOORTREKKER TO ALBERTON TAXI RANK.

ALTERNATIVEL 1. FROM PHUMULA EXTENTION 21 TAXI RANK, TURN RIGHT INTO R53 AND PROCEED STRAIGHT AND TURN LEFT INTO R103, PROCEED AND TURN LEFT INTO R554, PROCEED STRAIGHT AND JOIN VOORTREKKER TO ALBERTON TAXI RANK.

ALTERNATIVEL 2. FROM SPAR TAXI RANK TURN RIGHT INTO GUOSBLOM STREET, TURN LEFT INTO NEDERVEENWEG, PROCEED AND JOIN R554, PROCEED AND JOIN VOORTREKKER STREET TO ALBERTON TAXI RANK, RETURN BACK THE SAME ROUTE/S

7.1.1.5 GERMISTON STATION MAIN TAXI RANK (Origin), VEREENIGING TAXIDO JUCTION TAXI RANK (Destination) -GPEMM(GGTA)0908a(1001N31001I310185822)GERMISTON STATION TAXI RANK TAXIDO JUNCTION PLATFORM 37,VEREENIGING FROM GERMISTON STATION TAXI RANK LOAD,TURN TURN RIGHT INTO PLANTATION STREET,TURN RIGHT INTO RAND ROAD,TURN LEFT INTO PARK STREET ,TURN LEFT INTO JACK STREET,PROCEED STRAIGHT INTO M2 WEST,TURN RIGHT INTO N3 SOUTH,PROCEED STRAIGHT INTO N12,PROCEED STRAIGHT AND JOIN R59,OFF RAMP INTO SWARTKPOPPIES DROP OFF AND LOAD,OFF RAMP INTO KLIPRIVIER DROP OFF,OFF RAMP INTO RAND VAAL 39 DROP OFF AND LOAD,PROCEED STRAIGHT INTO BLOCKHOUSE STOP ONE DROP OFF AND LOAD,OFF RAMP INTO RAND EVATON DROP OFF AND LOAD,OFF RAMP INTO RAND VAAL WALKERVILLE,PROCEED STRAIGHT INTO HENLEY DRIVE DRO OFF AND LOAD,PROCEED STRAIGHT INTO MEYER STREET DROP OFF,OFF RAMP INTO JOHANDEO ROAD DROP OFF AND LOAD,OFF RAMP INTO VERWOERD DROP OFF AND LOAD,PROCEED STRAIGHT INTO VILLIERS REDAN DROP OFF AND LOAD,OFF RAMP INTO VOORTREKKER STREET,DROP OFF,TURN LEFT INTO BEACONSFIELD,PROCEED STRAIGHT INTO VEREENIGING TAXIDO JUNCTION TAXI DROP OFF AND LOAD.

RETURN ROUTE : RETURN BACK SAME ROUTE UNTIL GERMISTON, TURN RIGHT ITMO REFINERY ROAD., TURN LEFT INTO JACK STREET DROP OFF, PROCEED STRAIGHT INTO PARLK ROAD DROP OFF, TURN RIGHT INTO RAILWAY STREET, DROP OFF, TURN LEFT INTO GERMISTON STATION TAXI RANK. ALTINATIVE: FROM GERMISTON STATION MAIN TAXI RANK LOAD, TURN RIGHT INTO PLANTATION STREET, TURN RIGHT INTO RAND ROAD, TURN LEFT INTO PARK STREET, LEFT INTO JACK STREET, PROCEED STRAIGHT AND JOIN M2 WEST, TURN RIGHT INTO PARK STREET, LEFT INTO JACK STREET, PROCEED STRAIGHT AND JOIN M2 WEST, TURN RIGHT INTO NAS SOUTH, PROCEED STRAIGHT AND JOIN N12, PROCEED AND JOIN R59, OFF RAMP AT ROUX ROAD, PROCEED AND JOIN ST. PATRICK ROAD, DROP OFF AND LOAD, TURN LEFT INTO FALCON ROAD, TURN RIGHT INTO PALM SPRINS MALL TAXI RANK, TURN LEFT INTO R55, PROCEED STRAIGHT AND JOIN RESIDENSIA ROAD TO JOIN R82, TURN RIGHT AND PROCEED STRAIGHT TO VEREENIGING TAXIDO JUNKTION TAXI RANK OFFPLOAD AND LOAD, RETURN ROUTE: TURN RIGHT INTO VIDION STREET, TURN RIGHT INTO VOORTREKKER STREET R82, PROCEED AND JOIN R59, PROCEED AND AND JOIN MEYERTON ROAD, PROCEED AND TURN LEFT TO JOIN R59 TO GERMISTON TAXI RANK.

- 7.1.1.5 GERMISTON MAIN TAXI RANK (Origin), GELDENHUIS (Germiston Other) (Destination) -GPEMMGGTA0908(1001MM133SMP00185824)FROM GERMISTON STATION TAXI RANK LOAD, TURN RIGHT INTO PLANTATION ROAD,TURN RIGHT INTO RAND ROAD,TURN LEFT INTO PARK ROAD,TURN RIGHT INTO MAYER STREET DROP OFF AND LOAD ALL THE WAY UNTIL GELDENHUIS ROAD ,TURN LEFT INTO JOHANN RISSIK STREET,TURN LEFT INTO WOYGHWOOD ROAD,TURN RIGHT INTO LOBELLA ROAD,TURN LEFT INTO CYDORVIA ROAD, JOIN GELDENHUIS ROAD TEMPORARY ALLOCATED TAXI RANK DROP OFF AND LOAD AND RETURN BACK SAME ROUTE TO GERMISTON STATION TAXI RANK.
- 7.1.1.5 GERMISTON MAIN TAXI RANK (Origin), Chris Hani Informal (Benoni) (Destination) GPEMMGGTA1001 (1001MM1203EJ00185825)GERMISTON MAIN TAXI RANK RONDEBUILT / MAPLETON CHRIS HANI MALL TAXI RANK FROM RONDERBUILT CORNER RATAMELA AND PHILINDABA STREET TURN LEFT INTO PHELINDABA, TURN RIGHT INTO HEIDELBURG ROAD, TURN LEFT INTO LEONDALE ROAD, PROCEED AND JOIN BRICKFIELD ROAD, PROCEED STRAIGHT AND TURN LEFT INTO CHRIS HANI MALL TAXI RANK DROP OFF AND LOAD. RETURN BACK THE SAME ROUTE ROUTE B. FROM MAPLETON TAXI RANK TURN RIGHT LUTHANDO STREET, PROCEED STRAIGHT AND TURN LEFT INTO LEONDALE ROAD, PROCEED AND JOIN BRICKSFIELD ROAD, PROCEED STRAIGHT AND TURN LEFT INTO LEONDALE ROAD, RETURN BACK THE SAME ROUTE.
- 7.1.1.5 GERMISTON MAIN TAXI RANK (Origin), RANDBURG MAIN TAXI RANK (Destination) -GPEMM(GGTA)1019A(1001MM1001RB10185827)FROM GERMISTON TAXI RANK TURN RIGHT TO PLANTATION ROAD, TURN RIGHT TO HIGH ROAD, TURN LEFT TO PARK ROAD, PROCEED STRAIGHT TO JACK STREET, M2 WEST AND TURN RIGHT TO N3 NORTH FREEWAY OFFRAMP TO MARLBORO DRIVE, TURN LEFT DROP OFF AND LOAD, PROCEED STRAIGHT AND TURN LEFT TO KATHERINE STREET VIA SANDTON DROP AND LOAD AND PROCEED AND TURN RIGHT INTO WILLIAM NICOL DRIVE, TURN LEFT TO REPUBLIC DRIVE, TURN RIGHT INTO JAN SMUTS DRIVE, PROCEED STRAGHT TO RANDBURG TAXI RANK AND RETURN BACK TO GERMISTON THE SANE ROUTE.

7.1.1.5 GERMISTON MAIN TAXI RANK (Origin), ALBERTON TAXI RANK (Destination) -GPEMM(GGTA)1012(1001MM1001OU00185828)FROM GERMISTON TAXI RANK TURN LEFT INTO RAILWAY STREET, TURN RIGHT INTO DUNKIRK ROAD, TURRN LEFT INTO M53 ELSBURG ROAD, PROCEED STRAIGHT AND TURN LEFT INTO VOORTREKKER STREET, TURN LEFT INTO DRUG ROAD, TURN RIGHT INTO M35 ELSPARK ROAD, TURN LEFT INTO R554 BRAKPAN ROAD, OFF LOAD AND LOAD, PROCEED AND TURN RIGHT TO JOIN R550 NIGEL ROAD, PROCEED AND TURN RIGHT INTO M63, PROCEED AND TURN RIGHT TO JOIN NORTH ROAD, TURN LEFT INTO NIGEL TAXI RANK, DROP OFF, PROCEED AND TURN LEFT INTO NORTHERN ROAD, TURN LEFT TO R51, TURN RIGHT TO NANNA STREET TURN LEFT TO ARALA PARK TAXI RANK, DROP OFF AND LOAD, RETURN BACK TO NIGEL TAXI RANK, TURN LEFT TO R51, TURM LEFT TO M63 DUNNO TIAR, TURN LEFT TO N17, TURN RIGHT TO M53 OSBORN ROAD, TURN LEFT TO ELSBURG ROAD, PROCEED AND JOIN PRESIDENT STREET TO JOIN MEYER STREET, TURN RIGHT TO JACK STREET, PROCEED AND JOIN PARK ROAD PROCEED, TURN RIGHT AND JOIN RAILWAY STREET, TURN LEFT INTO GERMISTON TAXI RANK DROP OFF AND LOAD.

ALTERNATIVE: FROM GERMISTON TAXI RANK TURN LEFT INTO RAILWAY STREET, TURN RIGHT INTO DUNKIRK ROAD, TURRN LEFT INTO M53 ELSBURG ROAD, LOAD FROM DEKEMA MALL WADEVILLE TURN LEFT AND RIGHT INTO DEKEMA ROAD, TURN RIGHT TO JOIN OSBORN ROAD M53, TURN LEFT TO JOIN R554 BRAKPAN ROAD, TURN RIGHT INTO M35 RONDEBULT ROAD, LEFT INTO R550 NIGEL ROAD, PROCEED STRAIGHT AND TURN LEFT INTO SONOROR STREET, TURN INTO DUDUZA TAXI RANK OFFLOAD AND LOAD, TURN LEFT ON THE SAME ROUTE AND RIGHT INTO R550 KLIPRIVIER ROAD, TURN RIGHT TO JOIN R103 ALBERTON ROAD, TURN LEFT INTO R554, RIGHT INTO BLACK REEF ROAD, PROCEED STRAIGHT AND JOIN M37, TURN RIGHT INTO DEKEMA ROAD M94 DROP OFF AND LOAD, RETURN THE SAME ROUTE.

7.1.1.5 GERMISTON MAIN TAXI RANK (Origin), Duduza (Duduza) (Destination) -

GPEMM(GGTA)1010(1001MM1000OA00185829)FROM GERMISTON STATION RANK TURN LEFT INTO RAILWAY STREET, TURN RIGHT INTO DUNKIRK ROAD, TURN LEFT INTO ELSBURG ROAD, PROCEED TO OLIVER ROAD, WEBBER ROAD, TURN LEFT INTO N17, OFFRAMP INTO BRAKPAN ROAD, TURN RIGHT INTO ERGO ROAD M45, TURN RIGHT INTO 14TH VAENUE, OFFLOAD AND TURN LEFT INTO VLAKFONTEIN ROAD,TURN RIGHT INTO DUDUZA MAIN TAXI RANK, RETURN BACK THE SAME ROUTE. B. FROM DEKEMA MALL WADEVILLE TURN RIGHT INTO OSBORN ROAD M53, PROCEED STRAIGHT AND TURN LEFT INTO R554, PPROCEED STRAIGHT AND JOIN M63 SPRINGS ROAD LOAD AND OFFLOAD, TURN RIGHT INTO ERGO ROAD M45, TURN RIGHT INTO 12TH AVENUE, OFFLOAD AND LOAD, PROCEED TO VLAKFONTEIN ROAD OFFLOAD AND LOAD, PROCEED AND JOIN BLACK ROAD TO DUDUZA MAIN TAXI RANK OFFLOD AND LOAD, RETURN BACK THE SAME ROUTE

7.1.1.5 GERMISTON MAIN TAXI RANK (Origin), Duduza (Duduza) (Destination) -GPEMMGGTA1010(1001MM1000A00185833)FROM GERMISTON STATION RANK TURN LEFT INTO RAILWAY STREET, TURN RIGHT INTO DUNKIRK ROAD, TURN LEFT INTO ELSBURG ROAD,, PROCEED TO OLIVER ROAD, WEBBER ROAD, TURN LEFT INTO N17, OFFRAMP INTO BRAKPAN ROAD, TURN RIGHT INTO ERGO ROAD M45, TURN RIGHT INTO 14TH VAENUE, OFFLOAD AND TURN LEFT INTO VLAKFONTEIN ROAD,TURN RIGHT INTO DUDUZA MAIN TAXI RANK, RETURN BACK THE SAME ROUTE.
B. FROM DEKEMA MALL WADEVILLE TURN RIGHT INTO OSBORN ROAD M53, PROCEED STRAIGHT AND TURN LEFT INTO R554, PPROCEED STRAIGHT AND JOIN M63 SPRINGS ROAD LOAD AND OFFLOAD, TURN RIGHT INTO ERGO ROAD M45, TURN RIGHT INTO 12TH AVENUE, OFFLOAD AND LOAD, PROCEED TO VLAKFONTEIN ROAD OFFLOAD AND LOAD, PROCEED AND JOIN BLACK ROAD TO DUDUZA MAIN TAXI RANK OFFLOD AND LOAD, RETURN BACK THE SAME ROUTE

| 1) AOGPGP0119438 2) MJ NHLEKO 7005115310080 9 | 3) 28058 MOLOPO STREET, EXTENTION 12B, BRAKPAN, 1550 GREATER BRAKPAN TAXI ASSOCIATION |
|--|---|
| 4) not available New OL | 5) 1 x 16 (Seating) |
| 6) | Gazette Number: EKU - New App 04 (26 Jun 2016) |

7.1.) Proposed List of Routes

- 7.1.1.) Minibus taxi-type service
- 7.1.1.1. GELUKSDAL BLUE TAXI RANK (Origin), BRAKPAN STATION TAXI RANK (Destination) -GPEMM(GBTA)0804(1001ZW1001ZV00056514)FROM GELUKSDAL BLUE TAXI RANK LOAD, PROCEED STRAIGHT INTO UITTOG AVENUE,TURN RIGHT GELUKSDAL ROAD,TURN LEFT INTO 12TH ROAD DROP OFF AND LOAD ALONG THE ROUTE,TURN LEFT INTO ERGO ROAD DROP OFF AND LOAD ALONG THE ROUTE, PROCEED STRAIGHT AND JOIN LEMMER ROAD DROP OFF AND LOAD ALONG THE ROUTE, TURN RIGHT INTO GOODS ROAD DROP OFF AND LOAD ALONG THE ROUTE ,TURN RIGHT INTO STOFFBERG AVENUE DROP OFF AND LOAD ALONG THE ROUTE ,PROCEED STRAIGHT AND TURN LEFT INTO CAVENDISH AVENUE ROP OFF AND LOAD ALONG THE ROUTE ,PROCEED STRAIGHT AND TURN LEFT INTO CAVENDISH AVENUE ROP OFF AND LOAD ,TURN LEFT INTO VOORTREKKER STREET DROP OFF AND LOAD,PROCEED STRIAGHT AND TURN LEFT INTO STATION ROAD DROP OFF AND LOAD,PROCEED STRAIGHT INTO BRAKPAN STATION TAXI RANK DROP OFF AND LOAD AND RETURN BACK SAME ROUTE TO GELUKSDAL BLUE TAXI RANK.
- 7.1.1.2. GELUKSDAL BLUE TAXI RANK (Origin), BRAKPAN STATION TAXI RANK (Destination) -GPEMM(GBTA)0804A1(1001ZW1001ZV00056515)FROM GELUKSDAL BLUE TAXI RANK TAXI LOAD, PROCEED STRAIGHT INTO UITTOG AVENUE, TURN RIGHT INTO RHEUMANELLA DRIVE, TURN LEFT INTO GELUKSDAL ROAD, TURN RIGHT INTO HEIDELBERG ROAD, TURN RIGHT INTO KOOT STREET DROP OFF AND LOAD, PROCEED STRAIGHT AND JOIN DENNER ROAD, DROP OFF AND LOAD, PROCED STRAIGHT AND JOIN GOODS ROAD, TURN RIGHT INTO STOFFBERG AVENUE DROP OFF AND LOAD ALONG THE ROUTE ,PROCEED STRAIGHT AND TURN LEFT INTO CAVENDISH AVENUE ROP OFF AND LOAD ,TURN LEFT INTO VOORTREKKER STREET DROP OFF AND LOAD,PROCEED STRAIGHT AND TURN LEFT INTO STATION ROAD DROP OFF AND LOAD,PROCEED STRAIGHT INTO BRAKPAN STATION TAXI RANK DROP OFF AND LOAD AND RETURN BACK SAME ROUTE TO GELUKSDAL BLUE TAXI RANK.

В

- 7.1.1.3. GELUKSDAL BLUE TAXI RANK (Origin), BRAKPAN STATION TAXI RANK (Destination) -GPEMM(GBTA)0804A2(1001ZW1001ZV00056516)FROM GELUKSDAL BLUE TAXI RANK TAXI LOAD, PROCEED STRAIGHT INTO UITTOG AVENUE, TURN RIGHT INTO RUTH FIRST STREET,TURN RIGHT INTI KENNETH WILLIAMS DRIVE,TUTRN LEFT INTO RHEUMANELLA DRIVE,TURN LEFT INTO GELUKSDAL ROAD,TURN RIGHT INTO HEIDELBERG ROAD,TURN RIGHT INTO KOOT STREET DROP OFF AND LOAD,PROCEED STRAIGHT AND JOIN DENNER ROAD,DROP OFF AND LOAD,PROCED STRAIGHT AND JOIN GOODS ROAD, TURN RIGHT INTO STOFFBERG AVENUE DROP OFF AND LOAD ALONG THE ROUTE, PROCEED STRAIGHT AND TURN LEFT INTO CAVENDISH AVENUE ROP OFF AND LOAD,TURN LEFT INTO VOORTREKKER STREET DROP OFF AND LOAD,PROCEED STRAIGHT AND TURN LEFT INTO STATION ROAD DROP OFF AND LOAD,PROCEED STRAIGHT INTO BRAKPAN STATION TAXI RANK DROP OFF AND LOAD AND RETURN BACK SAME ROUTE TO GELUKSDAL BLUE TAXI RANK.
- 7.1.1.4. GELUKSDAL BLUE TAXI RANK (Origin), CARNIVAL CITY TAXI RANK (Destination) -GPEMM(GBTA)0805(1001ZW1001ZX00056517)FROM GELUKSDAL BLUE TAXI RANK TAXI LOAD,PROCEED STRAIGHT INTO UITTOG AVENUE,TURN LEFT INTO GELUKSDAL ROAD,PROCEED STRAIGHT AND TURN RIGHT INTO HEIDELBURG ROAD,TURN LEFT INTO AIRPORT ROAD DROP OFF,PROCEED STRAIGHT AND TURN

LEFT INTO ELSBURG ROAD, TURN RIGHT INTO CARNIVAL CITY TAXI RANK DROP OFF AND LOAD AND RETURN BACK SAME ROUTE TO GELUKSDAL BLUE TAXI RANK.

- 7.1.1.5. GELUKSDAL BLUE TAXI RANK (Origin), DUNSWART STATION TAXI RANK (Destination) -GPEMM(GBTA)0806(1001ZW1001JS00056518)FROM GELUKSDAL BLUE TAXI RANK TAXI LOAD,PROCEED STRAIGHT INTO UITTOG AVENUE,TURN LEFT INTO GELUKSDAL ROAD,TURN RIGHT INTO HEILDELBURG ROAD PROCEED STRAIGHT AND TURN LEFT INTO AIRPORT ROAD DROP OFF AND LOAD,TURN RIGHT INTO VAN DYK ROAD,PROCEED STRAIGHT INTO BARRY MARAIS DRIVE ,TURN RIGHT COMMISSIONER STREET DROP OFF,TURN LEFT INTO MAIN REEF ROAD TURN LEFT INTO DUNSWART STATION TAXI RANK DROP OFF AND LOAD AND RETURN BACK SAME ROUTE TO GELUKSDAL BLUE TAXI RANK.
- 7.1.1.6. TSAKANE MAIN TAXI RANK (Origin), HEIDELBERG TAXI RANK* (Destination) -GPEMM(GBTA)0808(1001ZZ1001WM10056519)FROM TSAKANE TAXI RANK LOAD,PROCEED STRAIGHT AND JOIN GELUKSDAL ROAD,TURN LEFT INTO R23,TURN LEFT INTO LOUW STREET,TURN RIGHT INTO JACOBS STREET,TURN LEFT INTO VOORTREKKER STREET,PROCEED STRAIGHT INTO HEIDELBERG TAXI RANK DROP OFF AND LOAD AND RETURN BACK SAME ROUTE TO TSAKANE TAXI RANK.
- 7.1.1.7. BRAKPAN STATION TAXI RANK (Origin), BOSMAN STATION MAIN TAXI RANK (Destination) -GPEMM(GBTA)0809(1001ZV1001RS10056520)FROM BRAKPAN STATION TAXI RANK LOAD, TURN LEFT INTO STATION ROAD, PROCEED STRAIGHT INTO MAIN REEF ROAD, TURN RIGHT INTO SNAKE ROAD, TURN LEFT INTO PRETORIA ROAD, TURN RIGHT INTO GREAT NORTH ROAD ,PROCEED STRAIGHT AND TURN RIGHT INTO BRAND WOOD PARK, TURN RIGHT INTO R21, PROCEED STRAIGHT AND JOIN VAN DER WALT STREET, TURN LEFT INTO RAILWAY STREET, TURN RIGHT INTO BOSMAN STREET, PROCEED STRAIGHT INTO PRETORIA STATION BOSMAN TAXI RANK DROP OFF AND LOAD AND RETURN BACK SAME ROUTE TO BRAKPAN STATION TAXI RANK.
- 7.1.1.8. BRAKPAN STATION TAXI RANK (Origin), PRETORIA PUTLA TAXI RANK (Destination) -GPEMM(GBTA)0810(1001ZV10020410056521)FROM BRAKPAN STATION TAXI RANK LOAD,TURN LEFT STATION ROAD,PROCEED STRAIGHT INTO MAIN REEF ROAD,TURN RIGHT INTO SNAKE ROAD,TURN LEFT INTO PRETORIA ROAD,TURN RIGHT INTO GREAT NORTH ROAD ,PROCEED STRAIGHT AND TURN RIGHT INTO BRAND WOOD PARK,TURN RIGHT INTO R21,PROCEED STRAIGHT AND JOIN VAN DER WALT STREET, TURN RIGHT INTO BOOM STREET,TURN LEFT INTO H.F. VERWOERD ROAD ,TURN RIGHT INTO PUTLA TAXI RANK DROP OFF AND LOAD AND RETURN BACK SAME ROUTE TO BRAKPAN STATION TAXI RANK
- 7.1.1.9. BRAKPAN STATION TAXI RANK (Origin), PRETORIA PUTLA TAXI RANK (Destination) -GPEMM(GBTA)0810A1(1001ZV10020410056522)FROM BRAKPAN STATION TAXI RANK LOAD,TURN LEFT STATION ROAD,PROCEED STRAIGHT INTO MAIN REEF ROAD,TURN RIGHT INTO SNAKE ROAD,TURN LEFT INTO PRETORIA ROAD,TURN RIGHT INTO GREAT NORTH ROAD,PROCEED STRAIGHT AND TURN RIGHT INTO BRAND WOOD PARK,TURN RIGHT INTO R23,PROCEED STRAIGHT AND TURN RIGHT INTO PRETORIA ROAD,DROP OFF AT OAKMOOR EAST TAXI RANK,PROCEED STRAIGHT AND TURN RIGHT INTO OLIFANTSFONTEIN ROAD,ON RAMP INTO R21,PROCEED STRAIGHT AND JOIN VAN DER WALT STREET, TURN RIGHT INTO BOOM STREET,TURN LEFT INTO H.F. VERWOERD ROAD,TURN RIGHT INTO PUTLA TAXI RANK DROP OFF AND LOAD AND RETURN BACK SAME ROUTE TO BRAKPAN STATION TAXI RANK.
- 7.1.1.1 TSAKANE MAIN TAXI RANK (Origin), MEYERTON TAXI RANK (MEYERTON) (Destination) -GPEMM(GBTA)0811(1001ZZ10002J10056523)FROM TSAKANE MAIN TAXI RANK TURN RIGHT INTO BLACK ROAD,TURN RIGHT INTO NDABA STREET,PROCEED STRAIGHT INTO 12TH ROAD,TURN LEFT INTO GELUKSDAL ROAD,TURN LEFT INTO HEIDELBURG ROAD,PROCEED STRAIGHT AND TURN RIGHT INTO R550,TURN LEFT INTO M6,PROCEED STRAIGHT INTO DALESIDE DROP OFF,PROCEED STRAIGHT INTO MEYERTON TAXI RANK DROP OFF AND LOAD AND RETURN BACK SAME ROUTE TO TSAKANE MAIN TAXI RANK.
- 7.1.1.1 TSAKANE MAIN TAXI RANK (Origin), BRAKPAN STATION TAXI RANK (Destination) -GPEMM(GBTA)0812(1001ZZ1001ZV00056524)FROM TSAKANE TOWNSHIP PROCEED STRAIGHT INTO BLACK ROAD,TURN LEFT INTO VLAKFONTEIN DROP OFF AND LOAD, TURN RIGHT INTO 12TH ROAD DROP OFF AND LOAD,TURN LEFT INTO ERGO ROAD DROP OFF AND LOAD, TURN LEFT INTO LEMMER ROAD DROP OFF AND LOAD,TURN RIGHT INTO GOODS ROAD DROP OFF AND LOAD,TURN RIGHT INTO STOFBERG ROAD,TURN LEFT INTO CAVENDISH ROAD DROP OFF AND LOAD,TURN LEFT INTO VOORTREKKER DROP OFF,TURN LEFT INTOO STATION ROAD DROP OFF,PROCEED STRAIGHT INTO BRAKPAN STATION TAXI RANK DROP OFF AND LOD AND RETURN BACK SAME ROUTE TO TSAKANE TOWNSHIP.
- 7.1.1.1 TSAKANE MAIN TAXI RANK (Origin), BRAKPAN STATION TAXI RANK (Destination) -GPEMM(GBTA)0812A1(1001ZZ1001ZV00056525)FROM TSAKANE TOWNSHIP PROCEED STRAIGHT INTO BLACK ROAD,TURN LEFT INTO VLAKFONTEIN DROP OFF AND LOAD, ,TURN RIGHT INTO 12TH ROAD DROP OFF AND

LOAD, TURN RIGHT INTO KWA THEMA ROAD, PROCEED STRAIGHT AND JOIN RIETVILLE, TURNN LEFT INTO PRINCE GEORGE STREET DROP OFF AND LOAD, TURN LEFT INTO STOFFBERG STREET, TURN RIGHT INTO STATION ROAD, PROCEED STRAIGHT INTO BRAKPAN STATION TAXI RANK DROP OFF AND LOAD AND RETURN BACK SAME ROUTE TO TSAKANE TOWNSHIP..

- 7.1.1.1 BRAKPAN STATION TAXI RANK (Origin), GERMISTON MAIN TAXI RANK (Destination) -GPEMM(GBTA)0815(1001ZV1001MM00056526)FROM GREATER BRAKPAN STATION TAXI RANK LOAD, TURN LEFT INTO STATION ROAD, TURN LEFT INTO VOORTREKKER, TURN LEFT INTO VAN DER WALT STREET, TURN RIGHT INTO HENDRICK POTGIETER, PROCEED STRAIGHT INTO ATHLONE SDTREET, PROCEED STRAIGHT INTO AIRPORT ROAD DROP OFF AND LOAD, PROCEED STRAIGHT INTO JUBILEE STREET, TURN LEFT INTO LEEUWKOP ROAD ,TURN ROIGHT INTO M46 WEST, TURN RIGHT INTO RAILWAY STREET, TURN RIGHT INTO GERMISTON STATION TAXI RANK DROP OFF AND LOAD AND RETURN BACK SAME ROUTE TO GREATER BRAKPAN STATION TAXI RANK.
- 7.1.1.1 CARNIVAL CITY TAXI RANK (Origin), JOHANNERSBURG CNR.WANDERERS STREET & NOORD STREET TEMPORARY ALLOCATED TAXI RANK (Destination) - GPEMM(GBTA)0816(1001ZX10020510056527)FROM CARNIVAL CASINO TAXI RANK LOAD,TURN LEFT INTO R554,TURN LEFT INTO R23,TURN LEFT N17, OFF RAMP,TURN LEFT INTO PRETORIA ROAD,TURN LEFT INTO M2,TURN LEFT JOE SLOVO DRIVE,TURN LEFT INTO ANDERSON STREET,TURN RIGHT INTO TROYE STREET DROP OFF,TURN LEFT INTO COMMISSIONER STREET DROP OFF, TURN RIGHT INTO VON WEILLEIGH STREET DROP OFF, KLEIN STREET DROP OFF,TURN LEFT PLEIN DROP OFF, TURN RIGHT INTO WANDERERS STREET DROP OFF AND LOAD IN CORNER WANDERERS AND NOORD STREET AND RETURN BACK SAME ROUTE TO CARNIVAL CITY CASINO TAXI RANK.
- 7.1.1.1 MALANDELA TAXI RANK (Origin), DUNSWART STATION TAXI RANK (Destination) -GPEMM(GBTA)0817(1002061001JS00056528)FROM MALANDELA TAXI RANK LOAD, TURN LEFT INTO ZULU, PROCEED STRAIGHT INTO 12TH ROAD, TURN LEFT INTO GELUKSDAL ROAD, TURN RIGHT INTO HEIDELBURG ROAD, TURN LEFT INTO AIRPORT ROAD, TURN RIGHT INTO BARRY MARAIS ROAD, PROCEED STRAIGHT AND JOIN COMMISSIONER DROP OFF AND LOAD, TURN LEFT INTO MAIN REEF ROAD, TURN LEFT INTO DUNSWART TAXI RANK DROP OFF AN DLOAD AND RETURN BACK SAME ROUTE TO MALANDELA TAXI RANK.
- 7.1.1.1 MALANDELA TAXI RANK (Origin), DUNSWART STATION TAXI RANK (Destination) -GPEMM(GBTA)0817A1(1002061001JS00056529)FROM MALANDELA TAXI RANK LOAD, TURN LEFT INTO ZULU, PROCEED STRAIGHT INTO 12TH ROAD, TURN LEFT INTO GELUKSDAL ROAD, TURN RIGHT INTO HEIDELBURG ROAD, TURN LEFT INTO ELSBURG ROAD, PROCEED STRAIGHT INTO CARNIVAL CITY DROP OFF, TURN RIGHT INTO VAN DYK ROAD, TURN LEFT INTO AIRPORT ROAD, TURN RIGHT INTO BARRY MARAIS ROAD, PROCEED STRAIGHT AND JOIN COMMISSIONER DROP OFF AND LOAD, TURN LEFT INTO MAIN REEF ROAD, TURN LEFT INTO DUNSWART TAXI RANK DROP OFF AN DLOAD AND RETURN BACK SAME ROUTE TO MALANDELA TAXI RANK.
- 7.1.1.1 TSAKANE MAIN TAXI RANK (Origin), VOSLOORUS TRANSFER TAXI RANK (Destination) -GPEMM(GBTA)0819(1001ZZ10010V00056530)FROM TSAKANE MAIN TAXI RANK LOAD, TURN LEFT INTO VLAKFONTEIN ROAD, TURN LEFT INTO 12TH ROAD, TURN RIGHT INTO GELUKSDAL ROAD, TURN LEFT INTO HEIDELBERG ROAD, TURN RIGHT INTO R550, TURN RIGHT INTO DIANA ROAD, TURN RIGHT INTO R103, TUR N LEFT INTO BARRY MARAIS ROAD, TURN LET INTO VOSLOORUS TRANSFER TAXI RANLK DROP OFF AND LOAD AND RETURN BACK SAME ROUTE TO TSAKANE MAIN TAXI RANK.
- 7.1.1.1 TSAKANE MAIN TAXI RANK (Origin), VOSLOORUS TRANSFER TAXI RANK (Destination) -GPEMM(GBTA)0819A1(1001ZZ1001OV00056531)FROM TSAKANE MAIN TAXI RANK LOAD, TURN LEFT INTO VLAKFONTEIN ROAD, TURN RIGHT INTO 12TH ROAD, TURN LEFT INTO ERGO ROAD, TURN LEFT INTO SPRINGS ROAD, PROCEED STRAIGHT AND JOIN R554, TURN LEFT INTO BARRY MARAIS ROAD, TURN LEFT INTO VOSLOORUS TRANSFER TAXI RANK DROP OFF AND LOAD AND RETURN BACK SAME ROUTE TO TSAKANE MAIN TAXI RANK.
- 7.1.1.1 TSAKANE MAIN TAXI RANK (Origin), DUNSWART STATION TAXI RANK (Destination) -GPEMM(GBTA)0820(1001ZZ1001JS00056532)FROM TAXI TSAKANE MAIN RANK LOAD, TURN LEFT INTO VLAKFONTEIN ROAD, TURN RIGHT INTO 12TH ROAD, TURN LEFT INTO ERGO ROAD, TURN LEFT INTO N17, TURN RIGHT INTO HEIDELBURG ROAD, TURN LEFT INTO AIRPORT ROAD, TURN RIGHT INTO BARRY MARAIS ROAD DROP OFF, PROCEED STRAIGHT AND TURN RIGHT INTO COMMISSIONER STREET, TURN LEFT INTO MAIN REEF ROAD, TURN LEFT INTO DUNSWART TAXI RANK DROP OFF AND LOAD AND RETURN BACK SAME ROUTE TO TSAKANE MAIN TAXI RANK.
- 7.1.1.2 BRAKPAN STATION TAXI RANK (Origin), JOHANNESBURG WANDERES MAIN RANK (Destination) -GPEMM(GBTA)0821(1001ZV1001M410056533)FROM BRAKPAN STATION TAXI RANK LOAD, TURN LEFT INTO STATION, TURN LEFT INTO VOORTREKKER ROAD, TURN LEFT INTO VAN DER WALT STREET, TURN RIGHT INTO HENDRICK PORGIETER, PROCEED STRSAIGHT AND JOIN ATHLONE ROAD, PROCEED STRAIGHT AND TURN LEFT INTO HEIDELBURG ROAD, ON RAMP INTO N17, TURN RIGHT INTO WEMMER PAN ROAD, PROCEED STRAIGHT INTO ROSETTEN ROAD DROP OFF ALONG THE ROUTE , PROCED STRAIGHT AND JOIN VON WEILLEIGH DROP OFF, PROCED STRAIGHT AND JOIN KLEIN STREET DROP OFF, PROCEED STRAIGHT INTO 100

WANDERERS STREET TAXI RANK DROP OFF AND LOAD AND RETURN BACK SAME ROUTE TO BRAKPAN STATION TAXI RANK.

- 7.1.1.2 TSAKANE MAIN TAXI RANK (Origin), GERMISTON STATION MAIN TAXI RANK (Destination) -GPEMM(GBTA)0822(1001ZZ1001N300056534)FROM TSAKANE MAIN TAXOI RANK LOAD,TURN LEFT INTO VLAKFONTEIN ROAD,TURN RIGHT INTO 12TH ROAD,TURN LEFT INTO ERGO ROAD,TURN LEFT INTO N17, OFF RAMP AND TURN RIGHT INTO OSBORN ROAD, TURN RIGHT OINTO ELSBURG ROAD,TURN RIGHT INTO DUNKIRK ROAD,TURN LEFT INTO RAILWAY STREET DROP OFF ,TURN LEFT INTO PLANTATION ROAD,PROCEED STRAIGHT INTO GERMISTON STATION TAXI RANK AND RETURN BACK SAME ROUTE TO TSAKANE MAIN TAXI RANK.
- 7.1.1.2 TSAKANE MAIN TAXI RANK (Origin), GERMISTON STATION MAIN TAXI RANK (Destination) -GPEMM(GBTA)0822A1(1001ZZ1001N300056535)FROM TSAKANE MAIN TAXI RANK LOAD, TURN LEFT INTO VLAKFONTEIN ROAD, TURN RIGHT INTO 12TH ROAD, TURN LEFT INTO ERGO ROAD, TURN LEFT INTO SPRINGS ROAD, TURN RIGHT INTO HEIDELBERG ROAD, TURN LEFT INTO AIRPORT ROAD, PROCEED STRAIGHT AND JOIN JUBILEE ROAD, TURN LEFT INTO LEEWPOORT ROAD DROP OFF, PROCEED STRAIGHT AND TURN LEFT INTO M46 WEST, TURN RIGHT INTO RAILWAY STREET DROP OFF, TURN RIGHT INTO PLANTATION STREET PROCEED STRAIGHT INTO GERMISTON STATION TAXI RANK AND RETURN BACK SAME ROUTE TO TSAKANE MAIN TAXI RANK.,
- 7.1.1.2 TSAKANE MAIN TAXI RANK (Origin), EDENVALE TAXI RANK (Destination) -GPEMM(GBTA)0823(1001ZZ1001NK00056536)FROM TSAKANE MAIN TAXI RANK LOAD, TURN LEFT INTO VLAKFONTEIN ROAD, TURN RIGHT INTO 12TH ROAD, TURN LEFT INTO ERGO ROAD, TURN LEFT INTO SPRINGS ROAD, TURN RIGHT INTO R23 HEIDELBERG, TURN LEFT INTO N12, OFF RAMP INTO EDENVALE, ROAD, TURN RIGHT INTO VAN HENDRICK STREET, TURN RIGHT INTO 2ND AVENUE, TURN LEFT INTO VOORTREKKER ROAD, TURN RIGHT INTO HENDRICK POTGIETER STREET, PROCEED STRAIGHT TO EDENVALE WEST ROAD, TURN RIGHT INTO EDENVALE MAIN TAXI RANK DROP OFF AND LOAD AND RETURN BACK SAME ROUTE TO TSAKANE MAIN TAXI RANK.
- 7.1.1.2 BRAKPAN STATION TAXI RANK (Origin), SPRINGS STATION MAIN TAXI RANK (Destination) -GPEMM(GBTA)0824(1001ZV1001K900056537)FROM BRAKPAN STATION TAXI RANK LOAD TURN LEFT INTO STATION ROAD,TURN LEFT INTO STOFFBERG AVENUE,TURN RIGHT INTO PRINCE GEORGE AVENUE,TURN LEFT INTO MAIN REEF ROAD, TURN LEFT INTO 1ST STREET DROP OFF, TURN LEFT INTO SPRINGS STATION TAXI RANK DROP OFF AN DLOAD AND RETURN BACK SAME ROUTE TO BRAKPAN STATION TAXI RANK.
- 7.1.1.2 CARNIVAL CITY TAXI RANK (Origin), BENONI STATION TAXI RANK (Destination) -GPEMM(GBTA)0826(1001ZX1000P100056538)FROM CARNIVAL CITY TAXI RANK LOAD,TURN LEFT INTO R554, TURN LEFT INTO R23,(RANGE VIEW ROAD),TURN LEFT INTO LANCASTER STREET,TURN RIGHT INTO DAGENHAM STREET,TURN RIGHT INTO LUTON ROAD INTO BENONI STATION TAXI RANK DROP OFF AND LOAD AND RETURN BACK SAME ROUTE TO CARNIVAL CITY TAXI RANK.
- 7.1.1.2 BRAKPAN STATION TAXI RANK (Origin), BENONI STATION TAXI RANK (Destination) -GPEMM(GBTA)0827(1001ZV1000P100056539)FROM BRAKPAN STATION TAXI RANK LOAD,TURN LEFT INTO STATION ROAD,TURN LEFT INTO M56,TURN RIGHT INTO R23,TURN LEFT INTO LANCASTER ROAD,TURN RIGHT INTO DAGENHAM STREET,TURN RIGHT INTO BOLTON, TURN RIGHT INTO LUTON STREET,PROCEED STRAIGHT INTO BENONI STATION TAXI RANK DROP OFF AND LOAD AND RETURN BACK SAME ROUTE TO BRAKPAN STATION TAXI RANK.
- 7.1.1.2 BRAKPAN STATION TAXI RANK (Origin), BENONI STATION TAXI RANK (Destination) -GPEMM(GBTA)0827A1(1001ZV1000P100056540)FROM BRAKPAN STATION TAXI RANK LOAD, TURN LEFT INTO STATION ROAD, TURN RIGHT INTO VOORTREKKER STREET, TURN LEFT INTO PRINCE GEORGE AVENUE, PROCEED STRAIGHT AND JOIN MAIN REEF ROAD, TURN LEFT INTO AMPHILL ROAD DROP OFF, TURN LEFT INTO LIVERPOOL STREET, TURN RIGHT INTO LUTON ROAD, INTO BENONI TAXI RANK DROP OFF AND LOAD AND RETURN BACK SAME ROUTE TO BRAKPAN STATION TAXI RANK.
- 7.1.1.2 TSAKANE MAIN TAXI RANK (Origin), DAVEYTON MAIN TAXI RANK (Destination) -GPEMM(GBTA)0828(1001ZZ1001K000056541)FROM TSAKANE MAIN TAXI RANK LOAD, TURN LEFT INTO VLAKFONTEIN ROAD, TURN RIGHT INTO 12TH ROAD, TURN RIGHT INTO KWATHEMA ROAD, TURN RIGHT INTO SPRINGS WEST ROAD, TURN LEFT INTO PRINCE GEORGE, TURN LEFT INTO PRINCE GEORGE AVENUE, PROCEED STRAIGHT INTO M545, TURN RIGHT INTO HERALD STREET, TURN LEFT INTO ESSELEN STREET, TURN LEFT INTO DAVEYTON CIVIC TAXI RANK DROP OFF AND LOAD AND RETURN BACK SAME ROUTE TO TSAKANE MAIN TAXI RANK.
- 7.1.1.2 TSAKANE MAIN TAXI RANK (Origin), DAVEYTON CENTRAL TAXI RANK (Destination) -GPEMM(GBTA)0829(1001ZZ1001JU00056542)FROM TSAKANE PHOLOSONG TAXI RANK LOAD,TURN RIGHT INTO

NDABA STREET,TURN RIGHT INTO 12TH ROAD,TURN LEFT INTO GELUKSDAL ROAD,TURN LETF INTO RHEUMANELLA CRESENT,PROCEED STRAIGHT INTO UITTOG AVENUE,TURN LEFTINTO GELUKSDAL ROAD,TURN RIGHT INTO HEIDELBURG ROAD,TURN RIGHT INTO MODDER ROAD,TURN LEFT INTO MAIN REEF ROAD,PROCEED STRAIGHT INTO EISELLEN STREET ,PROCEED STRAIGHT INTO DAVEYTON CIVIC RANK DROP OFF AND LOAD AND RETURN BACK SAME ROUTE TO TSAKANE PHOLOSONG TAXI RANK.

- 7.1.1.3 BRAKPAN STATION TAXI RANK (Origin), Duduza (Duduza) (Destination) -GPEMM(GBTA)0830(1001ZV1000OA00056543)FROM BRAKPAN STATION TAXI RANK LOAD,TURN RIGHT INTO STATION ROAD,TURN RIGHT INTO STOFFBERG ROAD,PROCEED STRAIGHTAND TURTN LEFT INTO GOODS ROAD,TURN LEFT INTO LEMMER ROAD, TURN RIGHT ERGO ROAD, TURN RIGHT INTO 12TH ROAD, TURN LEFT INTO VLAKFONTEIN ROAD,TURN RIGHT INTO SONNERSTRAL ROAD,TURN LEFT INTO NDUDULA STREET DROP OFF,TURN LEFT INTO NALA STREET DROP OFF ,TURN RIGHT INTO LEKOPE STREET DROP OFF,PROCEED STRAIGHT INTO JACOBS STREET DROP OFF AND RETURN BACK SAME ROUTE TO BRAKPAN STATION TAXI RANK.
- 7.1.1.3 BRAKPAN STATION TAXI RANK (Origin), BENONI MARKET TAXI RANK (Destination) -GPEMM(GBTA)0831(1001ZV1001K200056545)FROMB RAKPAN STATION TAXI RANK LOAD, TURN LEFT INTO STATION ROAD, TURN RIGHT INTO VOORTREKKER STREET, PROCEED STRAIGHT AND TURN LEFT PRINCE GEORGE, PROCEED STRAIGHT AND JOIN MAIN REEF ROAD, PROCEED STRAIGHT INOT NEW MODDER ROAD, TURN LEFT INTO AMPTHILL AVENUE, TURN LEFT INTO KIMBLETON AVENUE, PROCEED STRAIGHT AND JOIN LIVERPOOL ROAD, TURN RIGHT INTO LUTON, INTO BENONI MARKET TAXI RANK DROP OFF AND LOAD AND RETURN BACK SAME ROUTE TO BRAKPAN STATION TAXI RANK.
- 7.1.1.3 BRAKPAN STATION TAXI RANK (Origin), DAVEYTON CENTRAL TAXI RANK (Destination) -GPEMM(GBTA)0832(1001ZV1001JU00056546)FROM BRAKPAN STATION TAXI RANK LOAD, TURN LEFT INTO STATION ROAD, TURN RIGHT INTO VOORTREKKER STREET, TURN RIGHT INTO HOSPITAL STREET, TURN RIGHT INTO MAINREEF ROAD, TURN LEFT INTO KINGSWAY STREET, TURN RIGHT INTO HERALD STREET, PROCEED STRAIGGHT AND TURN LEFT INTO ESSELEN TURN LEFT INTO DAVEYTON CIVIC TAXI RANK DROP OFF AND LOAD AND RETURN BACK SAME ROUTE TO BRAKPAN STATION TAXI RANK.
- 7.1.1.3 TSAKANE MAIN TAXI RANK (Origin), KEMPTON PARK STATION TAXI RANK (Destination) -GPEMM(GBTA)0833(1001ZZ1001K600056547)FROM TSAKANE MAIN TAXI RANK LOAD,TURN LEFT INTO VLAKFONTEIN ROAD,TURN RIGHT INTO 12TH ROAD,TURN LEFT INTO ERGO ROAD,TURN LEFT INTO SPRINGS ROAD, TURN RIGHT INTO M45,TURN RIGHT INTO R23,PROCEED STRAIGHT INTO O.RELLY MERRY STREET,TURN RIGHT INTO GREAT NORTH STREET, PROCEED STRAIGHT INTO NORTH ROAD, PROCEED STRAIGHT AND JOIN PRETORIA ROAD,PROCEED STRAIGHT INTO V.R SWART DROP OFF,PROCEED STRAIGHT AND JOIN ZUURFONTEIN ROAD,PROCEED STRAIGHT INTO KEMPTON PARK STATION TAXI RANK DROP OFF AND LOAD AND RETURN BACK SAME ROUTE TO TSAKANE MAIN TAXI RANK.
- 7.1.1.3 Geluksdal (Geluksdal Rank) (Origin), SPRINGS STATION MAIN TAXI RANK (Destination) -GPEMM(GBTA)0834(1000OE1001K900056548)FROM GELUKSDAL TEMPORARY ALLOCATED TAXI RANK LOAD, TURN LEFT INTO GELUKSDAL ROAD, TURN LEFT INTO 12TH ROAD, TURN RIGHT INTO KWA-THEMA ROAD, TURN RIGHT INTO SPRINGS WEST ROAD, TURN LEFT INTO 2ND STREET, TURN LEFT INTO 2ND AVENUE, TURN RIGHT INTO 1ST STREET, TURN LEFT INTO SPRING STATION TAXI RANK DROP OFF AND LOAD AND RETURN BACK SAME ROUTE TO GELUKSDAL TEMPORARY ALLOCATED TAXI RANK.
- 7.1.1.3 TSAKANE MAIN TAXI RANK (Origin), BRAKPAN STATION TAXI RANK (Destination) -GPEMM(GBTA)0835(1001ZZ1001ZV00056549)FROM TSAKANE TOWNSHIP LOAD,PROCEED STRAIGHT AND JOIN GELUKSDAL ROAD DROP OFF AND LOAD,TURN RIGHT INTO HEIDELBURG ROAD DROP OFF AND LOAD,PROCEED STRAIGHT INTO DALPARK EXTENSION 1 DROP OFF AND LOAD,PROCEED STRAIGHT INTO MINNERBRON, PROCEED STRAIGHT INTO DALPARK EXTENSION 6 DROP OFF AND LOAD, PROCEED STRAIGHT INTO LACHVILLE DROP OFF AND LOAD, PROCEED STRAIGHT INTO BRENDHEST DROP OFF AND LOAD, PROCEED STRAIGHT INTO STATE MINES DROP OFF AND LOAD, AND RETURN BACK SAME ROUTE TO TSAKANE TOWNSHIP.
- 7.1.1.3 TSAKANE MAIN TAXI RANK (Origin), ALBERTON PADSTOW TAXI RANK (Destination) -GPEMM(GBTA)0836(1001ZZ1001OP00056550)FROM TSAKANE TOWNSHIP LOAD,TURN LEFT INTO ZULU STREET,PROCEED STRAIGHT AND JOIN 12TH ROAD,TURN LEFT INTO GELUKSDAL ROAD,TURN RIGHT INTO HEIDELBURG ROAD,TURN LEFT INTO ELSBURG ROAD R554,TURN LEFT INTO HEIDELBURG ROAD,TURN RIGHT INTO PADSTON STREET, TURN LEFT INTO PADSTONE TAXI RANK DROP OFF AND LOAD AND RETURN BACK SAME ROUTE TO TSAKANE TOWNSHIP.
- 7.1.1.3 CARNIVAL CITY TAXI RANK (Origin), ALBERTON PADSTOW TAXI RANK (Destination) -GPEMM(GBTA)0837(1001ZX1001OP00056551)FROM CARNIVAL CITY CASINO TAXI RANK,TURN RIGHT INTO R554,TURN LEFT INTO HEIDELBURG ROAD,TURN RIGHT INTO PADSTONE STREET, TU RN LEFT INTO PADSTON TAXI RANK DROP OFF AND LOAD AND RETURN BACK SAME ROUTE TO TSAKANE TOWNSHIP.

| 1) AOGPGP0119439 2) MJ NHLEKO 7005115310080 2 | 3) 28058 MOLOPO STREET, EXTENTION 12B, BRAKPAN, 1550 GREATER BRAKPAN TAXI ASSOCIATION |
|--|---|
| 4) not available New OL | 5) 1 x 16 (Seating) |
| 6) | Gazette Number: EKU - New App 04 (26 Jun 2016) |

7.1.) Proposed List of Routes

7.1.1.) Minibus taxi-type service

7.1.1.1. GELUKSDAL BLUE TAXI RANK (Origin), BRAKPAN STATION TAXI RANK (Destination) -

- GPEMM(GBTA)0804(1001ZW1001ZV00056514)FROM GELUKSDAL BLUE TAXI RANK LOAD, PROCEED STRAIGHT INTO UITTOG AVENUE,TURN RIGHT GELUKSDAL ROAD,TURN LEFT INTO 12TH ROAD DROP OFF AND LOAD ALONG THE ROUTE,TURN LEFT INTO ERGO ROAD DROP OFF AND LOAD ALONG THE ROUTE, PROCEED STRAIGHT AND JOIN LEMMER ROAD DROP OFF AND LOAD ALONG THE ROUTE, TURN RIGHT INTO GOODS ROAD DROP OFF AND LOAD ALONG THE ROUTE ,TURN RIGHT INTO STOFFBERG AVENUE DROP OFF AND LOAD ALONG THE ROUTE ,PROCEED STRAIGHT AND TURN LEFT INTO CAVENDISH AVENUE ROP OFF AND LOAD ALONG THE ROUTE ,PROCEED STRAIGHT AND TURN LEFT INTO CAVENDISH AVENUE ROP OFF AND LOAD ,TURN LEFT INTO VOORTREKKER STREET DROP OFF AND LOAD,PROCEED STRAIGHT AND TURN LEFT INTO STATION ROAD DROP OFF AND LOAD,PROCEED STRAIGHT INTO BRAKPAN STATION TAXI RANK DROP OFF AND LOAD AND RETURN BACK SAME ROUTE TO GELUKSDAL BLUE TAXI RANK.
- 7.1.1.2. GELUKSDAL BLUE TAXI RANK (Origin), BRAKPAN STATION TAXI RANK (Destination) -GPEMM(GBTA)0804A1(1001ZW1001ZV00056515)FROM GELUKSDAL BLUE TAXI RANK TAXI LOAD, PROCEED STRAIGHT INTO UITTOG AVENUE, TURN RIGHT INTO RHEUMANELLA DRIVE, TURN LEFT INTO GELUKSDAL ROAD, TURN RIGHT INTO HEIDELBERG ROAD, TURN RIGHT INTO KOOT STREET DROP OFF AND LOAD, PROCEED STRAIGHT AND JOIN DENNER ROAD, DROP OFF AND LOAD, PROCED STRAIGHT AND JOIN GOODS ROAD, TURN RIGHT INTO STOFFBERG AVENUE DROP OFF AND LOAD ALONG THE ROUTE ,PROCEED STRAIGHT AND TURN LEFT INTO CAVENDISH AVENUE ROP OFF AND LOAD, TURN LEFT INTO VOORTREKKER STREET DROP OFF AND LOAD, PROCEED STRAIGHT AND TURN LEFT INTO STATION ROAD DROP OFF AND LOAD, PROCEED STRAIGHT INTO BRAKPAN STATION TAXI RANK DROP OFF AND LOAD AND RETURN BACK SAME ROUTE TO GELUKSDAL BLUE TAXI RANK.

В

- 7.1.1.3. GELUKSDAL BLUE TAXI RANK (Origin), BRAKPAN STATION TAXI RANK (Destination) -GPEMM(GBTA)0804A2(1001ZW1001ZV00056516)FROM GELUKSDAL BLUE TAXI RANK TAXI LOAD, PROCEED STRAIGHT INTO UITTOG AVENUE, TURN RIGHT INTO RUTH FIRST STREET,TURN RIGHT INTI KENNETH WILLIAMS DRIVE,TUTRN LEFT INTO RHEUMANELLA DRIVE,TURN LEFT INTO GELUKSDAL ROAD,TURN RIGHT INTO HEIDELBERG ROAD,TURN RIGHT INTO KOOT STREET DROP OFF AND LOAD,PROCEED STRAIGHT AND JOIN DENNER ROAD,DROP OFF AND LOAD,PROCED STRAIGHT AND JOIN GOODS ROAD, TURN RIGHT INTO STOFFBERG AVENUE DROP OFF AND LOAD ALONG THE ROUTE, PROCEED STRAIGHT AND TURN LEFT INTO CAVENDISH AVENUE ROP OFF AND LOAD,TURN LEFT INTO VOORTREKKER STREET DROP OFF AND LOAD,PROCEED STRAIGHT AND TURN LEFT INTO STATION ROAD DROP OFF AND LOAD,PROCEED STRAIGHT INTO BRAKPAN STATION TAXI RANK DROP OFF AND LOAD AND RETURN BACK SAME ROUTE TO GELUKSDAL BLUE TAXI RANK.
- 7.1.1.4. GELUKSDAL BLUE TAXI RANK (Origin), CARNIVAL CITY TAXI RANK (Destination) -GPEMM(GBTA)0805(1001ZW1001ZX00056517)FROM GELUKSDAL BLUE TAXI RANK TAXI LOAD,PROCEED STRAIGHT INTO UITTOG AVENUE,TURN LEFT INTO GELUKSDAL ROAD,PROCEED STRAIGHT AND TURN RIGHT INTO HEIDELBURG ROAD,TURN LEFT INTO AIRPORT ROAD DROP OFF,PROCEED STRAIGHT AND TURN LEFT INTO ELSBURG ROAD,TURN RIGHT INTO CARNIVAL CITY TAXI RANK DROP OFF AND LOAD AND RETURN BACK SAME ROUTE TO GELUKSDAL BLUE TAXI RANK.
- 7.1.1.5. GELUKSDAL BLUE TAXI RANK (Origin), DUNSWART STATION TAXI RANK (Destination) -GPEMM(GBTA)0806(1001ZW1001JS00056518)FROM GELUKSDAL BLUE TAXI RANK TAXI LOAD,PROCEED STRAIGHT INTO UITTOG AVENUE,TURN LEFT INTO GELUKSDAL ROAD,TURN RIGHT INTO HEILDELBURG ROAD PROCEED STRAIGHT AND TURN LEFT INTO AIRPORT ROAD DROP OFF AND LOAD,TURN RIGHT INTO VAN DYK ROAD,PROCEED STRAIGHT INTO BARRY MARAIS DRIVE ,TURN RIGHT COMMISSIONER STREET DROP OFF,TURN LEFT INTO MAIN REEF ROAD TURN LEFT INTO DUNSWART STATION TAXI RANK DROP OFF AND LOAD AND RETURN BACK SAME ROUTE TO GELUKSDAL BLUE TAXI RANK.
- 7.1.1.6. TSAKANE MAIN TAXI RANK (Origin), HEIDELBERG TAXI RANK* (Destination) -GPEMM(GBTA)0808(1001ZZ1001WM10056519)FROM TSAKANE TAXI RANK LOAD,PROCEED STRAIGHT AND JOIN GELUKSDAL ROAD,TURN LEFT INTO R23,TURN LEFT INTO LOUW STREET,TURN RIGHT INTO JACOBS STREET,TURN LEFT INTO VOORTREKKER STREET,PROCEED STRAIGHT INTO HEIDELBERG TAXI RANK DROP

OFF AND LOAD AND RETURN BACK SAME ROUTE TO TSAKANE TAXI RANK.

- 7.1.1.7. BRAKPAN STATION TAXI RANK (Origin), BOSMAN STATION MAIN TAXI RANK (Destination) -GPEMM(GBTA)0809(1001ZV1001RS10056520)FROM BRAKPAN STATION TAXI RANK LOAD, TURN LEFT INTO STATION ROAD, PROCEED STRAIGHT INTO MAIN REEF ROAD, TURN RIGHT INTO SNAKE ROAD, TURN LEFT INTO PRETORIA ROAD, TURN RIGHT INTO GREAT NORTH ROAD ,PROCEED STRAIGHT AND TURN RIGHT INTO BRAND WOOD PARK, TURN RIGHT INTO R21, PROCEED STRAIGHT AND JOIN VAN DER WALT STREET, TURN LEFT INTO RAILWAY STREET, TURN RIGHT INTO BOSMAN STREET,PROCEED STRAIGHT INTO PRETORIA STATION BOSMAN TAXI RANK DROP OFF AND LOAD AND RETURN BACK SAME ROUTE TO BRAKPAN STATION TAXI RANK.
- 7.1.1.8. BRAKPAN STATION TAXI RANK (Origin), PRETORIA PUTLA TAXI RANK (Destination) -GPEMM(GBTA)0810(1001ZV10020410056521)FROM BRAKPAN STATION TAXI RANK LOAD,TURN LEFT STATION ROAD,PROCEED STRAIGHT INTO MAIN REEF ROAD,TURN RIGHT INTO SNAKE ROAD,TURN LEFT INTO PRETORIA ROAD,TURN RIGHT INTO GREAT NORTH ROAD,PROCEED STRAIGHT AND TURN RIGHT INTO BRAND WOOD PARK,TURN RIGHT INTO R21,PROCEED STRAIGHT AND JOIN VAN DER WALT STREET, TURN RIGHT INTO BOOM STREET,TURN LEFT INTO H.F. VERWOERD ROAD,TURN RIGHT INTO PUTLA TAXI RANK DROP OFF AND LOAD AND RETURN BACK SAME ROUTE TO BRAKPAN STATION TAXI RANK
- 7.1.1.9. BRAKPAN STATION TAXI RANK (Origin), PRETORIA PUTLA TAXI RANK (Destination) -GPEMM(GBTA)0810A1(1001ZV10020410056522)FROM BRAKPAN STATION TAXI RANK LOAD, TURN LEFT STATION ROAD, PROCEED STRAIGHT INTO MAIN REEF ROAD, TURN RIGHT INTO SNAKE ROAD, TURN LEFT INTO PRETORIA ROAD, TURN RIGHT INTO GREAT NORTH ROAD, PROCEED STRAIGHT AND TURN RIGHT INTO BRAND WOOD PARK, TURN RIGHT INTO R23, PROCEED STRAIGHT AND TURN RIGHT INTO PRETORIA ROAD, DROP OFF AT OAKMOOR EAST TAXI RANK, PROCEED STRAIGHT AND TURN RIGHT INTO OLIFANTSFONTEIN ROAD, ON RAMP INTO R21, PROCEED STRAIGHT AND JOIN VAN DER WALT STREET, TURN RIGHT INTO BOOM STREET, TURN LEFT INTO H.F. VERWOERD ROAD, TURN RIGHT INTO PUTLA TAXI RANK DROP OFF AND LOAD AND RETURN BACK SAME ROUTE TO BRAKPAN STATION TAXI RANK.
- 7.1.1.1 TSAKANE MAIN TAXI RANK (Origin), MEYERTON TAXI RANK (MEYERTON) (Destination) -GPEMM(GBTA)0811(1001ZZ10002J10056523)FROM TSAKANE MAIN TAXI RANK TURN RIGHT INTO BLACK ROAD,TURN RIGHT INTO NDABA STREET,PROCEED STRAIGHT INTO 12TH ROAD,TURN LEFT INTO GELUKSDAL ROAD,TURN LEFT INTO HEIDELBURG ROAD,PROCEED STRAIGHT AND TURN RIGHT INTO R550,TURN LEFT INTO M6,PROCEED STRAIGHT INTO DALESIDE DROP OFF,PROCEED STRAIGHT INTO MEYERTON TAXI RANK DROP OFF AND LOAD AND RETURN BACK SAME ROUTE TO TSAKANE MAIN TAXI RANK.
- 7.1.1.1 TSAKANE MAIN TAXI RANK (Origin), BRAKPAN STATION TAXI RANK (Destination) -GPEMM(GBTA)0812(1001ZZ1001ZV00056524)FROM TSAKANE TOWNSHIP PROCEED STRAIGHT INTO BLACK ROAD,TURN LEFT INTO VLAKFONTEIN DROP OFF AND LOAD, TURN RIGHT INTO 12TH ROAD DROP OFF AND LOAD,TURN LEFT INTO ERGO ROAD DROP OFF AND LOAD TURN LEFT INTO LEMMER ROAD DROP OFF AND LOAD,TURN RIGHT INTO GOODS ROAD DROP OFF AND LOAD,TURN RIGHT INTO STOFBERG ROAD,TURN LEFT INTO CAVENDISH ROAD DROP OFF AND LOAD,TURN LEFT INTO VOORTREKKER DROP OFF,TURN LEFT INTOO STATION ROAD DROP OFF,PROCEED STRAIGHT INTO BRAKPAN STATION TAXI RANK DROP OFF AND LOD AND RETURN BACK SAME ROUTE TO TSAKANE TOWNSHIP.
- 7.1.1.1 TSAKANE MAIN TAXI RANK (Origin), BRAKPAN STATION TAXI RANK (Destination) -GPEMM(GBTA)0812A1(1001ZZ1001ZV00056525)FROM TSAKANE TOWNSHIP PROCEED STRAIGHT INTO BLACK ROAD,TURN LEFT INTO VLAKFONTEIN DROP OFF AND LOAD, ,TURN RIGHT INTO 12TH ROAD DROP OFF AND LOAD,TURN RIGHT INTO KWA THEMA ROAD,PROCEED STRAIGHT AND JOIN RIETVILLE ,TURNN LEFT INTO PRINCE GEORGE STREET DROP OFF AND LOAD,TURN LEFT INTO STOFFBERG STREET,TURN RIGHT INTO STATION ROAD,PROCEED STRAIGHT INTO BRAKPAN STATION TAXI RANK DROP OFF AND LOAD AND RETURN BACK SAME ROUTE TO TSAKANE TOWNSHIP..
- 7.1.1.1 BRAKPAN STATION TAXI RANK (Origin), GERMISTON MAIN TAXI RANK (Destination) -GPEMM(GBTA)0815(1001ZV1001MM00056526)FROM GREATER BRAKPAN STATION TAXI RANK LOAD, TURN LEFT INTO STATION ROAD, TURN LEFT INTO VOORTREKKER, TURN LEFT INTO VAN DER WALT STREET, TURN RIGHT INTO HENDRICK POTGIETER, PROCEED STRAIGHT INTO ATHLONE SDTREET, PROCEED STRAIGHT INTO AIRPORT ROAD DROP OFF AND LOAD, PROCEED STRAIGHT INTO JUBILEE STREET, TURN LEFT INTO LEEUWKOP ROAD ,TURN ROIGHT INTO M46 WEST, TURN RIGHT INTO RAILWAY STREET, TURN RIGHT INTO GERMISTON STATION TAXI RANK DROP OFF AND LOAD AND RETURN BACK SAME ROUTE TO GREATER BRAKPAN STATION TAXI RANK.
- 7.1.1.1 CARNIVAL CITY TAXI RANK (Origin), JOHANNERSBURG CNR.WANDERERS STREET & NOORD STREET TEMPORARY ALLOCATED TAXI RANK (Destination) - GPEMM(GBTA)0816(1001ZX10020510056527)FROM CARNIVAL CASINO TAXI RANK LOAD, TURN LEFT INTO R554, TURN LEFT INTO R23, TURN LEFT N17, OFF RAMP, TURN LEFT INTO PRETORIA ROAD, TURN LEFT INTO M2, TURN LEFT JOE SLOVO DRIVE, TURN LEFT 104

INTO ANDERSON STREET, TURN RIGHT INTO TROYE STREET DROP OFF, TURN LEFT INTO COMMISSIONER STREET DROP OFF, TURN RIGHT INTO VON WEILLEIGH STREET DROP OFF, KLEIN STREET DROP OFF, TURN LEFT PLEIN DROP OFF, TURN RIGHT INTO WANDERERS STREET DROP OFF AND LOAD IN CORNER WANDERERS AND NOORD STREET AND RETURN BACK SAME ROUTE TO CARNIVAL CITY CASINO TAXI RANK.

- 7.1.1.1 MALANDELA TAXI RANK (Origin), DUNSWART STATION TAXI RANK (Destination) -GPEMM(GBTA)0817(1002061001JS00056528)FROM MALANDELA TAXI RANK LOAD, TURN LEFT INTO ZULU, PROCEED STRAIGHT INTO 12TH ROAD, TURN LEFT INTO GELUKSDAL ROAD, TURN RIGHT INTO HEIDELBURG ROAD, TURN LEFT INTO AIRPORT ROAD, TURN RIGHT INTO BARRY MARAIS ROAD, PROCEED STRAIGHT AND JOIN COMMISSIONER DROP OFF AND LOAD, TURN LEFT INTO MAIN REEF ROAD, TURN LEFT INTO DUNSWART TAXI RANK DROP OFF AN DLOAD AND RETURN BACK SAME ROUTE TO MALANDELA TAXI RANK.
- 7.1.1.1 MALANDELA TAXI RANK (Origin), DUNSWART STATION TAXI RANK (Destination) -GPEMM(GBTA)0817A1(1002061001JS00056529)FROM MALANDELA TAXI RANK LOAD, TURN LEFT INTO ZULU, PROCEED STRAIGHT INTO 12TH ROAD, TURN LEFT INTO GELUKSDAL ROAD, TURN RIGHT INTO HEIDELBURG ROAD, TURN LEFT INTO ELSBURG ROAD, PROCEED STRAIGHT INTO CARNIVAL CITY DROP OFF, TURN RIGHT INTO VAN DYK ROAD, TURN LEFT INTO AIRPORT ROAD, TURN RIGHT INTO BARRY MARAIS ROAD, PROCEED STRAIGHT AND JOIN COMMISSIONER DROP OFF AND LOAD, TURN LEFT INTO MAIN REEF ROAD, TURN LEFT INTO DUNSWART TAXI RANK DROP OFF AN DLOAD AND RETURN BACK SAME ROUTE TO MALANDELA TAXI RANK.
- 7.1.1.1 TSAKANE MAIN TAXI RANK (Origin), VOSLOORUS TRANSFER TAXI RANK (Destination) -GPEMM(GBTA)0819(1001ZZ10010V00056530)FROM TSAKANE MAIN TAXI RANK LOAD, TURN LEFT INTO VLAKFONTEIN ROAD, TURN LEFT INTO 12TH ROAD, TURN RIGHT INTO GELUKSDAL ROAD, TURN LEFT INTO HEIDELBERG ROAD, TURN RIGHT INTO R550, TURN RIGHT INTO DIANA ROAD, TURN RIGHT INTO R103, TUR N LEFT INTO BARRY MARAIS ROAD, TURN LET INTO VOSLOORUS TRANSFER TAXI RANLK DROP OFF AND LOAD AND RETURN BACK SAME ROUTE TO TSAKANE MAIN TAXI RANK.
- 7.1.1.1 TSAKANE MAIN TAXI RANK (Origin), VOSLOORUS TRANSFER TAXI RANK (Destination) -GPEMM(GBTA)0819A1(1001ZZ1001OV00056531)FROM TSAKANE MAIN TAXI RANK LOAD, TURN LEFT INTO VLAKFONTEIN ROAD, TURN RIGHT INTO 12TH ROAD, TURN LEFT INTO ERGO ROAD, TURN LEFT INTO SPRINGS ROAD, PROCEED STRAIGHT AND JOIN R554, TURN LEFT INTO BARRY MARAIS ROAD, TURN LEFT INTO VOSLOORUS TRANSFER TAXI RANK DROP OFF AND LOAD AND RETURN BACK SAME ROUTE TO TSAKANE MAIN TAXI RANK.
- 7.1.1.1 TSAKANE MAIN TAXI RANK (Origin), DUNSWART STATION TAXI RANK (Destination) -GPEMM(GBTA)0820(1001ZZ1001JS00056532)FROM TAXI TSAKANE MAIN RANK LOAD, TURN LEFT INTO VLAKFONTEIN ROAD, TURN RIGHT INTO 12TH ROAD, TURN LEFT INTO ERGO ROAD, TURN LEFT INTO N17, TURN RIGHT INTO HEIDELBURG ROAD, TURN LEFT INTO AIRPORT ROAD, TURN RIGHT INTO BARRY MARAIS ROAD DROP OFF, PROCEED STRAIGHT AND TURN RIGHT INTO COMMISSIONER STREET, TURN LEFT INTO MAIN REEF ROAD, TURN LEFT INTO DUNSWART TAXI RANK DROP OFF AND LOAD AND RETURN BACK SAME ROUTE TO TSAKANE MAIN TAXI RANK.
- 7.1.1.2 BRAKPAN STATION TAXI RANK (Origin), JOHANNESBURG WANDERES MAIN RANK (Destination) -GPEMM(GBTA)0821(1001ZV1001M410056533)FROM BRAKPAN STATION TAXI RANK LOAD, TURN LEFT INTO STATION, TURN LEFT INTO VOORTREKKER ROAD, TURN LEFT INTO VAN DER WALT STREET, TURN RIGHT INTO HENDRICK PORGIETER, PROCEED STRSAIGHT AND JOIN ATHLONE ROAD, PROCEED STRAIGHT AND TURN LEFT INTO HEIDELBURG ROAD, ON RAMP INTO N17, TURN RIGHT INTO WEMMER PAN ROAD, PROCEED STRAIGHT INTO ROSETTEN ROAD DROP OFF ALONG THE ROUTE ,PROCED STRAIGHT AND JOIN VON WEILLEIGH DROP OFF, PROCED STRAIGHT AND JOIN KLEIN STREET DROP OFF, PROCEED STRAIGHT INTO WANDERERS STREET TAXI RANK DROP OFF AND LOAD AND RETURN BACK SAME ROUTE TO BRAKPAN STATION TAXI RANK.
- 7.1.1.2 TSAKANE MAIN TAXI RANK (Origin), GERMISTON STATION MAIN TAXI RANK (Destination) -GPEMM(GBTA)0822(1001ZZ1001N300056534)FROM TSAKANE MAIN TAXOI RANK LOAD,TURN LEFT INTO VLAKFONTEIN ROAD,TURN RIGHT INTO 12TH ROAD,TURN LEFT INTO ERGO ROAD,TURN LEFT INTO N17, OFF RAMP AND TURN RIGHT INTO OSBORN ROAD, TURN RIGHT OINTO ELSBURG ROAD,TURN RIGHT INTO DUNKIRK ROAD,TURN LEFT INTO RAILWAY STREET DROP OFF ,TURN LEFT INTO PLANTATION ROAD,PROCEED STRAIGHT INTO GERMISTON STATION TAXI RANK AND RETURN BACK SAME ROUTE TO TSAKANE MAIN TAXI RANK.
- 7.1.1.2 TSAKANE MAIN TAXI RANK (Origin), GERMISTON STATION MAIN TAXI RANK (Destination) -GPEMM(GBTA)0822A1(1001ZZ1001N300056535)FROM TSAKANE MAIN TAXI RANK LOAD, TURN LEFT INTO VLAKFONTEIN ROAD, TURN RIGHT INTO 12TH ROAD, TURN LEFT INTO ERGO ROAD, TURN LEFT INTO SPRINGS ROAD, TURN RIGHT INTO HEIDELBERG ROAD, TURN LEFT INTO AIRPORT ROAD, PROCEED STRAIGHT AND JOIN JUBILEE ROAD, TURN LEFT INTO LEEWPOORT ROAD DROP OFF, PROCEED STRAIGHT AND TURN LEFT 105

INTO M46 WEST TURN RIGHT INTO RAILWAY STREET DROP OFF TURN RIGHT INTO PLANTATION STREET PROCEED STRAIGHT INTO GERMISTON STATION TAXI RANK AND RETURN BACK SAME ROUTE TO TSAKANE MAIN TAXI RANK.,

- 7.1.1.2 TSAKANE MAIN TAXI RANK (Origin), EDENVALE TAXI RANK (Destination) -GPEMM(GBTA)0823(1001ZZ1001NK00056536)FROM TSAKANE MAIN TAXI RANK LOAD, TURN LEFT INTO VLAKFONTEIN ROAD, TURN RIGHT INTO 12TH ROAD, TURN LEFT INTO ERGO ROAD, TURN LEFT INTO SPRINGS ROAD, TURN RIGHT INTO R23 HEIDELBERG, TURN LEFT INTO N12, OFF RAMP INTO EDENVALE, ROAD, TURN RIGHT INTO VAN HENDRICK STREET, TURN RIGHT INTO 2ND AVENUE, TURN LEFT INTO VOORTREKKER ROAD TURN RIGHT INTO HENDRICK POTGIETER STREET PROCEED STRAIGHT TO EDENVALE WEST ROAD, TURN RIGHT INTO EDENVALE MAIN TAXI RANK DROP OFF AND LOAD AND RETURN BACK SAME ROUTE TO TSAKANE MAIN TAXI RANK.
- 7.1.1.2 BRAKPAN STATION TAXI RANK (Origin), SPRINGS STATION MAIN TAXI RANK (Destination) -GPEMM(GBTA)0824(1001ZV1001K900056537)FROM BRAKPAN STATION TAXI RANK LOAD TURN LEFT INTO STATION ROAD, TURN LEFT INTO STOFFBERG AVENUE, TURN RIGHT INTO PRINCE GEORGE AVENUE, TURN LEFT INTO MAIN REEF ROAD, TURN LEFT INTO 1ST STREET DROP OFF, TURN LEFT INTO SPRINGS STATION TAXI RANK DROP OFF AN DLOAD AND RETURN BACK SAME ROUTE TO BRAKPAN STATION TAXI RANK .
- 7.1.1.2 CARNIVAL CITY TAXI RANK (Origin), BENONI STATION TAXI RANK (Destination) -GPEMM(GBTA)0826(1001ZX1000P100056538)FROM CARNIVAL CITY TAXI RANK LOAD, TURN LEFT INTO R554, TURN LÈFT INTO R23, (RANGE VIEW ROAD), TURN LEFT INTO LANCASTER STREET, TURN RIGHT INTO DAGENHAM STREET, TURN RIGHT INTO LUTON ROAD INTO BENONI STATION TAXI RANK DROP OFF AND LOAD AND RETURN BACK SAME ROUTE TO CARNIVAL CITY TAXI RANK.
- 7.1.1.2 BRAKPAN STATION TAXI RANK (Origin), BENONI STATION TAXI RANK (Destination) -GPEMM(GBTA)0827(1001ZV1000P100056539)FROM BRAKPAN STATION TAXI RANK LOAD, TURN LEFT INTO STATION ROAD, TURN LEFT INTO M56, TURN RIGHT INTO R23, TURN LEFT INTO LANCASTER ROAD, TURN RIGHT INTO DAGENHAM STREET, TURN RIGHT INTO BOLTON, TURN RIGHT INTO LUTON STREET, PROCEED STRAIGHT INTO BENONI STATION TAXI RANK DROP OFF AND LOAD AND RETURN BACK SAME ROUTE TO BRAKPAN STATION TAXI RANK.
- 7.1.1.2 BRAKPAN STATION TAXI RANK (Origin), BENONI STATION TAXI RANK (Destination) -GPEMM(GBTA)0827A1(1001ZV1000P100056540)FROM BRAKPAN STATION TAXI RANK LOAD TURN LEFT INTO STATION ROAD, TURN RIGHT INTO VOORTREKKER STREET, TURN LEFT INTO PRINCE GEORGE AVENUE, PROCEED STRAIGHT AND JOIN MAIN REEF ROAD, TURN LEFT INTO AMPHILL ROAD DROP OFF, TURN LEFT INTO LIVERPOOL STREET, TURN RIGHT INTO LUTON ROAD, INTO BENONI TAXI RANK DROP OFF AND LOAD AND RETURN BACK SAME ROUTE TO BRAKPAN STATION TAXI RANK.
- 7.1.1.2 TSAKANE MAIN TAXI RANK (Origin), DAVEYTON MAIN TAXI RANK (Destination) -GPEMM(GBTA)0828(1001ZZ1001K000056541)FROM TSAKANE MAIN TAXI RANK LOAD, TURN LEFT INTO VLAKFONTEIN ROAD, TURN RIGHT INTO 12TH ROAD, TURN RIGHT INTO KWATHEMA ROAD, TURN RIGHT INTO SPRINGS WEST ROAD, TURN LEFT INTO PRINCE GEORGE, TURN LEFT INTO PRINCE GEORGE AVENUE, PROCEED STRAIGHT INTO M545, TURN RIGHT INTO HERALD STREET, TURN LEFT INTO ESSELEN STREET, TURN LEFT INTO DAVEYTON CIVIC TAXI RANK DROP OFF AND LOAD AND RETURN BACK SAME ROUTE TO TSAKANE MAIN TAXI RANK.
- 7.1.1.2 TSAKANE MAIN TAXI RANK (Origin), DAVEYTON CENTRAL TAXI RANK (Destination) -GPEMM(GBTA)0829(1001ZZ1001JU00056542)FROM TSAKANE PHOLOSONG TAXI RANK LOAD, TURN RIGHT INTO NDABA STREET, TURN RIGHT INTO 12TH ROAD, TURN LEFT INTO GELUKSDAL ROAD, TURN LETF INTO RHEUMANELLA CRESENT, PROCEED STRAIGHT INTO UITTOG AVENUE, TURN LEFTINTO GELUKSDAL ROAD.TURN RIGHT INTO HEIDELBURG ROAD.TURN RIGHT INTO MODDER ROAD.TURN LEFT INTO MAIN REEF ROAD, PROCEED STRAIGHT INTO EISELLEN STREET, PROCEED STRAIGHT INTO DAVEYTON CIVIC RANK DROP OFF AND LOAD AND RETURN BACK SAME ROUTE TO TSAKANE PHOLOSONG TAXI RANK.
- 7.1.1.3 BRAKPAN STATION TAXI RANK (Origin), Duduza (Duduza) (Destination) -GPEMM(GBTA)0830(1001ZV1000OA00056543)FROM BRAKPAN STATION TAXI RANK LOAD, TURN RIGHT INTO STATION ROAD, TURN RIGHT INTO STOFFBERG ROAD, PROCEED STRAIGHTAND TURTN LEFT INTO GOODS ROAD, TURN LEFT INTO LEMMER ROAD, TURN RIGHT ERGO ROAD, TURN RIGHT INTO 12TH ROAD, TURN LEFT INTO VLAKFONTEIN ROAD, TURN RIGHT INTO SONNERSTRAL ROAD, TURN LEFT INTO NDUDULA STREET DROP OFF, TURN LEFT INTO NALA STREET DROP OFF, TURN RIGHT INTO LEKOPE STREET DROP OFF, PROCEED STRAIGHT INTO JACOBS STREET DROP OFF AND RETURN BACK SAME ROUTE TO BRAKPAN STATION TAXI RANK.
- 7.1.1.3 BRAKPAN STATION TAXI RANK (Origin), BENONI MARKET TAXI RANK (Destination) -GPEMM(GBTA)0831(1001ZV1001K200056545)FROMB RAKPAN STATION TAXI RANK LOAD, TURN LEFT INTO STATION ROAD, TURN RIGHT INTO VOORTREKKER STREET, PROCEED STRAIGHT AND TURN LEFT PRINCE

GEORGE, PROCEED STRAIGHT AND JOIN MAIN REEF ROAD, PROCEED STRAIGHT INOT NEW MODDER ROAD, TURN LEFT INTO AMPTHILL AVENUE, TURN LEFT INTO KIMBLETON AVENUE, PROCEED STRAIGHT AND JOIN LIVERPOOL ROAD, TURN RIGHT INTO LUTON, INTO BENONI MARKET TAXI RANK DROP OFF AND LOAD AND RETURN BACK SAME ROUTE TO BRAKPAN STATION TAXI RANK.

- 7.1.1.3 BRAKPAN STATION TAXI RANK (Origin), DAVEYTON CENTRAL TAXI RANK (Destination) -GPEMM(GBTA)0832(1001ZV1001JU00056546)FROM BRAKPAN STATION TAXI RANK LOAD, TURN LEFT INTO STATION ROAD, TURN RIGHT INTO VOORTREKKER STREET, TURN RIGHT INTO HOSPITAL STREET, TURN RIGHT INTO MAINREEF ROAD, TURN LEFT INTO KINGSWAY STREET, TURN RIGHT INTO HERALD STREET, PROCEED STRAIGGHT AND TURN LEFT INTO ESSELEN TURN LEFT INTO DAVEYTON CIVIC TAXI RANK DROP OFF AND LOAD AND RETURN BACK SAME ROUTE TO BRAKPAN STATION TAXI RANK.
- 7.1.1.3 TSAKANE MAIN TAXI RANK (Origin), KEMPTON PARK STATION TAXI RANK (Destination) -GPEMM(GBTA)0833(1001ZZ1001K600056547)FROM TSAKANE MAIN TAXI RANK LOAD,TURN LEFT INTO VLAKFONTEIN ROAD,TURN RIGHT INTO 12TH ROAD,TURN LEFT INTO ERGO ROAD,TURN LEFT INTO SPRINGS ROAD, TURN RIGHT INTO M45,TURN RIGHT INTO R23,PROCEED STRAIGHT INTO O.RELLY MERRY STREET,TURN RIGHT INTO GREAT NORTH STREET, PROCEED STRAIGHT INTO NORTH ROAD, PROCEED STRAIGHT AND JOIN PRETORIA ROAD,PROCEED STRAIGHT INTO V.R SWART DROP OFF,PROCEED STRAIGHT AND JOIN ZUURFONTEIN ROAD,PROCEED STRAIGHT INTO KEMPTON PARK STATION TAXI RANK DROP OFF AND LOAD AND RETURN BACK SAME ROUTE TO TSAKANE MAIN TAXI RANK.
- 7.1.1.3 Geluksdal (Geluksdal Rank) (Origin), SPRINGS STATION MAIN TAXI RANK (Destination) -GPEMM(GBTA)0834(10000E1001K900056548)FROM GELUKSDAL TEMPORARY ALLOCATED TAXI RANK LOAD,TURN LEFT INTO GELUKSDAL ROAD, TURN LEFT INTO 12TH ROAD,TURN RIGHT INTO KWA-THEMA ROAD, TURN RIGHT INTO SPRINGS WEST ROAD,TURN LEFT INTO 2ND STREET,TURN LEFT INTO 2ND AVENUE,TURN RIGHT INTO 1ST STREET,TURN LEFT INTO SPRING STATION TAXI RANK DROP OFF AND LOAD AND RETURN BACK SAME ROUTE TO GELUKSDAL TEMPORARY ALLOCATED TAXI RANK.
- 7.1.1.3 TSAKANE MAIN TAXI RANK (Origin), BRAKPAN STATION TAXI RANK (Destination) -GPEMM(GBTA)0835(1001ZZ1001ZV00056549)FROM TSAKANE TOWNSHIP LOAD,PROCEED STRAIGHT AND JOIN GELUKSDAL ROAD DROP OFF AND LOAD,TURN RIGHT INTO HEIDELBURG ROAD DROP OFF AND LOAD,PROCEED STRAIGHT INTO DALPARK EXTENSION 1 DROP OFF AND LOAD,PROCEED STRAIGHT INTO MINNERBRON, PROCEED STRAIGHT INTO DALPARK EXTENSION 6 DROP OFF AND LOAD, PROCEED STRAIGHT INTO LACHVILLE DROP OFF AND LOAD, PROCEED STRAIGHT INTO BRENDHEST DROP OFF AND LOAD, PROCEED STRAIGHT INTO STATE MINES DROP OFF AND LOAD, AND RETURN BACK SAME ROUTE TO TSAKANE TOWNSHIP.
- 7.1.1.3 TSAKANE MAIN TAXI RANK (Origin), ALBERTON PADSTOW TAXI RANK (Destination) -GPEMM(GBTA)0836(1001ZZ1001OP00056550)FROM TSAKANE TOWNSHIP LOAD,TURN LEFT INTO ZULU STREET,PROCEED STRAIGHT AND JOIN 12TH ROAD,TURN LEFT INTO GELUKSDAL ROAD,TURN RIGHT INTO HEIDELBURG ROAD,TURN LEFT INTO ELSBURG ROAD R554,TURN LEFT INTO HEIDELBURG ROAD,TURN RIGHT INTO PADSTON STREET, TURN LEFT INTO PADSTONE TAXI RANK DROP OFF AND LOAD AND RETURN BACK SAME ROUTE TO TSAKANE TOWNSHIP.
- 7.1.1.3 CARNIVAL CITY TAXI RANK (Origin), ALBERTON PADSTOW TAXI RANK (Destination) -GPEMM(GBTA)0837(1001ZX1001OP00056551)FROM CARNIVAL CITY CASINO TAXI RANK,TURN RIGHT INTO R554,TURN LEFT INTO HEIDELBURG ROAD,TURN RIGHT INTO PADSTONE STREET, TU RN LEFT INTO PADSTON TAXI RANK DROP OFF AND LOAD AND RETURN BACK SAME ROUTE TO TSAKANE TOWNSHIP.

JOHANNESBURG

Address to which representations must be submitted: The Secretary, Local Road Transportation Board, Private Bag X12, Johannesburg, 2000, and the respective applicant.

Adres waarheen vertoë gerig moet word: Die Sekretaris, Plaaslike Padvervoerraad, Privaat Sak X12, Johannesburg, 2000, en die betrokke applikant.

Full particulars in respect of each application are open to inspection at the Local Road Transportation Board's office.

Volle besonderhede ten opsigte van elke aansoek lê ter insae by die Plaaslike Padvervoerraad se kantoor.

EKU - New App 05

- 1) AOGPGP0119433 2) M.N.Y NGOBESE 6107030452087
- 4) not available New OL
- 6)

3) 2481 IXIYA STREET, BOKSBURG, 1459, 1459 THUTHUKANI LONG DISTANCE TAXI ASSOCIATION 5) 1 x 15 (Seating)

Gazette Number: EKU - New App 05 (05 Jul 2016)

7

- 7.1.) Proposed List of Routes
- 7.1.1.) Minibus taxi-type service
- 7.1.1.1. GERMISTON STATION MAIN TAXI RANK (Origin), Nqutu Taxi Rank (Destination) -GPEMM(THULDTA)3001.A1(1001N32001A010124849)3001.A1 FROM GERMISTON STATION TAXI RANK LOAD, TÙRN RIGHT INTO PLANTATION ROAD, TURN RIGHT5 INTO RAND ROAD, TURN LEFT INTO PARK ROAD, PROCEED STRAIGHT AND JOIN JBACK STREET, PROCEED STRAIGHT AND JOIN M2 WEST, TURN LEFT INTO N3, PROCEED STRAIGHT AND PASS HEIDELBURG AND OFF RAMP INTO R23, PROCEED STRAIGHT INTO GREYLINGSTAD, PROCEED STRAIGHT INTO STANDERTON, TURN RIGHT INTO WAL6TER SISULU DRIVE, PROCEED STRAIGHT AND TURN LEFT INTO DR.NELSON MANDELA DRIVE, PROCE4ED STRAIGHT AND JOIN R23 TO PERDEKOP, PROCEED STRAIGHT INTO VOLKRAST, TURN LEFT INTO JOUBERT STREET, PROCEED STRAIGHT AND TURN RIGHT INTO ELAINGSNEK STREET, PROCEED STRAIGHT AND JOIN N11, PROCEED STRAIGHT AND PASS NEW CASTLE , TURN LEFT INTO R621, PROCEED STRAIGHT AND PASS DANHAUSER, PROCEED STRAIGHT INTO HATTINGH SPRUIT, PROCEED STRAIGHT AND TURN LEFT INTO R68 DUNDEE, PROCEED STRAIGHT INTO KARREL LANDMAN STREET , PROCEED STRAIGHT AND TURN LEFT INTO VICTORIA STREET, DROP OFF AT DUNDEE TAXI RANK, PROCEED STRAIGHT AND JOIN R68/R33, P-ROCEED STRAIGHT AND TURN RIGHT INTO NQUTHU, PROCEED STRAIGHT INTO NQUTHU TAXI RANK DROP OFF AND LOAD.

RETURN ROUTE:RETURN BACK SAME ROUTE UNTIL N3, TURN LEFT INTO BARRY MARAIS STREET, PROCEED STRAIGHT INTO VOSLLOORUS TRANSFER TAXI RANK DROP OFF, TURN LEFT INTO BARRY MARAIS STREET, PROCEED STRAIGHT INTO N3, PROCEED STRAIGHT AND OFF RAMP INTO M2 WEST, TURN LEFT JOE SLOVO DRIVE, TURN LEFT INTO ANDERSON STREET, TURN RIGHT INTO VON WILLIEGH STREET DROP OFF, PROCEED STRAIGHT AND TURN RIGHT INTO BREE STREET DROP OFF, TURN LEF T INTO END STREET, TURN RIGHT INTO ROCKEY STREET, PROCEED STRAIGHT AND TURN RIGHT INTO JOE SLOVO DRIVE, TURN LEFT INTO M2 EAST, TURN RIGHT INTO REFINERY ROAD, TURN LEFT INTO JACK STREET, PROCEED STRAIGHT AND JOIN PARK ROAD, TURN RIGHT INTO RAILWAY ROAD, TURN LEFT INTO GERMISTON STATION TAXI RANK DROP OFF AND LOAD.

7.1.1.2. GERMISTON MAIN TAXI RANK (Origin), Ngutu Taxi Rank (Destination) -

GPEMM(THULTDA)3001(1001MM1001X010056195)FROM GERMISTON STATION TAXI RANK LOAD, TURN RIGHT INTO PLANTATION ROAD, TURN RIGHT INTO RAND ROAD, TURN LEFT INTO PARK ROAD, PROCEED STRAIGHT AND JOIN JACK STREET, PROCEED STRAIGHT AND JOIN M2 WEST, TURN LEFT INTO N3, PROCEED STRAIGHT AND PASS HEIDELBURG AND OFF RAMP INTO R23, PROCEED STRAIGHT INTO GREYLINGSTAD, PROCEED STRAIGHT INTO STANDERTON, TURN RIGHT INTO WALTER SISULU DRIVE, PROCEED STRAIGHT AND TURN LEFT INTO DR.NELSON MANDELA DRIVE, PROCEED STRAIGHT AND JOIN R23 TO PERDEKOP, PROCEED STRAIGHT INTO VOLKRAST.TURN LEFT INTO JOUBERT STREET.PROCEED STRAIGHT AND TURN RIGHT INTO ELAINGSNEK STREET, PROCEED STRAIGHT AND JOIN N11, TURN LEFT INTO R34, PROCEED STRAIGHT AND PASS UTRECHT DROP OFF, PROCEEED STRAIGHT INTO BLOOD RIVER DROP OFF, PROCEED STRAIGHT INTO NQUTHU, TURN LEFT INTO R68, PROCEED STRAIGHT INTO NQUTHU TAXI RANK DROP OFF AND LOAD.

RETURN ROUTE:RETURN BACK SAME ROUTE UNTIL N3, TURN LEFT INTO BARRY MARAIS STREET, PROCEED STRAIGHT INTO VOSLLOORUS TRANSFER TAXI RANK DROP OFF, TURN LEFT INTO BARRY MARAIS STREET, PROCEED STRAIGHT INTO N3, PROCEED STRAIGHT AND OFF RAMP INTO M2 WEST, TURN LEFT JOE SLOVO DRIVE, TURN LEFT INTO ANDERSON STREET, TURN RIGHT INTO VON WILLIEGH STREET DROP OFF, PROCEED STRAIGHT AND TURN RIGHT INTO BREE STREET DROP OFF, TURN LEFT INTO END STREET, TURN RIGHT INTO ROCKEY STREET, PROCEED STRAIGHT AND TUBRN RIGHT INTO JOE SLOVO DRIVE, TURN LEFT INTO M2 EAST, TURN RIGHT INTO REFINERY ROAD, TURN LEFT INTO JACK STREET, PROCEED STRAIGHT AND JOIN PARK ROAD, TURN RIGHT INTO RAILWAY ROAD, TURN LEFT INTO GERMISTON STATION TAXI RANK DROP OFF AND LOAD.

1) AOGPGP0119463 2) AWE BROWN 7609235256089 2

4) not available New OL

6)

7.1.) Proposed List of Routes

7.1.1.) Minibus taxi-type service

3) 28 MELKHOUT STREET, MAYBERRY PARK, ALBERTON, 1448 Greater Alberton Taxi Association 5) 1 x 15 (Seating) Gazette Number: EKU - New App 05 (05 Jul 2016)

7.1.1.1. THOKOZA TEMPORARY ALLOCATED TAXI RANK (Origin), DIMAPAINT TAXI RANK (Destination) -GPEMM(GATA)0717(1001P01001P600119764)FROM THOKOZA TEMPORARY ALLOCATED TAXI RANK LOAD, PROCEED STRAIGHT INTO BOSWORTH STREET DROP OFF AND LOAD, TURN RIGHT INTO DAN JACOBS STREET DROP OFF AND LOAD, TURN LEFT INTO OLD VEREENIGING ROAD DROP OFF AND LOAD, TURN LEFT INTO COMBRINK STREET DROP OFF AND LOAD, TURN LEFT INTO GARFIELD STREET DROP OFF AND LOAD AND RETURN BACK SAME ROUTE TO THOKOZA TEMPORARY ALLOCATED TAXI RANK.

- 7.1.1.2. THOKOZA TEMPORARY ALLOCATED TAXI RANK (Origin), BRAKENHURST TEMPORARY ALLOCATED TAXI RANK (Destination) - GPEMMGATA0723A1(1001P01001P700051995)FROM THOKOZA TEMPORARY ALLOCATED TAXI RANK LOAD, TURN LEFT INTO KHUMALO STREET, TURN RIGHT INTO YENDE STREET, TURN RIGHT INTO K146 TURN LEFT INTO R556, TURN RIGHT INTO J.G.STRYDOM STREET DROP OFF AND LOAD, TURN LEFT INTO HENNIE ALBERT DROP OFF AND LOAD, TURN RIGHT INTO RAE FRANKEL STREET DROP OFF AND LOAD, PROCEED STRAIGHT AND JOIN PRINCE ALBERT DROP OFF AND LOAD, TURN LEFT INTO VERMOOTEN STREET DROP OFF AND LOAD, TURN RIGHT INTO ABEL MOLLER STREET DROP OFF AND LOAD, PROCEED STRAIGHT AND TURN RIGHT INTO DELPHINIUM STREET DROP OFF AND LOAD, PROCEED STRAIGHT AND TURN RIGHT INTO DE VAAL STREET DROP OFF AND LOAD, PROCEED STRAIGHT AND TURN RIGHT INTO RAE FRANKEL STREET DROP OFF AND LOAD AND RETURN BACK SAME ROUTE TO THOKOZA TEMPORARY ALLOCATED TAXI RANK.
- 7.1.1.3. THOKOZA TEMPORARY ALLOCATED TAXI RANK (Origin), BRAKENHURST TEMPORARY ALLOCATED TAXI RANK (Destination) - GPEMMGATA0723(1001P01001P700051994)FROM THOKOZA TEMPORARY ALLOCATED TAXI RANK LOAD, TURN LEFT INTO KHUMALO STREET, PROCEED STRAIGHT INTO BOSWORTH STREET, TURN LEFT INTO POTGIETER STREET DROP OFF AND LOAD, PROCEED STRAIGHT AND TURN LEFT INTO SWAARTKOPPIES ROAD, TURN LEFT INTO VERMOOTEN ROAD DROP OFF AND LOAD, TURN LEFT INTO ABEL MOLLER STREET DROP OFF AND LOAD, RETURN BACK TO VERMOOTEN STREET, PROCEED STRAIGHT INTO PRINCE ALBERT STREET DROP OFF AND LOAD, PROCEED STRAIGHT AND JOIN RAE FRANKEL STREET DROP OF AND LOAD, TURN LEFT INTO HENNIE ALBERT STREET DROP OFF AND LOAD, PROCEED STRAIGHT AND TURN RIGHT INTO ANDRIES STREET DROP OFF AND LOAD, TURN RIGHT INTO DE VAAL STREET DROP OFF AND LOAD, PROCEED STRAIGHT AND TURN RIGHT INTO RAE FRANKEL STREET DROP OFF AND LOAD, BACK SAME ROUTE TO THOKOZA TEMPORARY ALLOCATED TAXI RANK.
- 7.1.1.4. PHOLA PARK TAXI RANK(THOKOZA) (Origin), JOHANNESBURG NOORD STREET TEMPORARY ALLOCATED TAXI RANK (Destination) - GPEMMGATA0722(10010X1001ND10051993)FROM PHOLA PARK TAXI RANK LOAD, TURN RIGHT INTO YENDE STREET, TURN RIGHT INTO K146, PROCEED STRAIGHT AND JOIN R556, PROCEED STRAIGHT AND JOIN J.G.STRYDOM STREET, TURN LEFT INTO HENNIE ALBERT STREET, TURN RIGHT INTO MICHELLE STREET, TURN LEFT AND JOIN R59, TURN RIGHT INTO SOUTH RAND ROAD, PROCEED STRAIGHT AND TURN LEFT INTO HEIDELBURG ROAD, PROCEED STRAIGHT INTO JOE SLOVO DRIVE, TURN LEFT INTO END STREET, TURN LEFT INTO WEMMER JUBILLE STREET, TURN RIGHT INTO VON WILLIEGH DROP OFF, TURN LEFT INTO JEPPE STREET DROP OFF, TURN RIGHT INTO KRUIS STREET DROP OFF, TURN RIGHT INTO BREE STREET DROP OFF, TURN LEFT INTO PLEIN STREET, TURN RIGHT INTO NOORD TEMPORARY ALLOCATED TAXI RANK DROP OFF AND LOAD.

RETURN ROUTE: FROM NOORD RANK TURN RIGHT INTO END STREET, TURN LEFT INTO ROCKEY STREET, TURN RIGHT INTO SIVEWRIGHT STREET, PROCEED STRAIGHT AND JOIN M2, P0ROCEED STRAIGHT AND JOIN HEIDELBURG ROAD BACK TO PHOLA PARK TAXI RANK.

7.1.1.5. PALMRIDGE TEMPORARY ALLOCATED TAXI RANK (Origin), JOHANNESBURG CORNER JOUBERT STREET & BREE STREET TEMPORARY ALLOCATED TAXI RANK (Destination) -GPEMMGATA0719A1(10009X1001NX10051992)FROM PALMRIDGE TEMPORARY ALLOCATED TAXI RANK LOAD, PROCEED STRAIGHT INTO CELTIS STREET, TURN RIGHT INTO TEEBOS LYN, PROCEED STRAIGHT AND JOIN PIETERSON ROAD, TURN RIGHT INTO ABRAHAM STREET, INTO ADEN PARK TAXI RANK LOAD, RETURN BACK TO ABRAHAM STREET AND JOIN PIETERSON STREET, TURN LEFT INOT K146, PROCED STRAIGHT AND TURN RIGHT INTO R556, PROCEED STRAIGHT INTO BOYSENS STREET DROP OFF AND LOAD, TURN RIGHT INTO SAUER STREET DROP OFF, TURN RIGHT INTO BREE STREET DROP OFF AND LOAD,

RETURN ROUTE: FROM BREE AND JOUBERT STREET TAXI RANK, TURN RIGHT INTO JEPPE STREE, TURN LEFT INTO SIMMONDS STREET, PROCEED STRAIGHT AND JOIN BOYSENS STREET, TURN LEFT INTO R556, TURN RIGHT INTO K146, TURN RIGHT INTO K91, AND RETURN BACK SAME ROUTE TO PALMRIDGE TEMPORARY ALLOCATED TAXI RANK.

7.1.1.6. PALMRIDGE TEMPORARY ALLOCATED TAXI RANK (Origin), JOHANNESBURG CORNER JOUBERT STREET & BREE STREET TEMPORARY ALLOCATED TAXI RANK (Destination) -GPEMMGATA0719(10009X1001NX10051991)FROM PALMRIDGE TEMPORARY ALLOCATED TAXI RANK LOAD, PROCEED STRAIGHT INTO CELTIS STREET, TURN RIGHT INTO TEEBOS LYN, PROCEED STRAIGHT AND TURN RIGHT INTO K91, TURN LEFT INTO K146, PROCEED STRAIGHT AND TURN LEFT INTO R556, PROCEED STRAIGHT AND TURN RIGHT INTO BOYSENS ROAD DROP OFF AND LOAD,TURN RIGHT INTO SAUER STREET DROP OFF, TURN RIGHT INTO BREE STREET DROP OFF AND LOAD,

RETURN ROUTE:FROM BREE AND JOUBERT STREET TAXI RANK, TURN RIGHT INTO JEPPE STREET, TURN LEFT INTO SIMMONDS STREET, PROCEED STRAIGHT AND JOIN BOYSENS STREET, TURN LEFT INTO R556,

TURN RIGHT INTO K146, TURN RIGHT INTO K91, AND RETURN BACKI SAME ROUTE TO PALMRIDGE TEMPORARY ALLOCATED TAXI RANK.

- 7.1.1.7. THOKOZA TEMPORARY ALLOCATED TAXI RANK (Origin), J.G. STRYDOM STREET & POTGIETER STREET (MAYBERRY PARK) (Destination) - GPEMMGATA0716(1001LN1205BZ00051989)FROM THOKOZA TEMPORARY ALLOCATED TAXI RANK, TURN LEFT INTO KHUMALO STREET, PROCEED STRAIGHT AND JOIN POTGIETER ROAD DROP OFF AND LOAD, TURN LEFT INTO BENTONITE STREET DROP OFF AND LOAD, TURN LEFT INTO FLAMINK STREET DROP OFF AND LOAD, PROCEED STRAIGHT AND TURN RIGHT INTO DELPHINIUM STREET DROP OFF AND, LOAD, TURN RIGHT INTO J.G. STRYDOM STREET DROP OFF AND LOAD AND RETURN BACK SAME ROUTE TO THOKOZA TEMPORARY ALLOCATED TAXI RANK.
- 7.1.1.8. THOKOZA TEMPORARY ALLOCATED TAXI RANK (Origin), CORNER GARFIELD, POTGIETER STREET & SWARTKOPPIES/ALRODE SNACK BAR TEMPORARY ALLOCATED TAXI RANK(ALROD -GPEMMGATA0715(1001LN1000AE00051988)FROM THOKOZA TEMPORARY ALLOCATED TAXI RANK LOAD, TURN LEFT INTO KHUMALO STREET, PROCEED STRAIGHT INTO BOSWORTH STREERT, TURN LEFT INTO POT GIETER STREET DROP OFF AND LOAD, PROCEED STRAIGHT AND TURN RIGHT INTO DAN JACOBS STREET DROP OFF AND LOAD, TURN LEFT INTO CHRIS STREET OR ARNOLD STREET DROP OFF AND LOAD, TURN LEFT INTO GARFIELD STREET DROP OFF AND LOAD, TURN LEFT INTO SWARTKOPPIES STREET, TURN LEFT INTO POTGIEER STREET DROP OFF AND LOAD AND RETURN BACK SAME ROUTE TO THOKOZA TEMPORARY ALLOCATED TAXI RANK.
- 7.1.1.9. PALMRIDGE TEMPORARY ALLOCATED TAXI RANK (Origin), VAN RIEBEECK TAXI RANK(ALBERTON) (Destination) - GPEMMGATA0714(10009X1000AR00051987)FROM PALMRIDGE TEMPORARY ALLOCATED TAXI RANK LOAD, TURN RIGHT INTO CELTIS ROAD, TURN RIGHT INTO TEEBOS LANE ROAD, TURN RIGHT INTO K91, TURN LEFT INTO K46, PROCEED STRAIGHT AND TURN RIGHT INTO KLIPRIVIER, TURN LEFT INTO VEREENIGING ROAD, TURN LEFT INTO HEIDELBURG ROAD, TURN RIGHT INTO VOORTREKER ROAD DROP OFF AND LOAD, TURN LEFT INTO PENZANCE STREET, TURN RIGHT INTO CLINTON ROAD, TURN RIGHT INTO REDRUTH STREET, DROP OFF AND LOAD, PROCEED STRAIGHT INTO 7TH AVENUE DROP OFF AND LOAD, TURN RIGHT INTO HENDRICK POTGIETER STREET DROP OF AND LOAD, TURN LEFT INTO PIETER UYS LANE DROP OFF AND LOAD, PROCEED STRAIGHT INTO RADIO ROAD, PROCEED STRAIGHT INTO VAN RIEBEECK TAXI RANK DROP OFF AND LOAD AND RETURN BACK SAME ROUTE TO PALMRIDGE TEMPORARY ALLOCATED TAXI RANK.
- 7.1.1.1 THOKOZA TEMPORARY ALLOCATED TAXI RANK (Origin), KRITZINGER STREET(VERWOERD PARK) (Destination) -GPEMMGATA0713(1001LN1000AS00051986)FROM THOKOZA TEMPORARY ALLOCATED TAXI RANK LOAD, TURN LEFT INTO KHUMALO STREET, PROCEE3D STRAIGHT INTO BOSWORTH STREET, TURN LEFT INTO VEREENIGING ROAD, PROCEED STRAIGHT AND TURN LEFT INTO HEIDELBURG ROAD, TURN RIGHT INTOI VOORTREKEER STREET, PROCEED STRAIGHT INTO RING ROAD EAST, TURN RIGHT INTO PADSTOW DROP OFF ALONG THE ROAD, TURN RIGHT INTO 2ND AVENUE STREET DROP OFF, PROCEED STRAIGHT INTO KRITZINGER STREET DROP OFF AND LOAD AND RETURN BACK SAME ROUTE TO THOKOZA TEMPORARY ALLOCATED TAXI RANK.
- 7.1.1.1 THOKOZA TEMPORARY ALLOCATED TAXI RANK (Origin), ORANGE FARM TAXI RANK (Destination) -GPEMMGATA0712(1001LN1001BP10051984)FROM THOKOZA TEMPORARY ALLOCATED TAXI RANK LOAD, TURN LEFT INTO KHUMALO STREET, PROCEED STRAIGHT INTO BOSWORTH, TURN LEFT INTO POTGIETER STREET DROP OFF AND LOAD, PROCEED STRAIGHT AND TURN LEFT INTO SWARTKOPPIES ROAD DROP OFF AND LOAD, PROCEED STRAIGHT AND TURN RIGHT INTO R550 VEREENIGING ROAD TURN RIGHT INTO R553 VANDERBIJL ROAD, PROCEED STRAIGHT AND TURN LEFT INTO LINK ROAD, TURN LEFT INTO ORANGE FARM TAXI RANK DROP OFF AND LOAD AND RETURN BACK SAME ROUTE TO THOKOZA TEMPORARY ALLOCATED TAXI RANK.
- 7.1.1.1 PHOLA PARK TAXI RANK(THOKOZA) (Origin), FARADAY TAXI RANK (Destination) -GPEMMGATA0711(10009Z1001JV00051982)FROM PHOLA PARK TAXI RANK LOAD, TURN RIGHT INO YENDE3 STREET, TURN RIGHT INTO K146, PROCEED STRAIGHT AND JOIN R59, PROCEED STRAIGHT AND JOIN N3/N12, PROCEED STRAIGHT INTO SOUTH RAND ROAD, TURN LEFT INTO HEIDELBURG ROAD, PROCEED STRAIGHT AND JOIN JOE SLOVO DRIVE, TURN LEFT INTO END STREET, TURN LEFT INTO WEMMER JUBILLE STREET, TURN LEFT INTO ELOFF STREET, PROCEED STRAIGHT AND TURN LEFT INTO FARADAY TAXI RANK DROP OFF AND LOAD AND RETURN BACK SAME ROUTE TO THOKOZA TEMPORARY ALLOCATED TAXI RANK.
- 7.1.1.1 THOKOZA TEMPORARY ALLOCATED TAXI RANK NEXT TO COUNCIL ADMINSTRARTION OFFICES (Origin), BARAGWANATH HOSPITAL MAIN TAXI RANK (Destination) - GPEMMGATA0708(1001LN1001GE10051979)FROM THOKOZA TEMPORARY ALLOCATED TAXI RANK NEXT TO COUNCIL ADMINISTRATION OFFICES LOAD TURN LEFT INTO KHUMALO STREET PROCEED STRAIGHT AND JOIN BOSWORTH STREET LOAD, TURN LEFT INTO

POTGIETER STREET LOAD, TURN LEFT INTO SWARTKOPPIES ROAD, PROCEED AND TURN RIGHT INTO R59, PROCEED STRAIGHT AND TURN LEFT INTO N12, PROCEED STRAIGHT INTO KLIPRIVIER ROAD DROP OFF AND LOAD, JOIN XAVIER STREET, TURN RIGHT INTO RIFLE RANGE ROAD(ROBERT SAM) DROP OFF AND LOAD, PROCEED STRAIGHT INTO MANSONCO DROP OFF AND LOAD TURN LEFT AND RIGHT INTO SABAX ROADT TURN RIGHT DROP OFF AND LOAD TURN LEFT INTO AERODROME ROAD DROP OFF AND LOAD, TURN RIGHT INTO SOUTH GATE MALL DROP OFF AND LOAD, TURN LEFT INTO POTCHEFSTROOM ROAD DROP OFF AND LOAD,PROCEED INTO BARAGWANATH HOSPITAL TAXI RANK

- 7.1.1.1 ALBERTON TAXI RANK (Origin), Jane Furse Taxi rank(Ngwaritsi) (Destination) -GPEMMGATA0707(1000AS5000ZM10051977)FROM ALBERTON ROYAL YORK TAXI RANK LOAD TURN LEFT INTO RING ROAD, TURN RIGHT INTO VOORTREKKER STREET, TURN LEFT INTO N12 WITBANK FREEWAY OFF RAMP INTO R21 PASS JOHANNESBURG INTERNATIONAL AIRPORT, OFF RAMP INTO R21, OFF RAMP AND TURN RIGHT INTO R25, PASS BAPSFONTEIN DROP OFF AND LOAD, WELBEKEND DROP OFF AND LOAD, BRONKHORSPRUIT DROP OFF AND LOAD, PROCEED STRAIGHT INTO VERENA DROP OFF AND LOAD, PROCEED STRAIGHT INTO DINELTON DROP OFF AND LOAD, TURN RIGHT INTO VAN RIEBEECK STREET, AT GROBLESDAL DROP OFF AND LOAD, JOIN STOFBURG ROAD TURN LEFT INTO MOTETEMA ROAD ALONG THE ROUTE DROP OFF AND LOAD, AT TAFELKOP DROP OFF AND LOAD, LUKAU DROP OFF AND LOAD, AT MONSTERLOS DROP OFF AND LOAD, TURN LEFT INTO VLEISBOOM ROAD ALONG THE ROUTE DROP OFF AND LOAD, TURN LEFT INTO VLEISBOOM ROAD ALONG THE ROUTE DROP OFF AND LOAD, GLENCOWIE DROP OFF AND LOAD, TURN RIGHT INTO JANEFURSE TAXI RANK DROP OFF AND LOAD AND RETURN BACK THE SAME ROUTE TO ALBERTON ROYAL YORK TAXI RANK.
- 7.1.1.1 THOKOZA TEMPORARY ALLOCATED TAXI RANK NEXT TO COUNCIL ADMINSTRARTION OFFICES (Origin), RANDHART(CORNER JACQUELINE STREET AND FORE STREET) PENZACE STREET (Destination) -GPEMMGATA0706(1001LN1354CD00051976)FROM THOKOZA TEMPORARY ALLOCATED TAXI RANK NEXT TO COUNCIL ADMINISTRATION OFFICES LOAD PROCEED STRAIGHT INTO KHUMALO STREET PROCEED AND JOIN BOSWORTH STREET, TURN LEFT INTO POTGIETER STREET, TURN RIGHT INTO SWARTKOPPPIES ROAD, TURN LEFT INTO JACQUELINE STREET DROP OFF AND LOAD ALONG THE ROUTE, PROCEED STRAIGHT AND TURN RIGHT INTO GENERAL ALBERT STREET DROP OFF AND LOAD ALONG THE ROUTE, TURN RIGHT INTO FORE STREET DROP OFF AND LOAD AND RETURN BACK SAME ROUTE TO THOKOZA TEMPORARY ALLOCATED TAXI RANK NEXT TO CONCIL ADMINISTRATION OFFICES.
- 7.1.1.1 ALBERTON TAXI RANK (Origin), VOSLOORUS TRANSFER TAXI RANK (Destination) -GPEMMGATA0705(1000AS1001OA00051975)FROM ALBERTON TAXI RANK LOAD, TURN LEFT INTO PADSTOW STREET, TURN LEFT INTO VOORTREKKER STREET, TURN RIGHT INTO RING ROAD EAST, PROCEED STRAIGHT INTO HEIDELBERG ROAD, TURN LEFT INTO N3, OFF RAMP TO LEONDALE ROAD, TURN RIGHT INTO MOAGI ROAD, TURN LEFT INTO NOMBHELA STREET, TURN RIGHT INTO THEKWANE STREET, TURN LEFT INTO RED SQUARE STREET, TURN RIGHT INTO NOMBHELA STREET, PROCEED STRAIGHT TO GOLD SPOT TAXI RANK DROP OFF AND LOAD, PROCEED STRAIGHT INTO SAM SEKOATI AVENUE, TURN; LEFT INTO SITHOHIMELA STREET, TURN LEFT INTO UMKHOMISO STREET, TURN LEFT INTO MAHOODISA STREET, TURN RIGHT INTO MNGANU ROAD, TURN RIGHT INTO MBANDE STREET, PROCEED STRAIGHT INTO KHOZA ROAD, TURN LEFT INTO ROBOTS, PROCEED STRAIGHT TO JOIN M.C. BOTHA DRIVE, PROCEED STRAIGHT INTO BARRY MARAIS ROAD, TURN LEFT INTO M3, TURN LEFT INTO R554, TURN LEFT INTO M61 SOUTH VEREENIGING ROAD, TURN RIGHT INTO TO DAN JACOBS STREET, TURN RIGHT INTO BOSWORTH STREET, TURN RIGHT INTO POTGIETER STREET, TURN RIGHT IN TO SWARTKPOPPIES ROAD, PROCEED STRAIGHT INTO VOORTTREKKER STREET, TURN INTO RING ROAD WEST, KRITZINGER ROAD TURN TO BLOUTULP ROAD, TURN LEFT INTO JACOBA STREET, TURN RIGHT INTO PRINSLOO STREET, TURN LEFT INTO PIETER UYS, TURN RIGHT INTO HENDRICK POTGIETER STREET, TURN LEFT INTO SEVENTH AVENUE, PROCEED STRAIGHT INTO REDRUTH ROAD, TURN LEFT INTO CLINTON ROAD, TURN LEFT INTO HELSTON ROAD, BACK TO VOORTREKKER STREET.
- 7.1.1.1 THOKOZA TEMPORARY ALLOCATED TAXI RANK (Origin), ZONKIZIZWE TAXI RANK (Destination) -GPEMMGATA0704(1001LN1000A200051974)FROM THOKOZA TEMPORARY ALLOCATED TAXI RANK NEXT TO COUNCIL ADMINISTRATION OFFICES LOAD, PROCEED STRAIGHT INTO KHUMALO STREET PROCEED AND JOIN BOSWORTH STREET, TURN RIGHT INTO POTGIETER STREET, TURN RIGHT INTO OLD VEREENIGING ROAD, PROCEED STRAIGHT AND TURN LEFT INTO HEIDELBERG ROAD DROP OFF AND LOAD, TURN LEFT INTO ZONKIZIZWE TAXI RANK DROP OFF AND LOAD AND RETURN BACK SAME ROUTE TO THOKOZA TEMPORARY ALLOCATED TAXI RANK NEXT TO COUNCIL ADMINISTRATION OFFICES.
- 7.1.1.1 THOKOZA TEMPORARY ALLOCATED TAXI RANK NEXT TO COUNCIL ADMINSTRARTION OFFICES (Origin), RESIDENSIA TEMPORARY ALLOCATED TAXI RANK(SHELL GARAGE) (Destination) -GPEMMGATA0703(1001LN1001JK10051973)FROM THOKOZA TEMPORARY ALLOCATED TAXI RANK NEXT TO COUNCIL ADMINISTRATION OFFICES LOAD, PROCEED STRAIGHT INTO KHUMALO STREET, PROCEED AND TURN RIGHT INTO POTGIETER STREET, TURN RIGHT INTO OLD VEREENIGING ROAD, PROCEED STRAIGHT AND TURN RIGHT INTO KLIPRIVIER ROAD DROP OFF NEXT TO NAMPAK INDUSTRIAL AREA, PROCEED STRAIGHT ON KLIPRIVIER ROAD, PROCEED AND JOIN M61 PROCEED STRAIGHT AND JOIN SPRINGBOK ROAD TURN RIGHT INTO R551 (DE DEUR) DROP OFF PROCEED AND TURN RIGHT INTO R82 JOHANNESBURG ROAD,

TURN LEFT INTO R551 PROCEED AND TURN LEFT INTO SEBE STREET PROCEED STRAIGHT INTO RESIDENSIA TEMPORARY ALLOCATED TAXI RANK (SHELL GARAGE) DROP OFF AND LOAD, RETURN

7.1.1.1 THOKOZA TEMPORARY ALLOCATED TAXI RANK NEXT TO COUNCIL ADMINSTRARTION OFFICES (Origin), VEREENIGING TAXIDO JUCTION TAXI RANK (Destination) - GPEMMGATA0702(1001LN1001I310051972)FROM TEMPORARY ALLOCATED TAXI RANK NEXT TO COUNCIL ADMINSTRATION OFFICES LOAD, PROCEED STRAIGHT INTO KHUMALO STREET, PROCEED AND TURN RIGHT INTO POTGIETER STREET, TURN RIGHT INTO OLD VEREENIGING ROAD, PROCEED STRAIGHT AND TURN RIGHT INTO KLIPRIVEIR ROAD DROP OFF NEXT TO NAMPAK INDUSTRIAL AREA, PROCEED AND TURN LEFT INTO R59 PROCEED STRAIGHT AND OFF RAMP INTO VOORTREKKER STREET DROP OFF, TURN LEFT UNION STREET DROP OFF, TURN LEFT INTO BEACONSFIELD STREET DROP OFF, PROCEED STRAIGHT INTO VEREENIGING TAXIDO JUNCTION TAXI RANK DROP OFF AND LOAD. RETURN ROUTE: PROCEED STRAIGHT INTO SENATOR MARKS STREET, TURN RIGHT INTO VOORTREKKER

STREET ON RAMP INTO R59 RETURN BACK THE SAME ROUTE AND DROP OFF ALONG THE ROUTE THOKOZA TEMPORARY ALLOCATED TAXI RANK NEXT TO COUNCIL ADMINSTRATION OFFICES.

- 7.1.1.2 THOKOZA TEMPORARY ALLOCATED TAXI RANK NEXT TO COUNCIL ADMINSTRARTION OFFICES (Origin), ALBERTON DU PLESSIS TAXI RANK (Destination) - GPEMMGATA0701A4(1001LN1000AS00051971)FROM THOKOZA TEMPORARY ALLOCATED TAXI RANK NEXT TO COUNCIL ADMNINISTRATION OFFICES LOAD, PROCEED STRAIGHT INTO KHUMALO STREET, PROCEED STRAIGHT INTO BOSWORTH STREET OR TURN LEFT INTO PORTGIETER STREET PROCEED STRAIGHT AND TURN LEFT INTO OLD VEREENIGING ROAD, TURN LEFT INTO HEIDELBURG ROAD ALONG THE ROAD DROP OFF AND LOAD PROCEED STRAIGHT AND TURN RIGHT INTO VEORTREKKER ROAD DROP OFF AND LOAD, PROCEED AND TURN LEFT INTO DU PLESSIS STREET DROP OFF AND PROCEED STRAIGHT AND TURN RIGHT INTO VEORTREKKER ROAD DROP OFF AND LOAD, RETURN BACK SAME ROUTE UNTIL VOORTREKKER ROAD PROCEED AND JOIN SWARTKOPPIES ROAD,TURN LEFT INTO POTGIETER ROAD AND TURN RIGHT INTO KHUMALO STREET DROP OFF AND LOAD AND TURN LEFT INTO POTGIETER ROAD AND TURN RIGHT INTO KHUMALO STREET DROP OFF AND LOAD AND TURN LEFT INTO NKAKHI STREET DROP OFF AND LOAD, TURN RIGHT INTO YENDE STREET DROP OFF AND LOAD AND RETURN BACK TO THOKOZA TEMPORARY ALLOCATED TAXI RANK NEXT TO COUNCIL ADMINISTRATION OFFICES DROP OFF AND LOAD.
- 7.1.1.2 THOKOZA TEMPORARY ALLOCATED TAXI RANK NEXT TO COUNCIL ADMINSTRARTION OFFICES (Origin), ALBERTON NORTH TAXI RANK (Destination) - GPEMMGATA0701A3(1001LN1000AS00051970)FROM THOKOZA TEMPORARY ALLOCATED TAXI RANK NEXT TO COUNCIL ADMINSTRATION OFFICES LOAD, PROCEED STRAIGHT INTO KHUMALO STREET TURN LEFT INTO POTGIETER STREET, PROCEED STRAIGHT AND TURN RIGHT INTO SWARTKOPPIES ROAD ALONG THE ROUTE DROP OFF AND LOAD, PROCEED AND JOIN VOORTREKKER ROAD DROP OFF AND LOAD, PROCEED STRAIGHT AND JOIN HEILSTON STREET, AND TURN RIGHT INTO RING ROAD WEST ROAD, TURN RIGHT INTO CLINTON ROAD DROP OFF AND LOAD, TURN RIGHT INTO RED RUTH STREET DROP OFF AND LOAD, PROCEED STRAIGHT AND JOIN SEVENTH AVENUE TURN RIGHT INTO HENDRIK POTGIETER STREET, TURN LEFT INTO PIETER UYS AVENUE, TURN LEFT INTO RADIO ROAD ANDTURN RIGHT INTO FIRST AVENUE AND TURN RIGHT INTO ALBERTON STATION ROAD DROP OFF AND LOAD AND RETURN TO ALBERTON NORTH TAXI RANK DROP OFF AND LOAD AND RETURN BACK SAME ROUTE TO THOKOZA TEMPORARY ALLOCATED TAXI RANK NEXT TO COUNCIL ADMINISTRATION OFFICES DROP OFF AND LOAD, PROCEED STRAIGHT INTO KHUMALO STREET DROP OFF AND LOAD AND TURN LEFT INTO NKAKHI STREET DROP OFF AND LOAD, TURN RIGHT INTO YENDE STREET DROP OFF AND LOAD AND RETURN BACK TO THOKOZA TEMPORARY ALLOCATED TAXI RANK NEXT TO COUNCIL ADMINISTRATION OFFICES DROP OFF AND LOAD.
- 7.1.1.2 THOKOZA TEMPORARY ALLOCATED TAXI RANK NEXT TO COUNCIL ADMINSTRARTION OFFICES (Origin), ALBERTON NORTH TAXI RANK (Destination) - GPEMMGATA0701A2(1000AG1000AS00051969)FROM THOKOZA TEMPORARY ALLOCATED TAXI RANK NEXT TO COUNCIL ADMINSTRATION OFFICES LOAD, PROCEED STRAIGHT INTO KHUMALO STREET, PROCEED STRAIGHT INTO BOSWORTH STREET OR TURN LEFT INTO PORTGIETER STREET PROCEED STRAIGHT AND TURN LEFT INTO OLD VEREENIGING ROAD AND TURN LEFT INTO HEIDELBURG ROAD ALONG THE ROAD DROP OFF AND LOAD PROCEED STRAIGHT AND TURN RIGHT INTO VOORTREKKER ROAD DROP OFF AND LOAD, PROCEED STRAIGHT AND JOIN HEILSTON STREET, AND TURN RIGHT INTO RING ROAD WEST ROAD, TURN RIGHT INTO CLINTON ROAD DROP OFF AND LOAD, TURN RIGHT INTO RED RUTH STREET DROP OFF AND LOAD, PROCEED STRAIGHT AND JOIN SEVENTH AVENUE TURN RIGHT INTO HENDRIK POTGIETER STREET, TURN LEFT INTO PIETER UYS AVENUE, TURN LEFT INTO RADIO ROAD AND TURN RIGHT INTO FIRST AVENUE AND TURN RIGHT INTO ALBERTON STATION ROAD DROP OFF AND LOAD AND RETURN TO ALBERTON NORTH TAXI RANK DROP OFF AND LOAD AND RETURN BACK SAME ROUTE TO THOKOZA TEMPORARY ALLOCATED TAXI RANK NEXT TO COUNCIL ADMINISTRATION OFFICES DROP OFF AND LOAD, PROCEED STRAIGHT INTO KHUMALO STREET DROP OFF AND LOAD AND TURN LEFT INTO NKAKHI STREET DROP OFF AND LOAD, TURN RIGHT INTO YENDE STREET DROP OFF AND LOAD AND RETURN BACK TO THOKOZA TEMPORARY ALLOCATED TAXI RANK NEXT TO COUNCIL ADMINSTRATION OFFICES DROP OFF AND LOAD.
- 7.1.1.2 THOKOZA TEMPORARY ALLOCATED TAXI RANK NEXT TO COUNCIL ADMINSTRARTION OFFICES (Origin), ALBERTON DU PLESSIS TAXI RANK (Destination) - GPEMMGATA0701A1(1001LN1000AS00051968)FROM

THOKOZA TEMPORARY ALLOCATED TAXI RANK NEXT TO COUNCIL ADMNINSTRATION OFFICES LOAD, PROCEED STRAIGHT INTO KHUMALO STREET, PROCEED STRAIGHT INTO BOSWORTH STREET OR TURN LEFT INTO PORTGIETER STREET PROCEED STRAIGHT AND TURN LEFT INTO OLD VEREENIGING ROAD AND TURN LEFT INTO HEIDELBURG ROAD ALONG THE ROAD DROP OFF AND LOAD PROCEED STRAIGHT AND TURN RIGHT INTO VOORTREKKER ROAD DROP OFF AND LOAD, PROCEED AND TURN LEFT INTO DU PLESSIS STREET DROP OFF AND PROCEED STRAIGHT AND TURN RIGHT INTO DU PLESSIS TAXI RANK DROP OFF AND LOAD, AND RETURN BACK SAME ROUTE TO THOKOZA TEMPORARY ALLOCATED TAXI RANK NEXT TO COUNCIL ADMINSTRATION OFFICES.

7.1.1.2 THOKOZA TEMPORARY ALLOCATED TAXI RANK NEXT TO COUNCIL ADMINSTRARTION OFFICES (Origin), ALBERTON PADSTOW TAXI RANK (Destination) - GPEMMGATA0701(1001LN1000AR00051967)FROM THOKOZA TEMPORARY ALLOCATED TAXI RANK NEXT TO COUNCIL ADMNINSTRATION OFFICES LOAD, PROCEED STRAIGHT INTO KHUMULO STREET, PROCEED STRAIGHT INTO BOSWORTH STREET OR TURN LEFT INTO PORTGIETER STREET PROCEED STRAIGHT AND TURN LEFT INTO OLD VEREENIGING ROAD AND TURN LEFT INTO HEIDELBURG ROAD ALONG THE ROAD DROP OFF AND LOAD PROCEED STRAIGHT AND TURN RIGHT INTO VOORTREKKER ROAD DROP OFF AND LOAD, TURN RIGHT INTO PADSTOW STREET,PROCEED STRAIGHT INTO PADSTOW TAXI RANK DROP OFF AND LOAD,AND RETURN BACK SAME ROUTE OR JOIN VOORTREKKER ROAD PROCEED AND JOIN SWARTKOPPIES ROAD,TURN LEFT INTO POTGIETER ROAD AND TURN RIGHT INTO KHUMALO STREET DROP OFF AND LOAD AND TURN LEFT INTO NKAKHI STREET DROP OFF AND LOAD, TURN RIGHT INTO YENDE STREET DROP OFF AND LOAD AND RETURN BACK TO THOKOZA TEMPORARY ALLOCATED TAXI RANK NEXT TO COUNCIL ADMINSTRATION OFFICES DROP OFF AND LOAD.AND RETURN BACK SAME ROUTE TO THOKOZA TEMPORARY ALLOCATED TAXI RANK NEXT TO COUNCIL ADMINISTRATION OFFICES.

1) AOGPGP0119463 2) M MARINDZA 6309285132089

4) not available New OL

6)

 3) 23155 MARIMBA STREET, BARCELON, DAVEYTON, 1520 Benoni Taxi Association
 5) 1 x 14 (Seating)
 Gazette Number: EKU - New App 05 (05 Jul 2016)

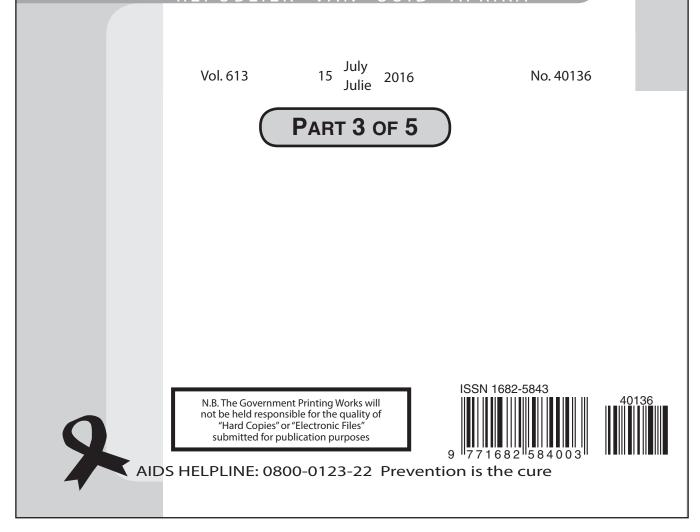
- 7.1.) Proposed List of Routes
- 7.1.1.) Minibus taxi-type service
- 7.1.1.1. LAKESIDE TAXI RANK (Lake Side Mall) (Origin), DUNGENI (Daveyton) (Destination) -GPEMMBTA0102(1000P21383T900050992)FROM LAKESIDE MALL TAXI RANK LOAD, TURN LEFT INTO VOORTREKKER STREET, TURN LEFT INTO KEMPSTON STREET, TURN RIGHT INTO WILLSTEAD STREET, TURN LEFT INTO PRINCESS STREET, PROCEED STRAIGHT AND JOIN NEW MODDE ROAD, TURN LEFT INTO DAVEYTON ROAD, PROCEED STRAIGHT INTO HEALD STREET DROP OFF AND LOAD, PROCEED STRAIGHT INTO MATHEWSON STREET DROP OFF AND LOAD, PROCEED STRAIGHT INTO BRITS STREET DROP OFF AND LOAD, U-TURN AT MATHEWSON STREET, TURN LEFT INTO SEHOKO STREET DROP OFF AND LOAD, PROCEED STRAIGHT INTO THONGA STREET DROP OFF AND LOAD, TURN LEFT INTO DUNGENI STREET DROP OFF AND LOAD, U-TURN AT DUNGENI STREET, INTO EISELEN STREET DROP OFF AND LOAD AND RETURN BACK SAME ROUTE TO LAKESIDE TAXI RANK.
- 7.1.1.2. DAVEYTON MAIN TAXI RANK (Origin), APEX-INDUSTRIES TAXI RANK (Destination) -GPEMMBTA0130(1000J11000P500051009)FROM DAVEYTON TAXI RANK LOAD, TURN RIGHT INTO EISELEN STREET, PROCEED STRAIGHT INTO HEALD STREET, PROCEED STRAIGHT INTO DAVEYTON ROAD, TURN LEFT INTO MAIN REEF ROAD, TURN RIGHT INTO APEX ROAD DROP OFF AND LOAD, TURN LEFT INTO DE TROIT ROAD, TURN RIGHT INTO APEX STREET, IN APEX INDUSTRIES DROP OFF AND LOAD AND RETURN BACK SAME ROUTE TO DAVEYTON TAXI RANK.
- 7.1.1.3. BENONI STATION TAXI RANK (Origin), BARCELONA TAXI RANK (Destination) -GPEMMBTA0127(1000P81000PM10051005)FROM BENONI STATION TAXI RANK LOAD, TURN LEFT INTO LURTON ROAD, TURN LEFT INTO LIVERPOOL ROAD, TURN RIGHT INTO HAPUR AVENUE, TURN LEFT INTO BUNYAN STREET, TURN RIGHT INTO N12, OFF-RAMP AND TURN LEFT INTO PUTFONTEIN ROAD DROP OFF AND LOAD, TURN LEFT INTO R51 DROP OFF AND LOAD, PROCEED STRAIGHT INTO DURANT ROAD DROP OFF AND LOAD, PROCEED STRAIGHT INTO MORGAN TEBATABA ROAD DROP OFF AND LOAD, PROCEED STRAIGHT INTO BARCELONA TAXI RANK DROP OFF AND LOAD AND RETURN BACK SAME ROUTE TO BENONI STATION TAXI RANK,
- 7.1.1.4. LAS VEGAS TAXI RANK (ETWATWA) (Origin), ATLASVILLE TAXI RANK (Destination) -GPEMMBTA0126(1000PE1205LI00051004)FROM LASVEGAS TAXI RANK(ETWATWA) LOAD,TURN LEFT INTO EISELEN STREET,TURN RIGHT INTO MADIKIZELA STREET,TURN RIGHT INTO HOLLFONTEIN ROAD,TURN RIGHT INTO N12,OFF RAMP AND TURN RIGHT INTO ATLAS ROAD DROP OFF AND LOAD,TURN RIGHT INTO FINCH ROAD,TURN LEFT INTO FINCH ROAD DROP OFF AND LOAD AND RETURN BACK SAME ROUTE TO

CONTINUES ON PAGE 258 - PART 3

This gazette is also available free online at www.gpwonline.co.za



Government Gazette Staatskoerant REPUBLIC OF SOUTH AFRICA REPUBLIEK VAN SUID AFRIKA



ETWATWA TAXI RANK (ETWATWA).

- 7.1.1.5. LAS VEGAS TAXI RANK (ETWATWA) (Origin), SPRINGS STATION MAIN TAXI RANK (Destination) -GPEMMBTA0124(1000PE1000OS00051000)FROM LASVEGAS TAXI RANK (ETHWATHWA) LOAD, TURN LEFT INTO EISELEN STREET, TURN RIGHT INTO R555, PROCEED STRAIGHT INTO PANSY STREET, PROCEED STRAIGHT INTO MAIN WELGEDACHT DROP OFF AND LOAD, TURN LEFT INTO R29 SPRINGS ROAD DROP OFF AND LOAD, TURN RIGHT INTO SECOND STREET DROP OFF AND LOAD, PROCEED STRAIGHT INTO SPRINGS STATION TAXI RANK DROP OFF AND LOAD AND RETURN BACK SAME ROUTE TO LASVEGAS TAXI RANK(ETHWATHWA).
- 7.1.1.6. LAKESIDE TAXI RANK (Lake Side Mall) (Origin), SEYISO & EISELEN STREET TEMPORARY ALLOCATED TAXI RANK (DAVEYTON) (Destination) - GPEMMBTA0103(1384361A2UYM00050996)FROM TEMPORARY ALLOCATED TAXI RANK NEXT TO LAKESIDE MALL IN BENONI LOAD, TURN LEFT INTO VOORTREKKER STREET, TURN LEFT INTO KEMPSTON STREET, TURN RIGHT INTO WILLSTEAD STREET, TURN LEFT INTO PRINCESS STREET, PROCEED STRAIGHT AND JOIN NEW MODDER ROAD, TURN LEFT INTO DAVEYTON ROAD, PROCEED STRAIGHT INTO HEALD STREET DROP OFF AND LOAD, PROCEED STRAIGHT INTO MATHEWSON STREET DROP OFF AND LOAD, PROCEED STRAIGHT INTO PHASWANA STREET DROP OFF AND LOAD, PROCEED STREET INTO NGOMANE STREET DROP OFF AND LOAD, PROCEED STRAIGHT INTO MPISANE STREET DROP OFF AND LOAD, PROCEED STRAIGHT INTO TRAFFIC CIRCLE DROP OFF AND LOAD, PROCEED STRAIGHT INTO EISELEN STREEET DROP OFF AND LOAD, PROCEED STRAIGHT INTO DAVEYTON MALL TAXI RANK DROP OFF AND LOAD, PROCEED STRAIGHT INTO EISELEN AND DUNGENI STREET DROP OFF AND LOAD, PROCEED STRAIGHT INTO WESLEY.PROCEED STRAIGHT INTO GUMEDE STREET.PROCEED STRAIGHT INTO THITHA THEATRE DROP OFF AND LOAD, PROCEED STRAIGHT INTO TUTON STREET DROP OFF AND LOAD, PROCEED STRAIGHT INTO CATHOLIC CHURCH DROP OFF AND LOAD, PROCEED STRAIGHT INTO GUMBI STREET DROP OFF AND LOAD, PROCEEED STRAIGHT INTO KWA KHUMALO SHOP DROP OFF AND LOAD, PROCEED STRAIGHT INTO POLONY PASSAGE DROP OFF AND LOAD , PROCEED STRAIGHT INTO NKABINDE STREET DROP OFF AND LOAD, PROCEED STRAIGHT INTO BHEKUZULU AND EISELEN STREET DROP OFF AND LOAD, PROCEED STRAIGHT INTO INAMA STREET DROP OFF AND LOAD PROCEED STRAIGHT INTO SEYISO AND EISELEN TEMPORARY ALLOCATED TAXI RANK DROP- OFF AND LOAD AND RETURN BACK SAME ROUTE TO LAKESIDE TAXI RANK.
- 7.1.1.7. DAVEYTON CENTRAL TAXI RANK (Origin), ATLASVILLE TAXI RANK (Destination) -GPEMMBTA0134(1000P81000P700050995)FROM DAVEYTON CENTRAL TAXI RANK LOAD, PROCEED STRAIGHT INTO TURTON STREET, PROCEED STRAIGHT AND JOIN LURRIE ROAD, TURN LEFT INTO KERK STREET, TURN LEFT INTO R51 PAUL KRUGER ROAD, DROP OFF AND LOAD, TURN RIGHT INTO BEDFONTEIN ROAD DROP OFF AND LOAD, TURN RIGHT INTO N12, OFF RAMP AND TURN RIGHT INTO ATLAS ROAD DROP OFF AND LOAD ALONG THE ROUTE, TURN RIGHT INTO FINCH ROAD, TURN LEFT INTO ATLAS TAXI RANK DROP OFF AND LOAD AND RETURN BACK SAME ROUTE TO DAVEYTON CENTRAL TAXI RANK.
- 7.1.1.8. BARCELONA TAXI RANK (Origin), RYNFIELD TEMPORARY ALLOCATED TAXI RANK (Destination) -GPEMMBTA0133(1000PD1203E900050994)FROM BARCELONA TAXI RANK LOAD, PROCEED STRAIGHT INTO MORGAN MTEBATEBA ROAD, PROCEED STRAIGHT INTO DURANT ROAD, PROCEED STRAIGHT INTO SPRINGS ROAD DROP OFF AND LOAD, TURN LEFT INTO PRETORIA ROAD DROP OFF AND LOAD, PROCEED STRAIGHT INTO HASSIE PARK IN RYNFIELD DROP OFF AND LOAD AND RETURN BACK SAME ROUTE TO BARCELONA TAXI RANK.
- 7.1.1.9. DAVEYTON MAIN TAXI RANK (Origin), OAKMORE STATION TAXI RANK (Destination) -GPEMMBTA0118(1000J21000J300050980)FROM DAVEYTON MAIN TAXI RANK LOAD, TURN RIGHT INTO EISELEN STREET, PROCEED STRAIGHT INTO HEALD STREET, TURN RIGHT INTO KINGSWAY ROAD, TURN RIGHT INTO R51, TURN LEFT INTO SPRINGS ROAD, PROCEED STRAIGHT AND TURN RIGHT INTO PRETORIA ROAD, TURN LEFT INTO PUTFONTEIN ROAD, TURN RIGHT INTO R23, TURN RIGHT INTO OLD PRETORIA ROAD, TURN LEFT INTO OAKMOOR STATION TAXI RANK DROP OFF AND LOAD AND RETURN BACK SAME ROUTE TO DAVEYTON MAIN TAXI RANK.
- 7.1.1.1 BENONI STATION TAXI RANK (Origin), BARCELONA TAXI RANK (Destination) -GPEMMBTA0119(1000P11000PD00050981)FROM BENONI STATION TAXI RANK LOAD, TURN LEFT INTO LURTON ROAD, TURN LEFT INTO LIVERPOOL ROAD, TURN RIGHT INTO HAPUR AVENUE, TURN LEFT INTO BUNYAN STREET, TURN RIGHT INTO N12, OFF-RAMP AND TURN LEFT INTO PUTFONTEIN ROAD DROP OFF AND LOAD, TURN LEFT INTO R51 DROP OFF AND LOAD, PROCEED STRAIGHT INTO DURANT ROAD DROP OFF AND LOAD, PROCEED STRAIGHT INTO MORGAN TEBATABA ROAD DROP OFF AND LOAD, PROCEED STRAIGHT INTO BARCELONA TAXI RANK DROP OFF AND LOAD AND RETURN BACK SAME ROUTE TO BENONI STATION TAXI RANK,
- 7.1.1.1 BARCELONA TAXI RANK (Origin), RYNFIELD TEMPORARY ALLOCATED TAXI RANK (Destination) -GPEMMBTA0155(1000PD1203E900051305)FROM BARCELONA TAXI RANK LOAD,PROCEED STRAIGHT INTO MORGAN MTEBATEBA ROAD,PROCEED STRAIGHT INTO DURANT ROAD, PROCEED STRAIGHT INTO SPRINGS ROAD DROP OFF AND LOAD,TURN LEFT INTO PRETORIA ROAD DROP OFF AND LOAD,PROCEED STRAIGHT INTO HASSIE PARK IN RYNFIELD DROP OFF AND LOAD AND RETURN BACK SAME ROUTE TO BARCELONA TAXI RANK.

- 7.1.1.1 DAVEYTON MAIN TAXI RANK (Origin), PRETORIA LONG DISTANCE TAX RANK (Destination) -GPEMMBTA0156(1000P81001FJ10051306)FROM DAVEYTON TAXI RANK LOAD,PROCEED STRAIGHT INTO EISELEN STREET,TURN LEFT INTO TURTON STREET,PROCEED STRAIGHT INTO LURRIE ROAD,TURN RIGHT INTO KERK STREET,TURN LEFT INTO GELDENHUIS STREET R32,PROCEED STRAIGHT INTO BIRCH ROAD,PROCEED STRAIGHT AND JOIN ELMA ROAD,PROCEED STRAIGHT AND JOIN THIRD STREET,TURN RIGHT INTO R23,TURN RIGHT INTO R21,PROCEED STRAIGHT INTO MANDELA DRIVE,TURN LEFT INTO BOSMAN STREET,PROCEED STRAIGHT INTO PRETORIA LONG DISTANCE TAXI RANK DROP OFF AND LOAD,AND RETURN BACK SAME ROUTE TO DAVEYTON TAXI RANK.
- 7.1.1.1 DAVEYTON CENTRAL TAXI RANK (Origin), ETWATWA EAST LASVEGAS TAXI RANK (Destination) -GPEMMBTA0158(1000P61001JI00051307)FROM DAVEYTON MAIN TAXI RANK LOAD, TURN LEFT INTO EISELEN STREET,TURN RIGHT INTO EISELEN STREET,TURN LEFT INTO KOPPIE MOTIBANG STREET DROP OFF AND LOAD,PROCEED STRAIGHT INTO LONDON CITY STREET DROP OFF AND LOAD,TURN LEFT INTO NGUNGUNYANE STREET DROP OFF AND LOD,TURN RIGHT ITO EMPILWENI STREET DROP OFF AND LOAD,PROCEED STRAIGHT INTO STATION STREET DROP OFF AND LOAD,TURN LEFT INTO EISELEN STREET DROP OFF AND LOAD,TURN LEFT INTO CHRIS HANI DRIVE DROP OFF AND LOAD, TURN RIGHT INTO MADIKIZELA ROAD DROP OFF AND LOAD,TURN RIGHT INTO GUINEA FOUL STREET DROP OFF AND LOAD,PROCEED STRAIGHT INTO MAIN STREET DROP OFF AND LOAD,TURN LEFT INTO EISELEN STREET DROP OFF AND LOAD TURN RIGHT INTO MAIN STREET DROP OFF AND LOAD,TURN LEFT INTO EISELEN STREET DROP OFF AND LOAD TURN RIGHT INTO ETWATWA EAST (LASVEGAS) TAXI RANK DROP OFF AND LOAD AND RETURN BACK SAME ROUTE TO DAVEYTON MAIN TAXI RANK.
- 7.1.1.1 BENONI STATION TAXI RANK (Origin), PRETORIA BOSMAN STATION TAXI RANK (Destination) -GPEMMBTA0114(1000P71000L810050975)FROM BENONI STATION TAXI RANK LOAD,PROCEED STRAIGHT INTO LURTON ROAD, TURN LEFT INTO LIVERPOOL STREET,TURN RIGHT INTO HARPUR AVENUE,TURN LEFT INTO BUNYAN STREET,PROCEED STRAIGHT AND JOIN GREAT NORTH ROAD,TURN RIGHT INTO HIGH ROAD,PROCEED STRAIGHT AND JOIN R25 (OLIFANTS ROAD) TURN RIGHT INTO FREEWAY R21,PROCEED STRAIGHT INTO MANDELA DRIVE ,TURN LEFT INTO BOSMAN STREET, PROCEED STRAIGHT INTO BOSMAN STATION TAXI RANK DROP OFF AND LOAD AND RETURN BACK SAME ROUTE TO BENONI TAXI RANK.
- 7.1.1.1 BENONI STATION TAXI RANK (Origin), DAVEYTON MAIN TAXI RANK (Destination) -GPEMMBTA0113(1000XP1001FJ10050974)FROM BENONI STATION TAXI RANK LOAD, TURN LEFT INTO LIVERPOOL ROAD, TURN RIGHT INTO HARPER AVENUE, TURN RIGHT INTO VOORTREKKER STREET, TURN LEFT INTO SNAKE ROAD, TURN RIGHT INTO MAIN REEF ROAD, TURN LEFT INTO DAVEYTON ROAD, PROCEED STRAIGHT AND JOIN HEALD STREET, PROCEED STRAIGHT INTO PHASWANE STREET DROP OFF AND LOAD, PROCEED STRAIGHT INTO NGOMANE STREET DROP OFF AND LOAD, PROCEED STRAIGHT INTO DUNGENI STREET DROP OFF AND LOAD, PROCEED STRAIGHT INTO SEHOKO STREET DROP OFF AND LOAD, PROCEED STRAIGHT INTO MOCKE STREET DROP OFF AND LOAD, PROCEED STRAIGHT INTO RAMZA STREET DROP OFF AND LOAD, PROCEED STRAIGHT INTO SEHOKO STREET DROP OFF AND LOAD, PROCEED STRAIGHT INTO MOCKE STREET DROP OFF AND LOAD, PROCEED STRAIGHT INTO RAMZA STREET DROP OFF AND LOAD, PROCEED STRAIGHT INTO ITHONGA STREET DROP OFF AND LOAD, PROCEED STRAIGHT INTO ISIGALO STREET DROP OFF AND LOAD, PROCEED STRAIGHT INTO GUMEDE STREET DROP OFF AND LOAD, PROCEED STRAIGHT INTO TURTON STREET DROP OFF AND LOAD, PROCEED STRAIGHT INTO MOLOKO STREET DROP OFF AND LOAD, PROCEED STRAIGHT INTO EISELEN STREET DROP OFF AND LOAD, TURN LEFT INTO SEYISO STREET, TURN RIGHT INTO MOLOKO STREET DROP OFF AND LOAD, TURN LEFT INTO SEYISO STREET, PROCEED STRAIGHT INTO DAVEYTON MAIN TAXI RANK DROP OFF AND LOAD AND RETURN BACK SAME ROUTE TO BENONI STATION TAXI RANK.
- 7.1.1.1 BENONI MARKET TAXI RANK (Origin), MAMKELI STREET TEMPORARY ALLOCATED TAXI RANK (WATTVILLE) (Destination) - GPEMMBTA0115(1000XP1000P100050973)FROM BENONI MARKET TAXI RANK LOAD,TURN RIGHT INTO LURTON ROAD,TURN LEFT INTO BIRMINGHAM ROAD, TURN RIGHT INTO READING ROAD,PROCEED STRAIGHT AND JOIN MABUYA STREET DROP OFF AND LOAD,TURN LEFT INTO DUBE STREET DROP OFF AND LOAD,PROCEED STRAIGHT AND TURN RIGHT INTO XABA STREET DROP OFF AND LOAD,PROCEED STRAIGHT INTO MAMKELI STREET DROP OFF AND LOAD AND RETURN BACK SAME ROUTE TO BENONI MARKET TAXI RANK.
- 7.1.1.1 DAVEYTON MAIN TAXI RANK (Origin), DUNSWART STATION TAXI RANK (Destination) -GPEMMBTA0112(1000XP1000P800050972)FROM DAVEYTON MAIN TAXI RANK LOAD,PROCEED STRAIGHT INTO EISELEN STREET,PROCEED STRAIGHT AND JOIN HEALD STREET,PROCEED STRAIGHT INTO DAVEYTON ROAD,TURN RIGHT INTO NEW MODDER ROAD,PROCEED STRAIGHT AND JOIN AMPHILL AVENUE,PROCEED STRAIGHT AND JOIN MAIN REEF ROAD,TURN LEFT INTO COMMISSIONER STREET,TURN RIGHT INTO DUNSWART TAXI RANK DROP OFF AND LOAD AND RETURN BACK SAME ROUTE TO DAVEYTON MAIN TAXI RANK.
- 7.1.1.1 BARCELONA TAXI RANK (Origin), DUNSWART STATION TAXI RANK (Destination) -GPEMMBTA0111(1000P81000J100050971)FROM BARCELONA TAXI RANK LOAD, PROCEED STRAIGHT INTO ETWATWA WEST TAXI RANK LOAD,PROCEED STRAIGHT INTO KOPIE MOTEBANG AVENUE,TURN RIGHT INTO HOLLFONTEIN ROAD,TURN RIGHT INTO N12,OFF RAMP INTO ATLAS ROAD, TURN RIGHT INTO COMMISIONER STREET,PROCEED STRAIGHT INTO DUNSWARD STATION TAXI RANK DROP OFF AND LOAD AND RETURN BACK SAME ROUTE TO BARCELONA TAXI RANK.

- 7.1.1.1 DUNSWART STATION TAXI RANK (Origin), Dennilton (Greater Groblersdal Rural) (Destination) -GPEMM(BTALD)0145(1001JS5200UX10198863)FROM DUNSWART STATION TAXI RANK LOAD, TURN LEFT INTO COMMISIONER STREET,TURN RIGHT INTO MAIN REEF,PROCEED STRAIGHT INTO PRINCESS, PROCEED STRAIGHT AND JOIN NEW MODDER ROAD,TURN LEFT INTO SNAKE ROAD,INTO PRETORIA ROAD, PROCEED STRAIGHT INTO R25 (BAPSFONTEIN),PROCEED STRAIGHT AND PASS BRONKHORSTPRUIT,PROCEED STRAIGHT AND PASS VERENA DROP OFF ALONG THE ROUTE,PROCEED STRAIGHT INTO DENNILTON, TURN RIGHT INTO DENNILTON TAXI RANK DROP OFF AND LOAD AND RETURN SAME ROUTE TO DUNSWART STATION AXI RANK.
- 7.1.1.2 BENONI STATION TAXI RANK (Origin), Kwamhlanga (Kwamahlanga) (Destination) -GPEMM(BTALD)0101(1000P18201D610198778)FROM BENONI STATION TAXI RANK LOAD, PROCEED STRAIGHT INTO LUTON ROAD, TURN LEFT INTO LIVERPOOL ROAD, TURN RIGHT INTO HARPUR AVENUE, TURN RIGHT INTO VOORTREKKER STREET, TURN LEFT INTO RANGEVIEW ROAD, PROCEED STRAIGHT AND JOIN SNAKE ROAD, PROCEED STRAIGHT AND JOIN PRETORIA ROAD, PROCEED STRAIGHT AND JOIN R25, BAPSFONTEIN ROAD, TURN LEFT INTO R568, PROCEED STRAIGHT INTO EKANGALA DROP OFF ALONG THE ROUTE, PROCEED STRAIGHT INTO KWAMHLANGA DROP OFF ALONG THE ROUTE, PROCEED STRAIGHT AND TURN RIGHT INTO KWA MHLANGA TAXI RANK DROP OFF AND LOAD AND RETURN BACK SAME ROUTE TO BENONI STATION TAXI RANK.
- 7.1.1.2 BENONI STATION TAXI RANK (Origin), Polokwane Indian Centre Taxi rank (Destination) -GPEMM(BTA-LD)0137(1000P150023G10198710)BENONI STATION TAXI RANK TO POLOKWANE TAXI RANK FROM BENONI STATION TAXI RANK LOAD,TURN RIGHT INTO LUTON ROAD,TURN LEFT INTO LIVERPOOL STREET,TURN RIGHT INTO HARPUR STREET,TURN LEFT INTO BUNYAN STREET,PROCEED STRAIGHT AND JOIN GREAT NORTH,TURN RIGHT INTO HIGH ROAD,PROCEED STRAIGHT AND JOIN R23,TURN RIGHT INTO R21,OFF RAMP INTO NI NORTH,TURN LEFT INTO R101,PROCEED STRAIGHT AND PASS NABOOMSPRUIT,POTGIETERRUS,PROCEED STRAIGHT WITH R101, PROCEED STRAIGHT INTO POLOKWANE TOWNLANDS,TURN RIGHT INTO POLOKWANE TAXI RANK DROP OFF AND LOAD AND RETURN BACK SAME ROUTE TO BENONI STATION TAXI RANK.
- 7.1.1.2 Daveyton Central (Daveyton Central) (Origin), Bushbuckridge (Bushbuckridge Rural) (Destination) -GPEMM(BTALD)0144(1000P8820AMP10198781)FROM DAVEYTON CBD TAXI RANK LOAD ,TURN RIGHT INTO EISELEN STREET,PROCEED STRAIGHT AND JOIN HEALD STREET, TURN RIGHT INTO KINGSWAY STREET, TURN LEFT INTO PAUL KRUGER ROAD R51, TURN LEFT INTO N12 WITBANK, PROCEED STRAIGHT AND JOIN N4,TURN LEFT INTO R40 WHITE RIVER,DROP OFF ALONG THE ROUTE,PROCEED STRAIGHT WITH R40 TO HAZYVIEW DROP OFF,PROCEED STRAIGHT INTO PAULIAN DRO OFF,PROCEED STRAIGHT WITH R40 TO BUSHBUCKRIDGE TAXI RANK DROP OFF AND LOAD AND RETURN BACK SAME ROUTE TO DAVEYTON CBD TAXI RANK.
- 7.1.1.2 BENONI STATION TAXI RANK (Origin), OAKMOOR A (OAKMOOR STATION) (Destination) -GPEMMBTA0121(1000P11000J00050997)FROM BENONI STATION TAXI RANK LOAD, TURN LEFT INTO LURTON ROAD, TURN LEFT INTO LIVERPOOL ROAD, TURN RIGHT INTO HARPUR AVENUE, TURN LEFT INTO BUNYAN STREET, PROCEED STRAIGHT INTO GREAT NORTH ROAD, TURN RIGHT INTO HIGH ROAD, PROCEED STRAIGHT INTO R23, TURN RIGHT INTO WORTHS STREET, TURN LEFT INTO OAKMORE STATION TAXI RANK DROP OFF AND LOAD AND RETURN BACK SAME ROUTE TO BENONI STATION TAXI RANK.
- 7.1.1.2 SEYISO & EISELEN STREET TEMPORARY ALLOCATED TAXI RANK (DAVEYTON) (Origin), BENONI TRAFFIC CIRCLE CORNER OF LIVERPOOL, BIRNMINGHAM & READING STREET (Destination) GPEMMBTA0104(1000P81000XP00051273)FROM SEYISO & EISELEN TEMPORARY ALLOCATED TAXI RANK LOAD, TURN RIGHT INTO MOCKE STREET, TURN RIGHT5 INTO EISELEN STREET, PROCEED STRAIGHT INTO HEALD STREET, PROCEED STRAIGHT INTO DAVEYTON ROAD, TURN RIGHT INTO NEW MODDER ROAD, TURN RIGHT INTO AMPHILL AVENUE DROP OFF AND LOAD ALONG THE ROUTE, PROCEED STRAIGHT INTO KIMBOLTON ROAD DROP OFF ANHD LOAD ALONG THE ROUTE, PROCEED STRAIGHT INTO LUVERPOOL ROAD, TURN RIGHT INTO LUTON ROAD DROP OFF AND LOAD ALONG THE ROUTE, PROCEED STRAIGHT AND TURN LEFT INTO LUTON ROAD DROP OFF AND LOAD ALONG THE ROUTE, PROCEED STRAIGHT AND TURN LEFT INTO BIRMINGHAM ROAD DROP OFF AND LOAD ALONG THE ROUTE PROCEED STRAIGHT AND TURN LEFT INTO BIRMINGHAM AND READING STREET DROP OFF AND LOAD AND RETRUN BACK SAME ROUTE TO SEYISO & EISELEN TEMPORARY ALLOCATED TAXI RANK. ORIGIN & DESTINATION VISA VERSA??????
- 7.1.1.2 LAKESIDE TAXI RANK (Lake Side Mall) (Origin), SEYISO & EISELEN STREET TEMPORARY ALLOCATED TAXI RANK (DAVEYTON) (Destination) - GPEMMBTA0103A4(1000P21000P800051271)FROM TEMPORARY ALLOCATED TAXI RANK NEXT TO LAKESIDE MALL LOAD, TURN LEFT INTO VOORTREKKER STREET, TURN LEFT INTO KEMPSTON STREET, TURN RIGHT INTO WILLSTEAD STREET, TURN LEFT INTO PRINCESS STREET, PROCEED STRAIGHT AND JOIN NEW MODDE ROAD, TURN LEFT INTO DAVEYTON ROAD, PROCEED STRAIGHT INTO HEALD STREET DROP OFF AND LOAD, PROCEED STRAIGHT AND JOIN EISELEN STREET, TURN LEFT INTO MOCKE STREET DROP OFF AND LOAD, PROCEED STRAIGHT AND TURN LEFT INTO EISELEN

STREET, PROCEED STRAIGHT INTO SEYISO AND EISELEN TEMPORARY ALLOCATED TAXI RANK DROP OFF AND LOAD, AND RETURN BACK SAME ROUTE TO LAKESIDE TAXI RANK.

- 7.1.1.2 LAKESIDE TAXI RANK (Lake Side Mall) (Origin), NORTHMEAD TAXI RANK (Destination) -GPEMMBTA0109(1000P21000J400051281)FROM BENONI LAKESIDE TAXI RANK LOAD, PROCEED STRAIGHT INTO KEMPSTON STREET, TURN RIGHT INTO VOORTREKKER STREET, PROCEED STRAIGHT AND JOIN SEVENTH STREET, TURN RIGHT INTO WEBB STREET, PROCEED STRAIGHT AND JOIN HANNEKOM STREET, TURN LEFT INTO OAK STREET, PROCEED STRAIGHT AND JOIN BENONI ROAD, TURN RIGHT INTO QUEENSBERRY STREET DROP OFF AND LOAD, TURN LEFT AND TURN RIGHT INTO HIGH ROAD , PROCEED STRAIGHT INTO GREAT NORTH ROAD DROP OFF AND LOAD, TURN RIGHT INTO BAILEY STREET DROP OFF AND LOAD, PROCEED STRAIGHT INTO SOUTHY STREET DROP OFF AND LOAD, PROCEED STRAIGHT INTO MAIN ROAD , PROCEED STRAIGHT INTO NORTHMEAD TAXI RANK DROP OFF AND LOAD AND RETURN BACK SAME ROUTE BACK TO BENONI LAKESIDE TAXI RANK.
- 7.1.1.2 ETWATWA WEST TAXI RANK (Origin), BENONI TRAFFIC CIRCLE CORNER OF LIVERPOOL, BIRNMINGHAM & READING STREET (Destination) GPEMMBTA0116A2(1001JI1000XP00051289)FROM BARCELONA TAXI RANK LOAD,PROCEED STRAIGHT INTO ETWATWA WEST TAXI RANK LOAD,PROCEED STRAIGHT INTO KOPIE MOTEBANG AVENUE,TURN RIGHT INTO HOLLFONTEIN ROAD,TURN RIGHT INTO N12,OFF RAMP INTO SNAKE ROAD,TURN RIGHT INTO NEW MODDER ROAD,PROCEED STRAIGHT AND JOIN AMPHILL ROAD DROP OFF AND LOAD, TURN LEFT INTO KIMBOLTON ROAD DROP OFF AND LOAD,PROCEED STRAIGHT AND JOIN LIVERPOOL ROAD,TURN RIGHT INTO LURTON ROAD DROP OFF AND LOAD,TURN LEFT INTO BIRMINGHAM ROAD DROP OFF AND LOAD,PROCEED STRAIGHT INTO BIRMINGHAM ROAD DROP OFF AND LOAD,PROCEED STRAIGHT INTO TRAFFIC CIRCLE AT BIRMINGHAM,LIVERPOOL AND READING STREET DROP OFF AND LOAD AND RETURN BACK SAME ROUTE TO ETWATWA WEST TAXI RANK.
- 7.1.1.2 DAVEYTON CENTRAL TAXI RANK (Origin), FARAMEYER HOSPITAL ROAD TAXI RANK (Destination) -GPEMMBTA0108(1000P81000KP00051280)FROM DAVEYTON CENTRAL TAXI RANK LOAD, PROCEED STRAIGHT INTO TURTON STREET, PROCEED STRAIGHT AND JOIN LURRIE ROAD, TURN LEFT INTO KERK STREET, PROCEED STRAIGHT INTO KINGSWAY ROAD, TURN RIGHT INTO PUTFONTEIN, PROCEED STRAIGHT INTO N12, TURN LEFT INTO TOM JONES STREET, TURN RIGHT INTO GREAT NORTH ROAD, TURN LEFT INTO MAIN ROAD, TURN RIGHT INTO BAILEY ROAD, PROCEED STRAIGHT AND JOIN MERCURY STREET, TURN RIGHT INTO SOUTHY STREET, PROCEED STRAIGHT INTO KEI STREET, PROCEED STRAIGHT INTO HOSPITAL ROAD TURN LEFT INTO HOSPITAL TAXI RANK DROP OFF AND LOAD AND RETURN BACK SAME ROUTE TO DAVEYTON CENTRAL TAXI RANK.
- 7.1.1.2 LAKESIDE TAXI RANK (Lake Side Mall) (Origin), SEYISO & EISELEN STREET TEMPORARY ALLOCATED TAXI RANK (DAVEYTON) (Destination) - GPEMMBTA0103A2(1000P21000P800051268)FROM TEMPORARY ALLOCATED TAXI RANK NEXT TO LAKESIDE MALL IN BENONI LOAD, TURN LEFT INTO VOORTREKKER STREET, TURN LEFT INTO KEMPSTON STREET, TURN RIGHT INTO WILLSTEAD STREET, TURN LEFT INTO PRINCESS STREET, PROCEED STRAIGHT AND JOIN NEW MODDER ROAD, TURN LEFT INTO DAVEYTON ROAD, PROCEED STRAIGHT INTO HEALD STREET DROP OFF AND LOAD, PROCEED STRAIGHT INTO MATHEWSON STREET DROP OFF AND LOAD, TURN LEFT INTO PHASWANA STREET DROP OFF AND LOAD, PROCEED STRAIGHT AND TURN RIGHT INTO SEHOKO STREET DROP OFF AND LOAD, PROCEED STRAIGHT INTO THONGA STREET, DROP OFF AND LOAD, PROCEED STRAIGHT INTO RHAMZA STREET DROP OFF AND LOAD, PROCEED STRAIGHT AND TURN RIGHT INTO GUMEDE STREET DROP- OFF AND LOAD, TURN LEFT INTO MOCKE STREET DROP OFF AND LOAD, PROCEED STRAIGHT INTO RHAMZA STREET DROP OFF AND LOAD, PROCEED STRAIGHT AND TURN RIGHT INTO GUMEDE STREET DROP- OFF AND LOAD, TURN LEFT INTO MOCKE STREET DROP OFF AND LOAD, TURN LEFT INTO EISELEN STREET DROP-OFF AND LOAD, PROCEED STRAIGHT INTO EISELEN STREET TEMPORARY ALLOCATED TAXI RANK DROP OFF AND LOAD AND RETURN BACK SAME ROUTE TO LAKESIDE MALL TAXI RANK(BENONI).
- 7.1.1.3 ETWATWA WEST TAXI RANK (Origin), DUNSWART STATION TAXI RANK (Destination) -GPEMMBTA0107A1(1001JI1000J300051279)FROM BARCELONA TAXI RANK LOAD,PROCEED STRAIGHT INTO TWATWA WEST TAXI RANK LOAD,PROCEED STRAIGHT INTO KOPIE MOTEBANG AVENUE,TURN RIGHT INTO HOLLFONTEIN ROAD,TURN RIGHT INTO N12,OFF RAMP INTO ATLAS ROAD, TURN RIGHT INTO COMMISIONER STREET,PROCEED STRAIGHT INTO DUNSWARD STATION TAXI RANK DROP OFF AND LOAD AND RETURN BACK SAME ROUTE TO TWATWA WEST TAXI RANK.
- 7.1.1.3 ETWATWA EAST LASVEGAS TAXI RANK (Origin), DUNSWART STATION TAXI RANK (Destination) -GPEMMBTA0107(1001JI1000J200051278)FROM ETWATWA EAST LASVEGAS TAXI RANK LOAD,PROCEED STRAIGHT INTO EISELEN STREET,TURN RIGHT INTO MADIKIZELA STREET,PROCEED STRAIGHT AND TURN RIGHT INTO HOLLFONTEIN ROAD,TURN RIGHT INTO N12,OFF RAMP INTO ATLAS ROAD,TURN RIGHT INTO COMMISIONER STREET,PROCEED STRAIGHT INTO DUNSWARD STATION TAXI RANK DROP OFF AND LOAD AND RETURN BACK SAME ROUTE TO THWATHWA EAST LASVEGAS TAXI RANK.
- 7.1.1.3 ETWATWA EAST LASVEGAS TAXI RANK (Origin), HOSPITAL ROAD TAXI RANK (NORTHMEAD) (Destination) -GPEMMBTA0106(1001JI1000KP00051276)FROM ETWATWA EAST LASVEGAS TAXI RANK LOAD,PROCEED STRAIGHT INTO EISELEN STREET, TURN RIGHT INTO MADIKIZELA STREET,TURN RIGHT INTO HOLLFONTEIN ROAD TURN RIGHT INTO N12,OFF RAMP INTO SNAKE ROAD ,TURN RIGHT INTO PRETORIA ROAD,TURN LEFT INTO 11TH STREET,TURN RIGHT INTO O'LLERYMEIL STREET DROP- OFF AND LOAD,PROCEED STRAIGHT INTO STOCKROS STREET,DROP OFF AND LOAD,PROCEED STRAIGHT INTO HANNEKOM STREET DROP OFF

AND LOAD ALONG THE ROUTE, PROCEED STRAIGHT INTO OAKS STREET DROP OFF AND LOAD ALONG THE ROUTE, PROCEED STRAIGHT INTO GREAT NORTH ROAD DROP OFF ALONG THE ROUTE, PROCEED STRAIGHT INTO HOSPITAL ROAD DROP OFF, PROCEED STRAIGHT INTO WEBB STREET DROP OFF, PROCEED STRAIGHT INTO HOSPITAL ROAD TAXI RANK DROP OFF AND LOAD AND RETURN BACK SAME ROUTE TO ETWATWA EAST LASVEGAS TAXI RANK.

- 7.1.1.3 BARCELONA TAXI RANK & ETWATWA WEST TAXI RANK (Origin), HOSPITAL ROAD TAXI RANK (FARAMEYER) (Destination) - GPEMMBTA0105A1(1000PD1000KP00051275)FROM BARCELONA TAXI RANK LOAD,PROCEED STRAIGHT INTO ETWATWA WEST TAXI RANK LOAD,PROCEED STRAIGHT INTO KOPIE MOTEBANG AVENUE,TURN RIGHT INTO HOLLFONTEIN ROAD,TURN RIGHT INTO N12,OFF RAMP INTO TOM JONES,TURN RIGHT INTO GREAT NORTH ROAD,TURN LEFT INTO MAIN STREET,TURN RIGHT INTO BAYLEY STREET,PROCEED STRAIGHT INTO SOUTHY STREET,PROCEED STRAIGHT INTO KEI ROAD,TURN LEFT INTO HOSPITAL ROAD TAXI RANK DROP OFF AND LOAD AND RETURN BACK SAME ROUTE TO THWATHWA EAST LASVEGAS TAXI RANK.
- 7.1.1.3 LAS VEGAS TAXI RANK (ETWATWA) (Origin), ATLAS TAXI RANK (Destination) -GPEMMBTA0135(1000PE1205LI00051298)FROM LASVEGAS TAXI RANK(ETWATWA) LOAD, TURN LEFT INTO EISELEN STREET, TURN RIGHT INTO MADIKIZELA STREET, TURN RIGHT INTO HOLLFONTEIN ROAD, TURN RIGHT INTO N12, OFF RAMP AND TURN RIGHT INTO ATLAS ROAD DROP OFF AND LOAD, TURN RIGHT INTO FINCH ROAD, TURN LEFT INTO FINCH ROADAT ATLAS TAXI RANK DROP OFF AND LOAD AND RETURN BACK SAME ROUTE TO LASVEGAS TAXI RANK(ETWATWA).
- 7.1.1.3 ETWATWA EAST LASVEGAS TAXI RANK (Origin), HOSPITAL ROAD TAXI RANK (FARAMEYER) (Destination) -GPEMMBTA0105(1001JI1000KP00051274)FROM ETWATWA EAST LASVEGAS TAXI RANK LOAD,PROCEED STRAIGHT EISELEN STREET,TURN RIGHT INTO MADIKIZELA STREET ,PROCEED STRAIGHT AND TURN RIGHT INTO HOLLFONTEIN ROAD,TURN RIGHT INTO N12,OFF RAMP INTO TOM JONES,TURN RIGHT INTO GREAT NORTH ROAD,TURN LEFT INTO MAIN STREET,TURN RIGHT INTO BAYLEY STREET,PROCEED STRAIGHT INTO SOUTH STREET,PROCEED STRAIGHT INTO KEI ROAD,TURN LEFT INTO HOSPITAL ROAD TAXI RANK DROP OFF AND LOAD AND RETURN BACK SAME ROUTE TO THWATHWA EAST LASVEGAS TAXI RANK.
- 7.1.1.3 DAVEYTON MAIN TAXI RANK (Origin), MAMELODI DENNEBOOM TAXI RANK (Destination) -GPEMMBTA0136(1000P81000PM10051299)FROM DAVEYTON MAIN TAXI RANK LOAD, TURN LEFT INTO EISELEN STREET, TURN LEFT INTO TURTON STREET PROCEED STRAIGHT AND JOIN LURRIE ROAD, TURN RIGHT INTO KERK STREET, TURN LEFT INTO GELDENHUIS ROAD, TURN RIGHT INTO R25 BAPSFONTEIN ROAD, TURN LEFT INTO WAPADRAND LYNWOOD ROAD, PROCEED STRAIGHT INTO SIMON VERMOOD ROAD, TURN RIGHT INTO WATLOO ROAD TURN RIGHT INTO TSAMAYA ROAD, TURN RIGHT INTO MAMELODI DENNEBOOM TAXI RANK DROP 0FF AND LOAD AND RETURN BACK SAME TO DAVEYTON MAIN TAXI RANK.
- 7.1.1.3 NORTHMEAD MALL TAXI RANK (Origin), DAVEYTON MAIN TAXI RANK (Destination) -GPEMMBTA0139(1000J41000P800051300)FROM NORTHMEAD MALL TAXI RANK LOAD, PROCEED STRAIGHT INTO SECOND STREET, TURN LEFT INTO FIFTH STREET, TURN RIGHT INTO SNAKE ROAD, TURN LEFT INTO N12, OFF-RAMP AND TURN LEFT INTO R51 PAUL KRUGER ROAD, TURN RIGHT INTO KINGSWAY ROAD, TURN LEFT INTO HEALD ROAD DROP OFF AND LOAD TURN LEFT INTO PASWANE STREET DROP OFF AND LOAD TURN LEFT INTO NGOMANE STREET DROP OFF AND LOAD, TURN RIGHT INTO SEHOKO STREET DROP OFF AND LOAD, PROCEED STRAIGHT INTO SIGALO STREET DROP OFF AND LOAD ALONG THE ROUTE, PROCEED STRAIGHT INTO TONGA STREET DROP OFF ALONG THE ROUTE , PROCEED STRAIGHT INTO RAMZA STREET DROP OFF AND LOAD ALONG THE ROUTE, PROCEED STRAIGHT INTO DUNGENI STREET DROP OFF AND LOAD ALONG THE ROUTE, TURN RIGHT INTO GUMEDE STREETDROP OFF AND LOAD ALONG THE ROUTE, PROCEED STRAIGHT INTO TURTON STREET DROP OFF AND LOAD, PROCEED STRAIGHT INTO MOCKE STREET DROP OFF AND LOAD ALONG THE ROUTE, PROCEED STRAIGHT INTO EISELEN STREET DROP OFF AND LOAD, TURN RIGHT INTO SEVISO STREET DROP OFF AND LOAD, TURN RIGHT INTO MOLOKO STREET DROP OFF AND LOAD, TURN RIGHT INTO INAMA STREET DROP OFF AND LOAD, TURN LEFT INTO EISELEN STREET DROP OFF AND LOAD ALONG THE ROUTE, PROCEED STRAIGHT INTO DAVEYTON MAIN TAXI RANK DROP OFF AND LOAD AND RETURN BACK SAME ROUTE TO NORTHMEAD MALL TAXI RANK.
- 7.1.1.3 DAVEYTON MAIN TAXI RANK (Origin), SPRINGS STATION MAIN TAXI RANK (Destination) -GPEMMBTA0142(1000P81000OS00051301)FROM DAVEYTON STATION TAXI RANK LOAD, TURN RIGHT INTO EISELEN STREET, PROCEED STRAIGHT INTO HEALD ROAD, TURN RIGHT INTO KINGSWAY ROAD, TURN LEFT INTO R51 PAUL KRUGER ROAD, TURN LEFT INTO FOURTH AVENUE DROP OFF AND LOAD, TURN RIGHT INTO FIRST AVENUE DROP OFF AND LOAD, TURN LEFT INTO FIRST STREET DROP OFF AND LOAD, PROCEED STRAIGHT INTO SPRINGS STATION TAXI RANK DROP OFF AND LOAD AND RETURN BACK SAME ROUTE TO DAVEYTON MAIN TAXI RANK.
- 7.1.1.3 ETWATWA EAST LASVEGAS TAXI RANK (Origin), BENONI TRAFFIC CIRCLE CORNER OF LIVERPOOL, BIRNMINGHAM & READING STREET (Destination) - GPEMMBTA0116(1000P81000XP00050977)FROM ETWATWA EAST LASVEGAS TAXI RANK LOAD,INTO EISELEN STREET,PROCEED STRAIGHT AND TURN RIGHT INTO MADIKIZELA STREET,TURN RIGHT INTO HOLLFONTEIN PROCEED STRAIGHT AND JOIN N12, OFF RAMP INTO SNAKE ROAD TURN RIGHT INTO NEW MODDER ROAD,PROCEED STRAIGHT AND JOIN AMPHILL ROAD DROP OFF AND LOAD, TURN LEFT INTO TOM JONES STREET DROP OFF AND LOAD,TURN RIGHT INTO HAPUR

AVENUE DROP OFF AND LOAD, TURN LEFT INTO LIVERPOOL ROAD,TURN RIGHT INTO LURTON ROAD DROP OFF AND LOAD,TURN LEFT INTO BIRMINGHAM ROAD DROP OFF AND LOAD,PROCEED STRAIGHT INTO TRAFFIC CIRCLE AT BIRMINGHAM,LIVERPOOL AND READING DROP OFF AND LOAD AND RETURN BACK SAME ROUTE TO ETWATWA EAST LASVEGAS TAXI RANK.

7.1.1.4 DAVEYTON MAIN TAXI RANK (Origin), NORTHMEAD TAXI RANK (Destination) -GPEMMBTA0131(1205LB1000P500050976)FROM DAVEYTON TAXI RANK LOAD,PROCEED STRAIGHT INTO TURTON STREET, PROCEED STRAIGHT INTO LURRIE ROAD,TURN LEFT INTO KERK STREET,TURN LEFT INTO R51,TURN RIGHT INTO PUTFONTEIN ROAD,TURN RIGHT INTO N12, OFF RAMP INTO SNAKE ROAD,TURN RIGHT INTO PRETORIA ROAD,TURN LEFT INTO ELEVENTH STREET,TURN RIGHT INTO O'LERRYMEIL STREET,PROCEED STRAIGHT INTO STOCKROSS STREET,PROCEED STRAIGHT AND JOIN HANNEKOM STREET,PROCEED STRAIGHT INTO WEBB STREET DROP OFF AND LOAD,TURN RIGHT INTO GREAT NBORTH ROAD DROP OFF AND LOAD,TURN LEFT INTO HOSPITAL ROAD DROP OFF AND LOAD,TURN LEFT INTO NORTHMEAD TAXI RANK DROP OFF AND LOAD AND RETURN BACK SAME ROUTE TO DAVEYTON TAXI RANK.

| 1) AOGPGP0119468 2) VG MKWANAZI 6907275643088 | 3) 4225 SHINGA STREET, TSAKANE, BRAKPAN, 1550 |
|--|---|
| 4 | GREATER BRAKPAN TAXI ASSOCIATION |
| 4) not available New OL6) | 5) 1 x 14 (Seating) Gazette Number: EKU - New App 05 (05 Jul 2016) |

- 7.1.) Proposed List of Routes
- 7.1.1.) Minibus taxi-type service
- 7.1.1.1. CARNIVAL CITY TAXI RANK (Origin), ALBERTON PADSTOW TAXI RANK (Destination) -GPEMM(GBTA)0837(1001ZX1001OP00056551)FROM CARNIVAL CITY CASINO TAXI RANK,TURN RIGHT INTO R554,TURN LEFT INTO HEIDELBURG ROAD,TURN RIGHT INTO PADSTONE STREET, TU RN LEFT INTO PADSTON TAXI RANK DROP OFF AND LOAD AND RETURN BACK SAME ROUTE TO TSAKANE TOWNSHIP.
- 7.1.1.2. TSAKANE MAIN TAXI RANK (Origin), ALBERTON PADSTOW TAXI RANK (Destination) -GPEMM(GBTA)0836(1001ZZ1001OP00056550)FROM TSAKANE TOWNSHIP LOAD,TURN LEFT INTO ZULU STREET,PROCEED STRAIGHT AND JOIN 12TH ROAD,TURN LEFT INTO GELUKSDAL ROAD,TURN RIGHT INTO HEIDELBURG ROAD,TURN LEFT INTO ELSBURG ROAD R554,TURN LEFT INTO HEIDELBURG ROAD,TURN RIGHT INTO PADSTON STREET, TURN LEFT INTO PADSTONE TAXI RANK DROP OFF AND LOAD AND RETURN BACK SAME ROUTE TO TSAKANE TOWNSHIP.
- 7.1.1.3. TSAKANE MAIN TAXI RANK (Origin), BRAKPAN STATION TAXI RANK (Destination) -GPEMM(GBTA)0835(1001ZZ1001ZV00056549)FROM TSAKANE TOWNSHIP LOAD,PROCEED STRAIGHT AND JOIN GELUKSDAL ROAD DROP OFF AND LOAD,TURN RIGHT INTO HEIDELBURG ROAD DROP OFF AND LOAD,PROCEED STRAIGHT INTO DALPARK EXTENSION 1 DROP OFF AND LOAD,PROCEED STRAIGHT INTO MINNERBRON, PROCEED STRAIGHT INTO DALPARK EXTENSION 6 DROP OFF AND LOAD, PROCEED STRAIGHT INTO LACHVILLE DROP OFF AND LOAD, PROCEED STRAIGHT INTO BRENDHEST DROP OFF AND LOAD, PROCEED STRAIGHT INTO STATE MINES DROP OFF AND LOAD, AND RETURN BACK SAME ROUTE TO TSAKANE TOWNSHIP.
- 7.1.1.4. Geluksdal (Geluksdal Rank) (Origin), SPRINGS STATION MAIN TAXI RANK (Destination) -GPEMM(GBTA)0834(1000OE1001K900056548)FROM GELUKSDAL TEMPORARY ALLOCATED TAXI RANK LOAD,TURN LEFT INTO GELUKSDAL ROAD, TURN LEFT INTO 12TH ROAD,TURN RIGHT INTO KWA-THEMA ROAD, TURN RIGHT INTO SPRINGS WEST ROAD,TURN LEFT INTO 2ND STREET,TURN LEFT INTO 2ND AVENUE,TURN RIGHT INTO 1ST STREET,TURN LEFT INTO SPRING STATION TAXI RANK DROP OFF AND LOAD AND RETURN BACK SAME ROUTE TO GELUKSDAL TEMPORARY ALLOCATED TAXI RANK.
- 7.1.1.5. TSAKANE MAIN TAXI RANK (Origin), KEMPTON PARK STATION TAXI RANK (Destination) -GPEMM(GBTA)0833(1001ZZ1001K600056547)FROM TSAKANE MAIN TAXI RANK LOAD, TURN LEFT INTO VLAKFONTEIN ROAD, TURN RIGHT INTO 12TH ROAD, TURN LEFT INTO ERGO ROAD, TURN LEFT INTO SPRINGS ROAD, TURN RIGHT INTO M45, TURN RIGHT INTO R23, PROCEED STRAIGHT INTO O.RELLY MERRY STREET, TURN RIGHT INTO GREAT NORTH STREET, PROCEED STRAIGHT INTO NORTH ROAD, PROCEED STRAIGHT AND JOIN PRETORIA ROAD, PROCEED STRAIGHT INTO V.R SWART DROP OFF, PROCEED STRAIGHT AND JOIN ZUURFONTEIN ROAD, PROCEED STRAIGHT INTO KEMPTON PARK STATION TAXI RANK DROP OFF AND LOAD AND RETURN BACK SAME ROUTE TO TSAKANE MAIN TAXI RANK.
- 7.1.1.6. BRAKPAN STATION TAXI RANK (Origin), DAVEYTON CENTRAL TAXI RANK (Destination) -GPEMM(GBTA)0832(1001ZV1001JU00056546)FROM BRAKPAN STATION TAXI RANK LOAD, TURN LEFT INTO STATION ROAD, TURN RIGHT INTO VOORTREKKER STREET, TURN RIGHT INTO HOSPITAL STREET, TURN RIGHT INTO MAINREEF ROAD, TURN LEFT INTO KINGSWAY STREET, TURN RIGHT INTO HERALD STREET, PROCEED STRAIGGHT AND TURN LEFT INTO ESSELEN TURN LEFT INTO DAVEYTON CIVIC TAXI

RANK DROP OFF AND LOAD AND RETURN BACK SAME ROUTE TO BRAKPAN STATION TAXI RANK.

- 7.1.1.7. BRAKPAN STATION TAXI RANK (Origin), BENONI MARKET TAXI RANK (Destination) -GPEMM(GBTA)0831(1001ZV1001K200056545)FROMB RAKPAN STATION TAXI RANK LOAD, TURN LEFT INTO STATION ROAD, TURN RIGHT INTO VOORTREKKER STREET, PROCEED STRAIGHT AND TURN LEFT PRINCE GEORGE, PROCEED STRAIGHT AND JOIN MAIN REEF ROAD, PROCEED STRAIGHT INOT NEW MODDER ROAD, TURN LEFT INTO AMPTHILL AVENUE, TURN LEFT INTO KIMBLETON AVENUE, PROCEED STRAIGHT AND JOIN LIVERPOOL ROAD, TURN RIGHT INTO LUTON, INTO BENONI MARKET TAXI RANK DROP OFF AND LOAD AND RETURN BACK SAME ROUTE TO BRAKPAN STATION TAXI RANK.
- 7.1.1.8. BRAKPAN STATION TAXI RANK (Origin), Duduza (Duduza) (Destination) -GPEMM(GBTA)0830(1001ZV1000A00056543)FROM BRAKPAN STATION TAXI RANK LOAD,TURN RIGHT INTO STATION ROAD,TURN RIGHT INTO STOFFBERG ROAD,PROCEED STRAIGHTAND TURTN LEFT INTO GOODS ROAD,TURN LEFT INTO LEMMER ROAD, TURN RIGHT ERGO ROAD, TURN RIGHT INTO 12TH ROAD, TURN LEFT INTO VLAKFONTEIN ROAD,TURN RIGHT INTO SONNERSTRAL ROAD,TURN LEFT INTO NDUDULA STREET DROP OFF,TURN LEFT INTO NALA STREET DROP OFF ,TURN RIGHT INTO LEKOPE STREET DROP OFF,PROCEED STRAIGHT INTO JACOBS STREET DROP OFF AND RETURN BACK SAME ROUTE TO BRAKPAN STATION TAXI RANK.
- 7.1.1.9. TSAKANE MAIN TAXI RANK (Origin), DAVEYTON CENTRAL TAXI RANK (Destination) -GPEMM(GBTA)0829(1001ZZ1001JU00056542)FROM TSAKANE PHOLOSONG TAXI RANK LOAD, TURN RIGHT INTO NDABA STREET, TURN RIGHT INTO 12TH ROAD, TURN LEFT INTO GELUKSDAL ROAD, TURN LETF INTO RHEUMANELLA CRESENT, PROCEED STRAIGHT INTO UITTOG AVENUE, TURN LEFTINTO GELUKSDAL ROAD, TURN RIGHT INTO HEIDELBURG ROAD, TURN RIGHT INTO MODDER ROAD, TURN LEFT INTO MAIN REEF ROAD, PROCEED STRAIGHT INTO EISELLEN STREET, PROCEED STRAIGHT INTO DAVEYTON CIVIC RANK DROP OFF AND LOAD AND RETURN BACK SAME ROUTE TO TSAKANE PHOLOSONG TAXI RANK.
- 7.1.1.1 TSAKANE MAIN TAXI RANK (Origin), DAVEYTON MAIN TAXI RANK (Destination) -GPEMM(GBTA)0828(1001ZZ1001K000056541)FROM TSAKANE MAIN TAXI RANK LOAD, TURN LEFT INTO VLAKFONTEIN ROAD, TURN RIGHT INTO 12TH ROAD, TURN RIGHT INTO KWATHEMA ROAD, TURN RIGHT INTO SPRINGS WEST ROAD, TURN LEFT INTO PRINCE GEORGE, TURN LEFT INTO PRINCE GEORGE AVENUE, PROCEED STRAIGHT INTO M545, TURN RIGHT INTO HERALD STREET, TURN LEFT INTO ESSELEN STREET, TURN LEFT INTO DAVEYTON CIVIC TAXI RANK DROP OFF AND LOAD AND RETURN BACK SAME ROUTE TO TSAKANE MAIN TAXI RANK.
- 7.1.1.1 BRAKPAN STATION TAXI RANK (Origin), BENONI STATION TAXI RANK (Destination) -GPEMM(GBTA)0827A1(1001ZV1000P100056540)FROM BRAKPAN STATION TAXI RANK LOAD, TURN LEFT INTO STATION ROAD, TURN RIGHT INTO VOORTREKKER STREET, TURN LEFT INTO PRINCE GEORGE AVENUE, PROCEED STRAIGHT AND JOIN MAIN REEF ROAD, TURN LEFT INTO AMPHILL ROAD DROP OFF, TURN LEFT INTO LIVERPOOL STREET, TURN RIGHT INTO LUTON ROAD, INTO BENONI TAXI RANK DROP OFF AND LOAD AND RETURN BACK SAME ROUTE TO BRAKPAN STATION TAXI RANK.
- 7.1.1.1 BRAKPAN STATION TAXI RANK (Origin), BENONI STATION TAXI RANK (Destination) -GPEMM(GBTA)0827(1001ZV1000P100056539)FROM BRAKPAN STATION TAXI RANK LOAD,TURN LEFT INTO STATION ROAD,TURN LEFT INTO M56,TURN RIGHT INTO R23,TURN LEFT INTO LANCASTER ROAD,TURN RIGHT INTO DAGENHAM STREET,TURN RIGHT INTO BOLTON, TURN RIGHT INTO LUTON STREET,PROCEED STRAIGHT INTO BENONI STATION TAXI RANK DROP OFF AND LOAD AND RETURN BACK SAME ROUTE TO BRAKPAN STATION TAXI RANK.
- 7.1.1.1 CARNIVAL CITY TAXI RANK (Origin), BENONI STATION TAXI RANK (Destination) -GPEMM(GBTA)0826(1001ZX1000P100056538)FROM CARNIVAL CITY TAXI RANK LOAD, TURN LEFT INTO R554, TURN LEFT INTO R23,(RANGE VIEW ROAD), TURN LEFT INTO LANCASTER STREET, TURN RIGHT INTO DAGENHAM STREET, TURN RIGHT INTO LUTON ROAD INTO BENONI STATION TAXI RANK DROP OFF AND LOAD AND RETURN BACK SAME ROUTE TO CARNIVAL CITY TAXI RANK.
- 7.1.1.1 BRAKPAN STATION TAXI RANK (Origin), SPRINGS STATION MAIN TAXI RANK (Destination) -GPEMM(GBTA)0824(1001ZV1001K900056537)FROM BRAKPAN STATION TAXI RANK LOAD TURN LEFT INTO STATION ROAD, TURN LEFT INTO STOFFBERG AVENUE, TURN RIGHT INTO PRINCE GEORGE AVENUE, TURN LEFT INTO MAIN REEF ROAD, TURN LEFT INTO 1ST STREET DROP OFF, TURN LEFT INTO SPRINGS STATION TAXI RANK DROP OFF AN DLOAD AND RETURN BACK SAME ROUTE TO BRAKPAN STATION TAXI RANK.
- 7.1.1.1 TSAKANE MAIN TAXI RANK (Origin), EDENVALE TAXI RANK (Destination) -GPEMM(GBTA)0823(1001ZZ1001NK00056536)FROM TSAKANE MAIN TAXI RANK LOAD, TURN LEFT INTO VLAKFONTEIN ROAD, TURN RIGHT INTO 12TH ROAD, TURN LEFT INTO ERGO ROAD, TURN LEFT INTO SPRINGS ROAD, TURN RIGHT INTO R23 HEIDELBERG, TURN LEFT INTO N12, OFF RAMP INTO EDENVALE, ROAD, TURN RIGHT INTO VAN HENDRICK STREET, TURN RIGHT INTO 2ND AVENUE, TURN LEFT INTO VOORTREKKER ROAD, TURN RIGHT INTO HENDRICK POTGIETER STREET, PROCEED STRAIGHT TO

EDENVALE WEST ROAD, TURN RIGHT INTO EDENVALE MAIN TAXI RANK DROP OFF AND LOAD AND RETURN BACK SAME ROUTE TO TSAKANE MAIN TAXI RANK.

- 7.1.1.1 TSAKANE MAIN TAXI RANK (Origin), GERMISTON STATION MAIN TAXI RANK (Destination) -GPEMM(GBTA)0822A1(1001ZZ1001N300056535)FROM TSAKANE MAIN TAXI RANK LOAD,TURN LEFT INTO VLAKFONTEIN ROAD,TURN RIGHT INTO 12TH ROAD,TURN LEFT INTO ERGO ROAD,TURN LEFT INTO SPRINGS ROAD,TURN RIGHT INTO HEIDELBERG ROAD,TURN LEFT INTO AIRPORT ROAD, PROCEED STRAIGHT AND JOIN JUBILEE ROAD,TURN LEFT INTO LEEWPOORT ROAD DROP OFF, PROCEED STRAIGHT AND TURN LEFT INTO M46 WEST,TURN RIGHT INTO RAILWAY STREET DROP OFF,TURN RIGHT INTO PLANTATION STREET PROCEED STRAIGHT INTO GERMISTON STATION TAXI RANK AND RETURN BACK SAME ROUTE TO TSAKANE MAIN TAXI RANK.,
- 7.1.1.1 TSAKANE MAIN TAXI RANK (Origin), GERMISTON STATION MAIN TAXI RANK (Destination) -GPEMM(GBTA)0822(1001ZZ1001N300056534)FROM TSAKANE MAIN TAXOI RANK LOAD,TURN LEFT INTO VLAKFONTEIN ROAD,TURN RIGHT INTO 12TH ROAD,TURN LEFT INTO ERGO ROAD,TURN LEFT INTO N17, OFF RAMP AND TURN RIGHT INTO OSBORN ROAD, TURN RIGHT OINTO ELSBURG ROAD,TURN RIGHT INTO DUNKIRK ROAD,TURN LEFT INTO RAILWAY STREET DROP OFF ,TURN LEFT INTO PLANTATION ROAD,PROCEED STRAIGHT INTO GERMISTON STATION TAXI RANK AND RETURN BACK SAME ROUTE TO TSAKANE MAIN TAXI RANK.
- 7.1.1.1 BRAKPAN STATION TAXI RANK (Origin), JOHANNESBURG WANDERES MAIN RANK (Destination) -GPEMM(GBTA)0821(1001ZV1001M410056533)FROM BRAKPAN STATION TAXI RANK LOAD, TURN LEFT INTO STATION, TURN LEFT INTO VOORTREKKER ROAD, TURN LEFT INTO VAN DER WALT STREET, TURN RIGHT INTO HENDRICK PORGIETER, PROCEED STRSAIGHT AND JOIN ATHLONE ROAD, PROCEED STRAIGHT AND TURN LEFT INTO HEIDELBURG ROAD, ON RAMP INTO N17, TURN RIGHT INTO WEMMER PAN ROAD, PROCEED STRAIGHT INTO ROSETTEN ROAD DROP OFF ALONG THE ROUTE ,PROCED STRAIGHT AND JOIN VON WEILLEIGH DROP OFF, PROCED STRAIGHT AND JOIN KLEIN STREET DROP OFF, PROCEED STRAIGHT INTO WANDERERS STREET TAXI RANK DROP OFF AND LOAD AND RETURN BACK SAME ROUTE TO BRAKPAN STATION TAXI RANK.
- 7.1.1.1 TSAKANE MAIN TAXI RANK (Origin), DUNSWART STATION TAXI RANK (Destination) -GPEMM(GBTA)0820(1001ZZ1001JS00056532)FROM TAXI TSAKANE MAIN RANK LOAD, TURN LEFT INTO VLAKFONTEIN ROAD, TURN RIGHT INTO 12TH ROAD, TURN LEFT INTO ERGO ROAD, TURN LEFT INTO N17, TURN RIGHT INTO HEIDELBURG ROAD, TURN LEFT INTO AIRPORT ROAD, TURN RIGHT INTO BARRY MARAIS ROAD DROP OFF, PROCEED STRAIGHT AND TURN RIGHT INTO COMMISSIONER STREET, TURN LEFT INTO MAIN REEF ROAD, TURN LEFT INTO DUNSWART TAXI RANK DROP OFF AND LOAD AND RETURN BACK SAME ROUTE TO TSAKANE MAIN TAXI RANK.
- 7.1.1.2 TSAKANE MAIN TAXI RANK (Origin), VOSLOORUS TRANSFER TAXI RANK (Destination) -GPEMM(GBTA)0819A1(1001ZZ1001OV00056531)FROM TSAKANE MAIN TAXI RANK LOAD, TURN LEFT INTO VLAKFONTEIN ROAD, TURN RIGHT INTO 12TH ROAD, TURN LEFT INTO ERGO ROAD, TURN LEFT INTO SPRINGS ROAD, PROCEED STRAIGHT AND JOIN R554, TURN LEFT INTO BARRY MARAIS ROAD, TURN LEFT INTO VOSLOORUS TRANSFER TAXI RANK DROP OFF AND LOAD AND RETURN BACK SAME ROUTE TO TSAKANE MAIN TAXI RANK.
- 7.1.1.2 TSAKANE MAIN TAXI RANK (Origin), VOSLOORUS TRANSFER TAXI RANK (Destination) -GPEMM(GBTA)0819(1001ZZ10010V00056530)FROM TSAKANE MAIN TAXI RANK LOAD, TURN LEFT INTO VLAKFONTEIN ROAD, TURN LEFT INTO 12TH ROAD, TURN RIGHT INTO GELUKSDAL ROAD, TURN LEFT INTO HEIDELBERG ROAD, TURN RIGHT INTO R550, TURN RIGHT INTO DIANA ROAD, TURN RIGHT INTO R103, TUR N LEFT INTO BARRY MARAIS ROAD, TURN LET INTO VOSLOORUS TRANSFER TAXI RANLK DROP OFF AND LOAD AND RETURN BACK SAME ROUTE TO TSAKANE MAIN TAXI RANK.
- 7.1.1.2 MALANDELA TAXI RANK (Origin), DUNSWART STATION TAXI RANK (Destination) -GPEMM(GBTA)0817A1(1002061001JS00056529)FROM MALANDELA TAXI RANK LOAD, TURN LEFT INTO ZULU, PROCEED STRAIGHT INTO 12TH ROAD, TURN LEFT INTO GELUKSDAL ROAD, TURN RIGHT INTO HEIDELBURG ROAD, TURN LEFT INTO ELSBURG ROAD, PROCEED STRAIGHT INTO CARNIVAL CITY DROP OFF, TURN RIGHT INTO VAN DYK ROAD, TURN LEFT INTO AIRPORT ROAD, TURN RIGHT INTO BARRY MARAIS ROAD, PROCEED STRAIGHT AND JOIN COMMISSIONER DROP OFF AND LOAD, TURN LEFT INTO MAIN REEF ROAD, TURN LEFT INTO DUNSWART TAXI RANK DROP OFF AN DLOAD AND RETURN BACK SAME ROUTE TO MALANDELA TAXI RANK.
- 7.1.1.2 MALANDELA TAXI RANK (Origin), DUNSWART STATION TAXI RANK (Destination) -GPEMM(GBTA)0817(1002061001JS00056528)FROM MALANDELA TAXI RANK LOAD, TURN LEFT INTO ZULU, PROCEED STRAIGHT INTO 12TH ROAD, TURN LEFT INTO GELUKSDAL ROAD, TURN RIGHT INTO HEIDELBURG ROAD, TURN LEFT INTO AIRPORT ROAD, TURN RIGHT INTO BARRY MARAIS ROAD, PROCEED STRAIGHT AND

JOIN COMMISSIONER DROP OFF AND LOAD, TURN LEFT INTO MAIN REEF ROAD, TURN LEFT INTO DUNSWART TAXI RANK DROP OFF AN DLOAD AND RETURN BACK SAME ROUTE TO MALANDELA TAXI RANK.

- 7.1.1.2 CARNIVAL CITY TAXI RANK (Origin), JOHANNERSBURG CNR.WANDERERS STREET & NOORD STREET TEMPORARY ALLOCATED TAXI RANK (Destination) - GPEMM(GBTA)0816(1001ZX10020510056527)FROM CARNIVAL CASINO TAXI RANK LOAD,TURN LEFT INTO R554,TURN LEFT INTO R23,TURN LEFT N17, OFF RAMP,TURN LEFT INTO PRETORIA ROAD,TURN LEFT INTO M2,TURN LEFT JOE SLOVO DRIVE,TURN LEFT INTO ANDERSON STREET,TURN RIGHT INTO TROYE STREET DROP OFF,TURN LEFT INTO COMMISSIONER STREET DROP OFF, TURN RIGHT INTO VON WEILLEIGH STREET DROP OFF, KLEIN STREET DROP OFF,TURN LEFT PLEIN DROP OFF , TURN RIGHT INTO WANDERERS STREET DROP OFF AND LOAD IN CORNER WANDERERS AND NOORD STREET AND RETURN BACK SAME ROUTE TO CARNIVAL CITY CASINO TAXI RANK.
- 7.1.1.2 BRAKPAN STATION TAXI RANK (Origin), GERMISTON MAIN TAXI RANK (Destination) -GPEMM(GBTA)0815(1001ZV1001MM00056526)FROM GREATER BRAKPAN STATION TAXI RANK LOAD,TURN LEFT INTO STATION ROAD,TURN LEFT INTO VOORTREKKER, TURN LEFT INTO VAN DER WALT STREET,TURN RIGHT INTO HENDRICK POTGIETER,PROCEED STRAIGHT INTO ATHLONE SDTREET,PROCEED STRAIGHT INTO AIRPORT ROAD DROP OFF AND LOAD,PROCEED STRAIGHT INTO JUBILEE STREET, TURN LEFT INTO LEEUWKOP ROAD ,TURN ROIGHT INTO M46 WEST,TURN RIGHT INTO RAILWAY STREET,TURN RIGHT INTO GERMISTON STATION TAXI RANK DROP OFF AND LOAD AND RETURN BACK SAME ROUTE TO GREATER BRAKPAN STATION TAXI RANK.
- 7.1.1.2 TSAKANE MAIN TAXI RANK (Origin), BRAKPAN STATION TAXI RANK (Destination) -GPEMM(GBTA)0812A1(1001ZZ1001ZV00056525)FROM TSAKANE TOWNSHIP PROCEED STRAIGHT INTO BLACK ROAD,TURN LEFT INTO VLAKFONTEIN DROP OFF AND LOAD, ,TURN RIGHT INTO 12TH ROAD DROP OFF AND LOAD,TURN RIGHT INTO KWA THEMA ROAD,PROCEED STRAIGHT AND JOIN RIETVILLE ,TURNN LEFT INTO PRINCE GEORGE STREET DROP OFF AND LOAD,TURN LEFT INTO STOFFBERG STREET,TURN RIGHT INTO STATION ROAD,PROCEED STRAIGHT INTO BRAKPAN STATION TAXI RANK DROP OFF AND LOAD AND RETURN BACK SAME ROUTE TO TSAKANE TOWNSHIP..
- 7.1.1.2 TSAKANE MAIN TAXI RANK (Origin), BRAKPAN STATION TAXI RANK (Destination) -GPEMM(GBTA)0812(1001ZZ1001ZV00056524)FROM TSAKANE TOWNSHIP PROCEED STRAIGHT INTO BLACK ROAD,TURN LEFT INTO VLAKFONTEIN DROP OFF AND LOAD, ,TURN RIGHT INTO 12TH ROAD DROP OFF AND LOAD,TURN LEFT INTO ERGO ROAD DROP OFF AND LOAD ,TURN LEFT INTO LEMMER ROAD DROP OFF AND LOAD,TURN RIGHT INTO GOODS ROAD DROP OFF AND LOAD,TURN RIGHT INTO STOFBERG ROAD,TURN LEFT INTO CAVENDISH ROAD DROP OFF AND LOAD,TURN LEFT INTO VOORTREKKER DROP OFF,TURN LEFT INTOO STATION ROAD DROP OFF,PROCEED STRAIGHT INTO BRAKPAN STATION TAXI RANK DROP OFF AND LOD AND RETURN BACK SAME ROUTE TO TSAKANE TOWNSHIP.
- 7.1.1.2 TSAKANE MAIN TAXI RANK (Origin), MEYERTON TAXI RANK (MEYERTON) (Destination) -GPEMM(GBTA)0811(1001ZZ10002J10056523)FROM TSAKANE MAIN TAXI RANK TURN RIGHT INTO BLACK ROAD,TURN RIGHT INTO NDABA STREET,PROCEED STRAIGHT INTO 12TH ROAD,TURN LEFT INTO GELUKSDAL ROAD,TURN LEFT INTO HEIDELBURG ROAD,PROCEED STRAIGHT AND TURN RIGHT INTO R550,TURN LEFT INTO M6,PROCEED STRAIGHT INTO DALESIDE DROP OFF,PROCEED STRAIGHT INTO MEYERTON TAXI RANK DROP OFF AND LOAD AND RETURN BACK SAME ROUTE TO TSAKANE MAIN TAXI RANK.
- 7.1.1.2 BRAKPAN STATION TAXI RANK (Origin), PRETORIA PUTLA TAXI RANK (Destination) -GPEMM(GBTA)0810A1(1001ZV10020410056522)FROM BRAKPAN STATION TAXI RANK LOAD, TURN LEFT STATION ROAD, PROCEED STRAIGHT INTO MAIN REEF ROAD, TURN RIGHT INTO SNAKE ROAD, TURN LEFT INTO PRETORIA ROAD, TURN RIGHT INTO GREAT NORTH ROAD, PROCEED STRAIGHT AND TURN RIGHT INTO BRAND WOOD PARK, TURN RIGHT INTO R23, PROCEED STRAIGHT AND TURN RIGHT INTO PRETORIA ROAD, DROP OFF AT OAKMOOR EAST TAXI RANK, PROCEED STRAIGHT AND TURN RIGHT INTO OLIFANTSFONTEIN ROAD, ON RAMP INTO R21, PROCEED STRAIGHT AND JOIN VAN DER WALT STREET, TURN RIGHT INTO BOOM STREET, TURN LEFT INTO H.F. VERWOERD ROAD, TURN RIGHT INTO PUTLA TAXI RANK DROP OFF AND LOAD AND RETURN BACK SAME ROUTE TO BRAKPAN STATION TAXI RANK.
- 7.1.1.3 BRAKPAN STATION TAXI RANK (Origin), PRETORIA PUTLA TAXI RANK (Destination) -GPEMM(GBTA)0810(1001ZV10020410056521)FROM BRAKPAN STATION TAXI RANK LOAD, TURN LEFT STATION ROAD, PROCEED STRAIGHT INTO MAIN REEF ROAD, TURN RIGHT INTO SNAKE ROAD, TURN LEFT INTO PRETORIA ROAD, TURN RIGHT INTO GREAT NORTH ROAD, PROCEED STRAIGHT AND TURN RIGHT INTO BRAND WOOD PARK, TURN RIGHT INTO R21, PROCEED STRAIGHT AND JOIN VAN DER WALT STREET, TURN RIGHT INTO BOOM STREET, TURN LEFT INTO H.F. VERWOERD ROAD, TURN RIGHT INTO PUTLA TAXI RANK DROP OFF AND LOAD AND RETURN BACK SAME ROUTE TO BRAKPAN STATION TAXI RANK
- 7.1.1.3 BRAKPAN STATION TAXI RANK (Origin), BOSMAN STATION MAIN TAXI RANK (Destination) -GPEMM(GBTA)0809(1001ZV1001RS10056520)FROM BRAKPAN STATION TAXI RANK LOAD, TURN LEFT INTO STATION ROAD, PROCEED STRAIGHT INTO MAIN REEF ROAD, TURN RIGHT INTO SNAKE ROAD, TURN LEFT

INTO PRETORIA ROAD, TURN RIGHT INTO GREAT NORTH ROAD, PROCEED STRAIGHT AND TURN RIGHT INTO BRAND WOOD PARK, TURN RIGHT INTO R21, PROCEED STRAIGHT AND JOIN VAN DER WALT STREET, TURN LEFT INTO RAILWAY STREET, TURN RIGHT INTO BOSMAN STREET, PROCEED STRAIGHT INTO PRETORIA STATION BOSMAN TAXI RANK DROP OFF AND LOAD AND RETURN BACK SAME ROUTE TO BRAKPAN STATION TAXI RANK.

- 7.1.1.3 TSAKANE MAIN TAXI RANK (Origin), HEIDELBERG TAXI RANK* (Destination) -GPEMM(GBTA)0808(1001ZZ1001WM10056519)FROM TSAKANE TAXI RANK LOAD,PROCEED STRAIGHT AND JOIN GELUKSDAL ROAD,TURN LEFT INTO R23,TURN LEFT INTO LOUW STREET,TURN RIGHT INTO JACOBS STREET,TURN LEFT INTO VOORTREKKER STREET,PROCEED STRAIGHT INTO HEIDELBERG TAXI RANK DROP OFF AND LOAD AND RETURN BACK SAME ROUTE TO TSAKANE TAXI RANK.
- 7.1.1.3 GELUKSDAL BLUE TAXI RANK (Origin), DUNSWART STATION TAXI RANK (Destination) -GPEMM(GBTA)0806(1001ZW1001JS00056518)FROM GELUKSDAL BLUE TAXI RANK TAXI LOAD,PROCEED STRAIGHT INTO UITTOG AVENUE,TURN LEFT INTO GELUKSDAL ROAD,TURN RIGHT INTO HEILDELBURG ROAD PROCEED STRAIGHT AND TURN LEFT INTO AIRPORT ROAD DROP OFF AND LOAD,TURN RIGHT INTO VAN DYK ROAD,PROCEED STRAIGHT INTO BARRY MARAIS DRIVE ,TURN RIGHT COMMISSIONER STREET DROP OFF,TURN LEFT INTO MAIN REEF ROAD TURN LEFT INTO DUNSWART STATION TAXI RANK DROP OFF AND LOAD AND RETURN BACK SAME ROUTE TO GELUKSDAL BLUE TAXI RANK .
- 7.1.1.3 GELUKSDAL BLUE TAXI RANK (Origin), CARNIVAL CITY TAXI RANK (Destination) -GPEMM(GBTA)0805(1001ZW1001ZX00056517)FROM GELUKSDAL BLUE TAXI RANK TAXI LOAD,PROCEED STRAIGHT INTO UITTOG AVENUE,TURN LEFT INTO GELUKSDAL ROAD,PROCEED STRAIGHT AND TURN RIGHT INTO HEIDELBURG ROAD,TURN LEFT INTO AIRPORT ROAD DROP OFF,PROCEED STRAIGHT AND TURN LEFT INTO ELSBURG ROAD,TURN RIGHT INTO CARNIVAL CITY TAXI RANK DROP OFF AND LOAD AND RETURN BACK SAME ROUTE TO GELUKSDAL BLUE TAXI RANK.
- 7.1.1.3 GELUKSDAL BLUE TAXI RANK (Origin), BRAKPAN STATION TAXI RANK (Destination) -GPEMM(GBTA)0804A2(1001ZW1001ZV00056516)FROM GELUKSDAL BLUE TAXI RANK TAXI LOAD, PROCEED STRAIGHT INTO UITTOG AVENUE, TURN RIGHT INTO RUTH FIRST STREET,TURN RIGHT INTI KENNETH WILLIAMS DRIVE,TUTRN LEFT INTO RHEUMANELLA DRIVE,TURN LEFT INTO GELUKSDAL ROAD,TURN RIGHT INTO HEIDELBERG ROAD,TURN RIGHT INTO KOOT STREET DROP OFF AND LOAD,PROCEED STRAIGHT AND JOIN DENNER ROAD,DROP OFF AND LOAD,PROCED STRAIGHT AND JOIN GOODS ROAD, TURN RIGHT INTO STOFFBERG AVENUE DROP OFF AND LOAD ALONG THE ROUTE, PROCEED STRAIGHT AND TURN LEFT INTO CAVENDISH AVENUE ROP OFF AND LOAD,TURN LEFT INTO VOORTREKKER STREET DROP OFF AND LOAD,PROCEED STRAIGHT AND TURN LEFT INTO STATION ROAD DROP OFF AND LOAD,PROCEED STRAIGHT INTO BRAKPAN STATION TAXI RANK DROP OFF AND LOAD AND RETURN BACK SAME ROUTE TO GELUKSDAL BLUE TAXI RANK.
- 7.1.1.3 GELUKSDAL BLUE TAXI RANK (Origin), BRAKPAN STATION TAXI RANK (Destination) -GPEMM(GBTA)0804A1(1001ZW1001ZV00056515)FROM GELUKSDAL BLUE TAXI RANK TAXI LOAD, PROCEED STRAIGHT INTO UITTOG AVENUE, TURN RIGHT INTO RHEUMANELLA DRIVE, TURN LEFT INTO GELUKSDAL ROAD, TURN RIGHT INTO HEIDELBERG ROAD, TURN RIGHT INTO KOOT STREET DROP OFF AND LOAD,PROCEED STRAIGHT AND JOIN DENNER ROAD,DROP OFF AND LOAD,PROCED STRAIGHT AND JOIN GOODS ROAD, TURN RIGHT INTO STOFFBERG AVENUE DROP OFF AND LOAD ALONG THE ROUTE ,PROCEED STRAIGHT AND TURN LEFT INTO CAVENDISH AVENUE ROP OFF AND LOAD ,TURN LEFT INTO VOORTREKKER STREET DROP OFF AND LOAD,PROCEED STRAIGHT AND TURN LEFT INTO STATION ROAD DROP OFF AND LOAD,PROCEED STRAIGHT INTO BRAKPAN STATION TAXI RANK DROP OFF AND LOAD AND RETURN BACK SAME ROUTE TO GELUKSDAL BLUE TAXI RANK.
 - В
- 7.1.1.3 GELUKSDAL BLUE TAXI RANK (Origin), BRAKPAN STATION TAXI RANK (Destination) -GPEMM(GBTA)0804(1001ZW1001ZV00056514)FROM GELUKSDAL BLUE TAXI RANK LOAD, PROCEED STRAIGHT INTO UITTOG AVENUE, TURN RIGHT GELUKSDAL ROAD, TURN LEFT INTO 12TH ROAD DROP OFF AND LOAD ALONG THE ROUTE, TURN LEFT INTO ERGO ROAD DROP OFF AND LOAD ALONG THE ROUTE, PROCEED STRAIGHT AND JOIN LEMMER ROAD DROP OFF AND LOAD ALONG THE ROUTE, TURN RIGHT INTO GOODS ROAD DROP OFF AND LOAD ALONG THE ROUTE ,TURN RIGHT INTO STOFFBERG AVENUE DROP OFF AND LOAD ALONG THE ROUTE, PROCEED STRAIGHT AND TURN LEFT INTO CAVENDISH AVENUE ROP OFF AND LOAD, TURN LEFT INTO VOORTREKKER STREET DROP OFF AND LOAD,PROCEED STRIAGHT AND TURN LEFT INTO STATION ROAD DROP OFF AND LOAD,PROCEED STRAIGHT INTO BRAKPAN STATION TAXI RANK DROP OFF AND LOAD AND RETURN BACK SAME ROUTE TO GELUKSDAL BLUE TAXI RANK.

1) AOGPGP0119472 2) MOISEIS ALBERTO MBALATE

3) 7437 IVORY PARK EXT 7, TEMBISA, EKURHULENI, 16

6410235254187

4) not available

6)

8

New OL

1685 KEMPTON PARK TAXI ASSOCIATION 5) 1 x 13 (Seating) Gazette Number: EKU - New App 05 (05 Jul 2016)

7.1.) Proposed List of Routes

7.1.1.) Minibus taxi-type service

7.1.1.1. KEMPTON PARK MAIN TAXI RANK (Origin), Thohoyandou (Thohayandou) (Destination) -GPEMMKPTA1426-IV(1001N75209HL10186308)VENDA TAXI RANK (MVUSULUDZO) DESCRIPTION: FROM KEMPTON PARK TAXI RANK JOIN PRETORIA ROAD TURN LEFT JOIN R21, TURN RIGHT INTO N1 PROCEED STRAIGHT INTO KRANSKOP TOLL GATE PROCEED STRAIGHT INTO GROBLER STREET TURN LEFT INTO MARKS STREET PROCEED STRAIGHT AND JOIN LANDROS MARE TURN RIGHT INTO N1 PASS BOTLOKWA TAXI RANK DROP OFF AND PROCEED STRAIGHT ON N1 TO MAKHADO TAXI RANK DOP OFF TURN RIGHT AND JOIN R524 TO THOHOYANDOU TURN LEFT INTO MAIN ROAD TURN RIGHT INTO THE DEPARTMENT OF LABOUR TURN LEFT INTO MVUSULUDZO TAXI RANK DROP OFF AND LOAD RETURN BACK THE SAME ROUTE TO OAKMOOR WEST TAXI

7.1.1.2. KEMPTON PARK HOLDING AREA TEMPORARY ALLOCATED TAXI RANK (Origin), PIETERSBURG RSA TAXI RANK (Destination) - GPEMMKPTA1424INP(1001TJ50022Y10184576)FROM KEMPTON PARK HOLDING AREA TURN **RIGHT TO CENTRAL AVENUE** STRAIGHT TO JOIN R21, PROCEED STRAIGHT TO MOKOPANE, PROCEED STRAIGHT TO NABOOM SPRUIT AND PROCEED STRAIGHT TO POTGIETERSRUS PROCEED STRAIGHT TO PIETERSBURG PICK N PAY TAXI RANK AND RETURN THE THE SAME ROUTE.

7.1.1.3. KEMPTON PARK HOLDING AREA TEMPORARY ALLOCATED TAXI RANK (Origin), Acornhoek (Bushbuckridge Rural) (Destination) - GPEMMKPTA1423INP(1001TJ8209C110184575)FROM KEMPTON PARK HOLDING AREA TURN **RIGHT TO CENTRAL AVENUE** STRAIGHT TO JOIN R21 TURN RIGHT ATLAS ROAD AND TURN LEFT TO JOIN N12 HIGHWAY STRAIGHT TO WITBANK AND STRAIGHT TO BELFAST AND TURN LEFT TO R33 AND TURN RIGHT TO R540 DULLSTROOM AND TURN LEFT TO MASHISHI VOORTREKKER STREET TURN RIGHT TO DECLERO STREET AND PROCEED STRAIGHT TO LYDENBURG AND PROCEED STRAIGHT TO R36 OHRIGSTAD TURN RIGHT TO R53 STRAIGHT TO ACORNHOEK TAXI RANK AND RETURN THE SAME ROUTE.

7.1.1.4. KEMPTON PARK HOLDING AREA TEMPORARY ALLOCATED TAXI RANK (Origin), Bushbuckridge (Bushbuckridge Rural) (Destination) - GPEMMKPTA1422INP(1001TJ820AMP10184574)FROM KEMPTON PARK HOLDING AREA TURN RIGHT TO CENTRAL AVENUE STRAIGHT TO JOIN R21 PROCEED STRAIGHT TURN RIGHT TO M87 PROCEED STRAIGHT AND TURN RIGHT TO R50 BAPSFONTEIN TURN LEFT R25 PROCEED STRAIGHT TO BRONKHORSPRUIT TURN RIGHT TO JOIN N4 HIGH WAY PROCEED STRAIGHT TO WITBANK AND PROCEED STRAIGHT TO BELFAST PROCEED STRAIGHT TO NELSPRUIT AND TURN LEFT TO R40 STRAIGHT TO HAZEYVIEW AND STRAIGHT TO BUSHBUCKRIDGE PROCEED STRAIGHT TO ACORNHOEK TAXI RANK AND RETURN THE SAME ROUTE.

7.1.1.5. KEMPTON PARK HOLDING AREA TEMPORARY ALLOCATED TAXI RANK (Origin), Lebowakgomo (Lepelle-Nkumpi Rural) (Destination) - GPEMMKPTA1421INP(1001TJ52097V10184573)FROM KEMPTON PARK HOLDING AREA TURN **RIGHT TO CENTRAL AVENUE** STRAIGHT TO JOIN R21 PROCEED STRAIGHT TURN RIGHT TO M87 PROCEED STRAIGHT AND TURN RIGHT TO R50 BAPSFONTEIN TURN LEFT R25 PROCEED STRAIGHT TURN LEFT TO R568 ENKANDUSTRIA PROCEED STRAIGHT TO KWA-MHLANGA TURN RIGHT TO JOIN MOLOTO ROAD PROCEED STRAIGHT TO MARBLE HULL TURN LEFT YO R518 PROCEED STRAIGHT TO MOLETLANE VILLAGE DISCO RANK, PROCEED STRAIGHT TURN RIGHT TO LEBOWAKGOMO AND STRAIGHT TO PODINGWANE 1&2 AND RETURN TO THE SAME ROUTE.

- 7.1.1.6. KEMPTON PARK HOLDING AREA TEMPORARY ALLOCATED TAXI RANK (Origin), Kwamhlanga NU (Kwamahlanga) (Destination) - GPEMMNKPTA1420INP(1001TJ8201D510184572)FROM KEMPTON PARK HOLDING AREA TURN **RIGHT TO CENTRAL AVENUE** STRAIGHT TO JOIN R21 PROCEED STRAIGHT TURN RIGHT TO JOIN N1 HIGHWAY PROCEED STRAIGHT TURN RIGHT TO ZAMBESI DRIVE AND TURN LEFT TO JOIN MOLOTO ROAD AND PROCEED STRAIGHT TO KWA-MHLANGA TAXI RANK AND RETURN THE SAME ROUTE.
- 7.1.1.7. KEMPTON PARK HOLDING AREA TEMPORARY ALLOCATED TAXI RANK (Origin), Kwamhlanga (Kwamahlanga) (Destination) - GPEMMKPTA1419INP(1001TJ8201D610184571)

FROM KEMPTON PARK HOLDING AREA TURN RIGHT TO CENTRAL AVENUE

STRAIGHT TO JOIN R21 PROCEED STRAIGHT TURN RIGHT TO M87 PROCEED STRAIGHT TURN RIGHT R50 BAPSFONTEIN TURN LEFT TO R568 TURN RIGHT TO JOIN ATLAS ROAD TURN LEFT TO JOIN N25 PROCEED STRAIGHT TURN LEFT TO R568 EKANDUSTRIA PROCEED STRAIGHT TO KWA-MHLANGA TURN RIGHT TO JOIN MOLOTO ROAD PROCEED STRAIGHT TO SIYABUSWA TAXI RANK RETURN THE SAME ROUTE.

- 7.1.1.8. KEMPTON PARK HOLDING AREA TEMPORARY ALLOCATED TAXI RANK (Origin), Witbank (Witbank) (Destination) -GPEMMKPTA1410A1INP(1001TJ8203FF10184570) FROM KEMPTON PARK HOLDING AREA TURN RIGHT TO CENTRAL AVENUE STRAIGHT TO JOIN R21 TURN RIGHT TO JOIN ATLAS ROAD TURN LEFT TO JOIN N12, PROCEED AND OFFRAMP INTO R555, TURN RIGHT INTO MAIN STREET AND PROCEED STRAIGHT TO WITBANK TAXI RANK AND RETURN TO THE SAME.
- 7.1.1.9. KEMPTON PARK MAIN TAXI RANK (Origin), Moletlane Village (Lepelle-Nkumpi Rural) (Destination) -GPEMMKPTA1412A(1001N7520AKX10184123)FROM KEMPTON PARK HOLDING AREA TURN RIGHT TO CENTRAL AVENUE

STRAIGHT TO JOIN R21PROCEED STRAIGHT TURN OFF TO JOIN N1 HIGHWAY PROCEED STRAIGHT TURN RIGHT TO SETLERS ROAD TURN LEFT TO CRECY R516 TURN LEFT TO RPEDTAN R516 PROCEED STRAIGHT TO MOLETLANE VILLAGE DISCO RANK AND PROCEED

- 7.1.1.1 KEMPTON PARK HOLDING AREA TEMPORARY ALLOCATED TAXI RANK (Origin), Witbank (Witbank) (Destination) -GPEMMKPTA1410INP(1001TJ8203FF10178431)FROM KEMPTON PARK HOLDING AREA TURN RIGHT TO CENTRAL AVENUE TRAIGHT TO JOIN R21 AND PROCEED STRAIGHT TURN RIGHT TO JOIN M87 PROCEED STRAIGHT TO TURN RIGHT TO R50 TURN LEFT TO BAPSFONTEIN R25 PROCEED TO BRONKHORSPRUIT TURN RIGHT TO JOIN N4 HIGHWAY, PROCEED AND JOIN MAIN STREET, PROCEED STRAIGHT TO WITBANK TAXI RANK AND RETURN TO THE SAME ROUTE. B.FROM KEMPTON PARK HOLDING AREA TURN RIGHT TO CENTRAL AVENUE STRAIGHT TO JOIN R21 TURN RIGHT TO JOIN ATLAS ROAD TURN LEFT TO JOIN N12 TURN HIGH WAY PROCEED STRAIGHT TO WITBANK RANK AND RETURN TO THE SAME.
- 7.1.1.1 KEMPTON PARK MAIN TAXI RANK (Origin), Schoemansdal (Nkomazi Rural) (Destination) -GPEMMKPTA1426INP(1001N78207AA10186167)FROM KEMPTON PARK MAIN TAXI RANK, PRETORIA ROAD TO SCHOEMANSDAL JUNCTION SHOPPING PLAZA TAXI RANK IN MPUMALANGA PROVINCE.

FROM KEMPTON PARK MAIN TAXI RANK PRETORIA ROAD, TURN RIGHT CENTRAL AVE AND JOIN R21 FREE WAY OFF RAMP INTO ATLAS ROAD, PROCEED STRAIGHT AND TURN LEFT INTO N12 WITBANK FREE WAY, PROCEED STRAIGHT INTO N4 MIDDLEBURG TOLL ROUTE PROCEED STRAIGHT AND PASS MACHADO TOLL GATE INTO N4 ROUTE AND PASS NELSPRUIT CBD, CROSS OVER R40 INTO SAMORA MICHEL DRIVE, PROCEED INTO N4 PASS KANYAMAZANE AND MATSULA OFF RAMP INTO KHOMAZI TOLL PLAZA GATE STRAIGHT WITH N4 PASS MALELANA AIR STREET AND DROP OFF PROCEED AND TURN LEFT INTO JEPPES REEF R570, PROCEED STRAIGHT TO SCHOEMANSDAL JUNCTION SHOPPING PLAZA TAXI RANK, DROP OFF AND LOAD AS PER ARRANGEMENT AND RETURN WITH THE SAME ROUTE TO KEMPTON PARK TAXI RANK.

- 7.1.1.1 KEMPTON PARK MAIN TAXI RANK (Origin), PHOMOLONG TAXI RANK (Destination) -GPEMMKPTA1406(1001N71001MS00054678)KEMPTON PARK MAIN TAXI RANK LOAD TURN LEFT INTO PRETORIA ROAD PROCEED STRAIGHT AND TURN RIGHT INTO C.R. SWART DRIVE, TO JOIN ZUURFONTEIN ROAD ALONG THE ROUTE DROP OFF AND LOAD PROCEED STRAIGHT TO ANDREW MAPHETO ALONG THE ROUTE DROP OFF AND LOAD ,TURN LEFT INTO S.M. SONGO ROAD DROP OFF AND LOAD ALONG THE ROUTE , TURN LEFT INTO MADUNA DRIVE , TURN RIGHT INTO EDWARD AVENUE TURN LEFT TO PHOMOLONG TAXI RANK RETURN BACK TURN RIGHT INOT EDWARD ROAD TURN RIGHT INTO MADUNA, TURN LEFT INTO S.M.SONGO ,TURN RIGHT INTO ANDREW MAPHETHO TO KEMPTON PARK MAIN TAXI RANK.
- 7.1.1.1 KEMPTON PARK HOLDING AREA TEMPORARY ALLOCATED TAXI RANK (Origin), GERMISTON MAIN TAXI RANK (Destination) GPEMMKPTA1407(1001TJ1001MM00054677)kempKEMPTON PARK HOLDING AREA TEMPORARY ALLOCATED TAXI RANK LOAD TURN RIGHT INTO PRETOTRIA ROAD PROCEED STRAIGHT TO JOIN YORK STREET PROCEED STRAIGHT TO JET PARK ROAD DROP OFF AND LOAD ALONG THE ROUTE TURN RIGHT INTO NORTH REEF, TURN LEFT INTO KRAFT STREET PROCEED STRAIGHT TO ACCIA STREET PROCEED STRAIGHT TO HOMESTEAD STREET TURN RIGHT INTO MAIN REEF ROAD DROP OFF AND LOAD ALONG THE ROUTE TURN RIGHT INTO KRAFT STREET DROCEED STRAIGHT TO ACCIA STREET PROCEED STRAIGHT TO HOMESTEAD STREET TURN RIGHT INTO MAIN REEF ROAD DROP OFF AND LOAD ALONG THE ROUTE TURN LEFT INTO STANLEY STREET DROP OFF AND LOAD ALONG THE ROUTE TURN RIGHT INTO KESWICK ROAD PROCEED STRAIGHT TO JOIN VICTORIA ROAD TURN LEFT INTO JACK STREET PROCEED STRAIGHT TO PARK, TURN RIGHT INTO RAILWAY STREET TURN LEFT INTO PLANTATION ROAD TURN RIGHT INTO THE GERMISTON MAIN TAXI RANK.
- 7.1.1.1 TEMBISA HOSPITAL TAXI RANK(MAIN LINE) (Origin), CROYDON TAXI RANK (Destination) -GPEMMKPTA1418(1001SE1001TQ00054676)FROM TEMBISA HOSPITAL LOAD TURN RIGHT INTO SAMORA

MARCHEL TURN RIGHT INTO REVEREND NAMANI (3 OPTIONS) MAINLINE, STRAIGHT LINE & RABASOTHO LINE TURN LEFT, OR RIGHT OR STRAIGHT INTO ANDREW MAPHETHO DRIVE PROCEED AND JOIN ZUURFONTEIN ROAD TO JOIN ISANDO ROAD TURN RIGHT INTO BRABAZON INTO CROYDON TAXI RANK DDROP OFF AND LOAD AND RETURN SAME ROUTE TO TEMBISA HOSPITAL TAXI RANK.

- 7.1.1.1 TEMBISA HOSPITAL TAXI RANK(MAIN LINE) (Origin), ISANDO CROWN CORK TAXI RANK (Destination) -GPEMMKPTA1409(1001SE1001TM00054675)FROM TEMBISA HOSPITAL LOAD TURN RIGHT INTO SAMORA MARCHEL TURN RIGHT INTO REVEREND NAMANI (3 OPTIONS) MAINLINE, STRAIGHT LINE & RABASOTHO LINE TURN LEFT, OR RIGHT OR STRAIGHT INTO ANDREW MAPHETHO DRIVE PROCEED AND JOIN ZUURFONTEIN ROAD TO JOIN ISANDO ROAD TURN LEFT INTO BREWERY STREET TURN RIGHT INTO MONTEER STREET DROP OFF AND LOAD TURN RIGHT INTO FONDARY ROAD DROP OFF AND LOAD TO CROWNCORK ISANDO TAXI RANK AND RETURN BACK SAME ROUTE.
- 7.1.1.1 TEMBISA HOSPITAL TAXI RANK(MAIN LINE) (Origin), CROYDON TAXI RANK (Destination) -GPEMMKPTA1418A1(1001SE1001TQ00054674)FROM TEMBISA HOSPITAL LOAD TURN RIGHT INTO SAMORA MARCHEL TURN RIGHT INTO REVEREND NAMANI (3 OPTIONS) MAINLINE, STRAGHT LINE & RABASOTHO LINE TURN LEFT,OR TURN RIGHT OR PROCEED STRAIGHT INTO ANDREW MAPHETHO DRIVE PROCEED AND JOIN ZUURFONTEIN ROAD TO JOIN ISANDO ROAD TURN RIGHT INTO SERENA STREET DROP OFF AND LOAD ALONG THE ROUTE,TURN RIGHT INTO JACOB LOOTS PROCEED STRAIGHT INTO MAJOR MILLER, MAKE A U-TURN RETURN SAME ROUTE TILL TURN RIGHT INTO ISANDO ROAD TURN RIGHT INTO BRABAZON TO JOIN CROYDON TAXI RANK DROP OFF AND LOAD AND RETURN BACK SAME ROUTE TO TEMBISA HOSPITAL TAXI RANK.
- 7.1.1.1 TEMBISA HOSPITAL TAXI RANK(MAIN LINE) (Origin), ELANDSFONTEIN TEMPORARY ALLOCATED TAXI RANK (Destination) - GPEMMKPTA1415(1001SE1001TO00054673)FROM TEMBISA HOSPITAL LOAD TURN RIGHT INTO SAMORA MARCHEL TURN RIGHT INTO REVEREND NAMANI (3 OPTIONS) MAINLINE, STRAGHT LINE & RABASOTHO LINE TURN LEFT, OR RIGHT OR STRAIGHT INTO ANDREW MAPHETHO DRIVE PROCEED AND JOIN ZUURFONTEIN ROAD TO JOIN ISANDO ROAD PROCEED STRAIGHT DROP OFF AND LOAD TURN LEFT INTO DIESEL STREET TURN RIGHT INTO HATTINGH STREET PROCEED STRAIGHT INTO PROCEED STRAIGHT INTO CORNER KRAFT AND AMBER STREET ALONG THE ROUTE DROP OFF AND LOAD AND RETURN SAME ROUTE.
- 7.1.1.1 TEMBISA HOSPITAL TAXI RANK(MAIN LINE) (Origin), SPARTAN INDUSTRIAL AREA CORNER FITTER AND GREEN ROAD (Destination) - GPEMMKPTA1408(1001SE1001TL00054672)FROM TEMBISA HOSPITAL LOAD TURN RIGHT INTO SAMORA MARCHEL TURN RIGHT INTO REVEREND NAMANI (3 OPTIONS) MAINLINE, STRAGHT LINE & RABASOTHO LINE TURN LEFT AND RIGHT INTO ANDREW MAPHETHO DRIVE PROCEED AND JOIN ZUURFONTEIN ROAD TURN RIGHT INTO PLEIN STREET DROP OF AND LOAD TURN LEFT INTO LOVATO STREET TURN RIGHT INTO FOREMAN DROP OFF AND LOAD TURN LEFT INTO VUURSLAG STREET DROP OFF AND LOAD BACK INTO FOREMAN PROCEED UNTIL JOIN PLEIN ROAD DROP OFF AND LOAD TURN RIGHT INTO CHESTNUT STREET DROP OFF AND LOAD OR PROCEED TO NEWTON STREET DROP OFF AND LOAD OR TURN INTO KELVIN ROAD DROP OFF AND LOADS TO JOIN CORNER FITTER ROAD AND CHESTNUT DROP OFF AND LOAD.
- 7.1.1.1 KEMPTON PARK MAIN TAXI RANK (Origin), MIDRAND MAIN TAXI RANK (Destination) -GPEMMKPTA1411(1001N71001KO10054671)FROM KEMPTON PARK MAIN TAXI RANK LOAWD TURN RIGHT INTO KRAAYENBRINK TURN LEFT INTO PRETORIA OLD TURN LEFT INTO C.R.SWART PROCEED STRAIGHT IN TO ZUURFONTEIN TURN LEFT INTO ALLANDALE ROAD TURN RIGHT INTO R101 TURN LEFT INTO SUTTIE ROAD PROCEED STRAGHT TO JOIN JAMES STREET TURN RIGHT INTO OLD PRETORIA ROAD DROP OFF AND LOAQD PROCEED STRAIGHT AND TURN RIGHT INTO SOUTH STREET AND TURN LEFT INTO MARKET STREET TO MIDRAND TAXI RANK RETURN BACK SAME ROUTE.
- 7.1.1.2 KEMPTON PARK MAIN TAXI RANK (Origin), TEMBISA HOSPITAL TAXI RANK(MAIN LINE) (Destination) -GPEMMKPTA1402(1001N71001SE00054670)FROM KEMPTON PARK MAIN TAXI RANK LOAD, TURN LEFT INTO PRETORIA ROAD PROCEED AND TURN LEFT INTO C.R SWART, PROCEED STRAIGHT AND JOIN ZUURFONTEIN ROAD ALONG THE ROUTE DROP OFF AND LOAD, PROCEED STRAIGHT AND JOIN ANDREW MAPHETHU DRIVE DROP OFF AND LOAD, PROCEED ON ANDREW MAPHETHU ALONG THE ROUTE PASS THE FOLLOWING PLACES: MTHAMBEKA, SANGWENI, THITENG, LEKANENG, MPHO, ISIVANA, ISIZIBA, ENDULWENI ALONG THE ROUTE DROP OFF AND LOAD, PROCEED AND TURN RIGHT INTO HLAHLANDLELA STREET DROP OFF, PROCEED AND TURN RIGHT INTO SAM MOLELE STREET DROP OFF, PROCEED AND TURN RIGHT INTO BRIAN MAZIBUKO DRIVE DROP OFF, PROCEED STRAIGHT UNTIL T-JUNCTION TURN RIGHT INTO REV RTJ NAMANE DRIVE DROP OFF AND LOAD, PROCEED TURN LEFT INTO RUTH FIRST STREET DROP OFF AND LOAD, PROCEED TURN RIGHT INTO ZEPH MOTHOPENG STREET DROP OFF AND LOAD, PROCEED AND JOIN GRIFFITHS MXENGE STREET DROP OFF AND LOAD, PROCEED AND TURN RIGHT INTO FLINT MAZIBUKO STREET DROP OFF AND LOAD, PROCEED INTO TEMBISA HOSPITAL TAXI RANK AT CORNER FLINT MAZIBUKO STREET AND SAMORA MACHEL STREET DROP OFF AND LOAD.

IN RETURN: FROM TEMBISA HOSPITAL TAXI RANK AT CORNER FLINT MAZIBUKO AND SAMORA MACHEL STREET, TURN RIGHT INTO REV RTJ NAMANE AND RETURN BACK THE SAME ROUTE TO KEMPTON PARK MAIN TAXI RANK.

- 7.1.1.2 KEMPTON PARK MAIN TAXI RANK (Origin), RABIE RIDGE TAXI RANK (Destination) -GPEMMKPTA1401(1001N71001TI00054669)FROM KEMPTON PARK MAIN TAXI RANK LOAD, TURN LEFT INTO PRETORIA ROAD PROCEED AND TURN LEFT INTO C.R SWART, PROCEED STRAIGHT AND JOIN ZUURFONTEIN ROAD ALONG THE ROUTE DROP OFF AND LOAD, PROCEED STRAIGHT AND TURN LEFT INTO MODDERFONTEIN ROAD DROP OFF, PROCEED AND TURN RIGHT INTO RIETDUIKER ROAD DROP OFF, TURN LEFT KRAAI STREET DROP OFF, TURN LEFT INTO RABIE RIDGE TAXI RANK, DROP OFF AND LOAD RETURN BACK THE SAME ROUTE TO KEMPTON PARK MAIN TAXI RANK.
- 7.1.1.2 KEMPTON PARK MAIN TAXI RANK (Origin), TEMBISA HOSPITAL TAXI RANK(MAIN LINE) (Destination) -GPEMMKPTA1402A1(1001N71001SE00054660)FROM KEMPTON PARK MAIN TAXI RANK LOAD, INTO KRAAYENBRINK STREET, TURN LEFT INTO PRETORIA ROAD, PROCEED ALONG THE ROUTE DROP OFF AND LOAD, PROCEED STRAIGHT AND TURN LEFT INTO TEMBISA NEW ROAD ALONG THE ROUTE DROP OFF AND LOAD, PROCEED AND JOIN RUTH FIRST DROP OFF AND LOAD, TURN RIGHT INTO ZEPH MOTHOPENG ALONG THE ROUTE DROP OFF AND LOAD, PROCEED AND JOIN GRIFFITHS MXENGE STREET DROP OFF AND LOAD, PROCEED AND JOIN GRIFFITHS MXENGE STREET DROP OFF AND LOAD, PROCEED AND TURN RIGHT INTO FLINT MAZIBUKO STREET DROP OFF AND LOAD, PROCEED INTO TEMBISA HOSPITAL TAXI RANK AT CORNER FLINT MAZIBUKO STREET DROP OFF AND LOAD.

RETURN ROUTE : FROM TEMBISA HOSPITAL TAXI RANK AT CORNER FLINT MAZIBUKO AND SAMORA MACHEL STREET, JOIN SAMORA MACHEL, TURN RIGHT INTO REV RTJ NAMANE STREET ALONG THE ROUTE DROP OFF AND LOAD, RETURN BACK THE SAME ROUTE TO KEMPTON PARK MAIN TAXI RANK.

7.1.1.2 KEMPTON PARK HOLDING AREA TEMPORARY ALLOCATED TAXI RANK (Origin), JOHANNESBURG CORNER DE VILLIERS STREET AND CLAIM STREET TEMPORARY ALLOCATED TAXI RANK (Destination) - GPEMMKPTA1404(1001TJ1001TS10054659)FROM KEMPTON PARK HOLDING AREA TEMPORARY ALLOCATED TAXI RANK LOAD, TURN LEFT INTO PRETORIA ROAD, PROCEED AND TURN RIGHT CENTRAL ROAD, PROCEED AND JOIN VOORTREKKER ROAD, PROCEED AND TURN RIGHT INTO R21, PROCEED STRAIGHT AND JOIN R24, PROCEED AND JOIN N12, PROCEED AND JOIN BROADWAY ROAD DROP OFF, PROCEED AND JOIN KITCHENER AVENUE DROP OFF, PROCEED AND JOIN BEZEDUINHOUT ROAD DROP OFF, PROCEED AND JOIN KITCHENER AVENUE DROP OFF, PROCEED AND TURN RIGHT INTO TROYE STREET DROP OFF, PROCEED AND JOIN TWIST STREET DROP OFF, AND TURN RIGHT INTO TROYE STREET DROP OFF, PROCEED AND JOIN TWIST STREET DROP OFF, TURN RIGHT INTO NOORD STREET DROP OFF, TURN RIGHT INTO JOHANNESBURG CORNER DE VILLIERS STREET AND CLAIM STREET TEMPORARY ALLOCATED TAXI RANK DROP OFF AND LOAD.

IN RETURN: FROM JOHANNESBURG CORNER DE VILLIERS STREET AND CLAIM STREET TEMPORARY ALLOCATED TAXI RANK, PROCEED AND INTO CLAIM STREET AND TURN LEFT INTO MARKET STREET, RETURN BACK THE SAME ROUTE TO KEMPTON PARK HOLDING AREA TEMPORARY ALLOCATED TAXI RANK.

7.1.1.2 ISANDO CROWN CORK TAXI RANK (Origin), KEMPTON PARK HOLDING AREA TEMPORARY ALLOCATED TAXI RANK (Destination) - GPEMMKPTA1417(1001TM1001TJ00054658)FROM KEMPTON PARK HOLDING AREA TEMPORARY ALLOCATED TAXI RANK LOAD, TURN LEFT INTO PRETORIA ROAD, PROCEED AND TURN RIGHT CENTRAL AVENUE, PROCEED AND JOIN VOORTREKKER ROAD, PROCEED AND TURN RIGHT INTO R21, PROCEED STRAIGHT AND JOIN R24, PROCEED AND JOIN N12, PROCEED AND JOIN BROADWAY ROAD DROP OFF, PROCEED AND JOIN KITCHENER AVENUE DROP OFF, PROCEED AND JOIN BEZEDUINHOUT ROAD DROP OFF, PROCEED AND JOIN COMMISSIONER STREET DROP OFF, AND TURN RIGHT INTO TRYE STREET DROP OFF, PROCEED AND JOIN TWIST STREET DROP OFF, TURN RIGHT INTO NOORD STREET DROP OFF, TURN RIGHT INTO JOHANNESBURG CORNER DE VILLIERS STREET AND CLAIM STREET TEMPORARY ALLOCATED TAXI RANK DROP OFF AND LOAD.

RETURN: FROM JOHANNESBURG CORNER DE VILLIERS STREET AND CLAIM STREET TEMPORARY ALLOCATED TAXI RANK, PROCEED AND INTO CLAIM STREET AND TURN LEFT INTO MARKET STREET,

RETURN BACK THE SAME ROUTE UNTIL R24, TURN LEFT INTO BARBARA ROAD, TURN BARBARA ZONE ROAD DROP OFF AND LOAD, PROCEED AND JOIN ANDRE GREYVENSTEIN STREET DROP OFF AND LOAD, TURN LEFT INTO YORK STREET DROP OFF AND LOAD PROCEED AND JOIN PRETORIA ROAD DROP OFF AND LOAD, TURN LEFT INTO KEMPTON PARK HOLDING AREA TEMPORARY ALLOCATED TAXI RANK.

7.1.1.2 KEMPTON PARK HOLDING AREA TEMPORARY ALLOCATED TAXI RANK (Origin), IMPALA TEMPORARY ALLOCATED TAXI RANK (Destination) - GPEMMKPTA1405(1001TJ1001TK00054657)FROM KEMPTON PARK HOLDING AREA TEMPORARY ALLOCATED TAXI RANK LOAD, TURN LEFT INTO PRETORIA ROAD, PROCEED AND TURN RIGHT CENTRAL AVENUE, PROCEED AND JOIN VOORTREKKER ROAD, PROCEED AND TURN LEFT TO JOIN R21, PROCEED STRAIGHT AND TURN LEFT AND TURN RIGHT INTO ATLAS ROAD DROP OFF AND LOAD, TURN RIGHT AND PROCEED STRAIGHT AND TURN RIGHT INTO BONAERO DRIVE, TURN RIGHT AND MAKE A U- TURN , DROP OFF AND LOAD AT SAFAIR FACTORY TURN RIGHT AT JMB HERTZOG PROCEED STRAIGHT AND JOIN TEMPEL HOF SOUTH AND TURN RIGHT INTO ALTLAS TURN RIGHT INTO DENEL AVIATION , TURN RIGHT INTO ATLAS ROAD, TURN LEFT INTO FINCH ROAD DROP OFF AND LOAD, TURN RIGHT INTO REIER ROAD DROP OFF AND LOAD, PROCEED TO JOIN MERCURY STREET, TURN RIGHT INTO ATLAS DROP OFF AND LOAD AT IMPALA TEMPORARY ALLOCATED TAXI RANK RETURN BACK TO JOIN ATLAS ROAD, TURN RIGHT AND TURN LEFT INTO GREAT NORTH PROCEED STRAIGHT AND TURN LEFT TO JOIN POMONA ROAD PROCEED AND JOIN ALBATROS TURN RIGHT CIPRESS STREET AND TURN LEFT TO JOIN PARK STREET OR TURN RIGHT INTO GLADIATOR AND TURN LEFT TO JOIN PARK TURN RIGHT AT PRETORUIS STREET AND LEFT INTO KEMPTON PARK HOLDING AREA TEMPORARY ALLOCATED.

7.1.1.2 KEMPTON PARK HOLDING AREA TEMPORARY ALLOCATED TAXI RANK (Origin), JOHANNESBURG CORNER DE VILLIERS STREET AND CLAIM STREET TEMPORARY ALLOCATED TAXI RANK (Destination) -GPEMMKPTA1404A1(1001TJ1001TS10054656)FROM KEMPTON PARK HOLDING AREA TEMPORARY ALLOCATED TAXI RANK LOAD, TURN LEFT INTO PRETORIA ROAD, PROCEED AND TURN RIGHT CENTRAL AVENUE, PROCEED AND JOIN VOORTREKKER ROAD, PROCEED AND TURN RIGHT INTO R21, PROCEED STRAIGHT AND JOIN R24, PROCEED AND JOIN N12, PROCEED AND JOIN BROADWAY ROAD DROP OFF, PROCEED AND JOIN KITCHENER AVENUE DROP OFF, PROCEED AND JOIN BEZEDUINHOUT ROAD DROP OFF, PROCEED AND JOIN COMMISSIONER STREET DROP OFF, AND TURN RIGHT INTO TROYE STREET DROP OFF, PROCEED AND JOIN TWIST STREET DROP OFF, TURN RIGHT INTO NOORD STREET DROP OFF, TURN RIGHT INTO JOHANNESBURG CORNER DE VILLIERS STREET AND CLAIM STREET TEMPORARY ALLOCATED TAXI RANK DROP OFF AND LOAD.

RETURN: FROM JOHANNESBURG CORNER DE VILLIERS STREET AND CLAIM STREET TEMPORARY ALLOCATED TAXI RANK, PROCEED AND INTO CLAIM STREET AND TURN LEFT INTO MARKET STREET, RETURN BACK THE SAME ROUTE UNTIL R24, TURN LEFT INTO BARBARA ROAD, TURN BARBARA ZONE ROAD DROP OFF AND LOAD, PROCEED AND JOIN ANDRE GREYVENSTEIN STREET DROP OFF AND LOAD, TURN LEFT INTO YORK STREET DROP OFF AND LOAD PROCEED AND JOIN PRETORIA ROAD DROP OFF AND LOAD, TURN LEFT INTO KEMPTON PARK HOLDING AREA TEMPORARY ALLOCATED TAXI RANK.

- 7.1.1.2 KEMPTON PARK HOLDING AREA TEMPORARY ALLOCATED TAXI RANK (Origin), BOKSBURG DUNSWART TAXI RANK (Destination) - GPEMMKPTA1412A1(1001TJ1001TN00054655)FROM KEMPTON PARK HOLDING AREA TEMPORARY ALLOCATED TAXI RANK LOAD TURN RIGHT INTO PRETORIA ROAD TURN LEFT INTO PARK STREET, TURN RIGHT INTO GLADIATOR STREET/ CYPRESS/ LANGENHOVEN STREET TURN RIGHT INTO ALBATROS STREET DROP OFF AND LOAD ALONG THE ROUTE PROCEED STRAIGHT AND TURN AND RIGHT INTO GREAT NORTH TURN RIGHT INTO ATLAS ROAD DROP OFF AND LOAD PROCEED STRAIGHT AND TURN LEFT AND RIGHT INTO MAIN REEF ROAD INTO DUNSWART DROP OFF AND LOAD.
- 7.1.1.2 KEMPTON PARK HOLDING AREA TEMPORARY ALLOCATED TAXI RANK (Origin), BOKSBURG DUNSWART TAXI RANK (Destination) - GPEMMKPTA1412(1001TJ1001TN00054654)FROM KEMPTON PARK HOLDING AREA TEMPORARY ALLOCATED TAXI RANK LOAD TURN LEFT INTO PRETORIA ROAD TURN RIGHT INTO CENTRAL AVENUE TO JOIN VOORTREKKER ROAD, JOIN R21 PROCEED STRAIGHT TO JOIN RIETFONTEIN DROP OFF AND LOAD AT EAST RAND MALL PROCEED STRAIGHT AND DROP OFF ALONG THE ROAD TURN LEFT INTO CARSON STREET TO JOIN MAIN REEF ROAD INTO THE DUNSWART TAXI RANK , RETURN ON R21 TURN LEFT INTO GRIFFITHS STREET DROP OFF TURN RIGHT INTO PRETORIA ROAD DROP OFF PROCEED TO YORK STREET PROCEED STRAIGHT TO PRETORIA ROAD TURN LEFT INTO A HOLDING AREA .
- 7.1.1.2 KEMPTON PARK HOLDING AREA TEMPORARY ALLOCATED TAXI RANK (Origin), BRAKPAN TAXI RANK (Destination) GPEMMKPTA1413(1001TJ10010700054653)FROM KEMPTON PARK HOLDING AREA TEMPORARY ALLOCATED TAXI RANK LOAD TURN LEFT INTO PRETORIA ROAD ,TURN RIGHT INTO CENTRAL AVENUE JOIN VOORTREKKER STREET JOIN R21 PROCEED STRAIGHT TO JOIN N2 TURN LEFT INTO N12 PROCEED STRAIGHT TURN RIGHT INTO SNAKE ROAD,TURN LEFT INTO M46 ROAD PROCEED STRAIGHT DROP OFF AND LOAD ALONG THE ROUTE TURN LEFT INTO BRAKPAN ROAD PROCEED STRAIGHT TO STATION ROAD DROP OFF AND LOAD AT BRAKPAN TAXI RANK AND RETURN BACK SAME ROUTE.
- 7.1.1.3 KEMPTON PARK HOLDING AREA TEMPORARY ALLOCATED TAXI RANK (Origin), ALEXANDRA (WYNBERG) CORNER 4TH STREET AND NORTH STREET (Destination) - GPEMMKPTA1414(1001TJ1001TT10054652)FROM KEMPTON PARK HOLDING AREA TEMPORARY ALLOCATED TAXI RANK LOAD TURN RIGHT INTO PRETORIA TURN RIGHT INTO PLEIN ST6REET TURN RIGHT INTO ZUURFONTEIN ROAD LEFT INTO PARKLAND ROAD LEFT INTO MODDERFONTEIN PROCEED STRAIGHTDROP OFF AND LOAD RIGHT INTO WORDS WORTH PROCEED TO MAIN ROAD PROCEED STRAIGHT INTO CUNNING ROAD DROP OFF AND LOAD PROCEDE STRAIGHT TURN LEFT INTO WYNBERG/ LONDON ROAD PROCEED STRAIGHT TO ARKWRIGHT TURN RIGHT INTO 3RD STREET TURN L EFT DROP OFF AND LOAD AND TURN RIGHT INTO 4TH STREET PROCEED TO ALEXANDRA (WYNBERG) CORNER 4TH STREET AND NORTH STREET.

ALTERNATIVE ROUTE:

FROM CUNNING ROAD PROCEED STRAIGHT TO 13TH AVENUE DROP OFFR AND LOAD TURN LEFT INTO ROOSEVELDT DROP OFF ALONG THE ROUTE, TURN RIGHT INTO 1ST AVENUE TURN LEFT INTO 2ND STREET TURN LEFT AND TURN RIGHT INTO 4TH STREET AT THE TAXI RANK DROP OFF AND LOAD RETURN SAME ROUTE.

7.1.1.3 KEMPTON PARK HOLDING AREA TEMPORARY ALLOCATED TAXI RANK (Origin), DAVEYTON SQUARE TAXI RANK (Destination) - GPEMMKPTA1416(1001TJ1001TP00054651)FROM KEMPTON PARK HOLDING AREA TEMPORARY ALLOCATED TAXI RANK LOAD TURN RIGHT INTO PRETORIA ROAD TURN LEFT INTO PARKS ROAD (3 OPTIONS) GLADIATOR, CYPRESS AND LANGENHOVEN TURN RIGHT INTO ALBATROS PROCEED STRAIGHT INTO POMONA ROAD PROCEED TO 3RD AVENUE PROCEED STRAIGHT INTO ELM ROAD PROCEED STRAIGHT INTO BIRCH ROAD TURN LEFT INTO ZESFONTEIN ROAD TURN RIGHT INTO

GELDENHUIS ROAD TURN RIGHT INTO KERK STREET TURN LEFT INTO LURIE STREET PROCEED STRAIGHT TO JOIN TURTON PROCEED STRAIGHT TO ESSELEN TURN RIGHT INTO EMBUSWENI TO JOIN DAVEYTON SQUARE TAXI RANK DROP OFF AND LOAD, AND RETURN BACK SAME ROUTE TO ISANDO/CROWN CORK TAXI RANK AT FOUNDARY ROAD.

7.1.1.3 KEMPTON PARK HOLDING AREA TEMPORARY ALLOCATED TAXI RANK (Origin), POMONA CORNER HIGH STREET AND THOMAS STREET TEMPORARY ALLOCATED TAXI RANK (Destination) -GPEMMKPTA1410(1001TJ1001TR00054650)FROM KEMPTON PARK HOLDING TEMPORARY ALLOCATED TAXI RANK LOAD TURN RIGHT INTO PRETORIA ROAD TURN LEFT INTO PARK STREET TURN RUGHT LANGENHOVEN STREET TURN LEFT INTO ALBATROS PROCEED STRAIGHT TO POMONA ROAD DROP OFF AND LOAD PROCEED STRAIGHT TO 3RD AVENUE PROCEED STRAIGHT TO ELM ROAD TURN RIGHT INTO GLEN GORIE STREET PROCEED TO BENONI TURN RIGHT INTO QUEENSBERY STREET DROP OFF AND LOAD, PROCEED AND TURN LEFT AT THOMAS DROP OFF AND LOAD TURN RIGHT OR LEFT INTO HIGH ROAD DROP OFF AND LOAD PROCEED ON LEFT ON HIGH ROAD TURN RIGHT INTO GREAT NORTH TURN LEFT INTO POMONA ROAD TO JOIN ALBATROS TURN RIGHT CIPRESS STREET AND TURN LEFT TO JOIN PARK STREET OR TURN RIGHT INTO GLADIATOR AND TURN LEFT TO JOIN PARK TURN RIGHT AT PRETORUIS STREET AND LEFT INTO KEMPTON PARK HOLDING AREA.

| 1) AOGPGP0119477 2) GJ MNGUNI 5712075342084 5 | 319 EMFIHLWENI SECTION, TEMBISA, TEMBISA, 1632 Tembisa Pretoria Taxi Association |
|--|--|
| 4) not available New OL | 5) 1 x 21 (Seating) |
| 6) | Gazette Number: EKU - New App 05 (05 Jul 2016) |

- 7.1.) Proposed List of Routes
- 7.1.1.) Minibus taxi-type service
- 7.1.1.1. OLIFANTSFONTEIN TEMPORARY ALLOCATED TAXI RANK (Origin), PRETORIA CORNER RAILWAY STREET SCHEIDEING STREET TEMPORARY ALLOCATED TAXI RANK (Destination) -GPEMMTEPTA2705(1000JM1001FJ10051660)FROM OLIFANTSFONTEIN TEMPORARY ALLOCATED TAXI RANK LOAD,PROCEED STRAIGHT INTO CORNER OLIFANSFONTEIN ROAD AND M18(MAIN ROAD) LOAD,PROCEED STRAIGHT INTO PINEDENE AND IRENE DROP OFF AND LOAD,PROCEED STRAIGHT AND JOIN BOTHA AVENUE,ALONG THE ROUTE DROP OFF AND LOAD UNTIL FOUNTAIN ENTRANCE INTO NELSON MANDELA DRIVE,TURN LEFT INTO RAILWAY STREET DROP OFF,TURN LEFT INTO SCHEIDEING STREET,TURN RIGHT INTO PAUL KRUGER DROP OFF TURN RIGHT INTO SCHOEMAN STREET DROP OFF TURN LEFT INTO VAN DER WALT STREET DROP OFF TURN LEFT INTO BLOED STREET DROP OFF TURN RIGHT INTO COWEY STREET DROP OFF TURN RIGHT INTO BOOM STREET DROP OFF TURN RIGHT INTO ANDRIES STREET TURN LEFT INTO BEREA STREET TURN LEFT INTO VAN DER WALT STREET TURN RIGHT INTO HOLDING BAY BETWEEN WALKER STREET AND VAN DER WALT STREET,TURN LEFT INTO WALKER STREET INTO SCHEIDEING TEMPORARY ALLOCATED TAXI RANK DROP OFF AND LOAD AND RETURN BACK SAME ROUTE TO OLIFANTSFONTEIN TEMPORARY ALLOCATED TAXI RANK.
- 7.1.1.2. OLIFANTSFONTEIN TEMPORARY ALLOCATED TAXI RANK (Origin), PRETORIA CORNER ANDRIES STREET AND PROES STREET TEMPORARY ALLOCATED TAXI RANK (Destination) -GPEMMTEPTA2706(1000IQ1001FJ10051658)FROM PRETORIA CORNER ANDRIES STREET AND PROES STREET TEMPORARY ALLOCATED TAXI RANK LOAD, TURN RIGHT INTO NELSON MANDELA DRIVE UNTIL FOUNTAIN ENTRANCE, PROCEED STRAIGHT INTO BOTHA AVENUE DROP OFF AND LOAD, PROCEED STRAIGHT AND JOIN M18,(MAIN ROAD)DROP OFF AND LOAD,PROCEED STRAIGHT INTO IRENE DROP OFF AND LOAD PROCEED STRAIGHT INTO PINEDENE DROP OFF AND LOAD, PROCEED STRAIGHT INTO OLIFANTSFONTEIN, TURN RIGHT INTO PORCELAIN STREET DROP OFFF AND LOAD, TURN RIGHT INTO M18 DROP OFF AT OLIFANTSFONTEIN TEMPORARY ALLOCATED TAXI RANK, TURN RIGHT INTO OLIFANTSFONTEIN ROAD, TURN LEFT INTO INDUSTRY ROAD, DROP OFF, TURN RIGHT INTO NUT AVENUE DROP OFF, TURN RIGHT INTO SPANNER ROAD, DROP OFF AND LOAD, TURN LEFT INTO BAK STEEN ROAD DROP OFF AND LOAD, TURN LET INTO AXEL DRIVE DROP OFF AND LOAD, PROCEED STRAIGHT AND TURN RIGHT INTO SPANNER ROAD, TURTN LEFT INTO NUT STREET, TURN RIGHT INTO RTJ NAMANI DRIVE, TURN RIGHT INTO FLINT MAZIBUKO DRIVE (TEMBISA HOSPITAL TAXI RANK) DROP OFF AND LOAD, RETURN BACK TO RTJ NAMANI DRIVE, DROP OFF, TURN LEFT INTO NYARHI STREET DROP OFF PROCEED STRAIGHT INTO OAKMOOR STATION TAXI RANK DROP OFF AND LOAD AND RETURN BACK SAME ROUTE TO PRETORIA CORNER ANDRIES STREET AND PROES STREET TEMPORARY ALLOCATED TAXI RANK
- 7.1.1.3. OAKMORE STATION TAXI RANK (Origin), MAMELODI DENNEBOOM TAXI RANK (Destination) -GPEMMTEPTA2704(1001K41001KB10051651)FROM OAKMOOR STATION TAXI RANK LOAD INTO NKANYAMBA STREET JOIN MBIZA STREET TURN RIGHT INTO REV. RTJ NAMANE DRIVE TURN RIGHT INTO TEMBISA NEW ROAD EXTENSION TURN LEFT INTO OLD PRETORIA ROAD TURN RIGHT INTO R562 TURN LEFT INTO R21 TURN LEFT INTO N1 OFF RAMP INTO STORMVOEL ROAD AND TURN RIGHT INTO STORMVOEL ROAD DROP OFF INTO TSAMAYA ROAD TURN RIGHT INTO MAMELODI/DENNEBOOM TAXI RANK DROP OFF AND LOAD AND RETURN BACK THE SAME ROUTE TO OAKMOOR STATION TAXI RANK.

- 7.1.1.4. OAKMORE STATION TAXI RANK (Origin), PRETORIA CORNER RAILWAY STREET SCHEIDEING STREET TEMPORARY ALLOCATED TAXI RANK (Destination) - GPEMMTEPTA2703(1001K41001FJ10051650)FROM OAKMOOR STATION TAXI RANK LOAD INTO NKANYAMBA STREET JOIN MBIZA STREET TURN RIGHT INTO REV. RTJ NAMANE DRIVE TURN RIGHT INTO TEMBISA NEW ROAD EXTENSION TURN LEFT INTO OLD PRETORIA ROAD TURN RIGHT INTO R562 TURN LEFT INTO R21 INTO M7, TURN LEFT INTO ELANDSPOORT STREET DROP OFF, TURN LEFT INTO WILLOWS STREET DROP OFF TURN RIGHT INTO VAN DER WALT DROP OFF TURN LEFT INTO BLOED STREET DROP OFF TURN RIGHT INTO COWEY STREET DROP OFF TURN RIGHT INTO BOOM STREET DROP OFF TURN RIGHT INTO PRINSLOO STREET TURN RIGHT INTO READ STREET INTO HOLDING BAY BETWEEN WALKER STREET AND VAN DER WALT STREET TURN LEFT INTO WALKER STREET INTO SCHEIDEING TEMPORARY ALLOCATED TAXI RANK DROP OFF AND LOAD. RETURN ROUTE-: TURN LEFT INTO TULLEKEN STREET TURN RIGHT INTO ANDRIES STREET TURN RIGHT INTO NELSON MANDELA DRIVE UNTIL FOUNTAIN ENTRANCE INTO BOTHA AVENUE DROP OFF AND LOAD AND JOIN N18 UNTIL OLIFANDSFONTEIN DROP OFF AND LOAD TURN RIGHT INTO SOUTH VIEW AND TURN LEFT INTO INDUSTRY ROAD DROP OFF INTO REV. RTJ NAMANE DRIVE TURN RIGHT INTO FLINT MAZIBUKO DRIVE TEMBISA HOSPITAL TAXI RANK DROP OFF AND BACK INTO REV.RTJ NAMANE TURN LEFT INTO BRIAN MAZIBUKO DRIVE DROP OFF TURN LEFT INTO NYARHI STREET DROP OFF UNTIL OAKMOOR STATION TAXI RANK
- 7.1.1.5. OAKMORE STATION TAXI RANK (Origin), PRETORIA CORNER RAILWAY STREET SCHEIDEING STREET TEMPORARY ALLOCATED TAXI RANK (Destination) - GPEMMTEPTA2701(1001K41001FJ10051647)FROM OAKMOOR STATION TAXI RANK LOAD INTO NKANYAMBA STREET JOIN MBIZA STREET TURN RIGHT INTO REV. RTJ NAMANE AND JOIN INDUSTRY ROAD TURN RIGHT INTO SOUTH VIEW ROAD TURN LEFT INTO MAIN ROAD (N18) PROCEED STRAIGHT AND DROP OFF AND LOAD AT PINEDENE AND IREN JOIN BOTHA AVENUE ALONG BOTHA AVENUE ROUTE DROP OFF UNTIL FOUNTAIN ENTRANCE INTO NELSON MANDELA DRIVE TURN LEFT INTO RAILWAY STREET DROP OFF TURN LEFT INTO SCHEIDEING STREET TURN RIGHT INTO PAUL KRUGER DROP OFF TURN RIGHT INTO SCHOEMAN STREET DROP OFF TURN LEFT INTO VAN DER WALT STREET DROP OFF TURN LEFT INTO BLOED STREET DROP OFF TURN RIGHT INTO COWEY STREET DROP OFF TURN RIGHT INTO BOOM STREET DROP OFF TURN RIGHT INTO ANDRIES STREET TURN LEFT INTO BEREA STREET TURN LEFT INTO VAN DER WALT STREET TURN RIGHT INTO HOLDING BAY BETWEEN WALKER STREET AND VAN DER WALT STREET TURN LEFT INTO WALKER STREET INTO SCHEIDEING TEMPORARY ALLOCATED TAXI RANK DROP OFF AND LOAD.

RETURN ROUTE: -TURN LEFT INTO TULLEKEN STREET TURN RIGHT INTO ANDRIES STREET TURN RIGHT INTO NELSON MANDELA DRIVE UNTIL FOUNTAIN ENTRANCE INTO BOTHA AVENUE DROP OFF AND LOAD AND JOIN N18 UNTIL OLIFANTSFONTEIN DROP OFF AND LOAD TURN RIGHT INTO SOUTH VIEW AND TURN LEFT INTO INDUSTRY ROAD DROP OFF INTO REV. RTJ NAMANE DRIVE TURN RIGHT INTO FLINT MAZIBUKO DRIVE TEMBISA HOSPITAL TAXI RANK DROP OFF AND BACK INTO REV.RTJ NAMANE TURN LEFT INTO BRIAN MAZIBUKO DRIVE DROP OFF TURN LEFT INTO NYARHI STREET DROP OFF UNTIL OAKMOOR STATION TAXI RANK.

7.1.1.6. OAKMORE STATION TAXI RANK (Origin), PRETORIA CORNER RAILWAY STREET SCHEIDEING STREET TEMPORARY ALLOCATED TAXI RANK (Destination) - GPEMMTEPTA2701A1(1001K41001FJ10051648)FROM OAKMOOR STATION TAXI RANK LOAD INTO NKANYAMBA STREET JOIN MBIZA STREET TURN RIGHT INTO REV. RTJ NAMANE DRIVE TURN RIGHT INTO TEMBISA NEW ROAD EXTENSION TURN LEFT INTO OLD PRETORIA ROAD PROCEED STRAIGHT INTO NELMAPUIS ROAD DROP OFF AND LOAD TURN RIGHT INTO R21,PROCEED STRAIGHT INTO NELSON MANDELA JOIN VAN DER WALT STREET DROP OFF TURN LEFT INTO BLOED STREET DROP OFF TURN RIGHT INTO COWEY STREET DROP OFF TURN RIGHT INTO BOOM STREET DROP OFF TURN RIGHT INTO PRINSLOO STREET TURN RIGHT INTO READ STREET INTO HOLDING BAY BETWEEN WALKER STREET AND VAN DER WALT STREET TURN LEFT INTO SCHEIDEING TEMPORARY ALLOCATED TAXI RANK DROP OFF AND LOAD.

RETURN ROUTE- TURN LEFT INTO TULLEKEN STREET TURN RIGHT INTO ANDRIES STREET TURN RIGHT INTO NELSON MANDELA DRIVE UNTIL FOUNTAIN ENTRANCE INTO BOTHA AVENUE DROP OFF AND LOAD AND JOIN N18 UNTIL OLIFANDSFONTEIN DROP OFF AND LOAD TURN RIGHT INTO SOUTH VIEW AND TURN LEFT INTO INDUSTRY ROAD DROP OFF INTO REV. RTJ NAMANE DRIVE TURN RIGHT INTO FLINT MAZIBUKO DRIVE (TEMBISA HOSPITAL TAXI RANK) DROP OFF AND BACK INTO REV.RTJ NAMANE TURN LEFT INTO BRIAN MAZIBUKO DRIVE DROP OFF TURN LEFT INTO NYARHI STREET DROP OFF UNTIL OAKMOOR STATION TAXI RANK.

7.1.1.7. OAKMORE STATION TAXI RANK (Origin), CENTURION SOUTH LAKE TAXI RANK (Destination) -GPEMMTEPTA2702(1001K41001KT10051649)FROM OAKMOOR STATION TAXI RANK LOAD INTO NKANYAMBA STREET JOIN MBIZA STREET TURN RIGHT INTO REV. RTJ NAMANE AND JOIN INDUSTRY ROAD TURN RIGHT INTO SOUTH VIEW ROAD TURN LEFT INTO MAIN ROAD (M18) DROP OFF AND TURN LEFT INTO NELMAPIUS TURN RIGHT INTO JOHN VOSTER DRIVE DROP OFF PROCEED AND TURN RIGHT INTO HEUWEL STREET DROP OFF, TURN LEFT INTO SUID STREET,PROCEED STRAIGHT INTO CENTURION SOUTH LAKE TAXI RANK DROP OFF TURN RIGHT INTO HENDRICK VERWOED DRIVE,TURN LEFT INTO GEAN STREET DROP OFF TURN RIGHT INTO CANTONMENT STREET DROP OFF RETURN THE SAME ROUTE TO CENTURION SOUTH LAKE TAXI RANK LOAD AND RETURN BACK THE SAME ROUTE TO OAKMOOR STATION TAXI RANK.

Gazette Number: EKU - New App 05 (05 Jul 2016)

1) AOGPGP0119477 2) F.A NGOBESE 6111105393085
93) 57 CLAIM STREET, BOKSBURG, BOKSBURG, 1459
Vosloorus & Boksburg District Taxi Association4) not availableNew OL5) 1 x 22 (Seating)

6)

- 7.1.) Proposed List of Routes
- 7.1.1.) Minibus taxi-type service
- 7.1.1.1. VOSLOORUS TRANSFER TAXI RANK (Origin), Nqutu Taxi Rank (Destination) -GPEMM(VBDTA)3126.INP(10010V2001A010119233)FROM VOSLOORUS TRANSFER TAXI RANK LOAD, TURN RIGHT INTO BARRY MARAIS ROAD, TURN LEFT INTO N3 FREEWAY, PASS HEIDELBURG AND TURN LEFT INTO R23, PASS THE FOLLOWING TOWNS :BALFOUR, GREYLINGSTAD, STANDERTON, VOLKSRAST, PROCEED STRAIGHT AND JOIN N11, PASS NEWCASTLE, TURN LEFT INTO DUNNOUSER, TURN LEFT INTO R621, DUNDEE ROAD, TURN LEFT INTO DUNDEE TAXI RANK DROP OFF, RETURN BACK TO R621, TURN LEFT INTO R68, PROCEED STRAIGHT INTO NQUTU TAXI RANK DROP OFF AND LOAD AND RETURN BACK SAME ROUTE TO VOSLOORUS TRANSFER TAXI RANK.

ALTERNATIVE RETURN ROUTE: FROM NQUTHU TAXI RANK TURN RIGHT INTO R34, PROCEED STRAIGHT INTO BLOOD RIVER, PROCEEED STRAIGHT INTO UTRECHT, PROCEED STRAIGHT AND JOIN N11, BACK SAME ROUTE TO VOSLOORUS TRANSFER TAXI RANK.

- 7.1.1.2. VOSLOORUS TRANSFER TAXI RANK (Origin), Ulundi Plaza Taxi Rank (Destination) -GPEMM(VBDTA)3112.INP(10010V20019I10119229)FROM VOSLOORUS TRANSFER TAXI RANK LOAD TURN RIGHT INTO BARRY MARAIS, TURN LEFT INTO N3, TURN LEFT INTO R23 BALFOUR ROAD, PROCEED STRAIGHT INTO MPUMALANGA, PROCEED STRAIGHT INTO R23, PROCEED STRAIGHT INTO STANDERTON TAXI RANK DROP OFF RETURN BACK TO R23, TURN RIGHT INTO ROMBARD STREET, TURN LEFT INTO HANDEL STREET, PROCEED STRAIGHT INTO VOLKRUST TAXI RANK DROP OFF, PROCEED STRAIGHT INTO N11, TURN LEFT INTO R34, PASS UTRECHT R33, TURN LEFT INTO R34, PROCEED STRAIGHT INTO VRYHEID ROAD, INTO VRYHEID TAXI RANK DROP OFF, PASS BABANANGO, PROCEED STRAIGHT INTO R34 MELMOTH ROAD, PROCEED STRAIGHT INTO MELMOTH TAXI RANK DROP OFF, TURN RIGHT INTO PRINCESS MAGOGO STREET, PROCEED STRAIGHT INTO R66 MAHLABATHINI, TURN RIGHT INTO MKABAYI STREET, PROCEED STRAIGHT INTO ULUNDI TAXI RANK DROP OFF AND LOAD AND RETURN BACK SAME ROUTE TO VOSLOORUS TRANSFER TAXI RANK.
- 7.1.1.3. VOSLOORUS TRANSFER TAXI RANK (Origin), Ulundi Plaza Taxi Rank (Destination) -GPEMM(VBDTA)3112..A1.INP(10010V20019I10119230)FROM VOSLOORUS TRANSFER TAXI RANK LOAD TURN RIGHT INTO BARRY MARAIS, TURN LEFT INTO N3, TURN LEFT INTO R23 BALFOUR ROAD, PROCEED STRAIGHT INTO MPUMALANGA, PROCEED STRAIGHT INTO R23, PROCEED STRAIGHT INTO STANDERTON TAXI RANK DROP OFF RETURN BACK TO R23, TURN RIGHT INTO ROMBARD STREET, TURN LEFT INTO HANDEL STREET, PROCEED STRAIGHT INTO VOLKRUST TAXI RANK DROP OFF, PROCEED STRAIGHT INTO N11, TURN LEFT INTO R34, PASS UTRECHT R33, TURN LEFT INTO R34, PROCEED STRAIGHT INTO VRYHEID ROAD, INTO VRYHEID TAXI RANK DROP OFF, PASS BABANANGO, PROCEED STRAIGHT INTO R34 MELMOTH ROAD, PROCEED STRAIGHT INTO MELMOTH TAXI RANK DROP OFF, TURN RIGHT INTO PRINCESS MAGOGO STREET, PROCEED STRAIGHT INTO R66 MAHLABATHINI, TURN LEFT INTO R244 NTLAZATSHE ROAD, TURN LEFT INTO R700 DLEBE ROAD, PROCEED STRAIGHT INTO ULUNDI TAXI RANK DROP OFF AND LOAD AND RETURN BACK SAME ROUTE TO VOSLOORUS TRANSFER TAXI RANK.
- 7.1.1.4. VOSLOORUS TRANSFER TAXI RANK (Origin), Vryheid Taxi Rank (Destination) -GPEMM(VBDTA)3124.INP(10010V2001A410119231)FROM VOSLOORUS TRANSFER TAXI RANK LOAD, TURN RIGHT INTO BARRY MARAIS, TURN LEFT INTO N3, TURN LEFT INTO R23 BALFOUR ROAD, PROCEED STRAIGHT INTO MPUMALANGA, PROCEED STRAIGHT INTO R23, PROCEED STRAIGHT INTO STANDERTON TAXI RANK DROP OFF RETURN BACK TO R23, TURN RIGHT INTO ROMBARD STREET, TURN LEFT INTO HANDEL STREET, PROCEED STRAIGHT INTO VOLKRUST TAXI RANK DROP OFF, TURN LEFT INTO N11, TURN LEFT INTO R34 UTRECHT, PROCEED STRAIGHT INTO MONDLO TAXI RANK DROP OFF, AND LOAD AND RETURN BACK SAME ROUTE TO VOSLOORUS TRANSFER TAXI RANK.
- 7.1.1.5. VOSLOORUS TRANSFER TAXI RANK (Origin), Newcastle Taxi Rank (Destination) -GPEMM(VBDTA)3133.INP(10010V20018Z10119234)FROM VOSLOORUS TRANSFER TAXI RANK LOAD, TURN RIGHT INTO BARRY MARAIS ROAD,TURN LEFT INTO N3 FREEWAY, PASS HEIDELBURG AND TURN LEFT INTO R23, PASS THE FOLLOWING TOWNS: BALFOUR, GREYLINGSTAD, STANDERTON, VOLKSRAST, PROCEED STRAIGHT AND JOIN N11, PROCEED STRAIGHT INTO NEWCASTLE TAXI RANK DROP OFF AND LOAD AND RETURN BACK SAME ROUTE TO VOSLOORUS TRANSFER TAXI RANK.

- 7.1.1.6. VOSLOORUS TRANSFER TAXI RANK (Origin), Dennilton (Greater Groblersdal Rural) (Destination) -GPEMM(VBDTA)3137.INP(10010V8200UX10119236)FROM DUNSWARTSTATION TAXI RANK LOAD, PROCEED STRAIGHT INTO ATLAS ROAD, TURN RIGHT INTO N12 FREEWAY OFF-RAMP, PROCEED STRAIGHT INTO OLD PRETORIA ROAD R25, PROCEED STRAIGHT INTO BAPSFONTEIN DROP OFF, PROCEED STRAIGHT INTO BRONKHORSPRUIT DROP OFF, PROCEED STRAIGHT INTO VERENA DROP OFF, PROCEED STRAIGHT INTO DENNILTON TAXI RANK DROP OFF AND LOAD, AND RETURN BACK THE SAME ROUTE TO VOSLOORUS TRAN SFER TAXI RANK.
- 7.1.1.7. VOSLOORUS TRANSFER TAXI RANK (Origin), Nkandla Taxi Rank (Destination) -GPEMM(VBDTA)3141.INP(10010V20019Z10119238)FROM VOSLOORUS TRANSFER TAXI RANK LOAD, TURN RIGHT INTO BARRY MARAIS ROAD, TURN LEFT INTO N3, PASS HEIDELBURG, PROCEED STRAIGHT AND OFF RAMP INTO R23, PROCEED STRAIGHT INTO BALFOUR, PROCEED STRAIGHT AND PASS STANDERTON, TURN RIGHT INTO N11, TURN LEFT INTO R34, PROCEED STRAIGHT INTO UTRECHT, PROCEED STRAIGHT AND PASS BLOOD RIVER, PROCEED STRAIGHT AND PASS NQUTHU, PROCEED STRAIGHT AND TURN RIGHT INTO P50/3 ROAD, PROCEED STRAIGHT INTO FORTRUIS SHOP, DROP OFF, PROCEED STRAIGHT INTO NKANDLA, TURN RIGHT INTO NKANDLA TAXI RANK DROP OFF AND LOAD AND RETURN BACK SAME ROUTE TO VOSLOORUS TRANSFER TAXI RANK.
- 7.1.1.8. VOSLOORUS TRANSFER TAXI RANK (Origin), Babanango Taxi Rank (Destination) -GPEMM(VBDTA)3142.INP(10010V20019R10119240)FROM VOSLOORUS TRANSFER TAXI RANK LOAD TURN RIGHT INTO BARRY MARAIS ROAD, TURN LEFT INTO N3, PASS HEIDELBURG, TURN LEFT INTO R23, PASS BALFOUR, GREYLINGSTAD, STANDERTON, VOLKRAST, PROCEED STRAIGHT AND JOIN N11, TURN LEFT INTO UTRECHT R34, PROCEED STRAIGHT INTO BLOOD RIVER, PROCEED STRAIGHT INTO NQUTHU TAXI RANK, PROCEED STRAIGHT INTO BABANANGO TAXI RANK DROP OFF AND LOAD AND RETURN BACK SAME ROUTE TO VOSLOORUS TRANSFER TAXI RANK.
- 7.1.1.9. VOSLOORUS TRANSFER TAXI RANK (Origin), JOHANNESBURG JACK MINCER TAXI RANK (Destination) -GPEMM(VBDTA)3101(10010V1001YI10057213)FROM VOSLOORUS TRANSFER TAXI RANK LOAD, PROCEED STRAIGHT INTO N3, PROCEED STRAIGHT INTO M2 WEST PROCEED OFF RAMP LEFT INTO CLEVELAND DROP OFF, RETURN BACK TO M2 WEST OFF RAMP LEFT INTO BENROSE DROP OFF, RETURN BACK TO M2 WEST PROCEED STRAIGHT AND OFF RAMP INTO JOE SLOVO DRIVE PROCEED AND TURN LEFT INTO MOSELEY STREET DROP OFF TURN RIGHT INTO END STREET DROP OFF, TURN LEFT INTO JEPPE STREET DROP OFF PROCEED STRAIGHT AND TURN RIGHT INTO END STREET DROP OFF, TURN RIGHT INTO BREE STREET DROP OFF AND TURN LEFT INTO WANDERERS STREET DROP OFF, TURN RIGHT INTO PLEIN STREET DROP OFF PROCEED STRAIGHT INTO JOHANNESBURG JACK MINCER TAXI RANK DROP OFF AND LOAD. IN RETURN TURN RIGHT INTO PLEIN STREET, TURN RIGHT INTO BANKET STREET, TURN LEFT INTO BREE STREET, TURN LEFT INTO PLEIN STREET, TURN RIGHT INTO BANKET STREET, TURN LEFT INTO BREE STREET, TURN LEFT INTO END STREET, TURN RIGHT INTO BANKET STREET, TURN LEFT INTO BREE STREET, TURN LEFT INTO END STREET, TURN RIGHT INTO BANKET STREET, TURN RIGHT INTO SIVERWRIGHT AVENUE M2 EAST, RETURN BACK THE SAME ROUTE TO VOSLOORUS TRANSFER TAXI RANK.
- 7.1.1.1 VOSLOORUS TRANSFER TAXI RANK (Origin), JOHANNESBURG JACK MINCER TAXI RANK (Destination) -GPEMM(VBDTA)3101A1(10010V1001YI10057214)FROM VOSLOORUS TRANSFER TAXI RANK LOAD, PROCEED STRAIGHT INTO N3, PROCEED STRAIGHT INTO M2 WEST PROCEED OFF RAMP LEFT INTO CLEVELAND DROP OFF, RETURN BACK TO M2 WEST OFF RAMP LEFT INTO BENROSE DROP OFF, RETURN BACK TO M2 WEST PROCEED STRAIGHT AND OFF RAMP LEFT INTO JOE SLOVO DRIVE PROCEED AND TURN LEFT INTO ANDERSON STREET DROP OFF, TURN RIGHT INTO TROYE STREET DROP OFF, TURN LEFT INTO JEPPE STREET DROP OFF, TURN RIGHT INTO KRUIS STREET DROP OFF, TURN RIGHT INTO BREE STREET DROP OFF AND TURN LEFT INTO WANDERERS STREET DROP OFF, TURN RIGHT INTO BREE STREET DROP OFF PROCEED STRAIGHT INTO VANDERERS STREET DROP OFF, TURN RIGHT INTO PLEIN STREET DROP OFF PROCEED STRAIGHT INTO JOHANNESBURG JACK MINCER TAXI RANK DROP OFF AND LOAD. IN RETURN TURN RIGHT INTO PLEIN STREET, TURN RIGHT INTO BANKET STREET, TURN LEFT INTO BREE STREET, TURN LEFT INTO PLEIN STREET, TURN RIGHT INTO BANKET STREET, TURN RIGHT INTO BREE STREET, TURN LEFT INTO PLEIN STREET, TURN RIGHT INTO BANKET STREET, TURN RIGHT INTO BREE STREET, TURN LEFT INTO PLEIN STREET, TURN RIGHT INTO BANKET STREET, TURN RIGHT INTO SIVERWRIGHT AVENUE M2 EAST, RETURN BACK THE SAME ROUTE TO VOSLOORUS TRANSFER TAXI RANK.
- 7.1.1.1 Vosloorus Taxi Rank (Origin), JOHANNESBURG JACK MINCER TAXI RANK (Destination) -GPEMM(VBDTA)3102(10017V1001YI10057215)FROM VOSLOORUS SEBENZA TAXI RANK LOAD, TURN RIGHT INTO SAM SEKOATI STREET, TURN RIGHT INTO BARRY MARIAS STREET AND TURN LEFT INTO N3 , PROCEED STRAIGHT INTO M2 WEST PROCEED OFF RAMP LEFT INTO CLEVELAND DROP OFF, RETURN BACK TO M2 WEST OFF RAMP LEFT INTO BENROSE DROP OFF, RETURN BACK TO M2 WEST PROCEED STRAIGHT AND OFF RAMP LEFT INTO JOE SLOVO DRIVE PROCEED AND TURN LEFT INTO MOSELEY STREET DROP OFF TURN RIGHT INTO END STREET DROP OFF, TURN LEFT INTO JEPPE STREET DROP OFF PROCEED STRAIGHT AND TURN RIGHT INTO KRUIS STREET DROP OFF, TURN RIGHT INTO BEE STREET DROP OFF AND TURN LEFT INTO WANDERERS STREET DROP OFF, TURN RIGHT INTO PLEIN STREET DROP OFF PROCEED STRAIGHT INTO JOHANNESBURG JACK MINCER TAXI RANK DROP OFF AND LOAD. IN RETURN TURN RIGHT INTO PLEIN STREET, TURN RIGHT INTO BANKET STREET, TURN LEFT INTO BREE STREET, TURN LEFT INTO PLEIN STREET, TURN RIGHT INTO BANKET STREET, TURN LEFT INTO BREE STREET, TURN LEFT INTO PLEIN STREET, TURN RIGHT INTO BANKET STREET, TURN RIGHT INTO BREE

SIVERWRIGHT AVENUE M2 EAST, RETURN BACK THE SAME ROUTE TO VOSLOORUS TRANSFER TAXI RANK. 25 7.1.1.1 Vosloorus Taxi Rank (Origin), JOHANNESBURG JACK MINCER TAXI RANK (Destination) -GPEMM(VBDTA)3102A1(10017V1001YI10057216)FROM SEBENZA TAXI RANK LOAD, TURN RIGHT INTO SAM SEKOATI STREET, TURN RIGHT INTO BARRY MARIAS STREET AND TURN LEFT INTO N3 , PROCEED STRAIGHT INTO M2 WEST PROCEED OFF RAMP LEFT INTO CLEVELAND DROP OFF, RETURN BACK TO M2 WEST OFF RAMP LEFT INTO BENROSE DROP OFF, RETURN BACK TO M2 WEST PROCEED STRAIGHT AND OFF RAMP LEFT INTO JOE SLOVO DRIVE PROCEED AND TURN LEFT INTO ANDERSON STREET DROP OFF, TURN RIGHT INTO TROYE STREET DROP OFF, TURN LEFT INTO JEPPE STREET DROP OFF, TURN RIGHT INTO KRUIS STREET DROP OFF, TURN RIGHT INTO BREE STREET DROP OFF AND TURN LEFT INTO WANDERERS STREET DROP OFF, TURN RIGHT INTO PLEIN STREET DROP OFF PROCEED STRAIGHT INTO JOHANNESBURG JACK MINCER TAXI RANK DROP OFF AND LOAD. IN RETURN TURN RIGHT INTO PLEIN STREET, TURN RIGHT INTO BANKET STREET, TURN LEFT INTO BREE

STREET, TURN LEFT INTO PLEIN STREET, TURN RIGHT INTO BANKET STREET, TURN LEFT INTO BREE STREET, TURN LEFT INTO END STREET, TURN RIGHT INTO ROCKEY STREET, TURN RIGHT INTO SIVERWRIGHT AVENUE M2 EAST, RETURN BACK THE SAME ROUTE TO VOSLOORUS TRANSFER TAXI RANK.

- 7.1.1.1 VOSLOORUS CORNER MZUKUZA STREET & KUSASA STREET TEMPORARY ALLOCATED TAXI RANK (Origin), JOHANNESBURG JACK MINCER TAXI RANK (Destination) - GPEMM(VBDTA)3103(10022N1001Y110057217)FROM VOSLOORUS CORNER MZUKUZA STREET & KUSASA STREET TEMPORARY ALLOCATED TAXI RANK LOAD, TURN LEFT INTO KUSASA STREET, TURN RIGHT INTO NGUZA STREET, OR PROCEED AND JOIN SAM SEKOATI AVENUE, TURN LEFT SITHOHIMELA STREET, TURN RIGHT INTO SAM SEKOATI AVENUE, TURN RIGHT INTO BARRY MARIAS STREET AND TURN LEFT INTO N3 , PROCEED STRAIGHT INTO M2 WEST PROCEED OFF RAMP LEFT INTO CLEVELAND DROP OFF, RETURN BACK TO M2 WEST OFF RAMP LEFT INTO BENROSE DROP OFF, RETURN BACK TO M2 WEST PROCEED STRAIGHT AND OFF RAMP LEFT INTO BENROSE DROP OFF, RETURN BACK TO M2 WEST PROCEED STRAIGHT AND OFF RAMP LEFT INTO JOE SLOVO DRIVE PROCEED AND TURN LEFT INTO ANDERSON STREET DROP OFF, TURN RIGHT INTO TROYE STREET DROP OFF, TURN LEFT INTO JEPPE STREET DROP OFF, TURN RIGHT INTO KRUIS STREET DROP OFF, TURN RIGHT INTO JEPPE STREET DROP OFF, TURN RIGHT INTO KRUIS STREET DROP OFF, TURN RIGHT INTO PLEIN STREET DROP OFF AND TURN LEFT INTO WANDERERS STREET DROP OFF, TURN RIGHT INTO PLEIN STREET DROP OFF ROCEED STRAIGHT INTO JOHANNESBURG JACK MINCER TAXI RANK DROP OFF AND LOAD. IN RETURN TURN RIGHT INTO PLEIN STREET, TURN RIGHT INTO BANKET STREET, TURN LEFT INTO BREE STREET, TURN LEFT INTO END STREET, TURN RIGHT INTO BANKET STREET, TURN LEFT INTO BREE STREET, TURN LEFT INTO PLEIN STREET, TURN RIGHT INTO BANKET STREET, TURN LEFT INTO BREE STREET, TURN LEFT INTO PLEIN STREET, TURN RIGHT INTO BANKET STREET, TURN LEFT INTO BREE STREET, TURN LEFT INTO END STREET, TURN RIGHT INTO ROCKEY STREET, TURN RIGHT INTO SIVERWRIGHT AVENUE M2 EAST, RETURN BACK THE SAME ROUTE TO VOSLOORUS CORNER MZUKUZA STREET & KUSASA STREET TEMPORARY ALLOCATED TAXI RANK.
- 7.1.1.1 VOSLOORUS CORNER MZUKUZA STREET & KUSASA STREET TEMPORARY ALLOCATED TAXI RANK (Origin), JOHANNESBURG JACK MINCER TAXI RANK (Destination) - GPEMM(VBDTA)3103A1(10022N1001YI10057218)FROM VOSLOORUS CORNER MZUKUZA STREET & KUSASA STREET TEMPORARY ALLOCATED TAXI RANK LOAD, TURN LEFT INTO KUSASA STREET, TURN RIGHT INTO NGUZA STREET, OR PROCEED STRAIGHT AND JOIN SAM SEKOATI AVENUE, TURN LEFT INTO SITHOHIMELA STREET, TURN RIGHT INTO SAM SEKOATI AVENUE, TURN RIGHT INTO BARRY MARIAS STREET AND TURN LEFT INTO N3 , PROCEED STRAIGHT INTO M2 WEST PROCEED OFF RAMP LEFT INTO CLEVELAND DROP OFF, RETURN BACK TO M2 WEST OFF RAMP LEFT INTO JOE SLOVO DRIVE PROCEED AND TURN LEFT, PROCEED STRAIGHT AND OFF RAMP LEFT INTO JOE SLOVO DRIVE PROCEED AND TURN LEFT, PROCEED STRAIGHT AND OFF RAMP LEFT INTO JOE SLOVO DRIVE PROCEED AND TURN LEFT, PROCEED STRAIGHT AND OFF RAMP LEFT INTO JOE SLOVO DRIVE PROCEED AND TURN LEFT, PROCEED STRAIGHT AND TURN RIGHT INTO END STREET DROP OFF, TURN LEFT INTO JEPPE STREET DROP OFF PROCEED STRAIGHT AND TURN RIGHT INTO KRUIS STREET DROP OFF, TURN RIGHT INTO BREE STREET DROP OFF AND TURN LEFT INTO WANDERERS STREET DROP OFF, TURN RIGHT INTO PLEIN STREET DROP OFF PROCEED STRAIGHT INTO JOHANNESBURG JACK MINCER TAXI RANK DROP OFF AND LOAD.

IN RETURN TURN RIGHT INTO PLEIN STREET, TURN RIGHT INTO BANKET STREET, TURN LEFT INTO BREE STREET, TURN LEFT INTO END STREET, TURN RIGHT INTO ROCKEY STREET, TURN RIGHT INTO SIVERWRIGHT AVENUE M2 EAST, RETURN BACK THE SAME ROUTE TO VOSLOORUS TRANSFER TAXI RANK.

7.1.1.1 VOSLOORUS LESEDI TAXI RANK (Origin), JOHANNESBURG JACK MINCER TAXI RANK (Destination) -GPEMM(VBDTA)3104(1002201001YI10057219)FROM VOSLOORUS LESEDI TAXI RANK LOAD, TURN RIGHT INTO MC BOTHA STREET, TURN LEFT INTO MOAGI STREET PROCEED AND JOIN T.P SILUMA DRIVE AND TURN RIGHT INTO BRICKFIELD ROAD AND TURN LEFT INTO N3 WEST PROCEED STRAIGHT INTO M2 WEST PROCEED OFF RAMP LEFT INTO CLEVELAND DROP OFF, RETURN BACK TO M2 WEST OFF RAMP LEFT INTO BENROSE DROP OFF, RETURN BACK TO M2 WEST PROCEED STRAIGHT AND OFF RAMP LEFT INTO JOE SLOVO DRIVE PROCEED AND TURN LEFT, PROCEED STRAIGHT AND OFF RAMP LEFT INTO JOE SLOVO DRIVE PROCEED AND TURN LEFT INTO MOSELEY STREET DROP OFF TURN RIGHT INTO END STREET DROP OFF, TURN LEFT INTO JEPPE STREET DROP OFF PROCEED STRAIGHT AND TURN RIGHT INTO KRUIS STREET DROP OFF, TURN RIGHT INTO BREE STREET DROP OFF AND TURN LEFT INTO WANDERERS STREET DROP OFF, TURN RIGHT INTO PLEIN STREET DROP OFF PROCEED STRAIGHT INTO JOHANNESBURG JACK MINCER TAXI RANK DROP OFF AND LOAD.

IN RETURN TURN RIGHT INTO PLEIN STREET, TURN RIGHT INTO BANKET STREET, TURN LEFT INTO BREE STREET, TURN LEFT INTO END STREET, TURN RIGHT INTO ROCKEY STREET, TURN RIGHT INTO SIVERWRIGHT AVENUE M2 EAST, RETURN BACK THE SAME ROUTE TO VOSLOORUS LESEDI TAXI RANK.

7.1.1.1 VOSLOORUS LESEDI TAXI RANK (Origin), JOHANNESBURG JACK MINCER TAXI RANK (Destination) -GPEMM(VBDTA)3104A1(10022O1001YI10057220)FROM VOSLOORUS LESEDI TAXI RANK LOAD, TURN RIGHT INTO MC BOTHA STREET, TURN LEFT INTO MOAGI STREET PROCEED AND JOIN T.P SILUMA DRIVE AND TURN

RIGHT INTO BRICKFIELD ROAD AND TURN LEFT INTO N3 WEST PROCEED STRAIGHT INTO M2 WEST PROCEED OFF RAMP LEFT INTO CLEVELAND DROP OFF, RETURN BACK TO M2 WEST OFF RAMP LEFT INTO BENROSE DROP OFF, RETURN BACK TO M2 WEST PROCEED STRAIGHT AND OFF RAMP LEFT INTO JOE SLOVO DRIVE PROCEED AND TURN LEFT, PROCEED STRAIGHT AND OFF RAMP LEFT INTO JOE SLOVO DRIVE PROCEED AND TURN LEFT INTO ANDERSON STREET DROP OFF, TURN RIGHT INTO TROYE STREET DROP OFF, TURN LEFT INTO JOEPPE STREET DROP OFF, TURN RIGHT INTO KRUIS STREET DROP OFF, TURN RIGHT INTO BREE STREET DROP OFF AND TURN LEFT INTO WANDERERS STREET DROP OFF, TURN RIGHT INTO PLEIN STREET DROP OFF PROCEED STRAIGHT INTO JOHANNESBURG JACK MINCER TAXI RANK DROP OFF AND LOAD.

IN RETURN TURN RIGHT INTO PLEIN STREET, TURN RIGHT INTO BANKET STREET, TURN LEFT INTO BREE STREET, TURN LEFT INTO END STREET, TURN RIGHT INTO ROCKEY STREET, TURN RIGHT INTO SIVERWRIGHT AVENUE M2 EAST, RETURN BACK THE SAME ROUTE TO VOSLOORUS LESEDI TAXI RANK.

7.1.1.1 VOSLOORUS PHASE 1 NGANU STREET TEMPORARY ALLOCATED TAXI RANK (Origin), JOHANNESBURG JACK MINCER TAXI RANK (Destination) - GPEMM(VBDTA)3105(10022P1001Y110057221)FROM VOSLOORUS PHASE 1 NGANU STREET TEMPORARY ALLOCATED TAXI RANK LOAD, TURN RIGHT INTO NGUNU STREET PROCEED AND TURN RIGHT INTO KHOZA STREET, TURN LEFT INTO ROETS DRIVE PROCEED AND TURN RIGHT INTO MC BOTHA STREET, TURN LEFT INTO MOAGI STREET PROCEED AND JOIN T.P SILUMA DRIVE AND TURN RIGHT INTO BRICKFIELD ROAD AND TURN LEFT INTO N3 WEST PROCEED STRAIGHT INTO M2 WEST PROCEED OFF RAMP LEFT INTO CLEVELAND DROP OFF, RETURN BACK TO M2 WEST OFF RAMP LEFT INTO BENROSE DROP OFF, RETURN BACK TO M2 WEST PROCEED STRAIGHT AND OFF RAMP LEFT INTO JOE SLOVO DRIVE PROCEED AND TURN LEFT, PROCEED STRAIGHT AND OFF RAMP LEFT INTO JOE SLOVO DRIVE PROCEED AND TURN LEFT, PROCEED STRAIGHT AND OFF RAMP LEFT INTO JOE SLOVO DRIVE PROCEED AND TURN LEFT, PROCEED STRAIGHT AND OFF RAMP LEFT INTO JOE SLOVO DRIVE PROCEED AND TURN LEFT, PROCEED STRAIGHT AND DFF RAMP LEFT INTO JOE SLOVO DRIVE PROCEED AND TURN LEFT, PROCEED STRAIGHT AND TURN RIGHT INTO KRUIS STREET DROP OFF, TURN RIGHT INTO MOSELEY STREET DROP OFF TURN RIGHT INTO KRUIS STREET DROP OFF, TURN RIGHT INTO BREE STREET DROP OFF AND TURN LEFT INTO WANDERERS STREET DROP OFF, TURN RIGHT INTO PLEIN STREET DROP OFF PROCEED STRAIGHT INTO JOHANNESBURG JACK MINCER TAXI RANK DROP OFF AND LOAD.

IN RETURN TURN RIGHT INTO PLEIN STREET, TURN RIGHT INTO BANKET STREET, TURN LEFT INTO BREE STREET, TURN LEFT INTO END STREET, TURN RIGHT INTO ROCKEY STREET, TURN RIGHT INTO SIVERWRIGHT AVENUE M2 EAST, RETURN BACK THE SAME ROUTE TO VOSLOORUS LESEDI TAXI RANK.

7.1.1.1 VOSLOORUS PHASE 1 NGANU STREET TEMPORARY ALLOCATED TAXI RANK (Origin), JOHANNESBURG JACK MINCER TAXI RANK (Destination) - GPEMM(VBDTA)3105A1(10022P1001YI10057222)FROM VOSLOORUS PHASE 1 NGANU STREET TEMPORARY ALLOCATED TAXI RANK LOAD, , TURN RIGHT INTO NGUNU STREET PROCEED AND TURN RIGHT INTO KHOZA STREET, TURN LEFT INTO ROETS DRIVE PROCEED AND TURN RIGHT INTO KHOZA STREET, TURN LEFT INTO ROETS DRIVE PROCEED AND TURN RIGHT INTO MC BOTHA STREET, TURN LEFT INTO MOAGI STREET PROCEED AND JOIN T.P SILUMA DRIVE AND TURN RIGHT INTO BRICKFIELD ROAD AND TURN LEFT INTO N3 WEST PROCEED STRAIGHT INTO M2 WEST PROCEED OFF RAMP LEFT INTO CLEVELAND DROP OFF, RETURN BACK TO M2 WEST OFF RAMP LEFT INTO BENROSE DROP OFF, RETURN BACK TO M2 WEST PROCEED STRAIGHT AND OFF RAMP LEFT INTO JOE SLOVO DRIVE PROCEED AND TURN LEFT. INTO ANDERSON STREET DROP OFF, TURN RIGHT INTO TROYE STREET DROP OFF, TURN LEFT INTO JEPPE STREET DROP OFF, TURN RIGHT INTO KRUIS STREET DROP OFF, TURN RIGHT INTO BREE STREET DROP OFF AND TURN LEFT INTO JOPANNESBURG JACK MINCER TAXI RANK DROP OFF AND LOAD.

IN RETURN TURN RIGHT INTO PLEIN STREET, TURN RIGHT INTO BANKET STREET, TURN LEFT INTO BREE STREET, TURN LEFT INTO END STREET, TURN RIGHT INTO ROCKEY STREET, TURN RIGHT INTO SIVERWRIGHT AVENUE M2 EAST, RETURN BACK THE SAME ROUTE TO VOSLOORUS PHASE 1 NGANU STREET TEMPORARY ALLOCATED TAXI RANK.

7.1.1.1 VOSLOORUS TRANSFER TAXI RANK (Origin), JOHANNESBURG JACK MINCER TAXI RANK (Destination) -GPEMM(VBDTA)3106(10010V1001YI10057223)FROM VOSLOORUS TRANSFER TAXI RANK LOAD,PROCEED STRAIGHT INTO N3,PROCEED STRAIGHT AND JOIN M2,PROCEED STRAIGHT AND TURN RIGHT INTO REFINERY ROAD,TURN LEFT INTO PARK STREET,PROCEED STRAIGHT INTO JACK STREET,PROCEED STRAIGHT AND TURN RIGHT INTO RAILWAY STREET,TURN LEFT INTO PLANTATION STREET DROP OFF AND LOAD.

RETURN ROUTE: FROM TAXI RANK PROCEED STRAIGHT INTO PLANTATION STREET, TURN RIGHT INTO PARK ROAD, PROCEED STRAIGHT INTO JACK STREET AND RETURN BACK SAME ROUTE TO VOSLOORUS TRANSFER TAXI RANK.

7.1.1.2 DUNSWART STATION TAXI RANK (Origin), ELANDSFONTEIN STATION TAXI RANK (Destination) -GPEMM(VBDTA)3107(1001JS1000IP00057224)FROM DUNSWART TAXI RANK LOAD,TURN LEFT INTO MAIN REEF ROAD,PROCEED STRAIGHT INTO CASON ROAD, PROCEED STRAIGHT AND PASS ANGELO AND LILLIANTON,PROCEED STRAIGHT INTO KNIGHTS HOSPITAL DROP OFF AND LOAD,TURN LEFT INTO MAIN STREET,PROCEED STRAIGHT AND PASS WITFIELD INDUSTRIA,PROCEED STRAIGHT INTO N12,TURN LEFT INTO JET PARK ROAD,TURN RIGHT INTO JET PARK ROAD,PROCEED STRAIGHT INTO ELANDSFONTEIN TAXI RANK DROP OFF AND LOAD AND RETURN BACK SAME ROUTE TO DUNSWART TAXI RANK.

ALTERNATIVE RETURN ROUTE:FROM ELANDSFONTEIN TAXI RANK,PROCEED STRAIGHT INTO J.P.ROAD,TURN RIGHT INTO GRIFFITHS ROAD,TURN LEFT INTO JONES ROAD,PROCEED STRAIGHT AND PASS E MPERORS PALACE DROP OFF AND LOAD,RETURN BACK TO JONES ROAD,TURN RIGHT INTO JONES ROAD,TURN LEFT INTO SPRINGBOK ROAD DROP OFF A AND LOAD,TURN LEFT INTO YALDWYN ROAD DROP OFF AND LOAD,PROCEED STRAIGHT INTO RICH ROAD,TUR LEFT INTO ATLAS ROAD,TURN RIGHT IN TO MERCURY STREET,PASS FINCH STREET,PROCEED STRAIGHT AN D TURN LEFT INTO VERNUS STREET,TURN LEFT INTO REIER STREET DROP OFF AND LOAD,TURN RIGHT INTO ATLAS VILLE TAXI RANK DROP OFF AND LOAD,TURN RIGHT INTO FINCH STREET.PROCEED STRAIGHT INTO ELIZABETH ROAD,PROCEED STRAIGHT INTO BARTLET ROAD,PASS THE FOLLOWING TOWNS: BEYERS PARK,IMPALA PARK,TURN LEFT INTO DOMEHL ROAD,PROCEED STRAIGHT AND TURN RIGHT INTO SKEW ROAD,TURN LEFT INTO PAUL SMITH ROAD,TURN RIGHT INTO ATLAS ROAD,TURN LEFT INTO CASON STREET INTO MAIN REEF ROAD INTO DUNSWART TAXI RANK.

- 7.1.1.2 DUNSWART STATION TAXI RANK (Origin), ELANDSFONTEIN STATION TAXI RANK (Destination) GPEMM (VBDTA)3107(1001JS1000IP00057225)FROM DUNSWART TAXI RANK LOAD,TURN LEFT INTO MAIN REEF ROAD,PROCEED STRAIGHT INTO CASON ROAD,TURN RIGHT INTO PRETORIA ROAD, PROCEED STRAIGHT INTO JET PARK ROAD,TURN RIGHT INTO JET PARK ROAD,TURN LEFT INTO JET PARK ROAD,INTO ELANDSFONTEIN TAXI RANK DROP OFF AND LOAD,AND RETURN BACK SAME ROUTE TO DUNSWART TAXI RANK.
- 7.1.1.2 DUNSWART STATION TAXI RANK (Origin), ELANDSFONTEIN STATION TAXI RANK (Destination) GPEMM (VBDTA)3107A1(1001JS1000IP00057226)FROM DUNSWART TAXI RANK LOAD,TURN LEFT INTO MAIN REEF ROAD,PROCEED STRAIGHT INTO CASON ROAD,TURN RIGHT INTO PRETORIA ROAD, PROCEED STRAIGHT INTO JET PARK ROAD,TURN RIGHT INTO JET PARK ROAD,TURN LEFT INTO JET PARK ROAD,INTO ELANDSFONTEIN TAXI RANK DROP OFF AND LOAD,AND RETURN BACK SAME ROUTE TO DUNSWART TAXI RANK.
- 7.1.1.2 MAILULA TAXI RANK(VOSLOORUS) (Origin), BOKSBURG TOWN MARKET TAXI RANK (Destination) GPEMM (VBDTA)3111(10022Q1001NW00057227)FROM VOSLOORUS MAILULA TAXI RANK LOAD, TURN RIGHT INTO ROETS DRIVE, TURN LEFT INTO MOAGI STREET, TURN RIGHT INTO GAMPU STREET, TURN RIGHT INTO MABASO STREET, PROCEED STRAIGHT AND JOIN M.C. BOTHA DRIVE, PROCEED STRAIGHT AND JOIN BARRY MARAIS DRIVE, TURN RIGHT INTO OLD HEIDELBURG ROAD, TURN LEFT INTO HEIDELBURG ROAD, PROCEED STRAIGHT AND PASS VEGIELAND DROP OFF AND LOAD ,TURN RIGHT INTO NORTH BOUNDARY ROAD,TURN RIGHT INTO AGULHAAS STREET, PASS GROENEVALE AND KLIPOORTJIE DROP OFF AND LOAD, TURN LEFT INTO RONDEBULT DROP OFF AND LOAD, PROCEED STRAIGHT AND OFF RAMP INTO M46, TURN LEFT INTO COMMISSIONER STREET INTO EAST RAND STATION DROP OFF AND LOAD, RETURN BACK TO COMMISSIONER STREET, TURN LEFT INTO RISSIK STREET, PROCEED STRAIGHT INTO COMET ROAD, PROCED STRAIGHT AND TURN RIGHT INTO RONDEBULT ROAD, PROCEED STRAIGHT AND TURN LEFT INTO RIETFONTEIN DROP OFF AND LOAD DROP OFF AND LOAD, PROCEED STRAIGHT INTO EAST RAND MALL DROP OFF AND LOAD, TURN RIGHT INTO NORTH RAND ROAD, PROCEED STRAIGHT AND TURN RIGHT INTO PRITCHARD STREET, PROCEED STRAIGHT AND TURN RIUGHT INTO LEEWPOORT STREET, TURN LEFT INTO PRETORIA ROAD, TURN LEFT INTO ADDERLEY ROAD INTO BOKSBURG TAXI RANK DROP OFF AND LOAD AND RETURN BACK SAME ROUTE TO MAILULA TAXI RANK (VOSLOORUS).
- 7.1.1.2 VOSLOORUS TRANSFER TAXI RANK (Origin), BOKSBURG TOWN MARKET TAXI RANK (Destination) GPEMM (VBDTA)3111 A1(10010V1001NW00057228)FROM VOSLOORUS TRANSFER TAXI RANK LOAD,PROCEED STRAIGHT INTO BARRY MARAIS DRIVE,TURN LEFT INTO VILLA LIZA DROP OFF AND LOAD ALONG THE ROUTE,PROCEED STRAIGHT INTO DAWN PARK DROP OFF AND LOAD ALONG THE ROUTE,TURN LEFT INTO RONDEBULT,TURN RIGHT INTO KING FISHER STREET,PROCEED STRAIGHT AND PASS SUNWARD PARK HOSPITAL DROP OFF AND LOAD ALONG THE ROUTE ,TURN LEFT INTO TRICHART STREET, PROCEED STRAIGHT AND PASS PARK RAND DROP OFF AND LOAD,TURN LEFT INTO ADDERLEY ROAD INTO BOKSBURG TAXI RANK DROP OFF AND LOAD AND RETURN BACK SAME ROUTE TO VOSLOORUS TAXI RANK.
- 7.1.1.2 VOSLOORUS TRANSFER TAXI RANK (Origin), DUNSWART STATION TAXI RANK (Destination) GPEMM (VBDTA)3113(10010V1001JS00057229)FROM VOSLOORUS TRANSFER TAXI RANK LOAD,PROCEED STRAIGHT INTO BARRY MARAIS ROAD,PROCEED STRAIGHT INTO OLD HEIDELBURG ROAD DROP OFF AND LOAD,PROCEED STRAIGHT WITH BARRY MARAIS DRIVE,TO VILLA LIZA DROP OFF AND LOAD,PROCEED STRAIGHT INTO DAWN PARK DROP OFF AND LOAD,PROCEED STRAIGHT INTO HOLOMISA DROP OFF AND LOAD,PROCEED STRAIGHT INTO BOKSBURG PRISON DROP OFF AND LOAD,PROCEED STRAIGHT INTO VAN DYK ROAD,PROCEED STRAIGHT INTO ATLAS ROAD,PROCEED STRAIGHT INTO PAUL SMITH ROAD,PROCEED STRAIGHT INTO INDUSTRIAL SITE DROP OFF AND LOAD,TURN LEFT INTO 14TH AVENUE,TURN LEFT INTO MAIN REEF ROAD,INTO DUNSWART STATION TAXI RANK DROP OFF AND LOAD.

- 7.1.1.2 VOSLOORUS TRANSFER TAXI RANK (Origin), DUNSWART STATION TAXI RANK (Destination) GPEMM (VBDTA)3113 A1(10010V1001JS00057230)FROM VOSLOORUS TRANSFER TAXI RANK LOAD,PROCEED STRAIGHT INTO BARRY MARAIS ROAD,PROCEED STRAIGHT INTO OLD HEIDELBURG ROAD DROP OFF AND LOAD,PROCEED STRAIGHT WITH BARRY MARAIS DRIVE,TO VILLA LIZA DROP OFF AND LOAD,PROCEED STRAIGHT INTO DAWN PARK DROPOFF AND LOAD,PROCEED STRAIGHT INTO HOLOMISA DROP OFF AND LOAD,PROCEED STRAIGHT INTO BOKSBURG PRISON DROP OFF AND LOAD,PROCEED STRAIGHT INTO VAN DYK ROAD, TURN LEFT INTO BAKPAN ROAD,TURN RIGHT INTO COMMISSIONER STREET INTO LEVER BROTHERS DROP OFF AND LOAD,PASS COLGATE PALMOLIVE,PROCEED STRAIGHT AND TURN LEFT INTO MAIN REEF ROAD INTO DUNSWART STATION TAXI RANK DROP OFF AND LOAD AND RETURN BACK SAME ROUTE TO VOSLOORUS TRANSFER TAXI RANK.
- 7.1.1.2 DUNSWART STATION TAXI RANK (Origin), KEMPTON PARK STATION TAXI RANK (Destination) -GPEMM(VBDTA)3114(1001JS1001K600057231)FROM DUNSWART TAXI RANK LOAD,TURN LEFT INTO MAIN REEFR ROAD,PROCEED STRAIGHT INTO CASON ROAD,PROCEED STRAIGHT AN DTUR RIGHT INTO RIETFONTEIN ROAD,PROCFEED TRAIGHT INTO R21,OFF RAMP INTO GRIFFITHS ROAD,TURNN RIGHT INTO GRIFFITHS ROAD,TURN LEFT INTO JONES ROAD,PROCEED STRAIGHT AND PASS EMPERORS PALACE DROP OFF AND LOAD,TURN RIGHT INTO PRETORIA ROAD, PROCEED STRAIGHT INTO RHODES FIELD DROP OFF AND LOAD,TURN LEFT INTO KEMPTON PARK STATION TAXI RANK DROP OFF AND LOAD AND RETURN BACK SAME ROUTE TO DUNSWART TAXI RANK.

ALTERNATIVE RETURN ROUTE: FROM TAXI RANK TURN LEFT INTO PRETORIA ROAD, TURN RIGHT INTO CENTRAL AVENUE, TURN RIGHT INTO LANGENHOVEN ROAD, TURN LEFT INTO ALBETROS STREET, PROCEED STRAIGHT AND OFF RAMP INTO R23 BENONI ROAD, TURN RIGHT INTO ATLAS ROAD, PROCEED STRAIGHT INTO M43, TURN LEFT INTO COMMISSIONER STREET, TURN RIGHT INTO MAIN REEF ROAD INTO DUNSWART TAXI RANK.

7.1.1.2 ZONKIZIZWE EXTENSION 2 (SUNRISE) (Origin), GERMISTON STATION MAIN TAXI RANK (Destination) -GPEMM(VBDTA)3115(10022R1001N300057232)FROM ZONKIZIZWE EXTENSION 2(SUNRISE) TEMPORARY ALLOCATED TAXI RANK LOAD,PROCEED STRAIGHT INTO KHOTSO STREET,TURN LEFT INTO MERCURY STREET AND VERNUS STREET DROP OFF AND LOAD,PROCEED STRAIGHT INTO BIERMAN STREET,PROCEED STRAIGHT AND JOIN BRICKFIELD ROAD,PROCEED STRAIGHT AND JOIN LEONDALE ROAD DROP OFF AND LOAD,PROCEED STRAIGHT AND JOIN OSBORN ROAD DROP OFF AND LOAD,TURN LEFT INTO ROSSOUW STREET,PROCEED STRAIGHT AND JOIN WADEVILLE ROAD,TURN LEFT INTO DAVIDSON STREET,PRPOCEED STRAIGHT AND TURN LEFT INTO DEKEMA STREET,PROCEED STRAIGHT AND TURN LEFT INTO SBORN STREET,PROCEED STRAIGHT AND JOIN OLIVIER ROAD,PROCEED STRAIGHT INTO VOORTREKKER STREET,TURN LEFT INTO ELSBURG ROAD DROP OFF AND LOAD,PROCEED STRAIGHT INTO MEYER STREET DROP OFF AND LOAD,TURN RIGHT INTO JACK STREET DROP OFF AND LOAD,PROCEED STRAIGHT AND JOIN PARK,TURN RIGHT INTO RAILWAY STREET TURN LEFT INTO GERMISTON STATION TAXI RANK DROP OFF AND LOAD.

RETURN ROUTE: FROM THE TAXI RANK TURN RIGHT INTO PLANTATION ROAD, TURN LEFT INTO RAILWAY STREET,TURN RIGHT INTO LINTON JONES,TURN LEFT INTO VICTORIA STREET,TURN LEFT INTO ELSBURG AND RETURN BACK THE SAME ROUTE TO ZONKIZIZWE EXTENION 2 (SUNRISE) TEMPORARY ALLOCATED TAXI RANK.

7.1.1.2 VOSLOORUS TRANSFER TAXI RANK (Origin), ALBERTON TAXI RANK (Destination) -GPEMM(VBDTA)3116(10010V10010U00057233)FROM VOSLOORUS TRANSFER TAXI RANK LOAD, PROCEED STRAIGHT INTO N3,PROCEED STRAIGHT AND OFF RAMP INTO GREY AVENUE,TURN LEFT INTO KRITZINGER ROAD,PROCEED STRAIGHT AND TURN RIGHT INTO KRITZINGER ROAD DROP OFF AND LOAD,TURN RIGHT INTO BLOWTALP STREET,PROCEED STRAIGHT AND TURN LEFT INTO RADIO ROAD DROP OFF AND LOAD,TURN RIGHT INTO ANDRIES PRETORIUS ROAD DROP OFF AND LOAD,TURN LEFT INTO 2ND AVENUE DROP OFF AND LOAD,TURN RIGHT INTO HENDRICK POT GIETER DROP OFF AND LOAD,TURN LEFT INTO 7TH STREET,PROCEED STRAIGHT AND JOIN REDRUTHN STREET DROP OFF AND LOAD,TURN LEFT INTO CLINTON ROAD,PROCEED STRAIGHT INTO SHOPRITE DROP OFF AND LOAD,PROCEEE TRAIGHT INTO UNION HOSPITAL DROP OFF AND LOAD,TURN RIGHT INTO RINGPAD WEG,TURN LEFT INTO HELSTON ROAD,TURN RIGHT INTO VOORTREKKER STREET,TURN LEFT INTO RING ROAD EAST INTO ALBERTON TAXI RANK DROP OFF AND LOAD.

RETURN ROUTE: FROM TAXI RANK TURN LEFT INTO PADSTOW STREET, TURN LEFT INTO VOORTREKKER STREET, TURN RIGHT INTO RING ROAD EAST, TURN LEFT INTO HEIDELBURG ROAD, PROCEED STRAIGHT AND OFF RAMP INTO N3, OFF RAMP INTO VOSLOORUS, TURN RIGHT INTO BARRY MARAIS DRIVE INTO VOSLOORUS TRANSFER TAXI RANK.

ALTERNATIVE RETURN ROUTE:FROM TAXI RANK RETURN UNTIL BARRY MARAIS DRIVE, TURN RIGHT INTO M.C. BOTHA DRIVE, TURN LEFT INTO SAM SEKOATI DRIVE, TURN RIGHT INTO MASIANOKE STREET,PROCEED STRAIGHT AND PASS KINGDOM HALL,PROCEED TRAIGHT AND TURN LEFT INTO MOAGI STREET,PROCEED STRAIGHT AND TURN RIGHT INTO ROETS DRIVE DROP OFF AND LOAD,PROCEED STRAIGHT AND TURN RIGHT INTO DIBETSO STREET DROP OFF AND LOAD,TURN LEFT INTO MOAGI STREET,TURN RIGHT INTO HATTINGH DRIVE,TURN LEFT INTO M.C.BOTHA DRIVE INTO VOSLOORUS TRANSFER TAXI RANK DROP OFF

AND LOAD.

7.1.1.3 VOSLOORUS TRANSFER TAXI RANK (Origin), ALBERTON TAXI RANK (Destination) - GPEMM(VBDTA)3116 A1(10010V10010U00057234)FROM VOSLOORUS TRANSFER TAXI RANK LOAD, PROCEED STRAIGHT INTO N3,OFF RAMP INTO HEIDELBURG ROAD,TURN RIGHT INTO HEIDELBURG ROAD ,TURN LEFT INTO VEREENIGING ROAD,TURN RIGHT INTO ANDRE MARIUS STREET,PROCEED STRAIGHT AND JOIN BOSWORTH STREET DROP OFF AND LOAD,TURN RIGHT INTO POT GIETER STREET DROP OFF AND LOAD,TURN RIGHT INTO DAN JACOBS STREET,TURN LEFT INTO VEREENIGING ROAD,TURN LEFT INTO HEIDELBURGB ROAD,TURN RIGHT INTO VOORTREKKER STREET,TURN RIGHT INTO RING ROAD EAST,INTO ALBERTON TAXI RANK DROP OFF AND LOAD AND RETURN BACK SAME ROUTE TO VOSLOORUS TRANSFER TAXI RANK.

ALTERNATIVE RETURN ROUTE: FROM TAXI RANK TURN LEFT INTO PADSTOW STREET, TURN LEFT INTO VOORTREKKER STREET, TURN RIGHT INTO RING ROAD EAS, TURN LEFT INTO HEIDELBURG ROAD, PROCEED STRAIGHT AND PASS LEONDALE, ROODEKOP, TURN RIGHT INTO OLD HEIDELBURG ROAD, TURN RIGHT INTO LEONDALE ROAD, TURN RIGHT INTO BRINKFIELD STREET, TURN LEFT INTO MOAGI STREET, INTO SPRUITVIEW SHOPPING COMPLEX DROP OFF AND LOAD, TURN LEFT INTO NOMBHELA DRIVE, PROCEED STRAIGHT AND TURN LEFT INTO M.C. BOTHA DRIVE INTO VOSLOORUS TRANSFRER TAXI RANK DROP OFF AND LOAD.

7.1.1.3 VOSLOORUS TRANSFER TAXI RANK (Origin), GERMISTON STATION MAIN TAXI RANK (Destination) -GPEMM(VBDTA)3117(10010V1001N300057235)FROM VOSLOORUS TRANSFER TAXI RANK LOAD, TURN RIGHT INTO BARRY MARAIS STREET, TURN RIGHT INTO OLD HEIDELBURG ROAD, TURN LEFT INTO HEIDELBURG ROAD, PROCEEED STRAIGHT INTO PLANTATION FARM DROP OFF AND LOAD, PROCEED STRAIGHT AND PASS RONDEBULT SCHOOL DROP OFF AND LOAD, PROCEED STRAIGHT INTO VEGIELAND DROP OFF AND LOAD, PROCEED STRAIGHT INTO ELSPARK PICK'N PAY DROP OFF AND LOAD, PROCEED STRAIGHT INTO GRACELAND DROP OFF AND LOAD, PROCEED STRAIGHT AND TURN LEFT INTO BURG ROAD, TURN RIGHT INTO VOORTREKKER STREET, TURN RIGHT INTO VOORTRELKKER STREET, PROCEED STRAIGHT AND PASS ELISBSURG STATION DROP OFF AND LOAD, TURN LEFT INTO ELSBURG ROAD, PROCEED STRAIGHT AND PASS PARK HILL, PROCEED STRAIGHT AND JOIN PRESIDENT STREET, PROCEED STRAIGHT AND JOIN MEYER STREET DROP OFF AND LOAD, PROCEED STRAIGHT AND JOIN JACK STREET DROP OFF, TURN RIGHT INTO RAILWAY STREET, TURN LEFT INTO PLANTATION STREET INTO GERMISTON STATION TAXI RANK DROP OFF AND LOAD.

RETURN ROUTE: FROM THE TAXI RANK, TURN LEFT INTO RAILWAY STREET, TURN LEFT INTO LINTON JONES STREET, PROCEED STRAIGHT AND JOIN LOWER STREET, TURN RIGHT INTO ELBURG ROAD, TURN LEFT INTO HEIDELBURG ROAD AND RETURN BACK SAME ROUTE TO VOSLOORUS TRANSFER TAXI RANK.

- 7.1.1.3 MAILULA TAXI RANK(VOSLOORUS) (Origin), GERMISTON STATION MAIN TAXI RANK (Destination) -GPEMM(VBDTA)3118(10022Q1001N300057236)FROM MAILULA TAXI RANK LOAD,TURN LEFT INTO MAHOOADISA ROAD,TURN RIGHT INTO BIERMAN STREET,PROCEEED STRAIGHT INTO BRINKFIELD STREET,PROCEED STRAIGHT INTO LEONDALE ROAD,PROCEED STRAIGHT AND TURN LEFT INTO OLD HEIDELBURG ROAD,TURN RIGHT INTO VAN DYK ROAD,TURN LEFT INTO OSBORN ROAD,PROCEED STRAIGHT INTO OLIVER STREET DROP OFF, PROCEED STRAIGHT INTO VOORTREKKER STREET,TURN LEFT INTO ELIBURG ROAD,PROCEED STRAIGHT INTO PRESIDENT STREET,TURN LEFT INTO MEYER STREET DROP OFF,TURN RIGHT INTO JACK STREET,TURN RIGHT INTO RAILWAY STREET,TURN LEFT INTO PLANTATION STREET INTO GERMISTON STATION TAXI RANK DROP OFF AND LOAD AND RETURN BACK SAME ROUTE TO MAILULA TAXI RANK.
- 7.1.1.3 VOSLOORUS LESEDI TAXI RANK (Origin), GERMISTON STATION MAIN TAXI RANK (Destination) -GPEMM(VBDTA)3119(1002201001N300057237)FROM VOSLOORUS LESEDI TAXI RANK LOAD,TURN RIGHT INTO M.C BOTHA ROAD,PROCEED STRAIGHT AND JOIN BARRY MARAIS, TURN LEFT INTO OLD HEIDELBERG ROAD, PROCEED STRAIGHT AND TURN RIGHT TO VAN DYK ROAD,TURN LEFT INTO OSBORN STREET, PROCEED STRAIGHT INTO OLIVER STREET DROP OFF, PROCEED STRAIGHT INTO VOORTREKKER STREET,TURN LEFT INTO ELISBURG ROAD,PROCEED STRAIGHT INTO PRESIDENT STREET,TURN LEFT INTO MEYER STREET DROP OFF,TURN RIGHT INTO JACK STREET,TURN RIGHT INTO RAILWAY STREET,TURN LEFT INTO PLANTATION STREET INTO GERMISTON STATION TAXI RANK DROP OFF AND LOAD AND RETURN BACK SAME ROUTE TO VOSLOORUS LESEDI TAXI RANK.
- 7.1.1.3 SPRUITVIEW SHOPPING CENTRE (Origin), GERMISTON STATION MAIN TAXI RANK (Destination) -GPEMM(VBDTA)3120(1001US1001N300057238)FROM SPRUITVIEW SHOPPING COMPLEX TAXI RANK LOAD,TURN RIGHT INTO MOAGI STREET,TURN RIGHT INTO BRICKFIELD STREET,PROCEED STRAIGHT INTO LEONDALE ROAD,PROCEED STRAIGHT AND PASS PHUMULA, PROCEED STRAIGHT INTO OSBORN ROAD, PROCEED STRAIGHT INTO OLIVIER STREET,PROCEED STRAIGHT INTO VOORTREKKER STREET,PROCEED STRAIGHT INTO TURN LEFT INTO ELSBURG ROAD,PROCEED STRAIGHT AND PASS PARK HILL,PROCEED STRAIGHT AND JOIN PRESIDENT STREET,PROCEED STRAIGHT AND JOIN MEYER STREET DROP OFF AND LOAD,PROCEED STRAIGHT AND JOIN JACK STREET DROP OFF,TURN RIGHT INTO RAILWAY STREET,TURN LEFT INTO PLANTATION STREET INTO GERMISTON STATION TAXI RANK DROP OFF AND LOAD. RETURN ROUTE: FROM THE TAXI RANK,TURN LEFT INTO RAILWAY STREET,TURN LEFT INTO LINTON JONES

STREET, PROCEED STRAIGHT AND JOIN LOWER STREET, TURN RIGHT INTO ELBURG ROAD, TURN LEFT INTO HEIDELBURG ROAD AND RETURN BACK AME ROUTE TO SPRUITVIEW SHOPPING COMPLEX TAXI RANK.

- 7.1.1.3 PHUMULA TEMPORARY ALLOCATED TAXI RANK (Origin), JOHANNESBURG JACK MINCER TAXI RANK (Destination) - GPEMM(VBDTA)3121(10022S1001YI10057239)FROM PHUMULA TEMPORARY ALLOCATED TAXI RANK LOAD,TURN LEFT INTO OLD HEIDELBURG ROAD,PROCEED STRAIGHT AND PASS ROODEKOP DROP OFF,PROCEED STRAIGHT AND TURN RIGHT INTO N3,PROCEED STRAIGHT INTO M2 WEST,TURN LOEFT INTO JOE SLOVO DRIVE,TURN LEFT INTO SIMMET STREET DROP OFF,PROCEED STRAIGHT INTO JEPPE STREET DROP OFF,TURN RIGHT INTO KRUIS STREET DROP OFF,TURN RIGHT INTO WANDERERS STREET DROP OFF,TURN RIGHT INTO KRUIS STREET DROP OFF,TURN RIGHT INTO WANDERERS STREET DROP OFF,TURN RIGHT INTO PLEIN STREET DROP OFF,TURN RIGHT INTO KLEIN STREET DROP OFF,TURN LEFT INTO BREE STREET DROP OFF,TURN LEFT INTO TROY STREET DROP OFF,TURN LEFT INTO JACK MINCER TAXI RANK DROP OFF AND LOAD AND RETURN BACK SAME ROUTE TO PHUMULA TEMPORARY ALLOCATED TAXI RANK.
- 7.1.1.3 DUNSWART STATION TAXI RANK (Origin), Malandela(Tsakane) (Malandela) (Destination) -GPEMM(VBDTA)3122(1001JS10000900057240)FROM DUNSWART STATION TAXI RANK LOAD, TURNN RIGHT INTO MAINREEF ROAD, TURN LEFT INTO COMMISSIONER STREE, TURN LEFT INTO ATLAS STREET, PROCEED STRAIGHT INTO VAN DYK ROAD, TURN LEFT INTO JUBILLEE ROAD, PROCEED STRAIGHT INTO LOUW STREET, PROCEED STRAIGHT INTO R554 BRAKPAN ROAD, PROCEED STRAIGHT INTO CARNIVAL CITY DROP OFF AND LOAD, TURN RIGHT INTO HEIDELBURG ROAD, PROCEED STRAIGHT AND PASS DALPARK EXT.1 DROP OFF AND LOAD, PROCEED STRAIGHT INTO HEIDELBURG ROAD, TURN LEFT INTO GELUKSDAL ROAD DROP OFF AND LOAD, TURN RIGHT INTO 12TH STREET, PROCEED STRAIGHT AND JOIN ZULU STREET, TURN LEFT INTO MALANDELA STREET, TURN LEFT INTO MHLAMBE STREET, INTO MALANDELA TAXI RANK DROP OFF AND LOAD AND RETURN BACK SAME ROUTE TO DUNSWART TAXI RANK.
- 7.1.1.3 DUNSWART STATION TAXI RANK (Origin), DUDUZA TAXI RANK BAY NO.803 (Destination) -GPEMM(VBDTA)3122A1(1001JS1001V800057241)FROM DUNSWART STATION TAXI RANK LOAD, TURN RIGHT INTO MAIN REEF ROAD ,TURN LEFT INTO COMMISSIONER STREE,TURN LEFT INTO ATLAS STREET, PROCEED STRAIGHT INTO VAN DYK ROAD,TURN LEFT INTO JUBILLEE ROAD,PROCEED STRAIGHT AND PASS CARNIVAL MALL DROP OFF AND LOAD,TURN RIGHT INTO HEIDELBURG ROAD, ,TURN LEFT INTO GELUKSDAL ROAD DROP OFF AND LOAD,TURN RIGHT INTO 12TH STREET,PROCEED STRAIGHT AND JOIN ZULU STREET,TURN LEFT INTO MALANDELA STREET DROP OFF AND LOAD,TURN LEFT INTO NDABEZITHA STRAIGHT DROP OFF AND LOAD,PROCEED STRAIGHT INTO JUDUZA TAXI RANJK DROP OFF AND LOAD. RETURN ROUTE: FROM TAXI RANK TURN LEFT INTO VLAKFONTEIN ROAD,PROCEED STRAIGHT INTO 12TH STREET,PROCEED STRAIGHT AND TURN LEFT INTO VLAKFONTEIN ROAD,PROCEED STRAIGHT INTO 12TH RIGHT INTO R23 BENONI,TURN LEFT INTO JUBILEE STREET AND RETURN SAME ROUTE TO DUNSWART TAXI RANK.
- 7.1.1.3 VALELISA TEMPORARY ALLOCATED TAXI RANK(DAWN PARK) (Origin), GERMISTON STATION MAIN TAXI RANK (Destination) - GPEMM(VBDTA)3123(10022T1001N300057242)FROM VALELISA TEMPORARY ALLOCATED TAXI RANK LOAD,PROCEED STRAIGHT INTO LAMA STREET,TURN RIGHT INTO WATERBUCK STREET,TURN RIGHT INTO ELEPHANT STREET,TURN LEFT INTO PATRIDGE STREET,PROCEED STRAIGHT INTO DAWN PARK TAXI RANK LOAD,RETURN BACK TO PATRIDGE STREET,TURN LEFT INTO BARRY MARAIS STREET,PROCEED STRAIGHT AND PASS HOLOMISA,TURN LEFT INTO EAST CENTRAL ROAD,PRO CEED STRAIGHT AND PASS WINDMILL PARK,TURN RIGHT INTO RONDEBULT ROAD,TURN LEFT INTO VAN DYK ROAD, PROCEED STRAIGHT AND TURN RIGHT INTO OLD HEIDELBURG ROAD,PROCEED STRAIGHT INTO ELSPARK PICK'N PAY DROP OFF AND LOAD,PROCEED STRAIGHT INTO GRACELAND DROP OFF AND LOAD,PROCEED STRAIGHT AND TURN LEFT INTO BURG ROAD,TURN RIGHT INTO VOORTREKKER STREET,TURN RIGHT INTO VOORTREKKER STREET,PROCEED STRAIGHT AND PASS ELISBURG STATION DROP OFF AND LOAD,TURN LEFT INTO ELSBURG ROAD,PROCEED STRAIGHT AND PASS PARK HILL,PROCEED STRAIGHT AND JOIN PRESIDENT STREET,PROCEED STRAIGHT AND PASS PARK HILL,PROCEED STRAIGHT AND JOIN PRESIDENT STREET,PROCEED STRAIGHT AND PASS PARK HILL,PROCEED STRAIGHT AND JOIN PRESIDENT STREET,PROCEED STRAIGHT AND PASS PARK HILL,PROCEED STRAIGHT AND JOIN PRESIDENT STREET,PROCEED STRAIGHT AND PASS PARK HILL,PROCEED STRAIGHT AND JOIN PRESIDENT STREET,PROCEED STRAIGHT AND PASS PARK HILL,PROCEED STRAIGHT AND JOIN PRESIDENT STREET,PROCEED STRAIGHT AND PASS PARK HILL,PROCEED STRAIGHT AND JOIN PRESIDENT STREET,PROCEED STRAIGHT AND PASS PARK HILL,PROCEED STRAIGHT AND JOIN STREET INTO GERMISTON STATION TAXI RANK DROP OFF AND LOAD.

RETURN ROUTE: FROM THE TAXI RANK,TURN LEFT INTO RAILWAY STREET,TURN LEFT INTO LINTON JONES STREET,PROCEED STRAIGHT AND JOIN LOWER STREET,TURN RIGHT INTO ELBURG ROAD, TURN LEFT INTO HEIDELBURG ROAD,TURN LEFT INTO WEST CENTRAL,PROCEED STRAIGHT INTO SOUTH BOUNDARY, TURN RIGHT INTO EAST CENTRAL ,AND RETURN BACK ROUTE TO VALELISA TEMPORARY ALLOCATED TAXI RANK(DAWN PARK)

7.1.1.3 SUNWARD PARK PICK' PAY TEMPORARY ALLOCATED TAXI RANK (Origin), GERMISTON STATION MAIN TAXI RANK (Destination) - GPEMM(VBDTA)3125(10022U1001N300057243)FROM SUNWARD PARK PICK 'N PAY TAXI RANK LOAD,PROCEED STRAIGHT INTO KING FISHER STREET, PROCEED STRAIGHT INTO FREEWAY PARK,TURN RIGHT INTO HEIDELBURG ROAD,PROCEED STRAIGHT INTO GRACELAND DROP OFF AND LOAD,PROCEED STRAIGHT AND TURN LEFT INTO BRUG STREET,TURN RIGHT INTO VOORTREKKER STREET DROP OFF AND LOAD,TURN LEFT INTO ELSBURG ROAD,PROCEED STRAIGHT INTO PRESIDENT STREET DROP OFF AND LOAD, PROCEED STRAIGHT AND JOIN MEYER STREET DROP OFF AND LOAD,PROCEED STRAIGHT AND JOIN JACK STREET DROP OFF, TURN RIGHT INTO RAILWAY STREET, TURN LEFT INTO PLANTATION STREET INTO GERMISTON STATION TAXI RANK DROP OFF AND LOAD.

RETURN ROUTE: FROM THE TAXI RANK, TURN LEFT INTO RAILWAY STREET, TURN LEFT INTO LINTON JONES STREET, PROCEED STRAIGHT AND JOIN LOWER STREET, TURN RIGHT INTO ELSBURG ROAD, TURN LEFT INTO HEIDELBURG ROAD, PROCEED STRAIGHT INTO KING FISHER STREET, AND RETURN BACK SAME ROUTE TO SUNWARD PARK PICK' PAY TEMPORARY ALLOCATED TAXI RANK.

- 7.1.1.4 DUNSWART STATION TAXI RANK (Origin), KINGFISHER (Freeway Park) (Destination) -GPEMM(VBDTA)3127(1001JS1001N300057244)FROM DUNSWART TAXI RANK LOAD,TURN RIGHT INTO MAIN REEF ROAD,TURN LEFT INTO COMMISSIONER TREET,TURN LEFT INTO ATLAS ROAD,PROCEED STRAIGHT INTO VAN DYK ROAD,TURN RIGHT INJTO MIMOSA STREET,PROCEED STRAIGHT INTO PARK RAND SHOPPING COMPLEX DROP OFF AND LOAD,PROCEED STRAIGHT INTO VAN WYK RYLAAN,TURN LEFT INTO OPPERMAN STREET DROP OFF AND LOAD,TURN LEFT INTO SLATTER STREET DROP OFF AND LOAD,TURN RIGHT INTO KIRSCH STREET DROP OFF AND LOAD,TURN LEFT INTO TRICHARD TREET DROP OFF AND LOAD,PROCEED STRAIGHT INTO PARK RAND DROP OFF AND LOAD,TURN RIGHT INTO KING FISHER AVENUE DROP OFF AND LOAD,PROCEED STRAIGHT AND TURN LEFT INTO MORGENSTER ROAD DROP OFF AND LOAD,TURN LEFT INTO RONDEBULT ROAD,TURN RIGHT INTO KING FISHER AVENUE DROP OFF AND LOAD,TURN BACK SAME ROUTE TO DUNSWART TAXI RANK.
- 7.1.1.4 DUNSWART STATION TAXI RANK (Origin), GERMISTON STATION MAIN TAXI RANK (Destination) -GPEMM(VBDTA)3128(1001JS1001N300057245)FROM DUNSWART STATION TAXI RANK LOAD, PROCEED STRAIGHT INTO ATLAS ROAD,TURN RIGHT INTO MAIN REEF ROAD, TURN RIGHT INTO COMMISSIONER STREET,PROCEED STRAIGHT INTO LEEUPORT, PROCEED STRAIGHT AND PASS BOKSBURG TAXI RANK DROP OFF AND LOAD, PROCEED STRAIGHT AND TURN RIGHT INTO RONDEBULT ROAD,OFF RAMP INTO M46, TURN LEFT INTO COMMISSIONER STREET, PROCEED STRAIGHT INTO EAST RAND STATION DROP OFF AND LOAD, PROCEED STRAIGHT INTO LINTON JONES STREET DROP OFF AND LOAD,PROCEED STRAIGHT INTO RAMAPHOSA SQUATTER CAMP DROP OFF AND LOAD,PROCEED STRAIGHT INTO DELMO GARDENS,PROCEED STRAIGHT INTO DELMO PARK DROP OFF AND LOAD,PROCEED STRAIGHT INTO ANGELO HOSTEL, TURN RIGHT INTO RAILWAY STREET,TURN RIGHT INTO PLANTATION STREET INTO GERMISTON STATION TAXI RANK DROP OFF AND LOAD AND RETURN BACK SAME ROUTE TO DUNSWART STATION TAXI RANK.
- 7.1.1.4 DUNSWART STATION TAXI RANK (Origin), JOHANNESBURG JACK MINCER TAXI RANK (Destination) -GPEMM(VBDTA)3129(1001JS1001YI10057246)FROM DUNSWART TAXI RAN LOAD,TURN LEFT INTO MIAN REEF ROAD,PROCEED STRAIGHT INTO CASON ROAD DROP OFF AND LOAD,TURN RIGHT INTO RIETFONTEIN ROAD,TURN RIGHT INTO BENTEL ROAD DROP OFF AND LOAD,PROCEED STRAIGHT INTO EAST RAND MALL DROP OFF AND LOAD,RETURN BACK TO BENTEL ROAD,TURN RIGHT INTO RIETFONTEIN ROAD,PROCEED STRAIGHT INTO R21,OFF RAMP INTO N12 TO WEST,PROCEED STRAIGHT AND OFF RAMP INTO R29,PROCEED STRAIGHT INTO BROADWAY ROAD,PROCEED STRAIGHT INTO KISHENER STREET,PROCEED STRAIGHT INTO BEZUIDENHOUT DROP OFF AND LOAD,PROCEED STRAIGHT INTO COMMISSIONER STREET,TURN RIGHT INTO TROY STREET,PROCEED STRAIGHT INTO TWIST STREET,TURN LEFT INTO PLEIN STREET INTO JOHANNEBURG JACK MINCER TAXI RANK DROP OFF AND LOAD.

RETURN ROUTE: FROM TAXI RANK, TURN LEFT INTO TWIST STREET, PROCEED STRAIGHT INTO SMITH STREET, TURN LEFT INTO BEZUIDENHOUT STREET ANDN RETURN BACK SAME ROUTE TO DUNSWART TAXI RANK.

- 7.1.1.4 BOKSBURG TOWN MARKET TAXI RANK (Origin), GERMISTON STATION MAIN TAXI RANK (Destination) -GPEMM(VBDTA)3130(1001NW1001N300057247)ROM BOKSBURG TAXI RANK LOAD,TURN LEFT INTO LEEWPOORT STREET, TURN RIGHT INTO RONDEBULT ROAD, OFF RAMP INTO M46, TURN LEFT INTO COMMISSIONER STREET, PROCEED STRAIGHT INTO EAST RAND STATION DROP OFF AND LOAD, PROCEED STRAIGHT INTO LINTON JONES STREET DROP OFF AND LOAD,PROCEED STRAIGHT INTO RAMOPHOSA SQUATTER CAMP DROP OFF AND LOAD,PROCEED STRAIGHT INTO DELMO GARDENS,PROCEED STRAIGHT INTO DELMO PARK DROP OFF AND LOAD,PROCEED STRAIGHT INTO ANGELO HOSTEL, TURN RIGHT INTO RAILWAY STREET,TURN RIGHT INTO PLANTATION STREET INTO GERMISTON STATION TAXI RANK DROP OFF AND LOAD AND RETURN BACK SAME ROUTE TO DUNSWART STATION TAXI RANK.
- 7.1.1.4 BOKSBURG TOWN MARKET TAXI RANK (Origin), BENONI STATION TAXI RANK (Destination) -GPEMM(VBDTA)3131(1001NW1000P100057248)3131 FROM BOKSBURG TAXI RANK LOAD, PROCEED STRAIGHT INTO LEEUWPOORT STREET DROP OFF AND LOAD, PROCEED STRAIGHT INTO COMMISSIONER STREET DROP OFF AND LOAD, TURN RIGHT INTO LINCOLN ROAD DROP OFF AND LOAD, TURN RIGHT INTO BIRMINGHAM STREET DROP OFF AND LOAD, TURN LEFT INTO LUTON ROAD INTO BENONI STATION TAXI RANK DROP OFF AND LOAD AND RETURN BACK SAME ROUTE TO BOSBURG TAXI RANK.
- 7.1.1.4 VOSLOORUS TRANSFER TAXI RANK (Origin), BENONI STATION-LAKESIDE MAIN TAXI RANK (Destination) -GPEMM(VBDTA)3132(10010V1001SY00057249)FROM VOSLOORUS TRANSFER TAXI RANK LOAD, TURN RIGHT INTO BARRY MARAIS STREET, TURN RIGHT INTO VAN DYK STREET, TURN RIGHT INTO BRAKPAN ROAD, DROP

OFF AT CARNIVAL CITY, TURN LEFT INTO HEIDELBURG ROAD, PROCEED STRAIGHT ANDN TURN LEFT INTO ACTOVILLE, TURN RIGHT INTO LUTON STREET, INTO BENONI STATION TAXI RANK DROP OFF AND LOAD, PROCEED STRAIGHT INTO LIVERPOOL STREET, TURN RIGHT INTO HARPUR STREET, TURN LEFT INTO VOORTREKKER STREET, PROCEED STRAIGHT INTO NORTHMEAD, PROCEED STRAIGHT INTO SOUTH AND MAIN STREET DROP OFF AND LOAD, PROCEED STRAIGHT INTO LAKEIDE MALL TAXI RANK DROP OFF AND LOAD.

RETURN ROUTE: FROM LAKESIDE MALL TAXI RANK, TURN LEFT INTO WILLSTEAD STREET, TURN LEFT INTO VOORTREKKER STREET, TURN RIGHT INTO TOM JONES STREET, INTO HEIDELBURG ROAD INTO VOSLOORUS TRANFER TAXI RANK.

7.1.1.4 VOSLOORUS TRANSFER TAXI RANK (Origin), BENONI STATION-LAKESIDE MAIN TAXI RANK (Destination) -GPEMM(VBDTA)3132A1(10010V1001SY00057250)FROM VOSLOORUS TRANSFER TAXI RANK LOAD, TURN RIGHT INTO BARRY MARAIS STREET, PROCEED STRAIGHT AND JOIN VAN DYK STREET, TURN RIGHT INTI JUBILLEE STREET, PROCEED STRAIGHT INTO CARNIVAL MALL DROP OFF AND LOAD, TURN LEFT INTO HEIDELBURG ROAD, PROCEED STRAIGHT ANDN TURN LEFT INTO ACTOVILLE, TURN RIGHT INTO LUTON STREET, INTO BENONI STATION TAXI RANK DROP OFF AND LOAD, PROCEED STRAIGHT INTO LOAD, STREET, TURN RIGHT INTO HARPUR STREET, TURN LEFT INTO VOORTREKKER STREET, PROCEED STRAIGHT INTO NORTHMEAD, PROCEED STRAIGHT INTO SOUTH AND MAIN STREET DROP OFF AND LOAD, PROCEED STRAIGHT INTO LAKESIDE MALL TAXI RANK DROP OFF AND LOAD.

RETURN ROUTE: FROM LAKESIDE MALL TAXI RANK, TURN LEFT INTO WILLSTEAD STREET , TURN LEFT INTO VOORTREKKER STREET, TURN RIGHT INTO TOM JONES STREET, INTO HEIDELBURG ROAD INTO VOSLOORUS TRANFER TAXI RANK.

7.1.1.4 EAST RAND MALL TEMPORARY ALLOCATED TAXI RANK (Origin), DAVEYTON MAIN TAXI RANK (Destination) -GPEMM(VBDTA)3134(1001001001K000057251)FROM EAST RAND MALL ALLOCATED TAXI RANK LOAD, TURN RIGHT INTO NORTH RAND ROAD DROP OFF AND LOAD,TURN LEFT INTO ATLAS ROAD DROP OFF LOAD,PROCEED STRAIGHT AND JOIN N12,OFF RAMP INTO HEALD ROAD,TURN RIGHT INTO R51 DROP OFF AND LOAD,PROCEED STRAIGHT INTO DAVEYTON TAXI RANK DROP OFF AND LOAD AND RETURN BACK SAME ROUTE TO EAST RAND MALL TEMPORARY ALLOCATED TAXI RANK.

ALTERNATIVE RETURN ROUTE: FROM THE TAXI RANK, TURN LEFT INTO EISELEN STREET, TURN RIGHT INTO HEALD ROAD, PROCEED STRAIGHT AND JOIN HARRY GWALA, PROCEED STRAIGHT INTO CLOVERDEAN, TURN LEFT INTO PUTFONTEIN ROAD, PROCEED STRAIGHT AND TURN RIGHT INTO N12, TURN LEFT INTO RIETFONTEIN ROAD, INTO EAST RAND MALL TEMPORARY ALLOCATED TAXI RANK.

- 7.1.1.4 DUNSWART STATION TAXI RANK (Origin), Pongola Taxi Rank (Destination) -GPEMM(VBDTA)3108.INP(1001JS20019F10119225)FROM DUNSWART STATION TAXI RANK LOAD, TURN RIGHT INTO MAIN REEF ROAD, TURN RIGHT INTO VAN DYK, TURN LEFT INTO JUBILEE ROAD, TURN RIGHT INTO HEIDELBERG ROAD AND TURN LEFT INTO N17 FREEWAY TO LEANDRA, TURN RIGHT INTO N2 ROAD, PROCEED STRAIGHT INTO KINROSS DROP OFF, PASS THE FOLLOWING TOWNS: TRICHARDT DROP OFF, BETHAL DROP OFF, ERMELO DROP OFF, PIET RETIEF TAXI RANK DROP OFF, PROCEED STRAIGHT AND JOIN N2, PROCEED STRAIGHT INTO PONGOLA TAXI RANK DROP OFF AND LOAD AND RETURN BACK SAME ROUTE TO DUNSWART STATION TAXI RANK.
- 7.1.1.4 VOSLOORUS TRANSFER TAXI RANK (Origin), Pietermaritzburg Taxi Rank (Destination) -GPEMM(VBDTA)3109.INP(1001OV20018310119226)FROM VOSLOORUS TRANSFER TAXI RANK LOAD, TURN RIGHT INTO BARRY MARAIS ROAD, TURN LEFT INTO N3, PROCEED STRAIGHT INTO HEIDELBERG, PASS THE FOLLOWING TOWNS: VILLIERS, WARDEN, HARRYSMITH, DROP OFF, VAN REENEN, PROCEED STRAIGHT INTO LADYSMITH TAXI RANK DROP OFF, PROCEED STRAIGHT INTO COLENZO, ESCOURT, MOOI RIVER INTO PIETERMARITZBURG TAXI RANK DROP OFF ONLY AND RETURN BACK SAME ROUTE TO LADYSMITH TAXI RANK LOAD AND RETURN BACK SAME ROUTE TO VOSLOORUS TRANSFER TAXI RANK.
- 7.1.1.5 VOSLOORUS TRANSFER TAXI RANK (Origin), Pietersburg Central (Pietersburg) (Destination) -GPEMM(VBDTA)3110.INP(10010V52090G10119227)FROM VOSLOORUS TRANSFER TAXI RANK, TURN RIGHT INTO BARRY MARAIS ROAD, TURN LEFT INTO M43, TURN LEFT INTO RIETFONTEIN ROAD, PROCCED STRAIGHT AND JOIN R21, AND PASS JOHANNESBURG INTERNATIONAL AIRPORT, PROCEED AND TURN LEFT ON THE OFF RAMP JOINING N1, PROCEED STRAIGHT INTO PIETERSBURG FREEWAY AND INTO PIETERSBURG STATION DROP OFF AND LOAD AND RETURN BACK SAME ROUTE TO VOSLOORUS TRANSFER TAXI RANK.
- 7.1.1.5 VOSLOORUS TRANSFER TAXI RANK (Origin), Dundee Taxi Rank (Destination) -GPEMM(VBDTA)3143.INP(1001OV2001AT10119241)FROM VOSLOORUS TRANSFER TAXI RANK LOAD,TURN RIGHT INTO BARRY MARAIS ROAD,TURN LEFT INTO N3, PASS HEIDELBURG,TURN LEFT INTO R23, PASS BALFOUR, GREYLINGSTAD, STANDERTON, VOLKRAST, PROCEED STRAIGHT AND JOIN N11, PASS NEW CASTLE, TURN LEFT INTO DUNHOUSER R621, TURN LEFT INTO DUNDEE TAXI RANK DROP OFF AND LOAD

AND RETURN BACK SAME ROUTE TO VOSLOORUS TRANSFER TAXI RANK.

7.1.1.5 VOSLOORUS TRANSFER TAXI RANK (Origin), Nongoma Taxi Rank (Destination) -GPEMM(VBDTA)3144.INP(10010V20019H10119242)FROM VOSLOORUS TRANSFER TAXI RANK LOAD, TURN RIGHT INTO BARRY MARAIS ROAD, TURN LEFT INTO N3, PASS HEIDELBURG,TURN LEFT INTO R23, PASS BALFOUR, GREYLINGSTAD, STANDERTON, BOMBARD STREET, HANDEL STREET, BOTHA ROAD, STANDERTON TOWN, VOLKRAST, JUBERT LAINGSNER VOLKRAST TOWNPROCEED STRAIGHT AND JOIN N11, TURN LEFT INTO R34, PASS UTRECHT ROAD, TURN LEFT INTO BLOOD RIVER, PROCEED STRAIGHT INTO VRYHEID TOWN, TURN LEFT INTO HLOBANE R69, PASS ALFA, PASS NGOME, TURN RIGHT INTO R618, PROCEED STRAIGHT INTO NONGOMA TAXI RANK DROP OFF AND LOAD AND RETURN BACK SAME ROUTE TO VOSLOORUS TRANSFER TAXI RANK.

| 1) AOGPGP011947 0 | 78 2) F.A NGOBESE 6111105393085 | 3) 57 CLAIM STREET, BOKSBURG, BOKSBURG, 1459 Vosloorus & Boksburg District Taxi Association | |
|----------------------|---------------------------------|--|--|
| 4) not available | New OL | 5) 1 x 22 (Seating) | |
| 6) | | Gazette Number: EKU - New App 05 (05 Jul 2016) | |

7.1.) Proposed List of Routes

7.1.1.) Minibus taxi-type service

- 7.1.1.1. VOSLOORUS TRANSFER TAXI RANK (Origin), Pietersburg Central (Pietersburg) (Destination) -GPEMM(VBDTA)3110.INP(10010V52090G10119227)FROM VOSLOORUS TRANSFER TAXI RANK, TURN RIGHT INTO BARRY MARAIS ROAD, TURN LEFT INTO M43, TURN LEFT INTO RIETFONTEIN ROAD, PROCCED STRAIGHT AND JOIN R21, AND PASS JOHANNESBURG INTERNATIONAL AIRPORT, PROCEED AND TURN LEFT ON THE OFF RAMP JOINING N1, PROCEED STRAIGHT INTO PIETERSBURG FREEWAY AND INTO PIETERSBURG STATION DROP OFF AND LOAD AND RETURN BACK SAME ROUTE TO VOSLOORUS TRANSFER TAXI RANK.
- 7.1.1.2. VOSLOORUS TRANSFER TAXI RANK (Origin), Ulundi Plaza Taxi Rank (Destination) -GPEMM(VBDTA)3112.INP(10010V20019I10119229)FROM VOSLOORUS TRANSFER TAXI RANK LOAD TURN RIGHT INTO BARRY MARAIS, TURN LEFT INTO N3, TURN LEFT INTO R23 BALFOUR ROAD, PROCEED STRAIGHT INTO MPUMALANGA, PROCEED STRAIGHT INTO R23, PROCEED STRAIGHT INTO STANDERTON TAXI RANK DROP OFF RETURN BACK TO R23, TURN RIGHT INTO ROMBARD STREET, TURN LEFT INTO HANDEL STREET, PROCEED STRAIGHT INTO VOLKRUST TAXI RANK DROP OFF, PROCEED STRAIGHT INTO N11, TURN LEFT INTO R34, PASS UTRECHT R33, TURN LEFT INTO R34, PROCEED STRAIGHT INTO VRYHEID ROAD, INTO VRYHEID TAXI RANK DROP OFF, PASS BABANANGO, PROCEED STRAIGHT INTO R34 MELMOTH ROAD, PROCEED STRAIGHT INTO MELMOTH TAXI RANK DROP OFF, TURN RIGHT INTO PRINCESS MAGOGO STREET, PROCEED STRAIGHT INTO R66 MAHLABATHINI, TURN RIGHT INTO MKABAYI STREET, PROCEED STRAIGHT INTO ULUNDI TAXI RANK DROP OFF AND LOAD AND RETURN BACK SAME ROUTE TO VOSLOORUS TRANSFER TAXI RANK.
- 7.1.1.3. VOSLOORUS TRANSFER TAXI RANK (Origin), Ulundi Plaza Taxi Rank (Destination) -GPEMM(VBDTA)3112..A1.INP(10010V20019I10119230)FROM VOSLOORUS TRANSFER TAXI RANK LOAD TURN RIGHT INTO BARRY MARAIS, TURN LEFT INTO N3, TURN LEFT INTO R23 BALFOUR ROAD, PROCEED STRAIGHT INTO MPUMALANGA, PROCEED STRAIGHT INTO R23, PROCEED STRAIGHT INTO STANDERTON TAXI RANK DROP OFF RETURN BACK TO R23, TURN RIGHT INTO ROMBARD STREET, TURN LEFT INTO HANDEL STREET, PROCEED STRAIGHT INTO VOLKRUST TAXI RANK DROP OFF, PROCEED STRAIGHT INTO N11, TURN LEFT INTO R34, PASS UTRECHT R33, TURN LEFT INTO R34, PROCEED STRAIGHT INTO VRYHEID ROAD, INTO VRYHEID TAXI RANK DROP OFF, PASS BABANANGO, PROCEED STRAIGHT INTO R34 MELMOTH ROAD, PROCEED STRAIGHT INTO MELMOTH TAXI RANK DROP OFF, TURN RIGHT INTO PRINCESS MAGOGO STREET, PROCEED STRAIGHT INTO R66 MAHLABATHINI, TURN LEFT INTO R244 NTLAZATSHE ROAD, TURN LEFT INTO R700 DLEBE ROAD, PROCEED STRAIGHT INTO ULUNDI TAXI RANK DROP OFF AND LOAD AND RETURN BACK SAME ROUTE TO VOSLOORUS TRANSFER TAXI RANK.
- 7.1.1.4. VOSLOORUS TRANSFER TAXI RANK (Origin), Vryheid Taxi Rank (Destination) -GPEMM(VBDTA)3124.INP(10010V2001A410119231)FROM VOSLOORUS TRANSFER TAXI RANK LOAD, TURN RIGHT INTO BARRY MARAIS, TURN LEFT INTO N3, TURN LEFT INTO R23 BALFOUR ROAD, PROCEED STRAIGHT INTO MPUMALANGA, PROCEED STRAIGHT INTO R23, PROCEED STRAIGHT INTO STANDERTON TAXI RANK DROP OFF RETURN BACK TO R23, TURN RIGHT INTO ROMBARD STREET, TURN LEFT INTO HANDEL STREET, PROCEED STRAIGHT INTO VOLKRUST TAXI RANK DROP OFF, TURN LEFT INTO N11, TURN LEFT INTO R34 UTRECHT, PROCEED STRAIGHT AND TURN LEFT INTO VRYHEID TOWN INTO VRYHEID TAXI RANK DROP OFF, PROCEED STRAIGHT INTO MONDLO TAXI RANK DROP OFF AND LOAD AND RETURN BACK SAME ROUTE TO VOSLOORUS TRANSFER TAXI RANK.

7.1.1.5. VOSLOORUS TRANSFER TAXI RANK (Origin), Nqutu Taxi Rank (Destination) -

GPEMM(VBDTA)3126.INP(10010V2001A010119233)FROM VOSLOORUS TRANSFER TAXI RANK LOAD, TURN RIGHT INTO BARRY MARAIS ROAD, TURN LEFT INTO N3 FREEWAY, PASS HEIDELBURG AND TURN LEFT INTO R23, PASS THE FOLLOWING TOWNS :BALFOUR, GREYLINGSTAD, STANDERTON, VOLKSRAST, PROCEED STRAIGHT AND JOIN N11, PASS NEWCASTLE, TURN LEFT INTO DUNNOUSER, TURN LEFT INTO R621, DUNDEE ROAD, TURN LEFT INTO DUNDEE TAXI RANK DROP OFF, RETURN BACK TO R621, TURN LEFT INTO R68, PROCEED STRAIGHT INTO NQUTU TAXI RANK DROP OFF AND LOAD AND RETURN BACK SAME ROUTE TO VOSLOORUS TRANSFER TAXI RANK.

ALTERNATIVE RETURN ROUTE: FROM NQUTHU TAXI RANK TURN RIGHT INTO R34, PROCEED STRAIGHT INTO BLOOD RIVER, PROCEEED STRAIGHT INTO UTRECHT, PROCEED STRAIGHT AND JOIN N11, BACK SAME ROUTE TO VOSLOORUS TRANSFER TAXI RANK.

- 7.1.1.6. VOSLOORUS TRANSFER TAXI RANK (Origin), Newcastle Taxi Rank (Destination) -GPEMM(VBDTA)3133.INP(10010V20018Z10119234)FROM VOSLOORUS TRANSFER TAXI RANK LOAD, TURN RIGHT INTO BARRY MARAIS ROAD,TURN LEFT INTO N3 FREEWAY, PASS HEIDELBURG AND TURN LEFT INTO R23, PASS THE FOLLOWING TOWNS: BALFOUR, GREYLINGSTAD, STANDERTON, VOLKSRAST, PROCEED STRAIGHT AND JOIN N11, PROCEED STRAIGHT INTO NEWCASTLE TAXI RANK DROP OFF AND LOAD AND RETURN BACK SAME ROUTE TO VOSLOORUS TRANSFER TAXI RANK.
- 7.1.1.7. VOSLOORUS TRANSFER TAXI RANK (Origin), JOHANNESBURG JACK MINCER TAXI RANK (Destination) -GPEMM(VBDTA)3101(10010V1001YI10057213)FROM VOSLOORUS TRANSFER TAXI RANK LOAD, PROCEED STRAIGHT INTO N3, PROCEED STRAIGHT INTO M2 WEST PROCEED OFF RAMP LEFT INTO CLEVELAND DROP OFF, RETURN BACK TO M2 WEST OFF RAMP LEFT INTO BENROSE DROP OFF, RETURN BACK TO M2 WEST PROCEED STRAIGHT AND OFF RAMP INTO JOE SLOVO DRIVE PROCEED AND TURN LEFT INTO MOSELEY STREET DROP OFF TURN RIGHT INTO END STREET DROP OFF, TURN LEFT INTO JEPPE STREET DROP OFF PROCEED STRAIGHT AND TURN RIGHT INTO END STREET DROP OFF, TURN RIGHT INTO BREE STREET DROP OFF AND TURN LEFT INTO WANDERERS STREET DROP OFF, TURN RIGHT INTO PLEIN STREET DROP OFF PROCEED STRAIGHT INTO JOHANNESBURG JACK MINCER TAXI RANK DROP OFF AND LOAD. IN RETURN TURN RIGHT INTO PLEIN STREET, TURN RIGHT INTO BANKET STREET, TURN LEFT INTO BREE STREET, TURN LEFT INTO PLEIN STREET, TURN RIGHT INTO BANKET STREET, TURN RIGHT INTO BREE STREET, TURN LEFT INTO PLEIN STREET, TURN RIGHT INTO BANKET STREET, TURN RIGHT INTO SIVERWRIGHT AVENUE M2 EAST, RETURN BACK THE SAME ROUTE TO VOSLOORUS TRANSFER TAXI RANK.
- 7.1.1.8. VOSLOORUS TRANSFER TAXI RANK (Origin), JOHANNESBURG JACK MINCER TAXI RANK (Destination) -GPEMM(VBDTA)3101A1(10010V1001YI10057214)FROM VOSLOORUS TRANSFER TAXI RANK LOAD, PROCEED STRAIGHT INTO N3, PROCEED STRAIGHT INTO M2 WEST PROCEED OFF RAMP LEFT INTO CLEVELAND DROP OFF, RETURN BACK TO M2 WEST OFF RAMP LEFT INTO BENROSE DROP OFF, RETURN BACK TO M2 WEST PROCEED STRAIGHT AND OFF RAMP LEFT INTO JOE SLOVO DRIVE PROCEED AND TURN LEFT INTO ANDERSON STREET DROP OFF, TURN RIGHT INTO TROYE STREET DROP OFF, TURN LEFT INTO JEPPE STREET DROP OFF, TURN RIGHT INTO KRUIS STREET DROP OFF, TURN RIGHT INTO BREE STREET DROP OFF AND TURN LEFT INTO WANDERERS STREET DROP OFF, TURN RIGHT INTO BREE STREET DROP OFF PROCEED STRAIGHT INTO JOHANNESBURG JACK MINCER TAXI RANK DROP OFF AND LOAD. IN RETURN TURN RIGHT INTO PLEIN STREET, TURN RIGHT INTO BANKET STREET, TURN LEFT INTO BREE STREET, TURN LEFT INTO PLEIN STREET, TURN RIGHT INTO BANKET STREET, TURN LEFT INTO BREE STREET, TURN LEFT INTO PLEIN STREET, TURN RIGHT INTO BANKET STREET, TURN LEFT INTO BREE STREET, TURN LEFT INTO END STREET, TURN RIGHT INTO BANKET STREET, TURN RIGHT INTO SIVERWRIGHT AVENUE M2 EAST, RETURN BACK THE SAME ROUTE TO VOSLOORUS TRANSFER TAXI RANK.
- 7.1.1.9. Vosloorus Taxi Rank (Origin), JOHANNESBURG JACK MINCER TAXI RANK (Destination) -GPEMM(VBDTA)3102(10017V1001YI10057215)FROM VOSLOORUS SEBENZA TAXI RANK LOAD, TURN RIGHT INTO SAM SEKOATI STREET, TURN RIGHT INTO BARRY MARIAS STREET AND TURN LEFT INTO N3 , PROCEED STRAIGHT INTO M2 WEST PROCEED OFF RAMP LEFT INTO CLEVELAND DROP OFF, RETURN BACK TO M2 WEST OFF RAMP LEFT INTO BENROSE DROP OFF, RETURN BACK TO M2 WEST PROCEED STRAIGHT AND OFF RAMP LEFT INTO JOE SLOVO DRIVE PROCEED AND TURN LEFT INTO MOSELEY STREET DROP OFF TURN RIGHT INTO END STREET DROP OFF, TURN LEFT INTO JEPPE STREET DROP OFF PROCEED STRAIGHT AND TURN RIGHT INTO KRUIS STREET DROP OFF, TURN RIGHT INTO BEE STREET DROP OFF AND TURN LEFT INTO WANDERERS STREET DROP OFF, TURN RIGHT INTO PLEIN STREET DROP OFF PROCEED STRAIGHT INTO JOHANNESBURG JACK MINCER TAXI RANK DROP OFF AND LOAD. IN RETURN TURN RIGHT INTO PLEIN STREET, TURN RIGHT INTO BANKET STREET, TURN LEFT INTO BREE STREET, TURN LEFT INTO END STREET, TURN RIGHT INTO ROCKEY STREET, TURN RIGHT INTO SIVERWRIGHT AVENUE M2 EAST, RETURN BACK THE SAME ROUTE TO VOSLOORUS TRANSFER TAXI RANK.
- 7.1.1.1 Vosloorus Taxi Rank (Origin), JOHANNESBURG JACK MINCER TAXI RANK (Destination) -GPEMM(VBDTA)3102A1(10017V1001YI10057216)FROM SEBENZA TAXI RANK LOAD, TURN RIGHT INTO SAM SEKOATI STREET, TURN RIGHT INTO BARRY MARIAS STREET AND TURN LEFT INTO N3 , PROCEED STRAIGHT INTO M2 WEST PROCEED OFF RAMP LEFT INTO CLEVELAND DROP OFF, RETURN BACK TO M2 WEST OFF RAMP LEFT INTO BENROSE DROP OFF, RETURN BACK TO M2 WEST PROCEED STRAIGHT AND OFF RAMP LEFT INTO JOE SLOVO DRIVE PROCEED AND TURN LEFT INTO ANDERSON STREET DROP OFF, TURN RIGHT INTO TROYE STREET DROP OFF, TURN LEFT INTO JEPPE STREET DROP OFF, TURN RIGHT INTO KRUIS STREET DROP OFF, TURN RIGHT INTO BREE STREET DROP OFF AND TURN LEFT INTO WANDERERS STREET DROP OFF, TURN RIGHT INTO PLEIN STREET DROP OFF PROCEED STRAIGHT INTO JOHANNESBURG JACK

MINCER TAXI RANK DROP OFF AND LOAD. IN RETURN TURN RIGHT INTO PLEIN STREET, TURN RIGHT INTO BANKET STREET, TURN LEFT INTO BREE STREET, TURN LEFT INTO END STREET, TURN RIGHT INTO ROCKEY STREET, TURN RIGHT INTO SIVERWRIGHT AVENUE M2 EAST, RETURN BACK THE SAME ROUTE TO VOSLOORUS TRANSFER TAXI RANK.

- 7.1.1.1 VOSLOORUS CORNER MZUKUZA STREET & KUSASA STREET TEMPORARY ALLOCATED TAXI RANK (Origin), JOHANNESBURG JACK MINCER TAXI RANK (Destination) - GPEMM(VBDTA)3103(10022N1001YI10057217)FROM VOSLOORUS CORNER MZUKUZA STREET & KUSASA STREET TEMPORARY ALLOCATED TAXI RANK LOAD, TURN LEFT INTO KUSASA STREET, TURN RIGHT INTO NGUZA STREET, OR PROCEED AND JOIN SAM SEKOATI AVENUE, TURN LEFT SITHOHIMELA STREET, TURN RIGHT INTO SAM SEKOATI AVENUE, TURN RIGHT INTO BARRY MARIAS STREET AND TURN LEFT INTO N3, PROCEED STRAIGHT INTO M2 WEST PROCEED OFF RAMP LEFT INTO CLEVELAND DROP OFF, RETURN BACK TO M2 WEST OFF RAMP LEFT INTO BENROSE DROP OFF, RETURN BACK TO M2 WEST PROCEED STRAIGHT AND OFF RAMP LEFT INTO JOE SLOVO DRIVE PROCEED AND TURN LEFT INTO ANDERSON STREET DROP OFF, TURN RIGHT INTO TROYE STREET DROP OFF, TURN LEFT INTO JEPPE STREET DROP OFF, TURN RIGHT INTO KRUIS STREET DROP OFF, TURN RIGHT INTO BREE STREET DROP OFF AND TURN LEFT INTO WANDERERS STREET DROP OFF, TURN RIGHT INTO PLEIN STREET DROP OFF PROCEED STRAIGHT INTO JOHANNESBURG JACK MINCER TAXI RANK DROP OFF AND LOAD. IN RETURN TURN RIGHT INTO PLEIN STREET, TURN RIGHT INTO BANKET STREET, TURN LEFT INTO BREE STREET, TURN LEFT INTO END STREET, TURN RIGHT INTO ROCKEY STREET, TURN RIGHT INTO SIVERWRIGHT AVENUE M2 EAST, RETURN BACK THE SAME ROUTE TO VOSLOORUS CORNER MZUKUZA STREET & KUSASA STREET TEMPORARY ALLOCATED TAXI RANK.
- 7.1.1.1 VOSLOORUS CORNER MZUKUZA STREET & KUSASA STREET TEMPORARY ALLOCATED TAXI RANK (Origin), JOHANNESBURG JACK MINCER TAXI RANK (Destination) - GPEMM(VBDTA)3103A1(10022N1001Y110057218)FROM VOSLOORUS CORNER MZUKUZA STREET & KUSASA STREET TEMPORARY ALLOCATED TAXI RANK LOAD, TURN LEFT INTO KUSASA STREET, TURN RIGHT INTO NGUZA STREET, OR PROCEED STRAIGHT AND JOIN SAM SEKOATI AVENUE, TURN LEFT INTO SITHOHIMELA STREET, TURN RIGHT INTO SAM SEKOATI AVENUE, TURN RIGHT INTO BARRY MARIAS STREET AND TURN LEFT INTO N3 , PROCEED STRAIGHT INTO M2 WEST PROCEED OFF RAMP LEFT INTO CLEVELAND DROP OFF, RETURN BACK TO M2 WEST OFF RAMP LEFT INTO BENROSE DROP OFF, RETURN BACK TO M2 WEST PROCEED STRAIGHT AND OFF RAMP LEFT INTO JOE SLOVO DRIVE PROCEED AND TURN LEFT, PROCEED STRAIGHT AND OFF RAMP LEFT INTO JOE SLOVO DRIVE PROCEED AND TURN LEFT, PROCEED STRAIGHT AND OFF RAMP LEFT INTO JOE SLOVO DRIVE PROCEED AND TURN LEFT INTO MOSELEY STREET DROP OFF TURN RIGHT INTO END STREET DROP OFF, TURN LEFT INTO JEPPE STREET DROP OFF PROCEED STRAIGHT AND TURN RIGHT INTO KRUIS STREET DROP OFF, TURN RIGHT INTO BREE STREET DROP OFF AND TURN LEFT INTO WANDERERS STREET DROP OFF, TURN RIGHT INTO PLEIN STREET DROP OFF PROCEED STRAIGHT INTO JOHANNESBURG JACK MINCER TAXI RANK DROP OFF AND LOAD.

IN RETURN TURN RIGHT INTO PLEIN STREET, TURN RIGHT INTO BANKET STREET, TURN LEFT INTO BREE STREET, TURN LEFT INTO END STREET, TURN RIGHT INTO ROCKEY STREET, TURN RIGHT INTO SIVERWRIGHT AVENUE M2 EAST, RETURN BACK THE SAME ROUTE TO VOSLOORUS TRANSFER TAXI RANK.

7.1.1.1 VOSLOORUS LESEDI TAXI RANK (Origin), JOHANNESBURG JACK MINCER TAXI RANK (Destination) -GPEMM(VBDTA)3104(1002201001YI10057219)FROM VOSLOORUS LESEDI TAXI RANK LOAD, TURN RIGHT INTO MC BOTHA STREET, TURN LEFT INTO MOAGI STREET PROCEED AND JOIN T.P SILUMA DRIVE AND TURN RIGHT INTO BRICKFIELD ROAD AND TURN LEFT INTO N3 WEST PROCEED STRAIGHT INTO M2 WEST PROCEED OFF RAMP LEFT INTO CLEVELAND DROP OFF, RETURN BACK TO M2 WEST OFF RAMP LEFT INTO BENROSE DROP OFF, RETURN BACK TO M2 WEST PROCEED STRAIGHT AND OFF RAMP LEFT INTO JOE SLOVO DRIVE PROCEED AND TURN LEFT, PROCEED STRAIGHT AND OFF RAMP LEFT INTO JOE SLOVO DRIVE PROCEED AND TURN LEFT, PROCEED STRAIGHT AND OFF RAMP LEFT INTO JOE SLOVO DRIVE PROCEED AND TURN LEFT, PROCEED STRAIGHT AND OFF RAMP LEFT INTO JOE SLOVO DRIVE PROCEED AND TURN LEFT INTO MOSELEY STREET DROP OFF TURN RIGHT INTO END STREET DROP OFF, TURN LEFT INTO JEPPE STREET DROP OFF PROCEED STRAIGHT AND TURN RIGHT INTO KRUIS STREET DROP OFF, TURN RIGHT INTO BREE STREET DROP OFF AND TURN LEFT INTO WANDERERS STREET DROP OFF, TURN RIGHT INTO PLEIN STREET DROP OFF PROCEED STRAIGHT INTO JOHANNESBURG JACK MINCER TAXI RANK DROP OFF AND LOAD.

IN RETURN TURN RIGHT INTO PLEIN STREET, TURN RIGHT INTO BANKET STREET, TURN LEFT INTO BREE STREET, TURN LEFT INTO END STREET, TURN RIGHT INTO ROCKEY STREET, TURN RIGHT INTO SIVERWRIGHT AVENUE M2 EAST, RETURN BACK THE SAME ROUTE TO VOSLOORUS LESEDI TAXI RANK.

7.1.1.1 VOSLOORUS LESEDI TAXI RANK (Origin), JOHANNESBURG JACK MINCER TAXI RANK (Destination) -GPEMM(VBDTA)3104A1(1002201001YI10057220)FROM VOSLOORUS LESEDI TAXI RANK LOAD, TURN RIGHT INTO MC BOTHA STREET, TURN LEFT INTO MOAGI STREET PROCEED AND JOIN T.P SILUMA DRIVE AND TURN RIGHT INTO BRICKFIELD ROAD AND TURN LEFT INTO N3 WEST PROCEED STRAIGHT INTO M2 WEST PROCEED OFF RAMP LEFT INTO CLEVELAND DROP OFF, RETURN BACK TO M2 WEST OFF RAMP LEFT INTO BENROSE DROP OFF, RETURN BACK TO M2 WEST PROCEED STRAIGHT AND OFF RAMP LEFT INTO JOE SLOVO DRIVE PROCEED AND TURN LEFT, PROCEED STRAIGHT AND OFF RAMP LEFT INTO JOE SLOVO DRIVE PROCEED AND TURN LEFT, PROCEED STRAIGHT AND OFF RAMP LEFT INTO JOE SLOVO DRIVE PROCEED AND TURN LEFT, PROCEED STRAIGHT AND OFF, RAMP LEFT INTO JOE SLOVO DRIVE PROCEED AND TURN LEFT INTO ANDERSON STREET DROP OFF, TURN RIGHT INTO TROYE STREET DROP OFF, TURN LEFT INTO JEPPE STREET DROP OFF, TURN RIGHT INTO KRUIS STREET DROP OFF, TURN RIGHT INTO BREE STREET DROP OFF AND TURN LEFT INTO WANDERERS STREET DROP OFF, TURN RIGHT INTO PLEIN STREET DROP OFF PROCEED STRAIGHT INTO JOHANNESBURG JACK MINCER TAXI RANK DROP OFF AND LOAD.

IN RETURN TURN RIGHT INTO PLEIN STREET, TURN RIGHT INTO BANKET STREET, TURN LEFT INTO BREE

STREET, TURN LEFT INTO END STREET, TURN RIGHT INTO ROCKEY STREET, TURN RIGHT INTO SIVERWRIGHT AVENUE M2 EAST, RETURN BACK THE SAME ROUTE TO VOSLOORUS LESEDI TAXI RANK.

7.1.1.1 VOSLOORUS PHASE 1 NGANU STREET TEMPORARY ALLOCATED TAXI RANK (Origin), JOHANNESBURG JACK MINCER TAXI RANK (Destination) - GPEMM(VBDTA)3105(10022P1001YI10057221)FROM VOSLOORUS PHASE 1 NGANU STREET TEMPORARY ALLOCATED TAXI RANK LOAD, TURN RIGHT INTO NGUNU STREET PROCEED AND TURN RIGHT INTO KHOZA STREET, TURN LEFT INTO ROETS DRIVE PROCEED AND TURN RIGHT INTO KHOZA STREET, TURN LEFT INTO ROETS DRIVE PROCEED AND TURN RIGHT INTO MC BOTHA STREET, TURN LEFT INTO MOAGI STREET PROCEED AND JOIN T.P SILUMA DRIVE AND TURN RIGHT INTO BRICKFIELD ROAD AND TURN LEFT INTO N3 WEST PROCEED STRAIGHT INTO M2 WEST PROCEED OFF RAMP LEFT INTO CLEVELAND DROP OFF, RETURN BACK TO M2 WEST OFF RAMP LEFT INTO BENROSE DROP OFF, RETURN BACK TO M2 WEST PROCEED STRAIGHT AND OFF RAMP LEFT INTO JOE SLOVO DRIVE PROCEED AND TURN LEFT, PROCEED STRAIGHT AND OFF RAMP LEFT INTO JOE SLOVO DRIVE PROCEED AND TURN LEFT, PROCEED STRAIGHT AND OFF RAMP LEFT INTO JOE SLOVO DRIVE PROCEED AND TURN LEFT, PROCEED STRAIGHT AND OFF RAMP LEFT INTO JOE SLOVO DRIVE PROCEED AND TURN LEFT, PROCEED STRAIGHT AND OFF RAMP LEFT INTO JOE SLOVO DRIVE PROCEED AND TURN LEFT INTO MOSELEY STREET DROP OFF TURN RIGHT INTO END STREET DROP OFF, TURN LEFT INTO JEST PROCEED STRAIGHT AND TURN RIGHT INTO KRUIS STREET DROP OFF, TURN RIGHT INTO BREE STREET DROP OFF AND TURN LEFT INTO WANDERERS STREET DROP OFF, TURN RIGHT INTO PLEIN STREET DROP OFF PROCEED STRAIGHT INTO JOHANNESBURG JACK MINCER TAXI RANK DROP OFF AND LOAD.
IN RETURN TURN RIGHT INTO PLEIN STREET, TURN RIGHT INTO BANKET STREET, TURN LEFT INTO BREE

STREET, TURN LEFT INTO END STREET, TURN RIGHT INTO ROCKEY STREET, TURN RIGHT INTO SIVERWRIGHT AVENUE M2 EAST, RETURN BACK THE SAME ROUTE TO VOSLOORUS LESEDI TAXI RANK.

7.1.1.1 VOSLOORUS PHASE 1 NGANU STREET TEMPORARY ALLOCATED TAXI RANK (Origin), JOHANNESBURG JACK MINCER TAXI RANK (Destination) - GPEMM(VBDTA)3105A1(10022P1001Y110057222)FROM VOSLOORUS PHASE 1 NGANU STREET TEMPORARY ALLOCATED TAXI RANK LOAD, , TURN RIGHT INTO NGUNU STREET PROCEED AND TURN RIGHT INTO KHOZA STREET, TURN LEFT INTO ROETS DRIVE PROCEED AND TURN RIGHT INTO MC BOTHA STREET, TURN LEFT INTO MOAGI STREET PROCEED AND JOIN T.P SILUMA DRIVE AND TURN RIGHT INTO BRICKFIELD ROAD AND TURN LEFT INTO N3 WEST PROCEED STRAIGHT INTO M2 WEST PROCEED OFF RAMP LEFT INTO CLEVELAND DROP OFF, RETURN BACK TO M2 WEST OFF RAMP LEFT INTO BENROSE DROP OFF, RETURN BACK TO M2 WEST PROCEED STRAIGHT AND OFF RAMP LEFT INTO JOE SLOVO DRIVE PROCEED AND TURN LEFT, PROCEED STRAIGHT AND OFF RAMP LEFT INTO JOE SLOVO DRIVE PROCEED AND TURN LEFT, PROCEED STRAIGHT AND OFF RAMP LEFT INTO JOE SLOVO DRIVE PROCEED AND TURN LEFT INTO ANDERSON STREET DROP OFF, TURN RIGHT INTO TROYE STREET DROP OFF, TURN LEFT INTO JEPPE STREET DROP OFF, TURN RIGHT INTO KRUIS STREET DROP OFF, TURN RIGHT INTO BREE STREET DROP OFF AND TURN LEFT INTO WANDERERS STREET DROP OFF, TURN RIGHT INTO PLEIN STREET DROP OFF PROCEED STRAIGHT INTO JOHANNESBURG JACK MINCER TAXI RANK DROP OFF AND LOAD.

IN RETURN TURN RIGHT INTO PLEIN STREET, TURN RIGHT INTO BANKET STREET, TURN LEFT INTO BREE STREET, TURN LEFT INTO END STREET, TURN RIGHT INTO ROCKEY STREET, TURN RIGHT INTO SIVERWRIGHT AVENUE M2 EAST, RETURN BACK THE SAME ROUTE TO VOSLOORUS PHASE 1 NGANU STREET TEMPORARY ALLOCATED TAXI RANK.

7.1.1.1 VOSLOORUS TRANSFER TAXI RANK (Origin), JOHANNESBURG JACK MINCER TAXI RANK (Destination) -GPEMM(VBDTA)3106(10010V1001YI10057223)FROM VOSLOORUS TRANSFER TAXI RANK LOAD,PROCEED STRAIGHT INTO N3,PROCEED STRAIGHT AND JOIN M2,PROCEED STRAIGHT AND TURN RIGHT INTO REFINERY ROAD,TURN LEFT INTO PARK STREET,PROCEED STRAIGHT INTO JACK STREET,PROCEED STRAIGHT AND TURN RIGHT INTO RAILWAY STREET,TURN LEFT INTO PLANTATION STREET DROP OFF AND LOAD.

RETURN ROUTE: FROM TAXI RANK PROCEED STRAIGHT INTO PLANTATION STREET, TURN RIGHT INTO PARK ROAD, PROCEED STRAIGHT INTO JACK STREET AND RETURN BACK SAME ROUTE TO VOSLOORUS TRANSFER TAXI RANK.

7.1.1.1 DUNSWART STATION TAXI RANK (Origin), ELANDSFONTEIN STATION TAXI RANK (Destination) -GPEMM(VBDTA)3107(1001JS1000IP00057224)FROM DUNSWART TAXI RANK LOAD,TURN LEFT INTO MAIN REEF ROAD,PROCEED STRAIGHT INTO CASON ROAD, PROCEED STRAIGHT AND PASS ANGELO AND LILLIANTON,PROCEED STRAIGHT INTO KNIGHTS HOSPITAL DROP OFF AND LOAD,TURN LEFT INTO MAIN STREET,PROCEED STRAIGHT AND PASS WITFIELD INDUSTRIA,PROCEED STRAIGHT INTO N12,TURN LEFT INTO JET PARK ROAD,TURN RIGHT INTO JET PARK ROAD,PROCEED STRAIGHT INTO ELANDSFONTEIN TAXI RANK DROP OFF AND LOAD AND RETURN BACK SAME ROUTE TO DUNSWART TAXI RANK.

ALTERNATIVE RETURN ROUTE:FROM ELANDSFONTEIN TAXI RANK,PROCEED STRAIGHT INTO J.P.ROAD,TURN RIGHT INTO GRIFFITHS ROAD,TURN LEFT INTO JONES ROAD,PROCEED STRAIGHT AND PASS E MPERORS PALACE DROP OFF AND LOAD,RETURN BACK TO JONES ROAD,TURN RIGHT INTO JONES ROAD,TURN LEFT INTO SPRINGBOK ROAD DROP OFF A AND LOAD,TURN LEFT INTO YALDWYN ROAD DROP OFF AND LOAD,PROCEED STRAIGHT INTO RICH ROAD,TUR LEFT INTO ATLAS ROAD,TURN RIGHT IN TO MERCURY STREET,PASS FINCH STREET,PROCEED STRAIGHT AN D TURN LEFT INTO VERNUS STREET,TURN LEFT INTO REIER STREET DROP OFF AND LOAD,TURN RIGHT INTO ATLAS VILLE TAXI RANK DROP OFF AND LOAD,TURN RIGHT INTO FINCH STREET.PROCEED STRAIGHT INTO ELIZABETH ROAD,PROCEED STRAIGHT INTO BARTLET

ROAD, PASS THE FOLLOWING TOWNS: BEYERS PARK, IMPALA PARK, TURN LEFT INTO DOMEHL ROAD, PROCEED STRAIGHT AND TURN RIGHT INTO SKEW ROAD, TURN LEFT INTO PAUL SMITH ROAD, TURN RIGHT INTO ATLAS ROAD, TURN LEFT INTO COMMISIONER STREET, TURN RIGHT INTO CASON STREET INTO MAIN REEF ROAD INTO DUNSWART TAXI RANK.

7.1.1.1 DUNSWART STATION TAXI RANK (Origin), KEMPTON PARK STATION TAXI RANK (Destination) -GPEMM(VBDTA)3114(1001JS1001K600057231)FROM DUNSWART TAXI RANK LOAD,TURN LEFT INTO MAIN REEFR ROAD,PROCEED STRAIGHT INTO CASON ROAD,PROCEED STRAIGHT AN DTUR RIGHT INTO RIETFONTEIN ROAD,PROCFEED TRAIGHT INTO R21,OFF RAMP INTO GRIFFITHS ROAD,TURNN RIGHT INTO GRIFFITHS ROAD,TURN LEFT INTO JONES ROAD,PROCEED STRAIGHT AND PASS EMPERORS PALACE DROP OFF AND LOAD,TURN RIGHT INTO PRETORIA ROAD, PROCEED STRAIGHT INTO RHODES FIELD DROP OFF AND LOAD,TURN LEFT INTO KEMPTON PARK STATION TAXI RANK DROP OFF AND LOAD AND RETURN BACK SAME ROUTE TO DUNSWART TAXI RANK.

ALTERNATIVE RETURN ROUTE: FROM TAXI RANK TURN LEFT INTO PRETORIA ROAD, TURN RIGHT INTO CENTRAL AVENUE, TURN RIGHT INTO LANGENHOVEN ROAD, TURN LEFT INTO ALBETROS STREET, PROCEED STRAIGHT AND OFF RAMP INTO R23 BENONI ROAD, TURN RIGHT INTO ATLAS ROAD, PROCEED STRAIGHT INTO M43, TURN LEFT INTO COMMISSIONER STREET, TURN RIGHT INTO MAIN REEF ROAD INTO DUNSWART TAXI RANK.

7.1.1.2 ZONKIZIZWE EXTENSION 2 (SUNRISE) (Origin), GERMISTON STATION MAIN TAXI RANK (Destination) -GPEMM(VBDTA)3115(10022R1001N300057232)FROM ZONKIZIZWE EXTENSION 2(SUNRISE) TEMPORARY ALLOCATED TAXI RANK LOAD,PROCEED STRAIGHT INTO KHOTSO STREET,TURN LEFT INTO MERCURY STREET AND VERNUS STREET DROP OFF AND LOAD,PROCEED STRAIGHT INTO BIERMAN STREET,PROCEED STRAIGHT AND JOIN BRICKFIELD ROAD,PROCEED STRAIGHT AND JOIN LEONDALE ROAD DROP OFF AND LOAD,PROCEED STRAIGHT AND JOIN OSBORN ROAD DROP OFF AND LOAD,TURN LEFT INTO ROSSOUW STREET,PROCEED STRAIGHT AND JOIN WADEVILLE ROAD,TURN LEFT INTO DAVIDSON STREET,PRPOCEED STRAIGHT AND TURN LEFT INTO DEKEMA STREET,PROCEED STRAIGHT AND TURN LEFT INTO OSBORN STREET,PROCEED STRAIGHT AND JOIN OLIVIER ROAD,PROCEED STRAIGHT INTO VOORTREKKER STREET,TURN LEFT INTO ELSBURG ROAD DROP OFF AND LOAD,PROCEED STRAIGHT INTO MEYER STREET DROP OFF AND LOAD,TURN RIGHT INTO JACK STREET DROP OFF AND LOAD,PROCEED STRAIGHT AND JOIN PARK,TURN RIGHT INTO RAILWAY STREET TURN LEFT INTO GERMISTON STATION TAXI RANK DROP OFF AND LOAD.

RETURN ROUTE: FROM THE TAXI RANK TURN RIGHT INTO PLANTATION ROAD, TURN LEFT INTO RAILWAY STREET,TURN RIGHT INTO LINTON JONES,TURN LEFT INTO VICTORIA STREET,TURN LEFT INTO ELSBURG AND RETURN BACK THE SAME ROUTE TO ZONKIZIZWE EXTENION 2 (SUNRISE) TEMPORARY ALLOCATED TAXI RANK.

- 7.1.1.2 MAILULA TAXI RANK(VOSLOORUS) (Origin), GERMISTON STATION MAIN TAXI RANK (Destination) -GPEMM(VBDTA)3118(10022Q1001N300057236)FROM MAILULA TAXI RANK LOAD, TURN LEFT INTO MAHOOADISA ROAD, TURN RIGHT INTO BIERMAN STREET, PROCEEED STRAIGHT INTO BRINKFIELD STREET, PROCEED STRAIGHT INTO LEONDALE ROAD, PROCEED STRAIGHT AND TURN LEFT INTO OLD HEIDELBURG ROAD, TURN RIGHT INTO VAN DYK ROAD, TURN LEFT INTO OSBORN ROAD, PROCEED STRAIGHT INTO OLIVER STREET DROP OFF, PROCEED STRAIGHT INTO VOORTREKKER STREET, TURN LEFT INTO ELIBURG ROAD, PROCEED STRAIGHT INTO PRESIDENT STREET, TURN LEFT INTO MEYER STREET DROP OFF, TURN RIGHT INTO JACK STREET, TURN RIGHT INTO RAILWAY STREET, TURN LEFT INTO PLANTATION STREET INTO GERMISTON STATION TAXI RANK DROP OFF AND LOAD AND RETURN BACK SAME ROUTE TO MAILULA TAXI RANK.
- 7.1.1.2 SUNWARD PARK PICK' PAY TEMPORARY ALLOCATED TAXI RANK (Origin), GERMISTON STATION MAIN TAXI RANK (Destination) - GPEMM(VBDTA)3125(10022U1001N300057243)FROM SUNWARD PARK PICK 'N PAY TAXI RANK LOAD,PROCEED STRAIGHT INTO KING FISHER STREET, PROCEED STRAIGHT INTO FREEWAY PARK,TURN RIGHT INTO HEIDELBURG ROAD,PROCEED STRAIGHT INTO GRACELAND DROP OFF AND LOAD,PROCEED STRAIGHT AND TURN LEFT INTO BRUG STREET,TURN RIGHT INTO VOORTREKKER STREET DROP OFF AND LOAD,TURN LEFT INTO ELSBURG ROAD,PROCEED STRAIGHT INTO PRESIDENT STREET DROP OFF AND LOAD, PROCEED STRAIGHT AND JOIN MEYER STREET DROP OFF AND LOAD,PROCEED STRAIGHT AND JOIN JACK STREET DROP OFF, TURN RIGHT INTO RAILWAY STREET,TURN LEFT INTO PLANTATION STREET INTO GERMISTON STATION TAXI RANK DROP OFF AND LOAD.

RETURN ROUTE: FROM THE TAXI RANK, TURN LEFT INT0 RAILWAY STREET, TURN LEFT INTO LINTON JONES STREET, PROCEED STRAIGHT AND JOIN LOWER STREET, TURN RIGHT INTO ELSBURG ROAD, TURN LEFT INTO HEIDELBURG ROAD, PROCEED STRAIGHT INTO KING FISHER STREET, AND RETURN BACK SAME ROUTE TO SUNWARD PARK PICK' PAY TEMPORARY ALLOCATED TAXI RANK.

- 7.1.1.2 DUNSWART STATION TAXI RANK (Origin), KINGFISHER (Freeway Park) (Destination) -GPEMM(VBDTA)3127(1001JS1001N300057244)FROM DUNSWART TAXI RANK LOAD,TURN RIGHT INTO MAIN REEF ROAD,TURN LEFT INTO COMMISSIONER TREET,TURN LEFT INTO ATLAS ROAD,PROCEED STRAIGHT INTO VAN DYK ROAD,TURN RIGHT INJTO MIMOSA STREET,PROCEED STRAIGHT INTO PARK RAND SHOPPING COMPLEX DROP OFF AND LOAD,PROCEED STRAIGHT INTO VAN WYK RYLAAN,TURN LEFT INTO OPPERMAN STREET DROP OFF AND LOAD,TURN LEFT INTO SLATTER STREET DROP OFF AND LOAD,TURN RIGHT INTO KIRSCH STREET DROP OFF AND LOAD,TURN LEFT INTO TRICHARD TREET DROP OFF AND LOAD,PROCEED STRAIGHT INTO PARK RAND DROP OFF AND LOAD,TURN RIGHT INTO KING FISHER AVENUE DROP OFF AND LOAD,PROCEED STRAIGHT AND TURN LEFT INTO MORGENSTER ROAD DROP OFF AND LOAD,TURN LEFT INTO RONDEBULT ROAD,TURN RIGHT INTO KING FISHER AVENUE DROP OFF AND LOAD,TURN BACK SAME ROUTE TO DUNSWART TAXI RANK.
- 7.1.1.2 DUNSWART STATION TAXI RANK (Origin), GERMISTON STATION MAIN TAXI RANK (Destination) -GPEMM(VBDTA)3128(1001JS1001N300057245)FROM DUNSWART STATION TAXI RANK LOAD, PROCEED STRAIGHT INTO ATLAS ROAD,TURN RIGHT INTO MAIN REEF ROAD, TURN RIGHT INTO COMMISSIONER STREET,PROCEED STRAIGHT INTO LEEUPORT, PROCEED STRAIGHT AND PASS BOKSBURG TAXI RANK DROP OFF AND LOAD, PROCEED STRAIGHT AND TURN RIGHT INTO RONDEBULT ROAD,OFF RAMP INTO M46, TURN LEFT INTO COMMISSIONER STREET, PROCEED STRAIGHT INTO RONDEBULT ROAD,OFF RAMP INTO M46, TURN PROCEED STRAIGHT INTO LINTON JONES STREET DROP OFF AND LOAD,PROCEED STRAIGHT INTO RAMAPHOSA SQUATTER CAMP DROP OFF AND LOAD,PROCEED STRAIGHT INTO DELMO GARDENS,PROCEED STRAIGHT INTO DELMO PARK DROP OFF AND LOAD,PROCEED STRAIGHT INTO ANGELO HOSTEL, TURN RIGHT INTO RAILWAY STREET,TURN RIGHT INTO PLANTATION STREET INTO GERMISTON STATION TAXI RANK DROP OFF AND LOAD AND RETURN BACK SAME ROUTE TO DUNSWART STATION TAXI RANK.
- 7.1.1.2 DUNSWART STATION TAXI RANK (Origin), JOHANNESBURG JACK MINCER TAXI RANK (Destination) -GPEMM(VBDTA)3129(1001JS1001YI10057246)FROM DUNSWART TAXI RAN LOAD,TURN LEFT INTO MIAN REEF ROAD,PROCEED STRAIGHT INTO CASON ROAD DROP OFF AND LOAD,TURN RIGHT INTO RIETFONTEIN ROAD,TURN RIGHT INTO BENTEL ROAD DROP OFF AND LOAD,PROCEED STRAIGHT INTO EAST RAND MALL DROP OFF AND LOAD,RETURN BACK TO BENTEL ROAD,TURN RIGHT INTO RIETFONTEIN ROAD,PROCEED STRAIGHT INTO R21,OFF RAMP INTO N12 TO WEST,PROCEED STRAIGHT AND OFF RAMP INTO R29,PROCEED STRAIGHT INTO BROADWAY ROAD,PROCEED STRAIGHT INTO KISHENER STREET,PROCEED STRAIGHT INTO BEZUIDENHOUT DROP OFF AND LOAD,PROCEED STRAIGHT INTO COMMISSIONER STREET,TURN RIGHT INTO TROY STREET,PROCEED STRAIGHT INTO TWIST STREET,TURN LEFT INTO PLEIN STREET INTO JOHANNEBURG JACK MINCER TAXI RANK DROP OFF AND LOAD.

RETURN ROUTE: FROM TAXI RANK, TURN LEFT INTO TWIST STREET, PROCEED STRAIGHT INTO SMITH STREET, TURN LEFT INTO BEZUIDENHOUT STREET ANDN RETURN BACK SAME ROUTE TO DUNSWART TAXI RANK.

- 7.1.1.2 BOKSBURG TOWN MARKET TAXI RANK (Origin), GERMISTON STATION MAIN TAXI RANK (Destination) -GPEMM(VBDTA)3130(1001NW1001N300057247)ROM BOKSBURG TAXI RANK LOAD,TURN LEFT INTO LEEWPOORT STREET, TURN RIGHT INTO RONDEBULT ROAD, OFF RAMP INTO M46, TURN LEFT INTO COMMISSIONER STREET, PROCEED STRAIGHT INTO EAST RAND STATION DROP OFF AND LOAD, PROCEED STRAIGHT INTO LINTON JONES STREET DROP OFF AND LOAD,PROCEED STRAIGHT INTO RAMOPHOSA SQUATTER CAMP DROP OFF AND LOAD,PROCEED STRAIGHT INTO DELMO GARDENS,PROCEED STRAIGHT INTO DELMO PARK DROP OFF AND LOAD,PROCEED STRAIGHT INTO ANGELO HOSTEL, TURN RIGHT INTO RAILWAY STREET,TURN RIGHT INTO PLANTATION STREET INTO GERMISTON STATION TAXI RANK DROP OFF AND LOAD AND RETURN BACK SAME ROUTE TO DUNSWART STATION TAXI RANK.
- 7.1.1.2 BOKSBURG TOWN MARKET TAXI RANK (Origin), BENONI STATION TAXI RANK (Destination) -GPEMM(VBDTA)3131(1001NW1000P100057248)3131 FROM BOKSBURG TAXI RANK LOAD, PROCEED STRAIGHT INTO LEEUWPOORT STREET DROP OFF AND LOAD, PROCEED STRAIGHT INTO COMMISSIONER STREET DROP OFF AND LOAD,TURN RIGHT INTO LINCOLN ROAD DROP OFF AND LOAD,TURN RIGHT INTO BIRMINGHAM STREET DROP OFF AND LOAD,TURN LEFT INTO LUTON ROAD INTO BENONI STATION TAXI RANK DROP OFF AND LOAD AND RETURN BACK SAME ROUTE TO BOSBURG TAXI RANK.
- 7.1.1.2 VOSLOORUS TRANSFER TAXI RANK (Origin), BENONI STATION-LAKESIDE MAIN TAXI RANK (Destination) -GPEMM(VBDTA)3132(10010V1001SY00057249)FROM VOSLOORUS TRANSFER TAXI RANK LOAD, TURN RIGHT INTO BARRY MARAIS STREET, TURN RIGHT INTO VAN DYK STREET, TURN RIGHT INTO BRAKPAN ROAD, DROP OFF AT CARNIVAL CITY, TURN LEFT INTO HEIDELBURG ROAD, PROCEED STRAIGHT ANDN TURN LEFT INTO ACTOVILLE, TURN RIGHT INTO LUTON STREET, INTO BENONI STATION TAXI RANK DROP OFF AND LOAD, PROCEED STRAIGHT INTO LUVERPOOL STREET, TURN RIGHT INTO HARPUR STREET, TURN LEFT INTO VOORTREKKER STREET, PROCEED STRAIGHT INTO NORTHMEAD, PROCEED STRAIGHT INTO SOUTH AND MAIN STREET DROP OFF AND LOAD, PROCEED STRAIGHT INTO LAKEIDE MALL TAXI RANK DROP OFF AND LOAD.

RETURN ROUTE: FROM LAKESIDE MALL TAXI RANK, TURN LEFT INTO WILLSTEAD STREET , TURN LEFT INTO VOORTREKKER STREET, TURN RIGHT INTO TOM JONES STREET, INTO HEIDELBURG ROAD INTO VOSLOORUS

TRANFER TAXI RANK.

7.1.1.2 VOSLOORUS TRANSFER TAXI RANK (Origin), BENONI STATION-LAKESIDE MAIN TAXI RANK (Destination) -GPEMM(VBDTA)3132A1(10010V1001SY00057250)FROM VOSLOORUS TRANSFER TAXI RANK LOAD,TURN RIGHT INTO BARRY MARAIS STREET,PROCEED STRAIGHT AND JOIN VAN DYK STREET,TURN RIGHT INTI JUBILLEE STREET,PROCEED STRAIGHT INTO CARNIVAL MALL DROP OFF AND LOAD,TURN LEFT INTO HEIDELBURG ROAD, PROCEED STRAIGHT ANDN TURN LEFT INTO ACTOVILLE,TURN RIGHT INTO LUTON STREET,INTO BENONI STATION TAXI RANK DROP OFF AND LOAD,PROCEED STRAIGHT INTO LIVERPOOL STREET,TURN RIGHT INTO HARPUR STREET,TURN LEFT INTO VOORTREKKER STREET,PROCEED STRAIGHT INTO NORTHMEAD,PROCEED STRAIGHT INTO SOUTH AND MAIN STREET DROP OFF AND LOAD,PROCEED STRAIGHT INTO LAKESIDE MALL TAXI RANK DROP OFF AND LOAD.

RETURN ROUTE: FROM LAKESIDE MALL TAXI RANK, TURN LEFT INTO WILLSTEAD STREET, TURN LEFT INTO VOORTREKKER STREET, TURN RIGHT INTO TOM JONES STREET, INTO HEIDELBURG ROAD INTO VOSLOORUS TRANFER TAXI RANK.

- 7.1.1.3 VOSLOORUS TRANSFER TAXI RANK (Origin), Pietermaritzburg Taxi Rank (Destination) -GPEMM(VBDTA)3109.INP(10010V20018310119226)FROM VOSLOORUS TRANSFER TAXI RANK LOAD, TURN RIGHT INTO BARRY MARAIS ROAD, TURN LEFT INTO N3, PROCEED STRAIGHT INTO HEIDELBERG, PASS THE FOLLOWING TOWNS: VILLIERS, WARDEN, HARRYSMITH, DROP OFF, VAN REENEN, PROCEED STRAIGHT INTO LADYSMITH TAXI RANK DROP OFF, PROCEED STRAIGHT INTO COLENZO, ESCOURT, MOOI RIVER INTO PIETERMARITZBURG TAXI RANK DROP OFF ONLY AND RETURN BACK SAME ROUTE TO LADYSMITH TAXI RANK LOAD AND RETURN BACK SAME ROUTE TO VOSLOORUS TRANSFER TAXI RANK.
- 7.1.1.3 VOSLOORUS TRANSFER TAXI RANK (Origin), Dennilton (Greater Groblersdal Rural) (Destination) -GPEMM(VBDTA)3137.INP(10010V8200UX10119236)FROM DUNSWARTSTATION TAXI RANK LOAD, PROCEED STRAIGHT INTO ATLAS ROAD, TURN RIGHT INTO N12 FREEWAY OFF-RAMP, PROCEED STRAIGHT INTO OLD PRETORIA ROAD R25, PROCEED STRAIGHT INTO BAPSFONTEIN DROP OFF, PROCEED STRAIGHT INTO BRONKHORSPRUIT DROP OFF, PROCEED STRAIGHT INTO VERENA DROP OFF, PROCEED STRAIGHT INTO DENNILTON TAXI RANK DROP OFF AND LOAD, AND RETURN BACK THE SAME ROUTE TO VOSLOORUS TRAN SFER TAXI RANK.
- 7.1.1.3 DUNSWART STATION TAXI RANK (Origin), Pongola Taxi Rank (Destination) -GPEMM(VBDTA)3108.INP(1001JS20019F10119225)FROM DUNSWART STATION TAXI RANK LOAD, TURN RIGHT INTO MAIN REEF ROAD, TURN RIGHT INTO VAN DYK, TURN LEFT INTO JUBILEE ROAD, TURN RIGHT INTO HEIDELBERG ROAD AND TURN LEFT INTO N17 FREEWAY TO LEANDRA, TURN RIGHT INTO N2 ROAD, PROCEED STRAIGHT INTO KINROSS DROP OFF, PASS THE FOLLOWING TOWNS: TRICHARDT DROP OFF, BETHAL DROP OFF, ERMELO DROP OFF, PIET RETIEF TAXI RANK DROP OFF, PROCEED STRAIGHT AND JOIN N2, PROCEED STRAIGHT INTO PONGOLA TAXI RANK DROP OFF AND LOAD AND RETURN BACK SAME ROUTE TO DUNSWART STATION TAXI RANK.
- 7.1.1.3 VOSLOORUS LESEDI TAXI RANK (Origin), GERMISTON STATION MAIN TAXI RANK (Destination) -GPEMM(VBDTA)3119(10022O1001N300057237)FROM VOSLOORUS LESEDI TAXI RANK LOAD, TURN RIGHT INTO M.C BOTHA ROAD, PROCEED STRAIGHT AND JOIN BARRY MARAIS, TURN LEFT INTO OLD HEIDELBERG ROAD, PROCEED STRAIGHT AND TURN RIGHT TO VAN DYK ROAD, TURN LEFT INTO OSBORN STREET, PROCEED STRAIGHT INTO OLIVER STREET DROP OFF, PROCEED STRAIGHT INTO VOORTREKKER STREET, TURN LEFT INTO ELISBURG ROAD, PROCEED STRAIGHT INTO PRESIDENT STREET, TURN LEFT INTO MEYER STREET DROP OFF, TURN RIGHT INTO JACK STREET, TURN RIGHT INTO RAILWAY STREET, TURN LEFT INTO PLANTATION STREET INTO GERMISTON STATION TAXI RANK DROP OFF AND LOAD AND RETURN BACK SAME ROUTE TO VOSLOORUS LESEDI TAXI RANK.
- 7.1.1.3 SPRUITVIEW SHOPPING CENTRE (Origin), GERMISTON STATION MAIN TAXI RANK (Destination) -GPEMM(VBDTA)3120(1001US1001N300057238)FROM SPRUITVIEW SHOPPING COMPLEX TAXI RANK LOAD,TURN RIGHT INTO MOAGI STREET,TURN RIGHT INTO BRICKFIELD STREET,PROCEED STRAIGHT INTO LEONDALE ROAD,PROCEED STRAIGHT AND PASS PHUMULA, PROCEED STRAIGHT INTO OSBORN ROAD, PROCEED STRAIGHT INTO OLIVIER STREET,PROCEED STRAIGHT INTO VOORTREKKER STREET,PROCEED STRAIGHT INTO TURN LEFT INTO ELSBURG ROAD,PROCEED STRAIGHT AND PASS PARK HILL,PROCEED STRAIGHT AND JOIN PRESIDENT STREET,PROCEED STRAIGHT AND JOIN MEYER STREET DROP OFF AND LOAD,PROCEED STRAIGHT AND JOIN JACK STREET DROP OFF,TURN RIGHT INTO RAILWAY STREET,TURN LEFT INTO PLANTATION STREET INTO GERMISTON STATION TAXI RANK DROP OFF AND LOAD. RETURN ROUTE: FROM THE TAXI RANK,TURN LEFT INTO RAILWAY STREET,TURN LEFT INTO LINTON JONES STREET,PROCEED STRAIGHT AND JOIN LOWER STREET,TURN RIGHT INTO ELBURG ROAD, TURN LEFT INTO HEIDELBURG ROAD AND RETURN BACK AME ROUTE TO SPRUITVIEW SHOPPING COMPLEX TAXI RANK.

- 7.1.1.3 PHUMULA TEMPORARY ALLOCATED TAXI RANK (Origin), JOHANNESBURG JACK MINCER TAXI RANK (Destination) - GPEMM(VBDTA)3121(10022S1001YI10057239)FROM PHUMULA TEMPORARY ALLOCATED TAXI RANK LOAD,TURN LEFT INTO OLD HEIDELBURG ROAD,PROCEED STRAIGHT AND PASS ROODEKOP DROP OFF,PROCEED STRAIGHT AND TURN RIGHT INTO N3,PROCEED STRAIGHT INTO M2 WEST,TURN LOEFT INTO JOE SLOVO DRIVE,TURN LEFT INTO SIMMET STREET DROP OFF,PROCEED STRAIGHT INTO JEPPE STREET DROP OFF,TURN RIGHT INTO KRUIS STREET DROP OFF,TURN RIGHT INTO WANDERERS STREET DROP OFF,TURN RIGHT INTO PLEIN STREET DROP OFF,TURN RIGHT INTO KALEIN STREET DROP OFF,TURN RIGHT INTO PLEIN STREET DROP OFF,TURN RIGHT INTO KLEIN STREET DROP OFF,TURN RIGHT INTO PLEIN STREET DROP OFF,TURN RIGHT INTO KLEIN STREET DROP OFF,TURN RIGHT INTO PLEIN STREET DROP OFF,TURN RIGHT INTO KLEIN STREET DROP OFF,TURN RIGHT INTO PLEIN STREET DROP OFF,TURN RIGHT INTO KLEIN STREET DROP OFF,TURN LEFT INTO BREE STREET DROP OFF,TURN LEFT INTO TROY STREET DROP OFF,TURN LEFT INTO BREE STREET DROP OFF, AND LOAD AND RETURN BACK SAME ROUTE TO PHUMULA TEMPORARY ALLOCATED TAXI RANK DROP OFF AND LOAD AND RETURN BACK SAME ROUTE TO PHUMULA TEMPORARY ALLOCATED TAXI RANK.
- 7.1.1.3 DUNSWART STATION TAXI RANK (Origin), Malandela(Tsakane) (Malandela) (Destination) -GPEMM(VBDTA)3122(1001JS10000900057240)FROM DUNSWART STATION TAXI RANK LOAD, TURNN RIGHT INTO MAINREEF ROAD, TURN LEFT INTO COMMISSIONER STREE, TURN LEFT INTO ATLAS STREET, PROCEED STRAIGHT INTO VAN DYK ROAD, TURN LEFT INTO JUBILLEE ROAD, PROCEED STRAIGHT INTO LOUW STREET, PROCEED STRAIGHT INTO R554 BRAKPAN ROAD, PROCEED STRAIGHT INTO CARNIVAL CITY DROP OFF AND LOAD, TURN RIGHT INTO HEIDELBURG ROAD, PROCEED STRAIGHT AND PASS DALPARK EXT.1 DROP OFF AND LOAD, PROCEED STRAIGHT INTO HEIDELBURG ROAD, TURN LEFT INTO GELUKSDAL ROAD DROP OFF AND LOAD, TURN RIGHT INTO 12TH STREET, PROCEED STRAIGHT AND JOIN ZULU STREET, TURN LEFT INTO MALANDELA STREET, TURN LEFT INTO MHLAMBE STREET, INTO MALANDELA TAXI RANK DROP OFF AND LOAD AND RETURN BACK SAME ROUTE TO DUNSWART TAXI RANK.
- 7.1.1.3 DUNSWART STATION TAXI RANK (Origin), DUDUZA TAXI RANK BAY NO.803 (Destination) -GPEMM(VBDTA)3122A1(1001JS1001V800057241)FROM DUNSWART STATION TAXI RANK LOAD, TURN RIGHT INTO MAIN REEF ROAD ,TURN LEFT INTO COMMISSIONER STREE,TURN LEFT INTO ATLAS STREET, PROCEED STRAIGHT INTO VAN DYK ROAD,TURN LEFT INTO JUBILLEE ROAD,PROCEED STRAIGHT AND PASS CARNIVAL MALL DROP OFF AND LOAD,TURN RIGHT INTO HEIDELBURG ROAD, TURN LEFT INTO GELUKSDAL ROAD DROP OFF AND LOAD,TURN RIGHT INTO 12TH STREET,PROCEED STRAIGHT AND JOIN ZULU STREET,TURN LEFT INTO MALANDELA STREET DROP OFF AND LOAD,TURN LEFT INTO NDABEZITHA STRAIGHT DROP OFF AND LOAD,PROCEED STRAIGHT INTO DUDUZA TAXI RANJK DROP OFF AND LOAD. RETURN ROUTE: FROM TAXI RANK TURN LEFT INTO VLAKFONTEIN ROAD,PROCEED STRAIGHT INTO 12TH STREET,PROCEED STRAIGHT AND TURN LEFT INTO GO STREET,TURN LEFT INTO SPRINGS ROAD,TURN RIGHT INTO R23 BENONI,TURN LEFT INTO JUBILEE STREET AND RETURN SAME ROUTE TO DUNSWART TAXI RANK.
- 7.1.1.3 VALELISA TEMPORARY ALLOCATED TAXI RANK(DAWN PARK) (Origin), GERMISTON STATION MAIN TAXI RANK (Destination) - GPEMM(VBDTA)3123(10022T1001N300057242)FROM VALELISA TEMPORARY ALLOCATED TAXI RANK LOAD,PROCEED STRAIGHT INTO LAMA STREET,TURN RIGHT INTO WATERBUCK STREET,TURN RIGHT INTO ELEPHANT STREET,TURN LEFT INTO PATRIDGE STREET,PROCEED STRAIGHT INTO DAWN PARK TAXI RANK LOAD,RETURN BACK TO PATRIDGE STREET,TURN LEFT INTO BARRY MARAIS STREET,PROCEED STRAIGHT AND PASS HOLOMISA,TURN LEFT INTO EAST CENTRAL ROAD,PRO CEED STRAIGHT AND PASS WINDMILL PARK,TURN RIGHT INTO RONDEBULT ROAD,TURN LEFT INTO VAN DYK ROAD, PROCEED STRAIGHT AND TURN RIGHT INTO OLD HEIDELBURG ROAD,PROCEED STRAIGHT INTO ELSPARK PICK'N PAY DROP OFF AND LOAD,PROCEED STRAIGHT INTO GRACELAND DROP OFF AND LOAD,PROCEED STRAIGHT AND TURN LEFT INTO BURG ROAD,TURN RIGHT INTO VOORTREKKER STREET,TURN RIGHT INTO VOORTREKKER STREET,PROCEED STRAIGHT AND PASS ELISBURG STATION DROP OFF AND LOAD,TURN LEFT INTO STREET,PROCEED STRAIGHT AND PASS ELISBURG STATION DROP OFF AND LOAD,TURN LEFT INTO STREET,PROCEED STRAIGHT AND PASS PARK HILL,PROCEED STRAIGHT AND JOIN PRESIDENT STREET,PROCEED STRAIGHT AND JOIN MEYER STREET DROP OFF AND LOAD,PROCEED STRAIGHT AND JOIN JACK STREET DROP OFF,TURN RIGHT INTO RAILWAY STREET,TURN LEFT INTO PLANTATION STREET INTO GERMISTON STATION TAXI RANK DROP OFF AND LOAD.

RETURN ROUTE: FROM THE TAXI RANK, TURN LEFT INTO RAILWAY STREET, TURN LEFT INTO LINTON JONES STREET, PROCEED STRAIGHT AND JOIN LOWER STREET, TURN RIGHT INTO ELBURG ROAD, TURN LEFT INTO HEIDELBURG ROAD, TURN LEFT INTO WEST CENTRAL, PROCEED STRAIGHT INTO SOUTH BOUNDARY, TURN RIGHT INTO EAST CENTRAL , AND RETURN BACK ROUTE TO VALELISA TEMPORARY ALLOCATED TAXI RANK(DAWN PARK)

- 7.1.1.3 DUNSWART STATION TAXI RANK (Origin), ELANDSFONTEIN STATION TAXI RANK (Destination) GPEMM (VBDTA)3107(1001JS1000IP00057225)FROM DUNSWART TAXI RANK LOAD,TURN LEFT INTO MAIN REEF ROAD,PROCEED STRAIGHT INTO CASON ROAD,TURN RIGHT INTO PRETORIA ROAD, PROCEED STRAIGHT INTO JET PARK ROAD,TURN RIGHT INTO JET PARK ROAD,TURN LEFT INTO JET PARK ROAD,INTO ELANDSFONTEIN TAXI RANK DROP OFF AND LOAD,AND RETURN BACK SAME ROUTE TO DUNSWART TAXI RANK.
- 7.1.1.4 VOSLOORUS TRANSFER TAXI RANK (Origin), Nkandla Taxi Rank (Destination) -GPEMM(VBDTA)3141.INP(10010V20019Z10119238)FROM VOSLOORUS TRANSFER TAXI RANK LOAD, TURN RIGHT INTO BARRY MARAIS ROAD, TURN LEFT INTO N3, PASS HEIDELBURG, PROCEED STRAIGHT AND OFF

RAMP INTO R23, PROCEED STRAIGHT INTO BALFOUR, PROCEED STRAIGHT AND PASS STANDERTON, TURN RIGHT INTO N11, TURN LEFT INTO R34, PROCEED STRAIGHT INTO UTRECHT, PROCEED STRAIGHT AND PASS BLOOD RIVER, PROCEED STRAIGHT AND PASS NQUTHU, PROCEED STRAIGHT AND TURN RIGHT INTO P50/3 ROAD, PROCEED STRAIGHT INTO FORTRUIS SHOP, DROP OFF, PROCEED STRAIGHT INTO NKANDLA, TURN RIGHT INTO NKANDLA TAXI RANK DROP OFF AND LOAD AND RETURN BACK SAME ROUTE TO VOSLOORUS TRANSFER TAXI RANK.

- 7.1.1.4 DUNSWART STATION TAXI RANK (Origin), ELANDSFONTEIN STATION TAXI RANK (Destination) GPEMM (VBDTA)3107A1(1001JS1000IP00057226)FROM DUNSWART TAXI RANK LOAD,TURN LEFT INTO MAIN REEF ROAD,PROCEED STRAIGHT INTO CASON ROAD,TURN RIGHT INTO PRETORIA ROAD, PROCEED STRAIGHT INTO JET PARK ROAD,TURN RIGHT INTO JET PARK ROAD,TURN LEFT INTO JET PARK ROAD,INTO ELANDSFONTEIN TAXI RANK DROP OFF AND LOAD,AND RETURN BACK SAME ROUTE TO DUNSWART TAXI RANK.
- 7.1.1.4 EAST RAND MALL TEMPORARY ALLOCATED TAXI RANK (Origin), DAVEYTON MAIN TAXI RANK (Destination) -GPEMM(VBDTA)3134(1001001001K000057251)FROM EAST RAND MALL ALLOCATED TAXI RANK LOAD, TURN RIGHT INTO NORTH RAND ROAD DROP OFF AND LOAD,TURN LEFT INTO ATLAS ROAD DROP OFF LOAD,PROCEED STRAIGHT AND JOIN N12,OFF RAMP INTO HEALD ROAD,TURN RIGHT INTO R51 DROP OFF AND LOAD,PROCEED STRAIGHT INTO DAVEYTON TAXI RANK DROP OFF AND LOAD AND RETURN BACK SAME ROUTE TO EAST RAND MALL TEMPORARY ALLOCATED TAXI RANK.

ALTERNATIVE RETURN ROUTE: FROM THE TAXI RANK, TURN LEFT INTO EISELEN STREET, TURN RIGHT INTO HEALD ROAD, PROCEED STRAIGHT AND JOIN HARRY GWALA, PROCEED STRAIGHT INTO CLOVERDEAN, TURN LEFT INTO PUTFONTEIN ROAD, PROCEED STRAIGHT AND TURN RIGHT INTO N12, TURN LEFT INTO RIETFONTEIN ROAD, INTO EAST RAND MALL TEMPORARY ALLOCATED TAXI RANK.

- 7.1.1.4 VOSLOORUS TRANSFER TAXI RANK (Origin), Babanango Taxi Rank (Destination) -GPEMM(VBDTA)3142.INP(10010V20019R10119240)FROM VOSLOORUS TRANSFER TAXI RANK LOAD TURN RIGHT INTO BARRY MARAIS ROAD, TURN LEFT INTO N3, PASS HEIDELBURG, TURN LEFT INTO R23, PASS BALFOUR, GREYLINGSTAD, STANDERTON, VOLKRAST, PROCEED STRAIGHT AND JOIN N11, TURN LEFT INTO UTRECHT R34, PROCEED STRAIGHT INTO BLOOD RIVER, PROCEED STRAIGHT INTO NQUTHU TAXI RANK, PROCEED STRAIGHT INTO BABANANGO TAXI RANK DROP OFF AND LOAD AND RETURN BACK SAME ROUTE TO VOSLOORUS TRANSFER TAXI RANK.
- 7.1.1.4 VOSLOORUS TRANSFER TAXI RANK (Origin), Dundee Taxi Rank (Destination) -GPEMM(VBDTA)3143.INP(10010V2001AT10119241)FROM VOSLOORUS TRANSFER TAXI RANK LOAD,TURN RIGHT INTO BARRY MARAIS ROAD,TURN LEFT INTO N3, PASS HEIDELBURG,TURN LEFT INTO R23, PASS BALFOUR, GREYLINGSTAD, STANDERTON, VOLKRAST, PROCEED STRAIGHT AND JOIN N11, PASS NEW CASTLE, TURN LEFT INTO DUNHOUSER R621, TURN LEFT INTO DUNDEE TAXI RANK DROP OFF AND LOAD AND RETURN BACK SAME ROUTE TO VOSLOORUS TRANSFER TAXI RANK.
- 7.1.1.4 VOSLOORUS TRANSFER TAXI RANK (Origin), Nongoma Taxi Rank (Destination) -GPEMM(VBDTA)3144.INP(10010V20019H10119242)FROM VOSLOORUS TRANSFER TAXI RANK LOAD, TURN RIGHT INTO BARRY MARAIS ROAD, TURN LEFT INTO N3, PASS HEIDELBURG,TURN LEFT INTO R23, PASS BALFOUR, GREYLINGSTAD, STANDERTON, BOMBARD STREET, HANDEL STREET, BOTHA ROAD, STANDERTON TOWN, VOLKRAST, JUBERT LAINGSNER VOLKRAST TOWNPROCEED STRAIGHT AND JOIN N11, TURN LEFT INTO R34, PASS UTRECHT ROAD, TURN LEFT INTO BLOOD RIVER, PROCEED STRAIGHT INTO VRYHEID TOWN, TURN LEFT INTO HLOBANE R69, PASS ALFA, PASS NGOME, TURN RIGHT INTO R618, PROCEED STRAIGHT INTO NONGOMA TAXI RANK DROP OFF AND LOAD AND RETURN BACK SAME ROUTE TO VOSLOORUS TRANSFER TAXI RANK.
- 7.1.1.4 MAILULA TAXI RANK(VOSLOORUS) (Origin), BOKSBURG TOWN MARKET TAXI RANK (Destination) GPEMM (VBDTA)3111(10022Q1001NW00057227)FROM VOSLOORUS MAILULA TAXI RANK LOAD, TURN RIGHT INTO ROETS DRIVE, TURN LEFT INTO MOAGI STREET,TURN RIGHT INTO GAMPU STREET,TURN RIGHT INTO MABASO STREET,PROCEED STRAIGHT AND JOIN M.C. BOTHA DRIVE,PROCEED STRAIGHT AND JOIN BARRY MARAIS DRIVE,TURN RIGHT INTO OLD HEIDELBURG ROAD,TURN LEFT INTO HEIDELBURG ROAD,PROCEED STRAIGHT AND PASS VEGIELAND DROP OFF AND LOAD,TURN RIGHT INTO NORTH BOUNDARY ROAD,TURN RIGHT INTO AGULHAAS STREET,PASS GROENEVALE AND KLIPOORTJIE DROP OFF AND LOAD,TURN LEFT INTO RONDEBULT DROP OFF AND LOAD, PROCEED STRAIGHT AND OFF RAMP INTO M46,TURN LEFT INTO COMMISSIONER STREET INTO EAST RAND STATION DROP OFF AND LOAD,RETURN BACK TO COMMISSIONER STREET,TURN LEFT INTO RONDEBULT ROAD,PROCEED STRAIGHT AND TURN RIGHT INTO RONDEBULT ROAD,PROCEED STRAIGHT AND TURN LEFT INTO RONDEBULT ROAD,PROCEED STRAIGHT AND TURN LEFT INTO RONDEBULT ROAD,PROCEED STRAIGHT AND TURN LEFT INTO RONDEBULT ROAD,PROCEED STRAIGHT INTO COMET ROAD,PROCED STRAIGHT AND TURN RIGHT INTO RONDEBULT ROAD,PROCEED STRAIGHT AND TURN LEFT INTO RONDEBULT ROAD,PROCEED STRAIGHT AND TURN LEFT INTO RISTIN DROP OFF AND LOAD,PROCEED STRAIGHT AND TURN RIGHT INTO RONDEBULT ROAD,PROCEED STRAIGHT AND TURN LEFT INTO RISTIN DROP OFF AND LOAD,PROCEED STRAIGHT AND TURN STREET,PROCEED STRAIGHT AND TURN RIGHT INTO NORTH RAND ROAD,PROCEED STRAIGHT AND TURN RIGHT INTO RONDEBULT ROAD,PROCEED STRAIGHT AND TURN RIGHT INTO PRITCHARD STREET,PROCEED STRAIGHT AND TURN RIGHT INTO NORTH RAND ROAD,PROCEED STRAIGHT AND TURN RIGHT INTO PRITCHARD STREET,PROCEED STRAIGHT

ADDERLEY ROAD INTO BOKSBURG TAXI RANK DROP OFF AND LOAD AND RETURN BACK SAME ROUTE TO MAILULA TAXI RANK (VOSLOORUS).

- 7.1.1.4 VOSLOORUS TRANSFER TAXI RANK (Origin), BOKSBURG TOWN MARKET TAXI RANK (Destination) GPEMM (VBDTA)3111 A1(10010V1001NW00057228)FROM VOSLOORUS TRANSFER TAXI RANK LOAD,PROCEED STRAIGHT INTO BARRY MARAIS DRIVE,TURN LEFT INTO VILLA LIZA DROP OFF AND LOAD ALONG THE ROUTE,PROCEED STRAIGHT INTO DAWN PARK DROP OFF AND LOAD ALONG THE ROUTE,TURN LEFT INTO RONDEBULT,TURN RIGHT INTO KING FISHER STREET,PROCEED STRAIGHT AND PASS SUNWARD PARK HOSPITAL DROP OFF AND LOAD ALONG THE ROUTE ,TURN LEFT INTO TRICHART STREET, PROCEED STRAIGHT AND PASS PARK RAND DROP OFF AND LOAD,TURN LEFT INTO ADDERLEY ROAD INTO BOKSBURG TAXI RANK DROP OFF AND LOAD AND RETURN BACK SAME ROUTE TO VOSLOORUS TAXI RANK.
- 7.1.1.4 VOSLOORUS TRANSFER TAXI RANK (Origin), DUNSWART STATION TAXI RANK (Destination) GPEMM (VBDTA)3113(10010V1001JS00057229)FROM VOSLOORUS TRANSFER TAXI RANK LOAD,PROCEED STRAIGHT INTO BARRY MARAIS ROAD,PROCEED STRAIGHT INTO OLD HEIDELBURG ROAD DROP OFF AND LOAD,PROCEED STRAIGHT WITH BARRY MARAIS DRIVE,TO VILLA LIZA DROP OFF AND LOAD,PROCEED STRAIGHT INTO DAWN PARK DROP OFF AND LOAD,PROCEED STRAIGHT INTO HOLOMISA DROP OFF AND LOAD,PROCEED STRAIGHT INTO BOKSBURG PRISON DROP OFF AND LOAD,PROCEED STRAIGHT INTO VAN DYK ROAD,PROCEED STRAIGHT INTO ATLAS ROAD,PROCEED STRAIGHT INTO PAUL SMITH ROAD,PROCEED STRAIGHT INTO INDUSTRIAL SITE DROP OFF AND LOAD,TURN LEFT INTO 14TH AVENUE,TURN LEFT INTO MAIN REEF ROAD,INTO DUNSWART STATION TAXI RANK DROP OFF AND LOAD.
- 7.1.1.4 VOSLOORUS TRANSFER TAXI RANK (Origin), DUNSWART STATION TAXI RANK (Destination) GPEMM (VBDTA)3113 A1(10010V1001JS00057230)FROM VOSLOORUS TRANSFER TAXI RANK LOAD,PROCEED STRAIGHT INTO BARRY MARAIS ROAD,PROCEED STRAIGHT INTO OLD HEIDELBURG ROAD DROP OFF AND LOAD,PROCEED STRAIGHT WITH BARRY MARAIS DRIVE,TO VILLA LIZA DROP OFF AND LOAD,PROCEED STRAIGHT INTO DAWN PARK DROPOFF AND LOAD,PROCEED STRAIGHT INTO HOLOMISA DROP OFF AND LOAD,PROCEED STRAIGHT INTO BOKSBURG PRISON DROP OFF AND LOAD,PROCEED STRAIGHT INTO VAN DYK ROAD, TURN LEFT INTO BAKPAN ROAD,TURN RIGHT INTO COMMISSIONER STREET INTO LEVER BROTHERS DROP OFF AND LOAD,PASS COLGATE PALMOLIVE,PROCEED STRAIGHT AND TURN LEFT INTO MAIN REEF ROAD INTO DUNSWART STATION TAXI RANK DROP OFF AND LOAD AND RETURN BACK SAME ROUTE TO VOSLOORUS TRANSFER TAXI RANK.
- 7.1.1.5 VOSLOORUS TRANSFER TAXI RANK (Origin), ALBERTON TAXI RANK (Destination) -GPEMM(VBDTA)3116(10010V10010U00057233)FROM VOSLOORUS TRANSFER TAXI RANK LOAD, PROCEED STRAIGHT INTO N3,PROCEED STRAIGHT AND OFF RAMP INTO GREY AVENUE,TURN LEFT INTO KRITZINGER ROAD,PROCEED STRAIGHT AND TURN RIGHT INTO KRITZINGER ROAD DROP OFF AND LOAD,TURN RIGHT INTO BLOWTALP STREET,PROCEED STRAIGHT AND TURN LEFT INTO RADIO ROAD DROP OFF AND LOAD,TURN RIGHT INTO ANDRIES PRETORIUS ROAD DROP OFF AND LOAD,TURN LEFT INTO 2ND AVENUE DROP OFF AND LOAD,TURN RIGHT INTO HENDRICK POT GIETER DROP OFF AND LOAD,TURN LEFT INTO 7TH STREET,PROCEED STRAIGHT AND JOIN REDRUTHN STREET DROP OFF AND LOAD,TURN LEFT INTO CLINTON ROAD,PROCEED STRAIGHT INTO SHOPRITE DROP OFF AND LOAD,PROCEEE TRAIGHT INTO UNION HOSPITAL DROP OFF AND LOAD,TURN RIGHT INTO RINGPAD WEG,TURN LEFT INTO HELSTON ROAD,TURN RIGHT INTO VOORTREKKER STREET,TURN LEFT INTO RING ROAD EAST INTO ALBERTON TAXI RANK DROP OFF AND LOAD.

RETURN ROUTE: FROM TAXI RANK TURN LEFT INTO PADSTOW STREET, TURN LEFT INTO VOORTREKKER STREET, TURN RIGHT INTO RING ROAD EAST, TURN LEFT INTO HEIDELBURG ROAD, PROCEED STRAIGHT AND OFF RAMP INTO N3, OFF RAMP INTO VOSLOORUS, TURN RIGHT INTO BARRY MARAIS DRIVE INTO VOSLOORUS TRANSFER TAXI RANK.

ALTERNATIVE RETURN ROUTE:FROM TAXI RANK RETURN UNTIL BARRY MARAIS DRIVE,TURN RIGHT INTO M.C. BOTHA DRIVE, TURN LEFT INTO SAM SEKOATI DRIVE, TURN RIGHT INTO MASIANOKE STREET,PROCEED STRAIGHT AND PASS KINGDOM HALL,PROCEED TRAIGHT AND TURN LEFT INTO MOAGI STREET,PROCEED STRAIGHT AND TURN RIGHT INTO ROETS DRIVE DROP OFF AND LOAD,PROCEED STRAIGHT AND TURN RIGHT INTO DIBETSO STREET DROP OFF AND LOAD,TURN LEFT INTO MOAGI STREET,TURN RIGHT INTO HATTINGH DRIVE,TURN LEFT INTO M.C.BOTHA DRIVE INTO VOSLOORUS TRANSFER TAXI RANK DROP OFF AND LOAD.

7.1.1.5 VOSLOORUS TRANSFER TAXI RANK (Origin), ALBERTON TAXI RANK (Destination) - GPEMM(VBDTA)3116 A1(10010V10010U00057234)FROM VOSLOORUS TRANSFER TAXI RANK LOAD, PROCEED STRAIGHT INTO N3,OFF RAMP INTO HEIDELBURG ROAD,TURN RIGHT INTO HEIDELBURG ROAD ,TURN LEFT INTO VEREENIGING ROAD,TURN RIGHT INTO ANDRE MARIUS STREET,PROCEED STRAIGHT AND JOIN BOSWORTH STREET DROP OFF AND LOAD,TURN RIGHT INTO POT GIETER STREET DROP OFF AND LOAD,TURN RIGHT INTO DAN JACOBS STREET,TURN LEFT INTO VEREENIGING ROAD,TURN LEFT INTO HEIDELBURGB ROAD,TURN RIGHT INTO VOORTREKKER STREET,TURN RIGHT INTO RING ROAD EAST,INTO ALBERTON TAXI RANK DROP OFF AND LOAD AND RETURN BACK SAME ROUTE TO VOSLOORUS TRANSFER TAXI RANK.

ALTERNATIVE RETURN ROUTE: FROM TAXI RANK TURN LEFT INTO PADSTOW STREET, TURN LEFT INTO 43 VOORTREKKER STREET, TURN RIGHT INTO RING ROAD EAS, TURN LEFT INTO HEIDELBURG ROAD, PROCEED STRAIGHT AND PASS LEONDALE, ROODEKOP, TURN RIGHT INTO OLD HEIDELBURG ROAD, TURN RIGHT INTO LEONDALE ROAD, TURN RIGHT INTO BRINKFIELD STREET, TURN LEFT INTO MOAGI STREET, INTO SPRUITVIEW SHOPPING COMPLEX DROP OFF AND LOAD, TURN LEFT INTO NOMBHELA DRIVE, PROCEED STRAIGHT AND TURN LEFT INTO M.C. BOTHA DRIVE INTO VOSLOORUS TRANSFRER TAXI RANK DROP OFF AND LOAD.

7.1.1.5 VOSLOORUS TRANSFER TAXI RANK (Origin), GERMISTON STATION MAIN TAXI RANK (Destination) -GPEMM(VBDTA)3117(10010V1001N300057235)FROM VOSLOORUS TRANSFER TAXI RANK LOAD, TURN RIGHT INTO BARRY MARAIS STREET, TURN RIGHT INTO OLD HEIDELBURG ROAD, TURN LEFT INTO HEIDELBURG ROAD, PROCEEED STRAIGHT INTO PLANTATION FARM DROP OFF AND LOAD, PROCEED STRAIGHT AND PASS RONDEBULT SCHOOL DROP OFF AND LOAD, PROCEED STRAIGHT INTO VEGIELAND DROP OFF AND LOAD, PROCEED STRAIGHT INTO ELSPARK PICK'N PAY DROP OFF AND LOAD, PROCEED STRAIGHT INTO GRACELAND DROP OFF AND LOAD, PROCEED STRAIGHT AND TURN LEFT INTO BURG ROAD, TURN RIGHT INTO VOORTREKKER STREET, TURN RIGHT INTO VOORTRELKKER STREET, PROCEED STRAIGHT AND PASS ELISBSURG STATION DROP OFF AND LOAD, TURN LEFT INTO ELSBURG ROAD, PROCEED STRAIGHT AND PASS PARK HILL, PROCEED STRAIGHT AND JOIN PRESIDENT STREET, PROCEED STRAIGHT AND JOIN MEYER STREET DROP OFF AND LOAD, PROCEED STRAIGHT AND JOIN JACK STREET DROP OFF, TURN RIGHT INTO RAILWAY STREET, TURN LEFT INTO PLANTATION STREET INTO GERMISTON STATION TAXI RANK DROP OFF AND LOAD.

RETURN ROUTE: FROM THE TAXI RANK,TURN LEFT INT0 RAILWAY STREET,TURN LEFT INTO LINTON JONES STREET,PROCEED STRAIGHT AND JOIN LOWER STREET,TURN RIGHT INTO ELBURG ROAD, TURN LEFT INTO HEIDELBURG ROAD AND RETURN BACK SAME ROUTE TO VOSLOORUS TRANSFER TAXI RANK.

| 1) AOGPGP0119478 2) F.A NGOBESE 6111105393085 2 | 3) 57 CLAIM STREET, BOKSBURG, BOKSBURG, 1459 Vosloorus & Boksburg District Taxi Association |
|--|--|
| 4) not available New OL6) | 5) 1 x 22 (Seating) Gazette Number: EKU - New App 05 (05 Jul 2016) |
| 8) | |

- 7.1.) Proposed List of Routes
- 7.1.1.) Minibus taxi-type service
- 7.1.1.1. VOSLOORUS TRANSFER TAXI RANK (Origin), JOHANNESBURG JACK MINCER TAXI RANK (Destination) -GPEMM(VBDTA)3101(10010V1001YI10057213)FROM VOSLOORUS TRANSFER TAXI RANK LOAD, PROCEED STRAIGHT INTO N3, PROCEED STRAIGHT INTO M2 WEST PROCEED OFF RAMP LEFT INTO CLEVELAND DROP OFF, RETURN BACK TO M2 WEST OFF RAMP LEFT INTO BENROSE DROP OFF, RETURN BACK TO M2 WEST PROCEED STRAIGHT AND OFF RAMP INTO JOE SLOVO DRIVE PROCEED AND TURN LEFT INTO MOSELEY STREET DROP OFF TURN RIGHT INTO END STREET DROP OFF, TURN LEFT INTO JEPPE STREET DROP OFF PROCEED STRAIGHT AND TURN RIGHT INTO KRUIS STREET DROP OFF, TURN RIGHT INTO BREE STREET DROP OFF AND TURN LEFT INTO WANDERERS STREET DROP OFF, TURN RIGHT INTO PLEIN STREET DROP OFF PROCEED STRAIGHT INTO JOHANNESBURG JACK MINCER TAXI RANK DROP OFF AND LOAD. IN RETURN TURN RIGHT INTO PLEIN STREET, TURN RIGHT INTO BAKET STREET, TURN LEFT INTO BREE STREET, TURN LEFT INTO PLEIN STREET, TURN RIGHT INTO BAKET STREET, TURN LEFT INTO BREE STREET, TURN LEFT INTO PLEIN STREET, TURN RIGHT INTO BAKKET STREET, TURN LEFT INTO BREE STREET, TURN LEFT INTO PLEIN STREET, TURN RIGHT INTO BAKKET STREET, TURN RIGHT INTO SIVERWRIGHT AVENUE M2 EAST, RETURN BACK THE SAME ROUTE TO VOSLOORUS TRANSFER TAXI RANK.
- 7.1.1.2. VOSLOORUS TRANSFER TAXI RANK (Origin), JOHANNESBURG JACK MINCER TAXI RANK (Destination) -GPEMM(VBDTA)3101A1(10010V1001YI10057214)FROM VOSLOORUS TRANSFER TAXI RANK LOAD, PROCEED STRAIGHT INTO N3, PROCEED STRAIGHT INTO M2 WEST PROCEED OFF RAMP LEFT INTO CLEVELAND DROP OFF, RETURN BACK TO M2 WEST OFF RAMP LEFT INTO BENROSE DROP OFF, RETURN BACK TO M2 WEST PROCEED STRAIGHT AND OFF RAMP LEFT INTO JOE SLOVO DRIVE PROCEED AND TURN LEFT INTO ANDERSON STREET DROP OFF, TURN RIGHT INTO TROYE STREET DROP OFF, TURN LEFT INTO JEPPE STREET DROP OFF, TURN RIGHT INTO KRUIS STREET DROP OFF, TURN RIGHT INTO BREE STREET DROP OFF AND TURN LEFT INTO WANDERERS STREET DROP OFF, TURN RIGHT INTO PLEIN STREET DROP OFF PROCEED STRAIGHT INTO JOHANNESBURG JACK MINCER TAXI RANK DROP OFF AND LOAD. IN RETURN TURN RIGHT INTO PLEIN STREET, TURN RIGHT INTO BANKET STREET, TURN LEFT INTO BREE STREET, TURN LEFT INTO PLEIN STREET, TURN RIGHT INTO BANKET STREET, TURN LEFT INTO BREE STREET, TURN LEFT INTO PLEIN STREET, TURN RIGHT INTO BANKET STREET, TURN LEFT INTO BREE STREET, TURN LEFT INTO PLEIN STREET, TURN RIGHT INTO BANKET STREET, TURN LEFT INTO BREE STREET, TURN LEFT INTO PLEIN STREET, TURN RIGHT INTO BANKET STREET, TURN RIGHT INTO SIVERWRIGHT AVENUE M2 EAST, RETURN BACK THE SAME ROUTE TO VOSLOORUS TRANSFER TAXI RANK.
- 7.1.1.3. Vosloorus Taxi Rank (Origin), JOHANNESBURG JACK MINCER TAXI RANK (Destination) -GPEMM(VBDTA)3102(10017V1001YI10057215)FROM VOSLOORUS SEBENZA TAXI RANK LOAD, TURN RIGHT INTO SAM SEKOATI STREET, TURN RIGHT INTO BARRY MARIAS STREET AND TURN LEFT INTO N3 , PROCEED STRAIGHT INTO M2 WEST PROCEED OFF RAMP LEFT INTO CLEVELAND DROP OFF, RETURN BACK TO M2 WEST OFF RAMP LEFT INTO BENROSE DROP OFF, RETURN BACK TO M2 WEST PROCEED STRAIGHT AND OFF RAMP LEFT INTO JOE SLOVO DRIVE PROCEED AND TURN LEFT INTO MOSELEY STREET DROP OFF TURN RIGHT INTO END STREET DROP OFF, TURN LEFT INTO JEPPE STREET DROP OFF PROCEED STRAIGHT AND TURN RIGHT INTO KRUIS STREET DROP OFF, TURN RIGHT INTO BREE STREET DROP OFF AND TURN LEFT INTO WANDERERS STREET DROP OFF, TURN RIGHT INTO PLEIN STREET DROP OFF PROCEED STRAIGHT

INTO JOHANNESBURG JACK MINCER TAXI RANK DROP OFF AND LOAD. IN RETURN TURN RIGHT INTO PLEIN STREET, TURN RIGHT INTO BANKET STREET, TURN LEFT INTO BREE STREET, TURN LEFT INTO END STREET, TURN RIGHT INTO ROCKEY STREET, TURN RIGHT INTO SIVERWRIGHT AVENUE M2 EAST, RETURN BACK THE SAME ROUTE TO VOSLOORUS TRANSFER TAXI RANK.

7.1.1.4. Vosloorus Taxi Rank (Origin), JOHANNESBURG JACK MINCER TAXI RANK (Destination) -GPEMM(VBDTA)3102A1(10017V1001YI10057216)FROM SEBENZA TAXI RANK LOAD, TURN RIGHT INTO SAM SEKOATI STREET, TURN RIGHT INTO BARRY MARIAS STREET AND TURN LEFT INTO N3 , PROCEED STRAIGHT INTO M2 WEST PROCEED OFF RAMP LEFT INTO CLEVELAND DROP OFF, RETURN BACK TO M2 WEST OFF RAMP LEFT INTO BENROSE DROP OFF, RETURN BACK TO M2 WEST PROCEED STRAIGHT AND OFF RAMP LEFT INTO JOE SLOVO DRIVE PROCEED AND TURN LEFT INTO ANDERSON STREET DROP OFF, TURN RIGHT INTO TROYE STREET DROP OFF, TURN LEFT INTO JEPPE STREET DROP OFF, TURN RIGHT INTO KRUIS STREET DROP OFF, TURN RIGHT INTO BREE STREET DROP OFF AND TURN LEFT INTO WANDERERS STREET DROP OFF, TURN RIGHT INTO PLEIN STREET DROP OFF PROCEED STRAIGHT INTO JOHANNESBURG JACK MINCER TAXI RANK DROP OFF AND LOAD.

IN RETURN TURN RIGHT INTO PLEIN STREET, TURN RIGHT INTO BANKET STREET, TURN LEFT INTO BREE STREET, TURN LEFT INTO END STREET, TURN RIGHT INTO ROCKEY STREET, TURN RIGHT INTO SIVERWRIGHT AVENUE M2 EAST, RETURN BACK THE SAME ROUTE TO VOSLOORUS TRANSFER TAXI RANK.

- 7.1.1.5. VOSLOORUS CORNER MZUKUZA STREET & KUSASA STREET TEMPORARY ALLOCATED TAXI RANK (Origin), JOHANNESBURG JACK MINCER TAXI RANK (Destination) - GPEMM(VBDTA)3103(10022N1001YI10057217)FROM VOSLOORUS CORNER MZUKUZA STREET & KUSASA STREET TEMPORARY ALLOCATED TAXI RANK LOAD. TURN LEFT INTO KUSASA STREET, TURN RIGHT INTO NGUZA STREET, OR PROCEED AND JOIN SAM SEKOATI AVENUE, TURN LEFT SITHOHIMELA STREET, TURN RIGHT INTO SAM SEKOATI AVENUE, TURN RIGHT INTO BARRY MARIAS STREET AND TURN LEFT INTO N3, PROCEED STRAIGHT INTO M2 WEST PROCEED OFF RAMP LEFT INTO CLEVELAND DROP OFF, RETURN BACK TO M2 WEST OFF RAMP LEFT INTO BENROSE DROP OFF, RETURN BACK TO M2 WEST PROCEED STRAIGHT AND OFF RAMP LEFT INTO JOE SLOVO DRIVE PROCEED AND TURN LEFT INTO ANDERSON STREET DROP OFF, TURN RIGHT INTO TROYE STREET DROP OFF, TURN LEFT INTO JEPPE STREET DROP OFF, TURN RIGHT INTO KRUIS STREET DROP OFF, TURN RIGHT INTO BREE STREET DROP OFF AND TURN LEFT INTO WANDERERS STREET DROP OFF, TURN RIGHT INTO PLEIN STREET DROP OFF PROCEED STRAIGHT INTO JOHANNESBURG JACK MINCER TAXI RANK DROP OFF AND LOAD. IN RETURN TURN RIGHT INTO PLEIN STREET, TURN RIGHT INTO BANKET STREET, TURN LEFT INTO BREE STREET, TURN LEFT INTO END STREET, TURN RIGHT INTO ROCKEY STREET, TURN RIGHT INTO SIVERWRIGHT AVENUE M2 EAST, RETURN BACK THE SAME ROUTE TO VOSLOORUS CORNER MZUKUZA STREET & KUSASA STREET TEMPORARY ALLOCATED TAXI RANK.
- 7.1.1.6. VOSLOORUS CORNER MZUKUZA STREET & KUSASA STREET TEMPORARY ALLOCATED TAXI RANK (Origin), JOHANNESBURG JACK MINCER TAXI RANK (Destination) - GPEMM(VBDTA)3103A1(10022N1001Y110057218)FROM VOSLOORUS CORNER MZUKUZA STREET & KUSASA STREET TEMPORARY ALLOCATED TAXI RANK LOAD, TURN LEFT INTO KUSASA STREET, TURN RIGHT INTO NGUZA STREET, OR PROCEED STRAIGHT AND JOIN SAM SEKOATI AVENUE, TURN LEFT INTO SITHOHIMELA STREET, TURN RIGHT INTO SAM SEKOATI AVENUE, TURN RIGHT INTO BARRY MARIAS STREET AND TURN LEFT INTO N3 , PROCEED STRAIGHT INTO M2 WEST PROCEED OFF RAMP LEFT INTO CLEVELAND DROP OFF, RETURN BACK TO M2 WEST OFF RAMP LEFT INTO BENROSE DROP OFF, RETURN BACK TO M2 WEST PROCEED STRAIGHT AND OFF RAMP LEFT INTO JOE SLOVO DRIVE PROCEED AND TURN LEFT, PROCEED STRAIGHT AND OFF RAMP LEFT INTO JOE SLOVO DRIVE PROCEED AND TURN LEFT, PROCEED STRAIGHT AND OFF RAMP LEFT INTO JOE SLOVO DRIVE PROCEED AND TURN LEFT, PROCEED STRAIGHT AND OFF RAMP LEFT INTO JOE SLOVO DRIVE PROCEED AND TURN LEFT, PROCEED STRAIGHT AND TURN RIGHT INTO KRUIS STREET DROP OFF, TURN RIGHT INTO MOSELEY STREET DROP OFF TURN RIGHT INTO KRUIS STREET DROP OFF, TURN RIGHT INTO BREE STREET DROP OFF AND TURN LEFT INTO KRUIS STREET DROP OFF, TURN RIGHT INTO BREE STREET DROP OFF AND TURN LEFT INTO WANDERERS STREET DROP OFF, TURN RIGHT INTO PLEIN STREET DROP OFF PROCEED STRAIGHT INTO JOHANNESBURG JACK MINCER TAXI RANK DROP OFF AND LOAD.

IN RETURN TURN RIGHT INTO PLEIN STREET, TURN RIGHT INTO BANKET STREET, TURN LEFT INTO BREE STREET, TURN LEFT INTO END STREET, TURN RIGHT INTO ROCKEY STREET, TURN RIGHT INTO SIVERWRIGHT AVENUE M2 EAST, RETURN BACK THE SAME ROUTE TO VOSLOORUS TRANSFER TAXI RANK.

7.1.1.7. VOSLOORUS LESEDI TAXI RANK (Origin), JOHANNESBURG JACK MINCER TAXI RANK (Destination) -GPEMM(VBDTA)3104(1002201001YI10057219)FROM VOSLOORUS LESEDI TAXI RANK LOAD, TURN RIGHT INTO MC BOTHA STREET, TURN LEFT INTO MOAGI STREET PROCEED AND JOIN T.P SILUMA DRIVE AND TURN RIGHT INTO BRICKFIELD ROAD AND TURN LEFT INTO N3 WEST PROCEED STRAIGHT INTO M2 WEST PROCEED OFF RAMP LEFT INTO CLEVELAND DROP OFF, RETURN BACK TO M2 WEST OFF RAMP LEFT INTO BENROSE DROP OFF, RETURN BACK TO M2 WEST PROCEED STRAIGHT AND OFF RAMP LEFT INTO JOE SLOVO DRIVE PROCEED AND TURN LEFT, PROCEED STRAIGHT AND OFF RAMP LEFT INTO JOE SLOVO DRIVE PROCEED AND TURN LEFT, PROCEED STRAIGHT AND OFF RAMP LEFT INTO JOE SLOVO DRIVE PROCEED AND TURN LEFT, PROCEED STRAIGHT AND OFF RAMP LEFT INTO JOE SLOVO DRIVE PROCEED AND TURN LEFT, PROCEED STRAIGHT AND TURN RIGHT INTO END STREET DROP OFF, TURN LEFT INTO JEPPE STREET DROP OFF PROCEED STRAIGHT AND TURN RIGHT INTO KRUIS STREET DROP OFF, TURN RIGHT INTO BREE STREET DROP OFF AND TURN LEFT INTO WANDERERS STREET DROP OFF, TURN RIGHT INTO PLEIN STREET DROP OFF PROCEED STRAIGHT INTO JOHANNESBURG JACK MINCER TAXI RANK DROP OFF AND LOAD.

IN RETURN TURN RIGHT INTO PLEIN STREET, TURN RIGHT INTO BANKET STREET, TURN LEFT INTO BREE STREET, TURN LEFT INTO END STREET, TURN RIGHT INTO ROCKEY STREET, TURN RIGHT INTO SIVERWRIGHT AVENUE M2 EAST, RETURN BACK THE SAME ROUTE TO VOSLOORUS LESEDI TAXI RANK. 7.1.1.8. VOSLOORUS LESEDI TAXI RANK (Origin), JOHANNESBURG JACK MINCER TAXI RANK (Destination) -GPEMM(VBDTA)3104A1(1002201001YI10057220)FROM VOSLOORUS LESEDI TAXI RANK LOAD, TURN RIGHT INTO MC BOTHA STREET, TURN LEFT INTO MOAGI STREET PROCEED AND JOIN T.P SILUMA DRIVE AND TURN RIGHT INTO BRICKFIELD ROAD AND TURN LEFT INTO N3 WEST PROCEED STRAIGHT INTO M2 WEST PROCEED OFF RAMP LEFT INTO CLEVELAND DROP OFF, RETURN BACK TO M2 WEST OFF RAMP LEFT INTO BENROSE DROP OFF, RETURN BACK TO M2 WEST PROCEED STRAIGHT AND OFF RAMP LEFT INTO JOE SLOVO DRIVE PROCEED AND TURN LEFT, PROCEED STRAIGHT AND OFF RAMP LEFT INTO JOE SLOVO DRIVE PROCEED AND TURN LEFT, PROCEED STRAIGHT AND OFF RAMP LEFT INTO JOE SLOVO DRIVE PROCEED AND TURN LEFT, PROCEED STRAIGHT AND OFF RAMP LEFT INTO JOE SLOVO DRIVE PROCEED AND TURN LEFT, PROCEED STRAIGHT AND OFF, TURN RIGHT INTO JOE SLOVO DRIVE PROCEED AND TURN LEFT INTO ANDERSON STREET DROP OFF, TURN RIGHT INTO TROYE STREET DROP OFF, TURN LEFT INTO JEPPE STREET DROP OFF, TURN RIGHT INTO KRUIS STREET DROP OFF, TURN RIGHT INTO BREE STREET DROP OFF AND TURN LEFT INTO WANDERERS STREET DROP OFF, TURN RIGHT INTO PLEIN STREET DROP OFF PROCEED STRAIGHT INTO JOHANNESBURG JACK MINCER TAXI RANK DROP OFF AND LOAD.

IN RETURN TURN RIGHT INTO PLEIN STREET, TURN RIGHT INTO BANKET STREET, TURN LEFT INTO BREE STREET, TURN LEFT INTO END STREET, TURN RIGHT INTO ROCKEY STREET, TURN RIGHT INTO SIVERWRIGHT AVENUE M2 EAST, RETURN BACK THE SAME ROUTE TO VOSLOORUS LESEDI TAXI RANK.

7.1.1.9. VOSLOORUS PHASE 1 NGANU STREET TEMPORARY ALLOCATED TAXI RANK (Origin), JOHANNESBURG JACK MINCER TAXI RANK (Destination) - GPEMM(VBDTA)3105(10022P1001YI10057221)FROM VOSLOORUS PHASE 1 NGANU STREET TEMPORARY ALLOCATED TAXI RANK LOAD, TURN RIGHT INTO NGUNU STREET PROCEED AND TURN RIGHT INTO KHOZA STREET, TURN LEFT INTO ROETS DRIVE PROCEED AND TURN RIGHT INTO KHOZA STREET, TURN LEFT INTO ROETS DRIVE PROCEED AND TURN RIGHT INTO KHOZA STREET, TURN LEFT INTO ROETS DRIVE PROCEED AND TURN RIGHT INTO MC BOTHA STREET, TURN LEFT INTO MOAGI STREET PROCEED AND JOIN T.P SILUMA DRIVE AND TURN RIGHT INTO BRICKFIELD ROAD AND TURN LEFT INTO N3 WEST PROCEED STRAIGHT INTO M2 WEST PROCEED OFF RAMP LEFT INTO CLEVELAND DROP OFF, RETURN BACK TO M2 WEST OFF RAMP LEFT INTO BENROSE DROP OFF, RETURN BACK TO M2 WEST PROCEED STRAIGHT AND OFF RAMP LEFT INTO JOE SLOVO DRIVE PROCEED AND TURN LEFT, PROCEED STRAIGHT AND OFF RAMP LEFT INTO JOE SLOVO DRIVE PROCEED AND TURN LEFT, PROCEED STRAIGHT AND OFF RAMP LEFT INTO JOE SLOVO DRIVE PROCEED AND TURN LEFT, PROCEED STRAIGHT AND OFF RAMP LEFT INTO JOE SLOVO DRIVE PROCEED AND TURN LEFT, PROCEED STRAIGHT AND TURN RIGHT INTO END STREET DROP OFF, TURN LEFT INTO JEPPE STREET DROP OFF PROCEED STRAIGHT AND TURN RIGHT INTO KRUIS STREET DROP OFF, TURN RIGHT INTO BREE STREET DROP OFF AND TURN LEFT INTO JOHANNESBURG JACK MINCER TAXI RANK DROP OFF AND LOAD.

IN RETURN TURN RIGHT INTO PLEIN STREET, TURN RIGHT INTO BANKET STREET, TURN LEFT INTO BREE STREET, TURN LEFT INTO END STREET, TURN RIGHT INTO ROCKEY STREET, TURN RIGHT INTO SIVERWRIGHT AVENUE M2 EAST, RETURN BACK THE SAME ROUTE TO VOSLOORUS LESEDI TAXI RANK.

7.1.1.1 VOSLOORUS PHASE 1 NGANU STREET TEMPORARY ALLOCATED TAXI RANK (Origin), JOHANNESBURG JACK MINCER TAXI RANK (Destination) - GPEMM(VBDTA)3105A1(10022P1001YI10057222)FROM VOSLOORUS PHASE 1 NGANU STREET TEMPORARY ALLOCATED TAXI RANK LOAD, , TURN RIGHT INTO NGUNU STREET PROCEED AND TURN RIGHT INTO KHOZA STREET, TURN LEFT INTO ROETS DRIVE PROCEED AND TURN RIGHT INTO KHOZA STREET, TURN LEFT INTO ROETS DRIVE PROCEED AND TURN RIGHT INTO MC BOTHA STREET, TURN LEFT INTO MOAGI STREET PROCEED AND JOIN T.P SILUMA DRIVE AND TURN RIGHT INTO BRICKFIELD ROAD AND TURN LEFT INTO N3 WEST PROCEED STRAIGHT INTO M2 WEST PROCEED OFF RAMP LEFT INTO CLEVELAND DROP OFF, RETURN BACK TO M2 WEST OFF RAMP LEFT INTO BENROSE DROP OFF, RETURN BACK TO M2 WEST PROCEED STRAIGHT AND OFF RAMP LEFT INTO JOE SLOVO DRIVE PROCEED AND TURN LEFT, PROCEED STRAIGHT AND OFF RAMP LEFT INTO JOE SLOVO DRIVE PROCEED AND TURN LEFT INTO ANDERSON STREET DROP OFF, TURN RIGHT INTO TROYE STREET DROP OFF, TURN LEFT INTO JEPPE STREET DROP OFF, TURN RIGHT INTO KRUIS STREET DROP OFF, TURN RIGHT INTO BREE STREET DROP OFF AND TURN LEFT INTO JOHANNESBURG JACK MINCER TAXI RANK DROP OFF AND LOAD.

IN RETURN TURN RIGHT INTO PLEIN STREET, TURN RIGHT INTO BANKET STREET, TURN LEFT INTO BREE STREET, TURN LEFT INTO END STREET, TURN RIGHT INTO ROCKEY STREET, TURN RIGHT INTO SIVERWRIGHT AVENUE M2 EAST, RETURN BACK THE SAME ROUTE TO VOSLOORUS PHASE 1 NGANU STREET TEMPORARY ALLOCATED TAXI RANK.

7.1.1.1 VOSLOORUS TRANSFER TAXI RANK (Origin), JOHANNESBURG JACK MINCER TAXI RANK (Destination) -GPEMM(VBDTA)3106(10010V1001YI10057223)FROM VOSLOORUS TRANSFER TAXI RANK LOAD,PROCEED STRAIGHT INTO N3,PROCEED STRAIGHT AND JOIN M2,PROCEED STRAIGHT AND TURN RIGHT INTO REFINERY ROAD,TURN LEFT INTO PARK STREET,PROCEED STRAIGHT INTO JACK STREET,PROCEED STRAIGHT AND TURN RIGHT INTO RAILWAY STREET,TURN LEFT INTO PLANTATION STREET DROP OFF AND LOAD.

RETURN ROUTE: FROM TAXI RANK PROCEED STRAIGHT INTO PLANTATION STREET, TURN RIGHT INTO PARK ROAD, PROCEED STRAIGHT INTO JACK STREET AND RETURN BACK SAME ROUTE TO VOSLOORUS TRANSFER TAXI RANK.

7.1.1.1 DUNSWART STATION TAXI RANK (Origin), ELANDSFONTEIN STATION TAXI RANK (Destination) -GPEMM(VBDTA)3107(1001JS1000IP00057224)FROM DUNSWART TAXI RANK LOAD,TURN LEFT INTO MAIN REEF

ROAD, PROCEED STRAIGHT INTO CASON ROAD, PROCEED STRAIGHT AND PASS ANGELO AND LILLIANTON, PROCEED STRAIGHT INTO KNIGHTS HOSPITAL DROP OFF AND LOAD, TURN LEFT INTO MAIN STREET, PROCEED STRAIGHT AND PASS WITFIELD INDUSTRIA, PROCEED STRAIGHT INTO N12, TURN LEFT INTO JET PARK ROAD, TURN RIGHT INTO JET PARK ROAD, PROCEED STRAIGHT INTO ELANDSFONTEIN TAXI RANK DROP OFF AND LOAD AND RETURN BACK SAME ROUTE TO DUNSWART TAXI RANK.

ALTERNATIVE RETURN ROUTE:FROM ELANDSFONTEIN TAXI RANK,PROCEED STRAIGHT INTO J.P.ROAD,TURN RIGHT INTO GRIFFITHS ROAD,TURN LEFT INTO JONES ROAD,PROCEED STRAIGHT AND PASS E MPERORS PALACE DROP OFF AND LOAD,RETURN BACK TO JONES ROAD,TURN RIGHT INTO JONES ROAD,TURN LEFT INTO SPRINGBOK ROAD DROP OFF A AND LOAD,TURN LEFT INTO YALDWYN ROAD DROP OFF AND LOAD,PROCEED STRAIGHT INTO RICH ROAD,TUR LEFT INTO ATLAS ROAD,TURN RIGHT IN TO MERCURY STREET,PASS FINCH STREET,PROCEED STRAIGHT AN D TURN LEFT INTO VERNUS STREET,TURN LEFT INTO REIER STREET DROP OFF AND LOAD,TURN RIGHT INTO ATLAS VILLE TAXI RANK DROP OFF AND LOAD,TURN RIGHT INTO FINCH STREET.PROCEED STRAIGHT INTO ELIZABETH ROAD,PROCEED STRAIGHT INTO BARTLET ROAD,PASS THE FOLLOWING TOWNS: BEYERS PARK,IMPALA PARK,TURN LEFT INTO DOMEHL ROAD,PROCEED STRAIGHT AND TURN RIGHT INTO SKEW ROAD,TURN LEFT INTO PAUL SMITH ROAD,TURN RIGHT INTO ATLAS ROAD,TURN LEFT INTO COMMISIONER STREET,TURN RIGHT INTO CASON STREET INTO MAIN REEF ROAD INTO DUNSWART TAXI RANK.

- 7.1.1.1 DUNSWART STATION TAXI RANK (Origin), ELANDSFONTEIN STATION TAXI RANK (Destination) GPEMM (VBDTA)3107(1001JS1000IP00057225)FROM DUNSWART TAXI RANK LOAD,TURN LEFT INTO MAIN REEF ROAD,PROCEED STRAIGHT INTO CASON ROAD,TURN RIGHT INTO PRETORIA ROAD, PROCEED STRAIGHT INTO JET PARK ROAD,TURN RIGHT INTO JET PARK ROAD,TURN LEFT INTO JET PARK ROAD,INTO ELANDSFONTEIN TAXI RANK DROP OFF AND LOAD,AND RETURN BACK SAME ROUTE TO DUNSWART TAXI RANK.
- 7.1.1.1 DUNSWART STATION TAXI RANK (Origin), ELANDSFONTEIN STATION TAXI RANK (Destination) GPEMM (VBDTA)3107A1(1001JS1000IP00057226)FROM DUNSWART TAXI RANK LOAD,TURN LEFT INTO MAIN REEF ROAD,PROCEED STRAIGHT INTO CASON ROAD,TURN RIGHT INTO PRETORIA ROAD, PROCEED STRAIGHT INTO JET PARK ROAD,TURN RIGHT INTO JET PARK ROAD,TURN LEFT INTO JET PARK ROAD,INTO ELANDSFONTEIN TAXI RANK DROP OFF AND LOAD,AND RETURN BACK SAME ROUTE TO DUNSWART TAXI RANK.
- 7.1.1.1 MAILULA TAXI RANK(VOSLOORUS) (Origin), BOKSBURG TOWN MARKET TAXI RANK (Destination) GPEMM (VBDTA)3111(10022Q1001NW00057227)FROM VOSLOORUS MAILULA TAXI RANK LOAD, TURN RIGHT INTO ROETS DRIVE, TURN LEFT INTO MOAGI STREET, TURN RIGHT INTO GAMPU STREET, TURN RIGHT INTO MABASO STREET.PROCEED STRAIGHT AND JOIN M.C. BOTHA DRIVE.PROCEED STRAIGHT AND JOIN BARRY MARAIS DRIVE, TURN RIGHT INTO OLD HEIDELBURG ROAD, TURN LEFT INTO HEIDELBURG ROAD, PROCEED STRAIGHT AND PASS VEGIELAND DROP OFF AND LOAD TURN RIGHT INTO NORTH BOUNDARY ROAD TURN RIGHT INTO AGULHAAS STREET, PASS GROENEVALE AND KLIPOORTJIE DROP OFF AND LOAD, TURN LEFT INTO RONDEBULT DROP OFF AND LOAD, PROCEED STRAIGHT AND OFF RAMP INTO M46, TURN LEFT INTO COMMISSIONER STREET INTO EAST RAND STATION DROP OFF AND LOAD, RETURN BACK TO COMMISSIONER STREET TURN LEFT INTO RISSIK STREET PROCEED STRAIGHT INTO COMET ROAD PROCED STRAIGHT AND TURN RIGHT INTO RONDEBULT ROAD, PROCEED STRAIGHT AND TURN LEFT INTO RIETFONTEIN DROP OFF AND LOAD DROP OFF AND LOAD, PROCEED STRAIGHT INTO EAST RAND MALL DROP OFF AND LOAD, TURN RIGHT INTO NORTH RAND ROAD, PROCEED STRAIGHT AND TURN RIGHT INTO PRITCHARD STREET, PROCEED STRAIGHT AND TURN RIUGHT INTO LEEWPOORT STREET, TURN LEFT INTO PRETORIA ROAD, TURN LEFT INTO ADDERLEY ROAD INTO BOKSBURG TAXI RANK DROP OFF AND LOAD AND RETURN BACK SAME ROUTE TO MAILULA TAXI RANK (VOSLOORUS).
- 7.1.1.1 VOSLOORUS TRANSFER TAXI RANK (Origin), BOKSBURG TOWN MARKET TAXI RANK (Destination) GPEMM (VBDTA)3111 A1(10010V1001NW00057228)FROM VOSLOORUS TRANSFER TAXI RANK LOAD,PROCEED STRAIGHT INTO BARRY MARAIS DRIVE,TURN LEFT INTO VILLA LIZA DROP OFF AND LOAD ALONG THE ROUTE,PROCEED STRAIGHT INTO DAWN PARK DROP OFF AND LOAD ALONG THE ROUTE,TURN LEFT INTO RONDEBULT,TURN RIGHT INTO KING FISHER STREET,PROCEED STRAIGHT AND PASS SUNWARD PARK HOSPITAL DROP OFF AND LOAD ALONG THE ROUTE ,TURN LEFT INTO TRICHART STREET, PROCEED STRAIGHT AND PASS PARK RAND DROP OFF AND LOAD,TURN LEFT INTO ADDERLEY ROAD INTO BOKSBURG TAXI RANK DROP OFF AND LOAD AND RETURN BACK SAME ROUTE TO VOSLOORUS TAXI RANK.
- 7.1.1.1 VOSLOORUS TRANSFER TAXI RANK (Origin), DUNSWART STATION TAXI RANK (Destination) GPEMM (VBDTA)3113(10010V1001JS00057229)FROM VOSLOORUS TRANSFER TAXI RANK LOAD,PROCEED STRAIGHT INTO BARRY MARAIS ROAD,PROCEED STRAIGHT INTO OLD HEIDELBURG ROAD DROP OFF AND LOAD,PROCEED STRAIGHT WITH BARRY MARAIS DRIVE,TO VILLA LIZA DROP OFF AND LOAD,PROCEED STRAIGHT INTO DAWN PARK DROP OFF AND LOAD,PROCEED STRAIGHT INTO HOLOMISA DROP OFF AND LOAD,PROCEED STRAIGHT INTO BOKSBURG PRISON DROP OFF AND LOAD,PROCEED STRAIGHT INTO VAN

DYK ROAD, PROCEED STRAIGHT INTO ATLAS ROAD, PROCEED STRAIGHT INTO PAUL SMITH ROAD, PROCEED STRAIGHT INTO INDUSTRIAL SITE DROP OFF AND LOAD, TURN LEFT INTO 14TH AVENUE, TURN LEFT INTO MAIN REEF ROAD, INTO DUNSWART STATION TAXI RANK DROP OFF AND LOAD.

7.1.1.1 VOSLOORUS TRANSFER TAXI RANK (Origin), DUNSWART STATION TAXI RANK (Destination) - GPEMM (VBDTA)3113 A1(10010V1001JS00057230)FROM VOSLOORUS TRANSFER TAXI RANK LOAD,PROCEED STRAIGHT INTO BARRY MARAIS ROAD,PROCEED STRAIGHT INTO OLD HEIDELBURG ROAD DROP OFF AND LOAD,PROCEED STRAIGHT WITH BARRY MARAIS DRIVE,TO VILLA LIZA DROP OFF AND LOAD,PROCEED STRAIGHT INTO DAWN PARK DROPOFF AND LOAD,PROCEED STRAIGHT INTO HOLOMISA DROP OFF AND LOAD,PROCEED STRAIGHT INTO BOKSBURG PRISON DROP OFF AND LOAD,PROCEED STRAIGHT INTO VAN DYK ROAD, TURN LEFT INTO BAKPAN ROAD,TURN RIGHT INTO COMMISSIONER STREET INTO LEVER BROTHERS DROP OFF AND LOAD,PASS COLGATE PALMOLIVE,PROCEED STRAIGHT AND TURN LEFT INTO MAIN REEF ROAD INTO DUNSWART STATION TAXI RANK DROP OFF AND LOAD AND RETURN BACK SAME ROUTE TO VOSLOORUS TRANSFER TAXI RANK.

7.1.1.1 DUNSWART STATION TAXI RANK (Origin), KEMPTON PARK STATION TAXI RANK (Destination) -GPEMM(VBDTA)3114(1001JS1001K600057231)FROM DUNSWART TAXI RANK LOAD, TURN LEFT INTO MAIN REEFR ROAD, PROCEED STRAIGHT INTO CASON ROAD, PROCEED STRAIGHT AN DTUR RIGHT INTO RIETFONTEIN ROAD, PROCFEED TRAIGHT INTO R21, OFF RAMP INTO GRIFFITHS ROAD, TURNN RIGHT INTO GRIFFITHS ROAD, TURN LEFT INTO JONES ROAD, PROCEED STRAIGHT AND PASS EMPERORS PALACE DROP OFF AND LOAD, TURN RIGHT INTO PRETORIA ROAD, PROCEED STRAIGHT INTO RHODES FIELD DROP OFF AND LOAD, TURN LEFT INTO KEMPTON PARK STATION TAXI RANK DROP OFF AND LOAD AND RETURN BACK SAME ROUTE TO DUNSWART TAXI RANK.

ALTERNATIVE RETURN ROUTE: FROM TAXI RANK TURN LEFT INTO PRETORIA ROAD, TURN RIGHT INTO CENTRAL AVENUE, TURN RIGHT INTO LANGENHOVEN ROAD, TURN LEFT INTO ALBETROS STREET, PROCEED STRAIGHT AND OFF RAMP INTO R23 BENONI ROAD, TURN RIGHT INTO ATLAS ROAD, PROCEED STRAIGHT INTO M43, TURN LEFT INTO COMMISSIONER STREET, TURN RIGHT INTO MAIN REEF ROAD INTO DUNSWART TAXI RANK.

7.1.1.2 ZONKIZIZWE EXTENSION 2 (SUNRISE) (Origin), GERMISTON STATION MAIN TAXI RANK (Destination) -GPEMM(VBDTA)3115(10022R1001N300057232)FROM ZONKIZIZWE EXTENSION 2(SUNRISE) TEMPORARY ALLOCATED TAXI RANK LOAD,PROCEED STRAIGHT INTO KHOTSO STREET,TURN LEFT INTO MERCURY STREET AND VERNUS STREET DROP OFF AND LOAD,PROCEED STRAIGHT INTO BIERMAN STREET,PROCEED STRAIGHT AND JOIN BRICKFIELD ROAD,PROCEED STRAIGHT AND JOIN LEONDALE ROAD DROP OFF AND LOAD,PROCEED STRAIGHT AND JOIN OSBORN ROAD DROP OFF AND LOAD,TURN LEFT INTO ROSSOUW STREET,PROCEED STRAIGHT AND JOIN WADEVILLE ROAD,TURN LEFT INTO DAVIDSON STREET,PRPOCEED STRAIGHT AND TURN LEFT INTO DEKEMA STREET,PROCEED STRAIGHT AND TURN LEFT INTO OSBORN STREET,PROCEED STRAIGHT AND JOIN OLIVIER ROAD,PROCEED STRAIGHT INTO VOORTREKKER STREET,TURN LEFT INTO ELSBURG ROAD DROP OFF AND LOAD,PROCEED STRAIGHT INTO MEYER STREET DROP OFF AND LOAD,TURN RIGHT INTO JACK STREET DROP OFF AND LOAD,PROCEED STRAIGHT AND JOIN PARK,TURN RIGHT INTO RAILWAY STREET TURN LEFT INTO GERMISTON STATION TAXI RANK DROP OFF AND LOAD.

RETURN ROUTE: FROM THE TAXI RANK TURN RIGHT INTO PLANTATION ROAD, TURN LEFT INTO RAILWAY STREET,TURN RIGHT INTO LINTON JONES,TURN LEFT INTO VICTORIA STREET,TURN LEFT INTO ELSBURG AND RETURN BACK THE SAME ROUTE TO ZONKIZIZWE EXTENION 2 (SUNRISE) TEMPORARY ALLOCATED TAXI RANK.

7.1.1.2 VOSLOORUS TRANSFER TAXI RANK (Origin), ALBERTON TAXI RANK (Destination) -

GPEMM(VBDTA)3116(10010V10010U00057233)FROM VOSLOORUS TRANSFER TAXI RANK LOAD, PROCEED STRAIGHT INTO N3,PROCEED STRAIGHT AND OFF RAMP INTO GREY AVENUE,TURN LEFT INTO KRITZINGER ROAD,PROCEED STRAIGHT AND TURN RIGHT INTO KRITZINGER ROAD DROP OFF AND LOAD,TURN RIGHT INTO BLOWTALP STREET,PROCEED STRAIGHT AND TURN LEFT INTO RADIO ROAD DROP OFF AND LOAD,TURN RIGHT INTO ANDRIES PRETORIUS ROAD DROP OFF AND LOAD,TURN LEFT INTO 2ND AVENUE DROP OFF AND LOAD,TURN RIGHT INTO HENDRICK POT GIETER DROP OFF AND LOAD,TURN LEFT INTO 7TH STREET,PROCEED STRAIGHT AND JOIN REDRUTHN STREET DROP OFF AND LOAD,TURN LEFT INTO CLINTON ROAD,PROCEED STRAIGHT INTO SHOPRITE DROP OFF AND LOAD,PROCEEE TRAIGHT INTO UNION HOSPITAL DROP OFF AND LOAD,TURN RIGHT INTO RINGPAD WEG,TURN LEFT INTO HELSTON ROAD,TURN RIGHT INTO VOORTREKKER STREET,TURN LEFT INTO RING ROAD EAST INTO ALBERTON TAXI RANK DROP OFF AND LOAD.

RETURN ROUTE: FROM TAXI RANK TURN LEFT INTO PADSTOW STREET, TURN LEFT INTO VOORTREKKER STREET, TURN RIGHT INTO RING ROAD EAST, TURN LEFT INTO HEIDELBURG ROAD, PROCEED STRAIGHT AND OFF RAMP INTO N3, OFF RAMP INTO VOSLOORUS, TURN RIGHT INTO BARRY MARAIS DRIVE INTO VOSLOORUS TRANSFER TAXI RANK.

ALTERNATIVE RETURN ROUTE:FROM TAXI RANK RETURN UNTIL BARRY MARAIS DRIVE, TURN RIGHT INTO M.C. BOTHA DRIVE, TURN LEFT INTO SAM SEKOATI DRIVE, TURN RIGHT INTO MASIANOKE STREET, PROCEED

STRAIGHT AND PASS KINGDOM HALL, PROCEED TRAIGHT AND TURN LEFT INTO MOAGI STREET, PROCEED STRAIGHT AND TURN RIGHT INTO ROETS DRIVE DROP OFF AND LOAD, PROCEED STRAIGHT AND TURN RIGHT INTO DIBETSO STREET DROP OFF AND LOAD, TURN LEFT INTO MOAGI STREET, TURN RIGHT INTO HATTINGH DRIVE, TURN LEFT INTO M.C.BOTHA DRIVE INTO VOSLOORUS TRANSFER TAXI RANK DROP OFF AND LOAD.

7.1.1.2 VOSLOORUS TRANSFER TAXI RANK (Origin), ALBERTON TAXI RANK (Destination) - GPEMM(VBDTA)3116 A1(10010V10010U00057234)FROM VOSLOORUS TRANSFER TAXI RANK LOAD, PROCEED STRAIGHT INTO N3,OFF RAMP INTO HEIDELBURG ROAD,TURN RIGHT INTO HEIDELBURG ROAD ,TURN LEFT INTO VEREENIGING ROAD,TURN RIGHT INTO ANDRE MARIUS STREET,PROCEED STRAIGHT AND JOIN BOSWORTH STREET DROP OFF AND LOAD,TURN RIGHT INTO POT GIETER STREET DROP OFF AND LOAD,TURN RIGHT INTO DAN JACOBS STREET,TURN LEFT INTO VEREENIGING ROAD,TURN LEFT INTO HEIDELBURGB ROAD,TURN RIGHT INTO VOORTREKKER STREET,TURN RIGHT INTO RING ROAD EAST,INTO ALBERTON TAXI RANK DROP OFF AND LOAD AND RETURN BACK SAME ROUTE TO VOSLOORUS TRANSFER TAXI RANK.

ALTERNATIVE RETURN ROUTE: FROM TAXI RANK TURN LEFT INTO PADSTOW STREET, TURN LEFT INTO VOORTREKKER STREET, TURN RIGHT INTO RING ROAD EAS, TURN LEFT INTO HEIDELBURG ROAD, PROCEED STRAIGHT AND PASS LEONDALE, ROODEKOP, TURN RIGHT INTO OLD HEIDELBURG ROAD, TURN RIGHT INTO LEONDALE ROAD, TURN RIGHT INTO BRINKFIELD STREET, TURN LEFT INTO MOAGI STREET, INTO SPRUITVIEW SHOPPING COMPLEX DROP OFF AND LOAD, TURN LEFT INTO NOMBHELA DRIVE, PROCEED STRAIGHT AND TURN LEFT INTO M.C. BOTHA DRIVE INTO VOSLOORUS TRANSFRER TAXI RANK DROP OFF AND LOAD.

7.1.1.2 VOSLOORUS TRANSFER TAXI RANK (Origin), GERMISTON STATION MAIN TAXI RANK (Destination) -GPEMM(VBDTA)3117(10010V1001N300057235)FROM VOSLOORUS TRANSFER TAXI RANK LOAD, TURN RIGHT INTO BARRY MARAIS STREET, TURN RIGHT INTO OLD HEIDELBURG ROAD, TURN LEFT INTO HEIDELBURG ROAD, PROCEEED STRAIGHT INTO PLANTATION FARM DROP OFF AND LOAD, PROCEED STRAIGHT AND PASS RONDEBULT SCHOOL DROP OFF AND LOAD, PROCEED STRAIGHT INTO VEGIELAND DROP OFF AND LOAD, PROCEED STRAIGHT INTO ELSPARK PICK'N PAY DROP OFF AND LOAD, PROCEED STRAIGHT INTO GRACELAND DROP OFF AND LOAD, PROCEED STRAIGHT AND TURN LEFT INTO BURG ROAD, TURN RIGHT INTO VOORTREKKER STREET, TURN RIGHT INTO VOORTRELKKER STREET, PROCEED STRAIGHT AND PASS ELISBSURG STATION DROP OFF AND LOAD, TURN LEFT INTO ELSBURG ROAD, PROCEED STRAIGHT AND PASS PARK HILL, PROCEED STRAIGHT AND JOIN PRESIDENT STREET, PROCEED STRAIGHT AND JOIN MEYER STREET DROP OFF AND LOAD, PROCEED STRAIGHT AND JOIN JACK STREET DROP OFF, TURN RIGHT INTO RAILWAY STREET, TURN LEFT INTO PLANTATION STREET INTO GERMISTON STATION TAXI RANK DROP OFF AND LOAD.

RETURN ROUTE: FROM THE TAXI RANK, TURN LEFT INTO RAILWAY STREET, TURN LEFT INTO LINTON JONES STREET, PROCEED STRAIGHT AND JOIN LOWER STREET, TURN RIGHT INTO ELBURG ROAD, TURN LEFT INTO HEIDELBURG ROAD AND RETURN BACK SAME ROUTE TO VOSLOORUS TRANSFER TAXI RANK.

- 7.1.1.2 MAILULA TAXI RANK(VOSLOORUS) (Origin), GERMISTON STATION MAIN TAXI RANK (Destination) -GPEMM(VBDTA)3118(10022Q1001N300057236)FROM MAILULA TAXI RANK LOAD, TURN LEFT INTO MAHOOADISA ROAD, TURN RIGHT INTO BIERMAN STREET, PROCEEED STRAIGHT INTO BRINKFIELD STREET, PROCEED STRAIGHT INTO LEONDALE ROAD, PROCEED STRAIGHT AND TURN LEFT INTO OLD HEIDELBURG ROAD, TURN RIGHT INTO VAN DYK ROAD, TURN LEFT INTO OSBORN ROAD, PROCEED STRAIGHT INTO OLIVER STREET DROP OFF, PROCEED STRAIGHT INTO VOORTREKKER STREET, TURN LEFT INTO ELIBURG ROAD, PROCEED STRAIGHT INTO PRESIDENT STREET, TURN LEFT INTO MEYER STREET DROP OFF, TURN RIGHT INTO JACK STREET, TURN RIGHT INTO RAILWAY STREET, TURN LEFT INTO PLANTATION STREET INTO GERMISTON STATION TAXI RANK DROP OFF AND LOAD AND RETURN BACK SAME ROUTE TO MAILULA TAXI RANK.
- 7.1.1.2 VOSLOORUS LESEDI TAXI RANK (Origin), GERMISTON STATION MAIN TAXI RANK (Destination) -GPEMM(VBDTA)3119(1002201001N300057237)FROM VOSLOORUS LESEDI TAXI RANK LOAD, TURN RIGHT INTO M.C BOTHA ROAD, PROCEED STRAIGHT AND JOIN BARRY MARAIS, TURN LEFT INTO OLD HEIDELBERG ROAD, PROCEED STRAIGHT AND TURN RIGHT TO VAN DYK ROAD, TURN LEFT INTO OSBORN STREET, PROCEED STRAIGHT INTO OLIVER STREET DROP OFF, PROCEED STRAIGHT INTO VOORTREKKER STREET, TURN LEFT INTO ELISBURG ROAD, PROCEED STRAIGHT INTO PRESIDENT STREET, TURN LEFT INTO MEYER STREET DROP OFF, TURN RIGHT INTO JACK STREET, TURN RIGHT INTO RAILWAY STREET, TURN LEFT INTO PLANTATION STREET INTO GERMISTON STATION TAXI RANK DROP OFF AND LOAD AND RETURN BACK SAME ROUTE TO VOSLOORUS LESEDI TAXI RANK.
- 7.1.1.2 SPRUITVIEW SHOPPING CENTRE (Origin), GERMISTON STATION MAIN TAXI RANK (Destination) -GPEMM(VBDTA)3120(1001US1001N300057238)FROM SPRUITVIEW SHOPPING COMPLEX TAXI RANK LOAD, TURN RIGHT INTO MOAGI STREET, TURN RIGHT INTO BRICKFIELD STREET, PROCEED STRAIGHT INTO LEONDALE ROAD, PROCEED STRAIGHT AND PASS PHUMULA, PROCEED STRAIGHT INTO OSBORN ROAD, PROCEED STRAIGHT INTO OLIVIER STREET, PROCEED STRAIGHT INTO VOORTREKKER STREET, PROCEED STRAIGHT INTO TURN LEFT INTO ELSBURG ROAD, PROCEED STRAIGHT AND PASS PARK HILL, PROCEED

STRAIGHT AND JOIN PRESIDENT STREET, PROCEED STRAIGHT AND JOIN MEYER STREET DROP OFF AND LOAD, PROCEED STRAIGHT AND JOIN JACK STREET DROP OFF, TURN RIGHT INTO RAILWAY STREET, TURN LEFT INTO PLANTATION STREET INTO GERMISTON STATION TAXI RANK DROP OFF AND LOAD. RETURN ROUTE: FROM THE TAXI RANK, TURN LEFT INTO RAILWAY STREET, TURN LEFT INTO LINTON JONES STREET, PROCEED STRAIGHT AND JOIN LOWER STREET, TURN RIGHT INTO ELBURG ROAD, TURN LEFT INTO HEIDELBURG ROAD AND RETURN BACK AME ROUTE TO SPRUITVIEW SHOPPING COMPLEX TAXI RANK.

- 7.1.1.2 PHUMULA TEMPORARY ALLOCATED TAXI RANK (Origin), JOHANNESBURG JACK MINCER TAXI RANK (Destination) - GPEMM(VBDTA)3121(10022S1001YI10057239)FROM PHUMULA TEMPORARY ALLOCATED TAXI RANK LOAD,TURN LEFT INTO OLD HEIDELBURG ROAD,PROCEED STRAIGHT AND PASS ROODEKOP DROP OFF,PROCEED STRAIGHT AND TURN RIGHT INTO N3,PROCEED STRAIGHT INTO M2 WEST,TURN LOEFT INTO JOE SLOVO DRIVE,TURN LEFT INTO SIMMET STREET DROP OFF,PROCEED STRAIGHT INTO JEPPE STREET DROP OFF,TURN RIGHT INTO KRUIS STREET DROP OFF,TURN RIGHT INTO WANDERERS STREET DROP OFF,TURN RIGHT INTO KRUIS STREET DROP OFF,TURN RIGHT INTO WANDERERS STREET DROP OFF,TURN RIGHT INTO PLEIN STREET DROP OFF,TURN RIGHT INTO KLEIN STREET DROP OFF,TURN LEFT INTO BREE STREET DROP OFF,TURN LEFT INTO TROY STREET DROP OFF,TURN LEFT INTO JACK MINCER TAXI RANK DROP OFF AND LOAD AND RETURN BACK SAME ROUTE TO PHUMULA TEMPORARY ALLOCATED TAXI RANK.
- 7.1.1.2 DUNSWART STATION TAXI RANK (Origin), Malandela(Tsakane) (Malandela) (Destination) -GPEMM(VBDTA)3122(1001JS1000O900057240)FROM DUNSWART STATION TAXI RANK LOAD, TURNN RIGHT INTO MAINREEF ROAD, TURN LEFT INTO COMMISSIONER STREE, TURN LEFT INTO ATLAS STREET, PROCEED STRAIGHT INTO VAN DYK ROAD, TURN LEFT INTO JUBILLEE ROAD, PROCEED STRAIGHT INTO LOUW STREET, PROCEED STRAIGHT INTO R554 BRAKPAN ROAD, PROCEED STRAIGHT INTO CARNIVAL CITY DROP OFF AND LOAD, TURN RIGHT INTO HEIDELBURG ROAD, PROCEED STRAIGHT AND PASS DALPARK EXT.1 DROP OFF AND LOAD, PROCEED STRAIGHT INTO HEIDELBURG ROAD, TURN LEFT INTO GELUKSDAL ROAD DROP OFF AND LOAD, TURN RIGHT INTO 12TH STREET, PROCEED STRAIGHT AND JOIN ZULU STREET, TURN LEFT INTO MALANDELA STREET, TURN LEFT INTO MHLAMBE STREET, INTO MALANDELA TAXI RANK DROP OFF AND LOAD AND RETURN BACK SAME ROUTE TO DUNSWART TAXI RANK.
- 7.1.1.2 DUNSWART STATION TAXI RANK (Origin), DUDUZA TAXI RANK BAY NO.803 (Destination) -GPEMM(VBDTA)3122A1(1001JS1001V800057241)FROM DUNSWART STATION TAXI RANK LOAD, TURN RIGHT INTO MAIN REEF ROAD, TURN LEFT INTO COMMISSIONER STREE, TURN LEFT INTO ATLAS STREET, PROCEED STRAIGHT INTO VAN DYK ROAD, TURN LEFT INTO JUBILLEE ROAD, PROCEED STRAIGHT AND PASS CARNIVAL MALL DROP OFF AND LOAD, TURN RIGHT INTO HEIDELBURG ROAD, TURN LEFT INTO GELUKSDAL ROAD DROP OFF AND LOAD, TURN RIGHT INTO 12TH STREET, PROCEED STRAIGHT AND JOIN ZULU STREET, TURN LEFT INTO MALANDELA STREET DROP OFF AND LOAD, TURN LEFT INTO NDABEZITHA STRAIGHT DROP OFF AND LOAD, PROCEED STRAIGHT INTO DUDUZA TAXI RANJK DROP OFF AND LOAD. RETURN ROUTE: FROM TAXI RANK TURN LEFT INTO VLAKFONTEIN ROAD, PROCEED STRAIGHT INTO 12TH STREET, PROCEED STRAIGHT AND TURN LEFT INTO EGO STREET, TURN LEFT INTO SPRINGS ROAD, TURN RIGHT INTO R23 BENONI, TURN LEFT INTO JUBILEE STREET AND RETURN SAME ROUTE TO DUNSWART TAXI RANK.
- 7.1.1.3 VALELISA TEMPORARY ALLOCATED TAXI RANK(DAWN PARK) (Origin), GERMISTON STATION MAIN TAXI RANK (Destination) - GPEMM(VBDTA)3123(10022T1001N300057242)FROM VALELISA TEMPORARY ALLOCATED TAXI RANK LOAD,PROCEED STRAIGHT INTO LAMA STREET,TURN RIGHT INTO WATERBUCK STREET,TURN RIGHT INTO ELEPHANT STREET,TURN LEFT INTO PATRIDGE STREET,PROCEED STRAIGHT INTO DAWN PARK TAXI RANK LOAD,RETURN BACK TO PATRIDGE STREET,TURN LEFT INTO BARRY MARAIS STREET,PROCEED STRAIGHT AND PASS HOLOMISA,TURN LEFT INTO EAST CENTRAL ROAD,PRO CEED STRAIGHT AND PASS WINDMILL PARK,TURN RIGHT INTO RONDEBULT ROAD,TURN LEFT INTO VAN DYK ROAD, PROCEED STRAIGHT AND TURN RIGHT INTO OLD HEIDELBURG ROAD,PROCEED STRAIGHT INTO ELSPARK PICK'N PAY DROP OFF AND LOAD,PROCEED STRAIGHT INTO GRACELAND DROP OFF AND LOAD,PROCEED STRAIGHT AND TURN LEFT INTO BURG ROAD,TURN RIGHT INTO VOORTREKKER STREET,TURN RIGHT INTO VOORTREKKER STREET,PROCEED STRAIGHT AND PASS ELISBURG STATION DROP OFF AND LOAD,TURN LEFT INTO ELSBURG ROAD,PROCEED STRAIGHT AND PASS PARK HILL,PROCEED STRAIGHT AND JOIN PRESIDENT STREET,PROCEED STRAIGHT AND PASS PARK HILL,PROCEED STRAIGHT AND JOIN PRESIDENT STREET,PROCEED STRAIGHT AND PASS PARK HILL,PROCEED STRAIGHT AND JOIN PRESIDENT STREET,PROCEED STRAIGHT AND PASS PARK HILL,PROCEED STRAIGHT AND JOIN PRESIDENT STREET,PROCEED STRAIGHT AND PASS PARK HILL,PROCEED STRAIGHT AND JOIN PRESIDENT STREET,PROCEED STRAIGHT AND PASS PARK HILL,PROCEED STRAIGHT AND JOIN PRESIDENT STREET,PROCEED STRAIGHT AND PASS PARK HILL,PROCEED STRAIGHT AND JOIN PRESIDENT STREET,PROCEED STRAIGHT AND PASS PARK HILL,PROCEED STRAIGHT AND JOIN PRESIDENT STREET,PROCEED STRAIGHT AND PASS PARK HILL,PROCEED STRAIGHT AND JOIN STREET INTO GERMISTON STATION TAXI RANK DROP OFF AND LOAD.

RETURN ROUTE: FROM THE TAXI RANK, TURN LEFT INTO RAILWAY STREET, TURN LEFT INTO LINTON JONES STREET, PROCEED STRAIGHT AND JOIN LOWER STREET, TURN RIGHT INTO ELBURG ROAD, TURN LEFT INTO HEIDELBURG ROAD, TURN LEFT INTO WEST CENTRAL, PROCEED STRAIGHT INTO SOUTH BOUNDARY, TURN RIGHT INTO EAST CENTRAL , AND RETURN BACK ROUTE TO VALELISA TEMPORARY ALLOCATED TAXI RANK(DAWN PARK)

7.1.1.3 SUNWARD PARK PICK' PAY TEMPORARY ALLOCATED TAXI RANK (Origin), GERMISTON STATION MAIN TAXI RANK (Destination) - GPEMM(VBDTA)3125(10022U1001N300057243)FROM SUNWARD PARK PICK 'N PAY TAXI RANK LOAD,PROCEED STRAIGHT INTO KING FISHER STREET, PROCEED STRAIGHT INTO FREEWAY

PARK,TURN RIGHT INTO HEIDELBURG ROAD,PROCEED STRAIGHT INTO GRACELAND DROP OFF AND LOAD,PROCEED STRAIGHT AND TURN LEFT INTO BRUG STREET,TURN RIGHT INTO VOORTREKKER STREET DROP OFF AND LOAD,TURN LEFT INTO ELSBURG ROAD,PROCEED STRAIGHT INTO PRESIDENT STREET DROP OFF AND LOAD, PROCEED STRAIGHT AND JOIN MEYER STREET DROP OFF AND LOAD,PROCEED STRAIGHT AND JOIN JACK STREET DROP OFF,TURN RIGHT INTO RAILWAY STREET,TURN LEFT INTO PLANTATION STREET INTO GERMISTON STATION TAXI RANK DROP OFF AND LOAD.

RETURN ROUTE: FROM THE TAXI RANK, TURN LEFT INT0 RAILWAY STREET, TURN LEFT INTO LINTON JONES STREET, PROCEED STRAIGHT AND JOIN LOWER STREET, TURN RIGHT INTO ELSBURG ROAD, TURN LEFT INTO HEIDELBURG ROAD, PROCEED STRAIGHT INTO KING FISHER STREET, AND RETURN BACK SAME ROUTE TO SUNWARD PARK PICK' PAY TEMPORARY ALLOCATED TAXI RANK.

- 7.1.1.3 DUNSWART STATION TAXI RANK (Origin), KINGFISHER (Freeway Park) (Destination) -GPEMM(VBDTA)3127(1001JS1001N300057244)FROM DUNSWART TAXI RANK LOAD,TURN RIGHT INTO MAIN REEF ROAD,TURN LEFT INTO COMMISSIONER TREET,TURN LEFT INTO ATLAS ROAD,PROCEED STRAIGHT INTO VAN DYK ROAD,TURN RIGHT INJTO MIMOSA STREET,PROCEED STRAIGHT INTO PARK RAND SHOPPING COMPLEX DROP OFF AND LOAD,PROCEED STRAIGHT INTO VAN WYK RYLAAN,TURN LEFT INTO OPPERMAN STREET DROP OFF AND LOAD,TURN LEFT INTO SLATTER STREET DROP OFF AND LOAD,TURN RIGHT INTO KIRSCH STREET DROP OFF AND LOAD,TURN LEFT INTO SLATTER STREET DROP OFF AND LOAD,PROCEED STRAIGHT INTO PARK RAND DROP OFF AND LOAD,TURN RIGHT INTO KING FISHER AVENUE DROP OFF AND LOAD,PROCEED STRAIGHT INTO PARK RAND DROP OFF AND LOAD,TURN RIGHT INTO KING FISHER ROAD DROP OFF AND LOAD,TURN LEFT INTO RONDEBULT ROAD,TURN RIGHT INTO KING FISHER AVENUE DROP OFF AND LOAD ANDE RETURN BACK SAME ROUTE TO DUNSWART TAXI RANK.
- 7.1.1.3 DUNSWART STATION TAXI RANK (Origin), GERMISTON STATION MAIN TAXI RANK (Destination) -GPEMM(VBDTA)3128(1001JS1001N300057245)FROM DUNSWART STATION TAXI RANK LOAD, PROCEED STRAIGHT INTO ATLAS ROAD, TURN RIGHT INTO MAIN REEF ROAD, TURN RIGHT INTO COMMISSIONER STREET, PROCEED STRAIGHT INTO LEEUPORT, PROCEED STRAIGHT AND PASS BOKSBURG TAXI RANK DROP OFF AND LOAD, PROCEED STRAIGHT AND TURN RIGHT INTO RONDEBULT ROAD,OFF RAMP INTO M46, TURN LEFT INTO COMMISSIONER STREET, PROCEED STRAIGHT INTO EAST RAND STATION DROP OFF AND LOAD, PROCEED STRAIGHT INTO JONES STREET DROP OFF AND LOAD,PROCEED STRAIGHT INTO RAMAPHOSA SQUATTER CAMP DROP OFF AND LOAD,PROCEED STRAIGHT INTO DELMO GARDENS,PROCEED STRAIGHT INTO DELMO PARK DROP OFF AND LOAD,PROCEED STRAIGHT INTO ANGELO HOSTEL, TURN RIGHT INTO RAILWAY STREET,TURN RIGHT INTO PLANTATION STREET INTO GERMISTON STATION TAXI RANK DROP OFF AND LOAD AND RETURN BACK SAME ROUTE TO DUNSWART STATION TAXI RANK.
- 7.1.1.3 DUNSWART STATION TAXI RANK (Origin), JOHANNESBURG JACK MINCER TAXI RANK (Destination) -GPEMM(VBDTA)3129(1001JS1001YI10057246)FROM DUNSWART TAXI RAN LOAD,TURN LEFT INTO MIAN REEF ROAD,PROCEED STRAIGHT INTO CASON ROAD DROP OFF AND LOAD,TURN RIGHT INTO RIETFONTEIN ROAD,TURN RIGHT INTO BENTEL ROAD DROP OFF AND LOAD,PROCEED STRAIGHT INTO EAST RAND MALL DROP OFF AND LOAD,RETURN BACK TO BENTEL ROAD,TURN RIGHT INTO RIETFONTEIN ROAD,PROCEED STRAIGHT INTO R21,OFF RAMP INTO N12 TO WEST,PROCEED STRAIGHT AND OFF RAMP INTO R29,PROCEED STRAIGHT INTO BROADWAY ROAD,PROCEED STRAIGHT INTO KISHENER STREET,PROCEED STRAIGHT INTO BEZUIDENHOUT DROP OFF AND LOAD,PROCEED STRAIGHT INTO COMMISSIONER STREET,TURN RIGHT INTO TROY STREET,PROCEED STRAIGHT INTO TWIST STREET,TURN LEFT INTO PLEIN STREET INTO JOHANNEBURG JACK MINCER TAXI RANK DROP OFF AND LOAD.

RETURN ROUTE: FROM TAXI RANK, TURN LEFT INTO TWIST STREET, PROCEED STRAIGHT INTO SMITH STREET, TURN LEFT INTO BEZUIDENHOUT STREET ANDN RETURN BACK SAME ROUTE TO DUNSWART TAXI RANK.

- 7.1.1.3 BOKSBURG TOWN MARKET TAXI RANK (Origin), GERMISTON STATION MAIN TAXI RANK (Destination) -GPEMM(VBDTA)3130(1001NW1001N300057247)ROM BOKSBURG TAXI RANK LOAD,TURN LEFT INTO LEEWPOORT STREET, TURN RIGHT INTO RONDEBULT ROAD, OFF RAMP INTO M46, TURN LEFT INTO COMMISSIONER STREET, PROCEED STRAIGHT INTO EAST RAND STATION DROP OFF AND LOAD, PROCEED STRAIGHT INTO LINTON JONES STREET DROP OFF AND LOAD,PROCEED STRAIGHT INTO RAMOPHOSA SQUATTER CAMP DROP OFF AND LOAD,PROCEED STRAIGHT INTO DELMO GARDENS,PROCEED STRAIGHT INTO DELMO PARK DROP OFF AND LOAD,PROCEED STRAIGHT INTO ANGELO HOSTEL, TURN RIGHT INTO RAILWAY STREET,TURN RIGHT INTO PLANTATION STREET INTO GERMISTON STATION TAXI RANK DROP OFF AND LOAD AND RETURN BACK SAME ROUTE TO DUNSWART STATION TAXI RANK.
- 7.1.1.3 BOKSBURG TOWN MARKET TAXI RANK (Origin), BENONI STATION TAXI RANK (Destination) -GPEMM(VBDTA)3131(1001NW1000P100057248)3131 FROM BOKSBURG TAXI RANK LOAD, PROCEED STRAIGHT INTO LEEUWPOORT STREET DROP OFF AND LOAD, PROCEED STRAIGHT INTO COMMISSIONER STREET DROP OFF AND LOAD,TURN RIGHT INTO LINCOLN ROAD DROP OFF AND LOAD,TURN RIGHT INTO BIRMINGHAM STREET DROP OFF AND LOAD,TURN LEFT INTO LUTON ROAD INTO BENONI STATION TAXI RANK DROP OFF AND LOAD AND RETURN BACK SAME ROUTE TO BOSBURG TAXI RANK.

7.1.1.3 VOSLOORUS TRANSFER TAXI RANK (Origin), BENONI STATION-LAKESIDE MAIN TAXI RANK (Destination) -GPEMM(VBDTA)3132(10010V1001SY00057249)FROM VOSLOORUS TRANSFER TAXI RANK LOAD, TURN RIGHT INTO BARRY MARAIS STREET, TURN RIGHT INTO VAN DYK STREET, TURN RIGHT INTO BRAKPAN ROAD, DROP OFF AT CARNIVAL CITY, TURN LEFT INTO HEIDELBURG ROAD, PROCEED STRAIGHT ANDN TURN LEFT INTO ACTOVILLE, TURN RIGHT INTO LUTON STREET, INTO BENONI STATION TAXI RANK DROP OFF AND LOAD, PROCEED STRAIGHT INTO LUTON STREET, TURN RIGHT INTO HARPUR STREET, TURN LEFT INTO VOORTREKKER STREET, PROCEED STRAIGHT INTO NORTHMEAD, PROCEED STRAIGHT INTO SOUTH AND MAIN STREET DROP OFF AND LOAD, PROCEED STRAIGHT INTO LAKEIDE MALL TAXI RANK DROP OFF AND LOAD.

RETURN ROUTE: FROM LAKESIDE MALL TAXI RANK, TURN LEFT INTO WILLSTEAD STREET , TURN LEFT INTO VOORTREKKER STREET, TURN RIGHT INTO TOM JONES STREET, INTO HEIDELBURG ROAD INTO VOSLOORUS TRANFER TAXI RANK.

7.1.1.3 VOSLOORUS TRANSFER TAXI RANK (Origin), BENONI STATION-LAKESIDE MAIN TAXI RANK (Destination) -GPEMM(VBDTA)3132A1(10010V1001SY00057250)FROM VOSLOORUS TRANSFER TAXI RANK LOAD,TURN RIGHT INTO BARRY MARAIS STREET,PROCEED STRAIGHT AND JOIN VAN DYK STREET,TURN RIGHT INTI JUBILLEE STREET,PROCEED STRAIGHT INTO CARNIVAL MALL DROP OFF AND LOAD,TURN LEFT INTO HEIDELBURG ROAD, PROCEED STRAIGHT ANDN TURN LEFT INTO ACTOVILLE,TURN RIGHT INTO LUTON STREET,INTO BENONI STATION TAXI RANK DROP OFF AND LOAD,PROCEED STRAIGHT INTO LIVERPOOL STREET,TURN RIGHT INTO HARPUR STREET,TURN LEFT INTO VOORTREKKER STREET,PROCEED STRAIGHT INTO NORTHMEAD,PROCEED STRAIGHT INTO SOUTH AND MAIN STREET DROP OFF AND LOAD,PROCEED STRAIGHT INTO LAKESIDE MALL TAXI RANK DROP OFF AND LOAD.

RETURN ROUTE: FROM LAKESIDE MALL TAXI RANK, TURN LEFT INTO WILLSTEAD STREET, TURN LEFT INTO VOORTREKKER STREET, TURN RIGHT INTO TOM JONES STREET, INTO HEIDELBURG ROAD INTO VOSLOORUS TRANFER TAXI RANK.

7.1.1.3 EAST RAND MALL TEMPORARY ALLOCATED TAXI RANK (Origin), DAVEYTON MAIN TAXI RANK (Destination) -GPEMM(VBDTA)3134(1001001001K000057251)FROM EAST RAND MALL ALLOCATED TAXI RANK LOAD, TURN RIGHT INTO NORTH RAND ROAD DROP OFF AND LOAD,TURN LEFT INTO ATLAS ROAD DROP OFF LOAD,PROCEED STRAIGHT AND JOIN N12,OFF RAMP INTO HEALD ROAD,TURN RIGHT INTO R51 DROP OFF AND LOAD,PROCEED STRAIGHT INTO DAVEYTON TAXI RANK DROP OFF AND LOAD AND RETURN BACK SAME ROUTE TO EAST RAND MALL TEMPORARY ALLOCATED TAXI RANK.

ALTERNATIVE RETURN ROUTE: FROM THE TAXI RANK, TURN LEFT INTO EISELEN STREET, TURN RIGHT INTO HEALD ROAD, PROCEED STRAIGHT AND JOIN HARRY GWALA, PROCEED STRAIGHT INTO CLOVERDEAN, TURN LEFT INTO PUTFONTEIN ROAD, PROCEED STRAIGHT AND TURN RIGHT INTO N12, TURN LEFT INTO RIETFONTEIN ROAD, INTO EAST RAND MALL TEMPORARY ALLOCATED TAXI RANK.

- 7.1.1.4 DUNSWART STATION TAXI RANK (Origin), Pongola Taxi Rank (Destination) -GPEMM(VBDTA)3108.INP(1001JS20019F10119225)FROM DUNSWART STATION TAXI RANK LOAD, TURN RIGHT INTO MAIN REEF ROAD, TURN RIGHT INTO VAN DYK, TURN LEFT INTO JUBILEE ROAD, TURN RIGHT INTO HEIDELBERG ROAD AND TURN LEFT INTO N17 FREEWAY TO LEANDRA, TURN RIGHT INTO N2 ROAD, PROCEED STRAIGHT INTO KINROSS DROP OFF, PASS THE FOLLOWING TOWNS: TRICHARDT DROP OFF, BETHAL DROP OFF, ERMELO DROP OFF, PIET RETIEF TAXI RANK DROP OFF, PROCEED STRAIGHT AND JOIN N2, PROCEED STRAIGHT INTO PONGOLA TAXI RANK DROP OFF AND LOAD AND RETURN BACK SAME ROUTE TO DUNSWART STATION TAXI RANK.
- 7.1.1.4 VOSLOORUS TRANSFER TAXI RANK (Origin), Pietermaritzburg Taxi Rank (Destination) -GPEMM(VBDTA)3109.INP(10010V20018310119226)FROM VOSLOORUS TRANSFER TAXI RANK LOAD, TURN RIGHT INTO BARRY MARAIS ROAD, TURN LEFT INTO N3, PROCEED STRAIGHT INTO HEIDELBERG, PASS THE FOLLOWING TOWNS: VILLIERS, WARDEN, HARRYSMITH, DROP OFF, VAN REENEN, PROCEED STRAIGHT INTO LADYSMITH TAXI RANK DROP OFF, PROCEED STRAIGHT INTO COLENZO, ESCOURT, MOOI RIVER INTO PIETERMARITZBURG TAXI RANK DROP OFF ONLY AND RETURN BACK SAME ROUTE TO LADYSMITH TAXI RANK LOAD AND RETURN BACK SAME ROUTE TO VOSLOORUS TRANSFER TAXI RANK.
- 7.1.1.4 VOSLOORUS TRANSFER TAXI RANK (Origin), Pietersburg Central (Pietersburg) (Destination) -GPEMM(VBDTA)3110.INP(10010V52090G10119227)FROM VOSLOORUS TRANSFER TAXI RANK, TURN RIGHT INTO BARRY MARAIS ROAD, TURN LEFT INTO M43, TURN LEFT INTO RIETFONTEIN ROAD, PROCCED STRAIGHT AND JOIN R21, AND PASS JOHANNESBURG INTERNATIONAL AIRPORT, PROCEED AND TURN LEFT ON THE OFF RAMP JOINING N1, PROCEED STRAIGHT INTO PIETERSBURG FREEWAY AND INTO PIETERSBURG STATION DROP OFF AND LOAD AND RETURN BACK SAME ROUTE TO VOSLOORUS TRANSFER TAXI RANK.
- 7.1.1.4 VOSLOORUS TRANSFER TAXI RANK (Origin), Ulundi Plaza Taxi Rank (Destination) -

GPEMM(VBDTA)3112.INP(10010V20019I10119229)FROM VOSLOORUS TRANSFER TAXI RANK LOAD TURN RIGHT INTO BARRY MARAIS, TURN LEFT INTO N3, TURN LEFT INTO R23 BALFOUR ROAD, PROCEED STRAIGHT INTO MPUMALANGA, PROCEED STRAIGHT INTO R23, PROCEED STRAIGHT INTO STANDERTON TAXI RANK DROP OFF RETURN BACK TO R23, TURN RIGHT INTO ROMBARD STREET, TURN LEFT INTO HANDEL STREET, PROCEED STRAIGHT INTO VOLKRUST TAXI RANK DROP OFF, PROCEED STRAIGHT INTO N11, TURN LEFT INTO R34, PASS UTRECHT R33, TURN LEFT INTO R34, PROCEED STRAIGHT INTO VRYHEID ROAD, INTO VRYHEID TAXI RANK DROP OFF, PASS BABANANGO, PROCEED STRAIGHT INTO R34 MELMOTH ROAD, PROCEED STRAIGHT INTO MELMOTH TAXI RANK DROP OFF, TURN RIGHT INTO PRINCESS MAGOGO STREET, PROCEED STRAIGHT INTO R66 MAHLABATHINI, TURN RIGHT INTO MKABAYI STREET, PROCEED STRAIGHT INTO ULUNDI TAXI RANK DROP OFF AND LOAD AND RETURN BACK SAME ROUTE TO VOSLOORUS TRANSFER TAXI RANK.

- 7.1.1.4 VOSLOORUS TRANSFER TAXI RANK (Origin), Ulundi Plaza Taxi Rank (Destination) -GPEMM(VBDTA)3112..A1.INP(10010V20019I10119230)FROM VOSLOORUS TRANSFER TAXI RANK LOAD TURN RIGHT INTO BARRY MARAIS, TURN LEFT INTO N3, TURN LEFT INTO R23 BALFOUR ROAD, PROCEED STRAIGHT INTO MPUMALANGA, PROCEED STRAIGHT INTO R23, PROCEED STRAIGHT INTO STANDERTON TAXI RANK DROP OFF RETURN BACK TO R23, TURN RIGHT INTO ROMBARD STREET, TURN LEFT INTO HANDEL STREET, PROCEED STRAIGHT INTO VOLKRUST TAXI RANK DROP OFF, PROCEED STRAIGHT INTO N11, TURN LEFT INTO R34, PASS UTRECHT R33, TURN LEFT INTO R34, PROCEED STRAIGHT INTO VRYHEID ROAD, INTO VRYHEID TAXI RANK DROP OFF, PASS BABANANGO, PROCEED STRAIGHT INTO R34 MELMOTH ROAD, PROCEED STRAIGHT INTO MELMOTH TAXI RANK DROP OFF, TURN RIGHT INTO PRINCESS MAGOGO STREET, PROCEED STRAIGHT INTO R66 MAHLABATHINI, TURN LEFT INTO R244 NTLAZATSHE ROAD, TURN LEFT INTO R700 DLEBE ROAD, PROCEED STRAIGHT INTO ULUNDI TAXI RANK DROP OFF AND LOAD AND RETURN BACK SAME ROUTE TO VOSLOORUS TRANSFER TAXI RANK.
- 7.1.1.4 VOSLOORUS TRANSFER TAXI RANK (Origin), Vryheid Taxi Rank (Destination) -GPEMM(VBDTA)3124.INP(10010V2001A410119231)FROM VOSLOORUS TRANSFER TAXI RANK LOAD, TURN RIGHT INTO BARRY MARAIS, TURN LEFT INTO N3, TURN LEFT INTO R23 BALFOUR ROAD, PROCEED STRAIGHT INTO MPUMALANGA, PROCEED STRAIGHT INTO R23, PROCEED STRAIGHT INTO STANDERTON TAXI RANK DROP OFF RETURN BACK TO R23, TURN RIGHT INTO ROMBARD STREET, TURN LEFT INTO HANDEL STREET, PROCEED STRAIGHT INTO VOLKRUST TAXI RANK DROP OFF, TURN LEFT INTO N11, TURN LEFT INTO R34 UTRECHT, PROCEED STRAIGHT AND TURN LEFT INTO VRYHEID TOWN INTO VRYHEID TAXI RANK DROP OFF, PROCEED STRAIGHT INTO MONDLO TAXI RANK DROP OFF AND LOAD AND RETURN BACK SAME ROUTE TO VOSLOORUS TRANSFER TAXI RANK.
- 7.1.1.4 VOSLOORUS TRANSFER TAXI RANK (Origin), Nqutu Taxi Rank (Destination) -GPEMM(VBDTA)3126.INP(10010V2001A010119233)FROM VOSLOORUS TRANSFER TAXI RANK LOAD, TURN RIGHT INTO BARRY MARAIS ROAD, TURN LEFT INTO N3 FREEWAY, PASS HEIDELBURG AND TURN LEFT INTO R23, PASS THE FOLLOWING TOWNS :BALFOUR, GREYLINGSTAD, STANDERTON, VOLKSRAST, PROCEED STRAIGHT AND JOIN N11, PASS NEWCASTLE, TURN LEFT INTO DUNNOUSER, TURN LEFT INTO R621, DUNDEE ROAD, TURN LEFT INTO DUNDEE TAXI RANK DROP OFF, RETURN BACK TO R621, TURN LEFT INTO R68, PROCEED STRAIGHT INTO NQUTU TAXI RANK DROP OFF AND LOAD AND RETURN BACK SAME ROUTE TO VOSLOORUS TRANSFER TAXI RANK. ALTERNATIVE RETURN ROUTE: FROM NQUTHU TAXI RANK TURN RIGHT INTO R34, PROCEED STRAIGHT INTO BLOOD RIVER, PROCEEED STRAIGHT INTO UTRECHT, PROCEED STRAIGHT AND JOIN N11, BACK SAME ROUTE TO VOSLOORUS TRANSFER TAXI RANK.
- 7.1.1.4 VOSLOORUS TRANSFER TAXI RANK (Origin), Newcastle Taxi Rank (Destination) -GPEMM(VBDTA)3133.INP(10010V20018Z10119234)FROM VOSLOORUS TRANSFER TAXI RANK LOAD, TURN RIGHT INTO BARRY MARAIS ROAD,TURN LEFT INTO N3 FREEWAY, PASS HEIDELBURG AND TURN LEFT INTO R23, PASS THE FOLLOWING TOWNS: BALFOUR, GREYLINGSTAD, STANDERTON, VOLKSRAST, PROCEED STRAIGHT AND JOIN N11, PROCEED STRAIGHT INTO NEWCASTLE TAXI RANK DROP OFF AND LOAD AND RETURN BACK SAME ROUTE TO VOSLOORUS TRANSFER TAXI RANK.
- 7.1.1.4 VOSLOORUS TRANSFER TAXI RANK (Origin), Dennilton (Greater Groblersdal Rural) (Destination) -GPEMM(VBDTA)3137.INP(10010V8200UX10119236)FROM DUNSWARTSTATION TAXI RANK LOAD, PROCEED STRAIGHT INTO ATLAS ROAD, TURN RIGHT INTO N12 FREEWAY OFF-RAMP, PROCEED STRAIGHT INTO OLD PRETORIA ROAD R25, PROCEED STRAIGHT INTO BAPSFONTEIN DROP OFF, PROCEED STRAIGHT INTO BRONKHORSPRUIT DROP OFF, PROCEED STRAIGHT INTO VERENA DROP OFF, PROCEED STRAIGHT INTO DENNILTON TAXI RANK DROP OFF AND LOAD, AND RETURN BACK THE SAME ROUTE TO VOSLOORUS TRAN SFER TAXI RANK.
- 7.1.1.4 VOSLOORUS TRANSFER TAXI RANK (Origin), Nkandla Taxi Rank (Destination) -GPEMM(VBDTA)3141.INP(10010V20019Z10119238)FROM VOSLOORUS TRANSFER TAXI RANK LOAD, TURN RIGHT INTO BARRY MARAIS ROAD, TURN LEFT INTO N3, PASS HEIDELBURG, PROCEED STRAIGHT AND OFF

RAMP INTO R23, PROCEED STRAIGHT INTO BALFOUR, PROCEED STRAIGHT AND PASS STANDERTON, TURN RIGHT INTO N11, TURN LEFT INTO R34, PROCEED STRAIGHT INTO UTRECHT, PROCEED STRAIGHT AND PASS BLOOD RIVER, PROCEED STRAIGHT AND PASS NQUTHU, PROCEED STRAIGHT AND TURN RIGHT INTO P50/3 ROAD, PROCEED STRAIGHT INTO FORTRUIS SHOP, DROP OFF, PROCEED STRAIGHT INTO NKANDLA, TURN RIGHT INTO NKANDLA TAXI RANK DROP OFF AND LOAD AND RETURN BACK SAME ROUTE TO VOSLOORUS TRANSFER TAXI RANK.

- 7.1.1.5 VOSLOORUS TRANSFER TAXI RANK (Origin), Babanango Taxi Rank (Destination) -GPEMM(VBDTA)3142.INP(10010V20019R10119240)FROM VOSLOORUS TRANSFER TAXI RANK LOAD TURN RIGHT INTO BARRY MARAIS ROAD, TURN LEFT INTO N3, PASS HEIDELBURG, TURN LEFT INTO R23, PASS BALFOUR, GREYLINGSTAD, STANDERTON, VOLKRAST, PROCEED STRAIGHT AND JOIN N11, TURN LEFT INTO UTRECHT R34, PROCEED STRAIGHT INTO BLOOD RIVER, PROCEED STRAIGHT INTO NQUTHU TAXI RANK, PROCEED STRAIGHT INTO BABANANGO TAXI RANK DROP OFF AND LOAD AND RETURN BACK SAME ROUTE TO VOSLOORUS TRANSFER TAXI RANK.
- 7.1.1.5 VOSLOORUS TRANSFER TAXI RANK (Origin), Dundee Taxi Rank (Destination) -GPEMM(VBDTA)3143.INP(10010V2001AT10119241)FROM VOSLOORUS TRANSFER TAXI RANK LOAD,TURN RIGHT INTO BARRY MARAIS ROAD,TURN LEFT INTO N3, PASS HEIDELBURG,TURN LEFT INTO R23, PASS BALFOUR, GREYLINGSTAD, STANDERTON, VOLKRAST, PROCEED STRAIGHT AND JOIN N11, PASS NEW CASTLE, TURN LEFT INTO DUNHOUSER R621, TURN LEFT INTO DUNDEE TAXI RANK DROP OFF AND LOAD AND RETURN BACK SAME ROUTE TO VOSLOORUS TRANSFER TAXI RANK.
- 7.1.1.5 VOSLOORUS TRANSFER TAXI RANK (Origin), Nongoma Taxi Rank (Destination) -GPEMM(VBDTA)3144.INP(10010V20019H10119242)FROM VOSLOORUS TRANSFER TAXI RANK LOAD, TURN RIGHT INTO BARRY MARAIS ROAD, TURN LEFT INTO N3, PASS HEIDELBURG, TURN LEFT INTO R23, PASS BALFOUR, GREYLINGSTAD, STANDERTON, BOMBARD STREET, HANDEL STREET, BOTHA ROAD, STANDERTON TOWN, VOLKRAST, JUBERT LAINGSNER VOLKRAST TOWNPROCEED STRAIGHT AND JOIN N11, TURN LEFT INTO R34, PASS UTRECHT ROAD, TURN LEFT INTO BLOOD RIVER, PROCEED STRAIGHT INTO VRYHEID TOWN, TURN LEFT INTO HLOBANE R69, PASS ALFA, PASS NGOME, TURN RIGHT INTO R618, PROCEED STRAIGHT INTO NONGOMA TAXI RANK DROP OFF AND LOAD AND RETURN BACK SAME ROUTE TO VOSLOORUS TRANSFER TAXI RANK.

JOHANNESBURG

Address to which representations must be submitted: The Secretary, Local Road Transportation Board, Private Bag X12, Johannesburg, 2000, and the respective applicant.

Adres waarheen vertoë gerig moet word: Die Sekretaris, Plaaslike Padvervoerraad, Privaat Sak X12, Johannesburg, 2000, en die betrokke applikant.

Full particulars in respect of each application are open to inspection at the Local Road Transportation Board's office.

Volle besonderhede ten opsigte van elke aansoek lê ter insae by die Plaaslike Padvervoerraad se kantoor.

New OL EXP 04

1) AOGPGP0119378 2) TJ NAILANA 5305145546089 8

4) not available New OL

6)

_ . . _ _ .

- 7.1.) Proposed List of Routes7.1.1.) Minibus taxi-type service
- Association 5) 1 x 14 (Seating) Gazette Number: EKU - New OL EXP 04 (26 Jun 2016)

3) 4338 ZANDEMELA STREET, VOSLOORUS,

BOKSBURG, 1475 Vosloorus & Boksburg District Taxi

7.1.1.1. DUNSWART STATION TAXI RANK (Origin), ELANDSFONTEIN STATION TAXI RANK (Destination) -GPEMM(VBDTA)3107(1001JS1000IP00057224)FROM DUNSWART TAXI RANK LOAD, TURN LEFT INTO MAIN REEF ROAD,PROCEED STRAIGHT INTO CASON ROAD, PROCEED STRAIGHT AND PASS ANGELO AND LILLIANTON,PROCEED STRAIGHT INTO KNIGHTS HOSPITAL DROP OFF AND LOAD,TURN LEFT INTO MAIN STREET,PROCEED STRAIGHT AND PASS WITFIELD INDUSTRIA,PROCEED STRAIGHT INTO N12,TURN LEFT INTO JET PARK ROAD,TURN RIGHT INTO JET PARK ROAD,PROCEED STRAIGHT INTO ELANDSFONTEIN TAXI RANK DROP OFF AND LOAD AND RETURN BACK SAME ROUTE TO DUNSWART TAXI RANK.

ALTERNATIVE RETURN ROUTE:FROM ELANDSFONTEIN TAXI RANK,PROCEED STRAIGHT INTO J.P.ROAD,TURN RIGHT INTO GRIFFITHS ROAD,TURN LEFT INTO JONES ROAD,PROCEED STRAIGHT AND PASS E MPERORS PALACE DROP OFF AND LOAD,RETURN BACK TO JONES ROAD,TURN RIGHT INTO JONES ROAD,TURN LEFT INTO SPRINGBOK ROAD DROP OFF A AND LOAD,TURN LEFT INTO YALDWYN ROAD DROP OFF AND LOAD,PROCEED STRAIGHT INTO RICH ROAD,TUR LEFT INTO ATLAS ROAD,TURN RIGHT IN TO MERCURY STREET,PASS FINCH STREET,PROCEED STRAIGHT AN D TURN LEFT INTO VERNUS STREET,TURN LEFT INTO REIER STREET DROP OFF AND LOAD,TURN RIGHT INTO ATLAS VILLE TAXI RANK DROP OFF AND LOAD,TURN RIGHT INTO FINCH STREET.PROCEED STRAIGHT INTO ELIZABETH ROAD,PROCEED STRAIGHT INTO BARTLET ROAD,PASS THE FOLLOWING TOWNS: BEYERS PARK,IMPALA PARK,TURN LEFT INTO DOMEHL ROAD,PROCEED STRAIGHT AND TURN RIGHT INTO SKEW ROAD,TURN LEFT INTO PAUL SMITH ROAD,TURN RIGHT INTO ATLAS ROAD,TURN LEFT INTO COMMISIONER STREET,TURN RIGHT INTO CASON STREET INTO MAIN REEF ROAD INTO DUNSWART TAXI RANK.

- 7.1.1.2. DUNSWART STATION TAXI RANK (Origin), ELANDSFONTEIN STATION TAXI RANK (Destination) GPEMM (VBDTA)3107(1001JS1000IP00057225)FROM DUNSWART TAXI RANK LOAD, TURN LEFT INTO MAIN REEF ROAD, PROCEED STRAIGHT INTO CASON ROAD, TURN RIGHT INTO PRETORIA ROAD, PROCEED STRAIGHT INTO JET PARK ROAD, TURN RIGHT INTO JET PARK ROAD, TURN LEFT INTO JET PARK ROAD, INTO ELANDSFONTEIN TAXI RANK DROP OFF AND LOAD, AND RETURN BACK SAME ROUTE TO DUNSWART TAXI RANK.
- 7.1.1.3. DUNSWART STATION TAXI RANK (Origin), ELANDSFONTEIN STATION TAXI RANK (Destination) GPEMM (VBDTA)3107A1(1001JS1000IP00057226)FROM DUNSWART TAXI RANK LOAD,TURN LEFT INTO MAIN REEF ROAD,PROCEED STRAIGHT INTO CASON ROAD,TURN RIGHT INTO PRETORIA ROAD, PROCEED STRAIGHT INTO JET PARK ROAD,TURN RIGHT INTO JET PARK ROAD,TURN LEFT INTO JET PARK ROAD,INTO ELANDSFONTEIN TAXI RANK DROP OFF AND LOAD,AND RETURN BACK SAME ROUTE TO DUNSWART TAXI RANK.
- 7.1.1.4. MAILULA TAXI RANK(VOSLOORUS) (Origin), BOKSBURG TOWN MARKET TAXI RANK (Destination) GPEMM (VBDTA)3111(10022Q1001NW00057227)FROM VOSLOORUS MAILULA TAXI RANK LOAD, TURN RIGHT INTO ROETS DRIVE, TURN LEFT INTO MOAGI STREET, TURN RIGHT INTO GAMPU STREET, TURN RIGHT INTO MABASO STREET, PROCEED STRAIGHT AND JOIN M.C. BOTHA DRIVE, PROCEED STRAIGHT AND JOIN BARRY MARAIS DRIVE, TURN RIGHT INTO OLD HEIDELBURG ROAD, TURN LEFT INTO HEIDELBURG ROAD, PROCEED STRAIGHT AND PASS VEGIELAND DROP OFF AND LOAD ,TURN RIGHT INTO NORTH BOUNDARY ROAD,TURN RIGHT INTO AGULHAAS STREET, PASS GROENEVALE AND KLIPOORTJIE DROP OFF AND LOAD, TURN LEFT INTO RONDEBULT DROP OFF AND LOAD, PROCEED STRAIGHT AND OFF RAMP INTO M46, TURN LEFT INTO COMMISSIONER STREET INTO EAST RAND STATION DROP OFF AND LOAD, RETURN BACK TO COMMISSIONER STREET, TURN LEFT INTO RISSIK STREET, PROCEED STRAIGHT INTO COMET ROAD, PROCED STRAIGHT AND TURN RIGHT INTO RONDEBULT ROAD, PROCEED STRAIGHT AND TURN LEFT INTO RIETFONTEIN DROP OFF AND LOAD DROP OFF AND LOAD PROCEED STRAIGHT INTO EAST RAND MALL DROP OFF AND LOAD TURN RIGHT INTO NORTH RAND ROAD, PROCEED STRAIGHT AND TURN RIGHT INTO PRITCHARD STREET, PROCEED STRAIGHT AND TURN RIUGHT INTO LEEWPOORT STREET, TURN LEFT INTO PRETORIA ROAD, TURN LEFT INTO ADDERLEY ROAD INTO BOKSBURG TAXI RANK DROP OFF AND LOAD AND RETURN BACK SAME ROUTE TO MAILULA TAXI RANK (VOSLOORUS).
- 7.1.1.5. VOSLOORUS TRANSFER TAXI RANK (Origin), BOKSBURG TOWN MARKET TAXI RANK (Destination) GPEMM (VBDTA)3111 A1(10010V1001NW00057228)FROM VOSLOORUS TRANSFER TAXI RANK LOAD,PROCEED STRAIGHT INTO BARRY MARAIS DRIVE,TURN LEFT INTO VILLA LIZA DROP OFF AND LOAD ALONG THE ROUTE,PROCEED STRAIGHT INTO DAWN PARK DROP OFF AND LOAD ALONG THE ROUTE,TURN LEFT INTO 1

RONDEBULT, TURN RIGHT INTO KING FISHER STREET, PROCEED STRAIGHT AND PASS SUNWARD PARK HOSPITAL DROP OFF AND LOAD ALONG THE ROUTE , TURN LEFT INTO TRICHART STREET, PROCEED STRAIGHT AND PASS PARK RAND DROP OFF AND LOAD, TURN LEFT INTO ADDERLEY ROAD INTO BOKSBURG TAXI RANK DROP OFF AND LOAD AND RETURN BACK SAME ROUTE TO VOSLOORUS TAXI RANK.

- 7.1.1.6. VOSLOORUS TRANSFER TAXI RANK (Origin), DUNSWART STATION TAXI RANK (Destination) GPEMM (VBDTA)3113(10010V1001JS00057229)FROM VOSLOORUS TRANSFER TAXI RANK LOAD,PROCEED STRAIGHT INTO BARRY MARAIS ROAD,PROCEED STRAIGHT INTO OLD HEIDELBURG ROAD DROP OFF AND LOAD,PROCEED STRAIGHT WITH BARRY MARAIS DRIVE,TO VILLA LIZA DROP OFF AND LOAD,PROCEED STRAIGHT INTO DAWN PARK DROP OFF AND LOAD,PROCEED STRAIGHT INTO HOLOMISA DROP OFF AND LOAD,PROCEED STRAIGHT INTO BOKSBURG PRISON DROP OFF AND LOAD,PROCEED STRAIGHT INTO VAN DYK ROAD,PROCEED STRAIGHT INTO ATLAS ROAD,PROCEED STRAIGHT INTO PAUL SMITH ROAD,PROCEED STRAIGHT INTO INDUSTRIAL SITE DROP OFF AND LOAD,TURN LEFT INTO 14TH AVENUE,TURN LEFT INTO MAIN REEF ROAD,INTO DUNSWART STATION TAXI RANK DROP OFF AND LOAD.
- 7.1.1.7. VOSLOORUS TRANSFER TAXI RANK (Origin), DUNSWART STATION TAXI RANK (Destination) GPEMM (VBDTA)3113 A1(10010V1001JS00057230)FROM VOSLOORUS TRANSFER TAXI RANK LOAD,PROCEED STRAIGHT INTO BARRY MARAIS ROAD,PROCEED STRAIGHT INTO OLD HEIDELBURG ROAD DROP OFF AND LOAD,PROCEED STRAIGHT WITH BARRY MARAIS DRIVE,TO VILLA LIZA DROP OFF AND LOAD,PROCEED STRAIGHT INTO DAWN PARK DROPOFF AND LOAD,PROCEED STRAIGHT INTO HOLOMISA DROP OFF AND LOAD,PROCEED STRAIGHT INTO BOKSBURG PRISON DROP OFF AND LOAD,PROCEED STRAIGHT INTO VAN DYK ROAD, TURN LEFT INTO BAKPAN ROAD,TURN RIGHT INTO COMMISSIONER STREET INTO LEVER BROTHERS DROP OFF AND LOAD,PASS COLGATE PALMOLIVE,PROCEED STRAIGHT AND TURN LEFT INTO MAIN REEF ROAD INTO DUNSWART STATION TAXI RANK DROP OFF AND LOAD AND RETURN BACK SAME ROUTE TO VOSLOORUS TRANSFER TAXI RANK.
- 7.1.1.8. DUNSWART STATION TAXI RANK (Origin), KEMPTON PARK STATION TAXI RANK (Destination) -GPEMM(VBDTA)3114(1001JS1001K600057231)FROM DUNSWART TAXI RANK LOAD,TURN LEFT INTO MAIN REEFR ROAD,PROCEED STRAIGHT INTO CASON ROAD,PROCEED STRAIGHT AN DTUR RIGHT INTO RIETFONTEIN ROAD,PROCFEED TRAIGHT INTO R21,OFF RAMP INTO GRIFFITHS ROAD,TURNN RIGHT INTO GRIFFITHS ROAD,TURN LEFT INTO JONES ROAD,PROCEED STRAIGHT AND PASS EMPERORS PALACE DROP OFF AND LOAD,TURN RIGHT INTO PRETORIA ROAD, PROCEED STRAIGHT INTO RHODES FIELD DROP OFF AND LOAD,TURN LEFT INTO KEMPTON PARK STATION TAXI RANK DROP OFF AND LOAD AND RETURN BACK SAME ROUTE TO DUNSWART TAXI RANK.

ALTERNATIVE RETURN ROUTE: FROM TAXI RANK TURN LEFT INTO PRETORIA ROAD, TURN RIGHT INTO CENTRAL AVENUE, TURN RIGHT INTO LANGENHOVEN ROAD, TURN LEFT INTO ALBETROS STREET, PROCEED STRAIGHT AND OFF RAMP INTO R23 BENONI ROAD, TURN RIGHT INTO ATLAS ROAD, PROCEED STRAIGHT INTO M43, TURN LEFT INTO COMMISSIONER STREET, TURN RIGHT INTO MAIN REEF ROAD INTO DUNSWART TAXI RANK.

7.1.1.9. ZONKIZIZWE EXTENSION 2 (SUNRISE) (Origin), GERMISTON STATION MAIN TAXI RANK (Destination) -GPEMM(VBDTA)3115(10022R1001N300057232)FROM ZONKIZIZWE EXTENSION 2(SUNRISE) TEMPORARY ALLOCATED TAXI RANK LOAD,PROCEED STRAIGHT INTO KHOTSO STREET,TURN LEFT INTO MERCURY STREET AND VERNUS STREET DROP OFF AND LOAD,PROCEED STRAIGHT INTO BIERMAN STREET,PROCEED STRAIGHT AND JOIN BRICKFIELD ROAD,PROCEED STRAIGHT AND JOIN LEONDALE ROAD DROP OFF AND LOAD,PROCEED STRAIGHT AND JOIN OSBORN ROAD DROP OFF AND LOAD,TURN LEFT INTO ROSSOUW STREET,PROCEED STRAIGHT AND JOIN WADEVILLE ROAD,TURN LEFT INTO DAVIDSON STREET,PRPOCEED STRAIGHT AND TURN LEFT INTO DEKEMA STREET,PROCEED STRAIGHT AND TURN LEFT INTO OSBORN STREET,PROCEED STRAIGHT AND JOIN OLIVIER ROAD,PROCEED STRAIGHT INTO VOORTREKKER STREET,TURN LEFT INTO ELSBURG ROAD DROP OFF AND LOAD,PROCEED STRAIGHT INTO MEYER STREET DROP OFF AND LOAD,TURN RIGHT INTO JACK STREET DROP OFF AND LOAD,PROCEED STRAIGHT AND JOIN PARK,TURN RIGHT INTO RAILWAY STREET TURN LEFT INTO GERMISTON STATION TAXI RANK DROP OFF AND LOAD.

RETURN ROUTE: FROM THE TAXI RANK TURN RIGHT INTO PLANTATION ROAD, TURN LEFT INTO RAILWAY STREET,TURN RIGHT INTO LINTON JONES,TURN LEFT INTO VICTORIA STREET,TURN LEFT INTO ELSBURG AND RETURN BACK THE SAME ROUTE TO ZONKIZIZWE EXTENION 2 (SUNRISE) TEMPORARY ALLOCATED TAXI RANK.

7.1.1.1 VOSLOORUS TRANSFER TAXI RANK (Origin), ALBERTON TAXI RANK (Destination) -GPEMM(VBDTA)3116(10010V10010U00057233)FROM VOSLOORUS TRANSFER TAXI RANK LOAD, PROCEED STRAIGHT INTO N3,PROCEED STRAIGHT AND OFF RAMP INTO GREY AVENUE,TURN LEFT INTO KRITZINGER ROAD,PROCEED STRAIGHT AND TURN RIGHT INTO KRITZINGER ROAD DROP OFF AND LOAD,TURN RIGHT INTO BLOWTALP STREET,PROCEED STRAIGHT AND TURN LEFT INTO RADIO ROAD DROP OFF AND LOAD,TURN RIGHT INTO ANDRIES PRETORIUS ROAD DROP OFF AND LOAD,TURN LEFT INTO 2ND AVENUE DROP OFF AND LOAD,TURN RIGHT INTO HENDRICK POT GIETER DROP OFF AND LOAD,TURN LEFT INTO 7TH STREET,PROCEED STRAIGHT AND JOIN REDRUTHN STREET DROP OFF AND LOAD,TURN LEFT INTO CLINTON

ROAD, PROCEED STRAIGHT INTO SHOPRITE DROP OFF AND LOAD, PROCEEE TRAIGHT INTO UNION HOSPITAL DROP OFF AND LOAD, TURN RIGHT INTO RINGPAD WEG, TURN LEFT INTO HELSTON ROAD, TURN RIGHT INTO VOORTREKKER STREET, TURN LEFT INTO RING ROAD EAST INTO ALBERTON TAXI RANK DROP OFF AND LOAD.

RETURN ROUTE: FROM TAXI RANK TURN LEFT INTO PADSTOW STREET, TURN LEFT INTO VOORTREKKER STREET, TURN RIGHT INTO RING ROAD EAST, TURN LEFT INTO HEIDELBURG ROAD, PROCEED STRAIGHT AND OFF RAMP INTO N3, OFF RAMP INTO VOSLOORUS, TURN RIGHT INTO BARRY MARAIS DRIVE INTO VOSLOORUS TRANSFER TAXI RANK.

ALTERNATIVE RETURN ROUTE: FROM TAXI RANK RETURN UNTIL BARRY MARAIS DRIVE, TURN RIGHT INTO M.C. BOTHA DRIVE, TURN LEFT INTO SAM SEKOATI DRIVE, TURN RIGHT INTO MASIANOKE STREET, PROCEED STRAIGHT AND PASS KINGDOM HALL, PROCEED TRAIGHT AND TURN LEFT INTO MOAGI STREET, PROCEED STRAIGHT AND TURN RIGHT INTO ROETS DRIVE DROP OFF AND LOAD, PROCEED STRAIGHT AND TURN RIGHT INTO DIBETSO STREET DROP OFF AND LOAD, TURN LEFT INTO MOAGI STREET, TURN RIGHT INTO HATTINGH DRIVE, TURN LEFT INTO M.C.BOTHA DRIVE INTO VOSLOORUS TRANSFER TAXI RANK DROP OFF AND LOAD.

- 7.1.1.1 MAILULA TAXI RANK(VOSLOORUS) (Origin), GERMISTON STATION MAIN TAXI RANK (Destination) -GPEMM(VBDTA)3118(10022Q1001N300057236)FROM MAILULA TAXI RANK LOAD,TURN LEFT INTO MAHOOADISA ROAD,TURN RIGHT INTO BIERMAN STREET,PROCEEED STRAIGHT INTO BRINKFIELD STREET,PROCEED STRAIGHT INTO LEONDALE ROAD,PROCEED STRAIGHT AND TURN LEFT INTO OLD HEIDELBURG ROAD,TURN RIGHT INTO VAN DYK ROAD,TURN LEFT INTO OSBORN ROAD, PROCEED STRAIGHT INTO OLIVER STREET DROP OFF, PROCEED STRAIGHT INTO VOORTREKKER STREET,TURN LEFT INTO ELIBURG ROAD,PROCEED STRAIGHT INTO PRESIDENT STREET,TURN LEFT INTO MEYER STREET DROP OFF,TURN RIGHT INTO JACK STREET,TURN RIGHT INTO RAILWAY STREET,TURN LEFT INTO PLANTATION STREET INTO GERMISTON STATION TAXI RANK DROP OFF AND LOAD AND RETURN BACK SAME ROUTE TO MAILULA TAXI RANK.
- 7.1.1.1 VOSLOORUS LESEDI TAXI RANK (Origin), GERMISTON STATION MAIN TAXI RANK (Destination) -GPEMM(VBDTA)3119(1002201001N300057237)FROM VOSLOORUS LESEDI TAXI RANK LOAD, TURN RIGHT INTO M.C BOTHA ROAD, PROCEED STRAIGHT AND JOIN BARRY MARAIS, TURN LEFT INTO OLD HEIDELBERG ROAD, PROCEED STRAIGHT AND TURN RIGHT TO VAN DYK ROAD, TURN LEFT INTO OSBORN STREET, PROCEED STRAIGHT INTO OLIVER STREET DROP OFF, PROCEED STRAIGHT INTO VOORTREKKER STREET, TURN LEFT INTO ELISBURG ROAD, PROCEED STRAIGHT INTO PRESIDENT STREET, TURN LEFT INTO MEYER STREET DROP OFF, TURN RIGHT INTO JACK STREET, TURN RIGHT INTO RAILWAY STREET, TURN LEFT INTO PLANTATION STREET INTO GERMISTON STATION TAXI RANK DROP OFF AND LOAD AND RETURN BACK SAME ROUTE TO VOSLOORUS LESEDI TAXI RANK.
- 7.1.1.1 SPRUITVIEW SHOPPING CENTRE (Origin), GERMISTON STATION MAIN TAXI RANK (Destination) -GPEMM(VBDTA)3120(1001US1001N300057238)FROM SPRUITVIEW SHOPPING COMPLEX TAXI RANK LOAD,TURN RIGHT INTO MOAGI STREET,TURN RIGHT INTO BRICKFIELD STREET,PROCEED STRAIGHT INTO LEONDALE ROAD,PROCEED STRAIGHT AND PASS PHUMULA, PROCEED STRAIGHT INTO OSBORN ROAD, PROCEED STRAIGHT INTO OLIVIER STREET,PROCEED STRAIGHT INTO VOORTREKKER STREET,PROCEED STRAIGHT INTO TURN LEFT INTO ELSBURG ROAD,PROCEED STRAIGHT AND PASS PARK HILL,PROCEED STRAIGHT AND JOIN PRESIDENT STREET,PROCEED STRAIGHT AND JOIN MEYER STREET DROP OFF AND LOAD,PROCEED STRAIGHT AND JOIN JACK STREET DROP OFF,TURN RIGHT INTO RAILWAY STREET,TURN LEFT INTO PLANTATION STREET INTO GERMISTON STATION TAXI RANK DROP OFF AND LOAD. RETURN ROUTE: FROM THE TAXI RANK,TURN LEFT INTO RAILWAY STREET,TURN LEFT INTO LINTON JONES STREET,PROCEED STRAIGHT AND JOIN LOWER STREET,TURN RIGHT INTO ELBURG ROAD, TURN LEFT INTO HEIDELBURG ROAD AND RETURN BACK AME ROUTE TO SPRUITVIEW SHOPPING COMPLEX TAXI RANK.
- 7.1.1.1 PHUMULA TEMPORARY ALLOCATED TAXI RANK (Origin), JOHANNESBURG JACK MINCER TAXI RANK (Destination) - GPEMM(VBDTA)3121(10022S1001YI10057239)FROM PHUMULA TEMPORARY ALLOCATED TAXI RANK LOAD,TURN LEFT INTO OLD HEIDELBURG ROAD,PROCEED STRAIGHT AND PASS ROODEKOP DROP OFF,PROCEED STRAIGHT AND TURN RIGHT INTO N3,PROCEED STRAIGHT INTO M2 WEST,TURN LOEFT INTO JOE SLOVO DRIVE,TURN LEFT INTO SIMMET STREET DROP OFF,PROCEED STRAIGHT INTO JEPPE STREET DROP OFF,TURN RIGHT INTO KRUIS STREET DROP OFF,TURN RIGHT INTO WANDERERS STREET DROP OFF,TURN RIGHT INTO PLEIN STREET DROP OFF,TURN RIGHT INTO KLEIN STREET DROP OFF,TURN LEFT INTO BREE STREET DROP OFF,TURN LEFT INTO TROY STREET DROP OFF,TURN LEFT INTO JACK MINCER TAXI RANK DROP OFF AND LOAD AND RETURN BACK SAME ROUTE TO PHUMULA TEMPORARY ALLOCATED TAXI RANK.
- 7.1.1.1 DUNSWART STATION TAXI RANK (Origin), Malandela(Tsakane) (Malandela) (Destination) -GPEMM(VBDTA)3122(1001JS1000O900057240)FROM DUNSWART STATION TAXI RANK LOAD, TURNN RIGHT INTO MAINREEF ROAD, TURN LEFT INTO COMMISSIONER STREE, TURN LEFT INTO ATLAS STREET, PROCEED STRAIGHT INTO VAN DYK ROAD, TURN LEFT INTO JUBILLEE ROAD, PROCEED STRAIGHT INTO LOUW

STREET, PROCEED STRAIGHT INTO R554 BRAKPAN ROAD, PROCEED STRAIGHT INTO CARNIVAL CITY DROP OFF AND LOAD, TURN RIGHT INTO HEIDELBURG ROAD, PROCEED STRAIGHT AND PASS DALPARK EXT.1 DROP OFF AND LOAD, PROCEED STRAIGHT INTO HEIDELBURG ROAD, TURN LEFT INTO GELUKSDAL ROAD DROP OFF AND LOAD, TURN RIGHT INTO 12TH STREET, PROCEED STRAIGHT AND JOIN ZULU STREET, TURN LEFT INTO MALANDELA STREET, TURN LEFT INTO MHLAMBE STREET, INTO MALANDELA TAXI RANK DROP OFF AND LOAD AND RETURN BACK SAME ROUTE TO DUNSWART TAXI RANK.

- 7.1.1.1 DUNSWART STATION TAXI RANK (Origin), DUDUZA TAXI RANK BAY NO.803 (Destination) -GPEMM(VBDTA)3122A1(1001JS1001V800057241)FROM DUNSWART STATION TAXI RANK LOAD, TURN RIGHT INTO MAIN REEF ROAD ,TURN LEFT INTO COMMISSIONER STREE,TURN LEFT INTO ATLAS STREET, PROCEED STRAIGHT INTO VAN DYK ROAD,TURN LEFT INTO JUBILLEE ROAD,PROCEED STRAIGHT AND PASS CARNIVAL MALL DROP OFF AND LOAD,TURN RIGHT INTO HEIDELBURG ROAD, ,TURN LEFT INTO GELUKSDAL ROAD DROP OFF AND LOAD,TURN RIGHT INTO 12TH STREET,PROCEED STRAIGHT AND JOIN ZULU STREET,TURN LEFT INTO MALANDELA STREET DROP OFF AND LOAD,TURN LEFT INTO NDABEZITHA STRAIGHT DROP OFF AND LOAD,PROCEED STRAIGHT INTO DUDUZA TAXI RANJK DROP OFF AND LOAD. RETURN ROUTE: FROM TAXI RANK TURN LEFT INTO VLAKFONTEIN ROAD,PROCEED STRAIGHT INTO 12TH STREET,PROCEED STRAIGHT AND TURN LEFT INTO EGO STREET,TURN LEFT INTO SPRINGS ROAD,TURN RIGHT INTO R23 BENONI,TURN LEFT INTO JUBILEE STREET AND RETURN SAME ROUTE TO DUNSWART TAXI RANK.
- 7.1.1.1 VALELISA TEMPORARY ALLOCATED TAXI RANK(DAWN PARK) (Origin), GERMISTON STATION MAIN TAXI RANK (Destination) - GPEMM(VBDTA)3123(10022T1001N300057242)FROM VALELISA TEMPORARY ALLOCATED TAXI RANK LOAD,PROCEED STRAIGHT INTO LAMA STREET,TURN RIGHT INTO WATERBUCK STREET,TURN RIGHT INTO ELEPHANT STREET,TURN LEFT INTO PATRIDGE STREET,PROCEED STRAIGHT INTO DAWN PARK TAXI RANK LOAD,RETURN BACK TO PATRIDGE STREET,TURN LEFT INTO BARRY MARAIS STREET,PROCEED STRAIGHT AND PASS HOLOMISA,TURN LEFT INTO EAST CENTRAL ROAD,PRO CEED STRAIGHT AND PASS WINDMILL PARK,TURN RIGHT INTO RONDEBULT ROAD,TURN LEFT INTO VAN DYK ROAD, PROCEED STRAIGHT AND TURN RIGHT INTO OLD HEIDELBURG ROAD,PROCEED STRAIGHT INTO ELSPARK PICK'N PAY DROP OFF AND LOAD,PROCEED STRAIGHT INTO GRACELAND DROP OFF AND LOAD,PROCEED STRAIGHT AND TURN LEFT INTO BURG ROAD,TURN RIGHT INTO VOORTREKKER STREET,TURN RIGHT INTO VOORTREKKER STREET,PROCEED STRAIGHT AND PASS ELISBURG STATION DROP OFF AND LOAD,TURN LEFT INTO ELSBURG ROAD,PROCEED STRAIGHT AND PASS PARK HILL,PROCEED STRAIGHT AND JOIN PRESIDENT STREET,PROCEED STRAIGHT AND JOIN MEYER STREET DROP OFF AND LOAD,PROCEED STRAIGHT AND JOIN JACK STREET DROP OFF,TURN RIGHT INTO RAILWAY STREET,TURN LEFT INTO PLANTATION STREET INTO GERMISTON STATION TAXI RANK DROP OFF AND LOAD.

RETURN ROUTE: FROM THE TAXI RANK, TURN LEFT INTO RAILWAY STREET, TURN LEFT INTO LINTON JONES STREET, PROCEED STRAIGHT AND JOIN LOWER STREET, TURN RIGHT INTO ELBURG ROAD, TURN LEFT INTO HEIDELBURG ROAD, TURN LEFT INTO WEST CENTRAL, PROCEED STRAIGHT INTO SOUTH BOUNDARY, TURN RIGHT INTO EAST CENTRAL , AND RETURN BACK ROUTE TO VALELISA TEMPORARY ALLOCATED TAXI RANK(DAWN PARK)

7.1.1.1 SUNWARD PARK PICK' PAY TEMPORARY ALLOCATED TAXI RANK (Origin), GERMISTON STATION MAIN TAXI RANK (Destination) - GPEMM(VBDTA)3125(10022U1001N300057243)FROM SUNWARD PARK PICK 'N PAY TAXI RANK LOAD,PROCEED STRAIGHT INTO KING FISHER STREET, PROCEED STRAIGHT INTO FREEWAY PARK,TURN RIGHT INTO HEIDELBURG ROAD,PROCEED STRAIGHT INTO GRACELAND DROP OFF AND LOAD,PROCEED STRAIGHT AND TURN LEFT INTO BRUG STREET,TURN RIGHT INTO VOORTREKKER STREET DROP OFF AND LOAD,TURN LEFT INTO ELSBURG ROAD,PROCEED STRAIGHT INTO PRESIDENT STREET DROP OFF AND LOAD, PROCEED STRAIGHT AND JOIN MEYER STREET DROP OFF AND LOAD,PROCEED STRAIGHT AND JOIN JACK STREET DROP OFF,TURN RIGHT INTO RAILWAY STREET,TURN LEFT INTO PLANTATION STREET INTO GERMISTON STATION TAXI RANK DROP OFF AND LOAD.

RETURN ROUTE: FROM THE TAXI RANK, TURN LEFT INT0 RAILWAY STREET, TURN LEFT INTO LINTON JONES STREET, PROCEED STRAIGHT AND JOIN LOWER STREET, TURN RIGHT INTO ELSBURG ROAD, TURN LEFT INTO HEIDELBURG ROAD, PROCEED STRAIGHT INTO KING FISHER STREET, AND RETURN BACK SAME ROUTE TO SUNWARD PARK PICK' PAY TEMPORARY ALLOCATED TAXI RANK.

7.1.1.1 DUNSWART STATION TAXI RANK (Origin), KINGFISHER (Freeway Park) (Destination) -GPEMM(VBDTA)3127(1001JS1001N300057244)FROM DUNSWART TAXI RANK LOAD,TURN RIGHT INTO MAIN REEF ROAD,TURN LEFT INTO COMMISSIONER TREET,TURN LEFT INTO ATLAS ROAD,PROCEED STRAIGHT INTO VAN DYK ROAD,TURN RIGHT INJTO MIMOSA STREET,PROCEED STRAIGHT INTO PARK RAND SHOPPING COMPLEX DROP OFF AND LOAD,PROCEED STRAIGHT INTO VAN WYK RYLAAN,TURN LEFT INTO OPPERMAN STREET DROP OFF AND LOAD,TURN LEFT INTO SLATTER STREET DROP OFF AND LOAD,TURN RIGHT INTO KIRSCH STREET DROP OFF AND LOAD,TURN LEFT INTO TRICHARD TREET DROP OFF AND LOAD,PROCEED STRAIGHT INTO PARK RAND DROP OFF AND LOAD,TURN RIGHT INTO KING FISHER AVENUE DROP OFF AND LOAD,PROCEED STRAIGHT AND TURN LEFT INTO MORGENSTER ROAD DROP OFF AND LOAD,TURN LEFT INTO RONDEBULT ROAD,TURN RIGHT INTO KING FISHER AVENUE DROP OFF AND LOAD,TURN BACK SAME ROUTE TO DUNSWART TAXI RANK.

- 7.1.1.2 DUNSWART STATION TAXI RANK (Origin), GERMISTON STATION MAIN TAXI RANK (Destination) -GPEMM(VBDTA)3128(1001JS1001N300057245)FROM DUNSWART STATION TAXI RANK LOAD, PROCEED STRAIGHT INTO ATLAS ROAD, TURN RIGHT INTO MAIN REEF ROAD, TURN RIGHT INTO COMMISSIONER STREET, PROCEED STRAIGHT INTO LEEUPORT, PROCEED STRAIGHT AND PASS BOKSBURG TAXI RANK DROP OFF AND LOAD, PROCEED STRAIGHT AND TURN RIGHT INTO RONDEBULT ROAD, OFF RAMP INTO M46, TURN LEFT INTO COMMISSIONER STREET, PROCEED STRAIGHT INTO EAST RAND STATION DROP OFF AND LOAD, PROCEED STRAIGHT INTO LINTON JONES STREET DROP OFF AND LOAD,PROCEED STRAIGHT INTO RAMAPHOSA SQUATTER CAMP DROP OFF AND LOAD,PROCEED STRAIGHT INTO DELMO GARDENS,PROCEED STRAIGHT INTO DELMO PARK DROP OFF AND LOAD,PROCEED STRAIGHT INTO ANGELO HOSTEL, TURN RIGHT INTO RAILWAY STREET,TURN RIGHT INTO PLANTATION STREET INTO GERMISTON STATION TAXI RANK DROP OFF AND LOAD AND RETURN BACK SAME ROUTE TO DUNSWART STATION TAXI RANK.
- 7.1.1.2 DUNSWART STATION TAXI RANK (Origin), JOHANNESBURG JACK MINCER TAXI RANK (Destination) -GPEMM(VBDTA)3129(1001JS1001YI10057246)FROM DUNSWART TAXI RAN LOAD,TURN LEFT INTO MIAN REEF ROAD,PROCEED STRAIGHT INTO CASON ROAD DROP OFF AND LOAD,TURN RIGHT INTO RIETFONTEIN ROAD,TURN RIGHT INTO BENTEL ROAD DROP OFF AND LOAD,PROCEED STRAIGHT INTO EAST RAND MALL DROP OFF AND LOAD,RETURN BACK TO BENTEL ROAD,TURN RIGHT INTO RIETFONTEIN ROAD,PROCEED STRAIGHT INTO R21,OFF RAMP INTO N12 TO WEST,PROCEED STRAIGHT AND OFF RAMP INTO R29,PROCEED STRAIGHT INTO BROADWAY ROAD,PROCEED STRAIGHT INTO KISHENER STREET,PROCEED STRAIGHT INTO BEZUIDENHOUT DROP OFF AND LOAD,PROCEED STRAIGHT INTO COMMISSIONER STREET,TURN RIGHT INTO TROY STREET,PROCEED STRAIGHT INTO TWIST STREET,TURN LEFT INTO PLEIN STREET INTO JOHANNEBURG JACK MINCER TAXI RANK DROP OFF AND LOAD.

RETURN ROUTE: FROM TAXI RANK, TURN LEFT INTO TWIST STREET, PROCEED STRAIGHT INTO SMITH STREET, TURN LEFT INTO BEZUIDENHOUT STREET ANDN RETURN BACK SAME ROUTE TO DUNSWART TAXI RANK.

- 7.1.1.2 BOKSBURG TOWN MARKET TAXI RANK (Origin), GERMISTON STATION MAIN TAXI RANK (Destination) -GPEMM(VBDTA)3130(1001NW1001N300057247)ROM BOKSBURG TAXI RANK LOAD,TURN LEFT INTO LEEWPOORT STREET, TURN RIGHT INTO RONDEBULT ROAD, OFF RAMP INTO M46, TURN LEFT INTO COMMISSIONER STREET, PROCEED STRAIGHT INTO EAST RAND STATION DROP OFF AND LOAD, PROCEED STRAIGHT INTO LINTON JONES STREET DROP OFF AND LOAD,PROCEED STRAIGHT INTO RAMOPHOSA SQUATTER CAMP DROP OFF AND LOAD,PROCEED STRAIGHT INTO DELMO GARDENS,PROCEED STRAIGHT INTO DELMO PARK DROP OFF AND LOAD,PROCEED STRAIGHT INTO ANGELO HOSTEL, TURN RIGHT INTO RAILWAY STREET,TURN RIGHT INTO PLANTATION STREET INTO GERMISTON STATION TAXI RANK DROP OFF AND LOAD AND RETURN BACK SAME ROUTE TO DUNSWART STATION TAXI RANK.
- 7.1.1.2 BOKSBURG TOWN MARKET TAXI RANK (Origin), BENONI STATION TAXI RANK (Destination) -GPEMM(VBDTA)3131(1001NW1000P100057248)3131 FROM BOKSBURG TAXI RANK LOAD, PROCEED STRAIGHT INTO LEEUWPOORT STREET DROP OFF AND LOAD, PROCEED STRAIGHT INTO COMMISSIONER STREET DROP OFF AND LOAD, TURN RIGHT INTO LINCOLN ROAD DROP OFF AND LOAD, TURN RIGHT INTO BIRMINGHAM STREET DROP OFF AND LOAD, TURN LEFT INTO LUTON ROAD INTO BENONI STATION TAXI RANK DROP OFF AND LOAD AND RETURN BACK SAME ROUTE TO BOSBURG TAXI RANK.
- 7.1.1.2 VOSLOORUS TRANSFER TAXI RANK (Origin), BENONI STATION-LAKESIDE MAIN TAXI RANK (Destination) -GPEMM(VBDTA)3132(10010V1001SY00057249)FROM VOSLOORUS TRANSFER TAXI RANK LOAD, TURN RIGHT INTO BARRY MARAIS STREET, TURN RIGHT INTO VAN DYK STREET, TURN RIGHT INTO BRAKPAN ROAD, DROP OFF AT CARNIVAL CITY, TURN LEFT INTO HEIDELBURG ROAD, PROCEED STRAIGHT ANDN TURN LEFT INTO ACTOVILLE, TURN RIGHT INTO LUTON STREET, INTO BENONI STATION TAXI RANK DROP OFF AND LOAD, PROCEED STRAIGHT INTO LIVERPOOL STREET, TURN RIGHT INTO HARPUR STREET, TURN LEFT INTO VOORTREKKER STREET, PROCEED STRAIGHT INTO NORTHMEAD, PROCEED STRAIGHT INTO SOUTH AND MAIN STREET DROP OFF AND LOAD, PROCEED STRAIGHT INTO LAKEIDE MALL TAXI RANK DROP OFF AND LOAD.

RETURN ROUTE: FROM LAKESIDE MALL TAXI RANK, TURN LEFT INTO WILLSTEAD STREET, TURN LEFT INTO VOORTREKKER STREET, TURN RIGHT INTO TOM JONES STREET, INTO HEIDELBURG ROAD INTO VOSLOORUS TRANFER TAXI RANK.

7.1.1.2 VOSLOORUS TRANSFER TAXI RANK (Origin), BENONI STATION-LAKESIDE MAIN TAXI RANK (Destination) -GPEMM(VBDTA)3132A1(10010V1001SY00057250)FROM VOSLOORUS TRANSFER TAXI RANK LOAD,TURN RIGHT INTO BARRY MARAIS STREET,PROCEED STRAIGHT AND JOIN VAN DYK STREET,TURN RIGHT INTI JUBILLEE STREET,PROCEED STRAIGHT INTO CARNIVAL MALL DROP OFF AND LOAD,TURN LEFT INTO HEIDELBURG ROAD, PROCEED STRAIGHT ANDN TURN LEFT INTO ACTOVILLE,TURN RIGHT INTO LUTON STREET,INTO BENONI STATION TAXI RANK DROP OFF AND LOAD,PROCEED STRAIGHT INTO LOUTON STREET,TURN RIGHT INTO HARPUR STREET,TURN LEFT INTO VOORTREKKER STREET,PROCEED STRAIGHT INTO NORTHMEAD,PROCEED STRAIGHT INTO SOUTH AND MAIN STREET DROP OFF AND LOAD,PROCEED STRAIGHT INTO LAKESIDE MALL TAXI RANK DROP OFF AND LOAD.

RETURN ROUTE: FROM LAKESIDE MALL TAXI RANK, TURN LEFT INTO WILLSTEAD STREET , TURN LEFT INTO VOORTREKKER STREET, TURN RIGHT INTO TOM JONES STREET, INTO HEIDELBURG ROAD INTO VOSLOORUS TRANFER TAXI RANK.

7.1.1.2 EAST RAND MALL TEMPORARY ALLOCATED TAXI RANK (Origin), DAVEYTON MAIN TAXI RANK (Destination) -GPEMM(VBDTA)3134(1001001001K000057251)FROM EAST RAND MALL ALLOCATED TAXI RANK LOAD, TURN RIGHT INTO NORTH RAND ROAD DROP OFF AND LOAD, TURN LEFT INTO ATLAS ROAD DROP OFF LOAD, PROCEED STRAIGHT AND JOIN N12, OFF RAMP INTO HEALD ROAD, TURN RIGHT INTO R51 DROP OFF AND LOAD, PROCEED STRAIGHT INTO DAVEYTON TAXI RANK DROP OFF AND LOAD AND RETURN BACK SAME ROUTE TO EAST RAND MALL TEMPORARY ALLOCATED TAXI RANK.

ALTERNATIVE RETURN ROUTE: FROM THE TAXI RANK, TURN LEFT INTO EISELEN STREET, TURN RIGHT INTO HEALD ROAD, PROCEED STRAIGHT AND JOIN HARRY GWALA, PROCEED STRAIGHT INTO CLOVERDEAN, TURN LEFT INTO PUTFONTEIN ROAD, PROCEED STRAIGHT AND TURN RIGHT INTO N12, TURN LEFT INTO RIETFONTEIN ROAD, INTO EAST RAND MALL TEMPORARY ALLOCATED TAXI RANK.

7.1.1.2 VOSLOORUS TRANSFER TAXI RANK (Origin), ALBERTON TAXI RANK (Destination) - GPEMM(VBDTA)3116 A1(10010V10010U00057234)FROM VOSLOORUS TRANSFER TAXI RANK LOAD, PROCEED STRAIGHT INTO N3,OFF RAMP INTO HEIDELBURG ROAD,TURN RIGHT INTO HEIDELBURG ROAD ,TURN LEFT INTO VEREENIGING ROAD,TURN RIGHT INTO ANDRE MARIUS STREET,PROCEED STRAIGHT AND JOIN BOSWORTH STREET DROP OFF AND LOAD,TURN RIGHT INTO POT GIETER STREET DROP OFF AND LOAD,TURN RIGHT INTO DAN JACOBS STREET,TURN LEFT INTO VEREENIGING ROAD,TURN LEFT INTO HEIDELBURGB ROAD,TURN RIGHT INTO VOORTREKKER STREET,TURN RIGHT INTO RING ROAD EAST,INTO ALBERTON TAXI RANK DROP OFF AND LOAD AND RETURN BACK SAME ROUTE TO VOSLOORUS TRANSFER TAXI RANK.

ALTERNATIVE RETURN ROUTE: FROM TAXI RANK TURN LEFT INTO PADSTOW STREET, TURN LEFT INTO VOORTREKKER STREET, TURN RIGHT INTO RING ROAD EAS, TURN LEFT INTO HEIDELBURG ROAD, PROCEED STRAIGHT AND PASS LEONDALE, ROODEKOP, TURN RIGHT INTO OLD HEIDELBURG ROAD, TURN RIGHT INTO LEONDALE ROAD, TURN RIGHT INTO BRINKFIELD STREET, TURN LEFT INTO MOAGI STREET, INTO SPRUITVIEW SHOPPING COMPLEX DROP OFF AND LOAD, TURN LEFT INTO NOMBHELA DRIVE, PROCEED STRAIGHT AND TURN LEFT INTO M.C. BOTHA DRIVE INTO VOSLOORUS TRANSFRER TAXI RANK DROP OFF AND LOAD.

7.1.1.2 VOSLOORUS TRANSFER TAXI RANK (Origin), GERMISTON STATION MAIN TAXI RANK (Destination) -GPEMM(VBDTA)3117(10010V1001N300057235)FROM VOSLOORUS TRANSFER TAXI RANK LOAD, TURN RIGHT INTO BARRY MARAIS STREET, TURN RIGHT INTO OLD HEIDELBURG ROAD, TURN LEFT INTO HEIDELBURG ROAD, PROCEEED STRAIGHT INTO PLANTATION FARM DROP OFF AND LOAD, PROCEED STRAIGHT AND PASS RONDEBULT SCHOOL DROP OFF AND LOAD, PROCEED STRAIGHT INTO VEGIELAND DROP OFF AND LOAD, PROCEED STRAIGHT INTO ELSPARK PICK'N PAY DROP OFF AND LOAD, PROCEED STRAIGHT INTO GRACELAND DROP OFF AND LOAD, PROCEED STRAIGHT AND TURN LEFT INTO BURG ROAD, TURN RIGHT INTO VOORTREKKER STREET, TURN RIGHT INTO VOORTRELKKER STREET, PROCEED STRAIGHT AND PASS ELISBSURG STATION DROP OFF AND LOAD, TURN LEFT INTO ELSBURG ROAD, PROCEED STRAIGHT AND PASS PARK HILL, PROCEED STRAIGHT AND JOIN PRESIDENT STREET, PROCEED STRAIGHT AND JOIN MEYER STREET DROP OFF AND LOAD, PROCEED STRAIGHT AND JOIN JACK STREET DROP OFF, TURN RIGHT INTO RAILWAY STREET, TURN LEFT INTO PLANTATION STREET INTO GERMISTON STATION TAXI RANK DROP OFF AND LOAD.

RETURN ROUTE: FROM THE TAXI RANK, TURN LEFT INT0 RAILWAY STREET, TURN LEFT INTO LINTON JONES STREET, PROCEED STRAIGHT AND JOIN LOWER STREET, TURN RIGHT INTO ELBURG ROAD, TURN LEFT INTO HEIDELBURG ROAD AND RETURN BACK SAME ROUTE TO VOSLOORUS TRANSFER TAXI RANK.

- 7.1.1.2 VOSLOORUS TRANSFER TAXI RANK (Origin), Dennilton (Greater Groblersdal Rural) (Destination) -GPEMM(VBDTA)3137.INP(10010V8200UX10119236)FROM DUNSWARTSTATION TAXI RANK LOAD, PROCEED STRAIGHT INTO ATLAS ROAD, TURN RIGHT INTO N12 FREEWAY OFF-RAMP, PROCEED STRAIGHT INTO OLD PRETORIA ROAD R25, PROCEED STRAIGHT INTO BAPSFONTEIN DROP OFF, PROCEED STRAIGHT INTO BRONKHORSPRUIT DROP OFF, PROCEED STRAIGHT INTO VERENA DROP OFF, PROCEED STRAIGHT INTO DENNILTON TAXI RANK DROP OFF AND LOAD, AND RETURN BACK THE SAME ROUTE TO VOSLOORUS TRAN SFER TAXI RANK.
- 7.1.1.3 VOSLOORUS TRANSFER TAXI RANK (Origin), Nkandla Taxi Rank (Destination) -GPEMM(VBDTA)3141.INP(10010V20019Z10119238)FROM VOSLOORUS TRANSFER TAXI RANK LOAD, TURN RIGHT INTO BARRY MARAIS ROAD, TURN LEFT INTO N3, PASS HEIDELBURG, PROCEED STRAIGHT AND OFF RAMP INTO R23, PROCEED STRAIGHT INTO BALFOUR, PROCEED STRAIGHT AND PASS STANDERTON, TURN RIGHT INTO N11, TURN LEFT INTO R34, PROCEED STRAIGHT INTO UTRECHT, PROCEED STRAIGHT AND PASS BLOOD RIVER, PROCEED STRAIGHT AND PASS NQUTHU, PROCEED STRAIGHT AND TURN RIGHT INTO P50/3 ROAD, PROCEED STRAIGHT INTO FORTRUIS SHOP, DROP OFF, PROCEED STRAIGHT INTO NKANDLA, TURN RIGHT INTO NKANDLA TAXI RANK DROP OFF AND LOAD AND RETURN BACK SAME ROUTE TO VOSLOORUS

TRANSFER TAXI RANK.

- 7.1.1.3 VOSLOORUS TRANSFER TAXI RANK (Origin), Babanango Taxi Rank (Destination) -GPEMM(VBDTA)3142.INP(10010V20019R10119240)FROM VOSLOORUS TRANSFER TAXI RANK LOAD TURN RIGHT INTO BARRY MARAIS ROAD, TURN LEFT INTO N3, PASS HEIDELBURG, TURN LEFT INTO R23, PASS BALFOUR, GREYLINGSTAD, STANDERTON, VOLKRAST, PROCEED STRAIGHT AND JOIN N11, TURN LEFT INTO UTRECHT R34, PROCEED STRAIGHT INTO BLOOD RIVER, PROCEED STRAIGHT INTO NQUTHU TAXI RANK, PROCEED STRAIGHT INTO BABANANGO TAXI RANK DROP OFF AND LOAD AND RETURN BACK SAME ROUTE TO VOSLOORUS TRANSFER TAXI RANK.
- 7.1.1.3 VOSLOORUS TRANSFER TAXI RANK (Origin), Dundee Taxi Rank (Destination) -GPEMM(VBDTA)3143.INP(10010V2001AT10119241)FROM VOSLOORUS TRANSFER TAXI RANK LOAD, TURN RIGHT INTO BARRY MARAIS ROAD, TURN LEFT INTO N3, PASS HEIDELBURG, TURN LEFT INTO R23, PASS BALFOUR, GREYLINGSTAD, STANDERTON, VOLKRAST, PROCEED STRAIGHT AND JOIN N11, PASS NEW CASTLE, TURN LEFT INTO DUNHOUSER R621, TURN LEFT INTO DUNDEE TAXI RANK DROP OFF AND LOAD AND RETURN BACK SAME ROUTE TO VOSLOORUS TRANSFER TAXI RANK.
- 7.1.1.3 VOSLOORUS TRANSFER TAXI RANK (Origin), Nongoma Taxi Rank (Destination) -GPEMM(VBDTA)3144.INP(10010V20019H10119242)FROM VOSLOORUS TRANSFER TAXI RANK LOAD, TURN RIGHT INTO BARRY MARAIS ROAD, TURN LEFT INTO N3, PASS HEIDELBURG, TURN LEFT INTO R23, PASS BALFOUR, GREYLINGSTAD, STANDERTON, BOMBARD STREET, HANDEL STREET, BOTHA ROAD, STANDERTON TOWN, VOLKRAST, JUBERT LAINGSNER VOLKRAST TOWNPROCEED STRAIGHT AND JOIN N11, TURN LEFT INTO R34, PASS UTRECHT ROAD, TURN LEFT INTO BLOOD RIVER, PROCEED STRAIGHT INTO VRYHEID TOWN, TURN LEFT INTO HLOBANE R69, PASS ALFA, PASS NGOME, TURN RIGHT INTO R618, PROCEED STRAIGHT INTO NONGOMA TAXI RANK DROP OFF AND LOAD AND RETURN BACK SAME ROUTE TO VOSLOORUS TRANSFER TAXI RANK.
- 7.1.1.3 DUNSWART STATION TAXI RANK (Origin), Pongola Taxi Rank (Destination) -GPEMM(VBDTA)3108.INP(1001JS20019F10119225)FROM DUNSWART STATION TAXI RANK LOAD, TURN RIGHT INTO MAIN REEF ROAD, TURN RIGHT INTO VAN DYK, TURN LEFT INTO JUBILEE ROAD, TURN RIGHT INTO HEIDELBERG ROAD AND TURN LEFT INTO N17 FREEWAY TO LEANDRA, TURN RIGHT INTO N2 ROAD, PROCEED STRAIGHT INTO KINROSS DROP OFF, PASS THE FOLLOWING TOWNS: TRICHARDT DROP OFF, BETHAL DROP OFF, ERMELO DROP OFF, PIET RETIEF TAXI RANK DROP OFF, PROCEED STRAIGHT INTO PONGOLA TAXI RANK DROP OFF AND LOAD AND RETURN BACK SAME ROUTE TO DUNSWART STATION TAXI RANK.
- 7.1.1.3 VOSLOORUS TRANSFER TAXI RANK (Origin), Newcastle Taxi Rank (Destination) -GPEMM(VBDTA)3133.INP(10010V20018Z10119234)FROM VOSLOORUS TRANSFER TAXI RANK LOAD, TURN RIGHT INTO BARRY MARAIS ROAD,TURN LEFT INTO N3 FREEWAY, PASS HEIDELBURG AND TURN LEFT INTO R23, PASS THE FOLLOWING TOWNS: BALFOUR, GREYLINGSTAD, STANDERTON, VOLKSRAST, PROCEED STRAIGHT AND JOIN N11, PROCEED STRAIGHT INTO NEWCASTLE TAXI RANK DROP OFF AND LOAD AND RETURN BACK SAME ROUTE TO VOSLOORUS TRANSFER TAXI RANK.

7.1.1.3 VOSLOORUS TRANSFER TAXI RANK (Origin), Nqutu Taxi Rank (Destination) -GPEMM(VBDTA)3126.INP(10010V2001A010119233)FROM VOSLOORUS TRANSFER TAXI RANK LOAD, TURN RIGHT INTO BARRY MARAIS ROAD, TURN LEFT INTO N3 FREEWAY, PASS HEIDELBURG AND TURN LEFT INTO R23, PASS THE FOLLOWING TOWNS :BALFOUR, GREYLINGSTAD, STANDERTON, VOLKSRAST, PROCEED STRAIGHT AND JOIN N11, PASS NEWCASTLE, TURN LEFT INTO DUNNOUSER, TURN LEFT INTO R621, DUNDEE ROAD, TURN LEFT INTO DUNDEE TAXI RANK DROP OFF, RETURN BACK TO R621, TURN LEFT INTO R68, PROCEED STRAIGHT INTO NQUTU TAXI RANK DROP OFF AND LOAD AND RETURN BACK SAME ROUTE TO VOSLOORUS TRANSFER TAXI RANK.
ALTERNATIVE RETURN ROUTE: FROM NQUTHU TAXI RANK TURN RIGHT INTO R34, PROCEED STRAIGHT INTO BLOOD RIVER, PROCEEED STRAIGHT INTO UTRECHT, PROCEED STRAIGHT AND JOIN N11, BACK SAME ROUTE TO VOSLOORUS TRANSFER TAXI RANK.

7.1.1.3 VOSLOORUS TRANSFER TAXI RANK (Origin), Vryheid Taxi Rank (Destination) -GPEMM(VBDTA)3124.INP(10010V2001A410119231)FROM VOSLOORUS TRANSFER TAXI RANK LOAD, TURN RIGHT INTO BARRY MARAIS, TURN LEFT INTO N3, TURN LEFT INTO R23 BALFOUR ROAD, PROCEED STRAIGHT INTO MPUMALANGA, PROCEED STRAIGHT INTO R23, PROCEED STRAIGHT INTO STANDERTON TAXI RANK DROP OFF RETURN BACK TO R23, TURN RIGHT INTO ROMBARD STREET, TURN LEFT INTO HANDEL STREET, PROCEED STRAIGHT INTO VOLKRUST TAXI RANK DROP OFF, TURN LEFT INTO N11, TURN LEFT INTO R34 UTRECHT, PROCEED STRAIGHT AND TURN LEFT INTO VRYHEID TOWN INTO VRYHEID TAXI RANK DROP OFF, PROCEED STRAIGHT INTO MONDLO TAXI RANK DROP OFF AND LOAD AND RETURN BACK

This gazette is also available free online at www.gpwonline.co.za

SAME ROUTE TO VOSLOORUS TRANSFER TAXI RANK.

- 7.1.1.3 VOSLOORUS TRANSFER TAXI RANK (Origin), Ulundi Plaza Taxi Rank (Destination) -GPEMM(VBDTA)3112..A1.INP(10010V20019I10119230)FROM VOSLOORUS TRANSFER TAXI RANK LOAD TURN RIGHT INTO BARRY MARAIS, TURN LEFT INTO N3, TURN LEFT INTO R23 BALFOUR ROAD, PROCEED STRAIGHT INTO MPUMALANGA, PROCEED STRAIGHT INTO R23, PROCEED STRAIGHT INTO STANDERTON TAXI RANK DROP OFF RETURN BACK TO R23, TURN RIGHT INTO ROMBARD STREET, TURN LEFT INTO HANDEL STREET, PROCEED STRAIGHT INTO VOLKRUST TAXI RANK DROP OFF, PROCEED STRAIGHT INTO N11, TURN LEFT INTO R34, PASS UTRECHT R33, TURN LEFT INTO R34, PROCEED STRAIGHT INTO VRYHEID ROAD, INTO VRYHEID TAXI RANK DROP OFF, PASS BABANANGO, PROCEED STRAIGHT INTO R34 MELMOTH ROAD, PROCEED STRAIGHT INTO MELMOTH TAXI RANK DROP OFF, TURN RIGHT INTO PRINCESS MAGOGO STREET, PROCEED STRAIGHT INTO R66 MAHLABATHINI, TURN LEFT INTO R244 NTLAZATSHE ROAD, TURN LEFT INTO R700 DLEBE ROAD, PROCEED STRAIGHT INTO ULUNDI TAXI RANK DROP OFF AND LOAD AND RETURN BACK SAME ROUTE TO VOSLOORUS TRANSFER TAXI RANK.
- 7.1.1.3 VOSLOORUS TRANSFER TAXI RANK (Origin), Ulundi Plaza Taxi Rank (Destination) -GPEMM(VBDTA)3112.INP(10010V20019I10119229)FROM VOSLOORUS TRANSFER TAXI RANK LOAD TURN RIGHT INTO BARRY MARAIS, TURN LEFT INTO N3, TURN LEFT INTO R23 BALFOUR ROAD, PROCEED STRAIGHT INTO MPUMALANGA, PROCEED STRAIGHT INTO R23, PROCEED STRAIGHT INTO STANDERTON TAXI RANK DROP OFF RETURN BACK TO R23, TURN RIGHT INTO ROMBARD STREET, TURN LEFT INTO HANDEL STREET, PROCEED STRAIGHT INTO VOLKRUST TAXI RANK DROP OFF, PROCEED STRAIGHT INTO N11, TURN LEFT INTO R34, PASS UTRECHT R33, TURN LEFT INTO R34, PROCEED STRAIGHT INTO VRYHEID ROAD, INTO VRYHEID TAXI RANK DROP OFF, PASS BABANANGO, PROCEED STRAIGHT INTO R34 MELMOTH ROAD, PROCEED STRAIGHT INTO MELMOTH TAXI RANK DROP OFF, TURN RIGHT INTO PRINCESS MAGOGO STREET, PROCEED STRAIGHT INTO R66 MAHLABATHINI, TURN RIGHT INTO MKABAYI STREET, PROCEED STRAIGHT INTO ULUNDI TAXI RANK DROP OFF AND LOAD AND RETURN BACK SAME ROUTE TO VOSLOORUS TRANSFER TAXI RANK.
- 7.1.1.4 VOSLOORUS TRANSFER TAXI RANK (Origin), Pietersburg Central (Pietersburg) (Destination) -GPEMM(VBDTA)3110.INP(10010V52090G10119227)FROM VOSLOORUS TRANSFER TAXI RANK, TURN RIGHT INTO BARRY MARAIS ROAD, TURN LEFT INTO M43, TURN LEFT INTO RIETFONTEIN ROAD, PROCCED STRAIGHT AND JOIN R21, AND PASS JOHANNESBURG INTERNATIONAL AIRPORT, PROCEED AND TURN LEFT ON THE OFF RAMP JOINING N1, PROCEED STRAIGHT INTO PIETERSBURG FREEWAY AND INTO PIETERSBURG STATION DROP OFF AND LOAD AND RETURN BACK SAME ROUTE TO VOSLOORUS TRANSFER TAXI RANK.
- 7.1.1.4 VOSLOORUS TRANSFER TAXI RANK (Origin), Pietermaritzburg Taxi Rank (Destination) -GPEMM(VBDTA)3109.INP(10010V20018310119226)FROM VOSLOORUS TRANSFER TAXI RANK LOAD, TURN RIGHT INTO BARRY MARAIS ROAD, TURN LEFT INTO N3, PROCEED STRAIGHT INTO HEIDELBERG, PASS THE FOLLOWING TOWNS: VILLIERS, WARDEN, HARRYSMITH, DROP OFF, VAN REENEN, PROCEED STRAIGHT INTO LADYSMITH TAXI RANK DROP OFF, PROCEED STRAIGHT INTO COLENZO, ESCOURT, MOOI RIVER INTO PIETERMARITZBURG TAXI RANK DROP OFF ONLY AND RETURN BACK SAME ROUTE TO LADYSMITH TAXI RANK LOAD AND RETURN BACK SAME ROUTE TO VOSLOORUS TRANSFER TAXI RANK.
- 7.1.1.4 VOSLOORUS TRANSFER TAXI RANK (Origin), JOHANNESBURG JACK MINCER TAXI RANK (Destination) -GPEMM(VBDTA)3106(10010V1001YI10057223)FROM VOSLOORUS TRANSFER TAXI RANK LOAD,PROCEED STRAIGHT INTO N3,PROCEED STRAIGHT AND JOIN M2,PROCEED STRAIGHT AND TURN RIGHT INTO REFINERY ROAD,TURN LEFT INTO PARK STREET,PROCEED STRAIGHT INTO JACK STREET,PROCEED STRAIGHT AND TURN RIGHT INTO RAILWAY STREET,TURN LEFT INTO PLANTATION STREET DROP OFF AND LOAD.

RETURN ROUTE: FROM TAXI RANK PROCEED STRAIGHT INTO PLANTATION STREET, TURN RIGHT INTO PARK ROAD, PROCEED STRAIGHT INTO JACK STREET AND RETURN BACK SAME ROUTE TO VOSLOORUS TRANSFER TAXI RANK.

7.1.1.4 VOSLOORUS PHASE 1 NGANU STREET TEMPORARY ALLOCATED TAXI RANK (Origin), JOHANNESBURG JACK MINCER TAXI RANK (Destination) - GPEMM(VBDTA)3105A1(10022P1001YI10057222)FROM VOSLOORUS PHASE 1 NGANU STREET TEMPORARY ALLOCATED TAXI RANK LOAD, , TURN RIGHT INTO NGUNU STREET PROCEED AND TURN RIGHT INTO KHOZA STREET, TURN LEFT INTO ROETS DRIVE PROCEED AND TURN RIGHT INTO MC BOTHA STREET, TURN LEFT INTO MOAGI STREET PROCEED AND JOIN T.P SILUMA DRIVE AND TURN RIGHT INTO BRICKFIELD ROAD AND TURN LEFT INTO N3 WEST PROCEED STRAIGHT INTO M2 WEST PROCEED OFF RAMP LEFT INTO CLEVELAND DROP OFF, RETURN BACK TO M2 WEST OFF RAMP LEFT INTO BENROSE DROP OFF, RETURN BACK TO M2 WEST PROCEED STRAIGHT AND OFF RAMP LEFT INTO JOE SLOVO DRIVE PROCEED AND TURN LEFT, PROCEED STRAIGHT AND OFF RAMP LEFT INTO JOE SLOVO DRIVE PROCEED AND TURN LEFT INTO ANDERSON STREET DROP OFF, TURN RIGHT INTO TROYE STREET DROP OFF, TURN LEFT INTO JEPPE STREET DROP OFF, TURN RIGHT INTO KRUIS STREET DROP OFF, TURN

RIGHT INTO BREE STREET DROP OFF AND TURN LEFT INTO WANDERERS STREET DROP OFF, TURN RIGHT INTO PLEIN STREET DROP OFF PROCEED STRAIGHT INTO JOHANNESBURG JACK MINCER TAXI RANK DROP OFF AND LOAD.

IN RETURN TURN RIGHT INTO PLEIN STREET, TURN RIGHT INTO BANKET STREET, TURN LEFT INTO BREE STREET, TURN LEFT INTO END STREET, TURN RIGHT INTO ROCKEY STREET, TURN RIGHT INTO SIVERWRIGHT AVENUE M2 EAST, RETURN BACK THE SAME ROUTE TO VOSLOORUS PHASE 1 NGANU STREET TEMPORARY ALLOCATED TAXI RANK.

7.1.1.4 VOSLOORUS PHASE 1 NGANU STREET TEMPORARY ALLOCATED TAXI RANK (Origin), JOHANNESBURG JACK MINCER TAXI RANK (Destination) - GPEMM(VBDTA)3105(10022P1001YI10057221)FROM VOSLOORUS PHASE 1 NGANU STREET TEMPORARY ALLOCATED TAXI RANK LOAD, TURN RIGHT INTO NGUNU STREET PROCEED AND TURN RIGHT INTO KHOZA STREET, TURN LEFT INTO ROETS DRIVE PROCEED AND TURN RIGHT INTO KHOZA STREET, TURN LEFT INTO ROETS DRIVE PROCEED AND TURN RIGHT INTO KOL BOTHA STREET, TURN LEFT INTO MOAGI STREET PROCEED AND JOIN T.P SILUMA DRIVE AND TURN RIGHT INTO BRICKFIELD ROAD AND TURN LEFT INTO N3 WEST PROCEED STRAIGHT INTO M2 WEST PROCEED OFF RAMP LEFT INTO CLEVELAND DROP OFF, RETURN BACK TO M2 WEST OFF RAMP LEFT INTO BENROSE DROP OFF, RETURN BACK TO M2 WEST PROCEED STRAIGHT AND OFF RAMP LEFT INTO JOE SLOVO DRIVE PROCEED AND TURN LEFT, PROCEED STRAIGHT AND OFF RAMP LEFT INTO JOE SLOVO DRIVE PROCEED AND TURN LEFT, PROCEED STRAIGHT AND OFF RAMP LEFT INTO JOE SLOVO DRIVE PROCEED AND TURN LEFT, PROCEED STRAIGHT AND OFF RAMP LEFT INTO JOE SLOVO DRIVE PROCEED AND TURN LEFT INTO MOSELEY STREET DROP OFF TURN RIGHT INTO END STREET DROP OFF, TURN LEFT INTO JEPPE STREET DROP OFF PROCEED STRAIGHT AND TURN RIGHT INTO KUIS STREET DROP OFF, TURN RIGHT INTO BREE STREET DROP OFF AND TURN LEFT INTO WANDERERS STREET DROP OFF, TURN RIGHT INTO PLEIN STREET DROP OFF PROCEED STRAIGHT INTO JOHANNESBURG JACK MINCER TAXI RANK DROP OFF AND LOAD.

IN RETURN TURN RIGHT INTO PLEIN STREET, TURN RIGHT INTO BANKET STREET, TURN LEFT INTO BREE STREET, TURN LEFT INTO END STREET, TURN RIGHT INTO ROCKEY STREET, TURN RIGHT INTO SIVERWRIGHT AVENUE M2 EAST, RETURN BACK THE SAME ROUTE TO VOSLOORUS LESEDI TAXI RANK.

7.1.1.4 VOSLOORUS LESEDI TAXI RANK (Origin), JOHANNESBURG JACK MINCER TAXI RANK (Destination) -GPEMM(VBDTA)3104A1(1002201001YI10057220)FROM VOSLOORUS LESEDI TAXI RANK LOAD, TURN RIGHT INTO MC BOTHA STREET, TURN LEFT INTO MOAGI STREET PROCEED AND JOIN T.P SILUMA DRIVE AND TURN RIGHT INTO BRICKFIELD ROAD AND TURN LEFT INTO N3 WEST PROCEED STRAIGHT INTO M2 WEST PROCEED OFF RAMP LEFT INTO CLEVELAND DROP OFF, RETURN BACK TO M2 WEST OFF RAMP LEFT INTO BENROSE DROP OFF, RETURN BACK TO M2 WEST PROCEED STRAIGHT AND OFF RAMP LEFT INTO JOE SLOVO DRIVE PROCEED AND TURN LEFT, PROCEED STRAIGHT AND OFF RAMP LEFT INTO JOE SLOVO DRIVE PROCEED AND TURN LEFT, PROCEED STRAIGHT AND OFF RAMP LEFT INTO JOE SLOVO DRIVE PROCEED AND TURN LEFT, PROCEED STRAIGHT AND OFF, RAMP LEFT INTO JOE SLOVO DRIVE PROCEED AND TURN LEFT INTO ANDERSON STREET DROP OFF, TURN RIGHT INTO TROYE STREET DROP OFF, TURN LEFT INTO JEPPE STREET DROP OFF, TURN RIGHT INTO KRUIS STREET DROP OFF, TURN RIGHT INTO BREE STREET DROP OFF AND TURN LEFT INTO WANDERERS STREET DROP OFF, TURN RIGHT INTO PLEIN STREET DROP OFF PROCEED STRAIGHT INTO JOHANNESBURG JACK MINCER TAXI RANK DROP OFF AND LOAD.

IN RETURN TURN RIGHT INTO PLEIN STREET, TURN RIGHT INTO BANKET STREET, TURN LEFT INTO BREE STREET, TURN LEFT INTO END STREET, TURN RIGHT INTO ROCKEY STREET, TURN RIGHT INTO SIVERWRIGHT AVENUE M2 EAST, RETURN BACK THE SAME ROUTE TO VOSLOORUS LESEDI TAXI RANK.

7.1.1.4 VOSLOORUS LESEDI TAXI RANK (Origin), JOHANNESBURG JACK MINCER TAXI RANK (Destination) -GPEMM(VBDTA)3104(1002201001YI10057219)FROM VOSLOORUS LESEDI TAXI RANK LOAD, TURN RIGHT INTO MC BOTHA STREET, TURN LEFT INTO MOAGI STREET PROCEED AND JOIN T.P SILUMA DRIVE AND TURN RIGHT INTO BRICKFIELD ROAD AND TURN LEFT INTO N3 WEST PROCEED STRAIGHT INTO M2 WEST PROCEED OFF RAMP LEFT INTO CLEVELAND DROP OFF, RETURN BACK TO M2 WEST OFF RAMP LEFT INTO BENROSE DROP OFF, RETURN BACK TO M2 WEST PROCEED STRAIGHT AND OFF RAMP LEFT INTO JOE SLOVO DRIVE PROCEED AND TURN LEFT, PROCEED STRAIGHT AND OFF RAMP LEFT INTO JOE SLOVO DRIVE PROCEED AND TURN LEFT, PROCEED STRAIGHT AND OFF RAMP LEFT INTO JOE SLOVO DRIVE PROCEED AND TURN LEFT, PROCEED STRAIGHT AND OFF RAMP LEFT INTO JOE SLOVO DRIVE PROCEED AND TURN LEFT INTO MOSELEY STREET DROP OFF TURN RIGHT INTO END STREET DROP OFF, TURN LEFT INTO JEPPE STREET DROP OFF PROCEED STRAIGHT AND TURN RIGHT INTO KRUIS STREET DROP OFF, TURN RIGHT INTO BREE STREET DROP OFF AND TURN LEFT INTO WANDERERS STREET DROP OFF, TURN RIGHT INTO PLEIN STREET DROP OFF PROCEED STRAIGHT INTO JOHANNESBURG JACK MINCER TAXI RANK DROP OFF AND LOAD.

IN RETURN TURN RIGHT INTO PLEIN STREET, TURN RIGHT INTO BANKET STREET, TURN LEFT INTO BREE STREET, TURN LEFT INTO END STREET, TURN RIGHT INTO ROCKEY STREET, TURN RIGHT INTO SIVERWRIGHT AVENUE M2 EAST, RETURN BACK THE SAME ROUTE TO VOSLOORUS LESEDI TAXI RANK.

7.1.1.4 VOSLOORUS CORNER MZUKUZA STREET & KUSASA STREET TEMPORARY ALLOCATED TAXI RANK (Origin), JOHANNESBURG JACK MINCER TAXI RANK (Destination) - GPEMM(VBDTA)3103A1(10022N1001YI10057218)FROM VOSLOORUS CORNER MZUKUZA STREET & KUSASA STREET TEMPORARY ALLOCATED TAXI RANK LOAD, TURN LEFT INTO KUSASA STREET, TURN RIGHT INTO NGUZA STREET, OR PROCEED STRAIGHT AND JOIN SAM SEKOATI AVENUE, TURN LEFT INTO SITHOHIMELA STREET, TURN RIGHT INTO SAM SEKOATI AVENUE, TURN RIGHT INTO BARRY MARIAS STREET AND TURN LEFT INTO N3 , PROCEED STRAIGHT INTO M2 WEST PROCEED OFF RAMP LEFT INTO CLEVELAND DROP OFF, RETURN BACK TO M2 WEST OFF RAMP LEFT INTO BENROSE DROP OFF, RETURN BACK TO M2 WEST PROCEED STRAIGHT AND OFF RAMP LEFT INTO JOE SLOVO DRIVE PROCEED AND TURN LEFT, PROCEED STRAIGHT AND OFF RAMP LEFT INTO JOE

PROCEED AND TURN LEFT INTO MOSELEY STREET DROP OFF TURN RIGHT INTO END STREET DROP OFF, TURN LEFT INTO JEPPE STREET DROP OFF PROCEED STRAIGHT AND TURN RIGHT INTO KRUIS STREET DROP OFF, TURN RIGHT INTO BREE STREET DROP OFF AND TURN LEFT INTO WANDERERS STREET DROP OFF, TURN RIGHT INTO PLEIN STREET DROP OFF PROCEED STRAIGHT INTO JOHANNESBURG JACK MINCER TAXI RANK DROP OFF AND LOAD.

IN RETURN TURN RIGHT INTO PLEIN STREET, TURN RIGHT INTO BANKET STREET, TURN LEFT INTO BREE STREET, TURN LEFT INTO END STREET, TURN RIGHT INTO ROCKEY STREET, TURN RIGHT INTO SIVERWRIGHT AVENUE M2 EAST, RETURN BACK THE SAME ROUTE TO VOSLOORUS TRANSFER TAXI RANK.

7.1.1.4 VOSLOORUS CORNER MZUKUZA STREET & KUSASA STREET TEMPORARY ALLOCATED TAXI RANK (Origin), JOHANNESBURG JACK MINCER TAXI RANK (Destination) - GPEMM(VBDTA)3103(10022N1001Y110057217)FROM VOSLOORUS CORNER MZUKUZA STREET & KUSASA STREET TEMPORARY ALLOCATED TAXI RANK LOAD, TURN LEFT INTO KUSASA STREET, TURN RIGHT INTO NGUZA STREET, OR PROCEED AND JOIN SAM SEKOATI AVENUE, TURN LEFT SITHOHIMELA STREET, TURN RIGHT INTO SAM SEKOATI AVENUE, TURN RIGHT INTO BARRY MARIAS STREET AND TURN LEFT INTO N3 , PROCEED STRAIGHT INTO M2 WEST PROCEED OFF RAMP LEFT INTO CLEVELAND DROP OFF, RETURN BACK TO M2 WEST OFF RAMP LEFT INTO BENROSE DROP OFF, RETURN BACK TO M2 WEST PROCEED STRAIGHT AND OFF RAMP LEFT INTO BENROSE DROP OFF, RETURN BACK TO M2 WEST PROCEED STRAIGHT AND OFF RAMP LEFT INTO JOE SLOVO DRIVE PROCEED AND TURN LEFT INTO ANDERSON STREET DROP OFF, TURN RIGHT INTO TROYE STREET DROP OFF, TURN LEFT INTO JEPPE STREET DROP OFF, TURN RIGHT INTO KUIS STREET DROP OFF, TURN RIGHT INTO BREE STREET DROP OFF AND TURN LEFT INTO JOHANNESBURG JACK MINCER TAXI RANK DROP OFF AND LOAD. IN RETURN TURN RIGHT INTO PLEIN STREET, TURN RIGHT INTO BANKET STREET, TURN LEFT INTO BREE STREET, TURN LEFT INTO PLEIN STREET, TURN RIGHT INTO BANKET STREET, TURN LEFT INTO BREE STREET, TURN LEFT INTO PLEIN STREET, TURN RIGHT INTO BANKET STREET, TURN LEFT INTO BREE STREET, TURN LEFT INTO PLEIN STREET, TURN RIGHT INTO BANKET STREET, TURN LEFT INTO BREE STREET, TURN LEFT INTO PLEIN STREET, TURN RIGHT INTO BANKET STREET, TURN LEFT INTO BREE STREET, TURN LEFT INTO END STREET, TURN RIGHT INTO ROCKEY STREET, TURN RIGHT INTO SIVERWRIGHT AVENUE M2 EAST, RETURN BACK THE SAME ROUTE TO VOSLOORUS CORNER MZUKUZA STREET & KUSASA STREET TEMPORARY ALLOCATED TAXI RANK.

7.1.1.4 Vosloorus Taxi Rank (Origin), JOHANNESBURG JACK MINCER TAXI RANK (Destination) -GPEMM(VBDTA)3102A1(10017V1001YI10057216)FROM SEBENZA TAXI RANK LOAD, TURN RIGHT INTO SAM SEKOATI STREET, TURN RIGHT INTO BARRY MARIAS STREET AND TURN LEFT INTO N3 , PROCEED STRAIGHT INTO M2 WEST PROCEED OFF RAMP LEFT INTO CLEVELAND DROP OFF, RETURN BACK TO M2 WEST OFF RAMP LEFT INTO BENROSE DROP OFF, RETURN BACK TO M2 WEST PROCEED STRAIGHT AND OFF RAMP LEFT INTO JOE SLOVO DRIVE PROCEED AND TURN LEFT INTO ANDERSON STREET DROP OFF, TURN RIGHT INTO TROYE STREET DROP OFF, TURN LEFT INTO JEPPE STREET DROP OFF, TURN RIGHT INTO KRUIS STREET DROP OFF, TURN RIGHT INTO BREE STREET DROP OFF AND TURN LEFT INTO WANDERERS STREET DROP OFF, TURN RIGHT INTO BREE STREET DROP OFF PROCEED STRAIGHT INTO JOHANNESBURG JACK MINCER TAXI RANK DROP OFF AND LOAD.

IN RETURN TURN RIGHT INTO PLEIN STREET, TURN RIGHT INTO BANKET STREET, TURN LEFT INTO BREE STREET, TURN LEFT INTO END STREET, TURN RIGHT INTO ROCKEY STREET, TURN RIGHT INTO SIVERWRIGHT AVENUE M2 EAST, RETURN BACK THE SAME ROUTE TO VOSLOORUS TRANSFER TAXI RANK.

7.1.1.5 Vosloorus Taxi Rank (Origin), JOHANNESBURG JACK MINCER TAXI RANK (Destination) -GPEMM(VBDTA)3102(10017V1001YI10057215)FROM VOSLOORUS SEBENZA TAXI RANK LOAD, TURN RIGHT INTO SAM SEKOATI STREET, TURN RIGHT INTO BARRY MARIAS STREET AND TURN LEFT INTO N3 , PROCEED STRAIGHT INTO M2 WEST PROCEED OFF RAMP LEFT INTO CLEVELAND DROP OFF, RETURN BACK TO M2 WEST OFF RAMP LEFT INTO BENROSE DROP OFF, RETURN BACK TO M2 WEST PROCEED STRAIGHT AND OFF RAMP LEFT INTO JOE SLOVO DRIVE PROCEED AND TURN LEFT INTO MOSELEY STREET DROP OFF TURN RIGHT INTO END STREET DROP OFF, TURN LEFT INTO JEPPE STREET DROP OFF PROCEED STRAIGHT AND TURN RIGHT INTO KRUIS STREET DROP OFF, TURN RIGHT INTO BREE STREET DROP OFF AND TURN LEFT INTO WANDERERS STREET DROP OFF, TURN RIGHT INTO PLEIN STREET DROP OFF PROCEED STRAIGHT INTO JOHANNESBURG JACK MINCER TAXI RANK DROP OFF AND LOAD. IN RETURN TURN RIGHT INTO PLEIN STREET, TURN RIGHT INTO BANKET STREET, TURN LEFT INTO BREE STREET, TURN LEFT INTO PLEIN STREET, TURN RIGHT INTO BANKET STREET, TURN LEFT INTO BREE STREET, TURN LEFT INTO PLEIN STREET, TURN RIGHT INTO BANKET STREET, TURN LEFT INTO BREE STREET, TURN LEFT INTO PLEIN STREET, TURN RIGHT INTO BANKET STREET, TURN RIGHT INTO SIVERWRIGHT AVENUE M2 EAST, RETURN BACK THE SAME ROUTE TO VOSLOORUS TRANSFER TAXI RANK.

- 7.1.1.5 VOSLOORUS TRANSFER TAXI RANK (Origin), JOHANNESBURG JACK MINCER TAXI RANK (Destination) -GPEMM(VBDTA)3101A1(10010V1001YI10057214)FROM VOSLOORUS TRANSFER TAXI RANK LOAD, PROCEED STRAIGHT INTO N3, PROCEED STRAIGHT INTO M2 WEST PROCEED OFF RAMP LEFT INTO CLEVELAND DROP OFF, RETURN BACK TO M2 WEST OFF RAMP LEFT INTO BENROSE DROP OFF, RETURN BACK TO M2 WEST PROCEED STRAIGHT AND OFF RAMP LEFT INTO JOE SLOVO DRIVE PROCEED AND TURN LEFT INTO ANDERSON STREET DROP OFF, TURN RIGHT INTO TROYE STREET DROP OFF, TURN LEFT INTO JEPPE STREET DROP OFF, TURN RIGHT INTO KRUIS STREET DROP OFF, TURN RIGHT INTO BREE STREET DROP OFF AND TURN LEFT INTO WANDERERS STREET DROP OFF, TURN RIGHT INTO PLEIN STREET DROP OFF PROCEED STRAIGHT INTO JOHANNESBURG JACK MINCER TAXI RANK DROP OFF AND LOAD. IN RETURN TURN RIGHT INTO PLEIN STREET, TURN RIGHT INTO BANKET STREET, TURN LEFT INTO BREE STREET, TURN LEFT INTO DEND STREET, TURN RIGHT INTO BANKET STREET, TURN LEFT INTO BREE STREET, TURN LEFT INTO PLEIN STREET, TURN RIGHT INTO BANKET STREET, TURN LEFT INTO BREE STREET, TURN LEFT INTO END STREET, TURN RIGHT INTO BANKET STREET, TURN LEFT INTO BREE STREET, TURN LEFT INTO END STREET, TURN RIGHT INTO BANKET STREET, TURN RIGHT INTO SIVERWRIGHT AVENUE M2 EAST, RETURN BACK THE SAME ROUTE TO VOSLOORUS TRANSFER TAXI RANK.
- 7.1.1.5 VOSLOORUS TRANSFER TAXI RANK (Origin), JOHANNESBURG JACK MINCER TAXI RANK (Destination) -GPEMM(VBDTA)3101(10010V1001YI10057213)FROM VOSLOORUS TRANSFER TAXI RANK LOAD, PROCEED STRAIGHT INTO N3, PROCEED STRAIGHT INTO M2 WEST PROCEED OFF RAMP LEFT INTO CLEVELAND DROP

OFF, RETURN BACK TO M2 WEST OFF RAMP LEFT INTO BENROSE DROP OFF, RETURN BACK TO M2 WEST PROCEED STRAIGHT AND OFF RAMP INTO JOE SLOVO DRIVE PROCEED AND TURN LEFT INTO MOSELEY STREET DROP OFF TURN RIGHT INTO END STREET DROP OFF, TURN LEFT INTO JEPPE STREET DROP OFF PROCEED STRAIGHT AND TURN RIGHT INTO KRUIS STREET DROP OFF, TURN RIGHT INTO BREE STREET DROP OFF AND TURN LEFT INTO WANDERERS STREET DROP OFF, TURN RIGHT INTO PLEIN STREET DROP OFF PROCEED STRAIGHT INTO JOHANNESBURG JACK MINCER TAXI RANK DROP OFF AND LOAD. IN RETURN TURN RIGHT INTO PLEIN STREET, TURN RIGHT INTO BANKET STREET, TURN LEFT INTO BREE STREET, TURN LEFT INTO END STREET, TURN RIGHT INTO ROCKEY STREET, TURN RIGHT INTO SIVERWRIGHT AVENUE M2 EAST, RETURN BACK THE SAME ROUTE TO VOSLOORUS TRANSFER TAXI RANK.

 AOGPGP0119379 2) TK PHORA 5208275578080 5
 not available New OL

4) not available
 6)

 29 CAMORUN STR, WINDMILL PARK, BOKSBURG, 1471 Vosloorus & Boksburg District Taxi Association
 1 x 15 (Seating)
 Gazette Number: EKU - New OL EXP 04 (26 Jun 2016)

7.1.) Proposed List of Routes

7.1.1.) Minibus taxi-type service

- 7.1.1.1. SPRUITVIEW SHOPPING CENTRE (Origin), GERMISTON STATION MAIN TAXI RANK (Destination) -GPEMM(VBDTA)3120(1001US1001N300057238)FROM SPRUITVIEW SHOPPING COMPLEX TAXI RANK LOAD,TURN RIGHT INTO MOAGI STREET,TURN RIGHT INTO BRICKFIELD STREET,PROCEED STRAIGHT INTO LEONDALE ROAD,PROCEED STRAIGHT AND PASS PHUMULA, PROCEED STRAIGHT INTO OSBORN ROAD, PROCEED STRAIGHT INTO OLIVIER STREET,PROCEED STRAIGHT INTO VOORTREKKER STREET,PROCEED STRAIGHT INTO TURN LEFT INTO ELSBURG ROAD,PROCEED STRAIGHT AND PASS PARK HILL,PROCEED STRAIGHT AND JOIN PRESIDENT STREET,PROCEED STRAIGHT AND JOIN MEYER STREET DROP OFF AND LOAD,PROCEED STRAIGHT AND JOIN JACK STREET DROP OFF,TURN RIGHT INTO RAILWAY STREET,TURN LEFT INTO PLANTATION STREET INTO GERMISTON STATION TAXI RANK DROP OFF AND LOAD. RETURN ROUTE: FROM THE TAXI RANK,TURN LEFT INTO RAILWAY STREET,TURN LEFT INTO LINTON JONES STREET,PROCEED STRAIGHT AND JOIN LOWER STREET,TURN RIGHT INTO ELBURG ROAD, TURN LEFT INTO HEIDELBURG ROAD AND RETURN BACK AME ROUTE TO SPRUITVIEW SHOPPING COMPLEX TAXI RANK.
- 7.1.1.2. PHUMULA TEMPORARY ALLOCATED TAXI RANK (Origin), JOHANNESBURG JACK MINCER TAXI RANK (Destination) - GPEMM(VBDTA)3121(10022S1001YI10057239)FROM PHUMULA TEMPORARY ALLOCATED TAXI RANK LOAD,TURN LEFT INTO OLD HEIDELBURG ROAD,PROCEED STRAIGHT AND PASS ROODEKOP DROP OFF,PROCEED STRAIGHT AND TURN RIGHT INTO N3,PROCEED STRAIGHT INTO M2 WEST,TURN LOEFT INTO JOE SLOVO DRIVE,TURN LEFT INTO SIMMET STREET DROP OFF,PROCEED STRAIGHT INTO JEPPE STREET DROP OFF,TURN RIGHT INTO KRUIS STREET DROP OFF,TURN RIGHT INTO WANDERERS STREET DROP OFF,TURN RIGHT INTO PLEIN STREET DROP OFF,TURN RIGHT INTO KLEIN STREET DROP OFF,TURN LEFT INTO BREE STREET DROP OFF,TURN LEFT INTO TROY STREET DROP OFF,TURN LEFT INTO BREE STREET DROP OFF,TURN BACK SAME ROUTE TO PHUMULA TEMPORARY ALLOCATED TAXI RANK DROP OFF AND LOAD AND RETURN BACK SAME ROUTE TO PHUMULA TEMPORARY ALLOCATED TAXI RANK.
- 7.1.1.3. DUNSWART STATION TAXI RANK (Origin), Malandela(Tsakane) (Malandela) (Destination) -GPEMM(VBDTA)3122(1001JS1000O900057240)FROM DUNSWART STATION TAXI RANK LOAD, TURNN RIGHT INTO MAINREEF ROAD, TURN LEFT INTO COMMISSIONER STREE, TURN LEFT INTO ATLAS STREET, PROCEED STRAIGHT INTO VAN DYK ROAD, TURN LEFT INTO JUBILLEE ROAD, PROCEED STRAIGHT INTO LOUW STREET, PROCEED STRAIGHT INTO R554 BRAKPAN ROAD, PROCEED STRAIGHT INTO CARNIVAL CITY DROP OFF AND LOAD, TURN RIGHT INTO HEIDELBURG ROAD, PROCEED STRAIGHT AND PASS DALPARK EXT.1 DROP OFF AND LOAD, PROCEED STRAIGHT INTO HEIDELBURG ROAD, TURN LEFT INTO GELUKSDAL ROAD DROP OFF AND LOAD, TURN RIGHT INTO 12TH STREET, PROCEED STRAIGHT AND JOIN ZULU STREET, TURN LEFT INTO MALANDELA STREET, TURN LEFT INTO MHLAMBE STREET, INTO MALANDELA TAXI RANK DROP OFF AND LOAD AND RETURN BACK SAME ROUTE TO DUNSWART TAXI RANK.
- 7.1.1.4. DUNSWART STATION TAXI RANK (Origin), DUDUZA TAXI RANK BAY NO.803 (Destination) -GPEMM(VBDTA)3122A1(1001JS1001V800057241)FROM DUNSWART STATION TAXI RANK LOAD, TURN RIGHT INTO MAIN REEF ROAD, TURN LEFT INTO COMMISSIONER STREE, TURN LEFT INTO ATLAS STREET, PROCEED STRAIGHT INTO VAN DYK ROAD, TURN LEFT INTO JUBILLEE ROAD, PROCEED STRAIGHT AND PASS CARNIVAL MALL DROP OFF AND LOAD, TURN RIGHT INTO HEIDELBURG ROAD, ,TURN LEFT INTO GELUKSDAL ROAD DROP OFF AND LOAD, TURN RIGHT INTO 12TH STREET, PROCEED STRAIGHT AND JOIN ZULU STREET, TURN LEFT INTO MALANDELA STREET DROP OFF AND LOAD, TURN LEFT INTO NDABEZITHA STRAIGHT DROP OFF AND LOAD, PROCEED STRAIGHT INTO DUDUZA TAXI RANJK DROP OFF AND LOAD. RETURN ROUTE: FROM TAXI RANK TURN LEFT INTO VLAKFONTEIN ROAD, PROCEED STRAIGHT INTO 12TH STREET, PROCEED STRAIGHT AND TURN LEFT INTO EGO STREET, TURN LEFT INTO SPRINGS ROAD, TURN RIGHT INTO R23 BENONI, TURN LEFT INTO JUBILEE STREET AND RETURN SAME ROUTE TO DUNSWART TAXI RANK.

7.1.1.5. VALELISA TEMPORARY ALLOCATED TAXI RANK(DAWN PARK) (Origin), GERMISTON STATION MAIN TAXI RANK (Destination) - GPEMM(VBDTA)3123(10022T1001N300057242)FROM VALELISA TEMPORARY ALLOCATED TAXI RANK LOAD,PROCEED STRAIGHT INTO LAMA STREET,TURN RIGHT INTO WATERBUCK STREET,TURN RIGHT INTO ELEPHANT STREET,TURN LEFT INTO PATRIDGE STREET,PROCEED STRAIGHT INTO DAWN PARK TAXI RANK LOAD,RETURN BACK TO PATRIDGE STREET,TURN LEFT INTO BARRY MARAIS STREET,PROCEED STRAIGHT AND PASS HOLOMISA,TURN LEFT INTO EAST CENTRAL ROAD,PRO CEED STRAIGHT AND PASS WINDMILL PARK,TURN RIGHT INTO RONDEBULT ROAD,TURN LEFT INTO VAN DYK ROAD, PROCEED STRAIGHT AND TURN RIGHT INTO OLD HEIDELBURG ROAD,PROCEED STRAIGHT INTO ELSPARK PICK'N PAY DROP OFF AND LOAD,PROCEED STRAIGHT INTO GRACELAND DROP OFF AND LOAD,PROCEED STRAIGHT AND TURN LEFT INTO BURG ROAD,TURN RIGHT INTO VOORTREKKER STREET,TURN RIGHT INTO VOORTREKKER STREET,PROCEED STRAIGHT AND PASS ELISBURG STATION DROP OFF AND LOAD,TURN LEFT INTO STREET,PROCEED STRAIGHT AND PASS ELISBURG STATION DROP OFF AND LOAD,TURN LEFT INTO STREET,PROCEED STRAIGHT AND PASS PARK HILL,PROCEED STRAIGHT AND JOIN PRESIDENT STREET,PROCEED STRAIGHT AND JOIN MEYER STREET DROP OFF AND LOAD,PROCEED STRAIGHT AND JOIN JACK STREET DROP OFF,TURN RIGHT INTO RAILWAY STREET,TURN LEFT INTO PLANTATION STREET INTO GERMISTON STATION TAXI RANK DROP OFF AND LOAD.

RETURN ROUTE: FROM THE TAXI RANK, TURN LEFT INTO RAILWAY STREET, TURN LEFT INTO LINTON JONES STREET, PROCEED STRAIGHT AND JOIN LOWER STREET, TURN RIGHT INTO ELBURG ROAD, TURN LEFT INTO HEIDELBURG ROAD, TURN LEFT INTO WEST CENTRAL, PROCEED STRAIGHT INTO SOUTH BOUNDARY, TURN RIGHT INTO EAST CENTRAL , AND RETURN BACK ROUTE TO VALELISA TEMPORARY ALLOCATED TAXI RANK(DAWN PARK)

7.1.1.6. SUNWARD PARK PICK' PAY TEMPORARY ALLOCATED TAXI RANK (Origin), GERMISTON STATION MAIN TAXI RANK (Destination) - GPEMM(VBDTA)3125(10022U1001N300057243)FROM SUNWARD PARK PICK 'N PAY TAXI RANK LOAD,PROCEED STRAIGHT INTO KING FISHER STREET, PROCEED STRAIGHT INTO FREEWAY PARK,TURN RIGHT INTO HEIDELBURG ROAD,PROCEED STRAIGHT INTO GRACELAND DROP OFF AND LOAD,PROCEED STRAIGHT AND TURN LEFT INTO BRUG STREET,TURN RIGHT INTO VOORTREKKER STREET DROP OFF AND LOAD,TURN LEFT INTO ELSBURG ROAD,PROCEED STRAIGHT INTO PRESIDENT STREET DROP OFF AND LOAD, PROCEED STRAIGHT AND JOIN MEYER STREET DROP OFF AND LOAD,PROCEED STRAIGHT AND JOIN JACK STREET DROP OFF,TURN RIGHT INTO RAILWAY STREET,TURN LEFT INTO PLANTATION STREET INTO GERMISTON STATION TAXI RANK DROP OFF AND LOAD.

RETURN ROUTE: FROM THE TAXI RANK, TURN LEFT INT0 RAILWAY STREET, TURN LEFT INTO LINTON JONES STREET, PROCEED STRAIGHT AND JOIN LOWER STREET, TURN RIGHT INTO ELSBURG ROAD, TURN LEFT INTO HEIDELBURG ROAD, PROCEED STRAIGHT INTO KING FISHER STREET, AND RETURN BACK SAME ROUTE TO SUNWARD PARK PICK' PAY TEMPORARY ALLOCATED TAXI RANK.

- 7.1.1.7. DUNSWART STATION TAXI RANK (Origin), KINGFISHER (Freeway Park) (Destination) -GPEMM(VBDTA)3127(1001JS1001N300057244)FROM DUNSWART TAXI RANK LOAD,TURN RIGHT INTO MAIN REEF ROAD,TURN LEFT INTO COMMISSIONER TREET,TURN LEFT INTO ATLAS ROAD,PROCEED STRAIGHT INTO VAN DYK ROAD,TURN RIGHT INJTO MIMOSA STREET,PROCEED STRAIGHT INTO PARK RAND SHOPPING COMPLEX DROP OFF AND LOAD,PROCEED STRAIGHT INTO VAN WYK RYLAAN,TURN LEFT INTO OPPERMAN STREET DROP OFF AND LOAD,TURN LEFT INTO SLATTER STREET DROP OFF AND LOAD,TURN RIGHT INTO KIRSCH STREET DROP OFF AND LOAD,TURN LEFT INTO TRICHARD TREET DROP OFF AND LOAD,PROCEED STRAIGHT INTO PARK RAND DROP OFF AND LOAD,TURN RIGHT INTO KING FISHER AVENUE DROP OFF AND LOAD,PROCEED STRAIGHT AND TURN LEFT INTO MORGENSTER ROAD DROP OFF AND LOAD,TURN LEFT INTO RONDEBULT ROAD,TURN RIGHT INTO KING FISHER AVENUE DROP OFF AND LOAD,TURN BACK SAME ROUTE TO DUNSWART TAXI RANK.
- 7.1.1.8. VOSLOORUS TRANSFER TAXI RANK (Origin), JOHANNESBURG JACK MINCER TAXI RANK (Destination) -GPEMM(VBDTA)3101(10010V1001YI10057213)FROM VOSLOORUS TRANSFER TAXI RANK LOAD, PROCEED STRAIGHT INTO N3, PROCEED STRAIGHT INTO M2 WEST PROCEED OFF RAMP LEFT INTO CLEVELAND DROP OFF, RETURN BACK TO M2 WEST OFF RAMP LEFT INTO BENROSE DROP OFF, RETURN BACK TO M2 WEST PROCEED STRAIGHT AND OFF RAMP INTO JOE SLOVO DRIVE PROCEED AND TURN LEFT INTO MOSELEY STREET DROP OFF TURN RIGHT INTO END STREET DROP OFF, TURN LEFT INTO JEPPE STREET DROP OFF PROCEED STRAIGHT AND TURN RIGHT INTO END STREET DROP OFF, TURN RIGHT INTO BREE STREET DROP OFF AND TURN LEFT INTO WANDERERS STREET DROP OFF, TURN RIGHT INTO PLEIN STREET DROP OFF PROCEED STRAIGHT INTO JOHANNESBURG JACK MINCER TAXI RANK DROP OFF AND LOAD. IN RETURN TURN RIGHT INTO PLEIN STREET, TURN RIGHT INTO BAKET STREET, TURN LEFT INTO BREE STREET, TURN LEFT INTO PLEIN STREET, TURN RIGHT INTO BAKKET STREET, TURN RIGHT INTO BREE STREET, TURN LEFT INTO PLEIN STREET, TURN RIGHT INTO BAKKET STREET, TURN RIGHT INTO BREE STREET, TURN LEFT INTO END STREET, TURN RIGHT INTO BAKKET STREET, TURN RIGHT INTO SIVERWRIGHT AVENUE M2 EAST, RETURN BACK THE SAME ROUTE TO VOSLOORUS TRANSFER TAXI RANK.
- 7.1.1.9. VOSLOORUS TRANSFER TAXI RANK (Origin), JOHANNESBURG JACK MINCER TAXI RANK (Destination) -GPEMM(VBDTA)3101A1(10010V1001YI10057214)FROM VOSLOORUS TRANSFER TAXI RANK LOAD, PROCEED STRAIGHT INTO N3, PROCEED STRAIGHT INTO M2 WEST PROCEED OFF RAMP LEFT INTO CLEVELAND DROP OFF, RETURN BACK TO M2 WEST OFF RAMP LEFT INTO BENROSE DROP OFF, RETURN BACK TO M2 WEST PROCEED STRAIGHT AND OFF RAMP LEFT INTO JOE SLOVO DRIVE PROCEED AND TURN LEFT INTO ANDERSON STREET DROP OFF, TURN RIGHT INTO TROYE STREET DROP OFF, TURN LEFT INTO JEPPE

STREET DROP OFF, TURN RIGHT INTO KRUIS STREET DROP OFF, TURN RIGHT INTO BREE STREET DROP OFF AND TURN LEFT INTO WANDERERS STREET DROP OFF, TURN RIGHT INTO PLEIN STREET DROP OFF PROCEED STRAIGHT INTO JOHANNESBURG JACK MINCER TAXI RANK DROP OFF AND LOAD. IN RETURN TURN RIGHT INTO PLEIN STREET, TURN RIGHT INTO BANKET STREET, TURN LEFT INTO BREE STREET, TURN LEFT INTO END STREET, TURN RIGHT INTO ROCKEY STREET, TURN RIGHT INTO SIVERWRIGHT AVENUE M2 EAST, RETURN BACK THE SAME ROUTE TO VOSLOORUS TRANSFER TAXI RANK.

- 7.1.1.1 Vosloorus Taxi Rank (Origin), JOHANNESBURG JACK MINCER TAXI RANK (Destination) -GPEMM(VBDTA)3102(10017V1001YI10057215)FROM VOSLOORUS SEBENZA TAXI RANK LOAD, TURN RIGHT INTO SAM SEKOATI STREET, TURN RIGHT INTO BARRY MARIAS STREET AND TURN LEFT INTO N3 , PROCEED STRAIGHT INTO M2 WEST PROCEED OFF RAMP LEFT INTO CLEVELAND DROP OFF, RETURN BACK TO M2 WEST OFF RAMP LEFT INTO BENROSE DROP OFF, RETURN BACK TO M2 WEST PROCEED STRAIGHT AND OFF RAMP LEFT INTO JOE SLOVO DRIVE PROCEED AND TURN LEFT INTO MOSELEY STREET DROP OFF TURN RIGHT INTO END STREET DROP OFF, TURN LEFT INTO JEPPE STREET DROP OFF PROCEED STRAIGHT AND TURN RIGHT INTO KRUIS STREET DROP OFF, TURN RIGHT INTO BEE STREET DROP OFF AND TURN LEFT INTO WANDERERS STREET DROP OFF, TURN RIGHT INTO PLEIN STREET DROP OFF PROCEED STRAIGHT INTO JOHANNESBURG JACK MINCER TAXI RANK DROP OFF AND LOAD. IN RETURN TURN RIGHT INTO PLEIN STREET, TURN RIGHT INTO BANKET STREET, TURN LEFT INTO BREE STREET, TURN LEFT INTO PLEIN STREET, TURN RIGHT INTO BANKET STREET, TURN LEFT INTO BREE STREET, TURN LEFT INTO PLEIN STREET, TURN RIGHT INTO BANKET STREET, TURN LEFT INTO BREE STREET, TURN LEFT INTO PLEIN STREET, TURN RIGHT INTO ROCKEY STREET, TURN RIGHT INTO SIVERWRIGHT AVENUE M2 EAST, RETURN BACK THE SAME ROUTE TO VOSLOORUS TRANSFER TAXI RANK.
- 7.1.1.1 Vosloorus Taxi Rank (Origin), JOHANNESBURG JACK MINCER TAXI RANK (Destination) -GPEMM(VBDTA)3102A1(10017V1001YI10057216)FROM SEBENZA TAXI RANK LOAD, TURN RIGHT INTO SAM SEKOATI STREET, TURN RIGHT INTO BARRY MARIAS STREET AND TURN LEFT INTO N3 , PROCEED STRAIGHT INTO M2 WEST PROCEED OFF RAMP LEFT INTO CLEVELAND DROP OFF, RETURN BACK TO M2 WEST OFF RAMP LEFT INTO BENROSE DROP OFF, RETURN BACK TO M2 WEST PROCEED STRAIGHT AND OFF RAMP LEFT INTO JOE SLOVO DRIVE PROCEED AND TURN LEFT INTO ANDERSON STREET DROP OFF, TURN RIGHT INTO TROYE STREET DROP OFF, TURN LEFT INTO JEPPE STREET DROP OFF, TURN RIGHT INTO KRUIS STREET DROP OFF, TURN RIGHT INTO BREE STREET DROP OFF AND TURN LEFT INTO WANDERERS STREET DROP OFF, TURN RIGHT INTO BREE STREET DROP OFF PROCEED STRAIGHT INTO JOHANNESBURG JACK MINCER TAXI RANK DROP OFF AND LOAD. IN RETURN TURN RIGHT INTO PLEIN STREET, TURN RIGHT INTO BANKET STREET, TURN LEFT INTO BREE

STREET, TURN LEFT INTO END STREET, TURN RIGHT INTO ROCKEY STREET, TURN RIGHT INTO SIVERWRIGHT AVENUE M2 EAST, RETURN BACK THE SAME ROUTE TO VOSLOORUS TRANSFER TAXI RANK.

- 7.1.1.1 VOSLOORUS CORNER MZUKUZA STREET & KUSASA STREET TEMPORARY ALLOCATED TAXI RANK (Origin). JOHANNESBURG JACK MINCER TAXI RANK (Destination) - GPEMM(VBDTA)3103(10022N1001YI10057217)FROM VOSLOORUS CORNER MZUKUZA STREET & KUSASA STREET TEMPORARY ALLOCATED TAXI RANK LÓAD, TURN LEFT INTO KUSASA STREET, TURN RIGHT INTO NGUZA STREET, OR PROCEED AND JOIN SAM SEKOATI AVENUE, TURN LEFT SITHOHIMELA STREET, TURN RIGHT INTO SAM SEKOATI AVENUE, TURN RIGHT INTO BARRY MARIAS STREET AND TURN LEFT INTO N3, PROCEED STRAIGHT INTO M2 WEST PROCEED OFF RAMP LEFT INTO CLEVELAND DROP OFF, RETURN BACK TO M2 WEST OFF RAMP LEFT INTO BENROSE DROP OFF, RETURN BACK TO M2 WEST PROCEED STRAIGHT AND OFF RAMP LEFT INTO JOE SLOVO DRIVE PROCEED AND TURN LEFT INTO ANDERSON STREET DROP OFF, TURN RIGHT INTO TROYE STREET DROP OFF, TURN LEFT INTO JEPPE STREET DROP OFF, TURN RIGHT INTO KRUIS STREET DROP OFF, TURN RIGHT INTO BREE STREET DROP OFF AND TURN LEFT INTO WANDERERS STREET DROP OFF, TURN RIGHT INTO PLEIN STREET DROP OFF PROCEED STRAIGHT INTO JOHANNESBURG JACK MINCER TAXI RANK DROP OFF AND LOAD. IN RETURN TURN RIGHT INTO PLEIN STREET, TURN RIGHT INTO BANKET STREET, TURN LEFT INTO BREE STREET, TURN LEFT INTO END STREET, TURN RIGHT INTO ROCKEY STREET, TURN RIGHT INTO SIVERWRIGHT AVENUE M2 EAST, RETURN BACK THE SAME ROUTE TO VOSLOORUS CORNER MZUKUZA STREET & KUSASA STREET TEMPORARY ALLOCATED TAXI RANK.
- 7.1.1.1 VOSLOORUS CORNER MZUKUZA STREET & KUSASA STREET TEMPORARY ALLOCATED TAXI RANK (Origin), JOHANNESBURG JACK MINCER TAXI RANK (Destination) - GPEMM(VBDTA)3103A1(10022N1001Y110057218)FROM VOSLOORUS CORNER MZUKUZA STREET & KUSASA STREET TEMPORARY ALLOCATED TAXI RANK LOAD, TURN LEFT INTO KUSASA STREET, TURN RIGHT INTO NGUZA STREET, OR PROCEED STRAIGHT AND JOIN SAM SEKOATI AVENUE, TURN LEFT INTO SITHOHIMELA STREET, TURN RIGHT INTO SAM SEKOATI AVENUE, TURN RIGHT INTO BARRY MARIAS STREET AND TURN LEFT INTO N3 , PROCEED STRAIGHT INTO M2 WEST PROCEED OFF RAMP LEFT INTO CLEVELAND DROP OFF, RETURN BACK TO M2 WEST OFF RAMP LEFT INTO BENROSE DROP OFF, RETURN BACK TO M2 WEST PROCEED STRAIGHT AND OFF RAMP LEFT INTO JOE SLOVO DRIVE PROCEED AND TURN LEFT, PROCEED STRAIGHT AND OFF RAMP LEFT INTO JOE SLOVO DRIVE PROCEED AND TURN LEFT, PROCEED STRAIGHT AND OFF RAMP LEFT INTO JOE SLOVO DRIVE PROCEED AND TURN LEFT INTO MOSELEY STREET DROP OFF TURN RIGHT INTO END STREET DROP OFF, TURN LEFT INTO JEPPE STREET DROP OFF PROCEED STRAIGHT AND TURN RIGHT INTO KRUIS STREET DROP OFF, TURN RIGHT INTO BREE STREET DROP OFF AND TURN LEFT INTO KRUIS STREET DROP OFF, TURN RIGHT INTO BREE STREET DROP OFF PROCEED STRAIGHT INTO JOHANNESBURG JACK MINCER TAXI RANK DROP OFF AND LOAD.

IN RETURN TURN RIGHT INTO PLEIN STREET, TURN RIGHT INTO BANKET STREET, TURN LEFT INTO BREE STREET, TURN LEFT INTO END STREET, TURN RIGHT INTO ROCKEY STREET, TURN RIGHT INTO SIVERWRIGHT AVENUE M2 EAST, RETURN BACK THE SAME ROUTE TO VOSLOORUS TRANSFER TAXI RANK. 7.1.1.1 VOSLOORUS LESEDI TAXI RANK (Origin), JOHANNESBURG JACK MINCER TAXI RANK (Destination) -GPEMM(VBDTA)3104(1002201001YI10057219)FROM VOSLOORUS LESEDI TAXI RANK LOAD, TURN RIGHT INTO MC BOTHA STREET, TURN LEFT INTO MOAGI STREET PROCEED AND JOIN T.P SILUMA DRIVE AND TURN RIGHT INTO BRICKFIELD ROAD AND TURN LEFT INTO N3 WEST PROCEED STRAIGHT INTO M2 WEST PROCEED OFF RAMP LEFT INTO CLEVELAND DROP OFF, RETURN BACK TO M2 WEST OFF RAMP LEFT INTO BENROSE DROP OFF, RETURN BACK TO M2 WEST PROCEED STRAIGHT AND OFF RAMP LEFT INTO JOE SLOVO DRIVE PROCEED AND TURN LEFT, PROCEED STRAIGHT AND OFF RAMP LEFT INTO JOE SLOVO DRIVE PROCEED AND TURN LEFT, PROCEED STRAIGHT AND OFF RAMP LEFT INTO JOE SLOVO DRIVE PROCEED AND TURN LEFT, PROCEED STRAIGHT AND OFF RAMP LEFT INTO JOE SLOVO DRIVE PROCEED AND TURN LEFT INTO MOSELEY STREET DROP OFF TURN RIGHT INTO END STREET DROP OFF, TURN LEFT INTO JEPPE STREET DROP OFF PROCEED STRAIGHT AND TURN RIGHT INTO KRUIS STREET DROP OFF, TURN RIGHT INTO BREE STREET DROP OFF AND TURN LEFT INTO WANDERERS STREET DROP OFF, TURN RIGHT INTO PLEIN STREET DROP OFF PROCEED STRAIGHT INTO JOHANNESBURG JACK MINCER TAXI RANK DROP OFF AND LOAD. IN RETURN TURN RIGHT INTO PLEIN STREET, TURN RIGHT INTO BANKET STREET, TURN LEFT INTO BREE

STREET, TURN LEFT INTO END STREET, TURN RIGHT INTO BANKET STREET, TURN RIGHT INTO STREET, TURN RIGHT INTO STREET, TURN RIGHT INTO STREET, TURN BACK THE SAME ROUTE TO VOSLOORUS LESEDI TAXI RANK.

- 7.1.1.1 DUNSWART STATION TAXI RANK (Origin), GERMISTON STATION MAIN TAXI RANK (Destination) -GPEMM(VBDTA)3128(1001JS1001N300057245)FROM DUNSWART STATION TAXI RANK LOAD, PROCEED STRAIGHT INTO ATLAS ROAD,TURN RIGHT INTO MAIN REEF ROAD, TURN RIGHT INTO COMMISSIONER STREET,PROCEED STRAIGHT INTO LEEUPORT, PROCEED STRAIGHT AND PASS BOKSBURG TAXI RANK DROP OFF AND LOAD, PROCEED STRAIGHT AND TURN RIGHT INTO RONDEBULT ROAD,OFF RAMP INTO M46, TURN LEFT INTO COMMISSIONER STREET, PROCEED STRAIGHT INTO EAST RAND STATION DROP OFF AND LOAD, PROCEED STRAIGHT INTO LINTON JONES STREET DROP OFF AND LOAD,PROCEED STRAIGHT INTO RAMAPHOSA SQUATTER CAMP DROP OFF AND LOAD,PROCEED STRAIGHT INTO DELMO GARDENS,PROCEED STRAIGHT INTO DELMO PARK DROP OFF AND LOAD,PROCEED STRAIGHT INTO ANGELO HOSTEL, TURN RIGHT INTO RAILWAY STREET,TURN RIGHT INTO PLANTATION STREET INTO GERMISTON STATION TAXI RANK DROP OFF AND LOAD AND RETURN BACK SAME ROUTE TO DUNSWART STATION TAXI RANK.
- 7.1.1.1 DUNSWART STATION TAXI RANK (Origin), JOHANNESBURG JACK MINCER TAXI RANK (Destination) -GPEMM(VBDTA)3129(1001JS1001YI10057246)FROM DUNSWART TAXI RAN LOAD,TURN LEFT INTO MIAN REEF ROAD,PROCEED STRAIGHT INTO CASON ROAD DROP OFF AND LOAD,TURN RIGHT INTO RIETFONTEIN ROAD,TURN RIGHT INTO BENTEL ROAD DROP OFF AND LOAD,PROCEED STRAIGHT INTO EAST RAND MALL DROP OFF AND LOAD,RETURN BACK TO BENTEL ROAD,TURN RIGHT INTO RIETFONTEIN ROAD,PROCEED STRAIGHT INTO R21,OFF RAMP INTO N12 TO WEST,PROCEED STRAIGHT AND OFF RAMP INTO R29,PROCEED STRAIGHT INTO BROADWAY ROAD,PROCEED STRAIGHT INTO KISHENER STREET,PROCEED STRAIGHT INTO BEZUIDENHOUT DROP OFF AND LOAD,PROCEED STRAIGHT INTO COMMISSIONER STREET,TURN RIGHT INTO TROY STREET,PROCEED STRAIGHT INTO TWIST STREET,TURN LEFT INTO PLEIN STREET INTO JOHANNEBURG JACK MINCER TAXI RANK DROP OFF AND LOAD.

RETURN ROUTE: FROM TAXI RANK, TURN LEFT INTO TWIST STREET, PROCEED STRAIGHT INTO SMITH STREET, TURN LEFT INTO BEZUIDENHOUT STREET ANDN RETURN BACK SAME ROUTE TO DUNSWART TAXI RANK.

- 7.1.1.1 BOKSBURG TOWN MARKET TAXI RANK (Origin), GERMISTON STATION MAIN TAXI RANK (Destination) -GPEMM(VBDTA)3130(1001NW1001N300057247)ROM BOKSBURG TAXI RANK LOAD,TURN LEFT INTO LEEWPOORT STREET, TURN RIGHT INTO RONDEBULT ROAD, OFF RAMP INTO M46, TURN LEFT INTO COMMISSIONER STREET, PROCEED STRAIGHT INTO EAST RAND STATION DROP OFF AND LOAD, PROCEED STRAIGHT INTO LINTON JONES STREET DROP OFF AND LOAD,PROCEED STRAIGHT INTO RAMOPHOSA SQUATTER CAMP DROP OFF AND LOAD,PROCEED STRAIGHT INTO DELMO GARDENS,PROCEED STRAIGHT INTO DELMO PARK DROP OFF AND LOAD,PROCEED STRAIGHT INTO ANGELO HOSTEL, TURN RIGHT INTO RAILWAY STREET,TURN RIGHT INTO PLANTATION STREET INTO GERMISTON STATION TAXI RANK DROP OFF AND LOAD AND RETURN BACK SAME ROUTE TO DUNSWART STATION TAXI RANK.
- 7.1.1.1 BOKSBURG TOWN MARKET TAXI RANK (Origin), BENONI STATION TAXI RANK (Destination) -GPEMM(VBDTA)3131(1001NW1000P100057248)3131 FROM BOKSBURG TAXI RANK LOAD, PROCEED STRAIGHT INTO LEEUWPOORT STREET DROP OFF AND LOAD, PROCEED STRAIGHT INTO COMMISSIONER STREET DROP OFF AND LOAD,TURN RIGHT INTO LINCOLN ROAD DROP OFF AND LOAD,TURN RIGHT INTO BIRMINGHAM STREET DROP OFF AND LOAD,TURN LEFT INTO LUTON ROAD INTO BENONI STATION TAXI RANK DROP OFF AND LOAD AND RETURN BACK SAME ROUTE TO BOSBURG TAXI RANK.
- 7.1.1.1 VOSLOORUS TRANSFER TAXI RANK (Origin), BENONI STATION-LAKESIDE MAIN TAXI RANK (Destination) -GPEMM(VBDTA)3132(10010V1001SY00057249)FROM VOSLOORUS TRANSFER TAXI RANK LOAD, TURN RIGHT INTO BARRY MARAIS STREET, TURN RIGHT INTO VAN DYK STREET, TURN RIGHT INTO BRAKPAN ROAD, DROP OFF AT CARNIVAL CITY, TURN LEFT INTO HEIDELBURG ROAD, PROCEED STRAIGHT ANDN TURN LEFT INTO ACTOVILLE, TURN RIGHT INTO LUTON STREET, INTO BENONI STATION TAXI RANK DROP OFF AND LOAD, PROCEED STRAIGHT INTO LIVERPOOL STREET, TURN RIGHT INTO HARPUR STREET, TURN LEFT INTO VOORTREKKER STREET, PROCEED STRAIGHT INTO NORTHMEAD, PROCEED STRAIGHT INTO SOUTH AND

MAIN STREET DROP OFF AND LOAD, PROCEED STRAIGHT INTO LAKEIDE MALL TAXI RANK DROP OFF AND LOAD.

RETURN ROUTE: FROM LAKESIDE MALL TAXI RANK, TURN LEFT INTO WILLSTEAD STREET, TURN LEFT INTO VOORTREKKER STREET, TURN RIGHT INTO TOM JONES STREET, INTO HEIDELBURG ROAD INTO VOSLOORUS TRANFER TAXI RANK.

7.1.1.2 VOSLOORUS TRANSFER TAXI RANK (Origin), BENONI STATION-LAKESIDE MAIN TAXI RANK (Destination) -GPEMM(VBDTA)3132A1(10010V1001SY00057250)FROM VOSLOORUS TRANSFER TAXI RANK LOAD,TURN RIGHT INTO BARRY MARAIS STREET,PROCEED STRAIGHT AND JOIN VAN DYK STREET,TURN RIGHT INTI JUBILLEE STREET,PROCEED STRAIGHT INTO CARNIVAL MALL DROP OFF AND LOAD,TURN LEFT INTO HEIDELBURG ROAD, PROCEED STRAIGHT ANDN TURN LEFT INTO ACTOVILLE,TURN RIGHT INTO LUTON STREET,INTO BENONI STATION TAXI RANK DROP OFF AND LOAD,PROCEED STRAIGHT INTO LIVERPOOL STREET,TURN RIGHT INTO HARPUR STREET,TURN LEFT INTO VOORTREKKER STREET,PROCEED STRAIGHT INTO NORTHMEAD,PROCEED STRAIGHT INTO SOUTH AND MAIN STREET DROP OFF AND LOAD,PROCEED STRAIGHT INTO LAKESIDE MALL TAXI RANK DROP OFF AND LOAD.

RETURN ROUTE: FROM LAKESIDE MALL TAXI RANK, TURN LEFT INTO WILLSTEAD STREET, TURN LEFT INTO VOORTREKKER STREET, TURN RIGHT INTO TOM JONES STREET, INTO HEIDELBURG ROAD INTO VOSLOORUS TRANFER TAXI RANK.

7.1.1.2 EAST RAND MALL TEMPORARY ALLOCATED TAXI RANK (Origin), DAVEYTON MAIN TAXI RANK (Destination) -GPEMM(VBDTA)3134(1001001001K000057251)FROM EAST RAND MALL ALLOCATED TAXI RANK LOAD, TURN RIGHT INTO NORTH RAND ROAD DROP OFF AND LOAD,TURN LEFT INTO ATLAS ROAD DROP OFF LOAD,PROCEED STRAIGHT AND JOIN N12,OFF RAMP INTO HEALD ROAD,TURN RIGHT INTO R51 DROP OFF AND LOAD,PROCEED STRAIGHT INTO DAVEYTON TAXI RANK DROP OFF AND LOAD AND RETURN BACK SAME ROUTE TO EAST RAND MALL TEMPORARY ALLOCATED TAXI RANK.

ALTERNATIVE RETURN ROUTE: FROM THE TAXI RANK, TURN LEFT INTO EISELEN STREET, TURN RIGHT INTO HEALD ROAD, PROCEED STRAIGHT AND JOIN HARRY GWALA, PROCEED STRAIGHT INTO CLOVERDEAN, TURN LEFT INTO PUTFONTEIN ROAD, PROCEED STRAIGHT AND TURN RIGHT INTO N12, TURN LEFT INTO RIETFONTEIN ROAD, INTO EAST RAND MALL TEMPORARY ALLOCATED TAXI RANK.

- 7.1.1.2 DUNSWART STATION TAXI RANK (Origin), Pongola Taxi Rank (Destination) -GPEMM(VBDTA)3108.INP(1001JS20019F10119225)FROM DUNSWART STATION TAXI RANK LOAD, TURN RIGHT INTO MAIN REEF ROAD, TURN RIGHT INTO VAN DYK, TURN LEFT INTO JUBILEE ROAD, TURN RIGHT INTO HEIDELBERG ROAD AND TURN LEFT INTO N17 FREEWAY TO LEANDRA, TURN RIGHT INTO N2 ROAD, PROCEED STRAIGHT INTO KINROSS DROP OFF, PASS THE FOLLOWING TOWNS: TRICHARDT DROP OFF, BETHAL DROP OFF, ERMELO DROP OFF, PIET RETIEF TAXI RANK DROP OFF, PROCEED STRAIGHT INTO PONGOLA TAXI RANK DROP OFF AND LOAD AND RETURN BACK SAME ROUTE TO DUNSWART STATION TAXI RANK.
- 7.1.1.2 VOSLOORUS TRANSFER TAXI RANK (Origin), Pietermaritzburg Taxi Rank (Destination) -GPEMM(VBDTA)3109.INP(10010V20018310119226)FROM VOSLOORUS TRANSFER TAXI RANK LOAD, TURN RIGHT INTO BARRY MARAIS ROAD, TURN LEFT INTO N3, PROCEED STRAIGHT INTO HEIDELBERG, PASS THE FOLLOWING TOWNS: VILLIERS, WARDEN, HARRYSMITH, DROP OFF, VAN REENEN, PROCEED STRAIGHT INTO LADYSMITH TAXI RANK DROP OFF, PROCEED STRAIGHT INTO COLENZO, ESCOURT, MOOI RIVER INTO PIETERMARITZBURG TAXI RANK DROP OFF ONLY AND RETURN BACK SAME ROUTE TO LADYSMITH TAXI RANK LOAD AND RETURN BACK SAME ROUTE TO VOSLOORUS TRANSFER TAXI RANK.
- 7.1.1.2 VOSLOORUS TRANSFER TAXI RANK (Origin), Pietersburg Central (Pietersburg) (Destination) -GPEMM(VBDTA)3110.INP(10010V52090G10119227)FROM VOSLOORUS TRANSFER TAXI RANK, TURN RIGHT INTO BARRY MARAIS ROAD, TURN LEFT INTO M43, TURN LEFT INTO RIETFONTEIN ROAD, PROCCED STRAIGHT AND JOIN R21, AND PASS JOHANNESBURG INTERNATIONAL AIRPORT, PROCEED AND TURN LEFT ON THE OFF RAMP JOINING N1, PROCEED STRAIGHT INTO PIETERSBURG FREEWAY AND INTO PIETERSBURG STATION DROP OFF AND LOAD AND RETURN BACK SAME ROUTE TO VOSLOORUS TRANSFER TAXI RANK.
- 7.1.1.2 VOSLOORUS TRANSFER TAXI RANK (Origin), Ulundi Plaza Taxi Rank (Destination) -GPEMM(VBDTA)3112.INP(10010V20019I10119229)FROM VOSLOORUS TRANSFER TAXI RANK LOAD TURN RIGHT INTO BARRY MARAIS, TURN LEFT INTO N3, TURN LEFT INTO R23 BALFOUR ROAD, PROCEED STRAIGHT INTO MPUMALANGA, PROCEED STRAIGHT INTO R23, PROCEED STRAIGHT INTO STANDERTON TAXI RANK DROP OFF RETURN BACK TO R23, TURN RIGHT INTO ROMBARD STREET, TURN LEFT INTO HANDEL STREET, PROCEED STRAIGHT INTO VOLKRUST TAXI RANK DROP OFF, PROCEED STRAIGHT INTO VRYHEID ROAD, INTO VRYHEID TAXI RANK DROP OFF, PASS BABANANGO, PROCEED STRAIGHT INTO R34 MELMOTH ROAD, PROCEED STRAIGHT INTO MELMOTH TAXI RANK DROP OFF, TURN RIGHT INTO PRINCESS MAGOG

STREET, PROCEED STRAIGHT INTO R66 MAHLABATHINI, TURN RIGHT INTO MKABAYI STREET, PROCEED STRAIGHT INTO ULUNDI TAXI RANK DROP OFF AND LOAD AND RETURN BACK SAME ROUTE TO VOSLOORUS TRANSFER TAXI RANK.

- 7.1.1.2 VOSLOORUS TRANSFER TAXI RANK (Origin), Ulundi Plaza Taxi Rank (Destination) -GPEMM(VBDTA)3112...A1.INP(10010V20019I10119230)FROM VOSLOORUS TRANSFER TAXI RANK LOAD TURN RIGHT INTO BARRY MARAIS, TURN LEFT INTO N3, TURN LEFT INTO R23 BALFOUR ROAD, PROCEED STRAIGHT INTO MPUMALANGA, PROCEED STRAIGHT INTO R23, PROCEED STRAIGHT INTO STANDERTON TAXI RANK DROP OFF RETURN BACK TO R23, TURN RIGHT INTO ROMBARD STREET, TURN LEFT INTO HANDEL STREET, PROCEED STRAIGHT INTO VOLKRUST TAXI RANK DROP OFF, PROCEED STRAIGHT INTO N11, TURN LEFT INTO R34, PASS UTRECHT R33, TURN LEFT INTO R34, PROCEED STRAIGHT INTO VRYHEID ROAD, INTO VRYHEID TAXI RANK DROP OFF, PASS BABANANGO, PROCEED STRAIGHT INTO R34 MELMOTH ROAD, PROCEED STRAIGHT INTO MELMOTH TAXI RANK DROP OFF, TURN RIGHT INTO PRINCESS MAGOGO STREET, PROCEED STRAIGHT INTO R66 MAHLABATHINI, TURN LEFT INTO R244 NTLAZATSHE ROAD, TURN LEFT INTO R700 DLEBE ROAD, PROCEED STRAIGHT INTO ULUNDI TAXI RANK DROP OFF AND LOAD AND RETURN BACK SAME ROUTE TO VOSLOORUS TRANSFER TAXI RANK.
- 7.1.1.2 VOSLOORUS TRANSFER TAXI RANK (Origin), Vryheid Taxi Rank (Destination) -GPEMM(VBDTA)3124.INP(10010V2001A410119231)FROM VOSLOORUS TRANSFER TAXI RANK LOAD, TURN RIGHT INTO BARRY MARAIS, TURN LEFT INTO N3, TURN LEFT INTO R23 BALFOUR ROAD, PROCEED STRAIGHT INTO MPUMALANGA, PROCEED STRAIGHT INTO R23, PROCEED STRAIGHT INTO STANDERTON TAXI RANK DROP OFF RETURN BACK TO R23, TURN RIGHT INTO ROMBARD STREET, TURN LEFT INTO HANDEL STREET, PROCEED STRAIGHT INTO VOLKRUST TAXI RANK DROP OFF, TURN LEFT INTO N11, TURN LEFT INTO R34 UTRECHT, PROCEED STRAIGHT AND TURN LEFT INTO VRYHEID TOWN INTO VRYHEID TAXI RANK DROP OFF, PROCEED STRAIGHT INTO MONDLO TAXI RANK DROP OFF AND LOAD AND RETURN BACK SAME ROUTE TO VOSLOORUS TRANSFER TAXI RANK.
- 7.1.1.2 VOSLOORUS TRANSFER TAXI RANK (Origin), Nqutu Taxi Rank (Destination) -GPEMM(VBDTA)3126.INP(10010V2001A010119233)FROM VOSLOORUS TRANSFER TAXI RANK LOAD, TURN RIGHT INTO BARRY MARAIS ROAD, TURN LEFT INTO N3 FREEWAY, PASS HEIDELBURG AND TURN LEFT INTO R23, PASS THE FOLLOWING TOWNS :BALFOUR, GREYLINGSTAD, STANDERTON, VOLKSRAST, PROCEED STRAIGHT AND JOIN N11, PASS NEWCASTLE, TURN LEFT INTO DUNNOUSER, TURN LEFT INTO R621, DUNDEE ROAD, TURN LEFT INTO DUNDEE TAXI RANK DROP OFF, RETURN BACK TO R621, TURN LEFT INTO R68, PROCEED STRAIGHT INTO NQUTU TAXI RANK DROP OFF AND LOAD AND RETURN BACK SAME ROUTE TO VOSLOORUS TRANSFER TAXI RANK. ALTERNATIVE RETURN ROUTE: FROM NQUTHU TAXI RANK TURN RIGHT INTO R34, PROCEED STRAIGHT INTO BLOOD RIVER, PROCEEED STRAIGHT INTO UTRECHT, PROCEED STRAIGHT AND JOIN N11, BACK SAME ROUTE TO VOSLOORUS TRANSFER TAXI RANK.
- 7.1.1.2 VOSLOORUS TRANSFER TAXI RANK (Origin), Newcastle Taxi Rank (Destination) -GPEMM(VBDTA)3133.INP(10010V20018Z10119234)FROM VOSLOORUS TRANSFER TAXI RANK LOAD, TURN RIGHT INTO BARRY MARAIS ROAD, TURN LEFT INTO N3 FREEWAY, PASS HEIDELBURG AND TURN LEFT INTO R23, PASS THE FOLLOWING TOWNS: BALFOUR, GREYLINGSTAD, STANDERTON, VOLKSRAST, PROCEED STRAIGHT AND JOIN N11, PROCEED STRAIGHT INTO NEWCASTLE TAXI RANK DROP OFF AND LOAD AND RETURN BACK SAME ROUTE TO VOSLOORUS TRANSFER TAXI RANK.
- 7.1.1.3 VOSLOORUS TRANSFER TAXI RANK (Origin), Dennilton (Greater Groblersdal Rural) (Destination) -GPEMM(VBDTA)3137.INP(10010V8200UX10119236)FROM DUNSWARTSTATION TAXI RANK LOAD, PROCEED STRAIGHT INTO ATLAS ROAD, TURN RIGHT INTO N12 FREEWAY OFF-RAMP, PROCEED STRAIGHT INTO OLD PRETORIA ROAD R25, PROCEED STRAIGHT INTO BAPSFONTEIN DROP OFF, PROCEED STRAIGHT INTO BRONKHORSPRUIT DROP OFF, PROCEED STRAIGHT INTO VERENA DROP OFF, PROCEED STRAIGHT INTO DENNILTON TAXI RANK DROP OFF AND LOAD, AND RETURN BACK THE SAME ROUTE TO VOSLOORUS TRAN SFER TAXI RANK.
- 7.1.1.3 VOSLOORUS TRANSFER TAXI RANK (Origin), Nkandla Taxi Rank (Destination) -GPEMM(VBDTA)3141.INP(10010V20019Z10119238)FROM VOSLOORUS TRANSFER TAXI RANK LOAD, TURN RIGHT INTO BARRY MARAIS ROAD, TURN LEFT INTO N3, PASS HEIDELBURG, PROCEED STRAIGHT AND OFF RAMP INTO R23, PROCEED STRAIGHT INTO BALFOUR, PROCEED STRAIGHT AND PASS STANDERTON,TURN RIGHT INTO N11, TURN LEFT INTO R34, PROCEED STRAIGHT INTO UTRECHT, PROCEED STRAIGHT AND PASS BLOOD RIVER, PROCEED STRAIGHT AND PASS NQUTHU,PROCEED STRAIGHT AND TURN RIGHT INTO PROCEED STRAIGHT INTO POS/3 ROAD, PROCEED STRAIGHT INTO FORTRUIS SHOP,DROP OFF, PROCEED STRAIGHT INTO NKANDLA, TURN RIGHT INTO NKANDLA TAXI RANK DROP OFF AND LOAD AND RETURN BACK SAME ROUTE TO VOSLOORUS TRANSFER TAXI RANK.

- 7.1.1.3 VOSLOORUS TRANSFER TAXI RANK (Origin), Babanango Taxi Rank (Destination) -GPEMM(VBDTA)3142.INP(10010V20019R10119240)FROM VOSLOORUS TRANSFER TAXI RANK LOAD TURN RIGHT INTO BARRY MARAIS ROAD, TURN LEFT INTO N3, PASS HEIDELBURG, TURN LEFT INTO R23, PASS BALFOUR, GREYLINGSTAD, STANDERTON, VOLKRAST, PROCEED STRAIGHT AND JOIN N11, TURN LEFT INTO UTRECHT R34, PROCEED STRAIGHT INTO BLOOD RIVER, PROCEED STRAIGHT INTO NQUTHU TAXI RANK, PROCEED STRAIGHT INTO BABANANGO TAXI RANK DROP OFF AND LOAD AND RETURN BACK SAME ROUTE TO VOSLOORUS TRANSFER TAXI RANK.
- 7.1.1.3 VOSLOORUS TRANSFER TAXI RANK (Origin), Dundee Taxi Rank (Destination) -GPEMM(VBDTA)3143.INP(10010V2001AT10119241)FROM VOSLOORUS TRANSFER TAXI RANK LOAD, TURN RIGHT INTO BARRY MARAIS ROAD, TURN LEFT INTO N3, PASS HEIDELBURG, TURN LEFT INTO R23, PASS BALFOUR, GREYLINGSTAD, STANDERTON, VOLKRAST, PROCEED STRAIGHT AND JOIN N11, PASS NEW CASTLE, TURN LEFT INTO DUNHOUSER R621, TURN LEFT INTO DUNDEE TAXI RANK DROP OFF AND LOAD AND RETURN BACK SAME ROUTE TO VOSLOORUS TRANSFER TAXI RANK.
- 7.1.1.3 VOSLOORUS TRANSFER TAXI RANK (Origin), Nongoma Taxi Rank (Destination) -GPEMM(VBDTA)3144.INP(10010V20019H10119242)FROM VOSLOORUS TRANSFER TAXI RANK LOAD, TURN RIGHT INTO BARRY MARAIS ROAD, TURN LEFT INTO N3, PASS HEIDELBURG,TURN LEFT INTO R23, PASS BALFOUR, GREYLINGSTAD, STANDERTON, BOMBARD STREET, HANDEL STREET, BOTHA ROAD, STANDERTON TOWN, VOLKRAST, JUBERT LAINGSNER VOLKRAST TOWNPROCEED STRAIGHT AND JOIN N11, TURN LEFT INTO R34, PASS UTRECHT ROAD, TURN LEFT INTO BLOOD RIVER, PROCEED STRAIGHT INTO VRYHEID TOWN, TURN LEFT INTO HLOBANE R69, PASS ALFA, PASS NGOME, TURN RIGHT INTO R618, PROCEED STRAIGHT INTO NONGOMA TAXI RANK DROP OFF AND LOAD AND RETURN BACK SAME ROUTE TO VOSLOORUS TRANSFER TAXI RANK.
- 7.1.1.3 VOSLOORUS LESEDI TAXI RANK (Origin), JOHANNESBURG JACK MINCER TAXI RANK (Destination) -GPEMM(VBDTA)3104A1(1002201001YI10057220)FROM VOSLOORUS LESEDI TAXI RANK LOAD, TURN RIGHT INTO MC BOTHA STREET, TURN LEFT INTO MOAGI STREET PROCEED AND JOIN T.P SILUMA DRIVE AND TURN RIGHT INTO BRICKFIELD ROAD AND TURN LEFT INTO N3 WEST PROCEED STRAIGHT INTO M2 WEST PROCEED OFF RAMP LEFT INTO CLEVELAND DROP OFF, RETURN BACK TO M2 WEST OFF RAMP LEFT INTO BENROSE DROP OFF, RETURN BACK TO M2 WEST PROCEED STRAIGHT AND OFF RAMP LEFT INTO JOE SLOVO DRIVE PROCEED AND TURN LEFT, PROCEED STRAIGHT AND OFF RAMP LEFT INTO JOE SLOVO DRIVE PROCEED AND TURN LEFT, PROCEED STRAIGHT AND OFF RAMP LEFT INTO JOE SLOVO DRIVE PROCEED AND TURN LEFT, PROCEED STRAIGHT AND OFF RAMP LEFT INTO JOE SLOVO DRIVE PROCEED AND TURN LEFT INTO ANDERSON STREET DROP OFF, TURN RIGHT INTO TROYE STREET DROP OFF, TURN LEFT INTO JEPPE STREET DROP OFF, TURN RIGHT INTO KRUIS STREET DROP OFF, TURN RIGHT INTO BREE STREET DROP OFF AND TURN LEFT INTO WANDERERS STREET DROP OFF, TURN RIGHT INTO PLEIN STREET DROP OFF PROCEED STRAIGHT INTO JOHANNESBURG JACK MINCER TAXI RANK DROP OFF AND LOAD.

IN RETURN TURN RIGHT INTO PLEIN STREET, TURN RIGHT INTO BANKET STREET, TURN LEFT INTO BREE STREET, TURN LEFT INTO END STREET, TURN RIGHT INTO ROCKEY STREET, TURN RIGHT INTO SIVERWRIGHT AVENUE M2 EAST, RETURN BACK THE SAME ROUTE TO VOSLOORUS LESEDI TAXI RANK.

7.1.1.3 VOSLOORUS PHASE 1 NGANU STREET TEMPORARY ALLOCATED TAXI RANK (Origin), JOHANNESBURG JACK MINCER TAXI RANK (Destination) - GPEMM(VBDTA)3105(10022P1001YI10057221)FROM VOSLOORUS PHASE 1 NGANU STREET TEMPORARY ALLOCATED TAXI RANK LOAD, TURN RIGHT INTO NGUNU STREET PROCEED AND TURN RIGHT INTO KHOZA STREET, TURN LEFT INTO ROETS DRIVE PROCEED AND TURN RIGHT INTO KHOZA STREET, TURN LEFT INTO ROETS DRIVE PROCEED AND TURN RIGHT INTO MC BOTHA STREET, TURN LEFT INTO MOAGI STREET PROCEED AND JOIN T.P SILUMA DRIVE AND TURN RIGHT INTO BRICKFIELD ROAD AND TURN LEFT INTO N3 WEST PROCEED STRAIGHT INTO M2 WEST PROCEED OFF RAMP LEFT INTO CLEVELAND DROP OFF, RETURN BACK TO M2 WEST OFF RAMP LEFT INTO BENROSE DROP OFF, RETURN BACK TO M2 WEST PROCEED STRAIGHT AND OFF RAMP LEFT INTO JOE SLOVO DRIVE PROCEED AND TURN LEFT, PROCEED STRAIGHT AND OFF RAMP LEFT INTO JOE SLOVO DRIVE PROCEED AND TURN LEFT, PROCEED STRAIGHT AND OFF RAMP LEFT INTO JOE SLOVO DRIVE PROCEED AND TURN LEFT, PROCEED STRAIGHT AND OFF RAMP LEFT INTO JOE SLOVO DRIVE PROCEED AND TURN LEFT, PROCEED STRAIGHT AND OFF RAMP LEFT INTO JOE SLOVO DRIVE PROCEED AND TURN LEFT, PROCEED STRAIGHT AND TURN RIGHT INTO END STREET DROP OFF, TURN LEFT INTO JOE SLOVO DRIVE PROCEED AND TURN LEFT INTO MOSELEY STREET DROP OFF TURN RIGHT INTO KRUIS STREET DROP OFF, TURN RIGHT INTO BREE STREET DROP OFF AND TURN LEFT INTO JOHANNESBURG JACK MINCER TAXI RANK DROP OFF AND LOAD.

IN RETURN TURN RIGHT INTO PLEIN STREET, TURN RIGHT INTO BANKET STREET, TURN LEFT INTO BREE STREET, TURN LEFT INTO END STREET, TURN RIGHT INTO ROCKEY STREET, TURN RIGHT INTO SIVERWRIGHT AVENUE M2 EAST, RETURN BACK THE SAME ROUTE TO VOSLOORUS LESEDI TAXI RANK.

7.1.1.3 VOSLOORUS PHASE 1 NGANU STREET TEMPORARY ALLOCATED TAXI RANK (Origin), JOHANNESBURG JACK MINCER TAXI RANK (Destination) - GPEMM(VBDTA)3105A1(10022P1001YI10057222)FROM VOSLOORUS PHASE 1 NGANU STREET TEMPORARY ALLOCATED TAXI RANK LOAD, , TURN RIGHT INTO NGUNU STREET PROCEED AND TURN RIGHT INTO KHOZA STREET, TURN LEFT INTO ROETS DRIVE PROCEED AND TURN RIGHT INTO MC BOTHA STREET, TURN LEFT INTO MOAGI STREET PROCEED AND JOIN T.P SILUMA DRIVE AND TURN RIGHT INTO BRICKFIELD ROAD AND TURN LEFT INTO N3 WEST PROCEED STRAIGHT INTO M2 WEST PROCEED OFF

RAMP LEFT INTO CLEVELAND DROP OFF, RETURN BACK TO M2 WEST OFF RAMP LEFT INTO BENROSE DROP OFF, RETURN BACK TO M2 WEST PROCEED STRAIGHT AND OFF RAMP LEFT INTO JOE SLOVO DRIVE PROCEED AND TURN LEFT, PROCEED STRAIGHT AND OFF RAMP LEFT INTO JOE SLOVO DRIVE PROCEED AND TURN LEFT INTO TURN LEFT INTO ANDERSON STREET DROP OFF, TURN RIGHT INTO TROYE STREET DROP OFF, TURN LEFT INTO JEPPE STREET DROP OFF, TURN RIGHT INTO KRUIS STREET DROP OFF, TURN RIGHT INTO BREE STREET DROP OFF AND TURN LEFT INTO WANDERERS STREET DROP OFF, TURN RIGHT INTO PLEIN STREET DROP OFF PROCEED STRAIGHT INTO JOHANNESBURG JACK MINCER TAXI RANK DROP OFF AND LOAD.

IN RETURN TURN RIGHT INTO PLEIN STREET, TURN RIGHT INTO BANKET STREET, TURN LEFT INTO BREE STREET, TURN LEFT INTO END STREET, TURN RIGHT INTO ROCKEY STREET, TURN RIGHT INTO SIVERWRIGHT AVENUE M2 EAST, RETURN BACK THE SAME ROUTE TO VOSLOORUS PHASE 1 NGANU STREET TEMPORARY ALLOCATED TAXI RANK.

7.1.1.3 VOSLOORUS TRANSFER TAXI RANK (Origin), JOHANNESBURG JACK MINCER TAXI RANK (Destination) -GPEMM(VBDTA)3106(10010V1001YI10057223)FROM VOSLOORUS TRANSFER TAXI RANK LOAD,PROCEED STRAIGHT INTO N3,PROCEED STRAIGHT AND JOIN M2,PROCEED STRAIGHT AND TURN RIGHT INTO REFINERY ROAD,TURN LEFT INTO PARK STREET,PROCEED STRAIGHT INTO JACK STREET,PROCEED STRAIGHT AND TURN RIGHT INTO RAILWAY STREET,TURN LEFT INTO PLANTATION STREET DROP OFF AND LOAD.

RETURN ROUTE: FROM TAXI RANK PROCEED STRAIGHT INTO PLANTATION STREET, TURN RIGHT INTO PARK ROAD, PROCEED STRAIGHT INTO JACK STREET AND RETURN BACK SAME ROUTE TO VOSLOORUS TRANSFER TAXI RANK.

7.1.1.3 DUNSWART STATION TAXI RANK (Origin), ELANDSFONTEIN STATION TAXI RANK (Destination) -GPEMM(VBDTA)3107(1001JS1000IP00057224)FROM DUNSWART TAXI RANK LOAD, TURN LEFT INTO MAIN REEF ROAD,PROCEED STRAIGHT INTO CASON ROAD, PROCEED STRAIGHT AND PASS ANGELO AND LILLIANTON,PROCEED STRAIGHT INTO KNIGHTS HOSPITAL DROP OFF AND LOAD,TURN LEFT INTO MAIN STREET,PROCEED STRAIGHT AND PASS WITFIELD INDUSTRIA,PROCEED STRAIGHT INTO N12,TURN LEFT INTO JET PARK ROAD,TURN RIGHT INTO JET PARK ROAD,PROCEED STRAIGHT INTO ELANDSFONTEIN TAXI RANK DROP OFF AND LOAD AND RETURN BACK SAME ROUTE TO DUNSWART TAXI RANK.

ALTERNATIVE RETURN ROUTE:FROM ELANDSFONTEIN TAXI RANK,PROCEED STRAIGHT INTO J.P.ROAD,TURN RIGHT INTO GRIFFITHS ROAD,TURN LEFT INTO JONES ROAD,PROCEED STRAIGHT AND PASS E MPERORS PALACE DROP OFF AND LOAD,RETURN BACK TO JONES ROAD,TURN RIGHT INTO JONES ROAD,TURN LEFT INTO SPRINGBOK ROAD DROP OFF A AND LOAD,TURN LEFT INTO YALDWYN ROAD DROP OFF AND LOAD,PROCEED STRAIGHT INTO RICH ROAD,TUR LEFT INTO ATLAS ROAD,TURN RIGHT IN TO MERCURY STREET,PASS FINCH STREET,PROCEED STRAIGHT AN D TURN LEFT INTO VERNUS STREET,TURN LEFT INTO REIER STREET DROP OFF AND LOAD,TURN RIGHT INTO ATLAS VILLE TAXI RANK DROP OFF AND LOAD,TURN RIGHT INTO FINCH STREET.PROCEED STRAIGHT INTO ELIZABETH ROAD,PROCEED STRAIGHT INTO BARTLET ROAD,PASS THE FOLLOWING TOWNS: BEYERS PARK,IMPALA PARK,TURN LEFT INTO DOMEHL ROAD,PROCEED STRAIGHT AND TURN RIGHT INTO SKEW ROAD,TURN RIGHT INTO PAUL SMITH ROAD,TURN RIGHT INTO ATLAS ROAD,TURN LEFT INTO COMMISIONER STREET,TURN RIGHT INTO CASON STREET INTO MAIN REEF ROAD INTO DUNSWART TAXI RANK.

- 7.1.1.4 DUNSWART STATION TAXI RANK (Origin), ELANDSFONTEIN STATION TAXI RANK (Destination) GPEMM (VBDTA)3107(1001JS1000IP00057225)FROM DUNSWART TAXI RANK LOAD,TURN LEFT INTO MAIN REEF ROAD,PROCEED STRAIGHT INTO CASON ROAD,TURN RIGHT INTO PRETORIA ROAD, PROCEED STRAIGHT INTO JET PARK ROAD,TURN RIGHT INTO JET PARK ROAD,TURN LEFT INTO JET PARK ROAD,INTO ELANDSFONTEIN TAXI RANK DROP OFF AND LOAD,AND RETURN BACK SAME ROUTE TO DUNSWART TAXI RANK.
- 7.1.1.4 DUNSWART STATION TAXI RANK (Origin), ELANDSFONTEIN STATION TAXI RANK (Destination) GPEMM (VBDTA)3107A1(1001JS1000IP00057226)FROM DUNSWART TAXI RANK LOAD,TURN LEFT INTO MAIN REEF ROAD,PROCEED STRAIGHT INTO CASON ROAD,TURN RIGHT INTO PRETORIA ROAD, PROCEED STRAIGHT INTO JET PARK ROAD,TURN RIGHT INTO JET PARK ROAD,TURN LEFT INTO JET PARK ROAD,INTO ELANDSFONTEIN TAXI RANK DROP OFF AND LOAD,AND RETURN BACK SAME ROUTE TO DUNSWART TAXI RANK.
- 7.1.1.4 MAILULA TAXI RANK(VOSLOORUS) (Origin), BOKSBURG TOWN MARKET TAXI RANK (Destination) GPEMM (VBDTA)3111(10022Q1001NW00057227)FROM VOSLOORUS MAILULA TAXI RANK LOAD, TURN RIGHT INTO ROETS DRIVE, TURN LEFT INTO MOAGI STREET,TURN RIGHT INTO GAMPU STREET,TURN RIGHT INTO MABASO STREET,PROCEED STRAIGHT AND JOIN M.C. BOTHA DRIVE,PROCEED STRAIGHT AND JOIN BARRY MARAIS DRIVE,TURN RIGHT INTO OLD HEIDELBURG ROAD,TURN LEFT INTO HEIDELBURG ROAD,PROCEED STRAIGHT AND PASS VEGIELAND DROP OFF AND LOAD ,TURN RIGHT INTO NORTH BOUNDARY ROAD,TURN

RIGHT INTO AGULHAAS STREET, PASS GROENEVALE AND KLIPOORTJIE DROP OFF AND LOAD, TURN LEFT INTO RONDEBULT DROP OFF AND LOAD, PROCEED STRAIGHT AND OFF RAMP INTO M46, TURN LEFT INTO COMMISSIONER STREET INTO EAST RAND STATION DROP OFF AND LOAD, RETURN BACK TO COMMISSIONER STREET, TURN LEFT INTO RISSIK STREET, PROCEED STRAIGHT INTO COMET ROAD, PROCED STRAIGHT AND TURN RIGHT INTO RONDEBULT ROAD, PROCEED STRAIGHT AND TURN LEFT INTO RIETFONTEIN DROP OFF AND LOAD DROP OFF AND LOAD, PROCEED STRAIGHT INTO EAST RAND MALL DROP OFF AND LOAD, TURN RIGHT INTO NORTH RAND ROAD, PROCEED STRAIGHT AND TURN RIGHT INTO PRITCHARD STREET, PROCEED STRAIGHT AND TURN RIGHT INTO PRETORIA ROAD, TURN LEFT INTO ADDERLEY ROAD INTO BOKSBURG TAXI RANK DROP OFF AND LOAD AND RETURN BACK SAME ROUTE TO MAILULA TAXI RANK (VOSLOORUS).

- 7.1.1.4 VOSLOORUS TRANSFER TAXI RANK (Origin), BOKSBURG TOWN MARKET TAXI RANK (Destination) GPEMM (VBDTA)3111 A1(10010V1001NW00057228)FROM VOSLOORUS TRANSFER TAXI RANK LOAD,PROCEED STRAIGHT INTO BARRY MARAIS DRIVE,TURN LEFT INTO VILLA LIZA DROP OFF AND LOAD ALONG THE ROUTE,PROCEED STRAIGHT INTO DAWN PARK DROP OFF AND LOAD ALONG THE ROUTE,TURN LEFT INTO RONDEBULT,TURN RIGHT INTO KING FISHER STREET,PROCEED STRAIGHT AND PASS SUNWARD PARK HOSPITAL DROP OFF AND LOAD ALONG THE ROUTE ,TURN LEFT INTO TRICHART STREET, PROCEED STRAIGHT AND PASS PARK RAND DROP OFF AND LOAD,TURN LEFT INTO ADDERLEY ROAD INTO BOKSBURG TAXI RANK DROP OFF AND LOAD AND RETURN BACK SAME ROUTE TO VOSLOORUS TAXI RANK.
- 7.1.1.4 VOSLOORUS TRANSFER TAXI RANK (Origin), DUNSWART STATION TAXI RANK (Destination) GPEMM (VBDTA)3113(10010V1001JS00057229)FROM VOSLOORUS TRANSFER TAXI RANK LOAD,PROCEED STRAIGHT INTO BARRY MARAIS ROAD,PROCEED STRAIGHT INTO OLD HEIDELBURG ROAD DROP OFF AND LOAD,PROCEED STRAIGHT WITH BARRY MARAIS DRIVE,TO VILLA LIZA DROP OFF AND LOAD,PROCEED STRAIGHT INTO DAWN PARK DROP OFF AND LOAD,PROCEED STRAIGHT INTO HOLOMISA DROP OFF AND LOAD,PROCEED STRAIGHT INTO BOKSBURG PRISON DROP OFF AND LOAD,PROCEED STRAIGHT INTO VAN DYK ROAD,PROCEED STRAIGHT INTO ATLAS ROAD,PROCEED STRAIGHT INTO PAUL SMITH ROAD,PROCEED STRAIGHT INTO INDUSTRIAL SITE DROP OFF AND LOAD,TURN LEFT INTO 14TH AVENUE,TURN LEFT INTO MAIN REEF ROAD,INTO DUNSWART STATION TAXI RANK DROP OFF AND LOAD.
- 7.1.1.4 VOSLOORUS TRANSFER TAXI RANK (Origin), DUNSWART STATION TAXI RANK (Destination) GPEMM (VBDTA)3113 A1(10010V1001JS00057230)FROM VOSLOORUS TRANSFER TAXI RANK LOAD,PROCEED STRAIGHT INTO BARRY MARAIS ROAD,PROCEED STRAIGHT INTO OLD HEIDELBURG ROAD DROP OFF AND LOAD,PROCEED STRAIGHT WITH BARRY MARAIS DRIVE,TO VILLA LIZA DROP OFF AND LOAD,PROCEED STRAIGHT INTO DAWN PARK DROPOFF AND LOAD,PROCEED STRAIGHT INTO HOLOMISA DROP OFF AND LOAD,PROCEED STRAIGHT INTO DAWN PARK DROPOFF AND LOAD,PROCEED STRAIGHT INTO HOLOMISA DROP OFF AND LOAD,PROCEED STRAIGHT INTO BOKSBURG PRISON DROP OFF AND LOAD,PROCEED STRAIGHT INTO VAN DYK ROAD, TURN LEFT INTO BAKPAN ROAD,TURN RIGHT INTO COMMISSIONER STREET INTO LEVER BROTHERS DROP OFF AND LOAD,PASS COLGATE PALMOLIVE,PROCEED STRAIGHT AND TURN LEFT INTO MAIN REEF ROAD INTO DUNSWART STATION TAXI RANK DROP OFF AND LOAD AND RETURN BACK SAME ROUTE TO VOSLOORUS TRANSFER TAXI RANK.
- 7.1.1.4 DUNSWART STATION TAXI RANK (Origin), KEMPTON PARK STATION TAXI RANK (Destination) -GPEMM(VBDTA)3114(1001JS1001K600057231)FROM DUNSWART TAXI RANK LOAD, TURN LEFT INTO MAIN REEFR ROAD, PROCEED STRAIGHT INTO CASON ROAD, PROCEED STRAIGHT AN DTUR RIGHT INTO RIETFONTEIN ROAD, PROCFEED TRAIGHT INTO R21, OFF RAMP INTO GRIFFITHS ROAD, TURNN RIGHT INTO GRIFFITHS ROAD, TURN LEFT INTO JONES ROAD, PROCEED STRAIGHT AND PASS EMPERORS PALACE DROP OFF AND LOAD, TURN RIGHT INTO PRETORIA ROAD, PROCEED STRAIGHT INTO RHODES FIELD DROP OFF AND LOAD, TURN LEFT INTO KEMPTON PARK STATION TAXI RANK DROP OFF AND LOAD AND RETURN BACK SAME ROUTE TO DUNSWART TAXI RANK.

ALTERNATIVE RETURN ROUTE: FROM TAXI RANK TURN LEFT INTO PRETORIA ROAD, TURN RIGHT INTO CENTRAL AVENUE, TURN RIGHT INTO LANGENHOVEN ROAD, TURN LEFT INTO ALBETROS STREET, PROCEED STRAIGHT AND OFF RAMP INTO R23 BENONI ROAD, TURN RIGHT INTO ATLAS ROAD, PROCEED STRAIGHT INTO M43, TURN LEFT INTO COMMISSIONER STREET, TURN RIGHT INTO MAIN REEF ROAD INTO DUNSWART TAXI RANK.

7.1.1.4 ZONKIZIZWE EXTENSION 2 (SUNRISE) (Origin), GERMISTON STATION MAIN TAXI RANK (Destination) -GPEMM(VBDTA)3115(10022R1001N300057232)FROM ZONKIZIZWE EXTENSION 2(SUNRISE) TEMPORARY ALLOCATED TAXI RANK LOAD,PROCEED STRAIGHT INTO KHOTSO STREET,TURN LEFT INTO MERCURY STREET AND VERNUS STREET DROP OFF AND LOAD,PROCEED STRAIGHT INTO BIERMAN STREET,PROCEED STRAIGHT AND JOIN BRICKFIELD ROAD,PROCEED STRAIGHT AND JOIN LEONDALE ROAD DROP OFF AND LOAD,PROCEED STRAIGHT AND JOIN OSBORN ROAD DROP OFF AND LOAD,TURN LEFT INTO ROSSOUW STREET,PROCEED STRAIGHT AND JOIN WADEVILLE ROAD,TURN LEFT INTO AVIDSON STREET,PRPOCEED STRAIGHT AND TURN LEFT INTO DEKEMA STREET,PROCEED STRAIGHT AND TURN LEFT INTO OSBORN STREET,PROCEED STRAIGHT AND JOIN OLIVIER ROAD,PROCEED STRAIGHT INTO VOORTREKKER STREET,TURN LEFT INTO ELSBURG ROAD DROP OFF AND LOAD,PROCEED STRAIGHT INTO MEYER STREET DROP OFF AND LOAD,TURN RIGHT INTO JACK STREET DROP OFF AND LOAD,PROCEED STRAIGHT AND JOIN

PARK, TURN RIGHT INTO RAILWAY STREET TURN LEFT INTO GERMISTON STATION TAXI RANK DROP OFF AND LOAD.

RETURN ROUTE: FROM THE TAXI RANK TURN RIGHT INTO PLANTATION ROAD, TURN LEFT INTO RAILWAY STREET,TURN RIGHT INTO LINTON JONES,TURN LEFT INTO VICTORIA STREET,TURN LEFT INTO ELSBURG AND RETURN BACK THE SAME ROUTE TO ZONKIZIZWE EXTENION 2 (SUNRISE) TEMPORARY ALLOCATED TAXI RANK.

7.1.1.4 VOSLOORUS TRANSFER TAXI RANK (Origin), ALBERTON TAXI RANK (Destination) -

GPEMM(VBDTA)3116(10010V10010U00057233)FROM VOSLOORUS TRANSFER TAXI RANK LOAD, PROCEED STRAIGHT INTO N3,PROCEED STRAIGHT AND OFF RAMP INTO GREY AVENUE,TURN LEFT INTO KRITZINGER ROAD,PROCEED STRAIGHT AND TURN RIGHT INTO KRITZINGER ROAD DROP OFF AND LOAD,TURN RIGHT INTO BLOWTALP STREET,PROCEED STRAIGHT AND TURN LEFT INTO RADIO ROAD DROP OFF AND LOAD,TURN RIGHT INTO ANDRIES PRETORIUS ROAD DROP OFF AND LOAD,TURN LEFT INTO 2ND AVENUE DROP OFF AND LOAD,TURN RIGHT INTO HENDRICK POT GIETER DROP OFF AND LOAD,TURN LEFT INTO 7TH STREET,PROCEED STRAIGHT AND JOIN REDRUTHN STREET DROP OFF AND LOAD,TURN LEFT INTO CLINTON ROAD,PROCEED STRAIGHT INTO SHOPRITE DROP OFF AND LOAD,PROCEED TRAIGHT INTO SHOPRITE DROP OFF AND LOAD,ROAD,TURN LEFT INTO MOSPITAL DROP OFF AND LOAD,TURN RIGHT INTO RINGPAD WEG,TURN LEFT INTO HELSTON ROAD,TURN RIGHT INTO VOORTREKKER STREET,TURN LEFT INTO RING ROAD EAST INTO ALBERTON TAXI RANK DROP OFF AND LOAD.

RETURN ROUTE: FROM TAXI RANK TURN LEFT INTO PADSTOW STREET, TURN LEFT INTO VOORTREKKER STREET, TURN RIGHT INTO RING ROAD EAST, TURN LEFT INTO HEIDELBURG ROAD, PROCEED STRAIGHT AND OFF RAMP INTO N3, OFF RAMP INTO VOSLOORUS, TURN RIGHT INTO BARRY MARAIS DRIVE INTO VOSLOORUS TRANSFER TAXI RANK.

ALTERNATIVE RETURN ROUTE:FROM TAXI RANK RETURN UNTIL BARRY MARAIS DRIVE,TURN RIGHT INTO M.C. BOTHA DRIVE, TURN LEFT INTO SAM SEKOATI DRIVE, TURN RIGHT INTO MASIANOKE STREET,PROCEED STRAIGHT AND PASS KINGDOM HALL,PROCEED TRAIGHT AND TURN LEFT INTO MOAGI STREET,PROCEED STRAIGHT AND TURN RIGHT INTO ROETS DRIVE DROP OFF AND LOAD,PROCEED STRAIGHT AND TURN RIGHT INTO DIBETSO STREET DROP OFF AND LOAD,TURN LEFT INTO MOAGI STREET,TURN RIGHT INTO HATTINGH DRIVE,TURN LEFT INTO M.C.BOTHA DRIVE INTO VOSLOORUS TRANSFER TAXI RANK DROP OFF AND LOAD.

7.1.1.4 VOSLOORUS TRANSFER TAXI RANK (Origin), ALBERTON TAXI RANK (Destination) - GPEMM(VBDTA)3116 A1(10010V10010U00057234)FROM VOSLOORUS TRANSFER TAXI RANK LOAD, PROCEED STRAIGHT INTO N3,OFF RAMP INTO HEIDELBURG ROAD,TURN RIGHT INTO HEIDELBURG ROAD ,TURN LEFT INTO VEREENIGING ROAD,TURN RIGHT INTO ANDRE MARIUS STREET,PROCEED STRAIGHT AND JOIN BOSWORTH STREET DROP OFF AND LOAD,TURN RIGHT INTO POT GIETER STREET DROP OFF AND LOAD,TURN RIGHT INTO DAN JACOBS STREET,TURN LEFT INTO VEREENIGING ROAD,TURN LEFT INTO HEIDELBURGB ROAD,TURN RIGHT INTO VOORTREKKER STREET,TURN RIGHT INTO RING ROAD EAST,INTO ALBERTON TAXI RANK DROP OFF AND LOAD AND RETURN BACK SAME ROUTE TO VOSLOORUS TRANSFER TAXI RANK.

ALTERNATIVE RETURN ROUTE: FROM TAXI RANK TURN LEFT INTO PADSTOW STREET, TURN LEFT INTO VOORTREKKER STREET, TURN RIGHT INTO RING ROAD EAS, TURN LEFT INTO HEIDELBURG ROAD, PROCEED STRAIGHT AND PASS LEONDALE, ROODEKOP, TURN RIGHT INTO OLD HEIDELBURG ROAD, TURN RIGHT INTO LEONDALE ROAD, TURN RIGHT INTO BRINKFIELD STREET, TURN LEFT INTO MOAGI STREET, INTO SPRUITVIEW SHOPPING COMPLEX DROP OFF AND LOAD, TURN LEFT INTO NOMBHELA DRIVE, PROCEED STRAIGHT AND TURN LEFT INTO M.C. BOTHA DRIVE INTO VOSLOORUS TRANSFRER TAXI RANK DROP OFF AND LOAD.

7.1.1.5 VOSLOORUS TRANSFER TAXI RANK (Origin), GERMISTON STATION MAIN TAXI RANK (Destination) -GPEMM(VBDTA)3117(10010V1001N300057235)FROM VOSLOORUS TRANSFER TAXI RANK LOAD, TURN RIGHT INTO BARRY MARAIS STREET, TURN RIGHT INTO OLD HEIDELBURG ROAD, TURN LEFT INTO HEIDELBURG ROAD, PROCEEED STRAIGHT INTO PLANTATION FARM DROP OFF AND LOAD, PROCEED STRAIGHT AND PASS RONDEBULT SCHOOL DROP OFF AND LOAD, PROCEED STRAIGHT INTO VEGIELAND DROP OFF AND LOAD, PROCEED STRAIGHT INTO ELSPARK PICK'N PAY DROP OFF AND LOAD, PROCEED STRAIGHT INTO GRACELAND DROP OFF AND LOAD, PROCEED STRAIGHT AND TURN LEFT INTO BURG ROAD, TURN RIGHT INTO VOORTREKKER STREET, TURN RIGHT INTO VOORTRELKKER STREET, PROCEED STRAIGHT AND PASS ELISBSURG STATION DROP OFF AND LOAD, TURN LEFT INTO ELSBURG ROAD, PROCEED STRAIGHT AND PASS PARK HILL, PROCEED STRAIGHT AND JOIN PRESIDENT STREET, PROCEED STRAIGHT AND JOIN MEYER STREET DROP OFF AND LOAD, PROCEED STRAIGHT AND JOIN JACK STREET DROP OFF, TURN RIGHT INTO RAILWAY STREET, TURN LEFT INTO PLANTATION STREET INTO GERMISTON STATION TAXI RANK DROP OFF AND LOAD.

RETURN ROUTE: FROM THE TAXI RANK, TURN LEFT INTO RAILWAY STREET, TURN LEFT INTO LINTON JONES STREET, PROCEED STRAIGHT AND JOIN LOWER STREET, TURN RIGHT INTO ELBURG ROAD, TURN LEFT INTO HEIDELBURG ROAD AND RETURN BACK SAME ROUTE TO VOSLOORUS TRANSFER TAXI RANK.

7.1.1.5 MAILULA TAXI RANK(VOSLOORUS) (Origin), GERMISTON STATION MAIN TAXI RANK (Destination) - GPEMM(VBDTA)3118(10022Q1001N300057236)FROM MAILULA TAXI RANK LOAD,TURN LEFT INTO

MAHOOADISA ROAD, TURN RIGHT INTO BIERMAN STREET, PROCEEED STRAIGHT INTO BRINKFIELD STREET, PROCEED STRAIGHT INTO LEONDALE ROAD, PROCEED STRAIGHT AND TURN LEFT INTO OLD HEIDELBURG ROAD, TURN RIGHT INTO VAN DYK ROAD, TURN LEFT INTO OSBORN ROAD, PROCEED STRAIGHT INTO OLIVER STREET DROP OFF, PROCEED STRAIGHT INTO VOORTREKKER STREET, TURN LEFT INTO ELIBURG ROAD, PROCEED STRAIGHT INTO PRESIDENT STREET, TURN LEFT INTO MEYER STREET DROP OFF, TURN RIGHT INTO JACK STREET, TURN RIGHT INTO RAILWAY STREET, TURN LEFT INTO PLANTATION STREET INTO GERMISTON STATION TAXI RANK DROP OFF AND LOAD AND RETURN BACK SAME ROUTE TO MAILULA TAXI RANK.

7.1.1.5 VOSLOORUS LESEDI TAXI RANK (Origin), GERMISTON STATION MAIN TAXI RANK (Destination) -GPEMM(VBDTA)3119(1002201001N300057237)FROM VOSLOORUS LESEDI TAXI RANK LOAD, TURN RIGHT INTO M.C BOTHA ROAD, PROCEED STRAIGHT AND JOIN BARRY MARAIS, TURN LEFT INTO OLD HEIDELBERG ROAD, PROCEED STRAIGHT AND TURN RIGHT TO VAN DYK ROAD, TURN LEFT INTO OSBORN STREET, PROCEED STRAIGHT INTO OLIVER STREET DROP OFF, PROCEED STRAIGHT INTO VOORTREKKER STREET, TURN LEFT INTO ELISBURG ROAD, PROCEED STRAIGHT INTO PRESIDENT STREET, TURN LEFT INTO MEYER STREET DROP OFF, TURN RIGHT INTO JACK STREET, TURN RIGHT INTO RAILWAY STREET, TURN LEFT INTO PLANTATION STREET INTO GERMISTON STATION TAXI RANK DROP OFF AND LOAD AND RETURN BACK SAME ROUTE TO VOSLOORUS LESEDI TAXI RANK.

| 1) AOGPGP0119404 2) M I ZUMA 6111215566083 | 1/4 BLOCK F, NGUNI HOSTEL, VOSLOORUS, 1475 |
|--|--|
| 3 | Vosloorus & Boksburg District Taxi Association |
| 4) not available New OL6) | 5) 1 x 11 (Seating) Gazette Number: EKU - New OL EXP 04 (26 Jun 2016) |

- 7.1.) Proposed List of Routes
- 7.1.1.) Minibus taxi-type service
- 7.1.1.1. VOSLOORUS TRANSFER TAXI RANK (Origin), JOHANNESBURG JACK MINCER TAXI RANK (Destination) -GPEMM(VBDTA)3101(10010V1001YI10057213)FROM VOSLOORUS TRANSFER TAXI RANK LOAD, PROCEED STRAIGHT INTO N3, PROCEED STRAIGHT INTO M2 WEST PROCEED OFF RAMP LEFT INTO CLEVELAND DROP OFF, RETURN BACK TO M2 WEST OFF RAMP LEFT INTO BENROSE DROP OFF, RETURN BACK TO M2 WEST PROCEED STRAIGHT AND OFF RAMP INTO JOE SLOVO DRIVE PROCEED AND TURN LEFT INTO MOSELEY STREET DROP OFF TURN RIGHT INTO END STREET DROP OFF, TURN LEFT INTO JEPPE STREET DROP OFF PROCEED STRAIGHT AND TURN RIGHT INTO KRUIS STREET DROP OFF, TURN RIGHT INTO BREE STREET DROP OFF AND TURN LEFT INTO WANDERERS STREET DROP OFF, TURN RIGHT INTO PLEIN STREET DROP OFF PROCEED STRAIGHT INTO JOHANNESBURG JACK MINCER TAXI RANK DROP OFF AND LOAD. IN RETURN TURN RIGHT INTO PLEIN STREET, TURN RIGHT INTO BANKET STREET, TURN LEFT INTO BREE STREET, TURN LEFT INTO END STREET, TURN RIGHT INTO BANKET STREET, TURN LEFT INTO BREE STREET, TURN LEFT INTO END STREET, TURN RIGHT INTO BANKET STREET, TURN LEFT INTO BREE STREET, TURN LEFT INTO END STREET, TURN RIGHT INTO BANKET STREET, TURN RIGHT INTO SIVERWRIGHT AVENUE M2 EAST, RETURN BACK THE SAME ROUTE TO VOSLOORUS TRANSFER TAXI RANK.
- 7.1.1.2. VOSLOORUS TRANSFER TAXI RANK (Origin), JOHANNESBURG JACK MINCER TAXI RANK (Destination) -GPEMM(VBDTA)3101A1(10010V1001YI10057214)FROM VOSLOORUS TRANSFER TAXI RANK LOAD, PROCEED STRAIGHT INTO N3, PROCEED STRAIGHT INTO M2 WEST PROCEED OFF RAMP LEFT INTO CLEVELAND DROP OFF, RETURN BACK TO M2 WEST OFF RAMP LEFT INTO BENROSE DROP OFF, RETURN BACK TO M2 WEST PROCEED STRAIGHT AND OFF RAMP LEFT INTO JOE SLOVO DRIVE PROCEED AND TURN LEFT INTO ANDERSON STREET DROP OFF, TURN RIGHT INTO TROYE STREET DROP OFF, TURN LEFT INTO JEPPE STREET DROP OFF, TURN RIGHT INTO KRUIS STREET DROP OFF, TURN RIGHT INTO BREE STREET DROP OFF AND TURN LEFT INTO WANDERERS STREET DROP OFF, TURN RIGHT INTO PLEIN STREET DROP OFF PROCEED STRAIGHT INTO JOHANNESBURG JACK MINCER TAXI RANK DROP OFF AND LOAD. IN RETURN TURN RIGHT INTO PLEIN STREET, TURN RIGHT INTO BANKET STREET, TURN LEFT INTO BREE STREET, TURN LEFT INTO DIE STREET, TURN RIGHT INTO BANKET STREET, TURN LEFT INTO BREE STREET, TURN LEFT INTO PLEIN STREET, TURN RIGHT INTO BANKET STREET, TURN LEFT INTO BREE STREET, TURN LEFT INTO PLEIN STREET, TURN RIGHT INTO BANKET STREET, TURN LEFT INTO BREE STREET, TURN LEFT INTO PLEIN STREET, TURN RIGHT INTO BANKET STREET, TURN RIGHT INTO SIVERWRIGHT AVENUE M2 EAST, RETURN BACK THE SAME ROUTE TO VOSLOORUS TRANSFER TAXI RANK.
- 7.1.1.3. Vosloorus Taxi Rank (Origin), JOHANNESBURG JACK MINCER TAXI RANK (Destination) -GPEMM(VBDTA)3102(10017V1001YI10057215)FROM VOSLOORUS SEBENZA TAXI RANK LOAD, TURN RIGHT INTO SAM SEKOATI STREET, TURN RIGHT INTO BARRY MARIAS STREET AND TURN LEFT INTO N3 , PROCEED STRAIGHT INTO M2 WEST PROCEED OFF RAMP LEFT INTO CLEVELAND DROP OFF, RETURN BACK TO M2 WEST OFF RAMP LEFT INTO BENROSE DROP OFF, RETURN BACK TO M2 WEST PROCEED STRAIGHT AND OFF RAMP LEFT INTO JOE SLOVO DRIVE PROCEED AND TURN LEFT INTO MOSELEY STREET DROP OFF TURN RIGHT INTO END STREET DROP OFF, TURN LEFT INTO JEPPE STREET DROP OFF PROCEED STRAIGHT AND TURN RIGHT INTO KRUIS STREET DROP OFF, TURN RIGHT INTO BEE STREET DROP OFF AND TURN LEFT INTO WANDERERS STREET DROP OFF, TURN RIGHT INTO PLEIN STREET DROP OFF PROCEED STRAIGHT INTO JOHANNESBURG JACK MINCER TAXI RANK DROP OFF AND LOAD. IN RETURN TURN RIGHT INTO PLEIN STREET, TURN RIGHT INTO BANKET STREET, TURN LEFT INTO BREE STREET, TURN LEFT INTO PLEIN STREET, TURN RIGHT INTO BANKET STREET, TURN LEFT INTO BREE STREET, TURN LEFT INTO PLEIN STREET, TURN RIGHT INTO BANKET STREET, TURN LEFT INTO BREE

SIVERWRIGHT AVENUE M2 EAST, RETURN BACK THE SAME ROUTE TO VOSLOORUS TRANSFER TAXI RANK.

7.1.1.4. Vosloorus Taxi Rank (Origin), JOHANNESBURG JACK MINCER TAXI RANK (Destination) -

GPEMM(VBDTA)3102A1(10017V1001YI10057216)FROM SEBENZA TAXI RANK LOAD, TURN RIGHT INTO SAM SEKOATI STREET, TURN RIGHT INTO BARRY MARIAS STREET AND TURN LEFT INTO N3, PROCEED STRAIGHT INTO M2 WEST PROCEED OFF RAMP LEFT INTO CLEVELAND DROP OFF, RETURN BACK TO M2 WEST OFF RAMP LEFT INTO BENROSE DROP OFF, RETURN BACK TO M2 WEST PROCEED STRAIGHT AND OFF RAMP LEFT INTO JOE SLOVO DRIVE PROCEED AND TURN LEFT INTO ANDERSON STREET DROP OFF, TURN RIGHT INTO TROYE STREET DROP OFF, TURN LEFT INTO JEPPE STREET DROP OFF, TURN RIGHT INTO KRUIS STREET DROP OFF, TURN RIGHT INTO BREE STREET DROP OFF AND TURN LEFT INTO WANDERERS STREET DROP OFF, TURN RIGHT INTO PLEIN STREET DROP OFF PROCEED STRAIGHT INTO JOHANNESBURG JACK MINCER TAXI RANK DROP OFF AND LOAD.

IN RETURN TURN RIGHT INTO PLEIN STREET, TURN RIGHT INTO BANKET STREET, TURN LEFT INTO BREE STREET, TURN LEFT INTO END STREET, TURN RIGHT INTO ROCKEY STREET, TURN RIGHT INTO SIVERWRIGHT AVENUE M2 EAST, RETURN BACK THE SAME ROUTE TO VOSLOORUS TRANSFER TAXI RANK.

- 7.1.1.5. VOSLOORUS CORNER MZUKUZA STREET & KUSASA STREET TEMPORARY ALLOCATED TAXI RANK (Origin). JOHANNESBURG JACK MINCER TAXI RANK (Destination) - GPEMM(VBDTA)3103(10022N1001YI10057217)FROM VOSLOORUS CORNER MZUKUZA STREET & KUSASA STREET TEMPORARY ALLOCATED TAXI RANK LOAD, TURN LEFT INTO KUSASA STREET, TURN RIGHT INTO NGUZA STREET, OR PROCEED AND JOIN SAM SEKOATI AVENUE, TURN LEFT SITHOHIMELA STREET, TURN RIGHT INTO SAM SEKOATI AVENUE, TURN RIGHT INTO BARRY MARIAS STREET AND TURN LEFT INTO N3, PROCEED STRAIGHT INTO M2 WEST PROCEED OFF RAMP LEFT INTO CLEVELAND DROP OFF, RETURN BACK TO M2 WEST OFF RAMP LEFT INTO BENROSE DROP OFF, RETURN BACK TO M2 WEST PROCEED STRAIGHT AND OFF RAMP LEFT INTO JOE SLOVO DRIVE PROCEED AND TURN LEFT INTO ANDERSON STREET DROP OFF, TURN RIGHT INTO TROYE STREET DROP OFF, TURN LEFT INTO JEPPE STREET DROP OFF, TURN RIGHT INTO KRUIS STREET DROP OFF, TURN RIGHT INTO BREE STREET DROP OFF AND TURN LEFT INTO WANDERERS STREET DROP OFF, TURN RIGHT INTO PLEIN STREET DROP OFF PROCEED STRAIGHT INTO JOHANNESBURG JACK MINCER TAXI RANK DROP OFF AND LOAD. IN RETURN TURN RIGHT INTO PLEIN STREET, TURN RIGHT INTO BANKET STREET, TURN LEFT INTO BREE STREET, TURN LEFT INTO END STREET, TURN RIGHT INTO ROCKEY STREET, TURN RIGHT INTO SIVERWRIGHT AVENUE M2 EAST, RETURN BACK THE SAME ROUTE TO VOSLOORUS CORNER MZUKUZA STREET & KUSASA STREET TEMPORARY ALLOCATED TAXI RANK.
- 7.1.1.6. VOSLOORUS CORNER MZUKUZA STREET & KUSASA STREET TEMPORARY ALLOCATED TAXI RANK (Origin), JOHANNESBURG JACK MINCER TAXI RANK (Destination) - GPEMM(VBDTA)3103A1(10022N1001Y110057218)FROM VOSLOORUS CORNER MZUKUZA STREET & KUSASA STREET TEMPORARY ALLOCATED TAXI RANK LOAD, TURN LEFT INTO KUSASA STREET, TURN RIGHT INTO NGUZA STREET, OR PROCEED STRAIGHT AND JOIN SAM SEKOATI AVENUE, TURN LEFT INTO SITHOHIMELA STREET, TURN RIGHT INTO SAM SEKOATI AVENUE, TURN RIGHT INTO BARRY MARIAS STREET AND TURN LEFT INTO N3 , PROCEED STRAIGHT INTO M2 WEST PROCEED OFF RAMP LEFT INTO CLEVELAND DROP OFF, RETURN BACK TO M2 WEST OFF RAMP LEFT INTO BENROSE DROP OFF, RETURN BACK TO M2 WEST PROCEED STRAIGHT AND OFF RAMP LEFT INTO JOE SLOVO DRIVE PROCEED AND TURN LEFT, PROCEED STRAIGHT AND OFF RAMP LEFT INTO JOE SLOVO DRIVE PROCEED AND TURN LEFT, PROCEED STRAIGHT AND OFF RAMP LEFT INTO JOE SLOVO DRIVE PROCEED AND TURN LEFT, PROCEED STRAIGHT AND OFF RAMP LEFT INTO JOE SLOVO DRIVE PROCEED AND TURN LEFT, PROCEED STRAIGHT AND TURN RIGHT INTO SLOVO DRIVE PROCEED AND TURN LEFT INTO MOSELEY STREET DROP OFF TURN RIGHT INTO KRUIS STREET DROP OFF, TURN RIGHT INTO BREE STREET DROP OFF AND TURN RIGHT INTO KRUIS STREET DROP OFF, TURN RIGHT INTO BREE STREET DROP OFF AND TURN LEFT INTO WANDERERS STREET DROP OFF, TURN RIGHT INTO PLEIN STREET DROP OFF PROCEED STRAIGHT INTO JOHANNESBURG JACK MINCER TAXI RANK DROP OFF AND LOAD.

IN RETURN TURN RIGHT INTO PLEIN STREET, TURN RIGHT INTO BANKET STREET, TURN LEFT INTO BREE STREET, TURN LEFT INTO END STREET, TURN RIGHT INTO ROCKEY STREET, TURN RIGHT INTO SIVERWRIGHT AVENUE M2 EAST, RETURN BACK THE SAME ROUTE TO VOSLOORUS TRANSFER TAXI RANK.

7.1.1.7. VOSLOORUS LESEDI TAXI RANK (Origin), JOHANNESBURG JACK MINCER TAXI RANK (Destination) -GPEMM(VBDTA)3104(1002201001YI10057219)FROM VOSLOORUS LESEDI TAXI RANK LOAD, TURN RIGHT INTO MC BOTHA STREET, TURN LEFT INTO MOAGI STREET PROCEED AND JOIN T.P SILUMA DRIVE AND TURN RIGHT INTO BRICKFIELD ROAD AND TURN LEFT INTO N3 WEST PROCEED STRAIGHT INTO M2 WEST PROCEED OFF RAMP LEFT INTO CLEVELAND DROP OFF, RETURN BACK TO M2 WEST OFF RAMP LEFT INTO BENROSE DROP OFF, RETURN BACK TO M2 WEST PROCEED STRAIGHT AND OFF RAMP LEFT INTO JOE SLOVO DRIVE PROCEED AND TURN LEFT, PROCEED STRAIGHT AND OFF RAMP LEFT INTO JOE SLOVO DRIVE PROCEED AND TURN LEFT, PROCEED STRAIGHT AND OFF RAMP LEFT INTO JOE SLOVO DRIVE PROCEED AND TURN LEFT INTO MOSELEY STREET DROP OFF TURN RIGHT INTO END STREET DROP OFF, TURN LEFT INTO JEPPE STREET DROP OFF PROCEED STRAIGHT AND TURN RIGHT INTO KRUIS STREET DROP OFF, TURN RIGHT INTO BREE STREET DROP OFF AND TURN LEFT INTO WANDERERS STREET DROP OFF, TURN RIGHT INTO PLEIN STREET DROP OFF PROCEED STRAIGHT INTO JOHANNESBURG JACK MINCER TAXI RANK DROP OFF AND LOAD.

IN RETURN TURN RIGHT INTO PLEIN STREET, TURN RIGHT INTO BANKET STREET, TURN LEFT INTO BREE STREET, TURN LEFT INTO END STREET, TURN RIGHT INTO ROCKEY STREET, TURN RIGHT INTO SIVERWRIGHT AVENUE M2 EAST, RETURN BACK THE SAME ROUTE TO VOSLOORUS LESEDI TAXI RANK.

7.1.1.8. VOSLOORUS LESEDI TAXI RANK (Origin), JOHANNESBURG JACK MINCER TAXI RANK (Destination) -GPEMM(VBDTA)3104A1(1002201001YI10057220)FROM VOSLOORUS LESEDI TAXI RANK LOAD, TURN RIGHT INTO MC BOTHA STREET, TURN LEFT INTO MOAGI STREET PROCEED AND JOIN T.P SILUMA DRIVE AND TURN RIGHT INTO BRICKFIELD ROAD AND TURN LEFT INTO N3 WEST PROCEED STRAIGHT INTO M2 WEST PROCEED OFF RAMP LEFT INTO CLEVELAND DROP OFF, RETURN BACK TO M2 WEST OFF RAMP LEFT INTO BENROSE DROP OFF, RETURN BACK TO M2 WEST PROCEED STRAIGHT AND OFF RAMP LEFT INTO JOE SLOVO DRIVE PROCEED AND TURN LEFT, PROCEED STRAIGHT AND OFF RAMP LEFT INTO JOE SLOVO DRIVE PROCEED AND TURN LEFT INTO ANDERSON STREET DROP OFF, TURN RIGHT INTO TROYE STREET DROP OFF, TURN LEFT INTO JOEPPE STREET DROP OFF, TURN RIGHT INTO TROYE STREET DROP OFF, TURN LEFT INTO JOEPPE STREET DROP OFF, TURN RIGHT INTO KRUIS STREET DROP OFF, TURN RIGHT INTO BREE STREET DROP OFF AND TURN LEFT INTO WANDERERS STREET DROP OFF, TURN RIGHT INTO PLEIN STREET DROP OFF PROCEED STRAIGHT INTO JOHANNESBURG JACK MINCER TAXI RANK DROP OFF AND LOAD.

IN RETURN TURN RIGHT INTO PLEIN STREET, TURN RIGHT INTO BANKET STREET, TURN LEFT INTO BREE STREET, TURN LEFT INTO END STREET, TURN RIGHT INTO ROCKEY STREET, TURN RIGHT INTO SIVERWRIGHT AVENUE M2 EAST, RETURN BACK THE SAME ROUTE TO VOSLOORUS LESEDI TAXI RANK.

7.1.1.9. VOSLOORUS PHASE 1 NGANU STREET TEMPORARY ALLOCATED TAXI RANK (Origin), JOHANNESBURG JACK MINCER TAXI RANK (Destination) - GPEMM(VBDTA)3105(10022P1001Y110057221)FROM VOSLOORUS PHASE 1 NGANU STREET TEMPORARY ALLOCATED TAXI RANK LOAD, TURN RIGHT INTO NGUNU STREET PROCEED AND TURN RIGHT INTO KHOZA STREET, TURN LEFT INTO ROETS DRIVE PROCEED AND TURN RIGHT INTO KHOZA STREET, TURN LEFT INTO ROETS DRIVE PROCEED AND TURN RIGHT INTO MC BOTHA STREET, TURN LEFT INTO MOAGI STREET PROCEED AND JOIN T.P SILUMA DRIVE AND TURN RIGHT INTO BRICKFIELD ROAD AND TURN LEFT INTO N3 WEST PROCEED STRAIGHT INTO M2 WEST PROCEED OFF RAMP LEFT INTO CLEVELAND DROP OFF, RETURN BACK TO M2 WEST OFF RAMP LEFT INTO BENROSE DROP OFF, RETURN BACK TO M2 WEST PROCEED STRAIGHT AND OFF RAMP LEFT INTO JOE SLOVO DRIVE PROCEED AND TURN LEFT, PROCEED STRAIGHT AND OFF RAMP LEFT INTO JOE SLOVO DRIVE PROCEED AND TURN LEFT, PROCEED STRAIGHT AND OFF RAMP LEFT INTO JOE SLOVO DRIVE PROCEED AND TURN LEFT, PROCEED STRAIGHT AND OFF RAMP LEFT INTO JOE SLOVO DRIVE PROCEED AND TURN LEFT, PROCEED STRAIGHT AND DIT RIGHT INTO KOUS STREET DROP OFF, TURN LEFT INTO JEPPE STREET DROP OFF PROCEED STRAIGHT AND TURN RIGHT INTO KUIS STREET DROP OFF, TURN RIGHT INTO BREE STREET DROP OFF AND TURN LEFT INTO WANDERERS STREET DROP OFF, TURN RIGHT INTO PLEIN STREET DROP OFF PROCEED STRAIGHT INTO JOHANNESBURG JACK MINCER TAXI RANK DROP OFF AND LOAD.

IN RETURN TURN RIGHT INTO PLEIN STREET, TURN RIGHT INTO BANKET STREET, TURN LEFT INTO BREE STREET, TURN LEFT INTO END STREET, TURN RIGHT INTO ROCKEY STREET, TURN RIGHT INTO SIVERWRIGHT AVENUE M2 EAST, RETURN BACK THE SAME ROUTE TO VOSLOORUS LESEDI TAXI RANK.

7.1.1.1 VOSLOORUS PHASE 1 NGANU STREET TEMPORARY ALLOCATED TAXI RANK (Origin), JOHANNESBURG JACK MINCER TAXI RANK (Destination) - GPEMM(VBDTA)3105A1(10022P1001YI10057222)FROM VOSLOORUS PHASE 1 NGANU STREET TEMPORARY ALLOCATED TAXI RANK LOAD, , TURN RIGHT INTO NGUNU STREET PROCEED AND TURN RIGHT INTO KHOZA STREET, TURN LEFT INTO ROETS DRIVE PROCEED AND TURN RIGHT INTO KHOZA STREET, TURN LEFT INTO ROETS DRIVE PROCEED AND TURN RIGHT INTO MC BOTHA STREET, TURN LEFT INTO MOAGI STREET PROCEED AND JOIN T.P SILUMA DRIVE AND TURN RIGHT INTO BRICKFIELD ROAD AND TURN LEFT INTO N3 WEST PROCEED STRAIGHT INTO M2 WEST PROCEED OFF RAMP LEFT INTO CLEVELAND DROP OFF, RETURN BACK TO M2 WEST OFF RAMP LEFT INTO BENROSE DROP OFF, RETURN BACK TO M2 WEST PROCEED STRAIGHT AND OFF RAMP LEFT INTO JOE SLOVO DRIVE PROCEED AND TURN LEFT, PROCEED STRAIGHT AND OFF RAMP LEFT INTO JOE SLOVO DRIVE PROCEED AND TURN LEFT INTO ANDERSON STREET DROP OFF, TURN RIGHT INTO TROYE STREET DROP OFF, TURN LEFT INTO JEPPE STREET DROP OFF, TURN RIGHT INTO KRUIS STREET DROP OFF, TURN RIGHT INTO BREE STREET DROP OFF AND TURN LEFT INTO JOHANNESBURG JACK MINCER TAXI RANK DROP OFF AND LOAD.

IN RETURN TURN RIGHT INTO PLEIN STREET, TURN RIGHT INTO BANKET STREET, TURN LEFT INTO BREE STREET, TURN LEFT INTO END STREET, TURN RIGHT INTO ROCKEY STREET, TURN RIGHT INTO SIVERWRIGHT AVENUE M2 EAST, RETURN BACK THE SAME ROUTE TO VOSLOORUS PHASE 1 NGANU STREET TEMPORARY ALLOCATED TAXI RANK.

7.1.1.1 VOSLOORUS TRANSFER TAXI RANK (Origin), JOHANNESBURG JACK MINCER TAXI RANK (Destination) -GPEMM(VBDTA)3106(10010V1001YI10057223)FROM VOSLOORUS TRANSFER TAXI RANK LOAD,PROCEED STRAIGHT INTO N3,PROCEED STRAIGHT AND JOIN M2,PROCEED STRAIGHT AND TURN RIGHT INTO REFINERY ROAD,TURN LEFT INTO PARK STREET,PROCEED STRAIGHT INTO JACK STREET,PROCEED STRAIGHT AND TURN RIGHT INTO RAILWAY STREET,TURN LEFT INTO PLANTATION STREET DROP OFF AND LOAD.

RETURN ROUTE: FROM TAXI RANK PROCEED STRAIGHT INTO PLANTATION STREET, TURN RIGHT INTO PARK ROAD, PROCEED STRAIGHT INTO JACK STREET AND RETURN BACK SAME ROUTE TO VOSLOORUS TRANSFER TAXI RANK.

7.1.1.1 DUNSWART STATION TAXI RANK (Origin), ELANDSFONTEIN STATION TAXI RANK (Destination) -GPEMM(VBDTA)3107(1001JS1000IP00057224)FROM DUNSWART TAXI RANK LOAD,TURN LEFT INTO MAIN REEF ROAD,PROCEED STRAIGHT INTO CASON ROAD, PROCEED STRAIGHT AND PASS ANGELO AND LILLIANTON,PROCEED STRAIGHT INTO KNIGHTS HOSPITAL DROP OFF AND LOAD,TURN LEFT INTO MAIN STREET,PROCEED STRAIGHT AND PASS WITFIELD INDUSTRIA,PROCEED STRAIGHT INTO N12,TURN LEFT INTO JET PARK ROAD,TURN RIGHT INTO JET PARK ROAD,PROCEED STRAIGHT INTO ELANDSFONTEIN TAXI

RANK DROP OFF AND LOAD AND RETURN BACK SAME ROUTE TO DUNSWART TAXI RANK.

ALTERNATIVE RETURN ROUTE:FROM ELANDSFONTEIN TAXI RANK,PROCEED STRAIGHT INTO J.P.ROAD,TURN RIGHT INTO GRIFFITHS ROAD,TURN LEFT INTO JONES ROAD,PROCEED STRAIGHT AND PASS E MPERORS PALACE DROP OFF AND LOAD,RETURN BACK TO JONES ROAD,TURN RIGHT INTO JONES ROAD,TURN LEFT INTO SPRINGBOK ROAD DROP OFF A AND LOAD,TURN LEFT INTO YALDWYN ROAD DROP OFF AND LOAD,PROCEED STRAIGHT INTO RICH ROAD,TUR LEFT INTO ATLAS ROAD,TURN RIGHT IN TO MERCURY STREET,PASS FINCH STREET,PROCEED STRAIGHT AN D TURN LEFT INTO VERNUS STREET,TURN LEFT INTO REIER STREET DROP OFF AND LOAD,TURN RIGHT INTO ATLAS VILLE TAXI RANK DROP OFF AND LOAD,TURN RIGHT INTO FINCH STREET.PROCEED STRAIGHT INTO ELIZABETH ROAD,PROCEED STRAIGHT INTO BARTLET ROAD,PASS THE FOLLOWING TOWNS: BEYERS PARK,IMPALA PARK,TURN LEFT INTO DOMEHL ROAD,PROCEED STRAIGHT AND TURN RIGHT INTO SKEW ROAD,TURN LEFT INTO PAUL SMITH ROAD,TURN RIGHT INTO ATLAS ROAD,TURN LEFT INTO COMMISIONER STREET,TURN RIGHT INTO CASON STREET INTO MAIN REEF ROAD INTO DUNSWART TAXI RANK.

- 7.1.1.1 DUNSWART STATION TAXI RANK (Origin), ELANDSFONTEIN STATION TAXI RANK (Destination) GPEMM (VBDTA)3107(1001JS1000IP00057225)FROM DUNSWART TAXI RANK LOAD,TURN LEFT INTO MAIN REEF ROAD,PROCEED STRAIGHT INTO CASON ROAD,TURN RIGHT INTO PRETORIA ROAD, PROCEED STRAIGHT INTO JET PARK ROAD,TURN RIGHT INTO JET PARK ROAD,TURN LEFT INTO JET PARK ROAD,INTO ELANDSFONTEIN TAXI RANK DROP OFF AND LOAD,AND RETURN BACK SAME ROUTE TO DUNSWART TAXI RANK.
- 7.1.1.1 DUNSWART STATION TAXI RANK (Origin), ELANDSFONTEIN STATION TAXI RANK (Destination) GPEMM (VBDTA)3107A1(1001JS1000IP00057226)FROM DUNSWART TAXI RANK LOAD,TURN LEFT INTO MAIN REEF ROAD,PROCEED STRAIGHT INTO CASON ROAD,TURN RIGHT INTO PRETORIA ROAD, PROCEED STRAIGHT INTO JET PARK ROAD,TURN RIGHT INTO JET PARK ROAD,TURN LEFT INTO JET PARK ROAD,INTO ELANDSFONTEIN TAXI RANK DROP OFF AND LOAD,AND RETURN BACK SAME ROUTE TO DUNSWART TAXI RANK.
- 7.1.1.1 MAILULA TAXI RANK(VOSLOORUS) (Origin), BOKSBURG TOWN MARKET TAXI RANK (Destination) GPEMM (VBDTA)3111(10022Q1001NW00057227)FROM VOSLOORUS MAILULA TAXI RANK LOAD, TURN RIGHT INTO ROETS DRIVE, TURN LEFT INTO MOAGI STREET, TURN RIGHT INTO GAMPU STREET, TURN RIGHT INTO MABASO STREET, PROCEED STRAIGHT AND JOIN M.C. BOTHA DRIVE, PROCEED STRAIGHT AND JOIN BARRY MARAIS DRIVE, TURN RIGHT INTO OLD HEIDELBURG ROAD, TURN LEFT INTO HEIDELBURG ROAD, PROCEED STRAIGHT AND PASS VEGIELAND DROP OFF AND LOAD ,TURN RIGHT INTO NORTH BOUNDARY ROAD,TURN RIGHT INTO AGULHAAS STREET, PASS GROENEVALE AND KLIPOORTJIE DROP OFF AND LOAD, TURN LEFT INTO RONDEBULT DROP OFF AND LOAD, PROCEED STRAIGHT AND OFF RAMP INTO M46, TURN LEFT INTO COMMISSIONER STREET INTO EAST RAND STATION DROP OFF AND LOAD, RETURN BACK TO COMMISSIONER STREET, TURN LEFT INTO RISSIK STREET, PROCEED STRAIGHT INTO COMET ROAD, PROCED STRAIGHT AND TURN RIGHT INTO RONDEBULT ROAD, PROCEED STRAIGHT AND TURN LEFT INTO RIETFONTEIN DROP OFF AND LOAD DROP OFF AND LOAD, PROCEED STRAIGHT INTO EAST RAND MALL DROP OFF AND LOAD, TURN RIGHT INTO NORTH RAND ROAD, PROCEED STRAIGHT AND TURN RIGHT INTO PRITCHARD STREET, PROCEED STRAIGHT AND TURN RIUGHT INTO LEEWPOORT STREET, TURN LEFT INTO PRETORIA ROAD, TURN LEFT INTO ADDERLEY ROAD INTO BOKSBURG TAXI RANK DROP OFF AND LOAD AND RETURN BACK SAME ROUTE TO MAILULA TAXI RANK (VOSLOORUS).
- 7.1.1.1 VOSLOORUS TRANSFER TAXI RANK (Origin), BOKSBURG TOWN MARKET TAXI RANK (Destination) GPEMM (VBDTA)3111 A1(10010V1001NW00057228)FROM VOSLOORUS TRANSFER TAXI RANK LOAD,PROCEED STRAIGHT INTO BARRY MARAIS DRIVE,TURN LEFT INTO VILLA LIZA DROP OFF AND LOAD ALONG THE ROUTE,PROCEED STRAIGHT INTO DAWN PARK DROP OFF AND LOAD ALONG THE ROUTE,TURN LEFT INTO RONDEBULT,TURN RIGHT INTO KING FISHER STREET,PROCEED STRAIGHT AND PASS SUNWARD PARK HOSPITAL DROP OFF AND LOAD ALONG THE ROUTE, TURN LEFT INTO TRICHART STREET, PROCEED STRAIGHT AND PASS PARK RAND DROP OFF AND LOAD,TURN LEFT INTO ADDERLEY ROAD INTO BOKSBURG TAXI RANK DROP OFF AND LOAD AND RETURN BACK SAME ROUTE TO VOSLOORUS TAXI RANK.
- 7.1.1.1 VOSLOORUS TRANSFER TAXI RANK (Origin), DUNSWART STATION TAXI RANK (Destination) GPEMM (VBDTA)3113(10010V1001JS00057229)FROM VOSLOORUS TRANSFER TAXI RANK LOAD,PROCEED STRAIGHT INTO BARRY MARAIS ROAD,PROCEED STRAIGHT INTO OLD HEIDELBURG ROAD DROP OFF AND LOAD,PROCEED STRAIGHT WITH BARRY MARAIS DRIVE,TO VILLA LIZA DROP OFF AND LOAD,PROCEED STRAIGHT INTO DAWN PARK DROP OFF AND LOAD,PROCEED STRAIGHT INTO HOLOMISA DROP OFF AND LOAD,PROCEED STRAIGHT INTO BOKSBURG PRISON DROP OFF AND LOAD,PROCEED STRAIGHT INTO VAN DYK ROAD,PROCEED STRAIGHT INTO ATLAS ROAD,PROCEED STRAIGHT INTO PAUL SMITH ROAD,PROCEED STRAIGHT INTO INDUSTRIAL SITE DROP OFF AND LOAD,TURN LEFT INTO 14TH AVENUE,TURN LEFT INTO MAIN REEF ROAD,INTO DUNSWART STATION TAXI RANK DROP OFF AND LOAD.

- 7.1.1.1 VOSLOORUS TRANSFER TAXI RANK (Origin), DUNSWART STATION TAXI RANK (Destination) GPEMM (VBDTA)3113 A1(10010V1001JS00057230)FROM VOSLOORUS TRANSFER TAXI RANK LOAD,PROCEED STRAIGHT INTO BARRY MARAIS ROAD,PROCEED STRAIGHT INTO OLD HEIDELBURG ROAD DROP OFF AND LOAD,PROCEED STRAIGHT WITH BARRY MARAIS DRIVE,TO VILLA LIZA DROP OFF AND LOAD,PROCEED STRAIGHT INTO DAWN PARK DROPOFF AND LOAD,PROCEED STRAIGHT INTO HOLOMISA DROP OFF AND LOAD,PROCEED STRAIGHT INTO BOKSBURG PRISON DROP OFF AND LOAD,PROCEED STRAIGHT INTO VAN DYK ROAD, TURN LEFT INTO BAKPAN ROAD,TURN RIGHT INTO COMMISSIONER STREET INTO LEVER BROTHERS DROP OFF AND LOAD,PASS COLGATE PALMOLIVE,PROCEED STRAIGHT AND TURN LEFT INTO MAIN REEF ROAD INTO DUNSWART STATION TAXI RANK DROP OFF AND LOAD AND RETURN BACK SAME ROUTE TO VOSLOORUS TRANSFER TAXI RANK.
- 7.1.1.1 DUNSWART STATION TAXI RANK (Origin), KEMPTON PARK STATION TAXI RANK (Destination) -GPEMM(VBDTA)3114(1001JS1001K600057231)FROM DUNSWART TAXI RANK LOAD, TURN LEFT INTO MAIN REEFR ROAD, PROCEED STRAIGHT INTO CASON ROAD, PROCEED STRAIGHT AN DTUR RIGHT INTO RIETFONTEIN ROAD, PROCFEED TRAIGHT INTO R21, OFF RAMP INTO GRIFFITHS ROAD, TURNN RIGHT INTO GRIFFITHS ROAD, TURN LEFT INTO JONES ROAD, PROCEED STRAIGHT AND PASS EMPERORS PALACE DROP OFF AND LOAD, TURN RIGHT INTO PRETORIA ROAD, PROCEED STRAIGHT INTO RHODES FIELD DROP OFF AND LOAD, TURN LEFT INTO KEMPTON PARK STATION TAXI RANK DROP OFF AND LOAD AND RETURN BACK SAME ROUTE TO DUNSWART TAXI RANK.

ALTERNATIVE RETURN ROUTE:FROM TAXI RANK TURN LEFT INTO PRETORIA ROAD,TURN RIGHT INTO CENTRAL AVENUE,TURN RIGHT INTO LANGENHOVEN ROAD,TURN LEFT INTO ALBETROS STREET,PROCEED STRAIGHT AND OFF RAMP INTO R23 BENONI ROAD,TURN RIGHT INTO ATLAS ROAD,PROCEED STRAIGHT INTO M43,TURN LEFT INTO COMMISSIONER STREET,TURN RIGHT INTO MAIN REEF ROAD INTO DUNSWART TAXI RANK.

7.1.1.2 ZONKIZIZWE EXTENSION 2 (SUNRISE) (Origin), GERMISTON STATION MAIN TAXI RANK (Destination) -GPEMM(VBDTA)3115(10022R1001N300057232)FROM ZONKIZIZWE EXTENSION 2(SUNRISE) TEMPORARY ALLOCATED TAXI RANK LOAD,PROCEED STRAIGHT INTO KHOTSO STREET,TURN LEFT INTO MERCURY STREET AND VERNUS STREET DROP OFF AND LOAD,PROCEED STRAIGHT INTO BIERMAN STREET,PROCEED STRAIGHT AND JOIN BRICKFIELD ROAD,PROCEED STRAIGHT AND JOIN LEONDALE ROAD DROP OFF AND LOAD,PROCEED STRAIGHT AND JOIN OSBORN ROAD DROP OFF AND LOAD,TURN LEFT INTO ROSSOUW STREET,PROCEED STRAIGHT AND JOIN WADEVILLE ROAD,TURN LEFT INTO DAVIDSON STREET,PRPOCEED STRAIGHT AND TURN LEFT INTO DEKEMA STREET,PROCEED STRAIGHT AND TURN LEFT INTO OSBORN STREET,PROCEED STRAIGHT AND JOIN OLIVIER ROAD,PROCEED STRAIGHT INTO VOORTREKKER STREET,TURN LEFT INTO ELSBURG ROAD DROP OFF AND LOAD,PROCEED STRAIGHT INTO MEYER STREET DROP OFF AND LOAD,TURN RIGHT INTO JACK STREET DROP OFF AND LOAD,PROCEED STRAIGHT AND JOIN PARK,TURN RIGHT INTO RAILWAY STREET TURN LEFT INTO GERMISTON STATION TAXI RANK DROP OFF AND LOAD.

RETURN ROUTE: FROM THE TAXI RANK TURN RIGHT INTO PLANTATION ROAD, TURN LEFT INTO RAILWAY STREET,TURN RIGHT INTO LINTON JONES,TURN LEFT INTO VICTORIA STREET,TURN LEFT INTO ELSBURG AND RETURN BACK THE SAME ROUTE TO ZONKIZIZWE EXTENION 2 (SUNRISE) TEMPORARY ALLOCATED TAXI RANK.

7.1.1.2 VOSLOORUS TRANSFER TAXI RANK (Origin), ALBERTON TAXI RANK (Destination) -GPEMM(VBDTA)3116(10010V10010U00057233)FROM VOSLOORUS TRANSFER TAXI RANK LOAD, PROCEED STRAIGHT INTO N3,PROCEED STRAIGHT AND OFF RAMP INTO GREY AVENUE,TURN LEFT INTO KRITZINGER ROAD,PROCEED STRAIGHT AND TURN RIGHT INTO KRITZINGER ROAD DROP OFF AND LOAD,TURN RIGHT INTO BLOWTALP STREET,PROCEED STRAIGHT AND TURN LEFT INTO RADIO ROAD DROP OFF AND LOAD,TURN RIGHT INTO ANDRIES PRETORIUS ROAD DROP OFF AND LOAD,TURN LEFT INTO 2ND AVENUE DROP OFF AND LOAD,TURN RIGHT INTO HENDRICK POT GIETER DROP OFF AND LOAD,TURN LEFT INTO 7TH STREET,PROCEED STRAIGHT AND JOIN REDRUTHN STREET DROP OFF AND LOAD,TURN LEFT INTO CLINTON ROAD,PROCEED STRAIGHT INTO SHOPRITE DROP OFF AND LOAD,PROCEEE TRAIGHT INTO UNION HOSPITAL DROP OFF AND LOAD,TURN RIGHT INTO RINGPAD WEG,TURN LEFT INTO HELSTON ROAD,TURN RIGHT INTO VOORTREKKER STREET,TURN LEFT INTO RING ROAD EAST INTO ALBERTON TAXI RANK DROP OFF AND LOAD.

RETURN ROUTE: FROM TAXI RANK TURN LEFT INTO PADSTOW STREET, TURN LEFT INTO VOORTREKKER STREET, TURN RIGHT INTO RING ROAD EAST, TURN LEFT INTO HEIDELBURG ROAD, PROCEED STRAIGHT AND OFF RAMP INTO N3, OFF RAMP INTO VOSLOORUS, TURN RIGHT INTO BARRY MARAIS DRIVE INTO VOSLOORUS TRANSFER TAXI RANK.

ALTERNATIVE RETURN ROUTE:FROM TAXI RANK RETURN UNTIL BARRY MARAIS DRIVE, TURN RIGHT INTO M.C. BOTHA DRIVE, TURN LEFT INTO SAM SEKOATI DRIVE, TURN RIGHT INTO MASIANOKE STREET,PROCEED STRAIGHT AND PASS KINGDOM HALL,PROCEED TRAIGHT AND TURN LEFT INTO MOAGI STREET,PROCEED STRAIGHT AND TURN RIGHT INTO ROETS DRIVE DROP OFF AND LOAD,PROCEED STRAIGHT AND TURN RIGHT INTO DIBETSO STREET DROP OFF AND LOAD,TURN LEFT INTO MOAGI STREET,TURN RIGHT INTO HATTINGH DRIVE,TURN LEFT INTO M.C.BOTHA DRIVE INTO VOSLOORUS TRANSFER TAXI RANK DROP OFF

AND LOAD.

7.1.1.2 VOSLOORUS TRANSFER TAXI RANK (Origin), ALBERTON TAXI RANK (Destination) - GPEMM(VBDTA)3116 A1(10010V10010U00057234)FROM VOSLOORUS TRANSFER TAXI RANK LOAD, PROCEED STRAIGHT INTO N3,OFF RAMP INTO HEIDELBURG ROAD,TURN RIGHT INTO HEIDELBURG ROAD ,TURN LEFT INTO VEREENIGING ROAD,TURN RIGHT INTO ANDRE MARIUS STREET,PROCEED STRAIGHT AND JOIN BOSWORTH STREET DROP OFF AND LOAD,TURN RIGHT INTO POT GIETER STREET DROP OFF AND LOAD,TURN RIGHT INTO DAN JACOBS STREET,TURN LEFT INTO VEREENIGING ROAD,TURN LEFT INTO HEIDELBURGB ROAD,TURN RIGHT INTO VOORTREKKER STREET,TURN RIGHT INTO RING ROAD EAST,INTO ALBERTON TAXI RANK DROP OFF AND LOAD AND RETURN BACK SAME ROUTE TO VOSLOORUS TRANSFER TAXI RANK.

ALTERNATIVE RETURN ROUTE: FROM TAXI RANK TURN LEFT INTO PADSTOW STREET, TURN LEFT INTO VOORTREKKER STREET, TURN RIGHT INTO RING ROAD EAS, TURN LEFT INTO HEIDELBURG ROAD, PROCEED STRAIGHT AND PASS LEONDALE, ROODEKOP, TURN RIGHT INTO OLD HEIDELBURG ROAD, TURN RIGHT INTO LEONDALE ROAD, TURN RIGHT INTO BRINKFIELD STREET, TURN LEFT INTO MOAGI STREET, INTO SPRUITVIEW SHOPPING COMPLEX DROP OFF AND LOAD, TURN LEFT INTO NOMBHELA DRIVE, PROCEED STRAIGHT AND TURN LEFT INTO M.C. BOTHA DRIVE INTO VOSLOORUS TRANSFRER TAXI RANK DROP OFF AND LOAD.

7.1.1.2 VOSLOORUS TRANSFER TAXI RANK (Origin), GERMISTON STATION MAIN TAXI RANK (Destination) -GPEMM(VBDTA)3117(10010V1001N300057235)FROM VOSLOORUS TRANSFER TAXI RANK LOAD,TURN RIGHT INTO BARRY MARAIS STREET,TURN RIGHT INTO OLD HEIDELBURG ROAD,TURN LEFT INTO HEIDELBURG ROAD,PROCEEED STRAIGHT INTO PLANTATION FARM DROP OFF AND LOAD,PROCEED STRAIGHT AND PASS RONDEBULT SCHOOL DROP OFF AND LOAD,PROCEED STRAIGHT INTO VEGIELAND DROP OFF AND LOAD,PROCEED STRAIGHT INTO ELSPARK PICK'N PAY DROP OFF AND LOAD,PROCEED STRAIGHT INTO GRACELAND DROP OFF AND LOAD,PROCEED STRAIGHT AND TURN LEFT INTO BURG ROAD,TURN RIGHT INTO VOORTREKKER STREET,TURN RIGHT INTO VOORTRELKKER STREET,PROCEED STRAIGHT AND PASS ELISBSURG STATION DROP OFF AND LOAD,TURN LEFT INTO ELSBURG ROAD,PROCEED STRAIGHT AND PASS PARK HILL,PROCEED STRAIGHT AND JOIN PRESIDENT STREET,PROCEED STRAIGHT AND JOIN MEYER STREET DROP OFF AND LOAD,PROCEED STRAIGHT AND JOIN JACK STREET DROP OFF,TURN RIGHT INTO RAILWAY STREET,TURN LEFT INTO PLANTATION STREET INTO GERMISTON STATION TAXI RANK DROP OFF AND LOAD.

RETURN ROUTE: FROM THE TAXI RANK, TURN LEFT INTO RAILWAY STREET, TURN LEFT INTO LINTON JONES STREET, PROCEED STRAIGHT AND JOIN LOWER STREET, TURN RIGHT INTO ELBURG ROAD, TURN LEFT INTO HEIDELBURG ROAD AND RETURN BACK SAME ROUTE TO VOSLOORUS TRANSFER TAXI RANK.

- 7.1.1.2 MAILULA TAXI RANK(VOSLOORUS) (Origin), GERMISTON STATION MAIN TAXI RANK (Destination) -GPEMM(VBDTA)3118(10022Q1001N300057236)FROM MAILULA TAXI RANK LOAD, TURN LEFT INTO MAHOOADISA ROAD, TURN RIGHT INTO BIERMAN STREET, PROCEEED STRAIGHT INTO BRINKFIELD STREET, PROCEED STRAIGHT INTO LEONDALE ROAD, PROCEED STRAIGHT AND TURN LEFT INTO OLD HEIDELBURG ROAD, TURN RIGHT INTO VAN DYK ROAD, TURN LEFT INTO OSBORN ROAD, PROCEED STRAIGHT INTO OLIVER STREET DROP OFF, PROCEED STRAIGHT INTO VOORTREKKER STREET, TURN LEFT INTO ELIBURG ROAD, PROCEED STRAIGHT INTO PRESIDENT STREET, TURN LEFT INTO MEYER STREET DROP OFF, TURN RIGHT INTO JACK STREET, TURN RIGHT INTO PRESIDENT STREET, TURN LEFT INTO PLANTATION STREET INTO GERMISTON STATION TAXI RANK DROP OFF AND LOAD AND RETURN BACK SAME ROUTE TO MAILULA TAXI RANK.
- 7.1.1.2 VOSLOORUS LESEDI TAXI RANK (Origin), GERMISTON STATION MAIN TAXI RANK (Destination) -GPEMM(VBDTA)3119(10022O1001N300057237)FROM VOSLOORUS LESEDI TAXI RANK LOAD,TURN RIGHT INTO M.C BOTHA ROAD,PROCEED STRAIGHT AND JOIN BARRY MARAIS, TURN LEFT INTO OLD HEIDELBERG ROAD, PROCEED STRAIGHT AND TURN RIGHT TO VAN DYK ROAD,TURN LEFT INTO OSBORN STREET, PROCEED STRAIGHT INTO OLIVER STREET DROP OFF, PROCEED STRAIGHT INTO VOORTREKKER STREET,TURN LEFT INTO ELISBURG ROAD,PROCEED STRAIGHT INTO PRESIDENT STREET,TURN LEFT INTO MEYER STREET DROP OFF,TURN RIGHT INTO JACK STREET,TURN RIGHT INTO RAILWAY STREET,TURN LEFT INTO PLANTATION STREET INTO GERMISTON STATION TAXI RANK DROP OFF AND LOAD AND RETURN BACK SAME ROUTE TO VOSLOORUS LESEDI TAXI RANK.
- 7.1.1.2 SPRUITVIEW SHOPPING CENTRE (Origin), GERMISTON STATION MAIN TAXI RANK (Destination) -GPEMM(VBDTA)3120(1001US1001N300057238)FROM SPRUITVIEW SHOPPING COMPLEX TAXI RANK LOAD, TURN RIGHT INTO MOAGI STREET, TURN RIGHT INTO BRICKFIELD STREET, PROCEED STRAIGHT INTO LEONDALE ROAD, PROCEED STRAIGHT AND PASS PHUMULA, PROCEED STRAIGHT INTO OSBORN ROAD, PROCEED STRAIGHT INTO OLIVIER STREET, PROCEED STRAIGHT INTO VOORTREKKER STREET, PROCEED STRAIGHT INTO TURN LEFT INTO ELSBURG ROAD, PROCEED STRAIGHT AND PASS PARK HILL, PROCEED STRAIGHT AND JOIN PRESIDENT STREET, PROCEED STRAIGHT AND PASS PARK HILL, PROCEED STRAIGHT AND JOIN PRESIDENT STREET, PROCEED STRAIGHT AND DASS PARK HILL, PROF AND LOAD, PROCEED STRAIGHT AND JOIN JACK STREET DROP OFF, TURN RIGHT INTO RAILWAY STREET, TURN LEFT INTO PLANTATION STREET INTO GERMISTON STATION TAXI RANK DROP OFF AND LOAD. RETURN ROUTE: FROM THE TAXI RANK, TURN LEFT INTO RAILWAY STREET, TURN LEFT INTO LINTON JONES

STREET, PROCEED STRAIGHT AND JOIN LOWER STREET, TURN RIGHT INTO ELBURG ROAD, TURN LEFT INTO HEIDELBURG ROAD AND RETURN BACK AME ROUTE TO SPRUITVIEW SHOPPING COMPLEX TAXI RANK.

- 7.1.1.2 PHUMULA TEMPORARY ALLOCATED TAXI RANK (Origin), JOHANNESBURG JACK MINCER TAXI RANK (Destination) - GPEMM(VBDTA)3121(10022S1001YI10057239)FROM PHUMULA TEMPORARY ALLOCATED TAXI RANK LOAD,TURN LEFT INTO OLD HEIDELBURG ROAD,PROCEED STRAIGHT AND PASS ROODEKOP DROP OFF,PROCEED STRAIGHT AND TURN RIGHT INTO N3,PROCEED STRAIGHT INTO M2 WEST,TURN LOEFT INTO JOE SLOVO DRIVE,TURN LEFT INTO SIMMET STREET DROP OFF,PROCEED STRAIGHT INTO JEPPE STREET DROP OFF,TURN RIGHT INTO KRUIS STREET DROP OFF,TURN RIGHT INTO WANDERERS STREET DROP OFF,TURN RIGHT INTO KRUIS STREET DROP OFF,TURN RIGHT INTO WANDERERS STREET DROP OFF,TURN RIGHT INTO PLEIN STREET DROP OFF,TURN RIGHT INTO KLEIN STREET DROP OFF,TURN LEFT INTO BREE STREET DROP OFF,TURN LEFT INTO TROY STREET DROP OFF,TURN LEFT INTO JACK MINCER TAXI RANK DROP OFF AND LOAD AND RETURN BACK SAME ROUTE TO PHUMULA TEMPORARY ALLOCATED TAXI RANK.
- 7.1.1.2 DUNSWART STATION TAXI RANK (Origin), Malandela(Tsakane) (Malandela) (Destination) -GPEMM(VBDTA)3122(1001JS10000900057240)FROM DUNSWART STATION TAXI RANK LOAD, TURNN RIGHT INTO MAINREEF ROAD, TURN LEFT INTO COMMISSIONER STREE, TURN LEFT INTO ATLAS STREET, PROCEED STRAIGHT INTO VAN DYK ROAD, TURN LEFT INTO JUBILLEE ROAD, PROCEED STRAIGHT INTO LOUW STREET, PROCEED STRAIGHT INTO R554 BRAKPAN ROAD, PROCEED STRAIGHT INTO CARNIVAL CITY DROP OFF AND LOAD, TURN RIGHT INTO HEIDELBURG ROAD, PROCEED STRAIGHT AND PASS DALPARK EXT.1 DROP OFF AND LOAD, PROCEED STRAIGHT INTO HEIDELBURG ROAD, TURN LEFT INTO GELUKSDAL ROAD DROP OFF AND LOAD, TURN RIGHT INTO 12TH STREET, PROCEED STRAIGHT AND JOIN ZULU STREET, TURN LEFT INTO MALANDELA STREET, TURN LEFT INTO MHLAMBE STREET, INTO MALANDELA TAXI RANK DROP OFF AND LOAD AND RETURN BACK SAME ROUTE TO DUNSWART TAXI RANK.
- 7.1.1.2 DUNSWART STATION TAXI RANK (Origin), DUDUZA TAXI RANK BAY NO.803 (Destination) -GPEMM(VBDTA)3122A1(1001JS1001V800057241)FROM DUNSWART STATION TAXI RANK LOAD, TURN RIGHT INTO MAIN REEF ROAD, TURN LEFT INTO COMMISSIONER STREE, TURN LEFT INTO ATLAS STREET, PROCEED STRAIGHT INTO VAN DYK ROAD, TURN LEFT INTO JUBILLEE ROAD, PROCEED STRAIGHT AND PASS CARNIVAL MALL DROP OFF AND LOAD, TURN RIGHT INTO HEIDELBURG ROAD, ,TURN LEFT INTO GELUKSDAL ROAD DROP OFF AND LOAD, TURN RIGHT INTO 12TH STREET, PROCEED STRAIGHT AND JOIN ZULU STREET, TURN LEFT INTO MALANDELA STREET DROP OFF AND LOAD, TURN LEFT INTO NDABEZITHA STRAIGHT DROP OFF AND LOAD, PROCEED STRAIGHT INTO DUDUZA TAXI RANJK DROP OFF AND LOAD. RETURN ROUTE: FROM TAXI RANK TURN LEFT INTO VLAKFONTEIN ROAD, PROCEED STRAIGHT INTO 12TH STREET, PROCEED STRAIGHT AND TURN LEFT INTO EGO STREET, TURN LEFT INTO SPRINGS ROAD, TURN RIGHT INTO R23 BENONI, TURN LEFT INTO JUBILEE STREET AND RETURN SAME ROUTE TO DUNSWART TAXI RANK.
- 7.1.1.3 VALELISA TEMPORARY ALLOCATED TAXI RANK(DAWN PARK) (Origin), GERMISTON STATION MAIN TAXI RANK (Destination) - GPEMM(VBDTA)3123(10022T1001N300057242)FROM VALELISA TEMPORARY ALLOCATED TAXI RANK LOAD,PROCEED STRAIGHT INTO LAMA STREET,TURN RIGHT INTO WATERBUCK STREET,TURN RIGHT INTO ELEPHANT STREET,TURN LEFT INTO PATRIDGE STREET,PROCEED STRAIGHT INTO DAWN PARK TAXI RANK LOAD,RETURN BACK TO PATRIDGE STREET,TURN LEFT INTO BARRY MARAIS STREET,PROCEED STRAIGHT AND PASS HOLOMISA,TURN LEFT INTO EAST CENTRAL ROAD,PRO CEED STRAIGHT AND PASS WINDMILL PARK,TURN RIGHT INTO RONDEBULT ROAD,TURN LEFT INTO VAN DYK ROAD, PROCEED STRAIGHT AND TURN RIGHT INTO OLD HEIDELBURG ROAD,PROCEED STRAIGHT INTO ELSPARK PICK'N PAY DROP OFF AND LOAD,PROCEED STRAIGHT INTO GRACELAND DROP OFF AND LOAD,PROCEED STRAIGHT AND TURN LEFT INTO BURG ROAD,TURN RIGHT INTO VOORTREKKER STREET,TURN RIGHT INTO VOORTREKKER STREET,PROCEED STRAIGHT AND PASS ELISBURG STATION DROP OFF AND LOAD,TURN LEFT INTO STREET,PROCEED STRAIGHT AND PASS PARK HILL,PROCEED STRAIGHT AND JOIN PRESIDENT STREET,PROCEED STRAIGHT AND PASS PARK HILL,PROCEED STRAIGHT AND JOIN PRESIDENT STREET,PROCEED STRAIGHT AND PASS PARK HILL,PROCEED STRAIGHT AND JOIN PRESIDENT STREET,PROCEED STRAIGHT AND PASS PARK HILL,PROCEED STRAIGHT AND JOIN PRESIDENT STREET,PROCEED STRAIGHT AND PASS PARK HILL,PROCEED STRAIGHT AND JOIN PRESIDENT STREET,PROCEED STRAIGHT AND PASS PARK HILL,PROCEED STRAIGHT AND JOIN PRESIDENT STREET,PROCEED STRAIGHT AND PASS PARK HILL,PROCEED STRAIGHT AND JOIN PRESIDENT STREET,PROCEED STRAIGHT AND PASS PARK HILL,PROCEED STRAIGHT AND JOIN STREET JOIN JACK STREET DROP OFF,TURN RIGHT INTO RAILWAY STREET,TURN LEFT INTO PLANTATION STREET INTO GERMISTON STATION TAXI RANK DROP OFF AND LOAD.

RETURN ROUTE: FROM THE TAXI RANK,TURN LEFT INTO RAILWAY STREET,TURN LEFT INTO LINTON JONES STREET,PROCEED STRAIGHT AND JOIN LOWER STREET,TURN RIGHT INTO ELBURG ROAD, TURN LEFT INTO HEIDELBURG ROAD,TURN LEFT INTO WEST CENTRAL,PROCEED STRAIGHT INTO SOUTH BOUNDARY, TURN RIGHT INTO EAST CENTRAL ,AND RETURN BACK ROUTE TO VALELISA TEMPORARY ALLOCATED TAXI RANK(DAWN PARK)

7.1.1.3 SUNWARD PARK PICK' PAY TEMPORARY ALLOCATED TAXI RANK (Origin), GERMISTON STATION MAIN TAXI RANK (Destination) - GPEMM(VBDTA)3125(10022U1001N300057243)FROM SUNWARD PARK PICK 'N PAY TAXI RANK LOAD,PROCEED STRAIGHT INTO KING FISHER STREET, PROCEED STRAIGHT INTO FREEWAY PARK,TURN RIGHT INTO HEIDELBURG ROAD,PROCEED STRAIGHT INTO GRACELAND DROP OFF AND LOAD,PROCEED STRAIGHT AND TURN LEFT INTO BRUG STREET,TURN RIGHT INTO VOORTREKKER STREET DROP OFF AND LOAD,TURN LEFT INTO ELSBURG ROAD,PROCEED STRAIGHT INTO PRESIDENT STREET DROP OFF AND LOAD, PROCEED STRAIGHT AND JOIN MEYER STREET DROP OFF AND LOAD,PROCEED

STRAIGHT AND JOIN JACK STREET DROP OFF, TURN RIGHT INTO RAILWAY STREET, TURN LEFT INTO PLANTATION STREET INTO GERMISTON STATION TAXI RANK DROP OFF AND LOAD.

RETURN ROUTE: FROM THE TAXI RANK, TURN LEFT INT0 RAILWAY STREET, TURN LEFT INTO LINTON JONES STREET, PROCEED STRAIGHT AND JOIN LOWER STREET, TURN RIGHT INTO ELSBURG ROAD, TURN LEFT INTO HEIDELBURG ROAD, PROCEED STRAIGHT INTO KING FISHER STREET, AND RETURN BACK SAME ROUTE TO SUNWARD PARK PICK' PAY TEMPORARY ALLOCATED TAXI RANK.

- 7.1.1.3 DUNSWART STATION TAXI RANK (Origin), KINGFISHER (Freeway Park) (Destination) -GPEMM(VBDTA)3127(1001JS1001N300057244)FROM DUNSWART TAXI RANK LOAD,TURN RIGHT INTO MAIN REEF ROAD,TURN LEFT INTO COMMISSIONER TREET,TURN LEFT INTO ATLAS ROAD,PROCEED STRAIGHT INTO VAN DYK ROAD,TURN RIGHT INJTO MIMOSA STREET,PROCEED STRAIGHT INTO PARK RAND SHOPPING COMPLEX DROP OFF AND LOAD,PROCEED STRAIGHT INTO VAN WYK RYLAAN,TURN LEFT INTO OPPERMAN STREET DROP OFF AND LOAD,TURN LEFT INTO SLATTER STREET DROP OFF AND LOAD,TURN RIGHT INTO KIRSCH STREET DROP OFF AND LOAD,TURN LEFT INTO TRICHARD TREET DROP OFF AND LOAD,PROCEED STRAIGHT INTO PARK RAND DROP OFF AND LOAD,TURN RIGHT INTO KING FISHER AVENUE DROP OFF AND LOAD,PROCEED STRAIGHT AND TURN LEFT INTO MORGENSTER ROAD DROP OFF AND LOAD,TURN LEFT INTO RONDEBULT ROAD,TURN RIGHT INTO KING FISHER AVENUE DROP OFF AND LOAD,TURN BACK SAME ROUTE TO DUNSWART TAXI RANK.
- 7.1.1.3 DUNSWART STATION TAXI RANK (Origin), GERMISTON STATION MAIN TAXI RANK (Destination) -GPEMM(VBDTA)3128(1001JS1001N300057245)FROM DUNSWART STATION TAXI RANK LOAD, PROCEED STRAIGHT INTO ATLAS ROAD, TURN RIGHT INTO MAIN REEF ROAD, TURN RIGHT INTO COMMISSIONER STREET, PROCEED STRAIGHT INTO LEEUPORT, PROCEED STRAIGHT AND PASS BOKSBURG TAXI RANK DROP OFF AND LOAD, PROCEED STRAIGHT AND TURN RIGHT INTO RONDEBULT ROAD, OFF RAMP INTO M46, TURN LEFT INTO COMMISSIONER STREET, PROCEED STRAIGHT INTO EAST RAND STATION DROP OFF AND LOAD, PROCEED STRAIGHT INTO LINTON JONES STREET DROP OFF AND LOAD,PROCEED STRAIGHT INTO RAMAPHOSA SQUATTER CAMP DROP OFF AND LOAD,PROCEED STRAIGHT INTO DELMO GARDENS,PROCEED STRAIGHT INTO DELMO PARK DROP OFF AND LOAD,PROCEED STRAIGHT INTO ANGELO HOSTEL, TURN RIGHT INTO RAILWAY STREET,TURN RIGHT INTO PLANTATION STREET INTO GERMISTON STATION TAXI RANK DROP OFF AND LOAD AND RETURN BACK SAME ROUTE TO DUNSWART STATION TAXI RANK.
- 7.1.1.3 DUNSWART STATION TAXI RANK (Origin), JOHANNESBURG JACK MINCER TAXI RANK (Destination) -GPEMM(VBDTA)3129(1001JS1001YI10057246)FROM DUNSWART TAXI RAN LOAD,TURN LEFT INTO MIAN REEF ROAD,PROCEED STRAIGHT INTO CASON ROAD DROP OFF AND LOAD,TURN RIGHT INTO RIETFONTEIN ROAD,TURN RIGHT INTO BENTEL ROAD DROP OFF AND LOAD,PROCEED STRAIGHT INTO EAST RAND MALL DROP OFF AND LOAD,RETURN BACK TO BENTEL ROAD,TURN RIGHT INTO RIETFONTEIN ROAD,PROCEED STRAIGHT INTO R21,OFF RAMP INTO N12 TO WEST,PROCEED STRAIGHT AND OFF RAMP INTO R29,PROCEED STRAIGHT INTO BROADWAY ROAD,PROCEED STRAIGHT INTO KISHENER STREET,PROCEED STRAIGHT INTO BEZUIDENHOUT DROP OFF AND LOAD,PROCEED STRAIGHT INTO COMMISSIONER STREET,TURN RIGHT INTO TROY STREET,PROCEED STRAIGHT INTO TWIST STREET,TURN LEFT INTO PLEIN STREET INTO JOHANNEBURG JACK MINCER TAXI RANK DROP OFF AND LOAD.

RETURN ROUTE: FROM TAXI RANK, TURN LEFT INTO TWIST STREET, PROCEED STRAIGHT INTO SMITH STREET, TURN LEFT INTO BEZUIDENHOUT STREET ANDN RETURN BACK SAME ROUTE TO DUNSWART TAXI RANK.

- 7.1.1.3 BOKSBURG TOWN MARKET TAXI RANK (Origin), GERMISTON STATION MAIN TAXI RANK (Destination) -GPEMM(VBDTA)3130(1001NW1001N300057247)ROM BOKSBURG TAXI RANK LOAD,TURN LEFT INTO LEEWPOORT STREET, TURN RIGHT INTO RONDEBULT ROAD, OFF RAMP INTO M46, TURN LEFT INTO COMMISSIONER STREET, PROCEED STRAIGHT INTO EAST RAND STATION DROP OFF AND LOAD, PROCEED STRAIGHT INTO LINTON JONES STREET DROP OFF AND LOAD,PROCEED STRAIGHT INTO RAMOPHOSA SQUATTER CAMP DROP OFF AND LOAD,PROCEED STRAIGHT INTO DELMO GARDENS,PROCEED STRAIGHT INTO DELMO PARK DROP OFF AND LOAD,PROCEED STRAIGHT INTO ANGELO HOSTEL, TURN RIGHT INTO RAILWAY STREET,TURN RIGHT INTO PLANTATION STREET INTO GERMISTON STATION TAXI RANK DROP OFF AND LOAD AND RETURN BACK SAME ROUTE TO DUNSWART STATION TAXI RANK.
- 7.1.1.3 BOKSBURG TOWN MARKET TAXI RANK (Origin), BENONI STATION TAXI RANK (Destination) -GPEMM(VBDTA)3131(1001NW1000P100057248)3131 FROM BOKSBURG TAXI RANK LOAD, PROCEED STRAIGHT INTO LEEUWPOORT STREET DROP OFF AND LOAD, PROCEED STRAIGHT INTO COMMISSIONER STREET DROP OFF AND LOAD,TURN RIGHT INTO LINCOLN ROAD DROP OFF AND LOAD,TURN RIGHT INTO BIRMINGHAM STREET DROP OFF AND LOAD,TURN LEFT INTO LUTON ROAD INTO BENONI STATION TAXI RANK DROP OFF AND LOAD AND RETURN BACK SAME ROUTE TO BOSBURG TAXI RANK.
- 7.1.1.3 VOSLOORUS TRANSFER TAXI RANK (Origin), BENONI STATION-LAKESIDE MAIN TAXI RANK (Destination) -GPEMM(VBDTA)3132(10010V1001SY00057249)FROM VOSLOORUS TRANSFER TAXI RANK LOAD,TURN RIGHT INTO BARRY MARAIS STREET,TURN RIGHT INTO VAN DYK STREET,TURN RIGHT INTO BRAKPAN ROAD,DROP

OFF AT CARNIVAL CITY, TURN LEFT INTO HEIDELBURG ROAD, PROCEED STRAIGHT ANDN TURN LEFT INTO ACTOVILLE, TURN RIGHT INTO LUTON STREET, INTO BENONI STATION TAXI RANK DROP OFF AND LOAD, PROCEED STRAIGHT INTO LIVERPOOL STREET, TURN RIGHT INTO HARPUR STREET, TURN LEFT INTO VOORTREKKER STREET, PROCEED STRAIGHT INTO NORTHMEAD, PROCEED STRAIGHT INTO SOUTH AND MAIN STREET DROP OFF AND LOAD, PROCEED STRAIGHT INTO LAKEIDE MALL TAXI RANK DROP OFF AND LOAD.

RETURN ROUTE: FROM LAKESIDE MALL TAXI RANK, TURN LEFT INTO WILLSTEAD STREET, TURN LEFT INTO VOORTREKKER STREET, TURN RIGHT INTO TOM JONES STREET, INTO HEIDELBURG ROAD INTO VOSLOORUS TRANFER TAXI RANK.

7.1.1.3 VOSLOORUS TRANSFER TAXI RANK (Origin), BENONI STATION-LAKESIDE MAIN TAXI RANK (Destination) -GPEMM(VBDTA)3132A1(10010V1001SY00057250)FROM VOSLOORUS TRANSFER TAXI RANK LOAD,TURN RIGHT INTO BARRY MARAIS STREET,PROCEED STRAIGHT AND JOIN VAN DYK STREET,TURN RIGHT INTI JUBILLEE STREET,PROCEED STRAIGHT INTO CARNIVAL MALL DROP OFF AND LOAD,TURN LEFT INTO HEIDELBURG ROAD, PROCEED STRAIGHT ANDN TURN LEFT INTO ACTOVILLE,TURN RIGHT INTO LUTON STREET,INTO BENONI STATION TAXI RANK DROP OFF AND LOAD,PROCEED STRAIGHT INTO LOAD,STREET,TURN RIGHT INTO HARPUR STREET,TURN LEFT INTO VOORTREKKER STREET,PROCEED STRAIGHT INTO NORTHMEAD,PROCEED STRAIGHT INTO SOUTH AND MAIN STREET DROP OFF AND LOAD,PROCEED STRAIGHT INTO LAKESIDE MALL TAXI RANK DROP OFF AND LOAD.

RETURN ROUTE: FROM LAKESIDE MALL TAXI RANK, TURN LEFT INTO WILLSTEAD STREET , TURN LEFT INTO VOORTREKKER STREET, TURN RIGHT INTO TOM JONES STREET, INTO HEIDELBURG ROAD INTO VOSLOORUS TRANFER TAXI RANK.

7.1.1.3 EAST RAND MALL TEMPORARY ALLOCATED TAXI RANK (Origin), DAVEYTON MAIN TAXI RANK (Destination) -GPEMM(VBDTA)3134(1001001001K000057251)FROM EAST RAND MALL ALLOCATED TAXI RANK LOAD, TURN RIGHT INTO NORTH RAND ROAD DROP OFF AND LOAD,TURN LEFT INTO ATLAS ROAD DROP OFF LOAD,PROCEED STRAIGHT AND JOIN N12,OFF RAMP INTO HEALD ROAD,TURN RIGHT INTO R51 DROP OFF AND LOAD,PROCEED STRAIGHT INTO DAVEYTON TAXI RANK DROP OFF AND LOAD AND RETURN BACK SAME ROUTE TO EAST RAND MALL TEMPORARY ALLOCATED TAXI RANK.

ALTERNATIVE RETURN ROUTE: FROM THE TAXI RANK, TURN LEFT INTO EISELEN STREET, TURN RIGHT INTO HEALD ROAD, PROCEED STRAIGHT AND JOIN HARRY GWALA, PROCEED STRAIGHT INTO CLOVERDEAN, TURN LEFT INTO PUTFONTEIN ROAD, PROCEED STRAIGHT AND TURN RIGHT INTO N12, TURN LEFT INTO RIETFONTEIN ROAD, INTO EAST RAND MALL TEMPORARY ALLOCATED TAXI RANK.

- 7.1.1.4 DUNSWART STATION TAXI RANK (Origin), Pongola Taxi Rank (Destination) -GPEMM(VBDTA)3108.INP(1001JS20019F10119225)FROM DUNSWART STATION TAXI RANK LOAD, TURN RIGHT INTO MAIN REEF ROAD, TURN RIGHT INTO VAN DYK, TURN LEFT INTO JUBILEE ROAD, TURN RIGHT INTO HEIDELBERG ROAD AND TURN LEFT INTO N17 FREEWAY TO LEANDRA, TURN RIGHT INTO N2 ROAD, PROCEED STRAIGHT INTO KINROSS DROP OFF, PASS THE FOLLOWING TOWNS: TRICHARDT DROP OFF, BETHAL DROP OFF, ERMELO DROP OFF, PIET RETIEF TAXI RANK DROP OFF, PROCEED STRAIGHT INTO PONGOLA TAXI RANK DROP OFF AND LOAD AND RETURN BACK SAME ROUTE TO DUNSWART STATION TAXI RANK.
- 7.1.1.4 VOSLOORUS TRANSFER TAXI RANK (Origin), Pietermaritzburg Taxi Rank (Destination) -GPEMM(VBDTA)3109.INP(1001OV20018310119226)FROM VOSLOORUS TRANSFER TAXI RANK LOAD, TURN RIGHT INTO BARRY MARAIS ROAD, TURN LEFT INTO N3, PROCEED STRAIGHT INTO HEIDELBERG, PASS THE FOLLOWING TOWNS: VILLIERS, WARDEN, HARRYSMITH, DROP OFF, VAN REENEN, PROCEED STRAIGHT INTO LADYSMITH TAXI RANK DROP OFF, PROCEED STRAIGHT INTO COLENZO, ESCOURT, MOOI RIVER INTO PIETERMARITZBURG TAXI RANK DROP OFF ONLY AND RETURN BACK SAME ROUTE TO LADYSMITH TAXI RANK LOAD AND RETURN BACK SAME ROUTE TO VOSLOORUS TRANSFER TAXI RANK.
- 7.1.1.4 VOSLOORUS TRANSFER TAXI RANK (Origin), Pietersburg Central (Pietersburg) (Destination) -GPEMM(VBDTA)3110.INP(10010V52090G10119227)FROM VOSLOORUS TRANSFER TAXI RANK, TURN RIGHT INTO BARRY MARAIS ROAD, TURN LEFT INTO M43, TURN LEFT INTO RIETFONTEIN ROAD, PROCCED STRAIGHT AND JOIN R21, AND PASS JOHANNESBURG INTERNATIONAL AIRPORT, PROCEED AND TURN LEFT ON THE OFF RAMP JOINING N1, PROCEED STRAIGHT INTO PIETERSBURG FREEWAY AND INTO PIETERSBURG STATION DROP OFF AND LOAD AND RETURN BACK SAME ROUTE TO VOSLOORUS TRANSFER TAXI RANK.
- 7.1.1.4 VOSLOORUS TRANSFER TAXI RANK (Origin), Ulundi Plaza Taxi Rank (Destination) -GPEMM(VBDTA)3112.INP(10010V20019I10119229)FROM VOSLOORUS TRANSFER TAXI RANK LOAD TURN RIGHT INTO BARRY MARAIS, TURN LEFT INTO N3, TURN LEFT INTO R23 BALFOUR ROAD, PROCEED STRAIGHT INTO MPUMALANGA, PROCEED STRAIGHT INTO R23, PROCEED STRAIGHT INTO STANDERTON TAXI RANK DROP OFF RETURN BACK TO R23, TURN RIGHT INTO ROMBARD STREET, TURN LEFT INTO

HANDEL STREET, PROCEED STRAIGHT INTO VOLKRUST TAXI RANK DROP OFF, PROCEED STRAIGHT INTO N11, TURN LEFT INTO R34, PASS UTRECHT R33, TURN LEFT INTO R34, PROCEED STRAIGHT INTO VRYHEID ROAD, INTO VRYHEID TAXI RANK DROP OFF, PASS BABANANGO, PROCEED STRAIGHT INTO R34 MELMOTH ROAD, PROCEED STRAIGHT INTO MELMOTH TAXI RANK DROP OFF, TURN RIGHT INTO PRINCESS MAGOGO STREET, PROCEED STRAIGHT INTO R66 MAHLABATHINI, TURN RIGHT INTO MKABAYI STREET, PROCEED STRAIGHT INTO R66 MAHLABATHINI, TURN RIGHT INTO MKABAYI STREET, PROCEED STRAIGHT INTO R66 MAHLABATHINI, TURN RIGHT INTO MKABAYI STREET, PROCEED STRAIGHT INTO R66 MAHLABATHINI, TURN RIGHT INTO MKABAYI STREET, PROCEED STRAIGHT INTO R66 MAHLABATHINI, TURN RIGHT INTO MKABAYI STREET, PROCEED STRAIGHT INTO R66 MAHLABATHINI, TURN RIGHT INTO MKABAYI STREET, PROCEED STRAIGHT INTO ULUNDI TAXI RANK DROP OFF AND LOAD AND RETURN BACK SAME ROUTE TO VOSLOORUS TRANSFER TAXI RANK.

7.1.1.4 VOSLOORUS TRANSFER TAXI RANK (Origin), Ulundi Plaza Taxi Rank (Destination) -GPEMM(VBDTA)3112..A1.INP(10010V20019I10119230)FROM VOSLOORUS TRANSFER TAXI RANK LOAD TURN RIGHT INTO BARRY MARAIS, TURN LEFT INTO N3, TURN LEFT INTO R23 BALFOUR ROAD, PROCEED STRAIGHT INTO MPUMALANGA, PROCEED STRAIGHT INTO R23, PROCEED STRAIGHT INTO STANDERTON TAXI RANK DROP OFF RETURN BACK TO R23, TURN RIGHT INTO ROMBARD STREET, TURN LEFT INTO HANDEL STREET, PROCEED STRAIGHT INTO VOLKRUST TAXI RANK DROP OFF, PROCEED STRAIGHT INTO N11, TURN LEFT INTO R34, PASS UTRECHT R33, TURN LEFT INTO R34, PROCEED STRAIGHT INTO VRYHEID ROAD, INTO VRYHEID TAXI RANK DROP OFF, PASS BABANANGO, PROCEED STRAIGHT INTO R34 MELMOTH ROAD, PROCEED STRAIGHT INTO MELMOTH TAXI RANK DROP OFF, TURN RIGHT INTO PRINCESS MAGOGO STREET, PROCEED STRAIGHT INTO R66 MAHLABATHINI, TURN LEFT INTO R244 NTLAZATSHE ROAD, TURN LEFT INTO R700 DLEBE ROAD, PROCEED STRAIGHT INTO ULUNDI TAXI RANK DROP OFF AND LOAD AND RETURN BACK SAME ROUTE TO VOSLOORUS TRANSFER TAXI RANK.

- 7.1.1.4 VOSLOORUS TRANSFER TAXI RANK (Origin), Vryheid Taxi Rank (Destination) -GPEMM(VBDTA)3124.INP(10010V2001A410119231)FROM VOSLOORUS TRANSFER TAXI RANK LOAD, TURN RIGHT INTO BARRY MARAIS, TURN LEFT INTO N3, TURN LEFT INTO R23 BALFOUR ROAD, PROCEED STRAIGHT INTO MPUMALANGA, PROCEED STRAIGHT INTO R23, PROCEED STRAIGHT INTO STANDERTON TAXI RANK DROP OFF RETURN BACK TO R23, TURN RIGHT INTO ROMBARD STREET, TURN LEFT INTO HANDEL STREET, PROCEED STRAIGHT INTO VOLKRUST TAXI RANK DROP OFF, TURN LEFT INTO N11, TURN LEFT INTO R34 UTRECHT, PROCEED STRAIGHT AND TURN LEFT INTO VRYHEID TOWN INTO VRYHEID TAXI RANK DROP OFF, PROCEED STRAIGHT INTO MONDLO TAXI RANK DROP OFF AND LOAD AND RETURN BACK SAME ROUTE TO VOSLOORUS TRANSFER TAXI RANK.
- 7.1.1.4 VOSLOORUS TRANSFER TAXI RANK (Origin), Nqutu Taxi Rank (Destination) -GPEMM(VBDTA)3126.INP(10010V2001A010119233)FROM VOSLOORUS TRANSFER TAXI RANK LOAD, TURN RIGHT INTO BARRY MARAIS ROAD, TURN LEFT INTO N3 FREEWAY, PASS HEIDELBURG AND TURN LEFT INTO R23, PASS THE FOLLOWING TOWNS :BALFOUR, GREYLINGSTAD, STANDERTON, VOLKSRAST, PROCEED STRAIGHT AND JOIN N11, PASS NEWCASTLE, TURN LEFT INTO DUNNOUSER, TURN LEFT INTO R621, DUNDEE ROAD, TURN LEFT INTO DUNDEE TAXI RANK DROP OFF, RETURN BACK TO R621, TURN LEFT INTO R68, PROCEED STRAIGHT INTO NQUTU TAXI RANK DROP OFF AND LOAD AND RETURN BACK SAME ROUTE TO VOSLOORUS TRANSFER TAXI RANK. ALTERNATIVE RETURN ROUTE: FROM NQUTHU TAXI RANK TURN RIGHT INTO R34, PROCEED STRAIGHT INTO BLOOD RIVER, PROCEEED STRAIGHT INTO UTRECHT, PROCEED STRAIGHT AND JOIN N11, BACK SAME ROUTE TO VOSLOORUS TRANSFER TAXI RANK.
- 7.1.1.4 VOSLOORUS TRANSFER TAXI RANK (Origin), Newcastle Taxi Rank (Destination) -GPEMM(VBDTA)3133.INP(10010V20018Z10119234)FROM VOSLOORUS TRANSFER TAXI RANK LOAD, TURN RIGHT INTO BARRY MARAIS ROAD, TURN LEFT INTO N3 FREEWAY, PASS HEIDELBURG AND TURN LEFT INTO R23, PASS THE FOLLOWING TOWNS: BALFOUR, GREYLINGSTAD, STANDERTON, VOLKSRAST, PROCEED STRAIGHT AND JOIN N11, PROCEED STRAIGHT INTO NEWCASTLE TAXI RANK DROP OFF AND LOAD AND RETURN BACK SAME ROUTE TO VOSLOORUS TRANSFER TAXI RANK.
- 7.1.1.4 VOSLOORUS TRANSFER TAXI RANK (Origin), Dennilton (Greater Groblersdal Rural) (Destination) -GPEMM(VBDTA)3137.INP(10010V8200UX10119236)FROM DUNSWARTSTATION TAXI RANK LOAD, PROCEED STRAIGHT INTO ATLAS ROAD, TURN RIGHT INTO N12 FREEWAY OFF-RAMP, PROCEED STRAIGHT INTO OLD PRETORIA ROAD R25, PROCEED STRAIGHT INTO BAPSFONTEIN DROP OFF, PROCEED STRAIGHT INTO BRONKHORSPRUIT DROP OFF, PROCEED STRAIGHT INTO VERENA DROP OFF, PROCEED STRAIGHT INTO DENNILTON TAXI RANK DROP OFF AND LOAD, AND RETURN BACK THE SAME ROUTE TO VOSLOORUS TRAN SFER TAXI RANK.
- 7.1.1.4 VOSLOORUS TRANSFER TAXI RANK (Origin), Nkandla Taxi Rank (Destination) -GPEMM(VBDTA)3141.INP(10010V20019Z10119238)FROM VOSLOORUS TRANSFER TAXI RANK LOAD, TURN RIGHT INTO BARRY MARAIS ROAD, TURN LEFT INTO N3, PASS HEIDELBURG, PROCEED STRAIGHT AND OFF RAMP INTO R23, PROCEED STRAIGHT INTO BALFOUR, PROCEED STRAIGHT AND PASS STANDERTON, TURN RIGHT INTO N11, TURN LEFT INTO R34, PROCEED STRAIGHT INTO UTRECHT, PROCEED STRAIGHT AND PASS BLOOD RIVER, PROCEED STRAIGHT AND PASS NQUTHU, PROCEED STRAIGHT AND TURN RIGHT INTO P50/3 ROAD, PROCEED STRAIGHT INTO FORTRUIS SHOP, DROP OFF, PROCEED STRAIGHT INTO NKANDLA, TURN

RIGHT INTO NKANDLA TAXI RANK DROP OFF AND LOAD AND RETURN BACK SAME ROUTE TO VOSLOORUS TRANSFER TAXI RANK.

- 7.1.1.5 VOSLOORUS TRANSFER TAXI RANK (Origin), Babanango Taxi Rank (Destination) -GPEMM(VBDTA)3142.INP(10010V20019R10119240)FROM VOSLOORUS TRANSFER TAXI RANK LOAD TURN RIGHT INTO BARRY MARAIS ROAD, TURN LEFT INTO N3, PASS HEIDELBURG, TURN LEFT INTO R23, PASS BALFOUR, GREYLINGSTAD, STANDERTON, VOLKRAST, PROCEED STRAIGHT AND JOIN N11, TURN LEFT INTO UTRECHT R34, PROCEED STRAIGHT INTO BLOOD RIVER, PROCEED STRAIGHT INTO NQUTHU TAXI RANK, PROCEED STRAIGHT INTO BABANANGO TAXI RANK DROP OFF AND LOAD AND RETURN BACK SAME ROUTE TO VOSLOORUS TRANSFER TAXI RANK.
- 7.1.1.5 VOSLOORUS TRANSFER TAXI RANK (Origin), Dundee Taxi Rank (Destination) -GPEMM(VBDTA)3143.INP(10010V2001AT10119241)FROM VOSLOORUS TRANSFER TAXI RANK LOAD, TURN RIGHT INTO BARRY MARAIS ROAD, TURN LEFT INTO N3, PASS HEIDELBURG, TURN LEFT INTO R23, PASS BALFOUR, GREYLINGSTAD, STANDERTON, VOLKRAST, PROCEED STRAIGHT AND JOIN N11, PASS NEW CASTLE, TURN LEFT INTO DUNHOUSER R621, TURN LEFT INTO DUNDEE TAXI RANK DROP OFF AND LOAD AND RETURN BACK SAME ROUTE TO VOSLOORUS TRANSFER TAXI RANK.
- 7.1.1.5 VOSLOORUS TRANSFER TAXI RANK (Origin), Nongoma Taxi Rank (Destination) -GPEMM(VBDTA)3144.INP(10010V20019H10119242)FROM VOSLOORUS TRANSFER TAXI RANK LOAD, TURN RIGHT INTO BARRY MARAIS ROAD, TURN LEFT INTO N3, PASS HEIDELBURG,TURN LEFT INTO R23, PASS BALFOUR, GREYLINGSTAD, STANDERTON, BOMBARD STREET, HANDEL STREET, BOTHA ROAD, STANDERTON TOWN, VOLKRAST, JUBERT LAINGSNER VOLKRAST TOWNPROCEED STRAIGHT AND JOIN N11, TURN LEFT INTO R34, PASS UTRECHT ROAD, TURN LEFT INTO BLOOD RIVER, PROCEED STRAIGHT INTO VRYHEID TOWN, TURN LEFT INTO HLOBANE R69, PASS ALFA, PASS NGOME, TURN RIGHT INTO R618, PROCEED STRAIGHT INTO NONGOMA TAXI RANK DROP OFF AND LOAD AND RETURN BACK SAME ROUTE TO VOSLOORUS TRANSFER TAXI RANK.

5) 1 x 11 (Seating)

3) 4138 MBATHA STREET, VOSLOORUS, BOKSBURG, 1475 Vosloorus & Boksburg District Taxi Association

Gazette Number: EKU - New OL EXP 04 (26 Jun 2016)

1) AOGPGP0119410 2) SM NKOSI 6511035286087

2

- 4) not available New OL
- 6)
- 7.1.) Proposed List of Routes
- 7.1.1.) Minibus taxi-type service
- 7.1.1.1. VOSLOORUS TRANSFER TAXI RANK (Origin), JOHANNESBURG JACK MINCER TAXI RANK (Destination) -GPEMM(VBDTA)3101(10010V1001YI10057213)FROM VOSLOORUS TRANSFER TAXI RANK LOAD, PROCEED STRAIGHT INTO N3, PROCEED STRAIGHT INTO M2 WEST PROCEED OFF RAMP LEFT INTO CLEVELAND DROP OFF, RETURN BACK TO M2 WEST OFF RAMP LEFT INTO BENROSE DROP OFF, RETURN BACK TO M2 WEST PROCEED STRAIGHT AND OFF RAMP INTO JOE SLOVO DRIVE PROCEED AND TURN LEFT INTO MOSELEY STREET DROP OFF TURN RIGHT INTO END STREET DROP OFF, TURN LEFT INTO JEPPE STREET DROP OFF PROCEED STRAIGHT AND TURN RIGHT INTO KRUIS STREET DROP OFF, TURN RIGHT INTO BREE STREET DROP OFF AND TURN LEFT INTO WANDERERS STREET DROP OFF, TURN RIGHT INTO PLEIN STREET DROP OFF PROCEED STRAIGHT INTO JOHANNESBURG JACK MINCER TAXI RANK DROP OFF AND LOAD. IN RETURN TURN RIGHT INTO PLEIN STREET, TURN RIGHT INTO BANKET STREET, TURN LEFT INTO BREE STREET, TURN LEFT INTO END STREET, TURN RIGHT INTO BANKET STREET, TURN LEFT INTO BREE STREET, TURN LEFT INTO END STREET, TURN RIGHT INTO BANKET STREET, TURN LEFT INTO BREE STREET, TURN LEFT INTO END STREET, TURN RIGHT INTO BANKET STREET, TURN RIGHT INTO SIVERWRIGHT AVENUE M2 EAST, RETURN BACK THE SAME ROUTE TO VOSLOORUS TRANSFER TAXI RANK.
- 7.1.1.2. VOSLOORUS TRANSFER TAXI RANK (Origin), JOHANNESBURG JACK MINCER TAXI RANK (Destination) -GPEMM(VBDTA)3101A1(10010V1001YI10057214)FROM VOSLOORUS TRANSFER TAXI RANK LOAD, PROCEED STRAIGHT INTO N3, PROCEED STRAIGHT INTO M2 WEST PROCEED OFF RAMP LEFT INTO CLEVELAND DROP OFF, RETURN BACK TO M2 WEST OFF RAMP LEFT INTO BENROSE DROP OFF, RETURN BACK TO M2 WEST PROCEED STRAIGHT AND OFF RAMP LEFT INTO JOE SLOVO DRIVE PROCEED AND TURN LEFT INTO ANDERSON STREET DROP OFF, TURN RIGHT INTO TROYE STREET DROP OFF, TURN LEFT INTO JEPPE STREET DROP OFF, TURN RIGHT INTO KRUIS STREET DROP OFF, TURN RIGHT INTO BREE STREET DROP OFF AND TURN LEFT INTO WANDERERS STREET DROP OFF, TURN RIGHT INTO BREE STREET DROP OFF PROCEED STRAIGHT INTO JOHANNESBURG JACK MINCER TAXI RANK DROP OFF AND LOAD. IN RETURN TURN RIGHT INTO PLEIN STREET, TURN RIGHT INTO BANKET STREET, TURN LEFT INTO BREE STREET, TURN LEFT INTO PLEIN STREET, TURN RIGHT INTO BANKET STREET, TURN LEFT INTO BREE STREET, TURN LEFT INTO PLEIN STREET, TURN RIGHT INTO BANKET STREET, TURN LEFT INTO BREE STREET, TURN LEFT INTO END STREET, TURN RIGHT INTO BANKET STREET, TURN RIGHT INTO SIVERWRIGHT AVENUE M2 EAST, RETURN BACK THE SAME ROUTE TO VOSLOORUS TRANSFER TAXI RANK.
- 7.1.1.3. Vosloorus Taxi Rank (Origin), JOHANNESBURG JACK MINCER TAXI RANK (Destination) -GPEMM(VBDTA)3102(10017V1001YI10057215)FROM VOSLOORUS SEBENZA TAXI RANK LOAD, TURN RIGHT

INTO SAM SEKOATI STREET, TURN RIGHT INTO BARRY MARIAS STREET AND TURN LEFT INTO N3, PROCEED STRAIGHT INTO M2 WEST PROCEED OFF RAMP LEFT INTO CLEVELAND DROP OFF, RETURN BACK TO M2 WEST OFF RAMP LEFT INTO BENROSE DROP OFF, RETURN BACK TO M2 WEST PROCEED STRAIGHT AND OFF RAMP LEFT INTO JOE SLOVO DRIVE PROCEED AND TURN LEFT INTO MOSELEY STREET DROP OFF TURN RIGHT INTO END STREET DROP OFF, TURN LEFT INTO JEPPE STREET DROP OFF PROCEED STRAIGHT AND TURN RIGHT INTO KRUIS STREET DROP OFF, TURN RIGHT INTO BREE STREET DROP OFF AND TURN LEFT INTO WANDERERS STREET DROP OFF, TURN RIGHT INTO PLEIN STREET DROP OFF PROCEED STRAIGHT INTO JOHANNESBURG JACK MINCER TAXI RANK DROP OFF AND LOAD.

STREET, TURN LEFT INTO END STREET, TURN RIGHT INTO ROCKEY STREET, TURN RIGHT INTO SIVERWRIGHT AVENUE M2 EAST, RETURN BACK THE SAME ROUTE TO VOSLOORUS TRANSFER TAXI RANK.

7.1.1.4. Vosloorus Taxi Rank (Origin), JOHANNESBURG JACK MINCER TAXI RANK (Destination) -GPEMM(VBDTA)3102A1(10017V1001YI10057216)FROM SEBENZA TAXI RANK LOAD, TURN RIGHT INTO SAM SEKOATI STREET, TURN RIGHT INTO BARRY MARIAS STREET AND TURN LEFT INTO N3 , PROCEED STRAIGHT INTO M2 WEST PROCEED OFF RAMP LEFT INTO CLEVELAND DROP OFF, RETURN BACK TO M2 WEST OFF RAMP LEFT INTO BENROSE DROP OFF, RETURN BACK TO M2 WEST PROCEED STRAIGHT AND OFF RAMP LEFT INTO JOE SLOVO DRIVE PROCEED AND TURN LEFT INTO ANDERSON STREET DROP OFF, TURN RIGHT INTO TROYE STREET DROP OFF, TURN LEFT INTO JEPPE STREET DROP OFF, TURN RIGHT INTO KRUIS STREET DROP OFF, TURN RIGHT INTO BREE STREET DROP OFF AND TURN LEFT INTO WANDERERS STREET DROP OFF, TURN RIGHT INTO PLEIN STREET DROP OFF PROCEED STRAIGHT INTO JOHANNESBURG JACK MINCER TAXI RANK DROP OFF AND LOAD.

IN RETURN TURN RIGHT INTO PLEIN STREET, TURN RIGHT INTO BANKET STREET, TURN LEFT INTO BREE STREET, TURN LEFT INTO END STREET, TURN RIGHT INTO ROCKEY STREET, TURN RIGHT INTO SIVERWRIGHT AVENUE M2 EAST, RETURN BACK THE SAME ROUTE TO VOSLOORUS TRANSFER TAXI RANK.

- 7.1.1.5. VOSLOORUS CORNER MZUKUZA STREET & KUSASA STREET TEMPORARY ALLOCATED TAXI RANK (Origin), JOHANNESBURG JACK MINCER TAXI RANK (Destination) - GPEMM(VBDTA)3103(10022N1001YI10057217)FROM VOSLOORUS CORNER MZUKUZA STREET & KUSASA STREET TEMPORARY ALLOCATED TAXI RANK LOAD. TURN LEFT INTO KUSASA STREET, TURN RIGHT INTO NGUZA STREET, OR PROCEED AND JOIN SAM SEKOATI AVENUE, TURN LEFT SITHOHIMELA STREET, TURN RIGHT INTO SAM SEKOATI AVENUE, TURN RIGHT INTO BARRY MARIAS STREET AND TURN LEFT INTO N3, PROCEED STRAIGHT INTO M2 WEST PROCEED OFF RAMP LEFT INTO CLEVELAND DROP OFF, RETURN BACK TO M2 WEST OFF RAMP LEFT INTO BENROSE DROP OFF, RETURN BACK TO M2 WEST PROCEED STRAIGHT AND OFF RAMP LEFT INTO JOE SLOVO DRIVE PROCEED AND TURN LEFT INTO ANDERSON STREET DROP OFF, TURN RIGHT INTO TROYE STREET DROP OFF, TURN LEFT INTO JEPPE STREET DROP OFF, TURN RIGHT INTO KRUIS STREET DROP OFF, TURN RIGHT INTO BREE STREET DROP OFF AND TURN LEFT INTO WANDERERS STREET DROP OFF, TURN RIGHT INTO PLEIN STREET DROP OFF PROCEED STRAIGHT INTO JOHANNESBURG JACK MINCER TAXI RANK DROP OFF AND LOAD. IN RETURN TURN RIGHT INTO PLEIN STREET, TURN RIGHT INTO BANKET STREET, TURN LEFT INTO BREE STREET, TURN LEFT INTO END STREET, TURN RIGHT INTO ROCKEY STREET, TURN RIGHT INTO SIVERWRIGHT AVENUE M2 EAST. RETURN BACK THE SAME ROUTE TO VOSLOORUS CORNER MZUKUZA STREET & KUSASA STREET TEMPORARY ALLOCATED TAXI RANK.
- 7.1.1.6. VOSLOORUS CORNER MZUKUZA STREET & KUSASA STREET TEMPORARY ALLOCATED TAXI RANK (Origin), JOHANNESBURG JACK MINCER TAXI RANK (Destination) - GPEMM(VBDTA)3103A1(10022N1001Y110057218)FROM VOSLOORUS CORNER MZUKUZA STREET & KUSASA STREET TEMPORARY ALLOCATED TAXI RANK LOAD, TURN LEFT INTO KUSASA STREET, TURN RIGHT INTO NGUZA STREET, OR PROCEED STRAIGHT AND JOIN SAM SEKOATI AVENUE, TURN LEFT INTO SITHOHIMELA STREET, TURN RIGHT INTO SAM SEKOATI AVENUE, TURN RIGHT INTO BARRY MARIAS STREET AND TURN LEFT INTO N3 , PROCEED STRAIGHT INTO M2 WEST PROCEED OFF RAMP LEFT INTO CLEVELAND DROP OFF, RETURN BACK TO M2 WEST OFF RAMP LEFT INTO BENROSE DROP OFF, RETURN BACK TO M2 WEST PROCEED STRAIGHT AND OFF RAMP LEFT INTO JOE SLOVO DRIVE PROCEED AND TURN LEFT, PROCEED STRAIGHT AND OFF RAMP LEFT INTO JOE SLOVO DRIVE PROCEED AND TURN LEFT, PROCEED STRAIGHT AND OFF RAMP LEFT INTO JOE SLOVO DRIVE PROCEED AND TURN LEFT INTO MOSELEY STREET DROP OFF TURN RIGHT INTO END STREET DROP OFF, TURN LEFT INTO JEPPE STREET DROP OFF PROCEED STRAIGHT AND TURN RIGHT INTO KRUIS STREET DROP OFF, TURN RIGHT INTO BREE STREET DROP OFF AND TURN LEFT INTO WANDERERS STREET DROP OFF, TURN RIGHT INTO PLEIN STREET DROP OFF PROCEED STRAIGHT INTO JOHANNESBURG JACK MINCER TAXI RANK DROP OFF AND LOAD.

IN RETURN TURN RIGHT INTO PLEIN STREET, TURN RIGHT INTO BANKET STREET, TURN LEFT INTO BREE STREET, TURN LEFT INTO END STREET, TURN RIGHT INTO ROCKEY STREET, TURN RIGHT INTO SIVERWRIGHT AVENUE M2 EAST, RETURN BACK THE SAME ROUTE TO VOSLOORUS TRANSFER TAXI RANK.

7.1.1.7. VOSLOORUS LESEDI TAXI RANK (Origin), JOHANNESBURG JACK MINCER TAXI RANK (Destination) -GPEMM(VBDTA)3104(1002201001YI10057219)FROM VOSLOORUS LESEDI TAXI RANK LOAD, TURN RIGHT INTO MC BOTHA STREET, TURN LEFT INTO MOAGI STREET PROCEED AND JOIN T.P SILUMA DRIVE AND TURN RIGHT INTO BRICKFIELD ROAD AND TURN LEFT INTO N3 WEST PROCEED STRAIGHT INTO M2 WEST PROCEED OFF RAMP LEFT INTO CLEVELAND DROP OFF, RETURN BACK TO M2 WEST OFF RAMP LEFT INTO BENROSE DROP OFF, RETURN BACK TO M2 WEST PROCEED STRAIGHT AND OFF RAMP LEFT INTO JOE SLOVO DRIVE PROCEED AND TURN LEFT, PROCEED STRAIGHT AND OFF RAMP LEFT INTO JOE SLOVO DRIVE PROCEED AND TURN LEFT INTO MOSELEY STREET DROP OFF TURN RIGHT INTO END STREET DROP OFF, TURN LEFT INTO JEPPE STREET DROP OFF PROCEED STRAIGHT AND TURN RIGHT INTO KRUIS STREET

DROP OFF, TURN RIGHT INTO BREE STREET DROP OFF AND TURN LEFT INTO WANDERERS STREET DROP OFF, TURN RIGHT INTO PLEIN STREET DROP OFF PROCEED STRAIGHT INTO JOHANNESBURG JACK MINCER TAXI RANK DROP OFF AND LOAD.

IN RETURN TURN RIGHT INTO PLEIN STREET, TURN RIGHT INTO BANKET STREET, TURN LEFT INTO BREE STREET, TURN LEFT INTO END STREET, TURN RIGHT INTO ROCKEY STREET, TURN RIGHT INTO SIVERWRIGHT AVENUE M2 EAST, RETURN BACK THE SAME ROUTE TO VOSLOORUS LESEDI TAXI RANK.

7.1.1.8. VOSLOORUS LESEDI TAXI RANK (Origin), JOHANNESBURG JACK MINCER TAXI RANK (Destination) -GPEMM(VBDTA)3104A1(1002201001YI10057220)FROM VOSLOORUS LESEDI TAXI RANK LOAD, TURN RIGHT INTO MC BOTHA STREET, TURN LEFT INTO MOAGI STREET PROCEED AND JOIN T.P SILUMA DRIVE AND TURN RIGHT INTO BRICKFIELD ROAD AND TURN LEFT INTO N3 WEST PROCEED STRAIGHT INTO M2 WEST PROCEED OFF RAMP LEFT INTO CLEVELAND DROP OFF, RETURN BACK TO M2 WEST OFF RAMP LEFT INTO BENROSE DROP OFF, RETURN BACK TO M2 WEST PROCEED STRAIGHT AND OFF RAMP LEFT INTO JOE SLOVO DRIVE PROCEED AND TURN LEFT, PROCEED STRAIGHT AND OFF RAMP LEFT INTO JOE SLOVO DRIVE PROCEED AND TURN LEFT, PROCEED STRAIGHT AND OFF RAMP LEFT INTO JOE SLOVO DRIVE PROCEED AND TURN LEFT INTO ANDERSON STREET DROP OFF, TURN RIGHT INTO TROYE STREET DROP OFF, TURN LEFT INTO JEPPE STREET DROP OFF, TURN RIGHT INTO KRUIS STREET DROP OFF, TURN RIGHT INTO BREE STREET DROP OFF AND TURN LEFT INTO WANDERERS STREET DROP OFF, TURN RIGHT INTO PLEIN STREET DROP OFF PROCEED STRAIGHT INTO JOHANNESBURG JACK MINCER TAXI RANK DROP OFF AND LOAD.

IN RETURN TURN RIGHT INTO PLEIN STREET, TURN RIGHT INTO BANKET STREET, TURN LEFT INTO BREE STREET, TURN LEFT INTO END STREET, TURN RIGHT INTO ROCKEY STREET, TURN RIGHT INTO SIVERWRIGHT AVENUE M2 EAST, RETURN BACK THE SAME ROUTE TO VOSLOORUS LESEDI TAXI RANK.

7.1.1.9. VOSLOORUS PHASE 1 NGANU STREET TEMPORARY ALLOCATED TAXI RANK (Origin), JOHANNESBURG JACK MINCER TAXI RANK (Destination) - GPEMM(VBDTA)3105(10022P1001Y110057221)FROM VOSLOORUS PHASE 1 NGANU STREET TEMPORARY ALLOCATED TAXI RANK LOAD, TURN RIGHT INTO NGUNU STREET PROCEED AND TURN RIGHT INTO KHOZA STREET, TURN LEFT INTO ROETS DRIVE PROCEED AND TURN RIGHT INTO MCO BOTHA STREET, TURN LEFT INTO MOAGI STREET PROCEED AND JOIN T.P SILUMA DRIVE AND TURN RIGHT INTO BRICKFIELD ROAD AND TURN LEFT INTO N3 WEST PROCEED STRAIGHT INTO M2 WEST PROCEED OFF RAMP LEFT INTO CLEVELAND DROP OFF, RETURN BACK TO M2 WEST OFF RAMP LEFT INTO BENROSE DROP OFF, RETURN BACK TO M2 WEST PROCEED STRAIGHT AND OFF RAMP LEFT INTO JOE SLOVO DRIVE PROCEED AND TURN LEFT, PROCEED STRAIGHT AND OFF RAMP LEFT INTO JOE SLOVO DRIVE PROCEED AND TURN LEFT, PROCEED STRAIGHT AND OFF RAMP LEFT INTO JOE SLOVO DRIVE PROCEED AND TURN LEFT, PROCEED STRAIGHT AND OFF RAMP LEFT INTO JOE SLOVO DRIVE PROCEED AND TURN LEFT, PROCEED STRAIGHT AND OFF RAMP LEFT INTO JOE SLOVO DRIVE PROCEED AND TURN LEFT INTO MOSELEY STREET DROP OFF TURN RIGHT INTO END STREET DROP OFF, TURN LEFT INTO JEPPE STREET DROP OFF PROCEED STRAIGHT AND TURN RIGHT INTO KRUIS STREET DROP OFF, TURN RIGHT INTO BREE STREET DROP OFF AND TURN LEFT INTO WANDERERS STREET DROP OFF, TURN RIGHT INTO PLEIN STREET DROP OFF PROCEED STRAIGHT INTO JOHANNESBURG JACK MINCER TAXI RANK DROP OFF AND LOAD.

IN RETURN TURN RIGHT INTO PLEIN STREET, TURN RIGHT INTO BANKET STREET, TURN LEFT INTO BREE STREET, TURN LEFT INTO END STREET, TURN RIGHT INTO ROCKEY STREET, TURN RIGHT INTO SIVERWRIGHT AVENUE M2 EAST, RETURN BACK THE SAME ROUTE TO VOSLOORUS LESEDI TAXI RANK.

7.1.1.1 VOSLOORUS PHASE 1 NGANU STREET TEMPORARY ALLOCATED TAXI RANK (Origin), JOHANNESBURG JACK MINCER TAXI RANK (Destination) - GPEMM(VBDTA)3105A1(10022P1001YI10057222)FROM VOSLOORUS PHASE 1 NGANU STREET TEMPORARY ALLOCATED TAXI RANK LOAD, , TURN RIGHT INTO NGUNU STREET PROCEED AND TURN RIGHT INTO KHOZA STREET, TURN LEFT INTO ROETS DRIVE PROCEED AND TURN RIGHT INTO KHOZA STREET, TURN LEFT INTO ROETS DRIVE PROCEED AND TURN RIGHT INTO MC BOTHA STREET, TURN LEFT INTO MOAGI STREET PROCEED AND JOIN T.P SILUMA DRIVE AND TURN RIGHT INTO BRICKFIELD ROAD AND TURN LEFT INTO N3 WEST PROCEED STRAIGHT INTO M2 WEST PROCEED OFF RAMP LEFT INTO CLEVELAND DROP OFF, RETURN BACK TO M2 WEST OFF RAMP LEFT INTO BENROSE DROP OFF, RETURN BACK TO M2 WEST PROCEED STRAIGHT AND OFF RAMP LEFT INTO JOE SLOVO DRIVE PROCEED AND TURN LEFT, PROCEED STRAIGHT AND OFF RAMP LEFT INTO JOE SLOVO DRIVE PROCEED AND TURN LEFT INTO ANDERSON STREET DROP OFF, TURN RIGHT INTO TROYE STREET DROP OFF, TURN LEFT INTO JEPPE STREET DROP OFF, TURN RIGHT INTO KRUIS STREET DROP OFF, TURN RIGHT INTO BREE STREET DROP OFF AND TURN LEFT INTO WANDERERS STREET DROP OFF, TURN RIGHT INTO PLEIN STREET DROP OFF PROCEED STRAIGHT INTO JOHANNESBURG JACK MINCER TAXI RANK DROP OFF AND LOAD.

IN RETURN TURN RIGHT INTO PLEIN STREET, TURN RIGHT INTO BANKET STREET, TURN LEFT INTO BREE STREET, TURN LEFT INTO END STREET, TURN RIGHT INTO ROCKEY STREET, TURN RIGHT INTO SIVERWRIGHT AVENUE M2 EAST, RETURN BACK THE SAME ROUTE TO VOSLOORUS PHASE 1 NGANU STREET TEMPORARY ALLOCATED TAXI RANK.

7.1.1.1 VOSLOORUS TRANSFER TAXI RANK (Origin), JOHANNESBURG JACK MINCER TAXI RANK (Destination) -GPEMM(VBDTA)3106(10010V1001YI10057223)FROM VOSLOORUS TRANSFER TAXI RANK LOAD,PROCEED STRAIGHT INTO N3,PROCEED STRAIGHT AND JOIN M2,PROCEED STRAIGHT AND TURN RIGHT INTO REFINERY ROAD,TURN LEFT INTO PARK STREET,PROCEED STRAIGHT INTO JACK STREET,PROCEED STRAIGHT AND TURN RIGHT INTO RAILWAY STREET,TURN LEFT INTO PLANTATION STREET DROP OFF AND LOAD. RETURN ROUTE: FROM TAXI RANK PROCEED STRAIGHT INTO PLANTATION STREET, TURN RIGHT INTO PARK ROAD, PROCEED STRAIGHT INTO JACK STREET AND RETURN BACK SAME ROUTE TO VOSLOORUS TRANSFER TAXI RANK.

7.1.1.1 DUNSWART STATION TAXI RANK (Origin), ELANDSFONTEIN STATION TAXI RANK (Destination) -GPEMM(VBDTA)3107(1001JS1000IP00057224)FROM DUNSWART TAXI RANK LOAD,TURN LEFT INTO MAIN REEF ROAD,PROCEED STRAIGHT INTO CASON ROAD, PROCEED STRAIGHT AND PASS ANGELO AND LILLIANTON,PROCEED STRAIGHT INTO KNIGHTS HOSPITAL DROP OFF AND LOAD,TURN LEFT INTO MAIN STREET,PROCEED STRAIGHT AND PASS WITFIELD INDUSTRIA,PROCEED STRAIGHT INTO N12,TURN LEFT INTO JET PARK ROAD,TURN RIGHT INTO JET PARK ROAD,PROCEED STRAIGHT INTO ELANDSFONTEIN TAXI RANK DROP OFF AND LOAD AND RETURN BACK SAME ROUTE TO DUNSWART TAXI RANK.

ALTERNATIVE RETURN ROUTE:FROM ELANDSFONTEIN TAXI RANK,PROCEED STRAIGHT INTO J.P.ROAD,TURN RIGHT INTO GRIFFITHS ROAD,TURN LEFT INTO JONES ROAD,PROCEED STRAIGHT AND PASS E MPERORS PALACE DROP OFF AND LOAD,RETURN BACK TO JONES ROAD,TURN RIGHT INTO JONES ROAD,TURN LEFT INTO SPRINGBOK ROAD DROP OFF A AND LOAD,TURN LEFT INTO YALDWYN ROAD DROP OFF AND LOAD,PROCEED STRAIGHT INTO RICH ROAD,TUR LEFT INTO ATLAS ROAD,TURN RIGHT IN TO MERCURY STREET,PASS FINCH STREET,PROCEED STRAIGHT AN D TURN LEFT INTO VERNUS STREET,TURN LEFT INTO REIER STREET DROP OFF AND LOAD,TURN RIGHT INTO ATLAS VILLE TAXI RANK DROP OFF AND LOAD,TURN RIGHT INTO FINCH STREET.PROCEED STRAIGHT INTO ATLAS VILLE TAXI RANK DROP OFF AND LOAD,TURN RIGHT INTO FINCH STREET.PROCEED STRAIGHT INTO ELIZABETH ROAD,PROCEED STRAIGHT INTO BARTLET ROAD,PASS THE FOLLOWING TOWNS: BEYERS PARK,IMPALA PARK,TURN LEFT INTO DOMEHL ROAD,PROCEED STRAIGHT AND TURN RIGHT INTO SKEW ROAD,TURN LEFT INTO PAUL SMITH ROAD,TURN RIGHT INTO ATLAS ROAD,TURN LEFT INTO COMMISIONER STREET,TURN RIGHT INTO CASON STREET INTO MAIN REEF ROAD INTO DUNSWART TAXI RANK.

- 7.1.1.1 DUNSWART STATION TAXI RANK (Origin), ELANDSFONTEIN STATION TAXI RANK (Destination) GPEMM (VBDTA)3107(1001JS1000IP00057225)FROM DUNSWART TAXI RANK LOAD,TURN LEFT INTO MAIN REEF ROAD,PROCEED STRAIGHT INTO CASON ROAD,TURN RIGHT INTO PRETORIA ROAD, PROCEED STRAIGHT INTO JET PARK ROAD,TURN RIGHT INTO JET PARK ROAD,TURN LEFT INTO JET PARK ROAD,INTO ELANDSFONTEIN TAXI RANK DROP OFF AND LOAD,AND RETURN BACK SAME ROUTE TO DUNSWART TAXI RANK.
- 7.1.1.1 DUNSWART STATION TAXI RANK (Origin), ELANDSFONTEIN STATION TAXI RANK (Destination) GPEMM (VBDTA)3107A1(1001JS1000IP00057226)FROM DUNSWART TAXI RANK LOAD,TURN LEFT INTO MAIN REEF ROAD,PROCEED STRAIGHT INTO CASON ROAD,TURN RIGHT INTO PRETORIA ROAD, PROCEED STRAIGHT INTO JET PARK ROAD,TURN RIGHT INTO JET PARK ROAD,TURN LEFT INTO JET PARK ROAD,INTO ELANDSFONTEIN TAXI RANK DROP OFF AND LOAD,AND RETURN BACK SAME ROUTE TO DUNSWART TAXI RANK.
- 7.1.1.1 MAILULA TAXI RANK(VOSLOORUS) (Origin), BOKSBURG TOWN MARKET TAXI RANK (Destination) GPEMM (VBDTA)3111(10022Q1001NW00057227)FROM VOSLOORUS MAILULA TAXI RANK LOAD, TURN RIGHT INTO ROETS DRIVE, TURN LEFT INTO MOAGI STREET, TURN RIGHT INTO GAMPU STREET, TURN RIGHT INTO MABASO STREET, PROCEED STRAIGHT AND JOIN M.C. BOTHA DRIVE, PROCEED STRAIGHT AND JOIN BARRY MARAIS DRIVE, TURN RIGHT INTO OLD HEIDELBURG ROAD, TURN LEFT INTO HEIDELBURG ROAD, PROCEED STRAIGHT AND PASS VEGIELAND DROP OFF AND LOAD , TURN RIGHT INTO NORTH BOUNDARY ROAD, TURN RIGHT INTO AGULHAAS STREET, PASS GROENEVALE AND KLIPOORTJIE DROP OFF AND LOAD, TURN LEFT INTO RONDEBULT DROP OFF AND LOAD, PROCEED STRAIGHT AND OFF RAMP INTO M46, TURN LEFT INTO COMMISSIONER STREET INTO EAST RAND STATION DROP OFF AND LOAD, RETURN BACK TO COMMISSIONER STREET, TURN LEFT INTO RISSIK STREET, PROCEED STRAIGHT INTO COMET ROAD, PROCED STRAIGHT AND TURN RIGHT INTO RONDEBULT ROAD, PROCEED STRAIGHT AND TURN LEFT INTO RIETFONTEIN DROP OFF AND LOAD DROP OFF AND LOAD.PROCEED STRAIGHT INTO EAST RAND MALL DROP OFF AND LOAD.TURN RIGHT INTO NORTH RAND ROAD, PROCEED STRAIGHT AND TURN RIGHT INTO PRITCHARD STREET, PROCEED STRAIGHT AND TURN RIUGHT INTO LEEWPOORT STREET, TURN LEFT INTO PRETORIA ROAD, TURN LEFT INTO ADDERLEY ROAD INTO BOKSBURG TAXI RANK DROP OFF AND LOAD AND RETURN BACK SAME ROUTE TO MAILULA TAXI RANK (VOSLOORUS).
- 7.1.1.1 VOSLOORUS TRANSFER TAXI RANK (Origin), BOKSBURG TOWN MARKET TAXI RANK (Destination) GPEMM (VBDTA)3111 A1(10010V1001NW00057228)FROM VOSLOORUS TRANSFER TAXI RANK LOAD,PROCEED STRAIGHT INTO BARRY MARAIS DRIVE,TURN LEFT INTO VILLA LIZA DROP OFF AND LOAD ALONG THE ROUTE,PROCEED STRAIGHT INTO DAWN PARK DROP OFF AND LOAD ALONG THE ROUTE,TURN LEFT INTO RONDEBULT,TURN RIGHT INTO KING FISHER STREET,PROCEED STRAIGHT AND PASS SUNWARD PARK HOSPITAL DROP OFF AND LOAD ALONG THE ROUTE ,TURN LEFT INTO TRICHART STREET, PROCEED STRAIGHT AND PASS PARK RAND DROP OFF AND LOAD,TURN LEFT INTO ADDERLEY ROAD INTO BOKSBURG TAXI RANK DROP OFF AND LOAD AND RETURN BACK SAME ROUTE TO VOSLOORUS TAXI RANK.

- 7.1.1.1 VOSLOORUS TRANSFER TAXI RANK (Origin), DUNSWART STATION TAXI RANK (Destination) GPEMM (VBDTA)3113(10010V1001JS00057229)FROM VOSLOORUS TRANSFER TAXI RANK LOAD,PROCEED STRAIGHT INTO BARRY MARAIS ROAD,PROCEED STRAIGHT INTO OLD HEIDELBURG ROAD DROP OFF AND LOAD,PROCEED STRAIGHT WITH BARRY MARAIS DRIVE,TO VILLA LIZA DROP OFF AND LOAD,PROCEED STRAIGHT INTO DAWN PARK DROP OFF AND LOAD,PROCEED STRAIGHT INTO HOLOMISA DROP OFF AND LOAD,PROCEED STRAIGHT INTO BOKSBURG PRISON DROP OFF AND LOAD,PROCEED STRAIGHT INTO VAN DYK ROAD,PROCEED STRAIGHT INTO ATLAS ROAD,PROCEED STRAIGHT INTO PAUL SMITH ROAD,PROCEED STRAIGHT INTO INDUSTRIAL SITE DROP OFF AND LOAD,TURN LEFT INTO 14TH AVENUE,TURN LEFT INTO MAIN REEF ROAD,INTO DUNSWART STATION TAXI RANK DROP OFF AND LOAD.
- 7.1.1.1 VOSLOORUS TRANSFER TAXI RANK (Origin), DUNSWART STATION TAXI RANK (Destination) GPEMM (VBDTA)3113 A1(10010V1001JS00057230)FROM VOSLOORUS TRANSFER TAXI RANK LOAD,PROCEED STRAIGHT INTO BARRY MARAIS ROAD,PROCEED STRAIGHT INTO OLD HEIDELBURG ROAD DROP OFF AND LOAD,PROCEED STRAIGHT WITH BARRY MARAIS DRIVE,TO VILLA LIZA DROP OFF AND LOAD,PROCEED STRAIGHT INTO DAWN PARK DROPOFF AND LOAD,PROCEED STRAIGHT INTO HOLOMISA DROP OFF AND LOAD,PROCEED STRAIGHT INTO BOKSBURG PRISON DROP OFF AND LOAD,PROCEED STRAIGHT INTO VAN DYK ROAD, TURN LEFT INTO BAKPAN ROAD,TURN RIGHT INTO COMMISSIONER STREET INTO LEVER BROTHERS DROP OFF AND LOAD,PASS COLGATE PALMOLIVE,PROCEED STRAIGHT AND TURN LEFT INTO MAIN REEF ROAD INTO DUNSWART STATION TAXI RANK DROP OFF AND LOAD AND RETURN BACK SAME ROUTE TO VOSLOORUS TRANSFER TAXI RANK.
- 7.1.1.1 DUNSWART STATION TAXI RANK (Origin), KEMPTON PARK STATION TAXI RANK (Destination) -GPEMM(VBDTA)3114(1001JS1001K600057231)FROM DUNSWART TAXI RANK LOAD, TURN LEFT INTO MAIN REEFR ROAD, PROCEED STRAIGHT INTO CASON ROAD, PROCEED STRAIGHT AN DTUR RIGHT INTO RIETFONTEIN ROAD, PROCFEED TRAIGHT INTO R21, OFF RAMP INTO GRIFFITHS ROAD, TURNN RIGHT INTO GRIFFITHS ROAD, TURN LEFT INTO JONES ROAD, PROCEED STRAIGHT AND PASS EMPERORS PALACE DROP OFF AND LOAD, TURN RIGHT INTO PRETORIA ROAD, PROCEED STRAIGHT INTO RHODES FIELD DROP OFF AND LOAD, TURN LEFT INTO KEMPTON PARK STATION TAXI RANK DROP OFF AND LOAD AND RETURN BACK SAME ROUTE TO DUNSWART TAXI RANK.

ALTERNATIVE RETURN ROUTE: FROM TAXI RANK TURN LEFT INTO PRETORIA ROAD, TURN RIGHT INTO CENTRAL AVENUE, TURN RIGHT INTO LANGENHOVEN ROAD, TURN LEFT INTO ALBETROS STREET, PROCEED STRAIGHT AND OFF RAMP INTO R23 BENONI ROAD, TURN RIGHT INTO ATLAS ROAD, PROCEED STRAIGHT INTO M43, TURN LEFT INTO COMMISSIONER STREET, TURN RIGHT INTO MAIN REEF ROAD INTO DUNSWART TAXI RANK.

7.1.1.2 ZONKIZIZWE EXTENSION 2 (SUNRISE) (Origin), GERMISTON STATION MAIN TAXI RANK (Destination) -GPEMM(VBDTA)3115(10022R1001N300057232)FROM ZONKIZIZWE EXTENSION 2(SUNRISE) TEMPORARY ALLOCATED TAXI RANK LOAD,PROCEED STRAIGHT INTO KHOTSO STREET,TURN LEFT INTO MERCURY STREET AND VERNUS STREET DROP OFF AND LOAD,PROCEED STRAIGHT INTO BIERMAN STREET,PROCEED STRAIGHT AND JOIN BRICKFIELD ROAD,PROCEED STRAIGHT AND JOIN LEONDALE ROAD DROP OFF AND LOAD,PROCEED STRAIGHT AND JOIN OSBORN ROAD DROP OFF AND LOAD,TURN LEFT INTO ROSSOUW STREET,PROCEED STRAIGHT AND JOIN WADEVILLE ROAD,TURN LEFT INTO DAVIDSON STREET,PRPOCEED STRAIGHT AND TURN LEFT INTO DEKEMA STREET,PROCEED STRAIGHT AND TURN LEFT INTO OSBORN STREET,PROCEED STRAIGHT AND JOIN OLIVIER ROAD,PROCEED STRAIGHT INTO VOORTREKKER STREET,TURN LEFT INTO ELSBURG ROAD DROP OFF AND LOAD,PROCEED STRAIGHT INTO MEYER STREET DROP OFF AND LOAD,TURN RIGHT INTO JACK STREET DROP OFF AND LOAD,PROCEED STRAIGHT AND JOIN PARK,TURN RIGHT INTO RAILWAY STREET TURN LEFT INTO GERMISTON STATION TAXI RANK DROP OFF AND LOAD.

RETURN ROUTE: FROM THE TAXI RANK TURN RIGHT INTO PLANTATION ROAD, TURN LEFT INTO RAILWAY STREET,TURN RIGHT INTO LINTON JONES,TURN LEFT INTO VICTORIA STREET,TURN LEFT INTO ELSBURG AND RETURN BACK THE SAME ROUTE TO ZONKIZIZWE EXTENION 2 (SUNRISE) TEMPORARY ALLOCATED TAXI RANK.

7.1.1.2 VOSLOORUS TRANSFER TAXI RANK (Origin), ALBERTON TAXI RANK (Destination) -GPEMM(VBDTA)3116(10010V10010U00057233)FROM VOSLOORUS TRANSFER TAXI RANK LOAD, PROCEED STRAIGHT INTO N3,PROCEED STRAIGHT AND OFF RAMP INTO GREY AVENUE,TURN LEFT INTO KRITZINGER ROAD,PROCEED STRAIGHT AND TURN RIGHT INTO KRITZINGER ROAD DROP OFF AND LOAD,TURN RIGHT INTO BLOWTALP STREET,PROCEED STRAIGHT AND TURN LEFT INTO RADIO ROAD DROP OFF AND LOAD,TURN RIGHT INTO ANDRIES PRETORIUS ROAD DROP OFF AND LOAD,TURN LEFT INTO 2ND AVENUE DROP OFF AND LOAD,TURN RIGHT INTO HENDRICK POT GIETER DROP OFF AND LOAD,TURN LEFT INTO 7TH STREET,PROCEED STRAIGHT AND JOIN REDRUTHN STREET DROP OFF AND LOAD,TURN LEFT INTO CLINTON ROAD,PROCEED STRAIGHT INTO SHOPRITE DROP OFF AND LOAD,PROCEEE TRAIGHT INTO UNION HOSPITAL DROP OFF AND LOAD,TURN RIGHT INTO RINGPAD WEG,TURN LEFT INTO HELSTON ROAD,TURN RIGHT INTO VOORTREKKER STREET,TURN LEFT INTO RING ROAD EAST INTO ALBERTON TAXI RANK DROP OFF AND LOAD. RETURN ROUTE: FROM TAXI RANK TURN LEFT INTO PADSTOW STREET, TURN LEFT INTO VOORTREKKER STREET, TURN RIGHT INTO RING ROAD EAST, TURN LEFT INTO HEIDELBURG ROAD, PROCEED STRAIGHT AND OFF RAMP INTO N3, OFF RAMP INTO VOSLOORUS, TURN RIGHT INTO BARRY MARAIS DRIVE INTO VOSLOORUS TRANSFER TAXI RANK.

ALTERNATIVE RETURN ROUTE: FROM TAXI RANK RETURN UNTIL BARRY MARAIS DRIVE, TURN RIGHT INTO M.C. BOTHA DRIVE, TURN LEFT INTO SAM SEKOATI DRIVE, TURN RIGHT INTO MASIANOKE STREET, PROCEED STRAIGHT AND PASS KINGDOM HALL, PROCEED TRAIGHT AND TURN LEFT INTO MOAGI STREET, PROCEED STRAIGHT AND TURN RIGHT INTO ROETS DRIVE DROP OFF AND LOAD, PROCEED STRAIGHT AND TURN RIGHT INTO ROETS DRIVE DROP OFF AND LOAD, PROCEED STRAIGHT AND TURN RIGHT INTO DIBETSO STREET DROP OFF AND LOAD, TURN LEFT INTO MOAGI STREET, TURN RIGHT INTO HATTINGH DRIVE, TURN LEFT INTO M.C.BOTHA DRIVE INTO VOSLOORUS TRANSFER TAXI RANK DROP OFF AND LOAD.

7.1.1.2 VOSLOORUS TRANSFER TAXI RANK (Origin), ALBERTON TAXI RANK (Destination) - GPEMM(VBDTA)3116 A1(10010V10010U00057234)FROM VOSLOORUS TRANSFER TAXI RANK LOAD, PROCEED STRAIGHT INTO N3,OFF RAMP INTO HEIDELBURG ROAD,TURN RIGHT INTO HEIDELBURG ROAD ,TURN LEFT INTO VEREENIGING ROAD,TURN RIGHT INTO ANDRE MARIUS STREET,PROCEED STRAIGHT AND JOIN BOSWORTH STREET DROP OFF AND LOAD,TURN RIGHT INTO POT GIETER STREET DROP OFF AND LOAD,TURN RIGHT INTO DAN JACOBS STREET,TURN LEFT INTO VEREENIGING ROAD,TURN LEFT INTO HEIDELBURGB ROAD,TURN RIGHT INTO VOORTREKKER STREET,TURN RIGHT INTO RING ROAD EAST,INTO ALBERTON TAXI RANK DROP OFF AND LOAD AND RETURN BACK SAME ROUTE TO VOSLOORUS TRANSFER TAXI RANK.

ALTERNATIVE RETURN ROUTE: FROM TAXI RANK TURN LEFT INTO PADSTOW STREET, TURN LEFT INTO VOORTREKKER STREET, TURN RIGHT INTO RING ROAD EAS, TURN LEFT INTO HEIDELBURG ROAD, PROCEED STRAIGHT AND PASS LEONDALE, ROODEKOP, TURN RIGHT INTO OLD HEIDELBURG ROAD, TURN RIGHT INTO LEONDALE ROAD, TURN RIGHT INTO BRINKFIELD STREET, TURN LEFT INTO MOAGI STREET, INTO SPRUITVIEW SHOPPING COMPLEX DROP OFF AND LOAD, TURN LEFT INTO NOMBHELA DRIVE, PROCEED STRAIGHT AND TURN LEFT INTO M.C. BOTHA DRIVE INTO VOSLOORUS TRANSFRER TAXI RANK DROP OFF AND LOAD.

7.1.1.2 VOSLOORUS TRANSFER TAXI RANK (Origin), GERMISTON STATION MAIN TAXI RANK (Destination) -GPEMM(VBDTA)3117(10010V1001N300057235)FROM VOSLOORUS TRANSFER TAXI RANK LOAD, TURN RIGHT INTO BARRY MARAIS STREET, TURN RIGHT INTO OLD HEIDELBURG ROAD, TURN LEFT INTO HEIDELBURG ROAD, PROCEEED STRAIGHT INTO PLANTATION FARM DROP OFF AND LOAD, PROCEED STRAIGHT AND PASS RONDEBULT SCHOOL DROP OFF AND LOAD, PROCEED STRAIGHT INTO VEGIELAND DROP OFF AND LOAD, PROCEED STRAIGHT INTO ELSPARK PICK'N PAY DROP OFF AND LOAD, PROCEED STRAIGHT INTO GRACELAND DROP OFF AND LOAD, PROCEED STRAIGHT AND TURN LEFT INTO BURG ROAD, TURN RIGHT INTO VOORTREKKER STREET, TURN RIGHT INTO VOORTRELKKER STREET, PROCEED STRAIGHT AND PASS ELISBSURG STATION DROP OFF AND LOAD, TURN LEFT INTO ELSBURG ROAD, PROCEED STRAIGHT AND PASS PARK HILL, PROCEED STRAIGHT AND JOIN PRESIDENT STREET, PROCEED STRAIGHT AND JOIN MEYER STREET DROP OFF AND LOAD, PROCEED STRAIGHT AND JOIN JACK STREET DROP OFF, TURN RIGHT INTO RAILWAY STREET, TURN LEFT INTO PLANTATION STREET INTO GERMISTON STATION TAXI RANK DROP OFF AND LOAD.

RETURN ROUTE: FROM THE TAXI RANK, TURN LEFT INTO RAILWAY STREET, TURN LEFT INTO LINTON JONES STREET, PROCEED STRAIGHT AND JOIN LOWER STREET, TURN RIGHT INTO ELBURG ROAD, TURN LEFT INTO HEIDELBURG ROAD AND RETURN BACK SAME ROUTE TO VOSLOORUS TRANSFER TAXI RANK.

- 7.1.1.2 MAILULA TAXI RANK(VOSLOORUS) (Origin), GERMISTON STATION MAIN TAXI RANK (Destination) -GPEMM(VBDTA)3118(10022Q1001N300057236)FROM MAILULA TAXI RANK LOAD,TURN LEFT INTO MAHOOADISA ROAD,TURN RIGHT INTO BIERMAN STREET,PROCEEED STRAIGHT INTO BRINKFIELD STREET,PROCEED STRAIGHT INTO LEONDALE ROAD,PROCEED STRAIGHT AND TURN LEFT INTO OLD HEIDELBURG ROAD,TURN RIGHT INTO VAN DYK ROAD,TURN LEFT INTO OSBORN ROAD, PROCEED STRAIGHT INTO OLIVER STREET DROP OFF, PROCEED STRAIGHT INTO VOORTREKKER STREET,TURN LEFT INTO ELIBURG ROAD,PROCEED STRAIGHT INTO PRESIDENT STREET,TURN LEFT INTO MEYER STREET DROP OFF,TURN RIGHT INTO JACK STREET,TURN RIGHT INTO RAILWAY STREET,TURN LEFT INTO PLANTATION STREET INTO GERMISTON STATION TAXI RANK DROP OFF AND LOAD AND RETURN BACK SAME ROUTE TO MAILULA TAXI RANK.
- 7.1.1.2 VOSLOORUS LESEDI TAXI RANK (Origin), GERMISTON STATION MAIN TAXI RANK (Destination) -GPEMM(VBDTA)3119(1002201001N300057237)FROM VOSLOORUS LESEDI TAXI RANK LOAD, TURN RIGHT INTO M.C BOTHA ROAD, PROCEED STRAIGHT AND JOIN BARRY MARAIS, TURN LEFT INTO OLD HEIDELBERG ROAD, PROCEED STRAIGHT AND TURN RIGHT TO VAN DYK ROAD, TURN LEFT INTO OSBORN STREET, PROCEED STRAIGHT INTO OLIVER STREET DROP OFF, PROCEED STRAIGHT INTO VOORTREKKER STREET, TURN LEFT INTO ELISBURG ROAD, PROCEED STRAIGHT INTO PRESIDENT STREET, TURN LEFT INTO MEYER STREET DROP OFF, TURN RIGHT INTO JACK STREET, TURN RIGHT INTO RAILWAY STREET, TURN LEFT INTO PLANTATION STREET INTO GERMISTON STATION TAXI RANK DROP OFF AND LOAD AND RETURN BACK SAME ROUTE TO VOSLOORUS LESEDI TAXI RANK.

- 7.1.1.2 SPRUITVIEW SHOPPING CENTRE (Origin), GERMISTON STATION MAIN TAXI RANK (Destination) -GPEMM(VBDTA)3120(1001US1001N300057238)FROM SPRUITVIEW SHOPPING COMPLEX TAXI RANK LOAD, TURN RIGHT INTO MOAGI STREET, TURN RIGHT INTO BRICKFIELD STREET, PROCEED STRAIGHT INTO LEONDALE ROAD, PROCEED STRAIGHT AND PASS PHUMULA, PROCEED STRAIGHT INTO OSBORN ROAD, PROCEED STRAIGHT INTO OLIVIER STREET, PROCEED STRAIGHT INTO VOORTREKKER STREET, PROCEED STRAIGHT INTO TURN LEFT INTO ELSBURG ROAD, PROCEED STRAIGHT AND PASS PARK HILL, PROCEED STRAIGHT AND JOIN PRESIDENT STREET, PROCEED STRAIGHT AND JOIN MEYER STREET DROP OFF AND LOAD, PROCEED STRAIGHT AND JOIN JACK STREET DROP OFF, TURN RIGHT INTO RAILWAY STREET, TURN LEFT INTO PLANTATION STREET INTO GERMISTON STATION TAXI RANK DROP OFF AND LOAD. RETURN ROUTE: FROM THE TAXI RANK, TURN LEFT INTO RAILWAY STREET, TURN LEFT INTO LINTON JONES STREET, PROCEED STRAIGHT AND JOIN LOWER STREET, TURN RIGHT INTO ELBURG ROAD, TURN LEFT INTO HEIDELBURG ROAD AND RETURN BACK AME ROUTE TO SPRUITVIEW SHOPPING COMPLEX TAXI RANK.
- 7.1.1.2 PHUMULA TEMPORARY ALLOCATED TAXI RANK (Origin), JOHANNESBURG JACK MINCER TAXI RANK (Destination) - GPEMM(VBDTA)3121(10022S1001YI10057239)FROM PHUMULA TEMPORARY ALLOCATED TAXI RANK LOAD,TURN LEFT INTO OLD HEIDELBURG ROAD,PROCEED STRAIGHT AND PASS ROODEKOP DROP OFF,PROCEED STRAIGHT AND TURN RIGHT INTO N3,PROCEED STRAIGHT INTO M2 WEST,TURN LOEFT INTO JOE SLOVO DRIVE,TURN LEFT INTO SIMMET STREET DROP OFF,PROCEED STRAIGHT INTO JEPPE STREET DROP OFF,TURN RIGHT INTO KRUIS STREET DROP OFF,TURN RIGHT INTO WANDERERS STREET DROP OFF,TURN RIGHT INTO KRUIS STREET DROP OFF,TURN RIGHT INTO WANDERERS STREET DROP OFF,TURN RIGHT INTO PLEIN STREET DROP OFF,TURN RIGHT INTO KLEIN STREET DROP OFF,TURN LEFT INTO BREE STREET DROP OFF,TURN LEFT INTO TROY STREET DROP OFF,TURN LEFT INTO JACK MINCER TAXI RANK DROP OFF AND LOAD AND RETURN BACK SAME ROUTE TO PHUMULA TEMPORARY ALLOCATED TAXI RANK.
- 7.1.1.2 DUNSWART STATION TAXI RANK (Origin), Malandela(Tsakane) (Malandela) (Destination) -GPEMM(VBDTA)3122(1001JS1000O900057240)FROM DUNSWART STATION TAXI RANK LOAD, TURNN RIGHT INTO MAINREEF ROAD, TURN LEFT INTO COMMISSIONER STREE, TURN LEFT INTO ATLAS STREET, PROCEED STRAIGHT INTO VAN DYK ROAD, TURN LEFT INTO JUBILLEE ROAD, PROCEED STRAIGHT INTO LOUW STREET, PROCEED STRAIGHT INTO R554 BRAKPAN ROAD, PROCEED STRAIGHT INTO CARNIVAL CITY DROP OFF AND LOAD, TURN RIGHT INTO HEIDELBURG ROAD, PROCEED STRAIGHT AND PASS DALPARK EXT.1 DROP OFF AND LOAD, PROCEED STRAIGHT INTO HEIDELBURG ROAD, TURN LEFT INTO GELUKSDAL ROAD DROP OFF AND LOAD, TURN RIGHT INTO 12TH STREET, PROCEED STRAIGHT AND JOIN ZULU STREET, TURN LEFT INTO MALANDELA STREET, TURN LEFT INTO MHLAMBE STREET, INTO MALANDELA TAXI RANK DROP OFF AND LOAD AND RETURN BACK SAME ROUTE TO DUNSWART TAXI RANK.
- 7.1.1.2 DUNSWART STATION TAXI RANK (Origin), DUDUZA TAXI RANK BAY NO.803 (Destination) -GPEMM(VBDTA)3122A1(1001JS1001V800057241)FROM DUNSWART STATION TAXI RANK LOAD, TURN RIGHT INTO MAIN REEF ROAD, TURN LEFT INTO COMMISSIONER STREE, TURN LEFT INTO ATLAS STREET, PROCEED STRAIGHT INTO VAN DYK ROAD, TURN LEFT INTO JUBILLEE ROAD, PROCEED STRAIGHT AND PASS CARNIVAL MALL DROP OFF AND LOAD, TURN RIGHT INTO HEIDELBURG ROAD, TURN LEFT INTO GELUKSDAL ROAD DROP OFF AND LOAD, TURN RIGHT INTO 12TH STREET, PROCEED STRAIGHT AND JOIN ZULU STREET, TURN LEFT INTO MALANDELA STREET DROP OFF AND LOAD, TURN LEFT INTO NDABEZITHA STRAIGHT DROP OFF AND LOAD, PROCEED STRAIGHT INTO DUDUZA TAXI RANJK DROP OFF AND LOAD. RETURN ROUTE: FROM TAXI RANK TURN LEFT INTO VLAKFONTEIN ROAD, PROCEED STRAIGHT INTO 12TH STREET, PROCEED STRAIGHT AND TURN LEFT INTO EGO STREET, TURN LEFT INTO SPRINGS ROAD, TURN RIGHT INTO R23 BENONI, TURN LEFT INTO JUBILEE STREET AND RETURN SAME ROUTE TO DUNSWART TAXI RANK.
- 7.1.1.3 VALELISA TEMPORARY ALLOCATED TAXI RANK(DAWN PARK) (Origin), GERMISTON STATION MAIN TAXI RANK (Destination) - GPEMM(VBDTA)3123(10022T1001N300057242)FROM VALELISA TEMPORARY ALLOCATED TAXI RANK LOAD,PROCEED STRAIGHT INTO LAMA STREET,TURN RIGHT INTO WATERBUCK STREET,TURN RIGHT INTO ELEPHANT STREET,TURN LEFT INTO PATRIDGE STREET,PROCEED STRAIGHT INTO DAWN PARK TAXI RANK LOAD,RETURN BACK TO PATRIDGE STREET,TURN LEFT INTO BARRY MARAIS STREET,PROCEED STRAIGHT AND PASS HOLOMISA,TURN LEFT INTO EAST CENTRAL ROAD,PRO CEED STRAIGHT AND PASS WINDMILL PARK,TURN RIGHT INTO RONDEBULT ROAD,TURN LEFT INTO VAN DYK ROAD, PROCEED STRAIGHT AND TURN RIGHT INTO OLD HEIDELBURG ROAD,PROCEED STRAIGHT INTO ELSPARK PICK'N PAY DROP OFF AND LOAD,PROCEED STRAIGHT INTO GRACELAND DROP OFF AND LOAD,PROCEED STRAIGHT AND TURN LEFT INTO BURG ROAD,TURN RIGHT INTO VOORTREKKER STREET,TURN RIGHT INTO VOORTREKKER STREET,PROCEED STRAIGHT AND PASS ELISBURG STATION DROP OFF AND LOAD,TURN LEFT INTO ELSBURG ROAD,PROCEED STRAIGHT AND PASS PARK HILL,PROCEED STRAIGHT AND JOIN PRESIDENT STREET,PROCEED STRAIGHT AND JOIN MEYER STREET DROP OFF AND LOAD,PROCEED STRAIGHT AND JOIN JACK STREET DROP OFF,TURN RIGHT INTO RAILWAY STREET,TURN LEFT INTO PLANTATION STREET INTO GERMISTON STATION TAXI RANK DROP OFF AND LOAD.

RETURN ROUTE: FROM THE TAXI RANK, TURN LEFT INTO RAILWAY STREET, TURN LEFT INTO LINTON JONES STREET, PROCEED STRAIGHT AND JOIN LOWER STREET, TURN RIGHT INTO ELBURG ROAD, TURN LEFT INTO HEIDELBURG ROAD, TURN LEFT INTO WEST CENTRAL, PROCEED STRAIGHT INTO SOUTH BOUNDARY, TURN

RIGHT INTO EAST CENTRAL ,AND RETURN BACK ROUTE TO VALELISA TEMPORARY ALLOCATED TAXI RANK(DAWN PARK)

7.1.1.3 SUNWARD PARK PICK' PAY TEMPORARY ALLOCATED TAXI RANK (Origin), GERMISTON STATION MAIN TAXI RANK (Destination) - GPEMM(VBDTA)3125(10022U1001N300057243)FROM SUNWARD PARK PICK 'N PAY TAXI RANK LOAD,PROCEED STRAIGHT INTO KING FISHER STREET, PROCEED STRAIGHT INTO FREEWAY PARK,TURN RIGHT INTO HEIDELBURG ROAD,PROCEED STRAIGHT INTO GRACELAND DROP OFF AND LOAD,PROCEED STRAIGHT AND TURN LEFT INTO BRUG STREET,TURN RIGHT INTO VOORTREKKER STREET DROP OFF AND LOAD,TURN LEFT INTO ELSBURG ROAD,PROCEED STRAIGHT INTO PRESIDENT STREET DROP OFF AND LOAD, PROCEED STRAIGHT AND JOIN MEYER STREET DROP OFF AND LOAD,PROCEED STRAIGHT AND JOIN JACK STREET DROP OFF, TURN RIGHT INTO RAILWAY STREET,TURN LEFT INTO PLANTATION STREET INTO GERMISTON STATION TAXI RANK DROP OFF AND LOAD.

RETURN ROUTE: FROM THE TAXI RANK, TURN LEFT INT0 RAILWAY STREET, TURN LEFT INTO LINTON JONES STREET, PROCEED STRAIGHT AND JOIN LOWER STREET, TURN RIGHT INTO ELSBURG ROAD, TURN LEFT INTO HEIDELBURG ROAD, PROCEED STRAIGHT INTO KING FISHER STREET, AND RETURN BACK SAME ROUTE TO SUNWARD PARK PICK' PAY TEMPORARY ALLOCATED TAXI RANK.

- 7.1.1.3 DUNSWART STATION TAXI RANK (Origin), KINGFISHER (Freeway Park) (Destination) -GPEMM(VBDTA)3127(1001JS1001N300057244)FROM DUNSWART TAXI RANK LOAD,TURN RIGHT INTO MAIN REEF ROAD,TURN LEFT INTO COMMISSIONER TREET,TURN LEFT INTO ATLAS ROAD,PROCEED STRAIGHT INTO VAN DYK ROAD,TURN RIGHT INJTO MIMOSA STREET,PROCEED STRAIGHT INTO PARK RAND SHOPPING COMPLEX DROP OFF AND LOAD,PROCEED STRAIGHT INTO VAN WYK RYLAAN,TURN LEFT INTO OPPERMAN STREET DROP OFF AND LOAD,TURN LEFT INTO SLATTER STREET DROP OFF AND LOAD,TURN RIGHT INTO KIRSCH STREET DROP OFF AND LOAD,TURN LEFT INTO TRICHARD TREET DROP OFF AND LOAD,PROCEED STRAIGHT INTO PARK RAND DROP OFF AND LOAD,TURN RIGHT INTO KING FISHER AVENUE DROP OFF AND LOAD,PROCEED STRAIGHT AND TURN LEFT INTO MORGENSTER ROAD DROP OFF AND LOAD,TURN LEFT INTO RONDEBULT ROAD,TURN RIGHT INTO KING FISHER AVENUE DROP OFF AND LOAD,TURN BACK SAME ROUTE TO DUNSWART TAXI RANK.
- 7.1.1.3 DUNSWART STATION TAXI RANK (Origin), GERMISTON STATION MAIN TAXI RANK (Destination) -GPEMM(VBDTA)3128(1001JS1001N300057245)FROM DUNSWART STATION TAXI RANK LOAD, PROCEED STRAIGHT INTO ATLAS ROAD,TURN RIGHT INTO MAIN REEF ROAD, TURN RIGHT INTO COMMISSIONER STREET,PROCEED STRAIGHT INTO LEEUPORT, PROCEED STRAIGHT AND PASS BOKSBURG TAXI RANK DROP OFF AND LOAD, PROCEED STRAIGHT AND TURN RIGHT INTO RONDEBULT ROAD,OFF RAMP INTO M46, TURN LEFT INTO COMMISSIONER STREET, PROCEED STRAIGHT INTO RONDEBULT ROAD,OFF RAMP INTO M46, TURN PROCEED STRAIGHT INTO LINTON JONES STREET DROP OFF AND LOAD,PROCEED STRAIGHT INTO RAMAPHOSA SQUATTER CAMP DROP OFF AND LOAD,PROCEED STRAIGHT INTO DELMO GARDENS,PROCEED STRAIGHT INTO DELMO PARK DROP OFF AND LOAD,PROCEED STRAIGHT INTO ANGELO HOSTEL, TURN RIGHT INTO RAILWAY STREET,TURN RIGHT INTO PLANTATION STREET INTO GERMISTON STATION TAXI RANK DROP OFF AND LOAD AND RETURN BACK SAME ROUTE TO DUNSWART STATION TAXI RANK.
- 7.1.1.3 DUNSWART STATION TAXI RANK (Origin), JOHANNESBURG JACK MINCER TAXI RANK (Destination) -GPEMM(VBDTA)3129(1001JS1001YI10057246)FROM DUNSWART TAXI RAN LOAD,TURN LEFT INTO MIAN REEF ROAD,PROCEED STRAIGHT INTO CASON ROAD DROP OFF AND LOAD,TURN RIGHT INTO RIETFONTEIN ROAD,TURN RIGHT INTO BENTEL ROAD DROP OFF AND LOAD,PROCEED STRAIGHT INTO EAST RAND MALL DROP OFF AND LOAD,RETURN BACK TO BENTEL ROAD,TURN RIGHT INTO RIETFONTEIN ROAD,PROCEED STRAIGHT INTO R21,OFF RAMP INTO N12 TO WEST,PROCEED STRAIGHT AND OFF RAMP INTO R29,PROCEED STRAIGHT INTO BROADWAY ROAD,PROCEED STRAIGHT INTO KISHENER STREET,PROCEED STRAIGHT INTO BEZUIDENHOUT DROP OFF AND LOAD,PROCEED STRAIGHT INTO COMMISSIONER STREET,TURN RIGHT INTO TROY STREET,PROCEED STRAIGHT INTO TWIST STREET,TURN LEFT INTO PLEIN STREET INTO JOHANNEBURG JACK MINCER TAXI RANK DROP OFF AND LOAD.

RETURN ROUTE: FROM TAXI RANK, TURN LEFT INTO TWIST STREET, PROCEED STRAIGHT INTO SMITH STREET, TURN LEFT INTO BEZUIDENHOUT STREET ANDN RETURN BACK SAME ROUTE TO DUNSWART TAXI RANK.

7.1.1.3 BOKSBURG TOWN MARKET TAXI RANK (Origin), GERMISTON STATION MAIN TAXI RANK (Destination) -GPEMM(VBDTA)3130(1001NW1001N300057247)ROM BOKSBURG TAXI RANK LOAD,TURN LEFT INTO LEEWPOORT STREET, TURN RIGHT INTO RONDEBULT ROAD, OFF RAMP INTO M46, TURN LEFT INTO COMMISSIONER STREET, PROCEED STRAIGHT INTO EAST RAND STATION DROP OFF AND LOAD, PROCEED STRAIGHT INTO LINTON JONES STREET DROP OFF AND LOAD,PROCEED STRAIGHT INTO RAMOPHOSA SQUATTER CAMP DROP OFF AND LOAD,PROCEED STRAIGHT INTO DELMO GARDENS,PROCEED STRAIGHT INTO DELMO PARK DROP OFF AND LOAD,PROCEED STRAIGHT INTO ANGELO HOSTEL, TURN RIGHT INTO RAILWAY STREET,TURN RIGHT INTO PLANTATION STREET INTO GERMISTON STATION TAXI RANK DROP OFF AND LOAD AND RETURN BACK SAME ROUTE TO DUNSWART STATION TAXI RANK.

- 7.1.1.3 BOKSBURG TOWN MARKET TAXI RANK (Origin), BENONI STATION TAXI RANK (Destination) -GPEMM(VBDTA)3131(1001NW1000P100057248)3131 FROM BOKSBURG TAXI RANK LOAD, PROCEED STRAIGHT INTO LEEUWPOORT STREET DROP OFF AND LOAD, PROCEED STRAIGHT INTO COMMISSIONER STREET DROP OFF AND LOAD,TURN RIGHT INTO LINCOLN ROAD DROP OFF AND LOAD,TURN RIGHT INTO BIRMINGHAM STREET DROP OFF AND LOAD,TURN LEFT INTO LUTON ROAD INTO BENONI STATION TAXI RANK DROP OFF AND LOAD AND RETURN BACK SAME ROUTE TO BOSBURG TAXI RANK.
- 7.1.1.3 VOSLOORUS TRANSFER TAXI RANK (Origin), BENONI STATION-LAKESIDE MAIN TAXI RANK (Destination) -GPEMM(VBDTA)3132(10010V1001SY00057249)FROM VOSLOORUS TRANSFER TAXI RANK LOAD, TURN RIGHT INTO BARRY MARAIS STREET, TURN RIGHT INTO VAN DYK STREET, TURN RIGHT INTO BRAKPAN ROAD, DROP OFF AT CARNIVAL CITY, TURN LEFT INTO HEIDELBURG ROAD, PROCEED STRAIGHT ANDN TURN LEFT INTO ACTOVILLE, TURN RIGHT INTO LUTON STREET, INTO BENONI STATION TAXI RANK DROP OFF AND LOAD, PROCEED STRAIGHT INTO LUTON STREET, TURN RIGHT INTO HARPUR STREET, TURN LEFT INTO VOORTREKKER STREET, PROCEED STRAIGHT INTO NORTHMEAD, PROCEED STRAIGHT INTO SOUTH AND MAIN STREET DROP OFF AND LOAD, PROCEED STRAIGHT INTO LAKEIDE MALL TAXI RANK DROP OFF AND LOAD.

RETURN ROUTE: FROM LAKESIDE MALL TAXI RANK, TURN LEFT INTO WILLSTEAD STREET, TURN LEFT INTO VOORTREKKER STREET, TURN RIGHT INTO TOM JONES STREET, INTO HEIDELBURG ROAD INTO VOSLOORUS TRANFER TAXI RANK.

7.1.1.3 VOSLOORUS TRANSFER TAXI RANK (Origin), BENONI STATION-LAKESIDE MAIN TAXI RANK (Destination) -GPEMM(VBDTA)3132A1(10010V1001SY00057250)FROM VOSLOORUS TRANSFER TAXI RANK LOAD,TURN RIGHT INTO BARRY MARAIS STREET,PROCEED STRAIGHT AND JOIN VAN DYK STREET,TURN RIGHT INTI JUBILLEE STREET,PROCEED STRAIGHT INTO CARNIVAL MALL DROP OFF AND LOAD,TURN LEFT INTO HEIDELBURG ROAD, PROCEED STRAIGHT ANDN TURN LEFT INTO ACTOVILLE,TURN RIGHT INTO LUTON STREET,INTO BENONI STATION TAXI RANK DROP OFF AND LOAD,PROCEED STRAIGHT INTO LIVERPOOL STREET,TURN RIGHT INTO HARPUR STREET,TURN LEFT INTO VOORTREKKER STREET,PROCEED STRAIGHT INTO NORTHMEAD,PROCEED STRAIGHT INTO SOUTH AND MAIN STREET DROP OFF AND LOAD,PROCEED STRAIGHT INTO LAKESIDE MALL TAXI RANK DROP OFF AND LOAD.

RETURN ROUTE: FROM LAKESIDE MALL TAXI RANK, TURN LEFT INTO WILLSTEAD STREET , TURN LEFT INTO VOORTREKKER STREET, TURN RIGHT INTO TOM JONES STREET, INTO HEIDELBURG ROAD INTO VOSLOORUS TRANFER TAXI RANK.

7.1.1.3 EAST RAND MALL TEMPORARY ALLOCATED TAXI RANK (Origin), DAVEYTON MAIN TAXI RANK (Destination) -GPEMM(VBDTA)3134(1001001001K000057251)FROM EAST RAND MALL ALLOCATED TAXI RANK LOAD, TURN RIGHT INTO NORTH RAND ROAD DROP OFF AND LOAD,TURN LEFT INTO ATLAS ROAD DROP OFF LOAD,PROCEED STRAIGHT AND JOIN N12,OFF RAMP INTO HEALD ROAD,TURN RIGHT INTO R51 DROP OFF AND LOAD,PROCEED STRAIGHT INTO DAVEYTON TAXI RANK DROP OFF AND LOAD AND RETURN BACK SAME ROUTE TO EAST RAND MALL TEMPORARY ALLOCATED TAXI RANK.

ALTERNATIVE RETURN ROUTE: FROM THE TAXI RANK, TURN LEFT INTO EISELEN STREET, TURN RIGHT INTO HEALD ROAD, PROCEED STRAIGHT AND JOIN HARRY GWALA, PROCEED STRAIGHT INTO CLOVERDEAN, TURN LEFT INTO PUTFONTEIN ROAD, PROCEED STRAIGHT AND TURN RIGHT INTO N12, TURN LEFT INTO RIETFONTEIN ROAD, INTO EAST RAND MALL TEMPORARY ALLOCATED TAXI RANK.

- 7.1.1.4 DUNSWART STATION TAXI RANK (Origin), Pongola Taxi Rank (Destination) -GPEMM(VBDTA)3108.INP(1001JS20019F10119225)FROM DUNSWART STATION TAXI RANK LOAD, TURN RIGHT INTO MAIN REEF ROAD, TURN RIGHT INTO VAN DYK, TURN LEFT INTO JUBILEE ROAD, TURN RIGHT INTO HEIDELBERG ROAD AND TURN LEFT INTO N17 FREEWAY TO LEANDRA, TURN RIGHT INTO N2 ROAD, PROCEED STRAIGHT INTO KINROSS DROP OFF, PASS THE FOLLOWING TOWNS: TRICHARDT DROP OFF, BETHAL DROP OFF, ERMELO DROP OFF, PIET RETIEF TAXI RANK DROP OFF, PROCEED STRAIGHT INTO PONGOLA TAXI RANK DROP OFF AND LOAD AND RETURN BACK SAME ROUTE TO DUNSWART STATION TAXI RANK.
- 7.1.1.4 VOSLOORUS TRANSFER TAXI RANK (Origin), Pietermaritzburg Taxi Rank (Destination) -GPEMM(VBDTA)3109.INP(10010V20018310119226)FROM VOSLOORUS TRANSFER TAXI RANK LOAD, TURN RIGHT INTO BARRY MARAIS ROAD, TURN LEFT INTO N3, PROCEED STRAIGHT INTO HEIDELBERG, PASS THE FOLLOWING TOWNS: VILLIERS, WARDEN, HARRYSMITH, DROP OFF, VAN REENEN, PROCEED STRAIGHT INTO LADYSMITH TAXI RANK DROP OFF, PROCEED STRAIGHT INTO COLENZO, ESCOURT, MOOI RIVER INTO PIETERMARITZBURG TAXI RANK DROP OFF ONLY AND RETURN BACK SAME ROUTE TO LADYSMITH TAXI RANK LOAD AND RETURN BACK SAME ROUTE TO VOSLOORUS TRANSFER TAXI RANK.
- 7.1.1.4 VOSLOORUS TRANSFER TAXI RANK (Origin), Pietersburg Central (Pietersburg) (Destination) -GPEMM(VBDTA)3110.INP(1001OV52090G10119227)FROM VOSLOORUS TRANSFER TAXI RANK, TURN RIGHT

INTO BARRY MARAIS ROAD, TURN LEFT INTO M43, TURN LEFT INTO RIETFONTEIN ROAD, PROCCED STRAIGHT AND JOIN R21, AND PASS JOHANNESBURG INTERNATIONAL AIRPORT, PROCEED AND TURN LEFT ON THE OFF RAMP JOINING N1, PROCEED STRAIGHT INTO PIETERSBURG FREEWAY AND INTO PIETERSBURG STATION DROP OFF AND LOAD AND RETURN BACK SAME ROUTE TO VOSLOORUS TRANSFER TAXI RANK.

- 7.1.1.4 VOSLOORUS TRANSFER TAXI RANK (Origin), Ulundi Plaza Taxi Rank (Destination) -GPEMM(VBDTA)3112.INP(10010V20019I10119229)FROM VOSLOORUS TRANSFER TAXI RANK LOAD TURN RIGHT INTO BARRY MARAIS, TURN LEFT INTO N3, TURN LEFT INTO R23 BALFOUR ROAD, PROCEED STRAIGHT INTO MPUMALANGA, PROCEED STRAIGHT INTO R23, PROCEED STRAIGHT INTO STANDERTON TAXI RANK DROP OFF RETURN BACK TO R23, TURN RIGHT INTO ROMBARD STREET, TURN LEFT INTO HANDEL STREET, PROCEED STRAIGHT INTO VOLKRUST TAXI RANK DROP OFF, PROCEED STRAIGHT INTO N11, TURN LEFT INTO R34, PASS UTRECHT R33, TURN LEFT INTO R34, PROCEED STRAIGHT INTO VRYHEID ROAD, INTO VRYHEID TAXI RANK DROP OFF, PASS BABANANGO, PROCEED STRAIGHT INTO R34 MELMOTH ROAD, PROCEED STRAIGHT INTO MELMOTH TAXI RANK DROP OFF, TURN RIGHT INTO PRINCESS MAGOGO STREET, PROCEED STRAIGHT INTO R66 MAHLABATHINI, TURN RIGHT INTO MKABAYI STREET, PROCEED STRAIGHT INTO ULUNDI TAXI RANK DROP OFF AND LOAD AND RETURN BACK SAME ROUTE TO VOSLOORUS TRANSFER TAXI RANK.
- 7.1.1.4 VOSLOORUS TRANSFER TAXI RANK (Origin), Ulundi Plaza Taxi Rank (Destination) -GPEMM(VBDTA)3112...A1.INP(10010V20019I10119230)FROM VOSLOORUS TRANSFER TAXI RANK LOAD TURN RIGHT INTO BARRY MARAIS, TURN LEFT INTO N3, TURN LEFT INTO R23 BALFOUR ROAD, PROCEED STRAIGHT INTO MPUMALANGA, PROCEED STRAIGHT INTO R23, PROCEED STRAIGHT INTO STANDERTON TAXI RANK DROP OFF RETURN BACK TO R23, TURN RIGHT INTO ROMBARD STREET, TURN LEFT INTO HANDEL STREET, PROCEED STRAIGHT INTO VOLKRUST TAXI RANK DROP OFF, PROCEED STRAIGHT INTO N11, TURN LEFT INTO R34, PASS UTRECHT R33, TURN LEFT INTO R34, PROCEED STRAIGHT INTO VRYHEID ROAD, INTO VRYHEID TAXI RANK DROP OFF, PASS BABANANGO, PROCEED STRAIGHT INTO R34 MELMOTH ROAD, PROCEED STRAIGHT INTO MELMOTH TAXI RANK DROP OFF, TURN RIGHT INTO PRINCESS MAGOGO STREET, PROCEED STRAIGHT INTO R66 MAHLABATHINI, TURN LEFT INTO R244 NTLAZATSHE ROAD, TURN LEFT INTO R700 DLEBE ROAD, PROCEED STRAIGHT INTO ULUNDI TAXI RANK DROP OFF AND LOAD AND RETURN BACK SAME ROUTE TO VOSLOORUS TRANSFER TAXI RANK.
- 7.1.1.4 VOSLOORUS TRANSFER TAXI RANK (Origin), Vryheid Taxi Rank (Destination) -GPEMM(VBDTA)3124.INP(10010V2001A410119231)FROM VOSLOORUS TRANSFER TAXI RANK LOAD, TURN RIGHT INTO BARRY MARAIS, TURN LEFT INTO N3, TURN LEFT INTO R23 BALFOUR ROAD, PROCEED STRAIGHT INTO MPUMALANGA, PROCEED STRAIGHT INTO R23, PROCEED STRAIGHT INTO STANDERTON TAXI RANK DROP OFF RETURN BACK TO R23, TURN RIGHT INTO ROMBARD STREET, TURN LEFT INTO HANDEL STREET, PROCEED STRAIGHT INTO VOLKRUST TAXI RANK DROP OFF, TURN LEFT INTO N11, TURN LEFT INTO R34 UTRECHT, PROCEED STRAIGHT AND TURN LEFT INTO VRYHEID TOWN INTO VRYHEID TAXI RANK DROP OFF, PROCEED STRAIGHT INTO MONDLO TAXI RANK DROP OFF AND LOAD AND RETURN BACK SAME ROUTE TO VOSLOORUS TRANSFER TAXI RANK.
- 7.1.1.4 VOSLOORUS TRANSFER TAXI RANK (Origin), Nqutu Taxi Rank (Destination) -GPEMM(VBDTA)3126.INP(10010V2001A010119233)FROM VOSLOORUS TRANSFER TAXI RANK LOAD, TURN RIGHT INTO BARRY MARAIS ROAD, TURN LEFT INTO N3 FREEWAY, PASS HEIDELBURG AND TURN LEFT INTO R23, PASS THE FOLLOWING TOWNS :BALFOUR, GREYLINGSTAD, STANDERTON, VOLKSRAST, PROCEED STRAIGHT AND JOIN N11, PASS NEWCASTLE, TURN LEFT INTO DUNNOUSER, TURN LEFT INTO R621, DUNDEE ROAD, TURN LEFT INTO DUNDEE TAXI RANK DROP OFF, RETURN BACK TO R621, TURN LEFT INTO R68, PROCEED STRAIGHT INTO NQUTU TAXI RANK DROP OFF AND LOAD AND RETURN BACK SAME ROUTE TO VOSLOORUS TRANSFER TAXI RANK. ALTERNATIVE RETURN ROUTE: FROM NQUTHU TAXI RANK TURN RIGHT INTO R34, PROCEED STRAIGHT INTO BLOOD RIVER, PROCEEED STRAIGHT INTO UTRECHT, PROCEED STRAIGHT AND JOIN N11, BACK SAME ROUTE TO VOSLOORUS TRANSFER TAXI RANK.
- 7.1.1.4 VOSLOORUS TRANSFER TAXI RANK (Origin), Newcastle Taxi Rank (Destination) -GPEMM(VBDTA)3133.INP(10010V20018Z10119234)FROM VOSLOORUS TRANSFER TAXI RANK LOAD, TURN RIGHT INTO BARRY MARAIS ROAD, TURN LEFT INTO N3 FREEWAY, PASS HEIDELBURG AND TURN LEFT INTO R23, PASS THE FOLLOWING TOWNS: BALFOUR, GREYLINGSTAD, STANDERTON, VOLKSRAST, PROCEED STRAIGHT AND JOIN N11, PROCEED STRAIGHT INTO NEWCASTLE TAXI RANK DROP OFF AND LOAD AND RETURN BACK SAME ROUTE TO VOSLOORUS TRANSFER TAXI RANK.
- 7.1.1.4 VOSLOORUS TRANSFER TAXI RANK (Origin), Dennilton (Greater Groblersdal Rural) (Destination) -GPEMM(VBDTA)3137.INP(1001OV8200UX10119236)FROM DUNSWARTSTATION TAXI RANK LOAD, PROCEED STRAIGHT INTO ATLAS ROAD, TURN RIGHT INTO N12 FREEWAY OFF-RAMP, PROCEED STRAIGHT INTO OLD PRETORIA ROAD R25, PROCEED STRAIGHT INTO BAPSFONTEIN DROP OFF, PROCEED STRAIGHT INTO BRONKHORSPRUIT DROP OFF, PROCEED STRAIGHT INTO VERENA DROP OFF, PROCEED STRAIGHT INTO

DENNILTON TAXI RANK DROP OFF AND LOAD, AND RETURN BACK THE SAME ROUTE TO VOSLOORUS TRAN SFER TAXI RANK.

- 7.1.1.4 VOSLOORUS TRANSFER TAXI RANK (Origin), Nkandla Taxi Rank (Destination) -GPEMM(VBDTA)3141.INP(10010V20019Z10119238)FROM VOSLOORUS TRANSFER TAXI RANK LOAD, TURN RIGHT INTO BARRY MARAIS ROAD, TURN LEFT INTO N3, PASS HEIDELBURG, PROCEED STRAIGHT AND OFF RAMP INTO R23, PROCEED STRAIGHT INTO BALFOUR, PROCEED STRAIGHT AND PASS STANDERTON,TURN RIGHT INTO N11, TURN LEFT INTO R34, PROCEED STRAIGHT INTO UTRECHT, PROCEED STRAIGHT AND PASS BLOOD RIVER, PROCEED STRAIGHT AND PASS NQUTHU,PROCEED STRAIGHT AND TURN RIGHT INTO PSO/3 ROAD, PROCEED STRAIGHT INTO FORTRUIS SHOP,DROP OFF, PROCEED STRAIGHT INTO NKANDLA, TURN RIGHT INTO NKANDLA TAXI RANK DROP OFF AND LOAD AND RETURN BACK SAME ROUTE TO VOSLOORUS TRANSFER TAXI RANK.
- 7.1.1.5 VOSLOORUS TRANSFER TAXI RANK (Origin), Babanango Taxi Rank (Destination) -GPEMM(VBDTA)3142.INP(10010V20019R10119240)FROM VOSLOORUS TRANSFER TAXI RANK LOAD TURN RIGHT INTO BARRY MARAIS ROAD, TURN LEFT INTO N3, PASS HEIDELBURG, TURN LEFT INTO R23, PASS BALFOUR, GREYLINGSTAD, STANDERTON, VOLKRAST, PROCEED STRAIGHT AND JOIN N11, TURN LEFT INTO UTRECHT R34, PROCEED STRAIGHT INTO BLOOD RIVER, PROCEED STRAIGHT INTO NQUTHU TAXI RANK, PROCEED STRAIGHT INTO BABANANGO TAXI RANK DROP OFF AND LOAD AND RETURN BACK SAME ROUTE TO VOSLOORUS TRANSFER TAXI RANK.
- 7.1.1.5 VOSLOORUS TRANSFER TAXI RANK (Origin), Dundee Taxi Rank (Destination) -GPEMM(VBDTA)3143.INP(10010V2001AT10119241)FROM VOSLOORUS TRANSFER TAXI RANK LOAD,TURN RIGHT INTO BARRY MARAIS ROAD,TURN LEFT INTO N3, PASS HEIDELBURG,TURN LEFT INTO R23, PASS BALFOUR, GREYLINGSTAD, STANDERTON, VOLKRAST, PROCEED STRAIGHT AND JOIN N11, PASS NEW CASTLE, TURN LEFT INTO DUNHOUSER R621, TURN LEFT INTO DUNDEE TAXI RANK DROP OFF AND LOAD AND RETURN BACK SAME ROUTE TO VOSLOORUS TRANSFER TAXI RANK.
- 7.1.1.5 VOSLOORUS TRANSFER TAXI RANK (Origin), Nongoma Taxi Rank (Destination) -GPEMM(VBDTA)3144.INP(10010V20019H10119242)FROM VOSLOORUS TRANSFER TAXI RANK LOAD, TURN RIGHT INTO BARRY MARAIS ROAD, TURN LEFT INTO N3, PASS HEIDELBURG,TURN LEFT INTO R23, PASS BALFOUR, GREYLINGSTAD, STANDERTON, BOMBARD STREET, HANDEL STREET, BOTHA ROAD, STANDERTON TOWN, VOLKRAST, JUBERT LAINGSNER VOLKRAST TOWNPROCEED STRAIGHT AND JOIN N11, TURN LEFT INTO R34, PASS UTRECHT ROAD, TURN LEFT INTO BLOOD RIVER, PROCEED STRAIGHT INTO VRYHEID TOWN, TURN LEFT INTO HLOBANE R69, PASS ALFA, PASS NGOME, TURN RIGHT INTO R618, PROCEED STRAIGHT INTO NONGOMA TAXI RANK DROP OFF AND LOAD AND RETURN BACK SAME ROUTE TO VOSLOORUS TRANSFER TAXI RANK.

| 1) AOGPGP011943 7 | 0 2) S.V MOTSHWENE 5605015810089 | 3) 10853 LETWAE Benoni Taxi Ass | BA STR, DAVEYTON, BENONI, 1520 sociation |
|--|----------------------------------|---|--|
| 4) not available 6) | New OL | 5) 1 x 11 (Seating) Gazette Number: |) EKU - New OL EXP 04 (26 Jun 2016) |

7.1.) Proposed List of Routes

7.1.1.) Minibus taxi-type service

- 7.1.1.1. DAVEYTON MAIN TAXI RANK (Origin), APEX-INDUSTRIES TAXI RANK (Destination) -GPEMMBTA0130(1000J11000P500051009)FROM DAVEYTON TAXI RANK LOAD, TURN RIGHT INTO EISELEN STREET, PROCEED STRAIGHT INTO HEALD STREET, PROCEED STRAIGHT INTO DAVEYTON ROAD, TURN LEFT INTO MAIN REEF ROAD, TURN RIGHT INTO APEX ROAD DROP OFF AND LOAD, TURN LEFT INTO DE TROIT ROAD, TURN RIGHT INTO APEX STREET, IN APEX INDUSTRIES DROP OFF AND LOAD AND RETURN BACK SAME ROUTE TO DAVEYTON TAXI RANK.
- 7.1.1.2. BENONI STATION TAXI RANK (Origin), OAKMORE STATION TAXI RANK (Destination) -GPEMMBTA0129(1000P81000OS00051007)FROM BENONI STATION TAXI RANK LOAD, TURN LEFT INTO LURTON ROAD, TURN LEFT INTO LIVERPOOL ROAD, TURN RIGHT INTO HARPUR AVENUE, TURN LEFT INTO BUNYAN STREET, PROCEED STRAIGHT INTO GREAT NORTH ROAD, TURN RIGHT INTO HIGH ROAD, PROCEED STRAIGHT INTO R23, TURN RIGHT INTO WORTHS STREET, TURN LEFT INTO OAKMORE STATION TAXI RANK DROP OFF AND LOAD AND RETURN BACK SAME ROUTE TO BENONI STATION TAXI RANK.
- 7.1.1.3. BENONI STATION TAXI RANK (Origin), KEMPTON PARK STATION TAXI RANK (Destination) -GPEMMBTA0128(1000J41000P800051006)FROM BENONI STATION TAXI RANK LOAD,TURN LEFT INTO LURTON ROAD,TURN LEFT INTO LIVERPOOL ROAD,TURN RIGHT INTO HAPUR AVENUE,TURN LEFT INTO BUNYAN

STREET ,PROCEED STRAIGHT INTO GREAT NORTH ROAD, POMONA M32,TURN LEFT INTO ALBERTROSS ROAD,TURN RIGHT INTO LANGHOVEN STREET,TURN LEFT INTO CENTRAL AVENUE, TURN LEFT INTO PRETORIA ROAD,TURN RIGHT INTO KEPMTON PARK STATION TAXI RANK DROP OFF AND LOAD AND RETURN BACK SAME ROUTE TO BENONI STATION TAXI RANK.

- 7.1.1.4. BENONI STATION TAXI RANK (Origin), BARCELONA TAXI RANK (Destination) -GPEMMBTA0127(1000P81000PM10051005)FROM BENONI STATION TAXI RANK LOAD, TURN LEFT INTO LURTON ROAD, TURN LEFT INTO LIVERPOOL ROAD, TURN RIGHT INTO HAPUR AVENUE, TURN LEFT INTO BUNYAN STREET, TURN RIGHT INTO N12, OFF-RAMP AND TURN LEFT INTO PUTFONTEIN ROAD DROP OFF AND LOAD, TURN LEFT INTO R51 DROP OFF AND LOAD, PROCEED STRAIGHT INTO DURANT ROAD DROP OFF AND LOAD, PROCEED STRAIGHT INTO MORGAN TEBATABA ROAD DROP OFF AND LOAD, PROCEED STRAIGHT INTO BARCELONA TAXI RANK DROP OFF AND LOAD AND RETURN BACK SAME ROUTE TO BENONI STATION TAXI RANK,
- 7.1.1.5. LAS VEGAS TAXI RANK (ETWATWA) (Origin), ATLASVILLE TAXI RANK (Destination) -GPEMMBTA0126(1000PE1205LI00051004)FROM LASVEGAS TAXI RANK(ETWATWA) LOAD, TURN LEFT INTO EISELEN STREET, TURN RIGHT INTO MADIKIZELA STREET, TURN RIGHT INTO HOLLFONTEIN ROAD, TURN RIGHT INTO N12, OFF RAMP AND TURN RIGHT INTO ATLAS ROAD DROP OFF AND LOAD, TURN RIGHT INTO FINCH ROAD, TURN LEFT INTO FINCH ROAD DROP OFF AND LOAD AND RETURN BACK SAME ROUTE TO ETWATWA TAXI RANK (ETWATWA).
- 7.1.1.6. DAVEYTON CENTRAL TAXI RANK (Origin), ATLASVILLE TAXI RANK (Destination) -GPEMMBTA0125(1000P81205LI00051002)FROM DAVEYTON CENTRAL TAXI RANK LOAD, PROCEED STRAIGHT INTO TURTON STREET, PROCEED STRAIGHT AND JOIN LURRIE ROAD, TURN LEFT INTO KERK STREET, TURN LEFT INTO R51 PAUL KRUGER ROAD, DROP OFF AND LOAD, TURN RIGHT INTO BEDFONTEIN ROAD DROP OFF AND LOAD, TURN RIGHT INTO N12, OFF RAMP AND TURN RIGHT INTO ATLAS ROAD DROP OFF AND LOAD ALONG THE ROUTE, TURN RIGHT INTO FINCH ROAD, TURN LEFT INTO ATLAS TAXI RANK DROP OFF AND LOAD AND RETURN BACK SAME ROUTE TO DAVEYTON CENTRAL TAXI RANK.
- 7.1.1.7. BENONI MARKET TAXI RANK (Origin), MAMKELI STREET TEMPORARY ALLOCATED TAXI RANK (WATTVILLE) (Destination) - GPEMMBTA0115(1000XP1000P100050973)FROM BENONI MARKET TAXI RANK LOAD, TURN RIGHT INTO LURTON ROAD, TURN LEFT INTO BIRMINGHAM ROAD, TURN RIGHT INTO READING ROAD, PROCEED STRAIGHT AND JOIN MABUYA STREET DROP OFF AND LOAD, TURN LEFT INTO DUBE STREET DROP OFF AND LOAD, PROCEED STRAIGHT AND TURN RIGHT INTO XABA STREET DROP OFF AND LOAD, PROCEED STRAIGHT INTO MAMKELI STREET DROP OFF AND LOAD AND RETURN BACK SAME ROUTE TO BENONI MARKET TAXI RANK.
- 7.1.1.8. DAVEYTON MAIN TAXI RANK (Origin), DUNSWART STATION TAXI RANK (Destination) -GPEMMBTA0112(1000XP1000P800050972)FROM DAVEYTON MAIN TAXI RANK LOAD,PROCEED STRAIGHT INTO EISELEN STREET,PROCEED STRAIGHT AND JOIN HEALD STREET,PROCEED STRAIGHT INTO DAVEYTON ROAD,TURN RIGHT INTO NEW MODDER ROAD,PROCEED STRAIGHT AND JOIN AMPHILL AVENUE,PROCEED STRAIGHT AND JOIN MAIN REEF ROAD,TURN LEFT INTO COMMISSIONER STREET,TURN RIGHT INTO DUNSWART TAXI RANK DROP OFF AND LOAD AND RETURN BACK SAME ROUTE TO DAVEYTON MAIN TAXI RANK.
- 7.1.1.9. BARCELONA TAXI RANK (Origin), DUNSWART STATION TAXI RANK (Destination) -GPEMMBTA0111(1000P81000J100050971)FROM BARCELONA TAXI RANK LOAD, PROCEED STRAIGHT INTO ETWATWA WEST TAXI RANK LOAD,PROCEED STRAIGHT INTO KOPIE MOTEBANG AVENUE,TURN RIGHT INTO HOLLFONTEIN ROAD,TURN RIGHT INTO N12,OFF RAMP INTO ATLAS ROAD, TURN RIGHT INTO COMMISIONER STREET,PROCEED STRAIGHT INTO DUNSWARD STATION TAXI RANK DROP OFF AND LOAD AND RETURN BACK SAME ROUTE TO BARCELONA TAXI RANK.
- 7.1.1.1 DUNSWART STATION TAXI RANK (Origin), ATLAS TAXI RANK (Destination) -GPEMMBTA0123(1000P81000J400050998)FROM DUNSWART STATION TAXI RANK LOAD, TURN LEFT INTO COMMISIONER STREET, TURN RIGHT INTO MAIN REEF ROAD, TURN LEFT INTO EDWARD STREET DROP OFF AND LOAD, TURN RIGHT INTO SUNNYSIDE STREET DROP OFF AND LOAD, TURN RIGHT INTO LAKEFIELD ROAD DROP OFF AND LOAD, PROCEED STRAIGHT INTO MAIN REEF ROAD DROP OFF AND LOAD , TURN LEFT INTO FUELED STREET DROP OFF AND LOAD, PROCEED STRAIGHT INTO MAIN REEF ROAD DROP OFF AND LOAD , TURN LEFT INTO FUELED STREET DROP OFF AND LOAD, PROCEED STRAIGHT INTO MERCURY STREET DROP OFF AND LOAD, PROCEED STRAIGHT INTO ATLAS TAXI RANK DROP OFF AND LOAD AND RETURN BACK SAME ROUTE TO DUNSWART STATION TAXI RANK.
- 7.1.1.1 BENONI STATION TAXI RANK (Origin), OAKMOOR A (OAKMOOR STATION) (Destination) -GPEMMBTA0121(1000P11000J00050997)FROM BENONI STATION TAXI RANK LOAD,TURN LEFT INTO LURTON ROAD,TURN LEFT INTO LIVERPOOL ROAD, TURN RIGHT INTO HARPUR AVENUE,TURN LEFT INTO BUNYAN STREET, PROCEED STRAIGHT INTO GREAT NORTH ROAD,TURN RIGHT INTO HIGH ROAD,PROCEED STRAIGHT INTO R23,TURN RIGHT INTO WORTHS STREET,TURN LEFT INTO OAKMORE STATION TAXI RANK DROP OFF AND LOAD AND RETURN BACK SAME ROUTE TO BENONI STATION TAXI RANK.

- 7.1.1.1 LAKESIDE TAXI RANK (Lake Side Mall) (Origin), SEYISO & EISELEN STREET TEMPORARY ALLOCATED TAXI RANK (DAVEYTON) (Destination) - GPEMMBTA0103(1384361A2UYM00050996)FROM TEMPORARY ALLOCATED TAXI RANK NEXT TO LAKESIDE MALL IN BENONI LOAD TURN LEFT INTO VOORTREKKER STREET TURN LEFT INTO KEMPSTON STREET, TURN RIGHT INTO WILLSTEAD STREET, TURN LEFT INTO PRINCESS STREET, PROCEED STRAIGHT AND JOIN NEW MODDER ROAD, TURN LEFT INTO DAVEYTON ROAD, PROCEED STRAIGHT INTO HEALD STREET DROP OFF AND LOAD.PROCEED STRAIGHT INTO MATHEWSON STREET DROP OFF AND LOAD, PROCEED STRAIGHT INTO PHASWANA STREET DROP OFF AND LOAD, PROCEED STREET INTO NGOMANE STREET DROP OFF AND LOAD, PROCEED STRAIGHT INTO MPISANE STREET DROP OFF AND LOAD.PROCEED STRAIGHT INTO TRAFFIC CIRCLE DROP OFF AND LOAD.PROCEED STRAIGHT INTO EISELEN STREEET DROP OFF AND LOAD, PROCEED STRAIGHT INTO DAVEYTON MALL TAXI RANK DROP OFF AND LOAD, PROCEED STRAIGHT INTO EISELEN AND DUNGENI STREET DROP OFF AND LOAD, PROCEED STRAIGHT INTO WESLEY PROCEED STRAIGHT INTO GUMEDE STREET PROCEED STRAIGHT INTO THITHA THEATRE DROP OFF AND LOAD, PROCEED STRAIGHT INTO TUTON STREET DROP OFF AND LOAD, PROCEED STRAIGHT INTO CATHOLIC CHURCH DROP OFF AND LOAD, PROCEED STRAIGHT INTO GUMBI STREET DROP OFF AND LOAD, PROCEEED STRAIGHT INTO KWA KHUMALO SHOP DROP OFF AND LOAD, PROCEED STRAIGHT INTO POLONY PASSAGE DROP OFF AND LOAD , PROCEED STRAIGHT INTO NKABINDE STREET DROP OFF AND LOAD, PROCEED STRAIGHT INTO BHEKUZULU AND EISELEN STREET DROP OFF AND LOAD, PROCEED STRAIGHT INTO INAMA STREET DROP OFF AND LOAD, PROCEED STRAIGHT INTO SEYISO AND EISELEN TEMPORARY ALLOCATED TAXI RANK DROP- OFF AND LOAD AND RETURN BACK SAME ROUTE TO LAKESIDE TAXI RANK
- 7.1.1.1 DAVEYTON CENTRAL TAXI RANK (Origin), ATLASVILLE TAXI RANK (Destination) -GPEMMBTA0134(1000P81000P700050995)FROM DAVEYTON CENTRAL TAXI RANK LOAD, PROCEED STRAIGHT INTO TURTON STREET, PROCEED STRAIGHT AND JOIN LURRIE ROAD, TURN LEFT INTO KERK STREET, TURN LEFT INTO R51 PAUL KRUGER ROAD, DROP OFF AND LOAD, TURN RIGHT INTO BEDFONTEIN ROAD DROP OFF AND LOAD, TURN RIGHT INTO N12, OFF RAMP AND TURN RIGHT INTO ATLAS ROAD DROP OFF AND LOAD ALONG THE ROUTE, TURN RIGHT INTO FINCH ROAD, TURN LEFT INTO ATLAS TAXI RANK DROP OFF AND LOAD AND RETURN BACK SAME ROUTE TO DAVEYTON CENTRAL TAXI RANK.
- 7.1.1.1 BARCELONA TAXI RANK (Origin), RYNFIELD TEMPORARY ALLOCATED TAXI RANK (Destination) -GPEMMBTA0133(1000PD1203E900050994)FROM BARCELONA TAXI RANK LOAD, PROCEED STRAIGHT INTO MORGAN MTEBATEBA ROAD, PROCEED STRAIGHT INTO DURANT ROAD, PROCEED STRAIGHT INTO SPRINGS ROAD DROP OFF AND LOAD, TURN LEFT INTO PRETORIA ROAD DROP OFF AND LOAD, PROCEED STRAIGHT INTO HASSIE PARK IN RYNFIELD DROP OFF AND LOAD AND RETURN BACK SAME ROUTE TO BARCELONA TAXI RANK.
- 7.1.1.1 LAS VEGAS TAXI RANK (ETWATWA) (Origin), SPRINGS STATION MAIN TAXI RANK (Destination) -GPEMMBTA0132(1000BX1000P500050993)FROM LASVEGAS TAXI RANK (ETWATWA) LOAD, TURN LEFT INTO EISELEN STREET, TURN RIGHT INTO R555, PROCEED STRAIGHT INTO PANSY STREET, PROCEED STRAIGHT INTO MAIN WELGEDACHT DROP OFF AND LOAD, TURN LEFT INTO R29 SPRINGS ROAD DROP OFF AND LOAD, TURN RIGHT INTO SECOND STREET DROP OFF AND LOAD, PROCEED STRAIGHT INTO SPRINGS STATION TAXI RANK DROP OFF AND LOAD AND RETURN BACK SAME ROUTE TO LASVEGAS TAXI RANK(ETWATWA).
- 7.1.1.1 LAKESIDE TAXI RANK (Lake Side Mall) (Origin), DUNGENI (Daveyton) (Destination) -GPEMMBTA0102(1000P21383T900050992)FROM LAKESIDE MALL TAXI RANK LOAD, TURN LEFT INTO VOORTREKKER STREET, TURN LEFT INTO KEMPSTON STREET, TURN RIGHT INTO WILLSTEAD STREET, TURN LEFT INTO PRINCESS STREET, PROCEED STRAIGHT AND JOIN NEW MODDE ROAD, TURN LEFT INTO DAVEYTON ROAD, PROCEED STRAIGHT INTO HEALD STREET DROP OFF AND LOAD , PROCEED STRAIGHT INTO MATHEWSON STREET DROP OFF AND LOAD, PROCEED STRAIGHT INTO BRITS STREET DROP OFF AND LOAD, U-TURN AT MATHEWSON STREET, TURN LEFT INTO SEHOKO STREET DROP OFF AND LOAD, PROCEED STRAIGHT INTO THONGA STREET DROP OFF AND LOAD, TURN LEFT INTO DUNGENI STREET DROP OFF AND LOAD, U-TURN AT DUNGENI STREET, INTO EISELEN STREET DROP OFF AND LOAD AND RETURN BACK SAME ROUTE TO LAKESIDE TAXI RANK.
- 7.1.1.1 LAKESIDE TAXI RANK (Lake Side Mall) (Origin), FOURWAY STOP BP GARAGE TEMPORARY ALLOCATED TAXI RANK (BAPSFONTEIN) (Destination) - GPEMMBTA0110(1000P21000P800051282)FROM BENONI LAKESIDE TAXI RANK LOAD,TURN RIGHT INTO VOORTREKKER STREET,PROCEED AND JOIN SEVENTH STREET,TURN RIGHT INTO FIFTH STREET,TURN LEFT INTO PRETORIA ROAD,PROCEED STRAIGHT INTO BAPSFONTEIN FOURWAY STOP BP GARAGE TEMPORARY ALLOCATED TAXI RANK DROP OFF AND LOAD AND RETURN BACK SAME ROUTE TO BENONI LAKESIDE TAXI RANK.
- 7.1.1.1 LAKESIDE TAXI RANK (Lake Side Mall) (Origin), NORTHMEAD TAXI RANK (Destination) -GPEMMBTA0109(1000P21000J400051281)FROM BENONI LAKESIDE TAXI RANK LOAD, PROCEED STRAIGHT INTO KEMPSTON STREET,TURN RIGHT INTO VOORTREKKER STREET, PROCEED STRAIGHT AND JOIN SEVENTH STREET,TURN RIGHT INTO WEBB STREET,PROCEED STRAIGHT AND JOIN HANNEKOM STREET,TURN LEFT INTO OAK STREET,PROCEED STRAIGHT AND JOIN BENONI ROAD,TURN RIGHT INTO QUEENSBERRY STREET DROP OFF AND LOAD,TURN LEFT AND TURN RIGHT INTO HIGH ROAD ,PROCEED STRAIGHT INTO GREAT NORTH ROAD DROP OFF AND LOAD,TURN RIGHT INTO BAILEY STREET DROP OFF

AND LOAD, PROCEED STRAIGHT INTO STOCKROSS STREET, PROCEED STRAIGHT INTO SOUTHY STREET DROP OFF AND LOAD, PROCEED STRAIGHT INTO MAIN ROAD, PROCEED STRAIGHT INTO NORTHMEAD TAXI RANK DROP OFF AND LOAD AND RETURN BACK SAME ROUTE BACK TO BENONI LAKESIDE TAXI RANK.

- 7.1.1.1 DAVEYTON CENTRAL TAXI RANK (Origin), FARAMEYER HOSPITAL ROAD TAXI RANK (Destination) -GPEMMBTA0108(1000P81000KP00051280)FROM DAVEYTON CENTRAL TAXI RANK LOAD, PROCEED STRAIGHT INTO TURTON STREET, PROCEED STRAIGHT AND JOIN LURRIE ROAD, TURN LEFT INTO KERK STREET, PROCEED STRAIGHT INTO KINGSWAY ROAD, TURN RIGHT INTO PUTFONTEIN, PROCEED STRAIGHT INTO N12, TURN LEFT INTO TOM JONES STREET, TURN RIGHT INTO GREAT NORTH ROAD, TURN LEFT INTO MAIN ROAD, TURN RIGHT INTO BAILEY ROAD, PROCEED STRAIGHT AND JOIN MERCURY STREET, TURN RIGHT INTO SOUTHY STREET, PROCEED STRAIGHT INTO KEI STREET, PROCEED STRAIGHT INTO HOSPITAL ROAD TURN LEFT INTO HOSPITAL TAXI RANK DROP OFF AND LOAD AND RETURN BACK SAME ROUTE TO DAVEYTON CENTRAL TAXI RANK.
- 7.1.1.2 ETWATWA WEST TAXI RANK (Origin), DUNSWART STATION TAXI RANK (Destination) -GPEMMBTA0107A1(1001JI1000J300051279)FROM BARCELONA TAXI RANK LOAD,PROCEED STRAIGHT INTO TWATWA WEST TAXI RANK LOAD,PROCEED STRAIGHT INTO KOPIE MOTEBANG AVENUE,TURN RIGHT INTO HOLLFONTEIN ROAD,TURN RIGHT INTO N12,OFF RAMP INTO ATLAS ROAD, TURN RIGHT INTO COMMISIONER STREET,PROCEED STRAIGHT INTO DUNSWARD STATION TAXI RANK DROP OFF AND LOAD AND RETURN BACK SAME ROUTE TO TWATWA WEST TAXI RANK.
- 7.1.1.2 ETWATWA EAST LASVEGAS TAXI RANK (Origin), DUNSWART STATION TAXI RANK (Destination) -GPEMMBTA0107(1001JI1000J200051278)FROM ETWATWA EAST LASVEGAS TAXI RANK LOAD,PROCEED STRAIGHT INTO EISELEN STREET,TURN RIGHT INTO MADIKIZELA STREET ,PROCEED STRAIGHT AND TURN RIGHT INTO HOLLFONTEIN ROAD,TURN RIGHT INTO N12,OFF RAMP INTO ATLAS ROAD,TURN RIGHT INTO COMMISIONER STREET,PROCEED STRAIGHT INTO DUNSWARD STATION TAXI RANK DROP OFF AND LOAD AND RETURN BACK SAME ROUTE TO THWATHWA EAST LASVEGAS TAXI RANK.
- 7.1.1.2 ETWATWA WEST TAXI RANK (Origin), HOSPITAL ROAD TAXI RANK (NORTHMEAD) (Destination) -GPEMMBTA0106A1(1001JI1000KP00051277)FROM BARCELONA TAXI RANK LOAD,PROCEED STRAIGHT INTO ETWATWA WEST TAXI RANK LOAD,PROCEED STRAIGHT INTO KOPIE MOTEBANG AVENUE,TURN RIGHT INTO HOLLFONTEIN ROAD,TURN RIGHT INTO N12,OFF RAMP INTO SNAKE ROAD,TURN RIGHT INTO PRETORIA ROAD,TURN LEFT INTO 11TH STREET,TURN RIGHT INTO O'LLERYMEIL STREET DROP- OFF AND LOAD,PROCEED STRAIGHT INTO STOCKROS STREET,DROP OFF AND LOAD,PROCEED STRAIGHT INTO HANNEKOM STREET DROP OFF AND LOAD ALONG THE ROUTE,PROCEED STRAIGHT INTO OKS STREET DROP OFF AND LOAD ALONG THE ROUTE,PROCEED STRAIGHT INTO GREAT NORTH ROAD DROP OFF ALONG THE ROUTE,PROCEED STRAIGHT INTO HOSPITAL ROAD DROP OFF,PROCEED STRAIGHT INTO WEBB STREET DROP OFF,PROCEED STRAIGHT INTO HOSPITAL ROAD TAXI RANK DROP OFF AND LOAD AND RETURN BACK SAME ROUTE TO ETWATWA WEST TAXI RANK.
- 7.1.1.2 ETWATWA EAST LASVEGAS TAXI RANK (Origin), HOSPITAL ROAD TAXI RANK (NORTHMEAD) (Destination) -GPEMMBTA0106(1001JI1000KP00051276)FROM ETWATWA EAST LASVEGAS TAXI RANK LOAD,PROCEED STRAIGHT INTO EISELEN STREET, TURN RIGHT INTO MADIKIZELA STREET,TURN RIGHT INTO HOLLFONTEIN ROAD TURN RIGHT INTO N12,OFF RAMP INTO SNAKE ROAD ,TURN RIGHT INTO PRETORIA ROAD,TURN LEFT INTO 11TH STREET,TURN RIGHT INTO O'LLERYMEIL STREET DROP- OFF AND LOAD,PROCEED STRAIGHT INTO STOCKROS STREET,DROP OFF AND LOAD,PROCEED STRAIGHT INTO HANNEKOM STREET DROP OFF AND LOAD ALONG THE ROUTE,PROCEED STRAIGHT INTO OAKS STREET DROP OFF AND LOAD ALONG THE ROUTE,PROCEED STRAIGHT INTO GREAT NORTH ROAD DROP OFF ALONG THE ROUTE,PROCEED STRAIGHT INTO HOSPITAL ROAD DROP OFF,PROCEED STRAIGHT INTO WEBB STREET DROP OFF,PROCEED STRAIGHT INTO HOSPITAL ROAD TAXI RANK DROP OFF AND LOAD AND RETURN BACK SAME ROUTE TO ETWATWA EAST LASVEGAS TAXI RANK.
- 7.1.1.2 BARCELONA TAXI RANK & ETWATWA WEST TAXI RANK (Origin), HOSPITAL ROAD TAXI RANK (FARAMEYER) (Destination) - GPEMMBTA0105A1(1000PD1000KP00051275)FROM BARCELONA TAXI RANK LOAD,PROCEED STRAIGHT INTO ETWATWA WEST TAXI RANK LOAD,PROCEED STRAIGHT INTO KOPIE MOTEBANG AVENUE,TURN RIGHT INTO HOLLFONTEIN ROAD,TURN RIGHT INTO N12,OFF RAMP INTO TOM JONES,TURN RIGHT INTO GREAT NORTH ROAD,TURN LEFT INTO MAIN STREET,TURN RIGHT INTO BAYLEY STREET,PROCEED STRAIGHT INTO SOUTHY STREET,PROCEED STRAIGHT INTO KEI ROAD,TURN LEFT INTO HOSPITAL ROAD TAXI RANK DROP OFF AND LOAD AND RETURN BACK SAME ROUTE TO THWATHWA EAST LASVEGAS TAXI RANK.
- 7.1.1.2 ETWATWA EAST LASVEGAS TAXI RANK (Origin), HOSPITAL ROAD TAXI RANK (FARAMEYER) (Destination) -GPEMMBTA0105(1001JI1000KP00051274)FROM ETWATWA EAST LASVEGAS TAXI RANK LOAD, PROCEED STRAIGHT EISELEN STREET, TURN RIGHT INTO MADIKIZELA STREET , PROCEED STRAIGHT AND TURN RIGHT INTO HOLLFONTEIN ROAD, TURN RIGHT INTO N12, OFF RAMP INTO TOM JONES, TURN RIGHT INTO GREAT NORTH ROAD, TURN LEFT INTO MAIN STREET, TURN RIGHT INTO BAYLEY STREET, PROCEED STRAIGHT INTO SOUTH STREET, PROCEED STRAIGHT INTO KEI ROAD, TURN LEFT INTO HOSPITAL ROAD TAXI RANK DROP OFF AND LOAD AND RETURN BACK SAME ROUTE TO THWATHWA EAST LASVEGAS TAXI RANK.

- 7.1.1.2 SEYISO & EISELEN STREET TEMPORARY ALLOCATED TAXI RANK (DAVEYTON) (Origin), BENONI TRAFFIC CIRCLE CORNER OF LIVERPOOL, BIRNMINGHAM & READING STREET (Destination) GPEMMBTA0104(1000P81000XP00051273)FROM SEYISO & EISELEN TEMPORARY ALLOCATED TAXI RANK LOAD, TURN RIGHT INTO MOCKE STREET, TURN RIGHT5 INTO EISELEN STREET, PROCEED STRAIGHT INTO HEALD STREET, PROCEED STRAIGHT INTO DAVEYTON ROAD, TURN RIGHT INTO NEW MODDER ROAD, TURN RIGHT INTO AMPHILL AVENUE DROP OFF AND LOAD ALONG THE ROUTE, PROCEED STRAIGHT INTO KIMBOLTON ROAD DROP OFF ANHD LOAD ALONG THE ROUTE, PROCEED STRAIGHT INTO LIVERPOOL ROAD, TURN RIGHT INTO LUTON ROAD DROP OFF AND LOAD ALONG THE ROUTE, PROCEED STRAIGHT INTO LIVERPOOL ROAD, TURN RIGHT INTO LUTON ROAD DROP OFF AND LOAD ALONG THE ROUTE, PROCEED STRAIGHT AND TURN LEFT INTO BIRMINGHAM ROAD DROP OFF AND LOAD ALONG THE ROUTE PROCEED STRAIGHT INTO RAFRIC CIRCLE CORNER OF LIVERPOOL, BIRMINGHSAM AND READING STREET DROP OFF AND LOAD AND RETRUN BACK SAME ROUTE TO SEYISO & EISELEN TEMPORARY ALLOCATED TAXI RANK. ORIGIN & DESTINATION VISA VERSA???????
- 7.1.1.2 LAKESIDE TAXI RANK (Lake Side Mall) (Origin), SEYISO & EISELEN STREET TEMPORARY ALLOCATED TAXI RANK (DAVEYTON) (Destination) - GPEMMBTA0103A5(1000P21000P800051272)FROM TEMPORARY ALLOCATED TAXI RANK NEXT TO LAKESIDE MALL IN BENONI LOAD,TURN RIGHT INTO VOORTREKKER STREET,PROCEED STRAIGHT AND JOIN 7TH STREET,TURN RIGHT INTO 5TH STREET,TURN LEFT INTO 2ND STREET DROP OFF AND LOAD,TURN RIGHT INTO ELEVENTH STREET DROP OFF AND LOAD,TURN LEFT INTO PRETORIA ROAD DROP OFF AND LOAD,TURN RIGHT INTO SPRINGS ROAD R51 DROP OFF AND LOAD,TURN RIGHT INTO CONCOURT STREET/SENTRAST STREET DROP OFF AND LOAD,TURN LEFT INTO TOTIUS STREET DROP OFF AND LOAD,TURN RIGHT AND JOIN SPRINGS ROAD DROP OFFAND LOAD,TURN RIGHT INTO KINGSWAY ROAD DROP OFF AND LOAD,TURN LEFT INTO HEALD STREET, DROP OFF AND LOAD AND PROCEED STRAIGHT INTO VARIOUS ALTERNATIVES,DROP OFF AND LOAD AND RETURN BACK TO LAKESIDE TAXI RANK.
- 7.1.1.2 LAKESIDE TAXI RANK (Lake Side Mall) (Origin), SEYISO & EISELEN STREET TEMPORARY ALLOCATED TAXI RANK (DAVEYTON) (Destination) - GPEMMBTA0103A4(1000P21000P800051271)FROM TEMPORARY ALLOCATED TAXI RANK NEXT TO LAKESIDE MALL LOAD,TURN LEFT INTO VOORTREKKER STREET,TURN LEFT INTO KEMPSTON STREET,TURN RIGHT INTO WILLSTEAD STREET,TURN LEFT INTO PRINCESS STREET,PROCEED STRAIGHT AND JOIN NEW MODDE ROAD,TURN LEFT INTO DAVEYTON ROAD,PROCEED STRAIGHT INTO HEALD STREET DROP OFF AND LOAD,PROCEED STRAIGHT AND JOIN EISELEN STREET,TURN LEFT INTO MOCKE STREET DROP OFF AND LOAD,PROCEED STRAIGHT AND TURN LEFT INTO EISELEN STREET,PROCEED STRAIGHT INTO SEYISO AND EISELEN TEMPORARY ALLOCATED TAXI RANK DROP OFF AND LOAD,AND RETURN BACK SAME ROUTE TO LAKESIDE TAXI RANK.
- 7.1.1.2 LAKESIDE TAXI RANK (Lake Side Mall) (Origin), SEYISO & EISELEN STREET TEMPORARY ALLOCATED TAXI RANK (DAVEYTON) (Destination) - GPEMMBTA0103A3(1000P21000P800051269)FROM TEMPORARY ALLOCATED TAXI RANK NEXT TO LAKESIDE MALL IN BENONI LOAD,TURN LEFT INTO VOORTREKKER STREET,TURN LEFT INTO KEMPSTON STREET,TURN RIGHT INTO WILLSTEAD STREET,TURN LEFT INTO PRINCESS STREET,PROCEED STRAIGHT AND JOIN NEW MODDER ROAD,TURN LEFT INTO DAVEYTON ROAD,PROCEED STRAIGHT INTO HEALD STREET DROP OFF AND LOAD,TURN LEFT INTO NGOMANI STREET DROP OFF AND LOAD,TUN RIGHT INTO SIGALO STREET DROP OFF AND LOAD,TURN RIGHT INTI GIJA STREET DROP-OFF AND LOAD,PROCEED STRAIGHT INTO HLAKWANE STREET DROP OFF AND LOAD,PROCEED STRAIGHT INTO EISELEN DROP OFF AND LOAD,PROCEED STRAIGHT INTO SEYISO AND EISELEN STREET TEMPORARY ALLCATED TAXI RANK (DROP OFF AND LOAD, RETURN BACK SAME ROUTE TO LAKESIDE MALL TAXI RANK(BENONI).
- 7.1.1.3 LAKESIDE TAXI RANK (Lake Side Mall) (Origin), SEYISO & EISELEN STREET TEMPORARY ALLOCATED TAXI RANK (DAVEYTON) (Destination) - GPEMMBTA0103A2(1000P21000P800051268)FROM TEMPORARY ALLOCATED TAXI RANK NEXT TO LAKESIDE MALL IN BENONI LOAD, TURN LEFT INTO VOORTREKKER STREET, TURN LEFT INTO KEMPSTON STREET, TURN RIGHT INTO WILLSTEAD STREET, TURN LEFT INTO PRINCESS STREET, PROCEED STRAIGHT AND JOIN NEW MODDER ROAD, TURN LEFT INTO DAVEYTON ROAD, PROCEED STRAIGHT INTO HEALD STREET DROP OFF AND LOAD, PROCEED STRAIGHT INTO MATHEWSON STREET DROP OFF AND LOAD, TURN LEFT INTO PHASWANA STREET DROP OFF AND LOAD, PROCEED STRAIGHT AND TURN RIGHT INTO SEHOKO STREET DROP OFF AND LOAD, PROCEED STRAIGHT INTO THONGA STREET, DROP OFF AND LOAD, PROCEED STRAIGHT INTO RHAMZA STREET DROP OFF AND LOAD, PROCEED STRAIGHT AND TURN RIGHT INTO GUMEDE STREET DROP- OFF AND LOAD, TURN LEFT INTO MOCKE STREET DROP OFF AND LOAD, TURN LEFT INTO EISELEN STREET DROP- OFF AND LOAD, PROCEED STRAIGHT INTO EISELEN STREET TEMPORARY ALLOCATED TAXI RANK DROP OFF AND LOAD AND RETURN BACK SAME ROUTE TO LAKESIDE MALL TAXI RANK(BENONI).
- 7.1.1.3 LAKESIDE TAXI RANK (Lake Side Mall) (Origin), SEYISO & EISELEN STREET TEMPORARY ALLOCATED TAXI RANK (DAVEYTON) (Destination) - GPEMMBTA0103A1(1000P21000P800051265)FROM TEMPORARY ALLOCATED TAXI RANK NEXT TO LAKESIDE MALL IN BENONI LOAD,TURN LEFT INTO VOORTREKKER STREET,TURN LEFT INTO KEMPSTON STREET,TURN RIGHT INTO WILLSTEAD STREET,TURN LEFT INTO PRINCESS STREET,PROCEED STRAIGHT AND JOIN NEW MODDER ROAD,TURN LEFT INTO DAVEYTON ROAD,PROCEED STRAIGHT INTO HEALD STREET DROP OFF AND LOAD ,PROCEED STRAIGHT INTO MATHEWSON STREET DROP OFF AND LOAD,PROCEED STRAIGHT INTO BRITS STREET DROP OFF AND LOAD,U-TURN AT MATHEWSON STREET,TURN LEFT INTO SEHOKO STREET DROP OFF AND LOAD,PROCEED STRAIGHT INTO THONGA STREET DROP OFF AND LOAD, TURN LEFT INTO DUNGENI STREET DROP OFF AND LOAD,U-TURN AT DUNGENI STREET, INTO EISELEN STREET TEMPORARY ALLOCATED TAXI RANK DROP OFF AND LOAD AND

RETURN BACK SAME ROUTE TO LAKESIDE TAXI RANK.

- 7.1.1.3 ACTONVILLE CIRCLE TAXI RANK (Origin), KINGSWAY TAXI RANK (Destination) -GPEMMBTA0153(1000BW1000P500051303)FROM ACTONVILLE CIRCLE TAXI RANK LOAD,PROCEED STRAIGHT INTO READING ROAD,TURN LEFT INTO LANCASTER ROAD,TURN LEFT INTO R23,TURN RTGHT INTO MAIN REEF ROAD,TURN LOEFT INTO R29,TURN LEFT INTO R51, DROP OFF AND LOAD,TURN LEFT INTO KINGSWAY TAXI RANK DROP OFF AND LOAD AND RETURN BACK SAME ROUTE TO ACTONVILLE CIRCLE TAXI RANK.
- 7.1.1.3 MAHAMBA TAXI RANK (Origin), KINGSWAY TAXI RANK (Destination) -GPEMMBTA0154(1000BX1000P500051304)FROM APEX INDUSTRIAL TEMPORARY ALLOCATED TAXI RANK LOAD, PROCEED STRAIGHT INTO APEX STREET, TURN RIGHT INTO DE TROIT ROAD, PROCEED STRAIGHT INTO APEX ROAD, TURN LEFT INTO MAIN REEF ROAD, TURN RIGHT INTO R29, TURN LEFT INTO R51 DROP OFF AND LOAD, TURN LEFT INTO KINGSWAY TAXI RANK DROP OFF AND LOAD AND RETURN BACK SAME ROUTE TO APEX INDUSTRIAL TEMPORARY ALLOCATED TAXI RANK.,
- 7.1.1.3 BARCELONA TAXI RANK (Origin), RYNFIELD TEMPORARY ALLOCATED TAXI RANK (Destination) -GPEMMBTA0155(1000PD1203E900051305)FROM BARCELONA TAXI RANK LOAD,PROCEED STRAIGHT INTO MORGAN MTEBATEBA ROAD,PROCEED STRAIGHT INTO DURANT ROAD, PROCEED STRAIGHT INTO SPRINGS ROAD DROP OFF AND LOAD,TURN LEFT INTO PRETORIA ROAD DROP OFF AND LOAD,PROCEED STRAIGHT INTO HASSIE PARK IN RYNFIELD DROP OFF AND LOAD AND RETURN BACK SAME ROUTE TO BARCELONA TAXI RANK.
- 7.1.1.3 DAVEYTON MAIN TAXI RANK (Origin), PRETORIA LONG DISTANCE TAX RANK (Destination) -GPEMMBTA0156(1000P81001FJ10051306)FROM DAVEYTON TAXI RANK LOAD,PROCEED STRAIGHT INTO EISELEN STREET,TURN LEFT INTO TURTON STREET,PROCEED STRAIGHT INTO LURRIE ROAD,TURN RIGHT INTO KERK STREET,TURN LEFT INTO GELDENHUIS STREET R32,PROCEED STRAIGHT INTO BIRCH ROAD,PROCEED STRAIGHT AND JOIN ELMA ROAD,PROCEED STRAIGHT AND JOIN THIRD STREET,TURN RIGHT INTO R23,TURN RIGHT INTO R21,PROCEED STRAIGHT INTO MANDELA DRIVE,TURN LEFT INTO BOSMAN STREET,PROCEED STRAIGHT INTO PRETORIA LONG DISTANCE TAXI RANK DROP OFF AND LOAD,AND RETURN BACK SAME ROUTE TO DAVEYTON TAXI RANK.
- 7.1.1.3 DAVEYTON CENTRAL TAXI RANK (Origin), ETWATWA EAST LASVEGAS TAXI RANK (Destination) -GPEMMBTA0158(1000P61001JI00051307)FROM DAVEYTON MAIN TAXI RANK LOAD, TURN LEFT INTO EISELEN STREET,TURN RIGHT INTO EISELEN STREET,TURN LEFT INTO KOPPIE MOTIBANG STREET DROP OFF AND LOAD,PROCEED STRAIGHT INTO LONDON CITY STREET DROP OFF AND LOAD,TURN LEFT INTO NGUNGUNYANE STREET DROP OFF AND LOD,TURN RIGHT ITO EMPILWENI STREET DROP OFF AND LOAD,PROCEED STRAIGHT INTO STATION STREET DROP OFF AND LOAD,TURN LEFT INTO BROP OFF AND LOAD,TURN LEFT INTO CHRIS HANI DRIVE DROP OFF AND LOAD, TURN RIGHT INTO MADIKIZELA ROAD DROP OFF AND LOAD,TURN RIGHT INTO GUINEA FOUL STREET DROP OFF AND LOAD,PROCEED STRAIGHT INTO MAIN STREET DROP OFF AND LOAD,TURN LEFT INTO EISELEN STREET DROP OFF AND LOAD,TURN RIGHT INTO MAIN STREET DROP OFF AND LOAD,TURN LEFT INTO EISELEN STREET DROP OFF AND LOAD TURN RIGHT INTO ETWATWA EAST (LASVEGAS) TAXI RANK DROP OFF AND LOAD AND RETURN BACK SAME ROUTE TO DAVEYTON MAIN TAXI RANK.
- 7.1.1.3 ETWATWA WEST TAXI RANK (Origin), BENONI TRAFFIC CIRCLE CORNER OF LIVERPOOL, BIRNMINGHAM & READING STREET (Destination) GPEMMBTA0116A1(1001JI1000XP00051288)FROM BARCELONA TAXI RANK LOAD,PROCEED STRAIGHT INTO ETWATWA WEST TAXI RANK LOAD,PROCEED STRAIGHT INTO KOPIE MOTEBANG AVENUE,TURN RIGHT INTO HOLLFONTEIN ROAD,TURN RIGHT INTO N12,OFF RAMP INTO TOM JONES,TURN RIGHT INTO HARPUR STREET DROP OFF AND LOAD,TURN LEFT INTO LIVERPOOL STREET DROP OFF AND LOAD ,TURN LEFT INTO BIRMINGHAM ROAD DROP OFF AND LOAD,PROCEED STRAIGHT INTO BIRMINGHAM ROAD DROP OFF AND LOAD,PROCEED STRAIGHT INTO TRAFFIC CIRCLE AT BIRMINGHAM,LIVERPOOL AND READING STREET DROP OFF AND LOAD AND RETURN BACK SAME ROUTE TO ETWATWA WEST TAXI RANK.
- 7.1.1.3 LAS VEGAS TAXI RANK (ETWATWA) (Origin), SPRINGS STATION MAIN TAXI RANK (Destination) -GPEMMBTA0124(1000PE1000OS00051000)FROM LASVEGAS TAXI RANK (ETHWATHWA) LOAD, TURN LEFT INTO EISELEN STREET, TURN RIGHT INTO R555, PROCEED STRAIGHT INTO PANSY STREET, PROCEED STRAIGHT INTO MAIN WELGEDACHT DROP OFF AND LOAD, TURN LEFT INTO R29 SPRINGS ROAD DROP OFF AND LOAD, TURN RIGHT INTO SECOND STREET DROP OFF AND LOAD, PROCEED STRAIGHT INTO SPRINGS STATION TAXI RANK DROP OFF AND LOAD AND RETURN BACK SAME ROUTE TO LASVEGAS TAXI RANK(ETHWATHWA).
- 7.1.1.3 BENONI STATION TAXI RANK (Origin), BARCELONA TAXI RANK (Destination) -GPEMMBTA0119(1000P11000PD00050981)FROM BENONI STATION TAXI RANK LOAD, TURN LEFT INTO LURTON ROAD, TURN LEFT INTO LIVERPOOL ROAD, TURN RIGHT INTO HAPUR AVENUE, TURN LEFT INTO BUNYAN STREET, TURN RIGHT INTO N12, OFF-RAMP AND TURN LEFT INTO PUTFONTEIN ROAD DROP OFF AND LOAD, TURN LEFT INTO R51 DROP OFF AND LOAD, PROCEED STRAIGHT INTO DURANT ROAD DROP OFF AND LOAD, PROCEED STRAIGHT INTO MORGAN TEBATABA ROAD DROP OFF AND LOAD, PROCEED STRAIGHT INTO BARCELONA TAXI RANK DROP OFF AND LOAD AND RETURN BACK SAME ROUTE TO BENONI STATION TAXI RANK,

- 7.1.1.4 DAVEYTON MAIN TAXI RANK (Origin), OAKMORE STATION TAXI RANK (Destination) -GPEMMBTA0118(1000J21000J300050980)FROM DAVEYTON MAIN TAXI RANK LOAD, TURN RIGHT INTO EISELEN STREET, PROCEED STRAIGHT INTO HEALD STREET, TURN RIGHT INTO KINGSWAY ROAD, TURN RIGHT INTO R51, TURN LEFT INTO SPRINGS ROAD, PROCEED STRAIGHT AND TURN RIGHT INTO PRETORIA ROAD, TURN LEFT INTO PUTFONTEIN ROAD, TURN RIGHT INTO R23, TURN RIGHT INTO OLD PRETORIA ROAD, TURN LEFT INTO OAKMOOR STATION TAXI RANK DROP OFF AND LOAD AND RETURN BACK SAME ROUTE TO DAVEYTON MAIN TAXI RANK.
- 7.1.1.4 ETWATWA EAST LASVEGAS TAXI RANK (Origin), BENONI TRAFFIC CIRCLE CORNER OF LIVERPOOL, BIRNMINGHAM & READING STREET (Destination) - GPEMMBTA0116(1000P81000XP00050977)FROM ETWATWA EAST LASVEGAS TAXI RANK LOAD,INTO EISELEN STREET,PROCEED STRAIGHT AND TURN RIGHT INTO MADIKIZELA STREET,TURN RIGHT INTO HOLLFONTEIN PROCEED STRAIGHT AND JOIN N12, OFF RAMP INTO SNAKE ROAD TURN RIGHT INTO NEW MODDER ROAD,PROCEED STRAIGHT AND JOIN AMPHILL ROAD DROP OFF AND LOAD, TURN LEFT INTO TOM JONES STREET DROP OFF AND LOAD,TURN RIGHT INTO HAPUR AVENUE DROP OFF AND LOAD, TURN LEFT INTO LIVERPOOL ROAD,TURN RIGHT INTO LURTON ROAD DROP OFF AND LOAD,TURN LEFT INTO BIRMINGHAM ROAD DROP OFF AND LOAD,PROCEED STRAIGHT INTO TRAFFIC CIRCLE AT BIRMINGHAM,LIVERPOOL AND READING DROP OFF AND LOAD AND RETURN BACK SAME ROUTE TO ETWATWA EAST LASVEGAS TAXI RANK.
- 7.1.1.4 DAVEYTON MAIN TAXI RANK (Origin), NORTHMEAD TAXI RANK (Destination) -GPEMMBTA0131(1205LB1000P500050976)FROM DAVEYTON TAXI RANK LOAD, PROCEED STRAIGHT INTO TURTON STREET, PROCEED STRAIGHT INTO LURRIE ROAD, TURN LEFT INTO KERK STREET, TURN LEFT INTO R51, TURN RIGHT INTO PUTFONTEIN ROAD, TURN RIGHT INTO N12, OFF RAMP INTO SNAKE ROAD, TURN RIGHT INTO PRETORIA ROAD, TURN LEFT INTO ELEVENTH STREET, TURN RIGHT INTO O'LERRYMEIL STREET, PROCEED STRAIGHT INTO STOCKROSS STREET, PROCEED STRAIGHT AND JOIN HANNEKOM STREET, PROCEED STRAIGHT INTO WEBB STREET DROP OFF AND LOAD, TURN RIGHT INTO GREAT NBORTH ROAD DROP OFF AND LOAD, TURN LEFT INTO HOSPITAL ROAD DROP OFF AND LOAD, TURN LEFT INTO NORTHMEAD TAXI RANK DROP OFF AND LOAD AND RETURN BACK SAME ROUTE TO DAVEYTON TAXI RANK.
- 7.1.1.4 BENONI STATION TAXI RANK (Origin), PRETORIA BOSMAN STATION TAXI RANK (Destination) -GPEMMBTA0114(1000P71000L810050975)FROM BENONI STATION TAXI RANK LOAD,PROCEED STRAIGHT INTO LURTON ROAD, TURN LEFT INTO LIVERPOOL STREET,TURN RIGHT INTO HARPUR AVENUE,TURN LEFT INTO BUNYAN STREET,PROCEED STRAIGHT AND JOIN GREAT NORTH ROAD,TURN RIGHT INTO HIGH ROAD,PROCEED STRAIGHT AND JOIN R25 (OLIFANTS ROAD) TURN RIGHT INTO FREEWAY R21,PROCEED STRAIGHT INTO MANDELA DRIVE ,TURN LEFT INTO BOSMAN STREET, PROCEED STRAIGHT INTO BOSMAN STATION TAXI RANK DROP OFF AND LOAD AND RETURN BACK SAME ROUTE TO BENONI TAXI RANK.
- 7.1.1.4 BENONI STATION TAXI RANK (Origin), DAVEYTON MAIN TAXI RANK (Destination) -GPEMMBTA0113(1000XP1001FJ10050974)FROM BENONI STATION TAXI RANK LOAD, TURN LEFT INTO LIVERPOOL ROAD, TURN RIGHT INTO HARPER AVENUE, TURN RIGHT INTO VOORTREKKER STREET, TURN LEFT INTO SNAKE ROAD, TURN RIGHT INTO MAIN REEF ROAD, TURN LEFT INTO DAVEYTON ROAD, PROCEED STRAIGHT AND JOIN HEALD STREET, PROCEED STRAIGHT INTO PHASWANE STREET DROP OFF AND LOAD, PROCEED STRAIGHT INTO NGOMANE STREET DROP OFF AND LOAD, PROCEED STRAIGHT INTO DUNGENI STREET DROP OFF AND LOAD, PROCEED STRAIGHT INTO SEHOKO STREET DROP OFF AND LOAD, PROCEED STRAIGHT INTO MOCKE STREET DROP OFF AND LOAD, PROCEED STRAIGHT INTO RAMZA STREET DROP OFF AND LOAD, PROCEED STRAIGHT INTO SEHOKO STREET DROP OFF AND LOAD, PROCEED STRAIGHT INTO MOCKE STREET DROP OFF AND LOAD, PROCEED STRAIGHT INTO RAMZA STREET DROP OFF AND LOAD, PROCEED STRAIGHT INTO ITHONGA STREET DROP OFF AND LOAD, PROCEED STRAIGHT INTO ISIGALO STREET DROP OFF AND LOAD, PROCEED STRAIGHT INTO GUMEDE STREET DROP OFF AND LOAD, PROCEED STRAIGHT INTO TURTON STREET DROP OFF AND LOAD, PROCEED STRAIGHT INTO MOLOKO STREET DROP OFF AND LOAD,PROCEED STRAIGHT INTO EISELEN STREET DROP OFF AND LOAD,TURN LEFT INTO SEYISO STREET,TURN RIGHT INTO MOLOKO STREET DROP OFF AND LOAD,TURN LEFT INTO EISELEN STREET,PROCEED STRAIGHT INTO DAVEYTON MAIN TAXI RANK DROP OFF AND LOAD AND RETURN BACK SAME ROUTE TO BENONI STATION TAXI RANK.
- 7.1.1.4 DUNSWART STATION TAXI RANK (Origin), KINGSWAY TAXI RANK (Destination) -GPEMMBTA0151(1000J31000P500051302)FROM DUNSWART STATION TAXI RANK LOAD, TURN LEFT INTO LINCOLN STREET, TURN RIGHT INTO BENLEY STREET, TURN LEFT INTO READING ROAD, TURN LEFT INTO LANCASTER STREET, TURN LEFT INTO R23, TURN RIGHT INTO MAIN REEF ROAD, TURN LEFT INTO R29, TURN LEFT INTO R51, DROP OFF AND LOAD, TURN LEFT INTO KINGSWAY TAXI RANK DROP OFF LOAD AND RETURN BACK SAME ROUTE TO DUNSWART STATION TAXI RANK.
- 7.1.1.4 DAVEYTON MAIN TAXI RANK (Origin), SPRINGS STATION MAIN TAXI RANK (Destination) -GPEMMBTA0142(1000P81000OS00051301)FROM DAVEYTON STATION TAXI RANK LOAD,TURN RIGHT INTO EISELEN STREET, PROCEED STRAIGHT INTO HEALD ROAD,TURN RIGHT INTO KINGSWAY ROAD,TURN LEFT INTO R51 PAUL KRUGER ROAD,TURN LEFT INTO FOURTH AVENUE DROP OFF AND LOAD,TURN RIGHT INTO FIRST AVENUE DROP OFF AND LOAD,TURN LEFT INTO FIRST STREET DROP OFF AND LOAD,PROCEED STRAIGHT INTO SPRINGS STATION TAXI RANK DROP OFF AND LOAD AND RETURN BACK SAME ROUTE TO DAVEYTON MAIN TAXI RANK.

- 7.1.1.4 ETWATWA WEST TAXI RANK (Origin), BENONI TRAFFIC CIRCLE CORNER OF LIVERPOOL, BIRNMINGHAM & READING STREET (Destination) GPEMMBTA0116A2(1001JI1000XP00051289)FROM BARCELONA TAXI RANK LOAD,PROCEED STRAIGHT INTO ETWATWA WEST TAXI RANK LOAD,PROCEED STRAIGHT INTO KOPIE MOTEBANG AVENUE,TURN RIGHT INTO HOLLFONTEIN ROAD,TURN RIGHT INTO N12,OFF RAMP INTO SNAKE ROAD,TURN RIGHT INTO NEW MODDER ROAD,PROCEED STRAIGHT AND JOIN AMPHILL ROAD DROP OFF AND LOAD, TURN LEFT INTO KIMBOLTON ROAD DROP OFF AND LOAD,PROCEED STRAIGHT AND JOIN LIVERPOOL ROAD,TURN RIGHT INTO LURTON ROAD DROP OFF AND LOAD,TURN LEFT INTO BIRMINGHAM ROAD DROP OFF AND LOAD,PROCEED STRAIGHT INTO BIRMINGHAM ROAD DROP OFF AND LOAD,PROCEED STRAIGHT INTO TRAFFIC CIRCLE AT BIRMINGHAM,LIVERPOOL AND READING STREET DROP OFF AND LOAD AND RETURN BACK SAME ROUTE TO ETWATWA WEST TAXI RANK.
- 7.1.1.4 LAS VEGAS TAXI RANK (ETWATWA) (Origin), ATLAS TAXI RANK (Destination) -GPEMMBTA0135(1000PE1205LI00051298)FROM LASVEGAS TAXI RANK(ETWATWA) LOAD, TURN LEFT INTO EISELEN STREET, TURN RIGHT INTO MADIKIZELA STREET, TURN RIGHT INTO HOLLFONTEIN ROAD, TURN RIGHT INTO N12, OFF RAMP AND TURN RIGHT INTO ATLAS ROAD DROP OFF AND LOAD, TURN RIGHT INTO FINCH ROAD, TURN LEFT INTO FINCH ROADAT ATLAS TAXI RANK DROP OFF AND LOAD AND RETURN BACK SAME ROUTE TO LASVEGAS TAXI RANK(ETWATWA).
- 7.1.1.4 DAVEYTON MAIN TAXI RANK (Origin), MAMELODI DENNEBOOM TAXI RANK (Destination) -GPEMMBTA0136(1000P81000PM10051299)FROM DAVEYTON MAIN TAXI RANK LOAD, TURN LEFT INTO EISELEN STREET, TURN LEFT INTO TURTON STREET PROCEED STRAIGHT AND JOIN LURRIE ROAD, TURN RIGHT INTO KERK STREET, TURN LEFT INTO GELDENHUIS ROAD, TURN RIGHT INTO R25 BAPSFONTEIN ROAD, TURN LEFT INTO WAPADRAND LYNWOOD ROAD, PROCEED STRAIGHT INTO SIMON VERMOOD ROAD, TURN RIGHT INTO WATLOO ROAD TURN RIGHT INTO TSAMAYA ROAD, TURN RIGHT INTO MAMELODI DENNEBOOM TAXI RANK DROP 0FF AND LOAD AND RETURN BACK SAME TO DAVEYTON MAIN TAXI RANK.
- 7.1.1.5 NORTHMEAD MALL TAXI RANK (Origin), DAVEYTON MAIN TAXI RANK (Destination) -GPEMMBTA0139(1000J41000P800051300)FROM NORTHMEAD MALL TAXI RANK LOAD, PROCEED STRAIGHT INTO SECOND STREET, TURN LEFT INTO FIFTH STREET, TURN RIGHT INTO SNAKE ROAD, TURN LEFT INTO N12. OFF-RAMP AND TURN LEFT INTO R51 PAUL KRUGER ROAD, TURN RIGHT INTO KINGSWAY ROAD, TURN LEFT INTO HEALD ROAD DROP OFF AND LOAD, TURN LEFT INTO PASWANE STREET DROP OFF AND LOAD, TURN LEFT INTO NGOMANE STREET DROP OFF AND LOAD, TURN RIGHT INTO SEHOKO STREET DROP OFF AND LOAD, PROCEED STRAIGHT INTO SIGALO STREET DROP OFF AND LOAD ALONG THE ROUTE, PROCEED STRAIGHT INTO TONGA STREET DROP 0FF ALONG THE ROUTE , PROCEED STRAIGHT INTO RAMZA STREET DROP OFF AND LOAD ALONG THE ROUTE, PROCEED STRAIGHT INTO DUNGENI STREET DROP OFF AND LOAD ALONG THE ROUTE, TURN RIGHT INTO GUMEDE STREETDROP OFF AND LOAD ALONG THE ROUTE, PROCEED STRAIGHT INTO TURTON STREET DROP OFF AND LOAD, PROCEED STRAIGHT INTO MOCKE STREET DROP OFF AND LOAD ALONG THE ROUTE PROCEED STRAIGHT INTO EISELEN STREET DROP OFF AND LOAD TURN RIGHT INTO SEVISO STREET DROP OFF AND LOAD, TURN RIGHT INTO MOLOKO STREET DROP OFF AND LOAD, TURN RIGHT INTO INAMA STREET DROP OFF AND LOAD, TURN LEFT INTO EISELEN STREET DROP OFF AND LOAD ALONG THE ROUTE, PROCEED STRAIGHT INTO DAVEYTON MAIN TAXI RANK DROP OFF AND LOAD AND RETURN BACK SAME ROUTE TO NORTHMEAD MALL TAXI RANK.
- 7.1.1.5 DAVEYTON MAIN TAXI RANK (Origin), Graskop (Graskop) (Destination) -GPEMM(BTALD)0159(1001K08200XO10225148)FROM DAVEYTON TAXI RANK TO MATIBIDI TAXI RANK.

FORWARD JOURNEY:

FROM DAVEYTON MAIN TAXI RANK, DAVEYTON, DISTRICT BENONI IN EKURHULENI METROPOLITAN MUNICIPALITY AT GAUTENG PROVINCE, PROCEED TO HEALD STREET, TURN LEFT INTO KINGSWAY AND CONTINUE WITH KINGSWAY TO THE R22 ON-RAMP. PROCEED ALONG THE R22 TO WITBANK WHERE THE R22 BECOMES THE N4. CONTINUE ON THE N4 VIA MIDDLEBURG TO BELFAST. AT BELFAST TURN ONTO THE R540 TO LYDENBURG AT LYDENBURG TURN ONTO THE R36 AND TRAVEL VIA OHRIGSTAD TO MOGABA WHERETHE VEHILCE WILL TURN ONTO R532 AND TRAVEL TO 96 MATIBIDI LOCATION, SITUATED ON ELANDSFONTEIN 435, DISTRUCT PLIGRIMS REST IN MPUMALANGA PROVINCE.

RETURN JOURNEY:

FROM 96 MATIBIDI LOCATION, SITUATED ON ELANDSFONTEIN 435 DISTRICT PILGRIMS REST, THE VEHICLE WILL TRAVEL ALONG R532 TO MOGABA AND THEN TURN ONTO THE R36 AND TRAVEL VIA OHRIGSTAD TO LYDENBURG AT LYDENBURG THE VEHICLE WILL TURN ONTO THE R540 AND TRAVEL TO BELFAST AT BELFAST CONTINUE ON THE N4 VIA MIDDLEBURG PROCEED ALONG N4 TO WITBANK WHERE THE N4 BECOMES THE R22 TAKE THE R22 OFF-RAMP AND TRAVEL TO KINGSWAY AND CONTINUE WITH KINGSWAY TURNING RIGHT INTO HEALD STREET AND PROCEED TO DAVEYTON MAIN TAXI RANK, DAVEYTON DISTRICT BENONI AT EKURHULENI METROPOLITAN MUNICIPALITY IN GAUTENG PROVINCE.

7.1.1.5 DAVEYTON CENTRAL TAXI RANK (Origin), KING WILLIAMSTOWN TAXI RANK (Destination) -GPEMM(BTALD)1121(1001JU10024Q00198871)FROM DAVEYTON CBD TAXI RANK LOAD,TURN RIGHT INTO

EISELEN STREET, PROCEED STRAIGHT INTO HEADLD STREET, TURN RIGHT INTO KINGSWAY ROAD, TURN LEFT INTO PAUL KRUGER ROAD R51, TURN LEFT INTO N1, TURN RIGHT INTO 12, PROCEED STRAIGHT AND PASS THE FOLLOWING TOWNS :SASOL, KROONSTAD, VENTERSBURG, WYNBURG, BLOEMFONTEIN, RIEDERSBURG, SMITHFIELD, ROUXVILLE, PROCEED STRAIGHT INTO ALIWAL NORTH, DROP OFF, PROCEED STRAIGHT INTO JAMESTOWN DROP OFF, PROCEED STRAIGHT INTO QUEENSTOWN DROP OFF, PROCEED STRAIGHT INTO AUTHCATT DROP OFF, PROCEED STRAIGHT INTO AUTHCATT DROP OFF, PROCEED STRAIGHT INTO STUTTERHEIM DROP OFF, PROCEED STRAIGHT AND TURN RIGHT INTO R46, PROCEED STRAIGHT INTO KING WILLIAM STOWN ,INTO KING WILLIAMSTOWN TAXI RANK DROP OFF AND LOAD AND RETURN BACK SAME ROUTE TO DAVEYTON CBD TAXI RANK .

- 7.1.1.5 DAVEYTON CENTRAL TAXI RANK (Origin), Ermelo (Ermelo) (Destination) -GPEMM(BTALD)0140(1001JU82026010198869)FROM DAVEYTON CBD TAXI RANK LOAD,TURN RIGHT INTO EISELEN STREET,PROCEED STRAIGHT AND JOIN HEALD STREET, TURN RIGHT KINGSWAY ROAD, TURN LEFT INTO PAUL KRUGER ROAD R51,TURN LEFT INTO FOURTH STREET, TURN LEFT INTO ERMELO ROAD R29 ,PROCEED STRAIGHT AND PASS BETHAL N17 ,PROCEED STRAIGHT AND TURN RIGHT INTO ERMELO TAXI RANK DROP OFF AND LOAD AND RETURN BACK SAME ROUTE TO DAVEYTON CBD TAXI RANK.
- 7.1.1.5 BENONI STATION TAXI RANK (Origin), Vryheid Taxi Rank (Destination) -GPEMM(BTALD)1133(1000P12001A410198868)BENONI STATION TAXI RANK VRYHEID TAXI RANK FROM BENONI STATION TAXI RANK LOAD, TURN RIGHT INTO LUTON ROAD, TURN RIGHT INTO LIVERPOOL STREET, TURN LEFT INTO LANCASTER ROAD, TURN RIGHT INTO R23 HEIDELBURG ROAD, TURN LEFT INTO N3, TURN LEFT INTO WALTER SISULU DRIVE, TURN LEFT INTO DR. NELSON MANDELA DRIVE, RETURN BACK TO R23, PROCEED STRAIGHT INTO DAN PIENAAR STREET IN VOLKRUST, TURN LEFT INTO JOUBERT STREET, TURN RIGHT INTO LAINGSNEK STREET, PROCEED STRAIGHT INTO N11, PROCEED STRAIGHT AND TURN RIGHT INTO ALLEN STREET IN NEW CASTLE, INTO NEWCASTLE TAXI RANK DROP OFF, TURN LEFT INTO ALLEN STREET, PROCEED STRAIGHT INTO KARREL LANDMAN STREET, TURN LEFT INTO R68, TURN LEFT INTO R621, PROCEED STRAIGHT INTO KARREL LANDMAN STREET, TURN LEFT INTO VICTORIA STREET, INTO DUNDEE TAXI RANK DROP OFF, PROCEED STRAIGHT INTO R34, PROCEED STRAIGHT AND PASS KNGSLEY, BLOODRIVER, PROCEED STRAIGHT INTO CHURH STREET, TURNLEFT INTO VRYHEID TAXI RANK DROP OFF AND LOAD AND RETURN BACK SAME ROUTE TO BENONI STATION TAXI RANK.
- 7.1.1.5 BENONI STATION TAXI RANK (Origin), Groblersdal (Groblersdal) (Destination) -GPEMM(BTALD)0169(1000P15201NM10198865)FROM BENONI STATION TAXI RANK LOAD, TURN LEFT INTO LUTON ROAD, TURN LEFT INTO LIVERPOOL ROAD, TURN RIGHT INTO HARPUR AVENUE, TURN RIGHT INTO VOORTREKKER STREET, TURN LEFT INTO R23, PROCEED STRAIGHT AND JOIN SNAKE ROAD, PROCEED STRAIGHT AND JOIN PRETORIA ROAD R25 (BAPSFONTEIN), PROCEED STRAIGHT AND PASS BRONKHORSPRUIT, PAS VERENA, PROCEED STRAIGHT AND PASS DENNILTON .TURNRIGHTITNO R25, PROCEED STRAIGHT AND JOIN VAN RIEBEECK STREET, TURN RIGHT INTO VOORTREKKER STREET, TURN LEFT INTO KLIP STREET INTO GROBLERSDAL TAXI RANK DROP OFF AND LOAD AND RETURN BACK SAME ROUTE TO BENONI STATION TAXI RANK.
- 7.1.1.5 DUNSWART STATION TAXI RANK (Origin), SIYABUSWA TAXI RANK (Destination) -GPEMM(BTALD)0166(1001JS10024O10198864)FROM DUNSWART STATION TAXI RANK LOAD, TURN LEFT COMMISSIONER STREET, TURN RIGHT INTO MAIN REEF ROAD PROCEED STRAIGHT AND JOIN PRINCESS AVENUE, PROCEED STRAIGHT AND JOIN NEW MODDER ROAD,TURN LEFT INTO SNAKE ROAD,PROCEED STRAIGHT AND JOIN PRETORIA ROAD, PROCEED STRAIGHT AND JOIN BAPSFONTAIN R25, TURN LEFT INTO EKANDUSTRIA R568,PROCEED STRAIGHT AND PASS KWA-MHLANGA, PROCEED STRAIGHT AND PASS VAALBANK TURN RIGHT INTO MAPHOHLA INTO SIYABUSWA TAXI RANK DROP OFF AND LOAD AND RETURN BACK SAME ROUTE TO DUNSWART STATION TAXI RANK.
- 7.1.1.5 DUNSWART STATION TAXI RANK (Origin), Dennilton (Greater Groblersdal Rural) (Destination) -GPEMM(BTALD)0145(1001JS5200UX10198863)FROM DUNSWART STATION TAXI RANK LOAD, TURN LEFT INTO COMMISIONER STREET,TURN RIGHT INTO MAIN REEF,PROCEED STRAIGHT INTO PRINCESS, PROCEED STRAIGHT AND JOIN NEW MODDER ROAD,TURN LEFT INTO SNAKE ROAD,INTO PRETORIA ROAD, PROCEED STRAIGHT INTO R25 (BAPSFONTEIN),PROCEED STRAIGHT AND PASS BRONKHORSTPRUIT,PROCEED STRAIGHT AND PASS VERENA DROP OFF ALONG THE ROUTE,PROCEED STRAIGHT INTO DENNILTON, TURN RIGHT INTO DENNILTON TAXI RANK DROP OFF AND LOAD AND RETURN SAME ROUTE TO DUNSWART STATION AXI RANK.
- 7.1.1.5 BENONI STATION TAXI RANK (Origin), Piet Retief (Piet Retief) (Destination) -GPEMM(BTALD)0141(1000P18201I410198861)FROM BENONI STATION TAXI RANK LOAD, TURN LEFT INTO LUTON ROAD, TURN RIGHT INTO LIVERPOOL ROAD, TURN LEFT INTO LANCASTER ROAD,TURN LEFT INTO R23,TURN RIGHT INTO MAIN REEF ROAD, TURN RIGHT INTO R51,TURN LEFT INTO FOURTH STREET,TURN

LEFT INTO R29, ERMELO ROAD, PROCEED STRAIGHT AND PASS BETHAL N17, PROCEED STRAIGHT INTO ERMELLO R29, PROCEED STRAIGHT AND TURN RIGHT INTO PIET RETIEF, TURN RIGHT INTO VOORTREKKER STREET INTO PIET RETIEF TAXI RANK DROP OFF AND LOAD AND RETURN BACK SAME ROUTE TO BENONI STATION TAXI RANK.

- 7.1.1.5 Daveyton Central (Daveyton Central) (Origin), Burgersfort Taxi Rank (Destination) -GPEMM(BTALD)0147(1000P85000ZA10198850)FROM DAVEYTON CBD TAXI RANK LOAD ,TURN RIGHT INTO EISELEN STREET,PROCEED STRAIGHT AND JOIN HEALD STREET, TURN RIGHT INTO KINGSWAY STREET, TURN LEFT INTO PAUL KRUGER ROAD R51, TURN LEFT INTO N12 WITBANK, PROCEED STRAIGHT AND JOIN N4,PROCEED STRAIGHT AND PASS TOLL GATE,TURN LEFT INTO VAN DYKSDRIFT,TURN RIGHT INTO HOSPITAL ROAD,PROCEED STRAIGHT INTO CHURCH STREET,TURN RIGHT INTO COWAN NTULI STREET,TURN LEFT INTO MEYER STREET,PROCEED STRAIGHT INTO R555,PROCEED STRAIGHT AND PASS STEELPOORT, TURN RIGHT INTO R555,TURN LEFT INTO BURGESFORT TAXI RANK DROP OFF AND LOAD AND RETURN BACK SAME ROUTE TO DAVEYTON CBD TAXI RANK.
- 7.1.1.6 BENONI STATION TAXI RANK (Origin), Jane Furse Taxi rank(Ngwaritsi) (Destination) -GPEMM(BTALD)0143(1000P15000ZM10198782)FROM BENONI STATION RAXI RANK LOAD TURN LEFT INOT LUTON ROAD TURN RIGHT INTO LIVERPOOL ROAD TURN LEFT IOHARPUR STREET TURN RIGHT INO VOORTREEKEER TURN LEFT IO SNAKE ROAD PROCEED STRAIGHT ADNJOIN PRETORIA ROAD PROCEED STRAIGHT INO BAPSFONTEIN R25 PROCEED STRAIGHT INTO BRONKHORSTSPRUIT PROCEES INO DENNILTON PROCEED STRAIGHT INO GROBLESDAL PROCEED INTO STRAIGHT INO MOTETEMA PROCEED STRAIGHT INO TEFELKOP PROCEED STRAIGHT INTO MOSTERLOOS PROCEED STRAIGHT INO VLEISBOOM (MALAITA) PROCEED STRAIGHT INO NEBO PROCEED STRAIGHT INO GLENCOWIE PROCEED STRAIGHT INTO JANE FURSE TAXI RANK DROP OFF AND LOAD AND RETURN BACK SME ROUTE TO BENONI STATION TAXI RANK. KRUGER ROAD R51 TURN LEFT INTO N12 WITBANK PROCEED STRAIGHT AND JOIN N4 TURN LEFT INTO R40 WHIT RIVER DROP OFF ALONG THE ROUTE PROCEED STRAIGHT WITH R40 TO HAZYVIEW DROP

ROUTE TO DAVEYTON CBD TAXI RANK.

7.1.1.6 Daveyton Central (Daveyton Central) (Origin), Bushbuckridge (Bushbuckridge Rural) (Destination) -GPEMM(BTALD)0144(1000P8820AMP10198781)FROM DAVEYTON CBD TAXI RANK LOAD ,TURN RIGHT INTO EISELEN STREET,PROCEED STRAIGHT AND JOIN HEALD STREET, TURN RIGHT INTO KINGSWAY STREET, TURN LEFT INTO PAUL KRUGER ROAD R51, TURN LEFT INTO N12 WITBANK, PROCEED STRAIGHT AND JOIN N4,TURN LEFT INTO R40 WHITE RIVER,DROP OFF ALONG THE ROUTE,PROCEED STRAIGHT WITH R40 TO HAZYVIEW DROP OFF,PROCEED STRAIGHT INTO PAULIAN DRO OFF,PROCEED STRAIGHT WITH R40 TO BUSHBUCKRIDGE TAXI RANK DROP OFF AND LOAD AND RETURN BACK SAME ROUTE TO DAVEYTON CBD TAXI RANK.

OFF PROCEED STRAIGHT INO PAULIAN DROP OFF PROCEED STRAIGHT WITH R40 TO RETURN BACK SAME

- 7.1.1.6 Daveyton Central (Daveyton Central) (Origin), Umtata Main Rank (Destination) -GPEMM(BTALD)0120A1(1000P830014B10198780)FROM DAVEYTON CBD TAXI RANK LOAD, TURN RIGHT INTO EISELEN STREET, PROCEED STRAIGHT INTO HEADLD STREET, TURN RIGHT INTO KINGSWAY ROAD, TURN LEFT INTO PAUL KRUGER ROAD R51, TURN RIGHT INTO N12, PROCEED STRAIGHT AND PASS HEIDELBURG, VILLIERS, WARDEN, HARRY SMITH, ESCOURT, MOOI RIVER, HOWICK, OFF RAMP INTO R99, TURN RIGHT INTO PIETERMARITZBURG, PROCEED STRAIGHT AMND PASS THE FOLLWING TOWNS RICHMOND, IXOPO, DROP OFF, PROCEED STRAIGHT AINOT UM, ZIMKHULU TAXI RANK DROP OFF, PROCEED STRAIGHT INTO KOKSTAD, DROP OFF, PROCEED STRAIGHT INTO MOUNT AYLIFF, DROP OFF, PROCEED STRAIGHT INTO MOUNT FRERE, DROP OFF, PROCEED STRAIGHT INTO QUMBU DROP OFF, PROCEED STRAIGHT INTO TSOLO DROP OFF, PROCEED STRAIGHT AND TURN RIGHT INTO MADEIRA STREET INTO EAGLES STREET TEMPORARY ALLOCATED TAXI RANK AND RETUIRN BACK SAME ROUTE TO DAVEYTTON CBD TAXI RANK.
- 7.1.1.6 Daveyton Central (Daveyton Central) (Origin), Umtata Main Rank (Destination) -GPEMM(BTALD)0120(1000P830014B10198779)FROM DAVEYTON CBD TAXI RANK LOAD, TURN RIGHT INTO EISELEN STREET, PROCEED STRAIGHT INTO HEALD STREET, TURN RIGHT INTO KINGSWAY ROAD, TURN LEFT INTO PAUL KRUGER ROAD R51, TURN RIGHT INTO N12, TURN LEFT INTO N1, TURN RIGHT INTO 12, PROCEED STRAIGHT AND PASS THE FOLLOWING TOWNS SASOL, KROONSTAD, VENTERSBURG, WYNBURG, BLOEMFONTEIN, RIEDERSBURG, SMITHFIELD, ROUXVILLE, PROCEED STRAIGHT INTO ALIWAL NORTH, DROP OFF, PROCEED STRAIGHT INTO JAMESTOWN DROP OFF, PROCEED STRAIGHT INTO DODRECHT DROP OFF, PROCEED STRAIGHT INTO INDWE DROP OFF, PROCEED STRAIGHT INTO ELLIOT DROP OFF, PROCEED STRAIGHT INTO CALA DROP OFF, PROCEED STRAIGHT INTO ENGCOBO, DROP OFF, PROCEED STRAIGHT INTO UMTATA EAGLES TEMPORARY ALLOCATED TAXI RANK, DROP OFF AND LOD AND RETURN BACK SAME ROUTE TO DAVEYTON CBD TAXI RANK.
- 7.1.1.6 BENONI STATION TAXI RANK (Origin), Kwamhlanga (Kwamahlanga) (Destination) -GPEMM(BTALD)0101(1000P18201D610198778)FROM BENONI STATION TAXI RANK LOAD, PROCEED STRAIGHT INTO LUTON ROAD, TURN LEFT INTO LIVERPOOL ROAD, TURN RIGHT INTO HARPUR AVENUE, TURN RIGHT

INTO VOORTREKKER STREET, TURN LEFT INTO RANGEVIEW ROAD, PROCEED STRAIGHT AND JOIN SNAKE ROAD, PROCEED STRAIGHT AND JOIN PRETORIA ROAD, PROCEED STRAIGHT AND JOIN R25, BAPSFONTEIN ROAD, TURN LEFT INTO R568, PROCEED STRAIGHT INTO EKANGALA DROP OFF ALONG THE ROUTE, PROCEED STRAIGHT INTO KWAMHLANGA DROP OFF ALONG THE ROUTE, PROCEED STRAIGHT AND TURN RIGHT INTO KWA MHLANGA TAXI RANK DROP OFF AND LOAD AND RETURN BACK SAME ROUTE TO BENONI STATION TAXI RANK.

7.1.1.6 Benoni Taxi Rank (Origin), Leporogong(Lebowakgomo) (Lepelle-Nkumpi Rural) (Destination) -GPEMM(BTALD)0138B(1000XP520ALB10198777)FROM BENONI STATION TAXI RANK LOAD,ITURN LEFT INTO LUTON ROAD,TURN LEFT INTO LIVERPOOL ROAD, TURN RIGHT INTO HAPUR AVENUE,TURN LEFT INTO BUNYAN STREET,PROCEED STRAIGHT AND JOIN GREAT NORTH, TURN RIGHT INTO HIGH ROAD,TURN RIGHT INTO R21,OFF-RAMP AND TURN RIGHT INTO N1, OFF-RAMP AND TURN RIGHT INTO SETTLERS, PROCEED STRAIGHT AND PASS ROADTAN, ZEBEDIELA, GROOTHOEK, TURN RIGHT TO LEBOWA-KGOMO, HABAKUK CHIKOANE TAXI RANK DROP OFF AND LOAD AND RETURN BACK SAME ROUTE TO BENONI STATION TAXI RANK.

7.1.1.6 BENONI STATION TAXI RANK (Origin), Polokwane Indian Centre Taxi rank (Destination) -GPEMM(BTA-LD)0137(1000P150023G10198710)BENONI STATION TAXI RANK TO POLOKWANE TAXI RANK FROM BENONI STATION TAXI RANK LOAD,TURN RIGHT INTO LUTON ROAD,TURN LEFT INTO LIVERPOOL STREET,TURN RIGHT INTO HARPUR STREET,TURN LEFT INTO BUNYAN STREET,PROCEED STRAIGHT AND JOIN GREAT NORTH,TURN RIGHT INTO HIGH ROAD,PROCEED STRAIGHT AND JOIN R23,TURN RIGHT INTO R21,OFF RAMP INTO NI NORTH,TURN LEFT INTO R101,PROCEED STRAIGHT AND PASS NABOOMSPRUIT,POTGIETERRUS,PROCEED STRAIGHT WITH R101, PROCEED STRAIGHT INTO POLOKWANE TOWNLANDS,TURN RIGHT INTO POLOKWANE TAXI RANK DROP OFF AND LOAD AND RETURN BACK SAME ROUTE TO BENONI STATION TAXI RANK.

| 1) AOGPGP0119436 2) PD MNISI 53092 5 | 0353082 3) 14296 BENMYATAZA, DAVEYTON, DAVEYTON, 1520 Benoni Taxi Association | |
|--|--|--|
| 4) not available New OL6) | 5) 1 x 13 (Seating) Gazette Number: EKU - New OL EXP 04 (26 Jun 2016) | |

7.1.) Proposed List of Routes

- 7.1.1.) Minibus taxi-type service
- 7.1.1.1. BARCELONA TAXI RANK (Origin), DUNSWART STATION TAXI RANK (Destination) -GPEMMBTA0111(1000P81000J100050971)FROM BARCELONA TAXI RANK LOAD, PROCEED STRAIGHT INTO ETWATWA WEST TAXI RANK LOAD,PROCEED STRAIGHT INTO KOPIE MOTEBANG AVENUE,TURN RIGHT INTO HOLLFONTEIN ROAD,TURN RIGHT INTO N12,OFF RAMP INTO ATLAS ROAD, TURN RIGHT INTO COMMISIONER STREET,PROCEED STRAIGHT INTO DUNSWARD STATION TAXI RANK DROP OFF AND LOAD AND RETURN BACK SAME ROUTE TO BARCELONA TAXI RANK.
- 7.1.1.2. DAVEYTON MAIN TAXI RANK (Origin), DUNSWART STATION TAXI RANK (Destination) -GPEMMBTA0112(1000XP1000P800050972)FROM DAVEYTON MAIN TAXI RANK LOAD,PROCEED STRAIGHT INTO EISELEN STREET,PROCEED STRAIGHT AND JOIN HEALD STREET,PROCEED STRAIGHT INTO DAVEYTON ROAD,TURN RIGHT INTO NEW MODDER ROAD,PROCEED STRAIGHT AND JOIN AMPHILL AVENUE,PROCEED STRAIGHT AND JOIN MAIN REEF ROAD,TURN LEFT INTO COMMISSIONER STREET,TURN RIGHT INTO DUNSWART TAXI RANK DROP OFF AND LOAD AND RETURN BACK SAME ROUTE TO DAVEYTON MAIN TAXI RANK.
- 7.1.1.3. BENONI MARKET TAXI RANK (Origin), MAMKELI STREET TEMPORARY ALLOCATED TAXI RANK (WATTVILLE) (Destination) - GPEMMBTA0115(1000XP1000P100050973)FROM BENONI MARKET TAXI RANK LOAD, TURN RIGHT INTO LURTON ROAD, TURN LEFT INTO BIRMINGHAM ROAD, TURN RIGHT INTO READING ROAD, PROCEED STRAIGHT AND JOIN MABUYA STREET DROP OFF AND LOAD, TURN LEFT INTO DUBE STREET DROP OFF AND LOAD, PROCEED STRAIGHT AND TURN RIGHT INTO XABA STREET DROP OFF AND LOAD, PROCEED STRAIGHT INTO MAMKELI STREET DROP OFF AND LOAD AND RETURN BACK SAME ROUTE TO BENONI MARKET TAXI RANK.
- 7.1.1.4. BENONI STATION TAXI RANK (Origin), DAVEYTON MAIN TAXI RANK (Destination) -GPEMMBTA0113(1000XP1001FJ10050974)FROM BENONI STATION TAXI RANK LOAD, TURN LEFT INTO LIVERPOOL ROAD, TURN RIGHT INTO HARPER AVENUE, TURN RIGHT INTO VOORTREKKER STREET, TURN LEFT INTO SNAKE ROAD, TURN RIGHT INTO MAIN REEF ROAD, TURN LEFT INTO DAVEYTON ROAD, PROCEED STRAIGHT AND JOIN HEALD STREET, PROCEED STRAIGHT INTO PHASWANE STREET DROP OFF AND LOAD, PROCEED STRAIGHT INTO NGOMANE STREET DROP OFF AND LOAD, PROCEED STRAIGHT INTO DUNGENI STREET DROP OFF AND LOAD, PROCEED STRAIGHT INTO SEHOKO STREET DROP OFF AND LOAD, PROCEED STRAIGHT INTO MOCKE STREET DROP OFF AND LOAD, PROCEED STRAIGHT INTO RAMZA

STREET DROP OFF AND LOAD, PROCEED STRAIGHT INTO ITHONGA STREET DROP OFF AND LOAD, PROCEED STRAIGHT INTO ISIGALO STREET DROP OFF AND LOAD, PROCEED STRAIGHT INTO GUMEDE STREET DROP OFF AND LOAD, PROCEED STRAIGHT INTO TURTON STREET DROP OFF AND LOAD, PROCEED STRAIGHT INTO MOLOKO STREET DROP OFF AND LOAD, PROCEED STRAIGHT INTO EISELEN STREET DROP OFF AND LOAD, TURN LEFT INTO SEYISO STREET, TURN RIGHT INTO MOLOKO STREET , TURN RIGHT INTO INAMA STREET, TURN LEFT INTO EISELEN STREET, PROCEED STRAIGHT INTO DAVEYTON MAIN TAXI RANK DROP OFF AND LOAD AND RETURN BACK SAME ROUTE TO BENONI STATION TAXI RANK.

- 7.1.1.5. BENONI STATION TAXI RANK (Origin), PRETORIA BOSMAN STATION TAXI RANK (Destination) -GPEMMBTA0114(1000P71000L810050975)FROM BENONI STATION TAXI RANK LOAD,PROCEED STRAIGHT INTO LURTON ROAD, TURN LEFT INTO LIVERPOOL STREET,TURN RIGHT INTO HARPUR AVENUE,TURN LEFT INTO BUNYAN STREET,PROCEED STRAIGHT AND JOIN GREAT NORTH ROAD,TURN RIGHT INTO HIGH ROAD,PROCEED STRAIGHT AND JOIN R25 (OLIFANTS ROAD) TURN RIGHT INTO FREEWAY R21,PROCEED STRAIGHT INTO MANDELA DRIVE ,TURN LEFT INTO BOSMAN STREET, PROCEED STRAIGHT INTO BOSMAN STATION TAXI RANK DROP OFF AND LOAD AND RETURN BACK SAME ROUTE TO BENONI TAXI RANK.
- 7.1.1.6. DAVEYTON MAIN TAXI RANK (Origin), NORTHMEAD TAXI RANK (Destination) -GPEMMBTA0131(1205LB1000P500050976)FROM DAVEYTON TAXI RANK LOAD, PROCEED STRAIGHT INTO TURTON STREET, PROCEED STRAIGHT INTO LURRIE ROAD, TURN LEFT INTO KERK STREET, TURN LEFT INTO R51, TURN RIGHT INTO PUTFONTEIN ROAD, TURN RIGHT INTO N12, OFF RAMP INTO SNAKE ROAD, TURN RIGHT INTO PRETORIA ROAD, TURN LEFT INTO ELEVENTH STREET, TURN RIGHT INTO O'LERRYMEIL STREET, PROCEED STRAIGHT INTO STOCKROSS STREET, PROCEED STRAIGHT AND JOIN HANNEKOM STREET, PROCEED STRAIGHT INTO WEBB STREET DROP OFF AND LOAD, TURN RIGHT INTO GREAT NBORTH ROAD DROP OFF AND LOAD, TURN LEFT INTO HOSPITAL ROAD DROP OFF AND LOAD, TURN LEFT INTO NORTHMEAD TAXI RANK DROP OFF AND LOAD AND RETURN BACK SAME ROUTE TO DAVEYTON TAXI RANK.
- 7.1.1.7. ETWATWA EAST LASVEGAS TAXI RANK (Origin), BENONI TRAFFIC CIRCLE CORNER OF LIVERPOOL, BIRNMINGHAM & READING STREET (Destination) - GPEMMBTA0116(1000P81000XP00050977)FROM ETWATWA EAST LASVEGAS TAXI RANK LOAD,INTO EISELEN STREET,PROCEED STRAIGHT AND TURN RIGHT INTO MADIKIZELA STREET,TURN RIGHT INTO HOLLFONTEIN PROCEED STRAIGHT AND JOIN N12, OFF RAMP INTO SNAKE ROAD TURN RIGHT INTO NEW MODDER ROAD,PROCEED STRAIGHT AND JOIN AMPHILL ROAD DROP OFF AND LOAD, TURN LEFT INTO TOM JONES STREET DROP OFF AND LOAD,TURN RIGHT INTO HAPUR AVENUE DROP OFF AND LOAD, TURN LEFT INTO LIVERPOOL ROAD,TURN RIGHT INTO LURTON ROAD DROP OFF AND LOAD,TURN LEFT INTO BIRMINGHAM ROAD DROP OFF AND LOAD,PROCEED STRAIGHT INTO TRAFFIC CIRCLE AT BIRMINGHAM,LIVERPOOL AND READING DROP OFF AND LOAD AND RETURN BACK SAME ROUTE TO ETWATWA EAST LASVEGAS TAXI RANK.
- 7.1.1.8. DAVEYTON MAIN TAXI RANK (Origin), OAKMORE STATION TAXI RANK (Destination) -GPEMMBTA0118(1000J21000J300050980)FROM DAVEYTON MAIN TAXI RANK LOAD, TURN RIGHT INTO EISELEN STREET, PROCEED STRAIGHT INTO HEALD STREET, TURN RIGHT INTO KINGSWAY ROAD, TURN RIGHT INTO R51, TURN LEFT INTO SPRINGS ROAD, PROCEED STRAIGHT AND TURN RIGHT INTO PRETORIA ROAD, TURN LEFT INTO PUTFONTEIN ROAD, TURN RIGHT INTO R23, TURN RIGHT INTO OLD PRETORIA ROAD, TURN LEFT INTO OAKMOOR STATION TAXI RANK DROP OFF AND LOAD AND RETURN BACK SAME ROUTE TO DAVEYTON MAIN TAXI RANK.
- 7.1.1.9. BENONI STATION TAXI RANK (Origin), BARCELONA TAXI RANK (Destination) -GPEMMBTA0119(1000P11000PD00050981)FROM BENONI STATION TAXI RANK LOAD, TURN LEFT INTO LURTON ROAD, TURN LEFT INTO LIVERPOOL ROAD, TURN RIGHT INTO HAPUR AVENUE, TURN LEFT INTO BUNYAN STREET, TURN RIGHT INTO N12, OFF-RAMP AND TURN LEFT INTO PUTFONTEIN ROAD DROP OFF AND LOAD, TURN LEFT INTO R51 DROP OFF AND LOAD, PROCEED STRAIGHT INTO DURANT ROAD DROP OFF AND LOAD, PROCEED STRAIGHT INTO MORGAN TEBATABA ROAD DROP OFF AND LOAD, PROCEED STRAIGHT INTO BARCELONA TAXI RANK DROP OFF AND LOAD AND RETURN BACK SAME ROUTE TO BENONI STATION TAXI RANK,
- 7.1.1.1 LAKESIDE TAXI RANK (Lake Side Mall) (Origin), DUNGENI (Daveyton) (Destination) -GPEMMBTA0102(1000P21383T900050992)FROM LAKESIDE MALL TAXI RANK LOAD, TURN LEFT INTO VOORTREKKER STREET, TURN LEFT INTO KEMPSTON STREET, TURN RIGHT INTO WILLSTEAD STREET, TURN LEFT INTO PRINCESS STREET, PROCEED STRAIGHT AND JOIN NEW MODDE ROAD, TURN LEFT INTO DAVEYTON ROAD, PROCEED STRAIGHT INTO HEALD STREET DROP OFF AND LOAD , PROCEED STRAIGHT INTO MATHEWSON STREET DROP OFF AND LOAD, PROCEED STRAIGHT INTO BRITS STREET DROP OFF AND LOAD, U-TURN AT MATHEWSON STREET, TURN LEFT INTO SEHOKO STREET DROP OFF AND LOAD, PROCEED STRAIGHT INTO THONGA STREET DROP OFF AND LOAD, TURN LEFT INTO DUNGENI STREET DROP OFF AND LOAD, U-TURN AT DUNGENI STREET, INTO EISELEN STREET DROP OFF AND LOAD AND RETURN BACK SAME ROUTE TO LAKESIDE TAXI RANK.
- 7.1.1.1 LAS VEGAS TAXI RANK (ETWATWA) (Origin), SPRINGS STATION MAIN TAXI RANK (Destination) -GPEMMBTA0132(1000BX1000P500050993)FROM LASVEGAS TAXI RANK (ETWATWA) LOAD, TURN LEFT INTO EISELEN STREET, TURN RIGHT INTO R555, PROCEED STRAIGHT INTO PANSY STREET, PROCEED STRAIGHT

INTO MAIN WELGEDACHT DROP OFF AND LOAD, TURN LEFT INTO R29 SPRINGS ROAD DROP OFF AND LOAD, TURN RIGHT INTO SECOND STREET DROP OFF AND LOAD, PROCEED STRAIGHT INTO SPRINGS STATION TAXI RANK DROP OFF AND LOAD AND RETURN BACK SAME ROUTE TO LASVEGAS TAXI RANK(ETWATWA).

- 7.1.1.1 BARCELONA TAXI RANK (Origin), RYNFIELD TEMPORARY ALLOCATED TAXI RANK (Destination) -GPEMMBTA0133(1000PD1203E900050994)FROM BARCELONA TAXI RANK LOAD,PROCEED STRAIGHT INTO MORGAN MTEBATEBA ROAD,PROCEED STRAIGHT INTO DURANT ROAD, PROCEED STRAIGHT INTO SPRINGS ROAD DROP OFF AND LOAD,TURN LEFT INTO PRETORIA ROAD DROP OFF AND LOAD,PROCEED STRAIGHT INTO HASSIE PARK IN RYNFIELD DROP OFF AND LOAD AND RETURN BACK SAME ROUTE TO BARCELONA TAXI RANK.
- 7.1.1.1 DAVEYTON CENTRAL TAXI RANK (Origin), ATLASVILLE TAXI RANK (Destination) -GPEMMBTA0134(1000P81000P700050995)FROM DAVEYTON CENTRAL TAXI RANK LOAD, PROCEED STRAIGHT INTO TURTON STREET, PROCEED STRAIGHT AND JOIN LURRIE ROAD, TURN LEFT INTO KERK STREET, TURN LEFT INTO R51 PAUL KRUGER ROAD, DROP OFF AND LOAD, TURN RIGHT INTO BEDFONTEIN ROAD DROP OFF AND LOAD, TURN RIGHT INTO N12, OFF RAMP AND TURN RIGHT INTO ATLAS ROAD DROP OFF AND LOAD ALONG THE ROUTE, TURN RIGHT INTO FINCH ROAD, TURN LEFT INTO ATLAS TAXI RANK DROP OFF AND LOAD AND RETURN BACK SAME ROUTE TO DAVEYTON CENTRAL TAXI RANK.
- 7.1.1.1 LAKESIDE TAXI RANK (Lake Side Mall) (Origin), SEYISO & EISELEN STREET TEMPORARY ALLOCATED TAXI RANK (DAVEYTON) (Destination) - GPEMMBTA0103(1384361A2UYM00050996)FROM TEMPORARY ALLOCATED TAXI RANK NEXT TO LAKESIDE MALL IN BENONI LOAD TURN LEFT INTO VOORTREKKER STREET TURN LEFT INTO KEMPSTON STREET, TURN RIGHT INTO WILLSTEAD STREET, TURN LEFT INTO PRINCESS STREET, PROCEED STRAIGHT AND JOIN NEW MODDER ROAD, TURN LEFT INTO DAVEYTON ROAD, PROCEED STRAIGHT INTO HEALD STREET DROP OFF AND LOAD, PROCEED STRAIGHT INTO MATHEWSON STREET DROP OFF AND LOAD, PROCEED STRAIGHT INTO PHASWANA STREET DROP OFF AND LOAD, PROCEED STREET INTO NGOMANE STREET DROP OFF AND LOAD.PROCEED STRAIGHT INTO MPISANE STREET DROP OFF AND LOAD, PROCEED STRAIGHT INTO TRAFFIC CIRCLE DROP OFF AND LOAD, PROCEED STRAIGHT INTO EISELEN STREEET DROP OFF AND LOAD, PROCEED STRAIGHT INTO DAVEYTON MALL TAXI RANK DROP OFF AND LOAD, PROCEED STRAIGHT INTO EISELEN AND DUNGENI STREET DROP OFF AND LOAD, PROCEED STRAIGHT INTO WESLEY, PROCEED STRAIGHT INTO GUMEDE STREET, PROCEED STRAIGHT INTO THITHA THEATRE DROP OFF AND LOAD, PROCEED STRAIGHT INTO TUTON STREET DROP OFF AND LOAD, PROCEED STRAIGHT INTO CATHOLIC CHURCH DROP OFF AND LOAD PROCEED STRAIGHT INTO GUMBI STREET DROP OFF AND LOAD, PROCEEED STRAIGHT INTO KWA KHUMALO SHOP DROP OFF AND LOAD, PROCEED STRAIGHT INTO POLONY PASSAGE DROP OFF AND LOAD .PROCEED STRAIGHT INTO NKABINDE STREET DROP OFF AND LOAD, PROCEED STRAIGHT INTO BHEKUZULU AND EISELEN STREET DROP OFF AND LOAD, PROCEED STRAIGHT INTO INAMA STREET DROP OFF AND LOAD, PROCEED STRAIGHT INTO SEVISO AND EISELEN TEMPORARY ALLOCATED TAXI RANK DROP- OFF AND LOAD AND RETURN BACK SAME ROUTE TO LAKESIDE TAXI RANK.
- 7.1.1.1 BENONI STATION TAXI RANK (Origin), OAKMOOR A (OAKMOOR STATION) (Destination) -GPEMMBTA0121(1000P11000J000050997)FROM BENONI STATION TAXI RANK LOAD,TURN LEFT INTO LURTON ROAD,TURN LEFT INTO LIVERPOOL ROAD, TURN RIGHT INTO HARPUR AVENUE,TURN LEFT INTO BUNYAN STREET, PROCEED STRAIGHT INTO GREAT NORTH ROAD,TURN RIGHT INTO HIGH ROAD,PROCEED STRAIGHT INTO R23,TURN RIGHT INTO WORTHS STREET,TURN LEFT INTO OAKMORE STATION TAXI RANK DROP OFF AND LOAD AND RETURN BACK SAME ROUTE TO BENONI STATION TAXI RANK.
- 7.1.1.1 DUNSWART STATION TAXI RANK (Origin), ATLAS TAXI RANK (Destination) -GPEMMBTA0123(1000P81000J400050998)FROM DUNSWART STATION TAXI RANK LOAD, TURN LEFT INTO COMMISIONER STREET, TURN RIGHT INTO MAIN REEF ROAD, TURN LEFT INTO EDWARD STREET DROP OFF AND LOAD, TURN RIGHT INTO SUNNYSIDE STREET DROP OFF AND LOAD, TURN RIGHT INTO LAKEFIELD ROAD DROP OFF AND LOAD, PROCEED STRAIGHT INTO MAIN REEF ROAD DROP OFF AND LOAD , TURN LEFT INTO FUELED STREET DROP OFF AND LOAD, PROCEED STRAIGHT INTO MAIN REEF ROAD DROP OFF AND LOAD , TURN LEFT INTO FUELED STREET DROP OFF AND LOAD, PROCEED STRAIGHT INTO MERCURY STREET DROP OFF AND LOAD, PROCEED STRAIGHT INTO ATLAS TAXI RANK DROP OFF AND LOAD AND RETURN BACK SAME ROUTE TO DUNSWART STATION TAXI RANK.
- 7.1.1.1 LAS VEGAS TAXI RANK (ETWATWA) (Origin), SPRINGS STATION MAIN TAXI RANK (Destination) -GPEMMBTA0124(1000PE1000OS00051000)FROM LASVEGAS TAXI RANK (ETHWATHWA) LOAD, TURN LEFT INTO EISELEN STREET, TURN RIGHT INTO R555, PROCEED STRAIGHT INTO PANSY STREET, PROCEED STRAIGHT INTO MAIN WELGEDACHT DROP OFF AND LOAD, TURN LEFT INTO R29 SPRINGS ROAD DROP OFF AND LOAD, TURN RIGHT INTO SECOND STREET DROP OFF AND LOAD, PROCEED STRAIGHT INTO SPRINGS STATION TAXI RANK DROP OFF AND LOAD AND RETURN BACK SAME ROUTE TO LASVEGAS TAXI RANK(ETHWATHWA).
- 7.1.1.1 DAVEYTON CENTRAL TAXI RANK (Origin), ATLASVILLE TAXI RANK (Destination) -GPEMMBTA0125(1000P81205LI00051002)FROM DAVEYTON CENTRAL TAXI RANK LOAD, PROCEED STRAIGHT INTO TURTON STREET, PROCEED STRAIGHT AND JOIN LURRIE ROAD, TURN LEFT INTO KERK STREET, TURN LEFT INTO R51 PAUL KRUGER ROAD, DROP OFF AND LOAD, TURN RIGHT INTO BEDFONTEIN ROAD DROP OFF AND LOAD, TURN RIGHT INTO N12, OFF RAMP AND TURN RIGHT INTO ATLAS ROAD DROP OFF AND LOAD

ALONG THE ROUTE, TURN RIGHT INTO FINCH ROAD, TURN LEFT INTO ATLAS TAXI RANK DROP OFF AND LOAD AND RETURN BACK SAME ROUTE TO DAVEYTON CENTRAL TAXI RANK.

- 7.1.1.1 BENONI STATION TAXI RANK (Origin), BARCELONA TAXI RANK (Destination) -GPEMMBTA0127(1000P81000PM10051005)FROM BENONI STATION TAXI RANK LOAD, TURN LEFT INTO LURTON ROAD, TURN LEFT INTO LIVERPOOL ROAD, TURN RIGHT INTO HAPUR AVENUE, TURN LEFT INTO BUNYAN STREET, TURN RIGHT INTO N12, OFF-RAMP AND TURN LEFT INTO PUTFONTEIN ROAD DROP OFF AND LOAD, TURN LEFT INTO R51 DROP OFF AND LOAD, PROCEED STRAIGHT INTO DURANT ROAD DROP OFF AND LOAD, PROCEED STRAIGHT INTO MORGAN TEBATABA ROAD DROP OFF AND LOAD, PROCEED STRAIGHT INTO BARCELONA TAXI RANK DROP OFF AND LOAD AND RETURN BACK SAME ROUTE TO BENONI STATION TAXI RANK,
- 7.1.1.2 BENONI STATION TAXI RANK (Origin), KEMPTON PARK STATION TAXI RANK (Destination) -GPEMMBTA0128(1000J41000P800051006)FROM BENONI STATION TAXI RANK LOAD, TURN LEFT INTO LURTON ROAD, TURN LEFT INTO LIVERPOOL ROAD, TURN RIGHT INTO HAPUR AVENUE, TURN LEFT INTO BUNYAN STREET , PROCEED STRAIGHT INTO GREAT NORTH ROAD, POMONA M32, TURN LEFT INTO ALBERTROSS ROAD, TURN RIGHT INTO LANGHOVEN STREET, TURN LEFT INTO CENTRAL AVENUE, TURN LEFT INTO PRETORIA ROAD, TURN RIGHT INTO KEPMTON PARK STATION TAXI RANK DROP OFF AND LOAD AND RETURN BACK SAME ROUTE TO BENONI STATION TAXI RANK.
- 7.1.1.2 BENONI STATION TAXI RANK (Origin), OAKMORE STATION TAXI RANK (Destination) -GPEMMBTA0129(1000P81000OS00051007)FROM BENONI STATION TAXI RANK LOAD, TURN LEFT INTO LURTON ROAD, TURN LEFT INTO LIVERPOOL ROAD, TURN RIGHT INTO HARPUR AVENUE, TURN LEFT INTO BUNYAN STREET, PROCEED STRAIGHT INTO GREAT NORTH ROAD, TURN RIGHT INTO HIGH ROAD, PROCEED STRAIGHT INTO R23, TURN RIGHT INTO WORTHS STREET, TURN LEFT INTO OAKMORE STATION TAXI RANK DROP OFF AND LOAD AND RETURN BACK SAME ROUTE TO BENONI STATION TAXI RANK.
- 7.1.1.2 DAVEYTON MAIN TAXI RANK (Origin), APEX-INDUSTRIES TAXI RANK (Destination) -GPEMMBTA0130(1000J11000P500051009)FROM DAVEYTON TAXI RANK LOAD, TURN RIGHT INTO EISELEN STREET, PROCEED STRAIGHT INTO HEALD STREET, PROCEED STRAIGHT INTO DAVEYTON ROAD, TURN LEFT INTO MAIN REEF ROAD, TURN RIGHT INTO APEX ROAD DROP OFF AND LOAD, TURN LEFT INTO DE TROIT ROAD, TURN RIGHT INTO APEX STREET, IN APEX INDUSTRIES DROP OFF AND LOAD AND RETURN BACK SAME ROUTE TO DAVEYTON TAXI RANK.
- 7.1.1.2 LAKESIDE TAXI RANK (Lake Side Mall) (Origin), SEYISO & EISELEN STREET TEMPORARY ALLOCATED TAXI RANK (DAVEYTON) (Destination) - GPEMMBTA0103A1(1000P21000P800051265)FROM TEMPORARY ALLOCATED TAXI RANK NEXT TO LAKESIDE MALL IN BENONI LOAD,TURN LEFT INTO VOORTREKKER STREET,TURN LEFT INTO KEMPSTON STREET,TURN RIGHT INTO WILLSTEAD STREET,TURN LEFT INTO PRINCESS STREET,PROCEED STRAIGHT AND JOIN NEW MODDER ROAD,TURN LEFT INTO DAVEYTON ROAD,PROCEED STRAIGHT INTO HEALD STREET DROP OFF AND LOAD ,PROCEED STRAIGHT INTO MATHEWSON STREET DROP OFF AND LOAD,PROCEED STRAIGHT INTO BRITS STREET DROP OFF AND LOAD,U-TURN AT MATHEWSON STREET,TURN LEFT INTO SEHOKO STREET DROP OFF AND LOAD,PROCEED STRAIGHT INTO THONGA STREET DROP OFF AND LOAD, TURN LEFT INTO DUNGENI STREET DROP OFF AND LOAD,U-TURN AT DUNGENI STREET, INTO EISELEN STREET TEMPORARY ALLOCATED TAXI RANK DROP OFF AND LOAD AND RETURN BACK SAME ROUTE TO LAKESIDE TAXI RANK.
- 7.1.1.2 LAKESIDE TAXI RANK (Lake Side Mall) (Origin), SEYISO & EISELEN STREET TEMPORARY ALLOCATED TAXI RANK (DAVEYTON) (Destination) - GPEMMBTA0103A3(1000P21000P800051269)FROM TEMPORARY ALLOCATED TAXI RANK NEXT TO LAKESIDE MALL IN BENONI LOAD,TURN LEFT INTO VOORTREKKER STREET,TURN LEFT INTO KEMPSTON STREET,TURN RIGHT INTO WILLSTEAD STREET,TURN LEFT INTO PRINCESS STREET,PROCEED STRAIGHT AND JOIN NEW MODDER ROAD,TURN LEFT INTO DAVEYTON ROAD,PROCEED STRAIGHT INTO HEALD STREET DROP OFF AND LOAD,TURN LEFT INTO NGOMANI STREET DROP OFF AND LOAD,TUN RIGHT INTO SIGALO STREET DROP OFF AND LOAD,TURN RIGHT INTI GIJA STREET DROP-OFF AND LOAD,PROCEED STRAIGHT INTO HLAKWANE STREET DROP OFF AND LOAD,PROCEED STRAIGHT AND TURN LEFT INTO TUTON STREET DROP-OFF AND LOAD,PROCEED STRAIGHT AND TURN COFF AND LOAD,PROCEED STRAIGHT INTO SEYISO AND EISELEN STREET TEMPORARY ALLCATED TAXI RANK DROP OFF AND LOAD AND RETURN BACK SAME ROUTE TO LAKESIDE MALL TAXI RANK(BENONI).
- 7.1.1.2 LAKESIDE TAXI RANK (Lake Side Mall) (Origin), SEYISO & EISELEN STREET TEMPORARY ALLOCATED TAXI RANK (DAVEYTON) (Destination) - GPEMMBTA0103A4(1000P21000P800051271)FROM TEMPORARY ALLOCATED TAXI RANK NEXT TO LAKESIDE MALL LOAD,TURN LEFT INTO VOORTREKKER STREET,TURN LEFT INTO KEMPSTON STREET,TURN RIGHT INTO WILLSTEAD STREET,TURN LEFT INTO PRINCESS STREET,PROCEED STRAIGHT AND JOIN NEW MODDE ROAD,TURN LEFT INTO DAVEYTON ROAD,PROCEED STRAIGHT INTO HEALD STREET DROP OFF AND LOAD,PROCEED STRAIGHT AND JOIN EISELEN STREET,TURN LEFT INTO MOCKE STREET DROP OFF AND LOAD,PROCEED STRAIGHT AND TURN LEFT INTO EISELEN STREET,PROCEED STRAIGHT INTO SEYISO AND EISELEN TEMPORARY ALLOCATED TAXI RANK DROP OFF AND LOAD,AND RETURN BACK SAME ROUTE TO LAKESIDE TAXI RANK.

- 7.1.1.2 LAKESIDE TAXI RANK (Lake Side Mall) (Origin), SEYISO & EISELEN STREET TEMPORARY ALLOCATED TAXI RANK (DAVEYTON) (Destination) - GPEMMBTA0103A5(1000P21000P800051272)FROM TEMPORARY ALLOCATED TAXI RANK NEXT TO LAKESIDE MALL IN BENONI LOAD,TURN RIGHT INTO VOORTREKKER STREET,PROCEED STRAIGHT AND JOIN 7TH STREET,TURN RIGHT INTO 5TH STREET,TURN LEFT INTO 2ND STREET DROP OFF AND LOAD,TURN RIGHT INTO ELEVENTH STREET DROP OFF AND LOAD,TURN LEFT INTO PRETORIA ROAD DROP OFF AND LOAD,TURN RIGHT INTO SPRINGS ROAD R51 DROP OFF AND LOAD,TURN RIGHT INTO CONCOURT STREET/SENTRAST STREET DROP OFF AND LOAD,TURN LEFT INTO TOTIUS STREET DROP OFF AND LOAD,TURN RIGHT AND JOIN SPRINGS ROAD DROP OFFAND LOAD,TURN RIGHT INTO KINGSWAY ROAD DROP OFF AND LOAD,TURN LEFT INTO HEALD STREET, DROP OFF AND LOAD,TURN RIGHT INTO KINGSWAY ROAD DROP OFF AND LOAD,TURN LEFT INTO HEALD STREET, DROP OFF AND LOAD AND PROCEED STRAIGHT INTO VARIOUS ALTERNATIVES,DROP OFF AND LOAD AND RETURN BACK TO LAKESIDE TAXI RANK.
- 7.1.1.2 ETWATWA EAST LASVEGAS TAXI RANK (Origin), HOSPITAL ROAD TAXI RANK (FARAMEYER) (Destination) -GPEMMBTA0105(1001JI1000KP00051274)FROM ETWATWA EAST LASVEGAS TAXI RANK LOAD,PROCEED STRAIGHT EISELEN STREET,TURN RIGHT INTO MADIKIZELA STREET ,PROCEED STRAIGHT AND TURN RIGHT INTO HOLLFONTEIN ROAD,TURN RIGHT INTO N12,OFF RAMP INTO TOM JONES,TURN RIGHT INTO GREAT NORTH ROAD,TURN LEFT INTO MAIN STREET,TURN RIGHT INTO BAYLEY STREET,PROCEED STRAIGHT INTO SOUTH STREET,PROCEED STRAIGHT INTO KEI ROAD,TURN LEFT INTO HOSPITAL ROAD TAXI RANK DROP OFF AND LOAD AND RETURN BACK SAME ROUTE TO THWATHWA EAST LASVEGAS TAXI RANK.
- 7.1.1.2 BARCELONA TAXI RANK & ETWATWA WEST TAXI RANK (Origin), HOSPITAL ROAD TAXI RANK (FARAMEYER) (Destination) - GPEMMBTA0105A1(1000PD1000KP00051275)FROM BARCELONA TAXI RANK LOAD,PROCEED STRAIGHT INTO ETWATWA WEST TAXI RANK LOAD,PROCEED STRAIGHT INTO KOPIE MOTEBANG AVENUE,TURN RIGHT INTO HOLLFONTEIN ROAD,TURN RIGHT INTO N12,OFF RAMP INTO TOM JONES,TURN RIGHT INTO GREAT NORTH ROAD,TURN LEFT INTO MAIN STREET,TURN RIGHT INTO BAYLEY STREET,PROCEED STRAIGHT INTO SOUTHY STREET,PROCEED STRAIGHT INTO KEI ROAD,TURN LEFT INTO HOSPITAL ROAD TAXI RANK DROP OFF AND LOAD AND RETURN BACK SAME ROUTE TO THWATHWA EAST LASVEGAS TAXI RANK.
- 7.1.1.2 ETWATWA EAST LASVEGAS TAXI RANK (Origin), HOSPITAL ROAD TAXI RANK (NORTHMEAD) (Destination) -GPEMMBTA0106(1001JI1000KP00051276)FROM ETWATWA EAST LASVEGAS TAXI RANK LOAD,PROCEED STRAIGHT INTO EISELEN STREET, TURN RIGHT INTO MADIKIZELA STREET,TURN RIGHT INTO HOLLFONTEIN ROAD TURN RIGHT INTO N12,OFF RAMP INTO SNAKE ROAD ,TURN RIGHT INTO PRETORIA ROAD,TURN LEFT INTO 11TH STREET,TURN RIGHT INTO O'LLERYMEIL STREET DROP- OFF AND LOAD,PROCEED STRAIGHT INTO STOCKROS STREET,DROP OFF AND LOAD,PROCEED STRAIGHT INTO HANNEKOM STREET DROP OFF AND LOAD ALONG THE ROUTE,PROCEED STRAIGHT INTO OAKS STREET DROP OFF AND LOAD ALONG THE ROUTE,PROCEED STRAIGHT INTO GREAT NORTH ROAD DROP OFF ALONG THE ROUTE,PROCEED STRAIGHT INTO HOSPITAL ROAD DROP OFF,PROCEED STRAIGHT INTO WEBB STREET DROP OFF,PROCEED STRAIGHT INTO HOSPITAL ROAD TAXI RANK DROP OFF AND LOAD AND RETURN BACK SAME ROUTE TO ETWATWA EAST LASVEGAS TAXI RANK.
- 7.1.1.3 ETWATWA WEST TAXI RANK (Origin), HOSPITAL ROAD TAXI RANK (NORTHMEAD) (Destination) -GPEMMBTA0106A1(1001JI1000KP00051277)FROM BARCELONA TAXI RANK LOAD,PROCEED STRAIGHT INTO ETWATWA WEST TAXI RANK LOAD,PROCEED STRAIGHT INTO KOPIE MOTEBANG AVENUE,TURN RIGHT INTO HOLLFONTEIN ROAD,TURN RIGHT INTO N12,OFF RAMP INTO SNAKE ROAD,TURN RIGHT INTO PRETORIA ROAD,TURN LEFT INTO 11TH STREET,TURN RIGHT INTO O'LLERYMEIL STREET DROP- OFF AND LOAD,PROCEED STRAIGHT INTO STOCKROS STREET,DROP OFF AND LOAD,PROCEED STRAIGHT INTO HANNEKOM STREET DROP OFF AND LOAD ALONG THE ROUTE,PROCEED STRAIGHT INTO OAKS STREET DROP OFF AND LOAD ALONG THE ROUTE,PROCEED STRAIGHT INTO OAKS STREET DROP OFF AND LOAD ALONG THE ROUTE,PROCEED STRAIGHT INTO WEBB STREET DROP OFF,PROCEED STRAIGHT INTO HOSPITAL ROAD DROP OFF,PROCEED STRAIGHT INTO WEBB STREET DROP OFF,PROCEED STRAIGHT INTO HOSPITAL ROAD TAXI RANK DROP OFF AND LOAD AND RETURN BACK SAME ROUTE TO ETWATWA WEST TAXI RANK.
- 7.1.1.3 ETWATWA EAST LASVEGAS TAXI RANK (Origin), DUNSWART STATION TAXI RANK (Destination) -GPEMMBTA0107(1001JI1000J200051278)FROM ETWATWA EAST LASVEGAS TAXI RANK LOAD, PROCEED STRAIGHT INTO EISELEN STREET, TURN RIGHT INTO MADIKIZELA STREET, PROCEED STRAIGHT AND TURN RIGHT INTO HOLLFONTEIN ROAD, TURN RIGHT INTO N12, OFF RAMP INTO ATLAS ROAD, TURN RIGHT INTO COMMISIONER STREET, PROCEED STRAIGHT INTO DUNSWARD STATION TAXI RANK DROP OFF AND LOAD AND RETURN BACK SAME ROUTE TO THWATHWA EAST LASVEGAS TAXI RANK.
- 7.1.1.3 ETWATWA WEST TAXI RANK (Origin), DUNSWART STATION TAXI RANK (Destination) -GPEMMBTA0107A1(1001JI1000J300051279)FROM BARCELONA TAXI RANK LOAD,PROCEED STRAIGHT INTO TWATWA WEST TAXI RANK LOAD,PROCEED STRAIGHT INTO KOPIE MOTEBANG AVENUE,TURN RIGHT INTO HOLLFONTEIN ROAD,TURN RIGHT INTO N12,OFF RAMP INTO ATLAS ROAD, TURN RIGHT INTO COMMISIONER STREET,PROCEED STRAIGHT INTO DUNSWARD STATION TAXI RANK DROP OFF AND LOAD AND RETURN BACK SAME ROUTE TO TWATWA WEST TAXI RANK.
- 7.1.1.3 DAVEYTON CENTRAL TAXI RANK (Origin), FARAMEYER HOSPITAL ROAD TAXI RANK (Destination) -GPEMMBTA0108(1000P81000KP00051280)FROM DAVEYTON CENTRAL TAXI RANK LOAD,PROCEED STRAIGHT INTO TURTON STREET,PROCEED STRAIGHT AND JOIN LURRIE ROAD,TURN LEFT INTO KERK STREET,PROCEED STRAIGHT INTO KINGSWAY ROAD, TURN RIGHT INTO PUTFONTEIN, PROCEED STRAIGHT

INTO N12,TURN LEFT INTO TOM JONES STREET,TURN RIGHT INTO GREAT NORTH ROAD,TURN LEFT INTO MAIN ROAD,TURN RIGHT INTO BAILEY ROAD,PROCEED STRAIGHT AND JOIN MERCURY STREET,TURN RIGHT INTO SOUTHY STREET,PROCEED STRAIGHT INTO KEI STREET,PROCEED STRAIGHT INTO HOSPITAL ROAD TURN LEFT INTO HOSPITAL TAXI RANK DROP OFF AND LOAD AND RETURN BACK SAME ROUTE TO DAVEYTON CENTRAL TAXI RANK.

- 7.1.1.3 LAKESIDE TAXI RANK (Lake Side Mall) (Origin), NORTHMEAD TAXI RANK (Destination) -GPEMMBTA0109(1000P21000J400051281)FROM BENONI LAKESIDE TAXI RANK LOAD, PROCEED STRAIGHT INTO KEMPSTON STREET, TURN RIGHT INTO VOORTREKKER STREET, PROCEED STRAIGHT AND JOIN SEVENTH STREET, TURN RIGHT INTO WEBB STREET, PROCEED STRAIGHT AND JOIN HANNEKOM STREET, TURN LEFT INTO OAK STREET, PROCEED STRAIGHT AND JOIN BENONI ROAD, TURN RIGHT INTO QUEENSBERRY STREET DROP OFF AND LOAD, TURN LEFT AND TURN RIGHT INTO HIGH ROAD, PROCEED STRAIGHT INTO GREAT NORTH ROAD DROP OFF AND LOAD, TURN RIGHT INTO BAILEY STREET DROP OFF AND LOAD, PROCEED STRAIGHT INTO STOCKROSS STREET, PROCEED STRAIGHT INTO SOUTHY STREET DROP OFF AND LOAD, PROCEED STRAIGHT INTO MAIN ROAD, PROCEED STRAIGHT INTO NORTHMEAD TAXI RANK DROP OFF AND LOAD AND RETURN BACK SAME ROUTE BACK TO BENONI LAKESIDE TAXI RANK.
- 7.1.1.3 LAKESIDE TAXI RANK (Lake Side Mall) (Origin), FOURWAY STOP BP GARAGE TEMPORARY ALLOCATED TAXI RANK (BAPSFONTEIN) (Destination) - GPEMMBTA0110(1000P21000P800051282)FROM BENONI LAKESIDE TAXI RANK LOAD, TURN RIGHT INTO VOORTREKKER STREET, PROCEED AND JOIN SEVENTH STREET, TURN RIGHT INTO FIFTH STREET, TURN LEFT INTO PRETORIA ROAD, PROCEED STRAIGHT INTO BAPSFONTEIN FOURWAY STOP BP GARAGE TEMPORARY ALLOCATED TAXI RANK DROP OFF AND LOAD AND RETURN BACK SAME ROUTE TO BENONI LAKESIDE TAXI RANK.
- 7.1.1.3 ETWATWA WEST TAXI RANK (Origin), BENONI TRAFFIC CIRCLE CORNER OF LIVERPOOL, BIRNMINGHAM & READING STREET (Destination) GPEMMBTA0116A2(1001JI1000XP00051289)FROM BARCELONA TAXI RANK LOAD,PROCEED STRAIGHT INTO ETWATWA WEST TAXI RANK LOAD,PROCEED STRAIGHT INTO KOPIE MOTEBANG AVENUE,TURN RIGHT INTO HOLLFONTEIN ROAD,TURN RIGHT INTO N12,OFF RAMP INTO SNAKE ROAD,TURN RIGHT INTO NEW MODDER ROAD,PROCEED STRAIGHT AND JOIN AMPHILL ROAD DROP OFF AND LOAD, TURN LEFT INTO KIMBOLTON ROAD DROP OFF AND LOAD,PROCEED STRAIGHT AND JOIN LIVERPOOL ROAD,TURN RIGHT INTO LURTON ROAD DROP OFF AND LOAD,TURN LEFT INTO BIRMINGHAM ROAD DROP OFF AND LOAD,PROCEED STRAIGHT INTO BIRMINGHAM ROAD DROP OFF AND LOAD,PROCEED STRAIGHT INTO TRAFFIC CIRCLE AT BIRMINGHAM,LIVERPOOL AND READING STREET DROP OFF AND LOAD AND RETURN BACK SAME ROUTE TO ETWATWA WEST TAXI RANK.
- 7.1.1.3 LAS VEGAS TAXI RANK (ETWATWA) (Origin), ATLAS TAXI RANK (Destination) -GPEMMBTA0135(1000PE1205LI00051298)FROM LASVEGAS TAXI RANK(ETWATWA) LOAD, TURN LEFT INTO EISELEN STREET, TURN RIGHT INTO MADIKIZELA STREET, TURN RIGHT INTO HOLLFONTEIN ROAD, TURN RIGHT INTO N12, OFF RAMP AND TURN RIGHT INTO ATLAS ROAD DROP OFF AND LOAD, TURN RIGHT INTO FINCH ROAD, TURN LEFT INTO FINCH ROADAT ATLAS TAXI RANK DROP OFF AND LOAD AND RETURN BACK SAME ROUTE TO LASVEGAS TAXI RANK(ETWATWA).
- 7.1.1.3 DAVEYTON MAIN TAXI RANK (Origin), MAMELODI DENNEBOOM TAXI RANK (Destination) -GPEMMBTA0136(1000P81000PM10051299)FROM DAVEYTON MAIN TAXI RANK LOAD, TURN LEFT INTO EISELEN STREET, TURN LEFT INTO TURTON STREET PROCEED STRAIGHT AND JOIN LURRIE ROAD, TURN RIGHT INTO KERK STREET, TURN LEFT INTO GELDENHUIS ROAD, TURN RIGHT INTO R25 BAPSFONTEIN ROAD, TURN LEFT INTO WAPADRAND LYNWOOD ROAD, PROCEED STRAIGHT INTO SIMON VERMOOD ROAD, TURN RIGHT INTO WATLOO ROAD TURN RIGHT INTO TSAMAYA ROAD, TURN RIGHT INTO MAMELODI DENNEBOOM TAXI RANK DROP 0FF AND LOAD AND RETURN BACK SAME TO DAVEYTON MAIN TAXI RANK.
- 7.1.1.3 NORTHMEAD MALL TAXI RANK (Origin), DAVEYTON MAIN TAXI RANK (Destination) -GPEMMBTA0139(1000J41000P800051300)FROM NORTHMEAD MALL TAXI RANK LOAD, PROCEED STRAIGHT INTO SECOND STREET, TURN LEFT INTO FIFTH STREET, TURN RIGHT INTO SNAKE ROAD, TURN LEFT INTO N12, OFF-RAMP AND TURN LEFT INTO R51 PAUL KRUGER ROAD, TURN RIGHT INTO KINGSWAY ROAD, TURN LEFT INTO HEALD ROAD DROP OFF AND LOAD, TURN LEFT INTO PASWANE STREET DROP OFF AND LOAD, TURN LEFT INTO NGOMANE STREET DROP OFF AND LOAD, TURN RIGHT INTO SEHOKO STREET DROP OFF AND LOAD, PROCEED STRAIGHT INTO SIGALO STREET DROP OFF AND LOAD ALONG THE ROUTE, PROCEED STRAIGHT INTO TONGA STREET DROP 0FF ALONG THE ROUTE , PROCEED STRAIGHT INTO RAMZA STREET DROP OFF AND LOAD ALONG THE ROUTE, PROCEED STRAIGHT INTO DUNGENI STREET DROP OFF AND LOAD ALONG THE ROUTE TURN RIGHT INTO GUMEDE STREETDROP OFF AND LOAD ALONG THE ROUTE PROCEED STRAIGHT INTO TURTON STREET DROP OFF AND LOAD, PROCEED STRAIGHT INTO MOCKE STREET DROP OFF AND LOAD ALONG THE ROUTE, PROCEED STRAIGHT INTO EISELEN STREET DROP OFF AND LOAD, TURN RIGHT INTO SEYISO STREET DROP OFF AND LOAD, TURN RIGHT INTO MOLOKO STREET DROP OFF AND LOAD, TURN RIGHT INTO INAMA STREET DROP OFF AND LOAD, TURN LEFT INTO EISELEN STREET DROP OFF AND LOAD ALONG THE ROUTE, PROCEED STRAIGHT INTO DAVEYTON MAIN TAXI RANK DROP OFF AND LOAD AND RETURN BACK SAME ROUTE TO NORTHMEAD MALL TAXI RANK.
- 7.1.1.4 DAVEYTON MAIN TAXI RANK (Origin), SPRINGS STATION MAIN TAXI RANK (Destination) -GPEMMBTA0142(1000P81000OS00051301)FROM DAVEYTON STATION TAXI RANK LOAD, TURN RIGHT INTO

EISELEN STREET, PROCEED STRAIGHT INTO HEALD ROAD, TURN RIGHT INTO KINGSWAY ROAD, TURN LEFT INTO R51 PAUL KRUGER ROAD, TURN LEFT INTO FOURTH AVENUE DROP OFF AND LOAD, TURN RIGHT INTO FIRST AVENUE DROP OFF AND LOAD, TURN LEFT INTO FIRST STREET DROP OFF AND LOAD, PROCEED STRAIGHT INTO SPRINGS STATION TAXI RANK DROP OFF AND LOAD AND RETURN BACK SAME ROUTE TO DAVEYTON MAIN TAXI RANK.

- 7.1.1.4 DUNSWART STATION TAXI RANK (Origin), KINGSWAY TAXI RANK (Destination) -GPEMMBTA0151(1000J31000P500051302)FROM DUNSWART STATION TAXI RANK LOAD, TURN LEFT INTO LINCOLN STREET, TURN RIGHT INTO BENLEY STREET, TURN LEFT INTO READING ROAD, TURN LEFT INTO LANCASTER STREET, TURN LEFT INTO R23, TURN RIGHT INTO MAIN REEF ROAD, TURN LEFT INTO R29, TURN LEFT INTO R51, DROP OFF AND LOAD, TURN LEFT INTO KINGSWAY TAXI RANK DROP OFF LOAD AND RETURN BACK SAME ROUTE TO DUNSWART STATION TAXI RANK.
- 7.1.1.4 ACTONVILLE CIRCLE TAXI RANK (Origin), KINGSWAY TAXI RANK (Destination) -GPEMMBTA0153(1000BW1000P500051303)FROM ACTONVILLE CIRCLE TAXI RANK LOAD, PROCEED STRAIGHT INTO READING ROAD, TURN LEFT INTO LANCASTER ROAD, TURN LEFT INTO R23, TURN RTGHT INTO MAIN REEF ROAD, TURN LOEFT INTO R29, TURN LEFT INTO R51, DROP OFF AND LOAD, TURN LEFT INTO KINGSWAY TAXI RANK DROP OFF AND LOAD AND RETURN BACK SAME ROUTE TO ACTONVILLE CIRCLE TAXI RANK.
- 7.1.1.4 MAHAMBA TAXI RANK (Origin), KINGSWAY TAXI RANK (Destination) -GPEMMBTA0154(1000BX1000P500051304)FROM APEX INDUSTRIAL TEMPORARY ALLOCATED TAXI RANK LOAD, PROCEED STRAIGHT INTO APEX STREET, TURN RIGHT INTO DE TROIT ROAD, PROCEED STRAIGHT INTO APEX ROAD, TURN LEFT INTO MAIN REEF ROAD, TURN RIGHT INTO R29, TURN LEFT INTO R51 DROP OFF AND LOAD, TURN LEFT INTO KINGSWAY TAXI RANK DROP OFF AND LOAD AND RETURN BACK SAME ROUTE TO APEX INDUSTRIAL TEMPORARY ALLOCATED TAXI RANK.,
- 7.1.1.4 BARCELONA TAXI RANK (Origin), RYNFIELD TEMPORARY ALLOCATED TAXI RANK (Destination) -GPEMMBTA0155(1000PD1203E900051305)FROM BARCELONA TAXI RANK LOAD,PROCEED STRAIGHT INTO MORGAN MTEBATEBA ROAD,PROCEED STRAIGHT INTO DURANT ROAD, PROCEED STRAIGHT INTO SPRINGS ROAD DROP OFF AND LOAD,TURN LEFT INTO PRETORIA ROAD DROP OFF AND LOAD,PROCEED STRAIGHT INTO HASSIE PARK IN RYNFIELD DROP OFF AND LOAD AND RETURN BACK SAME ROUTE TO BARCELONA TAXI RANK.
- 7.1.1.4 DAVEYTON MAIN TAXI RANK (Origin), PRETORIA LONG DISTANCE TAX RANK (Destination) -GPEMMBTA0156(1000P81001FJ10051306)FROM DAVEYTON TAXI RANK LOAD,PROCEED STRAIGHT INTO EISELEN STREET,TURN LEFT INTO TURTON STREET,PROCEED STRAIGHT INTO LURRIE ROAD,TURN RIGHT INTO KERK STREET,TURN LEFT INTO GELDENHUIS STREET R32,PROCEED STRAIGHT INTO BIRCH ROAD,PROCEED STRAIGHT AND JOIN ELMA ROAD,PROCEED STRAIGHT AND JOIN THIRD STREET,TURN RIGHT INTO R23,TURN RIGHT INTO R21,PROCEED STRAIGHT INTO MANDELA DRIVE,TURN LEFT INTO BOSMAN STREET,PROCEED STRAIGHT INTO PRETORIA LONG DISTANCE TAXI RANK DROP OFF AND LOAD,AND RETURN BACK SAME ROUTE TO DAVEYTON TAXI RANK.
- 7.1.1.4 DAVEYTON CENTRAL TAXI RANK (Origin), ETWATWA EAST LASVEGAS TAXI RANK (Destination) -GPEMMBTA0158(1000P61001JI00051307)FROM DAVEYTON MAIN TAXI RANK LOAD, TURN LEFT INTO EISELEN STREET,TURN RIGHT INTO EISELEN STREET,TURN LEFT INTO KOPPIE MOTIBANG STREET DROP OFF AND LOAD,PROCEED STRAIGHT INTO LONDON CITY STREET DROP OFF AND LOAD,TURN LEFT INTO NGUNGUNYANE STREET DROP OFF AND LOD,TURN RIGHT ITO EMPILWENI STREET DROP OFF AND LOAD,PROCEED STRAIGHT INTO STATION STREET DROP OFF AND LOAD,TURN LEFT INTO EISELEN STREET DROP OFF AND LOAD,TURN LEFT INTO CHRIS HANI DRIVE DROP OFF AND LOAD, TURN RIGHT INTO MADIKIZELA ROAD DROP OFF AND LOAD,TURN RIGHT INTO GUINEA FOUL STREET DROP OFF AND LOAD,PROCEED STRAIGHT INTO MAIN STREET DROP OFF AND LOAD,TURN LEFT INTO EISELEN STREET DROP OFF AND LOAD TURN RIGHT INTO GUINEA FOUL STREET DROP OFF AND LOAD,PROCEED STRAIGHT INTO MAIN STREET DROP OFF AND LOAD,TURN LEFT INTO EISELEN STREET DROP OFF AND LOAD TURN RIGHT INTO ETWATWA EAST (LASVEGAS) TAXI RANK DROP OFF AND LOAD AND RETURN BACK SAME ROUTE TO DAVEYTON MAIN TAXI RANK.
- 7.1.1.4 BENONI STATION TAXI RANK (Origin), Polokwane Indian Centre Taxi rank (Destination) -GPEMM(BTA-LD)0137(1000P150023G10198710)BENONI STATION TAXI RANK TO POLOKWANE TAXI RANK FROM BENONI STATION TAXI RANK LOAD,TURN RIGHT INTO LUTON ROAD,TURN LEFT INTO LIVERPOOL STREET,TURN RIGHT INTO HARPUR STREET,TURN LEFT INTO BUNYAN STREET,PROCEED STRAIGHT AND JOIN GREAT NORTH,TURN RIGHT INTO HIGH ROAD,PROCEED STRAIGHT AND JOIN R23,TURN RIGHT INTO R21,OFF RAMP INTO NI NORTH,TURN LEFT INTO R101,PROCEED STRAIGHT AND PASS NABOOMSPRUIT,POTGIETERRUS,PROCEED STRAIGHT WITH R101, PROCEED STRAIGHT INTO POLOKWANE TOWNLANDS,TURN RIGHT INTO POLOKWANE TAXI RANK DROP OFF AND LOAD AND RETURN BACK SAME ROUTE TO BENONI STATION TAXI RANK.
- 7.1.1.4 Benoni Taxi Rank (Origin), Leporogong(Lebowakgomo) (Lepelle-Nkumpi Rural) (Destination) -GPEMM(BTALD)0138B(1000XP520ALB10198777)FROM BENONI STATION TAXI RANK LOAD,ITURN LEFT INTO LUTON ROAD,TURN LEFT INTO LIVERPOOL ROAD, TURN RIGHT INTO HAPUR AVENUE,TURN LEFT INTO

BUNYAN STREET, PROCEED STRAIGHT AND JOIN GREAT NORTH, TURN RIGHT INTO HIGH ROAD, TURN RIGHT INTO R21, OFF-RAMP AND TURN RIGHT INTO N1, OFF-RAMP AND TURN RIGHT INTO SETTLERS, PROCEED STRAIGHT AND PASS ROADTAN, ZEBEDIELA, GROOTHOEK, TURN RIGHT TO LEBOWA-KGOMO, HABAKUK CHIKOANE TAXI RANK DROP OFF AND LOAD AND RETURN BACK SAME ROUTE TO BENONI STATION TAXI RANK.

7.1.1.4 BENONI STATION TAXI RANK (Origin), Kwamhlanga (Kwamahlanga) (Destination) -GPEMM(BTALD)0101(1000P18201D610198778)FROM BENONI STATION TAXI RANK LOAD,PROCEED STRAIGHT INTO LUTON ROAD,TURN LEFT INTO LIVERPOOL ROAD,TURN RIGHT INTO HARPUR AVENUE,TURN RIGHT INTO VOORTREKKER STREET,TURN LEFT INTO RANGEVIEW ROAD,PROCEED STRAIGHT AND JOIN SNAKE ROAD,PROCEED STRAIGHT AND JOIN PRETORIA ROAD,PROCEED STRAIGHT AND JOIN R25,BAPSFONTEIN ROAD,TURN LEFT INTO R568,PROCEED STRAIGHT INTO EKANGALA DROP OFF ALONG THE ROUTE,PROCEED STRAIGHT INTO KWAMHLANGA DROP OFF ALONG THE ROUTE, PROCEED STRAIGHT AND TURN RIGHT INTO KWA MHLANGA TAXI RANK DROP OFF AND LOAD AND RETURN BACK SAME ROUTE TO BENONI STATION TAXI RANK.

- 7.1.1.5 Daveyton Central (Daveyton Central) (Origin), Umtata Main Rank (Destination) -GPEMM(BTALD)0120(1000P830014B10198779)FROM DAVEYTON CBD TAXI RANK LOAD, TURN RIGHT INTO EISELEN STREET, PROCEED STRAIGHT INTO HEALD STREET, TURN RIGHT INTO KINGSWAY ROAD, TURN LEFT INTO PAUL KRUGER ROAD R51, TURN RIGHT INTO N12, TURN LEFT INTO N1, TURN RIGHT INTO 12, PROCEED STRAIGHT AND PASS THE FOLLOWING TOWNS SASOL, KROONSTAD, VENTERSBURG, WYNBURG, BLOEMFONTEIN, RIEDERSBURG, SMITHFIELD, ROUXVILLE, PROCEED STRAIGHT INTO ALIWAL NORTH, DROP OFF, PROCEED STRAIGHT INTO JAMESTOWN DROP OFF, PROCEED STRAIGHT INTO DODRECHT DROP OFF, PROCEED STRAIGHT INTO INDWE DROP OFF, PROCEED STRAIGHT INTO ELLIOT DROP OFF, PROCEED STRAIGHT INTO CALA DROP OFF, PROCEED STRAIGHT INTO ENGCOBO, DROP OFF, PROCEED STRAIGHT INTO UMTATA EAGLES TEMPORARY ALLOCATED TAXI RANK, DROP OFF AND LOD AND RETURN BACK SAME ROUTE TO DAVEYTON CBD TAXI RANK.
- 7.1.1.5 Daveyton Central (Daveyton Central) (Origin), Umtata Main Rank (Destination) -GPEMM(BTALD)0120A1(1000P830014B10198780)FROM DAVEYTON CBD TAXI RANK LOAD, TURN RIGHT INTO EISELEN STREET, PROCEED STRAIGHT INTO HEADLD STREET, TURN RIGHT INTO KINGSWAY ROAD, TURN LEFT INTO PAUL KRUGER ROAD R51, TURN RIGHT INTO N12, PROCEED STRAIGHT AND PASS HEIDELBURG, VILLIERS, WARDEN, HARRY SMITH, ESCOURT, MOOI RIVER, HOWICK, OFF RAMP INTO R99, TURN RIGHT INTO PIETERMARITZBURG, PROCEED STRAIGHT AMND PASS THE FOLLWING TOWNS RICHMOND, IXOPO, DROP OFF, PROCEED STRAIGHT AINOT UM, ZIMKHULU TAXI RANK DROP OFF, PROCEED STRAIGHT INTO KOKSTAD, DROP OFF, PROCEED STRAIGHT INTO MOUNT AYLIFF, DROP OFF, PROCEED STRAIGHT INTO MOUNT FRERE, DROP OFF, PROCEED STRAIGHT INTO QUMBU DROP OFF, PROCEED STRAIGHT INTO TSOLO DROP OFF, PROCEED STRAIGHT AND TURN RIGHT INTO MADEIRA STREET INTO EAGLES STREET TEMPORARY ALLOCATED TAXI RANK AND RETUIRN BACK SAME ROUTE TO DAVEYTTON CBD TAXI RANK.
- 7.1.1.5 Daveyton Central (Daveyton Central) (Origin), Bushbuckridge (Bushbuckridge Rural) (Destination) -GPEMM(BTALD)0144(1000P8820AMP10198781)FROM DAVEYTON CBD TAXI RANK LOAD ,TURN RIGHT INTO EISELEN STREET,PROCEED STRAIGHT AND JOIN HEALD STREET, TURN RIGHT INTO KINGSWAY STREET, TURN LEFT INTO PAUL KRUGER ROAD R51, TURN LEFT INTO N12 WITBANK, PROCEED STRAIGHT AND JOIN N4,TURN LEFT INTO R40 WHITE RIVER,DROP OFF ALONG THE ROUTE,PROCEED STRAIGHT WITH R40 TO HAZYVIEW DROP OFF,PROCEED STRAIGHT INTO PAULIAN DRO OFF,PROCEED STRAIGHT WITH R40 TO BUSHBUCKRIDGE TAXI RANK DROP OFF AND LOAD AND RETURN BACK SAME ROUTE TO DAVEYTON CBD TAXI RANK.
- 7.1.1.5 BENONI STATION TAXI RANK (Origin), Jane Furse Taxi rank(Ngwaritsi) (Destination) -GPEMM(BTALD)0143(1000P15000ZM10198782)FROM BENONI STATION RAXI RANK LOAD TURN LEFT INOT LUTON ROAD TURN RIGHT INTO LIVERPOOL ROAD TURN LEFT IOHARPUR STREET TURN RIGHT INO VOORTREEKEER TURN LEFT IO SNAKE ROAD PROCEED STRAIGHT ADNJOIN PRETORIA ROAD PROCEED STRAIGHT INO BAPSFONTEIN R25 PROCEED STRAIGHT INTO BRONKHORSTSPRUIT PROCEES INO DENNILTON PROCEED STRAIGHT INO GROBLESDAL PROCEED INTO STRAIGHT INO MOTETEMA PROCEED STRAIGHT INO TEFELKOP PROCEED STRAIGHT INTO MOSTERLOOS PROCEED STRAIGHT INO VLEISBOOM (MALAITA) PROCEED STRAIGHT INO NEBO PROCEED STRAIGHT INO GLENCOWIE PROCEED STRAIGHT INTO JANE FURSE TAXI RANK DROP OFF AND LOAD AND RETURN BACK SME ROUTE TO BENONI STATION TAXI RANK. KRUGER ROAD R51 TURN LEFT INTO N12 WITBANK PROCEED STRAIGHT AND JOIN NA TURN LEFT INTO R40 WHIT RIVER DROP OFF ALONG THE ROUTE PROCEED STRAIGHT WITH R40 TO RETURN BACK SAME ROUTE TO DAVEYTON CBD TAXI RANK.
- 7.1.1.5 Daveyton Central (Daveyton Central) (Origin), Burgersfort Taxi Rank (Destination) -GPEMM(BTALD)0147(1000P85000ZA10198850)FROM DAVEYTON CBD TAXI RANK LOAD ,TURN RIGHT INTO EISELEN STREET,PROCEED STRAIGHT AND JOIN HEALD STREET, TURN RIGHT INTO KINGSWAY STREET,

TURN LEFT INTO PAUL KRUGER ROAD R51, TURN LEFT INTO N12 WITBANK, PROCEED STRAIGHT AND JOIN N4, PROCEED STRAIGHT AND PASS TOLL GATE, TURN LEFT INTO VAN DYKSDRIFT, TURN RIGHT INTO HOSPITAL ROAD, PROCEED STRAIGHT INTO CHURCH STREET, TURN RIGHT INTO COWAN NTULI STREET, TURN LEFT INTO MEYER STREET, PROCEED STRAIGHT INTO R555, PROCEED STRAIGHT AND PASS STEELPOORT, TURN RIGHT INTO R555, TURN LEFT INTO BURGESFORT TAXI RANK DROP OFF AND LOAD AND RETURN BACK SAME ROUTE TO DAVEYTON CBD TAXI RANK.

- 7.1.1.5 BENONI STATION TAXI RANK (Origin), Piet Retief (Piet Retief) (Destination) -GPEMM(BTALD)0141(1000P18201I410198861)FROM BENONI STATION TAXI RANK LOAD, TURN LEFT INTO LUTON ROAD, TURN RIGHT INTO LIVERPOOL ROAD, TURN LEFT INTO LANCASTER ROAD,TURN LEFT INTO R23,TURN RIGHT INTO MAIN REEF ROAD, TURN RIGHT INTO R51,TURN LEFT INTO FOURTH STREET,TURN LEFT INTO R29,ERMELO ROAD,PROCEED STRAIGHT AND PASS BETHAL N17,PROCEED STRAIGHT INTO ERMELLO R29,PROCEED STRAIGHT AND TURN RIGHT INTO PIET RETIEF,TURN RIGHT INTO VOORTREKKER STREET INTO PIET RETIEF TAXI RANK DROP OFF AND LOAD AND RETURN BACK SAME ROUTE TO BENONI STATION TAXI RANK.
- 7.1.1.5 DUNSWART STATION TAXI RANK (Origin), Dennilton (Greater Groblersdal Rural) (Destination) -GPEMM(BTALD)0145(1001JS5200UX10198863)FROM DUNSWART STATION TAXI RANK LOAD, TURN LEFT INTO COMMISIONER STREET, TURN RIGHT INTO MAIN REEF, PROCEED STRAIGHT INTO PRINCESS, PROCEED STRAIGHT AND JOIN NEW MODDER ROAD, TURN LEFT INTO SNAKE ROAD, INTO PRETORIA ROAD, PROCEED STRAIGHT INTO R25 (BAPSFONTEIN), PROCEED STRAIGHT AND PASS BRONKHORSTPRUIT, PROCEED STRAIGHT AND PASS VERENA DROP OFF ALONG THE ROUTE, PROCEED STRAIGHT INTO DENNILTON, TURN RIGHT INTO DENNILTON TAXI RANK DROP OFF AND LOAD AND RETURN SAME ROUTE TO DUNSWART STATION AXI RANK.
- 7.1.1.5 DUNSWART STATION TAXI RANK (Origin), SIYABUSWA TAXI RANK (Destination) -GPEMM(BTALD)0166(1001JS10024O10198864)FROM DUNSWART STATION TAXI RANK LOAD, TURN LEFT COMMISSIONER STREET, TURN RIGHT INTO MAIN REEF ROAD PROCEED STRAIGHT AND JOIN PRINCESS AVENUE, PROCEED STRAIGHT AND JOIN NEW MODDER ROAD,TURN LEFT INTO SNAKE ROAD,PROCEED STRAIGHT AND JOIN PRETORIA ROAD, PROCEED STRAIGHT AND JOIN BAPSFONTAIN R25, TURN LEFT INTO EKANDUSTRIA R568,PROCEED STRAIGHT AND PASS KWA-MHLANGA, PROCEED STRAIGHT AND PASS VAALBANK TURN RIGHT INTO MAPHOHLA INTO SIYABUSWA TAXI RANK DROP OFF AND LOAD AND RETURN BACK SAME ROUTE TO DUNSWART STATION TAXI RANK.
- 7.1.1.5 BENONI STATION TAXI RANK (Origin), Groblersdal (Groblersdal) (Destination) -GPEMM(BTALD)0169(1000P15201NM10198865)FROM BENONI STATION TAXI RANK LOAD, TURN LEFT INTO LUTON ROAD, TURN LEFT INTO LIVERPOOL ROAD, TURN RIGHT INTO HARPUR AVENUE, TURN RIGHT INTO VOORTREKKER STREET, TURN LEFT INTO R23, PROCEED STRAIGHT AND JOIN SNAKE ROAD, PROCEED STRAIGHT AND JOIN PRETORIA ROAD R25 (BAPSFONTEIN), PROCEED STRAIGHT AND PASS BRONKHORSPRUIT, PAS VERENA, PROCEED STRAIGHT AND PASS DENNILTON . TURNRIGHTITNO R25, PROCEED STRAIGHT AND JOIN VAN RIEBEECK STREET, TURN RIGHT INTO VOORTREKKER STREET, TURN LEFT INTO KLIP STREET INTO GROBLERSDAL TAXI RANK DROP OFF AND LOAD AND RETURN BACK SAME ROUTE TO BENONI STATION TAXI RANK.
- 7.1.1.5 BENONI STATION TAXI RANK (Origin), Vryheid Taxi Rank (Destination) -GPEMM(BTALD)1133(1000P12001A410198868)BENONI STATION TAXI RANK VRYHEID TAXI RANK FROM BENONI STATION TAXI RANK LOAD, TURN RIGHT INTO LUTON ROAD, TURN RIGHT INTO LIVERPOOL STREET, TURN LEFT INTO LANCASTER ROAD, TURN RIGHT INTO R23 HEIDELBURG ROAD, TURN LEFT INTO N3, TURN LEFT ITNO R23, PROCEED STRAIGHT INTO BALFOUR ROAD, PROCEED STRAIGHT INTO STANDERTON, TURN RIGHT INTO WALTER SISULU DRIVE, TURN LEFT INTO DR. NELSON MANDELA DRIVE, RETURN BACK TO R23, PROCEED STRAIGHT INTO DAN PIENAAR STREET IN VOLKRUST, TURN LEFT INTO JOUBERT STREET, TURN RIGHT INTO LAINGSNEK STREET, PROCEED STRAIGHT INTO N11, PROCEED STRAIGHT AND TURN RIGHT INTO ALLEN STREET IN NEW CASTLE, INTO NEWCASTLE TAXI RANK DROP OFF, TURN LEFT INTO ALLEN STREET, PROCEED STRAIGHT AND JOIN N11, PROCEED STRAIGHT AND TURN LEFT INTO R68, TURN LEFT INTO R621, PROCEED STRAIGHT INTO KARREL LANDMAN STREET, TURN LEFT INTO VICTORIA STREET, INTO DUNDEE TAXI RANK DROP OFF, PROCEED STRAIGHT INTO R34, PROCEED STRAIGHT AND PASS KNGSLEY, BLOODRIVER, PROCEED STRAIGHT INTO CHURH STREEET, TURNLEFT INTO VRYHEID TAXI RANK DROP OFF AND LOAD AND RETURN BACK SAME ROUTE TO BENONI STATION TAXI RANK.
- 7.1.1.6 DAVEYTON CENTRAL TAXI RANK (Origin), Ermelo (Ermelo) (Destination) -GPEMM(BTALD)0140(1001JU82026010198869)FROM DAVEYTON CBD TAXI RANK LOAD,TURN RIGHT INTO EISELEN STREET,PROCEED STRAIGHT AND JOIN HEALD STREET, TURN RIGHT KINGSWAY ROAD, TURN LEFT INTO PAUL KRUGER ROAD R51,TURN LEFT INTO FOURTH STREET, TURN LEFT INTO ERMELO ROAD R29

,PROCEED STRAIGHT AND PASS BETHAL N17 ,PROCEED STRAIGHT AND TURN RIGHT INTO ERMELO TAXI RANK DROP OFF AND LOAD AND RETURN BACK SAME ROUTE TO DAVEYTON CBD TAXI RANK.

- 7.1.1.6 DAVEYTON CENTRAL TAXI RANK (Origin), KING WILLIAMSTOWN TAXI RANK (Destination) -GPEMM(BTALD)1121(1001JU10024Q00198871)FROM DAVEYTON CBD TAXI RANK LOAD,TURN RIGHT INTO EISELEN STREET, PROCEED STRAIGHT INTO HEADLD STREET,TURN RIGHT INTO KINGSWAY ROAD,TURN LEFT INTO PAUL KRUGER ROAD R51, TURN LEFT INTO N1, TURN RIGHT INTO 12, PROCEED STRAIGHT AND PASS THE FOLLOWING TOWNS :SASOL, KROONSTAD, VENTERSBURG,WYNBURG,BLOEMFONTEIN, RIEDERSBURG,SMITHFIELD,ROUXVILLE,PROCEED STRAIGHT INTO ALIWAL NORTH, DROP OFF,PROCEED STRAIGHT INTO JAMESTOWN DROP OFF,PROCEED STRAIGHT INTO QUEENSTOWN DROP OFF,PROCEED STRAIGHT INTO CATHCART DROP OFF,PROCEED STRAIGHT INTO STUTTERHEIM DROP OFF,PROCEED STRAIGHT AND TURN RIGHT INTO R46,PROCEED STRAIGHT INTO KING WILLIAM STOWN ,INTO KING WILLIAMSTOWN TAXI RANK DROP OFF AND LOAD AND RETURN BACK SAME ROUTE TO DAVEYTON CBD TAXI RANK .
- 7.1.1.6 DAVEYTON MAIN TAXI RANK (Origin), Graskop (Graskop) (Destination) -GPEMM(BTALD)0159(1001K08200XO10225148)FROM DAVEYTON TAXI RANK TO MATIBIDI TAXI RANK.

FORWARD JOURNEY:

FROM DAVEYTON MAIN TAXI RANK, DAVEYTON, DISTRICT BENONI IN EKURHULENI METROPOLITAN MUNICIPALITY AT GAUTENG PROVINCE, PROCEED TO HEALD STREET, TURN LEFT INTO KINGSWAY AND CONTINUE WITH KINGSWAY TO THE R22 ON-RAMP. PROCEED ALONG THE R22 TO WITBANK WHERE THE R22 BECOMES THE N4. CONTINUE ON THE N4 VIA MIDDLEBURG TO BELFAST. AT BELFAST TURN ONTO THE R540 TO LYDENBURG AT LYDENBURG TURN ONTO THE R36 AND TRAVEL VIA OHRIGSTAD TO MOGABA WHERETHE VEHILCE WILL TURN ONTO R532 AND TRAVEL TO 96 MATIBIDI LOCATION, SITUATED ON ELANDSFONTEIN 435, DISTRUCT PLIGRIMS REST IN MPUMALANGA PROVINCE.

RETURN JOURNEY:

FROM 96 MATIBIDI LOCATION, SITUATED ON ELANDSFONTEIN 435 DISTRICT PILGRIMS REST, THE VEHICLE WILL TRAVEL ALONG R532 TO MOGABA AND THEN TURN ONTO THE R36 AND TRAVEL VIA OHRIGSTAD TO LYDENBURG AT LYDENBURG THE VEHICLE WILL TURN ONTO THE R540 AND TRAVEL TO BELFAST AT BELFAST CONTINUE ON THE N4 VIA MIDDLEBURG PROCEED ALONG N4 TO WITBANK WHERE THE N4 BECOMES THE R22 TAKE THE R22 OFF-RAMP AND TRAVEL TO KINGSWAY AND CONTINUE WITH KINGSWAY TURNING RIGHT INTO HEALD STREET AND PROCEED TO DAVEYTON MAIN TAXI RANK, DAVEYTON DISTRICT BENONI AT EKURHULENI METROPOLITAN MUNICIPALITY IN GAUTENG PROVINCE.

JOHANNESBURG

Address to which representations must be submitted: The Secretary, Local Road Transportation Board, Private Bag X12, Johannesburg, 2000, and the respective applicant.

Adres waarheen vertoë gerig moet word: Die Sekretaris, Plaaslike Padvervoerraad, Privaat Sak X12, Johannesburg, 2000, en die betrokke applikant.

Full particulars in respect of each application are open to inspection at the Local Road Transportation Board's office.

Volle besonderhede ten opsigte van elke aansoek lê ter insae by die Plaaslike Padvervoerraad se kantoor.

EKU - New OL EXP 04

5) 1 x 14 (Seating)

- 1) AOGPGP0119378 2) M.J MUFAMADI 6310235256085 5
- 3) PO BOX 1613, KEMPTON PARK, KEMPTON PARK, 1625 KEMPTON PARK TAXI ASSOCIATION

Gazette Number: EKU - New OL EXP 04 (26 Jun 2016)

- 4) not available New OL
- 6)

)

- 7.1.) Proposed List of Routes
- 7.1.1.) Minibus taxi-type service
- 7.1.1.1. KEMPTON PARK MAIN TAXI RANK (Origin), PHOMOLONG TAXI RANK (Destination) -
- GPEMMKPTA1406(1001N71001MS00054678)KEMPTON PARK MAIN TAXI RANK LOAD TURN LEFT INTO PRETORIA ROAD PROCEED STRAIGHT AND TURN RIGHT INTO C.R. SWART DRIVE, TO JOIN ZUURFONTEIN ROAD ALONG THE ROUTE DROP OFF AND LOAD PROCEED STRAIGHT TO ANDREW MAPHETO ALONG THE ROUTE DROP OFF AND LOAD ,TURN LEFT INTO S.M. SONGO ROAD DROP OFF AND LOAD ALONG THE ROUTE , TURN LEFT INTO MADUNA DRIVE , TURN RIGHT INTO EDWARD AVENUE TURN LEFT TO PHOMOLONG TAXI RANK RETURN BACK TURN RIGHT INOT EDWARD ROAD TURN RIGHT INTO MADUNA, TURN LEFT INTO S.M.SONGO ,TURN RIGHT INTO ANDREW MAPHETHO TO KEMPTON PARK MAIN TAXI RANK.
- 7.1.1.2. KEMPTON PARK HOLDING AREA TEMPORARY ALLOCATED TAXI RANK (Origin), GERMISTON MAIN TAXI RANK (Destination) GPEMMKPTA1407(1001TJ1001MM00054677)kempKEMPTON PARK HOLDING AREA TEMPORARY ALLOCATED TAXI RANK LOAD TURN RIGHT INTO PRETOTRIA ROAD PROCEED STRAIGHT TO JOIN YORK STREET PROCEED STRAIGHT TO JET PARK ROAD DROP OFF AND LOAD ALONG THE ROUTE TURN RIGHT INTO NORTH REEF, TURN LEFT INTO KRAFT STREET PROCEED STRAIGHT TO HOMESTEAD STREET TURN RIGHT INTO MAIN REEF ROAD DROP OFF AND LOAD ALONG THE ROUTE TURN LEFT INTO KRAFT STREET DROCEED STRAIGHT TO HOMESTEAD STREET TURN RIGHT INTO MAIN REEF ROAD DROP OFF AND LOAD ALONG THE ROUTE TURN LEFT INTO STANLEY STREET DROP OFF AND LOAD ALONG THE ROUTE TURN RIGHT INTO KESWICK ROAD PROCEED STRAIGHT TO JOIN VICTORIA ROAD TURN LEFT INTO JACK STREET PROCEED STRAIGHT TO PARK, TURN RIGHT INTO RAILWAY STREET TURN LEFT INTO PLANTATION ROAD TURN RIGHT INTO THE GERMISTON MAIN TAXI RANK.
- 7.1.1.3. TEMBISA HOSPITAL TAXI RANK(MAIN LINE) (Origin), CROYDON TAXI RANK (Destination) -GPEMMKPTA1418(1001SE1001TQ00054676)FROM TEMBISA HOSPITAL LOAD TURN RIGHT INTO SAMORA MARCHEL TURN RIGHT INTO REVEREND NAMANI (3 OPTIONS) MAINLINE, STRAIGHT LINE & RABASOTHO LINE TURN LEFT, OR RIGHT OR STRAIGHT INTO ANDREW MAPHETHO DRIVE PROCEED AND JOIN ZUURFONTEIN ROAD TO JOIN ISANDO ROAD TURN RIGHT INTO BRABAZON INTO CROYDON TAXI RANK DDROP OFF AND LOAD AND RETURN SAME ROUTE TO TEMBISA HOSPITAL TAXI RANK.
- 7.1.1.4. KEMPTON PARK HOLDING AREA TEMPORARY ALLOCATED TAXI RANK (Origin), Lebowakgomo (Lepelle-Nkumpi Rural) (Destination) - GPEMMKPTA1421INP(1001TJ52097V10184573)FROM KEMPTON PARK HOLDING AREA TURN RIGHT TO CENTRAL AVENUE STRAIGHT TO JOIN R21 PROCEED STRAIGHT TURN RIGHT TO M87 PROCEED STRAIGHT AND TURN RIGHT TO R50 BAPSFONTEIN TURN LEFT R25 PROCEED STRAIGHT TURN LEFT TO R568 ENKANDUSTRIA PROCEED STRAIGHT TO KWA-MHLANGA TURN RIGHT TO JOIN MOLOTO ROAD PROCEED STRAIGHT TO MARBLE HULL TURN LEFT YO R518 PROCEED STRAIGHT TO MOLETLANE VILLAGE DISCO RANK, PROCEED STRAIGHT TURN RIGHT TO LEBOWAKGOMO AND STRAIGHT TO PODINGWANE 1&2 AND RETURN TO THE SAME ROUTE.
- 7.1.1.5. KEMPTON PARK HOLDING AREA TEMPORARY ALLOCATED TAXI RANK (Origin), Bushbuckridge (Bushbuckridge Rural) (Destination) - GPEMMKPTA1422INP(1001TJ820AMP10184574)FROM KEMPTON PARK HOLDING AREA TURN RIGHT TO CENTRAL AVENUE STRAIGHT TO JOIN R21 PROCEED STRAIGHT TURN RIGHT TO M87 PROCEED STRAIGHT AND TURN RIGHT TO R50 BAPSFONTEIN TURN LEFT R25 PROCEED STRAIGHT TO BRONKHORSPRUIT TURN RIGHT TO JOIN N4 HIGH WAY PROCEED STRAIGHT TO WITBANK AND PROCEED STRAIGHT TO BELFAST PROCEED STRAIGHT TO NELSPRUIT AND TURN LEFT TO R40 STRAIGHT TO HAZEYVIEW AND STRAIGHT TO BUSHBUCKRIDGE PROCEED STRAIGHT TO ACORNHOEK TAXI RANK AND RETURN THE SAME ROUTE.
- 7.1.1.6. KEMPTON PARK HOLDING AREA TEMPORARY ALLOCATED TAXI RANK (Origin), Kwamhlanga (Kwamahlanga) (Destination) GPEMMKPTA1419INP(1001TJ8201D610184571)

FROM KEMPTON PARK HOLDING AREA TURN RIGHT TO CENTRAL AVENUE STRAIGHT TO JOIN R21 PROCEED STRAIGHT TURN RIGHT TO M87 PROCEED STRAIGHT TURN RIGHT R50 BAPSFONTEIN TURN LEFT TO R568 TURN RIGHT TO JOIN ATLAS ROAD TURN LEFT TO JOIN N25 PROCEED STRAIGHT TURN LEFT TO R568 EKANDUSTRIA PROCEED STRAIGHT TO KWA-MHLANGA TURN RIGHT TO JOIN MOLOTO ROAD PROCEED STRAIGHT TO SIYABUSWA TAXI RANK RETURN THE SAME ROUTE.

7.1.1.7. KEMPTON PARK HOLDING AREA TEMPORARY ALLOCATED TAXI RANK (Origin), Acornhoek (Bushbuckridge Rural) (Destination) - GPEMMKPTA1423INP(1001TJ8209C110184575)FROM KEMPTON PARK HOLDING AREA TURN

RIGHT TO CENTRAL AVENUE STRAIGHT TO JOIN R21 TURN RIGHT ATLAS ROAD AND TURN LEFT TO JOIN N12 HIGHWAY STRAIGHT TO WITBANK AND STRAIGHT TO BELFAST AND TURN LEFT TO R33 AND TURN RIGHT TO R540 DULLSTROOM AND TURN LEFT TO MASHISHI VOORTREKKER STREET TURN RIGHT TO DECLERO STREET AND PROCEED STRAIGHT TO LYDENBURG AND PROCEED STRAIGHT TO R36 OHRIGSTAD TURN RIGHT TO R53 STRAIGHT TO ACORNHOEK TAXI RANK AND RETURN THE SAME ROUTE.

- 7.1.1.8. KEMPTON PARK HOLDING AREA TEMPORARY ALLOCATED TAXI RANK (Origin), PIETERSBURG RSA TAXI RANK (Destination) - GPEMMKPTA1424INP(1001TJ50022Y10184576)FROM KEMPTON PARK HOLDING AREA TURN RIGHT TO CENTRAL AVENUE STRAIGHT TO JOIN R21, PROCEED STRAIGHT TO MOKOPANE, PROCEED STRAIGHT TO NABOOM SPRUIT AND PROCEED STRAIGHT TO POTGIETERSRUS PROCEED STRAIGHT TO PIETERSBURG PICK N PAY TAXI RANK AND RETURN THE THE SAME ROUTE.
- 7.1.1.9. KEMPTON PARK HOLDING AREA TEMPORARY ALLOCATED TAXI RANK (Origin), Witbank (Witbank) (Destination) -GPEMMKPTA1410INP(1001TJ8203FF10178431)FROM KEMPTON PARK HOLDING AREA TURN RIGHT TO CENTRAL AVENUE TRAIGHT TO JOIN R21 AND PROCEED STRAIGHT TURN RIGHT TO JOIN M87 PROCEED STRAIGHT TO TURN RIGHT TO R50 TURN LEFT TO BAPSFONTEIN R25 PROCEED TO BRONKHORSPRUIT TURN RIGHT TO JOIN N4 HIGHWAY, PROCEED AND JOIN MAIN STREET, PROCEED STRAIGHT TO WITBANK TAXI RANK AND RETURN TO THE SAME ROUTE. B.FROM KEMPTON PARK HOLDING AREA TURN RIGHT TO CENTRAL AVENUE STRAIGHT TO JOIN R21 TURN RIGHT TO JOIN ATLAS ROAD TURN LEFT TO JOIN N12 TURN HIGH WAY PROCEED STRAIGHT TO WITBANK TAXI RANK AND RETURN TO THE SAME.
- 7.1.1.1 KEMPTON PARK MAIN TAXI RANK (Origin), Schoemansdal (Nkomazi Rural) (Destination) -GPEMMKPTA1426INP(1001N78207AA10186167)FROM KEMPTON PARK MAIN TAXI RANK, PRETORIA ROAD TO SCHOEMANSDAL JUNCTION SHOPPING PLAZA TAXI RANK IN MPUMALANGA PROVINCE.

FROM KEMPTON PARK MAIN TAXI RANK PRETORIA ROAD, TURN RIGHT CENTRAL AVE AND JOIN R21 FREE WAY OFF RAMP INTO ATLAS ROAD, PROCEED STRAIGHT AND TURN LEFT INTO N12 WITBANK FREE WAY, PROCEED STRAIGHT INTO N4 MIDDLEBURG TOLL ROUTE PROCEED STRAIGHT AND PASS MACHADO TOLL GATE INTO N4 ROUTE AND PASS NELSPRUIT CBD, CROSS OVER R40 INTO SAMORA MICHEL DRIVE, PROCEED INTO N4 PASS KANYAMAZANE AND MATSULA OFF RAMP INTO KHOMAZI TOLL PLAZA GATE STRAIGHT WITH N4 PASS MALELANA AIR STREET AND DROP OFF PROCEED AND TURN LEFT INTO JEPPES REEF R570, PROCEED STRAIGHT TO SCHOEMANSDAL JUNCTION SHOPPING PLAZA TAXI RANK, DROP OFF AND LOAD AS PER ARRANGEMENT AND RETURN WITH THE SAME ROUTE TO KEMPTON PARK TAXI RANK.

- 7.1.1.1 KEMPTON PARK MAIN TAXI RANK (Origin), Thohoyandou (Thohayandou) (Destination) -GPEMMKPTA1426-IV(1001N75209HL10186308)VENDA TAXI RANK (MVUSULUDZO) DESCRIPTION: FROM KEMPTON PARK TAXI RANK JOIN PRETORIA ROAD TURN LEFT JOIN R21, TURN RIGHT INTO N1 PROCEED STRAIGHT INTO KRANSKOP TOLL GATE PROCEED STRAIGHT INTO GROBLER STREET TURN LEFT INTO MARKS STREET PROCEED STRAIGHT AND JOIN LANDROS MARE TURN RIGHT INTO N1 PASS BOTLOKWA TAXI RANK DROP OFF AND PROCEED STRAIGHT ON N1 TO MAKHADO TAXI RANK DOP OFF TURN RIGHT AND JOIN R524 TO THOHOYANDOU TURN LEFT INTO MAIN ROAD TURN RIGHT INTO THE DEPARTMENT OF LABOUR TURN LEFT INTO MVUSULUDZO TAXI RANK DROP OFF AND LOAD RETURN BACK THE SAME ROUTE TO OAKMOOR WEST TAXI
- 7.1.1.1 TEMBISA HOSPITAL TAXI RANK(MAIN LINE) (Origin), ISANDO CROWN CORK TAXI RANK (Destination) -GPEMMKPTA1409(1001SE1001TM00054675)FROM TEMBISA HOSPITAL LOAD TURN RIGHT INTO SAMORA MARCHEL TURN RIGHT INTO REVEREND NAMANI (3 OPTIONS) MAINLINE, STRAIGHT LINE & RABASOTHO LINE TURN LEFT, OR RIGHT OR STRAIGHT INTO ANDREW MAPHETHO DRIVE PROCEED AND JOIN ZUURFONTEIN ROAD TO JOIN ISANDO ROAD TURN LEFT INTO BREWERY STREET TURN RIGHT INTO MONTEER STREET DROP OFF AND LOAD TURN RIGHT INTO FONDARY ROAD DROP OFF AND LOAD TO CROWNCORK ISANDO TAXI RANK AND RETURN BACK SAME ROUTE.
- 7.1.1.1 TEMBISA HOSPITAL TAXI RANK(MAIN LINE) (Origin), CROYDON TAXI RANK (Destination) -GPEMMKPTA1418A1(1001SE1001TQ00054674)FROM TEMBISA HOSPITAL LOAD TURN RIGHT INTO SAMORA MARCHEL TURN RIGHT INTO REVEREND NAMANI (3 OPTIONS) MAINLINE, STRAGHT LINE & RABASOTHO LINE TURN LEFT,OR TURN RIGHT OR PROCEED STRAIGHT INTO ANDREW MAPHETHO DRIVE PROCEED AND JOIN ZUURFONTEIN ROAD TO JOIN ISANDO ROAD TURN RIGHT INTO SERENA STREET DROP OFF AND LOAD ALONG THE ROUTE,TURN RIGHT INTO JACOB LOOTS PROCEED STRAIGHT INTO MAJOR MILLER, MAKE A U-TURN RETURN SAME ROUTE TILL TURN RIGHT INTO ISANDO ROAD TURN RIGHT INTO BRABAZON TO JOIN CROYDON TAXI RANK DROP OFF AND LOAD AND RETURN BACK SAME ROUTE TO TEMBISA HOSPITAL TAXI RANK.

- 7.1.1.1 TEMBISA HOSPITAL TAXI RANK(MAIN LINE) (Origin), ELANDSFONTEIN TEMPORARY ALLOCATED TAXI RANK (Destination) - GPEMMKPTA1415(1001SE1001TO00054673)FROM TEMBISA HOSPITAL LOAD TURN RIGHT INTO SAMORA MARCHEL TURN RIGHT INTO REVEREND NAMANI (3 OPTIONS) MAINLINE, STRAGHT LINE & RABASOTHO LINE TURN LEFT, OR RIGHT OR STRAIGHT INTO ANDREW MAPHETHO DRIVE PROCEED AND JOIN ZUURFONTEIN ROAD TO JOIN ISANDO ROAD PROCEED STRAIGHT DROP OFF AND LOAD TURN LEFT INTO DIESEL STREET TURN RIGHT INTO HATTINGH STREET PROCEED STRAIGHT INTO PROCEED STRAIGHT INTO CORNER KRAFT AND AMBER STREET ALONG THE ROUTE DROP OFF AND LOAD AND RETURN SAME ROUTE.
- 7.1.1.1 TEMBISA HOSPITAL TAXI RANK(MAIN LINE) (Origin), SPARTAN INDUSTRIAL AREA CORNER FITTER AND GREEN ROAD (Destination) - GPEMMKPTA1408(1001SE1001TL00054672)FROM TEMBISA HOSPITAL LOAD TURN RIGHT INTO SAMORA MARCHEL TURN RIGHT INTO REVEREND NAMANI (3 OPTIONS) MAINLINE, STRAGHT LINE & RABASOTHO LINE TURN LEFT AND RIGHT INTO ANDREW MAPHETHO DRIVE PROCEED AND JOIN ZUURFONTEIN ROAD TURN RIGHT INTO PLEIN STREET DROP OF AND LOAD TURN LEFT INTO LOVATO STREET TURN RIGHT INTO FOREMAN DROP OFF AND LOAD TURN LEFT INTO VUURSLAG STREET DROP OFF AND LOAD BACK INTO FOREMAN PROCEED UNTIL JOIN PLEIN ROAD DROP OFF AND LOAD TURN RIGHT INTO CHESTNUT STREET DROP OFF AND LOAD OR PROCEED TO NEWTON STREET DROP OFF AND LOAD OR TURN INTO KELVIN ROAD DROP OFF AND LOADS TO JOIN CORNER FITTER ROAD AND CHESTNUT DROP OFF AND LOAD.
- 7.1.1.1 KEMPTON PARK MAIN TAXI RANK (Origin), MIDRAND MAIN TAXI RANK (Destination) -GPEMMKPTA1411(1001N71001KO10054671)FROM KEMPTON PARK MAIN TAXI RANK LOAWD TURN RIGHT INTO KRAAYENBRINK TURN LEFT INTO PRETORIA OLD TURN LEFT INTO C.R.SWART PROCEED STRAIGHT IN TO ZUURFONTEIN TURN LEFT INTO ALLANDALE ROAD TURN RIGHT INTO R101 TURN LEFT INTO SUTTIE ROAD PROCEED STRAGHT TO JOIN JAMES STREET TURN RIGHT INTO OLD PRETORIA ROAD DROP OFF AND LOAQD PROCEED STRAIGHT AND TURN RIGHT INTO SOUTH STREET AND TURN LEFT INTO MARKET STREET TO MIDRAND TAXI RANK RETURN BACK SAME ROUTE.
- 7.1.1.1 KEMPTON PARK MAIN TAXI RANK (Origin), TEMBISA HOSPITAL TAXI RANK(MAIN LINE) (Destination) -GPEMMKPTA1402(1001N71001SE00054670)FROM KEMPTON PARK MAIN TAXI RANK LOAD, TURN LEFT INTO PRETORIA ROAD PROCEED AND TURN LEFT INTO C.R SWART, PROCEED STRAIGHT AND JOIN ZUURFONTEIN ROAD ALONG THE ROUTE DROP OFF AND LOAD, PROCEED STRAIGHT AND JOIN ANDREW MAPHETHU DRIVE DROP OFF AND LOAD, PROCEED ON ANDREW MAPHETHU ALONG THE ROUTE PASS THE FOLLOWING PLACES: MTHAMBEKA, SANGWENI, THITENG, LEKANENG, MPHO, ISIVANA, ISIZIBA, ENDULWENI ALONG THE ROUTE DROP OFF AND LOAD, PROCEED AND TURN RIGHT INTO HLAHLANDLELA STREET DROP OFF. PROCEED AND TURN RIGHT INTO SAM MOLELE STREET DROP OFF, PROCEED AND TURN RIGHT INTO BRIAN MAZIBUKO DRIVE DROP OFF, PROCEED STRAIGHT UNTIL T-JUNCTION TURN RIGHT INTO REV RTJ NAMANE DRIVE DROP OFF AND LOAD, PROCEED TURN LEFT INTO RUTH FIRST STREET DROP OFF AND LOAD, PROCEED TURN RIGHT INTO ZEPH MOTHOPENG STREET DROP OFF AND LOAD, PROCEED AND JOIN GRIFFITHS MXENGE STREET DROP OFF AND LOAD, PROCEED AND TURN RIGHT INTO FLINT MAZIBUKO STREET DROP OFF AND LOAD, PROCEED INTO TEMBISA HOSPITAL TAXI RANK AT CORNER FLINT MAZIBUKO STREET AND SAMORA MACHEL STREET DROP OFF AND LOAD. IN RETURN: FROM TEMBISA HOSPITAL TAXI RANK AT CORNER FLINT MAZIBUKO AND SAMORA MACHEL STREET, TURN RIGHT INTO REV RTJ NAMANE AND RETURN BACK THE SAME ROUTE TO KEMPTON PARK MAIN TAXI RANK.
- 7.1.1.1 KEMPTON PARK MAIN TAXI RANK (Origin), RABIE RIDGE TAXI RANK (Destination) -GPEMMKPTA1401(1001N71001TI00054669)FROM KEMPTON PARK MAIN TAXI RANK LOAD, TURN LEFT INTO PRETORIA ROAD PROCEED AND TURN LEFT INTO C.R SWART, PROCEED STRAIGHT AND JOIN ZUURFONTEIN ROAD ALONG THE ROUTE DROP OFF AND LOAD, PROCEED STRAIGHT AND TURN LEFT INTO MODDERFONTEIN ROAD DROP OFF, PROCEED AND TURN RIGHT INTO RIETDUIKER ROAD DROP OFF, TURN LEFT KRAAI STREET DROP OFF, TURN LEFT INTO RABIE RIDGE TAXI RANK, DROP OFF AND LOAD RETURN BACK THE SAME ROUTE TO KEMPTON PARK MAIN TAXI RANK.
- 7.1.1.1 KEMPTON PARK MAIN TAXI RANK (Origin), TEMBISA HOSPITAL TAXI RANK(MAIN LINE) (Destination) -GPEMMKPTA1402A1(1001N71001SE00054660)FROM KEMPTON PARK MAIN TAXI RANK LOAD, INTO KRAAYENBRINK STREET, TURN LEFT INTO PRETORIA ROAD, PROCEED ALONG THE ROUTE DROP OFF AND LOAD, PROCEED STRAIGHT AND TURN LEFT INTO TEMBISA NEW ROAD ALONG THE ROUTE DROP OFF AND LOAD, PROCEED AND JOIN RUTH FIRST DROP OFF AND LOAD, TURN RIGHT INTO ZEPH MOTHOPENG ALONG THE ROUTE DROP OFF AND LOAD, PROCEED AND JOIN GRIFFITHS MXENGE STREET DROP OFF AND LOAD, PROCEED AND JOIN GRIFFITHS MXENGE STREET DROP OFF AND LOAD, PROCEED AND TURN RIGHT INTO FLINT MAZIBUKO STREET DROP OFF AND LOAD, PROCEED INTO TEMBISA HOSPITAL TAXI RANK AT CORNER FLINT MAZIBUKO STREET DROP OFF AND LOAD.

RETURN ROUTE : FROM TEMBISA HOSPITAL TAXI RANK AT CORNER FLINT MAZIBUKO AND SAMORA MACHEL STREET, JOIN SAMORA MACHEL, TURN RIGHT INTO REV RTJ NAMANE STREET ALONG THE ROUTE DROP OFF AND LOAD, RETURN BACK THE SAME ROUTE TO KEMPTON PARK MAIN TAXI RANK.

7.1.1.2 KEMPTON PARK HOLDING AREA TEMPORARY ALLOCATED TAXI RANK (Origin), JOHANNESBURG CORNER DE VILLIERS STREET AND CLAIM STREET TEMPORARY ALLOCATED TAXI RANK (Destination) - GPEMMKPTA1404(1001TJ1001TS10054659)FROM KEMPTON PARK HOLDING AREA TEMPORARY ALLOCATED TAXI RANK LOAD, TURN LEFT INTO PRETORIA ROAD, PROCEED AND TURN RIGHT CENTRAL ROAD, PROCEED AND JOIN VOORTREKKER ROAD, PROCEED AND TURN RIGHT INTO R21, PROCEED STRAIGHT AND JOIN R24, PROCEED AND JOIN N12, PROCEED AND JOIN BROADWAY ROAD DROP OFF, PROCEED AND JOIN KITCHENER AVENUE DROP OFF, PROCEED AND JOIN BEZEDUINHOUT ROAD DROP OFF, PROCEED AND JOIN KITCHENER AVENUE DROP OFF, PROCEED AND TURN RIGHT INTO TROYE STREET DROP OFF, PROCEED AND JOIN TWIST STREET DROP OFF, TURN RIGHT INTO NOORD STREET DROP OFF, TURN RIGHT INTO JOHANNESBURG CORNER DE VILLIERS STREET AND CLAIM STREET TEMPORARY ALLOCATED TAXI RANK DROP OFF AND LOAD.
IN RETURN: FROM JOHANNESBURG CORNER DE VILLIERS STREET AND CLAIM STREET TEMPORARY

ALLOCATED TAXI RANK, PROCEED AND INTO CLAIM STREET AND TURN LEFT INTO MARKET STREET, RETURN BACK THE SAME ROUTE TO KEMPTON PARK HOLDING AREA TEMPORARY ALLOCATED TAXI RANK.

7.1.1.2 ISANDO CROWN CORK TAXI RANK (Origin), KEMPTON PARK HOLDING AREA TEMPORARY ALLOCATED TAXI RANK (Destination) - GPEMMKPTA1417(1001TM1001TJ00054658)FROM KEMPTON PARK HOLDING AREA TEMPORARY ALLOCATED TAXI RANK LOAD, TURN LEFT INTO PRETORIA ROAD, PROCEED AND TURN RIGHT CENTRAL AVENUE, PROCEED AND JOIN VOORTREKKER ROAD, PROCEED AND TURN RIGHT INTO R21, PROCEED STRAIGHT AND JOIN R24, PROCEED AND JOIN N12, PROCEED AND JOIN BROADWAY ROAD DROP OFF, PROCEED AND JOIN KITCHENER AVENUE DROP OFF, PROCEED AND JOIN BEZEDUINHOUT ROAD DROP OFF, PROCEED AND JOIN COMMISSIONER STREET DROP OFF, AND TURN RIGHT INTO TROYE STREET DROP OFF, PROCEED AND JOIN TWIST STREET DROP OFF, TURN RIGHT INTO NOORD STREET DROP OFF, TURN RIGHT INTO JOHANNESBURG CORNER DE VILLIERS STREET AND CLAIM STREET TEMPORARY ALLOCATED TAXI RANK DROP OFF AND LOAD.

RETURN: FROM JOHANNESBURG CORNER DE VILLIERS STREET AND CLAIM STREET TEMPORARY ALLOCATED TAXI RANK, PROCEED AND INTO CLAIM STREET AND TURN LEFT INTO MARKET STREET,

RETURN BACK THE SAME ROUTE UNTIL R24, TURN LEFT INTO BARBARA ROAD, TURN BARBARA ZONE ROAD DROP OFF AND LOAD, PROCEED AND JOIN ANDRE GREYVENSTEIN STREET DROP OFF AND LOAD, TURN LEFT INTO YORK STREET DROP OFF AND LOAD PROCEED AND JOIN PRETORIA ROAD DROP OFF AND LOAD, TURN LEFT INTO KEMPTON PARK HOLDING AREA TEMPORARY ALLOCATED TAXI RANK.

- 7.1.1.2 KEMPTON PARK HOLDING AREA TEMPORARY ALLOCATED TAXI RANK (Origin), IMPALA TEMPORARY ALLOCATED TAXI RANK (Destination) - GPEMMKPTA1405(1001TJ1001TK00054657)FROM KEMPTON PARK HOLDING AREA TEMPORARY ALLOCATED TAXI RANK LOAD, TURN LEFT INTO PRETORIA ROAD, PROCEED AND TURN RIGHT CENTRAL AVENUE, PROCEED AND JOIN VOORTREKKER ROAD, PROCEED AND TURN LEFT TO JOIN R21, PROCEED STRAIGHT AND TURN LEFT AND TURN RIGHT INTO ATLAS ROAD DROP OFF AND LOAD,TURN RIGHT AND PROCEED STRAIGHT AND TURN RIGHT INTO BONAERO DRIVE, TURN RIGHT AND MAKE A U- TURN , DROP OFF AND LOAD AT SAFAIR FACTORY TURN RIGHT AT JMB HERTZOG PROCEED STRAIGHT AND JOIN TEMPEL HOF SOUTH AND TURN RIGHT INTO ALTLAS TURN RIGHT INTO DENEL AVIATION ,TURN RIGHT INTO ATLAS ROAD ,TURN LEFT INTO FINCH ROAD DROP OFF AND LOAD ,TURN RIGHT INTO REIER ROAD DROP OFF AND LOAD, PROCEED TO JOIN MERCURY STREET, TURN RIGHT INTO ATLAS DROP OFF AND LOAD AT IMPALA TEMPORARY ALLOCATED TAXI RANK RETURN BACK TO JOIN ATLAS ROAD,TURN RIGHT AND TURN LEFT INTO GREAT NORTH PROCEED STRAIGHT AND TURN LEFT TO JOIN POMONA ROAD PROCEED AND JOIN ALBATROS TURN RIGHT CIPRESS STREET AND TURN LEFT TO JOIN PARK STREET OR TURN RIGHT INTO GLADIATOR AND TURN LEFT TO JOIN PARK TURN RIGHT AT PRETORUIS STREET AND LEFT INTO KEMPTON PARK HOLDING AREA TEMPORARY ALLOCATED.
- 7.1.1.2 KEMPTON PARK HOLDING AREA TEMPORARY ALLOCATED TAXI RANK (Origin), JOHANNESBURG CORNER DE VILLIERS STREET AND CLAIM STREET TEMPORARY ALLOCATED TAXI RANK (Destination) GPEMMKPTA1404A1(1001TJ1001TS10054656)FROM KEMPTON PARK HOLDING AREA TEMPORARY ALLOCATED TAXI RANK LOAD, TURN LEFT INTO PRETORIA ROAD, PROCEED AND TURN RIGHT CENTRAL AVENUE, PROCEED AND JOIN VOORTREKKER ROAD, PROCEED AND TURN RIGHT INTO R21, PROCEED STRAIGHT AND JOIN R24, PROCEED AND JOIN N12, PROCEED AND JOIN BROADWAY ROAD DROP OFF, PROCEED AND JOIN KITCHENER AVENUE DROP OFF, PROCEED AND JOIN BEZEDUINHOUT ROAD DROP OFF, PROCEED AND JOIN COMMISSIONER STREET DROP OFF, AND TURN RIGHT INTO TROYE STREET DROP OFF, PROCEED AND JOIN TWIST STREET DROP OFF, TURN RIGHT INTO NOORD STREET DROP OFF, TURN RIGHT INTO JOHANNESBURG CORNER DE VILLIERS STREET AND CLAIM STREET TEMPORARY ALLOCATED TAXI RANK DROP OFF AND LOAD.

RETURN: FROM JOHANNESBURG CORNER DE VILLIERS STREET AND CLAIM STREET TEMPORARY ALLOCATED TAXI RANK, PROCEED AND INTO CLAIM STREET AND TURN LEFT INTO MARKET STREET, RETURN BACK THE SAME ROUTE UNTIL R24, TURN LEFT INTO BARBARA ROAD, TURN BARBARA ZONE ROAD DROP OFF AND LOAD, PROCEED AND JOIN ANDRE GREYVENSTEIN STREET DROP OFF AND LOAD, TURN LEFT INTO YORK STREET DROP OFF AND LOAD PROCEED AND JOIN PRETORIA ROAD DROP OFF AND LOAD, TURN LEFT INTO KEMPTON PARK HOLDING AREA TEMPORARY ALLOCATED TAXI RANK.

- 7.1.1.2 KEMPTON PARK HOLDING AREA TEMPORARY ALLOCATED TAXI RANK (Origin), BOKSBURG DUNSWART TAXI RANK (Destination) - GPEMMKPTA1412A1(1001TJ1001TN00054655)FROM KEMPTON PARK HOLDING AREA TEMPORARY ALLOCATED TAXI RANK LOAD TURN RIGHT INTO PRETORIA ROAD TURN LEFT INTO PARK STREET, TURN RIGHT INTO GLADIATOR STREET/ CYPRESS/ LANGENHOVEN STREET TURN RIGHT INTO ALBATROS STREET DROP OFF AND LOAD ALONG THE ROUTE PROCEED STRAIGHT AND TURN AND RIGHT INTO GREAT NORTH TURN RIGHT INTO ATLAS ROAD DROP OFF AND LOAD PROCEED STRAIGHT AND TURN LEFT AND RIGHT INTO MAIN REEF ROAD INTO DUNSWART DROP OFF AND LOAD.
- 7.1.1.2 KEMPTON PARK MAIN TAXI RANK (Origin), Moletlane Village (Lepelle-Nkumpi Rural) (Destination) -GPEMMKPTA1412A(1001N7520AKX10184123)FROM KEMPTON PARK HOLDING AREA TURN RIGHT TO CENTRAL AVENUE

STRAIGHT TO JOIN R21PROCEED STRAIGHT TURN OFF TO JOIN N1 HIGHWAY PROCEED STRAIGHT TURN RIGHT TO SETLERS ROAD TURN LEFT TO CRECY R516 TURN LEFT TO RPEDTAN R516 PROCEED STRAIGHT TO MOLETLANE VILLAGE DISCO RANK AND PROCEED

- 7.1.1.2 KEMPTON PARK HOLDING AREA TEMPORARY ALLOCATED TAXI RANK (Origin), Witbank (Witbank) (Destination) -GPEMMKPTA1410A1INP(1001TJ8203FF10184570) FROM KEMPTON PARK HOLDING AREA TURN RIGHT TO CENTRAL AVENUE STRAIGHT TO JOIN R21 TURN RIGHT TO JOIN ATLAS ROAD TURN LEFT TO JOIN N12, PROCEED AND OFFRAMP INTO R555, TURN RIGHT INTO MAIN STREET AND PROCEED STRAIGHT TO WITBANK TAXI RANK AND RETURN TO THE SAME.
- 7.1.1.2 KEMPTON PARK HOLDING AREA TEMPORARY ALLOCATED TAXI RANK (Origin), BOKSBURG DUNSWART TAXI RANK (Destination) - GPEMMKPTA1412(1001TJ1001TN00054654)FROM KEMPTON PARK HOLDING AREA TEMPORARY ALLOCATED TAXI RANK LOAD TURN LEFT INTO PRETORIA ROAD TURN RIGHT INTO CENTRAL AVENUE TO JOIN VOORTREKKER ROAD, JOIN R21 PROCEED STRAIGHT TO JOIN RIETFONTEIN DROP OFF AND LOAD AT EAST RAND MALL PROCEED STRAIGHT AND DROP OFF ALONG THE ROAD TURN LEFT INTO CARSON STREET TO JOIN MAIN REEF ROAD INTO THE DUNSWART TAXI RANK, RETURN ON R21 TURN LEFT INTO GRIFFITHS STREET DROP OFF TURN RIGHT INTO PRETORIA ROAD DROP OFF PROCEED TO YORK STREET PROCEED STRAIGHT TO PRETORIA ROAD TURN LEFT INTO A HOLDING AREA.
- 7.1.1.2 KEMPTON PARK HOLDING AREA TEMPORARY ALLOCATED TAXI RANK (Origin), BRAKPAN TAXI RANK (Destination) GPEMMKPTA1413(1001TJ10010700054653)FROM KEMPTON PARK HOLDING AREA TEMPORARY ALLOCATED TAXI RANK LOAD TURN LEFT INTO PRETORIA ROAD ,TURN RIGHT INTO CENTRAL AVENUE JOIN VOORTREKKER STREET JOIN R21 PROCEED STRAIGHT TO JOIN N2 TURN LEFT INTO N12 PROCEED STRAIGHT TURN RIGHT INTO SNAKE ROAD,TURN LEFT INTO M46 ROAD PROCEED STRAIGHT DROP OFF AND LOAD ALONG THE ROUTE TURN LEFT INTO BRAKPAN ROAD PROCEED STRAIGHT TO STATION ROAD DROP OFF AND LOAD AT BRAKPAN TAXI RANK AND RETURN BACK SAME ROUTE.
- 7.1.1.2 KEMPTON PARK HOLDING AREA TEMPORARY ALLOCATED TAXI RANK (Origin), ALEXANDRA (WYNBERG) CORNER 4TH STREET AND NORTH STREET (Destination) - GPEMMKPTA1414(1001TJ1001TT10054652)FROM KEMPTON PARK HOLDING AREA TEMPORARY ALLOCATED TAXI RANK LOAD TURN RIGHT INTO PRETORIA TURN RIGHT INTO PLEIN ST6REET TURN RIGHT INTO ZUURFONTEIN ROAD LEFT INTO PARKLAND ROAD LEFT INTO MODDERFONTEIN PROCEED STRAIGHTDROP OFF AND LOAD RIGHT INTO WORDS WORTH PROCEED TO MAIN ROAD PROCEED STRAIGHT INTO CUNNING ROAD DROP OFF AND LOAD PROCEDE STRAIGHT TURN LEFT INTO WYNBERG/ LONDON ROAD PROCEED STRAIGHT TO ARKWRIGHT TURN RIGHT INTO 3RD STREET TURN L EFT DROP OFF AND LOAD AND TURN RIGHT INTO 4TH STREET PROCEED TO ALEXANDRA (WYNBERG) CORNER 4TH STREET AND NORTH STREET.

ALTERNATIVE ROUTE:

FROM CUNNING ROAD PROCEED STRAIGHT TO 13TH AVENUE DROP OFFR AND LOAD TURN LEFT INTO ROOSEVELDT DROP OFF ALONG THE ROUTE, TURN RIGHT INTO 1ST AVENUE TURN LEFT INTO 2ND STREET TURN LEFT AND TURN RIGHT INTO 4TH STREET AT THE TAXI RANK DROP OFF AND LOAD RETURN SAME ROUTE.

- 7.1.1.3 KEMPTON PARK HOLDING AREA TEMPORARY ALLOCATED TAXI RANK (Origin), DAVEYTON SQUARE TAXI RANK (Destination) - GPEMMKPTA1416(1001TJ1001TP00054651)FROM KEMPTON PARK HOLDING AREA TEMPORARY ALLOCATED TAXI RANK LOAD TURN RIGHT INTO PRETORIA ROAD TURN LEFT INTO PARKS ROAD (3 OPTIONS) GLADIATOR, CYPRESS AND LANGENHOVEN TURN RIGHT INTO ALBATROS PROCEED STRAIGHT INTO POMONA ROAD PROCEED TO 3RD AVENUE PROCEED STRAIGHT INTO ELM ROAD PROCEED STRAIGHT INTO BIRCH ROAD TURN LEFT INTO ZESFONTEIN ROAD TURN RIGHT INTO GELDENHUIS ROAD TURN RIGHT INTO KERK STREET TURN LEFT INTO LURIE STREET PROCEED STRAIGHT TO JOIN TURTON PROCEED STRAIGHT TO ESSELEN TURN RIGHT INTO EMBUSWENI TO JOIN DAVEYTON SQUARE TAXI RANK DROP OFF AND LOAD, AND RETURN BACK SAME ROUTE TO ISANDO/CROWN CORK TAXI RANK AT FOUNDARY ROAD.
- 7.1.1.3 KEMPTON PARK HOLDING AREA TEMPORARY ALLOCATED TAXI RANK (Origin), POMONA CORNER HIGH STREET AND THOMAS STREET TEMPORARY ALLOCATED TAXI RANK (Destination) -

GPEMMKPTA1410(1001TJ1001TR00054650)FROM KEMPTON PARK HOLDING TEMPORARY ALLOCATED TAXI RANK LOAD TURN RIGHT INTO PRETORIA ROAD TURN LEFT INTO PARK STREET TURN RUGHT LANGENHOVEN STREET TURN LEFT INTO ALBATROS PROCEED STRAIGHT TO POMONA ROAD DROP OFF AND LOAD PROCEED STRAIGHT TO 3RD AVENUE PROCEED STRAIGHT TO ELM ROAD TURN RIGHT INTO GLEN GORIE STREET PROCEED TO BENONI TURN RIGHT INTO QUEENSBERY STREET DROP OFF AND LOAD, PROCEED AND TURN LEFT AT THOMAS DROP OFF AND LOAD TURN RIGHT OR LEFT INTO HIGH ROAD DROP OFF AND LOAD PROCEED ON LEFT ON HIGH ROAD TURN RIGHT INTO GREAT NORTH TURN LEFT INTO POMONA ROAD TO JOIN ALBATROS TURN RIGHT CIPRESS STREET AND TURN LEFT TO JOIN PARK STREET OR TURN RIGHT INTO GLADIATOR AND TURN LEFT TO JOIN PARK TURN RIGHT AT PRETORUIS STREET AND LEFT INTO KEMPTON PARK HOLDING AREA.

7.1.1.3 KEMPTON PARK HOLDING AREA TEMPORARY ALLOCATED TAXI RANK (Origin), Kwamhlanga NU (Kwamahlanga) (Destination) - GPEMMNKPTA1420INP(1001TJ8201D510184572)FROM KEMPTON PARK HOLDING AREA TURN RIGHT TO CENTRAL AVENUE STRAIGHT TO JOIN R21 PROCEED STRAIGHT TURN RIGHT TO JOIN N1 HIGHWAY PROCEED STRAIGHT TURN RIGHT TO ZAMBESI DRIVE AND TURN LEFT TO JOIN MOLOTO ROAD AND PROCEED STRAIGHT TO KWA-MHLANGA TAXI RANK AND RETURN THE SAME ROUTE.

| 1) AOGPGP0119410 2) SM NKOSI 6511035286087 3) | 4138 MBATHA STREET, VOSLOORUS, BOKSBURG, |
|---|--|
| 9 | 1475 Vosloorus & Boksburg District Taxi Association |
| , | 1 x 15 (Seating) azette Number: EKU - New OL EXP 04 (26 Jun 2016) |

7.1.) Proposed List of Routes

7.1.1.) Minibus taxi-type service

- 7.1.1.1. VOSLOORUS TRANSFER TAXI RANK (Origin), JOHANNESBURG JACK MINCER TAXI RANK (Destination) -GPEMM(VBDTA)3101A1(10010V1001YI10057214)FROM VOSLOORUS TRANSFER TAXI RANK LOAD, PROCEED STRAIGHT INTO N3, PROCEED STRAIGHT INTO M2 WEST PROCEED OFF RAMP LEFT INTO CLEVELAND DROP OFF, RETURN BACK TO M2 WEST OFF RAMP LEFT INTO BENROSE DROP OFF, RETURN BACK TO M2 WEST PROCEED STRAIGHT AND OFF RAMP LEFT INTO JOE SLOVO DRIVE PROCEED AND TURN LEFT INTO ANDERSON STREET DROP OFF, TURN RIGHT INTO TROYE STREET DROP OFF, TURN LEFT INTO JEPPE STREET DROP OFF, TURN RIGHT INTO KRUIS STREET DROP OFF, TURN RIGHT INTO BREE STREET DROP OFF AND TURN LEFT INTO WANDERERS STREET DROP OFF, TURN RIGHT INTO PLEIN STREET DROP OFF PROCEED STRAIGHT INTO JOHANNESBURG JACK MINCER TAXI RANK DROP OFF AND LOAD. IN RETURN TURN RIGHT INTO PLEIN STREET, TURN RIGHT INTO BANKET STREET, TURN LEFT INTO BREE STREET, TURN LEFT INTO PLEIN STREET, TURN RIGHT INTO BANKET STREET, TURN LEFT INTO BREE STREET, TURN LEFT INTO PLEIN STREET, TURN RIGHT INTO BANKET STREET, TURN LEFT INTO BREE STREET, TURN LEFT INTO PLEIN STREET, TURN RIGHT INTO BANKET STREET, TURN LEFT INTO BREE STREET, TURN LEFT INTO PLEIN STREET, TURN RIGHT INTO BANKET STREET, TURN LEFT INTO BREE STREET, TURN LEFT INTO PLEIN STREET, TURN RIGHT INTO BANKET STREET, TURN RIGHT INTO SIVERWRIGHT AVENUE M2 EAST, RETURN BACK THE SAME ROUTE TO VOSLOORUS TRANSFER TAXI RANK.
- 7.1.1.2. Vosloorus Taxi Rank (Origin), JOHANNESBURG JACK MINCER TAXI RANK (Destination) -GPEMM(VBDTA)3102(10017V1001YI10057215)FROM VOSLOORUS SEBENZA TAXI RANK LOAD, TURN RIGHT INTO SAM SEKOATI STREET, TURN RIGHT INTO BARRY MARIAS STREET AND TURN LEFT INTO N3 , PROCEED STRAIGHT INTO M2 WEST PROCEED OFF RAMP LEFT INTO CLEVELAND DROP OFF, RETURN BACK TO M2 WEST OFF RAMP LEFT INTO BENROSE DROP OFF, RETURN BACK TO M2 WEST PROCEED STRAIGHT AND OFF RAMP LEFT INTO JOE SLOVO DRIVE PROCEED AND TURN LEFT INTO MOSELEY STREET DROP OFF TURN RIGHT INTO END STREET DROP OFF, TURN LEFT INTO JEPPE STREET DROP OFF PROCEED STRAIGHT AND TURN RIGHT INTO KRUIS STREET DROP OFF, TURN RIGHT INTO BEE STREET DROP OFF AND TURN LEFT INTO WANDERERS STREET DROP OFF, TURN RIGHT INTO PLEIN STREET DROP OFF PROCEED STRAIGHT INTO JOHANNESBURG JACK MINCER TAXI RANK DROP OFF AND LOAD. IN RETURN TURN RIGHT INTO PLEIN STREET, TURN RIGHT INTO BANKET STREET, TURN LEFT INTO BREE STREET, TURN LEFT INTO END STREET, TURN RIGHT INTO ROCKEY STREET, TURN RIGHT INTO SIVERWRIGHT AVENUE M2 EAST, RETURN BACK THE SAME ROUTE TO VOSLOORUS TRANSFER TAXI RANK.
- 7.1.1.3. Vosloorus Taxi Rank (Origin), JOHANNESBURG JACK MINCER TAXI RANK (Destination) -GPEMM(VBDTA)3102A1(10017V1001YI10057216)FROM SEBENZA TAXI RANK LOAD, TURN RIGHT INTO SAM SEKOATI STREET, TURN RIGHT INTO BARRY MARIAS STREET AND TURN LEFT INTO N3 , PROCEED STRAIGHT INTO M2 WEST PROCEED OFF RAMP LEFT INTO CLEVELAND DROP OFF, RETURN BACK TO M2 WEST OFF RAMP LEFT INTO BENROSE DROP OFF, RETURN BACK TO M2 WEST PROCEED STRAIGHT AND OFF RAMP LEFT INTO JOE SLOVO DRIVE PROCEED AND TURN LEFT INTO ANDERSON STREET DROP OFF, TURN RIGHT INTO TROYE STREET DROP OFF, TURN LEFT INTO JEPPE STREET DROP OFF, TURN RIGHT INTO KRUIS STREET DROP OFF, TURN RIGHT INTO BREE STREET DROP OFF AND TURN LEFT INTO WANDERERS STREET DROP OFF, TURN RIGHT INTO PLEIN STREET DROP OFF PROCEED STRAIGHT INTO JOHANNESBURG JACK MINCER TAXI RANK DROP OFF AND LOAD.

IN RETURN TURN RIGHT INTO PLEIN STREET, TURN RIGHT INTO BANKET STREET, TURN LEFT INTO BREE STREET, TURN LEFT INTO END STREET, TURN RIGHT INTO ROCKEY STREET, TURN RIGHT INTO SIVERWRIGHT AVENUE M2 EAST, RETURN BACK THE SAME ROUTE TO VOSLOORUS TRANSFER TAXI RANK.

- 7.1.1.4. VOSLOORUS CORNER MZUKUZA STREET & KUSASA STREET TEMPORARY ALLOCATED TAXI RANK (Origin), JOHANNESBURG JACK MINCER TAXI RANK (Destination) - GPEMM(VBDTA)3103(10022N1001YI10057217)FROM VOSLOORUS CORNER MZUKUZA STREET & KUSASA STREET TEMPORARY ALLOCATED TAXI RANK LOAD, TURN LEFT INTO KUSASA STREET, TURN RIGHT INTO NGUZA STREET, OR PROCEED AND JOIN SAM SEKOATI AVENUE, TURN LEFT SITHOHIMELA STREET, TURN RIGHT INTO SAM SEKOATI AVENUE, TURN RIGHT INTO BARRY MARIAS STREET AND TURN LEFT INTO N3 , PROCEED STRAIGHT INTO M2 WEST PROCEED OFF RAMP LEFT INTO CLEVELAND DROP OFF, RETURN BACK TO M2 WEST OFF RAMP LEFT INTO BENROSE DROP OFF, RETURN BACK TO M2 WEST PROCEED STRAIGHT AND OFF RAMP LEFT INTO JOE SLOVO DRIVE PROCEED AND TURN LEFT INTO ANDERSON STREET DROP OFF, TURN RIGHT INTO TROYE STREET DROP OFF, TURN LEFT INTO JEPPE STREET DROP OFF, TURN RIGHT INTO KRUIS STREET DROP OFF, TURN RIGHT INTO BREE STREET DROP OFF AND TURN LEFT INTO WANDERERS STREET DROP OFF, TURN RIGHT INTO PLEIN STREET DROP OFF PROCEED STRAIGHT INTO JOHANNESBURG JACK MINCER TAXI RANK DROP OFF AND LOAD. IN RETURN TURN RIGHT INTO PLEIN STREET, TURN RIGHT INTO BANKET STREET, TURN LEFT INTO BREE STREET, TURN LEFT INTO END STREET, TURN RIGHT INTO ROCKEY STREET, TURN RIGHT INTO SIVERWRIGHT AVENUE M2 EAST, RETURN BACK THE SAME ROUTE TO VOSLOORUS CORNER MZUKUZA STREET & KUSASA STREET TEMPORARY ALLOCATED TAXI RANK.
- 7.1.1.5. VOSLOORUS CORNER MZUKUZA STREET & KUSASA STREET TEMPORARY ALLOCATED TAXI RANK (Origin), JOHANNESBURG JACK MINCER TAXI RANK (Destination) - GPEMM(VBDTA)3103A1(10022N1001Y110057218)FROM VOSLOORUS CORNER MZUKUZA STREET & KUSASA STREET TEMPORARY ALLOCATED TAXI RANK LOAD, TURN LEFT INTO KUSASA STREET, TURN RIGHT INTO NGUZA STREET, OR PROCEED STRAIGHT AND JOIN SAM SEKOATI AVENUE, TURN LEFT INTO SITHOHIMELA STREET, TURN RIGHT INTO SAM SEKOATI AVENUE, TURN RIGHT INTO BARRY MARIAS STREET AND TURN LEFT INTO N3 , PROCEED STRAIGHT INTO M2 WEST PROCEED OFF RAMP LEFT INTO CLEVELAND DROP OFF, RETURN BACK TO M2 WEST OFF RAMP LEFT INTO BENROSE DROP OFF, RETURN BACK TO M2 WEST PROCEED STRAIGHT AND JOE SLOVO DRIVE PROCEED AND TURN LEFT, PROCEED STRAIGHT AND OFF RAMP LEFT INTO JOE SLOVO DRIVE PROCEED AND TURN LEFT, PROCEED STRAIGHT AND OFF RAMP LEFT INTO JOE SLOVO DRIVE PROCEED AND TURN LEFT INTO MOSELEY STREET DROP OFF TURN RIGHT INTO END STREET DROP OFF, TURN LEFT INTO JEPPE STREET DROP OFF PROCEED STRAIGHT AND TURN RIGHT INTO KRUIS STREET DROP OFF, TURN RIGHT INTO BREE STREET DROP OFF AND TURN LEFT INTO WANDERERS STREET DROP OFF, TURN RIGHT INTO PLEIN STREET DROP OFF PROCEED STRAIGHT INTO JOHANNESBURG JACK MINCER TAXI RANK DROP OFF AND LOAD.

IN RETURN TURN RIGHT INTO PLEIN STREET, TURN RIGHT INTO BANKET STREET, TURN LEFT INTO BREE STREET, TURN LEFT INTO END STREET, TURN RIGHT INTO ROCKEY STREET, TURN RIGHT INTO SIVERWRIGHT AVENUE M2 EAST, RETURN BACK THE SAME ROUTE TO VOSLOORUS TRANSFER TAXI RANK.

7.1.1.6. VOSLOORUS LESEDI TAXI RANK (Origin), JOHANNESBURG JACK MINCER TAXI RANK (Destination) -GPEMM(VBDTA)3104(1002201001YI10057219)FROM VOSLOORUS LESEDI TAXI RANK LOAD, TURN RIGHT INTO MC BOTHA STREET, TURN LEFT INTO MOAGI STREET PROCEED AND JOIN T.P SILUMA DRIVE AND TURN RIGHT INTO BRICKFIELD ROAD AND TURN LEFT INTO N3 WEST PROCEED STRAIGHT INTO M2 WEST PROCEED OFF RAMP LEFT INTO CLEVELAND DROP OFF, RETURN BACK TO M2 WEST OFF RAMP LEFT INTO BENROSE DROP OFF, RETURN BACK TO M2 WEST PROCEED STRAIGHT AND OFF RAMP LEFT INTO JOE SLOVO DRIVE PROCEED AND TURN LEFT, PROCEED STRAIGHT AND OFF RAMP LEFT INTO JOE SLOVO DRIVE PROCEED AND TURN LEFT, PROCEED STRAIGHT AND OFF RAMP LEFT INTO JOE SLOVO DRIVE PROCEED AND TURN LEFT INTO MOSELEY STREET DROP OFF TURN RIGHT INTO END STREET DROP OFF, TURN LEFT INTO JEPPE STREET DROP OFF PROCEED STRAIGHT AND TURN RIGHT INTO KRUIS STREET DROP OFF, TURN RIGHT INTO BREE STREET DROP OFF AND TURN LEFT INTO WANDERERS STREET DROP OFF, TURN RIGHT INTO PLEIN STREET DROP OFF PROCEED STRAIGHT INTO JOHANNESBURG JACK MINCER TAXI RANK DROP OFF AND LOAD.

IN RETURN TURN RIGHT INTO PLEIN STREET, TURN RIGHT INTO BANKET STREET, TURN LEFT INTO BREE STREET, TURN LEFT INTO END STREET, TURN RIGHT INTO ROCKEY STREET, TURN RIGHT INTO SIVERWRIGHT AVENUE M2 EAST, RETURN BACK THE SAME ROUTE TO VOSLOORUS LESEDI TAXI RANK.

7.1.1.7. VOSLOORUS LESEDI TAXI RANK (Origin), JOHANNESBURG JACK MINCER TAXI RANK (Destination) -GPEMM(VBDTA)3104A1(1002201001YI10057220)FROM VOSLOORUS LESEDI TAXI RANK LOAD, TURN RIGHT INTO MC BOTHA STREET, TURN LEFT INTO MOAGI STREET PROCEED AND JOIN T.P SILUMA DRIVE AND TURN RIGHT INTO BRICKFIELD ROAD AND TURN LEFT INTO N3 WEST PROCEED STRAIGHT INTO M2 WEST PROCEED OFF RAMP LEFT INTO CLEVELAND DROP OFF, RETURN BACK TO M2 WEST OFF RAMP LEFT INTO BENROSE DROP OFF, RETURN BACK TO M2 WEST PROCEED STRAIGHT AND OFF RAMP LEFT INTO JOE SLOVO DRIVE PROCEED AND TURN LEFT, PROCEED STRAIGHT AND OFF RAMP LEFT INTO JOE SLOVO DRIVE PROCEED AND TURN LEFT, PROCEED STRAIGHT AND OFF RAMP LEFT INTO JOE SLOVO DRIVE PROCEED AND TURN LEFT INTO ANDERSON STREET DROP OFF, TURN RIGHT INTO TROYE STREET DROP OFF, TURN LEFT INTO JEPPE STREET DROP OFF, TURN RIGHT INTO KRUIS STREET DROP OFF, TURN RIGHT INTO BREE STREET DROP OFF AND TURN LEFT INTO WANDERERS STREET DROP OFF, TURN RIGHT INTO PLEIN STREET DROP OFF PROCEED STRAIGHT INTO JOHANNESBURG JACK MINCER TAXI RANK DROP OFF AND LOAD.

IN RETURN TURN RIGHT INTO PLEIN STREET, TURN RIGHT INTO BANKET STREET, TURN LEFT INTO BREE STREET, TURN LEFT INTO END STREET, TURN RIGHT INTO ROCKEY STREET, TURN RIGHT INTO SIVERWRIGHT AVENUE M2 EAST, RETURN BACK THE SAME ROUTE TO VOSLOORUS LESEDI TAXI RANK. 7.1.1.8. VOSLOORUS PHASE 1 NGANU STREET TEMPORARY ALLOCATED TAXI RANK (Origin), JOHANNESBURG JACK MINCER TAXI RANK (Destination) - GPEMM(VBDTA)3105(10022P1001YI10057221)FROM VOSLOORUS PHASE 1 NGANU STREET TEMPORARY ALLOCATED TAXI RANK LOAD, TURN RIGHT INTO NGUNU STREET PROCEED AND TURN RIGHT INTO KHOZA STREET, TURN LEFT INTO ROETS DRIVE PROCEED AND TURN RIGHT INTO KHOZA STREET, TURN LEFT INTO ROETS DRIVE PROCEED AND TURN RIGHT INTO KOL BOTHA STREET, TURN LEFT INTO MOAGI STREET PROCEED AND JOIN T.P SILUMA DRIVE AND TURN RIGHT INTO BRICKFIELD ROAD AND TURN LEFT INTO N3 WEST PROCEED STRAIGHT INTO M2 WEST PROCEED OFF RAMP LEFT INTO CLEVELAND DROP OFF, RETURN BACK TO M2 WEST OFF RAMP LEFT INTO BENROSE DROP OFF, RETURN BACK TO M2 WEST PROCEED STRAIGHT AND OFF RAMP LEFT INTO JOE SLOVO DRIVE PROCEED AND TURN LEFT, PROCEED STRAIGHT AND OFF RAMP LEFT INTO JOE SLOVO DRIVE PROCEED AND TURN LEFT INTO MOSELEY STREET DROP OFF TURN RIGHT INTO END STREET DROP OFF, TURN LEFT INTO JEPPE STREET DROP OFF PROCEED STRAIGHT AND TURN RIGHT INTO KRUIS STREET DROP OFF, TURN RIGHT INTO BREE STREET DROP OFF AND TURN LEFT INTO WANDERERS STREET DROP OFF, TURN RIGHT INTO PLEIN STREET DROP OFF PROCEED STRAIGHT INTO JOHANNESBURG JACK MINCER TAXI RANK DROP OFF AND LOAD.

IN RETURN TURN RIGHT INTO PLEIN STREET, TURN RIGHT INTO BANKET STREET, TURN LEFT INTO BREE STREET, TURN LEFT INTO END STREET, TURN RIGHT INTO ROCKEY STREET, TURN RIGHT INTO SIVERWRIGHT AVENUE M2 EAST, RETURN BACK THE SAME ROUTE TO VOSLOORUS LESEDI TAXI RANK.

7.1.1.9. VOSLOORUS PHASE 1 NGANU STREET TEMPORARY ALLOCATED TAXI RANK (Origin), JOHANNESBURG JACK MINCER TAXI RANK (Destination) - GPEMM(VBDTA)3105A1(10022P1001YI10057222)FROM VOSLOORUS PHASE 1 NGANU STREET TEMPORARY ALLOCATED TAXI RANK LOAD, , TURN RIGHT INTO NGUNU STREET PROCEED AND TURN RIGHT INTO KHOZA STREET, TURN LEFT INTO ROETS DRIVE PROCEED AND TURN RIGHT INTO KHOZA STREET, TURN LEFT INTO ROETS DRIVE PROCEED AND TURN RIGHT INTO MOAGI STREET PROCEED AND JOIN T.P SILUMA DRIVE AND TURN RIGHT INTO BRICKFIELD ROAD AND TURN LEFT INTO N3 WEST PROCEED STRAIGHT INTO M2 WEST PROCEED OFF RAMP LEFT INTO CLEVELAND DROP OFF, RETURN BACK TO M2 WEST OFF RAMP LEFT INTO BENROSE DROP OFF, RETURN BACK TO M2 WEST PROCEED STRAIGHT AND OFF RAMP LEFT INTO JOE SLOVO DRIVE PROCEED AND TURN LEFT, PROCEED STRAIGHT AND OFF RAMP LEFT INTO JOE SLOVO DRIVE PROCEED AND TURN LEFT, INTO ANDERSON STREET DROP OFF, TURN RIGHT INTO TROYE STREET DROP OFF, TURN LEFT INTO JEPPE STREET DROP OFF, TURN RIGHT INTO TROYE STREET DROP OFF, TURN LEFT INTO JEPPE STREET DROP OFF, TURN RIGHT INTO KRUIS STREET DROP OFF, TURN RIGHT INTO BREE STREET DROP OFF AND TURN LEFT INTO WANDERERS STREET DROP OFF, TURN RIGHT INTO PLEIN STREET DROP OFF PROCEED STRAIGHT INTO JOHANNESBURG JACK MINCER TAXI RANK DROP OFF AND LOAD.

IN RETURN TURN RIGHT INTO PLEIN STREET, TURN RIGHT INTO BANKET STREET, TURN LEFT INTO BREE STREET, TURN LEFT INTO END STREET, TURN RIGHT INTO ROCKEY STREET, TURN RIGHT INTO SIVERWRIGHT AVENUE M2 EAST, RETURN BACK THE SAME ROUTE TO VOSLOORUS PHASE 1 NGANU STREET TEMPORARY ALLOCATED TAXI RANK.

7.1.1.1 VOSLOORUS TRANSFER TAXI RANK (Origin), JOHANNESBURG JACK MINCER TAXI RANK (Destination) -GPEMM(VBDTA)3106(10010V1001YI10057223)FROM VOSLOORUS TRANSFER TAXI RANK LOAD,PROCEED STRAIGHT INTO N3,PROCEED STRAIGHT AND JOIN M2,PROCEED STRAIGHT AND TURN RIGHT INTO REFINERY ROAD,TURN LEFT INTO PARK STREET,PROCEED STRAIGHT INTO JACK STREET,PROCEED STRAIGHT AND TURN RIGHT INTO RAILWAY STREET,TURN LEFT INTO PLANTATION STREET DROP OFF AND LOAD.

RETURN ROUTE: FROM TAXI RANK PROCEED STRAIGHT INTO PLANTATION STREET, TURN RIGHT INTO PARK ROAD, PROCEED STRAIGHT INTO JACK STREET AND RETURN BACK SAME ROUTE TO VOSLOORUS TRANSFER TAXI RANK.

7.1.1.1 DUNSWART STATION TAXI RANK (Origin), ELANDSFONTEIN STATION TAXI RANK (Destination) -GPEMM(VBDTA)3107(1001JS1000IP00057224)FROM DUNSWART TAXI RANK LOAD,TURN LEFT INTO MAIN REEF ROAD,PROCEED STRAIGHT INTO CASON ROAD, PROCEED STRAIGHT AND PASS ANGELO AND LILLIANTON,PROCEED STRAIGHT INTO KNIGHTS HOSPITAL DROP OFF AND LOAD,TURN LEFT INTO MAIN STREET,PROCEED STRAIGHT AND PASS WITFIELD INDUSTRIA,PROCEED STRAIGHT INTO N12,TURN LEFT INTO JET PARK ROAD,TURN RIGHT INTO JET PARK ROAD,PROCEED STRAIGHT INTO ELANDSFONTEIN TAXI RANK DROP OFF AND LOAD AND RETURN BACK SAME ROUTE TO DUNSWART TAXI RANK.

ALTERNATIVE RETURN ROUTE:FROM ELANDSFONTEIN TAXI RANK,PROCEED STRAIGHT INTO J.P.ROAD,TURN RIGHT INTO GRIFFITHS ROAD,TURN LEFT INTO JONES ROAD,PROCEED STRAIGHT AND PASS E MPERORS PALACE DROP OFF AND LOAD,RETURN BACK TO JONES ROAD,TURN RIGHT INTO JONES ROAD,TURN LEFT INTO SPRINGBOK ROAD DROP OFF A AND LOAD,TURN LEFT INTO YALDWYN ROAD DROP OFF AND LOAD,PROCEED STRAIGHT INTO RICH ROAD,TUR LEFT INTO ATLAS ROAD,TURN RIGHT IN TO MERCURY STREET,PASS FINCH STREET,PROCEED STRAIGHT AN D TURN LEFT INTO VERNUS STREET,TURN LEFT INTO REIER STREET DROP OFF AND LOAD,TURN RIGHT INTO ATLAS VILLE TAXI RANK DROP OFF AND LOAD,TURN RIGHT INTO FINCH STREET.PROCEED STRAIGHT INTO ELIZABETH ROAD,PROCEED STRAIGHT INTO BARTLET ROAD,PASS THE FOLLOWING TOWNS: BEYERS PARK,IMPALA PARK,TURN LEFT INTO DOMEHL ROAD,PROCEED STRAIGHT AND TURN RIGHT INTO SKEW ROAD,TURN LEFT INTO PAUL SMITH ROAD,TURN RIGHT INTO ATLAS ROAD,TURN LEFT INTO COMMISIONER STREET,TURN RIGHT INTO CASON STREET INTO MAIN REEF ROAD INTO DUNSWART TAXI RANK.

- 7.1.1.1 DUNSWART STATION TAXI RANK (Origin), ELANDSFONTEIN STATION TAXI RANK (Destination) GPEMM (VBDTA)3107(1001JS1000IP00057225)FROM DUNSWART TAXI RANK LOAD,TURN LEFT INTO MAIN REEF ROAD,PROCEED STRAIGHT INTO CASON ROAD,TURN RIGHT INTO PRETORIA ROAD, PROCEED STRAIGHT INTO JET PARK ROAD,TURN RIGHT INTO JET PARK ROAD,TURN LEFT INTO JET PARK ROAD,INTO ELANDSFONTEIN TAXI RANK DROP OFF AND LOAD,AND RETURN BACK SAME ROUTE TO DUNSWART TAXI RANK.
- 7.1.1.1 DUNSWART STATION TAXI RANK (Origin), ELANDSFONTEIN STATION TAXI RANK (Destination) GPEMM (VBDTA)3107A1(1001JS1000IP00057226)FROM DUNSWART TAXI RANK LOAD,TURN LEFT INTO MAIN REEF ROAD,PROCEED STRAIGHT INTO CASON ROAD,TURN RIGHT INTO PRETORIA ROAD, PROCEED STRAIGHT INTO JET PARK ROAD,TURN RIGHT INTO JET PARK ROAD,TURN LEFT INTO JET PARK ROAD,INTO ELANDSFONTEIN TAXI RANK DROP OFF AND LOAD,AND RETURN BACK SAME ROUTE TO DUNSWART TAXI RANK.
- 7.1.1.1 MAILULA TAXI RANK(VOSLOORUS) (Origin), BOKSBURG TOWN MARKET TAXI RANK (Destination) GPEMM (VBDTA)3111(10022Q1001NW00057227)FROM VOSLOORUS MAILULA TAXI RANK LOAD, TURN RIGHT INTO ROETS DRIVE, TURN LEFT INTO MOAGI STREET, TURN RIGHT INTO GAMPU STREET, TURN RIGHT INTO MABASO STREET, PROCEED STRAIGHT AND JOIN M.C. BOTHA DRIVE, PROCEED STRAIGHT AND JOIN BARRY MARAIS DRIVE, TURN RIGHT INTO OLD HEIDELBURG ROAD, TURN LEFT INTO HEIDELBURG ROAD, PROCEED STRAIGHT AND PASS VEGIELAND DROP OFF AND LOAD , TURN RIGHT INTO NORTH BOUNDARY ROAD, TURN RIGHT INTO AGULHAAS STREET, PASS GROENEVALE AND KLIPOORTJIE DROP OFF AND LOAD, TURN LEFT INTO RONDEBULT DROP OFF AND LOAD, PROCEED STRAIGHT AND OFF RAMP INTO M46, TURN LEFT INTO COMMISSIONER STREET INTO EAST RAND STATION DROP OFF AND LOAD, RETURN BACK TO COMMISSIONER STREET, TURN LEFT INTO RISSIK STREET, PROCEED STRAIGHT INTO COMET ROAD, PROCED STRAIGHT AND TURN RIGHT INTO RONDEBULT ROAD, PROCEED STRAIGHT AND TURN LEFT INTO RIETFONTEIN DROP OFF AND LOAD DROP OFF AND LOAD, PROCEED STRAIGHT INTO EAST RAND MALL DROP OFF AND LOAD, TURN RIGHT INTO NORTH RAND ROAD, PROCEED STRAIGHT AND TURN RIGHT INTO PRITCHARD STREET, PROCEED STRAIGHT AND TURN RIUGHT INTO LEEWPOORT STREET, TURN LEFT INTO PRETORIA ROAD, TURN LEFT INTO ADDERLEY ROAD INTO BOKSBURG TAXI RANK DROP OFF AND LOAD AND RETURN BACK SAME ROUTE TO MAILULA TAXI RANK (VOSLOORUS).
- 7.1.1.1 VOSLOORUS TRANSFER TAXI RANK (Origin), BOKSBURG TOWN MARKET TAXI RANK (Destination) GPEMM (VBDTA)3111 A1(10010V1001NW00057228)FROM VOSLOORUS TRANSFER TAXI RANK LOAD,PROCEED STRAIGHT INTO BARRY MARAIS DRIVE,TURN LEFT INTO VILLA LIZA DROP OFF AND LOAD ALONG THE ROUTE,PROCEED STRAIGHT INTO DAWN PARK DROP OFF AND LOAD ALONG THE ROUTE,TURN LEFT INTO RONDEBULT,TURN RIGHT INTO KING FISHER STREET,PROCEED STRAIGHT AND PASS SUNWARD PARK HOSPITAL DROP OFF AND LOAD ALONG THE ROUTE ,TURN LEFT INTO TRICHART STREET, PROCEED STRAIGHT AND PASS PARK RAND DROP OFF AND LOAD,TURN LEFT INTO ADDERLEY ROAD INTO BOKSBURG TAXI RANK DROP OFF AND LOAD AND RETURN BACK SAME ROUTE TO VOSLOORUS TAXI RANK.
- 7.1.1.1 VOSLOORUS TRANSFER TAXI RANK (Origin), DUNSWART STATION TAXI RANK (Destination) GPEMM (VBDTA)3113(10010V1001JS00057229)FROM VOSLOORUS TRANSFER TAXI RANK LOAD,PROCEED STRAIGHT INTO BARRY MARAIS ROAD,PROCEED STRAIGHT INTO OLD HEIDELBURG ROAD DROP OFF AND LOAD,PROCEED STRAIGHT WITH BARRY MARAIS DRIVE,TO VILLA LIZA DROP OFF AND LOAD,PROCEED STRAIGHT INTO DAWN PARK DROP OFF AND LOAD,PROCEED STRAIGHT INTO HOLOMISA DROP OFF AND LOAD,PROCEED STRAIGHT INTO BOKSBURG PRISON DROP OFF AND LOAD,PROCEED STRAIGHT INTO VAN DYK ROAD,PROCEED STRAIGHT INTO ATLAS ROAD,PROCEED STRAIGHT INTO PAUL SMITH ROAD,PROCEED STRAIGHT INTO INDUSTRIAL SITE DROP OFF AND LOAD,TURN LEFT INTO 14TH AVENUE,TURN LEFT INTO MAIN REEF ROAD,INTO DUNSWART STATION TAXI RANK DROP OFF AND LOAD.
- 7.1.1.1 VOSLOORUS TRANSFER TAXI RANK (Origin), DUNSWART STATION TAXI RANK (Destination) GPEMM (VBDTA)3113 A1(10010V1001JS00057230)FROM VOSLOORUS TRANSFER TAXI RANK LOAD,PROCEED STRAIGHT INTO BARRY MARAIS ROAD,PROCEED STRAIGHT INTO OLD HEIDELBURG ROAD DROP OFF AND LOAD,PROCEED STRAIGHT WITH BARRY MARAIS DRIVE,TO VILLA LIZA DROP OFF AND LOAD,PROCEED STRAIGHT INTO DAWN PARK DROPOFF AND LOAD,PROCEED STRAIGHT INTO HOLOMISA DROP OFF AND LOAD,PROCEED STRAIGHT INTO BOKSBURG PRISON DROP OFF AND LOAD,PROCEED STRAIGHT INTO VAN DYK ROAD, TURN LEFT INTO BAKPAN ROAD,TURN RIGHT INTO COMMISSIONER STREET INTO LEVER BROTHERS DROP OFF AND LOAD,PASS COLGATE PALMOLIVE,PROCEED STRAIGHT AND TURN LEFT INTO MAIN REEF ROAD INTO DUNSWART STATION TAXI RANK DROP OFF AND LOAD AND RETURN BACK SAME ROUTE TO VOSLOORUS TRANSFER TAXI RANK.
- 7.1.1.1 VOSLOORUS TRANSFER TAXI RANK (Origin), JOHANNESBURG JACK MINCER TAXI RANK (Destination) -GPEMM(VBDTA)3101(10010V1001YI10057213)FROM VOSLOORUS TRANSFER TAXI RANK LOAD, PROCEED

STRAIGHT INTO N3, PROCEED STRAIGHT INTO M2 WEST PROCEED OFF RAMP LEFT INTO CLEVELAND DROP OFF, RETURN BACK TO M2 WEST OFF RAMP LEFT INTO BENROSE DROP OFF, RETURN BACK TO M2 WEST PROCEED STRAIGHT AND OFF RAMP INTO JOE SLOVO DRIVE PROCEED AND TURN LEFT INTO MOSELEY STREET DROP OFF TURN RIGHT INTO END STREET DROP OFF, TURN LEFT INTO JEPPE STREET DROP OFF PROCEED STRAIGHT AND TURN RIGHT INTO KRUIS STREET DROP OFF, TURN RIGHT INTO BREE STREET DROP OFF AND TURN LEFT INTO WANDERERS STREET DROP OFF, TURN RIGHT INTO PLEIN STREET, TURN RIGHT INTO BANKET STREET, TURN RIGHT INTO PLEIN STREET, TURN RIGHT INTO BANKET STREET, TURN LEFT INTO BREE STREET, TURN RIGHT INTO BANKET STREET, TURN LEFT INTO BREE STREET, TURN RIGHT INTO ROCKEY STREET, TURN RIGHT INTO SIVERWRIGHT AVENUE M2 EAST, RETURN BACK THE SAME ROUTE TO VOSLOORUS TRANSFER TAXI RANK.

- 7.1.1.1 VOSLOORUS TRANSFER TAXI RANK (Origin), Nongoma Taxi Rank (Destination) -GPEMM(VBDTA)3144.INP(10010V20019H10119242)FROM VOSLOORUS TRANSFER TAXI RANK LOAD, TURN RIGHT INTO BARRY MARAIS ROAD, TURN LEFT INTO N3, PASS HEIDELBURG,TURN LEFT INTO R23, PASS BALFOUR, GREYLINGSTAD, STANDERTON, BOMBARD STREET, HANDEL STREET, BOTHA ROAD, STANDERTON TOWN, VOLKRAST, JUBERT LAINGSNER VOLKRAST TOWNPROCEED STRAIGHT AND JOIN N11, TURN LEFT INTO R34, PASS UTRECHT ROAD, TURN LEFT INTO BLOOD RIVER, PROCEED STRAIGHT INTO VRYHEID TOWN, TURN LEFT INTO HLOBANE R69, PASS ALFA, PASS NGOME, TURN RIGHT INTO R618, PROCEED STRAIGHT INTO NONGOMA TAXI RANK DROP OFF AND LOAD AND RETURN BACK SAME ROUTE TO VOSLOORUS TRANSFER TAXI RANK.
- 7.1.1.2 VOSLOORUS TRANSFER TAXI RANK (Origin), Dundee Taxi Rank (Destination) -GPEMM(VBDTA)3143.INP(10010V2001AT10119241)FROM VOSLOORUS TRANSFER TAXI RANK LOAD,TURN RIGHT INTO BARRY MARAIS ROAD,TURN LEFT INTO N3, PASS HEIDELBURG,TURN LEFT INTO R23, PASS BALFOUR, GREYLINGSTAD, STANDERTON, VOLKRAST, PROCEED STRAIGHT AND JOIN N11, PASS NEW CASTLE, TURN LEFT INTO DUNHOUSER R621, TURN LEFT INTO DUNDEE TAXI RANK DROP OFF AND LOAD AND RETURN BACK SAME ROUTE TO VOSLOORUS TRANSFER TAXI RANK.
- 7.1.1.2 VOSLOORUS TRANSFER TAXI RANK (Origin), Babanango Taxi Rank (Destination) -GPEMM(VBDTA)3142.INP(10010V20019R10119240)FROM VOSLOORUS TRANSFER TAXI RANK LOAD TURN RIGHT INTO BARRY MARAIS ROAD, TURN LEFT INTO N3, PASS HEIDELBURG, TURN LEFT INTO R23, PASS BALFOUR, GREYLINGSTAD, STANDERTON, VOLKRAST, PROCEED STRAIGHT AND JOIN N11, TURN LEFT INTO UTRECHT R34, PROCEED STRAIGHT INTO BLOOD RIVER, PROCEED STRAIGHT INTO NQUTHU TAXI RANK, PROCEED STRAIGHT INTO BABANANGO TAXI RANK DROP OFF AND LOAD AND RETURN BACK SAME ROUTE TO VOSLOORUS TRANSFER TAXI RANK.
- 7.1.1.2 VOSLOORUS TRANSFER TAXI RANK (Origin), Nkandla Taxi Rank (Destination) -GPEMM(VBDTA)3141.INP(10010V20019Z10119238)FROM VOSLOORUS TRANSFER TAXI RANK LOAD, TURN RIGHT INTO BARRY MARAIS ROAD, TURN LEFT INTO N3, PASS HEIDELBURG, PROCEED STRAIGHT AND OFF RAMP INTO R23, PROCEED STRAIGHT INTO BALFOUR, PROCEED STRAIGHT AND PASS STANDERTON,TURN RIGHT INTO N11, TURN LEFT INTO R34, PROCEED STRAIGHT INTO UTRECHT, PROCEED STRAIGHT AND PASS BLOOD RIVER, PROCEED STRAIGHT AND PASS NQUTHU,PROCEED STRAIGHT AND TURN RIGHT INTO PROCEED STRAIGHT INTO FORTRUIS SHOP,DROP OFF, PROCEED STRAIGHT INTO NKANDLA, TURN RIGHT INTO NKANDLA TAXI RANK DROP OFF AND LOAD AND RETURN BACK SAME ROUTE TO VOSLOORUS TRANSFER TAXI RANK.
- 7.1.1.2 VOSLOORUS TRANSFER TAXI RANK (Origin), Dennilton (Greater Groblersdal Rural) (Destination) -GPEMM(VBDTA)3137.INP(10010V8200UX10119236)FROM DUNSWARTSTATION TAXI RANK LOAD, PROCEED STRAIGHT INTO ATLAS ROAD, TURN RIGHT INTO N12 FREEWAY OFF-RAMP, PROCEED STRAIGHT INTO OLD PRETORIA ROAD R25, PROCEED STRAIGHT INTO BAPSFONTEIN DROP OFF, PROCEED STRAIGHT INTO BRONKHORSPRUIT DROP OFF, PROCEED STRAIGHT INTO VERENA DROP OFF, PROCEED STRAIGHT INTO DENNILTON TAXI RANK DROP OFF AND LOAD, AND RETURN BACK THE SAME ROUTE TO VOSLOORUS TRAN SFER TAXI RANK.
- 7.1.1.2 VOSLOORUS TRANSFER TAXI RANK (Origin), Newcastle Taxi Rank (Destination) -GPEMM(VBDTA)3133.INP(10010V20018Z10119234)FROM VOSLOORUS TRANSFER TAXI RANK LOAD, TURN RIGHT INTO BARRY MARAIS ROAD,TURN LEFT INTO N3 FREEWAY, PASS HEIDELBURG AND TURN LEFT INTO R23, PASS THE FOLLOWING TOWNS: BALFOUR, GREYLINGSTAD, STANDERTON, VOLKSRAST, PROCEED STRAIGHT AND JOIN N11, PROCEED STRAIGHT INTO NEWCASTLE TAXI RANK DROP OFF AND LOAD AND RETURN BACK SAME ROUTE TO VOSLOORUS TRANSFER TAXI RANK.
- 7.1.1.2 VOSLOORUS TRANSFER TAXI RANK (Origin), Nqutu Taxi Rank (Destination) -GPEMM(VBDTA)3126.INP(1001OV2001A010119233)FROM VOSLOORUS TRANSFER TAXI RANK LOAD, TURN RIGHT INTO BARRY MARAIS ROAD, TURN LEFT INTO N3 FREEWAY, PASS HEIDELBURG AND TURN LEFT INTO

R23, PASS THE FOLLOWING TOWNS :BALFOUR, GREYLINGSTAD, STANDERTON, VOLKSRAST, PROCEED STRAIGHT AND JOIN N11, PASS NEWCASTLE, TURN LEFT INTO DUNNOUSER, TURN LEFT INTO R621, DUNDEE ROAD, TURN LEFT INTO DUNDEE TAXI RANK DROP OFF, RETURN BACK TO R621, TURN LEFT INTO R68, PROCEED STRAIGHT INTO NQUTU TAXI RANK DROP OFF AND LOAD AND RETURN BACK SAME ROUTE TO VOSLOORUS TRANSFER TAXI RANK.

ALTERNATIVE RETURN ROUTE: FROM NQUTHU TAXI RANK TURN RIGHT INTO R34, PROCEED STRAIGHT INTO BLOOD RIVER, PROCEEED STRAIGHT INTO UTRECHT, PROCEED STRAIGHT AND JOIN N11, BACK SAME ROUTE TO VOSLOORUS TRANSFER TAXI RANK.

- 7.1.1.2 VOSLOORUS TRANSFER TAXI RANK (Origin), Vryheid Taxi Rank (Destination) -GPEMM(VBDTA)3124.INP(10010V2001A410119231)FROM VOSLOORUS TRANSFER TAXI RANK LOAD, TURN RIGHT INTO BARRY MARAIS, TURN LEFT INTO N3, TURN LEFT INTO R23 BALFOUR ROAD, PROCEED STRAIGHT INTO MPUMALANGA, PROCEED STRAIGHT INTO R23, PROCEED STRAIGHT INTO STANDERTON TAXI RANK DROP OFF RETURN BACK TO R23, TURN RIGHT INTO ROMBARD STREET, TURN LEFT INTO HANDEL STREET, PROCEED STRAIGHT INTO VOLKRUST TAXI RANK DROP OFF, TURN LEFT INTO N11, TURN LEFT INTO R34 UTRECHT, PROCEED STRAIGHT AND TURN LEFT INTO VRYHEID TOWN INTO VRYHEID TAXI RANK DROP OFF, PROCEED STRAIGHT INTO MONDLO TAXI RANK DROP OFF AND LOAD AND RETURN BACK SAME ROUTE TO VOSLOORUS TRANSFER TAXI RANK.
- 7.1.1.2 VOSLOORUS TRANSFER TAXI RANK (Origin), Ulundi Plaza Taxi Rank (Destination) -GPEMM(VBDTA)3112...A1.INP(10010V20019I10119230)FROM VOSLOORUS TRANSFER TAXI RANK LOAD TURN RIGHT INTO BARRY MARAIS, TURN LEFT INTO N3, TURN LEFT INTO R23 BALFOUR ROAD, PROCEED STRAIGHT INTO MPUMALANGA, PROCEED STRAIGHT INTO R23, PROCEED STRAIGHT INTO STANDERTON TAXI RANK DROP OFF RETURN BACK TO R23, TURN RIGHT INTO ROMBARD STREET, TURN LEFT INTO HANDEL STREET, PROCEED STRAIGHT INTO VOLKRUST TAXI RANK DROP OFF, PROCEED STRAIGHT INTO N11, TURN LEFT INTO R34, PASS UTRECHT R33, TURN LEFT INTO R34, PROCEED STRAIGHT INTO VRYHEID ROAD, INTO VRYHEID TAXI RANK DROP OFF, PASS BABANANGO, PROCEED STRAIGHT INTO R34 MELMOTH ROAD, PROCEED STRAIGHT INTO MELMOTH TAXI RANK DROP OFF, TURN RIGHT INTO PRINCESS MAGOGO STREET, PROCEED STRAIGHT INTO R66 MAHLABATHINI, TURN LEFT INTO R244 NTLAZATSHE ROAD, TURN LEFT INTO R700 DLEBE ROAD, PROCEED STRAIGHT INTO ULUNDI TAXI RANK DROP OFF AND LOAD AND RETURN BACK SAME ROUTE TO VOSLOORUS TRANSFER TAXI RANK.
- 7.1.1.2 VOSLOORUS TRANSFER TAXI RANK (Origin), Ulundi Plaza Taxi Rank (Destination) -GPEMM(VBDTA)3112.INP(10010V20019I10119229)FROM VOSLOORUS TRANSFER TAXI RANK LOAD TURN RIGHT INTO BARRY MARAIS, TURN LEFT INTO N3, TURN LEFT INTO R23 BALFOUR ROAD, PROCEED STRAIGHT INTO MPUMALANGA, PROCEED STRAIGHT INTO R23, PROCEED STRAIGHT INTO STANDERTON TAXI RANK DROP OFF RETURN BACK TO R23, TURN RIGHT INTO ROMBARD STREET, TURN LEFT INTO HANDEL STREET, PROCEED STRAIGHT INTO VOLKRUST TAXI RANK DROP OFF, PROCEED STRAIGHT INTO N11, TURN LEFT INTO R34, PASS UTRECHT R33, TURN LEFT INTO R34, PROCEED STRAIGHT INTO VRYHEID ROAD, INTO VRYHEID TAXI RANK DROP OFF, PASS BABANANGO, PROCEED STRAIGHT INTO R34 MELMOTH ROAD, PROCEED STRAIGHT INTO MELMOTH TAXI RANK DROP OFF, TURN RIGHT INTO PRINCESS MAGOGO STREET, PROCEED STRAIGHT INTO R66 MAHLABATHINI, TURN RIGHT INTO MKABAYI STREET, PROCEED STRAIGHT INTO ULUNDI TAXI RANK DROP OFF AND LOAD AND RETURN BACK SAME ROUTE TO VOSLOORUS TRANSFER TAXI RANK.
- 7.1.1.2 VOSLOORUS TRANSFER TAXI RANK (Origin), Pietersburg Central (Pietersburg) (Destination) -GPEMM(VBDTA)3110.INP(10010V52090G10119227)FROM VOSLOORUS TRANSFER TAXI RANK, TURN RIGHT INTO BARRY MARAIS ROAD, TURN LEFT INTO M43, TURN LEFT INTO RIETFONTEIN ROAD, PROCCED STRAIGHT AND JOIN R21, AND PASS JOHANNESBURG INTERNATIONAL AIRPORT, PROCEED AND TURN LEFT ON THE OFF RAMP JOINING N1, PROCEED STRAIGHT INTO PIETERSBURG FREEWAY AND INTO PIETERSBURG STATION DROP OFF AND LOAD AND RETURN BACK SAME ROUTE TO VOSLOORUS TRANSFER TAXI RANK.
- 7.1.1.3 VOSLOORUS TRANSFER TAXI RANK (Origin), Pietermaritzburg Taxi Rank (Destination) -GPEMM(VBDTA)3109.INP(10010V20018310119226)FROM VOSLOORUS TRANSFER TAXI RANK LOAD, TURN RIGHT INTO BARRY MARAIS ROAD, TURN LEFT INTO N3, PROCEED STRAIGHT INTO HEIDELBERG, PASS THE FOLLOWING TOWNS: VILLIERS, WARDEN, HARRYSMITH, DROP OFF, VAN REENEN, PROCEED STRAIGHT INTO LADYSMITH TAXI RANK DROP OFF, PROCEED STRAIGHT INTO COLENZO, ESCOURT, MOOI RIVER INTO PIETERMARITZBURG TAXI RANK DROP OFF ONLY AND RETURN BACK SAME ROUTE TO LADYSMITH TAXI RANK LOAD AND RETURN BACK SAME ROUTE TO VOSLOORUS TRANSFER TAXI RANK.
- 7.1.1.3 DUNSWART STATION TAXI RANK (Origin), Pongola Taxi Rank (Destination) -GPEMM(VBDTA)3108.INP(1001JS20019F10119225)FROM DUNSWART STATION TAXI RANK LOAD,TURN RIGHT INTO MAIN REEF ROAD, TURN RIGHT INTO VAN DYK, TURN LEFT INTO JUBILEE ROAD, TURN RIGHT INTO HEIDELBERG ROAD AND TURN LEFT INTO N17 FREEWAY TO LEANDRA, TURN RIGHT INTO N2 ROAD, PROCEED STRAIGHT INTO KINROSS DROP OFF, PASS THE FOLLOWING TOWNS: TRICHARDT DROP OFF,

BETHAL DROP OFF, ERMELO DROP OFF, PIET RETIEF TAXI RANK DROP OFF, PROCEED STRAIGHT AND JOIN N2, PROCEED STRAIGHT INTO PONGOLA TAXI RANK DROP OFF AND LOAD AND RETURN BACK SAME ROUTE TO DUNSWART STATION TAXI RANK.

7.1.1.3 EAST RAND MALL TEMPORARY ALLOCATED TAXI RANK (Origin), DAVEYTON MAIN TAXI RANK (Destination) -GPEMM(VBDTA)3134(1001001001K000057251)FROM EAST RAND MALL ALLOCATED TAXI RANK LOAD, TURN RIGHT INTO NORTH RAND ROAD DROP OFF AND LOAD,TURN LEFT INTO ATLAS ROAD DROP OFF LOAD,PROCEED STRAIGHT AND JOIN N12,OFF RAMP INTO HEALD ROAD,TURN RIGHT INTO R51 DROP OFF AND LOAD,PROCEED STRAIGHT INTO DAVEYTON TAXI RANK DROP OFF AND LOAD AND RETURN BACK SAME ROUTE TO EAST RAND MALL TEMPORARY ALLOCATED TAXI RANK.

ALTERNATIVE RETURN ROUTE: FROM THE TAXI RANK, TURN LEFT INTO EISELEN STREET, TURN RIGHT INTO HEALD ROAD, PROCEED STRAIGHT AND JOIN HARRY GWALA, PROCEED STRAIGHT INTO CLOVERDEAN, TURN LEFT INTO PUTFONTEIN ROAD, PROCEED STRAIGHT AND TURN RIGHT INTO N12, TURN LEFT INTO RIETFONTEIN ROAD, INTO EAST RAND MALL TEMPORARY ALLOCATED TAXI RANK.

7.1.1.3 VOSLOORUS TRANSFER TAXI RANK (Origin), BENONI STATION-LAKESIDE MAIN TAXI RANK (Destination) -GPEMM(VBDTA)3132A1(10010V1001SY00057250)FROM VOSLOORUS TRANSFER TAXI RANK LOAD,TURN RIGHT INTO BARRY MARAIS STREET,PROCEED STRAIGHT AND JOIN VAN DYK STREET,TURN RIGHT INTI JUBILLEE STREET,PROCEED STRAIGHT INTO CARNIVAL MALL DROP OFF AND LOAD,TURN LEFT INTO HEIDELBURG ROAD, PROCEED STRAIGHT ANDN TURN LEFT INTO ACTOVILLE,TURN RIGHT INTO LUTON STREET,INTO BENONI STATION TAXI RANK DROP OFF AND LOAD,PROCEED STRAIGHT INTO HARPUR STREET,TURN RIGHT INTO HARPUR STREET,TURN LEFT INTO VOORTREKKER STREET,PROCEED STRAIGHT INTO NORTHMEAD,PROCEED STRAIGHT INTO SOUTH AND MAIN STREET DROP OFF AND LOAD,PROCEED STRAIGHT INTO LAKESIDE MALL TAXI RANK DROP OFF AND LOAD.

RETURN ROUTE: FROM LAKESIDE MALL TAXI RANK, TURN LEFT INTO WILLSTEAD STREET , TURN LEFT INTO VOORTREKKER STREET, TURN RIGHT INTO TOM JONES STREET, INTO HEIDELBURG ROAD INTO VOSLOORUS TRANFER TAXI RANK.

7.1.1.3 VOSLOORUS TRANSFER TAXI RANK (Origin), BENONI STATION-LAKESIDE MAIN TAXI RANK (Destination) -GPEMM(VBDTA)3132(10010V1001SY00057249)FROM VOSLOORUS TRANSFER TAXI RANK LOAD, TURN RIGHT INTO BARRY MARAIS STREET, TURN RIGHT INTO VAN DYK STREET, TURN RIGHT INTO BRAKPAN ROAD, DROP OFF AT CARNIVAL CITY, TURN LEFT INTO HEIDELBURG ROAD, PROCEED STRAIGHT ANDN TURN LEFT INTO ACTOVILLE, TURN RIGHT INTO LUTON STREET, INTO BENONI STATION TAXI RANK DROP OFF AND LOAD, PROCEED STRAIGHT INTO LUVERPOOL STREET, TURN RIGHT INTO HARPUR STREET, TURN LEFT INTO VOORTREKKER STREET, PROCEED STRAIGHT INTO NORTHMEAD, PROCEED STRAIGHT INTO SOUTH AND MAIN STREET DROP OFF AND LOAD, PROCEED STRAIGHT INTO LAKEIDE MALL TAXI RANK DROP OFF AND LOAD.

RETURN ROUTE: FROM LAKESIDE MALL TAXI RANK, TURN LEFT INTO WILLSTEAD STREET , TURN LEFT INTO VOORTREKKER STREET, TURN RIGHT INTO TOM JONES STREET, INTO HEIDELBURG ROAD INTO VOSLOORUS TRANFER TAXI RANK.

- 7.1.1.3 BOKSBURG TOWN MARKET TAXI RANK (Origin), BENONI STATION TAXI RANK (Destination) -GPEMM(VBDTA)3131(1001NW1000P100057248)3131 FROM BOKSBURG TAXI RANK LOAD, PROCEED STRAIGHT INTO LEEUWPOORT STREET DROP OFF AND LOAD, PROCEED STRAIGHT INTO COMMISSIONER STREET DROP OFF AND LOAD,TURN RIGHT INTO LINCOLN ROAD DROP OFF AND LOAD,TURN RIGHT INTO BIRMINGHAM STREET DROP OFF AND LOAD,TURN LEFT INTO LUTON ROAD INTO BENONI STATION TAXI RANK DROP OFF AND LOAD AND RETURN BACK SAME ROUTE TO BOSBURG TAXI RANK.
- 7.1.1.3 BOKSBURG TOWN MARKET TAXI RANK (Origin), GERMISTON STATION MAIN TAXI RANK (Destination) -GPEMM(VBDTA)3130(1001NW1001N300057247)ROM BOKSBURG TAXI RANK LOAD,TURN LEFT INTO LEEWPOORT STREET, TURN RIGHT INTO RONDEBULT ROAD, OFF RAMP INTO M46, TURN LEFT INTO COMMISSIONER STREET, PROCEED STRAIGHT INTO EAST RAND STATION DROP OFF AND LOAD, PROCEED STRAIGHT INTO LINTON JONES STREET DROP OFF AND LOAD,PROCEED STRAIGHT INTO RAMOPHOSA SQUATTER CAMP DROP OFF AND LOAD,PROCEED STRAIGHT INTO DELMO GARDENS,PROCEED STRAIGHT INTO DELMO PARK DROP OFF AND LOAD,PROCEED STRAIGHT INTO ANGELO HOSTEL, TURN RIGHT INTO RAILWAY STREET,TURN RIGHT INTO PLANTATION STREET INTO GERMISTON STATION TAXI RANK DROP OFF AND LOAD AND RETURN BACK SAME ROUTE TO DUNSWART STATION TAXI RANK.
- 7.1.1.3 DUNSWART STATION TAXI RANK (Origin), JOHANNESBURG JACK MINCER TAXI RANK (Destination) -GPEMM(VBDTA)3129(1001JS1001YI10057246)FROM DUNSWART TAXI RAN LOAD,TURN LEFT INTO MIAN REEF ROAD,PROCEED STRAIGHT INTO CASON ROAD DROP OFF AND LOAD,TURN RIGHT INTO RIETFONTEIN ROAD,TURN RIGHT INTO BENTEL ROAD DROP OFF AND LOAD,PROCEED STRAIGHT INTO EAST RAND MALL DROP OFF AND LOAD,RETURN BACK TO BENTEL ROAD,TURN RIGHT INTO RIETFONTEIN ROAD,PROCEED STRAIGHT INTO R21,OFF RAMP INTO N12 TO WEST,PROCEED STRAIGHT AND OFF RAMP INTO R29,PROCEED

STRAIGHT INTO BROADWAY ROAD, PROCEED STRAIGHT INTO KISHENER STREET, PROCEED STRAIGHT INTO BEZUIDENHOUT DROP OFF AND LOAD, PROCEED STRAIGHT INTO COMMISSIONER STREET, TURN RIGHT INTO TROY STREET, PROCEED STRAIGHT INTO TWIST STREET, TURN LEFT INTO PLEIN STREET INTO JOHANNEBURG JACK MINCER TAXI RANK DROP OFF AND LOAD.

RETURN ROUTE: FROM TAXI RANK, TURN LEFT INTO TWIST STREET, PROCEED STRAIGHT INTO SMITH STREET,TURN LEFT INTO BEZUIDENHOUT STREET ANDN RETURN BACK SAME ROUTE TO DUNSWART TAXI RANK.

- 7.1.1.3 DUNSWART STATION TAXI RANK (Origin), GERMISTON STATION MAIN TAXI RANK (Destination) -GPEMM(VBDTA)3128(1001JS1001N300057245)FROM DUNSWART STATION TAXI RANK LOAD, PROCEED STRAIGHT INTO ATLAS ROAD, TURN RIGHT INTO MAIN REEF ROAD, TURN RIGHT INTO COMMISSIONER STREET, PROCEED STRAIGHT INTO LEEUPORT, PROCEED STRAIGHT AND PASS BOKSBURG TAXI RANK DROP OFF AND LOAD, PROCEED STRAIGHT AND TURN RIGHT INTO RONDEBULT ROAD, OFF RAMP INTO M46, TURN LEFT INTO COMMISSIONER STREET, PROCEED STRAIGHT INTO EAST RAND STATION DROP OFF AND LOAD, PROCEED STRAIGHT INTO LINTON JONES STREET DROP OFF AND LOAD,PROCEED STRAIGHT INTO RAMAPHOSA SQUATTER CAMP DROP OFF AND LOAD,PROCEED STRAIGHT INTO DELMO GARDENS,PROCEED STRAIGHT INTO DELMO PARK DROP OFF AND LOAD,PROCEED STRAIGHT INTO ANGELO HOSTEL, TURN RIGHT INTO RAILWAY STREET,TURN RIGHT INTO PLANTATION STREET INTO GERMISTON STATION TAXI RANK DROP OFF AND LOAD AND RETURN BACK SAME ROUTE TO DUNSWART STATION TAXI RANK.
- 7.1.1.3 DUNSWART STATION TAXI RANK (Origin), KINGFISHER (Freeway Park) (Destination) -GPEMM(VBDTA)3127(1001JS1001N300057244)FROM DUNSWART TAXI RANK LOAD,TURN RIGHT INTO MAIN REEF ROAD,TURN LEFT INTO COMMISSIONER TREET,TURN LEFT INTO ATLAS ROAD,PROCEED STRAIGHT INTO VAN DYK ROAD,TURN RIGHT INJTO MIMOSA STREET,PROCEED STRAIGHT INTO PARK RAND SHOPPING COMPLEX DROP OFF AND LOAD,PROCEED STRAIGHT INTO VAN WYK RYLAAN,TURN LEFT INTO OPPERMAN STREET DROP OFF AND LOAD,TURN LEFT INTO SLATTER STREET DROP OFF AND LOAD,TURN RIGHT INTO KIRSCH STREET DROP OFF AND LOAD,TURN LEFT INTO TRICHARD TREET DROP OFF AND LOAD,PROCEED STRAIGHT INTO PARK RAND DROP OFF AND LOAD,TURN RIGHT INTO KING FISHER AVENUE DROP OFF AND LOAD,PROCEED STRAIGHT AND TURN LEFT INTO MORGENSTER ROAD DROP OFF AND LOAD,TURN LEFT INTO RONDEBULT ROAD,TURN RIGHT INTO KING FISHER AVENUE DROP OFF AND LOAD,TURN BACK SAME ROUTE TO DUNSWART TAXI RANK.
- 7.1.1.4 SUNWARD PARK PICK' PAY TEMPORARY ALLOCATED TAXI RANK (Origin), GERMISTON STATION MAIN TAXI RANK (Destination) - GPEMM(VBDTA)3125(10022U1001N300057243)FROM SUNWARD PARK PICK 'N PAY TAXI RANK LOAD,PROCEED STRAIGHT INTO KING FISHER STREET, PROCEED STRAIGHT INTO FREEWAY PARK,TURN RIGHT INTO HEIDELBURG ROAD,PROCEED STRAIGHT INTO GRACELAND DROP OFF AND LOAD,PROCEED STRAIGHT AND TURN LEFT INTO BRUG STREET,TURN RIGHT INTO VOORTREKKER STREET DROP OFF AND LOAD,TURN LEFT INTO ELSBURG ROAD,PROCEED STRAIGHT INTO PRESIDENT STREET DROP OFF AND LOAD, PROCEED STRAIGHT AND JOIN MEYER STREET DROP OFF AND LOAD,PROCEED STRAIGHT AND JOIN JACK STREET DROP OFF,TURN RIGHT INTO RAILWAY STREET,TURN LEFT INTO PLANTATION STREET INTO GERMISTON STATION TAXI RANK DROP OFF AND LOAD.

RETURN ROUTE: FROM THE TAXI RANK, TURN LEFT INT0 RAILWAY STREET, TURN LEFT INTO LINTON JONES STREET, PROCEED STRAIGHT AND JOIN LOWER STREET, TURN RIGHT INTO ELSBURG ROAD, TURN LEFT INTO HEIDELBURG ROAD, PROCEED STRAIGHT INTO KING FISHER STREET, AND RETURN BACK SAME ROUTE TO SUNWARD PARK PICK' PAY TEMPORARY ALLOCATED TAXI RANK.

7.1.1.4 VALELISA TEMPORARY ALLOCATED TAXI RANK(DAWN PARK) (Origin), GERMISTON STATION MAIN TAXI RANK (Destination) - GPEMM(VBDTA)3123(10022T1001N300057242)FROM VALELISA TEMPORARY ALLOCATED TAXI RANK LOAD,PROCEED STRAIGHT INTO LAMA STREET,TURN RIGHT INTO WATERBUCK STREET,TURN RIGHT INTO ELEPHANT STREET,TURN LEFT INTO PATRIDGE STREET,PROCEED STRAIGHT INTO DAWN PARK TAXI RANK LOAD,RETURN BACK TO PATRIDGE STREET,TURN LEFT INTO BARRY MARAIS STREET,PROCEED STRAIGHT AND PASS HOLOMISA,TURN LEFT INTO EAST CENTRAL ROAD,PRO CEED STRAIGHT AND PASS WINDMILL PARK,TURN RIGHT INTO RONDEBULT ROAD,TURN LEFT INTO VAN DYK ROAD, PROCEED STRAIGHT AND TURN RIGHT INTO OLD HEIDELBURG ROAD,PROCEED STRAIGHT INTO ELSPARK PICK'N PAY DROP OFF AND LOAD,PROCEED STRAIGHT INTO GRACELAND DROP OFF AND LOAD,PROCEED STRAIGHT AND TURN LEFT INTO BURG ROAD,TURN RIGHT INTO VOORTREKKER STREET,TURN RIGHT INTO VOORTREKKER STREET,PROCEED STRAIGHT AND PASS ELISBURG STATION DROP OFF AND LOAD,TURN LEFT INTO ELSBURG ROAD,PROCEED STRAIGHT AND PASS PARK HILL,PROCEED STRAIGHT AND JOIN PRESIDENT STREET,PROCEED STRAIGHT AND PASS PARK HILL,PROCEED STRAIGHT AND JOIN PRESIDENT STREET,PROCEED STRAIGHT AND PASS PARK HILL,PROCEED STRAIGHT AND JOIN PRESIDENT STREET,PROCEED STRAIGHT AND PASS PARK HILL,PROCEED STRAIGHT AND JOIN PRESIDENT STREET,PROCEED STRAIGHT AND PASS PARK HILL,PROCEED STRAIGHT AND JOIN PRESIDENT STREET,PROCEED STRAIGHT AND PASS PARK HILL,PROCEED STRAIGHT AND JOIN PRESIDENT STREET,PROCEED STRAIGHT AND PASS PARK HILL,PROCEED STRAIGHT AND JOIN PRESIDENT STREET,PROCEED STRAIGHT AND PASS PARK HILL,PROCEED STRAIGHT AND JOIN PRESIDENT STREET,PROCEED STRAIGHT AND PASS PARK HILL,PROCEED STRAIGHT AND JOIN STREET INTO GERMISTON STATION TAXI RANK DROP OFF AND LOAD.

RETURN ROUTE: FROM THE TAXI RANK,TURN LEFT INT0 RAILWAY STREET,TURN LEFT INTO LINTON JONES STREET,PROCEED STRAIGHT AND JOIN LOWER STREET,TURN RIGHT INTO ELBURG ROAD, TURN LEFT INTO HEIDELBURG ROAD,TURN LEFT INTO WEST CENTRAL,PROCEED STRAIGHT INTO SOUTH BOUNDARY, TURN RIGHT INTO EAST CENTRAL ,AND RETURN BACK ROUTE TO VALELISA TEMPORARY ALLOCATED TAXI

RANK(DAWN PARK)

- 7.1.1.4 DUNSWART STATION TAXI RANK (Origin), DUDUZA TAXI RANK BAY NO.803 (Destination) -GPEMM(VBDTA)3122A1(1001JS1001V800057241)FROM DUNSWART STATION TAXI RANK LOAD, TURN RIGHT INTO MAIN REEF ROAD, TURN LEFT INTO COMMISSIONER STREE, TURN LEFT INTO ATLAS STREET, PROCEED STRAIGHT INTO VAN DYK ROAD, TURN LEFT INTO JUBILLEE ROAD, PROCEED STRAIGHT AND PASS CARNIVAL MALL DROP OFF AND LOAD, TURN RIGHT INTO HEIDELBURG ROAD, TURN LEFT INTO GELUKSDAL ROAD DROP OFF AND LOAD, TURN RIGHT INTO 12TH STREET, PROCEED STRAIGHT AND JOIN ZULU STREET, TURN LEFT INTO MALANDELA STREET DROP OFF AND LOAD, TURN LEFT INTO NDABEZITHA STRAIGHT DROP OFF AND LOAD, PROCEED STRAIGHT INTO DUDUZA TAXI RANJK DROP OFF AND LOAD. RETURN ROUTE: FROM TAXI RANK TURN LEFT INTO VLAKFONTEIN ROAD, PROCEED STRAIGHT INTO 12TH STREET, PROCEED STRAIGHT AND TURN LEFT INTO EGO STREET, TURN LEFT INTO SPRINGS ROAD, TURN RIGHT INTO R23 BENONI, TURN LEFT INTO JUBILEE STREET AND RETURN SAME ROUTE TO DUNSWART TAXI RANK.
- 7.1.1.4 DUNSWART STATION TAXI RANK (Origin), Malandela(Tsakane) (Malandela) (Destination) -GPEMM(VBDTA)3122(1001JS10000900057240)FROM DUNSWART STATION TAXI RANK LOAD, TURNN RIGHT INTO MAINREEF ROAD, TURN LEFT INTO COMMISSIONER STREE, TURN LEFT INTO ATLAS STREET, PROCEED STRAIGHT INTO VAN DYK ROAD, TURN LEFT INTO JUBILLEE ROAD, PROCEED STRAIGHT INTO LOUW STREET, PROCEED STRAIGHT INTO R554 BRAKPAN ROAD, PROCEED STRAIGHT INTO CARNIVAL CITY DROP OFF AND LOAD, TURN RIGHT INTO HEIDELBURG ROAD, PROCEED STRAIGHT AND PASS DALPARK EXT.1 DROP OFF AND LOAD, PROCEED STRAIGHT INTO HEIDELBURG ROAD, TURN LEFT INTO GELUKSDAL ROAD DROP OFF AND LOAD, TURN RIGHT INTO 12TH STREET, PROCEED STRAIGHT AND JOIN ZULU STREET, TURN LEFT INTO MALANDELA STREET, TURN LEFT INTO MHLAMBE STREET, INTO MALANDELA TAXI RANK DROP OFF AND LOAD AND RETURN BACK SAME ROUTE TO DUNSWART TAXI RANK.
- 7.1.1.4 PHUMULA TEMPORARY ALLOCATED TAXI RANK (Origin), JOHANNESBURG JACK MINCER TAXI RANK (Destination) - GPEMM(VBDTA)3121(10022S1001YI10057239)FROM PHUMULA TEMPORARY ALLOCATED TAXI RANK LOAD,TURN LEFT INTO OLD HEIDELBURG ROAD,PROCEED STRAIGHT AND PASS ROODEKOP DROP OFF,PROCEED STRAIGHT AND TURN RIGHT INTO N3,PROCEED STRAIGHT INTO M2 WEST,TURN LOEFT INTO JOE SLOVO DRIVE,TURN LEFT INTO SIMMET STREET DROP OFF,PROCEED STRAIGHT INTO JEPPE STREET DROP OFF,TURN RIGHT INTO KUIS STREET DROP OFF,TURN RIGHT INTO WANDERERS STREET DROP OFF,TURN RIGHT INTO PLEIN STREET DROP OFF,TURN RIGHT INTO WANDERERS STREET DROP OFF,TURN RIGHT INTO PLEIN STREET DROP OFF,TURN RIGHT INTO KLEIN STREET DROP OFF,TURN LEFT INTO BREE STREET DROP OFF,TURN LEFT INTO TROY STREET DROP OFF,TURN LEFT INTO BREE STREET DROP OFF,TURN BACK SAME ROUTE TO PHUMULA TEMPORARY ALLOCATED TAXI RANK DROP OFF AND LOAD AND RETURN BACK SAME ROUTE TO PHUMULA TEMPORARY ALLOCATED TAXI RANK.
- 7.1.1.4 SPRUITVIEW SHOPPING CENTRE (Origin), GERMISTON STATION MAIN TAXI RANK (Destination) -GPEMM(VBDTA)3120(1001US1001N300057238)FROM SPRUITVIEW SHOPPING COMPLEX TAXI RANK LOAD,TURN RIGHT INTO MOAGI STREET,TURN RIGHT INTO BRICKFIELD STREET,PROCEED STRAIGHT INTO LEONDALE ROAD,PROCEED STRAIGHT AND PASS PHUMULA, PROCEED STRAIGHT INTO OSBORN ROAD, PROCEED STRAIGHT INTO OLIVIER STREET,PROCEED STRAIGHT INTO VOORTREKKER STREET,PROCEED STRAIGHT INTO TURN LEFT INTO ELSBURG ROAD,PROCEED STRAIGHT AND PASS PARK HILL,PROCEED STRAIGHT AND JOIN PRESIDENT STREET,PROCEED STRAIGHT AND JOIN MEYER STREET DROP OFF AND LOAD,PROCEED STRAIGHT AND JOIN JACK STREET DROP OFF,TURN RIGHT INTO RAILWAY STREET,TURN LEFT INTO PLANTATION STREET INTO GERMISTON STATION TAXI RANK DROP OFF AND LOAD. RETURN ROUTE: FROM THE TAXI RANK,TURN LEFT INTO RAILWAY STREET,TURN LEFT INTO LINTON JONES STREET,PROCEED STRAIGHT AND JOIN LOWER STREET,TURN RIGHT INTO ELBURG ROAD, TURN LEFT INTO HEIDELBURG ROAD AND RETURN BACK AME ROUTE TO SPRUITVIEW SHOPPING COMPLEX TAXI RANK.
- 7.1.1.4 VOSLOORUS LESEDI TAXI RANK (Origin), GERMISTON STATION MAIN TAXI RANK (Destination) -GPEMM(VBDTA)3119(10022O1001N300057237)FROM VOSLOORUS LESEDI TAXI RANK LOAD,TURN RIGHT INTO M.C BOTHA ROAD,PROCEED STRAIGHT AND JOIN BARRY MARAIS, TURN LEFT INTO OLD HEIDELBERG ROAD, PROCEED STRAIGHT AND TURN RIGHT TO VAN DYK ROAD,TURN LEFT INTO OSBORN STREET, PROCEED STRAIGHT INTO OLIVER STREET DROP OFF, PROCEED STRAIGHT INTO VOORTREKKER STREET,TURN LEFT INTO ELISBURG ROAD,PROCEED STRAIGHT INTO PRESIDENT STREET,TURN LEFT INTO MEYER STREET DROP OFF,TURN RIGHT INTO JACK STREET,TURN RIGHT INTO RAILWAY STREET,TURN LEFT INTO PLANTATION STREET INTO GERMISTON STATION TAXI RANK DROP OFF AND LOAD AND RETURN BACK SAME ROUTE TO VOSLOORUS LESEDI TAXI RANK.
- 7.1.1.4 MAILULA TAXI RANK(VOSLOORUS) (Origin), GERMISTON STATION MAIN TAXI RANK (Destination) -GPEMM(VBDTA)3118(10022Q1001N300057236)FROM MAILULA TAXI RANK LOAD,TURN LEFT INTO MAHOOADISA ROAD,TURN RIGHT INTO BIERMAN STREET,PROCEEED STRAIGHT INTO BRINKFIELD STREET,PROCEED STRAIGHT INTO LEONDALE ROAD,PROCEED STRAIGHT AND TURN LEFT INTO OLD HEIDELBURG ROAD,TURN RIGHT INTO VAN DYK ROAD,TURN LEFT INTO OSBORN ROAD ,PROCEED STRAIGHT INTO OLIVER STREET DROP OFF, PROCEED STRAIGHT INTO VOORTREKKER STREET,TURN LEFT

INTO ELIBURG ROAD, PROCEED STRAIGHT INTO PRESIDENT STREET, TURN LEFT INTO MEYER STREET DROP OFF, TURN RIGHT INTO JACK STREET, TURN RIGHT INTO RAILWAY STREET, TURN LEFT INTO PLANTATION STREET INTO GERMISTON STATION TAXI RANK DROP OFF AND LOAD AND RETURN BACK SAME ROUTE TO MAILULA TAXI RANK.

7.1.1.4 VOSLOORUS TRANSFER TAXI RANK (Origin), GERMISTON STATION MAIN TAXI RANK (Destination) -GPEMM(VBDTA)3117(10010V1001N300057235)FROM VOSLOORUS TRANSFER TAXI RANK LOAD, TURN RIGHT INTO BARRY MARAIS STREET, TURN RIGHT INTO OLD HEIDELBURG ROAD, TURN LEFT INTO HEIDELBURG ROAD, PROCEEED STRAIGHT INTO PLANTATION FARM DROP OFF AND LOAD, PROCEED STRAIGHT AND PASS RONDEBULT SCHOOL DROP OFF AND LOAD, PROCEED STRAIGHT INTO VEGIELAND DROP OFF AND LOAD, PROCEED STRAIGHT INTO ELSPARK PICK'N PAY DROP OFF AND LOAD, PROCEED STRAIGHT INTO GRACELAND DROP OFF AND LOAD, PROCEED STRAIGHT AND TURN LEFT INTO BURG ROAD, TURN RIGHT INTO VOORTREKKER STREET, TURN RIGHT INTO VOORTRELKKER STREET, PROCEED STRAIGHT AND PASS ELISBSURG STATION DROP OFF AND LOAD, TURN LEFT INTO ELSBURG ROAD, PROCEED STRAIGHT AND PASS PARK HILL, PROCEED STRAIGHT AND JOIN PRESIDENT STREET, PROCEED STRAIGHT AND JOIN MEYER STREET DROP OFF AND LOAD, PROCEED STRAIGHT AND JOIN JACK STREET DROP OFF, TURN RIGHT INTO RAILWAY STREET, TURN LEFT INTO PLANTATION STREET INTO GERMISTON STATION TAXI RANK DROP OFF AND LOAD.

RETURN ROUTE: FROM THE TAXI RANK, TURN LEFT INTO RAILWAY STREET, TURN LEFT INTO LINTON JONES STREET, PROCEED STRAIGHT AND JOIN LOWER STREET, TURN RIGHT INTO ELBURG ROAD, TURN LEFT INTO HEIDELBURG ROAD AND RETURN BACK SAME ROUTE TO VOSLOORUS TRANSFER TAXI RANK.

7.1.1.4 VOSLOORUS TRANSFER TAXI RANK (Origin), ALBERTON TAXI RANK (Destination) - GPEMM(VBDTA)3116 A1(10010V10010U00057234)FROM VOSLOORUS TRANSFER TAXI RANK LOAD, PROCEED STRAIGHT INTO N3,OFF RAMP INTO HEIDELBURG ROAD,TURN RIGHT INTO HEIDELBURG ROAD ,TURN LEFT INTO VEREENIGING ROAD,TURN RIGHT INTO ANDRE MARIUS STREET,PROCEED STRAIGHT AND JOIN BOSWORTH STREET DROP OFF AND LOAD,TURN RIGHT INTO POT GIETER STREET DROP OFF AND LOAD,TURN RIGHT INTO DAN JACOBS STREET,TURN LEFT INTO VEREENIGING ROAD,TURN LEFT INTO HEIDELBURGB ROAD,TURN RIGHT INTO VOORTREKKER STREET,TURN RIGHT INTO RING ROAD EAST,INTO ALBERTON TAXI RANK DROP OFF AND LOAD AND RETURN BACK SAME ROUTE TO VOSLOORUS TRANSFER TAXI RANK.

ALTERNATIVE RETURN ROUTE: FROM TAXI RANK TURN LEFT INTO PADSTOW STREET, TURN LEFT INTO VOORTREKKER STREET, TURN RIGHT INTO RING ROAD EAS, TURN LEFT INTO HEIDELBURG ROAD, PROCEED STRAIGHT AND PASS LEONDALE, ROODEKOP, TURN RIGHT INTO OLD HEIDELBURG ROAD, TURN RIGHT INTO LEONDALE ROAD, TURN RIGHT INTO BRINKFIELD STREET, TURN LEFT INTO MOAGI STREET, INTO SPRUITVIEW SHOPPING COMPLEX DROP OFF AND LOAD, TURN LEFT INTO NOMBHELA DRIVE, PROCEED STRAIGHT AND TURN LEFT INTO M.C. BOTHA DRIVE INTO VOSLOORUS TRANSFRER TAXI RANK DROP OFF AND LOAD.

7.1.1.5 VOSLOORUS TRANSFER TAXI RANK (Origin), ALBERTON TAXI RANK (Destination) -GPEMM(VBDTA)3116(10010V10010U00057233)FROM VOSLOORUS TRANSFER TAXI RANK LOAD, PROCEED STRAIGHT INTO N3,PROCEED STRAIGHT AND OFF RAMP INTO GREY AVENUE,TURN LEFT INTO KRITZINGER ROAD,PROCEED STRAIGHT AND TURN RIGHT INTO KRITZINGER ROAD DROP OFF AND LOAD,TURN RIGHT INTO BLOWTALP STREET,PROCEED STRAIGHT AND TURN LEFT INTO RADIO ROAD DROP OFF AND LOAD,TURN RIGHT INTO ANDRIES PRETORIUS ROAD DROP OFF AND LOAD,TURN LEFT INTO 2ND AVENUE DROP OFF AND LOAD,TURN RIGHT INTO HENDRICK POT GIETER DROP OFF AND LOAD,TURN LEFT INTO 7TH STREET,PROCEED STRAIGHT AND JOIN REDRUTHN STREET DROP OFF AND LOAD,TURN LEFT INTO CLINTON ROAD,PROCEED STRAIGHT INTO SHOPRITE DROP OFF AND LOAD,PROCEEE TRAIGHT INTO UNION HOSPITAL DROP OFF AND LOAD,TURN RIGHT INTO RINGPAD WEG,TURN LEFT INTO HELSTON ROAD,TURN RIGHT INTO VOORTREKKER STREET,TURN LEFT INTO RING ROAD EAST INTO ALBERTON TAXI RANK DROP OFF AND LOAD.

RETURN ROUTE: FROM TAXI RANK TURN LEFT INTO PADSTOW STREET, TURN LEFT INTO VOORTREKKER STREET, TURN RIGHT INTO RING ROAD EAST, TURN LEFT INTO HEIDELBURG ROAD, PROCEED STRAIGHT AND OFF RAMP INTO N3, OFF RAMP INTO VOSLOORUS, TURN RIGHT INTO BARRY MARAIS DRIVE INTO VOSLOORUS TRANSFER TAXI RANK.

ALTERNATIVE RETURN ROUTE:FROM TAXI RANK RETURN UNTIL BARRY MARAIS DRIVE,TURN RIGHT INTO M.C. BOTHA DRIVE, TURN LEFT INTO SAM SEKOATI DRIVE, TURN RIGHT INTO MASIANOKE STREET,PROCEED STRAIGHT AND PASS KINGDOM HALL,PROCEED TRAIGHT AND TURN LEFT INTO MOAGI STREET,PROCEED STRAIGHT AND TURN RIGHT INTO ROETS DRIVE DROP OFF AND LOAD,PROCEED STRAIGHT AND TURN RIGHT INTO DIBETSO STREET DROP OFF AND LOAD,TURN LEFT INTO MOAGI STREET,TURN RIGHT INTO HATTINGH DRIVE,TURN LEFT INTO M.C.BOTHA DRIVE INTO VOSLOORUS TRANSFER TAXI RANK DROP OFF AND LOAD.

7.1.1.5 ZONKIZIZWE EXTENSION 2 (SUNRISE) (Origin), GERMISTON STATION MAIN TAXI RANK (Destination) -GPEMM(VBDTA)3115(10022R1001N300057232)FROM ZONKIZIZWE EXTENSION 2(SUNRISE) TEMPORARY ALLOCATED TAXI RANK LOAD,PROCEED STRAIGHT INTO KHOTSO STREET,TURN LEFT INTO MERCURY STREET AND VERNUS STREET DROP OFF AND LOAD,PROCEED STRAIGHT INTO BIERMAN STREET,PROCEED

STRAIGHT AND JOIN BRICKFIELD ROAD, PROCEED STRAIGHT AND JOIN LEONDALE ROAD DROP OFF AND LOAD, PROCEED STRAIGHT AND JOIN OSBORN ROAD DROP OFF AND LOAD, TURN LEFT INTO ROSSOUW STREET, PROCEED STRAIGHT AND JOIN WADEVILLE ROAD, TURN LEFT INTO DAVIDSON STREET, PRPOCEED STRAIGHT AND TURN LEFT INTO DEKEMA STREET, PROCEED STRAIGHT AND TURN LEFT INTO OSBORN STREET, PROCEED STRAIGHT AND TURN LEFT INTO OSBORN STREET, PROCEED STRAIGHT AND JOIN OLIVIER ROAD, PROCEED STRAIGHT INTO VOORTREKKER STREET, TURN LEFT INTO ELSBURG ROAD DROP OFF AND LOAD, PROCEED STRAIGHT INTO MEYER STREET DROP OFF AND LOAD, TURN RIGHT INTO JACK STREET DROP OFF AND LOAD, PROCEED STRAIGHT AND JOIN PARK, TURN RIGHT INTO RAILWAY STREET TURN LEFT INTO GERMISTON STATION TAXI RANK DROP OFF AND LOAD.

RETURN ROUTE: FROM THE TAXI RANK TURN RIGHT INTO PLANTATION ROAD, TURN LEFT INTO RAILWAY STREET,TURN RIGHT INTO LINTON JONES,TURN LEFT INTO VICTORIA STREET,TURN LEFT INTO ELSBURG AND RETURN BACK THE SAME ROUTE TO ZONKIZIZWE EXTENION 2 (SUNRISE) TEMPORARY ALLOCATED TAXI RANK.

7.1.1.5 DUNSWART STATION TAXI RANK (Origin), KEMPTON PARK STATION TAXI RANK (Destination) -GPEMM(VBDTA)3114(1001JS1001K600057231)FROM DUNSWART TAXI RANK LOAD, TURN LEFT INTO MAIN REEFR ROAD, PROCEED STRAIGHT INTO CASON ROAD, PROCEED STRAIGHT AN DTUR RIGHT INTO RIETFONTEIN ROAD, PROCFEED TRAIGHT INTO R21, OFF RAMP INTO GRIFFITHS ROAD, TURNN RIGHT INTO GRIFFITHS ROAD, TURN LEFT INTO JONES ROAD, PROCEED STRAIGHT AND PASS EMPERORS PALACE DROP OFF AND LOAD, TURN RIGHT INTO PRETORIA ROAD, PROCEED STRAIGHT INTO RHODES FIELD DROP OFF AND LOAD, TURN LEFT INTO KEMPTON PARK STATION TAXI RANK DROP OFF AND LOAD AND RETURN BACK SAME ROUTE TO DUNSWART TAXI RANK.

ALTERNATIVE RETURN ROUTE:FROM TAXI RANK TURN LEFT INTO PRETORIA ROAD,TURN RIGHT INTO CENTRAL AVENUE,TURN RIGHT INTO LANGENHOVEN ROAD,TURN LEFT INTO ALBETROS STREET,PROCEED STRAIGHT AND OFF RAMP INTO R23 BENONI ROAD,TURN RIGHT INTO ATLAS ROAD,PROCEED STRAIGHT INTO M43,TURN LEFT INTO COMMISSIONER STREET,TURN RIGHT INTO MAIN REEF ROAD INTO DUNSWART TAXI RANK.

ASSOCIATION

5) 1 x 15 (Seating)

3) 98 PRESIDENT STR, OLD MUTUAL BUILDING, GERMISTON, 1401 GREATER GERMISTON TAXI

Gazette Number: EKU - New OL EXP 04 (26 Jun 2016)

| 1) AOGPGP0119419 2) | SP MCHUNU 6706135257083 |
|---------------------|-------------------------|
| 0 | |

New OL

4) not available

6)

7.1.) Proposed List of Routes

- 7.1.1.) Minibus taxi-type service
- 7.1.1.1. GERMISTON STATION MAIN TAXI RANK (Origin), FIELD WEG TEMPORARY ALLOCATED TAXI RANK (ENGELO) (Destination) - GPEMM(GGTA)0927(1001N31001V100055637)FROM GERMISTON STATION TAXI RANK LOAD, TURN RIGHT INTO PLANTATION, TURN RIGHT INTO RAND ROAD, TURN LEFT INTO PARK ROAD, TURN RIGHT INTO MAYER STREET, PROCEED STRAIGHT AND JOIN JOHANN RISSIK STREET, PROCEED STRAIGHT AND JOIN MAIN REEF ROAD, DROP OFF AND LOAD, PROCEED STRAIGHT INTO FIELD WEG TEMPORARY ALLOCATED TAXI RANK (ENGELO)DROP OFF AND LOAD AND RETURN BACK SAME ROUTE TO GERMISTON STATION TAXI RANK.
- 7.1.1.2. GERMISTON STATION MAIN TAXI RANK (Origin), PLEIN STREET TEMPORARY ALLOCATED TAXI RANK(KEMPTON PARK) (Destination) - GPEMM(GGTA)0926(1001N31001V000055636)FROM GERMISTON STATION TAXI RANK, TURN RIGHT INTO PLANTATION ROAD, TURN RIGHT RAND ROAD, TURN LEFT INTO PARK ROAD, TURN RIGHT INTO MAYER STREET, TURN RIGHT INTO MILNER ROAD, PROCEED STRAIGHT AND JOIN KNIGHTS ROAD, TURN RIGHT INTO MAIN REEF ROAD, TURN LEFT INTO HOMESTEAD ROAD, PROCEED STRAIGHT AND JOIN BARBARA ROAD, PROCEED STRAIGHT INTO ISANDO ROAD DROP OFF AND LOAD TURN RIGHT INTO ANDRE GREYVENSTEIN ROAD, DROP OFF AND LOAD, TURN RIGHT INTO ELECTRON AVENUE, TURN RIGHT INTO PRETORIA ROAD, TURN LEFT INTO HOLIDAY ,TURN LEFT INTO AIRPORT, DROP OFF, ALONG THE AIRPORT, TURN LEFT IMTO VOORTREKKER STREET, PROCEED STRAIGHT AND JOIN CENTRAL AVENUE, DROP OFF, TURN LEFT OIMT PRETORIA ROAD, TURN RIGHT INTO PLEIN STREET DROP OFF AND LOAD. RETURN ROUTE :FROM RANK TURN RIGHT INTO PRETORIA ROAD,PROCEED STRAIGHT AND JOIN JET PARK

RETURN ROUTE :FROM RANK TURN RIGHT INTO PRETORIA ROAD,PROCEED STRAIGHT AND JOIN JET PARK ROAD,TURN RIGHT INTO MAIN REEF ROAD,TURN LEFT INTO KRAFT ROAD AND RETURN BACK SAME ROUTE TO GERMISTON STATION TAXI RANK.

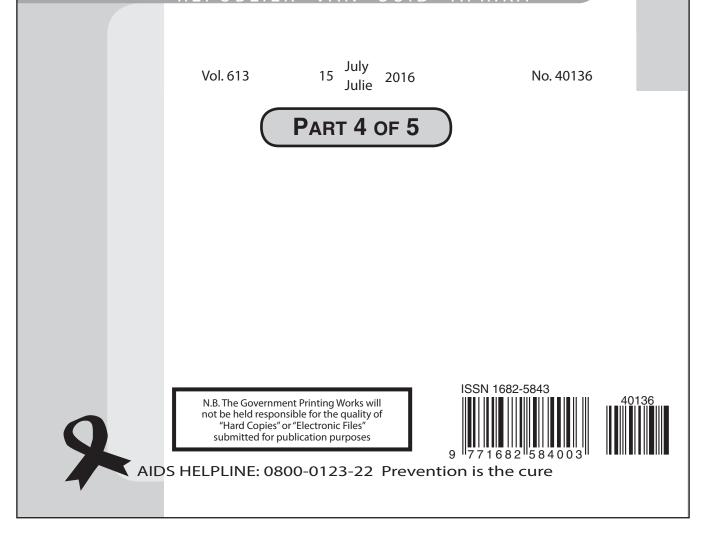
7.1.1.3. GERMISTON STATION MAIN TAXI RANK (Origin), GELDENHUIS ROAD TEMPORARY ALLOCATED TAXI RANK(MALVERN) (Destination) - GPEMM(GGTA)0925(1001N31001UZ10055635)FROM GERMISTON STATION TAXI RANK LOAD, TURN RIGHT INTO PLANTATION ROAD,TURN RIGHT INTO RAND ROAD,TURN LEFT INTO PARK

CONTINUES ON PAGE 386 - PART 4

This gazette is also available free online at www.gpwonline.co.za



Government Gazette Staatskoerant REPUBLIC OF SOUTH AFRICA REPUBLIEK VAN SUID AFRIKA



ROAD, TURN RIGHT INTO MAYER STREET DROP OFF AND LOAD ALL THE WAY UNTIL GELDENHUIS ROAD ,TURN LEFT INTO JOHANN RISSIK STREET, TURN LEFT INTO WOYGHWOOD ROAD, TURN RIGHT INTO LOBELLA ROAD, TURN LEFT INTO CYDORVIA ROAD, JOIN GELDENHUIS ROAD TEMPORARY ALLOCATED TAXI RANK DROP OFF AND LOAD AND RETURN BACK SAME ROUTE TO GERMISTON STATION TAXI RANK.

7.1.1.4. GERMISTON STATION MAIN TAXI RANK (Origin), KRAFT STREET & AMBER ROAD TEMPORARY ALOOCATED TAXI RANK(ELANDSFONTEIN) (Destination) - GPEMM(GGTA)0924.A1(1001N31001UY00055634)FROM GERMISTON TAXI RANK LOAD, TURN RIGHT INTO PLANTATION, TURN RIGHT TO RAND ROAD TURN LEFT TO PARK ROAD, TURN RIGHT TO MEYER STREET, TURN RIGHT INTO MILNER STREET, PROCEED STRAIGHT AND JOIN KNIGHTS ROAD, DROP OFF AND LOAD, TURN RIGHT INTO SHAFT ROAD, DROP OFF AND LOAD, TURN LEFTINTO STANLEY STREET DROP OFF AND LOAD, TURN RIGHT INTO MAIN REEF ROAD, DROP OFF AND LOAD, TURN RIGHT INTO PIET ROAD DROP OFF AND LOAD, PROCEED STRAIGHT AND JOIN HOMESSTAD ROAD DROP OFF AND LOAD, PROCEED STRAIGHT AND JOIN HOMESSTAD ROAD DROP OFF AND LOAD, PROCEED STRAIGHT AND JOIN BARBARA ROAD DROP OFF AND LOAD, TURN LEFT INTO RICHARD AVE,TURN RIGHT INTO ECTAVIA ROAD,TURN RIGHT INTO NORTH REEF ROAD DROP OFF AND LOAD,TURN LEFT INTO BARBARA ROAD,PROCEED STRAIGHT AND JOIN NORTH ROAD,PROCEED STRAIGHT AND JOIN ATLAS ROAD,TURN LEFT INTO SERENADE WEG,TURN LEFT INTO AMBER ROAD IN TO ELANDSFONTEIN TAXI RANK DROP OFF AND LOAD AND RETURN BACK SAME ROUTE TO GERMISTON STATION TAXI RANK.

ALTERNATIVE RETURN ROUTE:FROM ELANDSFONTEIN RANK, TURN RIGHT INTO TURN RIGHT INTO SERENADE WEG ,PROCEED STRAIGHT AND JOIN LOLIFANT STREET,TURN RIGHT INTO BARBARA ROAD,TURN RIGHT INTO TUNEY WEG DROP OFF AND LOAD,TURTNN LEFT INTO GROSS STREET,DROP OFF AND LOAD,PROCEED STRIAGHT INTO EXCESS STREET,DROP OFF AND LOAD,PROCEED STRAIGHT INTO GROSS STREET,TURN RIGHTINTO EVERGREEEN ROAD,TURN LEFT INTO SAMEGREEN ROAD DROP OFF AND LOAD,TURN RIGHT INTO WINDSOR STREET,DROP OFF AND LOAD,TURN LEFT INTO ROAD AVENUE,TURN RIGHT INTO WINDSOR STREET,DROP OFF AND LOAD,TURN LEFT INTO ROAD AVENUE,TURN RIGHT INTO PRETORIA ROAD,DROP- OFF AND LOAD,TURN LEFT INTO SHAMROCK ROAD,PROCEED STRAIGHT AND JOIN MAIN REEF ROAD,TURN RIGHT INTO JOHANN RISSIK ROAD, PROCEED STRAIGHT AND JOIN VICTORIA STREET,TURN LEFT INTO SIMMER STREET,TURN RIGHT INTO WATSON STREET,TURN LEFT INTO KNOX STREET DROP OFF,PROCEED STRAIGHT AND JOIN SATATION STREET,PROCEED STRAIGHT INTO RAILWAY STREET DROP OFF, INTO GERMISTON STATION TAXI RANK.

- 7.1.1.5. GERMISTON STATION MAIN TAXI RANK (Origin), KRAFT STREET & AMBER ROAD TEMPORARY ALOOCATED TAXI RANK(ELANDSFONTEIN) (Destination) - GPEMM(GGTA)0924(1001N31001UY00055633)FROM GERMISTON TAXI RANK LOAD, TURN RIGHT INTO PLANTATION, TURN RIGHT TO RAND ROAD TURN LEFT TO PARK ROAD, TURN RIGHT TO MEYER STREET, TURN LEFT INTO JOHANN RISSIK STREET, TURN RIGHT INTO RIETFONTEIN ROAD DROP OFF AND LOAD, PROCEED STRAIGHT AND JOIN PRETORIA ROAD, PROCEED STRAIGHT AND JOIN KRAFT ROAD DROP OFF AND LOAD, TURN LEFT INTO AMBER ROAD, TURN RIGHT INTO ELANDSFONTEIN TAXI RANK DROP OFF AND LOAD AND RETURN BACK THE SAME ROUTE UNTIL VICTORIA STREET, PROCEED STRAIGHT INTO STATION STREET, PROCEED STRAIGHT INTO RAILWAY STREET, TURN LEFT INTO GERMISTON STATION TAXI RANK.
- 7.1.1.6. GERMISTON STATION MAIN TAXI RANK (Origin), PHOLA PARK TEMPORARY ALLOCATED TAXI RANK (Destination) - GPEMM(GGTA)0923.A2(1001N31001UX00055632)FROM GERMISTON STATION TAXI RANK LOAD,PROCEED STRAIGHT AND JOIN PLANTATION ROAD,TURN RIGHT INTO RAND ROAD,TURN LEFT INTO PARK STREET,TURN LEFT INTO JACK STREET,PROCEED STRAIGHT AND JOIN M2 WEST,TURNN LEFT INTO N3,PROCEED STRAIGHT AND JOIN R59 VEREENIGING ROAD,OFF RAMP INTO JACKSON STREET,PROCEED STRAIGHT AND JOIN K146,TURN LEFT INTO PHOLA PARK TEMPORARY ALLOCATED TAXI RANK AND RETURN BACK SAME ROUTE TO GERMISTON STATION TAXI RANK
- 7.1.1.7. GERMISTON STATION MAIN TAXI RANK (Origin), PHOLA PARK TEMPORARY ALLOCATED TAXI RANK (Destination) - GPEMM(GGTA)0923(1001N31001UX00055631)FROM GERMISTON STATION TAXI RANK LOAD,TURN RIGHT INTO RAILWAY STREET,TURN RIGHT INTO LINTON JONES STREET, PROCEED STRAIGHT INTO POWER STREET, WERBER ROAD DROP OFF AND LOAD,PROCEED STRAIGHT AND JOIN ALBERTON ROAD,TURN LEFT INTO 2ND AVENUE,TURN RIGHT INTO DU PLESSIS STREET DROP OFF,TURN RIGHT INTO VOORTREKKER STREET DROP OFF,TURN RIGHT INTO RING ROAD DROP OFF,PROCEED STRAIGHT AND JOIN HEIDELBURG ROAD, PROCEED STRAIGHTAND JOIN VEREENIGING ROAD, TURN RIGHT AND JOIN BOSWORTH STREET DROP OFF, PROCEED STRAIGHT AND JOIN KHUMALO STREET, PROCEED STRAIGHT INTO PHJOL PARK TEMPORARY ALLOCATED TAXI RANK DROP OFF AND LOAD, AND RETURN BACK SAME ROUTE TO GERMISTON STATION TAXI RANK.
- 7.1.1.8. GERMISTON STATION MAIN TAXI RANK (Origin), PHOLA PARK TEMPORARY ALLOCATED TAXI RANK (Destination) - GPEMM(GGTA)0923.A1(1001N31001UX00055630)FROM GERMISTON STATION TAXI RANK LOAD, TURN RIGHT INTO RAILWAY STREET, TURN RIGHT INTO LINTON JONES STREET, PROCEED STRAIGHT INTO POWER STREET, WERBER ROAD DROP OFF AND LOAD,PROCEED STRAIGHT AND JOIN ALBERTON ROAD,TURN LEFT INTO 2ND AVENUE,TURN RIGHT INTO DU PLESSIS STREET DROP OFF,TURN RIGHT INTO VOORTREKKER STREET DROP OFF, ROAD, RIGHT INTO SWARTKPOPPIES ROAD DROP OFF, PROCEED STRAIGHT AND JOIN POTGIETER STREET DROP OFF, TURN LEFT INTO JACOB STREET DROP OFF, TURN RIGHT AND JOIN BOSWORTH STREET DROP OFF, PROCEED STRAIGHT AND JOIN KHUMALO STREET, PROCEED STRAIGHT INTO PHJOL PARK TEMPORARY ALLOCATED TAXI RANK DROP OFF AND LOAD,AND RETURN BACK SAME ROUTE TO GERMISTON STATION TAXI RANK.

7.1.1.9. GERMISTON STATION MAIN TAXI RANK (Origin), DUKATHOLE EXTENSION 9 TEMPORARY ALLOCATED TAXI RANK (Destination) - GPEMM(GGTA)0922. A1(1001N31001UW00055629)FROM GERMISTON STATION TAXI RANK LOAD, TURN LEFT INTO RAILWAY STREET, DROP OFF AND LOAD, PROCEED STRAIGHT AND JOIN LABBAS ROAD, DROP OFF AND LOAD, TURN RIGHT INTO DUNKIRK ROAD, TURN LEFT INTO ELLISBURG ROAD DROP OFF AND LOAD, TURN LEFT INTO OSTEND STREET, PROCEED STRAIGHT INTO SIMON BEKKER ROAD, DROP OFF AND LOAD, TURN LEFT INTO HENDERSON ROAD, TURN RIGHT INTO MFULA ROAD, INTO DUKATHOLE EXTENSIN 9 TEMPORARY ALLOOCATED TAXI RANK DROP OFF AND LOAD AND RETURN BACK SAME ROUTE TO GERMISTON STATION TAXI RANK.

RETURN ROUTE :FROM EXTENSION 9 RANK,PROCEED STRAIGHT INTO MZIMAYI STREET,TURN LEFT INTO SENZELA STREET,TURN LEFT INTO SIMON BEKKER STREET,TURN LEFT INTO LOWER BOKSBURG DROP OFF AND LOAD,PROCEED STRAIGHT AND JOIN LINTON JONES ROAD,TURN RIGHT INTO RAILWAY STREET,TURN RIGHT INTO GERMISTON STATION TAXI RANK.

- 7.1.1.1 GERMISTON STATION MAIN TAXI RANK (Origin), DUKATHOLE TAXI RANK (Destination) -GPEMM(GGTA)0922(1001N31000B400055628)FROM GERMISTON STATION TAXI RANK LOAD,TURN LEFT INTO RAILWAY STREET,DROP OFF AND LOAD,PROCRED STRAIGHT AND JOIN LABBAS ROAD, DROP OFF AND LOAD,TURN LEFT INTO VAN LINGEN STREET DROP OFF AND LOAD,TURN RIGHT INTO MOLLER ROAD DROP OFF AND LOAD,TURN RIGHT INTO LINK STREET DROP OFF AJND LOAD,TURN LEFT INTO JACK PINAAR STREET DROP OFF AND LOAD,PROCEED STRAIGHT AND JOIN VAN LINGEN STREET,PROCEED STRAIGHT INTO DUKATHOLE TAXI RANK DROP OFF AND LOAD AND RETURN BACK SAME ROUTE TO GERMISTON STATION TAXI RANK .
- 7.1.1.1 GERMISTON STATION MAIN TAXI RANK (Origin), MANAKO SHOPPING CENTRE(WADEVILLE) (Destination) -GPEMM(GGTA)0921.A1(1001N31001UV00055627)FROM GERMISTON STATION TAXI RANK LOAD,TURN RIGHT INTO QUARRY STREET,TURN RIGHT INTO RAILWAY STREET,TURN RIGHT INTO LINTON JONES STREET,PROCEED STRAIGHT INTO POWER STREET, WERBER ROAD DROP OFF AND LOAD,PROCEED STRAIGHT AND JOIN OSBORN ROAD DROP OFF AND LOAD, TURN LEFT INTO LAMP STREET,TURN RIGHT INTO MANCHESTER STREET DROP OFF AND LOAD,TURN LEFT INTO DEKEMA STREET DROP OFF AND LOAD , TURN RIGHT INTO DEKEMA STREET,INTO MANAKO SHOPPING CENTRE DROP OFF AND LOAD. RETURN ROUTE:FROM MANAKO,TURN RIGHT INTO BLACK REEF ROAD,TURN RIGHT INTO RUSSEL ROAD DROP OFF AND LOAD,PROCEED STRAIGHT AND JOIN JOUBERT STREET,TURN RIGHT INTO MEYER STREET,TURN RIGHT INTO JACK STREET,TURN RIGHT INTO RAILWAY STREET,INTO GERMISTON STATION TAXI RANK.
- 7.1.1.1 GERMISTON STATION MAIN TAXI RANK (Origin), MANAKO SHOPPING CENTRE(WADEVILLE) (Destination) -GPEMM(GGTA)0921(1001N31001UV00055626)FROM GERMISTON STATION TAXI RANK LOAD, TURN LEFT INTO RAILWAY STREET, TURN RIGHT INTO OOSTHUIZEN STREET, TURN LEFT INTO VICTORIA STREET, PROCEED STRAIGHT AND JOIN ELSBURG ROAD DROP OFF, PROCEED STRAIGHT AND JOIN OLIVIER ROAD DROP OFF, PROCEED STRAIGHT AND JOIN WERBER ROAD DROP OFF, PROCEED STRAIGHT AND JOIN OSBORN ROAD DROP OFF, TURN RIGHT INTO DEKEMA ROAD DROP OFF, INTO MANAKO SHPOPPING CENTRE DROP OFF AND LOAD AND RETURN BACK SAME ROUTE TO GERMISTON STATION TAXI RANK.
- 7.1.1.1 ZONKIZIZWE TAXI RANK (Origin), GERMISTON STATION MAIN TAXI RANK (Destination) -GPEMM(GGTA)0919.A1(1001OT1001N300055625)FROM ZONKIZIZWE TAXI RANK LOAD, TURN RIGHT INTO M53, PROCEED STRAIGHT AND JOIN MERCURY STREET DROP OFF, PROCEED STRAIGHT AND JOIN OSBORN STREET DROP OFF, PROCEED STRAIGHT AND JOIN OLIVER STREET DROP OFF, PROCEED STRAIGHT INTO ELSBURG DROP OFF AND LOAD, TURN RIGHT INTO AND DUNKIRK STREET DROP OFF AND LOAD, TURN LEFT INTO RAILWAY STREET DROP OFF, TURN RIGHT INTO GERMISTON STATION TAXI RANK DROP OFF AND LOAD AND RETURN BACK SAME ROUTE TO ZONKIZIZWE TAXI RANK.
- 7.1.1.1 GERMISTON STATION MAIN TAXI RANK (Origin), CORNER RADAMELA STREET & PHELANDABA STREET(RONDEBUILT) (Destination) - GPEMM(GGTA)0920(1001N31001UU00055624)FROM GERMISTON STATION TAXI RANK LOAD,TURN LEFT INTO RAILWAY STREET, TURN RIGHT INTO OOSTHUIZEN STREET,TURN LEFT INTO VICTORIA STREET, PROCEED STRAIGHT AND JOIN ELSBURG ROAD,PROCEED STRAIGHT AND JOIN OLIVIER ROAD,PROCEED STRAIGHT AND JOIN WERBER ROAD,PROCEED STRAIGHT AND JOIN OSBORN ROAD,TURN LEFT INTO NITROGEN STREET DROP OFF AND LOAD,TURN LEFT INTO DRAGON STREET DROP OFF AND LOAD,TURN RIGHT INTO OSBORN ROAD,PROCEED STRAIGHT INTO LEONDALE ROAD,TURN LEFT INTO R103,OLD HEIDELBURG ROAD, TURN LEFT INTO KERATANANG STREET DROP OFF,TURN RIGHT INTO PHELANDABA STREET AND RADAMELA STREET DROP OFF AND LOAD, AND RETURN BACK UNTIL ELSBURG JOIN MEYER STREET,TURN RIGHT INTO JACK STREET,TURN RIGHT INTO RAILWAY STREET,TURN LET INTO GERMISTON STATION TAXI RANK.
- 7.1.1.1 ZONKIZIZWE TAXI RANK (Origin), GERMISTON STATION MAIN TAXI RANK (Destination) -GPEMM(GGTA)0919(1001OT1001N300055623)FROM ZONKIZIZWE TAXI RANK LOAD, TURN LEFT INTO NIGEL ROAD R550, TURN LEFT INTO MAGAGULA STREET, DROP OFF AND LOAD, TURN LEFT INTO VLAKPLAAS, PROCEED STRAIGHT AND TURN LEFT INTO ALBERTON ROAD DROP OFF AND LOAD, TURN RIGHT INTO HEIDELBURG ROAD R35 DROP OFF AND LOAD, PROCEED STRAIGHT INTO RONDEBULT, PROCEED

STRAIGHT INTO VAN DYK STREET,PASS ELSPARK DROP OFF AND LOAD,PROCEED STRAIGHT INTO GRACELAND DROP OFF AND LOAD,PROCEED STRAIGHT INTO EGOLI VILLAGE, DROP OFF,PROCEED STRAIGHT INTO SAREL HATTINGH STREET,TURN LEFT INTO HEIDELBURG ROAD,TURN LEFT INTO BRUG STREET,TURN RIGHT INTO VOORTREKKER STREET DROP OFF AND LOAD,TURN RIGHT INTO ELSBURG ROAD,PROCEED STRAIGHT AND JOIN MEYER STREET DROP OFF AND LOAD,TURN RIGHT INTO JACK STREET DROP OFF,PROCEED STRAIGHT INTO RAILWAY STREET DROP OFF,PROCEED STRAIGHT INTO GERMISTON STATION TAXI RANK.

RETURN ROUTE: FROM TAXI RANK TURN LEFT INTO INSTITUTE STREET, TURN RIGHT INTO QUARRY STREET, TURN LEFT INTO RAILWAY STREET.TURN RIGHT INTO DUNKIRK STREET, TURN LEFT INTO ELSBURG AND RETURN BACK SAME ROUTE TO ZONKIZIZWE TAXI RANK.

ALTERNATIVE RETURN ROUTE: FROM TAXI RANK TURN LEFT INTO LINTON JONES, PROCEED STRAIGHT AND JOIN LOWER BOKSBURG ROAD, PROCEED STRAIGHT AND JOIN COMMISIONER STREET, TURN RIGHT INTO ELSBURG ROAD M35, PROCEED STRAIGHT INTO RAMAPHOSA DROP OFF AND LOAD ALONG THE ROUTE UNTIL ZONKIZIZWE TAXI RANK, TURN LEFT INTO HEIDELBURG ROAD, TURN LEFT IT O KING FISHER STREET, PROCEED STRAIGHT INTO FREEWAY PARK DROP OFF AND LOAD, PROCEED STRAIGHT INTO SUNWARD PARK, U-TURN INTO KING FISHER STREET, TURN LEFT INTO HEIDELBURG ROAD, TURN LEFT INTO KING FISHER STREET, TURN LEFT INTO HEIDELBURG ROAD, TURN LEFT INTO SUNWARD PARK, U-TURN INTO KING FISHER STREET, TURN LEFT INTO HEIDELBURG ROAD, TURN LEFT INTO KALBEJOU STREET, TURN LEFT INTO GROONEWALT STREET, TURN RIGHT INTO AGULLHAS STREET, PROCEED STRAIGHT INTO GROAD, TURN RIGHT INTO OUTENIQUE STREET, JOIN HEIDELBURG ROAD, TURN RIGHT INTO MAGAGULA STREET DROP OFF, TURN RIGHT INTO RAND VAAL DROP OFF AND LOAD, TURN RIGHT INTO ZONKIZIZWE TAXI RANK DROP OFF AND LOAD.

- 7.1.1.1 GERMISTON STATION MAIN TAXI RANK (Origin), Brakpan Station (Station & Victoria) (Destination) -GPEMM(GGTA)0918(1001N31000OJ00055622)FROM GERMISTON STATION TAXI RANK LOAD, TURN LEFT INTO RAILWAY STREET, TURN LEFT INTO LINTON JONES STREET, PROCEED STRAIGHT AND JOIN TIDE ROAD, PROCEED STRAIGHT INTO LOWER BOKSBURG ROAD, PROCEED STRAIGHT INTO RONDEBULT ROAD, TURN LEFT INTO COMMISIONER STREET DROP OFF, PROCEED STRAIGHT INTO LEEUWPOORT STREET, TURN RIGHT INTO JUBILLE ROAD, PROCEED STRAIGHT AND JOIN AIRPORT ROAD, PROCEED STRAIGHT AND JOIN ATHLONE DRIVE, TURN LEFT INTO VAN DER WALT ROAD, DROP OFF, TURN RIGHT INTO VOORTREKKER STREET DROP OFF, PROCEED STRAIGHT INTO BRAKPAN STATION TAXI RANK DROP OFF AND LOAD AND RETURN BACK SAME ROUTE TO GERMISTON STATION TAXI RANK.
- 7.1.1.1 GERMISTON STATION MAIN TAXI RANK (Origin), JOHANNESBURG NOORD STREET TEMPORARY ALLOCATED TAXI RANK (Destination) - GPEMM(GGTA)0917(1001N31001ND10055621)FROM GERMISTON STATION TAXI RANK LOAD,PROCEED STRAIGHT AND JOIN PLANTATION ROAD,TURN RIGHT INTO RAND ROAD,TURN LEFT INTO PARK STREET,TURN LEFT INTO JACK STREET,PROCEED STRAIGHT AND JOIN M2 WEST,OFF RAMP INTO CLEVELAND DROP OFF,ON RAMP AND JOIN M2 WEST,OFF RAMP INTO DENVER DROP OFF,ON RAMP INTO M2 WEST AND OFF RAMP INTO BENROSE DROP OFF,ON RAMP INTO M2 WEST,OFF RAMP INTO GAZAINE,ON RAMP INTO M2 WEST,ON RAMP INTO JOE SLOVO DRIVE,OFF RAMP INTO ANDERSON STREET DROP OFF,TURN RIGHT INTO TROYE STREET DROP OFF,PROCEED STRAIGHT AND JOIN TWIST STREET,TURN RIGHT INTO NOORD STREET TEMPORARY ALLOCATED TAXI RANK DROP OFF AND LOAD . RETURN ROUTE: FROM NOORD STREET,TURN RIGHT INTO END STREET,TURN LEFT INTO ROCKEY STREET,TURN RIGHT INTO SIVEWRIGHT STREET,PROCEED STRAIGHT AND ON RAMP INTO M2 EAST,TURN RIGHT INTO REFINERY ROAD,TURN LEFT INTO JACK STREET DROP OFF,PROCEED STRAIGHT AND JOIN TWIST STREET,TURN RIGHT INTO REFINERY ROAD,TURN LEFT INTO JACK STREET DROP OFF,PROCEED STRAIGHT AND JON RAMP INTO M2 EAST,TURN RIGHT INTO REFINERY ROAD,TURN LEFT INTO JACK STREET DROP OFF,PROCEED STRAIGHT AND JOIN TAXI RANK.
- 7.1.1.1 GERMISTON STATION MAIN TAXI RANK (Origin), JOHANNESBURG NOORD STREET TEMPORARY ALLOCATED TAXI RANK (Destination) - GPEMM(GGTA)0917.A1(1001N31001ND10055620)FROM GERMISTON STATION TAXI RANK LOAD,PROCEED STRAIGHT AND JOIN PLANTATION ROAD,TURN RIGHT INTO RAND ROAD,TURN LEFT INTO PARK STREET,TURN LEFT INTO JACK STREET,PROCEED STRAIGHT AND JOIN M2 WEST,OFF RAMP INTO CLEVELAND DROP OFF,ON RAMP AND JOIN M2 WEST,OFF RAMP INTO DENVER DROP OFF,ON RAMP INTO M2 WEST AND OFF RAMP INTO BENROSE DROP OFF,ON RAMP INTO M2 WEST,OFF RAMP INTO GAZAINE,ON RAMP INTO M2 WEST,ON RAMP INTO JOE SLOVO DRIVE,PROCEED STRAIGHT AND TURN LEFT INTO MOOI STREET DROP OFF,TURN RIGHT INTO END STREET,PROCEED STRAIGHT AND JOIN NOORD STREET TEMPORARY ALLOCATED TAXI RANK DROP OFF AND LOAD.

RETURN ROUTE: FROM NOORD STREET,TURN RIGHT INTO END STREET,TURN LEFT INTO ROCKEY STREET,TURN RIGHT INTO SIVEWRIGHT STREET,PROCEED STRAIGHT AND ON RAMP INTO M2 EAST,TURN RIGHT INTO REFINERY ROAD,TURN LEFT INTO JACK STREET DROP OFF,PROCEED STRAIGHT AND JOIN PARK ROAD DROP OFF, TURN RIGHT INTO RAILWAY STREET DROP OFF,TURN LEFT INTO GERNISTON STATION TAXI RANK.

7.1.1.1 GERMISTON STATION MAIN TAXI RANK (Origin), CORNER LUTHANDO STREET & LEONDALE ROAD (LEONDALE) (Destination) - GPEMM(GGTA)0915(1001N31001UR00055617)FROM GERMISTON STATION RANK LOAD, FROM GERMISTON STATION TAXI RANK LOAD, TURN LEFT INTO RAILWAY STREET, TURN RIGHT INTO OOSTHUIZEN STREET,TURN LEFT INTO VICTORIA STREET, PROCEED STRAIGHT AND JOIN ELSBURG ROAD DROP OFF AND LOAD, PROCEED STRAIGHT AND JOIN OLIVIER ROAD DROP OFF AND LOAD, PROCEED STRAIGHT AND JOIN WERBER ROAD, PROCEED STRAIGHT AND JOIN OSBORN ROAD, PROCEED STRAIGHT AND DROP OFF AND LOAD AT LICENCE DEPARTMENT, TURN RIGHT INTO VAN DYK ROAD R554, PROCEED STRAIGHT AND JOIN LEONDALE ROAD, TURN LEFT INTO LUTHANDO STREET DROP OFF AND LOAD, TURN LEFT INTO LITHEMBA STREET, TURN RIGHT INTO BUSASA STREET, RETURN BACK TO LUTHANDO STREET AND LITHEMBA STREET DROP OFF AND LOAD AND RETURN BACK SAME ROUTE UNTIL ELSBURG JOIN MEYER STREET, TURN RIGHT INTO JACK STREET, TURN RIGHT INTO RAILWAY STREET, TURN LET INTO GERMISTON STATION TAXI RANK.

- 7.1.1.2 GERMISTON STATION MAIN TAXI RANK (Origin), VOSLOORUS TRANSFER TAXI RANK (Destination) -GPEMM(GGTA)0916(1001N31001OV00055616)FROM GERMISTON STATION TAXI RANK LOAD, TURN LEFT INTO RAILWAY STREET, TURN RIGHT INTO OOSTHUIZEN STREET, TURN LEFT INTO VICTORIA STREET, PROCEED STRAIGHT AND JOIN ELSBURG ROAD, PROCEED STRAIGHT AND JOIN OLIVIER ROAD, PROCEED STRAIGHT AND JOIN WERBER ROAD, PROCEED STRAIGHT AND JOIN OSBORN ROAD, TURN LEFT INTO NITROGEN STREET DROP OFF AND LOAD, TURN LEFT INTO DRAGON STREET DROP OFF AND LOAD, TURN RIGHT INTO OSBORN ROAD, PROCEED STRAIGHT INTO LEONDALE ROAD, TURN LEFT INTO RIGHT INTO DROP OFF AND LOAD, TURN RIGHT INTO BARRY MARAIS DRIVE, TURN LEFT INTO VOSLOORUS TRANSFER TAXI RANK DROP OFF AND LOAD AND RETURN BACK UNTIL ELSBURG JOIN MEYER STREET, TURN RIGHT INTO JACK STREET, TURN RIGHT INTO RAILWAY STREET, TURN LET INTO GERMISTON STATION TAXI RANK.
- 7.1.1.2 GERMISTON STATION MAIN TAXI RANK (Origin), SPRUITVIEW SHOPPING CENTRE (Destination) -GPEMM(GGTA)0913(1001N31001US00055612)FROM GERMISTON STATION TAXI RANK LOAD, TURN LEFT INTO RAILWAY STREET, TURN RIGHT INTO OOSTHUIZEN STREET,TURN LEFT INTO VICTORIA STREET, PROCEED STRAIGHT AND JOIN ELSBURG ROAD DROP OFF AND LOAD,PROCEED STRAIGHT AND JOIN OLIVIER ROAD DROP OFF AND LOAD,PROCEED STRAIGHT AND JOIN WERBER ROAD,PROCEED STRAIGHT AND JOIN OLIVIER ROAD DROP OFF AND LOAD,PROCEED STRAIGHT AND DOIN WERBER ROAD,PROCEED STRAIGHT AND JOIN OSBORN ROAD,PROCEED STRAIGHT AND DOP OFF AND LOAD AT LICENCE DEPARTMENT,TURN RIGHT INTO VAN DYK ROAD R554,PROCEED STRAIGHT INTO LEONDALE ROAD,PROCEED STRAIGHT AND TURN RIGHT INTO SILUMA DRIVE DROP OFF AND LOAD,TURN LEFT INTO TSOMI STREET,TURN RIGHT INTO LEONDALE ROAD,TURN RIGHT INTO NOMBHELA ROAD DROP OFF AND LOAD,TURN RIGHT INTO THEKWANE DRIVE DROP OFF AND LOAD,TURN LEFT INTO RED SQUARE STREET(MFUNDO PARK) DROP OFF AND LOAD,TURN RIGHT INTO NGOLWANE STREET,TURN LEFT INTO LEFOKOANE STREET DROP OFF AND LOAD,TURN LEFT INTO NOMBHELA ROAD,TURN RIGHT INTO SPRUITVIEW SHOPPING CENTER DROP OFF AND LOAD AND RETURN BACK SAME ROUTE UNTIL ELSBURG,JOIN MEYER STREET,TURN RIGHT INTO JACK STREET,TURN RIGHT INTO RAILWAY STREET,TURN LET INTO GERMISTON STATION TAXI RANK.
- 7.1.1.2 GERMISTON STATION MAIN TAXI RANK (Origin), LESEDI TAXI RANK (VOSLOORUS) (Destination) -GPEMM(GGTA)0914(1001N31001UT00055610)FROM GERMISTON STATION TAXI RANK LOAD,TURN LEFT INTO RAILWAY STREET, TURN RIGHT INTO OOSTHUIZEN STREET,TURN LEFT INTO VICTORIA STREET, PROCEED STRAIGHT AND JOIN ELSBURG ROAD,PROCEED STRAIGHT AND JOIN OLIVIER ROAD,PROCEED STRAIGHT AND JOIN WERBER ROAD,PROCEED STRAIGHT AND JOIN OSBORN ROAD AND DEKEMA STREET, DROP OFF AND LOAD,PROCEED STRAIGHT AND JOIN LEONDALE ROAD,TURN LEFT INTO R103, OLD HEIDELBURG ROAD DROP OFF AND LOAD,TURN RIGHT INTO BARRY MARAIS DRIVE,TURN RIGHT INTO SAM SEKOATI AVENUE DROP OFF AND LOAD,PROCEED STRAIGHT AND JOIN UKUSAKUSA STREET DROP OFF AND LOAD,PROCEED STRAIGHT AND TURN RIGHT INTO UMZUKUZA STREET DROP OFF AND LOAD, PROCEED STRAIGHT AND TURN RIGHT INTO UMZUKUZA STREET DROP OFF AND LOAD, PROCEED STRAIGHT INTO EXTENSION 25 DROP OFF AND LOAD,RETURN BACK TO SAM SEKOATI AVENUE,TURN LEFT INTO NGUZA STREET DROP OFF AND LOAD,PROCEED STRAIGHT INTO EXTENSION 28 DROP OFF AND LOAD ALONG THE ROUTE,TURN RIGHT INTO UMZILA STREET DROP OFF AND LOAD ALONG THE ROUTE,TURN RIGHT INTO UMZILA STREET DROP OFF AND LOAD, TURN LEFT INTO BOTSWANA STREET DROP OFF AND LOAD,TURN RIGHT INTO KHOZA STREET DROP OFF AND LOAD,TURN LEFT INTO ROETS DRIVE,TURN RIGHT INOT M.C. BOTHA DRIVE,TURN RIGHT INTO LESEDI TAXI RANK(VOSLOORUS) DROP OFF AND LOAD.

RETURN ROUTE: FROM LESEDI TAXI RANK TURN RIGHT INTO M.C.BOTHA DRIVE, PROCEED STRAIGHT AND JOIN BARRY MARAIS DRIVE, TURN RIGHT INTO OLD HEIDELBURG ROAD, LOAD, AND REUTRN BACK SAME ROUTE TO GERMISTON STATION TAXI RANK.

ALTERNATIVE RETURN ROUTE: FROM LESEDI TAXI RANK TURN RIGHT INTO M.C.BOTHA DRIVE, PROCEED STRAIGHT AND JOIN BARRY MARAIS DRIVE, ON RAMP INTO N3, OFF RAMP INTO GERMISTON, PROCEED STRAIGHT AND JOIN REFINERY ROAD DROP OFF, TURN LEFT INTO JACK STREET DROP OFF, TURN RIGHT INTO RAILWAY STREET, TURN LEFT INTO GERMISTON STATION TAXI RANK.

7.1.1.2 GERMISTON STATION MAIN TAXI RANK (Origin), CORNER LUTHANDO STREET & LEONDALE ROAD (LEONDALE) (Destination) - GPEMM(GGTA)0912(1001N31001UR00055605)FROM GERMISTON STATION TAXI RANK LOAD,TURN LEFT INTO RAILWAY STREET, TURN RIGHT INTO OOSTHUIZEN STREET,TURN LEFT INTO VICTORIA STREET, PROCEED STRAIGHT AND JOIN ELSBURG ROAD DROP OFF AND LOAD,PROCEEED STRAIGHT AND JOIN OLIVIER ROAD DROP OFF AND LOAD,PROCEED STRAIGHT AND JOIN WERBER ROAD,PROCEED STRAIGHT AND JOIN OSBORN ROAD,PROCEED STRAIGHT AND DROP OFF AND LOAD AT LICENCE DEPARTMENT,TURN RIGHT INTO VAN DYK ROAD R554,PROCEED STRAIGHT INTO HEIDELBURG ROAD DROP OFF AND LOAD,TURN LEFT INTO CALTEX GARAGE,BLOUBOK WEG DROP OFF AND LOAD,TURN RIGHT INTO CURRY STREET DROP OFF AND LOAD,TURN LEFT INTO AGAPANTUS WEG DROP OFF AND LOAD,TURN LEFT ITNO REEEBOK STREET DROP OFF AND LOAD,PROCEED STRAIGHT INTO LUNDLELO

STREET, DROP OFF AND LOAD, TURN LEFT INTO LUTHANDO STREET AND LEONDALE ROAD DROP OFF AND LOAD AND RETURN BACK SAME ROUTE UNTIL ELSBURG, JOIN MEYER STREET, TURN RIGHT INTO JACK STREET, TURN RIGHT INTO RAILWAY STREET, TURN LET INTO GERMISTON STATION TAXI RANK.

- 7.1.1.2 GERMISTON STATION MAIN TAXI RANK (Origin), BENONI STATION TAXI RANK (Destination) -GPEMM(GGTA)0911(1001N31000P100055604)FROM GERMISTON STATION TAXI RANK LOAD,TURN LEFT INTO RAILWAY STREET,TURN LEFT INTO LINTON JONES STREET,PROCEED STRAIGHT AND JOIN TIDE ROAD,PROCEED STRAIGHT INTO LOWER BOKSBURG ROAD,PROCEED STRAIGHT INTO RONDEBULT ROAD,TURN LEFT INTO COMMISIONER STREET DROP OFF,PROCEED STRAIGHT INTO LEEUWPOORT STREET,PROCEED STRAIGHT AND JOIN COMMISIONER STREET DROP OFF, TURN RIGHT INTO LINCOLN ROAD DROP OFF,TURN RIGHT INTO BIRMINGHAM STREET,TURN LEFT INTO LYNTON STREET,DROP OFF AND LOAD,PROCEED STRAIGHT INTO BIRMINGHAM STREET,TURN LEFT INTO LYNTON STREET,DROP OFF AND SAME ROUTE TO GERMISTON STATION TAXI RANK.
- 7.1.1.2 GERMISTON STATION MAIN TAXI RANK (Origin), TAXIDO JUNCTION PLATFORM 37, VEREENIGING (Destination) -GPEMM(GGTA)0910(1001N31001V210055603)FROM GERMISTON STATION TAXI RANK LOAD, TURN TURN RIGHT INTO PLANTATION STREET, TURN RIGHT INTO RAND ROAD, TURN LEFT INTO PARK STREET , TURN LEFT INTO JACK STREET, PROCEED STRAIGHT INTO M2 WEST, TURN RIGHT INTO N3 SOUTH, PROCEED STRAIGHT INTO N12, PROCEED STRAIGHT AND JOIN R59, OFF RAMP INTO SWARTKPOPPIES DROP OFF AND LOAD, OFF RAMP INTO KLIPRIVIER DROP OFF, OFF RAMP INTO RAND VAAL 39 DROP OFF AND LOAD, PROCEED STRAIGHT INTO BLOCKHOUSE STOP ONE DROP OFF AND LOAD, OFF RAMP INTO RAND EVATON DROP OFF AND LOAD, OFF RAMP INTO RAND VAAL WALKERVILLE, PROCEED STRAIGHT INTO HENLEY DRIVE DRO OFF AND LOAD, OFF AND LOAD, OFF RAMP INTO MEYER STREET DROP OFF, OFF RAMP INTO JOHANDEO ROAD DROP OFF AND LOAD, OFF RAMP INTO VERWOERD DROP OFF AND LOAD, PROCEED STRAIGHT INTO VILLIERS REDAN DROP OFF AND LOAD, OFF RAMP INTO VOORTREKKER STREET, DROP OFF, TURN LEFT INTO BEACONSFIELD, PROCEED STRAIGHT INTO VEREENIGING TAXIDO JUNCTION TAXI DROP OFF AND LOAD. RETURN ROUTE : RETURN BACK SAME ROUTE UNTIL GERMISTON, TURN RIGHT ITMO REFINERY ROAD., TURN LEFT INTO JACK STREET DROP OFF, PROCEED STRAIGHT INTO PARLK ROAD DROP OFF, TURN RIGHT INTO RAILWAY STREET, DROP OFF, TURN LEFT INTO GERMISTON STATION TAXI RANK.
- 7.1.1.2 GERMISTON STATION MAIN TAXI RANK (Origin), MIDRAND MAIN TAXI RANK (Destination) -GPEMM(GGTA)0909(1001N31001KO10055600)FROM GERMISTON STATION TAXI RANK LOAD, TURN TURN RIGHT INTO PLANTATION STREET, TURN RIGHT INTO RAND ROAD, TURN LEFT INTO PARK STREET , TURN LEFT INTO JACK STREET, PROCEED STRAIGHT INTO M2 WEST, TURN RIGHT INTO N3 NORTH , TURN RIGHT INTO MODDERFONTEIN OFF RAMP, DROP OFF AND LOAD, RETURN BACK TO N3 NORTH, TURN RIGHT INTO N1 NORTH, TURN RIGHT INTO ALANDALE ROAD, TURN LEFT INTO OLD PRETORIA ROAD DROP OFF AND LOAD AND RETURN BACK SAME ROUTE TO GERMISTON STATION TAXI RANK.
- 7.1.1.2 GERMISTON STATION MAIN TAXI RANK (Origin), EASTGATE MAIN TAXI RANK @ THE SHOPPING CENTRE (Destination) - GPEMM(GGTA)0908.A2(1001N31001LD00055599)FROM GERMISTON STATION TAXI RANK LOAD,PROCEED STRAIGHT AND JOIN PLANTATION ROAD,TURN RIGHT INTO RAND ROAD,TURN LEFT INTO PARK STREET,TURN LEFT INTO JACK STREET,PROCEED STRAIGHT AND JOIN M2 WEST,PROCEED STRAIGHT AND JOIN N3 NORTH,VAN BUREN OFF RAMP DROP OFF AND LOAD,PROCEED STRSIGHT AND JOIN VANDEN LINDEN ROAD DROP OFF AND LOAD,TUTRN LEFT ITNO SMITH ROAD DROP OFF AND LOAD,TURN RIGHT ITNO ABROATH ROAD DROP OFF AND LOAD,.TUTRN LEFT ITNO VISCOUNT ROAD,TURN LEFT INTO EAST GATE SHOPPING CENTRE DROP OFF AND LOAD AND RREWTURNBACK SAME ROUTE TO GERMISTON STATION TAXI RANK.
- 7.1.1.2 GERMISTON STATION MAIN TAXI RANK (Origin), EASTGATE MAIN TAXI RANK @ THE SHOPPING CENTRE (Destination) - GPEMM(GGTA)0908.A1(1001N31001LD00055597)FROM GERMISTON STATION TAXI RANK LOAD,TURN RIGHT INTO HIGH ROAD,TURN RIGHT INTO PARK ROAD,TURN RIGHT INTO JOUBERT STREET,TURN LEFT INTO ODENDAAL ROAD,TURN RIGHT INTO MEYER STREET,PROCEED STRAIGHT AND JOIN RISSIK STREET,TURN LEFT INTO MAIN REEF ROAD DROP OFF AND LOAD,PROCEED STRAIGHT AND JOIN SHAMROCK ROAD DROP OFF AND LOAD,PROCEED STRAIGHT AND JOIN A.G. DE WET ROAD,DROP OFF AND LOAD,TURN LEFT INTO KLOOF ROAD DROP OFF AND LOAD,TURN RIGHT INTO KINGSROAD DROP OFF AND LOAD,TURN LEFT INTO VAN BUREN ROAD DROP OFF AND LOAD,PROCEED STRAIGHT AND JOIN SMITH DROP OFF, TURN RIGHT INTO BRAAD FORD ROAD DROP OFF, TURN LEFT INTO VISCOUNT ROAD TURN LEFT INTO EASTGATE SHOPPING CENTRE TAXI RANK DROP OFF AND LOAD, AND RETURN BACK SAME ROUTE TO GERMISTON STATION TAXI RANK.
- 7.1.1.2 GERMISTON STATION MAIN TAXI RANK (Origin), EASTGATE MAIN TAXI RANK @ THE SHOPPING CENTRE (Destination) - GPEMM(GGTA)0908(1001N31001LD00055596)FROM GERMISTON STATION TAXI RANK LOAD, TURN RIGHT INTO PLANTATION STREET, TURN RIGHT INTO RAND ROAD, TURN LEFT INTO PARK STREET , TURN LETF INTO JACK STREET, TURN RIGHT INTO MEYER STREET, TURN LEFT INTO EXODUS STREET, TURN LEFT INTO MAIN REEF ROAD, PROCEED STRAIGHT AND JOIN STANHOPE STREET, TURN RIGHT INTO MULLINS STREET, TURN RIGHT INTO OXFORD ROAD DROP OFF AND LOAD, TURN LEFT INTO SMITH ROAD DROP OFF AND LOAD, TURN RIGHT INTO BRAADFORD ROAD DROP OFF , TURN LEFT INTO VISCOUNT ROAD, TURN LEFT INTO EASTGATE SHOPPING CENTRE TAXI RANK DROP OFF AND LOAD,

RETURN ROUTE: RETURN BACK SAME ROUTE UNTIL EXODUS STREET, PROCEED STRAIGHT AND JOIN VICTORIA STREET, TURN LEFT INTO JACK STREET, PROCEED STRAIGHT AND JOIN RAILWAY STREET, TURN LEFT INTO GERMISTON STATION TAXI RANK.

ALTERNATIVE RETURN ROUTE: FROM EASTGATE TAXI RANK ,TURN LEFT INTO BRAAD FORD STREET,PROCEED STRAIGHT INTO N12,PROCEED STRAIGHT AND JOIN N3,OFF RAMP INTO REFINERY,TURN LEFT INTO JACK STREET AND RETURN BACK SAME ROUTE TO GERMISTON STATION TAXI RANK.

- 7.1.1.3 GERMISTON STATION MAIN TAXI RANK (Origin), TEMBISA THITENG TAXI RANK (Destination) -GPEMM(GGTA)0907.A1(1001N31001MK00055595)FROM GERMISTON STATION TAXI RANK LOAD, TURN RIGHT INTO PLANTATION ROAD, TURN RIGHT INTO RAND ROAD, TURN LEFT IN TO PARK ROAD, TURN RIGHT INTO MEYERS STREET, PROCEED STRRAIGHT INTO JOHAN RISSIK ROAD DROP OFF AND LOAD, PROCEED STRAIGHT INTO MAY DEEP ROAD TO PARK ROAD TURN RIGHT TO MEYER STREET, DROP OFF AND LOAD, TURN LEFT INTO MAIN REEF ROAD, PROCEEED STRAIGHT INTO SHAMROCK ROAD DROP OFF AND LOAD, PROCEED STRAIGHT INTO A.G. DE WET AVENUE, DROP OFF AND LOAD, PROCEED STRAIGHT INTO EDENVALE ROAD, TURN RIGHT INTO DICKCAM ROAD, TURN RIGHT INTO HERMAN STREET DROP OFF AND LOAD, TURN LEFT INTO SHERLTON STREET, TURN RIGHT INTO SAND VALLE ROAD, PROCEED STRAIGHT INTO BRABAZONE ROAD, TURN LEFT INTO ISANDO ROAD, PROCEED STRAIGHT INTO ZUURFONTEIN ROAD DROP OFF AND LOAD, PROCEED STRAIGHT INTO ANDREW MAPHETHO DRIVE, DROP OFF AND LOAD, TURN RIGHT INTO BENJI STREET, TURN LEFT INTO THITENG TAXI RANK DROP OFF AND LOAD AND RETURN BACK SAME ROUTE TO GERMISTON STATION TAXI RANK.
- 7.1.1.3 GERMISTON STATION MAIN TAXI RANK (Origin), TEMBISA THITENG TAXI RANK (Destination) -GPEMM(GGTA)0907(1001N31001MK00055594)FROM GERMISTON STATION TAXI RANK LOAD, TURN RIGHT INTO PLANTATION ROAD,TURN RIGHT INTO RAND ROAD,TURN LEFT IN TO PARK ROAD,TURN RIGHT INTO MEYERS STREET,PROCEED STRAIGHT INTO JOHAN RISSIK ROAD DROP OFF AND LOAD,PROCEED STRAIGHT INTO MAY DEEP ROAD TO PARK ROAD TURN RIGHT TO MEYER STREET,TURN RIGHT INTO MILNER STREET,PROCEED STRAIGHT INTO KESWICK STREET,TURN LEFT INTO STANLEY STREET,TURN RIGHT INTO MAIN REEF ROAD,TURN LFET INTO HOMESTEAD ROAD,PROCEED STRAIGHT INTO ACACIA ROAD,PROCEED STRAIGHT INTO BARBARA ROAD,TURN RIGHT INTO ELECTRON AVENUE,DROP OFF AND LOAD,TURN LEFT INTO ISANDO ROAD,DROP OFF AND LOAD,PROCEED STRAIGHT INTO ZUURFONTEIN ROAD DROP OFF AND LOAD,PROCEED STRAIGHT INTO ANDREW MAPHETHO DRIVE,DROP OFF AND LOAD,TURN RIGHT INTO BENJI STREET,TURN LEFT INTO THITENG TAXI RANK DROP OFF AND LOAD AND RETURN BACK SAME ROUTE TO GERMISTON STATION TAXI RANK.
- 7.1.1.3 GERMISTON STATION MAIN TAXI RANK (Origin), SEBENZA TAXI RANK (Destination) -GPEMM(GGTA)0906(1001N31001UQ00055593)FROM GERMISTON STATION TAXI RANK LOAD, TURN RIGHT INTO PLANTATION ROAD, TURN RIGHT INTO RAND ROAD, TURN LEFT IN TO PARK ROAD, TURN RIGHT INTO MEYERS STREET, PROCEED STRAIGHT INTO JOHAN RISSIK ROAD DROP OFF AND LOAD,PROCEED STRAIGHT INTO MAY DEEP ROAD TO PARK ROAD TURN RIGHT TO MEYER STREET, DROP OFF AND LOAD, TURN LEFT INTO MAIN REEF ROAD, PROCEEED STRAIGHT INTO SHAMROCK ROAD DROP OFF AND LOAD, PROCEED STRAIGHT INTO A.G. DE WET AVENUE, DROP OFF AND LOAD,PROCEED STRAIGHT INTO DICKCAM ROAD, TURN RIGHT INTO HERMAN STREET DROP OFF AND LOAD,TURN LEFT INTO SHERLTON STREET DROP OFF AND LOAD,PROCEED STRAIGHT INTO BESCHANA ROAD DROP OFF AND LOAD,TURN RIGHT INTO VENDA ROAD DROP OFF AND LOAD,TURN LEFT INTO BEUKES ROAD DROP OFF AND LOAD,TURN RIGHT INTO VENDA ROAD DROP OFF AND LOAD,TURN LEFT INTO BEUKES ROAD DROP OFF AND LOAD,TURN RIGHT INTO BEWBES NORTH ROAD,TURN RIGHT INTO SEBENZA TAXI RANK DROP OFF AND LOAD AND

RETURN ROUTE: RETURN BACK UNTIL GERMISTON, TURN RIGHT INTO VICTORIA STREET, TURN LEFT INTO PARK ROAD DRO OFF, TURN RIGHT INTO RAILWAY STREET, DROP OFF, AND TURN LEFT INTO GERMISTON STATION TAXI RANK.

- 7.1.1.3 GERMISTON STATION MAIN TAXI RANK (Origin), EDENMALL TAXI RANK (Destination) -GPEMM(GGTA)0905(1001N31001MN00055592)FROM GERMISTON STATION TAXI RANK LOAD,TURN RIGHT INTO PLANTATION ROAD,TURN RIGHT INTO RAND ROAD,TURN LEFT IN TO PARK ROAD,TURN RIGHT INTO MEYERS STREET,PROCEED STRRAIGHT INTO JOHAN RISSIK ROAD DROP OFF AND LOAD,PROCEED STRAIGHT INTO MAY DEEP ROAD TO PARK ROAD TURN RIGHT TO MEYER STREET,DROP OFF AND LOAD,TURN LEFT INTO MAIN REEF ROAD,PROCEEED STRAIGHT INTO SHAMROCK ROAD DROP OFF AND LOAD,TURN RIGHT INTO CHURCH HILL AVENUE,PROCEED STRAIGHT INTO SHAMROCK ROAD DROP OFF AND LOAD,TURN RIGHT INTO A.G. DE WET AVENUE,DROP OFF AND LOAD,PROCEED STRAIGHT INTO EDENVALE ROAD DROP OFF AND LOAD,PROCEED STRAIGHT INTO VAN RIEBEECK AVENUE DROP OFF AND LOAD,TURN RIGHT INTO 3RD STREET,TURN LEFT INTO VOORTREKKER STREET,TURN LEFT INTO EDEN MALL TAXI RANK DROP OFF AND LOAD AND RETURN BACK SAME ROUTE TO GERMISTON STATION TAXI RANK.
- 7.1.1.3 GERMISTON STATION MAIN TAXI RANK (Origin), EDENVALE EXTENSION 1 TEMPORARY ALLOCATED TAXI RANK (Destination) GPEMM(GGTA)0904(1001N31001UP00055586)FROM GERMISTON STATION TAXI RANK

LOAD, TURN RIGHT INTO PLANTATION ROAD, TURN RIGHT INTO RAND ROAD, TURN LEFT IN TO PARK ROAD, TURN RIGHT INTO MEYERS STREET, PROCEED STRAIGHT INTO JOHAN RISSIK ROAD DROP OFF AND LOAD, PROCEED STRAIGHT INTO MAY DEEP ROAD TO PARK ROAD TURN RIGHT TO MEYER STREET, DROP OFF AND LOAD, TURN LEFT INTO MAIN REEF ROAD, PROCEEED STRAIGHT INTO SHAMROCK ROAD DROP OFF AND LOAD, TURN RIGHT INTO CHURCH HILL AVENUE, PROCEED STRAIGHT INTO MAIN ROAD DROP OFF AND LOAD, TURN RIGHT INTO A.G. DE WET AVENUE, DROP OFF AND LOAD, PROCEED STRAIGHT INTO EDENVALE ROAD DROP OFF AND LOAD, PROCEED STRAIGHT INTO EDENVALE ROAD DROP OFF AND LOAD, PROCEED STRAIGHT INTO VAN RIEBEECK AVENUE DROP OFF AND LOAD AND RETURN BACK SAME ROUTE TO GERMISTON STATION TAXI RANK.

- 7.1.1.3 GERMISTON STATION MAIN TAXI RANK (Origin), EASTLEIGH COMMUTA CENTRE TAXI RANK (EDENVALE) (Destination) - GPEMM(GGTA)0903.A2(1001N31001UO00055583)FROM GERMISTON STATION TAXI RANK LOAD, TURN RIGHT INTO PLANTATION ROAD, TURN RIGHT INTO RAND ROAD, TURN LEFT IN TO PARK ROAD, TURN RIGHT INTO MEYERS STREET, PROCEED STRAIGHT INTO JOHAN RISSIK ROAD DROP OFF AND LOAD, PROCEED STRAIGHT INTO MAY DEEP ROAD TO PARK ROAD TURN RIGHT TO MEYER STREET, DROP OFF AND LOAD, TURN LEFT INTO MAIN REEF ROAD, PROCEEED STRAIGHT INTO SHAMROCK ROAD DROP OFF AND LOAD, TURN RIGHT INTO CHURCH HILL AVENUE, PROCEED STRAIGHT INTO MAIN ROAD DROP OFF AND LOAD, TURN RIGHT INTO A.G. DE WET AVENUE, DROP OFF AND LOAD, PROCEED STRAIGHT INTO BENVALE ROAD DROP OFF AND LOAD, PROCEED STRAIGHT INTO VAN RIEBEECK AVENUE DROP OFF AND LOAD, TURN RIGHT INTO POT GIETER STREET DROP OFF AND LOAD, PROCEED STRAIGHT AND JOIN EDENVALE ROAD DROP OFF AND LOAD, PROCEED STRAIGHT INTO EASTLEIGH TAXI RANK DROP OFF AND LOAD, AND RETURN BACK SAME ROUTE TO GERMISTON STATION TAXI RANK
- 7.1.1.3 GERMISTON STATION MAIN TAXI RANK (Origin), EASTLEIGH COMMUTA CENTRE TAXI RANK (EDENVALE) (Destination) - GPEMM(GGTA)0903.A1(1001N31001U000055582)FROM GERMISTON STATION TAXI RANK LOAD, TURN RIGHT INTO PLANTATION ROAD, TURN RIGHT INTO RAND ROAD, TURN LEFT IN TO PARK ROAD, TURN RIGHT INTO MEYERS STREET, PROCEED STRAIGHT INTO JOHAN RISSIK ROAD DROP OFF AND LOAD, PROCEED STRAIGHT INTO MAY DEEP ROAD TO PARK ROAD TURN RIGHT TO MEYER STREET, DROP OFF AND LOAD, TURN LEFT INTO MAIN REEF ROAD, PROCEEED STRAIGHT INTO SHAMROCK ROAD DROP OFF AND LOAD, TURN RIGHT INTO CHURCH HILL AVENUE, PROCEED STRAIGHT INTO MAIN ROAD DROP OFF AND LOAD, TURN RIGHT INTO A.G. DE WET AVENUE, DROP OFF AND LOAD, PROCEED STRAIGHT INTO BENVALE ROAD DROP OFF AND LOAD, PROCEED STRAIGHT INTO VAN RIEBEECK AVENUE DROP OFF AND LOAD, TURN RIGHT INTO 2ND STREET, DROP OFF AND LOAD, TURN LEFT INTO MAIN ROAD, DROP OFF AND LOAD, PROCEED STRAIGHT INTO EASTLEIGH COMMUNITY MAIN TAXI RANK DROP OFF AND LOAD.

RETURN ROUTE: TURN RIGHT INTO MAIN ROAD, TURN LEFT INTO EDENVALE ROAD, PROCEED STRAIGHT AND TURN RIGHT INTO HOUT STREET DROP OFF AND LOAD, AND RETURN BACK SAME ROUTE TO GERMISTON STATION TAXI RANK.

ALTERNATIVE RETURN ROUTE: TURN LEFT INTO MAIN ROAD, PROCEED STRAIGHT AND TURN RIGHT INTO HOUT STREET DROP OFF AND LOAD, AND RETURN BACK SAME ROUTE TO GERMISTON STATION TAXI RANK.

7.1.1.3 GERMISTON STATION MAIN TAXI RANK (Origin), EASTLEIGH COMMUTA CENTRE TAXI RANK (EDENVALE) (Destination) - GPEMM(GGTA)0903(1001N31001U000055581)FROM GERMISTON STATION TAXI RANK LOAD, TURN RIGHT INTO PLANTATION ROAD, TURN RIGHT INTO RAND ROAD, TURN LEFT IN TO PARK ROAD, TURN RIGHT INTO MEYERS STREET, PROCEED STRRAIGHT INTO JOHAN RISSIK ROAD DROP OFF AND LOAD, PROCEED STRAIGHT INTO MAY DEEP ROAD TO PARK ROAD TURN RIGHT TO MEYER STREET, DROP OFF AND LOAD, TURN LEFT INTO MAIN REEF ROAD, PROCEEED STRRAIGHT INTO SHAMROCK ROAD DROP OFF AND LOAD, PROCEED STRAIGHT INTO A.G. DE WET AVENUE, DROP OFF AND LOAD, PROCEED STRAIGHT INTO EDENVALE ROAD DROP OFF AND LOAD, PROCEED STRAIGHT INTO VAN RIEBEECK AVENUE DROP OFF AND LOAD, TURN RIGHT INTO 2ND STREET, DROP OFF AND LOAD, TURN LEFT INTO MAIN ROAD, DROP OFF AND LOAD, PROCEED STRAIGHT INTO EASTLEIGH COMMUNITY MAIN TAXI RANK DROP OFF AND LOAD.

RETURN ROUTE: TURN RIGHT INTO MAIN ROAD, PROCEED STRAIGHT AND TURN RIGHT INTO HOUT STREET DROP OFF AND LOAD, AND RETURN BACK SAME ROUTE TO GERMISTON STATION TAXI RANK.

7.1.1.3 EASTGATE MAIN TAXI RANK @ THE SHOPPING CENTRE (Origin), EDENMALL TAXI RANK (Destination) -GPEMM(GGTA)0902(1001LD1001MN00055580)FROM EAST GATE SHOPPING CENTRE TAXI RANK LOAD,TURN LEFT INTO BRAAD FORD STREET,TURN RIGHT INTO VISCOUNT ROAD, TURN LEFT INTO ABROATH ROAD,TURN LET INTO VAN DER LINDEN ROAD DROP OFF AND LOAD,TURN RIGHT INTO BOEING WEST DROP OFF AND LOAD,PROCEED STRAIGHT INTO CIVIC DRIVE DROP OFF AND LOAD,TURN LEFT INTO PEN HURST STREET DROP OFF AND LOAD,TURN RIGHT INTO FAIRWAY AVENUE DROP OFF AND LOAD,TURN RIGHT INTO MARAIS STREET DROP OFF AND LOAD, TURN LET INTO BOEING EAST DROP OFF AND LOAD,TURN LEFT INTO 1ST STREET DROP OFF AND LOAD,TURN RIGHT INTO 2ND STREET DROP OFF AND LOAD,TURN LEFT INTO VOORTREKKER STREET DROP OFF AND LOAD,TURN RIGHT INTO EDENMALL TAXI RANK DROP OFF AND LOAD.

RETURN ROUTE : FROM EDENMALL TAXI RANK, TURN RIGHT INTO VOORTREKKER STREET, TURN RIGHT INTO

3RD STREET, TURN LEFT INTO 8TH STREET LOAD, TURN RIGHT INTO HOWARD ROAD DROP OFF AND LOAD, TURN LEFT INTO 1ST STREET AND RETURN BACK SAME ROUTE TO EASTGATE SHOPPING CENTRE TAXI RANK.

7.1.1.3 EASTGATE MAIN TAXI RANK @ THE SHOPPING CENTRE (Origin), ELANDSFONTEIN STATION TAXI RANK (Destination) - GPEMM(GGTA)0901.A2(1001LD1000IP00055579)FROM EASTGATE SHOPPING CENTRE TAXI RANK LOAD, TURN LEFT INTO BRAADFORD ROAD, PROCEED STRAIGHT INTO N12, PROCEED STRAIGHT AND TURN LEFT INTO KRAFT ROAD, TURN LEFT INTO AMBER ROAD, TURN RIGHT INTO ELANDSFONTEIN STATION TAXI RANK.

RETURN ROUTE: TURN RIGHT INTO AMBER ROAD, TURN LEFT ITNO SERENADE STREET, TURN RIGHT INTO ATLAS ROAD, AND RETURN BACK SAME ROUTE TO EASTGATE SHOPPING CENTRE TAXI RANK.

7.1.1.4 EASTGATE MAIN TAXI RANK @ THE SHOPPING CENTRE (Origin), ELANDSFONTEIN STATION TAXI RANK (Destination) - GPEMM(GGTA)0901.A1(1001LD1000IP00055578)FROM EASTGATE SHOPPING CENTRE TAXI RANK LOAD,TURN RIGHT INTO BRAADFORD ROAD,TURN LEFT INTO NICOL ROAD,TURN RIGHT INTO ABROATH ROAD,TURN LEFT INTO SMITH ROAD,PROCEED STRAIGHT AND JOIN KLOOF, TURN LEFT INTO VAN BUREN STREET DROP OFF AND LOAD,PROCEED STRAIGHT AND JOIN NORTH REEF ROAD DROP OFF AND LOAD,TURN LEFT INTO SAM GREEN ROAD DROP OFF AND LOAD,PROCEED STRAIGHT AND JOIN TUNEY STREET, TURN LEFT INTO BARBARA STREET,TURN RIGHT INTO OLIFANTS STREET,PROCEED STRAIGHT AND JOIN SERENADE ROAD,TURN LEFT INTO ELANDFONTEIN STATION TAXI RANK DROP OFF AND LOAD.

RETURN ROUTE: TURN RIGHT INTO AMBER ROAD, TURN LEFT ITNO SERENADE STREET, TURN RIGHT INTO ATLAS ROAD, AND RETURN BACK SAME ROUTE TO EASTGATE SHOPPING CENTRE TAXI RANK.

7.1.1.4 EASTGATE MAIN TAXI RANK @ THE SHOPPING CENTRE (Origin), ELANDSFONTEIN STATION TAXI RANK (Destination) - GPEMM(GGTA)0901(1001LD1000IP00055577)FROM EASTGATE SHOPPING CENTRE TAXI RANK LOAD, TURN RIGHT INTO BRAADFORD ROAD, TURN LEFT INTO SMITH ROAD DROP OFF AND LOAD, PROCEED STRAIGHT INTO KLOOF STREET DROP OFF AND LOAD, TURN LEFT INTO VAN BUREN STREET DROP OFF AND LOAD, PROCEED STRAIGHT AND JOIN NORTH REEF ROAD DROP OFF AND LOAD, TURN LEFT INTO BARBARA ROAD DROP OFF AND LOAD, TURN RIGHT INTO ATLAS ROAD DROP OFF AND LOAD, TURN LEFT INTO CRAFT ROAD DROP OFF AND LOAD, TURN LEFT INTO AMBER STREET DROP OFF AND LOAD, TURN RIGHT INTO ELANDFONTEIN STATION TAXI RANK DROP OFF AND LOAD.

RETURN ROUTE: TURN RIGHT INTO AMBER ROAD, TURN LEFT INTO SERENADE STREET, TURN RIGHT INTO ATLAS ROAD, AND RETURN BACK SAME ROUTE TO EASTGATE SHOPPING CENTRE TAXI RANK.

| 1) AOGPGP0119423 2) S.M MOTJELELE 5704280627086 | 3) 550 INGADI STREET, LANGAVILLE EXT 2/SPRINGS, |
|--|--|
| 7 | EKURHULENI, 1550 SPRINGS TAXI ASSOCIATION |
| not available New OL 6) | 5) 1 x 15 (Seating) Gazette Number: EKU - New OL EXP 04 (26 Jun 2016) |

- 7.1.) Proposed List of Routes
- 7.1.1.) Minibus taxi-type service
- 7.1.1.1. SPRINGS MAIN TAXI RANK (Origin), IMPUMELELO ROAD TEMPORARY ALLOCATED TAXI RANK(DEVON) (Destination) - GPEMM(STA)2221(1001OG1001VA00056020)FROM SPRINGS MAIN TAXI RANK LOAD, TURN LEFT INTO FIRST STREET, TURN RIGHT INTO FIRST AVENUE, PROCEED AND JOIN 3RD STREET, TUTRN LEFT ITNO ERMELO ROAD R29, PROCEED STRAIGHT AND PASS ENDICOTT DROP OFF AND LOAD, PROCEED STRAIGHT AND PASS DEVON DROP OFF AND LOAD AND RETURN BACK SAME ROUTE TO SPRINGS MAIN TAXI RANK.
- 7.1.1.2. SPRINGS MAIN TAXI RANK (Origin), DAVEYTON MAIN TAXI RANK (Destination) -GPEMM(STA)2219(1001OG1001K000056019)FROM SPRINGS MAIN TAXI RANK LOAD, TURN LEFT INTO FIRST STREET, TURN RIGHT TO FIRST AVENUE, TURN LEFT INTO FOURTH AVENUE, TURN RIGHT INTO PAUL KRUGER ROAD, TURN RIGHT INTO HEILD STREET, TURN LEFT INTO EISELEN STREET, DROP OFF, PROCEED STRAIGHT INTO DAVEYTON TAXI RANK DROP OFF AND LOAD AND RETURN BACK SAME ROUTE TO SPRINGS MAIN TAXI RANK.
- 7.1.1.3. MAJOLA TAXI RANK(KWA THEMA) (Origin), NATALSPRUIT HOSPITAL TAXI RANK IN KATLEHONG (Destination) -GPEMM(STA)2218(10000L1001L500056018)FROM MAJOLA TAXI RANK LOAD, TURN LEFT INTO MAJOLA STREET, TURN LEFT INTO THEMA ROAD, TURN LEFT INTO WEST ROAD, PROCEED STRAIGHT AND JOIN ALBERTON ROAD, TURN LEFT INTO TSWELOPELE, TURN RIGHT INTO KGOTSO PROCEED STRAIGHT AND TURN LEFT INTO NATALSPRUIT HOSPITAL TAXI RANK DROP OFF AND LOAD AND RETURN BACK SAME ROUTE TO SPRINGS MAIN TAXI RANK.

- 7.1.1.4. SPRINGS MAIN TAXI RANK (Origin), BRAKPAN TAXI RANK (Destination) -GPEMM(STA)2216(1001OG10010700056017)FROM SPRINGS MAIN TAXI RANK LOAD, TURN RIGHT AT FIRST STREET, TURN RIGHT AT MAIN REEF ROAD DROP OFF AND LOAD, PROCEED STRAIGHT INTO TRAFFIC CIRCLE AND JOIN OLYMPIA, TURN RIGHT INTO PRICE GEORGE STREET M46, TURN LEFT INTO THOMAS STREET, TURN RIGHT INTO TWEEDY STREET, PROCEED STRAIGHT AND JOIN STATION ROAD INTO BRAKPAN STATION TAXI RANK DROP OFF AND LOAD AND RETURN BACK SAME ROUTE TO SPRINGS MAIN TAXI RANK.
- 7.1.1.5. SPRINGS MAIN TAXI RANK (Origin), LAS VEGAS TAXI RANK (ETWATWA) (Destination) -GPEMM(STA)2215(1001OG1001K800056016)FROM SPRINGS MAIN TAXI RANK LOAD, TURN LEFT INTO FIRST STREET, TURN RIGHT TO FIRST AVENUE, TURN LEFT INTO SECOND STREET, TURN RIGHT WELGEDAGT ROAD (R555,) TURN RIGHT INTO N12 WITBANK ROAD, PROCEED STRAIGHT AND JOIN HOLLFONTEIN ROAD, TURN LEFT INTO EISELEN STREET, PROCEED STRAIGHT UNTIL LASVEGAS TEMPORARY ALLOCATED TAXI RANK DROP OFF AND LOAD AND RETURN BACK SAME ROUTE TO SPRINGS MAIN TAXI RANK.
- 7.1.1.6. SPRINGS MAIN TAXI RANK (Origin), JOHANNESBURG PARK CITY MAIN TAXI RANK (Destination) -GPEMM(STA)2211(1001OG1001S010056015)FROM SPRINGS MAIN TAXI RANK LOAD, TURN RIGHT INTO FIRST STREET RIGHT, TURN RIGHT INTO MAIN REEF ROAD, TURN LEFT INTO PLANTATION ROAD, TURN RIGHT INTO WEST ROAD R554, TURN LEFT INTO TONK METER ROAD, TURN RIGHT INTO N17, PROCEED STRAIGHT AND OFF RAMP INTO WEMMER PAN ROAD, TURN LEFT INTO FRINNEL ROAD, TURN RIGHT INTO ROSSETTENVILLE ROAD, PROCEED STRAIGHT AND JOIN VON WILLIEGH, TURN RIGHT INTO KLEIN STREET, TURN LEFT INTO PLEIN STREET, TURN LEFT INTO PLEIN STREET, TURN RIGHT INTO RISSIK STREET, TURN RIGHT INTO DE VILLERS STREET, TURN LEFT INTO WANDERERS STREET, TURN LEFT INTO JOHANNEBURG PARK CITY TAXI RANK DROP OFF AND LOAD AND RETURN BACK SAME ROUTE TO SPRINGS MAIN TAXI RANK.
- 7.1.1.7. SPRINGS MAIN TAXI RANK (Origin), BENONI STATION TAXI RANK (Destination) -GPEMM(STA)2207.A1(1001OG1000P100056014)FROM SPRINGS MAIN TAXI RANK LOAD, TURN LEFT INTO FIRST STREET, TURN RIGHT INTO FIRST AVENUE, TURN LEFT INTO FOURTH AVENUE, TURN RIGHT INTO PAUL KRUGER ROAD, TURN LEFT INTO MAIN REEF ROAD R29, TURN LEFT INTO RANGE VIEW ROAD, TURN RIGHT INTO VOORTREKKER ROAD, TURN RIGHT INTO LAKESIDE MALL TAXI RANK DROP OFF, TURN LEFT INTO VOORTREKKER STREET, PROCEED STRAIGHT INTO AMPTHILL STREET, TURN RIGHT INTO HARPUR STREET, TURN LEFT INTO LIVERPOOL STREET, TURN RIGHT INTO LUTON STREET, INTO BENONI STATION TAXI RANK DROP OFF. RETURN ROUTE: FROM TAXI RANK TURN LEFT INTO LUTON STREET, TURNLEFT INTO LIVERPOOL STREET,

TURN RIGHT INTO HARPUR STREET, TURN RIGHT INTO RANGE VIEW ROAD, TURN LEFT INTO RANGE VIEW ROAD, TURN RIGHT INTO MAIN REEF ROAD AND RETURN BACK SAME ROUTE TO SPRINGS MAIN TAXI RANK.

- 7.1.1.8. SPRINGS MAIN TAXI RANK (Origin), BENONI STATION TAXI RANK (Destination) -GPEMM(STA)2207(1001OG1000P100056013)FROM SPRINGS MAIN TAXI RANK LOAD, TURN LEFT INTO FIRST STREET, TURN RIGHT INTO FIRST AVENUE, TURN LEFT INTO FOURTH AVENUE, TURN RIGHT INTO PAUL KRUGER ROAD, TURN LEFT INTO MAIN REEF ROAD R29, TURN LEFT INTO RANGE VIEW ROAD, TURN RIGHT INTO VOORTREKKEER ROAD, TURN LEFT INTO UPPER AVENUE, TURN LEFT INTO LIVERPOOL ROAD, TURN RIGHT INTO LUTON ROAD, PROCEED STRAIGHT INTO BENONI STATION TAXI RANK DROP OFF AND LOAD AND RETURN BACK SAME ROUTE TO SPRINGS MAIN TAXI RANK.
- 7.1.1.9. SPRINGS MAIN TAXI RANK (Origin), TUGELA -FERRY TAXI RANK (Destination) -GPEMM(STA)2206(1001OG1001YG00056428)FROM SPRINGS MAIN TAXI RANK LOAD TURN LEFT INTO FIRST STREET, TURN RIGHT INTO FIRST AVENUE, TURN LEWFT INTO ERMELO ROAD R29, TURN RIGHT INTO WIT ROAD , PROCEED STRAIGHT INTO NIGEL ROAR R51, PROCEED STRAIGHT AND JOIN R42, TURN LEFT INTO HARRYSMITH N3, OFF RAMP INTO NELSON MANDELA DRIVE , PROCEED STRAIGHT AND JOIN VOLRUST ROAD R23, PROCEED STRAIGHT INTO DAN PIENAAR STREET, TURN LEFT INTO JOUBERT STREET, TURN RIGHT INTO LANGSNEK STREET, TURN, LEFT INTO VOLKRUST TAXI RANK DROP OFF, TURN LEFT INTO ALLEN STREET, TURN RIGHT INTO KERKLAND STREET, TURN RIGHT INTO VOORTREKKER STREET, PROCEED STRAIGHT INTO NEW CASTLE ROAD N11 / R34, PROCEED STRAIGHT WITH VOORTREKKER STREET INTO NEW CASTLE TAXI RANK DROP OFF, PROCEED STRAIGHT WITH VOORTREKKER STREET, INTO KERKLAND STREET, TURN RIGHT INTO ALLEN STREET, PROCEED STRAIGHT INTO LADYSMITH ROAD N11, TURN LEFT INTO R68 DUNDEE ROAD, PROCEED STRAIGHT INTO KARREL LANDMAN STREET, PROCEED STRAIGHT INTO VICTORIA STREET, PROCEED STRAIGHT INTO DUNDEE MAIN TAXI RANK DROP OFF, TURN RIGHT INTO WILSON STREET, PROCEED STRAIGHT INTO GREYTOWN ROAD R33, PROCEED STRAIGHT INTO POMEROY STREET. TURN LEFT INTO POMEROY TAXI RANK DROP OFF.RETURN BACK TO POMEROY ROAD R33, PROCEED STRAIGHT INTO CHIEFS SKRAAL DROP OFF ALONG THE ROUTE, PROCEED STRAIGHT INTO NGIDI STORE DROP OFF, PROCEED STRAIGHT INTO TUGELA FERRY MAIN STREET, TURN LEFT INTO INKANYEZI CASH & CARRY COMPLEX, INTO TUGELA FERRY TAXI RANK DROP OFF AND LOAD AND RETURN BACK SAME ROUTE TO SPRINGS TAXI RANK.
- 7.1.1.1 SPRINGS MAIN TAXI RANK (Origin), NKOSI MAJOLA STREET (KWA THEMA) (Destination) -GPEMM(STA)2222(1001OG1001VB00056021)FROM SPRINGS MAIN TAXI RANK LOAD,TURN RIGHT AT FIRST STREET,TURN RIGHT AT MAIN REEF ROAD DROP OFF AND LOAD,PROCEED STRAIGHT AND TURN LEFT INTO PLANTATION ROAD DROP OFF AND LOAD,TURN RIGHT INTO WEST ROAD DROP OFF AND LOAD,TURN LEFT

INTO THEMA ROAD DROP OFF AND LOAD, TURN LEFT INTO JOB MASEKO DROP OFF AND LOAD, TURN RIGHT INTO NKOSI STREET DROP OFF AND LOAD, TURN LEFT INTO THEMA ROAD DROP OFF AND LOAD, TURN LEFT INTO MAJOLA STREET DROP OFF AND LOAD, TURN LEFT INTO KGASOANE STREET, DROP OFF AND LOAD, TURN RIGHT AT HLABANE DROP OFF AND LOAD, TURN LEFT INTO SHABANGU STREET DROP OFF AND LOAD, TURN LEFT INTO NKOSI STREET DROP OFF AND LOAD, TURN RIGHT INTO JOB MASEKO DROP OFF AND LOAD, TURN RIGHT INTO THEMA ROAD DROP OFF AND LOAD, TURN RIGHT INTO HABEDI STREET DROP OFF AND LOAD, TURN LEFT INTO VLAKFONTEIN ROAD, DROP OFF AND LOAD, TURN RIGHT INTO SPRINGS WEST ROAD DROP OFF AND LOAD, TURN LEFT INTO VLAKFONTEIN ROAD, DROP OFF AND LOAD, TURN RIGHT INTO SOUTH MAIN REEF ROAD DROP OFF AND LOAD, TURN LEFT INTO SPRINGS MAIN TAXI RANK DROP OFF AND LOAD.

- 7.1.1.1 SPRINGS MAIN TAXI RANK (Origin), DUDUZA NALA TAXI RANK (Destination) -GPEMM(STA)2225.A1(1001OG1001O600056032)FROM SPRINGS MAIN TAXI RANK LOAD, TURN RIGHT AT FIRST STREET, TURN RIGHT AT SOUTH MAIN REEF ROAD DROP OFF AND LOAD, TURN LEFT INTO PLANTATION ROAD DROP OFF AND LOAD, TURN RIGHT INTO SPRINGS WEST ROAD DROP OFF AND LOAD, TURN LEFT INTO TONKMETER ROAD DROP OFF AND LOAD, PROCEED STRAIGHT INTO SONNEKRAAL STREET DROP OFF, TURN LEFT INTO NDUDULA STREET DROP OFF, TURN LEFT INTO NALA STREET DROP OFF, TURN LEFT INTO DUDUZA NALA TAXI RANK DROP OFF AND LOAD AND RETURN BACK SAME ROUTE TO SPRINGS MAIN TAXI RANK.
- 7.1.1.1 SPRINGS MAIN TAXI RANK (Origin), DUDUZA NALA TAXI RANK (Destination) -GPEMM(STA)2225(1001OG10010600056031)FROM SPRINGS MAIN TAXI RANK LOAD, TURN RIGHT INTO FIRST STREET, TURN LEFT INTO FIFTH AVENUE, TURN RIGHT INTO THIRD STREET PROCEED THEN JOIN NIGEL ROAD PROCEED, PASS DUNNOTAR TAXI RANK, DROP OFF, TURN RIGHT TO VLAKFONTEIN ROAD DROP OFF, TURN LEFT INTO SONNERKRAAL ROAD, TURN LEFT INTO NDUDULA STREET,TURN LEFT INTO NALA STREET, TURN LEFT INTO DUDUZA NALA TAXI RANK DROP OFF AND LOAD AND RETURN BACK SAME ROUTE TO SPRINGS MAIN TAXI RANK.
- 7.1.1.1 SPRINGS MAIN TAXI RANK (Origin), ENSTRA TEMPORARY ALLOCATED TAXI RANK NEXT TO CARLETON PAPER AT 3RD STREET (Destination) - GPEMM(STA)2224(1001OG1001VJ00056030)FROM SPRINGS MAIN TAXI RANK LOAD,TURN LEFT INTO FIRST STREET,TURN LEFT INTO 1ST AVENUE,TURN LEFT INTO 4TH AVENUE,PROCEED STRAIGHT AND TURNN RIGHT INTO 3RD STREET, PROCEED STRAIGHT AND TURN RIGHT INTO ENSTRA TEMPORARAY ALLOCATED TAXI RANK INTO AT 3RD STREET DROP OFF AND LOAD AND RETURN BACK SAME ROUTE TO SPRINGS MAIN TAXI RANK.
- 7.1.1.1 SPRINGS MAIN TAXI RANK (Origin), SELCOURT TAXI RANK (Destination) -GPEMM(STA)2223.A1(1001OG1001VI00056029)FROM SPRINGS MAIN TAXI RANK LOAD, TURN RIGHT INTO FIRST STREET, TURN LEFT INTO 5TH AVENUE, TURN RIGHT AT THIRD STREET PROCEED STRAIGHT AND JOIN NIGEL ROAD, DROP OFF AND LOAD, TURN LEFT INTO DAVIS DRIVE DROP OFF AND LOAD, TURN LEFT INTO JAN SMUTS STREET DROP OFF AND LOAD, TURN RIGHT INTO WIT ROAD DROP OFF AND LOAD, TURN LEFT INTO JANSEN ROAD DROP OFF AND LOAD, TURN RIGHT INTO HASSETT ROAD DROP OFF AND LOAD, TURN RIGHT INTO COWAN ROAD DROP OFF AND LOAD, TURN RIGHT INTO BUTLER STREET, DROP OFF AND LOAD, TURN LEFT INTO WIT STREET DROP OFF AND LOAD, TURN RIGHT INTO CHARTERLAND AVENUE, DROP OFF AND LOAD, TURN LEFT INTO SELCOURT TAXI RANK DROP OFF AND LOAD.
- 7.1.1.1 SPRINGS MAIN TAXI RANK (Origin), SELCOURT TAXI RANK (Destination) -GPEMM(STA)2223(1001OG1001VI00056028)FROM SPRINGS MAIN TAXI RANK LOAD, TURN RIGHT AT FIRST STREET, TURN LEFT INTO 5TH AVENUE, TURN RIGHT AT THIRD STREET PROCEED STRAIGHT AND JOIN NIGEL ROAD, DROP OFF AND LOAD, TURN LEFT INTO CHARTERLAND AVENUE, TURN RIGHT INTO SELCOURT TAXI RANK DROP OFF AND LOAD.
- 7.1.1.1 SPRINGS MAIN TAXI RANK (Origin), EXTENSION 3(KWA THEMA) (Destination) -GPEMM(STA)2222.A6(1001OG1001VH00056027)FROM SPRINGS MAIN TAXI RANK LOAD, TURN RIGHT AT FIRST STREET, TURN RIGHT AT SOUTH MAIN REEF ROAD DROP OFF AND LOAD, TURN LEFT INTO PLANTATION ROAD DROP OFF AND LOAD, TURN RIGHT INTO SPRINGS WEST ROAD DROP OFF AND LOAD, TURN LEFT INTO TONKMETER ROAD DROP OFF AND LOAD, TURN RIGHT INTO KGASOANE STREET DROP OFF AND LOAD, TURN LEFT INTO MASEBENI STREET DROP OFF AND LOAD, TURN RIGHT INTO SEPTEMBER STREET DROP OFF AND LOAD, TURN LEFT INTO MARULE STREET DROP OFF AND LOAD, TURN RIGHT INTO KGASOANE STREET DROP OFF AND LOAD, TURN LEFT INTO JOE MZAMANE STREET DROP OFF AND LOAD AND RETURN BACK SAME ROUTE TO SPRINGS MAIN TAXI RANK.
- 7.1.1.1 SPRINGS MAIN TAXI RANK (Origin), EXTENSION 2 &4 (KWA THEMA) (Destination) -GPEMM(STA)2222.A5(1001OG1001VG00056026)FROM SPRINGS MAIN TAXI RANK LOAD, TURN RIGHT AT FIRST STREET, TURN RIGHT AT SOUTH MAIN REEF ROAD DROP OFF AND LOAD, TURN LEFT INTO PLANTATION ROAD DROP OFF AND LOAD, TURN RIGHT INTO SPRINGS WEST ROAD DROP OFF AND LOAD, TURN LEFT INTO TONKMETER ROAD DROP OFF AND LOAD, TURN RIGHT INTO RIETFONTEIN ROAD DROP OFF AND LOAD, TURN LEFT INTO JOE MZAMANE STREET DROP OFF AND LOAD, TURN LEFT INTO SAM NGEMA DRIVE DROP OFF

AND LOAD, TURN LEFT INTO KGASOANE STREET, DROP OFF AND LOAD , TURN RIGHT INTO MASEBENI STREET DROP OFF AND LOAD, TURN LEFT INTO MOJELA STREET DROP OFF AND LOAD AND RETURN BACK SAME ROUTE TO SPRINGS MAIN TAXI RANK DROP OFF AND LOAD.

- 7.1.1.1 SPRINGS MAIN TAXI RANK (Origin), EXTENSION 2 (KWA THEMA) (Destination) -GPEMM(STA)2222.A4(1001OG1001VF00056025)FROM SPRINGS MAIN TAXI RANK LOAD, TURN RIGHT AT FIRST STREET, TURN RIGHT AT SOUTH MAIN REEF ROAD DROP OFF AND LOAD, TURN LEFT INTO PLANTATION ROAD DROP OFF AND LOAD, TURN RIGHT INTO SPRINGS WEST ROAD DROP OFF AND LOAD, TURN LEFT INTO VLAKFONTEIN ROAD DROP OFF AND LOAD, PROCEED STRAIGHT AND JOIN JOE MZAMANE DRIVE DROP OFF AND LOAD, TURN LEFT INTO SAM NGEMA DRIVE DROP OFF AND LOAD, TURN RIGHT INTO KGASOANE STREET DROP OFF AND LOAD, TURN LEFT INTO SAM NGEMA DRIVE DROP OFF AND LOAD, TURN RIGHT INTO MARULE STREET DROP OFF AND LOAD, TURN LEFT INTO SEPTEMBER STREET DROP OFF AND LOAD, TURN LEFT INTO MASEBENI STREET DROP OFF AND LOAD, TURN RIGHT INTO KGASOANE STREET DROP OFF AND LOAD, TURN LEFT INTO MASEBENI STREET DROP OFF AND LOAD, TURN RIGHT INTO KGASOANE STREET DROP OFF AND LOAD, TURN LEFT INTO PLANTATION ROAD DROP OFF AND LOAD, TURN RIGHT INTO SOUTH MAIN REEF AND LOAD, TURN LEFT INTO PLANTATION ROAD DROP OFF AND LOAD, TURN RIGHT INTO SOUTH MAIN REEF ROAD, TURN LEFT INTO 1ST STREET, TURN LEFT INTO SPRINGS MAIN TAXI RANK.
- 7.1.1.1 SPRINGS MAIN TAXI RANK (Origin), HLALA -BADUZA STREET (KWA THEMA) (Destination) -GPEMM(STA)2222.A3(1001OG1001VE00056024)FROM SPRINGS MAIN TAXI RANK LOAD, TURN RIGHT AT FIRST STREET, TURN RIGHT AT SOUTH MAIN REEF ROAD DROP OFF AND LOAD, PROCEED STRAIGHT AND TURN LEFT INTO INDUSTRY ROAD DROP OFF AND LOAD, PROCEED STRAIGHT AND TURN RIGHT INTO WEST ROAD DROP OFF AND LOAD, TURN RIGHT INTO EPSTEIN ROAD DROP OFF AND LOAD, TURN LEFT INTO MEYER DRIVE DROP OFF AND LOAD, TURN RIGHT INTO PRINCE GEORGE STREET DROP OFF AND LOAD, TURN LEFT INTO FALCRUM ROAD DROP OFF AND LOAD, TURN RIGHT INTO SAN SALVADOR AVENUE. DROP OFF AND LOAD, PROCEED STRAIGHT AND TURN RIGHT INTO FALKRUM ROAD DROP OFF AND LOAD, PROCEED STRAIGHT INTO THEMA ROAD DROP OFF AND LOAD TURN LEFT INTO HABEDI STREET DROP OFF AND LOAD, TURN RIGHT INTO MOHLALA STREET DROP OFF AND LOAD, TURN LEFT INTO BADUZA STREET, TURN LEFT INTO SAM NGEMA DRIVE DROP OFF AND LOAD TURN RIGHT INTO MONARENG STREET DROP OFF AND LOAD, TURN RIGHT INTO SHABANGU STREET, DROP OFFN AND LOAD, TURN LEFT INTO NYAWENI STREET DROP OFF AND LOAD, TURN LEFT INTO PHOSWAYO STREET DROP OFF AND LOAD, TURN LEFT INTO RAMOTHIBE STREET DROP OFF AND LOAD, TURN LEFT INTO KGASOANE STREET, DROP OFF AND LOAD, TURN RIGHT INTO NCWADI STREET DROP OFF AND LOAD, TURN RIGHT INTO THEMA ROAD DROP OFF AND LOAD, PROCEED STRAIGHT INTO FALCRUM STREET DROP OFF AND LOAD, TURN RIGHT INTO PRINCE GEORGE STREET DROP OFF AND LOAD, TURN LEFT INTO MEYER DRIVE DROP OFF AND LOAD, TURN RIGHT INTO OFF ROAD DROP OF AND LOAD, TURN LEFT INTO SPRINGS WEST ROAD DROP OFF AND LOAD, TURN LEFT INTO INDUSTRIA ROAD DROP OFF AND LOAD, TURN LEFT INTO GOLD ROAD DROP OFF AND LOAD, PROCEED STRAIGHT INTO MAIN AVENUE DROP OFF AND LOAD, TURN RIGHT INTO SOUTH MAIN REEF ROAD DROP OFF AND LOAD, T URN LEFT INTO 1ST STREET DROP OFF AND LOAD, TURN LEFT INTO SPRINGS MAIN TAXI RANK.
- 7.1.1.2 SPRINGS MAIN TAXI RANK (Origin), REST IN PEACE SECTION (KWA THEMA) (Destination) -GPEMM(STA)2222.A2(1001OG1001VD00056023)FROM SPRINGS MAIN TAXI RANK LOAD, TURN RIGHT AT FIRST STREET, TURN RIGHT AT SOUTH MAIN REEF ROAD DROP OFF AND LOAD, TURN LEFT INTO PLANTATION ROAD DROP OFF AND LOAD, TURN RIGHT INTO SPRINGS WEST ROAD DROP OFF AND LOAD, TURN LEFT INTO VLAKFONTEIN ROAD DROP OFF AND LOAD, PROCEED STRAIGHT AND JOIN JOE MZAMANE DRIVE DROP OFF AND LOAD. TURN RIGHT INTO KGASOANE STREET DROP OFF AND LOAD, TURN LEFT INTO MOTLAPING STREET DROP OFF AND LOAD, TURN RIGHT INTO HUMA STREET DROP OFF AND LOAD, TURN LEFT INTO MARULE STREET DROP OFF AND LOAD, TURN RIGHT INTO BLOSSE STREET DROP OFF AND LOAD, TURN LEFT INTO RAMPELE STREET DROP OFF AND LOAD, TURN RIGHT INTO BLOSSE STREET DROP OFF AND LOAD, PROCEED STRAIGHT AND TURN RIGHT INTO NKOSI STREET DROP OFF AND LOAD, TURN LEFT INTO JOB MASEKO STREET DROP OFF AND LOAD, TURN RIGHT INTO THEMA ROAD DROP OFF AND LOAD, TURN RIGHT INTO SPRINGS WEST ROAD R554(WITPOORT) DROP OFF AND LOAD, PROCEED STRAIGHT AND TURN LEFT INTO 2ND STREET DROP OFF AND LOAD, TURN LEFT INTO 2ND AVENUE DROP OFF AND LOAD, TURN RIGHT INTO 1ST STREET, TURN LEFT INTO SPRINGS MAIN TAXI RANK DROP OFF AND LOAD.
- 7.1.1.2 SPRINGS MAIN TAXI RANK (Origin), KGASOANE STREET (KWA THEMA) (Destination) -GPEMM(STA)2222.A1(1001OG1001VC00056022)FROM SPRINGS MAIN TAXI RANK LOAD, TURN RIGHT AT FIRST STREET, TURN RIGHT AT MAIN REEF ROAD DROP OFF AND LOAD, PROCEED STRAIGHT AND TURN LEFT INTO PLANTATION ROAD DROP OFF AND LOAD, TURN RIGHT INTO WEST ROAD DROP OFF AND LOAD, TURN LEFT INTO THEMA ROAD DROP OFF AND LOAD, TURN RIGHT INTO JOB MASEKO DROP OFF AND LOAD, TURN LEFT INTO NKOSI STREET, DROP OFF AND LOAD, TURN RIGHT INTO SHABANGU STREET DROP OFF AND LOAD, TURN RIGHT INTO HLABANE STREET, DROP OFF AND LOAD .TURN LEFT INTO KGASOANE STREET DROP OFF AND LOA D, PROCEED STRAIGHT INTO RHOKANA STREET DROP OFF AND LOAD, TURN LEFT INTO NIGEL ROAD DROP OF AND LOAD, PROCEED STRAIGHT INTO 2ND STREET DROP OFF, AND LOAD, TURN LEFT INTO 2ND AVENUE DROP OFF AND LOAD, TURN RIGHT INTO 1ST STREET DROP OFF, TURN LEFT INTO SPRINGS MAIN TAXI RANK DROP OFF AND LOAD.

1) AOGPGP0119427 2) NW NHLAPO 4101095268084 3) 540 TWALA SECTION, KATLEHONG, KATLEHONG,

9 4) not available New OL

6)

1432 KATLEHONG PEOPLES TAXI ASSOCIATION 5) 1 x 14 (Seating) Gazette Number: EKU - New OL EXP 04 (26 Jun 2016)

7.1.) Proposed List of Routes

7.1.1.) Minibus taxi-type service

7.1.1.1. Natalspruit hospital (Kgotso Street) (Origin), Piet Retief (Piet Retief) (Destination) -

- GPEMM(KAPTA)1324A1(1000AH8201I410139170)FROM NATALSPRUIT TAXI RANK INTO KGOTSO STREET JOIN BLACK REEF ROAD, TURN RIGHT INTO DEKEMA ROAD, TURN LEFT INTO OSBORN ROAD, TURN RIGHT INTO SOUTH RAND FREEWAY N17 EAST PROCEED STRAIGHT TO LEANDRA, KINROSS, TRICHARD, BETHAL, ERMELO, TURN RIGHT INTO R65 TO AMSTERDAM DROP AND LOAD, TURN RIGHT INTO R33 TURN LEFT INTO N2 TO PIET RETIEF DROP AND LOAD, AND RETURN SAME ROUTE TO KATHLEHONG HOSPITAL TAXI RANK.
- 7.1.1.2. NATALSPRUIT HOSPITAL TAXI RANK IN KATLEHONG (Origin), ROETS (Vosloorus) (Destination) -GPEMM(KAPTA)1328A3(1001L51350X100139172)FROM NATALSPRUIT HOSPITAL TAXI RANK LOAD, TURN LEFT INTO HOSPITAL STREET, TURN RIGHT INTO SONTONGA STREET, TURN LEFT INTO VLAKPLAAS ROAD DROP OFF AND LOAD, PROCEED STRAIGHT INTO BARRY MARAIS DRIVE DROP OFF AND LOAD, TURN LEFT INTO MOKGAKWE STREET, TURN RIGHT INTO M.C BOTHA DRIVE, TURN LEFT INTO ROETS DRIVE DROP OFF AND LOAD, TURN LEFT TINTO NGUZA STREET TEMPORARY ALLOCATED TAXI RANK DROP OFF AND LOAD AND RETURN BACK SAME ROUTE TO KATHLEHONG HOSPITAL TAXI RANK.
- 7.1.1.3. GERMISTON MAIN TAXI RANK (Origin), SPRUITVIEW SHOPPING CENTRE (Destination) GPEMM(KAPTA)1320 (1001MM1001US00147797)FROM GERMISTON PARK RANK LOAD, PROCEED TO JACK STREET, KAHAN ROAD INTO M2, TURN LEFT INTO N3 SOUTH, TURN LEFT INTO LEONDALE ROAD TO PHUMULA DROP AND LOAD AT A TEMPORALY ALLOCATED RANK AND COME BACK WITH SAME ROAD TO SPRUITVIEW JOIN BRIECKFIELD ROAD, TURN RIGHT INTO O.P.J.SILUMA STREET, RIGHT INTO O.A.D. MAGAGULA CRESENT, U-TURNAND PROCEED WITH MAGAGULA, TURN LEFT INTO MOAGI STREET INTO SPRUITVIEW RETURN TO SPRUITVIEW SHOPPING CENTRE TAXI RANK DROP AND LOAD AND RETURN BACK SAME ROUTE TO GEMISTON PARK TAXI RANK.
- 7.1.1.4. NATALSPRUIT HOSPITAL TAXI RANK (Origin), GERMISTON STATION MAIN TAXI RANK (Destination) -GPEMM(KAPTA)1302A(1002451001N300147804) FROM NATALSPRUIT HOSPITAL TAXI RANK LOAD, TURN LEFT INTO HOSPITAL STREET, TURN LEFT INTO KGOTSO STREET DROP OFF AND LOAD, PROCEED STRAIGHT INTO MASAKHANE STREET DROP OFF AND LOAD, PROCEED STRAIGHT INTO BLACK REEF ROAD, TURN RIGHT INTO JUNCTION HILL INTO DEKEMA ROAD DROP OFF AND LOAD, TURN LEFT INTO OSBORN ROAD, DROP OFF AND LOAD, PROCEED STRAIGHT INTO WERBER ROAD, PROCEED STRAIGHT IN TO PRESIDENT STREET DROP OFF AND LOAD, TURN RIGHT INTO JACK STREET DROP OFF AND LOAD, PROCEED STRAIGHT AND JOIN PARK ROAD DROP OFF AND LOAD, TURN RIGHT INTO RAILWAY STREET, TURN LEFT INTO GERMISTON STATION TAXI RANK DROP OFF AND LOAD. RETURN ROUTE: FROM THE TAXI RANK TURN RIGHT INTO PLANTATION ROAD, TURN LEFT INTO RAILWAY STREET, TURN RIGHT INTO LINTON JONES, TURN LEFT INTO WERBER STREET AND RETURN BACK SAME ROUTE TO KATLEHONG HOSPITAL TAXI RANK.
- 7.1.1.5. MPHIKE STREET TEMPORARY TAXI RANK (KATLEHONG) (Origin), GERMISTON STATION MAIN TAXI RANK (Destination) - GPEMM(KAPTA)1301.A4(1352C11001N300139601)FROM MPHIKE TEMPORARY ALLOCATED TAXI RANK LOAD,TURN LEFT INTO SONTONGA STREET LOAD,TURN RIGHT INTO MASAKHANE STREET,DROP OFF AND LOAD,PROCEED STRAIGHT INTO BLACK REEF ROAD,PROCEED STRAIGHT INTO WITS RIFLES DRIVE DROP OFF AND LOAD,PROCEED STRAIGHT INTO RUSSEL ROAD DROP OFF AND LOAD,PROCEED STRAIGHT INTO LAKE ROAD DROP OFF AND LOAD DROP OFF AND LOAD,PROCEED STRAIGHT INTO JOUBERT STREET DROP OFF AND LOAD,TURN LEFT INTO MEYER STREET DROP OFF AND LOAD,TURN RIGHT INTO PARK STREET DROP OFF AND LOAD,TURN RIGHT INTO RAILWAY STREET DROP OFF AND LOAD,TURN LEFT INTO PLANTATION ROAD DROP OFF INTO GERMISTON STATION TAXI RANK DROP OFF AND LOAD.

RETURN ROUTE: FROM THE TAXI RANK TURN RIGHT INTO PLANTATION ROAD, TURN RIGHT INTO RAND ROAD, TURN LEFT INTO PARK ROAD, TURN LEFT INTO VICTORIA STREET, TURN RIGHT INTO GEORGE STREET, TURN LEFT INTO JOUBERT STREET AND RETURN BACK SAME ROUTE TO NATALSPRUIT HOSPITAL TAXI RANK.

ALTERNATIVE RETURN ROUTE: FROM THE TAXI RANK TURN RIGHT INTO PLANTATION ROAD, TURN LEFT INTO RAILWAY STREET, TURN RIGHT INTO OOSTHUIZEN STREET OR LINTON JONES STREET, PROCEED STRAIGHT AND JOIN POWER STREET, TURN LEFT INTO JOUBERT STREET AND RETURN BACK SAME ROUTE TO NATALSPRUIT HOSPITAL TAXI RANK.

7.1.1.6. SONTONGA TEMPORARY TAXI RANK (KATLEHONG) CNR. M7 & SONTONGA STR. (Origin), JOHANNESBURG METRO MALL TAXI RANK (Destination) - GPEMM(KAPTA)1313(1002331001RW10147703)FROM SONTONGA MALL

TAXI RANK LOAD, TURN RIGHT INTO SONTONGA ROAD, TURN RIGHT INTO VENUS STREET, PROCEED STRAIGHT AND TURN LEFT INTO MERCURY STREET, PROCEED STRAIGHT INTO BRICKFIELD ROAD, PROCEED STRAIGHT INTO LEONDALE ROAD, TURN LEFT INTO N3 NORTH, TURN LEFT INTO M2 WEST, TURN LEFT INTO JOE SLOVO DRIVE, TURN LEFT INTO MOSELEY STREET DROP OFF, TURN RIGHT INTO END STREET DROP OFF, TURN LEFT INTO JEPPE STREET DROP OFF, PROCEED STRAIGHT INTO SAUER STREET DROP OFF, TURN LEFT INTO PIM STREET, INTO BREE TAXI RANK DROP OFF AND LOAD.

RETURN ROUTE:FROM BREE TAXI RANK,PROCEED STRAIGHT INTO PIM STREET,TURN LEFT INTO WEST STREET,TURN LEFT INTO BREE STREET,PROCEED STRAIGHT AND TURN LEFT INTO END ,TURN RIGHT INTO ROCKEY STREET,TURN RIGHT INTO SIVE WRIGHT STREET,PROCEED STRAIGHT INTO M2 EAST ANDN RETURN BACK SAME ROUTE TO SONTONGA MALL TAXI RANK.

- 7.1.1.7. KATLEHONG KAPTA TAXI RANK (Origin), MASAKHANE (Katlehong & Tokoza) (Destination) -GPEMM(KAPTA)1328(1001OF1352C100137887)FROM NATALSPRUIT HOSPITAL TAXI RANK LOAD, TURN LEFT INTO HOSPITAL STREET, TURN RIGHT INTO MASAKHANE ROAD DROP AND LOAD THROUGH THE FOLLOWING SECTIONS; THWALA, NGEMA, GOBA, NCALA, MAVIMBELA, ZUMA, RADEBE, SALI AND MNGADI AND PROCEED TO KWESINE TEMPORALY ALLOCATED RANK AND RETURN SAME ROUTE
- 7.1.1.8. NATALSPRUIT HOSPITAL TAXI RANK IN KATLEHONG (Origin), GERMISTON STATION MAIN TAXI RANK (Destination) - GPEMM(KAPTA)1301(10010F1001N300137880)FROM NATALSPRUIT HOSPITAL TAXI RANK LOAD, TURN LEFT INTO HOSPITAL STREET,TURN LEFT INTO KGOTSO STREET DROP OFF AND LOAD,PROCEED STRAIGHT INTO MASAKHANE STREET DROP OFF AND LOAD,PROCEED STRAIGHT INTO BLACK REEF ROAD, PROCEED STRAIGHT INTO WITS RIFLES DRIVE DROP OFF AND LOAD,PROCEED STRAGHT INTO RUSSEL ROAD DROP OFF AND LOAD,PROCEED STRAIGHT INTO RUSSEL STRAIGHT INTO JOUBERT STREET DROP OFF AND LOAD,TURN LEFT INTO MEYER STREET DROP OFF AND LOAD,TURN RIGHT INTO JACK STREET DROP OFF AND LOAD,TURN RIGHT INTO RAILWAY STREET DROP OFF AND LOAD,TURN LEFT INTO PLANTATION ROAD DROP OFF INTO GERMISTON STATION TAXI RANK DROP OFF AND LOAD.

RETURN ROUTE: FROM THE TAXI RANK TURN RIGHT INTO PLANTATION ROAD, TURN RIGHT INTO RAND ROAD, TURN LEFT INTO PARK ROAD, TURN LEFT INTO VICTORIA STREET, TURN RIGHT INTO GEORGE STREET, TURN LEFT INTO JOUBERT STREET AND RETURN BACK SAME ROUTE TO NATALSPRUIT HOSPITAL TAXI RANK.

ALTERNATIVE RETURN ROUTE: FROM THE TAXI RANK TURN RIGHT INTO PLANTATION ROAD, TURN LEFT INTO RAILWAY STREET, TURN RIGHT INTO OOSTHUIZEN STREET OR LINTON JONES STREET, PROCEED STRAIGHT AND JOIN POWER STREET, TURN LEFT INTO JOUBERT STREET AND RETURN BACK SAME ROUTE TO NATALSPRUIT HOSPITAL TAXI RANK.

- 7.1.1.9. NATALSPRUIT HOSPITAL TAXI RANK IN KATLEHONG (Origin), PALMRIDGE TEMPORARY ALLOCATED TAXI RANK (Destination) - GPEMM(KAPTA)1328A4(1001OF10009X00137862)FROM NATALSPRUIT HOSPITAL TAXI RANK LOAD, TURN LEFT INTO HOSPITAL STREET, TURN RIGHT INTO KGOTSO STREET DROP AND LOAD THROUGH THE FOLLOWING SECTIONS THWALA, NCALA, MAVIMBELA, RADEBE, MNGADI AND BUYAFUTHI HOSTEL, TURN LEFT INTO VENUS STREET, TURN RIGHT INTO MASAKHANE ROAD, JOIN PALMRIDGE ROAD, TURN RIGHT INTO CELTIS STREET AND TURN RIGHT INTO PALMRIDGE TAXI RANK DROP AND LOAD AND RETURN THE SAME ROUTE.
- 7.1.1.1 KATLEHONG KAPTA TAXI RANK (Origin), EAST RAND STATION TAXI RANK (Destination) -GPEMM(KAPTA)1319(1001OF10010100137858)FROM NATALSPRUIT HOSPITAL TAXI RANK LOAD, JOIN KGOTSO STREET, JOIN MASAKHANE STREET, PROCEED WITH BLACK REEF ROAD, TURN RIGHT INTO DEKEMA ROAD, JOIN SAREL HATTING DROP AND LOAD, TURN LEFT INTO HIEDELBERG ROAD, TURN LEFT INTO BOKSBURG ROAD, TURN RIGHT INRO BUTCH JANTJIES STREET DROP AND LOAD, TURN LEFT INTO ELSBURG STREET, TURN LEFT INTO LEON FERREIRA STREET AND TURN LEFT INTO EAST RAND TAXI RANK AND RETURN THE SAME ROUTE.
- 7.1.1.1 NATALSPRUIT HOSPITAL TAXI RANK IN KATLEHONG (Origin), ELANDSFONTEIN STATION TAXI RANK (Destination) - GPEMM(KAPTA)1316(10010F1000IP00137856)FROM NATALSPRUIT HOSPITAL TAXI RANK LOAD, IO KGOTSO STREET, BLACK REEF ROAD, PROCEED THROUGH DINWIDDLE INTO WITS RIFLES DRIVE INTO RUSSEL ROAD INTO LAKE ROAD, PROCEED INTO JOUBERT STREET, TURN LEFT AT PRESIDENT STREET, TURN LEFT INTO JOHAN RISSIK ROAD DROP AND LOAD, JOIN MAY DEE STREET, JOIN SHAMROCK TURN RIGHT INTO PRETORIA ROAD JOIN KRAFT STREET AND TURN LEFRT INTO ELANDSFONTEIN TAXI RANK DROP AND LOAD RETURN THE SAME ROUTE.
- 7.1.1.1 NATALSPRUIT HOSPITAL TAXI RANK IN KATLEHONG (Origin), ZONE 4 KATLEHONG GARDENS (Destination) -GPEMM(KAPTA)1328A5(1001OF134ZYQ00137848)FROM NATALSPRUIT HOSPITAL TAXI RANK LOAD TURN LEFT INTO HOSPITAL STREET, TURN RIGHT INTO MPHIKE STREET THROUGH THE FOLLOWING SECTIONS; HLAHATSI, PHAKE, TSOLO, AROUND KATLEHONG HIGH SCHOOL CIRCLE, DROP AND LOAD, HLONGWANE, MOSELIKI,NDLANZI, MOKOENA. MONISI, RAMOKONOPI WEST, POLICE STATION DROP LOAD, DIKOLE, SILUMAVIEW AND KATLEHONG GARDENS INTO A TEMPORALY ALLOCATED RANK AND RETURN THE SAME

ROUTE.

- 7.1.1.1 NATALSPRUIT HOSPITAL TAXI RANK IN KATLEHONG (Origin), ZONE 7 / SILUMA TEMP. ALLOCATED TAXI RANK (Destination) - GPEMM(KAPTA)1328A6(10010F134ZRN00137889)FROM NATALSPRUIT HOSPITAL TAXI RANK LOAD, TURN LEFT INTO HOSPITAL STREET, TURN RIGHT INTO SONTONGA ROAD DROP LOAD THROUGH THE FOLLOWING SECTIONS; MOTSAMAI, MOPEDI, PHAKE, PHOKO, PHADIMA, MOSELIKI, MOFOKENG, MOKOENA, MONISE, RAMOKOPI EAST, RAMOKONOPI WEST, DIKOLE, MOLELEKI, AP KHUMALO, SILUMA, KATLEHONG GARDENS, DROP AND LOAD INTO A TEMPORARY ALLOCATED TAXI RANK AND RETURN SAME ROUTE.
- 7.1.1.1 ZONKIZIZWE EXTENTION 2 (SUNRISE) TEMPORARY ALLOCATED TAXI RANK (Origin), GERMISTON STATION MAIN TAXI RANK (Destination) - GPEMM(KAPTA)1304A1(1000B31001N300138073)FROM ZONKIZIZWE EXTENSION 2(SUNRISE) TEMPORARY ALLOCATED TAXI RANK LOAD,PROCEED STRAIGHT INTO KHOTSO STREET,TURN RIGHT INTO MERCURY STREET AND VERNUS STREET DROP OFF AND LOAD,PROCEED STRAIGHT INTO BIERMAN STREET,PROCEED STRAIGHT AND JOIN BRICKFIELD STREET DROP OFF AND LOAD,PROCEED STRAIGHT AND JOIN LEONDALE ROAD DROP OFF AND LOAD,TURN LEFT INTO HEIDELBURG ROAD,TURN LEFT INTO NEDERVEEN ROAD,TURN RIGHT IN TO BLACK REEF ROAD DROP OFF LOAD,TURN RIGHT INTO DEKEMA ROAD DROP OFF AND LOAD,TURN LEFT INTO SHEFFIELD STREET DROP OFF AND LOAD,TURN LEFT INTO GUTHRIE STREET,TURN RIGHT INTO DRUG STREET DROP OFF AND LOAD,TURN LEFT INTO STREET,TURN RIGHT INTO DRUG STREET DROP OFF AND LOAD,TURN LEFT INTO UNTRIE STREET,TURN RIGHT INTO DRUG STREET DROP OFF AND LOAD,TURN LEFT INTO STREET,TURN RIGHT INTO ELSBURG ROAD,PROCEED STRAIGHT INTO SIMON BEKKER STREET DROP OFF AND LOAD,TURN LEFT INTO COLINWADE STREET DROP OFF AND LOAD ALONG THE ROUTE,TURN LEFT INTO LINTON JONES ROAD DROP OFF AND LOAD,TURN LEFT INTO RAILWAY STREET INTO GERMISTON STATION TAXI RANK DROP OFF AND LOAD.

RETURN ROUTE: FROM THE TAXI RANK,TURN LEFT INTO RAILWAY STREET,TURN RIGHT INTO LINTON JONES,TURN RIGHT INTO COLLINWADE STREET,AND RETURN BACK SAME ROUTE TO MOLELEKI EXTENSION 2 TEMPORARY ALLOCATED TAXI RANK.

- 7.1.1.1 NATALSPRUIT HOSPITAL TAXI RANK IN KATLEHONG (Origin), MAIN REEF (Primrose) (Destination) -GPEMM(KAPTA)1311(1001OF136FX700137842)FROM NATALSPRUIT HOSPITAL TAXI RANK LOAD, TURN LEFT INTO KGOTSO STREET, PROCEED STRAIGHT INTO MASAKHANE STREET PROCEED STRAIGHT INTO BLACK REEF ROAD,PROCEED STRAIGHT INTO WITS RIFLES DRIVE,PROCEED STRAIGHT INTO RUSSEL ROAD,TURN LEFT INTO RAND AIRPORT ROAD DROP OFF AND LOAD,TURN RIGHT INTO POWER STREET DROP OFF AND LOAD,TURN LEFT INTO LAKE ROAD DROP OFF AND LOAD,PROCEED STRAIGHT INTO REFINERY ROAD,TURN LEFT INTO BARLOW STREET,DROP OFF AND LOAD,PROCEED STRAIGHT INTO NASMITH AVENUE DROP OFF AND LOAD,PROCEED STRAIGHT INTO JUPITER STREET, TURN RIGHT INTO LOWER GERMISTON ROAD DROP OFF AND LOAD,TURN LEFT INTO MAIN REEF ROAD DROP OFF AND LOAD,TURN RIGHT INTO CLEVELAND ROAD DRO OFF ADN LOAD,TURN RIGHT INTO JULES STREET,PROCEED STRAIGHT INTO GELDENHUIS ROAD,PROCEED STRAIGHT INTO CYDONIA ROAD DROP OFF AND LOAD,RETURN BACK SAME ROUTE UNTIL MAIN REEF ROAD TEMPORARY ALLOCATED TAXI RANK DROP OFF AND LOAD AND RETURN BACK SAME ROUTE TO NATALSPSRUIT HOSPITAL TAXI RANK.
- 7.1.1.1 KATLEHONG KAPTA TAXI RANK (Origin), MAJOLA TAXI RANK(KWA THEMA) (Destination) -GPEMM(KAPTA)1312A1(1001OF1000OL00137837)FROM NATALSPRUIT HOSPITAL TAXI RANK LOAD, TURN INTO KGOTSO STREET PROCEED STRAIGHT INTO MASAKHANE STREET,,PROCEED STRAIGHT INTO BLACK REEF ROAD,TURN LEFT INTO NEDERVEEN ROAD,TURN LEFT INTO HEIDELBERG ROAD,TURN LEFT INTO VAN DYK ROAD DROP OFF AND LOAD,PROCEED STRAIGHT INTO NORTH BOUNDARY ROAD DROP OFF AND LOAD,PROCEED STRAIGHT INTO BRAKPAN ROAD DROP OFF AND LOAD,PROCEED STRAIGHT AND JOIN SPRINGS ROAD,TURN RIGHT INTO KWA THEMA ROAD,PROCEED STRAIGHT INTO MAJOLA TAXI RANK DROP OFF AND LOAD AND RETURN BACK SAME ROUTE TO NATALSPRUIT HOSPITAL TAXI RANK.
- 7.1.1.1 KATLEHONG KAPTA TAXI RANK (Origin), SPRINGS MAIN TAXI RANK (Destination) -GPEMM(KAPTA)1312(10010F10010G00137832)FROM NATALSPRUIT HOSPITAL TAXI RANK LOAD, TURN INTO KGOTSO STREET PROCEED STRAIGHT INTO MASAKHANE STREET, PROCEED STRAIGHT INTO BLACK REEF ROAD,TURN LEFT INTO NEDERVEEN ROAD,TURN LEFT INTO HEIDELBERG ROAD,TURN LEFT INTO VAN DYK ROAD DROP OFF AND LOAD,PROCEED STRAIGHT INTO NORTH BOUNDARY ROAD DROP OFF AND LOAD,PROCEED STRAIGHT INTO BRAKPAN ROAD DROP OFF AND LOAD,PROCEED STRAIGHT INTO CARNIVAL CITY TAXI RANK DROP OFF AND LOAD,PROCEED STRAIGHT AND JOIN SPRINGS ROAD,TURN LEFT INTO INDUSTRIA STREET,TURN RIGHT INTO SOUTH MAIN REEF ROAD,TURN LEFT INTO 1ST STREET,INTO SPRINGS MAIN TAXI RANK DROP OFF AND LOAD AND RETURN BACK SAME ROUTE TO NATALSPRUIT HOSPITAL TAXI RANK.
- 7.1.1.1 ZONKIZIZWE EXTENTION 2 (SUNRISE) TEMPORARY ALLOCATED TAXI RANK (Origin), GERMISTON STATION MAIN TAXI RANK (Destination) - GPEMM*KAPTA)1303A1(1000B31001N300138079)FROM ZONKIZIZWE EXTENSION 2(SUNRISE) TEMPORARY ALLOCATED TAXI RANK LOAD,PROCEED STRAIGHT INTO KHOTSO STREET,TURN

LEFT INTO MERCURY STREET AND VERNUS STREET DROP OFF AND LOAD, PROCEED STRAIGHT INTO BIERMAN STREET, PROCEED STRAIGHT AND JOIN BRICKFIELD ROAD, PROCEED STRAIGHT AND JOIN LEONDALE ROAD DROP OFF AND LOAD, PROCEED STRAIGHT AND JOIN OSBORN ROAD DROP OFF AND LOAD, TURN RIGHT INTO OLIVIER ROAD, PROCEED STRAIGHT INTO VOORTREKKER STREET, TURN LEFT INTO ELSBURG ROAD DROP OFF AND LOAD, PROCEED STRAIGHT INTO MEYER STREET DROP OFF AND LOAD, TURN RIGHT INTO JACK STREET DROP OFF AND LOAD, PROCEED STRAIGHT AND JOIN PARK, TURN RIGHT INTO RAILWAY STREET TURN LEFT INTO GERMISTON STATION TAXI RANK DROP OFF AND LOAD.

RETURN ROUTE: FROM THE TAXI RANK TURN RIGHT INTO PLANTATION ROAD, TURN LEFT INTO RAILWAY STREET, TURN RIGHT INTO LINTON JONES, TURN LEFT INTO VICTORIA STREET, TURN LEFT INTO ELSBURG AND RETURN BACK THE SAME ROUTE TO KATLEHONG HOSPITAL TAXI RANK.

7.1.1.1 ZONKIZIZWE EXTENTION 2 (SUNRISE) TEMPORARY ALLOCATED TAXI RANK (Origin), GERMISTON STATION MAIN TAXI RANK (Destination) - GPEMM(KAPTA)1307(1000B31001N300138081)FROM ZONKIZIZWE EXTENSION 2 (SUNRISE) KATLEHONG SOUTH LOAD, TURN RIGHT INTO MERCURY STREET DROP OFF AND LOAD CORNER OF VERNUS STREET AND MERCURY STREET, PROCEED STRAIGHT INTO BRICKFIELD STREET, TURN LEFT INTO N3, OFF RAMP INTO M2 EAST, TURN LEFT INTO REFINERY STREET, TURN LEFT INTO SHALAND STREET DROP OFF AND LOAD, RETURN BACK TO REFINERY STREET, TURN LEFT INTO JACK STREET, PROCEED STRAIGHT INTO PARK STREET, TURN RIGHT INTO RAILWAY STREET, TURN RIGHT INTO PLANTATION STREET INTO GERMISTON STATION TAXI RANK DROP OFF AND LOAD.

RETURN ROUTE: FROM THE TAXI RANK TURN RIGHT INTO PLANTATION ROAD, TURN RIGHT INTO RAND ROAD, TURN LEFT INTO PARK ROAD, PROCEED STRAIGHT INTO JACK STREET, PROCEED STRAIGHT INTO M2 WEST, PROCED STRAIGHT INTO N3 SOUTH AND RETURN BACK SAME ROUTE TO ZONKIZIZWE EXTENSION 2 (SUNRISE)KATLEHONG SOUTH.

7.1.1.2 KATLEHONG KAPTA TAXI RANK (Origin), EDENVALE EASTLEIGH COMMUTERS TAXI RANK (Destination) -GPEMM(KAPTA)1314(1001OF1001MD00137463)FROM NATALSPRUIT HOSPITAL TAXI RANK LOAD, TURN LEFT INTO HOSPITAL STREET, TURN LEFT INTO KGOTSO STREET, PROCEED STRAIGHT INTO MASAKHANE STREET, PROCEED STRAIGHT INTO BLACK REEF ROAD, TURN LEFT INTO OLD HEIDELBURG ROAD, TURN RIGHT INTO N3 NORTH, PROCEED STRAIGHT AND OFF RAMP INTO VAN BUREN STREET, PROCEED STRAIGHT AND TURN LEFT INTO NORTH REEF ROAD DROP OFF AND LOAD, PROCEED STRAIGHT AND TURN LEFT INTO A.G.DE WITT STREET, PROCEED STRAIGHT INTO VAN RIEBEECK STREET DROP OFF AND LOAD, TURN RIGHT INTO 9TH STREET, TURN RIGHT INTO ANDRIES POT GIETER STREET DROP OFF AND LOAD, PROCEED STRAIGHT AND TURN LEFT INTO EDENVALE ROAD, INTO EDENVALE EATLEIGH COMMUTERS TAXI RANK DROP OFF AND LOAD.

RETURN ROUTE:FROM TAXI RANK,TURN LEFT INTO MAIN ROAD,TURN RIGHT INTO HORWOOD STREET,TURN LEFT INTO 9TH STREET,TURN RIGHT INTO R24,PROCEED STRAIGHT INTO N3,OFF RAMP INTO OLD HEIDELBURG ROAD,TURN RIGHT INTO BLACK REEF ROAD,PROCEED STRAIGHT AND JOIN MASAKHANE STREET,PROCEED STRAIGHT INTO KGOTSO STREET,INTO NATALSPRUIT HOSPITAL TAXI RANK.

7.1.1.2 MOLELEKI EXTENTION 2 TEMPORARY ALLOCATED TAXI RANK (Origin), GERMISTON STATION MAIN TAXI RANK (Destination) - GPEMM(KAPTA)1304(1359QL1001N300137461)FROM MOLELEKI EXTENTION 2 TAXI RANK LOAD,TURN LEFT INTO KGOTSO STREET,TURN LEFT INTO MERCURY AND VERNUS STREET DROP OFF AND LOAD,PROCEED STRAIGHT INTO BIERMAN STREET,PROCEED STRAIGHT AND JOIN BRICKFIELD STREET DROP OFF AND LOAD,PROCEED STRAIGHT AND JOIN LEONDALE ROAD DROP OFF AND LOAD,TURN LEFT INTO NEDERVEEN ROAD,TURN RIGHT IN TO BLACK REEF ROAD DROP OFF LOAD,TURN RIGHT INTO DEKEMA ROAD DROP OFF AND LOAD,TURN STREET DROP OFF AND LOAD,TURN LEFT INTO GUTHRIE STREET,TURN RIGHT INTO DRUG STREET DROP OFF AND LOAD,TURN LEFT INTO VOORTREKKER STREET,TURN RIGHT INTO ELSBURG ROAD,PROCEED STRAIGHT INTO SIMON BEKKER STREET DROP OFF AND LOAD,TURN LEFT INTO VOORTREKKER STREET,TURN RIGHT INTO COLINWADE STREET DROP OFF AND LOAD ALONG THE ROUTE,TURN LEFT INTO LOAD,TURN LEFT INTO LOAD,TURN LEFT INTO SIMON BEKKER STREET DROP OFF AND LOAD,TURN LEFT INTO SIMON STATION STATION STATION TAXI RANK DROP OFF AND LOAD,TURN LEFT INTO RAILWAY STREET INTO GERMISTON STATION TAXI RANK DROP OFF AND LOAD.

RETURN ROUTE: FROM THE TAXI RANK, TURN LEFT INTO RAILWAY STREET, TURN RIGHT INTO LINTON JONES, TURN RIGHT INTO COLLINWADE STREET, AND RETURN BACK SAME ROUTE TO MOLELEKI EXTENSION 2 TEMPORARY ALLOCATED TAXI RANK.

7.1.1.2 MOLELEKI EXTENTION 2 TEMPORARY ALLOCATED TAXI RANK (Origin), GERMISTON STATION MAIN TAXI RANK (Destination) - GPEMM(KAPTA)1303(1359QL1001N300137458)FROM MOLELEKI EXTENSION 2 TAXI RANK LOAD, TURN LEFT INTO KGOTSO STREET, TURN LEFT INTO MERCURY AND VERNUS STREET DROP OFF AND LOAD, PROCEED STRAIGHT INTO BIERMAN STREET, PROCEED STRAIGHT AND JOIN BRICKFIELD STREET DROP OFF AND LOAD, PROCEED STRAIGHT AND JOIN LEONDALE ROAD DROP OFF AND LOAD, PROCEED STRAIGHT AND JOIN OSBORN ROAD, PROCEED STRAIGHT ANDN JOIN WERBER ROAD DROP OFF AND LOAD, PROCEED STRAIGHT IN TO PRESIDENT STREET DROP OFF AND LOAD, TURN RIGHT INTO JACK STREET DROP

OFF AND LOAD, PROCEED STRAIGHT AND JOIN PARK ROAD DROP OFF AND LOAD, TURN RIGHT INTO RAILWAY STREET, TURN LEFT INTO GERMISTON STATION TAXI RANK DROP OFF AND LOAD.

RETURN ROUTE: FROM THE TAXI RANK TURN RIGHT INTO PLANTATION ROAD, TURN LEFT INTO RAILWAY STREET, TURN RIGHT INTO LINTON JONES, TURN LEFT INTO WERBER STREET, TURN RIGHT INTO OSBORN STREET, PROCEED STRAIGHT AND JOIN LEONDALE ROAD, PROCEED STRAIGHT AND JOIN BRICKFIELD STREET, STREET, TURN RIGHT INTO VERNUS STREET, TURN LEFT INTO MAMPAI STREET INTO MOLELEKI EXTENSION 2 TEMPORARY ALLOCATED TAXI RANK.

- 7.1.1.2 Katlehong & Tokoza (Germiston) (Origin), KATLEHONG KAPTA TAXI RANK (Destination) -GPEMM(KAPTA)1333(1205B01001OF00137453)FROM MAGAGULA HEIGHTS TAXI RANK INTO S. RINGANE STREET, TURN LEFT INTO M7(K146), TURN RIGHT INTO PALMRIDGE AVENUE THROUGH KWANELE TOWNSHIP, TURN LEFT INTO VENUS STREET, TURN RIGHT INTO KGOTSO STREET DROP/LOAD, TURN LEFT INTO NATALSPRUIT TAXI RANK DROP OFF AND LOAD AND RETURN BACK SAME ROUTE.
- 7.1.1.2 KGOTSO TEMPORARY ALLOCATED TAXI RANK (KATLEHONG) (Origin), GERMISTON STATION MAIN TAXI RANK (Destination) GPEMM(KAPTA)1301A2(1352C11001N300137447)FROM KWESINI TEMPORARY ALLOCATED TAXI RANK LOAD,PROCEED STRAIGHT INTO MASAKHANE STREET DROP OFF AND LOAD,PROCEED STRAIGHT INTO BLACK REEF ROAD,PROCEED STRAIGHT INTO WITS RIFLES DRIVE DROP OFF AND LOAD,PROCEED STRAGHT INTO RUSSEL ROAD DROP OFF AND LOAD,PROCEED STRAIGHT INTO LAKE ROAD DROP OFF AND LOAD,PROCEED STRAIGHT INTO MEYER STREET DROP OFF AND LOAD,TURN RIGHT INTO MEYER STREET DROP OFF AND LOAD,TURN RIGHT INTO PARK STREET DROP OFF AND LOAD,TURN RIGHT INTO RAILWAY STREET DROP OFF AND LOAD,TURN LEFT INTO RAILWAY STREET DROP OFF AND LOAD.

RETURN ROUTE: FROM THE TAXI RANK TURN RIGHT INTO PLANTATION ROAD, TURN RIGHT INTO RAND ROAD, TURN LEFT INTO PARK ROAD, TURN LEFT INTO VICTORIA STREET, TURN RIGHT INTO GEORGE STREET, TURN LEFT INTO JOUBERT STREET AND RETURN BACK SAME ROUTE TO NATALSPRUIT HOSPITAL TAXI RANK.

ALTERNATIVE RETURN ROUTE: FROM THE TAXI RANK TURN RIGHT INTO PLANTATION ROAD, TURN LEFT INTO RAILWAY STREET, TURN RIGHT INTO OOSTHUIZEN STREET OR LINTON JONES STREET, PROCEED STRAIGHT AND JOIN POWER STREET, TURN LEFT INTO JOUBERT STREET AND RETURN BACK SAME ROUTE TO NATALSPRUIT HOSPITAL TAXI RANK.

7.1.1.2 KGOTSO TEMPORARY ALLOCATED TAXI RANK (KATLEHONG) (Origin), GERMISTON STATION MAIN TAXI RANK (Destination) - GPEMM(KAPTA)1301A3(1351SE1001N300137441)FROM KGOTSO TEMPORARY ALLOCATED TAXI RANK LOAD, PROCEED STRAIGHT INTO MASAKHANE STREET DROP OFF AND LOAD, PROCEED STRAIGHT INTO BLACK REEF ROAD, PROCEED STRAIGHT INTO WITS RIFLES DRIVE DROP OFF AND LOAD, PROCEED STRAGHT INTO RUSSEL ROAD DROP OFF AND LOAD, PROCEED STRAIGHT INTO LAKE ROAD DROP OFF AND LOAD, PROCEED STRAIGHT INTO JOUBERT STREET DROP OFF AND LOAD, TURN LEFT INTO MEYER STREET DROP OFF AND LOAD, TURN RIGHT INTO PARK STREET DROP OFF AND LOAD, TURN RIGHT INTO RAILWAY STREET DROP OFF AND LOAD, TURN LEFT INTO PLANTATION ROAD DROP OFF INTO GERMISTON STATION TAXI RANK DROP OFF AND LOAD.

RETURN ROUTE: FROM THE TAXI RANK TURN RIGHT INTO PLANTATION ROAD, TURN RIGHT INTO RAND ROAD, TURN LEFT INTO PARK ROAD, TURN LEFT INTO VICTORIA STREET, TURN RIGHT INTO GEORGE STREET, TURN LEFT INTO JOUBERT STREET AND RETURN BACK SAME ROUTE TO NATALSPRUIT HOSPITAL TAXI RANK.

ALTERNATIVE RETURN ROUTE: FROM THE TAXI RANK TURN RIGHT INTO PLANTATION ROAD, TURN LEFT INTO RAILWAY STREET, TURN RIGHT INTO OOSTHUIZEN STREET OR LINTON JONES STREET, PROCEED STRAIGHT AND JOIN POWER STREET, TURN LEFT INTO JOUBERT STREET AND RETURN BACK SAME ROUTE TO NATALSPRUIT HOSPITAL TAXI RANK.

- 7.1.1.2 Zonkesizwe (Zonkesizwe) (Origin), Natalspruit Station (Natalspruit Station) (Destination) -GPEMM(KAPTA)1332(1000A21000AL00138085)FROM ZONKIZIZWE EXTENSION 1, 2 AND 3 TAXI RANKS INTO FIRST AVENUE, JOIN CHAT STREET, TURRN RIGHT INTO MERCURY STREET, TURN LEFT INTO VENUS STREET, TURN RIGHT INTO SONTONGA ROAD, TURN RIGHT INTO HOSPITAL STREET TO NATALSPRUIT TAXI RANK DROP AND/ OR PROCEED WITH KGOTSO STREET, TURN LEFT INTO TSHABALALA STREET THROUGH MANDELA SECTION TO A TEMPORALY ALLOCATED TAXI RANK AT NATALSPRUIT STATION WITH INTERMEDIATE PICK UPS AND DROP OFFS AND RETURN SAME ROUTE.
- 7.1.1.2 Sunrise(Katlehong) (Sunrise(Katlehong)) (Origin), JOHANNESBURG METRO MALL TAXI RANK (Destination) -GPEMM(KAPTA)1313A1(1000B31001RW10138093)FROM ZONKIZIZWE EXT.2 TEMPORARY ALLOCATED TAXI RANK(SUNRISE) LOAD, PROCEED STRAIGHT AND JOIN KGOTSO STREET,TURN RIGHT INTO MERCURY STREET DROP OFF AND LOAD CORNER MERCURY AND VERNUS STREET,PROCEED STRAIGHT AND JOIN 32

BRICKFIELD STREET, PROCEED STRAIGHT INTO LEONDALE ROAD, PROCEED STRAIGHT INTO M2 EAST, OFF RAMP INTO RISSIK STREET DROP OFF, TURN LEFT INTO JEPPE STREET, PROCEED STRAIGHT INTO SAUER STREET DROP OFF, TURN LEFT INTO PIM STREET, INTO BREE TAXI RANK DROP OFF AND LOAD.

RETURN ROUTE:FROM BREE TAXI RANK,PROCEED STRAIGHT INTO PIM STREET,TURN LEFT INTO WEST STREET,TURN LEFT INTO BREE STREET,PROCEED STRAIGHT AND TURN LEFT INTO END ,TURN RIGHT INTO ROCKEY STREET,TURN RIGHT INTO SIVE WRIGHT STREET,PROCEED STRAIGHT INTO M2 EAST AND RETURN BACK SAME ROUTE TO SONTONGA MALL TAXI RANK.

- 7.1.1.2 GERMISTON STATION MAIN TAXI RANK (Origin), Spruitview (Germiston) (Destination) -GPEMM(KAPTA)1305(1001N31205C300137292)FROM GERMISTON PARK RANK LOAD AND PROCEED TO JACK STREET, KAHAN ROAD INTO M2, TURN LEFT INTO N3 SOUTH, TURN LEFT INTO LEONDALE ROAD TO PHUMULA DROP AND LOAD AT A TEMPORALY ALLOCATED RANK AND COME BACK WITH SAME ROAD TO SPRUITVIEW JOIN BRIECKFIELD ROAD, TURN RIGHT INTO O.P.J.SILUMA STREET, RIGHT INTO O.A.D. MAGAGULA CRESENT, U-TURNAND PROCEED WITH MAGAGULA, TURN LEFT INTO MOAGI STREET INTO SPRUITVIEW RETURN TO SPRUITVIEW SHOPPING CENTRE TAXI RANK DROP AND LOAD AND RETURN BACK SAME ROUTE TO GEMISTON PARK TAXI RANK.
- 7.1.1.2 Katlehong & Tokoza (Germiston) (Origin), ALBERTON DU PLESSIS TAXI RANK (Destination) -GPEMM(KAPTA)1306(1205B01001OQ00137288)FROM CORNER VERNUS AND MERCURY STREET TEMPORARY ALLOCATED TAXI RANK(KATLEHONG SOUTH) LOAD,TURN LEFT INTO MERCURY STREET,PROCEED STRAIGHT INTO BRICKFIELD STREET DROP OFF AND LOAD,PROCEED STRAIGHT INTO LEONDALE ROAD,TURN LEFT INTO N3 NORTH,OFF RAMP INTO GRAY AVENUE,TURN LEFT INTO KRITZINGER ROAD,TURN LEFT INTO PIETER UYS STREET,TURN RIGHT INTO DU PLESSIS STREET,INTO ALBERTON DU PLESSIS TAXI RANK DROP OFF AND LOAD AND RETURN BACK SAME ROUTE TO CORNER VERNUS AND MERCURY STREET TEMPORARY ALLOCATED TAXI RANK(KATLEHONG SOUTH)
- 7.1.1.3 KATLEHONG KAPTA TAXI RANK (Origin), R543 (Piet Retief) (Destination) -GPEMM(KAPTA)1324(1001OF1001N300137283)FROM NATALSPRUIT TAXI RANK INTO KGOTSO STREET JOIN BLACK REEF ROAD, TURN RIGHT INTO DEKEMA ROAD, TURN LEFT INTO OSBORN ROAD, TURN RIGHT INTO SOUTH RAND FREEWAY N17 EAST PROCEED STRAIGHT TO LEANDRA, KINROSS, TRICHARD, BETHAL, ERMELO, TURN RIGHT INTO N2, SHEEPMOOR, PUANBULT, DRIEFONTEIN, ISWEPE DROP AND LOAD, TO PIET RETIEF DROP AND LOAD, TURN LEFT INTO R543 TO MAHAMBA BOARDER INTO A TEMPORALY ALLOCATED RANK AND RETURN THE SAME ROUE COME BACK SAME ROUTE.
- 7.1.1.3 GERMISTON STATION MAIN TAXI RANK (Origin), THITENG TAXI RANK (Destination) -GPEMM(KAPTA)1323(1001N31001SD00137312)FROM GERMISTON STATION TAXI RANK INTO PLANTATION STREET, TURN RIGHT INTO RAND ROAD, TURN LEFT INTO PARK ROAD JOIN JACK STREET, TURN RIGHT INTO MEYER STREET PROCEED STRAIGHT JOIN JOHAN RISSIK ROAD, TURN LEFT INTO SHAMROCK ROAD, TURN LEFT INTO CHURCHILL STREET JOIN MAIN STREET, TURN RIGHT INTO MAIN STREET JOIN GERMISTON/ EDENVALE STREET, TURN RIGHT INTO HERMAN STREET, TURN LEFT INTO SHALTON STREET, TURN RIGHT INTO SANDVALE JOIN BRABAZON ROAD, TURN LEFT TO ISANDO ROAD INTO ZUURFONTEIN ROAD PROCEED STRAIHGT TO TEMBISA SANGWENI TAXI AND RETURN.
- 7.1.1.3 SPRUITVIEW SHOPPING CENTRE (Origin), Eastgate Mall Rank (Bradford Weg) (Destination) -GPEMM(KAPTA)1315A1(1001US1000HQ00138104)FROM SPRUITVIEW SHOPPING MALL TAXI RANK LOAD,TURN RIGHT INTO MOAGI STREET,TURN RIGHT INTO BRICKFIELD ROAD,PROCEED STRAIGHT INTO LEONDALE ROAD,TURN RIGHT INTO N3 NORTH,PROCEED STRAIGHT AND OFF RAMP INTO VAN BUREN STREET,PROCEED STRAIGHT INTO VAN DE LINDEN ROAD,TURN LEFT INTO SMITH ROAD DROP OFF AND LOAD,TURN RIGHT INTO ANGUS STREET OR TURN LEFT INTO BRADFORD STREET,PROCEED STRAIGHT INTO EAST GATE MALL SHOPPING TAXI RANK DROP OFF AND LOAD RETURN SAME ROUTE UNTIL N3,OFF RAMP INTO LEONDALE ROAD,PROCEED STRAIGHT INTO BRICKFIELD ,TURN RIGHT INTO O.J. SILUMA STREET,TURN RIGHT INTO O..A.D MAGAGULA CRESCENT,U-TURN AND PROCEED TO MAGAGULA,TURN LEFT INTO BRICKFIELD STREET,TURN RIGHT INTO MOAGI STREET INTO SPRUITVIEW SHOPPING MALL TAXI RANK DROP OFF AND LOAD.
- 7.1.1.3 SONTONGA TEMPORARY TAXI RANK (KATLEHONG) CNR. M7 & SONTONGA STR. (Origin), ELS PARK TEMP. ALLOCATEDTAXI RANK (Destination) - GPEMM(KAPTA)1309A1(13502710022U00138108)FROM SONTONGA STREET TEMPORARY ALLOCATED TAXI RANK CORNER M7 AND SONTONGA STREET LOAD, TURN LEFT INTO HOSPITAL STREET, TURN LEFT INTO KGOTSO STREET, PROCEED STRAIGHT INTO MASAKHANE STREET WITH DROP OFFS AND PICK UPS , PROCEED STRAIGHT AND JOIN BLACK REEF ROADTURN LEFT AT NEDERVEEN ROAD DROP OFF AND PICK UP , PROCEED STRAIGHT INTO VAN DYK ROAD , DROP OFF AND PICK UP, TURN LEFT INTO HIEDELBURG ROAD, TURN RIGHT INTO KING FISHER ROAD, TURN RIGHT INTO SUNWARD PARK

PICK N' PAY DROP OFF AND LOAD AND RETURN THE SAME ROUTETO NATAL SPRUIT HOSPITAL TAXI RANK.

- 7.1.1.3 PALMRIDGE TEMPORARY ALLOCATED TAXI RANK (Origin), HENNIE ALBERTS (Meyersdal) (Destination) -GPEMM(KAPTA)1335(1001P21355GH00138839)FROM PALMRIDGE EXTENSION 1, 2,3,4,5,6,7,8. AND TAXI RANK INTO UMQANDANE STREET, NAMHLANJE STREET, UMBULUZI STREET, CELTIS STREET, COBRETOM STREET, PALMRIDGE ROAD, TURN LEFT INTO M7. JOIN KLIPRIVIER ROAD, TURN RIGHT INTO ANDRIES ROAD, TURN LEFT INTO DEVAAL STREET, JOIN MATHILDA STREET, PROCEED TO HENNIE ALBERTS STREET, CONTINUE TO MEYERSDAL TEMPORARY ALLOCATED TAXI RANK DROP OFF AND LOAD AND RETURN BACK SAME ROUTE.
- 7.1.1.3 PALMRIDGE TEMPORARY ALLOCATED TAXI RANK (Origin), ALBERTON DU PLESSIS TAXI RANK (Destination) -GPEMM(KAPTA)1334(1001P210010Q00138840)FROM PALMRIDGE EXTENSION 1, 2, 3, 4, 5, 6, 7, AND 8 ANY OTHER NEW DEVELOPMENTS INTO THE FOLLOWING STREETS: UMQANDANE STREET, NAMHLANJE STREET, UMBULUZI STREET, CELTIS STREET, COMBRETUM STREET, PALMRIDGE ROAD, SONTONGA ROAD, TURN LEFT INTO M7 JOIN OLD VEREENIGING ROAD INTO OLD HEIDELBURG ROAD TURN RIGHT INTO RING ROAD WEST, PROCEED AND JOIN RING ROAD EAST, TURN RIGHT INTO DU PLESSIS STREET, TURN LEFT INTO DU PLESSIS TAXI RANK DROP OFF AND LOAD AND RETURN.

(THE OPERATION IS A JOINT VENTURE BETWEEN G.A.T.A. AND KAPTA).

7.1.1.3 SONTONGA TEMPORARY TAXI RANK (KATLEHONG) CNR. M7 & SONTONGA STR. (Origin), GERMISTON STATION MAIN TAXI RANK (Destination) - GPEMM(KAPTA)1301A1(134ZRN1001N300138881)FROM SONTONGA TEMPORARY ALLOCATED TAXI RANK CORNER M7 AND SONTONGA STREET,LOAD,PROCEED STRAIGHT INTO SONTONGA SHOPPING MALL LOAD,PROCEED STRAIGHT INTO KATLEHONG RECREATION CENTRE LOAD ALONG THE ROUTE,PROCEED STRAIGHT INTO MASAKHANE STREET,DROP OFF AND LOAD,PROCEED STRAIGHT INTO BLACK REEF ROAD,PROCEED STRAIGHT INTO WITS RIFLES DRIVE DROP OFF AND LOAD,PROCEED STRAIGHT INTO JOUBERT STREET DROP OFF AND LOAD,PROCEED STRAIGHT INTO JOUBERT STREET DROP OFF AND LOAD,TURN LEFT INTO MEYER STREET DROP OFF AND LOAD,TURN RIGHT INTO PARK STREET DROP OFF AND LOAD,TURN RIGHT INTO MEYER STREET DROP OFF AND LOAD,TURN RIGHT INTO PARK STREET DROP OFF INTO GERMISTON STATION TAXI RANK DROP OFF AND LOAD.

RETURN ROUTE: FROM THE TAXI RANK TURN RIGHT INTO PLANTATION ROAD, TURN RIGHT INTO RAND ROAD, TURN LEFT INTO PARK ROAD, TURN LEFT INTO VICTORIA STREET, TURN RIGHT INTO GEORGE STREET, TURN LEFT INTO JOUBERT STREET AND RETURN BACK SAME ROUTE TO NATALSPRUIT HOSPITAL TAXI RANK.

ALTERNATIVE RETURN ROUTE: FROM THE TAXI RANK TURN RIGHT INTO PLANTATION ROAD, TURN LEFT INTO RAILWAY STREET, TURN RIGHT INTO OOSTHUIZEN STREET OR LINTON JONES STREET, PROCEED STRAIGHT AND JOIN POWER STREET, TURN LEFT INTO JOUBERT STREET AND RETURN BACK SAME ROUTE TO NATALSPRUIT HOSPITAL TAXI RANK.

7.1.1.3 Natalspruit hospital (Kgotso Street) (Origin), GERMISTON STATION MAIN TAXI RANK (Destination) -GPEMM(KAPTA)1302(1000AH1001N300138893)FROM NATALSPRUIT HOSPITAL TAXI RANK LOAD, TURN LEFT INTO HOSPITAL STREET, TURN LEFT INTO KGOTSO STREET DROP OFF AND LOAD, PROCEED STRAIGHT INTO MASAKHANE STREET DROP OFF AND LOAD, PROCEED STRAIGHT INTO BLACK REEF ROAD, PROCEED STRAIGHT INTO WITS RIFLES DRIVE DROP OFF AND LOAD, PROCEED STRAGHT INTO RUSSEL ROAD DROP OFF AND LOAD, PROCEED STRAIGHT INTO LAKE ROAD DROP OFF AND LOAD, PROCEED STRAIGHT INTO JOUBERT STREET DROP OFF AND LOAD, TURN LEFT INTO MEYER STREET DROP OFF AND LOAD, TURN RIGHT INTO JACK STREET DROP OFF AND LOAD, TURN RIGHT INTO RAILWAY STREET DROP OFF AND LOAD, TURN LEFT INTO PLANTATION ROAD DROP OFF INTO GERMISTON STATION TAXI RANK DROP OFF AND LOAD.

RETURN ROUTE: FROM THE TAXI RANK TURN RIGHT INTO PLANTATION ROAD, TURN RIGHT INTO RAND ROAD, TURN LEFT INTO PARK ROAD, TURN LEFT INTO VICTORIA STREET, TURN RIGHT INTO GEORGE STREET, TURN LEFT INTO JOUBERT STREET AND RETURN BACK SAME ROUTE TO NATALSPRUIT HOSPITAL TAXI RANK.

- 7.1.1.3 PALMRIDGE TEMPORARY ALLOCATED TAXI RANK (Origin), NATALSPRUIT HOSPITAL TAXI RANK IN KATLEHONG (Destination) - GPEMM(KAPTA)1331A1(1001P21001L500138838)FROM PALMRIDGE EXTENTION 6 AT CORNER UMQANDANE AND SONTONGA TAXI RANK TURN LEFT INTO UMQANDANE STREET, TURN LEFT INTO UDENGE STREET, TURN LEFT INTO UMBULUZI STREET, TURN RIGHT INTO SEFOKOBELEA STREET, TURN LEFT INTO CELTIS STREET, TURN RIGHT INTO COMPRETUM DRIVE, TURN RIGHT INTO CELTIS STREET, TURN LEFT INTO PALMRIDGE ROAD, JOIN MASAKHANE ROAD, TURN LEFT INTO VENUS STREET, TURN RIGHT INTO KGOTSO STREET DROP/LOAD, TURN LEFT INTO NATALSPRUIT HOSPITAL TAXI RANK DROP AND LOAD RETURN SAME ROUTE.
- 7.1.1.3 PALMRIDGE TEMPORARY ALLOCATED TAXI RANK (Origin), NATALSPRUIT HOSPITAL TAXI RANK IN

KATLEHONG (Destination) - GPEMM(KAPTA)1331(10009X1000AH00138837)FROM PALMRIDGE EXTENTION 6/7 (EMABHODINI) AT CORNER ESONTWENI STREETAND NAMHLANJE STREET, JOIN NAMHLANJE STREET, JOIN CELTIS STREET, TURN RIGHT INTO SONTONGA ROAD, TURN LEFT INTO M7 ROAD, TURN RIGHT INTO MPHIKE STREET DROP AND LOAD, VIA RAMOKONOPI WEST POLICE STATION THROUGH THE FOLLOWING SECTIONS: MONISE, MOKOENA, NDLANZI, HLONGWANE, TSOLO AND HLAHATSI DROP AND LOAD, TURN RIGHT INTO KGOTSO STREET, TURN LEFT INTO NATALSPRUIT HOSPITAL TAXI RANK DROP OFFF AND LOAD AND RETURN BACK SAME ROUTE.

- 7.1.1.4 Palmridge (Celtis Street & Palmridge Road) (Origin), JOHANNESBURG METRO MALL TAXI RANK (Destination) -GPEMM(KAPTA)1338(10009X1001RX10138836)FROM PALMRIDGE EXTENTION 6/7 (EMABHODINI) AT CORNER ESONTWENI STREETAND NAMHLANJE STREET, JOIN NAMHLANJE STREET, JOIN CELTIS STREET, TURN RIGHT INTO SONTONGA ROAD, TURN RIGHT INTO M7(K146) TO JOIN N12 NORTH TO STEELDALE. JOIN OLD HEIDELBURG ROAD VIA MARKET INTO M2 WEST. OFF INTO RISSIK ROAD, TURN LEFT INTO JEPPE STREET, TURN RIGHT AT WEST STREET INTO METRO MALL TAXI RANK DROP OFF AND LOAD. (JOINT VENTURE BETWEEN K.A.P.T.A. AND FARADAY TAXI ASSOCIATION). Operated by gata
- 7.1.1.4 Zonkesizwe (Zonkesizwe) (Origin), Natalspruit Station (Natalspruit Station) (Destination) -GPEMM(KAPTA)1332A1(1000A21000AL00138833)FROM ZONKIZIZWE EXTENSION 1, 2 AND 3 TAXI RANKS INTO FIRST AVENUE, JOIN CHAT STREET, TURRN RIGHT INTO MERCURY STREET, TURN LEFT INTO VENUS STREET, TURN RIGHT INTO SONTONGA ROAD, TURN RIGHT INTO HOSPITAL STREET TO NATALSPRUIT TAXI RANK DROP AND/ OR PROCEED WITH KGOTSO STREET, TURN LEFT INTO TSHABALALA STREET THROUGH MANDELA SECTION TO A TEMPORALY ALLOCATED TAXI RANK AT NATALSPRUIT STATION WITH INTERMEDIATE PICK UPS AND DROP OFFS AND RETURN SAME ROUTE.
- 7.1.1.4 Natalspruit hospital (Kgotso Street) (Origin), OAKMORE STATION TAXI RANK (Destination) -GPEMM(KAPTA)1327(1000AH1001K400138832)FROM NATALSPRUIT TAXI RANK INTO KGOTSO STREET JOIN BLACK REEF ROAD, TURN LEFT HEIDELBERG ROAD, TUN RIGHT INTO N3 NORTH FREEWAY, TURN RIGHT INTO N12 FREEWAY, AND TURN LEFT INTO R24 FREEWAY. TURN LEFT INTO BARBARA ROAD, TURN RIGHT INTO BARBAZON ROAD JOIN ANDRE GREYVENSTEIN ROAD, TURN LEFT INTO PREATORIA ROAD PROCEED THROUGH KEMPTON PARK ALONG PRETORIA ROAD M57, TURN LEFT INTO SAM MOLELE DRIVE SOUTH, TURN RIGHT INTO SAM MOLELE DRIVE EAST, TURN RIGHT INTO BRIAN MAZIBUKO DRIVE EAST AND TURN RIGHT INTO OAKMOOR STATION AND RETURN.
- 7.1.1.4 NATALSPRUIT HOSPITAL TAXI RANK IN KATLEHONG (Origin), NGUZA (Vosloorus) (Destination) -GPEMM(KAPTA)1328A1(1001L51351CF00138831)FROM NATALSPRUIT HOSPITAL TAXI RANK LOAD, TURN LEFT INTO HOSPITAL STREET, TURN RIGHT INTO SONTONGA STREET, TURN LEFT INTO VLAKPLAAS ROAD DROP OFF AND LOAD, PROCEED STRAIGHT AND JOIN BARRY MARAIS ROAD, TURN LEFT INTO MOKGAKO STREET, TURN LEFT INTO HATTINGH DRIVE, TURN LEFT INTO M.C. BOTHA DRIVE DROP OFF AND LOAD, TURN LEFT INTO SAM SEKOATI STREET DROP OFF AND LOAD, PROCEED STRAIGHT AND TURN LEFT INTO SITHOHIMELA STREET DEROP OFF AND LOAD, TURN RIGHT INTO NGUZA STREET TEMPORARY ALLOCATED TAXI RANK DROP OFF AND LOAD AND RETURN BACK SAME ROUTE TO KATHLEHONG HOSPITAL TAXI RANK.
- 7.1.1.4 JOUBERT (Germiston) (Origin), Eastrand Station (Commissioner Street) (Destination) -GPEMM(Kapta)1308(134ZOK1000BU00137305)FROM GERMISTON JOUBERT STREET TEMPORARY ALLOCATED TAXI RANK LOAD, TURN RIGHT INTO PARK ROAD, TURN LEFT INTO VICTORIA STREET AND PROCEED TO ELSBURG ROAD, TURN LEFT INTO VOORTREKKER ROAD, TURN LEFT INTO BRUG STREET PROCEED TO BOKSBURG ROAD, ENTER RAMAPHOSA STREET DROP OFF, TURN LEFT INTO ST. ANTHONY'S STREET, TURN LEFT INTO LEON FERREIRA TO EAST RAND STATION DROP OFF AND LOAD AND RETURN BACK SAME ROUTE TO GERMISTON JOUBERT STREET TEMPORARY ALLOCATED TAXI RANK.
- 7.1.1.4 KATLEHONG KAPTA TAXI RANK (Origin), NGUZA (Vosloorus) (Stopping Point 1), NGUZA (Vosloorus) (Destination) -GPEMM(KAPTA)1328A2(10010F1351CF00137297)FROM ENOCH SONTONGA TAXI RANK LOAD, TURN LEFT INTO SONTONGA ROAD, TURN LEFT INTO M7, TURN LEFT INTO KAUNDA ROAD, PROCEED STRAIGHT INTO MERCURY STREET, TURN RIGHT INTO MAHOADISA STREET DROP OFF AND LOAD, PROCEED TO NGANU ROAD DROP OFF AND LOAD, TURN LEFT INTO MAGODISA STREET, PROCEED TO NGUZA STREET TEMP0RARY ALLOCATED TAXI RANK DROP OFF AND LOAD AND RETURN BACK SAME ROUTE TO KATHLEHONG HOSPITAL T AXI RANK.
- 7.1.1.4 NATALSPRUIT HOSPITAL TAXI RANK IN KATLEHONG (Origin), LEONDALE (Spruitview) (Destination) -GPEMM(KAPTA)1328A7(1001L51350ZG00138830)FROM NATALSPRUIT HOSPITAL TAXI RANK LOAD, TURN LEFT INTO HOSPITAL STREET, TURN RIGHT INTO SONTONGA ROAD DROP LOAD THROUGH THE FOLLOWING SECTIONS; MOTSAMAI, MOPEDI, PHAKE, PHOKO, PHADIMA, TURN LEFT INTO VLAKPLAAS ROAD, TURN LEFT INTO BRICKFIELD ROAD, TURN LEFT INTO TSAKA STREET, TURN RIGHT INTO O.A.D. MAGAGULA STREET, PROCEED STRAIGHT WITH MAGAGULA DROP OFF AND LOAD TO SPRUITVIEW GARDENS U-TURN AND TURN

LEFT INTO O.P.J. SILUMA DRIVE PROCEED AND JOIN MOAGI STREET, PROCEED STRAIGHT INTO LEONDALE SHOPPING COMPLEX DROP OFF AND LOAD, TURN RIGHT NTO BRICKFIELD ROAD, JOIN LEONDALE ROAD, DROP OFF AND LOAD, TURN RIGHT INTO NOLUTANDO STREET, DROP AND LOAD, PROCEED TO MARBLETON INTO A TEMPORARY ALLOCATED TAXI RANK DROP OFF AND LOAD AND RETURN BACK SAME ROUTE TO KATLEHONG HOSPITAL TAXI RANK.

- 7.1.1.4 DONDONALD TAXI RANK (Origin), Wadeville North (Osborn Road) (Destination) -GPEMM(KAPTA)1308A1(1000HU1000B200139158)FROM GERMISTON JOURBET STREET TEMPORALY ALLOCATED TAXI RANK LOAD, TURN RIGHT INTO PARK ROAD, TURN LEFT INTO VICTORIA ROAD AND PROCEED TO ELSBURG ROAD, TURN LEFT INTO VOORTREKKER ROAD, TURN LEFT INTO BRUG STREET, TURN RIGHT INTO GERMISTON HEIDELBERG ROAD, TURN RIGHT INTO GRACELAND VILLAGE AND WADEVILLE INDUSTRIAL SITE INT A TEMPORALY ALLOCATED RANK
- 7.1.1.4 NATALSPRUIT HOSPITAL TAXI RANK IN KATLEHONG (Origin), Natalspruit Station (Natalspruit Station) (Destination) -GPEMM(KAPTA)1328A8(1001L51000AL00147788)KATLEHONG/ NATALSPRUIT HOSPITAL TAXI RANK (LOCAL OPERATIONS) FROM NATALSPRUIT TAXI RANK LOAD, TURN LEFT INTO HOSPITAL STREET, TURN LEFT INTO KGOTSO STREET DROP AND LOAD THROUGH THE FOLLOWING SECTIONS; SKHOSANA, MAPHANGA, CREDI,AND NHLAPHO, TURN LEFT INTO TSHABALALA STREET THROUGH MANDELA SECTION TO A TEMPORALY ALLOCATED TAXI RANK AT NATALSPRUIT STATION
- 7.1.1.4 KATLEHONG KAPTA TAXI RANK (Origin), KEMPTON PARK MAIN TAXI RANK (Destination) GPEMM(KAPTA)1326 (10010F1001N700147790)KATLEHONG HOSPITAL TAXI RANK KEMPTON PARK TAXI RANK FROM NATALSPRUIT TAXI RANK LOAD, TO KGOTSO STREET JOIN BLACKREEF ROAD, TURN LEFT INTO HEIDELBERG ROAD AND RIGHT INTO N3 FREE WAY NORTH. TURN RIGHT INTO N12,TAKE R24 FREE WAY, TURN LEFT INTO BARBARA, TURN RIGHT INTO BARBAZON ROAD JOIN ANDRE GREYVENSTEIN ROAD THROUGH SPARTAN DROP, TURN LEFT INTO PRETORIA ROAD AND TURN LEFT INTO KEMPTON PARK TAXI RANK DROP AND LOAD AND RETURN SAME ROUTE.
- 7.1.1.5 ZONKIZIZWE TAXI RANK (Origin), GERMISTON STATION MAIN TAXI RANK (Destination) -GPEMM(KAPTA)1336(1001OT1001N300138101)FROM ZONKEZIZWE EXTENSION 1,2,3 TAXI RANKS THROUGH THE FOLLOWING STREETS:CHAT STREET, FIRST AVENUE STREET INTO M7(K146), TURN RIGHT INTO MERCURY STREET. PROCEED STRAIGHT TO BRICKFIELD ROAD, LEONDALE ROAD, INTO MEYER STREET AND TURN RIGHT INTO PARK ROAD, TURN RIGHT INTO RAILWAY STREET INTO GERMISTON STATION TAXI RANK DROP OFF AND LOAD AND RETURN BACK SAME ROUTE.
- 7.1.1.5 PALMRIDGE TEMPORARY ALLOCATED TAXI RANK (Origin), VEREENIGING MAIN TAXI RANK (Destination) -GPEMM(KAPTA)1337(1001P21001GD10138882)FROM PALMRIDGE EXTENSION 1,2,3,4,5,6,7, AND 8 TAXI RANKS INTO MQANDANE STREET, JOIN NAMHLANJE STREET, JOIN CELTIS STREET, TURN RIGHT INTO SONTONGA ROAD,TURN LEFT INTO M7,TURN RIGHT INTO OLD VEREENIGING ROAD,TURN RIGHT INTO N12 FREEWAY, TURN LEF INTO MEYERTON OFF RAMP, DROP OFF,RETURN BACK TO N12 FREWAY,OFF RAMP INTO VOORTREKKER ROAD, INTO VEREENIGING MAIN TAXI RANK DROP OFF AND LOAD AND RETURN BACK SAME ROUTE.

(THE OPERATION IS A JOINT VENTURE WITH MEYERTON AFRICAN TAXI ASSOCIATION).

- 7.1.1.5 KATLEHONG KAPTA TAXI RANK (Origin), Nqutu Taxi Rank (Destination) -GPEMM(KAPTA)1325(10010F2001A010137432)FROM KATLEHONG HOSPITAL TAXI RANK LOAD, INTO KGOTSO STREET JOIN BLACK REEF ROAD, TURN LEFT INTO HEIDELBERG ROAD PICK UP POINTS AT MORENA BRIDGE RETURN WITH SAME ROAD (HEIDELBERG ROAD) ONTO N3 SOUTH FREEWAY ROAD, TURN LEFT INTO R23 BALFOUR ROAD, GREYLINGSTAD, STANDERTON, VOLKSRUST, TURN RIGHT INTO N11, TURN LEFT R34 UTRECHT ROAD PROCEED TO BLOOD RIVER, THROUGH NTABEBOMVU DROP AT KWA-GRACE PROCEED TO NQUTU TAXI RANK RETURN LOADING.
- 7.1.1.5 GERMISTON STATION MAIN TAXI RANK (Origin), TSAKA TAXI RANK (Destination) -GPEMM(KAPTA)1321(1001N31001MP00137429)FROM GERMISTON TAXI RANK INTO PLANTATION ROAD, TURN RIGHT INTO RAND STREET,TURN LEFT INTO PARK ROAD JOIN JACK STREET, TURN RIGHT INTO MEYER STREET JOIN JOHAN RISSIK ROAD, TURN LEFT INTO SHAMROCK ROAD,TURN RIGHT INTO CHURCHILL ROAD JOIN MAIN ROAD, TURN RIGHT INTO GERMISTON ROAD, TURN RIGHT INTO HERMAN STREET R24 INDUSTRIAL AREA IN MEADOWDALE DROP AND LOAD, TURN LEFT INTO SHELTON AVENUE JOIN HARRIS ROAD, TURN RIGHT INTO VENDA ROAD, DROP OFF ALONG THE ROAD IN SEBENZA INDUSTRIES, TURN LEFT BUWBES STREET, TURN LEFT INTO TERRACE ROAD AND RIGHT INTO TSAKA TAXI RANK AND RETURN SAME ROUTE.

- 7.1.1.5 GERMISTON STATION MAIN TAXI RANK (Origin), Palmridge (Germiston) (Destination) -GPEMM(KAPTA)1318A1(1001N31205AW00137421)FROM GERMISTON STATION TAXI RANK, INTO PLANTATION STREET TURN RIGHT INTO RAND ROAD TURN LEFT INTO PARK ROAD JOIN JACK STREET, PROCEED STRAIGHT INTO KAHAN ROAD INTO M2 FREEWAY, TURN LEFT INTO N3 SOUTH JOIN N12 WEST, TURN LEFT INTO R26 TO VEREENIGING.TURN LEFT INTO M7 ROAD, TURN RIGHT INTO SONTONGA ROAD, TURN LEFT INTO CELTIS STREET, PROCEED STRAIGHT AND JOIN NAMHLANJE STREET, INTO SONWABO TEMPORARY ALLOCATED TAXI RANK.
- 7.1.1.5 GERMISTON STATION MAIN TAXI RANK (Origin), Palmridge (Germiston) (Destination) -GPEMM(KAPTA)1318(1001N31205AW00137326)FROM GERMISTON STATION TAXI RANK, INTO PLANTATION STREET TURN RIGHT INTO RAND ROAD TURN LEFT INTO PARK ROAD JOIN JACK STREET, PROCEED STRAIGHT INTO KAHAN ROAD INTO M2 FREEWAY, TURN LEFT INTO N3 SOUTH JOIN N12 WEST, TURN LEFT INTO R26 TO VEREENIGING.TURN LEFT INTO M7 ROAD.PROVINCIAL ROAD, TURN RIGHT INTO OLD RIETFONTEIN ROAD TURN RIGHT INTO PALMRIDGE ROAD TURN LEFT INTO CELTIS ROAD,TURN RIGHT INTO MQANDANE STREET AND TURN LEFT INTO A TEMPORALY ALLOCATED TAXI RANK AT EMAGANDAGANDENI.RETURN SAME ROUTE WITH PICK UP AND DROP OFFS BACK TO GERMISTON STATION TAXI RANK.
- 7.1.1.5 GERMISTON STATION MAIN TAXI RANK (Origin), Rondebult (Germiston) (Destination) -GPEMM(KAPTA)1310A1(1001N31205CT00137320)FROM GERMISTON STATION TAXI RANK LOAD, TURN LEFT INTO RAILWAY STREET, TURN RIGHT INTO LINTON JONES STREET, TURN LEFT INTO VICTORIA ROAD ,PROCEED STRAIGHT INTO ELSBURG ROAD DROP OFF AND LOAD, TURN LEFT INTO VOORTREKKER ROAD DROP OFF AND LOAD, TURN LEFT INTO DRUG STREET DROP OFF AND LOAD, TURN RIGHT INTO HEIDELBURG ROAD DROP OFF AND LOAD, TURN RIGHT INTO VAN DYK ROAD DROP OFF AND LOAD, TURN LEFT INTO LEONDALE ROAD DROP OFF AND LOAD, OR TURN LEFT INTO HEIDELBURG ROAD DROP OFF AND LOAD ,PROCEED STRAIGHT INTO RONDEBULT, TURN LET INTO GRAPEFRUIT STREET, PROCEED STRAIGHT INTO PHELINDABA STREET, TURN RIGHT INTO HIBISCUS STREET INTO RONDEBULT TEMPORARY ALLOCATED TAXI RANK DROP OFF AND LOAD, AND RETURN BACK SAME ROUTE TO GERMISTON STATION TAXI RANK.
- 7.1.1.5 GERMISTON STATION MAIN TAXI RANK (Origin), Rondebult (Germiston) (Destination) -GPEMM(KAPTA)1310(1001N31205CT00137316)FROM GERMISTON STATION TAXI RANK LOAD,TURN LEFT INTO RAILWAY STREET,TURN RIGHT IMNO LINTON JONES STREET,TURN LEFT INTO VICTORIA ROAD ,PROCEED STRAIGHT INTO ELSBURG ROAD DROP OFF AND LOAD,TURN LEFT INTO VOORTREKKER ROAD DROP OFF AND LOAD,TURN LEFT INTO DRUG STREET DROP OFF AND LOAD,TURN RIGHT INTO HEIDELBURG ROAD DROP OFF AND LOAD,PROCEED STRAIGHT INTO VEGIELAND DROP OFF AND LOAD,TURN RIGHT INTO SOUTH BOUNDARY,TURN LEFT INTO KAOKAO STREET,PROCEED STRAIGHT AND CROSS A LEVEL CROSSING INTO RONDEBULT TEMPORARY ALLOCATED TAXI RANK DROP OFF AND LOAD AND RETURN BACK SAME ROUTE TO GERMISTON STATION TAXI RANK.
- 7.1.1.5 Natalspruit hospital (Kgotso Street) (Origin), ALEXANDRA PAN AFRICA TAXI RANK (Destination) -GPEMM(KAPTA)1330(1000AH1001NM10138883)FROM NATALSPRUIT TAXI RANK LOAD, INTO KGOTSO STREET, JOIN MASAKHANE STREET, JOIN BLACK REEF ROAD, TURN LEFT INTO HEIDELBERG ROAD, TURN RIGHT INTO N3 FREEWAY, TURN LEFT INTO MOODERFONTEIN OFF RAMP, TURN RIGHT INTO WORDS ROAD DROP LOAD NEAR EDENVALE HOSPITAL TURN LEFT INTO MAIN ROAD INTO CANNING ROAD JOIN NINTH AVENUE, TURN RIGHT INTO LOUIS BOTHA DRIVE DROP LOAD, TURN RIGHT INTO SECOND AVENUE INTO PAN AFRICAN TAXI RANK AND RETURN SAME ROUTE. (JOINT VENTURE - ATA)
- 7.1.1.5 NATALSPRUIT HOSPITAL TAXI RANK IN KATLEHONG (Origin), DUDUZA BLUEGUM VIEW TEMPORARY ALLOCATED TAXI RANK (Destination) - GPEMM(KAPTA)1317(10010F10010800137829)FROM NATALSPRUIT HOSPITAL TAXI RANK LOAD, TURN LEFT INTO HOSPITAL ROAD, AND TURN RIGHT INTO SONTONGA ROAD, TURN LEFT INTO THUTONG STREET,TURN LEFT INTO BIERMAN ROAD, PROCEED STRAIGHT AND JOIN SEFOLO STREET, AND PROCEED STRAIGHT AND RIGHT INTO MOKGAKO STREET, TURN LEFT INTO M.C. BOTHA STREET DROP OFF AND LOAD AT LESEDI SHOPPING CENTRE AND TURN RIGHT INTO BARRY MARAIS ROAD, TURN RIGHT INTO GOLD SPOT TEMPORARY ALLOCATED TAXI RANK DROP OFF AND LOAD,TURN LEFT INTO BARRY MARAIS ROAD, TURN RIGHT INTO R103 PROCEED STRAIGHT AND TURN RIGHT INTO DIANA ROAD, PROCEED AND TURN RIGHT INTO R550 ALBERTON ROAD,TURN LEFT INTO SONNERSTRAAL STREET,INTO DUDUZA BLUE GUM VIEW TEMPORARY ALLOCATED TAXI RANK DROP OFF AND LOAD AND RETURN BACK SAME ROUTE TO NATALSPRUIT HOSPITAL TAXI RANK.
- 7.1.1.6 Sunriseview (Germiston) (Origin), JOHANNESBURG METRO MALL TAXI RANK (Destination) -GPEMM(KAPTA)1313A2(1205CM1001RX10137471)FROM MOLELEKI EXTENSION 2 TEMPORARY ALLOCATED TAXI RANK(KATLEHONG SOUTH)LOAD, TURN LEFT INTO KGOTSO STREET,TURN LEFT INTO MERCURY STREET,DROP OFF AND LOAD AT CORNER VERNUS STREET, PROCEED STRAIGHT AND JOIN BRICKFIELD

STREET, PROCEED STRAIGHT INTO LEONDALE ROAD, PROCEED STRAIGHT INTO M2 EAST, OFF RAMP INTO RISSIK STREET DROP OFF, TURN LEFT INTO JEPPE STREET, PROCEED STRAIGHT INTO SAUER STREET DROP OFF, TURN LEFT INTO PIM STREET, INTO BREE TAXI RANK DROP OFF AND LOAD.

RETURN ROUTE:FROM BREE TAXI RANK,PROCEED STRAIGHT INTO PIM STREET,TURN LEFT INTO WEST STREET,TURN LEFT INTO BREE STREET,PROCEED STRAIGHT AND TURN LEFT INTO END ,TURN RIGHT INTO ROCKEY STREET,TURN RIGHT INTO SIVE WRIGHT STREET,PROCEED STRAIGHT INTO M2 EAST AND RETURN BACK SAME ROUTE TO SONTONGA MALL TAXI RANK. (Once operated)

7.1.1.6 NATALSPRUIT HOSPITAL TAXI RANK IN KATLEHONG (Origin), SUNWARD PARK PICK' PAY TEMPORARY ALLOCATED TAXI RANK (Destination) - GPEMM(KAPTA)1309(1001L510022U00139166)FROM NATALSPRUIT HOSPITAL TAXI RANK LOAD, TURN LEFT INTO HOSPITAL STREET, TURN LEFT INTO KGOTSO STREET, PROCEED STRAIGHT INTO MASAKHANE STREET DROP OFF AND LOAD, PROCEED STRAIGHT AND JOIN BLACK REEF ROAD DROP OFF AND LOAD, TURN LEFT INTO NEDERVEEN ROAD DROP OFF AND LOAD, PROCEED STRAIGHT INTO VAN DYK ROAD, DROP OFF AND LOAD, TURN LEFT INTO HEIDELBURG ROAD, TURN RIGHT INTO KINGFISHER ROAD, TURN RIGHT INTO SUNWARD PARK PICK N' PAY DROP OFF AND LOAD AND RETRUN BACK SAME ROUTE TO NATALSPRUIT HOSPITAL TAXI RANK.

| 1) AOGPGP0119430 2) D Miya 8008215549085 | |
|--|---|
| 0 | 1431 KATLEHONG PEOPLES TAXI ASSOCIATION |
| 4) not available New OL | 5) 1 x 11 (Seating) |
| 6) | Gazette Number: EKU - New OL EXP 04 (26 Jun 2016) |
| | |

7.1.) Proposed List of Routes

7.1.1.) Minibus taxi-type service

- 7.1.1.1. KATLEHONG KAPTA TAXI RANK (Origin), R543 (Piet Retief) (Destination) -GPEMM(KAPTA)1324(1001OF1001N300137283)FROM NATALSPRUIT TAXI RANK INTO KGOTSO STREET JOIN BLACK REEF ROAD, TURN RIGHT INTO DEKEMA ROAD, TURN LEFT INTO OSBORN ROAD, TURN RIGHT INTO SOUTH RAND FREEWAY N17 EAST PROCEED STRAIGHT TO LEANDRA, KINROSS, TRICHARD, BETHAL, ERMELO, TURN RIGHT INTO N2, SHEEPMOOR, PUANBULT, DRIEFONTEIN, ISWEPE DROP AND LOAD, TO PIET RETIEF DROP AND LOAD, TURN LEFT INTO R543 TO MAHAMBA BOARDER INTO A TEMPORALY ALLOCATED RANK AND RETURN THE SAME ROUE COME BACK SAME ROUTE.
- 7.1.1.2. Katlehong & Tokoza (Germiston) (Origin), ALBERTON DU PLESSIS TAXI RANK (Destination) -GPEMM(KAPTA)1306(1205B01001OQ00137288)FROM CORNER VERNUS AND MERCURY STREET TEMPORARY ALLOCATED TAXI RANK(KATLEHONG SOUTH) LOAD,TURN LEFT INTO MERCURY STREET,PROCEED STRAIGHT INTO BRICKFIELD STREET DROP OFF AND LOAD,PROCEED STRAIGHT INTO LEONDALE ROAD,TURN LEFT INTO N3 NORTH,OFF RAMP INTO GRAY AVENUE,TURN LEFT INTO KRITZINGER ROAD,TURN LEFT INTO PIETER UYS STREET,TURN RIGHT INTO DU PLESSIS STREET,INTO ALBERTON DU PLESSIS TAXI RANK DROP OFF AND LOAD AND RETURN BACK SAME ROUTE TO CORNER VERNUS AND MERCURY STREET TEMPORARY ALLOCATED TAXI RANK(KATLEHONG SOUTH)
- 7.1.1.3. JOUBERT (Germiston) (Origin), Eastrand Station (Commissioner Street) (Destination) -GPEMM(Kapta)1308(134ZOK1000BU00137305)FROM GERMISTON JOUBERT STREET TEMPORARY ALLOCATED TAXI RANK LOAD, TURN RIGHT INTO PARK ROAD, TURN LEFT INTO VICTORIA STREET AND PROCEED TO ELSBURG ROAD, TURN LEFT INTO VOORTREKKER ROAD, TURN LEFT INTO BRUG STREET PROCEED TO BOKSBURG ROAD, ENTER RAMAPHOSA STREET DROP OFF, TURN LEFT INTO ST. ANTHONY'S STREET, TURN LEFT INTO LEON FERREIRA TO EAST RAND STATION DROP OFF AND LOAD AND RETURN BACK SAME ROUTE TO GERMISTON JOUBERT STREET TEMPORARY ALLOCATED TAXI RANK.
- 7.1.1.4. GERMISTON STATION MAIN TAXI RANK (Origin), THITENG TAXI RANK (Destination) -GPEMM(KAPTA)1323(1001N31001SD00137312)FROM GERMISTON STATION TAXI RANK INTO PLANTATION STREET,TURN RIGHT INTO RAND ROAD, TURN LEFT INTO PARK ROAD JOIN JACK STREET,TURN RIGHT INTO MEYER STREET PROCEED STRAIGHT JOIN JOHAN RISSIK ROAD, TURN LEFT INTO SHAMROCK ROAD, TURN LEFT INTO CHURCHILL STREET JOIN MAIN STREET, TURN RIGHT INTO MAIN STREET JOIN GERMISTON/ EDENVALE STREET, TURN RIGHT INTO HERMAN STREET, TURN LEFT INTO SHALTON STREET, TURN RIGHT INTO SANDVALE JOIN BRABAZON ROAD, TURN LEFT TO ISANDO ROAD INTO ZUURFONTEIN ROAD PROCEED STRAIHGT TO TEMBISA SANGWENI TAXI AND RETURN.
- 7.1.1.5. GERMISTON STATION MAIN TAXI RANK (Origin), Rondebult (Germiston) (Destination) -GPEMM(KAPTA)1310(1001N31205CT00137316)FROM GERMISTON STATION TAXI RANK LOAD, TURN LEFT INTO

RAILWAY STREET, TURN RIGHT IMNO LINTON JONES STREET, TURN LEFT INTO VICTORIA ROAD , PROCEED STRAIGHT INTO ELSBURG ROAD DROP OFF AND LOAD, TURN LEFT INTO VOORTREKKER ROAD DROP OFF AND LOAD, TURN LEFT INTO DRUG STREET DROP OFF AND LOAD, TURN RIGHT INTO HEIDELBURG ROAD DROP OFF AND LOAD, PROCEED STRAIGHT INTO VEGIELAND DROP OFF AND LOAD, TURN RIGHT INTO SOUTH BOUNDARY, TURN LEFT INTO KAOKAO STREET, PROCEED STRAIGHT AND CROSS A LEVEL CROSSING INTO RONDEBULT TEMPORARY ALLOCATED TAXI RANK DROP OFF AND LOAD AND RETURN BACK SAME ROUTE TO GERMISTON STATION TAXI RANK.

- 7.1.1.6. GERMISTON STATION MAIN TAXI RANK (Origin), Rondebult (Germiston) (Destination) -GPEMM(KAPTA)1310A1(1001N31205CT00137320)FROM GERMISTON STATION TAXI RANK LOAD, TURN LEFT INTO RAILWAY STREET, TURN RIGHT INTO LINTON JONES STREET, TURN LEFT INTO VICTORIA ROAD ,PROCEED STRAIGHT INTO ELSBURG ROAD DROP OFF AND LOAD, TURN LEFT INTO VOORTREKKER ROAD DROP OFF AND LOAD, TURN LEFT INTO DRUG STREET DROP OFF AND LOAD, TURN RIGHT INTO HEIDELBURG ROAD DROP OFF AND LOAD, TURN RIGHT INTO VAN DYK ROAD DROP OFF AND LOAD, TURN LEFT INTO LEONDALE ROAD DROP OFF AND LOAD, OR TURN LEFT INTO HEIDELBURG ROAD DROP OFF AND LOAD, PROCEED STRAIGHT INTO RONDEBULT, TURN LET INTO GRAPEFRUIT STREET, PROCEED STRAIGHT INTO PHELINDABA STREET, TURN RIGHT INTO HIBISCUS STREET INTO RONDEBULT TEMPORARY ALLOCATED TAXI RANK DROP OFF AND LOAD, AND RETURN BACK SAME ROUTE TO GERMISTON STATION TAXI RANK.
- 7.1.1.7. GERMISTON STATION MAIN TAXI RANK (Origin), Palmridge (Germiston) (Destination) -GPEMM(KAPTA)1318(1001N31205AW00137326)FROM GERMISTON STATION TAXI RANK, INTO PLANTATION STREET TURN RIGHT INTO RAND ROAD TURN LEFT INTO PARK ROAD JOIN JACK STREET, PROCEED STRAIGHT INTO KAHAN ROAD INTO M2 FREEWAY, TURN LEFT INTO N3 SOUTH JOIN N12 WEST, TURN LEFT INTO R26 TO VEREENIGING.TURN LEFT INTO M7 ROAD.PROVINCIAL ROAD, TURN RIGHT INTO OLD RIETFONTEIN ROAD TURN RIGHT INTO PALMRIDGE ROAD TURN LEFT INTO CELTIS ROAD,TURN RIGHT INTO MQANDANE STREET AND TURN LEFT INTO A TEMPORALY ALLOCATED TAXI RANK AT EMAGANDAGANDENI.RETURN SAME ROUTE WITH PICK UP AND DROP OFFS BACK TO GERMISTON STATION TAXI RANK.
- 7.1.1.8. GERMISTON STATION MAIN TAXI RANK (Origin), Palmridge (Germiston) (Destination) -GPEMM(KAPTA)1318A1(1001N31205AW00137421)FROM GERMISTON STATION TAXI RANK, INTO PLANTATION STREET TURN RIGHT INTO RAND ROAD TURN LEFT INTO PARK ROAD JOIN JACK STREET, PROCEED STRAIGHT INTO KAHAN ROAD INTO M2 FREEWAY, TURN LEFT INTO N3 SOUTH JOIN N12 WEST, TURN LEFT INTO R26 TO VEREENIGING.TURN LEFT INTO M7 ROAD, TURN RIGHT INTO SONTONGA ROAD, TURN LEFT INTO CELTIS STREET, PROCEED STRAIGHT AND JOIN NAMHLANJE STREET, INTO SONWABO TEMPORARY ALLOCATED TAXI RANK.
- 7.1.1.9. GERMISTON STATION MAIN TAXI RANK (Origin), TSAKA TAXI RANK (Destination) -GPEMM(KAPTA)1321(1001N31001MP00137429)FROM GERMISTON TAXI RANK INTO PLANTATION ROAD, TURN RIGHT INTO RAND STREET,TURN LEFT INTO PARK ROAD JOIN JACK STREET, TURN RIGHT INTO MEYER STREET JOIN JOHAN RISSIK ROAD, TURN LEFT INTO SHAMROCK ROAD,TURN RIGHT INTO CHURCHILL ROAD JOIN MAIN ROAD, TURN RIGHT INTO GERMISTON ROAD, TURN RIGHT INTO HERMAN STREET R24 INDUSTRIAL AREA IN MEADOWDALE DROP AND LOAD, TURN LEFT INTO SHELTON AVENUE JOIN HARRIS ROAD, TURN RIGHT INTO VENDA ROAD, DROP OFF ALONG THE ROAD IN SEBENZA INDUSTRIES, TURN LEFT BUWBES STREET, TURN LEFT INTO TERRACE ROAD AND RIGHT INTO TSAKA TAXI RANK AND RETURN SAME ROUTE.
- 7.1.1.1 KATLEHONG KAPTA TAXI RANK (Origin), Nqutu Taxi Rank (Destination) -GPEMM(KAPTA)1325(10010F2001A010137432)FROM KATLEHONG HOSPITAL TAXI RANK LOAD, INTO KGOTSO STREET JOIN BLACK REEF ROAD, TURN LEFT INTO HEIDELBERG ROAD PICK UP POINTS AT MORENA BRIDGE RETURN WITH SAME ROAD (HEIDELBERG ROAD) ONTO N3 SOUTH FREEWAY ROAD, TURN LEFT INTO R23 BALFOUR ROAD, GREYLINGSTAD, STANDERTON, VOLKSRUST, TURN RIGHT INTO N11, TURN LEFT R34 UTRECHT ROAD PROCEED TO BLOOD RIVER, THROUGH NTABEBOMVU DROP AT KWA-GRACE PROCEED TO NQUTU TAXI RANK RETURN LOADING.
- 7.1.1.1 KGOTSO TEMPORARY ALLOCATED TAXI RANK (KATLEHONG) (Origin), GERMISTON STATION MAIN TAXI RANK (Destination) GPEMM(KAPTA)1301A3(1351SE1001N300137441)FROM KGOTSO TEMPORARY ALLOCATED TAXI RANK LOAD,PROCEED STRAIGHT INTO MASAKHANE STREET DROP OFF AND LOAD,PROCEED STRAIGHT INTO BLACK REEF ROAD,PROCEED STRAIGHT INTO WITS RIFLES DRIVE DROP OFF AND LOAD,PROCEED STRAGHT INTO RUSSEL ROAD DROP OFF AND LOAD,PROCEED STRAIGHT INTO JOUBERT STREET DROP OFF AND LOAD,PROCEED STRAIGHT INTO MEYER STREET DROP OFF AND LOAD,PROCEED STRAIGHT INTO JOUBERT STREET DROP OFF AND LOAD,TURN LEFT INTO MEYER STREET DROP OFF AND LOAD,TURN RIGHT INTO PARK STREET DROP OFF AND LOAD,TURN RIGHT INTO RAILWAY STREET DROP OFF AND LOAD,TURN LEFT INTO PLANTATION ROAD DROP OFF INTO GERMISTON STATION TAXI RANK DROP OFF AND LOAD.

RETURN ROUTE: FROM THE TAXI RANK TURN RIGHT INTO PLANTATION ROAD, TURN RIGHT INTO RAND ROAD, TURN LEFT INTO PARK ROAD, TURN LEFT INTO VICTORIA STREET, TURN RIGHT INTO GEORGE STREET, TURN LEFT INTO JOUBERT STREET AND RETURN BACK SAME ROUTE TO NATALSPRUIT HOSPITAL TAXI RANK.

ALTERNATIVE RETURN ROUTE: FROM THE TAXI RANK TURN RIGHT INTO PLANTATION ROAD, TURN LEFT INTO RAILWAY STREET, TURN RIGHT INTO OOSTHUIZEN STREET OR LINTON JONES STREET, PROCEED STRAIGHT AND JOIN POWER STREET, TURN LEFT INTO JOUBERT STREET AND RETURN BACK SAME ROUTE TO NATALSPRUIT HOSPITAL TAXI RANK.

7.1.1.1 KGOTSO TEMPORARY ALLOCATED TAXI RANK (KATLEHONG) (Origin), GERMISTON STATION MAIN TAXI RANK (Destination) - GPEMM(KAPTA)1301A2(1352C11001N300137447)FROM KWESINI TEMPORARY ALLOCATED TAXI RANK LOAD,PROCEED STRAIGHT INTO MASAKHANE STREET DROP OFF AND LOAD,PROCEED STRAIGHT INTO BLACK REEF ROAD,PROCEED STRAIGHT INTO WITS RIFLES DRIVE DROP OFF AND LOAD,PROCEED STRAGHT INTO RUSSEL ROAD DROP OFF AND LOAD,PROCEED STRAIGHT INTO JOUBERT STREET DROP OFF AND LOAD,PROCEED STRAIGHT INTO MEYER STREET DROP OFF AND LOAD,PROCEED STRAIGHT INTO MEYER STREET DROP OFF AND LOAD,TURN RIGHT INTO PARK STREET DROP OFF AND LOAD,TURN LEFT INTO MEYER STREET DROP OFF AND LOAD,TURN RIGHT INTO PARK STREET DROP OFF AND LOAD,TURN RIGHT INTO RAILWAY STREET DROP OFF AND LOAD,TURN LEFT INTO PLANTATION ROAD DROP OFF INTO GERMISTON STATION TAXI RANK DROP OFF AND LOAD.

RETURN ROUTE: FROM THE TAXI RANK TURN RIGHT INTO PLANTATION ROAD, TURN RIGHT INTO RAND ROAD, TURN LEFT INTO PARK ROAD, TURN LEFT INTO VICTORIA STREET, TURN RIGHT INTO GEORGE STREET, TURN LEFT INTO JOUBERT STREET AND RETURN BACK SAME ROUTE TO NATALSPRUIT HOSPITAL TAXI RANK.

ALTERNATIVE RETURN ROUTE: FROM THE TAXI RANK TURN RIGHT INTO PLANTATION ROAD, TURN LEFT INTO RAILWAY STREET, TURN RIGHT INTO OOSTHUIZEN STREET OR LINTON JONES STREET, PROCEED STRAIGHT AND JOIN POWER STREET, TURN LEFT INTO JOUBERT STREET AND RETURN BACK SAME ROUTE TO NATALSPRUIT HOSPITAL TAXI RANK.

- 7.1.1.1 Katlehong & Tokoza (Germiston) (Origin), KATLEHONG KAPTA TAXI RANK (Destination) -GPEMM(KAPTA)1333(1205B01001OF00137453)FROM MAGAGULA HEIGHTS TAXI RANK INTO S. RINGANE STREET, TURN LEFT INTO M7(K146), TURN RIGHT INTO PALMRIDGE AVENUE THROUGH KWANELE TOWNSHIP, TURN LEFT INTO VENUS STREET, TURN RIGHT INTO KGOTSO STREET DROP/LOAD, TURN LEFT INTO NATALSPRUIT TAXI RANK DROP OFF AND LOAD AND RETURN BACK SAME ROUTE.
- 7.1.1.1 MOLELEKI EXTENTION 2 TEMPORARY ALLOCATED TAXI RANK (Origin), GERMISTON STATION MAIN TAXI RANK (Destination) GPEMM(KAPTA)1303(1359QL1001N300137458)FROM MOLELEKI EXTENSION 2 TAXI RANK LOAD,TURN LEFT INTO KGOTSO STREET,TURN LEFT INTO MERCURY AND VERNUS STREET DROP OFF AND LOAD,PROCEED STRAIGHT INTO BIERMAN STREET,PROCEED STRAIGHT AND JOIN BRICKFIELD STREET DROP OFF AND LOAD, PROCEED STRAIGHT AND JOIN LEONDALE ROAD DROP OFF AND LOAD,PROCEED STRAIGHT AND JOIN OSBORN ROAD,PROCEED STRAIGHT ANDN JOIN WERBER ROAD DROP OFF AND LOAD, PROCEED STRAIGHT IN TO PRESIDENT STREET DROP OFF AND LOAD,TURN RIGHT INTO JACK STREET DROP OFF AND LOAD,PROCEED STRAIGHT AND JOIN PARK ROAD DROP OFF AND LOAD, TURN RIGHT INTO ACK STREET DROP OFF AND LOAD, TURN RIGHT INTO BIERMISTON STATION TAXI RANK DROP OFF AND LOAD.

RETURN ROUTE: FROM THE TAXI RANK TURN RIGHT INTO PLANTATION ROAD, TURN LEFT INTO RAILWAY STREET, TURN RIGHT INTO LINTON JONES, TURN LEFT INTO WERBER STREET, TURN RIGHT INTO OSBORN STREET, PROCEED STRAIGHT AND JOIN LEONDALE ROAD, PROCEED STRAIGHT AND JOIN BRICKFIELD STREET, STREET, TURN RIGHT INTO VERNUS STREET, TURN LEFT INTO MAMPAI STREET INTO MOLELEKI EXTENSION 2 TEMPORARY ALLOCATED TAXI RANK.

7.1.1.1 MOLELEKI EXTENTION 2 TEMPORARY ALLOCATED TAXI RANK (Origin), GERMISTON STATION MAIN TAXI RANK (Destination) - GPEMM(KAPTA)1304(1359QL1001N300137461)FROM MOLELEKI EXTENTION 2 TAXI RANK LOAD,TURN LEFT INTO KGOTSO STREET,TURN LEFT INTO MERCURY AND VERNUS STREET DROP OFF AND LOAD,ROCEED STRAIGHT INTO BIERMAN STREET,PROCEED STRAIGHT AND JOIN BRICKFIELD STREET DROP OFF AND LOAD,PROCEED STRAIGHT INTO BIERMAN STREET,PROCEED STRAIGHT AND JOIN BRICKFIELD STREET DROP OFF AND LOAD,PROCEED STRAIGHT ND JOIN LEONDALE ROAD DROP OFF AND LOAD,TURN LEFT INTO NEDERVEEN ROAD,TURN RIGHT IN TO BLACK REEF ROAD DROP OFF LOAD,TURN RIGHT INTO DEKEMA ROAD DROP OFF AND LOAD,TURN RIGHT INTO BLACK REEF ROAD DROP OFF LOAD,TURN RIGHT INTO DEKEMA ROAD DROP OFF AND LOAD,TURN LEFT INTO SHEFFIELD STREET DROP OFF AND LOAD,TURN LEFT INTO GUTHRIE STREET,TURN RIGHT INTO DRUG STREET DROP OFF AND LOAD,TURN LEFT INTO VOORTREKKER STREET,TURN RIGHT INTO ELSBURG ROAD,PROCEED STRAIGHT INTO SIMON BEKKER STREET DROP OFF AND LOAD,TURN LEFT INTO CLINWADE STREET DROP OFF AND LOAD,TURN LEFT INTO SIMON BEKKER STREET DROP OFF AND LOAD,TURN LEFT INTO CLINWADE STREET DROP OFF AND LOAD ALONG THE ROUTE,TURN LEFT INTO LINTON JONES ROAD DROP OFF AND LOAD,TURN LEFT INTO RAILWAY STREET INTO GERMISTON STATION TAXI RANK DROP OFF AND LOAD.

RETURN ROUTE: FROM THE TAXI RANK, TURN LEFT INTO RAILWAY STREET, TURN RIGHT INTO LINTON JONES, TURN RIGHT INTO COLLINWADE STREET, AND RETURN BACK SAME ROUTE TO MOLELEKI EXTENSION 2 TEMPORARY ALLOCATED TAXI RANK.

7.1.1.1 KATLEHONG KAPTA TAXI RANK (Origin), EDENVALE EASTLEIGH COMMUTERS TAXI RANK (Destination) -GPEMM(KAPTA)1314(1001OF1001MD00137463)FROM NATALSPRUIT HOSPITAL TAXI RANK LOAD, TURN LEFT INTO HOSPITAL STREET, TURN LEFT INTO KGOTSO STREET, PROCEED STRAIGHT INTO MASAKHANE STREET, PROCEED STRAIGHT INTO BLACK REEF ROAD, TURN LEFT INTO OLD HEIDELBURG ROAD, TURN RIGHT INTO N3 NORTH, PROCEED STRAIGHT AND OFF RAMP INTO VAN BUREN STREET, PROCEED STRAIGHT AND TURN LEFT INTO NORTH REEF ROAD DROP OFF AND LOAD, PROCEED STRAIGHT AND TURN LEFT INTO A.G.DE WITT STREET, PROCEED STRAIGHT INTO ANDRIES POT GIETER STREET DROP OFF AND LOAD, PROCEED STRAIGHT AND TURN LEFT INTO EDENVALE ROAD, INTO EDENVALE EATLEIGH COMMUTERS TAXI RANK DROP OFF AND LOAD.

RETURN ROUTE:FROM TAXI RANK,TURN LEFT INTO MAIN ROAD,TURN RIGHT INTO HORWOOD STREET,TURN LEFT INTO 9TH STREET,TURN RIGHT INTO R24,PROCEED STRAIGHT INTO N3,OFF RAMP INTO OLD HEIDELBURG ROAD,TURN RIGHT INTO BLACK REEF ROAD,PROCEED STRAIGHT AND JOIN MASAKHANE STREET,PROCEED STRAIGHT INTO KGOTSO STREET,INTO NATALSPRUIT HOSPITAL TAXI RANK.

7.1.1.1 Sunriseview (Germiston) (Origin), JOHANNESBURG METRO MALL TAXI RANK (Destination) -GPEMM(KAPTA)1313A2(1205CM1001RX10137471)FROM MOLELEKI EXTENSION 2 TEMPORARY ALLOCATED TAXI RANK(KATLEHONG SOUTH)LOAD, TURN LEFT INTO KGOTSO STREET,TURN LEFT INTO MERCURY STREET,DROP OFF AND LOAD AT CORNER VERNUS STREET, PROCEED STRAIGHT AND JOIN BRICKFIELD STREET,PROCEED STRAIGHT INTO LEONDALE ROAD,PROCEED STRAIGHT INTO M2 EAST,OFF RAMP INTO RISSIK STREET DROP OFF,TURN LEFT INTO JEPPE STREET,PROCEED STRAIGHT INTO SAUER STREET DROP OFF,TURN LEFT INTO PIM STREET,INTO BREE TAXI RANK DROP OFF AND LOAD.

RETURN ROUTE:FROM BREE TAXI RANK,PROCEED STRAIGHT INTO PIM STREET,TURN LEFT INTO WEST STREET,TURN LEFT INTO BREE STREET,PROCEED STRAIGHT AND TURN LEFT INTO END ,TURN RIGHT INTO ROCKEY STREET,TURN RIGHT INTO SIVE WRIGHT STREET,PROCEED STRAIGHT INTO M2 EAST AND RETURN BACK SAME ROUTE TO SONTONGA MALL TAXI RANK. (Once operated)

- 7.1.1.1 NATALSPRUIT HOSPITAL TAXI RANK IN KATLEHONG (Origin), DUDUZA BLUEGUM VIEW TEMPORARY ALLOCATED TAXI RANK (Destination) - GPEMM(KAPTA)1317(10010F10010800137829)FROM NATALSPRUIT HOSPITAL TAXI RANK LOAD, TURN LEFT INTO HOSPITAL ROAD, AND TURN RIGHT INTO SONTONGA ROAD, TURN LEFT INTO THUTONG STREET, TURN LEFT INTO BIERMAN ROAD, PROCEED STRAIGHT AND JOIN SEFOLO STREET, AND PROCEED STRAIGHT AND RIGHT INTO MOKGAKO STREET, TURN LEFT INTO M.C. BOTHA STREET DROP OFF AND LOAD AT LESEDI SHOPPING CENTRE AND TURN RIGHT INTO BARRY MARAIS ROAD, TURN RIGHT INTO GOLD SPOT TEMPORARY ALLOCATED TAXI RANK DROP OFF AND LOAD, TURN LEFT INTO BARRY MARAIS ROAD, TURN RIGHT INTO R103 PROCEED STRAIGHT AND TURN RIGHT INTO DIANA ROAD, PROCEED AND TURN RIGHT INTO R550 ALBERTON ROAD,TURN LEFT INTO SONNERSTRAAL STREET,INTO DUDUZA BLUE GUM VIEW TEMPORARY ALLOCATED TAXI RANK DROP OFF AND LOAD AND RETURN BACK SAME ROUTE TO NATALSPRUIT HOSPITAL TAXI RANK.
- 7.1.1.1 KATLEHONG KAPTA TAXI RANK (Origin), SPRINGS MAIN TAXI RANK (Destination) -GPEMM(KAPTA)1312(10010F10010G00137832)FROM NATALSPRUIT HOSPITAL TAXI RANK LOAD, TURN INTO KGOTSO STREET PROCEED STRAIGHT INTO MASAKHANE STREET, PROCEED STRAIGHT INTO BLACK REEF ROAD,TURN LEFT INTO NEDERVEEN ROAD,TURN LEFT INTO HEIDELBERG ROAD,TURN LEFT INTO VAN DYK ROAD DROP OFF AND LOAD,PROCEED STRAIGHT INTO NORTH BOUNDARY ROAD DROP OFF AND LOAD,PROCEED STRAIGHT INTO BRAKPAN ROAD DROP OFF AND LOAD,PROCEED STRAIGHT INTO CARNIVAL CITY TAXI RANK DROP OFF AND LOAD,PROCEED STRAIGHT AND JOIN SPRINGS ROAD,TURN LEFT INTO INDUSTRIA STREET,TURN RIGHT INTO SOUTH MAIN REEF ROAD,TURN LEFT INTO 1ST STREET,INTO SPRINGS MAIN TAXI RANK DROP OFF AND LOAD AND RETURN BACK SAME ROUTE TO NATALSPRUIT HOSPITAL TAXI RANK.
- 7.1.1.2 KATLEHONG KAPTA TAXI RANK (Origin), MAJOLA TAXI RANK(KWA THEMA) (Destination) -GPEMM(KAPTA)1312A1(1001OF1000OL00137837)FROM NATALSPRUIT HOSPITAL TAXI RANK LOAD, TURN INTO KGOTSO STREET PROCEED STRAIGHT INTO MASAKHANE STREET, PROCEED STRAIGHT INTO BLACK REEF ROAD,TURN LEFT INTO NEDERVEEN ROAD,TURN LEFT INTO HEIDELBERG ROAD,TURN LEFT INTO VAN DYK ROAD DROP OFF AND LOAD,PROCEED STRAIGHT INTO NORTH BOUNDARY ROAD DROP OFF AND LOAD,PROCEED STRAIGHT INTO BRAKPAN ROAD DROP OFF AND LOAD,PROCEED STRAIGHT AND JOIN SPRINGS ROAD,TURN RIGHT INTO KWA THEMA ROAD,PROCEED STRAIGHT INTO MAJOLA TAXI RANK DROP OFF AND LOAD AND RETURN BACK SAME ROUTE TO NATALSPRUIT HOSPITAL TAXI RANK.
- 7.1.1.2 NATALSPRUIT HOSPITAL TAXI RANK IN KATLEHONG (Origin), MAIN REEF (Primrose) (Destination) -

GPEMM(KAPTA)1311(10010F136FX700137842)FROM NATALSPRUIT HOSPITAL TAXI RANK LOAD, TURN LEFT INTO KGOTSO STREET, PROCEED STRAIGHT INTO MASAKHANE STREET PROCEED STRAIGHT INTO BLACK REEF ROAD,PROCEED STRAIGHT INTO WITS RIFLES DRIVE,PROCEED STRAIGHT INTO RUSSEL ROAD,TURN LEFT INTO RAND AIRPORT ROAD DROP OFF AND LOAD,TURN RIGHT INTO POWER STREET DROP OFF AND LOAD,TURN LEFT INTO LAKE ROAD DROP OFF AND LOAD,PROCEED STRAIGHT INTO REFINERY ROAD,TURN LEFT INTO BARLOW STREET,DROP OFF AND LOAD,PROCEED STRAIGHT INTO REFINERY ROAD,TURN LEFT INTO BARLOW STREET,DROP OFF AND LOAD,PROCEED STRAIGHT INTO NASMITH AVENUE DROP OFF AND LOAD,PROCEED STRAIGHT INTO LOWER GERMISTON ROAD DROP OFF AND LOAD,PROCEED STRAIGHT INTO CLEVELAND ROAD DROP OFF AND LOAD,TURN LEFT INTO MAIN REEF ROAD DROP OFF AND LOAD,TURN RIGHT INTO CLEVELAND ROAD DROP OFF AND LOAD,PROCEED STRAIGHT INTO CLEVELAND ROAD DROP OFF AND LOAD,PROCEED STRAIGHT INTO CLEVELAND ROAD DROP OFF AND LOAD,PROCEED STRAIGHT INTO CLEVELAND MAIN REEF ROAD DROP OFF AND LOAD,RETURN BACK SAME ROUTE UNTIL MAIN REEF ROAD TEMPORARY ALLOCATED TAXI RANK DROP OFF AND LOAD,RETURN BACK SAME ROUTE UNTIL MAIN REEF ROAD TAXI RANK DROP OFF AND LOAD AND RETURN BACK SAME ROUTE UNTIL MAIN REEF ROAD TAXI RANK.

- 7.1.1.2 NATALSPRUIT HOSPITAL TAXI RANK IN KATLEHONG (Origin), ZONE 4 KATLEHONG GARDENS (Destination) -GPEMM(KAPTA)1328A5(10010F134ZYQ00137848)FROM NATALSPRUIT HOSPITAL TAXI RANK LOAD TURN LEFT INTO HOSPITAL STREET, TURN RIGHT INTO MPHIKE STREET THROUGH THE FOLLOWING SECTIONS; HLAHATSI, PHAKE, TSOLO, AROUND KATLEHONG HIGH SCHOOL CIRCLE, DROP AND LOAD, HLONGWANE, MOSELIKI,NDLANZI, MOKOENA. MONISI, RAMOKONOPI WEST, POLICE STATION DROP LOAD, DIKOLE, SILUMAVIEW AND KATLEHONG GARDENS INTO A TEMPORALY ALLOCATED RANK AND RETURN THE SAME ROUTE.
- 7.1.1.2 NATALSPRUIT HOSPITAL TAXI RANK IN KATLEHONG (Origin), ELANDSFONTEIN STATION TAXI RANK (Destination) - GPEMM(KAPTA)1316(1001OF1000IP00137856)FROM NATALSPRUIT HOSPITAL TAXI RANK LOAD, IO KGOTSO STREET, BLACK REEF ROAD, PROCEED THROUGH DINWIDDLE INTO WITS RIFLES DRIVE INTO RUSSEL ROAD INTO LAKE ROAD, PROCEED INTO JOUBERT STREET, TURN LEFT AT PRESIDENT STREET, TURN LEFT INTO JOHAN RISSIK ROAD DROP AND LOAD, JOIN MAY DEE STREET, JOIN SHAMROCK TURN RIGHT INTO PRETORIA ROAD JOIN KRAFT STREET AND TURN LEFRT INTO ELANDSFONTEIN TAXI RANK DROP AND LOAD RETURN THE SAME ROUTE.
- 7.1.1.2 KATLEHONG KAPTA TAXI RANK (Origin), EAST RAND STATION TAXI RANK (Destination) -GPEMM(KAPTA)1319(1001OF1001O100137858)FROM NATALSPRUIT HOSPITAL TAXI RANK LOAD, JOIN KGOTSO STREET, JOIN MASAKHANE STREET, PROCEED WITH BLACK REEF ROAD, TURN RIGHT INTO DEKEMA ROAD, JOIN SAREL HATTING DROP AND LOAD, TURN LEFT INTO HIEDELBERG ROAD, TURN LEFT INTO BOKSBURG ROAD, TURN RIGHT INRO BUTCH JANTJIES STREET DROP AND LOAD, TURN LEFT INTO ELSBURG STREET, TURN LEFT INTO LEON FERREIRA STREET AND TURN LEFT INTO EAST RAND TAXI RANK AND RETURN THE SAME ROUTE.
- 7.1.1.2 NATALSPRUIT HOSPITAL TAXI RANK IN KATLEHONG (Origin), PALMRIDGE TEMPORARY ALLOCATED TAXI RANK (Destination) - GPEMM(KAPTA)1328A4(10010F10009X00137862)FROM NATALSPRUIT HOSPITAL TAXI RANK LOAD, TURN LEFT INTO HOSPITAL STREET, TURN RIGHT INTO KGOTSO STREET DROP AND LOAD THROUGH THE FOLLOWING SECTIONS THWALA, NCALA, MAVIMBELA, RADEBE, MNGADI AND BUYAFUTHI HOSTEL, TURN LEFT INTO VENUS STREET, TURN RIGHT INTO MASAKHANE ROAD, JOIN PALMRIDGE ROAD, TURN RIGHT INTO CELTIS STREET AND TURN RIGHT INTO PALMRIDGE TAXI RANK DROP AND LOAD AND RETURN THE SAME ROUTE.
- 7.1.1.2 NATALSPRUIT HOSPITAL TAXI RANK IN KATLEHONG (Origin), GERMISTON STATION MAIN TAXI RANK (Destination) - GPEMM(KAPTA)1301(1001OF1001N300137880)FROM NATALSPRUIT HOSPITAL TAXI RANK LOAD, TURN LEFT INTO HOSPITAL STREET,TURN LEFT INTO KGOTSO STREET DROP OFF AND LOAD,PROCEED STRAIGHT INTO MASAKHANE STREET DROP OFF AND LOAD,PROCEED STRAIGHT INTO BLACK REEF ROAD, PROCEED STRAIGHT INTO WITS RIFLES DRIVE DROP OFF AND LOAD,PROCEED STRAGHT INTO RUSSEL ROAD DROP OFF AND LOAD,PROCEED STRAIGHT INTO RUSSEL STRAIGHT INTO JOUBERT STREET DROP OFF AND LOAD,TURN LEFT INTO MEYER STREET DROP OFF AND LOAD,TURN RIGHT INTO JACK STREET DROP OFF AND LOAD,TURN RIGHT INTO RAILWAY STREET DROP OFF AND LOAD,TURN LEFT INTO PLANTATION ROAD DROP OFF INTO GERMISTON STATION TAXI RANK DROP OFF AND LOAD.

RETURN ROUTE: FROM THE TAXI RANK TURN RIGHT INTO PLANTATION ROAD, TURN RIGHT INTO RAND ROAD, TURN LEFT INTO PARK ROAD, TURN LEFT INTO VICTORIA STREET, TURN RIGHT INTO GEORGE STREET, TURN LEFT INTO JOUBERT STREET AND RETURN BACK SAME ROUTE TO NATALSPRUIT HOSPITAL TAXI RANK.

ALTERNATIVE RETURN ROUTE: FROM THE TAXI RANK TURN RIGHT INTO PLANTATION ROAD, TURN LEFT INTO RAILWAY STREET, TURN RIGHT INTO OOSTHUIZEN STREET OR LINTON JONES STREET, PROCEED STRAIGHT AND JOIN POWER STREET, TURN LEFT INTO JOUBERT STREET AND RETURN BACK SAME ROUTE TO NATALSPRUIT HOSPITAL TAXI RANK.

7.1.1.2 KATLEHONG KAPTA TAXI RANK (Origin), MASAKHANE (Katlehong & Tokoza) (Destination) -

GPEMM(KAPTA)1328(1001OF1352C100137887)FROM NATALSPRUIT HOSPITAL TAXI RANK LOAD, TURN LEFT INTO HOSPITAL STREET, TURN RIGHT INTO MASAKHANE ROAD DROP AND LOAD THROUGH THE FOLLOWING SECTIONS; THWALA, NGEMA, GOBA, NCALA, MAVIMBELA, ZUMA, RADEBE, SALI AND MNGADI AND PROCEED TO KWESINE TEMPORALY ALLOCATED RANK AND RETURN SAME ROUTE

- 7.1.1.2 NATALSPRUIT HOSPITAL TAXI RANK IN KATLEHONG (Origin), ZONE 7 / SILUMA TEMP. ALLOCATED TAXI RANK (Destination) - GPEMM(KAPTA)1328A6(1001OF134ZRN00137889)FROM NATALSPRUIT HOSPITAL TAXI RANK LOAD, TURN LEFT INTO HOSPITAL STREET, TURN RIGHT INTO SONTONGA ROAD DROP LOAD THROUGH THE FOLLOWING SECTIONS; MOTSAMAI, MOPEDI, PHAKE, PHOKO, PHADIMA, MOSELIKI, MOFOKENG, MOKOENA, MONISE, RAMOKOPI EAST, RAMOKONOPI WEST, DIKOLE, MOLELEKI, AP KHUMALO, SILUMA, KATLEHONG GARDENS, DROP AND LOAD INTO A TEMPORARY ALLOCATED TAXI RANK AND RETURN SAME ROUTE.
- 7.1.1.2 ZONKIZIZWE EXTENTION 2 (SUNRISE) TEMPORARY ALLOCATED TAXI RANK (Origin), GERMISTON STATION MAIN TAXI RANK (Destination) - GPEMM(KAPTA)1304A1(1000B31001N300138073)FROM ZONKIZIZWE EXTENSION 2(SUNRISE) TEMPORARY ALLOCATED TAXI RANK LOAD,PROCEED STRAIGHT INTO KHOTSO STREET,TURN RIGHT INTO MERCURY STREET AND VERNUS STREET DROP OFF AND LOAD,PROCEED STRAIGHT INTO BIERMAN STREET,PROCEED STRAIGHT AND JOIN BRICKFIELD STREET DROP OFF AND LOAD,PROCEED STRAIGHT AND JOIN LEONDALE ROAD DROP OFF AND LOAD,TURN LEFT INTO HEIDELBURG ROAD,TURN LEFT INTO NEDERVEEN ROAD,TURN RIGHT IN TO BLACK REEF ROAD DROP OFF LOAD,TURN RIGHT INTO DEKEMA ROAD DROP OFF AND LOAD,TURN LEFT INTO SHEFFIELD STREET DROP OFF AND LOAD,TURN LEFT INTO GUTHRIE STREET,TURN RIGHT INTO DRUG STREET DROP OFF AND LOAD,TURN LEFT INTO STREET,TURN RIGHT INTO DRUG STREET DROP OFF AND LOAD,TURN LEFT INTO UNTRIE STREET,TURN RIGHT INTO DRUG STREET DROP OFF AND LOAD,TURN LEFT INTO STREET,TURN RIGHT INTO DRUG STREET DROP OFF AND LOAD,TURN LEFT INTO UNTRIE STREET,TURN RIGHT INTO DRUG STREET DROP OFF AND LOAD,TURN LEFT INTO STREET,TURN RIGHT INTO DRUG STREET DROP OFF AND LOAD,TURN LEFT INTO UNTON JONES ROAD DROP OFF AND LOAD,TURN LEFT INTO SIMON BEKKER STREET DROP OFF AND LOAD,TURN LEFT INTO COLINWADE STREET DROP OFF AND LOAD ALONG THE ROUTE,TURN LEFT INTO LINTON JONES ROAD DROP OFF AND LOAD,TURN LEFT INTO STATION TAXI RANK DROP OFF AND LOAD.

RETURN ROUTE: FROM THE TAXI RANK, TURN LEFT INTO RAILWAY STREET, TURN RIGHT INTO LINTON JONES, TURN RIGHT INTO COLLINWADE STREET, AND RETURN BACK SAME ROUTE TO MOLELEKI EXTENSION 2 TEMPORARY ALLOCATED TAXI RANK.

7.1.1.3 ZONKIZIZWE EXTENTION 2 (SUNRISE) TEMPORARY ALLOCATED TAXI RANK (Origin), GERMISTON STATION MAIN TAXI RANK (Destination) - GPEMM*KAPTA)1303A1(1000B31001N300138079)FROM ZONKIZIZWE EXTENSION 2(SUNRISE) TEMPORARY ALLOCATED TAXI RANK LOAD, PROCEED STRAIGHT INTO KHOTSO STREET, TURN LEFT INTO MERCURY STREET AND VERNUS STREET DROP OFF AND LOAD, PROCEED STRAIGHT INTO BIERMAN STREET, PROCEED STRAIGHT AND JOIN BRICKFIELD ROAD, PROCEED STRAIGHT AND JOIN LEONDALE ROAD DROP OFF AND LOAD, PROCEED STRAIGHT AND JOIN OSBORN ROAD DROP OFF AND LOAD, TURN RIGHT INTO OLIVIER ROAD, PROCEED STRAIGHT INTO WOORTREKKER STREET, TURN LEFT INTO ELSBURG ROAD DROP OFF AND LOAD, PROCEED STRAIGHT INTO MEYER STREET DROP OFF AND LOAD, TURN RIGHT INTO JACK STREET DROP OFF AND LOAD, PROCEED STRAIGHT AND JOIN PARK, TURN RIGHT INTO RAILWAY STREET TURN LEFT INTO GERMISTON STATION TAXI RANK DROP OFF AND LOAD.

RETURN ROUTE: FROM THE TAXI RANK TURN RIGHT INTO PLANTATION ROAD, TURN LEFT INTO RAILWAY STREET, TURN RIGHT INTO LINTON JONES, TURN LEFT INTO VICTORIA STREET, TURN LEFT INTO ELSBURG AND RETURN BACK THE SAME ROUTE TO KATLEHONG HOSPITAL TAXI RANK.

7.1.1.3 ZONKIZIZWE EXTENTION 2 (SUNRISE) TEMPORARY ALLOCATED TAXI RANK (Origin), GERMISTON STATION MAIN TAXI RANK (Destination) - GPEMM(KAPTA)1307(1000B31001N300138081)FROM ZONKIZIZWE EXTENSION 2 (SUNRISE) KATLEHONG SOUTH LOAD,TURN RIGHT INTO MERCURY STREET DROP OFF AND LOAD CORNER OF VERNUS STREET AND MERCURY STREET,PROCEED STRAIGHT INTO BRICKFIELD STREET,TURN LEFT INTO N3,OFF RAMP INTO M2 EAST,TURN LEFT INTO REFINERY STREET,TURN LEFT INTO SHALAND STREET DROP OFF AND LOAD,RETURN BACK TO REFINERY STREET,TURN LEFT INTO JACK STREET,PROCEED STRAIGHT INTO PARK STREET,TURN RIGHT INTO RAILWAY STREET,TURN RIGHT INTO PLANTATION STREET INTO GERMISTON STATION TAXI RANK DROP OFF AND LOAD.

RETURN ROUTE: FROM THE TAXI RANK TURN RIGHT INTO PLANTATION ROAD, TURN RIGHT INTO RAND ROAD, TURN LEFT INTO PARK ROAD, PROCEED STRAIGHT INTO JACK STREET, PROCEED STRAIGHT INTO M2 WEST, PROCED STRAIGHT INTO N3 SOUTH AND RETURN BACK SAME ROUTE TO ZONKIZIZWE EXTENSION 2 (SUNRISE)KATLEHONG SOUTH.

7.1.1.3 Zonkesizwe (Zonkesizwe) (Origin), Natalspruit Station (Natalspruit Station) (Destination) -GPEMM(KAPTA)1332(1000A21000AL00138085)FROM ZONKIZIZWE EXTENSION 1, 2 AND 3 TAXI RANKS INTO FIRST AVENUE, JOIN CHAT STREET, TURRN RIGHT INTO MERCURY STREET, TURN LEFT INTO VENUS STREET, TURN RIGHT INTO SONTONGA ROAD, TURN RIGHT INTO HOSPITAL STREET TO NATALSPRUIT TAXI RANK DROP AND/ OR PROCEED WITH KGOTSO STREET, TURN LEFT INTO TSHABALALA STREET THROUGH MANDELA SECTION TO A TEMPORALY ALLOCATED TAXI RANK AT NATALSPRUIT STATION WITH INTERMEDIATE PICK UPS AND DROP OFFS AND RETURN SAME ROUTE.

7.1.1.3 Sunrise(Katlehong) (Sunrise(Katlehong)) (Origin), JOHANNESBURG METRO MALL TAXI RANK (Destination) -GPEMM(KAPTA)1313A1(1000B31001RW10138093)FROM ZONKIZIZWE EXT.2 TEMPORARY ALLOCATED TAXI RANK(SUNRISE) LOAD, PROCEED STRAIGHT AND JOIN KGOTSO STREET,TURN RIGHT INTO MERCURY STREET DROP OFF AND LOAD CORNER MERCURY AND VERNUS STREET,PROCEED STRAIGHT AND JOIN BRICKFIELD STREET,PROCEED STRAIGHT INTO LEONDALE ROAD,PROCEED STRAIGHT INTO M2 EAST,OFF RAMP INTO RISSIK STREET DROP OFF,TURN LEFT INTO JEPPE STREET,PROCEED STRAIGHT INTO SAUER STREET DROP OFF,TURN LEFT INTO PIM STREET,INTO BREE TAXI RANK DROP OFF AND LOAD.

RETURN ROUTE:FROM BREE TAXI RANK,PROCEED STRAIGHT INTO PIM STREET,TURN LEFT INTO WEST STREET,TURN LEFT INTO BREE STREET,PROCEED STRAIGHT AND TURN LEFT INTO END ,TURN RIGHT INTO ROCKEY STREET,TURN RIGHT INTO SIVE WRIGHT STREET,PROCEED STRAIGHT INTO M2 EAST AND RETURN BACK SAME ROUTE TO SONTONGA MALL TAXI RANK.

- 7.1.1.3 ZONKIZIZWE TAXI RANK (Origin), GERMISTON STATION MAIN TAXI RANK (Destination) -GPEMM(KAPTA)1336(1001OT1001N300138101)FROM ZONKEZIZWE EXTENSION 1,2,3 TAXI RANKS THROUGH THE FOLLOWING STREETS:CHAT STREET, FIRST AVENUE STREET INTO M7(K146), TURN RIGHT INTO MERCURY STREET. PROCEED STRAIGHT TO BRICKFIELD ROAD, LEONDALE ROAD, INTO MEYER STREET AND TURN RIGHT INTO PARK ROAD, TURN RIGHT INTO RAILWAY STREET INTO GERMISTON STATION TAXI RANK DROP OFF AND LOAD AND RETURN BACK SAME ROUTE.
- 7.1.1.3 SPRUITVIEW SHOPPING CENTRE (Origin), Eastgate Mall Rank (Bradford Weg) (Destination) -GPEMM(KAPTA)1315A1(1001US1000HQ00138104)FROM SPRUITVIEW SHOPPING MALL TAXI RANK LOAD,TURN RIGHT INTO MOAGI STREET,TURN RIGHT INTO BRICKFIELD ROAD,PROCEED STRAIGHT INTO LEONDALE ROAD,TURN RIGHT INTO N3 NORTH,PROCEED STRAIGHT AND OFF RAMP INTO VAN BUREN STREET,PROCEED STRAIGHT INTO VAN DE LINDEN ROAD,TURN LEFT INTO SMITH ROAD DROP OFF AND LOAD,TURN RIGHT INTO ANGUS STREET OR TURN LEFT INTO BRADFORD STREET,PROCEED STRAIGHT INTO EAST GATE MALL SHOPPING TAXI RANK DROP OFF AND LOAD RETURN SAME ROUTE UNTIL N3,OFF RAMP INTO LEONDALE ROAD,PROCEED STRAIGHT INTO BRICKFIELD ,TURN RIGHT INTO O.J. SILUMA STREET,TURN RIGHT INTO O.A.D MAGAGULA CRESCENT,U-TURN AND PROCEED TO MAGAGULA,TURN LEFT INTO BRICKFIELD STREET,TURN RIGHT INTO MOAGI STREET INTO SPRUITVIEW SHOPPING MALL TAXI RANK DROP OFF AND LOAD.
- 7.1.1.3 SONTONGA TEMPORARY TAXI RANK (KATLEHONG) CNR. M7 & SONTONGA STR. (Origin), ELS PARK TEMP. ALLOCATEDTAXI RANK (Destination) - GPEMM(KAPTA)1309A1(13502710022U00138108)FROM SONTONGA STREET TEMPORARY ALLOCATED TAXI RANK CORNER M7 AND SONTONGA STREET LOAD, TURN LEFT INTO HOSPITAL STREET, TURN LEFT INTO KGOTSO STREET, PROCEED STRAIGHT INTO MASAKHANE STREET WITH DROP OFFS AND PICK UPS , PROCEED STRAIGHT AND JOIN BLACK REEF ROADTURN LEFT AT NEDERVEEN ROAD DROP OFF AND PICK UP , PROCEED STRAIGHT INTO VAN DYK ROAD , DROP OFF AND PICK UP, TURN LEFT INTO HIEDELBURG ROAD, TURN RIGHT INTO KING FISHER ROAD, TURN RIGHT INTO SUNWARD PARK PICK N' PAY DROP OFF AND LOAD AND RETURN THE SAME ROUTETO NATAL SPRUIT HOSPITAL TAXI RANK.
- 7.1.1.3 NATALSPRUIT HOSPITAL TAXI RANK IN KATLEHONG (Origin), LEONDALE (Spruitview) (Destination) -GPEMM(KAPTA)1328A7(1001L51350ZG00138830)FROM NATALSPRUIT HOSPITAL TAXI RANK LOAD, TURN LEFT INTO HOSPITAL STREET, TURN RIGHT INTO SONTONGA ROAD DROP LOAD THROUGH THE FOLLOWING SECTIONS; MOTSAMAI, MOPEDI, PHAKE, PHOKO, PHADIMA, TURN LEFT INTO VLAKPLAAS ROAD, TURN LEFT INTO BRICKFIELD ROAD, TURN LEFT INTO TSAKA STREET, TURN RIGHT INTO O.A.D. MAGAGULA STREET, PROCEED STRAIGHT WITH MAGAGULA DROP OFF AND LOAD TO SPRUITVIEW GARDENS U-TURN AND TURN LEFT INTO O.P.J. SILUMA DRIVE PROCEED AND JOIN MOAGI STREET, PROCEED STRAIGHT INTO LEONDALE SHOPPING COMPLEX DROP OFF AND LOAD, TURN RIGHT NTO BRICKFIELD ROAD, JOIN LEONDALE ROAD,DROP OFF AND LOAD, TURN RIGHT INTO NOLUTANDO STREET, DROP AND LOAD, PROCEED TO MARBLETON INTO A TEMPORARY ALLOCATED TAXI RANK DROP OFF AND LOAD AND RETURN BACK SAME ROUTE TO KATLEHONG HOSPITAL TAXI RANK.
- 7.1.1.3 NATALSPRUIT HOSPITAL TAXI RANK IN KATLEHONG (Origin), NGUZA (Vosloorus) (Destination) -GPEMM(KAPTA)1328A1(1001L51351CF00138831)FROM NATALSPRUIT HOSPITAL TAXI RANK LOAD, TURN LEFT INTO HOSPITAL STREET, TURN RIGHT INTO SONTONGA STREET, TURN LEFT INTO VLAKPLAAS ROAD DROP OFF AND LOAD, PROCEED STRAIGHT AND JOIN BARRY MARAIS ROAD, TURN LEFT INTO MOKGAKO STREET, TURN LEFT INTO HATTINGH DRIVE, TURN LEFT INTO M.C. BOTHA DRIVE DROP OFF AND LOAD, TURN LEFT INTO SAM SEKOATI STREET DROP OFF AND LOAD, PROCEED STRAIGHT AND TURN LEFT INTO SITHOHIMELA STREET DEROP OFF AND LOAD, TURN RIGHT INTO NGUZA STREET TEMPORARY ALLOCATED TAXI RANK DROP OFF AND LOAD AND RETURN BACK SAME ROUTE TO KATHLEHONG HOSPITAL TAXI RANK.

- 7.1.1.3 Natalspruit hospital (Kgotso Street) (Origin), OAKMORE STATION TAXI RANK (Destination) -GPEMM(KAPTA)1327(1000AH1001K400138832)FROM NATALSPRUIT TAXI RANK INTO KGOTSO STREET JOIN BLACK REEF ROAD, TURN LEFT HEIDELBERG ROAD, TUN RIGHT INTO N3 NORTH FREEWAY, TURN RIGHT INTO N12 FREEWAY, AND TURN LEFT INTO R24 FREEWAY. TURN LEFT INTO BARBARA ROAD, TURN RIGHT INTO BARBAZON ROAD JOIN ANDRE GREYVENSTEIN ROAD, TURN LEFT INTO PREATORIA ROAD PROCEED THROUGH KEMPTON PARK ALONG PRETORIA ROAD M57, TURN LEFT INTO SAM MOLELE DRIVE SOUTH, TURN RIGHT INTO SAM MOLELE DRIVE EAST, TURN RIGHT INTO BRIAN MAZIBUKO DRIVE EAST AND TURN RIGHT INTO OAKMOOR STATION AND RETURN.
- 7.1.1.4 Zonkesizwe (Zonkesizwe) (Origin), Natalspruit Station (Natalspruit Station) (Destination) -GPEMM(KAPTA)1332A1(1000A21000AL00138833)FROM ZONKIZIZWE EXTENSION 1, 2 AND 3 TAXI RANKS INTO FIRST AVENUE, JOIN CHAT STREET, TURRN RIGHT INTO MERCURY STREET, TURN LEFT INTO VENUS STREET, TURN RIGHT INTO SONTONGA ROAD, TURN RIGHT INTO HOSPITAL STREET TO NATALSPRUIT TAXI RANK DROP AND/ OR PROCEED WITH KGOTSO STREET, TURN LEFT INTO TSHABALALA STREET THROUGH MANDELA SECTION TO A TEMPORALY ALLOCATED TAXI RANK AT NATALSPRUIT STATION WITH INTERMEDIATE PICK UPS AND DROP OFFS AND RETURN SAME ROUTE.

7.1.1.4 Palmridge (Celtis Street & Palmridge Road) (Origin), JOHANNESBURG METRO MALL TAXI RANK (Destination) -GPEMM(KAPTA)1338(10009X1001RX10138836)FROM PALMRIDGE EXTENTION 6/7 (EMABHODINI) AT CORNER ESONTWENI STREETAND NAMHLANJE STREET, JOIN NAMHLANJE STREET, JOIN CELTIS STREET, TURN RIGHT INTO SONTONGA ROAD, TURN RIGHT INTO M7(K146) TO JOIN N12 NORTH TO STEELDALE. JOIN OLD HEIDELBURG ROAD VIA MARKET INTO M2 WEST. OFF INTO RISSIK ROAD, TURN LEFT INTO JEPPE STREET, TURN RIGHT AT WEST STREET INTO METRO MALL TAXI RANK DROP OFF AND LOAD. (JOINT VENTURE BETWEEN K.A.P.T.A. AND FARADAY TAXI ASSOCIATION). Operated by gata

- 7.1.1.4 PALMRIDGE TEMPORARY ALLOCATED TAXI RANK (Origin), NATALSPRUIT HOSPITAL TAXI RANK IN KATLEHONG (Destination) - GPEMM(KAPTA)1331(10009X1000AH00138837)FROM PALMRIDGE EXTENTION 6/7 (EMABHODINI) AT CORNER ESONTWENI STREETAND NAMHLANJE STREET, JOIN NAMHLANJE STREET, JOIN CELTIS STREET, TURN RIGHT INTO SONTONGA ROAD, TURN LEFT INTO M7 ROAD, TURN RIGHT INTO MPHIKE STREET DROP AND LOAD, VIA RAMOKONOPI WEST POLICE STATION THROUGH THE FOLLOWING SECTIONS: MONISE, MOKOENA, NDLANZI, HLONGWANE, TSOLO AND HLAHATSI DROP AND LOAD, TURN RIGHT INTO KGOTSO STREET, TURN LEFT INTO NATALSPRUIT HOSPITAL TAXI RANK DROP OFFF AND LOAD AND RETURN BACK SAME ROUTE.
- 7.1.1.4 PALMRIDGE TEMPORARY ALLOCATED TAXI RANK (Origin), NATALSPRUIT HOSPITAL TAXI RANK IN KATLEHONG (Destination) - GPEMM(KAPTA)1331A1(1001P21001L500138838)FROM PALMRIDGE EXTENTION 6 AT CORNER UMQANDANE AND SONTONGA TAXI RANK TURN LEFT INTO UMQANDANE STREET, TURN LEFT INTO UDENGE STREET, TURN LEFT INTO UMBULUZI STREET, TURN RIGHT INTO SEFOKOBELEA STREET, TURN LEFT INTO CELTIS STREET, TURN RIGHT INTO COMPRETUM DRIVE, TURN RIGHT INTO CELTIS STREET, TURN LEFT INTO PALMRIDGE ROAD, JOIN MASAKHANE ROAD, TURN LEFT INTO VENUS STREET, TURN RIGHT INTO KGOTSO STREET DROP/LOAD, TURN LEFT INTO NATALSPRUIT HOSPITAL TAXI RANK DROP AND LOAD RETURN SAME ROUTE.
- 7.1.1.4 PALMRIDGE TEMPORARY ALLOCATED TAXI RANK (Origin), HENNIE ALBERTS (Meyersdal) (Destination) -GPEMM(KAPTA)1335(1001P21355GH00138839)FROM PALMRIDGE EXTENSION 1, 2,3,4,5,6,7,8. AND TAXI RANK INTO UMQANDANE STREET, NAMHLANJE STREET, UMBULUZI STREET, CELTIS STREET, COBRETOM STREET, PALMRIDGE ROAD, TURN LEFT INTO M7. JOIN KLIPRIVIER ROAD, TURN RIGHT INTO ANDRIES ROAD, TURN LEFT INTO DEVAAL STREET, JOIN MATHILDA STREET, PROCEED TO HENNIE ALBERTS STREET, CONTINUE TO MEYERSDAL TEMPORARY ALLOCATED TAXI RANK DROP OFF AND LOAD AND RETURN BACK SAME ROUTE.
- 7.1.1.4 PALMRIDGE TEMPORARY ALLOCATED TAXI RANK (Origin), ALBERTON DU PLESSIS TAXI RANK (Destination) -GPEMM(KAPTA)1334(1001P210010Q00138840)FROM PALMRIDGE EXTENSION 1, 2, 3, 4, 5, 6, 7, AND 8 ANY OTHER NEW DEVELOPMENTS INTO THE FOLLOWING STREETS: UMQANDANE STREET, NAMHLANJE STREET, UMBULUZI STREET, CELTIS STREET, COMBRETUM STREET, PALMRIDGE ROAD, SONTONGA ROAD, TURN LEFT INTO M7 JOIN OLD VEREENIGING ROAD INTO OLD HEIDELBURG ROAD TURN RIGHT INTO RING ROAD WEST, PROCEED AND JOIN RING ROAD EAST, TURN RIGHT INTO DU PLESSIS STREET, TURN LEFT INTO DU PLESSIS TAXI RANK DROP OFF AND LOAD AND RETURN.

(THE OPERATION IS A JOINT VENTURE BETWEEN G.A.T.A. AND KAPTA).

7.1.1.4 SONTONGA TEMPORARY TAXI RANK (KATLEHONG) CNR. M7 & SONTONGA STR. (Origin), GERMISTON STATION MAIN TAXI RANK (Destination) - GPEMM(KAPTA)1301A1(134ZRN1001N300138881)FROM SONTONGA TEMPORARY ALLOCATED TAXI RANK CORNER M7 AND SONTONGA STREET,LOAD,PROCEED STRAIGHT INTO SONTONGA SHOPPING MALL LOAD,PROCEED STRAIGHT INTO KATLEHONG RECREATION CENTRE LOAD

ALONG THE ROUTE, PROCEED STRAIGHT INTO MASAKHANE STREET, DROP OFF AND LOAD, PROCEED STRAIGHT INTO BLACK REEF ROAD, PROCEED STRAIGHT INTO WITS RIFLES DRIVE DROP OFF AND LOAD, PROCEED STRAIGHT INTO RUSSEL ROAD DROP OFF AND LOAD, PROCEED STRAIGHT INTO LAKE ROAD DROP OFF AND LOAD, PROCEED STRAIGHT INTO LAKE ROAD DROP OFF AND LOAD, PROCEED STRAIGHT INTO JOUBERT STREET DROP OFF AND LOAD, TURN LEFT INTO MEYER STREET DROP OFF AND LOAD, TURN RIGHT INTO PARK STREET DROP OFF AND LOAD, TURN RIGHT INTO RAILWAY STREET DROP OFF AND LOAD, TURN LEFT INTO PLANTATION ROAD DROP OFF INTO GERMISTON STATION TAXI RANK DROP OFF AND LOAD.

RETURN ROUTE: FROM THE TAXI RANK TURN RIGHT INTO PLANTATION ROAD, TURN RIGHT INTO RAND ROAD, TURN LEFT INTO PARK ROAD, TURN LEFT INTO VICTORIA STREET, TURN RIGHT INTO GEORGE STREET, TURN LEFT INTO JOUBERT STREET AND RETURN BACK SAME ROUTE TO NATALSPRUIT HOSPITAL TAXI RANK.

ALTERNATIVE RETURN ROUTE: FROM THE TAXI RANK TURN RIGHT INTO PLANTATION ROAD, TURN LEFT INTO RAILWAY STREET, TURN RIGHT INTO OOSTHUIZEN STREET OR LINTON JONES STREET, PROCEED STRAIGHT AND JOIN POWER STREET, TURN LEFT INTO JOUBERT STREET AND RETURN BACK SAME ROUTE TO NATALSPRUIT HOSPITAL TAXI RANK.

7.1.1.4 PALMRIDGE TEMPORARY ALLOCATED TAXI RANK (Origin), VEREENIGING MAIN TAXI RANK (Destination) -GPEMM(KAPTA)1337(1001P21001GD10138882)FROM PALMRIDGE EXTENSION 1,2,3,4,5,6,7, AND 8 TAXI RANKS INTO MQANDANE STREET, JOIN NAMHLANJE STREET, JOIN CELTIS STREET, TURN RIGHT INTO SONTONGA ROAD,TURN LEFT INTO M7,TURN RIGHT INTO OLD VEREENIGING ROAD,TURN RIGHT INTO N12 FREEWAY, TURN LEF INTO MEYERTON OFF RAMP, DROP OFF,RETURN BACK TO N12 FREWAY,OFF RAMP INTO VOORTREKKER ROAD, INTO VEREENIGING MAIN TAXI RANK DROP OFF AND LOAD AND RETURN BACK SAME ROUTE.

(THE OPERATION IS A JOINT VENTURE WITH MEYERTON AFRICAN TAXI ASSOCIATION).

- 7.1.1.4 Natalspruit hospital (Kgotso Street) (Origin), ALEXANDRA PAN AFRICA TAXI RANK (Destination) -GPEMM(KAPTA)1330(1000AH1001NM10138883)FROM NATALSPRUIT TAXI RANK LOAD, INTO KGOTSO STREET, JOIN MASAKHANE STREET, JOIN BLACK REEF ROAD, TURN LEFT INTO HEIDELBERG ROAD, TURN RIGHT INTO N3 FREEWAY, TURN LEFT INTO MOODERFONTEIN OFF RAMP, TURN RIGHT INTO WORDS ROAD DROP LOAD NEAR EDENVALE HOSPITAL TURN LEFT INTO MAIN ROAD INTO CANNING ROAD JOIN NINTH AVENUE, TURN RIGHT INTO LOUIS BOTHA DRIVE DROP LOAD, TURN RIGHT INTO SECOND AVENUE INTO PAN AFRICAN TAXI RANK AND RETURN SAME ROUTE. (JOINT VENTURE - ATA)
- 7.1.1.4 Natalspruit hospital (Kgotso Street) (Origin), GERMISTON STATION MAIN TAXI RANK (Destination) -GPEMM(KAPTA)1302(1000AH1001N300138893)FROM NATALSPRUIT HOSPITAL TAXI RANK LOAD, TURN LEFT INTO HOSPITAL STREET,TURN LEFT INTO KGOTSO STREET DROP OFF AND LOAD,PROCEED STRAIGHT INTO MASAKHANE STREET DROP OFF AND LOAD,PROCEED STRAIGHT INTO BLACK REEF ROAD, PROCEED STRAIGHT INTO WITS RIFLES DRIVE DROP OFF AND LOAD,PROCEED STRAGHT INTO RUSSEL ROAD DROP OFF AND LOAD,PROCEED STRAIGHT INTO LAKE ROAD DROP OFF AND LOAD,PROCEED STRAIGHT INTO JOUBERT STREET DROP OFF AND LOAD,TURN LEFT INTO MEYER STREET DROP OFF AND LOAD,TURN RIGHT INTO JACK STREET DROP OFF AND LOAD,TURN RIGHT INTO RAILWAY STREET DROP OFF AND LOAD,TURN LEFT INTO PLANTATION ROAD DROP OFF INTO GERMISTON STATION TAXI RANK DROP OFF AND LOAD.

RETURN ROUTE: FROM THE TAXI RANK TURN RIGHT INTO PLANTATION ROAD, TURN RIGHT INTO RAND ROAD, TURN LEFT INTO PARK ROAD, TURN LEFT INTO VICTORIA STREET, TURN RIGHT INTO GEORGE STREET, TURN LEFT INTO JOUBERT STREET AND RETURN BACK SAME ROUTE TO NATALSPRUIT HOSPITAL TAXI RANK.

- 7.1.1.5 DONDONALD TAXI RANK (Origin), Wadeville North (Osborn Road) (Destination) -GPEMM(KAPTA)1308A1(1000HU1000B200139158)FROM GERMISTON JOURBET STREET TEMPORALY ALLOCATED TAXI RANK LOAD, TURN RIGHT INTO PARK ROAD, TURN LEFT INTO VICTORIA ROAD AND PROCEED TO ELSBURG ROAD, TURN LEFT INTO VOORTREKKER ROAD, TURN LEFT INTO BRUG STREET, TURN RIGHT INTO GERMISTON HEIDELBERG ROAD, TURN RIGHT INTO GRACELAND VILLAGE AND WADEVILLE INDUSTRIAL SITE INT A TEMPORALY ALLOCATED RANK
- 7.1.1.5 NATALSPRUIT HOSPITAL TAXI RANK IN KATLEHONG (Origin), SUNWARD PARK PICK' PAY TEMPORARY ALLOCATED TAXI RANK (Destination) - GPEMM(KAPTA)1309(1001L510022U00139166)FROM NATALSPRUIT HOSPITAL TAXI RANK LOAD,TURN LEFT INTO HOSPITAL STREET,TURN LEFT INTO KGOTSO STREET,PROCEED STRAIGHT INTO MASAKHANE STREET DROP OFF AND LOAD,PROCEED STRAIGHT AND JOIN BLACK REEF ROAD DROP OFF AND LOAD,TURN LEFT INTO NEDERVEEN ROAD DROP OFF AND LOAD,PROCEED STRAIGHT INTO VAN DYK ROAD,DROP OFF AND LOAD,TURN LEFT INTO HEIDELBURG ROAD,TURN RIGHT INTO KINGFISHER ROAD,TURN RIGHT INTO SUNWARD PARK PICK N' PAY DROP OFF AND LOAD AND RETRUN BACK SAME ROUTE TO NATALSPRUIT HOSPITAL TAXI RANK.

- 7.1.1.5 Natalspruit hospital (Kgotso Street) (Origin), Piet Retief (Piet Retief) (Destination) -GPEMM(KAPTA)1324A1(1000AH8201I410139170)FROM NATALSPRUIT TAXI RANK INTO KGOTSO STREET JOIN BLACK REEF ROAD, TURN RIGHT INTO DEKEMA ROAD, TURN LEFT INTO OSBORN ROAD, TURN RIGHT INTO SOUTH RAND FREEWAY N17 EAST PROCEED STRAIGHT TO LEANDRA, KINROSS, TRICHARD, BETHAL, ERMELO, TURN RIGHT INTO R65 TO AMSTERDAM DROP AND LOAD, TURN RIGHT INTO R33 TURN LEFT INTO N2 TO PIET RETIEF DROP AND LOAD, AND RETURN SAME ROUTE TO KATHLEHONG HOSPITAL TAXI RANK.
- 7.1.1.5 NATALSPRUIT HOSPITAL TAXI RANK IN KATLEHONG (Origin), ROETS (Vosloorus) (Destination) -GPEMM(KAPTA)1328A3(1001L51350X100139172)FROM NATALSPRUIT HOSPITAL TAXI RANK LOAD,TURN LEFT INTO HOSPITAL STREET,TURN RIGHT INTO SONTONGA STREET,TURN LEFT INTO VLAKPLAAS ROAD DROP OFF AND LOAD,PROCEED STRAIGHT INTO BARRY MARAIS DRIVE DROP OFF AND LOAD,TURN LEFT INTO MOKGAKWE STREET, TURN RIGHT INTO M.C BOTHA DRIVE,TURN LEFT INTO ROETS DRIVE DROP OFF AND LOAD,TURN LEFT TINTO M.C BOTHA DRIVE,TURN LEFT INTO ROETS DRIVE DROP OFF AND LOAD,TURN LEFT TINTO NGUZA STREET TEMPORARY ALLOCATED TAXI RANK DROP OFF AND LOAD AND RETURN BACK SAME ROUTE TO KATHLEHONG HOSPITAL TAXI RANK.
- 7.1.1.5 MPHIKE STREET TEMPORARY TAXI RANK (KATLEHONG) (Origin), GERMISTON STATION MAIN TAXI RANK (Destination) - GPEMM(KAPTA)1301.A4(1352C11001N300139601)FROM MPHIKE TEMPORARY ALLOCATED TAXI RANK LOAD,TURN LEFT INTO SONTONGA STREET LOAD,TURN RIGHT INTO MASAKHANE STREET,DROP OFF AND LOAD,PROCEED STRAIGHT INTO BLACK REEF ROAD,PROCEED STRAIGHT INTO WITS RIFLES DRIVE DROP OFF AND LOAD,PROCEED STRAIGHT INTO RUSSEL ROAD DROP OFF AND LOAD,PROCEED STRAIGHT INTO LAKE ROAD DROP OFF AND LOAD DROP OFF AND LOAD,PROCEED STRAIGHT INTO JOUBERT STREET DROP OFF AND LOAD,TURN LEFT INTO MEYER STREET DROP OFF AND LOAD,TURN RIGHT INTO PARK STREET DROP OFF AND LOAD,TURN RIGHT INTO RAILWAY STREET DROP OFF AND LOAD,TURN LEFT INTO PLANTATION ROAD DROP OFF INTO GERMISTON STATION TAXI RANK DROP OFF AND LOAD.

RETURN ROUTE: FROM THE TAXI RANK TURN RIGHT INTO PLANTATION ROAD, TURN RIGHT INTO RAND ROAD, TURN LEFT INTO PARK ROAD, TURN LEFT INTO VICTORIA STREET, TURN RIGHT INTO GEORGE STREET, TURN LEFT INTO JOUBERT STREET AND RETURN BACK SAME ROUTE TO NATALSPRUIT HOSPITAL TAXI RANK.

ALTERNATIVE RETURN ROUTE: FROM THE TAXI RANK TURN RIGHT INTO PLANTATION ROAD, TURN LEFT INTO RAILWAY STREET, TURN RIGHT INTO OOSTHUIZEN STREET OR LINTON JONES STREET, PROCEED STRAIGHT AND JOIN POWER STREET, TURN LEFT INTO JOUBERT STREET AND RETURN BACK SAME ROUTE TO NATALSPRUIT HOSPITAL TAXI RANK.

7.1.1.5 SONTONGA TEMPORARY TAXI RANK (KATLEHONG) CNR. M7 & SONTONGA STR. (Origin), JOHANNESBURG METRO MALL TAXI RANK (Destination) - GPEMM(KAPTA)1313(1002331001RW10147703)FROM SONTONGA MALL TAXI RANK LOAD,TURN RIGHT INTO SONTONGA ROAD, TURN RIGHT INTO VENUS STREET,PROCEED STRAIGHT AND TURN LEFT INTO MERCURY STREET,PROCEED STRAIGHT INTO BRICKFIELD ROAD,PROCEED STRAIGHT INTO LEONDALE ROAD,TURN LEFT INTO N3 NORTH,TURN LEFT INTO M2 WEST,TURN LEFT INTO JOE SLOVO DRIVE,TURN LEFT INTO MOSELEY STREET DROP OFF,TURN RIGHT INTO END STREET DROP OFF,TURN LEFT INTO JEPPE STREET DROP OFF,PROCEED STRAIGHT INTO SAUER STREET DROP OFF,TURN LEFT INTO PIM STREET,INTO BREE TAXI RANK DROP OFF AND LOAD.

RETURN ROUTE:FROM BREE TAXI RANK,PROCEED STRAIGHT INTO PIM STREET,TURN LEFT INTO WEST STREET,TURN LEFT INTO BREE STREET,PROCEED STRAIGHT AND TURN LEFT INTO END ,TURN RIGHT INTO ROCKEY STREET,TURN RIGHT INTO SIVE WRIGHT STREET,PROCEED STRAIGHT INTO M2 EAST ANDN RETURN BACK SAME ROUTE TO SONTONGA MALL TAXI RANK.

- 7.1.1.5 NATALSPRUIT HOSPITAL TAXI RANK IN KATLEHONG (Origin), Natalspruit Station (Natalspruit Station) (Destination) -GPEMM(KAPTA)1328A8(1001L51000AL00147788)KATLEHONG/ NATALSPRUIT HOSPITAL TAXI RANK (LOCAL OPERATIONS) FROM NATALSPRUIT TAXI RANK LOAD, TURN LEFT INTO HOSPITAL STREET, TURN LEFT INTO KGOTSO STREET DROP AND LOAD THROUGH THE FOLLOWING SECTIONS; SKHOSANA, MAPHANGA, CREDI,AND NHLAPHO, TURN LEFT INTO TSHABALALA STREET THROUGH MANDELA SECTION TO A TEMPORALY ALLOCATED TAXI RANK AT NATALSPRUIT STATION
- 7.1.1.5 KATLEHONG KAPTA TAXI RANK (Origin), KEMPTON PARK MAIN TAXI RANK (Destination) GPEMM(KAPTA)1326 (10010F1001N700147790)KATLEHONG HOSPITAL TAXI RANK KEMPTON PARK TAXI RANK FROM NATALSPRUIT TAXI RANK LOAD, TO KGOTSO STREET JOIN BLACKREEF ROAD, TURN LEFT INTO HEIDELBERG ROAD AND RIGHT INTO N3 FREE WAY NORTH. TURN RIGHT INTO N12,TAKE R24 FREE WAY, TURN LEFT INTO BARBARA, TURN RIGHT INTO BARBAZON ROAD JOIN ANDRE GREYVENSTEIN ROAD THROUGH SPARTAN DROP, TURN LEFT INTO PRETORIA ROAD AND TURN LEFT INTO KEMPTON PARK TAXI RANK DROP AND LOAD AND RETURN SAME ROUTE.

- 7.1.1.5 GERMISTON MAIN TAXI RANK (Origin), SPRUITVIEW SHOPPING CENTRE (Destination) GPEMM(KAPTA)1320 (1001MM1001US00147797)FROM GERMISTON PARK RANK LOAD, PROCEED TO JACK STREET, KAHAN ROAD INTO M2, TURN LEFT INTO N3 SOUTH, TURN LEFT INTO LEONDALE ROAD TO PHUMULA DROP AND LOAD AT A TEMPORALY ALLOCATED RANK AND COME BACK WITH SAME ROAD TO SPRUITVIEW JOIN BRIECKFIELD ROAD, TURN RIGHT INTO O.P.J.SILUMA STREET, RIGHT INTO O.A.D. MAGAGULA CRESENT, U-TURNAND PROCEED WITH MAGAGULA, TURN LEFT INTO MOAGI STREET INTO SPRUITVIEW RETURN TO SPRUITVIEW SHOPPING CENTRE TAXI RANK DROP AND LOAD AND RETURN BACK SAME ROUTE TO GEMISTON PARK TAXI RANK.
- 7.1.1.5 NATALSPRUIT HOSPITAL TAXI RANK (Origin), GERMISTON STATION MAIN TAXI RANK (Destination) -GPEMM(KAPTA)1302A(1002451001N300147804) FROM NATALSPRUIT HOSPITAL TAXI RANK LOAD, TURN LEFT INTO HOSPITAL STREET, TURN LEFT INTO KGOTSO STREET DROP OFF AND LOAD, PROCEED STRAIGHT INTO MASAKHANE STREET DROP OFF AND LOAD, PROCEED STRAIGHT INTO BLACK REEF ROAD, TURN RIGHT INTO JUNCTION HILL INTO DEKEMA ROAD DROP OFF AND LOAD, TURN LEFT INTO OSBORN ROAD, DROP OFF AND LOAD, PROCEED STRAIGHT INTO WERBER ROAD, PROCEED STRAIGHT IN TO PRESIDENT STREET DROP OFF AND LOAD, TURN RIGHT INTO JACK STREET DROP OFF AND LOAD, PROCEED STRAIGHT AND JOIN PARK ROAD DROP OFF AND LOAD, TURN RIGHT INTO RAILWAY STREET, TURN LEFT INTO GERMISTON STATION TAXI RANK DROP OFF AND LOAD. RETURN ROUTE: FROM THE TAXI RANK TURN RIGHT INTO PLANTATION ROAD, TURN LEFT INTO RAILWAY STREET, TURN RIGHT INTO LINTON JONES, TURN LEFT INTO WERBER STREET AND RETURN BACK SAME ROUTE TO KATLEHONG HOSPITAL TAXI RANK.
- 7.1.1.6 GERMISTON STATION MAIN TAXI RANK (Origin), Spruitview (Germiston) (Destination) -GPEMM(KAPTA)1305(1001N31205C300137292)FROM GERMISTON PARK RANK LOAD AND PROCEED TO JACK STREET, KAHAN ROAD INTO M2, TURN LEFT INTO N3 SOUTH, TURN LEFT INTO LEONDALE ROAD TO PHUMULA DROP AND LOAD AT A TEMPORALY ALLOCATED RANK AND COME BACK WITH SAME ROAD TO SPRUITVIEW JOIN BRIECKFIELD ROAD, TURN RIGHT INTO O.P.J.SILUMA STREET, RIGHT INTO O.A.D. MAGAGULA CRESENT, U-TURNAND PROCEED WITH MAGAGULA, TURN LEFT INTO MOAGI STREET INTO SPRUITVIEW RETURN TO SPRUITVIEW SHOPPING CENTRE TAXI RANK DROP AND LOAD AND RETURN BACK SAME ROUTE TO GEMISTON PARK TAXI RANK.
- 7.1.1.6 KATLEHONG KAPTA TAXI RANK (Origin), NGUZA (Vosloorus) (Stopping Point 1), NGUZA (Vosloorus) (Destination) -GPEMM(KAPTA)1328A2(10010F1351CF00137297)FROM ENOCH SONTONGA TAXI RANK LOAD, TURN LEFT INTO SONTONGA ROAD, TURN LEFT INTO M7, TURN LEFT INTO KAUNDA ROAD, PROCEED STRAIGHT INTO MERCURY STREET, TURN RIGHT INTO MAHOADISA STREET DROP OFF AND LOAD, PROCEED TO NGANU ROAD DROP OFF AND LOAD, TURN LEFT INTO MAGODISA STREET, PROCEED TO NGUZA STREET TEMP0RARY ALLOCATED TAXI RANK DROP OFF AND LOAD AND RETURN BACK SAME ROUTE TO KATHLEHONG HOSPITAL T AXI RANK.

JOHANNESBURG

Address to which representations must be submitted: The Secretary, Local Road Transportation Board, Private Bag X12, Johannesburg, 2000, and the respective applicant.

Adres waarheen vertoë gerig moet word: Die Sekretaris, Plaaslike Padvervoerraad, Privaat Sak X12, Johannesburg, 2000, en die betrokke applikant.

Full particulars in respect of each application are open to inspection at the Local Road Transportation Board's office.

Volle besonderhede ten opsigte van elke aansoek lê ter insae by die Plaaslike Padvervoerraad se kantoor.

EKU - New OL EXP 04

- 1) AOGPGP0119373 2) HT NKOSI 7901095842086
- 3) NO 175 FRUISQUIN MALVERN, JHB, JHB, 2094 FARADAY TAXI ASSOCIATION
 5) 1 x 15 (Seating)

Gazette Number: EKU - New OL EXP 04 (26 Jun 2016)

- 4) not available New OL
- 6)

7

- 7.1.) Proposed List of Routes
- 7.1.1.) Minibus taxi-type service
- 7.1.1.1. JOHANNESBURG METRO MALL TAXI RANK (Origin), Rosherville (Sandton / Rosebank) (Destination) -GPCOJ(FTA)1844(1001RW120A0O00141343)FROM BREE STREET METRO MALL TAXI RANK LOAD, TURN LEFT INTO WEST STREET, TURN LEFT INTO BREE STREET, TURN LEFT INTO TWIST STREET, TURN RIGHT INTO BOK STREET, TURN RIGHT INTO NUGGET STREET, TURN RIGHT INTO PLEIN STREET, TURN LEFT INTO EDITH CAVELL STREET, PROCEED INTO DELVERS STREET, TURN LEFT INTO ALBERT STREET, TURN LEFT INTO BEREA ROAD, TURN RIGHT INTO MARSHALL STREET, TURN RIGHT MARITZBURG EAST STREET, TURN LEFT WOLHUTER STREET, CONTINUE MAIN REEF ROAD, TURN RIGHT LOWER GERMISTON ROAD, TURN LEFT INTO ROSHERVILLE TAXI RANK DROP OFF AND LOAD.

RETURN ROUTE: (ROSHERVILLE TAXI RANK), TURN RIGHT LOWER GERMISTON ROAD, TURN LEFT MAIN REEF ROAD, CONTINUE WOLHUTER STREET, TURN RIGHT MARITZBURG EAST STREET, TURN LEFT PARK STREET, CONTINUE ANDERSON STREET, TURN LEFT BEREA ROAD, TURN RIGHT DURBAN STREET, CONTINUE GRAHAMSTOWN STREET, TURN RIGHT ROSETTENVILLE ROAD, CONTINUE VON WEILLIGH STREET, TURN RIGHT BREE STREET, TURN LEFT NUGGET STREET, TURN LEFT BOK STREET, TURN LEFT CLAIM STREET, CONTINUE MOOI STREET, TURN RIGHT JEPPE STREET, TURN RIGHT WEST STREET, TURN RIGHT PIM STREET, END PIM STREET (C/O PIM AND SAUER STREET) (METRO MALL TAXI RANK).

7.1.1.2. JOHANNESBURG METRO MALL TAXI RANK (Origin), Malvern (Johannesburg South) (Destination) -GPCOJ(FTA)1845(1001RW1205Y400141346)FROM BREE STREET METRO MALL TAXI RANK, TURN LEFT WEST STREET, TURN LEFT PRITCHARD STREET, TURN RIGHT HARRISON STREET, TURN LEFT MARKET STREET, TURN RIGHT ELOFF STREET, TURN LEFT MAIN STREET, TURN RIGHT JOHN PAGE DRIVE, TURN LEFT JULES STREET, END JULES STREET (C/O JULES AND HERIOT STREET).

RETURN ROUTE: START JULES STREET (C/O JULES AND HERIOT STREET), TURN RIGHT JOHN PAGE DRIVE, TURN LEFT MAIN STREET, TURN RIGHT INTO KRUIS STREET, TURN LEFT INTO COMMISSIONER STREET, TURN RIGHT SAUER STREET, TURN LEFT JEPPE STREET, TURN RIGHT INTO NTEMI MPILISO STREET, TURN RIGHT INTO BREE STREET TAXI RANK.

7.1.1.3. Ellispark (Van Beeck & Angele) (Origin), Elandsfontein (Germiston) (Destination) -GPCOJ(FTA)1843(1000H91205K610141348)FROM ELLIS PARK TAXI RANK LOAD, PROCEED STRAIGHT INTO STABE STREET, TURN LEFT BEACON ROAD, TURN RIGHT LOWER PAGE STREET, TURN LEFT MARKET STREET, CONTINUE BEZUIDENHOUT STREET, CONTINUE KITCHENER AVENUE, CONTINUE BROAD WAY, CONTINUE ALLUM, CONTINUE N12, CONTINUE N12 NATIONAL, CONTINUE N12 NATIONAL, CONTINUE N12 NATIONAL, CONTINUE N12 NATIONAL, TURN LEFT N12 (KRAFT STREET OFF RAMP), CONTINUE KRAFT, END KRAFT (C/O KRAFT AND AMBER RD).

RETURN ROUTE: START KRAFT (C/O KRAFT AND AMBER RD), CONTINUE KRAFT, TURN RIGHT N12 FREEWAY OFF RAMP, CONTINUE N12 NATIONAL FREEWAY, CONTINUE N12 FREEWAY, CONTINUE ALLUM, CONTINUE BROAD WAY, CONTINUE KITCHENER AVENUE, CONTINUE BEZUIDENHOUT STREET, CONTINUE MARKET STREET, TURN RIGHT LOWER PAGE STREET, TURN LEFT BEACON ROAD, PROCEED STRAIGHT INTO ELLIS PARK TAXI RANK

7.1.1.4. Ellispark (Van Beeck & Angele) (Origin), ISANDO TEMPORARY ALLOCATED TAXI RANK (Destination) -GPCOJ(FTA)1842(1000H91001NG10141349)START VAN BEEK STREET (C/O VAN BEEK AND ERROR STREET) LOAD, TURN LEFT ERROR STREET, TURN RIGHT STAIB STREET, TURN LEFT BEACON ROAD, TURN RIGHT LOWER PAGE STREET, TURN LEFT MARKET STREET, CONTINUE BEZUIDENHOUT STREET, CONTINUE KITCHENER AVENUE, CONTINUE BROAD WAY, CONTINUE ALLUM, CONTINUE N12 FREEWAY, CONTINUE N12 NATIONAL FREEWAY, CONTINUE R24 FREEWAY, TURN RIGHT DRIEFONTEIN ROAD, CONTINUE BARBARA ROAD, TURN LEFT FOUNDRY STREET, TURN LEFT MONTEER STREET, TURN RIGHT BREWERY STREET, TURN RIGHT ANVIL STREET, TURN LEFT INTO INDUSTRIE STREET, TURN RIGHT WRENCH STREET, TURN LEFT METER STREET, END METER STREET (ISANDO STATION).

RETURN ROUTE: START METER STREET (ISANDO STATION), TURN RIGHT WRENCH STREET, TURN LEFT INDUSTRIE STREET, TURN RIGHT ANVIL STREET, TURN LEFT BREWERY STREET, TURN LEFT MONTEER STREET, TURN RIGHT FOUNDRY STREET, TURN RIGHT BARBARA ROAD, TURN LEFT R24 FREEWAY, CONTINUE R24 OFF RAMP TO VAN RIEBEEC ROAD, CONTINUE R24 ON RAMP, CONTINUE R24 FREEWAY, CONTINUE N12 NATIONAL FREEWAY, CONTINUE N12 OFF RAMP, CONTINUE CONCORD ROAD, CONTINUE COUNTY ROAD, TURN RIGHT CUMBERLAND ROAD, TURN RIGHT KITCHENER AVENUE, CONTINUE

BEZUIDENHOUT STREET, CONTINUE MARKET STREET, TURN RIGHT LOWER PAGE STREET, TURN LEFT BEACON ROAD, TURN RIGHT VAN BEEK STREET, END VAN BEEK STREET (C/O VAN BEEK AND ERROR STREET)

7.1.1.5. KRUIS (Johannesburg CBD) (Origin), CROYDON TAXI RANK (Destination) -

GPCOJ(FTA)1841(135KNB1001TQ10141350)FROM CORNER KRUIS AND MARKET STREET TEMPORARY ALLOCATED TAXI RANK LOAD, PROCEED TO BEZUIDENHOUT STREET, CONTINUE KITCHENER AVENUE, CONTINUE BROAD WAY, CONTINUE ALLUM, CONTINUE N12 FREEWAY, CONTINUE N12 NATIONAL FREEWAY, CONTINUE N12 OFF RAMP, CONTINUE BOEING WEST ROAD, CONTINUE N12 ON RAMP, CONTINUE N12 NATIONAL FREEWAY, CONTINUE N12 OFF RAMP TO VAN RIEBEEC ROAD, CONTINUE N12 ON RAMP, TURN RIGHT VAN RIEBEECK ROAD, CONTINUE NORTH REEF ROAD, CONTINUE AG DE WIT DRIVE, TURN LEFT MAIN ROAD, CONTINUE VIOLET ROAD, TURN LEFT RIETFONTEIN ROAD, CONTINUE PRETORIA ROAD, CONTINUE STREET, TURN LEFT BARBARA ROAD, CONTINUE DRIEFONTEIN ROAD, CONTINUE LUNIK DRIVE, END LUNIK DRIVE (C/O LUNIK DR AND TERRACE RD).

RETURN ROUTE: START LUNIK DRIVE (C/O LUNIK DR AND TERRACE RD), CONTINUE DRIEFONTEIN ROAD, CONTINUE BARBARA ROAD, CONTINUE ISANDO STREET, CONTINUE BARBARA ROAD, TURN RIGHT STREET, CONTINUE PRETORIA ROAD, TURN RIGHT OAK AVENUE, TURN LEFT RIETFONTEIN ROAD, TURN RIGHT VIOLET ROAD, CONTINUE MAIN ROAD, TURN RIGHT AG DE WIT DRIVE, CONTINUE NORTH REEF ROAD, CONTINUE VAN RIEBEECK ROAD, TURN LEFT N12 ON RAMP, CONTINUE N12 NATIONAL FREEWAY, CONTINUE N12 FREEWAY, CONTINUE BROAD WAY, CONTINUE KITCHENER AVENUE, CONTINUE BEZUIDENHOUT STREET, CONTINUE MARKET STREET, CONTINUE INTERCHANGE, CONTINUE COMMISSIONER STREET, TURN RIGHT KRUIS STREET, END KRUIS STREET (C/O KRUIS AND MARKET STREET).

| 1) AOGPGP0119373 2) HT NKOSI 7901095842086 | 3) NO 175 FRUISQUIN MALVERN, JHB, JHB, 2094 |
|--|--|
| 8 | FARADAY TAXI ASSOCIATION |
| 4) not available New OL6) | 5) 1 x 15 (Seating) Gazette Number: EKU - New OL EXP 04 (26 Jun 2016) |

7.1.) Proposed List of Routes

- 7.1.1.) Minibus taxi-type service
- 7.1.1.1. JOHANNESBURG METRO MALL TAXI RANK (Origin), Rosherville (Sandton / Rosebank) (Destination) -GPCOJ(FTA)1844(1001RW120A0000141343)FROM BREE STREET METRO MALL TAXI RANK LOAD, TURN LEFT INTO WEST STREET, TURN LEFT INTO BREE STREET, TURN LEFT INTO TWIST STREET, TURN RIGHT INTO BOK STREET, TURN RIGHT INTO NUGGET STREET, TURN RIGHT INTO PLEIN STREET, TURN LEFT INTO EDITH CAVELL STREET, PROCEED INTO DELVERS STREET, TURN LEFT INTO ALBERT STREET, TURN LEFT INTO BEREA ROAD, TURN RIGHT INTO MARSHALL STREET, TURN RIGHT MARITZBURG EAST STREET, TURN LEFT WOLHUTER STREET, CONTINUE MAIN REEF ROAD, TURN RIGHT LOWER GERMISTON ROAD, TURN LEFT INTO ROSHERVILLE TAXI RANK DROP OFF AND LOAD.

RETURN ROUTE: (ROSHERVILLE TAXI RANK), TURN RIGHT LOWER GERMISTON ROAD, TURN LEFT MAIN REEF ROAD, CONTINUE WOLHUTER STREET, TURN RIGHT MARITZBURG EAST STREET, TURN LEFT PARK STREET, CONTINUE ANDERSON STREET, TURN LEFT BEREA ROAD, TURN RIGHT DURBAN STREET, CONTINUE GRAHAMSTOWN STREET, TURN RIGHT ROSETTENVILLE ROAD, CONTINUE VON WEILLIGH STREET, TURN RIGHT BREE STREET, TURN LEFT NUGGET STREET, TURN LEFT BOK STREET, TURN LEFT CLAIM STREET, CONTINUE MOOI STREET, TURN RIGHT JEPPE STREET, TURN RIGHT WEST STREET, TURN RIGHT PIM STREET, END PIM STREET (C/O PIM AND SAUER STREET) (METRO MALL TAXI RANK).

7.1.1.2. JOHANNESBURG METRO MALL TAXI RANK (Origin), Malvern (Johannesburg South) (Destination) -GPCOJ(FTA)1845(1001RW1205Y400141346)FROM BREE STREET METRO MALL TAXI RANK, TURN LEFT WEST STREET, TURN LEFT PRITCHARD STREET, TURN RIGHT HARRISON STREET, TURN LEFT MARKET STREET, TURN RIGHT ELOFF STREET, TURN LEFT MAIN STREET, TURN RIGHT JOHN PAGE DRIVE, TURN LEFT JULES STREET, END JULES STREET (C/O JULES AND HERIOT STREET).

RETURN ROUTE: START JULES STREET (C/O JULES AND HERIOT STREET), TURN RIGHT JOHN PAGE DRIVE, TURN LEFT MAIN STREET, TURN RIGHT INTO KRUIS STREET, TURN LEFT INTO COMMISSIONER STREET, TURN RIGHT SAUER STREET, TURN LEFT JEPPE STREET, TURN RIGHT INTO NTEMI MPILISO STREET, TURN RIGHT INTO BREE STREET TAXI RANK.

7.1.1.3. Ellispark (Van Beeck & Angele) (Origin), Elandsfontein (Germiston) (Destination) -GPCOJ(FTA)1843(1000H91205K610141348)FROM ELLIS PARK TAXI RANK LOAD, PROCEED STRAIGHT INTO STABE STREET, TURN LEFT BEACON ROAD, TURN RIGHT LOWER PAGE STREET, TURN LEFT MARKET

STREET, CONTINUE BEZUIDENHOUT STREET, CONTINUE KITCHENER AVENUE, CONTINUE BROAD WAY, CONTINUE ALLUM, CONTINUE N12, CONTINUE N12 NATIONAL, CONTINUE N12, CONTINUE N12 NATIONAL, CONTINUE N12 NATIONAL, TURN LEFT N12 (KRAFT STREET OFF RAMP), CONTINUE KRAFT, END KRAFT (C/O KRAFT AND AMBER RD).

RETURN ROUTE: START KRAFT (C/O KRAFT AND AMBER RD), CONTINUE KRAFT, TURN RIGHT N12 FREEWAY OFF RAMP, CONTINUE N12 NATIONAL FREEWAY, CONTINUE N12 FREEWAY, CONTINUE ALLUM, CONTINUE BROAD WAY, CONTINUE KITCHENER AVENUE, CONTINUE BEZUIDENHOUT STREET, CONTINUE MARKET STREET, TURN RIGHT LOWER PAGE STREET, TURN LEFT BEACON ROAD, PROCEED STRAIGHT INTO ELLIS PARK TAXI RANK

7.1.1.4. Ellispark (Van Beeck & Angele) (Origin), ISANDO TEMPORARY ALLOCATED TAXI RANK (Destination) -GPCOJ(FTA)1842(1000H91001NG10141349)START VAN BEEK STREET (C/O VAN BEEK AND ERROR STREET) LOAD, TURN LEFT ERROR STREET, TURN RIGHT STAIB STREET, TURN LEFT BEACON ROAD, TURN RIGHT LOWER PAGE STREET, TURN LEFT MARKET STREET, CONTINUE BEZUIDENHOUT STREET, CONTINUE KITCHENER AVENUE, CONTINUE BROAD WAY, CONTINUE ALLUM, CONTINUE N12 FREEWAY, CONTINUE N12 NATIONAL FREEWAY, CONTINUE R24 FREEWAY, TURN RIGHT DRIEFONTEIN ROAD, CONTINUE BARBARA ROAD, TURN LEFT FOUNDRY STREET, TURN LEFT MONTEER STREET, TURN RIGHT BREWERY STREET, TURN RIGHT ANVIL STREET, TURN LEFT INTO INDUSTRIE STREET, TURN RIGHT WRENCH STREET, TURN LEFT METER STREET, END METER STREET (ISANDO STATION).

RETURN ROUTE: START METER STREET (ISANDO STATION), TURN RIGHT WRENCH STREET, TURN LEFT INDUSTRIE STREET, TURN RIGHT ANVIL STREET, TURN LEFT BREWERY STREET, TURN LEFT MONTEER STREET, TURN RIGHT FOUNDRY STREET, TURN RIGHT BARBARA ROAD, TURN LEFT R24 FREEWAY, CONTINUE R24 OFF RAMP TO VAN RIEBEEC ROAD, CONTINUE R24 ON RAMP, CONTINUE R24 FREEWAY, CONTINUE N12 NATIONAL FREEWAY, CONTINUE N12 OFF RAMP, CONTINUE CONCORD ROAD, CONTINUE COUNTY ROAD, TURN RIGHT CUMBERLAND ROAD, TURN RIGHT KITCHENER AVENUE, CONTINUE BEZUIDENHOUT STREET, CONTINUE MARKET STREET, TURN RIGHT LOWER PAGE STREET, TURN LEFT BEACON ROAD, TURN RIGHT VAN BEEK STREET, END VAN BEEK STREET (C/O VAN BEEK AND ERROR STREET)

7.1.1.5. KRUIS (Johannesburg CBD) (Origin), CROYDON TAXI RANK (Destination) -

GPCOJ(FTA)1841(135KNB1001TQ10141350)FROM CORNER KRUIS AND MARKET STREET TEMPORARY ALLOCATED TAXI RANK LOAD, PROCEED TO BEZUIDENHOUT STREET, CONTINUE KITCHENER AVENUE, CONTINUE BROAD WAY, CONTINUE ALLUM, CONTINUE N12 FREEWAY, CONTINUE N12 NATIONAL FREEWAY, CONTINUE N12 OFF RAMP, CONTINUE BOEING WEST ROAD, CONTINUE N12 ON RAMP, CONTINUE N12 NATIONAL FREEWAY, CONTINUE N12 OFF RAMP TO VAN RIEBEEC ROAD, CONTINUE N12 ON RAMP, TURN RIGHT VAN RIEBEECK ROAD, CONTINUE NORTH REEF ROAD, CONTINUE AG DE WIT DRIVE, TURN LEFT MAIN ROAD, CONTINUE VIOLET ROAD, TURN LEFT RIETFONTEIN ROAD, CONTINUE PRETORIA ROAD, CONTINUE STREET, TURN LEFT BARBARA ROAD, CONTINUE DRIEFONTEIN ROAD, CONTINUE LUNIK DRIVE, END LUNIK DRIVE (C/O LUNIK DR AND TERRACE RD).

RETURN ROUTE: START LUNIK DRIVE (C/O LUNIK DR AND TERRACE RD), CONTINUE DRIEFONTEIN ROAD, CONTINUE BARBARA ROAD, CONTINUE ISANDO STREET, CONTINUE BARBARA ROAD, TURN RIGHT STREET, CONTINUE PRETORIA ROAD, TURN RIGHT OAK AVENUE, TURN LEFT RIETFONTEIN ROAD, TURN RIGHT VIOLET ROAD, CONTINUE MAIN ROAD, TURN RIGHT AG DE WIT DRIVE, CONTINUE NORTH REEF ROAD, CONTINUE VAN RIEBEECK ROAD, TURN LEFT N12 ON RAMP, CONTINUE N12 NATIONAL FREEWAY, CONTINUE N12 FREEWAY, CONTINUE BROAD WAY, CONTINUE KITCHENER AVENUE, CONTINUE BEZUIDENHOUT STREET, CONTINUE MARKET STREET, CONTINUE INTERCHANGE, CONTINUE COMMISSIONER STREET, TURN RIGHT KRUIS STREET, END KRUIS STREET (C/O KRUIS AND MARKET STREET).

| 1) AOGPGP0119373 2) HT NKOSI 7901095842086 | 3) NO 175 FRUISQUIN MALVERN, JHB, JHB, 2094 |
|--|--|
| 9 | FARADAY TAXI ASSOCIATION |
| 4) not available New OL6) | 5) 1 x 15 (Seating) Gazette Number: EKU - New OL EXP 04 (26 Jun 2016) |

7.1.) Proposed List of Routes

7.1.1.) Minibus taxi-type service

7.1.1.1. JOHANNESBURG METRO MALL TAXI RANK (Origin), Rosherville (Sandton / Rosebank) (Destination) -GPCOJ(FTA)1844(1001RW120A0O00141343)FROM BREE STREET METRO MALL TAXI RANK LOAD, TURN LEFT INTO WEST STREET, TURN LEFT INTO BREE STREET, TURN LEFT INTO TWIST STREET, TURN RIGHT INTO BOK STREET, TURN RIGHT INTO NUGGET STREET, TURN RIGHT INTO PLEIN STREET, TURN LEFT INTO EDITH CAVELL STREET, PROCEED INTO DELVERS STREET, TURN LEFT INTO ALBERT STREET, TURN LEFT INTO BEREA ROAD, TURN RIGHT INTO MARSHALL STREET, TURN RIGHT MARITZBURG EAST STREET, TURN LEFT WOLHUTER STREET, CONTINUE MAIN REEF ROAD, TURN RIGHT LOWER GERMISTON ROAD, TURN LEFT INTO ROSHERVILLE TAXI RANK DROP OFF AND LOAD.

RETURN ROUTE: (ROSHERVILLE TAXI RANK), TURN RIGHT LOWER GERMISTON ROAD, TURN LEFT MAIN REEF ROAD, CONTINUE WOLHUTER STREET, TURN RIGHT MARITZBURG EAST STREET, TURN LEFT PARK STREET, CONTINUE ANDERSON STREET, TURN LEFT BEREA ROAD, TURN RIGHT DURBAN STREET, CONTINUE GRAHAMSTOWN STREET, TURN RIGHT ROSETTENVILLE ROAD, CONTINUE VON WEILLIGH STREET, TURN RIGHT BREE STREET, TURN LEFT NUGGET STREET, TURN LEFT BOK STREET, TURN LEFT CLAIM STREET, CONTINUE MOOI STREET, TURN RIGHT JEPPE STREET, TURN RIGHT WEST STREET, TURN RIGHT PIM STREET, END PIM STREET (C/O PIM AND SAUER STREET) (METRO MALL TAXI RANK).

7.1.1.2. JOHANNESBURG METRO MALL TAXI RANK (Origin), Malvern (Johannesburg South) (Destination) -GPCOJ(FTA)1845(1001RW1205Y400141346)FROM BREE STREET METRO MALL TAXI RANK, TURN LEFT WEST STREET, TURN LEFT PRITCHARD STREET, TURN RIGHT HARRISON STREET, TURN LEFT MARKET STREET, TURN RIGHT ELOFF STREET, TURN LEFT MAIN STREET, TURN RIGHT JOHN PAGE DRIVE, TURN LEFT JULES STREET, END JULES STREET (C/O JULES AND HERIOT STREET).

RETURN ROUTE: START JULES STREET (C/O JULES AND HERIOT STREET), TURN RIGHT JOHN PAGE DRIVE, TURN LEFT MAIN STREET, TURN RIGHT INTO KRUIS STREET, TURN LEFT INTO COMMISSIONER STREET, TURN RIGHT SAUER STREET, TURN LEFT JEPPE STREET, TURN RIGHT INTO NTEMI MPILISO STREET, TURN RIGHT INTO BREE STREET TAXI RANK.

7.1.1.3. Ellispark (Van Beeck & Angele) (Origin), Elandsfontein (Germiston) (Destination) -GPCOJ(FTA)1843(1000H91205K610141348)FROM ELLIS PARK TAXI RANK LOAD, PROCEED STRAIGHT INTO STABE STREET, TURN LEFT BEACON ROAD, TURN RIGHT LOWER PAGE STREET, TURN LEFT MARKET STREET, CONTINUE BEZUIDENHOUT STREET, CONTINUE KITCHENER AVENUE, CONTINUE BROAD WAY, CONTINUE ALLUM, CONTINUE N12, CONTINUE N12 NATIONAL, CONTINUE N12 NATIONAL, CONTINUE N12 NATIONAL, CONTINUE N12 NATIONAL, TURN LEFT N12 (KRAFT STREET OFF RAMP), CONTINUE KRAFT, END KRAFT (C/O KRAFT AND AMBER RD).

RETURN ROUTE: START KRAFT (C/O KRAFT AND AMBER RD), CONTINUE KRAFT, TURN RIGHT N12 FREEWAY OFF RAMP, CONTINUE N12 NATIONAL FREEWAY, CONTINUE N12 FREEWAY, CONTINUE ALLUM, CONTINUE BROAD WAY, CONTINUE KITCHENER AVENUE, CONTINUE BEZUIDENHOUT STREET, CONTINUE MARKET STREET, TURN RIGHT LOWER PAGE STREET, TURN LEFT BEACON ROAD, PROCEED STRAIGHT INTO ELLIS PARK TAXI RANK

7.1.1.4. Ellispark (Van Beeck & Angele) (Origin), ISANDO TEMPORARY ALLOCATED TAXI RANK (Destination) -GPCOJ(FTA)1842(1000H91001NG10141349)START VAN BEEK STREET (C/O VAN BEEK AND ERROR STREET) LOAD, TURN LEFT ERROR STREET, TURN RIGHT STAIB STREET, TURN LEFT BEACON ROAD, TURN RIGHT LOWER PAGE STREET, TURN LEFT MARKET STREET, CONTINUE BEZUIDENHOUT STREET, CONTINUE KITCHENER AVENUE, CONTINUE BROAD WAY, CONTINUE ALLUM, CONTINUE N12 FREEWAY, CONTINUE N12 NATIONAL FREEWAY, CONTINUE R24 FREEWAY, TURN RIGHT DRIEFONTEIN ROAD, CONTINUE BARBARA ROAD, TURN LEFT FOUNDRY STREET, TURN LEFT MONTEER STREET, TURN RIGHT BREWERY STREET, TURN RIGHT ANVIL STREET, TURN LEFT INTO INDUSTRIE STREET, TURN RIGHT WRENCH STREET, TURN LEFT METER STREET, END METER STREET (ISANDO STATION).

RETURN ROUTE: START METER STREET (ISANDO STATION), TURN RIGHT WRENCH STREET, TURN LEFT INDUSTRIE STREET, TURN RIGHT ANVIL STREET, TURN LEFT BREWERY STREET, TURN LEFT MONTEER STREET, TURN RIGHT FOUNDRY STREET, TURN RIGHT BARBARA ROAD, TURN LEFT R24 FREEWAY, CONTINUE R24 OFF RAMP TO VAN RIEBEEC ROAD, CONTINUE R24 ON RAMP, CONTINUE R24 FREEWAY, CONTINUE N12 NATIONAL FREEWAY, CONTINUE N12 OFF RAMP, CONTINUE CONCORD ROAD, CONTINUE COUNTY ROAD, TURN RIGHT CUMBERLAND ROAD, TURN RIGHT KITCHENER AVENUE, CONTINUE BEZUIDENHOUT STREET, CONTINUE MARKET STREET, TURN RIGHT LOWER PAGE STREET, TURN LEFT BEACON ROAD, TURN RIGHT VAN BEEK STREET, END VAN BEEK STREET (C/O VAN BEEK AND ERROR STREET)

7.1.1.5. KRUIS (Johannesburg CBD) (Origin), CROYDON TAXI RANK (Destination) -

GPCOJ(FTA)1841(135KNB1001TQ10141350)FROM CORNER KRUIS AND MARKET STREET TEMPORARY ALLOCATED TAXI RANK LOAD, PROCEED TO BEZUIDENHOUT STREET, CONTINUE KITCHENER AVENUE, CONTINUE BROAD WAY, CONTINUE ALLUM, CONTINUE N12 FREEWAY, CONTINUE N12 NATIONAL FREEWAY, CONTINUE N12 OFF RAMP, CONTINUE BOEING WEST ROAD, CONTINUE N12 ON RAMP, CONTINUE N12 NATIONAL FREEWAY, CONTINUE N12 OFF RAMP TO VAN RIEBEEC ROAD, CONTINUE N12 ON RAMP, TURN RIGHT VAN RIEBEECK ROAD, CONTINUE NORTH REEF ROAD, CONTINUE AG DE WIT DRIVE, TURN LEFT MAIN ROAD, CONTINUE VIOLET ROAD, TURN LEFT RIETFONTEIN ROAD, CONTINUE PRETORIA ROAD, CONTINUE STREET, TURN LEFT BARBARA ROAD, CONTINUE DRIEFONTEIN ROAD, CONTINUE LUNIK DRIVE, END LUNIK DRIVE (C/O LUNIK DR AND TERRACE RD).

RETURN ROUTE: START LUNIK DRIVE (C/O LUNIK DR AND TERRACE RD), CONTINUE DRIEFONTEIN ROAD, CONTINUE BARBARA ROAD, CONTINUE ISANDO STREET, CONTINUE BARBARA ROAD, TURN RIGHT STREET, CONTINUE PRETORIA ROAD, TURN RIGHT OAK AVENUE, TURN LEFT RIETFONTEIN ROAD, TURN RIGHT VIOLET ROAD, CONTINUE MAIN ROAD, TURN RIGHT AG DE WIT DRIVE, CONTINUE NORTH REEF ROAD, CONTINUE VAN RIEBEECK ROAD, TURN LEFT N12 ON RAMP, CONTINUE N12 NATIONAL FREEWAY, CONTINUE N12 FREEWAY, CONTINUE BROAD WAY, CONTINUE KITCHENER AVENUE, CONTINUE BEZUIDENHOUT STREET, CONTINUE MARKET STREET, CONTINUE INTERCHANGE, CONTINUE COMMISSIONER STREET, TURN RIGHT KRUIS STREET, END KRUIS STREET (C/O KRUIS AND MARKET STREET).

1) AOGPGP0119441 2) SJ VILAKAZI 5401315716089

4) not available New OL

6)

 3) 459, LEBOENG SEC, TEMBISA, 1652 LETHABONG TAXI ASSOCIATION
 5) 1 x 15 (Seating)
 Gazette Number: EKU - New OL EXP 04 (26 Jun 2016)

- 7.1.) Proposed List of Routes
- 7.1.1.) Minibus taxi-type service
- 7.1.1.1. EDENVALE EDENMALL TAXI RANK (Origin), GERMISTON MAIN TAXI RANK (Destination) -GPEMMLETA1515(10009Y1000HU00051707)FROM EDENMALL TAXI RANK LOAD, PROCEED STRAIGHT INTO, VAN RIEBEECK AVENUE, PROCEED AND JOIN SHAMROCK ROAD, DROP OFF LOAD PROCEED AND TURN RIGHT INTO JOHAN ROAD DROP OFF LOAD, PROCEED AND JOIN VICTORIA ROAD DROP OFF, TURN LEFT INTO KNOX STREET DROP OFF, TURN RIGHT INTO RAILWAY STREET DROP OFF AND LOAD, AND TURN RIGHT INTO GERMISTON TAXI RANK DROP OFF AND LOAD, RETURN BACK THE SAME ROUTE TO EDENMALL TAXI RANK.
- 7.1.1.2. (LETHABONG) EDENVALE EASTLEIGH COMMUTERS TAXI RANK (Origin), GERMISTON MAIN TAXI RANK (Destination) - GPEMMLETA1514(10009Y1000HU00051705)FROM (LETHABONG) EDENVALE EASTLEIGH COMMUTERS TAXI RANK LOAD, TURN LEFT INTO MAIN ROAD, PROCEED AND JOIN HORWOOD ROAD TURN LEFT INTO VAN RIEBEECK AVENUE, PROCEED AND JOIN SHAMROCK ROAD DROP OFF AND LOAD, PROCEED AND TURN RIGHT INTO JOHAN ROAD DROP OFF, PROCEED AND JOIN VICTORIA ROAD DROP OFF, TURN LEFT INTO KNOX STREET DROP OFF, TURN RIGHT INTO RAILWAY STREET ALONG THE ROUTE DROP OFF AND LOAD, AND TURN RIGHT INTO GERMISTON TAXI RANK DROP OFF AND LOAD, RETURN BACK THE SAME ROUTE TO (LETHABONG) EASTLEIGH COMMUTERS TAXI RANK.
- 7.1.1.3. EDENVALE JABULA TAXI RANK (Origin), TEMBISA THITENG TAXI RANK (Destination) -GPEMMLETA1513(10009Y1205LZ00051703)FROM EDENVALE JABULA TAXI RANK LOAD, PROCEED AND JOIN VAN RIEBEECK AVENUE PROCEED AND TURN RIGHT INTO TERRECE ROAD PROCEED AND TURN LEFT INTO BETSCHANA ROAD PROCEED AND JOIN LAURIE ROAD, DROP AND LOAD, TURN RIGHT INTO R25, PROCEED AND TURN LEFT INTO ZUURFONTEIN ROAD, PROCEED STRAIGHT AND JOIN ANDREW MAPHETHU ROAD AND DROP OFF, TURN RIGHT INTO TEMBISA THITENG TAXI RANK, DROP OFF AND LOAD RETURN BACK THE SAME ROUTE TO EDENVALE JABULA TAXI RANK.
- 7.1.1.4. EDENVALE BETSCHANA TAXI RANK (Origin), TEMBISA THITENG TAXI RANK (Destination) -GPEMMLETA1512(10009Y1205LZ00051701)FROM EDENVALE BETSCHANA TAXI RANK LOAD, PROCEED AND JOIN BETSCHANA ROAD, PROCEED AND JOIN LAURIE ROAD, DROP AND LOAD, TURN RIGHT INTO R25, PROCEED AND TURN LEFT INTO ZUURFONTEIN ROAD, PROCEED STRAIGHT AND JOIN ANDREW MAPHETHU ROAD AND DROP OFF, TURN RIGHT INTO TEMBISA THITENG TAXI RANK, DROP OFF AND LOAD RETURN BACK THE SAME ROUTE TO EDENVALE BETSCHANA TAXI RANK.
- 7.1.1.5. EDENVALE EDENMALL TAXI RANK (Origin), TEMBISA THITENG TAXI RANK (Destination) -GPEMMLETA1511(10009Y1205LZ00051699)FROM EDENMALL TAXI RANK LOAD, PROCEED AND JOIN VOORTREKKER AVENUE PROCEED AND TURN RIGHT INTO HEDRICK POTGIETER STREET, PROCEED AND JOIN ENDENDALE ROAD, PROCEED AND TURN LEFT INTO PALLISER ROAD, PROCEED AND TURN RIGHT INTO TERRECE ROAD PROCEED TURN LEFT INTO BETSHCHANA PROCEED AND JOIN LAURIE ROAD DROP AND LOAD TURN RIGHT INTO R25, PROCEED AND TURN LEFT INTO ZUURFONTEIN ROAD, PROCEED STRAIGHT AND JOIN ANDREW MAPHETHU ROAD AND DROP OFF, TURN RIGHT INTO TEMBISA THITENG TAXI RANK, DROP OFF AND LOAD RETURN BACK THE SAME ROUTE TO EDENVALE EDENMALL TAXI RANK.
- 7.1.1.6. EDENVALE EDENMALL TAXI RANK (Origin), TEMBISA THITENG TAXI RANK (Destination) -GPEMMLETA1510(10009Y1205LZ00051697)FROM EDENVALE EASTLEIGH COMMUTERS TAXI RANK LOAD, PROCEED AND JOIN EDENDALE ROAD PROCEED AND TURN LEFT INTO PALLISER STREET, PROCEED TURN RIGHT INTO TERRACE ROAD, PROCEED AND TURN LEFT INTO BETSHANA ROAD PROCEED AND JOIN LAURIE

ROAD DROP AND LOAD, TURN RIGHT INTO R25, PROCEED AND TURN LEFT INTO ZUURFONTEIN ROAD, PROCEED STRAIGHT AND JOIN ANDREW MAPHETHU ROAD AND DROP OFF, TURN RIGHT INTO TEMBISA THITENG TAXI RANK, DROP OFF AND LOAD RETURN BACK THE SAME ROUTE TO EDENVALE EASTLEIGH COMMUTERS TAXI RANK.

- 7.1.1.7. EDENVALE JABULA TAXI RANK (Origin), TEMBISA SWAZI INN TAXI RANK (Destination) -GPEMMLETA1509(10009Y1205LZ00051694)FROM EDENVALE JABULA TAXI RANK LOAD, PROCEED AND JOIN VAN RIEBEECK AVENUE PROCEED AND TURN RIGHT INTO TERRECE ROAD PROCEED AND TURN LEFT INTO BETSCHANA ROAD PROCEED AND JOIN LAURIE ROAD, DROP AND LOAD, TURN RIGHT INTO R25, PROCEED AND TURN LEFT INTO ZUURFONTEIN ROAD, PROCEED STRAIGHT AND JOIN ANDREW MAPHETHU ROAD AND DROP OFF, TURN LEFT INTO JOHN NKADIMENG DROP OFF, TURN RIGHT INTO MAMASHIANOKE DRIVE DROP OFF, TURN LEFT INTO JOHN NYANGA DRIVE DROP OFF, PROCEED STRAIGHT INTO TEMBISA SWAZI INN TAXI RANK DROP OFF AND LOAD, RETURN BACK THE SAME ROUTE TO EDENVALE JABULA TAXI RANK.
- 7.1.1.8. EDENVALE BETSCHANA TAXI RANK (Origin), TEMBISA SWAZI INN TAXI RANK (Destination) -GPEMMLETA1508(10009Y1205LZ00051689)FROM EDENVALE BETSHCHANA TAXI RANK LOAD, PROCEED AND JOIN BETSCHANA ROAD, PROCEED AND JOIN LAURIE ROAD, DROP AND LOAD, TURN RIGHT INTO R25, PROCEED AND TURN LEFT INTO ZUURFONTEIN ROAD, PROCEED STRAIGHT AND JOIN ANDREW MAPHETHU ROAD AND DROP OFF, TURN LEFT INTO JOHN NKADIMENG DROP OFF, TURN RIGHT INTO MAMASHIANOKE DRIVE DROP OFF, TURN LEFT INTO JOHN NYANGA DRIVE DROP OFF, PROCEED STRAIGHT INTO TEMBISA SWAZI INN TAXI RANK DROP OFF AND LOAD, RETURN BACK THE SAME ROUTE TO EDENVALE BETSCHANA TAXI RANK.
- 7.1.1.9. EDENVALE EDENMALL TAXI RANK (Origin), TEMBISA SWAZI INN TAXI RANK (Destination) -GPEMMLETA1507(10009Y1205LZ00051686)FROM EDENVAL EDENMALL TAXI RANK LOAD, PROCEED AND JOIN VOORTREKKER AVENUE PROCEED AND TURN RIGHT INTO HEDRICK POTGIETER STREET, PROCEED AND JOIN ENDENDALE ROAD, PROCEED AND TURN LEFT INTO PALLISER ROAD, PROCEED AND TURN RIGHT INTO TERRECE ROAD PROCEED TURN LEFT INTO BETSHCHANA PROCEED AND JOIN LAURIE ROAD DROP AND LOAD, TURN RIGHT INTO R25, PROCEED AND TURN LEFT INTO ZUURFONTEIN ROAD, PROCEED STRAIGHT AND JOIN ANDREW MAPHETHU ROAD AND DROP OFF, TURN LEFT INTO JOHN NKADIMENG DROP OFF, TURN RIGHT INTO MAMASHIANOKE DRIVE DROP OFF, TURN LEFT INTO JOHN NYANGA DRIVE DROP OFF, PROCEED STRAIGHT INTO TEMBISA SWAZI INN TAXI RANK DROP OFF AND LOAD, RETURN BACK THE SAME ROUTE TO EDENVALE EDENMALL TAXI RANK.
- 7.1.1.1 EDENVALE EASTLEIGH COMMUTERS TAXI RANK (Origin), TEMBISA SWAZI INN TAXI RANK (Destination) -GPEMMLETA1506(10009Y1205LZ00051683)FROM EDENVALE EASTLEIGH COMMUTERS TAXI RANK LOAD, PROCEED AND JOIN EDENDALE ROAD PROCEED AND TURN LEFT INTO PALLISER STREET, PROCEED TURN RIGHT INTO TERRACE ROAD, PROCEED AND TURN LEFT INTO BETSHANA ROAD PROCEED AND JOIN LAURIE ROAD DROP AND LOAD, TURN RIGHT INTO R25, PROCEED AND TURN LEFT INTO ZUURFONTEIN ROAD, PROCEED STRAIGHT AND JOIN ANDREW MAPHETHU ROAD AND DROP OFF, TURN LEFT INTO JOHN NKADIMENG DROP OFF, TURN RIGHT INTO MAMASHIANOKE DRIVE DROP OFF, TURN LEFT INTO JOHN NYANGA DRIVE DROP OFF, PROCEED STRAIGHT INTO TEMBISA SWAZI INN TAXI RANK DROP OFF AND LOAD, RETURN BACK THE SAME ROUTE TO EDENVALE EASTLEIGH COMMUTERS TAXI RANK.
- 7.1.1.1 EDENVALE JABULA TAXI RANK (Origin), TEMBISA ESIVANABAQCA BUS STOP TEMPORARY ALLOCATED TAXI RANK (Destination) - GPEMMLETA1505(10009Y1205LZ00051680)FROM EDENVALE JABULA TAXI RANK LOAD, PROCEED AND JOIN VAN RIEBEECK AVENUE PROCEED AND TURN RIGHT INTO TERRECE ROAD PROCEED AND TURN LEFT INTO BETSCHANA ROAD PROCEED AND JOIN LAURIE ROAD, DROP AND LOAD, TURN RIGHT INTO R25, PROCEED AND TURN LEFT INTO ZUURFONTEIN ROAD, PROCEED STRAIGHT AND JOIN ANDREW MAPHETHU ROAD AND DROP OFF, TURN RIGHT AND PASS TEMBISA THITENG TAXI RANK DROP OFF, TURN RIGHT INTO BENJAMEN NTLHANE DRIVE DROP OFF, TURN LEFT INTO SEPHANIA MATHEBULA DRIVE DROP OFF, PROCEED STRIAGHT INTO ESIVANABAQCA BUS STOP TEMPORARY ALLOCATED TAXI RANK, DROP OFF AND LOAD RETURN BACK THE SAME ROUTE TO EDENVALE JABULA TAXI RANK.
- 7.1.1.1 EDENVALE BETSCHANA TAXI RANK (Origin), TEMBISA ESIVANABAQCA BUS STOP TEMPORARY ALLOCATED TAXI RANK (Destination) - GPEMMLETA1504(10009Y1205LZ00051678)FROM EDENVALE BETSCHANA TAXI RANK LOAD, PROCEED AND JOIN BETSCHANA ROAD, PROCEED AND JOIN LAURIE ROAD, DROP AND LOAD, TURN RIGHT INTO R25, PROCEED AND TURN LEFT INTO ZUURFONTEIN ROAD, PROCEED STRAIGHT AND JOIN ANDREW MAPHETHU ROAD AND DROP OFF, TURN RIGHT AND PASS TEMBISA THITENG TAXI RANK DROP OFF, TURN RIGHT INTO BENJAMEN NTLHANE DRIVE DROP OFF, TURN LEFT INTO SEPHANIA MATHEBULA DRIVE DROP OFF, PROCEED STRIAGHT INTO ESIVANABAQCA BUS STOP TEMPORARY ALLOCATED TAXI RANK, DROP OFF AND LOAD RETURN BACK THE SAME ROUTE TO EDENVALE BETSCHANA TAXI RANK.

- 7.1.1.1 EDENVALE EDENMALL TAXI RANK (Origin), TEMBISA ESIVANABAQCA BUS STOP TEMPORARY ALLOCATED TAXI RANK (Destination) GPEMMLETA1503(10009Y1205LZ00051677)FROM EDENVALE EDENMALL TAXI RANK LOAD, PROCEED AND JOIN VOORTREKKER AVENUE PROCEED AND TURN RIGHT INTO HEDRICK POTGIETER STREET, PROCEED AND JOIN ENDENDALE ROAD, PROCEED AND TURN LEFT INTO PALLISER ROAD, PROCEED AND TURN RIGHT INTO TERRECE ROAD PROCEED TURN LEFT INTO BETSHCHANA PROCEED AND JOIN LAURIE ROAD DROP AND LOAD, TURN RIGHT INTO R25, PROCEED AND TURN LEFT INTO ZUURFONTEIN ROAD, PROCEED STRAIGHT AND JOIN ANDREW MAPHETHU ROAD AND DROP OFF, TURN RIGHT AND PASS TEMBISA THITENG TAXI RANK DROP OFF, TURN RIGHT INTO BENJAMEN NTLHANE DRIVE DROP OFF, TURN LEFT INTO SEPHANIA MATHEBULA DRIVE DROP OFF, PROCEED STRIAGHT INTO ESIVANABAQCA BUS STOP TEMPORARY ALLOCATED TAXI RANK, DROP OFF AND LOAD RETURN BACK THE SAME ROUTE TO EDENDALE MALL TAXI RANK.
- 7.1.1.1 EDENVALE EASTLEIGH COMMUTERS TAXI RANK (Origin), TEMBISA ESIVANABAQCA BUS STOP TEMPORARY ALLOCATED TAXI RANK (Destination) - GPEMMLETA1502(10009Y1205LZ00051675)FROM EDENVALE EASTLEIGH COMMUTERS TAXI RANK LOAD, PROCEED AND JOIN EDENDALE ROAD PROCEED AND TURN LEFT INTO PALLISER STREET, PROCEED TURN RIGHT INTO TERRACE ROAD, PROCEED AND TURN LEFT INTO BETSHANA ROAD PROCEED AND JOIN LAURIE ROAD DROP AND LOAD, TURN RIGHT INTO R25, PROCEED AND TURN LEFT INTO ZUURFONTEIN ROAD, PROCEED STRAIGHT AND JOIN ANDREW MAPHETHU ROAD AND DROP OFF, TURN RIGHT AND PASS TEMBISA THITENG TAXI RANK DROP OFF, TURN RIGHT INTO BENJAMEN NTLHANE DRIVE DROP OFF, TURN LEFT INTO SEPHANIA MATHEBULA DRIVE DROP OFF, PROCEED STRIAGHT INTO ESIVANABAQCA BUS STOP TEMPORARY ALLOCATED TAXI RANK, DROP OFF AND LOAD RETURN BACK THE SAME ROUTE TO EDENVALE EASTLEIGH COMMUTERS TAXI RANK.
- 7.1.1.1 EDENVALE EASTLEIGH COMMUTERS TAXI RANK (Origin), JOHANNESBURG KRUIS STREET TEMPORARY ALLOCATED TAXI RANK (Destination) - GPEMMLETA1501(10009Y1001KS10051674)FROM EDENVALE EASTLEIGH COMMUTERS TAXI RANK LOAD, TURN RIGHT INTO HENDRICK POTGIETER STREET PROCEED INTO VAN RIEBEECK AVENUE, TURN RIGHT INTO R25 PROCEED STRAIGHT, PROCEED AND JOIN KITCHENER AVENUE AND DROP OFF, PROCEED AND PASS JEPPE POLICE STATION DROP OFF, PROCEED STRAIGHT INTO COMMISSIONER STREET DROP OFF, TURN RIGHT INTO TROYE STREET DROP OFF, PROCEED AND TURN LEFT INTO PRITCHARD STREET PROCEED AND TURN LEFT INTO KRUIS STREET TEMPORARY ALLOCATED TAXI RANK DROP OFF AND LOAD.

IN RETURN: FROM KRUIS STREET TEMPORARY ALLOCATED TAXI RANK, TURN LEFT INTO MARKET STREET PROCEED AND PASS JEPPE POLICE STATION PROCEED AND JOIN KITCHNER AVENU PROCEED AND JOIN R25, PROCEED STRAIGHT AND TURN LEFT INTO VAN RIEBEECK AVENUE PROCEED AND TURN RIGHT INTO HOMESTEAD ROAD PROCEED AND TURN LEFT INTO MAIN ROAD PROCEED STRAIGHT INTO EASTGHLEIGH TAXI RANK.

- 7.1.1.1 (SEBENZA INDUSTRIAL AREA) TSAKA TAXI RANK (Origin), JOHANNESBURG KRUIS STREET TEMPORARY ALLOCATED TAXI RANK (Destination) - GPEMMLETA1519(1001MR1001ME10051724)FROM (SEBENZA INDUSTRIAL AREA) TSAKA TAXI RANK LOAD, TURN RIGHT INTO TERRACE ROAD AND TURN LEFT INTO PALLISER STREET, PROCEED AND TURN RIGHT HOMESTIS ROAD, TURN LEFT INTO VAN RIEBEECK AVENUE, TURN RIGHT INTO R25 PROCEED AND JOIN KITCHNER AVENUE, PASS BEZUIDENHOUT STREET, PASS JEPPE POLICE STATION, PROCEED AND JOIN COMMISSIONER STREET DROP OFF, TURN RIGHT INTO TROYE STREET, TURN LEFT INTO PRITCHARD STREET, ALONG THE ROUTE DROP OFF PROCEED STRAIGHT AND TURN LEFT INTO KRUIS STREET TEMPORARY ALLOCATED TAXI RANK DROP OFF AND LOAD. IN RETURN: FROM KRUIS STREET TEMPORARY ALLOCATED TAXI RANK, TURN LEFT INTO MARKET STREET PROCEED STRAIGHT AND PASS JEPPE POLICE STATION, PROCEED AND JOIN KITCHNER AVENUE PROCEED AND JOIN R25 PROCEED STRAIGHT TURN LEFT INTO VAN RIEBEECK AVENUE PROCEED AND TURN RIGHT INTO HOMESTEAD PROCEED AND TURN LEFT INTO HARRIS ROAD, PROCEED STRAIGHT INTO BETSHANA TAXI RANK.
- 7.1.1.1 (SEBENZA INDUSTRIAL AREA) BETSCHANA TAXI RANK (Origin), JOHANNESBURG KRUIS STREET TEMPORARY ALLOCATED TAXI RANK (Destination) - GPEMM(LETA)1518(1001MQ1001ME10051723)FROM (SEBENZA INDUSTRIAL AREA) BETSCHANA LOAD, TURN RIGHT INTO TERRACE ROAD AND TURN LEFT INTO PALLISER STREET, PROCEED AND TURN RIGHT HOMESTIS ROAD, TURN LEFT INTO VAN RIEBEECK AVENUE, TURN RIGHT INTO R25 PROCEED AND JOIN KITCHNER AVENUE, PASS BEZUIDENHOUT STREET, PASS JEPPE POLICE STATION, PROCEED AND JOIN COMMISSIONER STREET DROP OFF, TURN RIGHT INTO TROYE STREET, TURN LEFT INTO PRITCHARD STREET, ALONG THE ROUTE DROP OFF PROCEED STRAIGHT AND TURN LEFT INTO KRUIS STREET TEMPORARY ALLOCATED TAXI RANK DROP OFF AND LOAD. IN RETURN: FROM KRUIS STREET TEMPORARY ALLOCATED TAXI RANK, TURN LEFT INTO MARKET STREET PROCEED STRAIGHT AND PASS JEPPE POLICE STATION, PROCEED AND JOIN KITCHNER AVENUE PROCEED AND JOIN R25 PROCEED STRAIGHT TURN LEFT INTO VAN RIEBEECK AVENUE PROCEED AND TURN RIGHT INTO HOMESTEAD PROCEED AND TURN LEFT INTO HARRIS ROAD, PROCEED STRAIGHT INTO BETSCHANA TAXI RANK.

- 7.1.1.1 TSAKA TAXI RANK (Origin), GERMISTON MAIN TAXI RANK (Destination) -GPEMMLETA1517(1001MP1001MM00051722)FROM TSAKA TAXI RANK LOAD, PROCEED STRAIGHT INTO TERRACE ROAD, TURN LEFT INTO PALLISER ROAD PROCEED AND JOIN HORWOOD ROAD TURN LEFT INTO VAN RIEBEECK AVENUE, PROCEED AND JOIN SHAMROCK ROAD, ALONG THE ROUTE DROP OFF, PROCEED AND TURN RIGHT INTO JOHAN ROAD DROP OFF, PROCEED AND JOIN VICTORIA ROAD DROP OFF, TURN LEFT INTO KNOX STREET DROP OFF, TURN RIGHT INTO RAILWAY STREET ALONG THE ROUTE DROP OFF AND LOAD, AND TURN RIGHT INTO GERMISTON TAXI RANK DROP OFF AND LOAD, RETURN BACK THE SAME ROUTE TO TSAKA TAXI RANK.
- 7.1.1.1 BETSCHANA TAXI RANK (Origin), GERMISTON MAIN TAXI RANK (Destination) -GPEMMLETA1516(1001MO1001MM00051721)FROM BETSCHANA TAXI RANK LOAD, PROCEED STRAIGHT INTO TERRACE ROAD, TURN LEFT INTO PALLISER ROAD PROCEED AND JOIN HORWOOD ROAD TURN LEFT INTO VAN RIEBEECK AVENUE, PROCEED AND JOIN SHAMROCK ROAD, ALONG THE ROUTE DROP OFF AND LOAD, PROCEED AND TURN RIGHT INTO JOHAN ROAD DROP OFF AND LOAD, PROCEED AND JOIN VICTORIA ROAD DROP OFF, TURN LEFT INTO KNOX STREET DROP OFF, TURN RIGHT INTO RAILWAY STREET ALONG THE ROUTE DROP OFF, AND TURN RIGHT INTO GERMISTON TAXI RANK DROP OFF AND LOAD, RETURN BACK THE SAME ROUTE TO BETSCHANA TAXI RANK.
- 7.1.1.2 EDENVALE JABULA TAXI RANK (Origin), IVORY PARK EXTENSION 2 (EMTHONJENI TAXI RANK) EXTENSION 3 KOPANONG TAXI RANK (Destination) GPEMMLETA1530(10009Y1000JJ10051720)FROM EDENVALE JABULA TAXI RANK LOAD, PROCEED AND JOIN VAN RIEBEECK AVENUE PROCEED AND TURN RIGHT INTO TERRECE ROAD PROCEED AND TURN LEFT INTO BETSCHANA ROAD PROCEED AND JOIN LAURIE ROAD, DROP AND LOAD, TURN RIGHT INTO R25 PROCEED AND TURN LEFT INTO ZUURFONTEIN ROAD DROP OFF AND LOAD, TURN RIGHT INTO R25 PROCEED AND TURN LEFT INTO ZUURFONTEIN ROAD DROP OFF AND LOAD, TURN LEFT INTO ALLENDALE ROAD DROP OFF AND LOAD, PROCEED AND TURN RIGHT INTO REPUBLIC ROAD DROP OFF AND LOAD, PROCEED STRAIGHT AND JOIN MODDERFONTEIN ROAD DROP OFF AND LOAD, PROCEED AND JOIN FALCONPATREL ROAD DROP OFF AND LOAD PROCEED STRAIGHT INTO IVORY PARK EXTENSION 3 KOPANONG TAXI RANK DROP OFF AND LOAD, AND RETURN BACK THE SAME ROUTE UNTIL MODDERFONTEIN ROAD, TURN LEFT INTO ANGEL FISH DRIVE DROP OFF AND LOAD, RETURN BACK THE SAME ROUTE TO EDENVALE JABULA TAXI RANK.
- 7.1.1.2 EDENVALE BETSCHANA TAXI RANK (Origin), IVORY PARK EXTENSION 2 (EMTHONJENI TAXI RANK) EXTENSION 3 KOPANONG TAXI RANK (Destination) GPEMM(LETA)1529(10009Y1000JJ10051719)FROM BETSCHANA TAXI RANK LOAD, PROCEED AND JOIN VOORTREKKER AVENUE PROCEED AND TURN RIGHT INTO HEDRICK POTGIETER STREET, PROCEED AND JOIN ENDENDALE ROAD, PROCEED AND TURN LEFT INTO PALLISER ROAD, PROCEED AND TURN RIGHT INTO TERRECE ROAD PROCEED TURN LEFT INTO BETSHCHANA PROCEED AND JOIN LAURIE ROAD DROP AND LOAD, TURN RIGHT INTO R25 PROCEED AND TURN LEFT INTO ZUURFONTEIN ROAD DROP OFF AND LOAD, TURN LEFT INTO ALLENDALE ROAD DROP OFF AND LOAD, PROCEED AND TURN RIGHT INTO REPUBLIC ROAD DROP OFF AND LOAD, PROCEED STRAIGHT INTO REPUBLIC ROAD DROP OFF AND LOAD, PROCEED STRAIGHT INTO IVORY PARK EXTENSION 3 KOPANONG TAXI RANK DROP OFF AND LOAD, RETURN BACK THE SAME ROUTE UNTIL MODDERFONTEIN ROAD, TURN LEFT INTO ANGEL FISH DRIVE DROP OFF AND LOAD, RETURN BACK THE SAME ROUTE TO EDENVALE BETSCHANA TAXI RANK.
- 7.1.1.2 EDENVALE EDENMALL TAXI RANK (Origin), IVORY PARK EXTENSION 2 (EMTHONJENI TAXI RANK) EXTENSION 3 KOPANONG TAXI RANK (Destination) GPEMMLETA1528(10009Y1000JK10051718)FROM EDENVALE EDENMALL TAXI RANK LOAD, PROCEED AND JOIN EDENDALE ROAD PROCEED AND TURN LEFT INTO PALLISER STREET, PROCEED TURN RIGHT INTO TERRACE ROAD, PROCEED AND TURN LEFT INTO BETSHANA ROAD PROCEED AND JOIN LAURIE ROAD DROP AND LOAD, TURN RIGHT INTO R25 PROCEED AND TURN LEFT INTO ZUURFONTEIN ROAD DROP OFF AND LOAD, TURN LEFT INTO ALLENDALE ROAD DROP OFF AND LOAD, PROCEED AND TURN RIGHT INTO REPUBLIC ROAD DROP OFF AND LOAD, PROCEED STRAIGHT AND JOIN MODDERFONTEIN ROAD DROP OFF AND LOAD, PROCEED AND JOIN FALCONPATREL ROAD DROP OFF AND LOAD, RETURN BACK THE SAME ROUTE UNTIL MODDERFONTEIN ROAD, TURN LEFT INTO ANGEL FISH DRIVE DROP OFF AND LOAD, RETURN BACK THE SAME ROUTE TO EDENVALE EDENMALL TAXI RANK.
- 7.1.1.2 (LETHABONG) EDENVALE EASTLEIGH COMMUTERS TAXI RANK (Origin), IVORY PARK EXTENSION 2 (EMTHONJENI TAXI RANK) EXTENSION 3 KOPANONG TAXI RANK (Destination) -GPEMMLETA1527(10009Y1205LX10051717)FROM EDENVALE EASTLEIGH COMMUTERS TAXI RANK LOAD, PROCEED AND JOIN EDENDALE ROAD PROCEED AND TURN LEFT INTO PALLISER STREET, PROCEED TURN RIGHT INTO TERRACE ROAD, PROCEED AND TURN LEFT INTO BETSHANA ROAD PROCEED AND JOIN LAURIE ROAD DROP OFF AND LOAD, TURN RIGHT INTO R25 PROCEED AND TURN LEFT INTO ZUURFONTEIN ROAD DROP OFF AND LOAD, TURN RIGHT INTO R25 PROCEED AND TURN LEFT INTO ZUURFONTEIN ROAD DROP OFF AND LOAD, TURN LEFT INTO ALLENDALE ROAD DROP OFF AND LOAD, PROCEED AND TURN RIGHT INTO REPUBLIC ROAD DROP OFF AND LOAD, PROCEED STRAIGHT AND JOIN MODDERFONTEIN ROAD DROP OFF AND LOAD, PROCEED AND JOIN FALCONPATREL ROAD DROP OFF AND LOAD PROCEED STRAIGHT INTO IVORY PARK EXTENISON 3 KOPANONG TAXI RANK DROP OFF AND LOAD, RETURN BACK THE SAME ROUTE UNTIL MODDERFONTEIN ROAD, TURN LEFT INTO ANGEL FISH DRIVE DROP OFF AND LOAD, PROCEED

STRAIGHT INTO IVORY PARK EXTENSION 2 EMTHONJENI TAXI RANK DROP OFF AND LOAD, RETURN BACK THE SAME ROUTE TO ALL THESE DEPARTURE POINTS.

- 7.1.1.2 PHOMOLONG TAXI RANK (Origin), MODDERFONTEIN TAXI RANK (Destination) -GPEMMLETA1526A1(1000J61203EF00051716)FROM PHOMOLONG TAXI RANK LOAD, TURN LEFT INTO ANDREW MAPHETHU STREET PROCEED AND JOIN ZUURFONTEIN ROAD DROP OFF AND LOAD, TURN LEFT INTO R25, TURN RIGHT INTO VALLEY ROAD DROP OFF AND LOAD, PROCEED AND JOIN ANZWERY ROAD DROP OFF AND LOAD, PROCEED AND JOIN CENTENARY ROAD DROP OFF AND LOAD, PROCEED AND JOIN JOHANNESBURG ROAD DROP OFF AND LOAD, TURN RIGHT INTO HEREFORD ROAD DROP OFF AND LOAD, TURN LEFT INTO LONG MEADOW BLVD, PROCEED TURN LEFT INTO MODDERFONTEIN ROAD R25, PROCEED AND TURN LEFT INTO JOHANNESBURG ROAD, PROCEED AND JOIN CENTENARY ROAD TURN LEFT INTO HIGH STREET PROCEED AND TURN LEFT INTO, AND JOIN VELD STREET PROCEED STRAIGHT INTO MODDERFONTEIN TAXI RANK DROP OFF AND LOAD, RETURN BACK THE SAME ROUTE TO PHOMOLONG TAXI RANK.
- 7.1.1.2 TEMBISA THITENG TAXI RANK (Origin), MODDERFONTEIN TAXI RANK (Destination) -GPEMMLETA1526(1000J61203EF00051715)FROM TEMBISA THITENG TAXI RANK LOAD, TURN LEFT INTO ANDREW MAPHETHU STREET PROCEED AND JOIN ZUURFONTEIN ROAD DROP OFF AND LOAD, TURN LEFT INTO R25, TURN RIGHT INTO VALLEY ROAD DROP OFF AND LOAD, PROCEED AND JOIN ANZWERY ROAD DROP OFF AND LOAD, PROCEED AND JOIN CENTENARY ROAD DROP OFF AND LOAD, PROCEED AND JOIN JOHANNESBURG ROAD DROP OFF AND LOAD, TURN RIGHT INTO HEREFORD ROAD DROP OFF AND LOAD, TURN LEFT INTO LONG MEADOW BLVD, PROCEED TURN LEFT INTO MODDERFONTEIN ROAD R25, PROCEED AND TURN LEFT INTO JOHANNESBURG ROAD, PROCEED AND JOIN CENTENARY ROAD TURN LEFT INTO HIGH STREET PROCEED AND TURN LEFT INTO, AND JOIN VELD STREET PROCEED STRAIGHT INTO MODDERFONTEIN TAXI RANK DROP OFF AND LOAD, RETURN BACK THE SAME ROUTE TO TEMBISA THITENG TAXI RANK.
- 7.1.1.2 TEMBISA THITENG TAXI RANK (Origin), MEADOWDALE HYPERAMA SHOPPING CENTRE TAXI RANK (Destination) - GPEMMLETA1525(1205LZ1000HW00051714)FROM TEMBISA THITENG TAXI RANK LOAD, TURN LEFT INTO ANDREW MAPHETHU STREET, PROCEED AND JOIN ZUURFONTEIN ROAD DROP OFF AND LOAD, PROCEED AND JOIN ISANDO ROAD TURN RIGHT INTO ELECTRON ROAD, PROCEED INTO HERMAN STREET DROP OFF PROCEED STRAIGHT INTO MEADOWDALE HYPERAMA SHOPPING CENTRE TAXI RANK DROP OFF AND LOAD RETURN BACK THE SAME ROUTE TO TEMBISA THITENG TAXI RANK.
- 7.1.1.2 TEMBISA THITENG TAXI RANK (Origin), GERMISTON MAIN TAXI RANK (Destination) -GPEMMLETA1524(1205LZ1000HW00051713)FROM TEMBISA THITENG TAXI RANK LOAD, PROCEED STRAIGHT AND JOIN ANDREW MAPHETHU DRIVE, PROCEED STRAIGHT AND JOIN ZUURFONTEIN ROAD ALONG THE ROUTE DROP OFF AND LOAD, PROCEED STRAIGHT AND JOIN ISANDO ROAD, TURN RIGHT INTO BRABAZON ROAD AND TURN LEFT INTO SHELTON ROAD AND TURN RIGHT INTO HERMAN ROAD ALONG THE ROUTE DROP OFF AND LOAD, PROCEED AND TURN LEFT INTO VAN RIEBEECK AVENUE PROCEED AND JOIN SHAMROCK STREET DROP OFF AND LOAD, TURN RIGHT INTO JOHAN RISSIK STREET DROP OFF, TURN LEFT INTO VICTORIA STREET DROP OFF, TURN LEFT INTO KNOX STREET DROP OFF, TURN RIGHT INTO RAILWAY STREET DROP OFF, TURN LEFT INTO GERMISTON TAXI RANK DROP OFF AND LOAD. RETURN BACK THE SAME ROUTE TO TEMBISA THITENG TAXI RANK.

7.1.1.2 EDENVALE JABULA TAXI RANK (Origin), PHOMOLONG TAXI RANK (Destination) -GPEMMLETA1523(10009Y1000J600051712)FROM EDENVALE JABULA TAXI RANK LOAD, PROCEED AND JOIN VAN RIEBEECK AVENUE PROCEED AND TURN RIGHT INTO TERRECE ROAD PROCEED AND TURN LEFT INTO BETSCHANA ROAD PROCEED AND JOIN LAURIE ROAD, DROP AND LOAD, TURN RIGHT INTO R25, PROCEED AND TURN LEFT INTO ZUURFONTEIN ROAD, PROCEED STRAIGHT, TURN LEFT INTO ALLENDALE ROAD DROP OFF, TURN RIGHT INTO MADUNA STREET DROP OFF PROCEED AND TURN RIGHT INTO PHOMOLONG TAXI RANK DROP OFF AND LOAD.
IN RETURN: FROM PHOMOLONG TAXI RANK TURN RIGHT INTO SONGO ROAD, TURN RIGHT INTO ZUURFONTEIN ROAD, TURN LEFT INTO R25 PROCEED AND TURN LEFT INTO LEONDALE ROAD DROP OFF PROCEED AND JOIN BESTCHANA ROAD DROP OFF, TURN RIGHT INTO TERRACE ROAD DROP OFF, TURN LEFT INTO PALLISER ROAD DROP OFF, TURN RIGHT INTO EDENDALE ROAD DROP OFF, TURN HENDRICK POTGIETER STREET DROP OFF, TURN LEFT INTO VOORTREKKER AVENUE ALONG THE ROUTE DROP OFF AND TURN RIGHT INTO EDENVALE JABULA TAXI RANK.

7.1.1.2 EDENVALE BETSCHANA TAXI RANK (Origin), PHOMOLONG TAXI RANK (Destination) -GPEMMLETA1522(10009Y1000J600051711)FROM BETSCHANA TAXI RANK LOAD, PROCEED AND JOIN VOORTREKKER AVENUE PROCEED AND TURN RIGHT INTO HEDRICK POTGIETER STREET, PROCEED AND JOIN ENDENDALE ROAD, PROCEED AND TURN LEFT INTO PALLISER ROAD, PROCEED AND TURN RIGHT INTO TERRECE ROAD PROCEED TURN LEFT INTO BETSHCHANA PROCEED AND JOIN LAURIE ROAD DROP AND LOAD, TURN RIGHT INTO R25, PROCEED AND TURN LEFT INTO ZUURFONTEIN ROAD, PROCEED STRAIGHT, TURN LEFT INTO ALLENDALE ROAD DROP OFF, TURN RIGHT INTO MADUNA STREET DROP OFF PROCEED AND TURN RIGHT INTO PHOMOLONG TAXI RANK DROP OFF AND LOAD. IN RETURN: FROM PHOLOMOLONG TAXI RANK TURN RIGHT INTO SONGO ROAD, TURN RIGHT INTO ZUURFONTEIN ROAD, TURN LEFT INTO R25 PROCEED AND TURN LEFT INTO SONGO ROAD, TURN RIGHT INTO

PROCEED AND JOIN BESTCHANA ROAD DROP OFF, TURN RIGHT INTO TERRACE ROAD DROP OFF, TURN LEFT INTO PALLISER ROAD DROP OFF, TURN RIGHT INTO EDENDALE ROAD DROP OFF PROCEED AND JOIN HENDRICK POTGIETER STREET DROP OFF, TURN LEFT INTO VOORTREKKER AVENUE ALONG THE ROUTE DROP OFF AND TURN RIGHT INTO EDENVALE BETSCHANA TAXI RANK.

7.1.1.3 EDENVALE EDENMALL TAXI RANK (Origin), PHOMOLONG TAXI RANK (Destination) -GPEMMLETA1521(10009Y1000J600051710)FROM EDENVALE EDENMALL TAXI RANK LOAD, PROCEED AND JOIN EDENDALE ROAD PROCEED AND TURN LEFT INTO PALLISER STREET, PROCEED TURN RIGHT INTO TERRACE ROAD, PROCEED AND TURN LEFT INTO BETSHANA ROAD PROCEED AND JOIN LAURIE ROAD DROP AND LOAD, TURN RIGHT INTO R25, PROCEED AND TURN LEFT INTO ZUURFONTEIN ROAD, PROCEED STRAIGHT, TURN LEFT INTO ALLENDALE ROAD DROP OFF, TURN RIGHT INTO MADUNA STREET DROP OFF PROCEED AND TURN RIGHT INTO PHOMOLONG TAXI RANK DROP OFF AND LOAD.
IN RETURN: FROM PHOLOMOLONG TAXI RANK TURN RIGHT INTO SONGO ROAD, TURN RIGHT INTO ZUURFONTEIN ROAD, TURN LEFT INTO R25 PROCEED AND TURN LEFT INTO LEONDALE ROAD DROP OFF PROCEED AND JOIN BESTCHANA ROAD DROP OFF, TURN RIGHT INTO TERRACE ROAD DROP OFF, TURN LEFT INTO PALLISER ROAD DROP OFF, TURN RIGHT INTO TERRACE ROAD DROP OFF, TURN LEFT INTO PALLISER ROAD DROP OFF, TURN RIGHT INTO EDENDALE ROAD DROP OFF PROCEED AND JOIN HENDRICK POTGIETER STREET DROP OFF, TURN LEFT INTO VOORTREKKER AVENUE ALONG THE ROUTE DROP OFF AND TURN RIGHT INTO EDENVALE EDENDALE MALL TAXI RANK.

7.1.1.3 EDENVALE EASTLEIGH COMMUTERS TAXI RANK (Origin), PHOMOLONG TAXI RANK (Destination) -GPEMMLETA1520(10009Y1000J600051709)FROM EDENVALE EASTLEIGH COMMUTERS TAXI RANK LOAD, PROCEED AND JOIN EDENDALE ROAD PROCEED AND TURN LEFT INTO PALLISER STREET, PROCEED TURN RIGHT INTO TERRACE ROAD, PROCEED AND TURN LEFT INTO BETSHANA ROAD PROCEED AND JOIN LAURIE ROAD DROP OFF AND LOAD, TURN RIGHT INTO R25, PROCEED AND TURN LEFT INTO ZUURFONTEIN ROAD, PROCEED STRAIGHT, TURN LEFT INTO ALLENDALE ROAD DROP OFF, TURN RIGHT INTO MADUNA STREET DROP OFF PROCEED AND TURN RIGHT INTO PHOMOLONG TAXI RANK DROP OFF AND LOAD.

IN RETURN: FROM PHOLOMOLONG TAXI RANK TURN RIGHT INTO SONGO ROAD, TURN RIGHT INTO ZUURFONTEIN ROAD, TURN LEFT INTO R25 PROCEED AND TURN LEFT INTO LEONDALE ROAD DROP OFF PROCEED AND JOIN BESTCHANA ROAD DROP OFF, TURN RIGHT INTO TERRACE ROAD DROP OFF, TURN LEFT INTO PALLISER ROAD DROP OFF, TURN RIGHT INTO EDENDALE ROAD DROP OFF PROCEED AND JOIN HENDRICK POTGIETER STREET DROP OFF, TURN LEFT INTO VOORTREKKER AVENUE ALONG THE ROUTE DROP OFF AND TURN RIGHT INTO EDENVALE EASTLEIGH COMMUTERS TAXI RANK.

| 1) AOGPGP0119441 2) M.H THWALA 6511195527080 | 3) 22 VAN DER MERWE STREET, KIBLER PARK, |
|--|--|
| 7 | JOHANNESBURG, 2091 SOWETO TAXI SERVICES |
| 4) not available New OL6) | 5) 1 x 15 (Seating) Gazette Number: EKU - New OL EXP 04 (26 Jun 2016) |

7.1.) Proposed List of Routes

7.1.1.) Minibus taxi-type service

7.1.1.1. KLIPTOWN TAXI RANK (Origin), Nancefield (Ennerdale / Orange Farm) (Destination) -GPCOJ(STS)7446(10020S12058C00122146)FROM KLIPTOWN TURN RIGHT INTO KLIPTOWN RD AND TURN RIGHT INTO MDJADJI STREET PROCEED STRAIGHT INTO SOWETO COLLEGE CROSS OLD POTCH RD INTO MBAMRISA RD INTO LOEMBE STREET TURN RIGHT INTO TSOLO STREET PROCEED STRAIGHT AND CROSS RIVER INTO RAILWAY CROSS AND RETURN BACK TO KLIPTOWN

- 7.1.1.2. KLIPTOWN TAXI RANK (Origin), Protea Glen (Doornkop / Soweto) (Destination) -GPCOJ(STS)7445(10020S12057R00122143)TURN RIGHT AT KLIPTOWN AND TURN LEFT TO MDJADJI STREET TO MNITAMBO STREET TURN LEFT INTO MBOLEKWA STREET TURN LEFT INTO MAVISAUKELA INTO VIKE STREET TURN LEFT INTO MHLABA STREET TURN RIGHT INTO WISANI PROCEED TO KALINDE CROSS POTCH RD INTO ALKHINE PROCEED STRAIGHT PASSSAPS PROTEA MDLALOSE STREET TURN RIGHT AND TURN LEFT RADEBE STREET PROCEED INTO LETSATSI STREET STRAIGHT INTO NALEDI EXT PASS NALEDI STATION SOUTH CROSS THE BRIDGE INTO PROTEA GLEN EXT 1 TURN RIGHT INTO TOKTLOGO DAY CARE PASS THUBELISHA INTO MINI CLINIC AT GREEN VILLEGE AND RETURN BACK THE SAME ROUTE TO KLIPTOWN.
- 7.1.1.3. Naledi Station (Nkadimeng st) (Origin), Protea Glen (Doornkop / Soweto) (Destination) -GPCOJ(STS)7444(10004612057R00122137)FROM NALEDI STATION TURN RIGHT INTO LETSATSI STREET TURN LEFT TO PROTE GLEN AT TOKOLOGO TURN RIGHT TO GREEN VILLAGE .ALTERNATIVELY TURN LEFT TO PROTEA GLEN EXT 1-2, 3, 4
- 7.1.1.4. Protea (Doornkop / Soweto) (Origin), Protea (Doornkop / Soweto) (Destination) -GPCOJ(STS)7443(12057X12057X00122136)FROM THE TAXI RANK INTO OLD POTCH RD TURN LEFT INTO

ALKHINE STREET INTO NDABA DR TURN RIGHT INTO MDLALOSE STREET TURN LEFT INTO RADEBE DR JOIN LETSATSI STREET PROCEED TO NALEDI EXT 2RETURN JOURNEY SAME ROUTE .ALTERNATIVELY ROUTE FROM MDLALOSE STREET TURN LEFT AND PROCEED TO CASBAN TURN LEFT INTO PROTEA GLEN EXT 1-8 OR TURN RIGHT TO WILD CHESTNUT CROSS IMPALA RD TO PRETEA GLEN EXT 11, 12, 13 AND GREEN VILLAGE VIA IMPALA RD.RETURN BACK.

- 7.1.1.5. Mofolo-Central (Diepkloof / Meadowlands) (Origin), ORANGE FARM TAXI RANK (Destination) -GPCOJ(STS)74442(12058O1001YY00122135)FROM CROSS RD INTO RODEPOORT RD TURN RIGHT INTO OLD POTCH PROCEED TO MOROKA SAPS PASS BP MANGALANI GARAGE TO PROTEA GARDENS MALL TURN LEFT INTO LENASIA LINK TURN LEFT INTO NIVANA RD PROCEED TO FRUIT EN VAGE TURN RIGHT INTO KLIPSPRUIT VALLEY PASS LENMED CLINIC TO LENASIA SOUTH TURN ITO R553 GOLDEN HIGHWAY TURN RIGHT AND PROCEED STRAIGHT TO ORANGE FARM TAXI RANK. RETURN BACK
- 7.1.1.6. LENASIA TAXI RANK (Origin), LERATONG TAXI RANK (Destination) -GPCOJ(STS)7441(10021P1001ZN00122134)FROM LENASIA TAXI RANK INTO STATION PLAZA STREET TURN LEFT INTO GEMSOBOK STREET TURN RIGHT INTO NIVANA RD PROCEED TO BP GARAGE AND TURN LEFT INTO LENASIA LINK TURN LEFT AND N12 HIGHWAY TURN RIGHT AT WATER WORK AND JOIN IMPALA RD R558 PASS PROTEA GLEN EXT 11 PASS GREEN VILLAGE PROCEED AND CROSSMAIN REEF RD TURN LEFT INTO LERATONG TAXI RANK RETURN JOURNEY SAME ROUTE.
- 7.1.1.7. BARAGWANATH HOSPITAL MAIN TAXI RANK (Origin), Klipspruit Ext 2 (Francis & Adams Ave) (Destination) -GPCOJ(STS)7440(1001S310005000122133)FROM BREE STREET MALL TURN LEFT INTO GWIGWI MRWEBI STREET TURN RIGHT NTEMI PILISO STREET TURN LEFT INTO CARR STREET PROCEED TO M1 WEST ON RAMP TURN INTO M2 SOUTH PROCEED TO N12 HIGHWAY OFF RAMP AT OLD POTCH RD ANG TURN RIGHT AND PROCEED TO BARA TAXI RANK PAS ORLAND GARAGE TO KLIPSPRUIT TURN RIGHT INTO MOKOENA STRJOIN MOROKA NANCEFIELD RD PASS NANCEFIELD HOSTEL TURN LEFT INTO KLIPSPRUIT VALLEY RD AND TURN LEFT INTO KLIPSPRUIT EXT 2 (FRED CLARK).
- 7.1.1.8. BARAGWANATH HOSPITAL MAIN TAXI RANK (Origin), Protea Glen (Doornkop / Soweto) (Destination) -GPCOJ(STS)7439(1001S312057R00122129)FROM BARA TURN RIGHT INTO OLD POTCH RD PROCEED TO CHIAWELO AND PROTEA NORTH PASS PROTEA GLEN INTO IMPALA RD TURN RIGHT INTO R 559 PASS WATER WORKS INTO GLEN RIGDE AND EXT 9.RETURN BACK
- 7.1.1.9. HIGHGATE SHOPPING CENTRE TAXI RANK (Origin), Protea Glen (Doornkop / Soweto) (Destination) -GPCOJ(STS)7438(1001XC12057R00122087)FROM HIGHGATE TURN RIGHT INTO COMMANDO RD CROSS MAIN REEF RD ,PROCEED TO NEW CANANDA RD AND TURN RIGHT INTO SOWETO HIGHWAY TURN LEFT INTO KLIPSPRUIT VALLEY RD TURN RIGHT INTO OLD POTCH RD PROCEED TO MOROKA (SAPS) AND CHIAWELO AND BP MANGALANI GARAGE TURN RIGHT INTO TSHIANDA STREET PROCEED TO TSHITHUTHUNI STREET JOIN KUNENE STREET TURN RIGHT INTO NDABA STREET TURN RIGHT INTO MDLALOSE STREET TURN LEFT INTO RADEBE DR PROCEED TO LETSATSI STREET TURN LEFT AND PROCEED TO TOKOLOGO CENTER AND TURN RIGHT EXT 11,12,13AND PROCEED TO PROTEA GLEN EXT 1,2,3.4,5,6,7 AND 8.
- 7.1.1.1 HIGHGATE SHOPPING CENTRE TAXI RANK (Origin), KLIPTOWN TAXI RANK (Destination) -GPCOJ(STS)7437(1001XC10020S00122085)FROM HIGHGATE TURN RIGHT INTO COMMANDORD CROSS MAIN REEF RD INTO NEW CANANDA RD TURN RIGHT INTO SOWETO HIGHWAY TURN LEFT INTO KLIPSPRUIT VALLEY RD PROCEED AND TURN LEFT INTO MOROKA NANCEFIELD TURN LEFT INTO OLD POTCH RD TURN RIGHT INTOMOROLA STREET PROCEED TO MODJADJI STREET, TURN LEFT INTO KLIPSPRUIT VALLEY RD TURN AT SISULU SQUARE TURN LEFT INTO KLIPTOWN TAXI RANK.
- 7.1.1.1 HIGHGATE SHOPPING CENTRE TAXI RANK (Origin), Merafe Station (Next to Mapetla Bottle Store) (Destination) -GPCOJ(STS)7436(1001XC10004D00122084)FROM HIGHGATE TURN RIGHT INTO COMMANDO DR CROSS MAIN REEF RD INTO NEW CANANDA RD PROCEED TO SOWETO HIGHWAY AND TURN RIGHT TURN LEFT INTO KLIPSPRUIT VALLEY RD PROCEED AND TURN RIGHT INTO OLD POTCH RD PASS MOROKA SAPS TURN RIGHT INTO MABALANE STREET AND PROCEED TO MERAFE STATION TAXI RANK.
- 7.1.1.1 HIGHGATE SHOPPING CENTRE TAXI RANK (Origin), Emdeni (Doornkop / Soweto) (Destination) -GPCOJ(STS)7435(1001XC12057U00122083)FROM HIGHGATE TURN RIGHT INTO COMANDO RD CROSS MAIN

REEF RD INTO NEW CANANDA RD TURN RIGHT INTO SOWETO HIGHWAY TURN LEFT INTO KLIPVALLEY RD PASS NANCEFIELD HOSTEL TURN RIGHT INTO OLD POTCH RD TURN RIGHT RODEPOORT RD TURN LEFT INTOPHELA STREET JOIN THE BARA –NALEDI –EMDENI TERMINUS ROUTE. ALTERNATIVE ROUTE TURN RIGHT AT NANCEFIELD HOSTEL INTO MOROKA NANCEFIELD RD JOIN THE MAIN ROUTE IN PHELA STREET AND PROCEED TO EMDENI TERMINUS.

- 7.1.1.1 Mofolo-Central (Diepkloof / Meadowlands) (Origin), Merafe Station (Next to Mapetla Bottle Store) (Destination) -GPCOJ(STS)7434(12058O10004D00122082)FROM CROSS RD TURN RIGHT INTO RODEPOORT RD TURN RIGHT INTO OLD POTCH RD PROCEED TO ZENEX GARAGE AND TURN RIGHT INTO MABALANE STREET AND CONTINUE TO MERAFE STATION TAXI RANK.
- 7.1.1.1 KLIPTOWN TAXI RANK (Origin), Emdeni (Doornkop / Soweto) (Destination) -GPCOJ(STS)7433(10020S12057U00122081)FROM KLIPTOWN TAXI RANK TURN RIGHT TO KLIPVALLEY RD TURN RIGHT INTO MODJADJI STREET PROCEED TO PIMVILLE CLINIK AND TURN LEFT CONTINUE TO KENNY"S BRICKS (BLUE FLAME) TURN LEFT INTO OLD POTCH RD PROCEED TO ROODEPORT RD AND TURN RIGHT PROCEED TO CROSS RD AND TURN LEFT INTO PHELA STREET JOIN BARAGWANATH TO EMDENI TERMINUS.ALTINATIVE ROUTE FROM KLIPTOWN TAXI RANK TURN RIGHT INTO KLIPVALLEY RD PROCEED STRAIGHT TO OLD POTCH RD AND TURN LEFT JOIN THE MAIN ROUTE.
- 7.1.1.1 LENASIA TAXI RANK (Origin), Mofolo-Central (Diepkloof / Meadowlands) (Destination) -GPCOJ(STS)7432(10021P12058000122078)STATION PLAA TURN LEFT GERMSBOK TURN RIGHT INTO NIRVANA TURN LEFT INTO LENASIA LINK CROSS N12 INTO OLD POTCH RD TURN RIGHT POTCH RD PROCEED STRAIGHT INTO ROODEPOORT RD TURN LEFT AND PROCEED STRAIGHT TO PHERA ROADD AT CROSS ROAD C.W.J.
- 7.1.1.1 Baragwanath Hospital Main Taxi Rank (old Potchefstroom Road) (Origin), Green Village (Shenza St) (Destination) -GPCOJ(STS)7431(10008210003Z00122075)FROM BARA TURN RIGHT INTO OLD POTCH STRAIGHT TO CHIAWELO AND TURN INTO TSIAND STREET TO TSITHUTHUNE STREET INTO KUNENE STREET AND TURN RIGHT NDABA DRIVE TURN RIGHT INTO MDLALOSE DR TURN LEFT INTO RADEBE DR PROCEED STRAIGHT INTO LETSATSI STREET PROCEED STRAIGHT INTO PROTEA STRAIGHT TO NALEDI EXT 2 CROSS THE BRIGE INTO PROTEA GLEN AND TURN RIGHT AT TOKOLOGO DAY CARE CENTER.
- 7.1.1.1 BARAGWANATH HOSPITAL MAIN TAXI RANK (Origin), Chiawelo (Doornkop / Soweto) (Destination) -GPCOJ(STS)7430(1001S312058700121994)FROM BARA TURN RIGHT INTO OLD POTCH RD PROCEED STRAIGHT TO CHIAWELO TURN RIGHT INTO TSIANDA STREET TSITHUTHUNI STREET INTO KUNENE TO TURN RIGHT INTO NDABA DR TURN INTO MDLALOSE DR TURN LEFT INTO RADEBE DR PROCEED STRAIGHT INTO LETSATSI STREET PROCEED STRAIGHT TO NALEDI EXT 2.
- 7.1.1.1 BARAGWANATH HOSPITAL MAIN TAXI RANK (Origin), LENASIA MAIN TAXI RANK (Destination) -GPCOJ(STS)7429(1001S31001SA00121973)7429 FROM BARA TURN RIGHT INTO OLD POTCH PRCEED STRAIGHT INTO PROTEA GARDENS MALL TURN LEFT INTO LENASIA LINK TURN RIGHT NIVARNA DR PROCEED GERMSBOK STREET TURN RIGHT INTO STATION PLAZA STREET .ALTERNATIVELY FROM LENASIA LINK PROCEED INTO ROSE AVE TURN RIGHT INTO STATION PLAZA STREET TO THE TAXI RANK.RETURN BACK
- 7.1.1.1 BARAGWANATH HOSPITAL MAIN TAXI RANK (Origin), KLIPTOWN TAXI RANK (Destination) -GPCOJ(STS)7428(1001S310020S00121972)TURN RIGHT INTO OLD POTCH RD TURN LEFT INTO MOROLA STREET PROCEED INTO MODJADJI STREET INTO KLIPTOWN RD INTO KLIPTOWN TAXI MALL .ALTERNATIVELY TURN LEFT INTO MAROSADILEPE STREET PASS ROMA CHURCH PASS DR KHOA AND BACK TO MDJADJI STREET TO KLIPTOWN TAXI MALL.
- 7.1.1.2 BARAGWANATH HOSPITAL MAIN TAXI RANK (Origin), Merafe Station (Next to Mapetla Bottle Store) (Destination) -GPCOJ(STS)7427(1001S310004D00121971)FROM BARA TURN RIGHT INTO OLD POTCH RD PROCEED STRAIGHT TO ZENEX (ESSO) GARAGE TURN RIGHT INTO MABALANE STREET TO MERAFE STATION.RETURN BACK.
- 7.1.1.2 BARAGWANATH HOSPITAL MAIN TAXI RANK (Origin), Emdeni (Doornkop / Soweto) (Destination) -GPCOJ(STS)7426(1001S312057U00121970)BARA TAXI RANK TURN RIGHT INTO OLD POTCH PROCEED AND TURN RIGHT INTO ROODEPOORT RD AND TURN LEFT INTO PHERA STREET JOIN SIBIS STREET .MALIZA DR TURN LEFT INTO MOFOKENG STREET TURN RIGHT MPHAHLELE STREET TURN LEFT INTO MAISANE STREET TURN RIGHT INTO KOMA RD TURN LEFT INTO LEGWALE STREET PROCEED STRAIGHT INTO EMDENI BUS TERMINUS .ALTERNATIVELY FROM OLD POTCH TURN INTO SAFA SIMBA STADIUM PROCEED MOROKA NANCEFIELD RD JOIN PHERA STREET AT CROSS RD TO EMDENI TERMINUS.

- 7.1.1.2 Chiawelo (Doornkop / Soweto) (Origin), BARAGWANATH HOSPITAL MAIN TAXI RANK (Destination) -GPCOJ(STS)7425(1205871001S300121968)FROM ALKHINE STREET TO CHIAWELO EXT 4/5 VIA CHIAWELO POST OFFICE INTO MBOLEKWA STREET TURN RIGHT INTO MASHONGOLORO STREET TO KLIPTOWN STATION WEST VIA PIMVILLE CIRCLE TO MODJADJI STREET PIMVILLE AND JOIN MOROLA STREET TO OLD POTCH RD INTO BARA TAXI RANK.
- 7.1.1.2 KLIPTOWN TAXI RANK (Origin), JOHANNESBURG METRO MALL TAXI RANK (Destination) -GPCOJ(STS)7424(10020S1001RW00121958)FROM KLIPTOWN TAXI MALL INTO KLIPVALLEY RD TO TRAFFIC CIRCLE INTO MODJADJI RD AND JOIN MOOKA RD TO OLD POCTH .ALTERNATIVELY TURN RIGHT INTO MAROBADIPELE STREET PASS DR KHOZA PASS ST PETERS CHURCH INTO MODJADJI STREET TO OLD POTCH RD TO CHIRS HANI BARAGWANATH TO N12 HIGHWAY JOIN NALEDI, MERAFE, PROTEA NORTH AND SOUTH AND PROTEA GLEN ALL EXT TO VON BRANDIS POLLY STREET AND BREE STREET TAXI MALL AND RETURN BACK JOURNEY.
- 7.1.1.2 FANANI temporary allocated Taxi Rank @ c/o/ Potchefstroom Main Rd. and Sibasa Street in Chiawelo) (O, UNCLE TOMS HALL TAXI RANK (Destination) - GPCOJ(STS)7423(1001YA10022M00121956)FROM FANANANI GREEN CHURCH TAXI RANK TURN LEFT INTO POTCH RD TURN LEFT INTO NTULI STREET TURN RIGHT INTO VUNDLA DR TURN RIGHT INTO PHERA STREET PROCEED TO CROSS RD TURN LEFT INTO ROODPOORT RD TURN LEFT INTO MACHABA STREET TURN RIGHT INTO MAHALEFELA RD PROCEED TO PELA STREET PASS HECTOR PERTERSON MUSEUM PARK TO HOME AFFAIRS DEPARTMENT. RETURN
- 7.1.1.2 LENASIA MAIN TAXI RANK (Origin), Protea Glen (Doornkop / Soweto) (Destination) -GPCOJ(STS)7422(1001SA12057R00121853)FROM STATION PLAZA STREET TURN LEFT INTO GERMSBOK STREET TURN RIGHT INTO NIRVANA DR AND TURN LEFT INTO LANASIA LINK TURN LEFT INTO N12 WEST ON RAMP PROCEED STRAIGHT TURN RIGHT INTO R558 PROCEED STRAIGHT AND TURN RIGHT INTO EXT 8 PROTEA GLEN THROUGH ALL EXT 7,6,5,4,3,2 AND 1.CROSS IMPALA RD R558 TO EXT 11,12,13,14,16, PROTEA GLEN. RETURN BACK.
- 7.1.1.2 LENASIA MAIN TAXI RANK (Origin), RANDFONTEIN STATION MAIN TAXI RANK (Destination) -GPCOJ(STS)7421(1001SA1001G110121852)FROM STATION PLAZA STREET TURN LEFT INTO GERMSBOK STREET TURN RIGHT INTO NIRVANA PROCEED TO LENASIA LINK TURN LEFT TO N12 ON RAMP PROCEED STRAIGHT TURN RIGHT ON R558 AND TURN LEFT INTO R559 PROCEED STRAIGHT TOWARDS TOEKOMRUS AND MOHLAKENG AND RANDFONTEIN STATION TAXI RANK.
- 7.1.1.2 LENASIA MAIN TAXI RANK (Origin), Westonaria Mines taxi rank(Westonaria) (Destination) -GPCOJ(STS)7420(1001SA1000WN10121851)FROM STATION PLAZA STREET TURN RIGHT INTO GERMSBOK STREET .TURN RIGHT INTO NIRVANA RD TURN LEFT INTO LENASIA LINK AND TURN LEFT INTO N12 WEST ON RAMP PROCEED STRAIGHT TURN RIGHT INTO 17 SHAFT PROCEED STRAIGHT WESTONARIA / BEKKERSDAL
- 7.1.1.2 LENASIA TAXI RANK (Origin), Zuurbekom (Westonaria) (Destination) -GPCOJ(STS)7419(10021P12056V10121850)FROM STATION PLAZA STREET TURN RIGHT INTO GEMSBOK STREET TURN RIGHT INTO NIRVANA RD TURN LEFT INTO LENASIA LINK TURN LEFT INTO N12 ON RAMP PROCEED STRAIGHT AT 2ND AVE AND TURN 2ND AVE .TO MODISE CHURCH FROM MODISE CHURCH CROSS N12 TO5TH AVE SHEMBHE CHURCH
- 7.1.1.2 BARAGWANATH HOSPITAL MAIN TAXI RANK (Origin), Protea South (Doornkop / Soweto) (Destination) -GPCOJ(STS)7418(1001S312057Q00121849)TURN RIGHT INTO OLD POTCH RD PROCEED STRAIGHT PASS MIDWAY GARAGE AND PROTEA GARDEN MALL INTO PROTEA SOUTH TURN RIGHT INTO EMPIRE ROAD.
- 7.1.1.3 BARAGWANATH HOSPITAL MAIN TAXI RANK (Origin), RANDFONTEIN MAIN TAXI RANK (Destination) -GPCOJ(STS)7417(1001S312057Q00121847)FROM BARA TAXI RANK TURN RIGHT INTO POTCH RD PROCEED STRAIGHT INTO LENASIA LINK TURN RIGHT INTO N12 WEST TURN RIGHT INTO R558 AND LEFT ONTO R559 PROCEED STRAIGHT INTO TOEKOMSRUS AND MOHLAKENG INTO MAIN REEF RD TOWARDS RANDFONTEIN TAXI RANK.
- 7.1.1.3 BARAGWANATH HOSPITAL MAIN TAXI RANK (Origin), BEKKERSDAL MAIN TAXI RANK (WESTONARIA) (Destination) - GPCOJ(STS)7516(1001S310001410121844)TURN RIGHT INTO POTCH RD AND PROCEED STRAIGHT INTO LENASIA LINK TURN RIGHT INTO N12 WEST PROCEED STRAIGHT PASS CALTEX GARAGE MOROKA BY PASS TURN RIGHT INTO BEKKERSDAL ONR28 WEST RAND A.H. INTO BEKKERSDAL TAXI RANK.
- 7.1.1.3 BARAGWANATH HOSPITAL MAIN TAXI RANK (Origin), Zuurbekom (Westonaria) (Destination) -GPCOJ(STS)7415(1001S310001410121843)TURN RIGHT INTO POTCH RD AND PROCEED STRAIGHT INTO LENASIA LINK TURN LEFT INTO N12 WEST TURN RIGHT ON N12 WEST PROCEED STRAIGHT TURN RIGHT INTO CALTEX GARAGE AT ZUURBERKOM AT 2ND AVE TO MODISE CHURCH, FROM MODISE CHURCH CROSS N12 INTO 5TH STREET TO SHEMBHE CHURCH.

7.1.1.3 BARAGWANATH HOSPITAL MAIN TAXI RANK (Origin), CARLETONVILLE MAIN TAXI RANK (Destination) -GPCOJ(STS)7414(1001S310000M10119528)FROM BARAGWANATH HOSPITAL TAXI RANK, LOAD, TURN RIGHT INTO POTCH AND PROCEED STRAIGHT INTO LENASIA LINK TURN LEFT INTO N12 WEST PROCEED STRAIGHT TOWARDS CARLTONVILLE DIRECTION TURN RIGHT INTO CARLTONVILLE RD PROCEED STRAIGHT INTO CARTONVILLE TAXI RANK. DROP OFF AND LOAD

RETURN USING SAME ROUTE

- 7.1.1.3 Naledi Ext 2 (Naledi Ext 2) (Origin), LENASIA TAXI RANK (Destination) -GPCOJ(STS)7413(10003V10021P00119527)FROM NALEDI EXTENSION 2 TAXI RANK, PROCEED INTO LETSATSI STREET, PROCEED INTO RADEBE DRIVE, TURN RIGHT INTO MDLALOSE TURN LEFT INTO NDABA DR INTO ALKHINE STREET .TURN RIGHT INTO OLD POTCH RD TURN LEFT INTO LENASIA LINK TURN RIGHT INTO NIVARNA STREET TURN LEFT INTO ROSE AVE TURN RIGHT STATION PLAZA STREET INTO THE TAXI RANK .ALTERNATIVELY ROUTE FROM NIVARNA DR TO FLAMINGO STREET TURN RIGHT INTO ROSE AVE TURN RIGHT INTO STATION PLAZA STREET INTO THE TAXI RANK. DROP OFF AND LOAD
- 7.1.1.3 Zola Office (Bendile) (Origin), LENASIA TAXI RANK (Destination) GPCOJ(STS)7412(10004P10021P00119526)FROM ZOLA OFFICE TAXI RANK, LOAD, TURN RIGHT INTO JABAVU RD JOIN MAPHANGO STREET TURN LEFT INTO BOLANI RD TURN RIGHT INTO KOMA RD .TURN RIGHT INTO KHAMA STREET TURN LEFT INTO MABALANE STREET TURN RIGHT INTO KOMATI STREET TURN RIGHT INTO OLD POTCH RD PROCEED TO LENASIA LINK CROSS N12 HIGH WAY TURN RIGHT INTO NIVARNA RD TURN LEFT INTO ROSE AVE TURN RIGHT INTO STATION PLAZA INTO THE TAXI RANK. DROP OFF AND LOAD
- 7.1.1.3 KLIPTOWN TAXI RANK (Origin), LENASIA TAXI RANK (Destination) -GPCOJ(STS)7411(10020S10021P00119525)FROM KLIPTOWN TAXI RANK TURN RIGHT INTO KLIPVALLEY RD TURN LEFT AND CROSS RAILWAY BRIDGE CROSS KLIPRIVER TURN LEFT INTO MNTAMBO STREET .PROCEED TO MHLABA TURN LEFT INTO MBOLEKWA TURN LEFT INTO NEMATSWERAME INTO TSHARITSE STREET, TURN LEFT MAVISAUKELA STREET INTO VIKE STREET TURN RIGHT MHLABA TURN LEFT INTO WISANI STREET PROCEED TO KALINDE STREET AND TURN LEFT INTO OLD POTCH RD PROCEED AND TURN LEFT INTO LENASIA LINK TURN RIGHT INTO NIVARNA DR TURN LEFT INTO GEMSBOK STREET TURN RIGHT STATION PLAZA INTO THE TAXI RANK. ALTERNATIVELY FROM NIVARNA INTERSESSION INTO FLAMINGO RD TURN RIGHT INTO ROSE AVE CROSS GEMSBOK TURN RIGHT INTO STATION PLAZA STREET INTO LENASIA TAXI RANK. DROP OFF AND LOAD
- 7.1.1.3 KLIPTOWN TAXI RANK (Origin), Zola Office (Bendile) (Destination) -GPCOJ(STS)7410(10020S10004P00119523)FROM KLIPTOWN TAXI RANK TURN RIGHT INTO KLIPVALLEY RD TURN LEFT AND CROSS RAILWAY LINE THEN CROSS KLIPRIVER INTO MTAMBO STREET TURN RIGHT NGOASE STREET TURN RIGHT INTO MBOLEKWA STREET TO POTCH RD TURN RIGHT INTO MABALANE STREET PROCEED UP TO MERAFE STATION. PROCEED INTO KHAMA STREET TURN LEFT INTO KOMA STREET PROCEED AND TURN LEFT INTO BOLANI RD TURN RIGHT INTO NTSUNYAMA STREET INTO JABAVU RD UP TO MAHOLWANE RD AT ZOLA OFFICE TAXI RANK. DROP OFF AND LOAD.
- 7.1.1.3 KLIPTOWN TAXI RANK (Origin), Merafe Station (Next to Mapetla Bottle Store) (Destination) -GPCOJ(STS)7409(10020S10004D00119522)FROM KLIPTOWN TAXI RANK TURN RIGHT INTO KLIPVALLEY RD TURN LEFT AND CROSS RAILWAY LINE THEN CROSS KLIPRIVER INTO MTAMBO STREET TURN RIGHT NGOASE STREET TURN RIGHT INTO MBOLEKWA STREET TO POTCH RD TURN RIGHT INTO MABALANE STREET PROCEED UP TO MERAFE STATION. DROP OFF AND LOAD.
- 7.1.1.3 BARAGWANATH HOSPITAL MAIN TAXI RANK (Origin), Protea Glen (Doornkop / Soweto) (Destination) -GPCOJ(STS)7408(1001S312057R00119521)Start LENASIA DRIVE (c/o LENASIA St and GEMSBOK St), Turn Left R558 ROAD, Continue ADCOCK (R558) STREET, Continue ADCOCK STREET, End (c/o ADCOCK St and R41 MAIN Rd)

RETURN ROUTE

Start ADCOCK STREET (c/o ADCOCK St and R41 MAIN Rd), Continue ADCOCK (R558) STREET, Continue R558 ROAD, Turn Right LENASIA DRIVE, End (c/o LENASIA St and GEMSBOK St)

7.1.1.4 Naledi Ext 2 (Naledi Ext 2) (Origin), JOHANNESBURG METRO MALL TAXI RANK (Destination) -GPCOJ(STS)7407(10003V1001RW00119520)FROM NALEDI EXT 2 INTO LETSATSI STREET RADEBE DR TURN RIGHT INTO MDLALOSE STREET TURN LEFT INTO NDABA STREET TURN LEFT INTO KUNENE STREET PROCEED TO TSHITHUTHUNE AVE JOIN TSHIANDA STREET TURN LEFT INTO OLD POTCH RD PROCEED TO CHRIS HANI BARA HOSPITAL INTO N12 HIGHWAY TO M1 NORTH HIGHWAY PASS SELBY INTO VILLAGE MAIN TO SAUER STREET .ALTERNATIVELY OFF RAMP INTO BOOYSEN RD AND JOIN SAUER STREET TURN RIGHT INTO PRESIDENT STREET TO END STREET.

RETURN ROUTE

FROM SAUER STREET TURN RIGHT INTO BREE STREET TO END STREET TURN RIGHT INTO ROCKEY STREET CROSS SEIMENT ROAD TO ERROR STREET TURN RIGHT INTO STAIB STREET TURN RIGHT INTO VAN

BEECK STREET PROCEED TO ERROR STREET TURN LEFT INTO RIVERWRIGHT AVE INTO MOSELEY STREET TURN RIGHT INTO JEPPE STREET PROCEED TO SAURER STREET AND TURN RIGHT THEN TURN LEFT INTO GWIGWI MRWEBI STREET, TURN LEFT INTO GWIGWI MRWEBI STREET TURN RIGHT INTO NTEMI PILISO STREET TURN LEFT INTO CARR STREET TURN RIGHT INTO M1 SOUTH ON RAMP STRAIGHT TO M2 SOUTH JOIN N12 WEST OFF RAMP TO OLD POTCH RD TURN RIGHT AND PROCEED TO NALEDI EXT 2 TAXI RANK.

- 7.1.1.4 JOHANNESBURG VON BRANDIS TEMPORARY ALLOCATED TAXI RANK (Origin), Merafe Station (Next to Mapetla Bottle Store) (Destination) - GPCOJ(STS)7406(1001LH10004D00119519)TURN RIGHT INTO ANDERSON STREET.TURN LEFT INTO ELLOF STREET PROCEED TO ELOFF EXT TURN RIGHT INTO STOTT STREET TURN RIGHT INTO M1 WEST ON RAMP TO M2 SOUTH TO N12 HIGHWAY OFF RAMP INTO OLD POTCH RD TURN RIGHT AND PROCEED TO MERAFI STATION TAXI RANK.
- 7.1.1.4 JOHANNESBURG (JEPPE & POLLY TAXI RANK) (Origin), Merafe Station (Next to Mapetla Bottle Store) (Destination) -GPCOJ(STS)7405(1001ZL10004D00119508)FROM JOHANNESBURG POLLY STREET TAXI RANK, LOAD TURN LEFT INTO ANDERSON STREET TURN LEFT INTO VON WELIGH STREETTURN RIGHT INTO WEMMER JUBILEE STREET TO ELLOFF STREET EXT TURN RIGHT INTO STOTT STREET TO M1 WEST ON RAMP TO M2 SOUTH TO N12 HIGHWAY OFF RAMP INTO OLD POTCH TURN RIGHT AND PROCEED TO MERAFI STATION TAXI RANK. DROP OFF AND LOAD

RETURN USING SAME ROUTE

7.1.1.4 Merafe Station (Next to Mapetla Bottle Store) (Origin), JOHANNESBURG METRO MALL TAXI RANK (Destination) -GPCOJ(STS)7404(10004D1001RW00119505)FROM MERAFE STATION SOUTH INTO MABALANE STREET TURN LEFT INTO OLD POTCH RD TO CHRISHANI BARANGWANATH TO N12 EAST HIGHWAY TO M1 NORTH HIGHWAY PASS SELBY INTO VILLAGE MAIN INTO SAURER. ALTERNATIVELY BOOYSEN OFF RAMP INTO BOOYSEN RD AND JOIN SAUER STREET TURN RIGHT INTO PRESIDENT STREET INTO END STREET. DROP OFF AND LOAD.

RETURN ROUTE FROM SAUER STREET TURN RIGHT BREE STREET AND PROCEED TO END STREET CROSS SIEMENT RD TO ERROR STREET TURN INTO STIAB STREET TURN RIGHT INTO VAN BEECK STREET PROCEED TO ERROR STREET TURN LEFT TO SIVERWRIGHT AVE INTO MOSELEY STREET TURN RIGHT INTO JEPPE STREET AND TURN SAUER AND TURN LEFT INTO GWIGWI MRWEBI STREET, TURN LEFT INTO BREE STREET TAXI MALL RETURN BACK:TURN LEFT INTO GWIGWI MRWEBI STREET TURN RIGHT INTO NTEMI PILISO STREET TURN LEFT INTO CARR STREET TURN RIGHT INTO M1 SOUTH AND INTO N12 OFF RAMP INTO OLD POTCH RD STRAIGHT MERAFI STATION TAXI RANK.

7.1.1.4 JOHANNESBURG VON BRANDIS TEMPORARY ALLOCATED TAXI RANK (Origin), Emdeni (Doornkop / Soweto) (Destination) - GPCOJ(STS)7403(1001LH12057U00119504)FROM JOHANNESBURG VON BRANDIS TEMPORARY ALLOCATED TAXI RANK, LOAD, TURN RIGHT INTO ANDERSON STREET TURN LEFT INTO ELOFF STREET PROCEED TO ELOFF EXT TURN RIGHT INTO STOTT STREET TURN RIGHT INTO M1 WEST ON RAMP TO M2 SOUTH TO N12 HIGHWAY OFF RAMP INTO OLD POTCH TURN RIGHT AND PROCEED TO NALEDI BUS TERMINUS. DROP OFF AND LOAD.

RETURN USING SAME ROUTE

7.1.1.4 JOHANNESBURG (JEPPE & POLLY TAXI RANK) (Origin), Emdeni (Doornkop / Soweto) (Destination) -GPCOJ(STS)7402(1001ZL12057U00119503)FROM POLLY STREET TURN LEFT INTO ANDERSON STREET TURN LEFT INTO VON WEILLIGH STREET RIGHT INTO TURN WEMMER JUBILES RD TO ELOF EXT TURN RIGHT INTO STOTT STREET TO M2 SOUTH TO N12 HIGHWAY OFF RAMP INTO OLD POTCH RD AND PROCEED TO EMDENI BUS TERMINUS

RETURN USING SAME ROUTE

7.1.1.4 Emdeni (Doornkop / Soweto) (Origin), JOHANNESBURG METRO MALL TAXI RANK (Destination) -GPCOJ(STS)7401(12057U1001RW00119494)FROM EMDENI BUS TERMINUS INTO LEGWALE STREET PASS NALEDI DRIE HOEK PASS NALEDI SAPS ZENEX GARAGE TO TLADI LOCATION PASS TLADI CLINIC TO MOLETSANE PASS ENTOKOZWENI TO JABULANI FLATS TURN RIGHT INTO KOMA ROAD PASS BP GARAGE AND RAILWAY BRIDGE PASS MOLAPO AND MAPETLA LOCATION PASS ROCKVILLE AND CALTEX GARAGE PASS MOROKA SAPS TURN LEFT INTO POTCH ROAD PROCEED STRAIGHT TO CHIRIS HANI BARAGWANATH HOSPITAL TO N12 EAST HIGHWAY TO M1 NORTH HIGHWAY PASS SELBY INTO VILLAGE MAIN INTO SAURER STREET. ALTERNATIVELY BOOYSEN OFF RAMP INTO BOOYSEN ROAD AND JOIN SAURER STREET.TURN RIGHT INTO PRESIDENT STREET TO END STREET.

RETURN ROUTE

FROM SAUER STREET TURN RIGHT INTO BREE STREET AND PROCEED TO END STREET TURN RIGHT TO ROKECY STREET CROSS SIEMENT ROAD TO ERROR STREET TURN RIGHT TO STAIB STREET TURN RIGHT INTO VAN BEEK STREET PROCEED TO ERROR STREET TURN LEFT TO SIVERWRIGHT AVE INTO MOSELEY STREET TURN RIGHT INTO JEEPE STREET PROCEED TO SAURER STREET TURN LEFT INTO BREE STREET TAXI MALL. RETURN JOURNEY TURN LEFT INTO GWIGWI MRWEBI STREET TURN RIGHT INTO NTEMI PLISO

STREET TURN LEFT INTO CARR STREET TURN RIGHT INTO M1 SOUTH ON RAMP STRAIGHT TO M2 SOUTH AND BACK TO NALEDI BUS TURMINUS.

- 7.1.1.4 BARAGWANATH HOSPITAL MAIN TAXI RANK (Origin), LERATONG TAXI RANK (Destination) -GPCOJ(STS)7447(1001S31001ZN00122150)FROM BARA TURN RIGHT INTO OLD POTCH RD PROCEED STRAIGHT TO INTO PROTEA GARDENS AND TURN RIGHT INTO ALKHINE STREET PROCEED STRAIGHT INTO MDLALOSE STREET AND TURN LEFT INTO PROTEA GLEN EXT 2 ON PROTEA BLVD STREET INTO R558 KRUGERSDORP PROCEED STRAIGHT CROSS MAIN REEF RD INTO LERATONG HOSPITAL TAXI RANK AND RETURN BACK
- 7.1.1.4 LENASIA TAXI RANK (Origin), Protea Glen (Doornkop / Soweto) (Destination) -GPCOJ(STS)7448(10021P12057R00122226)FROM STATION PLAZA STREET TURN LEFT INTO GERMSBOK STREET TURN RIGHT INTO NIRVANA DR TURN LEFT INTO LENASIA LINK AND TURN LEFT INTO N12 WEST PROCEED STRAIGHT AND TURN RIGHT INTO R558 KRUGERSDORP RD TURN RIGHT INTO UBAMBO GLEN EXT 1-8TURN LEFT INTO WILD CHESTNUT STREET INTO PROTEA BLVD STREET CROSS R558 INTO PROTEA GLEN EXT 11, 12, 13 AND 16.RETURN BACK.
- 7.1.1.4 Klipspruit Ext 2 (Francis & Adams Ave) (Origin), JOHANNESBURG METRO MALL TAXI RANK (Destination) -GPCOJ(STS)7449(1000501001RW00122228)FROM KLIPSRUIT TURN RIGHT INTO KLIP VALLELY RD TURN LEFT INTO MOROKA NANCEFIELD RD CROO THE RAILWAY LINE INTO PIMVOLLE TURN LEFT INTO MBABISA DR PROCEED STRAIGHT INTO OLD POTCH RD TURN LEFT INTO POTCH RD PASS BARAGWANATH HOSPITAL INTO N12 EAST PASS BOOYSEN OFF RAMP PROCEED STRAIGHT INTO SELBY OFF RAMP INTO VILLAGE MAIN STREET TURN LEFT INTO SAURE STREET AND TURN RIGHT PRESIDENT STREET UP TO END STREET AND TURN LEFT INTO JEPPE STREET PROCEED STRAIGHT INTO SAUER STREET TURN RIGHT INTO SAUER TURN LEFT INTO GWIGWI MRWEBI STREET INTO METRO MALL TAXI RANK AND RETURN BACK TO (FRED CLARK) KLIPSRUIT EXT 2.
- 7.1.1.5 Protea Glen (Doornkop / Soweto) (Origin), ORANGE FARM TAXI RANK (Destination) -GPCOJ(STS)7450(12057R1001YY00122229)FROM THUBELISHA TO MINI CLINIC INTO R558 KRUGERSDORP TURN LEFT PROCEED STRAIGHT INTO N12 EAST OFF RAMP ON KLIPSPRUIT VALLEY CROSS NIRVANA DR EAST R554 PASS LENMED CLINIC INTO GRASMERE INTERSECTION FINE TOWN TURN LEFT AND TURN RIGHT INTO GOLDEN HIGHWAY R553 PASS MAGSON MANOR PASS MNTANI MINI MARKET TURN LEFT INTO ORANGE FARM EXT2 PASS SKHUMBUZO HIGH SCHOOL AND TURN LEFT INTO THE TAXI RANK.
- 7.1.1.5 BARAGWANATH HOSPITAL MAIN TAXI RANK (Origin), FOCHVILLE MAIN TAXI RANK (Destination) -GPCOJ(STS)7451(1001S36001HD10122237)FROM BARA TURN RIGHT INTO OLD POTCH ROAD PROCEED STRAIGHT INTO LENASIA LINK TURN LEFT INTO N12 WEST PASS ZUURBEKOM PASS LEBANON MINES TURN LEFT INTO CROSS ROAD FOCHVILLE AND CARLTONVILLE ROAD TURN RIGHT TO PRESIDENT STREET INTO CIRCLE OPPOSITE ZENNEX GARAGE AND SHELL GARAGE INTO KOKOSI TAXI RANK. RETURN BACK
- 7.1.1.5 LENASIA TAXI RANK (Origin), FOCHVILLE MAIN TAXI RANK (Destination) -GPCOJ(STS)7452(10021P1001FX10122256)FROM LENZ TO STATION PLAZA STREET INTO GERMSBOK STREET TURN RIGHT TO NIRVANA DRIVE TO LENASIA LINK TURN LEFT INTO N12 WEST PROCEED STRAIGHT INTO FOCHVILLE CROSS TURN LEFT PROCEED TO PRESIDENT STREET INTO CIRCLE OPPOSITE ZENEX GARAGE AND SHELL GARAGE INTO KOKOSI TAXI RANK AND RETURN BACK TO LENASIA STATION
- 7.1.1.5 LENASIA TAXI RANK (Origin), Protea (Doornkop / Soweto) (Destination) -GPCOJ(STS)7454(10021P12057X00122258)FROM LENASIA TAXI RANK TURN LEFT INTO STATION PLAZA STREET TURN LEFT INTO GERMSBOK TURN RIGHT INTO NIRVANA DR PROCEED STRAIGHT TURN LEFT INTO LENASIA LINK N12 WEST INTO TURN RIGHT INTO R558 KRUGERSDORP TURN LEFT INTO R558 RANDFONTEIN PROCEED STRAIGHT PASS PROTEA GLEN EXT GLEN 12 &13 TURN RIGHT INTO MAIN ENTRANCE .
- 7.1.1.5 Bree A (Bree Street) (Origin), Chiawelo (Doornkop / Soweto) (Destination) -GPCOJ(STS)7455(1000F112058700122259)FROM BREE STREET TAXI RANK TURN LEFT INTO GWIGWI MRWEBI STREET TURN RIGHT INTO NTEMI PILISO STREET TURN LEFT INTO CARR STREET TURN RIGHT INTO MIRRAM MAKEBA STREET JOIN M2 SOUTH FREEWAY JOIN N12 WEST OFF RAMP INTO DOORNKOP MILITARY CAMP TURN RIGHT INTO OLD POTCH RD PROCEED STRAIGHT TURN LEFT INTO KLIPSPRUIT VALLEY TURN RIGHT INTO MOROLA STREET JOIN MNTAMBO STREET TURN LEFT PROCEED TO MHLABA TURN LEFT INTO MBOLEKWE TURN LEFT INTO NEMATSWERANE INTO TSHARITSE STREET LEFT MAVISAUKELA STREET INTO VIKE STREET TURN RIGHT WISANI JOIN KALINDE STREET INTO OLD POTCH RD RETURN BACK TO JOHANNESBURG C.B.D AREA.

- 7.1.1.5 POLLY (Johannesburg CBD) (Origin), Chiawelo (Doornkop / Soweto) (Destination) -GPCOJ(STS)7456(135KE512058700122260)FROM POLLY STREET TAXI RANK –FARADAY TURN LEFT INTO ANDERSON STREET TURN LEFT INTO VON WELLIGHT STREET TURN RIGHT INTO WEMMER JUBILEE RD TO ELOFF STREET TURN RIGHT INTO STOTT STREET TO M2 WEST HIGHWAY OFF RAMP INTO OLD POTCH RD PROCEED STRAIGHT TURN RIGHT INTO KLIPSPRUIT VALLY TURN LEFT INTO MOROLA STREET JOIN MNTAMBO STREET PROCEED TO MHLABA TURN LEFT INTO MBOLEKWA TURN LEFT INTO NEMATSWERANE INTO TSHARITSE STREET TURN LEFT INTO MAVISAUKELA STREET INTO VIKE STREET TURN RIGHT INTO WISANI JOIN KALINDE STREET INTO OLD POTCH RD RETURN BACK TO J.H.B. C.BA.D AREA
- 7.1.1.5 LENASIA TAXI RANK (Origin), CARLETONVILLE MAIN TAXI RANK (Destination) -GPCOJ(STS)7453(10021P60000M10122261)FROM LENASIA TAXI RANK TURN RIGHT INTO STATION PLAZA STREET TURN LEFT INTO GERMBOK STREET TURN RIGHT INTO NIRVANA DR PROCEED STRAIGHT TURN LEFT LENASIA LINK INTO N12WEST PASS ZUURBEKOM PASS LEBANON TURN RIGHT TURN RIGHT INTO CARLTONVILLE TURN RIGHT INTO WEST DREIFONTEIN MINES CROSS RAILWAY LINE CROSS MAIN STREET TURN LEFT INTO TAXI RANK.
- 7.1.1.5 VON BRANDIS STREET TEMPORARY ALLOCATED TAXI RANK (JOHANNESBURG) (Origin), CHIAWELO FANANANI (ESO RANK) (Destination) GPCOJ(STS)7457(1001FU10022I00122262)FROM VON BRANDIS STREET TURN RIGHT ITO ANDRERSON STREET TURN LEFT INTO ELOFF STREET PROCEEDSTRAIGHT TO ELOFF EXT TURN RIGHT INTO STOTT STREET TURN RIGHT INTO M1 WEST ON RAMP TO M2 SOUTH TO N12 HIGHWAY OFF RAMP INTO OLD POTCH PROCEED STRAIGHT TURN RIGHT INTO KLIPSPRUIT VALLEY TURN LEFT INTO MOROLA STREET JOIN MNTAMBO STREET PROCEED TO MHLABA TURN LEFT INTO MBOLEKWA TURN LEFT INTO VIKE STREET TURN RIGHT INTO MVISAUKELA STREET INTO VIKE STREET TURN RIGHT INTO OLD POTCH RD RETURN BACK TO JOHANNESBURG CBD.

JOHANNESBURG

Address to which representations must be submitted: The Secretary, Local Road Transportation Board, Private Bag X12, Johannesburg, 2000, and the respective applicant.

Adres waarheen vertoë gerig moet word: Die Sekretaris, Plaaslike Padvervoerraad, Privaat Sak X12, Johannesburg, 2000, en die betrokke applikant.

Full particulars in respect of each application are open to inspection at the Local Road Transportation Board's office.

Volle besonderhede ten opsigte van elke aansoek lê ter insae by die Plaaslike Padvervoerraad se kantoor.

EKU - NEW OL EXP 05 PART 1

5) 1 x 13 (Seating)

- 1) AOGPGP0119438 2) B.C DLAMINI 6409155702084
- 3) POOX1585, PHOMOLONG, TEMBISA, 1628 LETHABONG TAXI ASSOCIATION

Gazette Number: EKU - New OL Exp 05 (04 Jul 2016)

- 4) not available New OL
- 6)
- 7.1.) Proposed List of Routes
- 7.1.1.) Minibus taxi-type service
- 7.1.1.1. EDENVALE EASTLEIGH COMMUTERS TAXI RANK (Origin), TEMBISA ESIVANABAQCA BUS STOP TEMPORARY ALLOCATED TAXI RANK (Destination) - GPEMMLETA1502(10009Y1205LZ00051675)FROM EDENVALE EASTLEIGH COMMUTERS TAXI RANK LOAD, PROCEED AND JOIN EDENDALE ROAD PROCEED AND TURN LEFT INTO PALLISER STREET, PROCEED TURN RIGHT INTO TERRACE ROAD, PROCEED AND TURN LEFT INTO BETSHANA ROAD PROCEED AND JOIN LAURIE ROAD DROP AND LOAD, TURN RIGHT INTO R25, PROCEED AND TURN LEFT INTO ZUURFONTEIN ROAD, PROCEED STRAIGHT AND JOIN ANDREW MAPHETHU ROAD AND DROP OFF, TURN RIGHT AND PASS TEMBISA THITENG TAXI RANK DROP OFF, TURN RIGHT INTO BENJAMEN NTLHANE DRIVE DROP OFF, TURN LEFT INTO SEPHANIA MATHEBULA DRIVE DROP OFF, PROCEED STRIAGHT INTO ESIVANABAQCA BUS STOP TEMPORARY ALLOCATED TAXI RANK, DROP OFF AND LOAD RETURN BACK THE SAME ROUTE TO EDENVALE EASTLEIGH COMMUTERS TAXI RANK.
- 7.1.1.2. EDENVALE EDENMALL TAXI RANK (Origin), TEMBISA ESIVANABAQCA BUS STOP TEMPORARY ALLOCATED TAXI RANK (Destination) - GPEMMLETA1503(10009Y1205LZ00051677)FROM EDENVALE EDENMALL TAXI RANK LOAD, PROCEED AND JOIN VOORTREKKER AVENUE PROCEED AND TURN RIGHT INTO HEDRICK POTGIETER STREET, PROCEED AND JOIN ENDENDALE ROAD, PROCEED AND TURN LEFT INTO PALLISER ROAD, PROCEED AND TURN RIGHT INTO TERRECE ROAD PROCEED TURN LEFT INTO BETSHCHANA PROCEED AND JOIN LAURIE ROAD DROP AND LOAD, TURN RIGHT INTO R25, PROCEED AND TURN LEFT INTO ZUURFONTEIN ROAD, PROCEED STRAIGHT AND JOIN ANDREW MAPHETHU ROAD AND DROP OFF, TURN RIGHT AND PASS TEMBISA THITENG TAXI RANK DROP OFF, TURN RIGHT INTO BENJAMEN NTLHANE DRIVE DROP OFF, TURN LEFT INTO SEPHANIA MATHEBULA DRIVE DROP OFF, PROCEED STRIAGHT INTO ESIVANABAQCA BUS STOP TEMPORARY ALLOCATED TAXI RANK, DROP OFF AND LOAD RETURN BACK THE SAME ROUTE TO EDENDALE MALL TAXI RANK.
- 7.1.1.3. EDENVALE BETSCHANA TAXI RANK (Origin), TEMBISA ESIVANABAQCA BUS STOP TEMPORARY ALLOCATED TAXI RANK (Destination) - GPEMMLETA1504(10009Y1205LZ00051678)FROM EDENVALE BETSCHANA TAXI RANK LOAD, PROCEED AND JOIN BETSCHANA ROAD, PROCEED AND JOIN LAURIE ROAD, DROP AND LOAD, TURN RIGHT INTO R25, PROCEED AND TURN LEFT INTO ZUURFONTEIN ROAD, PROCEED STRAIGHT AND JOIN ANDREW MAPHETHU ROAD AND DROP OFF, TURN RIGHT AND PASS TEMBISA THITENG TAXI RANK DROP OFF, TURN RIGHT INTO BENJAMEN NTLHANE DRIVE DROP OFF, TURN LEFT INTO SEPHANIA MATHEBULA DRIVE DROP OFF, PROCEED STRIAGHT INTO ESIVANABAQCA BUS STOP TEMPORARY ALLOCATED TAXI RANK, DROP OFF AND LOAD RETURN BACK THE SAME ROUTE TO EDENVALE BETSCHANA TAXI RANK.
- 7.1.1.4. EDENVALE JABULA TAXI RANK (Origin), TEMBISA ESIVANABAQCA BUS STOP TEMPORARY ALLOCATED TAXI RANK (Destination) - GPEMMLETA1505(10009Y1205LZ00051680)FROM EDENVALE JABULA TAXI RANK LOAD, PROCEED AND JOIN VAN RIEBEECK AVENUE PROCEED AND TURN RIGHT INTO TERRECE ROAD PROCEED AND TURN LEFT INTO BETSCHANA ROAD PROCEED AND JOIN LAURIE ROAD, DROP AND LOAD, TURN RIGHT INTO R25, PROCEED AND TURN LEFT INTO ZUURFONTEIN ROAD, PROCEED STRAIGHT AND JOIN ANDREW MAPHETHU ROAD AND DROP OFF, TURN RIGHT AND PASS TEMBISA THITENG TAXI RANK DROP OFF, TURN RIGHT INTO BENJAMEN NTLHANE DRIVE DROP OFF, TURN LEFT INTO SEPHANIA MATHEBULA DRIVE DROP OFF, PROCEED STRIAGHT INTO ESIVANABAQCA BUS STOP TEMPORARY ALLOCATED TAXI RANK, DROP OFF AND LOAD RETURN BACK THE SAME ROUTE TO EDENVALE JABULA TAXI RANK.
- 7.1.1.5. EDENVALE EASTLEIGH COMMUTERS TAXI RANK (Origin), TEMBISA SWAZI INN TAXI RANK (Destination) -GPEMMLETA1506(10009Y1205LZ00051683)FROM EDENVALE EASTLEIGH COMMUTERS TAXI RANK LOAD, PROCEED AND JOIN EDENDALE ROAD PROCEED AND TURN LEFT INTO PALLISER STREET, PROCEED TURN RIGHT INTO TERRACE ROAD, PROCEED AND TURN LEFT INTO BETSHANA ROAD PROCEED AND JOIN LAURIE ROAD DROP AND LOAD, TURN RIGHT INTO R25, PROCEED AND TURN LEFT INTO ZUURFONTEIN ROAD, PROCEED STRAIGHT AND JOIN ANDREW MAPHETHU ROAD AND DROP OFF, TURN LEFT INTO JOHN NKADIMENG DROP OFF, TURN RIGHT INTO MAMASHIANOKE DRIVE DROP OFF, TURN LEFT INTO JOHN NYANGA DRIVE DROP OFF, PROCEED STRAIGHT INTO TEMBISA SWAZI INN TAXI RANK DROP OFF AND LOAD, RETURN BACK THE SAME ROUTE TO EDENVALE EASTLEIGH COMMUTERS TAXI RANK.
- 7.1.1.6. EDENVALE EDENMALL TAXI RANK (Origin), TEMBISA SWAZI INN TAXI RANK (Destination) -GPEMMLETA1507(10009Y1205LZ00051686)FROM EDENVAL EDENMALL TAXI RANK LOAD, PROCEED AND JOIN VOORTREKKER AVENUE PROCEED AND TURN RIGHT INTO HEDRICK POTGIETER STREET, PROCEED AND JOIN ENDENDALE ROAD, PROCEED AND TURN LEFT INTO PALLISER ROAD, PROCEED AND TURN RIGHT INTO TERRECE ROAD PROCEED TURN LEFT INTO BETSHCHANA PROCEED AND JOIN LAURIE ROAD DROP AND

LOAD, TURN RIGHT INTO R25, PROCEED AND TURN LEFT INTO ZUURFONTEIN ROAD, PROCEED STRAIGHT AND JOIN ANDREW MAPHETHU ROAD AND DROP OFF, TURN LEFT INTO JOHN NKADIMENG DROP OFF, TURN RIGHT INTO MAMASHIANOKE DRIVE DROP OFF, TURN LEFT INTO JOHN NYANGA DRIVE DROP OFF, PROCEED STRAIGHT INTO TEMBISA SWAZI INN TAXI RANK DROP OFF AND LOAD, RETURN BACK THE SAME ROUTE TO EDENVALE EDENMALL TAXI RANK.

- 7.1.1.7. EDENVALE BETSCHANA TAXI RANK (Origin), TEMBISA SWAZI INN TAXI RANK (Destination) -GPEMMLETA1508(10009Y1205LZ00051689)FROM EDENVALE BETSHCHANA TAXI RANK LOAD, PROCEED AND JOIN BETSCHANA ROAD, PROCEED AND JOIN LAURIE ROAD, DROP AND LOAD, TURN RIGHT INTO R25, PROCEED AND TURN LEFT INTO ZUURFONTEIN ROAD, PROCEED STRAIGHT AND JOIN ANDREW MAPHETHU ROAD AND DROP OFF, TURN LEFT INTO JOHN NKADIMENG DROP OFF, TURN RIGHT INTO MAMASHIANOKE DRIVE DROP OFF, TURN LEFT INTO JOHN NYANGA DRIVE DROP OFF, PROCEED STRAIGHT INTO TEMBISA SWAZI INN TAXI RANK DROP OFF AND LOAD, RETURN BACK THE SAME ROUTE TO EDENVALE BETSCHANA TAXI RANK.
- 7.1.1.8. EDENVALE JABULA TAXI RANK (Origin), TEMBISA SWAZI INN TAXI RANK (Destination) -GPEMMLETA1509(10009Y1205LZ00051694)FROM EDENVALE JABULA TAXI RANK LOAD, PROCEED AND JOIN VAN RIEBEECK AVENUE PROCEED AND TURN RIGHT INTO TERRECE ROAD PROCEED AND TURN LEFT INTO BETSCHANA ROAD PROCEED AND JOIN LAURIE ROAD, DROP AND LOAD, TURN RIGHT INTO R25, PROCEED AND TURN LEFT INTO ZUURFONTEIN ROAD, PROCEED STRAIGHT AND JOIN ANDREW MAPHETHU ROAD AND DROP OFF, TURN LEFT INTO JOHN NKADIMENG DROP OFF, TURN RIGHT INTO TEMBISA SWAZI INN TAXI RANK DROP OFF AND LOAD, RETURN BACK THE SAME ROUTE TO EDENVALE JABULA TAXI RANK.
- 7.1.1.9. EDENVALE EDENMALL TAXI RANK (Origin), TEMBISA THITENG TAXI RANK (Destination) -GPEMMLETA1510(10009Y1205LZ00051697)FROM EDENVALE EASTLEIGH COMMUTERS TAXI RANK LOAD, PROCEED AND JOIN EDENDALE ROAD PROCEED AND TURN LEFT INTO PALLISER STREET, PROCEED TURN RIGHT INTO TERRACE ROAD, PROCEED AND TURN LEFT INTO BETSHANA ROAD PROCEED AND JOIN LAURIE ROAD DROP AND LOAD, TURN RIGHT INTO R25, PROCEED AND TURN LEFT INTO ZUURFONTEIN ROAD, PROCEED STRAIGHT AND JOIN ANDREW MAPHETHU ROAD AND DROP OFF, TURN RIGHT INTO TEMBISA THITENG TAXI RANK, DROP OFF AND LOAD RETURN BACK THE SAME ROUTE TO EDENVALE EASTLEIGH COMMUTERS TAXI RANK.
- 7.1.1.1 EDENVALE EDENMALL TAXI RANK (Origin), TEMBISA THITENG TAXI RANK (Destination) -GPEMMLETA1511(10009Y1205LZ00051699)FROM EDENMALL TAXI RANK LOAD, PROCEED AND JOIN VOORTREKKER AVENUE PROCEED AND TURN RIGHT INTO HEDRICK POTGIETER STREET, PROCEED AND JOIN ENDENDALE ROAD, PROCEED AND TURN LEFT INTO PALLISER ROAD, PROCEED AND TURN RIGHT INTO TERRECE ROAD PROCEED TURN LEFT INTO BETSHCHANA PROCEED AND JOIN LAURIE ROAD DROP AND LOAD TURN RIGHT INTO R25, PROCEED AND TURN LEFT INTO ZUURFONTEIN ROAD, PROCEED STRAIGHT AND JOIN ANDREW MAPHETHU ROAD AND DROP OFF, TURN RIGHT INTO TEMBISA THITENG TAXI RANK, DROP OFF AND LOAD RETURN BACK THE SAME ROUTE TO EDENVALE EDENMALL TAXI RANK.
- 7.1.1.1 EDENVALE BETSCHANA TAXI RANK (Origin), TEMBISA THITENG TAXI RANK (Destination) -GPEMMLETA1512(10009Y1205LZ00051701)FROM EDENVALE BETSCHANA TAXI RANK LOAD, PROCEED AND JOIN BETSCHANA ROAD, PROCEED AND JOIN LAURIE ROAD, DROP AND LOAD, TURN RIGHT INTO R25, PROCEED AND TURN LEFT INTO ZUURFONTEIN ROAD, PROCEED STRAIGHT AND JOIN ANDREW MAPHETHU ROAD AND DROP OFF, TURN RIGHT INTO TEMBISA THITENG TAXI RANK, DROP OFF AND LOAD RETURN BACK THE SAME ROUTE TO EDENVALE BETSCHANA TAXI RANK.
- 7.1.1.1 EDENVALE JABULA TAXI RANK (Origin), TEMBISA THITENG TAXI RANK (Destination) -GPEMMLETA1513(10009Y1205LZ00051703)FROM EDENVALE JABULA TAXI RANK LOAD, PROCEED AND JOIN VAN RIEBEECK AVENUE PROCEED AND TURN RIGHT INTO TERRECE ROAD PROCEED AND TURN LEFT INTO BETSCHANA ROAD PROCEED AND JOIN LAURIE ROAD, DROP AND LOAD, TURN RIGHT INTO R25, PROCEED AND TURN LEFT INTO ZUURFONTEIN ROAD, PROCEED STRAIGHT AND JOIN ANDREW MAPHETHU ROAD AND DROP OFF, TURN RIGHT INTO TEMBISA THITENG TAXI RANK, DROP OFF AND LOAD RETURN BACK THE SAME ROUTE TO EDENVALE JABULA TAXI RANK.
- 7.1.1.1 (LETHABONG) EDENVALE EASTLEIGH COMMUTERS TAXI RANK (Origin), GERMISTON MAIN TAXI RANK (Destination) - GPEMMLETA1514(10009Y1000HU00051705)FROM (LETHABONG) EDENVALE EASTLEIGH COMMUTERS TAXI RANK LOAD, TURN LEFT INTO MAIN ROAD, PROCEED AND JOIN HORWOOD ROAD TURN LEFT INTO VAN RIEBEECK AVENUE, PROCEED AND JOIN SHAMROCK ROAD DROP OFF AND LOAD, PROCEED AND TURN RIGHT INTO JOHAN ROAD DROP OFF, PROCEED AND JOIN VICTORIA ROAD DROP OFF, TURN LEFT INTO KNOX STREET DROP OFF, TURN RIGHT INTO RAILWAY STREET ALONG THE ROUTE DROP OFF AND LOAD, AND TURN RIGHT INTO GERMISTON TAXI RANK DROP OFF AND LOAD, RETURN BACK THE SAME

ROUTE TO (LETHABONG) EASTLEIGH COMMUTERS TAXI RANK.

- 7.1.1.1 EDENVALE EDENMALL TAXI RANK (Origin), GERMISTON MAIN TAXI RANK (Destination) -GPEMMLETA1515(10009Y1000HU00051707)FROM EDENMALL TAXI RANK LOAD, PROCEED STRAIGHT INTO, VAN RIEBEECK AVENUE, PROCEED AND JOIN SHAMROCK ROAD, DROP OFF LOAD PROCEED AND TURN RIGHT INTO JOHAN ROAD DROP OFF LOAD, PROCEED AND JOIN VICTORIA ROAD DROP OFF, TURN LEFT INTO KNOX STREET DROP OFF, TURN RIGHT INTO RAILWAY STREET DROP OFF AND LOAD, AND TURN RIGHT INTO GERMISTON TAXI RANK DROP OFF AND LOAD, RETURN BACK THE SAME ROUTE TO EDENMALL TAXI RANK.
- 7.1.1.1 TEMBISA THITENG TAXI RANK (Origin), MEADOWDALE HYPERAMA SHOPPING CENTRE TAXI RANK (Destination) - GPEMMLETA1525(1205LZ1000HW00051714)FROM TEMBISA THITENG TAXI RANK LOAD, TURN LEFT INTO ANDREW MAPHETHU STREET, PROCEED AND JOIN ZUURFONTEIN ROAD DROP OFF AND LOAD, PROCEED AND JOIN ISANDO ROAD TURN RIGHT INTO ELECTRON ROAD, PROCEED INTO HERMAN STREET DROP OFF PROCEED STRAIGHT INTO MEADOWDALE HYPERAMA SHOPPING CENTRE TAXI RANK DROP OFF AND LOAD RETURN BACK THE SAME ROUTE TO TEMBISA THITENG TAXI RANK.
- 7.1.1.1 TEMBISA THITENG TAXI RANK (Origin), MODDERFONTEIN TAXI RANK (Destination) -GPEMMLETA1526(1000J61203EF00051715)FROM TEMBISA THITENG TAXI RANK LOAD, TURN LEFT INTO ANDREW MAPHETHU STREET PROCEED AND JOIN ZUURFONTEIN ROAD DROP OFF AND LOAD, TURN LEFT INTO R25, TURN RIGHT INTO VALLEY ROAD DROP OFF AND LOAD, PROCEED AND JOIN ANZWERY ROAD DROP OFF AND LOAD, PROCEED AND JOIN CENTENARY ROAD DROP OFF AND LOAD, PROCEED AND JOIN JOHANNESBURG ROAD DROP OFF AND LOAD, TURN RIGHT INTO HEREFORD ROAD DROP OFF AND LOAD, TURN LEFT INTO LONG MEADOW BLVD, PROCEED TURN LEFT INTO MODDERFONTEIN ROAD R25, PROCEED AND TURN LEFT INTO JOHANNESBURG ROAD, PROCEED AND JOIN CENTENARY ROAD TURN LEFT INTO HIGH STREET PROCEED AND TURN LEFT INTO, AND JOIN VELD STREET PROCEED STRAIGHT INTO MODDERFONTEIN TAXI RANK DROP OFF AND LOAD, RETURN BACK THE SAME ROUTE TO TEMBISA THITENG TAXI RANK.
- 7.1.1.1 PHOMOLONG TAXI RANK (Origin), MODDERFONTEIN TAXI RANK (Destination) -GPEMMLETA1526A1(1000J61203EF00051716)FROM PHOMOLONG TAXI RANK LOAD, TURN LEFT INTO ANDREW MAPHETHU STREET PROCEED AND JOIN ZUURFONTEIN ROAD DROP OFF AND LOAD, TURN LEFT INTO R25, TURN RIGHT INTO VALLEY ROAD DROP OFF AND LOAD, PROCEED AND JOIN ANZWERY ROAD DROP OFF AND LOAD, PROCEED AND JOIN CENTENARY ROAD DROP OFF AND LOAD, PROCEED AND JOIN JOHANNESBURG ROAD DROP OFF AND LOAD, TURN RIGHT INTO HEREFORD ROAD DROP OFF AND LOAD, TURN LEFT INTO LONG MEADOW BLVD, PROCEED TURN LEFT INTO MODDERFONTEIN ROAD R25, PROCEED AND TURN LEFT INTO JOHANNESBURG ROAD, PROCEED AND JOIN CENTENARY ROAD TURN LEFT INTO HIGH STREET PROCEED AND TURN LEFT INTO, AND JOIN VELD STREET PROCEED STRAIGHT INTO MODDERFONTEIN TAXI RANK DROP OFF AND LOAD, RETURN BACK THE SAME ROUTE TO PHOMOLONG TAXI RANK.
- 7.1.1.1 (LETHABONG) EDENVALE EASTLEIGH COMMUTERS TAXI RANK (Origin), IVORY PARK EXTENSION 2 (EMTHONJENI TAXI RANK) EXTENSION 3 KOPANONG TAXI RANK (Destination) -GPEMMLETA1527(10009Y1205LX10051717)FROM EDENVALE EASTLEIGH COMMUTERS TAXI RANK LOAD, PROCEED AND JOIN EDENDALE ROAD PROCEED AND TURN LEFT INTO PALLISER STREET, PROCEED TURN RIGHT INTO TERRACE ROAD, PROCEED AND TURN LEFT INTO BETSHANA ROAD PROCEED AND JOIN LAURIE ROAD DROP OFF AND LOAD, TURN RIGHT INTO R25 PROCEED AND TURN LEFT INTO ZUURFONTEIN ROAD DROP OFF AND LOAD, TURN RIGHT INTO R25 PROCEED AND TURN LEFT INTO ZUURFONTEIN ROAD DROP OFF AND LOAD, TURN LEFT INTO ALLENDALE ROAD DROP OFF AND LOAD, PROCEED AND TURN RIGHT INTO REPUBLIC ROAD DROP OFF AND LOAD, PROCEED STRAIGHT AND JOIN MODDERFONTEIN ROAD DROP OFF AND LOAD, PROCEED AND JOIN FALCONPATREL ROAD DROP OFF AND LOAD PROCEED STRAIGHT INTO IVORY PARK EXTENISON 3 KOPANONG TAXI RANK DROP OFF AND LOAD, RETURN BACK THE SAME ROUTE UNTIL MODDERFONTEIN ROAD, TURN LEFT INTO ANGEL FISH DRIVE DROP OFF AND LOAD, PROCEED STRAIGHT INTO IVORY PARK EXTENSION 2 EMTHONJENI TAXI RANK DROP OFF AND LOAD, RETURN BACK THE SAME ROUTE TO ALL THESE DEPARTURE POINTS.
- 7.1.1.1 EDENVALE EDENMALL TAXI RANK (Origin), IVORY PARK EXTENSION 2 (EMTHONJENI TAXI RANK) EXTENSION 3 KOPANONG TAXI RANK (Destination) GPEMMLETA1528(10009Y1000JK10051718)FROM EDENVALE EDENMALL TAXI RANK LOAD, PROCEED AND JOIN EDENDALE ROAD PROCEED AND TURN LEFT INTO PALLISER STREET, PROCEED TURN RIGHT INTO TERRACE ROAD, PROCEED AND TURN LEFT INTO BETSHANA ROAD PROCEED AND JOIN LAURIE ROAD DROP AND LOAD, TURN RIGHT INTO R25 PROCEED AND TURN LEFT INTO ZUURFONTEIN ROAD DROP OFF AND LOAD, TURN LEFT INTO ALLENDALE ROAD DROP OFF AND LOAD, PROCEED AND TURN RIGHT INTO REPUBLIC ROAD DROP OFF AND LOAD, PROCEED STRAIGHT AND JOIN MODDERFONTEIN ROAD DROP OFF AND LOAD, PROCEED AND JOIN FALCONPATREL ROAD DROP OFF AND LOAD, RETURN BACK THE SAME ROUTE UNTIL MODDERFONTEIN ROAD, TURN LEFT INTO ANGEL FISH DRIVE DROP OFF AND LOAD, RETURN BACK THE SAME ROUTE TO EDENVALE EDENMALL TAXI RANK.
- 7.1.1.2 EDENVALE BETSCHANA TAXI RANK (Origin), IVORY PARK EXTENSION 2 (EMTHONJENI TAXI RANK) EXTENSION

3 KOPANONG TAXI RANK (Destination) - GPEMM(LETA)1529(10009Y1000JJ10051719)FROM BETSCHANA TAXI RANK LOAD, PROCEED AND JOIN VOORTREKKER AVENUE PROCEED AND TURN RIGHT INTO HEDRICK POTGIETER STREET, PROCEED AND JOIN ENDENDALE ROAD, PROCEED AND TURN LEFT INTO PALLISER ROAD, PROCEED AND TURN RIGHT INTO TERRECE ROAD PROCEED TURN LEFT INTO BETSHCHANA PROCEED AND JOIN LAURIE ROAD DROP AND LOAD, TURN RIGHT INTO R25 PROCEED AND TURN LEFT INTO ZUURFONTEIN ROAD DROP OFF AND LOAD, TURN LEFT INTO ALLENDALE ROAD DROP OFF AND LOAD, PROCEED AND TURN RIGHT INTO REPUBLIC ROAD DROP OFF AND LOAD, PROCEED STRAIGHT AND JOIN MODDERFONTEIN ROAD DROP OFF AND LOAD, PROCEED AND JOIN FALCONPATREL ROAD DROP OFF AND LOAD PROCEED STRAIGHT INTO IVORY PARK EXTENSION 3 KOPANONG TAXI RANK DROP OFF AND LOAD, RETURN BACK THE SAME ROUTE UNTIL MODDERFONTEIN ROAD, TURN LEFT INTO ANGEL FISH DRIVE DROP OFF AND LOAD, PROCEED STRAIGHT INTO IVORY PARK EXTENSION 2 EMTHONJENI TAXI RANK DROP OFF AND LOAD, RETURN BACK THE SAME ROUTE TO EDENVALE BETSCHANA TAXI RANK.

- 7.1.1.2 EDENVALE JABULA TAXI RANK (Origin), IVORY PARK EXTENSION 2 (EMTHONJENI TAXI RANK) EXTENSION 3 KOPANONG TAXI RANK (Destination) GPEMMLETA1530(10009Y1000JJ10051720)FROM EDENVALE JABULA TAXI RANK LOAD, PROCEED AND JOIN VAN RIEBEECK AVENUE PROCEED AND TURN RIGHT INTO TERRECE ROAD PROCEED AND TURN LEFT INTO BETSCHANA ROAD PROCEED AND JOIN LAURIE ROAD, DROP AND LOAD, TURN RIGHT INTO R25 PROCEED AND TURN LEFT INTO ZUURFONTEIN ROAD DROP OFF AND LOAD, TURN RIGHT INTO R25 PROCEED AND TURN LEFT INTO ZUURFONTEIN ROAD DROP OFF AND LOAD, TURN LEFT INTO ALLENDALE ROAD DROP OFF AND LOAD, PROCEED AND TURN RIGHT INTO REPUBLIC ROAD DROP OFF AND LOAD, PROCEED STRAIGHT AND JOIN MODDERFONTEIN ROAD DROP OFF AND LOAD, PROCEED AND JOIN FALCONPATREL ROAD DROP OFF AND LOAD PROCEED STRAIGHT INTO IVORY PARK EXTENSION 3 KOPANONG TAXI RANK DROP OFF AND LOAD, AND RETURN BACK THE SAME ROUTE UNTIL MODDERFONTEIN ROAD, TURN LEFT INTO ANGEL FISH DRIVE DROP OFF AND LOAD, RETURN BACK THE SAME ROUTE TO EDENVALE JABULA TAXI RANK.
- 7.1.1.2 BETSCHANA TAXI RANK (Origin), GERMISTON MAIN TAXI RANK (Destination) -GPEMMLETA1516(1001MO1001MM00051721)FROM BETSCHANA TAXI RANK LOAD, PROCEED STRAIGHT INTO TERRACE ROAD, TURN LEFT INTO PALLISER ROAD PROCEED AND JOIN HORWOOD ROAD TURN LEFT INTO VAN RIEBEECK AVENUE, PROCEED AND JOIN SHAMROCK ROAD, ALONG THE ROUTE DROP OFF AND LOAD, PROCEED AND TURN RIGHT INTO JOHAN ROAD DROP OFF AND LOAD, PROCEED AND JOIN VICTORIA ROAD DROP OFF, TURN LEFT INTO KNOX STREET DROP OFF, TURN RIGHT INTO RAILWAY STREET ALONG THE ROUTE DROP OFF, AND TURN RIGHT INTO GERMISTON TAXI RANK DROP OFF AND LOAD, RETURN BACK THE SAME ROUTE TO BETSCHANA TAXI RANK.
- 7.1.1.2 TSAKA TAXI RANK (Origin), GERMISTON MAIN TAXI RANK (Destination) -GPEMMLETA1517(1001MP1001MM00051722)FROM TSAKA TAXI RANK LOAD, PROCEED STRAIGHT INTO TERRACE ROAD, TURN LEFT INTO PALLISER ROAD PROCEED AND JOIN HORWOOD ROAD TURN LEFT INTO VAN RIEBEECK AVENUE, PROCEED AND JOIN SHAMROCK ROAD, ALONG THE ROUTE DROP OFF, PROCEED AND TURN RIGHT INTO JOHAN ROAD DROP OFF, PROCEED AND JOIN VICTORIA ROAD DROP OFF, TURN LEFT INTO KNOX STREET DROP OFF, TURN RIGHT INTO RAILWAY STREET ALONG THE ROUTE DROP OFF AND LOAD, AND TURN RIGHT INTO GERMISTON TAXI RANK DROP OFF AND LOAD, RETURN BACK THE SAME ROUTE TO TSAKA TAXI RANK.
- 7.1.1.2 (SEBENZA INDUSTRIAL AREA) BETSCHANA TAXI RANK (Origin), JOHANNESBURG KRUIS STREET TEMPORARY ALLOCATED TAXI RANK (Destination) - GPEMM(LETA)1518(1001MQ1001ME10051723)FROM (SEBENZA INDUSTRIAL AREA) BETSCHANA LOAD, TURN RIGHT INTO TERRACE ROAD AND TURN LEFT INTO PALLISER STREET, PROCEED AND TURN RIGHT HOMESTIS ROAD, TURN LEFT INTO VAN RIEBEECK AVENUE, TURN RIGHT INTO R25 PROCEED AND JOIN KITCHNER AVENUE, PASS BEZUIDENHOUT STREET, PASS JEPPE POLICE STATION, PROCEED AND JOIN COMMISSIONER STREET DROP OFF, TURN RIGHT INTO TROYE STREET, TURN LEFT INTO PRITCHARD STREET, ALONG THE ROUTE DROP OFF PROCEED STRAIGHT AND TURN LEFT INTO KRUIS STREET TEMPORARY ALLOCATED TAXI RANK DROP OFF AND LOAD. IN RETURN: FROM KRUIS STREET TEMPORARY ALLOCATED TAXI RANK, TURN LEFT INTO MARKET STREET PROCEED STRAIGHT AND PASS JEPPE POLICE STATION, PROCEED AND JOIN KITCHNER AVENUE PROCEED AND JOIN R25 PROCEED STRAIGHT TURN LEFT INTO VAN RIEBEECK AVENUE PROCEED AND TURN RIGHT INTO HOMESTEAD PROCEED AND TURN LEFT INTO HARRIS ROAD, PROCEED STRAIGHT INTO BETSCHANA TAXI RANK.
- 7.1.1.2 (SEBENZA INDUSTRIAL AREA) TSAKA TAXI RANK (Origin), JOHANNESBURG KRUIS STREET TEMPORARY ALLOCATED TAXI RANK (Destination) - GPEMMLETA1519(1001MR1001ME10051724)FROM (SEBENZA INDUSTRIAL AREA) TSAKA TAXI RANK LOAD, TURN RIGHT INTO TERRACE ROAD AND TURN LEFT INTO PALLISER STREET, PROCEED AND TURN RIGHT HOMESTIS ROAD, TURN LEFT INTO VAN RIEBEECK AVENUE, TURN RIGHT INTO R25 PROCEED AND JOIN KITCHNER AVENUE, PASS BEZUIDENHOUT STREET, PASS JEPPE POLICE STATION, PROCEED AND JOIN COMMISSIONER STREET DROP OFF, TURN RIGHT INTO TROYE STREET, TURN LEFT INTO PRITCHARD STREET, ALONG THE ROUTE DROP OFF PROCEED STRAIGHT AND TURN LEFT INTO KRUIS STREET TEMPORARY ALLOCATED TAXI RANK, TURN LEFT INTO MARKET STREET PROCEED STRAIGHT AND PASS JEPPE POLICE STATION, PROCEED AND JOIN KITCHNER AVENUE PROCEED

AND JOIN R25 PROCEED STRAIGHT TURN LEFT INTO VAN RIEBEECK AVENUE PROCEED AND TURN RIGHT INTO HOMESTEAD PROCEED AND TURN LEFT INTO HARRIS ROAD, PROCEED STRAIGHT INTO BETSHANA TAXI RANK.

7.1.1.2 EDENVALE EASTLEIGH COMMUTERS TAXI RANK (Origin), JOHANNESBURG KRUIS STREET TEMPORARY ALLOCATED TAXI RANK (Destination) - GPEMMLETA1501(10009Y1001KS10051674)FROM EDENVALE EASTLEIGH COMMUTERS TAXI RANK LOAD, TURN RIGHT INTO HENDRICK POTGIETER STREET PROCEED INTO VAN RIEBEECK AVENUE, TURN RIGHT INTO R25 PROCEED STRAIGHT, PROCEED AND JOIN KITCHENER AVENUE AND DROP OFF, PROCEED AND PASS JEPPE POLICE STATION DROP OFF, PROCEED STRAIGHT INTO COMMISSIONER STREET DROP OFF, TURN RIGHT INTO TROYE STREET DROP OFF, PROCEED AND TURN LEFT INTO PRITCHARD STREET PROCEED AND TURN LEFT INTO KRUIS STREET TEMPORARY ALLOCATED TAXI RANK DROP OFF AND LOAD. IN RETURN: FROM KRUIS STREET TEMPORARY ALLOCATED TAXI RANK, TURN LEFT INTO MARKET STREET PROCEED AND PASS JEPPE POLICE STATION PROCEED AND JOIN KITCHNER AVENU PROCEED AND JOIN R25, PROCEED STRAIGHT AND TURN LEFT INTO VAN RIEBEECK AVENUE PROCEED AND TURN RIGHT INTO HOMESTEAD ROAD PROCEED AND TURN LEFT INTO MAIN ROAD PROCEED STRAIGHT INTO EASTGHLEIGH

TAXI RANK.

7.1.1.2 EDENVALE EASTLEIGH COMMUTERS TAXI RANK (Origin), PHOMOLONG TAXI RANK (Destination) -GPEMMLETA1520(10009Y1000J600051709)FROM EDENVALE EASTLEIGH COMMUTERS TAXI RANK LOAD, PROCEED AND JOIN EDENDALE ROAD PROCEED AND TURN LEFT INTO PALLISER STREET, PROCEED TURN RIGHT INTO TERRACE ROAD, PROCEED AND TURN LEFT INTO BETSHANA ROAD PROCEED AND JOIN LAURIE ROAD DROP OFF AND LOAD, TURN RIGHT INTO R25, PROCEED AND TURN LEFT INTO ZUURFONTEIN ROAD, PROCEED STRAIGHT, TURN LEFT INTO ALLENDALE ROAD DROP OFF, TURN RIGHT INTO MADUNA STREET DROP OFF PROCEED AND TURN RIGHT INTO PHOMOLONG TAXI RANK DROP OFF AND LOAD.

IN RETURN: FROM PHOLOMOLONG TAXI RANK TURN RIGHT INTO SONGO ROAD, TURN RIGHT INTO ZUURFONTEIN ROAD, TURN LEFT INTO R25 PROCEED AND TURN LEFT INTO LEONDALE ROAD DROP OFF PROCEED AND JOIN BESTCHANA ROAD DROP OFF, TURN RIGHT INTO TERRACE ROAD DROP OFF, TURN LEFT INTO PALLISER ROAD DROP OFF, TURN RIGHT INTO EDENDALE ROAD DROP OFF PROCEED AND JOIN HENDRICK POTGIETER STREET DROP OFF, TURN LEFT INTO VOORTREKKER AVENUE ALONG THE ROUTE DROP OFF AND TURN RIGHT INTO EDENVALE EASTLEIGH COMMUTERS TAXI RANK.

- 7.1.1.2 EDENVALE EDENMALL TAXI RANK (Origin), PHOMOLONG TAXI RANK (Destination) -GPEMMLETA1521(10009Y1000J600051710)FROM EDENVALE EDENMALL TAXI RANK LOAD, PROCEED AND JOIN EDENDALE ROAD PROCEED AND TURN LEFT INTO PALLISER STREET, PROCEED TURN RIGHT INTO TERRACE ROAD, PROCEED AND TURN LEFT INTO BETSHANA ROAD PROCEED AND JOIN LAURIE ROAD DROP AND LOAD, TURN RIGHT INTO R25, PROCEED AND TURN LEFT INTO ZUURFONTEIN ROAD, PROCEED STRAIGHT, TURN LEFT INTO ALLENDALE ROAD DROP OFF, TURN RIGHT INTO MADUNA STREET DROP OFF PROCEED AND TURN RIGHT INTO PHOMOLONG TAXI RANK DROP OFF AND LOAD. IN RETURN: FROM PHOLOMOLONG TAXI RANK TURN RIGHT INTO SONGO ROAD, TURN RIGHT INTO ZUURFONTEIN ROAD, TURN LEFT INTO R25 PROCEED AND TURN LEFT INTO LEONDALE ROAD DROP OFF PROCEED AND JOIN BESTCHANA ROAD DROP OFF, TURN RIGHT INTO TERRACE ROAD DROP OFF, TURN LEFT INTO PALLISER ROAD DROP OFF, TURN RIGHT INTO TERRACE ROAD DROP OFF, TURN LEFT INTO PALLISER ROAD DROP OFF, TURN RIGHT INTO EDENDALE ROAD DROP OFF PROCEED AND JOIN HENDRICK POTGIETER STREET DROP OFF, TURN LEFT INTO VOORTREKKER AVENUE ALONG THE ROUTE DROP OFF AND TURN RIGHT INTO EDENVALE EDENDALE MALL TAXI RANK.
- 7.1.1.2 EDENVALE BETSCHANA TAXI RANK (Origin), PHOMOLONG TAXI RANK (Destination) -GPEMMLETA1522(10009Y1000J600051711)FROM BETSCHANA TAXI RANK LOAD, PROCEED AND JOIN VOORTREKKER AVENUE PROCEED AND TURN RIGHT INTO HEDRICK POTGIETER STREET, PROCEED AND JOIN ENDENDALE ROAD, PROCEED AND TURN LEFT INTO PALLISER ROAD, PROCEED AND TURN RIGHT INTO TERRECE ROAD PROCEED TURN LEFT INTO BETSHCHANA PROCEED AND JOIN LAURIE ROAD DROP AND LOAD, TURN RIGHT INTO R25, PROCEED AND TURN LEFT INTO ZUURFONTEIN ROAD, PROCEED STRAIGHT, TURN LEFT INTO ALLENDALE ROAD DROP OFF, TURN RIGHT INTO MADUNA STREET DROP OFF PROCEED AND TURN RIGHT INTO PHOMOLONG TAXI RANK DROP OFF AND LOAD. IN RETURN: FROM PHOLOMOLONG TAXI RANK TURN RIGHT INTO SONGO ROAD, TURN RIGHT INTO ZUURFONTEIN ROAD, TURN LEFT INTO R25 PROCEED AND TURN LEFT INTO LEONDALE ROAD DROP OFF PROCEED AND JOIN BESTCHANA ROAD DROP OFF, TURN RIGHT INTO LEONDALE ROAD DROP OFF PROCEED AND JOIN BESTCHANA ROAD DROP OFF, TURN RIGHT INTO TERRACE ROAD DROP OFF, TURN LEFT INTO PALLISER ROAD DROP OFF, TURN RIGHT INTO EDENDALE ROAD DROP OFF, TURN LEFT INTO PALLISER ROAD DROP OFF, TURN RIGHT INTO EDENDALE ROAD DROP OFF PROCEED AND JOIN HENDRICK POTGIETER STREET DROP OFF, TURN LEFT INTO VOORTREKKER AVENUE ALONG THE ROUTE DROP OFF AND TURN RIGHT INTO EDENVALE BETSCHANA TAXI RANK.
- 7.1.1.3 EDENVALE JABULA TAXI RANK (Origin), PHOMOLONG TAXI RANK (Destination) -GPEMMLETA1523(10009Y1000J600051712)FROM EDENVALE JABULA TAXI RANK LOAD, PROCEED AND JOIN VAN RIEBEECK AVENUE PROCEED AND TURN RIGHT INTO TERRECE ROAD PROCEED AND TURN LEFT INTO BETSCHANA ROAD PROCEED AND JOIN LAURIE ROAD, DROP AND LOAD, TURN RIGHT INTO R25, PROCEED AND TURN LEFT INTO ZUURFONTEIN ROAD, PROCEED STRAIGHT, TURN LEFT INTO ALLENDALE ROAD DROP

OFF, TURN RIGHT INTO MADUNA STREET DROP OFF PROCEED AND TURN RIGHT INTO PHOMOLONG TAXI RANK DROP OFF AND LOAD.

IN RETURN: FROM PHOMOLONG TAXI RANK TURN RIGHT INTO SONGO ROAD, TURN RIGHT INTO ZUURFONTEIN ROAD, TURN LEFT INTO R25 PROCEED AND TURN LEFT INTO LEONDALE ROAD DROP OFF PROCEED AND JOIN BESTCHANA ROAD DROP OFF, TURN RIGHT INTO TERRACE ROAD DROP OFF, TURN LEFT INTO PALLISER ROAD DROP OFF, TURN RIGHT INTO EDENDALE ROAD DROP OFF PROCEED AND JOIN HENDRICK POTGIETER STREET DROP OFF, TURN LEFT INTO VOORTREKKER AVENUE ALONG THE ROUTE DROP OFF AND TURN RIGHT INTO EDENVALE JABULA TAXI RANK.

7.1.1.3 TEMBISA THITENG TAXI RANK (Origin), GERMISTON MAIN TAXI RANK (Destination) -GPEMMLETA1524(1205LZ1000HW00051713)FROM TEMBISA THITENG TAXI RANK LOAD, PROCEED STRAIGHT AND JOIN ANDREW MAPHETHU DRIVE, PROCEED STRAIGHT AND JOIN ZUURFONTEIN ROAD ALONG THE ROUTE DROP OFF AND LOAD, PROCEED STRAIGHT AND JOIN ISANDO ROAD, TURN RIGHT INTO BRABAZON ROAD AND TURN LEFT INTO SHELTON ROAD AND TURN RIGHT INTO HERMAN ROAD ALONG THE ROUTE DROP OFF AND LOAD, PROCEED AND TURN LEFT INTO VAN RIEBEECK AVENUE PROCEED AND JOIN SHAMROCK STREET DROP OFF AND LOAD, TURN RIGHT INTO JOHAN RISSIK STREET DROP OFF, TURN LEFT INTO VICTORIA STREET DROP OFF, TURN LEFT INTO KNOX STREET DROP OFF, TURN RIGHT INTO RAILWAY STREET DROP OFF, TURN LEFT INTO GERMISTON TAXI RANK DROP OFF AND LOAD. RETURN BACK THE SAME ROUTE TO TEMBISA THITENG TAXI RANK.

| 1) AOGPGP0119461 2) KC NHATE 8010050828087 6 | 27628 BARCELONA EXT 27, BENONI, EKURHULENI, 1520 Benoni Taxi Association |
|---|--|
| 4) not available New OL | 5) 1 x 13 (Seating) |
| 6) | Gazette Number: EKU - New OL Exp 05 (04 Jul 2016) |

7.1.) Proposed List of Routes

7.1.1.) Minibus taxi-type service

7.1.1.1. BENONI STATION TAXI RANK (Origin), Groblersdal (Groblersdal) (Destination) -GPEMM(BTALD)0169(1000P15201NM10198865)FROM BENONI STATION TAXI RANK LOAD, TURN LEFT INTO LUTON ROAD, TURN LEFT INTO LIVERPOOL ROAD, TURN RIGHT INTO HARPUR AVENUE, TURN RIGHT INTO VOORTREKKER STREET, TURN LEFT INTO R23, PROCEED STRAIGHT AND JOIN SNAKE ROAD, PROCEED STRAIGHT AND JOIN PRETORIA ROAD R25 (BAPSFONTEIN), PROCEED STRAIGHT AND PASS BRONKHORSPRUIT, PAS VERENA, PROCEED STRAIGHT AND PASS DENNILTON .TURNRIGHTITNO R25, PROCEED STRAIGHT AND JOIN VAN RIEBEECK STREET, TURN RIGHT INTO VOORTREKKER STREET, TURN LEFT INTO KLIP STREET INTO GROBLERSDAL TAXI RANK DROP OFF AND LOAD AND RETURN BACK SAME ROUTE TO BENONI STATION TAXI RANK.

7.1.1.2. DUNSWART STATION TAXI RANK (Origin), SIYABUSWA TAXI RANK (Destination) -GPEMM(BTALD)0166(1001JS10024O10198864)FROM DUNSWART STATION TAXI RANK LOAD, TURN LEFT COMMISSIONER STREET, TURN RIGHT INTO MAIN REEF ROAD PROCEED STRAIGHT AND JOIN PRINCESS AVENUE, PROCEED STRAIGHT AND JOIN NEW MODDER ROAD,TURN LEFT INTO SNAKE ROAD,PROCEED STRAIGHT AND JOIN PRETORIA ROAD, PROCEED STRAIGHT AND JOIN BAPSFONTAIN R25, TURN LEFT INTO EKANDUSTRIA R568,PROCEED STRAIGHT AND PASS KWA-MHLANGA, PROCEED STRAIGHT AND PASS VAALBANK TURN RIGHT INTO MAPHOHLA INTO SIYABUSWA TAXI RANK DROP OFF AND LOAD AND RETURN BACK SAME ROUTE TO DUNSWART STATION TAXI RANK.

7.1.1.3. DUNSWART STATION TAXI RANK (Origin), Dennilton (Greater Groblersdal Rural) (Destination) -GPEMM(BTALD)0145(1001JS5200UX10198863)FROM DUNSWART STATION TAXI RANK LOAD, TURN LEFT INTO COMMISIONER STREET,TURN RIGHT INTO MAIN REEF,PROCEED STRAIGHT INTO PRINCESS, PROCEED STRAIGHT AND JOIN NEW MODDER ROAD,TURN LEFT INTO SNAKE ROAD,INTO PRETORIA ROAD, PROCEED STRAIGHT INTO R25 (BAPSFONTEIN),PROCEED STRAIGHT AND PASS BRONKHORSTPRUIT,PROCEED STRAIGHT AND PASS VERENA DROP OFF ALONG THE ROUTE,PROCEED STRAIGHT INTO DENNILTON, TURN RIGHT INTO DENNILTON TAXI RANK DROP OFF AND LOAD AND RETURN SAME ROUTE TO DUNSWART STATION AXI RANK.

7.1.1.4. Daveyton Central (Daveyton Central) (Origin), Burgersfort Taxi Rank (Destination) -GPEMM(BTALD)0147(1000P85000ZA10198850)FROM DAVEYTON CBD TAXI RANK LOAD ,TURN RIGHT INTO EISELEN STREET,PROCEED STRAIGHT AND JOIN HEALD STREET, TURN RIGHT INTO KINGSWAY STREET, TURN LEFT INTO PAUL KRUGER ROAD R51, TURN LEFT INTO N12 WITBANK, PROCEED STRAIGHT AND JOIN N4,PROCEED STRAIGHT AND PASS TOLL GATE,TURN LEFT INTO VAN DYKSDRIFT,TURN RIGHT INTO HOSPITAL ROAD,PROCEED STRAIGHT INTO CHURCH STREET,TURN RIGHT INTO COWAN NTULI STREET,TURN LEFT INTO MEYER STREET,PROCEED STRAIGHT INTO R555,PROCEED STRAIGHT AND PASS

STEELPOORT, TURN RIGHT INTO R555, TURN LEFT INTO BURGESFORT TAXI RANK DROP OFF AND LOAD AND RETURN BACK SAME ROUTE TO DAVEYTON CBD TAXI RANK.

- 7.1.1.5. Daveyton Central (Daveyton Central) (Origin), Bushbuckridge (Bushbuckridge Rural) (Destination) -GPEMM(BTALD)0144(1000P8820AMP10198781)FROM DAVEYTON CBD TAXI RANK LOAD ,TURN RIGHT INTO EISELEN STREET,PROCEED STRAIGHT AND JOIN HEALD STREET, TURN RIGHT INTO KINGSWAY STREET, TURN LEFT INTO PAUL KRUGER ROAD R51, TURN LEFT INTO N12 WITBANK, PROCEED STRAIGHT AND JOIN N4,TURN LEFT INTO R40 WHITE RIVER,DROP OFF ALONG THE ROUTE,PROCEED STRAIGHT WITH R40 TO HAZYVIEW DROP OFF,PROCEED STRAIGHT INTO PAULIAN DRO OFF,PROCEED STRAIGHT WITH R40 TO BUSHBUCKRIDGE TAXI RANK DROP OFF AND LOAD AND RETURN BACK SAME ROUTE TO DAVEYTON CBD TAXI RANK.
- 7.1.1.6. BENONI STATION TAXI RANK (Origin), Kwamhlanga (Kwamahlanga) (Destination) -GPEMM(BTALD)0101(1000P18201D610198778)FROM BENONI STATION TAXI RANK LOAD, PROCEED STRAIGHT INTO LUTON ROAD, TURN LEFT INTO LIVERPOOL ROAD, TURN RIGHT INTO HARPUR AVENUE, TURN RIGHT INTO VOORTREKKER STREET, TURN LEFT INTO RANGEVIEW ROAD, PROCEED STRAIGHT AND JOIN SNAKE ROAD, PROCEED STRAIGHT AND JOIN PRETORIA ROAD, PROCEED STRAIGHT AND JOIN R25, BAPSFONTEIN ROAD, TURN LEFT INTO R568, PROCEED STRAIGHT INTO EKANGALA DROP OFF ALONG THE ROUTE, PROCEED STRAIGHT INTO KWAMHLANGA DROP OFF ALONG THE ROUTE, PROCEED STRAIGHT AND TURN RIGHT INTO KWA MHLANGA TAXI RANK DROP OFF AND LOAD AND RETURN BACK SAME ROUTE TO BENONI STATION TAXI RANK.
- 7.1.1.7. Benoni Taxi Rank (Origin), Leporogong(Lebowakgomo) (Lepelle-Nkumpi Rural) (Destination) -GPEMM(BTALD)0138B(1000XP520ALB10198777)FROM BENONI STATION TAXI RANK LOAD,ITURN LEFT INTO LUTON ROAD,TURN LEFT INTO LIVERPOOL ROAD, TURN RIGHT INTO HAPUR AVENUE,TURN LEFT INTO BUNYAN STREET,PROCEED STRAIGHT AND JOIN GREAT NORTH, TURN RIGHT INTO HIGH ROAD,TURN RIGHT INTO R21,OFF-RAMP AND TURN RIGHT INTO N1, OFF-RAMP AND TURN RIGHT INTO SETTLERS, PROCEED STRAIGHT AND PASS ROADTAN, ZEBEDIELA, GROOTHOEK, TURN RIGHT TO LEBOWA-KGOMO, HABAKUK CHIKOANE TAXI RANK DROP OFF AND LOAD AND RETURN BACK SAME ROUTE TO BENONI STATION TAXI RANK.
- 7.1.1.8. BENONI STATION TAXI RANK (Origin), Polokwane Indian Centre Taxi rank (Destination) -GPEMM(BTA-LD)0137(1000P150023G10198710)BENONI STATION TAXI RANK TO POLOKWANE TAXI RANK FROM BENONI STATION TAXI RANK LOAD,TURN RIGHT INTO LUTON ROAD,TURN LEFT INTO LIVERPOOL STREET,TURN RIGHT INTO HARPUR STREET,TURN LEFT INTO BUNYAN STREET,PROCEED STRAIGHT AND JOIN GREAT NORTH,TURN RIGHT INTO HIGH ROAD,PROCEED STRAIGHT AND JOIN R23,TURN RIGHT INTO R21,OFF RAMP INTO NI NORTH,TURN LEFT INTO R101,PROCEED STRAIGHT AND PASS NABOOMSPRUIT,POTGIETERRUS,PROCEED STRAIGHT WITH R101, PROCEED STRAIGHT INTO POLOKWANE TOWNLANDS,TURN RIGHT INTO POLOKWANE TAXI RANK DROP OFF AND LOAD AND RETURN BACK SAME ROUTE TO BENONI STATION TAXI RANK.
- 7.1.1.9. DAVEYTON CENTRAL TAXI RANK (Origin), ETWATWA EAST LASVEGAS TAXI RANK (Destination) -GPEMMBTA0158(1000P61001JI00051307)FROM DAVEYTON MAIN TAXI RANK LOAD, TURN LEFT INTO EISELEN STREET,TURN RIGHT INTO EISELEN STREET,TURN LEFT INTO KOPPIE MOTIBANG STREET DROP OFF AND LOAD,PROCEED STRAIGHT INTO LONDON CITY STREET DROP OFF AND LOAD,TURN LEFT INTO NGUNGUNYANE STREET DROP OFF AND LOD,TURN RIGHT ITO EMPILWENI STREET DROP OFF AND LOAD,PROCEED STRAIGHT INTO STATION STREET DROP OFF AND LOAD,TURN LEFT INTO EISELEN STREET DROP OFF AND LOAD,TURN LEFT INTO CHRIS HANI DRIVE DROP OFF AND LOAD, TURN RIGHT INTO MADIKIZELA ROAD DROP OFF AND LOAD,TURN RIGHT INTO GUINEA FOUL STREET DROP OFF AND LOAD,PROCEED STRAIGHT INTO MAIN STREET DROP OFF AND LOAD,TURN LEFT INTO EISELEN STREET DROP OFF AND LOAD TURN RIGHT INTO GUINEA FOUL STREET DROP OFF AND LOAD,PROCEED STRAIGHT INTO MAIN STREET DROP OFF AND LOAD,TURN LEFT INTO EISELEN STREET DROP OFF AND LOAD TURN RIGHT INTO ETWATWA EAST (LASVEGAS) TAXI RANK DROP OFF AND LOAD AND RETURN BACK SAME ROUTE TO DAVEYTON MAIN TAXI RANK.
- 7.1.1.1 DAVEYTON MAIN TAXI RANK (Origin), PRETORIA LONG DISTANCE TAX RANK (Destination) -GPEMMBTA0156(1000P81001FJ10051306)FROM DAVEYTON TAXI RANK LOAD,PROCEED STRAIGHT INTO EISELEN STREET,TURN LEFT INTO TURTON STREET,PROCEED STRAIGHT INTO LURRIE ROAD,TURN RIGHT INTO KERK STREET,TURN LEFT INTO GELDENHUIS STREET R32,PROCEED STRAIGHT INTO BIRCH ROAD,PROCEED STRAIGHT AND JOIN ELMA ROAD,PROCEED STRAIGHT AND JOIN THIRD STREET,TURN RIGHT INTO R23,TURN RIGHT INTO R21,PROCEED STRAIGHT INTO MANDELA DRIVE,TURN LEFT INTO BOSMAN STREET,PROCEED STRAIGHT INTO PRETORIA LONG DISTANCE TAXI RANK DROP OFF AND LOAD,AND RETURN BACK SAME ROUTE TO DAVEYTON TAXI RANK.
- 7.1.1.1 BARCELONA TAXI RANK (Origin), RYNFIELD TEMPORARY ALLOCATED TAXI RANK (Destination) -GPEMMBTA0155(1000PD1203E900051305)FROM BARCELONA TAXI RANK LOAD, PROCEED STRAIGHT INTO MORGAN MTEBATEBA ROAD, PROCEED STRAIGHT INTO DURANT ROAD, PROCEED STRAIGHT INTO SPRINGS

ROAD DROP OFF AND LOAD, TURN LEFT INTO PRETORIA ROAD DROP OFF AND LOAD, PROCEED STRAIGHT INTO HASSIE PARK IN RYNFIELD DROP OFF AND LOAD AND RETURN BACK SAME ROUTE TO BARCELONA TAXI RANK.

- 7.1.1.1 DAVEYTON MAIN TAXI RANK (Origin), SPRINGS STATION MAIN TAXI RANK (Destination) -GPEMMBTA0142(1000P81000OS00051301)FROM DAVEYTON STATION TAXI RANK LOAD,TURN RIGHT INTO EISELEN STREET, PROCEED STRAIGHT INTO HEALD ROAD,TURN RIGHT INTO KINGSWAY ROAD,TURN LEFT INTO R51 PAUL KRUGER ROAD,TURN LEFT INTO FOURTH AVENUE DROP OFF AND LOAD,TURN RIGHT INTO FIRST AVENUE DROP OFF AND LOAD,TURN LEFT INTO FIRST STREET DROP OFF AND LOAD,PROCEED STRAIGHT INTO SPRINGS STATION TAXI RANK DROP OFF AND LOAD AND RETURN BACK SAME ROUTE TO DAVEYTON MAIN TAXI RANK.
- 7.1.1.1 NORTHMEAD MALL TAXI RANK (Origin), DAVEYTON MAIN TAXI RANK (Destination) -GPEMMBTA0139(1000J41000P800051300)FROM NORTHMEAD MALL TAXI RANK LOAD, PROCEED STRAIGHT INTO SECOND STREET, TURN LEFT INTO FIFTH STREET, TURN RIGHT INTO SNAKE ROAD, TURN LEFT INTO N12. OFF-RAMP AND TURN LEFT INTO R51 PAUL KRUGER ROAD, TURN RIGHT INTO KINGSWAY ROAD, TURN LEFT INTO HEALD ROAD DROP OFF AND LOAD, TURN LEFT INTO PASWANE STREET DROP OFF AND LOAD, TURN LEFT INTO NGOMANE STREET DROP OFF AND LOAD TURN RIGHT INTO SEHOKO STREET DROP OFF AND LOAD, PROCEED STRAIGHT INTO SIGALO STREET DROP OFF AND LOAD ALONG THE ROUTE, PROCEED STRAIGHT INTO TONGA STREET DROP 0FF ALONG THE ROUTE , PROCEED STRAIGHT INTO RAMZA STREET DROP OFF AND LOAD ALONG THE ROUTE PROCEED STRAIGHT INTO DUNGENI STREET DROP OFF AND LOAD ALONG THE ROUTE, TURN RIGHT INTO GUMEDE STREETDROP OFF AND LOAD ALONG THE ROUTE, PROCEED STRAIGHT INTO TURTON STREET DROP OFF AND LOAD, PROCEED STRAIGHT INTO MOCKE STREET DROP OFF AND LOAD ALONG THE ROUTE, PROCEED STRAIGHT INTO EISELEN STREET DROP OFF AND LOAD, TURN RIGHT INTO SEVISO STREET DROP OFF AND LOAD, TURN RIGHT INTO MOLOKO STREET DROP OFF AND LOAD, TURN RIGHT INTO INAMA STREET DROP OFF AND LOAD, TURN LEFT INTO EISELEN STREET DROP OFF AND LOAD ALONG THE ROUTE, PROCEED STRAIGHT INTO DAVEYTON MAIN TAXI RANK DROP OFF AND LOAD AND RETURN BACK SAME ROUTE TO NORTHMEAD MALL TAXI RANK.
- 7.1.1.1 DAVEYTON MAIN TAXI RANK (Origin), MAMELODI DENNEBOOM TAXI RANK (Destination) -GPEMMBTA0136(1000P81000PM10051299)FROM DAVEYTON MAIN TAXI RANK LOAD, TURN LEFT INTO EISELEN STREET, TURN LEFT INTO TURTON STREET PROCEED STRAIGHT AND JOIN LURRIE ROAD, TURN RIGHT INTO KERK STREET, TURN LEFT INTO GELDENHUIS ROAD, TURN RIGHT INTO R25 BAPSFONTEIN ROAD, TURN LEFT INTO WAPADRAND LYNWOOD ROAD, PROCEED STRAIGHT INTO SIMON VERMOOD ROAD, TURN RIGHT INTO WATLOO ROAD TURN RIGHT INTO TSAMAYA ROAD, TURN RIGHT INTO MAMELODI DENNEBOOM TAXI RANK DROP 0FF AND LOAD AND RETURN BACK SAME TO DAVEYTON MAIN TAXI RANK.
- 7.1.1.1 LAS VEGAS TAXI RANK (ETWATWA) (Origin), ATLAS TAXI RANK (Destination) -GPEMMBTA0135(1000PE1205LI00051298)FROM LASVEGAS TAXI RANK(ETWATWA) LOAD, TURN LEFT INTO EISELEN STREET, TURN RIGHT INTO MADIKIZELA STREET, TURN RIGHT INTO HOLLFONTEIN ROAD, TURN RIGHT INTO N12, OFF RAMP AND TURN RIGHT INTO ATLAS ROAD DROP OFF AND LOAD, TURN RIGHT INTO FINCH ROAD, TURN LEFT INTO FINCH ROADAT ATLAS TAXI RANK DROP OFF AND LOAD AND RETURN BACK SAME ROUTE TO LASVEGAS TAXI RANK(ETWATWA).
- 7.1.1.1 ETWATWA WEST TAXI RANK (Origin), BENONI TRAFFIC CIRCLE CORNER OF LIVERPOOL, BIRNMINGHAM & READING STREET (Destination) GPEMMBTA0116A1(1001JI1000XP00051288)FROM BARCELONA TAXI RANK LOAD,PROCEED STRAIGHT INTO ETWATWA WEST TAXI RANK LOAD,PROCEED STRAIGHT INTO KOPIE MOTEBANG AVENUE,TURN RIGHT INTO HOLLFONTEIN ROAD,TURN RIGHT INTO N12,OFF RAMP INTO TOM JONES,TURN RIGHT INTO HARPUR STREET DROP OFF AND LOAD,TURN LEFT INTO LIVERPOOL STREET DROP OFF AND LOAD ,TURN LEFT INTO BIRMINGHAM ROAD DROP OFF AND LOAD,PROCEED STRAIGHT INTO BIRMINGHAM ROAD DROP OFF AND LOAD,PROCEED STRAIGHT INTO TRAFFIC CIRCLE AT BIRMINGHAM,LIVERPOOL AND READING STREET DROP OFF AND LOAD AND RETURN BACK SAME ROUTE TO ETWATWA WEST TAXI RANK.
- 7.1.1.1 LAKESIDE TAXI RANK (Lake Side Mall) (Origin), FOURWAY STOP BP GARAGE TEMPORARY ALLOCATED TAXI RANK (BAPSFONTEIN) (Destination) - GPEMMBTA0110(1000P21000P800051282)FROM BENONI LAKESIDE TAXI RANK LOAD, TURN RIGHT INTO VOORTREKKER STREET, PROCEED AND JOIN SEVENTH STREET, TURN RIGHT INTO FIFTH STREET, TURN LEFT INTO PRETORIA ROAD, PROCEED STRAIGHT INTO BAPSFONTEIN FOURWAY STOP BP GARAGE TEMPORARY ALLOCATED TAXI RANK DROP OFF AND LOAD AND RETURN BACK SAME ROUTE TO BENONI LAKESIDE TAXI RANK.
- 7.1.1.1 DAVEYTON CENTRAL TAXI RANK (Origin), FARAMEYER HOSPITAL ROAD TAXI RANK (Destination) -GPEMMBTA0108(1000P81000KP00051280)FROM DAVEYTON CENTRAL TAXI RANK LOAD,PROCEED STRAIGHT INTO TURTON STREET,PROCEED STRAIGHT AND JOIN LURRIE ROAD,TURN LEFT INTO KERK STREET,PROCEED STRAIGHT INTO KINGSWAY ROAD, TURN RIGHT INTO PUTFONTEIN, PROCEED STRAIGHT INTO N12,TURN LEFT INTO TOM JONES STREET,TURN RIGHT INTO GREAT NORTH ROAD,TURN LEFT INTO MAIN ROAD,TURN RIGHT INTO BAILEY ROAD,PROCEED STRAIGHT AND JOIN MERCURY STREET,TURN RIGHT INTO SOUTHY STREET,PROCEED STRAIGHT INTO KEI STREET,PROCEED STRAIGHT INTO HOSPITAL ROAD TURN LEFT INTO HOSPITAL TAXI RANK DROP OFF AND LOAD AND RETURN BACK SAME ROUTE TO

DAVEYTON CENTRAL TAXI RANK.

- 7.1.1.1 ETWATWA WEST TAXI RANK (Origin), DUNSWART STATION TAXI RANK (Destination) -GPEMMBTA0107A1(1001JI1000J300051279)FROM BARCELONA TAXI RANK LOAD,PROCEED STRAIGHT INTO TWATWA WEST TAXI RANK LOAD,PROCEED STRAIGHT INTO KOPIE MOTEBANG AVENUE,TURN RIGHT INTO HOLLFONTEIN ROAD,TURN RIGHT INTO N12,OFF RAMP INTO ATLAS ROAD, TURN RIGHT INTO COMMISIONER STREET,PROCEED STRAIGHT INTO DUNSWARD STATION TAXI RANK DROP OFF AND LOAD AND RETURN BACK SAME ROUTE TO TWATWA WEST TAXI RANK.
- 7.1.1.2 ETWATWA EAST LASVEGAS TAXI RANK (Origin), DUNSWART STATION TAXI RANK (Destination) -GPEMMBTA0107(1001JI1000J200051278)FROM ETWATWA EAST LASVEGAS TAXI RANK LOAD,PROCEED STRAIGHT INTO EISELEN STREET,TURN RIGHT INTO MADIKIZELA STREET,PROCEED STRAIGHT AND TURN RIGHT INTO HOLLFONTEIN ROAD,TURN RIGHT INTO N12,OFF RAMP INTO ATLAS ROAD,TURN RIGHT INTO COMMISIONER STREET,PROCEED STRAIGHT INTO DUNSWARD STATION TAXI RANK DROP OFF AND LOAD AND RETURN BACK SAME ROUTE TO THWATHWA EAST LASVEGAS TAXI RANK.
- 7.1.1.2 ETWATWA WEST TAXI RANK (Origin), HOSPITAL ROAD TAXI RANK (NORTHMEAD) (Destination) -GPEMMBTA0106A1(1001JI1000KP00051277)FROM BARCELONA TAXI RANK LOAD,PROCEED STRAIGHT INTO ETWATWA WEST TAXI RANK LOAD,PROCEED STRAIGHT INTO KOPIE MOTEBANG AVENUE,TURN RIGHT INTO HOLLFONTEIN ROAD,TURN RIGHT INTO N12,OFF RAMP INTO SNAKE ROAD,TURN RIGHT INTO PRETORIA ROAD,TURN LEFT INTO 11TH STREET,TURN RIGHT INTO O'LLERYMEIL STREET DROP- OFF AND LOAD,PROCEED STRAIGHT INTO STOCKROS STREET,DROP OFF AND LOAD,PROCEED STRAIGHT INTO HANNEKOM STREET DROP OFF AND LOAD ALONG THE ROUTE,PROCEED STRAIGHT INTO OAKS STREET DROP OFF AND LOAD ALONG THE ROUTE,PROCEED STRAIGHT INTO OFF ALONG THE ROUTE,PROCEED STRAIGHT INTO HOSPITAL ROAD DROP OFF,PROCEED STRAIGHT INTO WEBB STREET DROP OFF,PROCEED STRAIGHT INTO HOSPITAL ROAD TAXI RANK DROP OFF AND LOAD AND RETURN BACK SAME ROUTE TO ETWATWA WEST TAXI RANK.
- 7.1.1.2 ETWATWA EAST LASVEGAS TAXI RANK (Origin), HOSPITAL ROAD TAXI RANK (NORTHMEAD) (Destination) -GPEMMBTA0106(1001JI1000KP00051276)FROM ETWATWA EAST LASVEGAS TAXI RANK LOAD,PROCEED STRAIGHT INTO EISELEN STREET, TURN RIGHT INTO MADIKIZELA STREET,TURN RIGHT INTO HOLLFONTEIN ROAD TURN RIGHT INTO N12,OFF RAMP INTO SNAKE ROAD ,TURN RIGHT INTO PRETORIA ROAD,TURN LEFT INTO 11TH STREET,TURN RIGHT INTO O'LLERYMEIL STREET DROP- OFF AND LOAD,PROCEED STRAIGHT INTO STOCKROS STREET,DROP OFF AND LOAD,PROCEED STRAIGHT INTO HANNEKOM STREET DROP OFF AND LOAD ALONG THE ROUTE,PROCEED STRAIGHT INTO OAKS STREET DROP OFF AND LOAD ALONG THE ROUTE,PROCEED STRAIGHT INTO GREAT NORTH ROAD DROP OFF ALONG THE ROUTE,PROCEED STRAIGHT INTO HOSPITAL ROAD DROP OFF,PROCEED STRAIGHT INTO WEBB STREET DROP OFF,PROCEED STRAIGHT INTO HOSPITAL ROAD TAXI RANK DROP OFF AND LOAD AND RETURN BACK SAME ROUTE TO ETWATWA EAST LASVEGAS TAXI RANK.
- 7.1.1.2 BARCELONA TAXI RANK & ETWATWA WEST TAXI RANK (Origin), HOSPITAL ROAD TAXI RANK (FARAMEYER) (Destination) - GPEMMBTA0105A1(1000PD1000KP00051275)FROM BARCELONA TAXI RANK LOAD,PROCEED STRAIGHT INTO ETWATWA WEST TAXI RANK LOAD,PROCEED STRAIGHT INTO KOPIE MOTEBANG AVENUE,TURN RIGHT INTO HOLLFONTEIN ROAD,TURN RIGHT INTO N12,OFF RAMP INTO TOM JONES,TURN RIGHT INTO GREAT NORTH ROAD,TURN LEFT INTO MAIN STREET,TURN RIGHT INTO BAYLEY STREET,PROCEED STRAIGHT INTO SOUTHY STREET,PROCEED STRAIGHT INTO KEI ROAD,TURN LEFT INTO HOSPITAL ROAD TAXI RANK DROP OFF AND LOAD AND RETURN BACK SAME ROUTE TO THWATHWA EAST LASVEGAS TAXI RANK.
- 7.1.1.2 ETWATWA EAST LASVEGAS TAXI RANK (Origin), HOSPITAL ROAD TAXI RANK (FARAMEYER) (Destination) -GPEMMBTA0105(1001JI1000KP00051274)FROM ETWATWA EAST LASVEGAS TAXI RANK LOAD,PROCEED STRAIGHT EISELEN STREET,TURN RIGHT INTO MADIKIZELA STREET ,PROCEED STRAIGHT AND TURN RIGHT INTO HOLLFONTEIN ROAD,TURN RIGHT INTO N12,OFF RAMP INTO TOM JONES,TURN RIGHT INTO GREAT NORTH ROAD,TURN LEFT INTO MAIN STREET,TURN RIGHT INTO BAYLEY STREET,PROCEED STRAIGHT INTO SOUTH STREET,PROCEED STRAIGHT INTO KEI ROAD,TURN LEFT INTO HOSPITAL ROAD TAXI RANK DROP OFF AND LOAD AND RETURN BACK SAME ROUTE TO THWATHWA EAST LASVEGAS TAXI RANK.
- 7.1.1.2 SEYISO & EISELEN STREET TEMPORARY ALLOCATED TAXI RANK (DAVEYTON) (Origin), BENONI TRAFFIC CIRCLE CORNER OF LIVERPOOL, BIRNMINGHAM & READING STREET (Destination) GPEMMBTA0104(1000P81000XP00051273)FROM SEYISO & EISELEN TEMPORARY ALLOCATED TAXI RANK LOAD, TURN RIGHT INTO MOCKE STREET, TURN RIGHT5 INTO EISELEN STREET, PROCEED STRAIGHT INTO HEALD STREET, PROCEED STRAIGHT INTO DAVEYTON ROAD, TURN RIGHT INTO NEW MODDER ROAD, TURN RIGHT INTO AMPHILL AVENUE DROP OFF AND LOAD ALONG THE ROUTE, PROCEED STRAIGHT INTO KIMBOLTON ROAD DROP OFF ANHD LOAD ALONG THE ROUTE, PROCEED STRAIGHT INTO LUVERPOOL ROAD, TURN RIGHT INTO LUTON ROAD DROP OFF AND LOAD ALONG THE ROUTE, PROCEED STRAIGHT AND TURN LEFT INTO BIRMINGHAM ROAD DROP OFF AND LOAD ALONG THE ROUTE PROCEED STRAIGHT AND TURN LEFT INTO BIRMINGHAM ROAD DROP OFF AND LOAD ALONG THE ROUTE DAVEY ON ROAD, TURN RIGHT INTO KIMBOLTON ROAD DROP OFF AND LOAD ALONG THE ROUTE PROCEED STRAIGHT AND TURN LEFT INTO BIRMINGHAM ROAD DROP OFF AND LOAD ALONG THE ROUTE PROCEED STRAIGHT AND TURN LEFT INTO BIRMINGHAM ROAD DROP OFF AND LOAD ALONG THE ROUTE PROCEED STRAIGHT INTO TRAFRIC CIRCLE CORNER OF LIVERPOOL, BIRMINGHSAM AND READING STREET DROP OFF AND LOAD AND RETRUN BACK SAME ROUTE TO SEYISO & EISELEN TEMPORARY ALLOCATED TAXI RANK. ORIGIN & DESTINATION VISA VERSA???????

- 7.1.1.2 LAKESIDE TAXI RANK (Lake Side Mall) (Origin), SEYISO & EISELEN STREET TEMPORARY ALLOCATED TAXI RANK (DAVEYTON) (Destination) - GPEMMBTA0103A4(1000P21000P800051271)FROM TEMPORARY ALLOCATED TAXI RANK NEXT TO LAKESIDE MALL LOAD, TURN LEFT INTO VOORTREKKER STREET, TURN LEFT INTO KEMPSTON STREET, TURN RIGHT INTO WILLSTEAD STREET, TURN LEFT INTO PRINCESS STREET, PROCEED STRAIGHT AND JOIN NEW MODDE ROAD, TURN LEFT INTO DAVEYTON ROAD, PROCEED STRAIGHT INTO HEALD STREET DROP OFF AND LOAD, PROCEED STRAIGHT AND JOIN EISELEN STREET, TURN LEFT INTO MOCKE STREET DROP OFF AND LOAD, PROCEED STRAIGHT AND TURN LEFT INTO EISELEN STREET, PROCEED STRAIGHT INTO SEYISO AND EISELEN TEMPORARY ALLOCATED TAXI RANK DROP OFF AND LOAD, AND RETURN BACK SAME ROUTE TO LAKESIDE TAXI RANK.
- 7.1.1.2 LAKESIDE TAXI RANK (Lake Side Mall) (Origin), SEYISO & EISELEN STREET TEMPORARY ALLOCATED TAXI RANK (DAVEYTON) (Destination) - GPEMMBTA0103A2(1000P21000P800051268)FROM TEMPORARY ALLOCATED TAXI RANK NEXT TO LAKESIDE MALL IN BENONI LOAD,TURN LEFT INTO VOORTREKKER STREET,TURN LEFT INTO KEMPSTON STREET,TURN RIGHT INTO WILLSTEAD STREET,TURN LEFT INTO PRINCESS STREET,PROCEED STRAIGHT AND JOIN NEW MODDER ROAD,TURN LEFT INTO DAVEYTON ROAD,PROCEED STRAIGHT INTO HEALD STREET DROP OFF AND LOAD,PROCEED STRAIGHT INTO MATHEWSON STREET DROP OFF AND LOAD,TURN LEFT INTO PHASWANA STREET DROP OFF AND LOAD,PROCEED STRAIGHT AND TURN RIGHT INTO SEHOKO STREET DROP OFF AND LOAD,PROCEED STRAIGHT INTO THONGA STREET,DROP OFF AND LOAD, PROCEED STRAIGHT INTO RHAMZA STREET DROP OFF AND LOAD,PROCEED STRAIGHT AND TURN RIGHT INTO GUMEDE STREET DROP- OFF AND LOAD,TURN LEFT INTO MOCKE STREET DROP OFF AND LOAD, PROCEED STRAIGHT INTO RHAMZA STREET DROP OFF AND LOAD,PROCEED STRAIGHT AND TURN RIGHT INTO GUMEDE STREET DROP- OFF AND LOAD,TURN LEFT INTO MOCKE STREET DROP OFF AND LOAD,TURN LEFT INTO EISELEN STREET DROP-OFF AND LOAD,ROCEED STRAIGHT INTO EISELEN STREET TEMPORARY ALLOCATED TAXI RANK DROP OFF AND LOAD AND RETURN BACK SAME ROUTE TO LAKESIDE MALL TAXI RANK(BENONI).
- 7.1.1.2 DAVEYTON MAIN TAXI RANK (Origin), APEX-INDUSTRIES TAXI RANK (Destination) -GPEMMBTA0130(1000J11000P500051009)FROM DAVEYTON TAXI RANK LOAD,TURN RIGHT INTO EISELEN STREET, PROCEED STRAIGHT INTO HEALD STREET,PROCEED STRAIGHT INTO DAVEYTON ROAD,TURN LEFT INTO MAIN REEF ROAD,TURN RIGHT INTO APEX ROAD DROP OFF AND LOAD,TURN LEFT INTO DE TROIT ROAD,TURN RIGHT INTO APEX STREET,IN APEX INDUSTRIES DROP OFF AND LOAD AND RETURN BACK SAME ROUTE TO DAVEYTON TAXI RANK.
- 7.1.1.2 BENONI STATION TAXI RANK (Origin), OAKMORE STATION TAXI RANK (Destination) -GPEMMBTA0129(1000P81000OS00051007)FROM BENONI STATION TAXI RANK LOAD, TURN LEFT INTO LURTON ROAD, TURN LEFT INTO LIVERPOOL ROAD, TURN RIGHT INTO HARPUR AVENUE, TURN LEFT INTO BUNYAN STREET, PROCEED STRAIGHT INTO GREAT NORTH ROAD, TURN RIGHT INTO HIGH ROAD, PROCEED STRAIGHT INTO R23, TURN RIGHT INTO WORTHS STREET, TURN LEFT INTO OAKMORE STATION TAXI RANK DROP OFF AND LOAD AND RETURN BACK SAME ROUTE TO BENONI STATION TAXI RANK.
- 7.1.1.3 BENONI STATION TAXI RANK (Origin), KEMPTON PARK STATION TAXI RANK (Destination) -GPEMMBTA0128(1000J41000P800051006)FROM BENONI STATION TAXI RANK LOAD,TURN LEFT INTO LURTON ROAD,TURN LEFT INTO LIVERPOOL ROAD,TURN RIGHT INTO HAPUR AVENUE,TURN LEFT INTO BUNYAN STREET ,PROCEED STRAIGHT INTO GREAT NORTH ROAD, POMONA M32,TURN LEFT INTO ALBERTROSS ROAD,TURN RIGHT INTO LANGHOVEN STREET,TURN LEFT INTO CENTRAL AVENUE, TURN LEFT INTO PRETORIA ROAD,TURN RIGHT INTO KEPMTON PARK STATION TAXI RANK DROP OFF AND LOAD AND RETURN BACK SAME ROUTE TO BENONI STATION TAXI RANK.
- 7.1.1.3 BENONI STATION TAXI RANK (Origin), BARCELONA TAXI RANK (Destination) -GPEMMBTA0127(1000P81000PM10051005)FROM BENONI STATION TAXI RANK LOAD, TURN LEFT INTO LURTON ROAD, TURN LEFT INTO LIVERPOOL ROAD, TURN RIGHT INTO HAPUR AVENUE, TURN LEFT INTO BUNYAN STREET, TURN RIGHT INTO N12, OFF-RAMP AND TURN LEFT INTO PUTFONTEIN ROAD DROP OFF AND LOAD, TURN LEFT INTO R51 DROP OFF AND LOAD, PROCEED STRAIGHT INTO DURANT ROAD DROP OFF AND LOAD, PROCEED STRAIGHT INTO MORGAN TEBATABA ROAD DROP OFF AND LOAD, PROCEED STRAIGHT INTO BARCELONA TAXI RANK DROP OFF AND LOAD AND RETURN BACK SAME ROUTE TO BENONI STATION TAXI RANK,
- 7.1.1.3 LAS VEGAS TAXI RANK (ETWATWA) (Origin), ATLASVILLE TAXI RANK (Destination) -GPEMMBTA0126(1000PE1205LI00051004)FROM LASVEGAS TAXI RANK(ETWATWA) LOAD, TURN LEFT INTO EISELEN STREET, TURN RIGHT INTO MADIKIZELA STREET, TURN RIGHT INTO HOLLFONTEIN ROAD, TURN RIGHT INTO N12, OFF RAMP AND TURN RIGHT INTO ATLAS ROAD DROP OFF AND LOAD, TURN RIGHT INTO FINCH ROAD, TURN LEFT INTO FINCH ROAD DROP OFF AND LOAD AND RETURN BACK SAME ROUTE TO ETWATWA TAXI RANK (ETWATWA).
- 7.1.1.3 DAVEYTON CENTRAL TAXI RANK (Origin), ATLASVILLE TAXI RANK (Destination) -GPEMMBTA0125(1000P81205L100051002)FROM DAVEYTON CENTRAL TAXI RANK LOAD, PROCEED STRAIGHT INTO TURTON STREET, PROCEED STRAIGHT AND JOIN LURRIE ROAD, TURN LEFT INTO KERK STREET, TURN LEFT INTO R51 PAUL KRUGER ROAD, DROP OFF AND LOAD, TURN RIGHT INTO BEDFONTEIN ROAD DROP OFF AND LOAD, TURN RIGHT INTO N12, OFF RAMP AND TURN RIGHT INTO ATLAS ROAD DROP OFF AND LOAD ALONG THE ROUTE, TURN RIGHT INTO FINCH ROAD, TURN LEFT INTO ATLAS TAXI RANK DROP OFF AND LOAD AND RETURN BACK SAME ROUTE TO DAVEYTON CENTRAL TAXI RANK.

- 7.1.1.3 LAS VEGAS TAXI RANK (ETWATWA) (Origin), SPRINGS STATION MAIN TAXI RANK (Destination) -GPEMMBTA0124(1000PE1000OS00051000)FROM LASVEGAS TAXI RANK (ETHWATHWA) LOAD, TURN LEFT INTO EISELEN STREET, TURN RIGHT INTO R555, PROCEED STRAIGHT INTO PANSY STREET, PROCEED STRAIGHT INTO MAIN WELGEDACHT DROP OFF AND LOAD, TURN LEFT INTO R29 SPRINGS ROAD DROP OFF AND LOAD, TURN RIGHT INTO SECOND STREET DROP OFF AND LOAD, PROCEED STRAIGHT INTO SPRINGS STATION TAXI RANK DROP OFF AND LOAD AND RETURN BACK SAME ROUTE TO LASVEGAS TAXI RANK(ETHWATHWA).
- 7.1.1.3 DUNSWART STATION TAXI RANK (Origin), ATLAS TAXI RANK (Destination) -GPEMMBTA0123(1000P81000J400050998)FROM DUNSWART STATION TAXI RANK LOAD, TURN LEFT INTO COMMISIONER STREET, TURN RIGHT INTO MAIN REEF ROAD, TURN LEFT INTO EDWARD STREET DROP OFF AND LOAD, TURN RIGHT INTO SUNNYSIDE STREET DROP OFF AND LOAD, TURN RIGHT INTO LAKEFIELD ROAD DROP OFF AND LOAD, PROCEED STRAIGHT INTO MAIN REEF ROAD DROP OFF AND LOAD , TURN LEFT INTO FUELED STREET DROP OFF AND LOAD, PROCEED STRAIGHT INTO MAIN REEF ROAD DROP OFF AND LOAD , TURN LEFT INTO FUELED STREET DROP OFF AND LOAD, PROCEED STRAIGHT INTO MERCURY STREET DROP OFF AND LOAD, PROCEED STRAIGHT INTO ATLAS TAXI RANK DROP OFF AND LOAD AND RETURN BACK SAME ROUTE TO DUNSWART STATION TAXI RANK.
- 7.1.1.3 BENONI STATION TAXI RANK (Origin), OAKMOOR A (OAKMOOR STATION) (Destination) -GPEMMBTA0121(1000P11000J00050997)FROM BENONI STATION TAXI RANK LOAD,TURN LEFT INTO LURTON ROAD,TURN LEFT INTO LIVERPOOL ROAD, TURN RIGHT INTO HARPUR AVENUE,TURN LEFT INTO BUNYAN STREET, PROCEED STRAIGHT INTO GREAT NORTH ROAD,TURN RIGHT INTO HIGH ROAD,PROCEED STRAIGHT INTO R23,TURN RIGHT INTO WORTHS STREET,TURN LEFT INTO OAKMORE STATION TAXI RANK DROP OFF AND LOAD AND RETURN BACK SAME ROUTE TO BENONI STATION TAXI RANK.
- 7.1.1.3 LAKESIDE TAXI RANK (Lake Side Mall) (Origin), SEYISO & EISELEN STREET TEMPORARY ALLOCATED TAXI RANK (DAVEYTON) (Destination) - GPEMMBTA0103(1384361A2UYM00050996)FROM TEMPORARY ALLOCATED TAXI RANK NEXT TO LAKESIDE MALL IN BENONI LOAD, TURN LEFT INTO VOORTREKKER STREET, TURN LEFT INTO KEMPSTON STREET, TURN RIGHT INTO WILLSTEAD STREET, TURN LEFT INTO PRINCESS STREET, PROCEED STRAIGHT AND JOIN NEW MODDER ROAD, TURN LEFT INTO DAVEYTON ROAD, PROCEED STRAIGHT INTO HEALD STREET DROP OFF AND LOAD, PROCEED STRAIGHT INTO MATHEWSON STREET DROP OFF AND LOAD, PROCEED STRAIGHT INTO PHASWANA STREET DROP OFF AND LOAD, PROCEED STREET INTO NGOMANE STREET DROP OFF AND LOAD, PROCEED STRAIGHT INTO MPISANE STREET DROP OFF AND LOAD, PROCEED STRAIGHT INTO TRAFFIC CIRCLE DROP OFF AND LOAD, PROCEED STRAIGHT INTO EISELEN STREEET DROP OFF AND LOAD, PROCEED STRAIGHT INTO DAVEYTON MALL TAXI RANK DROP OFF AND LOAD, PROCEED STRAIGHT INTO EISELEN AND DUNGENI STREET DROP OFF AND LOAD, PROCEED STRAIGHT INTO WESLEY, PROCEED STRAIGHT INTO GUMEDE STREET, PROCEED STRAIGHT INTO THITHA THEATRE DROP OFF AND LOAD, PROCEED STRAIGHT INTO TUTON STREET DROP OFF AND LOAD, PROCEED STRAIGHT INTO CATHOLIC CHURCH DROP OFF AND LOAD PROCEED STRAIGHT INTO GUMBI STREET DROP OFF AND LOAD, PROCEEED STRAIGHT INTO KWA KHUMALO SHOP DROP OFF AND LOAD, PROCEED STRAIGHT INTO POLONY PASSAGE DROP OFF AND LOAD , PROCEED STRAIGHT INTO NKABINDE STREET DROP OFF AND LOAD.PROCEED STRAIGHT INTO BHEKUZULU AND EISELEN STREET DROP OFF AND LOAD.PROCEED STRAIGHT INTO INAMA STREET DROP OFF AND LOAD, PROCEED STRAIGHT INTO SEYISO AND EISELEN TEMPORARY ALLOCATED TAXI RANK DROP- OFF AND LOAD AND RETURN BACK SAME ROUTE TO LAKESIDE TAXI RANK.
- 7.1.1.3 DAVEYTON CENTRAL TAXI RANK (Origin), ATLASVILLE TAXI RANK (Destination) -GPEMMBTA0134(1000P81000P700050995)FROM DAVEYTON CENTRAL TAXI RANK LOAD, PROCEED STRAIGHT INTO TURTON STREET, PROCEED STRAIGHT AND JOIN LURRIE ROAD, TURN LEFT INTO KERK STREET, TURN LEFT INTO R51 PAUL KRUGER ROAD, DROP OFF AND LOAD, TURN RIGHT INTO BEDFONTEIN ROAD DROP OFF AND LOAD, TURN RIGHT INTO N12, OFF RAMP AND TURN RIGHT INTO ATLAS ROAD DROP OFF AND LOAD ALONG THE ROUTE, TURN RIGHT INTO FINCH ROAD, TURN LEFT INTO ATLAS TAXI RANK DROP OFF AND LOAD AND RETURN BACK SAME ROUTE TO DAVEYTON CENTRAL TAXI RANK.
- 7.1.1.3 BARCELONA TAXI RANK (Origin), RYNFIELD TEMPORARY ALLOCATED TAXI RANK (Destination) -GPEMMBTA0133(1000PD1203E900050994)FROM BARCELONA TAXI RANK LOAD, PROCEED STRAIGHT INTO MORGAN MTEBATEBA ROAD, PROCEED STRAIGHT INTO DURANT ROAD, PROCEED STRAIGHT INTO SPRINGS ROAD DROP OFF AND LOAD, TURN LEFT INTO PRETORIA ROAD DROP OFF AND LOAD, PROCEED STRAIGHT INTO HASSIE PARK IN RYNFIELD DROP OFF AND LOAD AND RETURN BACK SAME ROUTE TO BARCELONA TAXI RANK.
- 7.1.1.4 LAS VEGAS TAXI RANK (ETWATWA) (Origin), SPRINGS STATION MAIN TAXI RANK (Destination) -GPEMMBTA0132(1000BX1000P500050993)FROM LASVEGAS TAXI RANK (ETWATWA) LOAD, TURN LEFT INTO EISELEN STREET, TURN RIGHT INTO R555, PROCEED STRAIGHT INTO PANSY STREET, PROCEED STRAIGHT INTO MAIN WELGEDACHT DROP OFF AND LOAD, TURN LEFT INTO R29 SPRINGS ROAD DROP OFF AND LOAD, TURN RIGHT INTO SECOND STREET DROP OFF AND LOAD, PROCEED STRAIGHT INTO SPRINGS STATION TAXI RANK DROP OFF AND LOAD AND RETURN BACK SAME ROUTE TO LASVEGAS TAXI RANK(ETWATWA).

- 7.1.1.4 LAKESIDE TAXI RANK (Lake Side Mall) (Origin), DUNGENI (Daveyton) (Destination) -GPEMMBTA0102(1000P21383T900050992)FROM LAKESIDE MALL TAXI RANK LOAD, TURN LEFT INTO VOORTREKKER STREET, TURN LEFT INTO KEMPSTON STREET, TURN RIGHT INTO WILLSTEAD STREET, TURN LEFT INTO PRINCESS STREET, PROCEED STRAIGHT AND JOIN NEW MODDE ROAD, TURN LEFT INTO DAVEYTON ROAD, PROCEED STRAIGHT INTO HEALD STREET DROP OFF AND LOAD, PROCEED STRAIGHT INTO MATHEWSON STREET DROP OFF AND LOAD, PROCEED STRAIGHT INTO BRITS STREET DROP OFF AND LOAD, U-TURN AT MATHEWSON STREET, TURN LEFT INTO SEHOKO STREET DROP OFF AND LOAD, PROCEED STRAIGHT INTO THONGA STREET DROP OFF AND LOAD, TURN LEFT INTO DUNGENI STREET DROP OFF AND LOAD, U-TURN AT DUNGENI STREET, INTO EISELEN STREET DROP OFF AND LOAD AND RETURN BACK SAME ROUTE TO LAKESIDE TAXI RANK.
- 7.1.1.4 BENONI STATION TAXI RANK (Origin), BARCELONA TAXI RANK (Destination) -GPEMMBTA0119(1000P11000PD00050981)FROM BENONI STATION TAXI RANK LOAD, TURN LEFT INTO LURTON ROAD, TURN LEFT INTO LIVERPOOL ROAD, TURN RIGHT INTO HAPUR AVENUE, TURN LEFT INTO BUNYAN STREET, TURN RIGHT INTO N12, OFF-RAMP AND TURN LEFT INTO PUTFONTEIN ROAD DROP OFF AND LOAD, TURN LEFT INTO R51 DROP OFF AND LOAD, PROCEED STRAIGHT INTO DURANT ROAD DROP OFF AND LOAD, PROCEED STRAIGHT INTO MORGAN TEBATABA ROAD DROP OFF AND LOAD, PROCEED STRAIGHT INTO BARCELONA TAXI RANK DROP OFF AND LOAD AND RETURN BACK SAME ROUTE TO BENONI STATION TAXI RANK,
- 7.1.1.4 DAVEYTON MAIN TAXI RANK (Origin), OAKMORE STATION TAXI RANK (Destination) -GPEMMBTA0118(1000J21000J300050980)FROM DAVEYTON MAIN TAXI RANK LOAD, TURN RIGHT INTO EISELEN STREET, PROCEED STRAIGHT INTO HEALD STREET, TURN RIGHT INTO KINGSWAY ROAD, TURN RIGHT INTO R51, TURN LEFT INTO SPRINGS ROAD, PROCEED STRAIGHT AND TURN RIGHT INTO PRETORIA ROAD, TURN LEFT INTO PUTFONTEIN ROAD, TURN RIGHT INTO R23, TURN RIGHT INTO OLD PRETORIA ROAD, TURN LEFT INTO OAKMOOR STATION TAXI RANK DROP OFF AND LOAD AND RETURN BACK SAME ROUTE TO DAVEYTON MAIN TAXI RANK.
- 7.1.1.4 ETWATWA EAST LASVEGAS TAXI RANK (Origin), BENONI TRAFFIC CIRCLE CORNER OF LIVERPOOL, BIRNMINGHAM & READING STREET (Destination) - GPEMMBTA0116(1000P81000XP00050977)FROM ETWATWA EAST LASVEGAS TAXI RANK LOAD,INTO EISELEN STREET,PROCEED STRAIGHT AND TURN RIGHT INTO MADIKIZELA STREET,TURN RIGHT INTO HOLLFONTEIN PROCEED STRAIGHT AND JOIN N12, OFF RAMP INTO SNAKE ROAD TURN RIGHT INTO NEW MODDER ROAD,PROCEED STRAIGHT AND JOIN AMPHILL ROAD DROP OFF AND LOAD, TURN LEFT INTO TOM JONES STREET DROP OFF AND LOAD,TURN RIGHT INTO HAPUR AVENUE DROP OFF AND LOAD, TURN LEFT INTO LIVERPOOL ROAD,TURN RIGHT INTO LURTON ROAD DROP OFF AND LOAD,TURN LEFT INTO BIRMINGHAM ROAD DROP OFF AND LOAD,PROCEED STRAIGHT INTO TRAFFIC CIRCLE AT BIRMINGHAM,LIVERPOOL AND READING DROP OFF AND LOAD AND RETURN BACK SAME ROUTE TO ETWATWA EAST LASVEGAS TAXI RANK.
- 7.1.1.4 DAVEYTON MAIN TAXI RANK (Origin), NORTHMEAD TAXI RANK (Destination) -GPEMMBTA0131(1205LB1000P500050976)FROM DAVEYTON TAXI RANK LOAD, PROCEED STRAIGHT INTO TURTON STREET, PROCEED STRAIGHT INTO LURRIE ROAD, TURN LEFT INTO KERK STREET, TURN LEFT INTO R51, TURN RIGHT INTO PUTFONTEIN ROAD, TURN RIGHT INTO N12, OFF RAMP INTO SNAKE ROAD, TURN RIGHT INTO PRETORIA ROAD, TURN LEFT INTO ELEVENTH STREET, TURN RIGHT INTO O'LERRYMEIL STREET, PROCEED STRAIGHT INTO STOCKROSS STREET, PROCEED STRAIGHT AND JOIN HANNEKOM STREET, PROCEED STRAIGHT INTO WEBB STREET DROP OFF AND LOAD, TURN RIGHT INTO GREAT NBORTH ROAD DROP OFF AND LOAD, TURN LEFT INTO HOSPITAL ROAD DROP OFF AND LOAD, TURN LEFT INTO NORTHMEAD TAXI RANK DROP OFF AND LOAD AND RETURN BACK SAME ROUTE TO DAVEYTON TAXI RANK.
- 7.1.1.4 BENONI STATION TAXI RANK (Origin), PRETORIA BOSMAN STATION TAXI RANK (Destination) -GPEMMBTA0114(1000P71000L810050975)FROM BENONI STATION TAXI RANK LOAD,PROCEED STRAIGHT INTO LURTON ROAD, TURN LEFT INTO LIVERPOOL STREET,TURN RIGHT INTO HARPUR AVENUE,TURN LEFT INTO BUNYAN STREET,PROCEED STRAIGHT AND JOIN GREAT NORTH ROAD,TURN RIGHT INTO HIGH ROAD,PROCEED STRAIGHT AND JOIN R25 (OLIFANTS ROAD) TURN RIGHT INTO FREEWAY R21,PROCEED STRAIGHT INTO MANDELA DRIVE ,TURN LEFT INTO BOSMAN STREET, PROCEED STRAIGHT INTO BOSMAN STATION TAXI RANK DROP OFF AND LOAD AND RETURN BACK SAME ROUTE TO BENONI TAXI RANK.
- 7.1.1.4 BENONI STATION TAXI RANK (Origin), DAVEYTON MAIN TAXI RANK (Destination) -GPEMMBTA0113(1000XP1001FJ10050974)FROM BENONI STATION TAXI RANK LOAD, TURN LEFT INTO LIVERPOOL ROAD, TURN RIGHT INTO HARPER AVENUE, TURN RIGHT INTO VOORTREKKER STREET, TURN LEFT INTO SNAKE ROAD, TURN RIGHT INTO MAIN REEF ROAD, TURN LEFT INTO DAVEYTON ROAD, PROCEED STRAIGHT AND JOIN HEALD STREET, PROCEED STRAIGHT INTO PHASWANE STREET DROP OFF AND LOAD, PROCEED STRAIGHT INTO NGOMANE STREET DROP OFF AND LOAD, PROCEED STRAIGHT INTO DUNGENI STREET DROP OFF AND LOAD, PROCEED STRAIGHT INTO SHOKO STREET DROP OFF AND LOAD, PROCEED STRAIGHT INTO MOCKE STREET DROP OFF AND LOAD, PROCEED STRAIGHT INTO RAMZA STREET DROP OFF AND LOAD, PROCEED STRAIGHT INTO SHOKO STREET DROP OFF AND LOAD, PROCEED STRAIGHT INTO MOCKE STREET DROP OFF AND LOAD, PROCEED STRAIGHT INTO RAMZA STREET DROP OFF AND LOAD, PROCEED STRAIGHT INTO ITHONGA STREET DROP OFF AND LOAD, PROCEED STRAIGHT INTO ISIGALO STREET DROP OFF AND LOAD, PROCEED STRAIGHT INTO GUMEDE STREET DROP OFF AND LOAD, PROCEED STRAIGHT INTO TURTON STREET DROP OFF AND LOAD, PROCEED STRAIGHT INTO

MOLOKO STREET DROP OFF AND LOAD, PROCEED STRAIGHT INTO EISELEN STREET DROP OFF AND LOAD, TURN LEFT INTO SEYISO STREET, TURN RIGHT INTO MOLOKO STREET, TURN RIGHT INTO INAMA STREET, TURN LEFT INTO EISELEN STREET, PROCEED STRAIGHT INTO DAVEYTON MAIN TAXI RANK DROP OFF AND LOAD AND RETURN BACK SAME ROUTE TO BENONI STATION TAXI RANK.

- 7.1.1.4 BENONI MARKET TAXI RANK (Origin), MAMKELI STREET TEMPORARY ALLOCATED TAXI RANK (WATTVILLE) (Destination) - GPEMMBTA0115(1000XP1000P100050973)FROM BENONI MARKET TAXI RANK LOAD, TURN RIGHT INTO LURTON ROAD, TURN LEFT INTO BIRMINGHAM ROAD, TURN RIGHT INTO READING ROAD, PROCEED STRAIGHT AND JOIN MABUYA STREET DROP OFF AND LOAD, TURN LEFT INTO DUBE STREET DROP OFF AND LOAD, PROCEED STRAIGHT AND TURN RIGHT INTO XABA STREET DROP OFF AND LOAD, PROCEED STRAIGHT INTO MAMKELI STREET DROP OFF AND LOAD AND RETURN BACK SAME ROUTE TO BENONI MARKET TAXI RANK.
- 7.1.1.4 DAVEYTON MAIN TAXI RANK (Origin), DUNSWART STATION TAXI RANK (Destination) -GPEMMBTA0112(1000XP1000P800050972)FROM DAVEYTON MAIN TAXI RANK LOAD,PROCEED STRAIGHT INTO EISELEN STREET,PROCEED STRAIGHT AND JOIN HEALD STREET,PROCEED STRAIGHT INTO DAVEYTON ROAD,TURN RIGHT INTO NEW MODDER ROAD,PROCEED STRAIGHT AND JOIN AMPHILL AVENUE,PROCEED STRAIGHT AND JOIN MAIN REEF ROAD,TURN LEFT INTO COMMISSIONER STREET,TURN RIGHT INTO DUNSWART TAXI RANK DROP OFF AND LOAD AND RETURN BACK SAME ROUTE TO DAVEYTON MAIN TAXI RANK.
- 7.1.1.5 BARCELONA TAXI RANK (Origin), DUNSWART STATION TAXI RANK (Destination) -GPEMMBTA0111(1000P81000J100050971)FROM BARCELONA TAXI RANK LOAD, PROCEED STRAIGHT INTO ETWATWA WEST TAXI RANK LOAD,PROCEED STRAIGHT INTO KOPIE MOTEBANG AVENUE,TURN RIGHT INTO HOLLFONTEIN ROAD,TURN RIGHT INTO N12,OFF RAMP INTO ATLAS ROAD, TURN RIGHT INTO COMMISIONER STREET,PROCEED STRAIGHT INTO DUNSWARD STATION TAXI RANK DROP OFF AND LOAD AND RETURN BACK SAME ROUTE TO BARCELONA TAXI RANK.

| 1) AOGPGP0119462 2) SP MADELA 5706155291088 | 3) 598 TWALA SECTION, KATLEHONG, GERMISTON, |
|--|--|
| 2 | 1431 KATLEHONG PEOPLES TAXI ASSOCIATION |
| 4) not available New OL6) | 5) 1 x 11 (Seating) Gazette Number: EKU - New OL Exp 05 (04 Jul 2016) |

7.1.) Proposed List of Routes

- 7.1.1.) Minibus taxi-type service
- 7.1.1.1. KATLEHONG KAPTA TAXI RANK (Origin), R543 (Piet Retief) (Destination) -
 - GPEMM(KAPTA)1324(10010F1001N300137283) FROM NATALSPRUIT TAXI RANK INTO KGOTSO STREET JOIN BLACK REEF ROAD, TURN RIGHT INTO DEKEMA ROAD, TURN LEFT INTO OSBORN ROAD, TURN RIGHT INTO SOUTH RAND FREEWAY N17 EAST PROCEED STRAIGHT TO LEANDRA, KINROSS, TRICHARD, BETHAL, ERMELO, TURN RIGHT INTO N2, SHEEPMOOR, PUANBULT, DRIEFONTEIN, ISWEPE DROP AND LOAD, TO PIET RETIEF DROP AND LOAD, TURN LEFT INTO R543 TO MAHAMBA BOARDER INTO A TEMPORALY ALLOCATED RANK AND RETURN THE SAME ROUE COME BACK SAME ROUTE.
- 7.1.1.2. Katlehong & Tokoza (Germiston) (Origin), ALBERTON DU PLESSIS TAXI RANK (Destination) -GPEMM(KAPTA)1306(1205B01001OQ00137288)FROM CORNER VERNUS AND MERCURY STREET TEMPORARY ALLOCATED TAXI RANK(KATLEHONG SOUTH) LOAD,TURN LEFT INTO MERCURY STREET,PROCEED STRAIGHT INTO BRICKFIELD STREET DROP OFF AND LOAD,PROCEED STRAIGHT INTO LEONDALE ROAD,TURN LEFT INTO N3 NORTH,OFF RAMP INTO GRAY AVENUE,TURN LEFT INTO KRITZINGER ROAD,TURN LEFT INTO PIETER UYS STREET,TURN RIGHT INTO DU PLESSIS STREET,INTO ALBERTON DU PLESSIS TAXI RANK DROP OFF AND LOAD AND RETURN BACK SAME ROUTE TO CORNER VERNUS AND MERCURY STREET TEMPORARY ALLOCATED TAXI RANK(KATLEHONG SOUTH)
- 7.1.1.3. GERMISTON STATION MAIN TAXI RANK (Origin), Spruitview (Germiston) (Destination) -GPEMM(KAPTA)1305(1001N31205C300137292)FROM GERMISTON PARK RANK LOAD AND PROCEED TO JACK STREET, KAHAN ROAD INTO M2, TURN LEFT INTO N3 SOUTH, TURN LEFT INTO LEONDALE ROAD TO PHUMULA DROP AND LOAD AT A TEMPORALY ALLOCATED RANK AND COME BACK WITH SAME ROAD TO SPRUITVIEW JOIN BRIECKFIELD ROAD, TURN RIGHT INTO O.P.J.SILUMA STREET, RIGHT INTO O.A.D. MAGAGULA CRESENT, U-TURNAND PROCEED WITH MAGAGULA, TURN LEFT INTO MOAGI STREET INTO SPRUITVIEW RETURN TO SPRUITVIEW SHOPPING CENTRE TAXI RANK DROP AND LOAD AND RETURN BACK SAME ROUTE TO GEMISTON PARK TAXI RANK.

7.1.1.4. KATLEHONG KAPTA TAXI RANK (Origin), NGUZA (Vosloorus) (Stopping Point 1), NGUZA (Vosloorus) (Destination) -

GPEMM(KAPTA)1328A2(1001OF1351CF00137297)FROM ENOCH SONTONGA TAXI RANK LOAD, TURN LEFT INTO SONTONGA ROAD, TURN LEFT INTO M7, TURN LEFT INTO KAUNDA ROAD, PROCEED STRAIGHT INTO MERCURY STREET, TURN RIGHT INTO MAHOADISA STREET DROP OFF AND LOAD, PROCEED TO NGANU ROAD DROP OFF AND LOAD, TURN LEFT INTO MAGODISA STREET, PROCEED TO NGUZA STREET TEMP0RARY ALLOCATED TAXI RANK DROP OFF AND LOAD AND RETURN BACK SAME ROUTE TO KATHLEHONG HOSPITAL T AXI RANK.

- 7.1.1.5. JOUBERT (Germiston) (Origin), Eastrand Station (Commissioner Street) (Destination) -GPEMM(Kapta)1308(134ZOK1000BU00137305)FROM GERMISTON JOUBERT STREET TEMPORARY ALLOCATED TAXI RANK LOAD, TURN RIGHT INTO PARK ROAD, TURN LEFT INTO VICTORIA STREET AND PROCEED TO ELSBURG ROAD, TURN LEFT INTO VOORTREKKER ROAD, TURN LEFT INTO BRUG STREET PROCEED TO BOKSBURG ROAD, ENTER RAMAPHOSA STREET DROP OFF, TURN LEFT INTO ST. ANTHONY'S STREET, TURN LEFT INTO LEON FERREIRA TO EAST RAND STATION DROP OFF AND LOAD AND RETURN BACK SAME ROUTE TO GERMISTON JOUBERT STREET TEMPORARY ALLOCATED TAXI RANK.
- 7.1.1.6. MPHIKE STREET TEMPORARY TAXI RANK (KATLEHONG) (Origin), GERMISTON STATION MAIN TAXI RANK (Destination) - GPEMM(KAPTA)1301.A4(1352C11001N300139601)FROM MPHIKE TEMPORARY ALLOCATED TAXI RANK LOAD,TURN LEFT INTO SONTONGA STREET LOAD,TURN RIGHT INTO MASAKHANE STREET,DROP OFF AND LOAD,PROCEED STRAIGHT INTO BLACK REEF ROAD,PROCEED STRAIGHT INTO WITS RIFLES DRIVE DROP OFF AND LOAD,PROCEED STRAIGHT INTO RUSSEL ROAD DROP OFF AND LOAD,PROCEED STRAIGHT INTO LAKE ROAD DROP OFF AND LOAD DROP OFF AND LOAD,PROCEED STRAIGHT INTO JOUBERT STREET DROP OFF AND LOAD,TURN LEFT INTO MEYER STREET DROP OFF AND LOAD,TURN RIGHT INTO PARK STREET DROP OFF AND LOAD,TURN RIGHT INTO RAILWAY STREET DROP OFF AND LOAD,TURN LEFT INTO PLANTATION ROAD DROP OFF INTO GERMISTON STATION TAXI RANK DROP OFF AND LOAD.

RETURN ROUTE: FROM THE TAXI RANK TURN RIGHT INTO PLANTATION ROAD, TURN RIGHT INTO RAND ROAD, TURN LEFT INTO PARK ROAD, TURN LEFT INTO VICTORIA STREET, TURN RIGHT INTO GEORGE STREET, TURN LEFT INTO JOUBERT STREET AND RETURN BACK SAME ROUTE TO NATALSPRUIT HOSPITAL TAXI RANK.

ALTERNATIVE RETURN ROUTE: FROM THE TAXI RANK TURN RIGHT INTO PLANTATION ROAD, TURN LEFT INTO RAILWAY STREET, TURN RIGHT INTO OOSTHUIZEN STREET OR LINTON JONES STREET, PROCEED STRAIGHT AND JOIN POWER STREET, TURN LEFT INTO JOUBERT STREET AND RETURN BACK SAME ROUTE TO NATALSPRUIT HOSPITAL TAXI RANK.

- 7.1.1.7. NATALSPRUIT HOSPITAL TAXI RANK IN KATLEHONG (Origin), ROETS (Vosloorus) (Destination) -GPEMM(KAPTA)1328A3(1001L51350X100139172)FROM NATALSPRUIT HOSPITAL TAXI RANK LOAD, TURN LEFT INTO HOSPITAL STREET, TURN RIGHT INTO SONTONGA STREET, TURN LEFT INTO VLAKPLAAS ROAD DROP OFF AND LOAD, PROCEED STRAIGHT INTO BARRY MARAIS DRIVE DROP OFF AND LOAD, TURN LEFT INTO MOKGAKWE STREET, TURN RIGHT INTO M.C BOTHA DRIVE, TURN LEFT INTO ROETS DRIVE DROP OFF AND LOAD, TURN LEFT TINTO NGUZA STREET TEMPORARY ALLOCATED TAXI RANK DROP OFF AND LOAD AND RETURN BACK SAME ROUTE TO KATHLEHONG HOSPITAL TAXI RANK.
- 7.1.1.8. Natalspruit hospital (Kgotso Street) (Origin), Piet Retief (Piet Retief) (Destination) -GPEMM(KAPTA)1324A1(1000AH8201I410139170)FROM NATALSPRUIT TAXI RANK INTO KGOTSO STREET JOIN BLACK REEF ROAD, TURN RIGHT INTO DEKEMA ROAD, TURN LEFT INTO OSBORN ROAD, TURN RIGHT INTO SOUTH RAND FREEWAY N17 EAST PROCEED STRAIGHT TO LEANDRA, KINROSS, TRICHARD, BETHAL, ERMELO, TURN RIGHT INTO R65 TO AMSTERDAM DROP AND LOAD, TURN RIGHT INTO R33 TURN LEFT INTO N2 TO PIET RETIEF DROP AND LOAD, AND RETURN SAME ROUTE TO KATHLEHONG HOSPITAL TAXI RANK.
- 7.1.1.9. NATALSPRUIT HOSPITAL TAXI RANK IN KATLEHONG (Origin), SUNWARD PARK PICK' PAY TEMPORARY ALLOCATED TAXI RANK (Destination) - GPEMM(KAPTA)1309(1001L510022U00139166)FROM NATALSPRUIT HOSPITAL TAXI RANK LOAD, TURN LEFT INTO HOSPITAL STREET, TURN LEFT INTO KGOTSO STREET, PROCEED STRAIGHT INTO MASAKHANE STREET DROP OFF AND LOAD, PROCEED STRAIGHT AND JOIN BLACK REEF ROAD DROP OFF AND LOAD, TURN LEFT INTO NEDERVEEN ROAD DROP OFF AND LOAD, PROCEED STRAIGHT INTO VAN DYK ROAD, DROP OFF AND LOAD, TURN LEFT INTO HEIDELBURG ROAD, TURN RIGHT INTO KINGFISHER ROAD, TURN RIGHT INTO SUNWARD PARK PICK N' PAY DROP OFF AND LOAD AND RETRUN BACK SAME ROUTE TO NATALSPRUIT HOSPITAL TAXI RANK.
- 7.1.1.1 DONDONALD TAXI RANK (Origin), Wadeville North (Osborn Road) (Destination) -GPEMM(KAPTA)1308A1(1000HU1000B200139158)FROM GERMISTON JOURBET STREET TEMPORALY ALLOCATED TAXI RANK LOAD, TURN RIGHT INTO PARK ROAD, TURN LEFT INTO VICTORIA ROAD AND PROCEED TO ELSBURG ROAD, TURN LEFT INTO VOORTREKKER ROAD, TURN LEFT INTO BRUG STREET, TURN RIGHT INTO GERMISTON HEIDELBERG ROAD, TURN RIGHT INTO GRACELAND VILLAGE AND WADEVILLE INDUSTRIAL SITE INT A TEMPORALY ALLOCATED RANK

7.1.1.1 Natalspruit hospital (Kgotso Street) (Origin), GERMISTON STATION MAIN TAXI RANK (Destination) -GPEMM(KAPTA)1302(1000AH1001N300138893)FROM NATALSPRUIT HOSPITAL TAXI RANK LOAD, TURN LEFT INTO HOSPITAL STREET,TURN LEFT INTO KGOTSO STREET DROP OFF AND LOAD,PROCEED STRAIGHT INTO MASAKHANE STREET DROP OFF AND LOAD,PROCEED STRAIGHT INTO BLACK REEF ROAD, PROCEED STRAIGHT INTO WITS RIFLES DRIVE DROP OFF AND LOAD,PROCEED STRAGHT INTO RUSSEL ROAD DROP OFF AND LOAD,PROCEED STRAIGHT INTO LAKE ROAD DROP OFF AND LOAD,PROCEED STRAIGHT INTO JOUBERT STREET DROP OFF AND LOAD,TURN LEFT INTO MEYER STREET DROP OFF AND LOAD,TURN RIGHT INTO JACK STREET DROP OFF AND LOAD,TURN RIGHT INTO RAILWAY STREET DROP OFF AND LOAD,TURN LEFT INTO PLANTATION ROAD DROP OFF INTO GERMISTON STATION TAXI RANK DROP OFF AND LOAD.

RETURN ROUTE: FROM THE TAXI RANK TURN RIGHT INTO PLANTATION ROAD, TURN RIGHT INTO RAND ROAD, TURN LEFT INTO PARK ROAD, TURN LEFT INTO VICTORIA STREET, TURN RIGHT INTO GEORGE STREET, TURN LEFT INTO JOUBERT STREET AND RETURN BACK SAME ROUTE TO NATALSPRUIT HOSPITAL TAXI RANK.

- 7.1.1.1 Natalspruit hospital (Kgotso Street) (Origin), ALEXANDRA PAN AFRICA TAXI RANK (Destination) -GPEMM(KAPTA)1330(1000AH1001NM10138883)FROM NATALSPRUIT TAXI RANK LOAD, INTO KGOTSO STREET, JOIN MASAKHANE STREET, JOIN BLACK REEF ROAD, TURN LEFT INTO HEIDELBERG ROAD, TURN RIGHT INTO N3 FREEWAY, TURN LEFT INTO MOODERFONTEIN OFF RAMP, TURN RIGHT INTO WORDS ROAD DROP LOAD NEAR EDENVALE HOSPITAL TURN LEFT INTO MAIN ROAD INTO CANNING ROAD JOIN NINTH AVENUE, TURN RIGHT INTO LOUIS BOTHA DRIVE DROP LOAD, TURN RIGHT INTO SECOND AVENUE INTO PAN AFRICAN TAXI RANK AND RETURN SAME ROUTE. (JOINT VENTURE - ATA)
- 7.1.1.1 PALMRIDGE TEMPORARY ALLOCATED TAXI RANK (Origin), VEREENIGING MAIN TAXI RANK (Destination) -GPEMM(KAPTA)1337(1001P21001GD10138882)FROM PALMRIDGE EXTENSION 1,2,3,4,5,6,7, AND 8 TAXI RANKS INTO MQANDANE STREET, JOIN NAMHLANJE STREET, JOIN CELTIS STREET, TURN RIGHT INTO SONTONGA ROAD,TURN LEFT INTO M7,TURN RIGHT INTO OLD VEREENIGING ROAD,TURN RIGHT INTO N12 FREEWAY, TURN LEF INTO MEYERTON OFF RAMP, DROP OFF,RETURN BACK TO N12 FREWAY,OFF RAMP INTO VOORTREKKER ROAD, INTO VEREENIGING MAIN TAXI RANK DROP OFF AND LOAD AND RETURN BACK SAME ROUTE.

(THE OPERATION IS A JOINT VENTURE WITH MEYERTON AFRICAN TAXI ASSOCIATION).

7.1.1.1 SONTONGA TEMPORARY TAXI RANK (KATLEHONG) CNR. M7 & SONTONGA STR. (Origin), GERMISTON STATION MAIN TAXI RANK (Destination) - GPEMM(KAPTA)1301A1(134ZRN1001N300138881)FROM SONTONGA TEMPORARY ALLOCATED TAXI RANK CORNER M7 AND SONTONGA STREET,LOAD,PROCEED STRAIGHT INTO SONTONGA SHOPPING MALL LOAD,PROCEED STRAIGHT INTO KATLEHONG RECREATION CENTRE LOAD ALONG THE ROUTE,PROCEED STRAIGHT INTO MASAKHANE STREET,DROP OFF AND LOAD,PROCEED STRAIGHT INTO BLACK REEF ROAD,PROCEED STRAIGHT INTO WITS RIFLES DRIVE DROP OFF AND LOAD,PROCEED STRAIGHT INTO JOUBERT STREET DROP OFF AND LOAD,PROCEED STRAIGHT INTO LAKE ROAD DROP OFF AND LOAD,PROCEED STRAIGHT INTO JOUBERT STREET DROP OFF AND LOAD,TURN RIGHT INTO MEYER STREET DROP OFF AND LOAD,TURN RIGHT INTO PARK STREET DROP OFF AND LOAD,TURN RIGHT INTO MEYER STREET DROP OFF AND LOAD,TURN RIGHT INTO PARK STREET DROP OFF INTO GERMISTON STATION TAXI RANK DROP OFF AND LOAD.

RETURN ROUTE: FROM THE TAXI RANK TURN RIGHT INTO PLANTATION ROAD, TURN RIGHT INTO RAND ROAD, TURN LEFT INTO PARK ROAD, TURN LEFT INTO VICTORIA STREET, TURN RIGHT INTO GEORGE STREET, TURN LEFT INTO JOUBERT STREET AND RETURN BACK SAME ROUTE TO NATALSPRUIT HOSPITAL TAXI RANK.

ALTERNATIVE RETURN ROUTE: FROM THE TAXI RANK TURN RIGHT INTO PLANTATION ROAD, TURN LEFT INTO RAILWAY STREET, TURN RIGHT INTO OOSTHUIZEN STREET OR LINTON JONES STREET, PROCEED STRAIGHT AND JOIN POWER STREET, TURN LEFT INTO JOUBERT STREET AND RETURN BACK SAME ROUTE TO NATALSPRUIT HOSPITAL TAXI RANK.

7.1.1.1 PALMRIDGE TEMPORARY ALLOCATED TAXI RANK (Origin), ALBERTON DU PLESSIS TAXI RANK (Destination) -GPEMM(KAPTA)1334(1001P210010Q00138840)FROM PALMRIDGE EXTENSION 1, 2, 3, 4, 5, 6, 7, AND 8 ANY OTHER NEW DEVELOPMENTS INTO THE FOLLOWING STREETS: UMQANDANE STREET, NAMHLANJE STREET, UMBULUZI STREET, CELTIS STREET, COMBRETUM STREET, PALMRIDGE ROAD, SONTONGA ROAD, TURN LEFT INTO M7 JOIN OLD VEREENIGING ROAD INTO OLD HEIDELBURG ROAD TURN RIGHT INTO RING ROAD WEST, PROCEED AND JOIN RING ROAD EAST, TURN RIGHT INTO DU PLESSIS STREET, TURN LEFT INTO DU PLESSIS TAXI RANK DROP OFF AND LOAD AND RETURN.

(THE OPERATION IS A JOINT VENTURE BETWEEN G.A.T.A. AND KAPTA).

7.1.1.1 PALMRIDGE TEMPORARY ALLOCATED TAXI RANK (Origin), HENNIE ALBERTS (Meyersdal) (Destination) -GPEMM(KAPTA)1335(1001P21355GH00138839)FROM PALMRIDGE EXTENSION 1, 2,3,4,5,6,7,8. AND TAXI RANK

INTO UMQANDANE STREET, NAMHLANJE STREET, UMBULUZI STREET, CELTIS STREET, COBRETOM STREET, PALMRIDGE ROAD, TURN LEFT INTO M7. JOIN KLIPRIVIER ROAD, TURN RIGHT INTO ANDRIES ROAD, TURN LEFT INTO DEVAAL STREET, JOIN MATHILDA STREET, PROCEED TO HENNIE ALBERTS STREET, CONTINUE TO MEYERSDAL TEMPORARY ALLOCATED TAXI RANK DROP OFF AND LOAD AND RETURN BACK SAME ROUTE.

- 7.1.1.1 PALMRIDGE TEMPORARY ALLOCATED TAXI RANK (Origin), NATALSPRUIT HOSPITAL TAXI RANK IN KATLEHONG (Destination) - GPEMM(KAPTA)1331A1(1001P21001L500138838)FROM PALMRIDGE EXTENTION 6 AT CORNER UMQANDANE AND SONTONGA TAXI RANK TURN LEFT INTO UMQANDANE STREET, TURN LEFT INTO UDENGE STREET, TURN LEFT INTO UMBULUZI STREET, TURN RIGHT INTO SEFOKOBELEA STREET, TURN LEFT INTO CELTIS STREET, TURN RIGHT INTO COMPRETUM DRIVE, TURN RIGHT INTO CELTIS STREET, TURN LEFT INTO PALMRIDGE ROAD, JOIN MASAKHANE ROAD, TURN LEFT INTO VENUS STREET, TURN RIGHT INTO KGOTSO STREET DROP/LOAD, TURN LEFT INTO NATALSPRUIT HOSPITAL TAXI RANK DROP AND LOAD RETURN SAME ROUTE.
- 7.1.1.1 PALMRIDGE TEMPORARY ALLOCATED TAXI RANK (Origin), NATALSPRUIT HOSPITAL TAXI RANK IN KATLEHONG (Destination) - GPEMM(KAPTA)1331(10009X1000AH00138837)FROM PALMRIDGE EXTENTION 6/7 (EMABHODINI) AT CORNER ESONTWENI STREETAND NAMHLANJE STREET, JOIN NAMHLANJE STREET, JOIN CELTIS STREET, TURN RIGHT INTO SONTONGA ROAD, TURN LEFT INTO M7 ROAD, TURN RIGHT INTO MPHIKE STREET DROP AND LOAD, VIA RAMOKONOPI WEST POLICE STATION THROUGH THE FOLLOWING SECTIONS: MONISE, MOKOENA, NDLANZI, HLONGWANE, TSOLO AND HLAHATSI DROP AND LOAD, TURN RIGHT INTO KGOTSO STREET, TURN LEFT INTO NATALSPRUIT HOSPITAL TAXI RANK DROP OFFF AND LOAD AND RETURN BACK SAME ROUTE.
- 7.1.1.1 Palmridge (Celtis Street & Palmridge Road) (Origin), JOHANNESBURG METRO MALL TAXI RANK (Destination) -GPEMM(KAPTA)1338(10009X1001RX10138836)FROM PALMRIDGE EXTENTION 6/7 (EMABHODINI) AT CORNER ESONTWENI STREETAND NAMHLANJE STREET, JOIN NAMHLANJE STREET, JOIN CELTIS STREET, TURN RIGHT INTO SONTONGA ROAD, TURN RIGHT INTO M7(K146) TO JOIN N12 NORTH TO STEELDALE. JOIN OLD HEIDELBURG ROAD VIA MARKET INTO M2 WEST. OFF INTO RISSIK ROAD, TURN LEFT INTO JEPPE STREET, TURN RIGHT AT WEST STREET INTO METRO MALL TAXI RANK DROP OFF AND LOAD. (JOINT VENTURE BETWEEN K.A.P.T.A. AND FARADAY TAXI ASSOCIATION). Operated by gata
- 7.1.1.2 Zonkesizwe (Zonkesizwe) (Origin), Natalspruit Station (Natalspruit Station) (Destination) -GPEMM(KAPTA)1332A1(1000A21000AL00138833)FROM ZONKIZIZWE EXTENSION 1, 2 AND 3 TAXI RANKS INTO FIRST AVENUE, JOIN CHAT STREET, TURRN RIGHT INTO MERCURY STREET, TURN LEFT INTO VENUS STREET, TURN RIGHT INTO SONTONGA ROAD, TURN RIGHT INTO HOSPITAL STREET TO NATALSPRUIT TAXI RANK DROP AND/ OR PROCEED WITH KGOTSO STREET, TURN LEFT INTO TSHABALALA STREET THROUGH MANDELA SECTION TO A TEMPORALY ALLOCATED TAXI RANK AT NATALSPRUIT STATION WITH INTERMEDIATE PICK UPS AND DROP OFFS AND RETURN SAME ROUTE.
- 7.1.1.2 Natalspruit hospital (Kgotso Street) (Origin), OAKMORE STATION TAXI RANK (Destination) -GPEMM(KAPTA)1327(1000AH1001K400138832)FROM NATALSPRUIT TAXI RANK INTO KGOTSO STREET JOIN BLACK REEF ROAD, TURN LEFT HEIDELBERG ROAD, TUN RIGHT INTO N3 NORTH FREEWAY, TURN RIGHT INTO N12 FREEWAY, AND TURN LEFT INTO R24 FREEWAY. TURN LEFT INTO BARBARA ROAD, TURN RIGHT INTO BARBAZON ROAD JOIN ANDRE GREYVENSTEIN ROAD, TURN LEFT INTO PREATORIA ROAD PROCEED THROUGH KEMPTON PARK ALONG PRETORIA ROAD M57, TURN LEFT INTO SAM MOLELE DRIVE SOUTH, TURN RIGHT INTO SAM MOLELE DRIVE EAST, TURN RIGHT INTO BRIAN MAZIBUKO DRIVE EAST AND TURN RIGHT INTO OAKMOOR STATION AND RETURN.
- 7.1.1.2 NATALSPRUIT HOSPITAL TAXI RANK IN KATLEHONG (Origin), NGUZA (Vosloorus) (Destination) -GPEMM(KAPTA)1328A1(1001L51351CF00138831)FROM NATALSPRUIT HOSPITAL TAXI RANK LOAD, TURN LEFT INTO HOSPITAL STREET, TURN RIGHT INTO SONTONGA STREET, TURN LEFT INTO VLAKPLAAS ROAD DROP OFF AND LOAD, PROCEED STRAIGHT AND JOIN BARRY MARAIS ROAD, TURN LEFT INTO MOKGAKO STREET, TURN LEFT INTO HATTINGH DRIVE, TURN LEFT INTO M.C. BOTHA DRIVE DROP OFF AND LOAD, TURN LEFT INTO SAM SEKOATI STREET DROP OFF AND LOAD, PROCEED STRAIGHT AND TURN LEFT INTO SITHOHIMELA STREET DEROP OFF AND LOAD, TURN RIGHT INTO NGUZA STREET TEMPORARY ALLOCATED TAXI RANK DROP OFF AND LOAD AND RETURN BACK SAME ROUTE TO KATHLEHONG HOSPITAL TAXI RANK.
- 7.1.1.2 NATALSPRUIT HOSPITAL TAXI RANK IN KATLEHONG (Origin), LEONDALE (Spruitview) (Destination) -GPEMM(KAPTA)1328A7(1001L51350ZG00138830)FROM NATALSPRUIT HOSPITAL TAXI RANK LOAD, TURN LEFT INTO HOSPITAL STREET,TURN RIGHT INTO SONTONGA ROAD DROP LOAD THROUGH THE FOLLOWING SECTIONS; MOTSAMAI, MOPEDI, PHAKE, PHOKO, PHADIMA, TURN LEFT INTO VLAKPLAAS ROAD, TURN LEFT INTO BRICKFIELD ROAD, TURN LEFT INTO TSAKA STREET, TURN RIGHT INTO O.A.D. MAGAGULA STREET, PROCEED STRAIGHT WITH MAGAGULA DROP OFF AND LOAD TO SPRUITVIEW GARDENS U-TURN AND TURN 16

LEFT INTO O.P.J. SILUMA DRIVE PROCEED AND JOIN MOAGI STREET, PROCEED STRAIGHT INTO LEONDALE SHOPPING COMPLEX DROP OFF AND LOAD, TURN RIGHT NTO BRICKFIELD ROAD, JOIN LEONDALE ROAD, DROP OFF AND LOAD, TURN RIGHT INTO NOLUTANDO STREET, DROP AND LOAD, PROCEED TO MARBLETON INTO A TEMPORARY ALLOCATED TAXI RANK DROP OFF AND LOAD AND RETURN BACK SAME ROUTE TO KATLEHONG HOSPITAL TAXI RANK.

- 7.1.1.2 SONTONGA TEMPORARY TAXI RANK (KATLEHONG) CNR. M7 & SONTONGA STR. (Origin), ELS PARK TEMP. ALLOCATEDTAXI RANK (Destination) - GPEMM(KAPTA)1309A1(13502710022U00138108)FROM SONTONGA STREET TEMPORARY ALLOCATED TAXI RANK CORNER M7 AND SONTONGA STREET LOAD, TURN LEFT INTO HOSPITAL STREET, TURN LEFT INTO KGOTSO STREET, PROCEED STRAIGHT INTO MASAKHANE STREET WITH DROP OFFS AND PICK UPS , PROCEED STRAIGHT AND JOIN BLACK REEF ROADTURN LEFT AT NEDERVEEN ROAD DROP OFF AND PICK UP , PROCEED STRAIGHT INTO VAN DYK ROAD , DROP OFF AND PICK UP, TURN LEFT INTO HIEDELBURG ROAD, TURN RIGHT INTO KING FISHER ROAD, TURN RIGHT INTO SUNWARD PARK PICK N' PAY DROP OFF AND LOAD AND RETURN THE SAME ROUTETO NATAL SPRUIT HOSPITAL TAXI RANK.
- 7.1.1.2 SPRUITVIEW SHOPPING CENTRE (Origin), Eastgate Mall Rank (Bradford Weg) (Destination) -GPEMM(KAPTA)1315A1(1001US1000HQ00138104)FROM SPRUITVIEW SHOPPING MALL TAXI RANK LOAD,TURN RIGHT INTO MOAGI STREET,TURN RIGHT INTO BRICKFIELD ROAD,PROCEED STRAIGHT INTO LEONDALE ROAD,TURN RIGHT INTO N3 NORTH,PROCEED STRAIGHT AND OFF RAMP INTO VAN BUREN STREET,PROCEED STRAIGHT INTO VAN DE LINDEN ROAD,TURN LEFT INTO SMITH ROAD DROP OFF AND LOAD,TURN RIGHT INTO ANGUS STREET OR TURN LEFT INTO BRADFORD STREET,PROCEED STRAIGHT INTO EAST GATE MALL SHOPPING TAXI RANK DROP OFF AND LOAD RETURN SAME ROUTE UNTIL N3,OFF RAMP INTO LEONDALE ROAD,PROCEED STRAIGHT INTO BRICKFIELD,TURN RIGHT INTO O.J. SILUMA STREET,TURN RIGHT INTO O.A.D MAGAGULA CRESCENT,U-TURN AND PROCEED TO MAGAGULA,TURN LEFT INTO BRICKFIELD STREET,TURN RIGHT INTO MOAGI STREET INTO SPRUITVIEW SHOPPING MALL TAXI RANK DROP OFF AND LOAD.
- 7.1.1.2 ZONKIZIZWE TAXI RANK (Origin), GERMISTON STATION MAIN TAXI RANK (Destination) -GPEMM(KAPTA)1336(1001OT1001N300138101)FROM ZONKEZIZWE EXTENSION 1,2,3 TAXI RANKS THROUGH THE FOLLOWING STREETS:CHAT STREET, FIRST AVENUE STREET INTO M7(K146), TURN RIGHT INTO MERCURY STREET. PROCEED STRAIGHT TO BRICKFIELD ROAD, LEONDALE ROAD, INTO MEYER STREET AND TURN RIGHT INTO PARK ROAD, TURN RIGHT INTO RAILWAY STREET INTO GERMISTON STATION TAXI RANK DROP OFF AND LOAD AND RETURN BACK SAME ROUTE.
- 7.1.1.2 Sunrise(Katlehong) (Sunrise(Katlehong)) (Origin), JOHANNESBURG METRO MALL TAXI RANK (Destination) -GPEMM(KAPTA)1313A1(1000B31001RW10138093)FROM ZONKIZIZWE EXT.2 TEMPORARY ALLOCATED TAXI RANK(SUNRISE) LOAD, PROCEED STRAIGHT AND JOIN KGOTSO STREET,TURN RIGHT INTO MERCURY STREET DROP OFF AND LOAD CORNER MERCURY AND VERNUS STREET,PROCEED STRAIGHT AND JOIN BRICKFIELD STREET,PROCEED STRAIGHT INTO LEONDALE ROAD,PROCEED STRAIGHT INTO M2 EAST,OFF RAMP INTO RISSIK STREET DROP OFF,TURN LEFT INTO JEPPE STREET,PROCEED STRAIGHT INTO SAUER STREET DROP OFF,TURN LEFT INTO PIM STREET,INTO BREE TAXI RANK DROP OFF AND LOAD.

RETURN ROUTE:FROM BREE TAXI RANK,PROCEED STRAIGHT INTO PIM STREET,TURN LEFT INTO WEST STREET,TURN LEFT INTO BREE STREET,PROCEED STRAIGHT AND TURN LEFT INTO END ,TURN RIGHT INTO ROCKEY STREET,TURN RIGHT INTO SIVE WRIGHT STREET,PROCEED STRAIGHT INTO M2 EAST AND RETURN BACK SAME ROUTE TO SONTONGA MALL TAXI RANK.

- 7.1.1.2 Zonkesizwe (Zonkesizwe) (Origin), Natalspruit Station (Natalspruit Station) (Destination) -GPEMM(KAPTA)1332(1000A21000AL00138085)FROM ZONKIZIZWE EXTENSION 1, 2 AND 3 TAXI RANKS INTO FIRST AVENUE, JOIN CHAT STREET, TURRN RIGHT INTO MERCURY STREET, TURN LEFT INTO VENUS STREET, TURN RIGHT INTO SONTONGA ROAD, TURN RIGHT INTO HOSPITAL STREET TO NATALSPRUIT TAXI RANK DROP AND/ OR PROCEED WITH KGOTSO STREET, TURN LEFT INTO TSHABALALA STREET THROUGH MANDELA SECTION TO A TEMPORALY ALLOCATED TAXI RANK AT NATALSPRUIT STATION WITH INTERMEDIATE PICK UPS AND DROP OFFS AND RETURN SAME ROUTE.
- 7.1.1.2 ZONKIZIZWE EXTENTION 2 (SUNRISE) TEMPORARY ALLOCATED TAXI RANK (Origin), GERMISTON STATION MAIN TAXI RANK (Destination) - GPEMM(KAPTA)1307(1000B31001N300138081)FROM ZONKIZIZWE EXTENSION 2 (SUNRISE) KATLEHONG SOUTH LOAD,TURN RIGHT INTO MERCURY STREET DROP OFF AND LOAD CORNER OF VERNUS STREET AND MERCURY STREET,PROCEED STRAIGHT INTO BRICKFIELD STREET,TURN LEFT INTO N3,OFF RAMP INTO M2 EAST,TURN LEFT INTO REFINERY STREET,TURN LEFT INTO SHALAND STREET DROP OFF AND LOAD,RETURN BACK TO REFINERY STREET,TURN LEFT INTO JACK STREET,PROCEED STRAIGHT INTO PARK STREET,TURN RIGHT INTO RAILWAY STREET,TURN RIGHT INTO PLANTATION STREET INTO GERMISTON STATION TAXI RANK DROP OFF AND LOAD.

RETURN ROUTE: FROM THE TAXI RANK TURN RIGHT INTO PLANTATION ROAD, TURN RIGHT INTO RAND ROAD, TURN LEFT INTO PARK ROAD, PROCEED STRAIGHT INTO JACK STREET, PROCEED STRAIGHT INTO M2 WEST, PROCED STRAIGHT INTO N3 SOUTH AND RETURN BACK SAME ROUTE TO ZONKIZIZWE EXTENSION 2 (SUNRISE)KATLEHONG SOUTH.

7.1.1.3 ZONKIZIZWE EXTENTION 2 (SUNRISE) TEMPORARY ALLOCATED TAXI RANK (Origin), GERMISTON STATION MAIN TAXI RANK (Destination) - GPEMM*KAPTA)1303A1(1000B31001N300138079)FROM ZONKIZIZWE EXTENSION 2(SUNRISE) TEMPORARY ALLOCATED TAXI RANK LOAD,PROCEED STRAIGHT INTO KHOTSO STREET,TURN LEFT INTO MERCURY STREET AND VERNUS STREET DROP OFF AND LOAD,PROCEED STRAIGHT INTO BIERMAN STREET,PROCEED STRAIGHT AND JOIN BRICKFIELD ROAD,PROCEED STRAIGHT AND JOIN LEONDALE ROAD DROP OFF AND LOAD,PROCEED STRAIGHT AND JOIN OSBORN ROAD DROP OFF AND LOAD,TURN RIGHT INTO OLIVIER ROAD,PROCEED STRAIGHT INTO WOORTREKKER STREET,TURN LEFT INTO ELSBURG ROAD DROP OFF AND LOAD,PROCEED STRAIGHT INTO MEYER STREET DROP OFF AND LOAD,TURN RIGHT INTO JACK STREET DROP OFF AND LOAD,PROCEED STRAIGHT AND JOIN PARK,TURN RIGHT INTO RAILWAY STREET TURN LEFT INTO GERMISTON STATION TAXI RANK DROP OFF AND LOAD.

RETURN ROUTE: FROM THE TAXI RANK TURN RIGHT INTO PLANTATION ROAD, TURN LEFT INTO RAILWAY STREET, TURN RIGHT INTO LINTON JONES, TURN LEFT INTO VICTORIA STREET, TURN LEFT INTO ELSBURG AND RETURN BACK THE SAME ROUTE TO KATLEHONG HOSPITAL TAXI RANK.

7.1.1.3 ZONKIZIZWE EXTENTION 2 (SUNRISE) TEMPORARY ALLOCATED TAXI RANK (Origin), GERMISTON STATION MAIN TAXI RANK (Destination) - GPEMM(KAPTA)1304A1(1000B31001N300138073)FROM ZONKIZIZWE EXTENSION 2(SUNRISE) TEMPORARY ALLOCATED TAXI RANK LOAD,PROCEED STRAIGHT INTO KHOTSO STREET,TURN RIGHT INTO MERCURY STREET AND VERNUS STREET DROP OFF AND LOAD,PROCEED STRAIGHT INTO BIERMAN STREET,PROCEED STRAIGHT AND JOIN BRICKFIELD STREET DROP OFF AND LOAD,PROCEED STRAIGHT AND JOIN LEONDALE ROAD DROP OFF AND LOAD,TURN LEFT INTO HEIDELBURG ROAD,TURN LEFT INTO NEDERVEEN ROAD,TURN RIGHT IN TO BLACK REEF ROAD DROP OFF LOAD,TURN RIGHT INTO DEKEMA ROAD DROP OFF AND LOAD,TURN LEFT INTO SHEFFIELD STREET DROP OFF AND LOAD,TURN LEFT INTO GUTHRIE STREET,TURN RIGHT INTO DRUG STREET DROP OFF AND LOAD,TURN LEFT INTO STREET,TURN RIGHT INTO ELSBURG ROAD,PROCEED STRAIGHT INTO SIMON BEKKER STREET DROP OFF AND LOAD,TURN LEFT INTO COLINWADE STREET DROP OFF AND LOAD ALONG THE ROUTE,TURN LEFT INTO LINTON JONES ROAD DROP OFF AND LOAD,TURN LEFT INTO SIMON STATION TAXI RANK DROP OFF AND LOAD.

RETURN ROUTE: FROM THE TAXI RANK, TURN LEFT INTO RAILWAY STREET, TURN RIGHT INTO LINTON JONES, TURN RIGHT INTO COLLINWADE STREET, AND RETURN BACK SAME ROUTE TO MOLELEKI EXTENSION 2 TEMPORARY ALLOCATED TAXI RANK.

- 7.1.1.3 NATALSPRUIT HOSPITAL TAXI RANK IN KATLEHONG (Origin), ZONE 7 / SILUMA TEMP. ALLOCATED TAXI RANK (Destination) - GPEMM(KAPTA)1328A6(1001OF134ZRN00137889)FROM NATALSPRUIT HOSPITAL TAXI RANK LOAD, TURN LEFT INTO HOSPITAL STREET, TURN RIGHT INTO SONTONGA ROAD DROP LOAD THROUGH THE FOLLOWING SECTIONS; MOTSAMAI, MOPEDI, PHAKE, PHOKO, PHADIMA, MOSELIKI, MOFOKENG, MOKOENA, MONISE, RAMOKOPI EAST, RAMOKONOPI WEST, DIKOLE, MOLELEKI, AP KHUMALO, SILUMA, KATLEHONG GARDENS, DROP AND LOAD INTO A TEMPORARY ALLOCATED TAXI RANK AND RETURN SAME ROUTE.
- 7.1.1.3 KATLEHONG KAPTA TAXI RANK (Origin), MASAKHANE (Katlehong & Tokoza) (Destination) -GPEMM(KAPTA)1328(1001OF1352C100137887)FROM NATALSPRUIT HOSPITAL TAXI RANK LOAD, TURN LEFT INTO HOSPITAL STREET, TURN RIGHT INTO MASAKHANE ROAD DROP AND LOAD THROUGH THE FOLLOWING SECTIONS; THWALA, NGEMA, GOBA, NCALA, MAVIMBELA, ZUMA, RADEBE, SALI AND MNGADI AND PROCEED TO KWESINE TEMPORALY ALLOCATED RANK AND RETURN SAME ROUTE
- 7.1.1.3 NATALSPRUIT HOSPITAL TAXI RANK IN KATLEHONG (Origin), GERMISTON STATION MAIN TAXI RANK (Destination) - GPEMM(KAPTA)1301(10010F1001N300137880)FROM NATALSPRUIT HOSPITAL TAXI RANK LOAD, TURN LEFT INTO HOSPITAL STREET,TURN LEFT INTO KGOTSO STREET DROP OFF AND LOAD,PROCEED STRAIGHT INTO MASAKHANE STREET DROP OFF AND LOAD,PROCEED STRAIGHT INTO BLACK REEF ROAD, PROCEED STRAIGHT INTO WITS RIFLES DRIVE DROP OFF AND LOAD,PROCEED STRAGHT INTO RUSSEL ROAD DROP OFF AND LOAD,PROCEED STRAIGHT INTO RUSSEL STRAIGHT INTO JOUBERT STREET DROP OFF AND LOAD,TURN LEFT INTO MEYER STREET DROP OFF AND LOAD,TURN RIGHT INTO JACK STREET DROP OFF AND LOAD,TURN RIGHT INTO RAILWAY STREET DROP OFF AND LOAD,TURN LEFT INTO PLANTATION ROAD DROP OFF INTO GERMISTON STATION TAXI RANK DROP OFF AND LOAD.

RETURN ROUTE: FROM THE TAXI RANK TURN RIGHT INTO PLANTATION ROAD, TURN RIGHT INTO RAND ROAD, TURN LEFT INTO PARK ROAD, TURN LEFT INTO VICTORIA STREET, TURN RIGHT INTO GEORGE STREET, TURN LEFT INTO JOUBERT STREET AND RETURN BACK SAME ROUTE TO NATALSPRUIT HOSPITAL TAXI RANK.

ALTERNATIVE RETURN ROUTE: FROM THE TAXI RANK TURN RIGHT INTO PLANTATION ROAD, TURN LEFT INTO RAILWAY STREET, TURN RIGHT INTO OOSTHUIZEN STREET OR LINTON JONES STREET, PROCEED STRAIGHT AND JOIN POWER STREET, TURN LEFT INTO JOUBERT STREET AND RETURN BACK SAME ROUTE TO NATALSPRUIT HOSPITAL TAXI RANK.

- 7.1.1.3 NATALSPRUIT HOSPITAL TAXI RANK IN KATLEHONG (Origin), PALMRIDGE TEMPORARY ALLOCATED TAXI RANK (Destination) - GPEMM(KAPTA)1328A4(1001OF10009X00137862)FROM NATALSPRUIT HOSPITAL TAXI RANK LOAD, TURN LEFT INTO HOSPITAL STREET, TURN RIGHT INTO KGOTSO STREET DROP AND LOAD THROUGH THE FOLLOWING SECTIONS THWALA, NCALA, MAVIMBELA, RADEBE, MNGADI AND BUYAFUTHI HOSTEL, TURN LEFT INTO VENUS STREET, TURN RIGHT INTO MASAKHANE ROAD, JOIN PALMRIDGE ROAD, TURN RIGHT INTO CELTIS STREET AND TURN RIGHT INTO PALMRIDGE TAXI RANK DROP AND LOAD AND RETURN THE SAME ROUTE.
- 7.1.1.3 KATLEHONG KAPTA TAXI RANK (Origin), EAST RAND STATION TAXI RANK (Destination) -GPEMM(KAPTA)1319(1001OF1001O100137858)FROM NATALSPRUIT HOSPITAL TAXI RANK LOAD, JOIN KGOTSO STREET, JOIN MASAKHANE STREET, PROCEED WITH BLACK REEF ROAD, TURN RIGHT INTO DEKEMA ROAD, JOIN SAREL HATTING DROP AND LOAD, TURN LEFT INTO HIEDELBERG ROAD, TURN LEFT INTO BOKSBURG ROAD, TURN RIGHT INRO BUTCH JANTJIES STREET DROP AND LOAD, TURN LEFT INTO ELSBURG STREET, TURN LEFT INTO LEON FERREIRA STREET AND TURN LEFT INTO EAST RAND TAXI RANK AND RETURN THE SAME ROUTE.
- 7.1.1.3 NATALSPRUIT HOSPITAL TAXI RANK IN KATLEHONG (Origin), ELANDSFONTEIN STATION TAXI RANK (Destination) - GPEMM(KAPTA)1316(1001OF1000IP00137856)FROM NATALSPRUIT HOSPITAL TAXI RANK LOAD, IO KGOTSO STREET, BLACK REEF ROAD, PROCEED THROUGH DINWIDDLE INTO WITS RIFLES DRIVE INTO RUSSEL ROAD INTO LAKE ROAD, PROCEED INTO JOUBERT STREET, TURN LEFT AT PRESIDENT STREET, TURN LEFT INTO JOHAN RISSIK ROAD DROP AND LOAD, JOIN MAY DEE STREET, JOIN SHAMROCK TURN RIGHT INTO PRETORIA ROAD JOIN KRAFT STREET AND TURN LEFRT INTO ELANDSFONTEIN TAXI RANK DROP AND LOAD RETURN THE SAME ROUTE.
- 7.1.1.3 NATALSPRUIT HOSPITAL TAXI RANK IN KATLEHONG (Origin), ZONE 4 KATLEHONG GARDENS (Destination) -GPEMM(KAPTA)1328A5(10010F134ZYQ00137848)FROM NATALSPRUIT HOSPITAL TAXI RANK LOAD TURN LEFT INTO HOSPITAL STREET, TURN RIGHT INTO MPHIKE STREET THROUGH THE FOLLOWING SECTIONS; HLAHATSI, PHAKE, TSOLO, AROUND KATLEHONG HIGH SCHOOL CIRCLE, DROP AND LOAD, HLONGWANE, MOSELIKI,NDLANZI, MOKOENA. MONISI, RAMOKONOPI WEST, POLICE STATION DROP LOAD, DIKOLE, SILUMAVIEW AND KATLEHONG GARDENS INTO A TEMPORALY ALLOCATED RANK AND RETURN THE SAME ROUTE.
- 7.1.1.3 NATALSPRUIT HOSPITAL TAXI RANK IN KATLEHONG (Origin), MAIN REEF (Primrose) (Destination) -GPEMM(KAPTA)1311(10010F136FX700137842)FROM NATALSPRUIT HOSPITAL TAXI RANK LOAD, TURN LEFT INTO KGOTSO STREET, PROCEED STRAIGHT INTO MASAKHANE STREET PROCEED STRAIGHT INTO BLACK REEF ROAD,PROCEED STRAIGHT INTO WITS RIFLES DRIVE,PROCEED STRAIGHT INTO RUSSEL ROAD,TURN LEFT INTO RAND AIRPORT ROAD DROP OFF AND LOAD,TURN RIGHT INTO POWER STREET DROP OFF AND LOAD,TURN LEFT INTO LAKE ROAD DROP OFF AND LOAD,PROCEED STRAIGHT INTO REFINERY ROAD,TURN LEFT INTO BARLOW STREET,DROP OFF AND LOAD,PROCEED STRAIGHT INTO NASMITH AVENUE DROP OFF AND LOAD,PROCEED STRAIGHT INTO JUPITER STREET, TURN RIGHT INTO LOWER GERMISTON ROAD DROP OFF AND LOAD,TURN LEFT INTO MAIN REEF ROAD DROP OFF AND LOAD,TURN RIGHT INTO CLEVELAND ROAD DRO OFF ADN LOAD,TURN RIGHT INTO JULES STREET,PROCEED STRAIGHT INTO GELDENHUIS ROAD,PROCEED STRAIGHT INTO CYDONIA ROAD DROP OFF AND LOAD,RETURN BACK SAME ROUTE UNTIL MAIN REEF ROAD TEMPORARY ALLOCATED TAXI RANK DROP OFF AND LOAD AND RETURN BACK SAME ROUTE TO NATALSPSRUIT HOSPITAL TAXI RANK.
- 7.1.1.4 KATLEHONG KAPTA TAXI RANK (Origin), MAJOLA TAXI RANK(KWA THEMA) (Destination) -GPEMM(KAPTA)1312A1(1001OF1000OL00137837)FROM NATALSPRUIT HOSPITAL TAXI RANK LOAD, TURN INTO KGOTSO STREET PROCEED STRAIGHT INTO MASAKHANE STREET,,PROCEED STRAIGHT INTO BLACK REEF ROAD,TURN LEFT INTO NEDERVEEN ROAD,TURN LEFT INTO HEIDELBERG ROAD,TURN LEFT INTO VAN DYK ROAD DROP OFF AND LOAD,PROCEED STRAIGHT INTO NORTH BOUNDARY ROAD DROP OFF AND LOAD,PROCEED STRAIGHT INTO BRAKPAN ROAD DROP OFF AND LOAD,PROCEED STRAIGHT AND JOIN SPRINGS ROAD,TURN RIGHT INTO KWA THEMA ROAD,PROCEED STRAIGHT INTO MAJOLA TAXI RANK DROP OFF AND LOAD AND RETURN BACK SAME ROUTE TO NATALSPRUIT HOSPITAL TAXI RANK.
- 7.1.1.4 KATLEHONG KAPTA TAXI RANK (Origin), SPRINGS MAIN TAXI RANK (Destination) -GPEMM(KAPTA)1312(1001OF1001OG00137832)FROM NATALSPRUIT HOSPITAL TAXI RANK LOAD, TURN INTO KGOTSO STREET PROCEED STRAIGHT INTO MASAKHANE STREET, PROCEED STRAIGHT INTO BLACK REEF ROAD, TURN LEFT INTO NEDERVEEN ROAD, TURN LEFT INTO HEIDELBERG ROAD, TURN LEFT INTO VAN DYK ROAD DROP OFF AND LOAD, PROCEED STRAIGHT INTO NORTH BOUNDARY ROAD DROP OFF AND

LOAD, PROCEED STRAIGHT INTO BRAKPAN ROAD DROP OFF AND LOAD, PROCEED STRAIGHT INTO CARNIVAL CITY TAXI RANK DROP OFF AND LOAD, PROCEED STRAIGHT AND JOIN SPRINGS ROAD, TURN LEFT INTO INDUSTRIA STREET, TURN RIGHT INTO SOUTH MAIN REEF ROAD, TURN LEFT INTO 1ST STREET, INTO SPRINGS MAIN TAXI RANK DROP OFF AND LOAD AND RETURN BACK SAME ROUTE TO NATALSPRUIT HOSPITAL TAXI RANK.

- 7.1.1.4 NATALSPRUIT HOSPITAL TAXI RANK IN KATLEHONG (Origin), DUDUZA BLUEGUM VIEW TEMPORARY ALLOCATED TAXI RANK (Destination) - GPEMM(KAPTA)1317(10010F10010800137829)FROM NATALSPRUIT HOSPITAL TAXI RANK LOAD, TURN LEFT INTO HOSPITAL ROAD, AND TURN RIGHT INTO SONTONGA ROAD, TURN LEFT INTO THUTONG STREET,TURN LEFT INTO BIERMAN ROAD, PROCEED STRAIGHT AND JOIN SEFOLO STREET, AND PROCEED STRAIGHT AND RIGHT INTO MOKGAKO STREET, TURN LEFT INTO M.C. BOTHA STREET DROP OFF AND LOAD AT LESEDI SHOPPING CENTRE AND TURN RIGHT INTO BARRY MARAIS ROAD, TURN RIGHT INTO GOLD SPOT TEMPORARY ALLOCATED TAXI RANK DROP OFF AND LOAD,TURN LEFT INTO BARRY MARAIS ROAD, TURN RIGHT INTO R103 PROCEED STRAIGHT AND TURN RIGHT INTO DIANA ROAD, PROCEED AND TURN RIGHT INTO R550 ALBERTON ROAD,TURN LEFT INTO SONNERSTRAAL STREET,INTO DUDUZA BLUE GUM VIEW TEMPORARY ALLOCATED TAXI RANK DROP OFF AND LOAD AND RETURN BACK SAME ROUTE TO NATALSPRUIT HOSPITAL TAXI RANK.
- 7.1.1.4 Sunriseview (Germiston) (Origin), JOHANNESBURG METRO MALL TAXI RANK (Destination) -GPEMM(KAPTA)1313A2(1205CM1001RX10137471)FROM MOLELEKI EXTENSION 2 TEMPORARY ALLOCATED TAXI RANK(KATLEHONG SOUTH)LOAD, TURN LEFT INTO KGOTSO STREET,TURN LEFT INTO MERCURY STREET,DROP OFF AND LOAD AT CORNER VERNUS STREET, PROCEED STRAIGHT AND JOIN BRICKFIELD STREET,PROCEED STRAIGHT INTO LEONDALE ROAD,PROCEED STRAIGHT INTO M2 EAST,OFF RAMP INTO RISSIK STREET DROP OFF,TURN LEFT INTO JEPPE STREET,PROCEED STRAIGHT INTO SAUER STREET DROP OFF,TURN LEFT INTO PIM STREET,INTO BREE TAXI RANK DROP OFF AND LOAD.

RETURN ROUTE:FROM BREE TAXI RANK,PROCEED STRAIGHT INTO PIM STREET,TURN LEFT INTO WEST STREET,TURN LEFT INTO BREE STREET,PROCEED STRAIGHT AND TURN LEFT INTO END ,TURN RIGHT INTO ROCKEY STREET,TURN RIGHT INTO SIVE WRIGHT STREET,PROCEED STRAIGHT INTO M2 EAST AND RETURN BACK SAME ROUTE TO SONTONGA MALL TAXI RANK. (Once operated)

7.1.1.4 KATLEHONG KAPTA TAXI RANK (Origin), EDENVALE EASTLEIGH COMMUTERS TAXI RANK (Destination) -GPEMM(KAPTA)1314(10010F1001MD00137463)FROM NATALSPRUIT HOSPITAL TAXI RANK LOAD, TURN LEFT INTO HOSPITAL STREET, TURN LEFT INTO KGOTSO STREET, PROCEED STRAIGHT INTO MASAKHANE STREET, PROCEED STRAIGHT INTO BLACK REEF ROAD, TURN LEFT INTO OLD HEIDELBURG ROAD, TURN RIGHT INTO N3 NORTH, PROCEED STRAIGHT AND OFF RAMP INTO VAN BUREN STREET, PROCEED STRAIGHT AND TURN LEFT INTO NORTH REEF ROAD DROP OFF AND LOAD, PROCEED STRAIGHT AND TURN LEFT INTO A.G.DE WITT STREET, PROCEED STRAIGHT INTO VAN RIEBEECK STREET DRO P OFF AND LOAD, TURN RIGHT INTO 9TH STREET, TURN RIGHT INTO ANDRIES POT GIETER STREET DROP OFF AND LOAD, PROCEED STRAIGHT AND TURN LEFT INTO EDENVALE ROAD, INTO EDENVALE EATLEIGH COMMUTERS TAXI RANK DROP OFF AND LOAD.

RETURN ROUTE:FROM TAXI RANK,TURN LEFT INTO MAIN ROAD,TURN RIGHT INTO HORWOOD STREET,TURN LEFT INTO 9TH STREET,TURN RIGHT INTO R24,PROCEED STRAIGHT INTO N3,OFF RAMP INTO OLD HEIDELBURG ROAD,TURN RIGHT INTO BLACK REEF ROAD,PROCEED STRAIGHT AND JOIN MASAKHANE STREET,PROCEED STRAIGHT INTO KGOTSO STREET,INTO NATALSPRUIT HOSPITAL TAXI RANK.

7.1.1.4 MOLELEKI EXTENTION 2 TEMPORARY ALLOCATED TAXI RANK (Origin), GERMISTON STATION MAIN TAXI RANK (Destination) - GPEMM(KAPTA)1304(1359QL1001N300137461)FROM MOLELEKI EXTENTION 2 TAXI RANK LOAD, TURN LEFT INTO KGOTSO STREET, TURN LEFT INTO MERCURY AND VERNUS STREET DROP OFF AND LOAD, PROCEED STRAIGHT INTO BIERMAN STREET, PROCEED STRAIGHT AND JOIN BRICKFIELD STREET DROP OFF AND LOAD, PROCEED STRAIGHT AND JOIN LEONDALE ROAD DROP OFF AND LOAD, TURN LEFT INTO NEDERVEEN ROAD, TURN RIGHT IN TO BLACK REEF ROAD DROP OFF LOAD, TURN RIGHT INTO DEKEMA ROAD DROP OFF AND LOAD, TURN RIGHT INTO DEKEMA ROAD DROP OFF AND LOAD, TURN RIGHT INTO SHEFFIELD STREET DROP OFF AND LOAD, TURN RIGHT INTO DEKEMA ROAD DROP OFF AND LOAD, TURN STREET DROP OFF AND LOAD, TURN LEFT INTO GUTHRIE STREET, TURN RIGHT INTO BLACK REEF ROAD DROP OFF AND LOAD, TURN LEFT INTO VOORTREKKER STREET, TURN RIGHT INTO ELSBURG ROAD, PROCEED STRAIGHT INTO SIMON BEKKER STREET DROP OFF AND LOAD, TURN LEFT INTO VOORTREKKER STREET, TURN RIGHT INTO COLINWADE STREET DROP OFF AND LOAD, TURN LEFT INTO LINTON JONES ROAD DROP OFF AND LOAD, TURN LEFT INTO RAILWAY STREET INTO GERMISTON STATION TAXI RANK DROP OFF AND LOAD.

RETURN ROUTE: FROM THE TAXI RANK, TURN LEFT INTO RAILWAY STREET, TURN RIGHT INTO LINTON JONES, TURN RIGHT INTO COLLINWADE STREET, AND RETURN BACK SAME ROUTE TO MOLELEKI EXTENSION 2 TEMPORARY ALLOCATED TAXI RANK.

7.1.1.4 MOLELEKI EXTENTION 2 TEMPORARY ALLOCATED TAXI RANK (Origin), GERMISTON STATION MAIN TAXI RANK (Destination) - GPEMM(KAPTA)1303(1359QL1001N300137458)FROM MOLELEKI EXTENSION 2 TAXI RANK LOAD,TURN LEFT INTO KGOTSO STREET,TURN LEFT INTO MERCURY AND VERNUS STREET DROP OFF AND LOAD,PROCEED STRAIGHT INTO BIERMAN STREET,PROCEED STRAIGHT AND JOIN BRICKFIELD STREET DROP OFF AND LOAD, PROCEED STRAIGHT AND JOIN LEONDALE ROAD DROP OFF AND LOAD,PROCEED STRAIGHT AND JOIN OSBORN ROAD,PROCEED STRAIGHT ANDN JOIN WERBER ROAD DROP OFF AND LOAD, PROCEED STRAIGHT IN TO PRESIDENT STREET DROP OFF AND LOAD,TURN RIGHT INTO JACK STREET DROP OFF AND LOAD,PROCEED STRAIGHT IN TO PRESIDENT STREET DROP OFF AND LOAD, TURN RIGHT INTO JACK STREET DROP OFF AND LOAD, TURN RIGHT INTO BIRMISTON STATION TAXI RANK DROP OFF AND LOAD.

RETURN ROUTE: FROM THE TAXI RANK TURN RIGHT INTO PLANTATION ROAD, TURN LEFT INTO RAILWAY STREET, TURN RIGHT INTO LINTON JONES, TURN LEFT INTO WERBER STREET, TURN RIGHT INTO OSBORN STREET, PROCEED STRAIGHT AND JOIN LEONDALE ROAD, PROCEED STRAIGHT AND JOIN BRICKFIELD STREET, STREET, TURN RIGHT INTO VERNUS STREET, TURN LEFT INTO MAMPAI STREET INTO MOLELEKI EXTENSION 2 TEMPORARY ALLOCATED TAXI RANK.

- 7.1.1.4 Katlehong & Tokoza (Germiston) (Origin), KATLEHONG KAPTA TAXI RANK (Destination) -GPEMM(KAPTA)1333(1205B01001OF00137453)FROM MAGAGULA HEIGHTS TAXI RANK INTO S. RINGANE STREET, TURN LEFT INTO M7(K146), TURN RIGHT INTO PALMRIDGE AVENUE THROUGH KWANELE TOWNSHIP, TURN LEFT INTO VENUS STREET, TURN RIGHT INTO KGOTSO STREET DROP/LOAD, TURN LEFT INTO NATALSPRUIT TAXI RANK DROP OFF AND LOAD AND RETURN BACK SAME ROUTE.
- 7.1.1.4 KGOTSO TEMPORARY ALLOCATED TAXI RANK (KATLEHONG) (Origin), GERMISTON STATION MAIN TAXI RANK (Destination) GPEMM(KAPTA)1301A2(1352C11001N300137447)FROM KWESINI TEMPORARY ALLOCATED TAXI RANK LOAD,PROCEED STRAIGHT INTO MASAKHANE STREET DROP OFF AND LOAD,PROCEED STRAIGHT INTO BLACK REEF ROAD,PROCEED STRAIGHT INTO WITS RIFLES DRIVE DROP OFF AND LOAD,PROCEED STRAGHT INTO RUSSEL ROAD DROP OFF AND LOAD,PROCEED STRAIGHT INTO LAKE ROAD DROP OFF AND LOAD,PROCEED STRAIGHT INTO JOUBERT STREET DROP OFF AND LOAD,TURN LEFT INTO MEYER STREET DROP OFF AND LOAD,TURN RIGHT INTO PARK STREET DROP OFF AND LOAD,TURN RIGHT INTO RAILWAY STREET DROP OFF AND LOAD,TURN LEFT INTO PLANTATION ROAD DROP OFF INTO GERMISTON STATION TAXI RANK DROP OFF AND LOAD.

RETURN ROUTE: FROM THE TAXI RANK TURN RIGHT INTO PLANTATION ROAD, TURN RIGHT INTO RAND ROAD, TURN LEFT INTO PARK ROAD, TURN LEFT INTO VICTORIA STREET, TURN RIGHT INTO GEORGE STREET, TURN LEFT INTO JOUBERT STREET AND RETURN BACK SAME ROUTE TO NATALSPRUIT HOSPITAL TAXI RANK.

ALTERNATIVE RETURN ROUTE: FROM THE TAXI RANK TURN RIGHT INTO PLANTATION ROAD, TURN LEFT INTO RAILWAY STREET, TURN RIGHT INTO OOSTHUIZEN STREET OR LINTON JONES STREET, PROCEED STRAIGHT AND JOIN POWER STREET, TURN LEFT INTO JOUBERT STREET AND RETURN BACK SAME ROUTE TO NATALSPRUIT HOSPITAL TAXI RANK.

7.1.1.4 KGOTSO TEMPORARY ALLOCATED TAXI RANK (KATLEHONG) (Origin), GERMISTON STATION MAIN TAXI RANK (Destination) - GPEMM(KAPTA)1301A3(1351SE1001N300137441)FROM KGOTSO TEMPORARY ALLOCATED TAXI RANK LOAD, PROCEED STRAIGHT INTO MASAKHANE STREET DROP OFF AND LOAD, PROCEED STRAIGHT INTO BLACK REEF ROAD, PROCEED STRAIGHT INTO WITS RIFLES DRIVE DROP OFF AND LOAD, PROCEED STRAGHT INTO RUSSEL ROAD DROP OFF AND LOAD, PROCEED STRAIGHT INTO LAKE ROAD DROP OFF AND LOAD, PROCEED STRAIGHT INTO JOUBERT STREET DROP OFF AND LOAD, TURN LEFT INTO MEYER STREET DROP OFF AND LOAD, TURN RIGHT INTO PARK STREET DROP OFF AND LOAD, TURN RIGHT INTO RAILWAY STREET DROP OFF AND LOAD, TURN LEFT INTO PLANTATION ROAD DROP OFF INTO GERMISTON STATION TAXI RANK DROP OFF AND LOAD.

RETURN ROUTE: FROM THE TAXI RANK TURN RIGHT INTO PLANTATION ROAD, TURN RIGHT INTO RAND ROAD, TURN LEFT INTO PARK ROAD, TURN LEFT INTO VICTORIA STREET, TURN RIGHT INTO GEORGE STREET, TURN LEFT INTO JOUBERT STREET AND RETURN BACK SAME ROUTE TO NATALSPRUIT HOSPITAL TAXI RANK.

ALTERNATIVE RETURN ROUTE: FROM THE TAXI RANK TURN RIGHT INTO PLANTATION ROAD, TURN LEFT INTO RAILWAY STREET, TURN RIGHT INTO OOSTHUIZEN STREET OR LINTON JONES STREET, PROCEED STRAIGHT AND JOIN POWER STREET, TURN LEFT INTO JOUBERT STREET AND RETURN BACK SAME ROUTE TO NATALSPRUIT HOSPITAL TAXI RANK.

7.1.1.5 KATLEHONG KAPTA TAXI RANK (Origin), Nqutu Taxi Rank (Destination) -GPEMM(KAPTA)1325(10010F2001A010137432)FROM KATLEHONG HOSPITAL TAXI RANK LOAD, INTO KGOTSO STREET JOIN BLACK REEF ROAD, TURN LEFT INTO HEIDELBERG ROAD PICK UP POINTS AT MORENA BRIDGE RETURN WITH SAME ROAD (HEIDELBERG ROAD) ONTO N3 SOUTH FREEWAY ROAD, TURN LEFT INTO R23 BALFOUR ROAD, GREYLINGSTAD, STANDERTON, VOLKSRUST, TURN RIGHT INTO N11, TURN LEFT R34 UTRECHT ROAD PROCEED TO BLOOD RIVER, THROUGH NTABEBOMVU DROP AT KWA-GRACE PROCEED TO

NQUTU TAXI RANK RETURN LOADING.

- 7.1.1.5 GERMISTON STATION MAIN TAXI RANK (Origin), TSAKA TAXI RANK (Destination) -GPEMM(KAPTA)1321(1001N31001MP00137429)FROM GERMISTON TAXI RANK INTO PLANTATION ROAD, TURN RIGHT INTO RAND STREET,TURN LEFT INTO PARK ROAD JOIN JACK STREET, TURN RIGHT INTO MEYER STREET JOIN JOHAN RISSIK ROAD, TURN LEFT INTO SHAMROCK ROAD,TURN RIGHT INTO CHURCHILL ROAD JOIN MAIN ROAD, TURN RIGHT INTO GERMISTON ROAD, TURN RIGHT INTO HERMAN STREET R24 INDUSTRIAL AREA IN MEADOWDALE DROP AND LOAD, TURN LEFT INTO SHELTON AVENUE JOIN HARRIS ROAD, TURN RIGHT INTO VENDA ROAD, DROP OFF ALONG THE ROAD IN SEBENZA INDUSTRIES, TURN LEFT BUWBES STREET, TURN LEFT INTO TERRACE ROAD AND RIGHT INTO TSAKA TAXI RANK AND RETURN SAME ROUTE.
- 7.1.1.5 GERMISTON STATION MAIN TAXI RANK (Origin), Palmridge (Germiston) (Destination) -GPEMM(KAPTA)1318A1(1001N31205AW00137421)FROM GERMISTON STATION TAXI RANK, INTO PLANTATION STREET TURN RIGHT INTO RAND ROAD TURN LEFT INTO PARK ROAD JOIN JACK STREET, PROCEED STRAIGHT INTO KAHAN ROAD INTO M2 FREEWAY, TURN LEFT INTO N3 SOUTH JOIN N12 WEST, TURN LEFT INTO R26 TO VEREENIGING.TURN LEFT INTO M7 ROAD, TURN RIGHT INTO SONTONGA ROAD, TURN LEFT INTO CELTIS STREET, PROCEED STRAIGHT AND JOIN NAMHLANJE STREET, INTO SONWABO TEMPORARY ALLOCATED TAXI RANK.
- 7.1.1.5 GERMISTON STATION MAIN TAXI RANK (Origin), Palmridge (Germiston) (Destination) -GPEMM(KAPTA)1318(1001N31205AW00137326)FROM GERMISTON STATION TAXI RANK, INTO PLANTATION STREET TURN RIGHT INTO RAND ROAD TURN LEFT INTO PARK ROAD JOIN JACK STREET, PROCEED STRAIGHT INTO KAHAN ROAD INTO M2 FREEWAY, TURN LEFT INTO N3 SOUTH JOIN N12 WEST, TURN LEFT INTO R26 TO VEREENIGING.TURN LEFT INTO M7 ROAD.PROVINCIAL ROAD, TURN RIGHT INTO OLD RIETFONTEIN ROAD TURN RIGHT INTO PALMRIDGE ROAD TURN LEFT INTO CELTIS ROAD,TURN RIGHT INTO MQANDANE STREET AND TURN LEFT INTO A TEMPORALY ALLOCATED TAXI RANK AT EMAGANDAGANDENI.RETURN SAME ROUTE WITH PICK UP AND DROP OFFS BACK TO GERMISTON STATION TAXI RANK.
- 7.1.1.5 GERMISTON STATION MAIN TAXI RANK (Origin), Rondebult (Germiston) (Destination) -GPEMM(KAPTA)1310A1(1001N31205CT00137320)FROM GERMISTON STATION TAXI RANK LOAD, TURN LEFT INTO RAILWAY STREET, TURN RIGHT INTO LINTON JONES STREET, TURN LEFT INTO VICTORIA ROAD ,PROCEED STRAIGHT INTO ELSBURG ROAD DROP OFF AND LOAD, TURN LEFT INTO VOORTREKKER ROAD DROP OFF AND LOAD, TURN LEFT INTO DRUG STREET DROP OFF AND LOAD, TURN RIGHT INTO HEIDELBURG ROAD DROP OFF AND LOAD, TURN RIGHT INTO VAN DYK ROAD DROP OFF AND LOAD, TURN LEFT INTO LEONDALE ROAD DROP OFF AND LOAD, OR TURN LEFT INTO HEIDELBURG ROAD DROP OFF AND LOAD ,PROCEED STRAIGHT INTO RONDEBULT, TURN LET INTO GRAPEFRUIT STREET, PROCEED STRAIGHT INTO PHELINDABA STREET, TURN RIGHT INTO HIBISCUS STREET INTO RONDEBULT TEMPORARY ALLOCATED TAXI RANK DROP OFF AND LOAD, AND RETURN BACK SAME ROUTE TO GERMISTON STATION TAXI RANK.
- 7.1.1.5 GERMISTON STATION MAIN TAXI RANK (Origin), Rondebult (Germiston) (Destination) -GPEMM(KAPTA)1310(1001N31205CT00137316)FROM GERMISTON STATION TAXI RANK LOAD,TURN LEFT INTO RAILWAY STREET,TURN RIGHT IMNO LINTON JONES STREET,TURN LEFT INTO VICTORIA ROAD ,PROCEED STRAIGHT INTO ELSBURG ROAD DROP OFF AND LOAD,TURN LEFT INTO VOORTREKKER ROAD DROP OFF AND LOAD,TURN LEFT INTO DRUG STREET DROP OFF AND LOAD,TURN RIGHT INTO HEIDELBURG ROAD DROP OFF AND LOAD,PROCEED STRAIGHT INTO VEGIELAND DROP OFF AND LOAD,TURN RIGHT INTO SOUTH BOUNDARY,TURN LEFT INTO KAOKAO STREET,PROCEED STRAIGHT AND CROSS A LEVEL CROSSING INTO RONDEBULT TEMPORARY ALLOCATED TAXI RANK DROP OFF AND LOAD AND RETURN BACK SAME ROUTE TO GERMISTON STATION TAXI RANK.
- 7.1.1.5 GERMISTON STATION MAIN TAXI RANK (Origin), THITENG TAXI RANK (Destination) -GPEMM(KAPTA)1323(1001N31001SD00137312)FROM GERMISTON STATION TAXI RANK INTO PLANTATION STREET, TURN RIGHT INTO RAND ROAD, TURN LEFT INTO PARK ROAD JOIN JACK STREET, TURN RIGHT INTO MEYER STREET PROCEED STRAIGHT JOIN JOHAN RISSIK ROAD, TURN LEFT INTO SHAMROCK ROAD, TURN LEFT INTO CHURCHILL STREET JOIN MAIN STREET, TURN RIGHT INTO MAIN STREET JOIN GERMISTON/ EDENVALE STREET, TURN RIGHT INTO HERMAN STREET, TURN LEFT INTO SHALTON STREET, TURN RIGHT INTO SANDVALE JOIN BRABAZON ROAD, TURN LEFT TO ISANDO ROAD INTO ZUURFONTEIN ROAD PROCEED STRAIHGT TO TEMBISA SANGWENI TAXI AND RETURN.
- 7.1.1.5 NATALSPRUIT HOSPITAL TAXI RANK (Origin), GERMISTON STATION MAIN TAXI RANK (Destination) -GPEMM(KAPTA)1302A(1002451001N300147804) FROM NATALSPRUIT HOSPITAL TAXI RANK LOAD, TURN LEFT INTO HOSPITAL STREET, TURN LEFT INTO KGOTSO STREET DROP OFF AND LOAD, PROCEED STRAIGHT INTO MASAKHANE STREET DROP OFF AND

LOAD, PROCEED STRAIGHT INTO BLACK REEF ROAD, TURN RIGHT INTO JUNCTION HILL INTO DEKEMA ROAD DROP OFF AND LOAD, TURN LEFT INTO OSBORN ROAD, DROP OFF AND LOAD, PROCEED STRAIGHT INTO WERBER ROAD, PROCEED STRAIGHT IN TO PRESIDENT STREET DROP OFF AND LOAD, TURN RIGHT INTO JACK STREET DROP OFF AND LOAD, PROCEED STRAIGHT AND JOIN PARK ROAD DROP OFF AND LOAD, TURN RIGHT INTO RAILWAY STREET, TURN LEFT INTO GERMISTON STATION TAXI RANK DROP OFF AND LOAD. RETURN ROUTE: FROM THE TAXI RANK TURN RIGHT INTO PLANTATION ROAD, TURN LEFT INTO RAILWAY STREET, TURN RIGHT INTO LINTON JONES, TURN LEFT INTO WERBER STREET AND RETURN BACK SAME ROUTE TO KATLEHONG HOSPITAL TAXI RANK.

- 7.1.1.5 GERMISTON MAIN TAXI RANK (Origin), SPRUITVIEW SHOPPING CENTRE (Destination) GPEMM(KAPTA)1320 (1001MM1001US00147797)FROM GERMISTON PARK RANK LOAD, PROCEED TO JACK STREET, KAHAN ROAD INTO M2, TURN LEFT INTO N3 SOUTH, TURN LEFT INTO LEONDALE ROAD TO PHUMULA DROP AND LOAD AT A TEMPORALY ALLOCATED RANK AND COME BACK WITH SAME ROAD TO SPRUITVIEW JOIN BRIECKFIELD ROAD, TURN RIGHT INTO O.P.J.SILUMA STREET, RIGHT INTO O.A.D. MAGAGULA CRESENT, U-TURNAND PROCEED WITH MAGAGULA, TURN LEFT INTO MOAGI STREET INTO SPRUITVIEW RETURN TO SPRUITVIEW SHOPPING CENTRE TAXI RANK DROP AND LOAD AND RETURN BACK SAME ROUTE TO GEMISTON PARK TAXI RANK.
- 7.1.1.5 KATLEHONG KAPTA TAXI RANK (Origin), KEMPTON PARK MAIN TAXI RANK (Destination) GPEMM(KAPTA)1326 (10010F1001N700147790)KATLEHONG HOSPITAL TAXI RANK KEMPTON PARK TAXI RANK FROM NATALSPRUIT TAXI RANK LOAD, TO KGOTSO STREET JOIN BLACKREEF ROAD, TURN LEFT INTO HEIDELBERG ROAD AND RIGHT INTO N3 FREE WAY NORTH. TURN RIGHT INTO N12,TAKE R24 FREE WAY, TURN LEFT INTO BARBARA, TURN RIGHT INTO BARBAZON ROAD JOIN ANDRE GREYVENSTEIN ROAD THROUGH SPARTAN DROP, TURN LEFT INTO PRETORIA ROAD AND TURN LEFT INTO KEMPTON PARK TAXI RANK DROP AND LOAD AND RETURN SAME ROUTE.
- 7.1.1.6 NATALSPRUIT HOSPITAL TAXI RANK IN KATLEHONG (Origin), Natalspruit Station (Natalspruit Station) (Destination) -GPEMM(KAPTA)1328A8(1001L51000AL00147788)KATLEHONG/ NATALSPRUIT HOSPITAL TAXI RANK (LOCAL OPERATIONS) FROM NATALSPRUIT TAXI RANK LOAD, TURN LEFT INTO HOSPITAL STREET, TURN LEFT INTO KGOTSO STREET DROP AND LOAD THROUGH THE FOLLOWING SECTIONS; SKHOSANA, MAPHANGA, CREDI,AND NHLAPHO, TURN LEFT INTO TSHABALALA STREET THROUGH MANDELA SECTION TO A TEMPORALY ALLOCATED TAXI RANK AT NATALSPRUIT STATION
- 7.1.1.6 SONTONGA TEMPORARY TAXI RANK (KATLEHONG) CNR. M7 & SONTONGA STR. (Origin), JOHANNESBURG METRO MALL TAXI RANK (Destination) - GPEMM(KAPTA)1313(1002331001RW10147703)FROM SONTONGA MALL TAXI RANK LOAD,TURN RIGHT INTO SONTONGA ROAD, TURN RIGHT INTO VENUS STREET,PROCEED STRAIGHT AND TURN LEFT INTO MERCURY STREET,PROCEED STRAIGHT INTO BRICKFIELD ROAD,PROCEED STRAIGHT INTO LEONDALE ROAD,TURN LEFT INTO N3 NORTH,TURN LEFT INTO M2 WEST,TURN LEFT INTO JOE SLOVO DRIVE,TURN LEFT INTO MOSELEY STREET DROP OFF,TURN RIGHT INTO END STREET DROP OFF,TURN LEFT INTO JEPPE STREET DROP OFF,PROCEED STRAIGHT INTO SAUER STREET DROP OFF,TURN LEFT INTO PIM STREET,INTO BREE TAXI RANK DROP OFF AND LOAD.

RETURN ROUTE:FROM BREE TAXI RANK,PROCEED STRAIGHT INTO PIM STREET,TURN LEFT INTO WEST STREET,TURN LEFT INTO BREE STREET,PROCEED STRAIGHT AND TURN LEFT INTO END ,TURN RIGHT INTO ROCKEY STREET,TURN RIGHT INTO SIVE WRIGHT STREET,PROCEED STRAIGHT INTO M2 EAST ANDN RETURN BACK SAME ROUTE TO SONTONGA MALL TAXI RANK.

| 1) AOGPGP0119464 2) M.M HANYANE 7304210387089 | 3) 279 PHOOKO STREET, KATLEHONG, GERMISTON, |
|--|--|
| 7 | 1431 KATLEHONG PEOPLES TAXI ASSOCIATION |
| 4) not available New OL6) | 5) 1 x 15 (Seating) Gazette Number: EKU - New OL Exp 05 (04 Jul 2016) |

7.1.) Proposed List of Routes

7.1.1.) Minibus taxi-type service

7.1.1.1. Natalspruit hospital (Kgotso Street) (Origin), Piet Retief (Piet Retief) (Destination) -GPEMM(KAPTA)1324A1(1000AH8201I410139170)FROM NATALSPRUIT TAXI RANK INTO KGOTSO STREET JOIN BLACK REEF ROAD, TURN RIGHT INTO DEKEMA ROAD, TURN LEFT INTO OSBORN ROAD, TURN RIGHT INTO SOUTH RAND FREEWAY N17 EAST PROCEED STRAIGHT TO LEANDRA, KINROSS, TRICHARD, BETHAL, ERMELO, TURN RIGHT INTO R65 TO AMSTERDAM DROP AND LOAD, TURN RIGHT INTO R33 TURN LEFT INTO N2 TO PIET RETIEF DROP AND LOAD, AND RETURN SAME ROUTE TO KATHLEHONG HOSPITAL TAXI RANK.

- 7.1.1.2. NATALSPRUIT HOSPITAL TAXI RANK IN KATLEHONG (Origin), ROETS (Vosloorus) (Destination) -GPEMM(KAPTA)1328A3(1001L51350X100139172)FROM NATALSPRUIT HOSPITAL TAXI RANK LOAD, TURN LEFT INTO HOSPITAL STREET, TURN RIGHT INTO SONTONGA STREET, TURN LEFT INTO VLAKPLAAS ROAD DROP OFF AND LOAD, PROCEED STRAIGHT INTO BARRY MARAIS DRIVE DROP OFF AND LOAD, TURN LEFT INTO MOKGAKWE STREET, TURN RIGHT INTO M.C BOTHA DRIVE, TURN LEFT INTO ROETS DRIVE DROP OFF AND LOAD, TURN LEFT TINTO NGUZA STREET TEMPORARY ALLOCATED TAXI RANK DROP OFF AND LOAD AND RETURN BACK SAME ROUTE TO KATHLEHONG HOSPITAL TAXI RANK.
- 7.1.1.3. MPHIKE STREET TEMPORARY TAXI RANK (KATLEHONG) (Origin), GERMISTON STATION MAIN TAXI RANK (Destination) - GPEMM(KAPTA)1301.A4(1352C11001N300139601)FROM MPHIKE TEMPORARY ALLOCATED TAXI RANK LOAD,TURN LEFT INTO SONTONGA STREET LOAD,TURN RIGHT INTO MASAKHANE STREET,DROP OFF AND LOAD,PROCEED STRAIGHT INTO BLACK REEF ROAD,PROCEED STRAIGHT INTO WITS RIFLES DRIVE DROP OFF AND LOAD,PROCEED STRAIGHT INTO RUSSEL ROAD DROP OFF AND LOAD,PROCEED STRAIGHT INTO LAKE ROAD DROP OFF AND LOAD DROP OFF AND LOAD,PROCEED STRAIGHT INTO JOUBERT STREET DROP OFF AND LOAD,TURN LEFT INTO MEYER STREET DROP OFF AND LOAD,TURN RIGHT INTO PARK STREET DROP OFF AND LOAD,TURN RIGHT INTO RAILWAY STREET DROP OFF AND LOAD,TURN LEFT INTO PLANTATION ROAD DROP OFF INTO GERMISTON STATION TAXI RANK DROP OFF AND LOAD.

RETURN ROUTE: FROM THE TAXI RANK TURN RIGHT INTO PLANTATION ROAD, TURN RIGHT INTO RAND ROAD, TURN LEFT INTO PARK ROAD, TURN LEFT INTO VICTORIA STREET, TURN RIGHT INTO GEORGE STREET, TURN LEFT INTO JOUBERT STREET AND RETURN BACK SAME ROUTE TO NATALSPRUIT HOSPITAL TAXI RANK.

ALTERNATIVE RETURN ROUTE: FROM THE TAXI RANK TURN RIGHT INTO PLANTATION ROAD, TURN LEFT INTO RAILWAY STREET, TURN RIGHT INTO OOSTHUIZEN STREET OR LINTON JONES STREET, PROCEED STRAIGHT AND JOIN POWER STREET, TURN LEFT INTO JOUBERT STREET AND RETURN BACK SAME ROUTE TO NATALSPRUIT HOSPITAL TAXI RANK.

7.1.1.4. SONTONGA TEMPORARY TAXI RANK (KATLEHONG) CNR. M7 & SONTONGA STR. (Origin), JOHANNESBURG METRO MALL TAXI RANK (Destination) - GPEMM(KAPTA)1313(1002331001RW10147703)FROM SONTONGA MALL TAXI RANK LOAD, TURN RIGHT INTO SONTONGA ROAD, TURN RIGHT INTO VENUS STREET, PROCEED STRAIGHT AND TURN LEFT INTO MERCURY STREET, PROCEED STRAIGHT INTO BRICKFIELD ROAD, PROCEED STRAIGHT INTO LEONDALE ROAD, TURN LEFT INTO N3 NORTH, TURN LEFT INTO M2 WEST, TURN LEFT INTO JOE SLOVO DRIVE, TURN LEFT INTO MOSELEY STREET DROP OFF, TURN RIGHT INTO END STREET DROP OFF, TURN LEFT INTO JEPPE STREET DROP OFF, PROCEED STRAIGHT INTO SAUER STREET DROP OFF, TURN LEFT INTO PIM STREET, INTO BREE TAXI RANK DROP OFF AND LOAD.

RETURN ROUTE:FROM BREE TAXI RANK,PROCEED STRAIGHT INTO PIM STREET,TURN LEFT INTO WEST STREET,TURN LEFT INTO BREE STREET,PROCEED STRAIGHT AND TURN LEFT INTO END ,TURN RIGHT INTO ROCKEY STREET,TURN RIGHT INTO SIVE WRIGHT STREET,PROCEED STRAIGHT INTO M2 EAST ANDN RETURN BACK SAME ROUTE TO SONTONGA MALL TAXI RANK.

- 7.1.1.5. NATALSPRUIT HOSPITAL TAXI RANK IN KATLEHONG (Origin), Natalspruit Station (Natalspruit Station) (Destination) -GPEMM(KAPTA)1328A8(1001L51000AL00147788)KATLEHONG/ NATALSPRUIT HOSPITAL TAXI RANK (LOCAL OPERATIONS) FROM NATALSPRUIT TAXI RANK LOAD, TURN LEFT INTO HOSPITAL STREET, TURN LEFT INTO KGOTSO STREET DROP AND LOAD THROUGH THE FOLLOWING SECTIONS; SKHOSANA, MAPHANGA, CREDI,AND NHLAPHO, TURN LEFT INTO TSHABALALA STREET THROUGH MANDELA SECTION TO A TEMPORALY ALLOCATED TAXI RANK AT NATALSPRUIT STATION
- 7.1.1.6. KATLEHONG KAPTA TAXI RANK (Origin), KEMPTON PARK MAIN TAXI RANK (Destination) GPEMM(KAPTA)1326 (10010F1001N700147790)KATLEHONG HOSPITAL TAXI RANK KEMPTON PARK TAXI RANK FROM NATALSPRUIT TAXI RANK LOAD, TO KGOTSO STREET JOIN BLACKREEF ROAD, TURN LEFT INTO HEIDELBERG ROAD AND RIGHT INTO N3 FREE WAY NORTH. TURN RIGHT INTO N12,TAKE R24 FREE WAY, TURN LEFT INTO BARBARA, TURN RIGHT INTO BARBAZON ROAD JOIN ANDRE GREYVENSTEIN ROAD THROUGH SPARTAN DROP, TURN LEFT INTO PRETORIA ROAD AND TURN LEFT INTO KEMPTON PARK TAXI RANK DROP AND LOAD AND RETURN SAME ROUTE.
- 7.1.1.7. GERMISTON MAIN TAXI RANK (Origin), SPRUITVIEW SHOPPING CENTRE (Destination) GPEMM(KAPTA)1320 (1001MM1001US00147797)FROM GERMISTON PARK RANK LOAD, PROCEED TO JACK STREET, KAHAN ROAD INTO M2, TURN LEFT INTO N3 SOUTH, TURN LEFT INTO LEONDALE ROAD TO PHUMULA DROP AND LOAD AT A TEMPORALY ALLOCATED RANK AND COME BACK WITH SAME ROAD TO SPRUITVIEW JOIN BRIECKFIELD ROAD, TURN RIGHT INTO O.P.J.SILUMA STREET, RIGHT INTO O.A.D. MAGAGULA CRESENT, U-TURNAND PROCEED WITH MAGAGULA, TURN LEFT INTO MOAGI STREET INTO SPRUITVIEW RETURN TO SPRUITVIEW SHOPPING CENTRE TAXI RANK DROP AND LOAD AND RETURN BACK SAME ROUTE TO

GEMISTON PARK TAXI RANK .

- 7.1.1.8. NATALSPRUIT HOSPITAL TAXI RANK (Origin), GERMISTON STATION MAIN TAXI RANK (Destination) -GPEMM(KAPTA)1302A(1002451001N300147804) FROM NATALSPRUIT HOSPITAL TAXI RANK LOAD, TURN LEFT INTO HOSPITAL STREET,TURN LEFT INTO KGOTSO STREET DROP OFF AND LOAD,PROCEED STRAIGHT INTO MASAKHANE STREET DROP OFF AND LOAD,PROCEED STRAIGHT INTO BLACK REEF ROAD,TURN RIGHT INTO JUNCTION HILL INTO DEKEMA ROAD DROP OFF AND LOAD,TURN LEFT INTO OSBORN ROAD, DROP OFF AND LOAD,PROCEED STRAIGHT INTO WERBER ROAD,PROCEED STRAIGHT IN TO PRESIDENT STREET DROP OFF AND LOAD,TURN RIGHT INTO JACK STREET DROP OFF AND LOAD,PROCEED STRAIGHT AND JOIN PARK ROAD DROP OFF AND LOAD, TURN RIGHT INTO RAILWAY STREET,TURN LEFT INTO GERMISTON STATION TAXI RANK DROP OFF AND LOAD, TURN RIGHT INTO RAILWAY STREET,TURN LEFT INTO GERMISTON STATION ROAD,TURN LEFT INTO RAILWAY STREET,TURN RIGHT INTO LINTON JONES,TURN LEFT INTO WERBER STREET AND RETURN BACK SAME ROUTE TO KATLEHONG HOSPITAL TAXI RANK.
- 7.1.1.9. JOUBERT (Germiston) (Origin), Eastrand Station (Commissioner Street) (Destination) -GPEMM(Kapta)1308(134ZOK1000BU00137305)FROM GERMISTON JOUBERT STREET TEMPORARY ALLOCATED TAXI RANK LOAD, TURN RIGHT INTO PARK ROAD, TURN LEFT INTO VICTORIA STREET AND PROCEED TO ELSBURG ROAD, TURN LEFT INTO VOORTREKKER ROAD, TURN LEFT INTO BRUG STREET PROCEED TO BOKSBURG ROAD, ENTER RAMAPHOSA STREET DROP OFF, TURN LEFT INTO ST. ANTHONY'S STREET, TURN LEFT INTO LEON FERREIRA TO EAST RAND STATION DROP OFF AND LOAD AND RETURN BACK SAME ROUTE TO GERMISTON JOUBERT STREET TEMPORARY ALLOCATED TAXI RANK.
- 7.1.1.1 KATLEHONG KAPTA TAXI RANK (Origin), NGUZA (Vosloorus) (Stopping Point 1), NGUZA (Vosloorus) (Destination) -GPEMM(KAPTA)1328A2(10010F1351CF00137297)FROM ENOCH SONTONGA TAXI RANK LOAD, TURN LEFT INTO SONTONGA ROAD, TURN LEFT INTO M7, TURN LEFT INTO KAUNDA ROAD, PROCEED STRAIGHT INTO MERCURY STREET, TURN RIGHT INTO MAHOADISA STREET DROP OFF AND LOAD, PROCEED TO NGANU ROAD DROP OFF AND LOAD, TURN LEFT INTO MAGODISA STREET, PROCEED TO NGUZA STREET TEMP0RARY ALLOCATED TAXI RANK DROP OFF AND LOAD AND RETURN BACK SAME ROUTE TO KATHLEHONG HOSPITAL T AXI RANK.
- 7.1.1.1 GERMISTON STATION MAIN TAXI RANK (Origin), Spruitview (Germiston) (Destination) -GPEMM(KAPTA)1305(1001N31205C300137292)FROM GERMISTON PARK RANK LOAD AND PROCEED TO JACK STREET, KAHAN ROAD INTO M2, TURN LEFT INTO N3 SOUTH, TURN LEFT INTO LEONDALE ROAD TO PHUMULA DROP AND LOAD AT A TEMPORALY ALLOCATED RANK AND COME BACK WITH SAME ROAD TO SPRUITVIEW JOIN BRIECKFIELD ROAD, TURN RIGHT INTO O.P.J.SILUMA STREET, RIGHT INTO O.A.D. MAGAGULA CRESENT, U-TURNAND PROCEED WITH MAGAGULA, TURN LEFT INTO MOAGI STREET INTO SPRUITVIEW RETURN TO SPRUITVIEW SHOPPING CENTRE TAXI RANK DROP AND LOAD AND RETURN BACK SAME ROUTE TO GEMISTON PARK TAXI RANK.
- 7.1.1.1 Katlehong & Tokoza (Germiston) (Origin), ALBERTON DU PLESSIS TAXI RANK (Destination) -GPEMM(KAPTA)1306(1205B010010Q00137288)FROM CORNER VERNUS AND MERCURY STREET TEMPORARY ALLOCATED TAXI RANK(KATLEHONG SOUTH) LOAD,TURN LEFT INTO MERCURY STREET,PROCEED STRAIGHT INTO BRICKFIELD STREET DROP OFF AND LOAD,PROCEED STRAIGHT INTO LEONDALE ROAD,TURN LEFT INTO N3 NORTH,OFF RAMP INTO GRAY AVENUE,TURN LEFT INTO KRITZINGER ROAD,TURN LEFT INTO PIETER UYS STREET,TURN RIGHT INTO DU PLESSIS STREET,INTO ALBERTON DU PLESSIS TAXI RANK DROP OFF AND LOAD AND RETURN BACK SAME ROUTE TO CORNER VERNUS AND MERCURY STREET TEMPORARY ALLOCATED TAXI RANK(KATLEHONG SOUTH)
- 7.1.1.1 KATLEHONG KAPTA TAXI RANK (Origin), R543 (Piet Retief) (Destination) -GPEMM(KAPTA)1324(1001OF1001N300137283)FROM NATALSPRUIT TAXI RANK INTO KGOTSO STREET JOIN BLACK REEF ROAD, TURN RIGHT INTO DEKEMA ROAD, TURN LEFT INTO OSBORN ROAD, TURN RIGHT INTO SOUTH RAND FREEWAY N17 EAST PROCEED STRAIGHT TO LEANDRA, KINROSS, TRICHARD, BETHAL, ERMELO, TURN RIGHT INTO N2, SHEEPMOOR, PUANBULT, DRIEFONTEIN, ISWEPE DROP AND LOAD, TO PIET RETIEF DROP AND LOAD, TURN LEFT INTO R543 TO MAHAMBA BOARDER INTO A TEMPORALY ALLOCATED RANK AND RETURN THE SAME ROUE COME BACK SAME ROUTE.
- 7.1.1.1 KATLEHONG KAPTA TAXI RANK (Origin), SPRINGS MAIN TAXI RANK (Destination) -GPEMM(KAPTA)1312(1001OF1001OG00137832)FROM NATALSPRUIT HOSPITAL TAXI RANK LOAD, TURN INTO KGOTSO STREET PROCEED STRAIGHT INTO MASAKHANE STREET, PROCEED STRAIGHT INTO BLACK REEF ROAD,TURN LEFT INTO NEDERVEEN ROAD,TURN LEFT INTO HEIDELBERG ROAD,TURN LEFT INTO VAN DYK ROAD DROP OFF AND LOAD,PROCEED STRAIGHT INTO NORTH BOUNDARY ROAD DROP OFF AND LOAD,PROCEED STRAIGHT INTO BRAKPAN ROAD DROP OFF AND LOAD,PROCEED STRAIGHT INTO CARNIVAL CITY TAXI RANK DROP OFF AND LOAD,PROCEED STRAIGHT AND JOIN SPRINGS ROAD,TURN LEFT INTO

INDUSTRIA STREET,TURN RIGHT INTO SOUTH MAIN REEF ROAD,TURN LEFT INTO 1ST STREET,INTO SPRINGS MAIN TAXI RANK DROP OFF AND LOAD AND RETURN BACK SAME ROUTE TO NATALSPRUIT HOSPITAL TAXI RANK.

- 7.1.1.1 KATLEHONG KAPTA TAXI RANK (Origin), MAJOLA TAXI RANK(KWA THEMA) (Destination) -GPEMM(KAPTA)1312A1(1001OF1000OL00137837)FROM NATALSPRUIT HOSPITAL TAXI RANK LOAD, TURN INTO KGOTSO STREET PROCEED STRAIGHT INTO MASAKHANE STREET,,PROCEED STRAIGHT INTO BLACK REEF ROAD,TURN LEFT INTO NEDERVEEN ROAD,TURN LEFT INTO HEIDELBERG ROAD,TURN LEFT INTO VAN DYK ROAD DROP OFF AND LOAD,PROCEED STRAIGHT INTO NORTH BOUNDARY ROAD DROP OFF AND LOAD,PROCEED STRAIGHT INTO BRAKPAN ROAD DROP OFF AND LOAD,PROCEED STRAIGHT AND JOIN SPRINGS ROAD,TURN RIGHT INTO KWA THEMA ROAD,PROCEED STRAIGHT INTO MAJOLA TAXI RANK DROP OFF AND LOAD AND RETURN BACK SAME ROUTE TO NATALSPRUIT HOSPITAL TAXI RANK.
- 7.1.1.1 NATALSPRUIT HOSPITAL TAXI RANK IN KATLEHONG (Origin), MAIN REEF (Primrose) (Destination) -GPEMM(KAPTA)1311(10010F136FX700137842)FROM NATALSPRUIT HOSPITAL TAXI RANK LOAD, TURN LEFT INTO KGOTSO STREET, PROCEED STRAIGHT INTO MASAKHANE STREET PROCEED STRAIGHT INTO BLACK REEF ROAD,PROCEED STRAIGHT INTO WITS RIFLES DRIVE,PROCEED STRAIGHT INTO RUSSEL ROAD,TURN LEFT INTO RAND AIRPORT ROAD DROP OFF AND LOAD,TURN RIGHT INTO POWER STREET DROP OFF AND LOAD,TURN LEFT INTO LAKE ROAD DROP OFF AND LOAD,PROCEED STRAIGHT INTO REFINERY ROAD,TURN LEFT INTO BARLOW STREET,DROP OFF AND LOAD,PROCEED STRAIGHT INTO REFINERY ROAD,TURN LEFT INTO BARLOW STREET,DROP OFF AND LOAD,PROCEED STRAIGHT INTO NASMITH AVENUE DROP OFF AND LOAD,PROCEED STRAIGHT INTO JUPITER STREET, TURN RIGHT INTO LOWER GERMISTON ROAD DROP OFF AND LOAD,TURN LEFT INTO MAIN REEF ROAD DROP OFF AND LOAD,TURN RIGHT INTO CLEVELAND ROAD DRO OFF ADN LOAD,TURN RIGHT INTO JULES STREET,PROCEED STRAIGHT INTO GELDENHUIS ROAD,PROCEED STRAIGHT INTO CYDONIA ROAD DROP OFF AND LOAD,RETURN BACK SAME ROUTE UNTIL MAIN REEF ROAD TEMPORARY ALLOCATED TAXI RANK DROP OFF AND LOAD AND RETURN BACK SAME ROUTE TO NATALSPSRUIT HOSPITAL TAXI RANK.
- 7.1.1.1 NATALSPRUIT HOSPITAL TAXI RANK IN KATLEHONG (Origin), ZONE 4 KATLEHONG GARDENS (Destination) -GPEMM(KAPTA)1328A5(1001OF134ZYQ00137848)FROM NATALSPRUIT HOSPITAL TAXI RANK LOAD TURN LEFT INTO HOSPITAL STREET, TURN RIGHT INTO MPHIKE STREET THROUGH THE FOLLOWING SECTIONS; HLAHATSI, PHAKE, TSOLO, AROUND KATLEHONG HIGH SCHOOL CIRCLE, DROP AND LOAD, HLONGWANE, MOSELIKI,NDLANZI, MOKOENA. MONISI, RAMOKONOPI WEST, POLICE STATION DROP LOAD, DIKOLE, SILUMAVIEW AND KATLEHONG GARDENS INTO A TEMPORALY ALLOCATED RANK AND RETURN THE SAME ROUTE.
- 7.1.1.1 NATALSPRUIT HOSPITAL TAXI RANK IN KATLEHONG (Origin), ELANDSFONTEIN STATION TAXI RANK (Destination) - GPEMM(KAPTA)1316(10010F1000IP00137856)FROM NATALSPRUIT HOSPITAL TAXI RANK LOAD, IO KGOTSO STREET, BLACK REEF ROAD, PROCEED THROUGH DINWIDDLE INTO WITS RIFLES DRIVE INTO RUSSEL ROAD INTO LAKE ROAD, PROCEED INTO JOUBERT STREET, TURN LEFT AT PRESIDENT STREET, TURN LEFT INTO JOHAN RISSIK ROAD DROP AND LOAD, JOIN MAY DEE STREET, JOIN SHAMROCK TURN RIGHT INTO PRETORIA ROAD JOIN KRAFT STREET AND TURN LEFRT INTO ELANDSFONTEIN TAXI RANK DROP AND LOAD RETURN THE SAME ROUTE.
- 7.1.1.1 KATLEHONG KAPTA TAXI RANK (Origin), EAST RAND STATION TAXI RANK (Destination) -GPEMM(KAPTA)1319(1001OF1001010137858)FROM NATALSPRUIT HOSPITAL TAXI RANK LOAD, JOIN KGOTSO STREET, JOIN MASAKHANE STREET, PROCEED WITH BLACK REEF ROAD, TURN RIGHT INTO DEKEMA ROAD, JOIN SAREL HATTING DROP AND LOAD, TURN LEFT INTO HIEDELBERG ROAD, TURN LEFT INTO BOKSBURG ROAD, TURN RIGHT INRO BUTCH JANTJIES STREET DROP AND LOAD, TURN LEFT INTO ELSBURG STREET, TURN LEFT INTO LEON FERREIRA STREET AND TURN LEFT INTO EAST RAND TAXI RANK AND RETURN THE SAME ROUTE.
- 7.1.1.2 NATALSPRUIT HOSPITAL TAXI RANK IN KATLEHONG (Origin), PALMRIDGE TEMPORARY ALLOCATED TAXI RANK (Destination) - GPEMM(KAPTA)1328A4(1001OF10009X00137862)FROM NATALSPRUIT HOSPITAL TAXI RANK LOAD, TURN LEFT INTO HOSPITAL STREET, TURN RIGHT INTO KGOTSO STREET DROP AND LOAD THROUGH THE FOLLOWING SECTIONS THWALA, NCALA, MAVIMBELA, RADEBE, MNGADI AND BUYAFUTHI HOSTEL, TURN LEFT INTO VENUS STREET, TURN RIGHT INTO MASAKHANE ROAD, JOIN PALMRIDGE ROAD, TURN RIGHT INTO CELTIS STREET AND TURN RIGHT INTO PALMRIDGE TAXI RANK DROP AND LOAD AND RETURN THE SAME ROUTE.
- 7.1.1.2 NATALSPRUIT HOSPITAL TAXI RANK IN KATLEHONG (Origin), GERMISTON STATION MAIN TAXI RANK (Destination) - GPEMM(KAPTA)1301(10010F1001N300137880)FROM NATALSPRUIT HOSPITAL TAXI RANK LOAD, TURN LEFT INTO HOSPITAL STREET,TURN LEFT INTO KGOTSO STREET DROP OFF AND LOAD,PROCEED STRAIGHT INTO MASAKHANE STREET DROP OFF AND LOAD,PROCEED STRAIGHT INTO BLACK REEF ROAD, PROCEED STRAIGHT INTO WITS RIFLES DRIVE DROP OFF AND LOAD,PROCEED STRAGHT INTO RUSSEL ROAD DROP OFF AND LOAD,PROCEED STRAIGHT INTO LAKE ROAD DROP OFF AND LOAD,PROCEED

STRAIGHT INTO JOUBERT STREET DROP OFF AND LOAD, TURN LEFT INTO MEYER STREET DROP OFF AND LOAD, TURN RIGHT INTO JACK STREET DROP OFF AND LOAD, TURN RIGHT INTO RAILWAY STREET DROP OFF AND LOAD, TURN LEFT INTO PLANTATION ROAD DROP OFF INTO GERMISTON STATION TAXI RANK DROP OFF AND LOAD.

RETURN ROUTE: FROM THE TAXI RANK TURN RIGHT INTO PLANTATION ROAD, TURN RIGHT INTO RAND ROAD, TURN LEFT INTO PARK ROAD, TURN LEFT INTO VICTORIA STREET, TURN RIGHT INTO GEORGE STREET, TURN LEFT INTO JOUBERT STREET AND RETURN BACK SAME ROUTE TO NATALSPRUIT HOSPITAL TAXI RANK.

ALTERNATIVE RETURN ROUTE: FROM THE TAXI RANK TURN RIGHT INTO PLANTATION ROAD, TURN LEFT INTO RAILWAY STREET, TURN RIGHT INTO OOSTHUIZEN STREET OR LINTON JONES STREET, PROCEED STRAIGHT AND JOIN POWER STREET, TURN LEFT INTO JOUBERT STREET AND RETURN BACK SAME ROUTE TO NATALSPRUIT HOSPITAL TAXI RANK.

- 7.1.1.2 KATLEHONG KAPTA TAXI RANK (Origin), MASAKHANE (Katlehong & Tokoza) (Destination) -GPEMM(KAPTA)1328(1001OF1352C100137887)FROM NATALSPRUIT HOSPITAL TAXI RANK LOAD, TURN LEFT INTO HOSPITAL STREET, TURN RIGHT INTO MASAKHANE ROAD DROP AND LOAD THROUGH THE FOLLOWING SECTIONS; THWALA, NGEMA, GOBA, NCALA, MAVIMBELA, ZUMA, RADEBE, SALI AND MNGADI AND PROCEED TO KWESINE TEMPORALY ALLOCATED RANK AND RETURN SAME ROUTE
- 7.1.1.2 NATALSPRUIT HOSPITAL TAXI RANK IN KATLEHONG (Origin), ZONE 7 / SILUMA TEMP. ALLOCATED TAXI RANK (Destination) - GPEMM(KAPTA)1328A6(1001OF134ZRN00137889)FROM NATALSPRUIT HOSPITAL TAXI RANK LOAD, TURN LEFT INTO HOSPITAL STREET, TURN RIGHT INTO SONTONGA ROAD DROP LOAD THROUGH THE FOLLOWING SECTIONS; MOTSAMAI, MOPEDI, PHAKE, PHOKO, PHADIMA, MOSELIKI, MOFOKENG, MOKOENA, MONISE, RAMOKOPI EAST, RAMOKONOPI WEST, DIKOLE, MOLELEKI, AP KHUMALO, SILUMA, KATLEHONG GARDENS, DROP AND LOAD INTO A TEMPORARY ALLOCATED TAXI RANK AND RETURN SAME ROUTE.
- 7.1.1.2 ZONKIZIZWE EXTENTION 2 (SUNRISE) TEMPORARY ALLOCATED TAXI RANK (Origin), GERMISTON STATION MAIN TAXI RANK (Destination) GPEMM(KAPTA)1304A1(1000B31001N300138073)FROM ZONKIZIZWE EXTENSION 2(SUNRISE) TEMPORARY ALLOCATED TAXI RANK LOAD,PROCEED STRAIGHT INTO KHOTSO STREET,TURN RIGHT INTO MERCURY STREET AND VERNUS STREET DROP OFF AND LOAD,PROCEED STRAIGHT INTO BIERMAN STREET,PROCEED STRAIGHT AND JOIN BRICKFIELD STREET DROP OFF AND LOAD,PROCEED STRAIGHT AND JOIN LEONDALE ROAD DROP OFF AND LOAD,TURN LEFT INTO HEIDELBURG ROAD,TURN LEFT INTO NEDERVEEN ROAD,TURN RIGHT IN TO BLACK REEF ROAD DROP OFF LOAD,TURN RIGHT INTO DEKEMA ROAD DROP OFF AND LOAD,TURN LEFT INTO SHEFFIELD STREET DROP OFF AND LOAD,TURN LEFT INTO GUTHRIE STREET,TURN RIGHT INTO DRUG STREET DROP OFF AND LOAD,TURN LEFT INTO VOORTREKKER STREET,TURN RIGHT INTO ELSBURG ROAD,PROCEED STRAIGHT INTO SIMON BEKKER STREET DROP OFF AND LOAD,TURN LEFT INTO COLINWADE STREET DROP OFF AND LOAD ALONG THE ROUTE,TURN LEFT INTO LINTON JONES ROAD DROP OFF AND LOAD,TURN LEFT INTO CULNWADE STREET DROP OFF AND LOAD ALONG THE ROUTE,TURN LEFT INTO LINTON JONES ROAD DROP OFF AND LOAD,TURN LEFT INTO TAXI RANK DROP OFF AND LOAD.

RETURN ROUTE: FROM THE TAXI RANK, TURN LEFT INTO RAILWAY STREET, TURN RIGHT INTO LINTON JONES, TURN RIGHT INTO COLLINWADE STREET, AND RETURN BACK SAME ROUTE TO MOLELEKI EXTENSION 2 TEMPORARY ALLOCATED TAXI RANK.

7.1.1.2 ZONKIZIZWE EXTENTION 2 (SUNRISE) TEMPORARY ALLOCATED TAXI RANK (Origin), GERMISTON STATION MAIN TAXI RANK (Destination) - GPEMM*KAPTA)1303A1(1000B31001N300138079)FROM ZONKIZIZWE EXTENSION 2(SUNRISE) TEMPORARY ALLOCATED TAXI RANK LOAD,PROCEED STRAIGHT INTO KHOTSO STREET,TURN LEFT INTO MERCURY STREET AND VERNUS STREET DROP OFF AND LOAD,PROCEED STRAIGHT INTO BIERMAN STREET,PROCEED STRAIGHT AND JOIN BRICKFIELD ROAD,PROCEED STRAIGHT AND JOIN LEONDALE ROAD DROP OFF AND LOAD,PROCEED STRAIGHT AND JOIN OSBORN ROAD DROP OFF AND LOAD,TURN RIGHT INTO OLIVIER ROAD,PROCEED STRAIGHT INTO VOORTREKKER STREET,TURN LEFT INTO ELSBURG ROAD DROP OFF AND LOAD,PROCEED STRAIGHT INTO MEYER STREET DROP OFF AND LOAD,TURN RIGHT INTO JACK STREET DROP OFF AND LOAD,PROCEED STRAIGHT AND JOIN PARK,TURN RIGHT INTO RAILWAY STREET TURN LEFT INTO GERMISTON STATION TAXI RANK DROP OFF AND LOAD.

RETURN ROUTE: FROM THE TAXI RANK TURN RIGHT INTO PLANTATION ROAD, TURN LEFT INTO RAILWAY STREET, TURN RIGHT INTO LINTON JONES, TURN LEFT INTO VICTORIA STREET, TURN LEFT INTO ELSBURG AND RETURN BACK THE SAME ROUTE TO KATLEHONG HOSPITAL TAXI RANK.

7.1.1.2 ZONKIZIZWE EXTENTION 2 (SUNRISE) TEMPORARY ALLOCATED TAXI RANK (Origin), GERMISTON STATION MAIN TAXI RANK (Destination) - GPEMM(KAPTA)1307(1000B31001N300138081)FROM ZONKIZIZWE EXTENSION 2 (SUNRISE) KATLEHONG SOUTH LOAD,TURN RIGHT INTO MERCURY STREET DROP OFF AND LOAD CORNER OF VERNUS STREET AND MERCURY STREET,PROCEED STRAIGHT INTO BRICKFIELD STREET,TURN LEFT INTO N3,OFF RAMP INTO M2 EAST,TURN LEFT INTO REFINERY STREET,TURN LEFT INTO SHALAND STREET DROP OFF AND LOAD,RETURN BACK TO REFINERY STREET,TURN LEFT INTO JACK STREET,PROCEED STRAIGHT INTO PARK STREET, TURN RIGHT INTO RAILWAY STREET, TURN RIGHT INTO PLANTATION STREET INTO GERMISTON STATION TAXI RANK DROP OFF AND LOAD.

RETURN ROUTE: FROM THE TAXI RANK TURN RIGHT INTO PLANTATION ROAD, TURN RIGHT INTO RAND ROAD, TURN LEFT INTO PARK ROAD, PROCEED STRAIGHT INTO JACK STREET, PROCEED STRAIGHT INTO M2 WEST, PROCED STRAIGHT INTO N3 SOUTH AND RETURN BACK SAME ROUTE TO ZONKIZIZWE EXTENSION 2 (SUNRISE)KATLEHONG SOUTH.

- 7.1.1.2 Zonkesizwe (Zonkesizwe) (Origin), Natalspruit Station (Natalspruit Station) (Destination) -GPEMM(KAPTA)1332(1000A21000AL00138085)FROM ZONKIZIZWE EXTENSION 1, 2 AND 3 TAXI RANKS INTO FIRST AVENUE, JOIN CHAT STREET, TURRN RIGHT INTO MERCURY STREET, TURN LEFT INTO VENUS STREET, TURN RIGHT INTO SONTONGA ROAD, TURN RIGHT INTO HOSPITAL STREET TO NATALSPRUIT TAXI RANK DROP AND/ OR PROCEED WITH KGOTSO STREET, TURN LEFT INTO TSHABALALA STREET THROUGH MANDELA SECTION TO A TEMPORALY ALLOCATED TAXI RANK AT NATALSPRUIT STATION WITH INTERMEDIATE PICK UPS AND DROP OFFS AND RETURN SAME ROUTE.
- 7.1.1.2 Sunrise(Katlehong) (Sunrise(Katlehong)) (Origin), JOHANNESBURG METRO MALL TAXI RANK (Destination) -GPEMM(KAPTA)1313A1(1000B31001RW10138093)FROM ZONKIZIZWE EXT.2 TEMPORARY ALLOCATED TAXI RANK(SUNRISE) LOAD, PROCEED STRAIGHT AND JOIN KGOTSO STREET,TURN RIGHT INTO MERCURY STREET DROP OFF AND LOAD CORNER MERCURY AND VERNUS STREET,PROCEED STRAIGHT AND JOIN BRICKFIELD STREET,PROCEED STRAIGHT INTO LEONDALE ROAD,PROCEED STRAIGHT INTO M2 EAST,OFF RAMP INTO RISSIK STREET DROP OFF,TURN LEFT INTO JEPPE STREET,PROCEED STRAIGHT INTO SAUER STREET DROP OFF,TURN LEFT INTO PIM STREET,INTO BREE TAXI RANK DROP OFF AND LOAD.

RETURN ROUTE:FROM BREE TAXI RANK,PROCEED STRAIGHT INTO PIM STREET,TURN LEFT INTO WEST STREET,TURN LEFT INTO BREE STREET,PROCEED STRAIGHT AND TURN LEFT INTO END ,TURN RIGHT INTO ROCKEY STREET,TURN RIGHT INTO SIVE WRIGHT STREET,PROCEED STRAIGHT INTO M2 EAST AND RETURN BACK SAME ROUTE TO SONTONGA MALL TAXI RANK.

- 7.1.1.2 ZONKIZIZWE TAXI RANK (Origin), GERMISTON STATION MAIN TAXI RANK (Destination) -GPEMM(KAPTA)1336(1001OT1001N300138101)FROM ZONKEZIZWE EXTENSION 1,2,3 TAXI RANKS THROUGH THE FOLLOWING STREETS:CHAT STREET, FIRST AVENUE STREET INTO M7(K146), TURN RIGHT INTO MERCURY STREET. PROCEED STRAIGHT TO BRICKFIELD ROAD, LEONDALE ROAD, INTO MEYER STREET AND TURN RIGHT INTO PARK ROAD, TURN RIGHT INTO RAILWAY STREET INTO GERMISTON STATION TAXI RANK DROP OFF AND LOAD AND RETURN BACK SAME ROUTE.
- 7.1.1.3 SPRUITVIEW SHOPPING CENTRE (Origin), Eastgate Mall Rank (Bradford Weg) (Destination) -GPEMM(KAPTA)1315A1(1001US1000HQ00138104)FROM SPRUITVIEW SHOPPING MALL TAXI RANK LOAD,TURN RIGHT INTO MOAGI STREET,TURN RIGHT INTO BRICKFIELD ROAD,PROCEED STRAIGHT INTO LEONDALE ROAD,TURN RIGHT INTO N3 NORTH,PROCEED STRAIGHT AND OFF RAMP INTO VAN BUREN STREET,PROCEED STRAIGHT INTO VAN DE LINDEN ROAD,TURN LEFT INTO SMITH ROAD DROP OFF AND LOAD,TURN RIGHT INTO ANGUS STREET OR TURN LEFT INTO BRADFORD STREET,PROCEED STRAIGHT INTO EAST GATE MALL SHOPPING TAXI RANK DROP OFF AND LOAD RETURN SAME ROUTE UNTIL N3,OFF RAMP INTO LEONDALE ROAD,PROCEED STRAIGHT INTO BRICKFIELD ,TURN RIGHT INTO O.J. SILUMA STREET,TURN RIGHT INTO O..A.D MAGAGULA CRESCENT,U-TURN AND PROCEED TO MAGAGULA,TURN LEFT INTO BRICKFIELD STREET,TURN RIGHT INTO MOAGI STREET INTO SPRUITVIEW SHOPPING MALL TAXI RANK DROP OFF AND LOAD.
- 7.1.1.3 SONTONGA TEMPORARY TAXI RANK (KATLEHONG) CNR. M7 & SONTONGA STR. (Origin), ELS PARK TEMP. ALLOCATEDTAXI RANK (Destination) - GPEMM(KAPTA)1309A1(13502710022U00138108)FROM SONTONGA STREET TEMPORARY ALLOCATED TAXI RANK CORNER M7 AND SONTONGA STREET LOAD, TURN LEFT INTO HOSPITAL STREET, TURN LEFT INTO KGOTSO STREET, PROCEED STRAIGHT INTO MASAKHANE STREET WITH DROP OFFS AND PICK UPS , PROCEED STRAIGHT AND JOIN BLACK REEF ROADTURN LEFT AT NEDERVEEN ROAD DROP OFF AND PICK UP , PROCEED STRAIGHT INTO VAN DYK ROAD , DROP OFF AND PICK UP, TURN LEFT INTO HIEDELBURG ROAD, TURN RIGHT INTO KING FISHER ROAD, TURN RIGHT INTO SUNWARD PARK PICK N' PAY DROP OFF AND LOAD AND RETURN THE SAME ROUTETO NATAL SPRUIT HOSPITAL TAXI RANK.
- 7.1.1.3 NATALSPRUIT HOSPITAL TAXI RANK IN KATLEHONG (Origin), LEONDALE (Spruitview) (Destination) -GPEMM(KAPTA)1328A7(1001L51350ZG00138830)FROM NATALSPRUIT HOSPITAL TAXI RANK LOAD, TURN LEFT INTO HOSPITAL STREET, TURN RIGHT INTO SONTONGA ROAD DROP LOAD THROUGH THE FOLLOWING SECTIONS; MOTSAMAI, MOPEDI, PHAKE, PHOKO, PHADIMA, TURN LEFT INTO VLAKPLAAS ROAD, TURN LEFT INTO BRICKFIELD ROAD, TURN LEFT INTO TSAKA STREET, TURN RIGHT INTO O.A.D. MAGAGULA STREET, PROCEED STRAIGHT WITH MAGAGULA DROP OFF AND LOAD TO SPRUITVIEW GARDENS U-TURN AND TURN LEFT INTO O.P.J. SILUMA DRIVE PROCEED AND JOIN MOAGI STREET, PROCEED STRAIGHT INTO LEONDALE

SHOPPING COMPLEX DROP OFF AND LOAD, TURN RIGHT NTO BRICKFIELD ROAD, JOIN LEONDALE ROAD, DROP OFF AND LOAD, TURN RIGHT INTO NOLUTANDO STREET, DROP AND LOAD, PROCEED TO MARBLETON INTO A TEMPORARY ALLOCATED TAXI RANK DROP OFF AND LOAD AND RETURN BACK SAME ROUTE TO KATLEHONG HOSPITAL TAXI RANK.

- 7.1.1.3 NATALSPRUIT HOSPITAL TAXI RANK IN KATLEHONG (Origin), NGUZA (Vosloorus) (Destination) -GPEMM(KAPTA)1328A1(1001L51351CF00138831)FROM NATALSPRUIT HOSPITAL TAXI RANK LOAD, TURN LEFT INTO HOSPITAL STREET, TURN RIGHT INTO SONTONGA STREET, TURN LEFT INTO VLAKPLAAS ROAD DROP OFF AND LOAD, PROCEED STRAIGHT AND JOIN BARRY MARAIS ROAD, TURN LEFT INTO MOKGAKO STREET, TURN LEFT INTO HATTINGH DRIVE, TURN LEFT INTO M.C. BOTHA DRIVE DROP OFF AND LOAD, TURN LEFT INTO SAM SEKOATI STREET DROP OFF AND LOAD, PROCEED STRAIGHT AND TURN LEFT INTO SITHOHIMELA STREET DEROP OFF AND LOAD, TURN RIGHT INTO NGUZA STREET TEMPORARY ALLOCATED TAXI RANK DROP OFF AND LOAD AND RETURN BACK SAME ROUTE TO KATHLEHONG HOSPITAL TAXI RANK.
- 7.1.1.3 Natalspruit hospital (Kgotso Street) (Origin), OAKMORE STATION TAXI RANK (Destination) -GPEMM(KAPTA)1327(1000AH1001K400138832)FROM NATALSPRUIT TAXI RANK INTO KGOTSO STREET JOIN BLACK REEF ROAD, TURN LEFT HEIDELBERG ROAD, TUN RIGHT INTO N3 NORTH FREEWAY, TURN RIGHT INTO N12 FREEWAY, AND TURN LEFT INTO R24 FREEWAY. TURN LEFT INTO BARBARA ROAD, TURN RIGHT INTO BARBAZON ROAD JOIN ANDRE GREYVENSTEIN ROAD, TURN LEFT INTO PREATORIA ROAD PROCEED THROUGH KEMPTON PARK ALONG PRETORIA ROAD M57, TURN LEFT INTO SAM MOLELE DRIVE SOUTH, TURN RIGHT INTO SAM MOLELE DRIVE EAST, TURN RIGHT INTO BRIAN MAZIBUKO DRIVE EAST AND TURN RIGHT INTO OAKMOOR STATION AND RETURN.
- 7.1.1.3 Zonkesizwe (Zonkesizwe) (Origin), Natalspruit Station (Natalspruit Station) (Destination) -GPEMM(KAPTA)1332A1(1000A21000AL00138833)FROM ZONKIZIZWE EXTENSION 1, 2 AND 3 TAXI RANKS INTO FIRST AVENUE, JOIN CHAT STREET, TURRN RIGHT INTO MERCURY STREET, TURN LEFT INTO VENUS STREET, TURN RIGHT INTO SONTONGA ROAD, TURN RIGHT INTO HOSPITAL STREET TO NATALSPRUIT TAXI RANK DROP AND/ OR PROCEED WITH KGOTSO STREET, TURN LEFT INTO TSHABALALA STREET THROUGH MANDELA SECTION TO A TEMPORALY ALLOCATED TAXI RANK AT NATALSPRUIT STATION WITH INTERMEDIATE PICK UPS AND DROP OFFS AND RETURN SAME ROUTE.
- 7.1.1.3 Palmridge (Celtis Street & Palmridge Road) (Origin), JOHANNESBURG METRO MALL TAXI RANK (Destination) -GPEMM(KAPTA)1338(10009X1001RX10138836)FROM PALMRIDGE EXTENTION 6/7 (EMABHODINI) AT CORNER ESONTWENI STREETAND NAMHLANJE STREET, JOIN NAMHLANJE STREET, JOIN CELTIS STREET, TURN RIGHT INTO SONTONGA ROAD, TURN RIGHT INTO M7(K146) TO JOIN N12 NORTH TO STEELDALE. JOIN OLD HEIDELBURG ROAD VIA MARKET INTO M2 WEST. OFF INTO RISSIK ROAD, TURN LEFT INTO JEPPE STREET, TURN RIGHT AT WEST STREET INTO METRO MALL TAXI RANK DROP OFF AND LOAD. (JOINT VENTURE BETWEEN K.A.P.T.A. AND FARADAY TAXI ASSOCIATION). Operated by gata
- 7.1.1.3 PALMRIDGE TEMPORARY ALLOCATED TAXI RANK (Origin), NATALSPRUIT HOSPITAL TAXI RANK IN KATLEHONG (Destination) - GPEMM(KAPTA)1331(10009X1000AH00138837)FROM PALMRIDGE EXTENTION 6/7 (EMABHODINI) AT CORNER ESONTWENI STREETAND NAMHLANJE STREET, JOIN NAMHLANJE STREET, JOIN CELTIS STREET, TURN RIGHT INTO SONTONGA ROAD, TURN LEFT INTO M7 ROAD, TURN RIGHT INTO MPHIKE STREET DROP AND LOAD, VIA RAMOKONOPI WEST POLICE STATION THROUGH THE FOLLOWING SECTIONS: MONISE, MOKOENA, NDLANZI, HLONGWANE, TSOLO AND HLAHATSI DROP AND LOAD, TURN RIGHT INTO KGOTSO STREET, TURN LEFT INTO NATALSPRUIT HOSPITAL TAXI RANK DROP OFFF AND LOAD AND RETURN BACK SAME ROUTE.
- 7.1.1.3 PALMRIDGE TEMPORARY ALLOCATED TAXI RANK (Origin), NATALSPRUIT HOSPITAL TAXI RANK IN KATLEHONG (Destination) - GPEMM(KAPTA)1331A1(1001P21001L500138838)FROM PALMRIDGE EXTENTION 6 AT CORNER UMQANDANE AND SONTONGA TAXI RANK TURN LEFT INTO UMQANDANE STREET, TURN LEFT INTO UDENGE STREET, TURN LEFT INTO UMBULUZI STREET, TURN RIGHT INTO SEFOKOBELEA STREET, TURN LEFT INTO CELTIS STREET, TURN RIGHT INTO COMPRETUM DRIVE, TURN RIGHT INTO CELTIS STREET, TURN LEFT INTO PALMRIDGE ROAD, JOIN MASAKHANE ROAD, TURN LEFT INTO VENUS STREET, TURN RIGHT INTO KGOTSO STREET DROP/LOAD, TURN LEFT INTO NATALSPRUIT HOSPITAL TAXI RANK DROP AND LOAD RETURN SAME ROUTE.
- 7.1.1.3 PALMRIDGE TEMPORARY ALLOCATED TAXI RANK (Origin), HENNIE ALBERTS (Meyersdal) (Destination) -GPEMM(KAPTA)1335(1001P21355GH00138839)FROM PALMRIDGE EXTENSION 1, 2,3,4,5,6,7,8. AND TAXI RANK INTO UMQANDANE STREET, NAMHLANJE STREET, UMBULUZI STREET, CELTIS STREET, COBRETOM STREET, PALMRIDGE ROAD, TURN LEFT INTO M7. JOIN KLIPRIVIER ROAD, TURN RIGHT INTO ANDRIES ROAD, TURN LEFT INTO DEVAAL STREET, JOIN MATHILDA STREET, PROCEED TO HENNIE ALBERTS STREET, CONTINUE TO

MEYERSDAL TEMPORARY ALLOCATED TAXI RANK DROP OFF AND LOAD AND RETURN BACK SAME ROUTE .

7.1.1.4 PALMRIDGE TEMPORARY ALLOCATED TAXI RANK (Origin), ALBERTON DU PLESSIS TAXI RANK (Destination) -GPEMM(KAPTA)1334(1001P210010Q00138840)FROM PALMRIDGE EXTENSION 1, 2, 3, 4, 5, 6, 7, AND 8 ANY OTHER NEW DEVELOPMENTS INTO THE FOLLOWING STREETS: UMQANDANE STREET, NAMHLANJE STREET, UMBULUZI STREET, CELTIS STREET, COMBRETUM STREET, PALMRIDGE ROAD, SONTONGA ROAD, TURN LEFT INTO M7 JOIN OLD VEREENIGING ROAD INTO OLD HEIDELBURG ROAD TURN RIGHT INTO RING ROAD WEST, PROCEED AND JOIN RING ROAD EAST, TURN RIGHT INTO DU PLESSIS STREET, TURN LEFT INTO DU PLESSIS TAXI RANK DROP OFF AND LOAD AND RETURN.

(THE OPERATION IS A JOINT VENTURE BETWEEN G.A.T.A. AND KAPTA).

7.1.1.4 SONTONGA TEMPORARY TAXI RANK (KATLEHONG) CNR. M7 & SONTONGA STR. (Origin), GERMISTON STATION MAIN TAXI RANK (Destination) - GPEMM(KAPTA)1301A1(134ZRN1001N300138881)FROM SONTONGA TEMPORARY ALLOCATED TAXI RANK CORNER M7 AND SONTONGA STREET,LOAD,PROCEED STRAIGHT INTO SONTONGA SHOPPING MALL LOAD,PROCEED STRAIGHT INTO KATLEHONG RECREATION CENTRE LOAD ALONG THE ROUTE,PROCEED STRAIGHT INTO MASAKHANE STREET,DROP OFF AND LOAD,PROCEED STRAIGHT INTO BLACK REEF ROAD,PROCEED STRAIGHT INTO WITS RIFLES DRIVE DROP OFF AND LOAD,PROCEED STRAIGHT INTO JOUBERT STREET DROP OFF AND LOAD,TURN LEFT INTO MEYER STREET DROP OFF AND LOAD,TURN RIGHT INTO JOUBERT STREET DROP OFF AND LOAD,TURN RIGHT INTO MEYER STREET DROP OFF AND LOAD,TURN RIGHT INTO PLANTATION ROAD DROP OFF INTO GERMISTON STATION TAXI RANK DROP OFF AND LOAD.

RETURN ROUTE: FROM THE TAXI RANK TURN RIGHT INTO PLANTATION ROAD, TURN RIGHT INTO RAND ROAD, TURN LEFT INTO PARK ROAD, TURN LEFT INTO VICTORIA STREET, TURN RIGHT INTO GEORGE STREET, TURN LEFT INTO JOUBERT STREET AND RETURN BACK SAME ROUTE TO NATALSPRUIT HOSPITAL TAXI RANK.

ALTERNATIVE RETURN ROUTE: FROM THE TAXI RANK TURN RIGHT INTO PLANTATION ROAD, TURN LEFT INTO RAILWAY STREET, TURN RIGHT INTO OOSTHUIZEN STREET OR LINTON JONES STREET, PROCEED STRAIGHT AND JOIN POWER STREET, TURN LEFT INTO JOUBERT STREET AND RETURN BACK SAME ROUTE TO NATALSPRUIT HOSPITAL TAXI RANK.

7.1.1.4 PALMRIDGE TEMPORARY ALLOCATED TAXI RANK (Origin), VEREENIGING MAIN TAXI RANK (Destination) -GPEMM(KAPTA)1337(1001P21001GD10138882)FROM PALMRIDGE EXTENSION 1,2,3,4,5,6,7, AND 8 TAXI RANKS INTO MQANDANE STREET, JOIN NAMHLANJE STREET, JOIN CELTIS STREET, TURN RIGHT INTO SONTONGA ROAD,TURN LEFT INTO M7,TURN RIGHT INTO OLD VEREENIGING ROAD,TURN RIGHT INTO N12 FREEWAY, TURN LEF INTO MEYERTON OFF RAMP, DROP OFF,RETURN BACK TO N12 FREWAY,OFF RAMP INTO VOORTREKKER ROAD, INTO VEREENIGING MAIN TAXI RANK DROP OFF AND LOAD AND RETURN BACK SAME ROUTE.

(THE OPERATION IS A JOINT VENTURE WITH MEYERTON AFRICAN TAXI ASSOCIATION).

- 7.1.1.4 Natalspruit hospital (Kgotso Street) (Origin), ALEXANDRA PAN AFRICA TAXI RANK (Destination) -GPEMM(KAPTA)1330(1000AH1001NM10138883)FROM NATALSPRUIT TAXI RANK LOAD, INTO KGOTSO STREET, JOIN MASAKHANE STREET, JOIN BLACK REEF ROAD, TURN LEFT INTO HEIDELBERG ROAD, TURN RIGHT INTO N3 FREEWAY, TURN LEFT INTO MOODERFONTEIN OFF RAMP, TURN RIGHT INTO WORDS ROAD DROP LOAD NEAR EDENVALE HOSPITAL TURN LEFT INTO MAIN ROAD INTO CANNING ROAD JOIN NINTH AVENUE, TURN RIGHT INTO LOUIS BOTHA DRIVE DROP LOAD, TURN RIGHT INTO SECOND AVENUE INTO PAN AFRICAN TAXI RANK AND RETURN SAME ROUTE. (JOINT VENTURE - ATA)
- 7.1.1.4 Natalspruit hospital (Kgotso Street) (Origin), GERMISTON STATION MAIN TAXI RANK (Destination) -GPEMM(KAPTA)1302(1000AH1001N300138893)FROM NATALSPRUIT HOSPITAL TAXI RANK LOAD, TURN LEFT INTO HOSPITAL STREET, TURN LEFT INTO KGOTSO STREET DROP OFF AND LOAD, PROCEED STRAIGHT INTO MASAKHANE STREET DROP OFF AND LOAD, PROCEED STRAIGHT INTO BLACK REEF ROAD, PROCEED STRAIGHT INTO WITS RIFLES DRIVE DROP OFF AND LOAD, PROCEED STRAGHT INTO RUSSEL ROAD DROP OFF AND LOAD, PROCEED STRAIGHT INTO LAKE ROAD DROP OFF AND LOAD, PROCEED STRAIGHT INTO JOUBERT STREET DROP OFF AND LOAD, TURN LEFT INTO MEYER STREET DROP OFF AND LOAD, TURN RIGHT INTO JACK STREET DROP OFF AND LOAD, TURN RIGHT INTO RAILWAY STREET DROP OFF AND LOAD, TURN LEFT INTO PLANTATION ROAD DROP OFF INTO GERMISTON STATION TAXI RANK DROP OFF AND LOAD.

RETURN ROUTE: FROM THE TAXI RANK TURN RIGHT INTO PLANTATION ROAD, TURN RIGHT INTO RAND ROAD, TURN LEFT INTO PARK ROAD, TURN LEFT INTO VICTORIA STREET, TURN RIGHT INTO GEORGE STREET, TURN LEFT INTO JOUBERT STREET AND RETURN BACK SAME ROUTE TO NATALSPRUIT HOSPITAL TAXI RANK.

- 7.1.1.4 DONDONALD TAXI RANK (Origin), Wadeville North (Osborn Road) (Destination) -GPEMM(KAPTA)1308A1(1000HU1000B200139158)FROM GERMISTON JOURBET STREET TEMPORALY ALLOCATED TAXI RANK LOAD, TURN RIGHT INTO PARK ROAD, TURN LEFT INTO VICTORIA ROAD AND PROCEED TO ELSBURG ROAD, TURN LEFT INTO VOORTREKKER ROAD, TURN LEFT INTO BRUG STREET, TURN RIGHT INTO GERMISTON HEIDELBERG ROAD, TURN RIGHT INTO GRACELAND VILLAGE AND WADEVILLE INDUSTRIAL SITE INT A TEMPORALY ALLOCATED RANK
- 7.1.1.4 NATALSPRUIT HOSPITAL TAXI RANK IN KATLEHONG (Origin), SUNWARD PARK PICK' PAY TEMPORARY ALLOCATED TAXI RANK (Destination) - GPEMM(KAPTA)1309(1001L510022U00139166)FROM NATALSPRUIT HOSPITAL TAXI RANK LOAD,TURN LEFT INTO HOSPITAL STREET,TURN LEFT INTO KGOTSO STREET,PROCEED STRAIGHT INTO MASAKHANE STREET DROP OFF AND LOAD,PROCEED STRAIGHT AND JOIN BLACK REEF ROAD DROP OFF AND LOAD,TURN LEFT INTO NEDERVEEN ROAD DROP OFF AND LOAD,PROCEED STRAIGHT INTO VAN DYK ROAD,DROP OFF AND LOAD,TURN LEFT INTO HEIDELBURG ROAD,TURN RIGHT INTO KINGFISHER ROAD,TURN RIGHT INTO SUNWARD PARK PICK N' PAY DROP OFF AND LOAD AND RETRUN BACK SAME ROUTE TO NATALSPRUIT HOSPITAL TAXI RANK.
- 7.1.1.4 NATALSPRUIT HOSPITAL TAXI RANK IN KATLEHONG (Origin), DUDUZA BLUEGUM VIEW TEMPORARY ALLOCATED TAXI RANK (Destination) - GPEMM(KAPTA)1317(10010F10010800137829)FROM NATALSPRUIT HOSPITAL TAXI RANK LOAD, TURN LEFT INTO HOSPITAL ROAD, AND TURN RIGHT INTO SONTONGA ROAD, TURN LEFT INTO THUTONG STREET,TURN LEFT INTO BIERMAN ROAD, PROCEED STRAIGHT AND JOIN SEFOLO STREET, AND PROCEED STRAIGHT AND RIGHT INTO MOKGAKO STREET, TURN LEFT INTO M.C. BOTHA STREET DROP OFF AND LOAD AT LESEDI SHOPPING CENTRE AND TURN RIGHT INTO BARRY MARAIS ROAD, TURN RIGHT INTO GOLD SPOT TEMPORARY ALLOCATED TAXI RANK DROP OFF AND LOAD,TURN LEFT INTO BARRY MARAIS ROAD, TURN RIGHT INTO R103 PROCEED STRAIGHT AND TURN RIGHT INTO DIANA ROAD, PROCEED AND TURN RIGHT INTO R550 ALBERTON ROAD,TURN LEFT INTO SONNERSTRAAL STREET,INTO DUDUZA BLUE GUM VIEW TEMPORARY ALLOCATED TAXI RANK DROP OFF AND LOAD AND RETURN BACK SAME ROUTE TO NATALSPRUIT HOSPITAL TAXI RANK.
- 7.1.1.4 Sunriseview (Germiston) (Origin), JOHANNESBURG METRO MALL TAXI RANK (Destination) -GPEMM(KAPTA)1313A2(1205CM1001RX10137471)FROM MOLELEKI EXTENSION 2 TEMPORARY ALLOCATED TAXI RANK(KATLEHONG SOUTH)LOAD, TURN LEFT INTO KGOTSO STREET,TURN LEFT INTO MERCURY STREET,DROP OFF AND LOAD AT CORNER VERNUS STREET, PROCEED STRAIGHT AND JOIN BRICKFIELD STREET,PROCEED STRAIGHT INTO LEONDALE ROAD,PROCEED STRAIGHT INTO M2 EAST,OFF RAMP INTO RISSIK STREET DROP OFF,TURN LEFT INTO JEPPE STREET,PROCEED STRAIGHT INTO SAUER STREET DROP OFF,TURN LEFT INTO PIM STREET,INTO BREE TAXI RANK DROP OFF AND LOAD.

RETURN ROUTE:FROM BREE TAXI RANK,PROCEED STRAIGHT INTO PIM STREET,TURN LEFT INTO WEST STREET,TURN LEFT INTO BREE STREET,PROCEED STRAIGHT AND TURN LEFT INTO END ,TURN RIGHT INTO ROCKEY STREET,TURN RIGHT INTO SIVE WRIGHT STREET,PROCEED STRAIGHT INTO M2 EAST AND RETURN BACK SAME ROUTE TO SONTONGA MALL TAXI RANK. (Once operated)

7.1.1.4 KATLEHONG KAPTA TAXI RANK (Origin), EDENVALE EASTLEIGH COMMUTERS TAXI RANK (Destination) -GPEMM(KAPTA)1314(10010F1001MD00137463)FROM NATALSPRUIT HOSPITAL TAXI RANK LOAD, TURN LEFT INTO HOSPITAL STREET,TURN LEFT INTO KGOTSO STREET,PROCEED STRAIGHT INTO MASAKHANE STREET,PROCEED STRAIGHT INTO BLACK REEF ROAD,TURN LEFT INTO OLD HEIDELBURG ROAD,TURN RIGHT INTO N3 NORTH,PROCEED STRAIGHT AND OFF RAMP INTO VAN BUREN STREET,PROCEED STRAIGHT AND TURN LEFT INTO NORTH REEF ROAD DROP OFF AND LOAD,PROCEED STRAIGHT AND TURN LEFT INTO A.G.DE WITT STREET,PROCEED STRAIGHT INTO VAN RIEBEECK STREET DRO P OFF AND LOAD,TURN RIGHT INTO 9TH STREET,TURN RIGHT INTO ANDRIES POT GIETER STREET DROP OFF AND LOAD,PROCEED STRAIGHT AND TURN LEFT INTO EDENVALE ROAD,INTO EDENVALE EATLEIGH COMMUTERS TAXI RANK DROP OFF AND LOAD.

RETURN ROUTE:FROM TAXI RANK,TURN LEFT INTO MAIN ROAD,TURN RIGHT INTO HORWOOD STREET,TURN LEFT INTO 9TH STREET,TURN RIGHT INTO R24,PROCEED STRAIGHT INTO N3,OFF RAMP INTO OLD HEIDELBURG ROAD,TURN RIGHT INTO BLACK REEF ROAD,PROCEED STRAIGHT AND JOIN MASAKHANE STREET,PROCEED STRAIGHT INTO KGOTSO STREET,INTO NATALSPRUIT HOSPITAL TAXI RANK.

7.1.1.5 MOLELEKI EXTENTION 2 TEMPORARY ALLOCATED TAXI RANK (Origin), GERMISTON STATION MAIN TAXI RANK (Destination) - GPEMM(KAPTA)1304(1359QL1001N300137461)FROM MOLELEKI EXTENTION 2 TAXI RANK LOAD,TURN LEFT INTO KGOTSO STREET,TURN LEFT INTO MERCURY AND VERNUS STREET DROP OFF AND LOAD,PROCEED STRAIGHT INTO BIERMAN STREET,PROCEED STRAIGHT AND JOIN BRICKFIELD STREET DROP OFF AND LOAD,PROCEED STRAIGHT AND JOIN LEONDALE ROAD DROP OFF AND LOAD,TURN LEFT INTO HEIDELBURG ROAD,TURN LEFT INTO NEDERVEEN ROAD,TURN RIGHT IN TO BLACK REEF ROAD DROP OFF LOAD,TURN RIGHT INTO DEKEMA ROAD DROP OFF AND LOAD,TURN LEFT INTO SHEFFIELD STREET

DROP OFF AND LOAD, TURN LEFT INTO GUTHRIE STREET, TURN RIGHT INTO DRUG STREET DROP OFF AND LOAD, TURN LEFT INTO VOORTREKKER STREET, TURN RIGHT INTO ELSBURG ROAD, PROCEED STRAIGHT INTO SIMON BEKKER STREET DROP OFF AND LOAD, TURN LEFT INTO COLINWADE STREET DROP OFF AND LOAD ALONG THE ROUTE, TURN LEFT INTO LINTON JONES ROAD DROP OFF AND LOAD, TURN LEFT INTO RAILWAY STREET INTO GERMISTON STATION TAXI RANK DROP OFF AND LOAD.

RETURN ROUTE: FROM THE TAXI RANK, TURN LEFT INTO RAILWAY STREET, TURN RIGHT INTO LINTON JONES, TURN RIGHT INTO COLLINWADE STREET, AND RETURN BACK SAME ROUTE TO MOLELEKI EXTENSION 2 TEMPORARY ALLOCATED TAXI RANK.

7.1.1.5 MOLELEKI EXTENTION 2 TEMPORARY ALLOCATED TAXI RANK (Origin), GERMISTON STATION MAIN TAXI RANK (Destination) - GPEMM(KAPTA)1303(1359QL1001N300137458)FROM MOLELEKI EXTENSION 2 TAXI RANK LOAD,TURN LEFT INTO KGOTSO STREET,TURN LEFT INTO MERCURY AND VERNUS STREET DROP OFF AND LOAD,PROCEED STRAIGHT INTO BIERMAN STREET,PROCEED STRAIGHT AND JOIN BRICKFIELD STREET DROP OFF AND LOAD, PROCEED STRAIGHT AND JOIN LEONDALE ROAD DROP OFF AND LOAD,PROCEED STRAIGHT AND JOIN OSBORN ROAD,PROCEED STRAIGHT ANDN JOIN WERBER ROAD DROP OFF AND LOAD, PROCEED STRAIGHT IN TO PRESIDENT STREET DROP OFF AND LOAD,TURN RIGHT INTO JACK STREET DROP OFF AND LOAD,PROCEED STRAIGHT AND JOIN VERBER ROAD DROP OFF AND LOAD, PROCEED STRAIGHT IN TO PRESIDENT STREET DROP OFF AND LOAD,TURN RIGHT INTO JACK STREET DROP OFF AND LOAD, TURN RIGHT INTO RAILWAY STREET,TURN LEFT INTO GERMISTON STATION TAXI RANK DROP OFF AND LOAD.

RETURN ROUTE: FROM THE TAXI RANK TURN RIGHT INTO PLANTATION ROAD, TURN LEFT INTO RAILWAY STREET, TURN RIGHT INTO LINTON JONES, TURN LEFT INTO WERBER STREET, TURN RIGHT INTO OSBORN STREET, PROCEED STRAIGHT AND JOIN LEONDALE ROAD, PROCEED STRAIGHT AND JOIN BRICKFIELD STREET, STREET, TURN RIGHT INTO VERNUS STREET, TURN LEFT INTO MAMPAI STREET INTO MOLELEKI EXTENSION 2 TEMPORARY ALLOCATED TAXI RANK.

- 7.1.1.5 Katlehong & Tokoza (Germiston) (Origin), KATLEHONG KAPTA TAXI RANK (Destination) -GPEMM(KAPTA)1333(1205B01001OF00137453)FROM MAGAGULA HEIGHTS TAXI RANK INTO S. RINGANE STREET, TURN LEFT INTO M7(K146), TURN RIGHT INTO PALMRIDGE AVENUE THROUGH KWANELE TOWNSHIP, TURN LEFT INTO VENUS STREET, TURN RIGHT INTO KGOTSO STREET DROP/LOAD, TURN LEFT INTO NATALSPRUIT TAXI RANK DROP OFF AND LOAD AND RETURN BACK SAME ROUTE.
- 7.1.1.5 KGOTSO TEMPORARY ALLOCATED TAXI RANK (KATLEHONG) (Origin), GERMISTON STATION MAIN TAXI RANK (Destination) GPEMM(KAPTA)1301A2(1352C11001N300137447)FROM KWESINI TEMPORARY ALLOCATED TAXI RANK LOAD,PROCEED STRAIGHT INTO MASAKHANE STREET DROP OFF AND LOAD,PROCEED STRAIGHT INTO BLACK REEF ROAD,PROCEED STRAIGHT INTO WITS RIFLES DRIVE DROP OFF AND LOAD,PROCEED STRAGHT INTO RUSSEL ROAD DROP OFF AND LOAD,PROCEED STRAIGHT INTO LAKE ROAD DROP OFF AND LOAD,PROCEED STRAIGHT INTO MEYER STREET DROP OFF AND LOAD,PROCEED STRAIGHT INTO MEYER STREET DROP OFF AND LOAD,TURN RIGHT INTO DARK STREET DROP OFF AND LOAD,TURN LEFT INTO MEYER STREET DROP OFF AND LOAD,TURN RIGHT INTO PARK STREET DROP OFF AND LOAD,TURN RIGHT INTO PARK STREET DROP OFF INTO GERMISTON STATION TAXI RANK DROP OFF AND LOAD.

RETURN ROUTE: FROM THE TAXI RANK TURN RIGHT INTO PLANTATION ROAD, TURN RIGHT INTO RAND ROAD, TURN LEFT INTO PARK ROAD, TURN LEFT INTO VICTORIA STREET, TURN RIGHT INTO GEORGE STREET, TURN LEFT INTO JOUBERT STREET AND RETURN BACK SAME ROUTE TO NATALSPRUIT HOSPITAL TAXI RANK.

ALTERNATIVE RETURN ROUTE: FROM THE TAXI RANK TURN RIGHT INTO PLANTATION ROAD, TURN LEFT INTO RAILWAY STREET, TURN RIGHT INTO OOSTHUIZEN STREET OR LINTON JONES STREET, PROCEED STRAIGHT AND JOIN POWER STREET, TURN LEFT INTO JOUBERT STREET AND RETURN BACK SAME ROUTE TO NATALSPRUIT HOSPITAL TAXI RANK.

7.1.1.5 KGOTSO TEMPORARY ALLOCATED TAXI RANK (KATLEHONG) (Origin), GERMISTON STATION MAIN TAXI RANK (Destination) - GPEMM(KAPTA)1301A3(1351SE1001N300137441)FROM KGOTSO TEMPORARY ALLOCATED TAXI RANK LOAD,PROCEED STRAIGHT INTO MASAKHANE STREET DROP OFF AND LOAD,PROCEED STRAIGHT INTO BLACK REEF ROAD,PROCEED STRAIGHT INTO WITS RIFLES DRIVE DROP OFF AND LOAD,PROCEED STRAGHT INTO RUSSEL ROAD DROP OFF AND LOAD,PROCEED STRAIGHT INTO LAKE ROAD DROP OFF AND LOAD,PROCEED STRAIGHT INTO JOUBERT STREET DROP OFF AND LOAD,TURN LEFT INTO MEYER STREET DROP OFF AND LOAD,TURN RIGHT INTO PARK STREET DROP OFF AND LOAD,TURN RIGHT INTO RAILWAY STREET DROP OFF AND LOAD,TURN LEFT INTO PLANTATION ROAD DROP OFF INTO GERMISTON STATION TAXI RANK DROP OFF AND LOAD.

RETURN ROUTE: FROM THE TAXI RANK TURN RIGHT INTO PLANTATION ROAD, TURN RIGHT INTO RAND ROAD, TURN LEFT INTO PARK ROAD, TURN LEFT INTO VICTORIA STREET, TURN RIGHT INTO GEORGE STREET, TURN LEFT INTO JOUBERT STREET AND RETURN BACK SAME ROUTE TO NATALSPRUIT HOSPITAL TAXI RANK.

ALTERNATIVE RETURN ROUTE: FROM THE TAXI RANK TURN RIGHT INTO PLANTATION ROAD, TURN LEFT

INTO RAILWAY STREET, TURN RIGHT INTO OOSTHUIZEN STREET OR LINTON JONES STREET, PROCEED STRAIGHT AND JOIN POWER STREET, TURN LEFT INTO JOUBERT STREET AND RETURN BACK SAME ROUTE TO NATALSPRUIT HOSPITAL TAXI RANK.

- 7.1.1.5 KATLEHONG KAPTA TAXI RANK (Origin), Nqutu Taxi Rank (Destination) -GPEMM(KAPTA)1325(10010F2001A010137432)FROM KATLEHONG HOSPITAL TAXI RANK LOAD, INTO KGOTSO STREET JOIN BLACK REEF ROAD, TURN LEFT INTO HEIDELBERG ROAD PICK UP POINTS AT MORENA BRIDGE RETURN WITH SAME ROAD (HEIDELBERG ROAD) ONTO N3 SOUTH FREEWAY ROAD, TURN LEFT INTO R23 BALFOUR ROAD, GREYLINGSTAD, STANDERTON, VOLKSRUST, TURN RIGHT INTO N11, TURN LEFT R34 UTRECHT ROAD PROCEED TO BLOOD RIVER, THROUGH NTABEBOMVU DROP AT KWA-GRACE PROCEED TO NQUTU TAXI RANK RETURN LOADING.
- 7.1.1.5 GERMISTON STATION MAIN TAXI RANK (Origin), TSAKA TAXI RANK (Destination) -GPEMM(KAPTA)1321(1001N31001MP00137429)FROM GERMISTON TAXI RANK INTO PLANTATION ROAD, TURN RIGHT INTO RAND STREET, TURN LEFT INTO PARK ROAD JOIN JACK STREET, TURN RIGHT INTO MEYER STREET JOIN JOHAN RISSIK ROAD, TURN LEFT INTO SHAMROCK ROAD, TURN RIGHT INTO CHURCHILL ROAD JOIN MAIN ROAD, TURN RIGHT INTO GERMISTON ROAD, TURN RIGHT INTO HERMAN STREET R24 INDUSTRIAL AREA IN MEADOWDALE DROP AND LOAD, TURN LEFT INTO SHELTON AVENUE JOIN HARRIS ROAD, TURN RIGHT INTO VENDA ROAD, DROP OFF ALONG THE ROAD IN SEBENZA INDUSTRIES, TURN LEFT BUWBES STREET, TURN LEFT INTO TERRACE ROAD AND RIGHT INTO TSAKA TAXI RANK AND RETURN SAME ROUTE.
- 7.1.1.5 GERMISTON STATION MAIN TAXI RANK (Origin), Palmridge (Germiston) (Destination) -GPEMM(KAPTA)1318A1(1001N31205AW00137421)FROM GERMISTON STATION TAXI RANK, INTO PLANTATION STREET TURN RIGHT INTO RAND ROAD TURN LEFT INTO PARK ROAD JOIN JACK STREET, PROCEED STRAIGHT INTO KAHAN ROAD INTO M2 FREEWAY, TURN LEFT INTO N3 SOUTH JOIN N12 WEST, TURN LEFT INTO R26 TO VEREENIGING.TURN LEFT INTO M7 ROAD, TURN RIGHT INTO SONTONGA ROAD, TURN LEFT INTO CELTIS STREET, PROCEED STRAIGHT AND JOIN NAMHLANJE STREET, INTO SONWABO TEMPORARY ALLOCATED TAXI RANK.
- 7.1.1.5 GERMISTON STATION MAIN TAXI RANK (Origin), Palmridge (Germiston) (Destination) -GPEMM(KAPTA)1318(1001N31205AW00137326)FROM GERMISTON STATION TAXI RANK, INTO PLANTATION STREET TURN RIGHT INTO RAND ROAD TURN LEFT INTO PARK ROAD JOIN JACK STREET, PROCEED STRAIGHT INTO KAHAN ROAD INTO M2 FREEWAY, TURN LEFT INTO N3 SOUTH JOIN N12 WEST, TURN LEFT INTO R26 TO VEREENIGING.TURN LEFT INTO M7 ROAD.PROVINCIAL ROAD, TURN RIGHT INTO OLD RIETFONTEIN ROAD TURN RIGHT INTO PALMRIDGE ROAD TURN LEFT INTO CELTIS ROAD,TURN RIGHT INTO MQANDANE STREET AND TURN LEFT INTO A TEMPORALY ALLOCATED TAXI RANK AT EMAGANDAGANDENI.RETURN SAME ROUTE WITH PICK UP AND DROP OFFS BACK TO GERMISTON STATION TAXI RANK.
- 7.1.1.5 GERMISTON STATION MAIN TAXI RANK (Origin), Rondebult (Germiston) (Destination) -GPEMM(KAPTA)1310A1(1001N31205CT00137320)FROM GERMISTON STATION TAXI RANK LOAD, TURN LEFT INTO RAILWAY STREET, TURN RIGHT INTO LINTON JONES STREET, TURN LEFT INTO VICTORIA ROAD PROCEED STRAIGHT INTO ELSBURG ROAD DROP OFF AND LOAD, TURN LEFT INTO VOORTREKKER ROAD DROP OFF AND LOAD, TURN LEFT INTO DRUG STREET DROP OFF AND LOAD, TURN RIGHT INTO HEIDELBURG ROAD DROP OFF AND LOAD, TURN RIGHT INTO VAN DYK ROAD DROP OFF AND LOAD, TURN LEFT INTO LEONDALE ROAD DROP OFF AND LOAD, OR TURN LEFT INTO HEIDELBURG ROAD DROP OFF AND LOAD, PROCEED STRAIGHT INTO RONDEBULT, TURN LET INTO GRAPEFRUIT STREET, PROCEED STRAIGHT INTO PHELINDABA STREET, TURN RIGHT INTO HIBISCUS STREET INTO RONDEBULT TEMPORARY ALLOCATED TAXI RANK DROP OFF AND LOAD, AND RETURN BACK SAME ROUTE TO GERMISTON STATION TAXI RANK.
- 7.1.1.6 GERMISTON STATION MAIN TAXI RANK (Origin), Rondebult (Germiston) (Destination) -GPEMM(KAPTA)1310(1001N31205CT00137316)FROM GERMISTON STATION TAXI RANK LOAD,TURN LEFT INTO RAILWAY STREET,TURN RIGHT IMNO LINTON JONES STREET,TURN LEFT INTO VICTORIA ROAD ,PROCEED STRAIGHT INTO ELSBURG ROAD DROP OFF AND LOAD,TURN LEFT INTO VOORTREKKER ROAD DROP OFF AND LOAD,TURN LEFT INTO DRUG STREET DROP OFF AND LOAD,TURN RIGHT INTO HEIDELBURG ROAD DROP OFF AND LOAD,PROCEED STRAIGHT INTO VEGIELAND DROP OFF AND LOAD,TURN RIGHT INTO SOUTH BOUNDARY,TURN LEFT INTO KAOKAO STREET,PROCEED STRAIGHT AND CROSS A LEVEL CROSSING INTO RONDEBULT TEMPORARY ALLOCATED TAXI RANK DROP OFF AND LOAD AND RETURN BACK SAME ROUTE TO GERMISTON STATION TAXI RANK.
- 7.1.1.6 GERMISTON STATION MAIN TAXI RANK (Origin), THITENG TAXI RANK (Destination) -GPEMM(KAPTA)1323(1001N31001SD00137312)FROM GERMISTON STATION TAXI RANK INTO PLANTATION STREET,TURN RIGHT INTO RAND ROAD, TURN LEFT INTO PARK ROAD JOIN JACK STREET,TURN RIGHT INTO

MEYER STREET PROCEED STRAIGHT JOIN JOHAN RISSIK ROAD, TURN LEFT INTO SHAMROCK ROAD, TURN LEFT INTO CHURCHILL STREET JOIN MAIN STREET, TURN RIGHT INTO MAIN STREET JOIN GERMISTON/ EDENVALE STREET, TURN RIGHT INTO HERMAN STREET, TURN LEFT INTO SHALTON STREET, TURN RIGHT INTO SANDVALE JOIN BRABAZON ROAD, TURN LEFT TO ISANDO ROAD INTO ZUURFONTEIN ROAD PROCEED STRAIHGT TO TEMBISA SANGWENI TAXI AND RETURN.

| 1) AOGPGP0119473 2) MR MTSHALI 5807255886080 | 208/212 JEPPE, JHB, JHB, 2001 Vosloorus & |
|--|--|
| 9 | Boksburg District Taxi Association |
| 4) not available New OL6) | 5) 1 x 14 (Seating) Gazette Number: EKU - New OL Exp 05 (04 Jul 2016) |

7.1.) Proposed List of Routes

7.1.1.) Minibus taxi-type service

7.1.1.1. VOSLOORUS TRANSFER TAXI RANK (Origin), Nqutu Taxi Rank (Destination) -

GPEMM(VBDTA)3126.INP(10010V2001A010119233)FROM VOSLOORUS TRANSFER TAXI RANK LOAD, TURN RIGHT INTO BARRY MARAIS ROAD, TURN LEFT INTO N3 FREEWAY, PASS HEIDELBURG AND TURN LEFT INTO R23, PASS THE FOLLOWING TOWNS :BALFOUR, GREYLINGSTAD, STANDERTON, VOLKSRAST, PROCEED STRAIGHT AND JOIN N11, PASS NEWCASTLE, TURN LEFT INTO DUNNOUSER, TURN LEFT INTO R621, DUNDEE ROAD, TURN LEFT INTO DUNDEE TAXI RANK DROP OFF, RETURN BACK TO R621, TURN LEFT INTO R68, PROCEED STRAIGHT INTO NQUTU TAXI RANK DROP OFF AND LOAD AND RETURN BACK SAME ROUTE TO VOSLOORUS TRANSFER TAXI RANK.

ALTERNATIVE RETURN ROUTE: FROM NQUTHU TAXI RANK TURN RIGHT INTO R34, PROCEED STRAIGHT INTO BLOOD RIVER, PROCEEED STRAIGHT INTO UTRECHT, PROCEED STRAIGHT AND JOIN N11, BACK SAME ROUTE TO VOSLOORUS TRANSFER TAXI RANK.

7.1.1.2. VOSLOORUS TRANSFER TAXI RANK (Origin), Vryheid Taxi Rank (Destination) -

GPEMM(VBDTA)3124.INP(10010V2001A410119231)FROM VOSLOORUS TRANSFER TAXI RANK LOAD, TURN RIGHT INTO BARRY MARAIS, TURN LEFT INTO N3, TURN LEFT INTO R23 BALFOUR ROAD, PROCEED STRAIGHT INTO MPUMALANGA, PROCEED STRAIGHT INTO R23, PROCEED STRAIGHT INTO STANDERTON TAXI RANK DROP OFF RETURN BACK TO R23, TURN RIGHT INTO ROMBARD STREET, TURN LEFT INTO HANDEL STREET, PROCEED STRAIGHT INTO VOLKRUST TAXI RANK DROP OFF, TURN LEFT INTO N11, TURN LEFT INTO R34 UTRECHT, PROCEED STRAIGHT AND TURN LEFT INTO VRYHEID TOWN INTO VRYHEID TAXI RANK DROP OFF, PROCEED STRAIGHT INTO MONDLO TAXI RANK DROP OFF AND LOAD AND RETURN BACK SAME ROUTE TO VOSLOORUS TRANSFER TAXI RANK.

- 7.1.1.3. VOSLOORUS TRANSFER TAXI RANK (Origin), Ulundi Plaza Taxi Rank (Destination) -GPEMM(VBDTA)3112...A1.INP(10010V20019I10119230)FROM VOSLOORUS TRANSFER TAXI RANK LOAD TURN RIGHT INTO BARRY MARAIS, TURN LEFT INTO N3, TURN LEFT INTO R23 BALFOUR ROAD, PROCEED STRAIGHT INTO MPUMALANGA, PROCEED STRAIGHT INTO R23, PROCEED STRAIGHT INTO STANDERTON TAXI RANK DROP OFF RETURN BACK TO R23, TURN RIGHT INTO ROMBARD STREET, TURN LEFT INTO HANDEL STREET, PROCEED STRAIGHT INTO VOLKRUST TAXI RANK DROP OFF, PROCEED STRAIGHT INTO N11, TURN LEFT INTO R34, PASS UTRECHT R33, TURN LEFT INTO R34, PROCEED STRAIGHT INTO VRYHEID ROAD, INTO VRYHEID TAXI RANK DROP OFF, PASS BABANANGO, PROCEED STRAIGHT INTO R34 MELMOTH ROAD, PROCEED STRAIGHT INTO MELMOTH TAXI RANK DROP OFF, TURN RIGHT INTO PRINCESS MAGOGO STREET, PROCEED STRAIGHT INTO R66 MAHLABATHINI, TURN LEFT INTO R244 NTLAZATSHE ROAD, TURN LEFT INTO R700 DLEBE ROAD, PROCEED STRAIGHT INTO ULUNDI TAXI RANK DROP OFF AND LOAD AND RETURN BACK SAME ROUTE TO VOSLOORUS TRANSFER TAXI RANK.
- 7.1.1.4. VOSLOORUS TRANSFER TAXI RANK (Origin), Ulundi Plaza Taxi Rank (Destination) -GPEMM(VBDTA)3112.INP(10010V20019I10119229)FROM VOSLOORUS TRANSFER TAXI RANK LOAD TURN RIGHT INTO BARRY MARAIS, TURN LEFT INTO N3, TURN LEFT INTO R23 BALFOUR ROAD, PROCEED STRAIGHT INTO MPUMALANGA, PROCEED STRAIGHT INTO R23, PROCEED STRAIGHT INTO STANDERTON TAXI RANK DROP OFF RETURN BACK TO R23, TURN RIGHT INTO ROMBARD STREET, TURN LEFT INTO HANDEL STREET, PROCEED STRAIGHT INTO VOLKRUST TAXI RANK DROP OFF, PROCEED STRAIGHT INTO N11, TURN LEFT INTO R34, PASS UTRECHT R33, TURN LEFT INTO R34, PROCEED STRAIGHT INTO VRYHEID ROAD, INTO VRYHEID TAXI RANK DROP OFF, PASS BABANANGO, PROCEED STRAIGHT INTO R34 MELMOTH ROAD, PROCEED STRAIGHT INTO MELMOTH TAXI RANK DROP OFF, TURN RIGHT INTO PRINCESS MAGOGO STREET, PROCEED STRAIGHT INTO R66 MAHLABATHINI, TURN RIGHT INTO MKABAYI STREET, PROCEED STRAIGHT INTO ULUNDI TAXI RANK DROP OFF AND LOAD AND RETURN BACK SAME ROUTE TO VOSLOORUS TRANSFER TAXI RANK.
- 7.1.1.5. VOSLOORUS TRANSFER TAXI RANK (Origin), Pietersburg Central (Pietersburg) (Destination) -GPEMM(VBDTA)3110.INP(1001OV52090G10119227)FROM VOSLOORUS TRANSFER TAXI RANK, TURN RIGHT

INTO BARRY MARAIS ROAD, TURN LEFT INTO M43, TURN LEFT INTO RIETFONTEIN ROAD, PROCCED STRAIGHT AND JOIN R21, AND PASS JOHANNESBURG INTERNATIONAL AIRPORT, PROCEED AND TURN LEFT ON THE OFF RAMP JOINING N1, PROCEED STRAIGHT INTO PIETERSBURG FREEWAY AND INTO PIETERSBURG STATION DROP OFF AND LOAD AND RETURN BACK SAME ROUTE TO VOSLOORUS TRANSFER TAXI RANK.

- 7.1.1.6. VOSLOORUS TRANSFER TAXI RANK (Origin), Pietermaritzburg Taxi Rank (Destination) -GPEMM(VBDTA)3109.INP(1001OV20018310119226)FROM VOSLOORUS TRANSFER TAXI RANK LOAD, TURN RIGHT INTO BARRY MARAIS ROAD, TURN LEFT INTO N3, PROCEED STRAIGHT INTO HEIDELBERG, PASS THE FOLLOWING TOWNS: VILLIERS, WARDEN, HARRYSMITH, DROP OFF, VAN REENEN, PROCEED STRAIGHT INTO LADYSMITH TAXI RANK DROP OFF, PROCEED STRAIGHT INTO COLENZO, ESCOURT, MOOI RIVER INTO PIETERMARITZBURG TAXI RANK DROP OFF ONLY AND RETURN BACK SAME ROUTE TO LADYSMITH TAXI RANK LOAD AND RETURN BACK SAME ROUTE TO VOSLOORUS TRANSFER TAXI RANK.
- 7.1.1.7. DUNSWART STATION TAXI RANK (Origin), Pongola Taxi Rank (Destination) -GPEMM(VBDTA)3108.INP(1001JS20019F10119225)FROM DUNSWART STATION TAXI RANK LOAD, TURN RIGHT INTO MAIN REEF ROAD, TURN RIGHT INTO VAN DYK, TURN LEFT INTO JUBILEE ROAD, TURN RIGHT INTO HEIDELBERG ROAD AND TURN LEFT INTO N17 FREEWAY TO LEANDRA, TURN RIGHT INTO N2 ROAD, PROCEED STRAIGHT INTO KINROSS DROP OFF, PASS THE FOLLOWING TOWNS: TRICHARDT DROP OFF, BETHAL DROP OFF, ERMELO DROP OFF, PIET RETIEF TAXI RANK DROP OFF, PROCEED STRAIGHT INTO PONGOLA TAXI RANK DROP OFF AND LOAD AND RETURN BACK SAME ROUTE TO DUNSWART STATION TAXI RANK.
- 7.1.1.8. VOSLOORUS TRANSFER TAXI RANK (Origin), Newcastle Taxi Rank (Destination) -GPEMM(VBDTA)3133.INP(10010V20018Z10119234)FROM VOSLOORUS TRANSFER TAXI RANK LOAD, TURN RIGHT INTO BARRY MARAIS ROAD,TURN LEFT INTO N3 FREEWAY, PASS HEIDELBURG AND TURN LEFT INTO R23, PASS THE FOLLOWING TOWNS: BALFOUR, GREYLINGSTAD, STANDERTON, VOLKSRAST, PROCEED STRAIGHT AND JOIN N11, PROCEED STRAIGHT INTO NEWCASTLE TAXI RANK DROP OFF AND LOAD AND RETURN BACK SAME ROUTE TO VOSLOORUS TRANSFER TAXI RANK.
- 7.1.1.9. VOSLOORUS TRANSFER TAXI RANK (Origin), Dennilton (Greater Groblersdal Rural) (Destination) -GPEMM(VBDTA)3137.INP(10010V8200UX10119236)FROM DUNSWARTSTATION TAXI RANK LOAD, PROCEED STRAIGHT INTO ATLAS ROAD, TURN RIGHT INTO N12 FREEWAY OFF-RAMP, PROCEED STRAIGHT INTO OLD PRETORIA ROAD R25, PROCEED STRAIGHT INTO BAPSFONTEIN DROP OFF, PROCEED STRAIGHT INTO BRONKHORSPRUIT DROP OFF, PROCEED STRAIGHT INTO VERENA DROP OFF, PROCEED STRAIGHT INTO DENNILTON TAXI RANK DROP OFF AND LOAD, AND RETURN BACK THE SAME ROUTE TO VOSLOORUS TRAN SFER TAXI RANK.
- 7.1.1.1 VOSLOORUS TRANSFER TAXI RANK (Origin), Nkandla Taxi Rank (Destination) -GPEMM(VBDTA)3141.INP(10010V20019Z10119238)FROM VOSLOORUS TRANSFER TAXI RANK LOAD, TURN RIGHT INTO BARRY MARAIS ROAD, TURN LEFT INTO N3, PASS HEIDELBURG, PROCEED STRAIGHT AND OFF RAMP INTO R23, PROCEED STRAIGHT INTO BALFOUR, PROCEED STRAIGHT AND PASS STANDERTON, TURN RIGHT INTO N11, TURN LEFT INTO R34, PROCEED STRAIGHT INTO UTRECHT, PROCEED STRAIGHT AND PASS BLOOD RIVER, PROCEED STRAIGHT AND PASS NQUTHU, PROCEED STRAIGHT AND TURN RIGHT INTO P50/3 ROAD, PROCEED STRAIGHT INTO FORTRUIS SHOP, DROP OFF, PROCEED STRAIGHT INTO NKANDLA, TURN RIGHT INTO NKANDLA TAXI RANK DROP OFF AND LOAD AND RETURN BACK SAME ROUTE TO VOSLOORUS TRANSFER TAXI RANK.
- 7.1.1.1 VOSLOORUS TRANSFER TAXI RANK (Origin), Babanango Taxi Rank (Destination) -GPEMM(VBDTA)3142.INP(10010V20019R10119240)FROM VOSLOORUS TRANSFER TAXI RANK LOAD TURN RIGHT INTO BARRY MARAIS ROAD, TURN LEFT INTO N3, PASS HEIDELBURG, TURN LEFT INTO R23, PASS BALFOUR, GREYLINGSTAD, STANDERTON, VOLKRAST, PROCEED STRAIGHT AND JOIN N11, TURN LEFT INTO UTRECHT R34, PROCEED STRAIGHT INTO BLOOD RIVER, PROCEED STRAIGHT INTO NQUTHU TAXI RANK, PROCEED STRAIGHT INTO BABANANGO TAXI RANK DROP OFF AND LOAD AND RETURN BACK SAME ROUTE TO VOSLOORUS TRANSFER TAXI RANK.
- 7.1.1.1 VOSLOORUS TRANSFER TAXI RANK (Origin), Dundee Taxi Rank (Destination) -GPEMM(VBDTA)3143.INP(10010V2001AT10119241)FROM VOSLOORUS TRANSFER TAXI RANK LOAD,TURN RIGHT INTO BARRY MARAIS ROAD,TURN LEFT INTO N3, PASS HEIDELBURG,TURN LEFT INTO R23, PASS BALFOUR, GREYLINGSTAD, STANDERTON, VOLKRAST, PROCEED STRAIGHT AND JOIN N11, PASS NEW CASTLE, TURN LEFT INTO DUNHOUSER R621, TURN LEFT INTO DUNDEE TAXI RANK DROP OFF AND LOAD AND RETURN BACK SAME ROUTE TO VOSLOORUS TRANSFER TAXI RANK.
- 7.1.1.1 VOSLOORUS TRANSFER TAXI RANK (Origin), Nongoma Taxi Rank (Destination) -

GPEMM(VBDTA)3144.INP(10010V20019H10119242)FROM VOSLOORUS TRANSFER TAXI RANK LOAD, TURN RIGHT INTO BARRY MARAIS ROAD, TURN LEFT INTO N3, PASS HEIDELBURG, TURN LEFT INTO R23, PASS BALFOUR, GREYLINGSTAD, STANDERTON, BOMBARD STREET, HANDEL STREET, BOTHA ROAD, STANDERTON TOWN, VOLKRAST, JUBERT LAINGSNER VOLKRAST TOWNPROCEED STRAIGHT AND JOIN N11, TURN LEFT INTO R34, PASS UTRECHT ROAD, TURN LEFT INTO BLOOD RIVER, PROCEED STRAIGHT INTO VRYHEID TOWN, TURN LEFT INTO HLOBANE R69, PASS ALFA, PASS NGOME, TURN RIGHT INTO R618, PROCEED STRAIGHT INTO NONGOMA TAXI RANK DROP OFF AND LOAD AND RETURN BACK SAME ROUTE TO VOSLOORUS TRANSFER TAXI RANK.

7.1.1.1 VOSLOORUS TRANSFER TAXI RANK (Origin), BENONI STATION-LAKESIDE MAIN TAXI RANK (Destination) -GPEMM(VBDTA)3132A1(10010V1001SY00057250)FROM VOSLOORUS TRANSFER TAXI RANK LOAD, TURN RIGHT INTO BARRY MARAIS STREET, PROCEED STRAIGHT AND JOIN VAN DYK STREET, TURN RIGHT INTI JUBILLEE STREET, PROCEED STRAIGHT INTO CARNIVAL MALL DROP OFF AND LOAD, TURN LEFT INTO HEIDELBURG ROAD, PROCEED STRAIGHT ANDN TURN LEFT INTO ACTOVILLE, TURN RIGHT INTO LUTON STREET, INTO BENONI STATION TAXI RANK DROP OFF AND LOAD, PROCEED STRAIGHT INTO STREET, TURN RIGHT INTO HARPUR STREET, TURN LEFT INTO VOORTREKKER STREET, PROCEED STRAIGHT INTO NORTHMEAD, PROCEED STRAIGHT INTO SOUTH AND MAIN STREET DROP OFF AND LOAD, PROCEED STRAIGHT INTO LAKESIDE MALL TAXI RANK DROP OFF AND LOAD.

RETURN ROUTE: FROM LAKESIDE MALL TAXI RANK, TURN LEFT INTO WILLSTEAD STREET , TURN LEFT INTO VOORTREKKER STREET, TURN RIGHT INTO TOM JONES STREET, INTO HEIDELBURG ROAD INTO VOSLOORUS TRANFER TAXI RANK.

7.1.1.1 EAST RAND MALL TEMPORARY ALLOCATED TAXI RANK (Origin), DAVEYTON MAIN TAXI RANK (Destination) -GPEMM(VBDTA)3134(1001001001K000057251)FROM EAST RAND MALL ALLOCATED TAXI RANK LOAD, TURN RIGHT INTO NORTH RAND ROAD DROP OFF AND LOAD,TURN LEFT INTO ATLAS ROAD DROP OFF LOAD,PROCEED STRAIGHT AND JOIN N12,OFF RAMP INTO HEALD ROAD,TURN RIGHT INTO R51 DROP OFF AND LOAD,PROCEED STRAIGHT INTO DAVEYTON TAXI RANK DROP OFF AND LOAD AND RETURN BACK SAME ROUTE TO EAST RAND MALL TEMPORARY ALLOCATED TAXI RANK.

ALTERNATIVE RETURN ROUTE: FROM THE TAXI RANK, TURN LEFT INTO EISELEN STREET, TURN RIGHT INTO HEALD ROAD, PROCEED STRAIGHT AND JOIN HARRY GWALA, PROCEED STRAIGHT INTO CLOVERDEAN, TURN LEFT INTO PUTFONTEIN ROAD, PROCEED STRAIGHT AND TURN RIGHT INTO N12, TURN LEFT INTO RIETFONTEIN ROAD, INTO EAST RAND MALL TEMPORARY ALLOCATED TAXI RANK.

7.1.1.1 VOSLOORUS TRANSFER TAXI RANK (Origin), BENONI STATION-LAKESIDE MAIN TAXI RANK (Destination) -GPEMM(VBDTA)3132(10010V1001SY00057249)FROM VOSLOORUS TRANSFER TAXI RANK LOAD, TURN RIGHT INTO BARRY MARAIS STREET, TURN RIGHT INTO VAN DYK STREET, TURN RIGHT INTO BRAKPAN ROAD, DROP OFF AT CARNIVAL CITY, TURN LEFT INTO HEIDELBURG ROAD, PROCEED STRAIGHT ANDN TURN LEFT INTO ACTOVILLE, TURN RIGHT INTO LUTON STREET, INTO BENONI STATION TAXI RANK DROP OFF AND LOAD, PROCEED STRAIGHT INTO LIVERPOOL STREET, TURN RIGHT INTO HARPUR STREET, TURN LEFT INTO VOORTREKKER STREET, PROCEED STRAIGHT INTO NORTHMEAD, PROCEED STRAIGHT INTO SOUTH AND MAIN STREET DROP OFF AND LOAD, PROCEED STRAIGHT INTO LAKEIDE MALL TAXI RANK DROP OFF AND LOAD.

RETURN ROUTE: FROM LAKESIDE MALL TAXI RANK, TURN LEFT INTO WILLSTEAD STREET, TURN LEFT INTO VOORTREKKER STREET, TURN RIGHT INTO TOM JONES STREET, INTO HEIDELBURG ROAD INTO VOSLOORUS TRANFER TAXI RANK.

- 7.1.1.1 BOKSBURG TOWN MARKET TAXI RANK (Origin), BENONI STATION TAXI RANK (Destination) -GPEMM(VBDTA)3131(1001NW1000P100057248)3131 FROM BOKSBURG TAXI RANK LOAD, PROCEED STRAIGHT INTO LEEUWPOORT STREET DROP OFF AND LOAD, PROCEED STRAIGHT INTO COMMISSIONER STREET DROP OFF AND LOAD, TURN RIGHT INTO LINCOLN ROAD DROP OFF AND LOAD, TURN RIGHT INTO BIRMINGHAM STREET DROP OFF AND LOAD, TURN LEFT INTO LUTON ROAD INTO BENONI STATION TAXI RANK DROP OFF AND LOAD AND RETURN BACK SAME ROUTE TO BOSBURG TAXI RANK.
- 7.1.1.1 BOKSBURG TOWN MARKET TAXI RANK (Origin), GERMISTON STATION MAIN TAXI RANK (Destination) -GPEMM(VBDTA)3130(1001NW1001N300057247)ROM BOKSBURG TAXI RANK LOAD,TURN LEFT INTO LEEWPOORT STREET, TURN RIGHT INTO RONDEBULT ROAD, OFF RAMP INTO M46, TURN LEFT INTO COMMISSIONER STREET, PROCEED STRAIGHT INTO EAST RAND STATION DROP OFF AND LOAD, PROCEED STRAIGHT INTO LINTON JONES STREET DROP OFF AND LOAD,PROCEED STRAIGHT INTO RAMOPHOSA SQUATTER CAMP DROP OFF AND LOAD,PROCEED STRAIGHT INTO DELMO GARDENS,PROCEED STRAIGHT INTO DELMO PARK DROP OFF AND LOAD,PROCEED STRAIGHT INTO ANGELO HOSTEL, TURN RIGHT INTO RAILWAY STREET,TURN RIGHT INTO PLANTATION STREET INTO GERMISTON STATION TAXI RANK DROP OFF AND LOAD AND RETURN BACK SAME ROUTE TO DUNSWART STATION TAXI RANK.

7.1.1.1 DUNSWART STATION TAXI RANK (Origin), JOHANNESBURG JACK MINCER TAXI RANK (Destination) -GPEMM(VBDTA)3129(1001JS1001YI10057246)FROM DUNSWART TAXI RAN LOAD,TURN LEFT INTO MIAN REEF ROAD,PROCEED STRAIGHT INTO CASON ROAD DROP OFF AND LOAD,TURN RIGHT INTO RIETFONTEIN ROAD,TURN RIGHT INTO BENTEL ROAD DROP OFF AND LOAD,PROCEED STRAIGHT INTO EAST RAND MALL DROP OFF AND LOAD,RETURN BACK TO BENTEL ROAD,TURN RIGHT INTO RIETFONTEIN ROAD,PROCEED STRAIGHT INTO R21,OFF RAMP INTO N12 TO WEST,PROCEED STRAIGHT AND OFF RAMP INTO R29,PROCEED STRAIGHT INTO BROADWAY ROAD,PROCEED STRAIGHT INTO KISHENER STREET,PROCEED STRAIGHT INTO BEZUIDENHOUT DROP OFF AND LOAD,PROCEED STRAIGHT INTO COMMISSIONER STREET,TURN RIGHT INTO TROY STREET,PROCEED STRAIGHT INTO TWIST STREET,TURN LEFT INTO PLEIN STREET INTO JOHANNEBURG JACK MINCER TAXI RANK DROP OFF AND LOAD.

RETURN ROUTE: FROM TAXI RANK, TURN LEFT INTO TWIST STREET, PROCEED STRAIGHT INTO SMITH STREET, TURN LEFT INTO BEZUIDENHOUT STREET ANDN RETURN BACK SAME ROUTE TO DUNSWART TAXI RANK.

7.1.1.2 SUNWARD PARK PICK' PAY TEMPORARY ALLOCATED TAXI RANK (Origin), GERMISTON STATION MAIN TAXI RANK (Destination) - GPEMM(VBDTA)3125(10022U1001N300057243)FROM SUNWARD PARK PICK 'N PAY TAXI RANK LOAD,PROCEED STRAIGHT INTO KING FISHER STREET, PROCEED STRAIGHT INTO FREEWAY PARK,TURN RIGHT INTO HEIDELBURG ROAD,PROCEED STRAIGHT INTO GRACELAND DROP OFF AND LOAD,PROCEED STRAIGHT AND TURN LEFT INTO BRUG STREET,TURN RIGHT INTO VOORTREKKER STREET DROP OFF AND LOAD,TURN LEFT INTO ELSBURG ROAD,PROCEED STRAIGHT INTO PRESIDENT STREET DROP OFF AND LOAD, PROCEED STRAIGHT AND JOIN MEYER STREET DROP OFF AND LOAD,PROCEED STRAIGHT AND JOIN JACK STREET DROP OFF,TURN RIGHT INTO RAILWAY STREET,TURN LEFT INTO PLANTATION STREET INTO GERMISTON STATION TAXI RANK DROP OFF AND LOAD.

RETURN ROUTE: FROM THE TAXI RANK, TURN LEFT INT0 RAILWAY STREET, TURN LEFT INTO LINTON JONES STREET, PROCEED STRAIGHT AND JOIN LOWER STREET, TURN RIGHT INTO ELSBURG ROAD, TURN LEFT INTO HEIDELBURG ROAD, PROCEED STRAIGHT INTO KING FISHER STREET, AND RETURN BACK SAME ROUTE TO SUNWARD PARK PICK' PAY TEMPORARY ALLOCATED TAXI RANK.

7.1.1.2 VALELISA TEMPORARY ALLOCATED TAXI RANK(DAWN PARK) (Origin), GERMISTON STATION MAIN TAXI RANK (Destination) - GPEMM(VBDTA)3123(10022T1001N300057242)FROM VALELISA TEMPORARY ALLOCATED TAXI RANK LOAD,PROCEED STRAIGHT INTO LAMA STREET,TURN RIGHT INTO WATERBUCK STREET,TURN RIGHT INTO ELEPHANT STREET,TURN LEFT INTO PATRIDGE STREET,PROCEED STRAIGHT INTO DAWN PARK TAXI RANK LOAD,RETURN BACK TO PATRIDGE STREET,TURN LEFT INTO BARRY MARAIS STREET,PROCEED STRAIGHT AND PASS HOLOMISA,TURN LEFT INTO EAST CENTRAL ROAD,PRO CEED STRAIGHT AND PASS WINDMILL PARK,TURN RIGHT INTO RONDEBULT ROAD,TURN LEFT INTO VAN DYK ROAD, PROCEED STRAIGHT AND TURN RIGHT INTO OLD HEIDELBURG ROAD,PROCEED STRAIGHT INTO ELSPARK PICK'N PAY DROP OFF AND LOAD,PROCEED STRAIGHT INTO GRACELAND DROP OFF AND LOAD,PROCEED STRAIGHT AND TURN LEFT INTO BURG ROAD,TURN RIGHT INTO VOORTREKKER STREET,TURN RIGHT INTO VOORTREKKER STREET,PROCEED STRAIGHT AND PASS ELISBURG STATION DROP OFF AND LOAD,TURN LEFT INTO ELSBURG ROAD,PROCEED STRAIGHT AND PASS PARK HILL,PROCEED STRAIGHT AND JOIN PRESIDENT STREET,PROCEED STRAIGHT AND JOIN MEYER STREET DROP OFF AND LOAD,PROCEED STRAIGHT AND JOIN JACK STREET DROP OFF,TURN RIGHT INTO RAILWAY STREET,TURN LEFT INTO PLANTATION STREET INTO GERMISTON STATION TAXI RANK DROP OFF AND LOAD.

RETURN ROUTE: FROM THE TAXI RANK,TURN LEFT INTO RAILWAY STREET,TURN LEFT INTO LINTON JONES STREET,PROCEED STRAIGHT AND JOIN LOWER STREET,TURN RIGHT INTO ELBURG ROAD, TURN LEFT INTO HEIDELBURG ROAD,TURN LEFT INTO WEST CENTRAL,PROCEED STRAIGHT INTO SOUTH BOUNDARY, TURN RIGHT INTO EAST CENTRAL ,AND RETURN BACK ROUTE TO VALELISA TEMPORARY ALLOCATED TAXI RANK(DAWN PARK)

- 7.1.1.2 DUNSWART STATION TAXI RANK (Origin), DUDUZA TAXI RANK BAY NO.803 (Destination) -GPEMM(VBDTA)3122A1(1001JS1001V800057241)FROM DUNSWART STATION TAXI RANK LOAD, TURN RIGHT INTO MAIN REEF ROAD, TURN LEFT INTO COMMISSIONER STREE, TURN LEFT INTO ATLAS STREET, PROCEED STRAIGHT INTO VAN DYK ROAD, TURN LEFT INTO JUBILLEE ROAD, PROCEED STRAIGHT AND PASS CARNIVAL MALL DROP OFF AND LOAD, TURN RIGHT INTO HEIDELBURG ROAD, ,TURN LEFT INTO GELUKSDAL ROAD DROP OFF AND LOAD, TURN RIGHT INTO 12TH STREET, PROCEED STRAIGHT AND JOIN ZULU STREET, TURN LEFT INTO MALANDELA STREET DROP OFF AND LOAD,TURN LEFT INTO NDABEZITHA STRAIGHT DROP OFF AND LOAD,PROCEED STRAIGHT INTO DUDUZA TAXI RANJK DROP OFF AND LOAD. RETURN ROUTE: FROM TAXI RANK TURN LEFT INTO VLAKFONTEIN ROAD,PROCEED STRAIGHT INTO 12TH STREET,PROCEED STRAIGHT AND TURN LEFT INTO EGO STREET,TURN LEFT INTO SPRINGS ROAD,TURN RIGHT INTO R23 BENONI,TURN LEFT INTO JUBILEE STREET AND RETURN SAME ROUTE TO DUNSWART TAXI RANK.
- 7.1.1.2 DUNSWART STATION TAXI RANK (Origin), Malandela(Tsakane) (Malandela) (Destination) -GPEMM(VBDTA)3122(1001JS1000O900057240)FROM DUNSWART STATION TAXI RANK LOAD, TURNN RIGHT INTO MAINREEF ROAD ,TURN LEFT INTO COMMISSIONER STREE,TURN LEFT INTO ATLAS STREET, PROCEED

STRAIGHT INTO VAN DYK ROAD, TURN LEFT INTO JUBILLEE ROAD, PROCEED STRAIGHT INTO LOUW STREET, PROCEED STRAIGHT INTO R554 BRAKPAN ROAD, PROCEED STRAIGHT INTO CARNIVAL CITY DROP OFF AND LOAD, TURN RIGHT INTO HEIDELBURG ROAD, PROCEED STRAIGHT AND PASS DALPARK EXT.1 DROP OFF AND LOAD, PROCEED STRAIGHT INTO HEIDELBURG ROAD, TURN LEFT INTO GELUKSDAL ROAD DROP OFF AND LOAD, TURN RIGHT INTO 12TH STREET, PROCEED STRAIGHT AND JOIN ZULU STREET, TURN LEFT INTO MALANDELA STREET, TURN LEFT INTO MHLAMBE STREET, INTO MALANDELA TAXI RANK DROP OFF AND LOAD AND RETURN BACK SAME ROUTE TO DUNSWART TAXI RANK.

- 7.1.1.2 PHUMULA TEMPORARY ALLOCATED TAXI RANK (Origin), JOHANNESBURG JACK MINCER TAXI RANK (Destination) - GPEMM(VBDTA)3121(10022S1001YI10057239)FROM PHUMULA TEMPORARY ALLOCATED TAXI RANK LOAD,TURN LEFT INTO OLD HEIDELBURG ROAD,PROCEED STRAIGHT AND PASS ROODEKOP DROP OFF,PROCEED STRAIGHT AND TURN RIGHT INTO N3,PROCEED STRAIGHT INTO M2 WEST,TURN LOEFT INTO JOE SLOVO DRIVE,TURN LEFT INTO SIMMET STREET DROP OFF,PROCEED STRAIGHT INTO JEPPE STREET DROP OFF,TURN RIGHT INTO KRUIS STREET DROP OFF,TURN RIGHT INTO WANDERERS STREET DROP OFF,TURN RIGHT INTO KRUIS STREET DROP OFF,TURN RIGHT INTO WANDERERS STREET DROP OFF,TURN RIGHT INTO PLEIN STREET DROP OFF,TURN RIGHT INTO KLEIN STREET DROP OFF,TURN LEFT INTO BREE STREET DROP OFF,TURN LEFT INTO TROY STREET DROP OFF,TURN LEFT INTO JACK MINCER TAXI RANK DROP OFF AND LOAD AND RETURN BACK SAME ROUTE TO PHUMULA TEMPORARY ALLOCATED TAXI RANK.
- 7.1.1.2 SPRUITVIEW SHOPPING CENTRE (Origin), GERMISTON STATION MAIN TAXI RANK (Destination) -GPEMM(VBDTA)3120(1001US1001N300057238)FROM SPRUITVIEW SHOPPING COMPLEX TAXI RANK LOAD, TURN RIGHT INTO MOAGI STREET, TURN RIGHT INTO BRICKFIELD STREET, PROCEED STRAIGHT INTO LEONDALE ROAD, PROCEED STRAIGHT AND PASS PHUMULA, PROCEED STRAIGHT INTO OSBORN ROAD, PROCEED STRAIGHT INTO OLIVIER STREET, PROCEED STRAIGHT INTO VOORTREKKER STREET, PROCEED STRAIGHT INTO TURN LEFT INTO ELSBURG ROAD, PROCEED STRAIGHT AND PASS PARK HILL, PROCEED STRAIGHT AND JOIN PRESIDENT STREET, PROCEED STRAIGHT AND DASS PARK HILL, PROCEED STRAIGHT AND JOIN PRESIDENT STREET, PROCEED STRAIGHT AND DASS PARK HILL, PROCEED STRAIGHT AND JOIN PRESIDENT STREET, PROCEED STRAIGHT AND DASS PARK HILL, PROCEED STRAIGHT AND JOIN PRESIDENT STREET, PROCEED STRAIGHT AND DASS PARK HILL, PROCEED STRAIGHT AND JOIN PRESIDENT STREET, PROCEED STRAIGHT AND PASS PARK HILL, PROCEED STRAIGHT AND JOIN PRESIDENT STREET, PROCEED STRAIGHT AND DASS PARK HILL, PROCEED STRAIGHT AND JOIN PRESIDENT STREET, PROCEED STRAIGHT AND DASS PARK HILL, PROCEED STRAIGHT AND JOIN PRESIDENT STREET, PROCEED STRAIGHT AND DASY STREET, TURN LEFT INTO PLANTATION STREET INTO GERMISTON STATION TAXI RANK DROP OFF AND LOAD. RETURN ROUTE: FROM THE TAXI RANK, TURN LEFT INTO RAILWAY STREET, TURN LEFT INTO LINTON JONES STREET, PROCEED STRAIGHT AND JOIN LOWER STREET, TURN RIGHT INTO ELBURG ROAD, TURN LEFT INTO HEIDELBURG ROAD AND RETURN BACK AME ROUTE TO SPRUITVIEW SHOPPING COMPLEX TAXI RANK.
- 7.1.1.2 VOSLOORUS LESEDI TAXI RANK (Origin), GERMISTON STATION MAIN TAXI RANK (Destination) -GPEMM(VBDTA)3119(1002201001N300057237)FROM VOSLOORUS LESEDI TAXI RANK LOAD,TURN RIGHT INTO M.C BOTHA ROAD,PROCEED STRAIGHT AND JOIN BARRY MARAIS, TURN LEFT INTO OLD HEIDELBERG ROAD, PROCEED STRAIGHT AND TURN RIGHT TO VAN DYK ROAD,TURN LEFT INTO OSBORN STREET, PROCEED STRAIGHT INTO OLIVER STREET DROP OFF, PROCEED STRAIGHT INTO VOORTREKKER STREET,TURN LEFT INTO ELISBURG ROAD,PROCEED STRAIGHT INTO PRESIDENT STREET,TURN LEFT INTO MEYER STREET DROP OFF,TURN RIGHT INTO JACK STREET,TURN RIGHT INTO RAILWAY STREET,TURN LEFT INTO PLANTATION STREET INTO GERMISTON STATION TAXI RANK DROP OFF AND LOAD AND RETURN BACK SAME ROUTE TO VOSLOORUS LESEDI TAXI RANK.
- 7.1.1.2 MAILULA TAXI RANK(VOSLOORUS) (Origin), GERMISTON STATION MAIN TAXI RANK (Destination) -GPEMM(VBDTA)3118(10022Q1001N300057236)FROM MAILULA TAXI RANK LOAD,TURN LEFT INTO MAHOOADISA ROAD,TURN RIGHT INTO BIERMAN STREET,PROCEEED STRAIGHT INTO BRINKFIELD STREET,PROCEED STRAIGHT INTO LEONDALE ROAD,PROCEED STRAIGHT AND TURN LEFT INTO OLD HEIDELBURG ROAD,TURN RIGHT INTO VAN DYK ROAD,TURN LEFT INTO OSBORN ROAD, PROCEED STRAIGHT INTO OLIVER STREET DROP OFF, PROCEED STRAIGHT INTO VOORTREKKER STREET,TURN LEFT INTO ELIBURG ROAD,PROCEED STRAIGHT INTO PRESIDENT STREET,TURN LEFT INTO MEYER STREET DROP OFF,TURN RIGHT INTO JACK STREET,TURN RIGHT INTO RAILWAY STREET,TURN LEFT INTO PLANTATION STREET INTO GERMISTON STATION TAXI RANK DROP OFF AND LOAD AND RETURN BACK SAME ROUTE TO MAILULA TAXI RANK.
- 7.1.1.2 VOSLOORUS TRANSFER TAXI RANK (Origin), GERMISTON STATION MAIN TAXI RANK (Destination) -GPEMM(VBDTA)3117(10010V1001N300057235)FROM VOSLOORUS TRANSFER TAXI RANK LOAD,TURN RIGHT INTO BARRY MARAIS STREET,TURN RIGHT INTO OLD HEIDELBURG ROAD,TURN LEFT INTO HEIDELBURG ROAD,PROCEEED STRAIGHT INTO PLANTATION FARM DROP OFF AND LOAD,PROCEED STRAIGHT AND PASS RONDEBULT SCHOOL DROP OFF AND LOAD,PROCEED STRAIGHT INTO VEGIELAND DROP OFF AND LOAD,PROCEED STRAIGHT INTO ELSPARK PICK'N PAY DROP OFF AND LOAD,PROCEED STRAIGHT INTO GRACELAND DROP OFF AND LOAD,PROCEED STRAIGHT AND TURN LEFT INTO BURG ROAD,TURN RIGHT INTO VOORTREKKER STREET,TURN RIGHT INTO VOORTRELKKER STREET,PROCEED STRAIGHT AND PASS ELISBSURG STATION DROP OFF AND LOAD,TURN LEFT INTO ELSBURG ROAD,PROCEED STRAIGHT AND PASS PARK HILL,PROCEED STRAIGHT AND JOIN PRESIDENT STREET,PROCEED STRAIGHT AND JOIN MEYER STREET DROP OFF AND LOAD,PROCEED STRAIGHT AND JOIN JACK STREET DROP OFF,TURN RIGHT INTO RAILWAY STREET,TURN LEFT INTO PLANTATION STREET INTO GERMISTON STATION TAXI RANK DROP OFF AND LOAD.

RETURN ROUTE: FROM THE TAXI RANK, TURN LEFT INTO RAILWAY STREET, TURN LEFT INTO LINTON JONES STREET, PROCEED STRAIGHT AND JOIN LOWER STREET, TURN RIGHT INTO ELBURG ROAD, TURN LEFT INTO HEIDELBURG ROAD AND RETURN BACK SAME ROUTE TO VOSLOORUS TRANSFER TAXI RANK.

7.1.1.2 VOSLOORUS TRANSFER TAXI RANK (Origin), ALBERTON TAXI RANK (Destination) - GPEMM(VBDTA)3116 A1(10010V10010U00057234)FROM VOSLOORUS TRANSFER TAXI RANK LOAD, PROCEED STRAIGHT INTO N3,OFF RAMP INTO HEIDELBURG ROAD,TURN RIGHT INTO HEIDELBURG ROAD ,TURN LEFT INTO VEREENIGING ROAD,TURN RIGHT INTO ANDRE MARIUS STREET,PROCEED STRAIGHT AND JOIN BOSWORTH STREET DROP OFF AND LOAD,TURN RIGHT INTO POT GIETER STREET DROP OFF AND LOAD,TURN RIGHT INTO DAN JACOBS STREET,TURN LEFT INTO VEREENIGING ROAD,TURN LEFT INTO HEIDELBURGB ROAD,TURN RIGHT INTO VOORTREKKER STREET,TURN RIGHT INTO RING ROAD EAST,INTO ALBERTON TAXI RANK DROP OFF AND LOAD AND RETURN BACK SAME ROUTE TO VOSLOORUS TRANSFER TAXI RANK.

ALTERNATIVE RETURN ROUTE: FROM TAXI RANK TURN LEFT INTO PADSTOW STREET, TURN LEFT INTO VOORTREKKER STREET, TURN RIGHT INTO RING ROAD EAS, TURN LEFT INTO HEIDELBURG ROAD, PROCEED STRAIGHT AND PASS LEONDALE, ROODEKOP, TURN RIGHT INTO OLD HEIDELBURG ROAD, TURN RIGHT INTO LEONDALE ROAD, TURN RIGHT INTO BRINKFIELD STREET, TURN LEFT INTO MOAGI STREET, INTO SPRUITVIEW SHOPPING COMPLEX DROP OFF AND LOAD, TURN LEFT INTO NOMBHELA DRIVE, PROCEED STRAIGHT AND TURN LEFT INTO M.C. BOTHA DRIVE INTO VOSLOORUS TRANSFRER TAXI RANK DROP OFF AND LOAD.

7.1.1.3 VOSLOORUS TRANSFER TAXI RANK (Origin), ALBERTON TAXI RANK (Destination) -GPEMM(VBDTA)3116(10010V10010U00057233)FROM VOSLOORUS TRANSFER TAXI RANK LOAD, PROCEED

STRAIGHT INTO N3,PROCEED STRAIGHT AND OFF RAMP INTO GREY AVENUE,TURN LEFT INTO KRITZINGER ROAD,PROCEED STRAIGHT AND TURN RIGHT INTO KRITZINGER ROAD DROP OFF AND LOAD,TURN RIGHT INTO BLOWTALP STREET,PROCEED STRAIGHT AND TURN LEFT INTO RADIO ROAD DROP OFF AND LOAD,TURN RIGHT INTO ANDRIES PRETORIUS ROAD DROP OFF AND LOAD,TURN LEFT INTO 2ND AVENUE DROP OFF AND LOAD,TURN RIGHT INTO HENDRICK POT GIETER DROP OFF AND LOAD,TURN LEFT INTO 7TH STREET,PROCEED STRAIGHT AND JOIN REDRUTHN STREET DROP OFF AND LOAD,TURN LEFT INTO CLINTON ROAD,PROCEED STRAIGHT INTO SHOPRITE DROP OFF AND LOAD,ROCEEE TRAIGHT INTO UNION HOSPITAL DROP OFF AND LOAD,TURN RIGHT INTO RINGPAD WEG,TURN LEFT INTO HELSTON ROAD,TURN RIGHT INTO VOORTREKKER STREET,TURN LEFT INTO RING ROAD EAST INTO ALBERTON TAXI RANK DROP OFF AND LOAD.

RETURN ROUTE: FROM TAXI RANK TURN LEFT INTO PADSTOW STREET, TURN LEFT INTO VOORTREKKER STREET, TURN RIGHT INTO RING ROAD EAST, TURN LEFT INTO HEIDELBURG ROAD, PROCEED STRAIGHT AND OFF RAMP INTO N3, OFF RAMP INTO VOSLOORUS, TURN RIGHT INTO BARRY MARAIS DRIVE INTO VOSLOORUS TRANSFER TAXI RANK.

ALTERNATIVE RETURN ROUTE:FROM TAXI RANK RETURN UNTIL BARRY MARAIS DRIVE,TURN RIGHT INTO M.C. BOTHA DRIVE, TURN LEFT INTO SAM SEKOATI DRIVE, TURN RIGHT INTO MASIANOKE STREET,PROCEED STRAIGHT AND PASS KINGDOM HALL,PROCEED TRAIGHT AND TURN LEFT INTO MOAGI STREET,PROCEED STRAIGHT AND TURN RIGHT INTO ROETS DRIVE DROP OFF AND LOAD,PROCEED STRAIGHT AND TURN RIGHT INTO DIBETSO STREET DROP OFF AND LOAD,TURN LEFT INTO MOAGI STREET,TURN RIGHT INTO HATTINGH DRIVE,TURN LEFT INTO M.C.BOTHA DRIVE INTO VOSLOORUS TRANSFER TAXI RANK DROP OFF AND LOAD.

7.1.1.3 ZONKIZIZWE EXTENSION 2 (SUNRISE) (Origin), GERMISTON STATION MAIN TAXI RANK (Destination) -GPEMM(VBDTA)3115(10022R1001N300057232)FROM ZONKIZIZWE EXTENSION 2(SUNRISE) TEMPORARY ALLOCATED TAXI RANK LOAD,PROCEED STRAIGHT INTO KHOTSO STREET,TURN LEFT INTO MERCURY STREET AND VERNUS STREET DROP OFF AND LOAD,PROCEED STRAIGHT INTO BIERMAN STREET,PROCEED STRAIGHT AND JOIN BRICKFIELD ROAD,PROCEED STRAIGHT AND JOIN LEONDALE ROAD DROP OFF AND L0AD,PROCEED STRAIGHT AND JOIN OSBORN ROAD DROP OFF AND LOAD,TURN LEFT INTO ROSSOUW STREET,PROCEED STRAIGHT AND JOIN WADEVILLE ROAD,TURN LEFT INTO DAVIDSON STREET,PRPOCEED STRAIGHT AND TURN LEFT INTO DEKEMA STREET,PROCEED STRAIGHT AND TURN LEFT INTO OSBORN STREET,PROCEED STRAIGHT AND JOIN OLIVIER ROAD,PROCEED STRAIGHT INTO VOORTREKKER STREET,TURN LEFT INTO ELSBURG ROAD DROP OFF AND LOAD,PROCEED STRAIGHT INTO MEYER STREET DROP OFF AND LOAD,TURN RIGHT INTO JACK STREET DROP OFF AND LOAD,PROCEED STRAIGHT AND JOIN PARK,TURN RIGHT INTO RAILWAY STREET TURN LEFT INTO GERMISTON STATION TAXI RANK DROP OFF AND LOAD.

RETURN ROUTE: FROM THE TAXI RANK TURN RIGHT INTO PLANTATION ROAD, TURN LEFT INTO RAILWAY STREET,TURN RIGHT INTO LINTON JONES,TURN LEFT INTO VICTORIA STREET,TURN LEFT INTO ELSBURG AND RETURN BACK THE SAME ROUTE TO ZONKIZIZWE EXTENION 2 (SUNRISE) TEMPORARY ALLOCATED TAXI RANK.

7.1.1.3 DUNSWART STATION TAXI RANK (Origin), KEMPTON PARK STATION TAXI RANK (Destination) -GPEMM(VBDTA)3114(1001JS1001K600057231)FROM DUNSWART TAXI RANK LOAD,TURN LEFT INTO MAIN REEFR ROAD,PROCEED STRAIGHT INTO CASON ROAD,PROCEED STRAIGHT AN DTUR RIGHT INTO RIETFONTEIN ROAD,PROCFEED TRAIGHT INTO R21,OFF RAMP INTO GRIFFITHS ROAD,TURNN RIGHT INTO

GRIFFITHS ROAD, TURN LEFT INTO JONES ROAD, PROCEED STRAIGHT AND PASS EMPERORS PALACE DROP OFF AND LOAD, TURN RIGHT INTO PRETORIA ROAD, PROCEED STRAIGHT INTO RHODES FIELD DROP OFF AND LOAD, TURN LEFT INTO KEMPTON PARK STATION TAXI RANK DROP OFF AND LOAD AND RETURN BACK SAME ROUTE TO DUNSWART TAXI RANK.

ALTERNATIVE RETURN ROUTE:FROM TAXI RANK TURN LEFT INTO PRETORIA ROAD,TURN RIGHT INTO CENTRAL AVENUE,TURN RIGHT INTO LANGENHOVEN ROAD,TURN LEFT INTO ALBETROS STREET,PROCEED STRAIGHT AND OFF RAMP INTO R23 BENONI ROAD,TURN RIGHT INTO ATLAS ROAD,PROCEED STRAIGHT INTO M43,TURN LEFT INTO COMMISSIONER STREET,TURN RIGHT INTO MAIN REEF ROAD INTO DUNSWART TAXI RANK.

- 7.1.1.3 VOSLOORUS TRANSFER TAXI RANK (Origin), DUNSWART STATION TAXI RANK (Destination) GPEMM (VBDTA)3113 A1(10010V1001JS00057230)FROM VOSLOORUS TRANSFER TAXI RANK LOAD,PROCEED STRAIGHT INTO BARRY MARAIS ROAD,PROCEED STRAIGHT INTO OLD HEIDELBURG ROAD DROP OFF AND LOAD,PROCEED STRAIGHT WITH BARRY MARAIS DRIVE,TO VILLA LIZA DROP OFF AND LOAD,PROCEED STRAIGHT INTO DAWN PARK DROPOFF AND LOAD,PROCEED STRAIGHT INTO HOLOMISA DROP OFF AND LOAD,PROCEED STRAIGHT INTO BOKSBURG PRISON DROP OFF AND LOAD,PROCEED STRAIGHT INTO VAN DYK ROAD, TURN LEFT INTO BAKPAN ROAD,TURN RIGHT INTO COMMISSIONER STREET INTO LEVER BROTHERS DROP OFF AND LOAD,PASS COLGATE PALMOLIVE,PROCEED STRAIGHT AND TURN LEFT INTO MAIN REEF ROAD INTO DUNSWART STATION TAXI RANK DROP OFF AND LOAD AND RETURN BACK SAME ROUTE TO VOSLOORUS TRANSFER TAXI RANK.
- 7.1.1.3 VOSLOORUS TRANSFER TAXI RANK (Origin), DUNSWART STATION TAXI RANK (Destination) GPEMM (VBDTA)3113(10010V1001JS00057229)FROM VOSLOORUS TRANSFER TAXI RANK LOAD,PROCEED STRAIGHT INTO BARRY MARAIS ROAD,PROCEED STRAIGHT INTO OLD HEIDELBURG ROAD DROP OFF AND LOAD,PROCEED STRAIGHT WITH BARRY MARAIS DRIVE,TO VILLA LIZA DROP OFF AND LOAD,PROCEED STRAIGHT INTO DAWN PARK DROP OFF AND LOAD,PROCEED STRAIGHT INTO HOLOMISA DROP OFF AND LOAD,PROCEED STRAIGHT INTO BOKSBURG PRISON DROP OFF AND LOAD,PROCEED STRAIGHT INTO VAN DYK ROAD,PROCEED STRAIGHT INTO ATLAS ROAD,PROCEED STRAIGHT INTO PAUL SMITH ROAD,PROCEED STRAIGHT INTO INDUSTRIAL SITE DROP OFF AND LOAD,TURN LEFT INTO 14TH AVENUE,TURN LEFT INTO MAIN REEF ROAD,INTO DUNSWART STATION TAXI RANK DROP OFF AND LOAD.
- 7.1.1.3 VOSLOORUS TRANSFER TAXI RANK (Origin), BOKSBURG TOWN MARKET TAXI RANK (Destination) GPEMM (VBDTA)3111 A1(10010V1001NW00057228)FROM VOSLOORUS TRANSFER TAXI RANK LOAD,PROCEED STRAIGHT INTO BARRY MARAIS DRIVE,TURN LEFT INTO VILLA LIZA DROP OFF AND LOAD ALONG THE ROUTE,PROCEED STRAIGHT INTO DAWN PARK DROP OFF AND LOAD ALONG THE ROUTE,TURN LEFT INTO RONDEBULT,TURN RIGHT INTO KING FISHER STREET,PROCEED STRAIGHT AND PASS SUNWARD PARK HOSPITAL DROP OFF AND LOAD ALONG THE ROUTE ,TURN LEFT INTO TRICHART STREET, PROCEED STRAIGHT AND PASS PARK RAND DROP OFF AND LOAD,TURN LEFT INTO ADDERLEY ROAD INTO BOKSBURG TAXI RANK DROP OFF AND LOAD AND RETURN BACK SAME ROUTE TO VOSLOORUS TAXI RANK.
- 7.1.1.3 MAILULA TAXI RANK(VOSLOORUS) (Origin), BOKSBURG TOWN MARKET TAXI RANK (Destination) GPEMM (VBDTA)3111(10022Q1001NW00057227)FROM VOSLOORUS MAILULA TAXI RANK LOAD, TURN RIGHT INTO ROETS DRIVE, TURN LEFT INTO MOAGI STREET, TURN RIGHT INTO GAMPU STREET, TURN RIGHT INTO MABASO STREET, PROCEED STRAIGHT AND JOIN M.C. BOTHA DRIVE, PROCEED STRAIGHT AND JOIN BARRY MARAIS DRIVE, TURN RIGHT INTO OLD HEIDELBURG ROAD, TURN LEFT INTO HEIDELBURG ROAD, PROCEED STRAIGHT AND PASS VEGIELAND DROP OFF AND LOAD TURN RIGHT INTO NORTH BOUNDARY ROAD TURN RIGHT INTO AGULHAAS STREET, PASS GROENEVALE AND KLIPOORTJIE DROP OFF AND LOAD, TURN LEFT INTO RONDEBULT DROP OFF AND LOAD, PROCEED STRAIGHT AND OFF RAMP INTO M46 TURN LEFT INTO COMMISSIONER STREET INTO EAST RAND STATION DROP OFF AND LOAD, RETURN BACK TO COMMISSIONER STREET.TURN LEFT INTO RISSIK STREET.PROCEED STRAIGHT INTO COMET ROAD.PROCED STRAIGHT AND TURN RIGHT INTO RONDEBULT ROAD, PROCEED STRAIGHT AND TURN LEFT INTO RIETFONTEIN DROP OFF AND LOAD DROP OFF AND LOAD, PROCEED STRAIGHT INTO EAST RAND MALL DROP OFF AND LOAD, TURN RIGHT INTO NORTH RAND ROAD PROCEED STRAIGHT AND TURN RIGHT INTO PRITCHARD STREET PROCEED STRAIGHT AND TURN RIUGHT INTO LEEWPOORT STREET, TURN LEFT INTO PRETORIA ROAD, TURN LEFT INTO ADDERLEY ROAD INTO BOKSBURG TAXI RANK DROP OFF AND LOAD AND RETURN BACK SAME ROUTE TO MAILULA TAXI RANK (VOSLOORUS).
- 7.1.1.3 DUNSWART STATION TAXI RANK (Origin), ELANDSFONTEIN STATION TAXI RANK (Destination) GPEMM (VBDTA)3107A1(1001JS1000IP00057226)FROM DUNSWART TAXI RANK LOAD,TURN LEFT INTO MAIN REEF ROAD,PROCEED STRAIGHT INTO CASON ROAD,TURN RIGHT INTO PRETORIA ROAD, PROCEED STRAIGHT INTO JET PARK ROAD,TURN RIGHT INTO JET PARK ROAD,TURN LEFT INTO JET PARK ROAD,INTO ELANDSFONTEIN TAXI RANK DROP OFF AND LOAD,AND RETURN BACK SAME ROUTE TO DUNSWART TAXI RANK.
- 7.1.1.3 DUNSWART STATION TAXI RANK (Origin), ELANDSFONTEIN STATION TAXI RANK (Destination) GPEMM

(VBDTA)3107(1001JS1000IP00057225)FROM DUNSWART TAXI RANK LOAD, TURN LEFT INTO MAIN REEF ROAD, PROCEED STRAIGHT INTO CASON ROAD, TURN RIGHT INTO PRETORIA ROAD, PROCEED STRAIGHT INTO JET PARK ROAD, TURN RIGHT INTO JET PARK ROAD, TURN LEFT INTO JET PARK ROAD, INTO ELANDSFONTEIN TAXI RANK DROP OFF AND LOAD, AND RETURN BACK SAME ROUTE TO DUNSWART TAXI RANK.

7.1.1.3 DUNSWART STATION TAXI RANK (Origin), ELANDSFONTEIN STATION TAXI RANK (Destination) -GPEMM(VBDTA)3107(1001JS1000IP00057224)FROM DUNSWART TAXI RANK LOAD, TURN LEFT INTO MAIN REEF ROAD,PROCEED STRAIGHT INTO CASON ROAD, PROCEED STRAIGHT AND PASS ANGELO AND LILLIANTON,PROCEED STRAIGHT INTO KNIGHTS HOSPITAL DROP OFF AND LOAD,TURN LEFT INTO MAIN STREET,PROCEED STRAIGHT AND PASS WITFIELD INDUSTRIA,PROCEED STRAIGHT INTO N12,TURN LEFT INTO JET PARK ROAD,TURN RIGHT INTO JET PARK ROAD,PROCEED STRAIGHT INTO ELANDSFONTEIN TAXI RANK DROP OFF AND LOAD AND RETURN BACK SAME ROUTE TO DUNSWART TAXI RANK.

ALTERNATIVE RETURN ROUTE:FROM ELANDSFONTEIN TAXI RANK,PROCEED STRAIGHT INTO J.P.ROAD,TURN RIGHT INTO GRIFFITHS ROAD,TURN LEFT INTO JONES ROAD,PROCEED STRAIGHT AND PASS E MPERORS PALACE DROP OFF AND LOAD,RETURN BACK TO JONES ROAD,TURN RIGHT INTO JONES ROAD,TURN LEFT INTO SPRINGBOK ROAD DROP OFF A AND LOAD,TURN LEFT INTO YALDWYN ROAD DROP OFF AND LOAD,PROCEED STRAIGHT INTO RICH ROAD,TUR LEFT INTO ATLAS ROAD,TURN RIGHT IN TO MERCURY STREET,PASS FINCH STREET,PROCEED STRAIGHT AN D TURN LEFT INTO VERNUS STREET,TURN LEFT INTO REIER STREET DROP OFF AND LOAD,TURN RIGHT INTO ATLAS VILLE TAXI RANK DROP OFF AND LOAD,TURN RIGHT INTO FINCH STREET.PROCEED STRAIGHT INTO ELIZABETH ROAD,PROCEED STRAIGHT INTO BARTLET ROAD,PASS THE FOLLOWING TOWNS: BEYERS PARK,IMPALA PARK,TURN LEFT INTO DOMEHL ROAD,PROCEED STRAIGHT AND TURN RIGHT INTO SKEW ROAD,TURN LEFT INTO PAUL SMITH ROAD,TURN RIGHT INTO ATLAS ROAD,TURN LEFT INTO COMMISIONER STREET,TURN RIGHT INTO CASON STREET INTO MAIN REEF ROAD INTO DUNSWART TAXI RANK.

7.1.1.4 VOSLOORUS TRANSFER TAXI RANK (Origin), JOHANNESBURG JACK MINCER TAXI RANK (Destination) -GPEMM(VBDTA)3106(10010V1001YI10057223)FROM VOSLOORUS TRANSFER TAXI RANK LOAD,PROCEED STRAIGHT INTO N3,PROCEED STRAIGHT AND JOIN M2,PROCEED STRAIGHT AND TURN RIGHT INTO REFINERY ROAD,TURN LEFT INTO PARK STREET,PROCEED STRAIGHT INTO JACK STREET,PROCEED STRAIGHT AND TURN RIGHT INTO RAILWAY STREET,TURN LEFT INTO PLANTATION STREET DROP OFF AND LOAD.

RETURN ROUTE: FROM TAXI RANK PROCEED STRAIGHT INTO PLANTATION STREET, TURN RIGHT INTO PARK ROAD, PROCEED STRAIGHT INTO JACK STREET AND RETURN BACK SAME ROUTE TO VOSLOORUS TRANSFER TAXI RANK.

7.1.1.4 VOSLOORUS PHASE 1 NGANU STREET TEMPORARY ALLOCATED TAXI RANK (Origin), JOHANNESBURG JACK MINCER TAXI RANK (Destination) - GPEMM(VBDTA)3105A1(10022P1001YI10057222)FROM VOSLOORUS PHASE 1 NGANU STREET TEMPORARY ALLOCATED TAXI RANK LOAD, , TURN RIGHT INTO NGUNU STREET PROCEED AND TURN RIGHT INTO KHOZA STREET, TURN LEFT INTO ROETS DRIVE PROCEED AND TURN RIGHT INTO KHOZA STREET, TURN LEFT INTO ROETS DRIVE PROCEED AND TURN RIGHT INTO MC BOTHA STREET, TURN LEFT INTO MOAGI STREET PROCEED AND JOIN T.P SILUMA DRIVE AND TURN RIGHT INTO BRICKFIELD ROAD AND TURN LEFT INTO N3 WEST PROCEED STRAIGHT INTO M2 WEST PROCEED OFF RAMP LEFT INTO CLEVELAND DROP OFF, RETURN BACK TO M2 WEST OFF RAMP LEFT INTO BENROSE DROP OFF, RETURN BACK TO M2 WEST PROCEED STRAIGHT AND OFF RAMP LEFT INTO JOE SLOVO DRIVE PROCEED AND TURN LEFT, PROCEED STRAIGHT AND OFF RAMP LEFT INTO JOE SLOVO DRIVE PROCEED AND TURN LEFT INTO ANDERSON STREET DROP OFF, TURN RIGHT INTO TROYE STREET DROP OFF, TURN LEFT INTO JEPPE STREET DROP OFF, TURN RIGHT INTO KRUIS STREET DROP OFF, TURN RIGHT INTO BREE STREET DROP OFF AND TURN LEFT INTO JEPPE STREET DROP OFF, TURN RIGHT INTO KRUIS STREET DROP OFF, TURN RIGHT INTO BREE STREET DROP OFF AND TURN LEFT INTO JOHANNESBURG JACK MINCER TAXI RANK DROP OFF AND LOAD.

IN RETURN TURN RIGHT INTO PLEIN STREET, TURN RIGHT INTO BANKET STREET, TURN LEFT INTO BREE STREET, TURN LEFT INTO END STREET, TURN RIGHT INTO ROCKEY STREET, TURN RIGHT INTO SIVERWRIGHT AVENUE M2 EAST, RETURN BACK THE SAME ROUTE TO VOSLOORUS PHASE 1 NGANU STREET TEMPORARY ALLOCATED TAXI RANK.

7.1.1.4 VOSLOORUS PHASE 1 NGANU STREET TEMPORARY ALLOCATED TAXI RANK (Origin), JOHANNESBURG JACK MINCER TAXI RANK (Destination) - GPEMM(VBDTA)3105(10022P1001YI10057221)FROM VOSLOORUS PHASE 1 NGANU STREET TEMPORARY ALLOCATED TAXI RANK LOAD, TURN RIGHT INTO NGUNU STREET PROCEED AND TURN RIGHT INTO KHOZA STREET, TURN LEFT INTO ROETS DRIVE PROCEED AND TURN RIGHT INTO MC BOTHA STREET, TURN LEFT INTO MOAGI STREET PROCEED AND JOIN T.P SILUMA DRIVE AND TURN RIGHT INTO BRICKFIELD ROAD AND TURN LEFT INTO N3 WEST PROCEED STRAIGHT INTO M2 WEST PROCEED OFF RAMP LEFT INTO CLEVELAND DROP OFF, RETURN BACK TO M2 WEST OFF RAMP LEFT INTO BENROSE DROP OFF, RETURN BACK TO M2 WEST PROCEED STRAIGHT AND OFF RAMP LEFT INTO JOE SLOVO DRIVE PROCEED AND TURN LEFT, PROCEED STRAIGHT AND OFF RAMP LEFT INTO JOE SLOVO DRIVE

AND TURN LEFT INTO MOSELEY STREET DROP OFF TURN RIGHT INTO END STREET DROP OFF, TURN LEFT INTO JEPPE STREET DROP OFF PROCEED STRAIGHT AND TURN RIGHT INTO KRUIS STREET DROP OFF, TURN RIGHT INTO BREE STREET DROP OFF AND TURN LEFT INTO WANDERERS STREET DROP OFF, TURN RIGHT INTO PLEIN STREET DROP OFF PROCEED STRAIGHT INTO JOHANNESBURG JACK MINCER TAXI RANK DROP OFF AND LOAD.

IN RETURN TURN RIGHT INTO PLEIN STREET, TURN RIGHT INTO BANKET STREET, TURN LEFT INTO BREE STREET, TURN LEFT INTO END STREET, TURN RIGHT INTO ROCKEY STREET, TURN RIGHT INTO SIVERWRIGHT AVENUE M2 EAST, RETURN BACK THE SAME ROUTE TO VOSLOORUS LESEDI TAXI RANK.

7.1.1.4 VOSLOORUS LESEDI TAXI RANK (Origin), JOHANNESBURG JACK MINCER TAXI RANK (Destination) -GPEMM(VBDTA)3104A1(1002201001YI10057220)FROM VOSLOORUS LESEDI TAXI RANK LOAD, TURN RIGHT INTO MC BOTHA STREET, TURN LEFT INTO MOAGI STREET PROCEED AND JOIN T.P SILUMA DRIVE AND TURN RIGHT INTO BRICKFIELD ROAD AND TURN LEFT INTO N3 WEST PROCEED STRAIGHT INTO M2 WEST PROCEED OFF RAMP LEFT INTO CLEVELAND DROP OFF, RETURN BACK TO M2 WEST OFF RAMP LEFT INTO BENROSE DROP OFF, RETURN BACK TO M2 WEST PROCEED STRAIGHT AND OFF RAMP LEFT INTO JOE SLOVO DRIVE PROCEED AND TURN LEFT, PROCEED STRAIGHT AND OFF RAMP LEFT INTO JOE SLOVO DRIVE PROCEED AND TURN LEFT, PROCEED STRAIGHT AND OFF RAMP LEFT INTO JOE SLOVO DRIVE PROCEED AND TURN LEFT, PROCEED STRAIGHT AND OFF RAMP LEFT INTO JOE SLOVO DRIVE PROCEED AND TURN LEFT INTO ANDERSON STREET DROP OFF, TURN RIGHT INTO TROYE STREET DROP OFF, TURN LEFT INTO JEPPE STREET DROP OFF, TURN RIGHT INTO KRUIS STREET DROP OFF, TURN RIGHT INTO BREE STREET DROP OFF AND TURN LEFT INTO WANDERERS STREET DROP OFF, TURN RIGHT INTO PLEIN STREET DROP OFF PROCEED STRAIGHT INTO JOHANNESBURG JACK MINCER TAXI RANK DROP OFF AND LOAD.

IN RETURN TURN RIGHT INTO PLEIN STREET, TURN RIGHT INTO BANKET STREET, TURN LEFT INTO BREE STREET, TURN LEFT INTO END STREET, TURN RIGHT INTO ROCKEY STREET, TURN RIGHT INTO SIVERWRIGHT AVENUE M2 EAST, RETURN BACK THE SAME ROUTE TO VOSLOORUS LESEDI TAXI RANK.

7.1.1.4 VOSLOORUS LESEDI TAXI RANK (Origin), JOHANNESBURG JACK MINCER TAXI RANK (Destination) -GPEMM(VBDTA)3104(1002201001YI10057219)FROM VOSLOORUS LESEDI TAXI RANK LOAD, TURN RIGHT INTO MC BOTHA STREET, TURN LEFT INTO MOAGI STREET PROCEED AND JOIN T.P SILUMA DRIVE AND TURN RIGHT INTO BRICKFIELD ROAD AND TURN LEFT INTO N3 WEST PROCEED STRAIGHT INTO M2 WEST PROCEED OFF RAMP LEFT INTO CLEVELAND DROP OFF, RETURN BACK TO M2 WEST OFF RAMP LEFT INTO BENROSE DROP OFF, RETURN BACK TO M2 WEST PROCEED STRAIGHT AND OFF RAMP LEFT INTO JOE SLOVO DRIVE PROCEED AND TURN LEFT, PROCEED STRAIGHT AND OFF RAMP LEFT INTO JOE SLOVO DRIVE PROCEED AND TURN LEFT, PROCEED STRAIGHT AND OFF RAMP LEFT INTO JOE SLOVO DRIVE PROCEED AND TURN LEFT, PROCEED STRAIGHT AND OFF RAMP LEFT INTO JOE SLOVO DRIVE PROCEED AND TURN LEFT INTO MOSELEY STREET DROP OFF TURN RIGHT INTO END STREET DROP OFF, TURN LEFT INTO JEPPE STREET DROP OFF PROCEED STRAIGHT AND TURN RIGHT INTO KRUIS STREET DROP OFF, TURN RIGHT INTO BREE STREET DROP OFF AND TURN LEFT INTO WANDERERS STREET DROP OFF, TURN RIGHT INTO PLEIN STREET DROP OFF PROCEED STRAIGHT INTO JOHANNESBURG JACK MINCER TAXI RANK DROP OFF AND LOAD.

IN RETURN TURN RIGHT INTO PLEIN STREET, TURN RIGHT INTO BANKET STREET, TURN LEFT INTO BREE STREET, TURN LEFT INTO END STREET, TURN RIGHT INTO ROCKEY STREET, TURN RIGHT INTO SIVERWRIGHT AVENUE M2 EAST, RETURN BACK THE SAME ROUTE TO VOSLOORUS LESEDI TAXI RANK.

7.1.1.4 VOSLOORUS CORNER MZUKUZA STREET & KUSASA STREET TEMPORARY ALLOCATED TAXI RANK (Origin), JOHANNESBURG JACK MINCER TAXI RANK (Destination) - GPEMM(VBDTA)3103A1(10022N1001Y110057218)FROM VOSLOORUS CORNER MZUKUZA STREET & KUSASA STREET TEMPORARY ALLOCATED TAXI RANK LOAD, TURN LEFT INTO KUSASA STREET, TURN RIGHT INTO NGUZA STREET, OR PROCEED STRAIGHT AND JOIN SAM SEKOATI AVENUE, TURN LEFT INTO SITHOHIMELA STREET, TURN RIGHT INTO SAM SEKOATI AVENUE, TURN RIGHT INTO BARRY MARIAS STREET AND TURN LEFT INTO N3 , PROCEED STRAIGHT INTO M2 WEST PROCEED OFF RAMP LEFT INTO CLEVELAND DROP OFF, RETURN BACK TO M2 WEST OFF RAMP LEFT INTO BENROSE DROP OFF, RETURN BACK TO M2 WEST PROCEED STRAIGHT AND OFF RAMP LEFT INTO JOE SLOVO DRIVE PROCEED AND TURN LEFT, PROCEED STRAIGHT AND OFF RAMP LEFT INTO JOE SLOVO DRIVE PROCEED AND TURN LEFT, PROCEED STRAIGHT AND OFF RAMP LEFT INTO JOE SLOVO DRIVE PROCEED AND TURN LEFT INTO MOSELEY STREET DROP OFF TURN RIGHT INTO END STREET DROP OFF, TURN LEFT INTO JEPPE STREET DROP OFF PROCEED STRAIGHT AND TURN RIGHT INTO KRUIS STREET DROP OFF, TURN RIGHT INTO BREE STREET DROP OFF AND TURN LEFT INTO WANDERERS STREET DROP OFF, TURN RIGHT INTO PLEIN STREET DROP OFF PROCEED STRAIGHT INTO JOHANNESBURG JACK MINCER TAXI RANK DROP OFF AND LOAD.

IN RETURN TURN RIGHT INTO PLEIN STREET, TURN RIGHT INTO BANKET STREET, TURN LEFT INTO BREE STREET, TURN LEFT INTO END STREET, TURN RIGHT INTO ROCKEY STREET, TURN RIGHT INTO SIVERWRIGHT AVENUE M2 EAST, RETURN BACK THE SAME ROUTE TO VOSLOORUS TRANSFER TAXI RANK.

7.1.1.4 VOSLOORUS CORNER MZUKUZA STREET & KUSASA STREET TEMPORARY ALLOCATED TAXI RANK (Origin), JOHANNESBURG JACK MINCER TAXI RANK (Destination) - GPEMM(VBDTA)3103(10022N1001YI10057217)FROM VOSLOORUS CORNER MZUKUZA STREET & KUSASA STREET TEMPORARY ALLOCATED TAXI RANK LOAD, TURN LEFT INTO KUSASA STREET, TURN RIGHT INTO NGUZA STREET, OR PROCEED AND JOIN SAM SEKOATI AVENUE, TURN LEFT SITHOHIMELA STREET, TURN RIGHT INTO SAM SEKOATI AVENUE, TURN RIGHT INTO BARRY MARIAS STREET AND TURN LEFT INTO N3 , PROCEED STRAIGHT INTO M2 WEST PROCEED OFF RAMP LEFT INTO CLEVELAND DROP OFF, RETURN BACK TO M2 WEST OFF RAMP LEFT INTO BENROSE DROP OFF, RETURN BACK TO M2 WEST PROCEED STRAIGHT AND OFF RAMP LEFT INTO JOE SLOVO DRIVE PROCEED

AND TURN LEFT INTO ANDERSON STREET DROP OFF, TURN RIGHT INTO TROYE STREET DROP OFF, TURN LEFT INTO JEPPE STREET DROP OFF, TURN RIGHT INTO KRUIS STREET DROP OFF, TURN RIGHT INTO BREE STREET DROP OFF AND TURN LEFT INTO WANDERERS STREET DROP OFF, TURN RIGHT INTO PLEIN STREET DROP OFF PROCEED STRAIGHT INTO JOHANNESBURG JACK MINCER TAXI RANK DROP OFF AND LOAD. IN RETURN TURN RIGHT INTO PLEIN STREET, TURN RIGHT INTO BANKET STREET, TURN LEFT INTO BREE STREET, TURN LEFT INTO END STREET, TURN RIGHT INTO ROCKEY STREET, TURN LEFT INTO BREE STREET, TURN LEFT INTO END STREET, TURN RIGHT INTO ROCKEY STREET, TURN RIGHT INTO SIVERWRIGHT AVENUE M2 EAST, RETURN BACK THE SAME ROUTE TO VOSLOORUS CORNER MZUKUZA STREET & KUSASA STREET TEMPORARY ALLOCATED TAXI RANK.

7.1.1.4 Vosloorus Taxi Rank (Origin), JOHANNESBURG JACK MINCER TAXI RANK (Destination) -GPEMM(VBDTA)3102A1(10017V1001YI10057216)FROM SEBENZA TAXI RANK LOAD, TURN RIGHT INTO SAM SEKOATI STREET, TURN RIGHT INTO BARRY MARIAS STREET AND TURN LEFT INTO N3, PROCEED STRAIGHT INTO M2 WEST PROCEED OFF RAMP LEFT INTO CLEVELAND DROP OFF, RETURN BACK TO M2 WEST OFF RAMP LEFT INTO BENROSE DROP OFF, RETURN BACK TO M2 WEST PROCEED STRAIGHT AND OFF RAMP LEFT INTO JOE SLOVO DRIVE PROCEED AND TURN LEFT INTO ANDERSON STREET DROP OFF, TURN RIGHT INTO TROYE STREET DROP OFF, TURN LEFT INTO JEPPE STREET DROP OFF, TURN RIGHT INTO KRUIS STREET DROP OFF, TURN RIGHT INTO BREE STREET DROP OFF AND TURN LEFT INTO WANDERERS STREET DROP OFF, TURN RIGHT INTO PLEIN STREET DROP OFF PROCEED STRAIGHT INTO JOHANNESBURG JACK MINCER TAXI RANK DROP OFF AND LOAD.

IN RETURN TURN RIGHT INTO PLEIN STREET, TURN RIGHT INTO BANKET STREET, TURN LEFT INTO BREE STREET, TURN LEFT INTO END STREET, TURN RIGHT INTO ROCKEY STREET, TURN RIGHT INTO SIVERWRIGHT AVENUE M2 EAST, RETURN BACK THE SAME ROUTE TO VOSLOORUS TRANSFER TAXI RANK.

- 7.1.1.4 Vosloorus Taxi Rank (Origin), JOHANNESBURG JACK MINCER TAXI RANK (Destination) -GPEMM(VBDTA)3102(10017V1001YI10057215)FROM VOSLOORUS SEBENZA TAXI RANK LOAD, TURN RIGHT INTO SAM SEKOATI STREET, TURN RIGHT INTO BARRY MARIAS STREET AND TURN LEFT INTO N3 , PROCEED STRAIGHT INTO M2 WEST PROCEED OFF RAMP LEFT INTO CLEVELAND DROP OFF, RETURN BACK TO M2 WEST OFF RAMP LEFT INTO BENROSE DROP OFF, RETURN BACK TO M2 WEST PROCEED STRAIGHT AND OFF RAMP LEFT INTO JOE SLOVO DRIVE PROCEED AND TURN LEFT INTO MOSELEY STREET DROP OFF TURN RIGHT INTO END STREET DROP OFF, TURN LEFT INTO JEPPE STREET DROP OFF PROCEED STRAIGHT AND TURN RIGHT INTO KRUIS STREET DROP OFF, TURN RIGHT INTO BREE STREET DROP OFF AND TURN LEFT INTO WANDERERS STREET DROP OFF, TURN RIGHT INTO BREE STREET DROP OFF PROCEED STRAIGHT INTO JOHANNESBURG JACK MINCER TAXI RANK DROP OFF AND LOAD. IN RETURN TURN RIGHT INTO PLEIN STREET, TURN RIGHT INTO BANKET STREET, TURN LEFT INTO BREE STREET, TURN LEFT INTO END STREET, TURN RIGHT INTO BANKET STREET, TURN LEFT INTO BREE STREET, TURN LEFT INTO END STREET, TURN RIGHT INTO ROCKEY STREET, TURN RIGHT INTO SIVERWRIGHT AVENUE M2 EAST, RETURN BACK THE SAME ROUTE TO VOSLOORUS TRANSFER TAXI RANK.
- 7.1.1.4 VOSLOORUS TRANSFER TAXI RANK (Origin), JOHANNESBURG JACK MINCER TAXI RANK (Destination) -GPEMM(VBDTA)3101A1(10010V1001YI10057214)FROM VOSLOORUS TRANSFER TAXI RANK LOAD, PROCEED STRAIGHT INTO N3, PROCEED STRAIGHT INTO M2 WEST PROCEED OFF RAMP LEFT INTO CLEVELAND DROP OFF, RETURN BACK TO M2 WEST OFF RAMP LEFT INTO BENROSE DROP OFF, RETURN BACK TO M2 WEST PROCEED STRAIGHT AND OFF RAMP LEFT INTO JOE SLOVO DRIVE PROCEED AND TURN LEFT INTO ANDERSON STREET DROP OFF, TURN RIGHT INTO TROYE STREET DROP OFF, TURN LEFT INTO JEPPE STREET DROP OFF, TURN RIGHT INTO KRUIS STREET DROP OFF, TURN RIGHT INTO BREE STREET DROP OFF AND TURN LEFT INTO WANDERERS STREET DROP OFF, TURN RIGHT INTO BREE STREET DROP OFF PROCEED STRAIGHT INTO JOHANNESBURG JACK MINCER TAXI RANK DROP OFF AND LOAD. IN RETURN TURN RIGHT INTO PLEIN STREET, TURN RIGHT INTO BANKET STREET, TURN LEFT INTO BREE STREET, TURN LEFT INTO PLEIN STREET, TURN RIGHT INTO BANKET STREET, TURN LEFT INTO BREE STREET, TURN LEFT INTO PLEIN STREET, TURN RIGHT INTO BANKET STREET, TURN LEFT INTO BREE STREET, TURN LEFT INTO END STREET, TURN RIGHT INTO BANKET STREET, TURN RIGHT INTO SIVERWRIGHT AVENUE M2 EAST, RETURN BACK THE SAME ROUTE TO VOSLOORUS TRANSFER TAXI RANK.
- 7.1.1.5 VOSLOORUS TRANSFER TAXI RANK (Origin), JOHANNESBURG JACK MINCER TAXI RANK (Destination) -GPEMM(VBDTA)3101(10010V1001YI10057213)FROM VOSLOORUS TRANSFER TAXI RANK LOAD, PROCEED STRAIGHT INTO N3, PROCEED STRAIGHT INTO M2 WEST PROCEED OFF RAMP LEFT INTO CLEVELAND DROP OFF, RETURN BACK TO M2 WEST OFF RAMP LEFT INTO BENROSE DROP OFF, RETURN BACK TO M2 WEST PROCEED STRAIGHT AND OFF RAMP INTO JOE SLOVO DRIVE PROCEED AND TURN LEFT INTO MOSELEY STREET DROP OFF TURN RIGHT INTO END STREET DROP OFF, TURN LEFT INTO JEPPE STREET DROP OFF PROCEED STRAIGHT AND TURN RIGHT INTO END STREET DROP OFF, TURN RIGHT INTO BREE STREET DROP OFF AND TURN LEFT INTO WANDERERS STREET DROP OFF, TURN RIGHT INTO PLEIN STREET DROP OFF PROCEED STRAIGHT INTO JOHANNESBURG JACK MINCER TAXI RANK DROP OFF AND LOAD. IN RETURN TURN RIGHT INTO PLEIN STREET, TURN RIGHT INTO BANKET STREET, TURN LEFT INTO BREE STREET, TURN LEFT INTO PLEIN STREET, TURN RIGHT INTO BANKET STREET, TURN LEFT INTO BREE STREET, TURN LEFT INTO PLEIN STREET, TURN RIGHT INTO BANKET STREET, TURN LEFT INTO BREE STREET, TURN LEFT INTO PLEIN STREET, TURN RIGHT INTO BANKET STREET, TURN RIGHT INTO SIVERWRIGHT AVENUE M2 EAST, RETURN BACK THE SAME ROUTE TO VOSLOORUS TRANSFER TAXI RANK.
- 7.1.1.5 DUNSWART STATION TAXI RANK (Origin), GERMISTON STATION MAIN TAXI RANK (Destination) -GPEMM(VBDTA)3128(1001JS1001N300057245)FROM DUNSWART STATION TAXI RANK LOAD, PROCEED STRAIGHT INTO ATLAS ROAD, TURN RIGHT INTO MAIN REEF ROAD, TURN RIGHT INTO COMMISSIONER STREET, PROCEED STRAIGHT INTO LEEUPORT, PROCEED STRAIGHT AND PASS BOKSBURG TAXI RANK DROP OFF AND LOAD, PROCEED STRAIGHT AND TURN RIGHT INTO RONDEBULT ROAD,OFF RAMP INTO M46, TURN LEFT INTO COMMISSIONER STREET, PROCEED STRAIGHT INTO EAST RAND STATION DROP OFF AND LOAD, PROCEED STRAIGHT INTO LINTON JONES STREET DROP OFF AND LOAD,PROCEED STRAIGHT INTO

RAMAPHOSA SQUATTER CAMP DROP OFF AND LOAD, PROCEED STRAIGHT INTO DELMO GARDENS, PROCEED STRAIGHT INTO DELMO PARK DROP OFF AND LOAD, PROCEED STRAIGHT INTO ANGELO HOSTEL, TURN RIGHT INTO RAILWAY STREET, TURN RIGHT INTO PLANTATION STREET INTO GERMISTON STATION TAXI RANK DROP OFF AND LOAD AND RETURN BACK SAME ROUTE TO DUNSWART STATION TAXI RANK.

- 7.1.1.5 DUNSWART STATION TAXI RANK (Origin), KINGFISHER (Freeway Park) (Destination) -GPEMM(VBDTA)3127(1001JS1001N300057244)FROM DUNSWART TAXI RANK LOAD,TURN RIGHT INTO MAIN REEF ROAD,TURN LEFT INTO COMMISSIONER TREET,TURN LEFT INTO ATLAS ROAD,PROCEED STRAIGHT INTO VAN DYK ROAD,TURN RIGHT INJTO MIMOSA STREET,PROCEED STRAIGHT INTO PARK RAND SHOPPING COMPLEX DROP OFF AND LOAD,PROCEED STRAIGHT INTO VAN WYK RYLAAN,TURN LEFT INTO OPPERMAN STREET DROP OFF AND LOAD,TURN LEFT INTO SLATTER STREET DROP OFF AND LOAD,TURN RIGHT INTO KIRSCH STREET DROP OFF AND LOAD,TURN LEFT INTO TRICHARD TREET DROP OFF AND LOAD,PROCEED STRAIGHT INTO PARK RAND DROP OFF AND LOAD,TURN RIGHT INTO KING FISHER AVENUE DROP OFF AND LOAD,TURN LEFT INTO RONDEBULT ROAD,TURN LEFT INTO MORGENSTER ROAD DROP OFF AND LOAD,TURN LEFT INTO RONDEBULT ROAD,TURN RIGHT INTO KING FISHER AVENUE DROP OFF AND LOAD,TURN BACK SAME ROUTE TO DUNSWART TAXI RANK.
- 1) AOGPGP0119474 2) E. MDHLULI 6203160778084
93) 1684 JACOBS STREET, DUDUZA, NIGEL, 1491 Nigel
Taxi Association4) not availableNew OL5) 1 x 13 (Seating)6)Gazette Number:EKU New OL Exp 05 (04 Jul 2016)
- 7.1.) Proposed List of Routes
- 7.1.1.) Minibus taxi-type service
- 7.1.1.1 DUDUZA NALA TAXI RANK (Origin), BRAKPAN TAXI RANK (Destination) -GPEMMNTA1701(1001O61001O700051896)FROM DUDUZA NALA TAXI RANK LOAD, TURN RIGHT INTO NALA STREET, TURN RIGHT INTO NDUDULA STREET PROCEED UNTIL AT THE FOURWAYS STOP TURN RIGHT INTO SONNESTRAAL ROAD, PROCEED STRAIGHT UNTIL AT THE FOURWAYS STOP TURN LEFT INTO VLAKFOTEIN ROAD M45 ALONG THE ROUTE DROP OFF AND LOAD, PROCEED STRAIGHT INTO KWATSADUZA TAXI RANK DROP OFF AND LOAD, PROCEED ON VLAKFONTEIN ROAD PROCEED AND TURN RIGHT INTO 12 AVENUE DROP OFF PROCEED AND TURN LEFT ERGO ROAD DROP OFF, PROCEED STRAIGHT AND TURN LEFT INTO LEMMER ROAD DROP OFF, TURN RIGHT INTO GOODS ROAD DROP OFF, TURN RIGHT INTO STOFFBURG AVENUE, TURN LEFT INTO STATION ROAD TURN LEFT INTO BRAKPAN TAXI RANK DROP OFF AND LOAD, IN RETURN TURN LEFT INTO STATION ROAD, TURN LEFT INTO VOORTREKKER STREET, TURN LEFT INTO GOODS ROAD, RETURN BACK THE SAME ROUTE TO DUDUZA NALA TAXI RANK.
- 7.1.1.2. DUDUZA BLUEGUM VIEW TEMPORARY ALLOCATED TAXI RANK (Origin), BRAKPAN TAXI RANK (Destination) -GPEMMNTA1701A1(10010810010700051897)FROM DUDUZA NALA TAXI RANK LOAD, TURN RIGHT INTO NALA STREET, TURN RIGHT INTO NDUDULA STREET PROCEED UNTIL AT THE FOURWAYS STOP TURN RIGHT INTO SONNESTRAAL ROAD, PROCEED STRAIGHT UNTIL AT THE FOURWAYS STOP TURN LEFT INTO VLAKFOTEIN ROAD M45 ALONG THE ROUTE DROP OFF AND LOAD, PROCEED STRAIGHT INTO KWATSADUZA TAXI RANK DROP OFF AND LOAD, PROCEED ON VLAKFONTEIN ROAD PROCEED AND TURN RIGHT INTO 12 AVENUE DROP OFF PROCEED AND TURN LEFT ERGO ROAD DROP OFF, PROCEED STRAIGHT AND TURN LEFT INTO LEMMER ROAD DROP OFF, TURN RIGHT INTO GOODS ROAD DROP OFF, TURN RIGHT INTO STOFFBURG AVENUE, TURN LEFT INTO STATION ROAD TURN LEFT INTO BRAKPAN TAXI RANK DROP OFF AND LOAD, IN RETURN TURN LEFT INTO STATION ROAD, TURN LEFT INTO VOORTREKKER STREET, TURN LEFT INTO GOODS ROAD, RETURN BACK THE SAME ROUTE TO DUDUZA BLUEGUM VIEW TEMPORARY ALLOCATED TAXI RANK.
- 7.1.1.3. DUDUZA NALA TAXI RANK (Origin), BRAKPAN TAXI RANK (Destination) -GPEMMNTA1701A2(10010610010700051898)FROM DUDUZA NALA TAXI RANK LOAD, TURN RIGHT INTO NALA STREET, TURN RIGHT INTO NDUDULA STREET PROCEED UNTIL AT THE FOURWAYS STOP TURN RIGHT INTO SONNESTRAAL ROAD, PROCEED STRAIGHT UNTIL AT THE FOURWAYS STOP TURN LEFT INTO VLAKFOTEIN ROAD M45 ALONG THE ROUTE DROP OFF AND LOAD, PROCEED STRAIGHT INTO KWATSADUZA TAXI RANK DROP OFF AND LOAD, PROCEED ON VLAKFONTEIN ROAD PROCEED AND TURN RIGHT INTO 12 AVENUE DROP OFF PROCEED AND TURN LEFT ERGO ROAD DROP OFF, PROCEED AND TURN LEFT INTO SPRINGS ROAD R554, PROCEED AND JOIN ELSBURG ROAD TURN RIGHT INTO CENTURY ROAD STRAIGHT INTO CARNIVAL CITY DROP OFF AND LOAD RETURN BACK INTO ELSBURG AND TURN LEFT HEIDELBERG ROAD R23 TURN LEFT INTO AIRPORT ROAD TURN LEFT INTO WORDWORTH STREET STRAIGHT INTO CARNICAL MALL DROP OFF AND LOAD, TURN RIGHT INTO AIRPORT ROAD PROCEED STRAIGHT ATHLONE AVENUE PROCEED AND JOIN HENDRICK POTGIETER ROAD AND TURN LEFT INTO VAN DER WALT ROAD, TURN RIGHT INTO VOORTREKKER ROAD TURN RIGHT INTO STATION STREET TURN RIGHT INTO BRAKPAN TAXI RANK DROP OFF AND LOAD RETURN BACK THE SAME ROUTE TO DUDUZA NALA TAXI RANK.
- 7.1.1.4. DUDUZA BLUEGUM VIEW TEMPORARY ALLOCATED TAXI RANK (Origin), BRAKPAN TAXI RANK (Destination) -

GPEMMNTA1701A3(10010810010700051899)FROM DUDUZA NALA TAXI RANK LOAD, TURN RIGHT INTO NALA STREET, TURN RIGHT INTO NDUDULA STREET PROCEED UNTIL AT THE FOURWAYS STOP TURN RIGHT INTO SONNESTRAAL ROAD, PROCEED STRAIGHT UNTIL AT THE FOURWAYS STOP TURN LEFT INTO VLAKFOTEIN ROAD M45 ALONG THE ROUTE DROP OFF AND LOAD, PROCEED STRAIGHT INTO KWATSADUZA TAXI RANK DROP OFF AND LOAD, PROCEED ON VLAKFONTEIN ROAD PROCEED AND TURN RIGHT INTO 12 AVENUE DROP OFF PROCEED AND TURN LEFT ERGO ROAD DROP OFF, PROCEED AND TURN LEFT INTO SPRINGS ROAD R554, PROCEED AND JOIN ELSBURG ROAD TURN RIGHT INTO CENTURY ROAD STRAIGHT INTO CARNICAL CITY DROP OFF AND LOAD RETURN BACK INTO ELSBURG AND TURN LEFT HEIDELBERG ROAD R23 TURN LEFT INTO AIRPORT ROAD TURN LEFT INTO AIRPORT ROAD AND TURN LEFT INTO AIRPORT ROAD AND TURN LEFT INTO AIRPORT ROAD AND TURN LEFT INTO VAN DER WALT ROAD, TURN RIGHT INTO VOORTREKKER ROAD TURN RIGHT INTO STATION STREET TURN RIGHT INTO BRAKPAN TAXI RANK DROP OFF AND LOAD RETURN BACK THE SAME ROUTE TO DUDUZA NALA TAXI RANK.

- 7.1.1.5. DUDUZA NALA TAXI RANK (Origin), NIGEL MAIN TAXI RANK (Destination) -GPEMMNTA1702(10010610010900051900)FROM DUDUZA NALA TAXI RANK LOAD, TURN LEFT INTO NALA STREET TURN RIGHT INTO DUDUZA SPRINGS ROAD DROP OFF PROCEED STRAIGHT INTO NIGEL TOWN ALONG THE ROUTE DROP OFF PROCEED AND TURN RIGHT INTO NORTHERN ROAD TURN LEFT INTO NIGEL MAIN TAXI RANK DROP OFF AND LOAD RETURN BACK THE SAME ROUTE DUDUZA NALA TAXI RANK.
- 7.1.1.6. DUDUZA BLUEGUM VIEW TEMPORARY ALLOCATED TAXI RANK (Origin), NIGEL MAIN TAXI RANK (Destination) -GPEMMNTA1702A1(10010810010900051901)FROM DUDUZA BLUEGUM VIEW TAXI RANK LOAD, TURN RIGHT INTO MANDELA STREET PROCEED STRAIGHT AND TURN RIGHT INTO LETSAPA STREET PROCEED STRAIGHT INTO DUDUZA ROAD TURN RIGHT INTO SPRINGS ROAD DROP OFF PROCEED STRAIGHT INTO NIGEL TOWN ALONG THE ROUTE DROP OFF PROCEED AND TURN RIGHT INTO NORTHERN ROAD TURN LEFT INTO NIGEL MAIN TAXI RANK DROP OFF AND LOAD RETURN BACK THE SAME ROUTE DUDUZA BLUEGUM VIEW TEMPORARY ALLOCATED TAXI RANK.
- 7.1.1.7. DUDUZA BLUEGUM VIEW TEMPORARY ALLOCATED TAXI RANK (Origin), NIGEL MAIN TAXI RANK (Destination) -GPEMMNTA1702A2(10010810010900051902)FROM DUDUZA BLUEGUM VIEW TEMPORARY ALLOCATED TAXI RANK LOAD, TURN RIGHT INTO MANDELA ROAD, AT THE FOURWAYS STOP TURN RIGHT INTO LEKOPE STREET PROCEED AND JOIN R550 PROCEED STRAIGHT TURN RIGHT INTO SPRINGS ROAD DROP OFF PROCEED STRAIGHT INTO NIGEL TOWN ALONG THE ROUTE DROP OFF PROCEED AND TURN RIGHT INTO NORTHERN ROAD TURN LEFT INTO NIGEL MAIN TAXI RANK DROP OFF AND LOAD RETURN BACK THE SAME ROUTE DUDUZA BLUEGUM VIEW TEMPORARY ALLOCATED TAXI RANK.
- 7.1.1.8. DUDUZA NALA TAXI RANK (Origin), VOSTERKROON INDUSTRIAL SITE MARIE (Destination) -GPEMMNTA1703(1001O61001OA00051903)FROM DUDUZA NALA TAXI RANK LOAD, TURN LEFT INTO NALA STREET PROCEED STRAIGHT AND TURN RIGHT INTO DUDUZA ROAD PROCEED AND JOIN WEGENER ROAD PROCEED AND JOIN VERSTERSKROON INDUSTRIAL SITE AREA DROP OFF AND LOAD TURN RIGHT INTO NIGEL MARIEVALE ROAD DROP OFF AND LOAD, RETURN BACK THE SAME ROUTE TO DUDUZA NALA TAXI RANK.
- 7.1.1.9. DUDUZA BLUEGUM VIEW TEMPORARY ALLOCATED TAXI RANK (Origin), VOSTERSKROON INDUSTRIAL AREA (Destination) - GPEMMNTA1703A(10010810010B00051904)FROM DUDUZA BLUEGUM VIEW TEMPORARY ALLOCATED TAXI RANK LOAD, TURN RIGHT INTO MANDELA ROAD DROP OFF AND LOAD, PROCEED AND TURN RIGHT INTO LETSAPA STREET DROP OFF AND LOAD, TURN RIGHT INTO DUDUZA ROAD DROP OFF AND LOAD PROCEED AND JOIN WEGENER ROAD DROP OFF AND LOAD PROCEED AND JOIN VERSTERSKROON INDUSTRIAL SITE AREA DROP OFF AND LOAD TURN RIGHT INTO NIGEL MARIEVALE ROAD DROP OFF AND LOAD, RETURN BACK THE SAME ROUTE TO DUDUZA BLUEGUM VIEW TEMPORARY ALLOCATED TAXI RANK.
- 7.1.1.1 DUDUZA BLUEGUM VIEW TEMPORARY ALLOCATED TAXI RANK (Origin), KATLEHONG KAPTA TAXI RANK (Destination) GPEMMNTA1707(1001081205B000051911)FROM DUDUZA BLUEGUM VIEW TEMPORARY ALLOCATED TAXI RANK LOAD, TURN LEFT SONNERSTRAAL STREET, TURN RIGHT INTO R550 ALBERTON ROAD PROCEED TURN RIGHT INTO DIANA ROAD, PROCEED TURN RIGHT INTO R103 PROCEED AND TURN LEFT INTO BARRY MARAIS ROAD, TURN RIGHT INTO GOLD SPOT TEMPORARY ALLOCATED TAXI RANK DROP OFF AND LOAD, TURN RIGHT INTO BARRY MARAIS ROAD, TURN RIGHT INTO MOKGAKO STREET DROP OFF AND LOAD AT LESEDI SHOPPING CENTRE AND TURN RIGHT INTO MOKGAKO STREET PROCEED AND JOIN SEFOLO STREET, TURN LEFT INTO BIERMAN ROAD, PROCEED AND JOIN THUSONG STREET PROCEED AND JOIN KHOTSO STREET PROCEED AND TURN LEFT INTO HOSPITAL ROAD AND TURN RIGHT INTO KATLEHONG KAPTA TAXI RANK DROP OFF AND LOAD. RETURN BACK THE SAME ROUTE TO DUDUZA BLUEGUM VIEW TEMPORARY ALLOCATED TAXI RANK.
- 7.1.1.1 DUDUZA BLUEGUM VIEW TEMPORARY ALLOCATED TAXI RANK (Origin), KATLEHONG KAPTA TAXI RANK (Destination) GPEMMNTA1707A1(1001081205B000051914)FROM DUDUZA BLUEGUM VIEW TEMPORARY

ALLOCATED TAXI RANK LOAD, TURN LEFT SONNERSTRAAL STREET, TURN RIGHT INTO R550 ALBERTON ROAD PROCEED TURN RIGHT INTO DIANA ROAD, PROCEED TURN RIGHT INTO R103 PROCEED AND TURN LEFT INTO BARRY MARAIS ROAD, TURN RIGHT INTO GOLD SPOT TEMPORARY ALLOCATED TAXI RANK DROP OFF AND LOAD, TURN RIGHT INTO BARRY MARIAS ROAD, TURN LEFT INTO MC BOTHA STREET DROP OFF AND LOAD AT LESEDI SHOPPING CENTRE AND TURN RIGHT INTO MOKGAKO STREET PROCEED AND JOIN SEFOLO STREET, TURN LEFT INTO BIERMAN ROAD, PROCEED AND TURN RIGHT INTO SOTONGA ROAD PROCEED AND TURN LEFT HOSPITAL ROAD PROCEED STRAIGHT AND TURN RIGHT INTO KATLEHONG KAPTA TAXI RANK DROP OFF AND LOAD, RETURN BACK THE SAME ROUTE TO DUDUZA BLUEGUM VIEW TEMPORARY ALLOCATED TAXI RANK.

- 7.1.1.1 NIGEL MAIN TAXI RANK (Origin), SPRINGS MAIN TAXI RANK (Destination) -GPEMMNTA1708(1001091001K900051918)FROM NIGEL MAIN TAXI RANK LOAD, TURN RIGHT INTO NORTHERN ROAD, TURN LEFT INTO SPRINGS ROAD, TURN RIGHT INTO NIGEL-SPRINGS ROAD R51 PROCEED STRAIGHT INTO NUFFIELD DROP OFF AND LOAD PROCEED AND TURN LEFT INTO ERMELO ROAD DROP OFF, PROCEED AND JOIN 2ND AVENUE DROP OFF, TURN RIGHT INTO 1ST STREET PROCEED STRAIGHT INTO SPRINGS MAIN TAXI RANK DROP OFF AND LOAD. IN RETURN TURN LEFT INTO 1ST STREET, TURN RIGHT INTO 1ST AVENUE, PROCEED AND JOIN ERMELO ROAD, RETURN BACK THE SAME ROUTE TO NIGEL MAIN TAXI RANK.
- 7.1.1.1 NIGEL MAIN TAXI RANK (Origin), SPRINGS MAIN TAXI RANK (Destination) -GPEMMNTA1708A1(1001O91001K900051919)FROM NIGEL MAIN TAXI RANK LOAD, TURN RIGHT INTO NORTHERN ROAD, TURN LEFT INTO SPRINGS ROAD, TURN RIGHT INTO NIGEL-SPRINGS ROAD R51, PROCEED AND TURN LEFT INTO AERODROME ROAD, TURN RIGHT INTO NIGEL ROAD SOUTH DUNNOTTAR DROP OFF, PROCEED STRAIGHT ON NIGEL ROAD SOUTH ALONG THE ROUTE DROP OFF AND LOAD, PROCEED STRAIGHT AND JOIN 2ND STREET, PROCEED AND TURN LEFT INTO 2ND AVENUE PROCEED STRAIGHT INTO SPRINGS MAIN TAXI RANK DROP OFF AND LOAD, RETURN BACK THE SAME ROUTE TO NIGEL MAIN TAXI RANK.
- 7.1.1.1 DUDUZA NALA TAXI RANK (Origin), SHARON PARK TAXI RANK (Destination) -GPEMMNTA1709(10010610010C00051920)FROM DUDUZA NALA TAXI RANK LOAD, TURN LEFT INTO NALA STREET, TURN RIGHT INTO NDUDULA STREET, PROCEED AND TURN RIGHT INTO SONNERSTRAAL STREET DROP OFF AND LOAD, TURN RIGHT VLAKFONTEIN DROP OFF AND LOAD, TURN LEFT INTO NIGEL ROAD DROP OFF AND LOAD, PROCEED STRAIGHT INTO DUNNOTTAR TAXI RANK DROP OFF AND LOAD, RETURN INTO NIGEL ROAD STRAIGHT INTO SHARON TAXI RANK DROP OFF AND LOAD RETURN BACK THE SAME ROUTE TO DUDUZA NALA TAXI RANK.
- 7.1.1.1 DUDUZA BLUEGUM VIEW TEMPORARY ALLOCATED TAXI RANK (Origin), SHARON PARK TAXI RANK (Destination) - GPEMMNTA1710(10010810010C00051921)FROM DUDUZA BLUEGUM VIEW TEMPORARY ALLOCATED TAXI RANK LOAD, TURN LEFT INTO NALA STREET, TURN RIGHT INTO NDUDULA STREET, PROCEED AND TURN RIGHT INTO SONNERSTRAAL STREET DROP OFF AND LOAD, TURN RIGHT VLAKFONTEIN DROP OFF AND LOAD, TURN LEFT INTO NIGEL ROAD DROP OFF AND LOAD, PROCEED STRAIGHT INTO DUNNOTTAR TAXI RANK DROP OFF AND LOAD, RETURN INTO NIGEL ROAD STRAIGHT INTO SHARON TAXI RANK DROP OFF AND LOAD AND RETURN BACK THE SAME ROUTE TO DUDUZA BLUEGUM VIEW TEMPORARY ALLOCATED TAXI RANK.
- 7.1.1.1 DUDUZA NALA TAXI RANK (Origin), PRETORIUSTAD INDUSTRIAL SITE (Destination) -GPEMMNTA1711(10010610010D00051922)FROM DUDUZA NALA TAXI RANK LOAD, TURN RIGHT INTO DUDUZA ROAD, PROCEED AND TURN RIGHT INTO NIGEL ROAD DROP OFF AND LOAD, PROCEED STRAIGHT AND TURN RIGHT INTO VISAGIE ROAD PROCEED STRAIGHT INTO BICKLEY ROAD DROP OFF AND LOAD, PROCEED AND JOIN KARIBA ROAD DROP OFF AND LOAD, TURN RIGHT INTO JOHNSON ROAD DROP OFF AND LOAD, RETURN BACK INTO VESAGIE ROAD RETURN BACK THE SAME ROUTE TO DUDUZA NALA TAXI RANK.
- 7.1.1.1 DUDUZA BLUEGUM VIEW TEMPORARY ALLOCATED TAXI RANK (Origin), PRETORIUSTAD INDUSTRIAL SITE (Destination) - GPEMMNTA1712(10010810010D00051923)FROM DUDUZA BLUEGUM VIEW TEMPORARY ALLOCATED TAXI RANK LOAD, TURN RIGHT INTO MANDELA ROAD DROP OFF AND LOAD, TURN RIGHT INTO LETSAPA STREET DROP OFF AND LOAD, TURN RIGHT INTO DUDUZA ROAD, PROCEED AND TURN RIGHT INTO NIGEL ROAD DROP OFF AND LOAD, PROCEED STRAIGHT AND TURN RIGHT INTO VISAGIE ROAD PROCEED STRAIGHT INTO BICKLEY ROAD DROP OFF AND LOAD, PROCEED AND JOIN KARIBA ROAD DROP OFF AND LOAD, TURN RIGHT INTO JOHNSON ROAD DROP OFF AND LOAD, RETURN BACK INTO VESAGIE ROAD RETURN BACK THE SAME ROUTE TO DUDUZA BLUEGUM VIEW TEMPORARY ALLOCATED TAXI RANK.
- 7.1.1.1 DUDUZA BLUEGUM VIEW TEMPORARY ALLOCATED TAXI RANK (Origin), PRETORIUSTAD INDUSTRIAL SITE (Destination) - GPEMMNTA1712A1(10010810010D00051924)FROM DUDUZA BLUEGUM VIEW TEMPORARY ALLOCATED TAXI RANK LOAD, TURN RIGHT INTO MANDELA ROAD DROP OFF AND LOAD, TURN RIGHT INTO LEKOPE STREET DROP OFF AND LOAD, TURN LEFT INTO ALBERTON ROAD TURN RIGHT INTO NIGEL ROAD DROP OFF AND LOAD, PROCEED STRAIGHT AND TURN RIGHT INTO VISAGIE ROAD PROCEED STRAIGHT INTO BICKLEY ROAD DROP OFF AND LOAD, PROCEED AND JOIN KARIBA ROAD DROP OFF AND LOAD, TURN RIGHT

INTO JOHNSON ROAD DROP OFF AND LOAD, RETURN BACK INTO VESAGIE ROAD RETURN BACK THE SAME ROUTE TO DUDUZA BLUEGUM VIEW TEMPORARY ALLOCATED TAXI RANK.

- 7.1.1.1 NIGEL MAIN TAXI RANK (Origin), HEIDELBERG MAIN TAXI RANK (Destination) -GPEMMNTA1713(10010910000310051925)FROM NIGEL MAIN TAXI RANK LOAD, TURN RIGHT INTO NORTHERN ROAD TURN LEFT INTO SPRINGS NIGEL ROAD R42, TURN LEFT INTO HEIDELBERG ROAD, TURN RIGHT INTO DAVIDS STREET, TURN LEFT INTO NIGEL – SPRINGS ROAD PROCEED AND TURN LEFT INTO ACKERMAN ROAD TURN LEFT INTO PROCEED STRAIGHT INTO HEIDELBERG MAIN TAXI RANK DROP OFF AND LOAD. RETURN BACK THE SAME ROUTE TO NIGEL MAIN TAXI RANK.
- 7.1.1.2 ALRA PARK TAXI RANK (Origin), VOSTERSKROON INDUSTRIAL AREA (Destination) -GPEMMNTA1715(1000OW1205R000051926)FROM ALRA PARK MAIN TAXI RANK LOAD, TURN LEFT INTO GAZEELLE DRIVE, TURN RIGHT INTO ZEBRA AVENUE, TURN LEFT INTO BALFOUR ROAD R51, PROCEED AND TURN RIGHT INTO NIGEL VORSTERKROON INDUSTRIAL AREA MARIEVALE ROAD DROP OFF AND LOAD, RETURN BACK THE SAME ROUTE TO ALRA PARK TAXI RANK.
- 7.1.1.2 ALRA PARK TAXI RANK (Origin), NIGEL MAIN TAXI RANK (Destination) -GPEMMNTA1716(1000OW10010900051927)FROM ALRA PARK TAXI RANK LOAD, TURN LEFT INTO GAZEELLE DRIVE, TURN RIGHT INTO ZEBRA AVENUE, TURN LEFT INTO BALFOUR ROAD R51, TURN LEFT INTO EEUFES ROAD DROP OFF, TURN RIGHT INTO HENDRICK VERWOED DROP OFF, TURN RIGHT INTO 2ND AVENUE DROP OFF, PROCEED STRAIGHT INTO NIGEL MAIN TAXI RANK DROP OFF AND LOAD, RETURN BACK THE SAME ROUTE ALRA PARK TAXI RANK.
- 7.1.1.2 ALRA PARK TAXI RANK (Origin), PRETORIUSTAD INDUSTRIAL AREA (NIGEL STATION) (Destination) -GPEMMNTA1717(10000W10010E00051928)FROM ALRA PARK TAXI RANK LOAD, TURN LEFT INTO GAZEELLE DRIVE, TURN RIGHT INTO ZEBRA AVENUE, TURN LEFT INTO BALFOUR ROAD R51, TURN LEFT INTO EEUFES ROAD DROP OFF, TURN RIGHT INTO NORTHERN ROAD DROP OFF, TURN LEFT INTO SPRINGS ROAD DROP OFF, PROCEED AND TURN LEFT INTO NIGEL SPRINGS ROAD DROP OFF, TURN RIGHT INTO STATION ROAD DROP OFF, PROCEED STRAIGHT INTO PRETORIUSSTAD INDUSTRIAL AREA TURN LEFT INTO BICKLEY ROAD PROCEED AND JOIN KARIBA ROAD DROP OFF, TURN RIGHT INTO JOHNSON DROP OFF AND LOAD, PROCEED AND JOIN STATION ROAD DROP OFF AND LOAD, RETURN BACK THE SAME ROUTE TO ALRA PARK TAXI RANK.
- 7.1.1.2 NIGEL MAIN TAXI RANK (Origin), Standerton (Destination) GPEMMNTA1705(1001098100JS10051929)FROM NIGEL MAIN TAXI RANK LOAD, TURN LEFT INTO NORTHERN ROAD, TURN LEFT INTO EEUFES STREET TURN RIGHT INTO R550 BALFOUR ROAD PROCEED AND JOIN R51, PROCEED STRAIGHT AND TURN LEFT INTO R23, PASS GREYLINGSTAD DROP OFF AND LOAD, PROCEED STRAIGHT TO STANDERTON MAIN TAXI RANK DROP OFF AND LOAD, RETURN BACK THE SAME ROUTE TO NIGEL MAIN TAXI RANK.
- 7.1.1.2 NIGEL MAIN TAXI RANK (Origin), Devon (Destination) GPEMM(NTA)1706(10010911004810058408)FROM NIGEL MAIN TAXI RANK LOAD, TURN LEFT INTO NORTHERN ROAD, TURN LEFT INTO EUFEES STREET TURN RIGHT INTO R550 BALFOUR ROAD, TURN LEFT INTO DEVON ROAD TURN LEFT INTO KAFFERSPRUIT ROAD, PROCEED STRAIGHT INTO DEVON TAXI RANK DROP OFF AND LOAD,

RETURN BACK THE SAME ROUTE TO NIGEL MAIN TAXI RANK.

| 1) AOGPGP0119475 2) MM NDWANDWE 4706065446088 | 3) 6 ZONKIZIZWE, SECTION 1, KATLEHONG, 1432 |
|--|--|
| 5 | ZONKIZIZWE TAXI ASSOCIATION |
| 4) not available New OL6) | 5) 1 x 12 (Seating) Gazette Number: EKU - New OL Exp 05 (04 Jul 2016) |

7.1.) Proposed List of Routes

7.1.1.) Minibus taxi-type service

^{7.1.1.1.} TSIETSI TEMPORARY ALLOCATED TAXI RANK(CORNER MQANDANE & SONTONGA STREET (Origin), KWESINI STATION TEMPORARY ALLOCATED TAXI RANK NEXT TO HOSTEL (Destination) -GPEMM(ZOTA)3317(1001V61001V700055937)FROM TSIETSI TEMPORARY ALLOCATED TAXI RANK CORNER MQANDANE STREET AND SONTONGA STREET LOAD, TURN LEFT INTO SONTONGA STREET, TURN LEFT INTO M7, TURN RIGHT INTO KWANELE STREET DROP OFF, PROCEED STRAIGHT AND TURN RIGHT INTO KHUMALO STREET DROP OFF, PROCEED STRAIGHT INTO KWESINI STATION TEMPORARY ALLOCATED TAXI RANK DROP OFF AND LOAD AND RETURN BACK SAME ROUTE TO TSIETSI TEMPORARY ALLOCATED TAXI RANK.

7.1.1.2. TSIETSI TEMPORARY ALLOCATED TAXI RANK(CORNER MQANDANE & SONTONGA STREET (Origin), DUDUZA TAXI RANK BAY NO.803 (Destination) - GPEMM(ZOTA)3316(1001V61001V800055936)FROM TSIETSI TEMPORARY ALLOCATED TAXI RANK CORNER MQANDANE STREET AND SONTONGA STREET LOAD,TURN LEFT INTO NAMHLANJE STREET,PROCEED STRAIGHT AND TURN LEFT INTO R550,DROP OFF AND LOAD,PROCEED STRAIGHT AND JOIN SONNEKRAAL STREET DROP OFF AND LOAD,PROCEED STRAIGHT AND TURN RIGHT INTO NALALETSAP STREET DROP OFF AND LOAD,PROCEED STRAIGHT AND TURN RIGHT STREET DROP OFF AND LOAD,TURN LEFT INTO DUDUZA TAXI RANK DROP OFF AND LOAD AND RETURN BACK SAME ROUTE TO TSIETSI TEMPORARY ALLOCATED TAXI RANK CORNER MQANDANE STREET AND SONTONGA STREET.

ALTERNATIVE RETURN ROUTE: RETURN BACK SAME ROUTE UNTIL R550, TURN RIGHT INTO VLAKPLAAS ROAD, TURN LEFT INTO M7 DROP OFF, PROCEED STRAIGHT AND TURN LEFT INTO SONTONGA STREET, TURN RIGHT INTO TSIETSI TEMPORARY ALLOCATED TAXI RANK CORNER MQANDANE STREET AND SONTONGA STREET.

- 7.1.1.3. TSIETSI TEMPORARY ALLOCATED TAXI RANK(CORNER MQANDANE & SONTONGA STREET (Origin), KLIPRIVIER TEMPORARY ALLOCATED OPPOSITE KLIPRIVIER STATION (Destination) -GPEMM(ZOTA)3314(1001V610006N10055919)FROM TSIETSI TEMPORARY ALLOCATED TAXI RANK CORNER MQANDANE STREET AND SONTONGA STREET LOAD, TURN LEFT INTO MQANDANE STREET, TURN LEFT INTO R550, TURN RIGHT INTO HEIDELBERG ROAD DROP OFF AND LOAD, PROCEED STRAIGHT AND JOIN OLD VEREENIGING ROAD DROP OFF AND LOAD, PROCEED STRAIGHT INTO KLIPRIVIER ROAD DROP OFF AND LOAD AND RETURN BACK SAME ROUTE TO TSIETSI TEMPORARY ALLOCATED TAXI RANK.
- 7.1.1.4. TSIETSI TEMPORARY ALLOCATED TAXI RANK(CORNER MQANDANE & SONTONGA STREET (Origin), VEREENIGING TAXIDO JUNCTION TAXI RANK (Destination) -GPEMM(ZOTA)3313A1(1001V61001IW10055918)FROM TSIETSI TEMPORARY ALLOCATED TAXI RANK CORNER MQANDANE STREET AND SONTONGA STREET LOAD,TURN LEFT INTO MQANDANE STREET,TURN LEFT INTO R550,TURN RIGHT INTO HEIDELBERG ROAD,PROCEED STRAIGHT AND JOIN MORRIS DRIVE DROP OFF AND LOAD,PROCEED STRAIGHT AND JOIN VEREENIGING ROAD R59,OFF RAMP INTO JOHANNESBURG ROAD,PROCEED STRAIGHT AND JOIN VOORTREKKER ROAD,TURN LEFT INTO MARKET STREET,PROCEED STRAIGHT INTO VEREENIGING TAXIDO JUNCTION DROP OFF AND LOAD AND RETURN BACK SAME ROUTE TO TSIETSI TEMPORARY ALLOCATED TAXI RANK.
- 7.1.1.5. TSIETSI TEMPORARY ALLOCATED TAXI RANK(CORNER MQANDANE & SONTONGA STREET (Origin), VEREENIGING TAXIDO JUNCTION TAXI RANK (Destination) - GPEMM(ZOTA)3313(1001V61001IW10055917)FROM TSIETSI TEMPORARY ALLOCATED TAXI RANK CORNER MQANDANE STREET AND SONTONGA STREET LOAD, TURN LEFT INTO MQANDANE STREET, TURN LEFT INTO R550, TURN RIGHT INTO HEIDELBERG ROAD, PROCEED STRAIGHT AND TURN LEFT INTO R59, OFF RAMP AND TURN LEFT INTO JOHANNEBURG ROAD, PROCEED STRAIGHT INTO VOORTREKKER STREET DROP OFF, TURN LEFT INTO MARKET STREET, PROCEED STRAIGHT INTO VEREENIGING TAXIDO JUNCTION TAXI RANK DROP OFF AND LOAD AND RETURN BACK SAME ROUTE TO TSIETSI TEMPORARY ALLOCATED TAXI RANK.
- 7.1.1.6. TSIETSI TEMPORARY ALLOCATED TAXI RANK(CORNER MQANDANE & SONTONGA STREET (Origin), GERMISTON STATION MAIN TAXI RANK (Destination) - GPEMM(ZOTA)3315 A1(1001V61001N300055935)FROM TSIETSI TEMPORARY ALLOCATED TAXI RANK CORNER MQANDANE STREET AND SONTONGA STREET LOAD, TURN LEFT INTO SONTONGA STREET, TURN RIGHT INTO M7, TURN LEFT INTO MERCURY STREET, PROCEED STRAIGHT INTO OSBORN STREET, TURN RIGHT INTO BRAKPAN ROAD, TURN LEFT INTO ELISPARK ROAD M35, DROP OFF, PROCEED STRAIGHT AND TURN RIGHT INTO VOORTREKKER STREET DROP OFF, PROCEED STRAIGHT AND TURN LEFT INTO M53 ELSBURG ROAD DROP OFF, PROCEED STRAIGHT AND JOIN MEYER STREET DROP OFF, TURN RIGHT INTO PARK STREET DROP OFF, TURN RIGHT INTO RAILWAY STREET DROP OFF, PROCEED STRAIGHT INTRO GERMISTON STATION TAXI RANK DROP OFF AND LOAD,

RETURN ROUTE:FROM THE RANK TURN LEFT INTO RAILWAY STREET, PROCEED STRAIGHT AND TURN RIGHT INTO OOSTHUIZEN STREET, TURN LEFT INTO VICTORIA STREET, PROCEED STRAIGHT AND JOIN ELSBURG ROAD, AND RETURN BACK SAME ROUTE TO TSIETSI TEMPORARY ALLOCATED TAXI RANK.

7.1.1.7. TSIETSI TEMPORARY ALLOCATED TAXI RANK(CORNER MQANDANE & SONTONGA STREET (Origin), MEYERTON TAXI RANK (MEYERTON) (Destination) - GPEMM(ZOTA)3312(1001V610002J10055908)FROM TSIETSI TEMPORARY ALLOCATED TAXI RANK CORNER MQANDANE STREET AND SONTONGA STREET LOAD, TURN LEFT INTO MQANDANE STREET, PROCEED STRAIGHT INTO R550, AND TURN RIGHT INTO HEIDELBERG ROAD, TURN LEFT INTO OLD VEREENIGING ROAD, PROCEED STRAIGHT AND TURN LEFT INTO JOHN LE ROUX STREET, INTO MEYERTON TAXI RANK DROP OFF AND LOAD AND RETURN BACK SAME ROUTE TO TSIETSI TEMPORARY ALLOCATED TAXI RANK.

- 7.1.1.8. TSIETSI TEMPORARY ALLOCATED TAXI RANK(CORNER MQANDANE & SONTONGA STREET (Origin), HEIDELBERG MAIN TAXI RANK (Destination) - GPEMM(ZOTA)3311(1001V61001OI10055907)FROM TSIETSI TEMPORARY ALLOCATED TAXI RANK CORNER MQANDANE STREET AND SONTONGA STREET LOAD,TURN RIGHT INTO MQANDANE STREET,TURN RIGHT INTO NAMHLANJE STREET,TURN LEFT INTO HEIDELBERG ROAD, PROCEED STRAIGHT AND TURN RIGHT OLD HEIDELBERG ROAD R103,TURN RIGHT INTO R23,PROCEED STRAIGHT AND TURN LEFT INTO LEEUW STREET,TURN RIGHT INTO MARAIS STREET,TURN LEFT INTO VOORTREKKER STREET,PROCEED STRAIGHT INTO HEIDELBEG TAXI RANK DROP OFF AND LOAD AND RETURN BACK SAME ROUTE TO TSIETSI TEMPORARY ALLOCATED TAXI RANK.
- 7.1.1.9. TSIETSI TEMPORARY ALLOCATED TAXI RANK(CORNER MQANDANE & SONTONGA STREET (Origin), VOSLOORUS TRANSFER TAXI RANK (Destination) - GPEMM(ZOTA)3310A1(1001V61001OV00055906)FROM TSIETSI TEMPORARY ALLOCATED TAXI RANK CORNER MQANDANE STREET AND SONTONGA STREET LOAD, TURN LEFT INTO SONTONGA STREET, TURN RIGHT INTO M7, TURN LEFT INTO MERCURY STREET DROP OFF AND LOAD, TURN RIGHT INTO VERNUS STREET DROP OFF, TURN LEFT INTO NGUZA STREET DROP OFF, PROCEED STRAIGHT AND TURN LEFT INTO SAM SEKOATI STREET DROP OFF, TURN RIGHT INTO VOSLOORUS TRANSFER TAXI RANK DROP OFF AND LOAD AND RETURN BACK SAME ROUTE TO TSIETSI TEMPORARY ALLOCATED TAXI RANK.
- 7.1.1.1 TSIETSI TEMPORARY ALLOCATED TAXI RANK(CORNER MQANDANE & SONTONGA STREET (Origin), VOSLOORUS TRANSFER TAXI RANK (Destination) - GPEMM(ZOTA)3310(1001V61001OV00055905)FROM TSIETSI TEMPORARY ALLOCATED TAXI RANK CORNER MQANDANE STREET AND SONTONGA STREET LOAD,TURN LEFT INTO SONTONGA STREET,PROCEED STRAIGHT AND TURN RIGHT INTO M7,TURN LEFT INTO MERCURY STREET DROP OFF AND LOAD,TURN RIGHT INTO M.C. BOTHA AVENUE DROP OFF AND LOAD,PROCEED STRAIGHT AND JOIN BARRY MARAIS ROAD DROP OFF,TURN RIGHT INTO VOSLOORUS TRANFER TAXI RANK DROP OFF AND LOAD AND RETURN BACK SAME ROUTE TO TSIETSI TEMPORARY ALLOCATED TAXI RANK.
- 7.1.1.1 ZONKIZIZWE TAXI RANK (Origin), FARADAY TAXI RANK (Destination) -GPEMM(ZOTA)3309(1001OT1001OZ10055904)FROM ZONKIZIZWE TAXI RANK LOAD, TURN RIGHT INTO HEIDELBURG ROAD, PROCEED STRAIGHT AND JOIN M7/KLIPRIVIER, PROCEED STRAIGHT AND JOIN VEREENIGING ROAD R59, OFF RAMP INTO KLIPRIVIER DROP OFF, PROCEED STRAIGHT AND TURN RGHT INTO BOYSENS ROAD DROP OFF, PROCEED STRAIGHT INTO SAUER STREET, TURN RIGHT INTO VLLAGE STREET, PROCEED STRAIGHT INTO WEMMER JUBILLE STREET, PROCEED STRAIGHT AND TURN RIGHT INTO FARADAY TAXI RANK DROP OFF LOAD AND RETURN BACK SAME ROUTE TO ZONKIZIZWE TAXI RANK.
- 7.1.1.1 ZONKIZIZWE TAXI RANK (Origin), GERMISTON STATION MAIN TAXI RANK (Destination) -GPEMM(ZOTA)3308(1001OT1001N300055903)FROM ZONKIZIZWE TAXI RANK LOAD, TURN LEFT INTO HEIDELBURG ROAD, TURN LEFT INTO VLAKPLAS ROAD, TURN LEFT INTO R103/ALBERTON ROAD, PROCEED STRAIGHT AND JOIN M35 GERMISTON/HEIDELBURG DROP OFF AND LOAD, PROCEED STRAIGHT AND TURN LEFT INTO ELSPARK M35 DROP OFF AND LOAD,TURN RIGHT INTO VOORTREKKER STREET,PROCEED STRAIGHT AND TURN LEFT INTO ELSBURG ROAD M53 DROP- OFF AND LOAD,PROCEED STRAIGHT AND JOIN MEYER STREET DROP OFF AND LOAD,TURN RIGHT INTO PARK STREET DROP OFF AND LOAD,TURN RIGHT INTO RAILWAY ROAD,PROCEED STRAIGHT INTO GERMISTON STATION TAXI RANK DROP OFF AND LOAD.

RETURN ROUTE: TURN LEFT INTO RAILWAY ROAD, TURN RIGHT INTO OOSTHUIZEN STREET, TURN LEFT INTO VICTORIA STREET, PROCEED STRAIGHT AND JOIN MEYER STREET AND RETURN BACK SAME ROUTE TO ZONKIZIZWE TAXI RANK.

- 7.1.1.1 ZONKIZIZWE TAXI RANK (Origin), NATALSPRUIT HOSPITAL TAXI RANK IN KATLEHONG (Destination) -GPEMM(ZOTA)3306A1(1001OT1001L500055902)FROM ZONKIZIZWE TAXI RANK LOAD, TURN RIGHT INTO MERCURY STREET, TURN LEFT INTO M7 DROP OFF AND LOAD, TURN RIGHT INTO PALMRIDGE ROAD DROP OFF AND LOAD, TURN LEFT INTO VENUS STREET DROP OFF AND LOAD,TURN RIGHT INTO KGOTSO STREET DROP OFF AND LOAD ,PROCEED STRAIGHT INTO NATALSPRUIT HOSPITAL TAXI RANK DROP OFF AND LOAD AND RETURN BACK SAME ROUTE TO ZONKIZIZWE TAXI RANK.
- 7.1.1.1 ZONKIZIZWE TAXI RANK (Origin), VEREENIGING TAXIDO JUNCTION TAXI RANK (Destination) -GPEMM(ZOTA)3305A1(1001OT1001IW10055899)FROM ZONKIZIZWE TAXI RANK LOAD, TURN RIGHT HEIDELBURG ROAD, PROCEED STRAIGHT AND JOIN MORRIS DRIVE DROP OFF AND LOAD, TURN RIGHT INTO JOHAN LE ROUX DRIVE,PROCEED STRAIGHT AND JOIN VEREENIGING ROAD R59,OFF RAMP INTO JOHANNESBURG ROAD,PROCEED STRAIGHT AND JOIN VOORTREKKER ROAD,TURN LEFT INTO MARKET STREET,PROCEED STRAIGHT INTO VEREENIGING TAXIDO JUNCTION TAXI RANK DROP OFF AND LOAD AND RETURN BACK SAME ROUTE TO ZNKIZIZWE TAXI RANK.

- 7.1.1.1 ZONKIZIZWE TAXI RANK (Origin), NATALSPRUIT HOSPITAL TAXI RANK IN KATLEHONG (Destination) -GPEMM(ZOTA)3306(10010T1001L500055898)FROM ZONKIZIZWE TAXI RANK LOAD, TURN RIGHT INTO MERCURY STREET, TURN LEFT INTO VENUS STREET, TURN RIGHT INTO SONTONGA STREET, TURN LEFT INTO MUNICIPALITY AREA, PROCEED STRAIGHT AND TURN LEFT INTO TSWELOPELE, TURN RIGHT INTO KGOTSO PROCEED STRAIGHT AND TURN LEFT INTO NATALSPRUIT HOSPITAL TAXI RANK DROP OFF AND LOAD AND RETURN BACK SAME ROUTE TO ZONKIZIZWE TAXI RANK.
- 7.1.1.1 ZONKIZIZWE TAXI RANK (Origin), VEREENIGING TAXIDO JUNCTION TAXI RANK (Destination) -GPEMM(ZOTA)3305(1001OT1001IW10055879)FROM ZONKIZIZWE TAXI RANK LOAD, TURN RIGHT HEIDELBURG ROAD, TURN LEFT INTO VEREENIGING ROAD R59, OFF RAMP INTO JOHANNESBURG ROAD PROCEED STRAIGHT AND JOIN VOORTREKKER ROAD, TURN LEFT INTO MARKET STREET, PROCEED STRAIGHT INTO VEREENIGING TAXI RANK DROP OFF AND LOAD AND RETURN BACK SAME ROUTE TO ZONKIZIZWE TAXI RANK.
- 7.1.1.1 ZONKIZIZWE TAXI RANK (Origin), OPPOSITE KLIPRIVIER STATION (Destination) -GPEMM(ZOTA)3304(1001OT1001V500055878)FROM ZONKIZIZWE TAXI RANK LOAD, TURN RIGHT INTO HEIDELBURG ROAD DROP OFF AND LOAD, TURN LEFT INTO OLD VEREENIGING ROAD DROP OFF AND LOAD, PROCEED STRAIGHT INTO OPPOSITE KLIPRIVIER STATION DROP OFF AND LOAD AND RETURN BACK SAME ROUTE TO ZONKIZIZWE TAXI RANK.
- 7.1.1.1 ZONKIZIZWE TAXI RANK (Origin), VOSLOORUS TRANSFER TAXI RANK (Destination) -GPEMM(ZOTA)3303A2(1001OT1001OV00055877)FROM ZONKIZIZWE TAXI RANK LOAD, TURN LEFT INTO HEIDELBURG ROAD, TURN LEFT INTO T.J. TSHWANE DROP OFF AND LOAD, TURN LEFT INTO VLAKPLAS ROAD DROP OFF AND LOAD, PROCEED STRAIGHT AND JOIN OLD HEIDELBURG ROAD DROP OFF AND LOAD, TURN LEFT INTO BARRY MARAIS ROAD, TURN LEFT INTO VOSLOORUS TRANSFER TAXI RANK DROP OFF AND LOAD AND RETURN BACK SAME ROUTE TO ZONKIZIZWE TAXI RANK.
- 7.1.1.1 ZONKIZIZWE TAXI RANK (Origin), VOSLOORUS TRANSFER TAXI RANK (Destination) -GPEMM(ZOTA)3303A1(1001OT1001OV00055875)FROM ZONKIZIZWE TAXI RANK LOAD, TURN RIGHT INTO MERCURY ROAD, PROCEED STRAIGHT AND TURN RIGHT INTO M7, TURN LEFT INTO VLAKPAS DROP OFF AND LOAD, PROCEED STRAIGHT AND TURN LEFT INTO OLD HEIDELBURG ROAD DROP OFF AND LOAD, TURN LEFT INTO BARRY MARAIS ROAD, TURN LEFT INTO VOSLOORUS TRANSFER TAXI RANK DROP ODD AND LOAD AND RETURN BACK SAME ROUTE TO ZONKIZIZWE TAXI RANK.
- 7.1.1.2 ZONKIZIZWE TAXI RANK (Origin), VOSLOORUS TRANSFER TAXI RANK (Destination) -GPEMM(ZOTA)3303(1001OT1001OV00055874)FROM ZONKIZIZWE TAXI RANK LOAD, TURN RIGHT INTO MERCURY ROAD DROP OFF AND LOAD,TURN RIGHT INTO M.C. BOTHA DRIVE DROP OFF AND LOAD,PROCEED STRAIGHT AND JOIN BARRY MARAIS ROAD,TURN RIGHT INTO VOSLOORUS TRANSFER TAXI RANK DROP OFF AND LOAD AND RETURN BACK SAME ROUTE TO ZONKIZIZWE TAXI RANK.
- 7.1.1.2 ZONKIZIZWE TAXI RANK (Origin), CORNER CELTIS STREET AND PALMRIDGE ROAD OPPOSITE COMMUNITY HALL (Destination) - GPEMM(ZOTA)3302A1(1001OT1001V400055873)FROM ZONKIZIZWE TAXI RANK LOAD, TURN RIGHT INTO MERCURY ROAD, TURN LEFT INTO M7, PROCEED STRAIGHT INTO SONTONGA STREET DROP OFF AND LOAD, PROCEEED STRAIGHT AND TURN LEFT INTO PALMRIDGE ROAD DROP OFF AND LOAD, TURN RIGHT INTO CORNER CELTIS STREET AND PALMRIDGE ROAD OPPOSITE COMMUNITY HALL DROP OFF AND LOAD AND RETURN BACK SAME ROUTE TO ZONKIZIZWE TAXI RANK.
- 7.1.1.2 ZONKIZIZWE TAXI RANK (Origin), CORNER CELTIS STREET AND PALMRIDGE ROAD OPPOSITE COMMUNITY HALL (Destination) - GPEMM(ZOTA)3302(1001OT1001V400055872)FROM ZONKIZIZWE TAXI RANK LOAD,TURN RIGHT INTO HEIDELBURG ROAD,TURN RGHT INTO NAMHLANJE STREET DROP OFF AND LOAD,PROCEED STRAIGHT AND JOIN CELTIS STREET DROP OFF AND LOAD,TURN RIGHT INTO CORNER CELTIS STREET AND PALMRIDGE ROAD OPPOSITE COMMUNITY HALL DROP OFF AND LOAD AND RETURN BACK SAME ROUTE TO ZONKIZIZWE TAXI RANK.
- 7.1.1.2 ZONKIZIZWE TAXI RANK (Origin), ESIHLAHLENI TEMPORARY ALLOCATED TAXI RANK (THOKOZA) (Destination) -GPEMM(ZOTA)3301(1001OT1001V300055871)FROM ZONKIZIZWE TAXI RANK LOAD, TURN RIGHT INTO HEIDELBURG ROAD, TURN RIGHT INTO OLD VEREENIGING ROAD DROP OFF, TURN LEFT INTO POTGIETER ROAD DROP OFF, TURN LEFT INTO BOSWORTH ROAD DROP OFF, PROCEED STRAIGHT AND JOIN KHUMALO STREET DROP OFF, TURN RIGHT INTO ESIHLAHLENI TEMPORARY ALLOCATED TAXI RANK DROP OFF AND LOAD AND RETURN BACK SAME ROUTE TO ZONKIZIZWE TAXI RANK.
- 7.1.1.2 TSIETSI TEMPORARY ALLOCATED TAXI RANK(CORNER MQANDANE & SONTONGA STREET (Origin), KWESINI STATION TEMPORARY ALLOCATED TAXI RANK NEXT TO HOSTEL (Destination) GPEMM(ZOTA)3317A1(1001V61001V700055938)FROM TSIETSI TEMPORARY ALLOCATED TAXI RANK CORNER

MQANDANE STREET AND SONTONGA STREET LOAD, TURN LEFT INTO SONTONGA STREET, TURN LEFT INTO M7, PROCEED STRAIGHT INTO SONTONGA STREET, TURN RIGHT INTO A SHOPPING COMPLEX DROP OFF AND LOAD, TURN RIGHT INTO SONTONGA STREET, TURN LET INTO VERNUS STREET DROP OFF AND LOAD, TURN RIGHT INTO KWANELE STREET DROP OFF AND LOAD, PROCEED STRAIGHT AND JOIN KHUMALO STREET DROP OFF AND LOAD, PROCEED STRAIGHT INTO KWESINI STATION TEMPORARY ALLOCATED TAXI RANK DROP OFF AND LOAD AND RETURN BACK SAME ROUTE TO TSIETSI TEMPORARY ALLOCATED TAXI RANK.

- 7.1.1.2 TSIETSI TEMPORARY ALLOCATED TAXI RANK(CORNER MQANDANE & SONTONGA STREET (Origin), KWESINI STATION TEMPORARY ALLOCATED TAXI RANK NEXT TO HOSTEL (Destination) GPEMM(ZOTA)3317A2(1001V61001V700055939)FROM TSIETSI TEMPORARY ALLOCATED TAXI RANK CORNER MQANDANE STREET AND SONTONGA STREET LOAD,TURN RIGHT INTO MQANDANE STREET,TURN RIGHT INTO UBUDE STREET DROP OFF AND LOAD ,TURN RIGHT INTO CELTIS STREET DROP OFF AND LOAD,TURN LEFT INTO PALMRIDGE ROAD DROP OFF AND LOAD,PROCEED STRAIGHT INTO KWANELE STREET DROP OFF AND LOAD, PROCEED STRAIGHT AND JOIN KHUMALO STREET DROP OFF AND LOAD,PROCEED STRAIGHT INTO KWESINI STATION TEMPORARY ALLOCATED TAXI RANK DROP OFF AND LOAD AND RETURN BACK SAME ROUTE TO TSIETSI TEMPORARY ALLOCATED TAXI RANK.
- 7.1.1.2 TSIETSI TEMPORARY ALLOCATED TAXI RANK(CORNER MQANDANE & SONTONGA STREET (Origin), PALMRIDGE TEMPORARY ALLOCATED TAXI RANK (Destination) -GPEMM(ZOTA)3318(1001V61001P200055940)FROM TSIETSI TEMPORARY ALLOCATED TAXI RANK CORNER MQANDANE STREET AND SONTONGA STREET LOAD, TURN RIGHT INTO MQANDANE STREET, TURN RIGHT INTO UBUDE STREET DROP OFF AND LOAD, TURN LEFT OR RIGHT INTO CELTIS STREET DROP OFF AND LOAD, TURN LEFT INTO PALMRIDGE TEMPORARY ALLOCATED TAXI RANK DROP OFF AND LOAD AND RETURN BACK AME ROUTE TO TSIETSI TEMPORARY ALLOCATED TAXI RANK.
- 7.1.1.2 TSIETSI TEMPORARY ALLOCATED TAXI RANK(CORNER MQANDANE & SONTONGA STREET (Origin), NATALSPRUIT HOSPITAL TAXI RANK IN KATLEHONG (Destination) -GPEMM(ZOTA)3319(1001V61001L500055941)FROM TSIETSI TEMPORARY ALLOCATED TAXI RANK CORNER MQANDANE STREET AND SONTONGA STREET LOAD,TURN LEFT INTO SONTONGA STREET,TURN LEFT INTO M7,PROCED STRAIGHT INTO SONTONGA STREET,TURN RIGHT INTO A SHOPPING COMPLEX DROP OFF AND LOAD, TURN RIGHT INTO SONTONGA STREET,TURN LET INTO VERNUS STREET DROP OFF AND LOAD,TURN RIGHT INTO KWANELE STREET DROP OFF AND LOAD,TURN LEFT INTO VERNUS STREET DROP OFF AND LOAD,TURN RIGHT INTO KGOTSO STREET DROP OFF AND LOAD,PROCEED STRAIGHT INTO NATALSPRUIT HOSPITAL TAXI RANK DROP OFF AND LOAD AND RETURN BACK SAME ROUTE TO TSIETSI TEMPORARY ALLOCATED TAXI RANK.
- 7.1.1.2 TSIETSI TEMPORARY ALLOCATED TAXI RANK(CORNER MQANDANE & SONTONGA STREET (Origin), NATALSPRUIT HOSPITAL TAXI RANK IN KATLEHONG (Destination) -GPEMM(ZOTA)3319A1(1001V61001L500055942)FROM TSIETSI TEMPORARY ALLOCATED TAXI RANK CORNER MQANDANE STREET AND SONTONGA STREET LOAD, TURN LEFT INTO SONTONGA STREET, TURN LEFT INTO M7, PROCEED STRAIGHT INTO SONTONGA STREET, TURN LEFT INTO TSWELOPELE STREET DROP OFF AND LOAD, TURN RIGHT INTO KGOTSO STREET DROP OFF AND LOAD, PROCEED STRAIGHT INTO NATALSPRUIT HOSPITAL TAXI RANK DROP OFF AND LOAD AND RETURN BACK SAME ROUTE TO TSIETSI TEMPORARY ALLOCATED TAXI RANK.
- 7.1.1.2 TSIETSI TEMPORARY ALLOCATED TAXI RANK(CORNER MQANDANE & SONTONGA STREET (Origin), GERMISTON STATION MAIN TAXI RANK (Destination) - GPEMM(ZOTA)3315(1001V61001N300055934)FROM TSIETSI TEMPORARY ALLOCATED TAXI RANK CORNER MQANDANE STREET AND SONTONGA STREET LOAD,TURN LEFT INTO SONTONGA STREET,TURN RIGHT INTO M7,TURN LEFT INTO MERCURY STREET,PROCEED STRAIGHT INTO OSBORN STREET,DROP OFF,PROCEED STRAIGHT AND TURN LEFT INTO LINTON STREET,TURN LEFT INTO MEYER STREET DROP OFF,TURN RIGHT INTO PARK STREET DROP OFF,TURN RIGHT INTO RAILWAY STREET INTO GERMISTON STATION TAXI RANK DROP OFF AND LOAD.

RETURN ROUTE:FROM THE RANK TURN LEFT INTO RAILWAY STREET, PROCEED STRAIGHT AND TURN RIGHT INTO OOSTHUIZEN STREET, TURN LEFT INTO VICTORIA STREET, PROCEED STRAIGHT AND JOIN ELSBURG ROAD, TURN RIGHT INTO OSBORN AND RETURN BACK SAME ROUTE TO TSIETSI TEMPORARY ALLOCATED TAXI RANK.

1) AOGPGP0119484 2) M MVELASE 6511125215087 6

6)

3) 7501 JUMBA STREET, DAVEYTON, BENONI, 1520 Benoni Taxi Association
5) 1 x 15 (Seating)
Gazette Number: EKU - New OL Exp 05 (04 Jul 2016)

⁴⁾ not available New OL

Outono Hambon. Ento Hom OE ENP 00 (01 041 E010)

~,

7.1.) Proposed List of Routes

7.1.1.) Minibus taxi-type service

- 7.1.1.1. BENONI STATION TAXI RANK (Origin), Piet Retief (Piet Retief) (Destination) -GPEMM(BTALD)0141(1000P18201I410198861)FROM BENONI STATION TAXI RANK LOAD, TURN LEFT INTO LUTON ROAD, TURN RIGHT INTO LIVERPOOL ROAD, TURN LEFT INTO LANCASTER ROAD,TURN LEFT INTO R23,TURN RIGHT INTO MAIN REEF ROAD, TURN RIGHT INTO R51,TURN LEFT INTO FOURTH STREET,TURN LEFT INTO R29,ERMELO ROAD,PROCEED STRAIGHT AND PASS BETHAL N17,PROCEED STRAIGHT INTO RC3,PROCEED STRAIGHT AND TURN RIGHT INTO PIET RETIEF,TURN RIGHT INTO VOORTREKKER STREET INTO PIET RETIEF TAXI RANK DROP OFF AND LOAD AND RETURN BACK SAME ROUTE TO BENONI STATION TAXI RANK.
- 7.1.1.2. DUNSWART STATION TAXI RANK (Origin), SIYABUSWA TAXI RANK (Destination) -GPEMM(BTALD)0166(1001JS10024O10198864)FROM DUNSWART STATION TAXI RANK LOAD, TURN LEFT COMMISSIONER STREET, TURN RIGHT INTO MAIN REEF ROAD PROCEED STRAIGHT AND JOIN PRINCESS AVENUE, PROCEED STRAIGHT AND JOIN NEW MODDER ROAD,TURN LEFT INTO SNAKE ROAD,PROCEED STRAIGHT AND JOIN PRETORIA ROAD, PROCEED STRAIGHT AND JOIN BAPSFONTAIN R25, TURN LEFT INTO EKANDUSTRIA R568,PROCEED STRAIGHT AND PASS KWA-MHLANGA, PROCEED STRAIGHT AND PASS VAALBANK TURN RIGHT INTO MAPHOHLA INTO SIYABUSWA TAXI RANK DROP OFF AND LOAD AND RETURN BACK SAME ROUTE TO DUNSWART STATION TAXI RANK.
- 7.1.1.3. BENONI STATION TAXI RANK (Origin), Groblersdal (Groblersdal) (Destination) -GPEMM(BTALD)0169(1000P15201NM10198865)FROM BENONI STATION TAXI RANK LOAD,TURN LEFT INTO LUTON ROAD,TURN LEFT INTO LIVERPOOL ROAD, TURN RIGHT INTO HARPUR AVENUE, TURN RIGHT INTO VOORTREKKER STREET,TURN LEFT INTO R23, PROCEED STRAIGHT AND JOIN SNAKE ROAD,PROCEED STRAIGHT AND JOIN PRETORIA ROAD R25 (BAPSFONTEIN),PROCEED STRAIGHT AND PASS BRONKHORSPRUIT,PAS VERENA,PROCEED STRAIGHT AND PASS DENNILTON .TURNRIGHTITNO R25,PROCEED STRAIGHT AND JOIN VAN RIEBEECK STREET,TURN RIGHT INTO VOORTREKKER STREET,TURN LEFT INTO KLIP STREET INTO GROBLERSDAL TAXI RANK DROP OFF AND LOAD AND RETURN BACK SAME ROUTE TO BENONI STATION TAXI RANK.
- 7.1.1.4. BENONI STATION TAXI RANK (Origin), Vryheid Taxi Rank (Destination) -GPEMM(BTALD)1133(1000P12001A410198868)BENONI STATION TAXI RANK VRYHEID TAXI RANK FROM BENONI STATION TAXI RANK LOAD, TURN RIGHT INTO LUTON ROAD, TURN RIGHT INTO LIVERPOOL STREET, TURN LEFT INTO LANCASTER ROAD, TURN RIGHT INTO R23 HEIDELBURG ROAD, TURN LEFT INTO N3, TURN LEFT ITNO R23, PROCEED STRAIGHT INTO BALFOUR ROAD, PROCEED STRAIGHT INTO STANDERTON, TURN RIGHT INTO WALTER SISULU DRIVE, TURN LEFT INTO DR. NELSON MANDELA DRIVE, RETURN BACK TO R23, PROCEED STRAIGHT INTO DAN PIENAAR STREET IN VOLKRUST, TURN LEFT INTO JOUBERT STREET, TURN RIGHT INTO LAINGSNEK STREET PROCEED STRAIGHT INTO N11 PROCEED STRAIGHT AND TURN RIGHT INTO ALLEN STREET IN NEW CASTLE, INTO NEWCASTLE TAXI RANK DROP OFF, TURN LEFT INTO ALLEN STREET, PROCEED STRAIGHT AND JOIN N11, PROCEED STRAIGHT AND TURN LEFT INTO R68, TURN LEFT INTO R621.PROCEED STRAIGHT INTO KARREL LANDMAN STREET.TURN LEFT INTO VICTORIA STREET.INTO DUNDEE TAXI RANK DROP OFF, PROCEED STRAIGHT INTO R34, PROCEED STRAIGHT AND PASS KNGSLEY, BLOODRIVER, PROCEED STRAIGHT INTO CHURH STREEET, TURNLEFT INTO VRYHEID TAXI RANK DROP OFF AND LOAD AND RETURN BACK SAME ROUTE TO BENONI STATION TAXI RANK.
- 7.1.1.5. DAVEYTON CENTRAL TAXI RANK (Origin), Ermelo (Ermelo) (Destination) -GPEMM(BTALD)0140(1001JU82026010198869)FROM DAVEYTON CBD TAXI RANK LOAD, TURN RIGHT INTO EISELEN STREET, PROCEED STRAIGHT AND JOIN HEALD STREET, TURN RIGHT KINGSWAY ROAD, TURN LEFT INTO PAUL KRUGER ROAD R51, TURN LEFT INTO FOURTH STREET, TURN LEFT INTO ERMELO ROAD R29 , PROCEED STRAIGHT AND PASS BETHAL N17 , PROCEED STRAIGHT AND TURN RIGHT INTO ERMELO TAXI RANK DROP OFF AND LOAD AND RETURN BACK SAME ROUTE TO DAVEYTON CBD TAXI RANK.
- 7.1.1.6. DAVEYTON CENTRAL TAXI RANK (Origin), ATLASVILLE TAXI RANK (Destination) -GPEMMBTA0134(1000P81000P700050995)FROM DAVEYTON CENTRAL TAXI RANK LOAD, PROCEED STRAIGHT INTO TURTON STREET, PROCEED STRAIGHT AND JOIN LURRIE ROAD, TURN LEFT INTO KERK STREET, TURN LEFT INTO R51 PAUL KRUGER ROAD, DROP OFF AND LOAD, TURN RIGHT INTO BEDFONTEIN ROAD DROP OFF AND LOAD, TURN RIGHT INTO N12, OFF RAMP AND TURN RIGHT INTO ATLAS ROAD DROP OFF AND LOAD ALONG THE ROUTE, TURN RIGHT INTO FINCH ROAD, TURN LEFT INTO ATLAS TAXI RANK DROP OFF AND LOAD AND RETURN BACK SAME ROUTE TO DAVEYTON CENTRAL TAXI RANK.
- 7.1.1.7. LAKESIDE TAXI RANK (Lake Side Mall) (Origin), SEYISO & EISELEN STREET TEMPORARY ALLOCATED TAXI RANK (DAVEYTON) (Destination) - GPEMMBTA0103(1384361A2UYM00050996)FROM TEMPORARY ALLOCATED TAXI RANK NEXT TO LAKESIDE MALL IN BENONI LOAD, TURN LEFT INTO VOORTREKKER STREET, TURN LEFT

INTO KEMPSTON STREET.TURN RIGHT INTO WILLSTEAD STREET.TURN LEFT INTO PRINCESS STREET, PROCEED STRAIGHT AND JOIN NEW MODDER ROAD, TURN LEFT INTO DAVEYTON ROAD, PROCEED STRAIGHT INTO HEALD STREET DROP OFF AND LOAD, PROCEED STRAIGHT INTO MATHEWSON STREET DROP OFF AND LOAD.PROCEED STRAIGHT INTO PHASWANA STREET DROP OFF AND LOAD.PROCEED STREET INTO NGOMANE STREET DROP OFF AND LOAD, PROCEED STRAIGHT INTO MPISANE STREET DROP OFF AND LOAD, PROCEED STRAIGHT INTO TRAFFIC CIRCLE DROP OFF AND LOAD, PROCEED STRAIGHT INTO EISELEN STREEET DROP OFF AND LOAD PROCEED STRAIGHT INTO DAVEYTON MALL TAXI RANK DROP OFF AND LOAD, PROCEED STRAIGHT INTO EISELEN AND DUNGENI STREET DROP OFF AND LOAD, PROCEED STRAIGHT INTO WESLEY, PROCEED STRAIGHT INTO GUMEDE STREET, PROCEED STRAIGHT INTO THITHA THEATRE DROP OFF AND LOAD, PROCEED STRAIGHT INTO TUTON STREET DROP OFF AND LOAD, PROCEED STRAIGHT INTO CATHOLIC CHURCH DROP OFF AND LOAD, PROCEED STRAIGHT INTO GUMBI STREET DROP OFF AND LOAD, PROCEEED STRAIGHT INTO KWA KHUMALO SHOP DROP OFF AND LOAD, PROCEED STRAIGHT INTO POLONY PASSAGE DROP OFF AND LOAD. PROCEED STRAIGHT INTO NKABINDE STREET DROP OFF AND LOAD, PROCEED STRAIGHT INTO BHEKUZULU AND EISELEN STREET DROP OFF AND LOAD, PROCEED STRAIGHT INTO INAMA STREET DROP OFF AND LOAD, PROCEED STRAIGHT INTO SEYISO AND EISELEN TEMPORARY ALLOCATED TAXI RANK DROP- OFF AND LOAD AND RETURN BACK SAME ROUTE TO LAKESIDE TAXI RANK.

- 7.1.1.8. LAS VEGAS TAXI RANK (ETWATWA) (Origin), SPRINGS STATION MAIN TAXI RANK (Destination) -GPEMMBTA0124(1000PE1000OS00051000)FROM LASVEGAS TAXI RANK (ETHWATHWA) LOAD,TURN LEFT INTO EISELEN STREET,TURN RIGHT INTO R555, PROCEED STRAIGHT INTO PANSY STREET,PROCEED STRAIGHT INTO MAIN WELGEDACHT DROP OFF AND LOAD,TURN LEFT INTO R29 SPRINGS ROAD DROP OFF AND LOAD,TURN RIGHT INTO SECOND STREET DROP OFF AND LOAD,PROCEED STRAIGHT INTO SPRINGS STATION TAXI RANK DROP OFF AND LOAD AND RETURN BACK SAME ROUTE TO LASVEGAS TAXI RANK(ETHWATHWA).
- 7.1.1.9. DAVEYTON CENTRAL TAXI RANK (Origin), ATLASVILLE TAXI RANK (Destination) -GPEMMBTA0125(1000P81205LI00051002)FROM DAVEYTON CENTRAL TAXI RANK LOAD, PROCEED STRAIGHT INTO TURTON STREET, PROCEED STRAIGHT AND JOIN LURRIE ROAD, TURN LEFT INTO KERK STREET, TURN LEFT INTO R51 PAUL KRUGER ROAD, DROP OFF AND LOAD, TURN RIGHT INTO BEDFONTEIN ROAD DROP OFF AND LOAD, TURN RIGHT INTO N12, OFF RAMP AND TURN RIGHT INTO ATLAS ROAD DROP OFF AND LOAD ALONG THE ROUTE, TURN RIGHT INTO FINCH ROAD, TURN LEFT INTO ATLAS TAXI RANK DROP OFF AND LOAD AND RETURN BACK SAME ROUTE TO DAVEYTON CENTRAL TAXI RANK.
- 7.1.1.1 LAS VEGAS TAXI RANK (ETWATWA) (Origin), ATLASVILLE TAXI RANK (Destination) -GPEMMBTA0126(1000PE1205LI00051004)FROM LASVEGAS TAXI RANK(ETWATWA) LOAD,TURN LEFT INTO EISELEN STREET,TURN RIGHT INTO MADIKIZELA STREET,TURN RIGHT INTO HOLLFONTEIN ROAD,TURN RIGHT INTO N12,OFF RAMP AND TURN RIGHT INTO ATLAS ROAD DROP OFF AND LOAD,TURN RIGHT INTO FINCH ROAD,TURN LEFT INTO FINCH ROAD DROP OFF AND LOAD AND RETURN BACK SAME ROUTE TO ETWATWA TAXI RANK (ETWATWA).
- 7.1.1.1 BENONI STATION TAXI RANK (Origin), BARCELONA TAXI RANK (Destination) -GPEMMBTA0127(1000P81000PM10051005)FROM BENONI STATION TAXI RANK LOAD, TURN LEFT INTO LURTON ROAD, TURN LEFT INTO LIVERPOOL ROAD, TURN RIGHT INTO HAPUR AVENUE, TURN LEFT INTO BUNYAN STREET, TURN RIGHT INTO N12, OFF-RAMP AND TURN LEFT INTO PUTFONTEIN ROAD DROP OFF AND LOAD, TURN LEFT INTO R51 DROP OFF AND LOAD, PROCEED STRAIGHT INTO DURANT ROAD DROP OFF AND LOAD, PROCEED STRAIGHT INTO MORGAN TEBATABA ROAD DROP OFF AND LOAD, PROCEED STRAIGHT INTO BARCELONA TAXI RANK DROP OFF AND LOAD AND RETURN BACK SAME ROUTE TO BENONI STATION TAXI RANK,
- 7.1.1.1 BENONI STATION TAXI RANK (Origin), KEMPTON PARK STATION TAXI RANK (Destination) -GPEMMBTA0128(1000J41000P800051006)FROM BENONI STATION TAXI RANK LOAD, TURN LEFT INTO LURTON ROAD, TURN LEFT INTO LIVERPOOL ROAD, TURN RIGHT INTO HAPUR AVENUE, TURN LEFT INTO BUNYAN STREET , PROCEED STRAIGHT INTO GREAT NORTH ROAD, POMONA M32, TURN LEFT INTO ALBERTROSS ROAD, TURN RIGHT INTO LANGHOVEN STREET, TURN LEFT INTO CENTRAL AVENUE, TURN LEFT INTO PRETORIA ROAD, TURN RIGHT INTO KEPMTON PARK STATION TAXI RANK DROP OFF AND LOAD AND RETURN BACK SAME ROUTE TO BENONI STATION TAXI RANK.
- 7.1.1.1 DAVEYTON MAIN TAXI RANK (Origin), APEX-INDUSTRIES TAXI RANK (Destination) -GPEMMBTA0130(1000J11000P500051009)FROM DAVEYTON TAXI RANK LOAD,TURN RIGHT INTO EISELEN STREET, PROCEED STRAIGHT INTO HEALD STREET,PROCEED STRAIGHT INTO DAVEYTON ROAD,TURN LEFT INTO MAIN REEF ROAD,TURN RIGHT INTO APEX ROAD DROP OFF AND LOAD,TURN LEFT INTO DE TROIT ROAD,TURN RIGHT INTO APEX STREET,IN APEX INDUSTRIES DROP OFF AND LOAD AND RETURN BACK SAME ROUTE TO DAVEYTON TAXI RANK.
- 7.1.1.1 BARCELONA TAXI RANK (Origin), RYNFIELD TEMPORARY ALLOCATED TAXI RANK (Destination) -GPEMMBTA0133(1000PD1203E900050994)FROM BARCELONA TAXI RANK LOAD,PROCEED STRAIGHT INTO MORGAN MTEBATEBA ROAD,PROCEED STRAIGHT INTO DURANT ROAD, PROCEED STRAIGHT INTO SPRINGS

ROAD DROP OFF AND LOAD, TURN LEFT INTO PRETORIA ROAD DROP OFF AND LOAD, PROCEED STRAIGHT INTO HASSIE PARK IN RYNFIELD DROP OFF AND LOAD AND RETURN BACK SAME ROUTE TO BARCELONA TAXI RANK.

- 7.1.1.1 LAS VEGAS TAXI RANK (ETWATWA) (Origin), SPRINGS STATION MAIN TAXI RANK (Destination) -GPEMMBTA0132(1000BX1000P500050993)FROM LASVEGAS TAXI RANK (ETWATWA) LOAD,TURN LEFT INTO EISELEN STREET,TURN RIGHT INTO R555, PROCEED STRAIGHT INTO PANSY STREET,PROCEED STRAIGHT INTO MAIN WELGEDACHT DROP OFF AND LOAD,TURN LEFT INTO R29 SPRINGS ROAD DROP OFF AND LOAD,TURN RIGHT INTO SECOND STREET DROP OFF AND LOAD,PROCEED STRAIGHT INTO SPRINGS STATION TAXI RANK DROP OFF AND LOAD AND RETURN BACK SAME ROUTE TO LASVEGAS TAXI RANK(ETWATWA).
- 7.1.1.1 DAVEYTON MAIN TAXI RANK (Origin), OAKMORE STATION TAXI RANK (Destination) -GPEMMBTA0118(1000J21000J300050980)FROM DAVEYTON MAIN TAXI RANK LOAD, TURN RIGHT INTO EISELEN STREET, PROCEED STRAIGHT INTO HEALD STREET, TURN RIGHT INTO KINGSWAY ROAD, TURN RIGHT INTO R51, TURN LEFT INTO SPRINGS ROAD, PROCEED STRAIGHT AND TURN RIGHT INTO PRETORIA ROAD, TURN LEFT INTO PUTFONTEIN ROAD, TURN RIGHT INTO R23, TURN RIGHT INTO OLD PRETORIA ROAD, TURN LEFT INTO OAKMOOR STATION TAXI RANK DROP OFF AND LOAD AND RETURN BACK SAME ROUTE TO DAVEYTON MAIN TAXI RANK.
- 7.1.1.1 ETWATWA EAST LASVEGAS TAXI RANK (Origin), DUNSWART STATION TAXI RANK (Destination) -GPEMMBTA0107(1001JI1000J200051278)FROM ETWATWA EAST LASVEGAS TAXI RANK LOAD,PROCEED STRAIGHT INTO EISELEN STREET,TURN RIGHT INTO MADIKIZELA STREET ,PROCEED STRAIGHT AND TURN RIGHT INTO HOLLFONTEIN ROAD,TURN RIGHT INTO N12,OFF RAMP INTO ATLAS ROAD,TURN RIGHT INTO COMMISIONER STREET,PROCEED STRAIGHT INTO DUNSWARD STATION TAXI RANK DROP OFF AND LOAD AND RETURN BACK SAME ROUTE TO THWATHWA EAST LASVEGAS TAXI RANK.
- 7.1.1.1 DAVEYTON CENTRAL TAXI RANK (Origin), FARAMEYER HOSPITAL ROAD TAXI RANK (Destination) -GPEMMBTA0108(1000P81000KP00051280)FROM DAVEYTON CENTRAL TAXI RANK LOAD, PROCEED STRAIGHT INTO TURTON STREET, PROCEED STRAIGHT AND JOIN LURRIE ROAD, TURN LEFT INTO KERK STREET, PROCEED STRAIGHT INTO KINGSWAY ROAD, TURN RIGHT INTO PUTFONTEIN, PROCEED STRAIGHT INTO N12, TURN LEFT INTO TOM JONES STREET, TURN RIGHT INTO GREAT NORTH ROAD, TURN LEFT INTO MAIN ROAD, TURN RIGHT INTO BAILEY ROAD, PROCEED STRAIGHT AND JOIN MERCURY STREET, TURN RIGHT INTO SOUTHY STREET, PROCEED STRAIGHT INTO KEI STREET, PROCEED STRAIGHT INTO HOSPITAL ROAD TURN LEFT INTO HOSPITAL TAXI RANK DROP OFF AND LOAD AND RETURN BACK SAME ROUTE TO DAVEYTON CENTRAL TAXI RANK.
- 7.1.1.1 LAKESIDE TAXI RANK (Lake Side Mall) (Origin), FOURWAY STOP BP GARAGE TEMPORARY ALLOCATED TAXI RANK (BAPSFONTEIN) (Destination) - GPEMMBTA0110(1000P21000P800051282)FROM BENONI LAKESIDE TAXI RANK LOAD, TURN RIGHT INTO VOORTREKKER STREET, PROCEED AND JOIN SEVENTH STREET, TURN RIGHT INTO FIFTH STREET, TURN LEFT INTO PRETORIA ROAD, PROCEED STRAIGHT INTO BAPSFONTEIN FOURWAY STOP BP GARAGE TEMPORARY ALLOCATED TAXI RANK DROP OFF AND LOAD AND RETURN BACK SAME ROUTE TO BENONI LAKESIDE TAXI RANK.
- 7.1.1.2 ETWATWA WEST TAXI RANK (Origin), BENONI TRAFFIC CIRCLE CORNER OF LIVERPOOL, BIRNMINGHAM & READING STREET (Destination) GPEMMBTA0116A2(1001JI1000XP00051289)FROM BARCELONA TAXI RANK LOAD,PROCEED STRAIGHT INTO ETWATWA WEST TAXI RANK LOAD,PROCEED STRAIGHT INTO KOPIE MOTEBANG AVENUE,TURN RIGHT INTO HOLLFONTEIN ROAD,TURN RIGHT INTO N12,OFF RAMP INTO SNAKE ROAD,TURN RIGHT INTO NEW MODDER ROAD,PROCEED STRAIGHT AND JOIN AMPHILL ROAD DROP OFF AND LOAD, TURN LEFT INTO KIMBOLTON ROAD DROP OFF AND LOAD,PROCEED STRAIGHT AND JOIN LIVERPOOL ROAD,TURN RIGHT INTO LURTON ROAD DROP OFF AND LOAD,TURN LEFT INTO BIRMINGHAM ROAD DROP OFF AND LOAD,PROCEED STRAIGHT INTO BIRMINGHAM ROAD DROP OFF AND LOAD,PROCEED STRAIGHT INTO TRAFFIC CIRCLE AT BIRMINGHAM,LIVERPOOL AND READING STREET DROP OFF AND LOAD AND RETURN BACK SAME ROUTE TO ETWATWA WEST TAXI RANK.
- 7.1.1.2 LAS VEGAS TAXI RANK (ETWATWA) (Origin), ATLAS TAXI RANK (Destination) -GPEMMBTA0135(1000PE1205LI00051298)FROM LASVEGAS TAXI RANK(ETWATWA) LOAD, TURN LEFT INTO EISELEN STREET, TURN RIGHT INTO MADIKIZELA STREET, TURN RIGHT INTO HOLLFONTEIN ROAD, TURN RIGHT INTO N12, OFF RAMP AND TURN RIGHT INTO ATLAS ROAD DROP OFF AND LOAD, TURN RIGHT INTO FINCH ROAD, TURN LEFT INTO FINCH ROADAT ATLAS TAXI RANK DROP OFF AND LOAD AND RETURN BACK SAME ROUTE TO LASVEGAS TAXI RANK(ETWATWA).
- 7.1.1.2 NORTHMEAD MALL TAXI RANK (Origin), DAVEYTON MAIN TAXI RANK (Destination) -GPEMMBTA0139(1000J41000P800051300)FROM NORTHMEAD MALL TAXI RANK LOAD, PROCEED STRAIGHT INTO SECOND STREET, TURN LEFT INTO FIFTH STREET, TURN RIGHT INTO SNAKE ROAD, TURN LEFT INTO N12, OFF-RAMP AND TURN LEFT INTO R51 PAUL KRUGER ROAD, TURN RIGHT INTO KINGSWAY ROAD, TURN LEFT INTO HEALD ROAD DROP OFF AND LOAD, TURN LEFT INTO PASWANE STREET DROP OFF AND LOAD, TURN LEFT INTO NGOMANE STREET DROP OFF AND LOAD, TURN RIGHT INTO SEHOKO STREET DROP OFF AND LOAD, PROCEED STRAIGHT INTO SIGALO STREET DROP OFF AND LOAD ALONG THE ROUTE, PROCEED STRAIGHT INTO TONGA STREET DROP OFF ALONG THE ROUTE , PROCEED STRAIGHT INTO RAMZA STREET

DROP OFF AND LOAD ALONG THE ROUTE, PROCEED STRAIGHT INTO DUNGENI STREET DROP OFF AND LOAD ALONG THE ROUTE, TURN RIGHT INTO GUMEDE STREETDROP OFF AND LOAD ALONG THE ROUTE, PROCEED STRAIGHT INTO TURTON STREET DROP OFF AND LOAD, PROCEED STRAIGHT INTO MOCKE STREET DROP OFF AND LOAD ALONG THE ROUTE, PROCEED STRAIGHT INTO EISELEN STREET DROP OFF AND LOAD, TURN RIGHT INTO SEYISO STREET DROP OFF AND LOAD, TURN RIGHT INTO MOLOKO STREET DROP OFF AND LOAD, TURN RIGHT INTO INAMA STREET DROP OFF AND LOAD, TURN LEFT INTO EISELEN STREET DROP OFF AND LOAD, TURN RIGHT INTO INAMA STREET DROP OFF AND LOAD, TURN LEFT INTO EISELEN STREET DROP OFF AND LOAD ALONG THE ROUTE, PROCEED STRAIGHT INTO DAVEYTON MAIN TAXI RANK DROP OFF AND LOAD AND RETURN BACK SAME ROUTE TO NORTHMEAD MALL TAXI RANK.

- 7.1.1.2 DAVEYTON MAIN TAXI RANK (Origin), SPRINGS STATION MAIN TAXI RANK (Destination) -GPEMMBTA0142(1000P81000OS00051301)FROM DAVEYTON STATION TAXI RANK LOAD, TURN RIGHT INTO EISELEN STREET, PROCEED STRAIGHT INTO HEALD ROAD, TURN RIGHT INTO KINGSWAY ROAD, TURN LEFT INTO R51 PAUL KRUGER ROAD, TURN LEFT INTO FOURTH AVENUE DROP OFF AND LOAD, TURN RIGHT INTO FIRST AVENUE DROP OFF AND LOAD, TURN LEFT INTO FIRST STREET DROP OFF AND LOAD, PROCEED STRAIGHT INTO SPRINGS STATION TAXI RANK DROP OFF AND LOAD AND RETURN BACK SAME ROUTE TO DAVEYTON MAIN TAXI RANK.
- 7.1.1.2 BARCELONA TAXI RANK (Origin), RYNFIELD TEMPORARY ALLOCATED TAXI RANK (Destination) -GPEMMBTA0155(1000PD1203E900051305)FROM BARCELONA TAXI RANK LOAD, PROCEED STRAIGHT INTO MORGAN MTEBATEBA ROAD, PROCEED STRAIGHT INTO DURANT ROAD, PROCEED STRAIGHT INTO SPRINGS ROAD DROP OFF AND LOAD, TURN LEFT INTO PRETORIA ROAD DROP OFF AND LOAD, PROCEED STRAIGHT INTO HASSIE PARK IN RYNFIELD DROP OFF AND LOAD AND RETURN BACK SAME ROUTE TO BARCELONA TAXI RANK.
- 7.1.1.2 DAVEYTON MAIN TAXI RANK (Origin), PRETORIA LONG DISTANCE TAX RANK (Destination) -GPEMMBTA0156(1000P81001FJ10051306)FROM DAVEYTON TAXI RANK LOAD,PROCEED STRAIGHT INTO EISELEN STREET,TURN LEFT INTO TURTON STREET,PROCEED STRAIGHT INTO LURRIE ROAD,TURN RIGHT INTO KERK STREET,TURN LEFT INTO GELDENHUIS STREET R32,PROCEED STRAIGHT INTO BIRCH ROAD,PROCEED STRAIGHT AND JOIN ELMA ROAD,PROCEED STRAIGHT AND JOIN THIRD STREET,TURN RIGHT INTO R23,TURN RIGHT INTO R21,PROCEED STRAIGHT INTO MANDELA DRIVE,TURN LEFT INTO BOSMAN STREET,PROCEED STRAIGHT INTO PRETORIA LONG DISTANCE TAXI RANK DROP OFF AND LOAD,AND RETURN BACK SAME ROUTE TO DAVEYTON TAXI RANK.
- 7.1.1.2 BENONI STATION TAXI RANK (Origin), Polokwane Indian Centre Taxi rank (Destination) -GPEMM(BTA-LD)0137(1000P150023G10198710)BENONI STATION TAXI RANK TO POLOKWANE TAXI RANK FROM BENONI STATION TAXI RANK LOAD,TURN RIGHT INTO LUTON ROAD,TURN LEFT INTO LIVERPOOL STREET,TURN RIGHT INTO HARPUR STREET,TURN LEFT INTO BUNYAN STREET,PROCEED STRAIGHT AND JOIN GREAT NORTH,TURN RIGHT INTO HIGH ROAD,PROCEED STRAIGHT AND JOIN R23,TURN RIGHT INTO R21,OFF RAMP INTO NI NORTH,TURN LEFT INTO R101,PROCEED STRAIGHT AND PASS NABOOMSPRUIT,POTGIETERRUS,PROCEED STRAIGHT WITH R101, PROCEED STRAIGHT INTO POLOKWANE TOWNLANDS,TURN RIGHT INTO POLOKWANE TAXI RANK DROP OFF AND LOAD AND RETURN BACK SAME ROUTE TO BENONI STATION TAXI RANK.
- 7.1.1.2 BENONI STATION TAXI RANK (Origin), Kwamhlanga (Kwamahlanga) (Destination) -GPEMM(BTALD)0101(1000P18201D610198778)FROM BENONI STATION TAXI RANK LOAD,PROCEED STRAIGHT INTO LUTON ROAD,TURN LEFT INTO LIVERPOOL ROAD,TURN RIGHT INTO HARPUR AVENUE,TURN RIGHT INTO VOORTREKKER STREET,TURN LEFT INTO RANGEVIEW ROAD,PROCEED STRAIGHT AND JOIN SNAKE ROAD,PROCEED STRAIGHT AND JOIN PRETORIA ROAD,PROCEED STRAIGHT AND JOIN R25,BAPSFONTEIN ROAD,TURN LEFT INTO R568,PROCEED STRAIGHT INTO EKANGALA DROP OFF ALONG THE ROUTE,PROCEED STRAIGHT INTO KWAMHLANGA DROP OFF ALONG THE ROUTE, PROCEED STRAIGHT AND TURN RIGHT INTO KWA MHLANGA TAXI RANK DROP OFF AND LOAD AND RETURN BACK SAME ROUTE TO BENONI STATION TAXI RANK.
- 7.1.1.2 Daveyton Central (Daveyton Central) (Origin), Bushbuckridge (Bushbuckridge Rural) (Destination) -GPEMM(BTALD)0144(1000P8820AMP10198781)FROM DAVEYTON CBD TAXI RANK LOAD ,TURN RIGHT INTO EISELEN STREET,PROCEED STRAIGHT AND JOIN HEALD STREET, TURN RIGHT INTO KINGSWAY STREET, TURN LEFT INTO PAUL KRUGER ROAD R51, TURN LEFT INTO N12 WITBANK, PROCEED STRAIGHT AND JOIN N4,TURN LEFT INTO R40 WHITE RIVER,DROP OFF ALONG THE ROUTE,PROCEED STRAIGHT WITH R40 TO HAZYVIEW DROP OFF,PROCEED STRAIGHT INTO PAULIAN DRO OFF,PROCEED STRAIGHT WITH R40 TO BUSHBUCKRIDGE TAXI RANK DROP OFF AND LOAD AND RETURN BACK SAME ROUTE TO DAVEYTON CBD TAXI RANK.
- 7.1.1.2 BENONI STATION TAXI RANK (Origin), Jane Furse Taxi rank(Ngwaritsi) (Destination) -GPEMM(BTALD)0143(1000P15000ZM10198782)FROM BENONI STATION RAXI RANK LOAD TURN LEFT INOT LUTON ROAD TURN RIGHT INTO LIVERPOOL ROAD TURN LEFT IOHARPUR STREET TURN RIGHT INO VOORTREEKEER TURN LEFT IO SNAKE ROAD PROCEED STRAIGHT ADNJOIN PRETORIA ROAD PROCEED STRAIGHT INO BAPSFONTEIN R25 PROCEED STRAIGHT INTO BRONKHORSTSPRUIT PROCEES INO

DENNILTON PROCEED STRAIGHT INO GROBLESDAL PROCEED INTO STRAIGHT INO MOTETEMA PROCEED STRAIGHT INO TEFELKOP PROCEED STRAIGHT INTO MOSTERLOOS PROCEED STRAIGHT INO VLEISBOOM (MALAITA) PROCEED STRAIGHT INO NEBO PROCEED STRAIGHT INO GLENCOWIE PROCEED STRAIGHT INTO JANE FURSE TAXI RANK DROP OFF AND LOAD AND RETURN BACK SME ROUTE TO BENONI STATION TAXI RANK. KRUGER ROAD R51 TURN LEFT INTO N12 WITBANK PROCEED STRAIGHT AND JOIN N4 TURN LEFT INTO R40 WHIT RIVER DROP OFF ALONG THE ROUTE PROCEED STRAIGHT WITH R40 TO HAZYVIEW DROP OFF PROCEED STRAIGHT INO PAULIAN DROP OFF PROCEED STRAIGHT WITH R40 TO RETURN BACK SAME ROUTE TO DAVEYTON CBD TAXI RANK.

- 7.1.1.3 Daveyton Central (Daveyton Central) (Origin), Burgersfort Taxi Rank (Destination) -GPEMM(BTALD)0147(1000P85000ZA10198850)FROM DAVEYTON CBD TAXI RANK LOAD ,TURN RIGHT INTO EISELEN STREET,PROCEED STRAIGHT AND JOIN HEALD STREET, TURN RIGHT INTO KINGSWAY STREET, TURN LEFT INTO PAUL KRUGER ROAD R51, TURN LEFT INTO N12 WITBANK, PROCEED STRAIGHT AND JOIN N4,PROCEED STRAIGHT AND PASS TOLL GATE,TURN LEFT INTO VAN DYKSDRIFT,TURN RIGHT INTO HOSPITAL ROAD,PROCEED STRAIGHT INTO CHURCH STREET,TURN RIGHT INTO COWAN NTULI STREET,TURN LEFT INTO MEYER STREET,PROCEED STRAIGHT INTO R555,PROCEED STRAIGHT AND PASS STEELPOORT, TURN RIGHT INTO R555,TURN LEFT INTO BURGESFORT TAXI RANK DROP OFF AND LOAD AND RETURN BACK SAME ROUTE TO DAVEYTON CBD TAXI RANK.
- 7.1.1.3 DAVEYTON MAIN TAXI RANK (Origin), DUNSWART STATION TAXI RANK (Destination) -GPEMMBTA0112(1000XP1000P800050972)FROM DAVEYTON MAIN TAXI RANK LOAD,PROCEED STRAIGHT INTO EISELEN STREET,PROCEED STRAIGHT AND JOIN HEALD STREET,PROCEED STRAIGHT INTO DAVEYTON ROAD,TURN RIGHT INTO NEW MODDER ROAD,PROCEED STRAIGHT AND JOIN AMPHILL AVENUE,PROCEED STRAIGHT AND JOIN MAIN REEF ROAD,TURN LEFT INTO COMMISSIONER STREET,TURN RIGHT INTO DUNSWART TAXI RANK DROP OFF AND LOAD AND RETURN BACK SAME ROUTE TO DAVEYTON MAIN TAXI RANK.
- 7.1.1.3 BARCELONA TAXI RANK (Origin), DUNSWART STATION TAXI RANK (Destination) -GPEMMBTA0111(1000P81000J100050971)FROM BARCELONA TAXI RANK LOAD, PROCEED STRAIGHT INTO ETWATWA WEST TAXI RANK LOAD,PROCEED STRAIGHT INTO KOPIE MOTEBANG AVENUE,TURN RIGHT INTO HOLLFONTEIN ROAD,TURN RIGHT INTO N12,OFF RAMP INTO ATLAS ROAD, TURN RIGHT INTO COMMISIONER STREET,PROCEED STRAIGHT INTO DUNSWARD STATION TAXI RANK DROP OFF AND LOAD AND RETURN BACK SAME ROUTE TO BARCELONA TAXI RANK.
- 7.1.1.3 ETWATWA EAST LASVEGAS TAXI RANK (Origin), BENONI TRAFFIC CIRCLE CORNER OF LIVERPOOL, BIRNMINGHAM & READING STREET (Destination) - GPEMMBTA0116(1000P81000XP00050977)FROM ETWATWA EAST LASVEGAS TAXI RANK LOAD,INTO EISELEN STREET,PROCEED STRAIGHT AND TURN RIGHT INTO MADIKIZELA STREET,TURN RIGHT INTO HOLLFONTEIN PROCEED STRAIGHT AND JOIN N12, OFF RAMP INTO SNAKE ROAD TURN RIGHT INTO NEW MODDER ROAD,PROCEED STRAIGHT AND JOIN AMPHILL ROAD DROP OFF AND LOAD, TURN LEFT INTO TOM JONES STREET DROP OFF AND LOAD,TURN RIGHT INTO HAPUR AVENUE DROP OFF AND LOAD, TURN LEFT INTO LIVERPOOL ROAD,TURN RIGHT INTO LURTON ROAD DROP OFF AND LOAD,TURN LEFT INTO BIRMINGHAM ROAD DROP OFF AND LOAD,PROCEED STRAIGHT INTO TRAFFIC CIRCLE AT BIRMINGHAM,LIVERPOOL AND READING DROP OFF AND LOAD AND RETURN BACK SAME ROUTE TO ETWATWA EAST LASVEGAS TAXI RANK.
- 7.1.1.3 DAVEYTON MAIN TAXI RANK (Origin), NORTHMEAD TAXI RANK (Destination) -GPEMMBTA0131(1205LB1000P500050976)FROM DAVEYTON TAXI RANK LOAD, PROCEED STRAIGHT INTO TURTON STREET, PROCEED STRAIGHT INTO LURRIE ROAD, TURN LEFT INTO KERK STREET, TURN LEFT INTO R51, TURN RIGHT INTO PUTFONTEIN ROAD, TURN RIGHT INTO N12, OFF RAMP INTO SNAKE ROAD, TURN RIGHT INTO PRETORIA ROAD, TURN LEFT INTO ELEVENTH STREET, TURN RIGHT INTO O'LERRYMEIL STREET, PROCEED STRAIGHT INTO STOCKROSS STREET, PROCEED STRAIGHT AND JOIN HANNEKOM STREET, PROCEED STRAIGHT INTO WEBB STREET DROP OFF AND LOAD, TURN RIGHT INTO GREAT NBORTH ROAD DROP OFF AND LOAD, TURN LEFT INTO HOSPITAL ROAD DROP OFF AND LOAD, TURN LEFT INTO NORTHMEAD TAXI RANK DROP OFF AND LOAD AND RETURN BACK SAME ROUTE TO DAVEYTON TAXI RANK.
- 7.1.1.3 BENONI STATION TAXI RANK (Origin), DAVEYTON MAIN TAXI RANK (Destination) -GPEMMBTA0113(1000XP1001FJ10050974)FROM BENONI STATION TAXI RANK LOAD, TURN LEFT INTO LIVERPOOL ROAD, TURN RIGHT INTO HARPER AVENUE, TURN RIGHT INTO VOORTREKKER STREET, TURN LEFT INTO SNAKE ROAD, TURN RIGHT INTO MAIN REEF ROAD, TURN LEFT INTO DAVEYTON ROAD, PROCEED STRAIGHT AND JOIN HEALD STREET, PROCEED STRAIGHT INTO PHASWANE STREET DROP OFF AND LOAD, PROCEED STRAIGHT INTO NGOMANE STREET DROP OFF AND LOAD, PROCEED STRAIGHT INTO DUNGENI STREET DROP OFF AND LOAD, PROCEED STRAIGHT INTO SHOKO STREET DROP OFF AND LOAD, PROCEED STRAIGHT INTO MOCKE STREET DROP OFF AND LOAD, PROCEED STRAIGHT INTO STREET DROP OFF AND LOAD, PROCEED STRAIGHT INTO SHOKO STREET DROP OFF AND LOAD, PROCEED STRAIGHT INTO MOCKE STREET DROP OFF AND LOAD, PROCEED STRAIGHT INTO RAMZA STREET DROP OFF AND LOAD, PROCEED STRAIGHT INTO ITHONGA STREET DROP OFF AND LOAD, PROCEED STRAIGHT INTO ISIGALO STREET DROP OFF AND LOAD, PROCEED STRAIGHT INTO GUMEDE STREET DROP OFF AND LOAD, PROCEED STRAIGHT INTO TURTON STREET DROP OFF AND LOAD, PROCEED STRAIGHT INTO MOLOKO STREET DROP OFF AND LOAD, PROCEED STRAIGHT INTO BUNGEN STREET DROP OFF AND LOAD, PROCEED STRAIGHT INTO MOLOKO STREET DROP OFF AND LOAD, PROCEED STRAIGHT INTO BUNGEN STREET DROP OFF AND

LOAD, TURN LEFT INTO SEYISO STREET, TURN RIGHT INTO MOLOKO STREET, TURN RIGHT INTO INAMA STREET, TURN LEFT INTO EISELEN STREET, PROCEED STRAIGHT INTO DAVEYTON MAIN TAXI RANK DROP OFF AND LOAD AND RETURN BACK SAME ROUTE TO BENONI STATION TAXI RANK.

- 7.1.1.3 BENONI MARKET TAXI RANK (Origin), MAMKELI STREET TEMPORARY ALLOCATED TAXI RANK (WATTVILLE) (Destination) - GPEMMBTA0115(1000XP1000P100050973)FROM BENONI MARKET TAXI RANK LOAD, TURN RIGHT INTO LURTON ROAD, TURN LEFT INTO BIRMINGHAM ROAD, TURN RIGHT INTO READING ROAD, PROCEED STRAIGHT AND JOIN MABUYA STREET DROP OFF AND LOAD, TURN LEFT INTO DUBE STREET DROP OFF AND LOAD, PROCEED STRAIGHT AND TURN RIGHT INTO XABA STREET DROP OFF AND LOAD, PROCEED STRAIGHT INTO MAMKELI STREET DROP OFF AND LOAD AND RETURN BACK SAME ROUTE TO BENONI MARKET TAXI RANK.
- 7.1.1.3 LAKESIDE TAXI RANK (Lake Side Mall) (Origin), SEYISO & EISELEN STREET TEMPORARY ALLOCATED TAXI RANK (DAVEYTON) (Destination) - GPEMMBTA0103A3(1000P21000P800051269)FROM TEMPORARY ALLOCATED TAXI RANK NEXT TO LAKESIDE MALL IN BENONI LOAD,TURN LEFT INTO VOORTREKKER STREET,TURN LEFT INTO KEMPSTON STREET,TURN RIGHT INTO WILLSTEAD STREET,TURN LEFT INTO PRINCESS STREET,PROCEED STRAIGHT AND JOIN NEW MODDER ROAD,TURN LEFT INTO DAVEYTON ROAD,PROCEED STRAIGHT INTO HEALD STREET DROP OFF AND LOAD,TURN LEFT INTO NGOMANI STREET DROP OFF AND LOAD,TUN RIGHT INTO SIGALO STREET DROP OFF AND LOAD,TURN RIGHT INTI GIJA STREET DROP-OFF AND LOAD,PROCEED STRAIGHT INTO HLAKWANE STREET DROP OFF AND LOAD,PROCEED STRAIGHT INTO STREET DROP-OFF AND LOAD,PROCEED STRAIGHT INTO BISELEN DROP OFF AND LOAD,PROCEED STRAIGHT INTO SEYISO AND EISELEN STREET TEMPORARY ALLCATED TAXI RANK DROP OFF AND LOAD AND RETURN BACK SAME ROUTE TO LAKESIDE MALL TAXI RANK(BENONI).
- 7.1.1.3 SEYISO & EISELEN STREET TEMPORARY ALLOCATED TAXI RANK (DAVEYTON) (Origin), BENONI TRAFFIC CIRCLE CORNER OF LIVERPOOL, BIRNMINGHAM & READING STREET (Destination) GPEMMBTA0104(1000P81000XP00051273)FROM SEYISO & EISELEN TEMPORARY ALLOCATED TAXI RANK LOAD, TURN RIGHT INTO MOCKE STREET, TURN RIGHT5 INTO EISELEN STREET, PROCEED STRAIGHT INTO HEALD STREET, PROCEED STRAIGHT INTO DAVEYTON ROAD, TURN RIGHT INTO NEW MODDER ROAD, TURN RIGHT INTO AMPHILL AVENUE DROP OFF AND LOAD ALONG THE ROUTE, PROCEED STRAIGHT INTO KIMBOLTON ROAD DROP OFF ANHD LOAD ALONG THE ROUTE, PROCEED STRAIGHT INTO LUVERPOOL ROAD, TURN RIGHT INTO LUTON ROAD DROP OFF AND LOAD ALONG THE ROUTE, PROCEED STRAIGHT INTO LIVERPOOL ROAD, TURN RIGHT INTO LUTON ROAD DROP OFF AND LOAD ALONG THE ROUTE, PROCEED STRAIGHT AND TURN LEFT INTO BIRMINGHAM ROAD DROP OFF AND LOAD ALONG THE ROUTE PROCEED STRAIGHT AND TURN LEFT INTO BIRMINGHAM ROAD DROP OFF AND LOAD ALONG THE ROUTE DESTRAIGHT INTO TRAFRIC CIRCLE CORNER OF LIVERPOOL, BIRMINGHSAM AND READING STREET DROP OFF AND LOAD AND RETRUN BACK SAME ROUTE TO SEYISO & EISELEN TEMPORARY ALLOCATED TAXI RANK. ORIGIN & DESTINATION VISA VERSA???????
- 7.1.1.3 BARCELONA TAXI RANK & ETWATWA WEST TAXI RANK (Origin), HOSPITAL ROAD TAXI RANK (FARAMEYER) (Destination) - GPEMMBTA0105A1(1000PD1000KP00051275)FROM BARCELONA TAXI RANK LOAD,PROCEED STRAIGHT INTO ETWATWA WEST TAXI RANK LOAD,PROCEED STRAIGHT INTO KOPIE MOTEBANG AVENUE,TURN RIGHT INTO HOLLFONTEIN ROAD,TURN RIGHT INTO N12,OFF RAMP INTO TOM JONES,TURN RIGHT INTO GREAT NORTH ROAD,TURN LEFT INTO MAIN STREET,TURN RIGHT INTO BAYLEY STREET,PROCEED STRAIGHT INTO SOUTHY STREET,PROCEED STRAIGHT INTO KEI ROAD,TURN LEFT INTO HOSPITAL ROAD TAXI RANK DROP OFF AND LOAD AND RETURN BACK SAME ROUTE TO THWATHWA EAST LASVEGAS TAXI RANK.

| 1) AOGPGP0119493 2) DW MPANZA 6008235460083 5 | 3) 160 MAVIMBELA SECTION, KATLEHONG, KATLEHONG, 1431 ZAMOKUHLE LONG DISTANCE TAXI ASSOCIATION |
|--|---|
| 4) not available New OL | 5) 1 x 14 (Seating) |
| 6) | Gazette Number: EKU - New OL Exp 05 (04 Jul 2016) |
| 7.1.) Proposed List of Routes | |
| 7.1.1.) Minibus taxi-type service | |
| 7.1.1.1. GERMISTON MAIN TAXI RANK (Origin), Vrede (Vrede) (Destination) - GPEMM(ZALDTA)2915(1001MM7203CH10178310)FROM GERMISTON JOIN PLANTION STREET TURN RIGHT TO HIGH ROAD TURN LEFT TO JACK STREET PROCEED STRAIGHT TO RIFINERY ROAD | |

STREET PROCEED STRAIGHT TO RIFINERY ROAD JOIN N2 HIGH WAY AND OFFRAMP TO N3, PROCEED AND TURN LEFT INTO R26 VILLIEARS, TURN INTO R103, PROCEED AND TURN LEFT INTO R543,TURN RIGHT INTO VREDE MAIN TAXI RANK. RETURN BACK USING THE SAME ROUTE.

7.1.1.2. GERMISTON MAIN TAXI RANK (Origin), Vryheid Taxi Rank (Destination) -

GPEMM(ZALDTA)2912(1001MM2001A410178308)FROM GERMISTON JOIN PLANTION STREET TURN RIGHT TO HIGH ROAD TURN LEFT TO JACK STREET PROCEED STRAIGHT TO RIFINERY ROAD JOIN N2 HIGH WAY AND OFFRAMP TO N3, OFF-RAMP AND TURN LEFT INTO R23 HEIDELBERG ROAD, TURN LEFT INTO PINAAR STREET,TURN RIGHT INTO JOUBERT STREET,PROCEED TO LAINGSNEK STREET PROCEED ASTRAIGHT INTO VOLKRUST ROAD,TURN LEFT INTO R34,TURN LEFT INTO R33,PROCEED AND ENTER VRYHEID MAIN TAXI RANK. RETURN BACK USING THE SAME ROUTE.

7.1.1.3. GERMISTON MAIN TAXI RANK (Origin), Ladysmith Taxi Rank (Destination) -GPEMM(ZALDTA)2911(1001MM2001A210178306)FROM GERMISTON JOIN PLANTATION STREET TURN RIGHT TO HIGH ROAD STREET, TURN RIHT INTO DEVILLIERS STREET, TURN LEFT INTO HARRISON STREET, TURN LEFT IN BREE STREET, TURN RIGHT LEFT IN TO END STREET, TURN RIGHT INTO ROCKY STREET ,TURN RIGHT INTO SIVEWRITE AVENUE, TURN LEFT INTO M2 EAST, TURN LEFT INTO N3, PROCEED WITH N3, TURN LEFT INTO ILLING ROAD, PROCEED TO LADYSMITH TOWN, PROCEED STRAIGHT INTO LADYSMITH SIZWE MAIN TAXI RANK DROP OFF AND LOAD. RETURN BACK USING THE SAME ROUTE **B. FROM GERMISTON JOIN PLATION STREET** TURN RIGHT TO HIGH ROAD TURN LEFT TO JACK STREET PROCEED STRAIGHT TO REFINERY ROAD JOIN N2 HIGH WAY AND OFFRAMP TO N3, TURN LEFT INTO ILLING ROAD, PROCEED TO LADYSMITH TOWN, PROCEED STRAIGHT INOT LADYSMITH SIZWE MAIN TAXI RANK DROP OFF AND LOAD. RETURN BACK USING THE SAME ROUTE.

7.1.1.4. GERMISTON STATION MAIN TAXI RANK (Origin), Pietermaritzburg Taxi Rank (Destination) -GPEMM(ZALDTA)2909(1001N320018310178302)FROM GERMISTON JOIN PLANTATION STREET TURN RIGHT TO HIGH ROAD TURN LEFT TO JACK STREET PROCEED STRAIGHT TO RIFINERY ROAD JOIN N2 HIGH WAY AND OFFRAMP TO N3,TO PIETRMARIZBURG,PROCEED TO PIETERMARITZBURG, OFF-RAMP AND TURN LEFT INTO CHURCH STREET,TURN RIGHT INTO BOOM STREET,TURN LEFT INTO PIETERMARITZBURG STREET,PROCEED STRAIGHT INTO 48 CHURCH STREET,ENTER PIETERMARITZBURG MAIN TAXI RANK.DROP OFF AND LOAD. RETURN BACK USING THE SAME ROUTE TO JOHANNESBURG PARK CITY TAXI RANK.

- 7.1.1.5. GERMISTON STATION MAIN TAXI RANK (Origin), Volksrust (Volksrust) (Destination) -GPEMM(ZALDTA)2908(1001N38202BV10178300)FROM GERMISTON JOIN PLANTATION STREET TURN RIGHT TO HIGH ROAD TURN LEFT TO JACK STREET PROCEED STRAIGHT TO RIFINERY ROAD JOIN N2 HIGH WAY AND OFFRAMP TO N3,PROCEED AND JOIN R23,TURN INTO PINAAR STREET,PROCEED AND TURN RIGHT INTO JOUBERT STREET, TURN RIGHT INTO LOUISTRICHART STREET,PROCEED AND ENTER VOLKRUST MAIN TAXI RANK,DROP OFF AND LOAD. RETURN BACK USE THE SAME ROUTE.
- 7.1.1.6. GERMISTON MAIN TAXI RANK (Origin), Durban Taxi Rank (Destination) -GPEMM(ZALDTA)2905A1-INP(1001MM20018410178297)FROM GERMISTON JOIN PLANTATION STREET TURN RIGHT TO HIGH ROAD TURN LEFT TO JACK STREET PROCEED STRAIGHT TO RIFINERY ROAD JOIN N2 HIGH WAY AND OFFRAMP TO N3 TO DURBAN,PROCEED STRAIGHT INTO DURBAN,TURN LEFT INTO ALICE STREET,TURN LEFT INTO ALBERT STREET,PROCEED STRAIGHT INTO MNGENI ROAD,ENTER DURBAN STATION MAIN TAXI RANK,DROP OFF AND LOAD.
- 7.1.1.7. GERMISTON STATION MAIN TAXI RANK (Origin), Nongoma Taxi Rank (Destination) -GPEMM(ZALDTA)2916(1001N320019H10178295)FROM GERMISTON JOIN PLANTION STREET TURN RIGHT TO HIGH ROAD TURN LEFT TO JACK STREET PROCEED STRAIGHT TO RIFINERY ROAD JOIN N2 HIGH WAY AND OFFRAMP TO N3, OFF RAMP AND TURN LEFT INTO R23 HEIDELBURG ROAD, TURN LEFT INTO PINAAR STREET, TURN RIGHT INTOJOUBERT STREET PROCEED TO LAINGSNEK STREET PROCEED STRAIGHT INTO VOLKRUST ROAD TURN LEFT INTO R34, TURN LEFT INTO R33, PROCEED AND

PASS VRYHEID, TURN LEFT INTO R69 TURN RIGHT INTO NONGOMA ROAD PROCEED AND PASS VRYHEID,TURN LEFT INTO R69, TURN RIGHT INTO NONGOMA ROAD PROCEED STRAIGHT AND ENTER NONGOMA MAIN TAXI RANK DROP OFF AND LOAD. RETURN BACK USING THE SAME ROUTE.

7.1.1.8. GERMISTON STATION MAIN TAXI RANK (Origin), Port Shepstone Taxi Rank (Destination) -GPEMM(ZALDTA)2917(1001N320018A10178293)FROM GERMISTON JOIN PLANTION STREET TURN RIGHT TO HIGH ROAD TURN LEFT TO JACK STREET PROCEED STRAIGHT TO RIFINERY ROAD JOIN N2 HIGH WAY AND OFFRAMP TO N3, TURN LEFT TO UMLAZI ROAD, PROCEED AND TURN LEFT INTO N2 SOUTH PROCEED PORTSHEPSTON, TURN LEFT INTO BEZLY STREET PROCEED AND ENTER PORTSHEPSTONE MAIN TAXI RANK. RETURN BACK USING THE SAME ROUTE.

- 7.1.1.9. GERMISTON MAIN TAXI RANK (Origin), MONDLO MAIN TAXI RANK* (Destination) -GPEMM(ZALDTA)3202A(1001MM1001WK10195463)FROM GERMISTON TAXI RANK, LOAD, PROCEED INTO PLANTATION ROAD, TURN RIGHT INTO HIGH ROAD, TURN LEFT INTO PARK STREET, PROCEED AND JOIN JACK STREET, PROCEED AND JOIN M2 WEST, PROCEED AND TURN LEFT INTO N3, PROCEED AND PASS HEIDELBURG, OFFRAMP LEFT INTO R23 TO BALFOUR, PROCEED AND PASS GREYLINGSTAD, PROCEED AND PASS STANDERTON, PROCEED TO PERDEKOP, OFFLOAD, PROCEED TO VOLKRAST, OFFLOAD, PROCEED PASS CHARLESTOWN, PROCEED AND JOIN N11, PROCEED AND TURN LEFT INTO R34, PROCEED TO UITRECHT, OFFLOAD AND LOAD ON RETURN, PROCEED TO BLOOD RIVER,TURN LEFT INTO R33, PROCCEED STRAIGHT INTO KERK STREET, TURN LEFT INTO LANDROST STREET, TURN RIGHT INTO VRYHEID OK 6TAXI RANK OFFLOAD AND LOAD ON RETURN, TURN RIGHT INTO KERK STREET, AND TURN LEFT INTO OOS STREET, TURN RIGHT INTO R34, INTO MONDLO TAXI RANK. DROP OFF AND LOAD, PROCEED AND TURN LEFT INTO P258 ROAD TO MVUNYANE TAXI RANK OFF LOAD AND PROCEED TO LEZA HOSPITAL LUNDI TAXI RANK OFFLOAD AND LOAD, RETURN TO MONDLO TAXI RANK, LOAD AND RETURN BACK THE SAME ROUTE TO GERMISTON TAXI RANK.
- 7.1.1.1 GERMISTON MAIN TAXI RANK (Origin), MONDLO MAIN TAXI RANK* (Destination) -GPEMM(ZALDTA)3202,INP(1001MM1001WK10195409)FROM GERMISTON TAXI RANK, LOAD, PROCEED INTO PLANTATION ROAD, TURN RIGHT INTO HIGH ROAD, TURN LEFT INTO PARK STREET, PROCEED AND JOIN JACK STREET, PROCEED AND JOIN M2 WEST, PROCEED AND TURN LEFT INTO N3, PROCEED AND PASS HEIDELBURG, OFFRAMP LEFT INTO R23 TO BALFOUR, PROCEED AND PASS GREYLINGSTAD, PROCEED AND PASS STANDERTON, PROCEED TO PERDEKOP, OFFLOAD, PROCEED TO VOLKRAST, OFFLOAD, PROCEED PASS CHARLESTOWN, PROCEED AND JOIN N1, PROCEED AND TURN LEFT INTO R34, PROCEED TO UITRECHT, OFFLOAD AND LOAD ON RETURN, PROCEED TO BLOOD RIVER,TURN LEFT INTO R33, PROCCEED STRAIGHT INTO KERK STREET, TURN LEFT INTO LANDROST STREET, TURN RIGHT INTO VRYHEID OK 6TAXI RANK OFFLOAD, TURN RIGHT INTO KERK STREET, AND TURN LEFT INTO OOS STREET, TURN RIGHT INTO R34, INTO MONDLO TAXI RANK OFFLOAD AND LOAD, PROCEED WITH P258 ROAD TO MVUNYANE TAXI RANK, DROP OFF AND LOAD AND RETURN BACK USING THE SAME ROUTE
- 7.1.1.1 GERMISTON MAIN TAXI RANK (Origin), MEMEL ZAMANI MAIN TAXI RANK* (Destination) GPEMM(ZALDTA) 3207(1001MM1001WP10195407)FROM GERMISTON MAIN TAXI RANK, LOAD, PROCEED INTO PLANTATION ROAD, TURN RIGHT INTO HIGH ROAD, TURN LEFT INTO PARK STREET, PROCEED AND JOIN JACK STREET, PROCEED AND JOIN M2 WEST, PROCEED AND TURN LEFT INTO N3,PROCEED ON N3 AND OFFRAMP LEFT INTO R103, PROCEED AND TURN RIGHT INTO R103, PROCEED AND TURN LEFT INTO R34, TURN RIGHT INTO R34, PROCEED AND TURN LEFT INTO VOORTREKKER STREET, TURN LEFT EUFEES STREET, ENTER INTO VILLIARS TAXI RANK OFF LOAD AND LOAD ON RETURN, PROCEED STRAGHT TO MEMEL ZAMANI TAXI RANK, DROP OFF AND LOAD AND RETURN BACK THE SAME ROUTE.
- 7.1.1.1 GERMISTON MAIN TAXI RANK (Origin), Newcastle Taxi Rank (Destination) -GPEMM(ZALDTA)3201INP(1001MM20018Z10195406)FROM GERMISTON TAXI RANK, LOAD, PROCEED INTO PLANTATION ROAD, TURN RIGHT INTO HIGH ROAD, TURN LEFT INTO PARK STREET, PROCEED AND JOIN JACK STREET, PROCEED AND JOIN M2 WEST, PROCEED AND TURN LEFT INTO N3, PROCEED AND PASS HEIDELBURG, OFFRAMP LEFT STANDERTON, PROCEED TO PERDEKOP, OFFLOAD, PROCEED TO VOLKRAST, OFFLOAD, PROCEED TO CHARLESTOWN, OFFLOAD, PROCEED AND OFFRAMP INTO N11, PROCEED AND JOIN ALLEN STREET, TURN RIGHT INTO KERKLAND STREET, PROCEED AND TURN RIGHT INTO VOORTREKKER STREET, PROCEED AND ENTER THE NEWCASTLE MAIN TAXI RANK. DROP OFF AND LOAD, RETURN BACK THE SAME ROUTE.
- 7.1.1.1 GERMISTON MAIN TAXI RANK (Origin), Standerton (Standerton) (Destination) -GPEMM(ZALDTA)3203INP(1001MM8203DN10195404)FROM GERMISTON MAIN TAXI RANK, LOAD, PROCEED INTO PLANTATION ROAD, TURN RIGHT INTO HIGH ROAD, TURN LEFT INTO PARK STREET, PROCEED AND

JOIN JACK STREET, PROCEED AND JOIN M2 WEST, PROCEED AND TURN LEFT INTO N3, PROCEED AND PASS HEIDELBURG, OFFRAMP LEFT INTO R23 TO BALFOUR, PROCEED AND PASS GREYLINGSTAD, PROCEED TO STANDERTON AND ENTER THE STANDERTON MAIN TAXI RANK. DROP OFF AND LOAD AND RETURN BACK THE SAME ROUTE

- 7.1.1.1 GERMISTON MAIN TAXI RANK (Origin), Durban Taxi Rank (Warwick Avenue) (Destination) -GPEMM(ZALDTA)3205INP(1001MM20019810195403)FROM GERMISTON MAIN TAXI RANK. LOAD. PROCEED INTO PLANTATION ROAD, TURN RIGHT INTO HIGH ROAD, TURN LEFT INTO PARK STREET, PROCEED AND JOIN JACK STREET, PROCEED AND JOIN M2 WEST, PROCEED AND TURN LEFT AND JOIN N3, PASS HEIDELBURG, PASS VILLIERS, PASS WARDEN, PASS HARRYSMITH, OFFRAMP INTO R103, PROCEED STRAIGHT INTO HARYSMITH ROAD, AND TURN LEFT INTO POORT STREET, PROCEED STRAIGHT AND JOIN ALEXANDER STREET, AND TURN RIGHT INTO LYELL STREET, INTO LADYSMITH MAIN TAXI RANK DROP OFF, PROCEED STRAIGHT INTO SHORT STREET AND TURN LEFT INTO N11/R103 PROCEED STRAIGHT AND PASS COLENZO ,PROCEED STRAIGHT INTO R74, AND TURN LEFT INTO R103, PROCEED STRAIGHT INTO HARDING STREET AND TURN RIGHT INTO ALEXANDER STREET INTO ESCOURT MAIN TAXI RANK DROP OFF, JOIN ALEXANDER AND TURN RIGHT TO JOIN HARDING STREET, AND TURN RIGHT INTO RORNES STREET, TURN LEFT AND JOIN N3, AND PASS MOOI RIVER, AND OFF RAMP AND TURN RIGHT INTO CHURCH STREET AND TURN RIGHT INTO EAST STREET PROCEED STRAIGHT INTO BOOM STREET, INTO PIETERMARITZBURG TAXI RANK DROP OFF, TURN LEFT INTO PINE STREET, TURN RIGHT INTO PETER KERKHHOOFF STREET, AND TURN RIGHT INTO BOSHOF STREET, PROCEED STRAIGHT INTO NEW ENGLAND STREET, AND TURN RIGHT AND JOIN N3, OFF RAMP AND JOIN RICHMOND ROAD, PROCEED STRAIGHT INTO OLD MAIN STREET AND TURN RIGHT INTO ANDERSON STREET INTO PINE TOWN TAXI DROP OFF AND LOAD PROCEED STRAIGHT AND TURN LEFT INTO OLD MAIN STREET, TURN LEFT AND JOIN N3, OFF RAMP AT BEREA ROAD, PROCEED STRAIGHT INTO ALICE STREET, INTO DURBAN MARKET TAXI RANK, DROP OFF AND LOAD AND RETURN BACK THE SAME ROUTE.
- 7.1.1.1 GERMISTON MAIN TAXI RANK (Origin), Balfour (Balfour) (Destination) -GPEMM(ZALDTA)3206INP(1001MM8203DA10195401)FROM GERMISTON MIAN TAXI RANK, LOAD, , PROCEED INTO PLANTATION ROAD, TURN RIGHT INTO HIGH ROAD, TURN LEFT INTO PARK STREET, PROCEED AND JOIN JACK STREET, PROCEED AND JOIN M2 WEST, PROCEED AND TURN LEFT INTO N3, PROCEED AND PASS HEIDELBURG, OFFRAMP LEFT INTO R23, PROCEED TO BALFOUR MAIN TAXI RANK. DROP OFF. DROP OFF AND LOAD AND RETURN BACK THE SAME ROUTE
- 7.1.1.1 GERMISTON MAIN TAXI RANK (Origin), Newcastle Taxi Rank (Destination) -GPEMM(ZALDTA)2910(1001MM20018Z10178303)FROM GERMISTON JOIN PLANTATION STREET TURN RIGHT TO HIGH ROAD TURN LEFT TO JACK STREET PROCEED STRAIGHT TO RIFINERY ROAD JOIN N2 HIGH WAY AND OFFRAMP TO N3,TURN LEFT INTO R23 IN HEIDLEBURG,PROCEED STRAIGHT AND TURN LEFT INTO DAN MINAAR STREET, TURN RIGHT INTO JOUBERT STREET PROCEED STRAIGHT INTO LANGSNEK STREET,PROCEED STRAIGHT INTO VOLKRUST ROAD,PROCEED INTO NEWCASTLE TOWN,TURN RIGHT INTO MURICHSON STREET,TURN RIGHT INTO VOORTREKKER STREET,PROCEED AND ENTER NEWCASTLE SIZWE MAIN TAXI RANK, DROP OFF AND LOAD. RETURN BACK USING THE SAME ROUTE TO JOHANNESBURG PARK CITY MAIN TAXI RANK

| 1) AOGPGP0119495 2) SMP NGWENYA 6407175686089 | 3) 321 MDAKANE STREET, KWA-THEMA, SPRINGS, |
|--|--|
| 1 | 1575 SPRINGS TAXI ASSOCIATION |
| 4) not available New OL6) | 5) 1 x 15 (Seating) Gazette Number: EKU - New OL Exp 05 (04 Jul 2016) |

- 7.1.) Proposed List of Routes
- 7.1.1.) Minibus taxi-type service
- 7.1.1.1. SPRINGS MAIN TAXI RANK (Origin), BENONI STATION TAXI RANK (Destination) -GPEMM(STA)2207(1001OG1000P100056013)FROM SPRINGS MAIN TAXI RANK LOAD, TURN LEFT INTO FIRST STREET, TURN RIGHT INTO FIRST AVENUE, TURN LEFT INTO FOURTH AVENUE, TURN RIGHT INTO PAUL KRUGER ROAD, TURN LEFT INTO MAIN REEF ROAD R29, TURN LEFT INTO RANGE VIEW ROAD, TURN RIGHT INTO VOORTREKKEER ROAD, TURN LEFT INTO UPPER AVENUE, TURN LEFT INTO LIVERPOOL ROAD, TURN RIGHT INTO LUTON ROAD, PROCEED STRAIGHT INTO BENONI STATION TAXI RANK DROP OFF AND LOAD AND RETURN BACK SAME ROUTE TO SPRINGS MAIN TAXI RANK.
- 7.1.1.2. SPRINGS MAIN TAXI RANK (Origin), BENONI STATION TAXI RANK (Destination) -GPEMM(STA)2207.A1(1001OG1000P100056014)FROM SPRINGS MAIN TAXI RANK LOAD,TURN LEFT INTO FIRST STREET, TURN RIGHT INTO FIRST AVENUE, TURN LEFT INTO FOURTH AVENUE, TURN RIGHT INTO PAUL KRUGER ROAD, TURN LEFT INTO MAIN REEF ROAD R29, TURN LEFT INTO RANGE VIEW ROAD, TURN RIGHT INTO VOORTREKKER ROAD, TURN RIGHT INTO LAKESIDE MALL TAXI RANK DROP OFF, TURN LEFT INTO VOORTREKKER STREET, PROCEED STRAIGHT INTO AMPTHILL STREET, TURN RIGHT INTO HARPUR STREET,

TURN LEFT INTO LIVERPOOL STREET, TURN RIGHT INTO LUTON STREET, INTO BENONI STATION TAXI RANK DROP OFF.

RETURN ROUTE: FROM TAXI RANK TURN LEFT INTO LUTON STREET, TURNLEFT INTO LIVERPOOL STREET, TURN RIGHT INTO HARPUR STREET, TURN RIGHT INTO RANGE VIEW ROAD, TURN LEFT INTO RANGE VIEW ROAD, TURN RIGHT INTO MAIN REEF ROAD AND RETURN BACK SAME ROUTE TO SPRINGS MAIN TAXI RANK.

- 7.1.1.3. SPRINGS MAIN TAXI RANK (Origin), JOHANNESBURG PARK CITY MAIN TAXI RANK (Destination) -GPEMM(STA)2211(1001OG1001S010056015)FROM SPRINGS MAIN TAXI RANK LOAD, TURN RIGHT INTO FIRST STREET RIGHT, TURN RIGHT INTO MAIN REEF ROAD, TURN LEFT INTO PLANTATION ROAD, TURN RIGHT INTO WEST ROAD R554, TURN LEFT INTO TONK METER ROAD, TURN RIGHT INTO N17, PROCEED STRAIGHT AND OFF RAMP INTO WEMMER PAN ROAD, TURN LEFT INTO FRINNEL ROAD, TURN RIGHT INTO ROSSETTENVILLE ROAD, PROCEED STRAIGHT AND JOIN VON WILLIEGH, TURN RIGHT INTO KLEIN STREET, TURN LEFT INTO PLEIN STREET, TURN LEFT INTO PLEIN STREET, TURN RIGHT INTO RISSIK STREET, TURN RIGHT INTO DE VILLERS STREET, TURN LEFT INTO WANDERERS STREET, TURN LEFT INTO JOHANNEBURG PARK CITY TAXI RANK DROP OFF AND LOAD AND RETURN BACK SAME ROUTE TO SPRINGS MAIN TAXI RANK.
- 7.1.1.4. SPRINGS MAIN TAXI RANK (Origin), LAS VEGAS TAXI RANK (ETWATWA) (Destination) -GPEMM(STA)2215(1001OG1001K800056016)FROM SPRINGS MAIN TAXI RANK LOAD, TURN LEFT INTO FIRST STREET, TURN RIGHT TO FIRST AVENUE, TURN LEFT INTO SECOND STREET, TURN RIGHT WELGEDAGT ROAD (R555,) TURN RIGHT INTO N12 WITBANK ROAD, PROCEED STRAIGHT AND JOIN HOLLFONTEIN ROAD, TURN LEFT INTO EISELEN STREET, PROCEED STRAIGHT UNTIL LASVEGAS TEMPORARY ALLOCATED TAXI RANK DROP OFF AND LOAD AND RETURN BACK SAME ROUTE TO SPRINGS MAIN TAXI RANK.
- 7.1.1.5. SPRINGS MAIN TAXI RANK (Origin), BRAKPAN TAXI RANK (Destination) -GPEMM(STA)2216(1001OG10010700056017)FROM SPRINGS MAIN TAXI RANK LOAD, TURN RIGHT AT FIRST STREET, TURN RIGHT AT MAIN REEF ROAD DROP OFF AND LOAD, PROCEED STRAIGHT INTO TRAFFIC CIRCLE AND JOIN OLYMPIA, TURN RIGHT INTO PRICE GEORGE STREET M46, TURN LEFT INTO THOMAS STREET, TURN RIGHT INTO TWEEDY STREET, PROCEED STRAIGHT AND JOIN STATION ROAD INTO BRAKPAN STATION TAXI RANK DROP OFF AND LOAD AND RETURN BACK SAME ROUTE TO SPRINGS MAIN TAXI RANK.
- 7.1.1.6. MAJOLA TAXI RANK(KWA THEMA) (Origin), NATALSPRUIT HOSPITAL TAXI RANK IN KATLEHONG (Destination) -GPEMM(STA)2218(10000L1001L500056018)FROM MAJOLA TAXI RANK LOAD, TURN LEFT INTO MAJOLA STREET, TURN LEFT INTO THEMA ROAD, TURN LEFT INTO WEST ROAD, PROCEED STRAIGHT AND JOIN ALBERTON ROAD, TURN LEFT INTO TSWELOPELE, TURN RIGHT INTO KGOTSO PROCEED STRAIGHT AND TURN LEFT INTO NATALSPRUIT HOSPITAL TAXI RANK DROP OFF AND LOAD AND RETURN BACK SAME ROUTE TO SPRINGS MAIN TAXI RANK.
- 7.1.1.7. SPRINGS MAIN TAXI RANK (Origin), DAVEYTON MAIN TAXI RANK (Destination) -GPEMM(STA)2219(1001OG1001K000056019)FROM SPRINGS MAIN TAXI RANK LOAD, TURN LEFT INTO FIRST STREET, TURN RIGHT TO FIRST AVENUE, TURN LEFT INTO FOURTH AVENUE, TURN RIGHT INTO PAUL KRUGER ROAD, TURN RIGHT INTO HEILD STREET, TURN LEFT INTO EISELEN STREET, DROP OFF, PROCEED STRAIGHT INTO DAVEYTON TAXI RANK DROP OFF AND LOAD AND RETURN BACK SAME ROUTE TO SPRINGS MAIN TAXI RANK.
- 7.1.1.8. SPRINGS MAIN TAXI RANK (Origin), IMPUMELELO ROAD TEMPORARY ALLOCATED TAXI RANK(DEVON) (Destination) - GPEMM(STA)2221(1001OG1001VA00056020)FROM SPRINGS MAIN TAXI RANK LOAD, TURN LEFT INTO FIRST STREET, TURN RIGHT INTO FIRST AVENUE, PROCEED AND JOIN 3RD STREET, TUTRN LEFT ITNO ERMELO ROAD R29, PROCEED STRAIGHT AND PASS ENDICOTT DROP OFF AND LOAD, PROCEED STRAIGHT AND PASS DEVON DROP OFF AND LOAD AND RETURN BACK SAME ROUTE TO SPRINGS MAIN TAXI RANK.
- 7.1.1.9. SPRINGS MAIN TAXI RANK (Origin), NKOSI MAJOLA STREET (KWA THEMA) (Destination) -GPEMM(STA)2222(1001OG1001VB00056021)FROM SPRINGS MAIN TAXI RANK LOAD, TURN RIGHT AT FIRST STREET, TURN RIGHT AT MAIN REEF ROAD DROP OFF AND LOAD, PROCEED STRAIGHT AND TURN LEFT INTO PLANTATION ROAD DROP OFF AND LOAD, TURN RIGHT INTO WEST ROAD DROP OFF AND LOAD, TURN LEFT INTO THEMA ROAD DROP OFF AND LOAD, TURN LEFT INTO JOB MASEKO DROP OFF AND LOAD, TURN RIGHT INTO NKOSI STREET DROP OFF AND LOAD, TURN LEFT INTO THEMA ROAD DROP OFF AND LOAD, TURN RIGHT INTO MAJOLA STREET DROP OFF AND LOAD, TURN LEFT INTO THEMA ROAD DROP OFF AND LOAD, TURN LEFT INTO MAJOLA STREET DROP OFF AND LOAD, TURN LEFT INTO KGASOANE STREET, DROP OFF AND LOAD, TURN RIGHT AT HLABANE DROP OFF AND LOAD, TURN LEFT INTO SHABANGU STREET DROP OFF AND LOAD, TURN LEFT INTO NKOSI STREET DROP OFF AND LOAD, TURN RIGHT INTO JOB MASEKO DROP OFF AND LOAD, TURN LEFT INTO NKOSI STREET DROP OFF AND LOAD, TURN RIGHT INTO JOB MASEKO DROP OFF AND LOAD, TURN LEFT INTO THEMA ROAD DROP OFF AND LOAD, TURN RIGHT INTO JOB MASEKO DROP OFF AND LOAD, TURN LEFT INTO VLAKFONTEIN ROAD, DROP OFF AND LOAD, TURN RIGHT INTO SPRINGS WEST ROAD DROP OFF AND LOAD, TURN LEFT INTO INDUSTRY ROAD DROP OFF AND LOAD, TURN RIGHT INTO SOUTH MAIN REEF ROAD DROP OFF AND LOAD, TURN LEFT INTO FIRST STREET DROP OFF AND LOAD, TURN SMAIN TAXI RANK DROP OFF AND LOAD.
- 7.1.1.1 SPRINGS MAIN TAXI RANK (Origin), KGASOANE STREET (KWA THEMA) (Destination) -GPEMM(STA)2222.A1(1001OG1001VC00056022)FROM SPRINGS MAIN TAXI RANK LOAD,TURN RIGHT AT FIRST STREET,TURN RIGHT AT MAIN REEF ROAD DROP OFF AND LOAD,PROCEED STRAIGHT AND TURN LEFT INTO

PLANTATION ROAD DROP OFF AND LOAD, TURN RIGHT INTO WEST ROAD DROP OFF AND LOAD, TURN LEFT INTO THEMA ROAD DROP OFF AND LOAD, TURN LEFT INTO JOB MASEKO DROP OFF AND LOAD, TURN LEFT INTO NKOSI STREET, DROP OFF AND LOAD, TURN RIGHT INTO SHABANGU STREET DROP OFF AND LOAD, TURN RIGHT INTO HLABANE STREET, DROP OFF AND LOAD .TURN LEFT INTO KGASOANE STREET DROP OFF AND LOA D, PROCEED STRAIGHT INTO RHOKANA STREET DROP OFF AND LOAD, TURN LEFT INTO NIGEL ROAD DROP OFF AND LOAD, TURN RIGHT INTO 2ND STREET DROP OFF AND LOAD, TURN LEFT INTO SHABANGU STREET DROP OFF AND LOAD, TURN LEFT INTO STREET DROP OFF, TURN LEFT INTO SPRINGS MAIN TAXI RANK DROP OFF AND LOAD.

- 7.1.1.1 SPRINGS MAIN TAXI RANK (Origin), REST IN PEACE SECTION (KWA THEMA) (Destination) -GPEMM(STA)2222.A2(1001OG1001VD00056023)FROM SPRINGS MAIN TAXI RANK LOAD,TURN RIGHT AT FIRST STREET,TURN RIGHT AT SOUTH MAIN REEF ROAD DROP OFF AND LOAD,TURN LEFT INTO PLANTATION ROAD DROP OFF AND LOAD,TURN RIGHT INTO SPRINGS WEST ROAD DROP OFF AND LOAD, TURN LEFT INTO VLAKFONTEIN ROAD DROP OFF AND LOAD, PROCEED STRAIGHT AND JOIN JOE MZAMANE DRIVE DROP OFF AND LOAD.TURN RIGHT INTO KGASOANE STREET DROP OFF AND LOAD,TURN LEFT INTO MOTLAPING STREET DROP OFF AND LOAD,TURN RIGHT INTO HUMA STREET DROP OFF AND LOAD,TURN LEFT INTO MARULE STREET DROP OFF AND LOAD,TURN RIGHT INTO BLOSSE STREET DROP OFF AND LOAD,TURN LEFT INTO RAMPELE STREET DROP OFF AND LOAD,TURN RIGHT INTO BLOSSE STREET DROP OFF AND LOAD,PROCEED STRAIGHT AND TURN RIGHT INTO NKOSI STREET DROP OFF AND LOAD,TURN LEFT INTO JOB MASEKO STREET DROP OFF AND LOAD,TURN RIGHT INTO THEMA ROAD DROP OFF AND LOAD,TURN RIGHT INTO SPRINGS WEST ROAD R554(WITPOORT) DROP OFF AND LOAD,PROCEED STRAIGHT AND TURN LEFT INTO 2ND STREET DROP OFF AND LOAD,TURN LEFT INTO 2ND AVENUE DROP OFF AND LOAD,TURN RIGHT INTO 1ST STREET,TURN LEFT INTO SPRINGS MAIN TAXI RANK DROP OFF AND LOAD.
- 7.1.1.1 SPRINGS MAIN TAXI RANK (Origin), HLALA -BADUZA STREET (KWA THEMA) (Destination) -GPEMM(STA)2222.A3(1001OG1001VE00056024)FROM SPRINGS MAIN TAXI RANK LOAD, TURN RIGHT AT FIRST STREET, TURN RIGHT AT SOUTH MAIN REEF ROAD DROP OFF AND LOAD, PROCEED STRAIGHT AND TURN LEFT INTO INDUSTRY ROAD DROP OFF AND LOAD PROCEED STRAIGHT AND TURN RIGHT INTO WEST ROAD DROP OFF AND LOAD, TURN RIGHT INTO EPSTEIN ROAD DROP OFF AND LOAD, TURN LEFT INTO MEYER DRIVE DROP OFF AND LOAD, TURN RIGHT INTO PRINCE GEORGE STREET DROP OFF AND LOAD, TURN LEFT INTO FALCRUM ROAD DROP OFF AND LOAD, TURN RIGHT INTO SAN SALVADOR AVENUE. DROP OFF AND LOAD, PROCEED STRAIGHT AND TURN RIGHT INTO FALKRUM ROAD DROP OFF AND LOAD, PROCEED STRAIGHT INTO THEMA ROAD DROP OFF AND LOAD, TURN LEFT INTO HABEDI STREET DROP OFF AND LOAD, TURN RIGHT INTO MOHLALA STREET DROP OFF AND LOAD, TURN LEFT INTO BADUZA STREET, TURN LEFT INTO SAM NGEMA DRIVE DROP OFF AND LOAD, TURN RIGHT INTO MONARENG STREET DROP OFF AND LOAD, TURN RIGHT INTO SHABANGU STREET, DROP OFFN AND LOAD, TURN LEFT INTO NYAWENI STREET DROP OFF AND LOAD, TURN LEFT INTO PHOSWAYO STREET DROP OFF AND LOAD, TURN LEFT INTO RAMOTHIBE STREET DROP OFF AND LOAD, TURN LEFT INTO KGASOANE STREET, DROP OFF AND LOAD, TURN RIGHT INTO NCWADI STREET DROP OFF AND LOAD, TURN RIGHT INTO THEMA ROAD DROP OFF AND LOAD, PROCEED STRAIGHT INTO FALCRUM STREET DROP OFF AND LOAD, TURN RIGHT INTO PRINCE GEORGE STREET DROP OFF AND LOAD. TURN LEFT INTO MEYER DRIVE DROP OFF AND LOAD. TURN RIGHT INTO OFF ROAD DROP OF AND LOAD, TURN LEFT INTO SPRINGS WEST ROAD DROP OFF AND LOAD, TURN LEFT INTO INDUSTRIA ROAD DROP OFF AND LOAD, TURN LEFT INTO GOLD ROAD DROP OFF AND LOAD, PROCEED STRAIGHT INTO MAIN AVENUE DROP OFF AND LOAD, TURN RIGHT INTO SOUTH MAIN REEF ROAD DROP OFF AND LOAD, T URN LEFT INTO 1ST STREET DROP OFF AND LOAD, TURN LEFT INTO SPRINGS MAIN TAXI RANK.
- 7.1.1.1 SPRINGS MAIN TAXI RANK (Origin), EXTENSION 2 (KWA THEMA) (Destination) -GPEMM(STA)2222.A4(1001OG1001VF00056025)FROM SPRINGS MAIN TAXI RANK LOAD, TURN RIGHT AT FIRST STREET, TURN RIGHT AT SOUTH MAIN REEF ROAD DROP OFF AND LOAD, TURN LEFT INTO PLANTATION ROAD DROP OFF AND LOAD, TURN RIGHT INTO SPRINGS WEST ROAD DROP OFF AND LOAD, TURN LEFT INTO VLAKFONTEIN ROAD DROP OFF AND LOAD, PROCEED STRAIGHT AND JOIN JOE MZAMANE DRIVE DROP OFF AND LOAD, TURN LEFT INTO SAM NGEMA DRIVE DROP OFF AND LOAD, TURN RIGHT INTO KGASOANE STREET DROP OFF AND LOAD, TURN LEFT INTO SAM NGEMA DRIVE DROP OFF AND LOAD, TURN RIGHT INTO MARULE STREET DROP OFF AND LOAD,TURN LEFT INTO SEPTEMBER STREET DROP OFF AND LOAD, TURN LEFT INTO MASEBENI STREET DROP OFF AND LOAD,TURN RIGHT INTO KGASOANE STREET DROP OFF AND LOAD,TURN LEFT INTO TONKMETER ROAD DROP OFF AND LOAD,TURN RIGHT INTO SPRINGS WEST ROAD DROP OFF AND LOAD,TURN LEFT INTO PLANTATION ROAD DROP OFF AND LOAD,TURN RIGHT INTO SOUTH MAIN REEF ROAD,TURN LEFT INTO 1ST STREET,TURN LEFT INTO SPRINGS MAIN TAXI RANK.
- 7.1.1.1 SPRINGS MAIN TAXI RANK (Origin), EXTENSION 2 &4 (KWA THEMA) (Destination) -GPEMM(STA)2222.A5(1001OG1001VG00056026)FROM SPRINGS MAIN TAXI RANK LOAD,TURN RIGHT AT FIRST STREET,TURN RIGHT AT SOUTH MAIN REEF ROAD DROP OFF AND LOAD,TURN LEFT INTO PLANTATION ROAD DROP OFF AND LOAD,TURN RIGHT INTO SPRINGS WEST ROAD DROP OFF AND LOAD, TURN LEFT INTO TONKMETER ROAD DROP OFF AND LOAD,TURN RIGHT INTO RIETFONTEIN ROAD DROP OFF AND LOAD,TURN LEFT INTO JOE MZAMANE STREET DROP OFF AND LOAD,TURN LEFT INTO SAM NGEMA DRIVE DROP OFF AND LOAD,TURN LEFT INTO KGASOANE STREET, DROP OFF AND LOAD,TURN RIGHT INTO MASEBENI STREET DROP OFF AND LOAD,TURN LEFT INTO MOJELA STREET DROP OFF AND LOAD AND RETURN BACK SAME ROUTE TO SPRINGS MAIN TAXI RANK DROP OFF AND LOAD.

- 7.1.1.1 SPRINGS MAIN TAXI RANK (Origin), EXTENSION 3(KWA THEMA) (Destination) -GPEMM(STA)2222.A6(1001OG1001VH00056027)FROM SPRINGS MAIN TAXI RANK LOAD,TURN RIGHT AT FIRST STREET,TURN RIGHT AT SOUTH MAIN REEF ROAD DROP OFF AND LOAD,TURN LEFT INTO PLANTATION ROAD DROP OFF AND LOAD,TURN RIGHT INTO SPRINGS WEST ROAD DROP OFF AND LOAD,TURN LEFT INTO TONKMETER ROAD DROP OFF AND LOAD, TURN RIGHT INTO KGASOANE STREET DROP OFF AND LOAD,TURN LEFT INTO MASEBENI STREET DROP OFF AND LOAD,TURN RIGHT INTO SEPTEMBER STREET DROP OFF AND LOAD,TURN LEFT INTO MARULE STREET DROP OFF AND LOAD,TURN RIGHT INTO KGASOANE STREET DROP OFF AND LOAD,TURN LEFT INTO JOE MZAMANE STREET DROP OFF AND LOAD AND RETURN BACK SAME ROUTE TO SPRINGS MAIN TAXI RANK.
- 7.1.1.1 SPRINGS MAIN TAXI RANK (Origin), SELCOURT TAXI RANK (Destination) -GPEMM(STA)2223(1001OG1001VI00056028)FROM SPRINGS MAIN TAXI RANK LOAD, TURN RIGHT AT FIRST STREET, TURN LEFT INTO 5TH AVENUE, TURN RIGHT AT THIRD STREET PROCEED STRAIGHT AND JOIN NIGEL ROAD, DROP OFF AND LOAD, TURN LEFT INTO CHARTERLAND AVENUE, TURN RIGHT INTO SELCOURT TAXI RANK DROP OFF AND LOAD.
- 7.1.1.1 SPRINGS MAIN TAXI RANK (Origin), SELCOURT TAXI RANK (Destination) -GPEMM(STA)2223.A1(1001OG1001VI00056029)FROM SPRINGS MAIN TAXI RANK LOAD,TURN RIGHT INTO FIRST STREET,TURN LEFT INTO 5TH AVENUE,TURN RIGHT AT THIRD STREET PROCEED STRAIGHT AND JOIN NIGEL ROAD, DROP OFF AND LOAD,TURN LEFT INTO DAVIS DRIVE DROP OFF AND LOAD,TURN LEFT INTO JAN SMUTS STREET DROP OFF AND LOAD,TURN RIGHT INTO WIT ROAD DROP OFF AND LOAD, TURN LEFT INTO JANSEN ROAD DROP OFF AND LOAD,TURN RIGHT INTO HASSETT ROAD DROP OFF AND LOAD,TURN RIGHT INTO COWAN ROAD DROP OFF AND LOAD,TURN RIGHT INTO BUTLER STREET, DROP OFF AND LOAD,TURN LEFT INTO WIT STREET DROP OFF AND LOAD, TURN RIGHT INTO CHARTERLAND AVENUE, DROP OFF AND LOAD,TURN LEFT INTO SELCOURT TAXI RANK DROP OFF AND LOAD.
- 7.1.1.1 SPRINGS MAIN TAXI RANK (Origin), ENSTRA TEMPORARY ALLOCATED TAXI RANK NEXT TO CARLETON PAPER AT 3RD STREET (Destination) - GPEMM(STA)2224(1001OG1001VJ00056030)FROM SPRINGS MAIN TAXI RANK LOAD, TURN LEFT INTO FIRST STREET, TURN LEFT INTO 1ST AVENUE, TURN LEFT INTO 4TH AVENUE, PROCEED STRAIGHT AND TURNN RIGHT INTO 3RD STREET, PROCEED STRAIGHT AND TURN RIGHT INTO ENSTRA TEMPORARAY ALLOCATED TAXI RANK INTO AT 3RD STREET DROP OFF AND LOAD AND RETURN BACK SAME ROUTE TO SPRINGS MAIN TAXI RANK.
- 7.1.1.1 SPRINGS MAIN TAXI RANK (Origin), DUDUZA NALA TAXI RANK (Destination) -GPEMM(STA)2225(1001OG10010600056031)FROM SPRINGS MAIN TAXI RANK LOAD, TURN RIGHT INTO FIRST STREET, TURN LEFT INTO FIFTH AVENUE, TURN RIGHT INTO THIRD STREET PROCEED THEN JOIN NIGEL ROAD PROCEED, PASS DUNNOTAR TAXI RANK, DROP OFF, TURN RIGHT TO VLAKFONTEIN ROAD DROP OFF, TURN LEFT INTO SONNERKRAAL ROAD, TURN LEFT INTO NDUDULA STREET,TURN LEFT INTO NALA STREET, TURN LEFT INTO DUDUZA NALA TAXI RANK DROP OFF AND LOAD AND RETURN BACK SAME ROUTE TO SPRINGS MAIN TAXI RANK.
- 7.1.1.2 SPRINGS MAIN TAXI RANK (Origin), DUDUZA NALA TAXI RANK (Destination) -GPEMM(STA)2225.A1(1001OG1001O600056032)FROM SPRINGS MAIN TAXI RANK LOAD, TURN RIGHT AT FIRST STREET, TURN RIGHT AT SOUTH MAIN REEF ROAD DROP OFF AND LOAD, TURN LEFT INTO PLANTATION ROAD DROP OFF AND LOAD, TURN RIGHT INTO SPRINGS WEST ROAD DROP OFF AND LOAD, TURN LEFT INTO TONKMETER ROAD DROP OFF AND LOAD, PROCEED STRAIGHT INTO SONNEKRAAL STREET DROP OFF, TURN LEFT INTO NDUDULA STREET DROP OFF, TURN LEFT INTO NALA STREET DROP OFF, TURN LEFT INTO DUDUZA NALA TAXI RANK DROP OFF AND LOAD AND RETURN BACK SAME ROUTE TO SPRINGS MAIN TAXI RANK.
- 7.1.1.2 SPRINGS MAIN TAXI RANK (Origin), TUGELA -FERRY TAXI RANK (Destination) -GPEMM(STA)2206(1001OG1001YG00056428)FROM SPRINGS MAIN TAXI RANK LOAD TURN LEFT INTO FIRST STREET, TURN RIGHT INTO FIRST AVENUE, TURN LEWFT INTO ERMELO ROAD R29, TURN RIGHT INTO WIT ROAD , PROCEED STRAIGHT INTO NIGEL ROAR R51, PROCEED STRAIGHT AND JOIN R42, TURN LEFT INTO HARRYSMITH N3, OFF RAMP INTO NELSON MANDELA DRIVE , PROCEED STRAIGHT AND JOIN VOLRUST ROAD R23, PROCEED STRAIGHT INTO DAN PIENAAR STREET, TURN LEFT INTO JOUBERT STREET, TURN RIGHT INTO LANGSNEK STREET, TURN, LEFT INTO VOLKRUST TAXI RANK DROP OFF, TURN LEFT INTO ALLEN STREET, TURN RIGHT INTO KERKLAND STREET, TURN RIGHT INTO VOORTREKKER STREET, PROCEED STRAIGHT INTO NEW CASTLE ROAD N11./ R34, PROCEED STRAIGHT WITH VOORTREKKER STREET INTO NEW CASTLE TAXI RANK DROP OFF, PROCEED STRAIGHT WITH VOORTREKKER STREET, INTO KERKLAND STREET, TURN RIGHT INTO ALLEN STREET, PROCEED STRAIGHT INTO LADYSMITH ROAD N11,TURN LEFT INTO R68 DUNDEE ROAD, PROCEED STRAIGHT INTO KARREL LANDMAN STREET, PROCEED STRAIGHT INTO VICTORIA STREET, PROCEED STRAIGHT INTO DUNDEE MAIN TAXI RANK DROP OFF, TURN RIGHT INTO WILSON STREET, PROCEED STRAIGHT INTO GREYTOWN ROAD R33, PROCEED STRAIGHT INTO POMEROY STREET, TURN LEFT INTO POMEROY TAXI RANK DROP OFF, RETURN BACK TO POMEROY ROAD R33, PROCEED STRAIGHT INTO CHIEFS SKRAAL DROP OFF ALONG THE ROUTE, PROCEED STRAIGHT INTO NGIDI STORE DROP OFF, PROCEED STRAIGHT INTO TUGELA FERRY MAIN STREET, TURN

LEFT INTO INKANYEZI CASH & CARRY COMPLEX,INTO TUGELA FERRY TAXI RANK DROP OFF AND LOAD AND RETURN BACK SAME ROUTE TO SPRINGS TAXI RANK.

JOHANNESBURG

Address to which representations must be submitted: The Secretary, Local Road Transportation Board, Private Bag X12, Johannesburg, 2000, and the respective applicant.

Adres waarheen vertoë gerig moet word: Die Sekretaris, Plaaslike Padvervoerraad, Privaat Sak X12, Johannesburg, 2000, en die betrokke applikant.

Full particulars in respect of each application are open to inspection at the Local Road Transportation Board's office.

Volle besonderhede ten opsigte van elke aansoek lê ter insae by die Plaaslike Padvervoerraad se kantoor.

EKU - NEW OL EXP 05 PART 2

- 1) AOGPGP0119503 2) DW MTSHALI 7410095406082 9
- 4) not available New OI
- 6)

3) 46 11TH STLEEY, SPRINGS SUB OLD, SPRINGS, 1559 Springs Long Distance Taxi Association 5) 1 x 13 (Seating)

Gazette Number: EKU - New OL Exp 05 (04 Jul 2016)

- 7.1.) Proposed List of Routes
- 7.1.1.) Minibus taxi-type service
- 7.1.1.1. SPRINGS MAIN TAXI RANK (Origin), Umtata Main Rank (Destination) -
- GPEMM(SLDTA)2203A2(1001OG30014B10170454)FROM SPRINGS MAIN TAXI RANK LOAD, TURN RIGHT INTO FIRST STREET, TURN RIGHT INTO MAIN REEF ROAD, TURN LEFT INTO PLANTATION ROAD, TURN RIGHT INTO WEST ROAD, TURN LEFT INTO THEMA ROAD, TURN RIGHT INTO JOB MASEKO ROAD, TURN LEF INTO 12TH ROAD, PROCEED STRAIGHT AND TURN RIGHT INTO GELUKSDAL ROAD, TURN LEFT INTO HEIDELBURG ROAD PROCEED STRAIGHT WITH N1, PASS KROONSTAD, VENTERSBURG, PARYS, PROCEED STRAIGHT INTO WYNBURG, PROCEED STRAIGHT INTO BLOEMFONTEIN TURN LEFT INTO N6, PROCEED STRAIGHT INTO RIEDERSBURG , PASS SMITHFIELD DROP OFF, ROUXVILLE DROP OFF, PROCEED STRAIGHT INTO ALIWAL NORTH DROP OFF. PROCEED STRAIGHT INTO JAMES TOWN DROP OFF. PROCEED STRAIGHT INTO QUEENSTOWN DROP OFF, PROCEED STRAIGHT AND TURN RIGHT INTO R61 COFIMVABA DROP OFF PROCEED STRAIGHT AND TURN RIGHT INTO TSOMO, PROCEED STRAIGHT INTO NQAMAKHWE DROP OFF .PROCEED STRAIGHT INTO BUTTERWORTH.PROCEED STRAIGHT AND TURN LEFT INTO IDUTYWA. PROCEED STRAIGHT AND JOIN NELSON MANDELA DRIVE, LEFT INTO YORK ROAD, INTO UMTATA EAGLES STREET TEMPORARY ALLOCATED TAXI RANK DROP OFF AND LOAD RETURN ROUTE: LOAD AT IDUTYWA. BUTTERWORTH. COFIMVABA AND RETURN BACK SAME ROUTE TO SPRINGS MAIN TAXI RANK.
- 7.1.1.2. SPRINGS MAIN TAXI RANK (Origin), Kwaggafontein (Thembisile Rural) (Destination) -GPEMM(STA)(SLDTA)2201(10010G8200UG10170458)FROM SPRINGS MAIN TAXI RANK LOAD, TURN LEFT INTO FIRST STREET, TURN RIGHT TO FIRST AVENUE, TURN LEFT INTO SECOND STREET, TURN RIGHT WELGEDAGT ROAD (R555,)TURN RIGHT INTO N12 WITBANK, PROCEED STRAIGHT AND OFFRAMP INTO R25, BRONKHORSTPRUIT ROAD, DROP OFF ALONG THE ROUTE, PROCEED STRAIGHT AND TURN RIGHT INTO BAPSFONTEIN ROAD R25, PROCEED STRAIGHT AND TURN LEFT INTO CULLINAN ROAD, TURN RIGHT INTO ENKANDASTRIA ROAD R513, DROP OFF AT FOURWAY STOP AND ALONG THE ROUTE, PROCEED STRAIGHT INTO FOURWAY STOP DROP OFF, TURN RIGHT INTO MOLOTO ROAD DROP OFF, PROCEED STRAIGHT INTO KWAGAFONTEIN, TURN RIGHT INTO KWAGGA C, INTO KWAGAFONTEIN PLAZA TAXI RANK DROP OFF AND LOAD.

RETURN ROUTE: FROM RETURN BACK SAME ROUTE UNTIL WELGEDACHT ROAD. TURN LEFT INTO 3RD STREET, TURN RIGHT INTO FIRST AVENUE, TURN LEFT INTO FIRST STREET, INTO SPRINGS MAIN TAXI RANK.

7.1.1.3. SPRINGS MAIN TAXI RANK (Origin), Kwaggafontein (Thembisile Rural) (Destination) - GPEMM(STA) (SLDTA) 2201A1(1001OG8200UG10170460)FROM ŠPRINGS MAIN TAXI RANK LOAD, TURŃ LEFT INTO FIRST STREET, TURN RIGHT TO FIRST AVENUE, TURN LEFT INTO FOURTH AVENUE, TURN RIGHT INTO PAUL KRUGER ROAD, PROCEED STRAIGHT AND JOIN PETITE ROAD R51, PROCEED STRAIGHT INTO BAPSFONTEIN R25, PROCEED STRAIGHT INTO BRONKHORSTSPRUIT, TURN LEFT INTO ENKANDASTRIA CULLINAN, PROCEED STRAIGHT INTO LIBA NGENI ROAD, TURN RIGHT INTO MOLOTO ROAD DROP OFF, PROCEED STRAIGHT INTO KWAGAFONTEIN, TURN RIGHT INTO KWAGGA C, INTO KWAGAFONTEIN PLAZA TAXI RANK DROP OFF AND I OAD

RETURN ROUTE: FROM RETURN BACK SAME ROUTE UNTIL FOURTH AVENUE, PROCEED STRAIGHT AND JOIN BOKSBURG STREET, TURN RIGHT INTO 3RD STREET, TURN RIGHT INTO SECOND STREET, TURN RIGHT INTO FIRST STREET INTO SPRINGS MAIN TAXI RANK.

- 7.1.1.4. SPRINGS MAIN TAXI RANK (Origin), Leandra/Leslie (Highveld East Rural) (Destination) -GPEMM(SLDTA)2119(10010G8203DS10124951)FROM SPRINGS TAXI RANK LOAD, TURN LEFT INTO FIRST STREET, TURN RIGHT INTO FIRST AVENUE, TURN RIGHT INTO ERMELO ROAD R29, PROCEDD STRAIGHT INTO DEVON DROP OFF AND LOAD , TURN RIGHT INTO STANDERTON ROAD, R50, PROCEED STRAIGHT INTO LESLEY ,PROCEED STRAIGHT INTO LEBOHANG TAXI RANK DROP OFF AND LOAD AND RETURN BACK SAME ROUTE TO SPRINGS MAIN TAXI RANK.
- 7.1.1.5. SPRINGS MAIN TAXI RANK (Origin), Piet Retief (Piet Retief) (Destination) -GPEMM(SLDTA)2126A1(1001OG8201I410124579)FROM SPRINGS MAIN TAXI RANK LOAD, TURN LEFT INTO FIRST STREET, TURN RIGHT INTO FIRST AVENUE, PROCEED STRAIGHT INTO ERMELO ROAD R29, PROCEED STRAIGHT AND PASS THE FOLLOWING TOWNS: DEVON, LEANDRA, PROCEED STRAIGHT INTO NODA STREET, PROCEED STRAIGHT AND JOIN N17, PROCEED STRAIGHT AND PASS KINROSS, PROCEED STRAIGHT INTO VOORTREKKER STREET PROCEED STRAIGHT INTO MAIN ROAD PROCEED STRAIGHT AND JOIN RASOL MALEK, PROCEED STRAIGHT AND PASS TRICHARD WITH VOORTREKKER, PROCEED STRAIGHT INTO VISSER STREET, PROCEED STRAIGHT BACK TO N17, TURN RIGHT INTO EEUFEES STREET IN BETHAL, TURN LEFT INTO CLECO STREET, TURN RIGHT INTO CLECO STREET, TURN RIGHT INTO SCHEEPERS STREET, PROCEED STRAIGHT WITH N17 ERMELO.PROCEED STRAIGHT INTO JOUBERT N STREET.TURN RIGHT INTO SLUITER STREET, TURN LEFT INTO WEGDEWOOD STREET, TU PROCEED STRAIGHT INTO KERK STREET IN PIET

RETIEF, TURN RIGHT INTO BRAND STREET TURN RIGHT INTO MARK STREET TURN RIGHT INTO PIET RETIEF TAXI RANK DROP OFF AND LOAD AND RETURN BACK SAME ROUTE TO SPRINGS MAIN TAXI RANK.

- 7.1.1.6. SPRINGS MAIN TAXI RANK (Origin), Kwamhlanga (Kwamahlanga) (Destination) -GPEMM(SLDTA)2117(1001OG8201D610124180)FROM SPRINGS TAXI RANK LOAD, TURN LEFT INTO FIRST STREET, TURN RIGHT INTO FIRST AVENUE, TURN LEFT INTO BOKSBURG ROAD, AND TURN RIGHT INTO WELGEDACHT R555, TURN RIGHT INTO STOFBERG ROAD, PROCEED STRAIGHT AND JOIN WITBANK ROAD, PROCEED STRAIGHT INTO PERSIDA DROP OFF AND LOAD, PROCEED STRAIGHT INTO SANDRA DROP OFF AND LOAD, PROCED STRAIGHT INTO ELOFF DROP OFF AND LOAD, PROCEED STRAIGHT INTO DELMAS, PROCEED STRAIGHT INTO SAREL CILLIERS STREET, TURN LEFT INTO VAN DER WALT STREET, PROPCEED STRAIGHT AND JOIN BRONKHORSTPRUIT ROAD R42, TURN RIGHT INTO BRONKHORSTPRUIT ROAD R25, TURN LEFT NTO DE LAEY STREET, TURN RIGHT INTO LANHAM STREET, TURN RIGHT INTO BRONKHORSTPRUIT TAXI RANK DROP OFF, PROCEED INTO EKNGAL DROP OFF, PROCEED STRAIGHT INTO BRONKHORSTPRUIT TAXI RANK DROP OFF, AND LOAD AND RETURN BACK SAME ROUTE TO SPRINGS TAXI RANK.
- 7.1.1.7. SPRINGS MAIN TAXI RANK (Origin), Umtata NU (King Sabata Dalindyebo Rural) (Destination) GPEMM(STA) (SLDTA) 2203A2(1001OG3202US10170464)FROM SPRINGS MAIN TAXI RANK LOAD TURN RIGHT INTO FIRST STREET, TURN RIGHT INTO MAIN REEF ROAD, TURN LEFT INTO PLANTATION ROAD, TURN RIGHT INTO WEST ROAD, TURN LEFT INTO THEMA ROAD, TURN RIGHT INTO JOB MASEKO ROAD, TURN LEF INTO 12TH ROAD.PROCEED STRAIGHT AND TURN RIGHT INTO GELUKSDAL ROAD.TURN LEFT INTO HEIDELBURG ROAD PROCEED STRAIGHT WITH N1, PASS KROONSTAD, VENTERSBURG, PARYS, PROCEED STRAIGHT INTO WYNBURG, PROCEED STRAIGHT INTO BLOEMFONTEIN TURN LEFT INTO N6, PROCEED STRAIGHT INTO RIEDERSBURG , PASS SMITHFIELD DROP OFF, ROUXVILLE DROP OFF, PROCEED STRAIGHT INTO ALIWAL NORTH DROP OFF, PROCEED STRAIGHT INTO JAMES TOWN DROP OFF, PROCEED STRAIGHT INTO QUEENSTOWN DROP OFF, PROCEED STRAIGHT AND TURN RIGHT INTO R61 COFIMVABA DROP OFF PROCEED STRAIGHT AND TURN RIGHT INTO TSOMO, PROCEED STRAIGHT INTO NOAMAKHWE DROP OFF PROCEED STRAIGHT INTO BUTTERWORTH, PROCEED STRAIGHT AND TURN LEFT INTO IDUTYWA, PROCEED STRAIGHT AND JOIN NELSON MANDELA DRIVE, LEFT INTO YORK ROAD, INTO UMTATA EAGLES STREET TEMPORARY ALLOCATED TAXI RANK DROP OFF AND LOAD RETURN ROUTE: LOAD AT IDUTYWA, BUTTERWORTH, COFIMVABA AND RETURN BACK SAME ROUTE TO SPRINGS MAIN TAXI RANK.
- 7.1.1.8. SPRINGS MAIN TAXI RANK (Origin), Piet Retief (Piet Retief) (Destination) GPEMM(STA) (SLDTA) 2208(1001OG8201I410170465)FROM SPRINGS MAIN TAXI RANK LOAD, TURN LEFT INTO FIRST STREET, TURN RIGHT INTO FIRST AVENUE, PROCEED STRAIGHT INTO ERMELO ROAD R29, PROCEED STRAIGHT AND PASS THE FOLLOWING TOWNS: DEVON, PROCEED STRAIGHT INTO LEANDRA, PROCEED STRAIGHT INTO NAUDE STREET, PROCEED STRAIGHT AND JOIN N17, PROCEED STRAIGHT AND PASS KINROSS, PROCEED STRAIGHT INTO VOORTREKKER STREET, PROCEED STRAIGHT INTO MAIN ROAD, PROCEED STRAIGHT AND JOIN RASOL MALEK, PROCEED STRAIGHT AND PASS TRICHARD WITH VOORTREKKER, PROCEED STRAIGHT INTO VISSER STREET, PROCEED STRAIGHT BACK TO N17, TURN RIGHT INTO EEUFEES STREET IN BETHAL, TURN LEFT INTO CLECO STREET, TURN LEFT INTO SCHEEPERS STREET, PROCEED STRAIGHT WITH N17 ERMELO, PROCEED AND JOIN LOTHAIR ROAD R33 OFFLOAD, PROCEED TO FERNIE TAXI RANK OFFLOAD, PROCEED TO MAYFLOWER OFFLOAD, PROCEED TO DUNDONALD TAXI RANK OFFLOAD, PROCEED TO EXAMPLE TO SCHEEPER SAME ROUTE TO SPRINGS MAIN TAXI RANK.
- 7.1.1.9. SPRINGS MAIN TAXI RANK (Origin), Umtata NU (King Sabata Dalindyebo Rural) (Destination) -GPEMM(STA)2203A1(10010G3202US10170468)FROM SPRINGS MAIN TAXI RANK LOAD, TURN RIGHT INTO FIRST STREET, TURN RIGHT INTO MAIN REEF ROAD, TURN LEFT INTO PLANTATION ROAD, TURN RIGHT INTO WEST ROAD, TURN LEFT INTO THEMA ROAD, TURN RIGHT INTO JOB MASEKO ROAD, TURN LEF INTO 12TH ROAD, PROCEED STRAIGHT AND TURN RIGHT INTO GELUKSDAL ROAD, TURN LEFT INTO HEIDELBURG ROAD, TURN LEFT INTO N3, PROCEED STRAIGHT AND PASS HEIDELBURG, VILLIERS, WARDEN, HARRY SMITH, ESCOURT, MOOI RIVER, HOWICK, OFF RAMP INTO R99, TURN RIGHT INTO BULWER R617, DROP OFF PROCEED STRAIGHT AND JOIN R617, PROCEED STRAIGHT INTO UNDERBERG, DROP OFF, PROCEED STRAIGHT INTO SWARTBERG DROP, PROCEED STRAIGHT INTO CEDARVILLE DROP OFF, PROCEED STRAIGHT INTO MATATIELE DROP OFF, PROCEED STRAIGHT INTO N2, KOKSTAD DROP OFF, PROCEED STRAIGHT INTO N2, PROCEED STRAIGHT INTO PHAKADE R61, DROP OFF, PROCEED STRAIGHT INTO BIZANA DROP OFF, PROCEED STRAIGHT INTO FLAGSTAFF DROP OFF ALONG THE ROUTE, PROCEED STRAIGHT INTO LUSIKISIKI DROP OFF, PROCEED STRAIGHT INTO MOUNT AYLIFF DROP OFF, PROCEED STRAIGHT AND JOIN N2.PROCEED STRAIGHT INTO MOUNT FRERE DROP OFF.PROCEED STRAIGHT INTO QUMBU DROP OFF ALONG THE ROUTE, PROCEED STRAIGHT AND TURN RIGHT INTO T21, INTO TSOLO TAXI RANK DROP OFF, TURN RIGHT INTO N2, PROCEED STRAIGHT INTO UMTATA, TURN RIGHT INTO MADEIRA STREET, TURN RIGHT INTO ELLIOT STREET, INTO EAGLES STREET TEMPORARY ALLOCATED TAXI RANK(UMTATA) DROP OFF AND LOAD.

RETURN ROUTE: LOAD AT MATATIELE AND RETURN BACK SAME ROUTE TO SPRINGS MAIN TAXI RANK.

SPRINGS MAIN TAXI RANK (Origin), Umtata Main Rank (Destination) - GPEMM(STA) (SLDTA) 7111 2203(1001OG30014B10170461)FROM SPRINGS MAIN TAXI RANK LOAD, TURN RIGHT INTÓ FIRST STREET, TURN RIGHT INTO MAIN REEF ROAD, TURN LEFT INTO PLANTATION ROAD, TURN RIGHT INTO WEST ROAD, TURN LEFT INTO THEMA ROAD, TURN RIGHT INTO JOB MASEKO ROAD, TURN LEF INTO 12TH ROAD, PROCEED STRAIGHT AND TURN RIGHT INTO GELUKSDAL ROAD, TURN LEFT INTO HEIDELBURG ROAD, TURN LEFT INTO N3, PROCEED STRAIGHT AND OFF RAMP INTO PIETERMARITZBURG, TURN RIGHT INTO ALBERT LUTHULI STREET, PROCEED STRAIGHT AND TURN LEFT INTO CHURCH STREET, PROCEED STRAIGHT AND TURN RIGHT INTO R56, PROCEED STRAIGHT INTO RICHMOND, PROCEED STRAIGHT AND PASS IXOPO, UMZIMKHULU DROP OFF, KOKSTAD DROP OFF, PROCEED STRAIGHT INTO N2, PROCEED STRAIGHT INTO PHAKADE DROP OFF, PROCEED STRAIGHT INTO BIZANA DROP OFF, PROCEED STRAIGHT INTO FLAGSTAFF DROP OFF ALONG THE ROUTE, PROCEED STRAIGHT INTO LUSIKISIKI DROP OFF, PROCEED STRAIGHT INTO MOUNT AYLIFF DROP OFF, PROCEED STRAIGHT AND JOIN N2, PROCEED STRAIGHT INTO MOUNT FRERE DROP OFF.PROCEED STRAIGHT INTO QUMBU DROP OFF ALONG THE ROUTE.PROCEED STRAIGHT AND TURN RIGHT INTO T21, INTO TSOLO TAXI RANK DROP OFF, TURN RIGHT INTO N2, PROCEED STRAIGHT INTO UMTATA, TURN RIGHT INTO MADEIRA STREET, TURN RIGHT INTO ELLIOT STREET, INTO UMTATA EAGLES STREET TEMPORARY ALLOCATED TAXI RANK(UMTATA) DROP OFF AND LOAD.

RETURN ROUTE: LOAD AT BIZANA, FLAGSTAFF, MATATIELE AND RETURN BACK SAME ROUTE TO SPRINGS MAIN TAXI RANK.

7.1.1.1 SPRINGS MAIN TAXI RANK (Origin), Piet Retief (Piet Retief) (Destination) -

GPEMM(SLDTA)2126A2(1001OG8201I410172890)FROM SPRINGS MAIN TAXI RANK LOAD, TURN LEFT INTO FIRST STREET, TURN RIGHT INTO FIRST AVENUE, PROCEED STRAIGHT INTO ERMELO ROAD R29, PROCEED STRAIGHT AND PASS THE FOLLOWING TOWNS: DEVON, LEANDRA, PROCEED STRAIGHT INTO NODA STREET, PROCEED STRAIGHT AND JOIN N17, PROCEED STRAIGHT AND PASS KINROSS, PROCEED STRAIGHT INTO VOORTREKKER STREET, PROCEED STRAIGHT INTO MAIN ROAD, PROCEED STRAIGHT AND JOIN RASOL MALEK, PROCEED STRAIGHT AND PASS TRICHARD WITH VOORTREKKER, PROCEED STRAIGHT INTO VISSER STREET, PROCEED STRAIGHT BACK TO N17, TURN RIGHT INTO EEUFEES STREET IN BETHAL, TURN LEFT INTO CLECO STREET, TURN RIGHT INTO CLECO STREET, TURN RIGHT INTO SCHEEPERS STREET, PROCEED STRAIGHT WITH N17 ERMELO, TURN LEFT INTO OOSTHUIZEN STREET, TURN RIGHT INTO ENNIS STREET, TURN LEFT INTO NAUDE, TURN LEFT INTO NAUDE STREET, TURN RIGHT INTO JOUBERT STREET, TURN LEFT INTO PIET RETIEF ROAD N12, TURN RIGHT INTO INDUSTRIA ROAD, TURN LEFT INTO BORDER STREET, TURN LEFT INTO VOORTREKKER ROAD, PROCEED STRAIGHT INTO PIET RETIEF ROAD N12, PROCEED STRAIGHT INTO KERK STREET. TURN LEFT INTO BRAND STREET.PROCEED STRAIGHT INTO MAHAMBA BORDER POST, PROCEED STRAIGHT AND JOIN MR 9, PROCEED STRAIGHT INTOI NHLANGANO HLATHIKHULU ROAD, TURN RIGHT INTO NHLANGANO ROAD MR11, TURN RIGHT INTO NHLANGANO TAXI RANK DROP OFF AND LOAD

RETURN ROUTE: A1 FROM N17 TURN WITS RIFLE DRIVE, TURN RIGHT INTO RUSSEL ROAD, PROCEED AND JOIN LAKE ROAD, PROCEED AND JOIN JOUBERT STREET, PROCEED AND JOIN PRESIDENT STREET, TURN RIGHT INTO GEORGE STREET, LEFT INTO VICTORIA ROAD, TURN RIGHT INTO OOSTHUIZEN ROAD, TURN LEFT INTO RAILWAY STREET, TURN RIGHT INTO GERMISTON TAXI RANK, OFFLOAD ONLY AND RETURN BACK TO SPRINGS TAXI RANK EMPTY. A2 FROM N17 OFFRAMP INTO WEMMER PAN ROAD, TURN LEFT INTO FENNEL ROAD, TURN RIGHT INTO ROSSETENVILLE ROAD, PROCEED AND JOIN VON WILLIGH STREET, TURN LEFT INTO PLAIN AND OFFLOAD AT CORNER PLAIN AND WANDERERS STREET AND RETURN BACK TO SPRINGS EMPTY.

- 7.1.1.1 SPRINGS MAIN TAXI RANK (Origin), Marble Hall (Marblehall) (Destination) -GPEMM(SLDTA)2121(1001OG5201N610124275)FROM SPRINGS TAXI RANK LOAD, TURN LEFT INTO FIRST STREET, TURN RIGHT INTO FIRST AVENUE, TURN LEFT INTO BOKSBURG ROAD, AND TURN RIGHT INTO WELGEDACHT R555, TURN RIGHT INTO STOFBERG ROAD, PROCEED STRAIGHT AND JOIN WITBANK ROAD N12,OFF RAMP, AND TURN LEFT INTO BRONKHORSTPRUIT ROAD R42, TURN RIGHT INTO GROBLERSDAL ROAD R25, PROCEED STRAIGHT INTO THE FOLLOWING TOWNS: VERINA DROP OFF, PROCEED STRAIGHT INTO DENNILTON DROP OFF, TURN LEFT INTO MARBLE HALL R33, AT T-JUNCTION PROCEED STRAIGHT AND TURN RIGHT INTO MARBLE HALL TAXI RANK DROP OFF AND LOAD AND RETURNBACK SAME ROUTE TO SPRINGS MAIN TAXI RANK.
- 7.1.1.1 SPRINGS MAIN TAXI RANK (Origin), Burgersfort Taxi Rank (Destination) -GPEMM(SLDTA)2113(1001OG5000ZA10124043)FROM SPRINGS TAXI RANK LOAD, TURN LEFT INTO FIRST STREET, TURN RIGHT INTO FIRST AVENUE, TURN LEFT INTO BOKSBURG ROAD, AND TURN RIGHT INTO WELGEDACHT R555 , TURN RIGHT INTO STOFBERG ROAD, PROCEED STRAIGHT AND JOIN WITBANK ROAD, PROCEED STRAIGHT INTO PERSIDA DROP OFF AND LOAD, PROCEED STRAIGHT INTO SANDRA, PROCEED STRAIGHT INTO GELUK ROAD, PROCEED STRAIGHT INTO BAPSFONTEIN ROAD/PRETORIA ROAD R50, TURN RIGHT INTO GELUK ROAD, PROCEED STRAIGHT INTO VAN DYKSDRIFT/ MIDDELBERG R575, TURN RIGHT INTO CHURCH STREET N11, PROCEED STRAIGHT AND TURN RIGHT INTO VAN RIEBEECK STREET, TURN LEFT INTO MEYER STREET, PROCEED STRAIGHT AND JOIN STOFBERG R555, PROCEED STRAIGHT AND PASS BLINK WATER, TURN RIGHT INTO ROSENEKAL DROP OFF, PROCEED

STRAIGHT INTO STEEL POORT DROP OFF, TURN RIGHT INTO DIRKWINTERBATCH ROAD R555/37, TURN LEFT NTO LIONVILLE ROAD, TURN RIGHT INTO BURGERSFORTH TAXI RANK DROP OFF AND LOAD AND RETURN BACK SAME ROUTE TO SPRINGS TAXI RANK.

- 7.1.1.1 SPRINGS MAIN TAXI RANK (Origin), Pietersburg Central (Pietersburg) (Destination) -GPEMM(SLDTA)2115A1(1001OG52090G10124047)FROM SPRINGS TAXI RANK LOAD,TURN LEFT INTO FIRST STREET,TURN RIGHT INTO FIRST AVENUE,TURN LEFT INTO BOKSBURG ROAD,PROCEED STRAIGHT INTO FOURTH AVENUE,TURN RIGHT INTO PAUL KRUGER ROA,PROCEED STRAIGHT INTO PETIT R51,TURN LEFT INTO SPRINGS ROAD,TURN RIGHT INTO PRETORIA ROAD M44,TURN LEFT INTO BIRCH STREET M32,PROCEED STRAIGHT AND JOIN ELM ROAD,PROCEED AND JOIN THIRD AVENUE BRADEL,TURN RIGHT INTO HIGHT ROAD,M57/23,TURN RIGHT INTO PRETORIA ROAD R21,PROCEED STRAIGHT AND JOIN DANI JOUBERT N1,PROCEED INTO PHUMLANI PLAZA,PROCEED STRAIGHT INTO CAROUSEL PLAZA,PROPCEED STRAIGHT INTO KRANSKOP NYL PLAZA,PROCEED STRAIGHT INTO SMUTS STREET,PROCEED STRAIGHT INTO GROBLER STREET,TURN LEFT INTO DAHL STREET,TURN RIGHT INTO PRIME SUPERMARKET TAXI RANK DROP OFF AND LOAD AND RETURN BACK SAME ROUTE TO SPRINGS MAIN TAXI RANK.
- 7.1.1.1 SPRINGS MAIN TAXI RANK (Origin), Secunda Taxi Rank(Secunda) (Destination) -GPCJ(SLDTA)2103.A1(1001OG8000RL10124941)FROM SPRINGS MAIN TAXI RANK LOAD,TURN LEFT INTO FIRST STREET,TURN RIGHT INTO FIRST AVENUE, PROCEED AND JOIN 3RD STREET,TURN L EFT INTO ERMELO ROAD R29,PROCEED STRAIGHT AND PASS DEVON,LESLEY,TURN RIGHT INTO R547 OLD STANDERTON ROAD,TURN LEFT INTO EVANDER R580,TURNLEFT INTO SECUNDA ROAD,TURN RIGHT INTO PAUL KRUGER ROAD,TURN LEFT INTO SECUNDA TAXI RANK DROP OFF AND LOAD AND RETURN BACK SAME ROUTE TO SPRINGS MAIN TAXI RANK.
- 7.1.1.1 SPRINGS MAIN TAXI RANK (Origin), Pietersburg Central (Pietersburg) (Destination) -GPEMM(SLDTA)2115(10010G52090G10124045)FROM SPRINGS TAXI RANK LOAD,TURN LEFT INTO FIRST STREET,TURN RIGHT INTO FIRST AVENUE,TURN LEFT INTO BOKSBURG ROAD,PROCEED STRAIGHT INTO FOURTH AVENUE,TURN RIGHT INTO PAUL KRUGER ROA,PROCEED STRAIGHT INTO PETIT R51 BAPSFONTEIN ROAD R25,PROCEED STRAIGHT INTO BRONKHORSTPRUIT,TURN LEFT INTO IKANDUSTRIA /CULLINAN ROAD R513/R568,PROCEED STRAIGHT AND JOIN LIBANGENI ROAD,TURN RIGHT INTO SIYABUSWA/MARBLEHALL R573,TURN LEFT INTO ROADTAN ROAD N11,TURN RIGHT INTO IMMERPAN ZEBEDIELA ROAD DROP OFF ALONG THE ROUTE,PROCEED STRAIGHT INTO LEBOWAKGOMO ROAD DROP OFF ALONG THE ROUTE,TURN RIGHT INTO POLOKWANE ROAD R101,PROCEED STRAIGHT AND JOIN N1,PROCEED STRAIGHT INTO SMUTS STREET,PROCEED STRAIGHT INTO GROBLER STREET,TURN LEFT INTO DAHL STREET,TURN RIGHT INTO PRIME SUPERMARKET TAXI RANK DROP OFF AND LOAD AND RETURN BACK SAME ROUTE TO SPRINGS MAIN TAXI RANK.
- 7.1.1.1 SPRINGS MAIN TAXI RANK (Origin), Delmas (Delmas) (Destination) -GPEMM(SLDTA)2111(1001OG8205RT10124040)FROM SPRINGS TAXI RANK LOAD, TURN LEFT INTO FIRST STREET, TURN RIGHT INTO FIRST AVENUE, TURN LEFT INTO BOKSBURG ROAD, AND TURN RIGHT INTO WELGEDACHT R555, TURN RIGHT INTO STOFBERG ROAD, PROCEED STRAIGHT AND JOIN WITBANK ROAD, PROCEED STRAIGHT INTO PERSIDA DROP OFF AND LOAD, PROCEED STRAIGHT INTO SANDRA DROP OFF AND LOAD, PROCED STRAIGHT INTO ELOFF DROP OFF AND LOAD, PROCEED STRAIGHT INTO DELMAS, PROCEED STRAIGHT INTO SAREL CILLIERS STREET DROP OFF AND LOAD ALONG THE ROUTE, INTO DELMAS TAXI RANK DROP OFF AND LOAD AND RETURN BACK SAME ROUTE TO SPRINGS MAIN TAXI RANK.
- 7.1.1.1 SPRINGS MAIN TAXI RANK (Origin), Bushbuckridge (Bushbuckridge Rural) (Destination) -GPEMM(SLDTA)2109(1001OG820AMP10124037)FROM SPRINGS MAIN TAXI RANK LOAD,TURN LEFT INTO FIRST STREET,TURN RIGHT TO FIRST AVENUE,TURN LEFT INTO BOKSBURG ROAD,TURN RIGHT INTO WELGEDAGT ROAD (R555,)TURN RIGHT INTO WITBANK N12,PROCEED AND PASS MIDDELBURG TOLL PLAZA,PROCEED STRAIGHT INTO BELFAST,MACHADODORP PLAZA N4,TURN LEFT INTO HARDEKOOL STREET,PROCEED STRAIGHT AND JOIN OLD PRETRORIA ROAD,TURN LEFT INTO DAN PIENAAR ROAD R40,PROCEED STRAIGHT TO WHITE RIVER ROAD,PROCEED STRAIGHT AND JOIN KRUGER PARK ROAD,TURN LEFT INTO KLEINHANS STREET,TURN RIGHT INTO HAZYVIEW ROAD R538,PROCEED STRAIGHT INTO WHITE RIVER ENT. MAIN ROAD,PROCEED STRAIGHT INTO BOKSBOKRAND R40,TURN LEFT INTO BUSHBUCKRIDGE TAXI RANK DROP OFF AND LOAD AND RETURN BACK SAME TO SPRINGS MAIN TAXI RANK.
- 7.1.1.1 SPRINGS MAIN TAXI RANK (Origin), Witbank (Witbank) (Destination) -GPEMM(SLDTA)2108A1(1001OG8203FF10124036)FROM SPRINGS MAIN TAXI RANK LOAD, TURN LEFT INTO FIRST STREET, TURN RIGHT TO FIRST AVENUE, TURN RIGHT INTO 3RD AVENUE, PROCEED STRAIGHT INTO WELGEDACHT ROAD R555, TURN RIGHT INTO WITBANK ROAD N12, TURN LEFT INTO OGIES/BALMORAL OFF RAMP R545 DROP OFF, TURN RIGHT INTO VULINDLELA TAXI RANK AT PHOLA DROP OFF, RETURN BACK TO WITBANK N12, PROCEED STRAIGHT INTO BLACKHILL ROAD, TURN RIGHT INTO BLACKHILL R555, TURN RIGHT INTO STOFBERG ROAD, PROCEED STRAIGHT AND PASS THE FOLLOWING TOWNS

:PERSIDA,ELOFF,DELMAS,OGIES DROP OFF, BLACKHILL DROP OFF ,PROCEED STRAIGHT AND JOIN EADIE STREET,TURN LEFT INTO BURGER STREET,TURN RIGHT INTO ROGER STREET,TURN RIGHT INTO WITBANK TAXI RANK AND RETURN BACK SAME ROUTE TO SPRINGS MAIN TAXI RANK .

- 7.1.1.2 SPRINGS MAIN TAXI RANK (Origin), Ermelo (Ermelo) (Destination) -GPEMM(SLDTA)2125(10010G82026010124576)FROM SPRINGS MAIN TAXI RANK LOAD, TURN LEFT INTO FIRST STREET, TURN RIGHT INTO FIRST AVENUE, PROCEED STRAIGHT INTO ERMELO ROAD R29, PROCEED STRAIGHT AND PASS THE FOLLOWING TOWNS: DEVON, LEANDRA, PROCEED STRAIGHT INTO NODA STREET, PROCEED STRAIGHT AND JOIN N17, PROCEED STRAIGHT AND PASS KINROSS, PROCEED STRAIGHT INTO VOORTREKKER STREET, PROCEED STRAIGHT INTO MAIN ROAD, PROCEED STRAIGHT AND JOIN RASOL MALEK, PROCEED STRAIGHT AND PASS TRICHARD WITH VOORTREKKER, PROCEED STRAIGHT INTO VISSER STREET, PROCEED STRAIGHT BACK TO N17, TURN RIGHT INTO EEUFEES STREET IN BETHAL, TURN LEFT INTO CLECO STREET, TURN RIGHT INTO CLECO STREET, TURN RIGHT INTO SCHEEPERS STREET, PROCEED STRAIGHT WITH N17 ERMELO, TURN LEFT INTO OOSTHUIZEN STREET, TURN RIGHT INTO ENNIS STREET INTO ERMELO TAXI RANK DROP OFF AND LOAD AND RETURN BACK SAME ROUTE TO SPRINGS MAIN TAXI RANK.
- 7.1.1.2 SPRINGS MAIN TAXI RANK (Origin), Witbank (Witbank) (Destination) -GPEMM(SLDTA)2108(1001OG8203FF10124035)FROM SPRINGS MAIN TAXI RANK LOAD, TURN LEFT INTO FIRST STREET, TURN RIGHT TO FIRST AVENUE, TURN LEFT INTO BOKSBURG ROAD, TURN RIGHT INTO WELGEDAGT ROAD (R555,)TURN RIGHT INTO STOFBERG ROAD, PROCEED STRAIGHT AND PASS THE FOLLOWING TOWNS : PERSIDA, ELOFF, DELMAS, OGIES DROP OFF, BLACKHILL DROP OFF, PROCEED STRAIGHT AND JOIN EADIE STREET, TURN LEFT INTO BURGER STREET, TURN RIGHT INTO ROGER STREET, TURN RIGHT INTO WITBANK TAXI RANK AND RETURN BACK SAME ROUTE TO SPRINGS MAIN TAXI RANK .
- 7.1.1.2 SPRINGS MAIN TAXI RANK (Origin), Nelspruit (Nelspruit) (Destination) -GPEMM(SLDTA)2124(1001OG8207RO10124575)FROM SPRINGS MAIN TAXI RANK LOAD, TURN LEFT INTO FIRST STREET, TURN RIGHT TO FIRST AVENUE, TURN LEFT INTO BOKSBURG ROAD, TURN RIGHT INTO WELGEDAGT ROAD (R555,)TURN RIGHT INTO WITBANK N12,PROCEED AND PASS MIDDELBURG TOLL PLAZA,PROCEED STRAIGHT INTO BELFAST,MACHADODORP PLAZA N4,TURN LEFT INTO HARDEKOOL STREET,PROCEED STRAIGHT AND JOIN OLD PRETORIA ROAD,PROCEED STRAIGHT AND JOIN ANDREW STREET INTO NELSPRUIT TAXI RANK DROP OFF AND LOAD AND RETURN BACK SAME ROUTE TO SPRINGS MAIN TAXI RANK.
- 7.1.1.2 SPRINGS MAIN TAXI RANK (Origin), Jane Furse Taxi rank(Ngwaritsi) (Destination) -GPEMM(SLDTA)2114(1001OG5000ZM10124044)FROM SPRINGS TAXI RANK LOAD,TURN LEFT INTO FIRST STREET,TURN RIGHT INTO FIRST AVENUE,TURN LEFT INTO BOKSBURG ROAD, AND TURN RIGHT INTO WELGEDACHT R555, TURN RIGHT INTO STOFBERG ROAD,PROCEED STRAIGHT AND JOIN WITBANK ROAD N12,OFF RAMP,AND TURN LEFT INTO BRONKHORSTPRUIT ROAD R42,TURN RIGHT INTO GROBLERSDAL ROAD R25,PROCEED STRAIGHT INTO THE FOLLOWING TOWNS: VERINA DROP OFF,PROCEED STRAIGHT INTO DENNILTON DROP OFF,TURN RIGHT INTO GLOBLERSDAL ROAD R33,PROCEED STRAIGHT INTO GLOBLERSDAL TAXI RANK DROP OFF AND LOAD,PROCEED STRAIGHT INTO MOTETEMA ROAD D1547,PROCEED STRAIGHT INTO TAFELKOP DROP OFF,ELUCAU DROP OFF AND LOAD,SEPHAKU MONSTERLOOS DROP OFF AND LOAD,VLEISCHBOOM DROP OFF AND LOAD,NEBO DROP OFF AND LOAD ,POKWANE DROP OFF ANDLOAD,GLENCOWIE,PROCEED STRAIGHT AND TURN RIGHT INTO LEBOWAKGOMO ROAD, INTO JANE FURSE TAXI RANK DROP OFF AND LOAD AND RETURN BACK SAME ROUTE TO SPRINGS TAXI RANK.
- 7.1.1.2 SPRINGS MAIN TAXI RANK (Origin), Piet Retief (Piet Retief) (Destination) -GPEMM(SLDTA)2126(1001OG8201I410124577)FROM SPRINGS MAIN TAXI RANK LOAD, TURN LEFT INTO FIRST STREET, TURN RIGHT INTO FIRST AVENUE, PROCEED STRAIGHT INTO ERMELO ROAD R29, PROCEED STRAIGHT AND PASS THE FOLLOWING TOWNS: DEVON, LEANDRA, PROCEED STRAIGHT INTO NODA STREET, PROCEED STRAIGHT AND JOIN N17, PROCEED STRAIGHT AND PASS KINROSS, PROCEED STRAIGHT INTO VOORTREKKER STREET, PROCEED STRAIGHT INTO MAIN ROAD, PROCEED STRAIGHT AND JOIN RASOL MALEK, PROCEED STRAIGHT AND PASS TRICHARD WITH VOORTREKKER, PROCEED STRAIGHT INTO VISSER STREET, PROCEED STRAIGHT BACK TO N17, TURN RIGHT INTO EEUFEES STREET IN BETHAL, TURN LEFT INTO CLECO STREET, TURN RIGHT INTO CLECO STREET, TURN RIGHT INTO SCHEEPERS STREET, PROCEED STRAIGHT WITH N17 ERMELO, PROCEED STRAIGHT INTO JOUBERT STREET, TURN RIGHT INTO MURRAY STREET, TURN LEFT INTO TAUTE STREET, TURN RIGHT INTO KERK STREET, TURN LEFT INTO VOORTREKKER STREET, PROCEED STRAIGHT INTO NARK STREET TURN RIGHT INTO VERK STREET IN PIET RETIEF, TURN RIGHT INTO BRAND STREET TURN RIGHT INTO MARK STREET TURN RIGHT INTO PIET RETIEF TAXI RANK DROP OFF AND LOAD AND RETURN BACK SAME ROUTE TO SPRINGS MAIN TAXI RANK.
- 7.1.1.2 SPRINGS MAIN TAXI RANK (Origin), Secunda Taxi Rank(Secunda) (Destination) -GPCOJ(SLDTA)2103(1001OG8000RL10124939)FROM SPRINGS MAIN TAXI RANK LOAD,TURN LEFT INTO FIRST STREET,TURN RIGHT INTO FIRST AVENUE, PROCEED AND JOIN 3RD STREET,TURN LEFT INTO ERMELO ROAD R29,PROCEED STRAIGHT AND TURN RIGHT INTO ANCHOR ROAD,TURN LEFT INTO N17,PROCEED STRAIGHT

AND TURN RIGHT INTO STANDERTON ROAD R50, PROCEED STRAIGHT AND TURN LEFT INTO KINROSS MINE ROAD, TURN RIGHT INTO STANDERTON ROAD R546, PROCEED STRAIGHT AND RIGHT INTO EMBHALENHLE TAXI RANK DROP OFF AND LOAD AND RETURN BACK SAME ROUTE TO SPRINGS MAIN TAXI RANK.

| 1) AOGPGP0119507 2) | ALBERT MJUNI NYATHELA |
|---------------------|-----------------------|
| 0 | 7704035808088 |

4) not available New OL

6)

 3) 5360 KAU STREET, DUDUZA, NIGEL, 1496 Nigel Taxi Association
 5) 1 x 15 (Seating) Gazette Number: EKU - New OL Exp 05 (04 Jul 2016)

7.1.) Proposed List of Routes

7.1.1.) Minibus taxi-type service

7.1.1.1. DUDUZA NALA TAXI RANK (Origin), BRAKPAN TAXI RANK (Destination) -GPEMMNTA1701(10010610010700051896)FROM DUDUZA NALA TAXI RANK LOAD, TURN RIGHT INTO NALA STREET, TURN RIGHT INTO NDUDULA STREET PROCEED UNTIL AT THE FOURWAYS STOP TURN RIGHT INTO SONNESTRAAL ROAD, PROCEED STRAIGHT UNTIL AT THE FOURWAYS STOP TURN LEFT INTO VLAKFOTEIN ROAD M45 ALONG THE ROUTE DROP OFF AND LOAD, PROCEED STRAIGHT INTO KWATSADUZA TAXI RANK DROP OFF AND LOAD, PROCEED ON VLAKFONTEIN ROAD PROCEED AND TURN RIGHT INTO 12 AVENUE DROP OFF PROCEED AND TURN LEFT ERGO ROAD DROP OFF, PROCEED STRAIGHT AND TURN LEFT INTO LEMMER ROAD DROP OFF, TURN RIGHT INTO GOODS ROAD DROP OFF, TURN RIGHT INTO STOFFBURG AVENUE, TURN LEFT INTO STATION ROAD TURN LEFT INTO BRAKPAN TAXI RANK DROP OFF AND LOAD, IN RETURN TURN LEFT INTO STATION ROAD, TURN LEFT INTO VOORTREKKER STREET, TURN LEFT INTO

GOODS ROAD, RETURN BACK THE SAME ROUTE TO DUDUZA NALA TAXI RANK.

- 7.1.1.2. DUDUZA BLUEGUM VIEW TEMPORARY ALLOCATED TAXI RANK (Origin), BRAKPAN TAXI RANK (Destination) -GPEMMNTA1701A1(10010810010700051897)FROM DUDUZA NALA TAXI RANK LOAD, TURN RIGHT INTO NALA STREET, TURN RIGHT INTO NDUDULA STREET PROCEED UNTIL AT THE FOURWAYS STOP TURN RIGHT INTO SONNESTRAAL ROAD, PROCEED STRAIGHT UNTIL AT THE FOURWAYS STOP TURN LEFT INTO VLAKFOTEIN ROAD M45 ALONG THE ROUTE DROP OFF AND LOAD, PROCEED STRAIGHT INTO KWATSADUZA TAXI RANK DROP OFF AND LOAD, PROCEED ON VLAKFONTEIN ROAD PROCEED AND TURN RIGHT INTO 12 AVENUE DROP OFF PROCEED AND TURN LEFT ERGO ROAD DROP OFF, PROCEED STRAIGHT AND TURN LEFT INTO LEMMER ROAD DROP OFF, TURN RIGHT INTO GOODS ROAD DROP OFF, TURN RIGHT INTO STOFFBURG AVENUE, TURN LEFT INTO STATION ROAD TURN LEFT INTO BRAKPAN TAXI RANK DROP OFF AND LOAD, IN RETURN TURN LEFT INTO STATION ROAD, TURN LEFT INTO VOORTREKKER STREET, TURN LEFT INTO GOODS ROAD, RETURN BACK THE SAME ROUTE TO DUDUZA BLUEGUM VIEW TEMPORARY ALLOCATED TAXI RANK.
- 7.1.1.3. DUDUZA NALA TAXI RANK (Origin), BRAKPAN TAXI RANK (Destination) -GPEMMNTA1701A2(10010610010700051898)FROM DUDUZA NALA TAXI RANK LOAD, TURN RIGHT INTO NALA STREET, TURN RIGHT INTO NDUDULA STREET PROCEED UNTIL AT THE FOURWAYS STOP TURN RIGHT INTO SONNESTRAAL ROAD, PROCEED STRAIGHT UNTIL AT THE FOURWAYS STOP TURN LEFT INTO VLAKFOTEIN ROAD M45 ALONG THE ROUTE DROP OFF AND LOAD, PROCEED STRAIGHT INTO KWATSADUZA TAXI RANK DROP OFF AND LOAD, PROCEED ON VLAKFONTEIN ROAD PROCEED AND TURN RIGHT INTO 12 AVENUE DROP OFF PROCEED AND TURN LEFT ERGO ROAD DROP OFF, PROCEED AND TURN LEFT INTO SPRINGS ROAD R554, PROCEED AND JOIN ELSBURG ROAD TURN RIGHT INTO CENTURY ROAD STRAIGHT INTO CARNIVAL CITY DROP OFF AND LOAD RETURN BACK INTO ELSBURG AND TURN LEFT HEIDELBERG ROAD R23 TURN LEFT INTO AIRPORT ROAD TURN LEFT INTO WORDWORTH STREET STRAIGHT INTO CARNICAL MALL DROP OFF AND LOAD, TURN RIGHT INTO AIRPORT ROAD PROCEED STRAIGHT ATHLONE AVENUE PROCEED AND JOIN HENDRICK POTGIETER ROAD AND TURN LEFT INTO VAN DER WALT ROAD, TURN RIGHT INTO VOORTREKKER ROAD TURN RIGHT INTO STATION STREET TURN RIGHT INTO BRAKPAN TAXI RANK DROP OFF AND LOAD RETURN BACK THE SAME ROUTE TO DUDUZA NALA TAXI RANK.
- 7.1.1.4. DUDUZA BLUEGUM VIEW TEMPORARY ALLOCATED TAXI RANK (Origin), BRAKPAN TAXI RANK (Destination) -GPEMMNTA1701A3(10010810010700051899)FROM DUDUZA NALA TAXI RANK LOAD, TURN RIGHT INTO NALA STREET, TURN RIGHT INTO NDUDULA STREET PROCEED UNTIL AT THE FOURWAYS STOP TURN RIGHT INTO SONNESTRAAL ROAD, PROCEED STRAIGHT UNTIL AT THE FOURWAYS STOP TURN LEFT INTO VLAKFOTEIN ROAD M45 ALONG THE ROUTE DROP OFF AND LOAD, PROCEED STRAIGHT INTO KWATSADUZA TAXI RANK DROP OFF AND LOAD, PROCEED ON VLAKFONTEIN ROAD PROCEED AND TURN RIGHT INTO 12 AVENUE DROP OFF PROCEED AND TURN LEFT ERGO ROAD DROP OFF, PROCEED AND TURN LEFT INTO SPRINGS ROAD R554, PROCEED AND JOIN ELSBURG ROAD TURN RIGHT INTO CENTURY ROAD STRAIGHT INTO CARNICAL CITY DROP OFF AND LOAD RETURN BACK INTO ELSBURG AND TURN LEFT HEIDELBERG ROAD R23 TURN LEFT INTO AIRPORT ROAD TURN LEFT INTO WORDWORTH STREET STRAIGHT INTO CARNICAL MALL DROP OFF AND LOAD, TURN RIGHT INTO AIRPORT ROAD PROCEED STRAIGHT ATHLONE AVENUE PROCEED AND JOIN HENDRICK POTGIETER ROAD AND TURN LEFT INTO VAN DER WALT ROAD, TURN RIGHT INTO VOORTREKKER ROAD TURN RIGHT INTO STATION STREET TURN RIGHT INTO BRAKPAN TAXI RANK DROP OFF AND LOAD RETURN BACK THE SAME ROUTE TO DUDUZA NALA TAXI RANK.

- 7.1.1.5. DUDUZA NALA TAXI RANK (Origin), NIGEL MAIN TAXI RANK (Destination) -GPEMMNTA1702(1001O61001O900051900)FROM DUDUZA NALA TAXI RANK LOAD, TURN LEFT INTO NALA STREET TURN RIGHT INTO DUDUZA SPRINGS ROAD DROP OFF PROCEED STRAIGHT INTO NIGEL TOWN ALONG THE ROUTE DROP OFF PROCEED AND TURN RIGHT INTO NORTHERN ROAD TURN LEFT INTO NIGEL MAIN TAXI RANK DROP OFF AND LOAD RETURN BACK THE SAME ROUTE DUDUZA NALA TAXI RANK.
- 7.1.1.6. DUDUZA BLUEGUM VIEW TEMPORARY ALLOCATED TAXI RANK (Origin), KATLEHONG KAPTA TAXI RANK (Destination) GPEMMNTA1707(1001081205B000051911)FROM DUDUZA BLUEGUM VIEW TEMPORARY ALLOCATED TAXI RANK LOAD, TURN LEFT SONNERSTRAAL STREET, TURN RIGHT INTO R550 ALBERTON ROAD PROCEED TURN RIGHT INTO DIANA ROAD, PROCEED TURN RIGHT INTO R103 PROCEED AND TURN LEFT INTO BARRY MARAIS ROAD, TURN RIGHT INTO GOLD SPOT TEMPORARY ALLOCATED TAXI RANK DROP OFF AND LOAD, TURN RIGHT INTO BARRY MARIAS ROAD, TURN RIGHT INTO MC BOTHA STREET DROP OFF AND LOAD AT LESEDI SHOPPING CENTRE AND TURN RIGHT INTO MOKGAKO STREET PROCEED AND JOIN SEFOLO STREET, TURN LEFT INTO BIERMAN ROAD, PROCEED AND JOIN THUSONG STREET PROCEED AND TURN LEFT INTO HOSPITAL ROAD AND TURN RIGHT INTO KATLEHONG KAPTA TAXI RANK DROP OFF AND LOAD. RETURN BACK THE SAME ROUTE TO DUDUZA BLUEGUM VIEW TEMPORARY ALLOCATED TAXI RANK.
- 7.1.1.7. DUDUZA BLUEGUM VIEW TEMPORARY ALLOCATED TAXI RANK (Origin), KATLEHONG KAPTA TAXI RANK (Destination) - GPEMMNTA1707A1(1001081205B000051914)FROM DUDUZA BLUEGUM VIEW TEMPORARY ALLOCATED TAXI RANK LOAD, TURN LEFT SONNERSTRAAL STREET, TURN RIGHT INTO R550 ALBERTON ROAD PROCEED TURN RIGHT INTO DIANA ROAD, PROCEED TURN RIGHT INTO R103 PROCEED AND TURN LEFT INTO BARRY MARAIS ROAD, TURN RIGHT INTO GOLD SPOT TEMPORARY ALLOCATED TAXI RANK DROP OFF AND LOAD, TURN RIGHT INTO BARRY MARIAS ROAD, TURN LEFT INTO MC BOTHA STREET DROP OFF AND LOAD AT LESEDI SHOPPING CENTRE AND TURN RIGHT INTO MOKGAKO STREET PROCEED AND JOIN SEFOLO STREET, TURN LEFT INTO BIERMAN ROAD, PROCEED AND TURN RIGHT INTO SOTONGA ROAD PROCEED AND TURN LEFT HOSPITAL ROAD PROCEED STRAIGHT AND TURN RIGHT INTO KATLEHONG KAPTA TAXI RANK DROP OFF AND LOAD, RETURN BACK THE SAME ROUTE TO DUDUZA BLUEGUM VIEW TEMPORARY ALLOCATED TAXI RANK.
- 7.1.1.8. NIGEL MAIN TAXI RANK (Origin), SPRINGS MAIN TAXI RANK (Destination) -GPEMMNTA1708(1001091001K900051918)FROM NIGEL MAIN TAXI RANK LOAD, TURN RIGHT INTO NORTHERN ROAD, TURN LEFT INTO SPRINGS ROAD, TURN RIGHT INTO NIGEL-SPRINGS ROAD R51 PROCEED STRAIGHT INTO NUFFIELD DROP OFF AND LOAD PROCEED AND TURN LEFT INTO ERMELO ROAD DROP OFF, PROCEED AND JOIN 2ND AVENUE DROP OFF, TURN RIGHT INTO 1ST STREET PROCEED STRAIGHT INTO SPRINGS MAIN TAXI RANK DROP OFF AND LOAD. IN RETURN TURN LEFT INTO 1ST STREET, TURN RIGHT INTO 1ST AVENUE, PROCEED AND JOIN ERMELO ROAD, RETURN BACK THE SAME ROUTE TO NIGEL MAIN TAXI RANK.
- 7.1.1.9. NIGEL MAIN TAXI RANK (Origin), SPRINGS MAIN TAXI RANK (Destination) -GPEMMNTA1708A1(1001091001K900051919)FROM NIGEL MAIN TAXI RANK LOAD, TURN RIGHT INTO NORTHERN ROAD, TURN LEFT INTO SPRINGS ROAD, TURN RIGHT INTO NIGEL-SPRINGS ROAD R51, PROCEED AND TURN LEFT INTO AERODROME ROAD, TURN RIGHT INTO NIGEL ROAD SOUTH DUNNOTTAR DROP OFF, PROCEED STRAIGHT ON NIGEL ROAD SOUTH ALONG THE ROUTE DROP OFF AND LOAD, PROCEED STRAIGHT AND JOIN 2ND STREET, PROCEED AND TURN LEFT INTO 2ND AVENUE PROCEED STRAIGHT INTO SPRINGS MAIN TAXI RANK DROP OFF AND LOAD, RETURN BACK THE SAME ROUTE TO NIGEL MAIN TAXI RANK.
- 7.1.1.1 DUDUZA NALA TAXI RANK (Origin), SHARON PARK TAXI RANK (Destination) -GPEMMNTA1709(10010610010C00051920)FROM DUDUZA NALA TAXI RANK LOAD, TURN LEFT INTO NALA STREET, TURN RIGHT INTO NDUDULA STREET, PROCEED AND TURN RIGHT INTO SONNERSTRAAL STREET DROP OFF AND LOAD, TURN RIGHT VLAKFONTEIN DROP OFF AND LOAD, TURN LEFT INTO NIGEL ROAD DROP OFF AND LOAD, PROCEED STRAIGHT INTO DUNNOTTAR TAXI RANK DROP OFF AND LOAD, RETURN INTO NIGEL ROAD STRAIGHT INTO SHARON TAXI RANK DROP OFF AND LOAD RETURN BACK THE SAME ROUTE TO DUDUZA NALA TAXI RANK.
- 7.1.1.1 NIGEL MAIN TAXI RANK (Origin), Standerton (Destination) GPEMMNTA1705(1001O98100JS10051929)FROM NIGEL MAIN TAXI RANK LOAD, TURN LEFT INTO NORTHERN ROAD, TURN LEFT INTO EEUFES STREET TURN RIGHT INTO R550 BALFOUR ROAD PROCEED AND JOIN R51, PROCEED STRAIGHT AND TURN LEFT INTO R23, PASS GREYLINGSTAD DROP OFF AND LOAD, PROCEED STRAIGHT TO STANDERTON MAIN TAXI RANK DROP OFF AND LOAD, RETURN BACK THE SAME ROUTE TO NIGEL MAIN TAXI RANK.
- 7.1.1.1 DUDUZA BLUEGUM VIEW TEMPORARY ALLOCATED TAXI RANK (Origin), SHARON PARK TAXI RANK (Destination) - GPEMMNTA1710(10010810010C00051921)FROM DUDUZA BLUEGUM VIEW TEMPORARY ALLOCATED TAXI RANK LOAD, TURN LEFT INTO NALA STREET, TURN RIGHT INTO NDUDULA STREET, PROCEED AND TURN RIGHT INTO SONNERSTRAAL STREET DROP OFF AND LOAD, TURN RIGHT VLAKFONTEIN DROP OFF AND LOAD, TURN LEFT INTO NIGEL ROAD DROP OFF AND LOAD, PROCEED STRAIGHT INTO DUNNOTTAR TAXI

RANK DROP OFF AND LOAD, RETURN INTO NIGEL ROAD STRAIGHT INTO SHARON TAXI RANK DROP OFF AND LOAD AND RETURN BACK THE SAME ROUTE TO DUDUZA BLUEGUM VIEW TEMPORARY ALLOCATED TAXI RANK.

- 7.1.1.1 DUDUZA BLUEGUM VIEW TEMPORARY ALLOCATED TAXI RANK (Origin), NIGEL MAIN TAXI RANK (Destination) -GPEMMNTA1702A2(10010810010900051902)FROM DUDUZA BLUEGUM VIEW TEMPORARY ALLOCATED TAXI RANK LOAD, TURN RIGHT INTO MANDELA ROAD, AT THE FOURWAYS STOP TURN RIGHT INTO LEKOPE STREET PROCEED AND JOIN R550 PROCEED STRAIGHT TURN RIGHT INTO SPRINGS ROAD DROP OFF PROCEED STRAIGHT INTO NIGEL TOWN ALONG THE ROUTE DROP OFF PROCEED AND TURN RIGHT INTO NORTHERN ROAD TURN LEFT INTO NIGEL MAIN TAXI RANK DROP OFF AND LOAD RETURN BACK THE SAME ROUTE DUDUZA BLUEGUM VIEW TEMPORARY ALLOCATED TAXI RANK.
- 7.1.1.1 DUDUZA NALA TAXI RANK (Origin), VOSTERKROON INDUSTRIAL SITE MARIE (Destination) -GPEMMNTA1703(10010610010A00051903)FROM DUDUZA NALA TAXI RANK LOAD, TURN LEFT INTO NALA STREET PROCEED STRAIGHT AND TURN RIGHT INTO DUDUZA ROAD PROCEED AND JOIN WEGENER ROAD PROCEED AND JOIN VERSTERSKROON INDUSTRIAL SITE AREA DROP OFF AND LOAD TURN RIGHT INTO NIGEL MARIEVALE ROAD DROP OFF AND LOAD, RETURN BACK THE SAME ROUTE TO DUDUZA NALA TAXI RANK.
- 7.1.1.1 DUDUZA BLUEGUM VIEW TEMPORARY ALLOCATED TAXI RANK (Origin), VOSTERSKROON INDUSTRIAL AREA (Destination) - GPEMMNTA1703A(10010810010B00051904)FROM DUDUZA BLUEGUM VIEW TEMPORARY ALLOCATED TAXI RANK LOAD, TURN RIGHT INTO MANDELA ROAD DROP OFF AND LOAD, PROCEED AND TURN RIGHT INTO LETSAPA STREET DROP OFF AND LOAD, TURN RIGHT INTO DUDUZA ROAD DROP OFF AND LOAD PROCEED AND JOIN WEGENER ROAD DROP OFF AND LOAD PROCEED AND JOIN VERSTERSKROON INDUSTRIAL SITE AREA DROP OFF AND LOAD TURN RIGHT INTO NIGEL MARIEVALE ROAD DROP OFF AND LOAD, RETURN BACK THE SAME ROUTE TO DUDUZA BLUEGUM VIEW TEMPORARY ALLOCATED TAXI RANK.
- 7.1.1.1 DUDUZA BLUEGUM VIEW TEMPORARY ALLOCATED TAXI RANK (Origin), NIGEL MAIN TAXI RANK (Destination) -GPEMMNTA1702A1(10010810010900051901)FROM DUDUZA BLUEGUM VIEW TAXI RANK LOAD, TURN RIGHT INTO MANDELA STREET PROCEED STRAIGHT AND TURN RIGHT INTO LETSAPA STREET PROCEED STRAIGHT INTO DUDUZA ROAD TURN RIGHT INTO SPRINGS ROAD DROP OFF PROCEED STRAIGHT INTO NIGEL TOWN ALONG THE ROUTE DROP OFF PROCEED AND TURN RIGHT INTO NORTHERN ROAD TURN LEFT INTO NIGEL MAIN TAXI RANK DROP OFF AND LOAD RETURN BACK THE SAME ROUTE DUDUZA BLUEGUM VIEW TEMPORARY ALLOCATED TAXI RANK.
- 7.1.1.1 ALRA PARK TAXI RANK (Origin), PRETORIUSTAD INDUSTRIAL AREA (NIGEL STATION) (Destination) -GPEMMNTA1717(10000W10010E00051928)FROM ALRA PARK TAXI RANK LOAD, TURN LEFT INTO GAZEELLE DRIVE, TURN RIGHT INTO ZEBRA AVENUE, TURN LEFT INTO BALFOUR ROAD R51, TURN LEFT INTO EEUFES ROAD DROP OFF, TURN RIGHT INTO NORTHERN ROAD DROP OFF, TURN LEFT INTO SPRINGS ROAD DROP OFF, PROCEED AND TURN LEFT INTO NIGEL SPRINGS ROAD DROP OFF, TURN RIGHT INTO STATION ROAD DROP OFF, PROCEED STRAIGHT INTO PRETORIUSSTAD INDUSTRIAL AREA TURN LEFT INTO BICKLEY ROAD PROCEED AND JOIN KARIBA ROAD DROP OFF, TURN RIGHT INTO JOHNSON DROP OFF AND LOAD, PROCEED AND JOIN STATION ROAD DROP OFF AND LOAD, RETURN BACK THE SAME ROUTE TO ALRA PARK TAXI RANK.
- 7.1.1.1 DUDUZA NALA TAXI RANK (Origin), PRETORIUSTAD INDUSTRIAL SITE (Destination) -GPEMMNTA1711(10010610010D00051922)FROM DUDUZA NALA TAXI RANK LOAD, TURN RIGHT INTO DUDUZA ROAD, PROCEED AND TURN RIGHT INTO NIGEL ROAD DROP OFF AND LOAD, PROCEED STRAIGHT AND TURN RIGHT INTO VISAGIE ROAD PROCEED STRAIGHT INTO BICKLEY ROAD DROP OFF AND LOAD, PROCEED AND JOIN KARIBA ROAD DROP OFF AND LOAD, TURN RIGHT INTO JOHNSON ROAD DROP OFF AND LOAD, RETURN BACK INTO VESAGIE ROAD RETURN BACK THE SAME ROUTE TO DUDUZA NALA TAXI RANK.
- 7.1.1.1 DUDUZA BLUEGUM VIEW TEMPORARY ALLOCATED TAXI RANK (Origin), PRETORIUSTAD INDUSTRIAL SITE (Destination) - GPEMMNTA1712(10010810010D00051923)FROM DUDUZA BLUEGUM VIEW TEMPORARY ALLOCATED TAXI RANK LOAD, TURN RIGHT INTO MANDELA ROAD DROP OFF AND LOAD, TURN RIGHT INTO LETSAPA STREET DROP OFF AND LOAD, TURN RIGHT INTO DUDUZA ROAD , PROCEED AND TURN RIGHT INTO NIGEL ROAD DROP OFF AND LOAD, PROCEED STRAIGHT AND TURN RIGHT INTO VISAGIE ROAD PROCEED STRAIGHT INTO BICKLEY ROAD DROP OFF AND LOAD, PROCEED AND JOIN KARIBA ROAD DROP OFF AND LOAD, TURN RIGHT INTO JOHNSON ROAD DROP OFF AND LOAD, RETURN BACK INTO VESAGIE ROAD RETURN BACK THE SAME ROUTE TO DUDUZA BLUEGUM VIEW TEMPORARY ALLOCATED TAXI RANK.
- 7.1.1.2 DUDUZA BLUEGUM VIEW TEMPORARY ALLOCATED TAXI RANK (Origin), PRETORIUSTAD INDUSTRIAL SITE (Destination) GPEMMNTA1712A1(10010810010D00051924)FROM DUDUZA BLUEGUM VIEW TEMPORARY

ALLOCATED TAXI RANK LOAD, TURN RIGHT INTO MANDELA ROAD DROP OFF AND LOAD, TURN RIGHT INTO LEKOPE STREET DROP OFF AND LOAD, TURN LEFT INTO ALBERTON ROAD TURN RIGHT INTO NIGEL ROAD DROP OFF AND LOAD, PROCEED STRAIGHT AND TURN RIGHT INTO VISAGIE ROAD PROCEED STRAIGHT INTO BICKLEY ROAD DROP OFF AND LOAD, PROCEED AND JOIN KARIBA ROAD DROP OFF AND LOAD, TURN RIGHT INTO JOHNSON ROAD DROP OFF AND LOAD, RETURN BACK INTO VESAGIE ROAD RETURN BACK THE SAME ROUTE TO DUDUZA BLUEGUM VIEW TEMPORARY ALLOCATED TAXI RANK.

- 7.1.1.2 NIGEL MAIN TAXI RANK (Origin), HEIDELBERG MAIN TAXI RANK (Destination) -GPEMMNTA1713(10010910000310051925)FROM NIGEL MAIN TAXI RANK LOAD, TURN RIGHT INTO NORTHERN ROAD TURN LEFT INTO SPRINGS NIGEL ROAD R42, TURN LEFT INTO HEIDELBERG ROAD, TURN RIGHT INTO DAVIDS STREET, TURN LEFT INTO NIGEL – SPRINGS ROAD PROCEED AND TURN LEFT INTO ACKERMAN ROAD TURN LEFT INTO PROCEED STRAIGHT INTO HEIDELBERG MAIN TAXI RANK DROP OFF AND LOAD. RETURN BACK THE SAME ROUTE TO NIGEL MAIN TAXI RANK.
- 7.1.1.2 ALRA PARK TAXI RANK (Origin), VOSTERSKROON INDUSTRIAL AREA (Destination) -GPEMMNTA1715(1000OW1205R000051926)FROM ALRA PARK MAIN TAXI RANK LOAD, TURN LEFT INTO GAZEELLE DRIVE, TURN RIGHT INTO ZEBRA AVENUE, TURN LEFT INTO BALFOUR ROAD R51, PROCEED AND TURN RIGHT INTO NIGEL VORSTERKROON INDUSTRIAL AREA MARIEVALE ROAD DROP OFF AND LOAD, RETURN BACK THE SAME ROUTE TO ALRA PARK TAXI RANK.
- 7.1.1.2 ALRA PARK TAXI RANK (Origin), NIGEL MAIN TAXI RANK (Destination) -GPEMMNTA1716(1000OW10010900051927)FROM ALRA PARK TAXI RANK LOAD, TURN LEFT INTO GAZEELLE DRIVE, TURN RIGHT INTO ZEBRA AVENUE, TURN LEFT INTO BALFOUR ROAD R51, TURN LEFT INTO EEUFES ROAD DROP OFF, TURN RIGHT INTO HENDRICK VERWOED DROP OFF, TURN RIGHT INTO 2ND AVENUE DROP OFF, PROCEED STRAIGHT INTO NIGEL MAIN TAXI RANK DROP OFF AND LOAD, RETURN BACK THE SAME ROUTE ALRA PARK TAXI RANK.
- 7.1.1.2 NIGEL MAIN TAXI RANK (Origin), Devon (Destination) GPEMM(NTA)1706(10010911004810058408)FROM NIGEL MAIN TAXI RANK LOAD, TURN LEFT INTO NORTHERN ROAD, TURN LEFT INTO EUFEES STREET TURN RIGHT INTO R550 BALFOUR ROAD, TURN LEFT INTO DEVON ROAD TURN LEFT INTO KAFFERSPRUIT ROAD, PROCEED STRAIGHT INTO DEVON TAXI RANK DROP OFF AND LOAD,

RETURN BACK THE SAME ROUTE TO NIGEL MAIN TAXI RANK.

| 1) AOGPGP0119507 2) AF ZEFENIAS 6312045143180 4 | 3) 5514 MOLELEKI EXT 1, KATLEHONG EXT 1, KATLEHONG, 1431 KATLEHONG PEOPLES TAXI ASSOCIATION |
|--|---|
| not available New OL 6) | 5) 1 x 11 (Seating) Gazette Number: EKU - New OL Exp 05 (04 Jul 2016) |

7.1.) Proposed List of Routes

7.1.1.) Minibus taxi-type service

- 7.1.1.1. NATALSPRUIT HOSPITAL TAXI RANK IN KATLEHONG (Origin), LEONDALE (Spruitview) (Destination) -GPEMM(KAPTA)1328A7(1001L51350ZG00138830)FROM NATALSPRUIT HOSPITAL TAXI RANK LOAD, TURN LEFT INTO HOSPITAL STREET, TURN RIGHT INTO SONTONGA ROAD DROP LOAD THROUGH THE FOLLOWING SECTIONS; MOTSAMAI, MOPEDI, PHAKE, PHOKO, PHADIMA, TURN LEFT INTO VLAKPLAAS ROAD, TURN LEFT INTO BRICKFIELD ROAD, TURN LEFT INTO TSAKA STREET, TURN RIGHT INTO O.A.D. MAGAGULA STREET, PROCEED STRAIGHT WITH MAGAGULA DROP OFF AND LOAD TO SPRUITVIEW GARDENS U-TURN AND TURN LEFT INTO O.P.J. SILUMA DRIVE PROCEED AND JOIN MOAGI STREET, PROCEED STRAIGHT INTO LEONDALE SHOPPING COMPLEX DROP OFF AND LOAD,TURN RIGHT NTO BRICKFIELD ROAD, JOIN LEONDALE ROAD,DROP OFF AND LOAD, TURN RIGHT INTO NOLUTANDO STREET, DROP AND LOAD, PROCEED TO MARBLETON INTO A TEMPORARY ALLOCATED TAXI RANK DROP OFF AND LOAD AND RETURN BACK SAME ROUTE TO KATLEHONG HOSPITAL TAXI RANK.
- 7.1.1.2. PALMRIDGE TEMPORARY ALLOCATED TAXI RANK (Origin), NATALSPRUIT HOSPITAL TAXI RANK IN KATLEHONG (Destination) - GPEMM(KAPTA)1331(10009X1000AH00138837)FROM PALMRIDGE EXTENTION 6/7 (EMABHODINI) AT CORNER ESONTWENI STREETAND NAMHLANJE STREET, JOIN NAMHLANJE STREET, JOIN CELTIS STREET, TURN RIGHT INTO SONTONGA ROAD, TURN LEFT INTO M7 ROAD, TURN RIGHT INTO MPHIKE STREET DROP AND LOAD, VIA RAMOKONOPI WEST POLICE STATION THROUGH THE FOLLOWING SECTIONS: MONISE, MOKOENA, NDLANZI, HLONGWANE, TSOLO AND HLAHATSI DROP AND LOAD, TURN RIGHT INTO KGOTSO STREET, TURN LEFT INTO NATALSPRUIT HOSPITAL TAXI RANK DROP OFFF AND LOAD AND RETURN BACK SAME ROUTE.

7.1.1.3. Palmridge (Celtis Street & Palmridge Road) (Origin), JOHANNESBURG METRO MALL TAXI RANK (Destination) -GPEMM(KAPTA)1338(10009X1001RX10138836)FROM PALMRIDGE EXTENTION 6/7 (EMABHODINI) AT CORNER ESONTWENI STREETAND NAMHLANJE STREET, JOIN NAMHLANJE STREET, JOIN CELTIS STREET, TURN RIGHT INTO SONTONGA ROAD, TURN RIGHT INTO M7(K146) TO JOIN N12 NORTH TO STEELDALE. JOIN OLD HEIDELBURG ROAD VIA MARKET INTO M2 WEST. OFF INTO RISSIK ROAD, TURN LEFT INTO JEPPE STREET, TURN RIGHT AT WEST STREET INTO METRO MALL TAXI RANK DROP OFF AND LOAD. (JOINT VENTURE BETWEEN K.A.P.T.A. AND FARADAY TAXI ASSOCIATION).

Operated by gata

7.1.1.4. Natalspruit hospital (Kgotso Street) (Origin), GERMISTON STATION MAIN TAXI RANK (Destination) -GPEMM(KAPTA)1302(1000AH1001N300138893)FROM NATALSPRUIT HOSPITAL TAXI RANK LOAD, TURN LEFT INTO HOSPITAL STREET, TURN LEFT INTO KGOTSO STREET DROP OFF AND LOAD, PROCEED STRAIGHT INTO MASAKHANE STREET DROP OFF AND LOAD, PROCEED STRAIGHT INTO BLACK REEF ROAD, PROCEED STRAIGHT INTO WITS RIFLES DRIVE DROP OFF AND LOAD, PROCEED STRAGHT INTO RUSSEL ROAD DROP OFF AND LOAD, PROCEED STRAIGHT INTO LAKE ROAD DROP OFF AND LOAD, PROCEED STRAIGHT INTO JOUBERT STREET DROP OFF AND LOAD, TURN LEFT INTO MEYER STREET DROP OFF AND LOAD, TURN RIGHT INTO JACK STREET DROP OFF AND LOAD, TURN RIGHT INTO RAILWAY STREET DROP OFF AND LOAD, TURN LEFT INTO PLANTATION ROAD DROP OFF INTO GERMISTON STATION TAXI RANK DROP OFF AND LOAD.

RETURN ROUTE: FROM THE TAXI RANK TURN RIGHT INTO PLANTATION ROAD, TURN RIGHT INTO RAND ROAD, TURN LEFT INTO PARK ROAD, TURN LEFT INTO VICTORIA STREET, TURN RIGHT INTO GEORGE STREET, TURN LEFT INTO JOUBERT STREET AND RETURN BACK SAME ROUTE TO NATALSPRUIT HOSPITAL TAXI RANK.

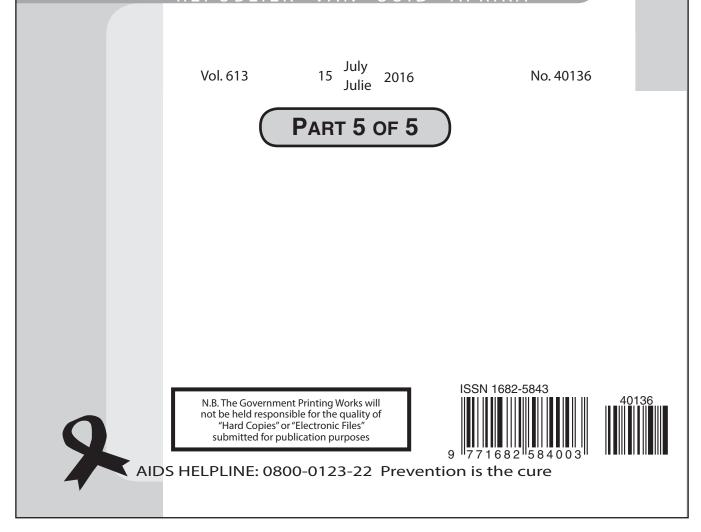
- 7.1.1.5. Natalspruit hospital (Kgotso Street) (Origin), ALEXANDRA PAN AFRICA TAXI RANK (Destination) -GPEMM(KAPTA)1330(1000AH1001NM10138883)FROM NATALSPRUIT TAXI RANK LOAD, INTO KGOTSO STREET, JOIN MASAKHANE STREET, JOIN BLACK REEF ROAD, TURN LEFT INTO HEIDELBERG ROAD, TURN RIGHT INTO N3 FREEWAY, TURN LEFT INTO MOODERFONTEIN OFF RAMP, TURN RIGHT INTO WORDS ROAD DROP LOAD NEAR EDENVALE HOSPITAL TURN LEFT INTO MAIN ROAD INTO CANNING ROAD JOIN NINTH AVENUE, TURN RIGHT INTO LOUIS BOTHA DRIVE DROP LOAD, TURN RIGHT INTO SECOND AVENUE INTO PAN AFRICAN TAXI RANK AND RETURN SAME ROUTE. (JOINT VENTURE - ATA)
- 7.1.1.6. NATALSPRUIT HOSPITAL TAXI RANK IN KATLEHONG (Origin), NGUZA (Vosloorus) (Destination) -GPEMM(KAPTA)1328A1(1001L51351CF00138831)FROM NATALSPRUIT HOSPITAL TAXI RANK LOAD, TURN LEFT INTO HOSPITAL STREET, TURN RIGHT INTO SONTONGA STREET, TURN LEFT INTO VLAKPLAAS ROAD DROP OFF AND LOAD, PROCEED STRAIGHT AND JOIN BARRY MARAIS ROAD, TURN LEFT INTO MOKGAKO STREET, TURN LEFT INTO HATTINGH DRIVE, TURN LEFT INTO M.C. BOTHA DRIVE DROP OFF AND LOAD, TURN LEFT INTO SAM SEKOATI STREET DROP OFF AND LOAD, PROCEED STRAIGHT AND TURN LEFT INTO SITHOHIMELA STREET DEROP OFF AND LOAD, TURN RIGHT INTO NGUZA STREET TEMPORARY ALLOCATED TAXI RANK DROP OFF AND LOAD AND RETURN BACK SAME ROUTE TO KATHLEHONG HOSPITAL TAXI RANK.
- 7.1.1.7. PALMRIDGE TEMPORARY ALLOCATED TAXI RANK (Origin), NATALSPRUIT HOSPITAL TAXI RANK IN KATLEHONG (Destination) - GPEMM(KAPTA)1331A1(1001P21001L500138838)FROM PALMRIDGE EXTENTION 6 AT CORNER UMQANDANE AND SONTONGA TAXI RANK TURN LEFT INTO UMQANDANE STREET, TURN LEFT INTO UDENGE STREET, TURN LEFT INTO UMBULUZI STREET, TURN RIGHT INTO SEFOKOBELEA STREET, TURN LEFT INTO CELTIS STREET, TURN RIGHT INTO COMPRETUM DRIVE, TURN RIGHT INTO CELTIS STREET, TURN LEFT INTO PALMRIDGE ROAD, JOIN MASAKHANE ROAD, TURN LEFT INTO VENUS STREET, TURN RIGHT INTO KGOTSO STREET DROP/LOAD, TURN LEFT INTO NATALSPRUIT HOSPITAL TAXI RANK DROP AND LOAD RETURN SAME ROUTE.
- 7.1.1.8. NATALSPRUIT HOSPITAL TAXI RANK IN KATLEHONG (Origin), ROETS (Vosloorus) (Destination) -GPEMM(KAPTA)1328A3(1001L51350X100139172)FROM NATALSPRUIT HOSPITAL TAXI RANK LOAD, TURN LEFT INTO HOSPITAL STREET, TURN RIGHT INTO SONTONGA STREET, TURN LEFT INTO VLAKPLAAS ROAD DROP OFF AND LOAD, PROCEED STRAIGHT INTO BARRY MARAIS DRIVE DROP OFF AND LOAD, TURN LEFT INTO MOKGAKWE STREET, TURN RIGHT INTO M.C BOTHA DRIVE, TURN LEFT INTO ROETS DRIVE DROP OFF AND LOAD, TURN LEFT TINTO NGUZA STREET TEMPORARY ALLOCATED TAXI RANK DROP OFF AND LOAD AND RETURN BACK SAME ROUTE TO KATHLEHONG HOSPITAL TAXI RANK.
- 7.1.1.9. DONDONALD TAXI RANK (Origin), Wadeville North (Osborn Road) (Destination) -GPEMM(KAPTA)1308A1(1000HU1000B200139158)FROM GERMISTON JOURBET STREET TEMPORALY ALLOCATED TAXI RANK LOAD , TURN RIGHT INTO PARK ROAD , TURN LEFT INTO VICTORIA ROAD AND PROCEED TO ELSBURG ROAD, TURN LEFT INTO VOORTREKKER ROAD, TURN LEFT INTO BRUG STREET,

CONTINUES ON PAGE 514 - PART 5

This gazette is also available free online at www.gpwonline.co.za



Government Gazette Staatskoerant REPUBLIC OF SOUTH AFRICA REPUBLIEK VAN SUID AFRIKA



TURN RIGHT INTO GERMISTON HEIDELBERG ROAD, TURN RIGHT INTO GRACELAND VILLAGE AND WADEVILLE INDUSTRIAL SITE INT A TEMPORALY ALLOCATED RANK

- 7.1.1.1 Natalspruit hospital (Kgotso Street) (Origin), Piet Retief (Piet Retief) (Destination) -GPEMM(KAPTA)1324A1(1000AH8201I410139170)FROM NATALSPRUIT TAXI RANK INTO KGOTSO STREET JOIN BLACK REEF ROAD, TURN RIGHT INTO DEKEMA ROAD, TURN LEFT INTO OSBORN ROAD, TURN RIGHT INTO SOUTH RAND FREEWAY N17 EAST PROCEED STRAIGHT TO LEANDRA, KINROSS, TRICHARD, BETHAL, ERMELO, TURN RIGHT INTO R65 TO AMSTERDAM DROP AND LOAD, TURN RIGHT INTO R33 TURN LEFT INTO N2 TO PIET RETIEF DROP AND LOAD, AND RETURN SAME ROUTE TO KATHLEHONG HOSPITAL TAXI RANK.
- 7.1.1.1 Natalspruit hospital (Kgotso Street) (Origin), OAKMORE STATION TAXI RANK (Destination) -GPEMM(KAPTA)1327(1000AH1001K400138832)FROM NATALSPRUIT TAXI RANK INTO KGOTSO STREET JOIN BLACK REEF ROAD, TURN LEFT HEIDELBERG ROAD, TUN RIGHT INTO N3 NORTH FREEWAY, TURN RIGHT INTO N12 FREEWAY, AND TURN LEFT INTO R24 FREEWAY. TURN LEFT INTO BARBARA ROAD, TURN RIGHT INTO BARBAZON ROAD JOIN ANDRE GREYVENSTEIN ROAD, TURN LEFT INTO PREATORIA ROAD PROCEED THROUGH KEMPTON PARK ALONG PRETORIA ROAD M57, TURN LEFT INTO SAM MOLELE DRIVE SOUTH, TURN RIGHT INTO SAM MOLELE DRIVE EAST, TURN RIGHT INTO BRIAN MAZIBUKO DRIVE EAST AND TURN RIGHT INTO OAKMOOR STATION AND RETURN.
- 7.1.1.1 NATALSPRUIT HOSPITAL TAXI RANK IN KATLEHONG (Origin), SUNWARD PARK PICK' PAY TEMPORARY ALLOCATED TAXI RANK (Destination) - GPEMM(KAPTA)1309(1001L510022U00139166)FROM NATALSPRUIT HOSPITAL TAXI RANK LOAD, TURN LEFT INTO HOSPITAL STREET, TURN LEFT INTO KGOTSO STREET, PROCEED STRAIGHT INTO MASAKHANE STREET DROP OFF AND LOAD, PROCEED STRAIGHT AND JOIN BLACK REEF ROAD DROP OFF AND LOAD, TURN LEFT INTO NEDERVEEN ROAD DROP OFF AND LOAD, PROCEED STRAIGHT INTO VAN DYK ROAD, DROP OFF AND LOAD, TURN LEFT INTO HEIDELBURG ROAD, TURN RIGHT INTO KINGFISHER ROAD, TURN RIGHT INTO SUNWARD PARK PICK N' PAY DROP OFF AND LOAD AND RETRUN BACK SAME ROUTE TO NATALSPRUIT HOSPITAL TAXI RANK.
- 7.1.1.1 PALMRIDGE TEMPORARY ALLOCATED TAXI RANK (Origin), HENNIE ALBERTS (Meyersdal) (Destination) -GPEMM(KAPTA)1335(1001P21355GH00138839)FROM PALMRIDGE EXTENSION 1, 2,3,4,5,6,7,8. AND TAXI RANK INTO UMQANDANE STREET, NAMHLANJE STREET, UMBULUZI STREET, CELTIS STREET, COBRETOM STREET, PALMRIDGE ROAD, TURN LEFT INTO M7. JOIN KLIPRIVIER ROAD, TURN RIGHT INTO ANDRIES ROAD, TURN LEFT INTO DEVAAL STREET, JOIN MATHILDA STREET, PROCEED TO HENNIE ALBERTS STREET, CONTINUE TO MEYERSDAL TEMPORARY ALLOCATED TAXI RANK DROP OFF AND LOAD AND RETURN BACK SAME ROUTE.
- 7.1.1.1 PALMRIDGE TEMPORARY ALLOCATED TAXI RANK (Origin), ALBERTON DU PLESSIS TAXI RANK (Destination) -GPEMM(KAPTA)1334(1001P21001OQ00138840)FROM PALMRIDGE EXTENSION 1, 2, 3, 4, 5, 6, 7, AND 8 ANY OTHER NEW DEVELOPMENTS INTO THE FOLLOWING STREETS: UMQANDANE STREET, NAMHLANJE STREET, UMBULUZI STREET, CELTIS STREET, COMBRETUM STREET, PALMRIDGE ROAD, SONTONGA ROAD, TURN LEFT INTO M7 JOIN OLD VEREENIGING ROAD INTO OLD HEIDELBURG ROAD TURN RIGHT INTO RING ROAD WEST, PROCEED AND JOIN RING ROAD EAST, TURN RIGHT INTO DU PLESSIS STREET, TURN LEFT INTO DU PLESSIS TAXI RANK DROP OFF AND LOAD AND RETURN.

(THE OPERATION IS A JOINT VENTURE BETWEEN G.A.T.A. AND KAPTA).

7.1.1.1 ZONKIZIZWE EXTENTION 2 (SUNRISE) TEMPORARY ALLOCATED TAXI RANK (Origin), GERMISTON STATION MAIN TAXI RANK (Destination) - GPEMM(KAPTA)1307(1000B31001N300138081)FROM ZONKIZIZWE EXTENSION 2 (SUNRISE) KATLEHONG SOUTH LOAD, TURN RIGHT INTO MERCURY STREET DROP OFF AND LOAD CORNER OF VERNUS STREET AND MERCURY STREET, PROCEED STRAIGHT INTO BRICKFIELD STREET, TURN LEFT INTO N3, OFF RAMP INTO M2 EAST, TURN LEFT INTO REFINERY STREET, TURN LEFT INTO SHALAND STREET DROP OFF AND LOAD, RETURN BACK TO REFINERY STREET, TURN LEFT INTO JACK STREET, PROCEED STRAIGHT INTO PARK STREET, TURN RIGHT INTO RAILWAY STREET, TURN RIGHT INTO PLANTATION STREET INTO GERMISTON STATION TAXI RANK DROP OFF AND LOAD.

RETURN ROUTE: FROM THE TAXI RANK TURN RIGHT INTO PLANTATION ROAD, TURN RIGHT INTO RAND ROAD, TURN LEFT INTO PARK ROAD, PROCEED STRAIGHT INTO JACK STREET, PROCEED STRAIGHT INTO M2 WEST, PROCED STRAIGHT INTO N3 SOUTH AND RETURN BACK SAME ROUTE TO ZONKIZIZWE EXTENSION 2 (SUNRISE)KATLEHONG SOUTH.

7.1.1.1 Zonkesizwe (Zonkesizwe) (Origin), Natalspruit Station (Natalspruit Station) (Destination) -GPEMM(KAPTA)1332A1(1000A21000AL00138833)FROM ZONKIZIZWE EXTENSION 1, 2 AND 3 TAXI RANKS INTO FIRST AVENUE, JOIN CHAT STREET, TURRN RIGHT INTO MERCURY STREET, TURN LEFT INTO VENUS STREET, TURN RIGHT INTO SONTONGA ROAD, TURN RIGHT INTO HOSPITAL STREET TO NATALSPRUIT TAXI RANK DROP AND/ OR PROCEED WITH KGOTSO STREET, TURN LEFT INTO TSHABALALA STREET THROUGH MANDELA SECTION TO A TEMPORALY ALLOCATED TAXI RANK AT

NATALSPRUIT STATION WITH INTERMEDIATE PICK UPS AND DROP OFFS AND RETURN SAME ROUTE.

- 7.1.1.1 SONTONGA TEMPORARY TAXI RANK (KATLEHONG) CNR. M7 & SONTONGA STR. (Origin), ELS PARK TEMP. ALLOCATEDTAXI RANK (Destination) - GPEMM(KAPTA)1309A1(13502710022U00138108)FROM SONTONGA STREET TEMPORARY ALLOCATED TAXI RANK CORNER M7 AND SONTONGA STREET LOAD, TURN LEFT INTO HOSPITAL STREET, TURN LEFT INTO KGOTSO STREET, PROCEED STRAIGHT INTO MASAKHANE STREET WITH DROP OFFS AND PICK UPS , PROCEED STRAIGHT AND JOIN BLACK REEF ROADTURN LEFT AT NEDERVEEN ROAD DROP OFF AND PICK UP , PROCEED STRAIGHT INTO VAN DYK ROAD , DROP OFF AND PICK UP, TURN LEFT INTO HIEDELBURG ROAD, TURN RIGHT INTO KING FISHER ROAD, TURN RIGHT INTO SUNWARD PARK PICK N' PAY DROP OFF AND LOAD AND RETURN THE SAME ROUTETO NATAL SPRUIT HOSPITAL TAXI RANK.
- 7.1.1.1 ZONKIZIZWE EXTENTION 2 (SUNRISE) TEMPORARY ALLOCATED TAXI RANK (Origin), GERMISTON STATION MAIN TAXI RANK (Destination) - GPEMM*KAPTA)1303A1(1000B31001N300138079)FROM ZONKIZIZWE EXTENSION 2(SUNRISE) TEMPORARY ALLOCATED TAXI RANK LOAD,PROCEED STRAIGHT INTO KHOTSO STREET,TURN LEFT INTO MERCURY STREET AND VERNUS STREET DROP OFF AND LOAD,PROCEED STRAIGHT INTO BIERMAN STREET,PROCEED STRAIGHT AND JOIN BRICKFIELD ROAD,PROCEED STRAIGHT AND JOIN LEONDALE ROAD DROP OFF AND LOAD,PROCEED STRAIGHT AND JOIN OSBORN ROAD DROP OFF AND LOAD,TURN RIGHT INTO OLIVIER ROAD,PROCEED STRAIGHT INTO WOORTREKKER STREET,TURN LEFT INTO ELSBURG ROAD DROP OFF AND LOAD,PROCEED STRAIGHT INTO MEYER STREET DROP OFF AND LOAD,TURN RIGHT INTO JACK STREET DROP OFF AND LOAD,PROCEED STRAIGHT AND JOIN PARK,TURN RIGHT INTO RAILWAY STREET TURN LEFT INTO GERMISTON STATION TAXI RANK DROP OFF AND LOAD.

RETURN ROUTE: FROM THE TAXI RANK TURN RIGHT INTO PLANTATION ROAD, TURN LEFT INTO RAILWAY STREET, TURN RIGHT INTO LINTON JONES, TURN LEFT INTO VICTORIA STREET, TURN LEFT INTO ELSBURG AND RETURN BACK THE SAME ROUTE TO KATLEHONG HOSPITAL TAXI RANK.

7.1.1.1 ZONKIZIZWE EXTENTION 2 (SUNRISE) TEMPORARY ALLOCATED TAXI RANK (Origin), GERMISTON STATION MAIN TAXI RANK (Destination) - GPEMM(KAPTA)1304A1(1000B31001N300138073)FROM ZONKIZIZWE EXTENSION 2(SUNRISE) TEMPORARY ALLOCATED TAXI RANK LOAD,PROCEED STRAIGHT INTO KHOTSO STREET,TURN RIGHT INTO MERCURY STREET AND VERNUS STREET DROP OFF AND LOAD,PROCEED STRAIGHT INTO BIERMAN STREET,PROCEED STRAIGHT AND JOIN BRICKFIELD STREET DROP OFF AND LOAD,PROCEED STRAIGHT AND JOIN LEONDALE ROAD DROP OFF AND LOAD,TURN LEFT INTO HEIDELBURG ROAD,TURN LEFT INTO NEDERVEEN ROAD,TURN RIGHT IN TO BLACK REEF ROAD DROP OFF LOAD,TURN RIGHT INTO DEKEMA ROAD DROP OFF AND LOAD,TURN LEFT INTO SHEFFIELD STREET DROP OFF AND LOAD,TURN LEFT INTO GUTHRIE STREET,TURN RIGHT INTO DRUG STREET DROP OFF AND LOAD,TURN LEFT INTO VOORTREKKER STREET,TURN RIGHT INTO ELSBURG ROAD,PROCEED STRAIGHT INTO SIMON BEKKER STREET DROP OFF AND LOAD,TURN LEFT INTO COLINWADE STREET DROP OFF AND LOAD ALONG THE ROUTE,TURN LEFT INTO LINTON JONES ROAD DROP OFF AND LOAD,TURN LEFT INTO CULNWADE STREET DROP OFF AND LOAD ALONG THE ROUTE,TURN LEFT INTO LINTON JONES ROAD DROP OFF AND LOAD,TURN LEFT INTO TAXI RANK DROP OFF AND LOAD.

RETURN ROUTE: FROM THE TAXI RANK, TURN LEFT INTO RAILWAY STREET, TURN RIGHT INTO LINTON JONES, TURN RIGHT INTO COLLINWADE STREET, AND RETURN BACK SAME ROUTE TO MOLELEKI EXTENSION 2 TEMPORARY ALLOCATED TAXI RANK.

- 7.1.1.2 SPRUITVIEW SHOPPING CENTRE (Origin), Eastgate Mall Rank (Bradford Weg) (Destination) -GPEMM(KAPTA)1315A1(1001US1000HQ00138104)FROM SPRUITVIEW SHOPPING MALL TAXI RANK LOAD,TURN RIGHT INTO MOAGI STREET,TURN RIGHT INTO BRICKFIELD ROAD,PROCEED STRAIGHT INTO LEONDALE ROAD,TURN RIGHT INTO N3 NORTH,PROCEED STRAIGHT AND OFF RAMP INTO VAN BUREN STREET,PROCEED STRAIGHT INTO VAN DE LINDEN ROAD,TURN LEFT INTO SMITH ROAD DROP OFF AND LOAD,TURN RIGHT INTO ANGUS STREET OR TURN LEFT INTO BRADFORD STREET,PROCEED STRAIGHT INTO EAST GATE MALL SHOPPING TAXI RANK DROP OFF AND LOAD RETURN SAME ROUTE UNTIL N3,OFF RAMP INTO LEONDALE ROAD,PROCEED STRAIGHT INTO BRICKFIELD ,TURN RIGHT INTO O.J. SILUMA STREET,TURN RIGHT INTO O..A.D MAGAGULA CRESCENT,U-TURN AND PROCEED TO MAGAGULA,TURN LEFT INTO BRICKFIELD STREET,TURN RIGHT INTO MOAGI STREET INTO SPRUITVIEW SHOPPING MALL TAXI RANK DROP OFF AND LOAD.
- 7.1.1.2 SONTONGA TEMPORARY TAXI RANK (KATLEHONG) CNR. M7 & SONTONGA STR. (Origin), GERMISTON STATION MAIN TAXI RANK (Destination) - GPEMM(KAPTA)1301A1(134ZRN1001N300138881)FROM SONTONGA TEMPORARY ALLOCATED TAXI RANK CORNER M7 AND SONTONGA STREET,LOAD,PROCEED STRAIGHT INTO SONTONGA SHOPPING MALL LOAD,PROCEED STRAIGHT INTO KATLEHONG RECREATION CENTRE LOAD ALONG THE ROUTE,PROCEED STRAIGHT INTO MASAKHANE STREET,DROP OFF AND LOAD,PROCEED STRAIGHT INTO BLACK REEF ROAD,PROCEED STRAIGHT INTO WITS RIFLES DRIVE DROP OFF AND LOAD,PROCEED STRAIGHT INTO RUSSEL ROAD DROP OFF AND LOAD,PROCEED STRAIGHT INTO LAKE ROAD DROP OFF AND LOAD,PROCEED STRAIGHT INTO JOUBERT STREET DROP OFF AND LOAD,TURN LEFT INTO MEYER STREET DROP OFF AND LOAD,TURN RIGHT INTO PARK STREET DROP OFF AND LOAD,TURN RIGHT

INTO RAILWAY STREET DROP OFF AND LOAD, TURN LEFT INTO PLANTATION ROAD DROP OFF INTO GERMISTON STATION TAXI RANK DROP OFF AND LOAD.

RETURN ROUTE: FROM THE TAXI RANK TURN RIGHT INTO PLANTATION ROAD, TURN RIGHT INTO RAND ROAD, TURN LEFT INTO PARK ROAD, TURN LEFT INTO VICTORIA STREET, TURN RIGHT INTO GEORGE STREET, TURN LEFT INTO JOUBERT STREET AND RETURN BACK SAME ROUTE TO NATALSPRUIT HOSPITAL TAXI RANK.

ALTERNATIVE RETURN ROUTE: FROM THE TAXI RANK TURN RIGHT INTO PLANTATION ROAD, TURN LEFT INTO RAILWAY STREET, TURN RIGHT INTO OOSTHUIZEN STREET OR LINTON JONES STREET, PROCEED STRAIGHT AND JOIN POWER STREET, TURN LEFT INTO JOUBERT STREET AND RETURN BACK SAME ROUTE TO NATALSPRUIT HOSPITAL TAXI RANK.

7.1.1.2 PALMRIDGE TEMPORARY ALLOCATED TAXI RANK (Origin), VEREENIGING MAIN TAXI RANK (Destination) -GPEMM(KAPTA)1337(1001P21001GD10138882)FROM PALMRIDGE EXTENSION 1,2,3,4,5,6,7, AND 8 TAXI RANKS INTO MQANDANE STREET, JOIN NAMHLANJE STREET, JOIN CELTIS STREET, TURN RIGHT INTO SONTONGA ROAD,TURN LEFT INTO M7,TURN RIGHT INTO OLD VEREENIGING ROAD,TURN RIGHT INTO N12 FREEWAY, TURN LEF INTO MEYERTON OFF RAMP, DROP OFF,RETURN BACK TO N12 FREWAY,OFF RAMP INTO VOORTREKKER ROAD, INTO VEREENIGING MAIN TAXI RANK DROP OFF AND LOAD AND RETURN BACK SAME ROUTE.

(THE OPERATION IS A JOINT VENTURE WITH MEYERTON AFRICAN TAXI ASSOCIATION).

- 7.1.1.2 KATLEHONG KAPTA TAXI RANK (Origin), MAJOLA TAXI RANK(KWA THEMA) (Destination) -GPEMM(KAPTA)1312A1(1001OF1000OL00137837)FROM NATALSPRUIT HOSPITAL TAXI RANK LOAD, TURN INTO KGOTSO STREET PROCEED STRAIGHT INTO MASAKHANE STREET, PROCEED STRAIGHT INTO BLACK REEF ROAD,TURN LEFT INTO NEDERVEEN ROAD,TURN LEFT INTO HEIDELBERG ROAD,TURN LEFT INTO VAN DYK ROAD DROP OFF AND LOAD,PROCEED STRAIGHT INTO NORTH BOUNDARY ROAD DROP OFF AND LOAD,PROCEED STRAIGHT INTO BRAKPAN ROAD DROP OFF AND LOAD,PROCEED STRAIGHT AND JOIN SPRINGS ROAD,TURN RIGHT INTO KWA THEMA ROAD,PROCEED STRAIGHT INTO MAJOLA TAXI RANK DROP OFF AND LOAD AND RETURN BACK SAME ROUTE TO NATALSPRUIT HOSPITAL TAXI RANK.
- 7.1.1.2 KATLEHONG KAPTA TAXI RANK (Origin), SPRINGS MAIN TAXI RANK (Destination) -GPEMM(KAPTA)1312(1001OF1001OG00137832)FROM NATALSPRUIT HOSPITAL TAXI RANK LOAD, TURN INTO KGOTSO STREET PROCEED STRAIGHT INTO MASAKHANE STREET, PROCEED STRAIGHT INTO BLACK REEF ROAD,TURN LEFT INTO NEDERVEEN ROAD,TURN LEFT INTO HEIDELBERG ROAD,TURN LEFT INTO VAN DYK ROAD DROP OFF AND LOAD,PROCEED STRAIGHT INTO NORTH BOUNDARY ROAD DROP OFF AND LOAD,PROCEED STRAIGHT INTO BRAKPAN ROAD DROP OFF AND LOAD,PROCEED STRAIGHT INTO CARNIVAL CITY TAXI RANK DROP OFF AND LOAD,PROCEED STRAIGHT AND JOIN SPRINGS ROAD,TURN LEFT INTO INDUSTRIA STREET,TURN RIGHT INTO SOUTH MAIN REEF ROAD,TURN LEFT INTO 1ST STREET,INTO SPRINGS MAIN TAXI RANK DROP OFF AND LOAD AND RETURN BACK SAME ROUTE TO NATALSPRUIT HOSPITAL TAXI RANK.
- 7.1.1.2 NATALSPRUIT HOSPITAL TAXI RANK IN KATLEHONG (Origin), ZONE 7 / SILUMA TEMP. ALLOCATED TAXI RANK (Destination) - GPEMM(KAPTA)1328A6(1001OF134ZRN00137889)FROM NATALSPRUIT HOSPITAL TAXI RANK LOAD, TURN LEFT INTO HOSPITAL STREET, TURN RIGHT INTO SONTONGA ROAD DROP LOAD THROUGH THE FOLLOWING SECTIONS; MOTSAMAI, MOPEDI, PHAKE, PHOKO, PHADIMA, MOSELIKI, MOFOKENG, MOKOENA, MONISE, RAMOKOPI EAST, RAMOKONOPI WEST, DIKOLE, MOLELEKI, AP KHUMALO, SILUMA, KATLEHONG GARDENS, DROP AND LOAD INTO A TEMPORARY ALLOCATED TAXI RANK AND RETURN SAME ROUTE.
- 7.1.1.2 ZONKIZIZWE TAXI RANK (Origin), GERMISTON STATION MAIN TAXI RANK (Destination) -GPEMM(KAPTA)1336(1001OT1001N300138101)FROM ZONKEZIZWE EXTENSION 1,2,3 TAXI RANKS THROUGH THE FOLLOWING STREETS:CHAT STREET, FIRST AVENUE STREET INTO M7(K146), TURN RIGHT INTO MERCURY STREET. PROCEED STRAIGHT TO BRICKFIELD ROAD, LEONDALE ROAD, INTO MEYER STREET AND TURN RIGHT INTO PARK ROAD, TURN RIGHT INTO RAILWAY STREET INTO GERMISTON STATION TAXI RANK DROP OFF AND LOAD AND RETURN BACK SAME ROUTE.
- 7.1.1.2 GERMISTON STATION MAIN TAXI RANK (Origin), Palmridge (Germiston) (Destination) -GPEMM(KAPTA)1318A1(1001N31205AW00137421)FROM GERMISTON STATION TAXI RANK, INTO PLANTATION STREET TURN RIGHT INTO RAND ROAD TURN LEFT INTO PARK ROAD JOIN JACK STREET, PROCEED STRAIGHT INTO KAHAN ROAD INTO M2 FREEWAY, TURN LEFT INTO N3 SOUTH JOIN N12 WEST, TURN LEFT INTO R26 TO VEREENIGING.TURN LEFT INTO M7 ROAD, TURN RIGHT INTO SONTONGA ROAD, TURN LEFT INTO CELTIS STREET, PROCEED STRAIGHT AND JOIN NAMHLANJE STREET, INTO SONWABO TEMPORARY ALLOCATED TAXI RANK.

- 7.1.1.2 NATALSPRUIT HOSPITAL TAXI RANK IN KATLEHONG (Origin), DUDUZA BLUEGUM VIEW TEMPORARY ALLOCATED TAXI RANK (Destination) - GPEMM(KAPTA)1317(10010F10010800137829)FROM NATALSPRUIT HOSPITAL TAXI RANK LOAD, TURN LEFT INTO HOSPITAL ROAD, AND TURN RIGHT INTO SONTONGA ROAD, TURN LEFT INTO THUTONG STREET,TURN LEFT INTO BIERMAN ROAD, PROCEED STRAIGHT AND JOIN SEFOLO STREET, AND PROCEED STRAIGHT AND RIGHT INTO MOKGAKO STREET, TURN LEFT INTO M.C. BOTHA STREET DROP OFF AND LOAD AT LESEDI SHOPPING CENTRE AND TURN RIGHT INTO BARRY MARAIS ROAD, TURN RIGHT INTO GOLD SPOT TEMPORARY ALLOCATED TAXI RANK DROP OFF AND LOAD,TURN LEFT INTO BARRY MARAIS ROAD, TURN RIGHT INTO R103 PROCEED STRAIGHT AND TURN RIGHT INTO DIANA ROAD, PROCEED AND TURN RIGHT INTO R550 ALBERTON ROAD,TURN LEFT INTO SONNERSTRAAL STREET,INTO DUDUZA BLUE GUM VIEW TEMPORARY ALLOCATED TAXI RANK DROP OFF AND LOAD AND RETURN BACK SAME ROUTE TO NATALSPRUIT HOSPITAL TAXI RANK.
- 7.1.1.2 NATALSPRUIT HOSPITAL TAXI RANK IN KATLEHONG (Origin), MAIN REEF (Primrose) (Destination) -GPEMM(KAPTA)1311(10010F136FX700137842)FROM NATALSPRUIT HOSPITAL TAXI RANK LOAD, TURN LEFT INTO KGOTSO STREET, PROCEED STRAIGHT INTO MASAKHANE STREET PROCEED STRAIGHT INTO BLACK REEF ROAD,PROCEED STRAIGHT INTO WITS RIFLES DRIVE,PROCEED STRAIGHT INTO RUSSEL ROAD,TURN LEFT INTO RAND AIRPORT ROAD DROP OFF AND LOAD,TURN RIGHT INTO POWER STREET DROP OFF AND LOAD,TURN LEFT INTO LAKE ROAD DROP OFF AND LOAD,PROCEED STRAIGHT INTO REFINERY ROAD,TURN LEFT INTO BARLOW STREET,DROP OFF AND LOAD,PROCEED STRAIGHT INTO NASMITH AVENUE DROP OFF AND LOAD,PROCEED STRAIGHT INTO JUPITER STREET, TURN RIGHT INTO LOWER GERMISTON ROAD DROP OFF AND LOAD,TURN LEFT INTO MAIN REEF ROAD DROP OFF AND LOAD,TURN RIGHT INTO CLEVELAND ROAD DRO OFF ADN LOAD,TURN RIGHT INTO JULES STREET,PROCEED STRAIGHT INTO GELDENHUIS ROAD,PROCEED STRAIGHT INTO CYDONIA ROAD DROP OFF AND LOAD,RETURN BACK SAME ROUTE UNTIL MAIN REEF ROAD TEMPORARY ALLOCATED TAXI RANK DROP OFF AND LOAD AND RETURN BACK SAME ROUTE TO NATALSPSRUIT HOSPITAL TAXI RANK.
- 7.1.1.3 Katlehong & Tokoza (Germiston) (Origin), KATLEHONG KAPTA TAXI RANK (Destination) -GPEMM(KAPTA)1333(1205B01001OF00137453)FROM MAGAGULA HEIGHTS TAXI RANK INTO S. RINGANE STREET, TURN LEFT INTO M7(K146), TURN RIGHT INTO PALMRIDGE AVENUE THROUGH KWANELE TOWNSHIP, TURN LEFT INTO VENUS STREET, TURN RIGHT INTO KGOTSO STREET DROP/LOAD, TURN LEFT INTO NATALSPRUIT TAXI RANK DROP OFF AND LOAD AND RETURN BACK SAME ROUTE.
- 7.1.1.3 KGOTSO TEMPORARY ALLOCATED TAXI RANK (KATLEHONG) (Origin), GERMISTON STATION MAIN TAXI RANK (Destination) GPEMM(KAPTA)1301A2(1352C11001N300137447)FROM KWESINI TEMPORARY ALLOCATED TAXI RANK LOAD,PROCEED STRAIGHT INTO MASAKHANE STREET DROP OFF AND LOAD,PROCEED STRAIGHT INTO BLACK REEF ROAD,PROCEED STRAIGHT INTO WITS RIFLES DRIVE DROP OFF AND LOAD,PROCEED STRAGHT INTO RUSSEL ROAD DROP OFF AND LOAD,PROCEED STRAIGHT INTO ADD,PROCEED STRAIGHT INTO RUSSEL ROAD DROP OFF AND LOAD,PROCEED STRAIGHT INTO ADD DROP OFF AND LOAD,PROCEED STRAIGHT INTO ADD DROP OFF AND LOAD,PROCEED STRAIGHT INTO ADD DROP OFF AND LOAD,PROCEED STRAIGHT INTO MEYER STREET DROP OFF AND LOAD,TURN LEFT INTO MEYER STREET DROP OFF AND LOAD,TURN RIGHT INTO PARK STREET DROP OFF AND LOAD,TURN RIGHT INTO RAILWAY STREET DROP OFF AND LOAD,TURN LEFT INTO PARK STREET DROP OFF AND LOAD,TURN RIGHT INTO RAILWAY STREET DROP OFF AND LOAD,TURN LEFT INTO PARK STREET DROP OFF INTO GERMISTON STATION TAXI RANK DROP OFF AND LOAD.

RETURN ROUTE: FROM THE TAXI RANK TURN RIGHT INTO PLANTATION ROAD, TURN RIGHT INTO RAND ROAD, TURN LEFT INTO PARK ROAD, TURN LEFT INTO VICTORIA STREET, TURN RIGHT INTO GEORGE STREET, TURN LEFT INTO JOUBERT STREET AND RETURN BACK SAME ROUTE TO NATALSPRUIT HOSPITAL TAXI RANK.

ALTERNATIVE RETURN ROUTE: FROM THE TAXI RANK TURN RIGHT INTO PLANTATION ROAD, TURN LEFT INTO RAILWAY STREET, TURN RIGHT INTO OOSTHUIZEN STREET OR LINTON JONES STREET, PROCEED STRAIGHT AND JOIN POWER STREET, TURN LEFT INTO JOUBERT STREET AND RETURN BACK SAME ROUTE TO NATALSPRUIT HOSPITAL TAXI RANK.

7.1.1.3 KGOTSO TEMPORARY ALLOCATED TAXI RANK (KATLEHONG) (Origin), GERMISTON STATION MAIN TAXI RANK (Destination) - GPEMM(KAPTA)1301A3(1351SE1001N300137441)FROM KGOTSO TEMPORARY ALLOCATED TAXI RANK LOAD,PROCEED STRAIGHT INTO MASAKHANE STREET DROP OFF AND LOAD,PROCEED STRAIGHT INTO BLACK REEF ROAD,PROCEED STRAIGHT INTO WITS RIFLES DRIVE DROP OFF AND LOAD,PROCEED STRAGHT INTO RUSSEL ROAD DROP OFF AND LOAD,PROCEED STRAIGHT INTO LOAD,PROCEED STRAGHT INTO RUSSEL ROAD DROP OFF AND LOAD,PROCEED STRAIGHT INTO JOUBERT STREET DROP OFF AND LOAD,TURN LEFT INTO MEYER STREET DROP OFF AND LOAD,TURN RIGHT INTO PARK STREET DROP OFF AND LOAD,TURN RIGHT INTO RAILWAY STREET DROP OFF AND LOAD,TURN LEFT INTO PARK STREET DROP OFF INTO GERMISTON STATION TAXI RANK DROP OFF AND LOAD.

RETURN ROUTE: FROM THE TAXI RANK TURN RIGHT INTO PLANTATION ROAD, TURN RIGHT INTO RAND ROAD, TURN LEFT INTO PARK ROAD, TURN LEFT INTO VICTORIA STREET, TURN RIGHT INTO GEORGE STREET, TURN LEFT INTO JOUBERT STREET AND RETURN BACK SAME ROUTE TO NATALSPRUIT HOSPITAL TAXI RANK.

ALTERNATIVE RETURN ROUTE: FROM THE TAXI RANK TURN RIGHT INTO PLANTATION ROAD, TURN LEFT INTO RAILWAY STREET, TURN RIGHT INTO OOSTHUIZEN STREET OR LINTON JONES STREET, PROCEED STRAIGHT AND JOIN POWER STREET, TURN LEFT INTO JOUBERT STREET AND RETURN BACK SAME ROUTE TO NATALSPRUIT HOSPITAL TAXI RANK.

- 7.1.1.3 KATLEHONG KAPTA TAXI RANK (Origin), Nqutu Taxi Rank (Destination) -GPEMM(KAPTA)1325(10010F2001A010137432)FROM KATLEHONG HOSPITAL TAXI RANK LOAD, INTO KGOTSO STREET JOIN BLACK REEF ROAD, TURN LEFT INTO HEIDELBERG ROAD PICK UP POINTS AT MORENA BRIDGE RETURN WITH SAME ROAD (HEIDELBERG ROAD) ONTO N3 SOUTH FREEWAY ROAD, TURN LEFT INTO R23 BALFOUR ROAD, GREYLINGSTAD, STANDERTON, VOLKSRUST, TURN RIGHT INTO N11, TURN LEFT R34 UTRECHT ROAD PROCEED TO BLOOD RIVER, THROUGH NTABEBOMVU DROP AT KWA-GRACE PROCEED TO NQUTU TAXI RANK RETURN LOADING.
- 7.1.1.3 KATLEHONG KAPTA TAXI RANK (Origin), MASAKHANE (Katlehong & Tokoza) (Destination) -GPEMM(KAPTA)1328(1001OF1352C100137887)FROM NATALSPRUIT HOSPITAL TAXI RANK LOAD, TURN LEFT INTO HOSPITAL STREET, TURN RIGHT INTO MASAKHANE ROAD DROP AND LOAD THROUGH THE FOLLOWING SECTIONS; THWALA, NGEMA, GOBA, NCALA, MAVIMBELA, ZUMA, RADEBE, SALI AND MNGADI AND PROCEED TO KWESINE TEMPORALY ALLOCATED RANK AND RETURN SAME ROUTE
- 7.1.1.3 NATALSPRUIT HOSPITAL TAXI RANK IN KATLEHONG (Origin), ZONE 4 KATLEHONG GARDENS (Destination) -GPEMM(KAPTA)1328A5(1001OF134ZYQ00137848)FROM NATALSPRUIT HOSPITAL TAXI RANK LOAD TURN LEFT INTO HOSPITAL STREET, TURN RIGHT INTO MPHIKE STREET THROUGH THE FOLLOWING SECTIONS; HLAHATSI, PHAKE, TSOLO, AROUND KATLEHONG HIGH SCHOOL CIRCLE, DROP AND LOAD, HLONGWANE, MOSELIKI,NDLANZI, MOKOENA. MONISI, RAMOKONOPI WEST, POLICE STATION DROP LOAD, DIKOLE, SILUMAVIEW AND KATLEHONG GARDENS INTO A TEMPORALY ALLOCATED RANK AND RETURN THE SAME ROUTE.
- 7.1.1.3 GERMISTON STATION MAIN TAXI RANK (Origin), Palmridge (Germiston) (Destination) -GPEMM(KAPTA)1318(1001N31205AW00137326)FROM GERMISTON STATION TAXI RANK, INTO PLANTATION STREET TURN RIGHT INTO RAND ROAD TURN LEFT INTO PARK ROAD JOIN JACK STREET, PROCEED STRAIGHT INTO KAHAN ROAD INTO M2 FREEWAY, TURN LEFT INTO N3 SOUTH JOIN N12 WEST, TURN LEFT INTO R26 TO VEREENIGING.TURN LEFT INTO M7 ROAD.PROVINCIAL ROAD, TURN RIGHT INTO OLD RIETFONTEIN ROAD TURN RIGHT INTO PALMRIDGE ROAD TURN LEFT INTO CELTIS ROAD,TURN RIGHT INTO MQANDANE STREET AND TURN LEFT INTO A TEMPORALY ALLOCATED TAXI RANK AT EMAGANDAGANDENI.RETURN SAME ROUTE WITH PICK UP AND DROP OFFS BACK TO GERMISTON STATION TAXI RANK.
- 7.1.1.3 GERMISTON STATION MAIN TAXI RANK (Origin), Rondebult (Germiston) (Destination) -GPEMM(KAPTA)1310A1(1001N31205CT00137320)FROM GERMISTON STATION TAXI RANK LOAD, TURN LEFT INTO RAILWAY STREET, TURN RIGHT INTO LINTON JONES STREET, TURN LEFT INTO VICTORIA ROAD ,PROCEED STRAIGHT INTO ELSBURG ROAD DROP OFF AND LOAD, TURN LEFT INTO VOORTREKKER ROAD DROP OFF AND LOAD, TURN LEFT INTO DRUG STREET DROP OFF AND LOAD, TURN RIGHT INTO HEIDELBURG ROAD DROP OFF AND LOAD, TURN RIGHT INTO VAN DYK ROAD DROP OFF AND LOAD, TURN LEFT INTO LEONDALE ROAD DROP OFF AND LOAD, OR TURN LEFT INTO HEIDELBURG ROAD DROP OFF AND LOAD ,PROCEED STRAIGHT INTO RONDEBULT, TURN LET INTO GRAPEFRUIT STREET, PROCEED STRAIGHT INTO PHELINDABA STREET, TURN RIGHT INTO HIBISCUS STREET INTO RONDEBULT TEMPORARY ALLOCATED TAXI RANK DROP OFF AND LOAD, AND RETURN BACK SAME ROUTE TO GERMISTON STATION TAXI RANK.
- 7.1.1.3 GERMISTON STATION MAIN TAXI RANK (Origin), Rondebult (Germiston) (Destination) -GPEMM(KAPTA)1310(1001N31205CT00137316)FROM GERMISTON STATION TAXI RANK LOAD,TURN LEFT INTO RAILWAY STREET,TURN RIGHT IMNO LINTON JONES STREET,TURN LEFT INTO VICTORIA ROAD ,PROCEED STRAIGHT INTO ELSBURG ROAD DROP OFF AND LOAD,TURN LEFT INTO VOORTREKKER ROAD DROP OFF AND LOAD,TURN LEFT INTO DRUG STREET DROP OFF AND LOAD,TURN RIGHT INTO HEIDELBURG ROAD DROP OFF AND LOAD,PROCEED STRAIGHT INTO VEGIELAND DROP OFF AND LOAD,TURN RIGHT INTO SOUTH BOUNDARY,TURN LEFT INTO KAOKAO STREET,PROCEED STRAIGHT AND CROSS A LEVEL CROSSING INTO RONDEBULT TEMPORARY ALLOCATED TAXI RANK DROP OFF AND LOAD AND RETURN BACK SAME ROUTE TO GERMISTON STATION TAXI RANK.
- 7.1.1.3 GERMISTON STATION MAIN TAXI RANK (Origin), THITENG TAXI RANK (Destination) -GPEMM(KAPTA)1323(1001N31001SD00137312)FROM GERMISTON STATION TAXI RANK INTO PLANTATION STREET, TURN RIGHT INTO RAND ROAD, TURN LEFT INTO PARK ROAD JOIN JACK STREET, TURN RIGHT INTO MEYER STREET PROCEED STRAIGHT JOIN JOHAN RISSIK ROAD, TURN LEFT INTO SHAMROCK ROAD, TURN LEFT INTO CHURCHILL STREET JOIN MAIN STREET, TURN RIGHT INTO MAIN STREET JOIN GERMISTON/ EDENVALE STREET, TURN RIGHT INTO HERMAN STREET, TURN LEFT INTO SHALTON STREET, TURN RIGHT INTO SANDVALE JOIN BRABAZON ROAD, TURN LEFT TO ISANDO ROAD INTO ZUURFONTEIN ROAD PROCEED

STRAIHGT TO TEMBISA SANGWENI TAXI AND RETURN.

- 7.1.1.4 JOUBERT (Germiston) (Origin), Eastrand Station (Commissioner Street) (Destination) -GPEMM(Kapta)1308(134ZOK1000BU00137305)FROM GERMISTON JOUBERT STREET TEMPORARY ALLOCATED TAXI RANK LOAD, TURN RIGHT INTO PARK ROAD, TURN LEFT INTO VICTORIA STREET AND PROCEED TO ELSBURG ROAD, TURN LEFT INTO VOORTREKKER ROAD, TURN LEFT INTO BRUG STREET PROCEED TO BOKSBURG ROAD, ENTER RAMAPHOSA STREET DROP OFF, TURN LEFT INTO ST. ANTHONY'S STREET, TURN LEFT INTO LEON FERREIRA TO EAST RAND STATION DROP OFF AND LOAD AND RETURN BACK SAME ROUTE TO GERMISTON JOUBERT STREET TEMPORARY ALLOCATED TAXI RANK.
- 7.1.1.4 KATLEHONG KAPTA TAXI RANK (Origin), EDENVALE EASTLEIGH COMMUTERS TAXI RANK (Destination) -GPEMM(KAPTA)1314(1001OF1001MD00137463)FROM NATALSPRUIT HOSPITAL TAXI RANK LOAD, TURN LEFT INTO HOSPITAL STREET, TURN LEFT INTO KGOTSO STREET, PROCEED STRAIGHT INTO MASAKHANE STREET, PROCEED STRAIGHT INTO BLACK REEF ROAD, TURN LEFT INTO OLD HEIDELBURG ROAD, TURN RIGHT INTO N3 NORTH, PROCEED STRAIGHT AND OFF RAMP INTO VAN BUREN STREET, PROCEED STRAIGHT AND TURN LEFT INTO NORTH REEF ROAD DROP OFF AND LOAD, PROCEED STRAIGHT AND TURN LEFT INTO A.G.DE WITT STREET, PROCEED STRAIGHT INTO VAN RIEBEECK STREET DROP OFF AND LOAD, TURN RIGHT INTO 9TH STREET, TURN RIGHT INTO ANDRIES POT GIETER STREET DROP OFF AND LOAD, PROCEED STRAIGHT AND TURN LEFT INTO EDENVALE ROAD, INTO EDENVALE EATLEIGH COMMUTERS TAXI RANK DROP OFF AND LOAD.

RETURN ROUTE:FROM TAXI RANK,TURN LEFT INTO MAIN ROAD,TURN RIGHT INTO HORWOOD STREET,TURN LEFT INTO 9TH STREET,TURN RIGHT INTO R24,PROCEED STRAIGHT INTO N3,OFF RAMP INTO OLD HEIDELBURG ROAD,TURN RIGHT INTO BLACK REEF ROAD,PROCEED STRAIGHT AND JOIN MASAKHANE STREET,PROCEED STRAIGHT INTO KGOTSO STREET,INTO NATALSPRUIT HOSPITAL TAXI RANK.

- 7.1.1.4 KATLEHONG KAPTA TAXI RANK (Origin), NGUZA (Vosloorus) (Stopping Point 1), NGUZA (Vosloorus) (Destination) -GPEMM(KAPTA)1328A2(10010F1351CF00137297)FROM ENOCH SONTONGA TAXI RANK LOAD, TURN LEFT INTO SONTONGA ROAD, TURN LEFT INTO M7, TURN LEFT INTO KAUNDA ROAD, PROCEED STRAIGHT INTO MERCURY STREET, TURN RIGHT INTO MAHOADISA STREET DROP OFF AND LOAD, PROCEED TO NGANU ROAD DROP OFF AND LOAD, TURN LEFT INTO MAGODISA STREET, PROCEED TO NGUZA STREET TEMP0RARY ALLOCATED TAXI RANK DROP OFF AND LOAD AND RETURN BACK SAME ROUTE TO KATHLEHONG HOSPITAL T AXI RANK.
- 7.1.1.4 MOLELEKI EXTENTION 2 TEMPORARY ALLOCATED TAXI RANK (Origin), GERMISTON STATION MAIN TAXI RANK (Destination) GPEMM(KAPTA)1304(1359QL1001N300137461)FROM MOLELEKI EXTENTION 2 TAXI RANK LOAD,TURN LEFT INTO KGOTSO STREET,TURN LEFT INTO MERCURY AND VERNUS STREET DROP OFF AND LOAD,ROCEED STRAIGHT INTO BIERMAN STREET,PROCEED STRAIGHT AND JOIN BRICKFIELD STREET DROP OFF AND LOAD,PROCEED STRAIGHT INTO BIERMAN STREET,PROCEED STRAIGHT AND JOIN BRICKFIELD STREET DROP OFF AND LOAD,ROCEED STRAIGHT ND DON LEONDALE ROAD DROP OFF AND LOAD,TURN LEFT INTO NEDERVEEN ROAD,TURN RIGHT IN TO BLACK REEF ROAD DROP OFF LOAD,TURN RIGHT INTO DEKEMA ROAD DROP OFF AND LOAD,TURN RIGHT INTO BLACK REEF ROAD DROP OFF LOAD,TURN RIGHT INTO DEKEMA ROAD DROP OFF AND LOAD,TURN STREET DROP OFF AND LOAD,TURN RIGHT INTO DRUG STREET DROP OFF AND LOAD,TURN LEFT INTO GUTHRIE STREET,TURN RIGHT INTO DRUG STREET DROP OFF AND LOAD,TURN LEFT INTO VOORTREKKER STREET,TURN RIGHT INTO COLINWADE STREET DROP OFF AND LOAD ALONG THE ROUTE,TURN LEFT INTO LINTON JONES ROAD DROP OFF AND LOAD,TURN LEFT INTO RAILWAY STREET INTO GERMISTON STATION TAXI RANK DROP OFF AND LOAD.

RETURN ROUTE: FROM THE TAXI RANK, TURN LEFT INTO RAILWAY STREET, TURN RIGHT INTO LINTON JONES, TURN RIGHT INTO COLLINWADE STREET, AND RETURN BACK SAME ROUTE TO MOLELEKI EXTENSION 2 TEMPORARY ALLOCATED TAXI RANK.

- 7.1.1.4 GERMISTON STATION MAIN TAXI RANK (Origin), Spruitview (Germiston) (Destination) -GPEMM(KAPTA)1305(1001N31205C300137292)FROM GERMISTON PARK RANK LOAD AND PROCEED TO JACK STREET, KAHAN ROAD INTO M2, TURN LEFT INTO N3 SOUTH, TURN LEFT INTO LEONDALE ROAD TO PHUMULA DROP AND LOAD AT A TEMPORALY ALLOCATED RANK AND COME BACK WITH SAME ROAD TO SPRUITVIEW JOIN BRIECKFIELD ROAD, TURN RIGHT INTO O.P.J.SILUMA STREET, RIGHT INTO O.A.D. MAGAGULA CRESENT, U-TURNAND PROCEED WITH MAGAGULA, TURN LEFT INTO MOAGI STREET INTO SPRUITVIEW RETURN TO SPRUITVIEW SHOPPING CENTRE TAXI RANK DROP AND LOAD AND RETURN BACK SAME ROUTE TO GEMISTON PARK TAXI RANK.
- 7.1.1.4 Katlehong & Tokoza (Germiston) (Origin), ALBERTON DU PLESSIS TAXI RANK (Destination) -GPEMM(KAPTA)1306(1205B01001OQ00137288)FROM CORNER VERNUS AND MERCURY STREET TEMPORARY ALLOCATED TAXI RANK(KATLEHONG SOUTH) LOAD,TURN LEFT INTO MERCURY STREET,PROCEED STRAIGHT INTO BRICKFIELD STREET DROP OFF AND LOAD,PROCEED STRAIGHT INTO LEONDALE ROAD,TURN LEFT INTO N3 NORTH,OFF RAMP INTO GRAY AVENUE,TURN LEFT INTO KRITZINGER ROAD,TURN

LEFT INTO PIETER UYS STREET, TURN RIGHT INTO DU PLESSIS STREET, INTO ALBERTON DU PLESSIS TAXI RANK DROP OFF AND LOAD AND RETURN BACK SAME ROUTE TO CORNER VERNUS AND MERCURY STREET TEMPORARY ALLOCATED TAXI RANK(KATLEHONG SOUTH)

7.1.1.4 KATLEHONG KAPTA TAXI RANK (Origin), R543 (Piet Retief) (Destination) -GPEMM(KAPTA)1324(1001OF1001N300137283)FROM NATALSPRUIT TAXI RANK INTO KGOTSO STREET JOIN BLACK REEF ROAD, TURN RIGHT INTO DEKEMA ROAD, TURN LEFT INTO OSBORN ROAD, TURN RIGHT INTO SOUTH RAND FREEWAY N17 EAST PROCEED STRAIGHT TO LEANDRA, KINROSS, TRICHARD, BETHAL, ERMELO, TURN RIGHT INTO N2, SHEEPMOOR, PUANBULT, DRIEFONTEIN, ISWEPE DROP AND LOAD, TO PIET RETIEF DROP AND LOAD, TURN LEFT INTO R543 TO MAHAMBA BOARDER INTO A TEMPORALY ALLOCATED RANK AND RETURN THE SAME ROUE COME BACK SAME ROUTE.

7.1.1.4 MOLELEKI EXTENTION 2 TEMPORARY ALLOCATED TAXI RANK (Origin), GERMISTON STATION MAIN TAXI RANK (Destination) - GPEMM(KAPTA)1303(1359QL1001N300137458)FROM MOLELEKI EXTENSION 2 TAXI RANK LOAD, TURN LEFT INTO KGOTSO STREET, TURN LEFT INTO MERCURY AND VERNUS STREET DROP OFF AND LOAD, PROCEED STRAIGHT INTO BIERMAN STREET, PROCEED STRAIGHT AND JOIN BRICKFIELD STREET DROP OFF AND LOAD, PROCEED STRAIGHT AND JOIN LEONDALE ROAD DROP OFF AND LOAD, PROCEED STRAIGHT AND JOIN OSBORN ROAD, PROCEED STRAIGHT ANDN JOIN WERBER ROAD DROP OFF AND LOAD, PROCEED STRAIGHT IN TO PRESIDENT STREET DROP OFF AND LOAD, TURN RIGHT INTO JACK STREET DROP OFF AND LOAD, PROCEED STRAIGHT AND JOIN PARK ROAD DROP OFF AND LOAD, TURN RIGHT INTO RAILWAY STREET, TURN LEFT INTO GERMISTON STATION TAXI RANK DROP OFF AND LOAD.

RETURN ROUTE: FROM THE TAXI RANK TURN RIGHT INTO PLANTATION ROAD, TURN LEFT INTO RAILWAY STREET, TURN RIGHT INTO LINTON JONES, TURN LEFT INTO WERBER STREET, TURN RIGHT INTO OSBORN STREET, PROCEED STRAIGHT AND JOIN LEONDALE ROAD, PROCEED STRAIGHT AND JOIN BRICKFIELD STREET, STREET, TURN RIGHT INTO VERNUS STREET, TURN LEFT INTO MAMPAI STREET INTO MOLELEKI EXTENSION 2 TEMPORARY ALLOCATED TAXI RANK.

7.1.1.4 GERMISTON STATION MAIN TAXI RANK (Origin), TSAKA TAXI RANK (Destination) -GPEMM(KAPTA)1321(1001N31001MP00137429)FROM GERMISTON TAXI RANK INTO PLANTATION ROAD, TURN RIGHT INTO RAND STREET,TURN LEFT INTO PARK ROAD JOIN JACK STREET, TURN RIGHT INTO MEYER STREET JOIN JOHAN RISSIK ROAD, TURN LEFT INTO SHAMROCK ROAD,TURN RIGHT INTO CHURCHILL ROAD JOIN MAIN ROAD, TURN RIGHT INTO GERMISTON ROAD, TURN RIGHT INTO HERMAN STREET R24 INDUSTRIAL AREA IN MEADOWDALE DROP AND LOAD, TURN LEFT INTO SHELTON AVENUE JOIN HARRIS ROAD, TURN RIGHT INTO VENDA ROAD, DROP OFF ALONG THE ROAD IN SEBENZA INDUSTRIES, TURN LEFT BUWBES STREET, TURN LEFT INTO TERRACE ROAD AND RIGHT INTO TSAKA TAXI RANK AND RETURN SAME ROUTE.

7.1.1.4 Sunriseview (Germiston) (Origin), JOHANNESBURG METRO MALL TAXI RANK (Destination) -GPEMM(KAPTA)1313A2(1205CM1001RX10137471)FROM MOLELEKI EXTENSION 2 TEMPORARY ALLOCATED TAXI RANK(KATLEHONG SOUTH)LOAD, TURN LEFT INTO KGOTSO STREET,TURN LEFT INTO MERCURY STREET,DROP OFF AND LOAD AT CORNER VERNUS STREET, PROCEED STRAIGHT AND JOIN BRICKFIELD STREET,PROCEED STRAIGHT INTO LEONDALE ROAD,PROCEED STRAIGHT INTO M2 EAST,OFF RAMP INTO RISSIK STREET DROP OFF,TURN LEFT INTO JEPPE STREET,PROCEED STRAIGHT INTO SAUER STREET DROP OFF,TURN LEFT INTO PIM STREET,INTO BREE TAXI RANK DROP OFF AND LOAD.

RETURN ROUTE:FROM BREE TAXI RANK,PROCEED STRAIGHT INTO PIM STREET,TURN LEFT INTO WEST STREET,TURN LEFT INTO BREE STREET,PROCEED STRAIGHT AND TURN LEFT INTO END ,TURN RIGHT INTO ROCKEY STREET,TURN RIGHT INTO SIVE WRIGHT STREET,PROCEED STRAIGHT INTO M2 EAST AND RETURN BACK SAME ROUTE TO SONTONGA MALL TAXI RANK. (Once operated)

7.1.1.5 Sunrise(Katlehong) (Sunrise(Katlehong)) (Origin), JOHANNESBURG METRO MALL TAXI RANK (Destination) -GPEMM(KAPTA)1313A1(1000B31001RW10138093)FROM ZONKIZIZWE EXT.2 TEMPORARY ALLOCATED TAXI RANK(SUNRISE) LOAD, PROCEED STRAIGHT AND JOIN KGOTSO STREET,TURN RIGHT INTO MERCURY STREET DROP OFF AND LOAD CORNER MERCURY AND VERNUS STREET,PROCEED STRAIGHT AND JOIN BRICKFIELD STREET,PROCEED STRAIGHT INTO LEONDALE ROAD,PROCEED STRAIGHT INTO M2 EAST,OFF RAMP INTO RISSIK STREET DROP OFF,TURN LEFT INTO JEPPE STREET,PROCEED STRAIGHT INTO SAUER STREET DROP OFF,TURN LEFT INTO PIM STREET,INTO BREE TAXI RANK DROP OFF AND LOAD.

RETURN ROUTE:FROM BREE TAXI RANK,PROCEED STRAIGHT INTO PIM STREET,TURN LEFT INTO WEST STREET,TURN LEFT INTO BREE STREET,PROCEED STRAIGHT AND TURN LEFT INTO END ,TURN RIGHT INTO ROCKEY STREET,TURN RIGHT INTO SIVE WRIGHT STREET,PROCEED STRAIGHT INTO M2 EAST AND RETURN BACK SAME ROUTE TO SONTONGA MALL TAXI RANK.

- 7.1.1.5 Zonkesizwe (Zonkesizwe) (Origin), Natalspruit Station (Natalspruit Station) (Destination) -GPEMM(KAPTA)1332(1000A21000AL00138085)FROM ZONKIZIZWE EXTENSION 1, 2 AND 3 TAXI RANKS INTO FIRST AVENUE, JOIN CHAT STREET, TURRN RIGHT INTO MERCURY STREET, TURN LEFT INTO VENUS STREET, TURN RIGHT INTO SONTONGA ROAD, TURN RIGHT INTO HOSPITAL STREET TO NATALSPRUIT TAXI RANK DROP AND/ OR PROCEED WITH KGOTSO STREET, TURN LEFT INTO TSHABALALA STREET THROUGH MANDELA SECTION TO A TEMPORALY ALLOCATED TAXI RANK AT NATALSPRUIT STATION WITH INTERMEDIATE PICK UPS AND DROP OFFS AND RETURN SAME ROUTE.
- 7.1.1.5 NATALSPRUIT HOSPITAL TAXI RANK IN KATLEHONG (Origin), Natalspruit Station (Natalspruit Station) (Destination) -GPEMM(KAPTA)1328A8(1001L51000AL00147788)KATLEHONG/ NATALSPRUIT HOSPITAL TAXI RANK (LOCAL OPERATIONS) FROM NATALSPRUIT TAXI RANK LOAD, TURN LEFT INTO HOSPITAL STREET, TURN LEFT INTO KGOTSO STREET DROP AND LOAD THROUGH THE FOLLOWING SECTIONS; SKHOSANA, MAPHANGA, CREDI,AND NHLAPHO, TURN LEFT INTO TSHABALALA STREET THROUGH MANDELA SECTION TO A TEMPORALY ALLOCATED TAXI RANK AT NATALSPRUIT STATION
- 7.1.1.5 GERMISTON MAIN TAXI RANK (Origin), SPRUITVIEW SHOPPING CENTRE (Destination) GPEMM(KAPTA)1320 (1001MM1001US00147797)FROM GERMISTON PARK RANK LOAD, PROCEED TO JACK STREET, KAHAN ROAD INTO M2, TURN LEFT INTO N3 SOUTH, TURN LEFT INTO LEONDALE ROAD TO PHUMULA DROP AND LOAD AT A TEMPORALY ALLOCATED RANK AND COME BACK WITH SAME ROAD TO SPRUITVIEW JOIN BRIECKFIELD ROAD, TURN RIGHT INTO O.P.J.SILUMA STREET, RIGHT INTO O.A.D. MAGAGULA CRESENT, U-TURNAND PROCEED WITH MAGAGULA, TURN LEFT INTO MOAGI STREET INTO SPRUITVIEW RETURN TO SPRUITVIEW SHOPPING CENTRE TAXI RANK DROP AND LOAD AND RETURN BACK SAME ROUTE TO GEMISTON PARK TAXI RANK.
- 7.1.1.5 NATALSPRUIT HOSPITAL TAXI RANK IN KATLEHONG (Origin), EAST-WEST CBD LOOP BRT STATION (NEWTOWN CIRCLE) (Destination) - GPEMM(KAPTA)3115(1001L510024310147704)FROM NATALSPRUIT HOSPITAL TAXI RANK LOAD, TURN LEFT INTO HOSPITAL STREET,TURN LEFT INTO KGOTSO STREET,PROCEED STRAIGHT INTO MASAKHANE STREET,PROCEED STRAIGHT INTO BLACK REEF ROAD,TURN LEFT INTO OLD HEIDELBURG ROAD,TURN RIGHT INTO N3 NORTH,PROCEED STRAIGHT AND OFF RAMP INTO VAN BUREN STREET,PROCEED STRAIGHT INTO VAN DE LINDEN ROAD,TURN LEFT INTO SMITH ROAD DROP OFF AND LOAD,TURN RIGHT INTO ANGUS STREET OR TURN LEFT INTO BRADFORD STREET,PROCEED STRAIGHT INTO EAST GATE MALL SHOPPING TAXI RANK DROP OFF AND LOAD,

RETURN ROUTE:FROM TAXI RANK TURN LEFT INTO BRADFORD STREET,PROCEED STRAIGHT INTO R24,PROCEED STRAIGHT INTO N12,ON RAMP INTO N3 SOUTH, OFF RAMP INTO OLD HEIDELBURG ROAD,TURN RIGHT INTO BLACK REEF ROAD,PROCEED STRAIGHT AND JOIN MASAKHANE STREET,PROCEED STRAIGHT INTO KGOTSO STREET,INTO NATALSPRUIT HOSPITAL TAXI RANK.

- 7.1.1.5 NATALSPRUIT HOSPITAL TAXI RANK (Origin), GERMISTON STATION MAIN TAXI RANK (Destination) -GPEMM(KAPTA)1302A(1002451001N300147804) FROM NATALSPRUIT HOSPITAL TAXI RANK LOAD, TURN LEFT INTO HOSPITAL STREET, TURN LEFT INTO KGOTSO STREET DROP OFF AND LOAD, PROCEED STRAIGHT INTO MASAKHANE STREET DROP OFF AND LOAD, PROCEED STRAIGHT INTO BLACK REEF ROAD, TURN RIGHT INTO JUNCTION HILL INTO DEKEMA ROAD DROP OFF AND LOAD, TURN LEFT INTO OSBORN ROAD, DROP OFF AND LOAD, PROCEED STRAIGHT INTO WERBER ROAD, PROCEED STRAIGHT IN TO PRESIDENT STREET DROP OFF AND LOAD, TURN RIGHT INTO JACK STREET DROP OFF AND LOAD, PROCEED STRAIGHT AND JOIN PARK ROAD DROP OFF AND LOAD, TURN RIGHT INTO RAILWAY STREET, TURN LEFT INTO GERMISTON STATION TAXI RANK DROP OFF AND LOAD. RETURN ROUTE: FROM THE TAXI RANK TURN RIGHT INTO PLANTATION ROAD, TURN LEFT INTO RAILWAY STREET, TURN RIGHT INTO LINTON JONES, TURN LEFT INTO WERBER STREET AND RETURN BACK SAME ROUTE TO KATLEHONG HOSPITAL TAXI RANK.
- 7.1.1.5 NATALSPRUIT HOSPITAL TAXI RANK IN KATLEHONG (Origin), GERMISTON STATION MAIN TAXI RANK (Destination) - GPEMM(KAPTA)1301(1001OF1001N300137880)FROM NATALSPRUIT HOSPITAL TAXI RANK LOAD, TURN LEFT INTO HOSPITAL STREET,TURN LEFT INTO KGOTSO STREET DROP OFF AND LOAD,PROCEED STRAIGHT INTO MASAKHANE STREET DROP OFF AND LOAD,PROCEED STRAIGHT INTO BLACK REEF ROAD, PROCEED STRAIGHT INTO WITS RIFLES DRIVE DROP OFF AND LOAD,PROCEED STRAGHT INTO RUSSEL ROAD DROP OFF AND LOAD,PROCEED STRAIGHT INTO RUSSEL STRAIGHT INTO JOUBERT STREET DROP OFF AND LOAD,TURN LEFT INTO MEYER STREET DROP OFF AND LOAD,TURN RIGHT INTO JACK STREET DROP OFF AND LOAD,TURN RIGHT INTO RAILWAY STREET DROP OFF AND LOAD,TURN LEFT INTO PLANTATION ROAD DROP OFF INTO GERMISTON STATION TAXI RANK DROP OFF AND LOAD.

RETURN ROUTE: FROM THE TAXI RANK TURN RIGHT INTO PLANTATION ROAD, TURN RIGHT INTO RAND ROAD, TURN LEFT INTO PARK ROAD, TURN LEFT INTO VICTORIA STREET, TURN RIGHT INTO GEORGE STREET, TURN LEFT INTO JOUBERT STREET AND RETURN BACK SAME ROUTE TO NATALSPRUIT HOSPITAL TAXI RANK.

ALTERNATIVE RETURN ROUTE: FROM THE TAXI RANK TURN RIGHT INTO PLANTATION ROAD, TURN LEFT INTO RAILWAY STREET, TURN RIGHT INTO OOSTHUIZEN STREET OR LINTON JONES STREET, PROCEED STRAIGHT AND JOIN POWER STREET, TURN LEFT INTO JOUBERT STREET AND RETURN BACK SAME ROUTE TO NATALSPRUIT HOSPITAL TAXI RANK.

- 7.1.1.5 NATALSPRUIT HOSPITAL TAXI RANK IN KATLEHONG (Origin), PALMRIDGE TEMPORARY ALLOCATED TAXI RANK (Destination) - GPEMM(KAPTA)1328A4(1001OF10009X00137862)FROM NATALSPRUIT HOSPITAL TAXI RANK LOAD, TURN LEFT INTO HOSPITAL STREET, TURN RIGHT INTO KGOTSO STREET DROP AND LOAD THROUGH THE FOLLOWING SECTIONS THWALA, NCALA, MAVIMBELA, RADEBE, MNGADI AND BUYAFUTHI HOSTEL, TURN LEFT INTO VENUS STREET, TURN RIGHT INTO MASAKHANE ROAD, JOIN PALMRIDGE ROAD, TURN RIGHT INTO CELTIS STREET AND TURN RIGHT INTO PALMRIDGE TAXI RANK DROP AND LOAD AND RETURN THE SAME ROUTE.
- 7.1.1.5 KATLEHONG KAPTA TAXI RANK (Origin), EAST RAND STATION TAXI RANK (Destination) -GPEMM(KAPTA)1319(1001OF1001010137858)FROM NATALSPRUIT HOSPITAL TAXI RANK LOAD, JOIN KGOTSO STREET, JOIN MASAKHANE STREET, PROCEED WITH BLACK REEF ROAD, TURN RIGHT INTO DEKEMA ROAD, JOIN SAREL HATTING DROP AND LOAD, TURN LEFT INTO HIEDELBERG ROAD, TURN LEFT INTO BOKSBURG ROAD, TURN RIGHT INRO BUTCH JANTJIES STREET DROP AND LOAD, TURN LEFT INTO ELSBURG STREET, TURN LEFT INTO LEON FERREIRA STREET AND TURN LEFT INTO EAST RAND TAXI RANK AND RETURN THE SAME ROUTE.
- 7.1.1.5 NATALSPRUIT HOSPITAL TAXI RANK IN KATLEHONG (Origin), ELANDSFONTEIN STATION TAXI RANK (Destination) - GPEMM(KAPTA)1316(10010F1000IP00137856)FROM NATALSPRUIT HOSPITAL TAXI RANK LOAD, IO KGOTSO STREET, BLACK REEF ROAD, PROCEED THROUGH DINWIDDLE INTO WITS RIFLES DRIVE INTO RUSSEL ROAD INTO LAKE ROAD, PROCEED INTO JOUBERT STREET, TURN LEFT AT PRESIDENT STREET, TURN LEFT INTO JOHAN RISSIK ROAD DROP AND LOAD, JOIN MAY DEE STREET, JOIN SHAMROCK TURN RIGHT INTO PRETORIA ROAD JOIN KRAFT STREET AND TURN LEFRT INTO ELANDSFONTEIN TAXI RANK DROP AND LOAD RETURN THE SAME ROUTE.
- 7.1.1.6 KATLEHONG KAPTA TAXI RANK (Origin), KEMPTON PARK MAIN TAXI RANK (Destination) GPEMM(KAPTA)1326 (10010F1001N700147790)KATLEHONG HOSPITAL TAXI RANK KEMPTON PARK TAXI RANK FROM NATALSPRUIT TAXI RANK LOAD, TO KGOTSO STREET JOIN BLACKREEF ROAD, TURN LEFT INTO HEIDELBERG ROAD AND RIGHT INTO N3 FREE WAY NORTH. TURN RIGHT INTO N12,TAKE R24 FREE WAY, TURN LEFT INTO BARBARA, TURN RIGHT INTO BARBAZON ROAD JOIN ANDRE GREYVENSTEIN ROAD THROUGH SPARTAN DROP, TURN LEFT INTO PRETORIA ROAD AND TURN LEFT INTO KEMPTON PARK TAXI RANK DROP AND LOAD AND RETURN SAME ROUTE.
- 7.1.1.6 SONTONGA TEMPORARY TAXI RANK (KATLEHONG) CNR. M7 & SONTONGA STR. (Origin), JOHANNESBURG METRO MALL TAXI RANK (Destination) - GPEMM(KAPTA)1313(1002331001RW10147703)FROM SONTONGA MALL TAXI RANK LOAD, TURN RIGHT INTO SONTONGA ROAD, TURN RIGHT INTO VENUS STREET, PROCEED STRAIGHT AND TURN LEFT INTO MERCURY STREET, PROCEED STRAIGHT INTO BRICKFIELD ROAD, PROCEED STRAIGHT INTO LEONDALE ROAD, TURN LEFT INTO N3 NORTH, TURN LEFT INTO M2 WEST, TURN LEFT INTO JOE SLOVO DRIVE, TURN LEFT INTO MOSELEY STREET DROP OFF, TURN RIGHT INTO END STREET DROP OFF, TURN LEFT INTO JEPPE STREET DROP OFF, PROCEED STRAIGHT INTO SAUER STREET DROP OFF, TURN LEFT INTO PIM STREET, INTO BREE TAXI RANK DROP OFF AND LOAD.

RETURN ROUTE:FROM BREE TAXI RANK,PROCEED STRAIGHT INTO PIM STREET,TURN LEFT INTO WEST STREET,TURN LEFT INTO BREE STREET,PROCEED STRAIGHT AND TURN LEFT INTO END ,TURN RIGHT INTO ROCKEY STREET,TURN RIGHT INTO SIVE WRIGHT STREET,PROCEED STRAIGHT INTO M2 EAST ANDN RETURN BACK SAME ROUTE TO SONTONGA MALL TAXI RANK.

7.1.1.6 MPHIKE STREET TEMPORARY TAXI RANK (KATLEHONG) (Origin), GERMISTON STATION MAIN TAXI RANK (Destination) - GPEMM(KAPTA)1301.A4(1352C11001N300139601)FROM MPHIKE TEMPORARY ALLOCATED TAXI RANK LOAD,TURN LEFT INTO SONTONGA STREET LOAD,TURN RIGHT INTO MASAKHANE STREET,DROP OFF AND LOAD,PROCEED STRAIGHT INTO BLACK REEF ROAD,PROCEED STRAIGHT INTO WITS RIFLES DRIVE DROP OFF AND LOAD,PROCEED STRAIGHT INTO RUSSEL ROAD DROP OFF AND LOAD,PROCEED STRAIGHT INTO LAKE ROAD DROP OFF AND LOAD DROP OFF AND LOAD,PROCEED STRAIGHT INTO JOUBERT STREET DROP OFF AND LOAD,TURN LEFT INTO MEYER STREET DROP OFF AND LOAD,TURN RIGHT INTO PARK STREET DROP OFF AND LOAD,TURN RIGHT INTO RAILWAY STREET DROP OFF AND LOAD,TURN LEFT INTO PLANTATION ROAD DROP OFF INTO GERMISTON STATION TAXI RANK DROP OFF AND LOAD.

RETURN ROUTE: FROM THE TAXI RANK TURN RIGHT INTO PLANTATION ROAD, TURN RIGHT INTO RAND

ROAD, TURN LEFT INTO PARK ROAD, TURN LEFT INTO VICTORIA STREET, TURN RIGHT INTO GEORGE STREET, TURN LEFT INTO JOUBERT STREET AND RETURN BACK SAME ROUTE TO NATALSPRUIT HOSPITAL TAXI RANK.

ALTERNATIVE RETURN ROUTE: FROM THE TAXI RANK TURN RIGHT INTO PLANTATION ROAD, TURN LEFT INTO RAILWAY STREET, TURN RIGHT INTO OOSTHUIZEN STREET OR LINTON JONES STREET, PROCEED STRAIGHT AND JOIN POWER STREET, TURN LEFT INTO JOUBERT STREET AND RETURN BACK SAME ROUTE TO NATALSPRUIT HOSPITAL TAXI RANK.

| 1) AOGPGP0119517 2) NF MAKHANANESA 7006075360081 5 | KEMPTON PARK, 1619 LETHABONG TAXI |
|---|---|
| | ASSOCIATION |
| 4) not available New OL | 5) 1 x 13 (Seating) |
| 6) | Gazette Number: EKU - New OL Exp 05 (04 Jul 2016) |

7.1.) Proposed List of Routes

7.1.1.) Minibus taxi-type service

7.1.1.1. EDENVALE EASTLEIGH COMMUTERS TAXI RANK (Origin), JOHANNESBURG KRUIS STREET TEMPORARY ALLOCATED TAXI RANK (Destination) - GPEMMLETA1501(10009Y1001KS10051674)FROM EDENVALE EASTLEIGH COMMUTERS TAXI RANK LOAD, TURN RIGHT INTO HENDRICK POTGIETER STREET PROCEED INTO VAN RIEBEECK AVENUE, TURN RIGHT INTO R25 PROCEED STRAIGHT, PROCEED AND JOIN KITCHENER AVENUE AND DROP OFF, PROCEED AND PASS JEPPE POLICE STATION DROP OFF, PROCEED STRAIGHT INTO COMMISSIONER STREET DROP OFF, TURN RIGHT INTO TROYE STREET DROP OFF, PROCEED AND TURN LEFT INTO PRITCHARD STREET PROCEED AND TURN LEFT INTO KRUIS STREET TEMPORARY ALLOCATED TAXI RANK DROP OFF AND LOAD. IN RETURN: FROM KRUIS STREET TEMPORARY ALLOCATED TAXI RANK, TURN LEFT INTO MARKET STREET PROCEED AND PASS JEPPE POLICE STATION PROCEED AND JOIN KITCHNER AVENU PROCEED AND JOIN

PROCEED AND PASS JEPPE POLICE STATION PROCEED AND JOIN KITCHNER AVENU PROCEED AND JOIN R25, PROCEED STRAIGHT AND TURN LEFT INTO VAN RIEBEECK AVENUE PROCEED AND TURN RIGHT INTO HOMESTEAD ROAD PROCEED AND TURN LEFT INTO MAIN ROAD PROCEED STRAIGHT INTO EASTGHLEIGH TAXI RANK.

- 7.1.1.2. EDENVALE BETSCHANA TAXI RANK (Origin), TEMBISA ESIVANABAQCA BUS STOP TEMPORARY ALLOCATED TAXI RANK (Destination) - GPEMMLETA1504(10009Y1205LZ00051678)FROM EDENVALE BETSCHANA TAXI RANK LOAD, PROCEED AND JOIN BETSCHANA ROAD, PROCEED AND JOIN LAURIE ROAD, DROP AND LOAD, TURN RIGHT INTO R25, PROCEED AND TURN LEFT INTO ZUURFONTEIN ROAD, PROCEED STRAIGHT AND JOIN ANDREW MAPHETHU ROAD AND DROP OFF, TURN RIGHT AND PASS TEMBISA THITENG TAXI RANK DROP OFF, TURN RIGHT INTO BENJAMEN NTLHANE DRIVE DROP OFF, TURN LEFT INTO SEPHANIA MATHEBULA DRIVE DROP OFF, PROCEED STRIAGHT INTO ESIVANABAQCA BUS STOP TEMPORARY ALLOCATED TAXI RANK, DROP OFF AND LOAD RETURN BACK THE SAME ROUTE TO EDENVALE BETSCHANA TAXI RANK.
- 7.1.1.3. EDENVALE JABULA TAXI RANK (Origin), TEMBISA ESIVANABAQCA BUS STOP TEMPORARY ALLOCATED TAXI RANK (Destination) - GPEMMLETA1505(10009Y1205LZ00051680)FROM EDENVALE JABULA TAXI RANK LOAD, PROCEED AND JOIN VAN RIEBEECK AVENUE PROCEED AND TURN RIGHT INTO TERRECE ROAD PROCEED AND TURN LEFT INTO BETSCHANA ROAD PROCEED AND JOIN LAURIE ROAD, DROP AND LOAD, TURN RIGHT INTO R25, PROCEED AND TURN LEFT INTO ZUURFONTEIN ROAD, PROCEED STRAIGHT AND JOIN ANDREW MAPHETHU ROAD AND DROP OFF, TURN RIGHT AND PASS TEMBISA THITENG TAXI RANK DROP OFF, TURN RIGHT INTO BENJAMEN NTLHANE DRIVE DROP OFF, TURN LEFT INTO SEPHANIA MATHEBULA DRIVE DROP OFF, PROCEED STRIAGHT INTO ESIVANABAQCA BUS STOP TEMPORARY ALLOCATED TAXI RANK, DROP OFF AND LOAD RETURN BACK THE SAME ROUTE TO EDENVALE JABULA TAXI RANK.
- 7.1.1.4. EDENVALE EASTLEIGH COMMUTERS TAXI RANK (Origin), TEMBISA SWAZI INN TAXI RANK (Destination) -GPEMMLETA1506(10009Y1205LZ00051683)FROM EDENVALE EASTLEIGH COMMUTERS TAXI RANK LOAD, PROCEED AND JOIN EDENDALE ROAD PROCEED AND TURN LEFT INTO PALLISER STREET, PROCEED TURN RIGHT INTO TERRACE ROAD, PROCEED AND TURN LEFT INTO BETSHANA ROAD PROCEED AND JOIN LAURIE ROAD DROP AND LOAD, TURN RIGHT INTO R25, PROCEED AND TURN LEFT INTO ZUURFONTEIN ROAD, PROCEED STRAIGHT AND JOIN ANDREW MAPHETHU ROAD AND DROP OFF, TURN LEFT INTO JOHN NKADIMENG DROP OFF, TURN RIGHT INTO MAMASHIANOKE DRIVE DROP OFF, TURN LEFT INTO JOHN NYANGA DRIVE DROP OFF, PROCEED STRAIGHT INTO TEMBISA SWAZI INN TAXI RANK DROP OFF AND LOAD, RETURN BACK THE SAME ROUTE TO EDENVALE EASTLEIGH COMMUTERS TAXI RANK.
- 7.1.1.5. EDENVALE JABULA TAXI RANK (Origin), TEMBISA SWAZI INN TAXI RANK (Destination) -GPEMMLETA1509(10009Y1205LZ00051694)FROM EDENVALE JABULA TAXI RANK LOAD, PROCEED AND JOIN VAN RIEBEECK AVENUE PROCEED AND TURN RIGHT INTO TERRECE ROAD PROCEED AND TURN LEFT INTO

BETSCHANA ROAD PROCEED AND JOIN LAURIE ROAD, DROP AND LOAD, TURN RIGHT INTO R25, PROCEED AND TURN LEFT INTO ZUURFONTEIN ROAD, PROCEED STRAIGHT AND JOIN ANDREW MAPHETHU ROAD AND DROP OFF, TURN LEFT INTO JOHN NKADIMENG DROP OFF, TURN RIGHT INTO MAMASHIANOKE DRIVE DROP OFF, TURN LEFT INTO JOHN NYANGA DRIVE DROP OFF, PROCEED STRAIGHT INTO TEMBISA SWAZI INN TAXI RANK DROP OFF AND LOAD, RETURN BACK THE SAME ROUTE TO EDENVALE JABULA TAXI RANK.

- 7.1.1.6. EDENVALE EDENMALL TAXI RANK (Origin), GERMISTON MAIN TAXI RANK (Destination) -GPEMMLETA1515(10009Y1000HU00051707)FROM EDENMALL TAXI RANK LOAD, PROCEED STRAIGHT INTO, VAN RIEBEECK AVENUE, PROCEED AND JOIN SHAMROCK ROAD, DROP OFF LOAD PROCEED AND TURN RIGHT INTO JOHAN ROAD DROP OFF LOAD, PROCEED AND JOIN VICTORIA ROAD DROP OFF, TURN LEFT INTO KNOX STREET DROP OFF, TURN RIGHT INTO RAILWAY STREET DROP OFF AND LOAD, AND TURN RIGHT INTO GERMISTON TAXI RANK DROP OFF AND LOAD, RETURN BACK THE SAME ROUTE TO EDENMALL TAXI RANK.
- 7.1.1.7. TEMBISA THITENG TAXI RANK (Origin), MEADOWDALE HYPERAMA SHOPPING CENTRE TAXI RANK (Destination) - GPEMMLETA1525(1205LZ1000HW00051714)FROM TEMBISA THITENG TAXI RANK LOAD, TURN LEFT INTO ANDREW MAPHETHU STREET, PROCEED AND JOIN ZUURFONTEIN ROAD DROP OFF AND LOAD, PROCEED AND JOIN ISANDO ROAD TURN RIGHT INTO ELECTRON ROAD, PROCEED INTO HERMAN STREET DROP OFF PROCEED STRAIGHT INTO MEADOWDALE HYPERAMA SHOPPING CENTRE TAXI RANK DROP OFF AND LOAD RETURN BACK THE SAME ROUTE TO TEMBISA THITENG TAXI RANK.
- 7.1.1.8. TEMBISA THITENG TAXI RANK (Origin), MODDERFONTEIN TAXI RANK (Destination) -GPEMMLETA1526(1000J61203EF00051715)FROM TEMBISA THITENG TAXI RANK LOAD, TURN LEFT INTO ANDREW MAPHETHU STREET PROCEED AND JOIN ZUURFONTEIN ROAD DROP OFF AND LOAD, TURN LEFT INTO R25, TURN RIGHT INTO VALLEY ROAD DROP OFF AND LOAD, PROCEED AND JOIN ANZWERY ROAD DROP OFF AND LOAD, PROCEED AND JOIN CENTENARY ROAD DROP OFF AND LOAD, PROCEED AND JOIN JOHANNESBURG ROAD DROP OFF AND LOAD, TURN RIGHT INTO HEREFORD ROAD DROP OFF AND LOAD, TURN LEFT INTO LONG MEADOW BLVD, PROCEED TURN LEFT INTO MODDERFONTEIN ROAD R25, PROCEED AND TURN LEFT INTO JOHANNESBURG ROAD, PROCEED AND JOIN CENTENARY ROAD TURN LEFT INTO HIGH STREET PROCEED AND TURN LEFT INTO, AND JOIN VELD STREET PROCEED STRAIGHT INTO MODDERFONTEIN TAXI RANK DROP OFF AND LOAD, RETURN BACK THE SAME ROUTE TO TEMBISA THITENG TAXI RANK.
- 7.1.1.9. BETSCHANA TAXI RANK (Origin), GERMISTON MAIN TAXI RANK (Destination) -GPEMMLETA1516(1001MO1001MM00051721)FROM BETSCHANA TAXI RANK LOAD, PROCEED STRAIGHT INTO TERRACE ROAD, TURN LEFT INTO PALLISER ROAD PROCEED AND JOIN HORWOOD ROAD TURN LEFT INTO VAN RIEBEECK AVENUE, PROCEED AND JOIN SHAMROCK ROAD, ALONG THE ROUTE DROP OFF AND LOAD, PROCEED AND TURN RIGHT INTO JOHAN ROAD DROP OFF AND LOAD, PROCEED AND JOIN VICTORIA ROAD DROP OFF, TURN LEFT INTO KNOX STREET DROP OFF, TURN RIGHT INTO RAILWAY STREET ALONG THE ROUTE DROP OFF, AND TURN RIGHT INTO GERMISTON TAXI RANK DROP OFF AND LOAD, RETURN BACK THE SAME ROUTE TO BETSCHANA TAXI RANK.
- 7.1.1.1 TSAKA TAXI RANK (Origin), GERMISTON MAIN TAXI RANK (Destination) -GPEMMLETA1517(1001MP1001MM00051722)FROM TSAKA TAXI RANK LOAD, PROCEED STRAIGHT INTO TERRACE ROAD, TURN LEFT INTO PALLISER ROAD PROCEED AND JOIN HORWOOD ROAD TURN LEFT INTO VAN RIEBEECK AVENUE, PROCEED AND JOIN SHAMROCK ROAD, ALONG THE ROUTE DROP OFF, PROCEED AND TURN RIGHT INTO JOHAN ROAD DROP OFF, PROCEED AND JOIN VICTORIA ROAD DROP OFF, TURN LEFT INTO KNOX STREET DROP OFF, TURN RIGHT INTO RAILWAY STREET ALONG THE ROUTE DROP OFF AND LOAD, AND TURN RIGHT INTO GERMISTON TAXI RANK DROP OFF AND LOAD, RETURN BACK THE SAME ROUTE TO TSAKA TAXI RANK.
- 7.1.1.1 (SEBENZA INDUSTRIAL AREA) BETSCHANA TAXI RANK (Origin), JOHANNESBURG KRUIS STREET TEMPORARY ALLOCATED TAXI RANK (Destination) - GPEMM(LETA)1518(1001MQ1001ME10051723)FROM (SEBENZA INDUSTRIAL AREA) BETSCHANA LOAD, TURN RIGHT INTO TERRACE ROAD AND TURN LEFT INTO PALLISER STREET, PROCEED AND TURN RIGHT HOMESTIS ROAD, TURN LEFT INTO VAN RIEBEECK AVENUE, TURN RIGHT INTO R25 PROCEED AND JOIN KITCHNER AVENUE, PASS BEZUIDENHOUT STREET, PASS JEPPE POLICE STATION, PROCEED AND JOIN COMMISSIONER STREET DROP OFF, TURN RIGHT INTO TROYE STREET, TURN LEFT INTO PRITCHARD STREET, ALONG THE ROUTE DROP OFF PROCEED STRAIGHT AND TURN LEFT INTO KRUIS STREET TEMPORARY ALLOCATED TAXI RANK DROP OFF AND LOAD. IN RETURN: FROM KRUIS STREET TEMPORARY ALLOCATED TAXI RANK, TURN LEFT INTO MARKET STREET PROCEED STRAIGHT AND PASS JEPPE POLICE STATION, PROCEED AND JOIN KITCHNER AVENUE PROCEED AND JOIN R25 PROCEED STRAIGHT TURN LEFT INTO VAN RIEBEECK AVENUE PROCEED AND TURN RIGHT INTO HOMESTEAD PROCEED AND TURN LEFT INTO HARRIS ROAD, PROCEED STRAIGHT INTO BETSCHANA TAXI RANK.
- 7.1.1.1 (SEBENZA INDUSTRIAL AREA) TSAKA TAXI RANK (Origin), JOHANNESBURG KRUIS STREET TEMPORARY

ALLOCATED TAXI RANK (Destination) - GPEMMLETA1519(1001MR1001ME10051724)FROM (SEBENZA INDUSTRIAL AREA) TSAKA TAXI RANK LOAD, TURN RIGHT INTO TERRACE ROAD AND TURN LEFT INTO PALLISER STREET, PROCEED AND TURN RIGHT HOMESTIS ROAD, TURN LEFT INTO VAN RIEBEECK AVENUE, TURN RIGHT INTO R25 PROCEED AND JOIN KITCHNER AVENUE, PASS BEZUIDENHOUT STREET, PASS JEPPE POLICE STATION, PROCEED AND JOIN COMMISSIONER STREET DROP OFF, TURN RIGHT INTO TROYE STREET, TURN LEFT INTO PRITCHARD STREET, ALONG THE ROUTE DROP OFF PROCEED STRAIGHT AND TURN LEFT INTO KRUIS STREET TEMPORARY ALLOCATED TAXI RANK DROP OFF AND LOAD. IN RETURN: FROM KRUIS STREET TEMPORARY ALLOCATED TAXI RANK, TURN LEFT INTO MARKET STREET PROCEED STRAIGHT AND PASS JEPPE POLICE STATION, PROCEED AND JOIN KITCHNER AVENUE PROCEED AND JOIN R25 PROCEED STRAIGHT TURN LEFT INTO VAN RIEBEECK AVENUE PROCEED AND TURN RIGHT INTO HOMESTEAD PROCEED AND TURN LEFT INTO HARRIS ROAD, PROCEED STRAIGHT INTO BETSHANA TAXI RANK.

- 7.1.1.1 EDENVALE EDENMALL TAXI RANK (Origin), TEMBISA THITENG TAXI RANK (Destination) -GPEMMLETA1510(10009Y1205LZ00051697)FROM EDENVALE EASTLEIGH COMMUTERS TAXI RANK LOAD, PROCEED AND JOIN EDENDALE ROAD PROCEED AND TURN LEFT INTO PALLISER STREET, PROCEED TURN RIGHT INTO TERRACE ROAD, PROCEED AND TURN LEFT INTO BETSHANA ROAD PROCEED AND JOIN LAURIE ROAD DROP AND LOAD, TURN RIGHT INTO R25, PROCEED AND TURN LEFT INTO ZUURFONTEIN ROAD, PROCEED STRAIGHT AND JOIN ANDREW MAPHETHU ROAD AND DROP OFF, TURN RIGHT INTO TEMBISA THITENG TAXI RANK, DROP OFF AND LOAD RETURN BACK THE SAME ROUTE TO EDENVALE EASTLEIGH COMMUTERS TAXI RANK.
- 7.1.1.1 EDENVALE BETSCHANA TAXI RANK (Origin), PHOMOLONG TAXI RANK (Destination) -GPEMMLETA1522(10009Y1000J600051711)FROM BETSCHANA TAXI RANK LOAD, PROCEED AND JOIN VOORTREKKER AVENUE PROCEED AND TURN RIGHT INTO HEDRICK POTGIETER STREET, PROCEED AND JOIN ENDENDALE ROAD, PROCEED AND TURN LEFT INTO PALLISER ROAD, PROCEED AND TURN RIGHT INTO TERRECE ROAD PROCEED TURN LEFT INTO BETSHCHANA PROCEED AND JOIN LAURIE ROAD DROP AND LOAD, TURN RIGHT INTO R25, PROCEED AND TURN LEFT INTO ZUURFONTEIN ROAD, PROCEED STRAIGHT, TURN LEFT INTO ALLENDALE ROAD DROP OFF, TURN RIGHT INTO MADUNA STREET DROP OFF PROCEED AND TURN RIGHT INTO PHOMOLONG TAXI RANK DROP OFF AND LOAD. IN RETURN: FROM PHOLOMOLONG TAXI RANK TURN RIGHT INTO SONGO ROAD, TURN RIGHT INTO ZUURFONTEIN ROAD, TURN LEFT INTO R25 PROCEED AND TURN LEFT INTO LEONDALE ROAD DROP OFF PROCEED AND JOIN BESTCHANA ROAD DROP OFF, TURN RIGHT INTO SONGO ROAD, TURN RIGHT INTO ZUURFONTEIN ROAD, TURN LEFT INTO R25 PROCEED AND TURN LEFT INTO LEONDALE ROAD DROP OFF PROCEED AND JOIN BESTCHANA ROAD DROP OFF, TURN RIGHT INTO TERRACE ROAD DROP OFF, TURN LEFT INTO PHOLLISER ROAD DROP OFF, TURN RIGHT INTO TERRACE ROAD DROP OFF, TURN LEFT INTO PALLISER ROAD DROP OFF, TURN RIGHT INTO EDENDALE ROAD DROP OFF PROCEED AND JOIN HENDRICK POTGIETER STREET DROP OFF, TURN LEFT INTO VOORTREKKER AVENUE ALONG THE ROUTE DROP OFF AND TURN RIGHT INTO EDENVALE BETSCHANA TAXI RANK.
- 7.1.1.1 EDENVALE JABULA TAXI RANK (Origin), PHOMOLONG TAXI RANK (Destination) -GPEMMLETA1523(10009Y1000J600051712)FROM EDENVALE JABULA TAXI RANK LOAD, PROCEED AND JOIN VAN RIEBEECK AVENUE PROCEED AND TURN RIGHT INTO TERRECE ROAD PROCEED AND TURN LEFT INTO BETSCHANA ROAD PROCEED AND JOIN LAURIE ROAD, DROP AND LOAD, TURN RIGHT INTO R25, PROCEED AND TURN LEFT INTO ZUURFONTEIN ROAD, PROCEED STRAIGHT, TURN LEFT INTO ALLENDALE ROAD DROP OFF, TURN RIGHT INTO MADUNA STREET DROP OFF PROCEED AND TURN RIGHT INTO PHOMOLONG TAXI RANK DROP OFF AND LOAD.
 IN RETURN: FROM PHOMOLONG TAXI RANK TURN RIGHT INTO SONGO ROAD, TURN RIGHT INTO ZUURFONTEIN ROAD, TURN LEFT INTO R25 PROCEED AND TURN LEFT INTO LEONDALE ROAD DROP OFF PROCEED AND JOIN BESTCHANA ROAD DROP OFF, TURN RIGHT INTO TERRACE ROAD DROP OFF, TURN LEFT INTO PALLISER ROAD DROP OFF, TURN RIGHT INTO EDENDALE ROAD DROP OFF PROCEED AND JOIN

HENDRICK POTGIETER STREET DROP OFF, TURN LEFT INTO VOORTREKKER AVENUE ALONG THE ROUTE

7.1.1.1 TEMBISA THITENG TAXI RANK (Origin), GERMISTON MAIN TAXI RANK (Destination) -GPEMMLETA1524(1205LZ1000HW00051713)FROM TEMBISA THITENG TAXI RANK LOAD, PROCEED STRAIGHT AND JOIN ANDREW MAPHETHU DRIVE, PROCEED STRAIGHT AND JOIN ZUURFONTEIN ROAD ALONG THE ROUTE DROP OFF AND LOAD, PROCEED STRAIGHT AND JOIN ISANDO ROAD, TURN RIGHT INTO BRABAZON ROAD AND TURN LEFT INTO SHELTON ROAD AND TURN RIGHT INTO HERMAN ROAD ALONG THE ROUTE DROP OFF AND LOAD, PROCEED AND TURN LEFT INTO VAN RIEBEECK AVENUE PROCEED AND JOIN SHAMROCK STREET DROP OFF AND LOAD, TURN RIGHT INTO JOHAN RISSIK STREET DROP OFF, TURN LEFT INTO VICTORIA STREET DROP OFF, TURN LEFT INTO KNOX STREET DROP OFF, TURN RIGHT INTO RAILWAY STREET DROP OFF, TURN LEFT INTO GERMISTON TAXI RANK DROP OFF AND LOAD. RETURN BACK THE SAME ROUTE TO TEMBISA THITENG TAXI RANK.

DROP OFF AND TURN RIGHT INTO EDENVALE JABULA TAXI RANK.

7.1.1.1 PHOMOLONG TAXI RANK (Origin), MODDERFONTEIN TAXI RANK (Destination) -GPEMMLETA1526A1(1000J61203EF00051716)FROM PHOMOLONG TAXI RANK LOAD, TURN LEFT INTO ANDREW MAPHETHU STREET PROCEED AND JOIN ZUURFONTEIN ROAD DROP OFF AND LOAD, TURN LEFT INTO R25, TURN RIGHT INTO VALLEY ROAD DROP OFF AND LOAD, PROCEED AND JOIN ANZWERY ROAD DROP OFF AND LOAD, PROCEED AND JOIN CENTENARY ROAD DROP OFF AND LOAD, PROCEED AND JOIN JOHANNESBURG ROAD DROP OFF AND LOAD, TURN RIGHT INTO HEREFORD ROAD DROP OFF AND LOAD, TURN LEFT INTO LONG MEADOW BLVD, PROCEED TURN LEFT INTO MODDERFONTEIN ROAD R25, PROCEED AND TURN LEFT INTO JOHANNESBURG ROAD, PROCEED AND JOIN CENTENARY ROAD TURN LEFT INTO HIGH STREET PROCEED AND TURN LEFT INTO, AND JOIN VELD STREET PROCEED STRAIGHT INTO MODDERFONTEIN TAXI RANK DROP OFF AND LOAD, RETURN BACK THE SAME ROUTE TO PHOMOLONG TAXI RANK.

- 7.1.1.1 (LETHABONG) EDENVALE EASTLEIGH COMMUTERS TAXI RANK (Origin), IVORY PARK EXTENSION 2 (EMTHONJENI TAXI RANK) EXTENSION 3 KOPANONG TAXI RANK (Destination) -GPEMMLETA1527(10009Y1205LX10051717)FROM EDENVALE EASTLEIGH COMMUTERS TAXI RANK LOAD, PROCEED AND JOIN EDENDALE ROAD PROCEED AND TURN LEFT INTO PALLISER STREET, PROCEED TURN RIGHT INTO TERRACE ROAD, PROCEED AND TURN LEFT INTO BETSHANA ROAD PROCEED AND JOIN LAURIE ROAD DROP OFF AND LOAD, TURN RIGHT INTO R25 PROCEED AND TURN LEFT INTO ZUURFONTEIN ROAD DROP OFF AND LOAD, TURN RIGHT INTO R25 PROCEED AND TURN LEFT INTO ZUURFONTEIN ROAD DROP OFF AND LOAD, TURN LEFT INTO ALLENDALE ROAD DROP OFF AND LOAD, PROCEED AND TURN RIGHT INTO REPUBLIC ROAD DROP OFF AND LOAD, PROCEED STRAIGHT AND JOIN MODDERFONTEIN ROAD DROP OFF AND LOAD, PROCEED AND JOIN FALCONPATREL ROAD DROP OFF AND LOAD PROCEED STRAIGHT INTO IVORY PARK EXTENSION 3 KOPANONG TAXI RANK DROP OFF AND LOAD, RETURN BACK THE SAME ROUTE UNTIL MODDERFONTEIN ROAD, TURN LEFT INTO ANGEL FISH DRIVE DROP OFF AND LOAD, PROCEED STRAIGHT INTO IVORY PARK EXTENSION 2 EMTHONJENI TAXI RANK DROP OFF AND LOAD, RETURN BACK THE SAME ROUTE TO ALL THESE DEPARTURE POINTS.
- 7.1.1.1 EDENVALE EDENMALL TAXI RANK (Origin), IVORY PARK EXTENSION 2 (EMTHONJENI TAXI RANK) EXTENSION 3 KOPANONG TAXI RANK (Destination) GPEMMLETA1528(10009Y1000JK10051718)FROM EDENVALE EDENMALL TAXI RANK LOAD, PROCEED AND JOIN EDENDALE ROAD PROCEED AND TURN LEFT INTO PALLISER STREET, PROCEED TURN RIGHT INTO TERRACE ROAD, PROCEED AND TURN LEFT INTO BETSHANA ROAD PROCEED AND JOIN LAURIE ROAD DROP AND LOAD, TURN RIGHT INTO R25 PROCEED AND TURN LEFT INTO ZUURFONTEIN ROAD DROP OFF AND LOAD, TURN LEFT INTO ALLENDALE ROAD DROP OFF AND LOAD, PROCEED AND TURN RIGHT INTO REPUBLIC ROAD DROP OFF AND LOAD, PROCEED STRAIGHT AND JOIN MODDERFONTEIN ROAD DROP OFF AND LOAD, PROCEED AND JOIN FALCONPATREL ROAD DROP OFF AND LOAD, RETURN BACK THE SAME ROUTE UNTIL MODDERFONTEIN ROAD, TURN LEFT INTO ANGEL FISH DRIVE DROP OFF AND LOAD, RETURN BACK THE SAME ROUTE TO EDENVALE EDENMALL TAXI RANK.
- 7.1.1.2 EDENVALE BETSCHANA TAXI RANK (Origin), IVORY PARK EXTENSION 2 (EMTHONJENI TAXI RANK) EXTENSION 3 KOPANONG TAXI RANK (Destination) GPEMM(LETA)1529(10009Y1000JJ10051719)FROM BETSCHANA TAXI RANK LOAD, PROCEED AND JOIN VOORTREKKER AVENUE PROCEED AND TURN RIGHT INTO HEDRICK POTGIETER STREET, PROCEED AND JOIN ENDENDALE ROAD, PROCEED AND TURN LEFT INTO PALLISER ROAD, PROCEED AND TURN RIGHT INTO TERRECE ROAD PROCEED TURN LEFT INTO BETSHCHANA PROCEED AND JOIN LAURIE ROAD DROP AND LOAD, TURN RIGHT INTO R25 PROCEED AND TURN LEFT INTO ZUURFONTEIN ROAD DROP OFF AND LOAD, TURN LEFT INTO ALLENDALE ROAD DROP OFF AND LOAD, PROCEED AND TURN RIGHT INTO REPUBLIC ROAD DROP OFF AND LOAD, PROCEED STRAIGHT AND JOIN MODDERFONTEIN ROAD DROP OFF AND LOAD, PROCEED AND JOIN FALCONPATREL ROAD DROP OFF AND LOAD, RETURN BACK THE SAME ROUTE UNTIL MODDERFONTEIN ROAD, TURN LEFT INTO ANGEL FISH DRIVE DROP OFF AND LOAD, RETURN BACK THE SAME ROUTE TO EDENVALE BETSCHANA TAXI RANK.
- 7.1.1.2 EDENVALE JABULA TAXI RANK (Origin), IVORY PARK EXTENSION 2 (EMTHONJENI TAXI RANK) EXTENSION 3 KOPANONG TAXI RANK (Destination) GPEMMLETA1530(10009Y1000JJ10051720)FROM EDENVALE JABULA TAXI RANK LOAD, PROCEED AND JOIN VAN RIEBEECK AVENUE PROCEED AND TURN RIGHT INTO TERRECE ROAD PROCEED AND TURN LEFT INTO BETSCHANA ROAD PROCEED AND JOIN LAURIE ROAD, DROP AND LOAD, TURN RIGHT INTO R25 PROCEED AND TURN LEFT INTO ZUURFONTEIN ROAD DROP OFF AND LOAD, TURN RIGHT INTO R25 PROCEED AND TURN LEFT INTO ZUURFONTEIN ROAD DROP OFF AND LOAD, TURN LEFT INTO ALLENDALE ROAD DROP OFF AND LOAD, PROCEED AND TURN RIGHT INTO REPUBLIC ROAD DROP OFF AND LOAD, PROCEED STRAIGHT AND JOIN MODDERFONTEIN ROAD DROP OFF AND LOAD, PROCEED AND JOIN FALCONPATREL ROAD DROP OFF AND LOAD PROCEED STRAIGHT INTO IVORY PARK EXTENSION 3 KOPANONG TAXI RANK DROP OFF AND LOAD, AND RETURN BACK THE SAME ROUTE UNTIL MODDERFONTEIN ROAD, TURN LEFT INTO ANGEL FISH DRIVE DROP OFF AND LOAD, RETURN BACK THE SAME ROUTE TO EDENVALE JABULA TAXI RANK.
- 7.1.1.2 EDENVALE EASTLEIGH COMMUTERS TAXI RANK (Origin), TEMBISA ESIVANABAQCA BUS STOP TEMPORARY ALLOCATED TAXI RANK (Destination) - GPEMMLETA1502(10009Y1205LZ00051675)FROM EDENVALE EASTLEIGH COMMUTERS TAXI RANK LOAD, PROCEED AND JOIN EDENDALE ROAD PROCEED AND TURN LEFT INTO PALLISER STREET, PROCEED TURN RIGHT INTO TERRACE ROAD, PROCEED AND TURN LEFT INTO BETSHANA ROAD PROCEED AND JOIN LAURIE ROAD DROP AND LOAD, TURN RIGHT INTO R25, PROCEED AND TURN LEFT INTO ZUURFONTEIN ROAD, PROCEED STRAIGHT AND JOIN ANDREW MAPHETHU ROAD AND DROP OFF, TURN RIGHT AND PASS TEMBISA THITENG TAXI RANK DROP OFF, TURN RIGHT INTO BENJAMEN NTLHANE DRIVE DROP OFF, TURN LEFT INTO SEPHANIA MATHEBULA DRIVE DROP OFF, PROCEED STRIAGHT

INTO ESIVANABAQCA BUS STOP TEMPORARY ALLOCATED TAXI RANK, DROP OFF AND LOAD RETURN BACK THE SAME ROUTE TO EDENVALE EASTLEIGH COMMUTERS TAXI RANK.

- 7.1.1.2 EDENVALE EDENMALL TAXI RANK (Origin), TEMBISA ESIVANABAQCA BUS STOP TEMPORARY ALLOCATED TAXI RANK (Destination) - GPEMMLETA1503(10009Y1205LZ00051677)FROM EDENVALE EDENMALL TAXI RANK LOAD, PROCEED AND JOIN VOORTREKKER AVENUE PROCEED AND TURN RIGHT INTO HEDRICK POTGIETER STREET, PROCEED AND JOIN ENDENDALE ROAD, PROCEED AND TURN LEFT INTO PALLISER ROAD, PROCEED AND TURN RIGHT INTO TERRECE ROAD PROCEED TURN LEFT INTO BETSHCHANA PROCEED AND JOIN LAURIE ROAD DROP AND LOAD, TURN RIGHT INTO R25, PROCEED AND TURN LEFT INTO ZUURFONTEIN ROAD, PROCEED STRAIGHT AND JOIN ANDREW MAPHETHU ROAD AND DROP OFF, TURN RIGHT AND PASS TEMBISA THITENG TAXI RANK DROP OFF, TURN RIGHT INTO BENJAMEN NTLHANE DRIVE DROP OFF, TURN LEFT INTO SEPHANIA MATHEBULA DRIVE DROP OFF, PROCEED STRIAGHT INTO ESIVANABAQCA BUS STOP TEMPORARY ALLOCATED TAXI RANK, DROP OFF AND LOAD RETURN BACK THE SAME ROUTE TO EDENDALE MALL TAXI RANK.
- 7.1.1.2 EDENVALE BETSCHANA TAXI RANK (Origin), TEMBISA SWAZI INN TAXI RANK (Destination) -GPEMMLETA1508(10009Y1205LZ00051689)FROM EDENVALE BETSHCHANA TAXI RANK LOAD, PROCEED AND JOIN BETSCHANA ROAD, PROCEED AND JOIN LAURIE ROAD, DROP AND LOAD, TURN RIGHT INTO R25, PROCEED AND TURN LEFT INTO ZUURFONTEIN ROAD, PROCEED STRAIGHT AND JOIN ANDREW MAPHETHU ROAD AND DROP OFF, TURN LEFT INTO JOHN NKADIMENG DROP OFF, TURN RIGHT INTO MAMASHIANOKE DRIVE DROP OFF, TURN LEFT INTO JOHN NYANGA DRIVE DROP OFF, PROCEED STRAIGHT INTO TEMBISA SWAZI INN TAXI RANK DROP OFF AND LOAD, RETURN BACK THE SAME ROUTE TO EDENVALE BETSCHANA TAXI RANK.
- 7.1.1.2 EDENVALE EDENMALL TAXI RANK (Origin), TEMBISA SWAZI INN TAXI RANK (Destination) -GPEMMLETA1507(10009Y1205LZ00051686)FROM EDENVAL EDENMALL TAXI RANK LOAD, PROCEED AND JOIN VOORTREKKER AVENUE PROCEED AND TURN RIGHT INTO HEDRICK POTGIETER STREET, PROCEED AND JOIN ENDENDALE ROAD, PROCEED AND TURN LEFT INTO PALLISER ROAD, PROCEED AND TURN RIGHT INTO TERRECE ROAD PROCEED TURN LEFT INTO BETSHCHANA PROCEED AND JOIN LAURIE ROAD DROP AND LOAD, TURN RIGHT INTO R25, PROCEED AND TURN LEFT INTO ZUURFONTEIN ROAD, PROCEED STRAIGHT AND JOIN ANDREW MAPHETHU ROAD AND DROP OFF, TURN LEFT INTO JOHN NKADIMENG DROP OFF, TURN RIGHT INTO MAMASHIANOKE DRIVE DROP OFF, TURN LEFT INTO JOHN NYANGA DRIVE DROP OFF, PROCEED STRAIGHT INTO TEMBISA SWAZI INN TAXI RANK DROP OFF AND LOAD, RETURN BACK THE SAME ROUTE TO EDENVALE EDENMALL TAXI RANK.
- 7.1.1.2 EDENVALE EDENMALL TAXI RANK (Origin), TEMBISA THITENG TAXI RANK (Destination) -GPEMMLETA1511(10009Y1205LZ00051699)FROM EDENMALL TAXI RANK LOAD, PROCEED AND JOIN VOORTREKKER AVENUE PROCEED AND TURN RIGHT INTO HEDRICK POTGIETER STREET, PROCEED AND JOIN ENDENDALE ROAD, PROCEED AND TURN LEFT INTO PALLISER ROAD, PROCEED AND TURN RIGHT INTO TERRECE ROAD PROCEED TURN LEFT INTO BETSHCHANA PROCEED AND JOIN LAURIE ROAD DROP AND LOAD TURN RIGHT INTO R25, PROCEED AND TURN LEFT INTO ZUURFONTEIN ROAD, PROCEED STRAIGHT AND JOIN ANDREW MAPHETHU ROAD AND DROP OFF, TURN RIGHT INTO TEMBISA THITENG TAXI RANK, DROP OFF AND LOAD RETURN BACK THE SAME ROUTE TO EDENVALE EDENMALL TAXI RANK.
- 7.1.1.2 EDENVALE BETSCHANA TAXI RANK (Origin), TEMBISA THITENG TAXI RANK (Destination) -GPEMMLETA1512(10009Y1205LZ00051701)FROM EDENVALE BETSCHANA TAXI RANK LOAD, PROCEED AND JOIN BETSCHANA ROAD, PROCEED AND JOIN LAURIE ROAD, DROP AND LOAD, TURN RIGHT INTO R25, PROCEED AND TURN LEFT INTO ZUURFONTEIN ROAD, PROCEED STRAIGHT AND JOIN ANDREW MAPHETHU ROAD AND DROP OFF, TURN RIGHT INTO TEMBISA THITENG TAXI RANK, DROP OFF AND LOAD RETURN BACK THE SAME ROUTE TO EDENVALE BETSCHANA TAXI RANK.
- 7.1.1.2 EDENVALE JABULA TAXI RANK (Origin), TEMBISA THITENG TAXI RANK (Destination) -GPEMMLETA1513(10009Y1205LZ00051703)FROM EDENVALE JABULA TAXI RANK LOAD, PROCEED AND JOIN VAN RIEBEECK AVENUE PROCEED AND TURN RIGHT INTO TERRECE ROAD PROCEED AND TURN LEFT INTO BETSCHANA ROAD PROCEED AND JOIN LAURIE ROAD, DROP AND LOAD, TURN RIGHT INTO R25, PROCEED AND TURN LEFT INTO ZUURFONTEIN ROAD, PROCEED STRAIGHT AND JOIN ANDREW MAPHETHU ROAD AND DROP OFF, TURN RIGHT INTO TEMBISA THITENG TAXI RANK, DROP OFF AND LOAD RETURN BACK THE SAME ROUTE TO EDENVALE JABULA TAXI RANK.
- 7.1.1.2 (LETHABONG) EDENVALE EASTLEIGH COMMUTERS TAXI RANK (Origin), GERMISTON MAIN TAXI RANK (Destination) - GPEMMLETA1514(10009Y1000HU00051705)FROM (LETHABONG) EDENVALE EASTLEIGH COMMUTERS TAXI RANK LOAD, TURN LEFT INTO MAIN ROAD, PROCEED AND JOIN HORWOOD ROAD TURN LEFT INTO VAN RIEBEECK AVENUE, PROCEED AND JOIN SHAMROCK ROAD DROP OFF AND LOAD, PROCEED AND TURN RIGHT INTO JOHAN ROAD DROP OFF, PROCEED AND JOIN VICTORIA ROAD DROP OFF, TURN LEFT

INTO KNOX STREET DROP OFF, TURN RIGHT INTO RAILWAY STREET ALONG THE ROUTE DROP OFF AND LOAD, AND TURN RIGHT INTO GERMISTON TAXI RANK DROP OFF AND LOAD, RETURN BACK THE SAME ROUTE TO (LETHABONG) EASTLEIGH COMMUTERS TAXI RANK.

7.1.1.3 EDENVALE EASTLEIGH COMMUTERS TAXI RANK (Origin), PHOMOLONG TAXI RANK (Destination) -GPEMMLETA1520(10009Y1000J600051709)FROM EDENVALE EASTLEIGH COMMUTERS TAXI RANK LOAD, PROCEED AND JOIN EDENDALE ROAD PROCEED AND TURN LEFT INTO PALLISER STREET, PROCEED TURN RIGHT INTO TERRACE ROAD, PROCEED AND TURN LEFT INTO BETSHANA ROAD PROCEED AND JOIN LAURIE ROAD DROP OFF AND LOAD, TURN RIGHT INTO R25, PROCEED AND TURN LEFT INTO ZUURFONTEIN ROAD, PROCEED STRAIGHT, TURN LEFT INTO ALLENDALE ROAD DROP OFF, TURN RIGHT INTO MADUNA STREET DROP OFF PROCEED AND TURN RIGHT INTO PHOMOLONG TAXI RANK DROP OFF AND LOAD.

IN RETURN: FROM PHOLOMOLONG TAXI RANK TURN RIGHT INTO SONGO ROAD, TURN RIGHT INTO ZUURFONTEIN ROAD, TURN LEFT INTO R25 PROCEED AND TURN LEFT INTO LEONDALE ROAD DROP OFF PROCEED AND JOIN BESTCHANA ROAD DROP OFF, TURN RIGHT INTO TERRACE ROAD DROP OFF, TURN LEFT INTO PALLISER ROAD DROP OFF, TURN RIGHT INTO EDENDALE ROAD DROP OFF PROCEED AND JOIN HENDRICK POTGIETER STREET DROP OFF, TURN LEFT INTO VOORTREKKER AVENUE ALONG THE ROUTE DROP OFF AND TURN RIGHT INTO EDENVALE EASTLEIGH COMMUTERS TAXI RANK.

7.1.1.3 EDENVALE EDENMALL TAXI RANK (Origin), PHOMOLONG TAXI RANK (Destination) -

GPEMMLETA1521(10009Y1000J600051710)FROM EDENVALE EDENMALL TAXI RANK LOAD, PROCEED AND JOIN
EDENDALE ROAD PROCEED AND TURN LEFT INTO PALLISER STREET, PROCEED TURN RIGHT INTO TERRACE
ROAD, PROCEED AND TURN LEFT INTO BETSHANA ROAD PROCEED AND JOIN LAURIE ROAD DROP AND
LOAD, TURN RIGHT INTO R25, PROCEED AND TURN LEFT INTO ZUURFONTEIN ROAD, PROCEED STRAIGHT,
TURN LEFT INTO ALLENDALE ROAD DROP OFF, TURN RIGHT INTO MADUNA STREET DROP OFF PROCEED
AND TURN RIGHT INTO PHOMOLONG TAXI RANK DROP OFF AND LOAD.
IN RETURN: FROM PHOLOMOLONG TAXI RANK TURN RIGHT INTO SONGO ROAD, TURN RIGHT INTO
ZUURFONTEIN ROAD, TURN LEFT INTO R25 PROCEED AND TURN LEFT INTO LEONDALE ROAD DROP OFF
PROCEED AND JOIN BESTCHANA ROAD DROP OFF, TURN RIGHT INTO TERRACE ROAD DROP OFF, TURN
LEFT INTO PALLISER ROAD DROP OFF, TURN RIGHT INTO EDENDALE ROAD DROP OFF PROCEED AND JOIN
HENDRICK POTGIETER STREET DROP OFF, TURN RIGHT INTO VOORTREKKER AVENUE ALONG THE ROUTE
DROP OFF AND TURN RIGHT INTO EDENVALE EDENDALE MALL TAXI RANK.

JOHANNESBURG

Address to which representations must be submitted: The Secretary, Local Road Transportation Board, Private Bag X12, Johannesburg, 2000, and the respective applicant.

Adres waarheen vertoë gerig moet word: Die Sekretaris, Plaaslike Padvervoerraad, Privaat Sak X12, Johannesburg, 2000, en die betrokke applikant.

Full particulars in respect of each application are open to inspection at the Local Road Transportation Board's office.

Volle besonderhede ten opsigte van elke aansoek lê ter insae by die Plaaslike Padvervoerraad se kantoor.

EKU - NMBT 05 PART 1

1401

5) 1 x 8 (Seating)

3) 69 STEENBOK AVENUE, LEONDALE, GERMISTON,

Gazette Number: EKU - NMBT 05 (25 Jun 2016)

- 1) AOGPGP0119380 2) MATLAKALA SUPRISE MABULANA 1 8411065710080
- 4) not available New OL
- 6)
- 7.1.) Proposed List of Routes

7.1.1.) Metered taxi

- 7.1.1.1. Area of Operation THE CONVEYANCE: METERED TAXI SERVICE.
 - NATIONAL ROUTE CODE:

BOARD ROUTE CODE: GPBRCMETMABASA DESTINATION: To Any Where in the Republic Of South Africa.

ORIGIN: The Operator is allowed to start the journey From a Holding / Parking Area at THE REEDS - CENTURION (18 SHAW AVENUE) in TSHWANE Metropolitan Municipality.

DESCRIPTION: Conveyance of Metered Taxi passengers may stand for hire at a holding area as defined above and is available for hire by hailing, by telephone or by any other communication the Tshwane Metropolitan Area to anywhere within the Boundaries of the Republic of South Africa.

TIME TABLES: Not Applicable

SERVICE CONDITIONS IMPOSED BY THE GAUTENG PROVINCIAL REGULATORY ENTITY:

1. This Operating License Is Subject To All Relevant Provisions Of The National Land Transport Act 05 Of 2009, The National Land Transport Regulations Of 2009, The Regulations Of Gauteng Public Transport Regulatory Entity Of 2011, National Road Traffic Act 93 Of 1996, Regulations In Terms Of The National Road Traffic Act, 1996 And All The By-Laws Relevant To The Local Authorities Where The Operator Operates.

2. A Valid Certificate Of Fitness (Cof) Must Be Submitted To The Gauteng Provincial Regulatory Entity., On An Annual Basis, That Is, One Year From The Date Of Issue.

3. The Distinguishing Mark Issued With The Operating Licence Must Be Displayed On The Vehicle At All Times In The Manner Prescribed.

. The Operator Is Allowed To Operate A Public Transport Service By Means Of A Motor Vehicle Which Is Designed, Or Lawfully Adapted, In Compliance With The National Road Traffic Act, (Act No. 93 Of 1996), To Carry Fewer Than 7 Seated Persons, Including The Driver, Where That Vehicle:

(A) Is Available For Hire By Hailing, By Telephone Or Otherwise;

(B) May Stand For Hire At A Rank As Defined Above; And

(C) Is Équipped With A Sealed Meter Calibrated To The Specific Vehicle In Use, In Good Working Order, For The Purpose Of Determining The Fare Payable.

5. Metered Taxis May Leave Their Defined Areas of Operation If: They Carry the Same Passengers To and From Their Destinations or If The Taxi Returns Empty.

6. The Vehicle Must Be Marked In The Prescribed Manner.

7. The Vehicle That Was Approved for the Operations Shall Not Be Altered without the Gauteng Provincial Regulatory Entity's Approval.

A Metered Taxi May Be Operated At A Fare Not Determined By The Meter If The Fare For The Particular Journey Is Agreed Before The Journey Begins.

THE AUTHORITY AND CONDITIONS CONTAINED HEREIN MAY BE REVIEWED AT ANY TIME.

NOTE: THESE CONDITIONS MUST BE DISPLAYED WITHIN THE VEHICLE AT ALL TIMES.

- GPBRCMETMABASA(1205MG1100HM00225485)THE CONVEYANCE: METERED TAXI SERVICE.

NATIONAL ROUTE CODE:

BOARD ROUTE CODE: GPBRCMETMABASA

DESTINATION: To Any Where in the Republic Of South Africa.

ORIGIN: The Operator is allowed to start the journey From a Holding / Parking Area at THE REEDS - CENTURION (18 SHAW AVENUE) in TSHWANE Metropolitan Municipality.

DESCRIPTION: Conveyance of Metered Taxi passengers may stand for hire at a holding area as defined above and is available for hire by hailing, by telephone or by any other communication the Tshwane Metropolitan Area to anywhere within the Boundaries of the Republic of South Africa.

TIME TABLES: Not Applicable

SERVICE CONDITIONS IMPOSED BY THE GAUTENG PROVINCIAL REGULATORY ENTITY:

1. This Operating License Is Subject To All Relevant Provisions Of The National Land Transport Act 05 Of 2009, The National Land Transport Regulations Of 2009, The Regulations Of Gauteng Public Transport Regulatory Entity Of 2011, National Road Traffic Act 93 Of 1996, Regulations In Terms Of The National Road Traffic Act, 1996 And All The By-Laws Relevant To The Local Authorities Where The Operator Operates.

2. A Valid Certificate Of Fitness (Cof) Must Be Submitted To The Gauteng Provincial Regulatory Entity., On An Annual Basis, That Is, One Year From The Date Of Issue.

3. The Distinguishing Mark Issued With The Operating Licence Must Be Displayed On The Vehicle At All Times In The Manner Prescribed.

. The Operator Is Allowed To Operate A Public Transport Service By Means Of A Motor Vehicle Which Is Designed, Or Lawfully Adapted, In Compliance With The National Road Traffic Act, (Act No. 93 Of 1996), To Carry Fewer Than 7 Seated Persons, Including The Driver, Where That Vehicle:

(A) Is Available For Hire By Hailing, By Telephone Or Otherwise;

(B) May Stand For Hire At A Rank As Defined Above; And

(C) Is Equipped With A Sealed Meter Calibrated To The Specific Vehicle In Use, In Good Working Order, For The Purpose Of Determining The Fare Pavable.

5. Metered Taxis May Leave Their Defined Areas of Operation If: They Carry the Same Passengers To and From Their

Destinations or If The Taxi Returns Empty.

6. The Vehicle Must Be Marked In The Prescribed Manner.

7. The Vehicle That Was Approved for the Operations Shall Not Be Altered without the Gauteng Provincial Regulatory Entity's Approval.

A Metered Taxi May Be Operated At A Fare Not Determined By The Meter If The Fare For The Particular Journey Is Agreed Before The Journey Begins.

THE AUTHORITY AND CONDITIONS CONTAINED HEREIN MAY BE REVIEWED AT ANY TIME. NOTE: THESE CONDITIONS MUST BE DISPLAYED WITHIN THE VEHICLE AT ALL TIMES.

1) AOGPGP0119380 2) MNTUBU TRADING CC 2011/062407/23) 1892 LITCHI STREET, RONDEBULT, GERMISTON, 5 1431 5) 1 x 15 (Seating)

New OL 4) not available

6)

7.1.) Proposed List of Routes

7.1.1.) Charter service

7.1.1.1. Pretoria (Origin), Pretoria (Destination) - GPBRCCHARTER02(1100HM1100HM00210425)THE CONVEYANCE OF : CHARTER TYPE SERVICES.

NATIONAL ROUTE CODE:

BOARD ROUTE CODE: GPBRCCHARTER02

DESTINATION: To points with a common destination within the boundaries of the Republic of South Africa and back to points within the province of Gauteng.

Gazette Number: EKU - NMBT 05 (25 Jun 2016)

ORIGIN: From points situated within the Province of Gauteng.

DESCRIPTION: Trips must be between points situated within the Province of Gauteng to points with a common destination within the boundaries of the Republic of South Africa and transporting the same group back to the starting points within the Province of Gauteng.

TIME-TABLE: Pre-arranged trips.

SERVICE CONDITIONS IMPOSED BY GAUTENG PROVINCIAL REGULATORY ENTITY :

1. This operating license is subject to all relevant provisions of the National Land Transport Act 05 of 2009, the National Land Transport Regulations of 2009, the Regulations of Gauteng Public Transport Regulatory Entity of 2011, National Road Traffic Act 93 of 1996, Regulations in terms of the National Road Traffic Act, 1996 and all the by-laws relevant to the local authority within the applicant's area of operation.

2. A valid certificate of fitness (COF) must be submitted to the Gauteng Provincial Regulatory Entity on an annual basis, that is, one year from the date of issue.

3. The vehicle that was approved for the operations shall not be altered without the approval of the Gauteng Provincial Regulatory Entity.

4. The distinguishing mark issued with the operating licence must be displayed on the vehicle at all times in the manner prescribed.

5. This service is for the conveyance of groups of passengers on pre-arranged trips including special events with a chauffer driven vehicle.

6. A "special event" means a cultural, marriage, funerals, religious, sporting (supporters or participants), recreational event, or any entertainment, conference, exhibition or show, which is to occur or be held on a specific day or a number of specific consecutive days at a predetermined venue or venues.

7. The vehicle must be marked in the prescribed manner.

8. In the case of a long distance service the holder must keep in the vehicle a complete passenger list as prescribed,

namely, name of passenger, contact person, contact number and address.

9. The authority and conditions contained herein may be reviewed at any time.

NOTE: THESE CONDITIONS MUST BE DISPLAYED WITHIN THE VEHICLE AT ALL TIMES.

1) AOGPGP0119382 2) ANDREW NNDWAMMBI 5303165555080) 15 JIVE CLOSE, ELSPARK EXT 4, GERMISTON, 1401

| 4) not available New OL6) | 5) 1 x 4 (Seating) Gazette Number: | EKU - NMBT 05 (25 Jun 2016) |
|--|---------------------------------------|-----------------------------|
| 7.1.) Proposed List of Routes | | |

7.1.1.) Metered taxi

7.1.1.1. Area of Operation - The conveyance: Metered taxi service.

National Route code:

Board route code: Destination: To any where in the Republic of South Africa. (This must be in accordance with the application made before the Gauteng Provincial Regulatory Entity.).

Origin: The operator is allowed to start the journey from EASTRAND MALL in Ekurhuleni Metro

Description: Time Tables: Not applicable Service conditions imposed by the Gauteng Provincial Regulatory Entity:

1. This operating license is subject to all relevant provisions of the National Land Transport Act 05 of 2009, the National Land Transport Regulations of 2009, the Regulations of Gauteng Public Transport Regulatory Entity of 2011, National Road Traffic Act 93 of 1996, Regulations in terms of the National Road Traffic Act, 1996 and all the by-laws relevant to the local authorities where the operator operates.

2. A valid certificate of fitness (COF) must be submitted to the Gauteng Provincial Regulatory Entity., on an annual basis, that is, one year from the date of issue.

3. The distinguishing mark issued with the operating licence must be displayed on the vehicle at all times in the manner prescribed.

4. The operator is allowed to operate a public transport service by means of a motor vehicle which is designed, or lawfully adapted, in compliance with the National Road Traffic Act, (Act No. 93 of 1996), to carry fewer than 7 seated persons, including the driver, where that vehicle:

(a) is available for hire by hailing, by telephone or otherwise;

(b) may stand for hire at a rank as defined above; and

(c) is equipped with a sealed meter calibrated to the specific vehicle in use, in good working order, for the purpose of determining the fare payable.

5. Metered taxis may leave their defined areas of operation if:

They carry the same passengers to and from their destinations or if

the taxi returns empty.

6. The vehicle must be marked in the prescribed manner.

7. The vehicle that was approved for the operations shall not be altered without the Gauteng Provincial Regulatory Entity's approval.

8. A metered taxi may be operated at a fare not determined by the meter if the fare for the particular journey is agreed before the journey begins.

9. The authority and conditions contained herein may be reviewed at any time.

NOTE: THESE CONDITIONS MUST BE DISPLAYED WITHIN THE VEHICLE AT ALL TIMES.

- GPBRCMETEM01(1000IR1000IR00209505)The conveyance: Metered taxi service.

National Route code:

Board route code:

Destination: To any where in the Republic of South Africa. (This must be in accordance with the application made before the Gauteng Provincial Regulatory Entity.).

Origin: The operator is allowed to start the journey from EASTRAND MALL in Ekurhuleni Metro

Description:

Time Tables: Not applicable

Service conditions imposed by the Gauteng Provincial Regulatory Entity:

1. This operating license is subject to all relevant provisions of the National Land Transport Act 05 of 2009, the National Land Transport Regulations of 2009, the Regulations of Gauteng Public Transport Regulatory Entity of 2011, National Road Traffic Act 93 of 1996, Regulations in terms of the National Road Traffic Act, 1996 and all the by-laws relevant to the local authorities where the operator operates.

2. A valid certificate of fitness (COF) must be submitted to the Gauteng Provincial Regulatory Entity., on an annual basis, that is, one year from the date of issue.

3. The distinguishing mark issued with the operating licence must be displayed on the vehicle at all times in the manner prescribed.

4. The operator is allowed to operate a public transport service by means of a motor vehicle which is designed, or lawfully adapted, in compliance with the National Road Traffic Act, (Act No. 93 of 1996), to carry fewer than 7 seated persons, including the driver, where that vehicle:

(a) is available for hire by hailing, by telephone or otherwise;

(b) may stand for hire at a rank as defined above; and

(c) is equipped with a sealed meter calibrated to the specific vehicle in use, in good working order, for the purpose of determining the fare payable.

5. Metered taxis may leave their defined areas of operation if:

They carry the same passengers to and from their destinations or if

the taxi returns empty.

6. The vehicle must be marked in the prescribed manner.

7. The vehicle that was approved for the operations shall not be altered without the Gauteng Provincial Regulatory Entity's approval.

8. A metered taxi may be operated at a fare not determined by the meter if the fare for the particular journey is agreed before the journey begins.

9. The authority and conditions contained herein may be reviewed at any time.

NOTE: THESE CONDITIONS MUST BE DISPLAYED WITHIN THE VEHICLE AT ALL TIMES.

1) AOGPGP0119384 2) THABO GEORGE SHALANG 1 7611065556083

4) not available New OL

6)

3) 9452 MAIDI STREET, TSAKANE, BRAKPAN, 1550

5) 1 x 22 (Seating) Gazette Number: EKU - NMBT 05 (25 Jun 2016)

7.1.1.) Scholar Transport

7.1.1.1. Tsakane (Brakpan) (Origin), Brakpan CBD (Brakpan) (Destination) -

GPBRCEDUSHALANG6(1205PO1205QG00218432)The conveyance of Education service: National Route code:

Board route code:

Destination: BRAKPAN PRIMARY SCHOOL, BRENTHURST PRIMARY SCHOOL.

Origin: TSAKANE.

Description: The Education service is specifically for the conveyance of learners, students, pre-school children, and supervisors between places of residence (their) and Education, institutions.

Time Tables: The schedules for this service is as follows:

Departure times:06:00am and 07:25am

Return times:14:00pm and 15:30pm

Service conditions imposed by the Gauteng Provincial Regulatory Entity:

1. This operating license is subject to all relevant provisions of the National Land Transport Act 05 of 2009, the National Land Transport Regulations of 2009, the Regulations of Gauteng Public Transport Regulatory Entity of 2011, National Road Traffic Act 93 of 1996, Regulations in terms of the National Road Traffic Act, 1996 and all the by-laws relevant to the local authorities where the operator operates.

2. A valid certificate of fitness (COF) must be submitted to the Board on an annual basis, that is, one year from the date of issue.

3. The distinguishing mark issued with the operating licence must be displayed on the vehicle at all times in the manner prescribed.

4. The operator is also allowed to transport individuals or groups of passengers (Learners and educators) to and from their educational institution on unscheduled trips that are concerned exclusively with education-related activities.

5. The holder of this operating licence must have in their vehicle, at all times, a completed passenger list reflecting the name, contact person, contact number and address of each passenger.

6. The vehicle that was approved for the operations shall not be altered without the Gauteng Provincial Regulatory Entity approval.

7. The authority and conditions contained herein may be reviewed at any time.

NOTE: THESE CONDITIONS MUST BE DISPLAYED WITHIN THE VEHICLE AT ALL TIMES.

7.1.2.) Charter service

7.1.2.1. Pretoria (Origin), Pretoria (Destination) - GPBRCCHARTER02(1100HM1100HM00210425)THE CONVEYANCE OF : CHARTER TYPE SERVICES.

NATIONAL ROUTE CODE:

BOARD ROUTE CODE:GPBRCCHARTER02

DESTINATION: To points with a common destination within the boundaries of the Republic of South Africa and back to points within the province of Gauteng.

ORIGIN: From points situated within the Province of Gauteng.

DESCRIPTION: Trips must be between points situated within the Province of Gauteng to points with a common destination within the boundaries of the Republic of South Africa and transporting the same group back to the starting points within the Province of Gauteng.

TIME-TABLE: Pre-arranged trips.

SERVICE CONDITIONS IMPOSED BY GAUTENG PROVINCIAL REGULATORY ENTITY :

1. This operating license is subject to all relevant provisions of the National Land Transport Act 05 of 2009, the National Land Transport Regulations of 2009, the Regulations of Gauteng Public Transport Regulatory Entity of 2011, National Road Traffic Act 93 of 1996, Regulations in terms of the National Road Traffic Act, 1996 and all the by-laws relevant to the local authority within the applicant's area of operation.

2. A valid certificate of fitness (COF) must be submitted to the Gauteng Provincial Regulatory Entity on an annual basis, that is, one year from the date of issue.

3. The vehicle that was approved for the operations shall not be altered without the approval of the Gauteng Provincial Regulatory Entity.

4. The distinguishing mark issued with the operating licence must be displayed on the vehicle at all times in the manner prescribed.

5. This service is for the conveyance of groups of passengers on pre-arranged trips including special events with a chauffer driven vehicle.

6. A "special event" means a cultural, marriage, funerals, religious, sporting (supporters or participants), recreational event, or any entertainment, conference, exhibition or show, which is to occur or be held on a specific day or a number of specific consecutive days at a predetermined venue or venues.

7. The vehicle must be marked in the prescribed manner.

8. In the case of a long distance service the holder must keep in the vehicle a complete passenger list as prescribed, namely, name of passenger, contact person, contact number and address.

9. The authority and conditions contained herein may be reviewed at any time.

NOTE: THESE CONDITIONS MUST BE DISPLAYED WITHIN THE VEHICLE AT ALL TIMES.

534 No. 40136 GOVERNMENT GAZETTE, 15 JULY 2016 1) AOGPGP0119396 2) SIGA EMMAH LEDWABA 6808130576085 557 ECALENI SECTION, TEMBISA, EKURHULENI, 8 1632 4) not available New OL 5) 1 x 15 (Seating) 6) Gazette Number: EKU - NMBT 05 (25 Jun 2016) 7.1.) Proposed List of Routes 7.1.1.) Scholar Transport 7.1.1.1. Tembisa (Midrand/Rabie Ridge/Ivory Park) (Origin), Modderfontein (Lethabong (Jhb)) (Destination) -GPBRCEDULEDWABA(1205LZ1205JJ10230456)The conveyance of Education service: National Route code: Board route code: Destination: NOBEL PRIMARY SCHOOL. Origin: TEMBISA IN EKURHULENI METRO. Description: The Education service is specifically for the conveyance of learners, students, pre-school children, and supervisors between places of residence (their) and Education, institutions. Time Tables: The schedules for this service is as follows: Departure times:05H30-07H30 Return times:14H00-17H00 Service conditions imposed by the Gauteng Provincial Regulatory Entity: 1. This operating license is subject to all relevant provisions of the National Land Transport Act 05 of 2009, the National Land Transport Regulations of 2009, the Regulations of Gauteng Public Transport Regulatory Entity of 2011, National Road Traffic Act 93 of 1996, Regulations in terms of the National Road Traffic Act, 1996 and all the by-laws relevant to the local authorities where the operator operates. 2. A valid certificate of fitness (COF) must be submitted to the Board on an annual basis, that is, one year from the date of issue. 3. The distinguishing mark issued with the operating licence must be displayed on the vehicle at all times in the manner prescribed. 4. The operator is also allowed to transport individuals or groups of passengers (Learners and educators) to and from their educational institution on unscheduled trips that are concerned exclusively with education-related activities. 5. The holder of this operating licence must have in their vehicle, at all times, a completed passenger list reflecting the name, contact person, contact number and address of each passenger. 6. The vehicle that was approved for the operations shall not be altered without the the Gauteng Provincial Regulatory Entity approval. 7. The authority and conditions contained herein may be reviewed at any time. NOTE: THESE CONDITIONS MUST BE DISPLAYED WITHIN THE VEHICLE AT ALL TIMES. 1) AOGPGP0119409 2) Shembi David Mhlambi 68092457040833) 823 KWANELE SOUTH, KATLEHONG, GERMISTON, 1 1431 4) not available New OL 5) 1 x 9 (Seating) 6) Gazette Number: EKU - NMBT 05 (25 Jun 2016) 7.1.) Proposed List of Routes 7.1.1.) Scholar Transport 7.1.1.1. Katlehong & Tokoza (Germiston) (Origin), Germiston (Germiston) (Destination) -GPBRCEDUMHLAMBISD(1205B01205C400230925)The conveyance of Education service: National Route code: Board route code: Destination: GALWAY PRIMARY SCHOOL, MEL INTERNATIONAL PRIMARY SCHOOL. Origin: KATLEHONG. Description: The Education service is specifically for the conveyance of learners, students, pre-school children, and supervisors between places of residence (their) and Education, institutions. Time Tables: The schedules for this service is as follows: Departure times: Return times:

Service conditions imposed by the Gauteng Provincial Regulatory Entity:

1. This operating license is subject to all relevant provisions of the National Land Transport Act 05 of 2009, the National Land Transport Regulations of 2009, the Regulations of Gauteng Public Transport Regulatory Entity of 2011, National Road Traffic Act 93 of 1996, Regulations in terms of the National Road Traffic Act, 1996 and all the by-laws relevant to the local authorities where the operator operates.

2. A valid certificate of fitness (COF) must be submitted to the Board on an annual basis, that is, one year from the date of issue.

3. The distinguishing mark issued with the operating licence must be displayed on the vehicle at all times in the manner prescribed.

4. The operator is also allowed to transport individuals or groups of passengers (Learners and educators) to and from their educational institution on unscheduled trips that are concerned exclusively with education-related activities.5. The holder of this operating licence must have in their vehicle, at all times, a completed passenger list reflecting the

name, contact person, contact number and address of each passenger. 6. The vehicle that was approved for the operations shall not be altered without the the Gauteng Provincial Regulatory Entity approval.

7. The authority and conditions contained herein may be reviewed at any time. NOTE: THESE CONDITIONS MUST BE DISPLAYED WITHIN THE VEHICLE AT ALL TIMES.

| a) ACGRGP0119418 2) NJ SPAMBO 561024533081 b) Z509 MODUVANE STR_LIKOLE EXT, KATLEHONG, 1431 c) A143 c) At available New OL c) S109 MODUVANE STR_LIKOLE EXT, KATLEHONG, 1431 c) X X 15 (Seating) c) X X 15 (Seating) c) X X 15 (Seating)<th></th><th></th> | | |
|--|--|--|
| | 1) AOGPGP0119418 2) N.J SPAMBO 5610245339081 0 | |
| 7.1.) Proposed List of Roules 7.1.1.) Charter service 7.1.1. Pretoria (Origin), Pretoria (Destination) - GPBRCCHARTER02(1100HM1100HM00210425)THE CONVEYANCE OF : CHARTER TYPE SERVICES. NATIONAL ROUTE CODE: 80ARD ROUTE COLE-GPBRCCHARTER02 DESTINATION: To points with a common destination within the boundaries of the Republic of South Africa and back to pression to the pression of the second cauteng. OESCRIPTION: Trips must be between points siluated within the Province of Gauteng to points with a common destination within the boundaries of the Republic of South Africa and transporting the same group back to the starting points within the Province of Gauteng. TIME-TABLE: Pre-arranged trips. SERVICE CONDITIONS IMPOSED BY CAUTENG PROVINCIAL REGULATORY ENTITY: 1. This operating license is subject to a relevant provincions of the National Land Transport Act 05 of 1996, Regulations in terms of the National Land Transport Act 05 of 1996, Regulations in terms of the National Road Traffic Act 93 of 1996, Regulations in terms of the National Road Traffic Act 93 of 1996, Regulations in terms of the National Road Traffic Act, 1996 and all the by-laws relevant to the local authority within the applicant's area of operation. 2. A valid certificate of fitness (CCP) must be submitted to the Gauteng Provincial Regulatory Entity on an annual basis, that is, one year from the date of sisue. 3. The vehicle that was approved for the operating licence must be displayed on the vehicle at all times in the manner prescribed. 6. A "special event" means a cultural, marriage, funerals, religious, sporting (supporters or participants), recreational event, or any entertainment, conference, exhibition or show, which is to accur or be held on a specific day or a number of specific consecutive distance service the holder must. 7. The vehicle mature the moletione onitat mamber and | 4) not available New OL | |
| 1.1.1) Charter service 7.1.1.1. Pretoria (Origin), Pretoria (Destination) - OPBRCCHARTER02(1100HM1100HM00210425)THE CONVEYANCE OF : CHARTER TYPE SERVICES. NATIONAL ROUTE CODE: BOARD ROUTE CODE: GPBRCCHARTER02 DESTINATION.T opoints with a common destination within the boundaries of the Republic of South Africa and back to points within the province of Gauteng. OPRIGIN: From points situated within the Province of Gauteng. OPRIGIN: From points situated within the Province of Gauteng. DESCREPTION. The prima be between points attuated within the Province of Gauteng to points with a common destination within the Province of Gauteng. DESCREPTION. The prima be between points attuated within the Province of Gauteng points within the Province of Gauteng. THIS operating license is subject to all relevant provisions of the National Land Transport Acgulatory Stranged trips. THERTABLE: Pre-arranged trips. This operating license is subject to all relevant provisions of the National Land Transport Acgulatory Strational Land Transport Regulators of 1996, Regulations in terms of the National Road Traffic Act, 1996 and all the by-laws relevant to the local authority within the applicant's area of operation. A valid certificate of fitness (COF) must be submitted to the Gauteng Provincial Regulatory Entity on annual basis, that is, one year from the date of issue. The vehicle that was approved for the operations shall not be altered without the approval of the Gauteng Provincial Regulatory Entity on annual basis, that is, one year from the date of issue. The vehicle must be mark issued with the operating licence must be displayed on the vehicle at all times in the manner prescribed. This service is for the conveyance of groups of passengers on pre-arranged trips including special events with a chalifier days at a predetemined venue or venues. < | 6) | Gazette Number: EKU - NMBT 05 (25 Jun 2016) |
| 1.1.1) Charter service 7.1.1.1. Pretoria (Origin), Pretoria (Destination) - OPBRCCHARTER02(1100HM1100HM00210425)THE CONVEYANCE OF : CHARTER TYPE SERVICES. NATIONAL ROUTE CODE: BOARD ROUTE CODE: GPBRCCHARTER02 DESTINATION.T opoints with a common destination within the boundaries of the Republic of South Africa and back to points within the province of Gauteng. OPRIGIN: From points situated within the Province of Gauteng. OPRIGIN: From points situated within the Province of Gauteng. DESCREPTION. The prima be between points attuated within the Province of Gauteng to points with a common destination within the Province of Gauteng. DESCREPTION. The prima be between points attuated within the Province of Gauteng points within the Province of Gauteng. THIS operating license is subject to all relevant provisions of the National Land Transport Acgulatory Stranged trips. THERTABLE: Pre-arranged trips. This operating license is subject to all relevant provisions of the National Land Transport Acgulatory Strational Land Transport Regulators of 1996, Regulations in terms of the National Road Traffic Act, 1996 and all the by-laws relevant to the local authority within the applicant's area of operation. A valid certificate of fitness (COF) must be submitted to the Gauteng Provincial Regulatory Entity on annual basis, that is, one year from the date of issue. The vehicle that was approved for the operations shall not be altered without the approval of the Gauteng Provincial Regulatory Entity on annual basis, that is, one year from the date of issue. The vehicle must be mark issued with the operating licence must be displayed on the vehicle at all times in the manner prescribed. This service is for the conveyance of groups of passengers on pre-arranged trips including special events with a chalifier days at a predetemined venue or venues. < | 7.1.) Proposed List of Routes | |
| CHARTER TYPE SERVICES. NATIONAL ROUTE CODE: BOARD ROUTE CODE: BOARD ROUTE CODE: BOARD ROUTE CODE: CORESING From points with a common destination within the province of Gauteng. DESCINET From points suitated within the Province of Gauteng. DESCRIPTION: Trips must be between points sluated within the Province of Gauteng to points with a common destination within the boundaries of the Republic of South Africa and transporting the same group back to the starting points within the Province of Gauteng. TIME-TABLE: Pre-arranged trips. SERVICE CONDITIONS IMPOSED BY GAUTENG PROVINCIAL REGULATORY ENTITY : 1. This operating license is subject to all relevant provisions of the National Land Transport Act D5 of 2009, the National Land Transport Regulations of 2009, the Regulations of Gauteng Public Transport Regulatory Entity of 2011, National Road Traffic Act 93 of 1996, Regulations in terms of the National Road Traffic Act 1996 and all the by-laws relevant to the local authority within the applicant's area of operation. 2. A valid certificate of fitness (COP) must be submitted to the Gauteng Provincial Regulatory Entity on an annual basis, that is, one year from the date of issue. 3. The vehicle that was approved for the operating licence must be displayed on the vehicle at all times in the manner prescribed. 5. This derivent withele: 6. A "special event" means a cultural, marriage, funerals, religious, sporting (supporters or participants), recreational event means a cultural, marriage, funerals, religious, sporting (supporters or participants), recreational event and conditions contained herein may be reviewed at any time. NOTE: THESE CONDITIONS MUST BE DISPLAYED WITHIN THE VEHICLE AT ALL TIMES. 1) AOGPGP0119424 2) LERONTI LAWRENCE NTSASI 4) 124 (Saating) 6) Tas autional Acute code: Board route code: Boar | | |
| 8 5301265571080 1426 4) not available New OL 5) 1 x 9 (Seating) 6) Gazette Number: EKU - NMBT 05 (25 Jun 2016) 7.1.) Proposed List of Routes 7.1.1.) Scholar Transport 7.1.1. Alberton (Alberton) (Origin), Alberton (Alberton) (Destination) - GPBRCEDUNTSATSI(1205C91205C900231009)The conveyance of Education service: National Route code: Board route code: Destination: ALBERTON PRIMARY SCHOOL. Origin: THOKOZA IN EKURHULENI METRO. Description: The Education service is specifically for the conveyance of learners, students, pre-school children, and supervisors between places of residence (their) and Education, institutions. Time Tables: The schedules for this service is as follows: Departure times:06H00-07H30 Return times:13H30-17H00 | CHARTER TYPE SERVICES. NATIONAL ROUTE CODE: BOARD ROUTE CODE:GPBRCCHARTER02 DESTINATION: To points with a common destination points within the province of Gauteng. ORIGIN: From points situated within the Province of DESCRIPTION: Trips must be between points situate destination within the boundaries of the Republic of S points within the Province of Gauteng. TIME-TABLE: Pre-arranged trips. SERVICE CONDITIONS IMPOSED BY GAUTENG F 1. This operating license is subject to all relevant pro Land Transport Regulations of 2009, the Regulations Road Traffic Act 93 of 1996, Regulations in terms of the local authority within the applicant's area of opera 2. A valid certificate of fitness (COF) must be submit that is, one year from the date of issue. 3. The vehicle that was approved for the operating prescribed. 5. This service is for the conveyance of groups of paschauffer driven vehicle. 6. A "special event" means a cultural, marriage, fune event, or any entertainment, conference, exhibition o specific consecutive days at a predetermined venue 7. The vehicle must be marked in the prescribed mar 8. In the case of a long distance service the holder m namely, name of passenger, contact person, contact 9. The authority and conditions contained herein may | n within the boundaries of the Republic of South Africa and back to Gauteng. ed within the Province of Gauteng to points with a common South Africa and transporting the same group back to the starting PROVINCIAL REGULATORY ENTITY : visions of the National Land Transport Act 05 of 2009, the National s of Gauteng Public Transport Regulatory Entity of 2011, National the National Road Traffic Act, 1996 and all the by-laws relevant to ation. tted to the Gauteng Provincial Regulatory Entity on an annual basis, shall not be altered without the approval of the Gauteng Provincial licence must be displayed on the vehicle at all times in the manner ssengers on pre-arranged trips including special events with a erals, religious, sporting (supporters or participants), recreational or show, which is to occur or be held on a specific day or a number of or venues. nner. nust keep in the vehicle a complete passenger list as prescribed, number and address. y be reviewed at any time. |
| 4) not available New OL 5) 1 x 9 (Seating) Gazette Number: EKU - NMBT 05 (25 Jun 2016) 7.1.) Proposed List of Routes 7.1.1) Scholar Transport 7.1.1.1 Alberton (Alberton) (Origin), Alberton (Alberton) (Destination) - GPBRCEDUNTSATSI(1205C91205C900231009)The conveyance of Education service: National Route code: Board route code: Destination: ALBERTON PRIMARY SCHOOL. Origin: THOKOZA IN EKURHULENI METRO. Description: The Education service is specifically for the conveyance of learners, students, pre-school children, and supervisors between places of residence (their) and Education, institutions. Time Tables: The schedules for this service is as follows: Departure times:06H00-07H30 Return times:13H30-17H00 | | |
| 6) Gazette Number: EKU - NMBT 05 (25 Jun 2016) 7.1.) Proposed List of Routes 7.1.1.) Scholar Transport 7.1.1. Alberton (Alberton) (Origin), Alberton (Alberton) (Destination) - GPBRCEDUNTSATSI(1205C91205C900231009)The conveyance of Education service: National Route code: Board route code: Destination: ALBERTON PRIMARY SCHOOL. Origin: THOKOZA IN EKURHULENI METRO. Description: The Education service is specifically for the conveyance of learners, students, pre-school children, and supervisors between places of residence (their) and Education, institutions. Time Tables: The schedules for this service is as follows: Departure times:06H00-07H30 Return times:13H30-17H00 | | |
| 7.1.1) Scholar Transport 7.1.1. Alberton (Alberton) (Origin), Alberton (Alberton) (Destination) - GPBRCEDUNTSATSI(1205C91205C900231009)The conveyance of Education service: National Route code: Board route code: Destination: ALBERTON PRIMARY SCHOOL. Origin: THOKOZA IN EKURHULENI METRO. Description: The Education service is specifically for the conveyance of learners, students, pre-school children, and supervisors between places of residence (their) and Education, institutions. Time Tables: The schedules for this service is as follows: Departure times:06H00-07H30 Return times:13H30-17H00 | , | , |
| 7.1.1.1. Alberton (Alberton) (Origin), Alberton (Alberton) (Destination) - GPBRCEDUNTSATSI(1205C91205C900231009)The conveyance of Education service: National Route code: Board route code: Destination: ALBERTON PRIMARY SCHOOL. Origin: THOKOZA IN EKURHULENI METRO. Description: The Education service is specifically for the conveyance of learners, students, pre-school children, and supervisors between places of residence (their) and Education, institutions. Time Tables: The schedules for this service is as follows: Departure times:06H00-07H30 Return times:13H30-17H00 | | |
| conveyance of Education service: National Route code: Board route code: Destination: ALBERTON PRIMARY SCHOOL. Origin: THOKOZA IN EKURHULENI METRO. Description: The Education service is specifically for the conveyance of learners, students, pre-school children, and supervisors between places of residence (their) and Education, institutions. Time Tables: The schedules for this service is as follows: Departure times:06H00-07H30 Return times:13H30-17H00 | , , , , , , , , , , , , , , , , , , , | |
| | conveyance of Education service: National Route code: Board route code: Destination: ALBERTON PRIMARY SCHOOL. Origin: THOKOZA IN EKURHULENI METRO. Description: The Education service is specifically for supervisors between places of residence (their) and Time Tables: The schedules for this service is as follo Departure times:06H00-07H30 | the conveyance of learners, students, pre-school children, and Education, institutions. ows: |

Service conditions imposed by the Gauteng Provincial Regulatory Entity:

1. This operating license is subject to all relevant provisions of the National Land Transport Act 05 of 2009, the National Land Transport Regulations of 2009, the Regulations of Gauteng Public Transport Regulatory Entity of 2011, National Road Traffic Act 93 of 1996, Regulations in terms of the National Road Traffic Act, 1996 and all the by-laws relevant to the local authorities where the operator operates.

2. A valid certificate of fitness (COF) must be submitted to the Board on an annual basis, that is, one year from the date of issue.

3. The distinguishing mark issued with the operating licence must be displayed on the vehicle at all times in the manner prescribed.

4. The operator is also allowed to transport individuals or groups of passengers (Learners and educators) to and from their educational institution on unscheduled trips that are concerned exclusively with education-related activities. 5. The holder of this operating licence must have in their vehicle, at all times, a completed passenger list reflecting the name, contact person, contact number and address of each passenger.

6. The vehicle that was approved for the operations shall not be altered without the the Gauteng Provincial Regulatory Entity approval.

7. The authority and conditions contained herein may be reviewed at any time.

NOTE: THESE CONDITIONS MUST BE DISPLAYED WITHIN THE VEHICLE AT ALL TIMES.

| 1) AOGPGP0119426 2) JEFFREY VUSIMUZI MTSHABANE 8 5710275799087 | 3) 71092 MARUMO STR, EXT 2, DAVEYTON, 1520 | |
|--|---|--|
| 4) not available New OL | 5) 1 x 6 (Seating) | |
| 6) | Gazette Number: EKU - NMBT 05 (25 Jun 2016) | |
| 7.1.) Proposed List of Routes7.1.1.) Metered taxi | | |
| 7.1.1.1. Area of Operation - The conveyance: Metered taxi service. | | |

National Route code:

Board route code:

Destination: To any where in the Republic of South Africa. (This must be in accordance with the application made before the Gauteng Provincial Regulatory Entity.).

Origin: The operator is allowed to start the journey from ROTHSAY STREET in Ekurhuleni Metro.

Description:

Time Tables: Not applicable

Service conditions imposed by the Gauteng Provincial Regulatory Entity:

1. This operating license is subject to all relevant provisions of the National Land Transport Act 05 of 2009, the National Land Transport Regulations of 2009, the Regulations of Gauteng Public Transport Regulatory Entity of 2011, National Road Traffic Act 93 of 1996, Regulations in terms of the National Road Traffic Act, 1996 and all the by-laws relevant to the local authorities where the operator operates.

2. A valid certificate of fitness (COF) must be submitted to the Gauteng Provincial Regulatory Entity., on an annual basis, that is, one year from the date of issue.

3. The distinguishing mark issued with the operating licence must be displayed on the vehicle at all times in the manner prescribed.

4. The operator is allowed to operate a public transport service by means of a motor vehicle which is designed, or lawfully adapted, in compliance with the National Road Traffic Act, (Act No. 93 of 1996), to carry fewer than 7 seated persons, including the driver, where that vehicle:

(a) is available for hire by hailing, by telephone or otherwise;

(b) may stand for hire at a rank as defined above; and

(c) is equipped with a sealed meter calibrated to the specific vehicle in use, in good working order, for the purpose of determining the fare payable.

5. Metered taxis may leave their defined areas of operation if:

They carry the same passengers to and from their destinations or if

the taxi returns empty.

6. The vehicle must be marked in the prescribed manner.

7. The vehicle that was approved for the operations shall not be altered without the Gauteng Provincial Regulatory Entity's approval.

8. A metered taxi may be operated at a fare not determined by the meter if the fare for the particular journey is agreed before the journey begins.

9. The authority and conditions contained herein may be reviewed at any time.

NOTE: THESE CONDITIONS MUST BE DISPLAYED WITHIN THE VEHICLE AT ALL TIMES.

- GPBRCMETRPA(11001711001700207055)The conveyance: Metered taxi service.

National Route code:

Board route code:

Destination: To any where in the Republic of South Africa. (This must be in accordance with the application made before the Gauteng Provincial Regulatory Entity.).

Origin: The operator is allowed to start the journey from ROTHSAY STREET in Ekurhuleni Metro. Description:

Time Tables: Not applicable

Service conditions imposed by the Gauteng Provincial Regulatory Entity:

1. This operating license is subject to all relevant provisions of the National Land Transport Act 05 of 2009, the National Land Transport Regulations of 2009, the Regulations of Gauteng Public Transport Regulatory Entity of 2011, National Road Traffic Act 93 of 1996, Regulations in terms of the National Road Traffic Act, 1996 and all the by-laws relevant to the local authorities where the operator operates.

2. A valid certificate of fitness (COF) must be submitted to the Gauteng Provincial Regulatory Entity., on an annual basis, that is, one year from the date of issue.

3. The distinguishing mark issued with the operating licence must be displayed on the vehicle at all times in the manner prescribed.

4. The operator is allowed to operate a public transport service by means of a motor vehicle which is designed, or lawfully adapted, in compliance with the National Road Traffic Act, (Act No. 93 of 1996), to carry fewer than 7 seated persons, including the driver, where that vehicle:

(a) is available for hire by hailing, by telephone or otherwise;

(b) may stand for hire at a rank as defined above; and

(c) is equipped with a sealed meter calibrated to the specific vehicle in use, in good working order, for the purpose of determining the fare payable.

5. Metered taxis may leave their defined areas of operation if:

They carry the same passengers to and from their destinations or if

the taxi returns empty.

6. The vehicle must be marked in the prescribed manner.

7. The vehicle that was approved for the operations shall not be altered without the Gauteng Provincial Regulatory Entity's approval.

8. A metered taxi may be operated at a fare not determined by the meter if the fare for the particular journey is agreed before the journey begins.

9. The authority and conditions contained herein may be reviewed at any time.

NOTE: THESE CONDITIONS MUST BE DISPLAYED WITHIN THE VEHICLE AT ALL TIMES.

| 1) AOGPGP011943 9 | 3 2) SIPHO JETRO MNCUBE 69051557500 | 0830) 2262 MAKHUKI ALBERTON, 14 | |
|--|---|---|---|
| 4) not available | New OL | 5) 1 x 9 (Seating) | |
| 6) | | Gazette Number: | EKU - NMBT 05 (25 Jun 2016) |
| 7.1.) Proposed List | | | |
| 7.1.1.) Scholar Trar | isport | | |
| conveyance National RC Board route Destination Origin: THC Description supervisors Time Table Departure t Return time Service cor 1. This opel Land Trans Road Traffit the local au 2. A valid co of issue. 3. The distin prescribed. 4. The oper their educat 5. The hold name, cont 6. The vehit Entity appro 7. The auth | a code: : LERATADIMA PRIMARY SCHOOL & ALBI DKOZA IN EKURHULENI METRO. : The Education service is specifically for the between places of residence (their) and Edu s: The schedules for this service is as follow imes:06H00-07H30 es:14H00-17H00 nditions imposed by the Gauteng Provincial F rating license is subject to all relevant provis port Regulations of 2009, the Regulations of c Act 93 of 1996, Regulations in terms of the thorities where the operator operates. ertificate of fitness (COF) must be submitted nguishing mark issued with the operating lice rator is also allowed to transport individuals of tional institution on unscheduled trips that ar er of this operating licence must have in thei act person, contact number and address of e cle that was approved for the operations sha | ERTON PRIMARY S e conveyance of learr ucation, institutions. s: Regulatory Entity: ions of the National L f Gauteng Public Trai e National Road Traff to the Board on an a ence must be display or groups of passeng e concerned exclusiv ir vehicle, at all times each passenger. all not be altered with e reviewed at any tim | ACHOOL. hers, students, pre-school children, and Land Transport Act 05 of 2009, the National nsport Regulatory Entity of 2011, National ic Act, 1996 and all the by-laws relevant to annual basis, that is, one year from the date red on the vehicle at all times in the manner lers (Learners and educators) to and from vely with education-related activities. , a completed passenger list reflecting the out the the Gauteng Provincial Regulatory ne. |
| | | | |

- 1) AOGPGP0119435 2) MBUZENI LAWRENCE MBOKAZI
 - 2 6406015406088 not available New OL
- 4) not available

- 3) 1575 MNUMZANE STREET, THOKOZA, ALBERTON,
- 1426 5) 1 x 6 (Seating)
- Gazette Number: EKU NMBT 05 (25 Jun 2016)

- 6)
- 7.1.) Proposed List of Routes
- 7.1.1.) Scholar Transport
- 7.1.1.1. Katlehong & Tokoza (Germiston) (Origin), Alberton (Alberton) (Destination) -
 - GPBRCEDUMLMBOK(1205B01205C900231053)The conveyance of Education service:
 - National Route code:
 - Board route code:
 - Destination: ALBERTON PRIMARY SCHOOL.
 - Origin: TOKOZA.

Description: The Education service is specifically for the conveyance of learners, students, pre-school children, and supervisors between places of residence (their) and Education, institutions.

- Time Tables: The schedules for this service is as follows:
- Departure times:06:00AM AND 07:25AM Return times:14:00PM AND 16:00PM
- Service conditions imposed by the Gauteng Provincial Regulatory Entity:

1. This operating license is subject to all relevant provisions of the National Land Transport Act 05 of 2009, the National Land Transport Regulations of 2009, the Regulations of Gauteng Public Transport Regulatory Entity of 2011, National Road Traffic Act 93 of 1996, Regulations in terms of the National Road Traffic Act, 1996 and all the by-laws relevant to the local authorities where the operator operates.

2. A valid certificate of fitness (COF) must be submitted to the Board on an annual basis, that is, one year from the date of issue.

3. The distinguishing mark issued with the operating licence must be displayed on the vehicle at all times in the manner prescribed.

4. The operator is also allowed to transport individuals or groups of passengers (Learners and educators) to and from their educational institution on unscheduled trips that are concerned exclusively with education-related activities.

5. The holder of this operating licence must have in their vehicle, at all times, a completed passenger list reflecting the name, contact person, contact number and address of each passenger.

6. The vehicle that was approved for the operations shall not be altered without the Gauteng Provincial Regulatory Entity approval.

7. The authority and conditions contained herein may be reviewed at any time.

NOTE: THESE CONDITIONS MUST BE DISPLAYED WITHIN THE VEHICLE AT ALL TIMES.

7.1.) Proposed List of Routes

7.1.1.) Charter service

7.1.1.1. Pretoria (Origin), Pretoria (Destination) - GPBRCCHARTER02(1100HM1100HM00210425)THE CONVEYANCE OF : CHARTER TYPE SERVICES.

NATIONAL ROUTE CODE:

BOARD ROUTE CODE:GPBRCCHARTER02

DESTINATION: To points with a common destination within the boundaries of the Republic of South Africa and back to points within the province of Gauteng.

ORIGIN: From points situated within the Province of Gauteng.

DESCRIPTION: Trips must be between points situated within the Province of Gauteng to points with a common destination within the boundaries of the Republic of South Africa and transporting the same group back to the starting points within the Province of Gauteng.

TIME-TABLE: Pre-arranged trips.

SERVICE CONDITIONS IMPOSED BY GAUTENG PROVINCIAL REGULATORY ENTITY :

1. This operating license is subject to all relevant provisions of the National Land Transport Act 05 of 2009, the National Land Transport Regulations of 2009, the Regulations of Gauteng Public Transport Regulatory Entity of 2011, National Road Traffic Act 93 of 1996, Regulations in terms of the National Road Traffic Act, 1996 and all the by-laws relevant to the local authority within the applicant's area of operation.

2. A valid certificate of fitness (COF) must be submitted to the Gauteng Provincial Regulatory Entity on an annual basis, that is, one year from the date of issue.

3. The vehicle that was approved for the operations shall not be altered without the approval of the Gauteng Provincial Regulatory Entity.

4. The distinguishing mark issued with the operating licence must be displayed on the vehicle at all times in the manner prescribed.

 ¹⁾ AOGPGP0119438 2) B.M.L MKAZA 6904295300088
 3) 7 WALNUT STREET, EXT 4 BAKERTON, SPRINGS, 1559

 4) not available
 New OL
 5) 1 x 21 (Seating)

 6)
 Gazette Number:
 EKU - NMBT 05 (25 Jun 2016)

5. This service is for the conveyance of groups of passengers on pre-arranged trips including special events with a chauffer driven vehicle.

6. A "special event" means a cultural, marriage, funerals, religious, sporting (supporters or participants), recreational event, or any entertainment, conference, exhibition or show, which is to occur or be held on a specific day or a number of specific consecutive days at a predetermined venue or venues.

7. The vehicle must be marked in the prescribed manner.

8. In the case of a long distance service the holder must keep in the vehicle a complete passenger list as prescribed, namely, name of passenger, contact person, contact number and address.

9. The authority and conditions contained herein may be reviewed at any time.

NOTE: THESÉ CONDITIONS MUST BE DISPLAYED WITHIN THE VEHICLE AT ALL TIMES.

JOHANNESBURG

Address to which representations must be submitted: The Secretary, Local Road Transportation Board, Private Bag X12, Johannesburg, 2000, and the respective applicant.

Adres waarheen vertoë gerig moet word: Die Sekretaris, Plaaslike Padvervoerraad, Privaat Sak X12, Johannesburg, 2000, en die betrokke applikant.

Full particulars in respect of each application are open to inspection at the Local Road Transportation Board's office.

Volle besonderhede ten opsigte van elke aansoek lê ter insae by die Plaaslike Padvervoerraad se kantoor.

EKU - NMBT 06 PART 1

5) 1 x 15 (Seating)

1) AOGPGP0119466 2) Elizabeth Nkosi 6202200365084

 11299 LENONG STREET EXTENSION 2, THOKOZA, ALBERTON, 1426

Gazette Number: EKU - NMBT 06 (06 Jul 2016)

4) not available New OL

6)

5

7.1.) Proposed List of Routes

- 7.1.1.) Scholar Transport
- 7.1.1.1. Katlehong & Tokoza (Germiston) (Origin), Alberton (Alberton) (Destination) -
 - GPBRCEDUENKOS(1205B01205C900231397)The conveyance of Education service:

National Route code: Board route code:

Destination: ALBERTON PRIMARY SCHOOL.

Origin: TOKOZA.

Description: The Education service is specifically for the conveyance of learners, students, pre-school children, and supervisors between places of residence (their) and Education, institutions.

Time Tables: The schedules for this service is as follows:

Departure times:06:00AM AND 07:25AM

Return times:14:00PM AND 16:00PM

Service conditions imposed by the Gauteng Provincial Regulatory Entity:

1. This operating license is subject to all relevant provisions of the National Land Transport Act 05 of 2009, the National Land Transport Regulations of 2009, the Regulations of Gauteng Public Transport Regulatory Entity of 2011, National Road Traffic Act 93 of 1996, Regulations in terms of the National Road Traffic Act, 1996 and all the by-laws relevant to the local authorities where the operator operates.

2. A valid certificate of fitness (COF) must be submitted to the Board on an annual basis, that is, one year from the date of issue.

3. The distinguishing mark issued with the operating licence must be displayed on the vehicle at all times in the manner prescribed.

4. The operator is also allowed to transport individuals or groups of passengers (Learners and educators) to and from their educational institution on unscheduled trips that are concerned exclusively with education-related activities.

5. The holder of this operating licence must have in their vehicle, at all times, a completed passenger list reflecting the name, contact person, contact number and address of each passenger.

6. The vehicle that was approved for the operations shall not be altered without the Gauteng Provincial Regulatory Entity approval.

7. The authority and conditions contained herein may be reviewed at any time.

NOTE: THESE CONDITIONS MUST BE DISPLAYED WITHIN THE VEHICLE AT ALL TIMES.

7.1.2.) Charter service

7.1.2.1. Pretoria (Origin), Pretoria (Destination) - GPBRCCHARTER02(1100HM1100HM00210425)THE CONVEYANCE OF : CHARTER TYPE SERVICES.

NATIONAL ROUTE CODE:

BOARD ROUTE CODE:GPBRCCHARTER02

DESTINATION: To points with a common destination within the boundaries of the Republic of South Africa and back to points within the province of Gauteng.

ORIGIN: From points situated within the Province of Gauteng.

DESCRIPTION: Trips must be between points situated within the Province of Gauteng to points with a common destination within the boundaries of the Republic of South Africa and transporting the same group back to the starting points within the Province of Gauteng.

TIME-TABLE: Pre-arranged trips.

SERVICE CONDITIONS IMPOSED BY GAUTENG PROVINCIAL REGULATORY ENTITY :

1. This operating license is subject to all relevant provisions of the National Land Transport Act 05 of 2009, the National Land Transport Regulations of 2009, the Regulations of Gauteng Public Transport Regulatory Entity of 2011, National Road Traffic Act 93 of 1996, Regulations in terms of the National Road Traffic Act, 1996 and all the by-laws relevant to the local authority within the applicant's area of operation.

2. A valid certificate of fitness (COF) must be submitted to the Gauteng Provincial Regulatory Entity on an annual basis, that is, one year from the date of issue.

3. The vehicle that was approved for the operations shall not be altered without the approval of the Gauteng Provincial Regulatory Entity.

4. The distinguishing mark issued with the operating licence must be displayed on the vehicle at all times in the manner prescribed.

5. This service is for the conveyance of groups of passengers on pre-arranged trips including special events with a chauffer driven vehicle.

6. A "special event" means a cultural, marriage, funerals, religious, sporting (supporters or participants), recreational event, or any entertainment, conference, exhibition or show, which is to occur or be held on a specific day or a number of specific consecutive days at a predetermined venue or venues.

7. The vehicle must be marked in the prescribed manner.

8. In the case of a long distance service the holder must keep in the vehicle a complete passenger list as prescribed, namely, name of passenger, contact person, contact number and address.

9. The authority and conditions contained herein may be reviewed at any time. NOTE: THESE CONDITIONS MUST BE DISPLAYED WITHIN THE VEHICLE AT ALL TIMES.

| 1) AOGPGP0119466 6 | 6 2) LOUIS MPHIKELELI SHEZI 6607145270084 | 3) 366 TSHIPI STF VOSLOORUS, | REET, MAILULA PARK EXT3, 1475 |
|---|--|---|--|
| 4) not available | New OL | 5) 1 x 9 (Seating) | |
| 6) | | Gazette Number: | EKU - NMBT 06 (06 Jul 2016) |
| 7.1.) Proposed List of | | | |
| 7.1.1.) Scholar Tran | | | |
| conveyance National Ro Board route Destination: Origin: Plac Description: supervisors Time Tables Departure ti Return time Service con 1. This oper Land Trans Road Traffic | | conveyance of learr ucation, institutions. 3: Regulatory Entity: ons of the National L Gauteng Public Trar | ners, students, pre-school children, and and Transport Act 05 of 2009, the National hsport Regulatory Entity of 2011, National |
| of iss3.The manner pre 4.The opera educational 5.The holde name, conta 6.The vehic Entity appro 7.The autho | ator is also allowed to transport individuals or institution on unscheduled trips that are con or of this operating licence must have in their act person, contact number and address of e le that was approved for the operations shall | g licence must be dis groups of passenge cerned exclusively w vehicle, at all times, each passenger. I not be altered withour reviewed at any time | splayed on the vehicle at all times in the ers (Learners and educators) to and from their vith education-related activities. a completed passenger list reflecting the but the the Gauteng Provincial Regulatory e. |
| conveyance National Ro Board route Destination: Origin: VOS Description: supervisors Time Tables Departure ti Return time Service con 1. This oper Land Trans Road Traffic the local au 2. A valid ce of issue. 3. The distir prescribed. 4. The oper their educat 5. The holdo name, conta | code: ROYAL SCHOOLS ALBERTON. SLOORUS. The Education service is specifically for the between places of residence (their) and Edu s: The schedules for this service is as follows mes:06:00AM AND 07:25AM s:14:00PM AND 16:00PM ditions imposed by the Gauteng Provincial F ating license is subject to all relevant provisi port Regulations of 2009, the Regulations of c Act 93 of 1996, Regulations in terms of the thorities where the operator operates. ertificate of fitness (COF) must be submitted nguishing mark issued with the operating lice ator is also allowed to transport individuals of ional institution on unscheduled trips that are er of this operating licence must have in their act person, contact number and address of e | conveyance of learn ucation, institutions. S: Regulatory Entity: ons of the National L Gauteng Public Tran National Road Traff to the Board on an a ence must be display or groups of passeng e concerned exclusive r vehicle, at all times each passenger. | hers, students, pre-school children, and and Transport Act 05 of 2009, the National hsport Regulatory Entity of 2011, National ic Act, 1996 and all the by-laws relevant to innual basis, that is, one year from the date ed on the vehicle at all times in the manner ers (Learners and educators) to and from rely with education-related activities. |

7. The authority and conditions contained herein may be reviewed at any time. NOTE: THESE CONDITIONS MUST BE DISPLAYED WITHIN THE VEHICLE AT ALL TIMES.

| 1) AOGPGP011946 9 | 66 2) Kufa Given Manana 7608255413083 | 3) 1203 KGORON VOSLOORUS, | IYANA STREET, SPRUITVIEW, 1431 |
|---|--|---|---|
| 4) not available | New OL | 5) 1 x 9 (Seating) | |
| 6) | | Gazette Number: | EKU - NMBT 06 (06 Jul 2016) |
| 7.1.) Proposed List | | | |
| 7.1.1.) Scholar Tra | | estination) - GPBPCE | EDUKCMAN(1205C31205C000231400)The |
| conveyanc National R Board rout Destinatior Origin: SPI Descriptior supervisors Time Table Departure Return time Service co 1. This ope Land Trans Road Traff the local at 2. A valid c of issue. 3. The dist prescribed 4. The ope their educa 5. The hold name, con 6. The veh approval. 7. The auth | e code: h: ALBERTON PRIMARY SCHOOL. RUITVIEW. h: The Education service is specifically for the s between places of residence (their) and Ed s: The schedules for this service is as follow times:06:00AM AND 07:25AM es:14:00PM AND 16:00PM nditions imposed by the Gauteng Provincial prating license is subject to all relevant provis sport Regulations of 2009, the Regulations of ic Act 93 of 1996, Regulations in terms of the uthorities where the operator operates. pertificate of fitness (COF) must be submitted inguishing mark issued with the operating licen- rator is also allowed to transport individuals of ational institution on unscheduled trips that and ther of this operating licence must have in the tact person, contact number and address of | e conveyance of learn ucation, institutions. rs: Regulatory Entity: ions of the National I f Gauteng Public Tra e National Road Traff to the Board on an a ence must be display or groups of passeng re concerned exclusiv ir vehicle, at all times each passenger. all not be altered with e reviewed at any tin | ners, students, pre-school children, and Land Transport Act 05 of 2009, the National insport Regulatory Entity of 2011, National fic Act, 1996 and all the by-laws relevant to annual basis, that is, one year from the date yed on the vehicle at all times in the manner gers (Learners and educators) to and from vely with education-related activities. s, a completed passenger list reflecting the nout the Gauteng Provincial Regulatory Entity ne. |
| 7.1.2.) Charter serv | vice | | |
| 7.1.2.1. Pretoria (C CHARTER NATIONAL BOARD R DESTINAT points with ORIGIN: F DESCRIPT destination points with TIME-TAB SERVICE 1. This ope Land Trans Road Traff the local au 2. A valid that is, one 3. The veh Regulatory 4. The dist prescribed 5. This ser | Arigin), Pretoria (Destination) - GPBRCCHAR TYPE SERVICES. ROUTE CODE: DUTE CODE:GPBRCCHARTER02 ION: To points with a common destination win in the province of Gauteng. rom points situated within the Province of Ga TION: Trips must be between points situated within the boundaries of the Republic of Sor in the Province of Gauteng. LE: Pre-arranged trips. CONDITIONS IMPOSED BY GAUTENG PR erating license is subject to all relevant provis sport Regulations of 2009, the Regulations of the the sor of the submittee certificate of fitness (COF) must be submittee year from the date of issue. nicle that was approved for the operations sh tentity. inguishing mark issued with the operating lice | vithin the boundaries within the Province of uth Africa and transpo OVINCIAL REGULA ions of the National I f Gauteng Public Tra e National Road Traff on. d to the Gauteng Pro all not be altered with ence must be display | of the Republic of South Africa and back to of Gauteng to points with a common orting the same group back to the starting TORY ENTITY : Land Transport Act 05 of 2009, the National insport Regulatory Entity of 2011, National fic Act, 1996 and all the by-laws relevant to vincial Regulatory Entity on an annual basis, hout the approval of the Gauteng Provincial yed on the vehicle at all times in the manner |

6. A "special event" means a cultural, marriage, funerals, religious, sporting (supporters or participants), recreational event, or any entertainment, conference, exhibition or show, which is to occur or be held on a specific day or a number of specific consecutive days at a predetermined venue or venues.

7. The vehicle must be marked in the prescribed manner.

8. In the case of a long distance service the holder must keep in the vehicle a complete passenger list as prescribed,

namely, name of passenger, contact person, contact number and address.

9. The authority and conditions contained herein may be reviewed at any time.

NOTE: THESÉ CONDITIONS MUST BE DISPLAYED WITHIN THE VEHICLE AT ALL TIMES.

 1) AOGPGP0119467 2) Elizabeth Mthembu 6106080313082
 3) 9421 SIBEKO STREET EXTENSION 2, THOKOZA, ALBERTON, 1426

 4) not available
 New OL
 5) 1 x 15 (Seating)

 6)
 Gazette Number:
 EKU - NMBT 06 (06 Jul 2016)

7.1.) Proposed List of Routes

7.1.1.) Scholar Transport

7.1.1.1. Katlehong & Tokoza (Germiston) (Origin), Alberton (Alberton) (Destination) -

GPBRCEDUEMTHEMB(1205B01205C900231396)The conveyance of Education service:

National Route code: Board route code:

Destination: ALBERTON PRIMARY SCHOOL.

Origin: TOKOZA.

Description: The Education service is specifically for the conveyance of learners, students, pre-school children, and supervisors between places of residence (their) and Education, institutions.

Time Tables: The schedules for this service is as follows:

Departure times:06:00AM AND 07:25AM

Return times:14:00PM AND 16:00PM

Service conditions imposed by the Gauteng Provincial Regulatory Entity:

1. This operating license is subject to all relevant provisions of the National Land Transport Act 05 of 2009, the National Land Transport Regulations of 2009, the Regulations of Gauteng Public Transport Regulatory Entity of 2011, National Road Traffic Act 93 of 1996, Regulations in terms of the National Road Traffic Act, 1996 and all the by-laws relevant to the local authorities where the operator operates.

2. A valid certificate of fitness (COF) must be submitted to the Board on an annual basis, that is, one year from the date of issue.

3. The distinguishing mark issued with the operating licence must be displayed on the vehicle at all times in the manner prescribed.

4. The operator is also allowed to transport individuals or groups of passengers (Learners and educators) to and from their educational institution on unscheduled trips that are concerned exclusively with education-related activities.5. The holder of this operating licence must have in their vehicle, at all times, a completed passenger list reflecting the

name, contact person, contact number and address of each passenger.

6. The vehicle that was approved for the operations shall not be altered without the Gauteng Provincial Regulatory Entity approval.

7. The authority and conditions contained herein may be reviewed at any time.

NOTE: THESE CONDITIONS MUST BE DISPLAYED WITHIN THE VEHICLE AT ALL TIMES.

7.1.2.) Charter service

7.1.2.1. Pretoria (Origin), Pretoria (Destination) - GPBRCCHARTER02(1100HM1100HM00210425)THE CONVEYANCE OF : CHARTER TYPE SERVICES.

NATIONAL ROUTE CODE:

BOARD ROUTE CODE: GPBRCCHARTER02

DESTINATION: To points with a common destination within the boundaries of the Republic of South Africa and back to points within the province of Gauteng.

ORIGIN: From points situated within the Province of Gauteng.

DESCRIPTION: Trips must be between points situated within the Province of Gauteng to points with a common destination within the boundaries of the Republic of South Africa and transporting the same group back to the starting points within the Province of Gauteng.

TIME-TABLE: Pre-arranged trips.

SERVICE CONDITIONS IMPOSED BY GAUTENG PROVINCIAL REGULATORY ENTITY :

1. This operating license is subject to all relevant provisions of the National Land Transport Act 05 of 2009, the National Land Transport Regulations of 2009, the Regulations of Gauteng Public Transport Regulatory Entity of 2011, National Road Traffic Act 93 of 1996, Regulations in terms of the National Road Traffic Act, 1996 and all the by-laws relevant to the local authority within the applicant's area of operation.

2. A valid certificate of fitness (COF) must be submitted to the Gauteng Provincial Regulatory Entity on an annual basis, that is, one year from the date of issue.

3. The vehicle that was approved for the operations shall not be altered without the approval of the Gauteng Provincial

Regulatory Entity.

4. The distinguishing mark issued with the operating licence must be displayed on the vehicle at all times in the manner prescribed.

5. This service is for the conveyance of groups of passengers on pre-arranged trips including special events with a chauffer driven vehicle.

6. A "special event" means a cultural, marriage, funerals, religious, sporting (supporters or participants), recreational event, or any entertainment, conference, exhibition or show, which is to occur or be held on a specific day or a number of specific consecutive days at a predetermined venue or venues.

7. The vehicle must be marked in the prescribed manner.

8. In the case of a long distance service the holder must keep in the vehicle a complete passenger list as prescribed, namely, name of passenger, contact person, contact number and address.

The authority and conditions contained herein may be reviewed at any time.

| 1) AOGPGP011947 5 | 2 2) Nomsa Jacoline Nobathana 6508210254088 | 3) 1840 KHOTSO VOSLOORUS, | STREET, SILUMA VIEW, 1434 |
|--|---|---|--|
| 4) not available | New OL | 5) 1 x 7 (Seating) | |
| 6) | | Gazette Number: | EKU - NMBT 06 (06 Jul 2016) |
| 7.1.) Proposed List | | | |
| 7.1.1.) Scholar Trai | • | | |
| GPBRCED National Re Board route Destination Origin: SILI Description supervisors Time Table Departure f Return time Service cor 1. This ope Land Trans Road Traffi the local au 2. A valid c of issue. 3. The disti prescribed. 4. The ope their educa 5. The hold name, cont 6. The vehi approval. 7. The auth NOTE: TH | e code: : ROYAL SCHOOOLS ALBERTON. JMA VIEW. : The Education service is specifically for the s between places of residence (their) and Ec s: The schedules for this service is as follow imes:06:00AM AND 07:25AM es:14:00PM AND 16:00PM nditions imposed by the Gauteng Provincial rating license is subject to all relevant provis sport Regulations of 2009, the Regulations of c Act 93 of 1996, Regulations in terms of the thorities where the operator operates. ertificate of fitness (COF) must be submitted nguishing mark issued with the operating licerator is also allowed to transport individuals tional institution on unscheduled trips that a er of this operating licence must have in the act person, contact number and address of cle that was approved for the operations share provide the operation of the operations share is and conditions contained herein may be ESE CONDITIONS MUST BE DISPLAYED | conveyance of Educ e conveyance of lear lucation, institutions. /s: Regulatory Entity: sions of the National f Gauteng Public Tra e National Road Traf d to the Board on an ence must be display or groups of passenger each passenger. all not be altered with we reviewed at any tir WITHIN THE VEHIC | ation service: ners, students, pre-school children, and Land Transport Act 05 of 2009, the National insport Regulatory Entity of 2011, National fic Act, 1996 and all the by-laws relevant to annual basis, that is, one year from the date yed on the vehicle at all times in the manner gers (Learners and educators) to and from vely with education-related activities. s, a completed passenger list reflecting the nout the Gauteng Provincial Regulatory Entity ne. CLE AT ALL TIMES. |
| 1) AOGPGP011947 6 | 2 2) Elizabeth Nkosi 6202200365084 | 3) 11299 LENON ALBERTON, 14 | G STREET EXTENSION 2, THOKOZA, |
| 4) not available | New OL | 5) 1 x 6 (Seating) | |
| 6) | | Gazette Number: | EKU - NMBT 06 (06 Jul 2016) |
| 7.1.) Proposed List | | | |
| 7.1.1.) Scholar Trai | • | | |
| GPBRCED National Ro Board route | e code: : ALBERTON PRIMARY SCHOOL. | | |
| č | | | 5 |
| | | | |

Description: The Education service is specifically for the conveyance of learners, students, pre-school children, and supervisors between places of residence (their) and Education, institutions.

Time Tables: The schedules for this service is as follows:

Departure times:06:00AM AND 07:25AM

Return times:14:00PM AND 16:00PM

Service conditions imposed by the Gauteng Provincial Regulatory Entity:

1. This operating license is subject to all relevant provisions of the National Land Transport Act 05 of 2009, the National Land Transport Regulations of 2009, the Regulations of Gauteng Public Transport Regulatory Entity of 2011, National Road Traffic Act 93 of 1996, Regulations in terms of the National Road Traffic Act, 1996 and all the by-laws relevant to the local authorities where the operator operates.

2. A valid certificate of fitness (COF) must be submitted to the Board on an annual basis, that is, one year from the date of issue

3. The distinguishing mark issued with the operating licence must be displayed on the vehicle at all times in the manner prescribed

4. The operator is also allowed to transport individuals or groups of passengers (Learners and educators) to and from their educational institution on unscheduled trips that are concerned exclusively with education-related activities.

5. The holder of this operating licence must have in their vehicle, at all times, a completed passenger list reflecting the name, contact person, contact number and address of each passenger.

6. The vehicle that was approved for the operations shall not be altered without the Gauteng Provincial Regulatory Entity approval.

Gazette Number: EKU - NMBT 06 (06 Jul 2016)

7. The authority and conditions contained herein may be reviewed at any time.

NOTE: THESE CONDITIONS MUST BE DISPLAYED WITHIN THE VEHICLE AT ALL TIMES.

1) AOGPGP0119472 2) Matome Jacobus Meela 66050555280873) 194 KWANELE SOUTH, KATLEHONG, GERMISTON, 1431 5) 1 x 7 (Seating)

| 4) | not available | New OL | |
|----|---------------|--------|--|
| | | | |

6)

7.1.) Proposed List of Routes

7.1.1.) Scholar Transport

7.1.1.1. Katlehong & Tokoza (Germiston) (Origin), Alberton (Alberton) (Destination) -

GPBRCEDUMEELA(1205B01205C900231011)The conveyance of Education service: National Route code:

Board route code:

Destination: ROYAL SCHOOLS.

Origin: KATLEHONG IN EKURHULENI METRO.

Description: The Education service is specifically for the conveyance of learners, students, pre-school children, and supervisors between places of residence (their) and Education, institutions.

Time Tables: The schedules for this service is as follows:

Departure times:06H30-07H30

Return times:13H30-17H00

Service conditions imposed by the Gauteng Provincial Regulatory Entity:

1. This operating license is subject to all relevant provisions of the National Land Transport Act 05 of 2009, the National Land Transport Regulations of 2009, the Regulations of Gauteng Public Transport Regulatory Entity of 2011, National Road Traffic Act 93 of 1996, Regulations in terms of the National Road Traffic Act, 1996 and all the by-laws relevant to the local authorities where the operator operates.

2. A valid certificate of fitness (COF) must be submitted to the Board on an annual basis, that is, one year from the date of issue

3. The distinguishing mark issued with the operating licence must be displayed on the vehicle at all times in the manner prescribed.

4. The operator is also allowed to transport individuals or groups of passengers (Learners and educators) to and from their educational institution on unscheduled trips that are concerned exclusively with education-related activities. 5. The holder of this operating licence must have in their vehicle, at all times, a completed passenger list reflecting the name, contact person, contact number and address of each passenger.

6. The vehicle that was approved for the operations shall not be altered without the the Gauteng Provincial Regulatory Entity approval.

7. The authority and conditions contained herein may be reviewed at any time.

| 1) AOGPGP0119481 2) SC MOTAUNG 7308265292086 | | 3) 80 RAMPELA, KWA THEMA, SPRINGS, 1575 | |
|--|--------|---|-----------------------------|
| 4 4) not available | New OL | 5) 1 x 19 (Seating) | |
| 6) | | Gazette Number: | EKU - NMBT 06 (06 Jul 2016) |

7.1.) Proposed List of Routes

7.1.1.) Scholar Transport

7.1.1.1. Kwathema Ext (Springs) (Origin), Nigel (Nigel (East Rand)) (Destination) -

GPBRCEDUSCMOTAUN(1205QB1205R000231577)The conveyance of Education service: National Route code:

Board route code:

Destination: ALRA PARK SECONDARY SCHOOL.

Origin: KWATHEMA.

Description: The Education service is specifically for the conveyance of learners, students, pre-school children, and supervisors between places of residence (their) and Education, institutions.

Time Tables: The schedules for this service is as follows:

Departure times:06:00AM AND 07:25AM

Return times:14:00PM AND 16:00PM

Service conditions imposed by the Gauteng Provincial Regulatory Entity:

1. This operating license is subject to all relevant provisions of the National Land Transport Act 05 of 2009, the National Land Transport Regulations of 2009, the Regulations of Gauteng Public Transport Regulatory Entity of 2011, National Road Traffic Act 93 of 1996, Regulations in terms of the National Road Traffic Act, 1996 and all the by-laws relevant to the local authorities where the operator operates.

2. A valid certificate of fitness (COF) must be submitted to the Board on an annual basis, that is, one year from the date of issue.

3. The distinguishing mark issued with the operating licence must be displayed on the vehicle at all times in the manner prescribed.

4. The operator is also allowed to transport individuals or groups of passengers (Learners and educators) to and from their educational institution on unscheduled trips that are concerned exclusively with education-related activities.

5. The holder of this operating licence must have in their vehicle, at all times, a completed passenger list reflecting the name, contact person, contact number and address of each passenger.

6. The vehicle that was approved for the operations shall not be altered without the the Gauteng Provincial Regulatory Entity approval.

The authority and conditions contained herein may be reviewed at any time.

NOTE: THESE CONDITIONS MUST BE DISPLAYED WITHIN THE VEHICLE AT ALL TIMES.

7.1.2.) Charter service

7.1.2.1. Pretoria (Origin), Pretoria (Destination) - GPBRCCHARTER02(1100HM1100HM00210425)THE CONVEYANCE OF : CHARTER TYPE SERVICES.

NATIONAL ROUTE CODE:

BOARD ROUTE CODE: GPBRCCHARTER02

DESTINATION: To points with a common destination within the boundaries of the Republic of South Africa and back to points within the province of Gauteng.

ORIGIN: From points situated within the Province of Gauteng.

DESCRIPTION: Trips must be between points situated within the Province of Gauteng to points with a common destination within the boundaries of the Republic of South Africa and transporting the same group back to the starting points within the Province of Gauteng.

TIME-TABLE: Pre-arranged trips.

SERVICE CONDITIONS IMPOSED BY GAUTENG PROVINCIAL REGULATORY ENTITY :

1. This operating license is subject to all relevant provisions of the National Land Transport Act 05 of 2009, the National Land Transport Regulations of 2009, the Regulations of Gauteng Public Transport Regulatory Entity of 2011, National Road Traffic Act 93 of 1996, Regulations in terms of the National Road Traffic Act, 1996 and all the by-laws relevant to the local authority within the applicant's area of operation.

2. A valid certificate of fitness (COF) must be submitted to the Gauteng Provincial Regulatory Entity on an annual basis, that is, one year from the date of issue.

3. The vehicle that was approved for the operations shall not be altered without the approval of the Gauteng Provincial Regulatory Entity.

4. The distinguishing mark issued with the operating licence must be displayed on the vehicle at all times in the manner prescribed.

5. This service is for the conveyance of groups of passengers on pre-arranged trips including special events with a chauffer driven vehicle.

6. A "special event" means a cultural, marriage, funerals, religious, sporting (supporters or participants), recreational event, or any entertainment, conference, exhibition or show, which is to occur or be held on a specific day or a number of specific consecutive days at a predetermined venue or venues.

7. The vehicle must be marked in the prescribed manner.

8. In the case of a long distance service the holder must keep in the vehicle a complete passenger list as prescribed, namely, name of passenger, contact person, contact number and address.

9. The authority and conditions contained herein may be reviewed at any time.

- 1) AOGPGP0119483 2) CHARLOTTE LUNGILE HLENGWA 7807200334085 0
- New OL 4) not available

6)

- RHODESFIELD, KEMPTON PARK, 1619 5) 1 x 4 (Seating)
 - - Gazette Number: EKU NMBT 06 (06 Jul 2016)

3) 40 AERO CITY ESTATE, DANIEL STREET

- 7.1.) Proposed List of Routes
- 7.1.1.) Metered taxi

7.1.1.1. Area of Operation - The conveyance: Metered taxi service.

- National Route code:
- Board route code:

Destination: To any where in the Republic of South Africa. (This must be in accordance with the application made before the Gauteng Provincial Regulatory Entity.).

Origin: The operator is allowed to start the journey from 7th and 3rd AVENUE IN PARKTOWN NORTH(JHB METRO) Description:

Time Tables: Not applicable

Service conditions imposed by the Gauteng Provincial Regulatory Entity:

1. This operating license is subject to all relevant provisions of the National Land Transport Act 05 of 2009, the National Land Transport Regulations of 2009, the Regulations of Gauteng Public Transport Regulatory Entity of 2011, National Road Traffic Act 93 of 1996, Regulations in terms of the National Road Traffic Act, 1996 and all the by-laws relevant to the local authorities where the operator operates.

2. A valid certificate of fitness (COF) must be submitted to the Gauteng Provincial Regulatory Entity., on an annual basis, that is, one year from the date of issue.

3. The distinguishing mark issued with the operating licence must be displayed on the vehicle at all times in the manner prescribed.

4. The operator is allowed to operate a public transport service by means of a motor vehicle which is designed, or lawfully adapted, in compliance with the National Road Traffic Act, (Act No. 93 of 1996), to carry fewer than 7 seated persons, including the driver, where that vehicle:

(a) is available for hire by hailing, by telephone or otherwise;

(b) may stand for hire at a rank as defined above; and

(c) is equipped with a sealed meter calibrated to the specific vehicle in use, in good working order, for the purpose of determining the fare payable.

5. Metered taxis may leave their defined areas of operation if:

They carry the same passengers to and from their destinations or if

the taxi returns empty.

6. The vehicle must be marked in the prescribed manner.

7. The vehicle that was approved for the operations shall not be altered without the Gauteng Provincial Regulatory Entity's approval.

8. A metered taxi may be operated at a fare not determined by the meter if the fare for the particular journey is agreed before the journey begins.

9. The authority and conditions contained herein may be reviewed at any time.

NOTE: THESE CONDITIONS MUST BE DISPLAYED WITHIN THE VEHICLE AT ALL TIMES.

- GPBRCMETTSA01(1205H91205KW10226486)The conveyance: Metered taxi service.

National Route code:

Board route code:

Destination: To any where in the Republic of South Africa. (This must be in accordance with the application made before the Gauteng Provincial Regulatory Entity.).

Origin: The operator is allowed to start the journey from 7th and 3rd AVENUE IN PARKTOWN NORTH(JHB METRO) Description:

Time Tables: Not applicable

Service conditions imposed by the Gauteng Provincial Regulatory Entity:

1. This operating license is subject to all relevant provisions of the National Land Transport Act 05 of 2009, the National Land Transport Regulations of 2009, the Regulations of Gauteng Public Transport Regulatory Entity of 2011, National Road Traffic Act 93 of 1996, Regulations in terms of the National Road Traffic Act, 1996 and all the by-laws relevant to the local authorities where the operator operates.

2. A valid certificate of fitness (COF) must be submitted to the Gauteng Provincial Regulatory Entity., on an annual basis, that is, one year from the date of issue.

3. The distinguishing mark issued with the operating licence must be displayed on the vehicle at all times in the manner prescribed.

4. The operator is allowed to operate a public transport service by means of a motor vehicle which is designed, or lawfully adapted, in compliance with the National Road Traffic Act, (Act No. 93 of 1996), to carry fewer than 7 seated persons, including the driver, where that vehicle:

(a) is available for hire by hailing, by telephone or otherwise;

(b) may stand for hire at a rank as defined above; and

(c) is equipped with a sealed meter calibrated to the specific vehicle in use, in good working order, for the purpose of determining the fare payable.

5. Metered taxis may leave their defined areas of operation if:

They carry the same passengers to and from their destinations or if

the taxi returns empty.

6. The vehicle must be marked in the prescribed manner.

7. The vehicle that was approved for the operations shall not be altered without the Gauteng Provincial Regulatory Entity's approval.

8. A metered taxi may be operated at a fare not determined by the meter if the fare for the particular journey is agreed before the journey begins.

9. The authority and conditions contained herein may be reviewed at any time.

NOTE: THESE CONDITIONS MUST BE DISPLAYED WITHIN THE VEHICLE AT ALL TIMES.

7.1.1.2. Area of Operation - The conveyance: Metered taxi service.

National Route code:

Board route code:

Destination: To any where in the Republic of South Africa. (This must be in accordance with the application made before the Gauteng Provincial Regulatory Entity.).

Origin: The operator is allowed to start the journey from CORNER THIRD & SEVENTH AVENUE (PARKTOWN NORTH) IN JHB METRO

Description:

Time Tables: Not applicable

Service conditions imposed by the Gauteng Provincial Regulatory Entity:

1. This operating license is subject to all relevant provisions of the National Land Transport Act 05 of 2009, the National Land Transport Regulations of 2009, the Regulations of Gauteng Public Transport Regulatory Entity of 2011, National Road Traffic Act 93 of 1996, Regulations in terms of the National Road Traffic Act, 1996 and all the by-laws relevant to the local authorities where the operator operates.

2. A valid certificate of fitness (COF) must be submitted to the Gauteng Provincial Regulatory Entity., on an annual basis, that is, one year from the date of issue.

3. The distinguishing mark issued with the operating licence must be displayed on the vehicle at all times in the manner prescribed.

⁴. The operator is allowed to operate a public transport service by means of a motor vehicle which is designed, or lawfully adapted, in compliance with the National Road Traffic Act, (Act No. 93 of 1996), to carry fewer than 7 seated persons, including the driver, where that vehicle:

(a) is available for hire by hailing, by telephone or otherwise;

(b) may stand for hire at a rank as defined above; and

(c) is equipped with a sealed meter calibrated to the specific vehicle in use, in good working order, for the purpose of determining the fare payable.

5. Metered taxis may leave their defined areas of operation if:

They carry the same passengers to and from their destinations or if

the taxi returns empty.

6. The vehicle must be marked in the prescribed manner.

7. The vehicle that was approved for the operations shall not be altered without the Gauteng Provincial Regulatory Entity's approval.

8. A metered taxi may be operated at a fare not determined by the meter if the fare for the particular journey is agreed before the journey begins.

9. The authority and conditions contained herein may be reviewed at any time.

NOTE: THESÉ CONDITIONS MUST BE DISPLAYED WITHIN THE VEHICLE AT ALL TIMES.

- GPBRCMETTSA(1205H91205H900208674)The conveyance: Metered taxi service.

National Route code:

Board route code:

Destination: To any where in the Republic of South Africa. (This must be in accordance with the application made before the Gauteng Provincial Regulatory Entity.).

Origin: The operator is allowed to start the journey from CORNER THIRD & SEVENTH AVENUE (PARKTOWN NORTH) IN JHB METRO

Description:

Time Tables: Not applicable

Service conditions imposed by the Gauteng Provincial Regulatory Entity:

1. This operating license is subject to all relevant provisions of the National Land Transport Act 05 of 2009, the National Land Transport Regulations of 2009, the Regulations of Gauteng Public Transport Regulatory Entity of 2011, National Road Traffic Act 93 of 1996, Regulations in terms of the National Road Traffic Act, 1996 and all the by-laws relevant to the local authorities where the operator operates.

2. A valid certificate of fitness (COF) must be submitted to the Gauteng Provincial Regulatory Entity., on an annual basis, that is, one year from the date of issue.

3. The distinguishing mark issued with the operating licence must be displayed on the vehicle at all times in the manner prescribed.

4. The operator is allowed to operate a public transport service by means of a motor vehicle which is designed, or lawfully adapted, in compliance with the National Road Traffic Act, (Act No. 93 of 1996), to carry fewer than 7 seated persons, including the driver, where that vehicle:

(a) is available for hire by hailing, by telephone or otherwise;

(b) may stand for hire at a rank as defined above; and

(c) is equipped with a sealed meter calibrated to the specific vehicle in use, in good working order, for the purpose of determining the fare payable.

5. Metered taxis may leave their defined areas of operation if:

They carry the same passengers to and from their destinations or if

the taxi returns empty.

6. The vehicle must be marked in the prescribed manner.

7. The vehicle that was approved for the operations shall not be altered without the Gauteng Provincial Regulatory Entity's approval.

8. A metered taxi may be operated at a fare not determined by the meter if the fare for the particular journey is agreed before the journey begins.

9. The authority and conditions contained herein may be reviewed at any time.

NOTE: THESE CONDITIONS MUST BE DISPLAYED WITHIN THE VEHICLE AT ALL TIMES.

1) AOGPGP0119497 2) JUDITH MORAJANE 5903040685083 3) 521 PHADIMA SECTION, SENONG STREET,

3

4) not available New OL

6)

KATLEHONG, 1432 5) 1 x 14 (Seating) Gazette Number: EKU - NMBT 06 (06 Jul 2016)

7.1.) Proposed List of Routes

7.1.1.) Scholar Transport

7.1.1.1. Katlehong & Tokoza (Germiston) (Origin), Brackendowns (Alberton) (Destination) -

GPBRCEDUJMORAJ(1205B01205B300231756)The conveyance of Education service:

National Route code:

Board route code:

Destination: GLENBRACK HIGH SCHOOL.

Origin: KATLEHONG.

Description: The Education service is specifically for the conveyance of learners, students, pre-school children, and supervisors between places of residence (their) and Education, institutions.

Time Tables: The schedules for this service is as follows:

Departure times:06:00AM AND 07:25AM

Return times:14:00PM AND 16:00PM Service conditions imposed by the Gauteng Provincial Regulatory Entity:

1. This operating license is subject to all relevant provisions of the National Land Transport Act 05 of 2009, the National Land Transport Regulations of 2009, the Regulations of Gauteng Public Transport Regulatory Entity of 2011, National Road Traffic Act 93 of 1996, Regulations in terms of the National Road Traffic Act, 1996 and all the by-laws relevant to the local authorities where the operator operates.

2. A valid certificate of fitness (COF) must be submitted to the Board on an annual basis, that is, one year from the date of issue.

3. The distinguishing mark issued with the operating licence must be displayed on the vehicle at all times in the manner prescribed.

4. The operator is also allowed to transport individuals or groups of passengers (Learners and educators) to and from their educational institution on unscheduled trips that are concerned exclusively with education-related activities.

5. The holder of this operating licence must have in their vehicle, at all times, a completed passenger list reflecting the name, contact person, contact number and address of each passenger.

6. The vehicle that was approved for the operations shall not be altered without the Gauteng Provincial Regulatory Entity approval.

7. The authority and conditions contained herein may be reviewed at any time.

NOTE: THESÉ CONDITIONS MUST BE DISPLAYED WITHIN THE VEHICLE AT ALL TIMES.

7.1.2.) Charter service

7.1.2.1. Pretoria (Origin), Pretoria (Destination) - GPBRCCHARTER02(1100HM1100HM00210425)THE CONVEYANCE OF : CHARTER TYPE SERVICES.

NATIONAL ROUTE CODE:

BOARD ROUTE CODE:GPBRCCHARTER02

DESTINATION: To points with a common destination within the boundaries of the Republic of South Africa and back to points within the province of Gauteng.

ORIGIN: From points situated within the Province of Gauteng.

DESCRIPTION: Trips must be between points situated within the Province of Gauteng to points with a common destination within the boundaries of the Republic of South Africa and transporting the same group back to the starting points within the Province of Gauteng.

TIME-TABLE: Pre-arranged trips.

SERVICE CONDITIONS IMPOSED BY GAUTENG PROVINCIAL REGULATORY ENTITY :

1. This operating license is subject to all relevant provisions of the National Land Transport Act 05 of 2009, the National Land Transport Regulations of 2009, the Regulations of Gauteng Public Transport Regulatory Entity of 2011, National Road Traffic Act 93 of 1996, Regulations in terms of the National Road Traffic Act, 1996 and all the by-laws relevant to the local authority within the applicant's area of operation.

2. A valid certificate of fitness (COF) must be submitted to the Gauteng Provincial Regulatory Entity on an annual basis, that is, one year from the date of issue.

3. The vehicle that was approved for the operations shall not be altered without the approval of the Gauteng Provincial Regulatory Entity.

4. The distinguishing mark issued with the operating licence must be displayed on the vehicle at all times in the manner prescribed.

5. This service is for the conveyance of groups of passengers on pre-arranged trips including special events with a chauffer driven vehicle.

6. A "special event" means a cultural, marriage, funerals, religious, sporting (supporters or participants), recreational event, or any entertainment, conference, exhibition or show, which is to occur or be held on a specific day or a number of specific consecutive days at a predetermined venue or venues.

7. The vehicle must be marked in the prescribed manner.

8. In the case of a long distance service the holder must keep in the vehicle a complete passenger list as prescribed, namely, name of passenger, contact person, contact number and address.

The authority and conditions contained herein may be reviewed at any time.

| 1) AOGPGP011949 4 | 7 2) BRILLIANT NOMTHANDAZO DUBE 8012090733087 | | G STREET, EXTENSION 3 ALBERTON, 1449 |
|---|---|--|--|
| 4) not available | New OL | 5) 1 x 7 (Seating) | |
| 6) | | Gazette Number: | EKU - NMBT 06 (06 Jul 2016) |
| 7.1.) Proposed List | of Routes | | |
| 7.1.1.) Scholar Trar | | | |
| conveyance National Re Board route Destination Origin: ROO Description supervisors Time Table Departure f Return time Service cor 1. This ope Land Trans Road Traffi the local au 2. A valid c of issue. 3. The disti prescribed. 4. The open their educa 5. The hold name, cont 6. The vehi approval. 7. The auth NOTE: TH | e of Education service: bute code: e code: h: LAERSKOOL ELANDIA. ODEKOP. h: The Education service is specifically for the s between places of residence (their) and Ed ses: The schedules for this service is as follow times:06:00AM AND 07:25AM es:14:00PM AND 16:00OPM nditions imposed by the Gauteng Provincial erating license is subject to all relevant provis sport Regulations of 2009, the Regulations o ic Act 93 of 1996, Regulations in terms of the uthorities where the operator operates. thertificate of fitness (COF) must be submitted inguishing mark issued with the operating lice rator is also allowed to transport individuals of tional institution on unscheduled trips that all ler of this operating licence must have in the tact person, contact number and address of icle that was approved for the operations sha | e conveyance of lear lucation, institutions. /s: Regulatory Entity: sions of the National f Gauteng Public Tra e National Road Traf t to the Board on an ence must be display or groups of passenger concerned exclusi ir vehicle, at all times each passenger. all not be altered with within the VEHIC | Land Transport Act 05 of 2009, the National ansport Regulatory Entity of 2011, National fic Act, 1996 and all the by-laws relevant to annual basis, that is, one year from the date yed on the vehicle at all times in the manner gers (Learners and educators) to and from vely with education-related activities. s, a completed passenger list reflecting the nout the Gauteng Provincial Regulatory Entity me. CLE AT ALL TIMES. |
| 1) AOGPGP011949 5 | 07 2) ISRAEL PULE MOLEKE 63071256080 | GERMISTON, | |
| 4) not available | New OL | 5) 1 x 15 (Seating |) |
| 6) | | Gazette Number: | EKU - NMBT 06 (06 Jul 2016) |
| 7.1.) Proposed List 7.1.1.) Scholar Trar | | | |
| GPBRCED National Ro Board route | e code: | onveyance of Educat | , |
| Destination | 1: RONDEBULT INDEPENDENT PRIMARY | SCHOOL. | |
| | | | 11 |

Origin: KATLEHONG.

Description: The Education service is specifically for the conveyance of learners, students, pre-school children, and supervisors between places of residence (their) and Education, institutions.

Time Tables: The schedules for this service is as follows:

Departure times:06:00AM AND 07:25AM

Return times:14:00PM AND 16:00PM

Service conditions imposed by the Gauteng Provincial Regulatory Entity:

1. This operating license is subject to all relevant provisions of the National Land Transport Act 05 of 2009, the National Land Transport Regulations of 2009, the Regulations of Gauteng Public Transport Regulatory Entity of 2011, National Road Traffic Act 93 of 1996, Regulations in terms of the National Road Traffic Act, 1996 and all the by-laws relevant to the local authorities where the operator operates.

2. A valid certificate of fitness (COF) must be submitted to the Board on an annual basis, that is, one year from the date of issue.

3. The distinguishing mark issued with the operating licence must be displayed on the vehicle at all times in the manner prescribed.

4. The operator is also allowed to transport individuals or groups of passengers (Learners and educators) to and from their educational institution on unscheduled trips that are concerned exclusively with education-related activities.

5. The holder of this operating licence must have in their vehicle, at all times, a completed passenger list reflecting the name, contact person, contact number and address of each passenger.

6. The vehicle that was approved for the operations shall not be altered without the Gauteng Provincial Regulatory Entity approval.

7. The authority and conditions contained herein may be reviewed at any time.

NOTE: THESE CONDITIONS MUST BE DISPLAYED WITHIN THE VEHICLE AT ALL TIMES.

7.1.1.2. Katlehong & Tokoza (Germiston) (Origin), Sunward Park (Boksburg) (Destination) -

GPBRCEDUIPMOLEK(1205B01205DI00221964)The conveyance of Education service:

National Route code:

Board route code:

Destination: FREEWAY PARK PRIMARY SCHOOL

Origin: KATLEHONG

Description: The Education service is specifically for the conveyance of learners, students, pre-school children, and supervisors between places of residence (their) and Education, institutions.

Time Tables: The schedules for this service is as follows:

Departure times:06:00AMAND 07:25AM

Return times:14:00PM AND 16:00PM

Service conditions imposed by the Gauteng Provincial Regulatory Entity:

1. This operating license is subject to all relevant provisions of the National Land Transport Act 05 of 2009, the National Land Transport Regulations of 2009, the Regulations of Gauteng Public Transport Regulatory Entity of 2011, National Road Traffic Act 93 of 1996, Regulations in terms of the National Road Traffic Act, 1996 and all the by-laws relevant to the local authorities where the operator operates.

2. A valid certificate of fitness (COF) must be submitted to the Board on an annual basis, that is, one year from the date of issue.

3. The distinguishing mark issued with the operating license must be displayed on the vehicle at all times in the manner prescribed.

4. The operator is also allowed to transport individuals or groups of passengers (Learners and educators) to and from their educational institution on unscheduled trips that are concerned exclusively with education-related activities.

5. The holder of this operating license must have in their vehicle, at all times, a completed passenger list reflecting the name, contact person, contact number and address of each passenger.

6. The vehicle that was approved for the operations shall not be altered without the Gauteng Provincial Regulatory Entity approval.

7. The authority and conditions contained herein may be reviewed at any time.

NOTE: THESE CONDITIONS MUST BE DISPLAYED WITHIN THE VEHICLE AT ALL TIMES.

1) AOGPGP0119498 2) KHINDI MESHACK MORAJANE 1 5001285461086

4) not available New OL

6)

606 KHUMALO VALLEY, KATLEHONG, GERMISTON, 1431

5) 1 x 9 (Seating) Gazette Number: EKU - NMBT 06 (06 Jul 2016)

7.1.) Proposed List of Routes

7.1.1.) Scholar Transport

^{7.1.1.1.} Katlehong & Tokoza (Germiston) (Origin), Reiger Park (Boksburg) (Destination) -GPBRCEDUMORAJANEKM(1205B01205DB00227285)The conveyance of Education service: National Route code:

Board route code:

Destination: ST. ANTHONY'S EDUCATION CENTRE.

Origin: KATLEHONG.

Description: The Education service is specifically for the conveyance of learners, students, pre-school children, and supervisors between places of residence (their) and Education, institutions.

Time Tables: The schedules for this service is as follows:

Departure times:06H00AM AND 07H00AM

Return times:14H00PM AND 15H00PM

Service conditions imposed by the Gauteng Provincial Regulatory Entity:

1. This operating license is subject to all relevant provisions of the National Land Transport Act 05 of 2009, the National Land Transport Regulations of 2009, the Regulations of Gauteng Public Transport Regulatory Entity of 2011, National Road Traffic Act 93 of 1996, Regulations in terms of the National Road Traffic Act, 1996 and all the by-laws relevant to the local authorities where the operator operates.

2. A valid certificate of fitness (COF) must be submitted to the Board on an annual basis, that is, one year from the date of issue.

3. The distinguishing mark issued with the operating licence must be displayed on the vehicle at all times in the manner prescribed.

4. The operator is also allowed to transport individuals or groups of passengers (Learners and educators) to and from their educational institution on unscheduled trips that are concerned exclusively with education-related activities.5. The holder of this operating licence must have in their vehicle, at all times, a completed passenger list reflecting the

name, contact person, contact number and address of each passenger.

6. The vehicle that was approved for the operations shall not be altered without the the Gauteng Provincial Regulatory Entity approval.

7. The authority and conditions contained herein may be reviewed at any time.

NOTE: THESE CONDITIONS MUST BE DISPLAYED WITHIN THE VEHICLE AT ALL TIMES.

7.1.2.) Charter service

7.1.2.1. Pretoria (Origin), Pretoria (Destination) - GPBRCCHARTER02(1100HM1100HM00210425)THE CONVEYANCE OF : CHARTER TYPE SERVICES.

NATIONAL ROUTE CODE:

BOARD ROUTE CODE:GPBRCCHARTER02

DESTINATION: To points with a common destination within the boundaries of the Republic of South Africa and back to points within the province of Gauteng.

ORIGIN: From points situated within the Province of Gauteng.

DESCRIPTION: Trips must be between points situated within the Province of Gauteng to points with a common destination within the boundaries of the Republic of South Africa and transporting the same group back to the starting points within the Province of Gauteng.

TIME-TABLE: Pre-arranged trips.

SERVICE CONDITIONS IMPOSED BY GAUTENG PROVINCIAL REGULATORY ENTITY :

1. This operating license is subject to all relevant provisions of the National Land Transport Act 05 of 2009, the National Land Transport Regulations of 2009, the Regulations of Gauteng Public Transport Regulatory Entity of 2011, National Road Traffic Act 93 of 1996, Regulations in terms of the National Road Traffic Act, 1996 and all the by-laws relevant to the local authority within the applicant's area of operation.

2. A valid certificate of fitness (COF) must be submitted to the Gauteng Provincial Regulatory Entity on an annual basis, that is, one year from the date of issue.

3. The vehicle that was approved for the operations shall not be altered without the approval of the Gauteng Provincial Regulatory Entity.

4. The distinguishing mark issued with the operating licence must be displayed on the vehicle at all times in the manner prescribed.

5. This service is for the conveyance of groups of passengers on pre-arranged trips including special events with a chauffer driven vehicle.

6. A "special event" means a cultural, marriage, funerals, religious, sporting (supporters or participants), recreational event, or any entertainment, conference, exhibition or show, which is to occur or be held on a specific day or a number of specific consecutive days at a predetermined venue or venues.

7. The vehicle must be marked in the prescribed manner.

8. In the case of a long distance service the holder must keep in the vehicle a complete passenger list as prescribed, namely, name of passenger, contact person, contact number and address.

9. The authority and conditions contained herein may be reviewed at any time.

NOTE: THESE CONDITIONS MUST BE DISPLAYED WITHIN THE VEHICLE AT ALL TIMES.

| 1) AOGPGP0 | 19498 2) JUDITH MORAJANE 59 | 03040685083 3) 521 PHADIMA SECTION, SENONG STREET, |
|-----------------|-----------------------------|--|
| 4 | | KATLEHONG, 1432 |
| 4) not availabl | e New OL | 5) 1 x 7 (Seating) |
| 6) | | Gazette Number: EKU - NMBT 06 (06 Jul 2016) |

7.1.) Proposed List of Routes

7.1.1.) Scholar Transport

7.1.1.1. Katlehong & Tokoza (Germiston) (Origin), Brackendowns (Alberton) (Destination) -

GPBRCEDUJMORAJ(1205B01205B300231756)The conveyance of Education service:

National Route code:

Board route code: Destination: GLENBRACK HIGH SCHOOL.

Origin: KATLEHONG.

Description: The Education service is specifically for the conveyance of learners, students, pre-school children, and supervisors between places of residence (their) and Education, institutions.

Time Tables: The schedules for this service is as follows:

Departure times:06:00AM AND 07:25AM

Return times:14:00PM AND 16:00PM

Service conditions imposed by the Gauteng Provincial Regulatory Entity:

1. This operating license is subject to all relevant provisions of the National Land Transport Act 05 of 2009, the National Land Transport Regulations of 2009, the Regulations of Gauteng Public Transport Regulatory Entity of 2011, National Road Traffic Act 93 of 1996, Regulations in terms of the National Road Traffic Act, 1996 and all the by-laws relevant to the local authorities where the operator operates.

2. A valid certificate of fitness (COF) must be submitted to the Board on an annual basis, that is, one year from the date of issue.

3. The distinguishing mark issued with the operating licence must be displayed on the vehicle at all times in the manner prescribed.

4. The operator is also allowed to transport individuals or groups of passengers (Learners and educators) to and from their educational institution on unscheduled trips that are concerned exclusively with education-related activities.

5. The holder of this operating licence must have in their vehicle, at all times, a completed passenger list reflecting the name, contact person, contact number and address of each passenger.

6. The vehicle that was approved for the operations shall not be altered without the Gauteng Provincial Regulatory Entity approval.

7. The authority and conditions contained herein may be reviewed at any time.

JOHANNESBURG

Address to which representations must be submitted: The Secretary, Local Road Transportation Board, Private Bag X12, Johannesburg, 2000, and the respective applicant.

Adres waarheen vertoë gerig moet word: Die Sekretaris, Plaaslike Padvervoerraad, Privaat Sak X12, Johannesburg, 2000, en die betrokke applikant.

Full particulars in respect of each application are open to inspection at the Local Road Transportation Board's office.

Volle besonderhede ten opsigte van elke aansoek lê ter insae by die Plaaslike Padvervoerraad se kantoor.

EKU - NMBT 06

| , | 2) NAPOLEON SIYABULELA MONAKA | ALI 3) 59 TANZANIA S | STR, SLOVO PARK, SPRINGS, 1559 |
|---|--|--|---|
| 34) not available6) | 8311065357082 New OL | 5) 1 x 9 (Seating) Gazette Number: | EKU - NMBT 06 (06 Jul 2016) |
| 7.1.) Proposed List of7.1.1.) Charter service | | | |
| CHARTER T NATIONAL F BOARD ROU DESTINATIO points within ORIGIN: Fro DESCRIPTIO destination w points within TIME-TABLE SERVICE CO 1. This opera Land Transp Road Traffic the local autt 2. A valid ce that is, one y 3. The vehic Regulatory E 4. The disting prescribed. 5. This servic chauffer drivu 6. A "special event, or any specific cons 7. The vehicl 8. In the cass namely, nam 9. The autho | YPE SERVICES. ROUTE CODE: JTE CODE:GPBRCCHARTER02 DN: To points with a common destination the province of Gauteng. m points situated within the Province of 0 DN: Trips must be between points situated within the boundaries of the Republic of S the Province of Gauteng. E: Pre-arranged trips. DNDITIONS IMPOSED BY GAUTENG P ating license is subject to all relevant provo- ort Regulations of 2009, the Regulations Act 93 of 1996, Regulations in terms of the nority within the applicant's area of operal artificate of fitness (COF) must be submitting ear from the date of issue. Is that was approved for the operations of an inity. guishing mark issued with the operating lock the sign the conveyance of groups of pass en vehicle. event'' means a cultural, marriage, funery encutive days at a predetermined venue of e must be marked in the prescribed man | within the boundaries Gauteng. ed within the Province of outh Africa and transpo- response of the National I of Gauteng Public Tra he National Road Traff tion. ted to the Gauteng Pro- shall not be altered with icence must be display sengers on pre-arrang rals, religious, sporting or venues. ner. ust keep in the vehicle number and address. be reviewed at any tim | TORY ENTITY : and Transport Act 05 of 2009, the National nsport Regulatory Entity of 2011, National ic Act, 1996 and all the by-laws relevant to vincial Regulatory Entity on an annual basis, nout the approval of the Gauteng Provincial red on the vehicle at all times in the manner ed trips including special events with a (supporters or participants), recreational ur or be held on a specific day or a number of a complete passenger list as prescribed, ne. |
| 1) AOGPGP0119504 3 | 2) REFILOE SYBEL SELEPE 8908030293084 | 3) 71 MOLELEKI 1432 | STREET, KATLEHONG, GERMISTON, |
| 4) not available 6) | New OL | 5) 1 x 9 (Seating) Gazette Number: | EKU - NMBT 06 (06 Jul 2016) |
| 7.1.) Proposed List of 7.1.1.) Scholar Trans | | | |
| 7.1.1.1. Katlehong & GPBRCEDU National Rou Board route o Destination: I Origin: KATL Description: supervisors b Time Tables: Departure tin Return times Service cond 1. This opera Land Transp Road Traffic the local autt 2. A valid cer of issue. | Tokoza (Germiston) (Origin), Kensingtor RSSELEP(1205B01205Y510231760)Th te code: code: EASTGATE PRIMARY SCHOOL. EHONG. The Education service is specifically for t between places of residence (their) and E The schedules for this service is as follo nes:06:00AM AND 07:25AM :14:00PM AND 16:00PM litions imposed by the Gauteng Provincia sting license is subject to all relevant prov ort Regulations of 2009, the Regulations Act 93 of 1996, Regulations in terms of t porties where the operator operates. tificate of fitness (COF) must be submitted | e conveyance of Educa the conveyance of learn Education, institutions. ows: al Regulatory Entity: visions of the National I of Gauteng Public Tra he National Road Traff ed to the Board on an a | ation service: |

prescribed.

4. The operator is also allowed to transport individuals or groups of passengers (Learners and educators) to and from their educational institution on unscheduled trips that are concerned exclusively with education-related activities.
5. The holder of this operating licence must have in their vehicle, at all times, a completed passenger list reflecting the name, contact person, contact number and address of each passenger.

6. The vehicle that was approved for the operations shall not be altered without the Gauteng Provincial Regulatory Entity approval.

7. The authority and conditions contained herein may be reviewed at any time.

NOTE: THESE CONDITIONS MUST BE DISPLAYED WITHIN THE VEHICLE AT ALL TIMES.

7.1.2.) Charter service

7.1.2.1. Pretoria (Origin), Pretoria (Destination) - GPBRCCHARTER02(1100HM1100HM00210425)THE CONVEYANCE OF : CHARTER TYPE SERVICES.

NATIONAL ROUTE CODE:

BOARD ROUTE CODE: GPBRCCHARTER02

DESTINATION: To points with a common destination within the boundaries of the Republic of South Africa and back to points within the province of Gauteng.

ORIGIN: From points situated within the Province of Gauteng.

DESCRIPTION: Trips must be between points situated within the Province of Gauteng to points with a common destination within the boundaries of the Republic of South Africa and transporting the same group back to the starting points within the Province of Gauteng.

TIME-TABLE: Pre-arranged trips.

SERVICE CONDITIONS IMPOSED BY GAUTENG PROVINCIAL REGULATORY ENTITY :

1. This operating license is subject to all relevant provisions of the National Land Transport Act 05 of 2009, the National Land Transport Regulations of 2009, the Regulations of Gauteng Public Transport Regulatory Entity of 2011, National Road Traffic Act 93 of 1996, Regulations in terms of the National Road Traffic Act, 1996 and all the by-laws relevant to the local authority within the applicant's area of operation.

2. A valid certificate of fitness (COF) must be submitted to the Gauteng Provincial Regulatory Entity on an annual basis, that is, one year from the date of issue.

3. The vehicle that was approved for the operations shall not be altered without the approval of the Gauteng Provincial Regulatory Entity.

4. The distinguishing mark issued with the operating licence must be displayed on the vehicle at all times in the manner prescribed.

5. This service is for the conveyance of groups of passengers on pre-arranged trips including special events with a chauffer driven vehicle.

6. A "special event" means a cultural, marriage, funerals, religious, sporting (supporters or participants), recreational event, or any entertainment, conference, exhibition or show, which is to occur or be held on a specific day or a number of specific consecutive days at a predetermined venue or venues.

7. The vehicle must be marked in the prescribed manner.

8. In the case of a long distance service the holder must keep in the vehicle a complete passenger list as prescribed, namely, name of passenger, contact person, contact number and address.

The authority and conditions contained herein may be reviewed at any time.

| AOGPGP0119505 2) KWETEPE GLADYS MAFOLO 6 6607080249085 4) not available New OL | 3) 13249 UNOME CRESCENT EXTENSION22, WILLOWDALE, VOSLOORUS, 1475 5) 1 x 9 (Seating) |
|---|---|
| 6) | Gazette Number: EKU - NMBT 06 (06 Jul 2016) |
| 7.1.) Proposed List of Routes7.1.1.) Scholar Transport7.1.1.1. Vosloorus (Boksburg) (Origin), Boksburg (Boksburg) (E | Destination) - |
| GPBRCEDUKGMAFOL(1205CN1205DO00231858)Th National Route code: Board route code: Destination: PARKDENE PRIMARY SCHOOL. Origin: VOSLOORUS. Description: The Education service is specifically for the | e conveyance of Education service: e conveyance of learners, students, pre-school children, and |
| supervisors between places of residence (their) and Ed Time Tables: The schedules for this service is as follow Departure times:06:00AM AND 07:25AM Return times:14:00PM AND 16:00PM Service conditions imposed by the Gauteng Provincial | vs: |
| 1. This operating license is subject to all relevant provis | f Gauteng Public Transport Regulatory Entity of 2009, the National f Gauteng Public Transport Regulatory Entity of 2011, National 2 |

Road Traffic Act 93 of 1996, Regulations in terms of the National Road Traffic Act, 1996 and all the by-laws relevant to the local authorities where the operator operates.

2. A valid certificate of fitness (COF) must be submitted to the Board on an annual basis, that is, one year from the date of issue.

3. The distinguishing mark issued with the operating licence must be displayed on the vehicle at all times in the manner prescribed.

4. The operator is also allowed to transport individuals or groups of passengers (Learners and educators) to and from their educational institution on unscheduled trips that are concerned exclusively with education-related activities. 5. The holder of this operating licence must have in their vehicle, at all times, a completed passenger list reflecting the name, contact person, contact number and address of each passenger.

6. The vehicle that was approved for the operations shall not be altered without the Gauteng Provincial Regulatory Entity approval.

7. The authority and conditions contained herein may be reviewed at any time.

NOTE: THESÉ CONDITIONS MUST BE DISPLAYED WITHIN THE VEHICLE AT ALL TIMES.

1) AOGPGP0119516 2) WEALTH ENGENEERING INSPECTIONS) 06 HAMPDEN STREET, RHODESFIELDS, KEMPTON 1 (PTY)LTD 2014/120058/07

4) not available

6)

PARK, 1619 5) 1 x 3 (Seating)

Gazette Number: EKU - NMBT 06 (06 Jul 2016)

7.1.) Proposed List of Routes

7.1.1.) Tuck-Tuck

7.1.1.1. Kempton Park Other (Lethabong (East Rand)) (Origin), Kempton Park Other (Lethabong (East Rand)) (Destination) -GPBRCTUKWEI(1205LP1205LP00231915)The conveyance of: Tuk Tuk service:

National Route code:

New OL

Board route code:

Destination: The operator shall be entitled to operate as a feeder service only within the boundaries of Monument road, Central avenue, Pretoria street, Voortrekker avenue, Highveld road, Commissioner street, Van Riebeck road, Central avenue, West street, Greyilla road, Langenhoven avenue, Long street, Partridge avenue, End street, Margret avenue and to access the R21 via Voortrekker road to Freight Complex and shall not be entitled to operate on scheduled mini-bus taxi route and bus routes within the area.

Origin: The operator shall commence his/her journey from KEMPTON PARK(JET PARK) in Ekurhuleni Metropolitan area.

Description: Tuk-Tuk service means a public passenger road transport service provided in an urban area describing the destinations.

Time Tables: This is an unscheduled on demand.

Service conditions imposed by the GPRE:

1. This operating license is subject to all relevant provisions of the National Land Transport Act 05 of 2009, the National Land Transport Regulations of 2009, the Regulations of Gauteng Public Transport Regulatory Entity of 2011, National Road Traffic Act 93 of 1996, Regulations in terms of the National Road Traffic Act, 1996 and all the by-laws relevant to the local authorities where the operator operates.

2.A valid certificate of fitness (COF) must be submitted to the Gauteng Provincial Regulatory Entity Such a certificate shall be re-evaluated annually.

3. The permit holder shall have public passenger liability insurance in such amounts as determined by Gauteng Provincial Regulatory Entity, which shall be valid for the duration of the period of the operating licence and which shall be available in the vehicle for inspection at all times.

4. The distinguishing mark issued with the operating licence must be displayed on the vehicle at all times in the manner prescribed.

5. The driver of the vehicle must be in possession of a valid Professional Driving Permit (PrDP).

6.A predetermined tariff per distance & waiting time per route which is advertised at Johannesburg as approved by Gauteng Provincial Regulatory Entity will be charged. The tariff shall also be displayed in the vehicle.

7. The vehicle must be marked in the prescribed manner.

8. The vehicle that was approved for the operations may not be altered without board's approval

9. The authority and conditions contained herein may be reviewed at any time.

JOHANNESBURG

Address to which representations must be submitted: The Secretary, Local Road Transportation Board, Private Bag X12, Johannesburg, 2000, and the respective applicant.

Adres waarheen vertoë gerig moet word: Die Sekretaris, Plaaslike Padvervoerraad, Privaat Sak X12, Johannesburg, 2000, en die betrokke applikant.

Full particulars in respect of each application are open to inspection at the Local Road Transportation Board's office.

Volle besonderhede ten opsigte van elke aansoek lê ter insae by die Plaaslike Padvervoerraad se kantoor.

6)

EKU - TRANS 03

1) AOGPGP0119487 2) MPUMELELO MNYANDU 641214068608) A36 LEITON CENTRE LONG STREET, KEMPTON 0 PARK, KEMPTON PARK, 1619 KEMPTON PARK TAXI

4) LGPGP0162952 Transfer of OL

ASSOCIATION 5) 1 x 15 (Seating) Gazette Number: EKU - Trans 03 (03 Jul 2016)

- 7.1.) Proposed List of Routes
- 7.1.1.) Minibus taxi-type service
- 7.1.1.1. KEMPTON PARK MAIN TAXI RANK (Origin), PHOMOLONG TAXI RANK (Destination) -GPEMMKPTA1406(1001N71001MS00054678)KEMPTON PARK MAIN TAXI RANK LOAD TURN LEFT INTO PRETORIA ROAD PROCEED STRAIGHT AND TURN RIGHT INTO C.R. SWART DRIVE, TO JOIN ZUURFONTEIN ROAD ALONG THE ROUTE DROP OFF AND LOAD PROCEED STRAIGHT TO ANDREW MAPHETO ALONG THE ROUTE DROP OFF AND LOAD ,TURN LEFT INTO S.M. SONGO ROAD DROP OFF AND LOAD ALONG THE ROUTE , TURN LEFT INTO MADUNA DRIVE , TURN RIGHT INTO EDWARD AVENUE TURN LEFT TO PHOMOLONG TAXI RANK RETURN BACK TURN RIGHT INOT EDWARD ROAD TURN RIGHT INTO MADUNA, TURN LEFT INTO S.M.SONGO ,TURN RIGHT INTO ANDREW MAPHETHO TO KEMPTON PARK MAIN TAXI RANK.
- 7.1.1.2. KEMPTON PARK HOLDING AREA TEMPORARY ALLOCATED TAXI RANK (Origin), GERMISTON MAIN TAXI RANK (Destination) GPEMMKPTA1407(1001TJ1001MM00054677)kempKEMPTON PARK HOLDING AREA TEMPORARY ALLOCATED TAXI RANK LOAD TURN RIGHT INTO PRETOTRIA ROAD PROCEED STRAIGHT TO JOIN YORK STREET PROCEED STRAIGHT TO JET PARK ROAD DROP OFF AND LOAD ALONG THE ROUTE TURN RIGHT INTO NORTH REEF, TURN LEFT INTO KRAFT STREET PROCEED STRAIGHT TO ACCIA STREET PROCEED STRAIGHT TO HOMESTEAD STREET TURN RIGHT INTO MAIN REEF ROAD DROP OFF AND LOAD ALONG THE ROUTE TURN LEFT INTO KRAFT STREET DROCEED STRAIGHT TO HOMESTEAD STREET TURN RIGHT INTO MAIN REEF ROAD DROP OFF AND LOAD ALONG THE ROUTE TURN LEFT INTO STANLEY STREET DROP OFF AND LOAD ALONG THE ROUTE TURN RIGHT INTO KESWICK ROAD PROCEED STRAIGHT TO JOIN VICTORIA ROAD TURN LEFT INTO JACK STREET PROCEED STRAIGHT TO PARK, TURN RIGHT INTO RAILWAY STREET TURN LEFT INTO PLANTATION ROAD TURN RIGHT INTO THE GERMISTON MAIN TAXI RANK.
- 7.1.1.3. KEMPTON PARK MAIN TAXI RANK (Origin), TEMBISA HOSPITAL TAXI RANK(MAIN LINE) (Destination) -GPEMMKPTA1402A1(1001N71001SE00054660)FROM KEMPTON PARK MAIN TAXI RANK LOAD, INTO KRAAYENBRINK STREET, TURN LEFT INTO PRETORIA ROAD, PROCEED ALONG THE ROUTE DROP OFF AND LOAD, PROCEED STRAIGHT AND TURN LEFT INTO TEMBISA NEW ROAD ALONG THE ROUTE DROP OFF AND LOAD, PROCEED AND JOIN RUTH FIRST DROP OFF AND LOAD, TURN RIGHT INTO ZEPH MOTHOPENG ALONG THE ROUTE DROP OFF AND LOAD, PROCEED AND JOIN GRIFFITHS MXENGE STREET DROP OFF AND LOAD, PROCEED AND JOIN GRIFFITHS MXENGE STREET DROP OFF AND LOAD, PROCEED AND TURN RIGHT INTO FLINT MAZIBUKO STREET DROP OFF AND LOAD, PROCEED INTO TEMBISA HOSPITAL TAXI RANK AT CORNER FLINT MAZIBUKO STREET DROP OFF AND LOAD.

RETURN ROUTE : FROM TEMBISA HOSPITAL TAXI RANK AT CORNER FLINT MAZIBUKO AND SAMORA MACHEL STREET, JOIN SAMORA MACHEL, TURN RIGHT INTO REV RTJ NAMANE STREET ALONG THE ROUTE DROP OFF AND LOAD, RETURN BACK THE SAME ROUTE TO KEMPTON PARK MAIN TAXI RANK.

- 7.1.1.4. KEMPTON PARK HOLDING AREA TEMPORARY ALLOCATED TAXI RANK (Origin), JOHANNESBURG CORNER DE VILLIERS STREET AND CLAIM STREET TEMPORARY ALLOCATED TAXI RANK (Destination) GPEMMKPTA1404(1001TJ1001TS10054659)FROM KEMPTON PARK HOLDING AREA TEMPORARY ALLOCATED TAXI RANK LOAD, TURN LEFT INTO PRETORIA ROAD, PROCEED AND TURN RIGHT CENTRAL ROAD, PROCEED AND JOIN VOORTREKKER ROAD, PROCEED AND TURN RIGHT INTO R21, PROCEED STRAIGHT AND JOIN R24, PROCEED AND JOIN N12, PROCEED AND JOIN BROADWAY ROAD DROP OFF, PROCEED AND JOIN KITCHENER AVENUE DROP OFF, PROCEED AND JOIN BEZEDUINHOUT ROAD DROP OFF, PROCEED AND JOIN KITCHENER AVENUE DROP OFF, PROCEED AND JOIN BEZEDUINHOUT ROAD DROP OFF, PROCEED AND JOIN KITCHENER AVENUE DROP OFF, TURN RIGHT INTO NOORD STREET DROP OFF, PROCEED AND JOIN TWIST STREET DROP OFF, TURN RIGHT INTO NOORD STREET DROP OFF, TURN RIGHT INTO JOHANNESBURG CORNER DE VILLIERS STREET AND CLAIM STREET TEMPORARY ALLOCATED TAXI RANK DROP OFF AND LOAD.
 IN RETURN: FROM JOHANNESBURG CORNER DE VILLIERS STREET AND CLAIM STREET TEMPORARY ALLOCATED TAXI RANK, PROCEED AND INTO CLAIM STREET AND TURN LEFT INTO MARKET STREET, RETURN BACK THE SAME ROUTE TO KEMPTON PARK HOLDING AREA TEMPORARY ALLOCATED TAXI RANK.
- 7.1.1.5. ISANDO CROWN CORK TAXI RANK (Origin), KEMPTON PARK HOLDING AREA TEMPORARY ALLOCATED TAXI RANK (Destination) - GPEMMKPTA1417(1001TM1001TJ00054658)FROM KEMPTON PARK HOLDING AREA TEMPORARY ALLOCATED TAXI RANK LOAD, TURN LEFT INTO PRETORIA ROAD, PROCEED AND TURN RIGHT CENTRAL AVENUE, PROCEED AND JOIN VOORTREKKER ROAD, PROCEED AND TURN RIGHT INTO R21, PROCEED STRAIGHT AND JOIN R24, PROCEED AND JOIN N12, PROCEED AND JOIN BROADWAY ROAD DROP OFF, PROCEED AND JOIN KITCHENER AVENUE DROP OFF, PROCEED AND JOIN BEZEDUINHOUT ROAD DROP OFF, PROCEED AND JOIN COMMISSIONER STREET DROP OFF, AND TURN RIGHT INTO TROYE STREET DROP OFF, PROCEED AND JOIN TWIST STREET DROP OFF, TURN RIGHT INTO NOORD STREET DROP OFF, TURN RIGHT INTO JOHANNESBURG CORNER DE VILLIERS STREET AND CLAIM STREET TEMPORARY ALLOCATED TAXI RANK DROP OFF AND LOAD.

RETURN: FROM JOHANNESBURG CORNER DE VILLIERS STREET AND CLAIM STREET TEMPORARY ALLOCATED TAXI RANK, PROCEED AND INTO CLAIM STREET AND TURN LEFT INTO MARKET STREET,

RETURN BACK THE SAME ROUTE UNTIL R24, TURN LEFT INTO BARBARA ROAD, TURN BARBARA ZONE ROAD DROP OFF AND LOAD, PROCEED AND JOIN ANDRE GREYVENSTEIN STREET DROP OFF AND LOAD, TURN LEFT INTO YORK STREET DROP OFF AND LOAD PROCEED AND JOIN PRETORIA ROAD DROP OFF AND LOAD, TURN LEFT INTO KEMPTON PARK HOLDING AREA TEMPORARY ALLOCATED TAXI RANK.

- 7.1.1.6. KEMPTON PARK HOLDING AREA TEMPORARY ALLOCATED TAXI RANK (Origin), IMPALA TEMPORARY ALLOCATED TAXI RANK (Destination) - GPEMMKPTA1405(1001TJ1001TK00054657)FROM KEMPTON PARK HOLDING AREA TEMPORARY ALLOCATED TAXI RANK LOAD, TURN LEFT INTO PRETORIA ROAD, PROCEED AND TURN RIGHT CENTRAL AVENUE, PROCEED AND JOIN VOORTREKKER ROAD, PROCEED AND TURN LEFT TO JOIN R21, PROCEED STRAIGHT AND TURN LEFT AND TURN RIGHT INTO ATLAS ROAD DROP OFF AND LOAD,TURN RIGHT AND PROCEED STRAIGHT AND TURN RIGHT INTO BONAERO DRIVE, TURN RIGHT AND MAKE A U- TURN , DROP OFF AND LOAD AT SAFAIR FACTORY TURN RIGHT AT JMB HERTZOG PROCEED STRAIGHT AND JOIN TEMPEL HOF SOUTH AND TURN RIGHT INTO ALTLAS TURN RIGHT INTO DENEL AVIATION ,TURN RIGHT INTO ATLAS ROAD ,TURN LEFT INTO FINCH ROAD DROP OFF AND LOAD ,TURN RIGHT INTO REIER ROAD DROP OFF AND LOAD, PROCEED TO JOIN MERCURY STREET, TURN RIGHT INTO ATLAS DROP OFF AND LOAD AT IMPALA TEMPORARY ALLOCATED TAXI RANK RETURN BACK TO JOIN ATLAS ROAD,TURN RIGHT AND TURN LEFT INTO GREAT NORTH PROCEED STRAIGHT AND TURN LEFT TO JOIN POMONA ROAD PROCEED AND JOIN ALBATROS TURN RIGHT CIPRESS STREET AND TURN LEFT TO JOIN PARK STREET OR TURN RIGHT INTO GLADIATOR AND TURN LEFT TO JOIN PARK TURN RIGHT AT PRETORUIS STREET AND LEFT INTO KEMPTON PARK HOLDING AREA TEMPORARY ALLOCATED.
- 7.1.1.7. KEMPTON PARK HOLDING AREA TEMPORARY ALLOCATED TAXI RANK (Origin), JOHANNESBURG CORNER DE VILLIERS STREET AND CLAIM STREET TEMPORARY ALLOCATED TAXI RANK (Destination) -GPEMMKPTA1404A1(1001TJ1001TS10054656)FROM KEMPTON PARK HOLDING AREA TEMPORARY ALLOCATED TAXI RANK LOAD, TURN LEFT INTO PRETORIA ROAD, PROCEED AND TURN RIGHT CENTRAL AVENUE, PROCEED AND JOIN VOORTREKKER ROAD, PROCEED AND TURN RIGHT INTO R21, PROCEED STRAIGHT AND JOIN R24, PROCEED AND JOIN N12, PROCEED AND JOIN BROADWAY ROAD DROP OFF, PROCEED AND JOIN KITCHENER AVENUE DROP OFF, PROCEED AND JOIN BEZEDUINHOUT ROAD DROP OFF, PROCEED AND JOIN COMMISSIONER STREET DROP OFF, AND TURN RIGHT INTO TROYE STREET DROP OFF, PROCEED AND JOIN TWIST STREET DROP OFF, TURN RIGHT INTO NOORD STREET DROP OFF, TURN RIGHT INTO JOHANNESBURG CORNER DE VILLIERS STREET AND CLAIM STREET TEMPORARY ALLOCATED TAXI RANK DROP OFF AND LOAD.

RETURN: FROM JOHANNESBURG CORNER DE VILLIERS STREET AND CLAIM STREET TEMPORARY ALLOCATED TAXI RANK, PROCEED AND INTO CLAIM STREET AND TURN LEFT INTO MARKET STREET, RETURN BACK THE SAME ROUTE UNTIL R24, TURN LEFT INTO BARBARA ROAD, TURN BARBARA ZONE ROAD DROP OFF AND LOAD, PROCEED AND JOIN ANDRE GREYVENSTEIN STREET DROP OFF AND LOAD, TURN LEFT INTO YORK STREET DROP OFF AND LOAD PROCEED AND JOIN PRETORIA ROAD DROP OFF AND LOAD, TURN LEFT INTO KEMPTON PARK HOLDING AREA TEMPORARY ALLOCATED TAXI RANK.

- 7.1.1.8. KEMPTON PARK HOLDING AREA TEMPORARY ALLOCATED TAXI RANK (Origin), BOKSBURG DUNSWART TAXI RANK (Destination) - GPEMMKPTA1412A1(1001TJ1001TN00054655)FROM KEMPTON PARK HOLDING AREA TEMPORARY ALLOCATED TAXI RANK LOAD TURN RIGHT INTO PRETORIA ROAD TURN LEFT INTO PARK STREET, TURN RIGHT INTO GLADIATOR STREET/ CYPRESS/ LANGENHOVEN STREET TURN RIGHT INTO ALBATROS STREET DROP OFF AND LOAD ALONG THE ROUTE PROCEED STRAIGHT AND TURN AND RIGHT INTO GREAT NORTH TURN RIGHT INTO ATLAS ROAD DROP OFF AND LOAD PROCEED STRAIGHT AND TURN LEFT AND RIGHT INTO MAIN REEF ROAD INTO DUNSWART DROP OFF AND LOAD.
- 7.1.1.9. KEMPTON PARK HOLDING AREA TEMPORARY ALLOCATED TAXI RANK (Origin), BOKSBURG DUNSWART TAXI RANK (Destination) - GPEMMKPTA1412(1001TJ1001TN00054654)FROM KEMPTON PARK HOLDING AREA TEMPORARY ALLOCATED TAXI RANK LOAD TURN LEFT INTO PRETORIA ROAD TURN RIGHT INTO CENTRAL AVENUE TO JOIN VOORTREKKER ROAD, JOIN R21 PROCEED STRAIGHT TO JOIN RIETFONTEIN DROP OFF AND LOAD AT EAST RAND MALL PROCEED STRAIGHT AND DROP OFF ALONG THE ROAD TURN LEFT INTO CARSON STREET TO JOIN MAIN REEF ROAD INTO THE DUNSWART TAXI RANK, RETURN ON R21 TURN LEFT INTO GRIFFITHS STREET DROP OFF TURN RIGHT INTO PRETORIA ROAD DROP OFF PROCEED TO YORK STREET PROCEED STRAIGHT TO PRETORIA ROAD TURN LEFT INTO A HOLDING AREA.
- 7.1.1.1 KEMPTON PARK HOLDING AREA TEMPORARY ALLOCATED TAXI RANK (Origin), BRAKPAN TAXI RANK (Destination) GPEMMKPTA1413(1001TJ10010700054653)FROM KEMPTON PARK HOLDING AREA TEMPORARY ALLOCATED TAXI RANK LOAD TURN LEFT INTO PRETORIA ROAD ,TURN RIGHT INTO CENTRAL AVENUE JOIN VOORTREKKER STREET JOIN R21 PROCEED STRAIGHT TO JOIN N2 TURN LEFT INTO N12 PROCEED STRAIGHT TURN RIGHT INTO SNAKE ROAD,TURN LEFT INTO M46 ROAD PROCEED STRAIGHT DROP OFF AND LOAD ALONG THE ROUTE TURN LEFT INTO BRAKPAN ROAD PROCEED STRAIGHT TO STATION ROAD DROP OFF AND LOAD AT BRAKPAN TAXI RANK AND RETURN BACK SAME ROUTE.
- 7.1.1.1 KEMPTON PARK HOLDING AREA TEMPORARY ALLOCATED TAXI RANK (Origin), ALEXANDRA (WYNBERG)

CORNER 4TH STREET AND NORTH STREET (Destination) - GPEMMKPTA1414(1001TJ1001TT10054652)FROM KEMPTON PARK HOLDING AREA TEMPORARY ALLOCATED TAXI RANK LOAD TURN RIGHT INTO PRETORIA TURN RIGHT INTO PLEIN ST6REET TURN RIGHT INTO ZUURFONTEIN ROAD LEFT INTO PARKLAND ROAD LEFT INTO MODDERFONTEIN PROCEED STRAIGHTDROP OFF AND LOAD RIGHT INTO WORDS WORTH PROCEED TO MAIN ROAD PROCEED STRAIGHT INTO CUNNING ROAD DROP OFF AND LOAD PROCEDE STRAIGHT TURN LEFT INTO WYNBERG/ LONDON ROAD PROCEED STRAIGHT TO ARKWRIGHT TURN RIGHT INTO 3RD STREET TURN L EFT DROP OFF AND LOAD AND TURN RIGHT INTO 4TH STREET PROCEED TO ALEXANDRA (WYNBERG) CORNER 4TH STREET AND NORTH STREET.

ALTERNATIVE ROUTE:

FROM CUNNING ROAD PROCEED STRAIGHT TO 13TH AVENUE DROP OFFR AND LOAD TURN LEFT INTO ROOSEVELDT DROP OFF ALONG THE ROUTE, TURN RIGHT INTO 1ST AVENUE TURN LEFT INTO 2ND STREET TURN LEFT AND TURN RIGHT INTO 4TH STREET AT THE TAXI RANK DROP OFF AND LOAD RETURN SAME ROUTE.

- 7.1.1.1 TEMBISA HOSPITAL TAXI RANK(MAIN LINE) (Origin), CROYDON TAXI RANK (Destination) -GPEMMKPTA1418(1001SE1001TQ00054676)FROM TEMBISA HOSPITAL LOAD TURN RIGHT INTO SAMORA MARCHEL TURN RIGHT INTO REVEREND NAMANI (3 OPTIONS) MAINLINE, STRAIGHT LINE & RABASOTHO LINE TURN LEFT, OR RIGHT OR STRAIGHT INTO ANDREW MAPHETHO DRIVE PROCEED AND JOIN ZUURFONTEIN ROAD TO JOIN ISANDO ROAD TURN RIGHT INTO BRABAZON INTO CROYDON TAXI RANK DDROP OFF AND LOAD AND RETURN SAME ROUTE TO TEMBISA HOSPITAL TAXI RANK.
- 7.1.1.1 TEMBISA HOSPITAL TAXI RANK(MAIN LINE) (Origin), SPARTAN INDUSTRIAL AREA CORNER FITTER AND GREEN ROAD (Destination) - GPEMMKPTA1408(1001SE1001TL00054672)FROM TEMBISA HOSPITAL LOAD TURN RIGHT INTO SAMORA MARCHEL TURN RIGHT INTO REVEREND NAMANI (3 OPTIONS) MAINLINE, STRAGHT LINE & RABASOTHO LINE TURN LEFT AND RIGHT INTO ANDREW MAPHETHO DRIVE PROCEED AND JOIN ZUURFONTEIN ROAD TURN RIGHT INTO PLEIN STREET DROP OF AND LOAD TURN LEFT INTO LOVATO STREET TURN RIGHT INTO FOREMAN DROP OFF AND LOAD TURN LEFT INTO VUURSLAG STREET DROP OFF AND LOAD BACK INTO FOREMAN PROCEED UNTIL JOIN PLEIN ROAD DROP OFF AND LOAD TURN RIGHT INTO CHESTNUT STREET DROP OFF AND LOAD OR PROCEED TO NEWTON STREET DROP OFF AND LOAD OR TURN INTO KELVIN ROAD DROP OFF AND LOADS TO JOIN CORNER FITTER ROAD AND CHESTNUT DROP OFF AND LOAD.
- 7.1.1.1 KEMPTON PARK MAIN TAXI RANK (Origin), MIDRAND MAIN TAXI RANK (Destination) -GPEMMKPTA1411(1001N71001KO10054671)FROM KEMPTON PARK MAIN TAXI RANK LOAWD TURN RIGHT INTO KRAAYENBRINK TURN LEFT INTO PRETORIA OLD TURN LEFT INTO C.R.SWART PROCEED STRAIGHT IN TO ZUURFONTEIN TURN LEFT INTO ALLANDALE ROAD TURN RIGHT INTO R101 TURN LEFT INTO SUTTIE ROAD PROCEED STRAGHT TO JOIN JAMES STREET TURN RIGHT INTO OLD PRETORIA ROAD DROP OFF AND LOAQD PROCEED STRAIGHT AND TURN RIGHT INTO SOUTH STREET AND TURN LEFT INTO MARKET STREET TO MIDRAND TAXI RANK RETURN BACK SAME ROUTE.
- 7.1.1.1 KEMPTON PARK MAIN TAXI RANK (Origin), TEMBISA HOSPITAL TAXI RANK(MAIN LINE) (Destination) GPEMMKPTA1402(1001N71001SE00054670)FROM KEMPTON PARK MAIN TAXI RANK LOAD, TURN LEFT INTO PRETORIA ROAD PROCEED AND TURN LEFT INTO C.R SWART, PROCEED STRAIGHT AND JOIN ZUURFONTEIN ROAD ALONG THE ROUTE DROP OFF AND LOAD, PROCEED STRAIGHT AND JOIN ANDREW MAPHETHU DRIVE DROP OFF AND LOAD, PROCEED ON ANDREW MAPHETHU ALONG THE ROUTE PASS THE FOLLOWING PLACES: MTHAMBEKA, SANGWENI, THITENG, LEKANENG, MPHO, ISIVANA, ISIZIBA, ENDULWENI ALONG THE ROUTE DROP OFF AND LOAD, PROCEED AND TURN RIGHT INTO HLAHLANDLELA STREET DROP OFF PROCEED AND TURN RIGHT INTO SAM MOLELE STREET DROP OFF. PROCEED AND TURN RIGHT INTO BRIAN MAZIBUKO DRIVE DROP OFF, PROCEED STRAIGHT UNTIL T-JUNCTION TURN RIGHT INTO REV RTJ NAMANE DRIVE DROP OFF AND LOAD, PROCEED TURN LEFT INTO RUTH FIRST STREET DROP OFF AND LOAD, PROCEED TURN RIGHT INTO ZEPH MOTHOPENG STREET DROP OFF AND LOAD, PROCEED AND JOIN GRIFFITHS MXENGE STREET DROP OFF AND LOAD, PROCEED AND TURN RIGHT INTO FLINT MAZIBUKO STREET DROP OFF AND LOAD, PROCEED INTO TEMBISA HOSPITAL TAXI RANK AT CORNER FLINT MAZIBUKO STREET AND SAMORA MACHEL STREET DROP OFF AND LOAD. IN RETURN: FROM TEMBISA HOSPITAL TAXI RANK AT CORNER FLINT MAZIBUKO AND SAMORA MACHEL STREET, TURN RIGHT INTO REV RTJ NAMANE AND RETURN BACK THE SAME ROUTE TO KEMPTON PARK MAIN TAXI RANK.
- 7.1.1.1 KEMPTON PARK MAIN TAXI RANK (Origin), RABIE RIDGE TAXI RANK (Destination) -GPEMMKPTA1401(1001N71001TI00054669)FROM KEMPTON PARK MAIN TAXI RANK LOAD, TURN LEFT INTO PRETORIA ROAD PROCEED AND TURN LEFT INTO C.R SWART, PROCEED STRAIGHT AND JOIN ZUURFONTEIN ROAD ALONG THE ROUTE DROP OFF AND LOAD, PROCEED STRAIGHT AND TURN LEFT INTO MODDERFONTEIN ROAD DROP OFF, PROCEED AND TURN RIGHT INTO RIETDUIKER ROAD DROP OFF, TURN LEFT KRAAI STREET DROP OFF, TURN LEFT INTO RABIE RIDGE TAXI RANK, DROP OFF AND LOAD RETURN BACK THE SAME ROUTE TO KEMPTON PARK MAIN TAXI RANK.
- 7.1.1.1 KEMPTON PARK HOLDING AREA TEMPORARY ALLOCATED TAXI RANK (Origin), DAVEYTON SQUARE TAXI

RANK (Destination) - GPEMMKPTA1416(1001TJ1001TP00054651)FROM KEMPTON PARK HOLDING AREA TEMPORARY ALLOCATED TAXI RANK LOAD TURN RIGHT INTO PRETORIA ROAD TURN LEFT INTO PARKS ROAD (3 OPTIONS) GLADIATOR, CYPRESS AND LANGENHOVEN TURN RIGHT INTO ALBATROS PROCEED STRAIGHT INTO POMONA ROAD PROCEED TO 3RD AVENUE PROCEED STRAIGHT INTO ELM ROAD PROCEED STRAIGHT INTO BIRCH ROAD TURN LEFT INTO ZESFONTEIN ROAD TURN RIGHT INTO GELDENHUIS ROAD TURN RIGHT INTO KERK STREET TURN LEFT INTO LURIE STREET PROCEED STRAIGHT TO JOIN TURTON PROCEED STRAIGHT TO ESSELEN TURN RIGHT INTO EMBUSWENI TO JOIN DAVEYTON SQUARE TAXI RANK DROP OFF AND LOAD, AND RETURN BACK SAME ROUTE TO ISANDO/CROWN CORK TAXI RANK AT FOUNDARY ROAD.

- 7.1.1.1 KEMPTON PARK HOLDING AREA TEMPORARY ALLOCATED TAXI RANK (Origin), POMONA CORNER HIGH STREET AND THOMAS STREET TEMPORARY ALLOCATED TAXI RANK (Destination) -GPEMMKPTA1410(1001TJ1001TR00054650)FROM KEMPTON PARK HOLDING TEMPORARY ALLOCATED TAXI RANK LOAD TURN RIGHT INTO PRETORIA ROAD TURN LEFT INTO PARK STREET TURN RUGHT LANGENHOVEN STREET TURN LEFT INTO ALBATROS PROCEED STRAIGHT TO POMONA ROAD DROP OFF AND LOAD PROCEED STRAIGHT TO 3RD AVENUE PROCEED STRAIGHT TO ELM ROAD TURN RIGHT INTO GLEN GORIE STREET PROCEED TO BENONI TURN RIGHT INTO QUEENSBERY STREET DROP OFF AND LOAD, PROCEED AND TURN LEFT AT THOMAS DROP OFF AND LOAD TURN RIGHT OR LEFT INTO HIGH ROAD DROP OFF AND LOAD PROCEED ON LEFT ON HIGH ROAD TURN RIGHT INTO GREAT NORTH TURN LEFT INTO POMONA ROAD TO JOIN ALBATROS TURN RIGHT CIPRESS STREET AND TURN LEFT TO JOIN PARK STREET OR TURN RIGHT INTO GLADIATOR AND TURN LEFT TO JOIN PARK TURN RIGHT AT PRETORUIS STREET AND LEFT INTO KEMPTON PARK HOLDING AREA.
- 7.1.1.1 TEMBISA HOSPITAL TAXI RANK(MAIN LINE) (Origin), ISANDO CROWN CORK TAXI RANK (Destination) -GPEMMKPTA1409(1001SE1001TM00054675)FROM TEMBISA HOSPITAL LOAD TURN RIGHT INTO SAMORA MARCHEL TURN RIGHT INTO REVEREND NAMANI (3 OPTIONS) MAINLINE, STRAIGHT LINE & RABASOTHO LINE TURN LEFT, OR RIGHT OR STRAIGHT INTO ANDREW MAPHETHO DRIVE PROCEED AND JOIN ZUURFONTEIN ROAD TO JOIN ISANDO ROAD TURN LEFT INTO BREWERY STREET TURN RIGHT INTO MONTEER STREET DROP OFF AND LOAD TURN RIGHT INTO FONDARY ROAD DROP OFF AND LOAD TO CROWNCORK ISANDO TAXI RANK AND RETURN BACK SAME ROUTE.
- 7.1.1.2 TEMBISA HOSPITAL TAXI RANK(MAIN LINE) (Origin), CROYDON TAXI RANK (Destination) -GPEMMKPTA1418A1(1001SE1001TQ00054674)FROM TEMBISA HOSPITAL LOAD TURN RIGHT INTO SAMORA MARCHEL TURN RIGHT INTO REVEREND NAMANI (3 OPTIONS) MAINLINE, STRAGHT LINE & RABASOTHO LINE TURN LEFT,OR TURN RIGHT OR PROCEED STRAIGHT INTO ANDREW MAPHETHO DRIVE PROCEED AND JOIN ZUURFONTEIN ROAD TO JOIN ISANDO ROAD TURN RIGHT INTO SERENA STREET DROP OFF AND LOAD ALONG THE ROUTE,TURN RIGHT INTO JACOB LOOTS PROCEED STRAIGHT INTO MAJOR MILLER, MAKE A U-TURN RETURN SAME ROUTE TILL TURN RIGHT INTO ISANDO ROAD TURN RIGHT INTO BRABAZON TO JOIN CROYDON TAXI RANK DROP OFF AND LOAD AND RETURN BACK SAME ROUTE TO TEMBISA HOSPITAL TAXI RANK.
- 7.1.1.2 TEMBISA HOSPITAL TAXI RANK(MAIN LINE) (Origin), ELANDSFONTEIN TEMPORARY ALLOCATED TAXI RANK (Destination) - GPEMMKPTA1415(1001SE1001TO00054673)FROM TEMBISA HOSPITAL LOAD TURN RIGHT INTO SAMORA MARCHEL TURN RIGHT INTO REVEREND NAMANI (3 OPTIONS) MAINLINE, STRAGHT LINE & RABASOTHO LINE TURN LEFT, OR RIGHT OR STRAIGHT INTO ANDREW MAPHETHO DRIVE PROCEED AND JOIN ZUURFONTEIN ROAD TO JOIN ISANDO ROAD PROCEED STRAIGHT DROP OFF AND LOAD TURN LEFT INTO DIESEL STREET TURN RIGHT INTO HATTINGH STREET PROCEED STRAIGHT INTO PROCEED STRAIGHT INTO CORNER KRAFT AND AMBER STREET ALONG THE ROUTE DROP OFF AND LOAD AND RETURN SAME ROUTE.

 1) AOGPGP0119487 2) MPUMELELO MNYANDU 641214068608) A36 LEITON CENTRE LONG STREET, KEMPTON PARK, KEMPTON PARK, 1619 KEMPTON PARK TAXI ASSOCIATION

 4) LGPGP0111801
 Transfer of OL
 5) 1 x 14 (Seating)

 6)
 Gazette Number:
 EKU - Trans 03 (03 Jul 2016)

7.1.) Proposed List of Routes

7.1.1.) Minibus taxi-type service

7.1.1.1. KEMPTON PARK HOLDING AREA TEMPORARY ALLOCATED TAXI RANK (Origin), IMPALA TEMPORARY ALLOCATED TAXI RANK (Destination) - GPEMMKPTA1405(1001TJ1001TK00054657)FROM KEMPTON PARK HOLDING AREA TEMPORARY ALLOCATED TAXI RANK LOAD, TURN LEFT INTO PRETORIA ROAD, PROCEED AND TURN RIGHT CENTRAL AVENUE, PROCEED AND JOIN VOORTREKKER ROAD, PROCEED AND TURN LEFT TO JOIN R21, PROCEED STRAIGHT AND TURN LEFT AND TURN RIGHT INTO ATLAS ROAD DROP OFF AND LOAD,TURN RIGHT AND PROCEED STRAIGHT AND TURN RIGHT INTO BONAERO DRIVE, TURN RIGHT AND MAKE A U- TURN , DROP OFF AND LOAD AT SAFAIR FACTORY TURN RIGHT AT JMB HERTZOG PROCEED STRAIGHT AND JOIN TEMPEL HOF SOUTH AND TURN RIGHT INTO ALTLAS TURN RIGHT INTO DENEL AVIATION

,TURN RIGHT INTO ATLAS ROAD, TURN LEFT INTO FINCH ROAD DROP OFF AND LOAD, TURN RIGHT INTO REIER ROAD DROP OFF AND LOAD, PROCEED TO JOIN MERCURY STREET, TURN RIGHT INTO ATLAS DROP OFF AND LOAD AT IMPALA TEMPORARY ALLOCATED TAXI RANK RETURN BACK TO JOIN ATLAS ROAD,TURN RIGHT AND TURN LEFT INTO GREAT NORTH PROCEED STRAIGHT ANRD TURN LEFT TO JOIN POMONA ROAD PROCEED AND JOIN ALBATROS TURN RIGHT CIPRESS STREET AND TURN LEFT TO JOIN PARK STREET OR TURN RIGHT INTO GLADIATOR AND TURN LEFT TO JOIN PARK TURN RIGHT AT PRETORUIS STREET AND LEFT INTO KEMPTON PARK HOLDING AREA TEMPORARY ALLOCATED.

7.1.1.2. ISANDO CROWN CORK TAXI RANK (Origin), KEMPTON PARK HOLDING AREA TEMPORARY ALLOCATED TAXI RANK (Destination) - GPEMMKPTA1417(1001TM1001TJ00054658)FROM KEMPTON PARK HOLDING AREA TEMPORARY ALLOCATED TAXI RANK LOAD, TURN LEFT INTO PRETORIA ROAD, PROCEED AND TURN RIGHT CENTRAL AVENUE, PROCEED AND JOIN VOORTREKKER ROAD, PROCEED AND TURN RIGHT INTO R21, PROCEED STRAIGHT AND JOIN R24, PROCEED AND JOIN N12, PROCEED AND JOIN BROADWAY ROAD DROP OFF, PROCEED AND JOIN KITCHENER AVENUE DROP OFF, PROCEED AND JOIN BEZEDUINHOUT ROAD DROP OFF, PROCEED AND JOIN COMMISSIONER STREET DROP OFF, AND TURN RIGHT INTO TROYE STREET DROP OFF, PROCEED AND JOIN TWIST STREET DROP OFF, TURN RIGHT INTO NOORD STREET DROP OFF, TURN RIGHT INTO JOHANNESBURG CORNER DE VILLIERS STREET AND CLAIM STREET TEMPORARY ALLOCATED TAXI RANK DROP OFF AND LOAD.

RETURN: FROM JOHANNESBURG CORNER DE VILLIERS STREET AND CLAIM STREET TEMPORARY ALLOCATED TAXI RANK, PROCEED AND INTO CLAIM STREET AND TURN LEFT INTO MARKET STREET,

RETURN BACK THE SAME ROUTE UNTIL R24, TURN LEFT INTO BARBARA ROAD, TURN BARBARA ZONE ROAD DROP OFF AND LOAD, PROCEED AND JOIN ANDRE GREYVENSTEIN STREET DROP OFF AND LOAD, TURN LEFT INTO YORK STREET DROP OFF AND LOAD PROCEED AND JOIN PRETORIA ROAD DROP OFF AND LOAD, TURN LEFT INTO KEMPTON PARK HOLDING AREA TEMPORARY ALLOCATED TAXI RANK.

7.1.1.3. KEMPTON PARK HOLDING AREA TEMPORARY ALLOCATED TAXI RANK (Origin), JOHANNESBURG CORNER DE VILLIERS STREET AND CLAIM STREET TEMPORARY ALLOCATED TAXI RANK (Destination) - GPEMMKPTA1404(1001TJ1001TS10054659)FROM KEMPTON PARK HOLDING AREA TEMPORARY ALLOCATED TAXI RANK LOAD, TURN LEFT INTO PRETORIA ROAD, PROCEED AND TURN RIGHT CENTRAL ROAD, PROCEED AND JOIN VOORTREKKER ROAD, PROCEED AND TURN RIGHT INTO R21, PROCEED STRAIGHT AND JOIN R24, PROCEED AND JOIN N12, PROCEED AND JOIN BROADWAY ROAD DROP OFF, PROCEED AND JOIN KITCHENER AVENUE DROP OFF, PROCEED AND JOIN BEZEDUINHOUT ROAD DROP OFF, PROCEED AND JOIN KITCHENER AVENUE DROP OFF, PROCEED AND JOIN BEZEDUINHOUT ROAD DROP OFF, PROCEED AND JOIN TWIST STREET DROP OFF, TURN RIGHT INTO NOORD STREET DROP OFF, TURN RIGHT INTO JOHANNESBURG CORNER DE VILLIERS STREET AND CLAIM STREET TEMPORARY ALLOCATED TAXI RANK DROP OFF AND LOAD.

IN RETURN: FROM JOHANNESBURG CORNER DE VILLIERS STREET AND CLAIM STREET TEMPORARY ALLOCATED TAXI RANK, PROCEED AND INTO CLAIM STREET AND TURN LEFT INTO MARKET STREET, RETURN BACK THE SAME ROUTE TO KEMPTON PARK HOLDING AREA TEMPORARY ALLOCATED TAXI RANK.

7.1.1.4. KEMPTON PARK MAIN TAXI RANK (Origin), TEMBISA HOSPITAL TAXI RANK(MAIN LINE) (Destination) -GPEMMKPTA1402A1(1001N71001SE00054660)FROM KEMPTON PARK MAIN TAXI RANK LOAD, INTO KRAAYENBRINK STREET, TURN LEFT INTO PRETORIA ROAD, PROCEED ALONG THE ROUTE DROP OFF AND LOAD, PROCEED STRAIGHT AND TURN LEFT INTO TEMBISA NEW ROAD ALONG THE ROUTE DROP OFF AND LOAD, PROCEED AND JOIN RUTH FIRST DROP OFF AND LOAD, TURN RIGHT INTO ZEPH MOTHOPENG ALONG THE ROUTE DROP OFF AND LOAD, PROCEED AND JOIN GRIFFITHS MXENGE STREET DROP OFF AND LOAD, PROCEED AND JOIN GRIFFITHS MXENGE STREET DROP OFF AND LOAD, PROCEED AND TURN RIGHT INTO FLINT MAZIBUKO STREET DROP OFF AND LOAD, PROCEED INTO TEMBISA HOSPITAL TAXI RANK AT CORNER FLINT MAZIBUKO STREET DROP OFF AND LOAD.

RETURN ROUTE : FROM TEMBISA HOSPITAL TAXI RANK AT CORNER FLINT MAZIBUKO AND SAMORA MACHEL STREET, JOIN SAMORA MACHEL, TURN RIGHT INTO REV RTJ NAMANE STREET ALONG THE ROUTE DROP OFF AND LOAD, RETURN BACK THE SAME ROUTE TO KEMPTON PARK MAIN TAXI RANK.

- 7.1.1.5. KEMPTON PARK MAIN TAXI RANK (Origin), RABIE RIDGE TAXI RANK (Destination) -GPEMMKPTA1401(1001N71001TI00054669)FROM KEMPTON PARK MAIN TAXI RANK LOAD, TURN LEFT INTO PRETORIA ROAD PROCEED AND TURN LEFT INTO C.R SWART, PROCEED STRAIGHT AND JOIN ZUURFONTEIN ROAD ALONG THE ROUTE DROP OFF AND LOAD, PROCEED STRAIGHT AND TURN LEFT INTO MODDERFONTEIN ROAD DROP OFF, PROCEED AND TURN RIGHT INTO RIETDUIKER ROAD DROP OFF, TURN LEFT KRAAI STREET DROP OFF, TURN LEFT INTO RABIE RIDGE TAXI RANK, DROP OFF AND LOAD RETURN BACK THE SAME ROUTE TO KEMPTON PARK MAIN TAXI RANK.
- 7.1.1.6. KEMPTON PARK MAIN TAXI RANK (Origin), TEMBISA HOSPITAL TAXI RANK(MAIN LINE) (Destination) -GPEMMKPTA1402(1001N71001SE00054670)FROM KEMPTON PARK MAIN TAXI RANK LOAD, TURN LEFT INTO PRETORIA ROAD PROCEED AND TURN LEFT INTO C.R SWART, PROCEED STRAIGHT AND JOIN ZUURFONTEIN ROAD ALONG THE ROUTE DROP OFF AND LOAD, PROCEED STRAIGHT AND JOIN ANDREW MAPHETHU DRIVE DROP OFF AND LOAD, PROCEED ON ANDREW MAPHETHU ALONG THE ROUTE PASS THE FOLLOWING

PLACES: MTHAMBEKA, SANGWENI, THITENG, LEKANENG, MPHO, ISIVANA, ISIZIBA, ENDULWENI ALONG THE ROUTE DROP OFF AND LOAD, PROCEED AND TURN RIGHT INTO HLAHLANDLELA STREET DROP OFF, PROCEED AND TURN RIGHT INTO SAM MOLELE STREET DROP OFF, PROCEED AND TURN RIGHT INTO BRIAN MAZIBUKO DRIVE DROP OFF, PROCEED STRAIGHT UNTIL T-JUNCTION TURN RIGHT INTO REV RTJ NAMANE DRIVE DROP OFF AND LOAD, PROCEED TURN LEFT INTO RUTH FIRST STREET DROP OFF AND LOAD, PROCEED TURN RIGHT INTO ZEPH MOTHOPENG STREET DROP OFF AND LOAD, PROCEED AND JOIN GRIFFITHS MXENGE STREET DROP OFF AND LOAD, PROCEED AND TURN RIGHT INTO FLINT MAZIBUKO STREET DROP OFF AND LOAD, PROCEED INTO TEMBISA HOSPITAL TAXI RANK AT CORNER FLINT MAZIBUKO STREET AND SAMORA MACHEL STREET DROP OFF AND LOAD. IN RETURN: FROM TEMBISA HOSPITAL TAXI RANK AT CORNER FLINT MAZIBUKO AND SAMORA MACHEL STREET, TURN RIGHT INTO REV RTJ NAMANE AND RETURN BACK THE SAME ROUTE TO KEMPTON PARK MAIN TAXI RANK.

- 7.1.1.7. KEMPTON PARK MAIN TAXI RANK (Origin), MIDRAND MAIN TAXI RANK (Destination) -GPEMMKPTA1411(1001N71001KO10054671)FROM KEMPTON PARK MAIN TAXI RANK LOAWD TURN RIGHT INTO KRAAYENBRINK TURN LEFT INTO PRETORIA OLD TURN LEFT INTO C.R.SWART PROCEED STRAIGHT IN TO ZUURFONTEIN TURN LEFT INTO ALLANDALE ROAD TURN RIGHT INTO R101 TURN LEFT INTO SUTTIE ROAD PROCEED STRAGHT TO JOIN JAMES STREET TURN RIGHT INTO OLD PRETORIA ROAD DROP OFF AND LOAQD PROCEED STRAIGHT AND TURN RIGHT INTO SOUTH STREET AND TURN LEFT INTO MARKET STREET TO MIDRAND TAXI RANK RETURN BACK SAME ROUTE.
- 7.1.1.8. TEMBISA HOSPITAL TAXI RANK(MAIN LINE) (Origin), SPARTAN INDUSTRIAL AREA CORNER FITTER AND GREEN ROAD (Destination) - GPEMMKPTA1408(1001SE1001TL00054672)FROM TEMBISA HOSPITAL LOAD TURN RIGHT INTO SAMORA MARCHEL TURN RIGHT INTO REVEREND NAMANI (3 OPTIONS) MAINLINE, STRAGHT LINE & RABASOTHO LINE TURN LEFT AND RIGHT INTO ANDREW MAPHETHO DRIVE PROCEED AND JOIN ZUURFONTEIN ROAD TURN RIGHT INTO PLEIN STREET DROP OF AND LOAD TURN LEFT INTO LOVATO STREET TURN RIGHT INTO FOREMAN DROP OFF AND LOAD TURN LEFT INTO VUURSLAG STREET DROP OFF AND LOAD BACK INTO FOREMAN PROCEED UNTIL JOIN PLEIN ROAD DROP OFF AND LOAD TURN RIGHT INTO CHESTNUT STREET DROP OFF AND LOAD OR PROCEED TO NEWTON STREET DROP OFF AND LOAD OR TURN INTO KELVIN ROAD DROP OFF AND LOADS TO JOIN CORNER FITTER ROAD AND CHESTNUT DROP OFF AND LOAD.
- 7.1.1.9. TEMBISA HOSPITAL TAXI RANK(MAIN LINE) (Origin), ELANDSFONTEIN TEMPORARY ALLOCATED TAXI RANK (Destination) - GPEMMKPTA1415(1001SE1001TO00054673)FROM TEMBISA HOSPITAL LOAD TURN RIGHT INTO SAMORA MARCHEL TURN RIGHT INTO REVEREND NAMANI (3 OPTIONS) MAINLINE, STRAGHT LINE & RABASOTHO LINE TURN LEFT, OR RIGHT OR STRAIGHT INTO ANDREW MAPHETHO DRIVE PROCEED AND JOIN ZUURFONTEIN ROAD TO JOIN ISANDO ROAD PROCEED STRAIGHT DROP OFF AND LOAD TURN LEFT INTO DIESEL STREET TURN RIGHT INTO HATTINGH STREET PROCEED STRAIGHT INTO PROCEED STRAIGHT INTO CORNER KRAFT AND AMBER STREET ALONG THE ROUTE DROP OFF AND LOAD AND RETURN SAME ROUTE.
- 7.1.1.1 TEMBISA HOSPITAL TAXI RANK(MAIN LINE) (Origin), CROYDON TAXI RANK (Destination) -GPEMMKPTA1418A1(1001SE1001TQ00054674)FROM TEMBISA HOSPITAL LOAD TURN RIGHT INTO SAMORA MARCHEL TURN RIGHT INTO REVEREND NAMANI (3 OPTIONS) MAINLINE, STRAGHT LINE & RABASOTHO LINE TURN LEFT,OR TURN RIGHT OR PROCEED STRAIGHT INTO ANDREW MAPHETHO DRIVE PROCEED AND JOIN ZUURFONTEIN ROAD TO JOIN ISANDO ROAD TURN RIGHT INTO SERENA STREET DROP OFF AND LOAD ALONG THE ROUTE,TURN RIGHT INTO JACOB LOOTS PROCEED STRAIGHT INTO MAJOR MILLER, MAKE A U-TURN RETURN SAME ROUTE TILL TURN RIGHT INTO ISANDO ROAD TURN RIGHT INTO BRABAZON TO JOIN CROYDON TAXI RANK DROP OFF AND LOAD AND RETURN BACK SAME ROUTE TO TEMBISA HOSPITAL TAXI RANK.
- 7.1.1.1 TEMBISA HOSPITAL TAXI RANK(MAIN LINE) (Origin), ISANDO CROWN CORK TAXI RANK (Destination) -GPEMMKPTA1409(1001SE1001TM00054675)FROM TEMBISA HOSPITAL LOAD TURN RIGHT INTO SAMORA MARCHEL TURN RIGHT INTO REVEREND NAMANI (3 OPTIONS) MAINLINE, STRAIGHT LINE & RABASOTHO LINE TURN LEFT, OR RIGHT OR STRAIGHT INTO ANDREW MAPHETHO DRIVE PROCEED AND JOIN ZUURFONTEIN ROAD TO JOIN ISANDO ROAD TURN LEFT INTO BREWERY STREET TURN RIGHT INTO MONTEER STREET DROP OFF AND LOAD TURN RIGHT INTO FONDARY ROAD DROP OFF AND LOAD TO CROWNCORK ISANDO TAXI RANK AND RETURN BACK SAME ROUTE.
- 7.1.1.1 TEMBISA HOSPITAL TAXI RANK(MAIN LINE) (Origin), CROYDON TAXI RANK (Destination) -GPEMMKPTA1418(1001SE1001TQ00054676)FROM TEMBISA HOSPITAL LOAD TURN RIGHT INTO SAMORA MARCHEL TURN RIGHT INTO REVEREND NAMANI (3 OPTIONS) MAINLINE, STRAIGHT LINE & RABASOTHO LINE TURN LEFT, OR RIGHT OR STRAIGHT INTO ANDREW MAPHETHO DRIVE PROCEED AND JOIN ZUURFONTEIN ROAD TO JOIN ISANDO ROAD TURN RIGHT INTO BRABAZON INTO CROYDON TAXI RANK DDROP OFF AND LOAD AND RETURN SAME ROUTE TO TEMBISA HOSPITAL TAXI RANK.
- 7.1.1.1 KEMPTON PARK HOLDING AREA TEMPORARY ALLOCATED TAXI RANK (Origin), GERMISTON MAIN TAXI RANK (Destination) GPEMMKPTA1407(1001TJ1001MM00054677)kempKEMPTON PARK HOLDING AREA TEMPORARY ALLOCATED TAXI RANK LOAD TURN RIGHT INTO PRETOTRIA ROAD PROCEED STRAIGHT TO JOIN YORK

STREET PROCEED STRAIGHT TO JET PARK ROAD DROP OFF AND LOAD ALONG THE ROUTE TURN RIGHT INTO NORTH REEF, TURN LEFT INTO KRAFT STREET PROCEED STRAIGHT TURN LEFT TO ACACIA STREET PROCEED STRAIGHT TO HOMESTEAD STREET TURN RIGHT INTO MAIN REEF ROAD DROP OFF AND LOAD ALONG THE ROUTE TURN LEFT INTO STANLEY STREET DROP OFF AND LOAD ALONG THE ROUTE TURN RIGHT INTO KESWICK ROAD PROCEED STRAIGHT TO JOIN VICTORIA ROAD TURN LEFT INTO JACK STREET PROCEED STRAIGHT TO PARK, TURN RIGHT INTO RAILWAY STREET TURN LEFT INTO PLANTATION ROAD TURN RIGHT INTO THE GERMISTON MAIN TAXI RANK.

- 7.1.1.1 KEMPTON PARK MAIN TAXI RANK (Origin), PHOMOLONG TAXI RANK (Destination) -GPEMMKPTA1406(1001N71001MS00054678)KEMPTON PARK MAIN TAXI RANK LOAD TURN LEFT INTO PRETORIA ROAD PROCEED STRAIGHT AND TURN RIGHT INTO C.R. SWART DRIVE, TO JOIN ZUURFONTEIN ROAD ALONG THE ROUTE DROP OFF AND LOAD PROCEED STRAIGHT TO ANDREW MAPHETO ALONG THE ROUTE DROP OFF AND LOAD ,TURN LEFT INTO S.M. SONGO ROAD DROP OFF AND LOAD ALONG THE ROUTE , TURN LEFT INTO MADUNA DRIVE , TURN RIGHT INTO EDWARD AVENUE TURN LEFT TO PHOMOLONG TAXI RANK RETURN BACK TURN RIGHT INOT EDWARD ROAD TURN RIGHT INTO MADUNA, TURN LEFT INTO S.M.SONGO ,TURN RIGHT INTO ANDREW MAPHETHO TO KEMPTON PARK MAIN TAXI RANK.
- 7.1.1.1 KEMPTON PARK HOLDING AREA TEMPORARY ALLOCATED TAXI RANK (Origin), JOHANNESBURG CORNER DE VILLIERS STREET AND CLAIM STREET TEMPORARY ALLOCATED TAXI RANK (Destination) -GPEMMKPTA1404A1(1001TJ1001TS10054656)FROM KEMPTON PARK HOLDING AREA TEMPORARY ALLOCATED TAXI RANK LOAD, TURN LEFT INTO PRETORIA ROAD, PROCEED AND TURN RIGHT CENTRAL AVENUE, PROCEED AND JOIN VOORTREKKER ROAD, PROCEED AND TURN RIGHT INTO R21, PROCEED STRAIGHT AND JOIN R24, PROCEED AND JOIN N12, PROCEED AND JOIN BROADWAY ROAD DROP OFF, PROCEED AND JOIN KITCHENER AVENUE DROP OFF, PROCEED AND JOIN BEZEDUINHOUT ROAD DROP OFF, PROCEED AND JOIN COMMISSIONER STREET DROP OFF, AND TURN RIGHT INTO TROYE STREET DROP OFF, PROCEED AND JOIN TWIST STREET DROP OFF, TURN RIGHT INTO NOORD STREET DROP OFF, TURN RIGHT INTO JOHANNESBURG CORNER DE VILLIERS STREET AND CLAIM STREET TEMPORARY ALLOCATED TAXI RANK DROP OFF AND LOAD.

RETURN: FROM JOHANNESBURG CORNER DE VILLIERS STREET AND CLAIM STREET TEMPORARY ALLOCATED TAXI RANK, PROCEED AND INTO CLAIM STREET AND TURN LEFT INTO MARKET STREET, RETURN BACK THE SAME ROUTE UNTIL R24, TURN LEFT INTO BARBARA ROAD, TURN BARBARA ZONE ROAD DROP OFF AND LOAD, PROCEED AND JOIN ANDRE GREYVENSTEIN STREET DROP OFF AND LOAD, TURN LEFT INTO YORK STREET DROP OFF AND LOAD PROCEED AND JOIN PRETORIA ROAD DROP OFF AND LOAD, TURN LEFT INTO KEMPTON PARK HOLDING AREA TEMPORARY ALLOCATED TAXI RANK.

- 7.1.1.1 KEMPTON PARK HOLDING AREA TEMPORARY ALLOCATED TAXI RANK (Origin), BOKSBURG DUNSWART TAXI RANK (Destination) - GPEMMKPTA1412A1(1001TJ1001TN00054655)FROM KEMPTON PARK HOLDING AREA TEMPORARY ALLOCATED TAXI RANK LOAD TURN RIGHT INTO PRETORIA ROAD TURN LEFT INTO PARK STREET, TURN RIGHT INTO GLADIATOR STREET/ CYPRESS/ LANGENHOVEN STREET TURN RIGHT INTO ALBATROS STREET DROP OFF AND LOAD ALONG THE ROUTE PROCEED STRAIGHT AND TURN AND RIGHT INTO GREAT NORTH TURN RIGHT INTO ATLAS ROAD DROP OFF AND LOAD PROCEED STRAIGHT AND TURN LEFT AND RIGHT INTO MAIN REEF ROAD INTO DUNSWART DROP OFF AND LOAD.
- 7.1.1.1 KEMPTON PARK HOLDING AREA TEMPORARY ALLOCATED TAXI RANK (Origin), BOKSBURG DUNSWART TAXI RANK (Destination) - GPEMMKPTA1412(1001TJ1001TN00054654)FROM KEMPTON PARK HOLDING AREA TEMPORARY ALLOCATED TAXI RANK LOAD TURN LEFT INTO PRETORIA ROAD TURN RIGHT INTO CENTRAL AVENUE TO JOIN VOORTREKKER ROAD, JOIN R21 PROCEED STRAIGHT TO JOIN RIETFONTEIN DROP OFF AND LOAD AT EAST RAND MALL PROCEED STRAIGHT AND DROP OFF ALONG THE ROAD TURN LEFT INTO CARSON STREET TO JOIN MAIN REEF ROAD INTO THE DUNSWART TAXI RANK , RETURN ON R21 TURN LEFT INTO GRIFFITHS STREET DROP OFF TURN RIGHT INTO PRETORIA ROAD DROP OFF PROCEED TO YORK STREET PROCEED STRAIGHT TO PRETORIA ROAD TURN LEFT INTO A HOLDING AREA .
- 7.1.1.1 KEMPTON PARK HOLDING AREA TEMPORARY ALLOCATED TAXI RANK (Origin), BRAKPAN TAXI RANK (Destination) GPEMMKPTA1413(1001TJ10010700054653)FROM KEMPTON PARK HOLDING AREA TEMPORARY ALLOCATED TAXI RANK LOAD TURN LEFT INTO PRETORIA ROAD ,TURN RIGHT INTO CENTRAL AVENUE JOIN VOORTREKKER STREET JOIN R21 PROCEED STRAIGHT TO JOIN N2 TURN LEFT INTO N12 PROCEED STRAIGHT TURN RIGHT INTO SNAKE ROAD,TURN LEFT INTO M46 ROAD PROCEED STRAIGHT DROP OFF AND LOAD ALONG THE ROUTE TURN LEFT INTO BRAKPAN ROAD PROCEED STRAIGHT TO STATION ROAD DROP OFF AND LOAD AT BRAKPAN TAXI RANK AND RETURN BACK SAME ROUTE.
- 7.1.1.1 KEMPTON PARK HOLDING AREA TEMPORARY ALLOCATED TAXI RANK (Origin), ALEXANDRA (WYNBERG) CORNER 4TH STREET AND NORTH STREET (Destination) - GPEMMKPTA1414(1001TJ1001TT10054652)FROM KEMPTON PARK HOLDING AREA TEMPORARY ALLOCATED TAXI RANK LOAD TURN RIGHT INTO PRETORIA TURN RIGHT INTO PLEIN ST6REET TURN RIGHT INTO ZUURFONTEIN ROAD LEFT INTO PARKLAND ROAD LEFT INTO MODDERFONTEIN PROCEED STRAIGHTDROP OFF AND LOAD RIGHT INTO WORDS WORTH PROCEED TO MAIN ROAD PROCEED STRAIGHT INTO CUNNING ROAD DROP OFF AND LOAD PROCED STRAIGHT TURN LEFT INTO WYNBERG/ LONDON ROAD PROCEED STRAIGHT TO ARKWRIGHT TURN RIGHT INTO 3RD STREET

TURN L EFT DROP OFF AND LOAD AND TURN RIGHT INTO 4TH STREET PROCEED TO ALEXANDRA (WYNBERG) CORNER 4TH STREET AND NORTH STREET.

ALTERNATIVE ROUTE:

FROM CUNNING ROAD PROCEED STRAIGHT TO 13TH AVENUE DROP OFFR AND LOAD TURN LEFT INTO ROOSEVELDT DROP OFF ALONG THE ROUTE, TURN RIGHT INTO 1ST AVENUE TURN LEFT INTO 2ND STREET TURN LEFT AND TURN RIGHT INTO 4TH STREET AT THE TAXI RANK DROP OFF AND LOAD RETURN SAME ROUTE.

- 7.1.1.2 KEMPTON PARK HOLDING AREA TEMPORARY ALLOCATED TAXI RANK (Origin), DAVEYTON SQUARE TAXI RANK (Destination) - GPEMMKPTA1416(1001TJ1001TP00054651)FROM KEMPTON PARK HOLDING AREA TEMPORARY ALLOCATED TAXI RANK LOAD TURN RIGHT INTO PRETORIA ROAD TURN LEFT INTO PARKS ROAD (3 OPTIONS) GLADIATOR, CYPRESS AND LANGENHOVEN TURN RIGHT INTO ALBATROS PROCEED STRAIGHT INTO POMONA ROAD PROCEED TO 3RD AVENUE PROCEED STRAIGHT INTO ELM ROAD PROCEED STRAIGHT INTO BIRCH ROAD TURN LEFT INTO ZESFONTEIN ROAD TURN RIGHT INTO GELDENHUIS ROAD TURN RIGHT INTO KERK STREET TURN LEFT INTO LURIE STREET PROCEED STRAIGHT TO JOIN TURTON PROCEED STRAIGHT TO ESSELEN TURN RIGHT INTO EMBUSWENI TO JOIN DAVEYTON SQUARE TAXI RANK DROP OFF AND LOAD, AND RETURN BACK SAME ROUTE TO ISANDO/CROWN CORK TAXI RANK AT FOUNDARY ROAD.
- 7.1.1.2 KEMPTON PARK HOLDING AREA TEMPORARY ALLOCATED TAXI RANK (Origin), POMONA CORNER HIGH STREET AND THOMAS STREET TEMPORARY ALLOCATED TAXI RANK (Destination) -GPEMMKPTA1410(1001TJ1001TR00054650)FROM KEMPTON PARK HOLDING TEMPORARY ALLOCATED TAXI RANK LOAD TURN RIGHT INTO PRETORIA ROAD TURN LEFT INTO PARK STREET TURN RUGHT LANGENHOVEN STREET TURN LEFT INTO ALBATROS PROCEED STRAIGHT TO POMONA ROAD DROP OFF AND LOAD PROCEED STRAIGHT TO 3RD AVENUE PROCEED STRAIGHT TO PLM ROAD TURN RIGHT INTO GLEN GORIE STREET PROCEED TO BENONI TURN RIGHT INTO QUEENSBERY STREET DROP OFF AND LOAD, PROCEED AND TURN LEFT AT THOMAS DROP OFF AND LOAD TURN RIGHT OR LEFT INTO HIGH ROAD DROP OFF AND LOAD PROCEED ON LEFT ON HIGH ROAD TURN RIGHT INTO GREAT NORTH TURN LEFT INTO POMONA ROAD TO JOIN ALBATROS TURN RIGHT CIPRESS STREET AND TURN LEFT TO JOIN PARK STREET OR TURN RIGHT INTO GLADIATOR AND TURN LEFT TO JOIN PARK TURN RIGHT AT PRETORUIS STREET AND LEFT INTO KEMPTON PARK HOLDING AREA.

JOHANNESBURG

Address to which representations must be submitted: The Secretary, Local Road Transportation Board, Private Bag X12, Johannesburg, 2000, and the respective applicant.

Adres waarheen vertoë gerig moet word: Die Sekretaris, Plaaslike Padvervoerraad, Privaat Sak X12, Johannesburg, 2000, en die betrokke applikant.

Full particulars in respect of each application are open to inspection at the Local Road Transportation Board's office.

Volle besonderhede ten opsigte van elke aansoek lê ter insae by die Plaaslike Padvervoerraad se kantoor.

1

NMBTSHW68 1) AOGPGP0119230 2) JAN THABO MAAPOLA 781218531308&) SP1181 STOFFEL PARK, MAMELODI EAST, TSHWANE, 0122 6 5) 1 x 4 (Seating) 4) not available New OL Gazette Number: NMBTSHW68 (22 Jun 2016) 6) 7.1.) Proposed List of Routes 7.1.1.) Metered taxi 7.1.1.1. Area of Operation - THE CONVEYANCE: METERED TAXI SERVICE. NATIONAL ROUTE CODE: BOARD ROUTE CODE: GPBRCMETMAAPOLA DESTINATION: To Any Where in the Republic Of South Africa. ORIGIN: The Operator is allowed to start the journey From a Holding / Parking Area at SP-1181 (Stoffel-Park) MAMELODI EAST within TSHWANE Metropolitan Municipality. DESCRIPTION: Conveyance of Metered Taxi passengers may stand for hire at a holding area as defined above and is available for hire by hailing, by telephone or by any other communication the Tshwane Metropolitan Area to anywhere within the Boundaries of the Republic of South Africa. TIME TABLES: Not Applicable SERVICE CONDITIONS IMPOSED BY THE GAUTENG PROVINCIAL REGULATORY ENTITY: 1. This Operating License Is Subject To All Relevant Provisions Of The National Land Transport Act 05 Of 2009, The National Land Transport Regulations Of 2009, The Regulations Of Gauteng Public Transport Regulatory Entity Of 2011, National Road Traffic Act 93 Of 1996, Regulations In Terms Of The National Road Traffic Act, 1996 And All The By-Laws Relevant To The Local Authorities Where The Operator Operates. 2. A Valid Certificate Of Fitness (Cof) Must Be Submitted To The Gauteng Provincial Regulatory Entity., On An Annual Basis, That Is, One Year From The Date Of Issue. 3. The Distinguishing Mark Issued With The Operating Licence Must Be Displayed On The Vehicle At All Times In The Manner Prescribed. The Operator Is Allowed To Operate A Public Transport Service By Means Of A Motor Vehicle Which Is Designed, Or Lawfully Adapted, In Compliance With The National Road Traffic Act, (Act No. 93 Of 1996), To Carry Fewer Than 7 Seated Persons, Including The Driver, Where That Vehicle: (A) Is Available For Hire By Hailing, By Telephone Or Otherwise; (B) May Stand For Hire At A Rank As Defined Above; And (C) Is Equipped With A Sealed Meter Calibrated To The Specific Vehicle In Use, In Good Working Order, For The Purpose Of Determining The Fare Payable. 5. Metered Taxis May Leave Their Defined Areas of Operation If: They Carry the Same Passengers To and From Their Destinations or If The Taxi Returns Empty. 6. The Vehicle Must Be Marked In The Prescribed Manner. 7. The Vehicle That Was Approved for the Operations Shall Not Be Altered without the Gauteng Provincial Regulatory Entity's Approval. A Metered Taxi May Be Operated At A Fare Not Determined By The Meter If The Fare For The Particular Journey Is Agreed Before The Journey Begins. THE AUTHORITY AND CONDITIONS CONTAINED HEREIN MAY BE REVIEWED AT ANY TIME. NOTE: THESE CONDITIONS MUST BE DISPLAYED WITHIN THE VEHICLE AT ALL TIMES. - GPBRCMETMAAPOLA(1205RN1100HM00229210)THE CONVEYANCE: METERED TAXI SERVICE. NATIONAL ROUTE CODE: BOARD ROUTE CODE: GPBRCMETMAAPOLA DESTINATION: To Any Where in the Republic Of South Africa. ORIGIN: The Operator is allowed to start the journey From a Holding / Parking Area at SP-1181 (Stoffel-Park) MAMELODI EAST within TSHWANE Metropolitan Municipality. DESCRIPTION: Conveyance of Metered Taxi passengers may stand for hire at a holding area as defined above and is available for hire by hailing, by telephone or by any other communication the Tshwane Metropolitan Area to anywhere within the Boundaries of the Republic of South Africa. TIME TABLES: Not Applicable SERVICE CONDITIONS IMPOSED BY THE GAUTENG PROVINCIAL REGULATORY ENTITY: 1. This Operating License Is Subject To All Relevant Provisions Of The National Land Transport Act 05 Of 2009, The National Land Transport Regulations Of 2009, The Regulations Of Gauteng Public Transport Regulatory Entity Of 2011, National Road Traffic Act 93 Of 1996, Regulations In Terms Of The National Road Traffic Act, 1996 And All The By-Laws Relevant To The Local Authorities Where The Operator Operates. 2. A Valid Certificate Of Fitness (Cof) Must Be Submitted To The Gauteng Provincial Regulatory Entity., On An Annual Basis. That Is. One Year From The Date Of Issue. 3. The Distinguishing Mark Issued With The Operating Licence Must Be Displayed On The Vehicle At All Times In The Manner Prescribed. The Operator Is Allowed To Operate A Public Transport Service By Means Of A Motor Vehicle Which Is Designed, Or Lawfully Adapted, In Compliance With The National Road Traffic Act, (Act No. 93 Of 1996), To Carry Fewer Than 7 Seated Persons, Including The Driver, Where That Vehicle: (A) Is Available For Hire By Hailing, By Telephone Or Otherwise; (B) May Stand For Hire At A Rank As Defined Above; And (C) Is Equipped With A Sealed Meter Calibrated To The Specific Vehicle In Use, In Good Working Order, For The

Purpose Of Determining The Fare Payable.

5. Metered Taxis May Leave Their Defined Areas of Operation If: They Carry the Same Passengers To and From Their Destinations or If The Taxi Returns Empty.

6. The Vehicle Must Be Marked In The Prescribed Manner.

7. The Vehicle That Was Approved for the Operations Shall Not Be Altered without the Gauteng Provincial Regulatory Entity's Approval.

A Metered Taxi May Be Operated At A Fare Not Determined By The Meter If The Fare For The Particular Journey Is Agreed Before The Journey Begins.

THE AUTHORITY AND CONDITIONS CONTAINED HEREIN MAY BE REVIEWED AT ANY TIME.

NOTE: THESE CONDITIONS MUST BE DISPLAYED WITHIN THE VEHICLE AT ALL TIMES.

1) AOGPGP0119278 2) MABHOKO EDWARD SYDNEY KHOZA3) 657 BLOCK BB, SOSHANGUVE, PRETORIA, 0152 2 5403155784086

4) not available 6)

5) 1 x 4 (Seating)

Gazette Number: NMBTSHW68 (22 Jun 2016)

7.1.) Proposed List of Routes

7 1 1) Metered taxi

7.1.1.1. Area of Operation - THE CONVEYANCE: METERED TAXI SERVICE.

NATIONAL ROUTE CODE:

New OL

BOARD ROUTE CODE: GPBRCMETKHOZA

DESTINATION: To Any Where in the Republic Of South Africa.

- ORIGIN: The Operator is allowed to start the journey From a Holding / Parking Area at UNIT 657-ZONE
- BB-SOSHANGUVE within TSHWANE Metropolitan Municipality.

DESCRIPTION: Conveyance of Metered Taxi passengers may stand for hire at a holding area as defined above and is available for hire by hailing, by telephone or by any other communication the Tshwane Metropolitan Area to anywhere within the Boundaries of the Republic of South Africa.

TIME TABLES: Not Applicable

SERVICE CONDITIONS IMPOSED BY THE GAUTENG PROVINCIAL REGULATORY ENTITY:

1. This Operating License Is Subject To All Relevant Provisions Of The National Land Transport Act 05 Of 2009, The National Land Transport Regulations Of 2009, The Regulations Of Gauteng Public Transport Regulatory Entity Of 2011, National Road Traffic Act 93 Of 1996, Regulations In Terms Of The National Road Traffic Act, 1996 And All The By-Laws Relevant To The Local Authorities Where The Operator Operates.

2. A Valid Certificate Of Fitness (Cof) Must Be Submitted To The Gauteng Provincial Regulatory Entity., On An Annual Basis, That Is, One Year From The Date Of Issue.

3. The Distinguishing Mark Issued With The Operating Licence Must Be Displayed On The Vehicle At All Times In The Manner Prescribed.

The Operator Is Allowed To Operate A Public Transport Service By Means Of A Motor Vehicle Which Is Designed, Or Lawfully Adapted, In Compliance With The National Road Traffic Act, (Act No. 93 Of 1996), To Carry Fewer Than 7 Seated Persons, Including The Driver, Where That Vehicle:

(A) Is Available For Hire By Hailing, By Telephone Or Otherwise;

(B) May Stand For Hire At A Rank As Defined Above; And

(C) Is Equipped With A Sealed Meter Calibrated To The Specific Vehicle In Use. In Good Working Order, For The Purpose Of Determining The Fare Payable.

5. Metered Taxis May Leave Their Defined Areas of Operation If: They Carry the Same Passengers To and From Their Destinations or If The Taxi Returns Empty.

6. The Vehicle Must Be Marked In The Prescribed Manner.

7. The Vehicle That Was Approved for the Operations Shall Not Be Altered without the Gauteng Provincial Regulatory Entity's Approval.

A Metered Taxi May Be Operated At A Fare Not Determined By The Meter If The Fare For The Particular Journey Is Agreed Before The Journey Begins.

THE AUTHORITY AND CONDITIONS CONTAINED HEREIN MAY BE REVIEWED AT ANY TIME.

NOTE: THESE CONDITIONS MUST BE DISPLAYED WITHIN THE VEHICLE AT ALL TIMES.

- GPBRCMETKHOZA(12063D1100HM00229580)THE CONVEYANCE: METERED TAXI SERVICE. NATIONAL ROUTE CODE

BOARD ROUTE CODE: GPBRCMETKHOZA

DESTINATION: To Any Where in the Republic Of South Africa.

ORIGIN: The Operator is allowed to start the journey From a Holding / Parking Area at UNIT 657-ZONE BB-SOSHANGUVE within TSHWANE Metropolitan Municipality.

DESCRIPTION: Conveyance of Metered Taxi passengers may stand for hire at a holding area as defined above and is available for hire by hailing, by telephone or by any other communication the Tshwane Metropolitan Area to anywhere within the Boundaries of the Republic of South Africa.

TIME TABLES: Not Applicable

SERVICE CONDITIONS IMPOSED BY THE GAUTENG PROVINCIAL REGULATORY ENTITY:

1. This Operating License Is Subject To All Relevant Provisions Of The National Land Transport Act 05 Of 2009, The National Land Transport Regulations Of 2009, The Regulations Of Gauteng Public Transport Regulatory Entity Of 2011, National Road Traffic Act 93 Of 1996, Regulations In Terms Of The National Road Traffic Act, 1996 And All The By-Laws Relevant To The Local Authorities Where The Operator Operates.

2. A Valid Certificate Of Fitness (Cof) Must Be Submitted To The Gauteng Provincial Regulatory Entity., On An Annual Basis, That Is, One Year From The Date Of Issue.

3. The Distinguishing Mark Issued With The Operating Licence Must Be Displayed On The Vehicle At All Times In The Manner Prescribed.

The Operator Is Allowed To Operate A Public Transport Service By Means Of A Motor Vehicle Which Is Designed, Or Lawfully Adapted, In Compliance With The National Road Traffic Act, (Act No. 93 Of 1996), To Carry Fewer Than 7 Seated Persons, Including The Driver, Where That Vehicle:

(A) Is Available For Hire By Hailing, By Telephone Or Otherwise;

(B) May Stand For Hire At A Rank As Defined Above; And

(C) Is Equipped With A Sealed Meter Calibrated To The Specific Vehicle In Use, In Good Working Order, For The Purpose Of Determining The Fare Payable.

5. Metered Taxis May Leave Their Defined Areas of Operation If: They Carry the Same Passengers To and From Their Destinations or If The Taxi Returns Empty.

6. The Vehicle Must Be Marked In The Prescribed Manner.

7. The Vehicle That Was Approved for the Operations Shall Not Be Altered without the Gauteng Provincial Regulatory Entity's Approval.

A Metered Taxi May Be Operated At A Fare Not Determined By The Meter If The Fare For The Particular Journey Is Agreed Before The Journey Begins.

THE AUTHORITY AND CONDITIONS CONTAINED HEREIN MAY BE REVIEWED AT ANY TIME.

NOTE: THESE CONDITIONS MUST BE DISPLAYED WITHIN THE VEHICLE AT ALL TIMES.

1) AOGPGP0119291 2) LAVHELESANI PHUME 87072708840853) 301 HELEN FLAT, 369 LYDS STREET, SUNNYSIDE, 0002 9

4) not available

6)

7.1.) Proposed List of Routes

7.1.1.) Metered taxi

7.1.1.1. Area of Operation - THE CONVEYANCE: METERED TAXI SERVICE.

NATIONAL ROUTE CODE:

New OL

BOARD ROUTE CODE: GPBRCMETLAVHELESANI

DESTINATION: To Any Where in the Republic Of South Africa.

ORIGIN: The Operator is allowed to start the journey From a Holding / Parking Area at 369 LEDYS STREET -

SUNNYSIDE within TSHWANE Metropolitan Municipality.

DESCRIPTION: Conveyance of Metered Taxi passengers may stand for hire at a holding area as defined above and is available for hire by hailing, by telephone or by any other communication the Tshwane Metropolitan Area to anywhere within the Boundaries of the Republic of South Africa.

5) 1 x 4 (Seating)

Gazette Number: NMBTSHW68 (22 Jun 2016)

TIME TABLES: Not Applicable

SERVICE CONDITIONS IMPOSED BY THE GAUTENG PROVINCIAL REGULATORY ENTITY:

1. This Operating License Is Subject To All Relevant Provisions Of The National Land Transport Act 05 Of 2009, The National Land Transport Regulations Of 2009, The Regulations Of Gauteng Public Transport Regulatory Entity Of 2011, National Road Traffic Act 93 Of 1996, Regulations In Terms Of The National Road Traffic Act, 1996 And All The By-Laws Relevant To The Local Authorities Where The Operator Operates.

2. A Valid Certificate Of Fitness (Cof) Must Be Submitted To The Gauteng Provincial Regulatory Entity. On An Annual Basis, That Is, One Year From The Date Of Issue.

3. The Distinguishing Mark Issued With The Operating Licence Must Be Displayed On The Vehicle At All Times In The Manner Prescribed.

The Operator Is Allowed To Operate A Public Transport Service By Means Of A Motor Vehicle Which Is Designed, Or Lawfully Adapted, In Compliance With The National Road Traffic Act, (Act No. 93 Of 1996), To Carry Fewer Than 7 Seated Persons, Including The Driver, Where That Vehicle:

(A) Is Available For Hire By Hailing, By Telephone Or Otherwise;

(B) May Stand For Hire At A Rank As Defined Above; And

(C) Is Equipped With A Sealed Meter Calibrated To The Specific Vehicle In Use, In Good Working Order, For The Purpose Of Determining The Fare Payable.

5. Metered Taxis May Leave Their Defined Areas of Operation If: They Carry the Same Passengers To and From Their Destinations or If The Taxi Returns Empty.

6. The Vehicle Must Be Marked In The Prescribed Manner.

7. The Vehicle That Was Approved for the Operations Shall Not Be Altered without the Gauteng Provincial Regulatory Entity's Approval.

A Metered Taxi May Be Operated At A Fare Not Determined By The Meter If The Fare For The Particular Journey Is 3

Agreed Before The Journey Begins.

THE AUTHORITY AND CONDITIONS CONTAINED HEREIN MAY BE REVIEWED AT ANY TIME. NOTE: THESE CONDITIONS MUST BE DISPLAYED WITHIN THE VEHICLE AT ALL TIMES.

- GPBRCMETLAVHELESANI(1205NB1100HM00229794)THE CONVEYANCE: METERED TAXI SERVICE. NATIONAL ROUTE CODE:

BOARD ROUTE CODE: GPBRCMETLAVHELESANI

DESTINATION: To Any Where in the Republic Of South Africa.

ORIGIN: The Operator is allowed to start the journey From a Holding / Parking Area at 369 LEDYS STREET -

SUNNYSIDE within TSHWANE Metropolitan Municipality.

DESCRIPTION: Conveyance of Metered Taxi passengers may stand for hire at a holding area as defined above and is available for hire by hailing, by telephone or by any other communication the Tshwane Metropolitan Area to anywhere within the Boundaries of the Republic of South Africa.

TIME TABLES: Not Applicable

SERVICE CONDITIONS IMPOSED BY THE GAUTENG PROVINCIAL REGULATORY ENTITY:

1. This Operating License Is Subject To All Relevant Provisions Of The National Land Transport Act 05 Of 2009, The National Land Transport Regulations Of 2009, The Regulations Of Gauteng Public Transport Regulatory Entity Of 2011, National Road Traffic Act 93 Of 1996, Regulations In Terms Of The National Road Traffic Act, 1996 And All The By-Laws Relevant To The Local Authorities Where The Operator Operates.

2. A Valid Certificate Of Fitness (Cof) Must Be Submitted To The Gauteng Provincial Regulatory Entity. On An Annual Basis, That Is, One Year From The Date Of Issue.

3. The Distinguishing Mark Issued With The Operating Licence Must Be Displayed On The Vehicle At All Times In The Manner Prescribed.

. The Operator Is Allowed To Operate A Public Transport Service By Means Of A Motor Vehicle Which Is Designed, Or Lawfully Adapted, In Compliance With The National Road Traffic Act, (Act No. 93 Of 1996), To Carry Fewer Than 7 Seated Persons, Including The Driver, Where That Vehicle:

(A) Is Available For Hire By Hailing, By Telephone Or Otherwise;

(B) May Stand For Hire At A Rank As Defined Above; And

(C) Is Equipped With A Sealed Meter Calibrated To The Specific Vehicle In Use, In Good Working Order, For The Purpose Of Determining The Fare Payable.

5. Metered Taxis May Leave Their Defined Areas of Operation If: They Carry the Same Passengers To and From Their Destinations or If The Taxi Returns Empty.

6. The Vehicle Must Be Marked In The Prescribed Manner.

7. The Vehicle That Was Approved for the Operations Shall Not Be Altered without the Gauteng Provincial Regulatory Entity's Approval.

A Metered Taxi May Be Operated At A Fare Not Determined By The Meter If The Fare For The Particular Journey Is Agreed Before The Journey Begins.

THE AUTHORITY AND CONDITIONS CONTAINED HEREIN MAY BE REVIEWED AT ANY TIME.

NOTE: THESE CONDITIONS MUST BE DISPLAYED WITHIN THE VEHICLE AT ALL TIMES.

| 1) AOGPGP0119360 2) JACOB RAMALEPA 6010045448084 | 3) 135 PITZER STREET, DANVILLE, PRETORIA WEST, |
|--|--|
| 5 | 0183 |
| 4) not available New OL | 5) 1 x 15 (Seating) |
| 6) | Gazette Number: NMBTSHW68 (22 Jun 2016) |

7.1.) Proposed List of Routes

7.1.1.) Charter service

7.1.1.1. Pretoria (Origin), Pretoria (Destination) - GPBRCCHARTER02(1100HM1100HM00210425)THE CONVEYANCE OF : CHARTER TYPE SERVICES.

NATIONAL ROUTE CODE:

BOARD ROUTE CODE: GPBRCCHARTER02

DESTINATION: To points with a common destination within the boundaries of the Republic of South Africa and back to points within the province of Gauteng.

ORIGIN: From points situated within the Province of Gauteng.

DESCRIPTION: Trips must be between points situated within the Province of Gauteng to points with a common destination within the boundaries of the Republic of South Africa and transporting the same group back to the starting points within the Province of Gauteng.

TIME-TABLE: Pre-arranged trips.

SERVICE CONDITIONS IMPOSED BY GAUTENG PROVINCIAL REGULATORY ENTITY :

1. This operating license is subject to all relevant provisions of the National Land Transport Act 05 of 2009, the National Land Transport Regulations of 2009, the Regulations of Gauteng Public Transport Regulatory Entity of 2011, National Road Traffic Act 93 of 1996, Regulations in terms of the National Road Traffic Act, 1996 and all the by-laws relevant to

the local authority within the applicant's area of operation.

2. A valid certificate of fitness (COF) must be submitted to the Gauteng Provincial Regulatory Entity on an annual basis, that is, one year from the date of issue.

3. The vehicle that was approved for the operations shall not be altered without the approval of the Gauteng Provincial Regulatory Entity.

4. The distinguishing mark issued with the operating licence must be displayed on the vehicle at all times in the manner prescribed.

5. This service is for the conveyance of groups of passengers on pre-arranged trips including special events with a chauffer driven vehicle.

6. A "special event" means a cultural, marriage, funerals, religious, sporting (supporters or participants), recreational event, or any entertainment, conference, exhibition or show, which is to occur or be held on a specific day or a number of specific consecutive days at a predetermined venue or venues.

5) 1 x 15 (Seating)

Gazette Number: NMBTSHW68 (22 Jun 2016)

7. The vehicle must be marked in the prescribed manner.

8. In the case of a long distance service the holder must keep in the vehicle a complete passenger list as prescribed, namely, name of passenger, contact person, contact number and address.

9. The authority and conditions contained herein may be reviewed at any time.

NOTE: THESE CONDITIONS MUST BE DISPLAYED WITHIN THE VEHICLE AT ALL TIMES.

1) AOGPGP0119362 2) SIMPHIWE NZIMANDE 82021457120833) 1706MAMELODI WEST, PRETORIA, PRETORIA, 0122 1

| not available | New OL | |
|---------------------------------|--------|--|
|---------------------------------|--------|--|

6)

7.1.) Proposed List of Routes

7.1.1.) Charter service

7.1.1.1. Pretoria (Origin), Pretoria (Destination) - GPBRCCHARTER02(1100HM1100HM00210425)THE CONVEYANCE OF : CHARTER TYPE SERVICES.

NATIONAL ROUTE CODE:

BOARD ROUTE CODE:GPBRCCHARTER02

DESTINATION: To points with a common destination within the boundaries of the Republic of South Africa and back to points within the province of Gauteng.

ORIGIN: From points situated within the Province of Gauteng.

DESCRIPTION: Trips must be between points situated within the Province of Gauteng to points with a common destination within the boundaries of the Republic of South Africa and transporting the same group back to the starting points within the Province of Gauteng.

TIME-TABLE: Pre-arranged trips.

SERVICE CONDITIONS IMPOSED BY GAUTENG PROVINCIAL REGULATORY ENTITY :

1. This operating license is subject to all relevant provisions of the National Land Transport Act 05 of 2009, the National Land Transport Regulations of 2009, the Regulations of Gauteng Public Transport Regulatory Entity of 2011, National Road Traffic Act 93 of 1996, Regulations in terms of the National Road Traffic Act, 1996 and all the by-laws relevant to the local authority within the applicant's area of operation.

2. A valid certificate of fitness (COF) must be submitted to the Gauteng Provincial Regulatory Entity on an annual basis, that is, one year from the date of issue.

3. The vehicle that was approved for the operations shall not be altered without the approval of the Gauteng Provincial Regulatory Entity.

4. The distinguishing mark issued with the operating licence must be displayed on the vehicle at all times in the manner prescribed.

5. This service is for the conveyance of groups of passengers on pre-arranged trips including special events with a chauffer driven vehicle.

6. A "special event" means a cultural, marriage, funerals, religious, sporting (supporters or participants), recreational event, or any entertainment, conference, exhibition or show, which is to occur or be held on a specific day or a number of specific consecutive days at a predetermined venue or venues.

7. The vehicle must be marked in the prescribed manner.

8. In the case of a long distance service the holder must keep in the vehicle a complete passenger list as prescribed, namely, name of passenger, contact person, contact number and address.

9. The authority and conditions contained herein may be reviewed at any time.

NOTE: THESE CONDITIONS MUST BE DISPLAYED WITHIN THE VEHICLE AT ALL TIMES.

1) AOGPGP0119363 2) JOHANNES KALABASHI MABUNDA 3 8611255672087

4) not available New OL

6)

3) 612 MABUNDA STAND, WINTERVELD, TSHWANE, 01905) 1 x 15 (Seating)

Gazette Number: NMBTSHW68 (22 Jun 2016)

7.1.) Proposed List of Routes

7.1.1.) Educational Transport

7.1.1.1. Mabopane (Pretoria Rural) (Origin), Pretoria Univ & Schools (Pretoria) (Destination) -

GPBRCEDÙMABUNDA(12062J1205NN00229694)THE CONVEYANCE OF EDUCATION SERVICES:

NATIONAL ROUTE CODE:

BOARD ROUTE CODE: GPBRCEDUMABUNDA

DESTINATION: To ROYAL SCHOOLS QUEENS PRIVATE SCHOOL, ELMAR COLLEGE AND BURGHER RIGHT SCHOOL within TSHWANE Metropolitan Municipality.

ORIGIN: From residential areas in MABOPANE in Tshwane metropolitan Municipality.

DESCRIPTION: The Education service is specifically for the conveyance of learners, students, pre-school children, and supervisors between places of residence (their) and Education, institutions.

TIME TABLES: The schedules for this service are as follows:

DEPARTURE TIMES: 03H45AM - 07H30AM

RETURN TIMES: 14H00PM - 17H00PM

DETAILED ROUTE DESCRIPTION:

Depart from UNIT 612 Winterveldt-MABOPANE at 03h45am, proceed to Bushveld road south to Mabopane until at Lewate Police Station and turn left to pick up learners at 04h45 at House no 504 Block E and proceed to house no 506 to pick up other leaners at 04h10am, turn right to pick up learners at house no 711 Block E at 04h10am, proceed the same street to pick up learners at house no 827 Block E at 04h15am, turn right at Walter Garage and proceed straight to Block B Mabopane to pick up learners at house no 324 at 04h25am, turn left to pick up learners at house no 407 at 04h30 and proceed to Block A in Mabopane to pick up other learners at house no 548 Block A at 04h40 and turn left to eastern direction to pick up other learners at House no 621 Block A at 04h45, proceed through Soshanguve Sunvalley Bridge to Soshanguve to start to pick up learners at House no 11 at 05h02 and drive straight to straight to house no 506 to pick up learners, at House no 777 and turn right to House no 1017 at Block G at 05h15am, turn left pass Soshanguve Medi-Clinic turn right to pick up learners at Hosue no 1110 Block G at 05h22am, proceed to House no 1201 Block G to pick up learners at 05h30am, proceed straight to Soshanguve Highway passing Wonder Park through Martin Sport Mountain and turn at Suideberg off-Ramp to the west, join Bremer street and drive through and turn left to Church Street pass Kwagga Plaza straight at WF Nkomo Street (Church Street)m turn right with Rebecca Street and turn left to Royal Private School to drop off learners, turn right to Frederick street to Pretoria West and Drop off other learners at Burgher Right School and turn right to the east to Quagga and Drop off Elmer College to drop off at 06h45am. Return the same route in reverse to residential area in and around Bougainville areas in the afternoon, last drop off at homes until at 16h00pm. SERVICE CONDITIONS IMPOSED BY THE GAUTENG PROVINCIAL REGULATORY ENTITY:

1. This operating license is subject to all relevant provisions of the National Land Transport Act 05 of 2009, the National Land Transport Regulations of 2009, the Regulations of Gauteng Public Transport Regulatory Entity of 2011, National Road Traffic Act 93 of 1996, Regulations in terms of the National Road Traffic Act, 1996 and all the by-laws relevant to the local authorities where the operator operates.

2. A valid certificate of fitness (COF) must be submitted to the Board on an annual basis, that is, one year from the date of issue.

3. The distinguishing mark issued with the operating licence must be displayed on the vehicle at all times in the manner prescribed.

4. The operator is also allowed to transport individuals or groups of passengers (Learners and educators) to and from their educational institution on unscheduled trips that are concerned exclusively with education-related activities.

5. The holder of this operating licence must have in their vehicle, at all times, a completed passenger list reflecting the name, contact person, contact number and address of each passenger.

6. The vehicle that was approved for the operations shall not be altered without the Gauteng Provincial Regulatory Entity approval.

7. The authority and conditions contained herein may be reviewed at any time.

NOTE: THESE CONDITIONS MUST BE DISPLAYED WITHIN THE VEHICLE AT ALL TIMES

7.1.2.) Charter service

7.1.2.1. Pretoria (Origin), Pretoria (Destination) - GPBRCCHARTER02(1100HM1100HM00210425)THE CONVEYANCE OF : CHARTER TYPE SERVICES.

NATIONAL ROUTE CODE:

BOARD ROUTE CODE: GPBRCCHARTER02

DESTINATION: To points with a common destination within the boundaries of the Republic of South Africa and back to points within the province of Gauteng.

ORIGIN: From points situated within the Province of Gauteng.

DESCRIPTION: Trips must be between points situated within the Province of Gauteng to points with a common

destination within the boundaries of the Republic of South Africa and transporting the same group back to the starting points within the Province of Gauteng.

TIME-TABLE: Pre-arranged trips.

SERVICE CONDITIONS IMPOSED BY GAUTENG PROVINCIAL REGULATORY ENTITY :

1. This operating license is subject to all relevant provisions of the National Land Transport Act 05 of 2009, the National Land Transport Regulations of 2009, the Regulations of Gauteng Public Transport Regulatory Entity of 2011, National Road Traffic Act 93 of 1996, Regulations in terms of the National Road Traffic Act, 1996 and all the by-laws relevant to

the local authority within the applicant's area of operation.

2. A valid certificate of fitness (COF) must be submitted to the Gauteng Provincial Regulatory Entity on an annual basis, that is, one year from the date of issue.

3. The vehicle that was approved for the operations shall not be altered without the approval of the Gauteng Provincial Regulatory Entity.

4. The distinguishing mark issued with the operating licence must be displayed on the vehicle at all times in the manner prescribed.

5. This service is for the conveyance of groups of passengers on pre-arranged trips including special events with a chauffer driven vehicle.

6. A "special event" means a cultural, marriage, funerals, religious, sporting (supporters or participants), recreational event, or any entertainment, conference, exhibition or show, which is to occur or be held on a specific day or a number of specific consecutive days at a predetermined venue or venues.

7. The vehicle must be marked in the prescribed manner.

8. In the case of a long distance service the holder must keep in the vehicle a complete passenger list as prescribed, namely, name of passenger, contact person, contact number and address.

9. The authority and conditions contained herein may be reviewed at any time.

NOTE: THESE CONDITIONS MUST BE DISPLAYED WITHIN THE VEHICLE AT ALL TIMES.

| 1) AOGPGP0119382 2) MODISE GLAYTON MODISE | 3) 430 HEINRICH AVENUE, KARENPARK EXTENSION, |
|---|--|
| 7 4008135408085 | AKASIA, 0118 |
| 4) not available New OL | 5) 1 x 52 (Seating) |
| 6) | Gazette Number: NMBTSHW68 (22 Jun 2016) |

,

7.1.) Proposed List of Routes

7.1.1.) Charter service

7.1.1.1. Pretoria (Origin), Pretoria (Destination) - GPBRCCHARTER02(1100HM1100HM00210425)THE CONVEYANCE OF : CHARTER TYPE SERVICES.

NATIONAL ROUTE CODE:

BOARD ROUTE CODE: GPBRCCHARTER02

DESTINATION: To points with a common destination within the boundaries of the Republic of South Africa and back to points within the province of Gauteng.

ORIGIN: From points situated within the Province of Gauteng.

DESCRIPTION: Trips must be between points situated within the Province of Gauteng to points with a common destination within the boundaries of the Republic of South Africa and transporting the same group back to the starting points within the Province of Gauteng.

. TIME-TABLE: Pre-arranged trips.

SERVICE CONDITIONS IMPOSED BY GAUTENG PROVINCIAL REGULATORY ENTITY :

1. This operating license is subject to all relevant provisions of the National Land Transport Act 05 of 2009, the National Land Transport Regulations of 2009, the Regulations of Gauteng Public Transport Regulatory Entity of 2011, National Road Traffic Act 93 of 1996, Regulations in terms of the National Road Traffic Act, 1996 and all the by-laws relevant to the local authority within the applicant's area of operation.

2. A valid certificate of fitness (COF) must be submitted to the Gauteng Provincial Regulatory Entity on an annual basis, that is, one year from the date of issue.

3. The vehicle that was approved for the operations shall not be altered without the approval of the Gauteng Provincial Regulatory Entity.

4. The distinguishing mark issued with the operating licence must be displayed on the vehicle at all times in the manner prescribed.

5. This service is for the conveyance of groups of passengers on pre-arranged trips including special events with a chauffer driven vehicle.

6. A "special event" means a cultural, marriage, funerals, religious, sporting (supporters or participants), recreational event, or any entertainment, conference, exhibition or show, which is to occur or be held on a specific day or a number of specific consecutive days at a predetermined venue or venues.

7. The vehicle must be marked in the prescribed manner.

8. In the case of a long distance service the holder must keep in the vehicle a complete passenger list as prescribed, namely, name of passenger, contact person, contact number and address.

9. The authority and conditions contained herein may be reviewed at any time.

NOTE: THESE CONDITIONS MUST BE DISPLAYED WITHIN THE VEHICLE AT ALL TIMES.

1) AOGPGP0119382 2) MODISE GLAYTON MODISE

8 4008135408085

4) not available New OL

6)

 430 HEINRICH AVENUE, KARENPARK EXTENSION, AKASIA, 0118
 1 x 72 (Seating)
 Gazette Number: NMBTSHW68 (22 Jun 2016)

7.1.) Proposed List of Routes

7.1.1.) Charter service

7.1.1.1. Pretoria (Origin), Pretoria (Destination) - GPBRCCHARTER02(1100HM1100HM00210425)THE CONVEYANCE OF : CHARTER TYPE SERVICES.

NATIONAL ROUTE CODE:

BOARD ROUTE CODE: GPBRCCHARTER02

DESTINATION: To points with a common destination within the boundaries of the Republic of South Africa and back to points within the province of Gauteng.

ORIGIN: From points situated within the Province of Gauteng.

DESCRIPTION: Trips must be between points situated within the Province of Gauteng to points with a common

destination within the boundaries of the Republic of South Africa and transporting the same group back to the starting points within the Province of Gauteng.

TIME-TABLE: Pre-arranged trips.

SERVICE CONDITIONS IMPOSED BY GAUTENG PROVINCIAL REGULATORY ENTITY :

1. This operating license is subject to all relevant provisions of the National Land Transport Act 05 of 2009, the National Land Transport Regulations of 2009, the Regulations of Gauteng Public Transport Regulatory Entity of 2011, National Road Traffic Act 93 of 1996, Regulations in terms of the National Road Traffic Act, 1996 and all the by-laws relevant to the local authority within the applicant's area of operation.

2. A valid certificate of fitness (COF) must be submitted to the Gauteng Provincial Regulatory Entity on an annual basis, that is, one year from the date of issue.

3. The vehicle that was approved for the operations shall not be altered without the approval of the Gauteng Provincial Regulatory Entity.

4. The distinguishing mark issued with the operating licence must be displayed on the vehicle at all times in the manner prescribed.

5. This service is for the conveyance of groups of passengers on pre-arranged trips including special events with a chauffer driven vehicle.

6. A "special event" means a cultural, marriage, funerals, religious, sporting (supporters or participants), recreational event, or any entertainment, conference, exhibition or show, which is to occur or be held on a specific day or a number of specific consecutive days at a predetermined venue or venues.

7. The vehicle must be marked in the prescribed manner.

8. In the case of a long distance service the holder must keep in the vehicle a complete passenger list as prescribed, namely, name of passenger, contact person, contact number and address.

9. The authority and conditions contained herein may be reviewed at any time.

NOTE: THESE CONDITIONS MUST BE DISPLAYED WITHIN THE VEHICLE AT ALL TIMES.

| 1) AOGPGP0119383 2) MODISE GLAYTON MODISE | 3) 430 HEINRICH AVENUE, KARENPARK EXTENSION, |
|---|--|
| 0 4008135408085 | AKASIA, 0118 |
| 4) not available New OL | 5) 1 x 72 (Seating) |
| 6) | Gazette Number: NMBTSHW68 (22 Jun 2016) |

- 7.1.) Proposed List of Routes
- 7.1.1.) Charter service

7.1.1.1. Pretoria (Origin), Pretoria (Destination) - GPBRCCHARTER02(1100HM1100HM00210425)THE CONVEYANCE OF : CHARTER TYPE SERVICES.

NATIONAL ROUTE CODE:

BOARD ROUTE CODE: GPBRCCHARTER02

DESTINATION: To points with a common destination within the boundaries of the Republic of South Africa and back to points within the province of Gauteng.

ORIGIN: From points situated within the Province of Gauteng.

DESCRIPTION: Trips must be between points situated within the Province of Gauteng to points with a common destination within the boundaries of the Republic of South Africa and transporting the same group back to the starting points within the Province of Gauteng.

TIME-TABLE: Pre-arranged trips.

SERVICE CONDITIONS IMPOSED BY GAUTENG PROVINCIAL REGULATORY ENTITY :

1. This operating license is subject to all relevant provisions of the National Land Transport Act 05 of 2009, the National Land Transport Regulations of 2009, the Regulations of Gauteng Public Transport Regulatory Entity of 2011, National Road Traffic Act 93 of 1996, Regulations in terms of the National Road Traffic Act, 1996 and all the by-laws relevant to the local authority within the applicant's area of operation.

2. A valid certificate of fitness (COF) must be submitted to the Gauteng Provincial Regulatory Entity on an annual basis, that is, one year from the date of issue.

3. The vehicle that was approved for the operations shall not be altered without the approval of the Gauteng Provincial Regulatory Entity.

4. The distinguishing mark issued with the operating licence must be displayed on the vehicle at all times in the manner prescribed.

5. This service is for the conveyance of groups of passengers on pre-arranged trips including special events with a chauffer driven vehicle.

6. A "special event" means a cultural, marriage, funerals, religious, sporting (supporters or participants), recreational event, or any entertainment, conference, exhibition or show, which is to occur or be held on a specific day or a number of

| specific consecutive days at a predetermined venue or 7. The vehicle must be marked in the prescribed manne 8. In the case of a long distance service the holder must namely, name of passenger, contact person, contact no 9. The authority and conditions contained herein may b NOTE: THESE CONDITIONS MUST BE DISPLAYED | er. t keep in the vehicle a complete passenger list as prescribed, imber and address. e reviewed at any time. |
|--|---|
| 1) AOGPGP0119385 2) CEMERA TRANSPORT SERVICES C 8 2006/017238/23 | C 3) 316 BLOCK M, SOSHANGUVE, PRETORIA, 0152 |
| 4) not available New OL6) | 5) 1 x 64 (Seating) Gazette Number: NMBTSHW68 (22 Jun 2016) |
| 7.1.) Proposed List of Routes7.1.1.) Charter service | |
| points within the province of Gauteng. ORIGIN: From points situated within the Province of Ga DESCRIPTION: Trips must be between points situated destination within the boundaries of the Republic of Sor points within the Province of Gauteng. TIME-TABLE: Pre-arranged trips. SERVICE CONDITIONS IMPOSED BY GAUTENG PR 1. This operating license is subject to all relevant provis Land Transport Regulations of 2009, the Regulations o Road Traffic Act 93 of 1996, Regulations in terms of the the local authority within the applicant's area of operatio 2. A valid certificate of fitness (COF) must be submitted that is, one year from the date of issue. 3. The vehicle that was approved for the operating lic prescribed. 5. This service is for the conveyance of groups of passe chauffer driven vehicle. 6. A "special event" means a cultural, marriage, funera event, or any entertainment, conference, exhibition or s specific consecutive days at a predetermined venue or 7. The vehicle must be marked in the prescribed manner | ithin the boundaries of the Republic of South Africa and back to nuteng. within the Province of Gauteng to points with a common uth Africa and transporting the same group back to the starting OVINCIAL REGULATORY ENTITY : ions of the National Land Transport Act 05 of 2009, the National f Gauteng Public Transport Regulatory Entity of 2011, National a National Road Traffic Act, 1996 and all the by-laws relevant to on. d to the Gauteng Provincial Regulatory Entity on an annual basis, all not be altered without the approval of the Gauteng Provincial ence must be displayed on the vehicle at all times in the manner engers on pre-arranged trips including special events with a ls, religious, sporting (supporters or participants), recreational how, which is to occur or be held on a specific day or a number of venues. er. t keep in the vehicle a complete passenger list as prescribed, imber and address. e reviewed at any time. |
| 1) AOGPGP0119387 2) TSHWENE MARGARET SEBULELE 5 5302050808083 | 3) 140 BLOCK F, SOSHANGUVE, PRETORIA, 0152 |
| 4) not available New OL6) | 5) 1 x 14 (Seating) Gazette Number: NMBTSHW68 (22 Jun 2016) |
| 7.1.) Proposed List of Routes7.1.1.) Charter service | |
| points within the province of Gauteng. ORIGIN: From points situated within the Province of Ga DESCRIPTION: Trips must be between points situated | ithin the boundaries of the Republic of South Africa and back to |

TIME-TABLE: Pre-arranged trips.

SERVICE CONDITIONS IMPOSED BY GAUTENG PROVINCIAL REGULATORY ENTITY :

1. This operating license is subject to all relevant provisions of the National Land Transport Act 05 of 2009, the National Land Transport Regulations of 2009, the Regulations of Gauteng Public Transport Regulatory Entity of 2011, National Road Traffic Act 93 of 1996, Regulations in terms of the National Road Traffic Act, 1996 and all the by-laws relevant to the local authority within the applicant's area of operation.

2. A valid certificate of fitness (COF) must be submitted to the Gauteng Provincial Regulatory Entity on an annual basis, that is, one year from the date of issue.

3. The vehicle that was approved for the operations shall not be altered without the approval of the Gauteng Provincial Regulatory Entity.

4. The distinguishing mark issued with the operating licence must be displayed on the vehicle at all times in the manner prescribed.

5. This service is for the conveyance of groups of passengers on pre-arranged trips including special events with a chauffer driven vehicle.

6. A "special event" means a cultural, marriage, funerals, religious, sporting (supporters or participants), recreational event, or any entertainment, conference, exhibition or show, which is to occur or be held on a specific day or a number of specific consecutive days at a predetermined venue or venues.

5) 1 x 65 (Seating)

Gazette Number: NMBTSHW68 (22 Jun 2016)

7. The vehicle must be marked in the prescribed manner.

8. In the case of a long distance service the holder must keep in the vehicle a complete passenger list as prescribed, namely, name of passenger, contact person, contact number and address.

9. The authority and conditions contained herein may be reviewed at any time.

NOTE: THESE CONDITIONS MUST BE DISPLAYED WITHIN THE VEHICLE AT ALL TIMES.

1) AOGPGP0119387 2) BOKAMOSO PASSENGER SERVICES3) P.O BOX 911-3438, ROSSLYN, PRETORIA, 0200 7 2006/011208/23

4) not available New OL

6)

7.1.) Proposed List of Routes

7.1.1.) Charter service

7.1.1.1. Pretoria (Origin), Pretoria (Destination) - GPBRCCHARTER02(1100HM1100HM00210425)THE CONVEYANCE OF : CHARTER TYPE SERVICES.

NATIONAL ROUTE CODE:

BOARD ROUTE CODE:GPBRCCHARTER02

DESTINATION: To points with a common destination within the boundaries of the Republic of South Africa and back to points within the province of Gauteng.

ORIGIN: From points situated within the Province of Gauteng.

DESCRIPTION: Trips must be between points situated within the Province of Gauteng to points with a common destination within the boundaries of the Republic of South Africa and transporting the same group back to the starting points within the Province of Gauteng.

TIME-TABLE: Pre-arranged trips.

SERVICE CONDITIONS IMPOSED BY GAUTENG PROVINCIAL REGULATORY ENTITY :

1. This operating license is subject to all relevant provisions of the National Land Transport Act 05 of 2009, the National Land Transport Regulations of 2009, the Regulations of Gauteng Public Transport Regulatory Entity of 2011, National Road Traffic Act 93 of 1996, Regulations in terms of the National Road Traffic Act, 1996 and all the by-laws relevant to the local authority within the applicant's area of operation.

2. A valid certificate of fitness (COF) must be submitted to the Gauteng Provincial Regulatory Entity on an annual basis, that is, one year from the date of issue.

3. The vehicle that was approved for the operations shall not be altered without the approval of the Gauteng Provincial Regulatory Entity.

4. The distinguishing mark issued with the operating licence must be displayed on the vehicle at all times in the manner prescribed.

5. This service is for the conveyance of groups of passengers on pre-arranged trips including special events with a chauffer driven vehicle.

6. A "special event" means a cultural, marriage, funerals, religious, sporting (supporters or participants), recreational event, or any entertainment, conference, exhibition or show, which is to occur or be held on a specific day or a number of specific consecutive days at a predetermined venue or venues.

7. The vehicle must be marked in the prescribed manner.

8. In the case of a long distance service the holder must keep in the vehicle a complete passenger list as prescribed, namely, name of passenger, contact person, contact number and address.

The authority and conditions contained herein may be reviewed at any time.

NOTE: THESE CONDITIONS MUST BE DISPLAYED WITHIN THE VEHICLE AT ALL TIMES.

1) AOGPGP0119388 2) SEAKGE WILLIAM MASHABELA 0 7503135641088 3) 4366 EXT 6, PHOMOLONG, MAMELODI EAST, 0122

4) not available New OL

5) 1 x 15 (Seating)

Gazette Number: NMBTSHW68 (22 Jun 2016)

7.1.) Proposed List of Routes

7.1.1.) Charter service

6)

7.1.1.1. Pretoria (Origin), Pretoria (Destination) - GPBRCCHARTER02(1100HM1100HM00210425)THE CONVEYANCE OF : CHARTER TYPE SERVICES.

NATIONAL ROUTE CODE:

BOARD ROUTE CODE:GPBRCCHARTER02

DESTINATION: To points with a common destination within the boundaries of the Republic of South Africa and back to points within the province of Gauteng.

ORIGIN: From points situated within the Province of Gauteng.

DESCRIPTION: Trips must be between points situated within the Province of Gauteng to points with a common destination within the boundaries of the Republic of South Africa and transporting the same group back to the starting points within the Province of Gauteng.

TIME-TABLE: Pre-arranged trips.

SERVICE CONDITIONS IMPOSED BY GAUTENG PROVINCIAL REGULATORY ENTITY :

1. This operating license is subject to all relevant provisions of the National Land Transport Act 05 of 2009, the National Land Transport Regulations of 2009, the Regulations of Gauteng Public Transport Regulatory Entity of 2011, National Road Traffic Act 93 of 1996, Regulations in terms of the National Road Traffic Act, 1996 and all the by-laws relevant to the local authority within the applicant's area of operation.

2. A valid certificate of fitness (COF) must be submitted to the Gauteng Provincial Regulatory Entity on an annual basis, that is, one year from the date of issue.

3. The vehicle that was approved for the operations shall not be altered without the approval of the Gauteng Provincial Regulatory Entity.

4. The distinguishing mark issued with the operating licence must be displayed on the vehicle at all times in the manner prescribed.

5. This service is for the conveyance of groups of passengers on pre-arranged trips including special events with a chauffer driven vehicle.

6. A "special event" means a cultural, marriage, funerals, religious, sporting (supporters or participants), recreational event, or any entertainment, conference, exhibition or show, which is to occur or be held on a specific day or a number of specific consecutive days at a predetermined venue or venues.

7. The vehicle must be marked in the prescribed manner.

8. In the case of a long distance service the holder must keep in the vehicle a complete passenger list as prescribed,

namely, name of passenger, contact person, contact number and address.

9. The authority and conditions contained herein may be reviewed at any time.

NOTE: THESE CONDITIONS MUST BE DISPLAYED WITHIN THE VEHICLE AT ALL TIMES.

| , | EXT 6, PHOMOLONG, MAMELODI EAST, 0122 |
|---|---------------------------------------|
| 1 7503135641088 | |
| 4) not available New OL 5) 1 x 1 | 5 (Seating) |
| 6) Gazette | Number: NMBTSHW68 (22 Jun 2016) |

7.1.) Proposed List of Routes

7.1.1.) Charter service

7.1.1.1. Pretoria (Origin), Pretoria (Destination) - GPBRCCHARTER02(1100HM1100HM00210425)THE CONVEYANCE OF : CHARTER TYPE SERVICES.

NATIONAL ROUTE CODE:

BOARD ROUTE CODE: GPBRCCHARTER02

DESTINATION: To points with a common destination within the boundaries of the Republic of South Africa and back to points within the province of Gauteng.

ORIGIN: From points situated within the Province of Gauteng.

DESCRIPTION: Trips must be between points situated within the Province of Gauteng to points with a common destination within the boundaries of the Republic of South Africa and transporting the same group back to the starting points within the Province of Gauteng.

TIME-TABLE: Pre-arranged trips.

SERVICE CONDITIONS IMPOSED BY GAUTENG PROVINCIAL REGULATORY ENTITY :

1. This operating license is subject to all relevant provisions of the National Land Transport Act 05 of 2009, the National Land Transport Regulations of 2009, the Regulations of Gauteng Public Transport Regulatory Entity of 2011, National Road Traffic Act 93 of 1996, Regulations in terms of the National Road Traffic Act, 1996 and all the by-laws relevant to the local authority within the applicant's area of operation.

2. A valid certificate of fitness (COF) must be submitted to the Gauteng Provincial Regulatory Entity on an annual basis, that is, one year from the date of issue.

3. The vehicle that was approved for the operations shall not be altered without the approval of the Gauteng Provincial Regulatory Entity.

4. The distinguishing mark issued with the operating licence must be displayed on the vehicle at all times in the manner

prescribed

5. This service is for the conveyance of groups of passengers on pre-arranged trips including special events with a chauffer driven vehicle.

6. A "special event" means a cultural, marriage, funerals, religious, sporting (supporters or participants), recreational event, or any entertainment, conference, exhibition or show, which is to occur or be held on a specific day or a number of specific consecutive days at a predetermined venue or venues.

7. The vehicle must be marked in the prescribed manner.

8. In the case of a long distance service the holder must keep in the vehicle a complete passenger list as prescribed, namely, name of passenger, contact person, contact number and address.

9. The authority and conditions contained herein may be reviewed at any time.

NOTE: THESE CONDITIONS MUST BE DISPLAYED WITHIN THE VEHICLE AT ALL TIMES.

1) AOGPGP0119388 2) BOKAMOSO PASSENGER SERVICES3) P.O BOX 911-3438, ROSSLYN, PRETORIA, 0200 2 2006/011208/23 4) not available New OL 5) 1 x 65 (Seating)

Gazette Number: NMBTSHW68 (22 Jun 2016)

7.1.) Proposed List of Routes

7.1.1.) Charter service

6)

- 7.1.1.1. Pretoria (Origin), Pretoria (Destination) GPBRCCHARTER02(1100HM1100HM00210425)THE CONVEYANCE OF : CHARTER TYPE SERVICES.
 - NATIONAL ROUTE CODE: BOARD ROUTE CODE: GPBRCCHARTER02

DESTINATION: To points with a common destination within the boundaries of the Republic of South Africa and back to points within the province of Gauteng.

ORIGIN: From points situated within the Province of Gauteng.

DESCRIPTION: Trips must be between points situated within the Province of Gauteng to points with a common destination within the boundaries of the Republic of South Africa and transporting the same group back to the starting points within the Province of Gauteng.

TIME-TABLE: Pre-arranged trips.

SERVICE CONDITIONS IMPOSED BY GAUTENG PROVINCIAL REGULATORY ENTITY :

1. This operating license is subject to all relevant provisions of the National Land Transport Act 05 of 2009, the National Land Transport Regulations of 2009, the Regulations of Gauteng Public Transport Regulatory Entity of 2011, National Road Traffic Act 93 of 1996, Regulations in terms of the National Road Traffic Act, 1996 and all the by-laws relevant to the local authority within the applicant's area of operation.

2. A valid certificate of fitness (COF) must be submitted to the Gauteng Provincial Regulatory Entity on an annual basis, that is, one year from the date of issue.

3. The vehicle that was approved for the operations shall not be altered without the approval of the Gauteng Provincial Regulatory Entity.

4. The distinguishing mark issued with the operating licence must be displayed on the vehicle at all times in the manner prescribed.

5. This service is for the conveyance of groups of passengers on pre-arranged trips including special events with a chauffer driven vehicle.

6. A "special event" means a cultural, marriage, funerals, religious, sporting (supporters or participants), recreational event, or any entertainment, conference, exhibition or show, which is to occur or be held on a specific day or a number of specific consecutive days at a predetermined venue or venues.

7. The vehicle must be marked in the prescribed manner.

8. In the case of a long distance service the holder must keep in the vehicle a complete passenger list as prescribed, namely, name of passenger, contact person, contact number and address.

9. The authority and conditions contained herein may be reviewed at any time.

NOTE: THESE CONDITIONS MUST BE DISPLAYED WITHIN THE VEHICLE AT ALL TIMES.

1) AOGPGP0119390 2) BOKAMOSO PASSENGER SERVICES3) P.O BOX 911-3438, ROSSLYN, PRETORIA, 0200 2006/011208/23 0 New OL 5) 1 x 65 (Seating)

4) not available

6)

7.1.) Proposed List of Routes

7.1.1.) Charter service

7.1.1.1. Pretoria (Origin), Pretoria (Destination) - GPBRCCHARTER02(1100HM1100HM00210425)THE CONVEYANCE OF : CHARTER TYPE SERVICES.

NATIONAL ROUTE CODE: BOARD ROUTE CODE: GPBRCCHARTER02

DESTINATION: To points with a common destination within the boundaries of the Republic of South Africa and back to

Gazette Number: NMBTSHW68 (22 Jun 2016)

points within the province of Gauteng.

ORIGIN: From points situated within the Province of Gauteng.

DESCRIPTION: Trips must be between points situated within the Province of Gauteng to points with a common destination within the boundaries of the Republic of South Africa and transporting the same group back to the starting points within the Province of Gauteng.

TIME-TABLE: Pre-arranged trips.

SERVICE CONDITIONS IMPOSED BY GAUTENG PROVINCIAL REGULATORY ENTITY :

1. This operating license is subject to all relevant provisions of the National Land Transport Act 05 of 2009, the National Land Transport Regulations of 2009, the Regulations of Gauteng Public Transport Regulatory Entity of 2011, National Road Traffic Act 93 of 1996, Regulations in terms of the National Road Traffic Act, 1996 and all the by-laws relevant to the local authority within the applicant's area of operation.

2. A valid certificate of fitness (COF) must be submitted to the Gauteng Provincial Regulatory Entity on an annual basis, that is, one year from the date of issue.

3. The vehicle that was approved for the operations shall not be altered without the approval of the Gauteng Provincial Regulatory Entity.

4. The distinguishing mark issued with the operating licence must be displayed on the vehicle at all times in the manner prescribed.

5. This service is for the conveyance of groups of passengers on pre-arranged trips including special events with a chauffer driven vehicle.

6. A "special event" means a cultural, marriage, funerals, religious, sporting (supporters or participants), recreational event, or any entertainment, conference, exhibition or show, which is to occur or be held on a specific day or a number of specific consecutive days at a predetermined venue or venues.

7. The vehicle must be marked in the prescribed manner.

8. In the case of a long distance service the holder must keep in the vehicle a complete passenger list as prescribed, namely, name of passenger, contact person, contact number and address.

9. The authority and conditions contained herein may be reviewed at any time.

NOTE: THESE CONDITIONS MUST BE DISPLAYED WITHIN THE VEHICLE AT ALL TIMES.

| 1) AOGPGP011939 1 | 00 2) BOKAMOSO PASSENGER SERVIC 2006/011208/23 | ES3) P.O BOX 911-3438, ROSSLYN, PRETORIA, 0200 |
|--|--|---|
| 4) not available | New OL | 5) 1 x 65 (Seating) |
| 6) | | Gazette Number: NMBTSHW68 (22 Jun 2016) |
| 0) | | |
| 7.1.) Proposed List | of Routes | |
| 7.1.1.) Charter ser | | |
| | Nice | |
| CHARTER NATIONAL BOARD R DESTINAT points with ORIGIN: F DESCRIP destination points with TIME-TAB SERVICE 1. This ope Land Tran: Road Traff the local a 2. A valid that is, one 3. The vel Regulatory 4. The dist prescribed 5. This ser chauffer dr 6. A "spec event, or a specific co 7. The veh 8. In the ca namely, na 9. The auti | TYPE SERVICES. ROUTE CODE: OUTE CODE: O | d within the Province of Gauteng to points with a common both Africa and transporting the same group back to the starting ROVINCIAL REGULATORY ENTITY : sions of the National Land Transport Act 05 of 2009, the National of Gauteng Public Transport Regulatory Entity of 2011, National te National Road Traffic Act, 1996 and all the by-laws relevant to ion. ed to the Gauteng Provincial Regulatory Entity on an annual basis, hall not be altered without the approval of the Gauteng Provincial cence must be displayed on the vehicle at all times in the manner sengers on pre-arranged trips including special events with a als, religious, sporting (supporters or participants), recreational show, which is to occur or be held on a specific day or a number of r venues. er. st keep in the vehicle a complete passenger list as prescribed, number and address. be reviewed at any time. |
| | | |
| | | |

| 1) AOGPGP01193 | 90 2) BOKAMOSO PASSENGER SERVIC 2006/011208/23 | ES3) P.O BOX 911-3438, ROSSLYN, PRETORIA, 0200 | | |
|--|---|---|--|--|
| 4) not available 6) | New OL | 5) 1 x 65 (Seating) Gazette Number: NMBTSHW68 (22 Jun 2016) | | |
| 7.1.) Proposed Lis 7.1.1.) Charter ser | | | | |
| CHARTER NATIONA BOARD R DESTINA points with ORIGIN: F DESCRIP destination points with TIME-TAE SERVICE 1. This op Land Tran Road Traf the local a 2. A valid that is, on 3. The ve Regulator 4. The dis prescribed 5. This se chauffer d 6. A "spec event, or a specific co 7. The vel 8. In the c namely, n 9. The aut NOTE: TI | R TYPE SERVICES. L ROUTE CODE: OUTE CODE:GPBRCCHARTER02 TION: To points with a common destination of in the province of Gauteng. From points situated within the Province of G TION: Trips must be between points situated in within the boundaries of the Republic of Sc in the Province of Gauteng. BLE: Pre-arranged trips. CONDITIONS IMPOSED BY GAUTENG PF erating license is subject to all relevant provi- isport Regulations of 2009, the Regulations of fic Act 93 of 1996, Regulations in terms of the inuthority within the applicant's area of operati- certificate of fitness (COF) must be submitted e year from the date of issue. hicle that was approved for the operating licen- sial event'' means a cultural, marriage, funera- any entertainment, conference, exhibition or onsecutive days at a predetermined venue of nicle must be marked in the prescribed mann- ase of a long distance service the holder mu- ame of passenger, contact person, contact re- thority and conditions CMUST BE DISPLAYED | d within the Province of Gauteng to points with a common both Africa and transporting the same group back to the starting ROVINCIAL REGULATORY ENTITY : sions of the National Land Transport Act 05 of 2009, the National of Gauteng Public Transport Regulatory Entity of 2011, National ne National Road Traffic Act, 1996 and all the by-laws relevant to ion. ed to the Gauteng Provincial Regulatory Entity on an annual basis, hall not be altered without the approval of the Gauteng Provincial cence must be displayed on the vehicle at all times in the manner sengers on pre-arranged trips including special events with a als, religious, sporting (supporters or participants), recreational show, which is to occur or be held on a specific day or a number of r venues. ner. Is tkeep in the vehicle a complete passenger list as prescribed, number and address. be reviewed at any time. | | |
| 4 | 90 2) TUMELO WALTER PHAHO 7901175620089 | 3) 34022 NTSWILA STREET, MAMELODI EAST, TSHWANE, 0122 | | |
| 4) not available 6) | New OL | 5) 1 x 15 (Seating) Gazette Number: NMBTSHW68 (22 Jun 2016) | | |
| 7.1.) Proposed List of Routes7.1.1.) Charter service | | | | |
| 7.1.1.1. Pretoria (C CHARTEF NATIONA BOARD R DESTINA points with ORIGIN: F DESCRIP destination | Drigin), Pretoria (Destination) - GPBRCCHAR R TYPE SERVICES. L ROUTE CODE: COUTE CODE:GPBRCCHARTER02 TION: To points with a common destination v in the province of Gauteng. From points situated within the Province of G TION: Trips must be between points situated | RTER02(1100HM1100HM00210425)THE CONVEYANCE OF : within the boundaries of the Republic of South Africa and back to auteng. d within the Province of Gauteng to points with a common bouth Africa and transporting the same group back to the starting | | |

TIME-TABLE: Pre-arranged trips.

SERVICE CONDITIONS IMPOSED BY GAUTENG PROVINCIAL REGULATORY ENTITY : 1. This operating license is subject to all relevant provisions of the National Land Transport Act 05 of 2009, the National Land Transport Regulations of 2009, the Regulations of Gauteng Public Transport Regulatory Entity of 2011, National Road Traffic Act 93 of 1996, Regulations in terms of the National Road Traffic Act, 1996 and all the by-laws relevant to the least outbeting intermetic actions the local authority within the applicant's area of operation.

2. A valid certificate of fitness (COF) must be submitted to the Gauteng Provincial Regulatory Entity on an annual basis, that is, one year from the date of issue.

3. The vehicle that was approved for the operations shall not be altered without the approval of the Gauteng Provincial Regulatory Entity.

4. The distinguishing mark issued with the operating licence must be displayed on the vehicle at all times in the manner prescribed.

5. This service is for the conveyance of groups of passengers on pre-arranged trips including special events with a chauffer driven vehicle.

6. A "special event" means a cultural, marriage, funerals, religious, sporting (supporters or participants), recreational event, or any entertainment, conference, exhibition or show, which is to occur or be held on a specific day or a number of specific consecutive days at a predetermined venue or venues.

7. The vehicle must be marked in the prescribed manner.

8. In the case of a long distance service the holder must keep in the vehicle a complete passenger list as prescribed, namely, name of passenger, contact person, contact number and address.

9. The authority and conditions contained herein may be reviewed at any time.

NOTE: THESÉ CONDITIONS MUST BE DISPLAYED WITHIN THE VEHICLE AT ALL TIMES.

1) AOGPGP0119390 2) BOKAMOSO PASSENGER SERVICES3) P.O BOX 911-3438, ROSSLYN, PRETORIA, 0200 5 2006/011208/23

| 4) not available | New OL | 5) 1 x 65 (Seating) | |
|------------------|--------|---------------------|-------------------------|
| 6) | | Gazette Number: | NMBTSHW68 (22 Jun 2016) |

7.1.) Proposed List of Routes

7.1.1.) Charter service

7.1.1.1. Pretoria (Origin), Pretoria (Destination) - GPBRCCHARTER02(1100HM1100HM00210425)THE CONVEYANCE OF : CHARTER TYPE SERVICES.

NATIONAL ROUTE CODE:

BOARD ROUTE CODE: GPBRCCHARTER02

DESTINATION: To points with a common destination within the boundaries of the Republic of South Africa and back to points within the province of Gauteng.

ORIGIN: From points situated within the Province of Gauteng.

DESCRIPTION: Trips must be between points situated within the Province of Gauteng to points with a common destination within the boundaries of the Republic of South Africa and transporting the same group back to the starting points within the Province of Gauteng.

TIME-TABLE: Pre-arranged trips.

SERVICE CONDITIONS IMPOSED BY GAUTENG PROVINCIAL REGULATORY ENTITY :

1. This operating license is subject to all relevant provisions of the National Land Transport Act 05 of 2009, the National Land Transport Regulations of 2009, the Regulations of Gauteng Public Transport Regulatory Entity of 2011, National Road Traffic Act 93 of 1996, Regulations in terms of the National Road Traffic Act, 1996 and all the by-laws relevant to the local authority within the applicant's area of operation.

2. A valid certificate of fitness (COF) must be submitted to the Gauteng Provincial Regulatory Entity on an annual basis, that is, one year from the date of issue.

3. The vehicle that was approved for the operations shall not be altered without the approval of the Gauteng Provincial Regulatory Entity.

4. The distinguishing mark issued with the operating licence must be displayed on the vehicle at all times in the manner prescribed.

5. This service is for the conveyance of groups of passengers on pre-arranged trips including special events with a chauffer driven vehicle.

6. A "special event" means a cultural, marriage, funerals, religious, sporting (supporters or participants), recreational event, or any entertainment, conference, exhibition or show, which is to occur or be held on a specific day or a number of specific consecutive days at a predetermined venue or venues.

7. The vehicle must be marked in the prescribed manner.

8. In the case of a long distance service the holder must keep in the vehicle a complete passenger list as prescribed, namely, name of passenger, contact person, contact number and address.

9. The authority and conditions contained herein may be reviewed at any time.

NOTE: THESE CONDITIONS MUST BE DISPLAYED WITHIN THE VEHICLE AT ALL TIMES.

| 1) AOGPGP011939 | 0 2) BOKAM | OSO PASSENGER SE | RVICES3) P.O BOX | x 911-3438, F | ROSSLYN, I | PRETORIA, | 0200 |
|------------------|------------|------------------|------------------|---------------|------------|-----------|------|
| 7 | 2006/011 | 208/23 | | | | | |
| 4) not available | New OL | | 5) 1 x 65 (S | Seating) | | | |

4) not a6)

5) 1 x 65 (Seating) Gazette Number: NMBTSHW68 (22 Jun 2016)

7.1.) Proposed List of Routes

7.1.1.) Charter service

7.1.1.1. Pretoria (Origin), Pretoria (Destination) - GPBRCCHARTER02(1100HM1100HM00210425)THE CONVEYANCE OF : CHARTER TYPE SERVICES.

NATIONAL ROUTE CODE:

BOARD ROUTE CODE: GPBRCCHARTER02

DESTINATION: To points with a common destination within the boundaries of the Republic of South Africa and back to points within the province of Gauteng.

ORIGIN: From points situated within the Province of Gauteng.

DESCRIPTION: Trips must be between points situated within the Province of Gauteng to points with a common destination within the boundaries of the Republic of South Africa and transporting the same group back to the starting

points within the Province of Gauteng.

TIME-TABLE: Pre-arranged trips.

SERVICE CONDITIONS IMPOSED BY GAUTENG PROVINCIAL REGULATORY ENTITY :

1. This operating license is subject to all relevant provisions of the National Land Transport Act 05 of 2009, the National Land Transport Regulations of 2009, the Regulations of Gauteng Public Transport Regulatory Entity of 2011, National Road Traffic Act 93 of 1996, Regulations in terms of the National Road Traffic Act, 1996 and all the by-laws relevant to the local authority within the applicant's area of operation.

2. A valid certificate of fitness (COF) must be submitted to the Gauteng Provincial Regulatory Entity on an annual basis, that is, one year from the date of issue.

3. The vehicle that was approved for the operations shall not be altered without the approval of the Gauteng Provincial Regulatory Entity.

4. The distinguishing mark issued with the operating licence must be displayed on the vehicle at all times in the manner prescribed.

5. This service is for the conveyance of groups of passengers on pre-arranged trips including special events with a chauffer driven vehicle.

6. A "special event" means a cultural, marriage, funerals, religious, sporting (supporters or participants), recreational event, or any entertainment, conference, exhibition or show, which is to occur or be held on a specific day or a number of specific consecutive days at a predetermined venue or venues.

5) 1 x 65 (Seating)

Gazette Number: NMBTSHW68 (22 Jun 2016)

7. The vehicle must be marked in the prescribed manner.

8. In the case of a long distance service the holder must keep in the vehicle a complete passenger list as prescribed, namely, name of passenger, contact person, contact number and address.

9. The authority and conditions contained herein may be reviewed at any time.

NOTE: THESE CONDITIONS MUST BE DISPLAYED WITHIN THE VEHICLE AT ALL TIMES.

1) AOGPGP0119390 2) BOKAMOSO PASSENGER SERVICES3) P.O BOX 911-3438, ROSSLYN, PRETORIA, 0200 8 2006/011208/23

4) not available New OL

6)

7.1.) Proposed List of Routes

7.1.1.) Charter service

7.1.1.1. Pretoria (Origin), Pretoria (Destination) - GPBRCCHARTER02(1100HM1100HM00210425)THE CONVEYANCE OF : CHARTER TYPE SERVICES.

NATIONAL ROUTE CODE:

BOARD ROUTE CODE: GPBRCCHARTER02

DESTINATION: To points with a common destination within the boundaries of the Republic of South Africa and back to points within the province of Gauteng.

ORIGIN: From points situated within the Province of Gauteng.

DESCRIPTION: Trips must be between points situated within the Province of Gauteng to points with a common destination within the boundaries of the Republic of South Africa and transporting the same group back to the starting points within the Province of Gauteng.

TIME-TABLE: Pre-arranged trips.

SERVICE CONDITIONS IMPOSED BY GAUTENG PROVINCIAL REGULATORY ENTITY :

1. This operating license is subject to all relevant provisions of the National Land Transport Act 05 of 2009, the National Land Transport Regulations of 2009, the Regulations of Gauteng Public Transport Regulatory Entity of 2011, National Road Traffic Act 93 of 1996, Regulations in terms of the National Road Traffic Act, 1996 and all the by-laws relevant to the local authority within the applicant's area of operation.

2. A valid certificate of fitness (COF) must be submitted to the Gauteng Provincial Regulatory Entity on an annual basis, that is, one year from the date of issue.

3. The vehicle that was approved for the operations shall not be altered without the approval of the Gauteng Provincial Regulatory Entity.

4. The distinguishing mark issued with the operating licence must be displayed on the vehicle at all times in the manner prescribed.

5. This service is for the conveyance of groups of passengers on pre-arranged trips including special events with a chauffer driven vehicle.

6. A "special event" means a cultural, marriage, funerals, religious, sporting (supporters or participants), recreational event, or any entertainment, conference, exhibition or show, which is to occur or be held on a specific day or a number of specific consecutive days at a predetermined venue or venues.

7. The vehicle must be marked in the prescribed manner. 8. In the case of a long distance service the holder must keep in the vehicle a complete passenger list as prescribed, namely, name of passenger, contact person, contact number and address. 9. The authority and conditions contained herein may be reviewed at any time. NOTE: THESE CONDITIONS MUST BE DISPLAYED WITHIN THE VEHICLE AT ALL TIMES. 1) AOGPGP0119390 2) BOKAMOSO PASSENGER SERVICES3) P.O BOX 911-3438, ROSSLYN, PRETORIA, 0200 9 2006/011208/23 4) not available New OI 5) 1 x 65 (Seating) Gazette Number: NMBTSHW68 (22 Jun 2016) 6) 7.1.) Proposed List of Routes 7.1.1.) Charter service 7.1.1.1. Pretoria (Origin), Pretoria (Destination) - GPBRCCHARTER02(1100HM1100HM00210425)THE CONVEYANCE OF : CHARTER TYPE SERVICES. NATIONAL ROUTE CODE: BOARD ROUTE CODE: GPBRCCHARTER02 DESTINATION: To points with a common destination within the boundaries of the Republic of South Africa and back to points within the province of Gauteng. ORIGIN: From points situated within the Province of Gauteng. DESCRIPTION: Trips must be between points situated within the Province of Gauteng to points with a common destination within the boundaries of the Republic of South Africa and transporting the same group back to the starting points within the Province of Gauteng. TIME-TABLE: Pre-arranged trips. SERVICE CONDITIONS IMPOSED BY GAUTENG PROVINCIAL REGULATORY ENTITY : 1. This operating license is subject to all relevant provisions of the National Land Transport Act 05 of 2009, the National Land Transport Regulations of 2009, the Regulations of Gauteng Public Transport Regulatory Entity of 2011, National Road Traffic Act 93 of 1996, Regulations in terms of the National Road Traffic Act, 1996 and all the by-laws relevant to the local authority within the applicant's area of operation. 2. A valid certificate of fitness (COF) must be submitted to the Gauteng Provincial Regulatory Entity on an annual basis, that is, one year from the date of issue. 3. The vehicle that was approved for the operations shall not be altered without the approval of the Gauteng Provincial Regulatory Entity. 4. The distinguishing mark issued with the operating licence must be displayed on the vehicle at all times in the manner prescribed. 5. This service is for the conveyance of groups of passengers on pre-arranged trips including special events with a chauffer driven vehicle. 6. A "special event" means a cultural, marriage, funerals, religious, sporting (supporters or participants), recreational event, or any entertainment, conference, exhibition or show, which is to occur or be held on a specific day or a number of specific consecutive days at a predetermined venue or venues. 7. The vehicle must be marked in the prescribed manner. 8. In the case of a long distance service the holder must keep in the vehicle a complete passenger list as prescribed, namely, name of passenger, contact person, contact number and address. 9. The authority and conditions contained herein may be reviewed at any time. NOTE: THESE CONDITIONS MUST BE DISPLAYED WITHIN THE VEHICLE AT ALL TIMES. 1) AOGPGP0119391 2) BOKAMOSO PASSENGER SERVICES3) P.O BOX 911-3438, ROSSLYN, PRETORIA, 0200 2006/011208/23 0 4) not available New OI 5) 1 x 65 (Seating) Gazette Number: NMBTSHW68 (22 Jun 2016) 6) 7.1.) Proposed List of Routes 7.1.1.) Charter service 7.1.1.1. Pretoria (Origin), Pretoria (Destination) - GPBRCCHARTER02(1100HM1100HM00210425)THE CONVEYANCE OF : CHARTER TYPE SERVICES. NATIONAL ROUTE CODE: BOARD ROUTE CODE: GPBRCCHARTER02 DESTINATION: To points with a common destination within the boundaries of the Republic of South Africa and back to points within the province of Gauteng. ORIGIN: From points situated within the Province of Gauteng. DESCRIPTION: Trips must be between points situated within the Province of Gauteng to points with a common destination within the boundaries of the Republic of South Africa and transporting the same group back to the starting points within the Province of Gauteng.

TIME-TABLE: Pre-arranged trips.

SERVICE CONDITIONS IMPOSED BY GAUTENG PROVINCIAL REGULATORY ENTITY :

1. This operating license is subject to all relevant provisions of the National Land Transport Act 05 of 2009, the National Land Transport Regulations of 2009, the Regulations of Gauteng Public Transport Regulatory Entity of 2011, National Road Traffic Act 93 of 1996, Regulations in terms of the National Road Traffic Act, 1996 and all the by-laws relevant to the local authority within the applicant's area of operation.

2. A valid certificate of fitness (COF) must be submitted to the Gauteng Provincial Regulatory Entity on an annual basis, that is, one year from the date of issue.

3. The vehicle that was approved for the operations shall not be altered without the approval of the Gauteng Provincial Regulatory Entity.

4. The distinguishing mark issued with the operating licence must be displayed on the vehicle at all times in the manner prescribed.

5. This service is for the conveyance of groups of passengers on pre-arranged trips including special events with a chauffer driven vehicle.

6. A "special event" means a cultural, marriage, funerals, religious, sporting (supporters or participants), recreational event, or any entertainment, conference, exhibition or show, which is to occur or be held on a specific day or a number of specific consecutive days at a predetermined venue or venues.

7. The vehicle must be marked in the prescribed manner.

8. In the case of a long distance service the holder must keep in the vehicle a complete passenger list as prescribed,

namely, name of passenger, contact person, contact number and address. 9. The authority and conditions contained herein may be reviewed at any time.

NOTE: THESE CONDITIONS MUST BE DISPLAYED WITHIN THE VEHICLE AT ALL TIMES.

1) AOGPGP0119405 2) JOHANNES PETRUS JANSEN
1 60122250550853) 10 JACO HOF, 31 VORSTER AVE, PIERRE VAN
RYNEVELDT, 00454) not availableNew OL5) 1 x 14 (Seating)6)Gazette Number:NMBTSHW68 (22 Jun 2016)

7.1.) Proposed List of Routes

7.1.1.) Tourist service

7.1.1.1. Pretoria CBD (Pretoria) (Origin), Pretoria CBD (Pretoria) (Destination) -

GPBRCTOURIST02(1205N91205N900210398)THE CONVEYANCE OF: TOURIST SERVICES.

NATIONAL ROUTE ROUTE:

BOARD ROUTE CODE: GPBRCTOURIST02

DESTINATION: To all tourist attractions within the Republic of South Africa.

ORIGIN: From points within Gauteng.

DESCRIPTION: Tourists and their personal effects from points within Gauteng to tourist attractions within the Republic of South Africa and return.

TIME-TABLE: On pre-arranged trips.

SERVICES CONDITIONS IMPOSED BY GAUTENG PROVINCIAL REGULATORY ENTITY:

This operating license is subject to all relevant provisions of the National Land Transport Act 05 of 2009, the National Land Transport Regulations of 2009, the Regulations of Gauteng Public Transport Regulatory Entity of 2011, National Road Traffic Act 93 of 1996, Regulations in terms of the National Road Traffic Act, 1996 and all the by-laws relevant to the local authorities where the operator operates.

2. A valid certificate of fitness (COF) must be submitted to the Gauteng Provincial Regulatory Entity on an annual basis, that is, one year from the date of issue.

3. The distinguishing mark issued with the operating licence must be displayed on the vehicle at all times in the manner prescribed.

4. No daily scheduled services operating in accordance with a timetable will be undertaken by the holder of this operating license in terms of this authority from any point referred to in the said authority to any other point referred to herein.5. The same tourist shall embark and disembark at the same point of embarking not withstanding that the point of embarking may differ from the point of disembarking.

6. Tourists travel as a group and the tourists. The comprising such a group shall embark and disembark as a group at the same point of embarking not withstanding that the point of embarking may differ from the point of disembarking.

7.1.2.) Charter service

7.1.2.1. Pretoria (Origin), Pretoria (Destination) - GPBRCCHARTER02(1100HM1100HM00210425)THE CONVEYANCE OF : CHARTER TYPE SERVICES.

NATIONAL ROUTE CODE:

BOARD ROUTE CODE: GPBRCCHARTER02

DESTINATION: To points with a common destination within the boundaries of the Republic of South Africa and back to points within the province of Gauteng.

ORIGIN: From points situated within the Province of Gauteng.

DESCRIPTION: Trips must be between points situated within the Province of Gauteng to points with a common destination within the boundaries of the Republic of South Africa and transporting the same group back to the starting points within the Province of Gauteng.

TIME-TABLE: Pre-arranged trips.

SERVICE CONDITIONS IMPOSED BY GAUTENG PROVINCIAL REGULATORY ENTITY :

1. This operating license is subject to all relevant provisions of the National Land Transport Act 05 of 2009, the National Land Transport Regulations of 2009, the Regulations of Gauteng Public Transport Regulatory Entity of 2011, National Road Traffic Act 93 of 1996, Regulations in terms of the National Road Traffic Act, 1996 and all the by-laws relevant to the local authority within the applicant's area of operation.

2. A valid certificate of fitness (COF) must be submitted to the Gauteng Provincial Regulatory Entity on an annual basis, that is, one year from the date of issue.

3. The vehicle that was approved for the operations shall not be altered without the approval of the Gauteng Provincial Regulatory Entity.

4. The distinguishing mark issued with the operating licence must be displayed on the vehicle at all times in the manner prescribed.

5. This service is for the conveyance of groups of passengers on pre-arranged trips including special events with a chauffer driven vehicle.

6. A "special event" means a cultural, marriage, funerals, religious, sporting (supporters or participants), recreational event, or any entertainment, conference, exhibition or show, which is to occur or be held on a specific day or a number of specific consecutive days at a predetermined venue or venues.

7. The vehicle must be marked in the prescribed manner.

8. In the case of a long distance service the holder must keep in the vehicle a complete passenger list as prescribed, namely, name of passenger, contact person, contact number and address.

9. The authority and conditions contained herein may be reviewed at any time.

NOTE: THESE CONDITIONS MUST BE DISPLAYED WITHIN THE VEHICLE AT ALL TIMES.

| 1) AOGPGP011940 | 09 2) MADIE PHILLEMON TABANE | 3) 308 JACOB MARE STREET, RANSBURG FLAT, |
|---------------------------------|------------------------------|--|
| 5 | 8002175493087 | PRETORIA, 0002 |
| not available | New OL | 5) 1 x 4 (Seating) |
| 6) | | Gazette Number: NMBTSHW68 (22 Jun 2016) |
| | | |

7.1.) Proposed List of Routes

7.1.1.) Metered taxi

7.1.1.1. Area of Operation - THE CONVEYANCE OF METERED TAXI SERVICES.

NATIONAL ROUTE CODE:

BOARD ROUTE CODE: GPBRCMETSOUTHERNS

DESTINATION: To any where in the Republic of South Africa. ORIGIN: The operator is allowed to start the journey from Holding / Parking area at SOUTHERN SUN, Cnr. Church and Beatrix streets in TSHWANE Metropolitan Municipality. DESCRIPTION: Conveyance of Metered Taxi Type Services passengers from any points within the Boundaries of TSHWANE metropolitan Municipality to any points within the Boundaries of Republic of South Africa. TIME TABLES: Not applicable

SERVICES CONDITIONS IMPOSED BY GAUTENG PROVINCIAL REGULATORY ENTITY:

1. This operating license is subject to all relevant provisions of the National Land Transport Act 05 of 2009, the National Land Transport Regulations of 2009, the Regulations of Gauteng Public Transport Regulatory Entity of 2011, National Road Traffic Act 93 of 1996, Regulations in terms of the National Road Traffic Act, 1996 and all the by-laws relevant to the local authorities where the operator operates.

2. A valid certificate of fitness (COF) must be submitted to the Gauteng Provincial Regulatory Entity., on an annual basis, that is, one year from the date of issue.

3. The distinguishing mark issued with the operating licence must be displayed on the vehicle at all times in the manner prescribed.

4. The operator is allowed to operate a public transport service by means of a motor vehicle which is designed, or lawfully adapted, in compliance with the National Road Traffic Act, (Act No. 93 of 1996), to carry fewer than 7 seated persons, including the driver, where that vehicle:

(a) is available for hire by hailing, by telephone or otherwise;

(b) may stand for hire at a rank as defined above; and

(c) is equipped with a sealed meter calibrated to the specific vehicle in use, in good working order, for the purpose of determining the fare payable.

5. Metered taxis may leave their defined areas of operation if:

They carry the same passengers to and from their destinations or if

the taxi returns empty.

6. The vehicle must be marked in the prescribed manner.

7. The vehicle that was approved for the operations shall not be altered without the Gauteng Provincial Regulatory Entity's approval.

8. A metered taxi may be operated at a fare not determined by the meter if the fare for the particular journey is agreed before the journey begins.

9. The authority and conditions contained herein may be reviewed at any time.

NOTE: THESE CONDITIONS MUST BE DISPLAYED WITHIN THE VEHICLE AT ALL TIMES.

- GPBRCMETSOUTHERNS(1374AU1100HM00212839)THE CONVEYANCE OF METERED TAXI SERVICES. NATIONAL ROUTE CODE:

BOARD ROUTE CODE: BOARD ROUTE CODE:GPBRCMETSOUTHERNS

DESTINATION: To any where in the Republic of South Africa. ORIGIN: The operator is allowed to start the journey from

Holding / Parking area at SOUTHERN SUN, Cnr. Church and Beatrix streets in TSHWANE Metropolitan Municipality. DESCRIPTION:Conveyance of Metered Taxi Type Services passengers from any points within the Boundaries of TSHWANE metropolitan Municipality to any points within the Boundaries of Republic of South Africa. TIME TABLES: Not applicable

SERVICES CONDITIONS IMPOSED BY GAUTENG PROVINCIAL REGULATORY ENTITY:

1. This operating license is subject to all relevant provisions of the National Land Transport Act 05 of 2009, the National Land Transport Regulations of 2009, the Regulations of Gauteng Public Transport Regulatory Entity of 2011, National Road Traffic Act 93 of 1996, Regulations in terms of the National Road Traffic Act, 1996 and all the by-laws relevant to the local authorities where the operator operates.

2. A valid certificate of fitness (COF) must be submitted to the Gauteng Provincial Regulatory Entity., on an annual basis, that is, one year from the date of issue.

3. The distinguishing mark issued with the operating licence must be displayed on the vehicle at all times in the manner prescribed.

4. The operator is allowed to operate a public transport service by means of a motor vehicle which is designed, or lawfully adapted, in compliance with the National Road Traffic Act, (Act No. 93 of 1996), to carry fewer than 7 seated persons, including the driver, where that vehicle:

(a) is available for hire by hailing, by telephone or otherwise;

(b) may stand for hire at a rank as defined above; and

(c) is equipped with a sealed meter calibrated to the specific vehicle in use, in good working order, for the purpose of determining the fare payable.

5. Metered taxis may leave their defined areas of operation if:

They carry the same passengers to and from their destinations or if

the taxi returns empty.

6. The vehicle must be marked in the prescribed manner.

7. The vehicle that was approved for the operations shall not be altered without the Gauteng Provincial Regulatory Entity's approval.

8. A metered taxi may be operated at a fare not determined by the meter if the fare for the particular journey is agreed before the journey begins.

9. The authority and conditions contained herein may be reviewed at any time.

NOTE: THESE CONDITIONS MUST BE DISPLAYED WITHIN THE VEHICLE AT ALL TIMES.

| 1) AOGPGP0119409 | 2) MADIE PHILLEMON TABANE | 3) 308 JACOB MARE STREET, RANSBURG FLA | Τ, |
|---------------------------------|---------------------------|---|----|
| 6 | 8002175493087 | PRETORIA, 0002 | |
| not available | New OL | 5) 1 x 4 (Seating) | |
| 6) | | Gazette Number: NMBTSHW68 (22 Jun 2016) | |
| | | | |

7.1.) Proposed List of Routes

7.1.1.) Metered taxi

7.1.1.1. Area of Operation - THE CONVEYANCE OF METERED TAXI SERVICES.

NATIONAL ROUTE CODE:

BOARD ROUTE CODE:GPBRCMETSOUTHERNS DESTINATION: To any where in the Republic of South Africa. ORIGIN: The operator is allowed to start the journey from

Holding / Parking area at SOUTHERN SUN, Cnr. Church and Beatrix streets in TSHWANE Metropolitan Municipality. DESCRIPTION:Conveyance of Metered Taxi Type Services passengers from any points within the Boundaries of TSHWANE metropolitan Municipality to any points within the Boundaries of Republic of South Africa. TIME TABLES: Not applicable

SERVICES CONDITIONS IMPOSED BY GAUTENG PROVINCIAL REGULATORY ENTITY:

1. This operating license is subject to all relevant provisions of the National Land Transport Act 05 of 2009, the National Land Transport Regulations of 2009, the Regulations of Gauteng Public Transport Regulatory Entity of 2011, National Road Traffic Act 93 of 1996, Regulations in terms of the National Road Traffic Act, 1996 and all the by-laws relevant to the local authorities where the operator operates.

2. A valid certificate of fitness (COF) must be submitted to the Gauteng Provincial Regulatory Entity., on an annual basis, that is, one year from the date of issue.

3. The distinguishing mark issued with the operating licence must be displayed on the vehicle at all times in the manner prescribed.

4. The operator is allowed to operate a public transport service by means of a motor vehicle which is designed, or lawfully adapted, in compliance with the National Road Traffic Act, (Act No. 93 of 1996), to carry fewer than 7 seated persons, including the driver, where that vehicle:

(a) is available for hire by hailing, by telephone or otherwise;

(b) may stand for hire at a rank as defined above; and

(c) is equipped with a sealed meter calibrated to the specific vehicle in use, in good working order, for the purpose of determining the fare payable.

5. Metered taxis may leave their defined areas of operation if:

They carry the same passengers to and from their destinations or if

the taxi returns empty.

6. The vehicle must be marked in the prescribed manner.

7. The vehicle that was approved for the operations shall not be altered without the Gauteng Provincial Regulatory

Entity's approval.

8. A metered taxi may be operated at a fare not determined by the meter if the fare for the particular journey is agreed before the journey begins.

9. The authority and conditions contained herein may be reviewed at any time.

NOTE: THESÉ CONDITIONS MUST BE DISPLAYED WITHIN THE VEHICLE AT ALL TIMES.

- GPBRCMETSOUTHERNS(1374AU1100HM00212839)THE CONVEYANCE OF METERED TAXI SERVICES.

NATIONAL ROUTE CODE:

BOARD ROUTE CODE: GPBRCMETSOUTHERNS

DESTINATION: To any where in the Republic of South Africa. ORIGIN: The operator is allowed to start the journey from Holding / Parking area at SOUTHERN SUN, Cnr. Church and Beatrix streets in TSHWANE Metropolitan Municipality. DESCRIPTION:Conveyance of Metered Taxi Type Services passengers from any points within the Boundaries of TSHWANE metropolitan Municipality to any points within the Boundaries of Republic of South Africa. TIME TABLES: Not applicable

SERVICES CONDITIONS IMPOSED BY GAUTENG PROVINCIAL REGULATORY ENTITY:

1. This operating license is subject to all relevant provisions of the National Land Transport Act 05 of 2009, the National Land Transport Regulations of 2009, the Regulations of Gauteng Public Transport Regulatory Entity of 2011, National Road Traffic Act 93 of 1996, Regulations in terms of the National Road Traffic Act, 1996 and all the by-laws relevant to the local authorities where the operator operates.

2. A valid certificate of fitness (COF) must be submitted to the Gauteng Provincial Regulatory Entity., on an annual basis, that is, one year from the date of issue.

3. The distinguishing mark issued with the operating licence must be displayed on the vehicle at all times in the manner prescribed.

⁴. The operator is allowed to operate a public transport service by means of a motor vehicle which is designed, or lawfully adapted, in compliance with the National Road Traffic Act, (Act No. 93 of 1996), to carry fewer than 7 seated persons, including the driver, where that vehicle:

(a) is available for hire by hailing, by telephone or otherwise;

(b) may stand for hire at a rank as defined above; and

(c) is equipped with a sealed meter calibrated to the specific vehicle in use, in good working order, for the purpose of determining the fare payable.

5. Metered taxis may leave their defined areas of operation if:

They carry the same passengers to and from their destinations or if

the taxi returns empty.

6. The vehicle must be marked in the prescribed manner.

7. The vehicle that was approved for the operations shall not be altered without the Gauteng Provincial Regulatory Entity's approval.

8. A metered taxi may be operated at a fare not determined by the meter if the fare for the particular journey is agreed before the journey begins.

9. The authority and conditions contained herein may be reviewed at any time.

NOTE: THESE CONDITIONS MUST BE DISPLAYED WITHIN THE VEHICLE AT ALL TIMES.

| 1) AOGPGP01194 | , | 3) 616 LEBANON, | , MABOPANE, TSHWANE, 0190 |
|---------------------------------|---------------|--------------------|---------------------------|
| 7 | 5607045766083 | | |
| not available | New OL | 5) 1 x 9 (Seating) | |
| 6) | | Gazette Number: | NMBTSHW68 (22 Jun 2016) |

7.1.) Proposed List of Routes

7.1.1.) Educational Transport

7.1.1.1. Mabopane (Pretoria Rural) (Origin), Ga-Rankuwa Zone5 (Ga Rankuwa) (Destination) -

GPBRCEDUMACHW(12062J12062100211283)The conveyance of Education service:

National Route code:

Board route code:

Destination: TOKYO SEXWALE PRIMARY SCHOOL, BOIKANYO PRIMARY SCHOOL.

Origin: MABOPANE.

Description: The Education service is specifically for the conveyance of learners, students, pre-school children, and supervisors between places of residence (their) and Education, institutions.

Time Tables: The schedules for this service is as follows:

Departure times:06:00AM AND 07:25AM

Return times:14:00PM AND 16:00PM

Service conditions imposed by the Gauteng Provincial Regulatory Entity:

1. This operating license is subject to all relevant provisions of the National Land Transport Act 05 of 2009, the National Land Transport Regulations of 2009, the Regulations of Gauteng Public Transport Regulatory Entity of 2011, National Road Traffic Act 93 of 1996, Regulations in terms of the National Road Traffic Act, 1996 and all the by-laws relevant to the local authorities where the operator operates.

2. A valid certificate of fitness (COF) must be submitted to the Board on an annual basis, that is, one year from the date of issue.

3. The distinguishing mark issued with the operating licence must be displayed on the vehicle at all times in the manner prescribed.

4. The operator is also allowed to transport individuals or groups of passengers (Learners and educators) to and from their educational institution on unscheduled trips that are concerned exclusively with education-related activities.
5. The holder of this operating licence must have in their vehicle, at all times, a completed passenger list reflecting the name, contact person, contact number and address of each passenger.

6. The vehicle that was approved for the operations shall not be altered without the Gauteng Provincial Regulatory Entity approval.

7. The authority and conditions contained herein may be reviewed at any time.

NOTE: THESÉ CONDITIONS MUST BE DISPLAYED WITHIN THE VEHICLE AT ALL TIMES.

7.1.2.) Charter service

7.1.2.1. Pretoria (Origin), Pretoria (Destination) - GPBRCCHARTER02(1100HM1100HM00210425)THE CONVEYANCE OF : CHARTER TYPE SERVICES.

NATIONAL ROUTE CODE:

BOARD ROUTE CODE:GPBRCCHARTER02

DESTINATION: To points with a common destination within the boundaries of the Republic of South Africa and back to points within the province of Gauteng.

ORIGIN: From points situated within the Province of Gauteng.

DESCRIPTION: Trips must be between points situated within the Province of Gauteng to points with a common destination within the boundaries of the Republic of South Africa and transporting the same group back to the starting points within the Province of Gauteng.

TIME-TABLE: Pre-arranged trips.

SERVICE CONDITIONS IMPOSED BY GAUTENG PROVINCIAL REGULATORY ENTITY :

1. This operating license is subject to all relevant provisions of the National Land Transport Act 05 of 2009, the National Land Transport Regulations of 2009, the Regulations of Gauteng Public Transport Regulatory Entity of 2011, National Road Traffic Act 93 of 1996, Regulations in terms of the National Road Traffic Act, 1996 and all the by-laws relevant to the local authority within the applicant's area of operation.

2. A valid certificate of fitness (COF) must be submitted to the Gauteng Provincial Regulatory Entity on an annual basis, that is, one year from the date of issue.

3. The vehicle that was approved for the operations shall not be altered without the approval of the Gauteng Provincial Regulatory Entity.

4. The distinguishing mark issued with the operating licence must be displayed on the vehicle at all times in the manner prescribed.

5. This service is for the conveyance of groups of passengers on pre-arranged trips including special events with a chauffer driven vehicle.

6. A "special event" means a cultural, marriage, funerals, religious, sporting (supporters or participants), recreational event, or any entertainment, conference, exhibition or show, which is to occur or be held on a specific day or a number of specific consecutive days at a predetermined venue or venues.

7. The vehicle must be marked in the prescribed manner.

8. In the case of a long distance service the holder must keep in the vehicle a complete passenger list as prescribed,

namely, name of passenger, contact person, contact number and address. 9. The authority and conditions contained herein may be reviewed at any time.

NOTE: THESE CONDITIONS MUST BE DISPLAYED WITHIN THE VEHICLE AT ALL TIMES.

| 1) AOGPGP01194 | 11 2) MAPUTLE TOLERANCE MOLAPO | 3) 8469 KGAUTA STREET, NELMAPIUS EXT 7, |
|---------------------------------|--------------------------------|---|
| 2 | 7909285827080 | MAMELODI, 0008 |
| not available | New OL | 5) 1 x 4 (Seating) |
| 6) | | Gazette Number: NMBTSHW68 (22 Jun 2016) |

7.1.) Proposed List of Routes

7.1.1.) Unscheduled service

7.1.1.1. Pretoria CBD (Pretoria) (Origin), Johannesburg Other (Johannesburg South) (Destination) -

GPBRCSHUTTLEMOLAPO(1205N912059J10230820)THE CONVEYANCE: SHUTTLE TYPE SERVICE NATIONAL BOARD ROUTE:

BOARD ROUTE CODE: GPBRCSHUTTLEMOLAPO

DESTINATION: Greater Tshwane Metro, Johannesburg Metro, Ekurhuleni Metro and OR Tambo Airport (On Pre-Arranged trips).

ORIGIN: Pretoria CBD (Tshwane Metropolitan Municipality)

DESCRIPTION: Shuttle service means a public passenger road transport service provided: in the following limited area: O.R. Tambo International Airport (on Pre-Arranged Trips) in the EKURHULENI and JOHANNESBURG Metropolitan Municipalities, and GREATER TSHWANE Metropolitan Municipality areas.(see attached Tariffs List) TIME-TABLES: This is a unscheduled service on demand.

SERVICE CONDITIONS IMPOSED BY THE GAUTENG PUBLIC TRANSPORT REGULATORY ENTITY:

1. This operating license is subject to all relevant provisions of the National Land Transport Act 05 of 2009, the National 22

Land Transport Regulations of 2009, the Regulations of Gauteng Public Transport Regulatory Entity of 2011, National Road Traffic Act 93 of 1996, Regulations in terms of the National Road Traffic Act, 1996 and all the by-laws relevant to the local authorities where the operator operates.

2.A valid certificate of fitness (COF) must be submitted to the Gauteng Provincial Regulatory Entity on an annual basis, that is, one year from the date of issue.

3. The distinguishing mark issued with the operating licence must be displayed on the vehicle at all times in the manner prescribed.

4.A predetermined tariff of (see attached Copy) per route which is advertised at TSHWANE as approved by the Gauteng Provincial Regulatory Entity will be charged.

5. The vehicle must be marked in the prescribed manner.

6. The vehicle that was approved for the operations shall not be altered without the Gauteng Provincial Regulatory Entity approval.

7. The authority and conditions contained herein may be reviewed at any time.

NOTE: THESE CONDITIONS MUST BE DISPLAYED WITHIN THE VEHICLE AT ALL TIMES.

1) AOGPGP0119415 2) ARONN TRANSPORT TRADING AND 3) MATSOBANE STREET EXT 8, HOUSE NO: 27089, 0 PROJECTS (PTY) LTD 2013/194203/07 MAMELODI, 0122

4) not available New OL

6)

5) 1 x 32 (Seating) Gazette Number: NMBTSHW68 (22 Jun 2016)

7.1.) Proposed List of Routes

7.1.1.) Tourist service

7.1.1.1. Pretoria CBD (Pretoria) (Origin), Pretoria CBD (Pretoria) (Destination) -

GPBRCTOURIST02(1205N91205N900210398)THE CONVEYANCE OF: TOURIST SERVICES.

NATIONAL ROUTE ROUTE:

BOARD ROUTE CODE:GPBRCTOURIST02 DESTINATION: To all tourist attractions within the Republic of South Africa.

ORIGIN: From points within Gauteng.

DESCRIPTION: Tourists and their personal effects from points within Gauteng to tourist attractions within the Republic of South Africa and return.

TIME-TABLE: On pre-arranged trips.

SERVICES CONDITIONS IMPOSED BY GAUTENG PROVINCIAL REGULATORY ENTITY:

This operating license is subject to all relevant provisions of the National Land Transport Act 05 of 2009, the National Land Transport Regulations of 2009, the Regulations of Gauteng Public Transport Regulatory Entity of 2011, National Road Traffic Act 93 of 1996, Regulations in terms of the National Road Traffic Act, 1996 and all the by-laws relevant to the local authorities where the operator operates.

2. A valid certificate of fitness (COF) must be submitted to the Gauteng Provincial Regulatory Entity on an annual basis, that is, one year from the date of issue.

3. The distinguishing mark issued with the operating licence must be displayed on the vehicle at all times in the manner prescribed.

4. No daily scheduled services operating in accordance with a timetable will be undertaken by the holder of this operating license in terms of this authority from any point referred to in the said authority to any other point referred to herein.5. The same tourist shall embark and disembark at the same point of embarking not withstanding that the point of embarking may differ from the point of disembarking.

6. Tourists travel as a group and the tourists. The comprising such a group shall embark and disembark as a group at the same point of embarking not withstanding that the point of embarking may differ from the point of disembarking.

7.1.2.) Charter service

7.1.2.1. Pretoria (Origin), Pretoria (Destination) - GPBRCCHARTER02(1100HM1100HM00210425)THE CONVEYANCE OF : CHARTER TYPE SERVICES.

NATIONAL ROUTE CODE:

BOARD ROUTE CODE: GPBRCCHARTER02

DESTINATION: To points with a common destination within the boundaries of the Republic of South Africa and back to points within the province of Gauteng.

ORIGIN: From points situated within the Province of Gauteng.

DESCRIPTION: Trips must be between points situated within the Province of Gauteng to points with a common destination within the boundaries of the Republic of South Africa and transporting the same group back to the starting points within the Province of Gauteng.

TIME-TABLE: Pre-arranged trips.

SERVICE CONDITIONS IMPOSED BY GAUTENG PROVINCIAL REGULATORY ENTITY :

1. This operating license is subject to all relevant provisions of the National Land Transport Act 05 of 2009, the National Land Transport Regulations of 2009, the Regulations of Gauteng Public Transport Regulatory Entity of 2011, National Road Traffic Act 93 of 1996, Regulations in terms of the National Road Traffic Act, 1996 and all the by-laws relevant to the local authority within the applicant's area of operation.

2. A valid certificate of fitness (COF) must be submitted to the Gauteng Provincial Regulatory Entity on an annual basis,

that is, one year from the date of issue.

3. The vehicle that was approved for the operations shall not be altered without the approval of the Gauteng Provincial Regulatory Entity.

4. The distinguishing mark issued with the operating licence must be displayed on the vehicle at all times in the manner prescribed.

5. This service is for the conveyance of groups of passengers on pre-arranged trips including special events with a chauffer driven vehicle.

6. A "special event" means a cultural, marriage, funerals, religious, sporting (supporters or participants), recreational event, or any entertainment, conference, exhibition or show, which is to occur or be held on a specific day or a number of specific consecutive days at a predetermined venue or venues.

7. The vehicle must be marked in the prescribed manner.

8. In the case of a long distance service the holder must keep in the vehicle a complete passenger list as prescribed, namely, name of passenger, contact person, contact number and address.

The authority and conditions contained herein may be reviewed at any time.

NOTE: THESE CONDITIONS MUST BE DISPLAYED WITHIN THE VEHICLE AT ALL TIMES.

| 1) AOGPGP0119415 2) WILLEM KOOS MASOMBUKA 4 6605115288086 | 186 KAMBULE STREET, RETHABISENG, BRONKHORSTSPRUIT, 1020 |
|--|---|
| 4) not available New OL | 5) 1 x 25 (Seating) |
| 6) | Gazette Number: NMBTSHW68 (22 Jun 2016) |
| | |
| 7.1.) Proposed List of Routes | |
| 7.1.1.) Charter service | |
| points within the province of Gauteng. ORIGIN: From points situated within the Province of Ga DESCRIPTION: Trips must be between points situated destination within the boundaries of the Republic of Sou points within the Province of Gauteng. TIME-TABLE: Pre-arranged trips. SERVICE CONDITIONS IMPOSED BY GAUTENG PRO 1. This operating license is subject to all relevant provis Land Transport Regulations of 2009, the Regulations of Road Traffic Act 93 of 1996, Regulations in terms of the the local authority within the applicant's area of operatio 2. A valid certificate of fitness (COF) must be submitted that is, one year from the date of issue. 3. The vehicle that was approved for the operating lice prescribed. 5. This service is for the conveyance of groups of passe chauffer driven vehicle. 6. A "special event" means a cultural, marriage, funeral event, or any entertainment, conference, exhibition or si specific consecutive days at a predetermined venue or 7. The vehicle must be marked in the prescribed manner | ithin the boundaries of the Republic of South Africa and back to nuteng. within the Province of Gauteng to points with a common uth Africa and transporting the same group back to the starting OVINCIAL REGULATORY ENTITY : ions of the National Land Transport Act 05 of 2009, the National f Gauteng Public Transport Regulatory Entity of 2011, National e National Road Traffic Act, 1996 and all the by-laws relevant to on. d to the Gauteng Provincial Regulatory Entity on an annual basis, all not be altered without the approval of the Gauteng Provincial ence must be displayed on the vehicle at all times in the manner engers on pre-arranged trips including special events with a ls, religious, sporting (supporters or participants), recreational how, which is to occur or be held on a specific day or a number of venues. er. t keep in the vehicle a complete passenger list as prescribed, umber and address. e reviewed at any time. |
| 1) AOGPGP0119415 2) WILLEM KOOS MASOMBUKA | 3) 186 KAMBULE STREET, RETHABISENG, |
| 5 6605115288086 | BRONKHORSTSPRUIT, 1020 |
| 4) not available New OL | 5) 1 x 14 (Seating) |
| 6) | Gazette Number: NMBTSHW68 (22 Jun 2016) |
| 7.1.) Proposed List of Routes | |

7.1.1.) Charter service

7.1.1.1. Pretoria (Origin), Pretoria (Destination) - GPBRCCHARTER02(1100HM1100HM00210425)THE CONVEYANCE OF :

CHARTER TYPE SERVICES.

NATIONAL ROUTE CODE: BOARD ROUTE CODE:GPBRCCHARTER02

DESTINATION: To points with a common destination within the boundaries of the Republic of South Africa and back to points within the province of Gauteng.

ORIGIN: From points situated within the Province of Gauteng.

DESCRIPTION: Trips must be between points situated within the Province of Gauteng to points with a common destination within the boundaries of the Republic of South Africa and transporting the same group back to the starting points within the Province of Gauteng.

TIME-TABLE: Pre-arranged trips.

SERVICE CONDITIONS IMPOSED BY GAUTENG PROVINCIAL REGULATORY ENTITY :

1. This operating license is subject to all relevant provisions of the National Land Transport Act 05 of 2009, the National Land Transport Regulations of 2009, the Regulations of Gauteng Public Transport Regulatory Entity of 2011, National Road Traffic Act 93 of 1996, Regulations in terms of the National Road Traffic Act, 1996 and all the by-laws relevant to the local authority within the applicant's area of operation.

2. A valid certificate of fitness (COF) must be submitted to the Gauteng Provincial Regulatory Entity on an annual basis, that is, one year from the date of issue.

3. The vehicle that was approved for the operations shall not be altered without the approval of the Gauteng Provincial Regulatory Entity.

4. The distinguishing mark issued with the operating licence must be displayed on the vehicle at all times in the manner prescribed.

5. This service is for the conveyance of groups of passengers on pre-arranged trips including special events with a chauffer driven vehicle.

6. A "special event" means a cultural, marriage, funerals, religious, sporting (supporters or participants), recreational event, or any entertainment, conference, exhibition or show, which is to occur or be held on a specific day or a number of specific consecutive days at a predetermined venue or venues.

7. The vehicle must be marked in the prescribed manner.

8. In the case of a long distance service the holder must keep in the vehicle a complete passenger list as prescribed, namely, name of passenger, contact person, contact number and address.

9. The authority and conditions contained herein may be reviewed at any time.

NOTE: THESE CONDITIONS MUST BE DISPLAYED WITHIN THE VEHICLE AT ALL TIMES.

JOHANNESBURG

Address to which representations must be submitted: The Secretary, Local Road Transportation Board, Private Bag X12, Johannesburg, 2000, and the respective applicant.

Adres waarheen vertoë gerig moet word: Die Sekretaris, Plaaslike Padvervoerraad, Privaat Sak X12, Johannesburg, 2000, en die betrokke applikant.

Full particulars in respect of each application are open to inspection at the Local Road Transportation Board's office.

Volle besonderhede ten opsigte van elke aansoek lê ter insae by die Plaaslike Padvervoerraad se kantoor.

NMBTSHW69

1) AOGPGP0119300 2) PILLOW AND SPOON 2007/015613/073) POSBUS 511, WIERDAPARK, TSHWANE, 0149 3 4) LGPGP0185854 Replacement of Vehicle 5) 1 x 11 (Seating) Gazette Number: NMBTSHW69 (18 Jul 2016) 6) 7.1.) Proposed List of Routes 7.1.1.) Charter service 7.1.1.1. Area of Operation - The conveyance : Charter type service. National Route code: Board route code: Destination: To points with a common destination within the boundaries of the Republic of South Africa and back to points within the province of Gauteng. Origin: From points situated within the Province of Gauteng. Description: Trips must be between points situated within the Province of Gauteng to points with a common destination within the boundaries of the Republic of South Africa and transporting the same group back to the starting points within the Province of Gauteng. Time Tables: Pre-arranged trips. Service conditions imposed by the : 1. This operating license is subject to all relevant provisions of the National Land Transport Act 05 of 2009, the National Land Transport Regulations of 2009, the Regulations of Gauteng Public Transport Regulatory Entity of 2011, National Road Traffic Act 93 of 1996, Regulations in terms of the National Road Traffic Act, 1996 and all the by-laws relevant to the local authority within the applicant's area of operation. 2. A valid certificate of fitness (COF) must be submitted to the Gauteng Provincial Regulatory Entity on an annual basis, that is, one year from the date of issue. 3. The vehicle that was approved for the operations shall not be altered without the approval of the Gauteng Provincial Regulatory Entity. 4. The distinguishing mark issued with the operating licence must be displayed on the vehicle at all times in the manner prescribed. 5. This service is for the conveyance of groups of passengers on pre-arranged trips including special events with a chauffer driven vehicle. 6. A "special event" means a cultural, marriage, funerals, religious, sporting (supporters or participants), recreational event, or any entertainment, conference, exhibition or show, which is to occur or be held on a specific day or a number of specific consecutive days at a predetermined venue or venues. 7. The vehicle must be marked in the prescribed manner. 8. In the case of a long distance service the holder must keep in the vehicle a complete passenger list as prescribed, namely, name of passenger, contact person, contact number and address. 9. The authority and conditions contained herein may be reviewed at any time. NOTE: THESÉ CONDITIONS MUST BE DISPLAYED WITHIN THE VEHICLE AT ALL TIMES. - GPBRCCHARTER(12059J12059J00204008)The conveyance : Charter type service. National Route code: Board route code: Destination: To points with a common destination within the boundaries of the Republic of South Africa and back to points within the province of Gauteng. Origin: From points situated within the Province of Gauteng. Description: Trips must be between points situated within the Province of Gauteng to points with a common destination within the boundaries of the Republic of South Africa and transporting the same group back to the starting points within the Province of Gauteng. Time Tables: Pre-arranged trips. Service conditions imposed by the : 1. This operating license is subject to all relevant provisions of the National Land Transport Act 05 of 2009, the National Land Transport Regulations of 2009, the Regulations of Gauteng Public Transport Regulatory Entity of 2011, National Road Traffic Act 93 of 1996, Regulations in terms of the National Road Traffic Act, 1996 and all the by-laws relevant to the local authority within the applicant's area of operation. 2. A valid certificate of fitness (COF) must be submitted to the Gauteng Provincial Regulatory Entity on an annual basis, that is, one year from the date of issue. 3. The vehicle that was approved for the operations shall not be altered without the approval of the Gauteng Provincial Regulatory Entity. 4. The distinguishing mark issued with the operating licence must be displayed on the vehicle at all times in the manner prescribed. 5. This service is for the conveyance of groups of passengers on pre-arranged trips including special events with a chauffer driven vehicle. 6. A "special event" means a cultural, marriage, funerals, religious, sporting (supporters or participants), recreational event, or any entertainment, conference, exhibition or show, which is to occur or be held on a specific day or a number of specific consecutive days at a predetermined venue or venues. 7. The vehicle must be marked in the prescribed manner. 8. In the case of a long distance service the holder must keep in the vehicle a complete passenger list as prescribed, namely, name of passenger, contact person, contact number and address. 9. The authority and conditions contained herein may be reviewed at any time. NOTE: THESE CONDITIONS MUST BE DISPLAYED WITHIN THE VEHICLE AT ALL TIMES. 1

1) AOGPGP0119345 2) SOLOMON MAKWALO 73100454300853) 495 BLOCK P, MABOPANE, PRETORIA, 0190 5 4) not available New OI 5) 1 x 15 (Seating) Gazette Number: NMBTSHW69 (18 Jul 2016) 6) 7.1.) Proposed List of Routes 7.1.1.) Educational Transport 7.1.1.1. Atteridgeville (Pretoria) (Origin), Pretoria Univ & Schools (Pretoria) (Destination) -GPBRCEDUMAKWALO(1205TT1205NN00230800)THE CONVEYANCE OF EDUCATION SERVICES: NATIONAL ROUTE CODE BOARD ROUTE CODE: GPBRCEDUMAKWALO DESTINATION: To BAGALE PRIMARY SCHOOL within TSHWANE Metropolitan Municipality. ORIGIN: From residential areas in ATTERIDGEVILLE in Tshwane metropolitan Municipality. DESCRIPTION: The Education service is specifically for the conveyance of learners, students, pre-school children, and supervisors between places of residence (their) and Education, institutions. TIME TABLES: The schedules for this service are as follows: DEPARTURE TIMES: 05H00AM - 07H15AM RETURN TIMES: 13H30PM - 16H00PM DETAILED ROUTE DESCRIPTION: Departures from House no 10522 Lebololo Stret Extension 4at 05h00am, proceed on Mashiya street and turn right on Mashiga street and turn right on House no 17 Madisha Street to pick up learners at 05h40am, proceed straight and turn right on Pula Crescent House no 8 and pick up learners at 05h50am, turn right on Mogolodi Street at House no 25 to pick up at 06h00am, proceed straight to Righane Street at House no 06 to pick up learners at 06h10am, proceed and turn right on Matshiga Street at House no 69 to pick up learners at 06h20am, turn left on Mohlabane Street at House no 46 to pick up learners, , proceed straight via WF Nkomo Street and turn right into Lotus Gardens at Mogothlou street and pick up learners at 06h50am at Houseno 311 Ajovan Street, turn right at Antner Avenue at 07h00am to pick up learners, proceed straight and turn left on Drosera Crescent to pick up learners at 07h10am, drive straight on Monepenepe Street and turn right on Rolihlahla Street at Phase 4 in Lotus Gardens to Drop of all learners at 07h15am. Return the same route in reverse to residential area in ATTERIDGEVILLE areas in the afternoon, last drop off at homes until at 16h00pm. SERVICE CONDITIONS IMPOSED BY THE GAUTENG PROVINCIAL REGULATORY ENTITY: 1. This operating license is subject to all relevant provisions of the National Land Transport Act 05 of 2009, the National Land Transport Regulations of 2009, the Regulations of Gauteng Public Transport Regulatory Entity of 2011, National Road Traffic Act 93 of 1996, Regulations in terms of the National Road Traffic Act, 1996 and all the by-laws relevant to the local authorities where the operator operates. 2. A valid certificate of fitness (COF) must be submitted to the Board on an annual basis, that is, one year from the date of issue. 3. The distinguishing mark issued with the operating licence must be displayed on the vehicle at all times in the manner prescribed. 4. The operator is also allowed to transport individuals or groups of passengers (Learners and educators) to and from their educational institution on unscheduled trips that are concerned exclusively with education-related activities. 5. The holder of this operating licence must have in their vehicle, at all times, a completed passenger list reflecting the name, contact person, contact number and address of each passenger. 6. The vehicle that was approved for the operations shall not be altered without the Gauteng Provincial Regulatory Entity approval. 7. The authority and conditions contained herein may be reviewed at any time. NOTE: THESE CONDITIONS MUST BE DISPLAYED WITHIN THE VEHICLE AT ALL TIMES

7.1.2.) Charter service

7.1.2.1. Pretoria (Origin), Pretoria (Destination) - GPBRCCHARTER02(1100HM1100HM00210425)THE CONVEYANCE OF : CHARTER TYPE SERVICES. NATIONAL ROUTE CODE:

BOARD ROUTE CODE:GPBRCCHARTER02

DESTINATION: To points with a common destination within the boundaries of the Republic of South Africa and back to points within the province of Gauteng.

ORIGIN: From points situated within the Province of Gauteng.

DESCRIPTION: Trips must be between points situated within the Province of Gauteng to points with a common destination within the boundaries of the Republic of South Africa and transporting the same group back to the starting

points within the Province of Gauteng.

TIME-TABLE: Pre-arranged trips.

SERVICE CONDITIONS IMPOSED BY GAUTENG PROVINCIAL REGULATORY ENTITY :

1. This operating license is subject to all relevant provisions of the National Land Transport Act 05 of 2009, the National Land Transport Regulations of 2009, the Regulations of Gauteng Public Transport Regulatory Entity of 2011, National Road Traffic Act 93 of 1996, Regulations in terms of the National Road Traffic Act, 1996 and all the by-laws relevant to the local authority within the applicant's area of operation.

2. A valid certificate of fitness (COF) must be submitted to the Gauteng Provincial Regulatory Entity on an annual basis, that is, one year from the date of issue.

3. The vehicle that was approved for the operations shall not be altered without the approval of the Gauteng Provincial Regulatory Entity.

4. The distinguishing mark issued with the operating licence must be displayed on the vehicle at all times in the manner prescribed.

5. This service is for the conveyance of groups of passengers on pre-arranged trips including special events with a chauffer driven vehicle.

6. A "special event" means a cultural, marriage, funerals, religious, sporting (supporters or participants), recreational event, or any entertainment, conference, exhibition or show, which is to occur or be held on a specific day or a number of specific consecutive days at a predetermined venue or venues.

7. The vehicle must be marked in the prescribed manner.

8. In the case of a long distance service the holder must keep in the vehicle a complete passenger list as prescribed,

namely, name of passenger, contact person, contact number and address.

9. The authority and conditions contained herein may be reviewed at any time.

NOTE: THESÉ CONDITIONS MUST BE DISPLAYED WITHIN THE VEHICLE AT ALL TIMES.

1) AOGPGP0119424 2)MATHAFENG BUS SERVICES (PTY)3) P.O BOX 2277, ROSSLYN, PRETORIA, 02001LTD 2014/059290/075) 1 x 64 (Seating)

6)

7.1.) Proposed List of Routes

7.1.1.) Charter service

7.1.1.1. Pretoria (Origin), Pretoria (Destination) - GPBRCCHARTER02(1100HM1100HM00210425)THE CONVEYANCE OF : CHARTER TYPE SERVICES.

NATIONAL ROUTE CODE:

BOARD ROUTE CODE: GPBRCCHARTER02

DESTINATION: To points with a common destination within the boundaries of the Republic of South Africa and back to points within the province of Gauteng.

Gazette Number: NMBTSHW69 (18 Jul 2016)

ORIGIN: From points situated within the Province of Gauteng.

DESCRIPTION: Trips must be between points situated within the Province of Gauteng to points with a common destination within the boundaries of the Republic of South Africa and transporting the same group back to the starting points within the Province of Gauteng.

TIME-TABLE: Pre-arranged trips.

SERVICE CONDITIONS IMPOSED BY GAUTENG PROVINCIAL REGULATORY ENTITY :

1. This operating license is subject to all relevant provisions of the National Land Transport Act 05 of 2009, the National Land Transport Regulations of 2009, the Regulations of Gauteng Public Transport Regulatory Entity of 2011, National Road Traffic Act 93 of 1996, Regulations in terms of the National Road Traffic Act, 1996 and all the by-laws relevant to the local authority within the applicant's area of operation.

2. A valid certificate of fitness (COF) must be submitted to the Gauteng Provincial Regulatory Entity on an annual basis, that is, one year from the date of issue.

3. The vehicle that was approved for the operations shall not be altered without the approval of the Gauteng Provincial Regulatory Entity.

4. The distinguishing mark issued with the operating licence must be displayed on the vehicle at all times in the manner prescribed.

5. This service is for the conveyance of groups of passengers on pre-arranged trips including special events with a chauffer driven vehicle.

6. A "special event" means a cultural, marriage, funerals, religious, sporting (supporters or participants), recreational event, or any entertainment, conference, exhibition or show, which is to occur or be held on a specific day or a number of specific consecutive days at a predetermined venue or venues.

7. The vehicle must be marked in the prescribed manner.

8. In the case of a long distance service the holder must keep in the vehicle a complete passenger list as prescribed, namely, name of passenger, contact person, contact number and address.

9. The authority and conditions contained herein may be reviewed at any time.

NOTE: THESE CONDITIONS MUST BE DISPLAYED WITHIN THE VEHICLE AT ALL TIMES.

1) AOGPGP0119424 2) MATHAFENG BUS SERVICES (PTY) 3) P.O BOX 2277, ROSSLYN, PRETORIA, 0200

5) 1 x 64 (Seating)

Gazette Number: NMBTSHW69 (18 Jul 2016)

2 LTD 2014/059290/07 New OL

4) not available

6)

7.1.) Proposed List of Routes

7.1.1.) Charter service

7.1.1.1. Pretoria (Origin), Pretoria (Destination) - GPBRCCHARTER02(1100HM1100HM00210425)THE CONVEYANCE OF : CHARTER TYPE SERVICES.

NATIONAL ROUTE CODE:

BOARD ROUTE CODE: GPBRCCHARTER02

DESTINATION: To points with a common destination within the boundaries of the Republic of South Africa and back to points within the province of Gauteng.

ORIGIN: From points situated within the Province of Gauteng.

DESCRIPTION: Trips must be between points situated within the Province of Gauteng to points with a common destination within the boundaries of the Republic of South Africa and transporting the same group back to the starting points within the Province of Gauteng.

TIME-TABLE: Pre-arranged trips.

SERVICE CONDITIONS IMPOSED BY GAUTENG PROVINCIAL REGULATORY ENTITY :

1. This operating license is subject to all relevant provisions of the National Land Transport Act 05 of 2009, the National Land Transport Regulations of 2009, the Regulations of Gauteng Public Transport Regulatory Entity of 2011, National Road Traffic Act 93 of 1996, Regulations in terms of the National Road Traffic Act, 1996 and all the by-laws relevant to the local authority within the applicant's area of operation.

2. A valid certificate of fitness (COF) must be submitted to the Gauteng Provincial Regulatory Entity on an annual basis, that is, one year from the date of issue.

3. The vehicle that was approved for the operations shall not be altered without the approval of the Gauteng Provincial Regulatory Entity.

4. The distinguishing mark issued with the operating licence must be displayed on the vehicle at all times in the manner prescribed.

5. This service is for the conveyance of groups of passengers on pre-arranged trips including special events with a chauffer driven vehicle.

6. A "special event" means a cultural, marriage, funerals, religious, sporting (supporters or participants), recreational event, or any entertainment, conference, exhibition or show, which is to occur or be held on a specific day or a number of specific consecutive days at a predetermined venue or venues.

7. The vehicle must be marked in the prescribed manner.

8. In the case of a long distance service the holder must keep in the vehicle a complete passenger list as prescribed, namely, name of passenger, contact person, contact number and address.

9. The authority and conditions contained herein may be reviewed at any time.

NOTE: THESE CONDITIONS MUST BE DISPLAYED WITHIN THE VEHICLE AT ALL TIMES.

1) AOGPGP0119424 2) MATHAFENG BUS SERVICES (PTY) 3) P.O BOX 2277, ROSSLYN, PRETORIA, 0200 LTD 2014/059290/07 4

4) not available New OL 5) 1 x 64 (Seating) Gazette Number: NMBTSHW69 (18 Jul 2016) 6)

7.1.) Proposed List of Routes

7.1.1.) Charter service

7.1.1.1. Pretoria (Origin), Pretoria (Destination) - GPBRCCHARTER02(1100HM1100HM00210425)THE CONVEYANCE OF : CHARTER TYPE SERVICES.

NATIONAL ROUTE CODE:

BOARD ROUTE CODE: GPBRCCHARTER02

DESTINATION: To points with a common destination within the boundaries of the Republic of South Africa and back to points within the province of Gauteng.

ORIGIN: From points situated within the Province of Gauteng.

DESCRIPTION: Trips must be between points situated within the Province of Gauteng to points with a common destination within the boundaries of the Republic of South Africa and transporting the same group back to the starting points within the Province of Gauteng.

TIME-TABLE: Pre-arranged trips.

SERVICE CONDITIONS IMPOSED BY GAUTENG PROVINCIAL REGULATORY ENTITY :

1. This operating license is subject to all relevant provisions of the National Land Transport Act 05 of 2009, the National Land Transport Regulations of 2009, the Regulations of Gauteng Public Transport Regulatory Entity of 2011, National Road Traffic Act 93 of 1996, Regulations in terms of the National Road Traffic Act, 1996 and all the by-laws relevant to the local authority within the applicant's area of operation.

2. A valid certificate of fitness (COF) must be submitted to the Gauteng Provincial Regulatory Entity on an annual basis, that is, one year from the date of issue.

3. The vehicle that was approved for the operations shall not be altered without the approval of the Gauteng Provincial Regulatory Entity.

4. The distinguishing mark issued with the operating licence must be displayed on the vehicle at all times in the manner prescribed.

5. This service is for the conveyance of groups of passengers on pre-arranged trips including special events with a chauffer driven vehicle.

6. A "special event" means a cultural, marriage, funerals, religious, sporting (supporters or participants), recreational event, or any entertainment, conference, exhibition or show, which is to occur or be held on a specific day or a number of specific consecutive days at a predetermined venue or venues.

7. The vehicle must be marked in the prescribed manner.

8. In the case of a long distance service the holder must keep in the vehicle a complete passenger list as prescribed, namely, name of passenger, contact person, contact number and address.

The authority and conditions contained herein may be reviewed at any time.

NOTE: THESE CONDITIONS MUST BE DISPLAYED WITHIN THE VEHICLE AT ALL TIMES.

1) AOGPGP0119424 2) MATHAFENG BUS SERVICES (PTY) 3) P.O BOX 2277, ROSSLYN, PRETORIA, 0200 LTD 2014/059290/07 6 4) not available New OL 5) 1 x 64 (Seating) 6) Gazette Number: NMBTSHW69 (18 Jul 2016) 7.1.) Proposed List of Routes 7.1.1.) Charter service 7.1.1.1. Pretoria (Origin), Pretoria (Destination) - GPBRCCHARTER02(1100HM1100HM00210425)THE CONVEYANCE OF : CHARTER TYPE SERVICES. NATIONAL ROUTE CODE: BOARD ROUTE CODE: GPBRCCHARTER02 DESTINATION: To points with a common destination within the boundaries of the Republic of South Africa and back to points within the province of Gauteng. ORIGIN: From points situated within the Province of Gauteng. DESCRIPTION: Trips must be between points situated within the Province of Gauteng to points with a common destination within the boundaries of the Republic of South Africa and transporting the same group back to the starting points within the Province of Gauteng. TIME-TABLE: Pre-arranged trips. SERVICE CONDITIONS IMPOSED BY GAUTENG PROVINCIAL REGULATORY ENTITY : 1. This operating license is subject to all relevant provisions of the National Land Transport Act 05 of 2009, the National Land Transport Regulations of 2009, the Regulations of Gauteng Public Transport Regulatory Entity of 2011, National Road Traffic Act 93 of 1996, Regulations in terms of the National Road Traffic Act, 1996 and all the by-laws relevant to the local authority within the applicant's area of operation. 2. A valid certificate of fitness (COF) must be submitted to the Gauteng Provincial Regulatory Entity on an annual basis, that is, one year from the date of issue. 3. The vehicle that was approved for the operations shall not be altered without the approval of the Gauteng Provincial Regulatory Entity. 4. The distinguishing mark issued with the operating licence must be displayed on the vehicle at all times in the manner prescribed. 5. This service is for the conveyance of groups of passengers on pre-arranged trips including special events with a chauffer driven vehicle. 6. A "special event" means a cultural, marriage, funerals, religious, sporting (supporters or participants), recreational event, or any entertainment, conference, exhibition or show, which is to occur or be held on a specific day or a number of specific consecutive days at a predetermined venue or venues. 7. The vehicle must be marked in the prescribed manner. 8. In the case of a long distance service the holder must keep in the vehicle a complete passenger list as prescribed, namely, name of passenger, contact person, contact number and address. 9. The authority and conditions contained herein may be reviewed at any time. NOTE: THESE CONDITIONS MUST BE DISPLAYED WITHIN THE VEHICLE AT ALL TIMES. 1) AOGPGP0119429 2) KEY SHUTTLES AND TOURS (PTY) LTD 286 WATKINS AVE, QUEENSWOOD, TSHWANE, 2015/296333/07 0 0186 4) not available New OI 5) 1 x 4 (Seating) Gazette Number: NMBTSHW69 (18 Jul 2016) 6) 7.1.) Proposed List of Routes 7.1.1.) Tourist service 7.1.1.1. Pretoria CBD (Pretoria) (Origin), Pretoria CBD (Pretoria) (Destination) -GPBRCTOURIST02(1205N91205N900210398)THE CONVEYANCE OF: TOURIST SERVICES. NATIONAL ROUTE ROUTE:

BOARD ROUTE CODE:GPBRCTOURIST02

DESTINATION: To all tourist attractions within the Republic of South Africa.

ORIGIN: From points within Gauteng.

DESCRIPTION: Tourists and their personal effects from points within Gauteng to tourist attractions within the Republic of South Africa and return.

TIME-TABLE: On pre-arranged trips.

SERVICES CONDITIONS IMPOSED BY GAUTENG PROVINCIAL REGULATORY ENTITY:

This operating license is subject to all relevant provisions of the National Land Transport Act 05 of 2009, the National Land Transport Regulations of 2009, the Regulations of Gauteng Public Transport Regulatory Entity of 2011, National Road Traffic Act 93 of 1996, Regulations in terms of the National Road Traffic Act, 1996 and all the by-laws relevant to the local authorities where the operator operates.

2. A valid certificate of fitness (COF) must be submitted to the Gauteng Provincial Regulatory Entity on an annual basis, that is, one year from the date of issue.

3. The distinguishing mark issued with the operating licence must be displayed on the vehicle at all times in the manner prescribed.

4. No daily scheduled services operating in accordance with a timetable will be undertaken by the holder of this operating license in terms of this authority from any point referred to in the said authority to any other point referred to herein.5. The same tourist shall embark and disembark at the same point of embarking not withstanding that the point of embarking may differ from the point of disembarking.

6. Tourists travel as a group and the tourists. The comprising such a group shall embark and disembark as a group at the same point of embarking not withstanding that the point of embarking may differ from the point of disembarking.

7.1.2.) Charter service

7.1.2.1. Pretoria (Origin), Pretoria (Destination) - GPBRCCHARTER02(1100HM1100HM00210425)THE CONVEYANCE OF : CHARTER TYPE SERVICES.

NATIONAL ROUTE CODE:

BOARD ROUTE CODE:GPBRCCHARTER02

DESTINATION: To points with a common destination within the boundaries of the Republic of South Africa and back to points within the province of Gauteng.

ORIGIN: From points situated within the Province of Gauteng.

DESCRIPTION: Trips must be between points situated within the Province of Gauteng to points with a common destination within the boundaries of the Republic of South Africa and transporting the same group back to the starting points within the Province of Gauteng.

TIME-TABLE: Pre-arranged trips.

SERVICE CONDITIONS IMPOSED BY GAUTENG PROVINCIAL REGULATORY ENTITY :

1. This operating license is subject to all relevant provisions of the National Land Transport Act 05 of 2009, the National Land Transport Regulations of 2009, the Regulations of Gauteng Public Transport Regulatory Entity of 2011, National Road Traffic Act 93 of 1996, Regulations in terms of the National Road Traffic Act, 1996 and all the by-laws relevant to the local authority within the applicant's area of operation.

2. A valid certificate of fitness (COF) must be submitted to the Gauteng Provincial Regulatory Entity on an annual basis, that is, one year from the date of issue.

3. The vehicle that was approved for the operations shall not be altered without the approval of the Gauteng Provincial Regulatory Entity.

4. The distinguishing mark issued with the operating licence must be displayed on the vehicle at all times in the manner prescribed.

5. This service is for the conveyance of groups of passengers on pre-arranged trips including special events with a chauffer driven vehicle.

6. A "special event" means a cultural, marriage, funerals, religious, sporting (supporters or participants), recreational event, or any entertainment, conference, exhibition or show, which is to occur or be held on a specific day or a number of specific consecutive days at a predetermined venue or venues.

7. The vehicle must be marked in the prescribed manner.

8. In the case of a long distance service the holder must keep in the vehicle a complete passenger list as prescribed, namely, name of passenger, contact person, contact number and address.

9. The authority and conditions contained herein may be reviewed at any time.

NOTE: THESE CONDITIONS MUST BE DISPLAYED WITHIN THE VEHICLE AT ALL TIMES.

| 1) AOGPGP01194 | 30 2) NOKO SALVETION MASEMOLA | 3) 34824 MAHLAKOLA STREET, MAMELODI EAST, |
|---------------------------------|-------------------------------|---|
| 9 | 8301095662080 | TSHWANE, 0122 |
| not available | New OL | 5) 1 x 22 (Seating) |
| 6) | | Gazette Number: NMBTSHW69 (18 Jul 2016) |
| | | |

7.1.) Proposed List of Routes

7.1.1.) Charter service

7.1.1.1. Pretoria (Origin), Pretoria (Destination) - GPBRCCHARTER02(1100HM1100HM00210425)THE CONVEYANCE OF : CHARTER TYPE SERVICES. NATIONAL ROUTE CODE: BOARD ROUTE CODE:GPBRCCHARTER02

DESTINATION: To points with a common destination within the boundaries of the Republic of South Africa and back to points within the province of Gauteng.

ORIGIN: From points situated within the Province of Gauteng.

DESCRIPTION: Trips must be between points situated within the Province of Gauteng to points with a common destination within the boundaries of the Republic of South Africa and transporting the same group back to the starting points within the Province of Gauteng.

TIME-TABLE: Pre-arranged trips.

SERVICE CONDITIONS IMPOSED BY GAUTENG PROVINCIAL REGULATORY ENTITY :

1. This operating license is subject to all relevant provisions of the National Land Transport Act 05 of 2009, the National Land Transport Regulations of 2009, the Regulations of Gauteng Public Transport Regulatory Entity of 2011, National Road Traffic Act 93 of 1996, Regulations in terms of the National Road Traffic Act, 1996 and all the by-laws relevant to the local authority within the applicant's area of operation.

2. A valid certificate of fitness (COF) must be submitted to the Gauteng Provincial Regulatory Entity on an annual basis, that is, one year from the date of issue.

3. The vehicle that was approved for the operations shall not be altered without the approval of the Gauteng Provincial Regulatory Entity.

4. The distinguishing mark issued with the operating licence must be displayed on the vehicle at all times in the manner prescribed.

5. This service is for the conveyance of groups of passengers on pre-arranged trips including special events with a chauffer driven vehicle.

6. A "special event" means a cultural, marriage, funerals, religious, sporting (supporters or participants), recreational event, or any entertainment, conference, exhibition or show, which is to occur or be held on a specific day or a number of specific consecutive days at a predetermined venue or venues.

7. The vehicle must be marked in the prescribed manner.

8. In the case of a long distance service the holder must keep in the vehicle a complete passenger list as prescribed, namely, name of passenger, contact person, contact number and address.

9. The authority and conditions contained herein may be reviewed at any time.

NOTE: THESE CONDITIONS MUST BE DISPLAYED WITHIN THE VEHICLE AT ALL TIMES.

1) AOGPGP0119433 2) BOISY LUCAS MOLEFE 5609245852083) 128 ZONE 7, GA-RANKUWA, TSHWANE, 0208

4) not available New OL

6)

5) 1 x 15 (Seating) Gazette Number: NMBTSHW69 (18 Jul 2016)

7.1.) Proposed List of Routes

7.1.1.) Educational Transport

7.1.1.1. Ga-Rankuwa Zone7 (Ga Rankuwa) (Origin), Pretoria Univ & Schools (Pretoria) (Destination) -GPBRCEDUMOLEFE(1206281205NN00230802)THE CONVEYANCE OF EDUCATION SERVICES: NATIONAL ROUTE CODE: BOARD ROUTE CODE: GPBRCEDUMOLEFE DESTINATION: To LESOLANG PRIMARY SCHOOL, LESEGO PRIMARY SCHOOL, BOIKANYO PRIMARY SCHOOL AND IKAGENG PRIMARY SCHOOL within TSHWANE Metropolitan Municipality.

ORIGIN: From residential areas in GA-RANKUWA in Tshwane metropolitan Municipality.

DESCRIPTION: The Education service is specifically for the conveyance of learners, students, pre-school children, and supervisors between places of residence (their) and Education, institutions.

TIME TABLES: The schedules for this service are as follows:

DEPARTURE TIMES: 06H20AM - 07H44AM

RETURN TIMES: 13H30PM – 16H00PM

DETAILED ROUTE DESCRIPTION:

Departures from House no 128 Makinta street at 06h20am, proceed same street and pick up learners, turn right via Mapitsi Supermarket proceed to Omega Supermarket to pick up learners at House no 2007 at 06h25am, turn left proceed to Monama street at 06h30am to pick up learners at House no 1225, proceed to pick up same street at House no 1218 at 06h27am, proceed to Mogale Street to pick up other learners at House no 1425, turn right at Moloka Street , turn right again at Mhlanga Street to pick up at 06h50am, continue to pick up at same street at House no 671, turn left and pass Mapitsi Supermarket, pass Traffic Circle and turn left to Rakale Primary School to drop off learners, proceed left and pass Drumbeat Supermarktes and turn left to pick up learners at 07h00am, proceed to Settalentwa street via the Magistrate Court to Mathabe street into Boikanyo Primary School to drop off learners, proceed straight to Neo Mokgaui street to pick up learners at 07h10am, proceed via Molefi Makinta street to Maboe Street and pick up learners at 07h10am, proceed via Molefi Makinta street to drap of pick up learners at 07h10am, proceed via Molefi Makinta street to drap of the remaining schools at 07h44am. Return the same route in reverse to residential area in GA-RANKUWA areas in the afternoon, last drop off at homes until at 16h00pm.

SERVICE CONDITIONS IMPOSED BY THE GAUTENG PROVINCIAL REGULATORY ENTITY:

1. This operating license is subject to all relevant provisions of the National Land Transport Act 05 of 2009, the National Land Transport Regulations of 2009, the Regulations of Gauteng Public Transport Regulatory Entity of 2011, National Road Traffic Act 93 of 1996, Regulations in terms of the National Road Traffic Act, 1996 and all the by-laws relevant to the local authorities where the operator operates.

2. A valid certificate of fitness (COF) must be submitted to the Board on an annual basis, that is, one year from the date of issue.

3. The distinguishing mark issued with the operating licence must be displayed on the vehicle at all times in the manner prescribed.

4. The operator is also allowed to transport individuals or groups of passengers (Learners and educators) to and from their educational institution on unscheduled trips that are concerned exclusively with education-related activities.

5. The holder of this operating licence must have in their vehicle, at all times, a completed passenger list reflecting the name, contact person, contact number and address of each passenger.

6. The vehicle that was approved for the operations shall not be altered without the Gauteng Provincial Regulatory Entity approval.

7. The authority and conditions contained herein may be reviewed at any time.

NOTE: THESE CONDITIONS MUST BE DISPLAYED WITHIN THE VEHICLE AT ALL TIMES

7.1.2.) Charter service

7.1.2.1. Pretoria (Origin), Pretoria (Destination) - GPBRCCHARTER02(1100HM1100HM00210425)THE CONVEYANCE OF : CHARTER TYPE SERVICES.

NATIONAL ROUTE CODE:

BOARD ROUTE CODE:GPBRCCHARTER02

DESTINATION: To points with a common destination within the boundaries of the Republic of South Africa and back to points within the province of Gauteng.

ORIGIN: From points situated within the Province of Gauteng.

DESCRIPTION: Trips must be between points situated within the Province of Gauteng to points with a common destination within the boundaries of the Republic of South Africa and transporting the same group back to the starting points within the Province of Gauteng.

TIME-TABLE: Pre-arranged trips.

SERVICE CONDITIONS IMPOSED BY GAUTENG PROVINCIAL REGULATORY ENTITY :

1. This operating license is subject to all relevant provisions of the National Land Transport Act 05 of 2009, the National Land Transport Regulations of 2009, the Regulations of Gauteng Public Transport Regulatory Entity of 2011, National Road Traffic Act 93 of 1996, Regulations in terms of the National Road Traffic Act, 1996 and all the by-laws relevant to the local authority within the applicant's area of operation.

2. A valid certificate of fitness (COF) must be submitted to the Gauteng Provincial Regulatory Entity on an annual basis, that is, one year from the date of issue.

3. The vehicle that was approved for the operations shall not be altered without the approval of the Gauteng Provincial Regulatory Entity.

4. The distinguishing mark issued with the operating licence must be displayed on the vehicle at all times in the manner prescribed.

5. This service is for the conveyance of groups of passengers on pre-arranged trips including special events with a chauffer driven vehicle.

6. A "special event" means a cultural, marriage, funerals, religious, sporting (supporters or participants), recreational event, or any entertainment, conference, exhibition or show, which is to occur or be held on a specific day or a number of specific consecutive days at a predetermined venue or venues.

7. The vehicle must be marked in the prescribed manner.

8. In the case of a long distance service the holder must keep in the vehicle a complete passenger list as prescribed, namely, name of passenger, contact person, contact number and address.

9. The authority and conditions contained herein may be reviewed at any time.

NOTE: THESE CONDITIONS MUST BE DISPLAYED WITHIN THE VEHICLE AT ALL TIMES.

| 1) AOGPGP0119443 2) FLOYD MOKONE 7407025343088 4 | 3) 13 RAMOFIE STREET, SAULSVILLE, PRETORIA, 0125 |
|--|--|
| not available New OL 6) | 5) 1 x 15 (Seating) Gazette Number: NMBTSHW69 (18 Jul 2016) |
| 7.1.) Proposed List of Routes | |

7.1.1.) Educational Transport

7.1.1.1. Atteridgeville (Pretoria) (Origin), Pretoria Univ & Schools (Pretoria) (Destination) -GPBRCEDUMOKONE1(1205TT1205NN00231132)THE CONVEYANCE OF EDUCATION SERVICES: NATIONAL ROUTE CODE: BOARD ROUTE CODE: GPBRCEDUMOKONE1

DESTINATION: To HIMALAYA SECONDARY SCHOOL, KWAGGASRANDSKOOL AND VALHALLA PRIMARY SCHOOL within TSHWANE Metropolitan Municipality. ORIGIN: From residential areas in ATTERIDGEVILLE in Tshwane metropolitan Municipality. DESCRIPTION: The Education service is specifically for the conveyance of learners, students, pre-school children, and supervisors between places of residence (their) and Education, institutions. TIME TABLES: The schedules for this service are as follows: DEPARTURE TIMES: 05H00AM - 08H00AM RETURN TIMES: 12H30PM - 16H00PM DETAILED ROUTE DESCRIPTION: Starting Point from 05h00 at 26 Umnga Street, Kalafong Heights, Atteridgeville from home join Umkhombe Street, turn left at the end of the Umkhombe, turn right into Pabadu Street to collect a child at Pabadu Street, at a traffic circle turn left into Phudufudu Street, turn right at the Khoza street traffic circle, turn right into Kalafong Road pass the hospital, turn left at the stop sign, proceed across WF Nkomo Street into Acridian Road, turn left into Anthesis Street, turn right into Festura Street, turn left into Attar Street collect a child at corner house, turn right into Festura Street, turn right into Anthisis, turn left into Citron Drive, turn right into Rholisizwe Street, turn left at the traffic circle into Rholihlahla Mandela Street, turn left into Jabulani Cres, collect a child fifth house on the right and proceed straight, turn left into Rholihlahla Mandela Street, turn left into Ruth First Street pass the shopping mall on the right, jump Randu Street and collect on child on the second house in the left, turn back using Ruth First Street, turn left into Citron Road at the traffic circle, over the N4 freeway, turn right into WF Nkomo Street, turn left into Tlou Street, at the T-Junction turn right into Moroe Street, turn left into Mhlanga Street, turn left into Lehabe Street collect a child at house no 20, turn left into Ratshoeuntane Street, turn left into Ramushu Street, proceed until T-Junction, turn left into Sekhu Street, proceed straight pass Maunde Street turn right into Tsheepe Street and collect a child at house no 39, turn right into Romano Street, turn left into Maunde Street, turn right into Ramofye Street and collect a child at house no 13, turn left into Ramosa Street, turn right in Ntsu Street, turn right into Ramokgopa Street, turn left into Ngaka Street, turn left into Mohlabane Street and collect a child at house no 68 and house no 71, proceed straight until T-Junction, turn left into Mngomezulu Street, turn right into Ramokgopa Street, turn right into Masopha Street, turn left into Hlakola Street, turn right into Makuruntsi Street, turn left into Kgaka Street, turn right into Letsatsi Street, turn left into Khabo Street and collect a child at corner Khabo and Kgokong Street, turn left into Fenyang Street, turn right into Kgaka Street, at the stop sign turn left into Chauke Street, turn left at the traffic circle into Hlakola Street, turn right into Modjadji Street proceed pass Makhaza Street, turn left into 4th Street, turn left into 18th Avenue, turn left into 10th Street, turn left into 13th Street and collect a child at Corner house (13th and 8th Street), proceed on 8th until T-junction, turn left into 10th Street, turn right into 18th Avenue, turn right into Schurweberg Road, turn left into Vergenoeg Street and collect a child at the last house before Mabunza Supermarket, turn left into Maunde Street, proceed straight and turn right into Hlahla Street, turn left into Mashupye Street and collect a child at seventh house on the right, turn right into Mamahlola Street, turn right into Hlahla Street, turn right into Maunde Street, proceed straight until Quagga Road, turn left into Quagga Road, turn left into Rod Street, turn left into Bosbok Street, turn left into Parakiet Street and drop off at Quaggasrand School, Proceed ahead and turn left into Waterbok Street, turn right into Rod Street, turn right into Quagga and proceed straight until traffic light, turn right into Military Road, turn right into 40th Ave, turn left into Bengal Street and drop Himalaya pupils, go back on Bengal Street toward the east until the street turns to 1st Avenue and to Maxwell Road, turn right into Quagga Road, turn left into Stephanus Schoeman Rd (M24), turn right into Alaric Road, turn right into Hans Road, turn into Imatra Road, turn right into Ninow Road until to the final destination Valhallla Primary School. The return trip Starts at 12h00, same route back home at about 16h00 delivery end. The return trip Starts at 12h30, same route back home at about 16h00 delivery endSERVICE CONDITIONS IMPOSED BY THE GAUTENG PROVINCIAL REGULATORY ENTITY: 1. This operating license is subject to all relevant provisions of the National Land Transport Act 05 of 2009, the National Land Transport Regulations of 2009, the Regulations of Gauteng Public

| 1) AOGPGP0119444 3 | 4 2) FLOYD MOKONE 7407025343088 | 3) 13 RAMOFIE ST 0125 | TREET, SAULSVILLE, PRETORIA, |
|--|--|---|--|
| 4) not available | New OL | 5) 1 x 15 (Seating) | |
| 6) | | Gazette Number: | NMBTSHW69 (18 Jul 2016) |
| 7.1.) Proposed List o | of Routes | | |
| 7.1.1.) Educational | Transport | | |
| GPBRČEDU NATIONAL BOARD RO DESTINATI SCHOOL wi ORIGIN: Fro DESCRIPTI Supervisors TIME TABLI DEPARTUR RETURN TI DETAILED I | e (Pretoria) (Origin), Pretoria Univ & Schools JMOKONE1(1205TT1205NN00231132)THE ROUTE CODE: DUTE CODE: GPBRCEDUMOKONE1 ON: To HIMALAYA SECONDARY SCHOOL ithin TSHWANE Metropolitan Municipality. om residential areas in ATTERIDGEVILLE in ION: The Education service is specifically fo between places of residence (their) and Edu ES: The schedules for this service are as fol RE TIMES: 05H00AM – 08H00AM IMES: 12H30PM – 16H00PM ROUTE DESCRIPTION: nt from 05h00 at 26 Umnga Street, Kalafong | E CONVEYANCE OF L, KWAGGASRANDS n Tshwane metropoli or the conveyance of I ucation, institutions. Ilows: | EDUCATION SERVICES: SKOOL AND VALHALLA PRIMARY tan Municipality. learners, students, pre-school children, and |

left at the end of the Umkhombe, turn right into Pabadu Street to collect a child at Pabadu Street, at a traffic circle turn left into Phudufudu Street, turn right at the Khoza street traffic circle, turn right into Kalafong Road pass the hospital, turn left at the stop sign, proceed across WF Nkomo Street into Acridian Road, turn left into Anthesis Street, turn right into Festura Street, turn left into Attar Street collect a child at corner house, turn right into Festura Street, turn right into Anthisis, turn left into Citron Drive, turn right into Rholisizwe Street, turn left at the traffic circle into Rholihlahla Mandela Street, turn left into Jabulani Cres, collect a child fifth house on the right and proceed straight, turn left into Rholihlahla Mandela Street, turn left into Ruth First Street pass the shopping mall on the right, jump Randu Street and collect on child on the second house in the left, turn back using Ruth First Street, turn left into Citron Road at the traffic circle, over the N4 freeway, turn right into WF Nkomo Street, turn left into Tlou Street, at the T-Junction turn right into Moroe Street, turn left into Mhlanga Street, turn left into Lehabe Street collect a child at house no 20, turn left into Ratshoeuntane Street, turn left into Ramushu Street, proceed until T-Junction, turn left into Sekhu Street, proceed straight pass Maunde Street turn right into Tsheepe Street and collect a child at house no 39, turn right into Romano Street, turn left into Maunde Street, turn right into Ramofye Street and collect a child at house no 13, turn left into Ramosa Street, turn right in Ntsu Street, turn right into Ramokgopa Street, turn left into Ngaka Street, turn left into Mohlabane Street and collect a child at house no 68 and house no 71, proceed straight until T-Junction, turn left into Mngomezulu Street, turn right into Ramokgopa Street, turn right into Masopha Street, turn left into Hlakola Street, turn right into Makuruntsi Street, turn left into Kgaka Street, turn right into Letsatsi Street, turn left into Khabo Street and collect a child at corner Khabo and Kgokong Street, turn left into Fenyang Street, turn right into Kgaka Street, at the stop sign turn left into Chauke Street, turn left at the traffic circle into Hlakola Street, turn right into Modjadji Street proceed pass Makhaza Street, turn left into 4th Street, turn left into 18th Avenue, turn left into 10th Street, turn left into 13th Street and collect a child at Corner house (13th and 8th Street), proceed on 8th until T-junction, turn left into 10th Street, turn right into 18th Avenue, turn right into Schurweberg Road, turn left into Vergenoeg Street and collect a child at the last house before Mabunza Supermarket, turn left into Maunde Street, proceed straight and turn right into Hlahla Street, turn left into Mashupye Street and collect a child at seventh house on the right, turn right into Mamahlola Street, turn right into Hlahla Street, turn right into Maunde Street, proceed straight until Quagga Road, turn left into Quagga Road, turn left into Rod Street, turn left into Bosbok Street, turn left into Parakiet Street and drop off at Quaggasrand School, Proceed ahead and turn left into Waterbok Street, turn right into Rod Street, turn right into Quagga and proceed straight until traffic light, turn right into Military Road, turn right into 40th Ave, turn left into Bengal Street and drop Himalaya pupils, go back on Bengal Street toward the east until the street turns to 1st Avenue and to Maxwell Road, turn right into Quagga Road, turn left into Stephanus Schoeman Rd (M24), turn right into Alaric Road, turn right into Hans Road, turn into Imatra Road, turn right into Ninow Road until to the final destination Valhallla Primary School. The return trip Starts at 12h00, same route back home at about 16h00 delivery end. The return trip Starts at 12h30, same route back home at about 16h00 delivery endSERVICE CONDITIONS IMPOSED BY THE GAUTENG PROVINCIAL REGULATORY ENTITY:

1. This operating license is subject to all relevant provisions of the National Land Transport Act 05 of 2009, the National Land Transport Regulations of 2009, the Regulations of Gauteng Public

| 1) AOGPGP0119445 2) PHUMUDZO LUCAS RAMUFHUFHI 3 9012055817080 | 01 KGABO STREET, ATTERIDGEVILLE EXT 31, PRETORIA, 0008 |
|---|---|
| 4) not available New OL | 5) 1 x 7 (Seating) |
| 6) | Gazette Number: NMBTSHW69 (18 Jul 2016) |
| supervisors between places of residence (their) and Ed TIME TABLES: The schedules for this service are as fo DEPARTURE TIMES: 05H30AM – 07H05AM RETURN TIMES: 14H30PM – 17H30PM DETAILED ROUTE DESCRIPTION: Depart from House no 01 Kgobo Street at Kalafong He Phudufudu Street, drive on Khoza Street towards Maur towards extension 6 to pick up at 06h05am House no 1 Vergenoeg turn into Schurweberg road and again into house no 06 and 10th Avenue, Extension 7, drive towa Khoza street, turn right to Phudufudu street to pick up at right to Modubunoka street to pick up at house no 09 al Phudufudu street towards Khoza, drive on khoza street WF Nkomo Street, drive to Acridian Road to Lotus gard Extension 12 Lotus Gardens. Drive on Acridia road tow Manhattans Flats at 06h55am at WF Nkomo street. Pro- |)THE CONVEYANCE OF EDUCATION SERVICES: ithin TSHWANE Metropolitan Municipality. in Tshwane metropolitan Municipality. or the conveyance of learners, students, pre-school children, and ducation, institutions. |

gardens last drop off at 17h30PM.

The return trip Starts at 12h30, same route back home at about 16h00 delivery endSERVICE CONDITIONS IMPOSED BY THE GAUTENG PROVINCIAL REGULATORY ENTITY:

1. This operating license is subject to all relevant provisions of the National Land Transport Act 05 of 2009, the National Land Transport Regulations of 2009, the Regulations of Gauteng Public Transport Regulatory Entity of 2011, National Road Traffic Act 93 of 1996, Regulations in terms of the National Road Traffic Act, 1996 and all the by-laws relevant to the local authorities where the operator operates.

2. A valid certificate of fitness (COF) must be submitted to the Board on an annual basis, that is, one year from the date of issue.

3. The distinguishing mark issued with the operating licence must be displayed on the vehicle at all times in the manner prescribed.

4. The operator is also allowed to transport individuals or groups of passengers (Learners and educators) to and from their educational institution on unscheduled trips that are concerned exclusively with education-related activities.

5. The holder of this operating licence must have in their vehicle, at all times, a completed passenger list reflecting the name, contact person, contact number and address of each passenger.

6. The vehicle that was approved for the operations shall not be altered without the Gauteng Provincial Regulatory Entity approval.

7. The authority and conditions contained herein may be reviewed at any time.

NOTE: THESE CONDITIONS MUST BE DISPLAYED WITHIN THE VEHICLE AT ALL TIMES

1) AOGPGP0119448 2) SECOND GENERATION CONSULTING) 549 LILIAN NGOYI, PRETORIA, PRETORIA, 0001 3 1998/009120/23

| not available | New OL | 5) 1 x 4 (Seating) | |
|---------------------------------|--------|--------------------|-------------------------|
| 6) | | Gazette Number: | NMBTSHW69 (18 Jul 2016) |

7.1.) Proposed List of Routes

7.1.1.) Tourist service

7.1.1.1. Pretoria CBD (Pretoria) (Origin), Pretoria CBD (Pretoria) (Destination) -

GPBRCTOURIST02(1205N91205N900210398)THE CONVEYANCE OF: TOURIST SERVICES. NATIONAL ROUTE ROUTE:

BOARD ROUTE CODE:GPBRCTOURIST02

DESTINATION: To all tourist attractions within the Republic of South Africa.

ORIGIN: From points within Gauteng.

DESCRIPTION: Tourists and their personal effects from points within Gauteng to tourist attractions within the Republic of South Africa and return.

TIME-TABLE: On pre-arranged trips.

SERVICES CONDITIONS IMPOSED BY GAUTENG PROVINCIAL REGULATORY ENTITY:

This operating license is subject to all relevant provisions of the National Land Transport Act 05 of 2009, the National Land Transport Regulations of 2009, the Regulations of Gauteng Public Transport Regulatory Entity of 2011, National Road Traffic Act 93 of 1996, Regulations in terms of the National Road Traffic Act, 1996 and all the by-laws relevant to the local authorities where the operator operates.

2. A valid certificate of fitness (COF) must be submitted to the Gauteng Provincial Regulatory Entity on an annual basis, that is, one year from the date of issue.

3. The distinguishing mark issued with the operating licence must be displayed on the vehicle at all times in the manner prescribed.

4. No daily scheduled services operating in accordance with a timetable will be undertaken by the holder of this operating license in terms of this authority from any point referred to in the said authority to any other point referred to herein.
5. The same tourist shall embark and disembark at the same point of embarking not withstanding that the point of embarking may differ from the point of disembarking.

6. Tourists travel as a group and the tourists. The comprising such a group shall embark and disembark as a group at the same point of embarking not withstanding that the point of embarking may differ from the point of disembarking.

7.1.2.) Charter service

7.1.2.1. Pretoria (Origin), Pretoria (Destination) - GPBRCCHARTER02(1100HM1100HM00210425)THE CONVEYANCE OF : CHARTER TYPE SERVICES.

NATIONAL ROUTE CODE:

BOARD ROUTE CODE: GPBRCCHARTER02

DESTINATION: To points with a common destination within the boundaries of the Republic of South Africa and back to points within the province of Gauteng.

ORIGIN: From points situated within the Province of Gauteng.

DESCRIPTION: Trips must be between points situated within the Province of Gauteng to points with a common destination within the boundaries of the Republic of South Africa and transporting the same group back to the starting points within the Province of Gauteng.

TIME-TABLE: Pre-arranged trips.

SERVICE CONDITIONS IMPOSED BY GAUTENG PROVINCIAL REGULATORY ENTITY :

1. This operating license is subject to all relevant provisions of the National Land Transport Act 05 of 2009, the National

Land Transport Regulations of 2009, the Regulations of Gauteng Public Transport Regulatory Entity of 2011, National Road Traffic Act 93 of 1996, Regulations in terms of the National Road Traffic Act, 1996 and all the by-laws relevant to the local authority within the applicant's area of operation.

2. A valid certificate of fitness (COF) must be submitted to the Gauteng Provincial Regulatory Entity on an annual basis, that is, one year from the date of issue.

3. The vehicle that was approved for the operations shall not be altered without the approval of the Gauteng Provincial Regulatory Entity.

4. The distinguishing mark issued with the operating licence must be displayed on the vehicle at all times in the manner prescribed.

5. This service is for the conveyance of groups of passengers on pre-arranged trips including special events with a chauffer driven vehicle.

6. A "special event" means a cultural, marriage, funerals, religious, sporting (supporters or participants), recreational event, or any entertainment, conference, exhibition or show, which is to occur or be held on a specific day or a number of specific consecutive days at a predetermined venue or venues.

7. The vehicle must be marked in the prescribed manner.

8. In the case of a long distance service the holder must keep in the vehicle a complete passenger list as prescribed, namely, name of passenger, contact person, contact number and address.

9. The authority and conditions contained herein may be reviewed at any time.

NOTE: THESE CONDITIONS MUST BE DISPLAYED WITHIN THE VEHICLE AT ALL TIMES.

| 1) AOGPGP0119455 6 | 5 2) ROBERT VUSI MAMINZA 6706275262083 | 3) 446 BLOCK X, SOSHANGUVE, PRETORIA, 0152 |
|--|---|--|
| 4) not available 6) | New OL | 5) 1 x 21 (Seating) Gazette Number: NMBTSHW69 (18 Jul 2016) |

7.1.) Proposed List of Routes

7.1.1.) Staff service

7.1.1.1. Soshanguve (Northern Pretoria) (Origin), Pretoria (Destination) - GPBRCSTAFFMAMIZA(12055T1100HM00218102)THE CONVEYANCE OF STAFF TRANSPORT SERVICE:

NATIONAL ROUTE CODE:

BOARD ROUTE CODE: GPBRCSTAFFMAMIZA

DESTINATION: To places of Employment at NECSA in PHELINDABA via Hartebees within TSHWANE Metropolitan Municipality.

ORIGIN: Employees will be transported from SOSHANGUVE in TSHWANE Metropolitan Municipality. DESCRIPTION: Staff service means a public transport service by road provided by means of a vehicle owned by an employer or a vehicle provided by a public transport operator in terms of a contract with the employer, when used exclusively for the conveyance of the employer's employees;

TIME TABLES: The schedules for this service are as follows:

DEPARTURE TIMES: 05h30 AM – 07H30 AM

RETURN TIME: 17H00 PM – 18H30 PM

ROUTE DESCRIPTION:

Depart from House no 446 House Block X at 05h: 30, then pick up the first prson at house no 451 Block X next Mabana Primary School at 05h35am, then I turn right and proceed until 4-way stop then turn left then go straight till T-Junction, turn left into Soutpan Road then continue up until I turn right into M44. Pick up two passengers on M44 road next to Batho Plaza at 05h40am, then proceed pass Block DD, Block BB and Block FF Fourway Stop, then pass BP Garage on My left, pick up four passnegrs at Chicken Licken food Store at 06h00am, proceed with M44 then turn left into Molefe makinta Drive to pick up three persons next to Ipeleng Test Station at 06h10am, Proceed pass Metro Police Offices on my right then traffic circle then pick up two person next Morula Sun at 06h15am, then proceed on Molefe makinta go through Hebron until zone 15 Industrial Site then pick up two persons next to Ga-Rankuwa Hights at 06h30 am proceed with Molefe Makinta then pick up another one next to Uncle nats Shops at 06h36am, then proceed with Kgware Road, Then cross the R566 into Dewild Road then turn right into R513 until we join R511 via Hartesbees then turn left at the TOTAL garage via Sediba Shopping Complex then go via Xanadu Estate the turn right into R512 then right again into Elias Motswaledi Stret into NECSA at PHELINDABA to Drop off at 07h30. In the Afternoon at 16h30 we will return the same trip in reverse and last drop of at residential areas is 18h30pm.

SERVICE CONDITIONS IMPOSED BY THE GAUTENG PROVINCIAL REGULATORY ENTITY:

1. This operating license is subject to all relevant provisions of the National Land Transport Act 05 of 2009, the National Land Transport Regulations of 2009, the Regulations of Gauteng Public Transport Regulatory Entity of 2011, National Road Traffic Act 93 of 1996, Regulations in terms of the National Road Traffic Act, 1996 and all the by-laws relevant to the local authorities where the operator operates.

2.A valid certificate of fitness (COF) must be submitted to the Gauteng Provincial Regulatory Entity on an annual basis, that is, one year from the date of issue.

3. The distinguishing mark issued with the operating licence must be displayed on the vehicle at all times in the manner prescribed.

4.In the case of a long distance service the holder must keep in the vehicle a complete passenger list as prescribed, namely, name of passenger, contact person, contact number and address.

5. The vehicle that was approved for the operations shall not be altered without the Gauteng Provincial Regulatory Entity approval.

6.The authority and conditions contained herein may be reviewed at any time. NOTE: THESE CONDITIONS MUST BE DISPLAYED WITHIN THE VEHICLE AT ALL TIMES. NOTE: THESE CONDITIONS MUST BE DISPLAYED WITHIN THE VEHICLE AT ALL TIMES.

7.1.2.) Charter service

7.1.2.1. Pretoria (Origin), Pretoria (Destination) - GPBRCCHARTER02(1100HM1100HM00210425)THE CONVEYANCE OF : CHARTER TYPE SERVICES.

NATIONAL ROUTE CODE:

BOARD ROUTE CODE: GPBRCCHARTER02

DESTINATION: To points with a common destination within the boundaries of the Republic of South Africa and back to points within the province of Gauteng.

ORIGIN: From points situated within the Province of Gauteng.

DESCRIPTION: Trips must be between points situated within the Province of Gauteng to points with a common destination within the boundaries of the Republic of South Africa and transporting the same group back to the starting points within the Province of Gauteng.

TIME-TABLE: Pre-arranged trips.

SERVICE CONDITIONS IMPOSED BY GAUTENG PROVINCIAL REGULATORY ENTITY :

1. This operating license is subject to all relevant provisions of the National Land Transport Act 05 of 2009, the National Land Transport Regulations of 2009, the Regulations of Gauteng Public Transport Regulatory Entity of 2011, National Road Traffic Act 93 of 1996, Regulations in terms of the National Road Traffic Act, 1996 and all the by-laws relevant to the local authority within the applicant's area of operation.

2. A valid certificate of fitness (COF) must be submitted to the Gauteng Provincial Regulatory Entity on an annual basis, that is, one year from the date of issue.

3. The vehicle that was approved for the operations shall not be altered without the approval of the Gauteng Provincial Regulatory Entity.

4. The distinguishing mark issued with the operating licence must be displayed on the vehicle at all times in the manner prescribed.

5. This service is for the conveyance of groups of passengers on pre-arranged trips including special events with a chauffer driven vehicle.

6. A "special event" means a cultural, marriage, funerals, religious, sporting (supporters or participants), recreational event, or any entertainment, conference, exhibition or show, which is to occur or be held on a specific day or a number of specific consecutive days at a predetermined venue or venues.

7. The vehicle must be marked in the prescribed manner.

8. In the case of a long distance service the holder must keep in the vehicle a complete passenger list as prescribed,

namely, name of passenger, contact person, contact number and address.

9. The authority and conditions contained herein may be reviewed at any time.

NOTE: THESE CONDITIONS MUST BE DISPLAYED WITHIN THE VEHICLE AT ALL TIMES.

| 1) AOGPGP0119455 2) KAB | U HEBRON MOKHINE 3) 4780 ODIRILE STREET, NELLMAPIUS | S, EXT 2, 0122 |
|-------------------------|---|----------------|
| 8 6811 | 275414088 | |
| 4) not available New OL | 5) 1 x 21 (Seating) | |
| 6) | Gazette Number: NMBTSHW69 (18 Jul | 2016) |

7.1.) Proposed List of Routes

7.1.1.) Charter service

7.1.1.1. Pretoria (Origin), Pretoria (Destination) - GPBRCCHARTER02(1100HM1100HM00210425)THE CONVEYANCE OF : CHARTER TYPE SERVICES.

NATIONAL ROUTE CODE:

BOARD ROUTE CODE:GPBRCCHARTER02

DESTINATION: To points with a common destination within the boundaries of the Republic of South Africa and back to points within the province of Gauteng.

ORIGIN: From points situated within the Province of Gauteng.

DESCRIPTION: Trips must be between points situated within the Province of Gauteng to points with a common destination within the boundaries of the Republic of South Africa and transporting the same group back to the starting points within the Province of Gauteng.

TIME-TABLE: Pre-arranged trips.

SERVICE CONDITIONS IMPOSED BY GAUTENG PROVINCIAL REGULATORY ENTITY :

1. This operating license is subject to all relevant provisions of the National Land Transport Act 05 of 2009, the National Land Transport Regulations of 2009, the Regulations of Gauteng Public Transport Regulatory Entity of 2011, National Road Traffic Act 93 of 1996, Regulations in terms of the National Road Traffic Act, 1996 and all the by-laws relevant to the local authority within the applicant's area of operation.

2. A valid certificate of fitness (COF) must be submitted to the Gauteng Provincial Regulatory Entity on an annual basis, that is, one year from the date of issue.

3. The vehicle that was approved for the operations shall not be altered without the approval of the Gauteng Provincial Regulatory Entity.

4. The distinguishing mark issued with the operating licence must be displayed on the vehicle at all times in the manner 13

prescribed

5. This service is for the conveyance of groups of passengers on pre-arranged trips including special events with a chauffer driven vehicle.

6. A "special event" means a cultural, marriage, funerals, religious, sporting (supporters or participants), recreational event, or any entertainment, conference, exhibition or show, which is to occur or be held on a specific day or a number of specific consecutive days at a predetermined venue or venues.

7. The vehicle must be marked in the prescribed manner.

8. In the case of a long distance service the holder must keep in the vehicle a complete passenger list as prescribed,

namely, name of passenger, contact person, contact number and address.

9. The authority and conditions contained herein may be reviewed at any time.

NOTE: THESE CONDITIONS MUST BE DISPLAYED WITHIN THE VEHICLE AT ALL TIMES.

1) AOGPGP0119464 2) TLADI FRANK LEPULE 57112758720803) 8474 ZONE 6, GA-RANKUWA, TSHWANE, 0190

6)

4) not available New OL 5) 1 x 15 (Seating)

Gazette Number: NMBTSHW69 (18 Jul 2016)

7.1.) Proposed List of Routes

7.1.1.) Tourist service

7.1.1.1. Pretoria CBD (Pretoria) (Origin), Pretoria CBD (Pretoria) (Destination) -

GPBRCTOURIST02(1205N91205N900210398)THE CONVEYANCE OF: TOURIST SERVICES.

NATIONAL ROUTE ROUTE:

BOARD ROUTE CODE: GPBRCTOURIST02

DESTINATION: To all tourist attractions within the Republic of South Africa.

ORIGIN: From points within Gauteng.

DESCRIPTION: Tourists and their personal effects from points within Gauteng to tourist attractions within the Republic of South Africa and return.

TIME-TABLE: On pre-arranged trips.

SERVICES CONDITIONS IMPOSED BY GAUTENG PROVINCIAL REGULATORY ENTITY:

This operating license is subject to all relevant provisions of the National Land Transport Act 05 of 2009, the National Land Transport Regulations of 2009, the Regulations of Gauteng Public Transport Regulatory Entity of 2011, National Road Traffic Act 93 of 1996, Regulations in terms of the National Road Traffic Act, 1996 and all the by-laws relevant to the local authorities where the operator operates.

2. A valid certificate of fitness (COF) must be submitted to the Gauteng Provincial Regulatory Entity on an annual basis, that is, one year from the date of issue.

3. The distinguishing mark issued with the operating licence must be displayed on the vehicle at all times in the manner prescribed.

4. No daily scheduled services operating in accordance with a timetable will be undertaken by the holder of this operating license in terms of this authority from any point referred to in the said authority to any other point referred to herein. 5. The same tourist shall embark and disembark at the same point of embarking not withstanding that the point of embarking may differ from the point of disembarking.

6. Tourists travel as a group and the tourists. The comprising such a group shall embark and disembark as a group at the same point of embarking not withstanding that the point of embarking may differ from the point of disembarking.

7.1.2.) Charter service

7.1.2.1. Pretoria (Origin), Pretoria (Destination) - GPBRCCHARTER02(1100HM1100HM00210425)THE CONVEYANCE OF : CHARTER TYPE SERVICES.

NATIONAL ROUTE CODE:

BOARD ROUTE CODE: GPBRCCHARTER02

DESTINATION: To points with a common destination within the boundaries of the Republic of South Africa and back to points within the province of Gauteng.

ORIGIN: From points situated within the Province of Gauteng.

DESCRIPTION: Trips must be between points situated within the Province of Gauteng to points with a common destination within the boundaries of the Republic of South Africa and transporting the same group back to the starting points within the Province of Gauteng.

TIME-TABLE: Pre-arranged trips.

SERVICE CONDITIONS IMPOSED BY GAUTENG PROVINCIAL REGULATORY ENTITY :

1. This operating license is subject to all relevant provisions of the National Land Transport Act 05 of 2009, the National Land Transport Regulations of 2009, the Regulations of Gauteng Public Transport Regulatory Entity of 2011, National Road Traffic Act 93 of 1996, Regulations in terms of the National Road Traffic Act, 1996 and all the by-laws relevant to the local authority within the applicant's area of operation.

2. A valid certificate of fitness (COF) must be submitted to the Gauteng Provincial Regulatory Entity on an annual basis, that is, one year from the date of issue.

3. The vehicle that was approved for the operations shall not be altered without the approval of the Gauteng Provincial Regulatory Entity.

4. The distinguishing mark issued with the operating licence must be displayed on the vehicle at all times in the manner

prescribed.

5. This service is for the conveyance of groups of passengers on pre-arranged trips including special events with a chauffer driven vehicle.

6. A "special event" means a cultural, marriage, funerals, religious, sporting (supporters or participants), recreational event, or any entertainment, conference, exhibition or show, which is to occur or be held on a specific day or a number of specific consecutive days at a predetermined venue or venues.

7. The vehicle must be marked in the prescribed manner.

8. In the case of a long distance service the holder must keep in the vehicle a complete passenger list as prescribed,

namely, name of passenger, contact person, contact number and address.

9. The authority and conditions contained herein may be reviewed at any time.

NOTE: THESE CONDITIONS MUST BE DISPLAYED WITHIN THE VEHICLE AT ALL TIMES.

| 1) AOGPGP0119469 4 | 9 2) SIPHO SIMON MBATHA 69021954930 | 86) 27162 BEN MARINE STREET, MAMELODI EAST, TSHWANE, 0122 |
|---|---|--|
| 4) not available | New OL | 5) 1 x 59 (Seating) |
| 6) | | Gazette Number: NMBTSHW69 (18 Jul 2016) |
| 7.1.) Proposed List c | of Routes | |
| 7.1.1.) Charter servi | ce | |
| CHARTER NATIONAL BOARD RO DESTINATI points withir ORIGIN: Fro DESCRIPTI destination v points withir TIME-TABL SERVICE C 1. This oper Land Transp Road Traffic the local aut 2. A valid co that is, one y 3. The vehi Regulatory I 4. The distin prescribed. 5. This servi chauffer driv 6. A "specia event, or an specific con 7. The vehic 8. In the cas namely, nam 9. The autho | TYPE SERVICES. ROUTE CODE: PUTE CODE:GPBRCCHARTER02 ON: To points with a common destination we the province of Gauteng. Impoints situated within the Province of Gauteng. Impoints situated within the Province of Gauteng. E: Trips must be between points situated within the boundaries of the Republic of Sound the Province of Gauteng. E: Pre-arranged trips. CONDITIONS IMPOSED BY GAUTENG PR rating license is subject to all relevant provise port Regulations of 2009, the Regulations of the conveyance of groups of the the operations of the thority within the applicant's area of operations of the thority of the date of issue. I that was approved for the operations she Entity. Inguishing mark issued with the operating license ice is for the conveyance of groups of passed ven vehicle. I event'' means a cultural, marriage, funerary y entertainment, conference, exhibition or sis secutive days at a predetermined venue or cle must be marked in the prescribed manned | within the Province of Gauteng to points with a common th Africa and transporting the same group back to the starting DVINCIAL REGULATORY ENTITY : ions of the National Land Transport Act 05 of 2009, the National Gauteng Public Transport Regulatory Entity of 2011, National National Road Traffic Act, 1996 and all the by-laws relevant to in. I to the Gauteng Provincial Regulatory Entity on an annual basis, all not be altered without the approval of the Gauteng Provincial ence must be displayed on the vehicle at all times in the manner engers on pre-arranged trips including special events with a s, religious, sporting (supporters or participants), recreational how, which is to occur or be held on a specific day or a number of venues. if. t keep in the vehicle a complete passenger list as prescribed, imber and address. e reviewed at any time. |
| 1) AOGPGP0119471 | 1 2) MPAPA SIMON MADISHA | 3) 1706 BLOCK I, BERUIT, WINTERVELD, 0198 |
| 6 | 5701075699080 | , |
| 4) not available 6) | New OL | 5) 1 x 15 (Seating) Gazette Number: NMBTSHW69 (18 Jul 2016) |
| 0) | | Gazette Number. Nimbi SHW09 (16 Jul 2010) |
| 7.1.) Proposed List c 7.1.1.) Educational | | |
| GPBRCEDU NATIONAL BOARD RO | Pretoria Rural) (Origin), Pretoria Univ & Scl JMADISHA(12062J1205NN00230150)THE ROUTE CODE: UTE CODE: GPBRCEDUMADISHA ON: To CLAPHAM HIGH SCHOOL within T | CONVEYANCE OF EDUCÁTION SERVICES: |
| | | 15 |
| | | |

ORIGIN: From residential areas in MABOPANE in Tshwane metropolitan Municipality.

DESCRIPTION: The Education service is specifically for the conveyance of learners, students, pre-school children, and supervisors between places of residence (their) and Education, institutions.

TIME TABLES: The schedules for this service are as follows:

DEPARTURE TIMES: 03H45AM - 07H30AM

RETURN TIMES: 14H00PM – 16H00PM

DETAILED ROUTE DESCRIPTION:

FIRST TRIP: Depart from House no 1706 Beirut, proceed to pick up learners at House no 707 at 07h45, then proceed and turn left to pick up learners at House no 02 & 03 at house no 711 Lebanon at 03h55am, proceed to pick up learners at House no 1161 Extension X at 04h00 and proceed straight to pick up learners at House no 1187 at 04h05 and turn right to pick up learners at House no 1334 at 04h14am, proceed straight to House no 441 Extension X, prick up learners at 04h20am, proceed and turn left to West direction to Morula View to pick up learners at House no 8029 at 04h30am and drive left to pick up learners at 04h35am, turn left again to pick up learners House no 321 Morula View at 04h40am proceed straight to pick up learners at House no 447 Block B Mabopane at 04h55am, turn left into House no 341 Block C to pick up learners at 05h00am, proceed straight to pick up learners at House no 2573 Block B at 05h10am, drive join route M17 and turn left to Ruth First Straight to Soshanguve Highway till at Mountain View proceed to Eskia Mphahlele Drive and turn left to 31 Avenue at 06h15am and drop off at Claphan High School. Return the same route in reverse to residential area in and around MABOPANE areas in the afternoon, last drop off at homes until at 16h00pm. SERVICE CONDITIONS IMPOSED BY THE GAUTENG PROVINCIAL REGULATORY ENTITY:

1. This operating license is subject to all relevant provisions of the National Land Transport Act 05 of 2009, the National Land Transport Regulations of 2009, the Regulations of Gauteng Public Transport Regulatory Entity of 2011, National Road Traffic Act 93 of 1996, Regulations in terms of the National Road Traffic Act, 1996 and all the by-laws relevant to the local authorities where the operator operates.

2. A valid certificate of fitness (COF) must be submitted to the Board on an annual basis, that is, one year from the date of issue.

3. The distinguishing mark issued with the operating licence must be displayed on the vehicle at all times in the manner prescribed.

4. The operator is also allowed to transport individuals or groups of passengers (Learners and educators) to and from their educational institution on unscheduled trips that are concerned exclusively with education-related activities.5. The holder of this operating licence must have in their vehicle, at all times, a completed passenger list reflecting the

name, contact person, contact number and address of each passenger. 6. The vehicle that was approved for the operations shall not be altered without the Gauteng Provincial Regulatory Entity approval.

7. The authority and conditions contained herein may be reviewed at any time.

NOTE: THESE CONDITIONS MUST BE DISPLAYED WITHIN THE VEHICLE AT ALL TIMES

- 7.1.2.) Charter service
- 7.1.2.1. Pretoria (Origin), Pretoria (Destination) GPBRCCHARTER02(1100HM1100HM00210425)THE CONVEYANCE OF : CHARTER TYPE SERVICES.

NATIONAL ROUTE CODE:

BOARD ROUTE CODE:GPBRCCHARTER02

DESTINATION: To points with a common destination within the boundaries of the Republic of South Africa and back to points within the province of Gauteng.

ORIGIN: From points situated within the Province of Gauteng.

DESCRIPTION: Trips must be between points situated within the Province of Gauteng to points with a common

destination within the boundaries of the Republic of South Africa and transporting the same group back to the starting points within the Province of Gauteng.

TIME-TABLE: Pre-arranged trips.

SERVICE CONDITIONS IMPOSED BY GAUTENG PROVINCIAL REGULATORY ENTITY :

1. This operating license is subject to all relevant provisions of the National Land Transport Act 05 of 2009, the National Land Transport Regulations of 2009, the Regulations of Gauteng Public Transport Regulatory Entity of 2011, National Road Traffic Act 93 of 1996, Regulations in terms of the National Road Traffic Act, 1996 and all the by-laws relevant to the local authority within the applicant's area of operation.

2. A valid certificate of fitness (COF) must be submitted to the Gauteng Provincial Regulatory Entity on an annual basis, that is, one year from the date of issue.

3. The vehicle that was approved for the operations shall not be altered without the approval of the Gauteng Provincial Regulatory Entity.

4. The distinguishing mark issued with the operating licence must be displayed on the vehicle at all times in the manner prescribed.

5. This service is for the conveyance of groups of passengers on pre-arranged trips including special events with a chauffer driven vehicle.

6. A "special event" means a cultural, marriage, funerals, religious, sporting (supporters or participants), recreational 16

event, or any entertainment, conference, exhibition or show, which is to occur or be held on a specific day or a number of specific consecutive days at a predetermined venue or venues.

7. The vehicle must be marked in the prescribed manner.

8. In the case of a long distance service the holder must keep in the vehicle a complete passenger list as prescribed,

namely, name of passenger, contact person, contact number and address.

9. The authority and conditions contained herein may be reviewed at any time. NOTE: THESE CONDITIONS MUST BE DISPLAYED WITHIN THE VEHICLE AT ALL TIMES.

| 1) AOGPGP011947 1 | 79 2) EMMANUEL PONI MPUTLA 6805225733084 | 3) STAND NO 1533, TEMBA, TEMBA, 0400 |
|---|---|--|
| 4) not available 6) | New OL | 5) 1 x 15 (Seating) Gazette Number: NMBTSHW69 (18 Jul 2016) |
| 7.1.) Proposed List 7.1.1.) Charter serv | | |
| 7.1.1.1. Pretoria (Origin), Pretoria (Destination) - GPBRCCHARTER02(1100HM1100HM00210425)THE CONVEYANCE OF : CHARTER TYPE SERVICES. NATIONAL ROUTE CODE: | | |
| DESTINAT points with | OUTE CODE:GPBRCCHARTER02 TON: To points with a common destination v in the province of Gauteng. rom points situated within the Province of G | within the boundaries of the Republic of South Africa and back to |
| DESCRIPT destination points with | FION: Trips must be between points situated within the boundaries of the Republic of Sc in the Province of Gauteng. | d within the Province of Gauteng to points with a common both Africa and transporting the same group back to the starting |
| | LE: Pre-arranged trips. | |
| | CONDITIONS IMPOSED BY GAUTENG PF | sions of the National Land Transport Act 05 of 2009, the National |
| Land Trans Road Traff | sport Regulations of 2009, the Regulations of Act 93 of 1996, Regulations in terms of th | of Gauteng Public Transport Regulatory Entity of 2011, National National Road Traffic Act, 1996 and all the by-laws relevant to |
| A valid of that is, one | e year from the date of issue. | ed to the Gauteng Provincial Regulatory Entity on an annual basis, |
| The veh Regulatory | | hall not be altered without the approval of the Gauteng Provincial |
| The disti prescribed. | · · · | cence must be displayed on the vehicle at all times in the manner |
| | vice is for the conveyance of groups of pass iven vehicle. | sengers on pre-arranged trips including special events with a |
| event, or a specific co | ny entertainment, conference, exhibition or a nsecutive days at a predetermined venue or | als, religious, sporting (supporters or participants), recreational show, which is to occur or be held on a specific day or a number of r venues. |
| 8. In the ca namely, na | me of passenger, contact person, contact n | st keep in the vehicle a complete passenger list as prescribed, number and address. |
| | nority and conditions contained herein may be IESE CONDITIONS MUST BE DISPLAYED | |
| | | |
| 1) AOGPGP011947 2 | 79 2) Emmanuel Poni Mputla 68052257330 | 0843) P. O .Box 1106, Temba, Temba, 0407 |
| 4) not available | New OL | 5) 1 x 15 (Seating) |
| 6) | | Gazette Number: NMBTSHW69 (18 Jul 2016) |
| 7.1.) Proposed List 7.1.1.) Charter serv | | |
| 7 1 1 1 Drotoria (O | rigin) Protoria (Doctination) CRRPCCHAE | |
| 7.1.1.1. Pretoria (Origin), Pretoria (Destination) - GPBRCCHARTER02(1100HM1100HM00210425)THE CONVEYANCE OF : CHARTER TYPE SERVICES. NATIONAL ROUTE CODE: | | |
| BOARD ROUTE CODE:GPBRCCHARTER02 DESTINATION: To points with a common destination within the boundaries of the Republic of South Africa and back to points within the province of Gauteng. | | |
| DESCRIPT | | auteng. d within the Province of Gauteng to points with a common buth Africa and transporting the same group back to the starting |
| | | 17 |
| | | |

points within the Province of Gauteng.

TIME-TABLE: Pre-arranged trips.

SERVICE CONDITIONS IMPOSED BY GAUTENG PROVINCIAL REGULATORY ENTITY :

1. This operating license is subject to all relevant provisions of the National Land Transport Act 05 of 2009, the National Land Transport Regulations of 2009, the Regulations of Gauteng Public Transport Regulatory Entity of 2011, National Road Traffic Act 93 of 1996, Regulations in terms of the National Road Traffic Act, 1996 and all the by-laws relevant to the local authority within the applicant's area of operation.

2. A valid certificate of fitness (COF) must be submitted to the Gauteng Provincial Regulatory Entity on an annual basis, that is, one year from the date of issue.

3. The vehicle that was approved for the operations shall not be altered without the approval of the Gauteng Provincial Regulatory Entity.

4. The distinguishing mark issued with the operating licence must be displayed on the vehicle at all times in the manner prescribed.

5. This service is for the conveyance of groups of passengers on pre-arranged trips including special events with a chauffer driven vehicle.

6. A "special event" means a cultural, marriage, funerals, religious, sporting (supporters or participants), recreational event, or any entertainment, conference, exhibition or show, which is to occur or be held on a specific day or a number of specific consecutive days at a predetermined venue or venues.

7. The vehicle must be marked in the prescribed manner.

8. In the case of a long distance service the holder must keep in the vehicle a complete passenger list as prescribed,

namely, name of passenger, contact person, contact number and address.

9. The authority and conditions contained herein may be reviewed at any time.

NOTE: THESE CONDITIONS MUST BE DISPLAYED WITHIN THE VEHICLE AT ALL TIMES.

| 1) AOGPGP011947 | 9 2) EMMANUEL PONI MPUTLA | 3) STAND NO 1533, TEMBA, TEMBA, 0400 |
|---------------------------------|---------------------------|---|
| 5 | 6805225733084 | |
| not available | New OL | 5) 1 x 15 (Seating) |
| 6) | | Gazette Number: NMBTSHW69 (18 Jul 2016) |

7.1.) Proposed List of Routes

7.1.1.) Charter service

7.1.1.1. Pretoria (Origin), Pretoria (Destination) - GPBRCCHARTER02(1100HM1100HM00210425)THE CONVEYANCE OF : CHARTER TYPE SERVICES.

NATIONAL ROUTE CODE:

BOARD ROUTE CODE: GPBRCCHARTER02

DESTINATION: To points with a common destination within the boundaries of the Republic of South Africa and back to points within the province of Gauteng.

ORIGIN: From points situated within the Province of Gauteng.

DESCRIPTION: Trips must be between points situated within the Province of Gauteng to points with a common destination within the boundaries of the Republic of South Africa and transporting the same group back to the starting points within the Province of Gauteng.

TIME-TABLE: Pre-arranged trips.

SERVICE CONDITIONS IMPOSED BY GAUTENG PROVINCIAL REGULATORY ENTITY :

1. This operating license is subject to all relevant provisions of the National Land Transport Act 05 of 2009, the National Land Transport Regulations of 2009, the Regulations of Gauteng Public Transport Regulatory Entity of 2011, National Road Traffic Act 93 of 1996, Regulations in terms of the National Road Traffic Act, 1996 and all the by-laws relevant to the local authority within the applicant's area of operation.

2. A valid certificate of fitness (COF) must be submitted to the Gauteng Provincial Regulatory Entity on an annual basis, that is, one year from the date of issue.

3. The vehicle that was approved for the operations shall not be altered without the approval of the Gauteng Provincial Regulatory Entity.

4. The distinguishing mark issued with the operating licence must be displayed on the vehicle at all times in the manner prescribed.

5. This service is for the conveyance of groups of passengers on pre-arranged trips including special events with a chauffer driven vehicle.

6. A "special event" means a cultural, marriage, funerals, religious, sporting (supporters or participants), recreational event, or any entertainment, conference, exhibition or show, which is to occur or be held on a specific day or a number of specific consecutive days at a predetermined venue or venues.

7. The vehicle must be marked in the prescribed manner.

8. In the case of a long distance service the holder must keep in the vehicle a complete passenger list as prescribed,

namely, name of passenger, contact person, contact number and address.

9. The authority and conditions contained herein may be reviewed at any time.

NOTE: THESE CONDITIONS MUST BE DISPLAYED WITHIN THE VEHICLE AT ALL TIMES.

1) AOGPGP0119483 2) MTHOMBO BLESSING NGUBANE

3) 155 HONBRI AVENUE, ROOIHUISKRAAL, TSHWANE,

0157

5) 1 x 21 (Seating)

Gazette Number: NMBTSHW69 (18 Jul 2016)

- 1 7606105372087
- 4) not available New OL

6)

7.1.) Proposed List of Routes

7.1.1.) Tourist service

7.1.1.1. Pretoria CBD (Pretoria) (Origin), Pretoria CBD (Pretoria) (Destination) -

GPBRCTOURIST02(1205N91205N900210398)THE CONVEYANCE OF: TOURIST SERVICES.

NATIONAL ROUTE ROUTE: BOARD ROUTE CODE:GPBRCTOURIST02

DESTINATION: To all tourist attractions within the Republic of South Africa.

ORIGIN: From points within Gauteng.

DESCRIPTION: Tourists and their personal effects from points within Gauteng to tourist attractions within the Republic of South Africa and return.

TIME-TABLE: On pre-arranged trips.

SERVICES CONDITIONS IMPOSED BY GAUTENG PROVINCIAL REGULATORY ENTITY:

This operating license is subject to all relevant provisions of the National Land Transport Act 05 of 2009, the National Land Transport Regulations of 2009, the Regulations of Gauteng Public Transport Regulatory Entity of 2011, National Road Traffic Act 93 of 1996, Regulations in terms of the National Road Traffic Act, 1996 and all the by-laws relevant to the local authorities where the operator operates.

2. A valid certificate of fitness (COF) must be submitted to the Gauteng Provincial Regulatory Entity on an annual basis, that is, one year from the date of issue.

3. The distinguishing mark issued with the operating licence must be displayed on the vehicle at all times in the manner prescribed.

4. No daily scheduled services operating in accordance with a timetable will be undertaken by the holder of this operating license in terms of this authority from any point referred to in the said authority to any other point referred to herein.5. The same tourist shall embark and disembark at the same point of embarking not withstanding that the point of embarking may differ from the point of disembarking.

6. Tourists travel as a group and the tourists. The comprising such a group shall embark and disembark as a group at the same point of embarking not withstanding that the point of embarking may differ from the point of disembarking.

| 1) AOGPGP0119487 2) NIKO DESMOND MALATJI | 3) P.O BOX 16235, LYTTELTON, PRETORIA, 0140 |
|--|---|
| 3 8205315283082 | |
| 4) not available New OL | 5) 1 x 15 (Seating) |
| 6) | Gazette Number: NMBTSHW69 (18 Jul 2016) |

- 7.1.) Proposed List of Routes
- 7.1.1.) Staff service

7.1.1.1. Pretoria (Origin), Pretoria CBD (Pretoria) (Destination) - GPBRCSTAFFMALATJIE1(1100HM1205N900226005)THE CONVEYANCE OF STAFF TRANSPORT SERVICE:

NATIONAL ROUTE CODE:

BOARD ROUTE CODE: GPBRCSTAFFMALTJIE1

DESTINATION: To places of Employment at in PRETORIA within TSHWANE Metropolitan Municipality.

ORIGIN: Employees will be transported from Mamelodi in TSHWANE Metropolitan Municipality.

DESCRIPTION: Staff service means a public transport service by road provided by means of a vehicle owned by an employer or a vehicle provided by a public transport operator in terms of a contract with the employer, when used exclusively for the conveyance of the employer's employees;

TIME TABLES: The schedules for this service are as follows:

DEPARTURE TIMES: 06h00AM - 07H30AM

RETURN TIME: 16H30 PM – 22H00 PM

ROUTE DESCRIPTION:

Depart from Steers Food Store and take aways at Pretorius and Lillian Ngoyi Streets at 06h00am, proceed to Vermeuleun Street to Stanza Bopape Street, proceed straight into Silverton Watloo street, proceed towards Tsamaya Road turning right at Watloo, tunr right into Tsamaya Avenue M8 to Mahube Complex to drop off and collect other employee, return to Pretoria CBD and after hours to convey other passengers from R104 Stanza Bopape Street, join Pretoria street in Silverton, then left into Watloo road, then right into Tsamatya Avenue M8 to Pretorius Street, turn left onto Andries street to R21 road into Monument Park turn right Makau Street at House no 19h00. SERVICE CONDITIONS IMPOSED BY THE GAUTENG PROVINCIAL REGULATORY ENTITY:

1. This operating license is subject to all relevant provisions of the National Land Transport Act 05 of 2009, the National Land Transport Regulations of 2009, the Regulations of Gauteng Public Transport Regulatory Entity of 2011, National Road Traffic Act 93 of 1996, Regulations in terms of the National Road Traffic Act, 1996 and all the by-laws relevant to the local authorities where the operator operates.

2.A valid certificate of fitness (COF) must be submitted to the Gauteng Provincial Regulatory Entity on an annual basis, that is, one year from the date of issue.

3. The distinguishing mark issued with the operating licence must be displayed on the vehicle at all times in the manner prescribed.

- 4.In the case of a long distance service the holder must keep in the vehicle a complete passenger list as prescribed, namely, name of passenger, contact person, contact number and address.
- 5. The vehicle that was approved for the operations shall not be altered without the Gauteng Provincial Regulatory Entity approval.

6.The authority and conditions contained herein may be reviewed at any time.

NOTE: THESE CONDITIONS MUST BE DISPLAYED WITHIN THE VEHICLE AT ALL TIMES. NOTE: THESE CONDITIONS MUST BE DISPLAYED WITHIN THE VEHICLE AT ALL TIMES.

7.1.2.) Charter service

7.1.2.1. Pretoria (Origin), Pretoria (Destination) - GPBRCCHARTER02(1100HM1100HM00210425)THE CONVEYANCE OF : CHARTER TYPE SERVICES.

NATIONAL ROUTE CODE:

BOARD ROUTE CODE: GPBRCCHARTER02

DESTINATION: To points with a common destination within the boundaries of the Republic of South Africa and back to points within the province of Gauteng.

ORIGIN: From points situated within the Province of Gauteng.

DESCRIPTION: Trips must be between points situated within the Province of Gauteng to points with a common destination within the boundaries of the Republic of South Africa and transporting the same group back to the starting points within the Province of Gauteng.

TIME-TABLE: Pre-arranged trips.

SERVICE CONDITIONS IMPOSED BY GAUTENG PROVINCIAL REGULATORY ENTITY :

1. This operating license is subject to all relevant provisions of the National Land Transport Act 05 of 2009, the National Land Transport Regulations of 2009, the Regulations of Gauteng Public Transport Regulatory Entity of 2011, National Road Traffic Act 93 of 1996, Regulations in terms of the National Road Traffic Act, 1996 and all the by-laws relevant to the local authority within the applicant's area of operation.

2. A valid certificate of fitness (COF) must be submitted to the Gauteng Provincial Regulatory Entity on an annual basis, that is, one year from the date of issue.

3. The vehicle that was approved for the operations shall not be altered without the approval of the Gauteng Provincial Regulatory Entity.

4. The distinguishing mark issued with the operating licence must be displayed on the vehicle at all times in the manner prescribed.

5. This service is for the conveyance of groups of passengers on pre-arranged trips including special events with a chauffer driven vehicle.

6. A "special event" means a cultural, marriage, funerals, religious, sporting (supporters or participants), recreational event, or any entertainment, conference, exhibition or show, which is to occur or be held on a specific day or a number of specific consecutive days at a predetermined venue or venues.

7. The vehicle must be marked in the prescribed manner.

8. In the case of a long distance service the holder must keep in the vehicle a complete passenger list as prescribed, namely, name of passenger, contact person, contact number and address.

9. The authority and conditions contained herein may be reviewed at any time.

NOTE: THESÉ CONDITIONS MUST BE DISPLAYED WITHIN THE VEHICLE AT ALL TIMES.

| 1) AOGPGP0119491 2) RAMETSE EXPRESS TOURS | P.O BOX 17694, PRETORIA NORTH, TSHWANE, |
|--|--|
| 2 2002/057088/23 | 0110 |
| 4) not available New OL6) | 5) 1 x 65 (Seating) Gazette Number: NMBTSHW69 (18 Jul 2016) |

7.1.) Proposed List of Routes

7.1.1.) Charter service

- 7.1.1.1. Pretoria (Origin), Pretoria (Destination) GPBRCCHARTER02(1100HM1100HM00210425)THE CONVEYANCE OF : CHARTER TYPE SERVICES.
 - NATIONAL ROUTE CODE:

BOARD ROUTE CODE: GPBRCCHARTER02

DESTINATION: To points with a common destination within the boundaries of the Republic of South Africa and back to points within the province of Gauteng.

ORIGIN: From points situated within the Province of Gauteng.

DESCRIPTION: Trips must be between points situated within the Province of Gauteng to points with a common destination within the boundaries of the Republic of South Africa and transporting the same group back to the starting points within the Province of Gauteng.

TIME-TABLE: Pre-arranged trips.

SERVICE CONDITIONS IMPOSED BY GAUTENG PROVINCIAL REGULATORY ENTITY :

1. This operating license is subject to all relevant provisions of the National Land Transport Act 05 of 2009, the National Land Transport Regulations of 2009, the Regulations of Gauteng Public Transport Regulatory Entity of 2011, National Road Traffic Act 93 of 1996, Regulations in terms of the National Road Traffic Act, 1996 and all the by-laws relevant to the local authority within the applicant's area of operation.

2. A valid certificate of fitness (COF) must be submitted to the Gauteng Provincial Regulatory Entity on an annual basis,

20

that is, one year from the date of issue.

3. The vehicle that was approved for the operations shall not be altered without the approval of the Gauteng Provincial Regulatory Entity.

4. The distinguishing mark issued with the operating licence must be displayed on the vehicle at all times in the manner prescribed.

5. This service is for the conveyance of groups of passengers on pre-arranged trips including special events with a chauffer driven vehicle.

6. A "special event" means a cultural, marriage, funerals, religious, sporting (supporters or participants), recreational event, or any entertainment, conference, exhibition or show, which is to occur or be held on a specific day or a number of specific consecutive days at a predetermined venue or venues.

7. The vehicle must be marked in the prescribed manner.

8. In the case of a long distance service the holder must keep in the vehicle a complete passenger list as prescribed, namely, name of passenger, contact person, contact number and address.

9. The authority and conditions contained herein may be reviewed at any time.

NOTE: THESE CONDITIONS MUST BE DISPLAYED WITHIN THE VEHICLE AT ALL TIMES.

| 1) AOGPGP0119491 2) RAMETSE EXPRESS TOURS 4 2002/057088/23 | 3) P.O BOX 17694, PRETORIA NORTH, TSHWANE, 0110 |
|---|--|
| 4) not available New OL6) | 5) 1 x 65 (Seating) Gazette Number: NMBTSHW69 (18 Jul 2016) |
| 7.1.) Proposed List of Routes | |
| 7.1.1.) Charter service | |
| points within the province of Gauteng. ORIGIN: From points situated within the Province of Ga DESCRIPTION: Trips must be between points situated | within the boundaries of the Republic of South Africa and back to |
| points within the Province of Gauteng. TIME-TABLE: Pre-arranged trips. | an And and hansporting the same group back to the starting |
| SERVICE CONDITIONS IMPOSED BY GAUTENG PR | |
| Land Transport Regulations of 2009, the Regulations of Road Traffic Act 93 of 1996, Regulations in terms of the the local authority within the applicant's area of operations in terms of the local authority within the applicant. | |
| that is, one year from the date of issue. | d to the Gauteng Provincial Regulatory Entity on an annual basis, all not be altered without the approval of the Gauteng Provincial |
| Regulatory Entity. 4. The distinguishing mark issued with the operating lice prescribed. | ence must be displayed on the vehicle at all times in the manner |
| | engers on pre-arranged trips including special events with a |
| | |
| In the case of a long distance service the holder mus namely, name of passenger, contact person, contact nu | t keep in the vehicle a complete passenger list as prescribed, umber and address. |
| The authority and conditions contained herein may b NOTE: THESE CONDITIONS MUST BE DISPLAYED | |
| | |
| 1) AOGPGP0119491 2) RAMETSE EXPRESS TOURS 5 2002/057088/23 | 3) P.O BOX 17694, PRETORIA NORTH, TSHWANE, 0110 |
| 4) not available New OL 6) | 5) 1 x 65 (Seating) Gazette Number: NMBTSHW69 (18 Jul 2016) |
| 7.1.) Proposed List of Routes | |

7.1.1.) Charter service

7.1.1.1. Pretoria (Origin), Pretoria (Destination) - GPBRCCHARTER02(1100HM1100HM00210425)THE CONVEYANCE OF :

21

CHARTER TYPE SERVICES.

NATIONAL ROUTE CODE: BOARD ROUTE CODE: GPBRCCHARTER02

DESTINATION: To points with a common destination within the boundaries of the Republic of South Africa and back to points within the province of Gauteng.

ORIGIN: From points situated within the Province of Gauteng.

DESCRIPTION: Trips must be between points situated within the Province of Gauteng to points with a common destination within the boundaries of the Republic of South Africa and transporting the same group back to the starting points within the Province of Gauteng.

TIME-TABLE: Pre-arranged trips.

SERVICE CONDITIONS IMPOSED BY GAUTENG PROVINCIAL REGULATORY ENTITY :

1. This operating license is subject to all relevant provisions of the National Land Transport Act 05 of 2009, the National Land Transport Regulations of 2009, the Regulations of Gauteng Public Transport Regulatory Entity of 2011, National Road Traffic Act 93 of 1996, Regulations in terms of the National Road Traffic Act, 1996 and all the by-laws relevant to the local authority within the applicant's area of operation.

2. A valid certificate of fitness (COF) must be submitted to the Gauteng Provincial Regulatory Entity on an annual basis, that is, one year from the date of issue.

3. The vehicle that was approved for the operations shall not be altered without the approval of the Gauteng Provincial Regulatory Entity.

4. The distinguishing mark issued with the operating licence must be displayed on the vehicle at all times in the manner prescribed.

5. This service is for the conveyance of groups of passengers on pre-arranged trips including special events with a chauffer driven vehicle.

6. A "special event" means a cultural, marriage, funerals, religious, sporting (supporters or participants), recreational event, or any entertainment, conference, exhibition or show, which is to occur or be held on a specific day or a number of specific consecutive days at a predetermined venue or venues.

7. The vehicle must be marked in the prescribed manner.

8. In the case of a long distance service the holder must keep in the vehicle a complete passenger list as prescribed, namely, name of passenger, contact person, contact number and address.

9. The authority and conditions contained herein may be reviewed at any time.

NOTE: THESE CONDITIONS MUST BE DISPLAYED WITHIN THE VEHICLE AT ALL TIMES.

1) AOGPGP0119495 2) JOB LEFU MOLLO 6304125727081 3) P.O BOX 1444, EKANGALA, EKANGALA, 1021 3 4) not available New OL 5) 1 x 15 (Seating) Gazette Number: NMBTSHW69 (18 Jul 2016)

6)

7.1.) Proposed List of Routes

7.1.1.) Charter service

7.1.1.1. Pretoria (Origin), Pretoria (Destination) - GPBRCCHARTER02(1100HM1100HM00210425)THE CONVEYANCE OF : CHARTER TYPE SERVICES.

NATIONAL ROUTE CODE:

BOARD ROUTE CODE: GPBRCCHARTER02

DESTINATION: To points with a common destination within the boundaries of the Republic of South Africa and back to points within the province of Gauteng.

ORIGIN: From points situated within the Province of Gauteng.

DESCRIPTION: Trips must be between points situated within the Province of Gauteng to points with a common destination within the boundaries of the Republic of South Africa and transporting the same group back to the starting points within the Province of Gauteng.

TIME-TABLE: Pre-arranged trips.

SERVICE CONDITIONS IMPOSED BY GAUTENG PROVINCIAL REGULATORY ENTITY :

1. This operating license is subject to all relevant provisions of the National Land Transport Act 05 of 2009, the National Land Transport Regulations of 2009, the Regulations of Gauteng Public Transport Regulatory Entity of 2011, National Road Traffic Act 93 of 1996, Regulations in terms of the National Road Traffic Act, 1996 and all the by-laws relevant to the local authority within the applicant's area of operation.

2. A valid certificate of fitness (COF) must be submitted to the Gauteng Provincial Regulatory Entity on an annual basis, that is, one year from the date of issue.

3. The vehicle that was approved for the operations shall not be altered without the approval of the Gauteng Provincial Regulatory Entity.

4. The distinguishing mark issued with the operating licence must be displayed on the vehicle at all times in the manner prescribed.

5. This service is for the conveyance of groups of passengers on pre-arranged trips including special events with a chauffer driven vehicle.

6. A "special event" means a cultural, marriage, funerals, religious, sporting (supporters or participants), recreational event, or any entertainment, conference, exhibition or show, which is to occur or be held on a specific day or a number of specific consecutive days at a predetermined venue or venues.

7. The vehicle must be marked in the prescribed manner.

8. In the case of a long distance service the holder must keep in the vehicle a complete passenger list as prescribed, namely, name of passenger, contact person, contact number and address.
9. The authority and conditions contained herein may be reviewed at any time.
NOTE: THESE CONDITIONS MUST BE DISPLAYED WITHIN THE VEHICLE AT ALL TIMES.

| 1) AOGPGP0119495 4 | 5 2) BENJAMIN WILFRED CICERO 4006065148085 | 3) 95 BALLAKISTA PRETORIA, 002 | AN AVENUE, EERSTERUST, 22 |
|---|---|---|--|
| 4) not available 6) | New OL | 5) 1 x 15 (Seating) Gazette Number: | NMBTSHW69 (18 Jul 2016) |
| 7.1.) Proposed List o | of Routes | | |
| CONVEYAN NATIONAL BOARD RO DESTINATIONAL Municipality ORIGIN: Em DESCRIPTI employer or exclusively f TIME TABLI DEPARTUR RETURN TI ROUTE DES Depart from | Pretoria) (Origin), Pretoria (Destination) - GPI NCE OF STAFF TRANSPORT SERVICE: ROUTE CODE: UTE CODE: OPBRCSTAFFCICERO1 ON: To places of Employment at "PICK 'N P. ployees will be transported from EERTERS ON: Staff service means a public transport s a vehicle provided by a public transport ope for the conveyance of the employer's employ ES: The schedules for this service are as foll RE TIMES: 04h10 AM – 05H45AM ME: 16H10 PM – 20H00 PM SCRIPTION: House no 191 James Dewrance street in Ee roceed same street, turn right in Floksie ave | AY" STORE in FARI UST in TSHWANE M ervice by road provi- rator in terms of a co rees; ows: | E-GLEN within TSHWANE Metropolitan Metropolitan Municipality. ded by means of a vehicle owned by an ontract with the employer, when used |
| on the easter Tsamaya Ro U-Turn proc Phase Three pick up at ho Phalaphala Mahube the house no 31 proceed on Phomola, pr hosue no 45 Khomotso s proceed sam pick up at Bi drive and tu proceed sam Rammapudi proceed on Extension 4 into Atterbur 05h45am to | ern side of the street turn left on Stormvoel ro bad at ZCC Churchm tuirn right into Bufferzo eed towards Tsamaya Road and turn right in e Mandela Village, proceed and turn left on F buse no 30333, proceed on same street turn street, turn left at Imbane street and proceed n into SS Mokone drive, turn left into Motalei 2 and pick up at 04h45am, make a U-turn at same street and turn rightinto Lesilo street, p foceed and turn left into Motalentwa street, p 53,. Proceed on same street and turn right in treet at hosue no 3899 Khomotso street to p ne snad turn left into SS Mokone drive, proce P garage at 05h03am, proceed and turn right m right into Sholovane street, turn right into I and proceed and turn left into Shilovhane st Solomon Mahlangu drive at Intersection of H , proceed on Solomon Mahlnagu Drive and y road, proceed and turn right into Silikaats of drop off all Employees. Return the same rou | ad, proceed on Stor ne, proceed to Hous to Tsamaya road pr Ramaroka street, pro- left into Mabena stru I and turn left into Kh mwa street, proceed nd proceed on mhlod proceed to hosue no roceed and turn into to Umulayeso street ick up, proced same eed andturn right at t onto Solomon Mah Rammapudi street E J-Turn and proceed treet, proceed and tu linterland and Solom pick up at Heatherda Causeway proceed a ute in the afternoon t | mvoel raod towards Mamelodi proceed on se no 20353 ro pick up at 04h40am. Make a roceed and turn right onto Mabena street ceed and turn right into Morwa street and eet, proceed on Mabena street turn left at nensani street, proceeda and turn left into and turn left into Mhloti stret, proceed to ti street, turn right into Hlabirwa street, 247 same street to pick up and into Mokone street at 04h59am to pick up at , proceed on same street and turn right into street and turn right on Mmogo street, LP Bambo street, proceed same street and nangu Road, proceed on Solomon Mahlangu extension, turn right into Buthelezi Street and on Buthelezi stteet and turn left into urn right onto Solomon mahlangu Drive, non Mahlangu drive, pick up at 05h10am at ale Cemetry entrance at 05h20am, turn right and turn left into Pick n Pay store at |
| SERVICE C 1.This opera Land Transp Road Traffic the local aut 2.A valid cer that is, one y 3.The disting prescribed. 4.In the case namely, nam 5.The vehicl approval. 6.The autho | I around Mamelodi and Eersterust until at 20 ONDITIONS IMPOSED BY THE GAUTENG ating license is subject to all relevant provisio port Regulations of 2009, the Regulations of Act 93 of 1996, Regulations in terms of the chorities where the operator operates. rtificate of fitness (COF) must be submitted to year from the date of issue. guishing mark issued with the operating licer the of a long distance service the holder must is ne of passenger, contact person, contact nur te that was approved for the operations shall rity and conditions contained herein may be ESE CONDITIONS MUST BE DISPLAYED V | PROVINCIAL REG ons of the National La Gauteng Public Trar National Road Traffi to the Gauteng Provi ince must be displaye keep in the vehicle a mber and address. not be altered witho reviewed at any tin | and Transport Act 05 of 2009, the National hsport Regulatory Entity of 2011, National ic Act, 1996 and all the by-laws relevant to ncial Regulatory Entity on an annual basis, ed on the vehicle at all times in the manner a complete passenger list as prescribed, but the Gauteng Provincial Regulatory Entity ne. |
| CONDITION | IS MUST BE DISPLAYED WITHIN THE VEH | HICLE AT ALL TIME | S. |

7.1.2.) Charter service

7.1.2.1. Pretoria (Origin), Pretoria (Destination) - GPBRCCHARTER02(1100HM1100HM00210425)THE CONVEYANCE OF : CHARTER TYPE SERVICES.

NATIONAL ROUTE CODE:

BOARD ROUTE CODE: GPBRCCHARTER02

DESTINATION: To points with a common destination within the boundaries of the Republic of South Africa and back to points within the province of Gauteng.

ORIGIN: From points situated within the Province of Gauteng.

DESCRIPTION: Trips must be between points situated within the Province of Gauteng to points with a common destination within the boundaries of the Republic of South Africa and transporting the same group back to the starting points within the Province of Gauteng.

TIME-TABLE: Pre-arranged trips.

SERVICE CONDITIONS IMPOSED BY GAUTENG PROVINCIAL REGULATORY ENTITY :

1. This operating license is subject to all relevant provisions of the National Land Transport Act 05 of 2009, the National Land Transport Regulations of 2009, the Regulations of Gauteng Public Transport Regulatory Entity of 2011, National Road Traffic Act 93 of 1996, Regulations in terms of the National Road Traffic Act, 1996 and all the by-laws relevant to the local authority within the applicant's area of operation.

2. A valid certificate of fitness (COF) must be submitted to the Gauteng Provincial Regulatory Entity on an annual basis, that is, one year from the date of issue.

3. The vehicle that was approved for the operations shall not be altered without the approval of the Gauteng Provincial Regulatory Entity.

4. The distinguishing mark issued with the operating licence must be displayed on the vehicle at all times in the manner prescribed.

5. This service is for the conveyance of groups of passengers on pre-arranged trips including special events with a chauffer driven vehicle.

6. A "special event" means a cultural, marriage, funerals, religious, sporting (supporters or participants), recreational event, or any entertainment, conference, exhibition or show, which is to occur or be held on a specific day or a number of specific consecutive days at a predetermined venue or venues.

7. The vehicle must be marked in the prescribed manner.

8. In the case of a long distance service the holder must keep in the vehicle a complete passenger list as prescribed, namely, name of passenger, contact person, contact number and address.

9. The authority and conditions contained herein may be reviewed at any time.

NOTE: THESÉ CONDITIONS MUST BE DISPLAYED WITHIN THE VEHICLE AT ALL TIMES.

| 1) AOGPGP0119496 2) MOLEBOGENG JUDICCA MOTHOA 1 8905150743088 | 3) 4659 MAJANENG, MOSHATE SECTION, HAMMANSKRAAL, 0402 |
|--|--|
| 4) not available New OL6) | 5) 1 x 15 (Seating) Gazette Number: NMBTSHW69 (18 Jul 2016) |
| 7.1.) Proposed List of Routes | |

7.1.1.) Charter service

7.1.1.1. Pretoria (Origin), Pretoria (Destination) - GPBRCCHARTER02(1100HM1100HM00210425)THE CONVEYANCE OF : CHARTER TYPE SERVICES.

NATIONAL ROUTE CODE:

BOARD ROUTE CODE:GPBRCCHARTER02

DESTINATION: To points with a common destination within the boundaries of the Republic of South Africa and back to points within the province of Gauteng.

ORIGIN: From points situated within the Province of Gauteng.

DESCRIPTION: Trips must be between points situated within the Province of Gauteng to points with a common destination within the boundaries of the Republic of South Africa and transporting the same group back to the starting points within the Province of Gauteng.

TIME-TABLE: Pre-arranged trips.

SERVICE CONDITIONS IMPOSED BY GAUTENG PROVINCIAL REGULATORY ENTITY :

1. This operating license is subject to all relevant provisions of the National Land Transport Act 05 of 2009, the National Land Transport Regulations of 2009, the Regulations of Gauteng Public Transport Regulatory Entity of 2011, National Road Traffic Act 93 of 1996, Regulations in terms of the National Road Traffic Act, 1996 and all the by-laws relevant to the local authority within the applicant's area of operation.

2. A valid certificate of fitness (COF) must be submitted to the Gauteng Provincial Regulatory Entity on an annual basis, that is, one year from the date of issue.

3. The vehicle that was approved for the operations shall not be altered without the approval of the Gauteng Provincial Regulatory Entity.

4. The distinguishing mark issued with the operating licence must be displayed on the vehicle at all times in the manner prescribed.

5. This service is for the conveyance of groups of passengers on pre-arranged trips including special events with a chauffer driven vehicle.

6. A "special event" means a cultural, marriage, funerals, religious, sporting (supporters or participants), recreational

event, or any entertainment, conference, exhibition or show, which is to occur or be held on a specific day or a number of specific consecutive days at a predetermined venue or venues.

7. The vehicle must be marked in the prescribed manner.

8. In the case of a long distance service the holder must keep in the vehicle a complete passenger list as prescribed,

namely, name of passenger, contact person, contact number and address.

9. The authority and conditions contained herein may be reviewed at any time. NOTE: THESE CONDITIONS MUST BE DISPLAYED WITHIN THE VEHICLE AT ALL TIMES.

| 1) AOGPGP0119496 2) BOPHELONG COMMUNITY 2 INDEPENDENT SCHOOL 056-903 NF | |
|--|--|
| 4) not available New OL | 5) 1 x 22 (Seating) |
| 6) | Gazette Number: NMBTSHW69 (18 Jul 2016) |
| 7.1.) Proposed List of Routes | |
| 7.1.1.) Charter service | |
| points within the province of Gauteng. ORIGIN: From points situated within the Province of Ga DESCRIPTION: Trips must be between points situated destination within the boundaries of the Republic of Son points within the Province of Gauteng. TIME-TABLE: Pre-arranged trips. SERVICE CONDITIONS IMPOSED BY GAUTENG PR 1. This operating license is subject to all relevant provis Land Transport Regulations of 2009, the Regulations of Road Traffic Act 93 of 1996, Regulations in terms of the the local authority within the applicant's area of operation 2. A valid certificate of fitness (COF) must be submitted that is, one year from the date of issue. 3. The vehicle that was approved for the operating lic prescribed. 5. This service is for the conveyance of groups of passe chauffer driven vehicle. 6. A "special event" means a cultural, marriage, funera event, or any entertainment, conference, exhibition or s specific consecutive days at a predetermined venue or 7. The vehicle must be marked in the prescribed manner | within the boundaries of the Republic of South Africa and back to auteng. I within the Province of Gauteng to points with a common uth Africa and transporting the same group back to the starting COVINCIAL REGULATORY ENTITY : sions of the National Land Transport Act 05 of 2009, the National of Gauteng Public Transport Regulatory Entity of 2011, National e National Road Traffic Act, 1996 and all the by-laws relevant to on. d to the Gauteng Provincial Regulatory Entity on an annual basis, hall not be altered without the approval of the Gauteng Provincial ence must be displayed on the vehicle at all times in the manner engers on pre-arranged trips including special events with a als, religious, sporting (supporters or participants), recreational show, which is to occur or be held on a specific day or a number of venues. er. st keep in the vehicle a complete passenger list as prescribed, umber and address. |

ΜΤΗΑΤΗΑ

Address to which representations must be submitted: The Secretary: Local Road Transportation Board, Private Bag X5036, Mthatha, 5100, and the respective applicant.

Adres waarheen vertoë gerig moet word: Die Sekretaris, Plaaslike Padvervoerraad, Privaat Sak X5036, Mthatha, 5100, en die betrokke applikant.

The detailed route description is available at the Transportation Board Offices in Mthatha.

| ORT110 NAT | | |
|---|--|--|
| 1) AOECORTL12304 2) LAMAVUSO TRANSPORT 7 1998-069540-23 | NO. 19 TYAMZASHE, KWEZI TOWNSHIP, MTHATHA, 5099 1 x 70 (Section) | |
| 4) not available New OL6) | 5) 1 x 70 (Seating) Gazette Number: ORT110 NAT (28 Jul 2016) | |
| 7.1.) Proposed List of Routes7.1.1.) Bus-type-service | | |
| Engcobo to Cofimvaba, Arrives at Cofimvaba bus rank passes Takastad to Cradock, Cradock to Graafreinet, 0 | rcortdbus183(3100P24309OL10229113)Conveyance of ngle joins Sutherland street R61, Ngcobo Main Road-departs from -stops joins R61again to Queenstown-, joins R61 to Tarkastad , Graafreinet to Beauford West, Beauford West Lainburg to a Stock Road, Stock Road Terminus and the last stopping point | |
| 1) AOECORTL12304 2) LAMAVUSO TRANSPORT 8 1998-069540-23 | 3) NO. 19 TYAMZASHE, KWEZI TOWNSHIP, MTHATHA, 5099 | |
| 4) not available New OL6) | 5) 1 x 70 (Seating) Gazette Number: ORT110 NAT (28 Jul 2016) | |
| , | Gazette Nullidel. OKTTO NAT (20 Jul 2010) | |
| 7.1.) Proposed List of Routes7.1.1.) Bus-type-service | | |
| Engcobo to Cofimvaba, Arrives at Cofimvaba bus rank passes Takastad to Cradock, Cradock to Graafreinet, (| rcortdbus183(3100P24309OL10229113)Conveyance of ngle joins Sutherland street R61, Ngcobo Main Road-departs from -stops joins R61again to Queenstown-, joins R61 to Tarkastad , Graafreinet to Beauford West, Beauford West Lainburg to a Stock Road, Stock Road Terminus and the last stopping point | |
| 1) AOECORTL12305 2) LAMAVUSO TRANSPORT | 3) NO. 19 TYAMZASHE, KWEZI TOWNSHIP, MTHATHA, | |
| 0 1998-069540-23 | 5099 | |
| 4) not available New OL6) | 5) 1 x 70 (Seating) Gazette Number: ORT110 NAT (28 Jul 2016) | |
| 7.1.) Proposed List of Routes7.1.1.) Bus-type-service | | |
| Engcobo to Cofimvaba, Arrives at Cofimvaba bus rank passes Takastad to Cradock, Cradock to Graafreinet, (| rcortdbus183(3100P24309OL10229113)Conveyance of ngle joins Sutherland street R61, Ngcobo Main Road-departs from -stops joins R61again to Queenstown-, joins R61 to Tarkastad , Graafreinet to Beauford West, Beauford West Lainburg to a Stock Road, Stock Road Terminus and the last stopping point | |
| 1) AOECORTL12305 2) LAMAVUSO TRANSPORT 1 1998-069540-23 | 3) NO. 19 TYAMZASHE, KWEZI TOWNSHIP, MTHATHA, 5099 | |
| 4) not available New OL6) | 5) 1 x 70 (Seating) Gazette Number: ORT110 NAT (28 Jul 2016) | |
| 7.1.) Proposed List of Routes7.1.1.) Bus-type-service | | |
| 7.1.1.1. Mthatha (Origin), STOCK (Nyanga) (Destination) - ecbrcortdbus183(3100P24309OL10229113)Conveyance of passengers and their personal effects from Circus Triangle joins Sutherland street R61, Ngcobo Main Road-departs from Engcobo to Cofimvaba, Arrives at Cofimvaba bus rank-stops joins R61again to Queenstown-, joins R61 to Tarkastad , passes Takastad to Cradock, Cradock to Graafreinet, Graafreinet to Beauford West, Beauford West Lainburg to Worcester, Worcester to Paarl, passing Paarl to Nyanga Stock Road, Stock Road Terminus and the last stopping point and Back to Mthatha | | |
| 1) AOECORTL12305 2) LAMAVUSO TRANSPORT | 3) NO. 19 TYAMZASHE, KWEZI TOWNSHIP, MTHATHA, | |

- 2
- 1998-069540-23

5099

| 622 No. 40136 | GOVERNMENT G | AZETTE, 15 JULY 2016 |
|--|---|--|
| 4) not available 6) | New OL | 5) 1 x 70 (Seating) Gazette Number: ORT110 NAT (28 Jul 2016) |
| 7.1.) Proposed List 7.1.1.) Bus-type-se | | |
| passenger Engcobo to passes Tal | s and their personal effects from Circus Triar o Cofimvaba, Arrives at Cofimvaba bus rank- kastad to Cradock, Cradock to Graafreinet, G Worcester to Paarl, passing Paarl to Nyang | cortdbus183(3100P24309OL10229113)Conveyance of igle joins Sutherland street R61, Ngcobo Main Road-departs from stops joins R61again to Queenstown-, joins R61 to Tarkastad , Graafreinet to Beauford West, Beauford West Lainburg to a Stock Road, Stock Road Terminus and the last stopping point |
| 1) AOECORTL1230 3 | 05 2) LAMAVUSO TRANSPORT 1998-069540-23 | 3) NO. 19 TYAMZASHE, KWEZI TOWNSHIP, MTHATHA, 5099 |
| 4) not available 6) | New OL | 5) 1 x 70 (Seating) Gazette Number: ORT110 NAT (28 Jul 2016) |
| 7.1.) Proposed List 7.1.1.) Bus-type-se | | |
| passengen Engcobo to passes Tal | s and their personal effects from Circus Triar o Cofimvaba, Arrives at Cofimvaba bus rank- kastad to Cradock, Cradock to Graafreinet, G Worcester to Paarl, passing Paarl to Nyang | cortdbus183(3100P24309OL10229113)Conveyance of agle joins Sutherland street R61, Ngcobo Main Road-departs from stops joins R61again to Queenstown-, joins R61 to Tarkastad , Graafreinet to Beauford West, Beauford West Lainburg to a Stock Road, Stock Road Terminus and the last stopping point |
| 1) AOECORTL1230 4 | 05 2) LAMAVUSO TRANSPORT 1998-069540-23 | 3) NO. 19 TYAMZASHE, KWEZI TOWNSHIP, MTHATHA, 5099 |
| 4) not available 6) | New OL | 5) 1 x 70 (Seating) Gazette Number: ORT110 NAT (28 Jul 2016) |
| 7.1.) Proposed List | | |
| passengen Engcobo to passes Tal | Origin), STOCK (Nyanga) (Destination) - ecbr s and their personal effects from Circus Triar o Cofimvaba, Arrives at Cofimvaba bus rank- kastad to Cradock, Cradock to Graafreinet, G Worcester to Paarl, passing Paarl to Nyang | cortdbus183(3100P24309OL10229113)Conveyance of ngle joins Sutherland street R61, Ngcobo Main Road-departs from stops joins R61again to Queenstown-, joins R61 to Tarkastad , Graafreinet to Beauford West, Beauford West Lainburg to a Stock Road, Stock Road Terminus and the last stopping point |
| 1) AOECORTL1230 5 | 05 2) LAMAVUSO TRANSPORT 1998-069540-23 | 3) NO. 19 TYAMZASHE, KWEZI TOWNSHIP, MTHATHA, 5099 |
| 4) not available 6) | New OL | 5) 1 x 70 (Seating) Gazette Number: ORT110 NAT (28 Jul 2016) |
| 7.1.) Proposed List 7.1.1.) Bus-type-se | | |
| 7.1.1.1. Mthatha (C passenger Engcobo to passes Tal | Origin), STOCK (Nyanga) (Destination) - ecbr s and their personal effects from Circus Triar o Cofimvaba, Arrives at Cofimvaba bus rank- kastad to Cradock, Cradock to Graafreinet, G Worcester to Paarl, passing Paarl to Nyang | cortdbus183(3100P24309OL10229113)Conveyance of Igle joins Sutherland street R61, Ngcobo Main Road-departs from stops joins R61again to Queenstown-, joins R61 to Tarkastad , Graafreinet to Beauford West, Beauford West Lainburg to a Stock Road, Stock Road Terminus and the last stopping point |

WARNING!!!

To all suppliers and potential suppliers of goods to the Government Printing Works

The Government Printing Works would like to warn members of the public against an organised syndicate(s) scamming unsuspecting members of the public and claiming to act on behalf of the Government Printing Works.

One of the ways in which the syndicate operates is by requesting quotations for various goods and services on a quotation form with the logo of the Government Printing Works. Once the official order is placed the syndicate requesting upfront payment before delivery will take place. Once the upfront payment is done the syndicate do not deliver the goods and service provider then expect payment from Government Printing Works.

Government Printing Works condemns such illegal activities and encourages service providers to confirm the legitimacy of purchase orders with GPW SCM, prior to processing and delivery of goods.

To confirm the legitimacy of purchase orders, please contact:

Renny Chetty (012) 748-6375 (Renny.Chetty@gpw.gov.za),

Anna-Marie du Toit (012) 748-6292 (Anna-Marie.DuToit@gpw.gov.za) and

Siraj Rizvi (012) 748-6380 (Siraj.Rizvi@gpw.gov.za)

Printed by and obtainable from the Government Printer, Bosman Street, Private Bag X85, Pretoria, 0001 Contact Centre Tel: 012-748 6200. eMail: info.egazette@gpw.gov.za Publications: Tel: (012) 748 6053, 748 6061, 748 6065